Banning Industrial 1219 and 1431 West Lincoln Street Banning, Riverside County, California

September 1, 2022

Terracon Project No. LA227292



Prepared for:

Brown Strauss, Inc. Aurora, Colorado

Prepared by:

Terracon Consultants, Inc. Colton, California

terracon.com



Environmental Facilities Geotechnical Materials

September 1, 2022



Brown Strauss, Inc. 2495 Uravan Street Aurora, Colorado 80011

Attn: Mr. Ryan Secrist

P: (303) 576-6215

E: rsecrist@brownstrauss.com

Re: Phase I Environmental Site Assessment

Banning Industrial

1219 and 1431 West Lincoln Street

Banning, Riverside County, California 92220

(Riverside County Assessor Parcel Numbers: 540-020, 540-180-022, and 540-180-026)

Terracon Project No. LA227292

Dear Mr. Secrist:

Terracon Consultants, Inc. (Terracon) is pleased to submit the enclosed Phase I Environmental Site Assessment (ESA) report for the above-referenced site. This assessment was performed in accordance with Agreement for Services associated with the Terracon Proposal No. PLA227292, dated August 2, 2022.

We appreciate the opportunity to be of service to you on this project. In addition to Phase I services, our professionals provide geotechnical, environmental, construction materials, and facilities services on a wide variety of projects locally, regionally and nationally. For more detailed information on all of Terracon's services please visit our website at www.terracon.com. If there are any questions regarding this report or if we may be of further assistance, please do not hesitate to contact us.

Sincerely,

Same Helman

Terracon Consultants, Inc.

Laura S. Hedman

Staff Geologist

Jennifer S. Van

Environmental Group Manager

Tong timbering

Tony P. Mikacich, PG

Senior Geologist / Department Manager I

Attachments

Terracon Consultants Inc. 1355 East Cooley Drive, Colton, California 92324-3954

P 909-824-7311 F 909-301-6016 terracon.com



Environmental

TABLE OF CONTENTS

			Page No.
EXEC	UTIVE	SUMMARY	1
	Findi	ngs and Opinions	1
	Signi	ficant Data Gaps	3
	Conc	clusions	3
	Reco	ommendations	3
1.0	INTR	ODUCTION	4
	1.1	Site Description	4
	1.2	Scope of Services	4
	1.3	Standard of Care	5
	1.4	Additional Scope Limitations, ASTM Deviations and Data Gaps	5
	1.5	Reliance	6
	1.6	Client Provided Information	6
2.0	PHY	SICAL SETTING	7
3.0	HIST	ORICAL USE INFORMATION	8
	3.1	Historical Topographic Maps, Aerial Photographs, Sanborn Maps	8
	3.2	Historical City Directories	10
	3.3	Site Ownership / Title Search	11
	3.4	Environmental Liens and Activity and Use Limitations	12
	3.5	Interviews Regarding Current and Historical Site Uses	12
	3.6	Prior Report Review	12
4.0	REC	ORDS	13
	4.1	Federal and State/Tribal Databases	13
	4.2	Local Agency Inquiries	16
	4.3	Local Area Knowledge	17
5.0	SITE	RECONNAISSANCE	17
	5.1	General Site Information	17
	5.2	Overview of Current Site Occupants and Site Operations	18
	5.3	Site Observations	18
6.0	ADJ	OINING PROPERTY RECONNAISSANCE	20
7.0	ADD	ITIONAL SERVICES	20
8.0	DEC	LARATION	21

TABLE OF CONTENTS (continued)

APPENDICES

APPENDIX A Exhibit 1 - Topographic Map, Exhibit 2 - Site Diagram

APPENDIX B Site Photographs

APPENDIX C Historical Documentation and User Questionnaire

APPENDIX D Environmental Database Information

APPENDIX E Credentials

APPENDIX F Description of Terms and Acronyms

Banning Industrial Banning, California

September 1, 2022 Terracon Project No. LA227292



EXECUTIVE SUMMARY

This Phase I Environmental Site Assessment (ESA) was performed in accordance with Agreement for Services associated with the Terracon Proposal No. PLA227292, dated August 2, 2022, and was conducted consistent with the procedures included in ASTM E1527-13, *Standard Practice for Environmental Site Assessments: Phase I Environmental Site Assessment Process*. The ESA was conducted under the supervision or responsible charge of Jennifer S. Van, Environmental Professional. Sabrina Chantler performed the site reconnaissance on August 11, 2022.

Findings and Opinions

A summary of findings is provided below. It should be recognized that details were not included or fully developed in this section, and the report must be read in its entirety for a comprehensive understanding of the items contained herein.

Site Description and Use

The site is located at 1219 and 1431 West Lincoln Street in Banning, Riverside County, California 92220. The site consists of three contiguous parcels of generally vacant land, totaling approximately 14.92-acres, and identified by Riverside County assessor parcel numbers (APNs): 540-020, 540-180-022, and 540-180-026. The site is further improved with a small animal enclosure and utilities. At the time of the site reconnaissance, the site was observed to be unoccupied.

Historical Information

Based on review of the historical information, the site consisted of undeveloped land from as early as 1901, followed by agricultural land activities from at least 1938 until sometime between 1953 and 1961. By 1961, the central and eastern portions of the site appeared graded, and another homestead/dwelling and apparent trailers/containers were visible. By 1989, the homestead/dwelling on the eastern portion of the site appeared to have been removed, followed by the apparent removal of the remaining homestead/dwelling on the western portion of the site, by 1990. Based on the 2002 aerial photograph, apparent containers/trailers were visible throughout the site. By 2006, the containers/trailers appeared to have been removed; however, an apparent container/trailer was visible in the 2016 aerial photograph. Based on the 2012 aerial photograph, an apparent water tank and small animal enclosure were visible, on the southwestern portion of the site. Mr. Michael Baldi, site owner, stated that the animal enclosure was used for cattle (for a brief period of time), which were subsequently removed from the site. At the time of the visual reconnaissance, the container/trailer had been removed from the site, and site appeared generally vacant.

Historically, the site has been used for agricultural activities (orchards), from at least 1938 until sometime between 1953 and 1961, which may include the use of pesticides and herbicides. Most

Banning Industrial Banning, California

September 1, 2022 Terracon Project No. LA227292



currently used agricultural chemicals do not persist for extended periods of time in the environment if applied appropriately; however, some agricultural chemicals persist in the environment, especially if misapplied. In addition, structures indicative of potential mixing of pesticides and/or herbicides were not observed onsite in the historical aerial photographs reviewed. In Terracon's experience, the application of herbicides and pesticides to agricultural fields can leave trace amounts of the compounds in the soil and/or groundwater; however, these residual amounts are generally below risk-based screening levels. Pesticide and/or herbicide misuse or vegetative stress were not observed on the site during the site reconnaissance.

The surrounding properties consisted of undeveloped land, with a railroad (Southern Pacific) to the north and an existing road (West Lincoln Street) to the south. By 1938, the surrounding properties appeared as agricultural land, with two apparent homesteads/dwellings to the adjacent south. By 1949, portions of the land, north of the railroad, appeared graded, and two more homesteads/dwellings were visible, on the land to the adjacent south. By 1961, the existing highway to the north (Christopher Columbus Transcontinental Highway/Interstate 10 Freeway) appeared to be in the early stages of development, followed by commercial development (further north), an apparent commercial building developed to the east, and the land to the west appeared graded and vacant. By 1967, the freeway to the north appeared fully developed. Commercial development continued, from the 1980s through the early 2000s, with the development of the existing commercial buildings to the east (various automotive businesses such as California Collision Center, Express Tires & Auto Repair, and precision Auto Service, 1143 West Lincoln Street, and Color Fast Industries, Dicks Tire Mart, Entrada Door Inc., EPD Wearness USA Inc., First Place Powder Coating, 1177 West Lincoln Street); an apparent dwelling/structure to the west; existing commercial/construction buildings developed further southeast (Zimmerman Larry Woodworking and Trench Shoring, 1184 West Lincoln Street); and trailers/containers were visible on the land to the south-southwest. Around 2002, homesteads/dwellings appeared to have been removed from the southeast and west. The site has remained consistent through the present. Recognized environmental conditions (RECs) were not identified in connection with the historical documentation.

Records Review

Selected federal and state environmental regulatory databases as well as responses from state and local regulatory agencies were reviewed. The site was not identified in the regulatory database information.

The remaining listed facilities do not constitute RECs based upon facility characteristics, distance, and/or topographic gradient in relation to the site.

Site Reconnaissance

During the site reconnaissance, Terracon observed an approximately 800-gallon water aboveground storage tank, and a pile of asphalt debris/cuttings (approximately 1-cubic yard). RECs were not identified in connection with the site.

Banning Industrial ■ Banning, California
September 1, 2022 ■ Terracon Project No. LA227292



Adjoining Properties

The northern adjoining properties consisted of Southern Pacific railroad, followed by the Christopher Columbus Transcontinental Highway (Interstate 10 Freeway), multi-tenant retail building (1510-1431 West Ramsey Street), and a vacant retail building (1374 West Ramsey Street). The eastern adjoining properties consisted of multi-tenant commercial buildings (1143 West Lincoln Street) and multi-tenant commercial building (1177 West Lincoln Street). West Lincoln Street abutted the site to the south, followed by residential dwellings and vacant land (1222-1476 West Lincoln Street), vacant land (1184 West Lincoln Street) to the southeast, and a residential dwelling (1522 West Lincoln Street) to the southwest. The western adjoining property consisted of vacant land (1541 West Lincoln Street). RECs were not observed with the adjoining properties.

Significant Data Gaps

Significant data gaps were not identified.

Conclusions

We have performed a Phase I ESA consistent with the procedures included in ASTM Practice E 1527-13 of the Banning Industrial site, located at 1219 and 1431 West Lincoln Street, Banning, Riverside County, California 92220 (Riverside County Assessor Parcel Numbers: 540-020, 540-180-022, and 540-180-026), the site. RECs or Controlled RECs (CRECs) were not identified in connection with the site.

Recommendations

Based on the scope of services, limitations, and conclusions of this assessment, Terracon does not recommend additional investigation at this time.

Banning Industrial ■ Banning, California September 1, 2022 ■ Terracon Project No. LA227292



1.0 INTRODUCTION

1.1 Site Description

Site Name	Banning Industrial	
Site Location/Address	1219 and 1431 West Lincoln Street, Banning, Riverside County, California (Riverside County Assessor Parcel Numbers: 540-020, 540-180-022, and 540-180-026)	
Land Area	Consists of an approximately three contiguous parcels totaling approximately 14.92-acres.	
Site Improvements	The site consisted of generally vacant land.	
Anticipated Future Site Use	Redevelopment for commercial use	
Reason for the ESA	Assist the client with acquiring the site.	

The location of the site is depicted on Exhibit 1 of Appendix A, which was reproduced from a portion of the Beaumont, California and Cabazon, California, USGS 7.5-minute series topographic map (2018). The site and adjoining properties are depicted on the Site Diagram, which is included as Exhibit 2 of Appendix A. Acronyms and terms used in this report are described in Appendix F.

1.2 Scope of Services

This Phase I ESA was performed in accordance with Agreement for Services associated with the Terracon Proposal No. PLA227292 dated August 2, 2022, and was conducted consistent with the procedures included in ASTM E1527-13, *Standard Practice for Environmental Site Assessments: Phase I Environmental Site Assessment Process*. The purpose of this ESA was to assist the client in developing information to identify RECs in connection with the site as reflected by the scope of this report. This purpose was undertaken through user-provided information, a regulatory database review, historical and physical records review, interviews, including local government inquiries, as applicable, and a visual noninvasive reconnaissance of the site and adjoining properties. Limitations, ASTM deviations, and significant data gaps (if identified) are noted in the applicable sections of the report.

ASTM E1527-13 contains a new definition of "migrate/migration," which refers to "the movement of hazardous substances or petroleum products in any form, including, for example, solid and liquid at the surface or subsurface, and vapor in the subsurface." By including this explicit reference to migration in ASTM E1527-13, the Standard clarifies that the potential for vapor migration should be addressed as part of a Phase I ESA. This Phase I ESA has considered vapor migration in evaluation of RECs associated with the site.

Banning Industrial Banning, California

September 1, 2022 Terracon Project No. LA227292



1.3 Standard of Care

This ESA was performed in accordance with generally accepted practices of this profession, undertaken in similar studies at the same time and in the same geographical area. We have endeavored to meet this standard of care, but may be limited by conditions encountered during performance, a client-driven scope of work, or inability to review information not received by the report date. Where appropriate, these limitations are discussed in the text of the report, and an evaluation of their significance with respect to our findings has been conducted.

Phase I ESAs, such as the one performed at this site, are of limited scope, are noninvasive, and cannot eliminate the potential that hazardous, toxic, or petroleum substances are present or have been released at the site beyond what is identified by the limited scope of this ESA. In conducting the limited scope of services described herein, certain sources of information and public records were not reviewed. It should be recognized that environmental concerns may be documented in public records that were not reviewed. No ESA can wholly eliminate uncertainty regarding the potential for RECs in connection with a property. Performance of this practice is intended to reduce, but not eliminate, uncertainty regarding the potential for RECs. No warranties, express or implied, are intended or made. The limitations herein must be considered when the user of this report formulates opinions as to risks associated with the site or otherwise uses the report for any other purpose. These risks may be further evaluated – but not eliminated – through additional research or assessment. We will, upon request, advise you of additional research or assessment options that may be available and associated costs.

1.4 Additional Scope Limitations, ASTM Deviations and Data Gaps

Based upon the agreed-on scope of services, this ESA did not include subsurface or other invasive assessments, vapor intrusion assessments or indoor air quality assessments (i.e. evaluation of the presence of vapors within a building structure), business environmental risk evaluations, or other services not particularly identified and discussed herein. Credentials of the company (Statement of Qualifications) have not been included in this report but are available upon request. Pertinent documents are referred to in the text of this report, and a separate reference section has not been included. Reasonable attempts were made to obtain information within the scope and time constraints set forth by the client; however, in some instances, information requested is not, or was not, received by the issuance date of the report. Information obtained for this ESA was received from several sources that we believe to be reliable; nonetheless, the authenticity or reliability of these sources cannot and is not warranted hereunder.

An evaluation of the significance of limitations and missing information with respect to our findings has been conducted, and where appropriate, significant data gaps are identified and discussed in the text of the report. However, it should be recognized that an evaluation of significant data gaps is based on the information available at the time of report issuance, and an evaluation of information received after the report issuance date may result in an alteration of our conclusions, recommendations, or opinions. We have no obligation to provide information obtained or discovered by us after the issuance date of the report, or to perform any additional services,

Banning Industrial

Banning, California

September 1, 2022 ■ Terracon Project No. LA227292



regardless of whether the information would affect any conclusions, recommendations, or opinions in the report. This disclaimer specifically applies to any information that has not been provided by the client.

This report represents our service to you as of the report date and constitutes our final document; its text may not be altered after final issuance. Findings in this report are based upon the site's current utilization, information derived from the most recent reconnaissance and from other activities described herein; such information is subject to change. Certain indicators of the presence of hazardous substances or petroleum products may have been latent, inaccessible, unobservable, or not present during the most recent reconnaissance and may subsequently become observable (such as after site renovation or development). Further, these services are not to be construed as legal interpretation or advice.

1.5 Reliance

This ESA report is prepared for the exclusive use and reliance of Brown Strauss, Inc. Use or reliance by any other party is prohibited without the written authorization of Brown Strauss Inc. and Terracon Consultants, Inc. (Terracon).

Reliance on the ESA by the client and all authorized parties will be subject to the terms, conditions and limitations stated in the proposal, ESA report, and Terracon's Agreement for Services. The limitation of liability defined in the Agreement for Services is the aggregate limit of Terracon's liability to the client and all relying parties.

Continued viability of this report is subject to ASTM E1527-13 Sections 4.6 and 4.8. If the ESA will be used by a different user (third party) than the user for whom the ESA was originally prepared, the third party must also satisfy the user's responsibilities in Section 6 of ASTM E1527-13.

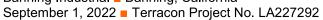
1.6 Client Provided Information

Prior to the site visit, Mr. Ryan Secrist, client's representative, was asked to provide the following user questionnaire information as described in ASTM E1527-13 Section 6.

Client Questionnaire Responses

Client Questionnaire Item	Client Did Not	Client's Response	
	Respond	Yes	No
Specialized Knowledge or Experience that is material to a REC in connection with the site.			Х
Actual Knowledge of Environmental Liens or Activity Use Limitations (AULs) that may encumber the site.			Х

Banning Industrial Banning, California





Client Questionnaire Item	Client Did Not Respond	Client's Response	
	Respond	Yes	No
Actual Knowledge of a Lower Purchase Price because contamination is known or believed to be present at the site.			X
Commonly Known or Reasonably Ascertainable Information that is material to a REC in connection with the site.			Х
Obvious Indicators of Contamination at the site.			Х

Terracon's consideration of the client provided information did not identify RECs. A copy of the questionnaire is included in Appendix C.

2.0 PHYSICAL SETTING

Physica	Setting Information	Source				
	Topography					
Site Elevation	Approximately 2,370 to 2,410 feet above mean sea level	USGS Topographic Maps; Beaumont, California and Cabazon, California				
Topographic Gradient	Sloping toward the southeast	Quadrangles, dated 2018, and Microsoft Bing Map Data (2022),				
Closest Surface Water	Montgomery Creek, is located approximately 1,100 feet southwest of the site.	www.bing.com/maps (Appendix A)				
	Soil Characteristics	6				
Soil Type	GyC2: Greenfield sandy loam, 2 to 8 percent slopes, eroded; RaB2: Ramona sandy loam, 2 to 5 percent slopes, eroded.					
Description	GyC2: Well drained soils. A typical soil profile consists of 0 to 26 inches below ground surface (bgs) sandy loam, 26 to 43 inches bgs fine sandy loam, 43 to 60 inches bgs loam, and 60 to 72 inches bgs stratified loamy sand to sandy loam. The parent material consists of alluvium derived from granite. RaB2: Well drained soils. A typical soil profile consists of 0 to 14 inches bgs sandy loam, 14 to 23 inches bgs fine sandy loam, 23 to 68 inches bgs sandy clay loam,	Riverside County, CA USDA-NRCS Web Soil Survey, issued September 13, 2021, https://websoilsurvey.sc.egov.usda.gov				

Banning Industrial

Banning, California





Physica	I Setting Information	Source
	and 68 to 74 inches bgs gravelly sandy loam. The parent material consists of alluvium derived from granite.	
	Geology/Hydrogeolo	ду
Formation	Older surficial sediments (Qf)	
Description	Weakly indurated alluvial fan deposits dissected or partially so; Alluvial fan of the San Gorgonio Pass, sand and gravel of plutonic and gneissic detritus derived from rising San Bernardino mountains to the north, dissected at lower south margins (Quaternary).	Geologic map of the Beaumont quadrangle, Riverside County, California (Dibblee, T.W. and Minch, J.A.; Dibblee Geological Foundation, 2003); https://ngmdb.usgs.gov/mapview
Estimated Depth to First Occurrence of Groundwater	Site: No data readily available. Vicinity: Approximately 519 feet bgs as measured in observation wells, located approximately 4,600 feet west of the site (last measured in October 2010).	Department of Water Resources State of California, Water Data Library; San Gorgonio Pass Subbasin Site Code No. 339231N1169081; State Well No. 03S01E08M001S; https://wdl.water.ca.gov
*Hydrogeologic Not known - may be inferred to be parallel to topographic gradier to the southeast).		

^{*} The groundwater flow direction and the depth to shallow, unconfined groundwater, if present, would likely vary depending upon seasonal variations in rainfall and other hydrogeological features. Without the benefit of on-site groundwater monitoring wells surveyed to a datum, groundwater depth and flow direction beneath the site cannot be directly ascertained.

3.0 HISTORICAL USE INFORMATION

Terracon reviewed the following historical sources to develop a history of the previous uses of the site and surrounding area, in order to help identify RECs associated with past uses. Copies of selected historical documents are included in Appendix C.

3.1 Historical Topographic Maps, Aerial Photographs, Sanborn Maps

Readily available historical USGS topographic maps, selected historical aerial photographs (at approximately 10- to-15-year intervals) were reviewed to evaluate land development and obtain information concerning the history of development on and near the site. Reviewed historical topographic maps and aerial photographs are summarized below.

Historical fire insurance maps produced by the Sanborn Map Company were requested from Environmental Data Resources, Inc. (EDR) to evaluate past uses and relevant characteristics of the site and surrounding properties. EDR provided Sanborn maps were not available.

Banning Industrial

Banning, California

September 1, 2022 ■ Terracon Project No. LA227292



Topographic maps:

- San Jacinto, California; published in **1901** (1:125,000)
- Banning, California; published in 1943 from 1941 aerial photographs;
 published in 1956 from 1951 aerial photographs (1:62,500)
- o Banning, California; published in **1948** (1:50,000)
- Beaumont, California; published in 1953 from 1949 aerial photographs; published in 1972 from 1972 aerial photographs; published in 1988 from 1949 aerial photographs; published in 1996 from 1994 aerial photographs; published in 2012, 2015, 2018 (1:24,000)
- Cabazon, California; published in 1956 from **1951** aerial photographs; published in 1972 from **1972** aerial photographs; published in 1988 from **1985** aerial photographs; published in 1996 from **1994** aerial photographs; published in **2012**, **2015**, **2018** (1:24,000)

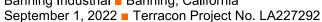
Aerial photographs:

- o USDA, **1938**, **1949**, **1953**, **1961**, **1967**, **1985**, **1989**, and **1990**, 1"=500"
- USGS, 1975, 1"=500"
- USGS/DOQQ, 1996 and 2002, 1"=500
- USDA/NAIP, 2006, 2009, 2012, and 2016, 1"=500"

Historical Maps and Aerial Photographs

Direction	Description
Site	Undeveloped land (1901); agricultural land (1938); apparent homesteads/dwellings depicted on the southern portion of the site (1949-1953); the central and eastern portions of the site appeared graded, and another homestead/dwelling and apparent trailers/containers were visible (1961-1985); the homestead/dwelling on the eastern portion of the site appeared to have been removed (1989); the remaining homestead/dwelling on the western portion of the site appeared to have been removed (1990-1996); apparent containers/trailers depicted throughout the site (2002); the containers/trailers appeared to have been removed (2006-2009); an apparent water container and small animal enclosure, located on the southwestern portion of the site (2012); an apparent container/trailer was visible (2016).
North	A railroad followed by undeveloped land (1901); agricultural land (1938); portions of the land, north of the railroad, appeared graded (1949-1953); early development of the existing highway, followed by commercial development (further north) (1961); the Christopher Columbus Transcontinental Highway appears fully developed (1967-2016).
East	Undeveloped land (1901); agricultural land (1938-1953); an apparent commercial building developed (1961-1967); agricultural activities appeared to have ceased (1975); portions of the land appeared graded (1989-2002); the existing commercial buildings developed (2006-2016).

Banning Industrial Banning, California





Direction	Description		
South	An existing road (West Lincoln Street), followed undeveloped land and a road (South 12 th Street) (1901); agricultural land and two apparent homesteads/dwellings (1938); two more homesteads/dwellings were visible (1949-1967); existing construction buildings developed further southeast (1975); an existing dwelling developed (1985); trailers/containers were visible on the land to the south-southwest (1989); southeastern homesteads/dwellings appeared to have been removed (2002-2016).		
West	Undeveloped land (1901); agricultural land (1938-1953); appears graded (1961); an apparent dwelling was visible (1985-1996); the dwelling appeared to have been removed (2002-2016).		

Historically, the site has been used for agricultural activities (orchards), from at least 1938 until sometime between 1953 and 1961, which may include the use of pesticides and herbicides. Most currently used agricultural chemicals do not persist for extended periods of time in the environment if applied appropriately; however, some agricultural chemicals persist in the environment, especially if misapplied. In addition, structures indicative of potential mixing of pesticides and/or herbicides were not observed onsite in the historical aerial photographs reviewed. In Terracon's experience, the application of herbicides and pesticides to agricultural fields can leave trace amounts of the compounds in the soil and/or groundwater; however, these residual amounts are generally below risk-based screening levels. Pesticide and/or herbicide misuse or vegetative stress were not observed on the site during the site reconnaissance.

3.2 **Historical City Directories**

EDR Digital Archive and Haines Criss-Cross Directory city directories used in this study were made available EDR (selected years reviewed: 1971-2017) and were reviewed at approximate five-year intervals, if readily available. West Lincoln Street listings not available prior to 1971. The current street address for the site was identified as 1219. 1431 West Lincoln Street was not identified in the city directories.

Historical City Directories

Direction	Description	
Site	1219 West Lincoln Street : Skare Harlan (1971); Don Cook (1976); Konnie Becerra (1980-1985); no listings (1990-2017).	
	1431 West Lincoln Street: no listings (1971-2017).	
North	Unaddressed highway-no listings	

Banning Industrial ■ Banning, California





Direction	Description		
	<u>1177 West Lincoln Street</u> : no listings (1971-2000); Color Fast Industries (2005); Dicks Tire Mart, Entrada Door Inc., EPD Wearness USA Inc., First Place Powder Coating (2010); Entrada Door Inc., EPD Wearness USA Inc., First Place Powder Coating (2014); Entrada Door Inc., EPD Wearness USA Inc., First Place Powder Coating; I-10 Commerce Center SBDO LP (2017).		
East	<u>1143 West Lincoln Street</u> : Vardanian Armen (1971-1980); no listings (1985); Pearl Vardanian (1990); no listings (1992-2000); "Occupants unknown" (2005); Bell Jeffrey, Belovac, California Collision Ctr, D&S Builders, Down Low Customz, Express Tires & Auto Repair, RTI Industries, Showcase, Tomms Auto Body (2010); Express Tires & Auto Repair, Fastenal, Harrison Air Conditioning, Harrison Contracting, i-10 Commerce Center San Bernardino, Precisions Auto Service, Pulte Homes, RTI Industries, Tomms Auto Body (2014-2017).		
	<u>1184 West Lincoln Street</u> : no listings (1971-1990); Stretch Plastics (1992-1995); Zimmerman Larry Woodworking (2000-2005); <u>Trench Shoring</u> (2010-2017).		
	1222 West Lincoln Street : Residential listings (1971-1995); "Occupant unknown" (2000); no listings (2005-2017).		
	1380 West Lincoln Street : no listings (1971); Residential listings (1976-2005); Robles Pipeline Laying Inc, Southern Valley Waterfeatures (2010); Robles Toni, Southern Valley Waterfeatures (2014-2017).		
South	1430 West Lincoln Street: Residential listings (1971-2017).		
	1450 West Lincoln Street : No listings (1971-1995); "Occupant unknown" (2000-2005); Residential listings (2010); "Occupant unknown" (2014), no listings (2017).		
	1476 West Lincoln Street : no listings (1971); Residential listings (1976-1980); no listings (1985-1992); Residential listing (1995); no listings (2000-2017).		
	1522 West Lincoln Street : Residential listings (1971-1995); no listings (2000); Residential listings (2005-2010); Edwards John P, John Edwards Enterprises (2014-2017).		
West	Unaddressed vacant land - No listings (1971-2017).		

The above underlined and italicized listings are identified in the regulatory databases and are further discussed in Section 4.1.

3.3 Site Ownership / Title Search

Based on a review of information obtained from Texas Environmental Research of Rockwell, Texas, the site consists of APNs: 540-180-020, 540-180-022, and 540-180-026, is currently owned by Baldi Real Estate. The effective date or date indicated on the provided documents as date of data review is reported as November 7, 2018. No ownership reference is made to industrial, manufacturing, or other entities of potential environmental concern during the time period mentioned.

Banning Industrial Banning, California

September 1, 2022 ■ Terracon Project No. LA227292



3.4 Environmental Liens and Activity and Use Limitations

At the direction of the client, performance of a review of environmental liens search was included as part of the scope of services for which Terracon engaged Texas Environmental Research of Rockwell, Texas. Based on a review of the title provider's research, environmental liens were not identified associate with the site. In addition, the EDR regulatory database report included a review of both Federal and State Engineering Control (EC) and Institutional Control (IC) databases. Based on a review of the database report, the site was not listed on the EC or IC databases.

3.5 Interviews Regarding Current and Historical Site Uses

The following individual was interviewed regarding the current and historical use of the site.

Interviewee

Interviewer	Name / Phone #	Title	Date/Time
Ms. Laura S. Hedman	Mr. Michael Baldi / (951) 845-9521	Site Owner, Baldi Real Estate	August 23, 2022 / Approximately 10:30 a.m.

Terracon interviewed Mr. Michael Baldi, site owner (Baldi Real Estate), telephonically (post site reconnaissance). Mr. Baldi indicated that the site has been in the family for over 30 years, and during that time, the site has been generally vacant, and has remained consistent through the present, with the exception of a small animal enclosure, used briefly for cattle. Mr. Baldi stated that he was unaware of any on-site USTs, ASTs, wells, or septic tanks. Additionally, Mr. Baldi indicated that he was not aware of the following:

- Pending environmental litigation
- Threatened environmental litigation
- Past environmental litigation
- Possible violations of environmental laws
- Possible environmental liability
- Any potential environmental concerns

3.6 Prior Report Review

Terracon requested the client provide any previous environmental reports, permits, registrations, and geotechnical reports they are aware of for the site. Previous reports were not provided by the client to Terracon for review.

Banning Industrial

Banning, California

September 1, 2022 Terracon Project No. LA227292



4.0 RECORDS REVIEW

Regulatory database information was provided by EDR, a contract information services company. The purpose of the records review was to identify RECs in connection with the site. Information in this section is subject to the accuracy of the data provided by the information services company and the date at which the information is updated. The scope herein did not include confirmation of facilities listed as "unmappable" by regulatory databases.

In some of the following subsections, the words up-gradient, cross-gradient and down-gradient refer to the topographic gradient in relation to the site. As stated previously, the groundwater flow direction and the depth to shallow groundwater, if present, would likely vary depending upon seasonal variations in rainfall and the depth to the soil/bedrock interface. Without the benefit of on-site groundwater monitoring wells surveyed to a datum, groundwater depth and flow direction beneath the site cannot be directly ascertained.

4.1 Federal and State/Tribal Databases

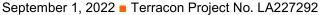
Listed below are the facility listings identified on federal and state/tribal databases within the ASTM-required search distances from the approximate site boundaries. Database definition, descriptions, and the database search report are included in Appendix D.

Federal Databases

Database	Description	Distance (miles)	Listings
CERCLIS (SEMS)	Comprehensive Environmental Response, Compensation, & Liability Information System	0.5	0
CERCLIS / NFRAP (SEMS ARCHIVE)	Comprehensive Environmental Response, Compensation, & Liability Information System/No Further Remedial Action Planned	0.5	0
ERNS	Emergency Response Notification System	Site	0
IC / EC	Institutional Control/Engineering Control	Site	0
NPL	National Priorities List	1.0	0
NPL (Delisted)	National Priorities Delisted List	0.5	0
RCRA CORRACTS/ TSD	RCRA Corrective Action Activity	1.0	0
RCRA Generators	Resource Conservation and Recovery Act	Site and adjoining properties	3
RCRA NonGen / NLR	RCRA- Non-Generator / No Longer Regulated	0.25	16

Banning Industrial

Banning, California





Database	Description	Distance (miles)	Listings
RCRA Non- CORRACTS/ TSD	RCRA Non-Corrective Action Activity	0.5	0

State/Tribal Databases

Database	Description	Distance (miles)	Listings
AST	Aboveground Storage Tank Facilities	Site and adjoining properties	0
CALSITES	CalSites Database	1.0	0
CALSITES (AWP)	Active Annual Workplan Sites	1.0	0
CERS	California Environmental Reporting System	Site	0
CERS HAZ WASTE	California Environmental Reporting System Hazardous Waste	0.25	8
CORTESE	Cortese" Hazardous Waste & Substance Site List	0.5	8
DRYCLEANERS	Cleaner Facilities	0.25	1
EDR MGP	EDR Proprietary Manufactured Gas Plants	1.0	1
ENVIROSTOR	Envirostor Database	1.0	4
HIST CORTESE	Hazardous Waste and Substance Site List	0.5	7
HIST UST	Hazardous Substance Storage Container Database	0.25	1
LUST	Leaking Underground Storage Tanks	0.5	14
SWEEPS UST	Statewide Environmental Evaluation Planning System Underground Storage Tank	0.25	1
SWF/LF	Solid Waste Facilities/Landfills	0.5	0
UST	Underground Storage Tank Facilities	Site and adjoining properties	0
VCP	Voluntary Cleanup Program	0.5	0

In addition to the above ASTM-required listings, Terracon reviewed other federal, state, local, and proprietary databases provided by the database firm. A list of the additional reviewed databases is included in the regulatory database report included in Appendix D.

The site was not listed in the regulatory database report.

The following table summarizes the site-specific information provided by the database and/or gathered by this office for identified facilities. Facilities within 500 feet of the site are listed in order of proximity to the site. Additional discussion for selected facilities follows the summary table.

Banning Industrial

Banning, California

September 1, 2022 ■ Terracon Project No. LA227292



Listed Facilities

Facility Name and Location	Estimated Distance / Direction/Gradient	Database Listings	Is a REC, CREC, or HREC to the Site
Poison Spyder Customs, Inc 1177 West Lincoln Street (Suite 100)	Adjoining / East / Cross-gradient	RCRA- NonGen/NLR	No, discussed below
Tom Malloy Corp dba Trench Shoring 1184 West Lincoln Street	65 feet / South-southeast / Down-gradient	RCRA- NonGen/NLR	No, based on status, depth to groundwater, and topographic down-gradient position
Class Acts Autobody Inc 1143 West Lincoln Street (Suites 9-10) Ochoa Motorsports LLC 1143 West Lincoln Street (Suite 13)	65 feet / East / Cross-gradient	RCRA- NonGen/NLR	No, based on status, depth to groundwater, and topographic cross-gradient position
Lawrence Equipment Banning 1879 West Lincoln Street	490 feet / West / Cross-gradient	CERS HAZ Waste, RCRA- NonGen/NLR	No, based on status, depth to groundwater, distance, and topographic cross-gradient position

Poison Spyder Customs, Inc. (1177 West Lincoln Street (Suite 100)

The above listed facility (vehicle bumper and vehicle exterior accessories manufacturer), identified to the adjacent east, and in a topographic cross-gradient position relative to the site, was identified in the RCRA Non-Generator/No Longer Regulated (NonGen/NLR) regulatory database. The database indicated that Poison Spyder Customs, Inc. operated under EPA ID No. CAC003022297, dated 2019, as a hardware manufacturer, with a current record, and as a non-generator of regulated hazardous waste. No violations were reported in the database. Based on review of the database, absence of release and violations, depth to groundwater, and topographic cross-gradient position relative to the site, the Poison Spyder Customs, Inc. listing does not represent a REC.

The remaining facilities listed in the database report do not appear to represent RECs to the site at this time based upon regulatory status, apparent topographic gradient, and/or distance from the site.

Unmapped facilities are those that do not contain sufficient address or location information to evaluate the facility listing locations relative to the site. The report listed six facilities in the

Banning Industrial ■ Banning, California September 1, 2022 ■ Terracon Project No. LA227292



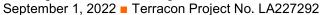
unmapped section. Determining the location of unmapped facilities is beyond the scope of this assessment; however, none of these facilities were identified as the site or adjacent properties. These facilities are listed in the database report in Appendix D.

4.2 Local Agency Inquiries

Agency Contacted/	
Contact Method	Response
County of Riverside, Department of Environmental Health (DEH) / Email: DEHRecordsMgmt@rivco.org	According to the DEH, no records were found associated with the site.
South Coast Air Quality Management District (SCAQMD) / online portal: http://www.aqmd.gov/nav/online- services/public-records; SCAQMD Facility Information Detail (F.I.N.D.), online database: F.I.N.D. (aqmd.gov)	According to the SCAQMD, no records were found associated with the site. Additionally, based on an online search of the SCAQMD F.I.N.D. database, no records were found associated with the site.
Santa Ana Regional Water Quality Control Board (RWQCB) / Email: filereview8@waterboards.ca.gov; State Water Resources Control Board; GeoTracker online portal: http://geotracker.waterboards.ca.gov	According to the RWQCB, no records were found associated with the site. Additionally, based on an online search of the GeoTracker online portal, no records were found associated with the site.
Department of Toxic Substances Control (DTSC) / Email: pubreqact@dtsc.ca.gov ; DTSC online EnviroStor Database, www.envirostor.dtsc.ca.gov DTSC online Hazardous Waste Tracking System (HWTS) Database, https://hwts.dtsc.ca.gov	According to Tee Xiong with the Department of Toxic Substances Control, records were not identified for the site addresses. According to the DTSC online EnviroStor and HWTS databases, no records were found associated with the site.
Riverside County Building and Safety/ by email https://www.rctlma.org/building/Records- Request/OnSubmit/3258	According to Sara at the Riverside Building and Safety, records were not identified for the site addresses.
Riverside County Land Use/Water Resources Department / by email landuserecords@rivco.org	According to the Land Use Department, no records were found associated with the site.

Banning Industrial

Banning, California





Agency Contacted/			
Contact Method	Response		
City of Banning City Clerk/ by online https://city-of-banning.nextrequest.com	According to the city of Banning City Clerk the following records were identified; - 05/02/1985: 1219 West Lincoln Street, building permit for electric service. - 09/25/1989: 1431 West Lincoln Street, building permit, for driveway/curb; plumbing permit for house sewer system.		

4.3 Local Area Knowledge

Based on a review of the California Department of Conservation, Geologic Energy Management Division well finder website (<u>CalGEM GIS</u>), the site is not identified within an oil field and there are no active or plugged oil production wells located at the site or adjoining properties.

Terracon researched on-line at the State Resources Water Control Board (SRWCB) GeoTracker database – Land Disposal Sites and landfills were not identified on-site or in the site vicinity.

5.0 SITE RECONNAISSANCE

5.1 General Site Information

Information contained in this section is based on a visual reconnaissance conducted while walking through the site and the accessible interior areas of structures, if any, located on the site. The site and adjoining properties are depicted on the Site Diagram, which is included in Exhibit 2 of Appendix A. Photo documentation of the site at the time of the visual reconnaissance is provided in Appendix B. Credentials of the individuals planning and conducting the site visit are included in Appendix E.

General Site Information

Site Reconnaissance			
Field Personnel	Sabrina Chantler		
Reconnaissance Date	August 11, 2022		
Weather Conditions	Sunny, 90° F		
Site Contact/Title	Mr. Michael Baldi / Site Owner		
Site / Vicinity Utilities			
Drinking Water	City of Banning		
Wastewater	City of Banning		
Electric	Southern California Edison (SCE)		

Banning Industrial ■ Banning, California September 1, 2022 ■ Terracon Project No. LA227292



Site Reconnaissance	
Natural Gas	Southern California Gas Company (SoCalGas)

5.2 Overview of Current Site Occupants and Site Operations

The site consisted of an approximately 14.92-acre parcel of vacant grassy land. The site was observed to be unoccupied.

5.3 Site Observations

The following table summarizes site observations and interviews. Affirmative responses (designated by an "X") are discussed in more detail following the table.

Site Characteristics

Category	Item or Feature	Observed or Identified
_	Emergency generators	
	Elevators	
	Air compressors	
	Hydraulic lifts	
	Dry cleaning	
	Photo processing	
	Ventilation hoods and/or incinerators	
Site	Waste treatment systems and/or water treatment systems	
Operations,	Heating and/or cooling systems	
Processes, and	Paint booths	
Equipment	Sub-grade mechanic pits	
	Wash-down areas or carwashes	
	Pesticide/herbicide production or storage	
	Printing operations	
	Metal finishing (e.g., electroplating, chrome plating, galvanizing, etc.)	
	Salvage operations	
	Oil, gas or mineral production	
	Other processes or equipment	
Aboveground	Aboveground storage tanks	X
Chemical or Waste	Drums, barrels and/or containers ≥ 5 gallons	
Storage	MSDS or SDS	

Banning Industrial Banning, California

September 1, 2022 Terracon Project No. LA227292



Category	Item or Feature	Observed or Identified
Underground	Underground storage tanks or ancillary UST equipment	
	Sumps, cisterns, French drains, catch basins and/or dry wells	
Chemical or	Grease traps	
Waste Storage,	Septic tanks and/or leach fields	
Drainage or Collection	Oil/water separators, clarifiers, sand traps, triple traps, interceptors	
Systems	Pipeline markers	
	Interior floor drains	
Electrical	Transformers and/or capacitors	
Transformers/ PCBs	Other equipment	
	Stressed vegetation	
	Stained soil	
	Stained pavement or similar surface	
	Leachate and/or waste seeps	
Releases or	Trash, debris and/or other waste materials	
Potential Releases	Dumping or disposal areas	
	Construction/demolition debris and/or dumped fill dirt	X
	Surface water discoloration, odor, sheen, and/or free floating product	
	Strong, pungent or noxious odors	
	Exterior pipe discharges and/or other effluent discharges	
	Surface water bodies	
Other Notable	Quarries or pits	
Site Features	Wastewater lagoons	
	Wells	

Aboveground Chemical or Waste Storage

Aboveground storage tanks

During the site reconnaissance, Terracon observed an apparent approximately 800-gallon capacity water container, located on the southwestern corner of the site. No evidence of chemical waste disposal, noxious odors, or other indications of releases were observed near the vicinity of the water container. Based on visual observations, the water container does not constitute a REC to the site.

Banning Industrial Banning, California

September 1, 2022 Terracon Project No. LA227292



Releases or Potential Releases

Construction/demolition debris and/or dumped fill dirt

At the time of the site reconnaissance, Terracon observed a pile of asphalt debris/cuttings (approximately 1-cubic yard), located on the southern portion of the site. No evidence of chemical waste disposal, noxious odors, or other indications of releases were observed near the vicinity of the asphalt debris pile. Based on visual observations, the asphalt debris pile does not constitute a REC to the site.

6.0 ADJOINING PROPERTY RECONNAISSANCE

Visual observations of adjoining properties (from site boundaries) are summarized below.

Adjoining Properties

Direction	Description
North	The northern adjoining properties consisted of a Southern Pacific railroad, followed by the Christopher Columbus Transcontinental Highway, multi-tenant retail building (1510-1431 West Ramsey Street), and a vacant retail building (1374 West Ramsey Street).
East	The eastern adjoining properties consisted of multi-tenant commercial buildings (1143 West Lincoln Street) and multi-tenant commercial building (1177 West Lincoln Street).
South	The southern adjoining properties consisted of West Lincoln Street, followed by residential dwellings and vacant land (1222-1476 West Lincoln Street), vacant land (1184 West Lincoln Street) to the southeast, and a residential dwelling (1522 West Lincoln Street) to the southwest.
West	The western adjoining property consists of vacant land (1541 West Lincoln Street).

RECs were not observed with the adjoining properties.

7.0 ADDITIONAL SERVICES

Per the agreed scope of services specified in the proposal, additional services (e.g. asbestos sampling, lead-based paint sampling, wetlands evaluation, lead in drinking water testing, radon testing, vapor encroachment screening, etc.) were not conducted.

Banning Industrial ■ Banning, California
September 1, 2022 ■ Terracon Project No. LA227292



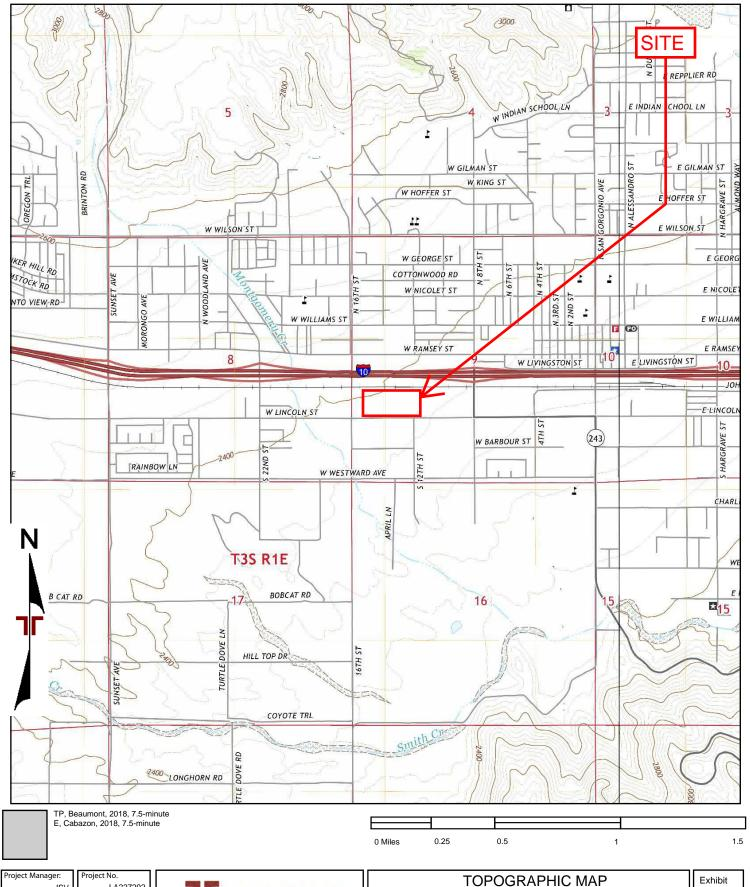
8.0 DECLARATION

I, Jennifer S. Van, declare that, to the best of my professional knowledge and belief, I meet the definition of Environmental Professional as defined in Section 312.10 of 40 CFR 312; and I have the specific qualifications based on education, training, and experience to assess a property of the nature, history, and setting of the site. I have developed and performed the All Appropriate Inquiries in conformance with the standards and practices set forth in 40 CFR Part 312.

Jennifer S. Van

Environmental Group Manager

APPENDIX A EXHIBIT 1 – TOPOGRAPHIC MAP EXHIBIT 2 – SITE DIAGRAM

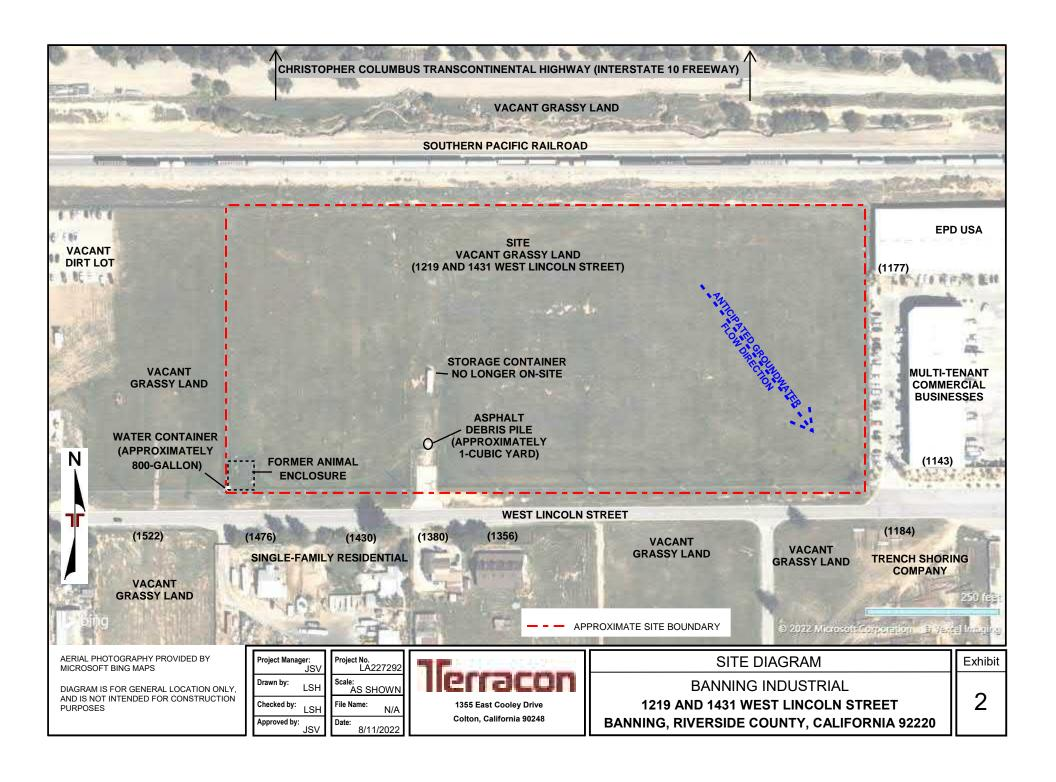


Tierracon

1355 East Cooley Drive Colton, California 92324

BANNING INDUSTRIAL 1219 AND 1431 WEST LINCOLN STREET BANNING, RIVERSIDE COUNTY, CALIFORNIA 92220

1



APPENDIX B SITE PHOTOGRAPHS





Photo #1 View of the southern portion of the site facing north.



Photo #2 View of the western portion of the site facing east.



Photo #3 View of the northern portion of the site facing south.



Photo #4 View of the eastern portion of the site facing west.



Photo #5 View of animal enclosure (vacant) with an approximately 800-gallon water container located on the southwestern portion of the site.



Photo #6 View of the northern adjoining, a railroad, followed by the Christopher Columbus Transcontinental Highway.





Photo #7 View of the further northern adjoining properties, multi-tenant retail building (1510-1431 West Ramsey Street).



Photo #8 View of the northeastern adjoining property, vacant retail building (1374 West Ramsey Street).



Photo #9 View of southeastern adjoining property, multi-tenant commercial buildings (1143 West Lincoln Street).



Photo #10 View of northeastern adjoining property, multi-tenant commercial building (1177 West Lincoln Street).



Photo #11 View of southern adjoining properties, dwellings and vacant land (1222-1476 West Lincoln Street).



Photo #12 View of the southeastern adjoining property, vacant land (1184 West Lincoln Street).





Photo #13 View of the southwestern adjoining property, dwelling (1522 West Lincoln Street).



Photo #14 View of the western adjoining property, vacant land (1541 West Lincoln Street).

	APPENDIX C		
HISTORICAL DOCUMEN	ITATION AND (USER QUESTIO	NNAIRE

Banning Industrial
1219 and 1431 West Lincoln Street
Banning, Riverside County, California 92220

Inquiry Number: 7078092.4

August 05, 2022

EDR Historical Topo Map Report

with QuadMatch™



EDR Historical Topo Map Report

08/05/22

Site Name: Client Name:

Banning Industrial

1431 and 1219 West Lincoln S

Banning, CA 92220

EDR Inquiry # 7078092.4

Terracon

23041 Avenida De La Carlota Ste 350

Laguna Hills, CA 92653

Contact: Sabrina Chantler



EDR Topographic Map Library has been searched by EDR and maps covering the target property location as provided by Terracon were identified for the years listed below. EDR's Historical Topo Map Report is designed to assist professionals in evaluating potential liability on a target property resulting from past activities. EDRs Historical Topo Map Report includes a search of a collection of public and private color historical topographic maps, dating back to the late 1800s.

Search Results:		Coordinates:	
P.O.#	NA	Latitude:	33.922496 33° 55' 21" North
Project:	LA227292	Longitude:	-116.892525 -116° 53' 33" West
-		UTM Zone:	Zone 11 North
		UTM X Meters:	509934.09
		UTM Y Meters:	3753567.74
		Elevation:	2394.04' above sea level

Maps Provided:

2018	1948
2015	1943
2012	1901
1996	
1988	
1972	
1956	
1953, 1956	

Disclaimer - Copyright and Trademark Notice

This Report contains certain information obtained from a variety of public and other sources reasonably available to Environmental Data Resources, Inc. It cannot be concluded from this Report that coverage information for the target and surrounding properties does not exist from other sources. NO WARRANTY EXPRESSED OR IMPLIED, IS MADE WHATSOEVER IN CONNECTION WITH THIS REPORT. ENVIRONMENTAL DATA RESOURCES, INC. SPECIFICALLY DISCLAIMS THE MAKING OF ANY SUCH WARRANTIES, INCLUDING WITHOUT LIMITATION, MERCHANTABILITY OR FITNESS FOR A PARTICULAR USE OR PURPOSE. ALL RISK IS ASSUMED BY THE USER. IN NO EVENT SHALL ENVIRONMENTAL DATA RESOURCES, INC. BE LIABLE TO ANYONE, WHETHER ARISING OUT OF ERRORS OR OMISSIONS, NEGLIGENCE, ACCIDENT OR ANY OTHER CAUSE, FOR ANY LOSS OF DAMAGE, INCLUDING, WITHOUT LIMITATION, SPECIAL, INCIDENTAL, CONSEQUENTIAL, OR EXEMPLARY DAMAGES. ANY LIABILITY ON THE PART OF ENVIRONMENTAL DATA RESOURCES, INC. IS STRICTLY LIMITED TO A REFUND OF THE AMOUNT PAID FOR THIS REPORT. Purchaser accepts this Report "AS IS". Any analyses, estimates, ratings, environmental risk levels or risk codes provided in this Report are provided for illustrative purposes only, and are not intended to provide, nor should they be interpreted as providing any facts regarding, or prediction or forecast of, any environmental risk for any property. Only a Phase I Environmental Site Assessment performed by an environmental professional can provide information regarding the environmental risk for any property. Additionally, the information provided in this Report is not to be construed as legal advice.

Copyright 2022 by Environmental Data Resources, Inc. All rights reserved. Reproduction in any media or format, in whole or in part, of any report or map of Environmental Data Resources, Inc., or its affiliates, is prohibited without prior written permission.

EDR and its logos (including Sanborn and Sanborn Map) are trademarks of Environmental Data Resources, Inc. or its affiliates. All other trademarks used herein are the property of their respective owners.

Topo Sheet Key

This EDR Topo Map Report is based upon the following USGS topographic map sheets.

2018 Source Sheets



Beaumont 2018 7.5-minute, 24000



Cabazon 2018 7.5-minute, 24000

2015 Source Sheets



Beaumont 2015 7.5-minute, 24000



Cabazon 2015 7.5-minute, 24000

2012 Source Sheets



Beaumont 2012 7.5-minute, 24000



Cabazon 2012 7.5-minute, 24000

1996 Source Sheets



Beaumont 1996 7.5-minute, 24000 Aerial Photo Revised 1994



Cabazon 1996 7.5-minute, 24000 Aerial Photo Revised 1994

Topo Sheet Key

This EDR Topo Map Report is based upon the following USGS topographic map sheets.

1988 Source Sheets



Cabazon 1988 7.5-minute, 24000 Aerial Photo Revised 1985



Beaumont 1988 7.5-minute, 24000 Aerial Photo Revised 1949

1972 Source Sheets



Cabazon 1972 7.5-minute, 24000 Aerial Photo Revised 1972



Beaumont 1972 7.5-minute, 24000 Aerial Photo Revised 1972

1956 Source Sheets



Banning 1956 15-minute, 62500 Aerial Photo Revised 1951

1953, 1956 Source Sheets



Beaumont 1953 7.5-minute, 24000 Aerial Photo Revised 1949



Cabazon 1956 7.5-minute, 24000 Aerial Photo Revised 1951

Topo Sheet Key

This EDR Topo Map Report is based upon the following USGS topographic map sheets.

1948 Source Sheets



BANNING 1948 15-minute, 50000

1943 Source Sheets



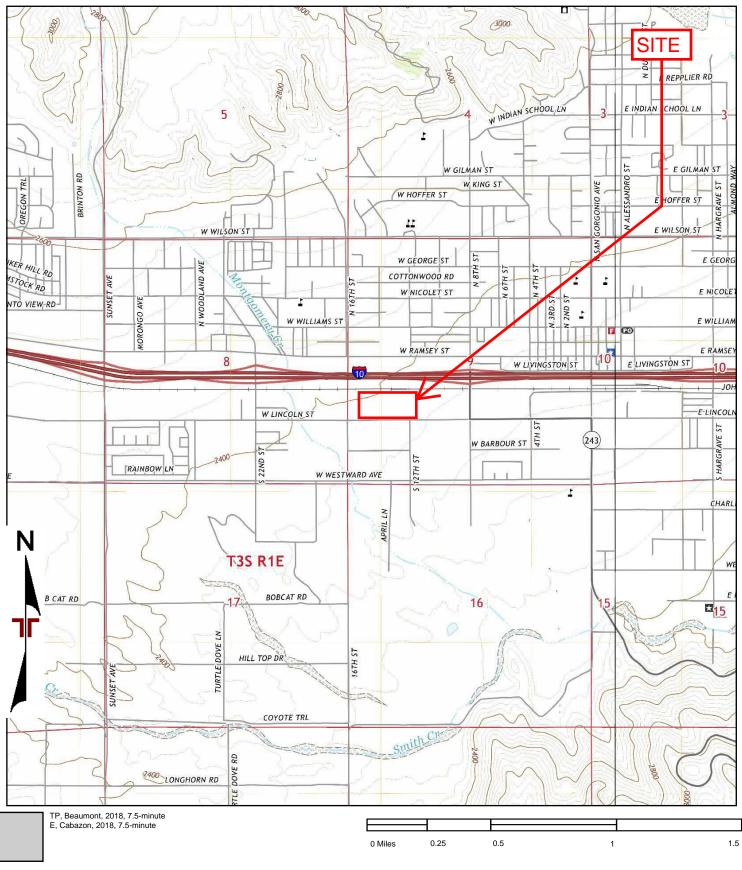
Banning 1943 15-minute, 62500 Aerial Photo Revised 1941

1901 Source Sheets



San Jacinto 1901 30-minute, 125000





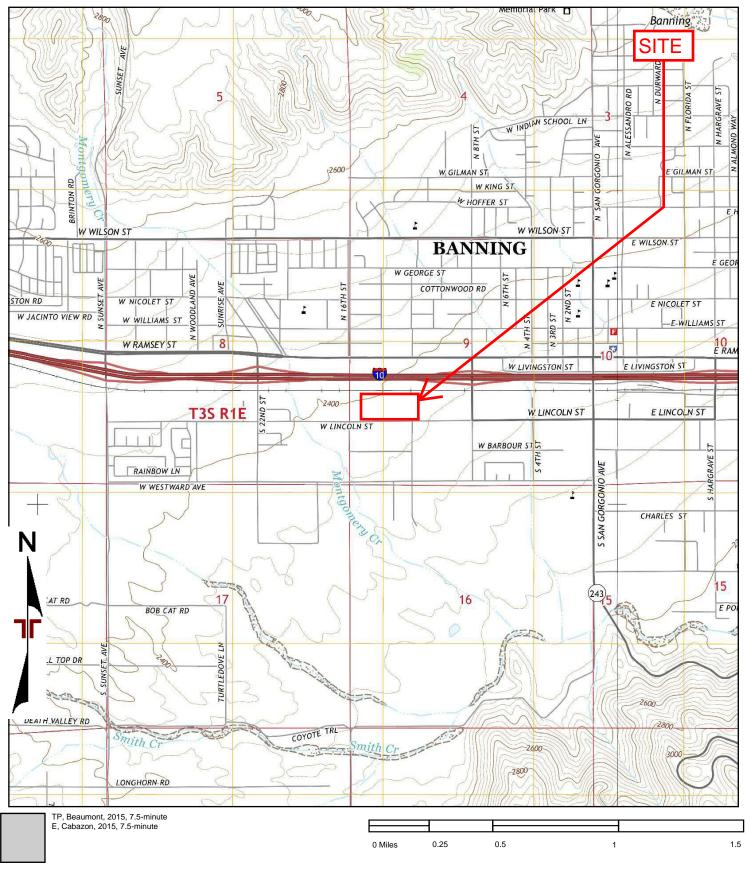
Project Manager:	Project No.
JSV	LA227292
Drawn by:	Scale:
SHC	As Showr
Checked by:	File Name:
JSV	N/
Approved by:	Date:
JSV	2018

Colton, California 92324

BANNING INDUSTRIAL 1219 AND 1431 WEST LINCOLN STREET BANNING, RIVERSIDE COUNTY, CALIFONRIA 92220

2018 TOPOGRAPHIC MAP





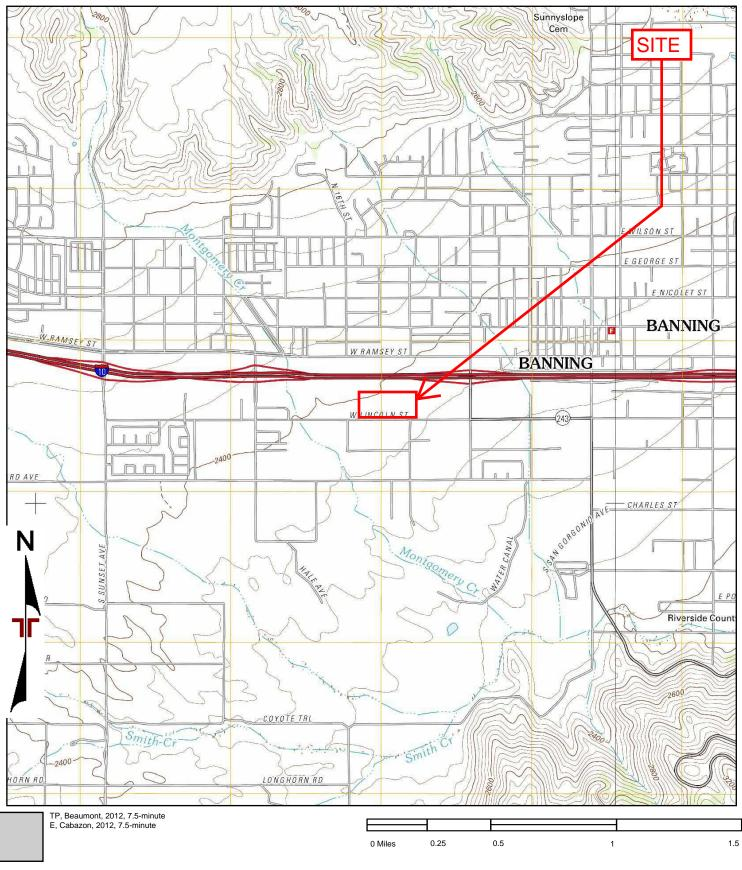
Project Manager:	Project No.	
JSV	LA227292	
Drawn by:	Scale:	
SHC	As Shown	
Checked by:	File Name:	
JSV	NA	
Approved by:	Date:	
JSV	2015	

lerracon

1355 East Cooley Drive Colton, California 92324 2015 TOPOGRAPHIC MAP
BANNING INDUSTRIAL

1219 AND 1431 WEST LINCOLN STREET BANNING, RIVERSIDE COUNTY, CALIFONRIA 92220





Project Manager:	Project No.
JSV	LA227292
Drawn by:	Scale:
SHC	As Shown
Checked by:	File Name:
JSV	NA
Approved by:	Date:
JSV	2012

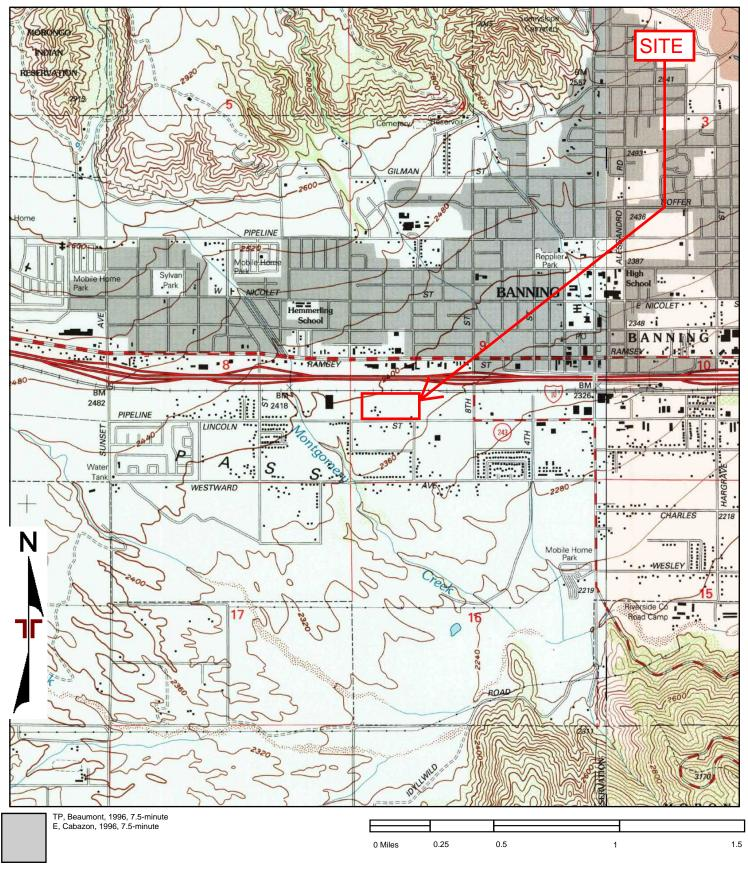
Colton, California 92324

BANNING INDUSTRIAL 1219 AND 1431 WEST LINCOLN STREET BANNING, RIVERSIDE COUNTY, CALIFONRIA 92220

2012 TOPOGRAPHIC MAP

 \sim





Project Manager:	Project No.
JSV	LA227292
Drawn by:	Scale:
SHC	As Shown
Checked by:	File Name:
JSV	NA
Approved by:	Date:
JSV	1996

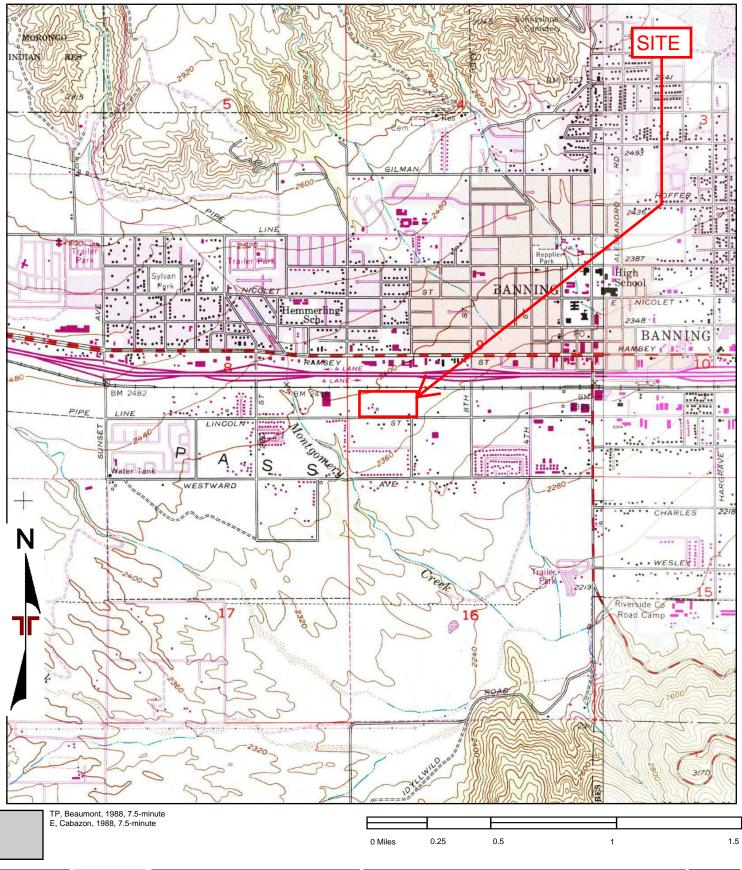
Terracon

1355 East Cooley Drive Colton, California 92324 1996 TOPOGRAPHIC MAP

BANNING INDUSTRIAL 1219 AND 1431 WEST LINCOLN STREET BANNING, RIVERSIDE COUNTY, CALIFONRIA 92220 Appendix

С





Project Manager:	Project No.
JSV	LA227292
Drawn by:	Scale:
SHC	As Shown
Checked by:	File Name:
JSV	NA
Approved by:	Date:
JSV	1988

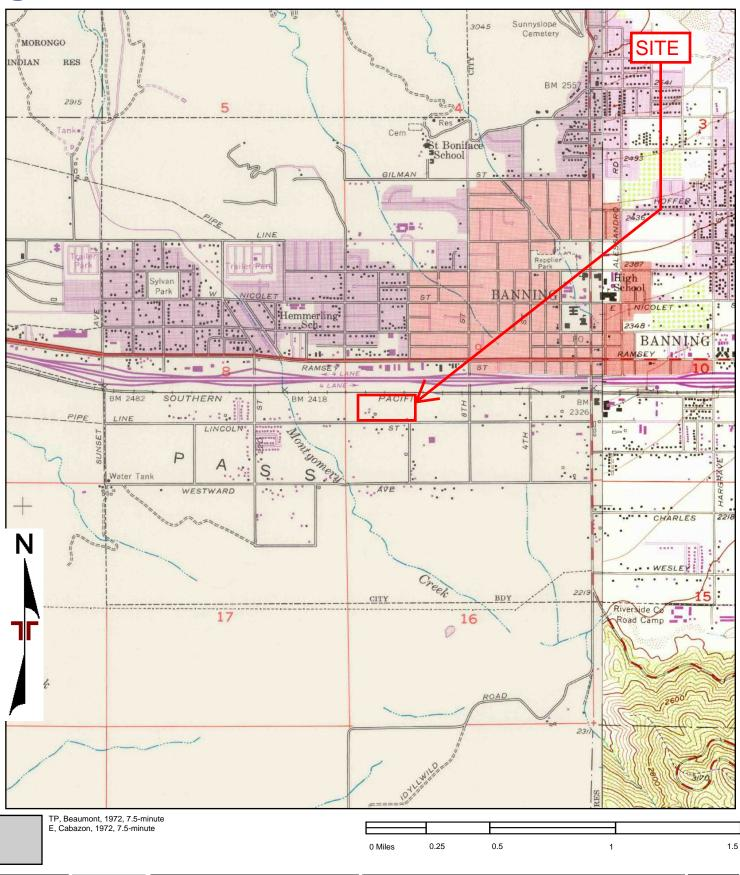
Colton, California 92324

BANNING INDUSTRIAL 1219 AND 1431 WEST LINCOLN STREET BANNING, RIVERSIDE COUNTY, CALIFONRIA 92220

1988 TOPOGRAPHIC MAP

Appendix





Project Manager:	Project No.	
JSV	LA227292	
Drawn by:	Scale:	
SHC	As Shown	
Checked by:	File Name:	
JSV	NA	
Approved by:	Date:	
JSV	1972	

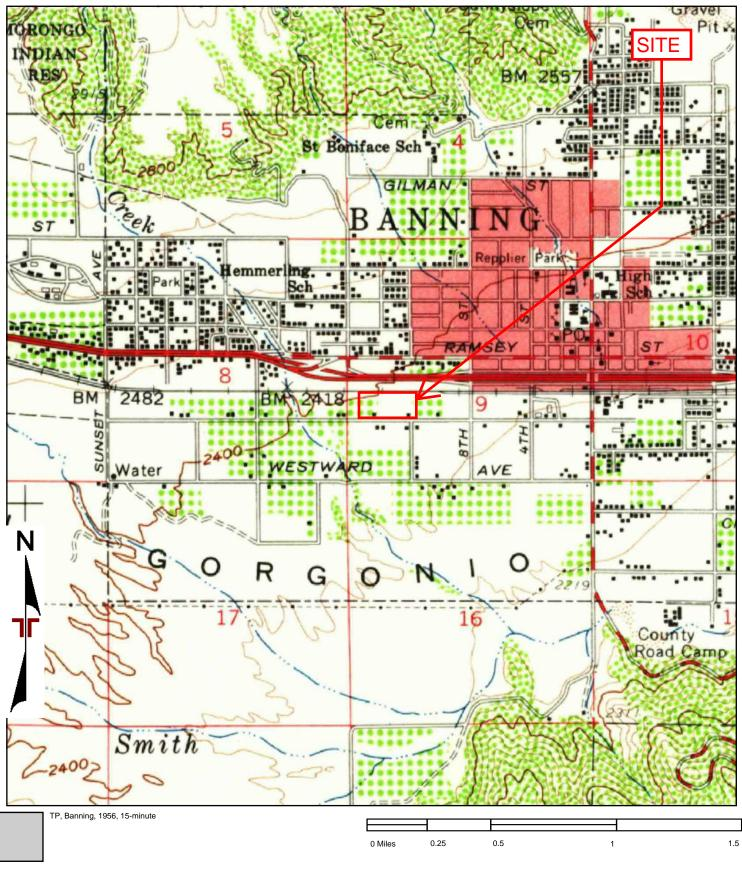
Colton, California 92324

BANNING INDUSTRIAL 1219 AND 1431 WEST LINCOLN STREET BANNING, RIVERSIDE COUNTY, CALIFONRIA 92220

1972 TOPOGRAPHIC MAP

Appendix





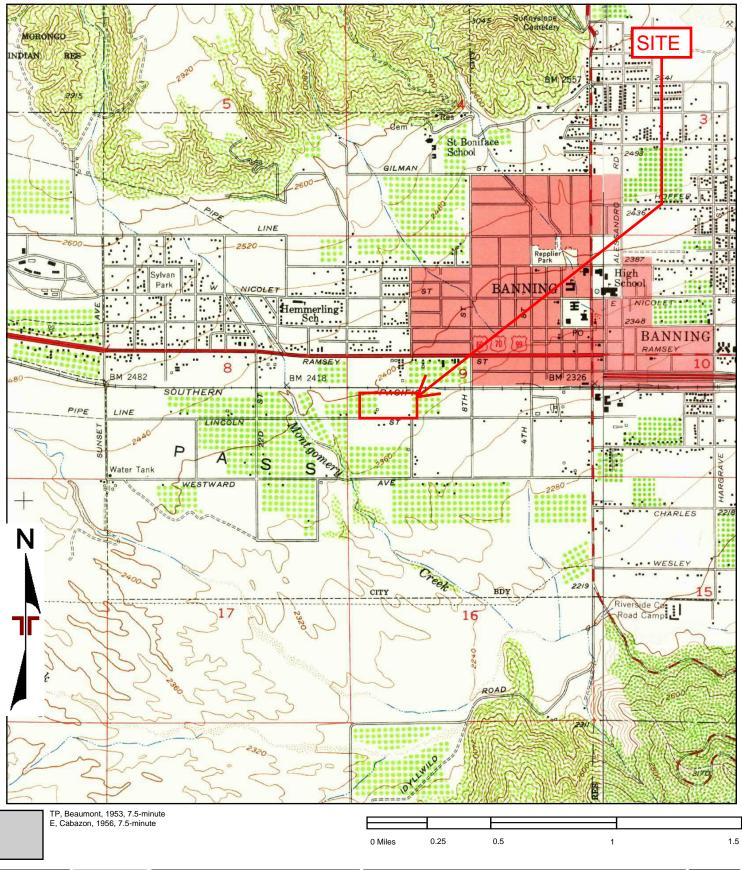
Project Manager:	Project No.
JSV	LA227292
Drawn by:	Scale:
SHC	As Showr
Checked by:	File Name:
JSV	N/
Approved by:	Date:
JSV	1956

Colton, California 92324

BANNING INDUSTRIAL 1219 AND 1431 WEST LINCOLN STREET BANNING, RIVERSIDE COUNTY, CALIFONRIA 92220

1956 TOPOGRAPHIC MAP





Project Manager:	Project No.
JSV	LA227292
Drawn by:	Scale:
SHC	As Shown
Checked by:	File Name:
JSV	NA
Approved by:	Date:
JSV	1953, 1956

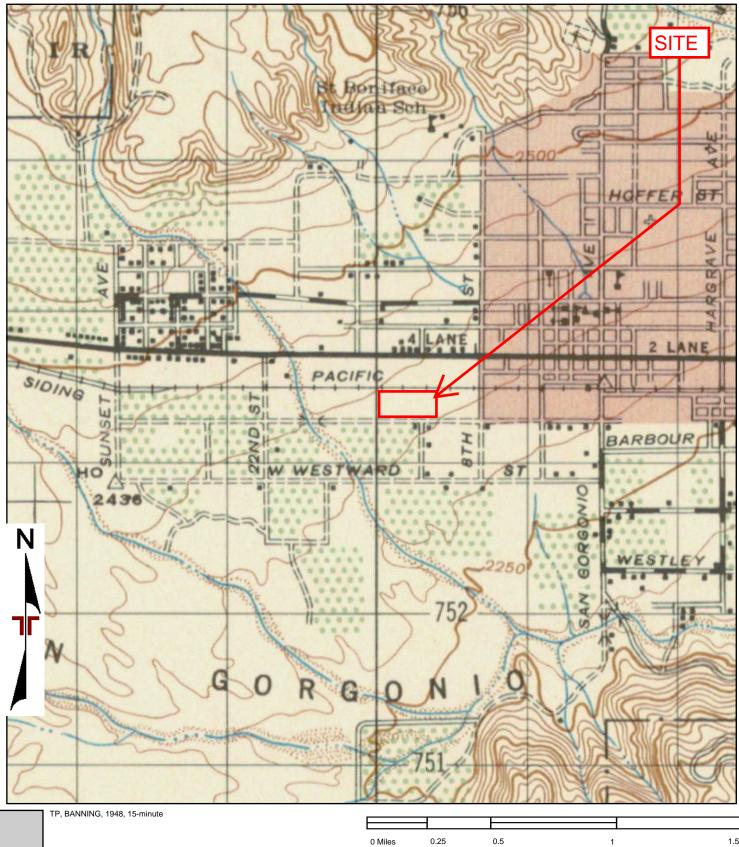
Colton, California 92324

BANNING INDUSTRIAL 1219 AND 1431 WEST LINCOLN STREET BANNING, RIVERSIDE COUNTY, CALIFONRIA 92220

1953, 1956 TOPOGRAPHIC MAP

С





Project Manager:

JSV

Drawn by:

Approved by:

JSV

Project No.
LA227292
Scale:
As Shown
File Name:
NA
Date:

Terracon

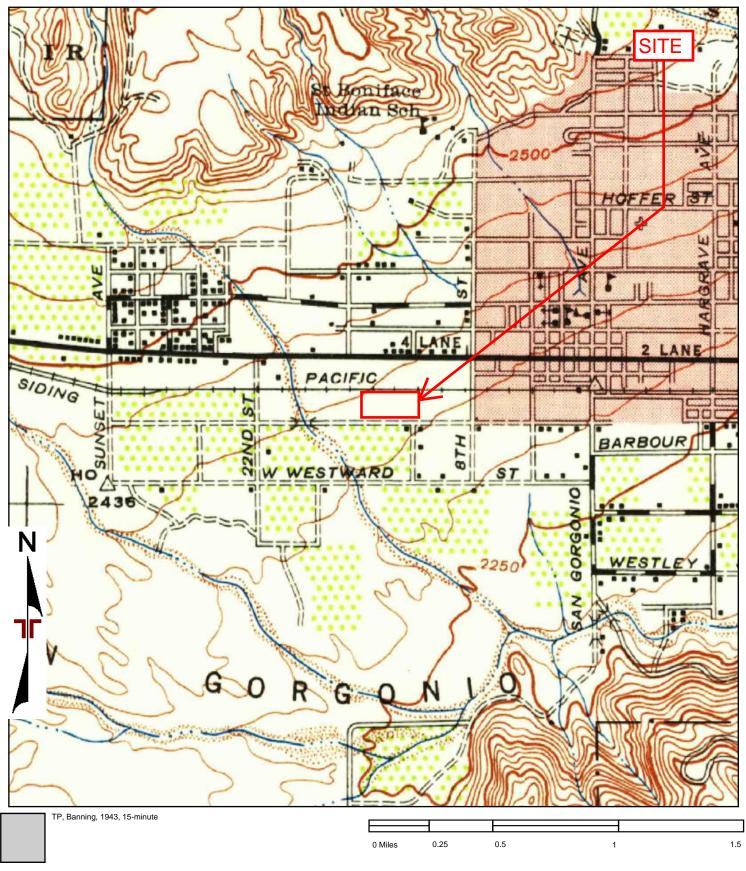
1355 East Cooley Drive Colton, California 92324

1948 TOPOGRAPHIC MAP

BANNING INDUSTRIAL 1219 AND 1431 WEST LINCOLN STREET BANNING, RIVERSIDE COUNTY, CALIFONRIA 92220 Appendix

С





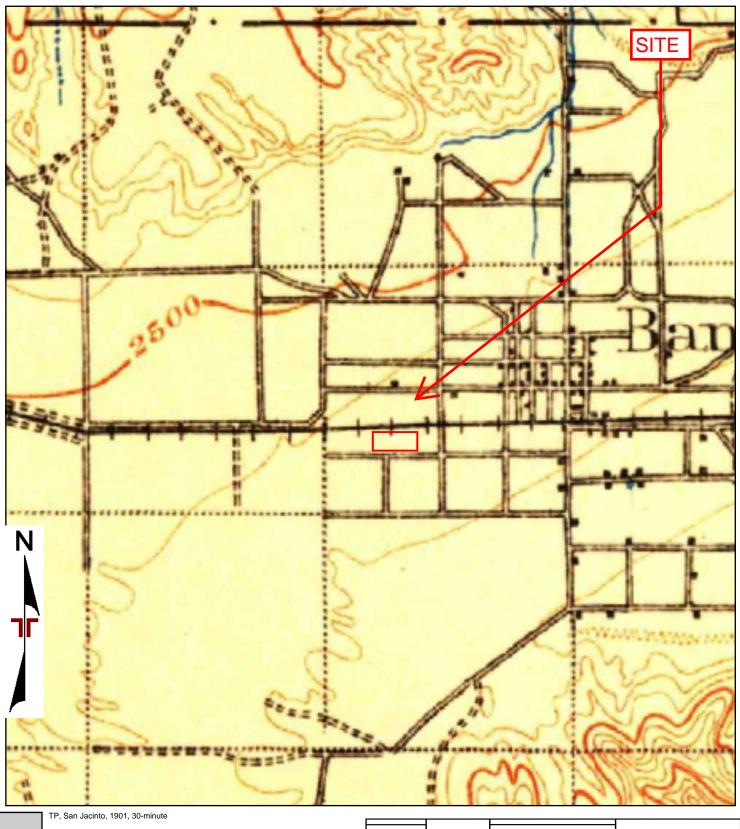
Project Manager:	Project No.
JSV	LA227292
Drawn by:	Scale:
SHC	As Shown
Checked by:	File Name:
JSV	NA
Approved by:	Date:
JSV	1943

Terracon

1355 East Cooley Drive Colton, California 92324 BANNING INDUSTRIAL 1219 AND 1431 WEST LINCOLN STREET BANNING, RIVERSIDE COUNTY, CALIFONRIA 92220

1943 TOPOGRAPHIC MAP





0 Miles	0.25	0.5	1	1.5

Project Manager:	Project No.	
JSV	LA227292	
Drawn by:	Scale:	
SHC	As Shown	
Checked by:	File Name:	
JSV	NA	
Approved by:	Date:	
JSV	1901	

1355 East Cooley Drive Colton, California 92324 1901 TOPOGRAPHIC MAP

BANNING INDUSTRIAL 1219 AND 1431 WEST LINCOLN STREET BANNING, RIVERSIDE COUNTY, CALIFONRIA 92220

Banning Industrial
1219 and 1431 West Lincoln Street
Banning, Riverside County, California 92220

Inquiry Number: 7078092.8

August 05, 2022

The EDR Aerial Photo Decade Package



EDR Aerial Photo Decade Package

08/05/22

Site Name: Client Name:

Banning Industrial

1431 and 1219 West Lincoln S

Banning, CA 92220 EDR Inquiry # 7078092.8 23041 Avenida De La Carlota Ste 350

Laguna Hills, CA 92653 Contact: Sabrina Chantler

Terracon



Environmental Data Resources, Inc. (EDR) Aerial Photo Decade Package is a screening tool designed to assist environmental professionals in evaluating potential liability on a target property resulting from past activities. EDR's professional researchers provide digitally reproduced historical aerial photographs, and when available, provide one photo per decade.

Search Results:

<u>Year</u>	<u>Scale</u>	<u>Details</u>	<u>Source</u>
2016	1"=500'	Flight Year: 2016	USDA/NAIP
2012	1"=500'	Flight Year: 2012	USDA/NAIP
2009	1"=500'	Flight Year: 2009	USDA/NAIP
2006	1"=500'	Flight Year: 2006	USDA/NAIP
2002	1"=500'	Acquisition Date: January 01, 2002	USGS/DOQQ
1996	1"=500'	Acquisition Date: September 30, 1996	USGS/DOQQ
1990	1"=500'	Flight Date: August 29, 1990	USDA
1989	1"=500'	Flight Date: August 14, 1989	USDA
1985	1"=500'	Flight Date: July 28, 1985	USDA
1975	1"=500'	Flight Date: August 01, 1975	USGS
1967	1"=500'	Flight Date: May 15, 1967	USDA
1961	1"=500'	Flight Date: June 04, 1961	USDA
1953	1"=500'	Flight Date: October 21, 1953	USDA
1949	1"=500'	Flight Date: June 01, 1949	USDA
1938	1"=500'	Flight Date: June 14, 1938	USDA

When delivered electronically by EDR, the aerial photo images included with this report are for ONE TIME USE ONLY. Further reproduction of these aerial photo images is prohibited without permission from EDR. For more information contact your EDR Account Executive.

Disclaimer - Copyright and Trademark Notice

This Report contains certain information obtained from a variety of public and other sources reasonably available to Environmental Data Resources, Inc. It cannot be concluded from this Report that coverage information for the target and surrounding properties does not exist from other sources. NO WARRANTY EXPRESSED OR IMPLIED, IS MADE WHATSOEVER IN CONNECTION WITH THIS REPORT. ENVIRONMENTAL DATA RESOURCES, INC. SPECIFICALLY DISCLAIMS THE MAKING OF ANY SUCH WARRANTIES, INCLUDING WITHOUT LIMITATION, MERCHANTABILITY OR FITNESS FOR A PARTICULAR USE OR PURPOSE. ALL RISK IS ASSUMED BY THE USER. IN NO EVENT SHALL ENVIRONMENTAL DATA RESOURCES, INC. BE LIABLE TO ANYONE, WHETHER ARISING OUT OF ERRORS OR OMISSIONS, NEGLIGENCE, ACCIDENT OR ANY OTHER CAUSE, FOR ANY LOSS OF DAMAGE, INCLUDING, WITHOUT LIMITATION, SPECIAL, INCIDENTAL, CONSEQUENTIAL, OR EXEMPLARY DAMAGES. ANY LIABILITY ON THE PART OF ENVIRONMENTAL DATA RESOURCES, INC. IS STRICTLY LIMITED TO A REFUND OF THE AMOUNT PAID FOR THIS REPORT. Purchaser accepts this Report "AS IS". Any analyses, estimates, ratings, environmental risk levels or risk codes provided in this Report are provided for illustrative purposes only, and are not intended to provide, nor should they be interpreted as providing any facts regarding, or prediction or forecast of, any environmental risk for any property. Only a Phase I Environmental Site Assessment performed by an environmental professional can provide information regarding the environmental risk for any property. Additionally, the information provided in this Report is not to be construed as legal advice.

Copyright 2022 by Environmental Data Resources, Inc. All rights reserved. Reproduction in any media or format, in whole or in part, of any report or map of Environmental Data Resources, Inc., or its affiliates, is prohibited without prior written permission.

EDR and its logos (including Sanborn and Sanborn Map) are trademarks of Environmental Data Resources, Inc. or its affiliates. All other trademarks used herein are the property of their respective owners.







Project Manager:

JSV
Project No:

LA227292

Drawn By:
SHC
As Shown



1355 East Cooley Drive Colton, California 92324 2016 AERIAL PHOTOGRAPH

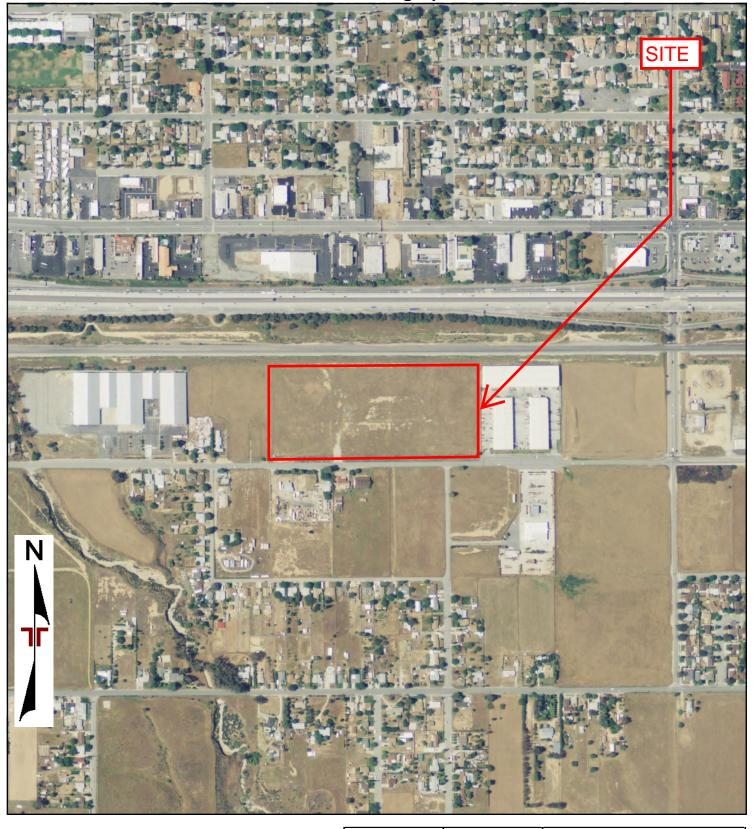
BANNING INDUSTRIAL
1219 AND 1431 WEST LINCOLN STREET
BANNING, RIVERSIDE COUNTY, CALIFONRIA 92220

Appendix

2000







 SHC
 As Shown

 Checked By:
 File Name:

 JSV
 NA

 Approved By:
 Date:

 JSV
 2012

lerracon

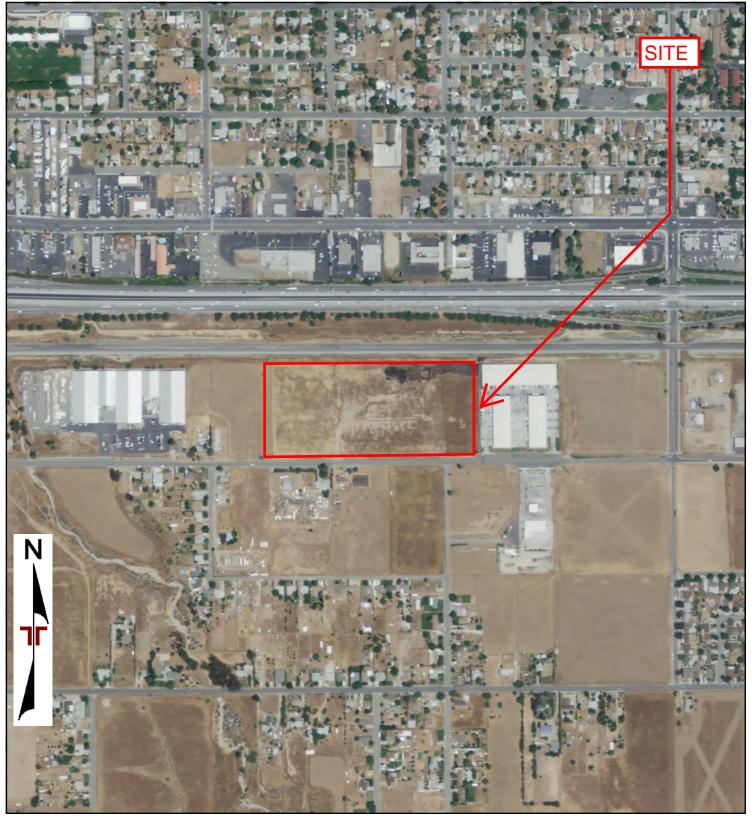
1355 East Cooley Drive Colton, California 92324 2012 AERIAL PHOTOGRAPH

BANNING INDUSTRIAL
1219 AND 1431 WEST LINCOLN STREET
BANNING, RIVERSIDE COUNTY, CALIFONRIA 92220

Appendix

2000





Project Manager.

JSV

Drawn By:

SHC

Project No:

LA227292

Scale:

As Shown

 SHC
 As Shown

 Checked By:
 JSV

 JSV
 NA

 Approved By:
 Date:

 JSV
 2009



1355 East Cooley Drive Colton, California 92324

2009 AERIAL PHOTOGRAPH

BANNING INDUSTRIAL
1219 AND 1431 WEST LINCOLN STREET
BANNING, RIVERSIDE COUNTY, CALIFONRIA 92220

Appendix





 Project Manager:
 JSV
 Project No:

 JSV
 LA227292

 Drawn By:
 Scale:

 SHC
 As Shown

Checked By: JSV Approved By: Scale:
As Shown
File Name:
NA
Date:
2006

lerracon

1355 East Cooley Drive Colton, California 92324 2006 AERIAL PHOTOGRAPH

BANNING INDUSTRIAL
1219 AND 1431 WEST LINCOLN STREET
BANNING, RIVERSIDE COUNTY, CALIFONRIA 92220

Appendix

С





Project Manager.

JSV Project No:

LA227292

Drawn By:

SHC Scale:

As Shown

Checked By: JSV Approved By: JSV LA227292
Scale:
As Shown
File Name:
NA
Date:
2002

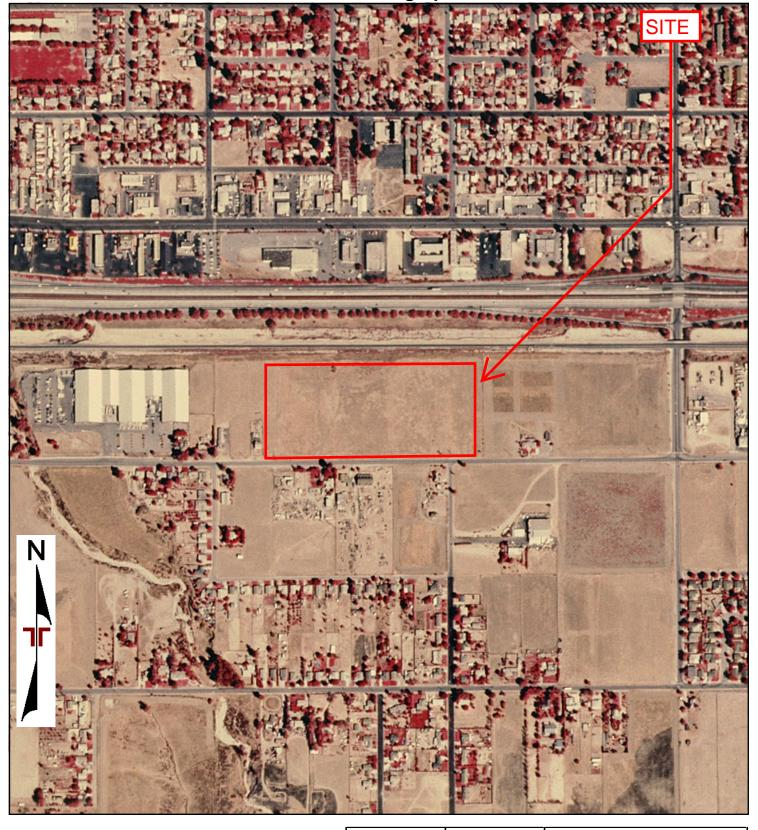
lerracon

1355 East Cooley Drive Colton, California 92324 2002 AERIAL PHOTOGRAPH

BANNING INDUSTRIAL
1219 AND 1431 WEST LINCOLN STREET
BANNING, RIVERSIDE COUNTY, CALIFONRIA 92220

Appendix





500 0 Feet

Appendix

2000

Project Manager LA227292 Drawn By: As Shown Checked By:

Approved By:

File Name: 1996

1355 East Cooley Drive Colton, California 92324 **BANNING INDUSTRIAL**

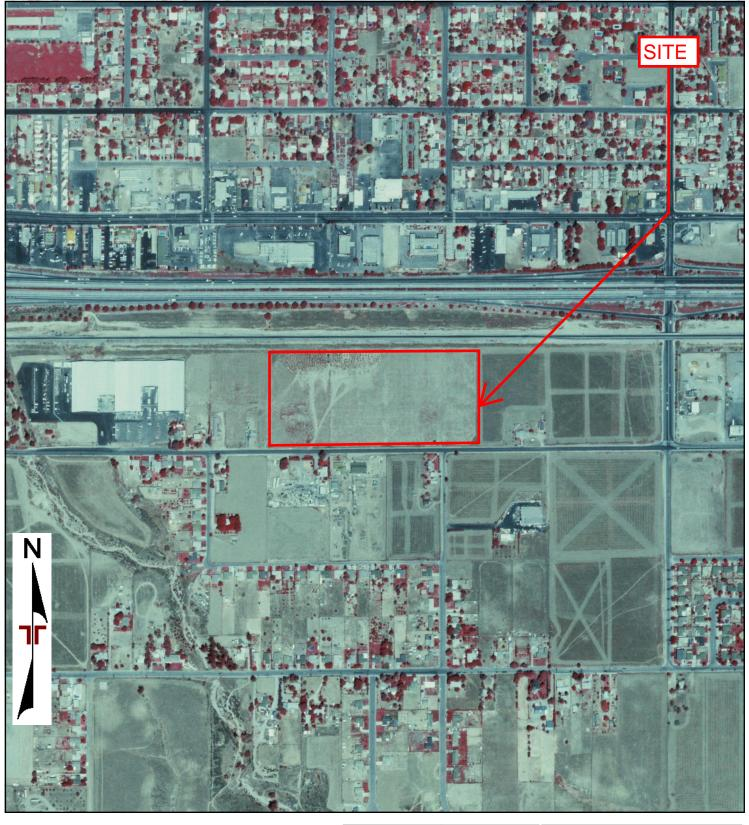
1996 AERIAL PHOTOGRAPH

1000

1219 AND 1431 WEST LINCOLN STREET BANNING, RIVERSIDE COUNTY, CALIFONRIA 92220







0 Feet

500

1000

Appendix

2000

 Project Manager:
 Project No:

 JSV
 LA227292

 Drawn By:
 Scale:

 SHC
 As Shown

 Checked By:
 File Name:

Approved By:

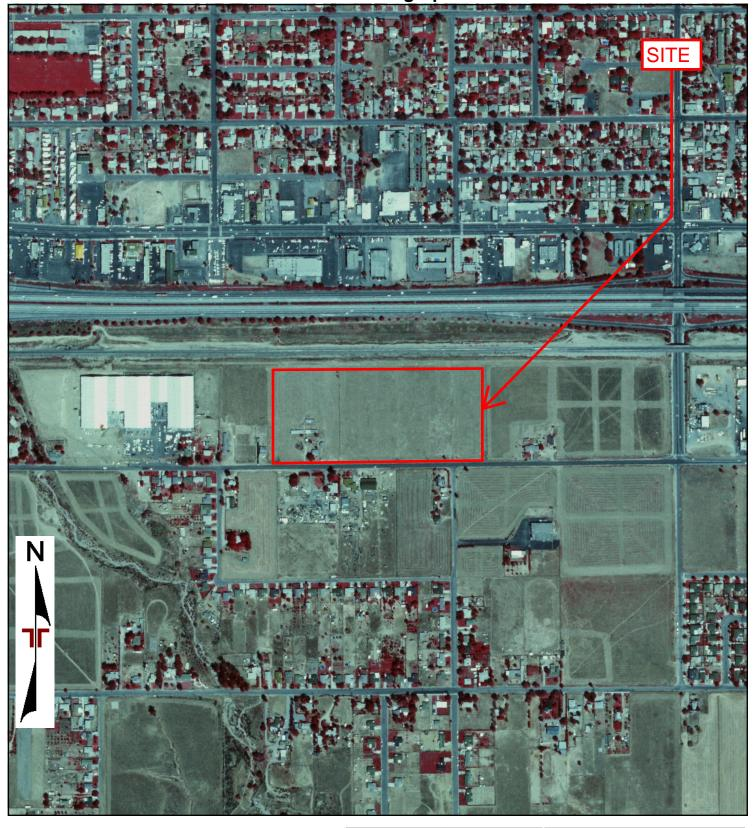
LA227292
Scale:
As Shown
File Name:
NA
Date:

lerracon

1355 East Cooley Drive Colton, California 92324 1990 AERIAL PHOTOGRAPH
BANNING INDUSTRIAL

1219 AND 1431 WEST LINCOLN STREET BANNING, RIVERSIDE COUNTY, CALIFONRIA 92220





 Project Manager:
 JSV
 Project No:
 LA227292

 Drawn By:
 Scale:
 As Shown

Checked By:
JSV
Approved By:
JSV
Date:

LA227292
Scale:
As Shown
File Name:
NA
Date:

lerracon

1355 East Cooley Drive Colton, California 92324 1989 AERIAL PHOTOGRAPH

BANNING INDUSTRIAL
1219 AND 1431 WEST LINCOLN STREET
BANNING, RIVERSIDE COUNTY, CALIFONRIA 92220

Appendix





Project Manager.

JSV

Drawn By:

SHC

Project No:

LA227292

Scale:

As Shown

 SHC
 As Shown

 Checked By:
 File Name:

 JSV
 NA

 Approved By:
 Date:

 JSV
 1985


lerracon

1355 East Cooley Drive Colton, California 92324 1985 AERIAL PHOTOGRAPH

BANNING INDUSTRIAL
1219 AND 1431 WEST LINCOLN STREET
BANNING, RIVERSIDE COUNTY, CALIFONRIA 92220

Appendix





Project Manager:

JSV Project No:

LA227292

Drawn By:

SHC SHC As Shown

Checked By:
JSV
Approved By:
Date:

Scale:
As Shown
File Name:
NA
Date:
1975

lerracon

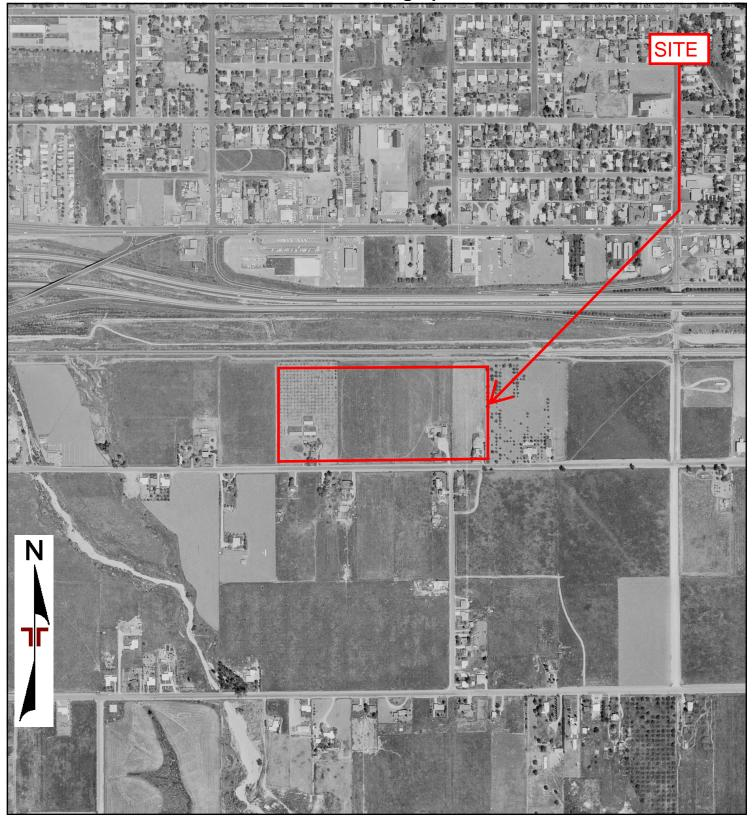
1355 East Cooley Drive Colton, California 92324

1975 AERIAL PHOTOGRAPH

BANNING INDUSTRIAL
1219 AND 1431 WEST LINCOLN STREET
BANNING, RIVERSIDE COUNTY, CALIFONRIA 92220

_





Project Manager.

JSV

Drawn By:

SHC

Project No:

LA227292

Scale:

As Shown

Checked By:
JSV

Approved By:
JSV

LA227292
Scale:
As Shown
File Name:
NA
Date:
1967


lerracon

1355 East Cooley Drive Colton, California 92324 1967 AERIAL PHOTOGRAPH

BANNING INDUSTRIAL
1219 AND 1431 WEST LINCOLN STREET
BANNING, RIVERSIDE COUNTY, CALIFONRIA 92220

Appendix





1961

Approved By:

1355 East Cooley Drive

Colton, California 92324


1961 AERIAL PHOTOGRAPH

BANNING INDUSTRIAL
1219 AND 1431 WEST LINCOLN STREET
BANNING, RIVERSIDE COUNTY, CALIFONRIA 92220

 \sim

2000





 Project Manager:
 JSV
 Project No:

 JSV
 LA227292

 Drawn By:
 Scale:
 As Shown

 Checked By:
 File Name:

1953

Approved By:

As Shown
ne:
NA

1355 East Cooley Drive
Colton, California 92324

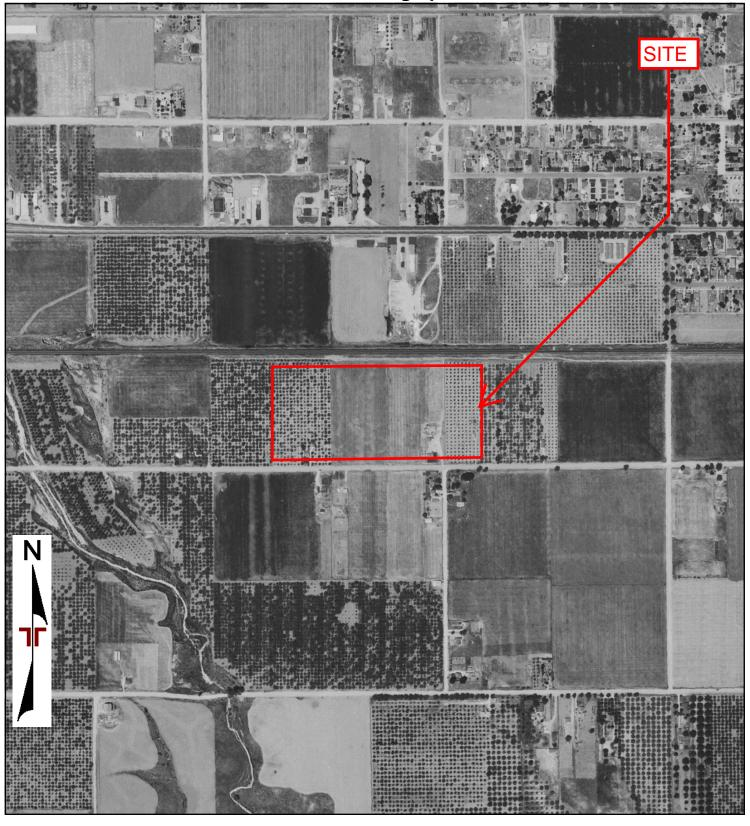
1953 AERIAL PHOTOGRAPH

BANNING INDUSTRIAL
1219 AND 1431 WEST LINCOLN STREET
BANNING, RIVERSIDE COUNTY, CALIFONRIA 92220

Appendix

2000





 Project Manager
 Project No:

 JSV
 LA227292

 Drawn By:
 SHC

 SHC
 As Shown

 Checked By:
 File Name:

1949

Approved By:

Tierracon

1355 East Cooley Drive Colton, California 92324

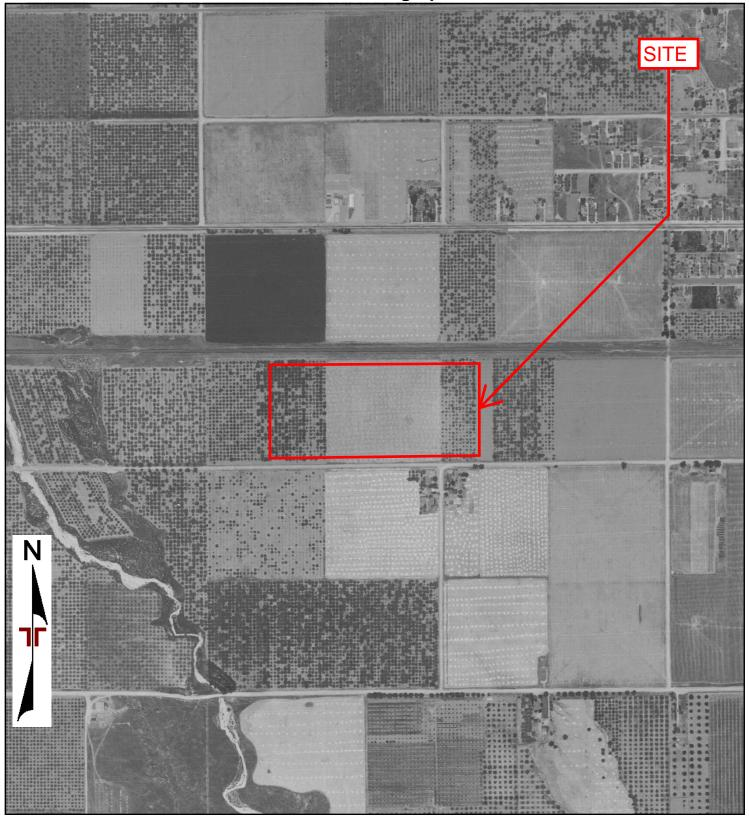
1949 AERIAL PHOTOGRAPH

BANNING INDUSTRIAL
1219 AND 1431 WEST LINCOLN STREET
BANNING, RIVERSIDE COUNTY, CALIFONRIA 92220

Appendix

2000





0 Feet

500

1000

Appendix

2000

Project Manager As Shown Checked By: File Name:

Approved By:

1355 East Cooley Drive Colton, California 92324 1938

BANNING INDUSTRIAL 1219 AND 1431 WEST LINCOLN STREET BANNING, RIVERSIDE COUNTY, CALIFONRIA 92220

1938 AERIAL PHOTOGRAPH

Banning Industrial
1219 and 1431 West Lincoln Street
Banning, Riverside County, California 92220

Inquiry Number: 7078092.3

August 05, 2022

Certified Sanborn® Map Report



6 Armstrong Road, 4th floor Shelton, CT 06484 Toll Free: 800.352.0050 www.edrnet.com

Certified Sanborn® Map Report

08/05/22

Site Name: Client Name:

Banning Industrial Terracon

1431 and 1219 West Lincoln Si 23041 Avenida De La Carlota Ste 350

Banning, CA 92220 Laguna Hills, CA 92653 EDR Inquiry # 7078092.3 Contact: Sabrina Chantler



The Sanborn Library has been searched by EDR and maps covering the target property location as provided by Terracon were identified for the years listed below. The Sanborn Library is the largest, most complete collection of fire insurance maps. The collection includes maps from Sanborn, Bromley, Perris & Browne, Hopkins, Barlow, and others. Only Environmental Data Resources Inc. (EDR) is authorized to grant rights for commercial reproduction of maps by the Sanborn Library LLC, the copyright holder for the collection. Results can be authenticated by visiting www.edrnet.com/sanborn.

The Sanborn Library is continually enhanced with newly identified map archives. This report accesses all maps in the collection as of the day this report was generated.

Certified Sanborn Results:

Certification # B1D2-434F-BCEA

PO# NA

Project LA227292

UNMAPPED PROPERTY

This report certifies that the complete holdings of the Sanborn Library, LLC collection have been searched based on client supplied target property information, and fire insurance maps covering the target property were not found.



Sanborn® Library search results

Certification #: B1D2-434F-BCEA

The Sanborn Library includes more than 1.2 million fire insurance maps from Sanborn, Bromley, Perris & Browne, Hopkins, Barlow and others which track historical property usage in approximately 12,000 American cities and towns. Collections searched:

Library of Congress

University Publications of America

EDR Private Collection

The Sanborn Library LLC Since 1866™

Limited Permission To Make Copies

Terracon (the client) is permitted to make up to FIVE photocopies of this Sanborn Map transmittal and each fire insurance map accompanying this report solely for the limited use of its customer. No one other than the client is authorized to make copies. Upon request made directly to an EDR Account Executive, the client may be permitted to make a limited number of additional photocopies. This permission is conditioned upon compliance by the client, its customer and their agents with EDR's copyright policy; a copy of which is available upon request.

Disclaimer - Copyright and Trademark Notice

This Report contains certain information obtained from a variety of public and other sources reasonably available to Environmental Data Resources, Inc. It cannot be concluded from this Report that coverage information for the target and surrounding properties does not exist from other sources. NO WARRANTY EXPRESSED OR IMPLIED, IS MADE WHATSOEVER IN CONNECTION WITH THIS REPORT. ENVIRONMENTAL DATA RESOURCES, INC. SPECIFICALLY DISCLAIMS THE MAKING OF ANY SUCH WARRANTIES, INCLUDING WITHOUT LIMITATION, MERCHANTABILITY OR FITNESS FOR A PARTICULAR USE OR PURPOSE. ALL RISK IS ASSUMED BY THE USER. IN NO EVENT SHALL ENVIRONMENTAL DATA RESOURCES, INC. BE LIABLE TO ANYONE, WHETHER ARISING OUT OF ERRORS OR OMISSIONS, NEGLIGENCE, ACCIDENT OR ANY OTHER CAUSE, FOR ANY LOSS OF DAMAGE, INCLUDING, WITHOUT LIMITATION, SPECIAL, INCIDENTAL, CONSEQUENTIAL, OR EXEMPLARY DAMAGES. ANY LIABILITY ON THE PART OF ENVIRONMENTAL DATA RESOURCES, INC. IS STRICTLY LIMITED TO A REFUND OF THE AMOUNT PAID FOR THIS REPORT. Purchaser accepts this Report "AS IS". Any analyses, estimates, ratings, environmental risk levels or risk codes provided in this Report are provided for illustrative purposes only, and are not intended to provide, nor should they be interpreted as providing any facts regarding, or prediction or forecast of, any environmental risk for any property. Only a Phase I Environmental Site Assessment performed by an environmental professional can provide information regarding the environmental risk for any property. Additionally, the information provided in this Report is not to be construed as legal advice.

Copyright 2022 by Environmental Data Resources, Inc. All rights reserved. Reproduction in any media or format, in whole or in part, of any report or map of Environmental Data Resources, Inc., or its affiliates, is prohibited without prior written permission.

EDR and its logos (including Sanborn and Sanborn Map) are trademarks of Environmental Data Resources, Inc. or its affiliates. All other trademarks used herein are the property of their respective owners.

page 2

Banning Industrial
1219 and 1431 West Lincoln Street
Banning, Riverside County, California 92220

Inquiry Number: 7078092.5 August 08, 2022

The EDR-City Directory Image Report



TABLE OF CONTENTS

SECTION

Executive Summary

Findings

City Directory Images

Thank you for your business.

Please contact EDR at 1-800-352-0050 with any questions or comments.

Disclaimer - Copyright and Trademark Notice

This Report contains certain information obtained from a variety of public and other sources reasonably available to Environmental Data Resources, Inc. It cannot be concluded from this Report that coverage information for the target and surrounding properties does not exist from other sources. NO WARRANTY EXPRESSED OR IMPLIED, IS MADE WHATSOEVER IN CONNECTION WITH THIS REPORT. ENVIRONMENTAL DATA RESOURCES, INC. SPECIFICALLY DISCLAIMS THE MAKING OF ANY SUCH WARRANTIES, INCLUDING WITHOUT LIMITATION, MERCHANTABILITY OR FITNESS FOR A PARTICULAR USE OR PURPOSE. ALL RISK IS ASSUMED BY THE USER. IN NO EVENT SHALL ENVIRONMENTAL DATA RESOURCES, INC. BE LIABLE TO ANYONE, WHETHER ARISING OUT OF ERRORS OR OMISSIONS, NEGLIGENCE, ACCIDENT OR ANY OTHER CAUSE, FOR ANY LOSS OR DAMAGE, INCLUDING, WITHOUT LIMITATION, SPECIAL, INCIDENTAL, CONSEQUENTIAL, OR EXEMPLARY DAMAGES. ANY LIABILITY ON THE PART OF ENVIRONMENTAL DATA RESOURCES, INC. IS STRICTLY LIMITED TO A REFUND OF THE AMOUNT PAID FOR THIS REPORT. Purchaser accepts this Report "AS IS". Any analyses, estimates, ratings, environmental risk levels or risk codes provided in this Report are provided for illustrative purposes only, and are not intended to provide, nor should they be interpreted as providing any facts regarding, or prediction orforecast of, any environmental risk for any property. Only a Phase I Environmental Site Assessment performed by an environmental professional can provide information regarding the environmental risk for any property. Additionally, the information provided in this Report is not to be construed as legal advice.

Copyright 2020 by Environmental Data Resources, Inc. All rights reserved. Reproduction in any media or format, in whole or in part, of any report or map of Environmental Data Resources, Inc. or its affiliates is prohibited without prior written permission.

EDR and its logos (including Sanborn and Sanborn Map) are trademarks of Environmental Data Resources, Inc. or its affiliates. All other trademarks used herein are the property of their respective owners.

EXECUTIVE SUMMARY

DESCRIPTION

Environmental Data Resources, Inc.'s (EDR) City Directory Report is a screening tool designed to assist environmental professionals in evaluating potential liability on a target property resulting from past activities. EDR's City Directory Report includes a search of available city directory data at 5 year intervals.

RECORD SOURCES

EDR's Digital Archive combines historical directory listings from sources such as Cole Information and Dun & Brad street. These standard sources of property information complement and enhance each other to provide a more comprehensive report.

EDR is licensed to reproduce certain City Directory works by the copyright holders of those works. The purchaser of this EDR City Directory Report may include it in report(s) delivered to a customer. Reproduction of City Directories without permission of the publisher or licensed vendor may be a violation of copyright.



RESEARCH SUMMARY

The following research sources were consulted in the preparation of this report. A check mark indicates where information was identified in the source and provided in this report.

<u>Year</u>	Target Street	Cross Street	<u>Source</u>
2017	$\overline{\checkmark}$	$\overline{\checkmark}$	EDR Digital Archive
2014		$\overline{\checkmark}$	EDR Digital Archive
2010		$\overline{\checkmark}$	EDR Digital Archive
2005		$\overline{\checkmark}$	EDR Digital Archive
2000		$\overline{\checkmark}$	EDR Digital Archive
1995		$\overline{\checkmark}$	EDR Digital Archive
1992		$\overline{\checkmark}$	EDR Digital Archive
1990		$\overline{\checkmark}$	Haines Criss-Cross Directory
1985		$\overline{\checkmark}$	Haines Criss-Cross Directory
1980		$\overline{\checkmark}$	Haines Criss-Cross Directory
1976		$\overline{\checkmark}$	Haines Criss-Cross Directory
1971	$\overline{\checkmark}$		Haines Criss-Cross Directory

FINDINGS

TARGET PROPERTY STREET

1431 and 1219 West Lincoln Street Banning, CA 92220

<u>Year</u>	<u>CD Image</u>	<u>Source</u>		
W LINCOLN ST				
2017	pg A2	EDR Digital Archive		
2014	pg A6	EDR Digital Archive		
2010	pg A10	EDR Digital Archive		
2005	pg A14	EDR Digital Archive		
2000	pg A18	EDR Digital Archive		
1995	pg A22	EDR Digital Archive		
1992	pg A26	EDR Digital Archive		
1990	pg A29	Haines Criss-Cross Directory		
1985	pg A31	Haines Criss-Cross Directory		
1980	pg A33	Haines Criss-Cross Directory		
1976	pg A36	Haines Criss-Cross Directory		
1971	pg A39	Haines Criss-Cross Directory		

7078092-5 Page 2

FINDINGS

CROSS STREETS

1976

1971

pg. A38

pg. A40

<u>Year</u>	<u>CD Image</u>	<u>Source</u>
<u>W RAMSE</u>	Y ST	
2017	pg.A4	EDR Digital Archive
2014	pg. A8	EDR Digital Archive
2010	pg. A12	EDR Digital Archive
2005	pg. A16	EDR Digital Archive
2000	pg. A20	EDR Digital Archive
1995	pg. A24	EDR Digital Archive
1992	pg. A27	EDR Digital Archive
1990	pg. A30	Haines Criss-Cross Directory
1985	pg. A32	Haines Criss-Cross Directory
1980	pg. A34	Haines Criss-Cross Directory
1980	pg. A35	Haines Criss-Cross Directory
1976	pg. A37	Haines Criss-Cross Directory

Haines Criss-Cross Directory

Haines Criss-Cross Directory

Page 3 7078092-5



	W LINCOLN ST 2017
101	APOLLO MASTERS CORP
201	PROLINE
	PROLINE RACING
268	PRECISION MATERIAL HANDELING
270	KENNY STRICKLAND INC
272	KENNY STRICKLAND INC
274	BANNCO INC
000	QST
300	HYDRO FOG INC
070	NORTH AMERICAN VAN LINES
679	TERPOGOSYAN
1143	EXPRESS TIRE & AUTO REPAIR
	FASTENAL LIARDISON AID CONDITIONING
	HARRISON AIR CONDITIONING HARRISON CONTRACTING INC
	HUNEYCUTT, JONATHAN
	I 10 COMMERCE CENTER SAN BERNARDINO
	PRECISION AUTO SERVICE
	SERVPRO
	TOMMS AUTO BODY
1177	ENTRADA DOOR IN
	EPD USA INC
	FIRST PLACE POWDER COATING
	I 10 COMMERCE CENTER SBDO LP
1184	TRENCH SHORING
-	TRENCH SHORING COMPANY
1380	ROBLES, TONI
	SOUTHERN VALLEY WATERFEATURES
1430	DOOLITTLE, JEFFREY M
1522	EDWARDS, JOHN P
1574	SIBOLE CONSTRUCTION
1626	GARCIA, ELENA
1640	ALVAREZ, D
1658	HOUGH, LINDA A
1676	ORTIZ, JOSH
1692	RUIZ, DANIEL P
1722	VILLALOBOS, ARTHUR E
1879	LAWRENCE EQUIPMENT
2005	GAREY, ANNETTE G
2008	ORMONDE, TERESA
2025	BELTRAN, GLORIA P
2028	HORSMAN, AARON
2044	FUERTE, GEORGE
2049	CALL, ALLAN R MERAZ, SENON P
2080 2099	GARCIA, SATURNINO S
2099	BARNES, MILDRED H
2102	COWDEN, MARC D
2131	BRADY, YAVETTE
2148	FISHER, TIMOTHY N

W LINCOLN ST 2017 (Cont'd)

2156	VAZQUEZ, JOSE D
2173	BENZER, NAOMI
2174	VALDEVIESO, MELBA
2216	ORTIZ, ANGELITA O
2266	WRIGHT, RALPH P
2290	MCCUISTION, DUSTIN
2387	RIO STONE BUILDING MATERIALS
2413	MUNOZ, DULCE
2435	LBJ & ASSOCIATES INC
2437	BOWMAN, LARRY C
	LBJ & ASSOCIATES INC
2539	AMERICAN AIR SERVICE
	MCCOY, BEVERLY
2565	LUCAS, MARILYN D
2571	VALENCIA, KATHERINE E
2585	EVANS, LOUIS
2611	AVILA, ALBERT
2671	ALL AMERICAN TOWING
2699	MARTIN, ROBERT
2705	CLARK, JAMES M
2721	CHAMBERS, JOHN
2723	SANCHEZ, ANDRES T
2909	PENSKE TRUCK RENTAL
	RIGHTSPACE STORAGE
	STORE MORE SELF STORAGE
2947	J K HAIR BEAUTY SALON
	LABOR FINDERS
	R V CASUALS
2981	XENIA PRINTING & ADVERTISING
2985	VOICE

1020	CERTIFIED TIRE
1034	CAL2 TECHNOLOGY SERVICES
	MUHAMMAD S AKHTAR MD
	PRO CABAZON GARAGE DOOR REPAIR
	PROGARAGE DOOR REPAIR
	R D COLLINS MD INC
102E	
1035	B & J TAX ASSOCIATES
	BANNING FAMILY DENTISTRY
	GREATER HOPE FOUNDATION FOR CHILDREN
	LIBERTY TAX SERVICE
	MFI RECOVERY CENTER
	ROSAS CONSULTING CENTER
	UNIVERSITY HEIGHTS FAMILY DENTISTRY
1125	BANNING JEWELRY & LOANS
1169	JOWSHONE LEE MD
1181	CASA DE TAXES
1231	THAI FOOD HOUSE
1240	HACIENDA INN & SUITES
1265	BANNING REALTY
1323	DOLLAR GENERAL STORE
1335	JOHNNY RUSSOS ITALIAN RESTAURANT
	RUSSOS ITALIAN KITCHEN
1374	BANK OF AMERICA
	BANK OF AMERICA FINANCIAL CENTER
1393	EXPECTANT CUTS & STYLES
	SMOKE SHOP PLUS
1420	ONE STOP ALL CLOTHING
1434	ALL IN ONE CLOTHING
1449	EDDIES LIQUOR MARKET
1481	FAMILY DOLLAR
	REDBOX
1484	LITTLE CAESARS
	RW AUTHORIZED RETAIL STORES LLC
	SEARS
	SEARS APPLIANCE REPAIR
	SEARS GARAGE DOOR INSTALLATION & REP
1486	FALABELLA FURNITURE
1498	ONE HUNDRED PERCENT SMOKE SHOP
1502	INLAND EMPIRE HYDRO
1508	INSTITUTE OF DEVINE METAPHYSICAL RES
1510	BANNING MASSAGE
1529	DESERT PALMS CLEANERS & LAUNDRY
1551	MARGARITA MOTEL
1585	CALIFORNIA COLLISION CENTER
1601	DAD & SONS AUTOMOTIVE INC
1630	H & B TEST ONLY CENTER
1690	SUPER 8
. 555	SUPER 8 BANNING CA CASINO OUTLET MAL
1700	TRAVELODGE BANNING CASINO & OUTLET
1735	WELLS FARGO BANK

W RAMSEY ST 2017 (Cont'd)

1750	SIZZLER
1795	PGF CARE INC
	PIONEER REALTY
1801	PARLETS JEWELRY & LOAN
1820	CERTIFIED TIRE & SERVICE CENTERS
1860	ADT SECURITY SERVICES
1000	PIZZA HUT
	PIZZA HUT WINGSTREET
1877	GEORGE, CHARLES O
1077	GEORGE, CORY
	HALLMARK, COREY
	HASTY, HORACE E
	LOPEZ, KRISTY
	MOTTO, LELLA M
	RODRIGUEZ, JESSICA
	SANCHEZ, GEORGE C
	TETI, STEVEN
1901	BAKER, DENNIS D
1301	DELATORRE, MONICA
	GARCIA, RITA
	MALDONADO, JORGE
	ORTEGA, CARLOS A
	RAMSEY BURGER
1905	PALACIOS, RUDOLPH N
1930	KFC
1935	WALL CHINESE CAFE
1939	CALIFORNIA BUDGET FINANCE
1000	QC HOLDINGS
1941	BANNING TOBACCO
1943	AGUILERA, LUIS
1040	AGUNDEZ, NOEMI
	ALVAREZ, HECTOR
	GOLDEN, WALTER C
	HARVARD, DANIEL
	MAYA, CARLOS
	MCDONALD, SANDRA
	MERCADO, SERGIO
	MILLARD, DIANNE
	MONTOYA, THOMAS L
	NATIVIDAD, JOSE D
	RAMSEY, ZABRIAN
	WHAT, CINDY
	WHITE, DENNIS
	WHITE, LYNLEA
1964	ALERT LOCKSMITH SERVICES
	DEL TACO
1987	AMERICAN LOCKSMITH & SECURITY
2140	MCDONALDS

	W LINCOLN 31	2014
101	APOLLO MASTERS CORP	
161	K S D INC	
201	PROLINE RACING	
268	PRECISION MATERIAL HANDELING	
270	KENNY STRICKLAND INC	
272	KENNY STRICKLAND INC	
274	BANNCO INC	
	QST	
300	BURGESS NORTH AMERICAN	
	HYDRO FOG INC	
	NORTH AMERICAN VAN LINES	
1143	EXPRESS TIRE & AUTO REPAIR	
	FASTENAL	
	HARRISON AIR CONDITIONING	
	HARRISON CONTRACTING INC	
	I 10 COMMERCE CENTER SAN BERNARDINO	
	PRECISION AUTO SERVICE	
	PULTE HOMES	
	RTI INDUSTRIES INC	
	TOMMS AUTO BODY	
1177	ENTRADA DOOR INC	
	EPD USA INC	
	FIRST PLACE POWDER COATING	
1184	TRENCH SHORING	
1356	OCCUPANT UNKNOWN,	
1380	NARANJO, VICTOR	
	SOUTHERN VALLEY WATERFEATURES	
1430	DOOLITTLE, JEFFREY M	
1450	OCCUPANT UNKNOWN,	
1522	EDWARDS, JOHN P	
	JOHN EDWARDS ENTERPRISES	
1574	OCCUPANT UNKNOWN,	
	SIBOLE CONSTRUCTION	
1626	CRUZ, LORENZO	
1640	ALVAREZ, D	
1658	HOUGH, LINDA A	
1661	CORTEZ, GLORIA	
1676	ORTIZ, JOSH	
1692	RUIZ, DANIEL P	
1706	VAZQUEZ, MARTIN J	
1722	VILLALOBOS, ARTHUR E	
1879	LAWRENCE EQUIPMENT INC	
2005	GAREY, ANNETTE	
2008	ORMONDE, TERESA	
2025	BELTRAN, TONY M	
2028	OCCUPANT UNKNOWN,	
2044	FUERTE, GEORGE	
2049	MARTINEZ, JESUS C	
2062	VELASQUEZ, SHELLY	
2071	OCCUPANT UNKNOWN,	

W LINCOLN ST 2014 (Cont'd)

0000	MEDAZ OFNON B
2080	MERAZ, SENON P
2099	GARCIA, SATURNINO S
2102	ALKIRE, JOANN M
2120	COWDEN, MARC D
2131	HIGGINS, LARRY L
2148	FISHER, TIMOTHY N
2156	VASQUEZ, JOSE D
2157	RIVERA, KETURAH R
2173	BENZER, N
2216	ORTIZ, ANGELITA O
2266	WRIGHT, RALPH P
2290	HATTABAUGH, DESTINY
2343	OCCUPANT UNKNOWN,
2345	OCCUPANT UNKNOWN,
2365	OCCUPANT UNKNOWN,
2387	RIO STONE BUILDING MATERIALS
2413	LOPEZ, CARLOS F
2435	LBJ & ASSOCIATES INC
2427	OCCUPANT UNKNOWN,
2437	EDWARDS, KIMBERLY
2520	LBJ & ASSOCIATES INC
2539	AMERICAN AIR SERVICE
2565	YLICKME, YOOUM A RAMIREZ-IXTA, L
2503 2571	VIRGEN, JULIO A
2585	EVANS, LOUIS
2611	AVILA, ALBERT
2637	RITCHA, SHEILA
2671	ALL AMERICAN TOWING
2699	BALDERAMA, BELINDA
2705	CLARK, JAMES
2721	WILSON, CLAVEN
2723	SANCHEZ, ANDRES T
2909	PENSKE TRUCK RENTAL
2000	SUNSET SELF STORAGE
2947	J K HAIR BEAUTY SALON
2017	LABOR FINDERS
	PETERSON KAREN
	R V CASUALS
	TATE, SHASTA E
	WAW CONSULTANTS LLC
2981	GRAY, WILLIAM W
2001	IVASCHUK, OLEG
	XENIA PRINTING & ADVERTISING
2985	VOICE
_000	· - ·

1025	LITTLE & WALL INSURANCE SERVICES INC
1034	AKHTAR MUHAMMAD S MD
	AKHTAR, MUHAMMAD S
	CAL2 TECHNOLOGY SERVICES
	R D COLLINS MD INC
	TSAI WEICHE DR
	URGENT CARE
1035	BANNING FAMILY DENTISTRY
	MED SHOP BANNING
	ROSAS CONSULTING CENTER
	STATE FARM INSURANCE
	VALERIE MENEFEE STATE FARM INSURAN
1118	CHASE
	CHASE BANK
1125	BANNING JEWELRY & LOANS
1169	LEE JOWSHONE MD
1170	CROSSROAD CHRISTIAN CENTER
1181	CASA DE TAXES
1231	THAI FOOD HOUSE
1240	HACIENDA INN & SUITES
1265	BANNING REALTY
1323	DOLLAR GENERAL STORE
1330	COUNTY OF RIVERSIDE
1335	RUSSOS ITALIAN KITCHEN
1393	EXPECTANT CUTS & STYLES
	SMOKE SHOP PLUS
1420	ONE STOP ALL CLOTHING
1434	COBBWEB ANTIQUES
1449	EDDIES LIQUOR MARKET
1481	FAMILY DOLLAR
1484	LITTLE CAESARS
	RW AUTHORIZED RETAIL STORES LLC
1496	LITTLE CAESARS PIZZA
1498	ONE HUNDRED PERCENT SMOKE SHOP
1502	E CUT HAIR SALON
1508	INSTITUTE OF DEVINE METAPHYSICAL RES
1529	DESERT PALMS CLEANERS & LAUNDRY
1551	MARGARITA MOTEL
1585	CALIFORNIA COLLISION CENTER
1601	DINOSAUR TIRE & ROAD SERVICE
1630	A PLUS AUTO
	H & B TEST ONLY CENTER
1690	SUPER 8
1735	WELLS FARGO BANK
1750	SIZZLER
1795	PIONEER REALTY
	TEN FREEWAY MOTORS INC
1801	PARLETS JEWELRY & LOAN
1820	CERTIFIED TIRE & SERVICE CTR
	GOODYEAR TIRE COMPANY

Target Street Cross Street Source
- Cross Street EDR Digital Archive

W RAMSEY ST 2014 (Cont'd)

1820	WINSTON TIRE COMPANY
1860	
1877	
1077	•
	BROWN, DEBORAH
	CARDENAS, MELISSA
	GEORGE, CHARLES O
	GIRON, ASHLEY
	RODRIGUEZ, NITA
1888	
1893	LARA, SANDRA M
	LOPEZ, FRANCISO
	OCCUPANT UNKNOWN,
1901	BAKER, DENNIS D
	DELATORRE, MONICA
	GARCIA, RITA
	RAMSEY BURGER
	RODRIGUEZ, DOROTHY
1905	STECKSTOR, SALLY R
1930	KFC
	KFC BANNING
1935	WALL CHINESE CAFE
1939	CALIFORNIA BUDGET FINANCE
	QC HOLDINGS
1941	BANNING TOBACCO NO 1
1943	ALVAREZ, LUCITA J
	HARVARD, CINDY
	LEY-GUERRERO, TOMAS L
	MAYA, CARLOS
	MCDONALD, SANDRA
	MCMEEKIN, TYLER
	MONTOYA, THOMAS L
	MYERS, ROCKY
	PEREZ, MIKE
	RAMSEY, ZABRIAN
	SANCHEZ, GRICELDA
	SUCHILT, JOSE D
	VALDEZ, GINA S
	VILLEGAS, FELIPE
	WALLACE, GREGORY L
	•
	WHITAKER, BETTY M
1004	WHITE, DENNIS
1964	DEL TACO SHOP
1987	CHELOS TACO SHOP
2034	CARROWS RESTAURANTS
2140	MCDONALDS

404	ADOLLO MACTEDO CODO
101	APOLLO MASTERS CORP
161	KSD INC
274	QST
300	BURGESS NORTH AMERICAN
4.4.40	HYDRO FOG INC
1143	BELL, JEFFREY
	BELOVAC
	CALIFORNIA COLLISION CTR
	D & S BUILDERS
	DOWN LOW CUSTOMZ
	EXPRESS TIRES & AUTO REPAIR
	RTI INDUSTRIES
	SHOWCASE
4477	TOMMS AUTO BODY
1177	DICKS TIRE MART
	ENTRADA DOOR INC
	EPD WEARNES USA INC
4404	FIRST PLACE POWDER COATING
1184	TRENCH SHORING
1380	ROBLES PIPELINE LAYING INC
	RODRIGUEZ, MARIA
1420	SOUTHERN VALLEY WATERFEATURES
1430	OCCUPANT UNKNOWN,
1450 1522	DOOLITTLE, JEFFREY M EDWARDS, JOHN P
1574	THOMAS, JAMES
1617	MARTINEZ, MARIA
1626	CRUZ, LORENZO
1640	LOVE, RAYMOND L
1658	LOERA, STEVEN M
1661	MEDLEY, PHILIP W
1676	MAYA, MARCO A
1692	RUIZ, DANIEL P
1706	OCCUPANT UNKNOWN,
1722	VILLALOBOS, ARTHUR E
2005	MUHAMMAD, KEVIN L
2008	WISEMAN, STEVEN D
2025	MORALES, ANTHONY R
2028	OCCUPANT UNKNOWN,
2044	DELAO, DONNA C
2049	MARTINEZ, JESUS
2062	BOWMAN, LARRY
2071	BANRASAVONG, BOONTHANH
2080	MERAZ, SENON P
2082	ZIBELL, MICHAEL A
2099	GARCIA, SATURNINO S
2102	ALKIRE, JOANN M
2120	COWDEN, MARC D
2131	FLORES, ERICA
2148	MALICKI, DOROTHY M

W LINCOLN ST 2010 (Cont'd)

	,
2156	VASQUEZ, JOSE D
2157	MILLSAP, PAM S
2173	BENZAR, VALENTIN T
2174	CURRIER, ELIZA
2216	CARRANZA, JEREMY
2266	WRIGHT, RALPH P
2290	GRISHAM, MEGAN
2343	OCCUPANT UNKNOWN,
2345	OCCUPANT UNKNOWN,
2365	OCCUPANT UNKNOWN,
2387	RIO STONE
2413	LOPEZ, CARLOS F
2435	OCCUPANT UNKNOWN,
2437	BOWMAN, LARRY E
	LBJ & ASSOC INC
2539	AMERICAN AIR SVC
	HOWTONS
	PIPPENGER, BRODIE L
2565	LEON, EVANGELINA
2571	SELWAY, JAMES M
2585	EVANS, LOIS
2611	AVILA, ALBERT
2637	RITCHA, RONALD W
2671	ALL AMERICAN TOWING
2699	REYNOLDS, HARLEY
2705	GARCIA, PHILIP
2721	CALKINS, AIMEE
2909	SUNSET SELF STORAGE
2947	CELEBRITY CARPETS
	GREEN POWER RESOURCE MGMT
	GREENOS ELECTRIC
	J K HAIR BEAUTY SALON
0004	R V CASUALS
2981	DREAM TEAM AUTOSOUND
	GRAY, WILLIAM W
	KOOL, KAT
0000	LOCOS JUMP & PARTY SUPPLIES
2983	PRO INSULATION INC
2985	MOJO LURES
	VOICE

1025	LITTLE & WALLS INSURANCE SVC
1034	AKHTAR, MUHAMMAD S
	R D COLLINS INC
1035	BANNING FAMILY DENTISTRY
	MEDICINE SHOPPE
	ROSAS CONSULTING CTR
	ROSAS PATIENT SVC
	STATE FARM INSURANCE
1115	ANCHOR INSURANCE CO
1118	CHASE
1125	BANNING JEWELRY & LOANS
1169	BANNING PEDIATRIC CLINIC
1170	CROSSROAD CHRISTIAN CTR
1231	THAI FOOD HOUSE
1240	HACIENDA INN
1255	
1265	BANNING REALTY
1335	JOHNNY RUSSOS ITALIAN KITCHEN
1374	BANK OF AMERICA
1393	CHO, DONG H
	CHOS NURSERY
	H&R BLOCK
	ONE STOP NOTARY SVC
1396	EXPECTED CUTZZ STYLEZZ
1449	EDDIES LIQUOR MARKET
1474	ONE STOP ALL CLOTHING
1486	PEPES MARKET
	PALMERMO PIZZA
1498	
1502	
1508	INSTITUTEDEVINE METAPHYSICAL
1551	MARGARITA MOTEL
	RAMSEY STREET FORD
1630	STERLING AUTO
	UHAUL CO
1672	MI RANCHITO
1690	SUPER 8CASINOOUTLET MALL
1700	TRAVELODGECASINOOUTLET MALL
1735	WELLS FARGO BANK
1750	SIZZLER
1795	A PLUS AUTO
4004	PIONEER REALTY
1801	PARLETS JEWELRY & LOAN
1820	CERTIFIED TIRES & SVC CTR
1860	PIZZA HUT
1865	HALS HORSERADISH SHOP
1877	BARRETT, JAMES
	BROWN, DEBORAH
	CARDENAS, JOSEPH
	GODOY, VANESSA

W RAMSEY ST 2010 (Cont'd)

1877	HOUSE, DEBBIE
	INGLETT, CANDACE
	RUTLEDGE, ABBEY
	WHITAKER, ROBERT R
	WHITTAKER, ROGER
1888	CARLS JR
1893	BROWN, LONNIE
	LARA, SANDRA M
	OCCUPANT UNKNOWN,
1901	CASTELLANOS, OCTAVIO C
	ENRIQUEZ, CARMEN
	RAMSEY BURGER
1905	STECKSTOR, SALLY R
1909	TRYON-STAPP, JEANNE
1930	KFC
1935	AUSTIN, DANIEL D
	WALL CHINESE CAFE
1939	CALIFORNIA BUDGET FINANCE
1941	BANNING TOBACCO
1943	ALVAREZ, HECTOR
	HURTADO, LISBET
	LEY, CARLOS
	LUNA, JUAN C
	MYA, ROSA
	MYERS, ROCKY
	NAVARRO, YAJAIRA
	RAMSEY, BURGER
	SANCHEZ, GRICELDA
	SILLAS, MARIA D
	SUCHILT, JOSE D
	VALDEZ, GINA S
	VILLEGAS, FELIPE
	WHITAKER, BETTY M
1964	DEL TACO
1987	CHELOS AUTHENTIC MEXICAN FOOD
2034	CARROWS RESTAURANT
2140	MC DONALDS

	77 2000	
101	APOLLO MASTERS CORP	
161	K S D INC	
201	PRO LINE	
266	MK ROSS	
274	BANNCO	
	QST	
300	BURGESS NORTH AMERICAN	
368	WW CRAFTSMEN INC	
679	SANTEE DAIRIES INC	
1103	OCCUPANT UNKNOWN,	
1143	OCCUPANT UNKNOWN,	
1177	COLOR FAST INDUSTRIES	
1184	ZIMMERMAN LARRY WOODWORKING	
4000	ZIMMERMAN, LARRY W	
1380	ROBLES, ROBERTO	
1430	DOOLITTLE, JAMES M	
4.450	JAMES M & JUDY DOOLITTLE	
1450	OCCUPANT UNKNOWN,	
1522	EDWARDS, JOHN P	
1574	OCCUPANT UNKNOWN,	
1589 1617	OCCUPANT UNKNOWN,	
1617	SCANDRICK, DEBORAH	
1626 1640	OCCUPANT UNKNOWN, TERRY, FRANCES L	
1658	HOGLE, RONALD A	
1661	MEDLEY, PHILIP W	
1001	PHILIP MEDLEY	
1676	MAYA, MARCO A	
1692	BUTRAKUNHA, UTHIT A	
1722	VILLALOBOS, ARTHUR E	
1879	MAGNA WINDOW CORP	
	PACIFIC WINDOW CORP	
2005	KALLAS, PETE	
2008	MUHAMMAD, KEISHA	
2025	MORALES, ANTHONY R	
2028	HORSMAN, STEVE J	
2044	RING, KATHERINE E	
2062	ZIBELL, MICHAEL A	
2071	BANRASAVONG, BOONTHANH	
2080	MERAZ, SENON P	
2099	GARCIA, SATURNINO S	
2102	ALKIRE, JOANN M	
2120	COWDEN, MARC D	
2148	MALICKI, DOROTHY M	
2156	VAZQUEZ, JOSE	
2157	MILLSAP, PAM S	
2173	SULLIVAN, DANIEL	
2174	OCCUPANT UNKNOWN,	
2216	CARRANZA, ALBERT F	
2266	CANDELARIA, DAN T	

W LINCOLN ST 2005 (Cont'd)

2290	WRIGHT, RALPH P
2387	RIO STONE BUILDING MATERIALS
2413	ORELLANA, AMBER
2435	WEGNER, DELBERT A
2437	BOWMAN, LARRY E
	LBJ & ASSOCIATES INC
2539	PIPPENGER, BRODIE L
2565	JRCCOMMISSARY PUSH CARS
	RAMIREZ, ROBERTO
2585	EVANS, LOIS
2611	AVILA, ALBERT
2637	,
2671	ALL AMERICAN TOWING
2705	
2721	CALKINS, AIMEE
2735	YANG, TOUA
2909	
2947	
	CELEBRITY CARPETS
	EXTREME GARAGES INC
	R V CASUALS
	SCANDIA IMAGING
2981	EP II INC
	FULL THROTTLE RACING
	HEAVENLY BOUNCERS
	RED BULL ENERGY DRINK
2983	BTS MOVING SYSTEMS
	ELLIS, SHARRON A
	UNI, VANLINES
	UNITED VAN LINES
2985	MOJO LURE CO

1025	LITTLE & WALLS INSURANCE SERVICES IN
1034	GUSS ROBERT B MD
	GUSS, ROBERT B
	MOTOR VEHICLES CALIFORN DEPT
	MUHAMMAD S AKHTAR MD
	RD COLLINS MD INC
	URGENT CARE
	WEI CHE TSAI MD
1035	BANNING PODIATRY GROUP
	GREGORY KING DPM
	HAIR WE ARE
	HAIR WE ARE JENNIFER SIBOLE
	KING, GREGORY A
	RAZ, EDGE
1072	PRISM AUTO INSURANCE
1115	RAMSEY TOBACCO & GIFT STORE
	R & M BIKES
1153	BULLSEYE TATTOO
1169	JAW SHONE LEE MD
1170 1181	CROSSROADS CHRISTIAN CENTER HELP U SELL PIONEER PROPERTIES
1184	SOCIAL SECURITY ADMN
	THAI FOOD HO
	HACIENDA INN
1265	BANNING REALTY
1330	LIVING HOPE CHRISTIAN CHURCH
.000	RIVERSIDE COUNTY MENTAL HEALTH
1335	JOHNNY RUSSOS ITALIAN KITCHEN
1374	BANK OF AMERICA NA
1393	CHOS NURSERY
	CLARK, K
	DC DESIGN
	H & R BLOCK
	UP AHEAD CUTS AND STYLES
1434	DECORATING ADDICT ANTIQUES
1449	TABEL EIDD
	WHEELS DEALS
1481	DICKS TIRE MART
1484	SUZIESWHIRLLED
1496	PALERMO PIZZA
1502	LOCATION
	TWO WILD ROSES
1551	TWO WILD ROSES ANTIQUES
1551 1585	MARGARITA MOTEL RAMSEY STREET FORD
1630	A PLUS SMOG CENTER
1030	A1 AUTO & SMOG
1675	SERGIOS MEXICAN FOOD
1013	SERGIOS RESTAURANT
1690	SUPER 8 MOTEL
. 555	

W RAMSEY ST 2005 (Cont'd)

4700	DANNING TRAVELORGE
1700 1735	BANNING TRAVELODGE VOLUNTEER CENTER OF RIVERSIDE
1733	WELLS FARGO BANK
	WESTERN TERRITORIAL SALVATION
1750	SIZZLER RESTAURANT
1795	MAIN STREET MORTGAGE
1750	PIONEER REALTY
1820	WINSTON TIRE CO
1860	PIZZA HUT
1865	
1877	BARRETT, ROBERT
	WHITAKER, ROY C
	WHITTAKER, ROGER
1888	MURPHYS STAR INC
1891	EAGLES CHECK CASHING
1893	GARCIA, LUCY
1901	RAMSEY BURGER
1905	STECKSTOR, SALLY R
1930	KENTUCKY FRIED CHICKEN
1935	AUSTIN, DANIEL D
	HILL, JAMI
	REID, SHAWNTE
	SANDS APARTMENTS
	WHITAKER, ROBERT R
1939	CALIFORNIA BUDGET FINANCE
1941	BANNING TOBACCO NO 1
1943	BOJORQUEZ, RAUL
	GARCIALUNA, JUAN
	HOLMES, ANGELETTE
	JONES, S MEJIA, PEREZ M
	MONTOYA, THOMAS L
	RAMIREZ, MIGUEL A
	REYES, JUAN
	SANTOS, RODOLFO
	VILLEGAS, FELIPE
1964	DEL TACO INC
1979	CARRERAS TIRE SHOP
1987	CHELOS TACO SHOP
2034	CARROWS RESTAURANTS
-	PRANDIUM
2140	MCDONALDS RESTAURANT

<u>Target Street</u> <u>Cross Street</u>

<u>Source</u> EDR Digital Archive

404	A DOLLO MA CTEDE CODDODATION
101	APOLLO MASTERS CORPORATION
161	K S D INCORPORATED WOOD, LARRY V
201	PRO LINE
251	OCCUPANT UNKNOWN,
272	TRAVEL QUEST INCORPORATED
300	BURGESS NORTH AMERICAN
	NORTH AMERICAN VAN LINES INCORPORATED
368	W W CRAFTSMEN INCORPORATED
504	OCCUPANT UNKNOWN,
679	MADDOX DISTRIBUTORS
1184	ZIMMERMAN LARRY WOODWORKING
1222	OCCUPANT UNKNOWN,
1430	OCCUPANT UNKNOWN,
1450	OCCUPANT UNKNOWN,
1541	OCCUPANT UNKNOWN,
1574	OCCUPANT UNKNOWN,
1589	FARRIS, JAMES B
1617	OCCUPANT UNKNOWN,
1640	TERRY, FRANCES L
1658	HOGLE, RON
1661	WELCH, PERRY S
1676	OCCUPANT UNKNOWN,
1692	RING, G
1706	ARCHAMBAULT, M
1722	VILLALOBOS, ARTHUR E
1777	PACIFIC WINDOW
4070	SUNAIR WINDOW CORPORATION
1879	PACIFIC WINDOW CORPORATION
1897	OCCUPANT UNKNOWN,
2005 2008	OCCUPANT UNKNOWN,
2008	BROWN, KENNETH OCCUPANT UNKNOWN,
2028	HORSMAN, STEVE
2044	RING, PAUL
2062	OCCUPANT UNKNOWN,
2071	FLOWERS, CRAIG
2080	MERAZ, RAYMOND
2099	GARCIA, STELLA
2120	COWDEN, MARC
2148	MALICKI, DOROTHY M
2156	OCCUPANT UNKNOWN,
2157	MILLSAP, DAVID
2216	CARRANZA, ALBERT F
2266	OCCUPANT UNKNOWN,
2290	HECK, STARK A
2343	OCCUPANT UNKNOWN,
2345	OCCUPANT UNKNOWN,
2365	OCCUPANT UNKNOWN,
2387	OCCUPANT UNKNOWN,

W LINCOLN ST 2000 (Cont'd)

2413	OCCUPANT UNKNOWN,
2435	WEGNER, MYRNA
2539	PALLMER, TAMMY
2565	WILSON, VICTOR J
2571	BROWNING, RALPH W
2585	EVANS, LOIS
2611	RIEGER, C W
2637	OCCUPANT UNKNOWN,
2671	ALL AMERICAN TOWING
	OCCUPANT UNKNOWN,
2699	CONDIFF, KIM H
2705	OCCUPANT UNKNOWN,
2721	OCCUPANT UNKNOWN,
2723	SANCHEZ, ANDRES
2735	OCCUPANT UNKNOWN,
2909	SUNSET RV & SELF STORAGE
	U HAUL COMPANY INDEPENDENT DEALERS
2947	BOB, R
2981	ESPERANZA HIGH SCHOOL
	SPA FACTORY THE
	TEEN MOTHERS
2985	ADVANCED AIR CONDITIONING & ELECTRIC
	BANNING AUTOMOTIVE
	SHEET METAL SHOP
	VOICE

1025	BIRD INSURANCE
	BIRD REALTY
	CHEYENE FINANCIAL SERVICES
1034	AKHTAR MUHAMMAD S MD URGENT CARE
	CALIFORNIA STATE OF MOTOR VEHICLES DEPARTMENT
	SOLARTE DAVID MD
1035	AFTER HOURS
	BANNING FAMILY DENTISTRY
	BANNING PODIATRY GROUP
	DAVIS, RUTH A
	DAYTER, K L
	FLOWERS BLOSSOM FLORIST
	SYNERGY WELLNESS CENTER INCORPORATED
	THE MEDICINE SHOP
1072	
1115	SELECT HOME LOANS
	WASHINGTON MUTUAL
1125	
1153	CHECK CASHING OF BANNING
	E G AUTO SALES
1165	·
1181	
1184	C & S NOTARY
	PASS TRAVEL SERVICE
4004	SMITH, WALTER
1231	LOS GALLOS RESTAURANT
1240	CHAO, TEH L
1055	HACIENDA INN
1255 1265	YOUR INCOME TAX SERVICE BANNING REALTY
1205	OCCUPANT UNKNOWN,
1330	HEILIG MEYERS FURNITURE COMPANY
1335	SAN GORGONIO BEAUTY COLLEGE
1391	BLOCK H & R
1393	CHOS NURSERY
1000	OCCUPANT UNKNOWN,
	SHEAR PERFECTIONS
	WHOLESALE APPLIANCE
1414	OCCUPANT UNKNOWN,
1420	CHEERS MARKET & LIQUOR
1433	EDDIES LIQUOR MARKET
1481	DICKS TIRE MART
	TIRE PROS
1496	THAI HOUSE
	THAI HOUSE RESTAURANT
1502	GREYHOUND BUS LINES INCORPORATED
1508	INSTITUTE OF DEVINE METAPHYSICAL RESEARCH
1529	ERMISCH MY CLEANER
1551	MARGARITA MOTEL
1585	OCCUPANT UNKNOWN,

2000

W RAMSEY ST (Cont'd)

1585	RAMSEY STREET FORD
1615	MIKES TEXACO
1630	A PLUS SMOG CENTER
	OCCUPANT UNKNOWN,
1675	SERGIOS MEXICAN FOOD
1676	OCCUPANT UNKNOWN,
1690	SUPER 8 MOTEL
1700	
1735	
	RIVERSIDE COUNTY OF PUB SCL SERVICES DEPARTMENT
	SALVATION ARMY
1750	SIZZLER RESTAURANT
1785	OCCUPANT UNKNOWN,
1795	MASON, DIANE
1100	PEOPLES, E
	PIONEER REALTY
1796	OCCUPANT UNKNOWN,
1801	OCCUPANT UNKNOWN,
1001	PARLETS JEWELRY & LOAN
1860	PIZZA HUT
1865	
1877	BEARD, JESSE
1011	BURKE, JAMES A
	HARTMAN, DEBORA D
1888	CARLS JR RESTAURANT
1891	BANNINGS CHECK CASHING
	CHECKS CASHED MONEY ORDERS EAGLES NO 6
	EAGLES NO 6 CHECK CASHING
	FOOD STAMP ISSUING CENTER
	MONEY GRAM SERVICE
1901	STAPP, BRUCE W
1905	OCCUPANT UNKNOWN,
1930	KENTUCKY FRIED CHICKEN
1935	DAHLQUIST, BONNIE
	LOPEZ, RUDY
1941	BANNING TOBACCO
1943	DUARTE, OCTAVIO
	FANTY, MARVINA F
	MONTOYA, THOMAS L
	OBOM, HARRY
1964	DEL TACO NO 39
1987	POTOSINOS MEXICAN FOOD
	VARGAS, JOSE J
2034	CARROWS RESTAURANTS
2067	HARVEY QUICK LUBE
2140	MCDONALDS RESTAURANT
•	

161	BANNING DRIVELINE SVC
004	RIVERSIDE COUNTY SOCIAL SVC
201	BANNING RECYCLING
	MRP
266	PRO LINE V R
272	TRAVEL QUEST INC
300	BURGESS NORTH AMERICAN INC
1184	STRETCH PLASTICS
1222	MARCELL, SHERRY
1380	MARCIA SZECSY
.000	SZECSY, FERENC
1430	DOOLITTLE, JAMES M
1476	GODINEZOROZCO, PABLO
1522	RENTFROW, KENNETH
1541	OCCUPANT UNKNOWNN
1574	OCCUPANT UNKNOWNN
1589	ANNHOLT, LEANNA
1626	OCCUPANT UNKNOWNN
1640	TERRY, FRANCES L
1658	HOGLE, RON
1661	STRUB, E M
1676	BROWN, KENNETH
1692	RING, G
1706	COOK, W T
1722	OCCUPANT UNKNOWNN
1777	SUNAIR ALUMINUM CORP
2005	OCCUPANT UNKNOWNN
2008	OCCUPANT UNKNOWNN
2025	OCCUPANT UNKNOWNN
2028	HUFF, S
2044	SANDERSON, YVONNE
2049	OCCUPANT UNKNOWNN
2062	GREULICH, THERESA M
2071	OCCUPANT UNKNOWNN
2080	MACIAS, IRENE
2099	GARCIA, STELLA
2102 2120	ALKIRE, JOANN M COWDEN, MARC
2131	HIGGINS, LARRY L
2148	MALICKI, DOROTHY M
2156	BYNUM, WILLIAM R
2157	MILLSAP, DAVID
2171	OCCUPANT UNKNOWNN
2173	THORNDIKE, DEB
2216	OCCUPANT UNKNOWNN
2266	CANDELARIA, DAN
2290	HARDING, MARTIN
2345	OLDS, RICHARD
2365	OLVERA, JOSEPH E

W LINCOLN ST 1995 (Cont'd)

2413	MCCOMISKY, CONNIE
2435	WEGNER, MYRNA
2513	SANBORN, DON E
2539	OCCUPANT UNKNOWNN
2565	OCCUPANT UNKNOWNN
2571	BROWNING, RALPH W
2611	RIEGER, C W
2637	OCCUPANT UNKNOWNN
2671	OASIS LANDSCAPING INC
2705	OCCUPANT UNKNOWNN
2723	SANCHEZ, ANDRES
2735	OCCUPANT UNKNOWNN
2909	SUNSET RV & SELF STORAGE
	U HAUL CO
2947	DRIVETRAINS LTD
	ROCHELLE, ROBERT C
2981	PALMER CABLEVISION BANNING
	TEEN MOTHERS
2985	K & L HEATING & AIR COND
	SHEET METAL SHOP

4005	DANINIO LIEIGUTO MUTUAL WATER
1025	BANNING HEIGHTS MUTUAL WATER
	BIRD REALTY
4004	THUNDERBIRD MORTGAGE CO
1034	MOTOR VEHICLE DEPT
	URGENT CARE
4005	WEICHE TSAI MD
1035	ALMOND BLOSSOM FLORIST
	BANNING FAMILY DENTISTRY
	BANNING PODIATRY GROUP
	BRIAN VAN DUSEN OD
	GEYER, ROBERT M HAREESH HAREESH DDS
	MEDICINE SHOP
	MEYERHOFF, GARY G PRIMARY EYE CARE VISION
	ROBERT M GEYER DPM
	ROSS FELDMAN MD
1072	WATSON PAINT & POOL STORE
1115	PAT SIVA
	AMERICAN SAVINGS BANK FA
1125	PASS CARPETS
1120	PASS MUSIC CTR
1169	BANNING PEDIATRICS
1181	BENEFICIAL INC
1184	C & S NOTARY
	JOB SERVICE
	PASS TRAVEL SVC
1231	EL OASIS RESTAURANT
1240	HACIENDA INN
	HAMMOCK, M
1255	YOUR INCOME TAX SVC
1265	BANNING REALTY
1330	MC MAHANS FURNITURE
1335	SAN GORGONIO BEAUTY COLLEGE
1374	BANK OF AMERICA
1391	H & R BLOCK INC
1393	CHOS NURSERY
	NAILS BY CAROLYN
4 400	SHEAR PERFECTIONS
1420	CHEERS MARKET & LIQUOR
1433	EDDIS LIQUOR MARKET
1449	WHITWATER RV RENTALS
1481	DICKS TIRE MART
1486	BANNING APPLIANCE CO
1498 1508	OCCUPANT UNKNOWNN PLAZA DRUG & GIFT STORE
1508	ERMISCH MY CLEANER
1529	MARGARITA MOTEL
1585	FUTURE FORD
1615	MIKES TEXACO
1010	WII.CO 1270.00

W RAMSEY ST 1995 (Cont'd)

	BANNING TIRE DISTR
1675	SERGIOS MEXICAN FOOD
	SUPER 8 MOTEL
1700	TRAVELODGE
1750	SIZZLER
	PIONEER REALTY
1801	TOMS PIZZA
1820	GOODYEAR TIRE & RUBBER CO
	PIZZA HUT
1865	EMBSHOFF, HAROLD F
1877	AUBE, AL
	HAUK, MARSHA
	QUICK, CLYDE M
4000	STAPLES, EDNA M
1888	CARLS JR RESTAURANT
1891	EAGLES
1901	BAKER, DENNIS A
4000	TREJORODRIGUEZ, ROBERTO
1903	MCKANE, PEGGY
1905	MANZO, GILBERT J
1930	KFC
1935	·
1941	BOLAND CONSTRUCTION
	MC RAE REALTY
40.40	SUN LAKES RESALES
1943	JONES, LINDA
	LANEHART, LEE H
	NOBLE, JEREMY
	RUNKEY, BARBARA
40.47	TUNKEY, BARBARA
1947	OCCUPANT UNKNOWNN
1964	
1979	
	FROSTY FEAST
2033	
2034	CARROWS RESTAURANTS

2140 MC DONALDS

101	APOLLO MASTERS CORP	
161	RIVRSD CO SOCL SERV	
201	BANNING RECYCLING	
	PRO LINE	
266	V R	
268	DOOLEYS ETC INC	
272	TRAVEL QUEST INC	
300	BURGESS NORTH AMER	
679	WEAVER, W P	
1184	STRETCH PLASTICS	
1222	BRUMMETT, SHERRY	
1380	SZECSY, FERENC	
1522	RENTFROW, KENNETH	
1692	RING, G	
1706	COOK, W T	
1777	ALUMINITE SOUTH INC	
	SUNAIR ALUMINUM	
2028	HUFF, S	
2044	RING, PAUL	
2071	DACUNHA, ANTHONY	
2080	MERAZ, RAYMOND	
2099	GARCIA, STELLA	
2120	MOORE, V C	
2131	HIGGINS, LARRY L	
2148	MALICKI, DOROTHY M	
2156	BYNUM, JAMES F	
2157	MILLSAP, DAVID	
2171	THORNDIKE, DEB	
2345	OLDS, RICHARD	
2435	WEGNER, MYRNA	
2539	DURKEE, CHARLES E	
2565	WILSON, VICTOR J	
2637	RIEGER, CHARLES	
2671	OASIS LANDSCAPING	
2723	SANCHEZ, ANDRES	
2909	CONN, JAMES L	
	SUNSET RV&SELF STRG	
	U HAUL CO	
2947	APPLIANCE FURNITURE	
	DRIVETRAINS LTD	
	SUNSET LIBATN&LNDRY	
2981	ESPERANZA HI SC	
	PALMER CABLEVISION	
2983	AMER STAMPING&MFG	
2985	K&L HEATING&AIR CND	
	SHEET METAL SHOP	
	- 	

Target Street

Cross Street

<u>Source</u> EDR Digital Archive

1025	BANNING HTS MTL WTR
1023	BIRD INS
	CHEYENE FINANCIAL
	THUNDERBIRD ACQSTN
1034	AKHTAR MUHAMMAD MD
1034	CA ST MTR VHCLS INF
	GUSS ROBERT B MD
	NEMETH PAUL PHD
	TSAI WEI CHE MD
1035	BANNING PODIATRY
1033	HAREESH HAREESH DDS
	MEDICINE SHOP THE
	VANDUSEN BRIAN OD
1072	WATSON PNT&PL STORE
1115	BUCHANAN JOHN RLTR
1113	MAYFAIR DEVELOPMENT
	SIVA PAT REALTOR
1118	AMER SAVINGS BANK
1125	PASS MUSIC CENTER
1153	BANNING FLORIST
1169	LEE JOW SHONE MD
1172	GATEWAY WESTERN BNK
1181	B N F C L CA INC
	BENEFCL CA INC
1184	GREAT AMERICAN RLTY
	PASS TRAVEL SERVICE
	PHILLIPS FRANK ATTY
	RICHARD RONALD LAW
	U S TAX&BOOKKEEPING
1231	EL OASIS
1240	HACIENDA INN
1255	CAMPESINOS UNIDOS
1265	BANNING REALTY
1330	MC MAHANS FURN STRS
1335	SAN GORGONIO CLG
1374	BANK AM EXISTING LN
1391	BLOCK H&R
1393	CHOS NURSERY
	NAILS BY CAROLYN
	SHEAR PERFECTIONS
1420	CHEERS MKT&LIQUOR
1434	BANNING CTY BILLING
1481	DICKS TIRE MART
1496	RESTAURANTS EL G
1498	YOUNGS HAIR STYLING
1502	O K VIDEO
1508	PLAZA DRUG&GIFT ST
1529	ERMISCH MY CLEANER
1551	MARGARITA MOTEL
1585	FUTURE FORD

W RAMSEY ST 1992 (Cont'd)

1615	MIKES TEXACO
	BANNING TIRE DISTB
1675	SERGIOS MEXICAN FD
1690	SUPER 8 MOTEL
1700	TRAVEL LODGE
1750	SIZZLER RESTAURANT
1795	CENTURY 21 PIONEER
1801	TOMS PIZZA
1820	BLOOME MARK C CO
1860	PIZZA HUT
1865	EMBSHOFF, HAROLD F
1877	BAKER, RONALD
	MILLER, JAMES
	QUICK, CLYDE M
	SAUBEL, VINCENT
	STAPLES, EDNA M
1888	CARLS JR RESTAURANT
1891	CHECKS CASHED NO 6
1901	RESTAURANT UNICRNIO
	RUBIO, MORALES E
	TREJORODRIGUEZ, ROBERTO
1903	PHIPPS, DONNA K
1930	KENTUCKY FRIED CHKN
1935	FLORIAN, DALE
	KELLY, K P
	WAGNER, HENRY
1941	BOLAND CONSTRUCTION
4004	MC RAE REALTY
1964	DEL TACO NO 39
1987	FROSTY FEAST
2033	CA ST TRANS MNT STN
2034	CARROWS RESTAURANTS
2140	MCDONALDS RSTRNT

Target Street Cross Street Source

→ Haines Criss-Cross Directory

BA	NNING	
1 60		849-4831-1-0
E I I	SHIP CITE THE PART OF	840-1728-40
	AMERICA CO DA SPAT AMERICA DO SOOL BERN	\$49-7718 E
	A RESERVE CO SOCI. BARY	BART-TRAIN W
- 30	ADDR LINE	\$49-9355 T
320		649-6355 J
		846-4827; B
137	*HUNDESS WOUTH AMEN	549-4751
11.44		000
100	FREE TAKE SPORE I	889-1743-1
	MERCHAN IN THE	549-2422.16
100	MANUS Spring	The same of the same
100		20 6
100		55
133		505-2014
		\$49-317E
C (a)		(II)
110		44
395		William III
0		\$49-4245 \$49-4346 +D
		100000000000000000000000000000000000000
1117		eek-rrab e
E344		000 910
120		00
N. S. S. S.	TO Committee	00
100		000
1 166		559-3801
15.70		60
		Sub-ITEL
15 11 15		Dist.
	WHITE Pales ?	DD:
House	WELDWINDOWS THREE	500
2.14	*BOTHLES ALLEGATION	650 4 649-4600 B
Berry	WDLS Dweld S	000
340		00
E389		100
	THE BUILD CA FRANCIS	NAME OF TAXABLE PARTY.
lean.		100
	TOTAL CIT Fine 2	00: 10
	- OLYMPI November	16 min 66
1111		BAS TRUE
301	WILLIAMS MITTER	BART WINE
	SAMPLE STREET	100
3004	HOMEDINES WITHOUT	10 1
100		100
III iii	HOTHER ACTION	100
羅州	ments a	BASH TECHNO
200	GARDA Selevies	646/2542
100	ACKRE Jone III	Part of the
150		\$49-5750 B
86	MINISTRATION	540-2748
214	Mark Children and	H-114
1348		
1.70		\$45-27(B) B
	WOLDER Page	Bed-Bridge
5363	TALKER SHOWS	And the of
310	CONTRACT PARTY.	
	METATRIC Division	11
227		Distance.
150		10.
238	KING	90
2.34		385
704	Statistical Communities	100
133	Mary State State	Pro 1979

Target Street Cross Street Source
- Haines Criss-Cross Directory

The second second	ANISETSI	1990
1004	saunuse ortain will	649-2648-1
2397	+885 905	549-5546 3
	SEREYESE PRINCIPLE	649-6439-6
100.9	HER OT MER VIKELD OF	199-1900 (4
1005		1949-2555 B
	+COLLING HO MO	Bettle-2,52 h, 6
	ADMINISTRAÇÃO ON THE	B49-1984 10
	ACTUAL ROSEST RIGHT	SANCTON S
	+ CUBS COST II MO	B49, 2524, III
	- NUMBERS PAIA, DWD	349-5084
	HEIST BOOK HE.	549-4008.3
	NAMES AND RESIDENCE OF THE PARTY AND PARTY.	B49-2005 HD
200	ANDA	Mark Control
100	WAS DOOR STORE STORE	MIN STAR
3116	+84 CHINGS (CHH N. 73	516 2134
	WHATEVER DEVELOPMENT	
	# SIKA PAT. BOH, TON	049-498-10
11.18	HAMER THURSDAY	845-4515 5
11125	STANDARD OF STANDARD	949-9462-3 949-7780-40
1000	HOSE / DW SHOWE MIT	849-1040 F
1111	* GANDWAY WENT ON DAM	SHIP SACE III
2000	*BEREFOL HOMBOX CO	10000-0710
3330	WERELT AMERICAN RETY	649 234F B
	HAPPER OF MOTORATE	949-H13K 4
	A PHOSE TRAVEL SOURCE HAS	\$49-4505 B
3977	*COMP. NAME OF THE PARTY OF THE	648-800W - 1
100	AND TOR AND THEORY	949-1018 T
1040	eneckings on	M49-4924 H
3/30	post.	网 名 2000 000
1385	HERBY BELLEVIA	449,7987,1
1000	VEALURA BEING	244-29(144)
122.0	INTERSOCIATE SHOP	544-F348
	ONLY EDGE OF TRACE	549-X311
dut	WHICH MANAGES FLORE STREET	1045-4109
100%	white intrinspose of \$1.	men-edition
786	3000	Maria Control
1514	* REAL TH CHECKING	319-3200-10
6385	* BLOCK HAR OF	549-570110
1000	58500mg 5	
	ACHDS MIRSTRY	B49-3908
	* STATES CAMPAGES	948-9018 S
	WHEN BLOCK CO	B48-8408
	HARRY BY CHROCON	1549-1101 1
	*SERVE PERFECTIONS	MAN HOLE
3405	+SECONO CUITATI	544 0017 1
4433	1117	
9834	* BRINKING OTY DICLING	1805-3005-21
	WHAT WE CTY OLDG	900 HOURS
	*REAR ME CIT FIELDS	962-1439 N
	*BARRETT FAMILE	
		822-1010 S
	ABOUND OF MARKETS	192-1006-5
	ADDRESS OF MEASURE	900-1086 - 1 900-1186 - 1
		100-1006 A 100-1106 A
1100	*SURVECTO PARACITO *SURVECTO PARACITO *SURVECTO PROPER	900-1086 A 500-1086 A 500-1086 A
9460	A DECEMBE OFF MEASURES * SANK AS CITY PROPER * SENSE STY PROPER ************************************	902-1086 A 802-1086 A 802-1086 A 802-1086 A
1110 1100	A DARWING CTT PLANES MEANN AS CTT PLANES MEANN AS CTT PROPER MEAN MEANN ME	902-1106 A 602-1106 A 603-1176 A 603-1176 A
987A 987A	ASSOCIACION MARLETA REARRAD CTY PLANNO REARRAD CTY PROME TITLE PLAN PLAN PLAN PLAN PLAN PLAN PLAN PLAN	972-1186 A 602-1198 A 802-1176 A 802-1176 A 803-1176 A
1110 1100	A DAGGER COM MANAGEM REAR ACT TO CARRO REAR ACT TO PERME TOTAL PERMENTAGEMENTS ACT TO PERMENTS ACT TO PERMENTS	902-1106 A 602-1106 A 603-1176 A 603-1176 A
9875 9875 9875 9881	ASSOCIACION MARLETA REARRAD CTY PLANNO REARRAD CTY PROME TITLE PLAN PLAN PLAN PLAN PLAN PLAN PLAN PLAN	900-1086 A 907-1196 A 900-1176 A 900-1176 A 900-1176 A 900-1176 A
1875 1875 1871 1886 1886	ASSESSED THE MARKETS RELIGIOUS ASSESSED TO PROPER THE PROPERTY OF STATE OF	922 1000 1 922 1100 1 922 1120 1 922 1120 1 923 1120 1 934 1120 1 944 1120 1 944 1120 1
1875 1875 1875 1876 1876 1876 1886	A DAGGER COM MANAGEM BANK ACCOM PLANN BANK ACCOM PLANN TEAM TEAM BELOW PLANNEDS BOOK BORD WAR BOX BORD WERE BALD MANAGEMENT BALD MANAGEMENT BOYCLE CONTROL	922 1000 1 922 1100 1 923 1120 1 924 1120 1 944 1120 1 945 1120 1 945 1120 1 946 1120 1 946 1120 1
1873 1873 1873 1874 1878 1878	A SUGNIME CTY MARKETYN MEANN AC CTY PLANNO MEANN AC CTY PROME. ATTH TEAN MEANN AC TO BE SOUTH OF THE MARKETYN AND TOTAL METHOD TO MAKE THE STORE OF THE ST	922-1986 2 922-1998 3 930-1936 9 9400-1936 9 9400-1936 9 940-1936 9 940-1936 9 940-1936 9 940-1936 9 940-1936 9 940-1936 9 940-1936 9
1875 1875 1871 1886 1886 1886 1886	ASSOCIACIONI MARACTEN BLANK AC. CTY DIGINO BLANK AC. CTY DEGNAL 1134 *CLUB FLANDEDO ************************************	922 1086 2 922 1108 3 923 1126 3 923 1126 3 944 3140 3 944 1126 3 944 1126 3 944 1126 3 944 1126 3 944 1126 3 944 1126 3
1875 1875 1875 1876 1876 1876 1886	A SUGNIME CTY MARKETYN MEANN AC CTY PLANNO MEANN AC CTY PROME. ATTH TEAN MEANN AC TO BE SOUTH OF THE MARKETYN AND TOTAL METHOD TO MAKE THE STORE OF THE ST	922-1986 2 922-1998 3 930-1936 9 9400-1936 9 9400-1936 9 940-1936 9 940-1936 9 940-1936 9 940-1936 9 940-1936 9 940-1936 9 940-1936 9
· · · · · · · · · · · · · · · · · · ·	A SUGNET CTT MARKETEN RELATE ACCTT PLANNE RELATE ACCTT PLANNE TENA RECORD PLANNEDS REST REST REST REST REST REST REST RES	972 1086 2 972 1108 3 973 1128 3 974 1126 3 974 1126 3 975 1126 3 976 1126 3 977 11
· · · · · · · · · · · · · · · · · · ·	ASSESSED THE MARKETS RELIEVED TO PROPER LIVE TO PROPERTY TO PRO	922 1086 0 922 1028 1 923 1028 1 924 1026 1 944 1026 1 944 1020 1 945 1020 1 946 1020 1
3.6.55 · 李月 - 5.4.85	A SAGNIME CTT MARKETTS # SANK ACCOUNTY OF CAME # SANK ACCOUNTY OF CAM	922 1086 0 922 1128 1 922 1128 1 923 1128 1 924 1126 1 944 1126 1
16-55	A DAGGER COM MANAGEM # BANK ACCOMP OCASION # BANK ACCOMP OCASION # BANK ACCOMP OF THE PROPERTY OF THE PROPE	922-1986 -> 922-1998 -> 922-1998 -> 922-1996 -> 922-19
工程等等等 幸世 事故な書母母書	ADMINIST THE MARKETS RELIEVED TO PERSON. TO	922 - 1086 - 2 1022 - 1120 - 3 1023 - 1126 - 3 103 - 1126 - 3 104 - 1126 - 3 105 - 1126 - 3 106 - 1126 - 3 107 - 1026 - 3 108 - 1126 - 3 108 - 1126 - 3 109 - 1126 -
16-55	A DAGGER COM MANAGEM # BANK ACCOMP OCASION # BANK ACCOMP OCASION # BANK ACCOMP OF THE PROPERTY OF THE PROPE	922-1986 -> 922-1998 -> 922-1998 -> 922-1996 -> 922-19
16:55F #1 5:089999	A SAGNING COM MARKETS REARR ACT OF CARROL REARRANCE TO CARROL REARRANCE TO DESCRIPT REARRANCE TO DESCRIPT ACT FOR STATE OF THE TOTAL PROPERTY LOTEL CONTROL OF THE TOTAL PROPERTY LOTEL CONTROL OF THE TOTAL PROPERTY LOTEL CONTROL TO SACROL RETURNEY TAKENDED RETURN TAKENDED RETURN THE TOTAL PROPERTY LOTEL RETURN TAKENDED RETURN THE TOTAL RETURN THE TOTAL ADMINISTRATION ADMINISTRATI	922 1000 0 922 1000 0 923 1020 0 93 1020 0 94 1020
16:50f #1 11:50H108:5	A SAGNING COM MANAGEM REARR ACT OF CASON REARRANGE TO DESCRICT TOTAL RELIGIO PLANDEDO MANAGEMENTOS TOTAL ACTA DOS D MANAGEMENTOS TOTAL LOTAL REMARKS RETURNES PARAGEMENT RETURNES PARAGEMENT	922 1000 0 922 1000 0 923 1020 0 924 1020 0 944 1020 0 945 1020 0 946 10
16:55F ## \$10000000000000000000000000000000000	A SAGNING COM MANAGEM REARR ACT OF CASCAD REARRANGE TO DESCRIPTION TOTAL RELIES PLANDEDS ACT FOR D WAS DOE D WAS DOE DOES WAS DOE DOES WAS DOE DOES WAS DOE DOES WAS DOE DOES WAS DOE DOES WINDOWS AND ENTRY LOTE CONTROL WITHOUT PARTIES WAS REPORTED BY EDITOR WAS REPORTED TO SOUTH FOREIGN WEST COMPRISED ***COMPANY OF THE COMPANY OF	900 1000 0 900 0 9
36年6月年 · 日本 日本本部 1918年1918年	A SAGNIME CTM MARKETON # SANN ME CTM POSSME LEMA **CLOS PLANNINGS **CLOS PARTICLE PROPERTY BY CLOS **CLOS PARTICLE PROPERTY BY **CLOS P	922-1006 - 0 1022-1120 - 1 1020-1120 - 1 1020-1120 - 1 1020-1120 - 1 1030-1120 - 1 1040-1120 - 1 1040-11
36年65年 全計 多年次表面分割日本有限名在	A SUCCESSION OF MARKETS RELIEVED TO POSSESSION OF STY POSSESSION OF SUCCESSION OF SUCC	900 1000 0 900
36年6月年 · 日本 日本本部 1918年1918年	A SAGNING CTT MARKETTS # SANK AC CTT PLANNED # SANK AC CTT PLANNED # SANK AC CTT PLANNED # SANK AC CTT PARKET ***********************************	902 1000 0 902 1000 0 903 1000 0 903 1000 0 904 10
36年65年 全計 多年次表面分割日本有限名在	A SUCCESSION OF MARKETS RELIEVED TO POSSESSION OF STY POSSESSION OF SUCCESSION OF SUCC	972 - 1086 - 2 1072 - 1120 - 3 1073 - 1120 - 3 1074 - 2120 - 3 1084 - 2020 - 3 1084 -
35年65年 · 曹田 - 曹北京教会共和国第二条686年	A SAGNING COM MARKETS REARR ACT OF CARROL REARRANCE TO CARROL REARRANCE TO CARROL REARRANCE TO PERSON REARRANCE TO SEEL SHEET REARRANCE TO S	022 - 1086 - 2 1022 - 1120 - 3 1023 - 1120 - 3 1023 - 1120 - 3 103 - 1120 - 3 104 - 1120 - 3 105 - 1120 - 3 106 - 1120 - 3 107 - 1120

Target Street Cross Street Source

→ Haines Criss-Cross Directory

	ACCUPATION ASSOCIATION OF	
LINC	OLN W 92220	
BANN	UNG	
101	DENERGY SYSTEMS	464-1700-1
	TRANSWORLD WIND	排除等157年以下6
100		344-5631
200	BURGESS & AMERING	349-4751
	BURGESS NO AMERING BURGESS NORTH AMER	121-1140
	BURGESS NORTH AMEEN	
	NORTH AM VAN LINES	849-4751
		887-3546
1016	HORTH AMERIYANDAS	123-400E 3
6730	CA THE MRS	349-7543.15
10,0000	SOUTHWESTERN TILE	3A8-7941 - 5
0.00	THE MILE	33h-1961 -9
1103	SDAWLSON BYENGY	12U-15AU-1
1343	XXXX	00
1239	BECERNA-KOMMI	844-88917-1
1277	SIGNE DE ARME	AND-29-11 11
TOTT	SZECSY MARCIA	54%-03700 54%-02900
1170	HANN MARKET	-00
1988	NAME OF TAXABLE PARTY.	(8) 1001-4046
1577	RENTEROOM AUMAUTH	\$401-4046
1002/E	PEANTREE WOODWORKS	345-0075 +1- 049-6400 +
1637	SELE JOHN E	NAME OF THE PARTY OF
1940	100	.00
102.0	AMDERGEN HOW	3943-10(34)
1000	DELAND Y E.	1989 - 1900. C
10210	MOPE JAS	548-415E L
1032	BING JUPIET	848-3777 C.
3350	COOKWE	498-4468
1000	TO A ALUMINUM PROD	949-2500 + 1
2005	TORS	100
potet:	THOMAS EMILYNE S	940-2008 To
2054	With the second	100
7078 2084	HUFF 2.	\$45-7557 S
2004/4	1000	:00
2062	XXXX	100
2071	REGOGNO GENNELS	\$48 (MIN) 53
2080	GARGIA SATURRAGO	BAS TUSA OF
2108	2.2.13	00
2.1200	MECKRE VICTORIA.E.	348-4176 TH
图 學力	HIGHING LAHET	##9-ST00
2166	HALIOO/BUNDSH! A!	885-7-DR II
2187	MELDAP DAWE	BENEFIT Y
23.73	HOVE JOHN W	A45,7886
2124	30793	200
2250	(Appenting	849-2000 A
7710	KENN	00
1000	0.00	30
138.00	LOVILL BALL	\$49.90 (0.43)
1381	DOMERUS MARCY IN	30 849-3195 + 1-
1000	POARTING A	848,0307-22

Target Street Cross Street Source
- Haines Criss-Cross Directory

VV	KAMSET SI	1985	
1029	RIFIT DES	645-3545 3	
1 1 1 1 1 1 1 1 1		048-4001 2	
S Surgery	DOLLING BORT D NO	845-9885+6	
# 1550,000	CUSS ROST HIND	345-3481 + 6	
F12	PAUM DEFINE MEDICL OF	\$49~5585+3-7	3100
H-1	PACIFIC GARRA, MITT	045-5605+5	331
F13		849-5980+3	
111	DILYEDHAN M H MC	\$48-5665.FF	
	STEPFEN CHAPLES MD	845-9585+6	13
	THATTE BORDON B OR	049-3505+1	
	SWEET MIN DOM	649-5685+5 849-5686+6	3.3
1000	HANDAGDER SAFFIC ME BASKING PETS	849-9220+5	33
33777	SEMES APPLIANCE	549-2330 H	33
10	DAMES RECEIVE AS	848-6486 - E	1
E - Arpan	SCORE	26	Bundana
5 (010	MINTSON PHENDS STORE	345-1548	0.3
PER CHARGO.	MICHARAMANADIANAM	849-2434 0	44
10000	STAHAM BITS	F13-000 0	TIND!
Section.	ALLSTATE SAVALGARS	349-4578	15
	FAMILIAGE DOC	\$49-4555	
	PARTS AREA ALCOIDED	649-6655 689-3553	
57:	PASS PLAYERS	849-1711+h	
ER	SEASO ENVIROS BINK	649-4378+9	
1100	FASS CARPOTT	849-3551 n	
1100	PURPERS AWALL AFENC	219-4377 D	13
BUSINE	SMACE APPEND REPART	BAD-ATTE -	0
1000	SERVICE MAINTAIN H	343-8338 +3	
FE-20 CT/2	DATEWAY WESTERN BAN		3.5
1101	SENERICE INCOME TAX		-
Little	MORETULE HATE HAVE !	249-4124 A	-6
17.17	ARTECALL.	1815-71435 H	Thunbulan.
(1981)	WEND HA	849-3091 9	
1240	SESTA INVINCTES	649-4938 7	
1131465	4800	66	
1969	Edithing PEALTH	849-7887-5	under Handau
1	CROWWELL MENNE IME	649-3870 (3)	
737	COOKATEL MENNE HIS	849-9286+1	
Server .	FREERICE HE ADENCY	849-9280 + 8	100
11119	EDITORIE CANES	1949-2811 (金庫)	
	WATE PARKET REST.	149-1101 1	
1000	NEW EDGERAL LANCE	849-7811 +5	-3
10.00	MOMENTANS FURNITH STR. SAN DURBONIO STR. CL.	249-4614 O	
1240	ECT.	444	-3
1100	SAME OF AM	349-6761 0	12
e inn	BLOCK HAP CO	\$49-2001, 0	34
Mark Company	CHOS MIRSON	849-3504 01	
	HAR BLOCK CO	BA9-8301 6	
To come	SHEAR PERFECTIONS	用种 8010 中計	
14,02	DEC A MUTH ENDING	640-4226+3	
Man	9333	99	231
1845	SLAZA DEDGA OFT STR	000-4000 11	. 1
Printed States and States	BANKING CHRYSLER	8878-4888 III 8878-5794 - 5	9.3
200	1.4.M060.00	849 1824 15	
11000	DAVISS HOME PRINCHES	869-2113-6	
1120		00	
mee	DAMES BEAUTY BALON	849-3111 3	
1500	28 ARMY RECOUNTING	B49-20(0:12)	
THE RESERVED OF		049-1112-3	
1640	3222	00	
11-11-20	CENSOCH MY CLEANER	Discourse of	13
1000	MASSAHETA MOTEL	889-31111	3.3
1691	RESTRICTA MOTER	949-1721	
24,000	BUDS TEXATE	B49-5207 -	unnannannannanna
	EANNING THE DISTR	889-2018-45	4
1661	TITE	66	
11000	SENCIOS MEDICAH FO	B45-1191 G	
11 11 12 12 12 12 12 12 12 12 12 12 12 1	140 TOUR	AND 1889 #	
LEDE	FOME PUZZE	MARKET S.	

Target Street Cross Street Source

→ Haines Criss-Cross Directory

BANK	The second second	Description of
## PER	00): 110) 1011	183-7600+0 800-0751+0 655-02548+0 6377-8465 × 869-8761 207-4408 0 00 60
1111	STORY STATE	545-3702-40
100	ALTERNATION OF THE PARTY ASSESSMENT OF THE PARTY OF THE P	(0) 63 2 8 2 58 + 0 64 5 - 42 55 64 9 - 82 22 14
166 1164	Section 6 Section 19 (1997) 10 Section 1997	(a) - 153E + 1 (a) - 16(1) (a) - 52E 1 - 5 (a) - 1600
2005 2005 2005 2015 2015	CONNECTOR OF B CONNECTOR ADMISTRA MONRES ENGINE 6 DOOR	644 4254 76 642 1775 46 642 7860 47 GL
70-17 10-67 10-67 70-17	PART THAT I HAVE I	845-844-42 447-840-42 6- 5-3-1/10-42 143-8-02-42
206	METAL SAMES METAL S SOUTH SAME AND ADDRESS GARDER W	646 1309 à 846 7301 +D 868 844 143 +D
115	MONTH MARKED WORK MARKEDS WILLIAM LITTLE WILLIAM LI	649-3355 549-3355 545-2748 5- 549-831570
計劃學		649-4221+0 649-4221+0 649-7270+0 649-7121 8
72 11 11 11 11 11 11 11 11 11 11 11 11 11	NAME OF THE PARTY	NA PORTO A
Bill.	POWER CHART STATE	DOL DOL DOC-GEERS W. BERNINGERS AND
100	STATE OF STA	00 840 (450 540 (4514 +0 810 (2214 +0 819 (3277
2711 2711 1775	CANCEL FORTY CANCEL FROM THE ANGEL AND ANGEL AND ANGEL AND ANGEL AND ANGEL AND ANGEL	\$49 E745 - E 844 - R22X + F 0481 5544 - 848 (945) / 844 - 3431 29 KEW

	1005	THORPE TRACY	849-6972+0
)	1025	AND A STATE OF THE PERSON OF T	849-7370+0
)	1035		
	1055	GRIMES NICKOLAS	849-6196 6
	1055	XXXX	00
0		WATSON D PAINT STR	
	1115*		849-2134+0
0		GRAHAM BOB	849-6666 +0
	1118*	ALLSTATE SAV&LOANS	849-4576 7
0	*	PASS PLAYERS	849-9017+0
0	1125★	PASS CARPETS	849-3551+0
	1153★	ROFFERS SMALL APLNC	849-4372+0
0	*	SMALL APPLNC REPAIR	849-4372 7
0	1172*	FIRST NATL BKATRST	849-4617+0
0	1181*	BENEFICIAL FINANCE	849-4711+0
	1184	HUSBY KENNETH B	849-3333 3
	*	INTER TRIBAL CNCL	849-2333+0
		LIONESS	849-6349+0
8		SHAKLEE PRD DISTB	849-2075 9
3	1211	HEDGE CECIL	849-7152+0
0	1231	OWENS H K	849-4992 9
0	1601	VOGT LESTER L	849-4071 9
	10404		849-8756+0
0	1240 *		
UI	*	SIESTA MOTEL	849-4636+0

Ш	RAMSE	Y W	12220 CONT
3	1255	XXXX	00
5	1265+	ROBERGE W F INC	849-4581+0
	1309 .	EDGEHILL LANES	849-4646+0
0	1330 .	MCMAHANS FURNITURE	849-4505-0
5	1335+	SAN GORGONIO BTY CL	849-4514+0
2	1353A s	SAN GORGONIO SCHL	849-4836+0
3	1363+	FRONTIER BUILDERS	849-6404+0
	13744	BANK OF AMER NTASA	849-4671+0
5		BANK OF AMER NTASA	849-6761+0
2	1393*	BLOCK HAR CO	849-8301+0
13		CHOS NURSERY	849-3984+0
93		HAR BLOCK CO	849-8301+0
0.1	1433+	BIG A AUTO PARTS	849-4559+0
		CAR PARTS INC	849-4559 5
3	1439	XXXX	00
D	1449 #	ROBERTSON LEWISSASC	849-4541+0
23	1451	XXXX	00
53	1474*	BANNING PLAZA DRUGS	849-4685 5
D		PLAZA DRUGS	849-4686+0
	1481.4	PASS CHRYSLE PLYMTH	849-4701+0
0	1486*	AMER AIR SYSTEMS	849-2945+0
93	*	ENTERPRISE THE	849-4531+0
		RIVERSO ENTERPRISE	849-4531+0
Di	1496*	BANNING PLAZA CARPT	849-1221 9
10	1498	XXXX	00
327	1502.	BANNING JEWELERS	849-6185+0
D	1508	XXXX	00
-3.5	1510*		849-1688+0
3.3	1529+	ERMISCH MY CLEANER	849-2141
D	1551	MARGARITA MOTEL	849-3019 5
D	1585*	BANNING FORD	849-4555+0
0	1615*	GOWS TEXACO SERV	849-7449+0
		GOWS TEXACO SERV	849-7570-0
0		NATIONAL AUTO CLUB	849-7570+0
2	1530	XXXX	00
D:	1651*	STAGE STOP AMUSEMN	T 849-7591+0
7.3	1675	SERGIOS MEXICAN FD	849-1191+0
D	1795	WILLCUTT CREIGHTON	849-3193+0
5	1801*	TOMS PIZZA	849-6741+0

<u>Target Street</u> <u>Cross Street</u> <u>Source</u>

✓ - Haines Criss-Cross Directory

W LINCOLN ST 1976

LINCOLN W 92220 BANN	ING
BOOMBUNGESS NORTH AMER	
PNORTH AM VAN LINES	6-6-4751
445 TOWNSEND JOHN	849-3239 5
679+CITY EXPRESS	849-4671
WLOS ANGLE CIVIERPS	
1103 BUSHER GARY	149+7567 5
1127 ALLEN B KAY	449-6571-5
LIAS VARDAVIAN ARREN	849-237A
1218 COD# BOW	849-344646
1222 MINURE JEANNE	有有每一之方面有:
1860 DICEALD MARCTA	869-217016
SZESSY FERENC	849-3170 5
1430 DODLITTLE JAS M	849-2606
1476 HORN HELES	前有有一点之内的 。张
1522 RENTEROW KENNETH	849-4246
1574 STLLEY WILSA	849-2562 3
1617 ISRELL DONALD &	849-3033+6
1661 HALL BOR H	849-3801
1492 RING DEPRY	849-3721 5
1705 CD05 W I	849=6465
1897 KENNEDY JAY K	849-4228
ZODS XXXX	DE .
ZODE AGUIRRE CARILO M	月4月-444月 五
2025 XXXX	00
2026 XXXX	60
2044 RENG PAUL	649-8161.5
TOWN AUMBERGER WM J	849+6565+6
ZOUZ GODOMAN BON W	849-7755
JCHO KXXX	.00
2099 SARCIA SATURNING	869-2642
2102 ENINS YVENNE	#49-7150+8
ZIZO HODRE HAROLD E	849-330A
	849-2749.5
SI48 MALICAL DORDTHY M	HA9-712916
2154 STAFFORD SHERRY	H65-366年 5
2174 GUERRERO EFRAIN	849-7571+6
2216 KXXX	CO
2266 KXXX	00
2290 LUNDEREN HARDLO	849-2159 5
2243 SQRIANO MARIA	849-2922+6
SOFTAND RUDEN	34年4年2月2日1年
2345 PLANTE D &	849-3771+6
2365 KXXX	60
2387 KKKK	00
2413 XXXX	00
243T XXXX	50
2559 DURKEE CHAS E	244年25年3 5
2565 LUPER BETTY	849-7300
2571 BOHEN A R	899-7653
2565 CORNELL JOHN	899-8514+6
2637 HUXLEY WM H SR	849-2236 5
ALEGER CHAS	849-3077
ZOTE DYNEE LARRY	899-1333 5
2705 CANSLER ELBERT	849-4975 5
1721 ARTAJOS MARIE J	859-7565
2735 LUBBICA MAURICE	899-3931
* 4 BUS 52 HES	10 To

Target Street

Cross Street

<u>Source</u>

Haines Criss-Cross Directory

W RAMSEY ST 1976

	1	MI	T	CH	HE	L	L	. !	HA	R	R	Y	-	J		84	, 9) -	. 7	5	0	0	+1	5
102	5 (GR	I	FF	= [T	H		RA	IN	D	Y				84	, 9) -	.7	2	7	5	1	5
103	5 * (GR	I	ME	ES		A	P	PL	I	A	N(E			84	19) -	. 7	3	7	0		
	(GR	I	ME	ES		N	I	CK	0	L	AS	5			84	, 9) —	6	1	9	6	+ (5
105	5	X	X	XX	(00)							
107	2 * 4	AA	T	SC	NC		D		PA	I	N	T	5	T	R	84	19) —	6	5	4	8		
111	5 * (DE	R	Ll	_ I	N	E	1	CL	. I	N	T	I	N	S	84	, 5) -	2	9	7	5		3
	* 1	NE	L	CC	MC	E	1	K	11	E	3	CC)			84	9) —	4	5	6	1		5
111	8 * 8	EM	P	IF	RE		S	V	NG	S	3	LI	1	A	SN	84	9	-	4	5	7	6		
	* 5	A	S	S	P	L	A	Y	ER	S						84	9) -	9	9	4	0	6	5
112	5 * F	A	S	S	C	A	R	P	ET	S						84	9	-	3	5	5	1	1	5
115	3 * F	10	F	FE	R	S		A	PP	L	N	C	P	P	R	84	9	-	4	3	7	2	6	5
117	2 * 5	= 1	R	ST	r	N	A	T	L	B	A	NH				84	9	-	4	6	1	7	6	5
118	1 * 6	3E	N	EF	= 1	C	I	A	L	F	I	NA	11	IC	E	84	9	-	4	7	1	1		5
118	4*1	40	GI	HE	ES		I	N	SU	IR	A	NO	E			84	9	-	4	5	5	1	+ (5

W RAMSEY ST 1976

. BAM	SEY W				922	20	CO	NT.	0.22
	низв	V KE	NNET	HA					3
- 3	The second second second	CARE			C 50				5
9	5001	AL SI							5
		EALT	E103403.10		THE RESERVE OF THE PARTY OF THE		300	705	
1231	XXX		100000	Saltona.		00	Stat.	A STATE	
1240	HARV	EY H	M.			84	9-3	761	
	KINN	200	Section 1			1000		010	
	STAR	LITE	ELE	DOGE		114	9-3	372	1000
1255	HALK					84	9-4	196	5
1265	ROBE	RGE V	N F			CONTRACT OF	1	581	
Control of the Control	EDGE	NOT SHOULD BE SHOULD BE	The second second			84	9-4	646	+6
1330	MCMA	HANS	FUF	N 5	TRS			606	
	BANN		1000	100	30 Sec. 150	277	1000	757	
1363A	CARL SALES	COLOR DE PAR	500 M 130					301	
A	HER I	BLOCK	C C C	10		84	9-8	301	
13741	BANK	DF)	AMER	1CA		84	9-6	761	
1393	CENT								
THE CONTRACT	MARCI	A STATE OF THE PARTY OF THE PAR			W. C. C.		THE RESERVE		
14334	CAR I	PART	5 16	C		84	9-4	559	5
1439	XXX	X	ESCHOOL S	8		00		CSATEN.	
The State of the State of Stat	THOM	And the second	JAN	ESC	ASC	84	9-4	541	
1451	XXX	X	22000			00			
1474	MARE	ING I	PLAZ	A D	RUGS	84	9-4	6.86	115
· · · · · · · · · · · · · · · · · · ·	PLAZ	A DR	UGS.			84	9-4	686	5
1481	PASS	CHA	YSLA	PE	YMTH	84	9-4	701	5
1496	MONT	GOME	Y	RD	CTLE	84	9 - 7	814	
	BELL				DE5			646	
15024	FIGUR	EROA	MEA	TH	KI	84	9-6	491	+6
	PASS					THE RESERVE OF THE PARTY.	The last transfer	413	
	ERMI				NER				
15514	MARGI						The second second		
1585	STRU	JD GE	ENE	FUR	0	84	9-4	555	3
1615	GOWS	TEX	CO	SEA	VICE	84	9-7	570	
	GOWS		Marie Williams	DESCRIPTION OF THE PARTY OF THE				449	
	NATE			Contract of the Contract of th	Company of the	84	9 - 7	570	5
	DISC				SLS			1000000	
The second second	BOSE		Color Service		SPL				
B*	HA1RI		THE PARTY			0.000000	ALC: NO SECURE	226	STATE OF THE OWNER, WHEN
1795	WILL			NAME OF TAXABLE PARTY.		CONTRACTOR DO			
1945	END C	THE RESERVE OF THE PARTY OF THE							

W LINCOLN ST 1971

U UUS ZS KES LINCOLN W 92220 BANNING 300 BANNING VANCSTORAGE849-4751 *NORTH AM VAN LINES 849-4751 679 CITY EXPRESS 849-4671 "LOS ANGLS CTY EXPRS849-4671 1143 VAROANIAN ARMEN 849-2378 1219 SKARE HARLAN S 849-2760 1222 SIGUR JEANNE 849-2614 1430 ODDL1TTLE JAS M 849-2606 1522 RENTFROW KENNETH 849-4246 1574 BUTLER CECTL R 849-6597 1661 HALL 808 W 849-3801 849-3982 1692 RING P W 1706 COOK W T 849-6465 1897 KENNEDY JAY R 849-422B 2005 HARVEY H M 849-4167 2008 SCHAFER ALBERT G 849-7345 SCHAFER LOUISE E 849-7345 2025 CALVIN GLORIA 849-4321 2028 JOHNSON CARL L 849-7631 2062 GOOOMAN 808 W 849-7755 2099 GARCIA SATURNINO 849-2642 2102 BROWNING PATRICK K 849-7281 2120 MOORE HARDLD E 849-3306 2148 MALICKI JEROME A 849-7129 2156 JONES CATHY 849-4134 2216 GORMAN CONALO R 849-3629 2266 PEHAU LAURENCE 849-7642 2387 CRNJANSKI LAZAR 849-6689 2413 HARWELL JOHN K 849-4392 2437 GRIFFIN LOUIS L 849-6038 2565 LUPER BETTY 849-7300 2571 BOWEN A R 849-7453 2637 RIEGER CHAS 849-3077 2671 REDA FRANK 5 849-6335 2705 NORMAN NORMAN F 849-8520 2721 ARTAJOS MARIE J 849-2564 2735 LUBRICA MAURICE 849-3931 4 8US 33 RES

Haines Criss-Cross Directory

W RAMSEY ST 1971

TITTOUTER LEH REALTURS 849-2272 1025 RANEY FRANK W B49-7267 WILSON ROST A 849-7355 1035*GRIMES APPLIANCE 849-7370 1055*PASS EMPLOYMENT AGC849-4497 1072*WATSON O PAINT STR 849-6548 1118 *EMPIRE SVNGSELN ASNB49-4576 1125*LEOS UPHOLSTERY 849-221 I 1153*ALL APPLIANCE SV 849-7491 1172*PALM SPRNGS NATL 8K849-4617 1184 DAVIS LESLIE G 849-2024 HUSBY KENNETH 8 849-3333 *RICHTER A GEO 849-7438 *SHAKLEE DISTRIBUTOR849-2024 1231*KNITTING NOOK 849-3616 1240 OICKINSON JOE C 849-3736 HARVEY H M 849-3761 *STAR LITE LOOGE 849-3372 STORTI JOS 849-2105 1255 CASTRO RAMON 849-3351 1265 * ROBERGE W F INC 849-4581 1330 * MCMAHANS FURN STRS 849-4606 1335 *TOPPERS STEAK HOUSE 849-9950 1363A*BLOCK HER CO B49-8301 A*HER BLOCK CO B49-8301 B*JACKS BARBER SHOP 849-2770 1374*BANK OF AMERICA B49-6761 1393*GAROEN BEVERAGE SH B49-391B *MARCELLS GRON CNIR 849-3984 1439*FARMERS INS GROUP 849-2070 *MCRAE 808 849-2070 1449*THOMPSON JAMESEASC 849-4541 1474*ALLSTATE ORUG STORE849-4686 14B1*8URSON POYNTER B49-4701 1496*MODE ODAY FROCK SH 849-2221 1498*BELLS FAMILY SHOES B49-7646 ISIO*KIRBYS TV 849-7633 1529*ERMISCH MY CLEANER 849-2141 1551*MARGARITA MOTEL B49-2705 *MARGARITA MOTEL 849-9920 ISBS*CLEVE WISCHAN FORO 849-4523 *WISCHAN CLEVE FORO 849-4523 1615*GOWS TEXACO SERVICEB49-7449 *GOWS TEXACO SERVICEB49-7570 1630*CLEVE WISCHAN FORO 849-7636 1675*AEW ROOT BEER 849-2405 1795 SUMPTER LEON 849-6186

Client/User Required Questionnaire



Person Completing Questionnaire	Name: Ryan Secrist Company: Brown Strauss, Inc.	Phone: 303-596-8641 Email: rsecrist@brownstrauss.com
Site Name	Banning Industrial	
Site Address	1431 and 1219 West Lincoln Street, Banning	, California 92220
Point of Contact for Access	Name: Michael Baldi Company: Baldi Real Estate	Phone: 951-845-9521 Email: mbaldi@baldibros.com
Access Restrictions or Special Site	X_NoYes (If yes, please explain)	
Requirements?		
Confidentiality Requirements?	X_NoYes (If yes, please explain)	
Current Site Owner	Name: Michael Baldi Company: Baldi Real Estate	Phone: 951-845-9521 Email: mbaldi@baldibros.com
Current Site Operator	Name: N/A - vacant land Company:	Phone: Email:
Reasons for ESA	Acquisition	
(e.g., financing, acquisition, lease,	7 toquisition	
etc.)		
Anticipated Future Site Use	Structural steel storage and distribu	tion
Relevant Documents?	Please provide Terracon copies of prior I	Phase I or II ESAs, Asbestos Surveys,
	Environmental Permits or Audit documents,	Underground Storage Tank documents,
	Geotechnical Investigations, Site Surveys	, Diagrams or Maps, or other relevant
	reports or documents.	
	ASTM User Questionnaire	
	iability Protections (LLPs) offered by the Small Bus	
	the user must respond to the following question gnificant data gaps, which may limit our ability to	
	ate inquiry" is not complete. This form represents a	
obligation to answer all questions in good fait		
1) Did a search of recorded land title re	ecords (or judicial records where appropriate)	identify any environmental liens filed or
recorded against the property under fed	eral, tribal, state, or local law (40 CFR 312.25))?
1 1	and send Terracon a copy of the title records	-
,	ecords (or judicial records where appropriate	,
, , ,	nd use restrictions, or institutional controls that	
	erty under federal, tribal, state, or local law (40	•
	and send Terracon a copy of the title records	
	Ige or experience related to the site or nearby	· · · · · · · · · · · · · · · · · · ·
	the current or former occupants of the site or nicals and processes used by this type of busi	
x No Yes (If yes, explain below)		11ess (40 OFN 312-20)!
	ower purchase price because contamination i	s known or believed to be present at the
site (40 CFR 312.29)?	ower paronase price because contamination	3 known or believed to be present at the
,	yes or Not applicable, explain below)	
	r reasonably ascertainable information about t	he site that would help the
, ,	onditions indicative of releases or threatened r	·
X_NoYes (If yes, explain below)		,
	ience related to the site, are there any obviou	is indicators that point to the presence or
likely presence of contamination at the s	site (40 CFR 312.31)?	
X_NoYes (If yes, explain below)		
Comments or explanations:		

DATE: 8-25-2022

LAURA HEDMAN

TERRACON

1355 EAST COOLEY DRIVE

COLTON, CALIFORNIA 92324

LA227292

TEXAS ENVIRONMENTAL RESEARCH

126 SCEPTRE DRIVE TEL: (972) 772-4283 ROCKWALL, TEXAS 75032 FAX: (972) 772-4283

ENVIRONMENTAL AND OTHER ACTIVITY AND USE LIMITATION

(AUL) SEARCH

THE ATTACHED REPORT IS BEING PROVIDED TO APPLICANT SOLELY FOR THE PURPOSE OF FACILITATING LANDOWNER OR PURCHASE DEFENSES WHICH MAY BE AVAILABLE UNDER THE LIABILITY ACT OF 1980, AS AMENDED. IT IS PROVIDED FOR THE SOLE USE AND BENEFIT OF APPLICANT AND MAY NOT BE USED OR RELIED UPON BY ANY OTHER PARTY FOR ANY REASON.

NOTE: THIS SEARCH REPRESENTS SURFACE CONVEYANCES ONLY. TOTAL LIABILITY OF TEXAS ENVIRONMENTAL RESEARCH COMPANY IS LIMITED TO THE AMOUNT PAID FOR THIS REPORT.

THIS REPORT WAS PREPARED FOR THE PURPOSE OF ASSISTING IN AN ENVIRONMENTAL HAZARD INSPECTION OF THE FOLLOWING DESCRIBED PROPERTY.

LEGAL DESCRIPTION: PARCEL'S: 540-180-020, 540-180-022 AND 540-180-026, 1431 AND 1219 WEST LINCOLN STREET.

CURRENT OWNER: BALDI REAL ESTATE.

DATE : NOVEMBER 7, 2018

INSTRUMENT: WARRANTY DEED

GRANTOR : BALDI BROTHERS CONSTRUCTION

GRANTEE : BALDI REAL ESTATE

FILE NO. : 438355

DATE : OCTOBER 28, 1971

INSTRUMENT: WARRANTY DEED

GRANTOR : MICHAEL V. BALDI, ET AL

GRANTEE : BALDI BROTHERS CONSTRUCTION

FILE NO. : 720915

DATE : MARCH 9, 1965

INSTRUMENT: WARRANTY DEED

GRANTOR : HERNALDO CANTO, ET AL

GRANTEE : MICHAEL V. BALDI, ET AL

FILE NO. : 573629

LA227292 (1)

DATE : MARCH 20, 1955

INSTRUMENT: WARRANTY DEED

GRANTOR : SHANTELL BIROTTE, ET AL

GRANTEE : HERNALDO CANTO, ET AL

FILE NO. : 00229

DATE : APRIL 1, 1944

INSTRUMENT: WARRANTY DEED

GRANTOR : NILDA DE LA PENA

GRANTEE : SHANTELL BIROTTE, ET AL

FILE NO. : 79153

DATE : MAY 17, 1936

INSTRUMENT: WARRANTY DEED

GRANTOR : GILBERT PENA

GRANTEE : NILDA DE LA PENA

FILE NO. : 492684

EASEMENTS: UTILITY EASEMENT.

Prepared by Texas Environmental Research on 8-25-2022.

LA227292 (2)

ENVIRONMENTAL LIEN AND OTHER ACTIVITY AND USE LIMITATIONS SEARCH

AFTER COMPLETING AN ENVIRONMENTAL LIEN AND OTHER

ACTIVITY AND USE LIMITATIONS SEARCH A FINDING THAT NO

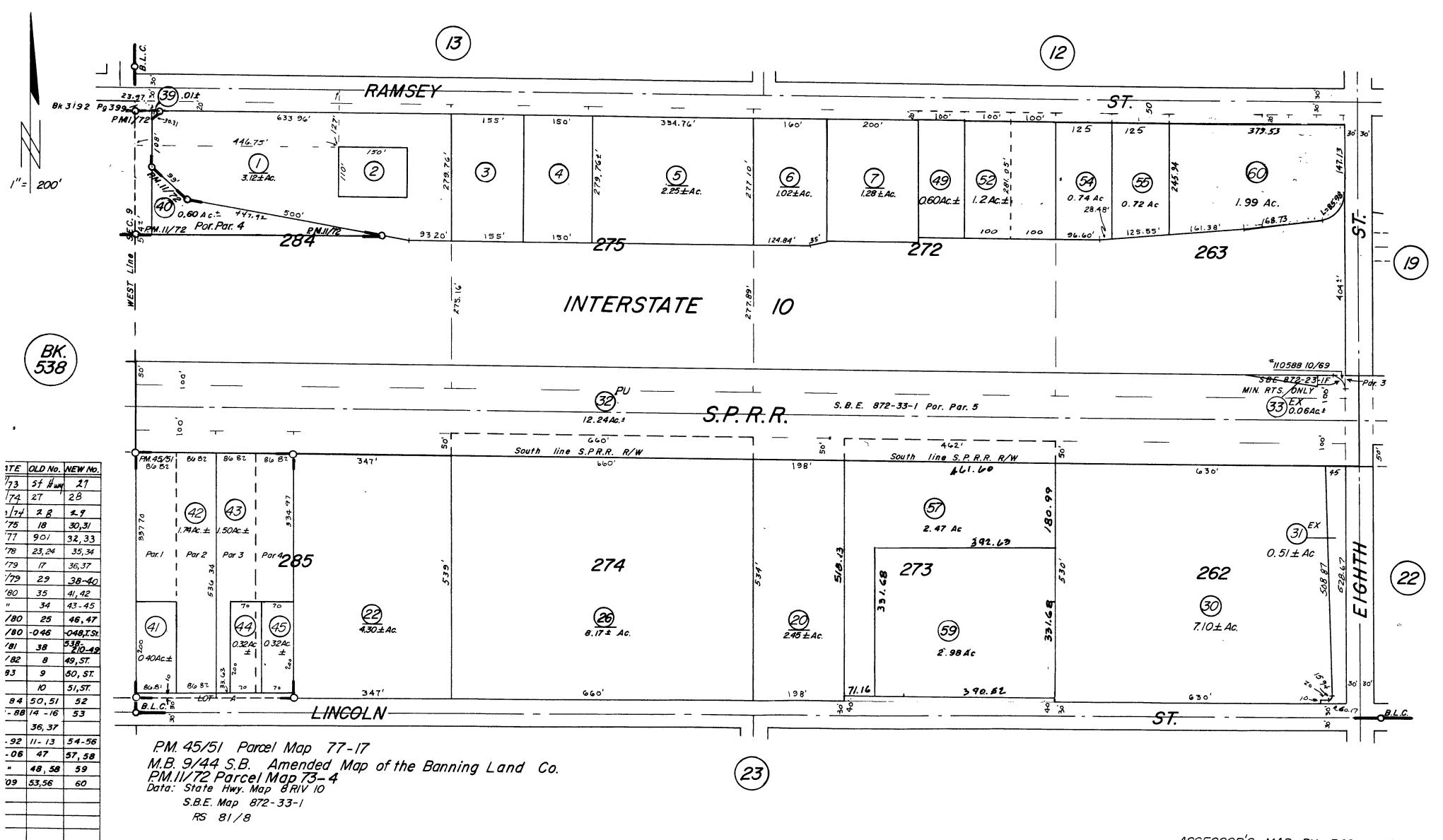
ENVIRONMENTAL LIENS OR AUL'S HAVE BEEN FILED OF PUBLIC

RECORD AND THAT IT HAS BEEN DETERMINED THAT THE

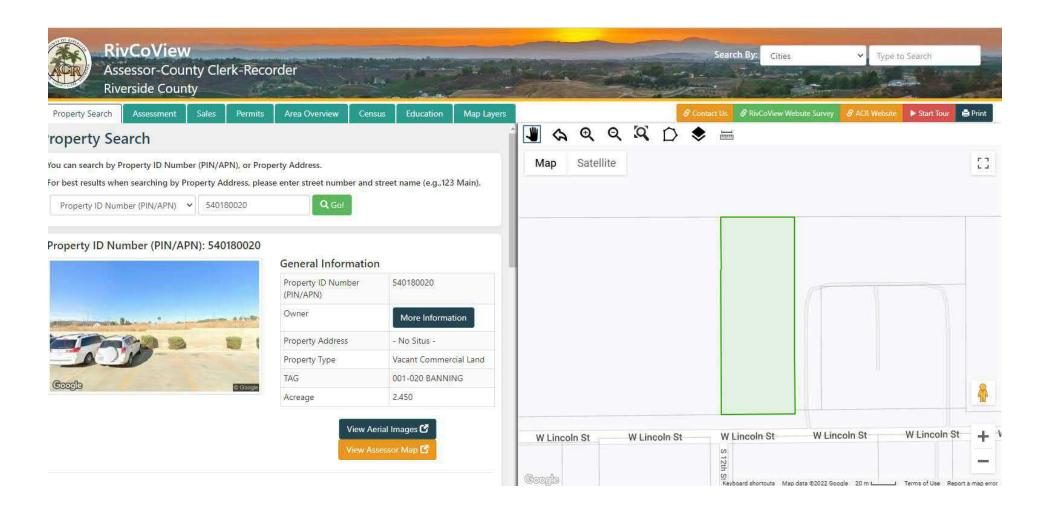
PROPERTY RESEARCHED IN THIS REPORT COMPLIES WITH ASTM E

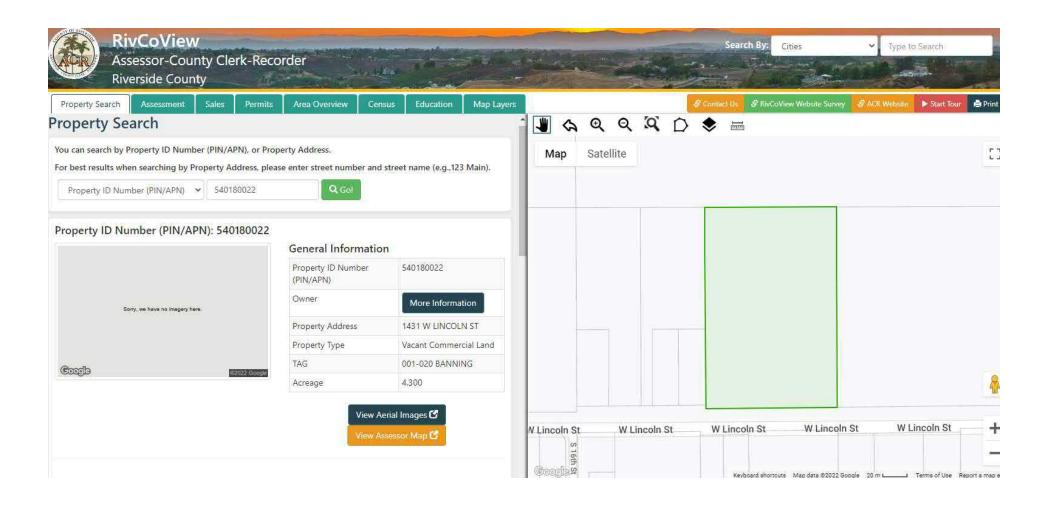
1527-21-SEC. 8.3.4.9 AND SECTION 6.2

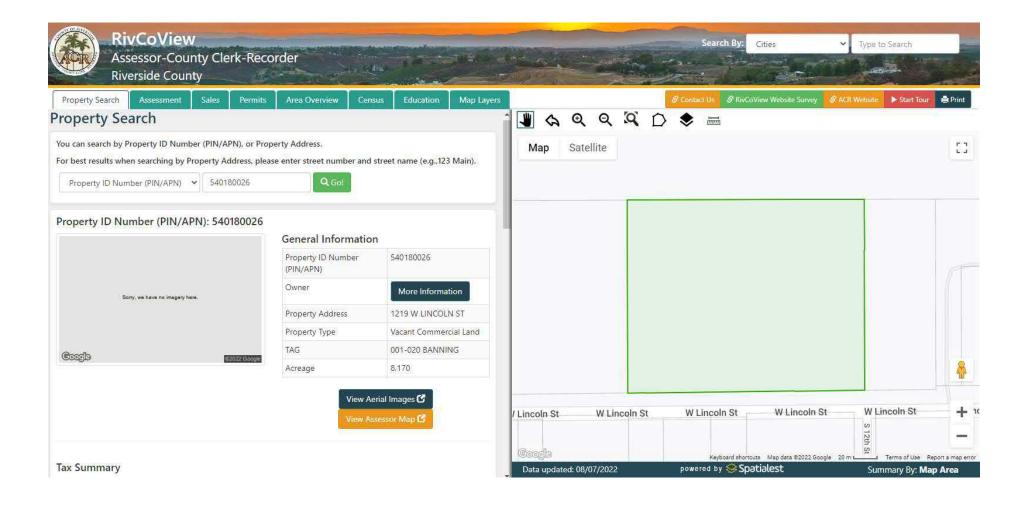
THIS REPORT MEETS OR EXCEEDS A.S.T.M. E 1527-21.

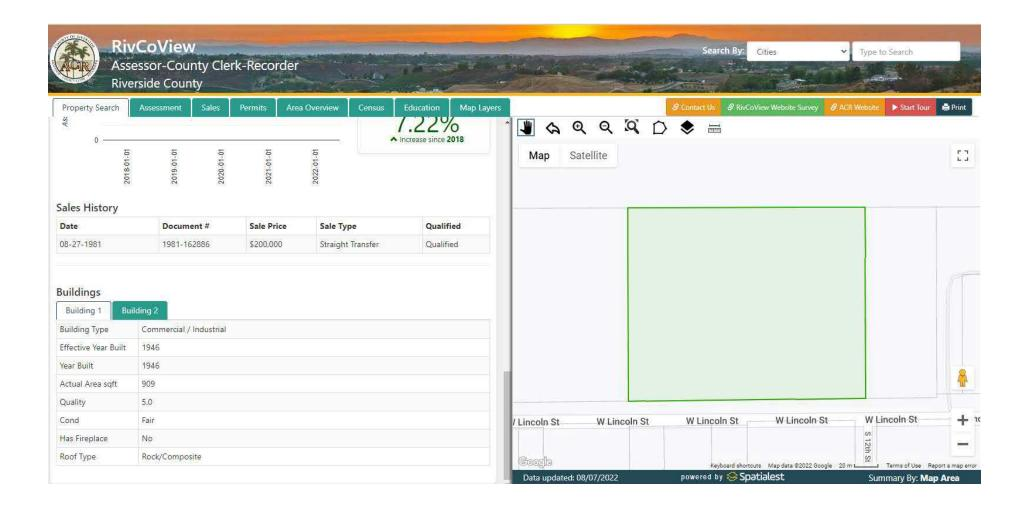


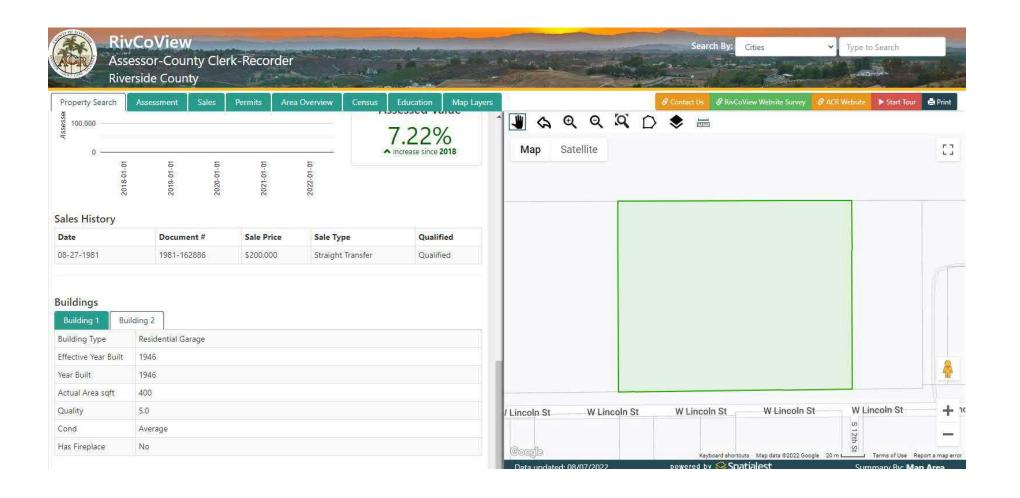
ASSESSOR'S MAP BK. 540 PG. 18 RIVERSIDE COUNTY, CALIF.













CITY OF BANNING OCFARTMENT OF BUILDING AND SAFETY

P.O. Box sea

Bunning, California 10224 545-4511

Own trans 5/2/95

5516

Ne

57700 F 5750 0	DATE OF THE			TRUCKS PENNIT					
	War.L	Bulde		States -	12	19	V4.1		
20 mg / 0 mg	To Date						W tin		
was Bear		¥ pi	45 4					Control for any Colors before	
AND COLD		Bour Gener		tortain and	an Cay (a	denomina.	Control and in	er eg time para. Mara enas enas	A Legisland
	4317		200		Brognon an	n here w	10000	The state of the s	Charles See
Boss Boss	9.95	- · ·	15 9	50/				Principles Com 1994 - Charles S Section Section	er delen er Theres ter
Marie V	ارجي			- Morae			ALCOHOLD STREET	arre .	er er tilbelet
HANN THE RESERVE			543		-	4 57	plant	-	
William Co.	j ana		-51	*Schilling			1000		2016
deme	danita. Pari					N.W.	ng believening.		
	1	- Jewsey		Love .	e.764		2000000		
	Others.	461		200		550	2000000		
Texas 7 % 1			$\neg \circ$. Inpose		221		Lie	
	Carron Maria	Indiana Incomes	1.16			Section 1	Leton I	524	
ESSAme	041	Personal	111				PI SEC	P NACH	• <u>2</u>
Exercise transposance in the		120-1	Anna sa	es e				13 m 2 m	3125
have deliber through and the first through the first state of the first through the			Form.		-100		9	general In I	
and of			intra.	11 Secretary of the Contract	er of Time. Up to dealer	H	Mar 1		
		10.0	10	2 PT -0	No.	- 11 MA			
		ben ri						rAIM/non	200
		-	10	et .				£20 —	7.4
		Mag.		W 6			1000	tree Princer Page	
		L Foreston	100AL	er é		964			-
PLOPERC REL	-	CONTRACT O			TOTAL	1			
CLASSICS FOR	- 1	A STATE OF THE PARTY OF THE PAR			Market Street,				
	-1-	SUSCIBLAL SE		MECHANICA		1	Paris	Dir American	-
COMMACTOR NAME	1	EDMINICTOR N		Cumpucros a	L.	1		DIC PERSONS	_
CONTRACTOR NAME		CONTRACTOR NA			L.		COMPA	ACTOR HAVE	-
CONTRACTOR NAME SHOULD BE	- 	CONTRACTOR N			L.	-1	Sa	error Haus Helica	-
CONTRACTOR NAME Statuta Fictor Traps	400	CONTRACTOR OF	eu.	Cumplicross	u wee	-1	Section Pro-	ecice mus erik e	-
State Liv. a Plater Trape Mig./Teaths Sense		ESSETTIAC (Co. 1). Saint Size Size of Section For Sould. PVT. People	eu.	Currences.	u wee	-1	Section Pro- Grading Pro- Grading Plan	acron mag dello d dello d Ratas	-
State Linux State Linux State Trape State Trape State Trape State Trape State Trape	- -	E State Size of Systems For Sold PVT. Peak Cartends/Closs	- X	Currences of Section 8	4 		System For Grading Plan Plan Bernand	acron mag dello d dello d Ratas	-
State Linux State Trape Mig. Trade Some Reference State PVI: Recope System	Ass. N	CONTRACTOR OF September For Sold PYT. Peoble Coronals/Close Every Person Son.	- A	Currences of See Line 8 Both See Cont. Both Markey	4 		Section Pro- Grading Pro- Grading Plan	e roe man de la p de Rosa de de	in the
State Liv. 1 State Liv. 2 St	456 8	E. State Siz. 9 Seatoma For Solul. PVT. Parch Controls/Close Temp. Prover Serv. Securitarian Solul.	- A	Bu. South. 9 Bu. Air Coul. Bu. Making Bu. Mach. Epig	4 	Tot	Stating Port Strating Port Grading Plan Plan Berman (Al. FEE	acron mag dello d dello d Ratas	in the
State Liv. 2 State Liv. 2 State Traps State Transport State Transport State Transport		CONTRACTOR OF State Size of Systems For Sold FYT. Peopl Contract/Closs Ramp. People Solution Recognition Solution Lighting Foreign	- A	Curvaturica a See Lin 9 See Air Cont See Maring May Mach Epin See Mach Line	4 	TOTO On Sa	Scaling Pro- Grading Plan Creding Plan Place Screener (AL PEE	e roe man de la p de Rosa de de	in the
State Lin. 2 State Lin. 2 State Trape Mile Teals Sever Enterent Dann PVT. Resupe System Water Heaten/Vents Led Warte Interrupte Rater System		CONTRACTOR IS Spanner For Sold PVT. Peak Contract Visco From Parer Son Bengainter Solution Lighting Fathers Son Application	- A	Bu. South S. Sur Lin S. Sur Air Coul. Sur Maring Size Marin Lips	4	TOT	School Processing Plant Conding Plant Processing Plant Processing Plant Plant Processing Plant P	e roe man de la p de Rosa de de	-
State Liv. a State Crops Mig./Tradio Serve Reference State PVI. Reseap System Water States Visits Ind. Water Laboragies Refer System Refer System Refer Matter States Refer Matter System		CONTRACTOR of Selection of State Selection for Salah PVT. People Contrady/Cross Eng. Preser Ser. Recognition Selection Lighting Francis Em. Application Res Sep. Appli	- A	Bu. State Lin. 8 But. Air Cond. But. Markey May. Mach. Epop May. Mach. Ing. Plan Ched. For Forest For		TOT On Se Canno	Strating Person Grading Plan Place Services (AL FEE In Impre.	e roe man de la p de Rosa de de	-
State Lis. 2 State Lis. 2 State Traps State Traps State Traps State Traps State State State State PVT: Remap System Water States Vents Ind. Water States State System Spr./Mt.Dooing.p.Pips Loon Sprinkler System		CONTRACTOR OF Statement For Sold PVT. Parel: Contrady/Cons Ramp. Preser Son. Recognition Solution Lighting Foreign Am. Application Res Rep. Appl. Preser Approxima	- A	Bu. South S. Su. Air Cond. Bu. Air Cond. Bu. Markey Blue Mach. Egyp Blue Mach.		TO) On Sale Company Floor Plant	Course Se Grading Poor Grading Plan Place Reviews (AL PEE	POPE MANAGE MANA	Mari MAT
State Lin. 2 State Lin. 2 State Trape Stig. Trailer State Reference State PVI. Sampe System Water States Vents Led Water Interactive Refer System Spr. Mr. Deimage Pipe Lean Sprinter System Absorber Vols. Strice	Asse. M	CONTRACTOR of State Lin. 9 Systems For Sold PYT. Peels Consols/Closs Recognition Solub. Lighting Foreits Am Application Res Sop Appl Parer Approxim Beneral	- A	Bu. Sub-Lin-R Bu. Air Cont. But Marks Syn May Mark Syn May Mark Syn Plant Son Frank Syn TOTAL FEE BEC. FREETS		Total	Course Sa Strating Proc Couling Plan Place Recomm (AL PEE Se Impro. Parish Parish Couling Course Cou	POPE MANAGE MANA	CAT CAT
State Liv. 2 State Trape State Trape State Trape State Trape State Trape State Trape State		External (100 m) Section For Sold PYT. Peak Control (100 m) Even Form Sold Even Form Sold Lighting Formio Even Application Run Rep. Appl Form Application Formion		Bu. Sale La. 8 Bu. Air Cond. Bu. Maring Blue Marin Law. Mar. Marin Law. Plan Hord. Inc. Plan Ched. For Period For Period For RECL PRINTER Code Complexes		Total	Courts Se Strating Proc Grading Plan Proc Beream (AL FEE Se larges Inciden Charles Cha	POPE MANAGE MANA	Mari MAT
State Liv. 2 State Liv. 2 State Trape State Trape State Trape State Trape State Stat		Extendit (Co. 1) Selection of State State of St		But Sank Line 8 But Air Cond. But Marking Blue Mark Equip Blue Mark Inc. Place Shock For Forest For FIRST FIELD REC. FRESSTE Code Completion For		TOT On Sal Cases Flooring Shoring Shoring Grap P	Course Sa Grading Proc Grading Play Place Reviews (AL FEE Tributes Tributes (AL FEE Tributes Tributes (AL FEE Tributes Tributes (AL FEE Tributes Tributes Tributes (AL FEE Tributes Tri	POPE MANAGE MANA	Mari MAT
State Lin. 2 Finter Trape Mig./Trades Server Reterrane State PVT. Restap System Water Hantar Vents Led. Water Interrupte Rater System Rps./Mr.Drinner Pipe Lean Sprinkler System Alempire: Year Strine Sandiller Perer Dec. Gas Pipes System Miss. Lage.		ESSETTIAL COLORS See Size of See Seed PVT. People Community Community Colors Energy Preserve See Seed Lighting Francis Seeds Seed Preserve Seed Preserve Seeds Seed Preserve Agency Colors Seeds Preserve Agency Colors Seeds Seed	- 1 - 1 - 1 - 1 - 1 - 1 - 1 - 1 - 1 - 1	Bu. Sout Lo. 9 Bu. Air Coul. Bu. Making Bur. Mach. Epop Bur. Mach. Epop Bur. Hock For French For		TOTAL On Said Control Plant Shorts Shorts Gray, Pl	Course Se Grading Prov Grading Plan Place Services Friedrich	POPE MANAGE MANA	in the
State Lin. 2 Finters Traps State Transport State Tr	Asse M	Extended (Co. 1) Section for Sold PYT. Peels Consols/Com Recognition Solution Extended Solution S	- 1 - 1 - 1 - 1 - 1 - 1 - 1 - 1 - 1 - 1	Bu. Sate La. 8 Bu. Air Cont. Bu. Maring Blue Marin Law Bur. Marin Law Plan Hord. Law Plan Hord. For Persis		TOTAL Control of the	Course Se Grading Poor Grading Plan Place Revision Floor Revision Floor Grading Floor Floor Grading Floor	POPE MANAGE MANA	Mari MAT
State Liv. a State Liv. a State Trape Mig./Trades Server Reterrorae State PVT. Reseape System Water States Visite Leaf. Water Interruptor Rater System Rep./Mic.Doinings Pipe Leave Sprinkler System Alempire: Visit String Randflow Pere. Dec. Gas Pipeng System Mice. Lage		External Colonial Systems For Sold PYT. Peak Colonial Closs Essay Form Sold Lighting Forms Somptimes Sold Lighting Forms Some Agentine Sold Form Agentine Sold Sold Sold Sold Sold Sold Sold Sold		Bu. Sout Lin 8 But Air Coul. But Making Blue Mach Egyp Blu		Tori Cases Floor Shorts Shorts Smith Smith	Grating Person Grating Pine Grating Pine Pine Revenue (Al. FEE in Impre. Track	POPE MANAGE MANA	Mari MAT
State Lin. 2 State Lin. 2 State Traps State Traps State Traps State Traps State Traps State State Retreater State State State State State State State State State Love Spaint State Alonging State Sta		Extended (Co. 1) Section for Sold PYT. Peels Consols/Com Recognition Solution Extended Solution S	- 1 - 1 - 1 - 1 - 1 - 1 - 1 - 1 - 1 - 1	Bu. Sub-Lin 8 Bu. Air Cont. Bu. Maring Bio. Mach. Equip Bio. Conglishop Bo-Impaction Equip Plan Serious Lev. By M. Arrandy Bio. Dilg. For		Total	Course Sa Grading Prov Grading Play Place Reviews (AL FEE In Improvement Course Cours	POPE MANAGE MANA	Mari UNT
State Lin. 2 State Lin. 2 State Trape Stig. Taulor State Reference State PVI. Sampe System Water States Vents Ind. Water Interceptor State System Spr. Mr. Drivings Pipe Learn Sprinkler System Alongian Vent. String Alongian Vent. Spring State System State System String System State Spring State System State State State State System State		External Colonial Systems For Sold PYT. Peak Colonial Closs Essay Form Sold Lighting Forms Somptimes Sold Lighting Forms Some Agentine Sold Form Agentine Sold Sold Sold Sold Sold Sold Sold Sold		Bu. Sou Lin 8 Bu. Air Coul. Bu. Making Bire Mach. Egys Bire Mach. Egys		TOTAL Control of Contr	Course Se Serving Prov Grading Plan Place Serving	Forter Amo	2,5%
Steel Liv. 2 Steel Liv. 2 Steelers Trape Steelers Trape Steelers Steelers Steelers Steelers Steelers Steelers Water Steelers Steelers Steeler Steeler Steeler Steeler Steeler Steeler Steeler Steeler Steeler Steeler Stee		External Colonial Systems For Sold PYT. Peak Colonial Closs Essay Form Sold Lighting Forms Somptimes Sold Lighting Forms Some Agentine Sold Form Agentine Sold Sold Sold Sold Sold Sold Sold Sold		Bu. Sou Lin 8 Bu. Air Coul. Bu. Making Bire Mach. Egys Bire Mach. Egys		Toy On Se Comp Plant Should Sh	Course Se Grading Prov Grading Plan Place Revenue (AL FEE In Surp In Surp	Forter Amo	Mari MAT
State Lin. 2 State Lin. 2 State Trape Stig. Taulor State Reference State PVI. Sampe System Water States Vents Ind. Water Interceptor State System Spr. Mr. Drivings Pipe Learn Sprinkler System Alongian Vent. String Alongian Vent. Spring State System State System String System State Spring State System State State State State System State		External Colonial Systems For Sold PYT. Peak Colonial Closs Essay Form Sold Lighting Forms Somptimes Sold Lighting Forms Some Agentine Sold Form Agentine Sold Sold Sold Sold Sold Sold Sold Sold		Bu. Sout La. 8 Bu. Air Cont. Bu. Making Bur. Mach. Equip Bur. Mach. Equip Bur. Hock For French Continuency But Agrandon For French Arrives Bur. By H. Barrishian By		Cas Se	Grating Pier Grating Pier Grating Pier Pier Berman (A) FEE In Impre. Track Tr	Forter Amo	2,5%
State Lin. 2 Finters Traps State Transport State Tr		External Colonial Systems For Sold PYT. Peak Colonial Closs Essay Form Sold Lighting Forms Somptimes Sold Lighting Forms Some Agentine Sold Form Agentine Sold Sold Sold Sold Sold Sold Sold Sold	23.00	Bu. Sou Lin 8 Bu. Air Coul. Bu. Making Bire Mach. Egys Bire Mach. Egys		TOTAL Course of Plant Course of Cour	Grating Pier Grating Pier Grating Pier Pier Berman (A) FEE In Impre. Track Tr	Forter Amo	2,5%

CITY OF BANNING

Banning Catherina 92222

Date tieves / 25 17

2946

849-4511 BUILDING FERMIT 24. 1421 16. Lincoln Let Calibra -Landing Late - 5314 4014406 0.00 12.0 Burger San Property state

F. Fulls, (In)	OLETRE AL PRE-	SEL HANK AL	GRADING RESIDES
120 at 12 (10)	100000000000000000000000000000000000000	HOTELETON SAME	TATOR TRANS
	Mary Committee 1991	the manager of	to the law and
CONTRACT (190	to beautiful to	a meter to	Audie Frank
	Secretarion	to better	task of Part Street
494	Pr. Eve	Ker A salang	Rections Serve
F 24-6	Carry Andrews	No. Note Easy	TOTAL Fol-
1,0027643	See Production	To Mark Sep	580087
	B. Spelle No. 64	PLAN MARKET	154 At
100 mm	James Louise	New H-	(metal)
A 71 1	A teams	DORAL FRE	P(a) b-1
\$4.0 m	San San Sagar	MR MINNE	Newson .
Calabinated Section	Frank Separation	Lake Longhists	Long
A dept.	No.	To be seen to	Modern
0.46(40.00)	Non-Polymon	The Rever Bes.	See No. 1001
91 40 41	Service Sea	9 H building	Seeding Properties
M	We appear	N H Assesser	Make From From
(Figure)	4++45 % % h	9- 96 f-	No. 886 14 50
0.0	Marilland Ave	National Inc.	Ender Georgia (Co.)
	Some for	1 mm	Court Br has
		spend Imperior	Part has age for
		and the properties.	254 - 2018
			No Deputing
		8 225 225	to our Barthali
1000 111	for a FR.	Person 30 18	тик ес. 30 <u>ес</u>
	ARTS Garagia, word 1800 P.	Appropriate that the search than	

Una f Burn

BUILDING DEPARTMENT PLUMBING PERMIT

6115

	.54 - 6	Ĭ.		1000
renormalismo and a medical experience of the control of the contro	Nese		- 3	S better t
form som i beirby granted	O WAR	italiaet	199	o un tab
# 1940 P. M. W.	5520	15-150	100	o followers
Astronomy, if			5	route-se-
is follows.	Contacts.		-	Fre
Planding Follows of Trap to abother				
Winter and Original Phones	3			3,354
Both Pules	20			2 A
Imamily Trays				10.00
Lorosane -				五 章
Kinks	1 12 1 K			2
Steward (Section for			200
tithers +				
225552 136554 P. S.		200	5000	
TOTAL POSTURES			784	5150.TX
0', o a basin saya Websi Treating		200	1.66	
B) firming		300	1.00	51.
How a Sewate		60	970	107
Constraint L.D. Septer Tonks 1 3.		7000	200	177
Warry Desires and or Wrote	- 11	70	100	
Gar, Stipping of A new Corders	10000	884	93	
G. Espina System		O.	20	
of 6 Uniters at more, per entlet		98	1.00	
temper of Vent Pipme, Best of Aller to				
그리 아이들 유명한 가입에 내려 되었다면 하는데 내가 가입을 하는데 되었다면 하는데 하다 되었다면 하다.			12(2)	
Committee brookers or back-flow protective				
Vacuum breakers or back-flow protective in your often county served is installed.	man has	geriji	1,40	(
Vacuum breakers or back-flow protective payers rates equip served is installed: -5 to 51	rou Pe		1,00 20	
Vacaum breakers or back-flow protective in your often county served is installed.	rigit Fis.	*		- menous

the preparation subject to all rules and regulations set forth in Ordinance X_0 , X'_1Z' of the Cure of Bonnous and amondments showed a cell of the X_1Z' subjection of Bonnous and amondments showed a cell of the X_1Z' subjection X_1Z' subjections.

Plumbing Official

TOTAL-

CITY OF BANNING PERSONAL CHARGE SO THEMPSON P.O. See, 930

Bancing, California 90335 122-1220

2655 Date haves \$ 25/912

BUILDING PERMIT

City Business League No.

Completion of the State of the same	1 420	2 8033 WEP1	
were Figure 4	Constitution of the second	PARTY OF THE STATE OF	Security.
ADDRESS PAR	MALTINET		AND THE WALL
ar diameter	\$ 7-1139	A CANADA BOOK SANDAR STREET, THE STREET, AND THE STREET, THE STREE	Fig. 17 (20) The first section and sections of the control of the
THE PARTY OF THE P	5-4-6K	· · · · · · · · · · · · · · · · · · ·	A CALL TO BE A COST OF THE DAY AND
Spens.		THE HOTE BUTTON BROWNING SHOPE IN A SECOND S	Company of the Barrier Surveys
1000 1000 1000	7	Petrolic subsection reportunity (4) (1) (2) (2) (2) (2) (2) (2) (2) (2) (2) (2	e Dr. J. Marting Common Continuously. Continues
THE PARTY OF THE P	20 y	SOUTHER SIZE	alatin
ACCES O	- 5 1 - 1 - 1 - 1 - 1 - 1 - 1 - 1 - 1 -	- warm 143/10/	Court PROPERTY CA
	90 = 23 = 1	7	1270 to the August
museum frank		STATEMEN PORTING	The state of the s
en domestr. The		No X 200 000	Principles Six -
Commence Commence of the state of	Wystan roll	The second secon	Busines Company
years contract	ament pare	1000 Magon Mark	Subdistance The monades of
Experience A piece	MA DAMP	THE STATE OF THE S	Schilleng Medical Press
SHOW COMMODER	And the Control of	Charge Derest.	#H10804416
Personal Contraction of the Contraction of the	100	1 20 1	Operating the first
MONORING AND LINES OF ANY AND AND AND ANY AND	(1) (1) (1) (1) (1) (1) (1) (1) (1) (1)	COUNTY CHARLE STORY	to many the con-
	1947 Sept 17		States Front Fee States House
	75 T		As organism
101000400-02	3# SHIP II	Search Chross	Mico Profile Access A N 1979-498
	Swine Address		11 a. J. Brancy, Cases 4 a 2000 major
* * *	1.760, 07		Gor B. program 45 (190-44)
-	COMMISSION IN THE	- ronal	Sept Surface Prints
PLUMBING PECS	FLECTRICAL FEES	MECHANICAL	Core Server for PCDS-6411
CONTRACTOR MANS	CONTRACTOR MAME	CONTRACTOR MANS	TOWNER TO
And the same of th			times to see
NO. SHOP LIKE Y AME	No SHOULE AND	No. Marian a day	Wind Michigan Salah Magaan P. Sitte-Hotel
Parkery Sea, 1	Copper	Pet at Case	
BX 75 H Vm	Total Control	25.740%	
Sanguer Colo	Terrando a	No Ne - Foot	SUBTOTAL
_ 70° emile \			100 mg
All of Holland and	terrane terrane	PA Constan	Try Corp. Try Corp.
Mr. Salari Salari	Logica Notice	tien day	har area
Mar 2 de	40.000	TOTAL FEE	Section 1985
the same of	11/4/6/6/34/19/10	THE RESERVE AND ADDRESS OF THE PERSON OF THE	
	SHAVAL		And And
		Autor & Plan Roses	A.C. May
	2-4/1	TOTAL PER	Control of the contro
	= 3K / HP		Of 1880-018
		Tremotes.	A A MARKET
L. Det ex	W. Start's	Aug School Na.	TO Committee out the second second second
Part (Part)	Pittle BY	promote say	(2.00 Feeting) (15.00 A) (1.00 A)
- MANIE			The same and the s
	f=====================================	Net or reported	Pro-Gregorian Cong Pro-Gregorian
		Now King No.	16006-016
		1-1-1-1	College
	Borney Contract		16.2020 17.2020
TOTAL PRO	127.52		
TOTAL FEE	TOTAL PER	TOTAL PER	TOTAL PER 72 T.

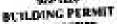
CITY OF BANNING DETARTMENT OF BUILDING AND SAFETY

P.O. Box 995

Berring, California 92220 922-1229

Data Hassed 8-14-90

onay



City Bushines License No.

CALH RECEIPT Wildet St 1431 more 1431 W A CONTEST Contract of Contract of the Co 3 9 49 4/34 or Phone no COMMON CLERGE PLUIDER en and protection. the Company of the Col. of the case in the reacting and regions of the party to in the committee organization in registration ACCOUNT. Mary Mary Harris 22 arre. 24 ACCRECATE OF A MODELL 714. THE WHITE PARTY NAMED IN 22.00 state Compa & Ftgs **基本學問題** COMM N 1.4.70% 4 ming scott is 1,600, 57 Mark. 300.00 No large Acting Conference HOTEL . 12.13.45 p. 186-448 ditta 14.30 the management 100 المواسين أن Automotive Co. particular in I gruppe | Maries 400 80000 per Avect # FOR 11 W Per Maria 540-050 -0001 NOTE -100 **MODEL** PARTY AND THE PROPERTY CARGO TA 5044 pintalis. Operations Public surveys introduced in covered a consistent transport becomes the total real state from the filter to the state of december 4 constructors with the contract of the contract of the contract plans of the contract plans of the contract of the contract plans of the contract of the contract plans of the contract of th 经产品 11.00 promoted and a promot 100.79 50 17 9 260 % 50 FT 6. GAR. 10 11 11 Bassey Francisco 64000 contract to the A. 100 A. ---CONTRACT MAKE MICHIGAL PLACE VACAL FREE 11 1 10 1 TH - 55 PLUMBOHO PERM CONTRACTOR NAME CONTRACTOR NAME Marie State of the State of the CONTRACTOR HAME BOOK LAST April . State List P glass like to her in 2005. Agency for 2.15 ... Marie 1989 36.86 MATORIAL. MI FOR page Thirty State NAME OF TAXABLE 100 (and 100) Committee Contract personal Print way been been these trees but on Bear have Proc Charles film Committee Committee AND PERSONS Part and Secret Sec. Agency field 21 NAME OF TAXABLE PARTY. 可可用料 图像 tion was 400 th man begann Day San Com WHEN ! species, held. the ten was been Spinist Carlotte Park State Service Service Sec. Apple the second days. YOUNG FEE balantah. Company from 1995 Contraction of Sept. Sept. Sept. de properties Santagarian Pr Services and Park ow thought for the Print By And Park September 1 Lane Allegaritation See Mile Assessment was married in the Party Street Street Fee mark St. tion the party build Page Chall See - 650-Service Property per year for **国际场** 7.50 36.86 TOTAL PIE DOME-FOR

DOTAL FEE



THICKLE PAR

CITY OF BANNING

DEPENTMENT OF BUILDING AND SAFETY

2.0. Sec 100

Danning, Collisions and the 140-1011

MP ... 6409

Dec tions 3/3/87

BUILDING PERMIT THE MIST W NEWLAT San Ocher The six a Newstrap first three true states in the project of the project of the states and the states of the state many 1430 les Startes # 149 1124 - Dames & ATE. more of the same Address on क्षा संस्था (स A CONTRACTOR million telephone as EPI man ADD MILE. 136 managed 100 any service 25 C) · lessent #000 40-6 Chicas I with Stelle. COMME 1180 STATE OF THE PARTY NAMED IN Sec. 900 Fig. and they arrest more and come USE days from danked assumes more translation with him that community at the land communities. AND THE PROPERTY OF COMMENT OF SHORE IN COMMENT OF STREET er e. 10 W W est, venantique 206 240 Fe 64 E. A. BELOW PART OF SQ OF A LEMBOLTS IN COMPACT PRICE PARAMENTS FERS MEDICAL STREET MARKS HIGHTS DURTHICAL FEIS CONTRACTOR HAME CONTRACTOR NAME CONTRACTOR NAME CONTRACTOR SALVE Sport Lie # Sec. Steen Library. Major Do. W. Basic Lay # Sec. Grating Francis Francisco Propins Special Fire Street Bo. Air Cook. Coules For Severy PVI Peri Plea British British Help / Treater Server the Hesting Commission Grove Nice High Lights TOTAL PAL Liberto Pers PAT Marga System Hot. Hock hee. Tongs Present States ARREST. Parks Bridge Victor Now Clearly Service On Sto Ingen lad. Made betreiben Lighting Pictories Person Free TOTAL RE Name Spines had been in Agricum MINIC PROMITS Ser / St. Drivery Plan Per See Apple Planting | 20.50 معبري ستطنعوا يمنعا General. France Assessed Code Complexion Street, New York Michigan 1 Indianation for Same or Rechiber Print Date Specification The Bridge Sec. Gen. Plan Nucle. San Piping System. Service China Ange 187 Hill Laboratory Counting Proper Free No. 144 Nic. Squares MAN ASSESSED Minister Plants, Print World in the Plan Charle For Min Police See Sec. Sec. For Property Cont. Plan Clean Fee Code Codellines بهنا ومشعبة Person from Cont. Release

> MA I Section Section Section of the Per Parline Cold Section Con-

TOTAL PRO

Special Important

Plea Disease Fee Charlet H.H.LP Park Bayer, Johnson No Past Pas Dark

THE ALL PERS

32 05

City of Banning

Street Improvement Permit Collar 7 195	
Permission is hereby granted the undersigned to make the following reprovements within a public right of way: Owner's Nome	
Owner's Nome 1 (LLL) 5 1 1 1 1 1 1 1 1 1 1 1 1 1 1 1 1 1 1	
Owner's Nome 1 (LLL) 5 1 1 1 1 1 1 1 1 1 1 1 1 1 1 1 1 1 1	
Owner's Nome 1 (LLL) 1 1 1 1 1 1 1 1 1 1 1 1 1 1 1 1 1 1	
Address 1 1 1 1 1 1 1 1 1 1 1 1 1 1 1 1 1 1	
Treat Address TYPE OF IMPROVEMENT	0.0
Street Address. TYPE OF IMPROVEMENT	
Street Address.	-3
TYPE OF IMPROVEMENT	42
TYPE OF IMPROVEMENT	
man the first transfer to a proper properties of the first transfer to the first transfer to the first transfer to	
Curtos & Gutters	Į.
Stelevicilità	
Christopher	
Temperary Drivered	
Other the city Engineer	ės ir
Total Linear feet of grades to be established by one Co.	28 H
	50
一个大大大大大大大大大大大大大大大大大大大大大大大大大大大大大大大大大大大大	00
The state of the s	77.1
Permit Fee TOT.VL FEES \$-	-
	ny dener
1 1 1 1 1 1 1 1 1 1 1 1 1 1 1 1 1 1 1	nech:
garaga da	
This permit is granted for the above described improvements which the rules	ore
This permit is granted for the above described improvements with the rules to be installed and/or constructed in accordance with the rules to be installed and/or constructed in accordance with the rules. Outlinesses No. 388 of the City of Sensing and and redinesses.	ove
this partial and/or constructed in accordance Bonning and am	week.
This permit is granted for the discharge with the reserve to be installed and/or constructed in accordance with the reserve to be installed and/or constructed in accordance with the reserve to be installed and ordinances.	
regulations of Ordinance No. 388 of the City of Salaring Co- regulations of Ordinance No. 388 of the City of Salaring Co- ments thereto and with all other applicable laws and ordinances	
THE ASSESSMENT	
- Official	
24.5000 ft.	
part terior <u>la la part</u> ica	12-1-12
: By	
r e	

of Banning, California

BUILDING DEPARTMENT

7586

 B_{2}

195

Decompositor, by benefits, ar entered

Addition of Paragraph

240

Leiston Addinse-

Volum of Building or Improvements \$

Airen Int Klein (Separate Sept.

8

Contractors

This period is based upon collect plants and specifications of unid work and written applications only filed in this affire, all of which are brindy released to such nearly part is not and are uniqued to all the other and regulations of the Receiver tool upon the filed with all mornishes the prior

Semi

STORES.

Heritage 1

Type

Part See.

Brickhing, Troppedae

Fron Treas

City of Education Building DEPARTMENT PLUMBING PERMIT

Nº 6282

Secondarium is hereby granted K/1-1/ 14 1 Xgt 11-1 Sumbing at AWY 17 1 1865 12	. voj t (0	6 ga Santra	ector) to	(1917) (Owner) (Install (Merca)
u follows: A to thit A Ken		1.2		
Plumbing Figures or Trep (including	Quantity		1300	77
Water and Drainage Figures)	Than and		100	
fath Tube	. 17.19	ġ.		2.5
Laustories	-	31	4.0	£ 3
Sinks	S. Same	6	- 67	3 5
Showers	724	24		2 4
Water Closets Others: CTIY UV	25500000	dia 💮		-
Constant	COLLIES.	DOM:		
TOTAL PINTURES		60	š ,80 🚬	U 27 10
Water Priorie and or Weter Treating	A THE	B.	er nazališí	
i aucontent	(i)	69	1.00	. 11 (1997) (5 (1997)
II.o.o Sovers	$Q = \frac{1}{2\pi} Q_{ij}^{(i)}$	60	1.00	100
Companis (.) Septic Tanks ()		4 9	2.00	121
Water Bruters and or Vents	Plat Per	10	1.00	
Cas Piping of Uto 5 Outlets Gas Piping System	Plat 200	400	1000	
of 8 Dutlets ov more, per outlet		100	20%	
(trainage of Vent Piping (Sep. or Alter)		65	1.00%	3575
Vacuum breakers or back-flow protective	3			
inches (after equip, served is installed)	150011		1.00	
či ko S)	1775	66	20	75
(6 or more) each For January Each Permit	ii.	385	- 3311	1 100
F-1 lixtuing each Faithus	14		3.4	
TOTAL		-0.0-0		1 00
this permit is subject to all rules and regular, 312 of the City of Banning and amon	ilations se dments th	t fort	h in O	rdnane all othe
promodule tawa. (2)		CONTRACTOR OF THE PARTY OF THE	M 1997, W.	2525. 5
	\$2000 A \$400	100	1111	S-54.7
distriction (1988)		nking	Othe	d H

City & Banning

BUILDING DEPARTMENT PLUMBING PERMIT

Nº 5774

V 3/8		
errorsom is hereby granted		- (Owner)
THE REPORT OF THE PROPERTY OF	11+ Contra	group to be trestable
plumbing at	W. Hilliam	Childrensi
as follows: 2	and a start	
	CHARTITY	Per
Planebing Fixtures or Trep (including	200000000000000000000000000000000000000	
Water and Drainage Puping) Buth Tasks	338 374	A282.73
Laundry Trave	22 10 20 10	11
Lavatories	7	8.5
Sinks	7.	12
Showers	82	Ã.
Water Clusets		50. 96 0.985.0
Others:		V. /- C13/00 (AC1)
mooney Constrained		and the state
TOTAL PIXTURES	1	
Water Physic; and or Water Treating	Fig. 1	and the second
Experiences!	7 M. 1	190
Bruse Sewers	170	1.00
Coopeals () Septic Tentes ()	70	2.00
Water Restern and or Venta	qr.	1.00
Fins Piping of 1 to 5 Outlets	this for I W	100 / _
view Popling System	133	183
of a Oction or more, per outlet	11125	230
Humany or Vent Pigting (Rep. or Altor.)	96	1.00
Vacuum breakers or back-flow nestertion		
Services tuffer equip, served is installed)	TOTAL STREET	93350
/1 to 5i	Det Per	1.00
(6 or more) each	2127 - SCOTING -	
F * Issuing Each Permit	5/10	7 00
TOTAL		

its paramet is related to all rules and regulations set forth in Ordinana. No. 372 of the City of Banning and amendments thereto, and all other applicable laws.

Plumbing Official

n le n Glisal	BUILDING PERMIT	Ne	7925
Permission is hereby against Address of Permitter	. Thirm him	Magazza.	th, see b,
Eq. (°)	illock Tract	W PE	2
laerMust Address Vision on Backdon on napprovennesse, s	Area lat Ptor	J.D.	Se Shews /
Settlent : The period is based upon certain plans on options on doly filed by this office, all of	Althos 1.5 mm. 1.5 m	March Str. Co.	6 <u>+</u> 577
set bewel and are orbject to all the min are well-set and are orbject to all the min are well-set and all resortments because	to said meetallions of the Environ tool	Hinnig Petrologia / Prps	â
E 56 E	" of him in glanner	Fin Ame	

City of Banning

Nº 5455

MEMILION IS HERRY GRANTED KA	(m)
SYm Elect	Contrador 10 BOTALL
ELECTRIC NE INSTALLAMENTS AT 1	y Note 14 1 When
AS FOLLOWS:	Member Only Fee 2 Main Total
USHTS.	1 11 145
SWITCHES	14 4 60
CONVENIENCE OUTLINE	14 4 70
AXTURES	
HEATERS	
PANGES	
SIGH TRANSPORMERS	
четов: ил	
NOTORS	
HOLORS N. O. AND J	
описк	TON .
OTHER PRE CENTRAL	E 10 1
1 x1	
FIXTURE FRE CE. SECTION	6 J
155UTHIG PAR	2
TOTAL RES MAID	
SURE BY	The same and the same
	71.16.
Chief Burvicul Jacqueter	
HISTALLATION APPROVED	
Over Sharried Inspector	





Department of Toxic Substances Control



Melecith Williams, PLD., Director. 8800 Call Center Drive Sacrimento, Californio 95826-8280

August 8, 2022

Sabrina Chantler Terracon Sabrina.Chantler@terracon.com

Public Records Request Number: 1-080522-03

Location(s): 1431 and 1219 West Lincoln Street, Banning, CA 92220

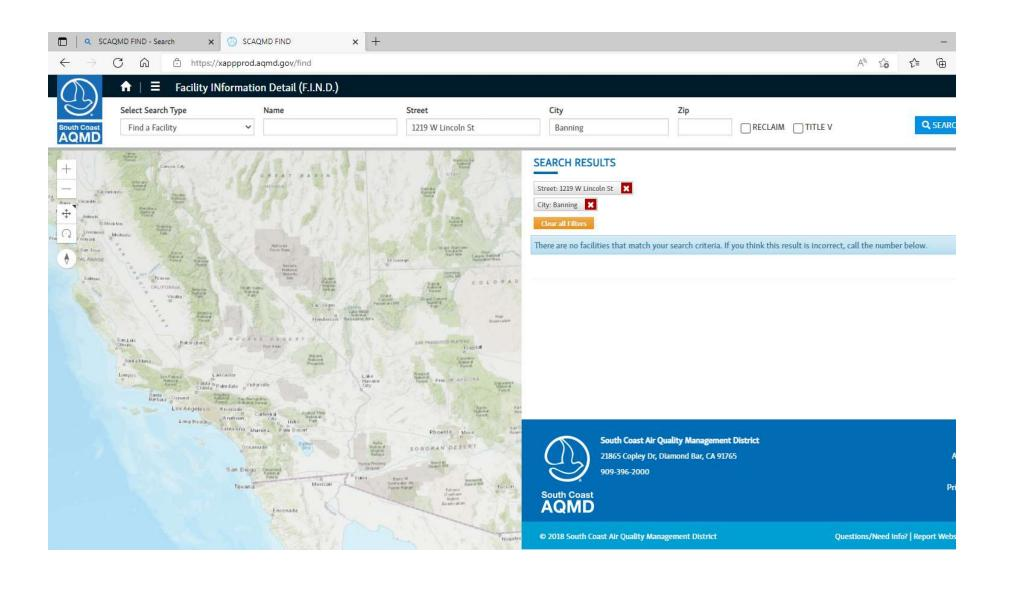
Dear Requestor:

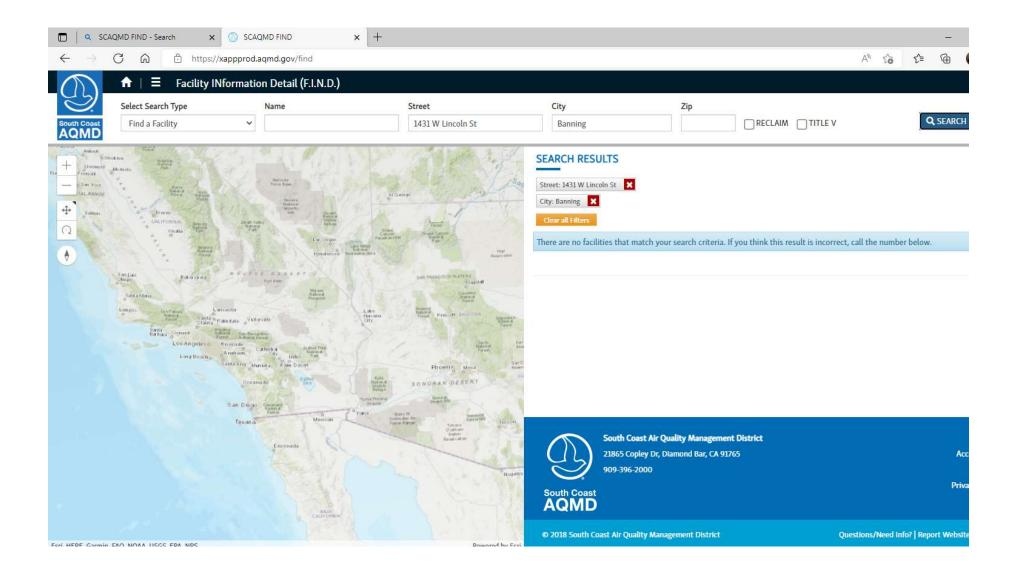
On August 5, 2022, the Department of Toxic Substances Control (DTSC) received your email of August 5, 2022 requesting records under the Public Records Act. After a thorough review of our files, no site records were found pertaining to the sites/facilities referenced above.

A large number of our records are available on EnviroStor, an online database that provides non-confidential, public access to DTSCs data management system. It tracks our cleanup, permitting, enforcement, and investigation efforts at hazardous waste facilities and sites with known or suspected contamination issues. EnviroStor is available 24/7, 365 days a year. The data reflects the latest updates as they are entered in the system. Access it from your computer or smartphone, the local library – anywhere Internet access is available. Just go to www.envirostor.dtsc.ca.gov. You'll find a step-by-step tour of EnviroStor under the "How to Use EnviroStor" menu on the website.

If you have any questions or would like further information regarding your request, please contact me at 916-255-3611 or via email at PubRegAct@dtsc.ca.gov.

Sincerely, Tee Xiong Tee Xiong Regional Records Coordinator





Hedman, Laura S

From: Chantler, Sabrina

Sent: Friday, August 26, 2022 8:31 AM

To: Hedman, Laura S

Subject: FW: SCAQMD Public Records Request# 1414362, -- Completion Letter

From: mcard@aqmd.gov < mcard@aqmd.gov > Sent: Thursday, August 11, 2022 11:59 AM

To: Chantler, Sabrina <Sabrina.Chantler@terracon.com>

Cc: ob pr support docs@aqmd.gov

Subject: SCAQMD Public Records Request# 1414362, -- Completion Letter



Sabrina.chantler Sabrina.chantler

Ref: Request for Records; Control No. 1414362, Received 8/5/2022

RE: P/O'S, EQL'S, NOV'S & ASBESTOS/SOIL NOTIF FOR 1431 & 1219 W LINCOLN ST, BANNING, CA, FROM 8/3/1922-8/5/2022.

After a thorough search of this agency's records:

NO REQUESTED RECORDS WERE FOUND FOR THE ABOVE REFERENCED FACILITY OR FACILITY SITE.

Should you have any questions or need additional information, please do not hesitate to contact me at (909) 396-3700, Tuesday through Friday, between the hours of 8:00 a.m. and 4:30 p.m.

Sincerely,

Michelle Card

For Colleen Paine

Public Records Coordinator Information Management



County of Riverside DEPARTMENT OF ENVIRONMENTAL HEALTH

JEFF JOHNSON, DIRECTOR

RELEASE OF RECORDS RESPONSE

August 12, 2022

Service Request No: 55485

Terracon Attn: Sabrina Chantler 1355 E Cooley Drive Colton, CA 92324

Our office has completed the research regarding your Hazardous Materials Management records request.

NO RECORDS WERE FOUND FOR THE FOLLOWING SITE ADDRESS:

1431, 1219 West Lincoln Street, Banning

We have closed this service request.

Thank you and have a great day.

Please feel free to use the following contact information to reach out to us with any questions:

Riverside County Department of Environmental Health Hazardous Materials Management Division 4065 County Circle Dr., Rm. 104 Riverside, CA 92503

Telephone: 951-358-5055 Fax: 951-358-5017

Additional information can be found on our website at www.rivcoeh.org

Hedman, Laura S

From: Chantler, Sabrina

Sent: Friday, August 26, 2022 8:31 AM

To: Hedman, Laura S
Subject: FW: LA227292 PRR

From: WB-RB8-FileReview8 < FileReview8@waterboards.ca.gov>

Sent: Monday, August 15, 2022 8:59 AM

To: Chantler, Sabrina <Sabrina.Chantler@terracon.com>

Subject: RE: LA227292 PRR

Good morning,

After careful review of our records, we show we have no files for the following site(s): 1431 and 1219 West Lincoln Street, Banning, Riverside County, California 92220

If we can be of further assistance, please do not hesitate to contact us again.

Thank you, File Review Desk 3737 Main St. Suite 500 Riverside, CA 92501

From: Chantler, Sabrina <Sabrina.Chantler@terracon.com>

Sent: Friday, August 5, 2022 9:30 AM

To: WB-RB8-FileReview8 < FileReview8@waterboards.ca.gov>

Subject: LA227292 PRR

EXTERNAL:

Terracon has been contracted to perform an environmental site assessment of the above-mentioned property on Records Request:

1431 and 1219 West Lincoln Street, Banning, Riverside County, California 92220 We would like to review environmental information (i.e. hazardous material responses/ inventory, records of soil and water contamination, LUST/UST, any permits or certificate of occupancies that may be on-file from the Building or Planning Divisions, etc.) that your office may have on file for the property.

Electronic responses are preferable. If electronic responses are not possible and the files are relatively small, please copy and Terracon will pay for copying costs. If there is too much information to copy/send, please call me to schedule a time that I may review this information. I can be reached at (909) 301-6046 or by e-mail at sabrina.chantler@terracon.com. Thank you for your time. If you have any questions, please feel free to contact me.

Sincerely, Sabrina Chantler Assistant Geologist

Sabrina H Chantler

Assistant Geologist | Environmental Services



1355 E. Cooley Drive I Colton, CA 92324 D (909) 301-6046 I M (951) 675-5719 <u>sabrina.chantler@terracon.com</u> I <u>Terracon.com</u>



Our Los Angeles office is now open! <u>Learn More ></u>

Terracon provides environmental, facilities, geotechnical, and materials consulting engineering services delivered with responsiveness, resourcefulness, and reliability.

Private and confidential as detailed here (<u>www.terracon.com/disclaimer</u>). If you cannot access the hyperlink, please e-mail sender.

APPENDIX D ENVIRONMENTAL DATABASE INFORMATION

Banning Industrial
1219 and 1431 West Lincoln Street
Banning, Riverside County, California 92220

Inquiry Number: 7078092.2s

August 05, 2022

The EDR Radius Map™ Report with GeoCheck®



6 Armstrong Road, 4th floor Shelton, CT 06484 Toll Free: 800.352.0050 www.edrnet.com

TABLE OF CONTENTS

SECTION	PAGE
Executive Summary	ES1
Overview Map	2
Detail Map.	3
Map Findings Summary	4
Map Findings.	
Orphan Summary.	258
Government Records Searched/Data Currency Tracking	GR-1
GEOCHECK ADDENDUM	
Physical Setting Source Addendum	A-1
Physical Setting Source Summary	A-2
Physical Setting SSURGO Soil Map	A-5
Physical Setting Source Map.	A-12
Physical Setting Source Map Findings.	A-14
Physical Setting Source Records Searched	PSCP-

Thank you for your business.
Please contact EDR at 1-800-352-0050
with any questions or comments.

Disclaimer - Copyright and Trademark Notice

This Report contains certain information obtained from a variety of public and other sources reasonably available to Environmental Data Resources, Inc. It cannot be concluded from this Report that coverage information for the target and surrounding properties does not exist from other sources. NO WARRANTY EXPRESSED OR IMPLIED, IS MADE WHATSOEVER IN CONNECTION WITH THIS REPORT. ENVIRONMENTAL DATA RESOURCES, INC. SPECIFICALLY DISCLAIMS THE MAKING OF ANY SUCH WARRANTIES, INCLUDING WITHOUT LIMITATION, MERCHANTABILITY OR FITNESS FOR A PARTICULAR USE OR PURPOSE. ALL RISK IS ASSUMED BY THE USER. IN NO EVENT SHALL ENVIRONMENTAL DATA RESOURCES, INC. BE LIABLE TO ANYONE, WHETHER ARISING OUT OF ERRORS OR OMISSIONS, NEGLIGENCE, ACCIDENT OR ANY OTHER CAUSE, FOR ANY LOSS OF DAMAGE, INCLUDING, WITHOUT LIMITATION, SPECIAL, INCIDENTAL, CONSEQUENTIAL, OR EXEMPLARY DAMAGES. ANY LIABILITY ON THE PART OF ENVIRONMENTAL DATA RESOURCES, INC. IS STRICTLY LIMITED TO A REFUND OF THE AMOUNT PAID FOR THIS REPORT. Purchaser accepts this Report "AS IS". Any analyses, estimates, ratings, environmental risk levels or risk codes provided in this Report are provided for illustrative purposes only, and are not intended to provide, nor should they be interpreted as providing any facts regarding, or prediction or forecast of, any environmental risk for any property. Only a Phase I Environmental Site Assessment performed by an environmental professional can provide information regarding the environmental risk for any property. Additionally, the information provided in this Report is not to be construed as legal advice.

Copyright 2020 by Environmental Data Resources, Inc. All rights reserved. Reproduction in any media or format, in whole or in part, of any report or map of Environmental Data Resources, Inc., or its affiliates, is prohibited without prior written permission.

EDR and its logos (including Sanborn and Sanborn Map) are trademarks of Environmental Data Resources, Inc. or its affiliates. All other trademarks used herein are the property of their respective owners.

A search of available environmental records was conducted by Environmental Data Resources, Inc. (EDR). The results of this search follow:

TARGET PROPERTY ADDRESS	STANDARD ENVIRONMENTAL RECORDS	ADDITIONAL ENVIRONMENTAL RECORDS
BANNING INDUSTRIAL 1431 AND 1219 WEST LINCOLN STREET BANNING, CA 92220 Elevation: 2396 ft. EDR Inquiry Number: 7078092.2s TARGET PROPERTY SEARCH RESULTS Site Map ID Direction Distance Distance ft Elevation fr	L LIENS listed NPL DERAL FACILITY MS MS-ARCHIVE RA-TSDF RA-TSDF RA-TSDF RA-TSDF RA-SQG CIS ENG CONTROLS SPONSE VIROSTOR VIROSTOR VIROSTOR ST ST MA UST T T	INDIAN VCP VCP BROWNFIELDS US BROWNFIELDS US BROWNFIELDS US BROWNFIELDS US BROWNFIELDS WMUDS/SWAT SWRCY HAULERS INDIAN ODI ODI DEBRIS REGION 9 IHS CALSITES US FIN ASSUR EPA WATCH LIST ZOZO COR ACTION TRIS SSTS INDIAN ODI ODI DEBRIS REGION 9 IHS CALSITES US FIN ASSUR EPA WATCH LIST ZOZO COR ACTION TSCA TRIS SSTS WCS US FIN ASSUR EPA WATCH LIST COAL ASH EPA COAL ASH EPA RADINFO HIST CALSITES US FIN ASSUR EPA WATCH LIST COAL ASH EPA COAL ASH EPA COAL ASH EPA COAL ASH EPA WCS SSTS WCS US FIN ASSUR EPA WATCH LIST COAL ASH EPA WCS SSTS WCS COAL ASH EPA WCS SSTS WCS US FIN ASSUR LENDS DOT OPS COAL ASH EPA COAL ASH EPA WCS SWEEDS UST HIST UST COAL ASH EPA COAL ASH E

The target property was not listed in any of the databases searched by EDR.

SURROUNDING SITES																					
SEARCH RESULTS																					
POISON SPYDER CUSTOMS, INC.	1												X								
BANNING, CA 92220	< 1/8 1 ft.																				
1025842687	2375 ft.																				
	Lower																				
TOM MALLOY CORP DBA TRENCH SHORING	2 ESE												X								
1184 W LINCOLN ST BANNING, CA 92220	< 1/8																				
1024817475	121 ft.																				
	2365 ft. Lower																				
CLASS ACTS AUTOBODY INC	A3																				
1143 W LINCOLN ST UNITS 9-10	East												X								
BANNING, CA 92220	< 1/8																				
1024861696	261 ft.																				
	2363 ft.																				
	Lower																				

TARGET PROPERTY ADDRES	ss s	TANDARD	ENVIRON	IMENTAL R	RECORDS						ADD	ITIONAL	ENVIR	ONME	NTAL RE	CORDS																							
BANNING INDUSTRIAL											-																												
1431 AND 1219 WEST LINCOL BANNING, CA 92220 Elevation: 2396 ft. EDR Inquiry Number: 7078092.2 SURROUNDING PROPERTY SEARCH RESULTS	Map ID Direction Distance	Proposed NPL NPL LIENS Delisted NPL	ERAL FACILITY S S-ARCHIVE	CORRACTS RCRA-TSDF RCRA-LQG	4-SQG 4-VSQG S	NG CONTROLS UST CONTROLS	PONSE ROSTOR	LUST INDIAN LUST CPS-SLIC	A UST	INDIAN UST INDIAN VCP	BROWNFIELDS US BROWNFIELDS WMUDS/SWAT	SWRCY HAULERS	NN ODI	RIS REGION 9 OPEN DUMPS	US HIST CDL HIST Cal-Sites SCH	Pits	CERS HAZ WASTE US CDL AQUEOUS FOAM	EPS UST	UST ID UST	S TANKS S	LIENS 2 DEED HMIRS	IRS	LS 90 A NonGen / NLR	D DRYCLEANERS	IN ASSUR WATCH LIST COR ACTION	TRIS SSTS	8		ASH DOE	TRANSFORMER NFO FTTS	OPS SENT NA RESERV	AP RA	LEAD SMELTERS US AIRS US MINES	ADONED MINES S	KET HWC	S PROGRAM	OND EXP. PLAN	A Listings	J 1
Site	Distance ft. Elevation ft.	Proport NPL I	SEM(S	COR RCR,	RCR,	US IN ERNS	RESF ENVI	LUST INDI/	FEM/ UST AST	NDIA NDIA	BRO US B	SWR	IQO I	DEBF IHS (US H HIST	CDL	CER! US C	PFAS	CAF	CER	DEET N	CHM	SPILI RCR,	SCRI	US F EPA 7 2020	TRIS SSTS	RMP RAA PRP	PADS ICIS FTTS	MLTS	RADI HST		FUSF	US A	ABAN	DOC	UXO	CA B	CUP/	EMI
OCHOA MOTORSPORTS LLC 1143 W LINCOLN ST STE 13 BANNING, CA 92220 1026493126	A4 East < 1/8 261 ft. 2363 ft. Lower																						x																
PACIFIC BELL 1409 RAMSEY ST BANNING, CA 92220 1000250404	B5 North 1/8-1/4 791 ft.																						×											x	x				
	2416 ft. Higher																																						\int
JASSO AUTO REPAIR 1630 W RAMSEY ST STE B BANNING, CA 92220 1024836513	C6 NW 1/8-1/4 833 ft. 2424 ft. Higher																						X																
BANNING ARCO 1979 WEST RAMSEY ST BANNING, CA 92220 1000316135	B7 North 1/8-1/4 838 ft. 2417 ft. Higher				x														X															x	x				
DOLLAR GENERAL 1323 W. RAMSEY STREET BANNING, CA 92220 S117310466	D8 NNE 1/8-1/4 853 ft. 2412 ft. Higher																x																						

TARGET PROPERTY ADDRE	ss	STANDARD	ENVIRON	IMENTAL F	RECORDS						AD	DITIONA	L ENV	IRONM	ENTAL R	ECORD	s																						
BANNING INDUSTRIAL		-																																					
1431 AND 1219 WEST LINCOL BANNING, CA 92220 Elevation: 2396 ft. EDR Inquiry Number: 7078092 SURROUNDING PROPERTY SEARCH RESULTS Site	.2s	NPL Proposed NPL NPL LIENS Delisted NPL	FEDERAL FACILITY SEMS SEMS-ARCHIVE	CORRACTS RCRA-TSDF RCRA-LQG	RCRA-SQG RCRA-VSQG LUCIS	US ENG CONTROLS US INST CONTROLS ERNS	RESPONSE ENVIROSTOR SWE/I F	LUST INDIAN LUST CPS-SLIC	FEMA UST UST AST	INDIAN UST INDIAN VCP	BROWNFIELDS US BROWNFIELDS	SWRCY HALII FRS	INDIAN ODI	DEBRIS REGION 9 IHS OPEN DUMPS	US HIST CDL HIST Cal-Sites	SCH CDL Tovic Dite	CERS HAZ WASTE	AQUEOUS FOAM PFAS	SWEEPS UST HIST UST	CERS TANKS	LENS 2	DEED HMIRS CHMIRS	LDS	SPILLS 90 RCRA NonGen / NLR FUDS	DOD SCRD DRYCLEANERS IS FIN ASSUIR	EPA WATCH LIST 2020 COR ACTION TSCA	TRIS SSTS ROD	RMP RAATS PRP	PADS ICIS FTTS	MLTS COAL ASH DOE COAL ASH EPA	PCB TRANSFORMER RADINFO HIST FTTS	DOT OPS CONSENT	FUSRAP	LEAD SMELIERS US AIRS US MINES	ABANDONED MINES FINDS	DOCKET HWC ECHO	UXO FUELS PROGRAM	CA BOND EXP. PLAN Cortese	CUPA Listings DRYCLEANERS EMI
DOLLAR GENERAL STORE	D9																																						
#13066	NNE																							X															
1323 W RAMSEY ST BANNING, CA 92220 1024834166	1/8-1/4 853 ft.																																						
102-100-100	2412 ft.																																						
	Higher														$\perp \perp \perp$																								\Box
FAMILY DOLLAR #29074 1481 W RAMSEY ST	B10																																						
BANNING, CA 92220	North 1/8-1/4																X																						
S113025732	855 ft.																																						
	2421 ft. Higher																																						
FAMILY DOLLAR INC #9074	B11																																						
1481 W RAMSEY ST	North																							X															
BANNING, CA 92220	1/8-1/4																																						
1024834353	855 ft.																																						
	2421 ft. Higher																																						
DESERT PALM CLEANERS	E12					+++				+++	+++		++	+	+++			++-			++												+++	+++					
1529 W RAMSEY ST	NNW																x																						$ \mathbf{x} _{X}$
BANNING, CA 92220	1/8-1/4																																						
1000262612	857 ft.																																						
	2423 ft.																																						
DESERT PALMS CLEANERS	Higher E13	+				+++			+	+++	+++		+	+	+++			+			++		+		+++	+++	+	+++				+++	+	+		+	+++		
1529 W RAMSEY ST	NNW																																						
BANNING, CA 92220	1/8-1/4																							^															
1024827757	857 ft.																																						
	2423 ft.																																						
	Higher																																						

TARGET PROPERTY ADDRES	SS	STANDARI	D ENVIRO	NMENTAL F	RECORDS						AD	DITION	AL ENV	IRONM	ENTAL F	RECOR	DS																						
BANNING INDUSTRIAL	_										-																												
1431 AND 1219 WEST LINCOL BANNING, CA 92220 Elevation: 2396 ft. EDR Inquiry Number: 7078092. SURROUNDING PROPERTY SEARCH RESULTS Site		NPL Proposed NPL NPL LIENS Delicted NPI	FEDERAL FACILITY SEMS. ADCHIVE	CORRACTS RCRA-TSDF RCRA-LQG	RCRA-SQG RCRA-VSQG LUCIS	US ENG CONTROLS US INST CONTROLS FRNS	RESPONSE ENVIROSTOR	SWF/LF LUST INDIAN LUST CPS-SI IC	FEMA UST UST	INDIAN UST	BROWNFIELDS US BROWNFIELDS	WWIUDS/SWAT	INDIAN ODI	DEBRIS REGION 9 IHS OPEN DUMPS	US HIST CDL HIST Cal-Sites	SCH	Toxic Pits CERS HAZ WASTE	US CDL AQUEOUS FOAM	PFAS SWEEPS UST HIST UST	CA FID UST CERS TANKS	LIENS	DEED HMIRS	CHMIRS LDS MCS	SPILLS 90 RCRA NonGen / NLR	FUDS DOD SCRD DRYCLEANERS	US FIN ASSUR EPA WATCH LIST 2020 COR ACTION	TSCA TRIS SSTS	RMP RAATS	PADS ICIS	MLTS COAL ASH DOE	PCB TRANSFORMER RADINFO HIST FTTS	DOT OPS CONSENT INDIAN RESERV	FUSRAP	LEAD SMELTERS US AIRS US MINES	ABANDONED MINES	DOCKET HWC ECHO	UXO FUELS PROGRAM	CA BOND EXP. PLAN Cortese	CUPA Listings DRYCLEANERS EMI
CALIFORNIA COLLISION	E14																																						
CENTER	NNW																							X															
1585 W RAMSEY ST BANNING, CA 92220 1024834185	1/8-1/4 993 ft.																																						
1024034103	2429 ft.																																						
	Higher																																						
CALIBER COLLISION	E15												\top																										
CENTERS	NNW																							X															
1585 W RAMSEY ST BANNING, CA 92220	1/8-1/4 993 ft.																																						
1027093402																																							
	2429 ft. Higher																																						1 /
RAMSEY STREET FORD	E16		+																																	+		+	\vdash
1585 W RAMSEY ST	NNW				x												x																		$ _{x}$	$ _{X}$			
BANNING, CA 92220	1/8-1/4																																						
1000427127	993 ft.																																						
	2429 ft.																																						
TEXACO MIKE'S	Higher C17		+++	+		+++			+++	+	+		++	+	+			++				+					-	+	+	+++	+++	+	+++						
1601 WEST RAMSEY STREET								×																														Y	
BANNING, CA 92220	1/8-1/4																																						
S106152947	1068 ft.																																						
	2432 ft.																																						
	Higher																																						
TEXACO MIKE'S	C18												\top																										
1601 WEST RAMSEY STREET								X																															
BANNING, CA 92220 S102618811	1/8-1/4 1068 ft.																																						
	2432 ft.																																						
	Higher																																						

TARGET PROPERTY ADDRES	ss	STANDARI	ENVIRON	IMENTAL F	RECORDS						ADD	ITIONAL	ENVIRO	NMEN	ITAL RE	CORDS																						
BANNING INDUSTRIAL																																						ļ
1431 AND 1219 WEST LINCOL BANNING, CA 92220 Elevation: 2396 ft. EDR Inquiry Number: 7078092. SURROUNDING PROPERTY SEARCH RESULTS Site		NPL Proposed NPL NPL LIENS Delisted NPI	FEDERAL FACILITY SEMS SEMS-ARCHIVE	CORRACTS RCRA-TSDF RCRA-LQG	RCRA-SQG RCRA-VSQG LUCIS	US ENG CONTROLS US INST CONTROLS ERNS	RESPONSE ENVIROSTOR SME// E	LUST INDIAN LUST CPS-SLIC	FEMA UST UST AST	INDIAN UST INDIAN VCP	BROWNFIELDS US BROWNFIELDS WMUDS/SWAT	SWRCY	INDIAN ODI ODI	IHS OPEN DUMPS	US HIST CAL-Sites SCH	CDL Toxic Pits	CERS HAZ WASTE US CDL AQUEOUS FOAM	PFAS SWEEPS UST	HIST UST CA FID UST	CERS TANKS LIENS	LIENS 2 DEED HMIRS	CHMIRS LDS	SPILLS 90 RCRA NonGen / NLR	DOD SCRD DRYCLEANERS	EPA WATCH LIST 2020 COR ACTION	TRIS SSTS ROD	RMP RAATS PRP	PADS ICIS FTTS	MLTS COAL ASH DOE COAL ASH EPA	PCB TRANSFORMER RADINFO HIST FTTS	DOT OPS CONSENT INDIAN RESERV	FUSRAP UMTRA	US MINES	ABANDONED MINES FINDS DOCKET HWC	ЕСНО	FUELS PROGRAM CA BOND EXP. PLAN	Cortese CUPA Listings	DRYCLEANERS
RITE AID #5672 806 RAMSEY STREET BANNING, CA 92220 1014387430	F19 ENE 1/8-1/4 1086 ft. 2378 ft. Lower				x												×																					
BANNING RECYCLING 284 S 8TH ST BANNING, CA 92220 1024821004	G20 ESE 1/8-1/4 1106 ft.																						X															
ANTIQUE CLASSIC CAR 314 S EIGHTH ST BANNING, CA S102424032	Lower G21 ESE 1/8-1/4 1122 ft. 2337 ft. Lower							X																														
ANTIQUE CLASSIC CAR 314 SOUTH EIGHTH STREET BANNING, CA 92220 S105022679	G22 ESE 1/8-1/4 1122 ft. 2337 ft. Lower							x																													x	
LAWRENCE EQUIPMENT 1879 W LINCOLN ST BANNING, CA 92220 1024838363	H23 WSW 1/8-1/4 1126 ft. 2397 ft. Higher																						x															

TARGET PROPERTY ADDRESS	<u> </u>	STANDAR	RD ENVIR	ONMENT	AL REC	ORDS							AD	DITION	AL ENV	IRONME	NTAL R	ECORD	S																								
SEARCH RESULTS		NPL Proposed NPL NPL LIENS	Delisted NPL FEDERAL FACILITY SEMS	SEMS-ARCHIVE CORRACTS RCRA-TSDF	RCRA-LQG	RCRA-VSQG LUCIS	US ENG CONTROLS US INST CONTROLS EDNS	RESPONSE ENVIROSTOR	SWF/LF LUST	INDIAN LUST CPS-SLIC	FEMA UST UST AST	INDIAN UST INDIAN VCP	BROWNFIELDS US BROWNFIELDS	WMUDS/SWAT SWRCY	HAULERS INDIAN ODI	DEBRIS REGION 9 IHS OPEN DUMPS	US HIST CDL HIST Cal-Sites	CDL Touis Dits	CERS HAZ WASTE	AQUEOUS FOAM PFAS	SWEEPS UST HIST UST	CA FID UST CERS TANKS	LIENS LIENS 2	DEED HMIRS	LDS	SPILLS 90 RCRA NonGen / NLR	FUDS	SCRD DRYCLEANERS US FIN ASSUR FPA WATCH LIST	2020 COR ACTION TSCA	TRIS	ROD RMP	PRP PADS ICIS	FTTS	COAL ASH DOE COAL ASH EPA PCB TRANSFORMER	RADINFO HIST FTTS	CONSENT INDIAN RESERV	FUSRAP	LEAD SMELTERS US AIRS US MINES	ABANDONED MINES	DOCKET HWC ECHO	UXO FUELS PROGRAM	CA BOND EXP. PLAN Cortese	CUPA Listings DRYCLEANERS EMI
LAWRENCE EQUIPMENT BANNING 1879 W LINCOLN STREET BANNING, CA 92220 S123077709	H24 WSW 1/8-1/4 1126 ft. 2397 ft. Higher																		x																								
WESTERN DENTAL SERVICES INC 887 W RAMSEY ST BANNING, CA 92220 1024822043	F25 ENE 1/8-1/4 1210 ft. 2384 ft. Lower																									х																	
WESTERN DENTAL 887 W RAMSEY BANNING, CA 92220 S123535333	F26 ENE 1/8-1/4 1210 ft. 2384 ft. Lower																		х																								
CERTIFIED TIRES & SERVICE CTRS INC #16 1820 W RAMSEY ST BANNING, CA 92220 S113122514	127 NW 1/8-1/4 1261 ft. 2430 ft. Higher																		х																								
CERTIFIED TIRE-1621 1820 W RAMSEY ST BANNING, CA 92220 1025871490	I28 NW 1/8-1/4 1261 ft. 2430 ft. Higher																									X																	

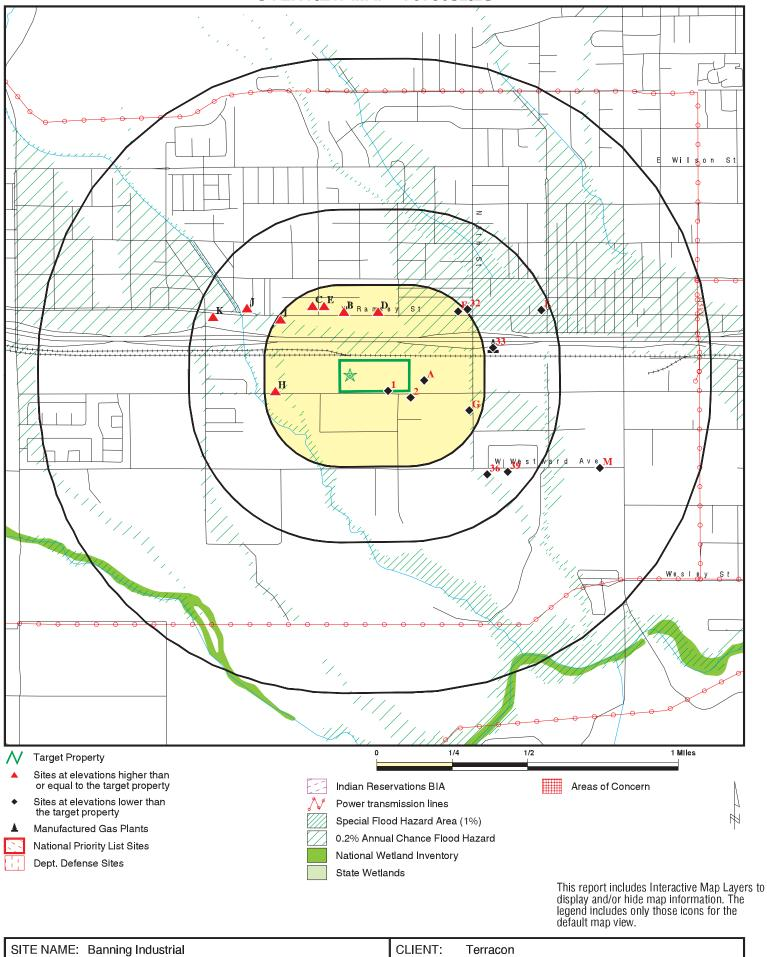
TARGET PROPERTY ADDRES	ss	STANDARD	ENVIRON	NMENTAL F	RECORDS						ADD	ITIONA	L ENVI	RONME	NTAL R	CORDS	<u>S</u>																						
BANNING INDUSTRIAL	-										-																												ļ
1431 AND 1219 WEST LINCOL BANNING, CA 92220 Elevation: 2396 ft. EDR Inquiry Number: 7078092.		Proposed NPL NPL LIENS Delisted NPL	FEDERAL FACILITY SEMS SEMS-ARCHIVE	CORRACTS RCRA-TSDF RCRA-LQG	RCRA-SQG RCRA-VSQG LUCIS	US ENG CONTROLS US INST CONTROLS ERNS	RESPONSE ENVIROSTOR	LUST INDIAN LUST CPS-SLIC	FEMA UST UST AST	INDIAN UST INDIAN VCP	BROWNFIELDS US BROWNFIELDS WMI IDS/SWAT	SWRCY HAULERS	INDIAN ODI ODI	DEBRIS REGION 9 IHS OPEN DUMPS	US HIST CDL HIST Cal-Sites	CDL Toxic Pits	CERS HAZ WASTE US CDL	AQUEOUS FOAM PFAS	SWEEPS UST HIST UST	CERS TANKS LIENS	LIENS 2 DEED	HMIRS CHMIRS	LDS	SPILLS 90 RCRA NonGen / NLR FUDS	DOD SCRD DRYCLEANERS US FIN ASSUR	EPA WATCH LIST 2020 COR ACTION TSCA	TRIS SSTS ROD	RMP RAATS PRP	PADS ICIS FTTS	MLTS COAL ASH DOE COAL ASH EPA	PCB TRANSFORMER RADINFO HIST FTTS	DOT OPS CONSENT INDIAN RESERV	FUSRAP UMTRA	LEAD SMELIERS US AIRS US MINES	ABANDONED MINES FINDS	DOCKET HWC ECHO	UXO FUELS PROGRAM	CA BOND EXP. PLAN Cortese	CUPA Listings DRYCLEANERS EMI
MARK C BLOOM	129																																						
1820 W RAMSEY ST	NW																		x																				
BANNING, CA 92220	1/8-1/4																																						
S100939581	1261 ft.																																						
	2430 ft.																																						
	Higher																																						
CERTIFIED TIRE & SERVICE	130																																						
CENTERS	NW 4/2-4/4																							X															
1820 W. RAMSEY ST. BANNING, CA 92220	1/8-1/4 1261 ft.																																						
1024804822	1201 11.																																						
102 100 1022	2430 ft.																																						
	Higher																																						
G & M OIL CO INC #20	F31																																						
827 RAMSEY STREET W BANNING, CA 92220	ENE 1/8-1/4							X																														X	
S104402579	1/8-1/4 1314 ft.																																						
3104402379	131411.																																						
	2380 ft.																																						
	Lower																																						
G&M OIL CO. #20	32																																				-		
827 W RAMSEY ST BANNING, CA 92220	ENE 1/4-1/2							X									X			X																			
S103965376	1/4-1/2 1357 ft.																																						
2.0000070	1007 11.																																						
	2382 ft.																																						
	Lower																																						
BANNING GAS AND LIGHT CO																															$ ^{-}$	$ ^{-}$					T		
WEST OF BRYANT STREET BANNING, CA 92220	ENE 1/4-1/2																																						
1008407657	1/4-1/2 1486 ft.																																						
133.33																																							
	2358 ft.																																						
	Lower																																						

TARGET PROPERTY ADDRES	ss	STANDAR	D ENV	IRONME	NTAL F	RECOR	DS								ADDITI	ONAL EN	IVIRON	MENTA	L RECO	ORDS																										
BANNING INDUSTRIAL	2																																													
1431 AND 1219 WEST LINCOL BANNING, CA 92220 Elevation: 2396 ft. EDR Inquiry Number: 7078092. SURROUNDING PROPERTY SEARCH RESULTS Site	.2s	Proposed NPL NPL LIENS	Delisted NPL FEDERAL FACILITY	SEMS SEMS-ARCHIVE CORRACTS	RCRA-TSDF RCRA-LQG	RCRA-SQG	LUCIS US ENG CONTROLS	US INST CONTROLS ERNS	RESPONSE ENVIROSTOR	SWF/LF LUST INDIAN I IST	CPS-SLIC FEMA UST	UST	INDIAN UST	VCP BROWNFIELDS	US BROWNFIELDS WMUDS/SWAT	HAULERS INDIAN ODI	ODI DEBRIS REGION 9	IHS OPEN DUMPS US HIST CDL	HIST Cal-Sites SCH	CDL Toxic Pits	US CDL	PFAS	SWEEPS UST HIST UST CA FID UST	CERS TANKS LIENS	LIENS 2 DEED	HMIRS CHMIRS	LDS	SPILLS 90 RCRA NonGen / NLR	FUDS	SCRD DRYCLEANERS US FIN ASSUR	2020 COR ACTION TSCA	TRIS SSTS ROD	RMP RAATS	PADS	ICIS FTTS	MLTS COAL ASH DOE	COAL ASH EPA PCB TRANSFORMER RADINFO	HIST FTTS DOT OPS	CONSENT INDIAN RESERV	FUSRAP	LEAD SMELTERS US AIRS	ABANDONED MINES	DOCKET HWC	UXO EI IEI S PROGRAM	Cortese	CUPA Listings DRYCLEANERS
N.B. PATEL	J34					+	+++	H			++-	+-+		+ -	- - -			$\exists \vdash$		- -		+++	-		$\exists \exists$	_	_		+++		+ + + + + + + + + + + + + + + + + + + +						++-		++-					+	+++	
1979 W RAMSEY ST	WNW									X													X																					4	X	
BANNING, CA 92220	1/4-1/2							$_{1}$ 1																																						
U001573544	1862 ft.																																													
	2439 ft.																																											4		
	Higher		$\perp \perp$	\perp	$\perp \perp$		$\perp \downarrow \downarrow \downarrow$				$\bot\bot$							\perp				\perp			\perp				\perp		$\bot \bot$			\perp	$\perp \perp$	$\perp \perp$	$\perp \perp \perp$		$\perp \perp$					4		
CALTRANS-BANNING MAINTENA	J35 WNW																																													
2033 RAMSEY	1/4-1/2							1 1																																						
BANNING, CA 92220	1955 ft.																																													
S105022669								$_{1}$ 1																																						
	2438 ft.							$_{1}$ 1																																						
	Higher						$\perp \perp \downarrow$	<u></u> '								$\perp \perp \perp$																														
BANNING HIGH SCHOOL	36																																													
EXPANSION SOUTH OF WEST WESTWARI	SE D 1/4-1/2								X										X																											
AVE/WEST OF CURRENT	2001 ft.							$_{1}$ 1																																						
BANNING HIGH SCHO																																														
BANNING, CA 92220	2304 ft.							$_{1}$ 1																																						
S116490711	Lower							<u> </u>																																						
7-ELEVEN STORE #19299	K37			_	1		$\Gamma \mid J$				<u> </u>	T	1		$\lceil \ \ $	_									_		_		_		_		T	_		_			T	T	_					
2217 RAMSEY STREET BANNING, CA	WNW 1/4-1/2									X																																				
S106152838	2153 ft.																																													
	2442 ft.																																													
COLUMN AND OTODE 40000	Higher		$\perp \perp \perp$	\perp			$\perp \downarrow \downarrow \downarrow$	+			$\perp \perp$					\perp													\dashv		$\bot\bot$		$\perp \perp \perp$		$\perp \perp \perp$	\perp	$\bot\bot$				\perp			4+		
SOUTHLAND STORE - 19299 2217 RAMSEY	K38 WNW							1 1																																						
BANNING, CA 92220	1/4-1/2							1 1		. X																																			X	
S104970818	2153 ft.																																													
	2442 ft.																																													
	Higher																																													

TARGET PROPERTY ADDRESS	,	STANDAR	D ENVIRO	NMENTAL F	RECORDS						ADI	DITIONA	L ENVI	RONME	NTAL RE	CORDS	<u> </u>																						
BANNING INDUSTRIAL	-										-																												
1431 AND 1219 WEST LINCOLN BANNING, CA 92220 Elevation: 2396 ft. EDR Inquiry Number: 7078092.2s SURROUNDING PROPERTY SEARCH RESULTS		Proposed NPL NPL LIENS	FEDERAL FACILITY SEMS	SEMIS-ARCHIVE CORRACTS RCRA-TSDF RCRA-LQG	RCRA-SQG RCRA-VSQG LUCIS	US ENG CONTROLS US INST CONTROLS ERNS	RESPONSE ENVIROSTOR SWE'I E	LUST INDIAN LUST CPS-SLIC	FEMA UST UST	INDIAN UST	BROWNFIELDS US BROWNFIELDS	SWRCY HAULERS	INDIAN ODI ODI	DEBRIS REGION 9 IHS OPEN DUMPS	US HIST CDL HIST Cal-Sites	CDL Toxic Pits	CERS HAZ WASTE US CDL	PFAS SMEEDS LIST	HIST UST	CERS TANKS LIENS	LIENS 2 DEED	HMIRS CHMIRS	LDS	SPILLS 90 RCRA NonGen / NLR FUDS	DOD SCRD DRYCLEANERS US FIN ASSUR	EPA WATCH LIST 2020 COR ACTION TSCA	TRIS SSTS ROD	RMP RAATS PRP	PADS ICIS FTTS	MLTS COAL ASH DOE	PCB TRANSFORMER RADINFO HIST FITS	DOT OPS CONSENT	INDIAN RESERV FUSRAP UMTRA	LEAD SMELTERS US AIRS	US MINES ABANDONED MINES	FINDS DOCKET HWC	UXO FUELS PROGRAM	Cortese	CUPA Listings DRYCLEANERS
BANNING USD PROPOSED	39										+							1																				+	
SCHOOL - PARCELS 3, 4, 18 AN 19 654 WEST WESTWARD AVENU	D ESE 1/4-1/2						X								×																								
(PARCEL 18 ONLY) BANNING, CA 92220	2298 ft.																																						
S120714358	Lower																																						4 17
MOBIL STATION #18-HNY 2192 WEST RAMSEY STREET	K40 WNW							\ \ \ \ \ \ \ \ \ \ \ \ \ \ \ \ \ \ \																															
BANNING, CA 92220	1/4-1/2							X																															4 17
S103978092	2343 ft.																																						11
	2446 ft. Higher																																						4 1
MOBIL STATION	K41																																						
2192 RAMSEY	WNW																																						4 17
BANNING, CA 92220	1/4-1/2																																						4 17
S105022670	2343 ft. 2446 ft.																																						11
	Higher																																						4 17
BANNING FUEL INC DBA 22ND	K42					+++					+++												+							+ + +	+ + +								
SHELL STATION	WNW							x									x	x		X		X																X	4 1
2192 W RAMSEY ST	1/4-1/2																																						4 17
BANNING, CA 92220 S103642448	2343 ft.																																						
	2446 ft.																																						
MOBIL SS #18-HNY	Higher K43		+								+												+															+	
2192 RAMSEY	WNW																																						4 17
BANNING, CA 92220	1/4-1/2																																						4 17
S105022671	2343 ft.																																						
	2446 ft.																																						4 7
	Higher																																						

TARGET PROPERTY ADDRESS	5	STANDARD	ENVIRON	IMENTAL F	RECORDS						AD	DITIONA	AL ENVI	IRONM	ENTAL R	RECOR	DS																						
BANNING INDUSTRIAL																																							
1431 AND 1219 WEST LINCOLN BANNING, CA 92220 Elevation: 2396 ft. EDR Inquiry Number: 7078092.2s SURROUNDING PROPERTY SEARCH RESULTS D		Proposed NPL NPL LIENS Delisted NPL	FEDERAL FACILITY SEMS SEMS-SEMS-ARCHIVE	CORRACTS RCRA-TSDF RCRA-LQG	RCRA-SQG RCRA-VSQG LUCIS	US ENG CONTROLS US INST CONTROLS ERNS	RESPONSE ENVIROSTOR SW/F/I F	LUST INDIAN LUST CPS-SLIC	FEMA UST UST AST	INDIAN UST INDIAN VCP	BROWNFIELDS US BROWNFIELDS	WWWDDS/SWAT SWRCY HAULERS	INDIAN ODI	DEBRIS REGION 9 IHS OPEN DUMPS	US HIST CDL HIST Cal-Sites	SCH	Toxic Pits CERS HAZ WASTE	US CDL AQUEOUS FOAM PFAS	SWEEPS UST HIST UST	CA FID UST CERS TANKS	LIENS LIENS 2	DEED HMIRS	CHMIRS LDS MCS	SPILLS 90 RCRA NonGen / NLR	DOD SCRD DRYCLEANERS	US FIN ASSUR EPA WATCH LIST 2020 COR ACTION	TSCA TRIS SSTS	ROD RMP RAATS	PADS ICIS FTTS	MLTS COAL ASH DOE	PCB TRANSFORMER RADINFO HIST FTTS	DOT OPS CONSENT INDIAN RESERV	FUSRAP	LEAD SMELIERS US AIRS US MINES	ABANDONED MINES FINDS	DOCKET HWC ЕСНО	UXO FUELS PROGRAM	CA BOND EXP. PLAN Cortese	CUPA Listings DRYCLEANERS EMI
MOBIL STATION #18-HNY 2192 WEST RAMSEY STREET BANNING, CA 92220 S104402580	K44 WNW 1/4-1/2 2343 ft. 2446 ft. Higher							x																															
437 W RAMSEY ST BANNING, CA 92220 U001573553	L45 ENE 1/4-1/2 2475 ft. 2360 ft. Lower							X											xx																				
UNOCAL STATION 4118 437 RAMSEY BANNING, CA 92220 S105022674	L46 ENE 1/4-1/2 2475 ft. 2360 ft. Lower							x											x																			X	
14-ACRE PROPERTY FOR FUTURE ELEMENTARY SCHOOL W. OF BANNING HS & SOUTH OF WESTWARD AVE. BANNING, CA 92220 S118757290	2285 ft. Lower						x									х																							
RIVERSIDE COUNTY OFFICE OF EDUCATION,BANNING HS ROP 100 W WESTWARD AVE BANNING, CA 92220 S113057762	M48 ESE 1/2-1 3675 ft. 2284 ft. Lower						X									х																							

OVERVIEW MAP - 7078092.2S



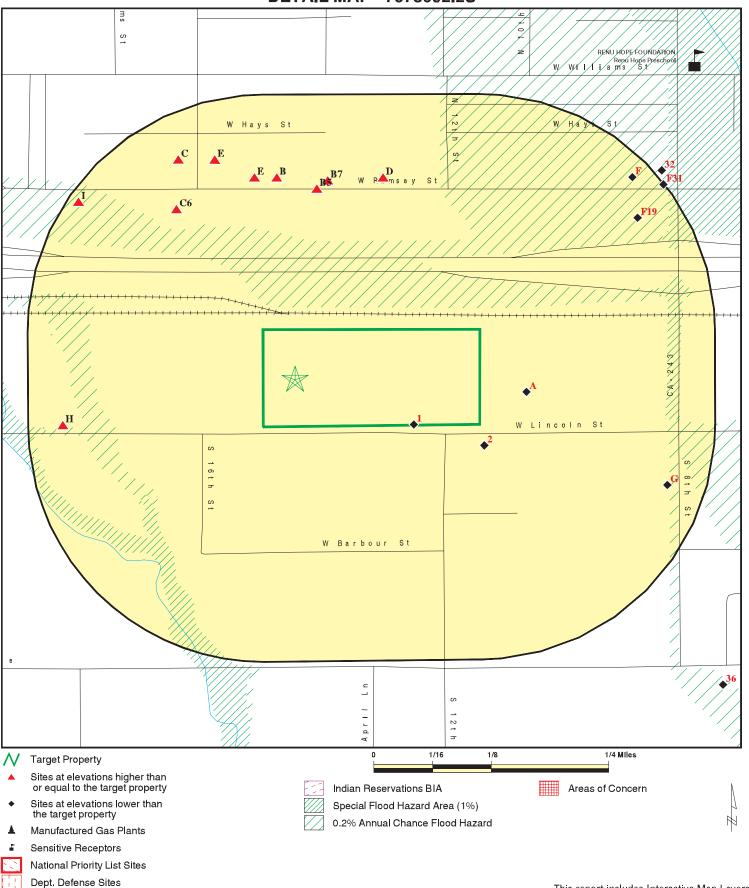
1431 and 1219 West Lincoln Street Banning CA 92220 33.922496 / 116.892525 ADDRESS:

LAT/LONG:

CLIENT: CONTACT: Sabrina Chantler INQUIRY #: 7078092.2s

August 05, 2022 12:30 pm DATE:

DETAIL MAP - 7078092.2S



This report includes Interactive Map Layers to display and/or hide map information. The legend includes only those icons for the default map view.

SITE NAME: Banning Industrial

1431 and 1219 West Lincoln Street Banning CA 92220 ADDRESS:

LAT/LONG: 33.922496 / 116.892525 CLIENT: CONTACT: Terracon Sabrina Chantler

INQUIRY #: 7078092.2s DATE: August 05, 2022 12:31 pm

Copyright © 2022 EDR, Inc. © 2015 TomTom Rel. 2015.

Database	Search Distance (Miles)	Target Property	< 1/8	1/8 - 1/4	1/4 - 1/2	1/2 - 1	> 1	Total Plotted	
STANDARD ENVIRONMENT	TAL RECORDS								
Lists of Federal NPL (Su	perfund) site:	s							
NPL Proposed NPL NPL LIENS	1.000 1.000 1.000		0 0 0	0 0 0	0 0 0	0 0 0	NR NR NR	0 0 0	
Lists of Federal Delisted	NPL sites								
Delisted NPL	1.000		0	0	0	0	NR	0	
Lists of Federal sites subject to CERCLA removals and CERCLA orders									
FEDERAL FACILITY SEMS	0.500 0.500		0 0	0 0	0	NR NR	NR NR	0 0	
Lists of Federal CERCLA	A sites with N	FRAP							
SEMS-ARCHIVE	0.500		0	0	0	NR	NR	0	
Lists of Federal RCRA fa undergoing Corrective A									
CORRACTS	1.000		0	0	0	0	NR	0	
Lists of Federal RCRA To	SD facilities								
RCRA-TSDF	0.500		0	0	0	NR	NR	0	
Lists of Federal RCRA g	enerators								
RCRA-LQG RCRA-SQG RCRA-VSQG	0.250 0.250 0.250		0 0 0	0 3 0	NR NR NR	NR NR NR	NR NR NR	0 3 0	
Federal institutional con engineering controls reg									
LUCIS US ENG CONTROLS US INST CONTROLS	0.500 0.500 0.500		0 0 0	0 0 0	0 0 0	NR NR NR	NR NR NR	0 0 0	
Federal ERNS list									
ERNS	TP		NR	NR	NR	NR	NR	0	
Lists of state- and tribal (Superfund) equivalent s	sites								
RESPONSE	1.000		0	0	0	0	NR	0	
Lists of state- and tribal hazardous waste facilities	es								
ENVIROSTOR	1.000		0	0	2	2	NR	4	
Lists of state and tribal landfills and solid waste disposal facilities									
SWF/LF	0.500		0	0	0	NR	NR	0	

Database	Search Distance (Miles)	Target Property	< 1/8	1/8 - 1/4	1/4 - 1/2	1/2 - 1	> 1	Total Plotted
Lists of state and tribal l	eaking storag	ge tanks						
LUST INDIAN LUST CPS-SLIC	0.500 0.500 0.500		0 0 0	5 0 0	9 0 0	NR NR NR	NR NR NR	14 0 0
Lists of state and tribal i	registered sto	rage tanks						
FEMA UST UST AST INDIAN UST	0.250 0.250 0.250 0.250		0 0 0 0	0 0 0 0	NR NR NR NR	NR NR NR NR	NR NR NR NR	0 0 0 0
Lists of state and tribal	-	anup sites						
INDIAN VCP VCP	0.500 0.500		0 0	0 0	0 0	NR NR	NR NR	0 0
Lists of state and tribal l	brownfield sit	es						
BROWNFIELDS	0.500		0	0	0	NR	NR	0
ADDITIONAL ENVIRONMEN	ITAL RECORD	<u>s</u>						
Local Brownfield lists								
US BROWNFIELDS	0.500		0	0	0	NR	NR	0
Local Lists of Landfill / S Waste Disposal Sites	Solid							
WMUDS/SWAT SWRCY HAULERS INDIAN ODI ODI DEBRIS REGION 9 IHS OPEN DUMPS	0.500 0.500 TP 0.500 0.500 0.500 0.500		0 0 NR 0 0 0	0 0 NR 0 0 0	0 0 NR 0 0 0	NR NR NR NR NR NR	NR NR NR NR NR NR	0 0 0 0 0 0
Local Lists of Hazardous waste / Contaminated Sites								
US HIST CDL HIST Cal-Sites SCH CDL Toxic Pits CERS HAZ WASTE US CDL AQUEOUS FOAM PFAS	TP 1.000 0.250 TP 1.000 0.250 TP TP 0.500		NR 0 0 NR 0 0 NR NR NR	NR 0 0 NR 0 8 NR NR 0	NR 0 NR NR 0 NR NR NR	NR 0 NR NR 0 NR NR NR	NR NR NR NR NR NR NR	0 0 0 0 0 8 0 0
Local Lists of Registered	_	iks						
SWEEPS UST HIST UST CA FID UST	0.250 0.250 0.250		0 0 0	1 1 0	NR NR NR	NR NR NR	NR NR NR	1 1 0

Database	Search Distance (Miles)	Target Property	< 1/8	1/8 - 1/4	1/4 - 1/2	1/2 - 1	> 1	Total Plotted
CERS TANKS	0.250		0	0	NR	NR	NR	0
Local Land Records								
LIENS LIENS 2 DEED	TP TP 0.500		NR NR 0	NR NR 0	NR NR 0	NR NR NR	NR NR NR	0 0 0
Records of Emergency I	Release Repo	orts						
HMIRS CHMIRS LDS MCS SPILLS 90	TP TP TP TP TP		NR NR NR NR NR	NR NR NR NR NR	NR NR NR NR NR	NR NR NR NR NR	NR NR NR NR NR	0 0 0 0
Other Ascertainable Rec	ords							
RCRA NonGen / NLR FUDS DOD SCRD DRYCLEANERS US FIN ASSUR EPA WATCH LIST 2020 COR ACTION TSCA TRIS SSTS ROD RMP RAATS PRP PADS ICIS FTTS MLTS COAL ASH DOE COAL ASH EPA PCB TRANSFORMER RADINFO HIST FTTS	0.250 1.000 1.000 0.500 TP TP 0.250 TP TP TP 1.000 TP		4 0 0 0 NR NR 0 NR NR 0 NR	12 0 0 0 NR NR 0 NR NR NR NR NR NR N	NR O O O R R R R R NR O R R R R R R R R	NR O O R R R R R R R R O R R R R R R R R	NR	16 0 0 0 0 0 0 0 0 0 0 0
DOT OPS CONSENT INDIAN RESERV FUSRAP UMTRA LEAD SMELTERS US AIRS US MINES ABANDONED MINES FINDS DOCKET HWC ECHO UXO	TP 1.000 1.000 1.000 0.500 TP TP 0.250 0.250 TP TP TP TP TP 1.000		NR 0 0 0 0 NR NR 0 0 NR NR NR NR	NR 0 0 0 0 NR NR 0 0 NR NR NR 0	NR 0 0 0 NR NR NR NR NR NR NR	NR 0 0 NR NR NR NR NR NR NR NR	NR NR NR NR NR NR NR NR NR NR NR NR	0 0 0 0 0 0 0 0

Database	Search Distance (Miles)	Target Property	< 1/8	1/8 - 1/4	1/4 - 1/2	1/2 - 1	> 1	Total Plotted	
	0.050	<u> </u>			- ND				
FUELS PROGRAM	0.250		0	0	NR	NR	NR	0	
CA BOND EXP. PLAN	1.000		0	0	0	0	NR	0	
CURAListings	0.500		0 0	3 0	5 ND	NR	NR	8	
CUPA Listings DRYCLEANERS	0.250 0.250		0	1	NR NR	NR NR	NR NR	0 1	
EMI	TP		NR	NR	NR	NR	NR	0	
ENF	TP		NR	NR	NR	NR	NR	0	
Financial Assurance	TP		NR	NR	NR	NR	NR	0	
HAZNET	TP		NR	NR	NR	NR	NR	0	
ICE	TP		NR	NR	NR	NR	NR	Ö	
HIST CORTESE	0.500		0	2	5	NR	NR	7	
HWP	1.000		Ö	0	Ō	0	NR	0	
HWT	0.250		0	0	NR	NR	NR	0	
MINES	0.250		0	0	NR	NR	NR	0	
MWMP	0.250		0	0	NR	NR	NR	0	
NPDES	TP		NR	NR	NR	NR	NR	0	
PEST LIC	TP		NR	NR	NR	NR	NR	0	
PROC	0.500		0	0	0	NR	NR	0	
Notify 65	1.000		0	0	0	0	NR	0	
UIC	TP		NR	NR	NR	NR	NR	0	
UIC GEO	TP		NR	NR	NR	NR	NR	0	
WASTEWATER PITS	0.500		0	0	0	NR	NR	0	
WDS	TP		NR	NR	NR	NR	NR	0	
WIP	0.250		0	0	NR	NR	NR	0	
MILITARY PRIV SITES	TP		NR	NR	NR	NR	NR	0	
PROJECT	TP		NR	NR	NR	NR	NR	0	
WDR	TP		NR	NR	NR	NR	NR	0	
CIWQS	TP		NR	NR	NR	NR	NR	0	
CERS	TP		NR	NR	NR	NR	NR	0	
NON-CASE INFO OTHER OIL GAS	TP		NR	NR	NR	NR	NR	0	
PROD WATER PONDS	TP TP		NR NR	NR NR	NR NR	NR NR	NR NR	0	
SAMPLING POINT	TP		NR	NR	NR	NR	NR	0 0	
WELL STIM PROJ	TP		NR	NR	NR	NR	NR	0	
MINES MRDS	TP		NR	NR	NR	NR	NR	0	
HWTS	TP		NR	NR	NR	NR	NR	0	
EDR HIGH RISK HISTORICA			IVIX	IVIX	IVIX	IVIX	IVIX	O	
EDK HIGH KISK HISTORICA	IL RECORDS								
EDR Exclusive Records									
EDR MGP	1.000		0	0	1	0	NR	1	
EDR Hist Auto	0.125		Ö	NR	NR	NR	NR	Ô	
EDR Hist Cleaner	0.125		0	NR	NR	NR	NR	0	
EDR RECOVERED GOVERNMENT ARCHIVES									
Exclusive Recovered Govt. Archives									
RGA LF	TP		NR	NR	NR	NR	NR	0	
RGA LUST	TP		NR	NR	NR	NR	NR	0	
- Totals		0	4	36	22	2	0	64	

Search

Distance (Miles)

Target Property

< 1/8 1/8 - 1/4

1/4 - 1/2

1/2 - 1

> 1

Total Plotted

NOTES:

Database

TP = Target Property

NR = Not Requested at this Search Distance

Sites may be listed in more than one database

Direction Distance

EDR ID Number Elevation Site **EPA ID Number** Database(s)

1 POISON SPYDER CUSTOMS, INC. RCRA NonGen / NLR 1025842687 1177 W LINCOLN ST STE 100 CAC003022297

< 1/8 BANNING, CA 92220

1 ft.

RCRA NonGen / NLR:

Relative: Date Form Received by Agency: 20190702 Lower POISON SPYDER CUSTOMS, INC. Handler Name:

1177 W LINCOLN ST STE 100 Handler Address: Actual:

Handler City, State, Zip: BANNING, CA 92220 2375 ft.

EPA ID: CAC003022297 Contact Name: **DANIEL PERALES** Contact Address: 2360 BOSWELL RD Contact City, State, Zip: CHULA VISTA, CA 91911

Contact Telephone: 619-216-1444

Contact Email: DPERALES@4WP.COM

EPA Region:

Federal Waste Generator Description: Not a generator, verified Active Site Indicator: Handler Activities Mailing Address: 2360 BOSWELL RD Mailing City, State, Zip: CHULA VISTA, CA 91911

Owner Name: POISON SPYDER TAP MANUFACTURING LLC

Owner Type: Other

Operator Name: DANIEL PERALES

Operator Type: Other Short-Term Generator Activity: No Importer Activity: No Mixed Waste Generator: Nο Transporter Activity: Nο Transfer Facility Activity: No Recycler Activity with Storage: No Small Quantity On-Site Burner Exemption: No Smelting Melting and Refining Furnace Exemption: Nο **Underground Injection Control:** No Off-Site Waste Receipt: No Universal Waste Indicator: Yes Universal Waste Destination Facility: Yes Federal Universal Waste: No Active Site State-Reg Handler: Hazardous Secondary Material Indicator: Ν

2018 GPRA Permit Baseline: Not on the Baseline 2018 GPRA Renewals Baseline: Not on the Baseline

No

202 GPRA Corrective Action Baseline: No Corrective Action Workload Universe: No Subject to Corrective Action Universe: No Non-TSDFs Where RCRA CA has Been Imposed Universe: No TSDFs Potentially Subject to CA Under 3004 (u)/(v) Universe: No TSDFs Only Subject to CA under Discretionary Auth Universe:

Corrective Action Priority Ranking: No NCAPS ranking

Environmental Control Indicator: No Institutional Control Indicator: Nο Human Exposure Controls Indicator: N/A Groundwater Controls Indicator: N/A Significant Non-Complier Universe: No Unaddressed Significant Non-Complier Universe: No Addressed Significant Non-Complier Universe: No Significant Non-Complier With a Compliance Schedule Universe: No Handler Date of Last Change: 20190729

Commercial TSD Indicator:

Direction Distance

EDR ID Number Elevation Site Database(s) **EPA ID Number**

POISON SPYDER CUSTOMS, INC. (Continued)

1025842687

Recognized Trader-Importer: No Recognized Trader-Exporter: No Importer of Spent Lead Acid Batteries: No Exporter of Spent Lead Acid Batteries: No Recycler Activity Without Storage: No Manifest Broker: No Sub-Part P Indicator: No

Handler - Owner Operator:

Owner/Operator Indicator: Owner

Owner/Operator Name: POISON SPYDER TAP MANUFACTURING LLC

Legal Status: Other

2360 BOSWELL RD Owner/Operator Address: Owner/Operator City, State, Zip: CHULA VISTA, CA 91914

Owner/Operator Telephone: 619-216-1444

Owner/Operator Indicator: Operator

Owner/Operator Name: DANIEL PERALES

Legal Status: Other

Owner/Operator Address: 2360 BOSWELL RD Owner/Operator City, State, Zip: CHULA VISTA, CA 91911

Owner/Operator Telephone: 619-216-1444

Historic Generators:

Receive Date: 20190702 Handler Name: POISON SPYDER CUSTOMS, INC.

Federal Waste Generator Description: Not a generator, verified

Large Quantity Handler of Universal Waste: No Recognized Trader Importer: No Recognized Trader Exporter: No Spent Lead Acid Battery Importer: No Spent Lead Acid Battery Exporter: No Current Record: Yes

List of NAICS Codes and Descriptions:

NAICS Code: 332510

NAICS Description: HARDWARE MANUFACTURING

Facility Has Received Notices of Violations:

Violations: No Violations Found

Evaluation Action Summary:

No Evaluations Found Evaluations:

Direction Distance

Elevation Site **EPA ID Number** Database(s)

2 TOM MALLOY CORP DBA TRENCH SHORING RCRA NonGen / NLR 1024817475 CAL000321742

ESE 1184 W LINCOLN ST BANNING, CA 92220 < 1/8

0.023 mi. 121 ft.

Relative: RCRA NonGen / NLR:

Lower Date Form Received by Agency: 20070703 Handler Name: TOM MALLOY CORP DBA TRENCH SHORING Actual: Handler Address: 1184 W LINCOLN ST 2365 ft.

Handler City, State, Zip: BANNING, CA 92220-4536

EPA ID: CAL000321742 **KEVIN MALLOY** Contact Name:

Contact Address: 636 E ROSECRANS AVE Contact City, State, Zip: LOS ANGELES, CA 90059

Contact Telephone: 310-327-5554 Contact Fax: 000-000-0000

Contact Email: KENGOT@TRENCHSHORING.COM

EPA Region:

Federal Waste Generator Description: Not a generator, verified Active Site Indicator: Handler Activities

636 E ROSECRANS AVE Mailing Address: Mailing City, State, Zip: LOS ANGELES, CA 90059-3507

Owner Name: THOMAS E MALLOY

Owner Type: Other

Operator Name: **KEVIN MALLOY**

Operator Type: Other Short-Term Generator Activity: No Importer Activity: No Mixed Waste Generator: No Transporter Activity: No Transfer Facility Activity: No Recycler Activity with Storage: Nο Small Quantity On-Site Burner Exemption: No Smelting Melting and Refining Furnace Exemption: No **Underground Injection Control:** No Off-Site Waste Receipt: No Universal Waste Indicator: Yes Universal Waste Destination Facility: Yes Federal Universal Waste: No Active Site State-Reg Handler:

Commercial TSD Indicator: 2018 GPRA Permit Baseline: Not on the Baseline 2018 GPRA Renewals Baseline: Not on the Baseline

Ν

Nο

202 GPRA Corrective Action Baseline: Nο Corrective Action Workload Universe: No Subject to Corrective Action Universe: No Non-TSDFs Where RCRA CA has Been Imposed Universe: No TSDFs Potentially Subject to CA Under 3004 (u)/(v) Universe: No TSDFs Only Subject to CA under Discretionary Auth Universe: No

No NCAPS ranking Corrective Action Priority Ranking:

Environmental Control Indicator: No Institutional Control Indicator: No Human Exposure Controls Indicator: N/A Groundwater Controls Indicator: N/A Significant Non-Complier Universe: No Unaddressed Significant Non-Complier Universe: No Addressed Significant Non-Complier Universe: No

Hazardous Secondary Material Indicator:

EDR ID Number

Distance

Elevation Site Database(s) EPA ID Number

TOM MALLOY CORP DBA TRENCH SHORING (Continued)

1024817475

EDR ID Number

Significant Non-Complier With a Compliance Schedule Universe: No 20180905 Handler Date of Last Change: Recognized Trader-Importer: No Recognized Trader-Exporter: No Importer of Spent Lead Acid Batteries: No Exporter of Spent Lead Acid Batteries: No Recycler Activity Without Storage: No Manifest Broker: No Sub-Part P Indicator: No

Handler - Owner Operator:

Owner/Operator Indicator: Owner

Owner/Operator Name: THOMAS E MALLOY

Legal Status: Other

Owner/Operator Address: 636 E ROSECRANS AVE
Owner/Operator City, State, Zip: LOS ANGELES, CA 90059-3507

Owner/Operator Telephone: 310-327-5554

Owner/Operator Indicator: Operator

Owner/Operator Name: KEVIN MALLOY

Legal Status: Other

Owner/Operator Address: 636 E ROSECRANS AVE
Owner/Operator City, State, Zip: LOS ANGELES, CA 90059

Owner/Operator Telephone: 310-327-5554

Historic Generators:

Receive Date: 20070703
Handler Name: TOM MALLOY CORP DBA TRENCH SHORING
Federal Waste Generator Description: Not a generator, verified

Large Quantity Handler of Universal Waste:

Recognized Trader Importer:

No
Recognized Trader Exporter:

No
Spent Lead Acid Battery Importer:

No
Spent Lead Acid Battery Exporter:

No
Current Record:

Yes

List of NAICS Codes and Descriptions:

NAICS Code: 562991

NAICS Description: SEPTIC TANK AND RELATED SERVICES

Facility Has Received Notices of Violations:

Violations: No Violations Found

Evaluation Action Summary:

Evaluations: No Evaluations Found

Direction Distance

Distance EDR ID Number Elevation Site EDR ID Number Database(s) EPA ID Number

A3 CLASS ACTS AUTOBODY INC RCRA NonGen / NLR 1024861696
East 1143 W LINCOLN ST UNITS 9-10 CAL000430183

< 1/8 BANNING, CA 92220

0.049 mi.

261 ft. Site 1 of 2 in cluster A

Relative: RCRA NonGen / NLR:

Lower Date Form Received by Agency: 20200205

Actual: Handler Name: CLASS ACTS AUTOBODY INC

2363 ft. Handler Address: 1143 W LINCOLN ST UNITS 9-10

Handler City, State, Zip:

EPA ID:

CAL000430183

Contact Name:

JOSEPH NEVINS

Contact Address:

W 6TH ST

Contact City, State, Zip: BEAUMONT, CA 92223

 Contact Telephone:
 951-845-2499

 Contact Fax:
 951-845-9491

Contact Email: JNEVINSJACC@YAHOO.COM

Contact Title: OWNER EPA Region: 09

Federal Waste Generator Description: Not a generator, verified

Mailing Address: W 6TH ST

Mailing City, State, Zip: BEAUMONT, CA 92223

Owner Name: JOSEPH NEVINS OWNER

Owner Type: Other

Operator Name: JOSEPH NEVINS OWNER

Operator Type: Other Short-Term Generator Activity: No Importer Activity: No Mixed Waste Generator: No Transporter Activity: No Transfer Facility Activity: No Recycler Activity with Storage: Nο Small Quantity On-Site Burner Exemption: No Smelting Melting and Refining Furnace Exemption: No **Underground Injection Control:** No Off-Site Waste Receipt: No Universal Waste Indicator: No Universal Waste Destination Facility: No Federal Universal Waste: No Active Site State-Reg Handler: Ν Hazardous Secondary Material Indicator:

2018 GPRA Permit Baseline:

Not on the Baseline
2018 GPRA Renewals Baseline:

Not on the Baseline

Nο

202 GPRA Corrective Action Baseline:

Corrective Action Workload Universe:

Subject to Corrective Action Universe:

No
Non-TSDFs Where RCRA CA has Been Imposed Universe:

TSDFs Potentially Subject to CA Under 3004 (u)/(v) Universe:

No
TSDFs Only Subject to CA under Discretionary Auth Universe:

No

Corrective Action Priority Ranking: No NCAPS ranking

Environmental Control Indicator:

Institutional Control Indicator:

No Human Exposure Controls Indicator:

N/A
Groundwater Controls Indicator:

N/A
Significant Non-Complier Universe:

No Unaddressed Significant Non-Complier Universe:

No Addressed Significant Non-Complier Universe:

No

Commercial TSD Indicator:

Distance Elevation

Database(s) EPA ID Number

CLASS ACTS AUTOBODY INC (Continued)

1024861696

EDR ID Number

Significant Non-Complier With a Compliance Schedule Universe: No 20200212 Handler Date of Last Change: Recognized Trader-Importer: No Recognized Trader-Exporter: No Importer of Spent Lead Acid Batteries: No Exporter of Spent Lead Acid Batteries: No Recycler Activity Without Storage: No Manifest Broker: Nο Sub-Part P Indicator: No

Handler - Owner Operator:

Owner/Operator Indicator: Operator

Owner/Operator Name: JOSEPH NEVINS OWNER

Legal Status: Other

Owner/Operator Address: 36431 ROGERS LN
Owner/Operator City, State, Zip: YUCAIPA, CA 92399
Owner/Operator Telephone: 951-743-2744

Owner/Operator Email: JNEVINSJACC@YAHOO.COM

Owner/Operator Indicator: Operator

Owner/Operator Name: JOSEPH NEVINS OWNER

Legal Status: Other

Owner/Operator Address: 33478 LANSFORD ST Owner/Operator City, State, Zip: YUCAIPA, CA 92399 Owner/Operator Telephone: 951-743-2744

Owner/Operator Indicator: Owner

Owner/Operator Name: JOSEPH NEVINS OWNER

Legal Status: Other

Owner/Operator Address: 36431 ROGERS LN Owner/Operator City, State, Zip: YUCAIPA, CA 92399

Owner/Operator Telephone: 951-743-2744

Owner/Operator Email: JNEVINSJACC@YAHOO.COM

Other

Owner/Operator Indicator: Owner

Owner/Operator Name: JOSEPH NEVINS

Legal Status:

Owner/Operator Address: 33478 LANSFORD ST Owner/Operator City, State, Zip: YUCAIPA, CA 92399 Owner/Operator Telephone: 951-743-2744

Historic Generators:

Receive Date: 20200205

Handler Name: CLASS ACTS AUTOBODY INC

Federal Waste Generator Description: Not a generator, verified

Large Quantity Handler of Universal Waste: No Recognized Trader Importer: No Recognized Trader Exporter: Nο Spent Lead Acid Battery Importer: No Spent Lead Acid Battery Exporter: No Current Record: Yes Non Storage Recycler Activity: No Electronic Manifest Broker: No

Receive Date: 20170822

MAP FINDINGS Map ID Direction

Distance

EDR ID Number Elevation Site Database(s) **EPA ID Number**

CLASS ACTS AUTOBODY INC (Continued)

Handler Name: **CLASS ACTS AUTOBODY**

Not a generator, verified Federal Waste Generator Description:

Large Quantity Handler of Universal Waste: No Recognized Trader Importer: No Recognized Trader Exporter: No Spent Lead Acid Battery Importer: No Spent Lead Acid Battery Exporter: No Current Record: Nο

List of NAICS Codes and Descriptions:

NAICS Code: 811121

NAICS Description: AUTOMOTIVE BODY, PAINT, AND INTERIOR REPAIR AND MAINTENANCE

Facility Has Received Notices of Violations:

Violations: No Violations Found

Evaluation Action Summary:

Evaluations: No Evaluations Found

Α4 **OCHOA MOTORSPORTS LLC** RCRA NonGen / NLR 1026493126 1143 W LINCOLN ST STE 13 **East** CAL000457932

< 1/8 BANNING, CA 92220

0.049 mi.

Relative:

261 ft. Site 2 of 2 in cluster A

RCRA NonGen / NLR:

Lower Date Form Received by Agency: 20201102

Handler Name: OCHOA MOTORSPORTS LLC Actual:

Handler Address: 1143 W LINCOLN ST STE 13 2363 ft.

Handler City, State, Zip: BANNING, CA 92220 EPA ID: CAL000457932 Contact Name: ANTHONY OCHOA Contact Address: 632 BRYCE LN Contact City, State, Zip: BEAUMONT, CA 92223

Contact Telephone: 909-478-2285

OCHOAMOTORSPORTS@GMAIL.COM Contact Email:

EPA Region: 09

Federal Waste Generator Description: Not a generator, verified Mailing Address: 632 BRYCE LN Mailing City, State, Zip: BEAUMONT, CA 92223

Owner Name: OCHOA MOTORSPORTS LLC

Owner Type: Other

Operator Name: ANTHONY OCHOA

Operator Type: Other Short-Term Generator Activity: No Importer Activity: Nο Mixed Waste Generator: No Transporter Activity: No Transfer Facility Activity: No Recycler Activity with Storage: No Small Quantity On-Site Burner Exemption: No Smelting Melting and Refining Furnace Exemption: No **Underground Injection Control:** No Off-Site Waste Receipt: No Universal Waste Indicator: Nο

1024861696

Direction Distance

EDR ID Number Elevation Site Database(s) **EPA ID Number**

OCHOA MOTORSPORTS LLC (Continued)

1026493126

Universal Waste Destination Facility: No Federal Universal Waste: No Active Site State-Reg Handler: Hazardous Secondary Material Indicator: Ν Commercial TSD Indicator: Nο

2018 GPRA Permit Baseline: Not on the Baseline 2018 GPRA Renewals Baseline: Not on the Baseline

202 GPRA Corrective Action Baseline: No Corrective Action Workload Universe: No Subject to Corrective Action Universe: No Non-TSDFs Where RCRA CA has Been Imposed Universe: No TSDFs Potentially Subject to CA Under 3004 (u)/(v) Universe: No TSDFs Only Subject to CA under Discretionary Auth Universe: No

Corrective Action Priority Ranking: No NCAPS ranking

Environmental Control Indicator: No Institutional Control Indicator: No Human Exposure Controls Indicator: N/A Groundwater Controls Indicator: N/A Significant Non-Complier Universe: No Unaddressed Significant Non-Complier Universe: No Addressed Significant Non-Complier Universe: No Significant Non-Complier With a Compliance Schedule Universe: No Handler Date of Last Change: 20201106 Recognized Trader-Importer: No Recognized Trader-Exporter: No Importer of Spent Lead Acid Batteries: No Exporter of Spent Lead Acid Batteries: No Recycler Activity Without Storage: No

No

No

Sub-Part P Indicator:

Handler - Owner Operator:

Manifest Broker:

Owner/Operator Indicator: Owner Owner/Operator Name: OCHOA MOTORSPORTS LLC Legal Status: Other

Owner/Operator Address: 632 BRYCE LN Owner/Operator City, State, Zip: BEAUMONT, CA 92223

Owner/Operator Telephone: 909-478-2285

Owner/Operator Indicator: Operator

Owner/Operator Name: ANTHONY OCHOA

Legal Status: Other Owner/Operator Address: 632 BRYCE LN

Owner/Operator City, State, Zip: BEAUMONT, CA 92223

Owner/Operator Telephone: 909-478-2285

Historic Generators:

20201102 Receive Date:

OCHOA MOTORSPORTS LLC Handler Name:

Federal Waste Generator Description: Not a generator, verified

Large Quantity Handler of Universal Waste: No Recognized Trader Importer: No Recognized Trader Exporter: No Spent Lead Acid Battery Importer: No Spent Lead Acid Battery Exporter: No Map ID MAP FINDINGS
Direction

Distance
Elevation Site Database(s)

OCHOA MOTORSPORTS LLC (Continued)

Current Record: Yes

List of NAICS Codes and Descriptions:

NAICS Code: 811111

NAICS Description: GENERAL AUTOMOTIVE REPAIR

Facility Has Received Notices of Violations:

Violations: No Violations Found

Evaluation Action Summary:

Evaluations: No Evaluations Found

 B5
 PACIFIC BELL
 RCRA NonGen / NLR
 1000250404

 North
 1409 RAMSEY ST
 FINDS
 CAT080025448

1/8-1/4 BANNING, CA 92220 ECHO

0.150 mi. 791 ft.

Relative: RCRA NonGen / NLR:

Site 1 of 4 in cluster B

Higher Date Form Received by Agency: 19970912

Actual: Handler Name: PACIFIC BELL

2416 ft. Handler Address: 1409 RAMSEY ST Handler City, State, Zip: BANNING, CA 92220

Handler City, State, Zip: BANNING, CA 92220 EPA ID: CAT080025448

Contact Name: ENVIRONMENTAL MANAGER

Contact Address: 1409 RAMSEY ST
Contact City, State, Zip: BANNING, CA 92220
Contact Telephone: 714-972-5116

EPA Region: 09

EPA Region: 09
Land Type: Other

Federal Waste Generator Description: Not a generator, verified

Mailing Address: 500 S.MAIN S TOWER BOCC RM 260

Mailing City, State, Zip:
ORANGE, CA 92668
Owner Name:
THE PACIFIC TELEPHONE AND TELEGRAPH CO

Owner Type: Private Short-Term Generator Activity: No Importer Activity: No Mixed Waste Generator: No Transporter Activity: No Transfer Facility Activity: No Recycler Activity with Storage: No Small Quantity On-Site Burner Exemption: No Smelting Melting and Refining Furnace Exemption: No **Underground Injection Control:** No Off-Site Waste Receipt: No Universal Waste Indicator: Nο Universal Waste Destination Facility: No Federal Universal Waste: No Active Site State-Reg Handler: Hazardous Secondary Material Indicator: NN

2018 GPRA Permit Baseline:

2018 GPRA Renewals Baseline:

Not on the Baseline

Not on the Baseline

No

202 GPRA Corrective Action Baseline: No Corrective Action Workload Universe: No

Commercial TSD Indicator:

EDR ID Number

EPA ID Number

1026493126

Direction Distance

EDR ID Number Elevation Site Database(s) **EPA ID Number**

PACIFIC BELL (Continued) 1000250404

Subject to Corrective Action Universe: No Non-TSDFs Where RCRA CA has Been Imposed Universe: No TSDFs Potentially Subject to CA Under 3004 (u)/(v) Universe: No TSDFs Only Subject to CA under Discretionary Auth Universe: No

Corrective Action Priority Ranking: No NCAPS ranking

Environmental Control Indicator: No Institutional Control Indicator: No Human Exposure Controls Indicator: N/A Groundwater Controls Indicator: N/A Significant Non-Complier Universe: No Unaddressed Significant Non-Complier Universe: No Addressed Significant Non-Complier Universe: No Significant Non-Complier With a Compliance Schedule Universe: No Handler Date of Last Change: 20020627 Recognized Trader-Importer: No Recognized Trader-Exporter: No Nο

Importer of Spent Lead Acid Batteries: Exporter of Spent Lead Acid Batteries: No Sub-Part P Indicator: No

Handler - Owner Operator:

Owner/Operator Indicator: Operator

Owner/Operator Name: NOT REQUIRED

Legal Status: Private

Owner/Operator Address: **NOT REQUIRED**

Owner/Operator City.State.Zip: NOT REQUIRED. ME 99999

Owner/Operator Telephone: 415-555-1212

Owner/Operator Indicator: Owner

Owner/Operator Name: THE PACIFIC TELEPHONE AND TELEGRAPH CO

Legal Status: Private

Owner/Operator Address: **NOT REQUIRED**

Owner/Operator City, State, Zip: NOT REQUIRED, ME 99999

Owner/Operator Telephone: 415-555-1212

Historic Generators:

Receive Date: 19960901

Handler Name: PACIFIC BELL

Federal Waste Generator Description: **Small Quantity Generator**

Large Quantity Handler of Universal Waste: No Recognized Trader Importer: No Recognized Trader Exporter: No Spent Lead Acid Battery Importer: No Spent Lead Acid Battery Exporter: No Current Record: No

Receive Date: 19810120

PACIFIC BELL Handler Name:

Federal Waste Generator Description: Large Quantity Generator

Large Quantity Handler of Universal Waste: Recognized Trader Importer: No Recognized Trader Exporter: No Spent Lead Acid Battery Importer: No Spent Lead Acid Battery Exporter: No **Current Record:** No

Direction Distance

EDR ID Number Elevation Site Database(s) **EPA ID Number**

PACIFIC BELL (Continued) 1000250404

19970912 Receive Date:

Handler Name: PACIFIC BELL

Federal Waste Generator Description: Not a generator, verified

Large Quantity Handler of Universal Waste: Recognized Trader Importer: No Recognized Trader Exporter: No Spent Lead Acid Battery Importer: No Spent Lead Acid Battery Exporter: No Current Record: Yes

List of NAICS Codes and Descriptions:

NAICS Codes: No NAICS Codes Found

Facility Has Received Notices of Violations:

Violations: No Violations Found

Evaluation Action Summary:

No Evaluations Found Evaluations:

FINDS:

Registry ID: 110002952458

Click Here for FRS Facility Detail Report:

Environmental Interest/Information System:

RCRAInfo is a national information system that supports the Resource Conservation and Recovery Act (RCRA) program through the tracking of events and activities related to facilities that generate, transport, and treat, store, or dispose of hazardous waste. RCRAInfo allows RCRA program staff to track the notification, permit, compliance, and corrective action activities required under RCRA.

Click this hyperlink while viewing on your computer to access additional FINDS: detail in the EDR Site Report.

ECHO:

Envid: 1000250404 Registry ID: 110002952458

DFR URL: http://echo.epa.gov/detailed-facility-report?fid=110002952458

Name: PACIFIC BELL Address: 1409 RAMSEY ST BANNING, CA 92220 City, State, Zip:

JASSO AUTO REPAIR C6 RCRA NonGen / NLR 1024836513 NW 1630 W RAMSEY ST STE B CAL000380442

1/8-1/4 BANNING, CA 92220

0.158 mi.

833 ft. Site 1 of 3 in cluster C

Relative: RCRA NonGen / NLR:

Higher Date Form Received by Agency: 20121120

Handler Name: JASSO AUTO REPAIR Actual:

1630 W RAMSEY ST STE B Handler Address: 2424 ft. Handler City, State, Zip: BANNING, CA 92220-4277

> EPA ID: CAL000380442

Direction Distance Elevation

Site Database(s) EPA ID Number

Other

Nο

JASSO AUTO REPAIR (Continued)

Commercial TSD Indicator:

1024836513

EDR ID Number

Contact Name: JOEL JASSO

Contact Address: 1630 W RAMSEY ST STE B Contact City, State, Zip: BANNING, CA 92220-4277

 Contact Telephone:
 951-345-2929

 Contact Fax:
 999-999-9999

Contact Email: JASSOJ-32@HOTMAIL.COM

EPA Region: 09

Federal Waste Generator Description:

Active Site Indicator:

Not a generator, verified
Handler Activities

Mailing Address: 1630 W RAMSEY ST STE B Mailing City, State, Zip: BANNING, CA 92220-4277

Owner Name: FERNANDO MONTOYA

Owner Type:

Operator Name: JOEL JASSO
Operator Type:

Other Short-Term Generator Activity: No Importer Activity: Nο Mixed Waste Generator: No Transporter Activity: No Transfer Facility Activity: No Recycler Activity with Storage: No Small Quantity On-Site Burner Exemption: No Smelting Melting and Refining Furnace Exemption: No **Underground Injection Control:** No Off-Site Waste Receipt: No Universal Waste Indicator: Yes Universal Waste Destination Facility: Yes Federal Universal Waste: No Active Site State-Reg Handler: Hazardous Secondary Material Indicator: Ν

2018 GPRA Permit Baseline:

Not on the Baseline
2018 GPRA Renewals Baseline:

Not on the Baseline

202 GPRA Corrective Action Baseline:

Corrective Action Workload Universe:

No Subject to Corrective Action Universe:

No Non-TSDFs Where RCRA CA has Been Imposed Universe:

No TSDFs Potentially Subject to CA Under 3004 (u)/(v) Universe:

No TSDFs Only Subject to CA under Discretionary Auth Universe:

No

Corrective Action Priority Ranking: No NCAPS ranking

Environmental Control Indicator: Nο Institutional Control Indicator: No Human Exposure Controls Indicator: N/A Groundwater Controls Indicator: N/A Significant Non-Complier Universe: No Unaddressed Significant Non-Complier Universe: No Addressed Significant Non-Complier Universe: No Significant Non-Complier With a Compliance Schedule Universe: No

Handler Date of Last Change:

Recognized Trader-Importer:

Recognized Trader-Exporter:

No
Importer of Spent Lead Acid Batteries:

No

Exporter of Spent Lead Acid Batteries: No Recycler Activity Without Storage: No Manifest Broker: No Sub-Part P Indicator: No

Direction Distance

EDR ID Number Elevation Site Database(s) **EPA ID Number**

Owner

JASSO AUTO REPAIR (Continued)

1024836513

Handler - Owner Operator:

Owner/Operator Indicator:

Owner/Operator Name: FERNANDO MONTOYA

Legal Status: Other

Owner/Operator Address: 1630 W RAMSEY ST STE B Owner/Operator City, State, Zip: BANNING, CA 92220-4277

Owner/Operator Telephone: 951-345-2929

Owner/Operator Indicator: Operator

Owner/Operator Name: JOEL JASSO

Legal Status: Other

Owner/Operator Address: 1630 W RAMSEY ST STE B Owner/Operator City, State, Zip: BANNING, CA 92220-4277

Owner/Operator Telephone: 951-345-2929

Historic Generators:

Receive Date: 20121120

Handler Name: JASSO AUTO REPAIR

Not a generator, verified Federal Waste Generator Description:

Large Quantity Handler of Universal Waste: No Recognized Trader Importer: No Recognized Trader Exporter: No Spent Lead Acid Battery Importer: No Spent Lead Acid Battery Exporter: No Current Record: Yes

List of NAICS Codes and Descriptions:

NAICS Code: 811111

NAICS Description: GENERAL AUTOMOTIVE REPAIR

Facility Has Received Notices of Violations:

Violations: No Violations Found

Evaluation Action Summary:

Evaluations: No Evaluations Found

BANNING ARCO RCRA-SQG 1000316135

North 1979 WEST RAMSEY ST **HIST UST** CAD981627011 BANNING, CA 92220 1/8-1/4 **FINDS**

0.159 mi. **ECHO**

Site 2 of 4 in cluster B 838 ft.

Relative: RCRA-SQG:

B7

Higher Date Form Received by Agency: 19960901

Handler Name: **BANNING ARCO** Actual:

1979 WEST RAMSEY ST Handler Address: 2417 ft. Handler City, State, Zip: BANNING, CA 92220 CAD981627011 EPA ID:

EPA Region:

Federal Waste Generator Description: **Small Quantity Generator** Active Site Indicator: Handler Activities

State District Owner: CA State District:

Mailing Address: 82083 INDIO BULD

Direction Distance Elevation

ce EDR ID Number on Site Database(s) EPA ID Number

BANNING ARCO (Continued) 1000316135

Mailing City, State, Zip: INDIO, CA 92201

Operator Name: NOT REQUIRED

Operator Type: Private Short-Term Generator Activity: No Importer Activity: No Mixed Waste Generator: No Transporter Activity: No Transfer Facility Activity: Nο Recycler Activity with Storage: No Small Quantity On-Site Burner Exemption: No Smelting Melting and Refining Furnace Exemption: No **Underground Injection Control:** No Off-Site Waste Receipt: No Universal Waste Indicator: No Universal Waste Destination Facility: No Federal Universal Waste: No Active Site State-Reg Handler: Hazardous Secondary Material Indicator: NN Commercial TSD Indicator: No

2018 GPRA Permit Baseline:

2018 GPRA Renewals Baseline:

Not on the Baseline

Not on the Baseline

202 GPRA Corrective Action Baseline:

Corrective Action Workload Universe:

Subject to Corrective Action Universe:

No
Non-TSDFs Where RCRA CA has Been Imposed Universe:

TSDFs Potentially Subject to CA Under 3004 (u)/(v) Universe:

TSDFs Only Subject to CA under Discretionary Auth Universe:

No

Corrective Action Priority Ranking: No NCAPS ranking

Environmental Control Indicator: No Institutional Control Indicator: No Human Exposure Controls Indicator: N/A Groundwater Controls Indicator: N/A Significant Non-Complier Universe: No Unaddressed Significant Non-Complier Universe: No Addressed Significant Non-Complier Universe: No Significant Non-Complier With a Compliance Schedule Universe: No Handler Date of Last Change: 20020627 Recognized Trader-Importer: No Recognized Trader-Exporter: No Importer of Spent Lead Acid Batteries: No Exporter of Spent Lead Acid Batteries: No Sub-Part P Indicator: No

Handler - Owner Operator:

Owner/Operator Indicator: Owner

Owner/Operator Name: DINESH A PATEL

Legal Status: Private

Owner/Operator Address: NOT REQUIRED

Owner/Operator City, State, Zip: NOT REQUIRED, ME 99999

Owner/Operator Telephone: 415-555-1212

Owner/Operator Indicator: Operator

Owner/Operator Name: NOT REQUIRED

Legal Status: Private

Owner/Operator Address: NOT REQUIRED

Owner/Operator City, State, Zip: NOT REQUIRED, ME 99999

Direction Distance

EDR ID Number Elevation Site Database(s) **EPA ID Number**

BANNING ARCO (Continued) 1000316135

Owner/Operator Telephone: 415-555-1212

Historic Generators:

Receive Date: 19960901

Handler Name: **BANNING ARCO**

Federal Waste Generator Description: **Small Quantity Generator**

State District Owner: Large Quantity Handler of Universal Waste: No Recognized Trader Importer: No Recognized Trader Exporter: No Spent Lead Acid Battery Importer: No Spent Lead Acid Battery Exporter: Nο Current Record: Yes

Receive Date: 19870202

Handler Name: **BANNING ARCO**

Federal Waste Generator Description: Large Quantity Generator

State District Owner: CA Large Quantity Handler of Universal Waste: No Recognized Trader Importer: No Recognized Trader Exporter: No Spent Lead Acid Battery Importer: No Spent Lead Acid Battery Exporter: No Current Record: No

List of NAICS Codes and Descriptions:

NAICS Codes: No NAICS Codes Found

Facility Has Received Notices of Violations:

Violations: No Violations Found

Evaluation Action Summary:

No Evaluations Found Evaluations:

HIST UST:

BANNING ARCO GAS STATION Name:

Address: 1479 W RAMSEY ST City,State,Zip: BANNING, CA 92220

File Number: 0001F81F

URL: http://geotracker.waterboards.ca.gov/ustpdfs/pdf/0001F81F.pdf

Region: STATE Facility ID: 00000060645 Facility Type: Gas Station Contact Name: **BOB PATEL** Telephone: 7148495817 Owner Name: N.B. PATEL, ETAL Owner Address: 1979 WEST RAMSEY ST Owner City, St, Zip: BANNING, CA 92220

Total Tanks: 0003

Tank Num: 001 Container Num:

00010000 Tank Capacity: **PRODUCT** Tank Used for:

Direction Distance

EDR ID Number Elevation Site Database(s) **EPA ID Number**

BANNING ARCO (Continued)

1000316135

Type of Fuel: **UNLEADED** Leak Detection: Stock Inventor

Tank Num: 002 Container Num: 2

Tank Capacity: 00000000 Tank Used for: **PRODUCT** Type of Fuel: **REGULAR** Leak Detection: None

003 Tank Num: Container Num: 3

00000000 Tank Capacity: Tank Used for: **PRODUCT** Type of Fuel: **PREMIUM** Leak Detection: None

Click here for Geo Tracker PDF:

FINDS:

110002729753 Registry ID:

Click Here for FRS Facility Detail Report:

Environmental Interest/Information System:

RCRAInfo is a national information system that supports the Resource Conservation and Recovery Act (RCRA) program through the tracking of events and activities related to facilities that generate, transport, and treat, store, or dispose of hazardous waste. RCRAInfo allows RCRA program staff to track the notification, permit, compliance, and

corrective action activities required under RCRA.

Click this hyperlink while viewing on your computer to access additional FINDS: detail in the EDR Site Report.

ECHO:

1000316135 Envid: Registry ID: 110002729753

DFR URL: http://echo.epa.gov/detailed-facility-report?fid=110002729753

BANNING ARCO Name: Address: 1979 WEST RAMSEY ST BANNING, CA 92220 City, State, Zip:

D8 **DOLLAR GENERAL** CERS HAZ WASTE \$117310466

NNE 1323 W. RAMSEY STREET **HAZNET** N/A 1/8-1/4 BANNING, CA 92220 **NPDES**

0.162 mi. **CERS** Site 1 of 2 in cluster D **HWTS** 853 ft.

CERS HAZ WASTE: Relative:

Higher Name: **DOLLAR GENERAL #13066** Address: 1323 W RAMSEY ST Actual: City,State,Zip: BANNING, CA 92220 2412 ft.

Site ID: 391562 CERS ID: 10330021

CERS Description: Hazardous Waste Generator

Direction Distance

EDR ID Number Elevation **EPA ID Number** Site Database(s)

DOLLAR GENERAL (Continued)

S117310466

HAZNET:

DOLLAR GENERAL STORE #13066 Name:

Address: 1323 W RAMSEY ST City, State, Zip: BANNING, CA 370722171 Contact: KRISTIN ELLIOTT Telephone: 6158555365 Mailing Address: 100 MISSION RDG

Year: 2019

Gepaid: CAL000374269 TSD EPA ID: NVD980895338

CA Waste Code: 331 - Off-specification, aged or surplus organics H141 - Storage, Bulking, And/Or Transfer Off Site--No Disposal Method: Treatment/Reovery (H010-H129) Or (H131-H135)

Tons: 0.03350

Year: 2019

Gepaid: CAL000374269 TSD EPA ID: AZR000515924

CA Waste Code: 331 - Off-specification, aged or surplus organics

H135 - Discharge To Sewer/Potw Or Npdes(With Prior Storage--With Or Disposal Method:

Without Treatment)

Tons: 0.03000

Year: 2019

Gepaid: CAL000374269 TSD EPA ID: CAD008364432

CA Waste Code: 181 - Other inorganic solid waste

H141 - Storage, Bulking, And/Or Transfer Off Site--No Disposal Method:

Treatment/Reovery (H010-H129) Or (H131-H135)

0.00050 Tons:

Year: 2019

CAL000374269 Gepaid: TSD EPA ID: NVD980895338

CA Waste Code: 141 - Off-specification, aged or surplus inorganics

Disposal Method: H070 -Tons: 0.00100

2019 Year: CAL000374269 Gepaid:

TSD EPA ID: CAD008364432

CA Waste Code: 331 - Off-specification, aged or surplus organics Disposal Method: H141 - Storage, Bulking, And/Or Transfer Off Site--No Treatment/Reovery (H010-H129) Or (H131-H135)

Tons: 0.02150

2019 Year:

Gepaid: CAL000374269 TSD EPA ID: CAD008364432

CA Waste Code: 122 - Alkaline solution without metals pH >= 12.5 Disposal Method: H141 - Storage, Bulking, And/Or Transfer Off Site--No

Treatment/Reovery (H010-H129) Or (H131-H135)

0.03450 Tons:

Year: 2019

Gepaid: CAL000374269

Direction Distance

EDR ID Number Elevation **EPA ID Number** Site Database(s)

DOLLAR GENERAL (Continued)

Tons:

S117310466

TSD EPA ID: AZR000515924

CA Waste Code: 331 - Off-specification, aged or surplus organics H141 - Storage, Bulking, And/Or Transfer Off Site--No Disposal Method: Treatment/Reovery (H010-H129) Or (H131-H135)

0.33150

2018 Year:

Gepaid: CAL000374269 TSD EPA ID: CAD008364432

CA Waste Code: 122 - Alkaline solution without metals pH >= 12.5 Disposal Method: H141 - Storage, Bulking, And/Or Transfer Off Site--No

Treatment/Reovery (H010-H129) Or (H131-H135)

Tons: 0.01500

Year: 2018

CAL000374269 Gepaid: TSD EPA ID: AZR000515924

CA Waste Code: 331 - Off-specification, aged or surplus organics Disposal Method: H141 - Storage, Bulking, And/Or Transfer Off Site--No

Treatment/Reovery (H010-H129) Or (H131-H135)

Tons: 0.25250

Year: 2018

Gepaid: CAL000374269 TSD EPA ID: CAD008364432

CA Waste Code: 352 - Other organic solids

Disposal Method: H141 - Storage, Bulking, And/Or Transfer Off Site--No

Treatment/Reovery (H010-H129) Or (H131-H135)

Tons: 0.00050

> Click this hyperlink while viewing on your computer to access 19 additional CA HAZNET: record(s) in the EDR Site Report.

Additional Info:

Year: 2016

CAL000374269 Gen EPA ID:

Shipment Date: 20150323 Creation Date: 6/25/2015 22:15:43

Receipt Date: 20150326 Manifest ID: 000976870PSC Trans EPA ID: CAD008364432 Trans Name: **RHO CHEM LLC** Trans 2 EPA ID: CAD983649880

PSC ENVIRONMENTAL SERVICES OF POMONA LP Trans 2 Name:

TSDF EPA ID: CAD008364432 Trans Name: **RHO CHEM LLC**

Waste Code Description: 331 - Off-specification, aged, or surplus organics

RCRA Code:

Meth Code: H141 - Storage, Bulking, And/Or Transfer Off Site--No

Treatment/Reovery (H010-H129) Or (H131-H135)

0.004 Quantity Tons: Waste Quantity: 8 Quantity Unit: Ρ

Shipment Date: 20150323

Direction Distance

EDR ID Number Elevation **EPA ID Number** Site Database(s)

DOLLAR GENERAL (Continued)

S117310466

Creation Date: 6/25/2015 22:15:43 Receipt Date: 20150326 Manifest ID: 000976870PSC Trans EPA ID: CAD008364432 Trans Name: **RHO CHEM LLC** Trans 2 EPA ID: CAD983649880

Trans 2 Name: PSC ENVIRONMENTAL SERVICES OF POMONA LP

TSDF EPA ID: CAD008364432 Trans Name: **RHO CHEM LLC**

Waste Code Description: 331 - Off-specification, aged, or surplus organics

RCRA Code: D001

Meth Code: H061 - Fuel Blending Prior To Energy Recovery At Another Site

Quantity Tons: 0.006 Waste Quantity: 12 Quantity Unit: Ρ

Shipment Date: 20150323

Creation Date: 6/25/2015 22:15:43 Receipt Date: 20150326 Manifest ID: 000976870PSC Trans EPA ID: CAD008364432 Trans Name: **RHO CHEM LLC**

Trans 2 EPA ID: CAD983649880

Trans 2 Name: PSC ENVIRONMENTAL SERVICES OF POMONA LP

TSDF EPA ID: CAD008364432 Trans Name: **RHO CHEM LLC**

Waste Code Description: 141 - Off-specification, aged, or surplus inorganics

RCRA Code:

H141 - Storage, Bulking, And/Or Transfer Off Site--No Meth Code:

Treatment/Reovery (H010-H129) Or (H131-H135)

Quantity Tons: 0.0005 Waste Quantity: Quantity Unit: Ρ

Shipment Date: 20150323 Manifest ID: 000976870PSC Trans EPA ID: CAD008364432 Trans Name: **RHO CHEM LLC** Trans 2 EPA ID: CAD983649880

PSC ENVIRONMENTAL SERVICES OF POMONA LP Trans 2 Name:

CAD008364432 TSDF EPA ID: Trans Name: **RHO CHEM LLC**

Waste Code Description: 331 - Off-specification, aged, or surplus organics Meth Code: H141 - Storage, Bulking, And/Or Transfer Off Site--No Treatment/Reovery (H010-H129) Or (H131-H135)

Quantity Tons: 0.0375 Waste Quantity: 75 Quantity Unit: Р

Shipment Date: 20150323 Manifest ID: 000976870PSC Trans EPA ID: CAD008364432 Trans Name: **RHO CHEM LLC** Trans 2 EPA ID: CAD983649880

Trans 2 Name: PSC ENVIRONMENTAL SERVICES OF POMONA LP

TSDF EPA ID: CAD008364432 Trans Name: **RHO CHEM LLC**

Direction Distance

EDR ID Number Elevation Database(s) **EPA ID Number** Site

DOLLAR GENERAL (Continued)

S117310466

Waste Code Description: 791 - Liquids with pH < 2 792 Liquids with pH < 2 with metals

D002 RCRA Code:

Meth Code: H141 - Storage, Bulking, And/Or Transfer Off Site--No

Treatment/Reovery (H010-H129) Or (H131-H135)

Quantity Tons: 0.007 Waste Quantity: 14 Quantity Unit: Р

Shipment Date: 20150323 Manifest ID: 000976870PSC Trans EPA ID: CAD008364432 Trans Name: RHO CHEM LLC Trans 2 EPA ID: CAD983649880

Trans 2 Name: PSC ENVIRONMENTAL SERVICES OF POMONA LP

TSDF EPA ID: CAD008364432 Trans Name: **RHO CHEM LLC**

122 - Alkaline solution without metals (pH > 12.5 Waste Code Description:

RCRA Code: D002

Meth Code: H141 - Storage, Bulking, And/Or Transfer Off Site--No

Treatment/Reovery (H010-H129) Or (H131-H135)

Quantity Tons: 0.0255 Waste Quantity: 51 Quantity Unit: Ρ

Shipment Date: 20150323

Creation Date: 6/25/2015 22:15:43 Receipt Date: 20150326 Manifest ID: 000976870PSC Trans EPA ID: CAD008364432 Trans Name: **RHO CHEM LLC** Trans 2 EPA ID: CAD983649880

Trans 2 Name: PSC ENVIRONMENTAL SERVICES OF POMONA LP

TSDF EPA ID: CAD008364432 Trans Name: **RHO CHEM LLC**

232 - Pesticides and other waste associated with pesticide production Waste Code Description:

RCRA Code:

Meth Code: H141 - Storage, Bulking, And/Or Transfer Off Site--No

Treatment/Reovery (H010-H129) Or (H131-H135)

Quantity Tons: 0.0095 Waste Quantity: 19 Р Quantity Unit:

Additional Info:

Year: 2017

Gen EPA ID: CAL000374269

Shipment Date: 20171127

Creation Date: 6/28/2018 18:30:17 Receipt Date: 20171206 Manifest ID: 010758904FLE Trans EPA ID: MNS000110924

Trans Name: STERICYCLE SPECIALTY WASTE SOLUTIONS INC

Trans 2 EPA ID: CAR000217000

Trans 2 Name: LA CHIQUITA TRUCKING

TSDF EPA ID: CAD008364432 Trans Name: **RHO CHEM LLC**

Waste Code Description: 122 - Alkaline solution without metals (pH > 12.5

Direction Distance

EDR ID Number Elevation **EPA ID Number** Site Database(s)

DOLLAR GENERAL (Continued)

S117310466

RCRA Code: D002

H141 - Storage, Bulking, And/Or Transfer Off Site--No Meth Code:

Treatment/Reovery (H010-H129) Or (H131-H135)

Quantity Tons: 0.005 Waste Quantity: 10 **Quantity Unit:** Р

Shipment Date: 20171127 Creation Date: 6/28/2018 18:30:17 Receipt Date: 20171206 Manifest ID: 010758904FLE

Trans EPA ID: MNS000110924

Trans Name: STERICYCLE SPECIALTY WASTE SOLUTIONS INC

Trans 2 EPA ID: CAR000217000

Trans 2 Name: LA CHIQUITA TRUCKING

TSDF EPA ID: CAD008364432 **RHO CHEM LLC** Trans Name:

Waste Code Description: 331 - Off-specification, aged, or surplus organics

RCRA Code: D001

H141 - Storage, Bulking, And/Or Transfer Off Site--No Meth Code:

Treatment/Reovery (H010-H129) Or (H131-H135)

Quantity Tons: 0.0025 Waste Quantity: 5 Quantity Unit: Ρ

Shipment Date: 20171127 Creation Date: 6/28/2018 18:30:17 Receipt Date: 20171206 Manifest ID: 010758904FLE Trans EPA ID: MNS000110924

STERICYCLE SPECIALTY WASTE SOLUTIONS INC Trans Name:

Trans 2 EPA ID: CAR000217000

Trans 2 Name: LA CHIQUITA TRUCKING

TSDF EPA ID: CAD008364432 Trans Name: **RHO CHEM LLC**

Waste Code Description: 331 - Off-specification, aged, or surplus organics

RCRA Code:

Meth Code: H141 - Storage, Bulking, And/Or Transfer Off Site--No

Treatment/Reovery (H010-H129) Or (H131-H135)

Quantity Tons: 0.001 Waste Quantity: 2 Quantity Unit:

Shipment Date: 20171127

Creation Date: 6/28/2018 18:30:17 Receipt Date: 20171206

Manifest ID: 010758904FLE Trans EPA ID: MNS000110924

Trans Name: STERICYCLE SPECIALTY WASTE SOLUTIONS INC

Trans 2 EPA ID: CAR000217000 Trans 2 Name: LA CHIQUITA TRUCKING

TSDF EPA ID: CAD008364432 Trans Name: **RHO CHEM LLC**

Waste Code Description: 331 - Off-specification, aged, or surplus organics Meth Code: H141 - Storage, Bulking, And/Or Transfer Off Site--No

Treatment/Reovery (H010-H129) Or (H131-H135)

Quantity Tons: 0.049

Direction Distance

EDR ID Number Elevation Site Database(s) **EPA ID Number**

DOLLAR GENERAL (Continued)

S117310466

Waste Quantity: 98 Quantity Unit: Р

Shipment Date: 20171127 Manifest ID: 010758904FLE Trans EPA ID: MNS000110924

Trans Name: STERICYCLE SPECIALTY WASTE SOLUTIONS INC

Trans 2 EPA ID: CAR000217000

Trans 2 Name: LA CHIQUITA TRUCKING

TSDF EPA ID: CAD008364432 **RHO CHEM LLC** Trans Name:

Waste Code Description: 331 - Off-specification, aged, or surplus organics H141 - Storage, Bulking, And/Or Transfer Off Site--No Meth Code: Treatment/Reovery (H010-H129) Or (H131-H135)

0.0365

Quantity Tons: Waste Quantity: 73 Quantity Unit: Ρ

Shipment Date: 20171030

Creation Date: 6/27/2018 18:30:19 Receipt Date: 20171109

Manifest ID: 010758819FLE Trans EPA ID: MNS000110924

Trans Name: STERICYCLE SPECIALTY WASTE SOLUTIONS INC

Trans 2 EPA ID: CAR000217000

Trans 2 Name: LA CHIQUITA TRUCKING

TSDF EPA ID: CAD008364432 Trans Name: **RHO CHEM LLC**

Waste Code Description: 331 - Off-specification, aged, or surplus organics

RCRA Code:

H141 - Storage, Bulking, And/Or Transfer Off Site--No Meth Code:

Treatment/Reovery (H010-H129) Or (H131-H135)

Quantity Tons: 0.0015 Waste Quantity: 3 Quantity Unit: Р

Shipment Date: 20171030 Manifest ID: 010758819FLE Trans EPA ID: MNS000110924

Trans Name: STERICYCLE SPECIALTY WASTE SOLUTIONS INC

Trans 2 EPA ID: CAR000217000

Trans 2 Name: LA CHIQUITA TRUCKING

TSDF EPA ID: CAD008364432 Trans Name: **RHO CHEM LLC**

Waste Code Description: 331 - Off-specification, aged, or surplus organics H141 - Storage, Bulking, And/Or Transfer Off Site--No Meth Code: Treatment/Reovery (H010-H129) Or (H131-H135)

Quantity Tons: 0.03 Waste Quantity: 60 Quantity Unit:

Shipment Date: 20171030 Creation Date: 6/27/2018 18:30:19 Receipt Date: 20171109 Manifest ID: 010758819FLE Trans EPA ID: MNS000110924

Trans Name: STERICYCLE SPECIALTY WASTE SOLUTIONS INC

Direction Distance

EDR ID Number Elevation Site Database(s) **EPA ID Number**

DOLLAR GENERAL (Continued)

S117310466

Trans 2 EPA ID: CAR000217000

LA CHIQUITA TRUCKING Trans 2 Name:

TSDF EPA ID: CAD008364432 Trans Name: **RHO CHEM LLC**

Waste Code Description: 122 - Alkaline solution without metals (pH > 12.5

RCRA Code: D002

Meth Code: H141 - Storage, Bulking, And/Or Transfer Off Site--No

Treatment/Reovery (H010-H129) Or (H131-H135)

Quantity Tons: 0.005 Waste Quantity: 10 Quantity Unit: Р

Shipment Date: 20171030 Creation Date: 6/27/2018 18:30:19 Receipt Date: 20171109

Manifest ID: 010758819FLE Trans EPA ID: MNS000110924

STERICYCLE SPECIALTY WASTE SOLUTIONS INC Trans Name:

Trans 2 EPA ID: CAR000217000

LA CHIQUITA TRUCKING Trans 2 Name:

TSDF EPA ID: CAD008364432 Trans Name: **RHO CHEM LLC**

Waste Code Description: 331 - Off-specification, aged, or surplus organics

RCRA Code: D005

Meth Code: H141 - Storage, Bulking, And/Or Transfer Off Site--No

Treatment/Reovery (H010-H129) Or (H131-H135)

Quantity Tons: 0.0045 Waste Quantity: Quantity Unit: Ρ

Shipment Date: 20171030 Manifest ID: 010758819FLE Trans EPA ID: MNS000110924

Trans Name: STERICYCLE SPECIALTY WASTE SOLUTIONS INC

Trans 2 EPA ID: CAR000217000

LA CHIQUITA TRUCKING Trans 2 Name:

TSDF EPA ID: CAD008364432 Trans Name: **RHO CHEM LLC**

Waste Code Description: 331 - Off-specification, aged, or surplus organics H141 - Storage, Bulking, And/Or Transfer Off Site--No Meth Code:

Treatment/Reovery (H010-H129) Or (H131-H135)

Quantity Tons: 0.0075 Waste Quantity: 15 Р Quantity Unit:

Additional Info:

Year: 2013

Gen EPA ID: CAL000374269

Shipment Date: 20131223

Creation Date: 2/24/2014 22:15:23 Receipt Date: 20140103 Manifest ID: 000665544PSC Trans EPA ID: CAD008364432 Trans Name: RHO CHEM LLC Trans 2 EPA ID: CAD983649880

PSC ENVIRONMENTAL SERVICES OF POMONA LP Trans 2 Name:

Direction Distance

EDR ID Number Elevation Site Database(s) **EPA ID Number**

DOLLAR GENERAL (Continued)

S117310466

TSDF EPA ID: CAD008364432 Trans Name: RHO CHEM LLC

Waste Code Description: 122 - Alkaline solution without metals (pH > 12.5

RCRA Code: D002

Meth Code: H141 - Storage, Bulking, And/Or Transfer Off Site--No

Treatment/Reovery (H010-H129) Or (H131-H135)

Quantity Tons: 0.0115 Waste Quantity: 23 Quantity Unit: Р

Shipment Date: 20130710 Creation Date: 9/22/2013 22:15:08 Receipt Date: 20130724

Manifest ID: 000555718PSC Trans EPA ID: CAD008364432 Trans Name: RHO CHEM LLC Trans 2 EPA ID: CAD983649880

Trans 2 Name: PSC ENVIRONMENTAL SERVICES OF POMONA LP

TSDF EPA ID: CAD008364432 Trans Name: **RHO CHEM LLC**

Waste Code Description: 232 - Pesticides and other waste associated with pesticide production

RCRA Code: D005

Meth Code: H141 - Storage, Bulking, And/Or Transfer Off Site--No.

Treatment/Reovery (H010-H129) Or (H131-H135)

Quantity Tons: 0.021 Waste Quantity: 42 Quantity Unit: Ρ

Shipment Date: 20130710

Creation Date: 9/22/2013 22:15:08

Receipt Date: 20130724 Manifest ID: 000555718PSC Trans EPA ID: CAD008364432 Trans Name: RHO CHEM LLC Trans 2 EPA ID: CAD983649880

PSC ENVIRONMENTAL SERVICES OF POMONA LP Trans 2 Name:

TSDF EPA ID: CAD008364432 Trans Name: **RHO CHEM LLC**

Waste Code Description: 331 - Off-specification, aged, or surplus organics

RCRA Code: D001

Meth Code: H141 - Storage, Bulking, And/Or Transfer Off Site--No

Treatment/Reovery (H010-H129) Or (H131-H135)

Quantity Tons: 0.0195 Waste Quantity: 39 Quantity Unit: Р

Additional Info:

2015 Year:

Gen EPA ID: CAL000374269

Shipment Date: 20150323 Manifest ID: 000976870PSC Trans EPA ID: CAD008364432 Trans Name: **RHO CHEM LLC** Trans 2 EPA ID: CAD983649880

Trans 2 Name: PSC ENVIRONMENTAL SERVICES OF POMONA LP

TSDF EPA ID: CAD008364432

Direction Distance

EDR ID Number Elevation **EPA ID Number** Site Database(s)

DOLLAR GENERAL (Continued)

S117310466

Trans Name: **RHO CHEM LLC**

791 - Liquids with pH < 2 792 Liquids with pH < 2 with metals Waste Code Description:

RCRA Code: D002

Meth Code: H141 - Storage, Bulking, And/Or Transfer Off Site--No

Treatment/Reovery (H010-H129) Or (H131-H135)

Quantity Tons: 0.007 Waste Quantity: 14 Р Quantity Unit:

Shipment Date: 20150323 Manifest ID: 000976870PSC Trans EPA ID: CAD008364432 Trans Name: **RHO CHEM LLC** Trans 2 EPA ID: CAD983649880

Trans 2 Name: PSC ENVIRONMENTAL SERVICES OF POMONA LP

TSDF EPA ID: CAD008364432 Trans Name: **RHO CHEM LLC**

Waste Code Description: 122 - Alkaline solution without metals (pH > 12.5

RCRA Code: D002

H141 - Storage, Bulking, And/Or Transfer Off Site--No Meth Code:

Treatment/Reovery (H010-H129) Or (H131-H135)

Quantity Tons: 0.0255 Waste Quantity: 51 Quantity Unit: Ρ

Shipment Date: 20150323 Manifest ID: 000976870PSC Trans EPA ID: CAD008364432 Trans Name: **RHO CHEM LLC** CAD983649880 Trans 2 EPA ID:

PSC ENVIRONMENTAL SERVICES OF POMONA LP Trans 2 Name:

TSDF EPA ID: CAD008364432 Trans Name: **RHO CHEM LLC**

Waste Code Description: 331 - Off-specification, aged, or surplus organics H141 - Storage, Bulking, And/Or Transfer Off Site--No Meth Code: Treatment/Reovery (H010-H129) Or (H131-H135)

Quantity Tons: 0.0375 Waste Quantity: 75 Ρ **Quantity Unit:**

Shipment Date: 20150323

Creation Date: 6/25/2015 22:15:43 Receipt Date: 20150326 Manifest ID: 000976870PSC Trans EPA ID: CAD008364432 Trans Name: **RHO CHEM LLC** Trans 2 EPA ID: CAD983649880

Trans 2 Name: PSC ENVIRONMENTAL SERVICES OF POMONA LP

TSDF EPA ID: CAD008364432 Trans Name: **RHO CHEM LLC**

Waste Code Description: 232 - Pesticides and other waste associated with pesticide production

RCRA Code:

H141 - Storage, Bulking, And/Or Transfer Off Site--No Meth Code:

Treatment/Reovery (H010-H129) Or (H131-H135)

Quantity Tons: 0.0095 Waste Quantity: 19 Quantity Unit: Ρ

Direction Distance

EDR ID Number Elevation Site Database(s) **EPA ID Number**

DOLLAR GENERAL (Continued)

S117310466

Shipment Date: 20150323

Creation Date: 6/25/2015 22:15:43 Receipt Date: 20150326 Manifest ID: 000976870PSC Trans EPA ID: CAD008364432 Trans Name: RHO CHEM LLC Trans 2 EPA ID: CAD983649880

Trans 2 Name: PSC ENVIRONMENTAL SERVICES OF POMONA LP

TSDF EPA ID: CAD008364432 Trans Name: **RHO CHEM LLC**

Waste Code Description: 331 - Off-specification, aged, or surplus organics

RCRA Code: D001

Meth Code: H061 - Fuel Blending Prior To Energy Recovery At Another Site

Quantity Tons: 0.006 Waste Quantity: 12 Quantity Unit: Ρ

Shipment Date: 20150323

Creation Date: 6/25/2015 22:15:43

Receipt Date: 20150326 Manifest ID: 000976870PSC Trans EPA ID: CAD008364432 Trans Name: **RHO CHEM LLC** Trans 2 EPA ID: CAD983649880

Trans 2 Name: PSC ENVIRONMENTAL SERVICES OF POMONA LP

TSDF EPA ID: CAD008364432 Trans Name: **RHO CHEM LLC**

Waste Code Description: 141 - Off-specification, aged, or surplus inorganics

RCRA Code:

Meth Code: H141 - Storage, Bulking, And/Or Transfer Off Site--No

Treatment/Reovery (H010-H129) Or (H131-H135)

Quantity Tons: 0.0005 Waste Quantity: Ρ Quantity Unit:

Shipment Date: 20150323 Creation Date: 6/25/2015 22:15:43

Receipt Date: 20150326 Manifest ID: 000976870PSC Trans EPA ID: CAD008364432 Trans Name: **RHO CHEM LLC** Trans 2 EPA ID: CAD983649880

Trans 2 Name: PSC ENVIRONMENTAL SERVICES OF POMONA LP

TSDF EPA ID: CAD008364432 Trans Name: **RHO CHEM LLC**

Waste Code Description: 331 - Off-specification, aged, or surplus organics

RCRA Code:

Meth Code: H141 - Storage, Bulking, And/Or Transfer Off Site--No Treatment/Reovery (H010-H129) Or (H131-H135)

Quantity Tons: 0.004 Waste Quantity: Quantity Unit: Р

Additional Info:

Year: 2014

Gen EPA ID: CAL000374269

Direction Distance

EDR ID Number Elevation Site Database(s) **EPA ID Number**

DOLLAR GENERAL (Continued)

S117310466

Shipment Date: 20141203

Creation Date: 2/11/2015 22:15:10 Receipt Date: 20141208 Manifest ID: 000901555PSC Trans EPA ID: CAD008364432 Trans Name: RHO CHEM LLC Trans 2 EPA ID: CAD983649880

Trans 2 Name: PSC ENVIRONMENTAL SERVICES OF POMONA LP

TSDF EPA ID: CAD008364432 Trans Name: **RHO CHEM LLC**

Waste Code Description: 331 - Off-specification, aged, or surplus organics

RCRA Code: D001

H141 - Storage, Bulking, And/Or Transfer Off Site--No Meth Code:

Treatment/Reovery (H010-H129) Or (H131-H135)

Quantity Tons: 0.004 Waste Quantity: 8 Quantity Unit: Ρ

Shipment Date: 20141203

Creation Date: 2/11/2015 22:15:10

Receipt Date: 20141208 Manifest ID: 000901555PSC Trans EPA ID: CAD008364432 Trans Name: **RHO CHEM LLC** Trans 2 EPA ID: CAD983649880

Trans 2 Name: PSC ENVIRONMENTAL SERVICES OF POMONA LP

TSDF EPA ID: CAD008364432 Trans Name: **RHO CHEM LLC**

Waste Code Description: 331 - Off-specification, aged, or surplus organics

RCRA Code: D001

Meth Code: H061 - Fuel Blending Prior To Energy Recovery At Another Site

Quantity Tons: 0.016 Waste Quantity: 32 Quantity Unit: Ρ

Shipment Date: 20141203 Manifest ID: 000901555PSC Trans EPA ID: CAD008364432 Trans Name: **RHO CHEM LLC** Trans 2 EPA ID: CAD983649880

Trans 2 Name: PSC ENVIRONMENTAL SERVICES OF POMONA LP

TSDF EPA ID: CAD008364432 Trans Name: **RHO CHEM LLC**

Waste Code Description: 232 - Pesticides and other waste associated with pesticide production

RCRA Code: D005

Meth Code: H141 - Storage, Bulking, And/Or Transfer Off Site--No Treatment/Reovery (H010-H129) Or (H131-H135)

Quantity Tons: 0.007 Waste Quantity: 14 Quantity Unit:

Shipment Date: 20141203

2/11/2015 22:15:10 Creation Date: Receipt Date: 20141208 Manifest ID: 000901555PSC Trans EPA ID: CAD008364432 Trans Name: **RHO CHEM LLC**

Direction Distance

EDR ID Number Elevation Site Database(s) **EPA ID Number**

DOLLAR GENERAL (Continued)

S117310466

Trans 2 EPA ID: CAD983649880

PSC ENVIRONMENTAL SERVICES OF POMONA LP Trans 2 Name:

TSDF EPA ID: CAD008364432 **RHO CHEM LLC** Trans Name:

Waste Code Description: 122 - Alkaline solution without metals (pH > 12.5

RCRA Code: D002

Meth Code: H141 - Storage, Bulking, And/Or Transfer Off Site--No

Treatment/Reovery (H010-H129) Or (H131-H135)

Quantity Tons: 0.011 Waste Quantity: 22 Quantity Unit: Р

Shipment Date: 20141203

Creation Date: 2/11/2015 22:15:10

Receipt Date: 20141208 Manifest ID: 000901555PSC Trans EPA ID: CAD008364432 Trans Name: **RHO CHEM LLC** Trans 2 EPA ID: CAD983649880

PSC ENVIRONMENTAL SERVICES OF POMONA LP Trans 2 Name:

TSDF EPA ID: CAD008364432 Trans Name: **RHO CHEM LLC**

Waste Code Description: 331 - Off-specification, aged, or surplus organics Meth Code: H141 - Storage, Bulking, And/Or Transfer Off Site--No

Treatment/Reovery (H010-H129) Or (H131-H135)

Quantity Tons: 0.028 Waste Quantity: 56 Quantity Unit: Ρ

NPDES:

Name: **DOLLAR GENERAL** Address: 1323 W. RAMSEY STREET

City, State, Zip: BANNING, CA 92220 WDID: 7 33W000612

Regulatory Measure Type: Construction Status: Expired Status Date: 09/12/2012

Operator Name: **Dynamic Development Company**

Operator Address: 1725 21st Street Operator City: Santa Monica Operator State: California Operator Zip: 90404

CERS:

DOLLAR GENERAL #13066 Name:

Address: 1323 W RAMSEY ST City,State,Zip: BANNING, CA 92220

Site ID: 391562 CERS ID: 10330021

CERS Description: Chemical Storage Facilities

Violations:

Site ID: 391562

Site Name: Dollar General #13066

Violation Date: 01-31-2014

Citation: 22 CCR 15 66265.33 - California Code of Regulations, Title 22, Chapter

15, Section(s) 66265.33

Direction Distance

Elevation Site Database(s) EPA ID Number

DOLLAR GENERAL (Continued)

S117310466

EDR ID Number

Violation Description: Failure of the facility to test and maintain all communications or

alarm systems, fire protection equipment, spill control equipment, and

decontamination equipment.

Violation Notes: Returned to compliance on 03/27/2014.
Violation Division: Riverside County Department of Env Health

Violation Program: HW
Violation Source: CERS,

Site ID: 391562

Site Name: Dollar General #13066

Violation Date: 03-11-2014

Citation: 22 CCR 15 66265.33 - California Code of Regulations, Title 22, Chapter

15, Section(s) 66265.33

Violation Description: Failure of the facility to test and maintain all communications or

alarm systems, fire protection equipment, spill control equipment, and

decontamination equipment.

Violation Notes: Returned to compliance on 03/27/2014.
Violation Division: Riverside County Department of Env Health

Violation Program: HW Violation Source: CERS,

Site ID: 391562

Site Name: Dollar General #13066

Violation Date: 05-17-2017

Citation: 22 CCR 12 66262.40(a) - California Code of Regulations, Title 22,

Chapter 12, Section(s) 66262.40(a)

Violation Description: Failure to keep a copy of each properly signed manifest for at least

three years from the date the waste was accepted by the initial transporter. The manifest signed at the time the waste was accepted for transport shall be kept until receiving a signed copy from the

designated facility which received the waste. Returned to compliance on 07/25/2017.

Violation Notes: Returned to compliance on 07/25/2017.
Violation Division: Riverside County Department of Env Health

Violation Program: HW Violation Source: CERS,

Site ID: 391562

Site Name: Dollar General #13066

Violation Date: 05-17-2017

Citation: 22 CCR 12 66262.34(f) - California Code of Regulations, Title 22,

Chapter 12, Section(s) 66262.34(f)

Violation Description: Failure to properly label hazardous waste accumulation containers and

portable tanks with the following requirements: "Hazardous Waste", name and address of the generator, physical and chemical

characteristics of the Hazardous Waste, and starting accumulation

date.

Violation Notes: Returned to compliance on 07/25/2017.

Violation Division: Riverside County Department of Env Health

Violation Program: HW
Violation Source: CERS,

Evaluation:

Eval General Type: Compliance Evaluation Inspection

Eval Date: 12-10-2019

Violations Found: No

Eval Type: Routine done by local agency

Eval Notes: Facility shall include accumulation start dates on totes.

Direction Distance

EDR ID Number Elevation Site Database(s) **EPA ID Number**

DOLLAR GENERAL (Continued)

S117310466

Eval Division: Riverside County Department of Env Health

HW Eval Program: Eval Source: CERS,

Eval General Type: Compliance Evaluation Inspection

01-31-2014 Eval Date: Violations Found: Yes

Eval Type: Routine done by local agency

Eval Notes: Generator inspection

Eval Division: Riverside County Department of Env Health

Eval Program: HW **Eval Source:** CERS,

Eval General Type: Other/Unknown Eval Date: 03-27-2014

Violations Found: No

Eval Type: Other, not routine, done by local agency

Eval Notes: Follow up inspection

Eval Division: Riverside County Department of Env Health

HW Eval Program: Eval Source: CERS,

Eval General Type: Other/Unknown Eval Date: 03-11-2014

Violations Found: Yes

Eval Type: Other, not routine, done by local agency

Eval Notes: Follow up inspection

Eval Division: Riverside County Department of Env Health

Eval Program: HW Eval Source: CERS,

Eval General Type: Compliance Evaluation Inspection

Eval Date: 05-17-2017 Violations Found: Yes

Eval Type: Routine done by local agency

Eval Division: Riverside County Department of Env Health

Eval Program: **Eval Source:** CERS,

Eval General Type: Other/Unknown Eval Date: 07-25-2017

Violations Found:

Eval Type: Other, not routine, done by local agency Riverside County Department of Env Health **Eval Division:**

Eval Program: HW Eval Source: CERS,

Enforcement Action:

Site ID: 391562

Dollar General #13066 Site Name: Site Address: 1323 W RAMSEY ST

Site City: **BANNING** Site Zip: 92220 Enf Action Date: 01-31-2014

Enf Action Type: Notice of Violation (Unified Program)

Enf Action Description: Notice of Violation Issued by the Inspector at the Time of Inspection

Enf Action Division: Riverside County Department of Env Health

Direction Distance

EDR ID Number Elevation Site Database(s) **EPA ID Number**

DOLLAR GENERAL (Continued)

S117310466

Enf Action Program: HW CERS, Enf Action Source:

Site ID: 391562

Site Name: Dollar General #13066 1323 W RAMSEY ST Site Address:

Site City: **BANNING** Site Zip: 92220 Enf Action Date: 03-11-2014

Enf Action Type: Notice of Violation (Unified Program)

Enf Action Description: Notice of Violation Issued by the Inspector at the Time of Inspection

Riverside County Department of Env Health Enf Action Division:

Enf Action Program: HW Enf Action Source: CERS,

Coordinates:

Site ID: 391562

Facility Name: Dollar General #13066

Env Int Type Code: **HMBP** Program ID: 10330021

Ref Point Type Desc: Center of a facility or station.,

Latitude: 33.925930 Longitude: -116.890900

Affiliation:

Affiliation Type Desc: **Document Preparer Entity Name:** ASHLEY CAMPBELL

Affiliation Phone:

Affiliation Type Desc: Facility Mailing Address **Entity Name:** Mailing Address

Affiliation Address: Environmental Compliance, 100 MISSION RIDGE

Affiliation City: Goodlettsville

Affiliation State: TN Affiliation Zip: 37072 Affiliation Phone:

Affiliation Type Desc: Identification Signer Entity Name: Ashley Campbell

COMPLIANCE® AFFAIR SPECIALIST Entity Title:

Affiliation Phone:

Environmental Contact Affiliation Type Desc:

Entity Name: **ERIC VOYLES**

Affiliation Address: Environmental Compliance, 100 MISSION RIDGE

Affiliation City: GOODLETTSVILLE

Affiliation State: TN Affiliation Zip: 37072 Affiliation Phone:

Affiliation Type Desc: Legal Owner

DOLGEN CALIFORNIA, LLC **Entity Name:** Affiliation Address: 100 MISSION RIDGE Affiliation City: GOODLETTSVILLE

Affiliation State: TN

Affiliation Country: **United States**

Direction Distance

EDR ID Number Elevation Site Database(s) **EPA ID Number**

DOLLAR GENERAL (Continued)

S117310466

Affiliation Zip: 37072

Affiliation Phone: (615) 855-4638,

Affiliation Type Desc: **CUPA** District

Entity Name: Riverside Cnty Env Health

Affiliation Address: 4065 County Circle Drive, Room 104

Affiliation City: Riverside Affiliation State: CA Affiliation Zip: 92503

Affiliation Phone: (951) 358-5055,

Affiliation Type Desc: Operator

DOLLAR GENERAL #13066 Entity Name:

Affiliation Phone: (951) 267-9221,

Affiliation Type Desc: Parent Corporation **Entity Name: Dollar General**

Affiliation Phone:

HWTS:

DOLLAR GENERAL STORE #13066 Name:

Address: 1323 W RAMSEY ST City,State,Zip: BANNING, CA 92220 EPA ID: CAL000374269 Create Date: 05/04/2012

Mailing Address: 100 MISSION RDG

Mailing City, State, Zip: GOODLETTSVILLE, TN 370722171

Owner Name: **DOLLAR GENERAL** Owner Address: 100 MISSION RDG

Owner City, State, Zip: GOODLETTSVILLE, TN 370722171

Contact Name: KRISTIN ELLIOTT Contact Address: 100 MISSION RIDGE

City, State, Zip: GOODLETTSVILLE, TN 37072

Facility Status: Active Facility Type: PERMANENT STATE Category: Latitude: 33.925479 -116.891185 Longitude:

NAICS:

EPA ID: CAL000374269

Create Date: 2012-05-04 12:11:46.940

NAICS Code: 45299

NAICS Description: All Other General Merchandise Stores

Issued EPA ID Date: 2012-05-04 12:11:46.94000

Facility Name: **DOLLAR GENERAL STORE #13066**

Facility Address: 1323 W RAMSEY ST

Facility City: **BANNING** Facility State: CA Facility Zip: 92220

MAP FINDINGS Map ID Direction

EDR ID Number Distance Elevation Site **EPA ID Number** Database(s)

D9 **DOLLAR GENERAL STORE #13066** RCRA NonGen / NLR 1024834166 NNE

1323 W RAMSEY ST CAL000374269

1/8-1/4 BANNING, CA 92220

0.162 mi.

853 ft. Site 2 of 2 in cluster D Relative: RCRA NonGen / NLR:

Higher 20120504 Date Form Received by Agency:

Handler Name: **DOLLAR GENERAL STORE #13066** Actual:

Handler Address: 1323 W RAMSEY ST 2412 ft. BANNING, CA 92220 Handler City, State, Zip:

EPA ID: CAL000374269 Contact Name: KRISTIN ELLIOTT Contact Address: 100 MISSION RIDGE

Contact City, State, Zip: GOODLETTSVILLE, TN 37072

Contact Telephone: 615-855-5365

Contact Email: ENVCOMPLIANCE@DOLLARGENERAL.COM

No

EPA Region:

Federal Waste Generator Description: Not a generator, verified Active Site Indicator: Handler Activities Mailing Address: 100 MISSION RDG

Mailing City, State, Zip: GOODLETTSVILLE, TN 37072-2171

Owner Name: DOLLAR GENERAL

Owner Type: Other

Operator Name: KRISTIN ELLIOTT

Operator Type: Other Short-Term Generator Activity: No Importer Activity: No Mixed Waste Generator: No Transporter Activity: No Transfer Facility Activity: No Recycler Activity with Storage: No Small Quantity On-Site Burner Exemption: Nο Smelting Melting and Refining Furnace Exemption: No **Underground Injection Control:** No Off-Site Waste Receipt: No Universal Waste Indicator: Yes Universal Waste Destination Facility: Yes Federal Universal Waste: No Active Site State-Reg Handler: Hazardous Secondary Material Indicator: Ν

2018 GPRA Permit Baseline: Not on the Baseline Not on the Baseline

2018 GPRA Renewals Baseline: 202 GPRA Corrective Action Baseline: No Corrective Action Workload Universe: No Subject to Corrective Action Universe: No

Non-TSDFs Where RCRA CA has Been Imposed Universe: No TSDFs Potentially Subject to CA Under 3004 (u)/(v) Universe: No TSDFs Only Subject to CA under Discretionary Auth Universe: No

Corrective Action Priority Ranking: No NCAPS ranking

Environmental Control Indicator: Nο Institutional Control Indicator: No Human Exposure Controls Indicator: N/A Groundwater Controls Indicator: N/A Significant Non-Complier Universe: No Unaddressed Significant Non-Complier Universe: No Addressed Significant Non-Complier Universe: No Significant Non-Complier With a Compliance Schedule Universe: No

Commercial TSD Indicator:

Direction Distance

Elevation Site Database(s) EPA ID Number

DOLLAR GENERAL STORE #13066 (Continued)

1024834166

EDR ID Number

Handler Date of Last Change: 20180906 Recognized Trader-Importer: No Recognized Trader-Exporter: No Importer of Spent Lead Acid Batteries: No Exporter of Spent Lead Acid Batteries: No Recycler Activity Without Storage: No Manifest Broker: No Sub-Part P Indicator: Nο

Handler - Owner Operator:

Owner/Operator Indicator: Operator

Owner/Operator Name: KRISTIN ELLIOTT

Legal Status: Other

Owner/Operator Address: 100 MISSION RIDGE

Owner/Operator City, State, Zip: GOODLETTS VILLE, TN 37072

Owner/Operator Telephone: 615-855-5365

Owner/Operator Indicator: Owner

Owner/Operator Name: DOLLAR GENERAL

Legal Status: Other

Owner/Operator Address: 100 MISSION RDG

Owner/Operator City, State, Zip: GOODLETTS VILLE, TN 37072-2171

Owner/Operator Telephone: 615-855-4000

Historic Generators:

Receive Date: 20120504 Handler Name: DOLLAR GENERAL STORE #13066

Federal Waste Generator Description: Not a generator, verified

Large Quantity Handler of Universal Waste:

Recognized Trader Importer:

No
Recognized Trader Exporter:

No
Spent Lead Acid Battery Importer:

No
Spent Lead Acid Battery Exporter:

No
Current Record:

Yes

List of NAICS Codes and Descriptions:

NAICS Code: 45299

NAICS Description: ALL OTHER GENERAL MERCHANDISE STORES

Facility Has Received Notices of Violations:

Violations: No Violations Found

Evaluation Action Summary:

Evaluations: No Evaluations Found

Direction Distance

Elevation Site Database(s) **EPA ID Number**

B10 **FAMILY DOLLAR #29074** CERS HAZ WASTE S113025732 North

1481 W RAMSEY ST **HAZNET** N/A

1/8-1/4 BANNING, CA 92220 **CERS** 0.162 mi. **HWTS**

855 ft. Site 3 of 4 in cluster B **CERS HAZ WASTE:** Relative:

Higher FAMILY DOLLAR #29074 Name: 1481 W RAMSEY ST Address: Actual: BANNING, CA 92220 City,State,Zip: 2421 ft.

Site ID: 29619 CERS ID: 10330105

> **CERS** Description: Hazardous Waste Generator

HAZNET:

Name: NEW BANNING C-P-D INC THE

Address: 1481 W RAMSEY ST City,State,Zip: BANNING, CA 922200000 Contact: **INACT PER 96 VQ AD**

Telephone:

Mailing Address: 1481 W RAMSEY ST

1993 Year:

CAL000012228 Gepaid: TSD EPA ID: CAD982524613

CA Waste Code: 541 - Photochemicals/photoprocessing waste

R01 - Recycler Disposal Method:

Tons: 0.0708

Additional Info:

1993 Year:

Gen EPA ID: CAL000012228

Shipment Date: 19930923 Creation Date: 9/12/1995 0:00:00 Receipt Date: 19930923 Manifest ID: 93172003 Trans EPA ID: CAD982524613 TSDF EPA ID: CAD982524613

Waste Code Description: 541 - Photochemicals / photo processing waste

RCRA Code: D011 Meth Code: R01 - Recycler **Quantity Tons:** 0.0708 Waste Quantity: 17 Quantity Unit: G

CERS:

FAMILY DOLLAR #29074 Name: Address: 1481 W RAMSEY ST City,State,Zip: BANNING, CA 92220

Site ID: 29619 CERS ID: 10330105

CERS Description: Chemical Storage Facilities

Evaluation:

Eval General Type: Compliance Evaluation Inspection

Eval Date: 08-04-2020 **EDR ID Number**

Direction Distance

Elevation Site Database(s) EPA ID Number

FAMILY DOLLAR #29074 (Continued)

S113025732

EDR ID Number

Violations Found: No

Eval Type: Routine done by local agency

Eval Notes: ** #42. While on site observed a portion of manifests without

designated facility signatures, was informed completed manifests are

kept in corporate office(s). *7

Eval Division: Riverside County Department of Env Health

Eval Program: HW Eval Source: CERS,

Eval General Type: Compliance Evaluation Inspection

Eval Date: 10-07-2015

Violations Found: No

Eval Type: Routine done by local agency

Eval Division: Riverside County Department of Env Health

Eval Program: HW Eval Source: CERS,

Eval General Type: Compliance Evaluation Inspection

Eval Date: 10-10-2018

Violations Found: No

Eval Type: Routine done by local agency

Eval Division: Riverside County Department of Env Health

Eval Program: HW Eval Source: CERS,

Eval General Type: Compliance Evaluation Inspection

Eval Date: 02-24-2022

Violations Found: No

Eval Type: Routine done by local agency

Eval Division: Riverside County Department of Env Health

Eval Program: HMRRP Eval Source: CERS,

Eval General Type: Compliance Evaluation Inspection

Eval Date: 02-24-2022

Violations Found: No

Eval Type: Routine done by local agency

Eval Notes: Facility is a retail store generating retail wastes including (state

toxins, corrosive acids, universal waste, and bases).

Eval Division: Riverside County Department of Env Health

Eval Program: HW Eval Source: CERS,

Coordinates:

Site ID: 29619

Facility Name: Family Dollar #29074

Env Int Type Code: HWG
Program ID: 10330105

Ref Point Type Desc: Center of a facility or station.,

Latitude: 33.925880 Longitude: -116.892870

Affiliation:

Affiliation Type Desc: Document Preparer Entity Name: JOSE FIGUEROA

Affiliation Phone: ,

Direction Distance

EDR ID Number Elevation Site Database(s) **EPA ID Number**

FAMILY DOLLAR #29074 (Continued)

S113025732

Affiliation Type Desc: **Environmental Contact**

Entity Name: Silvestre Luna Affiliation Address: 1122 Runway Drive

Affiliation City: Stockton Affiliation State: CA Affiliation Zip: 95206 Affiliation Phone:

Affiliation Type Desc: Legal Owner

Entity Name: Dollar Tree Stores, Inc. Affiliation Address: 500 Volvo Parkway Affiliation City: Chesapeake

Affiliation State:

Affiliation Country: **United States** Affiliation Zip: 23320

Affiliation Phone: (866) 377-6420,

Affiliation Type Desc: Operator

Entity Name: Dollar Tree Stores, Inc. Affiliation Phone: (757) 321-5000,

Affiliation Type Desc: **CUPA District**

Entity Name: Riverside Cnty Env Health

Affiliation Address: 4065 County Circle Drive, Room 104

Affiliation City: Riverside Affiliation State: CA Affiliation Zip: 92503

Affiliation Phone: (951) 358-5055.

Affiliation Type Desc: Facility Mailing Address Entity Name: Mailing Address 500 Volvo Parkway Affiliation Address: Affiliation City: Chesapeake

Affiliation State: 23320 Affiliation Zip: Affiliation Phone:

Affiliation Type Desc: Identification Signer **Entity Name:** Jose Figueroa Entity Title: **EH&S Specialist**

Affiliation Phone:

Affiliation Type Desc: Parent Corporation Family Dollar Stores, Inc. **Entity Name:**

Affiliation Phone:

HWTS:

NEW BANNING C-P-D INC THE Name:

Address: 1481 W RAMSEY ST City,State,Zip: BANNING, CA 92220 EPA ID: CAL000012228 Inactive Date: 06/30/1996 Create Date: 11/14/1989

Mailing Address: 1481 W RAMSEY ST Mailing City, State, Zip: BANNING, CA 922200000 MOORE JR HOMER Owner Name:

MAP FINDINGS Map ID Direction

Distance

EDR ID Number Elevation Site Database(s) **EPA ID Number**

FAMILY DOLLAR #29074 (Continued)

S113025732

CAL000374719

Contact Name: **INACT PER 96 VQ AD**

Facility Status: Inactive Facility Type: **PERMANENT** Category: STATE Latitude: 33.925447 Longitude: -116.892949

B11 **FAMILY DOLLAR INC #9074** RCRA NonGen / NLR 1024834353

North 1481 W RAMSEY ST 1/8-1/4 BANNING, CA 92220

0.162 mi.

Relative:

Site 4 of 4 in cluster B 855 ft.

RCRA NonGen / NLR:

Higher 20120521 Date Form Received by Agency:

Handler Name: **FAMILY DOLLAR INC #9074** Actual:

Handler Address: 1481 W RAMSEY ST 2421 ft. Handler City, State, Zip: BANNING, CA 92220-4449

EPA ID: CAL000374719 Contact Name: CONNIE KELCH Contact Address: 500 VOLVO PARKWAY

Contact City, State, Zip: CHESAPEAKE, VA 23320 Contact Telephone: 757-321-5405 Contact Fax: 757-321-5214

Contact Email: CKELCH@DOLLARTREE.COM

EPA Region:

Federal Waste Generator Description: Not a generator, verified Active Site Indicator: Handler Activities 500 VOLVO PARKWAY Mailing Address: CHESAPEAKE, VA 23320-0000

Other

Mailing City, State, Zip:

Owner Name: **FAMILY DOLLAR INC**

Owner Type:

Operator Name: CONNIE KELCH

Operator Type: Other Short-Term Generator Activity: No Importer Activity: No Mixed Waste Generator: No Transporter Activity: No Transfer Facility Activity: No Recycler Activity with Storage: No Small Quantity On-Site Burner Exemption: No Smelting Melting and Refining Furnace Exemption: No **Underground Injection Control:** No Off-Site Waste Receipt: Nο Universal Waste Indicator: Yes Universal Waste Destination Facility: Yes

Federal Universal Waste: No Active Site State-Reg Handler: Hazardous Secondary Material Indicator: Ν Commercial TSD Indicator: No

2018 GPRA Permit Baseline: Not on the Baseline 2018 GPRA Renewals Baseline: Not on the Baseline

202 GPRA Corrective Action Baseline: No Corrective Action Workload Universe: No Subject to Corrective Action Universe: No Non-TSDFs Where RCRA CA has Been Imposed Universe: No TSDFs Potentially Subject to CA Under 3004 (u)/(v) Universe: No TSDFs Only Subject to CA under Discretionary Auth Universe: No

Direction Distance

EDR ID Number Elevation Site Database(s) **EPA ID Number**

FAMILY DOLLAR INC #9074 (Continued)

1024834353

Corrective Action Priority Ranking: No NCAPS ranking

Environmental Control Indicator: No Institutional Control Indicator: No Human Exposure Controls Indicator: N/A Groundwater Controls Indicator: N/A Significant Non-Complier Universe: No Unaddressed Significant Non-Complier Universe: No Addressed Significant Non-Complier Universe: No Significant Non-Complier With a Compliance Schedule Universe: No Handler Date of Last Change: 20180906

Recognized Trader-Importer: No Recognized Trader-Exporter: No Importer of Spent Lead Acid Batteries: No Exporter of Spent Lead Acid Batteries: No Recycler Activity Without Storage: No Manifest Broker: No Sub-Part P Indicator: Nο

Handler - Owner Operator:

Owner/Operator Indicator: Owner

Owner/Operator Name: FAMILY DOLLAR INC

Other Legal Status:

Owner/Operator Address: 500 VOLVO PARKWAY

CHESAPEAKE, VA 23320-0000 Owner/Operator City, State, Zip:

757-321-5000 Owner/Operator Telephone:

Owner/Operator Indicator: Operator

Owner/Operator Name: CONNIE KELCH

Legal Status: Other

Owner/Operator Address: 500 VOLVO PARKWAY Owner/Operator City, State, Zip: CHESAPEAKE, VA 23320

Owner/Operator Telephone: 757-321-5405

Historic Generators:

20120521 Receive Date:

FAMILY DOLLAR INC #9074 Handler Name:

Federal Waste Generator Description: Not a generator, verified

Large Quantity Handler of Universal Waste: No Recognized Trader Importer: No Recognized Trader Exporter: No Spent Lead Acid Battery Importer: No Spent Lead Acid Battery Exporter: No Current Record: Yes

List of NAICS Codes and Descriptions:

45299 NAICS Code:

ALL OTHER GENERAL MERCHANDISE STORES NAICS Description:

Facility Has Received Notices of Violations:

No Violations Found Violations:

Evaluation Action Summary:

Evaluations: No Evaluations Found

Direction Distance

Elevation Site Database(s) **EPA ID Number**

E12 **DESERT PALM CLEANERS CERS HAZ WASTE** 1000262612 NNW

1529 W RAMSEY ST **DRYCLEANERS** N/A

1/8-1/4 BANNING, CA 92220 0.162 mi.

CERS HWTS 857 ft. Site 1 of 5 in cluster E

CERS HAZ WASTE: Relative: Higher **DESERT PALMS CLEANERS** Name:

Address: 1529 W RAMSEY ST Actual: City,State,Zip: BANNING, CA 92220 2423 ft.

Site ID: 24863 CERS ID: 10328248

CERS Description: Hazardous Waste Generator

DRYCLEANERS:

Name: **ERMISCH MY CLEANERS** Address: 1529 W RAMSEY ST BANNING, CA 922200000 City, State, Zip:

EPA Id: CAD981651904

NAICS Code: 81232

NAICS Description: Drycleaning and Laundry Services (except Coin-Operated)

SIC Code: 7211

Power Laundries, Family and Commercial SIC Description:

Create Date: 07/03/1987 Facility Active: No

06/30/2005 Inactive Date:

WOLFRAM AND SON INC Owner Name: Owner Address: 1529 W RAMSEY ST

Owner Telephone:

Contact Name: **CARL WOLFRAM** Contact Address: 1529 W RAMSEY ST

Contact Telephone: O

Mailing Address 1: 43420 DUNLAP RD

Mailing City: **BANNING** Mailing State: CA

Mailing Zip: 922200000 Region Code:

Latitude: 33.925448 Longitude: -116.8935

DESERT PALMS CLEANERS Name: Address: 1529 W RAMSEY ST BANNING, CA 922204451 City,State,Zip:

EPA Id: CAL000291156

NAICS Code: 81232

NAICS Description: Drycleaning and Laundry Services (except Coin-Operated)

SIC Code:

SIC Description: Power Laundries, Family and Commercial

Create Date: 02/14/2005

Facility Active: No

06/30/2008 Inactive Date:

MODESTO PONCE DELEON Owner Name:

Owner Address: 1529 W RAMSEY ST

Owner Telephone: 9517691736

Contact Name: MODESTO PONCE DELEON

Contact Address: 1529 W RAMSEY ST

Contact Telephone: 9518492141 Contact Fax: 9519228781

Mailing Address 1: 1529 W RAMSEY ST **EDR ID Number**

EMI

Direction Distance

EDR ID Number Elevation Site Database(s) **EPA ID Number**

DESERT PALM CLEANERS (Continued)

1000262612

BANNING Mailing City: Mailing State: CA Mailing Zip: 92220 Region Code: 4

Latitude: 33.925485 Longitude: -116.893526

DRYCLEAN SOUTH COAST:

Name: ERMISCH MY CLEANERS, WOLFRAM & SON INC

Address: 1529 W RAMSEY ST City,State,Zip: BANNING, CA 92220

Facility ID: 25024 Application Number: 00810E Permit Number: E03309 Status:

Representative Name: **CARL WOLFRAM** Representative Telephone: 951 8492141 Permit Status: **INACTIVE BCAT Number:** 000233

BCAT Description: DRY CLEANING EQUIP PETROLEUM SOLVENT

CCAT Number: 10

SOLVATION UNIT CCAT Description: UTM East: 509.87200928 UTM North: 3753.6960449 01/01/1990 Application Date: PO Issue Date: 02/08/1979 SIC Code: 7216

ERMISCH MY CLEANERS, WOLFRAM & SON INC Name:

1529 W RAMSEY ST Address: City,State,Zip: BANNING, CA 92220

Facility ID: 25024 **Application Number:** 319132 Permit Number: F3963 Status:

CARL WOLFRAM Representative Name: Representative Telephone: 951 8492141 Permit Status: **INACTIVE BCAT Number:** 000233

BCAT Description: DRY CLEANING EQUIP PETROLEUM SOLVENT

UTM East: 509.87200928 UTM North: 3753.6960449 Application Date: 08/29/1996 PO Issue Date: 11/14/1996 SIC Code: 7216

ERMISCH MY CLEANERS, WOLFRAM & SON INC Name:

Address: 1529 W RAMSEY ST City,State,Zip: BANNING, CA 92220

Facility ID: 25024 **Application Number:** 407702 Permit Number: F55743 Status:

Representative Name: **CARL WOLFRAM** Representative Telephone: 951 8492141 Permit Status: **INACTIVE BCAT Number:** 000233

Direction Distance

EDR ID Number Elevation Site Database(s) **EPA ID Number**

DESERT PALM CLEANERS (Continued)

1000262612

BCAT Description: DRY CLEANING EQUIP PETROLEUM SOLVENT

UTM East: 509.87200928 3753.6960449 UTM North: Application Date: 10/15/2002 PO Issue Date: 10/17/2002 SIC Code: 7216

Name: **DESERT PALM CLEANERS** Address: 1529 W RAMSEY ST City, State, Zip: BANNING, CA 92220

Facility ID: 144384 Application Number: 443262 Permit Number: F76077 Status:

MODASTO PONIE DE LEOW Representative Name:

Representative Telephone: 951 8492141 Permit Status: **ACTIVE BCAT Number:** 000233

DRY CLEANING EQUIP PETROLEUM SOLVENT **BCAT Description:**

UTM East: 509.83999634 UTM North: 3753.6999512 Application Date: 04/29/2005 PO Issue Date: 06/14/2005 NAICS Code: 812320 SIC Code: 7216

EMI:

Name: **ERMISCH MY CLEANERS, WOLFRAM &**

Address: 1529 W RAMSEY

City,State,Zip: BANNING, CA 922200000

1987 Year: County Code: 33 Air Basin: SC Facility ID: 25024 Air District Name: SC SIC Code: 7216

Air District Name: SOUTH COAST AQMD

Total Organic Hydrocarbon Gases Tons/Yr: Reactive Organic Gases Tons/Yr: 1 Carbon Monoxide Emissions Tons/Yr: 0 NOX - Oxides of Nitrogen Tons/Yr: 0 SOX - Oxides of Sulphur Tons/Yr: 0 Particulate Matter Tons/Yr: Part. Matter 10 Micrometers and Smllr Tons/Yr:0

ERMISCH MY CLEANERS, WOLFRAM & Name:

Address: 1529 W RAMSEY

BANNING, CA 922200000 City, State, Zip:

Year: 1990 County Code: 33 Air Basin: SC Facility ID: 25024 Air District Name: SC SIC Code: 7216

Air District Name: SOUTH COAST AQMD

Total Organic Hydrocarbon Gases Tons/Yr: Reactive Organic Gases Tons/Yr: 1

Direction Distance

EDR ID Number Elevation Site Database(s) **EPA ID Number**

DESERT PALM CLEANERS (Continued)

1000262612

Carbon Monoxide Emissions Tons/Yr: 0 NOX - Oxides of Nitrogen Tons/Yr: 0 SOX - Oxides of Sulphur Tons/Yr: 0 Particulate Matter Tons/Yr: Part. Matter 10 Micrometers and Smllr Tons/Yr:0

ERMISCH MY CLEANERS, WOLFRAM & SON INC Name:

Address: 1529 W RAMSEY ST BANNING, CA 922200000 City, State, Zip:

Year: 2002 County Code: 33 Air Basin: SC Facility ID: 25024 Air District Name: SC SIC Code: 7216

Air District Name: SOUTH COAST AQMD

Total Organic Hydrocarbon Gases Tons/Yr: 0 Reactive Organic Gases Tons/Yr: 0 Carbon Monoxide Emissions Tons/Yr: 0 NOX - Oxides of Nitrogen Tons/Yr: 0 SOX - Oxides of Sulphur Tons/Yr: 0 Particulate Matter Tons/Yr: 0 Part. Matter 10 Micrometers and Smllr Tons/Yr:0

ERMISCH MY CLEANERS, WOLFRAM & SON INC Name:

Address: 1529 W RAMSEY ST City,State,Zip: BANNING, CA 922200000

Year: 2003 County Code: 33 Air Basin: SC Facility ID: 25024 Air District Name: SC SIC Code: 7216

Air District Name: SOUTH COAST AQMD

Total Organic Hydrocarbon Gases Tons/Yr: Reactive Organic Gases Tons/Yr: 0 Carbon Monoxide Emissions Tons/Yr: 0 NOX - Oxides of Nitrogen Tons/Yr: 0 SOX - Oxides of Sulphur Tons/Yr: 0 Particulate Matter Tons/Yr: n Part. Matter 10 Micrometers and Smllr Tons/Yr:0

Name: ERMISCH MY CLEANERS, WOLFRAM & SON INC

Address: 1529 W RAMSEY ST BANNING, CA 922200000 City, State, Zip: 2004

Year: County Code: 33 Air Basin: SC Facility ID: 25024 Air District Name: SC SIC Code: 7216

SOUTH COAST AQMD Air District Name:

Total Organic Hydrocarbon Gases Tons/Yr: 0.00848 Reactive Organic Gases Tons/Yr: Carbon Monoxide Emissions Tons/Yr: 0.0332 NOX - Oxides of Nitrogen Tons/Yr: 0.0395 SOX - Oxides of Sulphur Tons/Yr: 0.000237

Direction Distance

EDR ID Number Elevation Site Database(s) **EPA ID Number**

DESERT PALM CLEANERS (Continued)

1000262612

Particulate Matter Tons/Yr: 0.003 Part. Matter 10 Micrometers and Smllr Tons/Yr:0

DESERT PALM CLEANERS Address: 1529 W RAMSEY ST City, State, Zip: BANNING, CA 92220

Year: 2012 County Code: 33 Air Basin: SC Facility ID: 144384 Air District Name: SC SIC Code: 7216

SOUTH COAST AQMD Air District Name:

Total Organic Hydrocarbon Gases Tons/Yr: 0.05225 Reactive Organic Gases Tons/Yr: 0.0209 Carbon Monoxide Emissions Tons/Yr: NOX - Oxides of Nitrogen Tons/Yr: 0 SOX - Oxides of Sulphur Tons/Yr: 0 Particulate Matter Tons/Yr: Part. Matter 10 Micrometers and Smllr Tons/Yr:0

DESERT PALM CLEANERS Name: 1529 W RAMSEY ST Address: City, State, Zip: BANNING, CA 92220

Year: 2013 County Code: 33 Air Basin: SC Facility ID: 144384 Air District Name: SC SIC Code: 7216

Air District Name: SOUTH COAST AQMD

0.069400822139 Total Organic Hydrocarbon Gases Tons/Yr:

Reactive Organic Gases Tons/Yr: 0.06245 Carbon Monoxide Emissions Tons/Yr: 0.03822 NOX - Oxides of Nitrogen Tons/Yr: 0.0455 SOX - Oxides of Sulphur Tons/Yr: 0.00027 Particulate Matter Tons/Yr: 0.00345 Part. Matter 10 Micrometers and Smllr Tons/Yr:0.00345

Name: **DESERT PALM CLEANERS** Address: 1529 W RAMSEY ST BANNING, CA 92220 City, State, Zip:

Year: 2016 County Code: 33 Air Basin: SC 144384 Facility ID: Air District Name: SC SIC Code: 7216

Air District Name: SOUTH COAST AQMD

Total Organic Hydrocarbon Gases Tons/Yr: 1.0173746526 Reactive Organic Gases Tons/Yr: 0.51223 Carbon Monoxide Emissions Tons/Yr: 0.03 NOX - Oxides of Nitrogen Tons/Yr: 0.04 SOX - Oxides of Sulphur Tons/Yr: 0.000243 Particulate Matter Tons/Yr: 0.00308 Part. Matter 10 Micrometers and Smllr Tons/Yr:0.00308

Direction Distance

Elevation Site Database(s) EPA ID Number

DESERT PALM CLEANERS (Continued)

1000262612

EDR ID Number

Name:DESERT PALM CLEANERSAddress:1529 W RAMSEY STCity,State,Zip:BANNING, CA 92220

 Year:
 2017

 County Code:
 33

 Air Basin:
 SC

 Facility ID:
 144384

 Air District Name:
 SC

 SIC Code:
 7216

Air District Name: SOUTH COAST AQMD

Total Organic Hydrocarbon Gases Tons/Yr: 1.0170791981
Reactive Organic Gases Tons/Yr: 0.5121
Carbon Monoxide Emissions Tons/Yr: 0.03
NOX - Oxides of Nitrogen Tons/Yr: 0.03
SOX - Oxides of Sulphur Tons/Yr: 0.0023
Particulate Matter Tons/Yr: 0.00291
Part. Matter 10 Micrometers and Smllr Tons/Yr:0.00291

Name:DESERT PALM CLEANERSAddress:1529 W RAMSEY STCity,State,Zip:BANNING, CA 92220

 Year:
 2018

 County Code:
 33

 Air Basin:
 SC

 Facility ID:
 144384

 Air District Name:
 SC

 SIC Code:
 7216

Air District Name:

Total Organic Hydrocarbon Gases Tons/Yr:

Reactive Organic Gases Tons/Yr:

Carbon Monoxide Emissions Tons/Yr:

NOX - Oxides of Nitrogen Tons/Yr:

SOX - Oxides of Sulphur Tons/Yr:

Particulate Matter Tons/Yr:

SOUTH COAST AQMD

0.038183951965

0.018942

0.03108

0.037

0.0037

0.000222

0.000222

Name:DESERT PALM CLEANERSAddress:1529 W RAMSEY STCity,State,Zip:BANNING, CA 92220

 Year:
 2019

 County Code:
 33

 Air Basin:
 SC

 Facility ID:
 144384

 Air District Name:
 SC

 SIC Code:
 7216

Part. Matter 10 Micrometers and Smllr Tons/Yr:0.002812

Air District Name: SOUTH COAST AQMD Total Organic Hydrocarbon Gases Tons/Yr: 0.046252834458
Reactive Organic Gases Tons/Yr: 0.0229634
Carbon Monoxide Emissions Tons/Yr: 0.0356832
NOX - Oxides of Nitrogen Tons/Yr: 0.04248
SOX - Oxides of Sulphur Tons/Yr: 0.00025488
Particulate Matter Tons/Yr: 0.00322848
Part. Matter 10 Micrometers and Smllr Tons/Yr:0.00322848

CERS:

Name: DESERT PALMS CLEANERS Address: 1529 W RAMSEY ST

Direction Distance

EDR ID Number Elevation **EPA ID Number** Site Database(s)

DESERT PALM CLEANERS (Continued)

1000262612

City, State, Zip: BANNING, CA 92220

Site ID: 24863 10328248 CERS ID:

CERS Description: Chemical Storage Facilities

Violations:

Site ID: 24863

Desert Palms Cleaners Site Name:

Violation Date: 01-28-2015

Citation: HSC 6.95 25508(a)(1) - California Health and Safety Code, Chapter

6.95, Section(s) 25508(a)(1)

Violation Description: Failure to complete and electronically submit a site map with all

required content.

Returned to compliance on 06/16/2015. Violation Notes: Violation Division: Riverside County Department of Env Health

Violation Program: **HMRRP** CERS, Violation Source:

Site ID: 24863

Site Name: **Desert Palms Cleaners**

01-28-2015 Violation Date:

HSC 6.95 25508(a)(1) - California Health and Safety Code, Chapter Citation:

6.95. Section(s) 25508(a)(1)

Violation Description: Failure to establish and electronically submit an adequate emergency

response plan and procedures for a release or threatened release of a

hazardous material.

Violation Notes: Returned to compliance on 06/16/2015. Violation Division: Riverside County Department of Env Health

Violation Program: **HMRRP** Violation Source: CERS,

Site ID: 24863

Site Name: **Desert Palms Cleaners**

Violation Date: 01-12-2021

HSC 6.95 25508(a)(3) - California Health and Safety Code, Chapter Citation:

6.95, Section(s) 25508(a)(3)

Violation Description: Failure to establish and electronically submit an adequate emergency

response plan and procedures for a release or threatened release of a

hazardous material.

Returned to compliance on 04/30/2021. OBSERVATION: Observed an Violation Notes:

incomplete emergency response plan and procedures submitted to CERS. Specifically, Emergency Response/Contingency Plan submitted is blank. CORRECTIVE ACTION: Owner/operator shall update the emergency response

plans and procedures. The following must be included: immediate notification contacts to the appropriate local emergency response personnel and to the unified program agency, procedures for the mitigation of a release or threatened release to minimize any

potential harm or damage to persons, property, or the environment, and evacuation plans and procedures that includes immediate notice for the

business site.

Violation Division: Riverside County Department of Env Health

Violation Program: **HMRRP** Violation Source: CERS,

Site ID: 24863

Site Name: **Desert Palms Cleaners**

Violation Date: 01-28-2015

HSC 6.95 25508(d) - California Health and Safety Code, Chapter 6.95, Citation:

Direction Distance

Elevation Site Database(s) EPA ID Number

DESERT PALM CLEANERS (Continued)

1000262612

EDR ID Number

Section(s) 25508(d)

Violation Description: Failure to complete and/or electronically submit a business plan when

storing/handling a hazardous material at or above reportable

quantities.

Violation Notes: Returned to compliance on 06/16/2015.

Violation Division: Riverside County Department of Env Health

Violation Program: HMRRP
Violation Source: CERS,

Site ID: 24863

Site Name: Desert Palms Cleaners

Violation Date: 01-28-2015

Citation: HSC 6.95 Multiple - California Health and Safety Code, Chapter 6.95,

Section(s) Multiple

Violation Description: Business Plan Program - Administration/Documentation - General

Violation Notes: Returned to compliance on 06/16/2015.
Violation Division: Riverside County Department of Env Health

Violation Program: HMRRP Violation Source: CERS,

Site ID: 24863

Site Name: Desert Palms Cleaners

Violation Date: 01-12-2021

Citation: HSC 6.95 25505(a)(4) - California Health and Safety Code, Chapter

6.95, Section(s) 25505(a)(4)

Violation Description: Failure to provide initial and annual training to all employees in

safety procedures in the event of a release or threatened release of a hazardous material or failure to document and maintain training

records for a minimum of three years.

Violation Notes: Returned to compliance on 01/12/2021. OBSERVATION: No training records

observed/provided during inspection. CORRECTIVE ACTION: Owner/operator

shall provide training to all employees. Documentation shall be retained and be made available for inspection for a minimum period of 3 years from the date of the training. * Training conducted while on

site.

Violation Division: Riverside County Department of Env Health

Violation Program: HMRRP Violation Source: CERS,

Site ID: 24863

Site Name: Desert Palms Cleaners

Violation Date: 01-28-2015

Citation: 19 CCR 6.95 25508(a)(1) - California Code of Regulations, Title 19,

Chapter 6.95, Section(s) 25508(a)(1)

Violation Description: Failure to complete and electronically submit the Business Activities

Page and/or Business Owner Operator Identification Page.

Violation Notes: Returned to compliance on 06/16/2015.
Violation Division: Riverside County Department of Env Health

Violation Program: HMRRP Violation Source: CERS,

Site ID: 24863

Site Name: Desert Palms Cleaners

Violation Date: 01-28-2015

Citation: HSC 6.95 25507 - California Health and Safety Code, Chapter 6.95,

Section(s) 25507

Violation Description: Failure to adequately establish and implement a business plan when

Map ID MAP FINDINGS
Direction

Distance

Elevation Site Database(s) EPA ID Number

DESERT PALM CLEANERS (Continued)

1000262612

EDR ID Number

storing/handling a hazardous material at or above reportable

quantities.

Violation Notes: Returned to compliance on 06/16/2015.
Violation Division: Riverside County Department of Env Health

Violation Program: HMRRP Violation Source: CERS,

Site ID: 24863

Site Name: Desert Palms Cleaners

Violation Date: 01-28-2015

Citation: HSC 6.95 25505(a)(4) - California Health and Safety Code, Chapter

6.95, Section(s) 25505(a)(4)

Violation Description: Failure to provide initial and annual training to all employees in

safety procedures in the event of a release or threatened release of a hazardous material or failure to document and maintain training

records for a minimum of three years.

Returned to compliance on 06/16/2015.

Riverside County Department of Env Health

Violation Division: Riverside
Violation Program: HMRRP
Violation Source: CERS,

Violation Notes:

Site ID: 24863

Site Name: Desert Palms Cleaners

Violation Date: 01-28-2015

Citation: HSC 6.95 25508(a)(1) - California Health and Safety Code, Chapter

6.95, Section(s) 25508(a)(1)

Violation Description: Failure to establish and electronically submit an adequate training

program in safety procedures in the event of a release or threatened

release of a hazardous material.

Violation Notes: Returned to compliance on 06/16/2015.
Violation Division: Riverside County Department of Env Health

Violation Program: HMRRP Violation Source: CERS,

Site ID: 24863

Site Name: Desert Palms Cleaners

Violation Date: 01-28-2015

Citation: HSC 6.95 25508.2 - California Health and Safety Code, Chapter 6.95,

Section(s) 25508.2

Violation Description: Failure to annually review and electronically certify that the

business plan is complete, accurate, and up-to-date.

Violation Notes: Returned to compliance on 06/16/2015.
Violation Division: Riverside County Department of Env Health

Violation Program: HMRRP Violation Source: CERS,

Site ID: 24863

Site Name: Desert Palms Cleaners

Violation Date: 01-12-2021

Citation: 40 CFR 1 265.33 - U.S. Code of Federal Regulations, Title 40, Chapter

1, Section(s) 265.33

Violation Description: Failure to test and maintain as necessary all facility communications

or alarm systems, fire protection equipment, spill control equipment, and decontamination equipment to assure its proper operation in time

of emergency.

Violation Notes: Returned to compliance on 04/30/2021. OBSERVATION: Observed fire

extinguishers not properly maintained. Last serviced 2019. CORRECTIVE

Direction Distance

Elevation Site Database(s) EPA ID Number

DESERT PALM CLEANERS (Continued)

1000262612

EDR ID Number

ACTION: Owner/operator shall properly test and maintain all emergency

equipment. Copies of invoices and pictures of serviced fire extinguishers can be emailed to: rsgarcia@rivco.org, faxed to:

951-791-1778, or I can stop by to review in-person.

Violation Division: Riverside County Department of Env Health

Violation Program: HW Violation Source: CERS,

Site ID: 24863

Site Name: Desert Palms Cleaners

Violation Date: 01-28-2015

Citation: HSC 6.95 25508(a)(1) - California Health and Safety Code, Chapter

6.95, Section(s) 25508(a)(1)

Violation Description: Failure to complete and electronically submit hazardous material

inventory information for all reportable hazardous materials on site

at or above reportable quantities.

Violation Notes: Returned to compliance on 06/16/2015.
Violation Division: Riverside County Department of Env Health

Violation Program: HMRRP Violation Source: CERS,

Site ID: 24863

Site Name: Desert Palms Cleaners

Violation Date: 01-28-2015

Citation: 22 CCR 12 66262.34(f) - California Code of Regulations, Title 22,

Chapter 12, Section(s) 66262.34(f)

Violation Description: Failure to properly label hazardous waste accumulation containers with

the following requirements: "Hazardous Waste", name and address of the

generator, physical and chemical characteristics of the Hazardous

Waste, and starting accumulation date.
Returned to compliance on 02/28/2015.
Riverside County Department of Env Health

Violation Program: HW
Violation Source: CERS,

Evaluation:

Violation Notes:

Violation Division:

Eval General Type: Compliance Evaluation Inspection

Eval Date: 01-12-2021

Violations Found: Yes

Eval Type: Routine done by local agency

Eval Division: Riverside County Department of Env Health

Eval Program: HMRRP Eval Source: CERS,

Eval General Type: Compliance Evaluation Inspection

Eval Date: 01-12-2021 Violations Found: Yes

Eval Type: Routine done by local agency

Eval Notes: ** #43. Manifests are stored in "AQMD Annual Emissions Report"

notebooks. **

Eval Division: Riverside County Department of Env Health

Eval Program: HW Eval Source: CERS,

Eval General Type: Compliance Evaluation Inspection

Eval Date: 01-28-2015

Violations Found: Yes

Direction Distance

Elevation Site Database(s) EPA ID Number

DESERT PALM CLEANERS (Continued)

1000262612

EDR ID Number

Eval Type: Routine done by local agency

Eval Division: Riverside County Department of Env Health

Eval Program: HW Eval Source: CERS,

Eval General Type: Other/Unknown
Eval Date: 04-30-2021

Violations Found: No

Eval Type: Other, not routine, done by local agency
Eval Division: Riverside County Department of Env Health

Eval Program: HMRRP Eval Source: CERS,

Eval General Type: Other/Unknown Eval Date: 04-30-2021

Violations Found: No

Eval Type: Other, not routine, done by local agency
Eval Division: Riverside County Department of Env Health

Eval Program: HW Eval Source: CERS,

Eval General Type: Compliance Evaluation Inspection

Eval Date: 04-03-2018

Violations Found: No

Eval Type: Routine done by local agency

Eval Division: Riverside County Department of Env Health

Eval Program: HW Eval Source: CERS,

Eval General Type: Compliance Evaluation Inspection

Eval Date: 01-28-2015 Violations Found: Yes

Eval Type: Routine done by local agency

Eval Division: Riverside County Department of Env Health

Eval Program: HMRRP
Eval Source: CERS,

Eval General Type: Other/Unknown
Eval Date: 02-27-2015

Violations Found: No

Eval Type: Other, not routine, done by local agency
Eval Notes: Attempted to help with facility CERS submittal.
Eval Division: Riverside County Department of Env Health

Eval Program: HMRRP Eval Source: CERS,

Eval General Type: Compliance Evaluation Inspection

Eval Date: 04-03-2018

Violations Found: No

Eval Type: Routine done by local agency

Eval Division: Riverside County Department of Env Health

Eval Program: HMRRP Eval Source: CERS,

Enforcement Action:

Site ID: 24863

Site Name: Desert Palms Cleaners

Direction Distance

Elevation Site Database(s) EPA ID Number

DESERT PALM CLEANERS (Continued)

1000262612

EDR ID Number

Site Address: 1529 W RAMSEY ST

Site City: BANNING
Site Zip: 92220
Enf Action Date: 01-28-2015

Enf Action Type: Notice of Violation (Unified Program)

Enf Action Description: Notice of Violation Issued by the Inspector at the Time of Inspection

Enf Action Division: Riverside County Department of Env Health

Enf Action Program: HMRRP Enf Action Source: CERS,

Site ID: 24863

Site Name: Desert Palms Cleaners
Site Address: 1529 W RAMSEY ST

Site City: BANNING
Site Zip: 92220
Enf Action Date: 01-28-2015

Enf Action Type: Notice of Violation (Unified Program)

Enf Action Description: Notice of Violation Issued by the Inspector at the Time of Inspection

Enf Action Division: Riverside County Department of Env Health

Enf Action Program: HW Enf Action Source: CERS,

Coordinates:

Site ID: 24863

Facility Name: Desert Palms Cleaners

Env Int Type Code: HWG Program ID: 10328248

Ref Point Type Desc: Center of a facility or station.,

Latitude: 33.925860 Longitude: -116.893280

Affiliation:

Affiliation Type Desc: CUPA District

Entity Name: Riverside Cnty Env Health

Affiliation Address: 4065 County Circle Drive, Room 104

Affiliation City: Riverside
Affiliation State: CA
Affiliation Zip: 92503

Affiliation Phone: (951) 358-5055,

Affiliation Type Desc: Environmental Contact Entity Name: Maria Caballero
Affiliation Address: 624 Falling Leaf Ln

Affiliation City: Banning
Affiliation State: CA
Affiliation Zip: 92220
Affiliation Phone: ,

Affiliation Type Desc: Legal Owner Entity Name: Maria Soto

Affiliation Address: 1529 W Ramsey St

Affiliation City: Banning
Affiliation State: CA

Affiliation Country: United States
Affiliation Zip: 92220

Affiliation Phone: (951) 849-2141,

Direction Distance

Elevation Site Database(s) EPA ID Number

DESERT PALM CLEANERS (Continued)

1000262612

EDR ID Number

Affiliation Type Desc: Parent Corporation
Entity Name: Desert Palms Cleaners

Affiliation Phone: ,

Affiliation Type Desc: Property Owner Entity Name: Carl Wolfram

Affiliation State: CA

Affiliation Country: United States
Affiliation Phone: (951) 634-5885,

Affiliation Type Desc: Facility Mailing Address
Entity Name: Mailing Address
Affiliation Address: 1529 W Ramsey St

Affiliation City: Banning
Affiliation State: CA
Affiliation Zip: 92220
Affiliation Phone:

Affiliation Type Desc: Operator
Entity Name: Maria Cabillero
Affiliation Phone: (951) 849-2141,

Affiliation Type Desc: Document Preparer

Entity Name: Maria Soto

Affiliation Phone: ,

Affiliation Type Desc: Identification Signer

Entity Name: Maria Soto
Entity Title: Owner
Affiliation Phone: ,

HWTS:

Name: DESERT PALMS CLEANERS

 Address:
 1529 W RAMSEY ST

 City, State, Zip:
 BANNING, CA 92220

 EPA ID:
 CAL000466212

 Create Date:
 10/15/2021

Mailing Address: 1529 W RAMSEY ST Mailing City, State, Zip: BANNING, CA 92220 Owner Name: JOSEFINA MARTINEZ Owner Address: 217 DWYER AVE Owner City, State, Zip: BEAUMONT, CA 92223 Contact Name: JOSEFINA MARTINEZ Contact Address: 1529 W RAMSEY ST City,State,Zip: BANNING, CA 92220

Facility Status: Active
Facility Type: PERMANENT
Category: STATE
Latitude: 33.925485
Longitude: -116.893526

Direction Distance

Elevation Site Database(s) EPA ID Number

E13 DESERT PALMS CLEANERS RCRA NonGen / NLR 1024827757
NNW 1529 W RAMSEY ST CAL000358184

NNW 1529 W RAMSEY ST 1/8-1/4 BANNING, CA 92220

0.162 mi.

Relative:

857 ft. Site 2 of 5 in cluster E

RCRA NonGen / NLR:

Higher Date Form Received by Agency: 20211015

Actual: DESERT PALMS CLEANERS

2423 ft. Handler Address: 1529 W RAMSEY ST Handler City, State, Zip: BANNING, CA 92220

Contact Address:

CAL000466212

COntact Name:

MODESTO PONCE DELEON

Contact Address:

1520 W BAMSEY ST

Contact Address: 1529 W RAMSEY ST
Contact City, State, Zip: BANNING, CA 92220
Contact Telephone: 951-849-2141
Contact Fax: 951-922-8781

Contact Email: LEONDEPONCE@VERIZON.NET

EPA Region: 09

Federal Waste Generator Description:

Mailing Address:

Mailing City, State, Zip:

Not a generator, verified
1529 W RAMSEY ST
BANNING, CA 92220

Owner Name: JOSEFINA MARTINEZ

Owner Type: Other

Operator Name: MODESTO PONCE DELEON

Operator Type: Other Short-Term Generator Activity: No Importer Activity: No Mixed Waste Generator: No Transporter Activity: No Transfer Facility Activity: No Recycler Activity with Storage: No Small Quantity On-Site Burner Exemption: Nο Smelting Melting and Refining Furnace Exemption: No **Underground Injection Control:** No Off-Site Waste Receipt: No Universal Waste Indicator: No Universal Waste Destination Facility: No Federal Universal Waste: No

Commercial TSD Indicator: No 2018 GPRA Permit Baseline: No Not on the Baseline

2018 GPRA Renewals Baseline: Not on the Baseline

Ν

202 GPRA Corrective Action Baseline:

Corrective Action Workload Universe:

No Subject to Corrective Action Universe:

No Non-TSDFs Where RCRA CA has Been Imposed Universe:

No TSDFs Potentially Subject to CA Under 3004 (u)/(v) Universe:

No TSDFs Only Subject to CA under Discretionary Auth Universe:

No

Corrective Action Priority Ranking: No NCAPS ranking

Environmental Control Indicator: Nο Institutional Control Indicator: No Human Exposure Controls Indicator: N/A Groundwater Controls Indicator: N/A Significant Non-Complier Universe: No Unaddressed Significant Non-Complier Universe: No Addressed Significant Non-Complier Universe: No Significant Non-Complier With a Compliance Schedule Universe: No

Active Site State-Reg Handler:

Hazardous Secondary Material Indicator:

EDR ID Number

MAP FINDINGS Map ID Direction

Distance

EDR ID Number Elevation Site Database(s) **EPA ID Number**

DESERT PALMS CLEANERS (Continued)

1024827757

Handler Date of Last Change: 20211018 Recognized Trader-Importer: No Recognized Trader-Exporter: No Importer of Spent Lead Acid Batteries: No Exporter of Spent Lead Acid Batteries: No Recycler Activity Without Storage: No Manifest Broker: No Sub-Part P Indicator: Nο

Handler - Owner Operator:

Owner/Operator Indicator: Operator

Owner/Operator Name: MODESTO PONCE DELEON

Legal Status: Other

Owner/Operator Address: 1529 W RAMSEY ST Owner/Operator City, State, Zip: BANNING, CA 92220 Owner/Operator Telephone: 951-849-2141

Owner/Operator Indicator: Owner

Owner/Operator Name: JOSEFINA MARTINEZ

Legal Status: Other

Owner/Operator Address: 217 DWYER AVE Owner/Operator City, State, Zip: BEAUMONT, CA 92223

Owner/Operator Telephone: 909-295-0183

Historic Generators:

Receive Date: 20211015

DESERT PALMS CLEANERS Handler Name:

Federal Waste Generator Description: Not a generator, verified

Large Quantity Handler of Universal Waste: No Recognized Trader Importer: No Recognized Trader Exporter: No Spent Lead Acid Battery Importer: No Spent Lead Acid Battery Exporter: No Current Record: Yes Non Storage Recycler Activity: No Electronic Manifest Broker: No

List of NAICS Codes and Descriptions:

NAICS Code:

NAICS Description: ALL OTHER WASTE MANAGEMENT SERVICES

Facility Has Received Notices of Violations:

Violations: No Violations Found

Evaluation Action Summary:

Evaluations: No Evaluations Found

Date Form Received by Agency: 20211006

DESERT PALMS CLEANERS Handler Name:

1529 W RAMSEY ST Handler Address: Handler City, State, Zip: BANNING, CA 92220-4451

EPA ID: CAL000358184 Contact Name: MARIA SOTO

MAP FINDINGS Map ID Direction

Distance

EDR ID Number Elevation Site Database(s) **EPA ID Number**

DESERT PALMS CLEANERS (Continued)

1024827757

Contact Address: **CHINABERRY**

Contact City, State, Zip: BEAUMONT, CA 92223

Contact Telephone: 650-504-0049

Contact Email: TRINIDAD-MARIA@SBCGLOBAL.NET

EPA Region:

Federal Waste Generator Description: Not a generator, verified

Mailing Address: W RAMSEY ST

BANNING, CA 92220-4451 Mailing City, State, Zip:

Owner Name: MARIA SOTO

Owner Type: Other

Operator Name: MARIA SOTO

Operator Type: Other Short-Term Generator Activity: No Importer Activity: No Mixed Waste Generator: No Transporter Activity: No Transfer Facility Activity: Nο Recycler Activity with Storage: No Small Quantity On-Site Burner Exemption: No Smelting Melting and Refining Furnace Exemption: No **Underground Injection Control:** No Off-Site Waste Receipt: No Universal Waste Indicator: No Universal Waste Destination Facility: No Federal Universal Waste: No Active Site State-Reg Handler: ---Hazardous Secondary Material Indicator: Ν Commercial TSD Indicator: No

2018 GPRA Permit Baseline: Not on the Baseline 2018 GPRA Renewals Baseline: Not on the Baseline

202 GPRA Corrective Action Baseline: No Corrective Action Workload Universe: No Subject to Corrective Action Universe: No Non-TSDFs Where RCRA CA has Been Imposed Universe: No TSDFs Potentially Subject to CA Under 3004 (u)/(v) Universe: No TSDFs Only Subject to CA under Discretionary Auth Universe: No

Corrective Action Priority Ranking: No NCAPS ranking

Environmental Control Indicator: No Institutional Control Indicator: No Human Exposure Controls Indicator: N/A Groundwater Controls Indicator: N/A Significant Non-Complier Universe: No Unaddressed Significant Non-Complier Universe: No Addressed Significant Non-Complier Universe: No Significant Non-Complier With a Compliance Schedule Universe: No Handler Date of Last Change: 20211012

Recognized Trader-Importer: Nο Recognized Trader-Exporter: No Importer of Spent Lead Acid Batteries: No Exporter of Spent Lead Acid Batteries: Nο Recycler Activity Without Storage: No Manifest Broker: No Sub-Part P Indicator: No

Handler - Owner Operator:

Owner/Operator Indicator: Operator

Distance

Elevation Site Database(s) EPA ID Number

DESERT PALMS CLEANERS (Continued)

Owner/Operator Name: MARIA SOTO

Other

Legal Status: Oth

Owner/Operator Address: 1416 CHINABERRY
Owner/Operator City, State, Zip: BEAUMONT, CA 92223

Owner/Operator Telephone: 650-504-0049

Owner/Operator Indicator: Operator

Owner/Operator Name: MARIA SOTO

Legal Status: Other

Owner/Operator Address:1529 W RAMSEY STOwner/Operator City, State, Zip:BANNING, CA 92220Owner/Operator Telephone:951-849-2141

Owner/Operator Indicator: Owner

Owner/Operator Name: MARIA SOTO

Legal Status: Other

Owner/Operator Address: 1416 CHINABERRY LN
Owner/Operator City, State, Zip: BEAUMONT, CA 92223-0000

Owner/Operator Telephone: 650-504-0049

Owner/Operator Indicator: Owner

Owner/Operator Name: MARIA SOTO

Legal Status: Other

Owner/Operator Address: 1416 CHINABERRY
Owner/Operator City, State, Zip: BEAUMONT, CA 92223

Owner/Operator Telephone: 650-504-0049

Historic Generators:

Receive Date: 20211006

Handler Name: DESERT PALMS CLEANERS

Federal Waste Generator Description: Not a generator, verified

Large Quantity Handler of Universal Waste: No Recognized Trader Importer: No Recognized Trader Exporter: No Spent Lead Acid Battery Importer: No Spent Lead Acid Battery Exporter: No Current Record: Yes Non Storage Recycler Activity: No Electronic Manifest Broker: No

Receive Date: 20101025

Handler Name: DESERT PALMS CLEANERS

Federal Waste Generator Description: Not a generator, verified

Large Quantity Handler of Universal Waste:

Recognized Trader Importer:

No
Recognized Trader Exporter:

No
Spent Lead Acid Battery Importer:

No
Spent Lead Acid Battery Exporter:

No
Current Record:

No

List of NAICS Codes and Descriptions:

NAICS Code: 56299

NAICS Description: ALL OTHER WASTE MANAGEMENT SERVICES

Facility Has Received Notices of Violations:

Violations: No Violations Found

EDR ID Number

1024827757

MAP FINDINGS Map ID Direction

Distance

EDR ID Number Elevation Site Database(s) **EPA ID Number**

DESERT PALMS CLEANERS (Continued)

1024827757

Evaluation Action Summary:

Evaluations: No Evaluations Found

E14 **CALIFORNIA COLLISION CENTER** RCRA NonGen / NLR 1024834185 CAL000374326

NNW 1585 W RAMSEY ST 1/8-1/4 BANNING, CA 92220

0.188 mi.

993 ft. Site 3 of 5 in cluster E

Relative: RCRA NonGen / NLR:

Higher Date Form Received by Agency: 20120507 Handler Name: CALIFORNIA COLLISION CENTER Actual:

2429 ft. Handler Address: 1585 W RAMSEY ST Handler City, State, Zip: BANNING, CA 92220

EPA ID: CAL000374326 Contact Name: ANTHONY GONZALEZ Contact Address: 1585 WEST RAMSEY ST Contact City, State, Zip: BANNING, CA 92220 951-849-7400 Contact Telephone:

Contact Fax: 951-849-7400

Contact Email: TONY711962@HOTMAIL.COM

EPA Region: 09

Federal Waste Generator Description: Not a generator, verified Active Site Indicator: Handler Activities Mailing Address: 1585 W RAMSEY ST Mailing City, State, Zip: BANNING, CA 92220-0000

Owner Name: ANTHONY GONZALEZ

Owner Type: Other

Operator Name: ANTHONY GONZALEZ

Operator Type: Other Short-Term Generator Activity: No Importer Activity: No Mixed Waste Generator: No Transporter Activity: No Transfer Facility Activity: No Recycler Activity with Storage: No Small Quantity On-Site Burner Exemption: No Smelting Melting and Refining Furnace Exemption: Nο **Underground Injection Control:** No Off-Site Waste Receipt: No Universal Waste Indicator: Yes Universal Waste Destination Facility: Yes Federal Universal Waste: No Active Site State-Reg Handler: Hazardous Secondary Material Indicator: Ν Commercial TSD Indicator: No

2018 GPRA Permit Baseline: Not on the Baseline 2018 GPRA Renewals Baseline: Not on the Baseline

202 GPRA Corrective Action Baseline: No Corrective Action Workload Universe: No Subject to Corrective Action Universe: No Non-TSDFs Where RCRA CA has Been Imposed Universe: No TSDFs Potentially Subject to CA Under 3004 (u)/(v) Universe: No TSDFs Only Subject to CA under Discretionary Auth Universe: No

Corrective Action Priority Ranking: No NCAPS ranking

Environmental Control Indicator: No

Direction Distance

EDR ID Number Elevation Site Database(s) **EPA ID Number**

CALIFORNIA COLLISION CENTER (Continued)

1024834185

Institutional Control Indicator: No Human Exposure Controls Indicator: N/A Groundwater Controls Indicator: N/A Significant Non-Complier Universe: No Unaddressed Significant Non-Complier Universe: No Addressed Significant Non-Complier Universe: No Significant Non-Complier With a Compliance Schedule Universe: No 20180906 Handler Date of Last Change:

Recognized Trader-Importer: No Recognized Trader-Exporter: No Importer of Spent Lead Acid Batteries: Nο Exporter of Spent Lead Acid Batteries: No Recycler Activity Without Storage: No Manifest Broker: No Sub-Part P Indicator: No

Handler - Owner Operator:

Owner/Operator Indicator: Owner

Owner/Operator Name: ANTHONY GONZALEZ

Legal Status: Other

Owner/Operator Address: 1585 WEST RAMSEY ST Owner/Operator City, State, Zip: BANNING, CA 92220-0000

Owner/Operator Telephone: 951-849-7400

Owner/Operator Indicator: Operator

Owner/Operator Name: ANTHONY GONZALEZ

Legal Status: Other

Owner/Operator Address: 1585 WEST RAMSEY ST Owner/Operator City, State, Zip: BANNING, CA 92220 Owner/Operator Telephone: 951-849-7400

Historic Generators:

20120507 Receive Date: CALIFORNIA COLLISION CENTER Handler Name:

Federal Waste Generator Description: Not a generator, verified

Large Quantity Handler of Universal Waste: No Recognized Trader Importer: No Recognized Trader Exporter: No Spent Lead Acid Battery Importer: No Spent Lead Acid Battery Exporter: No Current Record: Yes

List of NAICS Codes and Descriptions:

NAICS Code:

NAICS Description: AUTOMOTIVE BODY, PAINT, AND INTERIOR REPAIR AND MAINTENANCE

Facility Has Received Notices of Violations:

Violations: No Violations Found

Evaluation Action Summary:

No Evaluations Found **Evaluations:**

Direction
Distance

RCRA NonGen / NLR:

Distance Elevation Site EDR ID Number

EDR ID Number

EPA ID Number

E15 CALIBER COLLISION CENTERS RCRA NonGen / NLR 1027093402

CAL000466961

NNW 1585 W RAMSEY ST 1/8-1/4 BANNING, CA 92220

0.188 mi.

Relative:

993 ft. Site 4 of 5 in cluster E

Higher Date Form Received by Agency: 20211122

Actual: Handler Name: CALIBER COLLISION CENTERS

2429 ft. Handler Address: 1585 W RAMSEY ST Handler City, State, Zip: BANNING, CA 92220

 EPA ID:
 CAL000466961

 Contact Name:
 SHARON LAWERENCE

 Contact Address:
 2941 LAKE VISTA DR

 Contact City, State, Zip:
 LEWISVILLE, TX 75067

 Contact Telephone:
 469-948-9500

 Contact Fax:
 972-906-7214

Contact Email: LICENSEANDPERMITS@CALIBERCOLLISION.COM

EPA Region: 09

Federal Waste Generator Description:

Mailing Address:

Mailing City, State, Zip:

Not a generator, verified
2941 LAKE VISTA DR
LEWISVILLE, TX 75067

Owner Name: CALIBER BODYWORKS LLC

Owner Type: Other

Operator Name: SHARON LAWERENCE

Operator Type: Other Short-Term Generator Activity: No Importer Activity: No Mixed Waste Generator: No Transporter Activity: No Transfer Facility Activity: No Recycler Activity with Storage: No Small Quantity On-Site Burner Exemption: Nο Smelting Melting and Refining Furnace Exemption: No **Underground Injection Control:** No Off-Site Waste Receipt: No Universal Waste Indicator: No Universal Waste Destination Facility: No Federal Universal Waste: No Active Site State-Reg Handler: Hazardous Secondary Material Indicator: Ν

Commercial TSD Indicator: No

2018 GPRA Permit Baseline:

Not on the Baseline
2018 GPRA Renewals Baseline:

Not on the Baseline

202 GPRA Corrective Action Baseline:

Corrective Action Workload Universe:

No Subject to Corrective Action Universe:

No Non-TSDFs Where RCRA CA has Been Imposed Universe:

TSDFs Potentially Subject to CA Under 3004 (u)/(v) Universe:

No TSDFs Only Subject to CA under Discretionary Auth Universe:

No

Corrective Action Priority Ranking: No NCAPS ranking

Environmental Control Indicator: Nο Institutional Control Indicator: No Human Exposure Controls Indicator: N/A Groundwater Controls Indicator: N/A Significant Non-Complier Universe: No Unaddressed Significant Non-Complier Universe: No Addressed Significant Non-Complier Universe: No Significant Non-Complier With a Compliance Schedule Universe: No

Direction Distance

EDR ID Number Elevation Site Database(s) **EPA ID Number**

CALIBER COLLISION CENTERS (Continued)

1027093402

Handler Date of Last Change: 20211129 Recognized Trader-Importer: No Recognized Trader-Exporter: No Importer of Spent Lead Acid Batteries: No Exporter of Spent Lead Acid Batteries: No Recycler Activity Without Storage: No Manifest Broker: No Sub-Part P Indicator: Nο

Handler - Owner Operator:

Owner/Operator Indicator: Owner

Owner/Operator Name: CALIBER BODYWORKS LLC

Legal Status: Other

Owner/Operator Address: 7 OLDFIELD BLVD Owner/Operator City, State, Zip: **IRVINE, CA 92618** Owner/Operator Telephone: 469-948-9500

Owner/Operator Indicator: Operator

Owner/Operator Name: SHARON LAWERENCE

Legal Status: Other

Owner/Operator Address: 2941 LAKE VISTA DR Owner/Operator City, State, Zip: LEWISVILLE, TX 75067

Owner/Operator Telephone: 469-948-9500

Historic Generators:

Receive Date: 20211122

CALIBER COLLISION CENTERS Handler Name:

Federal Waste Generator Description: Not a generator, verified

Large Quantity Handler of Universal Waste: No Recognized Trader Importer: No Recognized Trader Exporter: No Spent Lead Acid Battery Importer: No Spent Lead Acid Battery Exporter: No Current Record: Yes Non Storage Recycler Activity: No Electronic Manifest Broker: No

List of NAICS Codes and Descriptions:

NAICS Code: 811121

NAICS Description: AUTOMOTIVE BODY, PAINT, AND INTERIOR REPAIR AND MAINTENANCE

Facility Has Received Notices of Violations:

Violations: No Violations Found

Evaluation Action Summary:

No Evaluations Found **Evaluations:**

Direction Distance

EDR ID Number Elevation Site Database(s) **EPA ID Number**

E16 **RAMSEY STREET FORD** RCRA-SQG 1000427127 NNW 1585 W RAMSEY ST **CERS HAZ WASTE** CAD982400798

1/8-1/4 BANNING, CA 92220

0.188 mi. **ECHO** 993 ft. Site 5 of 5 in cluster E **HAZNET CERS** Relative:

Higher RCRA-SQG: Actual:

Date Form Received by Agency: 19941129 2429 ft.

RAMSEY STREET FORD Handler Name:

Handler Address: 1585 W RAMSEY ST Handler City, State, Zip: BANNING, CA 92220 EPA ID: CAD982400798 Contact Name: LOU RODEMAN Contact Address: 1585 W RAMSEY ST Contact City, State, Zip: BANNING, CA 92220 909-849-6221

Contact Telephone: EPA Region: 09 Land Type: Private

Federal Waste Generator Description: **Small Quantity Generator**

Handler Activities Active Site Indicator:

State District Owner: CA State District: 4

Mailing Address: 1585 W RAMSEY ST Mailing City, State, Zip: BANNING, CA 92220

Owner Name: RAMSEY STREET AUTOMOTIVE INC Owner Type: Private

Operator Name: **NOT REQUIRED**

Operator Type: Private Short-Term Generator Activity: No Importer Activity: No Mixed Waste Generator: Nο Transporter Activity: No Transfer Facility Activity: No Recycler Activity with Storage: No Small Quantity On-Site Burner Exemption: No Smelting Melting and Refining Furnace Exemption: No **Underground Injection Control:** No Off-Site Waste Receipt: No Universal Waste Indicator: No Universal Waste Destination Facility: No Federal Universal Waste: Nο Active Site State-Reg Handler: Hazardous Secondary Material Indicator: NN Commercial TSD Indicator: Nο

2018 GPRA Permit Baseline: Not on the Baseline 2018 GPRA Renewals Baseline: Not on the Baseline

202 GPRA Corrective Action Baseline: No Corrective Action Workload Universe: No Subject to Corrective Action Universe: No Non-TSDFs Where RCRA CA has Been Imposed Universe: Nο TSDFs Potentially Subject to CA Under 3004 (u)/(v) Universe: No TSDFs Only Subject to CA under Discretionary Auth Universe: No

Corrective Action Priority Ranking: No NCAPS ranking

Environmental Control Indicator: No Institutional Control Indicator: No N/A Human Exposure Controls Indicator: Groundwater Controls Indicator: N/A **FINDS**

HWTS

Direction Distance

Elevation Site Database(s) EPA ID Number

RAMSEY STREET FORD (Continued)

1000427127

EDR ID Number

Significant Non-Complier Universe: No Unaddressed Significant Non-Complier Universe: No Addressed Significant Non-Complier Universe: No Significant Non-Complier With a Compliance Schedule Universe: No Handler Date of Last Change: 20020627 Recognized Trader-Importer: No Recognized Trader-Exporter: No Importer of Spent Lead Acid Batteries: No Exporter of Spent Lead Acid Batteries: No Sub-Part P Indicator: No

Handler - Owner Operator:

Owner/Operator Indicator: Operator

Owner/Operator Name: NOT REQUIRED

Legal Status: Private

Owner/Operator Address: NOT REQUIRED

Owner/Operator City, State, Zip: NOT REQUIRED, ME 99999

Owner/Operator Telephone: 415-555-1212

Owner/Operator Indicator: Owner
Owner/Operator Name: RAMSEY STREET AUTOMOTIVE INC
Legal Status: Private

Owner/Operator Address:1585 W RAMSEY STOwner/Operator City, State, Zip:BANNING, CA 92220Owner/Operator Telephone:909-849-6221

Historic Generators:

Receive Date: 19941129

Handler Name: RAMSEY STREET FORD

Federal Waste Generator Description: Small Quantity Generator

State District Owner:

CA
Large Quantity Handler of Universal Waste:

No
Recognized Trader Importer:

No
Recognized Trader Exporter:

No
Spent Lead Acid Battery Importer:

No
Spent Lead Acid Battery Exporter:

No
Current Record:

Yes

List of NAICS Codes and Descriptions:

NAICS Codes: No NAICS Codes Found

Facility Has Received Notices of Violations:

Violations: No Violations Found

Evaluation Action Summary:

Evaluations: No Evaluations Found

CERS HAZ WASTE:

Name: CALIBER COLLISION CENTER - BANNING

Address: 1585 W RAMSEY ST City, State, Zip: BANNING, CA 92220

Site ID: 599191

Direction Distance

EDR ID Number Elevation Site Database(s) **EPA ID Number**

RAMSEY STREET FORD (Continued)

1000427127

CERS ID: 10887766

CERS Description: Hazardous Waste Generator

FINDS:

Registry ID: 110002804001

Click Here for FRS Facility Detail Report:

Environmental Interest/Information System:

California Hazardous Waste Tracking System - Datamart (HWTS-DATAMART) provides California with information on hazardous waste shipments for generators, transporters, and treatment, storage, and disposal

facilities.

RCRAInfo is a national information system that supports the Resource Conservation and Recovery Act (RCRA) program through the tracking of events and activities related to facilities that generate, transport, and treat, store, or dispose of hazardous waste. RCRAInfo allows RCRA

program staff to track the notification, permit, compliance, and

corrective action activities required under RCRA.

Click this hyperlink while viewing on your computer to access additional FINDS: detail in the EDR Site Report.

ECHO:

1000427127 Envid: Registry ID: 110002804001

DFR URL: http://echo.epa.gov/detailed-facility-report?fid=110002804001

RAMSEY STREET FORD Name: 1585 W RAMSEY ST Address: City, State, Zip: BANNING, CA 92220

HAZNET:

Tons:

RAMSEY STREET FORD Name: Address: 1585 W RAMSEY ST BANNING, CA 922200000 City,State,Zip: SERVICE MANAGER Contact:

9518496221 Telephone: Mailing Address: PO BOX 829

2009 Year:

Gepaid: CAD982400798 TSD EPA ID: CAT080013352

CA Waste Code: 223 - Unspecified oil-containing waste

H039 - Other Recovery Of Reclamation For Reuse Including Acid Disposal Method:

Regeneration, Organics Recovery Ect

Tons: 0.1251

Year: 2009

CAD982400798 Gepaid: TSD EPA ID: CAT080013352

CA Waste Code: 135 - Unspecified aqueous solution

0.126

Disposal Method: H039 - Other Recovery Of Reclamation For Reuse Including Acid

Regeneration, Organics Recovery Ect

Year: 2009

Gepaid: CAD982400798

Direction Distance

EDR ID Number Elevation Site **EPA ID Number** Database(s)

RAMSEY STREET FORD (Continued)

1000427127

TSD EPA ID: CAT080013352

343 - Unspecified organic liquid mixture CA Waste Code:

H039 - Other Recovery Of Reclamation For Reuse Including Acid Disposal Method:

Regeneration, Organics Recovery Ect

Tons: 0.136

2008 Year:

Gepaid: CAD982400798 TSD EPA ID: CAT080013352

CA Waste Code: 343 - Unspecified organic liquid mixture

Disposal Method: H039 - Other Recovery Of Reclamation For Reuse Including Acid

Regeneration, Organics Recovery Ect

Tons: 0.204

Year: 2008

Gepaid: CAD982400798 TSD EPA ID: CAD097030993

CA Waste Code: 352 - Other organic solids

Disposal Method: H141 - Storage, Bulking, And/Or Transfer Off Site--No

Treatment/Reovery (H010-H129) Or (H131-H135)

Tons: 0.15

Year: 2007

Gepaid: CAD982400798 TSD EPA ID: CAD097030993

CA Waste Code: 352 - Other organic solids

Disposal Method: H141 - Storage, Bulking, And/Or Transfer Off Site--No

Treatment/Reovery (H010-H129) Or (H131-H135)

Tons: 0.07

2007 Year:

Gepaid: CAD982400798 TSD EPA ID: CAT080013352

CA Waste Code: 343 - Unspecified organic liquid mixture

Disposal Method: H039 - Other Recovery Of Reclamation For Reuse Including Acid

Regeneration, Organics Recovery Ect

0.187 Tons:

2006 Year:

Gepaid: CAD982400798 TSD EPA ID: CAD097030993

CA Waste Code: 352 - Other organic solids

Disposal Method: R01 - Recycler

Tons: 0.0625

Year: 2006

Gepaid: CAD982400798 TSD EPA ID: CAT080033681

CA Waste Code: 352 - Other organic solids

Disposal Method: R01 - Recycler

Tons: 0.035

2006 Year:

Gepaid: CAD982400798 TSD EPA ID: CAT080013352

CA Waste Code: 343 - Unspecified organic liquid mixture

Disposal Method: R01 - Recycler

Direction Distance

EDR ID Number Elevation Site Database(s) **EPA ID Number**

RAMSEY STREET FORD (Continued)

1000427127

Tons: 0.561

> Click this hyperlink while viewing on your computer to access 31 additional CA HAZNET: record(s) in the EDR Site Report.

Additional Info:

Year: 2008

Gen EPA ID: CAD982400798

Shipment Date: 20080412

Creation Date: 6/25/2008 18:30:27 Receipt Date: 20080423 Manifest ID: 004547861JJK Trans EPA ID: CAD028277036

Trans Name: ASBURY ENVIRONMENTAL SERVICES

TSDF EPA ID: CAT080013352

Trans Name: DEMENNO / KERDOON

Waste Code Description: 343 - Unspecified organic liquid mixture

RCRA Code: D018

H039 - Other Recovery Of Reclamation For Reuse Including Acid Meth Code:

Regeneration, Organics Recovery Ect

Quantity Tons: 0.17 50 Waste Quantity: Quantity Unit: G Additional Code 1: D001

Shipment Date: 20080412

6/25/2008 18:30:27 Creation Date: Receipt Date: 20080423 Manifest ID: 004547861JJK Trans EPA ID: CAD028277036

Trans Name: ASBURY ENVIRONMENTAL SERVICES

TSDF EPA ID: CAT080013352

DEMENNO / KERDOON Trans Name:

Waste Code Description: 343 - Unspecified organic liquid mixture

RCRA Code:

Meth Code: H039 - Other Recovery Of Reclamation For Reuse Including Acid

Regeneration, Organics Recovery Ect

Quantity Tons: 0.034 Waste Quantity: 10 Quantity Unit: G Additional Code 1: D001

Shipment Date: 20080317

Creation Date: 5/21/2008 18:30:28

Receipt Date: 20080328 Manifest ID: 003558534JJK Trans EPA ID: CAD028277036

ASBURY ENVIRONMENTAL SERVICES Trans Name:

TSDF EPA ID: CAD097030993

Trans Name: SIEMENS WATER TECHNOLOGIES CORP

Waste Code Description: 352 - Other organic solids

H141 - Storage, Bulking, And/Or Transfer Off Site--No Meth Code:

Treatment/Reovery (H010-H129) Or (H131-H135)

Quantity Tons: 0.15 Waste Quantity: 300

Direction Distance

EDR ID Number Elevation Site Database(s) **EPA ID Number**

RAMSEY STREET FORD (Continued)

1000427127

Quantity Unit: Ρ

Additional Info:

Year: 2000

Gen EPA ID: CAD982400798

Shipment Date: 20000711

8/16/2000 0:00:00 Creation Date: Receipt Date: 20000711 Manifest ID: 20221851 Trans EPA ID: CAD028277036 TSDF EPA ID: CAT080025711

Waste Code Description: 134 - Aqueous solution with <10% total organic residues

Meth Code: H01 - Transfer Station

Quantity Tons: 0.462 Waste Quantity: 110 Quantity Unit: G

Shipment Date: 20000523 Creation Date: 7/12/2000 0:00:00 Receipt Date: 20000523 Manifest ID: 20093024 Trans EPA ID: CAD028277036 TSDF EPA ID: CAT080025711

Waste Code Description: 134 - Aqueous solution with <10% total organic residues

Meth Code: H01 - Transfer Station

Quantity Tons: 0.231 Waste Quantity: 55 Quantity Unit: G

Shipment Date: 20000414

Creation Date: 5/30/2000 0:00:00 Receipt Date: 20000414 Manifest ID: 99772825 Trans EPA ID: CAD028277036 TSDF EPA ID: CAT080025711

Waste Code Description: 134 - Aqueous solution with <10% total organic residues

Meth Code: H01 - Transfer Station

0.462 Quantity Tons: Waste Quantity: 110 Quantity Unit: G

Shipment Date: 20000210 Creation Date: 4/4/2000 0:00:00 Receipt Date: 20000210 Manifest ID: 99772850 Trans EPA ID: CAD028277036 TSDF EPA ID: CAT080025711

Waste Code Description: 134 - Aqueous solution with <10% total organic residues

Meth Code: H01 - Transfer Station

Quantity Tons: 0.462 Waste Quantity: 110 Quantity Unit: G

Additional Info:

Year: 2009

Direction Distance

EDR ID Number Elevation Site Database(s) **EPA ID Number**

RAMSEY STREET FORD (Continued)

1000427127

Gen EPA ID: CAD982400798

Shipment Date: 20090224

Creation Date: 4/14/2009 18:30:22 Receipt Date: 20090304 Manifest ID: 004548395JJK Trans EPA ID: CAD028277036

Trans Name: ASBURY ENVIRONMENTAL SERVICES

TSDF EPA ID: CAT080013352 Trans Name: DEMENNO / KERDOON

Waste Code Description: 343 - Unspecified organic liquid mixture

D018 RCRA Code:

H039 - Other Recovery Of Reclamation For Reuse Including Acid Meth Code:

Regeneration, Organics Recovery Ect

Quantity Tons: 0.102 Waste Quantity: 30 Quantity Unit: G Additional Code 1: D001

Shipment Date: 20090224

Creation Date: 4/14/2009 18:30:22 Receipt Date: 20090304 Manifest ID: 004548395JJK

Trans Name: ASBURY ENVIRONMENTAL SERVICES

TSDF EPA ID: CAT080013352

Trans Name: DEMENNO / KERDOON

Waste Code Description: 135 - Unspecified aqueous solution

Meth Code: H039 - Other Recovery Of Reclamation For Reuse Including Acid

CAD028277036

Regeneration, Organics Recovery Ect

Quantity Tons: 0.126 Waste Quantity: 30 Quantity Unit: G

Trans EPA ID:

Shipment Date: 20090224 Creation Date: 4/14/2009 18:30:22 Receipt Date: 20090304 Manifest ID: 004548395JJK Trans EPA ID: CAD028277036

ASBURY ENVIRONMENTAL SERVICES Trans Name:

TSDF EPA ID: CAT080013352

DEMENNO / KERDOON Trans Name:

Waste Code Description: 223 - Unspecified oil-containing waste

H039 - Other Recovery Of Reclamation For Reuse Including Acid Meth Code:

Regeneration, Organics Recovery Ect

Quantity Tons: 0.1251 Waste Quantity: 30 Quantity Unit: G

Shipment Date: 20090224 Creation Date: 4/14/2009 18:30:22 Receipt Date: 20090304 Manifest ID: 004548395JJK Trans EPA ID: CAD028277036

Trans Name: ASBURY ENVIRONMENTAL SERVICES

TSDF EPA ID: CAT080013352

Trans Name: DEMENNO / KERDOON

Direction Distance

EDR ID Number Elevation Site Database(s) **EPA ID Number**

RAMSEY STREET FORD (Continued)

1000427127

Waste Code Description: 343 - Unspecified organic liquid mixture

RCRA Code: D018

Meth Code: H039 - Other Recovery Of Reclamation For Reuse Including Acid

Regeneration, Organics Recovery Ect

Quantity Tons: 0.034 Waste Quantity: 10 Quantity Unit: G Additional Code 1: D001

Additional Info:

2005 Year:

Gen EPA ID: CAD982400798

Shipment Date: 20051018

Creation Date: 12/22/2006 18:30:28

Receipt Date: 20051018 Manifest ID: 24371071 Trans EPA ID: TXR000050930

Trans Name: SAFETY-KLEEN SYSTEMS INC

TSDF EPA ID: CAT080013352

Trans Name: DEMENNO / KERDOON

CAT080013352 TSDF Alt EPA ID:

Waste Code Description: 222 - Oil/water separation sludge

Meth Code: R01 - Recycler Quantity Tons: 0.89655 Waste Quantity: 215 Quantity Unit:

Shipment Date: 20050721

Creation Date: 10/28/2005 18:30:54

Receipt Date: 20050728 Manifest ID: 24476894 Trans EPA ID: CAD028277036

Trans Name: ASBURY ENVIRONMENTAL SERVICES

TSDF EPA ID: CAT080033681 Trans Name: D/K ENVIRONMENTAL TSDF Alt EPA ID: CAT080033681 Waste Code Description: 352 - Other organic solids

Meth Code: R01 - Recycler

Quantity Tons: 0.125 Waste Quantity: 250 Quantity Unit:

Shipment Date: 20050331

Creation Date: 6/12/2005 18:30:59

Receipt Date: 20050331 Manifest ID: 24262998 TXR000050930 Trans EPA ID:

SAFETY-KLEEN SYSTEMS INC Trans Name:

TSDF EPA ID: CAT080013352 Trans Name: DEMENNO/KERDOON

TSDF Alt EPA ID: CAT080013352

Waste Code Description: 222 - Oil/water separation sludge

R01 - Recycler Meth Code: Quantity Tons: 1.1676 Waste Quantity: 280 **Quantity Unit:** G

Direction Distance

Elevation Site Database(s) EPA ID Number

RAMSEY STREET FORD (Continued)

1000427127

EDR ID Number

Additional Info:

Year: 1999

Gen EPA ID: CAD982400798

Shipment Date: 19991109

 Creation Date:
 1/11/2000 0:00:00

 Receipt Date:
 19991109

 Manifest ID:
 99127000

 Trans EPA ID:
 CAD028277036

 TSDF EPA ID:
 CAT080025711

Waste Code Description: 134 - Aqueous solution with <10% total organic residues

Meth Code: H01 - Transfer Station

Quantity Tons: 0.462
Waste Quantity: 110
Quantity Unit: G

Shipment Date: 19990903

Creation Date: 10/26/1999 0:00:00

 Receipt Date:
 19990903

 Manifest ID:
 99242474

 Trans EPA ID:
 CAD028277036

 TSDF EPA ID:
 CAT080013352

Waste Code Description: 133 - Aqueous solution with 10% or more total organic residues

Meth Code: R01 - Recycler

Quantity Tons: 0.417
Waste Quantity: 100
Quantity Unit: G

Shipment Date: 19990802

 Creation Date:
 9/23/1999 0:00:00

 Receipt Date:
 19990802

 Manifest ID:
 98501178

 Trans EPA ID:
 CAD028277036

 TSDF EPA ID:
 CAT080025711

Waste Code Description: 134 - Aqueous solution with <10% total organic residues

Meth Code: H01 - Transfer Station

Quantity Tons:0.336Waste Quantity:80Quantity Unit:G

 Shipment Date:
 19990415

 Creation Date:
 5/27/1999 0:00:00

 Receipt Date:
 19990415

 Manifest ID:
 98847014

 Trans EPA ID:
 CAD028277036

 TSDF EPA ID:
 CAT080025711

 TSDF Alt EPA ID:
 CAT080025711

Waste Code Description: 134 - Aqueous solution with <10% total organic residues

Meth Code: H01 - Transfer Station

Quantity Tons:0.252Waste Quantity:60Quantity Unit:G

 Shipment Date:
 19990224

 Creation Date:
 4/5/1999 0:00:00

 Manifest ID:
 98501190

Direction Distance

EDR ID Number Elevation Site Database(s) **EPA ID Number**

RAMSEY STREET FORD (Continued)

1000427127

Trans EPA ID: CAD028277036 TSDF EPA ID: CAT080025711

Waste Code Description: 134 - Aqueous solution with <10% total organic residues

Meth Code: - Not reported

Quantity Tons: 0.21 Waste Quantity: 50 Quantity Unit: G

Additional Info:

TSDF EPA ID:

Year: 1998

Gen EPA ID: CAD982400798

Shipment Date: 19981230 Creation Date: 3/1/1999 0:00:00 Receipt Date: 19981230 Manifest ID: 98505841 Trans EPA ID: CAD028277036 TSDF EPA ID: CAT080025711

Waste Code Description: 134 - Aqueous solution with <10% total organic residues

Meth Code: H01 - Transfer Station

0.252 Quantity Tons: Waste Quantity: 60 Quantity Unit: G

Shipment Date: 19980827 11/2/1998 0:00:00 Creation Date: 19980827 Receipt Date: Manifest ID: 98168255 Trans EPA ID: CAD028277036

CAT080013352 Waste Code Description: 133 - Aqueous solution with 10% or more total organic residues

R01 - Recycler Meth Code: Quantity Tons: 0.4587 Waste Quantity: 110 Quantity Unit: G

Shipment Date: 19980722 Creation Date: 10/1/1998 0:00:00 Receipt Date: 19980723 Manifest ID: 98162552 Trans EPA ID: CAD028277036 TSDF EPA ID: CAT080013352

Waste Code Description: 133 - Aqueous solution with 10% or more total organic residues

R01 - Recycler Meth Code: 0.2919 Quantity Tons: Waste Quantity: 70 Quantity Unit: G

19980618 Shipment Date: Creation Date: 9/3/1998 0:00:00 Receipt Date: 19980619 Manifest ID: 98260190 Trans EPA ID: CAD028277036 TSDF EPA ID: CAT080013352 TSDF Alt EPA ID: CAT080013352

Waste Code Description: 133 - Aqueous solution with 10% or more total organic residues

Meth Code: R01 - Recycler

Direction Distance

EDR ID Number Elevation Site Database(s) **EPA ID Number**

RAMSEY STREET FORD (Continued)

1000427127

Quantity Tons: 0.2085 Waste Quantity: 50 Quantity Unit: G

Shipment Date: 19980220 Creation Date: 5/8/1998 0:00:00 Receipt Date: 19980220 Manifest ID: 96835038 Trans EPA ID: CAD028277036 TSDF EPA ID: CAT080013352 TSDF Alt EPA ID: CAT080013352

Waste Code Description: 222 - Oil/water separation sludge

Meth Code: R01 - Recycler

Quantity Tons: 0.417 Waste Quantity: 100 Quantity Unit: G

Shipment Date: 19980220 Creation Date: 5/8/1998 0:00:00 Receipt Date: 19980220 Manifest ID: 96835032 Trans EPA ID: CAD028277036 TSDF EPA ID: CAT080013352

Waste Code Description: 222 - Oil/water separation sludge

Meth Code: R01 - Recycler Quantity Tons: 3.4402 Waste Quantity: 825 Quantity Unit: G

Shipment Date: 19980122 Creation Date: 4/16/1998 0:00:00 Receipt Date: 19980123 Manifest ID: 97231079 Trans EPA ID: CAD028277036 TSDF EPA ID: CAT080013352 TSDF Alt EPA ID: CAT080013352

Waste Code Description: 133 - Aqueous solution with 10% or more total organic residues

Meth Code: R01 - Recycler **Quantity Tons:** 0.4587 Waste Quantity: 110

Quantity Unit: G

Additional Info:

Year: 2007

Gen EPA ID: CAD982400798

Shipment Date: 20070130 Creation Date: 8/9/2007 18:30:52 Receipt Date: 20070207 002117252JJK Manifest ID: Trans EPA ID: CAD028277036

Trans Name: ASBURY ENVIRONMENTAL SERVICES

TSDF EPA ID: CAT080013352 Trans Name: DEMENNO/KERDOON

Waste Code Description: 343 - Unspecified organic liquid mixture

RCRA Code:

H039 - Other Recovery Of Reclamation For Reuse Including Acid Meth Code:

Direction Distance

Elevation Site Database(s) EPA ID Number

RAMSEY STREET FORD (Continued)

1000427127

EDR ID Number

Regeneration, Organics Recovery Ect

Quantity Tons:0.187Waste Quantity:55Quantity Unit:GAdditional Code 1:D001

 Shipment Date:
 20070130

 Creation Date:
 8/9/2007 18:30:32

 Receipt Date:
 20070208

 Manifest ID:
 002117251JJK

 Trans EPA ID:
 CAD028277036

Trans Name: ASBURY ENVIRONMENTAL SERVICES

TSDF EPA ID: CAD097030993

Trans Name: SIEMENS WATER TECHNOLOGIES CORP

Waste Code Description: 352 - Other organic solids

Meth Code: H141 - Storage, Bulking, And/Or Transfer Off Site--No

Treatment/Reovery (H010-H129) Or (H131-H135)

Quantity Tons:0.07Waste Quantity:140Quantity Unit:P

Additional Info:

Year: 1994

Gen EPA ID: CAD982400798

 Shipment Date:
 19941220

 Creation Date:
 3/28/1996 0:00:00

 Receipt Date:
 19941221

 Manifest ID:
 93703365

 Trans EPA ID:
 CAD028277036

 TSDF EPA ID:
 CAT080013352

 TSDF Alt EPA ID:
 CAT080013352

Waste Code Description: 135 - Unspecified aqueous solution

Meth Code: R01 - Recycler

Quantity Tons:0.42Waste Quantity:100Quantity Unit:G

Shipment Date: 19940819

Creation Date: 10/16/1995 0:00:00

 Receipt Date:
 19940819

 Manifest ID:
 93722237

 Trans EPA ID:
 CAD028277036

 TSDF EPA ID:
 CAT080013352

Waste Code Description: 135 - Unspecified aqueous solution

Meth Code: R01 - Recycler

Quantity Tons:0.231Waste Quantity:55Quantity Unit:G

 Shipment Date:
 19940607

 Creation Date:
 3/26/1996 0:00:00

 Receipt Date:
 19940608

 Manifest ID:
 93718447

 Trans EPA ID:
 CAD028277036

 TSDF EPA ID:
 CAT080025711

Waste Code Description: 135 - Unspecified aqueous solution

Direction Distance

EDR ID Number Elevation Site Database(s) **EPA ID Number**

RAMSEY STREET FORD (Continued)

1000427127

Meth Code: R01 - Recycler

0.231 Quantity Tons: Waste Quantity: 55 Quantity Unit: G

Shipment Date: 19940308 Creation Date: 3/25/1996 0:00:00 Receipt Date: 19940308 Manifest ID: 93322263 Trans EPA ID: CAD028277036 TSDF EPA ID: CAT080013352 TSDF Alt EPA ID: CAT080013352

Waste Code Description: 135 - Unspecified aqueous solution

Meth Code: R01 - Recycler

Quantity Tons: 0.231 Waste Quantity: 55 Quantity Unit: G

Additional Info:

Year: 2001

Gen EPA ID: CAD982400798

Shipment Date: 20011029 Creation Date: 1/16/2002 0:00:00 Receipt Date: 20011029 Manifest ID: 21386291 Trans EPA ID: SCR000075150 TSDF EPA ID: CAT000613927

Waste Code Description: 134 - Aqueous solution with <10% total organic residues

RCRA Code: D039

H01 - Transfer Station Meth Code:

Quantity Tons: 0.0798 Waste Quantity: 19 Quantity Unit: G

Shipment Date: 20010904

Creation Date: 10/23/2001 0:00:00

Receipt Date: 20010904 Manifest ID: 21114940 SCR000075150 Trans EPA ID: TSDF EPA ID: CAT000613927

Waste Code Description: 134 - Aqueous solution with <10% total organic residues

RCRA Code: D039

Meth Code: H01 - Transfer Station

Quantity Tons: 0.0546 Waste Quantity: 13 Quantity Unit: G

Shipment Date: 20010710 Creation Date: 8/24/2001 0:00:00 Receipt Date: 20010710 Manifest ID: 21131539 Trans EPA ID: SCR000075150 TSDF EPA ID: CAT000613927

Waste Code Description: 134 - Aqueous solution with <10% total organic residues

RCRA Code:

Meth Code: H01 - Transfer Station

Direction Distance

EDR ID Number Elevation Site Database(s) **EPA ID Number**

RAMSEY STREET FORD (Continued)

1000427127

Quantity Tons: 0.1092 Waste Quantity: 26 Quantity Unit: G

Shipment Date: 20010514 Creation Date: 7/10/2001 0:00:00 Receipt Date: 20010515 Manifest ID: 20642636 Trans EPA ID: SCR000075150 TSDF EPA ID: CAT000613927

Waste Code Description: 134 - Aqueous solution with <10% total organic residues

RCRA Code: D039

Meth Code: H01 - Transfer Station

Quantity Tons: 0.126 Waste Quantity: 30 Quantity Unit: G

Shipment Date: 20010316 Creation Date: 5/16/2001 0:00:00 Receipt Date: 20010319 Manifest ID: 20614208 Trans EPA ID: SCR000075150 TSDF EPA ID: CAT000613927

Waste Code Description: 134 - Aqueous solution with <10% total organic residues

RCRA Code: D039

Meth Code: H01 - Transfer Station

Quantity Tons: 0.1176 Waste Quantity: 28 Quantity Unit: G

Shipment Date: 20010122 Creation Date: 3/22/2001 0:00:00 Receipt Date: 20010122 Manifest ID: 20391981 Trans EPA ID: SCR000075150 TSDF EPA ID: CAT000613927 TSDF Alt EPA ID: CAT000613927

Waste Code Description: 134 - Aqueous solution with <10% total organic residues

RCRA Code: D039

Meth Code: H01 - Transfer Station

Quantity Tons: 0.084 Waste Quantity: 20 Quantity Unit: G

Additional Info:

Year: 2004

Gen EPA ID: CAD982400798

Shipment Date: 20040928

Creation Date: 12/31/2004 18:30:54

Receipt Date: 20040928 Manifest ID: 23727425 Trans EPA ID: TXR000050930

SAFETY-KLEEN SYSTEMS INC Trans Name:

TSDF EPA ID: CAT080013352 Trans Name: DEMENNO/KERDOON TSDF Alt EPA ID: CAT080013352

Direction Distance

EDR ID Number Elevation Site Database(s) **EPA ID Number**

RAMSEY STREET FORD (Continued)

1000427127

Waste Code Description: 222 - Oil/water separation sludge

Meth Code: R01 - Recycler Quantity Tons: 1.1676 Waste Quantity: 280 Quantity Unit: G

Shipment Date: 20040917

Creation Date: 12/21/2004 18:31:57

Receipt Date: 20040923 Manifest ID: 23587178 Trans EPA ID: CAD028277036

Trans Name: ASBURY ENVIRONMENTAL SERVICES

TSDF EPA ID: CAT080013352

Trans Name: DEMENNO / KERDOON

TSDF Alt EPA ID: CAT080013352

Waste Code Description: 343 - Unspecified organic liquid mixture

D001 RCRA Code:

Meth Code: R01 - Recycler

Quantity Tons: 0.187 Waste Quantity: 55 Quantity Unit: G

Shipment Date: 20040917

Creation Date: 12/21/2004 18:31:57

Receipt Date: 20040923 Manifest ID: 23587179 CAD028277036 Trans EPA ID:

Trans Name: ASBURY ENVIRONMENTAL SERVICES

TSDF EPA ID: CAT080033681

D/K-ENVIRONMENTAL Trans Name:

TSDF Alt EPA ID: CAT080033681

Waste Code Description: 352 - Other organic solids

RCRA Code: NONE Meth Code: R01 - Recycler

Quantity Tons: 0.15 Waste Quantity: 300 Quantity Unit:

Shipment Date: 20040330 Creation Date: 10/14/2004 7:49:48

Receipt Date: 20040330 Manifest ID: 23342142 Trans EPA ID: TXR000050930

Trans Name: SAFETY-KLEEN SYSTEMS INC

TSDF EPA ID: CAT080013352 Trans Name: DEMENNO/KERDOON TSDF Alt EPA ID: CAT080013352

Waste Code Description: 222 - Oil/water separation sludge

Meth Code: R01 - Recycler Quantity Tons: 0.5838 Waste Quantity: 140 Quantity Unit:

Shipment Date: 20040302

Creation Date: 10/1/2004 18:31:09

Receipt Date: 20040315 Manifest ID: 23332230

Direction Distance

EDR ID Number Elevation Site Database(s) **EPA ID Number**

RAMSEY STREET FORD (Continued)

1000427127

Trans EPA ID: CAD028277036

ASBURY ENVIRONMENTAL SERVICES Trans Name:

TSDF EPA ID: CAT080033681

Trans Name: D / K - ENVIRONMENTAL

TSDF Alt EPA ID: CAT080033681

Waste Code Description: 352 - Other organic solids

R01 - Recycler Meth Code:

Quantity Tons: 0.15 Waste Quantity: 300 Quantity Unit:

Shipment Date: 20040226 Creation Date: 8/23/2004 8:48:57 Receipt Date: 20040305 Manifest ID: 23332147 Trans EPA ID: CAD028277036

Trans Name: ASBURY ENVIRONMENTAL SERVICES

TSDF EPA ID: CAT080013352

Trans Name: DEMENNO / KERDOON

TSDF Alt EPA ID: CAT080013352

Waste Code Description: 343 - Unspecified organic liquid mixture

RCRA Code: D001

Meth Code: R01 - Recycler

Quantity Tons: 0.187 Waste Quantity: 55 Quantity Unit: G

Additional Info:

Year: 2006

Gen EPA ID: CAD982400798

Shipment Date: 20061108

Creation Date: 3/30/2007 13:33:02 Receipt Date: 20061109 Manifest ID: 000199707CEX

Trans EPA ID: TXR000050930

Trans Name: SAFETY-KLEEN SYSTEMS INC

TSDF EPA ID: CAT080013352

DEMENNO/KERDOON 050122 Trans Name: 222 - Oil/water separation sludge Waste Code Description:

H135 - Discharge To Sewer/Potw Or Npdes(With Prior Storage--With Or Meth Code:

Without Treatment)

Quantity Tons: 0.6255 Waste Quantity: 150 Quantity Unit: G

Shipment Date: 20061023 Creation Date: 3/30/2007 13:32:34 Receipt Date: 20061101

Manifest ID: 001597897JJK Trans EPA ID: CAD028277036

Trans Name: ASBURY ENVIRONMENTAL SERVICES

TSDF EPA ID: CAT080013352 DEMENNO / KERDOON Trans Name:

Waste Code Description: 343 - Unspecified organic liquid mixture

RCRA Code:

H039 - Other Recovery Of Reclamation For Reuse Including Acid Meth Code:

Direction Distance

Elevation Site Database(s) EPA ID Number

RAMSEY STREET FORD (Continued)

1000427127

EDR ID Number

Regeneration, Organics Recovery Ect

 Quantity Tons:
 0.102

 Waste Quantity:
 30

 Quantity Unit:
 G

 Additional Code 1:
 D001

 Shipment Date:
 20060802

 Creation Date:
 9/27/2006 18:36:37

 Receipt Date:
 20060817

 Manifest ID:
 24829180

 Trans EPA ID:
 CAD028277036

Trans Name: ASBURY ENVIRONMENTAL SERVICES

TSDF EPA ID: CAD097030993

Trans Name: US FILTER RECOVERY SERVICES CALIFORNIA

Waste Code Description: 352 - Other organic solids Meth Code: H01 - Transfer Station

Quantity Tons:0.15Waste Quantity:300Quantity Unit:P

Shipment Date: 20060802

Creation Date: 10/5/2006 18:32:01

 Receipt Date:
 20060816

 Manifest ID:
 24829181

 Trans EPA ID:
 CAD028277036

Trans Name: ASBURY ENVIRONMENTAL SERVICES

 TSDF EPA ID:
 CAT080013352

 Trans Name:
 DEMENNO KERDOON

 TSDF Alt EPA ID:
 CAT080013352

Waste Code Description: 343 - Unspecified organic liquid mixture

RCRA Code: D001

Meth Code: R01 - Recycler

Quantity Tons:0.187Waste Quantity:55Quantity Unit:G

Shipment Date: 20060522

Creation Date: 12/20/2006 18:30:06

 Receipt Date:
 20060522

 Manifest ID:
 25028528

 Trans EPA ID:
 TXR000050930

Trans Name: SAFETY KLEEN SYSTEMS INC

 TSDF EPA ID:
 CAT080013352

 Trans Name:
 DEMENNO KERDOON

 TSDF Alt EPA ID:
 CAT080013352

Waste Code Description: 222 - Oil/water separation sludge

Meth Code:R01 - RecyclerQuantity Tons:1.251Waste Quantity:300Quantity Unit:G

 Shipment Date:
 20060412

 Creation Date:
 8/4/2006 18:31:20

 Receipt Date:
 20060421

 Manifest ID:
 24837290

 Trans EPA ID:
 CAD028277036

Trans Name: ASBURY ENVIRONMENTAL SERVICES

Direction Distance

Elevation Site Database(s) EPA ID Number

RAMSEY STREET FORD (Continued)

1000427127

EDR ID Number

TSDF EPA ID: CAD097030993

Trans Name: US FILTER RECOVERY SERVICES CALIFORNIA

Waste Code Description: 352 - Other organic solids

Meth Code: R01 - Recycler
Quantity Tons: 0.0625
Waste Quantity: 125
Quantity Unit: P

Shipment Date: 20060412

Creation Date: 8/10/2006 18:35:36

 Receipt Date:
 20060421

 Manifest ID:
 24837291

 Trans EPA ID:
 CAD028277036

Trans Name: ASBURY ENVIRONMENTAL SERVICES

 TSDF EPA ID:
 CAT080013352

 Trans Name:
 DEMENNO KERDOON

 TSDF Alt EPA ID:
 CAT080013352

Waste Code Description: 343 - Unspecified organic liquid mixture

RCRA Code: D001

Meth Code: R01 - Recycler

Quantity Tons:0.187Waste Quantity:55Quantity Unit:G

Shipment Date: 20060207

Creation Date: 6/14/2006 18:34:03

 Receipt Date:
 20060207

 Manifest ID:
 25015636

 Trans EPA ID:
 TXR000050930

Trans Name: SAFETY-KLEEN SYSTEMS INC

TSDF EPA ID: CAT080013352

Trans Name: DEMENNO / KERDOON

TSDF Alt EPA ID: CAT080013352

Waste Code Description: 222 - Oil/water separation sludge

Meth Code: R01 - Recycler
Quantity Tons: 1.0425
Waste Quantity: 250
Quantity Unit: G

 Shipment Date:
 20060112

 Creation Date:
 5/5/2006 18:30:35

 Receipt Date:
 20060120

 Manifest ID:
 24836314

 Trans EPA ID:
 CAD028277036

Trans Name: ASBURY ENVIRONMENTAL SERVICES

TSDF EPA ID: CAT080013352

Trans Name: DEMENNO / KERDOON

TSDF Alt EPA ID: CAT080013352

Waste Code Description: 343 - Unspecified organic liquid mixture

RCRA Code: D001

Meth Code: R01 - Recycler

Quantity Tons:0.187Waste Quantity:55Quantity Unit:G

 Shipment Date:
 20060112

 Creation Date:
 5/5/2006 18:31:40

Direction Distance

EDR ID Number Elevation Site Database(s) **EPA ID Number**

RAMSEY STREET FORD (Continued)

1000427127

Receipt Date: 20060120 Manifest ID: 24837192 Trans EPA ID: CAD028277036

Trans Name: ASBURY ENVIRONMENTAL SERVICES

TSDF EPA ID: CAT080033681 D/K ENVIRONMENTAL Trans Name:

TSDF Alt EPA ID: CAT080033681

Waste Code Description: 352 - Other organic solids Meth Code: R01 - Recycler

Quantity Tons: 0.035 Waste Quantity: 70 Quantity Unit: Р

Additional Info:

1996 Year:

Gen EPA ID: CAD982400798

Shipment Date: 19961106 Creation Date: 5/20/1997 0:00:00 Receipt Date: 19961106 Manifest ID: 96347404 Trans EPA ID: CAD028277036 TSDF EPA ID: CAT080013352

Waste Code Description: 133 - Aqueous solution with 10% or more total organic residues

Meth Code: R01 - Recycler Quantity Tons: 0.4587 Waste Quantity: 110 Quantity Unit: G

Shipment Date: 19960726

Creation Date: 5/20/1997 0:00:00 Receipt Date: 19960726 Manifest ID: 96004445 Trans EPA ID: CAD028277036 TSDF EPA ID: CAT080013352

Waste Code Description: 133 - Aqueous solution with 10% or more total organic residues

Meth Code: R01 - Recycler 0.417

Quantity Tons: Waste Quantity: 100 Quantity Unit: G

Shipment Date: 19960530 Creation Date: 5/30/1997 0:00:00 Receipt Date: 19960531 Manifest ID: 96010139 Trans EPA ID: CAD028277036 TSDF EPA ID: CAT080013352

Waste Code Description: 133 - Aqueous solution with 10% or more total organic residues

Meth Code: R01 - Recycler **Quantity Tons:** 0.4587 Waste Quantity: 110

Quantity Unit: G

19960314 Shipment Date:

Creation Date: 10/16/1996 0:00:00

Receipt Date: 19960314 Manifest ID: 95811539

Direction Distance

EDR ID Number Elevation Site Database(s) **EPA ID Number**

RAMSEY STREET FORD (Continued)

1000427127

Trans EPA ID: CAD028277036 TSDF EPA ID: CAT080013352 TSDF Alt EPA ID: CAT080013352

Waste Code Description: 133 - Aqueous solution with 10% or more total organic residues

Meth Code: R01 - Recycler **Quantity Tons:** 0.4587 Waste Quantity: 110 Quantity Unit: G

Shipment Date: 19960223

Creation Date: 10/16/1996 0:00:00

Receipt Date: 19960301 Manifest ID: 96246920 Trans EPA ID: ILD984908202 Trans 2 EPA ID: ILD984908202 TSDF EPA ID: CAD093459485 TSDF Alt EPA ID: CAD093459485

Waste Code Description: 214 - Unspecified solvent mixture

RCRA Code: D039

H01 - Transfer Station Meth Code:

Quantity Tons: 0.0288 Waste Quantity: 8 Quantity Unit: G

Additional Info:

Year. 2003

Gen EPA ID: CAD982400798

Shipment Date: 20030930 Creation Date: 8/3/2004 15:01:39 Receipt Date: 20030930 Manifest ID: 22652490 Trans EPA ID: TXR000050930

SAFETY-KLEEN SYSTEMS INC Trans Name:

TSDF EPA ID: CAT080013352 Trans Name: **DEMENNO KERDOON**

TSDF Alt EPA ID: CAT080013352

Waste Code Description: 222 - Oil/water separation sludge Meth Code: R01 - Recycler 0.89655 Quantity Tons: Waste Quantity: 215 Quantity Unit: G

Shipment Date: 20030919 Creation Date: 8/3/2004 15:02:31 Receipt Date: 20031001 Manifest ID: 22812287 Trans EPA ID: CAD028277036

ASBURY ENVIRONMENTAL SERVICES Trans Name:

TSDF EPA ID: CAT080013352

Trans Name: DEMENNO / KERDOON

TSDF Alt EPA ID: CAT080013352

Waste Code Description: 343 - Unspecified organic liquid mixture

RCRA Code: D001

Meth Code: R01 - Recycler

Quantity Tons: 0.187 Waste Quantity: 55

Direction Distance

EDR ID Number Elevation Site Database(s) **EPA ID Number**

RAMSEY STREET FORD (Continued)

1000427127

Quantity Unit: G

20030331 Shipment Date:

Creation Date: 7/13/2003 18:31:11 Receipt Date: 20030331 Manifest ID: 22329993 Trans EPA ID: TXR000050930 TSDF EPA ID: CAT080013352 TSDF Alt EPA ID: CAT080013352

Waste Code Description: 222 - Oil/water separation sludge

Meth Code: R01 - Recycler Quantity Tons: 0.62133 Waste Quantity: 149 Quantity Unit: G

Additional Info:

Year: 1995

Gen EPA ID: CAD982400798

Shipment Date: 19951220 Creation Date: 9/18/1996 0:00:00 Receipt Date: 19951220 Manifest ID: 95391035 Trans EPA ID: CAD028277036 TSDF EPA ID: CAT080013352 TSDF Alt EPA ID: CAT080013352

Waste Code Description: 133 - Aqueous solution with 10% or more total organic residues

Meth Code: R01 - Recycler **Quantity Tons:** 0.3127 Waste Quantity: 75 Quantity Unit: G

Shipment Date: 19951128 Creation Date: 7/26/1996 0:00:00 Receipt Date: 19951204 Manifest ID: 95813227 Trans EPA ID: ILD984908202 Trans 2 EPA ID: ILD984908202 TSDF EPA ID: CAD093459485

Waste Code Description: 214 - Unspecified solvent mixture

RCRA Code: D039

Meth Code: H01 - Transfer Station

Quantity Tons: 0.0288 Waste Quantity: 8 Quantity Unit: G

Shipment Date: 19951004 7/26/1996 0:00:00 Creation Date: Receipt Date: 19951004 Manifest ID: 95493065 Trans EPA ID: CAD028277036 TSDF EPA ID: CAT080013352

Waste Code Description: 133 - Aqueous solution with 10% or more total organic residues

R01 - Recycler Meth Code: **Quantity Tons:** 0.4587 Waste Quantity: 110 **Quantity Unit:** G

Direction Distance

EDR ID Number Elevation Site Database(s) **EPA ID Number**

RAMSEY STREET FORD (Continued)

1000427127

Shipment Date: 19950719 Creation Date: 4/3/1996 0:00:00 Receipt Date: 19950720 Manifest ID: 95497794 Trans EPA ID: CAD028277036 TSDF EPA ID: CAT080013352 TSDF Alt EPA ID: CAT080013352

Waste Code Description: 133 - Aqueous solution with 10% or more total organic residues

Meth Code: R01 - Recycler Quantity Tons: 0.4587 Waste Quantity: 110 Quantity Unit: G

Shipment Date: 19950612 Creation Date: 4/2/1996 0:00:00 Receipt Date: 19950616 Manifest ID: 95516297 Trans EPA ID: ILD984908202 Trans 2 EPA ID: ILD984908202 CAD093459485 TSDF EPA ID: TSDF Alt EPA ID: CAD093459485

Waste Code Description: 214 - Unspecified solvent mixture

RCRA Code: D039

Meth Code: H01 - Transfer Station

Quantity Tons: 0.0144 Waste Quantity: Quantity Unit: G

Shipment Date: 19950413 Creation Date: 4/2/1996 0:00:00 Receipt Date: 19950414 Manifest ID: 95123738 Trans EPA ID: CAD028277036 TSDF EPA ID: CAT080013352

Waste Code Description: 135 - Unspecified aqueous solution

R01 - Recycler Meth Code:

Quantity Tons: 0.462 Waste Quantity: 110 Quantity Unit: G

Additional Info:

Year: 1993

Gen EPA ID: CAD982400798

Shipment Date: 19931215 Creation Date: 9/14/1995 0:00:00 Receipt Date: 19931215 Manifest ID: 93045558 Trans EPA ID: CAD028277036 TSDF EPA ID: CAT080013352 TSDF Alt EPA ID: CAT080013352

135 - Unspecified aqueous solution Waste Code Description:

R01 - Recycler Meth Code:

Quantity Tons: 0.231 Waste Quantity: 55 **Quantity Unit:** G

Direction Distance

EDR ID Number Elevation Site Database(s) **EPA ID Number**

RAMSEY STREET FORD (Continued)

1000427127

Shipment Date: 19930916 Creation Date: 9/13/1995 0:00:00 Manifest ID: 93150943 Trans EPA ID: CAD028277036 TSDF EPA ID: CAT080013352

135 - Unspecified aqueous solution Waste Code Description:

Meth Code: - Not reported Quantity Tons: 0.231 Waste Quantity: 55 Quantity Unit: G

Additional Info:

Year: 2002

Gen EPA ID: CAD982400798

Shipment Date: 20021004

Creation Date: 2/10/2003 18:31:16

Receipt Date: 20021004 Manifest ID: 22190192 Trans EPA ID: SCR000075150 TSDF EPA ID: CAT080013352

Waste Code Description: 222 - Oil/water separation sludge

Meth Code: R01 - Recycler Quantity Tons: 0.72975 Waste Quantity: 175 Quantity Unit: G

Additional Info:

Year: 1997

Gen EPA ID: CAD982400798

Shipment Date: 19970603 Creation Date: 12/4/1997 0:00:00 Receipt Date: 19970603 Manifest ID: 96825693 Trans EPA ID: CAD028277036 TSDF EPA ID: CAT080013352

Waste Code Description: 133 - Aqueous solution with 10% or more total organic residues

Meth Code: R01 - Recycler 0.4587 Quantity Tons: Waste Quantity: 110 **Quantity Unit:** G

CERS:

CALIBER COLLISION CENTER - BANNING Name:

1585 W RAMSEY ST Address: BANNING, CA 92220 City,State,Zip:

Site ID: 599191 CERS ID: 10887766

CERS Description: Chemical Storage Facilities

Violations:

599191 Site ID:

Site Name: Caliber Collision Center - Banning

Violation Date: 03-02-2022

Direction Distance

Elevation Site Database(s) EPA ID Number

RAMSEY STREET FORD (Continued)

1000427127

EDR ID Number

Citation: HSC 6.95 25505(a)(4) - California Health and Safety Code, Chapter

6.95, Section(s) 25505(a)(4)

Violation Description: Failure to provide initial and annual training to all employees in

safety procedures in the event of a release or threatened release of a hazardous material or failure to document and maintain training

records for a minimum of three years.

Violation Division: Riverside County Department of Env Health

Violation Program: HMRRP Violation Source: CERS,

Site ID: 599191

Site Name: Caliber Collision Center - Banning

Violation Date: 03-02-2022

Citation: 22 CCR 12 66262.11 - California Code of Regulations, Title 22, Chapter

12, Section(s) 66262.11

Violation Description: Failure to determine if wastes generated are hazardous waste by using

generator knowledge or applying testing method.

Violation Division: Riverside County Department of Env Health

Violation Program: HW
Violation Source: CERS,

Site ID: 599191

Site Name: Caliber Collision Center - Banning

Violation Date: 03-02-2022 Citation: Un-Specified

Violation Description: Business Plan Program - Administration/Documentation - General Local

Ordinance

Violation Division: Riverside County Department of Env Health

Violation Program: HMRRP Violation Source: CERS,

Site ID: 599191

Site Name: Caliber Collision Center - Banning

Violation Date: 03-02-2022 Citation: Un-Specified

Violation Description: Hazardous Waste Generator Program - Administration/Documentation -

General Local Ordinance

Violation Division: Riverside County Department of Env Health

Violation Program: HW Violation Source: CERS,

Site ID: 599191

Site Name: Caliber Collision Center - Banning

Violation Date: 03-02-2022

Citation: 22 CCR 12 66262.34(f) - California Code of Regulations, Title 22,

Chapter 12, Section(s) 66262.34(f)

Violation Description: Failure to properly label hazardous waste accumulation containers and

portable tanks with the following requirements: "Hazardous Waste", name and address of the generator, physical and chemical characteristics of the Hazardous Waste, and starting accumulation

date.

Violation Division: Riverside County Department of Env Health

Violation Program: HW
Violation Source: CERS,

Evaluation:

Eval General Type: Compliance Evaluation Inspection

Direction Distance

Elevation Site Database(s) EPA ID Number

RAMSEY STREET FORD (Continued)

1000427127

EDR ID Number

Eval Date: 03-02-2022

Violations Found: Yes

Eval Type: Routine done by local agency

Eval Division: Riverside County Department of Env Health

Eval Program: HMRRP Eval Source: CERS,

Eval General Type: Compliance Evaluation Inspection

Eval Date: 03-02-2022 Violations Found: Yes

Eval Type: Routine done by local agency

Eval Division: Riverside County Department of Env Health

Eval Program: HW Eval Source: CERS,

Affiliation:

Affiliation Type Desc: Document Preparer Entity Name: Allison Kahl

Affiliation Phone: ,

Affiliation Type Desc: Operator

Entity Name: Caliber Collision Center - Banning

Affiliation Phone: (951) 849-7400,

Affiliation Type Desc: Legal Owner

Entity Name: Caliber Bodyworks LLC
Affiliation Address: 2941 Lake Vista
Affiliation City: Lewisville

Affiliation State: TX

Affiliation Country: United States
Affiliation Zip: 75067

Affiliation Phone: (469) 948-9500,

Affiliation Type Desc: Environmental Contact

Entity Name: Khurram Kazmi
Affiliation Address: 7871 Cherry Ave

Affiliation City: Fontana
Affiliation State: CA
Affiliation Zip: 92336
Affiliation Phone: ,

Affiliation Type Desc: Facility Mailing Address
Entity Name: Mailing Address
Affiliation Address: 1585 W Ramsey St

Affiliation City: Banning
Affiliation State: CA
Affiliation Zip: 92220
Affiliation Phone: ,

Affiliation Type Desc: Parent Corporation

Entity Name: Caliber Bodyworks, Inc. dba Caliber Collision Centers

Affiliation Phone: ,

Affiliation Type Desc: CUPA District

Entity Name: Riverside Cnty Env Health

Affiliation Address: 4065 County Circle Drive, Room 104

Affiliation City: Riverside

Direction Distance

Elevation Site Database(s) EPA ID Number

RAMSEY STREET FORD (Continued)

1000427127

EDR ID Number

Affiliation State: CA
Affiliation Zip: 92503

Affiliation Phone: (951) 358-5055,

Affiliation Type Desc: Identification Signer
Entity Name: Steven Monroe
Entity Title: Center Manager

Affiliation Phone: ,

HWTS:

 Name:
 RAMSEY STREET FORD

 Address:
 1585 W RAMSEY ST

 City, State, Zip:
 BANNING, CA 92220

 EPA ID:
 CAD982400798

 Inactive Date:
 06/30/2010

 Create Date:
 06/29/1990

 Mailing Address:
 PO BOX 829

Mailing City, State, Zip:

Owner Name:

TIMOTHY MULLAHEY

Owner Address:

Owner City, State, Zip:

BANNING, CA 922204451

Contact Name:

SERVICE MANAGER

Contact Address:

1585 W RAMSEY ST

BANNING, CA 922204451

City, State, Zip:

BANNING, CA 922204451

Facility Status: Inactive
Facility Type: PERMANENT
Category: FEDERAL
Latitude: 33.92548
Longitude: -116.894077

NAICS:

EPA ID: CAD982400798 Create Date: 2002-03-14 16:36:27.000

NAICS Code: 44111

NAICS Description:
Issued EPA ID Date:
Inactive Date:
Facility Name:
RAMSEY STREET FORD
Facility Address:

New Car Dealers
1990-06-29 00:00:00
2010-06-30 00:00:00
RAMSEY STREET FORD
1585 W RAMSEY ST

Facility City: BANNING
Facility State: CA
Facility Zip: 922200000

TEXACO MIKE'S LUST S106152947
1601 WEST RAMSEY STREET Cortese N/A

1/8-1/4 BANNING, CA 92220

0.202 mi.

C17

NNW

1068 ft. Site 2 of 3 in cluster C

Relative: LUST: Higher Name:

Higher Name: TEXACO MIKE'S

Actual: Address: 1601 WEST RAMSEY STREET 2432 ft. City, State, Zip: BANNING, CA 92220

Lead Agency: RIVERSIDE COUNTY LOP

Case Type: LUST Cleanup Site

 $\label{lem:contrack:contrack:} Geo\ Track: \\ http://geotracker.waterboards.ca.gov/profile_report.asp?global_id=T0606500730$

Direction Distance

Elevation Site Database(s) **EPA ID Number**

TEXACO MIKE'S (Continued)

S106152947

EDR ID Number

Global Id: T0606500730 33.9256520443388 Latitude: Longitude: -116.8948137295 Status:

Completed - Case Closed

Status Date: 07/09/1998 Case Worker: RIV 7T2220016 RB Case Number:

RIVERSIDE COUNTY LOP Local Agency: File Location: Local Agency Warehouse

Local Case Number: 970535 Potential Media Affect: Soil Potential Contaminants of Concern: Gasoline

LUST:

T0606500730 Global Id:

Contact Type: Regional Board Caseworker

Contact Name: Phan Le

Organization Name: COLORADO RIVER BASIN RWQCB (REGION 7) Address: 73720 FRED WARING DRIVE SUITE #100

City: PALM DESERT

Email: phan.le@waterboards.ca.gov

Phone Number: 7607768974

Global Id: T0606500730

Local Agency Caseworker Contact Type: Riverside County LOP Contact Name: RIVERSIDE COUNTY LOP Organization Name: Address: 3880 LEMON ST SUITE 200

City: **RIVERSIDE** Phone Number: 9519558980

LUST:

Global Id: T0606500730 Action Type: Other 05/20/1997 Date: Action: Leak Reported

T0606500730 Global Id: Action Type: Other 04/08/1997 Date: Action: Leak Stopped

Global Id: T0606500730 Action Type: **ENFORCEMENT** Date: 07/09/1998

Closure/No Further Action Letter - #Riv Co Closure Action:

Global Id: T0606500730 Action Type: **ENFORCEMENT** 07/08/1998 Date:

File review - #RCDEH Upload Site File 10/29/2015 Action:

Global Id: T0606500730 Action Type: Other 05/20/1997 Date: Action: Leak Discovery

Direction Distance

EDR ID Number Elevation Site Database(s) **EPA ID Number**

TEXACO MIKE'S (Continued)

S106152947

LUST:

T0606500730 Global Id:

Status: Open - Case Begin Date

Status Date: 04/08/1997

Global Id: T0606500730

Completed - Case Closed Status:

07/09/1998 Status Date:

LUST REG 7:

Region:

Status: 9 - Case Closed Case Num: 7T2220016

Substance: Gasoline - Automotive

ID: 945

Global ID: T0606500730 Lead Agency: Local Agency

Case Worker: KO

CORTESE:

Name: **TEXACO MIKE'S**

1601 WEST RAMSEY STREET Address:

City,State,Zip: BANNING, CA 92220

Region: CORTESE Global ID: T0606500730

Site/Facility Type: LUST CLEANUP SITE

Cleanup Status: COMPLETED - CASE CLOSED

Flag: active Active Open File Name:

C18 **TEXACO MIKE'S** NNW **1601 WEST RAMSEY STREET**

BANNING, CA 92220 1/8-1/4

0.202 mi.

1068 ft.

Site 3 of 3 in cluster C

RIVERSIDE CO. LUST: Relative:

Higher TEXACO MIKE'S Name: Address: 1601 W RAMSEY ST Actual: City,State,Zip: BANNING, CA 2432 ft.

Region: **RIVERSIDE** Facility ID: 970535 Employee: Shurlow-LOP Site Closed: Yes Case Type: Soil only

Facility Status: closed/action completed Casetype Decode: Soil only is impacted Fstatus Decode: Closed/Action completed

CERS:

Name: TEXACO MIKE'S

Address: 1601 WEST RAMSEY STREET

BANNING, CA 92220 City,State,Zip:

Site ID: 250294 CERS ID: T0606500730 LUST

CERS

S102618811

N/A

Direction Distance

EDR ID Number Elevation Site Database(s) **EPA ID Number**

TEXACO MIKE'S (Continued) S102618811

CERS Description: Leaking Underground Storage Tank Cleanup Site

Affiliation:

Affiliation Type Desc: Regional Board Caseworker

Entity Name: Phan Le - COLORADO RIVER BASIN RWQCB (REGION 7)

Affiliation Address: 73720 FRED WARING DRIVE SUITE #100

Affiliation City: PALM DESERT

Affiliation State: CA

Affiliation Phone: 7607768974,

Affiliation Type Desc: Local Agency Caseworker

Riverside County LOP - RIVERSIDE COUNTY LOP Entity Name:

3880 LEMON ST SUITE 200 Affiliation Address:

Affiliation City: **RIVERSIDE**

Affiliation State: CA

Affiliation Phone: 9519558980,

F19 **RITE AID #5672** RCRA-SQG 1014387430 CERS HAZ WASTE **ENE 806 RAMSEY STREET** CAR000209643

1/8-1/4 BANNING, CA 92220 **HAZNET** 0.206 mi. **CERS HWTS** 1086 ft. Site 1 of 4 in cluster F

Relative: RCRA-SQG:

Lower Date Form Received by Agency: 20220316

Handler Name: **RITE AID #5672** Actual:

806 RAMSEY STREET Handler Address: 2378 ft. Handler City, State, Zip: BANNING, CA 92220-0000

CAR000209643 EPA ID: Contact Name: JOSEPH A CHEST Contact Address: **HUNTER LANE** Contact City, State, Zip: CAMP HILL, PA 17011 Contact Telephone: 717-975-8643 Contact Fax: 717-972-3989 Contact Email: EHS@RITEAID.COM

Contact Title: MANGER, ENVIRONMENTAL HEALTH SERVICES

Private

EPA Region: 09 Land Type: Private

Federal Waste Generator Description: Small Quantity Generator Handler Activities Active Site Indicator: Mailing Address: **HUNTER LANE** Mailing City, State, Zip: CAMP HILL, PA 17011

Owner Name: BANNING RAD, LLC

Owner Type:

Operator Name: THRIFTY PAYLESS, INC

Operator Type: Private Short-Term Generator Activity: No Importer Activity: Nο Mixed Waste Generator: No Transporter Activity: No Transfer Facility Activity: No Recycler Activity with Storage: No Small Quantity On-Site Burner Exemption: No Smelting Melting and Refining Furnace Exemption: No **Underground Injection Control:** No

Off-Site Waste Receipt: No Universal Waste Indicator: Nο

MAP FINDINGS Map ID Direction

Distance

EDR ID Number Elevation Site Database(s) **EPA ID Number**

RITE AID #5672 (Continued) 1014387430

Universal Waste Destination Facility: No Federal Universal Waste: No Active Site State-Reg Handler: Hazardous Secondary Material Indicator: Ν Commercial TSD Indicator: No

2018 GPRA Permit Baseline: Not on the Baseline 2018 GPRA Renewals Baseline: Not on the Baseline

202 GPRA Corrective Action Baseline: No Corrective Action Workload Universe: No Subject to Corrective Action Universe: No Non-TSDFs Where RCRA CA has Been Imposed Universe: No TSDFs Potentially Subject to CA Under 3004 (u)/(v) Universe: No TSDFs Only Subject to CA under Discretionary Auth Universe: No

Corrective Action Priority Ranking: No NCAPS ranking

Environmental Control Indicator: No Institutional Control Indicator: No Human Exposure Controls Indicator: N/A Groundwater Controls Indicator: N/A Significant Non-Complier Universe: No Unaddressed Significant Non-Complier Universe: No Addressed Significant Non-Complier Universe: No Significant Non-Complier With a Compliance Schedule Universe: No Handler Date of Last Change: 20220317 Recognized Trader-Importer: No Recognized Trader-Exporter: No

Importer of Spent Lead Acid Batteries: No Exporter of Spent Lead Acid Batteries: No Recycler Activity Without Storage: No Manifest Broker: No Sub-Part P Indicator: No

Biennial: List of Years

Year: 2019

Click Here for Biennial Reporting System Data: Year:

Click Here for Biennial Reporting System Data: Year:

Click Here for Biennial Reporting System Data:

Hazardous Waste Summary:

Waste Code: D001

IGNITABLE WASTE Waste Description:

Waste Code:

Waste Description: **CORROSIVE WASTE**

Waste Code: D005 Waste Description: **BARIUM**

Waste Code: D006 Waste Description: CADMIUM

Waste Code: D007

Direction Distance

EDR ID Number Elevation Site Database(s) **EPA ID Number**

RITE AID #5672 (Continued) 1014387430

Waste Description: **CHROMIUM**

D008 Waste Code: Waste Description: LEAD

Waste Code: D009 **MERCURY** Waste Description:

Waste Code: D010 Waste Description: **SELENIUM**

Waste Code: D011 Waste Description: SILVER

Waste Code:

Waste Description: 2,4-D (2,4-DICHLOROPHENOXYACETIC ACID)

Waste Code: D024 Waste Description: M-CRESOL

Waste Code: D026 Waste Description: **CRESOL**

Waste Code: D035

Waste Description: METHYL ETHYL KETONE

Waste Code:

Waste Description: 2H-1-BENZOPYRAN-2-ONE, 4-HYDROXY-3-(3-OXO-1-PHENYLBUTYL)-, & SALTS,

WHEN PRESENT AT CONCENTRATIONS GREATER THAN 0.3% (OR) WARFARIN, &

SALTS, WHEN PRESENT AT CONCENTRATIONS GREATER THAN 0.3%

Waste Code:

Waste Description: NICOTINE, & SALTS (OR) PYRIDINE, 3-(1-METHYL-2-PYRROLIDINYL)-,(S)-, &

SALTS

Waste Code: U002

Waste Description: 2-PROPANONE (I) (OR) ACETONE (I)

Waste Code: U080

Waste Description: METHANE, DICHLORO- (OR) METHYLENE CHLORIDE

Waste Code:

Waste Description: 2-BUTANONE, PEROXIDE (R,T) (OR) METHYL ETHYL KETONE PEROXIDE (R,T)

Waste Code: U165

NAPHTHALENE Waste Description:

Waste Code: U188 Waste Description: **PHENOL**

Waste Code:

Waste Description: 1,3-BENZENEDIOL (OR) RESORCINOL

Waste Code: U279 Waste Description: U279 Map ID Direction Distance

Elevation

MAP FINDINGS

Site EDR ID Number

Database(s) EPA ID Number

RITE AID #5672 (Continued) 1014387430

Operator

Operator

Owner

Handler - Owner Operator:

Owner/Operator Indicator: Operator

Owner/Operator Name: THRIFTY PAYLESS, INC

Legal Status: Private
Date Became Current: 19970303
Owner/Operator Address: 30 HUNTER LANE
Owner/Operator City,State,Zip: CAMP HILL, PA 17011
Owner/Operator Telephone: 717-761-2633

Owner/Operator Telephone: 717-761-2633
Owner/Operator Email: EHS@RITEAID.COM

Owner/Operator Indicator:

Owner/Operator Name: THRIFTY PAYLESS INC

Legal Status: Private
Date Became Current: 20090110

Owner/Operator Indicator: Owner

Owner/Operator Name: BANNING RAD, LLC

Legal Status: Private
Date Became Current: 20090110

Owner/Operator Address: 4438 EAST WICKHAM AVE
Owner/Operator City, State, Zip: ORANGE, CA 92867
Owner/Operator Telephone: 714-273-8929
Owner/Operator Email: EHS@RITEAID.COM

Owner/Operator Indicator:

Owner/Operator Name: THRIFTY PAYLESS, INC

Legal Status: Private
Date Became Current: 19970303

Owner/Operator Address:30 HUNTER LANEOwner/Operator City,State,Zip:CAMP HILL, PA 17011Owner/Operator Telephone:717-761-2633Owner/Operator Email:EHS@RITEAID.COM

Owner/Operator Indicator:

Owner/Operator Name: RITE AID CORP

Legal Status:PrivateDate Became Current:19620901Owner/Operator Address:30 HUNTER LNOwner/Operator City, State, Zip:HARRISBURG, PA 17011

Owner/Operator Telephone: 717-730-8225

Owner/Operator Indicator: Owner

Owner/Operator Name: BANNING RAD, LLC
Legal Status: Private
Date Became Current: 20090110

Owner/Operator Address:4438 EAST WICKHAM AVEOwner/Operator City, State, Zip:ORANGE, CA 92867Owner/Operator Telephone:714-273-8929

Owner/Operator Email: EHS@RITEAID.COM

Owner/Operator Indicator: Operator

Owner/Operator Name: THRIFTY PAYLESS INC

Legal Status:PrivateDate Became Current:20090226

Owner/Operator Indicator: Operator

Owner/Operator Name: THRIFTY PAYLESS, INC

Direction Distance Elevation

Site **EPA ID Number** Database(s)

RITE AID #5672 (Continued)

1014387430

EDR ID Number

Legal Status: Private 19970303 Date Became Current:

Owner/Operator Address: 30 HUNTER LANE Owner/Operator City, State, Zip: CAMP HILL, PA 17011 Owner/Operator Telephone: 717-761-2633 Owner/Operator Email: EHS@RITEAID.COM

Owner/Operator Indicator: Owner

Owner/Operator Name: BANNING RAD, LLC

Legal Status: Private Date Became Current: 20090110

Owner/Operator Address: 4438 EAST WICKHAM AVE Owner/Operator City, State, Zip: ORANGE, CA 92867 Owner/Operator Telephone: 714-273-8929 Owner/Operator Email: EHS@RITEAID.COM

Owner/Operator Indicator: Operator

Owner/Operator Name: RITE AID CORP

Legal Status: Private Date Became Current: 19620901 Owner/Operator Address: 30 HUNTER LN

Owner/Operator City, State, Zip: HARRISBURG, PA 17011

Owner/Operator Telephone: 717-730-8225

Owner/Operator Indicator: Owner Owner/Operator Name: BANNING AT 8TH STREET LLC Legal Status: Private Date Became Current: 20090110 Owner/Operator Address: 2651 IRVINE AVE COSTA MESA, CA 92627 Owner/Operator City, State, Zip:

Owner/Operator Telephone: 714-325-8696

Owner/Operator Indicator: Owner

Owner/Operator Name: BANNING RAD, LLC

Private Legal Status: Date Became Current: 20090110

Owner/Operator Address: 4438 EAST WICKHAM AVE Owner/Operator City, State, Zip: ORANGE, CA 92867 Owner/Operator Telephone: 714-273-8929 Owner/Operator Email: EHS@RITEAID.COM

Owner/Operator Indicator: Owner

Owner/Operator Name: BANNING RAD LLC

Legal Status: Private Date Became Current: 20090110

4438 E WICKHAM AVE Owner/Operator Address: Owner/Operator City, State, Zip: ORANGE, CA 92867 Owner/Operator Telephone: 714-273-8929

Operator

Owner/Operator Indicator:

Owner/Operator Name: THRIFTY PAYLESS, INC

Legal Status: Private Date Became Current: 19970303 Owner/Operator Address: 30 HUNTER LANE Owner/Operator City, State, Zip: CAMP HILL, PA 17011 Owner/Operator Telephone: 717-761-2633 Owner/Operator Email: EHS@RITEAID.COM

Map ID MAP FINDINGS

Direction Distance Elevation

EDR ID Number
Site Database(s) EPA ID Number

RITE AID #5672 (Continued) 1014387430

Historic Generators:

Receive Date: 20170414

Handler Name: RITE AID #5672

Federal Waste Generator Description: Conditionally Exempt Small Quantity Generator

Large Quantity Handler of Universal Waste:

Recognized Trader Importer:

No
Recognized Trader Exporter:

No
Spent Lead Acid Battery Importer:

No
Spent Lead Acid Battery Exporter:

No
Current Record:

No

Receive Date: 20180202

Handler Name: RITE AID #5672

Federal Waste Generator Description: Large Quantity Generator

Large Quantity Handler of Universal Waste: Nο Recognized Trader Importer: No Recognized Trader Exporter: No Spent Lead Acid Battery Importer: No Spent Lead Acid Battery Exporter: No Current Record: No Non Storage Recycler Activity: Nο Electronic Manifest Broker: No

Receive Date: 20200217

Handler Name: RITE AID #5672

Federal Waste Generator Description: Large Quantity Generator

Large Quantity Handler of Universal Waste: No Recognized Trader Importer: No Recognized Trader Exporter: No Spent Lead Acid Battery Importer: No Spent Lead Acid Battery Exporter: Nο Current Record: No Non Storage Recycler Activity: No Electronic Manifest Broker: No

Receive Date: 20100806

Handler Name: RITE AID 5672

Federal Waste Generator Description: Conditionally Exempt Small Quantity Generator

Large Quantity Handler of Universal Waste:

Recognized Trader Importer:

No
Recognized Trader Exporter:

No
Spent Lead Acid Battery Importer:

No
Spent Lead Acid Battery Exporter:

No
Current Record:

No

Receive Date: 20140730

Handler Name: RITE AID NO 5672

Federal Waste Generator Description: Large Quantity Generator

Large Quantity Handler of Universal Waste: No Recognized Trader Importer: No Recognized Trader Exporter: No Spent Lead Acid Battery Importer: No Spent Lead Acid Battery Exporter: No Current Record: No

Receive Date: 20190429

Handler Name: RITE AID #5672

Map ID MAP FINDINGS

Direction Distance

Elevation Site Database(s) EPA ID Number

RITE AID #5672 (Continued) 1014387430

Federal Waste Generator Description: Large Quantity Generator

Large Quantity Handler of Universal Waste: No Recognized Trader Importer: No Recognized Trader Exporter: No Spent Lead Acid Battery Importer: No Spent Lead Acid Battery Exporter: No Current Record: No Non Storage Recycler Activity: Nο Electronic Manifest Broker: No

Receive Date: 20220316

Handler Name: RITE AID #5672

Federal Waste Generator Description: Small Quantity Generator

Large Quantity Handler of Universal Waste:

Recognized Trader Importer:

No
Recognized Trader Exporter:

No
Spent Lead Acid Battery Importer:

No
Spent Lead Acid Battery Exporter:

No
Current Record:

No
Storage Recycler Activity:

No
Electronic Manifest Broker:

No

List of NAICS Codes and Descriptions:

NAICS Code: 44611

NAICS Description: PHARMACIES AND DRUG STORES

NAICS Code: 446110

NAICS Description: PHARMACIES AND DRUG STORES

Facility Has Received Notices of Violations:

Violations: No Violations Found

Evaluation Action Summary:

Evaluations: No Evaluations Found

CERS HAZ WASTE:

Name:RITE AID #5672Address:806 RAMSEY STCity,State,Zip:BANNING, CA 92220

 Site ID:
 148065

 CERS ID:
 10327297

CERS Description: Hazardous Waste Generator

 Name:
 RITE AID #5672

 Address:
 806 RAMSEY ST

 City,State,Zip:
 BANNING, CA 92220

Site ID: 148065 CERS ID: 10327297

CERS Description: RCRA LQ HW Generator

HAZNET:

 Name:
 RITE AID #5672

 Address:
 806 RAMSEY ST

 City,State,Zip:
 BANNING, CA 17011

EDR ID Number

Direction Distance

EDR ID Number Elevation **EPA ID Number** Site Database(s)

RITE AID #5672 (Continued) 1014387430

Contact: JOSEPH A. CHEST Telephone: 7179758643 30 HUNTER LN Mailing Address:

Year: 2019

Gepaid: CAR000209643 TSD EPA ID: NVT330010000

CA Waste Code: 122 - Alkaline solution without metals pH >= 12.5

H039 - Other Recovery Of Reclamation For Reuse Including Acid Disposal Method:

Regeneration, Organics Recovery Ect

0.00600 Tons:

Year: 2019

Gepaid: CAR000209643 TSD EPA ID: NVT330010000

CA Waste Code: 331 - Off-specification, aged or surplus organics

Disposal Method: H132 - Landfill Or Surface Impoundment That Will Be Closed As

Landfill(To Include On-Site Treatment And/Or Stabilization)

Tons: 0.14650

Year: 2019

Gepaid: CAR000209643 TSD EPA ID: NVT330010000

CA Waste Code: 141 - Off-specification, aged or surplus inorganics

Disposal Method: H132 - Landfill Or Surface Impoundment That Will Be Closed As

Landfill(To Include On-Site Treatment And/Or Stabilization)

Tons: 0.00950

Year: 2019

CAR000209643 Gepaid: TSD EPA ID: NVT330010000

CA Waste Code: 311 - Pharmaceutical waste

Disposal Method: H141 - Storage, Bulking, And/Or Transfer Off Site--No

Treatment/Reovery (H010-H129) Or (H131-H135)

Tons: 0.00400

Year: 2019

Gepaid: CAR000209643 TSD EPA ID: NVT330010000

CA Waste Code: 181 - Other inorganic solid waste

Disposal Method: H132 - Landfill Or Surface Impoundment That Will Be Closed As

Landfill(To Include On-Site Treatment And/Or Stabilization)

Tons: 0.00100

2019 Year:

CAR000209643 Gepaid: TSD EPA ID: NVT330010000

CA Waste Code: 331 - Off-specification, aged or surplus organics

Disposal Method: H039 - Other Recovery Of Reclamation For Reuse Including Acid

Regeneration, Organics Recovery Ect

Tons: 0.33850

2019 Year:

Gepaid: CAR000209643 TSD EPA ID: NVT330010000

CA Waste Code: 214 - Unspecified solvent mixture

Disposal Method: H141 - Storage, Bulking, And/Or Transfer Off Site--No

Direction Distance

EDR ID Number Elevation Site Database(s) **EPA ID Number**

RITE AID #5672 (Continued)

Treatment/Reovery (H010-H129) Or (H131-H135)

0.03350 Tons: 2019 Year:

Gepaid: CAR000209643 TSD EPA ID: NVT330010000

CA Waste Code: 141 - Off-specification, aged or surplus inorganics

H039 - Other Recovery Of Reclamation For Reuse Including Acid Disposal Method:

Regeneration, Organics Recovery Ect

Tons: 0.01900

Year: 2018

CAR000209643 Gepaid: TSD EPA ID: NVT330010000

CA Waste Code: 122 - Alkaline solution without metals pH >= 12.5

Disposal Method: H132 - Landfill Or Surface Impoundment That Will Be Closed As

Landfill(To Include On-Site Treatment And/Or Stabilization)

Tons: 0.00350

2018 Year:

Gepaid: CAR000209643 TSD EPA ID: NVT330010000

CA Waste Code: 122 - Alkaline solution without metals pH >= 12.5

Disposal Method: H039 - Other Recovery Of Reclamation For Reuse Including Acid

Regeneration, Organics Recovery Ect

0.00850 Tons:

> Click this hyperlink while viewing on your computer to access 36 additional CA HAZNET: record(s) in the EDR Site Report.

Additional Info:

Year: 2015

Gen EPA ID: CAR000209643

Shipment Date: 20151102 Manifest ID: 008563120FLE Trans EPA ID: MNS000110924

Trans Name: STERICYCLE SPECIALTY WASTE SOLUTIONS INC

Trans 2 EPA ID: CAD983649880

PSC ENVIRONMENTAL SERVICES LP Trans 2 Name:

TSDF EPA ID: CAD008364432 Trans Name: **RHO CHEM LLC** 561 - Not reported Waste Code Description:

Meth Code: H141 - Storage, Bulking, And/Or Transfer Off Site--No

Treatment/Reovery (H010-H129) Or (H131-H135)

Quantity Tons: 0.0575 Waste Quantity: 115 Quantity Unit: Р

Shipment Date: 20151102 Manifest ID: 008563120FLE Trans EPA ID: MNS000110924

Trans Name: STERICYCLE SPECIALTY WASTE SOLUTIONS INC

Trans 2 EPA ID: CAD983649880

Trans 2 Name: PSC ENVIRONMENTAL SERVICES LP

TSDF EPA ID: CAD008364432 1014387430

Direction Distance

EDR ID Number Elevation Site Database(s) **EPA ID Number**

RITE AID #5672 (Continued)

1014387430

Trans Name: **RHO CHEM LLC**

Waste Code Description: 561 - Not reported Meth Code:

H141 - Storage, Bulking, And/Or Transfer Off Site--No Treatment/Reovery (H010-H129) Or (H131-H135)

Quantity Tons: 0.0695 Waste Quantity: 139 Quantity Unit: Р

Shipment Date: 20151102 Manifest ID: 008563120FLE Trans EPA ID: MNS000110924

Trans Name: STERICYCLE SPECIALTY WASTE SOLUTIONS INC

Trans 2 EPA ID: CAD983649880

Trans 2 Name: PSC ENVIRONMENTAL SERVICES LP

TSDF EPA ID: CAD008364432 Trans Name: **RHO CHEM LLC**

331 - Off-specification, aged, or surplus organics Waste Code Description:

RCRA Code: D010

Meth Code: H141 - Storage, Bulking, And/Or Transfer Off Site--No

Treatment/Reovery (H010-H129) Or (H131-H135)

Quantity Tons: 0.009 Waste Quantity: 18 Quantity Unit: Additional Code 1: D007

Shipment Date: 20151102 Manifest ID: 008563120FLE Trans EPA ID: MNS000110924

Trans Name: STERICYCLE SPECIALTY WASTE SOLUTIONS INC

Trans 2 EPA ID: CAD983649880

PSC ENVIRONMENTAL SERVICES LP Trans 2 Name:

TSDF EPA ID: CAD008364432 Trans Name: **RHO CHEM LLC**

Waste Code Description: 122 - Alkaline solution without metals (pH > 12.5

RCRA Code: D002

H141 - Storage, Bulking, And/Or Transfer Off Site--No Meth Code:

Treatment/Reovery (H010-H129) Or (H131-H135)

Quantity Tons: 0.0025 Waste Quantity: 5 Quantity Unit: Р

Shipment Date: 20151102 Manifest ID: 008563120FLE Trans EPA ID: MNS000110924

Trans Name: STERICYCLE SPECIALTY WASTE SOLUTIONS INC

Trans 2 EPA ID: CAD983649880

Trans 2 Name: PSC ENVIRONMENTAL SERVICES LP

TSDF EPA ID: CAD008364432 RHO CHEM LLC Trans Name:

311 - Pharmaceutical waste Waste Code Description:

RCRA Code:

Meth Code: H141 - Storage, Bulking, And/Or Transfer Off Site--No

Treatment/Reovery (H010-H129) Or (H131-H135)

Quantity Tons: 0.0005 Waste Quantity: Quantity Unit: Ρ Additional Code 1: D010

Direction Distance

EDR ID Number Elevation Site Database(s) **EPA ID Number**

RITE AID #5672 (Continued)

1014387430

Additional Code 2: D007

Shipment Date: 20151102 Manifest ID: 008563120FLE Trans EPA ID: MNS000110924

Trans Name: STERICYCLE SPECIALTY WASTE SOLUTIONS INC

Trans 2 EPA ID: CAD983649880

Trans 2 Name: PSC ENVIRONMENTAL SERVICES LP

TSDF EPA ID: CAD008364432 Trans Name: RHO CHEM LLC

311 - Pharmaceutical waste Waste Code Description:

P075 RCRA Code:

H141 - Storage, Bulking, And/Or Transfer Off Site--No Meth Code:

Treatment/Reovery (H010-H129) Or (H131-H135)

Quantity Tons: 0.001 Waste Quantity: Quantity Unit: Ρ

Shipment Date: 20151102 Creation Date: 1/7/2016 22:15:09 Receipt Date: 20151105 Manifest ID: 008563120FLE Trans EPA ID: MNS000110924

Trans Name: STERICYCLE SPECIALTY WASTE SOLUTIONS INC

Trans 2 EPA ID: CAD983649880

Trans 2 Name: PSC ENVIRONMENTAL SERVICES LP

TSDF EPA ID: CAD008364432 Trans Name: **RHO CHEM LLC**

Waste Code Description: 311 - Pharmaceutical waste

RCRA Code: D001

H141 - Storage, Bulking, And/Or Transfer Off Site--No Meth Code:

Treatment/Reovery (H010-H129) Or (H131-H135)

Quantity Tons: 0.0005 Waste Quantity: Р Quantity Unit:

Shipment Date: 20151102 Creation Date: 1/7/2016 22:15:09 Receipt Date: 20151105 Manifest ID: 008563120FLE Trans EPA ID: MNS000110924

Trans Name: STERICYCLE SPECIALTY WASTE SOLUTIONS INC

Trans 2 EPA ID: CAD983649880

Trans 2 Name: PSC ENVIRONMENTAL SERVICES LP

TSDF EPA ID: CAD008364432 Trans Name: **RHO CHEM LLC**

Waste Code Description: 214 - Unspecified solvent mixture

RCRA Code:

Meth Code: H141 - Storage, Bulking, And/Or Transfer Off Site--No

Treatment/Reovery (H010-H129) Or (H131-H135)

Quantity Tons: 0.009 Waste Quantity: 18 Quantity Unit: Ρ

Shipment Date: 20151102 Creation Date: 1/7/2016 22:15:09 Receipt Date: 20151105

Direction Distance

EDR ID Number Elevation Site Database(s) **EPA ID Number**

RITE AID #5672 (Continued)

1014387430

Manifest ID: 008563120FLE MNS000110924 Trans EPA ID:

Trans Name: STERICYCLE SPECIALTY WASTE SOLUTIONS INC

Trans 2 EPA ID: CAD983649880

Trans 2 Name: PSC ENVIRONMENTAL SERVICES LP

TSDF EPA ID: CAD008364432 Trans Name: **RHO CHEM LLC**

Waste Code Description: 214 - Unspecified solvent mixture

RCRA Code:

Meth Code: H141 - Storage, Bulking, And/Or Transfer Off Site--No

Treatment/Reovery (H010-H129) Or (H131-H135)

Quantity Tons: 0.01 Waste Quantity: 20 Quantity Unit: Ρ

Shipment Date: 20151102 Manifest ID: 008563120FLE Trans EPA ID: MNS000110924

Trans Name: STERICYCLE SPECIALTY WASTE SOLUTIONS INC

Trans 2 EPA ID: CAD983649880

Trans 2 Name: PSC ENVIRONMENTAL SERVICES LP

TSDF EPA ID: CAD008364432 Trans Name: RHO CHEM LLC

Waste Code Description: 181 - Other inorganic solid waste Organics

Meth Code: H141 - Storage, Bulking, And/Or Transfer Off Site--No

Treatment/Reovery (H010-H129) Or (H131-H135)

Quantity Tons: 0.004 Waste Quantity: Quantity Unit: Р

Additional Info:

Year: 2017

Gen EPA ID: CAR000209643

Shipment Date: 20171020

Creation Date: 7/17/2018 18:30:18 Receipt Date: 20171026

Manifest ID: 010758816FLE Trans EPA ID: MNS000110924

STERICYCLE SPECIALTY WASTE SOLUTIONS INC Trans Name:

Trans 2 EPA ID: CAR000217000

Trans 2 Name: LA CHIQUITA TRUCKING

TSDF EPA ID: CAD008364432 Trans Name: **RHO CHEM LLC**

Waste Code Description: 311 - Pharmaceutical waste

RCRA Code: D026

Meth Code: H141 - Storage, Bulking, And/Or Transfer Off Site--No

Treatment/Reovery (H010-H129) Or (H131-H135)

Quantity Tons: 0.0185 Waste Quantity: 37 Quantity Unit: Ρ Additional Code 1: D024

Shipment Date: 20171020

Creation Date: 7/17/2018 18:30:18

Receipt Date: 20171026 Manifest ID: 010758816FLE

Direction Distance

EDR ID Number Elevation Site Database(s) **EPA ID Number**

RITE AID #5672 (Continued)

1014387430

Trans EPA ID: MNS000110924

STERICYCLE SPECIALTY WASTE SOLUTIONS INC Trans Name:

Trans 2 EPA ID: CAR000217000

Trans 2 Name: LA CHIQUITA TRUCKING

TSDF EPA ID: CAD008364432 Trans Name: RHO CHEM LLC

311 - Pharmaceutical waste Waste Code Description:

RCRA Code: P001

Meth Code: H141 - Storage, Bulking, And/Or Transfer Off Site--No

Treatment/Reovery (H010-H129) Or (H131-H135)

Quantity Tons: 0.0005 Waste Quantity: Ρ Quantity Unit:

Shipment Date: 20171020

Creation Date: 7/17/2018 18:30:18

Receipt Date: 20171026 Manifest ID: 010758816FLE Trans EPA ID: MNS000110924

Trans Name: STERICYCLE SPECIALTY WASTE SOLUTIONS INC

Trans 2 EPA ID: CAR000217000

Trans 2 Name: LA CHIQUITA TRUCKING

TSDF EPA ID: CAD008364432 Trans Name: **RHO CHEM LLC**

Waste Code Description: 311 - Pharmaceutical waste

RCRA Code: P075

Meth Code: H141 - Storage, Bulking, And/Or Transfer Off Site--No

Treatment/Reovery (H010-H129) Or (H131-H135)

Quantity Tons: 0.0005 Waste Quantity: Quantity Unit: Р

Shipment Date: 20171020

Creation Date: 7/17/2018 18:30:18

Receipt Date: 20171026 Manifest ID: 010758816FLE Trans EPA ID: MNS000110924

Trans Name: STERICYCLE SPECIALTY WASTE SOLUTIONS INC

Trans 2 EPA ID: CAR000217000

Trans 2 Name: LA CHIQUITA TRUCKING

TSDF EPA ID: CAD008364432 Trans Name: **RHO CHEM LLC**

Waste Code Description: 331 - Off-specification, aged, or surplus organics

RCRA Code: D011

Meth Code: H141 - Storage, Bulking, And/Or Transfer Off Site--No

Treatment/Reovery (H010-H129) Or (H131-H135)

Quantity Tons: 0.0005 Waste Quantity: Quantity Unit: Additional Code 1: D010 Additional Code 2: D007

Shipment Date: 20171020 Manifest ID: 010758816FLE Trans EPA ID: MNS000110924

STERICYCLE SPECIALTY WASTE SOLUTIONS INC Trans Name:

Trans 2 EPA ID: CAR000217000

Direction Distance

EDR ID Number Elevation Site **EPA ID Number** Database(s)

RITE AID #5672 (Continued)

1014387430

Trans 2 Name: LA CHIQUITA TRUCKING

TSDF EPA ID: CAD008364432 Trans Name: **RHO CHEM LLC**

Waste Code Description: 311 - Pharmaceutical waste

RCRA Code: D010

Meth Code: H141 - Storage, Bulking, And/Or Transfer Off Site--No

Treatment/Reovery (H010-H129) Or (H131-H135)

Quantity Tons: 0.001 Waste Quantity: 2 Quantity Unit: Р D007 Additional Code 1:

Shipment Date: 20171020 Manifest ID: 010758816FLE Trans EPA ID: MNS000110924

Trans Name: STERICYCLE SPECIALTY WASTE SOLUTIONS INC

Trans 2 EPA ID: CAR000217000

LA CHIQUITA TRUCKING Trans 2 Name:

TSDF EPA ID: CAD008364432 Trans Name: **RHO CHEM LLC**

Waste Code Description: 331 - Off-specification, aged, or surplus organics Meth Code: H141 - Storage, Bulking, And/Or Transfer Off Site--No

Treatment/Reovery (H010-H129) Or (H131-H135)

Quantity Tons: 0.085 Waste Quantity: 170 Quantity Unit: Р

Shipment Date: 20171020 Manifest ID: 010758816FLE Trans EPA ID: MNS000110924

STERICYCLE SPECIALTY WASTE SOLUTIONS INC Trans Name:

Trans 2 EPA ID: CAR000217000

Trans 2 Name: LA CHIQUITA TRUCKING

TSDF EPA ID: CAD008364432 Trans Name: **RHO CHEM LLC**

Waste Code Description: 141 - Off-specification, aged, or surplus inorganics

RCRA Code:

Meth Code: H141 - Storage, Bulking, And/Or Transfer Off Site--No

Treatment/Reovery (H010-H129) Or (H131-H135)

Quantity Tons: 0.002 Waste Quantity: 4 Quantity Unit: Р

Shipment Date: 20171020 Manifest ID: 010758816FLE Trans EPA ID: MNS000110924

Trans Name: STERICYCLE SPECIALTY WASTE SOLUTIONS INC

Trans 2 EPA ID: CAR000217000 Trans 2 Name: LA CHIQUITA TRUCKING TSDF EPA ID: CAD008364432

Trans Name: **RHO CHEM LLC**

Waste Code Description: 214 - Unspecified solvent mixture

RCRA Code: D001

Meth Code: H141 - Storage, Bulking, And/Or Transfer Off Site--No

Treatment/Reovery (H010-H129) Or (H131-H135)

Quantity Tons: 0.0125 Waste Quantity: 25

Direction Distance

EDR ID Number Elevation Site Database(s) **EPA ID Number**

RITE AID #5672 (Continued)

1014387430

Quantity Unit: Ρ

20171020 Shipment Date: Manifest ID: 010758816FLE Trans EPA ID: MNS000110924

Trans Name: STERICYCLE SPECIALTY WASTE SOLUTIONS INC

Trans 2 EPA ID: CAR000217000

Trans 2 Name: LA CHIQUITA TRUCKING

TSDF EPA ID: CAD008364432 Trans Name: **RHO CHEM LLC**

343 - Unspecified organic liquid mixture Waste Code Description:

D001 RCRA Code:

H141 - Storage, Bulking, And/Or Transfer Off Site--No Meth Code:

Treatment/Reovery (H010-H129) Or (H131-H135)

Quantity Tons: 0.014 Waste Quantity: 28 Quantity Unit: Ρ

Shipment Date: 20171020 Manifest ID: 010758816FLE Trans EPA ID: MNS000110924

Trans Name: STERICYCLE SPECIALTY WASTE SOLUTIONS INC

Trans 2 EPA ID: CAR000217000 Trans 2 Name: LA CHIQUITA TRUCKING

TSDF EPA ID: CAD008364432 Trans Name: **RHO CHEM LLC**

Waste Code Description: 181 - Other inorganic solid waste Organics

RCRA Code:

Meth Code: H141 - Storage, Bulking, And/Or Transfer Off Site--No

Treatment/Reovery (H010-H129) Or (H131-H135)

Quantity Tons: 0.0005 Waste Quantity: Quantity Unit: Ρ

Additional Info:

Year: 2016

Gen EPA ID: CAR000209643

Shipment Date: 20151102 Manifest ID: 008563120FLE Trans EPA ID: MNS000110924

Trans Name: STERICYCLE SPECIALTY WASTE SOLUTIONS INC

Trans 2 EPA ID: CAD983649880

PSC ENVIRONMENTAL SERVICES LP Trans 2 Name:

TSDF EPA ID: CAD008364432 **RHO CHEM LLC** Trans Name:

Waste Code Description: 311 - Pharmaceutical waste

RCRA Code: P075

H141 - Storage, Bulking, And/Or Transfer Off Site--No Meth Code:

Treatment/Reovery (H010-H129) Or (H131-H135)

Quantity Tons: 0.001 Waste Quantity: 2 Quantity Unit: Р

Shipment Date: 20151102 Manifest ID: 008563120FLE Trans EPA ID: MNS000110924

Direction Distance

EDR ID Number Elevation Site **EPA ID Number** Database(s)

RITE AID #5672 (Continued)

1014387430

Trans Name: STERICYCLE SPECIALTY WASTE SOLUTIONS INC

Trans 2 EPA ID: CAD983649880

Trans 2 Name: PSC ENVIRONMENTAL SERVICES LP

TSDF EPA ID: CAD008364432 Trans Name: **RHO CHEM LLC** Waste Code Description: 561 - Not reported

Meth Code: H141 - Storage, Bulking, And/Or Transfer Off Site--No

Treatment/Reovery (H010-H129) Or (H131-H135)

0.0575 **Quantity Tons:** Waste Quantity: 115 Quantity Unit: Ρ

Shipment Date: 20151102 Manifest ID: 008563120FLE Trans EPA ID: MNS000110924

Trans Name: STERICYCLE SPECIALTY WASTE SOLUTIONS INC

Trans 2 EPA ID: CAD983649880

PSC ENVIRONMENTAL SERVICES LP Trans 2 Name:

TSDF EPA ID: CAD008364432 Trans Name: **RHO CHEM LLC**

Waste Code Description: 122 - Alkaline solution without metals (pH > 12.5

RCRA Code: D002

Meth Code: H141 - Storage, Bulking, And/Or Transfer Off Site--No

Treatment/Reovery (H010-H129) Or (H131-H135)

Quantity Tons: 0.0025 Waste Quantity: 5 Quantity Unit: Ρ

Shipment Date: 20151102 Manifest ID: 008563120FLE Trans EPA ID: MNS000110924

Trans Name: STERICYCLE SPECIALTY WASTE SOLUTIONS INC

Trans 2 EPA ID: CAD983649880

Trans 2 Name: PSC ENVIRONMENTAL SERVICES LP

CAD008364432 TSDF EPA ID: Trans Name: **RHO CHEM LLC**

Waste Code Description: 331 - Off-specification, aged, or surplus organics

RCRA Code: D010

H141 - Storage, Bulking, And/Or Transfer Off Site--No Meth Code:

Treatment/Reovery (H010-H129) Or (H131-H135)

Quantity Tons: 0.009 Waste Quantity: 18 Quantity Unit: P Additional Code 1: D007

Shipment Date: 20151102 Manifest ID: 008563120FLE Trans EPA ID: MNS000110924

Trans Name: STERICYCLE SPECIALTY WASTE SOLUTIONS INC

Trans 2 EPA ID: CAD983649880

Trans 2 Name: PSC ENVIRONMENTAL SERVICES LP

TSDF EPA ID: CAD008364432 **RHO CHEM LLC** Trans Name: Waste Code Description: 561 - Not reported

Meth Code: H141 - Storage, Bulking, And/Or Transfer Off Site--No

Treatment/Reovery (H010-H129) Or (H131-H135)

Quantity Tons: 0.0695

Direction Distance

EDR ID Number Elevation Site Database(s) **EPA ID Number**

RITE AID #5672 (Continued)

1014387430

Waste Quantity: 139 Quantity Unit: Р

Shipment Date: 20151102 Manifest ID: 008563120FLE Trans EPA ID: MNS000110924

Trans Name: STERICYCLE SPECIALTY WASTE SOLUTIONS INC

Trans 2 EPA ID: CAD983649880

Trans 2 Name: PSC ENVIRONMENTAL SERVICES LP

TSDF EPA ID: CAD008364432 Trans Name: **RHO CHEM LLC**

Waste Code Description: 311 - Pharmaceutical waste

RCRA Code: D011

Meth Code: H141 - Storage, Bulking, And/Or Transfer Off Site--No

Treatment/Reovery (H010-H129) Or (H131-H135)

Quantity Tons: 0.0005 Waste Quantity: Quantity Unit: Additional Code 1: D010 Additional Code 2: D007

Shipment Date: 20151102 Manifest ID: 008563120FLE Trans EPA ID: MNS000110924

Trans Name: STERICYCLE SPECIALTY WASTE SOLUTIONS INC

Trans 2 EPA ID: CAD983649880

Trans 2 Name: PSC ENVIRONMENTAL SERVICES LP

TSDF EPA ID: CAD008364432 RHO CHEM LLC Trans Name:

181 - Other inorganic solid waste Organics Waste Code Description:

H141 - Storage, Bulking, And/Or Transfer Off Site--No Meth Code:

Treatment/Reovery (H010-H129) Or (H131-H135)

Quantity Tons: 0.0285 Waste Quantity: 57 Quantity Unit: Р

Shipment Date: 20151102 Manifest ID: 008563120FLE Trans EPA ID: MNS000110924

Trans Name: STERICYCLE SPECIALTY WASTE SOLUTIONS INC

Trans 2 EPA ID: CAD983649880

Trans 2 Name: PSC ENVIRONMENTAL SERVICES LP

TSDF EPA ID: CAD008364432 Trans Name: **RHO CHEM LLC**

Waste Code Description: 181 - Other inorganic solid waste Organics

H141 - Storage, Bulking, And/Or Transfer Off Site--No Meth Code:

Treatment/Reovery (H010-H129) Or (H131-H135)

Quantity Tons: 0.004 Waste Quantity: 8 Quantity Unit: Ρ

Shipment Date: 20151102 Creation Date: 1/7/2016 22:15:09 Receipt Date: 20151105 Manifest ID: 008563120FLE Trans EPA ID: MNS000110924

Trans Name: STERICYCLE SPECIALTY WASTE SOLUTIONS INC

Direction Distance

EDR ID Number Elevation Site Database(s) **EPA ID Number**

RITE AID #5672 (Continued)

1014387430

Trans 2 EPA ID: CAD983649880

PSC ENVIRONMENTAL SERVICES LP Trans 2 Name:

TSDF EPA ID: CAD008364432 **RHO CHEM LLC** Trans Name:

Waste Code Description: 214 - Unspecified solvent mixture

RCRA Code: D001

Meth Code: H141 - Storage, Bulking, And/Or Transfer Off Site--No

Treatment/Reovery (H010-H129) Or (H131-H135)

Quantity Tons: 0.01 Waste Quantity: 20 Quantity Unit: Р

Shipment Date: 20151102 Creation Date: 1/7/2016 22:15:09 Receipt Date: 20151105 Manifest ID: 008563120FLE Trans EPA ID: MNS000110924

STERICYCLE SPECIALTY WASTE SOLUTIONS INC Trans Name:

Trans 2 EPA ID: CAD983649880

PSC ENVIRONMENTAL SERVICES LP Trans 2 Name:

TSDF EPA ID: CAD008364432 Trans Name: **RHO CHEM LLC**

Waste Code Description: 214 - Unspecified solvent mixture

RCRA Code: D001

Meth Code: H141 - Storage, Bulking, And/Or Transfer Off Site--No Treatment/Reovery (H010-H129) Or (H131-H135)

Quantity Tons: 0.009 Waste Quantity: 18 Ρ Quantity Unit:

Additional Info:

Year: 2011

Gen EPA ID: CAR000209643

Shipment Date: 20111013

Creation Date: 3/26/2012 20:30:13 Receipt Date: 20111101

Manifest ID: 004969281FLE Trans EPA ID: MNS000110924

STERICYCLE SPECIALTY WASTE SOLUTIONS INC Trans Name:

Trans 2 EPA ID: OKD981588791

Trans 2 Name: TRIAD TRANSPORT INC

TSDF EPA ID: INR000110197 Trans Name: STERICYCLE INC

Waste Code Description: 311 - Pharmaceutical waste

RCRA Code:

Meth Code: H141 - Storage, Bulking, And/Or Transfer Off Site--No

Treatment/Reovery (H010-H129) Or (H131-H135)

Quantity Tons: 0.0005 Waste Quantity: Quantity Unit: Ρ Additional Code 1: P001

Shipment Date: 20111013

Creation Date: 3/26/2012 20:30:13 Receipt Date: 20111101

Manifest ID: 004969281FLE

Direction Distance

EDR ID Number Elevation Site Database(s) **EPA ID Number**

RITE AID #5672 (Continued)

Trans EPA ID: MNS000110924

STERICYCLE SPECIALTY WASTE SOLUTIONS INC Trans Name:

Trans 2 EPA ID: OKD981588791

Trans 2 Name: TRIAD TRANSPORT INC

TSDF EPA ID: INR000110197 Trans Name: STERICYCLE INC

Waste Code Description: 311 - Pharmaceutical waste

RCRA Code: D010

Meth Code: H141 - Storage, Bulking, And/Or Transfer Off Site--No

Treatment/Reovery (H010-H129) Or (H131-H135)

Quantity Tons: 0.0045 Waste Quantity: 9 Quantity Unit: Additional Code 1: D007

Additional Info:

Year: 2010

Gen EPA ID: CAR000209643

Shipment Date: 20100901 Manifest ID: 000018576MWI Trans EPA ID: CAD008364432 Trans Name: **RHO CHEM LLC** Trans 2 EPA ID: CAD980584510

Trans 2 Name: PHILIP WEST INDUSTRIAL SERVICES

TSDF EPA ID: CAD008364432 Trans Name: **RHO CHEM LLC**

Waste Code Description: 331 - Off-specification, aged, or surplus organics

RCRA Code: D016

Meth Code: H141 - Storage, Bulking, And/Or Transfer Off Site--No

Treatment/Reovery (H010-H129) Or (H131-H135)

Quantity Tons: 0.005 Waste Quantity: 10 Quantity Unit: Р

Shipment Date: 20100901 Manifest ID: 000018576MWI Trans EPA ID: CAD008364432 Trans Name: **RHO CHEM LLC** CAD980584510 Trans 2 EPA ID:

PHILIP WEST INDUSTRIAL SERVICES Trans 2 Name:

TSDF EPA ID: CAD008364432 Trans Name: **RHO CHEM LLC**

Waste Code Description: 122 - Alkaline solution without metals (pH > 12.5

RCRA Code: D002

Meth Code: H141 - Storage, Bulking, And/Or Transfer Off Site--No

Treatment/Reovery (H010-H129) Or (H131-H135)

Quantity Tons: 0.02 Waste Quantity: 40 Quantity Unit:

Shipment Date: 20100901

Creation Date: 11/3/2010 18:30:08

Receipt Date: 20100903 Manifest ID: 000018576MWI Trans EPA ID: CAD008364432 Trans Name: **RHO CHEM LLC** 1014387430

Direction Distance

EDR ID Number Elevation Site Database(s) **EPA ID Number**

RITE AID #5672 (Continued)

1014387430

Trans 2 EPA ID: CAD980584510

PHILIP WEST INDUSTRIAL SERVICES Trans 2 Name:

TSDF EPA ID: CAD008364432 **RHO CHEM LLC** Trans Name:

Waste Code Description: 214 - Unspecified solvent mixture

RCRA Code: D035

Meth Code: H061 - Fuel Blending Prior To Energy Recovery At Another Site

Quantity Tons: 0.0075 Waste Quantity: 15 Quantity Unit: Р Additional Code 1: D001

Shipment Date: 20100901

Creation Date: 11/3/2010 18:30:08

Receipt Date: 20100903 Manifest ID: 000018576MWI Trans EPA ID: CAD008364432 Trans Name: **RHO CHEM LLC** Trans 2 EPA ID: CAD980584510

PHILIP WEST INDUSTRIAL SERVICES Trans 2 Name:

TSDF EPA ID: CAD008364432 Trans Name: **RHO CHEM LLC**

Waste Code Description: 331 - Off-specification, aged, or surplus organics

RCRA Code: D035

Meth Code: H141 - Storage, Bulking, And/Or Transfer Off Site--No

Treatment/Reovery (H010-H129) Or (H131-H135)

Quantity Tons: 0.005 Waste Quantity: 10 Ρ Quantity Unit: Additional Code 1: D008 Additional Code 2: D007 Additional Code 3: D005 Additional Code 4: D001

Shipment Date: 20100901 Manifest ID: 000018576MWI Trans EPA ID: CAD008364432 Trans Name: **RHO CHEM LLC** Trans 2 EPA ID: CAD980584510

PHILIP WEST INDUSTRIAL SERVICES Trans 2 Name:

TSDF EPA ID: CAD008364432 **RHO CHEM LLC** Trans Name: Waste Code Description: - Not reported

Meth Code: H141 - Storage, Bulking, And/Or Transfer Off Site--No Treatment/Reovery (H010-H129) Or (H131-H135)

Additional Info:

2012 Year:

Gen EPA ID: CAR000209643

Shipment Date: 20121108 Manifest ID: 005525733FLE Trans EPA ID: MNS000110924

Trans Name: STERICYCLE SPECIALTY WASTE SOLUTIONS INC

Trans 2 EPA ID: OKD981588791

Trans 2 Name: TRIAD TRANSPORT INC

TSDF EPA ID: INR000110197

Direction Distance

EDR ID Number Elevation Site Database(s) **EPA ID Number**

RITE AID #5672 (Continued)

Trans Name: STERICYCLE INC

Waste Code Description: 214 - Unspecified solvent mixture

RCRA Code: D001

Meth Code: H141 - Storage, Bulking, And/Or Transfer Off Site--No

Treatment/Reovery (H010-H129) Or (H131-H135)

Quantity Tons: 0.005 Waste Quantity: 10 Р Quantity Unit:

Shipment Date: 20121108 Creation Date: 4/6/2013 22:15:07 Receipt Date: 20121119 Manifest ID: 005525733FLE Trans EPA ID: MNS000110924

Trans Name: STERICYCLE SPECIALTY WASTE SOLUTIONS INC

Trans 2 EPA ID: OKD981588791

TRIAD TRANSPORT INC Trans 2 Name:

TSDF EPA ID: INR000110197 Trans Name: STERICYCLE INC

232 - Pesticides and other waste associated with pesticide production Waste Code Description:

H141 - Storage, Bulking, And/Or Transfer Off Site--No Meth Code:

Treatment/Reovery (H010-H129) Or (H131-H135)

Quantity Tons: 0.001 Waste Quantity: 2 Quantity Unit: P

Shipment Date: 20121108 Creation Date: 4/6/2013 22:15:07 Receipt Date: 20121119 Manifest ID: 005525733FLE Trans EPA ID: MNS000110924

Trans Name: STERICYCLE SPECIALTY WASTE SOLUTIONS INC

Trans 2 EPA ID: OKD981588791

Trans 2 Name: TRIAD TRANSPORT INC

INR000110197 TSDF EPA ID: Trans Name: STERICYCLE INC

Waste Code Description: 791 - Liquids with pH < 2 792 Liquids with pH < 2 with metals

RCRA Code:

H141 - Storage, Bulking, And/Or Transfer Off Site--No Meth Code:

Treatment/Reovery (H010-H129) Or (H131-H135)

Quantity Tons: 0.001 Waste Quantity: 2 Quantity Unit: Р

Shipment Date: 20121108 Creation Date: 4/6/2013 22:15:07 Receipt Date: 20121119 Manifest ID: 005525733FLE Trans EPA ID: MNS000110924

Trans Name: STERICYCLE SPECIALTY WASTE SOLUTIONS INC

Trans 2 EPA ID: OKD981588791 Trans 2 Name: TRIAD TRANSPORT INC

TSDF EPA ID: INR000110197 Trans Name: STERICYCLE INC

Waste Code Description: 311 - Pharmaceutical waste

RCRA Code: P075

Meth Code: H141 - Storage, Bulking, And/Or Transfer Off Site--No 1014387430

Direction Distance

EDR ID Number Elevation Site Database(s) **EPA ID Number**

RITE AID #5672 (Continued) 1014387430

Treatment/Reovery (H010-H129) Or (H131-H135)

Quantity Tons: 0.001 Waste Quantity: 2 Quantity Unit: P001 Additional Code 1:

Shipment Date: 20121108 Manifest ID: 005525733FLE Trans EPA ID: MNS000110924

Trans Name: STERICYCLE SPECIALTY WASTE SOLUTIONS INC

Trans 2 EPA ID: OKD981588791

TRIAD TRANSPORT INC Trans 2 Name:

TSDF EPA ID: INR000110197 Trans Name: STERICYCLE INC Waste Code Description: 561 - Not reported Meth Code: - Not reported

Quantity Tons: 0.02 Waste Quantity: 40 Quantity Unit: Ρ

Shipment Date: 20121108 Manifest ID: 005525733FLE Trans EPA ID: MNS000110924

Trans Name: STERICYCLE SPECIALTY WASTE SOLUTIONS INC

Trans 2 EPA ID: OKD981588791

Trans 2 Name: TRIAD TRANSPORT INC TSDF EPA ID: INR000110197

Trans Name: STERICYCLE INC Waste Code Description: 311 - Pharmaceutical waste

Meth Code: - Not reported Quantity Tons: 0.0075 Waste Quantity: 15 Quantity Unit:

Shipment Date: 20121108 Manifest ID: 005525733FLE Trans EPA ID: MNS000110924

Trans Name: STERICYCLE SPECIALTY WASTE SOLUTIONS INC

Trans 2 EPA ID: OKD981588791

Trans 2 Name: TRIAD TRANSPORT INC

TSDF EPA ID: INR000110197 Trans Name: STERICYCLE INC Waste Code Description: - Not reported Meth Code: - Not reported Quantity Tons: 0.013 Waste Quantity: 26 Quantity Unit: Ρ

Shipment Date: 20121108 Manifest ID: 005525733FLE Trans EPA ID: MNS000110924

Trans Name: STERICYCLE SPECIALTY WASTE SOLUTIONS INC

Trans 2 EPA ID: OKD981588791

Trans 2 Name: TRIAD TRANSPORT INC

TSDF EPA ID: INR000110197 STERICYCLE INC Trans Name: Waste Code Description: - Not reported

Direction Distance

EDR ID Number Elevation Site Database(s) **EPA ID Number**

RITE AID #5672 (Continued)

1014387430

Meth Code: - Not reported 0.001 Quantity Tons: Waste Quantity: 2 Quantity Unit: Р

Shipment Date: 20121108 Manifest ID: 005525733FLE Trans EPA ID: MNS000110924

Trans Name: STERICYCLE SPECIALTY WASTE SOLUTIONS INC

Trans 2 EPA ID: OKD981588791

Trans 2 Name: TRIAD TRANSPORT INC

TSDF EPA ID: INR000110197 Trans Name: STERICYCLE INC

Waste Code Description: 311 - Pharmaceutical waste

Meth Code: - Not reported Quantity Tons: 0.0005 Waste Quantity: Ρ Quantity Unit:

Shipment Date: 20121108 Manifest ID: 005525733FLE Trans EPA ID: MNS000110924

Trans Name: STERICYCLE SPECIALTY WASTE SOLUTIONS INC

Trans 2 EPA ID: OKD981588791

TRIAD TRANSPORT INC Trans 2 Name:

TSDF EPA ID: INR000110197 Trans Name: STERICYCLE INC

Waste Code Description: 311 - Pharmaceutical waste

Meth Code: - Not reported Quantity Tons: 0.0005 Waste Quantity: Quantity Unit: Р

Additional Info:

2014 Year:

Gen EPA ID: CAR000209643

Shipment Date: 20141203 Manifest ID: 007330484FLE Trans EPA ID: MNS000110924

Trans Name: STERICYCLE SPECIALTY WASTE SOLUTIONS INC

Trans 2 EPA ID: CAD983649880

Trans 2 Name: PSC ENVIRONMENTAL SERVICES OF POMONA LP

TSDF EPA ID: CAD008364432 Trans Name: **RHO CHEM LLC**

Waste Code Description: 311 - Pharmaceutical waste

RCRA Code: P001

H141 - Storage, Bulking, And/Or Transfer Off Site--No Meth Code:

Treatment/Reovery (H010-H129) Or (H131-H135)

Quantity Tons: 0.0005 Waste Quantity: Quantity Unit: Р

Shipment Date: 20141203 Manifest ID: 007330484FLE Trans EPA ID: MNS000110924

STERICYCLE SPECIALTY WASTE SOLUTIONS INC Trans Name:

Map ID MAP FINDINGS

Direction Distance

EDR ID Number Elevation **EPA ID Number** Site Database(s)

RITE AID #5672 (Continued)

1014387430

Trans 2 EPA ID: CAD983649880

PSC ENVIRONMENTAL SERVICES OF POMONA LP Trans 2 Name:

TSDF EPA ID: CAD008364432 Trans Name: **RHO CHEM LLC**

Waste Code Description: 331 - Off-specification, aged, or surplus organics

RCRA Code: D010

Meth Code: H141 - Storage, Bulking, And/Or Transfer Off Site--No

Treatment/Reovery (H010-H129) Or (H131-H135)

Quantity Tons: 0.007 Waste Quantity: 14 Р Quantity Unit: Additional Code 1: D007

Shipment Date: 20141203 Manifest ID: 007330484FLE Trans EPA ID: MNS000110924

STERICYCLE SPECIALTY WASTE SOLUTIONS INC Trans Name:

Trans 2 EPA ID: CAD983649880

Trans 2 Name: PSC ENVIRONMENTAL SERVICES OF POMONA LP

TSDF EPA ID: CAD008364432 **RHO CHEM LLC** Trans Name:

Waste Code Description: 331 - Off-specification, aged, or surplus organics

RCRA Code:

Meth Code: H141 - Storage, Bulking, And/Or Transfer Off Site--No

Treatment/Reovery (H010-H129) Or (H131-H135)

Quantity Tons: 0.036 Waste Quantity: 72 Quantity Unit: Additional Code 1: D007

Shipment Date: 20141203 Manifest ID: 007330484FLE Trans EPA ID: MNS000110924

STERICYCLE SPECIALTY WASTE SOLUTIONS INC Trans Name:

Trans 2 EPA ID: CAD983649880

PSC ENVIRONMENTAL SERVICES OF POMONA LP Trans 2 Name:

TSDF EPA ID: CAD008364432 Trans Name: **RHO CHEM LLC**

Waste Code Description: 122 - Alkaline solution without metals (pH > 12.5

RCRA Code: D002

Meth Code: H141 - Storage, Bulking, And/Or Transfer Off Site--No

Treatment/Reovery (H010-H129) Or (H131-H135)

Quantity Tons: 0.0055 Waste Quantity: 11 Р Quantity Unit:

Shipment Date: 20141203 Manifest ID: 007330484FLE Trans EPA ID: MNS000110924

Trans Name: STERICYCLE SPECIALTY WASTE SOLUTIONS INC

Trans 2 EPA ID: CAD983649880

Trans 2 Name: PSC ENVIRONMENTAL SERVICES OF POMONA LP

TSDF EPA ID: CAD008364432 Trans Name: **RHO CHEM LLC** Waste Code Description: 352 - Other organic solids

RCRA Code: D009

Meth Code: H141 - Storage, Bulking, And/Or Transfer Off Site--No

Direction Distance

EDR ID Number Elevation Site Database(s) **EPA ID Number**

RITE AID #5672 (Continued)

1014387430

Treatment/Reovery (H010-H129) Or (H131-H135)

Quantity Tons: 0.001 Waste Quantity: 2 Quantity Unit: Р

Shipment Date: 20141203 Manifest ID: 007330484FLE Trans EPA ID: MNS000110924

Trans Name: STERICYCLE SPECIALTY WASTE SOLUTIONS INC

Trans 2 EPA ID: CAD983649880

Trans 2 Name: PSC ENVIRONMENTAL SERVICES OF POMONA LP

TSDF EPA ID: CAD008364432 Trans Name: **RHO CHEM LLC**

Waste Code Description: 214 - Unspecified solvent mixture

RCRA Code: D001

Meth Code: H141 - Storage, Bulking, And/Or Transfer Off Site--No

Treatment/Reovery (H010-H129) Or (H131-H135)

Quantity Tons: 0.005 Waste Quantity: 10 Р Quantity Unit:

Shipment Date: 20141203

Creation Date: 3/19/2015 22:14:50

Receipt Date: 20141211 Manifest ID: 007330484FLE Trans EPA ID: MNS000110924

Trans Name: STERICYCLE SPECIALTY WASTE SOLUTIONS INC

Trans 2 EPA ID: CAD983649880

Trans 2 Name: PSC ENVIRONMENTAL SERVICES OF POMONA LP

TSDF EPA ID: CAD008364432 **RHO CHEM LLC** Trans Name:

Waste Code Description: 311 - Pharmaceutical waste

RCRA Code:

Meth Code: H141 - Storage, Bulking, And/Or Transfer Off Site--No

Treatment/Reovery (H010-H129) Or (H131-H135)

Quantity Tons: 0.0005 Waste Quantity: Quantity Unit: Р

Shipment Date: 20141203 Manifest ID: 007330484FLE Trans EPA ID: MNS000110924

Trans Name: STERICYCLE SPECIALTY WASTE SOLUTIONS INC

Trans 2 EPA ID: CAD983649880

Trans 2 Name: PSC ENVIRONMENTAL SERVICES OF POMONA LP

TSDF EPA ID: CAD008364432 Trans Name: **RHO CHEM LLC**

Waste Code Description: 311 - Pharmaceutical waste

Meth Code: H141 - Storage, Bulking, And/Or Transfer Off Site--No

Treatment/Reovery (H010-H129) Or (H131-H135)

Quantity Tons: 0.046 Waste Quantity: 92 Quantity Unit: Ρ

Shipment Date: 20141203 Manifest ID: 007330484FLE Trans EPA ID: MNS000110924

Direction Distance

EDR ID Number Elevation Site Database(s) **EPA ID Number**

RITE AID #5672 (Continued)

1014387430

Trans Name: STERICYCLE SPECIALTY WASTE SOLUTIONS INC

Trans 2 EPA ID: CAD983649880

Trans 2 Name: PSC ENVIRONMENTAL SERVICES OF POMONA LP

TSDF EPA ID: CAD008364432 Trans Name: **RHO CHEM LLC** Waste Code Description: 561 - Not reported

Meth Code: H141 - Storage, Bulking, And/Or Transfer Off Site--No

Treatment/Reovery (H010-H129) Or (H131-H135)

0.0815 **Quantity Tons:** Waste Quantity: 163 Quantity Unit: Ρ

Shipment Date: 20141203 Manifest ID: 007330484FLE Trans EPA ID: MNS000110924

Trans Name: STERICYCLE SPECIALTY WASTE SOLUTIONS INC

Trans 2 EPA ID: CAD983649880

PSC ENVIRONMENTAL SERVICES OF POMONA LP Trans 2 Name:

TSDF EPA ID: CAD008364432 Trans Name: **RHO CHEM LLC** Waste Code Description: - Not reported

Meth Code: H141 - Storage, Bulking, And/Or Transfer Off Site--No

Treatment/Reovery (H010-H129) Or (H131-H135)

Quantity Tons: 0.0055 Waste Quantity: 11 Quantity Unit: Р

CERS:

Name: **RITE AID #5672** Address: 806 RAMSEY ST City,State,Zip: BANNING, CA 92220

Site ID: 148065 CERS ID: 10327297

CERS Description: Chemical Storage Facilities

Evaluation:

Eval General Type: Compliance Evaluation Inspection

Eval Date: 08-06-2015 Violations Found: No

Eval Type: Routine done by local agency

Eval Division: Riverside County Department of Env Health

Eval Program: HW Eval Source: CERS,

Eval General Type: Compliance Evaluation Inspection

09-15-2021 Eval Date:

Violations Found: No

Eval Type: Routine done by local agency

Eval Notes: Facility is a retail drug store which generates wastes in the following forms: soaps, lotions, electronics, medicines, cosmetics,

and other related wastes streams. Hazardous waste hauler for this

facility: EQ Industrial Services

Eval Division: Riverside County Department of Env Health

Eval Program: HW **Eval Source:** CERS,

Eval General Type: Compliance Evaluation Inspection Map ID MAP FINDINGS

Direction Distance

Elevation Site Database(s) EPA ID Number

RITE AID #5672 (Continued)

1014387430

EDR ID Number

Eval Date: 09-07-2018

Violations Found: No

Eval Type: Routine done by local agency

Eval Division: Riverside County Department of Env Health

Eval Program: HW Eval Source: CERS,

Affiliation:

Affiliation Type Desc: Document Preparer Entity Name: Jordan Anderson

Affiliation Phone: ,

Affiliation Type Desc:
Entity Name:
Affiliation Address:
Affiliation City:
Affiliation State:
Affiliation Zip:
Affiliation Phone:

Environmental Contact
Joseph A. Chest
30 Hunter Lane
Camp Hill
PA
17011

Affiliation Type Desc: Operator
Entity Name: Rite Aid #5672
Affiliation Phone: (951) 849-8614,

Affiliation Type Desc: CUPA District

Entity Name: Riverside Cnty Env Health

Affiliation Address: 4065 County Circle Drive, Room 104

Affiliation City: Riverside
Affiliation State: CA
Affiliation Zip: 92503

Affiliation Phone: (951) 358-5055,

Affiliation Type Desc: Parent Corporation
Entity Name: RITE AID CORPORATION

Affiliation Phone: ,

Affiliation Type Desc: Property Owner
Entity Name: Banning RAD, LLC
Affiliation Address: 4438 East Wickham Ave

Affiliation City: Orange
Affiliation State: CA

Affiliation Country: United States
Affiliation Zip: 92867

Affiliation Phone: (714) 273-8929,

Affiliation Type Desc: Facility Mailing Address
Entity Name: Mailing Address

Affiliation Address: 30 Hunter Lane, ATTN EHS

Affiliation City: Camp Hill
Affiliation State: PA
Affiliation Zip: 17011
Affiliation Phone: ,

Affiliation Type Desc: Identification Signer
Entity Name: Joseph A. Chest
Entity Title: Manager, EHS

Affiliation Phone:

Direction Distance

EDR ID Number Elevation Site Database(s) **EPA ID Number**

RITE AID #5672 (Continued) 1014387430

Affiliation Type Desc: Legal Owner Thrifty Payless, Inc **Entity Name:** Affiliation Address: 30 Hunter Lane Affiliation City: Camp Hill Affiliation State: PΑ

Affiliation Country: **United States** Affiliation Zip: 17011

Affiliation Phone: (717) 761-2633,

HWTS:

Name: RITE AID #5672 Address: 806 RAMSEY ST City,State,Zip: BANNING, CA 92220 EPA ID: CAR000209643 Create Date: 08/09/2010 Mailing Address: 30 HUNTER LN Mailing City, State, Zip: CAMP HILL, PA 17011 Owner Name: THRIFTY PAYLESS INC Owner Address: 30 HUNTER LN Owner City, State, Zip: CAMP HILL, PA 17011 Contact Name: JOSEPH A. CHEST Contact Address: 30 HUNTER LN City, State, Zip: CAMP HILL, PA 17011

Facility Status: Active Facility Type: **PERMANENT FEDERAL** Category: Latitude: 33.925376 Longitude: -116.867897

BANNING RECYCLING G20 RCRA NonGen / NLR 1024821004

ESE 284 S 8TH ST 1/8-1/4 BANNING, CA 92220

0.209 mi.

Relative:

1106 ft. Site 1 of 3 in cluster G

RCRA NonGen / NLR:

Lower Date Form Received by Agency: 20080819

BANNING RECYCLING Handler Name: Actual:

Handler Address: 284 S 8TH ST 2337 ft.

> Handler City, State, Zip: BANNING, CA 92220-4506

EPA ID: CAL000335600 Contact Name: **RAJ GANDHI** Contact Address: 2993 6TH ST Contact City, State, Zip: RIVERSIDE, CA 92507

Contact Telephone: 951-686-2129 Contact Fax: 951-686-8933

Contact Email: RAJMG1029@MSN.COM

EPA Region:

Federal Waste Generator Description: Not a generator, verified Active Site Indicator: Handler Activities Mailing Address: PO BOX 5288

Mailing City, State, Zip: RIVERSIDE, CA 92517-5288

Owner Name: RIVERSIDE SCRAP IRON & METAL Owner Type: Other

Operator Name: **RAJ GANDHI**

Operator Type: Other CAL000335600

Map ID MAP FINDINGS

Direction Distance

EDR ID Number Elevation Site **EPA ID Number** Database(s)

BANNING RECYCLING (Continued)

1024821004

Short-Term Generator Activity: No Importer Activity: No Mixed Waste Generator: Nο Transporter Activity: No Transfer Facility Activity: No Recycler Activity with Storage: No Small Quantity On-Site Burner Exemption: No Smelting Melting and Refining Furnace Exemption: Nο **Underground Injection Control:** No Off-Site Waste Receipt: No Universal Waste Indicator: Yes Universal Waste Destination Facility: Yes Federal Universal Waste: No Active Site State-Reg Handler: Hazardous Secondary Material Indicator: Ν Commercial TSD Indicator: No

2018 GPRA Permit Baseline: Not on the Baseline 2018 GPRA Renewals Baseline: Not on the Baseline

202 GPRA Corrective Action Baseline: No Corrective Action Workload Universe: No Subject to Corrective Action Universe: No Non-TSDFs Where RCRA CA has Been Imposed Universe: No TSDFs Potentially Subject to CA Under 3004 (u)/(v) Universe: No TSDFs Only Subject to CA under Discretionary Auth Universe: No

Corrective Action Priority Ranking: No NCAPS ranking **Environmental Control Indicator:** Nο

Institutional Control Indicator: Nο Human Exposure Controls Indicator: N/A Groundwater Controls Indicator: N/A Significant Non-Complier Universe: No Unaddressed Significant Non-Complier Universe: No Addressed Significant Non-Complier Universe: No Significant Non-Complier With a Compliance Schedule Universe: No Handler Date of Last Change: 20180905 Recognized Trader-Importer: No Recognized Trader-Exporter: No Importer of Spent Lead Acid Batteries: No Exporter of Spent Lead Acid Batteries: No

Recycler Activity Without Storage: No Manifest Broker: No Sub-Part P Indicator: Nο

Handler - Owner Operator:

Owner/Operator Indicator: Operator

Owner/Operator Name: RAJ GANDHI

Legal Status: Other Owner/Operator Address: 2993 6TH ST

Owner/Operator City, State, Zip: RIVERSIDE, CA 92507

Owner/Operator Telephone: 951-686-2129

Owner/Operator Indicator: Owner Owner/Operator Name: RIVERSIDE SCRAP IRON & METAL Legal Status: Other Owner/Operator Address: 2993 6TH ST

Owner/Operator City, State, Zip: RIVERSIDE, CA 92507-0000

Owner/Operator Telephone: 951-686-2129

Direction Distance

EDR ID Number Elevation Site Database(s) **EPA ID Number**

BANNING RECYCLING (Continued)

1024821004

Historic Generators:

20080819 Receive Date:

Handler Name: BANNING RECYCLING

Federal Waste Generator Description: Not a generator, verified

Large Quantity Handler of Universal Waste: No Recognized Trader Importer: No Recognized Trader Exporter: No Spent Lead Acid Battery Importer: No Spent Lead Acid Battery Exporter: No Current Record: Yes

List of NAICS Codes and Descriptions:

NAICS Code:

NAICS Description: RECYCLABLE MATERIAL WHOLESALERS

Facility Has Received Notices of Violations:

Violations: No Violations Found

Evaluation Action Summary:

Evaluations: No Evaluations Found

G21 ANTIQUE CLASSIC CAR LUST S102424032

314 S EIGHTH ST N/A

1/8-1/4 **BANNING, CA**

0.213 mi.

ESE

1122 ft. Site 2 of 3 in cluster G

RIVERSIDE CO. LUST: Relative:

Lower ANTIQUE CLASSIC CAR Name: 314 S EIGHTH ST Address: Actual: BANNING, CA City,State,Zip: 2337 ft.

RIVERSIDE Region: Facility ID: 90285 Employee: Rogers Site Closed: Yes Case Type: Soil only

Facility Status: closed/action completed Casetype Decode: Soil only is impacted Fstatus Decode: Closed/Action completed

G22 **ANTIQUE CLASSIC CAR** LUST S105022679

314 SOUTH EIGHTH STREET **ESE** Cortese N/A

HIST CORTESE 1/8-1/4 BANNING, CA 92220 0.213 mi. **CERS**

1122 ft. Site 3 of 3 in cluster G

LUST: Relative: ANTIQUE CLASSIC CAR Lower Name: Address: 314 SOUTH EIGHTH STREET Actual: City,State,Zip: BANNING, CA 92220 2337 ft.

Lead Agency: RIVERSIDE COUNTY LOP Case Type: LUST Cleanup Site

Map ID MAP FINDINGS

Direction Distance

Elevation Site Database(s) EPA ID Number

ANTIQUE CLASSIC CAR (Continued)

S105022679

EDR ID Number

Geo Track: http://geotracker.waterboards.ca.gov/profile_report.asp?global_id=T0606500719

 Global Id:
 T0606500719

 Latitude:
 33.9224633763925

 Longitude:
 -116.884991544111

 Status:
 Completed - Case Closed

 Status Date:
 07/25/1990

 Case Worker:
 RIV

 RB Case Number:
 7T2220005

Local Agency: RIVERSIDE COUNTY LOP File Location: Local Agency Warehouse

Local Case Number: 90285
Potential Media Affect: Soil
Potential Contaminants of Concern: Diesel

LUST:

Global Id: T0606500719

Contact Type: Regional Board Caseworker

Contact Name: Phan Le

Organization Name: COLORADO RIVER BASIN RWQCB (REGION 7)
Address: 73720 FRED WARING DRIVE SUITE #100

City: PALM DESERT

Email: phan.le@waterboards.ca.gov

Phone Number: 7607768974

Global Id: T0606500719

Contact Type: Local Agency Caseworker
Contact Name: Riverside County LOP
Organization Name: RIVERSIDE COUNTY LOP
Address: 3880 LEMON ST SUITE 200

City: RIVERSIDE Phone Number: 9519558980

LUST:

Global Id: T0606500719
Action Type: ENFORCEMENT
Date: 01/06/2009

Action: File review - #RCDEH Upload Site File 3/27/2015

 Global Id:
 T0606500719

 Action Type:
 Other

 Date:
 04/03/1990

 Action:
 Leak Reported

 Global Id:
 T0606500719

 Action Type:
 Other

 Date:
 03/21/1990

 Action:
 Leak Stopped

 Global Id:
 T0606500719

 Action Type:
 ENFORCEMENT

 Date:
 01/07/2009

Action: Closure/No Further Action Letter - #Site Closure

 Global Id:
 T0606500719

 Action Type:
 Other

 Date:
 03/21/1990

 Action:
 Leak Discovery

Direction Distance

EDR ID Number Elevation Site Database(s) **EPA ID Number**

ANTIQUE CLASSIC CAR (Continued)

S105022679

LUST:

T0606500719 Global Id:

Status: Open - Case Begin Date

Status Date: 03/21/1990

Global Id: T0606500719

Completed - Case Closed Status:

07/25/1990 Status Date:

LUST REG 7:

Region:

Status: 9 - Case Closed Case Num: 7T2220005

Substance: Diesel fuel oil and additives

ID: 407

Global ID: T0606500719 Lead Agency: Local Agency

Case Worker: RT

CORTESE:

Name: ANTIQUE CLASSIC CAR 314 SOUTH EIGHTH STREET Address:

BANNING, CA 92220 City,State,Zip:

Region: CORTESE Global ID: T0606500719

Site/Facility Type: LUST CLEANUP SITE

Cleanup Status: **COMPLETED - CASE CLOSED**

Flag: active File Name: Active Open

HIST CORTESE:

ANTIQUE CLASSIC CAR edr_fname:

edr_fadd1: 314 8TH

City,State,Zip: BANNING, CA 92220

Region: CORTESE Facility County Code: 33 LTNKA Reg By: Reg Id: 7T2220005

CERS:

ANTIQUE CLASSIC CAR Name: 314 SOUTH EIGHTH STREET Address:

BANNING, CA 92220 City,State,Zip:

Site ID: 256493 T0606500719 CERS ID:

CERS Description: Leaking Underground Storage Tank Cleanup Site

Affiliation:

Affiliation Type Desc: Local Agency Caseworker

Riverside County LOP - RIVERSIDE COUNTY LOP Entity Name:

3880 LEMON ST SUITE 200 Affiliation Address:

RIVERSIDE Affiliation City:

Affiliation State: CA

Affiliation Phone: 9519558980, Map ID MAP FINDINGS

Direction Distance

Distance Elevation Site EDR ID Number

EDR ID Number

EPA ID Number

ANTIQUE CLASSIC CAR (Continued)

S105022679

Affiliation Type Desc: Regional Board Caseworker

Entity Name: Phan Le - COLORADO RIVER BASIN RWQCB (REGION 7)

Affiliation Address: 73720 FRED WARING DRIVE SUITE #100

Affiliation City: PALM DESERT

Affiliation State: CA

Affiliation Phone: 7607768974,

 H23
 LAWRENCE EQUIPMENT
 RCRA NonGen / NLR
 1024838363

 WSW
 1879 W LINCOLN ST
 CAL000385093

1/8-1/4 BANNING, CA 92220

0.213 mi.

Relative:

1126 ft. Site 1 of 2 in cluster H

RCRA NonGen / NLR:

Higher Date Form Received by Agency: 20130502

Actual: Handler Name: LAWRENCE EQUIPMENT

2397 ft. Handler Address: 1879 W LINCOLN ST Handler City, State, Zip: BANNING, CA 92220-4218

EPA ID: CAL000385093
Contact Name: JOSE JACQUEZ

Contact Address: 2034 NORTH PECK ROAD Contact City, State, Zip: SOUTH EL MONTE, CA 91733

 Contact Telephone:
 626-442-2894

 Contact Fax:
 626-350-5181

Contact Email: JJACQUEZ@LAWRENCEEQUIPMENT.COM

EPA Region: 09

Federal Waste Generator Description:

Active Site Indicator:

Mailing Address:

Not a generator, verified
Handler Activities

2034 PECK RD

Mailing City, State, Zip: SOUTH EL MONTE, CA 91733-3727

Owner Name: LAWRENCE EQUIPMENT INC

Owner Type: Other

Operator Name: JOSE JACQUEZ

Other Operator Type: Short-Term Generator Activity: No Importer Activity: No Mixed Waste Generator: No Transporter Activity: No Transfer Facility Activity: No Recycler Activity with Storage: No Small Quantity On-Site Burner Exemption: No Smelting Melting and Refining Furnace Exemption: No **Underground Injection Control:** Nο Off-Site Waste Receipt: No Universal Waste Indicator: Yes Universal Waste Destination Facility: Yes Federal Universal Waste: No Active Site State-Reg Handler: Hazardous Secondary Material Indicator: Ν

Commercial TSD Indicator:

2018 GPRA Permit Baseline:

No
Not on the Baseline

2018 GPRA Renewals Baseline: Not on the Baseline

202 GPRA Corrective Action Baseline:

Corrective Action Workload Universe:

Subject to Corrective Action Universe:

No
Non-TSDFs Where RCRA CA has Been Imposed Universe:

TSDFs Potentially Subject to CA Under 3004 (u)/(v) Universe:

No

MAP FINDINGS Map ID Direction

Distance

EDR ID Number Elevation Site Database(s) **EPA ID Number**

LAWRENCE EQUIPMENT (Continued)

1024838363

TSDFs Only Subject to CA under Discretionary Auth Universe: No

No NCAPS ranking Corrective Action Priority Ranking:

Environmental Control Indicator: No Institutional Control Indicator: No Human Exposure Controls Indicator: N/A Groundwater Controls Indicator: N/A Significant Non-Complier Universe: No Unaddressed Significant Non-Complier Universe: No Addressed Significant Non-Complier Universe: No Significant Non-Complier With a Compliance Schedule Universe: No 20180906 Handler Date of Last Change: Recognized Trader-Importer: No No

Recognized Trader-Exporter: Importer of Spent Lead Acid Batteries: No Exporter of Spent Lead Acid Batteries: No Recycler Activity Without Storage: No Manifest Broker: Nο Sub-Part P Indicator: No

Handler - Owner Operator:

Owner/Operator Indicator: Operator

Owner/Operator Name: JOSE JACQUEZ

Legal Status: Other

Owner/Operator Address: 2034 NORTH PECK ROAD Owner/Operator City, State, Zip: SOUTH EL MONTE, CA 91733

Owner/Operator Telephone: 626-442-2894

Owner/Operator Indicator: Owner Owner/Operator Name: LAWRENCE EQUIPMENT INC

Legal Status: Other

Owner/Operator Address: 2034 PECK RD

Owner/Operator City, State, Zip: **SOUTH EL MONTE, CA 91733-3727**

Owner/Operator Telephone: 626-442-2894

Historic Generators:

Receive Date: 20130502

LAWRENCE EQUIPMENT Handler Name:

Federal Waste Generator Description: Not a generator, verified

Large Quantity Handler of Universal Waste: Nο Recognized Trader Importer: No Recognized Trader Exporter: No Spent Lead Acid Battery Importer: No Spent Lead Acid Battery Exporter: No Current Record: Yes

List of NAICS Codes and Descriptions:

NAICS Code: 333294

FOOD PRODUCT MACHINERY MANUFACTURING NAICS Description:

Facility Has Received Notices of Violations:

Violations: No Violations Found

Evaluation Action Summary:

No Evaluations Found Evaluations:

Direction Distance

WSW

EDR ID Number Elevation Site Database(s) **EPA ID Number**

H24 LAWRENCE EQUIPMENT BANNING **CERS HAZ WASTE** S123077709

1879 W LINCOLN STREET HAZNET N/A **NPDES**

> **CIWQS CERS**

> > **HWTS**

1/8-1/4 BANNING, CA 92220 0.213 mi.

1126 ft. Site 2 of 2 in cluster H

Relative: Higher **CERS HAZ WASTE:**

LAWRENCE EQUIPMENT Name: Actual: Address: 1879 W LINCOLN ST 2397 ft. BANNING, CA 92220 City,State,Zip:

> Site ID: 396348 CERS ID: 10329616

CERS Description: Hazardous Waste Generator

HAZNET:

LAWRENCE EQUIPMENT Name: Address: 1879 W LINCOLN ST City, State, Zip: BANNING, CA 917333727

Contact: JOSE JACQUEZ Telephone: 6264422894 2034 PECK RD Mailing Address:

Year: 2019

Gepaid: CAL000385093 TSD EPA ID: AZR000520478

CA Waste Code: 223 - Unspecified oil-containing waste

Disposal Method: H141 - Storage, Bulking, And/Or Transfer Off Site--No

Treatment/Reovery (H010-H129) Or (H131-H135)

Tons: 2.29340

2018 Year:

Gepaid: CAL000385093 TSD EPA ID: AZR000520304

CA Waste Code: 223 - Unspecified oil-containing waste

Disposal Method: H141 - Storage, Bulking, And/Or Transfer Off Site--No

Treatment/Reovery (H010-H129) Or (H131-H135)

Tons: 1.14675

Year: 2017

CAL000385093 Gepaid: TSD EPA ID: CAD044429835

CA Waste Code: 223 - Unspecified oil-containing waste

Disposal Method: H141 - Storage, Bulking, And/Or Transfer Off Site--No

Treatment/Reovery (H010-H129) Or (H131-H135)

Tons: 0.15

2017 Year:

CAL000385093 Gepaid: TSD EPA ID: CAD044429835

343 - Unspecified organic liquid mixture CA Waste Code:

Disposal Method: H141 - Storage, Bulking, And/Or Transfer Off Site--No

Treatment/Reovery (H010-H129) Or (H131-H135)

Tons: 0.2

Additional Info:

Year: 2017

Direction Distance

EDR ID Number Elevation Site Database(s) **EPA ID Number**

LAWRENCE EQUIPMENT BANNING (Continued)

S123077709

Gen EPA ID: CAL000385093

Shipment Date: 20170110

Creation Date: 3/23/2017 18:30:13 Receipt Date: 20170119 Manifest ID: 005864699SKS Trans EPA ID: TXR000081205

Trans Name: SAFETY-KLEEN SYSTEMS, INC.

TSDF EPA ID: CAD044429835

Trans Name: CLEAN HARBORS OF WILMINGTON, LLC 343 - Unspecified organic liquid mixture Waste Code Description:

H141 - Storage, Bulking, And/Or Transfer Off Site--No Meth Code:

Treatment/Reovery (H010-H129) Or (H131-H135)

Quantity Tons: Waste Quantity: 400 Quantity Unit: Р

Shipment Date: 20170110

Creation Date: 3/23/2017 18:30:13

Receipt Date: 20170119 Manifest ID: 005864699SKS Trans EPA ID: TXR000081205

Trans Name: SAFETY-KLEEN SYSTEMS, INC.

TSDF EPA ID: CAD044429835

CLEAN HARBORS OF WILMINGTON, LLC Trans Name: Waste Code Description: 223 - Unspecified oil-containing waste

RCRA Code:

Meth Code: H141 - Storage, Bulking, And/Or Transfer Off Site--No

Treatment/Reovery (H010-H129) Or (H131-H135)

Quantity Tons: 0.15 Waste Quantity: 300 Quantity Unit: Additional Code 1: D008 Additional Code 2: D007 Additional Code 3: D006 Additional Code 4: D005

NPDES:

LAWRENCE EQUIPMENT BANNING Name:

Address: 1879 W LINCOLN STREET BANNING, CA 92220 City,State,Zip:

WDID: 7 33C394552 Regulatory Measure Type: Construction Status: Active Status Date: 07/26/2021

Operator Name: Lawrence Equipment Inc

Operator Address: 143 6th Street Operator City: Seal Beach Operator State: California Operator Zip: 90740

LAWRENCE EQUIPMENT BANNING Name:

1879 W LINCOLN STREET Address: City,State,Zip: BANNING, CA 92220

Facility Status: Active NPDES Number: CAS000002

Region: 7

Direction Distance

EDR ID Number Elevation Site Database(s) **EPA ID Number**

143 6th Street

LAWRENCE EQUIPMENT BANNING (Continued)

S123077709

Agency Number: Regulatory Measure ID: 538495 Order Number: 2009-0009-DWQ WDID: 7 33C394552 Regulatory Measure Type: Enrollee Program Type: Construction Effective Date Of Regulatory Measure: 07/26/2021

Discharge Name: Lawrence Equipment Inc

Discharge City: Seal Beach Discharge State: California Discharge Zip: 90740

CIWQS:

Discharge Address:

LAWRENCE EQUIPMENT BANNING Name:

1879 W LINCOLN STREET Address: BANNING, CA 92220 City,State,Zip: Agency: Lawrence Equipment Inc

Agency Address: 143 6th Street, Seal Beach, CA 90740

Place/Project Type: Construction - Industrial

Region: CONSTW Program: Regulatory Measure Status: Active

Regulatory Measure Type: Storm water construction

Order Number: 2009-0009-DWQ WDID: 7 33C394552 NPDES Number: CAS000002 Effective Date: 07/26/2021

Enforcement Actions within 5 years: 0 Violations within 5 years: 0 33.9226 Latitude: Longitude: -116.89516

CERS:

LAWRENCE EQUIPMENT BANNING Name:

Address: 1879 W LINCOLN STREET City, State, Zip: BANNING, CA 92220

584545 Site ID: CERS ID: 895906

CERS Description: Construction Storm Water

Affiliation:

Affiliation Type Desc: Owner/Operator

Entity Name: Lawrence Equipment Inc

Entity Title: Operator Affiliation Address: 143 6th Street Affiliation City: Seal Beach Affiliation State: CA Affiliation Zip: 90740

Affiliation Phone:

LAWRENCE EQUIPMENT Name: 1879 W LINCOLN ST Address: BANNING, CA 92220 City,State,Zip:

Site ID: 396348 CERS ID: 10329616 Map ID MAP FINDINGS
Direction

Distance

Elevation Site Database(s) EPA ID Number

LAWRENCE EQUIPMENT BANNING (Continued)

S123077709

EDR ID Number

CERS Description: Chemical Storage Facilities

Violations:

Site ID: 396348

Site Name: Lawrence Equipment

Violation Date: 02-15-2022 Citation: Un-Specified

Violation Description: Business Plan Program - Operations/Maintenance - General Local

Ordinance

Violation Notes: OBSERVATION: Observed lack of proper signage posted for hazardous

waste storage and hazardous materials storage areas. CORRECTIVE ACTION: Owner/operator shall properly identify all hazardous materials

storage areas appropriately. Pictures can be emailed to:

rsgarcia@rivco.org, faxed to: 951-791-1778, or I can stop by to review

in-person.

Violation Division: Riverside County Department of Env Health

Violation Program: HMRRP Violation Source: CERS,

Site ID: 396348

Site Name: Lawrence Equipment

Violation Date: 10-27-2021

Citation: 22 CCR 12 66262.34(f) - California Code of Regulations, Title 22,

Chapter 12, Section(s) 66262.34(f)

Violation Description: Failure to properly label hazardous waste accumulation containers and

portable tanks with the following requirements: "Hazardous Waste", name and address of the generator, physical and chemical characteristics of the Hazardous Waste, and starting accumulation

date.

Violation Notes: OBSERVATION: Observed oily water tote missing proper labels.

CORRECTIVE ACTION: Owner/operator shall label hazardous waste containers with all the required information. Label shall include at least: the words ""hazardous waste"", generator name and address, accumulation start date, composition and physical state of waste, and

hazardous property statement. Pictures can be emailed to:

rsgarcia@rivco.org, faxed to: 951-791-1778, or I can stop by to review

in-person.

Violation Division: Riverside County Department of Env Health

Violation Program: HW Violation Source: CERS,

Site ID: 396348

Site Name: Lawrence Equipment

Violation Date: 09-04-2018

Citation: 22 CCR 12 66262.40(a) - California Code of Regulations, Title 22,

Chapter 12, Section(s) 66262.40(a)

Violation Description: Failure to keep a copy of each properly signed manifest for at least

three years from the date the waste was accepted by the initial transporter. The manifest signed at the time the waste was accepted for transport shall be kept until receiving a signed copy from the

designated facility which received the waste.

Violation Notes: Returned to compliance on 10/19/2018. OBSERVATION: No manifests

available during inspection. CORRECTIVE ACTION: Owner/operator shall obtain all manifests for hazardous waste shipments which occurred in the past 3 years. Manifests shall be made available for inspection. Copies of manifests can be emailed to rsgarcia@rivco.org or faxed to

951-791-1778.

Violation Division: Riverside County Department of Env Health

Direction Distance

EDR ID Number Elevation Site **EPA ID Number** Database(s)

LAWRENCE EQUIPMENT BANNING (Continued)

S123077709

Violation Program: HW Violation Source: CERS,

Site ID: 396348

Site Name: Lawrence Equipment

10-27-2021 Violation Date:

Citation: HSC 6.5 25250.22 - California Health and Safety Code, Chapter 6.5,

Section(s) 25250.22

Violation Description: Failure to properly manage used oil and/or fuel filters in accordance

with the requirements.

Violation Notes: OBSERVATION: Observed used oil/fuel filters being stored improperly.

Please see compliance item #1 for further detail. CORRECTIVE ACTION:

Owner/operator shall acquire an appropriate container with labeling.

Violation Division: Riverside County Department of Env Health

Violation Program: HW Violation Source: CERS,

Site ID: 396348

Site Name: Lawrence Equipment

Violation Date: 06-11-2015

HSC 6.95 25508(d) - California Health and Safety Code, Chapter 6.95, Citation:

Section(s) 25508(d)

Violation Description: Failure to complete and/or electronically submit a business plan when

storing/handling a hazardous material at or above reportable

quantities.

Violation Notes: Returned to compliance on 08/13/2015. Violation Division: Riverside County Department of Env Health

Violation Program: **HMRRP** Violation Source: CERS,

Site ID: 396348

Site Name: Lawrence Equipment

Violation Date: 08-13-2015

Citation: HSC 6.95 25505(a)(4) - California Health and Safety Code, Chapter

6.95, Section(s) 25505(a)(4)

Failure to provide initial and annual training to all employees in Violation Description:

safety procedures in the event of a release or threatened release of a hazardous material or failure to document and maintain training

records for a minimum of three years.

Violation Notes: Returned to compliance on 11/05/2015. Violation Division: Riverside County Department of Env Health

Violation Program: **HMRRP** Violation Source: CERS,

Site ID: 396348

Site Name: Lawrence Equipment

Violation Date: 06-11-2015

Citation: HSC 6.95 Multiple - California Health and Safety Code, Chapter 6.95,

Section(s) Multiple

Business Plan Program - Administration/Documentation - General Violation Description:

Violation Notes: Returned to compliance on 08/13/2015. Violation Division: Riverside County Department of Env Health

Violation Program: **HMRRP** CERS, Violation Source:

Site ID: 396348

Site Name: Lawrence Equipment

Direction Distance

EDR ID Number Elevation **EPA ID Number** Site Database(s)

LAWRENCE EQUIPMENT BANNING (Continued)

S123077709

Violation Date: 06-11-2015

Citation: HSC 6.95 25508(a)(1) - California Health and Safety Code, Chapter

6.95, Section(s) 25508(a)(1)

Failure to complete and electronically submit a site map with all Violation Description:

required content.

Returned to compliance on 11/05/2015. Violation Notes: Violation Division: Riverside County Department of Env Health

Violation Program: **HMRRP** Violation Source: CERS.

Site ID: 396348

Site Name: Lawrence Equipment

Violation Date: 08-13-2015

22 CCR 12 66262.34(f) - California Code of Regulations, Title 22, Citation:

Chapter 12, Section(s) 66262.34(f)

Violation Description: Failure to properly label hazardous waste accumulation containers with

the following requirements: "Hazardous Waste", name and address of the

generator, physical and chemical characteristics of the Hazardous

Waste, and starting accumulation date. Returned to compliance on 11/05/2015. Riverside County Department of Env Health

Violation Program: HW Violation Source: CERS.

Site ID: 396348

Violation Notes:

Violation Division:

Site Name: Lawrence Equipment

Violation Date: 10-27-2021

Citation: 40 CFR 1 265.174 - U.S. Code of Federal Regulations, Title 40, Chapter

1, Section(s) 265.174

Failure to inspect hazardous waste storage areas at least weekly and Violation Description:

look for leaking and deteriorating containers.

Violation Notes: OBSERVATION: Observed that weekly inspections of hazardous waste

storage areas are occurring however, deficiencies observed are not being corrected. Please see compliance item #1 for further detail. CORRECTIVE ACTION: Owner/operator shall correct any deficiencies observed during weekly hazardous waste storage area inspections.

Riverside County Department of Env Health Violation Division:

Violation Program: HW Violation Source: CERS.

Site ID: 396348

Site Name: Lawrence Equipment

Violation Date: 06-11-2015

HSC 6.95 Multiple - California Health and Safety Code, Chapter 6.95, Citation:

Section(s) Multiple

Violation Description: Business Plan Program - Administration/Documentation - General

Returned to compliance on 11/05/2015. Violation Notes: Violation Division: Riverside County Department of Env Health

Violation Program: **HMRRP** Violation Source: CERS, Site ID: 396348

Site Name: Lawrence Equipment

10-27-2021 Violation Date:

Citation: 40 CFR 1 265.31 - U.S. Code of Federal Regulations, Title 40, Chapter

1. Section(s) 265.31

Violation Description: Failure to maintain and operate the facility to minimize the

Direction Distance

EDR ID Number Elevation **EPA ID Number** Site Database(s)

LAWRENCE EQUIPMENT BANNING (Continued)

S123077709

possibility of a fire, explosion, or any unplanned sudden or

non-sudden release of hazardous waste or hazardous waste constituents to air, soil, or surface water which could threaten human health or

the environment.

Violation Notes: OBSERVATION: Observed facility lacking an appropriate container with

required labeling for used absorbent and used filters, used oil in pan located near north side of facility next to tractor, and coolant observed in five-gallon buckets without lids located under vehicle located on west side of facility. Observed compressor releasing oil onto surrounding ground and hazardous waste storage area lacking a spill kit nearby. These observations indicate weekly inspections

contain deficiencies. CORRECTIVE ACTION: Owner/operator shall address the aforementioned compliance issues, and manage according to Title 22

hazardous waste regulations. Pictures can be emailed to:

rsgarcia@rivco.org, faxed to: 951-791-1778, or I can stop by to review

in-person.

Violation Division: Riverside County Department of Env Health

Violation Program: HW Violation Source: CERS,

Site ID: 396348

Site Name: Lawrence Equipment

Violation Date: 10-27-2021

HSC 6.95 25508(a)(3) - California Health and Safety Code, Chapter Citation:

6.95, Section(s) 25508(a)(3)

Violation Description: Failure to complete and electronically submit a site map with all

required content.

Violation Notes: OBSERVATION: The site map submitted into the statewide information

management system does not match the facility. Specifically, the locations of the hazardous materials storage and hazardous waste storage areas. CORRECTIVE ACTION: Owner/operator shall complete an annotated site map which includes all elements outlined in CA Health and Safety Code: north orientation, loading areas, internal roads, adjacent streets, storm and sewer drain, access and exit points, emergency shut offs, evacuation staging areas, hazardous material handling and storage areas, and emergency response equipment. Submit site map into the statewide information management system (e.g. CERS)

at http://cers.calepa.ca.gov.

Violation Division: Riverside County Department of Env Health

Violation Program: **HMRRP** Violation Source: CERS,

Site ID: 396348

Site Name: Lawrence Equipment

06-11-2015 Violation Date:

Citation: 40 CFR 1 262.34(d)(5)(iii) - U.S. Code of Federal Regulations, Title

40, Chapter 1, Section(s) 262.34(d)(5)(iii)

Violation Description: Failure to ensure employees are familiar with the handling and

compliance of hazardous waste regulations and emergency response.

Violation Notes: Returned to compliance on 08/13/2015. Violation Division: Riverside County Department of Env Health

Violation Program: HW Violation Source: CERS,

Site ID: 396348

Lawrence Equipment Site Name:

Violation Date: 08-13-2015

Direction Distance

EDR ID Number Elevation **EPA ID Number** Site Database(s)

LAWRENCE EQUIPMENT BANNING (Continued)

S123077709

Citation: HSC 6.95 25508(a)(1) - California Health and Safety Code, Chapter

6.95, Section(s) 25508(a)(1)

Failure to complete and electronically submit a site map with all Violation Description:

required content.

Violation Notes: Returned to compliance on 11/05/2015. Violation Division: Riverside County Department of Env Health

Violation Program: **HMRRP** Violation Source: CERS,

Site ID: 396348

Lawrence Equipment Site Name:

02-15-2022 Violation Date:

Citation: HSC 6.95 25508(a)(3) - California Health and Safety Code, Chapter

6.95, Section(s) 25508(a)(3)

Violation Description: Failure to complete and electronically submit hazardous material

inventory information for all reportable hazardous materials on site

at or above reportable quantities.

Violation Notes: OBSERVATION: The most recent business plan submission in the statewide

> information management system (CERS) failed to contain a chemical inventory description page for oxygen and argon. CORRECTIVE ACTION:

Owner/operator shall complete a chemical inventory page for all reportable hazardous materials on site and submit to the statewide

information management system (e.g. CERS) at

http://cers.calepa.ca.gov. OBSERVATION: The chemical inventory description page submitted for VP racing fuel contained incorrect information. Observed 7+ drums on-site. CORRECTIVE ACTION: Owner/operator shall update the chemical inventory page for VP racing fuel and submit to the statewide information management system (e.g. CERS) at http://cers.calepa.ca.gov. Please refer to a current Safety

Data Sheet (SDS) for guidance.

Violation Division: Riverside County Department of Env Health

Violation Program: **HMRRP** Violation Source: CERS.

Site ID: 396348

Site Name: Lawrence Equipment

Violation Date: 06-11-2015

Citation: HSC 6.95 Multiple - California Health and Safety Code, Chapter 6.95,

Section(s) Multiple

Violation Description: Business Plan Program - Operations/Maintenance - General

Returned to compliance on 08/13/2015. Violation Notes: Riverside County Department of Env Health Violation Division:

Violation Program: **HMRRP** Violation Source: CERS,

Site ID: 396348

Site Name: Lawrence Equipment

Violation Date: 06-11-2015

Citation: 40 CFR 1 265.173 - U.S. Code of Federal Regulations, Title 40, Chapter

1, Section(s) 265.173

Violation Description: Failure to properly close hazardous waste containers when not in

active use.

Violation Notes: Returned to compliance on 08/13/2015. Riverside County Department of Env Health Violation Division:

Violation Program: HW Violation Source: CERS.

Direction Distance

EDR ID Number Elevation **EPA ID Number** Site Database(s)

LAWRENCE EQUIPMENT BANNING (Continued)

S123077709

Site ID: 396348

Site Name: Lawrence Equipment

Violation Date: 02-15-2022

Citation: 40 CFR 1 265.31 - U.S. Code of Federal Regulations, Title 40, Chapter

1, Section(s) 265.31

Violation Description: Failure to maintain and operate the facility to minimize the

possibility of a fire, explosion, or any unplanned sudden or

non-sudden release of hazardous waste or hazardous waste constituents to air, soil, or surface water which could threaten human health or

the environment.

Violation Notes: OBSERVATION: Observed facility lacking an appropriate container with

> required labeling for used absorbent and used filters, used oil in pan located near north side of facility next to tractor, and coolant observed in five-gallon buckets without lids located under vehicle located on west side of facility. Observed compressor releasing oil onto surrounding ground and hazardous waste storage area lacking a

spill kit nearby. These observations indicate weekly inspections

contain deficiencies. CORRECTIVE ACTION: Owner/operator shall address the aforementioned compliance issues, and manage according to Title 22

hazardous waste regulations. Pictures can be emailed to:

rsgarcia@rivco.org, faxed to: 951-791-1778, or I can stop by to review

in-person.

Violation Division: Riverside County Department of Env Health

Violation Program: HW Violation Source: CERS,

Site ID: 396348

Site Name: Lawrence Equipment

Violation Date: 02-15-2022

22 CCR 12 66262.34(f) - California Code of Regulations, Title 22, Citation:

Chapter 12, Section(s) 66262.34(f)

Violation Description: Failure to properly label hazardous waste accumulation containers and

> portable tanks with the following requirements: "Hazardous Waste", name and address of the generator, physical and chemical characteristics of the Hazardous Waste, and starting accumulation

date.

OBSERVATION: Observed oily water tote missing proper labels. Violation Notes:

> CORRECTIVE ACTION: Owner/operator shall label hazardous waste containers with all the required information. Label shall include at least: the words ""hazardous waste"", generator name and address, accumulation start date, composition and physical state of waste, and

hazardous property statement. Pictures can be emailed to:

rsgarcia@rivco.org, faxed to: 951-791-1778, or I can stop by to review

in-person.

Violation Division: Riverside County Department of Env Health

Violation Program: HW Violation Source: CERS,

Site ID: 396348

Site Name: Lawrence Equipment

Violation Date: 08-13-2015

Citation: 22 CCR 16 66266.130 - California Code of Regulations, Title 22,

Chapter 16, Section(s) 66266.130

Violation Description: Failure to properly handle, manage, label, and recycle used oil and

fuel filters.

Returned to compliance on 11/05/2015. Violation Notes: Violation Division: Riverside County Department of Env Health

Direction Distance

EDR ID Number Elevation **EPA ID Number** Site Database(s)

LAWRENCE EQUIPMENT BANNING (Continued)

S123077709

Violation Program: HW Violation Source: CERS,

Site ID: 396348

Site Name: Lawrence Equipment

08-13-2015 Violation Date:

Citation: HSC 6.95 Multiple - California Health and Safety Code, Chapter 6.95,

Section(s) Multiple

Business Plan Program - Administration/Documentation - General Violation Description:

Violation Notes: Returned to compliance on 11/05/2015. Violation Division: Riverside County Department of Env Health

HMRRP Violation Program: Violation Source: CERS,

Site ID: 396348

Site Name: Lawrence Equipment

Violation Date: 06-11-2015

Citation: 19 CCR 6.95 25508(a)(1) - California Code of Regulations, Title 19,

Chapter 6.95, Section(s) 25508(a)(1)

Violation Description: Failure to complete and electronically submit the Business Activities

Page and/or Business Owner Operator Identification Page.

Violation Notes: Returned to compliance on 08/13/2015. Riverside County Department of Env Health Violation Division:

Violation Program: **HMRRP** Violation Source: CERS,

Site ID: 396348

Site Name: Lawrence Equipment

Violation Date: 06-11-2015

HSC 6.95 25508(a)(1) - California Health and Safety Code, Chapter Citation:

6.95, Section(s) 25508(a)(1)

Violation Description: Failure to establish and electronically submit an adequate training

program in safety procedures in the event of a release or threatened

release of a hazardous material.

Violation Notes: Returned to compliance on 08/13/2015. Riverside County Department of Env Health Violation Division:

Violation Program: **HMRRP** Violation Source: CERS,

Site ID: 396348

Site Name: Lawrence Equipment

Violation Date: 10-27-2021

Citation: 40 CFR 1 265.33 - U.S. Code of Federal Regulations, Title 40, Chapter

1, Section(s) 265.33

Failure to test and maintain as necessary all facility communications Violation Description:

or alarm systems, fire protection equipment, spill control equipment, and decontamination equipment to assure its proper operation in time

Violation Notes: Returned to compliance on 02/15/2022. OBSERVATION: Observed fire

extinguishers not properly maintained. Last serviced 05/14/2020

CORRECTIVE ACTION: Owner/operator shall properly test and maintain all emergency equipment. Pictures can be emailed to: rsgarcia@rivco.org,

faxed to: 951-791-1778, or I can stop by to review in-person.

Violation Division: Riverside County Department of Env Health

Violation Program: HW Violation Source: CERS.

Direction Distance

EDR ID Number Elevation **EPA ID Number** Site Database(s)

LAWRENCE EQUIPMENT BANNING (Continued)

S123077709

Site ID: 396348

Site Name: Lawrence Equipment

Violation Date: 06-11-2015

Citation: 40 CFR 1 265.171 - U.S. Code of Federal Regulations, Title 40, Chapter

1, Section(s) 265.171

Violation Description: Failure to accumulate hazardous waste in a container that is in good

condition.

Violation Notes: Returned to compliance on 08/13/2015. Violation Division: Riverside County Department of Env Health

Violation Program: HW Violation Source: CERS,

Site ID: 396348

Site Name: Lawrence Equipment

Violation Date: 10-19-2018

Citation: HSC 6.95 25505(a)(4) - California Health and Safety Code, Chapter

6.95, Section(s) 25505(a)(4)

Violation Description: Failure to provide initial and annual training to all employees in

> safety procedures in the event of a release or threatened release of a hazardous material or failure to document and maintain training

records for a minimum of three years.

Violation Notes: Returned to compliance on 03/11/2019. OBSERVATION: No training records

observed/provided during inspection, CORRECTIVE ACTION: Owner/operator

shall provide training to all employees. Documentation shall be retained and be made available for inspection for a minimum period of

3 years from the date of the training. [[[Insert any specific correction items you need e.g., syllabus or initial training

records]]]

Violation Division: Riverside County Department of Env Health

HMRRP Violation Program: Violation Source: CERS,

Site ID: 396348

Site Name: Lawrence Equipment

Violation Date: 06-11-2015

HSC 6.95 25507 - California Health and Safety Code, Chapter 6.95, Citation:

Section(s) 25507

Violation Description: Failure to adequately establish and implement a business plan when

storing/handling a hazardous material at or above reportable

quantities.

Violation Notes: Returned to compliance on 08/13/2015. Violation Division: Riverside County Department of Env Health

Violation Program: **HMRRP** Violation Source: CERS,

Site ID: 396348

Site Name: Lawrence Equipment

Violation Date: 02-15-2022

Citation: HSC 6.95 25505(a)(4) - California Health and Safety Code, Chapter

6.95, Section(s) 25505(a)(4)

Violation Description: Failure to provide initial and annual training to all employees in

> safety procedures in the event of a release or threatened release of a hazardous material or failure to document and maintain training

records for a minimum of three years.

Violation Notes: OBSERVATION: No training records observed/provided during inspection.

> CORRECTIVE ACTION: Owner/operator shall provide training to all employees. Documentation shall be retained and be made available for

Direction Distance

Elevation Site Database(s) EPA ID Number

LAWRENCE EQUIPMENT BANNING (Continued)

S123077709

EDR ID Number

inspection for a minimum period of 3 years from the date of the training. Documentation can be emailed to: rsgarcia@rivco.org, faxed

to: 951-791-1778, or I can stop by to review in-person.

Violation Division: Riverside County Department of Env Health

Violation Program: HMRRP Violation Source: CERS,

Site ID: 396348

Site Name: Lawrence Equipment

Violation Date: 06-11-2015

Citation: 22 CCR 12 66262.34(f) - California Code of Regulations, Title 22,

Chapter 12, Section(s) 66262.34(f)

Violation Description: Failure to properly label hazardous waste accumulation containers with

the following requirements: "Hazardous Waste", name and address of the

generator, physical and chemical characteristics of the Hazardous

Waste, and starting accumulation date.
Returned to compliance on 11/05/2015.
Riverside County Department of Env Health

Violation Program: HW
Violation Source: CERS,

Violation Notes: Violation Division:

Site ID: 396348

Site Name: Lawrence Equipment

Violation Date: 02-15-2022

Citation: HSC 6.5 25250.22 - California Health and Safety Code, Chapter 6.5,

Section(s) 25250.22

Violation Description: Failure to properly manage used oil and/or fuel filters in accordance

with the requirements.

Violation Notes: OBSERVATION: Observed used oil/fuel filters being stored improperly.

Please see compliance item #1 for further detail. CORRECTIVE ACTION: Owner/operator shall acquire an appropriate container with labeling.

Violation Division: Riverside County Department of Env Health

Violation Program: HW Violation Source: CERS,

Site ID: 396348

Site Name: Lawrence Equipment

Violation Date: 06-11-2015

Citation: HSC 6.95 25508(a)(1) - California Health and Safety Code, Chapter

6.95, Section(s) 25508(a)(1)

Violation Description: Failure to complete and electronically submit hazardous material

inventory information for all reportable hazardous materials on site

at or above reportable quantities.

Violation Notes: Returned to compliance on 08/13/2015.

Violation Division: Riverside County Department of Env Health

Violation Program: HMRRP Violation Source: CERS,

Site ID: 396348

Site Name: Lawrence Equipment

Violation Date: 10-27-2021

Citation: HSC 6.95 25505(a)(4) - California Health and Safety Code, Chapter

6.95, Section(s) 25505(a)(4)

Violation Description: Failure to provide initial and annual training to all employees in

safety procedures in the event of a release or threatened release of a hazardous material or failure to document and maintain training

records for a minimum of three years.

Direction Distance

Elevation Site Database(s) EPA ID Number

LAWRENCE EQUIPMENT BANNING (Continued)

S123077709

EDR ID Number

Violation Notes: OBSERVATION: No training records observed/provided during inspection.

CORRECTIVE ACTION: Owner/operator shall provide training to all employees. Documentation shall be retained and be made available for inspection for a minimum period of 3 years from the date of the training. Documentation can be emailed to: rsgarcia@rivco.org, faxed

to: 951-791-1778, or I can stop by to review in-person.

Violation Division: Riverside County Department of Env Health

Violation Program: HMRRP Violation Source: CERS,

Site ID: 396348

Site Name: Lawrence Equipment

Violation Date: 10-27-2021 Citation: Un-Specified

Violation Description: Business Plan Program - Operations/Maintenance - General Local

Ordinance

Violation Notes: OBSERVATION: Observed lack of proper signage posted for hazardous

waste storage and hazardous materials storage areas. CORRECTIVE ACTION: Owner/operator shall properly identify all hazardous materials

storage areas appropriately. Pictures can be emailed to:

rsgarcia@rivco.org, faxed to: 951-791-1778, or I can stop by to review

in-person.

Violation Division: Riverside County Department of Env Health

Violation Program: HMRRP Violation Source: CERS,

Site ID: 396348

Site Name: Lawrence Equipment

Violation Date: 06-11-2015

Citation: 40 CFR 1 262.34(d)(5)(ii) - U.S. Code of Federal Regulations, Title

40, Chapter 1, Section(s) 262.34(d)(5)(ii)

Violation Description: Failure to post, next to the telephone, Emergency Information (SQG)

containing the location of emergency equipment, contact names and

numbers.

Violation Notes: Returned to compliance on 11/05/2015.

Violation Division: Riverside County Department of Env Health

Violation Program: HW
Violation Source: CERS,

Site ID: 396348

Site Name: Lawrence Equipment

Violation Date: 02-15-2022 Citation: Un-Specified

Violation Description: Business Plan Program - Operations/Maintenance - General Local

Ordinance

Violation Notes: OBSERVATION: Observed posted NFPA-704 signs to inaccurately reflect

the materials being stored in west building. Specifically, in regards to racing fuel. CORRECTIVE ACTION: Owner/operator shall research chemical safety data sheets and replace incorrect NFPA-704 signs.

Pictures can be emailed to: rsgarcia@rivco.org, faxed to: 951-791-1778, or I can stop by to review in-person.

Violation Division: Riverside County Department of Env Health

Violation Program: HMRRP Violation Source: CERS,

Site ID: 396348

Site Name: Lawrence Equipment

Map ID MAP FINDINGS
Direction

Distance Flevation

Elevation Site Database(s) EPA ID Number

LAWRENCE EQUIPMENT BANNING (Continued)

S123077709

EDR ID Number

Violation Date: 10-27-2021

Citation: HSC 6.95 25508(a)(3) - California Health and Safety Code, Chapter

6.95, Section(s) 25508(a)(3)

Violation Description: Failure to complete and electronically submit hazardous material

inventory information for all reportable hazardous materials on site

at or above reportable quantities.

Violation Notes: OBSERVATION: The most recent business plan submission in the statewide

information management system (CERS) failed to contain a chemical inventory description page for oxygen and argon. CORRECTIVE ACTION:

Owner/operator shall complete a chemical inventory page for all reportable hazardous materials on site and submit to the statewide

information management system (e.g. CERS) at

http://cers.calepa.ca.gov. OBSERVATION: The chemical inventory description page submitted for VP racing fuel contained incorrect information. Observed 7+ drums on-site. CORRECTIVE ACTION: Owner/operator shall update the chemical inventory page for VP racing fuel and submit to the statewide information management system (e.g. CERS) at http://cers.calepa.ca.gov. Please refer to a current Safety

Data Sheet (SDS) for guidance.

Violation Division: Riverside County Department of Env Health

Violation Program: HMRRP Violation Source: CERS,

Site ID: 396348

Site Name: Lawrence Equipment

Violation Date: 02-15-2022

Citation: HSC 6.95 25508(a)(3) - California Health and Safety Code, Chapter

6.95, Section(s) 25508(a)(3)

Violation Description: Failure to complete and electronically submit a site map with all

required content.

Violation Notes: OBSERVATION: The site map submitted into the statewide information

management system does not match the facility. Specifically, the locations of the hazardous materials storage and hazardous waste storage areas. CORRECTIVE ACTION: Owner/operator shall complete an annotated site map which includes all elements outlined in CA Health and Safety Code: north orientation, loading areas, internal roads, adjacent streets, storm and sewer drain, access and exit points, emergency shut offs, evacuation staging areas, hazardous material handling and storage areas, and emergency response equipment. Submit site map into the statewide information management system (e.g. CERS)

at http://cers.calepa.ca.gov.

Violation Division: Riverside County Department of Env Health

Violation Program: HMRRP Violation Source: CERS,

Site ID: 396348

Site Name: Lawrence Equipment

Violation Date: 02-15-2022

Citation: 40 CFR 1 265.174 - U.S. Code of Federal Regulations, Title 40, Chapter

1, Section(s) 265.174

Violation Description: Failure to inspect hazardous waste storage areas at least weekly and

look for leaking and deteriorating containers.

Violation Notes: OBSERVATION: Observed that weekly inspections of hazardous waste

storage areas are occurring however, deficiencies observed are not being corrected. Please see compliance item #1 for further detail. CORRECTIVE ACTION: Owner/operator shall correct any deficiencies observed during weekly hazardous waste storage area inspections.

Direction Distance

Elevation Site Database(s) EPA ID Number

LAWRENCE EQUIPMENT BANNING (Continued)

S123077709

EDR ID Number

Violation Division: Riverside County Department of Env Health

Violation Program: HW Violation Source: CERS,

Site ID: 396348

Site Name: Lawrence Equipment

Violation Date: 06-11-2015

Citation: 40 CFR 1 265.31 - U.S. Code of Federal Regulations, Title 40, Chapter

1, Section(s) 265.31

Violation Description: Failure to maintain and operate the facility to minimize the

possibility of a fire, explosion, or any unplanned sudden or

non-sudden release of hazardous waste or hazardous waste constituents to the air, soil, or surface water which could threaten human health

or the environment..

Violation Notes: Returned to compliance on 08/13/2015.
Violation Division: Riverside County Department of Env Health

Violation Program: HW Violation Source: CERS,

Site ID: 396348

Site Name: Lawrence Equipment

Violation Date: 10-27-2021 Citation: Un-Specified

Violation Description: Business Plan Program - Operations/Maintenance - General Local

Ordinance

Violation Notes: OBSERVATION: Observed posted NFPA-704 signs to inaccurately reflect

the materials being stored in west building. Specifically, in regards to racing fuel. CORRECTIVE ACTION: Owner/operator shall research chemical safety data sheets and replace incorrect NFPA-704 signs.

Pictures can be emailed to: rsgarcia@rivco.org, faxed to: 951-791-1778, or I can stop by to review in-person.

Violation Division: Riverside County Department of Env Health

Violation Program: HMRRP Violation Source: CERS,

Site ID: 396348

Site Name: Lawrence Equipment

Violation Date: 09-04-2018

Citation: HSC 6.95 25505(a)(4) - California Health and Safety Code, Chapter

6.95, Section(s) 25505(a)(4)

Violation Description: Failure to provide initial and annual training to all employees in

safety procedures in the event of a release or threatened release of a hazardous material or failure to document and maintain training

records for a minimum of three years.

Violation Notes: Returned to compliance on 03/11/2019. OBSERVATION: No training records

observed/provided during inspection. CORRECTIVE ACTION: Owner/operator

shall provide training to all employees. Documentation shall be

retained and be made available for inspection for a minimum period of 3 years from the date of the training. Copies of training records can be emailed to rsgarcia@rivco.org or faxed to 951-791-1778.

be emailed to rsgardia@fivco.org or faxed to 951-791-17

Violation Division: Riverside County Department of Env Health Violation Program: HMRRP

Violation Source: CERS,

Site ID: 396348

Site Name: Lawrence Equipment

Violation Date: 06-11-2015

Direction Distance

EDR ID Number Elevation Site Database(s) **EPA ID Number**

LAWRENCE EQUIPMENT BANNING (Continued)

S123077709

Citation: HSC 6.95 25505(a)(4) - California Health and Safety Code, Chapter

6.95, Section(s) 25505(a)(4)

Failure to provide initial and annual training to all employees in Violation Description:

safety procedures in the event of a release or threatened release of a hazardous material or failure to document and maintain training

records for a minimum of three years.

Returned to compliance on 11/05/2015. Violation Notes: Violation Division: Riverside County Department of Env Health

Violation Program: **HMRRP** Violation Source: CERS,

Evaluation:

Eval General Type: Other/Unknown Eval Date: 02-15-2022

Violations Found: Yes

Eval Type: Other, not routine, done by local agency Eval Division: Riverside County Department of Env Health

Eval Program: **HMRRP** Eval Source: CERS,

Eval General Type: Compliance Evaluation Inspection

Eval Date: 06-11-2015

Violations Found:

Eval Type: Routine done by local agency

Eval Division: Riverside County Department of Env Health

Eval Program: **HMRRP Eval Source:** CERS.

Eval General Type: Compliance Evaluation Inspection

06-11-2015 Eval Date:

Violations Found:

Eval Type: Routine done by local agency

Riverside County Department of Env Health **Eval Division:**

Eval Program: HW Eval Source: CERS,

Eval General Type: Other/Unknown **Eval Date:** 08-13-2015

Violations Found: Yes

Eval Type: Other, not routine, done by local agency Riverside County Department of Env Health **Eval Division:**

Eval Program: HW Eval Source: CERS.

Eval General Type: Compliance Evaluation Inspection

10-27-2021 Eval Date: Violations Found: Yes

Eval Type: Routine done by local agency

Facility is a tortilla machine manufacturing company with the **Eval Notes:**

following hazardous waste streams on-site: chromium [metal shavings]

and used oil.

Eval Division: Riverside County Department of Env Health

Eval Program: HW Eval Source: CERS,

Eval General Type: Other/Unknown Eval Date: 11-05-2015

Direction Distance

Elevation Site Database(s) EPA ID Number

LAWRENCE EQUIPMENT BANNING (Continued)

S123077709

EDR ID Number

Violations Found: No

Eval Type: Other, not routine, done by local agency
Eval Division: Riverside County Department of Env Health

Eval Program: HMRRP Eval Source: CERS,

Eval General Type: Compliance Evaluation Inspection

Eval Date: 09-04-2018 Violations Found: Yes

Eval Type: Routine done by local agency

Eval Division: Riverside County Department of Env Health

Eval Program: HMRRP Eval Source: CERS,

Eval General Type: Other/Unknown Eval Date: 10-19-2018

Violations Found: No

Eval Type: Other, not routine, done by local agency
Eval Division: Riverside County Department of Env Health

Eval Program: HW Eval Source: CERS,

Eval General Type: Compliance Evaluation Inspection

Eval Date: 09-04-2018

Violations Found: Yes

Eval Type: Routine done by local agency

Eval Division: Riverside County Department of Env Health

Eval Program: HW Eval Source: CERS,

Eval General Type: Other/Unknown Eval Date: 10-19-2018

Violations Found: Yes

Eval Type: Other, not routine, done by local agency
Eval Division: Riverside County Department of Env Health

Eval Program: HMRRP Eval Source: CERS,

Eval General Type: Other/Unknown Eval Date: 11-05-2015

Violations Found: No

Eval Type: Other, not routine, done by local agency
Eval Division: Riverside County Department of Env Health

Eval Program: HW Eval Source: CERS,

Eval General Type: Other/Unknown Eval Date: 02-15-2022

Violations Found: Yes

Eval Type: Other, not routine, done by local agency
Eval Division: Riverside County Department of Env Health

Eval Program: HW Eval Source: CERS,

Eval General Type: Other/Unknown
Eval Date: 08-13-2015
Violations Found: Yes

Direction Distance

Elevation Site Database(s) EPA ID Number

LAWRENCE EQUIPMENT BANNING (Continued)

S123077709

EDR ID Number

Eval Type: Other, not routine, done by local agency
Eval Division: Riverside County Department of Env Health

Eval Program: HMRRP Eval Source: CERS,

Eval General Type: Compliance Evaluation Inspection

Eval Date: 10-27-2021 Violations Found: Yes

Eval Type: Routine done by local agency

Eval Notes: Facility is a tortilla machine manufacturing company with various

lubricating oils, compressed gases, racing fuel, disinfectant, and lpg

fuel on-site.

Eval Division: Riverside County Department of Env Health

Eval Program: HMRRP Eval Source: CERS,

Enforcement Action:

Site ID: 396348

Site Name: Lawrence Equipment Site Address: 1879 W LINCOLN ST

 Site City:
 BANNING

 Site Zip:
 92220

 Enf Action Date:
 06-11-2015

Enf Action Type: Notice of Violation (Unified Program)

Enf Action Description: Notice of Violation Issued by the Inspector at the Time of Inspection

Enf Action Division: Riverside County Department of Env Health

Enf Action Program: HMRRP Enf Action Source: CERS,

Site ID: 396348

Site Name: Lawrence Equipment Site Address: 1879 W LINCOLN ST

 Site City:
 BANNING

 Site Zip:
 92220

 Enf Action Date:
 06-11-2015

Enf Action Type: Notice of Violation (Unified Program)

Enf Action Description: Notice of Violation Issued by the Inspector at the Time of Inspection

Enf Action Division: Riverside County Department of Env Health

Enf Action Program: HW
Enf Action Source: CERS,
Site ID: 396348

Site Name: Lawrence Equipment Site Address: 1879 W LINCOLN ST

Site City: BANNING
Site Zip: 92220
Enf Action Date: 08-13-2015

Enf Action Type: Notice of Violation (Unified Program)

Enf Action Description: Notice of Violation Issued by the Inspector at the Time of Inspection

Enf Action Division: Riverside County Department of Env Health

Enf Action Program: HMRRP Enf Action Source: CERS,

Site ID: 396348

Site Name: Lawrence Equipment Site Address: 1879 W LINCOLN ST

Site City: BANNING

Direction Distance

EDR ID Number Elevation Site Database(s) **EPA ID Number**

LAWRENCE EQUIPMENT BANNING (Continued)

S123077709

Site Zip: 92220 Enf Action Date: 08-13-2015

Enf Action Type: Notice of Violation (Unified Program)

Enf Action Description: Notice of Violation Issued by the Inspector at the Time of Inspection

Enf Action Division: Riverside County Department of Env Health

Enf Action Program: HW Enf Action Source: CERS,

Coordinates:

Site ID: 396348

Facility Name: Lawrence Equipment

Env Int Type Code: **HMBP** Program ID: 10329616

Center of a facility or station., Ref Point Type Desc:

Latitude: 33.921650 Longitude: -116.897170

Affiliation:

Affiliation Type Desc: Legal Owner JOHN LAWRENCE Entity Name: 2034 N. Peck Road Affiliation Address: Affiliation City: South El Monte Affiliation State: CA

Affiliation Country: **United States** 91733 Affiliation Zip:

Affiliation Phone: (562) 619-0205,

Affiliation Type Desc: Parent Corporation **Entity Name:** LAWRENCE EQUIPMENT

Affiliation Phone:

Affiliation Type Desc: **CUPA District**

Entity Name: Riverside Cnty Env Health

Affiliation Address: 4065 County Circle Drive, Room 104

Affiliation City: Riverside Affiliation State: CA Affiliation Zip: 92503

(951) 358-5055, Affiliation Phone:

Affiliation Type Desc: Operator

Entity Name: Lawrence Equipment, Inc.

Affiliation Phone: (626) 442-2894,

Affiliation Type Desc: **Environmental Contact**

Entity Name: **David Harvey**

Affiliation Address: 2034 North Peck Road Affiliation City: South El Monte

Affiliation State: CA Affiliation Zip: 91733 Affiliation Phone:

Affiliation Type Desc: Identification Signer Entity Name: Jose Jacquez Entity Title: Controller

Affiliation Phone:

Direction Distance

Elevation Site Database(s) EPA ID Number

LAWRENCE EQUIPMENT BANNING (Continued)

S123077709

EDR ID Number

Affiliation Type Desc: Document Preparer Entity Name: JOSE JACQUEZ

Affiliation Phone: ,

Affiliation Type Desc: Facility Mailing Address
Entity Name: Mailing Address
Affiliation Address: 2034 N. Peck Road
Affiliation City: South El Monte

Affiliation State: CA
Affiliation Zip: 91733
Affiliation Phone: ,

HWTS:

 Name:
 LAWRENCE EQUIPMENT

 Address:
 1879 W LINCOLN ST

 City, State, Zip:
 BANNING, CA 92220

 EPA ID:
 CAL000385093

 Create Date:
 05/02/2013

 Mailing Address:
 2034 PECK RD

Mailing City, State, Zip: SOUTH EL MONTE, CA 917333727
Owner Name: LAWRENCE EQUIPMENT INC

Owner Address: 2034 PECK RD

Owner City, State, Zip: SOUTH EL MONTE, CA 917333727

Contact Name: JOSE JACQUEZ

Contact Address: 2034 NORTH PECK ROAD
City,State,Zip: SOUTH EL MONTE, CA 91733

Facility Status: Active
Facility Type: PERMANENT
Category: STATE
Latitude: 33.921665
Longitude: -116.898827

NAICS:

EPA ID: CAL000385093

Create Date: 2013-05-02 15:52:52.837

NAICS Code: 333294

NAICS Description: Food Product Machinery Manufacturing

Issued EPA ID Date:2013-05-02 15:52:52.83300Facility Name:LAWRENCE EQUIPMENTFacility Address:1879 W LINCOLN ST

Facility City: BANNING
Facility State: CA
Facility Zip: 922204218

F25 WESTERN DENTAL SERVICES INC RCRA NonGen / NLR 1024822043
ENE 887 W RAMSEY ST CAL000339283

1/8-1/4 BANNING, CA 92220

0.229 mi.

1210 ft. Site 2 of 4 in cluster F

Relative: RCRA NonGen / NLR:

Lower Date Form Received by Agency: 20081223

Actual- WESTERN DENTAL SERVICES INC

Actual: Handler Name: WESTERN DENTAL SERVICES INC
2384 ft. Handler Address: 887 W RAMSEY ST

887 W RAMSEY ST

Handler City,State,Zip:

EPA ID:

BANNING, CA 92220

CAL000339283

Direction Distance

EDR ID Number Elevation Site Database(s) **EPA ID Number**

WESTERN DENTAL SERVICES INC (Continued)

1024822043

Contact Name: KAREN NGUYEN Contact Address: 530 S MAIN ST

ORANGE, CA 92868-0000 Contact City, State, Zip:

Contact Telephone: 714-571-3564 Contact Fax: 714-571-3599

Contact Email: KNGUYEN@WESTERNDENTAL.COM

EPA Region:

Federal Waste Generator Description: Not a generator, verified Active Site Indicator: Handler Activities Mailing Address: 530 S MAIN STREET ORANGE, CA 92868-0000 Mailing City, State, Zip:

Owner Name: WESTERN DENTAL SERVICES, INC Owner Type: Other

Operator Name: KAREN NGUYEN

Operator Type: Other Short-Term Generator Activity: No Importer Activity: Nο Mixed Waste Generator: No Transporter Activity: No Transfer Facility Activity: No Recycler Activity with Storage: No Small Quantity On-Site Burner Exemption: No Smelting Melting and Refining Furnace Exemption: No **Underground Injection Control:** No Off-Site Waste Receipt: No Universal Waste Indicator: Yes Universal Waste Destination Facility: Yes Federal Universal Waste: No Active Site State-Reg Handler: Hazardous Secondary Material Indicator: Ν Commercial TSD Indicator: Nο

2018 GPRA Permit Baseline: Not on the Baseline 2018 GPRA Renewals Baseline: Not on the Baseline

202 GPRA Corrective Action Baseline: No Corrective Action Workload Universe: No Subject to Corrective Action Universe: No Non-TSDFs Where RCRA CA has Been Imposed Universe: No TSDFs Potentially Subject to CA Under 3004 (u)/(v) Universe: No TSDFs Only Subject to CA under Discretionary Auth Universe: No

No NCAPS ranking Corrective Action Priority Ranking:

Environmental Control Indicator: Nο Institutional Control Indicator: No Human Exposure Controls Indicator: N/A **Groundwater Controls Indicator:** N/A Significant Non-Complier Universe: No Unaddressed Significant Non-Complier Universe: No Addressed Significant Non-Complier Universe: No Significant Non-Complier With a Compliance Schedule Universe: No Handler Date of Last Change: 20180905

Recognized Trader-Importer: Nο Recognized Trader-Exporter: No Importer of Spent Lead Acid Batteries: No Exporter of Spent Lead Acid Batteries: No Recycler Activity Without Storage: No Manifest Broker: No Sub-Part P Indicator: No

Direction Distance

Elevation Site Database(s) EPA ID Number

WESTERN DENTAL SERVICES INC (Continued)

1024822043

EDR ID Number

Handler - Owner Operator:

Owner/Operator Indicator: Operator

Owner/Operator Name: KAREN NGUYEN

Legal Status: Other

Owner/Operator Address: 530 S MAIN ST

Owner/Operator City, State, Zip: ORANGE, CA 92868-0000

Owner/Operator Telephone: 714-571-3564

Owner/Operator Indicator: Owner
Owner/Operator Name: WESTERN DENTAL SERVICES, INC
Legal Status: Other

Owner/Operator Address: 530 S MAIN STREET
Owner/Operator City, State, Zip: ORANGE, CA 92868-0000

Owner/Operator Telephone: 714-480-3000

Historic Generators:

Receive Date: 20081223 Handler Name: WESTERN DENTAL SERVICES INC

Federal Waste Generator Description: Not a generator, verified

Large Quantity Handler of Universal Waste:

Recognized Trader Importer:

No
Recognized Trader Exporter:

No
Spent Lead Acid Battery Importer:

No
Spent Lead Acid Battery Exporter:

No
Current Record:

Yes

List of NAICS Codes and Descriptions:

NAICS Code: 62121

NAICS Description: OFFICES OF DENTISTS

Facility Has Received Notices of Violations:

Violations: No Violations Found

Evaluation Action Summary:

Evaluations: No Evaluations Found

F26 WESTERN DENTAL CERS HAZ WASTE S123535333

ENE 887 W RAMSEY 1/8-1/4 BANNING, CA 92220

0.229 mi.

1210 ft. Site 3 of 4 in cluster F

Relative: CERS HAZ WASTE:

 Lower
 Name:
 WESTERN DENTAL

 Actual:
 Address:
 887 W RAMSEY

 2384 ft.
 City,State,Zip:
 BANNING, CA 92220

Site ID: 85510 CERS ID: 10451701

CERS Description: Hazardous Waste Generator

CERS:

Name: WESTERN DENTAL
Address: 887 W RAMSEY
City,State,Zip: BANNING, CA 92220

CERS

N/A

Direction Distance

Elevation Site Database(s) EPA ID Number

WESTERN DENTAL (Continued)

S123535333

EDR ID Number

Site ID: 85510 CERS ID: 10451701

CERS Description: Chemical Storage Facilities

Evaluation:

Eval General Type: Compliance Evaluation Inspection

Eval Date: 03-06-2019

Violations Found: No

Eval Type: Routine done by local agency

Eval Division: Riverside County Department of Env Health

Eval Program: HW Eval Source: CERS,

Eval General Type: Compliance Evaluation Inspection

Eval Date: 03-29-2016

Violations Found: No

Eval Type: Routine done by local agency

Eval Division: Riverside County Department of Env Health

Eval Program: HW Eval Source: CERS,

Eval General Type: Compliance Evaluation Inspection

Eval Date: 01-11-2022

Violations Found: No

Eval Type: Routine done by local agency

Eval Notes: Facility is a dental office which generates amalgam and

amalgam-related wastes. #43. Facility shall ensure three years of waste removal documentation [manifests, certificates, and so forth]

are available at the time of inspection. Riverside County Department of Env Health

Eval Division: Riverside County De Eval Program: HW

Eval Program: HW Eval Source: CERS,

Affiliation:

Affiliation Type Desc: Facility Mailing Address
Entity Name: Mailing Address
Affiliation Address: 530 S. Main Street

Affiliation City: Orange
Affiliation State: CA
Affiliation Zip: 92868
Affiliation Phone:

Affiliation Type Desc: Legal Owner

Entity Name: Western Dental Services, Inc.

Affiliation Address: 530 S. Main Street

Affiliation City: Orange Affiliation State: CA

Affiliation Country: United States
Affiliation Zip: 92868

Affiliation Phone: (714) 480-3000,
Affiliation Type Desc: CUPA District

Entity Name: Riverside Cnty Env Health

Affiliation Address: 4065 County Circle Drive, Room 104

Affiliation City: Riverside
Affiliation State: CA
Affiliation Zip: 92503

Direction Distance

Elevation Site Database(s) EPA ID Number

WESTERN DENTAL (Continued)

S123535333

EDR ID Number

Affiliation Phone: (951) 358-5055,

Affiliation Type Desc: Document Preparer Entity Name: Gerardo Mejia

Affiliation Phone: ,

Affiliation Type Desc: Environmental Contact

Entity Name: Anna Moreno
Affiliation Address: 530 South Main St.

Affiliation City: Orange
Affiliation State: CA
Affiliation Zip: 92868
Affiliation Phone: ,

Affiliation Type Desc: Parent Corporation

Entity Name: Western Dental Services, Inc.

Affiliation Phone: ,

Affiliation Type Desc: Identification Signer Entity Name: Gerardo Mejia

Entity Title: OSHA Compliance Manager

Affiliation Phone: ,

Affiliation Type Desc: Operator

Entity Name: Western Dental Services, Inc.

Affiliation Phone: (714) 480-3000,

Affiliation Type Desc: Property Owner
Entity Name: Fifth Keil Company

Affiliation Address: 244 Kearny Street, 3rd Floor

Affiliation City: San Francisco

Affiliation State: CA

Affiliation Country: United States
Affiliation Zip: 94108

Affiliation Phone: (415) 781-5546,

I27 CERTIFIED TIRES & SERVICE CTRS INC #16 CERS HAZ WASTE S113122514

NW 1820 W RAMSEY ST HAZNET N/A
1/8-1/4 BANNING, CA 92220 CERS
0.239 mi. HWTS

1261 ft. Site 1 of 4 in cluster I

Relative: CERS HAZ WASTE:

 Higher
 Name:
 TIRE CHOICE

 Actual:
 Address:
 1820 W RAMSEY ST

 2430 ft.
 City,State,Zip:
 BANNING, CA 92220

Site ID: 17836 CERS ID: 10320475

CERS Description: Hazardous Waste Generator

HAZNET:

Name: CERTIFIED TIRES & SERVICE CTRS INC #16

Address: 1820 W RAMSEY ST
City,State,Zip: BANNING, CA 925070000
Contact: MICHELE SCHOOF

Telephone: 9519004015

Direction Distance

EDR ID Number Elevation Site **EPA ID Number** Database(s)

CERTIFIED TIRES & SERVICE CTRS INC #16 (Continued)

S113122514

Mailing Address: 1875 IOWA AVE

2019 Year:

Gepaid: CAL000260266 TSD EPA ID: CAL000330453

CA Waste Code: 352 - Other organic solids

H141 - Storage, Bulking, And/Or Transfer Off Site--No Disposal Method:

Treatment/Reovery (H010-H129) Or (H131-H135)

0.08750 Tons:

Year: 2019

CAL000260266 Gepaid: CAL000330453 TSD EPA ID:

CA Waste Code: 352 - Other organic solids

Disposal Method: H010 - Metals Recovery Including Retoring, Smelting, Chemicals, Ect

Tons: 0.35000

2018 Year:

Gepaid: CAL000260266 TSD EPA ID: CAL000330453

CA Waste Code: 352 - Other organic solids

Disposal Method: H010 - Metals Recovery Including Retoring, Smelting, Chemicals, Ect

Tons: 0.27500

Year: 2018

CAL000260266 Gepaid: CAT080013352 TSD EPA ID:

CA Waste Code: 223 - Unspecified oil-containing waste

Disposal Method: H039 - Other Recovery Of Reclamation For Reuse Including Acid

Regeneration, Organics Recovery Ect

0.12510 Tons:

Year: 2017

Gepaid: CAL000260266 TSD EPA ID: CAL000330453

CA Waste Code: 352 - Other organic solids

Disposal Method: H010 - Metals Recovery Including Retoring, Smelting, Chemicals, Ect

Tons: 0.125

2017 Year:

CAL000260266 Gepaid: TSD EPA ID: CAT080013352

CA Waste Code: 223 - Unspecified oil-containing waste

Disposal Method: H039 - Other Recovery Of Reclamation For Reuse Including Acid

Regeneration, Organics Recovery Ect

Tons: 0.22935

Year: 2017

CAL000260266 Gepaid: TSD EPA ID: CAL000330453

CA Waste Code: 352 - Other organic solids

Disposal Method: H141 - Storage, Bulking, And/Or Transfer Off Site--No

Treatment/Reovery (H010-H129) Or (H131-H135)

Tons: 0.02

Year: 2017

Gepaid: CAL000260266

Direction Distance

EDR ID Number Elevation Site Database(s) **EPA ID Number**

CERTIFIED TIRES & SERVICE CTRS INC #16 (Continued)

S113122514

TSD EPA ID: CAD097030993

CA Waste Code: 352 - Other organic solids

H141 - Storage, Bulking, And/Or Transfer Off Site--No Disposal Method:

Treatment/Reovery (H010-H129) Or (H131-H135)

Tons: 0.019

2016 Year:

Gepaid: CAL000260266 TSD EPA ID: CAD097030993

CA Waste Code: 352 - Other organic solids

Disposal Method: H141 - Storage, Bulking, And/Or Transfer Off Site--No

Treatment/Reovery (H010-H129) Or (H131-H135)

Tons: 0.03

Year: 2016

CAL000260266 Gepaid: TSD EPA ID: CAT080013352

CA Waste Code: 223 - Unspecified oil-containing waste

Disposal Method: H039 - Other Recovery Of Reclamation For Reuse Including Acid

Regeneration, Organics Recovery Ect

Tons: 0.25854

> Click this hyperlink while viewing on your computer to access 15 additional CA HAZNET: record(s) in the EDR Site Report.

Additional Info:

Year: 2006

Gen EPA ID: CAL000260266

Shipment Date: 20061222

Creation Date: 4/19/2007 18:30:21 Receipt Date: 20061228 Manifest ID: 001461415JJK

Trans EPA ID: CAD982413262 Trans Name: **EVERGREEN ENVIRONMENTAL SERVICES**

TSDF EPA ID: CAD028409019

Trans Name: **CROSBY AND OVERTON**

Waste Code Description: 343 - Unspecified organic liquid mixture

H061 - Fuel Blending Prior To Energy Recovery At Another Site Meth Code:

Quantity Tons: 0.187 Waste Quantity: 55 Quantity Unit: G

Shipment Date: 20060914 Creation Date: 3/30/2007 13:31:06

Receipt Date: 20060918 Manifest ID: 001464564JJK Trans EPA ID: CAD982413262

EVERGREEN ENVIRONMENTAL Trans Name:

TSDF EPA ID: CAD028409019 Trans Name: **CROSBY & OVERTON**

Waste Code Description: 343 - Unspecified organic liquid mixture

Meth Code: H061 - Fuel Blending Prior To Energy Recovery At Another Site

Quantity Tons: 0.187 Waste Quantity: 55 **Quantity Unit:** G

Direction Distance

EDR ID Number Elevation Site Database(s) **EPA ID Number**

CERTIFIED TIRES & SERVICE CTRS INC #16 (Continued)

S113122514

20060616 Shipment Date:

Creation Date: 8/25/2006 18:37:36

Receipt Date: 20060619 Manifest ID: 24901945 Trans EPA ID: CAD982413262

EVERGREEN ENVIRONMENTAL SOUTH Trans Name:

TSDF EPA ID: CAD028409019 **CROSBY OVERTON** Trans Name: TSDF Alt EPA ID: CAD028409019

343 - Unspecified organic liquid mixture Waste Code Description:

Meth Code: H01 - Transfer Station

Quantity Tons: 0.187 Waste Quantity: 55 Quantity Unit: G

Shipment Date: 20060425

Creation Date: 12/22/2006 18:30:48

Receipt Date: 20060501 Manifest ID: 25003989 Trans EPA ID: CAD982413262

Trans Name: **EVERGREEN ENVIRONMENTAL SOUTH**

TSDF EPA ID: CAD028409019 Trans Name: **CROSBY OVERTON** TSDF Alt EPA ID: CAD028409019

Waste Code Description: 343 - Unspecified organic liquid mixture

Meth Code: H01 - Transfer Station

Quantity Tons: 0.187 Waste Quantity: 55 Quantity Unit: G

Shipment Date: 20060112

Creation Date: 6/22/2006 18:32:46

Receipt Date: 20060116 Manifest ID: 23800551 Trans EPA ID: CAD981696420

Trans Name: **EVERGREEN ENVIRONMENTAL SVCS**

TSDF EPA ID: CAD028409019 **CROSBY & OVERTON** Trans Name: TSDF Alt EPA ID: CAD028409019

Waste Code Description: 343 - Unspecified organic liquid mixture

H01 - Transfer Station Meth Code:

Quantity Tons: 0.187 Waste Quantity: 55 Quantity Unit: G

Additional Info:

2007 Year:

Gen EPA ID: CAL000260266

Shipment Date: 20071002 Creation Date: 1/9/2008 18:30:21 Receipt Date: 20071008 Manifest ID: 002476180JJK Trans EPA ID: CAD982413262

Trans Name: **EVERGREEN ENVIRONMENTAL SERVICES**

TSDF EPA ID: CAD028409019

Direction Distance

EDR ID Number Elevation Site Database(s) **EPA ID Number**

CERTIFIED TIRES & SERVICE CTRS INC #16 (Continued)

S113122514

Trans Name: **CROSBY & OVERTON**

343 - Unspecified organic liquid mixture Waste Code Description:

Meth Code: H061 - Fuel Blending Prior To Energy Recovery At Another Site

Quantity Tons: 0.187 Waste Quantity: 55 G **Quantity Unit:**

Shipment Date: 20070625 Creation Date: 11/3/2007 18:30:29

Receipt Date: 20070702 Manifest ID: 002470225JJK Trans EPA ID: CAD982413262

EVERGREEN ENVIRONMENTAL SERVICES Trans Name:

TSDF EPA ID: CAD028409019 Trans Name: **CROSBY & OVERTON**

Waste Code Description: 343 - Unspecified organic liquid mixture

H061 - Fuel Blending Prior To Energy Recovery At Another Site Meth Code:

Quantity Tons: 0.187 Waste Quantity: 55 G **Quantity Unit:**

Shipment Date: 20070409

Creation Date: 8/23/2007 18:30:34

Receipt Date: 20070416 Manifest ID: 001712895JJK Trans EPA ID: CAD982413262

Trans Name: **EVERGREEN ENVIRONMENTAL SERVICE**

TSDF EPA ID: CAD028409019 Trans Name: **CROSBY & OVERTON**

Waste Code Description: 343 - Unspecified organic liquid mixture

Meth Code: H061 - Fuel Blending Prior To Energy Recovery At Another Site

Quantity Tons: 0.187 Waste Quantity: 55 Quantity Unit: G

Shipment Date: 20070405

Creation Date: 8/23/2007 18:30:14

Receipt Date: 20070409 Manifest ID: 001826020JJK Trans EPA ID: CAD982413262

EVERGREEN ENVIRONMENTAL SERVICE Trans Name:

TSDF EPA ID: CAD028409019 Trans Name: **CROSBY & OVERTON**

Waste Code Description: 343 - Unspecified organic liquid mixture

H061 - Fuel Blending Prior To Energy Recovery At Another Site Meth Code:

Quantity Tons: 0.187 Waste Quantity: 55 Quantity Unit: G

Additional Info:

Year: 2014

Gen EPA ID: CAL000260266

Shipment Date: 20141024

Creation Date: 1/26/2015 22:15:11

Receipt Date: 20141105 Manifest ID: 013813265JJK

Direction Distance

EDR ID Number Elevation Site Database(s) **EPA ID Number**

CERTIFIED TIRES & SERVICE CTRS INC #16 (Continued)

S113122514

Trans EPA ID: CAD028277036

ASBURY ENVIRONMENTAL SERVICES Trans Name:

TSDF EPA ID: CAT080013352

DEMENNO / KERDOON Trans Name:

Waste Code Description: 223 - Unspecified oil-containing waste

H039 - Other Recovery Of Reclamation For Reuse Including Acid Meth Code:

Regeneration, Organics Recovery Ect

Quantity Tons: 0.22935 Waste Quantity: 55 Quantity Unit: G

Additional Info:

2005 Year:

Gen EPA ID: CAL000260266

20051102 Shipment Date:

Creation Date: 3/14/2007 18:30:14

Receipt Date: 20051109 Manifest ID: 24337063 Trans EPA ID: CAD982413262

Trans Name: **EVERGREEN ENVIRONMENTAL SERVICES**

TSDF EPA ID: CAD028409019 Trans Name: **CROSBY & OVERTON** TSDF Alt EPA ID: CAD028409019

Waste Code Description: 343 - Unspecified organic liquid mixture

Meth Code: H01 - Transfer Station

Quantity Tons: 0.187 Waste Quantity: 55 Quantity Unit: G

Shipment Date: 20050210

Creation Date: 4/29/2005 8:38:49

Receipt Date: 20050211 Manifest ID: 23792006 Trans EPA ID: CAD982413262

EVERGREEN ENVIRONMENTAL SERV Trans Name:

TSDF EPA ID: CAD028409019 Trans Name: **CROSBY & OVERTON** TSDF Alt EPA ID:

CAD028409019

Waste Code Description: 343 - Unspecified organic liquid mixture RCRA Code: NONE

Meth Code: H01 - Transfer Station

Quantity Tons: 0.187 Waste Quantity: 55 Quantity Unit: G

Additional Info:

Year: 2010

Gen EPA ID: CAL000260266

Shipment Date: 20101028 1/3/2011 18:30:39 Creation Date: Receipt Date: 20101105 Manifest ID: 007824040JJK Trans EPA ID: CAD982413262

Trans Name: **EVERGREEN ENVIRONMENTAL SERVICES**

Direction Distance

EDR ID Number Elevation Site Database(s) **EPA ID Number**

CERTIFIED TIRES & SERVICE CTRS INC #16 (Continued)

S113122514

TSDF EPA ID: CAD982444481

FILTER RECYCLING SERVICE Trans Name: 343 - Unspecified organic liquid mixture Waste Code Description:

Meth Code: H141 - Storage, Bulking, And/Or Transfer Off Site--No

Treatment/Reovery (H010-H129) Or (H131-H135)

Quantity Tons: 0.187 Waste Quantity: 55 Quantity Unit: G

Additional Info:

2008 Year:

Gen EPA ID: CAL000260266

Shipment Date: 20080416 Creation Date: 6/9/2008 18:30:32 Receipt Date: 20080421 Manifest ID: 003941666JJK Trans EPA ID: CAD982413262

Trans Name: **EVERGREEN ENVIRONMENTAL SERVICES**

TSDF EPA ID: CAD028409019 Trans Name: **CROSBY & OVERTON**

Waste Code Description: 343 - Unspecified organic liquid mixture

Meth Code: H061 - Fuel Blending Prior To Energy Recovery At Another Site

Quantity Tons: 0.187 Waste Quantity: 55 Quantity Unit: G

Shipment Date: 20080410 Creation Date: 6/4/2008 18:30:29 Receipt Date: 20080414 Manifest ID: 003941576JJK Trans EPA ID: CAD982413262

Trans Name: **EVERGREEN ENVIRONMENTAL SERVICES**

TSDF EPA ID: CAD028409019 **CROSBY & OVERTON** Trans Name:

Waste Code Description: 343 - Unspecified organic liquid mixture

Meth Code: H061 - Fuel Blending Prior To Energy Recovery At Another Site

Quantity Tons: 0.187 Waste Quantity: 55 Quantity Unit: G

Shipment Date: 20080320

Creation Date: 5/21/2008 18:30:07

Receipt Date: 20080320 Manifest ID: 003558884JJK Trans EPA ID: CAD028277036

ASBURY ENVIRONMENTAL SERVICES Trans Name:

TSDF EPA ID: CAT080013352 DEMENNO / KERDOON Trans Name:

Waste Code Description: 135 - Unspecified aqueous solution

Meth Code: H039 - Other Recovery Of Reclamation For Reuse Including Acid

Regeneration, Organics Recovery Ect

Quantity Tons: 3.36 Waste Quantity: 800 Quantity Unit: G

Shipment Date: 20080206

Direction Distance

EDR ID Number Elevation Site Database(s) **EPA ID Number**

CERTIFIED TIRES & SERVICE CTRS INC #16 (Continued)

S113122514

Creation Date: 4/3/2008 18:30:13 Receipt Date: 20080211 Manifest ID: 003851389JJK Trans EPA ID: CAD982413262

Trans Name: **EVERGREEN ENVIRONMENTAL SERVICES**

TSDF EPA ID: CAD028409019 Trans Name: **CROSBY & OVERTON**

Waste Code Description: 343 - Unspecified organic liquid mixture

Meth Code: H061 - Fuel Blending Prior To Energy Recovery At Another Site

Quantity Tons: 0.187 Waste Quantity: 55 Quantity Unit: G

Additional Info:

2017 Year:

Gen EPA ID: CAL000260266

Shipment Date: 20171114

Creation Date: 6/13/2018 18:30:46

Receipt Date: 20171128 Manifest ID: 017726479JJK Trans EPA ID: CAD028277036

Trans Name: ASBURY ENVIRONMENTAL SERVICES

TSDF EPA ID: CAT080013352

Trans Name: DEMENNO / KERDOON

223 - Unspecified oil-containing waste Waste Code Description:

H039 - Other Recovery Of Reclamation For Reuse Including Acid Meth Code:

Regeneration, Organics Recovery Ect

Quantity Tons: 0.22935 Waste Quantity: 55 Quantity Unit: G

Shipment Date: 20171026

Creation Date: 6/13/2018 18:30:34

Receipt Date: 20171026 Manifest ID: 018042336JJK Trans EPA ID: CAL000330453

Trans Name: **CLEANTECH ENVIRONMENTAL**

TSDF EPA ID: CAL000330453

CLEANTECH ENVIRONMENTAL Trans Name: Waste Code Description: 352 - Other organic solids

Meth Code: H141 - Storage, Bulking, And/Or Transfer Off Site--No

Treatment/Reovery (H010-H129) Or (H131-H135)

Quantity Tons: 0.02 Waste Quantity: 40 Quantity Unit: Ρ

Shipment Date: 20170831

6/20/2018 18:31:51 Creation Date:

Receipt Date: 20170831 Manifest ID: 017483992JJK Trans EPA ID: CAL000330453

CLEANTECH ENVIRONMENTAL Trans Name:

TSDF EPA ID: CAL000330453

Trans Name: **CLEANTECH ENVIRONMENTAL** Waste Code Description: 352 - Other organic solids

H010 - Metals Recovery Including Retoring, Smelting, Chemicals, Ect Meth Code:

Direction Distance

EDR ID Number Elevation Site Database(s) **EPA ID Number**

CERTIFIED TIRES & SERVICE CTRS INC #16 (Continued)

S113122514

Quantity Tons: 0.125 Waste Quantity: 250 Quantity Unit: Р

Shipment Date: 20170531

Creation Date: 5/17/2018 18:30:51 Receipt Date: 20170605 Manifest ID: 017448977JJK Trans EPA ID: CAD028277036

Trans Name: ASBURY ENVIRONMENTAL SERVICES

TSDF EPA ID: CAD097030993

US ECOLOGY VERNON INC Trans Name: Waste Code Description: 352 - Other organic solids

Meth Code: H141 - Storage, Bulking, And/Or Transfer Off Site--No

Treatment/Reovery (H010-H129) Or (H131-H135)

Quantity Tons: 0.019 38 Waste Quantity: Quantity Unit: Ρ

Additional Info:

Year: 2013

Gen EPA ID: CAL000260266

Shipment Date: 20130930 Creation Date: 11/7/2013 22:15:14

Receipt Date: 20131004 Manifest ID: 011732236JJK Trans EPA ID: TXR000081205

Trans Name: SAFETY KLEEN SYSTEMS INC

TSDF EPA ID: CAD982444481

Trans Name: FILTER RECYCLING SERVICE Waste Code Description: 343 - Unspecified organic liquid mixture

Meth Code: H141 - Storage, Bulking, And/Or Transfer Off Site--No

Treatment/Reovery (H010-H129) Or (H131-H135)

Quantity Tons: 0.187 Waste Quantity: 55 Quantity Unit: G

Shipment Date: 20130418 Creation Date: 6/18/2013 22:15:15 Receipt Date: 20130418 Manifest ID: 011353301JJK Trans EPA ID: CAD028277036

Trans Name: ASBURY ENVIRONMENTAL SERVICES

TSDF EPA ID: CAT080013352

DEMENNO / KERDOON Trans Name: Waste Code Description: 222 - Oil/water separation sludge

H039 - Other Recovery Of Reclamation For Reuse Including Acid Meth Code:

Regeneration, Organics Recovery Ect

Quantity Tons: 2.919 Waste Quantity: 700 Quantity Unit: G

Additional Info:

2009 Year:

Gen EPA ID: CAL000260266

Direction Distance

EDR ID Number Elevation Site Database(s) **EPA ID Number**

CERTIFIED TIRES & SERVICE CTRS INC #16 (Continued)

S113122514

Shipment Date: 20091215 3/5/2010 18:30:38 Creation Date: Receipt Date: 20091222 Manifest ID: 006128673JJK Trans EPA ID: CAD982413262

EVERGREEN ENVIRONMENTAL SERVICES Trans Name:

TSDF EPA ID: CAD028409019 Trans Name: **CROSBY & OVERTON**

Waste Code Description: 343 - Unspecified organic liquid mixture

Meth Code: H141 - Storage, Bulking, And/Or Transfer Off Site--No

Treatment/Reovery (H010-H129) Or (H131-H135)

Quantity Tons: 0.34 Waste Quantity: 100 Quantity Unit: G

Shipment Date: 20090917

Creation Date: 11/3/2009 18:30:20

Receipt Date: 20090922 Manifest ID: 001712480JJK Trans EPA ID: CAD982413262

Trans Name: **EVERGREEN ENVIRONMENTAL SERVICES**

TSDF EPA ID: CAD028409019

CROSBY AND OVERTON Trans Name:

Waste Code Description: 343 - Unspecified organic liquid mixture

Meth Code: H141 - Storage, Bulking, And/Or Transfer Off Site--No Treatment/Reovery (H010-H129) Or (H131-H135)

Quantity Tons: 0.187 Waste Quantity: 55 Quantity Unit: G

Additional Info:

Year: 2004

Gen EPA ID: CAL000260266

20041013 Shipment Date:

Creation Date: 1/11/2005 18:30:51

Receipt Date: 20041015 Manifest ID: 23498374 Trans EPA ID: CAD982413262

EVERGREEN ENVIRONMENTAL SERV Trans Name:

TSDF EPA ID: CAD028409019 Trans Name: **CROSBY & OVERTON** TSDF Alt EPA ID: CAD028409019

Waste Code Description: 343 - Unspecified organic liquid mixture

RCRA Code: NONE

Meth Code: H01 - Transfer Station

Quantity Tons: 0.187 Waste Quantity: 55 Quantity Unit: G

Shipment Date: 20040623 Creation Date: 11/1/2004 9:00:46 Receipt Date: 20040702 Manifest ID: 23490679

Trans EPA ID: CAD982413262 Trans Name: **EVERGREEN ENVIRONMENTAL SERV**

TSDF EPA ID: CAD028409019

Direction Distance

Elevation Site Database(s) EPA ID Number

CERTIFIED TIRES & SERVICE CTRS INC #16 (Continued)

S113122514

EDR ID Number

Trans Name: CROSBY & OVERTON

TSDF Alt EPA ID: CAD028409019

Waste Code Description: 343 - Unspecified organic liquid mixture

RCRA Code: NONE

Meth Code: H01 - Transfer Station

Quantity Tons:0.187Waste Quantity:55Quantity Unit:G

Shipment Date: 20040407

Creation Date: 10/14/2004 7:49:48

 Receipt Date:
 20040409

 Manifest ID:
 23490460

 Trans EPA ID:
 CAD982413262

Trans Name: EVERGREEN ENVIRONMENTAL SERV

 TSDF EPA ID:
 CAD028409019

 Trans Name:
 CROSBY & OVERTON

 TSDF Alt EPA ID:
 CAD028409019

Waste Code Description: 343 - Unspecified organic liquid mixture

Meth Code: H01 - Transfer Station

Quantity Tons:0.187Waste Quantity:55Quantity Unit:G

Shipment Date: 20040128

Creation Date: 11/18/2004 8:25:56

 Receipt Date:
 20040130

 Manifest ID:
 22607681

 Trans EPA ID:
 CAD982413262

Trans Name: EVERGREEN ENVIRONMENTAL SERVICES

 TSDF EPA ID:
 CAD028409019

 Trans Name:
 CROSBY & OVERTON

 TSDF Alt EPA ID:
 CAD028409019

Waste Code Description: 343 - Unspecified organic liquid mixture

Meth Code: H01 - Transfer Station

Quantity Tons:0.187Waste Quantity:55Quantity Unit:G

Additional Info:

Year: 2003

Gen EPA ID: CAL000260266

 Shipment Date:
 20031001

 Creation Date:
 8/3/2004 15:01:39

 Receipt Date:
 20031003

 Manifest ID:
 22610732

 Trans EPA ID:
 CAD982413262

Trans Name: EVERGREEN ENVIRONMENTAL SERVICES

 TSDF EPA ID:
 CAD028409019

 Trans Name:
 CROSBY & OVERTON

 TSDF Alt EPA ID:
 CAD028409019

Waste Code Description: 343 - Unspecified organic liquid mixture

Meth Code: H01 - Transfer Station

Quantity Tons: 0.187
Waste Quantity: 55
Quantity Unit: G

Direction Distance

EDR ID Number Elevation Site Database(s) **EPA ID Number**

CERTIFIED TIRES & SERVICE CTRS INC #16 (Continued)

S113122514

Shipment Date: 20030618 Creation Date: 7/22/2004 7:52:41 Receipt Date: 20030620 Manifest ID: 22553078 Trans EPA ID: CAD982413262 TSDF EPA ID: CAD028409019 TSDF Alt EPA ID: CAD028409019

Waste Code Description: 343 - Unspecified organic liquid mixture

Meth Code: H01 - Transfer Station

Quantity Tons: 0.187 Waste Quantity: 55 Quantity Unit: G

Additional Info:

Year: 2012

Gen EPA ID: CAL000260266

Shipment Date: 20121226

Creation Date: 3/15/2013 22:15:20

Receipt Date: 20130109 Manifest ID: 010864473JJK Trans EPA ID: CAD028277036

ASBURY ENVIRONMENTAL SERVICES Trans Name:

TSDF EPA ID: CAT080013352

Trans Name: DEMENNO / KERDOON

223 - Unspecified oil-containing waste Waste Code Description:

Meth Code: H039 - Other Recovery Of Reclamation For Reuse Including Acid

Regeneration, Organics Recovery Ect

Quantity Tons: 0.22935 Waste Quantity: 55 Quantity Unit: G

Shipment Date: 20120423

Creation Date: 6/14/2012 20:30:09

Receipt Date: 20120501 Manifest ID: 009484256JJK Trans EPA ID: CAD982413262

EVERGREEN ENVIRONMENTAL SERVICES Trans Name:

TSDF EPA ID: CAD982444481

FILTER RECYCLING SERVICE Trans Name: Waste Code Description: 343 - Unspecified organic liquid mixture

Meth Code: H141 - Storage, Bulking, And/Or Transfer Off Site--No

Treatment/Reovery (H010-H129) Or (H131-H135)

Quantity Tons: 0.187 Waste Quantity: 55 Quantity Unit: G

CERS:

TIRE CHOICE Name: Address: 1820 W RAMSEY ST City,State,Zip: BANNING, CA 92220

Site ID: 17836 CERS ID: 10320475

CERS Description: Chemical Storage Facilities

Direction Distance

EDR ID Number Elevation Site Database(s) **EPA ID Number**

CERTIFIED TIRES & SERVICE CTRS INC #16 (Continued)

S113122514

Violations:

Violation Program:

17836 Site ID: Site Name: Tire Choice Violation Date: 02-05-2015

Citation: 22 CCR 16 66266.130 - California Code of Regulations, Title 22,

Chapter 16, Section(s) 66266.130

Violation Description: Failure to properly handle, manage, label, and recycle used oil and

fuel filters.

Violation Notes: Returned to compliance on 05/07/2015. Violation Division: Riverside County Department of Env Health HW

Violation Source: CERS, 17836 Site ID: Site Name: Tire Choice 02-05-2015 Violation Date:

Citation: HSC 6.95 25508(a)(1) - California Health and Safety Code, Chapter

6.95, Section(s) 25508(a)(1)

Violation Description: Failure to complete and electronically submit a site map with all

required content.

Returned to compliance on 05/13/2015. Violation Notes: Violation Division: Riverside County Department of Env Health

Violation Program: **HMRRP** Violation Source: CERS,

Site ID: 17836 Site Name: Tire Choice Violation Date: 02-05-2015

Citation: 40 CFR 1 265.173 - U.S. Code of Federal Regulations, Title 40, Chapter

1, Section(s) 265.173

Violation Description: Failure to properly close hazardous waste containers when not in

active use.

Violation Notes: Returned to compliance on 05/07/2015. Riverside County Department of Env Health Violation Division:

Violation Program: HW Violation Source: CERS,

Evaluation:

Eval General Type: Compliance Evaluation Inspection

Eval Date: 04-05-2018

Violations Found:

Eval Type: Routine done by local agency

Riverside County Department of Env Health **Eval Division:**

HMRRP Eval Program: Eval Source: CERS,

Eval General Type: Other/Unknown Eval Date: 03-04-2015

Violations Found: No

Eval Type: Other, not routine, done by local agency **Eval Division:** Riverside County Department of Env Health

Eval Program: HW Eval Source: CERS,

Eval General Type: Compliance Evaluation Inspection

Eval Date: 03-18-2020

Direction Distance

EDR ID Number Elevation Site Database(s) **EPA ID Number**

CERTIFIED TIRES & SERVICE CTRS INC #16 (Continued)

S113122514

Violations Found: No

Eval Type: Routine done by local agency

Eval Division: Riverside County Department of Env Health

Eval Program: **HMRRP Eval Source:** CERS,

Eval General Type: Compliance Evaluation Inspection

03-18-2020 Eval Date:

Violations Found: No

Eval Type: Routine done by local agency

Eval Notes: Fire extinguishers last serviced April 2019. Riverside County Department of Env Health **Eval Division:**

Eval Program: HW **Eval Source:** CERS,

Eval General Type: Compliance Evaluation Inspection

Eval Date: 02-05-2015

Violations Found: Yes

Eval Type: Routine done by local agency

Riverside County Department of Env Health Eval Division:

Eval Program: **HMRRP** Eval Source: CERS.

Eval General Type: Compliance Evaluation Inspection

02-05-2015 Eval Date:

Violations Found: Yes

Eval Type: Routine done by local agency

Eval Division: Riverside County Department of Env Health

Eval Program: HW Eval Source: CERS,

Eval General Type: Other/Unknown Eval Date: 04-11-2018

Violations Found:

Eval Type: Other, not routine, done by local agency Eval Division: Riverside County Department of Env Health

Eval Program: **Eval Source:** CERS,

Eval General Type: Other/Unknown Eval Date: 05-07-2015

Violations Found:

Eval Type: Other, not routine, done by local agency Riverside County Department of Env Health **Eval Division:**

Eval Program: HW Eval Source: CERS,

Enforcement Action:

Site ID: 17836 Site Name: Tire Choice

Site Address: 1820 W RAMSEY ST

Site City: **BANNING** Site Zip: 92220 Enf Action Date: 02-05-2015

Enf Action Type: Notice of Violation (Unified Program)

Enf Action Description: Notice of Violation Issued by the Inspector at the Time of Inspection

Enf Action Division: Riverside County Department of Env Health

Direction Distance

EDR ID Number Elevation Site Database(s) **EPA ID Number**

CERTIFIED TIRES & SERVICE CTRS INC #16 (Continued)

S113122514

Enf Action Program: **HMRRP** Enf Action Source: CERS,

Site ID: 17836 Site Name: Tire Choice

1820 W RAMSEY ST Site Address: BANNING Site City:

Site Zip: 92220 Enf Action Date: 02-05-2015

Enf Action Type: Notice of Violation (Unified Program)

Enf Action Description: Notice of Violation Issued by the Inspector at the Time of Inspection

Riverside County Department of Env Health Enf Action Division:

Enf Action Program: HW Enf Action Source: CERS,

Coordinates:

17836 Site ID: Facility Name: Tire Choice Env Int Type Code: **HWG** Program ID: 10320475

Ref Point Type Desc: Center of a facility or station.,

Latitude: 33.924920 Longitude: -116.896540

Affiliation:

Affiliation Type Desc: **Environmental Contact Entity Name:** Greg Peterson Affiliation Address: 200 Holleder Parkway

Affiliation City: Rochester Affiliation State: NY Affiliation Zip: 14615 Affiliation Phone:

Affiliation Type Desc: **CUPA District**

Entity Name: Riverside Cnty Env Health

Affiliation Address: 4065 County Circle Drive, Room 104

Affiliation City: Riverside Affiliation State: CA Affiliation Zip: 92503

Affiliation Phone: (951) 358-5055,

Affiliation Type Desc: Identification Signer

Entity Name: Jack Fisher Entity Title:

Agent for MNRO Holdings, LLC

Affiliation Phone:

Affiliation Type Desc: Operator **Entity Name:** Tire Choice Affiliation Phone: (585) 647-6400,

Affiliation Type Desc: **Document Preparer**

Entity Name: Jack Fisher

Affiliation Phone:

Affiliation Type Desc: Parent Corporation

Entity Name: MNRO Holdings, LLC dba Tire Choice

Direction Distance

Elevation Site Database(s) EPA ID Number

CERTIFIED TIRES & SERVICE CTRS INC #16 (Continued)

S113122514

EDR ID Number

Affiliation Phone:

Affiliation Type Desc: Facility Mailing Address
Entity Name: Mailing Address
Affiliation Address: 200 Holleder Parkway

Affiliation City: Rochester
Affiliation State: NY
Affiliation Zip: 14615
Affiliation Phone: ,

Affiliation Type Desc: Legal Owner
Entity Name: MNRO Holdings, LLC
Affiliation Address: 200 Holleder Parkway

Affiliation City: Rochester
Affiliation State: NY

Affiliation Country: United States
Affiliation Zip: 14615

Affiliation Phone: (585) 647-6400,

Affiliation Type Desc: Property Owner
Entity Name: Robbie Lee Carlton
Affiliation Address: 620 Benowe Scotia

Affiliation City: Glendale
Affiliation State: CA

Affiliation Country: United States
Affiliation Zip: 91207
Affiliation Phone: (818) 247-8985,

HWTS:

Name: CERTIFIED TIRES & SERVICE CTRS INC #16

 Address:
 1820 W RAMSEY ST

 City, State, Zip:
 BANNING, CA 92220

 EPA ID:
 CAL000260266

 Inactive Date:
 06/30/2019

 Create Date:
 10/03/2002

Mailing Address: 221 E WILLIS RD SUITE 8
Mailing City,State,Zip: CHANDLER, AZ 852860000

Owner Name: JEFF DARROW

Owner Address: 221 E WILLIS RD SUITE 8
Owner City, State, Zip: CHANDLER, AZ 852860000
Contact Name: MICHELE SCHOOF
Contact Address: 221 E WILLIS RD SUITE 8
City, State, Zip: CHANDLER, AZ 85286

Facility Status: Inactive
Facility Type: PERMANENT
Category: STATE
Latitude: 33.925434
Longitude: -116.896912

NAICS:

EPA ID: CAL000260266

Create Date: 2002-10-03 14:54:26.483

NAICS Code: 811111

NAICS Description: General Automotive Repair Issued EPA ID Date: 2002-10-03 14:54:26.46700 Inactive Date: 2019-06-30 00:00:00

MAP FINDINGS Map ID Direction

Distance

EDR ID Number Elevation Site Database(s) **EPA ID Number**

CERTIFIED TIRES & SERVICE CTRS INC #16 (Continued)

S113122514

Facility Name: CERTIFIED TIRES & SERVICE CTRS INC #16

1820 W RAMSEY ST Facility Address:

Facility City: **BANNING** Facility State: CA Facility Zip: 92220

128 **CERTIFIED TIRE-1621** RCRA NonGen / NLR 1025871490 NW 1820 W RAMSEY ST CAL000444604

1/8-1/4 BANNING, CA 92220

0.239 mi.

Relative:

1261 ft. Site 2 of 4 in cluster I

RCRA NonGen / NLR:

Higher 20190321 Date Form Received by Agency:

Handler Name: **CERTIFIED TIRE-1621** Actual:

Handler Address: 1820 W RAMSEY ST 2430 ft. Handler City, State, Zip: BANNING, CA 92220

EPA ID: CAL000444604 Contact Name: JOHN A HEISMAN Contact Address: 200 HOLLEDER PKWY Contact City, State, Zip: ROCHESTER, NY 14615

Contact Telephone: 585-784-3384 Contact Fax: 585-647-0963

Contact Email: JACK.HEISMAN@MONRO.COM

EPA Region:

Federal Waste Generator Description: Not a generator, verified Active Site Indicator: Handler Activities 1820 W RAMSEY ST Mailing Address: Mailing City, State, Zip: FONTANA, CA 92220

Owner Name: MNRO HOLDINGS LLC C/O MONRO INC Owner Type: Other

Operator Name: JOHN A HEISMAN

Operator Type: Other Short-Term Generator Activity: No Importer Activity: No Mixed Waste Generator: No Transporter Activity: No Transfer Facility Activity: No Recycler Activity with Storage: Yes Small Quantity On-Site Burner Exemption: No Smelting Melting and Refining Furnace Exemption: No **Underground Injection Control:** No Off-Site Waste Receipt: Nο Universal Waste Indicator: Yes Universal Waste Destination Facility: Yes Federal Universal Waste: No

Commercial TSD Indicator: No 2018 GPRA Permit Baseline: Not on the Baseline 2018 GPRA Renewals Baseline: Not on the Baseline

Ν

202 GPRA Corrective Action Baseline: No Corrective Action Workload Universe: No Subject to Corrective Action Universe: No Non-TSDFs Where RCRA CA has Been Imposed Universe: No TSDFs Potentially Subject to CA Under 3004 (u)/(v) Universe: No TSDFs Only Subject to CA under Discretionary Auth Universe: No

Active Site State-Reg Handler:

Hazardous Secondary Material Indicator:

MAP FINDINGS Map ID Direction

Distance

EDR ID Number Elevation Site Database(s) **EPA ID Number**

CERTIFIED TIRE-1621 (Continued)

1025871490

Corrective Action Priority Ranking: No NCAPS ranking

Environmental Control Indicator: No Institutional Control Indicator: No Human Exposure Controls Indicator: N/A Groundwater Controls Indicator: N/A Significant Non-Complier Universe: No Unaddressed Significant Non-Complier Universe: No Addressed Significant Non-Complier Universe: No Significant Non-Complier With a Compliance Schedule Universe: No Handler Date of Last Change: 20190628 Recognized Trader-Importer: No No

Recognized Trader-Exporter: Importer of Spent Lead Acid Batteries: No Exporter of Spent Lead Acid Batteries: No Recycler Activity Without Storage: No Manifest Broker: No Sub-Part P Indicator: Nο

Handler - Owner Operator:

Owner/Operator Indicator: Operator

Owner/Operator Name: JOHN A HEISMAN

Legal Status: Other

Owner/Operator Address: 200 HOLLEDER PKWY Owner/Operator City, State, Zip: ROCHESTER, NY 14615

Owner/Operator Telephone: 585-784-3384

Owner/Operator Indicator: Owner Owner/Operator Name: MNRO HOLDINGS LLC C/O MONRO INC Legal Status: Other

Owner/Operator Address: 200 HOLLEDER PKWY Owner/Operator City, State, Zip: ROCHESTER, NY 14615

Owner/Operator Telephone: 585-784-3384

Historic Generators:

20190321 Receive Date:

Handler Name: **CERTIFIED TIRE-1621**

Federal Waste Generator Description: Not a generator, verified

Large Quantity Handler of Universal Waste: No Recognized Trader Importer: No Recognized Trader Exporter: No Spent Lead Acid Battery Importer: No Spent Lead Acid Battery Exporter: No Current Record: Yes

List of NAICS Codes and Descriptions:

NAICS Code: 811111

NAICS Description: GENERAL AUTOMOTIVE REPAIR

Facility Has Received Notices of Violations:

Violations: No Violations Found

Evaluation Action Summary:

Evaluations: No Evaluations Found

Direction Distance

EDR ID Number Elevation Site Database(s) **EPA ID Number**

129 MARK C BLOOM SWEEPS UST S100939581 NW

N/A

1820 W RAMSEY ST 1/8-1/4 BANNING, CA 92220

0.239 mi.

1261 ft. Site 3 of 4 in cluster I

Relative: SWEEPS UST:

Higher MARK C BLOOM Name: Address: 1820 W RAMSEY ST Actual:

2430 ft.

City: **BANNING** Status: Active Comp Number: 31189 Number:

Board Of Equalization: 44-018142 Referral Date: 06-06-90 Action Date: 06-06-90 Created Date: 03-16-89 Owner Tank Id: 000688

SWRCB Tank Id: 33-000-031189-000001

Tank Status: Capacity: 550 06-06-90 Active Date: UNKNOWN Tank Use:

STG: W

UNKNOWN CONT Content:

Number Of Tanks:

130 **CERTIFIED TIRE & SERVICE CENTERS RCRA NonGen / NLR** 1024804822 NW 1820 W. RAMSEY ST. CAL000260266

1/8-1/4 BANNING, CA 92220

0.239 mi.

1261 ft. Site 4 of 4 in cluster I

Relative: RCRA NonGen / NLR:

Higher 20180726 Date Form Received by Agency: **CERTIFIED TIRE & SERVICE CENTERS** Handler Name:

Actual: Handler Address:

1820 W. RAMSEY ST. 2430 ft. Handler City, State, Zip: BANNING, CA 92220 EPA ID: CAL000260266 Contact Name: JEREMY DARROW

Contact Address: **IOWA AVE** Contact City, State, Zip: RIVERSIDE, CA 92507

Contact Telephone: 951-369-0025 Contact Fax: 951-369-0690

JAD@CERTIFIEDTIRE.COM Contact Email:

Contact Title: **SUPERVISOR**

EPA Region: 09 Land Type: Private

Federal Waste Generator Description: Not a generator, verified

Mailing Address: **IOWA AVE**

Mailing City, State, Zip: RIVERSIDE, CA 92507

Owner Name: **CERTIFIED TIRE & SERVICE CENTERS** Owner Type: Private

Operator Name: **CERTIFIED TIRE & SERVICE CENTERS** Operator Type: Private Short-Term Generator Activity: No Importer Activity: No Mixed Waste Generator: No Transporter Activity: No Transfer Facility Activity: Nο

Direction Distance

EDR ID Number Elevation Site **EPA ID Number** Database(s)

CERTIFIED TIRE & SERVICE CENTERS (Continued)

1024804822

Recycler Activity with Storage: No Small Quantity On-Site Burner Exemption: No Smelting Melting and Refining Furnace Exemption: No **Underground Injection Control:** No Off-Site Waste Receipt: No Universal Waste Indicator: No Universal Waste Destination Facility: No Federal Universal Waste: Nο Active Site State-Reg Handler: Hazardous Secondary Material Indicator: NN Commercial TSD Indicator: Nο

2018 GPRA Permit Baseline: Not on the Baseline 2018 GPRA Renewals Baseline: Not on the Baseline

202 GPRA Corrective Action Baseline: Nο Corrective Action Workload Universe: No Subject to Corrective Action Universe: No Non-TSDFs Where RCRA CA has Been Imposed Universe: Nο TSDFs Potentially Subject to CA Under 3004 (u)/(v) Universe: No TSDFs Only Subject to CA under Discretionary Auth Universe: No

No NCAPS ranking Corrective Action Priority Ranking:

Environmental Control Indicator: No Institutional Control Indicator: No Human Exposure Controls Indicator: N/A Groundwater Controls Indicator: N/A Significant Non-Complier Universe: No Unaddressed Significant Non-Complier Universe: Nο Addressed Significant Non-Complier Universe: Nο Significant Non-Complier With a Compliance Schedule Universe: No Handler Date of Last Change: 20180726 Recognized Trader-Importer: No Recognized Trader-Exporter: Nο Importer of Spent Lead Acid Batteries: No Exporter of Spent Lead Acid Batteries: No Recycler Activity Without Storage: No Manifest Broker: No Sub-Part P Indicator:

Handler - Owner Operator:

Owner/Operator Indicator: Owner Owner/Operator Name: CERTIFIED TIRE & SERVICE CENTERS Legal Status: Private

Owner/Operator Address: 1875 IOWA AVE Owner/Operator City, State, Zip: RIVERSIDE, CA 92507

951-369-0025 Owner/Operator Telephone: Owner/Operator Fax: 951-369-0690

Owner/Operator Email: MSCHOOF@CERTIFIEDTIRE.COM

No

Owner/Operator Indicator: Operator Owner/Operator Name: CERTIFIED TIRE & SERVICE CENTERS Legal Status: Private

Owner/Operator Address: 1875 IOWA AVE Owner/Operator City, State, Zip: RIVERSIDE, CA 92507

Owner/Operator Telephone: 951-369-0025 Owner/Operator Fax: 951-369-0690

Owner/Operator Email: MSCHOOF@CERTIFIEDTIRE.COM

Direction Distance

EDR ID Number Elevation Site Database(s) **EPA ID Number**

CERTIFIED TIRE & SERVICE CENTERS (Continued)

1024804822

Historic Generators:

20180726 Receive Date: **CERTIFIED TIRE & SERVICE CENTERS** Handler Name:

Federal Waste Generator Description: Not a generator, verified

Large Quantity Handler of Universal Waste: Recognized Trader Importer: No Recognized Trader Exporter: No Spent Lead Acid Battery Importer: No Spent Lead Acid Battery Exporter: No Current Record: Yes Non Storage Recycler Activity: No Electronic Manifest Broker: Nο

List of NAICS Codes and Descriptions:

NAICS Code: 811111

NAICS Description: GENERAL AUTOMOTIVE REPAIR

Facility Has Received Notices of Violations:

Violations: No Violations Found

Evaluation Action Summary:

Evaluations: No Evaluations Found

F31 G & M OIL CO INC #20 LUST S104402579 827 RAMSEY STREET W **ENE** Cortese N/A

1/8-1/4 BANNING, CA 92220 **HIST CORTESE** 0.249 mi. **CERS**

1314 ft. Site 4 of 4 in cluster F

LUST: Relative:

Lower G & M OIL CO INC #20 Name: 827 RAMSEY STREET W Address: Actual: City, State, Zip: BANNING, CA 92220 2380 ft. Lead Agency: RIVERSIDE COUNTY LOP

LUST Cleanup Site Case Type:

Geo Track: http://geotracker.waterboards.ca.gov/profile_report.asp?global_id=T0606500733

Global Id: T0606500733 Latitude: 33.925670306 Longitude: -116.8856836

Completed - Case Closed Status:

Status Date: 06/15/2007 RB Case Number: 7T2220020 File Location: Local Agency 9915034 Local Case Number: Potential Media Affect: Soil Potential Contaminants of Concern: Gasoline

LUST:

T0606500733 Global Id:

Contact Type: Regional Board Caseworker

Phan Le Contact Name:

Organization Name: COLORADO RIVER BASIN RWQCB (REGION 7) Address: 73720 FRED WARING DRIVE SUITE #100

City: PALM DESERT

Email: phan.le@waterboards.ca.gov

Direction Distance

Elevation Site Database(s) EPA ID Number

G & M OIL CO INC #20 (Continued)

S104402579

EDR ID Number

Phone Number: 7607768974

LUST:

 Global Id:
 T0606500733

 Action Type:
 ENFORCEMENT

 Date:
 02/23/2006

 Action:
 File review

 Global Id:
 T0606500733

 Action Type:
 Other

 Date:
 03/22/1999

 Action:
 Leak Reported

 Global Id:
 T0606500733

 Action Type:
 REMEDIATION

 Date:
 07/08/2004

Action: Soil Vapor Extraction (SVE)

Global Id: T0606500733
Action Type: ENFORCEMENT
Date: 01/24/2006

Action: Technical Correspondence / Assistance / Other

Global Id: T0606500733
Action Type: ENFORCEMENT
Date: 02/09/2006

Action: Technical Correspondence / Assistance / Other

Global Id: T0606500733
Action Type: ENFORCEMENT
Date: 06/15/2007

Action: Closure/No Further Action Letter

Global Id: T0606500733
Action Type: ENFORCEMENT
Date: 09/25/2006

Action: Staff Letter - #092506

 Global Id:
 T0606500733

 Action Type:
 Other

 Date:
 12/03/1998

 Action:
 Leak Stopped

 Global Id:
 T0606500733

 Action Type:
 ENFORCEMENT

 Date:
 02/28/2006

 Action:
 File review

 Global Id:
 T0606500733

 Action Type:
 ENFORCEMENT

 Date:
 03/01/2006

 Action:
 File review

 Global Id:
 T0606500733

 Action Type:
 ENFORCEMENT

 Date:
 04/27/2006

 Action:
 File review

Direction Distance

EDR ID Number Elevation Site Database(s) **EPA ID Number**

G & M OIL CO INC #20 (Continued)

S104402579

Global Id: T0606500733 **ENFORCEMENT** Action Type: 06/14/2007 Date:

Action: File review - #RCDEH Upload Site File 2/8/2011

Global Id: T0606500733 Action Type: Other Date: 03/22/1999 Action: Leak Discovery

T0606500733 Global Id: **RESPONSE** Action Type: Date: 11/25/2006 Action: Unknown

LUST:

T0606500733 Global Id:

Status: Open - Case Begin Date

Status Date: 12/03/1998

Global Id: T0606500733

Status: Open - Site Assessment

Status Date: 03/22/1999

T0606500733 Global Id:

Open - Site Assessment Status:

Status Date: 04/23/1999

Global Id: T0606500733 Status: Open - Remediation

Status Date: 07/08/2004

T0606500733 Global Id:

Open - Verification Monitoring Status:

Status Date: 12/20/2005

Global Id: T0606500733

Status: Completed - Case Closed

06/15/2007 Status Date:

LUST REG 7:

Region:

Status: 5C - Pollution Characterization

7T2220020 Case Num:

Substance: Gasoline - Automotive

ID: 786

T0606500733 Global ID: Lead Agency: Local Agency

Case Worker: YO

CORTESE:

Name: G & M OIL CO INC #20 827 RAMSEY STREET W Address: City,State,Zip: BANNING, CA 92220

Region: **CORTESE**

Direction Distance

Distance Elevation Site EDR ID Number

Database(s) EPA ID Number

G & M OIL CO INC #20 (Continued)

S104402579

Global ID: T0606500733

Site/Facility Type: LUST CLEANUP SITE

Cleanup Status: COMPLETED - CASE CLOSED

Flag: active File Name: Active Open

HIST CORTESE:

 edr_fname:
 G & M OIL #20

 edr_fadd1:
 827 RAMSEY

 City,State,Zip:
 BANNING, CA

 Region:
 CORTESE

 Facility County Code:
 33

 Reg By:
 LTNKA

 Reg Id:
 7T2220020

CERS:

Name: G & M OIL CO INC #20
Address: 827 RAMSEY STREET W
City,State,Zip: BANNING, CA 92220

Site ID: 225021 CERS ID: T0606500733

CERS Description: Leaking Underground Storage Tank Cleanup Site

Affiliation:

Affiliation Type Desc: Regional Board Caseworker

Entity Name: Phan Le - COLORADO RIVER BASIN RWQCB (REGION 7)

Affiliation Address: 73720 FRED WARING DRIVE SUITE #100

Affiliation City: PALM DESERT

Affiliation State: CA

Affiliation Phone: 7607768974,

32 G&M OIL CO. #20 LUST S103965376 ENE 827 W RAMSEY ST CERS HAZ WASTE N/A

ENE 827 W RAMSEY ST CERS HAZ WASTE 1/4-1/2 BANNING, CA 92220 CERS TANKS

0.257 mi. 1357 ft.

Relative: RIVERSIDE CO. LUST:

 Lower
 Name:
 G & M OIL CO INC #20

 Actual:
 Address:
 827 W RAMSEY ST

 2382 ft.
 City,State,Zip:
 BANNING, CA

Region: RIVERSIDE
Facility ID: 9915034
Employee: Shurlow-LOP
Site Closed: Yes
Case Type: Soil only

Facility Status: closed/action completed
Casetype Decode: Soil only is impacted
Fstatus Decode: Closed/Action completed

CERS HAZ WASTE:

 Name:
 G&M OIL CO. #20

 Address:
 827 W RAMSEY ST

 City,State,Zip:
 BANNING, CA 92220

 Site ID:
 118540

 CERS ID:
 10138205

CERS

Direction Distance

EDR ID Number Elevation Site **EPA ID Number** Database(s)

G&M OIL CO. #20 (Continued)

S103965376

CERS Description: Hazardous Waste Generator

CERS TANKS:

Name: G&M OIL CO. #20 Address: 827 W RAMSEY ST City, State, Zip: BANNING, CA 92220

Site ID: 118540 CERS ID: 10138205

CERS Description: Underground Storage Tank

CERS:

G&M OIL CO. #20 Name: 827 W RAMSEY ST Address: City,State,Zip: BANNING, CA 92220

Site ID: 118540 CERS ID: 10138205

CERS Description: Chemical Storage Facilities

Violations:

Violation Division:

Site ID: 118540 Site Name: G&M Oil Co. #20 Violation Date: 02-15-2019

Citation: HSC 6.7 25284, 25286 - California Health and Safety Code, Chapter 6.7,

Section(s) 25284, 25286

Violation Description: Failure to submit a complete and accurate application for a permit to

operate a UST, or for renewal of the permit.

Returned to compliance on 08/07/2019, OBSERVATION: Observed UST Violation Notes:

> Monitoring Plan submitted in CERS to be inaccurate and/or missing information. . CORRECTIVE ACTION: Owner/operator shall make the corrections noted above to the UST Monitoring Plan as is detailed in a

message sent via CERS on 11/9/2018 Riverside County Department of Env Health

Violation Program: UST

CERS. Violation Source:

Site ID: 118540

G&M Oil Co. #20 Site Name: Violation Date: 02-15-2019

23 CCR 16 2641(h) - California Code of Regulations, Title 23, Chapter Citation:

16, Section(s) 2641(h)

Failure to have an approved UST Monitoring Plan. Violation Description:

Violation Notes: Returned to compliance on 08/07/2019. OBSERVATION: A Monitoring Plan has not been submitted in CERS, rather the response plan was uploaded

into this field. CORRECTIVE ACTION: Owner/operator shall submit a

complete UST Monitoring Plans in CERS. Riverside County Department of Env Health

Violation Division: Violation Program: UST

CERS, Violation Source:

Site ID: 118540 Site Name: G&M Oil Co. #20 Violation Date: 01-06-2014

Citation: HSC 6.95 Multiple - California Health and Safety Code, Chapter 6.95,

Section(s) Multiple

Violation Description: Business Plan Program - Operations/Maintenance - General

Violation Notes: Returned to compliance on 01/06/2014. [LOCAL ORDINANCE VIOLATION 105A]

Hazardous materials are stored in a manner to minimize the possibility

Map ID Direction Distance Elevation

MAP FINDINGS

e EDR ID Number on Site Database(s) EPA ID Number

G&M OIL CO. #20 (Continued)

S103965376

of a fire, explosion, or release.

Violation Division: Riverside County Department of Env Health

Violation Program: HMRRP Violation Source: CERS,

Site ID: 118540

Site Name: G&M Oil Co. #20 Violation Date: 02-15-2019

Citation: 23 CCR 16 2712(b)(1)(G) - California Code of Regulations, Title 23,

Chapter 16, Section(s) 2712(b)(1)(G)

Violation Description: Failure to comply with one or more of the following overfill

prevention equipment requirements: Alert the transfer operator when the tank is 90 percent full by restricting the flow into the tank or triggering an audible and visual alarm; or Restrict delivery of flow to the tank at least 30 minutes before the tank overfills, provided the restriction occurs when the tank is filled to no more than 95 percent of capacity; and activate an audible alarm at least five minutes before the tank overfills; or Provide positive shut-off of flow to the tank when the tank is filled to no more than 95 percent of capacity; or Provide positive shut-off of flow to the tank so that none of the fittings located on the top of the tank are exposed to product due to overfilling. Install/retrofit overfill prevention equipment that does not use flow restrictors on vent piping to meet

overfill prevention equipment requirements when the overfill prevention equipment is installed, repaired, or replaced on and after October 1, 2018. For USTs installed before October 1, 2018, perform an inspection by October 13, 2018 and every 36 months thereafter. For USTs installed on and after October 1, 2018, perform an inspection at installation and every 36 months thereafter. Inspected within 30 days after a repair to the overfill prevention equipment. Inspected using an applicable manufacturer guidelines, industry codes, engineering standards, or a method approved by a professional engineer. Inspected by a certified UST service technician. Maintain records of overfill

prevention equipment inspection for 36 months.

Violation Notes: Returned to compliance on 08/07/2019. OBSERVATION: Observed installed

overfill equipment that doesn't meet current requirements. A detailed report was delivered to this facility on 11/29/18 requiring corrective actions be completed within 30 days. This violation will NOT be upgraded at this time to a Class I violation; however, if corrective actions are not completed within 14 days of this report, enforcement action may be taken against the owner/operator. CORRECTIVE ACTION: Owner/operator shall ensure that overfill requirements are being met

by adjusting/replacing overfill equipment. Any adjustment or replacement of overfill equipment may require a plan check.

Violation Division: Riverside County Department of Env Health

Violation Program: UST Violation Source: CERS,

Site ID: 118540

Site Name: G&M Oil Co. #20 Violation Date: 11-29-2018

Citation: 23 CCR 16 2712(b)(1)(G) - California Code of Regulations, Title 23,

Chapter 16, Section(s) 2712(b)(1)(G)

Violation Description: Failure to comply with one or more of the following overfill

prevention equipment requirements: Alert the transfer operator when the tank is 90 percent full by restricting the flow into the tank or triggering an audible and visual alarm; or Restrict delivery of flow Map ID MAP FINDINGS Direction

Distance Elevation

EPA ID Number Site Database(s)

G&M OIL CO. #20 (Continued)

S103965376

EDR ID Number

to the tank at least 30 minutes before the tank overfills, provided the restriction occurs when the tank is filled to no more than 95 percent of capacity; and activate an audible alarm at least five minutes before the tank overfills; or Provide positive shut-off of flow to the tank when the tank is filled to no more than 95 percent of capacity; or Provide positive shut-off of flow to the tank so that none of the fittings located on the top of the tank are exposed to product due to overfilling. Install/retrofit overfill prevention equipment that does not use flow restrictors on vent piping to meet overfill prevention equipment requirements when the overfill prevention equipment is installed, repaired, or replaced on and after October 1, 2018. For USTs installed before October 1, 2018, perform an inspection by October 13, 2018 and every 36 months thereafter. For USTs installed on and after October 1, 2018, perform an inspection at installation and every 36 months thereafter. Inspected within 30 days after a repair to the overfill prevention equipment. Inspected using an applicable manufacturer guidelines, industry codes, engineering standards, or a method approved by a professional engineer. Inspected by a certified UST service technician. Maintain records of overfill prevention equipment inspection for 36 months.

Violation Notes: Returned to compliance on 08/07/2019. Violation Division: Riverside County Department of Env Health

Violation Program: UST Violation Source: CERS,

Site ID: 118540

Site Name: G&M Oil Co. #20 Violation Date: 03-19-2019

Citation: 23 CCR 16 2712(b)(1)(G) - California Code of Regulations, Title 23,

Chapter 16, Section(s) 2712(b)(1)(G)

Violation Description: Failure to comply with one or more of the following overfill

> the tank is 90 percent full by restricting the flow into the tank or triggering an audible and visual alarm; or Restrict delivery of flow to the tank at least 30 minutes before the tank overfills, provided the restriction occurs when the tank is filled to no more than 95 percent of capacity; and activate an audible alarm at least five minutes before the tank overfills; or Provide positive shut-off of flow to the tank when the tank is filled to no more than 95 percent of capacity; or Provide positive shut-off of flow to the tank so that none of the fittings located on the top of the tank are exposed to product due to overfilling. Install/retrofit overfill prevention equipment that does not use flow restrictors on vent piping to meet overfill prevention equipment requirements when the overfill prevention equipment is installed, repaired, or replaced on and after October 1, 2018. For USTs installed before October 1, 2018, perform an inspection by October 13, 2018 and every 36 months thereafter. For USTs installed on and after October 1, 2018, perform an inspection at installation and every 36 months thereafter. Inspected within 30 days after a repair to the overfill prevention equipment. Inspected using an applicable manufacturer quidelines, industry codes, engineering standards, or a method approved by a professional engineer. Inspected

by a certified UST service technician. Maintain records of overfill

prevention equipment requirements: Alert the transfer operator when

prevention equipment inspection for 36 months. Returned to compliance on 08/07/2019. Riverside County Department of Env Health Violation Division:

Violation Program: UST

Violation Notes:

Direction Distance Elevation

EDR ID Number tion Site Database(s) EPA ID Number

G&M OIL CO. #20 (Continued)

S103965376

Violation Source: CERS,

Site ID: 118540

Site Name: G&M Oil Co. #20 Violation Date: 01-27-2016

Citation: HSC 6.95 25505(a)(4) - California Health and Safety Code, Chapter

6.95, Section(s) 25505(a)(4)

Violation Description: Failure to provide initial and annual training to all employees in

safety procedures in the event of a release or threatened release of a hazardous material or failure to document and maintain training

records for a minimum of three years.

Returned to compliance on 02/17/2016.

Violation Notes: Returned to compliance on 02/17/2016.
Violation Division: Riverside County Department of Env Health

Violation Program: HMRRP Violation Source: CERS,

Site ID: 118540

Site Name: G&M Oil Co. #20 Violation Date: 11-17-2021

Citation: 23 CCR 16 2712(b)(1)(G) - California Code of Regulations, Title 23,

Chapter 16, Section(s) 2712(b)(1)(G)

Violation Description: Failure to comply with one or more of the following overfill

prevention equipment requirements: Alert the transfer operator when the tank is 90 percent full by restricting the flow into the tank or triggering an audible and visual alarm; or Restrict delivery of flow to the tank at least 30 minutes before the tank overfills, provided the restriction occurs when the tank is filled to no more than 95 percent of capacity; and activate an audible alarm at least five minutes before the tank overfills; or Provide positive shut-off of flow to the tank when the tank is filled to no more than 95 percent of capacity; or Provide positive shut-off of flow to the tank so that none of the fittings located on the top of the tank are exposed to product due to overfilling. Install/retrofit overfill prevention

equipment that does not use flow restrictors on vent piping to meet overfill prevention equipment requirements when the overfill $\,$

prevention equipment is installed, repaired, or replaced on and after October 1, 2018. For USTs installed before October 1, 2018, perform an inspection by October 13, 2018 and every 36 months thereafter. For USTs installed on and after October 1, 2018, perform an inspection at installation and every 36 months thereafter. Inspected within 30 days after a repair to the overfill prevention equipment. Inspected using an applicable manufacturer guidelines, industry codes, engineering standards, or a method approved by a professional engineer. Inspected by a certified UST service technician. Maintain records of overfill

prevention equipment inspection for 36 months.

Violation Division: Riverside County Department of Env Health

Violation Program: UST Violation Source: UST CERS,

Site ID: 118540 Site Name: G&M Oil

Site Name: G&M Oil Co. #20
Violation Date: 04-12-2019
Citation: Un-Specified

Violation Description: Business Plan Program - Operations/Maintenance - General Local

Ordinance

Violation Notes: Returned to compliance on 08/07/2019. OBSERVATION: Required NFPA-704

signs were not posted. CORRECTIVE ACTION: Owner/operator shall

Direction Distance Elevation

EDR ID Number EPA ID Number Site Database(s)

G&M OIL CO. #20 (Continued)

Violation Notes:

Violation Division:

S103965376

research chemical safety data sheets and post proper NFPA-704 signs. Signs shall be posted at entrance of facility. Photos can be submitted to this department. E-mail: rsgarcia@rivco.org / Fax: 951-791-1778

Riverside County Department of Env Health Violation Division:

Violation Program: **HMRRP** Violation Source: CERS,

Site ID: 118540

Site Name: G&M Oil Co. #20 Violation Date: 01-31-2017

23 CCR 16 2665 - California Code of Regulations, Title 23, Chapter 16, Citation:

Section(s) 2665

Violation Description: Failure to comply with one or more of the following: Failure to

install or maintain a liquid-tight spill bucket. Have a minimum capacity of five gallons. Have a functional drain valve or other method for the removal of liquid from the spill bucket/spill

container. Be resistant to galvanic corrosion. Returned to compliance on 01/31/2017. Riverside County Department of Env Health

UST Violation Program: Violation Source: CERS,

Site ID: 118540

Site Name: G&M Oil Co. #20 Violation Date: 02-22-2022

Citation: HSC 6.95 25508.1(a)-(f) - California Health and Safety Code, Chapter

6.95, Section(s) 25508.1(a)-(f)

Violation Description: Failure to electronically update business plan within 30 days of any

one of the following events: A 100 percent or more increase in the quantity of a previously disclosed material. Any handling of a previously undisclosed hazardous materials at or above reportable quantities. A change of business address, business ownership, or business name. A substantial change in the handler's operations that

requires modification to any portion of the business plan.

Violation Notes: OBSERVATION: The hazardous material inventory for Carbon Dioxide was

> not updated within 30 days after a 100% or more increase in the quantity stored on site. At the time of inspection, observed a bulk liquid CO2 tank which is not being reported in CERS. CORRECTIVE ACTION: Owner/operator shall confirm the quantity of CO2 in the bulk CO2 tank and update/ submit a new hazardous material inventory page for each chemical stored on site at or above threshold quantities.

Violation Division: Riverside County Department of Env Health

Violation Program: **HMRRP** Violation Source: CERS,

Site ID: 118540 G&M Oil Co. #20 Site Name: Violation Date: 01-27-2016

Citation: 23 CCR 16 2636(f)(1) - California Code of Regulations, Title 23,

Chapter 16, Section(s) 2636(f)(1)

Failure of the double wall pressurized piping in the under dispenser containment to be continuously monitored by a method that either shuts

down the flow of product to the dispenser or activates an

audible/visual alarm when a leak is detected. Violation Notes: Returned to compliance on 01/27/2016. Riverside County Department of Env Health Violation Division:

Violation Program: UST

Violation Description:

Direction Distance

EDR ID Number Elevation **EPA ID Number** Site Database(s)

G&M OIL CO. #20 (Continued)

Violation Notes:

Violation Notes:

S103965376

Violation Source: CERS.

Site ID: 118540

G&M Oil Co. #20 Site Name: Violation Date: 01-16-2015

23 CCR 16 2636(f)(1) - California Code of Regulations, Title 23, Citation:

Chapter 16, Section(s) 2636(f)(1)

Violation Description: Failure of the double wall pressurized piping in the under dispenser

containment to be continuously monitored by a method that either shuts

down the flow of product to the dispenser or activates an

audible/visual alarm when a leak is detected. Returned to compliance on 01/16/2015.

Violation Division: Riverside County Department of Env Health Violation Program: Violation Source: CERS,

Site ID: 118540

Site Name: G&M Oil Co. #20 Violation Date: 01-31-2017

23 CCR 6.7 25284, 25286 - California Code of Regulations, Title 23, Citation:

Chapter 6.7, Section(s) 25284, 25286

Violation Description: Failure to submit a complete and accurate application for a permit to

> operate a UST, or for renewal of the permit. Returned to compliance on 03/14/2017.

Violation Division: Riverside County Department of Env Health Violation Program: UST

Violation Source: CERS,

Site ID: 118540

G&M Oil Co. #20 Site Name: Violation Date: 02-08-2018

Citation: HSC 6.7 25284, 25286 - California Health and Safety Code, Chapter 6.7,

Section(s) 25284, 25286

Violation Description: Failure to submit a complete and accurate application for a permit to

operate a UST, or for renewal of the permit.

Returned to compliance on 05/01/2018. Violation Notes: Riverside County Department of Env Health Violation Division:

Violation Program: UST Violation Source: CERS.

Site ID: 118540 Site Name: G&M Oil Co. #20 Violation Date: 02-15-2019

23 CCR 16 2712(i) - California Code of Regulations, Title 23, Chapter Citation:

16, Section(s) 2712(i)

Violation Description: Failure to have current UST Monitoring Plan available on site.

Violation Notes: Returned to compliance on 08/07/2019. OBSERVATION: No UST Monitoring

> Plan available on site during inspection. CORRECTIVE ACTION: Owner/operator shall maintain a current UST Monitoring Plan on site that has been accepted in CERS and make available for review.

Violation Division: Riverside County Department of Env Health

Violation Program: UST Violation Source: CERS,

Evaluation:

Eval General Type: Compliance Evaluation Inspection

Eval Date: 01-06-2014

Direction Distance

EDR ID Number Elevation Site Database(s) **EPA ID Number**

G&M OIL CO. #20 (Continued)

S103965376

Violations Found: No

Eval Type: Routine done by local agency

Eval Notes: No violations

Eval Division: Riverside County Department of Env Health

Eval Program: UST **Eval Source:** CERS,

Eval General Type: Compliance Evaluation Inspection

Eval Date: 01-27-2016

Violations Found:

Eval Type: Routine done by local agency

Riverside County Department of Env Health **Eval Division:**

Eval Program: HW **Eval Source:** CERS,

Eval General Type: Compliance Evaluation Inspection

Eval Date: 02-22-2022 Violations Found: Yes

Eval Type: Routine done by local agency

Facility is a gas station. Hazardous materials on site include **Eval Notes:**

Bio-Diesel, E-85, Regular and Premium Gasoline, and CO2.

Riverside County Department of Env Health **Eval Division:**

Eval Program: **HMRRP** Eval Source: CERS,

Eval General Type: Other/Unknown Eval Date: 03-19-2019

Violations Found: Yes

Eval Type: Other, not routine, done by local agency Eval Division: Riverside County Department of Env Health

UST Eval Program: **Eval Source:** CERS,

Eval General Type: Other/Unknown Eval Date: 03-28-2019

Violations Found: No

Other, not routine, done by local agency Eval Type:

Eval Notes: Drop off Overfill report

Riverside County Department of Env Health **Eval Division:**

Eval Program: UST Eval Source: CERS,

Eval General Type: Other/Unknown Eval Date: 11-17-2021 Violations Found: Yes

Eval Type: Other, not routine, done by local agency **Eval Division:** Riverside County Department of Env Health

Eval Program: UST Eval Source: CERS,

Other/Unknown Eval General Type: Eval Date: 11-29-2018 Violations Found:

Eval Type: Other, not routine, done by local agency **Eval Division:** Riverside County Department of Env Health

Eval Program: UST **Eval Source:** CERS,

Direction Distance

Elevation Site Database(s) **EPA ID Number**

G&M OIL CO. #20 (Continued)

S103965376

EDR ID Number

Compliance Evaluation Inspection Eval General Type:

01-06-2014 Eval Date: Violations Found: Yes

Eval Type: Routine done by local agency

Eval Notes: 1 violation corrected at time of inspection **Eval Division:** Riverside County Department of Env Health

Eval Program: **HMRRP** Eval Source: CERS,

Eval General Type: Compliance Evaluation Inspection

Eval Date: 02-20-2020

Violations Found: No

Eval Type: Routine done by local agency

Eval Notes: ** Last SB989 testing done 08/2017. ** **Eval Division:** Riverside County Department of Env Health

Eval Program: Eval Source: CERS,

Eval General Type: Compliance Evaluation Inspection

Eval Date: 02-24-2021

Violations Found: No

Eval Type: Routine done by local agency

Eval Notes: ** Observed dispenser 1/2 containing liquid. Several monthly DO

inspection reports stating the same; all supporting documentation of

appropriate actions taken were available on-site. *

Eval Division: Riverside County Department of Env Health

Eval Program: UST **Eval Source:** CERS.

Eval General Type: Other/Unknown 08-07-2019 Eval Date:

Violations Found: No

Other, not routine, done by local agency Eval Type:

Eval Notes: Found a complete submittal from combined collection of past

> submittals. Facility shall ensure complete and accurate Hazardous Materials Business Plan [HMBP] with all components is available to

personnel.

Eval Division: Riverside County Department of Env Health

Eval Program: UST Eval Source: CERS,

Eval General Type: Other/Unknown Eval Date: 09-05-2017

Violations Found:

Eval Type: Other, not routine, done by local agency

Eval Notes: SB989 repair notification

Eval Division: Riverside County Department of Env Health

Eval Program: UST Eval Source: CERS,

Eval General Type: Other/Unknown Eval Date: 10-17-2014

Violations Found: No

Eval Type: Other, not routine, done by local agency

Eval Notes: Wrote SB989 NOV

Eval Division: Riverside County Department of Env Health

Eval Program: HW

Direction Distance

Elevation Site Database(s) EPA ID Number

G&M OIL CO. #20 (Continued)

S103965376

EDR ID Number

Eval Source: CERS,

Eval General Type: Compliance Evaluation Inspection

Eval Date: 01-16-2015 Violations Found: Yes

Eval Type: Routine done by local agency

Eval Notes: CMD

Eval Division: Riverside County Department of Env Health

Eval Program: UST Eval Source: CERS,

Eval General Type: Compliance Evaluation Inspection

Eval Date: 01-27-2016

Violations Found: Yes

Eval Type: Routine done by local agency

Eval Division: Riverside County Department of Env Health

Eval Program: UST Eval Source: CERS,

Eval General Type: Compliance Evaluation Inspection

Eval Date: 02-08-2018

Violations Found: Yes

Eval Type: Routine done by local agency

Eval Division: Riverside County Department of Env Health

Eval Program: UST Eval Source: CERS,

Eval General Type: Compliance Evaluation Inspection

Eval Date: 04-12-2019

Violations Found: No

Eval Type: Routine done by local agency

Eval Division: Riverside County Department of Env Health

Eval Program: HW Eval Source: CERS,

Eval General Type: Other/Unknown Eval Date: 08-07-2019

Violations Found: No

Eval Type: Other, not routine, done by local agency

Eval Notes: Signage provided while on site.

Eval Division: Riverside County Department of Env Health

Eval Program: HMRRP Eval Source: CERS,

Eval General Type: Compliance Evaluation Inspection

Eval Date: 01-06-2014

Violations Found: No

Eval Type: Routine done by local agency

Eval Notes: No violations

Eval Division: Riverside County Department of Env Health

Eval Program: HW Eval Source: CERS,

Eval General Type: Compliance Evaluation Inspection

Eval Date: 01-27-2016 Violations Found: Yes

Eval Type: Routine done by local agency

Direction Distance

EDR ID Number Elevation Site Database(s) **EPA ID Number**

G&M OIL CO. #20 (Continued)

S103965376

Eval Division: Riverside County Department of Env Health

HMRRP Eval Program: Eval Source: CERS,

Eval General Type: Compliance Evaluation Inspection

01-31-2017 Eval Date: Violations Found: Yes

Eval Type: Routine done by local agency

Eval Notes:

Eval Division: Riverside County Department of Env Health

Eval Program: UST **Eval Source:** CERS,

Eval General Type: Compliance Evaluation Inspection

Eval Date: 02-15-2019 Violations Found: Yes

Eval Type: Routine done by local agency

Eval Division: Riverside County Department of Env Health

Eval Program: UST Eval Source: CERS,

Eval General Type: Compliance Evaluation Inspection

02-22-2022 Eval Date:

Violations Found: No

Eval Type: Routine done by local agency

Eval Notes: Facility is a gas station generating spent absorbent, fuel filters,

and UST test water.

Eval Division: Riverside County Department of Env Health

Eval Program: HW Eval Source: CERS,

Eval General Type: Compliance Evaluation Inspection

Eval Date: 02-22-2022

Violations Found: No

Eval Type: Routine done by local agency

Om site with William Coulter of Tank Tek for the facility's annual **Eval Notes:**

monitoring certification. At the time of inspection it was verified

that facility has singled walled vent and vapor piping.

Eval Division: Riverside County Department of Env Health

Eval Program: UST Eval Source: CERS,

Eval General Type: Compliance Evaluation Inspection

04-12-2019 Eval Date:

Violations Found: Yes

Eval Type: Routine done by local agency

Eval Division: Riverside County Department of Env Health

Eval Program: **HMRRP** Eval Source: CERS,

Eval General Type: Other/Unknown Eval Date: 10-21-2014

Violations Found: No

Eval Type: Other, not routine, done by local agency

Eval Notes: Delivered SB989 NOV

Eval Division: Riverside County Department of Env Health

Eval Program: UST

Direction Distance

EDR ID Number Elevation Site Database(s) **EPA ID Number**

G&M OIL CO. #20 (Continued)

S103965376

Eval Source: CERS.

Enforcement Action:

Site ID: 118540

Site Name: G&M Oil Co. #20 827 W RAMSEY ST Site Address:

BANNING Site City: Site Zip: 92220 Enf Action Date: 01-06-2014

Enf Action Type: Notice of Violation (Unified Program)

Enf Action Description: Notice of Violation Issued by the Inspector at the Time of Inspection

Enf Action Division: Riverside County Department of Env Health

HMRRP Enf Action Program: Enf Action Source: CERS,

Site ID: 118540

Site Name: G&M Oil Co. #20 Site Address: 827 W RAMSEY ST

Site City: **BANNING** Site Zip: 92220 Enf Action Date: 01-16-2015

Enf Action Type: Notice of Violation (Unified Program)

Enf Action Description: Notice of Violation Issued by the Inspector at the Time of Inspection

Enf Action Division: Riverside County Department of Env Health

Enf Action Program: UST Enf Action Source: CERS,

Site ID: 118540

Site Name: G&M Oil Co. #20 827 W RAMSEY ST Site Address:

Site City: **BANNING** Site Zip: 92220 Enf Action Date: 01-27-2016

Enf Action Type: Notice of Violation (Unified Program)

Notice of Violation Issued by the Inspector at the Time of Inspection Enf Action Description:

Enf Action Division: Riverside County Department of Env Health

Enf Action Program: **HMRRP** Enf Action Source: CERS,

Site ID: 118540

G&M Oil Co. #20 Site Name: Site Address: 827 W RAMSEY ST

Site City: **BANNING** Site Zip: 92220 Enf Action Date: 01-27-2016

Enf Action Type: Notice of Violation (Unified Program)

Enf Action Description: Notice of Violation Issued by the Inspector at the Time of Inspection

Riverside County Department of Env Health Enf Action Division:

UST Enf Action Program: Enf Action Source: CERS.

Coordinates:

Site ID: 118540 Facility Name: G&M Oil Co. #20

Env Int Type Code: **HWG** Program ID: 10138205

Direction Distance

EDR ID Number Elevation Site Database(s) **EPA ID Number**

G&M OIL CO. #20 (Continued)

S103965376

Ref Point Type Desc: Center of a facility or station.,

Latitude: 33.925700 Longitude: -116.885730

Affiliation:

Affiliation Type Desc: **Document Preparer** HORTENSIA NAVARRO Entity Name:

Affiliation Phone:

Affiliation Type Desc: Identification Signer

HORTENSIA NAVARRO for G&M OIL CO. Entity Name: COMPLIANCE ASSISTANT/CERS SPECIALIST **Entity Title:**

Affiliation Phone:

Affiliation Type Desc: **UST Permit Applicant** SOLEDAD GERMAN Entity Name:

Entity Title: **COMPLIANCE ADMINISTRATOR**

Affiliation Phone: (714) 475-6375,

Affiliation Type Desc: **UST Tank Owner** Entity Name: G&M OIL CO LLC Affiliation Address: 16868 A LANE

Affiliation City: **HUNTINGTON BEACH**

Affiliation State: CA

United States Affiliation Country: Affiliation Zip: 92647

Affiliation Phone: (714) 375-4700,

Affiliation Type Desc: Facility Mailing Address Entity Name: Mailing Address Affiliation Address: 16868 A LANE

Affiliation City: **HUNTINGTON BEACH**

Affiliation State: CA Affiliation Zip: 92647 Affiliation Phone:

Affiliation Type Desc: **CUPA District**

Entity Name: Riverside Cnty Env Health

Affiliation Address: 4065 County Circle Drive, Room 104

Affiliation City: Riverside Affiliation State: CA Affiliation Zip: 92503

Affiliation Phone: (951) 358-5055,

Affiliation Type Desc: Legal Owner Entity Name: G&M OIL CO LLC Affiliation Address: 16868 A LANE

Affiliation City: **HUNTINGTON BEACH**

Affiliation State: CA

United States Affiliation Country: Affiliation Zip: 92647

Affiliation Phone: (714) 375-4700,

Affiliation Type Desc: Parent Corporation G&M OIL CO. **Entity Name:**

Affiliation Phone:

Direction Distance

EDR ID Number Elevation Site Database(s) **EPA ID Number**

G&M OIL CO. #20 (Continued)

Affiliation Type Desc: **UST Property Owner Name**

G&M GAPCO, LLC **Entity Name:** Affiliation Address: 16868 A LANE Affiliation City: **HUNTINGTON BEACH**

Affiliation State: CA

Affiliation Country: **United States** Affiliation Zip: 92647

Affiliation Phone: (714) 375-4700,

Affiliation Type Desc: **UST Tank Operator Entity Name:** G&M OIL CO LLC Affiliation Address: 16868 A LANE

Affiliation City: **HUNTINGTON BEACH**

Affiliation State: CA

Affiliation Country: **United States** Affiliation Zip: 92647

Affiliation Phone: (714) 375-4700,

Affiliation Type Desc: **Environmental Contact Entity Name:** MICHAEL GRAY Affiliation Address: 16868 A LANE Affiliation City: **HUNTINGTON BEACH**

Affiliation State: CA Affiliation Zip: 92647 Affiliation Phone:

Affiliation Type Desc: Operator **Entity Name:** G&M OIL CO LLC Affiliation Phone: (714) 375-4700,

33 **BANNING GAS AND LIGHT CO EDR MGP** 1008407657

WEST OF BRYANT STREET ENE BANNING, CA 92220

1/4-1/2 0.281 mi.

1486 ft.

Relative: Manufactured Gas Plants:

Lower No additional information available

Actual:

2358 ft.

J34 LUST U001573544 **N.B. PATEL**

WNW 1979 W RAMSEY ST **HIST UST** N/A 1/4-1/2 BANNING, CA 92220 Cortese

0.353 mi.

1862 ft. Site 1 of 2 in cluster J

LUST: Relative: Higher Name:

FORMER USA GAS 1979 W RAMSEY STREET Address: Actual: City, State, Zip: BANNING, CA 92220 2439 ft.

Lead Agency: COLORADO RIVER BASIN RWQCB (REGION 7)

Case Type: LUST Cleanup Site

Geo Track: http://geotracker.waterboards.ca.gov/profile_report.asp?global_id=T0606537906

Global Id: T0606537906 **CERS**

N/A

S103965376

Direction Distance

EDR ID Number Elevation Site Database(s) **EPA ID Number**

N.B. PATEL (Continued) U001573544

Latitude: 33.9257697240964 -116.898501482935 Longitude: Status: Open - Inactive Status Date: 12/21/2018

PL

7t2220030 RB Case Number: Local Agency File Location: 200521233 Local Case Number: Potential Media Affect: Soil Potential Contaminants of Concern: Gasoline

Site History: 4 tanks removed from site January 14, 2005, 1-280 gallon w/o, 2 10K

gasoline and 1 8K gasoline. Soil samples from piping and dispensers and tanks 1 and 2 were clean. Tank 3 had 12 ppm TPHg at 2 and 3400

ppm at 4 below the east end of the tank.

LUST:

Case Worker:

Global Id: T0606537906

Contact Type: Regional Board Caseworker

Contact Name: Phan Le

COLORADO RIVER BASIN RWQCB (REGION 7) Organization Name: 73720 FRED WARING DRIVE SUITE #100 Address:

PALM DESERT City:

Email: phan.le@waterboards.ca.gov

Phone Number: 7607768974

LUST:

Global Id: T0606537906 Action Type: **ENFORCEMENT** Date: 05/28/2013

Staff Letter - #RCDEH 052813 Action:

Global Id: T0606537906 Action Type: **ENFORCEMENT** Date: 01/13/2020

Health and Safety Code Section 25296.10(c) Action:

Global Id: T0606537906 Action Type: **ENFORCEMENT** Date: 03/03/2020 Action: File review

Global Id: T0606537906 Action Type: **ENFORCEMENT** 11/21/2019 Date:

Action: Health and Safety Code Section 25296.10(c)

Global Id: T0606537906 Action Type: **ENFORCEMENT** Date: 06/25/2019 Action: File review

Global Id: T0606537906 Action Type: Other Date: 02/07/2005 Action: Leak Reported

Global Id: T0606537906

Direction Distance

EDR ID Number Elevation Site Database(s) **EPA ID Number**

N.B. PATEL (Continued) U001573544

Action Type: **ENFORCEMENT** 08/05/2009 Date:

Staff Letter - #Riv Co 080509 Action:

Global Id: T0606537906 Action Type: **ENFORCEMENT** Date: 12/18/2015

Staff Letter - #RCDEH 121815 Action:

Global Id: T0606537906 **ENFORCEMENT** Action Type: Date: 12/15/2016

Action: File review - #RCDEH uploaded site files 030106

Global Id: T0606537906 Action Type: **ENFORCEMENT** 10/21/2019 Date:

Action: Health and Safety Code Section 25296.10(c)

T0606537906 Global Id: Action Type: **ENFORCEMENT** Date: 11/18/2019 Action: Other Report

Global Id: T0606537906 Action Type: **ENFORCEMENT** Date: 10/09/2020

Action: Health and Safety Code Section 25296.10(c)

Global Id: T0606537906 **RESPONSE** Action Type: Date: 07/18/2013

Action: Preliminary Site Assessment Workplan - Regulator Responded

Global Id: T0606537906 **RESPONSE** Action Type: Date: 02/18/2016

Action: Preliminary Site Assessment Workplan - Regulator Responded

Global Id: T0606537906 Action Type: **ENFORCEMENT** 09/20/2007 Date: Action: Staff Letter

Global Id: T0606537906 **ENFORCEMENT** Action Type: Date: 11/22/2005

Action: Staff Letter - #112205

Global Id: T0606537906 Action Type: **ENFORCEMENT** Date: 12/04/2018 Action: File review

Global Id: T0606537906 Action Type: **ENFORCEMENT** Date: 12/13/2013

Direction Distance

EDR ID Number Elevation Site Database(s) **EPA ID Number**

N.B. PATEL (Continued) U001573544

Action: File review

T0606537906 Global Id: **ENFORCEMENT** Action Type: Date: 07/01/2017

Referral to Regional Board - #RCDEH notification letters Action:

Global Id: T0606537906 Action Type: **ENFORCEMENT** Date: 11/12/2019 Action: Other Report

T0606537906 Global Id: Action Type: **ENFORCEMENT** Date: 04/08/2022 Action: Notice of Violation

T0606537906 Global Id: Action Type: **ENFORCEMENT** Date: 11/01/2021 Action: File review

Global Id: T0606537906

Action Type: Other 01/14/2005 Date: Action: Leak Stopped

Global Id: T0606537906 **RESPONSE** Action Type: Date: 05/31/2012

Action: Preliminary Site Assessment Report

Global Id: T0606537906 Action Type: **ENFORCEMENT** Date: 11/19/2008

Staff Letter - #RCDEH111908 Action:

Global Id: T0606537906 **ENFORCEMENT** Action Type: Date: 10/12/2020 Action: Other Report

Global Id: T0606537906 Action Type: **ENFORCEMENT** Date: 12/14/2020 Action: Other Report

Global Id: T0606537906 Action Type: **ENFORCEMENT** Date: 01/24/2006

Action: Technical Correspondence / Assistance / Other

Global Id: T0606537906 Action Type: **ENFORCEMENT** Date: 06/22/2011

Action: Staff Letter - #RCDEH 062211

Direction Distance

Elevation Site Database(s) EPA ID Number

N.B. PATEL (Continued) U001573544

 Global Id:
 T0606537906

 Action Type:
 ENFORCEMENT

 Date:
 04/12/2012

Action: Staff Letter - #RCDEH 041212

 Global Id:
 T0606537906

 Action Type:
 ENFORCEMENT

 Date:
 07/01/2017

Action: File review - #RCDEH site summary

 Global Id:
 T0606537906

 Action Type:
 ENFORCEMENT

 Date:
 12/03/2019

 Action:
 Other Report

 Global Id:
 T0606537906

 Action Type:
 Other

 Date:
 02/07/2005

 Action:
 Leak Discovery

LUST:

Global Id: T0606537906

Status: Open - Case Begin Date

Status Date: 01/14/2005

Global Id: T0606537906

Status: Open - Site Assessment

Status Date: 02/07/2005

 Global Id:
 T0606537906

 Status:
 Open - Inactive

 Status Date:
 12/21/2018

RIVERSIDE CO. LUST:

Name: FORMER USA GAS
Address: 1979 W RAMSEY ST
City,State,Zip: BANNING, CA
Region: RIVERSIDE
Facility ID: 200521233
Employee: Shurlow-LOP

Site Closed: Referred to Water Board

Case Type: Soil only

Facility Status: closed/action completed
Casetype Decode: Soil only is impacted
Fstatus Decode: Closed/Action completed

HIST UST:

Name: N.B. PATEL

Address: 1979 W RAMSEY ST City,State,Zip: BANNING, CA 92220

Region: STATE
Facility ID: 0000040947
Facility Type: Gas Station

Contact Name: SMITH OIL COPANY

Telephone: 7148495817

EDR ID Number

Direction Distance

EDR ID Number Elevation Site Database(s) **EPA ID Number**

N.B. PATEL (Continued) U001573544

Owner Name: DINESH P. PATEL & DINESH A. PA

Owner Address: 892 WEST "G" ST. Owner City,St,Zip: **COLTON, CA 92324**

Total Tanks: 0003

Tank Num: 001 Container Num:

00010000 Tank Capacity: Tank Used for: **PRODUCT** UNLEADED Type of Fuel: Leak Detection: Pressure Test

002 Tank Num: Container Num: 00010000 Tank Capacity:

Tank Used for: **PRODUCT** UNLEADED Type of Fuel:

Container Construction Thickness:

Leak Detection: Pressure Test

Tank Num: 003 Container Num: 3 Tank Capacity: 0008000 Tank Used for: **PRODUCT** Type of Fuel: **PREMIUM**

Container Construction Thickness:

Leak Detection: Pressure Test

CORTESE:

FORMER USA GAS Name: Address: 1979 W RAMSEY STREET City,State,Zip: BANNING, CA 92220 Region: **CORTESE**

Global ID: T0606537906 Site/Facility Type: LUST CLEANUP SITE **OPEN - INACTIVE** Cleanup Status:

Flag: active File Name: Active Open

CERS:

FORMER USA GAS Name: 1979 W RAMSEY STREET Address: City,State,Zip: BANNING, CA 92220

Site ID: 243211 CERS ID: T0606537906

CERS Description: Leaking Underground Storage Tank Cleanup Site

Affiliation:

Affiliation Type Desc: Regional Board Caseworker

Entity Name: Phan Le - COLORADO RIVER BASIN RWQCB (REGION 7)

Affiliation Address: 73720 FRED WARING DRIVE SUITE #100

Affiliation City: PALM DESERT

Affiliation State: CA

Affiliation Phone: 7607768974,

Direction Distance

Distance Elevation Site EDR ID Number Database(s) EPA ID Number

J35 CALTRANS-BANNING MAINTENA HIST CORTESE \$105022669

N/A

WNW 2033 RAMSEY 1/4-1/2 BANNING, CA 92220

0.370 mi.

1955 ft. Site 2 of 2 in cluster J
Relative: HIST CORTESE:

Higher edr_fname: CALTRANS-BANNING MAINTENA

 Actual:
 edr_fadd1:
 2033 RAMSEY

 2438 ft.
 City,State,Zip:
 BANNING, CA 92220

Region: CORTESE
Facility County Code: 33
Reg By: LTNKA
Reg Id: 7T2220001

36 BANNING HIGH SCHOOL EXPANSION ENVIROSTOR \$116490711

SE SOUTH OF WEST WESTWARD AVE/WEST OF CURRENT BANNING HIGH SCHO SCH N/A

1/4-1/2 BANNING, CA 92220

0.379 mi. 2001 ft.

Relative: ENVIROSTOR:

Lower Name: BANNING HIGH SCHOOL EXPANSION

Actual: Address: SOUTH OF WEST WESTWARD AVE/WEST OF CURRENT BANNING HIGH SCHOOL

2304 ft. City, State, Zip: BANNING, CA 92220

 Facility ID:
 60001998

 Status:
 No Further Action

 Status Date:
 12/24/2015

 Site Code:
 404898

Site Type: School Investigation

Site Type Detailed: School
Acres: 9.06
NPL: NO
Regulatory Agencies: HWMP
Lead Agency: HWMP
Program Manager: Aslam Shareef
Supervisor: Shahir Haddad

Division Branch: Southern California Schools & Brownfields Outreach

Assembly: 42 Senate: 23

Special Program: Voluntary Agreement - Standard Voluntary Agreement

Restricted Use: NO

Site Mgmt Req: NONE SPECIFIED Funding: School District Latitude: 33.91776 Longitude: -116.8846

APN: 543-030-001, 543030001

Past Use: AGRICULTURAL - ORCHARD, RESIDENTIAL AREA

Potential COC: Under Investigation Confirmed COC: Under Investigation

Potential Description: SOIL, SV
Alias Name: 543-030-001
Alias Type: APN
Alias Name: 543030001
Alias Type: APN
Alias Name: 404898

Alias Type: Project Code (Site Code)

Alias Name: 60001998

Alias Type: Envirostor ID Number

Direction Distance

Elevation Site Database(s) EPA ID Number

BANNING HIGH SCHOOL EXPANSION (Continued)

S116490711

EDR ID Number

Completed Info:

Completed Area Name: PROJECT WIDE

Completed Document Type: Preliminary Endangerment Assessment Tech Memo

Completed Date: 08/26/2014

Comments: DTSC approved the TM provided DTSC comments are addressed during the

field/in future reports

Completed Area Name: PROJECT WIDE

Completed Document Type: Cost Recovery Closeout Memo

Completed Date: 09/12/2017

Completed Area Name: PROJECT WIDE

Completed Document Type: Environmental Oversight Agreement

Completed Date: 06/09/2014

Comments: Final signed and fully executed copy mailed out on 6/9/2014

Completed Area Name: PROJECT WIDE

Completed Document Type: Preliminary Endangerment Assessment Report

Completed Date: 12/24/2015

Comments: DTSC approved the PEA with a No Further Action determination

Completed Area Name: PROJECT WIDE
Completed Document Type: Other Report
Completed Date: 04/15/2014

Completed Area Name: PROJECT WIDE

Completed Document Type: Environmental Oversight Agreement Application

Completed Date: 05/27/2014

Comments: Application accepted and EOA executed

Completed Area Name: PROJECT WIDE

Completed Document Type: Annual Oversight Cost Estimate

Completed Date: 09/21/2015

Comments: Annual Cost Estimate emailed and mailed to BP.

SCH:

Name: BANNING HIGH SCHOOL EXPANSION

Address: SOUTH OF WEST WESTWARD AVE/WEST OF CURRENT BANNING HIGH SCHOOL

City, State, Zip: BANNING, CA 92220

Facility ID: 60001998

Site Type: School Investigation

Site Type Detail: School

Site Mgmt. Req.: NONE SPECIFIED

Acres: 9.06
National Priorities List: NO
Cleanup Oversight Agencies: HWMP
Lead Agency: HWMP

Lead Agency Description: DTSC - Hazardous Waste Management Program

Project Manager: Aslam Shareef Supervisor: Shahir Haddad

Division Branch: Southern California Schools & Brownfields Outreach

 Site Code:
 404898

 Assembly:
 42

 Senate:
 23

Direction Distance

EDR ID Number Elevation Site Database(s) **EPA ID Number**

BANNING HIGH SCHOOL EXPANSION (Continued)

S116490711

Special Program Status: Voluntary Agreement - Standard Voluntary Agreement

Status: No Further Action 12/24/2015 Status Date: Restricted Use: NO

Funding: School District Latitude: 33.91776 Longitude: -116.8846

APN: 543-030-001, 543030001

Past Use: AGRICULTURAL - ORCHARD, RESIDENTIAL AREA

Potential COC: **Under Investigation** Confirmed COC: **Under Investigation**

Potential Description: SOIL, SV 543-030-001 Alias Name: Alias Type: APN Alias Name: 543030001 APN Alias Type: 404898 Alias Name:

Alias Type: Project Code (Site Code)

Alias Name: 60001998

Envirostor ID Number Alias Type:

Completed Info:

PROJECT WIDE Completed Area Name:

Completed Document Type: Preliminary Endangerment Assessment Tech Memo

Completed Date: 08/26/2014

Comments: DTSC approved the TM provided DTSC comments are addressed during the

field/in future reports

Completed Area Name: PROJECT WIDE

Completed Document Type: Cost Recovery Closeout Memo

Completed Date: 09/12/2017

Completed Area Name: **PROJECT WIDE**

Completed Document Type: **Environmental Oversight Agreement**

Completed Date: 06/09/2014

Comments: Final signed and fully executed copy mailed out on 6/9/2014

Completed Area Name: **PROJECT WIDE**

Completed Document Type: Preliminary Endangerment Assessment Report

Completed Date: 12/24/2015

Comments: DTSC approved the PEA with a No Further Action determination

Completed Area Name: PROJECT WIDE Completed Document Type: Other Report Completed Date: 04/15/2014

PROJECT WIDE Completed Area Name:

Completed Document Type: **Environmental Oversight Agreement Application**

Completed Date: 05/27/2014

Comments: Application accepted and EOA executed

Completed Area Name: PROJECT WIDE

Completed Document Type: Annual Oversight Cost Estimate

Completed Date: 09/21/2015

Annual Cost Estimate emailed and mailed to BP. Comments:

MAP FINDINGS Map ID Direction

EDR ID Number Distance Elevation Site Database(s) **EPA ID Number**

K37 **7-ELEVEN STORE #19299** LUST S106152838 WNW 2217 RAMSEY STREET

N/A

CERS

1/4-1/2 **BANNING, CA**

0.408 mi.

Site 1 of 7 in cluster K 2153 ft.

LUST REG 7: Relative: Higher Region:

5C - Pollution Characterization Status: Actual:

Case Num: 7T2220012 2442 ft.

Substance: Gasoline - Automotive

> ID: 393

T0606500726 Global ID: Lead Agency: Local Agency

Case Worker: YO

K38 **SOUTHLAND STORE - 19299** LUST S104970818

WNW 2217 RAMSEY Cortese N/A **HIST CORTESE** 1/4-1/2 BANNING, CA 92220

0.408 mi.

2153 ft. Site 2 of 7 in cluster K

Relative: LUST:

Higher Name: SOUTHLAND #19299 Address: 2217 RAMSEY STREET Actual: City, State, Zip: BANNING, CA 92220 2442 ft. Lead Agency: RIVERSIDE COUNTY LOP

Case Type: **LUST Cleanup Site**

Geo Track: http://geotracker.waterboards.ca.gov/profile report.asp?global id=T0606500726

Global Id: T0606500726 33.925998 Latitude: Longitude: -116.901125

Status: Completed - Case Closed

Status Date: 04/29/2005 Case Worker: RIV RB Case Number: 7T2220012

RIVERSIDE COUNTY LOP Local Agency:

Local Case Number: 93835 Potential Media Affect: Soil Potential Contaminants of Concern: Gasoline

LUST:

T0606500726 Global Id:

Contact Type: Regional Board Caseworker

Contact Name: Phan Le

Organization Name: COLORADO RIVER BASIN RWQCB (REGION 7) Address: 73720 FRED WARING DRIVE SUITE #100

City: PALM DESERT

Email: phan.le@waterboards.ca.gov

Phone Number: 7607768974

T0606500726 Global Id:

Contact Type: Local Agency Caseworker Riverside County LOP Contact Name: RIVERSIDE COUNTY LOP Organization Name: 3880 LEMON ST SUITE 200 Address:

RIVERSIDE Citv: Phone Number: 9519558980

Direction Distance Elevation

evation Site Database(s) EPA ID Number

SOUTHLAND STORE - 19299 (Continued)

S104970818

EDR ID Number

LUST:

 Global Id:
 T0606500726

 Action Type:
 ENFORCEMENT

 Date:
 11/24/2003

Action: Technical Correspondence / Assistance / Other

Global Id: T0606500726
Action Type: Other
Date: 09/07/1993
Action: Leak Reported

 Global Id:
 T0606500726

 Action Type:
 ENFORCEMENT

 Date:
 04/03/2003

Action: Technical Correspondence / Assistance / Other

 Global Id:
 T0606500726

 Action Type:
 Other

 Date:
 08/18/1993

 Action:
 Leak Stopped

 Global Id:
 T0606500726

 Action Type:
 Other

 Date:
 08/18/1993

 Action:
 Leak Discovery

LUST:

Global Id: T0606500726

Status: Open - Case Begin Date

Status Date: 08/18/1993

Global Id: T0606500726

Status: Open - Site Assessment

Status Date: 09/15/1993

Global Id: T0606500726

Status: Open - Site Assessment

Status Date: 04/01/1998

Global Id: T0606500726

Status: Open - Site Assessment

Status Date: 08/01/1998

Global Id: T0606500726

Status: Open - Site Assessment

Status Date: 06/05/2000

Global Id: T0606500726

Status: Completed - Case Closed

Status Date: 04/29/2005

RIVERSIDE CO. LUST:

Name: SOUTHLAND #19299
Address: 2217 RAMSEY ST
City,State,Zip: BANNING, CA

Direction Distance

Elevation Site Database(s) EPA ID Number

SOUTHLAND STORE - 19299 (Continued)

S104970818

EDR ID Number

Region: RIVERSIDE
Facility ID: 93835
Employee: Shurlow-LOP
Site Closed: Yes
Case Type: Soil only

Facility Status: closed/action completed
Casetype Decode: Soil only is impacted
Fstatus Decode: Closed/Action completed

CORTESE:

Name: SOUTHLAND #19299
Address: 2217 RAMSEY STREET
City,State,Zip: BANNING, CA 92220

Region: CORTESE Global ID: T0606500726

Site/Facility Type: LUST CLEANUP SITE

Cleanup Status: COMPLETED - CASE CLOSED

Flag: active File Name: Active Open

HIST CORTESE:

edr_fname: SOUTHLAND STORE - 19299

edr_fadd1: 2217 RAMSEY City,State,Zip: BANNING, CA 92220

Region: CORTESE
Facility County Code: 33
Reg By: LTNKA
Reg Id: 7T2220012

CERS:

Name: SOUTHLAND #19299
Address: 2217 RAMSEY STREET
City,State,Zip: BANNING, CA 92220

Site ID: 260731

CERS ID: T0606500726

CERS Description: Leaking Underground Storage Tank Cleanup Site

Affiliation:

Affiliation Type Desc: Local Agency Caseworker

Entity Name: Riverside County LOP - RIVERSIDE COUNTY LOP

Affiliation Address: 3880 LEMON ST SUITE 200

Affiliation City: RIVERSIDE

Affiliation State: CA

Affiliation Phone: 9519558980,

Affiliation Type Desc: Regional Board Caseworker

Entity Name: Phan Le - COLORADO RIVER BASIN RWQCB (REGION 7)

Affiliation Address: 73720 FRED WARING DRIVE SUITE #100

Affiliation City: PALM DESERT

Affiliation State: CA

Affiliation Phone: 7607768974,

Direction Distance

Distance Elevation Site EDR ID Number Database(s) EPA ID Number

39 BANNING USD PROPOSED SCHOOL - PARCELS 3, 4, 18 AND ENVIROSTOR S120714358 ESE 654 WEST WESTWARD AVENUE (PARCEL 18 ONLY) SCH N/A

1/4-1/2 BANNING, CA 92220

0.423 mi. 2233 ft.

Relative: ENVIROSTOR:

Lower Name: BANNING USD PROPOSED SCHOOL - PARCELS 3, 4, 18 AND 19

Actual: Address: 654 WEST WESTWARD AVENUE (PARCEL 18 ONLY)

2298 ft. City,State,Zip: BANNING, CA 92220

 Facility ID:
 60002517

 Status:
 No Further Action

 Status Date:
 10/22/2018

 Site Code:
 404942

Site Type: School Investigation

Site Type Detailed: School
Acres: 18.3
NPL: NO
Regulatory Agencies: SMBRP
Lead Agency: SMBRP

Program Manager: Johnson Abraham Supervisor: Shahir Haddad

Division Branch: Southern California Schools & Brownfields Outreach

Assembly: , 42 Senate: , 23 Restricted Use: NO

Site Mgmt Req: NONE SPECIFIED Funding: School District Latitude: 33.91668 Longitude: -116.8834

APN: NONE SPECIFIED

Past Use: AGRICULTURAL - ORCHARD, FUEL - VEHICLE STORAGE/ REFUELING,

PESTICIDE/INSECTIDE/RODENTICIDE STORAGE, UNDERGROUND STORAGE TANKS,

UTILITY - ELECTRIC

Potential COC: NONE SPECIFIED No Contaminants found

Confirmed COC: NONE SPECIFIED

Potential Description: NMA

Alias Name: 404942

Alias Type: Project Code (Site Code)

Alias Name: 60002517

Alias Type: Envirostor ID Number

Completed Info:

Completed Area Name: PROJECT WIDE
Completed Document Type: Other Report
Completed Date: 06/23/2017

Comments: Phase I ESA Reports: 2 reports--one for Parcels 3, 4 & 19 and one for

Parcel 19.

Completed Area Name: PROJECT WIDE
Completed Document Type: Fieldwork
Completed Date: 10/20/2017

Completed Area Name: PROJECT WIDE

Completed Document Type: Environmental Oversight Agreement Application

Completed Date: 06/22/2017

Comments: District submitted EOP Application via email on 6/22/17; hard copy on

the way.

Completed Area Name: PROJECT WIDE

Direction Distance

Elevation Site Database(s) EPA ID Number

BANNING USD PROPOSED SCHOOL - PARCELS 3, 4, 18 AND 19 (Continued)

S120714358

EDR ID Number

Completed Document Type: Preliminary Endangerment Assessment Report

Completed Date: 11/05/2018

Completed Area Name: PROJECT WIDE

Completed Document Type: Preliminary Endangerment Assessment Workplan

Completed Date: 09/07/2017

Comments: DTSC conditionally approved the Tech Memo.

Completed Area Name: PROJECT WIDE

Completed Document Type: Environmental Oversight Agreement

Completed Date: 07/24/2017

Comments: Shahir signed for Peter; fully executed EOA sent to District 07/24/17

via regular mail.

Completed Area Name: PROJECT WIDE

Completed Document Type: Annual Oversight Cost Estimate

Completed Date: 09/18/2018

Comments: FY 1819 Estimate: \$2,439

SCH:

Name: BANNING USD PROPOSED SCHOOL - PARCELS 3, 4, 18 AND 19

Address: 654 WEST WESTWARD AVENUE (PARCEL 18 ONLY)

City, State, Zip: BANNING, CA 92220

Facility ID: 60002517

Site Type: School Investigation

Site Type Detail: School

Site Mgmt. Req.: NONE SPECIFIED

Acres: 18.3
National Priorities List: NO
Cleanup Oversight Agencies: SMBRP
Lead Agency: SMBRP

Lead Agency Description: DTSC - Site Cleanup Program

Project Manager: Johnson Abraham Supervisor: Shahir Haddad

Division Branch: Southern California Schools & Brownfields Outreach

 Site Code:
 404942

 Assembly:
 , 42

 Senate:
 , 23

Status: No Further Action Status Date: 10/22/2018

Restricted Use: NO

Funding: School District
Latitude: 33.91668
Longitude: -116.8834

APN: NONE SPECIFIED

Past Use: AGRICULTURAL - ORCHARD, FUEL - VEHICLE STORAGE/ REFUELING,

PESTICIDE/INSECTIDE/RODENTICIDE STORAGE, UNDERGROUND STORAGE TANKS,

UTILITY - ELECTRIC

Potential COC: NONE SPECIFIED, No Contaminants found

Confirmed COC: NONE SPECIFIED

Potential Description: NMA Alias Name: 404942

Alias Type: Project Code (Site Code)

Alias Name: 60002517

Alias Type: Envirostor ID Number

Direction Distance

EDR ID Number Elevation Site Database(s) **EPA ID Number**

BANNING USD PROPOSED SCHOOL - PARCELS 3, 4, 18 AND 19 (Continued)

S120714358

Completed Info:

Completed Area Name: PROJECT WIDE Other Report Completed Document Type: Completed Date: 06/23/2017

Comments: Phase I ESA Reports: 2 reports--one for Parcels 3, 4 & 19 and one for

Parcel 19.

PROJECT WIDE Completed Area Name: Completed Document Type: Fieldwork Completed Date: 10/20/2017

Completed Area Name: PROJECT WIDE

Completed Document Type: **Environmental Oversight Agreement Application**

Completed Date: 06/22/2017

District submitted EOP Application via email on 6/22/17; hard copy on Comments:

the way.

Completed Area Name: PROJECT WIDE

Completed Document Type: Preliminary Endangerment Assessment Report

Completed Date: 11/05/2018

PROJECT WIDE Completed Area Name:

Completed Document Type: Preliminary Endangerment Assessment Workplan

Completed Date: 09/07/2017

Comments: DTSC conditionally approved the Tech Memo.

PROJECT WIDE Completed Area Name:

Completed Document Type: **Environmental Oversight Agreement**

Completed Date: 07/24/2017

Shahir signed for Peter; fully executed EOA sent to District 07/24/17 Comments:

via regular mail.

PROJECT WIDE Completed Area Name:

Completed Document Type: Annual Oversight Cost Estimate

Completed Date: 09/18/2018

Comments: FY 1819 Estimate: \$2,439

MOBIL STATION #18-HNY LUST S103978092 2192 WEST RAMSEY STREET Cortese N/A

1/4-1/2 BANNING, CA 92220

0.444 mi.

K40

WNW

2343 ft. Site 3 of 7 in cluster K

Relative: LUST REG 7:

Higher Region:

Status: 9 - Case Closed Actual: 7T2220009 Case Num: 2446 ft.

> Substance: Gasoline - Automotive

T0606500723 Global ID: Lead Agency: Local Agency

Case Worker: RT

CORTESE:

MOBIL STATION #18-HNY Name: Address: 2192 WEST RAMSEY STREET

Direction Distance

Distance Elevation Site EDR ID Number Database(s) EPA ID Number

MOBIL STATION #18-HNY (Continued)

S103978092

City,State,Zip: BANNING, CA 92220

Region: CORTESE Global ID: T0606500723

Site/Facility Type: LUST CLEANUP SITE

Cleanup Status: COMPLETED - CASE CLOSED

Flag: active File Name: Active Open

K41 MOBIL STATION HIST CORTESE \$105022670

N/A

WNW 2192 RAMSEY 1/4-1/2 BANNING, CA 92220

0.444 mi.

2343 ft. Site 4 of 7 in cluster K
Relative: HIST CORTESE:

 Higher
 edr_fname:
 MOBIL STATION

 Actual:
 edr_fadd1:
 2192 RAMSEY

 2446 ft.
 City,State,Zip:
 BANNING, CA 92220

Region: CORTESE
Facility County Code: 33
Reg By: LTNKA
Reg Id: 7T2220009

K42 BANNING FUEL INC DBA 22ND SHELL STATION LUST \$103642448

WNW 2192 W RAMSEY ST CERS HAZ WASTE N/A

1/4-1/2 BANNING, CA 92220 SWEEPS UST

0.444 mi. CERS TANKS
2343 ft. Site 5 of 7 in cluster K CHMIRS

Relative:
Higher

Actual:
Cortese
HAZNET
CERS

Actual: HWTS 2446 ft.

LUST:

Name: MOBIL #18-HNY
Address: 2192 W RAMSEY ST
City,State,Zip: BANNING, CA 92220
Lead Agency: RIVERSIDE COUNTY LOP
Case Type: LUST Cleanup Site

Geo Track: http://geotracker.waterboards.ca.gov/profile_report.asp?global_id=T0606500734

Global Id: T0606500734
Latitude: 33.925168984
Longitude: -116.9006758

Status: Completed - Case Closed

Status Date: 01/16/2009
RB Case Number: 7T2220021
File Location: Local Agency
Local Case Number: 9914864
Potential Media Affect: Soil
Potential Contaminants of Concern: Gasoline

LUST:

Global Id: T0606500734

Contact Type: Regional Board Caseworker

Contact Name: KAI DUNN

Organization Name: COLORADO RIVER BASIN RWQCB (REGION 7)

Address: 73-720 FRED WARING DR. STE 100

Direction Distance

EDR ID Number Elevation Site Database(s) **EPA ID Number**

BANNING FUEL INC DBA 22ND SHELL STATION (Continued)

S103642448

City: PALM DESERT

Email: kai.dunn@waterboards.ca.gov

LUST:

Global Id: T0606500734 Action Type: **ENFORCEMENT** Date: 11/22/2002

Action: Technical Correspondence / Assistance / Other

Global Id: T0606500734 Action Type: **ENFORCEMENT** Date: 12/27/2002

Action: Technical Correspondence / Assistance / Other

Global Id: T0606500734 **ENFORCEMENT** Action Type: Date: 11/20/2002

Action: Technical Correspondence / Assistance / Other

Global Id: T0606500734 Action Type: **ENFORCEMENT** Date: 09/30/2003

Action: Technical Correspondence / Assistance / Other

Global Id: T0606500734 Action Type: **ENFORCEMENT** Date: 08/01/2005 Action: File review - #37622

Global Id: T0606500734 **ENFORCEMENT** Action Type: Date: 04/13/2004

Action: Technical Correspondence / Assistance / Other

Global Id: T0606500734 Action Type: **ENFORCEMENT** Date: 07/24/2003

Action: Technical Correspondence / Assistance / Other

T0606500734 Global Id: **ENFORCEMENT** Action Type: Date: 11/24/2003

Action: Technical Correspondence / Assistance / Other

Global Id: T0606500734 **ENFORCEMENT** Action Type: Date: 10/06/2003

Technical Correspondence / Assistance / Other Action:

Global Id: T0606500734 Action Type: **ENFORCEMENT** Date:

Action: Technical Correspondence / Assistance / Other

Global Id: T0606500734 Action Type: **ENFORCEMENT** Date: 04/25/2003

Direction Distance

EDR ID Number Elevation Site Database(s) **EPA ID Number**

BANNING FUEL INC DBA 22ND SHELL STATION (Continued)

S103642448

Action: Technical Correspondence / Assistance / Other

Global Id: T0606500734 **ENFORCEMENT** Action Type: Date: 11/06/2002

Action: Technical Correspondence / Assistance / Other

Global Id: T0606500734 Action Type: Other Date: 01/20/1999 Action: Leak Reported

T0606500734 Global Id: Action Type: REMEDIATION Date: 01/03/2003

Action: Soil Vapor Extraction (SVE)

T0606500734 Global Id: Action Type: **ENFORCEMENT** Date: 10/22/2003

Technical Correspondence / Assistance / Other Action:

Global Id: T0606500734 Action Type: **ENFORCEMENT** Date: 12/05/2007

Staff Letter - #120507 Action:

Global Id: T0606500734 Action Type: **ENFORCEMENT** Date: 01/15/2009

Other Report - #UST Sample Analytical Report Action:

Global Id: T0606500734 Action Type: **ENFORCEMENT** 07/13/2007 Date: Action: File review

Global Id: T0606500734 Action Type: **ENFORCEMENT** Date: 03/29/2006

Action: Technical Correspondence / Assistance / Other - #032906

Global Id: T0606500734 Action Type: **ENFORCEMENT** Date: 04/04/2008 Action: File review

Global Id: T0606500734 Action Type: **ENFORCEMENT** 10/18/2007 Date:

Action: Staff Letter - #101807

Global Id: T0606500734 Action Type: **ENFORCEMENT** Date: 03/20/2007 Action: File review

Direction Distance

EDR ID Number Elevation Site Database(s) **EPA ID Number**

BANNING FUEL INC DBA 22ND SHELL STATION (Continued)

S103642448

Global Id: T0606500734 Action Type: Other Date: 11/10/1998 Action: Leak Stopped

Global Id: T0606500734 Action Type: **ENFORCEMENT** Date: 04/18/2006 Action: File review

Global Id: T0606500734 Action Type: **ENFORCEMENT** Date: 04/05/2006 Action: File review

Global Id: T0606500734 **ENFORCEMENT** Action Type: Date: 01/19/2006

Action: Technical Correspondence / Assistance / Other

Global Id: T0606500734 Action Type: **ENFORCEMENT** Date: 01/26/2006

Action: Technical Correspondence / Assistance / Other

T0606500734 Global Id: Action Type: **ENFORCEMENT** Date: 04/28/2006 Action: File review

Global Id: T0606500734 Action Type: **ENFORCEMENT** Date: 10/22/2008 Action: File review

Global Id: T0606500734 **ENFORCEMENT** Action Type: Date: 01/16/2009

Closure/No Further Action Letter - #RCDEH Closure Action:

Global Id: T0606500734 Action Type: **ENFORCEMENT** Date: 06/17/2004 Action: File review

Global Id: T0606500734 Action Type: **RESPONSE** Date: 04/30/2005

Action: Monitoring Report - Quarterly

T0606500734 Global Id: Action Type: **RESPONSE** Date: 04/15/2007

Monitoring Report - Quarterly Action:

Global Id: T0606500734 Action Type: **ENFORCEMENT**

Direction Distance

EDR ID Number Elevation Site Database(s) **EPA ID Number**

BANNING FUEL INC DBA 22ND SHELL STATION (Continued)

S103642448

Date: 05/18/2005 Action: File review

Global Id: T0606500734 Action Type: **ENFORCEMENT** Date: 04/20/2007 Action: File review

Global Id: T0606500734 Action Type: **ENFORCEMENT** Date: 08/13/2008 Action: File review

Global Id: T0606500734 Action Type: Other Date: 01/20/1999 Action: Leak Discovery

Global Id: T0606500734 **RESPONSE** Action Type: Date: 10/15/2008

Action: Monitoring Report - Quarterly

Global Id: T0606500734 **RESPONSE** Action Type: Date: 05/05/2004

Action: Preliminary Site Assessment Report

T0606500734 Global Id: Action Type: **RESPONSE** 11/22/2007 Date:

Action: Request for Closure

Global Id: T0606500734 **ENFORCEMENT** Action Type: Date: 11/20/2002

Action: * Historical Enforcement

LUST:

T0606500734 Global Id:

Open - Case Begin Date Status:

Status Date: 11/10/1998

Global Id: T0606500734

Status: Open - Site Assessment

01/20/1999 Status Date:

Global Id: T0606500734

Open - Site Assessment Status:

03/08/1999 Status Date:

Global Id: T0606500734 Status: Open - Remediation

Status Date: 12/22/2002

Global Id: T0606500734

Status: Open - Site Assessment

Direction Distance

Elevation Site Database(s) EPA ID Number

BANNING FUEL INC DBA 22ND SHELL STATION (Continued)

S103642448

EDR ID Number

Status Date: 02/05/2004

Global Id: T0606500734

Status: Completed - Case Closed

Status Date: 01/16/2009

RIVERSIDE CO. LUST:

Name: MOBIL #18-HNY
Address: 2192 W RAMSEY ST
City,State,Zip: BANNING, CA
Region: RIVERSIDE
Facility ID: 9914864
Employee: Shurlow-LOP

Site Closed: Yes
Case Type: Soil only

Facility Status: closed/action completed
Casetype Decode: Soil only is impacted
Fstatus Decode: Closed/Action completed

MOBIL #18-HNY Name: Address: 2192 W RAMSEY ST City,State,Zip: BANNING, CA **RIVERSIDE** Region: Facility ID: 91536 Employee: Jones Site Closed: Yes Case Type: Undefined

Facility Status: closed/action completed

Casetype Decode: Undefined

Fstatus Decode: Closed/Action completed

CERS HAZ WASTE:

Name: 22ND STREET SHELL Address: 2192 W RAMSEY ST City, State, Zip: BANNING, CA 92220

Site ID: 423 CERS ID: 10317271

CERS Description: Hazardous Waste Generator

SWEEPS UST:

Name: MOBIL #18-HNY Address: 2192 W RAMSEY ST

City: BANNING
Status: Active
Comp Number: 39368
Number: 1

 Board Of Equalization:
 44-000400

 Referral Date:
 11-17-92

 Action Date:
 11-17-92

 Created Date:
 02-29-88

 Owner Tank Id:
 000726

SWRCB Tank ld: 33-000-039368-000001

Tank Status: A
Capacity: 12000
Active Date: 11-17-92

Direction Distance

EDR ID Number Elevation Site Database(s) **EPA ID Number**

BANNING FUEL INC DBA 22ND SHELL STATION (Continued)

S103642448

Tank Use: M.V. FUEL

STG:

REG UNLEADED Content:

Number Of Tanks:

MOBIL #18-HNY Name: 2192 W RAMSEY ST Address:

BANNING City: Status: Active Comp Number: 39368 Number: Board Of Equalization: 44-000400

11-17-92 Referral Date: Action Date: 11-17-92 Created Date: 02-29-88 Owner Tank Id: 000726

SWRCB Tank Id: 33-000-039368-000002

Tank Status: Capacity: 10000 11-17-92 Active Date: Tank Use: M.V. FUEL

STG: Ρ

Content: **REG UNLEADED**

Name: MOBIL #18-HNY 2192 W RAMSEY ST Address:

BANNING City: Status: Active Comp Number: 39368 Number:

Board Of Equalization: 44-000400 Referral Date: 11-17-92 Action Date: 11-17-92 Created Date: 02-29-88 000726 Owner Tank Id:

SWRCB Tank Id: 33-000-039368-000003

Tank Status: Capacity: 8000 11-17-92 Active Date: Tank Use: M.V. FUEL STG: Ρ Content: LEADED

CERS TANKS:

22ND STREET SHELL Name: Address: 2192 W RAMSEY ST City,State,Zip: BANNING, CA 92220

423 Site ID: 10317271 CERS ID:

Underground Storage Tank CERS Description:

CHMIRS:

Address: 2192 WEST RAMSEY ST

City,State,Zip: BANNING, CA 92220

OES Incident Number: 16-4267 OES notification: 07/14/2016

Direction Distance

EDR ID Number Elevation Site Database(s) **EPA ID Number**

07/14/2016

BANNING FUEL INC DBA 22ND SHELL STATION (Continued)

S103642448

Waterway Involved: No Waterway: n/a

Spill Site: Service Station Cleanup By: Unknown Type: **PETROLEUM** Measure: Gal(s) Date/Time: 1200 Year: 2016 NRC Agency:

Banning Fire Department Admin Agency:

Contained: Site Type: n/a

Substance: Unleaded Gasoline

Quantity Released: 12 #1 Pipeline: No #2 Pipeline: Nο #3 Pipeline: No #1 Vessel >= 300 Tons: No #2 Vessel >= 300 Tons: No #3 Vessel >= 300 Tons: No Evacs: No Injuries: No Fatals:

Description: NRC Report states: "CALLER IS REPORTING THAT THEY

> ARE PERFORMING CONSTRUCTION AT A GAS STATION AT THE INCIDENT LOCATION AND DURING CONSTRUCTION OPERATIONS ONE OF THE UNDERGROUND GAS LINES WAS BREACHED DISCHARGING APPROXIMATELY 12 GALLONS OF

GASOLINE. AFF

CORTESE:

Incident Date:

Name: MOBIL #18-HNY Address: 2192 W RAMSEY ST City,State,Zip: BANNING, CA 92220

Region: CORTESE Global ID: T0606500734

Site/Facility Type: LUST CLEANUP SITE

Cleanup Status: **COMPLETED - CASE CLOSED**

Flag: active File Name: Active Open

HAZNET:

BANNING FUEL INC DBA 22ND SHELL STATION Name:

Address: 2192 W RAMSEY ST City, State, Zip: BANNING, CA 92220 Contact: BEN NIKKAR Telephone: 9518491301

Mailing Address: 2192 W RAMSEY ST

Year: 2016

CAL000408093 Gepaid: TSD EPA ID: CAD044429835

CA Waste Code: 352 - Other organic solids

Disposal Method: H141 - Storage, Bulking, And/Or Transfer Off Site--No Treatment/Reovery (H010-H129) Or (H131-H135)

Direction Distance

Elevation Site Database(s) EPA ID Number

BANNING FUEL INC DBA 22ND SHELL STATION (Continued)

S103642448

EDR ID Number

Tons: 1.05

CERS:

 Name:
 MOBIL #18-HNY

 Address:
 2192 W RAMSEY ST

 City,State,Zip:
 BANNING, CA 92220

 Site ID:
 201272

 CERS ID:
 T0606500734

CERS Description: Leaking Underground Storage Tank Cleanup Site

Affiliation:

Affiliation Type Desc: Regional Board Caseworker

Entity Name: KAI DUNN - COLORADO RIVER BASIN RWQCB (REGION 7)

Affiliation Address: 73-720 FRED WARING DR. STE 100

Affiliation City: PALM DESERT

Affiliation State: CA
Affiliation Phone: ,

Name: 22ND STREET SHELL Address: 2192 W RAMSEY ST City, State, Zip: BANNING, CA 92220

Site ID: 423 CERS ID: 10317271

CERS Description: Chemical Storage Facilities

Violations:

Site ID: 423

Site Name: 22nd Street Shell Violation Date: 11-30-2018

Citation: 23 CCR 16 2711(a)(8) - California Code of Regulations, Title 23,

Chapter 16, Section(s) 2711(a)(8)

Violation Description: Failure to submit or maintain a current facility plot plan.

Violation Notes: Returned to compliance on 04/11/2019. OBSERVATION: Observed site plot

plan to be inaccurate and/or incomplete with missing required information. The plan failed to show accurate locations of 87 and 91 tanks. CORRECTIVE ACTION: Owner/operator shall update the facility site plot plan making sure all required information is documented on the map and submit in CERS maintaining a copy on site and available for review. [87 and 91 tanks are reversed on map, in actuality tank

nearest car wash contains 87.]

Violation Division: Riverside County Department of Env Health

Violation Program: UST Violation Source: UST,

Site ID: 423

Site Name: 22nd Street Shell Violation Date: 11-05-2020

Citation: 22 CCR 12 66262.23(a) - California Code of Regulations, Title 22,

Chapter 12, Section(s) 66262.23(a)

Violation Description: Failure to properly complete the Uniform Hazardous Waste Manifest.

Violation Notes: Returned to compliance on 07/30/2021. OBSERVATION: Observed manifest

with missing information. Specifically, manifest number 01995366JJK

for pick up that occurred on 02/07/2020 was missing designated

facility signature. CORRECTIVE ACTION: Owner/Operator shall properly prepare manifests for any transport of a hazardous waste for off-site transfer, treatment, storage or disposal. Provide a copy of a prepared

Direction Distance

EDR ID Number Elevation **EPA ID Number** Site Database(s)

BANNING FUEL INC DBA 22ND SHELL STATION (Continued)

S103642448

manifest to the CUPA to verify compliance. Copies of Manifests can be emailed to: rsgarcia@rivco.org, faxed to: 951-791-1778, or I can stop

by to review in-person.

Violation Division: Riverside County Department of Env Health

Violation Program: HW CERS, Violation Source:

Site ID: 423

22nd Street Shell Site Name: Violation Date: 08-28-2014

40 CFR 1 265.33 - U.S. Code of Federal Regulations, Title 40, Chapter Citation:

1, Section(s) 265.33

Violation Description: Failure of the facility to test and maintain all communications or

alarm systems, fire protection equipment, spill control equipment, and

decontamination equipment.

Violation Notes: Returned to compliance on 10/08/2014. Riverside County Department of Env Health Violation Division:

Violation Program: HW Violation Source: CERS,

Site ID: 423

Site Name: 22nd Street Shell Violation Date: 09-14-2017

Citation: 23 CCR 16 2641(h) - California Code of Regulations, Title 23, Chapter

16, Section(s) 2641(h)

Violation Description: Failure to have an approved UST Monitoring Plan.

Violation Notes: Returned to compliance on 12/01/2017. Violation Division: Riverside County Department of Env Health

Violation Program: UST Violation Source: CERS,

Site ID: 423

Site Name: 22nd Street Shell Violation Date: 06-10-2015

22 CCR 12 66262.34(f) - California Code of Regulations, Title 22, Citation:

Chapter 12, Section(s) 66262.34(f)

Failure to properly label hazardous waste accumulation containers with Violation Description:

> the following requirements: "Hazardous Waste", name and address of the generator, physical and chemical characteristics of the Hazardous

Waste, and starting accumulation date.

Violation Notes: Returned to compliance on 10/27/2015. Violation Division: Riverside County Department of Env Health

Violation Program: HW Violation Source: CERS,

Site ID: 423

Site Name: 22nd Street Shell Violation Date: 12-01-2017

Citation: HSC 6.95 25508(a)(1) - California Health and Safety Code, Chapter

6.95, Section(s) 25508(a)(1)

Violation Description: Failure to complete and electronically submit a site map with all

required content.

Returned to compliance on 12/28/2017. Violation Notes: Riverside County Department of Env Health Violation Division:

Violation Program: **HMRRP** Violation Source: CERS.

Direction Distance

EDR ID Number Elevation **EPA ID Number** Site Database(s)

BANNING FUEL INC DBA 22ND SHELL STATION (Continued)

S103642448

Site ID: 423

22nd Street Shell Site Name: Violation Date: 08-28-2014

Citation: 40 CFR 1 265.31 - U.S. Code of Federal Regulations, Title 40, Chapter

1, Section(s) 265.31

Violation Description: Failure to maintain and operate the facility to minimize the

possibility of a fire, explosion, or any unplanned sudden or

non-sudden release of hazardous waste or hazardous waste constituents to the air, soil, or surface water which could threaten human health

or the environment..

Violation Notes: Returned to compliance on 10/08/2014. Riverside County Department of Env Health Violation Division:

Violation Program: HW Violation Source: CERS,

Site ID: 423

22nd Street Shell Site Name: Violation Date: 10-03-2014

Citation: 40 CFR 1 265.33 - U.S. Code of Federal Regulations, Title 40, Chapter

1, Section(s) 265.33

Violation Description: Failure of the facility to test and maintain all communications or

alarm systems, fire protection equipment, spill control equipment, and

decontamination equipment.

Violation Notes: Returned to compliance on 10/08/2014. Violation Division: Riverside County Department of Env Health

Violation Program: HW Violation Source: CERS,

Site ID: 423

22nd Street Shell Site Name: Violation Date: 06-24-2015

Citation: HSC 6.75 25299.30-25299.34 - California Health and Safety Code,

Chapter 6.75, Section(s) 25299.30-25299.34

Violation Description: Failure to submit and maintain complete and current Certification of

Financial Responsibility or other mechanism of financial assurance.

Returned to compliance on 11/13/2015. Violation Notes: Riverside County Department of Env Health Violation Division:

Violation Program: UST Violation Source: CERS,

Site ID: 423

22nd Street Shell Site Name: Violation Date: 10-27-2015

HSC 6.7 25286(a) - California Health and Safety Code, Chapter 6.7, Citation:

Section(s) 25286(a)

Violation Description: Failure to submit an complete and accurate application for a permit to

operate an underground storage tank, or for renewal of the permit.

Violation Notes: Returned to compliance on 10/27/2015. Violation Division: Riverside County Department of Env Health

Violation Program: UST Violation Source: CERS.

Site ID: 423

Site Name: 22nd Street Shell Violation Date: 06-10-2015

HSC 6.95 25508(d) - California Health and Safety Code, Chapter 6.95. Citation:

Section(s) 25508(d)

Direction Distance

Elevation Site Database(s) EPA ID Number

BANNING FUEL INC DBA 22ND SHELL STATION (Continued)

S103642448

EDR ID Number

Violation Description: Failure to complete and/or electronically submit a business plan when

storing/handling a hazardous material at or above reportable

quantities.

Violation Notes: Returned to compliance on 10/27/2015.
Violation Division: Riverside County Department of Env Health

Violation Program: HMRRP Violation Source: CERS,

Site ID: 423

Site Name: 22nd Street Shell Violation Date: 06-24-2015

Citation: 23 CCR 16 2712(i) - California Code of Regulations, Title 23, Chapter

16, Section(s) 2712(i)

Violation Description: Failure to submit, obtain approval, or maintain a complete/accurate

response plan.

Violation Notes: Returned to compliance on 11/13/2015.
Violation Division: Riverside County Department of Env Health

Violation Program: UST Violation Source: CERS,

Site ID: 423

Site Name: 22nd Street Shell Violation Date: 06-10-2015

Citation: HSC 6.95 25507 - California Health and Safety Code, Chapter 6.95,

Section(s) 25507

Violation Description: Failure to adequately establish and implement a business plan when

storing/handling a hazardous material at or above reportable

quantities.

Violation Notes: Returned to compliance on 10/27/2015.
Violation Division: Riverside County Department of Env Health

Violation Program: HMRRP Violation Source: CERS,

Site ID: 423

Site Name: 22nd Street Shell Violation Date: 01-18-2017

Citation: 23 CCR 16 2712(i) - California Code of Regulations, Title 23, Chapter

16, Section(s) 2712(i)

Violation Description: Failure to have a UST Monitoring Plan available on site.

Violation Notes: Returned to compliance on 03/09/2017.
Violation Division: Riverside County Department of Env Health

Violation Program: UST Violation Source: CERS,

Site ID: 423

Site Name: 22nd Street Shell Violation Date: 09-14-2017 Citation: Un-Specified

Violation Description: Business Plan Program - Operations/Maintenance - General Local

Ordinance

Violation Notes: Returned to compliance on 09/14/2017.
Violation Division: Riverside County Department of Env Health

Violation Program: HMRRP Violation Source: CERS,

Site ID: 423

Site Name: 22nd Street Shell

Direction Distance

Distance Elevation Site EDR ID Number

Database(s) EPA ID Number

BANNING FUEL INC DBA 22ND SHELL STATION (Continued)

S103642448

Violation Date: 01-18-2017

Citation: 23 CCR 16 2632(d)(1)(C), 2641(h), 2711(a)(8) - California Code of

Regulations, Title 23, Chapter 16, Section(s) 2632(d)(1)(C), 2641(h),

2711(a)(8)

Violation Description: Failure to submit or update a plot plan.
Violation Notes: Returned to compliance on 03/09/2017.
Violation Division: Riverside County Department of Env Health

Violation Program: UST Violation Source: CERS,

Site ID: 423

Site Name: 22nd Street Shell Violation Date: 09-07-2016

Citation: 23 CCR 16 2712(i) - California Code of Regulations, Title 23, Chapter

16, Section(s) 2712(i)

Violation Description: Failure to have a UST Response Plan available on site.

Violation Notes: Returned to compliance on 03/09/2017.
Violation Division: Riverside County Department of Env Health

Violation Program: UST Violation Source: CERS,

Site ID: 423

Site Name: 22nd Street Shell Violation Date: 06-24-2015

Citation: 23 CCR 16 2715(a) - California Code of Regulations, Title 23, Chapter

16, Section(s) 2715(a)

Violation Description: Failure to submit statement of UST compliance and/or Designated

Operator certification.

Violation Notes: Returned to compliance on 10/27/2015.
Violation Division: Riverside County Department of Env Health

Violation Program: UST Violation Source: CERS,

Site ID: 423

Site Name: 22nd Street Shell Violation Date: 11-17-2021

Citation: 23 CCR 16 2712(b)(1)(G) - California Code of Regulations, Title 23,

Chapter 16, Section(s) 2712(b)(1)(G)

Violation Description: Failure to comply with one or more of the following overfill

prevention equipment requirements: Alert the transfer operator when the tank is 90 percent full by restricting the flow into the tank or triggering an audible and visual alarm; or Restrict delivery of flow to the tank at least 30 minutes before the tank overfills, provided the restriction occurs when the tank is filled to no more than 95 percent of capacity; and activate an audible alarm at least five minutes before the tank overfills; or Provide positive shut-off of flow to the tank when the tank is filled to no more than 95 percent of capacity; or Provide positive shut-off of flow to the tank so that none of the fittings located on the top of the tank are exposed to product due to overfilling. Install/retrofit overfill prevention equipment that does not use flow restrictors on vent piping to meet overfill prevention equipment requirements when the overfill prevention equipment is installed, repaired, or replaced on and after October 1, 2018. For USTs installed before October 1, 2018, perform an inspection by October 13, 2018 and every 36 months thereafter. For USTs installed on and after October 1, 2018, perform an inspection at

installation and every 36 months thereafter. Inspected within 30 days

Direction Distance

Elevation **EPA ID Number** Site Database(s)

BANNING FUEL INC DBA 22ND SHELL STATION (Continued)

S103642448

EDR ID Number

after a repair to the overfill prevention equipment. Inspected using an applicable manufacturer guidelines, industry codes, engineering standards, or a method approved by a professional engineer. Inspected by a certified UST service technician. Maintain records of overfill

prevention equipment inspection for 36 months.

Violation Notes: Returned to compliance on 02/03/2022. Violation Division: Riverside County Department of Env Health

Violation Program: UST Violation Source: CERS.

Site ID: 423

22nd Street Shell Site Name: Violation Date: 09-03-2020

22 CCR 12 66262.23(a) - California Code of Regulations, Title 22, Citation:

Chapter 12, Section(s) 66262.23(a)

Violation Description: Failure to properly complete the Uniform Hazardous Waste Manifest.

Returned to compliance on 07/30/2021. OBSERVATION: Observed manifest Violation Notes: with missing copy including Designated Facility signature. CORRECTIVE

ACTION: Owner/Operator shall properly prepare manifests for any transport of a hazardous waste for off-site transfer, treatment,

storage or disposal. Provide a copy of a prepared manifest to the CUPA to verify compliance. Copies of waste manifest documentation can be

sent via the following means: email: rsgarcia@rivco.org / fax: 951-791-1778; or I can stop by and review in person.

Riverside County Department of Env Health

Violation Division:

Violation Program: HW Violation Source: CERS,

Site ID: 423

22nd Street Shell Site Name: 01-18-2017 Violation Date:

Citation: 23 CCR 16 2712(i) - California Code of Regulations, Title 23, Chapter

16, Section(s) 2712(i)

Violation Description: Failure to have a UST Response Plan available on site.

Returned to compliance on 03/09/2017. Violation Notes: Riverside County Department of Env Health Violation Division:

UST Violation Program: Violation Source: CERS,

Site ID: 423

22nd Street Shell Site Name: Violation Date: 09-14-2017

Citation: 23 CCR 16 2637(e) - California Code of Regulations, Title 23, Chapter

16, Section(s) 2637(e)

Failure to submit a copy of the secondary containment test results to Violation Description:

the CUPA within 30 days after the test. Returned to compliance on 09/14/2017.

Violation Notes: Violation Division: Riverside County Department of Env Health

Violation Program: UST Violation Source: CERS,

Site ID: 423 22nd Street Shell Site Name:

Violation Date: 10-27-2015 Citation: HSC 6.95 25508(a)(1) - California Health and Safety Code, Chapter

6.95. Section(s) 25508(a)(1)

Violation Description: Failure to complete and electronically submit a site map with all

Direction Distance

Elevation Site Database(s) EPA ID Number

BANNING FUEL INC DBA 22ND SHELL STATION (Continued)

S103642448

EDR ID Number

required content.

Violation Notes: Returned to compliance on 01/06/2016.
Violation Division: Riverside County Department of Env Health

Violation Program: HMRRP Violation Source: CERS,

Site ID: 423

Site Name: 22nd Street Shell Violation Date: 09-07-2016

Citation: 23 CCR 16 2632(d)(1)(C), 2641(h), 2711(a)(8) - California Code of

Regulations, Title 23, Chapter 16, Section(s) 2632(d)(1)(C), 2641(h),

2711(a)(8)

Violation Description: Failure to submit or update a plot plan.
Violation Notes: Returned to compliance on 03/09/2017.
Violation Division: Riverside County Department of Env Health

Violation Program: UST Violation Source: CERS,

Site ID: 423

Site Name: 22nd Street Shell Violation Date: 09-07-2016

Citation: 23 CCR 16 2712(i) - California Code of Regulations, Title 23, Chapter

16, Section(s) 2712(i)

Violation Description: Failure to have a UST Monitoring Plan available on site.

Violation Notes: Returned to compliance on 03/09/2017.
Violation Division: Riverside County Department of Env Health

Violation Program: UST Violation Source: CERS,

Site ID: 423

Site Name: 22nd Street Shell Violation Date: 10-03-2014

Citation: HSC 6.95 Multiple - California Health and Safety Code, Chapter 6.95,

Section(s) Multiple

Violation Description: Business Plan Program - Operations/Maintenance - General

Violation Notes: Returned to compliance on 10/08/2014. [LOCAL ORDINANCE VIOLATION 104D]

Emergency equipment has been posted appropriately.

Violation Division: Riverside County Department of Env Health

Violation Program: HMRRP Violation Source: CERS,

Site ID: 423

Site Name: 22nd Street Shell Violation Date: 06-24-2015

Citation: 23 CCR 16 2711(a)(8) - California Code of Regulations, Title 23,

Chapter 16, Section(s) 2711(a)(8)

Violation Description: Failure to submit, obtain approval, or maintain a complete/accurate

plot plan.

Violation Notes: Returned to compliance on 11/13/2015.

Violation Division: Riverside County Department of Env Health

Violation Program: UST Violation Source: CERS,

Site ID: 423

Site Name: 22nd Street Shell Violation Date: 09-14-2017

Citation: HSC 6.95 25508.1(a)-(f) - California Health and Safety Code, Chapter

Direction Distance

EDR ID Number Elevation **EPA ID Number** Site Database(s)

BANNING FUEL INC DBA 22ND SHELL STATION (Continued)

S103642448

6.95, Section(s) 25508.1(a)-(f)

Violation Description: Failure to electronically update business plan within 30 days of any

one of the following events: A 100 percent or more increase in the quantity of a previously disclosed material. Any handling of a previously undisclosed hazardous materials at or above reportable quantities. A change of business address, business ownership, or business name. A substantial change in the handler's operations that

requires modification to any portion of the business plan.

Violation Notes: Returned to compliance on 12/28/2017. Violation Division: Riverside County Department of Env Health

Violation Program: **HMRRP** CERS, Violation Source:

Site ID: 423

22nd Street Shell Site Name: Violation Date: 09-07-2016

HSC 6.95 25505(c) - California Health and Safety Code, Chapter 6.95, Citation:

Section(s) 25505(c)

Violation Description: Failure to have a business plan readily available to personnel of the

business or the unified program facility with responsibilities for

emergency response or training.

Violation Notes: Returned to compliance on 03/09/2017. Riverside County Department of Env Health Violation Division:

Violation Program: **HMRRP** Violation Source: CERS,

Site ID: 423

Site Name: 22nd Street Shell Violation Date: 09-14-2017

HSC 6.95 25508(a)(1) - California Health and Safety Code, Chapter Citation:

6.95, Section(s) 25508(a)(1)

Violation Description: Failure to complete and electronically submit a site map with all

required content.

Violation Notes: Returned to compliance on 12/28/2017. Violation Division: Riverside County Department of Env Health

Violation Program: **HMRRP** Violation Source: CERS.

Site ID: 423

Site Name: 22nd Street Shell Violation Date: 09-14-2017

Citation: 22 CCR 12 66262.12 - California Code of Regulations, Title 22, Chapter

12, Section(s) 66262.12

Violation Description: Failure to obtain an Identification Number prior to treating, storing,

disposing of, transporting or offering for transportation any

hazardous waste.

Violation Notes: Returned to compliance on 12/01/2017. Violation Division: Riverside County Department of Env Health

Violation Program: HW Violation Source: CERS,

Site ID: 423

22nd Street Shell Site Name: Violation Date: 08-28-2014

Citation: HSC 6.95 25508(a)(1) - California Health and Safety Code, Chapter

6.95. Section(s) 25508(a)(1)

Violation Description: Failure to complete and electronically submit hazardous material

Direction Distance

EDR ID Number Elevation **EPA ID Number** Site Database(s)

BANNING FUEL INC DBA 22ND SHELL STATION (Continued)

S103642448

inventory information for all reportable hazardous materials on site

at or above reportable quantities.

Returned to compliance on 10/08/2014. Violation Notes: Riverside County Department of Env Health Violation Division:

Violation Program: **HMRRP** Violation Source: CERS,

Site ID: 423

22nd Street Shell Site Name: Violation Date: 12-01-2017

HSC 6.95 25508.1(a)-(f) - California Health and Safety Code, Chapter Citation:

6.95, Section(s) 25508.1(a)-(f)

Violation Description: Failure to electronically update business plan within 30 days of any

> one of the following events: A 100 percent or more increase in the quantity of a previously disclosed material. Any handling of a previously undisclosed hazardous materials at or above reportable quantities. A change of business address, business ownership, or business name. A substantial change in the handler's operations that

requires modification to any portion of the business plan.

Violation Notes: Returned to compliance on 12/28/2017. Violation Division: Riverside County Department of Env Health

Violation Program: **HMRRP** CERS. Violation Source:

Site ID: 423

Site Name: 22nd Street Shell Violation Date: 12-01-2017

Citation: HSC 6.95 25508(a)(1) - California Health and Safety Code, Chapter

6.95, Section(s) 25508(a)(1)

Failure to complete and electronically submit hazardous material Violation Description:

inventory information for all reportable hazardous materials on site

at or above reportable quantities.

Violation Notes: Returned to compliance on 12/28/2017. Violation Division: Riverside County Department of Env Health

Violation Program: **HMRRP** Violation Source: CERS,

Site ID: 423

Site Name: 22nd Street Shell Violation Date: 09-07-2016

Citation: HSC 6.75 25299.30-25299.34 - California Health and Safety Code,

Chapter 6.75, Section(s) 25299.30-25299.34

Violation Description: Failure to submit and maintain complete and current Certification of

Financial Responsibility or other mechanism of financial assurance.

Violation Notes: Returned to compliance on 03/09/2017. Violation Division: Riverside County Department of Env Health

Violation Program: UST Violation Source: CERS,

Site ID: 423

Site Name: 22nd Street Shell Violation Date: 09-14-2017

HSC 6.95 25508(a)(1) - California Health and Safety Code, Chapter Citation:

6.95, Section(s) 25508(a)(1)

Violation Description: Failure to complete and electronically submit hazardous material

inventory information for all reportable hazardous materials on site

at or above reportable quantities.

Direction Distance

Elevation Site Database(s) EPA ID Number

BANNING FUEL INC DBA 22ND SHELL STATION (Continued)

S103642448

EDR ID Number

Violation Notes: Returned to compliance on 12/28/2017.
Violation Division: Riverside County Department of Env Health

Violation Program: HMRRP Violation Source: CERS,

Site ID: 423

Site Name: 22nd Street Shell Violation Date: 02-02-2022

Citation: 23 CCR 16 2712(b)(1)(G) - California Code of Regulations, Title 23,

Chapter 16, Section(s) 2712(b)(1)(G)

Violation Description: Failure to comply with one or more of the following overfill

prevention equipment requirements: Alert the transfer operator when the tank is 90 percent full by restricting the flow into the tank or triggering an audible and visual alarm; or Restrict delivery of flow to the tank at least 30 minutes before the tank overfills, provided the restriction occurs when the tank is filled to no more than 95 percent of capacity; and activate an audible alarm at least five minutes before the tank overfills; or Provide positive shut-off of flow to the tank when the tank is filled to no more than 95 percent of capacity; or Provide positive shut-off of flow to the tank so that none of the fittings located on the top of the tank are exposed to product due to overfilling. Install/retrofit overfill prevention

equipment that does not use flow restrictors on vent piping to meet overfill prevention equipment requirements when the overfill prevention equipment is installed, repaired, or replaced on and afte

prevention equipment is installed, repaired, or replaced on and after October 1, 2018. For USTs installed before October 1, 2018, perform an inspection by October 13, 2018 and every 36 months thereafter. For USTs installed on and after October 1, 2018, perform an inspection at installation and every 36 months thereafter. Inspected within 30 days after a repair to the overfill prevention equipment. Inspected using an applicable manufacturer guidelines, industry codes, engineering standards, or a method approved by a professional engineer. Inspected by a certified UST service technician. Maintain records of overfill

prevention equipment inspection for 36 months.

Violation Notes: Returned to compliance on 02/03/2022.
Violation Division: Riverside County Department of Env Health

Violation Program: UST Violation Source: CERS,

Site ID: 423

Site Name: 22nd Street Shell Violation Date: 10-27-2015

Citation: 23 CCR 16 2715(f) - California Code of Regulations, Title 23, Chapter

16, Section(s) 2715(f)

Violation Description: Failure to comply with one or more of the following: provide training

to facility employee(s) responsible for proper operation and

maintenance every 12 months and/or train new employee(s) who are responsible for proper operation and maintenance within 30-days of hire and/or to have at least one employee present during operating hours that has been trained in the proper operation and maintenance of

the UST system.

Violation Notes: Returned to compliance on 03/29/2016.
Violation Division: Riverside County Department of Env Health

Violation Program: UST Violation Source: CERS,

Site ID: 423

Direction Distance

Elevation Site Database(s) EPA ID Number

BANNING FUEL INC DBA 22ND SHELL STATION (Continued)

S103642448

EDR ID Number

Site Name: 22nd Street Shell Violation Date: 01-05-2022

Citation: 23 CCR 16 2712(b)(1)(G) - California Code of Regulations, Title 23,

Chapter 16, Section(s) 2712(b)(1)(G)

Violation Description: Failure to comply with one or more of the following overfill

prevention equipment requirements: Alert the transfer operator when the tank is 90 percent full by restricting the flow into the tank or triggering an audible and visual alarm; or Restrict delivery of flow to the tank at least 30 minutes before the tank overfills, provided the restriction occurs when the tank is filled to no more than 95 percent of capacity; and activate an audible alarm at least five minutes before the tank overfills; or Provide positive shut-off of flow to the tank when the tank is filled to no more than 95 percent of capacity; or Provide positive shut-off of flow to the tank so that none of the fittings located on the top of the tank are exposed to product due to overfilling. Install/retrofit overfill prevention

equipment that does not use flow restrictors on vent piping to meet overfill prevention equipment requirements when the overfill

prevention equipment is installed, repaired, or replaced on and after October 1, 2018. For USTs installed before October 1, 2018, perform an inspection by October 13, 2018 and every 36 months thereafter. For USTs installed on and after October 1, 2018, perform an inspection at installation and every 36 months thereafter. Inspected within 30 days after a repair to the overfill prevention equipment. Inspected using an applicable manufacturer guidelines, industry codes, engineering standards, or a method approved by a professional engineer. Inspected by a certified UST service technician. Maintain records of overfill

prevention equipment inspection for 36 months.

Violation Notes: Returned to compliance on 02/03/2022.
Violation Division: Riverside County Department of Env Health

Violation Program: UST Violation Source: CERS,

Site ID: 423

Site Name: 22nd Street Shell Violation Date: 09-04-2018

Citation: 23 CCR 16 2711(a)(8) - California Code of Regulations, Title 23,

Chapter 16, Section(s) 2711(a)(8)

Violation Description: Failure to submit or maintain a current facility plot plan.

Violation Notes: Returned to compliance on 04/11/2019.
Violation Division: Riverside County Department of Env Health

Violation Program: UST Violation Source: UST,

Site ID: 423

Site Name: 22nd Street Shell Violation Date: 10-20-2014

Citation: 23 CCR 16 2715(f) - California Code of Regulations, Title 23, Chapter

16, Section(s) 2715(f)

Violation Description: Failure to comply with one or more of the following: provide training

to facility employee(s) responsible for proper operation and maintenance every 12 months and/or train new employee(s) who are responsible for proper operation and maintenance within 30-days of hire and/or to have at least one employee present during operating hours that has been trained in the proper operation and maintenance of

the UST system.

Violation Notes: Returned to compliance on 10/20/2014.

Direction Distance

EDR ID Number Elevation Site **EPA ID Number** Database(s)

BANNING FUEL INC DBA 22ND SHELL STATION (Continued)

S103642448

Violation Division: Riverside County Department of Env Health

Violation Program: UST Violation Source: CERS,

Site ID: 423

22nd Street Shell Site Name: Violation Date: 08-28-2014

Citation: HSC 6.95 Multiple - California Health and Safety Code, Chapter 6.95,

Section(s) Multiple

Violation Description: Business Plan Program - Operations/Maintenance - General

Violation Notes: Returned to compliance on 10/08/2014. [LOCAL ORDINANCE VIOLATION 104D]

Emergency equipment has been posted appropriately.

Riverside County Department of Env Health Violation Division:

Violation Program: **HMRRP** Violation Source: CERS,

Site ID: 423

Site Name: 22nd Street Shell Violation Date: 10-27-2015

23 CCR 16 2715(f)(2) - California Code of Regulations, Title 23, Citation:

Chapter 16, Section(s) 2715(f)(2)

Violation Description: The owner/operator has failed to obtain approval from the CUPA for a

training program at an unstaffed facility and/or implement the

approved training program.

Violation Notes: Returned to compliance on 11/13/2015. Riverside County Department of Env Health Violation Division:

Violation Program: UST Violation Source: CERS.

Site ID: 423

22nd Street Shell Site Name: Violation Date: 10-20-2014

23 CCR 16 2715(c)(2) - California Code of Regulations, Title 23, Citation:

Chapter 16, Section(s) 2715(c)(2)

Violation Description: Failure to comply with one or more of the following: maintain the

spill bucket in good condition, containment free of debris/liquid, and/or to remove the contents of the spill bucket when a

release/leak/spill was observed.

Violation Notes: Returned to compliance on 12/23/2014. Violation Division: Riverside County Department of Env Health

Violation Program: UST Violation Source: CERS.

Site ID: 423

22nd Street Shell Site Name: Violation Date: 06-10-2015

Citation: HSC 6.95 25508(a)(1) - California Health and Safety Code, Chapter

6.95, Section(s) 25508(a)(1)

Violation Description: Failure to complete and electronically submit a site map with all

required content.

Violation Notes: Returned to compliance on 11/13/2015. Violation Division: Riverside County Department of Env Health

Violation Program: **HMRRP** CERS, Violation Source:

Site ID: 423

Site Name: 22nd Street Shell

Direction Distance

EDR ID Number Elevation **EPA ID Number** Site Database(s)

BANNING FUEL INC DBA 22ND SHELL STATION (Continued)

S103642448

Violation Date: 09-14-2017

Citation: 22 CCR 12 66262.34(f) - California Code of Regulations, Title 22,

Chapter 12, Section(s) 66262.34(f)

Failure to properly label hazardous waste accumulation containers and Violation Description:

portable tanks with the following requirements: "Hazardous Waste",

name and address of the generator, physical and chemical

characteristics of the Hazardous Waste, and starting accumulation

Violation Notes: Returned to compliance on 09/14/2017. Violation Division: Riverside County Department of Env Health

Violation Program: HW Violation Source: CERS.

Site ID: 423

22nd Street Shell Site Name: Violation Date: 09-03-2020

HSC 6.95 25505(a)(4) - California Health and Safety Code, Chapter Citation:

6.95, Section(s) 25505(a)(4)

Violation Description: Failure to provide initial and annual training to all employees in

> safety procedures in the event of a release or threatened release of a hazardous material or failure to document and maintain training

records for a minimum of three years.

Violation Notes: Returned to compliance on 10/04/2020, OBSERVATION: No training records

> observed for 2019 and 2020. CORRECTIVE ACTION: Owner/operator shall provide training to all employees. Documentation shall be retained and be made available for inspection for a minimum period of 3 years from the date of the training. Copies of Hazardous Materials Training Documentation can be sent via the following means: email:

rsgarcia@rivco.org / fax: 951-791-1778; or I can stop by and review in

person.

Violation Division: Riverside County Department of Env Health

Violation Program: **HMRRP** Violation Source: CERS.

Site ID: 423

22nd Street Shell Site Name: 06-24-2015 Violation Date:

Citation: HSC 6.7 25286(a) - California Health and Safety Code, Chapter 6.7,

Section(s) 25286(a)

Violation Description: Failure to submit an complete and accurate application for a permit to

operate an underground storage tank, or for renewal of the permit.

Returned to compliance on 11/13/2015. Violation Notes: Violation Division: Riverside County Department of Env Health

Violation Program: UST Violation Source: CERS,

Site ID: 423

Site Name: 22nd Street Shell Violation Date: 06-10-2015

HSC 6.95 25508(a)(1) - California Health and Safety Code, Chapter Citation:

6.95, Section(s) 25508(a)(1)

Violation Description: Failure to complete and electronically submit hazardous material

inventory information for all reportable hazardous materials on site

at or above reportable quantities.

Violation Notes: Returned to compliance on 10/27/2015. Riverside County Department of Env Health Violation Division:

Violation Program: **HMRRP**

Direction Distance

Elevation Site Database(s) EPA ID Number

BANNING FUEL INC DBA 22ND SHELL STATION (Continued)

S103642448

EDR ID Number

Violation Source: CERS,

Site ID: 423

Site Name: 22nd Street Shell Violation Date: 06-10-2015

Citation: 19 CCR 6.95 25508(a)(1) - California Code of Regulations, Title 19,

Chapter 6.95, Section(s) 25508(a)(1)

Violation Description: Failure to complete and electronically submit the Business Activities

Page and/or Business Owner Operator Identification Page.

Violation Notes: Returned to compliance on 10/27/2015.
Violation Division: Riverside County Department of Env Health

Violation Program: HMRRP Violation Source: CERS,

Site ID: 423

Site Name: 22nd Street Shell Violation Date: 06-10-2015

Citation: HSC 6.95 Multiple - California Health and Safety Code, Chapter 6.95,

Section(s) Multiple

Violation Description: Business Plan Program - Administration/Documentation - General

Violation Notes: Returned to compliance on 10/27/2015.

Violation Division: Riverside County Department of Env Health

Violation Program: HMRRP Violation Source: CERS,

Site ID: 423

Site Name: 22nd Street Shell Violation Date: 06-10-2015

Citation: HSC 6.95 25508(a)(1) - California Health and Safety Code, Chapter

6.95, Section(s) 25508(a)(1)

Violation Description: Failure to establish and electronically submit an adequate emergency

response plan and procedures for a release or threatened release of a

hazardous material.

Violation Notes: Returned to compliance on 10/27/2015.

Violation Division: Riverside County Department of Env Health

Violation Program: HMRRP Violation Source: CERS,

Site ID: 423

Site Name: 22nd Street Shell Violation Date: 06-24-2015

Citation: 23 CCR 16 2712(i) - California Code of Regulations, Title 23, Chapter

16, Section(s) 2712(i)

Violation Description: Failure to maintain on site an approved monitoring plan.

Violation Notes: Returned to compliance on 11/13/2015.
Violation Division: Riverside County Department of Env Health

Violation Program: UST Violation Source: UST CERS,

Evaluation:

Eval General Type: Other/Unknown
Eval Date: 03-09-2017

Violations Found: No

Eval Type: Other, not routine, done by local agency
Eval Division: Riverside County Department of Env Health

Eval Program: HMRRP Eval Source: CERS,

Direction Distance

EDR ID Number Elevation Site Database(s) **EPA ID Number**

BANNING FUEL INC DBA 22ND SHELL STATION (Continued)

S103642448

Eval General Type: Compliance Evaluation Inspection

06-10-2015 Eval Date:

Violations Found: Yes

Routine done by local agency Eval Type:

Eval Division: Riverside County Department of Env Health

Eval Program: **HMRRP** Eval Source: CERS,

Eval General Type: Compliance Evaluation Inspection

Eval Date: 09-03-2020

Violations Found: Nο

Eval Type: Routine done by local agency

** #26./#28./#31. While on site observed current records and records **Eval Notes:**

> from the majority of the past three years. Facility shall ensure 3 years of monitoring/maintenance records, monthly DO inspection reports, and training records are available for review at the time of

inspection. **

Eval Division: Riverside County Department of Env Health

Eval Program: UST Eval Source: CERS,

Eval General Type: Compliance Evaluation Inspection

Eval Date: 09-03-2020

Violations Found: Yes

Eval Type: Routine done by local agency

Eval Division: Riverside County Department of Env Health

Eval Program: HW **Eval Source:** CERS.

Eval General Type: Compliance Evaluation Inspection

09-04-2018 Eval Date:

Violations Found: No

Eval Type: Routine done by local agency

Eval Division: Riverside County Department of Env Health

Eval Program: Eval Source: CERS,

Eval General Type: Compliance Evaluation Inspection

Eval Date: 09-04-2018 Violations Found: Yes

Eval Type: Routine done by local agency

Eval Division: Riverside County Department of Env Health

Eval Program: UST **Eval Source:** CERS,

Eval General Type: Compliance Evaluation Inspection

Eval Date: 09-07-2016

Violations Found:

Eval Type: Routine done by local agency

Eval Division: Riverside County Department of Env Health

Eval Program: **HMRRP Eval Source:** CERS,

Eval General Type: Compliance Evaluation Inspection

Eval Date: 09-14-2017 Violations Found: Yes

Eval Type: Routine done by local agency

Direction Distance

Elevation Site Database(s) EPA ID Number

BANNING FUEL INC DBA 22ND SHELL STATION (Continued)

S103642448

EDR ID Number

Eval Notes: Generator inspection

Eval Division: Riverside County Department of Env Health

Eval Program: HW Eval Source: CERS,

Eval General Type: Other/Unknown
Eval Date: 10-03-2014
Violations Found: Yes

Eval Type: Other, not routine, done by local agency

Eval Notes: Ride along with Jessica

Eval Division: Riverside County Department of Env Health

Eval Program: HMRRP Eval Source: CERS,

Eval General Type: Compliance Evaluation Inspection

Eval Date: 10-21-2013

Violations Found: No

Eval Type: Routine done by local agency

Eval Division: Riverside County Department of Env Health

Eval Program: UST Eval Source: CERS,

Eval General Type: Compliance Evaluation Inspection

Eval Date: 10-27-2015

Violations Found: Yes

Eval Type: Routine done by local agency

Eval Division: Riverside County Department of Env Health

Eval Program: UST Eval Source: CERS,

Eval General Type: Other/Unknown Eval Date: 11-05-2020

Violations Found: Yes

Eval Type: Other, not routine, done by local agency
Eval Division: Riverside County Department of Env Health

Eval Program: HW Eval Source: CERS,

Eval General Type: Other/Unknown Eval Date: 01-18-2017

Violations Found: Yes

Eval Type: Other, not routine, done by local agency
Eval Division: Riverside County Department of Env Health

Eval Program: UST Eval Source: CERS,

Eval General Type: Other/Unknown Eval Date: 03-09-2017

Violations Found: No

Eval Type: Other, not routine, done by local agency
Eval Division: Riverside County Department of Env Health

Eval Program: UST Eval Source: CERS,

Eval General Type: Compliance Evaluation Inspection

Eval Date: 06-10-2015 Violations Found: Yes

Direction Distance

EDR ID Number Elevation Site Database(s) **EPA ID Number**

BANNING FUEL INC DBA 22ND SHELL STATION (Continued)

S103642448

Eval Type: Routine done by local agency

Riverside County Department of Env Health Eval Division:

Eval Program: HW Eval Source: CERS.

Compliance Evaluation Inspection Eval General Type:

09-01-2021 Eval Date:

Violations Found:

Eval Type: Routine done by local agency

Eval Notes: Facility is a public gas station with three double-walled USTs: 10,000

gallons - Diesel, 8,000 gallons - 91, and 12,000 gallons - 87.

Riverside County Department of Env Health **Eval Division:**

Eval Program: UST **Eval Source:** CERS,

Eval General Type: Compliance Evaluation Inspection

Eval Date: 09-04-2019

Violations Found: No

Eval Type: Routine done by local agency

Eval Notes: Petrotech on site to perform annual monitoring certification and

> SB-989 testing. Ensure owner/operator signature is on all monthly DO reports and description of follow-up actions are documented. Employee training conducted while on site. UST employee training form provided

while on site.

Riverside County Department of Env Health Eval Division:

Eval Program: UST Eval Source: CERS,

Eval General Type: Compliance Evaluation Inspection

Eval Date: 09-07-2016

Violations Found: No

Eval Type: Routine done by local agency

Eval Division: Riverside County Department of Env Health

Eval Program: HW CERS, **Eval Source:**

Eval General Type: Compliance Evaluation Inspection

Eval Date: 10-20-2014 Violations Found: Yes

Eval Type: Routine done by local agency

Eval Division: Riverside County Department of Env Health

Eval Program: UST CERS, **Eval Source:**

Other/Unknown Eval General Type: 12-01-2017 Eval Date:

Violations Found: Yes

Eval Type: Other, not routine, done by local agency

Eval Notes: Follow up inspection

Eval Division: Riverside County Department of Env Health

Eval Program: **HMRRP Eval Source:** CERS,

Eval General Type: Other/Unknown Eval Date: 01-05-2022 Violations Found: Yes

Other, not routine, done by local agency Eval Type:

Direction Distance

Elevation Site Database(s) EPA ID Number

BANNING FUEL INC DBA 22ND SHELL STATION (Continued)

S103642448

EDR ID Number

Eval Division: Riverside County Department of Env Health

Eval Program: UST Eval Source: CERS,

Eval General Type: Other/Unknown
Eval Date: 01-18-2017

Violations Found: No

Eval Type: Other, not routine, done by local agency
Eval Division: Riverside County Department of Env Health

Eval Program: HMRRP Eval Source: CERS,

Eval General Type: Other/Unknown
Eval Date: 02-02-2022
Violations Found: Yes

Eval Type: Other, not routine, done by local agency
Eval Notes: Delivered failed OPEI NOV to facility.
Eval Division: Riverside County Department of Env Health

Eval Program: UST Eval Source: CERS,

Eval General Type: Other/Unknown Eval Date: 03-29-2016

Violations Found: No

Eval Type: Other, not routine, done by local agency
Eval Division: Riverside County Department of Env Health

Eval Program: UST Eval Source: CERS,

Eval General Type: Compliance Evaluation Inspection

Eval Date: 06-24-2015 Violations Found: Yes

Eval Type: Routine done by local agency

Eval Division: Riverside County Department of Env Health

Eval Program: UST Eval Source: CERS,

Eval General Type: Compliance Evaluation Inspection

Eval Date: 08-28-2014 Violations Found: Yes

Eval Type: Routine done by local agency

Eval Division: Riverside County Department of Env Health

Eval Program: HMRRP Eval Source: CERS,

Eval General Type: Compliance Evaluation Inspection

Eval Date: 09-03-2020

Violations Found: Yes

Eval Type: Routine done by local agency

Eval Notes: ** #18. Facility shall ensure up-to-date Safety Data Sheets[SDS] are

available for staff on site. **

Eval Division: Riverside County Department of Env Health

Eval Program: HMRRP Eval Source: CERS,

Eval General Type: Compliance Evaluation Inspection

Eval Date: 09-14-2017

Direction Distance

EDR ID Number Elevation Site Database(s) **EPA ID Number**

BANNING FUEL INC DBA 22ND SHELL STATION (Continued)

S103642448

Violations Found:

Eval Type: Routine done by local agency

Eval Notes:

Eval Division: Riverside County Department of Env Health

Eval Program: UST Eval Source: CERS,

Eval General Type: Other/Unknown Eval Date: 10-03-2014 Violations Found: Yes

Eval Type: Other, not routine, done by local agency

Eval Notes: Ride along with Jessica

Eval Division: Riverside County Department of Env Health

Eval Program: Eval Source: CERS,

Eval General Type: Other/Unknown Eval Date: 10-27-2015

Violations Found:

Other, not routine, done by local agency Eval Type: Eval Division: Riverside County Department of Env Health

Eval Program: HW **Eval Source:** CERS.

Other/Unknown Eval General Type: Eval Date: 12-01-2017

Violations Found:

Eval Type: Other, not routine, done by local agency

Eval Notes: Follow up inspection

Eval Division: Riverside County Department of Env Health

HW Eval Program: **Eval Source:** CERS,

Eval General Type: Other/Unknown Eval Date: 06-18-2015

Violations Found:

Other, not routine, done by local agency Eval Type: **Eval Division:** Riverside County Department of Env Health

Eval Program: UST Eval Source: CERS,

Eval General Type: Other/Unknown Eval Date: 07-30-2021

Violations Found:

Eval Type: Other, not routine, done by local agency

Eval Notes: #42. Generator's Initial Copy of manifest is left on-site at the time

of removal; once waste reaches Designated Facility a *Designated Facility to Generator* copy of the manifest is to be provided to generator/facility confirming waste(s) reaches Designated

Facility/"grave". In an instance when this final copy is not provided, the facility shall contact the waste hauler to acquire a copy.

Eval Division: Riverside County Department of Env Health

HW Eval Program: Eval Source: CERS,

Eval General Type: Compliance Evaluation Inspection

Eval Date: 08-28-2014

Direction Distance

Elevation Site Database(s) EPA ID Number

BANNING FUEL INC DBA 22ND SHELL STATION (Continued)

S103642448

EDR ID Number

Violations Found: Yes

Eval Type: Routine done by local agency

Eval Division: Riverside County Department of Env Health

Eval Program: HW Eval Source: CERS,

Eval General Type: Compliance Evaluation Inspection

Eval Date: 09-07-2016 Violations Found: Yes

Eval Type: Routine done by local agency

Eval Division: Riverside County Department of Env Health

Eval Program: UST Eval Source: CERS,

Eval General Type: Compliance Evaluation Inspection

Eval Date: 09-14-2017 Violations Found: Yes

Eval Type: Routine done by local agency

Eval Notes: Handler inspection

Eval Division: Riverside County Department of Env Health

Eval Program: HMRRP Eval Source: CERS,

Eval General Type: Other/Unknown Eval Date: 10-27-2015

Violations Found: Yes

Eval Type: Other, not routine, done by local agency
Eval Division: Riverside County Department of Env Health

Eval Program: HMRRP Eval Source: CERS,

Eval General Type: Other/Unknown
Eval Date: 11-17-2021
Violations Found: Yes

Eval Type: Other, not routine, done by local agency
Eval Division: Riverside County Department of Env Health

Eval Program: UST Eval Source: CERS,

Eval General Type: Other/Unknown
Eval Date: 11-30-2018
Violations Found: Yes

Eval Type: Other, not routine, done by local agency
Eval Division: Riverside County Department of Env Health

Eval Program: UST Eval Source: CERS,

Eval General Type: Other/Unknown
Eval Date: 12-01-2017

Violations Found: No

Eval Type: Other, not routine, done by local agency

Eval Notes: Follow up inspection

Eval Division: Riverside County Department of Env Health

Eval Program: UST Eval Source: CERS,

Direction Distance

EDR ID Number Elevation Database(s) **EPA ID Number** Site

BANNING FUEL INC DBA 22ND SHELL STATION (Continued)

S103642448

Enforcement Action:

Site ID: 423

Site Name: 22nd Street Shell Site Address: 2192 W RAMSEY ST

Site City: **BANNING** Site Zip: 92220 Enf Action Date: 06-10-2015

Enf Action Type: Notice of Violation (Unified Program)

Enf Action Description: Notice of Violation Issued by the Inspector at the Time of Inspection

Enf Action Division: Riverside County Department of Env Health

Enf Action Program: **HMRRP** Enf Action Source: CERS,

Site ID: 423

Site Name: 22nd Street Shell Site Address: 2192 W RAMSEY ST

Site City: **BANNING** Site Zip: 92220 Enf Action Date: 06-10-2015

Enf Action Type: Notice of Violation (Unified Program)

Notice of Violation Issued by the Inspector at the Time of Inspection Enf Action Description:

Enf Action Division: Riverside County Department of Env Health

Enf Action Program: HWCERS, Enf Action Source:

Site ID: 423

22nd Street Shell Site Name: Site Address: 2192 W RAMSEY ST

Site City: **BANNING** 92220 Site Zip: Enf Action Date: 06-24-2015

Enf Action Type: Notice of Violation (Unified Program)

Enf Action Description: Notice of Violation Issued by the Inspector at the Time of Inspection

Riverside County Department of Env Health Enf Action Division:

UST Enf Action Program: CERS, Enf Action Source:

Site ID: 423

22nd Street Shell Site Name: 2192 W RAMSEY ST Site Address:

BANNING Site City: Site Zip: 92220 Enf Action Date: 08-28-2014

Enf Action Type: Notice of Violation (Unified Program)

Enf Action Description: Notice of Violation Issued by the Inspector at the Time of Inspection

Enf Action Division: Riverside County Department of Env Health

Enf Action Program: **HMRRP** CERS, Enf Action Source:

Site ID: 423

Site Name: 22nd Street Shell Site Address: 2192 W RAMSEY ST

Site City: **BANNING** Site Zip: 92220 Enf Action Date: 08-28-2014

Enf Action Type: Notice of Violation (Unified Program)

Enf Action Description: Notice of Violation Issued by the Inspector at the Time of Inspection

Direction Distance

EDR ID Number Elevation Site Database(s) **EPA ID Number**

BANNING FUEL INC DBA 22ND SHELL STATION (Continued)

S103642448

Enf Action Division: Riverside County Department of Env Health

HW Enf Action Program: Enf Action Source: CERS,

Site ID: 423

22nd Street Shell Site Name: 2192 W RAMSEY ST Site Address:

Site City: **BANNING** Site Zip: 92220 Enf Action Date: 10-03-2014

Enf Action Type: Notice of Violation (Unified Program)

Enf Action Description: Notice of Violation Issued by the Inspector at the Time of Inspection

Enf Action Division: Riverside County Department of Env Health

Enf Action Program: **HMRRP** Enf Action Source: CERS,

Site ID: 423

Site Name: 22nd Street Shell Site Address: 2192 W RAMSEY ST

Site City: **BANNING** Site Zip: 92220 Enf Action Date: 10-03-2014

Enf Action Type: Notice of Violation (Unified Program)

Enf Action Description: Notice of Violation Issued by the Inspector at the Time of Inspection

Enf Action Division: Riverside County Department of Env Health

Enf Action Program: HW Enf Action Source: CERS,

Site ID: 423

Site Name: 22nd Street Shell 2192 W RAMSEY ST Site Address:

Site City: **BANNING** Site Zip: 92220 Enf Action Date: 10-20-2014

Enf Action Type: Notice of Violation (Unified Program)

Enf Action Description: Notice of Violation Issued by the Inspector at the Time of Inspection

Riverside County Department of Env Health Enf Action Division:

Enf Action Program: UST CERS, Enf Action Source:

Site ID: 423

Site Name: 22nd Street Shell Site Address: 2192 W RAMSEY ST

BANNING Site City: Site Zip: 92220 Enf Action Date: 10-27-2015

Enf Action Type: Notice of Violation (Unified Program)

Enf Action Description: Notice of Violation Issued by the Inspector at the Time of Inspection

Enf Action Division: Riverside County Department of Env Health

HMRRP Enf Action Program: Enf Action Source: CERS.

Site ID: 423

22nd Street Shell Site Name: Site Address: 2192 W RAMSEY ST

BANNING Site City: Site Zip: 92220

Direction Distance

EDR ID Number Elevation Site Database(s) **EPA ID Number**

BANNING FUEL INC DBA 22ND SHELL STATION (Continued)

S103642448

Enf Action Date: 10-27-2015

Enf Action Type: Notice of Violation (Unified Program)

Enf Action Description: Notice of Violation Issued by the Inspector at the Time of Inspection

Enf Action Division: Riverside County Department of Env Health

Enf Action Program: UST CERS, Enf Action Source:

Coordinates:

Site ID: 423

Facility Name: 22nd Street Shell

Env Int Type Code: **HWG** Program ID: 10317271

Ref Point Type Desc: Center of a facility or station.,

Latitude: 33.925200 Longitude: -116.900430

Affiliation:

Affiliation Type Desc: Identification Signer

Entity Name: Ben Nikkar **Entity Title:** Owner Affiliation Phone:

Affiliation Type Desc: **UST Permit Applicant**

Entity Name: Ben Nikkar Entity Title: Owner

Affiliation Phone: (909) 795-7045,

UST Property Owner Name Affiliation Type Desc:

Entity Name: Banning Fuel Inc. Affiliation Address: 2192 W. Ramsey St.

Affiliation City: Banning Affiliation State: CA

Affiliation Country: **United States** Affiliation Zip: 92220

Affiliation Phone: (909) 849-1301,

Affiliation Type Desc: **CUPA District**

Riverside Cnty Env Health **Entity Name:**

Affiliation Address: 4065 County Circle Drive, Room 104

Affiliation City: Riverside Affiliation State: CA Affiliation Zip: 92503

(951) 358-5055, Affiliation Phone:

Affiliation Type Desc: Operator

Entity Name: Banning Fuel Inc. (909) 795-7045, Affiliation Phone:

Affiliation Type Desc: Parent Corporation **Entity Name:** Banning Fuel Inc.

Affiliation Phone:

Affiliation Type Desc: **Document Preparer Entity Name:** shawn khattak

Affiliation Phone:

Direction Distance

EDR ID Number Elevation Site Database(s) **EPA ID Number**

BANNING FUEL INC DBA 22ND SHELL STATION (Continued)

S103642448

Affiliation Type Desc: Legal Owner Ben Nikkar **Entity Name:**

Affiliation Address: 2192 W. Ramsey St.

Affiliation City: Banning Affiliation State: CA

United States Affiliation Country: Affiliation Zip: 92220

Affiliation Phone: (909) 795-7045,

Affiliation Type Desc: **Environmental Contact**

Entity Name: Ben Nikkar

Affiliation Address: 2192 W. Ramsey St.

Affiliation City: Banning Affiliation State: CA Affiliation Zip: 92220 Affiliation Phone:

Facility Mailing Address Affiliation Type Desc: Entity Name: Mailing Address Affiliation Address: 2192 W. Ramsey St.

Banning Affiliation City: Affiliation State: CA Affiliation Zip: 92220 Affiliation Phone:

Affiliation Type Desc: Property Owner Banning Fuel Inc. **Entity Name:** Affiliation Address: 2192 W Ramsey St.

Affiliation City: Banning Affiliation State: CA

Affiliation Country: **United States** Affiliation Zip: 92220

Affiliation Phone: (909) 795-7045,

Affiliation Type Desc: **UST Tank Operator**

Entity Name: Ben Nikkar

Affiliation Address: 2192 W. Ramsey St.

Affiliation City: Banning Affiliation State: CA **United States** Affiliation Country:

Affiliation Zip: 92220

Affiliation Phone: (909) 795-7045,

Affiliation Type Desc: **UST Tank Owner** Entity Name: Banning Fuel Inc. Affiliation Address: 2192 W. Ramsey St.

Affiliation City: Banning Affiliation State: CA **United States** Affiliation Country: Affiliation Zip: 92220

Affiliation Phone: (909) 795-7045.

HWTS:

BANNING FUEL INC DBA 22ND SHELL STATION Name:

Address: 2192 W RAMSEY ST City, State, Zip: BANNING, CA 92220

Direction Distance

EDR ID Number Elevation Site **EPA ID Number** Database(s)

BANNING FUEL INC DBA 22ND SHELL STATION (Continued)

S103642448

EPA ID: CAL000408093 Create Date: 06/29/2015

Mailing Address: 2192 W RAMSEY ST Mailing City, State, Zip: BANNING, CA 92220 Owner Name: **BANNING FUEL INC** Owner Address: 2192 W RAMSEY ST Owner City, State, Zip: BANNING, CA 92220 Contact Name: **BEN NIKKAR**

Contact Address: 2192 W RAMSEY ST City, State, Zip: BANNING, CA 92220

Facility Status: Active Facility Type: **PERMANENT** Category: STATE Latitude: 33.92523 Longitude: -116.900487

NAICS:

EPA ID: CAL000408093

Create Date: 2015-06-29 16:47:38.460

NAICS Code: 44719

NAICS Description: Other Gasoline Stations Issued EPA ID Date: 2015-06-29 16:47:38.45700

Facility Name: BANNING FUEL INC DBA 22ND SHELL STATION

Facility Address: 2192 W RAMSEY ST

Facility City: **BANNING** Facility State: CA Facility Zip: 92220

K43 **MOBIL SS #18-HNY** HIST CORTESE \$105022671

WNW **2192 RAMSEY** BANNING, CA 92220

1/4-1/2

0.444 mi.

2343 ft. Site 6 of 7 in cluster K

Relative: HIST CORTESE: Higher edr_fname: MOBIL SS #18-HNY edr_fadd1: 2192 RAMSEY Actual:

City,State,Zip: BANNING, CA 92220 2446 ft. CORTESE Region: Facility County Code: 33

Reg By: **LTNKA** 7T2220021 Reg Id:

K44 **MOBIL STATION #18-HNY** LUST S104402580 WNW 2192 WEST RAMSEY STREET **CERS** N/A

1/4-1/2 BANNING, CA 92220

0.444 mi.

2343 ft. Site 7 of 7 in cluster K

Relative: LUST: Higher MOBIL STATION #18-HNY Name: 2192 WEST RAMSEY STREET Address: Actual: City,State,Zip: BANNING, CA 92220 2446 ft.

RIVERSIDE COUNTY LOP Lead Agency:

Case Type: **LUST Cleanup Site**

Geo Track: http://geotracker.waterboards.ca.gov/profile_report.asp?global_id=T0606500723

N/A

Direction Distance

Elevation Site Database(s) EPA ID Number

MOBIL STATION #18-HNY (Continued)

S104402580

EDR ID Number

 Global Id:
 T0606500723

 Latitude:
 33.9252964614027

 Longitude:
 -116.900618307935

 Status:
 Completed - Case Closed

 Status Date:
 08/25/1992

 Case Worker:
 RIV

 RB Case Number:
 7T2220009

Local Agency: RIVERSIDE COUNTY LOP File Location: Local Agency Warehouse

Local Case Number: 91536

Potential Media Affect: Under Investigation

Potential Contaminants of Concern: Gasoline

LUST:

Global Id: T0606500723

Contact Type: Regional Board Caseworker

Contact Name: Phan Le

Organization Name: COLORADO RIVER BASIN RWQCB (REGION 7)
Address: 73720 FRED WARING DRIVE SUITE #100

City: PALM DESERT

Email: phan.le@waterboards.ca.gov

Phone Number: 7607768974

Global Id: T0606500723

Contact Type: Local Agency Caseworker
Contact Name: Riverside County LOP
Organization Name: RIVERSIDE COUNTY LOP
Address: 3880 LEMON ST SUITE 200

City: RIVERSIDE Phone Number: 9519558980

LUST:

 Global Id:
 T0606500723

 Action Type:
 Other

 Date:
 08/19/1991

 Action:
 Leak Reported

 Global Id:
 T0606500723

 Action Type:
 ENFORCEMENT

 Date:
 02/17/2009

Action: Closure/No Further Action Letter - #Site Closure

Global Id: T0606500723
Action Type: ENFORCEMENT
Date: 02/16/2009

Action: File review - #RCDEH Upload Site File 7/12/2010

 Global Id:
 T0606500723

 Action Type:
 Other

 Date:
 08/19/1991

 Action:
 Leak Discovery

LUST:

Global Id: T0606500723

Status: Open - Case Begin Date

Status Date: 08/19/1991

Direction Distance

EDR ID Number Elevation Site Database(s) **EPA ID Number**

MOBIL STATION #18-HNY (Continued)

S104402580

Global Id: T0606500723

Completed - Case Closed Status:

08/25/1992 Status Date:

LUST REG 7:

Region:

5R - Remediation Plan Status:

Case Num: 7T2220021

Substance: Gasoline - Automotive

ID: 957

Global ID: T0606500734 Lead Agency: Local Agency

Case Worker: YO

CERS:

MOBIL STATION #18-HNY Name: Address: 2192 WEST RAMSEY STREET

City,State,Zip: BANNING, CA 92220

Site ID: 196023 CERS ID: T0606500723

CERS Description: Leaking Underground Storage Tank Cleanup Site

Affiliation:

Affiliation Type Desc: Regional Board Caseworker

Entity Name: Phan Le - COLORADO RIVER BASIN RWQCB (REGION 7)

Affiliation Address: 73720 FRED WARING DRIVE SUITE #100

Affiliation City: PALM DESERT

Affiliation State: CA

7607768974, Affiliation Phone:

Affiliation Type Desc: Local Agency Caseworker

Riverside County LOP - RIVERSIDE COUNTY LOP **Entity Name:**

Affiliation Address: 3880 LEMON ST SUITE 200

Affiliation City: **RIVERSIDE** Affiliation State: CA

Affiliation Phone: 9519558980.

L45 **UNOCAL #4118** LUST U001573553 **ENE** 437 W RAMSEY ST **SWEEPS UST** N/A 1/4-1/2 BANNING, CA 92220 **HIST UST**

0.469 mi.

Site 1 of 2 in cluster L 2475 ft. RIVERSIDE CO. LUST: Relative:

Lower Name: UNOCAL #4118 Address: 437 W RAMSEY ST Actual: City,State,Zip: BANNING, CA 2360 ft.

Region: **RIVERSIDE** Facility ID: 93938 Employee: Brown Site Closed: Yes Case Type: Soil only

Facility Status: closed/action completed Casetype Decode: Soil only is impacted Fstatus Decode: Closed/Action completed

Direction Distance

EDR ID Number Elevation Site Database(s) **EPA ID Number**

UNOCAL #4118 (Continued)

U001573553

SWEEPS UST:

UNOCAL #4118 Name: 437 W RAMSEY ST Address:

City: **BANNING** Status: Active 17848 Comp Number: Number:

Board Of Equalization: 44-001057

Referral Date: 11-19-92 Action Date: 11-19-92 Created Date: 02-29-88 Owner Tank Id: 4118-34

SWRCB Tank Id: 33-000-017848-000001

Tank Status: Capacity: 550 Active Date: 11-19-92 Tank Use: OIL STG: W

Content: WASTE OIL

Number Of Tanks:

UNOCAL #4118 Name: Address: 437 W RAMSEY ST

BANNING City: Status: Active Comp Number: 17848 Number:

Board Of Equalization: 44-001057 Referral Date: 11-19-92 11-19-92 Action Date: Created Date: 02-29-88 Owner Tank Id: 4118-22

33-000-017848-000002 SWRCB Tank Id:

Tank Status:

10000 Capacity: Active Date: 11-19-92 M.V. FUEL Tank Use:

STG:

REG UNLEADED Content:

UNOCAL #4118 Name: Address: 437 W RAMSEY ST

City: **BANNING** Status: Active Comp Number: 17848 Number:

Board Of Equalization: 44-001057 Referral Date: 11-19-92 11-19-92 Action Date: Created Date: 02-29-88 Owner Tank Id: 4118-11

33-000-017848-000003 SWRCB Tank Id:

Tank Status: 10000 Capacity: 11-19-92 Active Date: Tank Use: M.V. FUEL

Ρ STG:

Direction Distance

EDR ID Number Elevation Site Database(s) **EPA ID Number**

UNOCAL #4118 (Continued) U001573553

Content: **REG UNLEADED**

HIST UST:

Name: UNION OIL SERVICE STATION 411

Address: 437 W RAMSEY BANNING, CA 92220 City, State, Zip:

File Number: 0001FA63

URL: http://geotracker.waterboards.ca.gov/ustpdfs/pdf/0001FA63.pdf

Region: STATE Facility ID: 00000017848 Facility Type: Gas Station

Contact Name: **GREGORY A NICHOLSON**

Telephone: 7148493719

UNION OIL COMPANY OF CALIFORNI Owner Name:

123 CAMINO DELA REINA Owner Address: SAN DIEGO, CA 92108 Owner City, St, Zip:

Total Tanks: 0003

Tank Num: 001 Container Num: 4118-34 Year Installed: 1968 Tank Capacity: 00000550 Tank Used for: WASTE Type of Fuel: WASTE OIL Leak Detection: None

Tank Num: 002 Container Num: 4118-22 Year Installed: 1968 00010000 Tank Capacity: Tank Used for: **PRODUCT** Type of Fuel: **PREMIUM** Leak Detection: Stock Inventor, 10

Tank Num: 003 Container Num: 4118-11 Year Installed: 1968 Tank Capacity: 00010000 Tank Used for: **PRODUCT** UNLEADED Type of Fuel: Leak Detection: Stock Inventor, 10

Click here for Geo Tracker PDF:

S105022674 L46 **UNOCAL STATION 4118** LUST

ENE 437 RAMSEY HIST UST N/A

BANNING, CA 92220 1/4-1/2

Cortese **HIST CORTESE** 0.469 mi.

2475 ft. Site 2 of 2 in cluster L **CERS**

LUST: Relative: Lower Name: **UNOCAL STATION 4118** Address: 437 WEST RAMSEY STREET Actual: Citv.State.Zip: BANNING, CA 92220 2360 ft.

Lead Agency: RIVERSIDE COUNTY LOP Case Type: LUST Cleanup Site

Geo Track: http://geotracker.waterboards.ca.gov/profile_report.asp?global_id=T0606500727

Direction Distance

EDR ID Number Elevation Site Database(s) **EPA ID Number**

UNOCAL STATION 4118 (Continued)

S105022674

Global Id: T0606500727 33.9255825142536 Latitude: Longitude: -116.881496837504 Status: Completed - Case Closed

Status Date: 04/14/1994 Case Worker: RIV 7T2220013 RB Case Number:

RIVERSIDE COUNTY LOP Local Agency: File Location: Local Agency Warehouse

Local Case Number: 93938

Potential Media Affect: **Under Investigation**

Potential Contaminants of Concern: Gasoline

LUST:

T0606500727 Global Id:

Contact Type: Regional Board Caseworker

Contact Name: Phan Le

Organization Name: COLORADO RIVER BASIN RWQCB (REGION 7) Address: 73720 FRED WARING DRIVE SUITE #100

City: PALM DESERT

Email: phan.le@waterboards.ca.gov

Phone Number: 7607768974

Global Id: T0606500727

Local Agency Caseworker Contact Type: Riverside County LOP Contact Name: RIVERSIDE COUNTY LOP Organization Name: Address: 3880 LEMON ST SUITE 200

City: **RIVERSIDE** Phone Number: 9519558980

LUST:

Global Id: T0606500727 Action Type: Other 10/05/1993 Date: Action: Leak Reported

Global Id: T0606500727 **ENFORCEMENT** Action Type: Date: 04/13/1994

File review - #RCDEH Upload Site File 10/30/2015 Action:

Global Id: T0606500727 Action Type: Other Date: 10/05/1993 Action: Leak Stopped

T0606500727 Global Id: Action Type: **ENFORCEMENT** 04/14/1994 Date:

Action: Closure/No Further Action Letter - #Riv Co Closure

Global Id: T0606500727 Action Type: Other 10/04/1993 Date: Action: Leak Discovery Map ID MAP FINDINGS

Direction Distance

Elevation Site Database(s) EPA ID Number

UNOCAL STATION 4118 (Continued)

S105022674

EDR ID Number

LUST:

Global Id: T0606500727

Status: Open - Case Begin Date

Status Date: 10/04/1993

Global Id: T0606500727

Status: Completed - Case Closed

Status Date: 04/14/1994

LUST REG 7:

Region: 7

Status: 9 - Case Closed Case Num: 7T2220013

Substance: Gasoline - Automotive

ID: 1234

Global ID: T0606500727 Lead Agency: Local Agency

Case Worker: RT

HIST UST:

Name: STATION 4118
Address: 437 WEST RAMSEY
City,State,Zip: BANNING, CA 92220

File Number: 0001FA72

URL: http://geotracker.waterboards.ca.gov/ustpdfs/pdf/0001FA72.pdf

Click here for Geo Tracker PDF:

CORTESE:

Name: UNOCAL STATION 4118 Address: 437 WEST RAMSEY STREET

City,State,Zip: BANNING, CA 92220

 Region:
 CORTESE

 Global ID:
 T0606500727

Site/Facility Type: LUST CLEANUP SITE

Cleanup Status: COMPLETED - CASE CLOSED

Flag: active File Name: Active Open

HIST CORTESE:

edr_fname: UNOCAL STATION 4118

edr_fadd1: 437 RAMSEY
City,State,Zip: BANNING, CA 92220

Region: CORTESE
Facility County Code: 33
Reg By: LTNKA
Reg Id: 7T2220013

CERS:

Name: UNOCAL STATION 4118
Address: 437 WEST RAMSEY STREET

City,State,Zip: BANNING, CA 92220

Direction Distance

EDR ID Number Elevation Site Database(s) **EPA ID Number**

UNOCAL STATION 4118 (Continued)

S105022674

S118757290

N/A

Site ID: 210646 T0606500727 CERS ID:

CERS Description: Leaking Underground Storage Tank Cleanup Site

Affiliation:

Affiliation Type Desc: Regional Board Caseworker

Phan Le - COLORADO RIVER BASIN RWQCB (REGION 7) **Entity Name:**

Affiliation Address: 73720 FRED WARING DRIVE SUITE #100

PALM DESERT Affiliation City:

Affiliation State: CA

Affiliation Phone: 7607768974,

Affiliation Type Desc: Local Agency Caseworker

Entity Name: Riverside County LOP - RIVERSIDE COUNTY LOP

3880 LEMON ST SUITE 200 Affiliation Address:

Affiliation City: **RIVERSIDE**

Affiliation State: CA

9519558980. Affiliation Phone:

14-ACRE PROPERTY FOR FUTURE ELEMENTARY SCHOOL M47

ENVIROSTOR ESE W. OF BANNING HS & SOUTH OF WESTWARD AVE. SCH

BANNING, CA 92220

1/2-1

0.682 mi.

3599 ft. Site 1 of 2 in cluster M

Relative: **ENVIROSTOR:**

14-ACRE PROPERTY FOR FUTURE ELEMENTARY SCHOOL Lower Name:

Address: W. OF BANNING HS & SOUTH OF WESTWARD AVE. Actual: BANNING, CA 92220

City,State,Zip: 2285 ft.

Facility ID: 60002115 Status: No Action Required

Status Date: 01/15/2015 404906 Site Code:

School Investigation Site Type:

Site Type Detailed: School Acres: 14 NO NPL: **SMBRP** Regulatory Agencies: Lead Agency: **SMBRP**

Program Manager: Johnson Abraham Supervisor: Shahir Haddad

Southern California Schools & Brownfields Outreach Division Branch:

Assembly: 42 Senate: 23 Restricted Use: NO

NONE SPECIFIED Site Mgmt Req: Funding: School District Latitude: 33.91807 Longitude: -116.8781

APN: 543-040-001, 543-040-002

Past Use: NONE

Potential COC: **Under Investigation** Confirmed COC: **Under Investigation**

Potential Description: NMA

Alias Name: 543-040-001 Alias Type: APN 543-040-002 Alias Name:

Map ID MAP FINDINGS

Direction Distance

Elevation Site Database(s) EPA ID Number

14-ACRE PROPERTY FOR FUTURE ELEMENTARY SCHOOL (Continued)

S118757290

EDR ID Number

Alias Type: APN Alias Name: 404906

Alias Type: Project Code (Site Code)

Alias Name: 60002115

Alias Type: Envirostor ID Number

Completed Info:

Completed Area Name: PROJECT WIDE Completed Document Type: Phase 1 Completed Date: 01/15/2015

Completed Area Name: PROJECT WIDE
Completed Document Type: Other Report
Completed Date: 10/14/2014

Comments: Phase I Application received via email on 10/13/2014; hard copy

received on 10/20/2014.

SCH:

Name: 14-ACRE PROPERTY FOR FUTURE ELEMENTARY SCHOOL

Address: W. OF BANNING HS & SOUTH OF WESTWARD AVE.

City, State, Zip: BANNING, CA 92220

Facility ID: 60002115

Site Type: School Investigation

Site Type Detail: School

Site Mgmt. Req.: NONE SPECIFIED

Acres: 14
National Priorities List: NO
Cleanup Oversight Agencies: SMBRP
Lead Agency: SMBRP

Lead Agency Description: DTSC - Site Cleanup Program

Project Manager: Johnson Abraham Supervisor: Shahir Haddad

Division Branch: Southern California Schools & Brownfields Outreach

 Site Code:
 404906

 Assembly:
 42

 Senate:
 23

Status: No Action Required

Status Date: 01/15/2015

Restricted Use: NO

Funding: School District Latitude: 33.91807 Longitude: -116.8781

APN: 543-040-001, 543-040-002

Past Use: NONE

Potential COC: Under Investigation Confirmed COC: Under Investigation

Potential Description: NMA
Alias Name: 543-040-001
Alias Type: APN
Alias Name: 543-040-002
Alias Type: APN

Alias Type: Project Code (Site Code)

404906

Alias Name: 60002115

Alias Name:

Alias Type: Envirostor ID Number

Direction Distance

EDR ID Number Elevation Site Database(s) **EPA ID Number**

14-ACRE PROPERTY FOR FUTURE ELEMENTARY SCHOOL (Continued)

S118757290

Completed Info:

PROJECT WIDE Completed Area Name: Completed Document Type: Phase 1 Completed Date: 01/15/2015

PROJECT WIDE Completed Area Name: Completed Document Type: Other Report Completed Date: 10/14/2014

Comments: Phase I Application received via email on 10/13/2014; hard copy

received on 10/20/2014.

M48 RIVERSIDE COUNTY OFFICE OF EDUCATION, BANNING HS-RO **ENVIROSTOR** S113057762

ESE 100 W WESTWARD AVE SCH N/A 1/2-1 BANNING, CA 92220 **HAZNET**

0.696 mi.

3675 ft. Site 2 of 2 in cluster M

CERS HWTS

ENVIROSTOR: Relative:

Lower Name: BANNING HIGH SCHOOL 100 WEST WESTWARD AVENUE Address: Actual: City,State,Zip: BANNING, CA 92220 2284 ft.

> Facility ID: 60002529

Status: No Action Required Status Date: 09/07/2017 Site Code: 404943

Site Type: School Investigation

Site Type Detailed: School 50.69 Acres: NPL: NO Regulatory Agencies: **SMBRP** Lead Agency: **SMBRP**

Johnson Abraham Program Manager: Supervisor: Shahir Haddad

Division Branch: Southern California Schools & Brownfields Outreach

, 42 Assembly: Senate: , 23 Restricted Use: NO

NONE SPECIFIED Site Mgmt Req: School District Funding: Latitude: 33.91809 Longitude: -116.8781

APN: NONE SPECIFIED

Past Use: NONE

Potential COC: NONE SPECIFIED No Contaminants found

Confirmed COC: 31000-NO Potential Description: NMA Alias Name: 404943

Alias Type: Project Code (Site Code)

Alias Name: 60002529

Envirostor ID Number Alias Type:

Completed Info:

Completed Area Name: PROJECT WIDE Completed Document Type: Fieldwork Completed Date: 09/07/2017

Completed Area Name: PROJECT WIDE

Direction Distance

EDR ID Number Elevation Site Database(s) **EPA ID Number**

RIVERSIDE COUNTY OFFICE OF EDUCATION, BANNING HS-ROP (Continued)

S113057762

Completed Document Type: Phase 1 Completed Date: 09/07/2017

Comments: DTSC approved the Site with a recommendation "No Action Required at

the Site.'

Completed Area Name: PROJECT WIDE

Cost Recovery Closeout Memo Completed Document Type:

Completed Date: 05/31/2018

SCH:

BANNING HIGH SCHOOL Name:

Address: 100 WEST WESTWARD AVENUE

City,State,Zip: BANNING, CA 92220

Facility ID: 60002529 Site Type: School Investigation

Site Type Detail: School

Site Mgmt. Req.: NONE SPECIFIED

Acres: 50.69 National Priorities List: NO Cleanup Oversight Agencies: **SMBRP** Lead Agency: **SMBRP**

DTSC - Site Cleanup Program Lead Agency Description:

Project Manager: Johnson Abraham Supervisor: Shahir Haddad

Division Branch: Southern California Schools & Brownfields Outreach

Site Code: 404943 Assembly: , 42 , 23 Senate:

No Action Required Status:

Status Date: 09/07/2017

Restricted Use: NO

School District Funding: 33.91809 Latitude: Longitude: -116.8781

APN: NONE SPECIFIED

Past Use: NONE

Potential COC: NONE SPECIFIED, No Contaminants found

31000-NO Confirmed COC: Potential Description: NMA Alias Name: 404943

Alias Type: Project Code (Site Code)

Alias Name: 60002529

Alias Type: **Envirostor ID Number**

Completed Info:

PROJECT WIDE Completed Area Name: Completed Document Type: Fieldwork Completed Date: 09/07/2017

Completed Area Name: PROJECT WIDE Completed Document Type: Phase 1 Completed Date: 09/07/2017

Comments: DTSC approved the Site with a recommendation "No Action Required at

the Site.'

Map ID MAP FINDINGS

Direction Distance

Elevation Site Database(s) EPA ID Number

RIVERSIDE COUNTY OFFICE OF EDUCATION, BANNING HS-ROP (Continued)

S113057762

EDR ID Number

Completed Area Name: PROJECT WIDE

Completed Document Type: Cost Recovery Closeout Memo

Completed Date: 05/31/2018

HAZNET:

Name: RIVERSIDE COUNTY OFFICE OF EDUCATION, BANNING HS-ROP

Address: 100 W WESTWARD AVE City, State, Zip: BANNING, CA 922200000

Contact: RON VITO
Telephone: 9518266797
Mailing Address: PO BOX 868

Year: 2011

 Gepaid:
 CAL000094323

 TSD EPA ID:
 CAD982444481

CA Waste Code: 352 - Other organic solids

Disposal Method: H141 - Storage, Bulking, And/Or Transfer Off Site--No

Treatment/Reovery (H010-H129) Or (H131-H135)

Tons: 0.016

Year: 2010

 Gepaid:
 CAL000094323

 TSD EPA ID:
 TXD982560294

CA Waste Code: 551 - Laboratory waste chemicals

Disposal Method:

Tons: 0.0415

Year: 2006

 Gepaid:
 CAL000094323

 TSD EPA ID:
 CAD008364432

CA Waste Code: 331 - Off-specification, aged or surplus organics
Disposal Method: H141 - Storage, Bulking, And/Or Transfer Off Site--No

Treatment/Reovery (H010-H129) Or (H131-H135)

Tons: 0.02

Year: 2006

 Gepaid:
 CAL000094323

 TSD EPA ID:
 CAD008364432

CA Waste Code: 331 - Off-specification, aged or surplus organics

Disposal Method: H061 - Fuel Blending Prior To Energy Recovery At Another Site

Tons: 0.015

Year: 2006

 Gepaid:
 CAL000094323

 TSD EPA ID:
 WAD991281767

CA Waste Code: 551 - Laboratory waste chemicals

Disposal Method: H141 - Storage, Bulking, And/Or Transfer Off Site--No

Treatment/Reovery (H010-H129) Or (H131-H135)

Tons: 0.005

Year: 2006

 Gepaid:
 CAL000094323

 TSD EPA ID:
 WAD991281767

CA Waste Code: 343 - Unspecified organic liquid mixture

Disposal Method: H141 - Storage, Bulking, And/Or Transfer Off Site--No Treatment/Reovery (H010-H129) Or (H131-H135)

Direction Distance

EDR ID Number Elevation Site Database(s) **EPA ID Number**

RIVERSIDE COUNTY OFFICE OF EDUCATION, BANNING HS-ROP (Continued)

S113057762

Tons: 0.005

2006 Year:

Gepaid: CAL000094323 TSD EPA ID: CAD008364432

CA Waste Code: 181 - Other inorganic solid waste

Disposal Method: H141 - Storage, Bulking, And/Or Transfer Off Site--No

Treatment/Reovery (H010-H129) Or (H131-H135)

0.005 Tons:

2005 Year:

CAL000094323 Gepaid: TSD EPA ID: CAL000161743

CA Waste Code: 223 - Unspecified oil-containing waste

Disposal Method: R01 - Recycler

Tons: 0.1251

Additional Info:

Year: 2006

CAL000094323 Gen EPA ID:

Shipment Date: 20061121

3/30/2007 13:32:48 Creation Date:

Receipt Date: 20061122 Manifest ID: 000500228JJK Trans EPA ID: CAD008364432 Trans Name: **RHO-CHEM** TSDF EPA ID: CAD008364432

RHO-CHEM CORPORATION Trans Name:

Waste Code Description: 331 - Off-specification, aged, or surplus organics

RCRA Code:

H061 - Fuel Blending Prior To Energy Recovery At Another Site Meth Code:

Quantity Tons: 0.015 Waste Quantity: 30 Р Quantity Unit:

Shipment Date: 20061121

3/30/2007 13:32:48 Creation Date:

Receipt Date: 20061122 000500228JJK Manifest ID: Trans EPA ID: CAD008364432 Trans Name: **RHO-CHEM** TSDF EPA ID: CAD008364432

RHO-CHEM CORPORATION Trans Name:

Waste Code Description: 331 - Off-specification, aged, or surplus organics Meth Code: H141 - Storage, Bulking, And/Or Transfer Off Site--No

Treatment/Reovery (H010-H129) Or (H131-H135)

Quantity Tons: 0.02 Waste Quantity: 40 Quantity Unit: Ρ

Shipment Date: 20061121

10/30/2008 18:30:24 Creation Date:

Receipt Date: 20061215 Manifest ID: 000500230JJK Trans EPA ID: CAD008364432

Direction Distance

EDR ID Number Elevation Site Database(s) **EPA ID Number**

RIVERSIDE COUNTY OFFICE OF EDUCATION, BANNING HS-ROP (Continued)

S113057762

Trans Name: **RHO-CHEM** Trans 2 EPA ID: UTR000007708 Trans 2 Name: SLT EXPRESS TSDF EPA ID: WAD991281767

Trans Name: BURLINGTON ENVIRONMENTAL INC KENT FACILITY

Waste Code Description: 343 - Unspecified organic liquid mixture

RCRA Code: P075

Meth Code: H141 - Storage, Bulking, And/Or Transfer Off Site--No

Treatment/Reovery (H010-H129) Or (H131-H135)

Quantity Tons: 0.005 Waste Quantity: 10 Quantity Unit: Р

Shipment Date: 20061121

Creation Date: 10/30/2008 18:30:24

Receipt Date: 20061215 Manifest ID: 000500230JJK Trans EPA ID: CAD008364432 Trans Name: **RHO-CHEM** Trans 2 EPA ID: UTR000007708 Trans 2 Name: SLT EXPRESS TSDF EPA ID: WAD991281767

BURLINGTON ENVIRONMENTAL INC KENT FACILITY Trans Name: Waste Code Description: 551 - Laboratory waste chemicals 561 Detergent and soap

RCRA Code: D003

Meth Code: H141 - Storage, Bulking, And/Or Transfer Off Site--No

Treatment/Reovery (H010-H129) Or (H131-H135)

Quantity Tons: 0.005 Waste Quantity: 10 Quantity Unit: Additional Code 1: D002

Shipment Date: 20061121

Creation Date: 3/30/2007 13:32:48

Receipt Date: 20061122 Manifest ID: 000500228JJK Trans EPA ID: CAD008364432 Trans Name: **RHO-CHEM** TSDF EPA ID: CAD008364432

RHO-CHEM CORPORATION Trans Name:

Waste Code Description: 181 - Other inorganic solid waste Organics

RCRA Code:

Meth Code: H141 - Storage, Bulking, And/Or Transfer Off Site--No

Treatment/Reovery (H010-H129) Or (H131-H135)

0.005 Quantity Tons: Waste Quantity: 10 Quantity Unit: Ρ

Additional Info:

Year: 2011

Gen EPA ID: CAL000094323

Shipment Date: 20110107

Creation Date: 2/23/2011 18:30:25 Receipt Date: 20110117

Manifest ID: 007572656JJK Trans EPA ID: CAR000206086

Direction Distance

EDR ID Number Elevation Site Database(s) **EPA ID Number**

RIVERSIDE COUNTY OFFICE OF EDUCATION, BANNING HS-ROP (Continued)

S113057762

Trans Name: NORTH STATE ENVIRONMENTAL

TSDF EPA ID: CAD982444481

FILTER RECYCLING SERVICES INC Trans Name:

Waste Code Description: 352 - Other organic solids

Meth Code: H141 - Storage, Bulking, And/Or Transfer Off Site--No

Treatment/Reovery (H010-H129) Or (H131-H135)

Quantity Tons: 0.016 Waste Quantity: 32 Quantity Unit: Ρ

Additional Info:

Year: 2005

Gen EPA ID: CAL000094323

Shipment Date: 20051214 Creation Date: 1/4/2007 18:30:12 Receipt Date: 20051214 Manifest ID: 24774596 Trans EPA ID: CAR000007013

CLEARWATER ENVIRONMENTAL Trans Name:

TSDF EPA ID: CAL000161743

Trans Name: ALVISO INDEPENDENT OIL

TSDF Alt EPA ID: CAL000161743

Waste Code Description: 223 - Unspecified oil-containing waste

Meth Code: R01 - Recycler Quantity Tons: 0.1251

Waste Quantity: 30 Quantity Unit: G

Additional Info:

Year: 2010

Gen EPA ID: CAL000094323

Shipment Date: 20100107

Creation Date: 12/3/2012 22:15:55 Manifest ID: 007572655JJK Trans EPA ID: CAR000206086

NORTH STATE ENVIRONMENTAL Trans Name:

TSDF EPA ID: TXD982560294

NSSI/SOURCES & SERVICES INC Trans Name:

Waste Code Description: 551 - Laboratory waste chemicals 561 Detergent and soap

RCRA Code: U239 Meth Code: - Not reported

Quantity Tons: 0.014 Waste Quantity: 28 Quantity Unit: Ρ Additional Code 1: U019 Additional Code 2: D018 Additional Code 3: D001

Shipment Date: 20100107 12/3/2012 22:15:55 Creation Date: Manifest ID: 007572655JJK Trans EPA ID: CAR000206086

NORTH STATE ENVIRONMENTAL Trans Name:

TSDF EPA ID: TXD982560294

Direction Distance

EDR ID Number Elevation Site Database(s) **EPA ID Number**

RIVERSIDE COUNTY OFFICE OF EDUCATION, BANNING HS-ROP (Continued)

S113057762

Trans Name: NSSI/SOURCES & SERVICES INC

Waste Code Description: 551 - Laboratory waste chemicals 561 Detergent and soap

Meth Code: - Not reported **Quantity Tons:** 0.0045 Waste Quantity: 9 Quantity Unit: Ρ

Shipment Date: 20100107

Creation Date: 12/3/2012 22:15:55 Manifest ID: 007572655JJK Trans EPA ID: CAR000206086

Trans Name: NORTH STATE ENVIRONMENTAL

TSDF EPA ID: TXD982560294

Trans Name: NSSI/SOURCES & SERVICES INC

Waste Code Description: 551 - Laboratory waste chemicals 561 Detergent and soap

RCRA Code: D002

Meth Code: - Not reported **Quantity Tons:** 0.006 Waste Quantity: 12 Р **Quantity Unit:**

Shipment Date: 20100107

Creation Date: 12/3/2012 22:15:55 Manifest ID: 007572655JJK Trans EPA ID: CAR000206086

Trans Name: NORTH STATE ENVIRONMENTAL

TSDF EPA ID: TXD982560294

Trans Name: NSSI/SOURCES & SERVICES INC

Waste Code Description: 551 - Laboratory waste chemicals 561 Detergent and soap

RCRA Code: U122

Meth Code: - Not reported Quantity Tons: 0.017

Waste Quantity: 34 Quantity Unit: P Additional Code 1: D001

CERS:

Name: BANNING HIGH SCHOOL 100 WEST WESTWARD AVENUE Address:

BANNING, CA 92220 City,State,Zip:

Site ID: 606171 CERS ID: 60002529

CERS Description: School Investigation

Affiliation:

Affiliation Type Desc: Supervisor **Entity Name:** Shahir Haddad

Affiliation Phone:

Affiliation Type Desc: Lead Project Manager Entity Name: Johnson Abraham

Affiliation Phone:

Name: BANNING USD-BANNING HIGH SCHOOL

100 W WESTWARD AVE Address: City, State, Zip: BANNING, CA 92220

Map ID MAP FINDINGS

Direction Distance

Elevation Site Database(s) EPA ID Number

RIVERSIDE COUNTY OFFICE OF EDUCATION, BANNING HS-ROP (Continued)

S113057762

EDR ID Number

Site ID: 420531 CERS ID: 10731409

CERS Description: Chemical Storage Facilities

Violations:

Site ID: 420531

Site Name: Banning USD-Banning High School

Violation Date: 11-30-2021

Citation: HSC 6.95 25508(a)(3 - California Health and Safety Code, Chapter 6.95,

Section(s) 25508(a)(3

Violation Description: Failure to report program data electronically.

Violation Notes: OBSERVATION: The owner/operator page submitted with the most recent

hazardous materials business plan was incorrect. Specifically, the page submitted does not include Secondary Emergency Contact information CORRECTIVE ACTION: Owner/operator shall complete and submit an updated owner/operator page in the statewide information management system (e.g. CERS) at http://cers.calepa.ca.gov.

Violation Division: Riverside County Department of Env Health

Violation Program: HMRRP Violation Source: CERS,

Site ID: 420531

Site Name: Banning USD-Banning High School

Violation Date: 11-30-2021

Citation: HSC 6.95 25505(a)(4) - California Health and Safety Code, Chapter

6.95, Section(s) 25505(a)(4)

Violation Description: Failure to provide initial and annual training to all employees in

safety procedures in the event of a release or threatened release of a hazardous material or failure to document and maintain training

records for a minimum of three years.

Violation Notes: OBSERVATION: No training records observed/provided during inspection.

CORRECTIVE ACTION: Owner/operator shall provide training to all employees. Documentation shall be retained and be made available for inspection for a minimum period of 3 years from the date of the training. Documentation can be emailed to: rsgarcia@rivco.org, faxed

to: 951-791-1778, or I can stop by to review in-person.

Violation Division: Riverside County Department of Env Health

Violation Program: HMRRP Violation Source: CERS,

Site ID: 420531

Site Name: Banning USD-Banning High School

Violation Date: 04-01-2021

Citation: HSC 6.95 25508.2 - California Health and Safety Code, Chapter 6.95,

Section(s) 25508.2

Violation Description: Failure to annually review and electronically certify that the

business plan is complete and accurate on or before the annual due

date

Violation Notes: Returned to compliance on 04/15/2021.
Violation Division: Riverside County Department of Env Health

Violation Program: HMRRP Violation Source: CERS,

Site ID: 420531

Site Name: Banning USD-Banning High School

Violation Date: 11-30-2021

Citation: HSC 6.95 25505(c) - California Health and Safety Code, Chapter 6.95,

Section(s) 25505(c)

Map ID MAP FINDINGS

Direction Distance Elevation

vation Site Database(s) EPA ID Number

RIVERSIDE COUNTY OFFICE OF EDUCATION, BANNING HS-ROP (Continued)

S113057762

EDR ID Number

Violation Description: Failure to have a business plan readily available to personnel of the

business or the unified program facility with responsibilities for

emergency response or training.

Violation Notes: OBSERVATION: Facility personnel were unable to access/locate a current

copy of the business plan during the inspection. CORRECTIVE ACTION: Owner/operator shall ensure a current copy of the hazardous materials

business plan is readily available on site at all times when the

facility is staffed.

Violation Division: Riverside County Department of Env Health

Violation Program: HMRRP Violation Source: CERS,

Site ID: 420531

Site Name: Banning USD-Banning High School

Violation Date: 11-30-2021 Citation: Un-Specified

Violation Description: Business Plan Program - Operations/Maintenance - General Local

Ordinance

Violation Notes: OBSERVATION: Required NFPA-704 signs were not posted by generators.

CORRECTIVE ACTION: Owner/operator shall research chemical safety data

sheets and post proper NFPA-704 signs. Pictures can be emailed to: rsgarcia@rivco.org, faxed to: 951-791-1778, or I can stop by to review

in-person.

Violation Division: Riverside County Department of Env Health

Violation Program: HMRRP Violation Source: CERS,

Site ID: 420531

Site Name: Banning USD-Banning High School

Violation Date: 11-30-2021

Citation: HSC 6.95 25508(a)(1) - California Health and Safety Code, Chapter

6.95, Section(s) 25508(a)(1)

Violation Description: Failure to complete and electronically submit a business plan when

storing/handling a hazardous material at or above reportable

quantities.

Violation Notes: OBSERVATION: An incomplete Business Plan was submitted into the

statewide information management system. Specifically, Business Owner/Operator Identification page is missing Secondary Emergency contact information. CORRECTIVE ACTION: Owner/operator shall submit

all required Business Plan sections into the statewide information management system (e.g. CERS) at http://cers.calepa.ca.gov.

Violation Division: Riverside County Department of Env Health

Violation Program: HMRRP Violation Source: CERS,

Site ID: 420531

Site Name: Banning USD-Banning High School

Violation Date: 11-30-2021

Citation: HSC 6.95 25508(a)(3) - California Health and Safety Code, Chapter

6.95, Section(s) 25508(a)(3)

Violation Description: Failure to complete and electronically submit a site map with all

required content.

Violation Notes: OBSERVATION: Site map submitted in CERS was missing the location of

the back-up generator located near the stadium. CORRECTIVE ACTION: Owner/operator shall complete an annotated site map which includes all elements outlined in CA Health and Safety Code: north orientation, loading areas, internal roads, adjacent streets, storm and sewer

Map ID MAP FINDINGS

Direction Distance

Elevation Site Database(s) **EPA ID Number**

RIVERSIDE COUNTY OFFICE OF EDUCATION, BANNING HS-ROP (Continued)

S113057762

EDR ID Number

drain, access and exit points, emergency shut offs, evacuation staging areas, hazardous material handling and storage areas, and emergency response equipment. Submit site map into the statewide information management system (e.g. CERS) at http://cers.calepa.ca.gov.

Violation Division: Riverside County Department of Env Health

Violation Program: **HMRRP** Violation Source: CERS,

420531 Site ID:

Site Name: Banning USD-Banning High School

11-30-2021 Violation Date:

HSC 6.95 25508(a)(3) - California Health and Safety Code, Chapter Citation:

6.95, Section(s) 25508(a)(3)

Violation Description: Failure to complete and electronically submit hazardous material

inventory information for all reportable hazardous materials on site

at or above reportable quantities.

OBSERVATION: The most recent business plan submission in the statewide Violation Notes:

> information management system (CERS) failed to account for both back-up generators found on-site. Current inventory page for diesel accounts only for generator located near multi-purpose room/electric room. CORRECTIVE ACTION: Owner/operator shall complete a chemical

inventory page for all reportable hazardous materials on site and submit to the statewide information management system (e.g. CERS) at

http://cers.calepa.ca.gov.

Violation Division: Riverside County Department of Env Health

Violation Program: **HMRRP** Violation Source: CERS,

Evaluation:

Eval General Type: Compliance Evaluation Inspection

Eval Date: 12-05-2018

Violations Found: No

Eval Type: Routine done by local agency

Eval Division: Riverside County Department of Env Health

Eval Program: **HMRRP** Eval Source: CERS,

Eval General Type: Other/Unknown Eval Date: 04-01-2021

Violations Found: Yes

Eval Type: Other, not routine, done by local agency **Eval Division:** Riverside County Department of Env Health

Eval Program: **HMRRP** Eval Source: CERS,

Eval General Type: Compliance Evaluation Inspection

Eval Date: 11-30-2021 Violations Found: Yes

Eval Type: Routine done by local agency

Eval Notes: Facility is a high school with pool chemicals, lab chemicals, and

diesel fuel on-site.

Eval Division: Riverside County Department of Env Health

HMRRP Eval Program: **Eval Source:** CERS,

Coordinates:

Map ID MAP FINDINGS

Direction Distance

Elevation Site Database(s) EPA ID Number

RIVERSIDE COUNTY OFFICE OF EDUCATION, BANNING HS-ROP (Continued)

S113057762

EDR ID Number

Site ID: 420531

Facility Name: Banning USD-Banning High School

Env Int Type Code: HMBP
Program ID: 10731409

Ref Point Type Desc: Center of a facility or station.,

Latitude: 33.918040 Longitude: -116.877850

Affiliation:

Affiliation Type Desc: CUPA District

Entity Name: Riverside Cnty Env Health

Affiliation Address: 4065 County Circle Drive, Room 104

Affiliation City: Riverside
Affiliation State: CA
Affiliation Zip: 92503

Affiliation Phone: (951) 358-5055,

Affiliation Type Desc: Environmental Contact Entity Name: Cornell Williams
Affiliation Address: 161 W Williams Street

Affiliation City: Banning
Affiliation State: CA
Affiliation Zip: 92220
Affiliation Phone: ,

Affiliation Type Desc: Identification Signer Entity Name: Cornell Williams Entity Title: Director of MOT

Affiliation Phone: ,

Affiliation Type Desc:
Entity Name:

Affiliation Address:

Legal Owner
Banning USD
161 W Williams Street

Affiliation City:

Affiliation State:

CA

Affiliation Country:

United States

Affiliation Zip:

92220

Affiliation Phone:

(951) 922-0278,

Affiliation Type Desc: Parent Corporation

Entity Name: Banning Unified School Dist-MOT

Affiliation Phone: ,

Affiliation Type Desc: Document Preparer Entity Name: Leslie Heaviside

Affiliation Phone: ,

Affiliation Type Desc: Operator
Entity Name: Matt Valdivia
Affiliation Phone: (951) 922-0285,

Affiliation Type Desc: Facility Mailing Address
Entity Name: Mailing Address
Affiliation Address: 100 W Westward Ave

Affiliation City: Banning
Affiliation State: CA
Affiliation Zip: 92220

Direction Distance

EDR ID Number Elevation Site Database(s) **EPA ID Number**

RIVERSIDE COUNTY OFFICE OF EDUCATION, BANNING HS-ROP (Continued)

S113057762

Affiliation Phone:

HWTS:

RIVERSIDE COUNTY OFFICE OF EDUCATION, BANNING HS-ROP Name:

100 W WESTWARD AVE Address: BANNING, CA 92220 City,State,Zip: EPA ID: CAL000094323 Inactive Date: 06/30/2014 Create Date: 10/16/1992 Mailing Address: **PO BOX 868**

Mailing City, State, Zip: RIVERSIDE, CA 92502

Owner Name: RIVERSIDE COUNTY SUPER OF SCHO

Owner Address: 3939 13TH ST

Owner City, State, Zip: **RIVERSIDE, CA 925013505**

Contact Name: **RON VITO** Contact Address: PO BOX 868

City, State, Zip: RIVERSIDE, CA 92502

Facility Status: Inactive Facility Type: **PERMANENT** Category: STATE Latitude: 33.918101 Longitude: -116.878129

NAICS:

CAL000094323 EPA ID:

Create Date: 2002-03-14 16:36:27.000

NAICS Code: 61111

NAICS Description: Elementary and Secondary Schools

1992-10-16 00:00:00 Issued EPA ID Date: Inactive Date: 2014-06-30 00:00:00

Facility Name: RIVERSIDE COUNTY OFFICE OF EDUCATION, BANNING HS-ROP

Facility Address: 100 W WESTWARD AVE

Facility City: **BANNING** Facility State: CA Facility Zip: 922200000 Count: 6 records. ORPHAN SUMMARY

City	EDR ID	Site Name	Site Address	Zip	Database(s)	
BANNING	S121622301	BANNING ADJACENT PROPERTY	300 BLOCK OF EAST LINCOLN ST		CIWQS	
BANNING	S121622313	BANNING SUBSTATION EXTENSION	300 BLOCK OF E LINCOLN ST	92220	CIWQS	
BANNING	S128658795	BANNING	GILMAN STREET AND WYTE WAY	92220	NPDES	
BANNING	S112942850	SOUTHERN CALIFORNIA EDISON CO, BAN	LAT -116.886304, LNG 33.9555 L	92220	HAZNET, HWTS	
BANNING	1016424438	SCE BANNING SUBSTATION	LINCOLN ST 1/4 MILE EAST OF SA	92220	FINDS	
RIVERSIDE COUNTY	1023264791	FRENCH VALLEY INDUSTRIAL CENTER	NORTHWEST CORNER OF INTERSECTI		FINDS	

St	Acronym	Full Name	Government Agency	Gov Date	Arvl. Date	Active Date
CA	AQUEOUS FOAM	Former Fire Training Facility Assessments Listing	State Water Resources Control Board	02/20/2020	12/10/2021	02/25/2022
CA	AST	Aboveground Petroleum Storage Tank Facilities	California Environmental Protection Agency	07/06/2016	07/12/2016	09/19/2016
CA	BROWNFIELDS	Considered Brownfieds Sites Listing	State Water Resources Control Board	03/21/2022	03/21/2022	06/14/2022
CA	CA BOND EXP. PLAN	Bond Expenditure Plan	Department of Health Services	01/01/1989	07/27/1994	08/02/1994
CA	CA FID UST	Facility Inventory Database	California Environmental Protection Agency	10/31/1994	09/05/1995	09/29/1995
CA	CDL	Clandestine Drug Labs	Department of Toxic Substances Control	12/31/2019	01/20/2021	04/08/2021
CA	CERS	CalEPA Regulated Site Portal Data	California Environmental Protection Agency	04/18/2022	04/19/2022	07/12/2022
CA	CERS HAZ WASTE	CERS HAZ WASTE	CalEPA	04/18/2022	04/19/2022	07/12/2022
CA	CERS TANKS	California Environmental Reporting System (CERS) Tanks	California Environmental Protection Agency	04/18/2022	04/19/2022	07/12/2022
CA	CHMIRS	California Hazardous Material Incident Report System	Office of Emergency Services	04/03/2022	04/19/2022	07/12/2022
CA	CIWQS	California Integrated Water Quality System	State Water Resources Control Board	02/28/2022	02/28/2022	05/25/2022
CA	CORTESE	"Cortese" Hazardous Waste & Substances Sites List	CAL EPA/Office of Emergency Information	03/21/2022	03/21/2022	06/14/2022
CA	CPS-SLIC	Statewide SLIC Cases (GEOTRACKER)	State Water Resources Control Board	05/23/2022	05/23/2022	05/24/2022
CA	CUPA LIVERMORE-PLEASANTON		Livermore-Pleasanton Fire Department	12/07/2021	05/09/2022	05/17/2022
CA	DEED	Deed Restriction Listing	DTSC and SWRCB	02/28/2022	02/28/2022	05/25/2022
CA	DRYCLEAN AVAQMD	Antelope Valley Air Quality Management District Drycleaner L	Antelope Valley Air Quality Management Distri	02/24/2022	02/25/2022	05/18/2022
CA	DRYCLEAN SOUTH COAST	South Coast Air Quality Management District Drycleaner Listi	South Coast Air Quality Management District	02/17/2022	02/24/2022	05/18/2022
CA	DRYCLEANERS	Cleaner Facilities	Department of Toxic Substance Control	08/27/2021	09/01/2021	11/19/2021
CA	EMI	Emissions Inventory Data	California Air Resources Board	12/31/2019	06/10/2021	08/27/2021
CA	ENF	Enforcement Action Listing	State Water Resoruces Control Board	04/12/2022	04/19/2022	05/31/2022
CA	ENVIROSTOR	EnviroStor Database	Department of Toxic Substances Control	04/25/2022	04/26/2022	07/15/2022
CA	Financial Assurance 1	Financial Assurance Information Listing	Department of Toxic Substances Control	04/19/2022	04/29/2022	07/15/2022
CA	Financial Assurance 2	Financial Assurance Information Listing	California Integrated Waste Management Board	02/23/2022	02/24/2022	05/18/2022
CA	HAULERS	Registered Waste Tire Haulers Listing	Integrated Waste Management Board	02/15/2022	02/24/2022	05/25/2022
CA	HAZNET	Facility and Manifest Data	California Environmental Protection Agency	12/31/2019	04/15/2020	07/02/2020
CA	HIST CAL-SITES	Calsites Database	Department of Toxic Substance Control	08/08/2005	08/03/2006	08/24/2006
CA	HIST CORTESE	Hazardous Waste & Substance Site List	Department of Toxic Substances Control	04/01/2001	01/22/2009	04/08/2009
CA	HIST UST	Hazardous Substance Storage Container Database	State Water Resources Control Board	10/15/1990	01/25/1991	02/12/1991
CA	HWP	EnviroStor Permitted Facilities Listing	Department of Toxic Substances Control	05/16/2022	05/17/2022	08/03/2022
CA	HWT	Registered Hazardous Waste Transporter Database	Department of Toxic Substances Control	04/05/2022	04/05/2022	06/27/2022
CA	HWTS	Hazardous Waste Tracking System	Department of Toxic Substances Control	04/05/2022	04/05/2022	04/26/2022
CA	ICE	ICE	Department of Toxic Subsances Control	05/16/2022	05/17/2022	08/03/2022
CA	LDS	Land Disposal Sites Listing (GEOTRACKER)	State Water Quality Control Board	05/23/2022	05/23/2022	05/24/2022
CA	LIENS	Environmental Liens Listing	Department of Toxic Substances Control	02/24/2022	02/25/2022	03/09/2022
CA	LUST	Leaking Underground Fuel Tank Report (GEOTRACKER)	State Water Resources Control Board	05/23/2022	05/23/2022	05/24/2022
CA	LUST REG 1	Active Toxic Site Investigation	California Regional Water Quality Control Boa	02/01/2001	02/28/2001	03/29/2001
	LUST REG 2	Fuel Leak List	California Regional Water Quality Control Boa	09/30/2004	10/20/2004	11/19/2004
	LUST REG 3	Leaking Underground Storage Tank Database	California Regional Water Quality Control Boa	05/19/2003	05/19/2003	06/02/2003
_	LUST REG 4	Underground Storage Tank Leak List	California Regional Water Quality Control Boa	09/07/2004	09/07/2004	10/12/2004
	LUST REG 5	Leaking Underground Storage Tank Database	California Regional Water Quality Control Boa	07/01/2004	07/22/2008	07/31/2008
	LUST REG 6L	Leaking Underground Storage Tank Case Listing	California Regional Water Quality Control Boa	09/09/2003	09/10/2003	10/07/2003
	LUST REG 6V	Leaking Underground Storage Tank Case Listing Leaking Underground Storage Tank Case Listing	California Regional Water Quality Control Boa	06/07/2005	06/07/2005	06/29/2005
	LUST REG 7	Leaking Underground Storage Tank Case Listing Leaking Underground Storage Tank Case Listing	California Regional Water Quality Control Boa	02/26/2004	02/26/2004	03/24/2004
	LUST REG 8	Leaking Underground Storage Tanks	California Regional Water Quality Control Boa	02/14/2005	02/20/2004	03/28/2005
	LUST REG 9	Leaking Underground Storage Tank Report	California Regional Water Quality Control Boa	03/01/2001	04/23/2001	05/21/2001
CA	MCS	Military Cleanup Sites Listing (GEOTRACKER)	State Water Resources Control Board	05/23/2022	05/23/2022	05/24/2022
	MILITARY PRIV SITES	Military Privatized Sites (GEOTRACKER)	State Water Resources Control Board	05/23/2022	05/23/2022	06/02/2022
CA	WILLIAM I IMV SILLS	Williary I Tradized Olles (OLOTIVACIVEIV)	State Traduites Control Doald	03/23/2022	03/23/2022	00/02/2022

St	Acronym	Full Name	Government Agency	Gov Date	Arvl. Date	Active Date
CA	MILITARY UST SITES	Military UST Sites (GEOTRACKER)	State Water Resources Control Board	05/23/2022	05/23/2022	06/02/2022
CA	MINES	Mines Site Location Listing	Department of Conservation	03/07/2022	03/08/2022	06/01/2022
CA	MWMP	Medical Waste Management Program Listing	Department of Public Health	02/17/2022	02/28/2022	05/25/2022
CA	NON-CASE INFO	Non-Case Information Sites (GEOTRACKER)	State Water Resources Control Board	05/23/2022	05/23/2022	06/02/2022
CA	NOTIFY 65	Proposition 65 Records	State Water Resources Control Board	03/11/2022	03/15/2022	06/08/2022
CA	NPDES	NPDES Permits Listing	State Water Resources Control Board	05/09/2022	05/09/2022	07/29/2022
CA	OTHER OIL GAS	Other Oil & Gas Projects Sites (GEOTRACKER)	State Water Resources Control Board	05/23/2022	05/23/2022	06/02/2022
CA	PEST LIC	Pesticide Regulation Licenses Listing	Department of Pesticide Regulation	02/28/2022	02/28/2022	05/25/2022
CA	PFAS	PFAS Contamination Site Location Listing	State Water Resources Control Board	03/07/2022	03/08/2022	06/02/2022
CA	PROC	Certified Processors Database	Department of Conservation	03/07/2022	03/08/2022	06/02/2022
CA	PROD WATER PONDS	Produced Water Ponds Sites (GEOTRACKER)	State Water Resources Control Board	05/23/2022	05/23/2022	06/02/2022
CA	PROJECT	Project Sites (GEOTRACKER)	State Water Resources Control Board	05/23/2022	05/23/2022	06/02/2022
CA	RESPONSE	State Response Sites	Department of Toxic Substances Control	04/25/2022	04/26/2022	07/15/2022
CA	RGA LF	Recovered Government Archive Solid Waste Facilities List	Department of Resources Recycling and Recover		07/01/2013	01/13/2014
CA	RGA LUST	Recovered Government Archive Leaking Underground Storage Tan	State Water Resources Control Board		07/01/2013	12/30/2013
CA	SAMPLING POINT	Sampling Point ? Public Sites (GEOTRACKER)	State Water Resources Control Board	05/23/2022	05/23/2022	06/02/2022
CA	SAN FRANCISCO AST	Aboveground Storage Tank Site Listing	San Francisco County Department of Public Hea	05/05/2022	05/06/2022	07/21/2022
CA	SCH	School Property Evaluation Program	Department of Toxic Substances Control	04/25/2022	04/26/2022	07/15/2022
CA	SLIC REG 1	Active Toxic Site Investigations	California Regional Water Quality Control Boa	04/03/2003	04/07/2003	04/25/2003
CA	SLIC REG 2	Spills, Leaks, Investigation & Cleanup Cost Recovery Listing	Regional Water Quality Control Board San Fran	09/30/2004	10/20/2004	11/19/2004
CA	SLIC REG 3	Spills, Leaks, Investigation & Cleanup Cost Recovery Listing	California Regional Water Quality Control Boa	05/18/2006	05/18/2006	06/15/2006
CA	SLIC REG 4	Spills, Leaks, Investigation & Cleanup Cost Recovery Listing	Region Water Quality Control Board Los Angele	11/17/2004	11/18/2004	01/04/2005
CA	SLIC REG 5	Spills, Leaks, Investigation & Cleanup Cost Recovery Listing	Regional Water Quality Control Board Central	04/01/2005	04/05/2005	04/21/2005
CA	SLIC REG 6L	SLIC Sites	California Regional Water Quality Control Boa	09/07/2004	09/07/2004	10/12/2004
CA	SLIC REG 6V	Spills, Leaks, Investigation & Cleanup Cost Recovery Listing	Regional Water Quality Control Board, Victorv	05/24/2005	05/25/2005	06/16/2005
CA	SLIC REG 7	SLIC List	California Regional Quality Control Board, Co	11/24/2004	11/29/2004	01/04/2005
CA	SLIC REG 8	Spills, Leaks, Investigation & Cleanup Cost Recovery Listing	California Region Water Quality Control Board	04/03/2008	04/03/2008	04/14/2008
CA	SLIC REG 9	Spills, Leaks, Investigation & Cleanup Cost Recovery Listing	California Regional Water Quality Control Boa	09/10/2007	09/11/2007	09/28/2007
CA	SPILLS 90	SPILLS90 data from FirstSearch	FirstSearch	06/06/2012	01/03/2013	02/22/2013
CA	SWEEPS UST	SWEEPS UST Listing	State Water Resources Control Board	06/01/1994	07/07/2005	08/11/2005
CA	SWF/LF (SWIS)	Solid Waste Information System	Department of Resources Recycling and Recover	05/09/2022	05/09/2022	07/29/2022
CA	SWRCY	Recycler Database	Department of Conservation	03/07/2022	03/08/2022	06/02/2022
CA	TOXIC PITS	Toxic Pits Cleanup Act Sites	State Water Resources Control Board	07/01/1995	08/30/1995	09/26/1995
CA	UIC	UIC Listing	Deaprtment of Conservation	03/07/2022	03/08/2022	06/02/2022
CA	UIC GEO	Underground Injection Control Sites (GEOTRACKER)	State Water Resource Control Board	05/23/2022	05/23/2022	06/02/2022
CA	UST	Active UST Facilities	SWRCB	03/07/2022	03/08/2022	06/02/2022
CA	UST CLOSURE	Proposed Closure of Underground Storage Tank (UST) Cases	State Water Resources Control Board	03/07/2022	03/08/2022	06/03/2022
CA	VCP	Voluntary Cleanup Program Properties	Department of Toxic Substances Control	04/25/2022	04/26/2022	07/15/2022
CA	WASTEWATER PITS	Oil Wastewater Pits Listing	RWQCB, Central Valley Region	02/11/2021	07/01/2021	09/29/2021
CA	WDR	Waste Discharge Requirements Listing	State Water Resources Control Board	03/07/2022	03/08/2022	06/03/2022
CA	WDS	Waste Discharge System	State Water Resources Control Board	06/19/2007	06/20/2007	06/29/2007
CA	WELL STIM PROJ	Well Stimulation Project (GEOTRACKER)	State Water Resources Control Board	05/23/2022	05/23/2022	06/02/2022
CA	WIP	Well Investigation Program Case List	Los Angeles Water Quality Control Board	07/03/2009	07/21/2009	08/03/2009
CA	WMUDS/SWAT	Waste Management Unit Database	State Water Resources Control Board	04/01/2000	04/10/2000	05/10/2000
US	2020 COR ACTION	2020 Corrective Action Program List	Environmental Protection Agency	09/30/2017	05/08/2018	07/20/2018
US	ABANDONED MINES	Abandoned Mines	Department of Interior	03/10/2022	03/10/2022	06/14/2022
US	BRS	Biennial Reporting System	EPA/NTIS	12/31/2019	03/02/2022	03/25/2022

St	Acronym	Full Name	Government Agency	Gov Date	Arvl. Date	Active Date
US	COAL ASH DOE	Steam-Electric Plant Operation Data	Department of Energy	12/31/2020	11/30/2021	02/22/2022
US	COAL ASH EPA	Coal Combustion Residues Surface Impoundments List	Environmental Protection Agency	01/12/2017	03/05/2019	11/11/2019
US	CONSENT	Superfund (CERCLA) Consent Decrees	Department of Justice, Consent Decree Library	03/31/2022	04/14/2022	07/12/2022
US	CORRACTS	Corrective Action Report	EPA	06/20/2022	06/21/2022	06/28/2022
US	DEBRIS REGION 9	Torres Martinez Reservation Illegal Dump Site Locations	EPA, Region 9	01/12/2009	05/07/2009	09/21/2009
US	DOCKET HWC	Hazardous Waste Compliance Docket Listing	Environmental Protection Agency	05/06/2021	05/21/2021	08/11/2021
US	DOD	Department of Defense Sites	USGS	06/07/2021	07/13/2021	03/09/2022
US	DOT OPS	Incident and Accident Data	Department of Transporation, Office of Pipeli	01/02/2020	01/28/2020	04/17/2020
US	Delisted NPL	National Priority List Deletions	EPA	04/27/2022	05/05/2022	05/31/2022
US	ECHO	Enforcement & Compliance History Information	Environmental Protection Agency	04/02/2022	04/05/2022	06/28/2022
US	EDR Hist Auto	EDR Exclusive Historical Auto Stations	EDR. Inc.	0 ./ 02/2022	0 1/00/2022	00/20/2022
US	EDR Hist Cleaner	EDR Exclusive Historical Cleaners	EDR, Inc.			
US	EDR MGP	EDR Proprietary Manufactured Gas Plants	EDR, Inc.			
US	EPA WATCH LIST	EPA WATCH LIST	Environmental Protection Agency	08/30/2013	03/21/2014	06/17/2014
US	ERNS	Emergency Response Notification System	National Response Center, United States Coast	06/14/2022	06/15/2022	06/21/2022
US	FEDERAL FACILITY	Federal Facility Site Information listing	Environmental Protection Agency	05/25/2021	06/24/2021	09/20/2021
US	FEDLAND	Federal and Indian Lands	U.S. Geological Survey	04/02/2018	04/11/2018	11/06/2019
US	FEMA UST	Underground Storage Tank Listing	FEMA	10/14/2021	11/05/2021	02/01/2022
US	FINDS	Facility Index System/Facility Registry System	EPA	05/13/2022	05/18/2022	05/31/2022
US	FTTS	FIFRA/ TSCA Tracking System - FIFRA (Federal Insecticide, Fu	EPA/Office of Prevention, Pesticides and Toxi	04/09/2009	04/16/2009	05/11/2009
US	FTTS INSP	FIFRA/ TSCA Tracking System - FIFRA (Federal Insecticide, Fu	EPA	04/09/2009	04/16/2009	05/11/2009
US	FUDS	Formerly Used Defense Sites	U.S. Army Corps of Engineers	05/11/2022	05/17/2022	07/29/2022
US	FUELS PROGRAM	EPA Fuels Program Registered Listing	EPA	05/16/2022	05/17/2022	07/29/2022
	FUSRAP	Formerly Utilized Sites Remedial Action Program	Department of Energy	07/26/2021	07/27/2021	10/22/2021
US	HIST FTTS	FIFRA/TSCA Tracking System Administrative Case Listing	Environmental Protection Agency	10/19/2006	03/01/2007	04/10/2007
US	HIST FTTS INSP	FIFRA/TSCA Tracking System Inspection & Enforcement Case Lis	Environmental Protection Agency	10/19/2006	03/01/2007	04/10/2007
US	HMIRS	Hazardous Materials Information Reporting System	U.S. Department of Transportation	03/21/2022	03/21/2022	06/14/2022
US	ICIS	Integrated Compliance Information System	Environmental Protection Agency	11/18/2016	11/23/2016	02/10/2017
US	IHS OPEN DUMPS	Open Dumps on Indian Land	Department of Health & Human Serivces, Indian	04/01/2014	08/06/2014	01/29/2015
US	INDIAN LUST R1	Leaking Underground Storage Tanks on Indian Land	EPA Region 1	04/28/2021	06/11/2021	09/07/2021
US	INDIAN LUST R10	Leaking Underground Storage Tanks on Indian Land Leaking Underground Storage Tanks on Indian Land	EPA Region 10	10/12/2021	11/15/2021	02/08/2022
US	INDIAN LUST R4	Leaking Underground Storage Tanks on Indian Land Leaking Underground Storage Tanks on Indian Land	EPA Region 4	05/28/2021	06/22/2021	09/20/2021
US	INDIAN LUST R5	Leaking Underground Storage Tanks on Indian Land Leaking Underground Storage Tanks on Indian Land	EPA, Region 5	10/12/2021	11/15/2021	02/08/2022
US	INDIAN LUST R6	Leaking Underground Storage Tanks on Indian Land Leaking Underground Storage Tanks on Indian Land	EPA Region 6	10/12/2021	11/15/2021	02/08/2022
US	INDIAN LUST R7	Leaking Underground Storage Tanks on Indian Land Leaking Underground Storage Tanks on Indian Land	•	10/12/2021	11/15/2021	02/08/2022
US	INDIAN LUST R8	Leaking Underground Storage Tanks on Indian Land Leaking Underground Storage Tanks on Indian Land	EPA Region 7 EPA Region 8	10/12/2021	11/15/2021	02/08/2022
US	INDIAN LUST R9	Leaking Underground Storage Tanks on Indian Land Leaking Underground Storage Tanks on Indian Land	· · · · · · · · · · · · · · · · · · ·	10/12/2021	11/15/2021	02/08/2022
US			Environmental Protection Agency		12/03/2021	
	INDIAN DESERV	Report on the Status of Open Dumps on Indian Lands	Environmental Protection Agency	12/31/1998		01/24/2008
US	INDIAN LIST B4	Indian Reservations	USGS	12/31/2014	07/14/2015	01/10/2017
US	INDIAN UST R1	Underground Storage Tanks on Indian Land	EPA, Region 1	10/14/2021	11/15/2021	02/08/2022
US	INDIAN LIST R4	Underground Storage Tanks on Indian Land	EPA Region 10	10/12/2021	11/15/2021	02/08/2022
US	INDIAN LIST RE	Underground Storage Tanks on Indian Land	EPA Region 4	05/28/2021	06/22/2021	09/20/2021
US	INDIAN UST R5	Underground Storage Tanks on Indian Land	EPA Region 5	04/06/2021	06/11/2021	09/07/2021
US	INDIAN UST R6	Underground Storage Tanks on Indian Land	EPA Region 6	10/12/2021	11/15/2021	02/08/2022
US	INDIAN UST R7	Underground Storage Tanks on Indian Land	EPA Region 7	10/12/2021	11/15/2021	02/08/2022
US	INDIAN UST R8	Underground Storage Tanks on Indian Land	EPA Region 8	10/12/2021	11/15/2021	02/08/2022
US	INDIAN UST R9	Underground Storage Tanks on Indian Land	EPA Region 9	10/12/2021	11/15/2021	02/08/2022

SINDIAN VCP R7	St	Acronym	Full Name	Government Agency	Gov Date	Arvl. Date	Active Date
S. LEAD SMELTER Lead Smelter Sites	US	INDIAN VCP R1	Voluntary Cleanup Priority Listing	EPA, Region 1	07/27/2015	09/29/2015	02/18/2016
ISA D SMELTER 2 Lead Smelter Sites	US	INDIAN VCP R7	Voluntary Cleanup Priority Lisitng	EPA, Region 7	03/20/2008	04/22/2008	05/19/2008
US LICHNS CERCLA Lion Information Environmental Protection Agency 04/27/2022 05/39/2022 <td>US</td> <td>LEAD SMELTER 1</td> <td>Lead Smelter Sites</td> <td>Environmental Protection Agency</td> <td>04/27/2022</td> <td>05/05/2022</td> <td>05/31/2022</td>	US	LEAD SMELTER 1	Lead Smelter Sites	Environmental Protection Agency	04/27/2022	05/05/2022	05/31/2022
USI LUCIS Land Use Control Information System Department of the Nayy 65/16/2022 07/28/2022 07/28/2022 07/28/2022 07/28/2022 08/18/2012 03/21/2022	US	LEAD SMELTER 2	Lead Smelter Sites	American Journal of Public Health	04/05/2001	10/27/2010	12/02/2010
US MINES MRDS Mineral Resources Data System USGS 04/06/2018 10/21/2019 10/21/2019 10/21/2019 10/21/2019 10/21/2019 10/21/2019 10/21/2019 10/21/2019 10/21/2019 20/21/2022 06/31/2022 06	US	LIENS 2	CERCLA Lien Information	Environmental Protection Agency	04/27/2022	05/05/2022	05/31/2022
US MINES MRDS Mineral Resources Data System USGS 04/06/2018 10/21/2019 10/21/2019 10/21/2019 10/21/2019 10/21/2019 10/21/2019 10/21/2019 10/21/2019 10/21/2019 20/21/2022 06/31/2022 06	US	LUCIS	Land Use Control Information System	Department of the Navy	05/16/2022	05/19/2022	07/29/2022
US MINES VIOLATIONS MSHA Violation Assessment Data DOL, Mine Safety & Health Admi 032/17/202 03/25/202 20/25/2022 US 2/25/202 US 2/25/202 US 2/25/202 US 2/25/202 US 1/25/202 US 1/25/202 US 1/25/202 US 1/25/202 US 1/25/202 US 1/25/202 US 2/25/202 US 1/25/202		MINES MRDS			04/06/2018	10/21/2019	10/24/2019
US NLTS Material Licensing Tracking System Nuclear Regulatory Commission 02/17/2022 05/15/	US	MINES VIOLATIONS	· · · · · · · · · · · · · · · · · · ·	DOL, Mine Safety & Health Admi	03/21/2022	03/22/2022	03/25/2022
US NPL National Priority List EPA (M277/2022) 605/85/2022 05/85/2022 US NPL LIENS Federal Superfund Liens EPA 1011/61/991 (001/990) 06/90/1998 08/90/90/90 403/17/2004 US PADS CPCB TRANSFORMER PCB Transformer Registration Database Environmental Protection Agency 09/13/2019 101/06/2020 20/22/2022	US	MLTS	Material Licensing Tracking System		03/11/2022		06/14/2022
US NPL LIENS Federal Superfund Liens EPA 10/15/1991 02/02/1994 03/30/1994 US OO Open Dump Inventory Environmental Protection Agency 66/30/309 80/37/2004 04/17/2002 03/25/2022 US PCB TRANSFORMER PCB Transformer Registration Database Environmental Protection Agency 09/13/2019 10/20/2022 03/25/2022 US PCS ENF Enforcement data EPA, Office of Water 11/13/2014 08/05/2015 08	US	NPL				05/05/2022	
SP ADD Open Dump Inventory	US	NPL LIENS		EPA	10/15/1991	02/02/1994	03/30/1994
SPADS				Environmental Protection Agency			
US PCB TRANSFORMER	US	PADS		ŭ ,			
US PCS ENF	US	PCB TRANSFORMER		Environmental Protection Agency	09/13/2019	11/06/2019	02/10/2020
US PCS ENF	US	PCS	· · · · · · · · · · · · · · · · · · ·		07/14/2011	08/05/2011	
US PCS INACTIVE Listing of Inactive PCS Permits EPA 11/05/2012 01/06/2015 05/06/2015 US PRP Potentially Responsible Parties EPA 01/25/202 02/03/2022 02/53/2022 US PRP Proposed National Priority List Sites EPA 04/27/202 05/03/2022 05/03/2022 US RARTS RCRA Administrative Action Tracking System EPA 04/17/1995 07/03/1995 08/07/2015 08/07		PCS ENF	·	•			
US							
Proposed NPL			· · ·				
US RADINFO							
US RCRA NonGen / NLR RcRA - Non Generators / No Longer Regulated Environmental Protection Agency 07/01/2019 09/23/2019 08/2		•					
US RCRA NonGen / NLR		_					
US RCRA-LQG RCRA - Sange RCRA - Sand (a control of penetators) Environmental Protection Agency 06/20/2022 06/21/2022 06/22/2022 06/22/2022 06/22/2022 06/22/2022 06/22/2022 06/22/2022 06/22/2022 06/22/2022 06/22/2022 06/21/2022 06/21/2022 06/21/2022 06/21/2		_					
US RCRA-SQG RCRA - Small Quantity Generators Environmental Protection Agency 06/20/2022 06/21/2022 06/28/2022 US RCRA-TSDF RCRA - Very Small Quantity Generators (Formerly Conditionall Environmental Protection Agency 06/20/2022 06/21/2022 06/28/2022 US RCRA-VSQG RCRA - Very Small Quantity Generators (Formerly Conditionall Environmental Protection Agency 06/20/2022 06/21/2022 06/28/20	US						
US RCRA-TSDF RCRA - Treatment, Storage and Disposal Environmental Protection Agency 06/20/2022 06/21/2022							
US RCRA-VSQG RCRA - Very Small Quantity Generators (Formerly Conditional) Environmental Protection Agency 06/20/2022 06/21/2022 06/21/2022 06/21/2022 06/21/2022 06/21/2022 06/21/2022 06/21/2022 05/01/2022 0							
US RMP Risk Management Plans Environmental Protection Agency 04/27/2022 05/04/2022 05/10/2022 US ROD Records Of Decision Environmental Protection Agency 01/01/2017 05/05/2022 05/31/2022 US SCRD DRYCLEANERS State Coalition for Remediation of Drycleaners Listing Environmental Protection Agency 01/01/2017 04/07/2022 05/05/2022 05/31/2022 US SEMS Superfund Enterprise Management System EPA 04/27/2022 05/05/2022 05/31/2022 US SEMS-ARCHIVE Superfund Enterprise Management System Archive EPA 04/27/2022 05/05/2022 05/31/2022 US SEMS-ARCHIVE Superfund Enterprise Management System Archive EPA 04/27/2022 05/05/2022 05/31/2022 US SEMS-ARCHIVE Superfund Enterprise Management System Archive EPA 04/27/2022 05/05/2022 05/31/2022 US SEMS Saction of Tracking Systems EPA 07/18/2022 07/18/2022 07/18/2022 07/18/2022 07/18/2022 07/18/2022 07/18/2022 07/18/2022	US	RCRA-VSQG					
US ROD Records Of Decision EPA 04/27/2022 05/05/2022 05/31/2022 US SCRD DRYCLEANERS State Coalition for Remediation of Drycleaners Listing Environmental Protection Agency 01/01/2017 02/03/2017 04/07/2017 US SEMS Superfund Enterprise Management System EPA 04/27/2022 05/05/2022 05/31/2022 US SEMS-ARCHIVE Superfund Enterprise Management System Archive EPA 04/27/2022 05/05/2022 05/31/2022 US SSTS Section 7 Tracking Systems EPA 07/18/2022 09/10/2022 US US NAS							
US SCRD DRYCLEANERS State Coalition for Remediation of Drycleaners Listing Environmental Protection Agency 01/01/2017 02/03/2017 04/07/2021 US SEMS Superfund Enterprise Management System EPA 04/27/2022 05/05/2022 05/31/2022 US SEMS-ARCHIVE Superfund Enterprise Management System Archive EPA 04/27/2022 05/05/2022 05/31/2022 US SSTS Section 7 Tracking Systems EPA 07/18/2022 07/18/2022 07/18/2022 US TRIS Toxic Chemical Release Inventory System EPA 12/31/2018 08/14/2020 11/04/2020 US TSCA Toxic Substances Control Act EPA 12/31/2018 06/17/2020 09/10/2020 US US AIRS (AFS) A erometric Information Retrieval System Facility Subsystem (EPA 10/12/2016 10/26/2016 02/03/2017 US US AIRS (AFS) A Listing of Brownfields Sites EPA 10/12/2016 10/26/2016 02/03/2017 US US BROWNFIELDS A Listing of Brownfields Sites Environmental Protection Agency 02/23/2022 <td></td> <td></td> <td></td> <td></td> <td></td> <td></td> <td></td>							
US SEMS Superfund Enterprise Management System EPA 04/27/2022 05/05/2022 05/31/2022 US SEMS-ARCHIVE Superfund Enterprise Management System Archive EPA 04/27/2022 05/05/2022 05/31/2022 <td></td> <td></td> <td></td> <td>Environmental Protection Agency</td> <td></td> <td></td> <td></td>				Environmental Protection Agency			
US SEMS-ARCHIVE Superfund Enterprise Management System Archive EPA 04/27/2022 05/05/2022 05/31/2022 US SSTS Section 7 Tracking Systems EPA 07/18/2022 07/29/2022 US TRIS Toxic Chemical Release Inventory System EPA 12/31/2018 08/14/2020 11/04/2020 US TSCA Toxic Substances Control Act EPA 12/31/2016 06/17/2020 09/10/2020 US UMTRA Uranium Mill Tailings Sites Department of Energy 08/30/2019 11/15/2019 01/28/2020 US US AIRS (AFS) Aerometric Information Retrieval System Facility Subsystem (EPA 10/12/2016 10/26/2016 02/03/2017 US US AIRS MINOR Air Facility System Data EPA 10/12/2016 10/26/2016 02/03/2017 US US BROWNFIELDS A Listing of Brownfields Sites Environmental Protection Agency 02/23/2022 03/10/2022 03/10/2022 03/10/2022 03/10/2022 03/10/2022 03/10/2022 03/10/2022 03/10/2022 07/29/2022 US ENG CONTROLS Enginee	US						
US SSTS Section 7 Tracking Systems EPA 07/18/2022 07/18/2022 07/29/2022 US TRIS Toxic Chemical Release Inventory System EPA 12/31/2018 08/14/2020 11/04/2020 US TSCA Toxic Substances Control Act EPA 12/31/2016 06/17/2020 09/10/2020 US UMTRA Uranium Mill Tailings Sites Department of Energy 08/30/2019 11/15/2019 01/28/2020 US US AIRS (AFS) Aerometric Information Retrieval System Facility Subsystem (EPA 08/30/2019 11/15/2019 01/28/2020 US US AIRS MINOR Air Facility System Data EPA 10/12/2016 10/26/2016 02/03/2017 US US AIRS MINOR Air Eacility System Data EPA 10/12/2016 10/26/2016 02/03/2017 US US BROWNFIELDS A Listing of Brownfields Sites Environmental Protection Agency 02/23/2022 03/10/2022 03/10/2022 03/10/2022 03/10/2022 03/10/2022 03/10/2022 03/10/2022 03/10/2022 03/10/2022 03/10/2022 03/10	US	SEMS-ARCHIVE		EPA	04/27/2022	05/05/2022	05/31/2022
US TRIS Toxic Chemical Release Inventory System EPA 12/31/2018 08/14/2020 11/04/2020 US TSCA Toxic Substances Control Act EPA 12/31/2016 06/17/2020 09/10/2020 US UMTRA Uranium Mill Tailings Sites Department of Energy 08/30/2019 11/15/2019 01/28/2020 US US AIRS (AFS) Aerometric Information Retrieval System Facility Subsystem (EPA 10/12/2016 10/26/2016 02/03/2017 US US AIRS MINOR Air Facility System Data EPA 10/12/2016 01/26/2016 02/03/2017 US US BROWNFIELDS A Listing of Brownfields Sites Environmental Protection Agency 02/23/2022 03/10/2022 03/10/2022 03/10/2022 03/10/2022 03/10/2022 03/10/2022 03/10/2022 03/10/2022 05/24/2022 07/29/2022 07/29/2022 07/29/2022 07/29/2022 07/29/2022 07/29/2022 07/29/2022 07/29/2022 07/29/2022 07/29/2022 07/29/2022 07/29/2022 07/29/2022 07/29/2022 07/29/2022 07/29/2022 07/29/2022 </td <td>US</td> <td>SSTS</td> <td></td> <td>EPA</td> <td>07/18/2022</td> <td>07/18/2022</td> <td>07/29/2022</td>	US	SSTS		EPA	07/18/2022	07/18/2022	07/29/2022
US TSCA Toxic Substances Control Act EPA 12/31/2016 06/17/2020 09/10/2020 US UMTRA Uranium Mill Tailings Sites Department of Energy 08/30/2019 11/15/2019 01/28/2020 US US AIRS (AFS) Aerometric Information Retrieval System Facility Subsystem (EPA 10/12/2016 10/26/2016 02/03/2017 US US AIRS MINOR Air Facility System Data EPA 10/12/2016 10/26/2016 02/03/2017 US US BROWNFIELDS A Listing of Brownfields Sites Environmental Protection Agency 02/23/2022 03/10/2022 03/10/2022 03/10/2022 05/24/2022 07/29/2022 US US CDL Clandestine Drug Labs Drug Enforcement Administration 04/30/2022 05/24/2022 07/29/2022 US US FIN ASSUR Financial Assurance Information Environmental Protection Agency 05/16/2022 05/24/2022 07/29/2022 US US HIST CDL National Clandestine Laboratory Register Drug Enforcement Administration 04/30/2022 05/24/2022 07/29/2022 US US SINST CONTROLS							
US US AIRS (AFS) Aerometric Information Retrieval System Facility Subsystem (EPA 10/12/2016 10/26/2016 02/03/2017 US US AIRS MINOR Air Facility System Data EPA 10/12/2016 10/26/2016 02/03/2017 US US BROWNFIELDS A Listing of Brownfields Sites Environmental Protection Agency 02/23/2022 03/10/2022 03/10/2022 03/10/2022 03/10/2022 03/10/2022 03/10/2022 03/10/2022 03/10/2022 03/10/2022 03/10/2022 03/10/2022 03/10/2022 03/10/2022 03/10/2022 03/10/2022 03/10/2022 03/10/2022 07/29/2022 07/2			• •				
US US AIRS (AFS) Aerometric Information Retrieval System Facility Subsystem (EPA 10/12/2016 10/26/2016 02/03/2017 US US AIRS MINOR Air Facility System Data EPA 10/12/2016 10/26/2016 02/03/2017 US US BROWNFIELDS A Listing of Brownfields Sites Environmental Protection Agency 02/23/2022 03/10/2022 03/10/2022 03/10/2022 03/10/2022 07/29/2022 07/2	US	UMTRA	Uranium Mill Tailings Sites	Department of Energy	08/30/2019	11/15/2019	01/28/2020
US US AIRS MINOR Air Facility System Data EPA 10/12/2016 10/26/2016 02/03/2017 US US BROWNFIELDS A Listing of Brownfields Sites Environmental Protection Agency 02/23/2022 03/10/2022 03/10/2022 03/10/2022 US US CDL Clandestine Drug Labs Drug Enforcement Administration 04/30/2022 05/24/2022 07/29/2022 US US ENG CONTROLS Engineering Controls Sites List Environmental Protection Agency 05/16/2022 05/24/2022 07/29/2022 US US FIN ASSUR Financial Assurance Information Environmental Protection Agency 03/21/2022 03/21/2022 06/14/2022 US US HIST CDL National Clandestine Laboratory Register Drug Enforcement Administration 04/30/2022 05/24/2022 07/29/2022 US US INST CONTROLS Institutional Controls Sites List Environmental Protection Agency 05/16/2022 05/24/2022 07/29/2022 US US MINES Mines Master Index File Department of Labor, Mine Safety and Health A 05/02/2022 05/25/2022 07/29/2022 US US MINES Ferrous and Nonferrous Metal Mines Database Listing USGS	US	US AIRS (AFS)		,	10/12/2016	10/26/2016	02/03/2017
US US BROWNFIELDS A Listing of Brownfields Sites Environmental Protection Agency US 23/2022 03/10/2022 05/24/2022 05/24/2022 US US CDL Clandestine Drug Labs Drug Enforcement Administration 04/30/2022 05/24/2022 07/29/2022 US US ENG CONTROLS Engineering Controls Sites List Environmental Protection Agency 05/16/2022 05/24/2022 07/29/2022 US US FIN ASSUR Financial Assurance Information Environmental Protection Agency 03/21/2022 03/21/2022 05/24/2022 05/25/2022	US	,		EPA	10/12/2016	10/26/2016	02/03/2017
US US CDL Clandestine Drug Labs Drug Enforcement Administration 04/30/2022 05/24/2022 07/29/2022 US US ENG CONTROLS Engineering Controls Sites List Environmental Protection Agency 05/16/2022 05/24/2022 07/29/2022 US US FIN ASSUR Financial Assurance Information Environmental Protection Agency 03/21/2022 03/21/2022 06/14/2022 US US HIST CDL National Clandestine Laboratory Register Drug Enforcement Administration 04/30/2022 05/24/2022 07/29/2022 US US INST CONTROLS Institutional Controls Sites List Environmental Protection Agency 05/16/2022 05/24/2022 07/29/2022 US US MINES Mines Master Index File Department of Labor, Mine Safety and Health A 05/02/2022 05/25/2022 07/29/2022 US US MINES 2 Ferrous and Nonferrous Metal Mines Database Listing USGS 05/06/2020 05/27/2020 08/13/2020 US US MINES 3 Active Mines & Mineral Plants Database Listing USGS 04/14/2011 06/08/2011 09/13/2011	US	US BROWNFIELDS		Environmental Protection Agency			
US US ENG CONTROLS Engineering Controls Sites List Environmental Protection Agency 05/16/2022 05/24/2022 07/29/2022 US US FIN ASSUR Financial Assurance Information Environmental Protection Agency 03/21/2022 03/21/2022 06/14/2022 US US HIST CDL National Clandestine Laboratory Register Drug Enforcement Administration 04/30/2022 05/24/2022 07/29/2022 US US INST CONTROLS Institutional Controls Sites List Environmental Protection Agency 05/16/2022 05/24/2022 07/29/2022 US US MINES Mines Master Index File Department of Labor, Mine Safety and Health A 05/02/2022 05/25/2022 07/29/2022 US US MINES 2 Ferrous and Nonferrous Metal Mines Database Listing USGS 05/06/2020 05/06/2020 05/27/2020 08/13/2020 US US MINES 3 Active Mines & Mineral Plants Database Listing USGS 04/14/2011 06/08/2011 09/13/2011	US			5 ,			
US US FIN ASSUR Financial Assurance Information Environmental Protection Agency 03/21/2022 03/21/2022 06/14/2022 US US HIST CDL National Clandestine Laboratory Register Drug Enforcement Administration 04/30/2022 05/24/2022 07/29/2022 US US INST CONTROLS Institutional Controls Sites List Environmental Protection Agency 05/16/2022 05/24/2022 07/29/2022 US US MINES Mines Master Index File Department of Labor, Mine Safety and Health A 05/02/2022 05/25/2022 07/29/2022 US US MINES 2 Ferrous and Nonferrous Metal Mines Database Listing USGS 05/06/2020 05/06/2020 05/27/2020 08/13/2020 US US MINES 3 Active Mines & Mineral Plants Database Listing USGS 04/14/2011 06/08/2011 09/13/2011							
US US HIST CDL National Clandestine Laboratory Register Drug Enforcement Administration 04/30/2022 05/24/2022 07/29/2022 US US INST CONTROLS Institutional Controls Sites List Environmental Protection Agency 05/16/2022 05/24/2022 07/29/2022 US US MINES Mines Master Index File Department of Labor, Mine Safety and Health A 05/02/2022 05/25/2022 07/29/2022 US US MINES 2 Ferrous and Nonferrous Metal Mines Database Listing USGS 05/06/2020 05/06/2020 05/27/2020 08/13/2020 US US MINES 3 Active Mines & Mineral Plants Database Listing USGS 04/14/2011 06/08/2011 09/13/2011	US	US FIN ASSUR	•		03/21/2022	03/21/2022	06/14/2022
US US INST CONTROLS Institutional Controls Sites List Environmental Protection Agency 05/16/2022 05/24/2022 07/29/2022 US US MINES Mines Master Index File Department of Labor, Mine Safety and Health A 05/02/2022 05/25/2022 07/29/2022 US US MINES 2 Ferrous and Nonferrous Metal Mines Database Listing USGS 05/06/2020 05/27/2020 08/13/2020 US US MINES 3 Active Mines & Mineral Plants Database Listing USGS 04/14/2011 06/08/2011 09/13/2011				- · · · · · · · · · · · · · · · · · · ·			
US US MINES Mines Master Index File Department of Labor, Mine Safety and Health A 05/02/2022 05/25/2022 07/29/2022 US US MINES 2 Ferrous and Nonferrous Metal Mines Database Listing USGS 05/06/2020 05/27/2020 08/13/2020 US US MINES 3 Active Mines & Mineral Plants Database Listing USGS 04/14/2011 06/08/2011 09/13/2011							
US US MINES 2 Ferrous and Nonferrous Metal Mines Database Listing USGS 05/06/2020 05/27/2020 08/13/2020 US US MINES 3 Active Mines & Mineral Plants Database Listing USGS 04/14/2011 06/08/2011 09/13/2011							
US US MINES 3 Active Mines & Mineral Plants Database Listing USGS 04/14/2011 06/08/2011 09/13/2011							
· · · · · · · · · · · · · · · · · · ·			· ·				
			· ·				

St	Acronym	Full Name	Government Agency	Gov Date	Arvl. Date	Active Date
CT	CT MANIFEST	Hazardous Waste Manifest Data	Department of Energy & Environmental Protecti	05/08/2022	05/09/2022	07/28/2022
NJ	NJ MANIFEST	Manifest Information	Department of Environmental Protection	12/31/2018	04/10/2019	05/16/2019
NY	NY MANIFEST	Facility and Manifest Data	Department of Environmental Conservation	01/01/2019	10/29/2021	01/19/2022
PA	PA MANIFEST	Manifest Information	Department of Environmental Protection	06/30/2018	07/19/2019	09/10/2019
RI	RI MANIFEST	Manifest information	Department of Environmental Management	12/31/2020	11/30/2021	02/18/2022
WI	WI MANIFEST	Manifest Information	Department of Natural Resources	05/31/2018	06/19/2019	09/03/2019
US	AHA Hospitals	Sensitive Receptor: AHA Hospitals	American Hospital Association, Inc.			
US	Medical Centers	Sensitive Receptor: Medical Centers	Centers for Medicare & Medicaid Services			
US	Nursing Homes	Sensitive Receptor: Nursing Homes	National Institutes of Health			
US	Public Schools	Sensitive Receptor: Public Schools	National Center for Education Statistics			
US	Private Schools	Sensitive Receptor: Private Schools	National Center for Education Statistics			
CA	Daycare Centers	Sensitive Receptor: Licensed Facilities	Department of Social Services			
US	Flood Zones	100-year and 500-year flood zones	Emergency Management Agency (FEMA)			
US	NWI	National Wetlands Inventory	U.S. Fish and Wildlife Service			
CA	State Wetlands	Wetland Inventory	Department of Fish and Wildlife			
US	Topographic Map	Current USGS 7.5 Minute Topographic Map	U.S. Geological Survey			
US	Oil/Gas Pipelines		Endeavor Business Media			
US	Electric Power Transmission Line D	ata	Endeavor Business Media			

STREET AND ADDRESS INFORMATION

© 2015 TomTom North America, Inc. All rights reserved. This material is proprietary and the subject of copyright protection and other intellectual property rights owned by or licensed to Tele Atlas North America, Inc. The use of this material is subject to the terms of a license agreement. You will be held liable for any unauthorized copying or disclosure of this material.

GEOCHECK®-PHYSICAL SETTING SOURCE ADDENDUM

TARGET PROPERTY ADDRESS

BANNING INDUSTRIAL 1431 AND 1219 WEST LINCOLN STREET BANNING, CA 92220

TARGET PROPERTY COORDINATES

Latitude (North): 33.922496 - 33⁵⁵ 20.99" Longitude (West): 116.892525 - 116⁵³ 33.09"

Universal Tranverse Mercator: Zone 11 UTM X (Meters): 509934.3 UTM Y (Meters): 3753373.5

Elevation: 2396 ft. above sea level

USGS TOPOGRAPHIC MAP

Target Property Map: 12002802 BEAUMONT, CA

Version Date: 2018

East Map: 12002822 CABAZON, CA

Version Date: 2018

EDR's GeoCheck Physical Setting Source Addendum is provided to assist the environmental professional in forming an opinion about the impact of potential contaminant migration.

Assessment of the impact of contaminant migration generally has two principle investigative components:

- 1. Groundwater flow direction, and
- 2. Groundwater flow velocity.

Groundwater flow direction may be impacted by surface topography, hydrology, hydrogeology, characteristics of the soil, and nearby wells. Groundwater flow velocity is generally impacted by the nature of the geologic strata.

GROUNDWATER FLOW DIRECTION INFORMATION

Groundwater flow direction for a particular site is best determined by a qualified environmental professional using site-specific well data. If such data is not reasonably ascertainable, it may be necessary to rely on other sources of information, such as surface topographic information, hydrologic information, hydrogeologic data collected on nearby properties, and regional groundwater flow information (from deep aquifers).

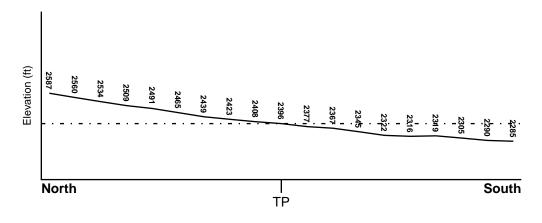
TOPOGRAPHIC INFORMATION

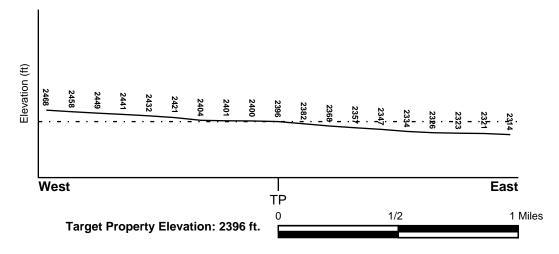
Surface topography may be indicative of the direction of surficial groundwater flow. This information can be used to assist the environmental professional in forming an opinion about the impact of nearby contaminated properties or, should contamination exist on the target property, what downgradient sites might be impacted.

TARGET PROPERTY TOPOGRAPHY

General Topographic Gradient: General SSE

SURROUNDING TOPOGRAPHY: ELEVATION PROFILES





Source: Topography has been determined from the USGS 7.5' Digital Elevation Model and should be evaluated on a relative (not an absolute) basis. Relative elevation information between sites of close proximity should be field verified.

HYDROLOGIC INFORMATION

Surface water can act as a hydrologic barrier to groundwater flow. Such hydrologic information can be used to assist the environmental professional in forming an opinion about the impact of nearby contaminated properties or, should contamination exist on the target property, what downgradient sites might be impacted.

Refer to the Physical Setting Source Map following this summary for hydrologic information (major waterways and bodies of water).

FEMA FLOOD ZONE

Flood Plain Panel at Target Property FEMA Source Type

06065C0817G FEMA FIRM Flood data

Additional Panels in search area: FEMA Source Type

06065C0816G FEMA FIRM Flood data

NATIONAL WETLAND INVENTORY

NWI Quad at Target Property Data Coverage

BEAUMONT YES - refer to the Overview Map and Detail Map

HYDROGEOLOGIC INFORMATION

Hydrogeologic information obtained by installation of wells on a specific site can often be an indicator of groundwater flow direction in the immediate area. Such hydrogeologic information can be used to assist the environmental professional in forming an opinion about the impact of nearby contaminated properties or, should contamination exist on the target property, what downgradient sites might be impacted.

Site-Specific Hydrogeological Data*:

Search Radius: 1.25 miles Status: Not found

AQUIFLOW®

Search Radius: 1.000 Mile.

EDR has developed the AQUIFLOW Information System to provide data on the general direction of groundwater flow at specific points. EDR has reviewed reports submitted by environmental professionals to regulatory authorities at select sites and has extracted the date of the report, groundwater flow direction as determined hydrogeologically, and the depth to water table.

LOCATION GENERAL DIRECTION
MAP ID FROM TP GROUNDWATER FLOW
Not Reported

GROUNDWATER FLOW VELOCITY INFORMATION

Groundwater flow velocity information for a particular site is best determined by a qualified environmental professional using site specific geologic and soil strata data. If such data are not reasonably ascertainable, it may be necessary to rely on other sources of information, including geologic age identification, rock stratigraphic unit and soil characteristics data collected on nearby properties and regional soil information. In general, contaminant plumes move more quickly through sandy-gravelly types of soils than silty-clayey types of soils.

GEOLOGIC INFORMATION IN GENERAL AREA OF TARGET PROPERTY

Geologic information can be used by the environmental professional in forming an opinion about the relative speed at which contaminant migration may be occurring.

ROCK STRATIGRAPHIC UNIT

GEOLOGIC AGE IDENTIFICATION

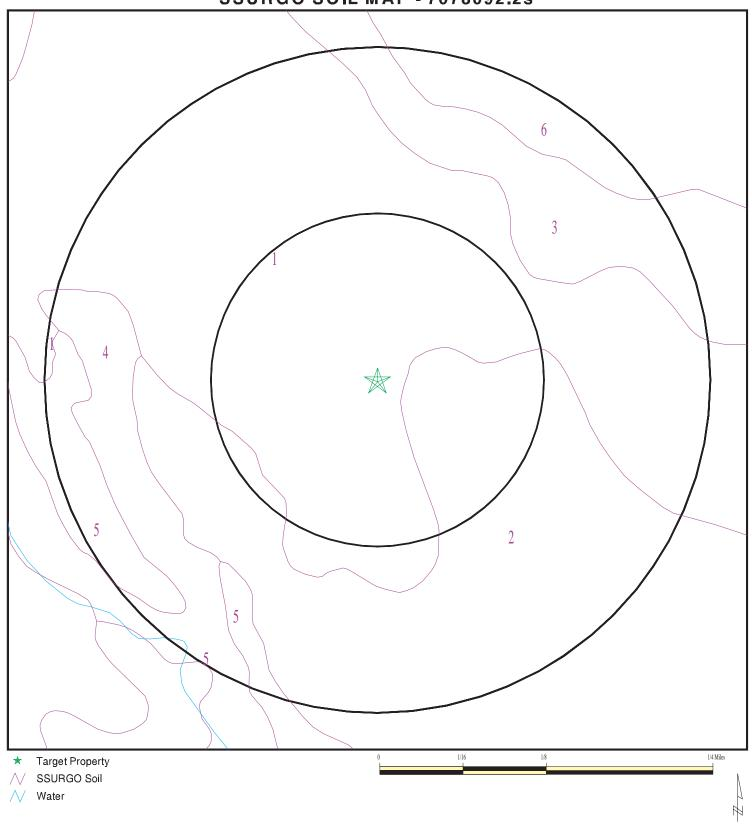
Era: Cenozoic Category: Stratifed Sequence

System: Quaternary Series: Quaternary

Code: Q (decoded above as Era, System & Series)

Geologic Age and Rock Stratigraphic Unit Source: P.G. Schruben, R.E. Arndt and W.J. Bawiec, Geology of the Conterminous U.S. at 1:2,500,000 Scale - a digital representation of the 1974 P.B. King and H.M. Beikman Map, USGS Digital Data Series DDS - 11 (1994).

SSURGO SOIL MAP - 7078092.2s



SITE NAME: Banning Industrial
ADDRESS: 1431 and 1219 West Lincoln Street
Banning CA 92220
LAT/LONG: 33.922496 / 116.892525

CLIENT: Terracon CONTACT: Sabrina Chantler

INQUIRY #: 7078092.2s DATE: August 05, 2022 12:31 pm

DOMINANT SOIL COMPOSITION IN GENERAL AREA OF TARGET PROPERTY

The U.S. Department of Agriculture's (USDA) Soil Conservation Service (SCS) leads the National Cooperative Soil Survey (NCSS) and is responsible for collecting, storing, maintaining and distributing soil survey information for privately owned lands in the United States. A soil map in a soil survey is a representation of soil patterns in a landscape. The following information is based on Soil Conservation Service SSURGO data.

Soil Map ID: 1

Soil Component Name: GREENFIELD

Soil Surface Texture: sandy loam

Hydrologic Group: Class B - Moderate infiltration rates. Deep and moderately deep,

moderately well and well drained soils with moderately coarse

textures.

Soil Drainage Class: Well drained

Hydric Status: Not hydric

Corrosion Potential - Uncoated Steel: Low

Depth to Bedrock Min: > 0 inches

Depth to Watertable Min: > 0 inches

	Soil Layer Information										
	Bou	ındary		Classi	fication	Saturated hydraulic					
Layer	Upper	Lower	Soil Texture Class	AASHTO Group	Unified Soil	conductivity micro m/sec					
1	0 inches	25 inches	sandy loam	Granular materials (35 pct. or less passing No. 200), Silty, or Clayey Gravel and Sand.	COARSE-GRAINED SOILS, Sands, Sands with fines, Silty Sand.	Max: 42 Min: 14	Max: 8.4 Min: 6.6				
2	25 inches	42 inches	fine sandy loam	Granular materials (35 pct. or less passing No. 200), Silty, or Clayey Gravel and Sand.	COARSE-GRAINED SOILS, Sands, Sands with fines, Silty Sand.	Max: 42 Min: 14	Max: 8.4 Min: 6.6				
3	42 inches	59 inches	loam	Granular materials (35 pct. or less passing No. 200), Silty, or Clayey Gravel and Sand.	COARSE-GRAINED SOILS, Sands, Sands with fines, Silty Sand.	Max: 42 Min: 14	Max: 8.4 Min: 6.6				

	Soil Layer Information										
	Boundary		oundary		fication	Saturated hydraulic					
Layer	Upper	Lower	Soil Texture Class	AASHTO Group	Unified Soil	conductivity micro m/sec	Con Reaction				
4	59 inches	72 inches	stratified loamy sand to sandy loam	Granular materials (35 pct. or less passing No. 200), Silty, or Clayey Gravel and Sand.	COARSE-GRAINED SOILS, Sands, Sands with fines, Silty Sand.	Max: 42 Min: 14	Max: 8.4 Min: 6.6				

Soil Map ID: 2

Soil Component Name: **RAMONA**

Soil Surface Texture: sandy loam

Class B - Moderate infiltration rates. Deep and moderately deep, moderately well and well drained soils with moderately coarse Hydrologic Group:

textures.

Soil Drainage Class: Well drained

Hydric Status: Not hydric

Corrosion Potential - Uncoated Steel: Moderate

Depth to Bedrock Min: > 0 inches Depth to Watertable Min: > 0 inches

	Soil Layer Information											
	Воц	ındary		Classif	fication	Saturated hydraulic						
Layer	Upper	Lower	Soil Texture Class	AASHTO Group	Unified Soil	conductivity micro m/sec						
1	0 inches	14 inches	sandy loam	Granular materials (35 pct. or less passing No. 200), Silty, or Clayey Gravel and Sand.	COARSE-GRAINED SOILS, Sands, Sands with fines, Clayey sand. COARSE-GRAINED SOILS, Sands, Sands with fines, Silty Sand.	Max: 4 Min: 1.4	Max: 8.4 Min: 6.6					

	Soil Layer Information										
	Bou	ındary		Classi	fication	Saturated hydraulic					
Layer	Upper	Lower	Soil Texture Class	AASHTO Group	Unified Soil	conductivity micro m/sec	Soil Reaction (pH)				
2	14 inches	22 inches	fine sandy loam	Granular materials (35 pct. or less passing No. 200), Silty, or Clayey Gravel and Sand.	COARSE-GRAINED SOILS, Sands, Sands with fines, Clayey sand. COARSE-GRAINED SOILS, Sands, Sands with fines, Silty Sand.	Max: 4 Min: 1.4	Max: 8.4 Min: 6.6				
3	22 inches	68 inches	sandy clay loam	Granular materials (35 pct. or less passing No. 200), Silty, or Clayey Gravel and Sand.	COARSE-GRAINED SOILS, Sands, Sands with fines, Clayey sand. COARSE-GRAINED SOILS, Sands, Sands with fines, Silty Sand.	Max: 4 Min: 1.4	Max: 8.4 Min: 6.6				
4	68 inches	74 inches	gravelly sandy loam	Granular materials (35 pct. or less passing No. 200), Silty, or Clayey Gravel and Sand.	COARSE-GRAINED SOILS, Sands, Sands with fines, Clayey sand. COARSE-GRAINED SOILS, Sands, Sands with fines, Silty Sand.	Max: 4 Min: 1.4	Max: 8.4 Min: 6.6				

Soil Map ID: 3

Soil Component Name: HANFORD

Soil Surface Texture: coarse sandy loam

Hydrologic Group: Class B - Moderate infiltration rates. Deep and moderately deep,

moderately well and well drained soils with moderately coarse

textures.

Soil Drainage Class: Well drained

Hydric Status: Not hydric

Corrosion Potential - Uncoated Steel: Low

Depth to Bedrock Min: > 0 inches

Depth to Watertable Min: > 0 inches

			Soil Layer	r Information			
	Вои	ındary		Classif	fication	Saturated hydraulic	
Layer	Upper	Lower	Soil Texture Class	AASHTO Group	Unified Soil	conductivity micro m/sec	0011 1104011011
1	0 inches	7 inches	coarse sandy loam	Silt-Clay Materials (more than 35 pct. passing No. 200), Silty Soils.	COARSE-GRAINED SOILS, Sands, Sands with fines, Silty Sand.	Max: 141 Min: 42	Max: 7.8 Min: 5.6
2	7 inches	40 inches	fine sandy loam	Silt-Clay Materials (more than 35 pct. passing No. 200), Silty Soils.	COARSE-GRAINED SOILS, Sands, Sands with fines, Silty Sand.	Max: 141 Min: 42	Max: 7.8 Min: 5.6
3	40 inches	59 inches	stratified loamy sand to coarse sandy loam	Silt-Clay Materials (more than 35 pct. passing No. 200), Silty Soils.	COARSE-GRAINED SOILS, Sands, Sands with fines, Silty Sand.	Max: 141 Min: 42	Max: 7.8 Min: 5.6

Soil Map ID: 4

Soil Component Name: Terrace escarpments

Soil Surface Texture: coarse sandy loam

Class B - Moderate infiltration rates. Deep and moderately deep, moderately well and well drained soils with moderately coarse Hydrologic Group:

textures.

Soil Drainage Class: Hydric Status: Not hydric

Corrosion Potential - Uncoated Steel: Not Reported

Depth to Bedrock Min: > 0 inches

Depth to Watertable Min: > 0 inches

No Layer Information available.

Soil Map ID: 5

Soil Component Name: **RAMONA**

Soil Surface Texture: sandy loam

Hydrologic Group: Class B - Moderate infiltration rates. Deep and moderately deep,

moderately well and well drained soils with moderately coarse

textures.

> 0 inches

Soil Drainage Class: Well drained

Hydric Status: Not hydric

Corrosion Potential - Uncoated Steel: Moderate

Depth to Bedrock Min: > 0 inches Depth to Watertable Min:

Soil Layer Information Saturated **Boundary** Classification hydraulic conductivity Layer Upper Lower Soil Texture Class **AASHTO Group Unified Soil Soil Reaction** micro m/sec (pH) 1 0 inches 14 inches Granular **COARSE-GRAINED** Max: 4 Max: 8.4 sandy loam SOILS, Sands, materials (35 Min: 1.4 Min: 6.6 pct. or less Sands with fines, Clayey sand. passing No. 200), Silty, or COARSE-GRAINED Clayey Gravel SOILS, Sands, and Sand. Sands with fines, Silty Sand. COARSE-GRAINED 2 14 inches 22 inches fine sandy loam Granular Max: 4 Max: 8.4 materials (35 SOILS, Sands, Min: 1.4 Min: 6.6 pct. or less Sands with fines, passing No. Clayey sand. COARSE-GRAINED 200), Silty, or Clayey Gravel SOILS, Sands, and Sand. Sands with fines, Silty Sand. Granular 3 22 inches COARSE-GRAINED Max: 8.4 68 inches sandy clay loam Max: 4 materials (35 SOILS, Sands, Min: 1.4 Min: 6.6 Sands with fines, pct. or less passing No. Clayey sand. COARSE-GRAINED 200), Silty, or Clayey Gravel SOILS, Sands, Sands with fines, and Sand. Silty Sand. COARSE-GRAINED 4 68 inches 74 inches gravelly sandy Granular Max: 4 Max: 8.4 materials (35 SOILS, Sands, Min: 1.4 Min: 6.6 loam pct. or less Sands with fines, passing No. Clayey sand. COARSE-GRAINED 200), Silty, or Clayey Gravel SOILS, Sands, Sands with fines, and Sand. Silty Sand.

Soil Map ID: 6

Soil Component Name: GORGONIO

Soil Surface Texture: gravelly loamy fine sand

Hydrologic Group: Class A - High infiltration rates. Soils are deep, well drained to

excessively drained sands and gravels.

Soil Drainage Class: Somewhat excessively drained

Hydric Status: Not hydric

Corrosion Potential - Uncoated Steel: Low

Depth to Bedrock Min: > 0 inches

Depth to Watertable Min: > 0 inches

	Soil Layer Information											
	Bou	ındary		Classi	fication	Saturated hydraulic						
Layer	Upper	Lower	Soil Texture Class	AASHTO Group	Unified Soil	conductivity micro m/sec	Soil Reaction (pH)					
1	0 inches	14 inches	gravelly loamy fine sand	Granular materials (35 pct. or less passing No. 200), Stone Fragments, Gravel and Sand.	COARSE-GRAINED SOILS, Sands, Sands with fines, Silty Sand.	Max: 141 Min: 42	Max: 7.3 Min: 5.6					
2	14 inches	59 inches	stratified gravelly loamy sand to gravelly loamy fine sand	Granular materials (35 pct. or less passing No. 200), Stone Fragments, Gravel and Sand.	COARSE-GRAINED SOILS, Sands, Sands with fines, Silty Sand.	Max: 141 Min: 42	Max: 7.3 Min: 5.6					

LOCAL / REGIONAL WATER AGENCY RECORDS

EDR Local/Regional Water Agency records provide water well information to assist the environmental professional in assessing sources that may impact ground water flow direction, and in forming an opinion about the impact of contaminant migration on nearby drinking water wells.

WELL SEARCH DISTANCE INFORMATION

DATABASE SEARCH DISTANCE (miles)

Federal USGS 1.000

Federal FRDS PWS Nearest PWS within 1 mile

State Database 1.000

FEDERAL USGS WELL INFORMATION

WELL ID	LOCATION FROM TP
USGS40000139006	1/2 - 1 Mile WSW
USGS40000138980	1/2 - 1 Mile WSW
USGS40000139041	1/2 - 1 Mile West
USGS40000139015	1/2 - 1 Mile East
	USGS40000139006 USGS40000138980 USGS40000139041

FEDERAL FRDS PUBLIC WATER SUPPLY SYSTEM INFORMATION

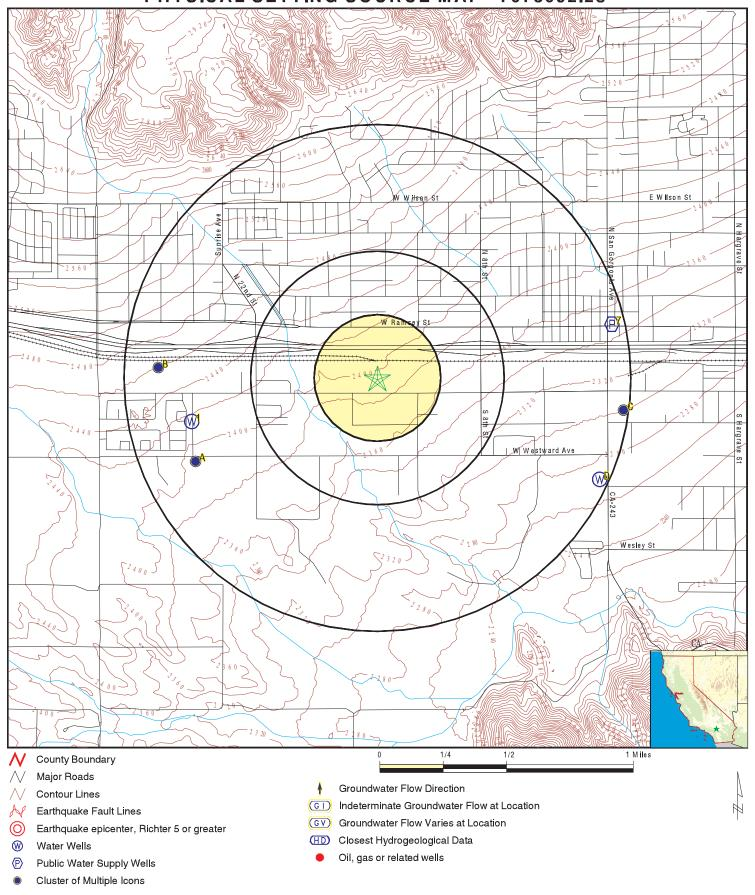
MAP ID	WELL ID	LOCATION FROM TP
7	090600142	1/2 - 1 Mile ENE

Note: PWS System location is not always the same as well location.

STATE DATABASE WELL INFORMATION

MAP ID	WELL ID	LOCATION FROM TP
	CADDW0000010333	1/2 - 1 Mile WSW
A3	CAUSGSN00003112	1/2 - 1 Mile WSW
B6	CADWR900006126	1/2 - 1 Mile West
C8	CADWR900006107	1/2 - 1 Mile East
D9	2343	1/2 - 1 Mile ESE
D10	2344	1/2 - 1 Mile ESE
C12	CADDW0000014314	1/2 - 1 Mile East
C13	CAUSGS000002636	1/2 - 1 Mile East
C14	CAUSGSN00002474	1/2 - 1 Mile East

PHYSICAL SETTING SOURCE MAP - 7078092.2s



SITE NAME: Banning Industrial

ADDRESS:

1431 and 1219 West Lincoln Street Banning CA 92220 33.922496 / 116.892525 LAT/LONG:

CLIENT: CONTACT: Terracon Sabrina Chantler

INQUIRY#: 7078092.2s August 05, 2022 12:31 pm DATE:

Map ID Direction Distance

Higher

EDR ID Number Elevation Database

wsw **FED USGS** USGS40000139006 1/2 - 1 Mile

Organization ID: **USGS-CA**

USGS California Water Science Center Organization Name:

Monitor Location: 003S001E08P001S Well Type:

Description: Not Reported HUC: Not Reported Not Reported Drainage Area Units: Not Reported Drainage Area: Contrib Drainage Area: Not Reported Contrib Drainage Area Unts: Not Reported

Aquifer: Basin and Range basin-fill aquifers

1978-02-23

Formation Type: Aquifer Type: Not Reported Not Reported

Construction Date: 1951 Well Depth: 800 Well Depth Units: ft Well Hole Depth: 800

Well Hole Depth Units: ft

Level reading date:

102 Level reading date: 1980-03-15 Ground water levels, Number of Measurements:

Feet below surface: Not Reported Feet to sea level: 2026

Note: Not Reported

Level reading date: Feet below surface: 1978-07-18 Not Reported

Feet to sea level: 2011 Note: Not Reported

Level reading date: 1978-06-27 Feet below surface: Not Reported

Feet to sea level: 2013 Note: Not Reported

Level reading date: 1978-05-26 Feet below surface: Not Reported Feet to sea level: 2013 Note: Not Reported

Level reading date: 1978-04-26 Feet below surface: Not Reported

Feet to sea level: 2013 Note: Not Reported

Level reading date: 1978-03-27 Feet below surface: Not Reported Feet to sea level: Note:

2013 Not Reported

Feet to sea level: 2013 Note: Not Reported

Feet below surface:

1978-01-26 Feet below surface: Level reading date: Not Reported Feet to sea level: 2013 Note: Not Reported

Level reading date: 1977-12-22 Feet below surface: Not Reported Feet to sea level: Not Reported 2013 Note:

Level reading date: 1977-11-22 Feet below surface: Not Reported

Feet to sea level: 2013 Note: Not Reported

Level reading date: 1977-10-24 Feet below surface: Not Reported 2013 Feet to sea level: Note: Not Reported

Level reading date: 1977-09-23 Feet below surface: Not Reported Feet to sea level: 2013 Note: Not Reported

1977-08-26 Level reading date: Feet below surface: Not Reported Feet to sea level: 2013 Note: Not Reported

Level reading date: 1977-07-27 Feet below surface: Not Reported Feet to sea level: 2013 Note: Not Reported

Not Reported

	1077 07 05		N (B)
Level reading date:	1977-07-05	Feet below surface:	Not Reported
Feet to sea level:	2012	Note:	Not Reported
Level reading date:	1977-06-01	Feet below surface:	Not Reported
Feet to sea level:	2012	Note:	Not Reported
Level reading date:	1977-05-01	Feet below surface:	Not Reported
Feet to sea level:	2012	Note:	Not Reported
Level reading date:	1977-04-01	Feet below surface:	Not Reported
Feet to sea level:	2012	Note:	Not Reported
Level reading date:	1977-03-02	Feet below surface:	Not Reported
Feet to sea level:	2012	Note:	Not Reported
Level reading date:	1977-02-02	Feet below surface:	Not Reported
Feet to sea level:	2012	Note:	Not Reported
Level reading date:	1977-01-03	Feet below surface:	Not Reported
Feet to sea level:	2011	Note:	Not Reported
Level reading date:	1976-12-04	Feet below surface:	Not Reported
Feet to sea level:	2011	Note:	Not Reported
Level reading date:	1976-11-03	Feet below surface:	Not Reported
Feet to sea level:	2011	Note:	Not Reported
Level reading date:	1976-10-04	Feet below surface:	Not Reported
Feet to sea level:	2011	Note:	Not Reported
Level reading date:	1976-09-04	Feet below surface:	Not Reported
Feet to sea level:	2012	Note:	Not Reported
Level reading date:	1976-07-31	Feet below surface:	Not Reported
Feet to sea level:	2012	Note:	Not Reported
Level reading date:	1976-07-03	Feet below surface:	Not Reported
Feet to sea level:	2012	Note:	Not Reported
Level reading date:	1976-07-02	Feet below surface:	Not Reported
Feet to sea level:	2012	Note:	Not Reported
Level reading date:	1976-06-02	Feet below surface:	Not Reported
Feet to sea level:	2012	Note:	Not Reported
Level reading date:	1976-05-01	Feet below surface:	Not Reported
Feet to sea level:	2012	Note:	Not Reported
Level reading date:	1976-04-01	Feet below surface:	Not Reported
Feet to sea level:	2012	Note:	Not Reported
Level reading date:	1976-03-31	Feet below surface:	Not Reported
Feet to sea level:	2012	Note:	Not Reported
Level reading date:	1976-02-29	Feet below surface:	Not Reported
Feet to sea level:	2012	Note:	Not Reported
Level reading date:	1976-02-12	Feet below surface:	Not Reported
Feet to sea level:	2012	Note:	Not Reported
Level reading date:	1976-01-29	Feet below surface:	Not Reported
Feet to sea level:	2013	Note:	Not Reported

Level reading date:	1975-12-23	Feet below surface:	Not Reported
Feet to sea level:	2013	Note:	Not Reported
Level reading date:	1975-11-22	Feet below surface:	Not Reported
Feet to sea level:	2013	Note:	Not Reported
Level reading date:	1973-09-28	Feet below surface:	Not Reported
Feet to sea level:	1997	Note:	Not Reported
Level reading date:	1973-07-06	Feet below surface:	Not Reported
Feet to sea level:	2010	Note:	Not Reported
Level reading date:	1973-04-27	Feet below surface:	Not Reported
Feet to sea level:	2012	Note:	Not Reported
Level reading date:	1973-02-23	Feet below surface:	Not Reported
Feet to sea level:	1997	Note:	Not Reported
Level reading date:	1972-12-14	Feet below surface:	Not Reported
Feet to sea level:	2006	Note:	Not Reported
Level reading date:	1972-11-01	Feet below surface:	Not Reported
Feet to sea level:	2008	Note:	Not Reported
Level reading date:	1972-07-07	Feet below surface:	Not Reported
Feet to sea level:	2009	Note:	Not Reported
Level reading date:	1972-04-07	Feet below surface:	Not Reported
Feet to sea level:	2009	Note:	Not Reported
Level reading date:	1972-01-28	Feet below surface:	Not Reported
Feet to sea level:	2009	Note:	Not Reported
Level reading date:	1971-11-24	Feet below surface:	Not Reported
Feet to sea level:	2009	Note:	Not Reported
Level reading date:	1971-09-03	Feet below surface:	Not Reported
Feet to sea level:	2008	Note:	Not Reported
Level reading date:	1971-07-30	Feet below surface:	Not Reported
Feet to sea level:	2007	Note:	Not Reported
Level reading date:	1971-04-23	Feet below surface:	Not Reported
Feet to sea level:	2008	Note:	Not Reported
Level reading date:	1971-02-24	Feet below surface:	Not Reported
Feet to sea level:	2002	Note:	Not Reported
Level reading date:	1971-01-18	Feet below surface:	Not Reported
Feet to sea level:	2006	Note:	Not Reported
Level reading date:	1970-10-19	Feet below surface:	Not Reported
Feet to sea level:	2008	Note:	Not Reported
Level reading date:	1970-08-07	Feet below surface:	Not Reported
Feet to sea level:	2007	Note:	Not Reported
Level reading date:	1966-08-26	Feet below surface:	Not Reported
Feet to sea level:	2010	Note:	Not Reported
Level reading date:	1962-01-26	Feet below surface:	Not Reported
Feet to sea level:	2022	Note:	Not Reported

Level reading date:	1961-10-13	Feet below surface:	Not Reported
Feet to sea level:	2023	Note:	Not Reported
Level reading date:	1961-08-04	Feet below surface:	Not Reported
Feet to sea level:	2026	Note:	Not Reported
Level reading date:	1961-06-02	Feet below surface:	Not Reported
Feet to sea level:	2013	Note:	Not Reported
Level reading date:	1961-02-10	Feet below surface:	Not Reported
Feet to sea level:	2018	Note:	Not Reported
Level reading date:	1960-12-02	Feet below surface:	Not Reported
Feet to sea level:	2026	Note:	Not Reported
Level reading date:	1960-10-07	Feet below surface:	Not Reported
Feet to sea level:	2026	Note:	Not Reported
Level reading date:	1960-08-11	Feet below surface:	Not Reported
Feet to sea level:	2026	Note:	Not Reported
Level reading date:	1960-05-27	Feet below surface:	Not Reported
Feet to sea level:	2026	Note:	Not Reported
Level reading date:	1960-04-08	Feet below surface:	Not Reported
Feet to sea level:	2027	Note:	Not Reported
Level reading date:	1960-02-05	Feet below surface:	Not Reported
Feet to sea level:	2027	Note:	Not Reported
Level reading date:	1959-12-11	Feet below surface:	Not Reported
Feet to sea level:	2027	Note:	Not Reported
Level reading date:	1959-09-04	Feet below surface:	Not Reported
Feet to sea level:	2028	Note:	Not Reported
Level reading date:	1959-06-11	Feet below surface:	Not Reported
Feet to sea level:	2029	Note:	Not Reported
Level reading date:	1959-04-17	Feet below surface:	Not Reported
Feet to sea level:	2030	Note:	Not Reported
Level reading date:	1959-02-20	Feet below surface:	Not Reported
Feet to sea level:	2030	Note:	Not Reported
Level reading date:	1958-11-28	Feet below surface:	Not Reported
Feet to sea level:	2030	Note:	Not Reported
Level reading date:	1958-10-02	Feet below surface:	Not Reported
Feet to sea level:	2029	Note:	Not Reported
Level reading date:	1958-08-08	Feet below surface:	Not Reported
Feet to sea level:	2031	Note:	Not Reported
Level reading date:	1958-06-11	Feet below surface:	Not Reported
Feet to sea level:	2031	Note:	Not Reported
Level reading date:	1958-04-11	Feet below surface:	Not Reported
Feet to sea level:	2031	Note:	Not Reported
Level reading date:	1958-02-07	Feet below surface:	Not Reported
Feet to sea level:	2032	Note:	Not Reported

Level reading date:	1957-12-13	Feet below surface:	Not Reported
Feet to sea level:	2032	Note:	Not Reported
Level reading date:	1957-10-02	Feet below surface:	Not Reported
Feet to sea level:	2032	Note:	Not Reported
Level reading date:	1957-08-01	Feet below surface:	Not Reported
Feet to sea level:	2031	Note:	Not Reported
Level reading date:	1957-06-24	Feet below surface:	Not Reported
Feet to sea level:	2081	Note:	Not Reported
Level reading date:	1957-03-29	Feet below surface:	Not Reported
Feet to sea level:	2036	Note:	Not Reported
Level reading date:	1957-01-25	Feet below surface:	Not Reported
Feet to sea level:	2036	Note:	Not Reported
Level reading date:	1955-04-11	Feet below surface:	Not Reported
Feet to sea level:	2046	Note:	Not Reported
Level reading date:	1955-03-07	Feet below surface:	Not Reported
Feet to sea level:	2046	Note:	Not Reported
Level reading date:	1955-02-07	Feet below surface:	Not Reported
Feet to sea level:	2046	Note:	Not Reported
Level reading date:	1955-01-10	Feet below surface:	Not Reported
Feet to sea level:	2046	Note:	Not Reported
Level reading date:	1954-12-06	Feet below surface:	Not Reported
Feet to sea level:	2046	Note:	Not Reported
Level reading date:	1954-11-15	Feet below surface:	Not Reported
Feet to sea level:	2040	Note:	Not Reported
Level reading date:	1954-10-04	Feet below surface:	Not Reported
Feet to sea level:	2040	Note:	Not Reported
Level reading date:	1954-09-20	Feet below surface:	Not Reported
Feet to sea level:	2040	Note:	Not Reported
Level reading date:	1954-07-05	Feet below surface:	Not Reported
Feet to sea level:	2046	Note:	Not Reported
Level reading date:	1954-06-07	Feet below surface:	Not Reported
Feet to sea level:	2046	Note:	Not Reported
Level reading date:	1954-05-03	Feet below surface:	Not Reported
Feet to sea level:	2046	Note:	Not Reported
Level reading date:	1954-04-05	Feet below surface:	Not Reported
Feet to sea level:	2026	Note:	Not Reported
Level reading date:	1954-02-08	Feet below surface:	Not Reported
Feet to sea level:	2036	Note:	Not Reported
Level reading date:	1954-01-11	Feet below surface:	Not Reported
Feet to sea level:	2036	Note:	Not Reported
Level reading date:	1953-12-14	Feet below surface:	Not Reported
Feet to sea level:	2034	Note:	Not Reported

Level reading date: 1953-10-12 Feet below surface: Not Reported Feet to sea level: Note: Note Reported

Level reading date: 1953-09-14 Feet below surface: Not Reported Feet to sea level: Note: Not Reported

Level reading date: 1953-08-10 Feet below surface: Not Reported

Feet to sea level: 1976 Note: Not Reported

Level reading date: 1953-07-13 Feet below surface: Not Reported Feet to sea level: 2036 Note: Note Reported

WSW CA WELLS CADDW000010333

1/2 - 1 Mile Higher

Well ID: 3310006-017 Well Type: MUNICIPAL

Source: Department of Health Services

Other Name: WELL C-05 GAMA PFAS Testing: Not Reported

Groundwater Quality Data: https://gamagroundwater.waterboards.ca.gov/gama/gamamap/public/GamaDataDisplay.asp?dataset=DHS&samp_

date=&global_id=&assigned_name=3310006-017&store_num=

GeoTracker Data: Not Reported

A3
WSW
CA WELLS CAUSGSN00003112
1/2 - 1 Mile

Higher

Well ID: USGS-335504116541501 Well Type: UNK

Source: United States Geological Survey

Other Name: USGS-335504116541501 GAMA PFAS Testing: Not Reported

Groundwater Quality Data: https://gamagroundwater.waterboards.ca.gov/gama/gamamap/public/GamaDataDisplay.asp?dataset=USGSNEW&s

amp_date=&global_id=&assigned_name=USGS-335504116541501&store_num=

GeoTracker Data: Not Reported

A4
WSW
FED USGS USGS40000138980
1/2 - 1 Mile

1/2 - 1 N Higher

Organization ID: USGS-CA

Organization Name: USGS California Water Science Center

Monitor Location: 003S001E17C001S Well Type: Description: Not Reported HUC: 18100200 Drainage Area: Not Reported Drainage Area Units: Not Reported Contrib Drainage Area: Not Reported Contrib Drainage Area Unts: Not Reported

Aquifer: Basin and Range basin-fill aquifers

Formation Type: Not Reported Aquifer Type: Not Reported Construction Date: 19900922 Well Depth: 1420 Well Depth Units: tt Well Hole Depth: 1440

Well Hole Depth Units: ft

Ground water levels, Number of Measurements: 7 Level reading date: 1999-04-01 Feet below surface: 315 Feet to sea level: Not Reported

Note: Not Reported

Level reading date: 1998-11-01 Feet below surface: 314

Feet to sea level: Not Reported Note: Not Reported

Level reading date: 1998-06-15 Feet below surface: 424

Feet to sea level: Not Reported Note: The site was being pumped.

Level reading date: 1997-10-20 Feet below surface: Not Reported

Feet to sea level: 1940 Note: Not Reported

Level reading date: 1996-09-17 Feet below surface: 325.95

Feet to sea level: Not Reported Note: Not Reported

Level reading date: 1993-06-04 Feet below surface: Not Reported

Feet to sea level: 2070 Note: Not Reported

Level reading date: 1993-04-29 Feet below surface: Not Reported Feet to sea level: 2026 Note: Note Reported

B5
West FED USGS USGS40000139041
1/2 - 1 Mile

Organization ID: USGS-CA

Higher

Organization Name: USGS California Water Science Center

Monitor Location: 7ype: Well

Description: Not Reported HUC: 18100200
Drainage Area: Not Reported Drainage Area Units: Not Reported
Contrib Drainage Area: Not Reported Contrib Drainage Area Units: Not Reported

Aquifer: Basin and Range basin-fill aquifers

Formation Type: Not Reported Aquifer Type: Not Reported Construction Date: Not Reported Well Depth: Not Reported Well Depth Units: Not Reported Well Hole Depth: Not Reported

Well Hole Depth Units: Not Reported

Ground water levels, Number of Measurements: 13 Level reading date: 2004-10-28

Feet below surface: 503.3 Feet to sea level: Not Reported

Note: Not Reported

Level reading date: 2004-04-22 Feet below surface: 501.7

Feet to sea level: Not Reported Note: Not Reported

Level reading date: 2003-11-20 Feet below surface: 500.9

Feet to sea level: Not Reported Note: Not Reported

Level reading date: 2003-04-29 Feet below surface: 499.4

Feet to sea level: Not Reported Note: Not Reported

Level reading date: 2002-11-06 Feet below surface: 498.6

Feet to sea level: Not Reported Note: Not Reported

Level reading date: 2002-04-24 Feet below surface: 497.1

Feet to sea level: Not Reported Note: Not Reported

Level reading date: 2001-11-06 Feet below surface: 496.1

Feet to sea level: Not Reported Note: Not Reported

Level reading date: 2001-05-16 Feet below surface: 494.7

Feet to sea level: Not Reported Note: Not Reported

494.6 Level reading date: 2000-10-25 Feet below surface:

Feet to sea level: Not Reported Note: Not Reported

Level reading date: 2000-04-25 Feet below surface: 494.3

Feet to sea level: Not Reported Note: Not Reported

Level reading date: 1999-10-28 Feet below surface: 494.9

Feet to sea level: Not Reported Note: Not Reported

Level reading date: 1999-04-28 494.8 Feet below surface:

Feet to sea level: Not Reported Note: Not Reported

Level reading date: 1996-09-17 Feet below surface: 497.55

Feet to sea level: Not Reported Note: Not Reported

CA WELLS CADWR9000006126 West

1/2 - 1 Mile Higher

> State Well #: 03S01E08M001S Station ID: 4176

Well Name: Not Reported Basin Name: San Gorgonio Pass Well Use: Unknown Well Type: Unknown Well Completion Rpt #: Well Depth: Not Reported

ENE **FRDS PWS** 090600142 1/2 - 1 Mile

Lower

Epa region: 09 State: 09 Pwsid: 090600142 Pwsname: Morongo Cityserved: Not Reported Stateserved:

Zipserved: Not Reported Not Reported Fipscounty: Active Status: Retpopsrvd: 10950 Pwssvcconn: 535 Psource longname: Groundwater Pwstype: **CWS** Owner: Native Am

Contact: Robert Martin Contactorgname: Morongo Band of Missions Indians

12700 Pumarra Rd Contactphone: 9518494697 Contactaddress1:

Contactaddress2: Not Reported Contactcity: Banning Contactstate: CA Contactzip: 92220

Pwsactivitycode: Α

Pwsid: 090600142 Facid: 0600142TP001

Trtmnt at the two 1-MG Tank Site - wells 5 & 6 Facname: Factype: Treatment_plant Facactivitycode:

Trtobjective: disinfection Trtprocess:

hypochlorination, post

Factypecode: ΤP

0600142TP002 Pwsid: 090600142 Facid: Secondary Disinfection for Cobblestone Well at ST004 Facname:

Factype: Treatment_plant Facactivitycode:

Trtobjective: disinfection Trtprocess: hypochlorination, post

ΤP Factypecode:

Pwsid: 090600142 Facid: 0600142TP003

Facname: Chlorination for Cobblestone Well

Factype: Facactivitycode: Treatment_plant

Trtobjective: disinfection Trtprocess: hypochlorination, post

Factypecode: TP

Pwsid:090600142Facid:0600142TP004Facname:Treatment for Well 3Factype:Treatment_plantFacactivitycode:ATrtobjective:disinfection

Trtprocess: hypochlorination, post Factypecode: TP

Pwsid:090600142Facid:0600142TP005Facname:Treatment for Well 6Factype:Treatment_plant

Facactivitycode: A Trtobjective: disinfection Trtprocess: hypochlorination, post Factypecode: TP

PWS ID: 090600142 PWS name: MORONGO RESERVATION

Address: 11581 POTRERO ROAD Care of: Not Reported

City:BANNINGState:CAZip:92220Owner:MORONGO RESERVATION

Source code: Ground water Population: 1500

PWS ID: 090600142 PWS type: Mailing
PWS name: MORONGO RESERVATION PWS address: Not Reported

PWS city: BANNING PWS state: CA
PWS zip: 92220 PWS name: Morongo
PWS type code: C Retail population served: 10000

Contact: Maurice Lyons Contact address: 11581 Potrero Road

Contact address: Banning Contact city: CA

Contact state: 92 Contact zip: 9518494697

Contact telephone: Not Reported

PWS ID: 090600142 Activity status: Active Date system activated: 8105 Date system deactivated: Not Reported

Retail population: 00000550 System name: MR. ROBERT MARTIN, CHAIRPERSON

System address: Not Reported System address: P.O. BOX 584

System city: BANNING System state: CA

System zip: Not Reported

County FIPS: Not Reported City served: SACRAMENTO IHS

County FIPS: 065 City served: SACRAMENTO IHS

Population served: 1,001 - 2,500 Persons Treatment: Not Reported

Latitude: 335532 Longitude: 1165232

 Violation id:
 060014203104012001
 Orig code:
 R

 State:
 09
 Violation Year:
 2001

Contamination code: 1040 Contamination Name: Nitrate
Violation code: 03 Violation name: Monitoring, Regular

Rule code: 331 Rule name: Nitrates

Violation measur: Not Reported Unit of measure: Not Reported
State mcl: Cmp bdt: 01/01/2001

Cmp edt: 12/31/2001

 Violation id:
 0600142243100102003
 Orig code:
 R

 State:
 09
 Violation Year:
 2003

Contamination code: 3100 Contamination Name: Coliform (TCR)

Violation code: 24 Violation name: Monitoring, Routine Minor (TCR)

Rule code: 110 Rule name: TCR

Violation measur:Not ReportedUnit of measure:Not ReportedState mcl:Not ReportedCmp bdt:10/01/2003

Cmp edt: 10/31/2003

Violation id: 0600142243100112007 Orig code: R

09 2007 State: Violation Year:

Contamination code: 3100 Contamination Name: Coliform (TCR)

Violation code: 24 Violation name: Monitoring, Routine Minor (TCR) 110 Rule name: **TCR**

Rule code: Not Reported Violation measur: Not Reported Unit of measure: Not Reported 11/01/2007 State mcl: Cmp bdt:

Cmp edt: 11/30/2007

0600142243100112008 R Violation id: Orig code: Violation Year: 2008 State:

3100 Coliform (TCR) Contamination code: Contamination Name:

Violation code: 24 Violation name: Monitoring, Routine Minor (TCR)

Rule code: 110 Rule name: **TCR** Violation measur: Not Reported Unit of measure: Not Reported Not Reported Cmp bdt: 11/01/2008

State mcl: 11/30/2008 Cmp edt:

Violation id: 0600142243100122006 Orig code: R

Violation Year: 2006 State: 09 Contamination code: 3100 Contamination Name:

Coliform (TCR) Violation name: Monitoring, Routine Minor (TCR) Violation code: 24

Rule code: 110 Rule name: **TCR**

Not Reported Violation measur: Not Reported Unit of measure: Not Reported 12/01/2006 State mcl: Cmp bdt:

Cmp edt: 12/31/2006

R 060014224310022005 Violation id: Orig code:

09 Violation Year: 2005 State: Contamination code: 3100 Contamination Name: Coliform (TCR)

Monitoring, Routine Minor (TCR) Violation code: 24 Violation name:

110 Rule code: Rule name: Violation measur: Not Reported Unit of measure: Not Reported 02/01/2005

Not Reported State mcl: 02/28/2005 Cmp edt:

Cmp edt:

060014224310042005 Violation id: Orig code: R

Violation Year: 2005 State: 09 3100 Contamination Name: Coliform (TCR) Contamination code:

Monitoring, Routine Minor (TCR) Violation code: 24 Violation name: Rule code: 110 Rule name: **TCR**

Cmp bdt:

Violation measur: Not Reported Unit of measure: Not Reported 04/01/2005 State mcl: Not Reported Cmp bdt: 04/30/2005 Cmp edt:

Violation id: 060014224310042006 Orig code: State: Violation Year:

2006 Contamination Name: Contamination code: 3100 Coliform (TCR)

Violation name: Monitoring, Routine Minor (TCR) Violation code: 24

Rule code: 110 Rule name: **TCR**

Violation measur: Not Reported Unit of measure: Not Reported Not Reported 04/01/2006 State mcl: Cmp bdt:

Violation id: 060014224310072005 Orig code: R

04/30/2006

State: 09 Violation Year: 2005 3100 Coliform (TCR) Contamination code: Contamination Name:

Monitoring, Routine Minor (TCR) Violation code: 24 Violation name: Rule code: 110 Rule name: **TCR**

Violation measur: Not Reported Unit of measure: Not Reported Not Reported 07/01/2005 State mcl: Cmp bdt: 07/31/2005 Cmp edt:

 Violation id:
 060014224310082007
 Orig code:
 R

 State:
 09
 Violation Year:
 2007

Contamination code: 3100 Contamination Name: Coliform (TCR)
Violation code: 24 Violation name: Monitoring, Routine Minor (TCR)

Rule code: 110 Rule name: TCR
Violation measur: Not Reported Unit of measure: Not Reported
State mcl: Not Reported Cmp bdt: 08/01/2007

State mcl: Not Reported Cmp edt: 08/31/2007

 Violation id:
 060014224310082008
 Orig code:
 R

 State:
 09
 Violation Year:
 2008

State: 09 Violation Year: 2008
Contamination code: 3100 Contamination Name: Coliform (TCR)

Violation code: 24 Violation name: Monitoring, Routine Minor (TCR)

Rule code: 110 Rule name: TCR
Violation measur: Not Reported Unit of measure: Not Reported
State mcl: Not Reported Cmp bdt: 08/01/2008
Cmp edt: 08/31/2008

 Violation id:
 060014224310092005
 Orig code:
 R

 State:
 09
 Violation Year:
 2005

Contamination code: 3100 Contamination Name: Coliform (TCR)

Violation code: 24 Violation name: Monitoring, Routine Minor (TCR)

Rule code: 110 Rule name: TCR

Violation measur:Not ReportedUnit of measure:Not ReportedState mcl:Not ReportedCmp bdt:09/01/2005Cmp edt:09/30/2005

 Violation id:
 060014271700072000
 Orig code:
 R

 State:
 09
 Violation Year:
 2000

Contamination code: 7000 Contamination Name: Consumer Confidence Rule
Violation code: 71 Violation name: CCR Complete Failure to Report

Rule code: 420 Rule name: CCR
Violation measure: Not Reported Unit of measure: Not Repo

Violation measur:Not ReportedUnit of measure:Not ReportedState mcl:Not ReportedCmp bdt:07/01/2000Cmp edt:Not Reported

Violation ID: 0600142023000101984 Orig Code: R

Enforcement FY: 2010 Enforcement Action: 01/21/2010 Enforcement Detail: Fed Compliance achieved Enforcement Category: Resolving

Enforcement FY: 2010 Enforcement Action: 01/21/2010

Enforcement Detail: Fed Compliance achieved Enforcement Category: Resolving

Violation ID: 060014202300011988 Orig Code: R

Enforcement FY: 2010 Enforcement Action: 01/21/2010

Enforcement Detail: Fed Compliance achieved Enforcement Category: Resolving

Violation ID: 060014202300041986 Orig Code: R

Enforcement FY: 2010 Enforcement Action: 01/21/2010

Enforcement Detail: Fed Compliance achieved Enforcement Category: Resolving

Violation ID: 060014202300041987 Orig Code: R

Enforcement FY: 2010 Enforcement Action: 01/21/2010

Enforcement Detail: Fed Compliance achieved Enforcement Category: Resolving

Violation ID: 060014202300071985 Orig Code: R

Enforcement FY: 2010 Enforcement Action: 01/21/2010

Enforcement Detail: Fed Compliance achieved Enforcement Category: Resolving

Violation ID: 060014202300071986 Orig Code: R

Enforcement FY: 2010 Enforcement Action: 01/21/2010

Enforcement Detail:	Fed Compliance achieved	Enforcement Category:	Resolving
Violation ID:	060014202300071987	Orig Code:	R
Enforcemnt FY:	2010	Enforcement Action:	01/21/2010
Enforcement Detail:	Fed Compliance achieved	Enforcement Category:	Resolving
Violation ID:	060014203102411998	Orig Code:	R
Enforcemnt FY:	2010	Enforcement Action:	01/21/2010
Enforcement Detail:	Fed Compliance achieved	Enforcement Category:	Resolving
Violation ID:	060014203104012001	Orig Code:	R
Enforcemnt FY:	2010	Enforcement Action:	01/21/2010
Enforcement Detail:	Fed Compliance achieved	Enforcement Category:	Resolving
Violation ID:	060014203104111998	Orig Code:	R
Enforcemnt FY:	2010	Enforcement Action:	01/21/2010
Enforcement Detail:	Fed Compliance achieved	Enforcement Category:	Resolving
Violation ID:	060014203109411998	Orig Code:	R
Enforcemnt FY:	2010	Enforcement Action:	01/21/2010
Enforcement Detail:	Fed Compliance achieved	Enforcement Category:	Resolving
Violation ID:	060014203203211998	Orig Code:	R
Enforcemnt FY:	2010	Enforcement Action:	01/21/2010
Enforcement Detail:	Fed Compliance achieved	Enforcement Category:	Resolving
Violation ID:	060014203204611998	Orig Code:	R
Enforcemnt FY:	2010	Enforcement Action:	01/21/2010
Enforcement Detail:	Fed Compliance achieved	Enforcement Category:	Resolving
Violation ID:	060014203206311998	Orig Code:	R
Enforcemnt FY:	2010	Enforcement Action:	01/21/2010
Enforcement Detail:	Fed Compliance achieved	Enforcement Category:	Resolving
Violation ID:	0600142033000101982	Orig Code:	R
Enforcemnt FY:	2010	Enforcement Action:	01/21/2010
Enforcement Detail:	Fed Compliance achieved	Enforcement Category:	Resolving
Violation ID:	0600142033000111982	Orig Code:	R
Enforcemnt FY:	2010	Enforcement Action:	01/21/2010
Enforcement Detail:	Fed Compliance achieved	Enforcement Category:	Resolving
Violation ID:	0600142033000111983	Orig Code:	R
Enforcemnt FY:	2010	Enforcement Action:	01/21/2010
Enforcement Detail:	Fed Compliance achieved	Enforcement Category:	Resolving
Violation ID:	060014203300011983	Orig Code:	R
Enforcemnt FY:	2010	Enforcement Action:	01/21/2010
Enforcement Detail:	Fed Compliance achieved	Enforcement Category:	Resolving
Violation ID:	060014203300011984	Orig Code:	R
Enforcemnt FY:	2010	Enforcement Action:	01/21/2010
Enforcement Detail:	Fed Compliance achieved	Enforcement Category:	Resolving
Violation ID:	0600142033000121982	Orig Code:	R
Enforcemnt FY:	2010	Enforcement Action:	01/21/2010
Enforcement Detail:	Fed Compliance achieved	Enforcement Category:	Resolving
Violation ID:	060014203300021983	Orig Code:	R
Enforcemnt FY:	2010	Enforcement Action:	01/21/2010
Enforcement Detail:	Fed Compliance achieved	Enforcement Category:	Resolving

Violation ID: 060014203300021984 Orig Code: Enforcemnt FY: 2010 **Enforcement Action:** 01/21/2010 **Enforcement Detail:** Fed Compliance achieved **Enforcement Category:** Resolving 060014203300031983 Violation ID: Orig Code: 01/21/2010 Enforcemnt FY: 2010 **Enforcement Action: Enforcement Detail:** Fed Compliance achieved **Enforcement Category:** Resolving 060014203300031984 Violation ID: Orig Code: Enforcement Action: 01/21/2010 Enforcemnt FY: 2010 Fed Compliance achieved **Enforcement Detail: Enforcement Category:** Resolving Violation ID: 060014203300041983 Orig Code: 01/21/2010 Enforcement Action: Enforcemnt FY: 2010 **Enforcement Detail:** Fed Compliance achieved Enforcement Category: Resolving Violation ID: 060014203300051983 Orig Code: Enforcemnt FY: 01/21/2010 2010 **Enforcement Action: Enforcement Detail:** Fed Compliance achieved Enforcement Category: Resolving Violation ID: 060014203300061983 Orig Code: Enforcemnt FY: 2010 **Enforcement Action:** 01/21/2010 **Enforcement Detail:** Fed Compliance achieved **Enforcement Category:** Resolving Violation ID: 060014203300061984 Orig Code: Enforcemnt FY: **Enforcement Action:** 01/21/2010 **Enforcement Detail:** Fed Compliance achieved **Enforcement Category:** Resolving Violation ID: 060014203300071983 Orig Code: R 01/21/2010 Enforcemnt FY: **Enforcement Action: Enforcement Detail:** Fed Compliance achieved **Enforcement Category:** Resolving 060014203300071984 Orig Code: R Violation ID: Enforcemnt FY: Enforcement Action: 01/21/2010 **Enforcement Category: Enforcement Detail:** Fed Compliance achieved Resolving Violation ID: 060014203300081983 Orig Code: Enforcement Action: 01/21/2010 Enforcemnt FY: 2010 **Enforcement Detail:** Fed Compliance achieved **Enforcement Category:** Resolving Violation ID: 060014203300081984 Orig Code: 01/21/2010 Enforcemnt FY: 2010 **Enforcement Action: Enforcement Detail:** Fed Compliance achieved **Enforcement Category:** Resolving Violation ID: 060014203300091983 Orig Code: Enforcemnt FY: **Enforcement Action:** 01/21/2010 **Enforcement Detail:** Fed Compliance achieved **Enforcement Category:** Resolving Violation ID: 060014203300091984 Orig Code: Enforcemnt FY: 2010 **Enforcement Action:** 01/21/2010 **Enforcement Detail:** Fed Compliance achieved **Enforcement Category:** Resolving Violation ID: 060014221310011991 Orig Code: Enforcemnt FY: 01/21/2010 **Enforcement Action: Enforcement Detail:** Fed Compliance achieved **Enforcement Category:** Resolving Violation ID: 0600142223100101991 Orig Code: Enforcemnt FY: 2010 **Enforcement Action:** 01/21/2010 **Enforcement Detail:** Fed Compliance achieved **Enforcement Category:** Resolving 0600142223100101998 Violation ID: Orig Code: Enforcemnt FY: 2010 **Enforcement Action:** 01/21/2010

Enforcement Detail:	Fed Compliance achieved	Enforcement Category:	Resolving
Violation ID:	060014222310011998	Orig Code:	R
Enforcemnt FY:	2010	Enforcement Action:	01/21/2010
Enforcement Detail:	Fed Compliance achieved	Enforcement Category:	Resolving
Violation ID:	0600142223100121997	Orig Code:	R
Enforcemnt FY:	2010	Enforcement Action:	01/21/2010
Enforcement Detail:	Fed Compliance achieved	Enforcement Category:	Resolving
Violation ID:	060014222310051991	Orig Code:	R
Enforcemnt FY:	2010	Enforcement Action:	01/21/2010
Enforcement Detail:	Fed Compliance achieved	Enforcement Category:	Resolving
Violation ID:	060014222310061998	Orig Code:	R
Enforcemnt FY:	2010	Enforcement Action:	01/21/2010
Enforcement Detail:	Fed Compliance achieved	Enforcement Category:	Resolving
Violation ID:	060014222310091991	Orig Code:	R
Enforcemnt FY:	2010	Enforcement Action:	01/21/2010
Enforcement Detail:	Fed Compliance achieved	Enforcement Category:	Resolving
Violation ID:	060014223310031996	Orig Code:	R
Enforcemnt FY:	2010	Enforcement Action:	01/21/2010
Enforcement Detail:	Fed Compliance achieved	Enforcement Category:	Resolving
Violation ID:	0600142243100102003	Orig Code:	R
Enforcemnt FY:	2010	Enforcement Action:	01/21/2010
Enforcement Detail:	Fed Compliance achieved	Enforcement Category:	Resolving
Violation ID:	0600142243100112007	Orig Code:	R
Enforcemnt FY:	2010	Enforcement Action:	01/21/2010
Enforcement Detail:	Fed Compliance achieved	Enforcement Category:	Resolving
Violation ID:	0600142243100112008	Orig Code:	R
Enforcemnt FY:	2010	Enforcement Action:	01/21/2010
Enforcement Detail:	Fed Compliance achieved	Enforcement Category:	Resolving
Violation ID:	0600142243100122006	Orig Code:	R
Enforcemnt FY:	2010	Enforcement Action:	01/21/2010
Enforcement Detail:	Fed Compliance achieved	Enforcement Category:	Resolving
Violation ID:	060014224310022005	Orig Code:	R
Enforcemnt FY:	2010	Enforcement Action:	01/21/2010
Enforcement Detail:	Fed Compliance achieved	Enforcement Category:	Resolving
Violation ID:	060014224310042005	Orig Code:	R
Enforcemnt FY:	2010	Enforcement Action:	01/21/2010
Enforcement Detail:	Fed Compliance achieved	Enforcement Category:	Resolving
Violation ID:	060014224310042006	Orig Code:	R
Enforcemnt FY:	2010	Enforcement Action:	01/21/2010
Enforcement Detail:	Fed Compliance achieved	Enforcement Category:	Resolving
Violation ID:	060014224310072005	Orig Code:	R
Enforcemnt FY:	2010	Enforcement Action:	01/21/2010
Enforcement Detail:	Fed Compliance achieved	Enforcement Category:	Resolving
Violation ID:	060014224310082007	Orig Code:	R
Enforcemnt FY:	2010	Enforcement Action:	01/21/2010
Enforcement Detail:	Fed Compliance achieved	Enforcement Category:	Resolving

Violation ID: 060014224310082008 Orig Code: Enforcemnt FY: 2010 **Enforcement Action:** 01/21/2010 **Enforcement Detail:** Fed Compliance achieved **Enforcement Category:** Resolving 060014224310092005 Violation ID: Orig Code: 01/21/2010 Enforcemnt FY: 2010 **Enforcement Action: Enforcement Detail:** Fed Compliance achieved **Enforcement Category:** Resolving

Violation ID:060014225310011998Orig Code:REnforcemnt FY:2010Enforcement Action:01/21/2010Enforcement Detail:Fed Compliance achievedEnforcement Category:Resolving

Violation ID:060014225310021998Orig Code:REnforcemnt FY:2010Enforcement Action:01/21/2010Enforcement Detail:Fed Compliance achievedEnforcement Category:Resolving

Violation ID:060014225310061998Orig Code:REnforcemnt FY:2010Enforcement Action:01/21/2010Enforcement Detail:Fed Compliance achievedEnforcement Category:Resolving

Violation ID: 060014271700072000 Orig Code: R

Enforcement FY: 2006 Enforcement Action: 08/18/2006

Enforcement Detail: Fed Compliance achieved Enforcement Category: Resolving

Violation ID: Not Reported Orig Code: R

Enforcement FY: 2005 Enforcement Action: 09/14/2005

Enforcement Detail: Fed Violation/Reminder Notice
Enforcement Category: Not Reported

Violation ID: Not Reported Orig Code: R

Enforcement FY: 2009 Enforcement Action: 05/12/2009
Enforcement Detail: Fed Tech Assistance Visit Enforcement Category: Not Reported

Violation ID: Not Reported Orig Code: R

Enforcement FY: 2014 Enforcement Action: 03/19/2014

Enforcement Detail: Fed Violation/Reminder Notice

Not Reported

Enforcement Category:

Violation ID:Not ReportedOrig Code:REnforcemnt FY:2007Enforcement Action:06/13/2007Enforcement Detail:Fed Tech Assistance VisitEnforcement Category:Not Reported

Violation ID: Not Reported Orig Code: R

Enforcement FY: 2009 Enforcement Action: 12/18/2008
Enforcement Detail: Fed Tech Assistance Visit Enforcement Category: Not Reported

Violation ID: Not Reported Orig Code: R

Enforcement FY: 2011 Enforcement Action: 11/01/2010

Enforcement Detail: Fed Tech Assistance Visit Enforcement Category: Not Reported

Violation ID: Not Reported Orig Code: R

Enforcement FY: 2007 Enforcement Action: 05/18/2007

Enforcement Detail: Fed Tech Assistance Visit Enforcement Category: Not Reported

Violation ID: Not Reported Orig Code: R

Enforcement FY: 2011 Enforcement Action: 02/15/2011
Enforcement Detail: Fed Compliance achieved Enforcement Category: Not Reported

Violation ID: Not Reported Orig Code: R

Enforcement FY: 2008 Enforcement Action: 11/15/2007

Enforcement Detail: Fed Tech Assistance Visit Enforcement Category: Not Reported

PWS name: 10000 Population served: Morongo PWS type code: Violation ID: 0102547 Contaminant: **NITRATE** Violation type:

1/1/2001 0:00:00 12/31/2001 0:00:00 Compliance start date: Compliance end date: Enforcement date: No Enf Action as of Enforcement action: 7/8/2009 0:00:00 Violation measurement: Not Reported

PWS name: Morongo Population served: 10000 С 0371817 PWS type code: Violation ID: 7000 Contaminant: Violation type:

7/1/2000 0:00:00 8/18/2006 0:00:00 Compliance start date: Compliance end date: 8/18/2006 0:00:00 Enforcement action: Fed Compliance Achieved Enforcement date: Violation measurement: Not Reported

PWS name: Population served: 10000 Morongo PWS type code: Violation ID: 0400048

COLIFORM (TCR) Contaminant: Violation type: Monitoring, Routine Minor (TCR)

10/1/2003 0:00:00 Compliance end date: 10/31/2003 0:00:00 Compliance start date: Enforcement action: 7/8/2009 0:00:00 Enforcement date: No Enf Action as of Violation measurement: Not Reported

PWS name: Population served: 10000 Morongo PWS type code: Violation ID: 0504361

COLIFORM (TCR) Monitoring, Routine Minor (TCR) Contaminant: Violation type:

2/28/2005 0:00:00 Compliance start date: 2/1/2005 0:00:00 Compliance end date: Enforcement date: No Enf Action as of Enforcement action: 7/8/2009 0:00:00 Violation measurement: Not Reported

PWS name: Morongo Population served: 10000 PWS type code: Violation ID: 0536780

Contaminant: COLIFORM (TCR) Monitoring, Routine Minor (TCR) Violation type:

Compliance start date: 4/1/2005 0:00:00 Compliance end date: 4/30/2005 0:00:00 Enforcement date: 7/8/2009 0:00:00 No Enf Action as of Enforcement action: Violation measurement: Not Reported

PWS name: Morongo Population served: 10000

PWS type code: Violation ID:

0600142243100112007 Contaminant: COLIFORM (TCR) Violation type: Monitoring, Routine Minor (TCR) 11/30/2007 0:00:00 Compliance start date: 11/1/2007 0:00:00 Compliance end date: Enforcement action: Enforcement date: No Enf Action as of 7/8/2009 0:00:00

Violation measurement: Not Reported

PWS name: Population served: 10000 Morongo

0600142243100112008 PWS type code: Violation ID:

Contaminant: COLIFORM (TCR) Violation type: Monitoring, Routine Minor (TCR) Compliance start date: 11/1/2008 0:00:00 Compliance end date: 11/30/2008 0:00:00

Enforcement action: No Enf Action as of 7/8/2009 0:00:00 Enforcement date: Not Reported Violation measurement:

PWS name: Morongo Population served: 10000

0600142243100122006 PWS type code: Violation ID:

COLIFORM (TCR) Monitoring, Routine Minor (TCR) Contaminant: Violation type: Compliance start date: 12/1/2006 0:00:00 Compliance end date: 12/31/2006 0:00:00

No Enf Action as of 7/8/2009 0:00:00 Enforcement date: Enforcement action: Violation measurement: Not Reported

10000 PWS name: Morongo Population served:

PWS type code: Violation ID: 060014224310042006

Contaminant: COLIFORM (TCR) Violation type: Monitoring, Routine Minor (TCR)

4/1/2006 0:00:00 4/30/2006 0:00:00 Compliance start date: Compliance end date: No Enf Action as of Enforcement action: 7/8/2009 0:00:00 Enforcement date: Violation measurement: Not Reported

PWS name: Morongo Population served: 10000

PWS type code: C Violation ID: 060014224310072005

Contaminant: COLIFORM (TCR) Violation type: Monitoring, Routine Minor (TCR)
Compliance start date: 7/1/2005 0:00:00 Compliance end date: 7/31/2005 0:00:00

Enforcement date: No Enf Action as of Enforcement action: 7/8/2009 0:00:00
Violation measurement: Not Reported

PWS name: Morongo Population served: 10000

PWS type code: C Violation ID: 060014224310082007

Contaminant: COLIFORM (TCR) Violation type: Monitoring, Routine Minor (TCR)
Compliance start date: 8/1/2007 0:00:00 Compliance end date: 8/31/2007 0:00:00

Enforcement date: No Enf Action as of Enforcement action: 7/8/2009 0:00:00
Violation measurement: Not Reported

PWS name: Morongo Population served: 10000

PWS type code: C Violation ID: 060014224310082008

Contaminant: COLIFORM (TCR) Violation type: Monitoring, Routine Minor (TCR)

Compliance start date: 8/1/2008 0:00:00 Compliance end date: 8/31/2008 0:00:00 Enforcement date: No Enf Action as of Enforcement action: 7/8/2009 0:00:00

PWS name: Morongo Population served: 10000

Not Reported

PWS type code: C Violation ID: 060014224310092005

Contaminant: COLIFORM (TCR) Violation type: Monitoring, Routine Minor (TCR)

Compliance start date: 9/1/2005 0:00:00 Compliance end date: 9/30/2005 0:00:00 Enforcement date: No Enf Action as of Enforcement action: 7/8/2009 0:00:00

Violation measurement: Not Reported

State Well #: 03S01E10N001S Station ID: 26103

Well Name: Not Reported Basin Name: San Gorgonio Pass

Well Use:UnknownWell Type:UnknownWell Depth:0Well Completion Rpt #:Not Reported

 Seq:
 2343
 Prim sta c:
 02S/01E-33J03 S

 Frds no:
 3310006003
 County:
 33

 District:
 14
 User id:
 WAT

Source nam: WELL 03 Station ty: WELL/AMBNT/MUN/INTAKE

Water type:

 Latitude:
 335500.0
 Longitude:
 1165235.0

 Precision:
 3
 Status:
 AR

Comment 1: Not Reported Comment 2: Not Reported Comment 3: Not Reported Comment 4: Not Reported Comment 5: Not Reported Comment 6: Not Reported

Comment 7: Not Reported

3310006

Violation measurement:

Lower

Lower

System no:

System no: 3310006 System nam: Banning, City Of Hqname: Not Reported Address: P.O. Box 998

City: Banning State: CA

Zip: 92220 Zip ext: Not Reported

G

Pop serv: Area serve:	24500 BANNING	Connection:	7400
Sample date: Chemical: Dlr:	27-APR-16 NITRATE (AS N) 0.4	Finding: Report units:	1.8 MG/L
Sample date: Chemical: Dlr:	29-APR-15 NITRATE (AS NO3) 2.	Finding: Report units:	7.7 MG/L
Sample date: Chemical: Dlr:	13-MAR-14 BICARBONATE ALKALINITY 0.	Finding: Report units:	270. MG/L
Sample date: Chemical: Dlr:	13-MAR-14 HARDNESS (TOTAL) AS CACO3 0.	Finding: Report units:	250. MG/L
Sample date: Chemical: Dlr:	13-MAR-14 CALCIUM 0.	Finding: Report units:	59. MG/L
Sample date: Chemical: Dlr:	13-MAR-14 MAGNESIUM 0.	Finding: Report units:	26. MG/L
Sample date: Chemical: Dlr:	13-MAR-14 SODIUM 0.	Finding: Report units:	29. MG/L
Sample date: Chemical: Dlr:	13-MAR-14 POTASSIUM 0.	Finding: Report units:	3.4 MG/L
Sample date: Chemical: Dlr:	13-MAR-14 CHLORIDE 0.	Finding: Report units:	15. MG/L
Sample date: Chemical: Dlr:	13-MAR-14 SULFATE 0.5	Finding: Report units:	50. MG/L
Sample date: Chemical: Dlr:	13-MAR-14 IRON 100.	Finding: Report units:	150. UG/L
Sample date: Chemical: Dlr:	13-MAR-14 TOTAL DISSOLVED SOLIDS 0.	Finding: Report units:	220. MG/L
Sample date: Chemical: Dlr:	13-MAR-14 NITRATE (AS NO3) 2.	Finding: Report units:	9.8 MG/L
Sample date: Chemical: Dlr:	13-MAR-14 TURBIDITY, LABORATORY 0.1	Finding: Report units:	0.78 NTU
Sample date: Chemical: Dlr:	13-MAR-14 GROSS ALPHA 3.	Finding: Report units:	4.24 PCI/L

1.45 Sample date: 13-MAR-14 Finding: Chemical: **GROSS ALPHA COUNTING ERROR** Report units: PCI/L DIr: Sample date: 13-MAR-14 Finding: 4.12 Chemical: URANIUM (PCI/L) Report units: PCI/L DIr: Sample date: 13-MAR-14 Finding: 1.24 **URANIUM COUNTING ERROR** Chemical: Report units: PCI/L DIr: Sample date: 13-MAR-14 Finding: 1.05 Chemical: **GROSS ALPHA MDA95** Report units: PCI/L DIr: Sample date: 13-MAR-14 Finding: 0.3 **URANIUM MDA95** PCI/L Chemical: Report units: DIr: Sample date: 13-MAR-14 220. Finding: Chemical: ALKALINITY (TOTAL) AS CACO3 Report units: MG/L DIr: Finding: Sample date: 13-MAR-14 7.3 Chemical: PH, LABORATORY Report units: Not Reported DIr: Sample date: 13-MAR-14 Finding: 600. Chemical: SPECIFIC CONDUCTANCE Report units: US DIr: 13-MAR-14 Sample date: Finding: 1.1 FLUORIDE (F) (NATURAL-SOURCE) Report units: Chemical: MG/L DIr: Sample date: 11-JUN-13 Finding: 5. Chemical: NITRATE (AS NO3) Report units: MG/L DIr: Sample date: 14-JUN-12 Finding: 3.3 Chemical: NITRATE (AS NO3) Report units: MG/L DIr: 2.

2344 02S/01E-33J04 S Seq: Prim sta c: Frds no: 3310006002 County: 33 District: 14 User id: WAT System no: 3310006 Water type: G WELL/AMBNT/MUN/INTAKE Source nam: WELL 02 Station ty: Latitude: 335500.0 Longitude: 1165235.0 Precision: 3 Status: AR Comment 1: Not Reported Comment 2: Not Reported Comment 3: Not Reported Comment 4: Not Reported

Comment 6:

Comment 5: Not Reported Comment 7: Not Reported

Lower

Not Reported

System no: Hqname: City: Zip: Pop serv: Area serve:	3310006 Not Reported Banning 92220 24500 BANNING	System nam: Address: State: Zip ext: Connection:	Banning, City Of P.O. Box 998 CA Not Reported 7400
Sample date: Chemical: Dlr:	27-APR-17 NITRATE (AS N) 0.4	Finding: Report units:	1.9 MG/L
Sample date: Chemical: Dlr:	27-APR-16 NITRATE (AS N) 0.4	Finding: Report units:	1.6 MG/L
Sample date: Chemical: Dlr:	24-MAR-16 GROSS ALPHA MDA95 0.	Finding: Report units:	1.64 PCI/L
Sample date: Chemical: Dlr:	24-MAR-16 GROSS ALPHA COUNTING ERROR 0.	Finding: Report units:	1.08 PCI/L
Sample date: Chemical: Dlr:	25-FEB-16 GROSS ALPHA MDA95 0.	Finding: Report units:	1.51 PCI/L
Sample date: Chemical: Dlr:	25-FEB-16 GROSS ALPHA COUNTING ERROR 0.	Finding: Report units:	1.59 PCI/L
Sample date: Chemical: Dlr:	25-FEB-16 TURBIDITY, LABORATORY 0.1	Finding: Report units:	0.12 NTU
Sample date: Chemical: Dlr:	25-FEB-16 TOTAL DISSOLVED SOLIDS 0.	Finding: Report units:	330. MG/L
Sample date: Chemical: DIr:	25-FEB-16 FLUORIDE (F) (NATURAL-SOURCE) 0.1	Finding: Report units:	1.1 MG/L
Sample date: Chemical: Dlr:	25-FEB-16 SULFATE 0.5	Finding: Report units:	43. MG/L
Sample date: Chemical: DIr:	25-FEB-16 CHLORIDE 0.	Finding: Report units:	14. MG/L
Sample date: Chemical: DIr:	25-FEB-16 POTASSIUM 0.	Finding: Report units:	3.2 MG/L
Sample date: Chemical: DIr:	25-FEB-16 SODIUM 0.	Finding: Report units:	24. MG/L
Sample date: Chemical: Dlr:	25-FEB-16 MAGNESIUM 0.	Finding: Report units:	20. MG/L

25-FEB-16 48. Sample date: Finding: Chemical: **CALCIUM** Report units: MG/L DIr: Sample date: 25-FEB-16 Finding: 210. HARDNESS (TOTAL) AS CACO3 Chemical: Report units: MG/L DIr: Finding: Sample date: 25-FEB-16 1.5 Chemical: NITRATE (AS N) Report units: MG/L DIr: 0.4 Sample date: 25-FEB-16 Finding: 240. Chemical: **BICARBONATE ALKALINITY** Report units: MG/L DIr: Sample date: 25-FEB-16 Finding: 200. ALKALINITY (TOTAL) AS CACO3 Chemical: Report units: MG/L DIr: Sample date: 25-FEB-16 7.3 Finding: Chemical: PH, LABORATORY Report units: Not Reported DIr: 0. Sample date: 25-FEB-16 540. Finding: Chemical: SPECIFIC CONDUCTANCE Report units: US DIr: Sample date: 29-APR-15 Finding: 6.8 NITRATE (AS NO3) Chemical: Report units: MG/L DIr: 28-MAY-14 Sample date: Finding: 9.5 NITRATE (AS NO3) Report units: Chemical: MG/L DIr: 26-JUN-13 Sample date: Finding: 150. ALKALINITY (TOTAL) AS CACO3 Chemical: Report units: MG/L DIr: 0. Sample date: 26-JUN-13 Finding: 180. **BICARBONATE ALKALINITY** Chemical: Report units: MG/L DIr: 0. Sample date: 26-JUN-13 Finding: 340. Chemical: SPECIFIC CONDUCTANCE Report units: US DIr: Sample date: 26-JUN-13 1.5 Finding: Chemical: **GROSS ALPHA MDA95** Report units: PCI/L DIr: Sample date: 26-JUN-13 Finding: 0.994 Chemical: GROSS ALPHA COUNTING ERROR Report units: PCI/L 26-JUN-13 Sample date: Finding: 2.8 Chemical: NITRATE (AS NO3) Report units: MG/L Sample date: 26-JUN-13 Finding: 200. Chemical: TOTAL DISSOLVED SOLIDS Report units: MG/L

Dlr: 0.

Sample date: 26-JUN-13 Finding: 8.0 FLUORIDE (F) (NATURAL-SOURCE) Chemical: Report units: MG/L

DIr: 0.1

Sample date: 26-JUN-13 Finding: 21. Chemical: **SULFATE** Report units: MG/L

DIr: 0.5

26-JUN-13 Sample date: Finding: 3.7 Chemical: **CHLORIDE** Report units: MG/L

DIr:

26-JUN-13 3.2 Sample date: Finding: Chemical: **POTASSIUM** Report units: MG/L

26-JUN-13 Sample date: Finding: 11. SODIUM Chemical: Report units: MG/L

DIr:

26-JUN-13 Finding: Sample date: 13. MAGNESIUM Chemical: Report units: MG/L

DIr:

26-JUN-13 Sample date: Finding: 41. Chemical: **CALCIUM** Report units: MG/L

DIr:

Sample date: 26-JUN-13 Finding: 7.6

Chemical: PH, LABORATORY Report units: Not Reported

DIr: 0.

Sample date: 26-JUN-13 Finding: 150. MG/L

HARDNESS (TOTAL) AS CACO3 Chemical: Report units:

DIr:

C11 **FED USGS** USGS40000139015 **East**

1/2 - 1 Mile

Organization ID: **USGS-CA**

Organization Name: USGS California Water Science Center

Monitor Location: 003S001E10N001S Well Type: Description: HUC: 18100200 Not Reported Drainage Area: Not Reported Drainage Area Units: Not Reported Contrib Drainage Area: Not Reported Contrib Drainage Area Unts: Not Reported

Basin and Range basin-fill aquifers Aquifer:

Not Reported Formation Type: Not Reported Aquifer Type:

Construction Date: 19900910 Well Depth: 1130 Well Depth Units: ft Well Hole Depth: 1180

Well Hole Depth Units: ft

Ground water levels, Number of Measurements: Level reading date: 2004-10-28 12 Feet below surface: Not Reported Feet to sea level: Not Reported

Note: The site was being pumped.

Level reading date: 2004-04-21 Feet below surface: 546.15

Feet to sea level: Not Reported Note: Not Reported

Level reading date: 2003-11-20 Feet below surface: 542.2

Feet to sea level: Not Reported Note: Not Reported

Level reading date: 2003-04-29 Feet below surface: 538.0

Feet to sea level: Not Reported Note: Not Reported

Level reading date: 2002-04-24 Feet below surface: 499.3

Feet to sea level: Not Reported Note: Not Reported

Level reading date: 2001-11-06 Feet below surface: 495.8

Feet to sea level: Not Reported Note: Not Reported

Feet below surface: Level reading date: 2001-05-16 493.0

Feet to sea level: Not Reported Note: Not Reported

Feet below surface: 490.3 Level reading date: 2000-10-25

Feet to sea level: Not Reported Note: Not Reported

Level reading date: 2000-04-25 Feet below surface: 488.7

Feet to sea level: Not Reported Not Reported Note:

1999-10-28 Feet below surface: 490.3

Level reading date: Feet to sea level: Not Reported Note: Not Reported

Level reading date: 1999-04-28 Feet below surface: 487.9

Feet to sea level: Not Reported Note: Not Reported

Level reading date: 1996-09-17 Feet below surface: 493.88

Feet to sea level: Not Reported Not Reported Note:

C12 **East CA WELLS** CADDW0000014314

1/2 - 1 Mile Lower

> Well ID: 3310006-018 Well Type: MUNICIPAL

Source: Department of Health Services

Other Name: WELL C-06 **GAMA PFAS Testing:** Not Reported

https://gamagroundwater.waterboards.ca.gov/gama/gamamap/public/GamaDataDisplay.asp?dataset=DHS&samp_ Groundwater Quality Data:

date=&global_id=&assigned_name=3310006-018&store_num=

GeoTracker Data: Not Reported

C13 **CA WELLS** CAUSGS000002636 East

1/2 - 1 Mile Lower

C14

CA WELLS CAUSGSN00002474 East 1/2 - 1 Mile Lower

Well ID: USGS-335515116522801 Well Type: UNK Source:

United States Geological Survey **GAMA PFAS Testing:** Other Name: USGS-335515116522801 Not Reported

Groundwater Quality Data: https://gamagroundwater.waterboards.ca.gov/gama/gamamap/public/GamaDataDisplay.asp?dataset=USGSNEW&s

amp_date=&global_id=&assigned_name=USGS-335515116522801&store_num=

GeoTracker Data: Not Reported

AREA RADON INFORMATION

State Database: CA Radon

Radon Test Results

Zipcode	Num Tests	> 4 pCi/L	
92220	7	0	

Federal EPA Radon Zone for RIVERSIDE County: 2

Note: Zone 1 indoor average level > 4 pCi/L.

: Zone 2 indoor average level >= 2 pCi/L and <= 4 pCi/L.

: Zone 3 indoor average level < 2 pCi/L.

Federal Area Radon Information for Zip Code: 92220

Number of sites tested: 1

Area Average Activity % <4 pCi/L % 4-20 pCi/L % >20 pCi/L Living Area - 1st Floor -1.000 pCi/L 100% 0% 0% Living Area - 2nd Floor Not Reported Not Reported Not Reported Not Reported Not Reported Basement Not Reported Not Reported Not Reported

PHYSICAL SETTING SOURCE RECORDS SEARCHED

TOPOGRAPHIC INFORMATION

USGS 7.5' Digital Elevation Model (DEM)

Source: United States Geologic Survey

EDR acquired the USGS 7.5' Digital Elevation Model in 2002 and updated it in 2006. The 7.5 minute DEM corresponds to the USGS 1:24,000- and 1:25,000-scale topographic quadrangle maps. The DEM provides elevation data with consistent elevation units and projection.

Current USGS 7.5 Minute Topographic Map Source: U.S. Geological Survey

HYDROLOGIC INFORMATION

Flood Zone Data: This data was obtained from the Federal Emergency Management Agency (FEMA). It depicts 100-year and 500-year flood zones as defined by FEMA. It includes the National Flood Hazard Layer (NFHL) which incorporates Flood Insurance Rate Map (FIRM) data and Q3 data from FEMA in areas not covered by NFHL.

Source: FEMA

Telephone: 877-336-2627

Date of Government Version: 2003, 2015

NWI: National Wetlands Inventory. This data, available in select counties across the country, was obtained by EDR in 2002, 2005 and 2010 from the U.S. Fish and Wildlife Service.

State Wetlands Data: Wetland Inventory Source: Department of Fish and Wildlife

Telephone: 916-445-0411

HYDROGEOLOGIC INFORMATION

AQUIFLOW^R Information System

Source: EDR proprietary database of groundwater flow information

EDR has developed the AQUIFLOW Information System (AIS) to provide data on the general direction of groundwater flow at specific points. EDR has reviewed reports submitted to regulatory authorities at select sites and has extracted the date of the report, hydrogeologically determined groundwater flow direction and depth to water table information.

GEOLOGIC INFORMATION

Geologic Age and Rock Stratigraphic Unit

Source: P.G. Schruben, R.E. Arndt and W.J. Bawiec, Geology of the Conterminous U.S. at 1:2,500,000 Scale - A digital representation of the 1974 P.B. King and H.M. Beikman Map, USGS Digital Data Series DDS - 11 (1994).

STATSGO: State Soil Geographic Database

Source: Department of Agriculture, Natural Resources Conservation Service (NRCS)

The U.S. Department of Agriculture's (USDA) Natural Resources Conservation Service (NRCS) leads the national Conservation Soil Survey (NCSS) and is responsible for collecting, storing, maintaining and distributing soil survey information for privately owned lands in the United States. A soil map in a soil survey is a representation of soil patterns in a landscape. Soil maps for STATSGO are compiled by generalizing more detailed (SSURGO) soil survey maps.

SSURGO: Soil Survey Geographic Database

Source: Department of Agriculture, Natural Resources Conservation Service (NRCS)

Telephone: 800-672-5559

SSURGO is the most detailed level of mapping done by the Natural Resources Conservation Service, mapping scales generally range from 1:12,000 to 1:63,360. Field mapping methods using national standards are used to construct the soil maps in the Soil Survey Geographic (SSURGO) database. SSURGO digitizing duplicates the original soil survey maps. This level of mapping is designed for use by landowners, townships and county natural resource planning and management.

PHYSICAL SETTING SOURCE RECORDS SEARCHED

LOCAL / REGIONAL WATER AGENCY RECORDS

FEDERAL WATER WELLS

PWS: Public Water Systems

Source: EPA/Office of Drinking Water

Telephone: 202-564-3750

Public Water System data from the Federal Reporting Data System. A PWS is any water system which provides water to at least 25 people for at least 60 days annually. PWSs provide water from wells, rivers and other sources.

PWS ENF: Public Water Systems Violation and Enforcement Data

Source: EPA/Office of Drinking Water

Telephone: 202-564-3750

Violation and Enforcement data for Public Water Systems from the Safe Drinking Water Information System (SDWIS) after August 1995. Prior to August 1995, the data came from the Federal Reporting Data System (FRDS).

USGS Water Wells: USGS National Water Inventory System (NWIS)

This database contains descriptive information on sites where the USGS collects or has collected data on surface water and/or groundwater. The groundwater data includes information on wells, springs, and other sources of groundwater.

OTHER STATE DATABASE INFORMATION

Groundwater Ambient Monitoring & Assessment Program

State Water Resources Control Board

Telephone: 916-341-5577

The GAMA Program is Californias comprehensive groundwater quality monitoring program. GAMA collects data by testing the untreated, raw water in different types of wells for naturally-occurring and man-made chemicals. The GAMA data includes Domestic, Monitoring and Municipal well types from the following sources, Department of Water Resources, Department of Heath Services, EDF, Agricultural Lands, Lawrence Livermore National Laboratory, Department of Pesticide Regulation, United States Geological Survey, Groundwater Ambient Monitoring and Assessment Program and Local Groundwater Projects.

Water Well Database

Source: Department of Water Resources

Telephone: 916-651-9648

California Drinking Water Quality Database Source: Department of Public Health

Telephone: 916-324-2319

The database includes all drinking water compliance and special studies monitoring for the state of California since 1984. It consists of over 3,200,000 individual analyses along with well and water system information.

California Oil and Gas Well Locations

Source: Dept of Conservation, Geologic Energy Management Division

Telephone: 916-323-1779

Oil and Gas well locations in the state.

California Earthquake Fault Lines

Source: California Division of Mines and Geology

The fault lines displayed on EDR's Topographic map are digitized quaternary fault lines prepared in 1975 by the United State Geological Survey. Additional information (also from 1975) regarding activity at specific fault lines comes from California's Preliminary Fault Activity Map prepared by the California Division of Mines and Geology.

RADON

State Database: CA Radon

Source: Department of Public Health

Telephone: 916-210-8558 Radon Database for California

PHYSICAL SETTING SOURCE RECORDS SEARCHED

Area Radon Information

Source: USGS

Telephone: 703-356-4020

The National Radon Database has been developed by the U.S. Environmental Protection Agency

(USEPA) and is a compilation of the EPA/State Residential Radon Survey and the National Residential Radon Survey. The study covers the years 1986 - 1992. Where necessary data has been supplemented by information collected at

private sources such as universities and research institutions.

EPA Radon Zones Source: EPA

Telephone: 703-356-4020

Sections 307 & 309 of IRAA directed EPA to list and identify areas of U.S. with the potential for elevated indoor

radon levels.

OTHER

Airport Landing Facilities: Private and public use landing facilities

Source: Federal Aviation Administration, 800-457-6656

Epicenters: World earthquake epicenters, Richter 5 or greater

Source: Department of Commerce, National Oceanic and Atmospheric Administration

California Earthquake Fault Lines: The fault lines displayed on EDR's Topographic map are digitized quaternary fault lines, prepared in 1975 by the United State Geological Survey. Additional information (also from 1975) regarding activity at specific fault lines comes from California's Preliminary Fault Activity Map prepared by the California Division of Mines and Geology.

STREET AND ADDRESS INFORMATION

© 2015 TomTom North America, Inc. All rights reserved. This material is proprietary and the subject of copyright protection and other intellectual property rights owned by or licensed to Tele Atlas North America, Inc. The use of this material is subject to the terms of a license agreement. You will be held liable for any unauthorized copying or disclosure of this material.

APPENDIX E CREDENTIALS

Sabrina, Chantler

Assistant Geologist

PROFESSIONAL EXPERIENCE

Ms. Chantler is an assistant geologist in Terracon's Colton, CA office, Environmental Department. Ms. Chantler's professional experience includes assisting Phase I Environmental Site Assessments (ESAs). These efforts involve field surveys, interviews with property owners, Environmental Data Resource reports, and file reviews at local county and city regulatory offices. As requires, each ESA is prepared and finalized in accordance with the new ASTM Standards. PROJECT EXPERIENCE

Undeveloped/Vacant/Agricultural- California

Assisted Phase I Environmental Site Assessment (ESA) report writing on undeveloped, vacant, and agricultural land. Performed site reconnaissance's on projects ranting on projects ranging from 5-acres to 50-acres for clients such as Navistar Inc. and real estate properties.

Commercial Properties - California

Performed site reconnaissance's, and assisted Project Managers on Environmental Site Assessments for commercial properties.

Industrial Properties - California

Performed site reconnaissance's, and assisted Project Managers on Environmental Site Assessments for industrial properties.

EDUCATION

Bachelor of Science, Environmental Science, University of California, Riverside, CA, 2021

Associate of Science, Natural Science, Orange Coast College, Costa Mesa, CA, 2019

WORK HISTORY

Terracon, Colton, California Assistant Geologist February 2022 to Present

Citrus Research Board/CASSA, Riverside, CA, Biological Technician June 2021 to February 2022



Laura Hedman

Staff Geologist

PROFESSIONAL EXPERIENCE

Ms. Hedman is a staff geologist in Terracon's Colton, CA office, Environmental Department. Ms. Hedman's professional experience includes Environmental Services, Phase I Environmental Site Assessments (ESAs), Limited Site Investigations (LSIs), soil and groundwater sampling, and groundwater monitoring projects. She has conducted site assessments on office facilities, warehouses, manufacturing facilities, automotive dealerships, restaurants, medical offices, telecommunication towers, vacant, and agricultural land. She prepares environmental site assessment reports; researches city directories and regulatory agency files; and reviews aerial photographs and topographic maps. In addition, she assists the Senior Project Manager in Phase I Environmental Site Assessments.

PROJECT EXPERIENCE

Office Buildings/Medical Office Building - California

Project Manager and Environmental Site Assessments on office properties, which includes multi-story financial, educational, medical office buildings, and a 95,000-square-foot community hospital.

Warehouse Buildings/Logistical Centers – California

Project Manager and Environmental Site Assessment on warehouses and logistical centers, which includes commercial facilities with 1.2 million-square-foot warehousing space.

Restaurants/Retail Buildings - California

Project Manager and Environmental Site Assessment on family-style restaurants, and retail lease spaces.

Auto Dealership/Automotive Service- California

Project Manager and Environmental Site Assessment on automotive dealerships, automotive maintenance facilities, and automotive collision repair centers.

Undeveloped/Vacant/Agricultural - California

Project Manager and Environmental Site Assessments on undeveloped, vacant, and agricultural land; from less than one-acre- to over 200-acre parcel of land.



EDUCATION

Bachelor of Science, Geology/Earth Science, University of California, Riverside, 2016

Mount San Jacinto College Associate of Science, Geographic Information Systems (GIS), May 2014

CERTIFICATIONS

Geologist in Training (Fundamental of Geology), June 2017

PROFESSIONAL TRAINING

40-Hour OHSA HAZWOPER

24-Hour AHERA Asbestos Abatement Building Inspector

40-Hour AHERA Asbestos Supervisor Training

WORK HISTORY

Terracon, Colton, California Staff Geologist January 2018 to Present

United States Army, Master Sergeant, Retired; Recruiting Battalion Operations Senior NonCommissioned Officer/ Senior Career Counselor August 1988 to February 2011

Jennifer S. Van

Project Manager / Environmental Group Manager

PROFESSIONAL EXPERIENCE

Ms. Van is an Environmental Group Manager in Terracon's Carson, Los Angeles County, California Office. She has over 10 years of experience in of environmental consulting experience including environmental Services; Phase I Environmental Site Assessments (ESAs), Limited Subsurface Investigations (LSIs), Spill Prevention, Control and Countermeasure Plans, regulatory compliance and Radon Measurement Provider. She possesses excellent organization, analytical, advisory and team management skills.

Ms. Van's team managements due diligence services throughout California and has vast experience in renewable energy, healthcare, commercial and residential types of projects.

PROJECT EXPERIENCE

Environmental Site Assessment (ESAs):

Performed and managed over 2,000 ESAs in California and several in Hawaii and Alaska for industrial, commercial, residential, and agricultural properties. Managed long-term national accounts for financial institutions (equity and loan portfolios), real estate investment trusts, developers and other real property owners. Understands facility operating systems; state and federal regulations; and fate and transport of chemicals through air, soil, vapor, surface water and groundwater. Is experienced in the performance of ESAs under the All Appropriate Inquiry rules (ASTM 1527-13), and meets the requirements of an Environmental Professional as defined in Section 312.10 of 40 CFR 312.

Radon Assessments

Performed and managed over 10 radon assessments including commercial and residential in California.

Limited Subsurface Investigations (LSIs):

Performed and managed over 10 LSI's in California. Investigated environmental conditions in soils and groundwater as a result of releases from a variety of sources, including service stations, dry cleaners, and a wide range of industrial and manufacturing operations. Specialized in collection and interpretation of data.



EDUCATION

Bachelor of Science, Environmental Sciences: Natural Sciences. Minor: Business Administration

Minor: Business Administration University of California Riverside, California, 2011.

Masters: Environmental Engineering California State University, Fullerton, 2018

CERTIFICATIONS

24-Hour AHERA Asbestos Abatement Building Inspector 40-Hour OSHA HAZWOPER National Radon Proficiency Program Residential Measurement Provider

WORK HISTORY

Terracon Consultants, Inc. (Tustin, CA). Environmental Group Manager February 2018 to Present

Terracon Consultants, Inc. (Irvine, CA). Senior Staff Scientist 2014 to February 2018

Terracon Consultants, Inc. (Irvine, CA). Staff Scientist August 2011 to 2014

Resumes

Spill Prevention, Control And Countermeasure Plans (SPCCs)

Ms. Van has experience with federal and state requirements for Spill Prevention, Control and Countermeasure Plans for Tier I and II qualified facilities.

Regulatory Compliance, Buena Park and Tipton, California

Project Manager for two regulatory compliance projects in Buena Park and Tipton, California, which included refrigeration and multiple dairy facilities.

Military Base Phase I ESAs and Soil Management Plans - San Diego County, California

Project Manager of ESAs and SMPs of over 100 sites for proposed telecommunication small cell locations within naval bases located within the San Diego County. Findings of the ESAs were utilized in creation of the SMPs, which was implemented at the installation of telecommunications utilities on the various bases.

Automotive Body Shop Portfolio, California

Portfolio assistant manager of environmental consulting services including Phase I ESA. The purpose of the services were to assist a client with a large acquisition of properties.



Todd G. McFarland, PG, CHG

DEPARTMENT MANAGER

PROFESSIONAL EXPERIENCE

Mr. McFarland has over 21 years of experience as a professional geologist and hydrogeologist, in over 200 site characterization and remediation projects throughout California. He is an environmental Department Manager for Terracon's Colton office. Mr. McFarland has been involved with environmental investigations, well design and construction, aquifer testing, Phase I and II ESAs, including agricultural, petroleum, and industrial properties; and remediation design and mitigation for commercial, industrial and LUST/LUFT projects.

Mr. McFarland's expertise includes hydrogeology, Phase I & II Environmental Assessments, Hazardous Waste Site Investigations, LUST/LUFT Site Investigation and Remediation (soil, vapor, and groundwater) Hydrogeology, Contaminant Fate & Transport, Well Design and Construction, Remedial Strategy and Design, California UST Cleanup Fund, Triad Approach Investigation Methods, and high resolution site characterization (HRSC).

PROJECT EXPERIENCE

Charis Corporation/US Army, Aquifer and Well Evaluation, Fort Irwin, California Project Geologist for the identification, assessment and testing of domestic and agricultural wells associated with the expansion of Ft. Irwin military base. Responsible for field mapping, staff and logistics coordination, subcontractor management, well pumping, mine shaft mapping and collection of samples for heavy metal analytical testing.

Bechtel, Mountain View Power Plant Expansion Project, Loma Linda, California Project Geologist support for pump test and analytical testing of new production well within the Bunker Hill Basin. Sampling and testing of water for Title 22, perchlorate and TCE to determine well viability, and ability to discharge surplus water to Santa Ana River.

Herzog, Rail Line Rehabilitation Project, San Bernardino, California

Project Geologist for compliance monitoring, soil sampling and remediation management of soils during rail line rehabilitation. Project work conducted for BNSF under their oversight and safety management guidelines. Managed daily soil screening, mobile laboratory analysis oversight and directed soil excavation and segregation for offsite disposal of hydrocarbon and solvent impacted soils.

Amtrak, 8th Street Amtrak Yard ROW Investigation, Los Angeles, California

Project Geologist for Phase I & II assessments along ROWs within the active rail yard for proposed ROW exchange. Project work included drilling and soil sampling adjacent to active rail lines associated with train maintenance and wash rack. Reporting and recommendations for soil remediation options.



EDUCATION

Bachelor of Science, Hydrogeology, Northern Arizona University, 1998

AA, Art/Architecture, Pasadena City College, 1992

REGISTRATIONS

California Professional Geologist, PG #7685

California Certified Hydrogeologist, CHG #979

CERTIFICATIONS

GIS Certification, University of California, Riverside, 2017

40-Hour OSHA Hazardous Materials Training

8-Hour OSHA Supervisory and Confined Space Training

8-Hour LPS/OSHA Refresher (current)

CPR/First Aid Certified (current)

LPS 8-Hour Training Certification, 5/2006

16-Hour Chevron EMC CSOC Training, 11/2007

Defensive Driving Course, 6/2006

DOT-Basic HazMat Training, 5/2007

Title 22 California-Hazardous Waste Generator Training, 5/2007

Lean Six Sigma Training, 3/2011

Cost Engineering and Cost Loaded Scheduling and Training, 4/2011 & 3/2012

WORK HISTORY

Terracon Consultants, Inc., Department Manager, 2018-Present

AECOM, Sr. Project Manager/Sr. Hydrogeologist, 2013-2018

HFA, Sr. Geologist/Sr. Project Manager, 2009-2013, Assoc. Geologist/Sr. Geologist/Project Manager/Office Manager, 2004-2009

Geo-Cal, Inc., Project Geologist, 2003 – 2004

CHJ, Inc., Staff Geologist, 1998-2003

Chevron and ExxonMobil, Service Station and Terminal Facility Management, Southern and Northern California

Project/Senior Geologist and Project Manager for portfolio of underground storage tank facilities. Managed schedule, costs and project work for numerous retail service station and bulk tank facilities. Scoped and executed assessment and remedial efforts targeted to model and remove contaminants. Geological logging and drilling oversight for the installation of numerous shallow and deep monitoring wells within unconsolidated and over-consolidated soils. Develop and execute aquifer, soil vapor extraction, and air sparge testing to determine feasibility of remedial options. Prepare conceptual site models to evaluate project data and develop remedial action plans and human health risk assessments. Collaborate with engineers to design, build and execute remedial systems for treatment of petroleum impacted soil and groundwater. Responsible for direct interaction with client and regulators to develop and execute strategies.

Chevron EMC, MTBE Groundwater Plume Investigation and Remediation, San Juan Capistrano California

Senior Geologist and Project Manager for two underground storage tank facilities that allegedly affected the City's water production supply. Scoped and executed assessment and remedial efforts targeted to model and remove benzene and MTBE. Installed and operated in-situ soil and groundwater remedial systems. Geological logging and drilling oversight for the installation of numerous shallow and deep monitoring and remediation wells. Testing and evaluation of City's production wells. Attend and participate in public hearings, plan and participate in planning and design review meetings. Conduct client meetings and provide project details to client's legal team.

Confidential Client, Crafton-Redlands Perchlorate Plume Investigation, Mentone, California

Project Geologist for underground storage tank facility. Geological logging and drilling oversight for the installation of deep monitoring wells within the Crafton-Redlands Plume using rotary casing hammer and sonic drilling rigs. Collection of soil and groundwater samples to evaluation aquifer for petroleum hydrocarbons, including MTBE and perchlorate. Conduct soil vapor extraction pilot testing for in-situ soil remediation of hydrocarbon impacts.

City of Rialto, Landfill Investigation and Post-Closure Monitoring, Rialto, California. Project Geologist for landfill closure and post-closure investigations and monitoring. On going monitoring of water quality beneath and surrounding the boundary limits of landfill. Statistical analysis and reporting of water quality data to determine trends and stability post-closure.

City of Los Angeles, Community Park Development, Lead Removal, California

Project Geologist for development of a community park. Planned, coordinated, and conducted assessment and remediation of aerial deposited lead within a residential community. Conducted lead dust monitoring, excavation activities and verification sampling and reporting.

City of Blythe, Citywide Commingled Plume Investigation, Blythe, California

Project Manager for city wide commingled plume assessment and remedial cleanup of 7 commingled plumes (over 30 individual sites) related to petroleum releases to groundwater. Conducted large-scale site assessment, well installation and remedial actions including soil vapor extraction, dual-phase extraction, free-product extraction and soil excavation. Managed complex financial contract and UST Cleanup Fund reimbursement. Responsible for direct interaction with client (City), UST Cleanup Fund and California's Water Board to develop and execute strategies.

AFCEC, Industrial Waste Line Removal and Vapor Intrusion Risk Assessment, Former Norton Air Force Base, San Bernardino, California

Senior hydrogeologist for evaluation of soil and soil vapor sampling. Conducted closure report review, human health risk assessment modeling and evaluation, and closure recommendations. Evaluation and reporting resulted in obtaining closure from DTSC.

APPENDIX F DESCRIPTION OF TERMS AND ACRONYMS

Term/Acronym	Description
	Asbestos Containing Material. Asbestos is a naturally occurring mineral, three varieties of which (chrysotile, amosite, crocidolite) have been commonly used as fireproofing or binding agents in construction materials. Exposure to asbestos, as well as ACM, has been documented to cause lung diseases including asbestosis (scarring of the lung), lung cancer and mesothelioma (a cancer of the lung lining).
ACM	Regulatory agencies have generally defined ACM as a material containing greater that one (1) percent asbestos, however some states (e.g. California) define ACM as materials having 0.1% asbestos. In order to define a homogenous material as non-ACM, a minimum number of samples must be collected from the material dependent upon its type and quantity. Homogenous materials defined as non-ACM must either have 1) no asbestos identified in all of its samples or 2) an identified asbestos concentration below the appropriate regulatory threshold. Asbestos concentrations are generally determined using polarized light microscopy or transmission electron microscopy. Point counting is an analytical method to statistically quantify the percentage of asbestos in a sample. The asbestos component of ACM may either be friable or non-friable. Friable materials, when dry, can be crumbled, pulverized, or reduced to powder by hand pressure and have a higher potential for a fiber release than non-friable ACM. Non-friable ACM are materials that are firmly bound in a matrix by plastic, cement, etc. and, if handled carefully, will not become friable.
	Federal and state regulations require that either all suspect building materials be presumed ACM or that an asbestos survey be performed prior to renovation, dismantling, demolition, or other activities that may disturb potential ACM. Notifications are required prior to demolition and/or renovation activities that may impact the condition of ACM in a building. ACM removal may be required if the ACM is likely to be disturbed or damaged during the demolition or renovation. Abatement of friable or potentially friable ACM must be performed by a licensed abatement contractor in accordance with state rules and NESHAP. Additionally, OSHA regulations for work classification, worker training and worker protection will apply.
AHERA	Asbestos Hazard Emergency Response Act
AST	Aboveground Storage Tanks. ASTs are generally described as storage tanks less than 10% of which are below ground (i.e., buried). Tanks located in a basement, but not buried, are also considered ASTs. Whether, and the extent to which, an AST is regulated, is determined on a case-by-case basis and depends upon tank size, its contents and the jurisdiction of its location.
BGS	Below Ground Surface
Brownfields	State and/or tribal listing of Brownfield properties addressed by Cooperative Agreement Recipients or Targeted Brownfields Assessments.
BTEX	Benzene, Toluene, Ethylbenzene, and Xylenes. BTEX are VOC components found in gasoline and commonly used as analytical indicators of a petroleum hydrocarbon release.
CERCLA	Comprehensive Environmental Response, Compensation and Liability Act (a.k.a. Superfund). CERCLA is the federal act that regulates abandoned or uncontrolled hazardous waste sites. Under this Act, joint and several liability may be imposed on potentially responsible parties for cleanup-related costs.
CERCLIS	Comprehensive Environmental Response, Compensation and Liability Information System. An EPA compilation of sites having suspected or actual releases of hazardous substances to the environment. CERCLIS also contains information on site inspections, preliminary assessments and remediation of hazardous waste sites. These sites are typically reported to EPA by states and municipalities or by third parties pursuant to CERCLA Section 103.
CESQG	Conditionally Exempt Small Quantity Generators
CFR	Code of Federal Regulations

Term/Acronym	Description
CREC	Controlled Recognized Environmental Condition is defined in ASTM E1527-13 as "a recognized environmental condition resulting from a past release of hazardous substances or petroleum products that has been addressed to the satisfaction of the applicable regulatory authority (for example, as evidenced by the issuance of a no further action letter or equivalent, or meeting risk-based criteria established by regulatory authority), with hazardous substances or petroleum products allowed to remain in place subject to the implementation of required controls (for example, property use restrictions, activity and use limitations, institutional controls, or engineering controls). A condition considered by the environmental professional to be a controlled recognized environmental condition shall be listed in the findings section of the Phase I Environmental Site Assessment report, and as a recognized environmental condition in the conclusions section of the Phase I Environmental Site Assessment report."
DOT	U.S. Department of Transportation
EPA	U.S. Environmental Protection Agency
ERNS	Emergency Response Notification System. An EPA-maintained federal database which stores information on notifications of oil discharges and hazardous substance releases in quantities greater than the applicable reportable quantity under CERCLA. ERNS is a cooperative datasharing effort between EPA, DOT, and the National Response Center.
ESA	Environmental Site Assessment
FRP	Fiberglass Reinforced Plastic
Hazardous Substance	As defined under CERCLA, this is (A) any substance designated pursuant to section 1321(b)(2)(A) of Title 33, (B) any element, compound, mixture, solution, or substance designated pursuant to section 9602 of this title; (C) any hazardous waste having characteristics identified under or listed pursuant to section 3001 of the Solid Waste Disposal Act (with some exclusions); (D) any toxic pollutant listed under section 1317(a) of Title 33; (E) any hazardous air pollutant listed under section 112 of the Clean Air Act; and (F) any imminently hazardous chemical substance or mixture with respect to which the EPA Administrator has taken action under section 2606 of Title 15. This term does not include petroleum, including crude oil or any fraction thereof which is not otherwise listed as a hazardous substance under subparagraphs (A) through (F) above, and the term include natural gas, or synthetic gas usable for fuel (or mixtures of natural gas and such synthetic gas).
Hazardous Waste	This is defined as having characteristics identified or listed under section 3001 of the Solid Waste Disposal Act (with some exceptions). RCRA, as amended by the Solid Waste Disposal Act of 1980, defines this term as a "solid waste, or combination of solid wastes, which because of its quantity, concentration, or physical, chemical, or infectious characteristics may (A) cause, or significantly contribute to an increase in mortality or an increase in serious irreversible, or incapacitating reversible illness; or (B) pose a substantial present or potential hazard to human health or the environment when improperly treated, stored, transported, or disposed of, or otherwise managed."
HREC	Historical Recognized Environmental Condition is defined in ASTM E1527-13 as "a past release of any hazardous substances or petroleum products that has occurred in connection with the property and has been addressed to the satisfaction of the applicable regulatory authority or meeting unrestricted residential use criteria established by a regulatory authority, without subjecting the property to any required controls (for example, property use restrictions, activity and use limitations, institutional controls, or engineering controls). Before calling the past release a historical recognized environmental condition, the environmental professional must determine whether the past release is a recognized environmental condition at the time of the Phase I Environmental Site Assessment is conducted (for example, if there has been a change in the regulatory criteria). If the EP considers the past release to be a recognized environmental condition at the time the Phase I ESA is conducted, the condition shall be included in the conclusions section of the report as a recognized environmental condition."

Term/Acronym	Description
IC/EC	A listing of sites with institutional and/or engineering controls in place. IC include administrative measures, such as groundwater use restrictions, construction restrictions, property use restrictions, and post remediation care requirements intended to prevent exposure to contaminants remaining on site. Deed restrictions are generally required as part of the institutional controls. EC include various forms of caps, building foundations, liners, and treatment methods to create pathway elimination for regulated substances to enter environmental media or effect human health.
ILP	Innocent Landowner/Operator Program
LQG	Large Quantity Generators
LUST	Leaking Underground Storage Tank. This is a federal term set forth under RCRA for leaking USTs. Some states also utilize this term.
MCL	Maximum Contaminant Level. This Safe Drinking Water concept (and also used by many states as a ground water cleanup criteria) refers to the limit on drinking water contamination that determines whether a supplier can deliver water from a specific source without treatment.
MSDS	Material Safety Data Sheets. Written/printed forms prepared by chemical manufacturers, importers and employers which identify the physical and chemical traits of hazardous chemicals under OSHA's Hazard Communication Standard.
NESHAP	National Emissions Standard for Hazardous Air Pollutants (Federal Clean Air Act). This part of the Clean Air Act regulates emissions of hazardous air pollutants.
NFRAP	Facilities where there is "No Further Remedial Action Planned," as more particularly described under the Records Review section of this report.
NOV	Notice of Violation. A notice of violation or similar citation issued to an entity, company or individual by a state or federal regulatory body indicating a violation of applicable rule or regulations has been identified.
NPDES	National Pollutant Discharge Elimination System (Clean Water Act). The federal permit system for discharges of polluted water.
NPL	The NPL is the EPA's database of uncontrolled or abandoned hazardous waste facilities that have been listed for priority remedial actions under the Superfund Program.
OSHA	Occupational Safety and Health Administration or Occupational Safety and Health Act
PACM	Presumed Asbestos-Containing Material. A material that is suspected of containing or presumed to contain asbestos but which has not been analyzed to confirm the presence or absence of asbestos.
РСВ	Polychlorinated Biphenyl. A halogenated organic compound commonly in the form of a viscous liquid or resin, a flowing yellow oil, or a waxy solid. This compound was historically used as dielectric fluid in electrical equipment (such as electrical transformers and capacitors, electrical ballasts, hydraulic and heat transfer fluids), and for numerous heat and fire sensitive applications. PCB was preferred due to its durability, stability (even at high temperatures), good chemical resistance, low volatility, flammability, and conductivity. PCBs, however, do not break down in the environment and are classified by the EPA as a suspected carcinogen. 1978 regulations, under the Toxic Substances Control Act, prohibit manufacturing of PCB-containing equipment; however, some of this equipment may still be in use today.
pCi/L	picoCuries per Liter of Air. Unit of measurement for Radon and similar radioactive materials.
PLM	Polarized Light Microscopy (see ACM section of the report, if included in the scope of services)
PST	Petroleum Storage Tank. An AST or UST that contains a petroleum product.

Term/Acronym	Description
Radon	A radioactive gas resulting from radioactive decay of naturally-occurring radioactive materials in rocks and soils containing uranium, granite, shale, phosphate, and pitchblende. Radon concentrations are measured in picoCuries per Liter of Air. Exposure to elevated levels of radon creates a risk of lung cancer; this risk generally increases as the level of radon and the duration of exposure increases. Outdoors, radon is diluted to such low concentrations that it usually does not present a health concern. However, radon can accumulate in building basements or similar enclosed spaces to levels that can pose a risk to human health. Indoor radon concentrations depend primarily upon the building's construction, design and the concentration of radon in the underlying soil and ground water. The EPA recommended annual average indoor "action level" concentration for residential structures is 4.0 pCi/l.
RCRA	Resource Conservation and Recovery Act. Federal act regulating solid and hazardous wastes from point of generation to time of disposal ('cradle to grave"). 42 U.S.C. 6901 et seq.
RCRA Generators	The RCRA Generators database, maintained by the EPA, lists facilities that generate hazardous waste as part of their normal business practices. Generators are listed as either large (LQG), small (SQG), or conditionally exempt (CESQG). LQG produce at least 1000 kg/month of non-acutely hazardous waste or 1 kg/month of acutely hazardous waste. SQG produce 100-1000 kg/month of non-acutely hazardous waste. CESQG are those that generate less than 100 kg/month of non-acutely hazardous waste.
RCRA CORRACTS/TS Ds	The USEPA maintains a database of RCRA facilities associated with treatment, storage, and disposal (TSD) of hazardous materials which are undergoing "corrective action". A "corrective action" order is issued when there is a release of hazardous waste or constituents into the environment from a RCRA facility.
RCRA Non- CORRACTS/TS Ds	The RCRA Non-CORRACTS/TSD Database is a compilation by the USEPA of facilities which report storage, transportation, treatment, or disposal of hazardous waste. Unlike the RCRA CORRACTS/TSD database, the RCRA Non-CORRACTS/TSD database does not include RCRA facilities where corrective action is required.
RCRA Violators List	RAATS. RCRA Administrative Actions Taken. RAATS information is now contained in the RCRIS database and includes records of administrative enforcement actions against facilities for noncompliance.
RCRIS	Resource Conservation and Recovery Information System, as defined in the Records Review section of this report.
REC	Recognized Environmental Conditions are defined by ASTM E1527-13 as "the presence or likely presence of any hazardous substances or petroleum products in, on, or at a property: 1) due to any release to the environment; 2) under conditions indicative of a release to the environment. De minimis conditions are not recognized environmental conditions."
SCL	State "CERCLIS" List (see SPL /State Priority List, below).
SPCC	Spill Prevention, Control and Countermeasures. SPCC plans are required under federal law (Clean Water Act and Oil Pollution Act) for any facility storing petroleum in tanks and/or containers of 55-gallons or more that when taken in aggregate exceed 1,320 gallons. SPCC plans are also required for facilities with underground petroleum storage tanks with capacities of over 42,000 gallons. Many states have similar spill prevention programs, which may have additional requirements.
SPL	State Priority List. State list of confirmed sites having contamination in which the state is actively involved in clean up activities or is actively pursuing potentially responsible parties for clean up. Sometimes referred to as a State "CERCLIS" List.
SQG	Small Quantity Generator
SWF/LF	State and/or Tribal database of Solid Waste/Landfill facilities. The database information may include the facility name, class, operation type, area, estimated operational life, and owner.
TPH	Total Petroleum Hydrocarbons
TRI	Toxic Release Inventory. Routine EPA report on releases of toxic chemicals to the environment based upon information submitted by entities subject to reporting under the Emergency Planning and Community Right to Know Act.

Term/Acronym	Description
TSCA	Toxic Substances Control Act. A federal law regulating manufacture, import, processing and distribution of chemical substances not specifically
	regulated by other federal laws (such as asbestos, PCBs, lead-based paint and radon). 15 U.S.C 2601 et seq.
USACE	United States Army Corps of Engineers
USC	United States Code
USGS	United States Geological Survey
USNRCS	United States Department of Agriculture-Natural Resource Conservation Service
UST	Underground Storage Tank. Most federal and state regulations, as well as ASTM E1527-13, define this as any tank, incl., underground piping connected to the tank, that is or has been used to contain hazardous substances or petroleum products and the volume of which is 10% or more beneath the surface of the ground (i.e., buried).
VCP	State and/or Tribal facilities included as Voluntary Cleanup Program sites.
VOC	Volatile Organic Compound
	Areas that are typically saturated with surface or ground water that creates an environment supportive of wetland vegetation (i.e., swamps, marshes, bogs). The <u>Corps of Engineers Wetlands Delineation Manual</u> (Technical Report Y-87-1) defines wetlands as areas inundated or saturated by surface or ground water at a frequency and duration sufficient to support, and that under normal circumstances do support, a prevalence of vegetation typically adapted for life in saturated soil conditions. For an area to be considered a jurisdictional wetland, it must meet the following criteria: more than 50 percent of the dominant plant species must be categorized as Obligate, Facultative Wetland, or Facultative on lists of plant species that occur in wetlands; the soil must be hydric; and, wetland hydrology must be present.
Wetlands	The federal Clean Water Act which regulates "waters of the US," also regulates wetlands, a program jointly administered by the USACE and the EPA. Waters of the U.S. are defined as: (1) waters used in interstate or foreign commerce, including all waters subject to the ebb and flow of tides; (2) all interstate waters including interstate wetlands; (3) all other waters such as intrastate lakes, rivers, streams (including intermittent streams), mudflats, sandflats, wetlands, sloughs, prairie potholes, wet meadows, playa lakes, or natural ponds, etc., which the use, degradation, or destruction could affect interstate/ foreign commerce; (4) all impoundments of waters otherwise defined as waters of the U.S., (5) tributaries of waters identified in 1 through 4 above; (6) the territorial seas; and (7) wetlands adjacent to waters identified in 1 through 6 above. Only the USACE has the authority to make a final wetlands jurisdictional determination.