

County of Calaveras Department of Planning

Phone (209) 754-6394 Fax (209) 754-6540 www.planning.calaverasgov.us

Initial Study / Mitigated Negative Declaration Review Period: April 24, 2024, through May 24, 2024

Initial Study ENVIRONMENTAL CHECKLIST

For: New Cingular Wireless PCS, C/O Epic Wireless Group Administrative Use Permit 2023-070 Assessor's Parcel No. 066-025-050 1. Project Title: 2023-070 – Administrative Use Permit for New Cingular Wireless PCS, C/O Epic Wireless Group LLC

2. Lead Agency Name and Address: Calaveras County Planning Department

891 Mountain Ranch Road San Andreas, CA 95249

3. Contact Person and Phone Number: Madeleine Flandreau, Planner III, (209) 754-6394

4. Project Location: 4143 Carson Street, Vallecito, CA, APN: 066-025-050 is in Section 30,

T03N, R14E.

5. Project Sponsor's Name and Address: New Cingular wireless PCS,

c/o EPIC Wireless Group LLC 605 Coolidge Dr, Suite 100

Folsom, CA 59251

6. General Plan Designation: Working Lands (WL)

7. Zoning: Rural Residential (RR)

- 8. Project Description: An application has been received by the Calaveras County Planning Department requesting an Administrative Use Permit (AUP) to install a new unmanned wireless telecommunications tower (monopole) and supporting ground equipment. The request includes installation of a new 100-foot (ft.) stealth monopine with six (6) antennas, nine (9) Radio Units, three (3) surge protectors at 90 ft., a diesel generator with a 190-gallon tank and associated small equipment. All facility equipment will be contained within a 30 ft. by 30 ft. fenced lease area surrounded by 6 ft., chain link fence, located approximately 104 ft. from the nearest property boundary.
- 9. Surrounding land uses and setting:

Location	General Plan Designation	Zoning	Land Use
North	Working Lands	Rural Residential/	Residential, vacant
		Agriculture Preserve	
South	Working Lands	General Agriculture/	Residential, vacant
		Residential Agriculture	
East	Working Lands	Agriculture Preserve	Residential
West	Working Lands	Residential Agriculture	Residential

- 10. Other public agencies whose approval is required: NONE
- 11. Have California Native American Tribes traditionally and culturally affiliated with the project area requested consultation pursuant to Public Resources Code §21080.3.1? **NO**

If so, is there a plan for consultation that includes, for example, the determination of significance of impacts to tribal cultural resources, procedures regarding confidentiality, etc.? **NO**.

mitigation measures that are imposed upon the proposed project, all impacts have been avoided or mitigated to a less-than-significant level and no further action is required.	impact that is a "Potentially Significant Impact", as indicated by the checklist on the following pages. Aesthetics	ENVIR	ONMENTAL FACTORS POTE	NTIA	LLY AFFECTED:		
Resources Biological Resources Cultural Resources Energy	Resources Biological Resources Cultural Resources Energy Geology/Soils Greenhouse Gas Emissions Hazards & Hazardous Materials Hydrology/Water Quality Land Use / Planning Mineral Resources Noise Population / Housing Public Services Recreation Transportation Tribal Cultural Resources Utilities/Service Systems Wildfire Mandatory Findings of Significance DETERMINATION (To be completed by Lead Agency): On the basis of this initial evaluation: I find that the proposed project COULD NOT have a significant effect on the environment and a NEGATIVE DECLARATION will be prepared. I find that, although the original scope of the proposed project COULD have had a potentially significant effect on the environment, there will NOT be a significant effect because revisions/mitigations to the project have bee made by or agreed to by the applicant. A MINGATED NEGATIVE DECLARATION will be prepared. I find that the proposed project MAY have a potentially significant effect on the environment and a ENVIRONMENTAL IMPACT REPORT or its functional equivalent will be prepared. I find that the proposed project MAY have a potentially significant impact on the environment. However, at least one impact has been adequately analyzed in an earlier document, pursuant to applicable legistandards, and has been addressed by mitigation measures based on the earlier analysis, as described in the report's attachments. An ENVIRONMENTAL IMPACT REPORT is required, but it must analyze only the impacts on sufficiently addressed in previous documents. I find that, although the proposed project could have had a significant effect on the environment, because a potentially significant effects have been adequately analyzed in an earlier EIR or Negative Declaration, pursuant to applicable standards, and have been avoided or mitigated, pursuant to an earlier EIR, including revisions of mitigation measures that are imposed upon the proposed project, all impacts have been avoided or mitigated to less-than-significant					-	
Geology/Soils Greenhouse Gas Emissions Hazards & Hazardous Materials Hydrology/Water Quality Land Use / Planning Mineral Resources Hydrology/Water Quality Land Use / Planning Mineral Resources Noise Population / Housing Public Services Recreation Transportation Tribal Cultural Resources Utilities/Service Systems Wildfire Mandatory Findings of Significance DETERMINATION (To be completed by Lead Agency): I find that the proposed project COULD NOT have a significant effect on the environment and a NEGATIVE DECLARATION will be prepared. I find that, although the original scope of the proposed project COULD have had a potentially significant effect on the environment, there will NOT be a significant effect because revisions/mitigations to the project have been made by or agreed to by the applicant. A MINIGATED NEGATIVE DECLARATION will be prepared. I find that the proposed project MAY have a potentially significant effect on the environment and an ENVIRONMENTAL IMPACT REPORT or its functional equivalent will be prepared. I find that the proposed project MAY have a potentially significant impact on the environment. However, at least one impact has been adequately analyzed in an earlier document, pursuant to applicable legal standards, and has been addressed by mitigation measures based on the earlier analysis, as described in the report's attachments. An ENVIRONMENTAL IMPACT REPORT is required, but it must analyze only the impacts not sufficiently addressed in previous documents. I find that, although the proposed project could have had a significant effect on the environment, because all potentially significant effects have been adequately analyzed in an earlier EIR or Negative Declaration, pursuant to applicable standards, and have been adequately analyzed in an earlier EIR or Negative Declaration, pursuant to an earlier EIR, including revisions or mitigation measures that are imposed upon the proposed project, all impacts have been avoided or mitigated to a less-than-significant level and no fu	Geology/Soils Greenhouse Gas Emissions Hazards & Hazardous Materials Hydrology/Water Quality Land Use / Planning Mineral Resources Noise Population / Housing Public Services Recreation Transportation Tribal Cultural Resources Utilities/Service Systems Wildfire Mandatory Findings of Significance DETERMINATION (To be completed by Lead Agency):		Aesthetics				Air Quality
Hydrology/Water Quality Land Use / Planning Mineral Resources Noise Population / Housing Public Services Recreation Transportation Tribal Cultural Resources Utilities/Service Systems Wildfire Mandatory Findings of Significance Mandatory Findings of Significance DETERMINATION (To be completed by Lead Agency): On the basis of this initial evaluation: I find that the proposed project COULD NOT have a significant effect on the environment and a NEGATIVE DECLARATION will be prepared. I find that, although the original scope of the proposed project COULD have had a potentially significant effect on the environment, there will NOT be a significant effect because revisions/mitigations to the project have been made by or agreed to by the applicant. A MITIGATED NEGATIVE DECLARATION will be prepared. I find that the proposed project MAY have a potentially significant effect on the environment and an ENVIRONMENTAL IMPACT REPORT or its functional equivalent will be prepared. I find that the proposed project MAY have a potentially significant impact on the environment. However, at least one impact has been adequately analyzed in an earlier document, pursuant to applicable legal standards, and has been addressed by mitigation measures based on the earlier analysis, as described in the report's attachments. An ENVIRONMENTAL IMPACT REPORT is required, but it must analyze only the impacts not sufficiently addressed in previous documents. I find that, although the proposed project could have had a significant effect on the environment, because all potentially significant effects have been adequately analyzed in an earlier EIR or Negative Declaration, pursuant to applicable standards, and have been avoided or mitigated, pursuant to an earlier EIR, including revisions or mitigation measures that are imposed upon the proposed project, all impacts have been avoided or mitigated to a less-than-significant level and no further action is required.	Hydrology/Water Quality Land Use / Planning Mineral Resources Noise Population / Housing Public Services Recreation Transportation Tribal Cultural Resources Wildfire Mandatory Findings of Significance I find that the proposed project COULD NOT have a significant effect on the environment and a NEGATIV DECLARATION will be prepared. I find that, although the original scope of the proposed project COULD have had a potentially significant effect on the environment, there will NOT be a significant effect because revisions/mitigations to the project have bee made by or agreed to by the applicant. A MITIGATED NEGATIVE DECLARATION will be prepared. I find that the proposed project MAY have a potentially significant effect on the environment and a ENVIRONMENTAL IMPACT REPORT or its functional equivalent will be prepared. I find that the proposed project MAY have a potentially significant impact on the environment. However, at least one impact has been adequately analyzed in an earlier document, pursuant to applicable legistandards, and has been addressed by mitigation measures based on the earlier analysis, as described in the report's attachments. An ENVIRONMENTAL IMPACT REPORT is required, but it must analyze only the impacts no sufficiently addressed in previous documents. I find that, although the proposed project could have had a significant effect on the environment, because a potentially significant effects have been adequately analyzed in an earlier EIR or Negative Declaration, pursuant applicable standards, and have been avoided or mitigated, pursuant to an earlier EIR, including revisions of mitigation measures that are imposed upon the proposed project, all impacts have been avoided or mitigated to less-than-significant level and no further action is required. Madeleine Flandreau Date		Biological Resources		Cultural Resources		Energy
Noise	Noise		Geology/Soils		Greenhouse Gas Emissions		Hazards & Hazardous Materials
Recreation Transportation Tribal Cultural Resources Wildfire Mandatory Findings of Significance DETERMINATION (To be completed by Lead Agency): On the basis of this initial evaluation: I find that the proposed project COULD NOT have a significant effect on the environment and a NEGATIVE DECLARATION will be prepared. I find that, although the original scope of the proposed project COULD have had a potentially significant effect on the environment, there will not be a significant effect because revisions/mitigations to the project have been made by or agreed to by the applicant. A MITIGATED NEGATIVE DECLARATION will be prepared. I find that the proposed project MAY have a potentially significant effect on the environment and an ENVIRONMENTAL IMPACT REPORT or its functional equivalent will be prepared. I find that the proposed project MAY have a potentially significant impact on the environment. However, at least one impact has been adequately analyzed in an earlier document, pursuant to applicable legal standards, and has been addressed by mitigation measures based on the earlier analysis, as described in the report's attachments. An ENVIRONMENTAL IMPACT REPORT is required, but it must analyze only the impacts not sufficiently addressed in previous documents. I find that, although the proposed project could have had a significant effect on the environment, because all potentially significant effects have been adequately analyzed in an earlier EIR or Negative Declaration, pursuant to applicable standards, and have been avoided or mitigated, pursuant to an earlier EIR, including revisions or mitigation measures that are imposed upon the proposed project, all impacts have been avoided or mitigated to a less-than-significant level and no further action is required.	Recreation Transportation Tribal Cultural Resources Utilities/Service Systems Wildfire Mandatory Findings of Significance		Hydrology/Water Quality		Land Use / Planning		Mineral Resources
DETERMINATION (To be completed by Lead Agency): On the basis of this initial evaluation: I find that the proposed project COULD NOT have a significant effect on the environment and a NEGATIVE DECLARATION will be prepared. I find that, although the original scope of the proposed project COULD have had a potentially significant effect on the environment, there will NOT be a significant effect because revisions/mitigations to the project have been made by or agreed to by the applicant. A MITIGATED NEGATIVE DECLARATION will be prepared. I find that the proposed project MAY have a potentially significant effect on the environment and an ENVIRONMENTAL IMPACT REPORT or its functional equivalent will be prepared. I find that the proposed project MAY have a potentially significant impact on the environment. However, at least one impact has been adequately analyzed in an earlier document, pursuant to applicable legal standards, and has been addressed by mitigation measures based on the earlier analysis, as described in the report's attachments. An ENVIRONMENTAL IMPACT REPORT is required, but it must analyze only the impacts not sufficiently addressed in previous documents. I find that, although the proposed project could have had a significant effect on the environment, because all potentially significant effects have been adequately analyzed in an earlier EIR or Negative Declaration, pursuant to applicable standards, and have been avoided or mitigated, pursuant to an earlier EIR, including revisions or mitigation measures that are imposed upon the proposed project, all impacts have been avoided or mitigated to a less-than-significant effect and no further action is required.	DETERMINATION (To be completed by Lead Agency): On the basis of this initial evaluation: I find that the proposed project COULD NOT have a significant effect on the environment and a NEGATIVE DECLARATION will be prepared. I find that, although the original scope of the proposed project could have had a potentially significant effect on the environment, there will not be a significant effect because revisions/mitigations to the project have been made by or agreed to by the applicant. A MITIGATED NEGATIVE DECLARATION will be prepared. I find that the proposed project MAY have a potentially significant effect on the environment and a ENVIRONMENTAL IMPACT REPORT or its functional equivalent will be prepared. I find that the proposed project MAY have a potentially significant impact on the environment. However, at least one impact has been adequately analyzed in an earlier document, pursuant to applicable legistandards, and has been addressed by mitigation measures based on the earlier analysis, as described in the report's attachments. An ENVIRONMENTAL IMPACT REPORT is required, but it must analyze only the impacts not sufficiently addressed in previous documents. I find that, although the proposed project could have had a significant effect on the environment, because a potentially significant effects have been adequately analyzed in an earlier EIR or Negative Declaration, pursuant to applicable standards, and have been avoided or mitigated, pursuant to an earlier EIR, including revisions of mitigation measures that are imposed upon the proposed project, all impacts have been avoided or mitigated to less-than-significant level and no further action is required. Madeleine Flandreau Date		Noise		Population / Housing		Public Services
DETERMINATION (To be completed by Lead Agency): On the basis of this initial evaluation: I find that the proposed project COULD NOT have a significant effect on the environment and a NEGATIVE DECLARATION will be prepared. I find that, although the original scope of the proposed project COULD have had a potentially significant effect on the environment, there WILL NOT be a significant effect because revisions/mitigations to the project have been made by or agreed to by the applicant. A MITIGATED NEGATIVE DECLARATION will be prepared. I find that the proposed project MAY have a potentially significant effect on the environment and an ENVIRONMENTAL IMPACT REPORT or its functional equivalent will be prepared. I find that the proposed project MAY have a potentially significant impact on the environment. However, at least one impact has been adequately analyzed in an earlier document, pursuant to applicable legal standards, and has been addressed by mitigation measures based on the earlier analysis, as described in the report's attachments. An ENVIRONMENTAL IMPACT REPORT is required, but it must analyze only the impacts not sufficiently addressed in previous documents. I find that, although the proposed project could have had a significant effect on the environment, because all potentially significant effects have been adequately analyzed in an earlier EIR or Negative Declaration, pursuant to applicable standards, and have been avoided or mitigated, pursuant to an earlier EIR, including revisions or mitigation measures that are imposed upon the proposed project, all impacts have been avoided or mitigated to a less-than-significant level and no further action is required.	DETERMINATION (To be completed by Lead Agency): On the basis of this initial evaluation: I find that the proposed project COULD NOT have a significant effect on the environment and a NEGATIVE DECLARATION will be prepared. I find that, although the original scope of the proposed project COULD have had a potentially significant effect on the environment, there will not be a significant effect because revisions/mitigations to the project have been made by or agreed to by the applicant. A MITIGATED NEGATIVE DECLARATION will be prepared. I find that the proposed project MAY have a potentially significant effect on the environment and a ENVIRONMENTAL IMPACT REPORT or its functional equivalent will be prepared. I find that the proposed project MAY have a potentially significant impact on the environment. However, at least one impact has been adequately analyzed in an earlier document, pursuant to applicable legistandards, and has been addressed by mitigation measures based on the earlier analysis, as described in the report's attachments. An ENVIRONMENTAL IMPACT REPORT is required, but it must analyze only the impacts not sufficiently addressed in previous documents. I find that, although the proposed project could have had a significant effect on the environment, because a potentially significant effects have been adequately analyzed in an earlier EIR or Negative Declaration, pursuant to applicable standards, and have been avoided or mitigated, pursuant to an earlier EIR, including revisions of mitigation measures that are imposed upon the proposed project, all impacts have been avoided or mitigated to less-than-significant level and no further action is required. 4/24/2024		Recreation		Transportation		Tribal Cultural Resources
On the basis of this initial evaluation: I find that the proposed project COULD NOT have a significant effect on the environment and a NEGATIVE DECLARATION will be prepared. I find that, although the original scope of the proposed project COULD have had a potentially significant effect on the environment, there WILL NOT be a significant effect because revisions/mitigations to the project have been made by or agreed to by the applicant. A MITIGATED NEGATIVE DECLARATION will be prepared. I find that the proposed project MAY have a potentially significant effect on the environment and an ENVIRONMENTAL IMPACT REPORT or its functional equivalent will be prepared. I find that the proposed project MAY have a potentially significant impact on the environment. However, at least one impact has been adequately analyzed in an earlier document, pursuant to applicable legal standards, and has been addressed by mitigation measures based on the earlier analysis, as described in the report's attachments. An ENVIRONMENTAL IMPACT REPORT is required, but it must analyze only the impacts not sufficiently addressed in previous documents. I find that, although the proposed project could have had a significant effect on the environment, because all potentially significant effects have been adequately analyzed in an earlier EIR or Negative Declaration, pursuant to applicable standards, and have been avoided or mitigated, pursuant to an earlier EIR, including revisions or mitigation measures that are imposed upon the proposed project, all impacts have been avoided or mitigated to a less-than-significant level and no further action is required.	On the basis of this initial evaluation: I find that the proposed project COULD NOT have a significant effect on the environment and a NEGATIVE DECLARATION will be prepared. I find that, although the original scope of the proposed project COULD have had a potentially significant effect on the environment, there WILL NOT be a significant effect because revisions/mitigations to the project have been made by or agreed to by the applicant. A MITIGATED NEGATIVE DECLARATION will be prepared. I find that the proposed project MAY have a potentially significant effect on the environment and a ENVIRONMENTAL IMPACT REPORT or its functional equivalent will be prepared. I find that the proposed project MAY have a potentially significant impact on the environment. However, at least one impact has been adequately analyzed in an earlier document, pursuant to applicable legistandards, and has been addressed by mitigation measures based on the earlier analysis, as described in the report's attachments. An ENVIRONMENTAL IMPACT REPORT is required, but it must analyze only the impacts not sufficiently addressed in previous documents. I find that, although the proposed project could have had a significant effect on the environment, because a potentially significant effects have been adequately analyzed in an earlier EIR or Negative Declaration, pursuant to applicable standards, and have been avoided or mitigated, pursuant to an earlier EIR, including revisions of mitigation measures that are imposed upon the proposed project, all impacts have been avoided or mitigated to less-than-significant level and no further action is required. 4/24/2024		Utilities/Service Systems		Wildfire		Mandatory Findings of Significance
On the basis of this initial evaluation: I find that the proposed project COULD NOT have a significant effect on the environment and a NEGATIVE DECLARATION will be prepared. I find that, although the original scope of the proposed project COULD have had a potentially significant effect on the environment, there WILL NOT be a significant effect because revisions/mitigations to the project have been made by or agreed to by the applicant. A MITIGATED NEGATIVE DECLARATION will be prepared. I find that the proposed project MAY have a potentially significant effect on the environment and an ENVIRONMENTAL IMPACT REPORT or its functional equivalent will be prepared. I find that the proposed project MAY have a potentially significant impact on the environment. However, at least one impact has been adequately analyzed in an earlier document, pursuant to applicable legal standards, and has been addressed by mitigation measures based on the earlier analysis, as described in the report's attachments. An ENVIRONMENTAL IMPACT REPORT is required, but it must analyze only the impacts not sufficiently addressed in previous documents. I find that, although the proposed project could have had a significant effect on the environment, because all potentially significant effects have been adequately analyzed in an earlier EIR or Negative Declaration, pursuant to applicable standards, and have been avoided or mitigated, pursuant to an earlier EIR, including revisions or mitigation measures that are imposed upon the proposed project, all impacts have been avoided or mitigated to a less-than-significant level and no further action is required.	On the basis of this initial evaluation: I find that the proposed project COULD NOT have a significant effect on the environment and a NEGATIVE DECLARATION will be prepared. I find that, although the original scope of the proposed project COULD have had a potentially significant effect on the environment, there WILL NOT be a significant effect because revisions/mitigations to the project have been made by or agreed to by the applicant. A MITIGATED NEGATIVE DECLARATION will be prepared. I find that the proposed project MAY have a potentially significant effect on the environment and a ENVIRONMENTAL IMPACT REPORT or its functional equivalent will be prepared. I find that the proposed project MAY have a potentially significant impact on the environment. However, at least one impact has been adequately analyzed in an earlier document, pursuant to applicable legistandards, and has been addressed by mitigation measures based on the earlier analysis, as described in the report's attachments. An ENVIRONMENTAL IMPACT REPORT is required, but it must analyze only the impacts not sufficiently addressed in previous documents. I find that, although the proposed project could have had a significant effect on the environment, because a potentially significant effects have been adequately analyzed in an earlier EIR or Negative Declaration, pursuant to applicable standards, and have been avoided or mitigated, pursuant to an earlier EIR, including revisions of mitigation measures that are imposed upon the proposed project, all impacts have been avoided or mitigated to less-than-significant level and no further action is required. 4/24/2024						
☐ I find that the proposed project COULD NOT have a significant effect on the environment and a NEGATIVE DECLARATION will be prepared. ☐ I find that, although the original scope of the proposed project COULD have had a potentially significant effect on the environment, there WILL NOT be a significant effect because revisions/mitigations to the project have been made by or agreed to by the applicant. A MITIGATED NEGATIVE DECLARATION will be prepared. ☐ I find that the proposed project MAY have a potentially significant effect on the environment and an ENVIRONMENTAL IMPACT REPORT or its functional equivalent will be prepared. ☐ I find that the proposed project MAY have a potentially significant impact on the environment. However, at least one impact has been adequately analyzed in an earlier document, pursuant to applicable legal standards, and has been addressed by mitigation measures based on the earlier analysis, as described in the report's attachments. An ENVIRONMENTAL IMPACT REPORT is required, but it must analyze only the impacts not sufficiently addressed in previous documents. ☐ I find that, although the proposed project could have had a significant effect on the environment, because all potentially significant effects have been adequately analyzed in an earlier EIR or Negative Declaration, pursuant to applicable standards, and have been avoided or mitigated, pursuant to an earlier EIR, including revisions or mitigation measures that are imposed upon the proposed project, all impacts have been avoided or mitigated to a less-than-significant level and no further action is required.	☐ I find that the proposed project COULD NOT have a significant effect on the environment and a NEGATIN DECLARATION will be prepared. ☐ I find that, although the original scope of the proposed project COULD have had a potentially significant effect on the environment, there WILL NOT be a significant effect because revisions/mitigations to the project have been made by or agreed to by the applicant. A MITIGATED NEGATIVE DECLARATION will be prepared. ☐ I find that the proposed project MAY have a potentially significant effect on the environment and a ENVIRONMENTAL IMPACT REPORT or its functional equivalent will be prepared. ☐ I find that the proposed project MAY have a potentially significant impact on the environment. However, at least one impact has been adequately analyzed in an earlier document, pursuant to applicable legistandards, and has been addressed by mitigation measures based on the earlier analysis, as described in the report's attachments. An ENVIRONMENTAL IMPACT REPORT is required, but it must analyze only the impacts not sufficiently addressed in previous documents. ☐ I find that, although the proposed project could have had a significant effect on the environment, because a potentially significant effects have been adequately analyzed in an earlier EIR or Negative Declaration, pursuant to applicable standards, and have been avoided or mitigated, pursuant to an earlier EIR, including revisions of mitigation measures that are imposed upon the proposed project, all impacts have been avoided or mitigated to less-than-significant level and no further action is required. ☐ 4/24/2024 ☐ Date	DETER	MINATION (To be complete	d by	Lead Agency):		
DECLARATION will be prepared. I find that, although the original scope of the proposed project COULD have had a potentially significant effect on the environment, there WILL NOT be a significant effect because revisions/mitigations to the project have been made by or agreed to by the applicant. A MITIGATED NEGATIVE DECLARATION will be prepared. I find that the proposed project MAY have a potentially significant effect on the environment and an ENVIRONMENTAL IMPACT REPORT or its functional equivalent will be prepared. I find that the proposed project MAY have a potentially significant impact on the environment. However, at least one impact has been adequately analyzed in an earlier document, pursuant to applicable legal standards, and has been addressed by mitigation measures based on the earlier analysis, as described in the report's attachments. An ENVIRONMENTAL IMPACT REPORT is required, but it must analyze only the impacts not sufficiently addressed in previous documents. I find that, although the proposed project could have had a significant effect on the environment, because all potentially significant effects have been adequately analyzed in an earlier EIR or Negative Declaration, pursuant to applicable standards, and have been avoided or mitigated, pursuant to an earlier EIR, including revisions or mitigation measures that are imposed upon the proposed project, all impacts have been avoided or mitigated to a less-than-significant level and no further action is required.	DECLARATION will be prepared. I find that, although the original scope of the proposed project could have had a potentially significant effect on the environment, there will not be a significant effect because revisions/mitigations to the project have bee made by or agreed to by the applicant. A MITIGATED NEGATIVE DECLARATION will be prepared. I find that the proposed project MAY have a potentially significant effect on the environment and a ENVIRONMENTAL IMPACT REPORT or its functional equivalent will be prepared. I find that the proposed project MAY have a potentially significant impact on the environment. However, at least one impact has been adequately analyzed in an earlier document, pursuant to applicable legs standards, and has been addressed by mitigation measures based on the earlier analysis, as described in the report's attachments. An ENVIRONMENTAL IMPACT REPORT is required, but it must analyze only the impacts no sufficiently addressed in previous documents. I find that, although the proposed project could have had a significant effect on the environment, because a potentially significant effects have been adequately analyzed in an earlier EIR or Negative Declaration, pursuant to applicable standards, and have been avoided or mitigated, pursuant to an earlier EIR, including revisions of mitigation measures that are imposed upon the proposed project, all impacts have been avoided or mitigated to less-than-significant level and no further action is required. Madeleine Flandreau Madeleine Flandreau Date	On the	basis of this initial evaluation	on:			
on the environment, there will not be a significant effect because revisions/mitigations to the project have been made by or agreed to by the applicant. A MITIGATED NEGATIVE DECLARATION will be prepared. I find that the proposed project MAY have a potentially significant effect on the environment and an ENVIRONMENTAL IMPACT REPORT or its functional equivalent will be prepared. I find that the proposed project MAY have a potentially significant impact on the environment. However, at least one impact has been adequately analyzed in an earlier document, pursuant to applicable legal standards, and has been addressed by mitigation measures based on the earlier analysis, as described in the report's attachments. An ENVIRONMENTAL IMPACT REPORT is required, but it must analyze only the impacts not sufficiently addressed in previous documents. I find that, although the proposed project could have had a significant effect on the environment, because all potentially significant effects have been adequately analyzed in an earlier EIR or Negative Declaration, pursuant to applicable standards, and have been avoided or mitigated, pursuant to an earlier EIR, including revisions or mitigation measures that are imposed upon the proposed project, all impacts have been avoided or mitigated to a less-than-significant level and no further action is required.	on the environment, there will not be a significant effect because revisions/mitigations to the project have been made by or agreed to by the applicant. A MITIGATED NEGATIVE DECLARATION will be prepared. I find that the proposed project MAY have a potentially significant effect on the environment and a ENVIRONMENTAL IMPACT REPORT or its functional equivalent will be prepared. I find that the proposed project MAY have a potentially significant impact on the environment. However, at least one impact has been adequately analyzed in an earlier document, pursuant to applicable legs standards, and has been addressed by mitigation measures based on the earlier analysis, as described in the report's attachments. An ENVIRONMENTAL IMPACT REPORT is required, but it must analyze only the impacts no sufficiently addressed in previous documents. I find that, although the proposed project could have had a significant effect on the environment, because a potentially significant effects have been adequately analyzed in an earlier EIR or Negative Declaration, pursuant to applicable standards, and have been avoided or mitigated, pursuant to an earlier EIR, including revisions of mitigation measures that are imposed upon the proposed project, all impacts have been avoided or mitigated to less-than-significant level and no further action is required. Madeleine Flandreau Date Da			oject	COULD NOT have a significant e	effect	on the environment and a NEGATIVE
ENVIRONMENTAL IMPACT REPORT or its functional equivalent will be prepared. ☐ I find that the proposed project MAY have a potentially significant impact on the environment. However, at least one impact has been adequately analyzed in an earlier document, pursuant to applicable legal standards, and has been addressed by mitigation measures based on the earlier analysis, as described in the report's attachments. An ENVIRONMENTAL IMPACT REPORT is required, but it must analyze only the impacts not sufficiently addressed in previous documents. ☐ I find that, although the proposed project could have had a significant effect on the environment, because all potentially significant effects have been adequately analyzed in an earlier EIR or Negative Declaration, pursuant to applicable standards, and have been avoided or mitigated, pursuant to an earlier EIR, including revisions or mitigation measures that are imposed upon the proposed project, all impacts have been avoided or mitigated to a less-than-significant level and no further action is required.	I find that the proposed project MAY have a potentially significant impact on the environment. However, at least one impact has been adequately analyzed in an earlier document, pursuant to applicable legs standards, and has been addressed by mitigation measures based on the earlier analysis, as described in the report's attachments. An ENVIRONMENTAL IMPACT REPORT is required, but it must analyze only the impacts no sufficiently addressed in previous documents. I find that, although the proposed project could have had a significant effect on the environment, because a potentially significant effects have been adequately analyzed in an earlier EIR or Negative Declaration, pursuant to applicable standards, and have been avoided or mitigated, pursuant to an earlier EIR, including revisions of mitigation measures that are imposed upon the proposed project, all impacts have been avoided or mitigated to less-than-significant level and no further action is required. Madeleine Flandreau Date	on the	environment, there will NO	τ be	a significant effect because revi	ision	s/mitigations to the project have been
However, at least one impact has been adequately analyzed in an earlier document, pursuant to applicable legal standards, and has been addressed by mitigation measures based on the earlier analysis, as described in the report's attachments. An Environmental impact report is required, but it must analyze only the impacts not sufficiently addressed in previous documents. I find that, although the proposed project could have had a significant effect on the environment, because all potentially significant effects have been adequately analyzed in an earlier EIR or Negative Declaration, pursuant to applicable standards, and have been avoided or mitigated, pursuant to an earlier EIR, including revisions or mitigation measures that are imposed upon the proposed project, all impacts have been avoided or mitigated to a less-than-significant level and no further action is required.	However, at least one impact has been adequately analyzed in an earlier document, pursuant to applicable legistandards, and has been addressed by mitigation measures based on the earlier analysis, as described in the report's attachments. An ENVIRONMENTAL IMPACT REPORT is required, but it must analyze only the impacts no sufficiently addressed in previous documents. I find that, although the proposed project could have had a significant effect on the environment, because a potentially significant effects have been adequately analyzed in an earlier EIR or Negative Declaration, pursuant to applicable standards, and have been avoided or mitigated, pursuant to an earlier EIR, including revisions of mitigation measures that are imposed upon the proposed project, all impacts have been avoided or mitigated to less-than-significant level and no further action is required. Whateun Hamber 4/24/2024 Madeleine Flandreau Date			-			t effect on the environment and an
potentially significant effects have been adequately analyzed in an earlier EIR or Negative Declaration, pursuant to applicable standards, and have been avoided or mitigated, pursuant to an earlier EIR, including revisions or mitigation measures that are imposed upon the proposed project, all impacts have been avoided or mitigated to a less-than-significant level and no further action is required.	potentially significant effects have been adequately analyzed in an earlier EIR or Negative Declaration, pursuant to applicable standards, and have been avoided or mitigated, pursuant to an earlier EIR, including revisions of mitigation measures that are imposed upon the proposed project, all impacts have been avoided or mitigated to less-than-significant level and no further action is required.	However, at least one impact has been adequately analyzed in an earlier document, pursuant to applicable legal standards, and has been addressed by mitigation measures based on the earlier analysis, as described in the report's attachments. An ENVIRONMENTAL IMPACT REPORT is required, but it must analyze only the impacts not					
(MA . O. lean Standard		potent applica mitigat less-th	potentially significant effects have been adequately analyzed in an earlier EIR or Negative Declaration, pursuant to applicable standards, and have been avoided or mitigated, pursuant to an earlier EIR, including revisions or mitigation measures that are imposed upon the proposed project, all impacts have been avoided or mitigated to a				
	Madeleine Flandreau Date	Me	edelect fanonia				
Madeleine Flandreau Date	Project Planner						

EVALUATION OF ENVIRONMENTAL IMPACTS

- 1. A brief explanation is required for all answers except "No Impact" answers that are adequately supported by the information sources a lead agency cites in the parentheses following each question. A "No Impact" answer is adequately supported if the referenced information sources show that the impact simply does not apply to projects like the one involved (e.g., the project falls outside a fault rupture zone). A "No Impact" answer should be explained where it is based on project-specific factors as well as general standards (e.g., the project will not expose sensitive receptors to pollutants, based on a project-specific screening analysis).
- 2. All answers must take account of the whole action involved, including off-site as well as on-site, cumulative as well as project-level, indirect as well as direct, and construction as well as operational impacts.
- 3. Once the lead agency has determined that a particular physical impact may occur, then the checklist answers must indicate whether the impact is potentially significant, less than significant with mitigation, or less than significant. "Potentially Significant Impact" is appropriate if there is substantial evidence that an effect may be significant. If there are one or more "Potentially Significant Impact" entries when the determination is made, an EIR is required.
- 4. "Negative Declaration: Less Than Significant With Mitigation Incorporated" applies where the incorporation of mitigation measures has reduced an effect from "Potentially Significant Impact" to a "Less Than Significant Impact." The lead agency must describe the mitigation measures, and briefly explain how they reduce the effect to a less than significant level (mitigation measures from "Earlier Analyses," as described in (5) below, may be cross-referenced).
- 5. Earlier analyses may be used where, pursuant to the tiering, program EIR, or other CEQA process, an effect has been adequately analyzed in an earlier EIR or negative declaration. Section 15063(c)(3)(D). In this case, a brief discussion should identify the following:
 - a) Earlier Analysis Used. Identify and state where they are available for review.
 - b) Impacts Adequately Addressed. Identify which effects from the above checklist were within the scope of and adequately analyzed in an earlier document pursuant to applicable legal standards, and state whether such effects were addressed by mitigation measures based on the earlier analysis.
 - c) Mitigation Measures. For effects that are "Less than Significant with Mitigation Measures Incorporated," describe the mitigation measures which were incorporated or refined from the earlier document and the extent to which they address site-specific conditions for the project.
- 6. Lead agencies are encouraged to incorporate into the checklist references to information sources for potential impacts (e.g., general plans, zoning ordinances). Reference to a previously prepared or outside document should, where appropriate, include a reference to the page or pages where the statement is substantiated.
- 7. Supporting Information Sources: A source list should be attached, and other sources used or individuals contacted should be cited in the discussion.
- 8. This is only a suggested form, and lead agencies are free to use different formats; however, lead agencies should normally address the questions from this checklist that are relevant to a project's environmental effects in whatever format is selected.
- 9. The explanation of each issue should identify:
 - a) the significance criteria or threshold, if any, used to evaluate each question; and
 - b) the mitigation measure identified, if any, to reduce the impact to less than significance

Environmental Impact Analysis:

This Initial Study has been prepared for Administrative Use Permit 2023-070 – New Cingular Wireless PCS, c/o EPIC Wireless Group LLC. The proposal includes the permitting for a wireless telecommunications facility. The proposed facility includes installation of a new 100-foot (ft.) stealth monopine with six (6) antennas, nine (9) Radio Units, and three (3) surge protectors mounted at 90-foot (ft.), a 30kw diesel generator with a 190-gallon tank and associated small equipment. All facility equipment will be contained within a 30 ft. by 30 ft. fenced lease area surrounded by 6 ft. chain link fence, located approximately 104 ft. from the nearest property boundary. Trenching for electrical and fiber utility lines will travel approximately 760-feet west from the equipment location to an existing wood utility pole located at Carson Street.

The Project site is 21.05 acres, and currently developed with a single-family residence and accessory structures. The parcel currently takes access off of Carson Street, which is a private road. An existing dirt road provides access to the site and will require improvements.

The Project site has a land use designation of Working Lands and is zoned Rural Residential (RR). The RR zone is intended to provide lands for personal ranches in which residential use is the primary land use. The RR zone is established to permit small-scale farming primarily for personal use and not as the primary use for the property. Telecommunications facilities are allowed in the Rural Residential (RR) zone with approval of an Administrative Use Permit (AUP).

The purpose of an Administrative Use Permit is to allow uses that are generally low impact to the community and environment. The planning director may impose requirements and conditions with respect to location, siting, construction, maintenance, operation, duration, and overall development as deemed reasonable and necessary for the protection of the public health, safety, and general welfare, and must make the findings in Section 17.83.020 in the Calaveras County Code.

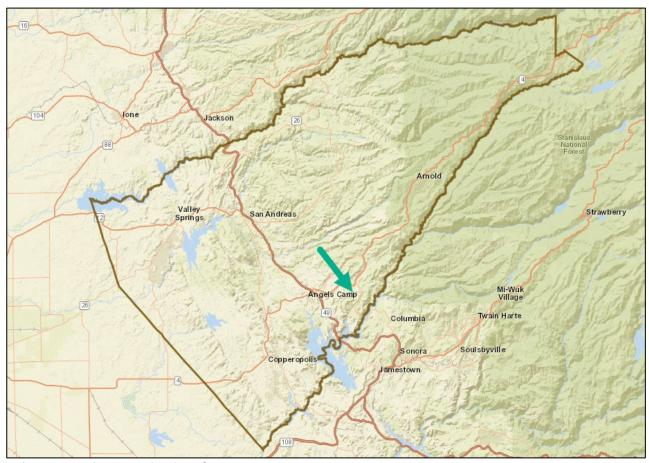


Figure 1- Project Location in Calaveras County

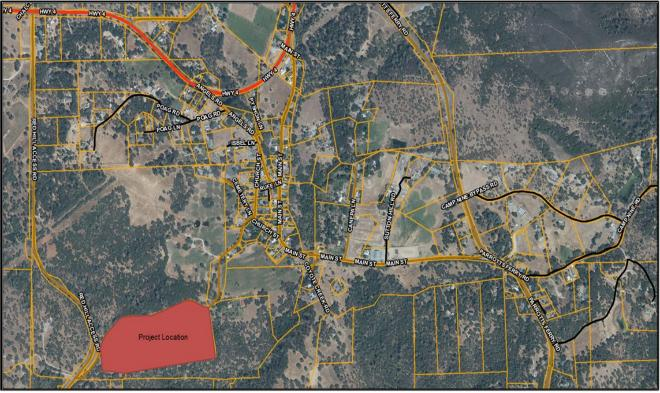


Figure 2- Location in Vallecito



Figure 3- Aerial Photo with Approximate Location of Proposed Tower (Parcel boundary lines shown are approximate)

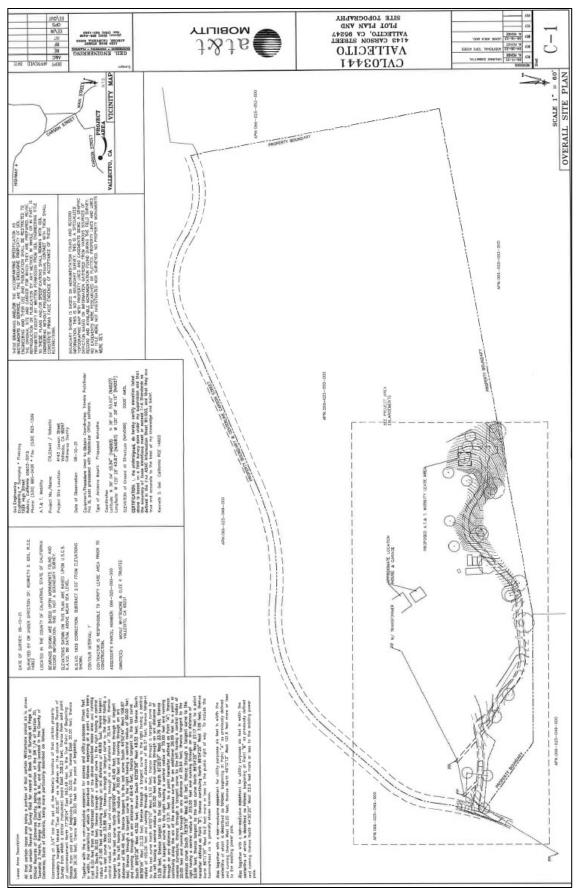


Figure 4 – Telecommunications Facility Site Development Plan

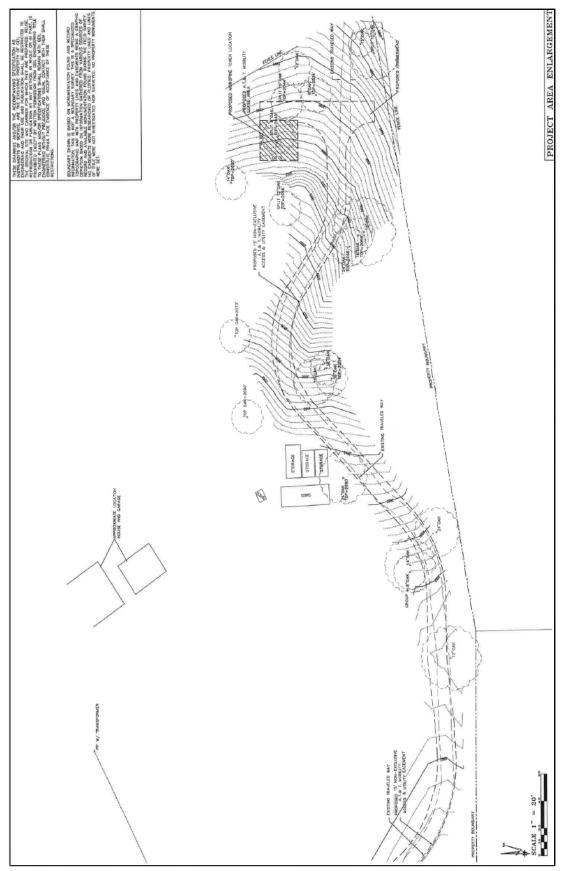


Figure 5 – Telecommunications Facility Site Development Plan

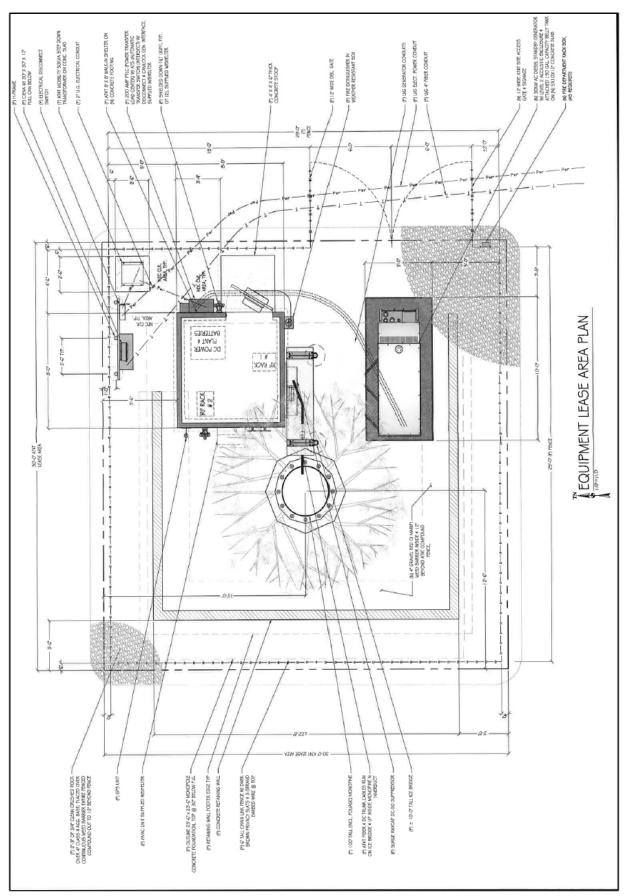


Figure 6 – Telecommunications Equipment Lease Area Plan




Figure 7 – Elevations




Figure 8 – Photo Simulation on Site




Figure 9 – Photo Simulation from Main Street




Figure 10 – Photo Simulation from Main Street

I. AESTHETICS	POTENTIALLY SIGNIFICANT IMPACT	LESS THAN SIGNIFICANT IMPACT WITH MITIGATION	LESS THAN SIGNIFICANT IMPACT	<u>NO</u> IMPACT
Except as provided in Public Resources Code §21099, would the project:	П	П		
 a) Have a substantial adverse effect on a scenic vista? 	_		_	
b) Substantially damage scenic resources, including, but not limited to, trees, rock outcroppings, and historic buildings within a state scenic highway?				\boxtimes
c) In non-urbanized areas, substantially degrade the existing visual character or quality of public views of the site and its surroundings? (Public views are those that are experienced from publicly accessible vantage points). If the project is in an urbanized area, would the project conflict with applicable zoning and other				
regulations governing scenic quality? d) Create a new source of substantial light or glare which would adversely affect day or nighttime views in the area?				

a & c) Less Than Significant Impact — A scenic vista is an area that is designated, signed, and accessible to the public for the express purposes of viewing and sightseeing. The County General Plan's Conservation and Open Space Element notes that the County's scenic resources are some of its most valued assets and include forests, rolling hills, ranches, agricultural land, historic landscapes, oak woodlands, rock formations and other unique topographical features, river corridors, lakes, and streams. The Project site located off of Carson Street in Vallecito on a 21-acre parcel developed with a single-family residence. The surrounding parcels are also large ranging from 6 to 100 acres in size most of which are developed with single-family dwellings. The Project site is not designated as a scenic vista by the County General Plan, nor does it contain any unique or distinguishing features that would qualify the site for designation as a scenic vista. The project site is on a localized hill with a cluster of native oak and pine trees surrounding it. Due to this, the proposed tower has been proposed as stealth construction to appear as a pine tree (See Figure 7). One oak tree with a diameter at breast height of 8 inches will be removed as part of this project. By disguising the tower as a pine tree and thus blend in more with surrounding vegetation, the proposed project will have a less than significant impact on the scenic vista.

The subject parcel and surrounding area contain several native oak and pine trees. To maintain the area's character and aesthetic, the telecommunications tower will be constructed to appear as a pine

tree to blend in with the surrounding landscape. Submitted photo simulations (Figures 8-10) indicate that the proposed tower appears to blend well with the existing landscape. As depicted on the simulation photos, there will be a less than significant impact to the existing visual character and the existing visual character or quality of public views of the site and its surroundings will not be substantially degraded.

- b) No Impact The Project site is not located within view of a state scenic highway. The nearest officially designated State Scenic Highway is the portion of State Route 4 (SR 4) known as Ebbetts Pass National Scenic Byway, located approximately 14 miles north of the Project site (Caltrans, 2022). As the Project site is not visible from SR 4, or any other state scenic highways, no impact would occur to scenic resources within a State Scenic Highway.
- d) No Impact Pursuant to Title 47 Section 17.7 and 17.21 of the Federal Aviation Administration (FAA) code of regulations, telecommunication towers that are less than 200 feet in height above the ground do not require FAA notification and therefore no lighting nor painting is required. The proposed tower is 100 feet high, with antennas to be attached at 90 ft. All new lighting will adhere to Calaveras County Code 17.36.060(C) which states that exterior lighting shall be shielded and directed in such a manner that it does not shine directly into adjoining residences. With the adherence to outdoor lighting regulations at the time of development, the proposed Project would not create new sources of substantial lighting or glare that would generate a significant impact.

II. AGRICULTURE AND FORESTRY RESOURCES

In determining whether impacts to agricultural resources are significant environmental effects, lead agencies my refer to the California Agricultural Land Evaluation and Site Assessment Model (1997) prepared by the California Dept. of Conservation as an optional model to use in assessing impacts on agriculture and farmland. In determining whether impacts to forest resources, including timberland, are significant environmental effects, lead agencies may refer to information compiled by the California Department of Forestry and Fire Protection regarding the state's inventory of forest land, including the Forest and Range Assessment Project and the Forest Legacy Assessment project; and forest carbon measurement methodology provided in Forest Protocols adopted by the California Air Resources Board.

Would the project:

 a) Convert Prime Farmland, Unique Farmland, or Farmland of Statewide Importance (Farmland), as shown on the maps prepared pursuant to the Farmland Mapping and

	LESS THAIN		
POTENTIALLY	SIGNIFICANT	LESS THAN	
SIGNIFICANT	IMPACT WITH	SIGNIFICANT	
<u>IMPACT</u>	MITIGATION	<u>IMPACT</u>	NO IMPACT
			\boxtimes

LECC THAN

	Monitoring Program of the California Resources Agency, to non-agricultural use?			
b)	Conflict with existing zoning for agricultural use, or a Williamson Act contract?			N-21
c)	Conflict with existing zoning for, or cause rezoning of, forest land (as defined in Public	Ш	Ш	
	Resources Code section 12220(g)), timberland (as defined by Public Resources Code section 4526), or timberland zoned Timberland Production (as defined by Government Code section 51104(g))?			
d)	Result in the loss of forest land or conversion of forest land to non-forest use?			\boxtimes
e)	Involve other changes in the existing environment which, due to their location or nature, could result in conversion of Farmland, to non-agricultural use or conversion of forest land to non-forest use?			

a-e) **No Impact** – According to the County General Plan, the proposed Project is not located on land classified as high capability agriculture, and there are no agricultural activities occurring within its boundary. No prime farmland will be converted as a result of this Project. The proposed Project site is not restricted by a Williamson Act contract. The County's General Plan and Zoning Ordinance does not consider the project site to be high capability timberland or a timber production zone, therefore, the proposed project would not result in loss or conversion of forest land to a non-forest use.

The California Department of Conservation Farmland Mapping and Monitoring Program has published map data for Calaveras as of 2020. The California Important Farmland Finder tool was used to identify land surrounding the project parcel. This land is categorized as "Grazing Land", defined as "Land on which the existing vegetation is suited to the grazing of livestock. This category is used only in California and was developed in cooperation with the California Cattlemen's Association, University of California Cooperative Extension, and other groups interested in the extent of grazing activities". This indicates this area including the project parcel, is not a prime farmland, unique farmland, or farmland of Statewide importance.

The proposed project is expected to remove one 8-inch oak tree and will be constructed on private property not considered forest land. The project should not result in the loss of forest land or conversion of forest land to non-forest use.

III. AIR QUALITY

Where available, the significance criteria established by the applicable air quality management or air pollution control district may be relied upon to make the following determinations.

LESS THAN
POTENTIALLY SIGNIFICANT LESS THAN
SIGNIFICANT IMPACT WITH SIGNIFICANT
IMPACT MITIGATION IMPACT

NO IMPACT

•••	odia trie project.		
a)	Conflict with or obstruct implementation of the applicable air quality plan?		
b)	Result in a cumulatively considerable net increase of any criteria pollutant for which the project region is non-attainment under an applicable federal or state ambient air quality standard?		
c)	Expose sensitive receptors to substantial pollutant concentrations?		
d)	Result in other emissions (such as those leading to odors) adversely affecting a substantial number of people?		

- a) **No Impact** Calaveras County is part of the Mountain Counties Air Basin (MCAB). Air quality within the County is under the jurisdiction of the Calaveras County Air Pollution Control District (CCAPCD). CCAPCD manages the County's air quality through education and enforcement of CCAPCD rules and California Air Resources Board (CARB) measures and regulations. The subject parcel is approximately 20 acres in size and is surrounded by similarly sized properties. Emissions that could be created by the proposed project would result not from the operation of the telecommunications tower but from temporary impacts during construction of the cell tower. These temporary construction activities would not generate significant volumes of air quality emissions and would be required to comply with all applicable CCAPCD requirements. Therefore, it will not conflict with or obstruct the current air quality plans.
- b) Less than Significant Impact The County has been classified as a non-attainment area for the State and Federal ozone standards (1-hour and 8-hour) and Particulate Matter standards (PM2.5 and PM10). An area is designated in attainment for the Federal standards if concentration for the specified pollutant is not exceeded on average more than once per year. The primary source of secondary particulate matter (i.e., ROG and NOx) is mobile sources, including cars, trucks, buses, construction equipment, and agricultural equipment. Common sources of particulate matter pollution in the County include residential, development, and land management related activities such as woodstoves, windblown dust and/or diesel from construction activities, and forestry management burning. Limited on-site construction activities would occur within the boundaries of the existing site. Construction would include grading for the 20' access road, a hammerhead turnaround, and concrete pad in the lease area. The Project would be subject to the applicable CCAPCD rules and regulations in addition to the General Plan policies, State, Federal Particulate Matter standards, and actions that aim to improve air quality and minimize pollutant concentrations. Therefore, the Project would have a less than significant impact that would result in a cumulatively considerable net increase of any criteria pollutant for which the project region is non-attainment under an applicable federal or State ambient air quality standard.
- c) Less than Significant Impact Sensitive receptors include those individuals within the population that have an increased sensitivity to air pollution or environmental contaminants. They include children, the elderly, and those with pre-existing serious health problems affected by air quality,

Would the project

and sensitive receptor locations include schools, parks and playgrounds, day care centers, nursing homes, hospitals, and residences. The closest sensitive receptor to the project site is the single-family residence located across the eastern side property boundary, approximately 1100' from the Project site.

The expected estimate of maintenance trips for the tower is once per month. A single-family residence can generate up to an average of 10 vehicle trips per day before it is considered significant. The maintenance of the tower should not be greater than the number of trips a residence would generate. A generator is proposed as part of this project. The permitting process would include compliance with air quality, building, fire, noise standards and plans. Therefore, the proposed project will have a less than significant impact on sensitive receptors.

d) **No Impact** – No odors or other emissions are expected to be emitted from the unmanned telecommunications facility with one back-up generator that would be considered impactful to the surrounding area.

IV. BIOLOGICAL RESOURCES	POTENTIALLY SIGNIFICANT IMPACT	LESS THAN SIGNIFICANT IMPACT WITH MITIGATION	LESS THAN SIGNIFICANT IMPACT	NO IMPACT
Would the project:				
a) Have a substantial adverse effect, either directly or through habitat modifications, on any species identified as a candidate, sensitive, or special status species in local or regional plans, policies, or regulations, or by the California Department of Fish and Wildlife or U.S. Fish and Wildlife Service?				
b) Have a substantial adverse effect on any riparian habitat or other sensitive natural community identified in local or regional plans, policies, regulations or by the California Department of Fish and Wildlife or US Fish and Wildlife Service?				
c) Have a substantial adverse effect on state or federally protected wetlands (including, but not limited to, marsh, vernal pool, coastal, etc.) through direct removal, filling, hydrological interruption, or other means?				
d) Interfere substantially with the movement of any native resident or migratory fish or wildlife species or with established native resident or migratory wildlife corridors, or impede the use of native wildlife nursery sites?				
e) Conflict with any local policies or ordinances protecting biological resources, such as a tree preservation policy or ordinance?				\boxtimes

- f) Conflict with the provisions of an adopted

 Habitat Conservation Plan, Natural

 Community Conservation Plan, or other
 approved local, regional, or state habitat
 conservation plan?
- a) **No Impact** A Biological Resources Impact Analysis prepared by Environmental Assessment Specialists Inc. was conducted for this project. The site survey was conducted on February 12, 2024. According to this study, no candidate, sensitive, or special status species are known to be on or near the Project site. Additionally, the project parcel is not within an area of critical habitat listed on the California Natural Diversity Database. The site species include common native and nonnative grasses and ruderal species. Proposed development will be contained within previously disturbed areas associated with the rural residential development and active grazing. This disturbance includes excavation, backfilling, and compaction activities resulting from previous construction and maintenance activities. Evidence of surface disturbance on and in the immediate vicinity of the site has greatly reduced the potential for sensitive plant and wildlife species to occupy the area. No portions of the proposed development footprint contain the important habitat suitability elements for any of the above-listed sensitive wildlife species; none are likely to occur within the proposed development footprint itself. No mitigation measures or further studies were recommended; therefore, the project would not result in any impacts to these resources.
- b) **No Impact** No riparian habitat or other sensitive natural community identified in local or regional plans, policies, regulations or by the California Department of Fish and Wildlife or US Fish and Wildlife Service is known to be on or directly near the subject property, nor will the proposed project impact one. The nearest watercourse is South Ditch which passes through the eastern most portion of the parcel. The proposed Project is proposed to be approximately 650 to the west of the South Ditch, and therefore, the Project would not result in any impacts to this resource.
- c) No Impact The Project site and surrounding area contain plant species commonly found in oak woodland communities. No hydrophytic plants were observed on the Project site; therefore, it was not necessary to examine for hydrology and soils, since all three criteria must be met where wetlands are present. No jurisdictional wetlands will be impacted by the installation of the proposed facility.
- d) Less Than Significant Impact with Mitigation The Migratory Bird Treaty Act (MBTA) protects all common wild birds in the United States except a select few species. California Fish and Game Code 3503 makes it illegal to destroy any bird nests or eggs protected under the MBTA. The Biological Resources Impact Analysis⁶ determined that no avian nests or activity was observed during the study. However, the trees in the nearby vicinity provide suitable nesting habitat for several avian species. Therefore, pursuant to the codes stated above, installation of the proposed tower is recommended to be outside the nesting season generally extending from early February through September including yearly variability due to weather conditions.

Mitigation Measure BR-1: If facility installation occurs within the nesting season, a qualified biologist shall conduct a nesting bird survey to identify nesting activity. If active nests are observed,

construction activity must be prohibited within a 500-foot buffer around the nest until the nestlings have fledged. All construction in the vicinity of the nest(s) must be in the presence of a qualified biological monitor. Construction activity may encroach into the buffer area at the discretion of the biological monitor.

e-f) **No Impact** – The Project site is not located within the boundaries of an adopted Habitat Conservation Plan, Natural Community Conservation Plan, or other approved local, regional, or State habitat conservation plan. Therefore, the Project would not conflict with any local policies, ordinances or plans protecting biological resources.

V. CULTURAL RESOURCES	POTENTIALLY SIGNIFICANT IMPACT	LESS THAN SIGNIFICANT IMPACT WITH MITIGATION	LESS THAN SIGNIFICANT IMPACT	NO IMPACT
Would the project:				
a) Cause a substantial adverse change in the significance of a historical resource pursuant to § 15064.5?				
b) Cause a substantial adverse change in the significance of an archaeological resource pursuant to § 15064.5?				\boxtimes
c) Disturb any human remains, including those interred outside of dedicated cemeteries?				\boxtimes

- a-b. **No Impact** A Cultural Resources Assessment was conducted by Archaeological Resources Technology on August 28, 2021. The investigation found no significant cultural or historic resources within the Direct Area of Potential Effects (APE), meaning the area where the telecommunications facility would be built. The Indirect Area of Potential Effects, the area within a ½ mile radius of the proposed facility, was also researched. There are five cultural resources recorded in this radius; however, these will not be affected by the construction of the Project. The results of the investigation that encompassed the Project area and vicinity were negative. ART recommended that no further investigations were necessary.
 - c. No Impact Development is not expected to have an impact on cultural resources within the project site, and no further studies were recommended. Local tribes were contacted as part of the study, and no responses received with concerns within the project area. In the event of accidental discovery of human remains, the procedures pursuant to Title 14 section 15064.5 of CA Code of Regulations should be followed. There was no evidence of cultural resources in the project area and there will be no impact to any archaeological or historical resources.

/I. ENERGY		LESS THAIN		
71. LIVLINGT	POTENTIALLY	SIGNIFICANT	LESS THAN	
	SIGNIFICANT	IMPACT WITH	SIGNIFICANT	
	<u>IMPACT</u>	MITIGATION	<u>IMPACT</u>	NO IMPACT
Would the project:				
a) Result in potentially significant environmental impact due to wasteful, inefficient, or unnecessary consumption of energy resources, during project construction or operation?				
b) Conflict with or obstruct a state or local plan for renewable energy or energy efficiency?				\boxtimes

α-b) No Impact – The proposed telecommunications facility will use electric power directly from the grid. Pacific Gas & Electric (PG&E) was notified of the proposed project and responded that the proposed Project did not appear to directly interfere with existing PG&E facilities. The applicant chose this location because of existing, adequate access and power for the proposed site. The project would provide wireless service to an under-served area, and therefore, the operation of the telecommunication facility would not represent a wasteful, inefficient, or unnecessary consumption of energy resources. Calaveras County has not adopted a local renewable energy or energy efficient plan. The proposed telecommunications facility will be built to all applicable energy codes, to prevent energy waste and unnecessary consumption. Calculations will be required to be certified by a licensed engineer in compliance with applicable State and Federal energy standards. Per these regulations, the project will not have an impact on renewable energy nor energy efficiency.

VII. GEOLOGY AND SOILS Would the project:	POTENTIALLY SIGNIFICANT IMPACT	LESS THAN SIGNIFICANT IMPACT WITH MITIGATION	LESS THAN SIGNIFICANT IMPACT	NO IMPACT
a) Directly or indirectly cause potential substantial adverse effects, including the risk of loss, injury, or death involving:				
i. Rupture of a known earthquake fault, as delineated on the most recent Alquist- Priolo Earthquake Fault Zoning Map issued by the State Geologist for the area or based on other substantial evidence of a known fault? Refer to Division of Mines and Geology Special Publication 42.				
ii. Strong seismic ground shaking?				
iii. Seismic-related ground failure, including liquefaction?iv. Landslides?				

- b) Result in substantial soil erosion or the loss of \boxtimes topsoil? c) Be located on a geologic unit or soil that is unstable, or that would become unstable as a result of the project, and potentially result in on- or off-site landslide, lateral spreading, subsidence, liquefaction or collapse? \boxtimes d) Be located on expansive soil, as defined in Table 18-1-B of the Uniform Building Code (1994), creating substantial direct or indirect risks to life or property? \boxtimes e) Have soils incapable of adequately supporting the use of septic tanks or alternative waste water disposal systems where sewers are not available for the disposal of waste water? \boxtimes f) Directly or indirectly destroy a unique paleontological resource or site or unique geologic feature?
- a. **No Impact** Calaveras County lies within the Sierra Block, an area of historically low seismicity. Though ground shaking from earthquakes with epicenters located elsewhere have been felt, no major earthquakes have been recorded within the County. The closest known source of large earthquakes is the Sierra Frontal Fault System along the eastern margin of the Sierra Nevada, which includes the Carson Valley Fault. This fault is located east of the County and has been evaluated as capable of generating earthquakes of up to magnitude 7.0. However, the risk of surface rupture is not considered sufficient to restrict the development found in the County. The parcel and surrounding area were checked for faults using the "EQ Zapp: California Earthquake Hazards Zone Application" online map. No local faults are noted on the map. Sites in Calaveras County with liquefaction potential would be those on alluvial deposits having groundwater and sand or silt layers of uniform grain sizes within about 30 feet of the surface. Such conditions are not found on the subject parcel and are generally not present in the County.
- b-c. Less Than Significant Impact The areas of landslide concern are those that include high elevations with steep ravines and gulches associated with river and stream channels. Located below 3,000 feet, the parcel has no ravines or gulches associated with rivers or stream channels. According to the USDA Natural Resources Conservation Service soils maps, the subject parcel contains soils classified as "Sierra-Flanly complex, 3-15 percent slopes" and "Sierra-Orose complex, 8-30 percent slopes." The hillsides are vegetated which increases the stability of the soil creating less probability of erosion. If erosion of soils were to occur, the risk of loss, injury or death is low because the development potential is limited. Utilization of best management practices to reduce the risk of erosion is a requirement of all grading and building in the County. Based on the stable soil types and shallow bedrock in this soil type, this project will have a less than significant impact to soil erosion, topsoil, and instability.
 - d. **Less Than Significant Impact** According to the USDA National Cooperative Soil Survey, both soil complexes "consist of shallow, well-drained soils" with "colluvium over residuum derived from

diorite: that can be found as close as 33 inches in depth. Therefore, these soils are not considered expansive soils and project will have a less than significant impact.

- e. **No Impact** A well and on-site septic system currently exist on the subject parcel. Installation of an unmanned telecommunications facility will not create an increased need or use of this infrastructure.
- f. **No Impact** There are no known unique paleontological resources or sites or unique geologic features on or near the subject parcel.

VIII. GREENHOUSE GAS EMISSIONS	POTENTIALLY SIGNIFICANT IMPACT	LESS THAN SIGNIFICANT IMPACT WITH MITIGATION	LESS THAN SIGNIFICANT IMPACT	NO IMPACT
Would the project: a) Generate greenhouse gas emissions, either directly or indirectly, that may have a significant impact on the environment?			\boxtimes	
b) Conflict with an applicable plan, policy or regulation adopted for the purpose of reducing the emissions of greenhouse gases?			\boxtimes	

a-b) Less than Significant Impact — Construction emissions would be limited to the construction employees travelling to the site, creation, construction, and installation proposed improvements. These emissions associated with this project are minimal and result in a less than significant impact. the project does not involve a site modification or operational usage that meets criteria for emissions generating uses. Although the telecommunications facility would generate periodic vehicular trips for management and maintenance, the project would fall below the CCAPCD thresholds, and the impact is considered less than significant. Future construction would be required to comply with the updated Title 24 of the California Code of Regulations established by the Energy Commission. The County has not adopted a plan or program to reduce GHG's so the proposed Project would not be in conflict with any such plan or program.

IX. HAZARDS AND	POTENTIALLY	<u>LESS THAN</u> SIGNIFICANT	LESS THAN	
HAZARDOUS MATERIALS	SIGNIFICANT IMPACT	IMPACT WITH MITIGATION	SIGNIFICANT IMPACT	NO IMPACT
Would the project:				
a) Create a significant hazard to the public or the environment through the routine transport, use, or disposal of hazardous materials?				
b) Create a significant hazard to the public or the environment through reasonably foreseeable				

	upset and accident conditions involving the release of hazardous materials into the environment?		
c)	Emit hazardous emissions or handle hazardous or acutely hazardous materials, substances, or waste within one-quarter mile of an existing or proposed school?		
d)	Be located on a site which is included on a list of hazardous materials sites compiled pursuant to Government Code Section 65962.5 and, as a result, would it create a significant hazard to the public or the environment?		
e)	For a project located within an airport land use plan or, where such a plan has not been adopted, within two miles of a public airport or public use airport, would the project result in a safety hazard or excessive noise for people residing or working in the project area?		
f)	Impair implementation of or physically interfere with an adopted emergency response plan or emergency evacuation plan?		
g)	Expose people or structures, either directly or indirectly, to a significant risk of loss, injury or death involving wildland fires?		

- a) Less Than Significant Impact The Environmental Health Department requires a Hazardous Materials Business Plan to be put in place if hazardous materials are stored or handled in quantities that equal or exceed 55 gallons for liquid, 500 pounds for solids, or 200 cubic feet for gases. All applicable Federal, State, and County regulations will apply to all hazardous materials that may be used or stored on the subject parcel. The proposed Project will not involve the transport of hazardous materials. Federal law preempts local decisions about telecommunication towers such as this one from direct or indirect environmental impacts from radio frequency (RF) emissions, assuming the provider is in compliance with the Federal Communication Commission's RF guidelines. This is further discussed in Section, XXI Mandatory Findings of Significance with reference to the RF study that was submitted as part of this application.
- b) Less Than Significant Impact Hazardous materials such as diesel, maintenance fluids, and paints would be used onsite during construction. Should they be stored onsite, these materials would be stored in secure locations to reduce the potential for upset or accident conditions.
- c) **No Impact** The nearest school to the project site is Albert Michelson Elementary School located approximately 3.8 miles to the northeast of the Project site. However, as stated in Section VIII (b) above, the operational use of the project would not include hazardous materials or substances.
- d) **No Impact** Based on a search of the California Department of Toxic Substances Control database, the project site does not contain any known EPA National Priority List sites, State response sites,

voluntary cleanup sites, or any school cleanup sites. No impact would occur as the project site is not on any known list of hazardous materials sites.

- e) **No Impact** The subject parcel is not located in an airport land use plan or within 2 miles of a public use airport.
- f) No Impact There is no adopted emergency response plan or emergency evacuation plan specifically involving the parcel in question. The proposed project does not impede any traffic or alter any roads. The proposed project has been reviewed by the Public Works Department. The existing access driveway would continue to serve the project and meets County Road Standards. Therefore, the project would not obstruct emergency vehicle access. The project has been reviewed by the County Fire Marshal and found acceptable, as conditioned.
- g) Less Than Significant Impact The project would not increase exposure of people and/or structures to a significant loss, injury or death involving wild land fires. The project would comply with current California Department of Forestry and California Building Code requirements for fire safety.

X. HYDROLOGY AND WATER QUALITY Would the project:	POTENTIALLY SIGNIFICANT IMPACT	LESS THAN SIGNIFICANT IMPACT WITH MITIGATION	LESS THAN SIGNIFICANT IMPACT	NO IMPACT
A) Violate any water quality standards or waste discharge requirements or otherwise substantially degrade surface or ground water quality?				
b) Substantially decrease groundwater supplies or interfere substantially with groundwater recharge such that the project may impede sustainable groundwater management of the basin?				
c) Substantially alter the existing drainage pattern of the site or area, including through the alteration of the course of a stream or river or through the addition of impervious surfaces, in a manner which would:				
(i) result in substantial erosion or siltation on- or off-site;				
 (ii) substantially increase the rate or amount of surface runoff in a manner which would result in flooding on- or off- site; 				
(iii) create or contribute runoff water which would exceed the capacity of existing or planned stormwater drainage systems				

sources of polluted runoff; or			
(iv)impede or redirect flood flows?	П		\bowtie
d) In flood hazard, tsunami, or seiche zones, risk release of pollutants due to project	Ш		<u></u>
inundation?			\boxtimes
e) Conflict with or obstruct implementation of a water quality control plan or sustainable groundwater management plan?			
3 1			\boxtimes

المساخل المناسمة ماييم

- a. **No Impact** The proposed telecommunications facility will not cause any additional waste discharge or similar effluent that would cause a degradation of ground water quality. All construction and operation of uses on the parcel are subject to all applicable codes, policies, and regulations regarding waste discharge and water quality.
- b. No Impact The project is within the Union Public Utility District service area district but does not propose to use any groundwater nor require water service for operation of the telecommunications facilities. For this reason, the proposed Project would not use any groundwater resources or lower the local groundwater table. The project would minimally increase the amount of impervious area on the project site. Therefore, the project would have no significant impact on groundwater recharge.
- c. Less Than Significant Impact The proposed Project would not substantially alter the existing drainage patterns of the site or vicinity. As the proposed Project is a minor physical change to the site, it would not result in an impact to or substantially alter the drainage pattern on site or cause a significant increase in erosion or siltation on or off the Project site. Compliance with applicable codes, policies, and regulations regarding waste discharge and water quality would ensure that Project operations would not violate any water quality standards or waste discharge requirements or otherwise substantially degrade surface or groundwater quality. Comments received from the County Public Works Department require compliance with the County Road Ordinance (Chapter 12.02), Encroachment Ordinance (Ch 12.08), Storm Water Quality Ordinance (13.01), and the Grading & Draining Ordinance (15.05), in order to prevent substantial impacts to erosion and pollution of water due to construction. These are utilized and enforced by not only the Public Works department during grading activities, but also the Building Department during construction through inspections. Compliance with these regulations and the small-scale of this project ensures there will not be substantial erosion, siltation or runoff that would impact the site or area off-site.
- d. **No Impact** The parcel is not located in an area that is subject to flood hazards, tsunamis, or seiches, and would not be at risk of releasing pollutants due to inundation. No impacts would occur.
- e. **No Impact** The proposed Project does not include development of that will impede or redirect flood flows and will not obstruct implementation of a water quality control plan or substantial groundwater management plan. No impacts would occur.

XI. LAND USE AND PLANNING Would the project:	POTENTIALLY SIGNIFICANT IMPACT	LESS THAN SIGNIFICANT IMPACT WITH MITIGATION	LESS THAN SIGNIFICANT IMPACT	NO IMPACT
a) Physically divide an established community?				
b) Couse a significant environmental impact due to a conflict with any land use plan, policy, or regulation adopted for the purpose of avoiding or mitigating an environmental effect?				
a-b) No Impact - The project would not occ the division of an established commun other applicable regulations. The prop the Napa County Zoning Ordinance, regulations. There are no habitat con applicable to the property. Therefore,	ity. The project posed project co applicable Cou aservation plan	complies with tomplies with the omplies with the onto the one sections or natural contral cont	he Napa Count Napa County ns, and all oth mmunity conso	cy Code and al General Plan her applicable
XII. MINERAL RESOURCES	POTENTIALLY SIGNIFICANT IMPACT	LESS THAN SIGNIFICANT IMPACT WITH MITIGATION	LESS THAN SIGNIFICANT IMPACT	NO IMPACT
Would the project:			<u></u>	
a) Result in the loss of availability of a known mineral resource that would be of value to the region and the residents of the state?				
b) Result in the loss of availability of a locally- important mineral resource recovery site delineated on a local general plan, specific plan or other land use plan?				
a-b) No Impact –The Project site is not locat the Project site designated as Working County with the potential to contain min vicinity of the Project site. The Project operations. Thus, the Project would no resources of value to the region or result site delineated on a local general plan, sp	Lands, which is neral resources t site is also no ot result in the t in the loss of a	a land use desi there are no k ot within or ad loss of availal locally importa	gnation for are nown resource jacent to any pility of any k nt mineral reso	eas within the es on or in the active mining nown minera ource recovery
XIII. NOISE	POTENTIALLY SIGNIFICANT IMPACT	LESS THAN SIGNIFICANT IMPACT WITH MITIGATION	LESS THAN SIGNIFICANT IMPACT	NO IMPACT

Would the project result in:

a)	Generation of a substantial, temporary, or permanent increase in ambient noise levels in the vicinity of the project in excess of standards established in the local general plan or noise ordinance, or applicable standards of				
b)	other agencies? Generation of excessive groundborne vibration or groundborne noise levels?				
c)	For a project located within the vicinity of a private airstrip or an airport land use plan or, where such a plan has not been adopted, within two miles of a public airport or public use airport, would the project expose people residing or working in the project area to excessive noise levels?				
a-b	a-b) Less Than Significant Impact— The project would result in a temporary increase in noise levels as there would be site grading and construction activities for the proposed project. The project must comply with the County Noise Ordinance (Chapter 9.02). As such, the proposed project would not result in long-term significant construction noise impacts. Conditions of approval identified below would require construction activities to be limited to be between 7:00 A.M. and 6:00 P.M. in order to comply with the county noise ordinance.				
	An acoustical analysis was conducted of the equipment will comply with equipment that was analyzed for noise for emergency backup during power far maximum during daytime hours only. Unit which will run during daytime and noise level of the A/C unit meets the combined anticipated levels of the equipmeasurements taken at the nearest present the company of the equipmeasurements taken at the nearest present the company of the equipmeasurements taken at the nearest present the equipmeasurements taken at the nearest present the equipment of the equip	the noise ordie includes: A/C ilure conditions There is one equipment and the old in the column is the column in t	nance. During Unit and 30 kW and is exercised uipment shelter urs. The analysic noise nighttime generator mee eras County Cod	proposed tow generator. The lonce a week to proposed to constitute s found that the levels of 50 ts the maximu le ⁸ 9.02.040 B v	ver operation, ie generator is for 30 minutes contain an A/C he anticipated dBA, and the m noise levels which requires
c)	No Impact – The subject parcel is not locause plan or within two miles of a public a		•	ate airstrip or a	an airport land
W	V. POPULATION AND HOUSING pulld the project:	POTENTIALLY SIGNIFICANT IMPACT	LESS THAN SIGNIFICANT IMPACT WITH MITIGATION	LESS THAN SIGNIFICANT IMPACT	NO IMPACT
a)	Induce substantial unplanned population growth in an area, either directly (for example, by proposing new homes and businesses) or	Ш	Ш	Ц	

indirectly (for example, through extension of roads or other infrastructure)?				
b) Displace substantial numbers of existing people or housing, necessitating the construction of replacement housing elsewhere?				
a-b) No Impact – The project would be vito monitor and provide maintenance minimal about of employees, it would it is considered to be relatively smartherefore, this increase in jobs will redemand for housing units within population and housing would occur housing units or people.	ce to the wireled not substantiall all compared to not contribute to Calaveras Count	ss telecommun y increase the n the overall are a cumulatively y and the gen	ications facilit umber of jobs i ea and nearby considerable i eral vicinity a	y. As this is a n the area and communities. ncrease in the ind impact to
XV. PUBLIC SERVICES	POTENTIALLY SIGNIFICANT IMPACT	LESS THAN SIGNIFICANT IMPACT WITH MITIGATION	LESS THAN SIGNIFICANT IMPACT	NO IMPACT
Would the project result in substantial adverse physical impacts associated with the provision of new or physically altered governmental facilities, need for new or physically altered governmental facilities, the construction of which could cause significant environmental impacts, in order to maintain acceptable service ratios, response times or other performance objectives for any of the public services:				
Fire protection?				abla
Police protection?				
Schools?				
Parks? Other public facilities?				
Other public facilities:				
a) No Impact – Public services are currer placed on existing services as a result of and Murphys Fire Protection District by conditioned. The proposed project work	of the proposed nave reviewed th	project would b ne application a	e minimal. The and recommen	e Fire Marshall d approval, as

proposed. No impacts to public services will occur.

XVI. RECREATION	POTENTIALLY SIGNIFICANT IMPACT	LESS THAN SIGNIFICANT IMPACT WITH MITIGATION	LESS THAN SIGNIFICANT IMPACT	NO IMPACT
a) Would the project increase the use of existing neighborhood and regional parks or other recreational facilities such that substantial physical deterioration of the facility would occur or be accelerated?				
b) Does the project include recreational facilities or require the construction or expansion of recreational facilities which might have an adverse physical effect on the environment?				
a-b) No Impact – The proposed Project wo regional parks or other recreational fac not proposed as part of the Project. No	ilities in the vici	nity. Developme		
XVII. TRANSPORTATION	POTENTIALLY SIGNIFICANT IMPACT	LESS THAN SIGNIFICANT IMPACT WITH MITIGATION	LESS THAN SIGNIFICANT IMPACT	NO IMPACT
Would the project: a) Conflict with a program plan, ordinance or policy addressing the circulation system, including transit, roadway, bicycle, and pedestrian facilities?				
b) Conflict or be inconsistent with CEQA Guidelines §15064.3, subdivision (b)?				
c) Substantially increase hazards due to a geometric design feature (e.g., sharp curves or dangerous intersections) or incompatible uses (e.g., farm equipment)?				
c) Substantially increase hazards due to a geometric design feature (e.g., sharp curves or dangerous intersections) or incompatible uses				

- a) **No Impact** The proposed addition of a telecommunications facility would utilize the existing infrastructure, taking access off of Carson Street, a private road, and driveway. The existing private access road for the cell tower facility will be improved for use by the leaseholder. This project does not require a traffic study, or access to transit, bicycle or pedestrian facilities. This project will comply with fire and road standards and will therefore not conflict with any plans, ordinances, or policies pertaining to transportation.
- b) **No Impact** The proposed cell tower is an allowable use with approval of an Administrative Use Permit in the RR zone. There are no high-volume transit stops in this rural residential area. The

proposed cellular tower will not be open to the public and should not generate additional traffic in this regard. As discussed in Section VIII, Greenhouse Gasses, the vehicle trips for maintenance are estimated to be one (1) per month. This will not exceed that of a single-family residence with allowed trips of 10 per day, comprising a less than significant impact.

- c) No Impact The existing encroachment and access road will be improved to provide adequate access from Carson Street to the cellular tower location and will not increase hazards or design features that are incompatible. The area consists of rural residential neighborhood with little traffic and parcels adjacent to the site, and there are no known hazardous design features. Therefore, the project will have no impact.
- d) Less than Significant Impact According to submitted plans, the road beyond the driveway on site will be improved to allow access to the cell tower. Local and State emergency services, including the fire district, have been notified of the project. The Calaveras County Fire Marshal has reviewed the plans for the access road and hammerhead turnaround as indicated on the plans and had comments and recommended conditions. Permitting procedures from the land use departments will ensure adequate emergency access, bringing this concern to a less than significant impact.

LESS THAN XVIII. TRIBAL CULTURAL **POTENTIALLY SIGNIFICANT LESS THAN** RESOURCES **SIGNIFICANT IMPACT WITH SIGNIFICANT** IMPACT MITIGATION IMPACT NO IMPACT Would the project cause a substantial adverse change in the significance of a tribal cultural resource, defined in Public Resources Code section 21074 as either a site, feature, place, cultural landscape that is geographically defined in terms of the size and scope of the landscape, sacred place, or object with cultural value to a California Native American tribe, and that is: a) Listed or eligible for listing in the California Register of Historical Resources, or in a local \boxtimes register of historical resources as defined in Public Resources Code section 5020.1(k), or b) A resource determined by the lead agency, in its discretion and supported by substantial \boxtimes evidence, to be significant pursuant to criteria set forth in subdivision (c) of Public Resources Code Section 5024.1. In applying the criteria set forth in subdivision (c) of Public Resources Code Section 5024.1, the lead agency shall consider the significance of the resource to a California Native American tribe.

a-b) **No Impact** — As discussed in Section 4.5, Cultural Resources, there are no known cultural or archaeological resources or dedicated cemeteries on the Project site. Therefore, no impact to tribal cultural resources would occur.

As part of the processing of the project application, County staff-initiated consultation with tribes that have requested formal notification of proposed projects within their geographic area of traditional and cultural affiliation per AB 52 Notification Request, Public Resources Code Section 21080.3(b). The Calaveras Band of Miwuk Indians, the California Valley Miwok Tribe, and the Ione Band of Miwok Indians Buena Vista Rancheria, and Washoe Tribe of Nevada and California have been notified of this project. No responses were received from the tribes.

XIX. UTILITIES AND SERVICE SYSTEMS	POTENTIALLY SIGNIFICANT IMPACT	LESS THAN SIGNIFICANT IMPACT WITH MITIGATION	LESS THAN SIGNIFICANT IMPACT	NO IMPACT
Would the project: a) Require or result in the relocation or construction of new or expanded water, wastewater treatment, stormwater drainage, electric power, natural gas, or telecommunications facilities, the construction or relocation of which could cause significant environmental effects?				
b) Have sufficient water supplies available to serve the project and reasonably foreseeable future development during normal, dry and multiple dry years?				
c) Result in a determination by the wastewater treatment provider which serves or may serve the project that it has adequate capacity to serve the project's projected demand in addition to the provider's existing commitments?				
d) Generate solid waste in excess of State or local standards, or in excess of the capacity of local infrastructure, or otherwise impair the attainment of solid waste reduction goals?				\boxtimes
e) Comply with federal, state, and local management and reduction statutes and regulations related to solid waste?				\boxtimes

a-e) **No Impact** – The proposed project will not require the construction of additional infrastructure beyond the telecommunications facility itself. There is adequate power near the site and sufficient drainage, being on a hilltop with well-draining soils. No new natural gas, water, or wastewater utilities are proposed nor will be needed on site as it is an unmanned facility. Permitting procedures from the land use departments will ensure proper installation of the facilities per local and State standards. Operation of the proposed Project would not generate demand for utilities requiring the relocation or construction of new or expanded facilities. The Project application was circulated to utility agencies for an opportunity to comment on the project. The County has not received any

letters concerning impacts to their services. The operation of the proposed cell tower facility does not generate solid waste. No impact would occur in this regard.

If located in or near state responsibility areas or lands classified as very high fire hazard severity zones, would the project:	POTENTIALLY SIGNIFICANT IMPACT	LESS THAN SIGNIFICANT IMPACT WITH MITIGATION	LESS THAN SIGNIFICANT IMPACT	NO IMPACT
a) Substantially impair an adopted emergency response plan or emergency evacuation plan?				\boxtimes
b) Due to slope, prevailing winds, and other factors, exacerbate wildfire risks, and thereby expose project occupants to, pollutant concentrations from a wildfire or the uncontrolled spread of a wildfire?				\boxtimes
c) Require the installation or maintenance of associated infrastructure (such as roads, fuel breaks, emergency water sources, power lines, or other utilities) that may exacerbate fire risk or that may result in temporary or ongoing impacts to the environment?				
d) Expose people or structures to significant risks, including downslope or downstream flooding or landslides, as a result of runoff, post-fire slope instability, or drainage changes?				

- a) **No Impact** The Project does not propose activities that would substantially impair the Calaveras County Emergency Operations Plan. All roads in the area would remain open. The project site is located on private property with adequate access to county roads. The project will not interfere with adjacent roadways that may be used for emergency response or evacuation. The project will not prohibit subsequent plans from being established or prevent the goals and objectives of existing plans from being carried out.
- b) **No Impact** The tower facility does not propose significant changes to the existing landscape and no project occupants will be stationed at the cell tower facility and so will have no impact on exposure of pollutants to occupants.
- c) Less Than Significant Impact The proposed telecommunications facility will have a road that meets fire access requirements and hammerhead turnaround, allowing for emergency vehicles at the site. The project was routed to all applicable fire departments and agencies and they had no additional conditions.

d) Less than Significant Impact — The telecommunications facility will utilize an existing encroachment. The proposed project only requires the installation of an extended access road, hammerhead turnaround and 900 square foot lease area entirely within the subject parcel allowing access for maintenance vehicles, or emergency access. The project will not alter any existing roads or impede traffic. As discussed in Section X, Hydrology and Water Quality, Section VII, Geology and Soils, and Section XVII, Transportation which include mitigation measures in order to prevent impacts to soil stability, erosion, and runoff. The installation of a telecommunications facility will not significantly alter drainage patterns, cause slope instability, or expose people or structures to risks associated with these impacts including post-fire events.

XXI. MANDATORY FINDINGS OF SIGNIFICANCE		POTENTIALLY SIGNIFICANT IMPACT	LESS THAN SIGNIFICANT IMPACT WITH MITIGATION	LESS THAN SIGNIFICANT IMPACT	NO IMPACT
a)	Does the project have the potential to Substantially degrade the quality of the environment, substantially reduce the habitat of a fish or wildlife species, cause a fish or wildlife population to drop below self-sustaining levels, threaten to eliminate a plant or animal community, substantially reduce the number or restrict the range of a rare or endangered plant or animal or eliminate important examples of the major periods of California history or prehistory?				
b)	Does the project have impacts that are individually limited, but cumulatively considerable? ("Cumulatively considerable" means that the incremental effects of a project are considerable when viewed in connection with the effects of past projects, the effects of other current projects, and the effects of probable future projects)?				
c)	Does the project have environmental effects which will cause substantial adverse effects on human beings, either directly or indirectly?			\boxtimes	

a) Less Than Significant Impact with Mitigation – Based on the information and analysis provided throughout this Initial Study, implementation of the proposed Project would not substantially degrade the quality of the environment and would not substantially reduce the habitat of a fish or wildlife species, cause a fish or wildlife population to drop below self-sustaining levels, threaten to eliminate a plant or animal community, reduce the number or restrict the range of rare or endangered plants or animals, or eliminate important examples of California history or prehistory. Per the biological study discussed in Section IV, Biological Resources, there is no known protected or special habitat or species that will be impacted by the proposed project. Mitigation protocols for the Migratory Bird

Treaty Act were recommended during certain months when constructing the proposed tower. The site of the proposed telecommunications facility will be built on existing paths created by previous development, and as such will have a minimal impact on the surrounding environment.

- b) **No Impact** The proposed telecommunications facility would not create a cumulative impact to any of the items discussed above. The proposed use is permitted in the Rural Residential zone with approval of an administrative use permit; therefore, the Project is consistent with the General Plan and Zoning Code. The impacts discussed above are either minor in nature or can be addressed through the compliance with County and State Development Standards. The proposed Project would not increase traffic compared to existing conditions; therefore, the proposed Project would not significantly contribute to cumulative impacts to vehicle miles traveled. The proposed Project would not result in a significant contribution to cumulatively considerable impacts.
- c) Less Than Significant Impact Federal law preempts local decisions about telecommunication towers such as this one from direct or indirect environmental effects of radio frequency (RF) emissions, assuming that the provider is in compliance with the Federal Communication Commission's RF guidelines. An RF study prepared by Waterford Consultants dated August 26, 2021, was submitted to examine potential impacts to public health and the environment as part of this application. The telecommunications tower uses Radio Frequency Emissions determined to be safe within the guidelines of the 1996 Telecommunications Act and the Federal Communications Commission (FCC). Because of FCC-determined frequencies, antennas require line-of-sight connections, and so are developed to be at a considerable height, pointed towards the horizon, with little energy wasted towards the ground or sky. A recent study, (2019) provides standards developed by the Institute of Electrical and Electronics Engineers (IEEE) and sets standards at 0 hertz (Hz) to 300 gigahertz (GHz), which bears similar limits to the FCC regulations. Relevant components of the proposed tower reach 600 megahertz (MHz) and 700 MHz, which are well within the limits described by the IEEE. All proposed tower equipment, including consideration of the nearest residence, will have a maximum of 0.016 milliwatts per centimeter squared (mW/cm²) which is 1.9% of the allowable public exposure limit, including worst-case assumptions. Therefore, this proposed project will have no significant impacts to humans either directly or indirectly.

REFERENCES

- 1. Calaveras County Planning Department. Land Use Application completed by New Cingular Wireless PCS, c/o EPIC Wireless Group, LLC, dated November 30, 2023.
- 2. Environmental Assessment Specialists, Inc. Biological Resources Impact Analysis. March 22, 2024.
- 3. Geist Engineering and Environmental Group, Inc. *Cultural Resources Investigation of Proposed Wireless Telecommunications Service Facility AT&T CCL03441 "Vallecito"*. August 28, 2021.
- 4. Waterford Consultants. Noise Assessment Letter. August 17, 2021.
- 5. Waterford Consultants. Radio Frequency Emissions Compliance Report For AT&T Mobility. August 26, 2021.
- 6. Calaveras County General Plan, November 12, 2019.
- 7. Calaveras County Municipal Code.
- 8. Calaveras County Air Quality Management District, Best Management Practices, 2004.
- 9. Calaveras County, Office of Emergency Services, Emergency Operations Plan, September 2019.
- 10. California Department of Transportation. California Scenic Highway Mapping System. https://dot.ca.gov/programs/design/lap-landscape-architecture-and-community-livability/lap-liv-i-scenic-highways
- 11. California Department of Forestry. *Fire Hazard Severity Zones in State Responsibility Areas*. Adopted by CAL FIRE on November 7, 2007.
- 12. California Geological Survey (CGS), *Earthquake Zones of Required Investigation*, https://maps.conservation.ca.gov/cgs/EQZApp/app/
- 13. California Department of Toxic Substances Control (DTSC), EnviroStor Hazardous Waste and Substances Site List (Cortese), https://www.envirostor.dtsc.ca.gov/public/search?cmd=search&reporttype=CORTESE&site_type=CSITES,FU_DS&status=ACT,BKLG,COM&reporttitle=HAZARDOUS+WASTE+AND+SUBSTANCES+SITE+LIST+%28CORTESE%29
- 14. Code of Federal Regulations: Title 47 Telecommunication." 2017. Federal Communications Commission. https://websoilsurvey.sc.egov.usda.gov/app/WebSoilSurvey.aspx.
- 15. Calaveras County Important Farmland Data Availability." 2020. California Department of Conservation. https://www.conservation.ca.gov/dlrp/fmmp/Pages/Calaveras.aspx
- 16. Natural Resources Conservation Service Soil Survey Map." n.d. United States Department of Agriculture. https://websoilsurvey.sc.egov.usda.gov/app/WebSoilSurvey.aspx