

**Transmission Structures** Existing Transmission Towers Existing Access Roads – Access Road Transmission New Optical Ground Wire Creosote bush scrub ---- Overhead **Construction Areas** Suard Structure  $\mathbb{N}$ Helicopter Landing Zone

\* Areas with no color fill

Source: SCE, BLM, CDFW, ESRI

300

are private land.

Feet

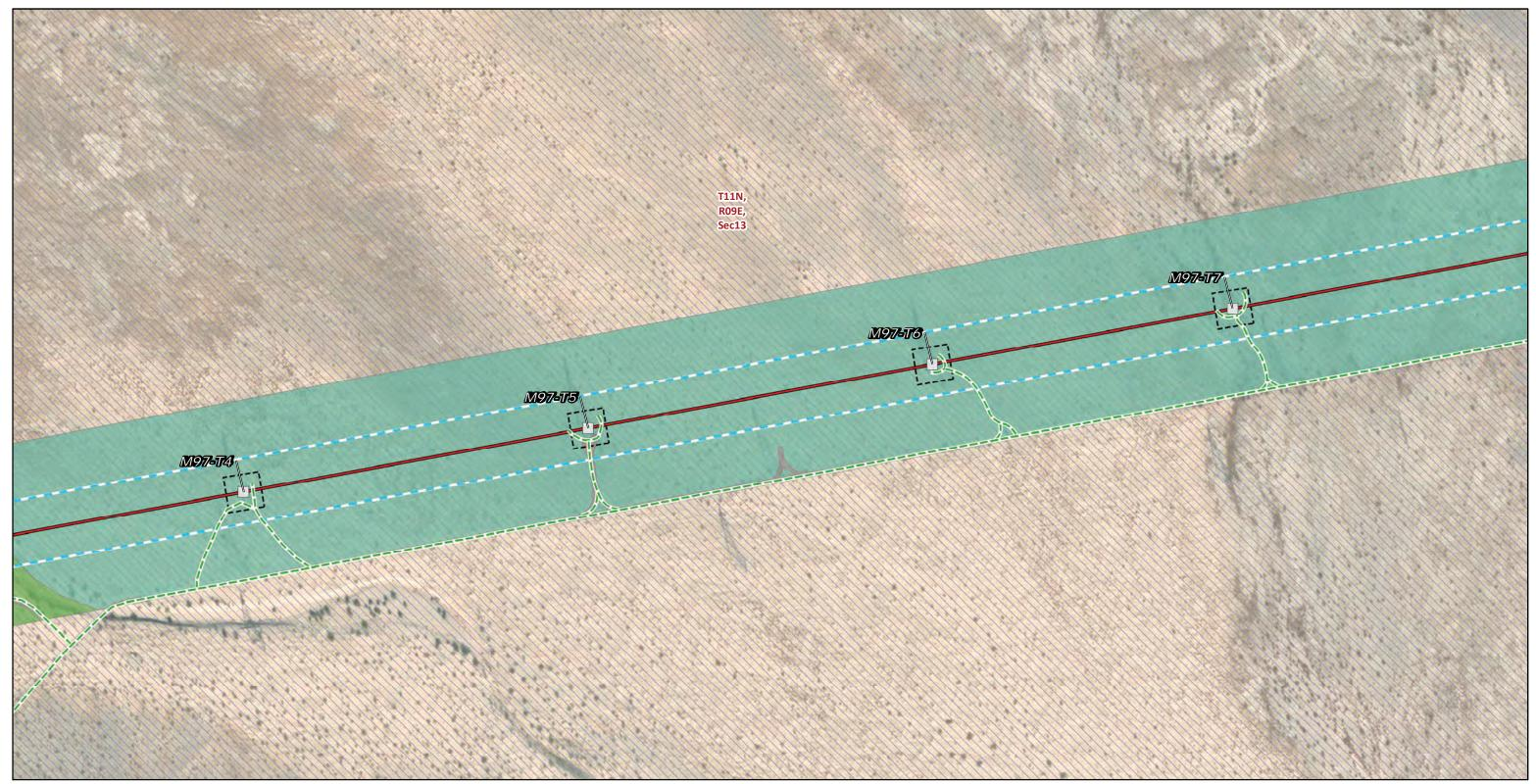
Structure Work Area Right of Way Land Cover Type Creosote bush - white bursage scrub Developed Land Ownership Bureau of Land Management Mojave National Preserve (NPS)

Public Land Survey System Township, Range and Section





FIGURE 4 Vegetation and Land Cover Segment 2 Page 121 of 244



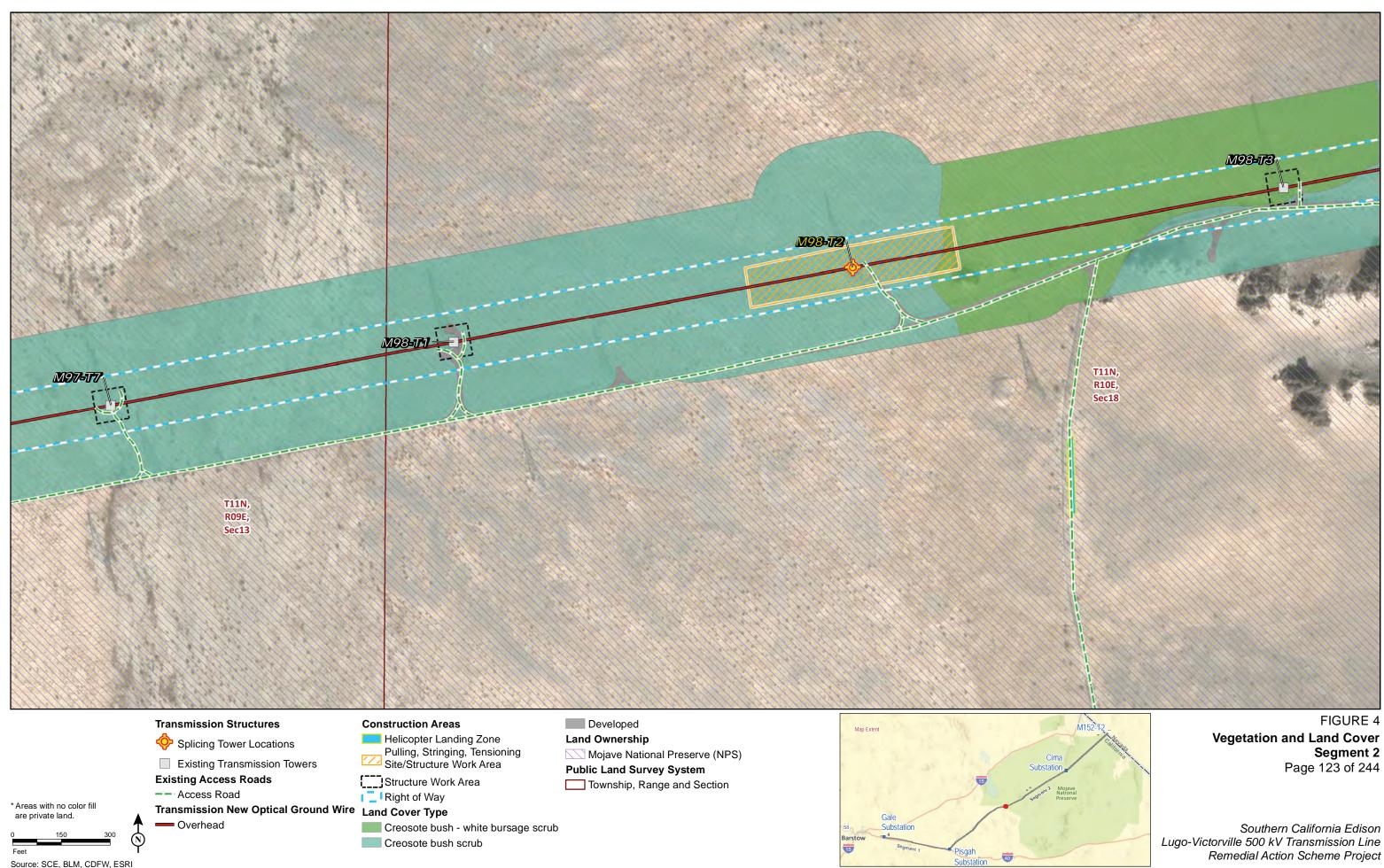


Feet

Source: SCE, BLM, CDFW, ESRI



FIGURE 4 Vegetation and Land Cover Segment 2 Page 122 of 244





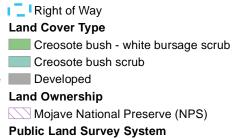


\* Areas with no color fill

Source: SCE, BLM, CDFW, ESRI

are private land

Feet

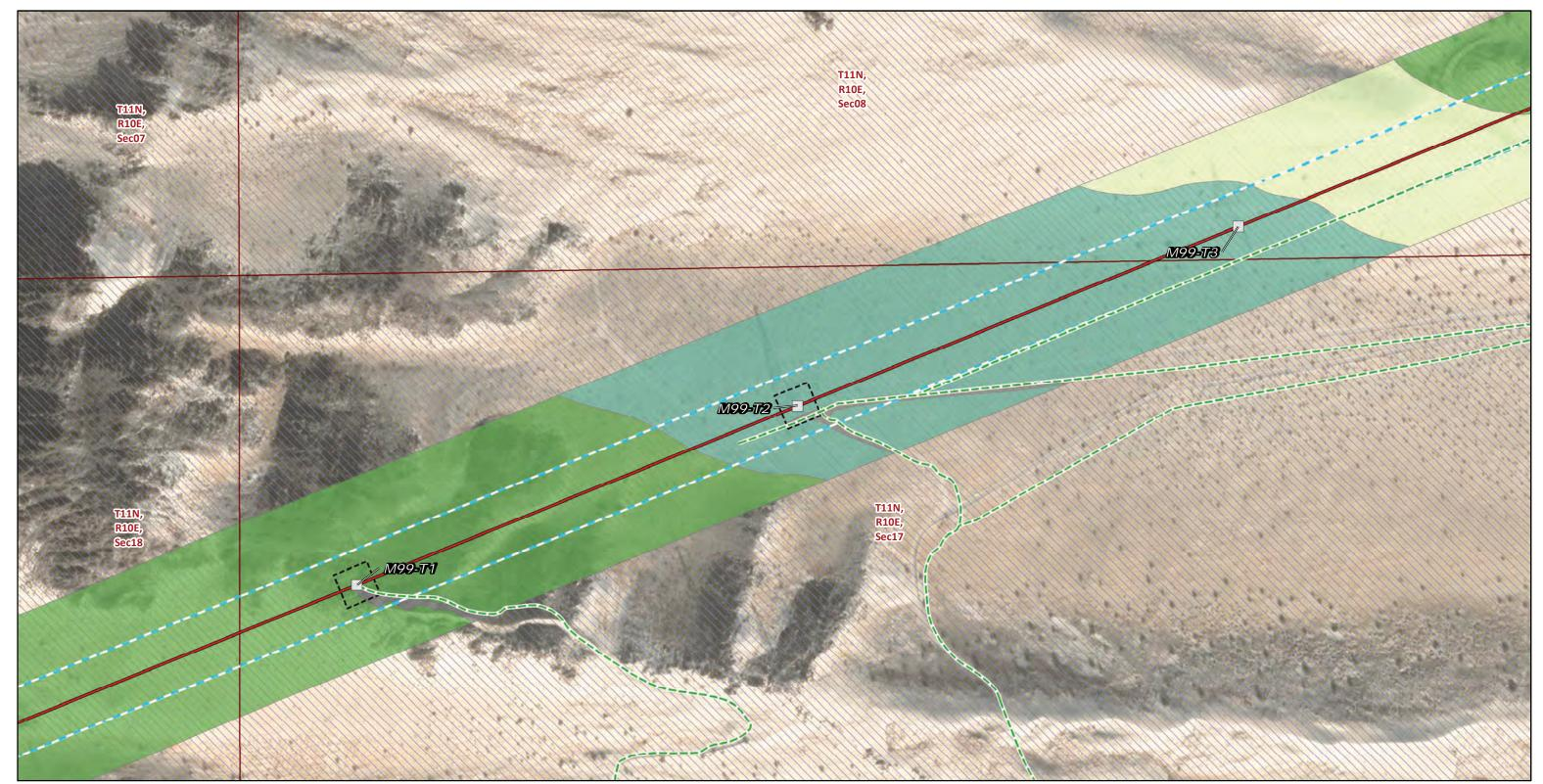


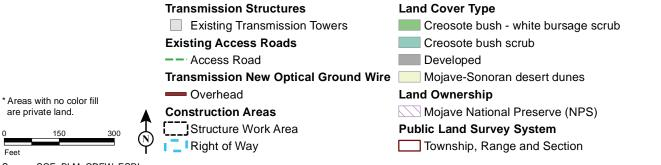
Township, Range and Section





FIGURE 4 Vegetation and Land Cover Segment 2 Page 124 of 244

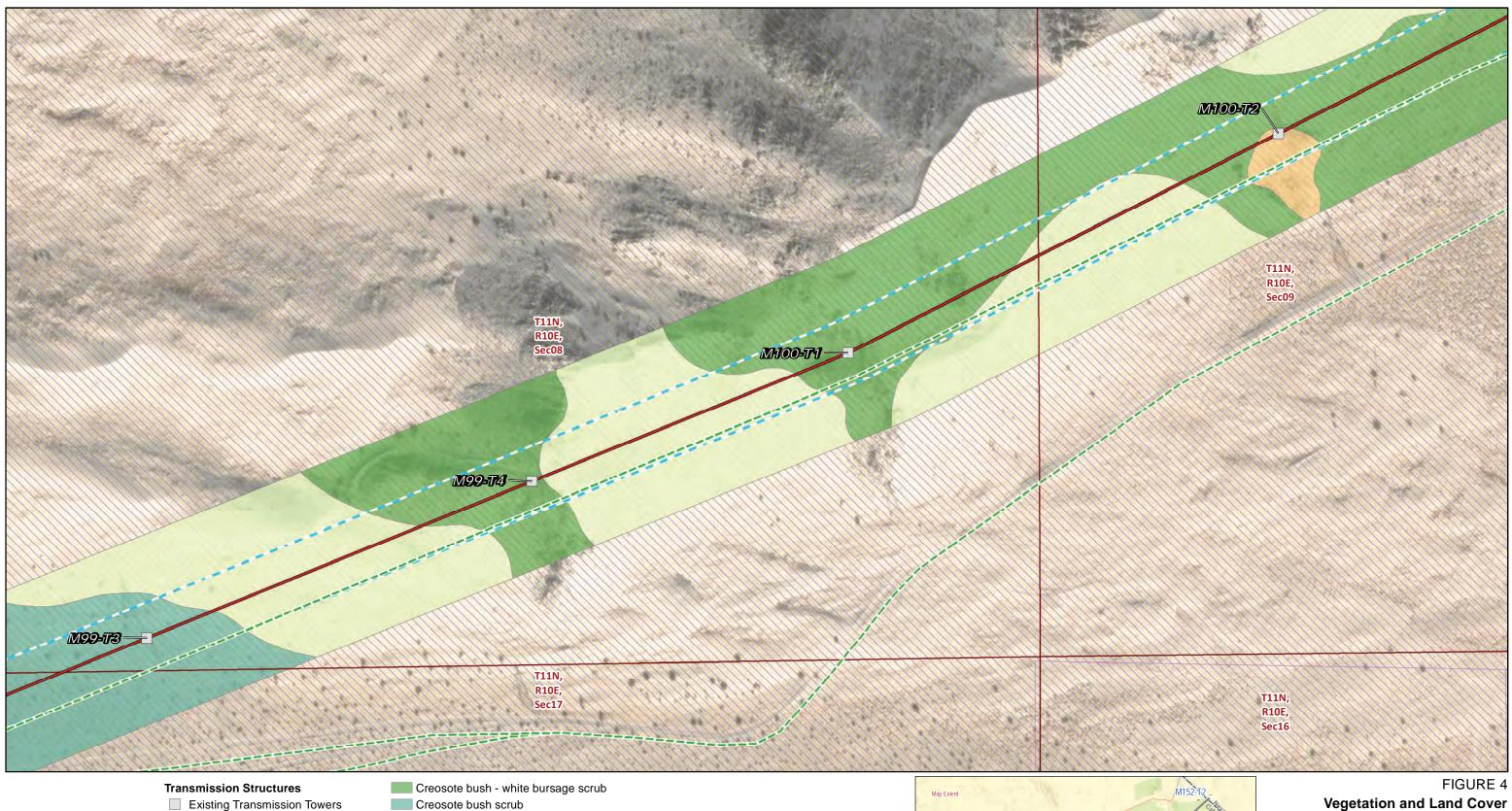






Feet

FIGURE 4 Vegetation and Land Cover Segment 2 Page 125 of 244





Feet

Source: SCE, BLM, CDFW, ESRI

Vegetation and Land Cover Segment 2 Page 126 of 244

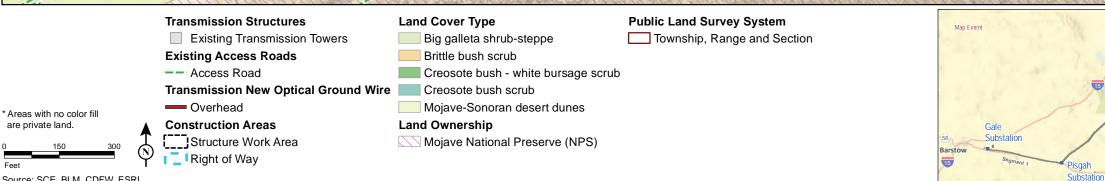
Southern California Edison Lugo-Victorville 500 kV Transmission Line Remedial Action Scheme Project

Cima Substati

Pisgah Substation

40



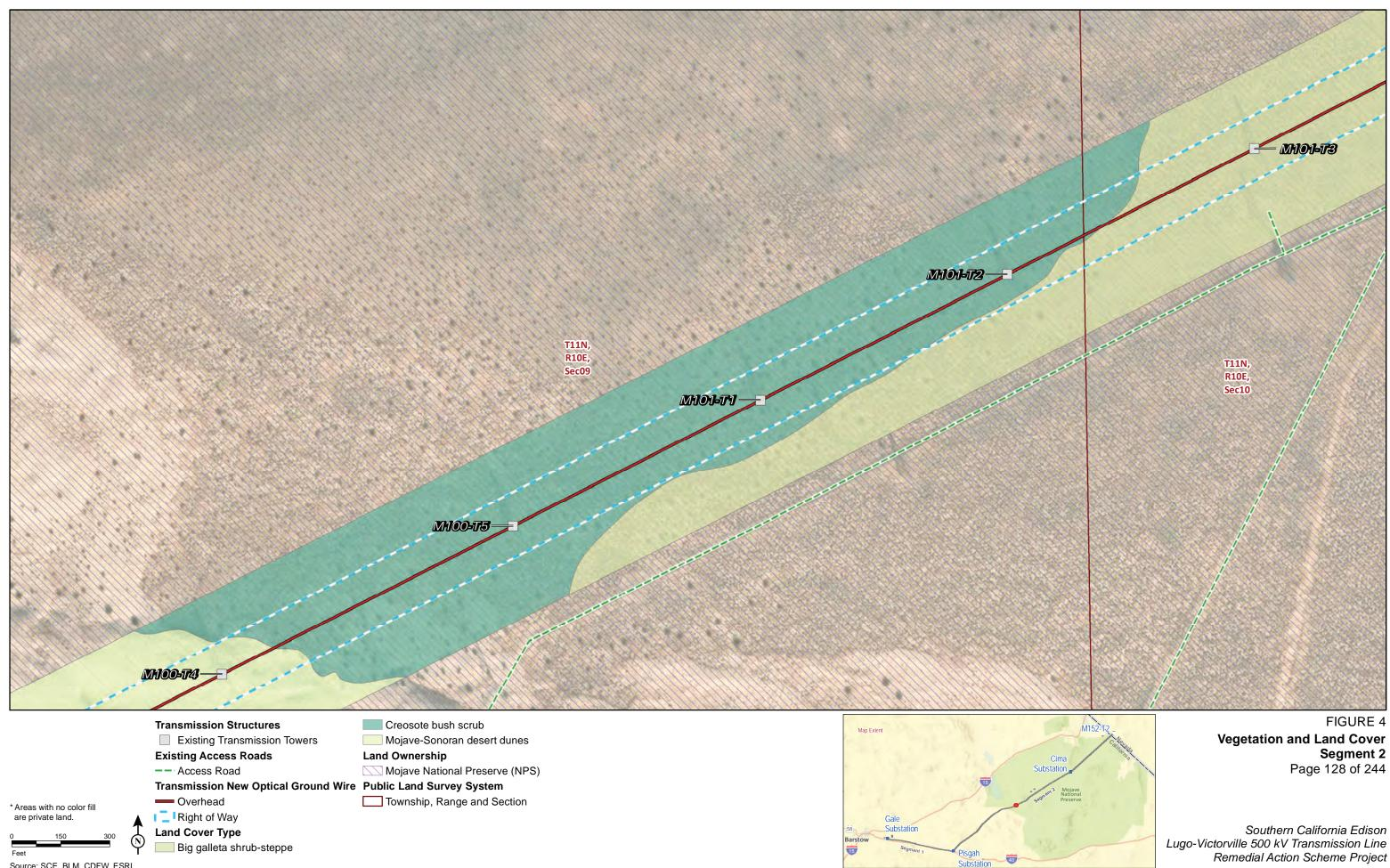


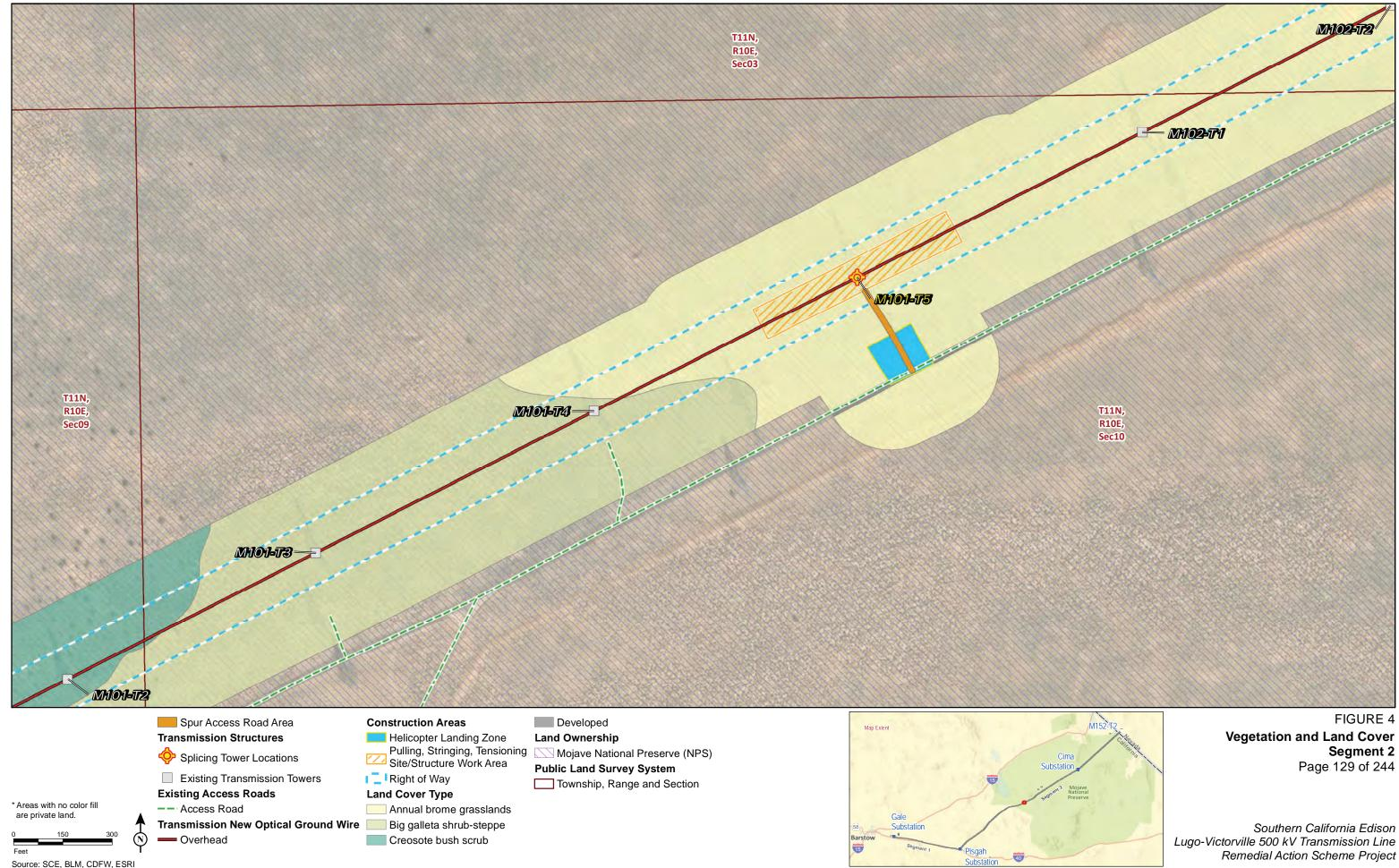
Fee

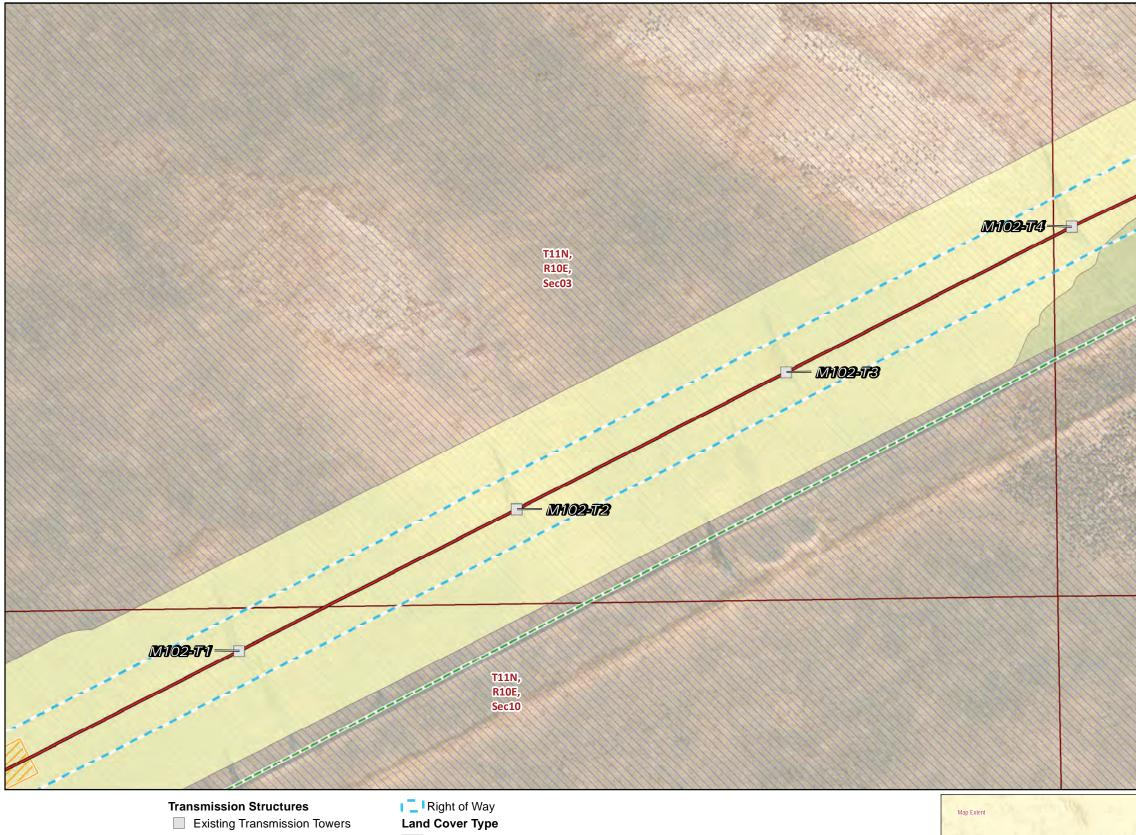


40

FIGURE 4 Vegetation and Land Cover Segment 2 Page 127 of 244









\* Areas with no color fill

Source: SCE, BLM, CDFW, ESRI

are private land.

Feet




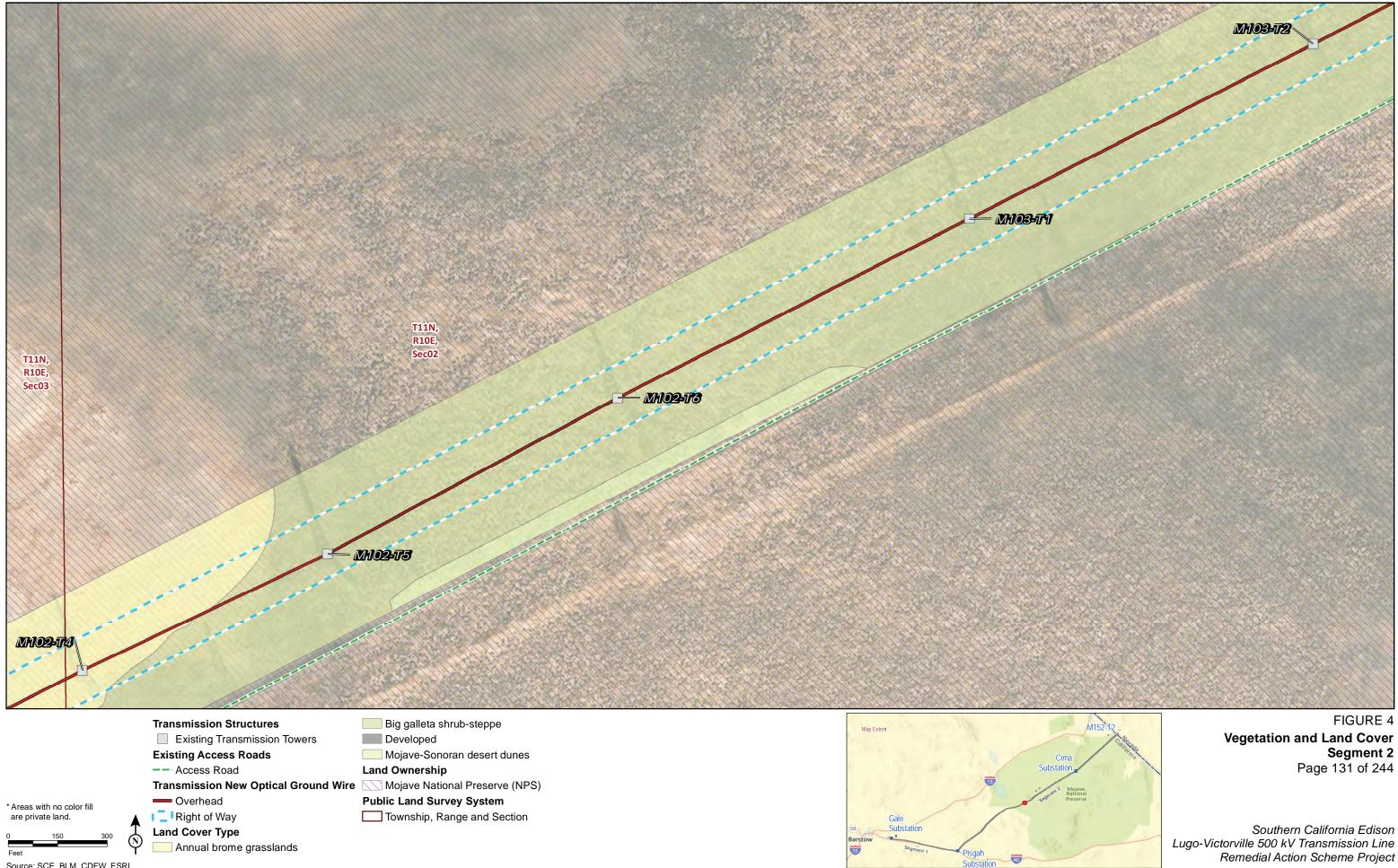




FIGURE 4 Vegetation and Land Cover Segment 2 Page 130 of 244





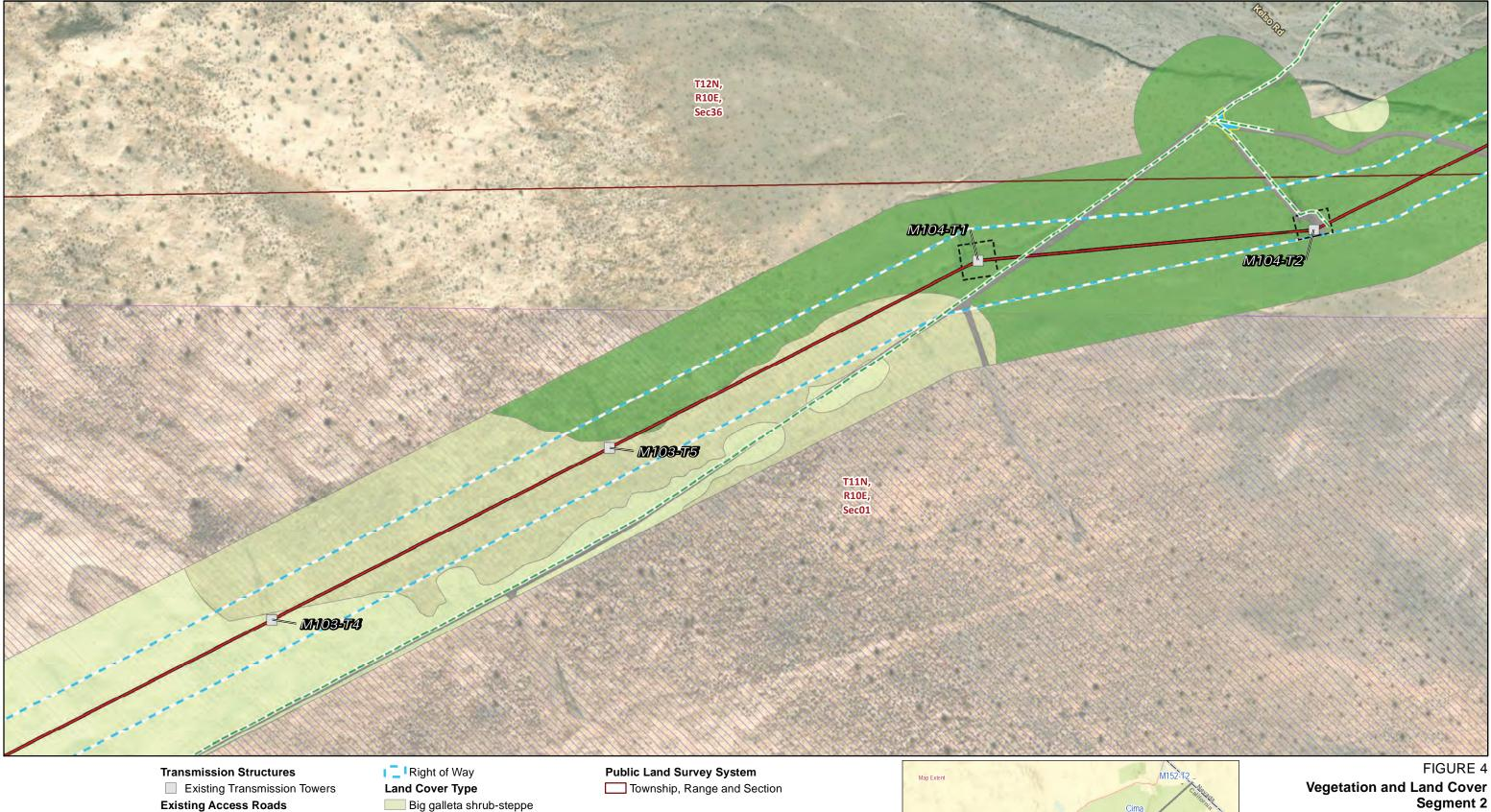
Mojave-Sonoran desert dunes Existing Transmission Towers Existing Access Roads Land Ownership Mojave National Preserve (NPS) – Access Road Transmission New Optical Ground Wire Public Land Survey System - Overhead Township, Range and Section \* Areas with no color fill Right of Way are private land. Land Cover Type 300  $\mathbb{N}$ Big galleta shrub-steppe Source: SCE, BLM, CDFW, ESRI

Feet





Vegetation and Land Cover Segment 2 Page 132 of 244



Creosote bush - white bursage scrub

Mojave-Sonoran desert dunes

Mojave National Preserve (NPS)

Land Ownership



\* Areas with no color fill

are private land.

Feet Source: SCE, BLM, CDFW, ESRI – Access Road

**Construction Areas** 

Helicopter Landing Zone

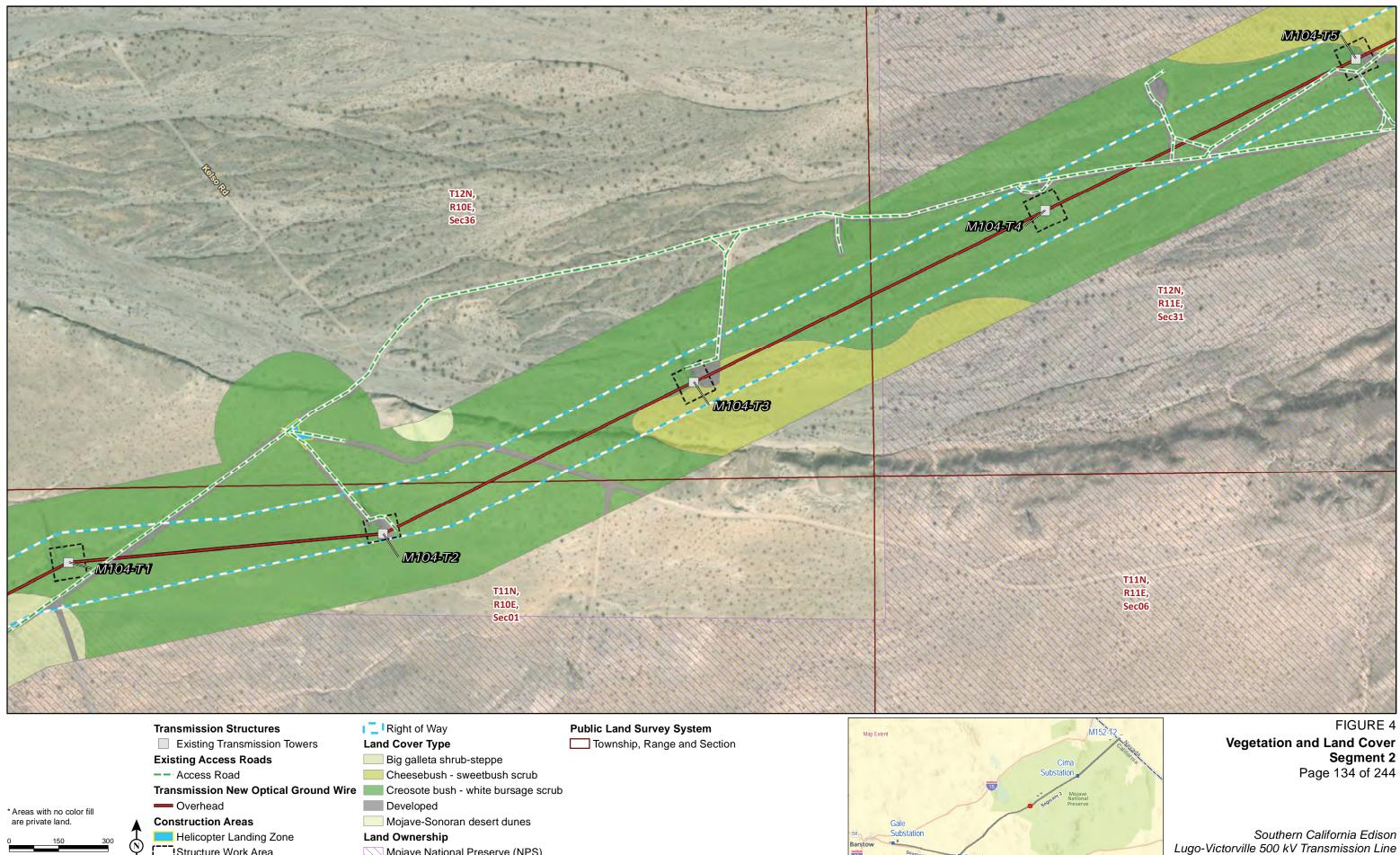
Structure Work Area

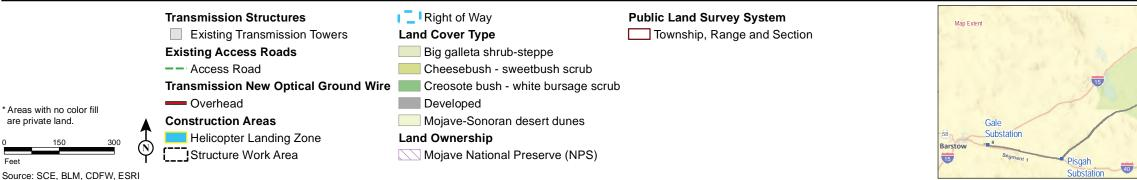
---- Overhead

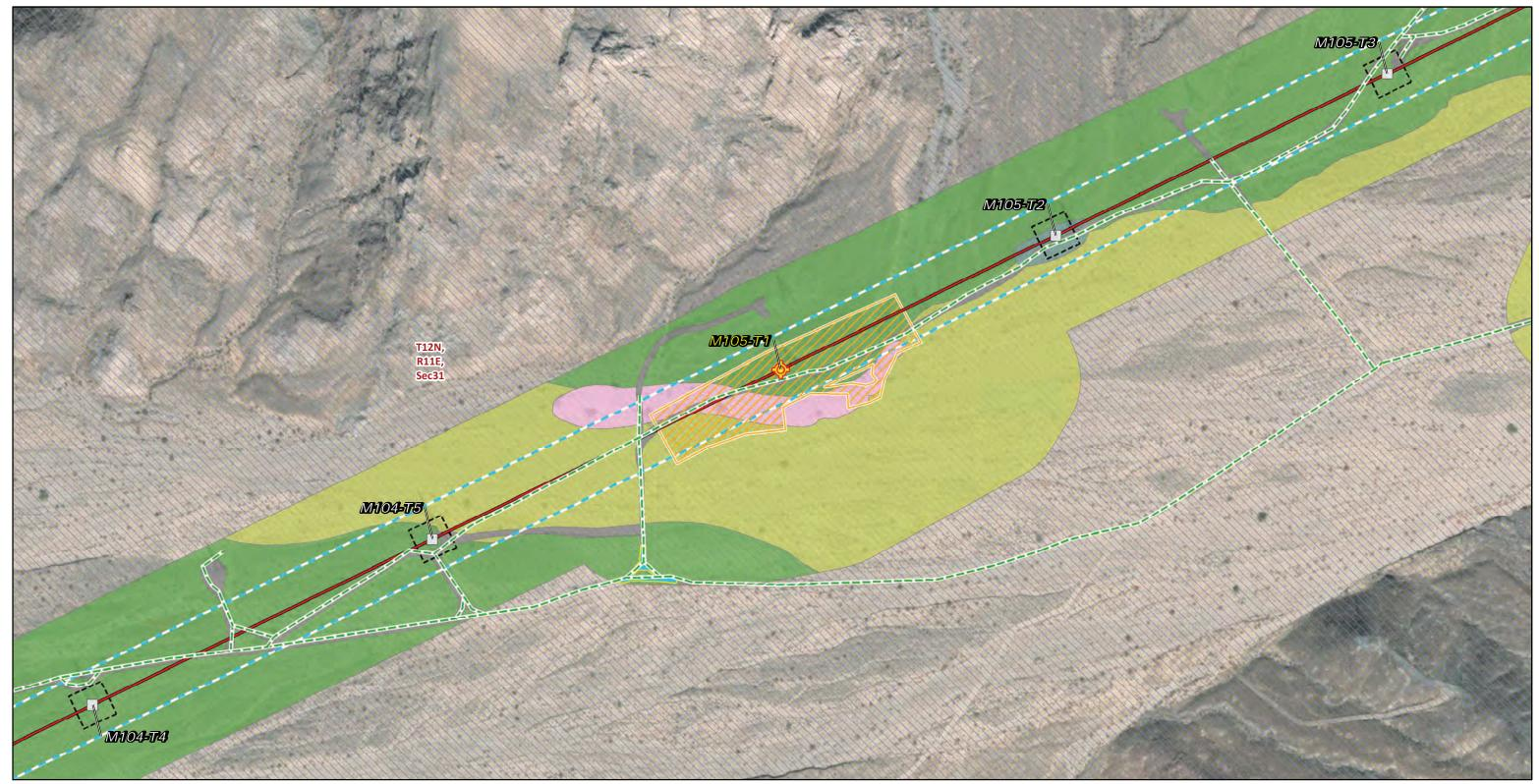
 $\mathbb{N}$ 

Transmission New Optical Ground Wire Developed

Segment 2 Page 133 of 244







## Transmission Structures

\* Areas with no color fill

Source: SCE, BLM, CDFW, ESRI

are private land

- Splicing Tower Locations
   Existing Transmission Towers
- Existing Access Roads
- Transmission New Optical Ground Wire Land Cover Type — Overhead Black-stem rat

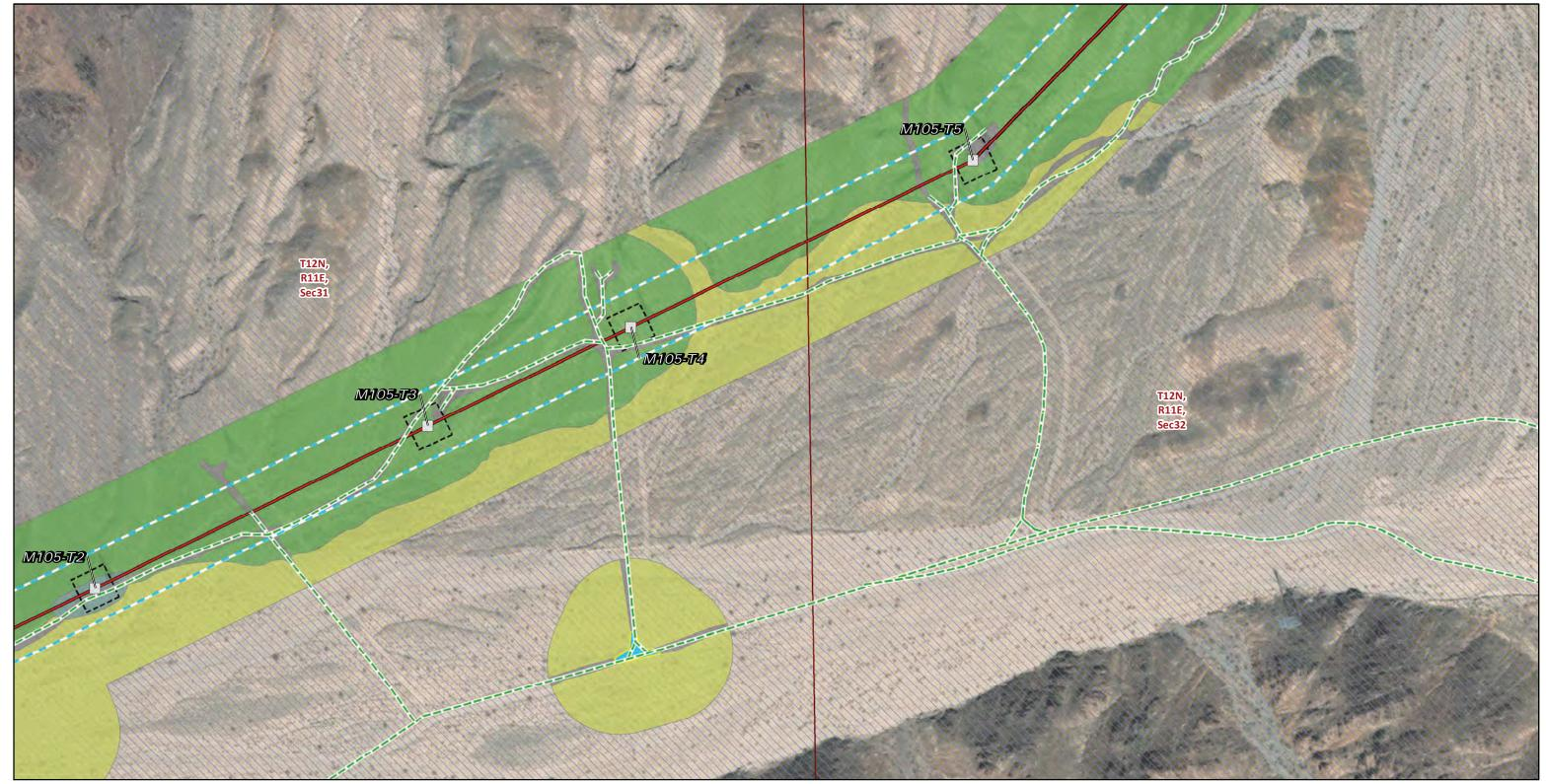
## **Construction Areas**

- Helicopter Landing Zone Pulling, Stringing, Tensioning Site/Structure Work Area
- Structure Work Area
- Right of Way
- Land Cover Type
  Black-stem rabbitbrush scrub
- Cheesebush sweetbush scrub
- Creosote bush white bursage scrub Desert willow - smoke tree wash woodland Developed Land Ownership Mojave National Preserve (NPS) Public Land Survey System Township, Range and Section





FIGURE 4 Vegetation and Land Cover Segment 2 Page 135 of 244





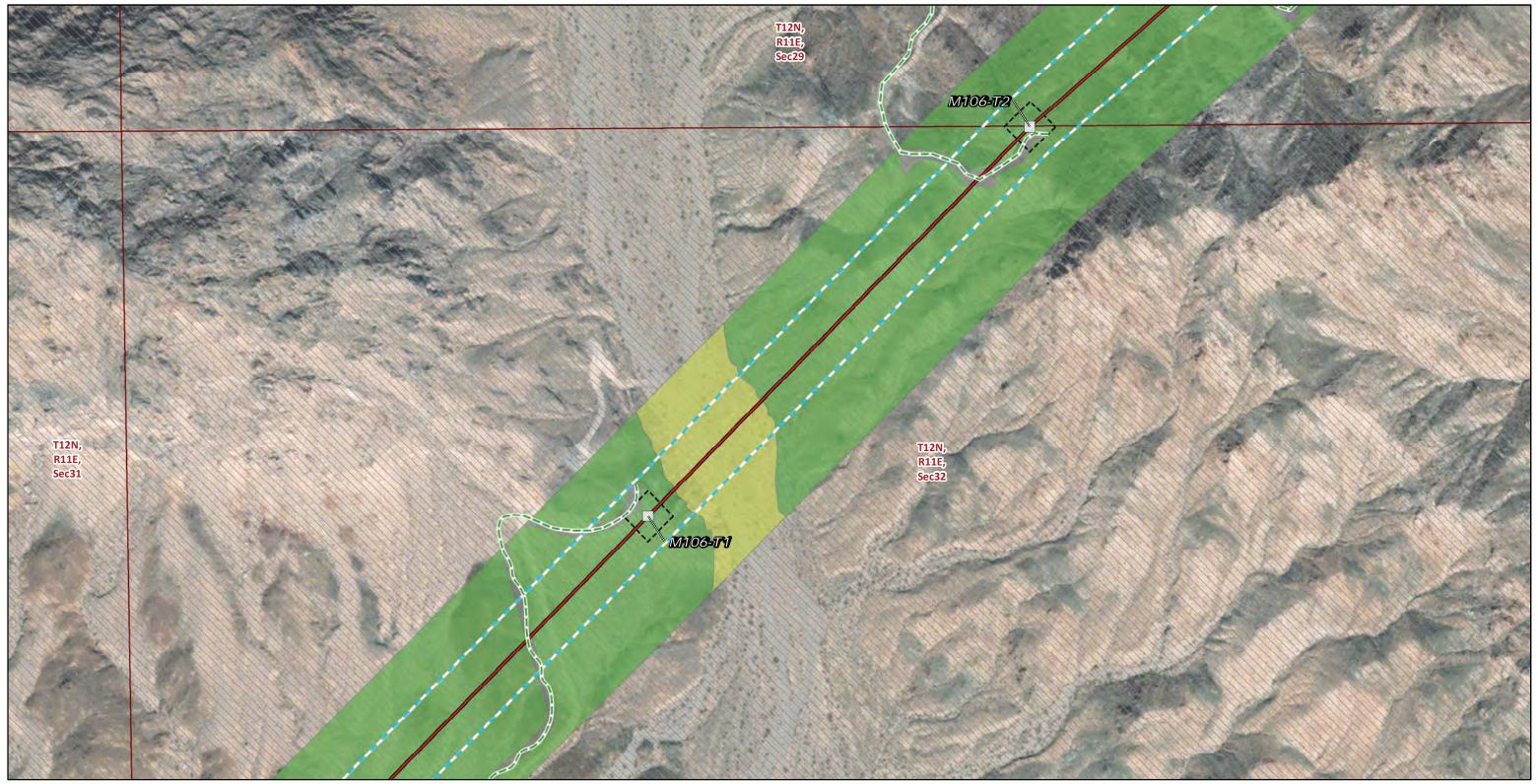
Fee

Public Land Survey System Township, Range and Section





FIGURE 4 Vegetation and Land Cover Segment 2 Page 136 of 244



**Transmission Structures** Land Cover Type Cheesebush - sweetbush scrub Existing Transmission Towers Existing Access Roads Creosote bush - white bursage scrub Developed – Access Road Transmission New Optical Ground Wire Land Ownership ---- Overhead Mojave National Preserve (NPS) **Construction Areas** Public Land Survey System Structure Work Area Township, Range and Section N Right of Way

\* Areas with no color fill

Source: SCE, BLM, CDFW, ESRI

are private land.

Fee





FIGURE 4 Vegetation and Land Cover Segment 2 Page 137 of 244



**Transmission Structures** Land Cover Type Existing Transmission Towers Creosote bush - white bursage scrub Developed Existing Access Roads – Access Road Land Ownership Transmission New Optical Ground Wire Mojave National Preserve (NPS) ---- Overhead Public Land Survey System \* Areas with no color fill **Construction Areas** Township, Range and Section are private land Structure Work Area N Right of Way



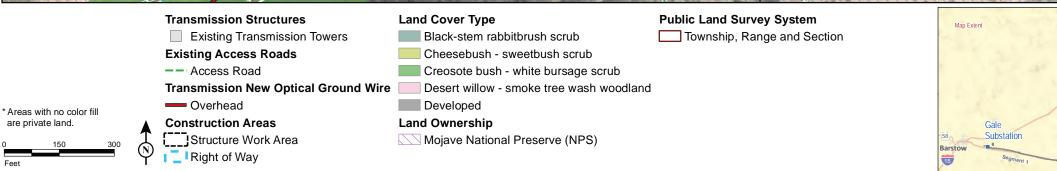
Source: SCE, BLM, CDFW, ESRI

Fee



FIGURE 4 Vegetation and Land Cover **Segment 2** Page 138 of 244





Fee

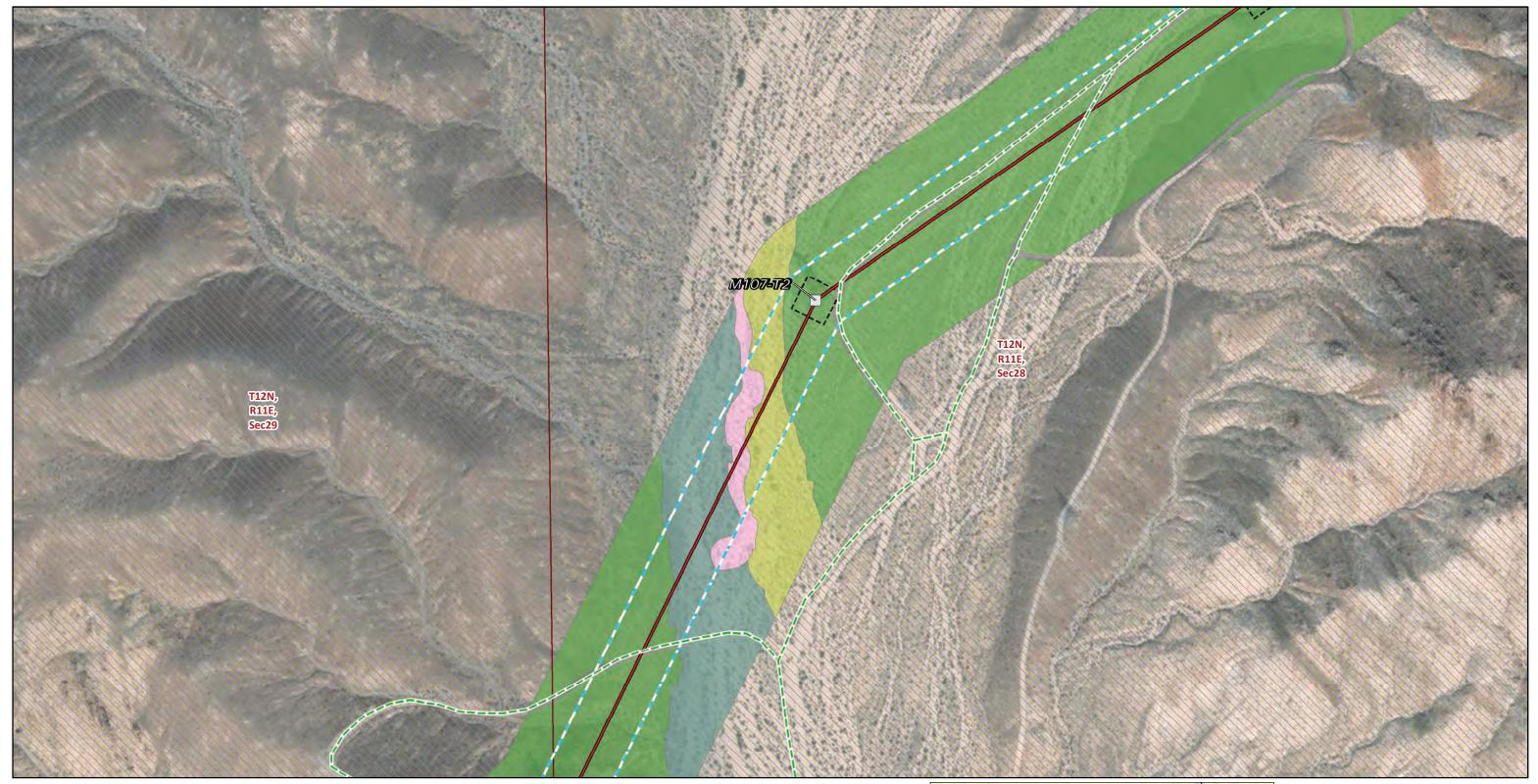


Pisgah

Substation

40

FIGURE 4 Vegetation and Land Cover Segment 2 Page 139 of 244





- Black-stem rabbitbrush scrub
- Cheesebush sweetbush scrub
- Creosote bush white bursage scrub
  - Desert willow smoke tree wash woodland
- Mojave National Preserve (NPS)

Public Land Survey System Township, Range and Section



Source: SCE, BLM, CDFW, ESRI

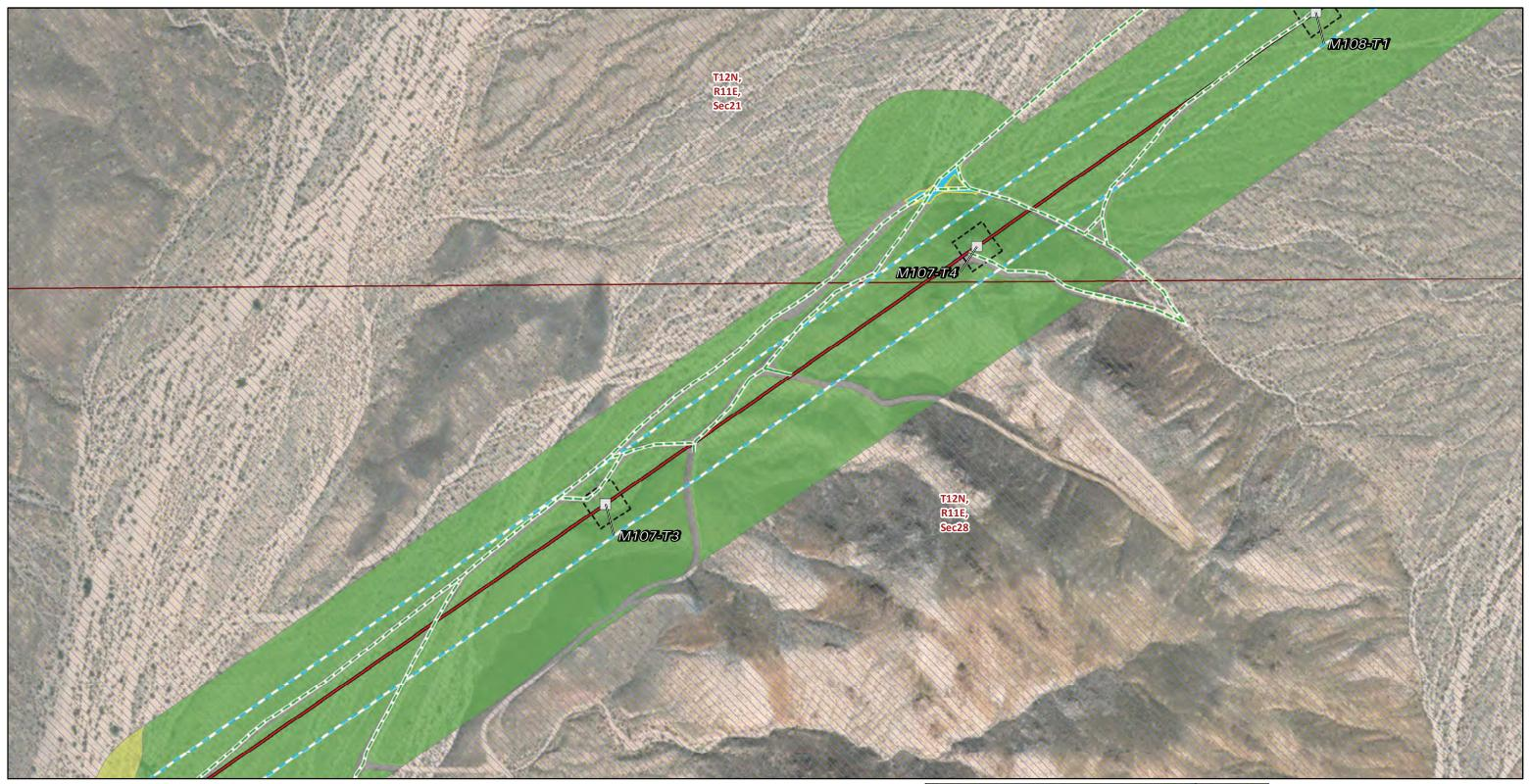
\* Areas with no color fill

are private land

Fee



FIGURE 4 Vegetation and Land Cover Segment 2 Page 140 of 244



**Transmission Structures** Right of Way Existing Transmission Towers Land Cover Type Existing Access Roads – Access Road Transmission New Optical Ground Wire Developed ---- Overhead Land Ownership **Construction Areas** Helicopter Landing Zone Ø Structure Work Area Source: SCE, BLM, CDFW, ESRI

\* Areas with no color fill

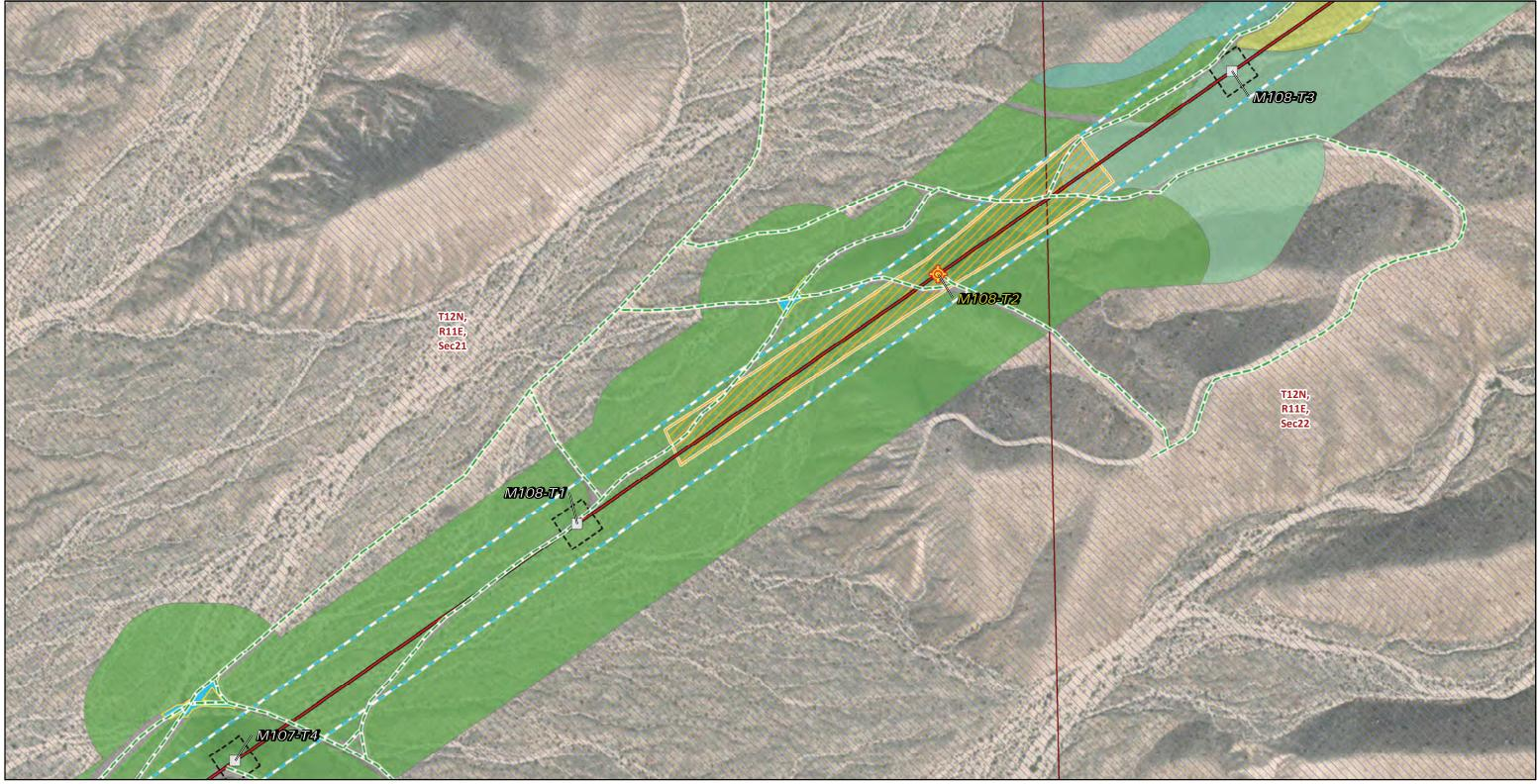
are private land

Feet

Cheesebush - sweetbush scrub Creosote bush - white bursage scrub Mojave National Preserve (NPS) Public Land Survey System Township, Range and Section



FIGURE 4 Vegetation and Land Cover Segment 2 Page 141 of 244



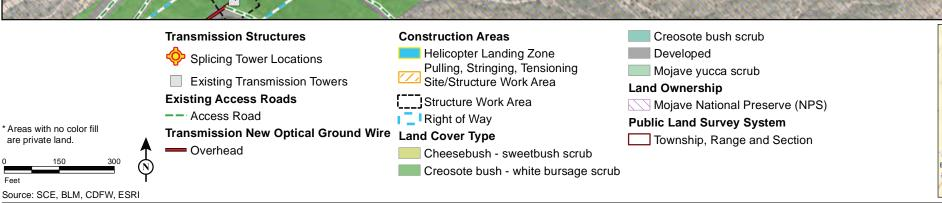
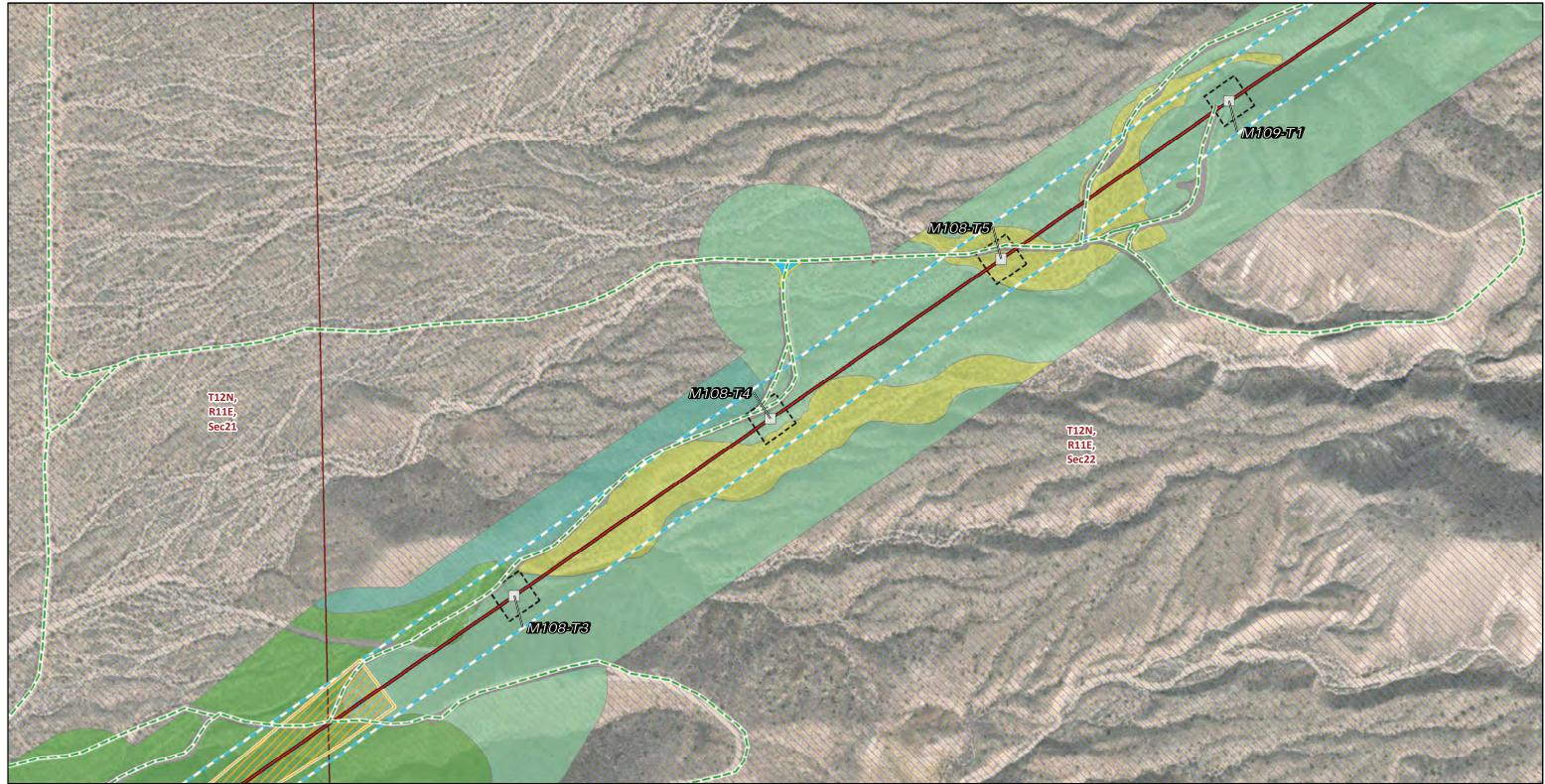




FIGURE 4 Vegetation and Land Cover Segment 2 Page 142 of 244



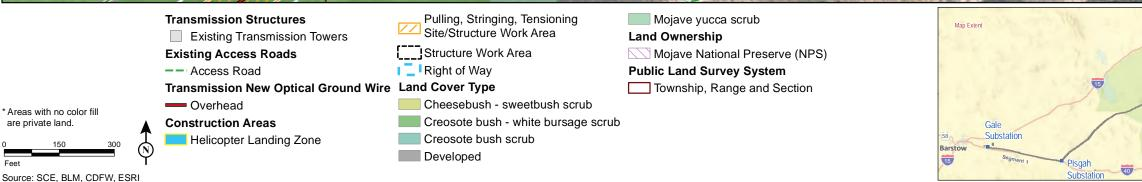
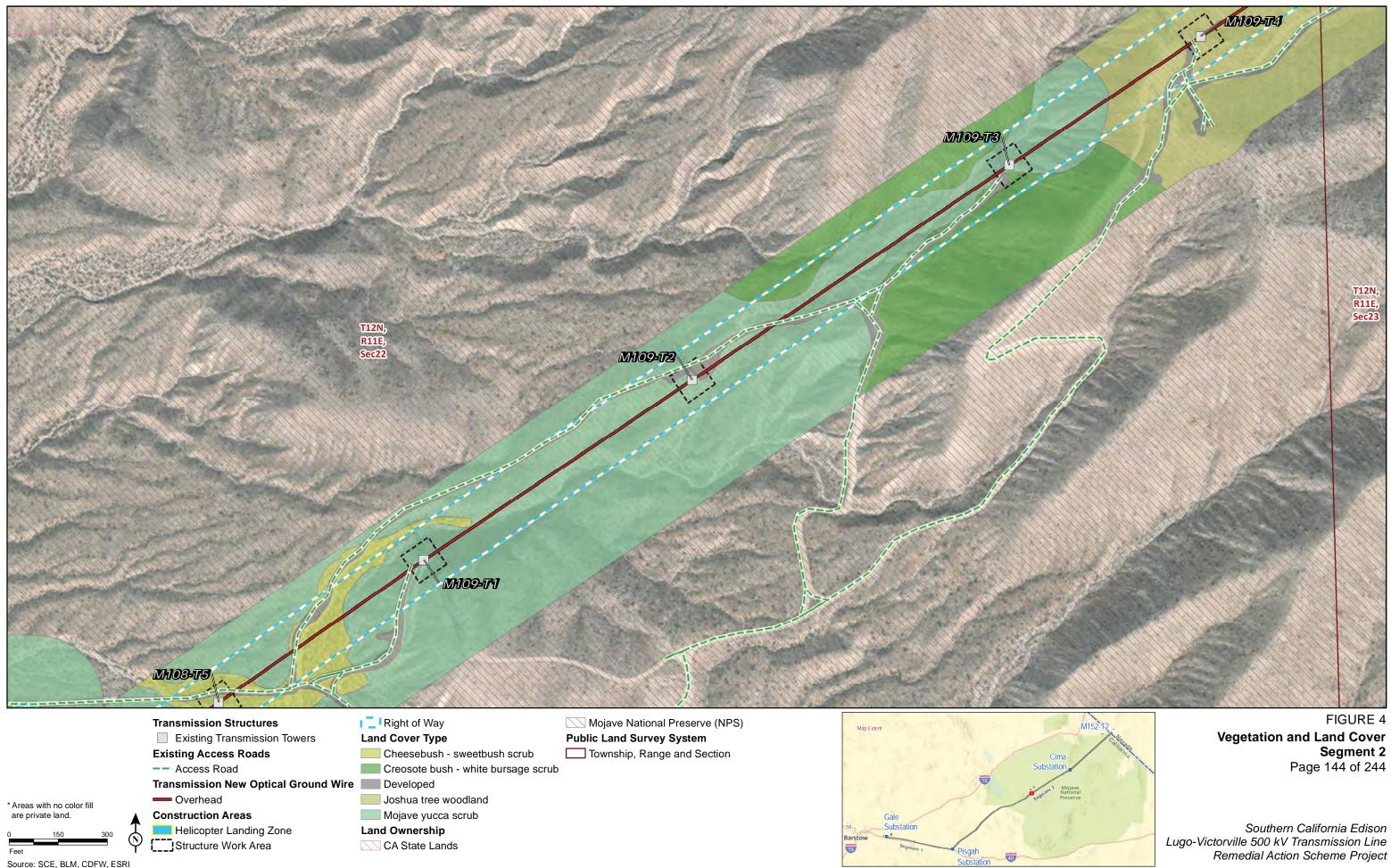




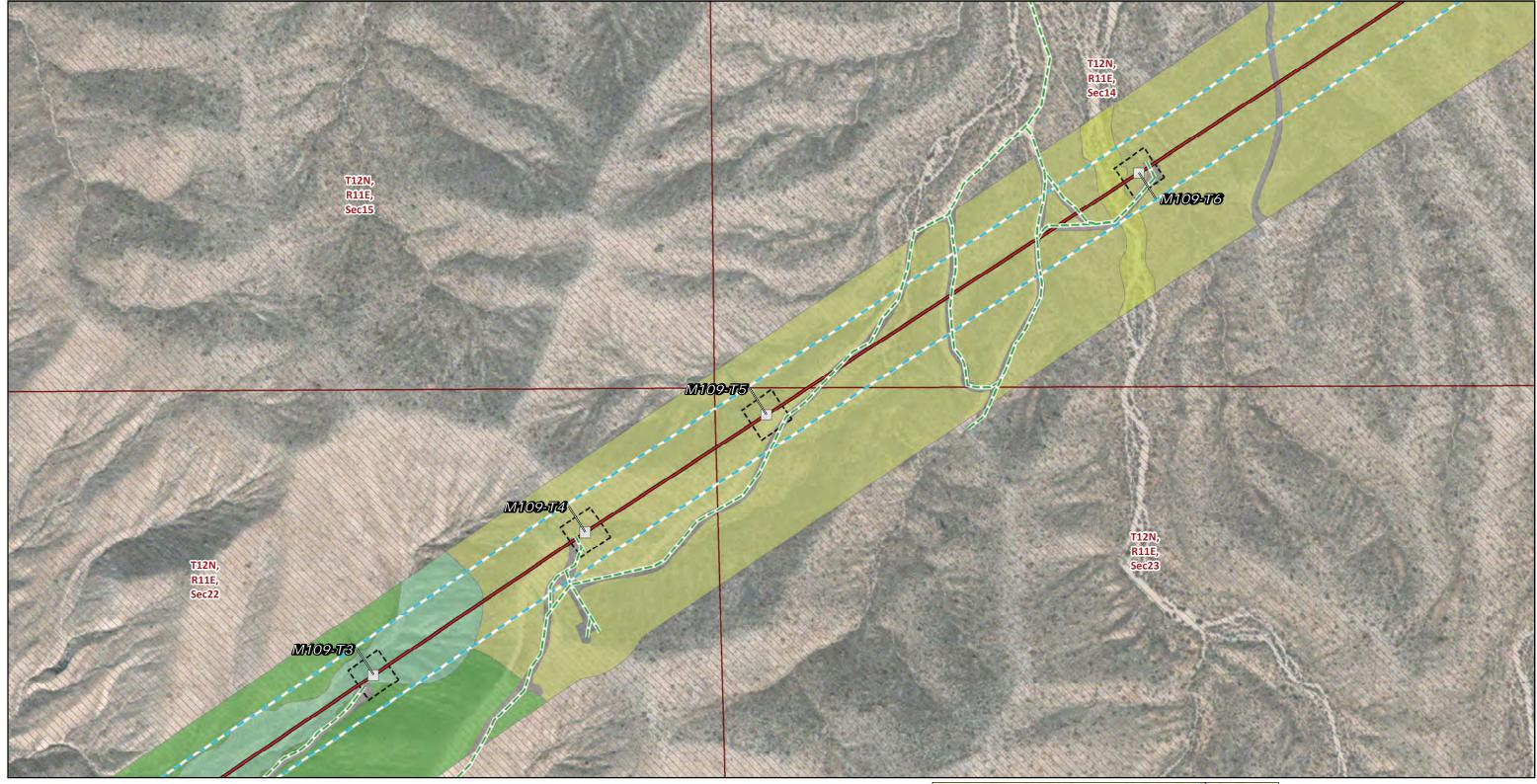
FIGURE 4 Vegetation and Land Cover Segment 2 Page 143 of 244

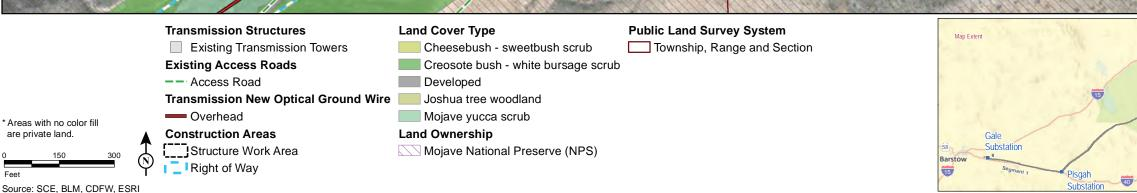












Fee



FIGURE 4 Vegetation and Land Cover Segment 2 Page 145 of 244

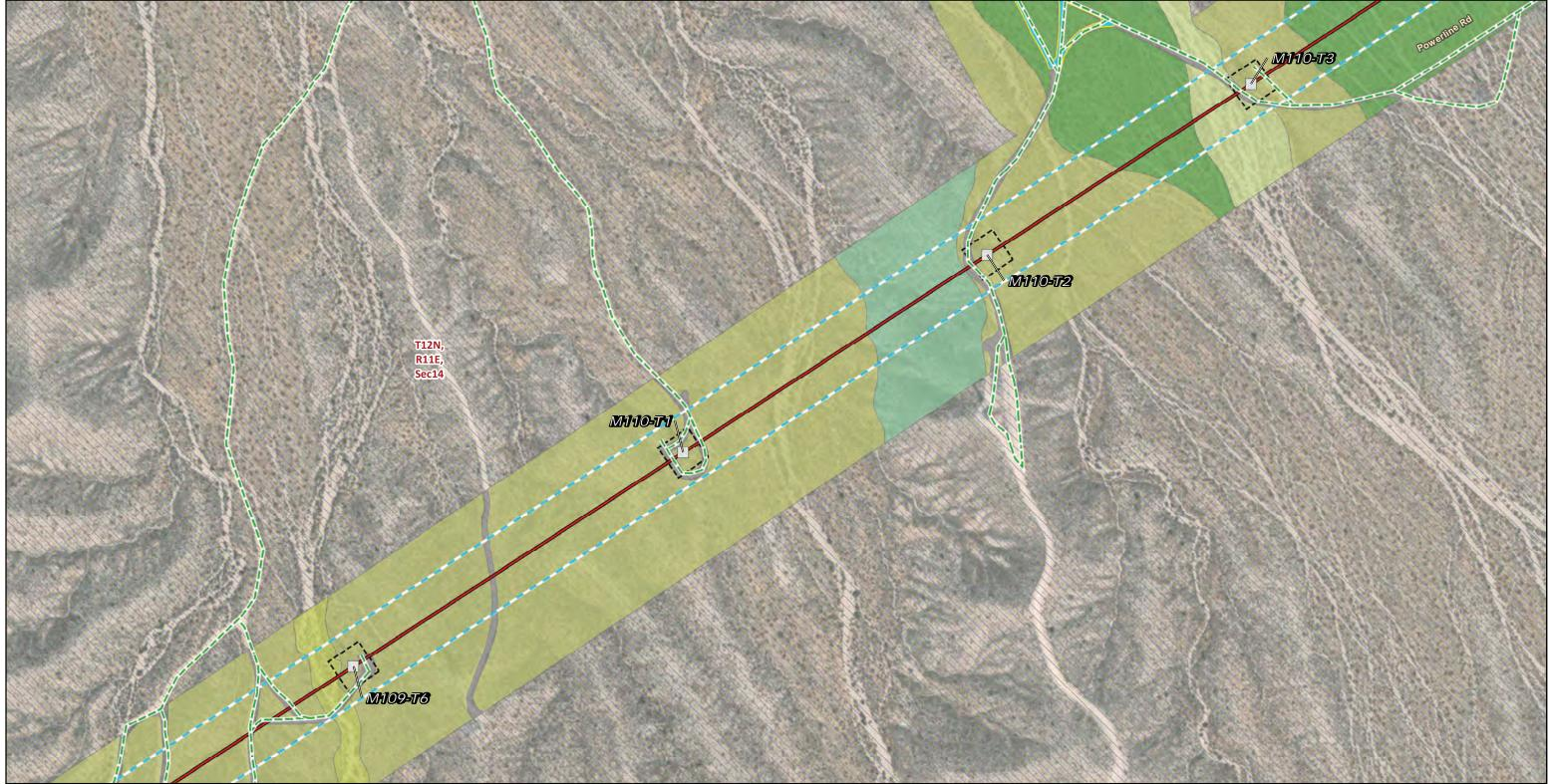
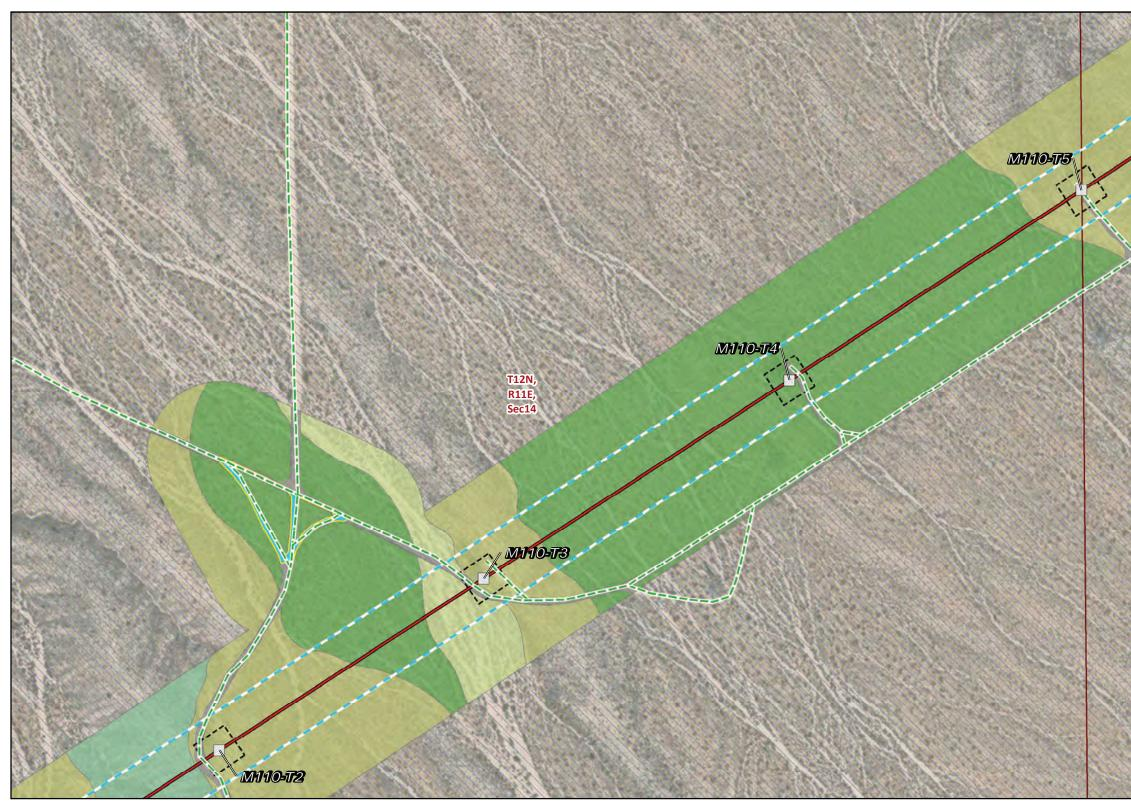








FIGURE 4 Vegetation and Land Cover Segment 2 Page 146 of 244



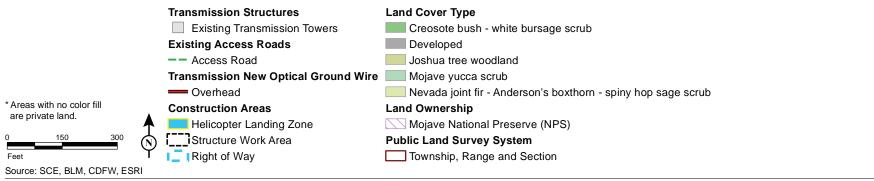
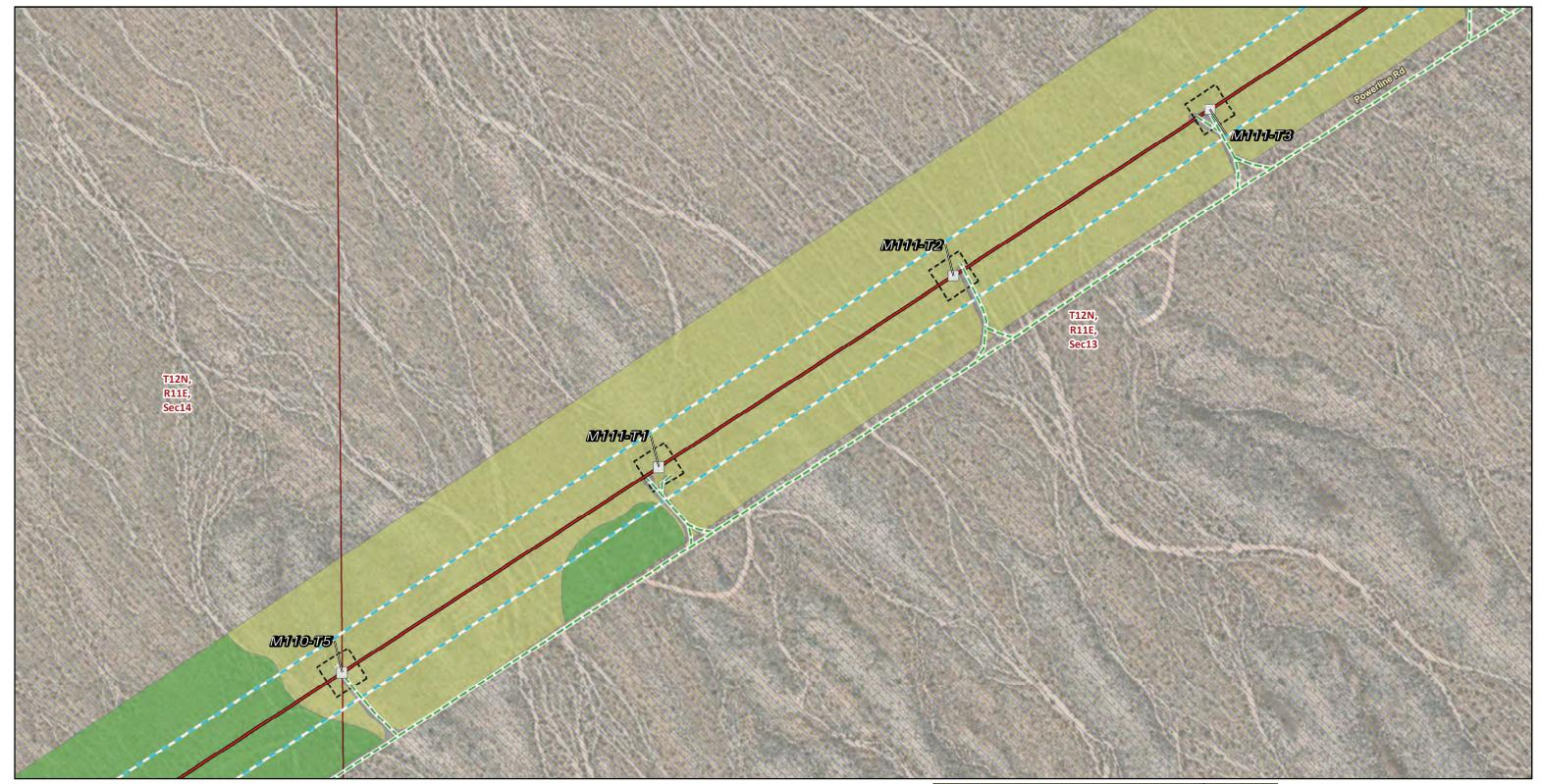
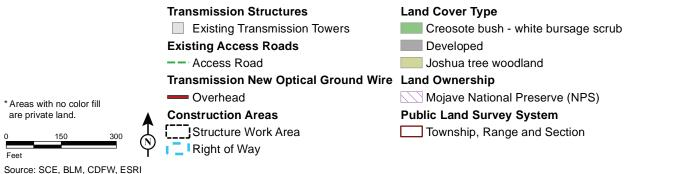






FIGURE 4 Vegetation and Land Cover Segment 2 Page 147 of 244

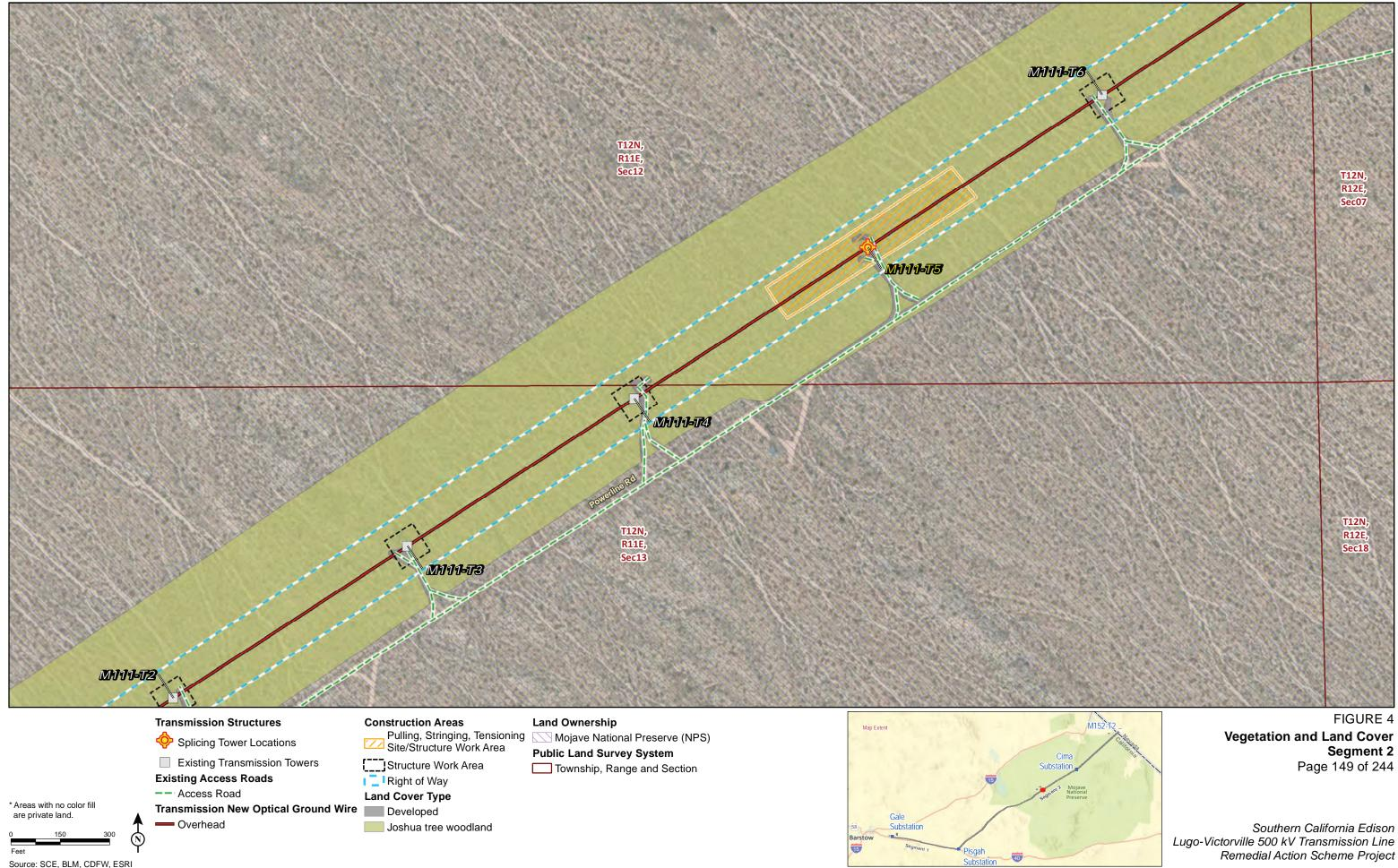


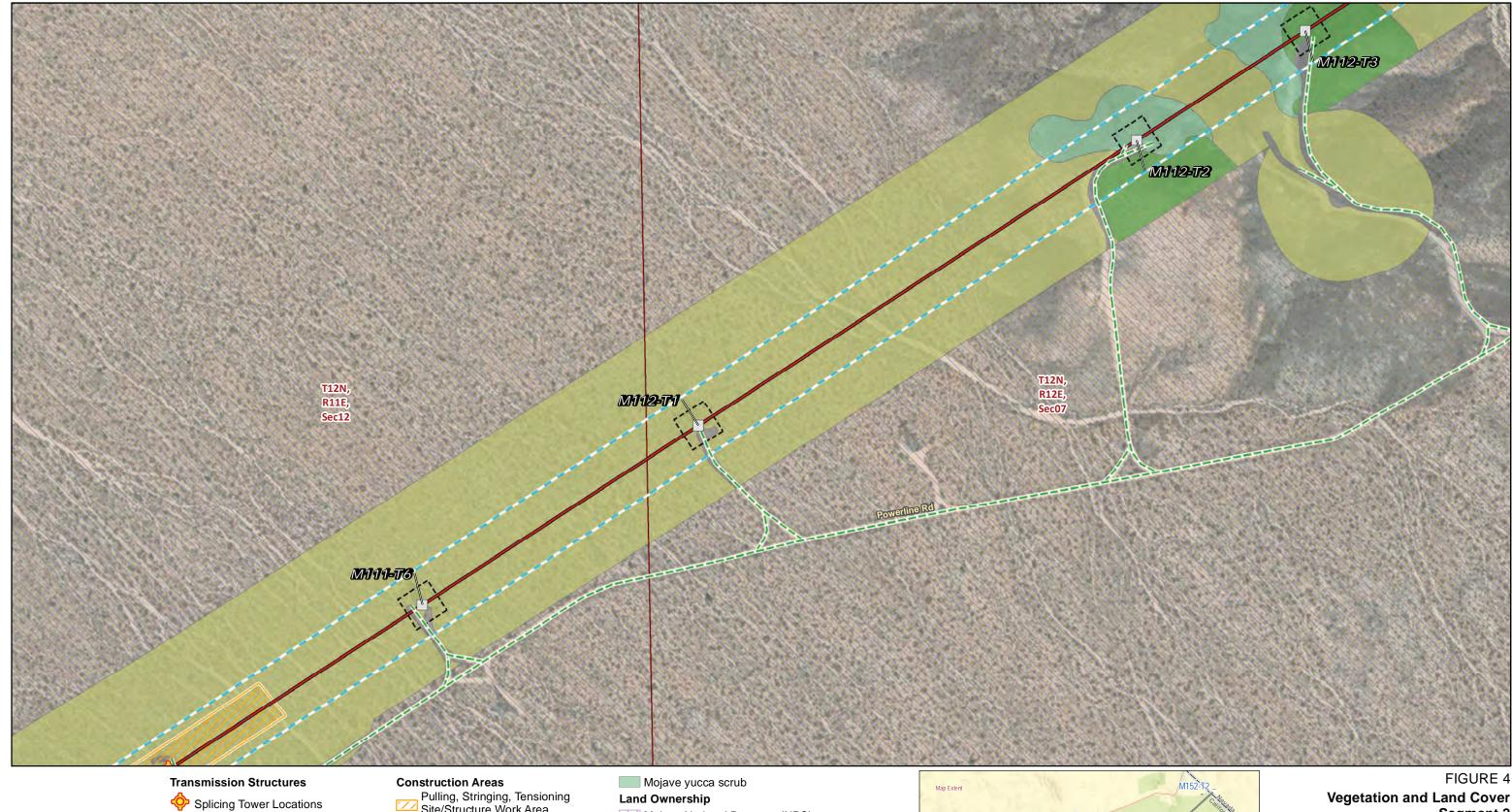


Feet

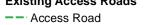


FIGURE 4 Vegetation and Land Cover Segment 2 Page 148 of 244









\* Areas with no color fill are private land

Source: SCE, BLM, CDFW, ESRI

Fee

(N

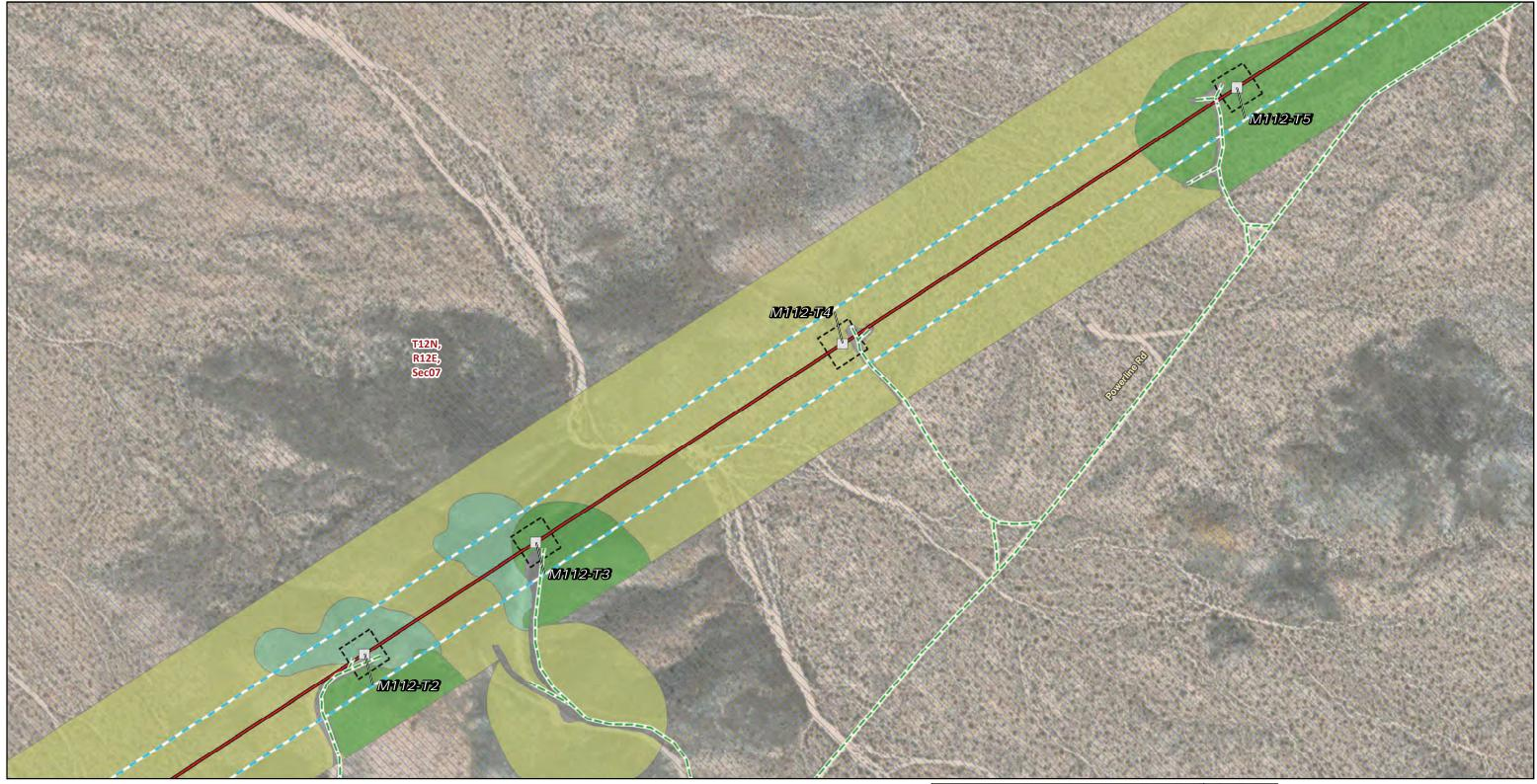
Transmission New Optical Ground Wire Creosote bush - white bursage scrub

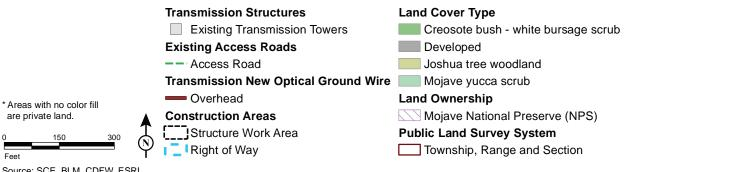


- Pulling, Stringing, Tensioning Site/Structure Work Area
- Structure Work Area
- Right of Way
- Land Cover Type
- Developed
- Joshua tree woodland
- Mojave National Preserve (NPS) Public Land Survey System Township, Range and Section



Segment 2 Page 150 of 244

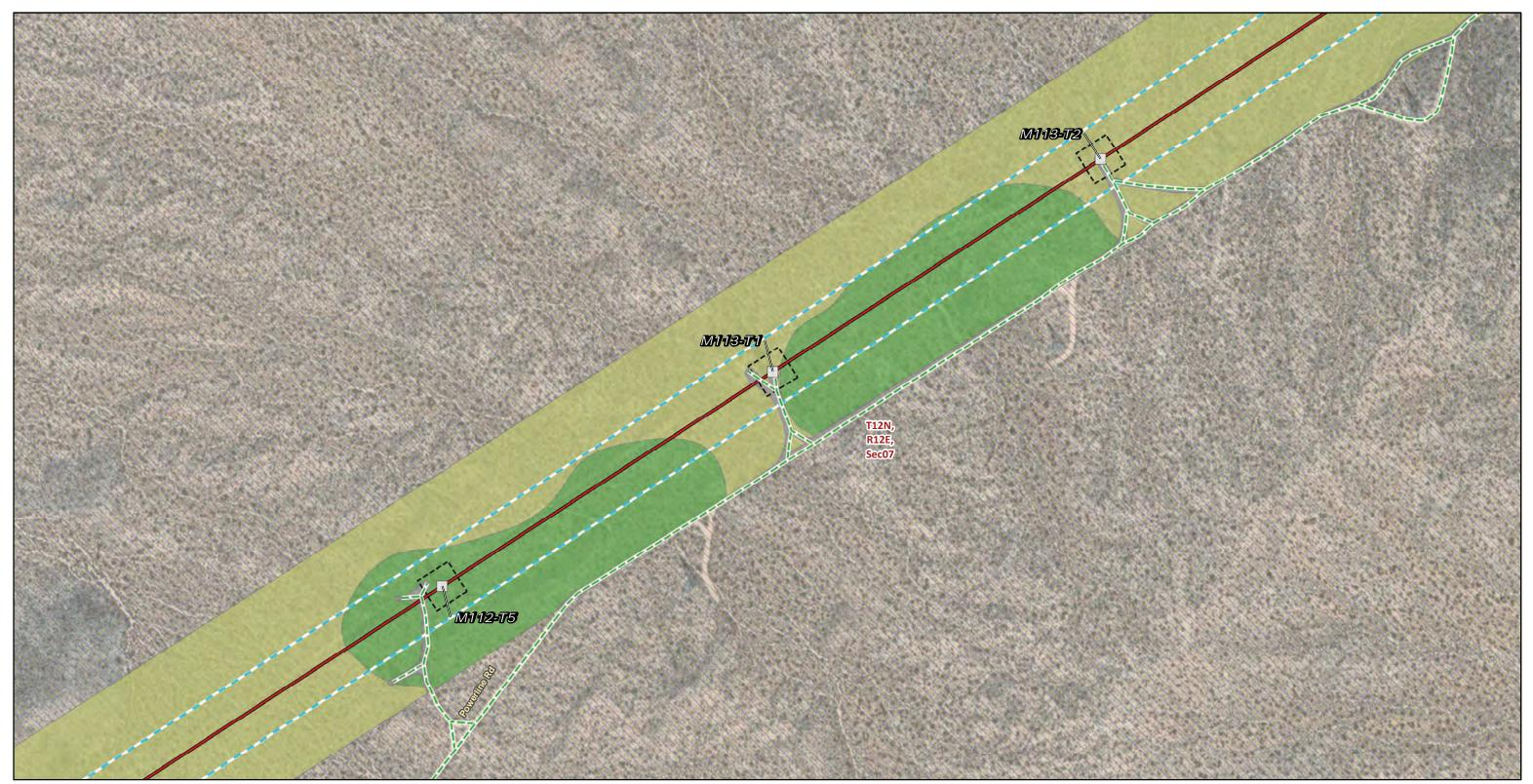


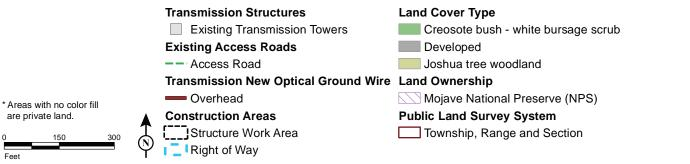




Feet

FIGURE 4 Vegetation and Land Cover Segment 2 Page 151 of 244



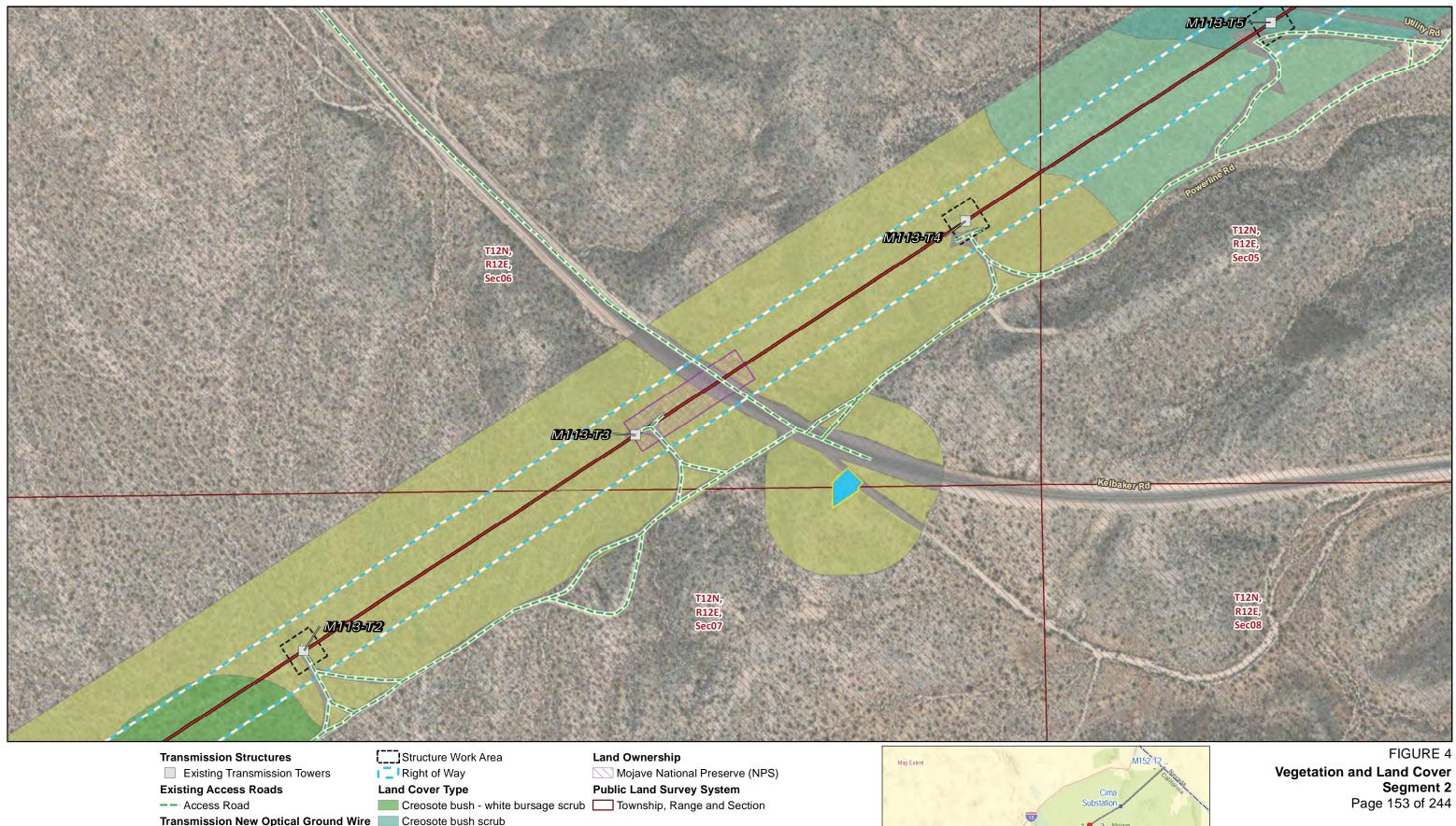


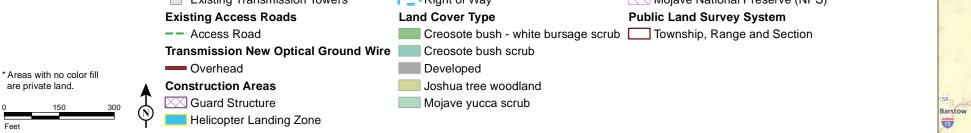


are private land

Fee

FIGURE 4 Vegetation and Land Cover Segment 2 Page 152 of 244

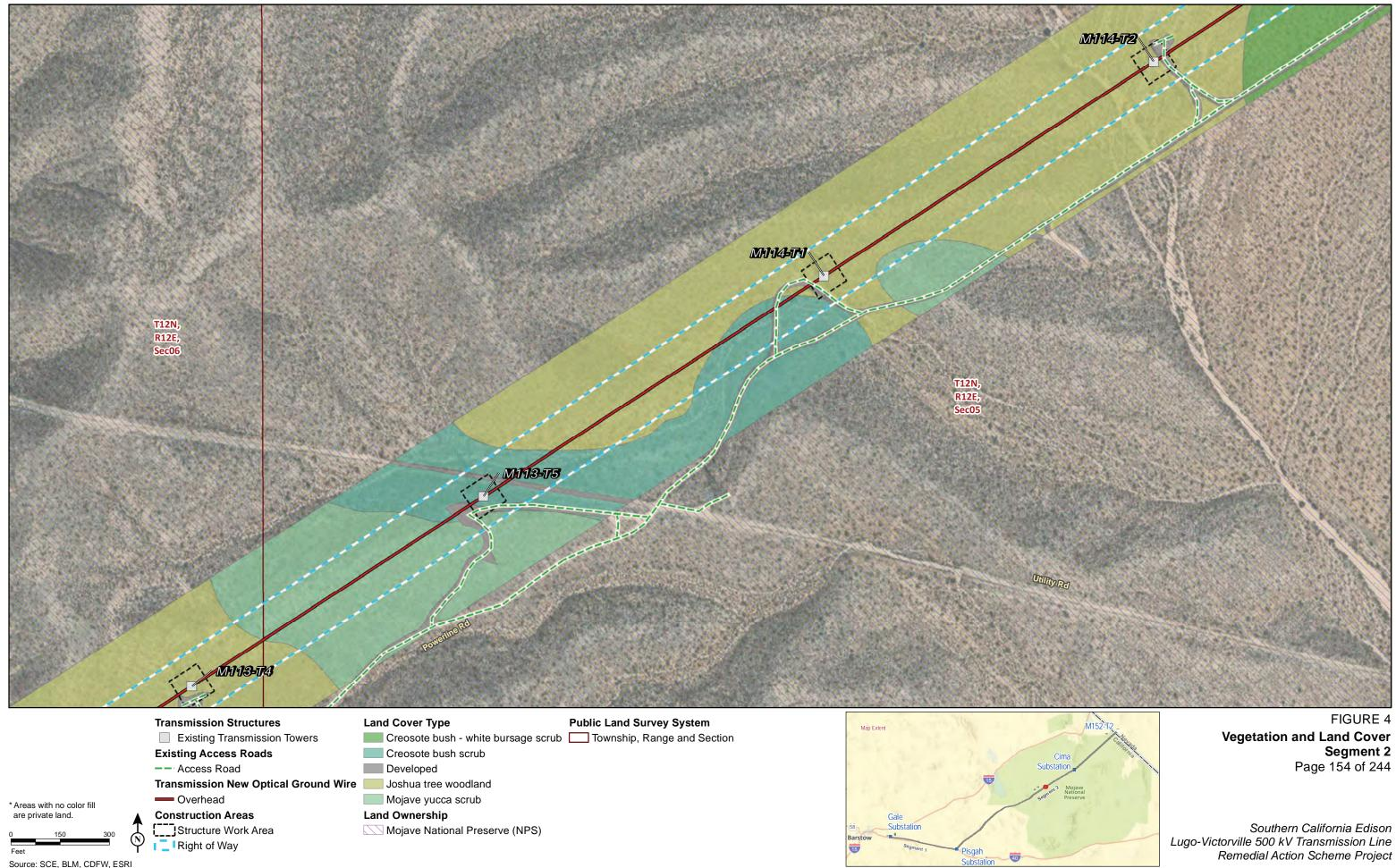


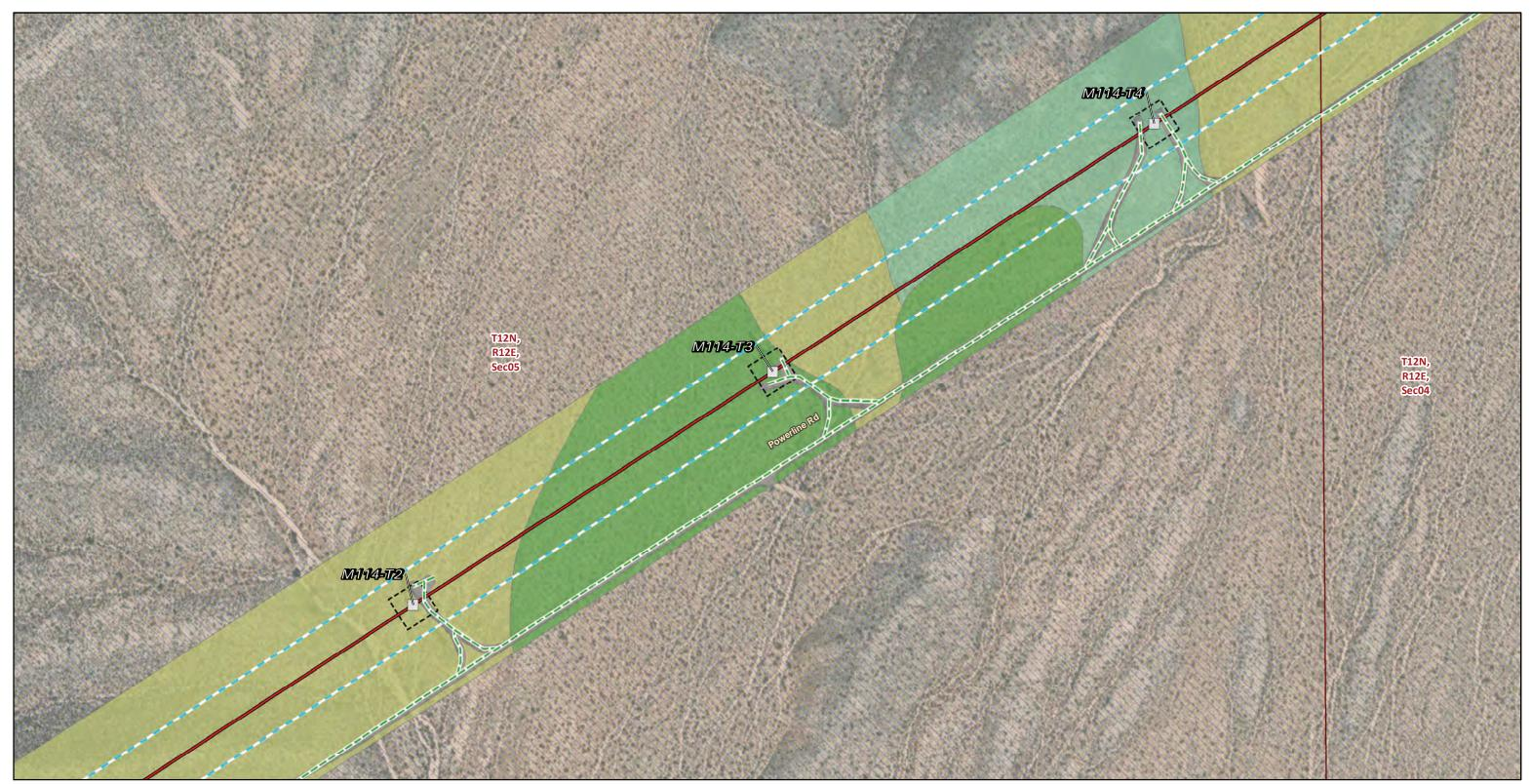


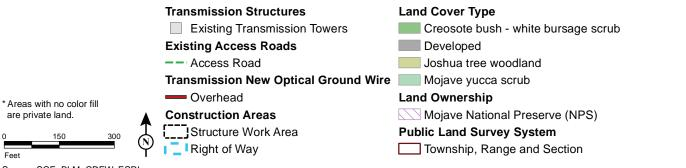
Southern California Edison Lugo-Victorville 500 kV Transmission Line Remedial Action Scheme Project

Pisgah Substation

40



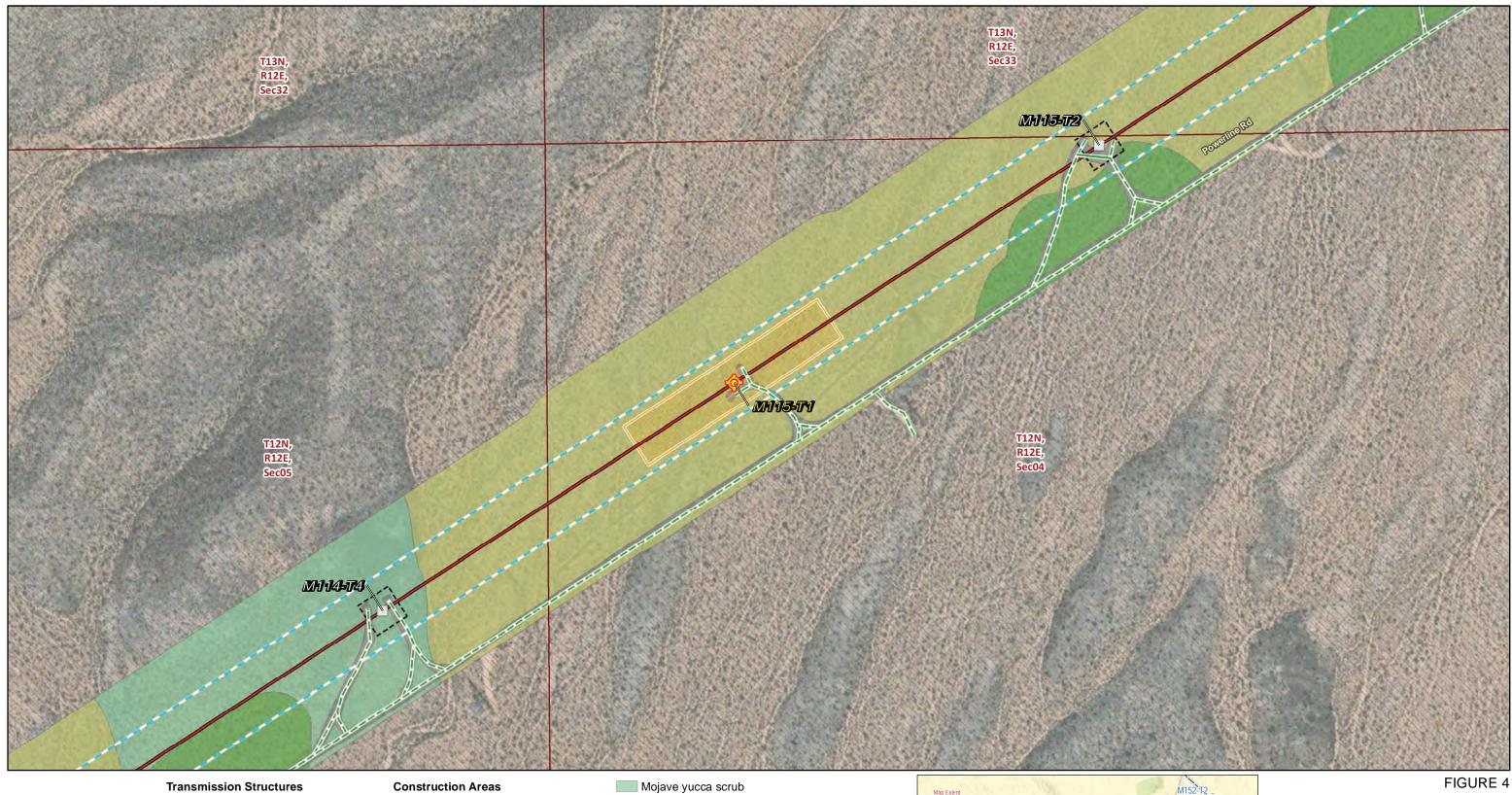




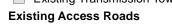


Feet

FIGURE 4 Vegetation and Land Cover Segment 2 Page 155 of 244









\* Areas with no color fill are private land.

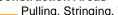
Source: SCE, BLM, CDFW, ESRI

Fee

300

N

Transmission New Optical Ground Wire Creosote bush - white bursage scrub Overhead

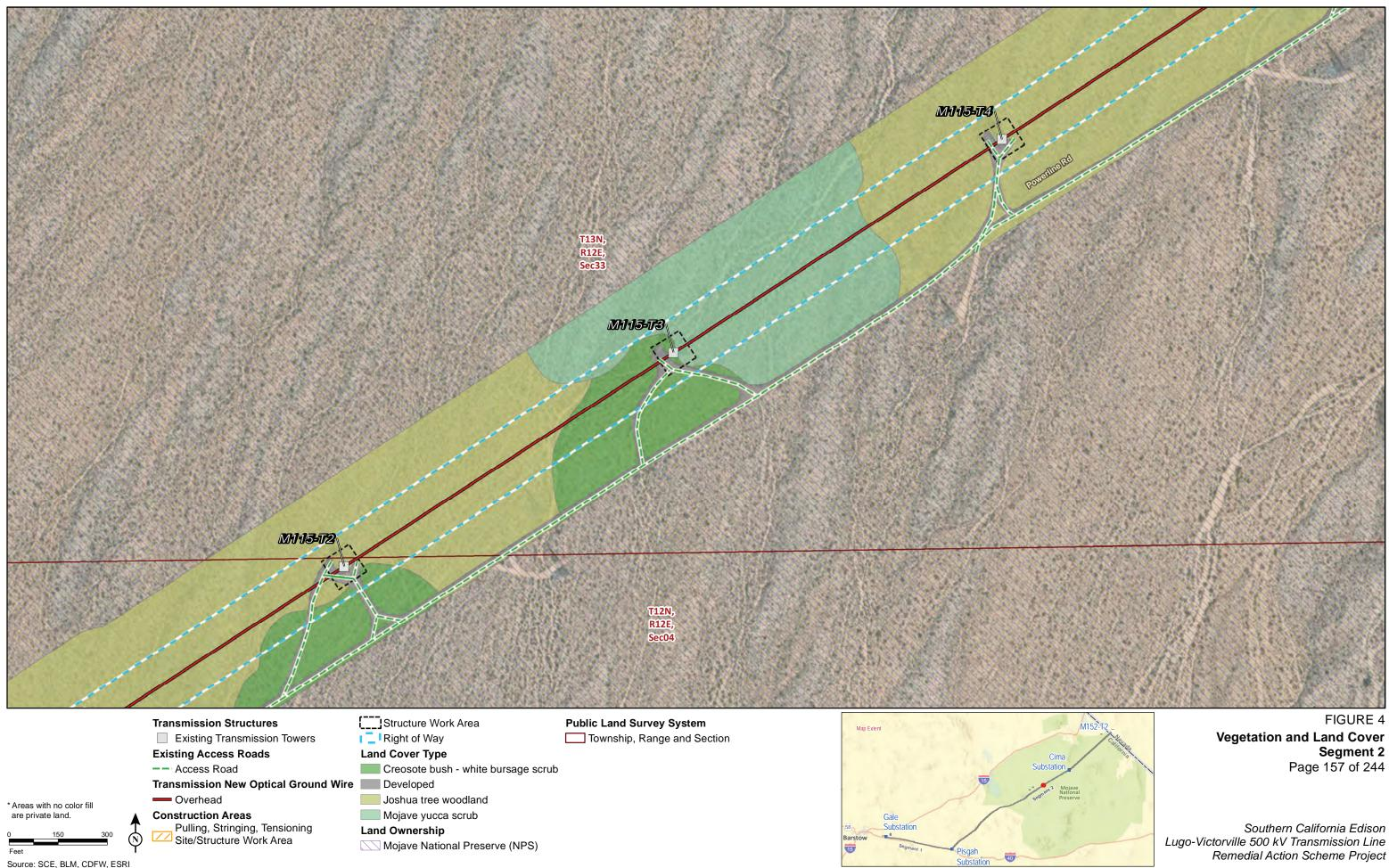


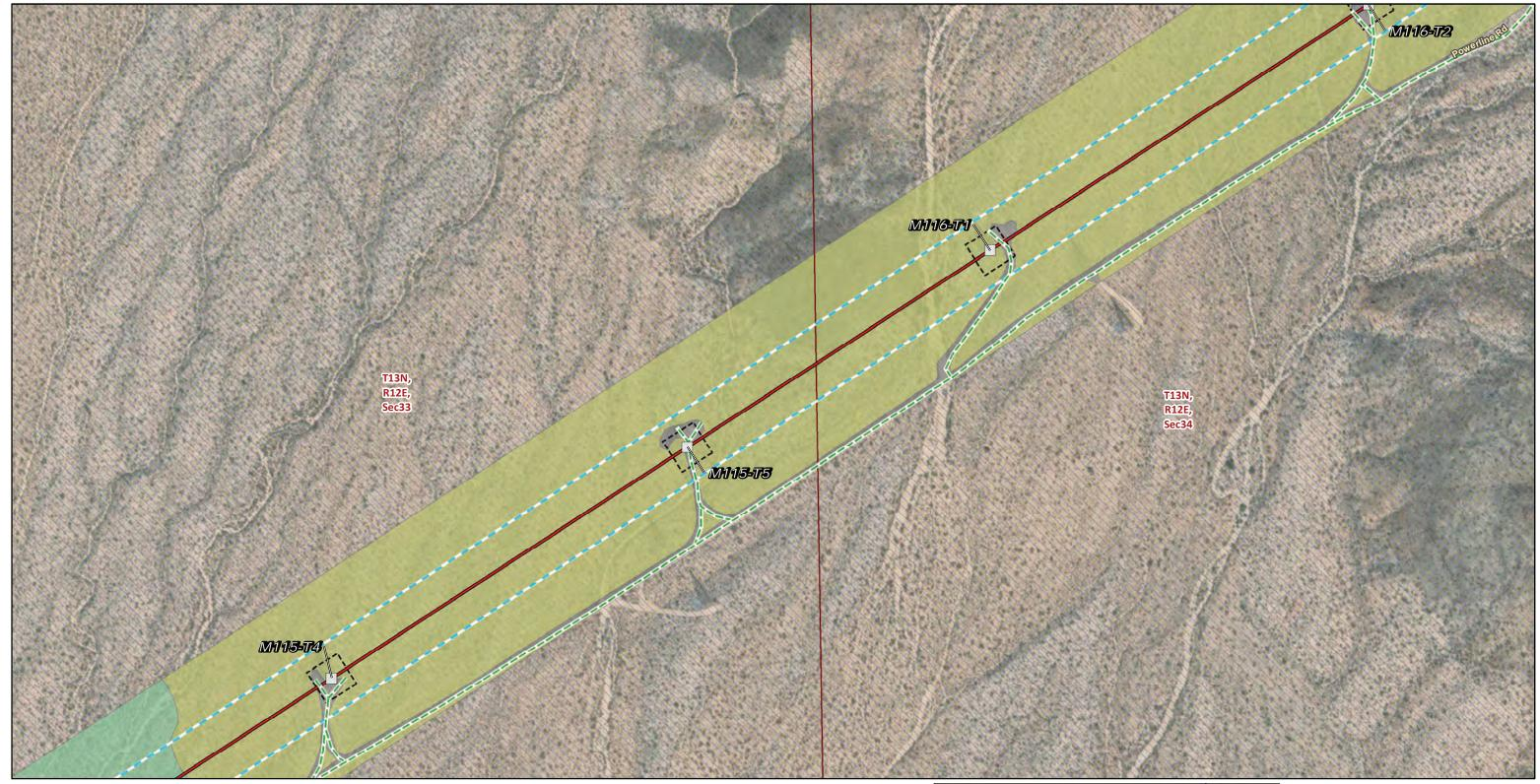
- Pulling, Stringing, Tensioning Site/Structure Work Area
- Structure Work Area
- Right of Way
- Land Cover Type
- Developed
- Joshua tree woodland
- Land Ownership Mojave National Preserve (NPS) Public Land Survey System Township, Range and Section





Vegetation and Land Cover Segment 2 Page 156 of 244



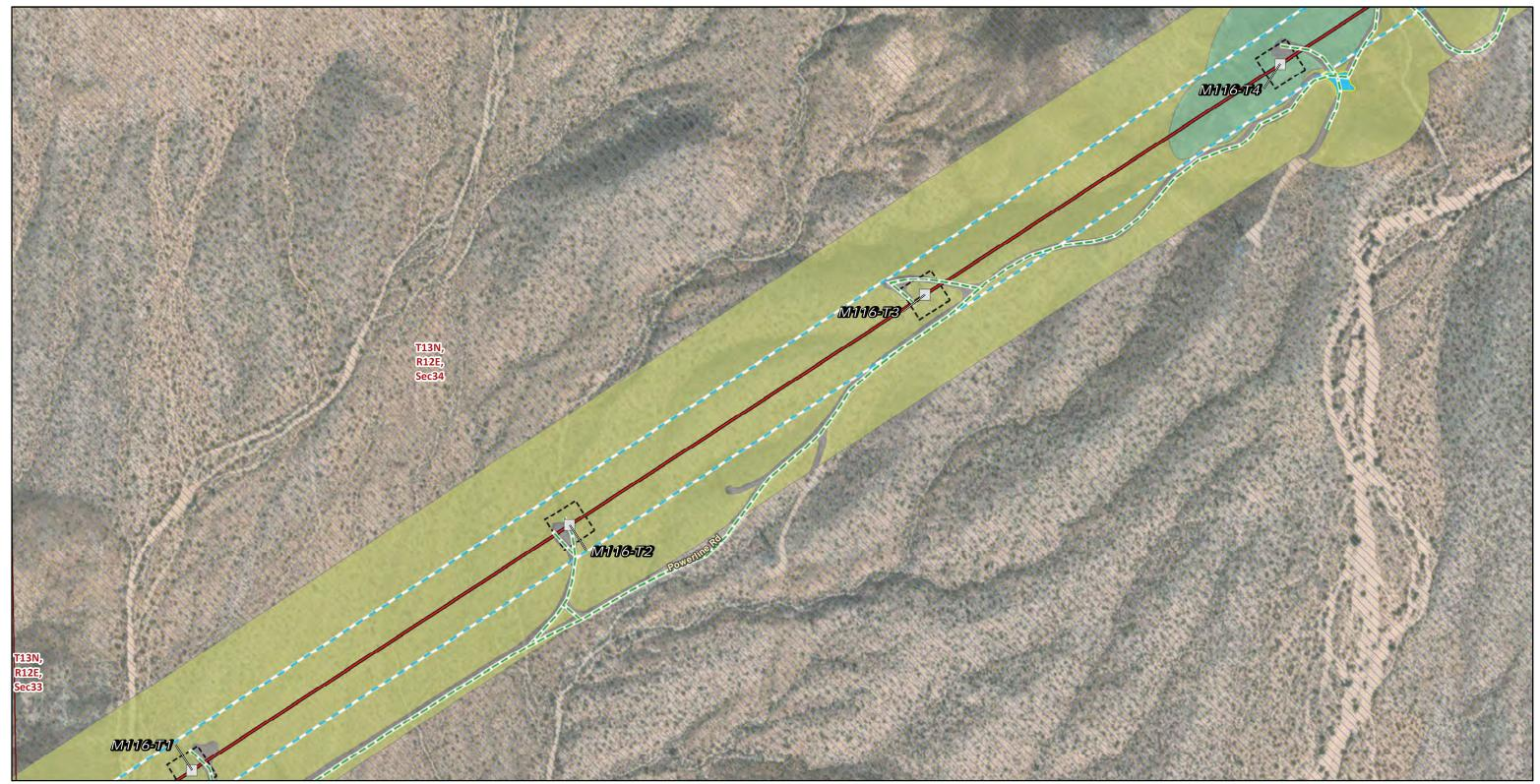




Feet



FIGURE 4 Vegetation and Land Cover Segment 2 Page 158 of 244





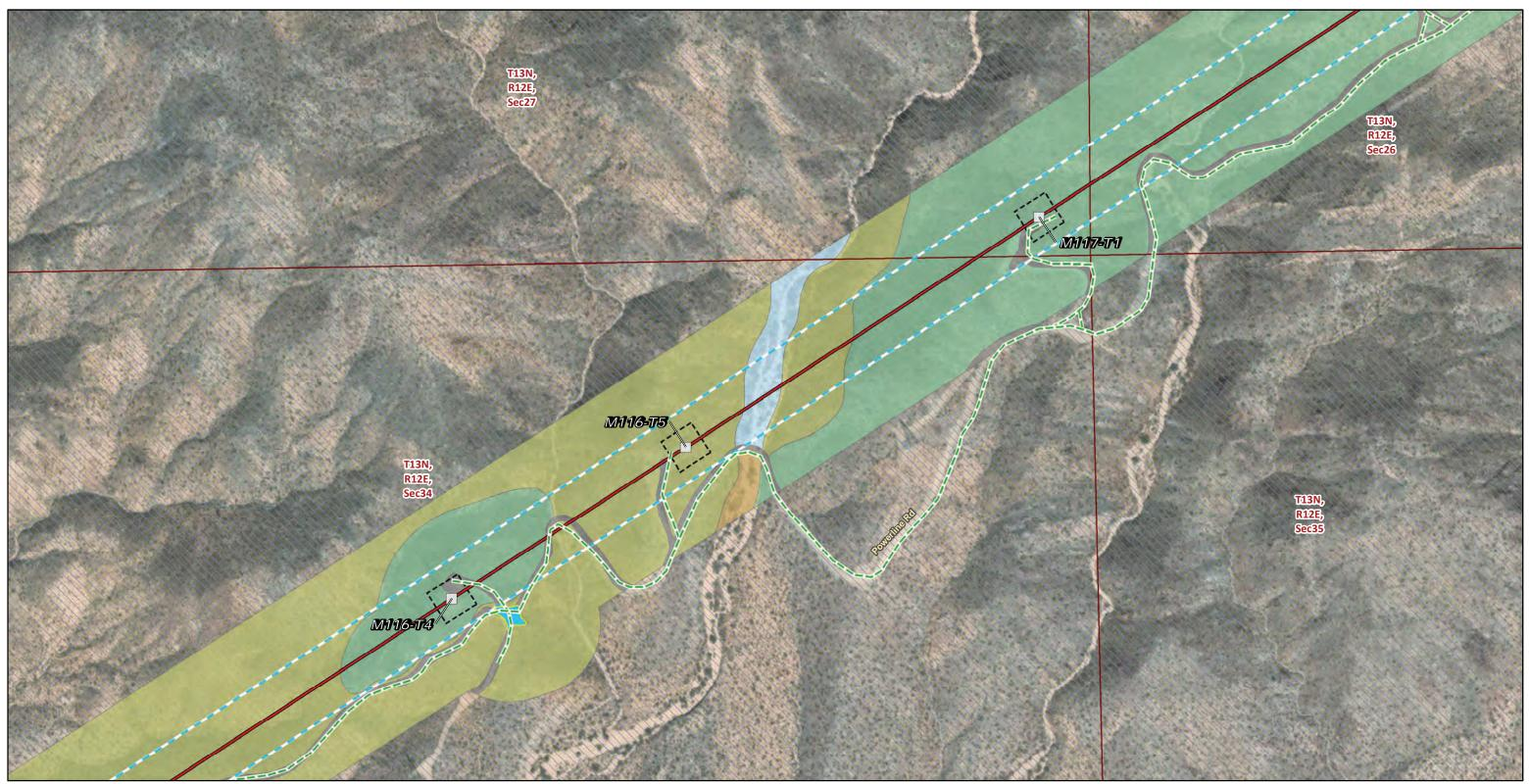
are private land

Feet





FIGURE 4 Vegetation and Land Cover Segment 2 Page 159 of 244



Public Land Survey System

Township, Range and Section



Fee





FIGURE 4 Vegetation and Land Cover Segment 2 Page 160 of 244