

Existing Transmission Towers Mojave National Preserve (NPS)

**Public Land Survey System** 

Township, Range and Section

#### **Existing Access Roads**

-- Access Road

#### **Transmission New Optical Ground Wire**

Overhead

### **Construction Areas**

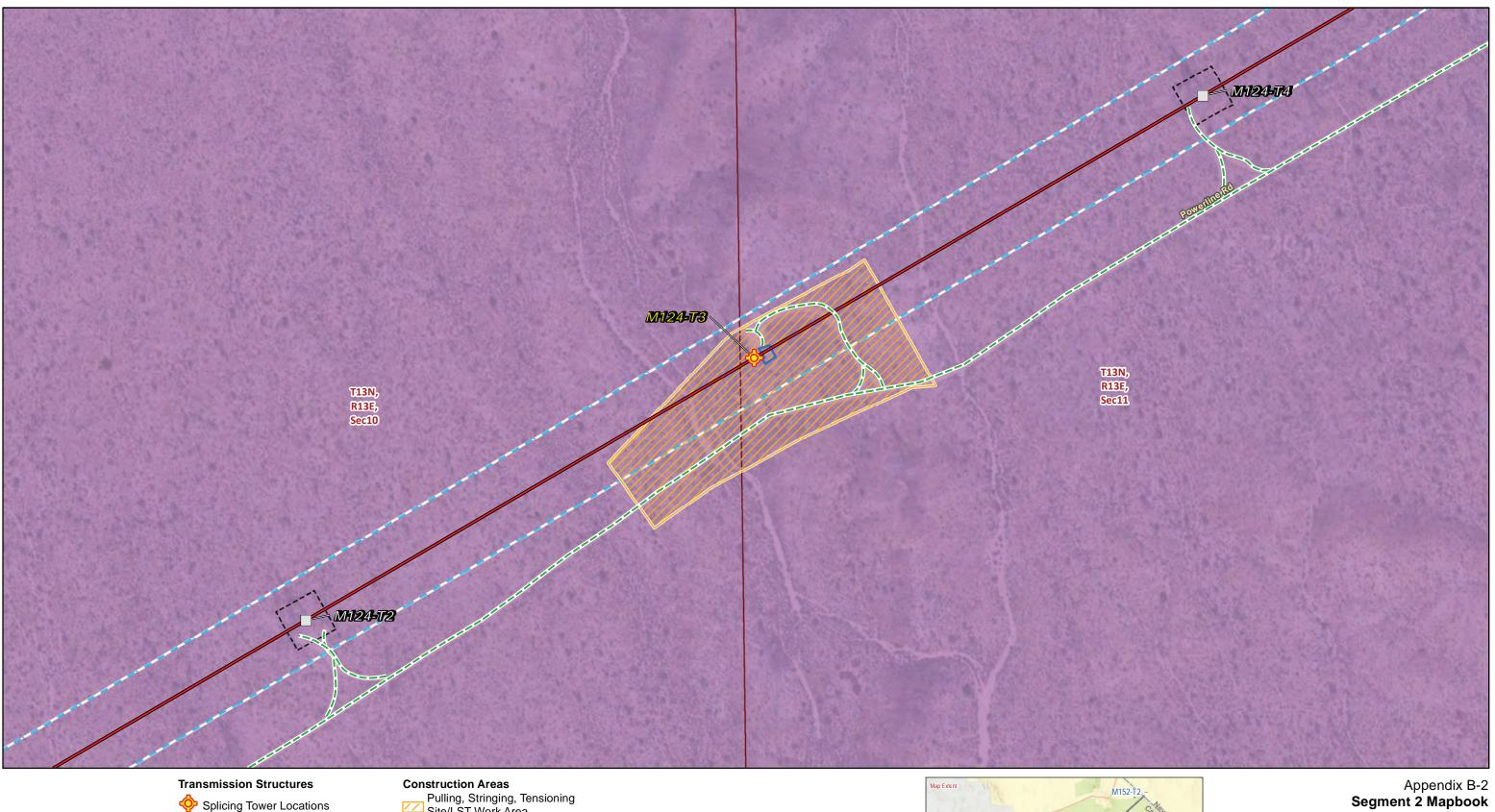
Structure Work Area

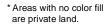
Right of Way

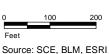


Segment 2 Mapbook

Page 121 of 192







Pulling, Stringing, Tensioning
Site/LST Work Area

Structure Work Area

Right of Way

Existing Transmission Towers

**Existing Access Roads** 

-- Access Road

Grading Limits

Overhead

Land Ownership\* Transmission New Optical Ground Wire \_\_\_\_\_ Mojave National Preserve (NPS)

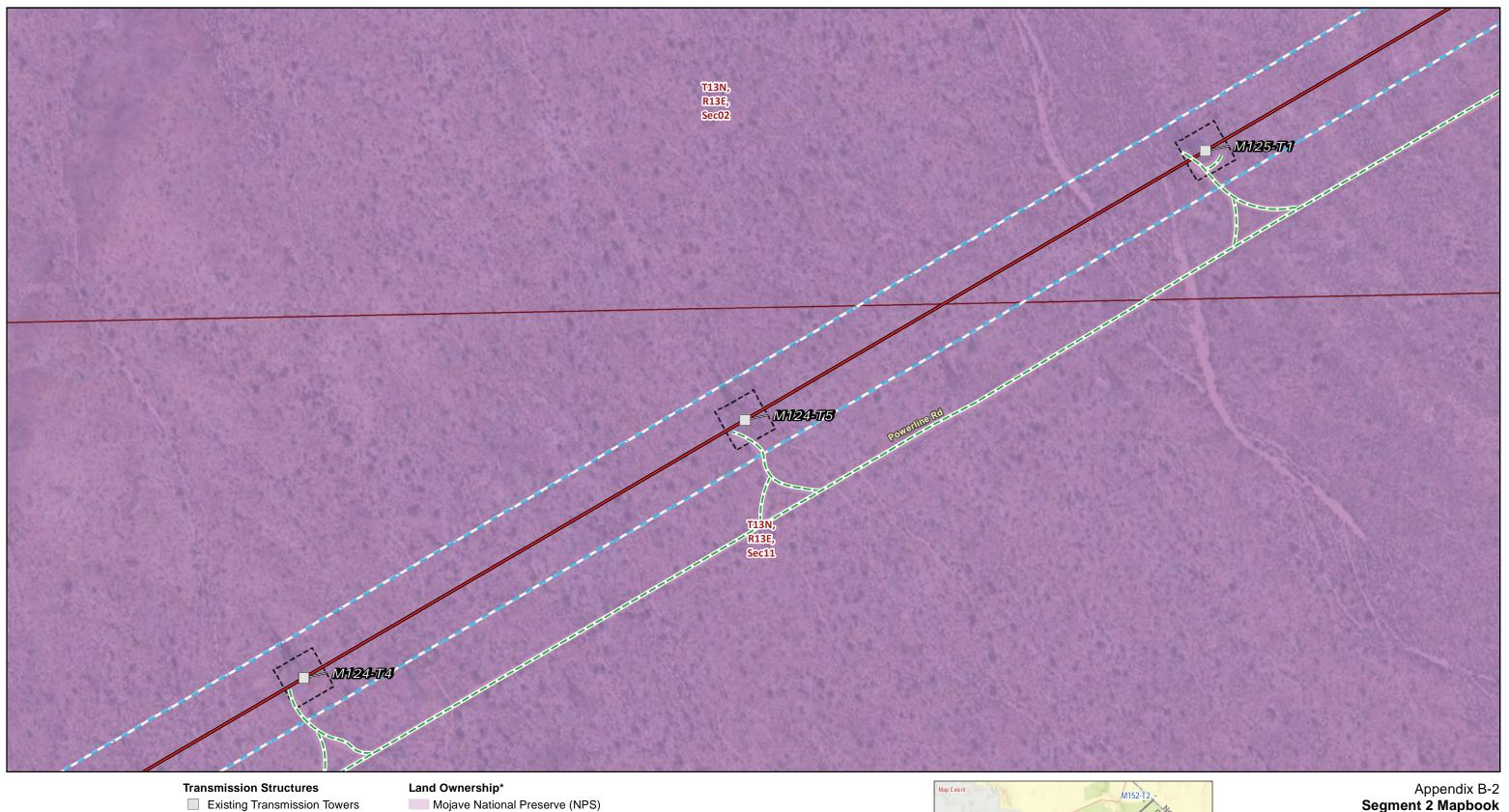
Public Land Survey System

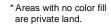
Township, Range and Section



Segment 2 Mapbook

Page 122 of 192







**Existing Access Roads** 

-- Access Road

**Transmission New Optical Ground Wire** 

Overhead

**Construction Areas** 

Structure Work Area

Right of Way

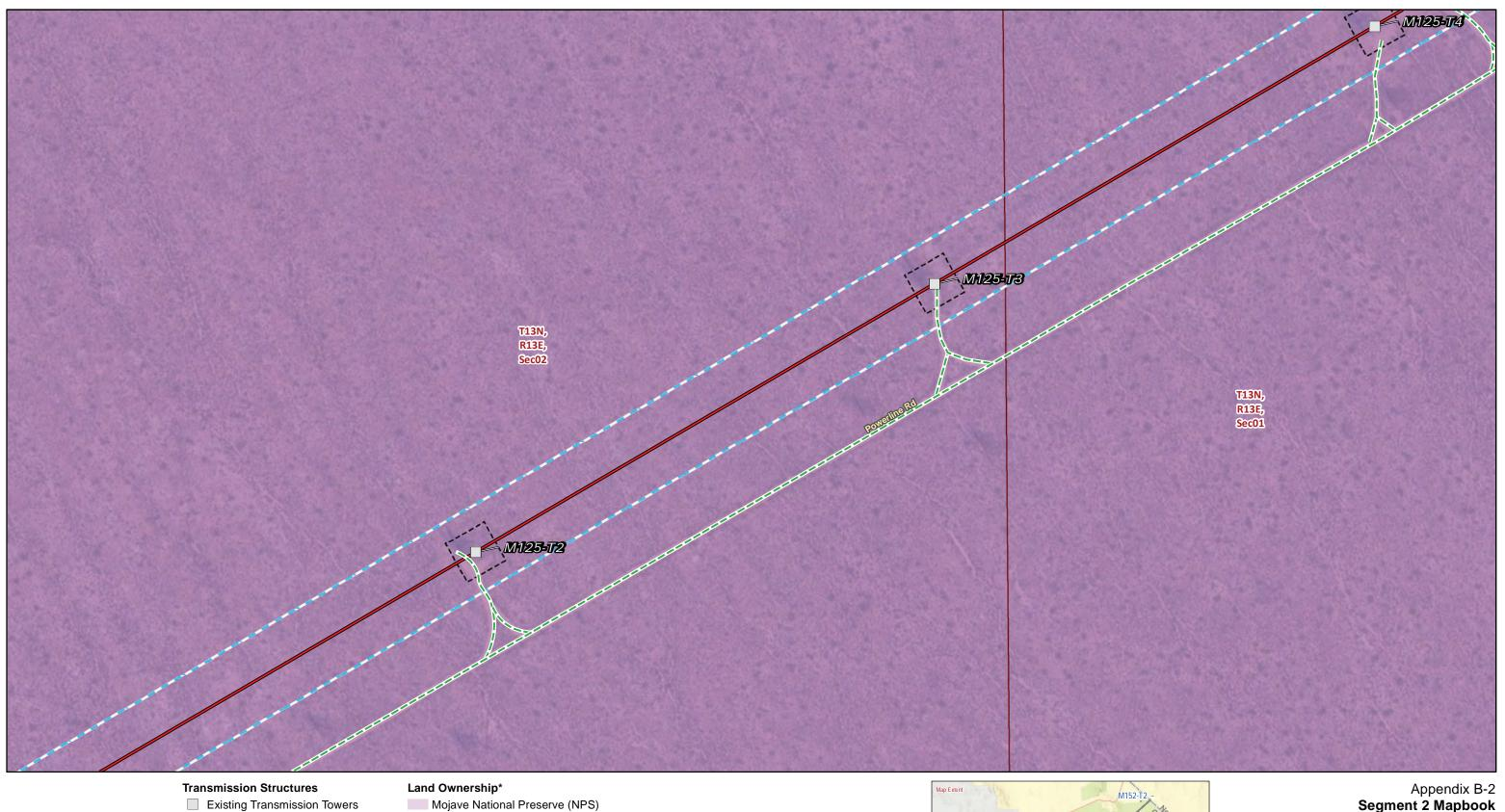
**Public Land Survey System** 

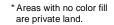
Township, Range and Section



Segment 2 Mapbook

Page 123 of 192







**Construction Areas** Structure Work Area Right of Way

**Existing Access Roads** 

-- Access Road

Overhead

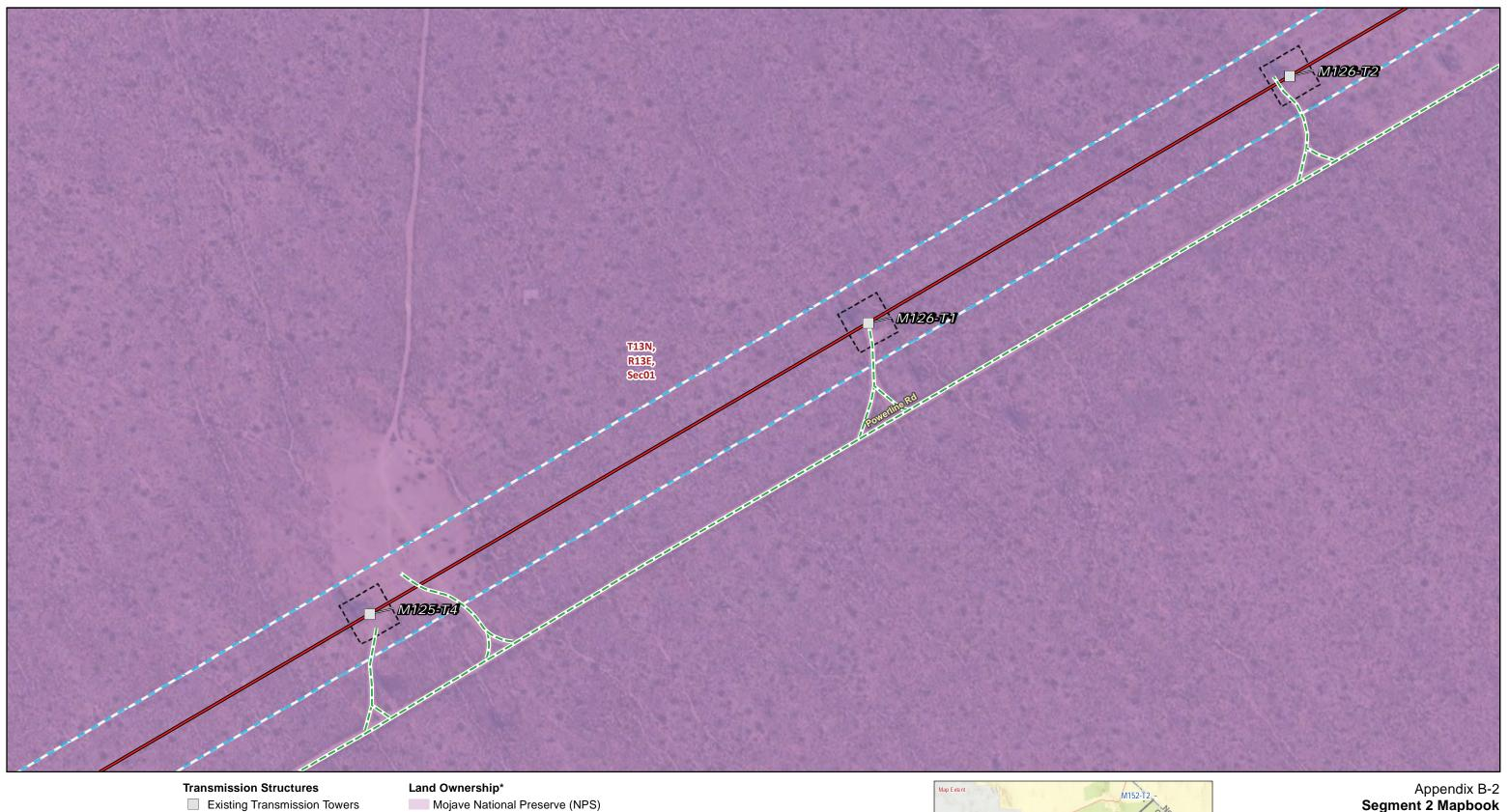
**Public Land Survey System** 

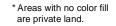


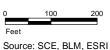


Segment 2 Mapbook

Page 124 of 192







**Existing Access Roads** 

-- Access Road

**Transmission New Optical Ground Wire** 

Overhead

**Construction Areas** 

Structure Work Area

Right of Way

Mojave National Preserve (NPS)

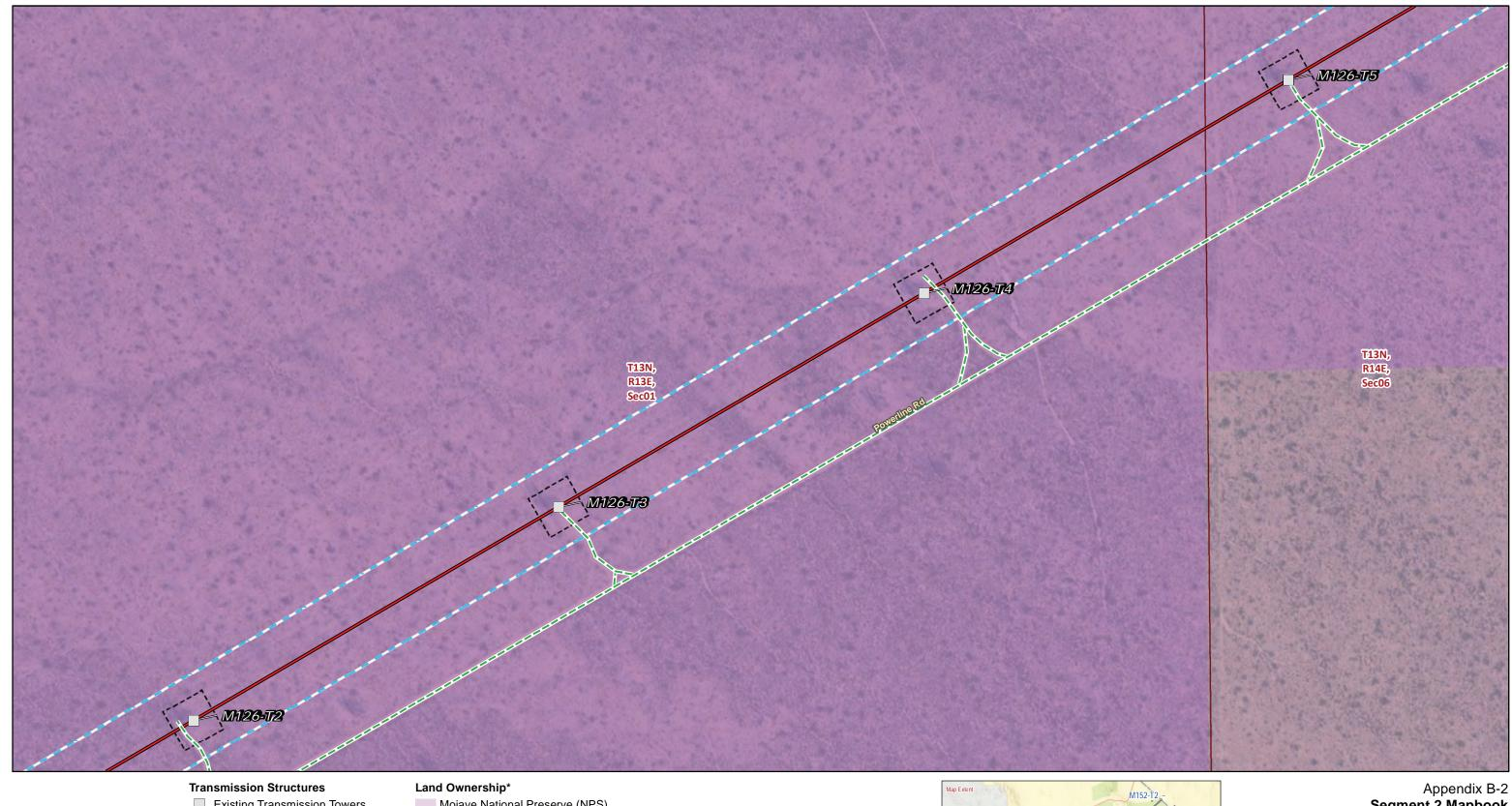
#### **Public Land Survey System**

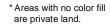
Township, Range and Section



Segment 2 Mapbook

Page 125 of 192







Source: SCE, BLM, ESRI

Existing Transmission Towers

**Existing Access Roads** 

-- Access Road

**Transmission New Optical Ground Wire** 

Overhead

**Construction Areas** 

Structure Work Area

Right of Way

Mojave National Preserve (NPS)

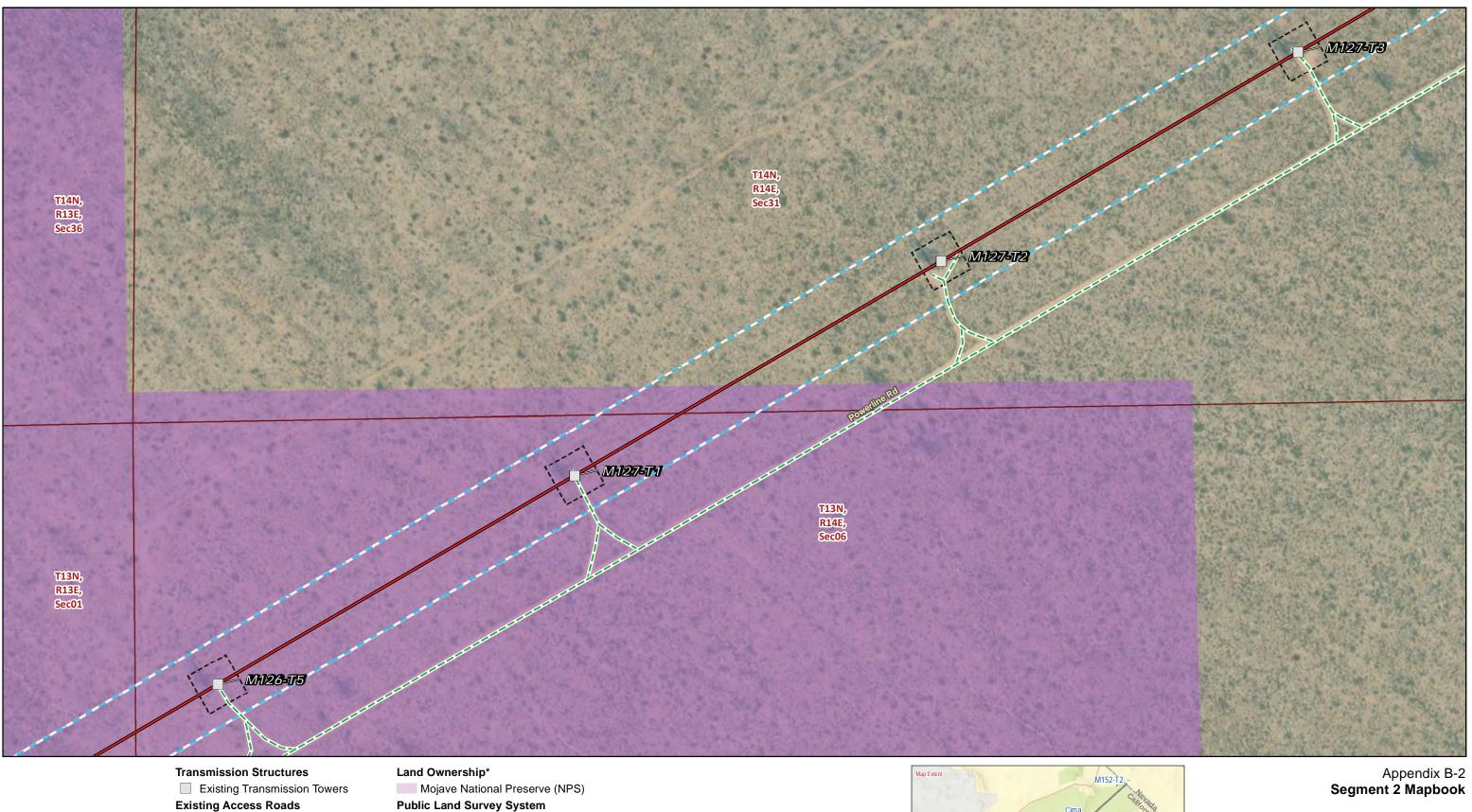
#### **Public Land Survey System**

Township, Range and Section



Segment 2 Mapbook

Page 126 of 192



\* Areas with no color fill

Source: SCE, BLM, ESRI

**Construction Areas** Structure Work Area

-- Access Road

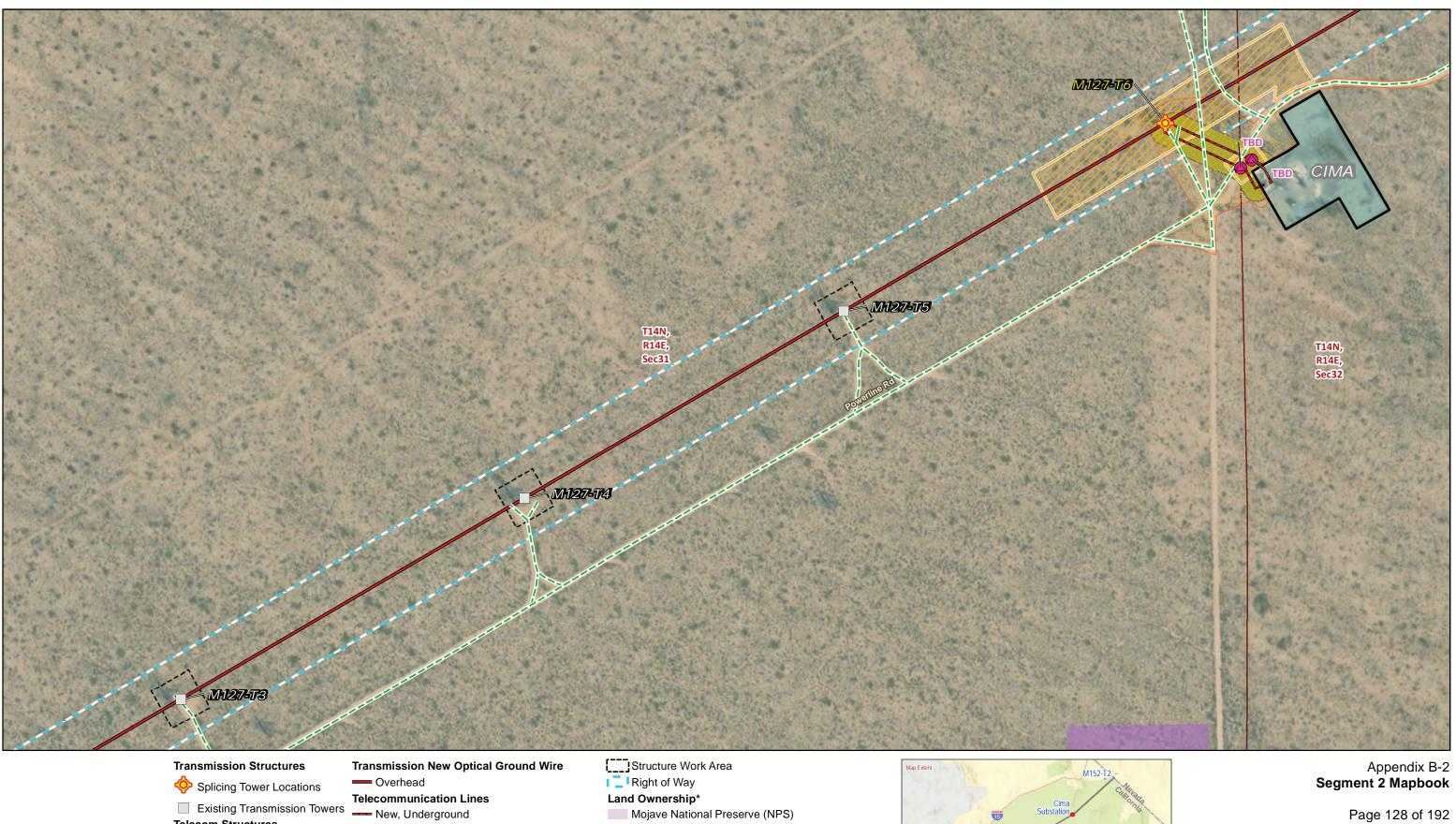
Overhead

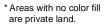
Right of Way

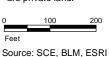
Township, Range and Section **Transmission New Optical Ground Wire** 



Page 127 of 192







**Telecom Structures** 

New, Manhole

-- Access Road

**Existing Access Roads** 

Existing Substation Boundary

**Construction Areas** 

Pulling, Stringing, Tensioning Site/LST Work Area

General Disturbance Area, Base Engineering Underground Disturbance

Mojave National Preserve (NPS)

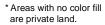
**Public Land Survey System** 


Township, Range and Section



Page 128 of 192







**Telecom Structures** 

New, Manhole

**Telecommunication Lines** Existing Transmission Towers
 New, Underground

**Construction Areas** 

Guard Structure

Existing Substation Boundary

Helicopter Landing Zone

Existing Access Roads

Pulling, Stringing, Tensioning

Site/LST Work Area

Right of Way

#### Land Ownership\*

Mojave National Preserve (NPS)


## **Public Land Survey System**

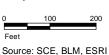
Township, Range and Section



Page 129 of 192







**Existing Access Roads** Mojave National Preserve (NPS)

**Public Land Survey System** -- Access Road

Transmission New Optical Ground Wire Township, Range and Section

Overhead

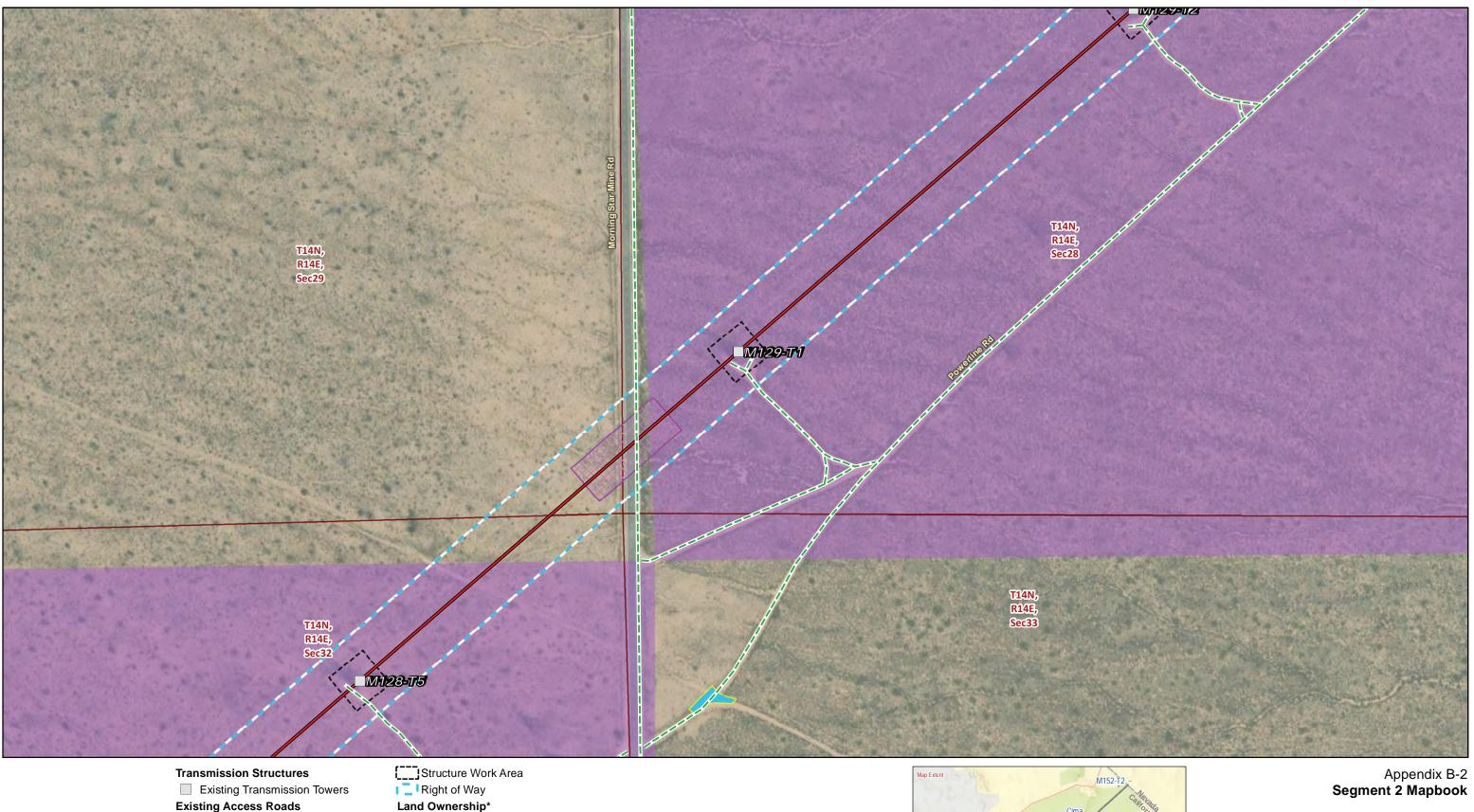
#### **Construction Areas**

Helicopter Landing Zone Structure Work Area



Segment 2 Mapbook

Page 130 of 192



\* Areas with no color fill

Source: SCE, BLM, ESRI

**Construction Areas** 

-- Access Road

Overhead

Guard Structure Helicopter Landing Zone

#### Land Ownership\*

Mojave National Preserve (NPS)

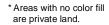
### Transmission New Optical Ground Wire Public Land Survey System


Township, Range and Section



Page 131 of 192







Mojave National Preserve (NPS)

**Public Land Survey System** 

Township, Range and Section

**Transmission New Optical Ground Wire** 

## Overhead

-- Access Road

**Existing Access Roads** 

**Construction Areas** 

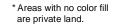


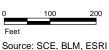


Appendix B-2
Segment 2 Mapbook

Page 132 of 192







Mojave National Preserve (NPS)

**Public Land Survey System** 

Township, Range and Section

**Transmission New Optical Ground Wire** 

Overhead

**Existing Access Roads** 

#### **Construction Areas**

Structure Work Area

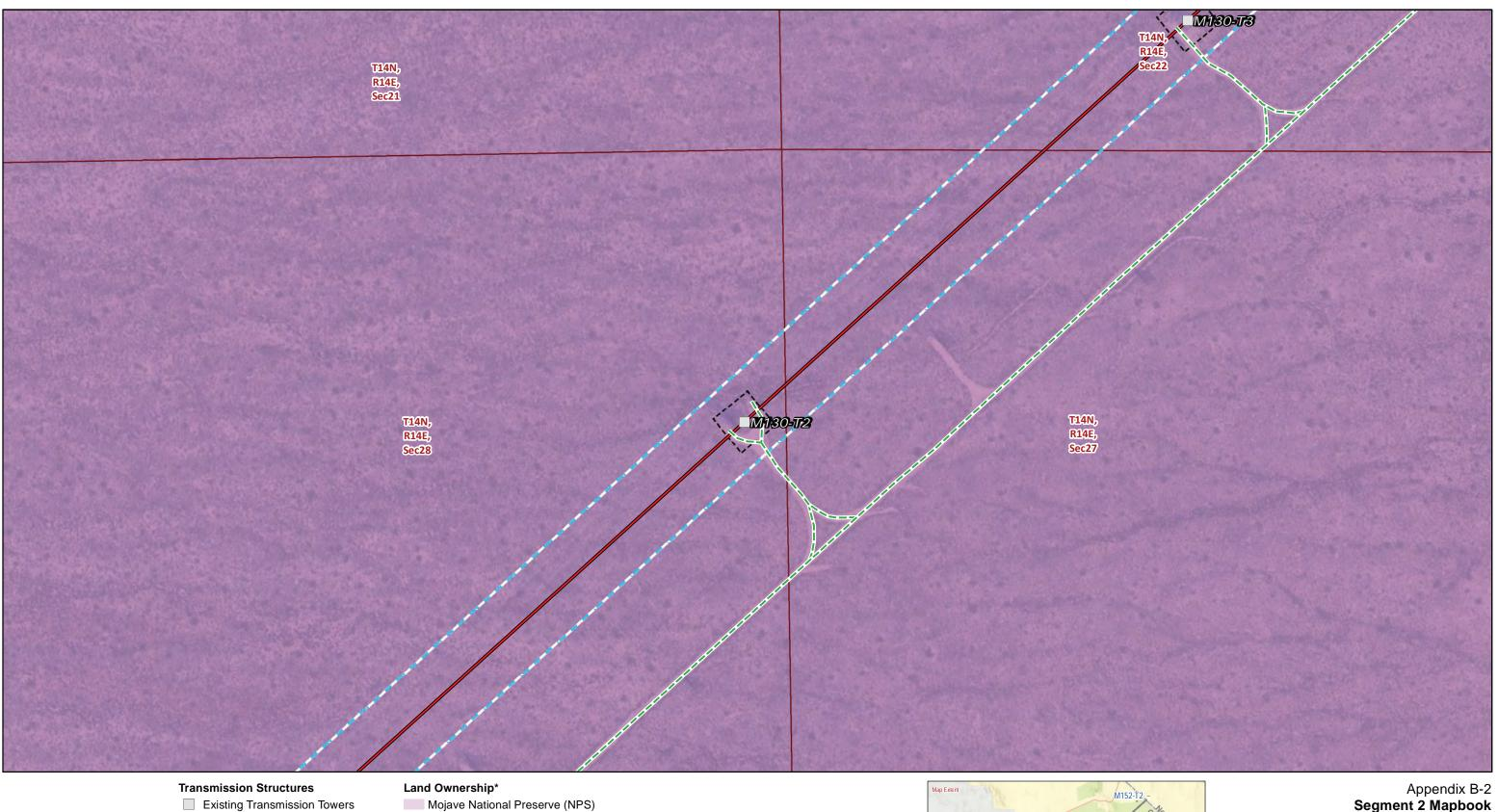
Right of Way

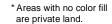
-- Access Road




Segment 2 Mapbook

Page 133 of 192







**Construction Areas** Structure Work Area

**Existing Access Roads** 

**Transmission New Optical Ground Wire** 

-- Access Road

Overhead

Right of Way

Mojave National Preserve (NPS)

#### **Public Land Survey System**

Township, Range and Section



Segment 2 Mapbook

Page 134 of 192



\* Areas with no color fill

Source: SCE, BLM, ESRI

Existing Transmission Towers Mojave National Preserve (NPS)

**Existing Access Roads Public Land Survey System** 

Township, Range and Section

**Transmission New Optical Ground Wire** 

Overhead

-- Access Road

**Construction Areas** 

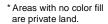
Structure Work Area Right of Way



Segment 2 Mapbook

Page 135 of 192







Source: SCE, BLM, ESRI

Splicing Tower Locations

**Existing Access Roads** 

-- Access Road

Overhead

**Construction Areas** 

Pulling, Stringing, Tensioning Site/LST Work Area

Land Ownership\*

Mojave National Preserve (NPS)

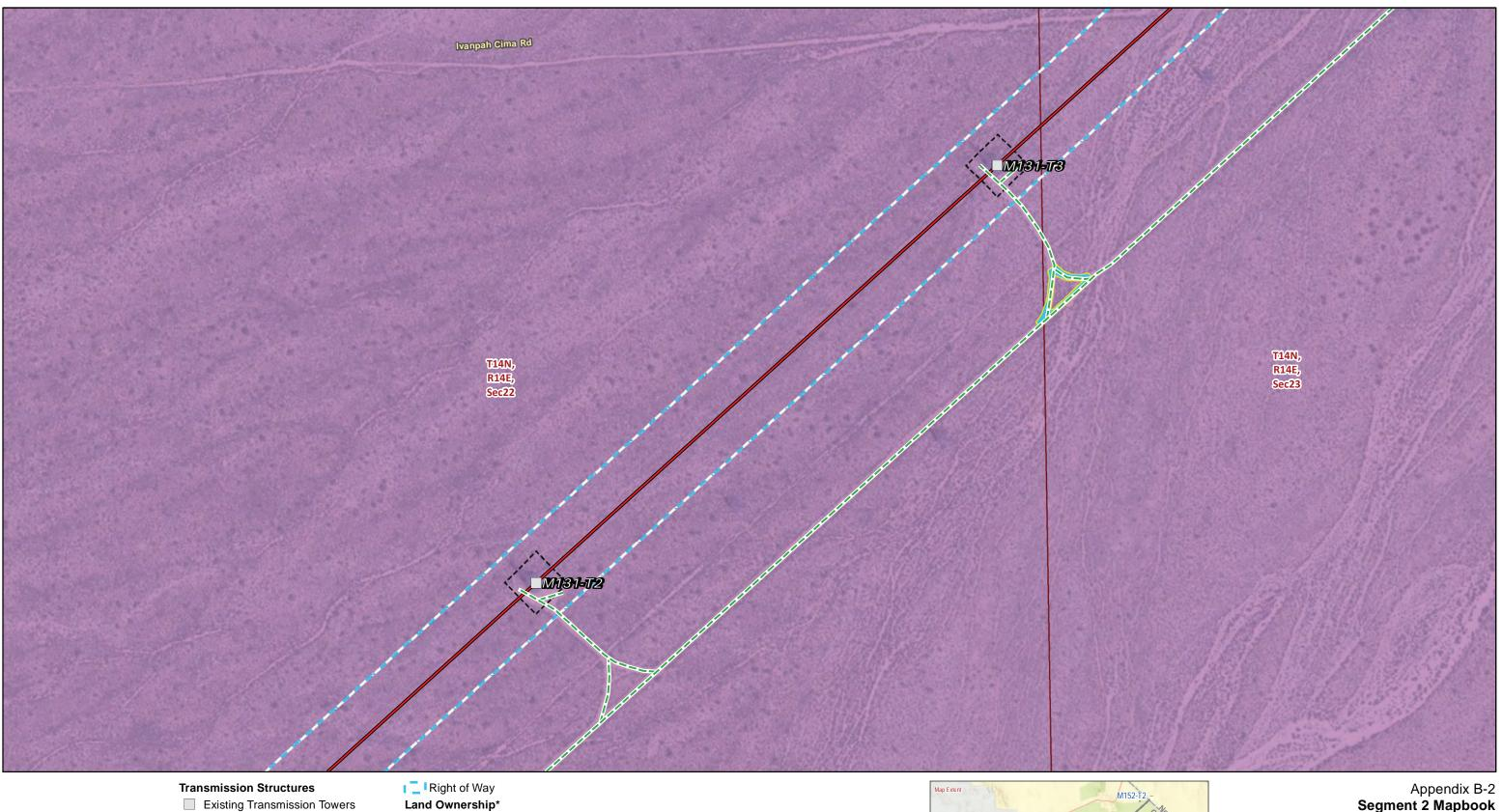
**Public Land Survey System** 

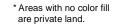





Segment 2 Mapbook

Page 136 of 192







**Existing Access Roads** 

-- Access Road

**Construction Areas** 

Helicopter Landing Zone

Structure Work Area

Overhead

Mojave National Preserve (NPS)

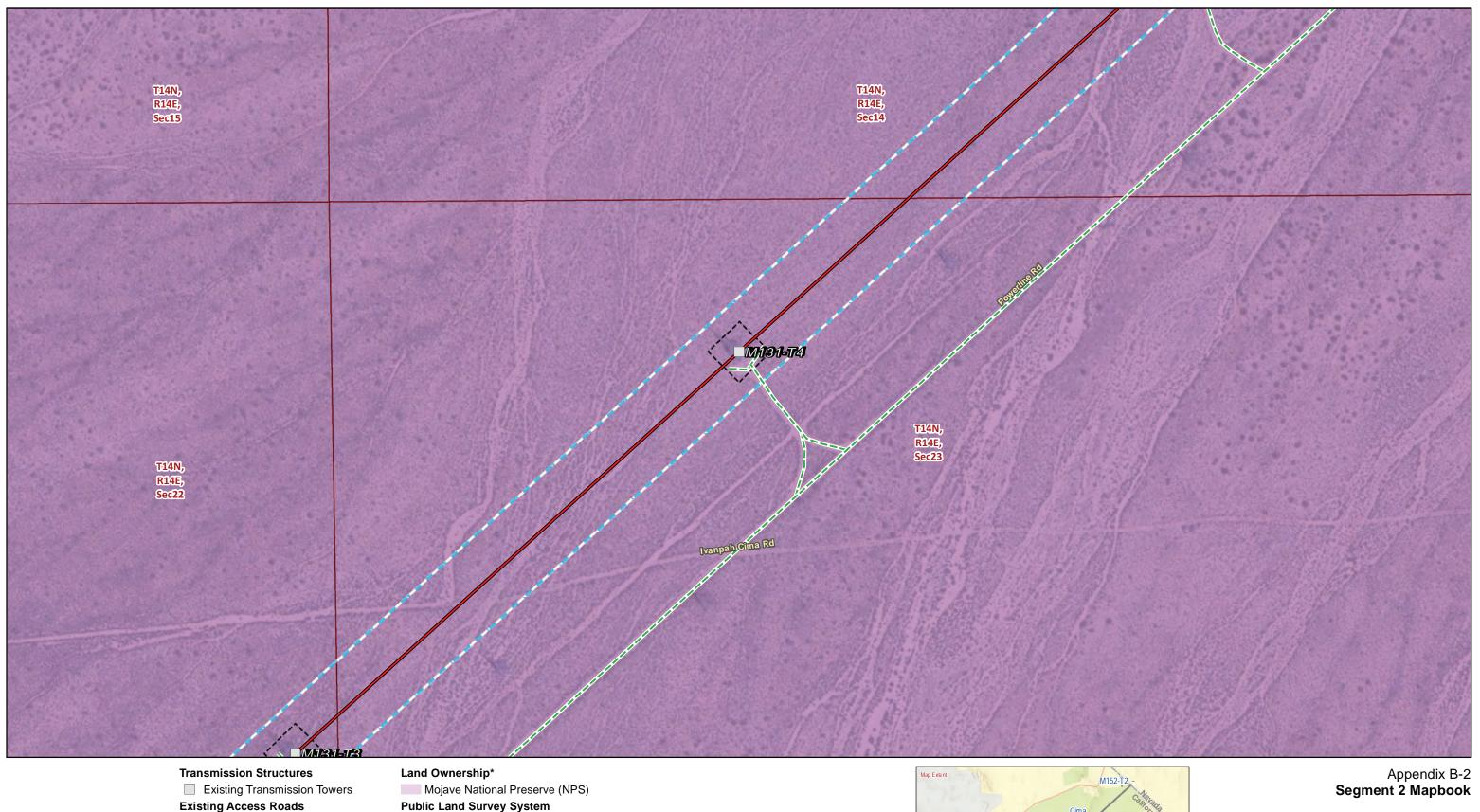
**Public Land Survey System** 




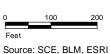


Segment 2 Mapbook

Page 137 of 192







#### **Public Land Survey System**

Township, Range and Section

**Transmission New Optical Ground Wire** 

Overhead

#### **Construction Areas**

Structure Work Area

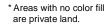
Right of Way


-- Access Road



Page 138 of 192







Mojave National Preserve (NPS)

#### **Public Land Survey System**

Township, Range and Section

-- Access Road **Transmission New Optical Ground Wire** 

#### Overhead

**Existing Access Roads** 

**Construction Areas** 


Structure Work Area Right of Way




Appendix B-2
Segment 2 Mapbook

Page 139 of 192







Mojave National Preserve (NPS)

**Public Land Survey System** 

Township, Range and Section

-- Access Road **Transmission New Optical Ground Wire** 

**Construction Areas** Structure Work Area Right of Way

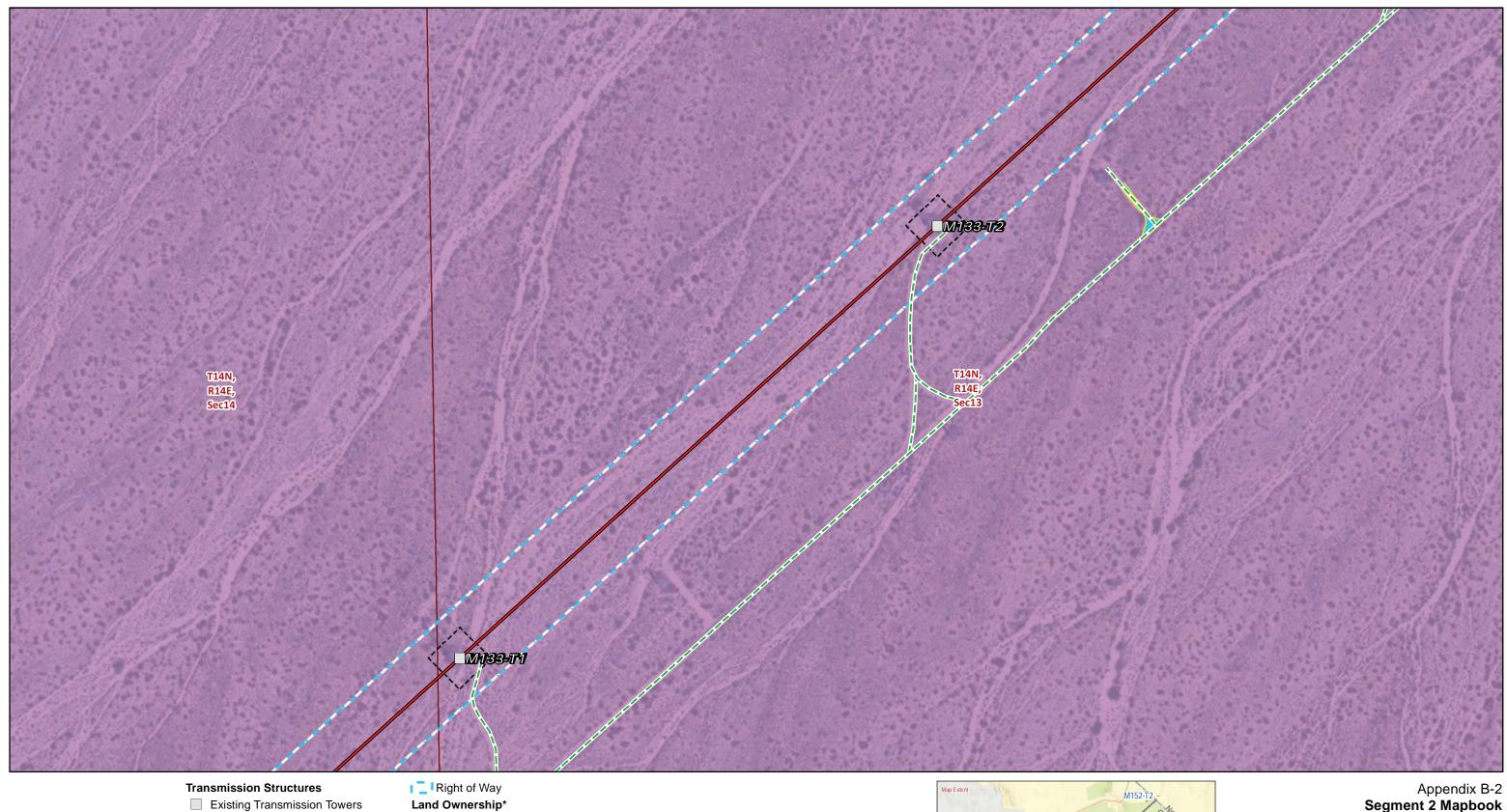
**Existing Access Roads** 

Overhead



Appendix B-2
Segment 2 Mapbook

Page 140 of 192



\* Areas with no color fill

Source: SCE, BLM, ESRI

Overhead **Construction Areas** 

**Existing Access Roads** 

-- Access Road

Mojave National Preserve (NPS)

**Public Land Survey System** 

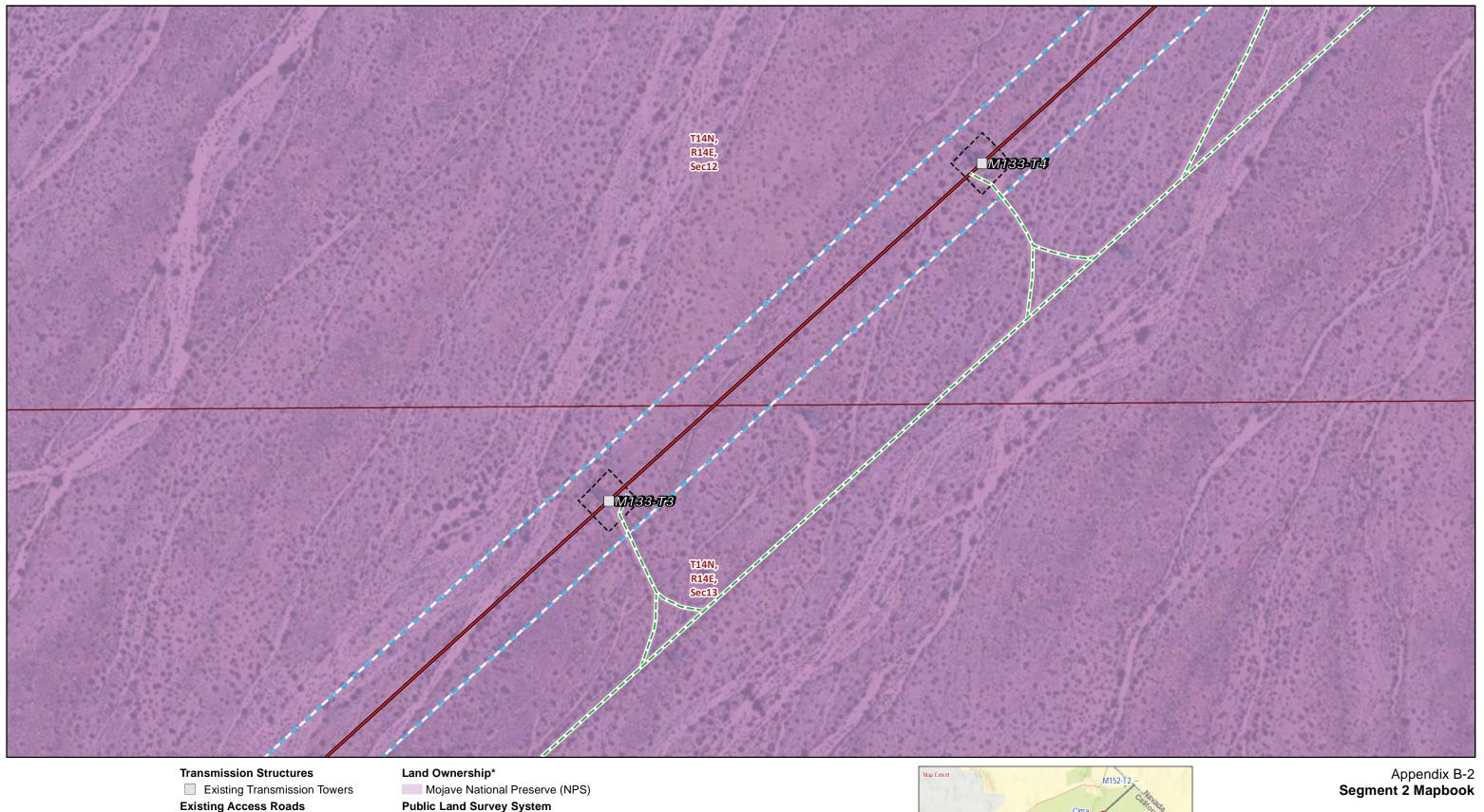
Transmission New Optical Ground Wire Township, Range and Section


Helicopter Landing Zone Structure Work Area



Segment 2 Mapbook

Page 141 of 192







**Existing Access Roads** 

-- Access Road

**Transmission New Optical Ground Wire** 

Township, Range and Section

Overhead

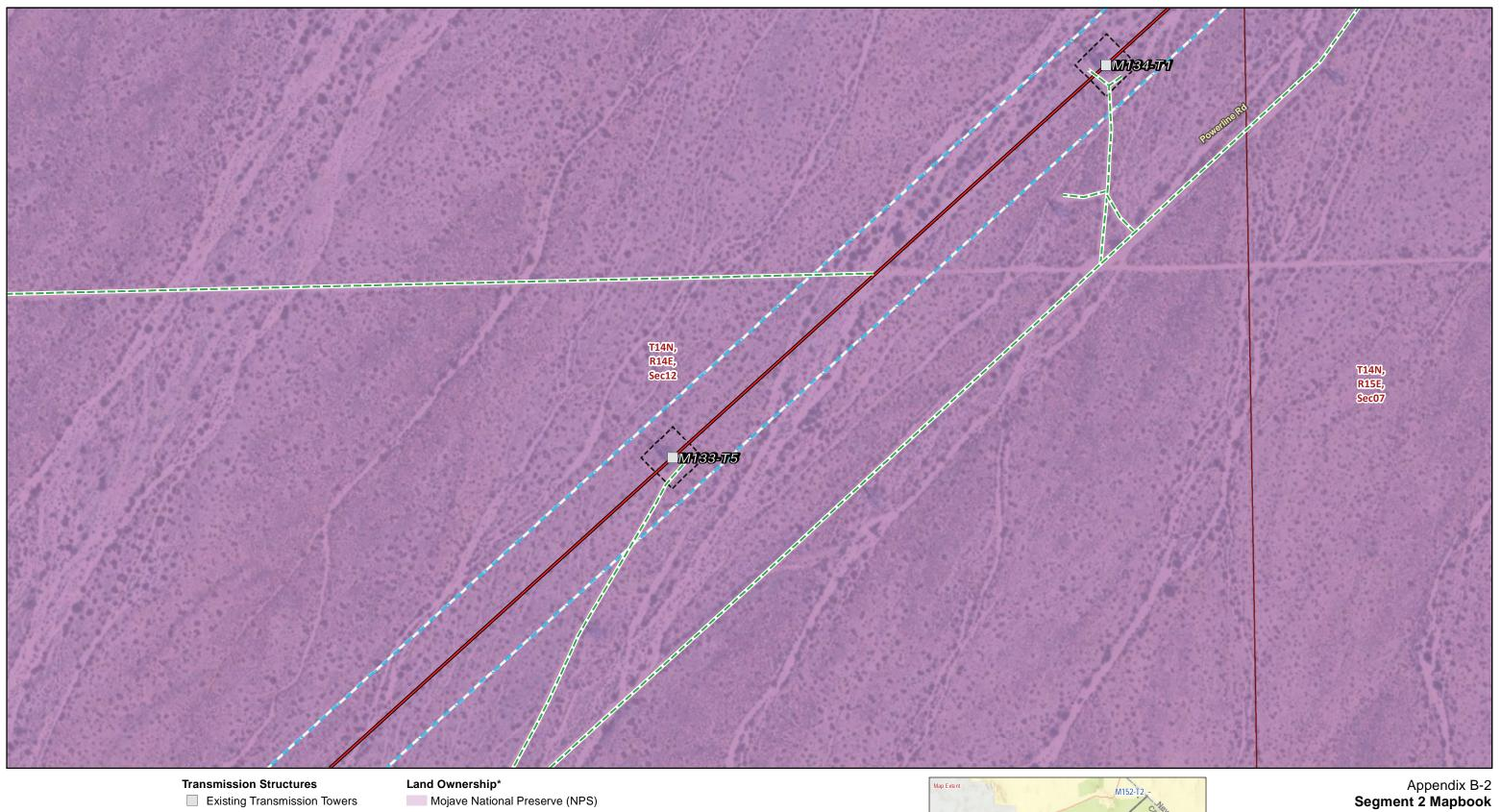
**Construction Areas** Structure Work Area


Right of Way






Page 142 of 192







**Public Land Survey System** 

Township, Range and Section

**Transmission New Optical Ground Wire** 

Overhead

-- Access Road

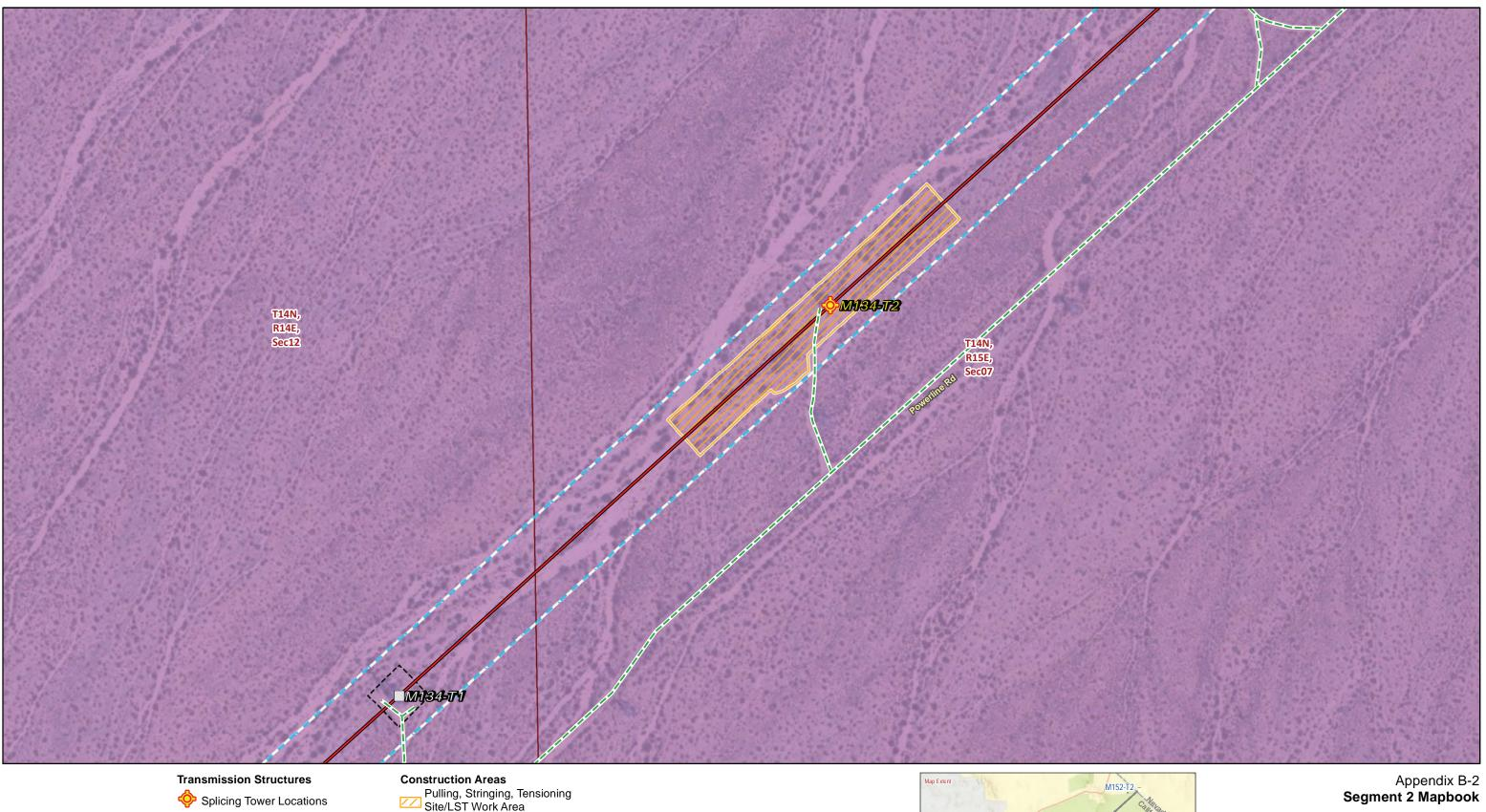
**Existing Access Roads** 

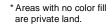
**Construction Areas** 


Structure Work Area Right of Way



Page 143 of 192







**Existing Access Roads** 

-- Access Road

Overhead

Pulling, Stringing, Tensioning
Site/LST Work Area

Existing Transmission Towers Structure Work Area

#### Right of Way Land Ownership\*

Transmission New Optical Ground Wire \_\_\_\_\_ Mojave National Preserve (NPS)

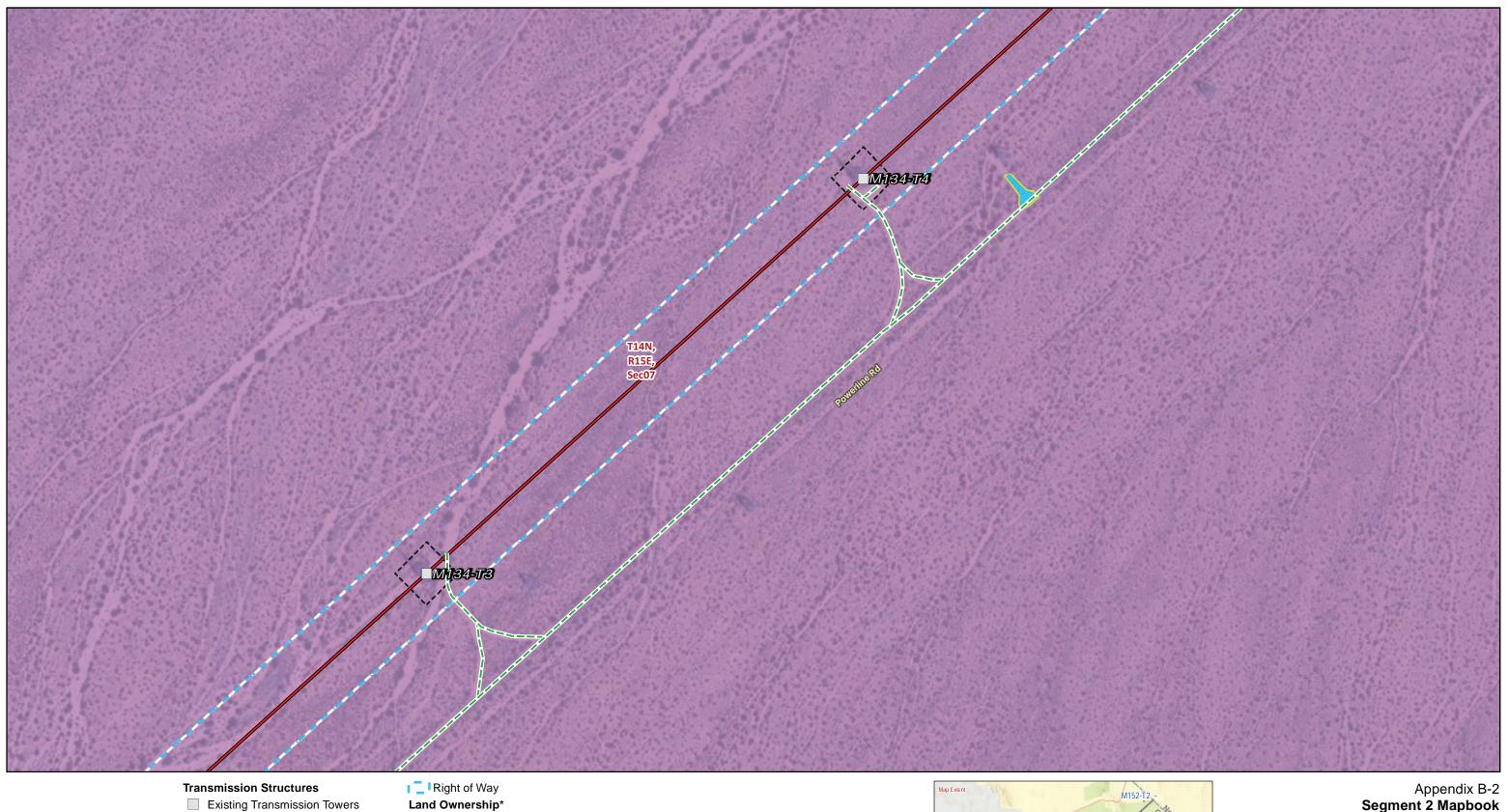
### **Public Land Survey System**

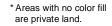
Township, Range and Section

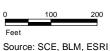


Segment 2 Mapbook

Page 144 of 192



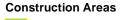




Mojave National Preserve (NPS)

**Public Land Survey System** -- Access Road

Transmission New Optical Ground Wire Township, Range and Section Overhead



**Existing Access Roads** 


Helicopter Landing Zone Structure Work Area




Segment 2 Mapbook

Page 145 of 192







**Existing Access Roads Public Land Survey System** -- Access Road

Township, Range and Section

**Transmission New Optical Ground Wire** 

## Overhead

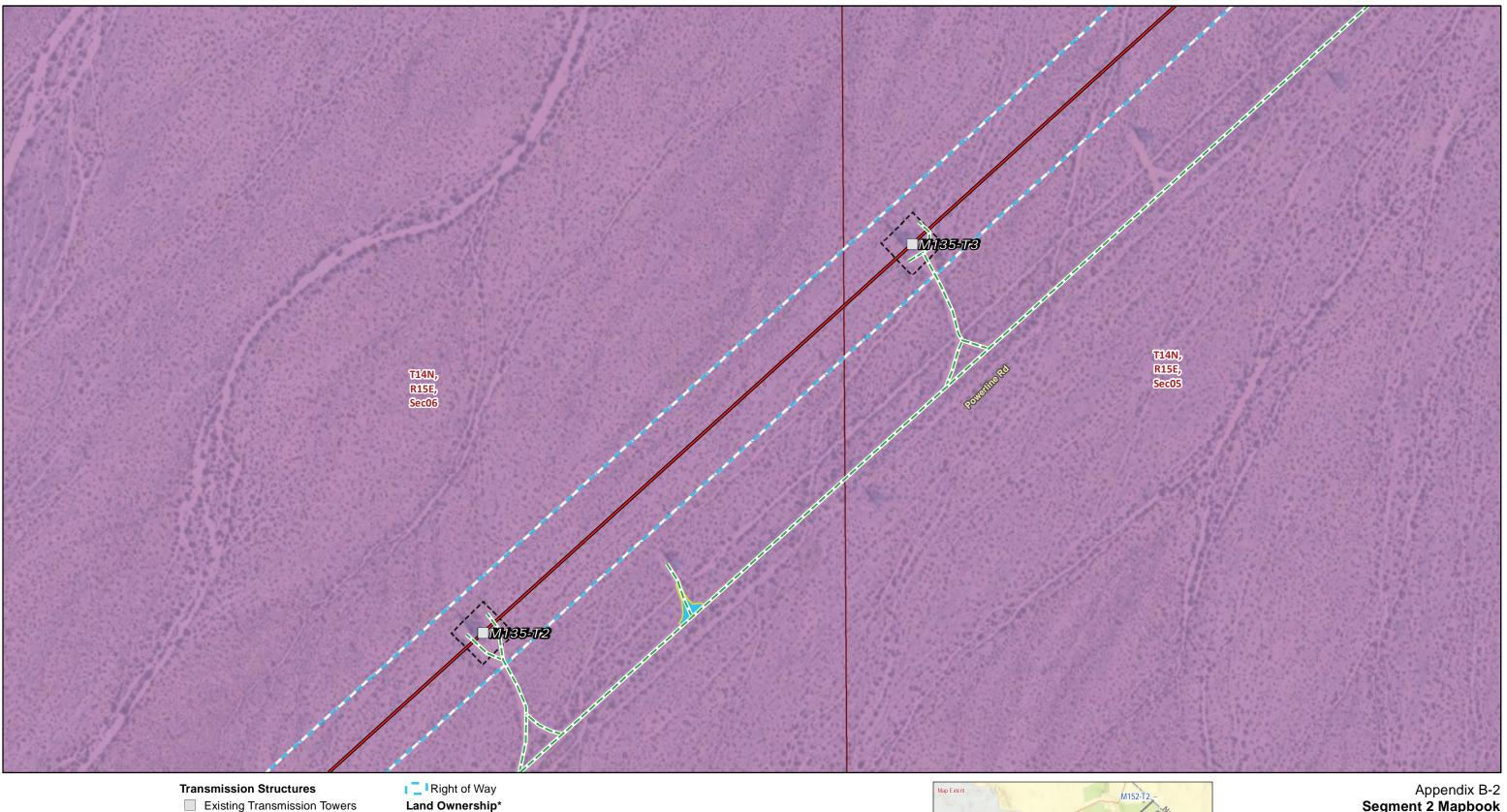
**Construction Areas** 


Structure Work Area

Right of Way



Page 146 of 192







Source: SCE, BLM, ESRI

Existing Transmission Towers

**Existing Access Roads** -- Access Road

**Public Land Survey System** Transmission New Optical Ground Wire Township, Range and Section

Mojave National Preserve (NPS)

Overhead

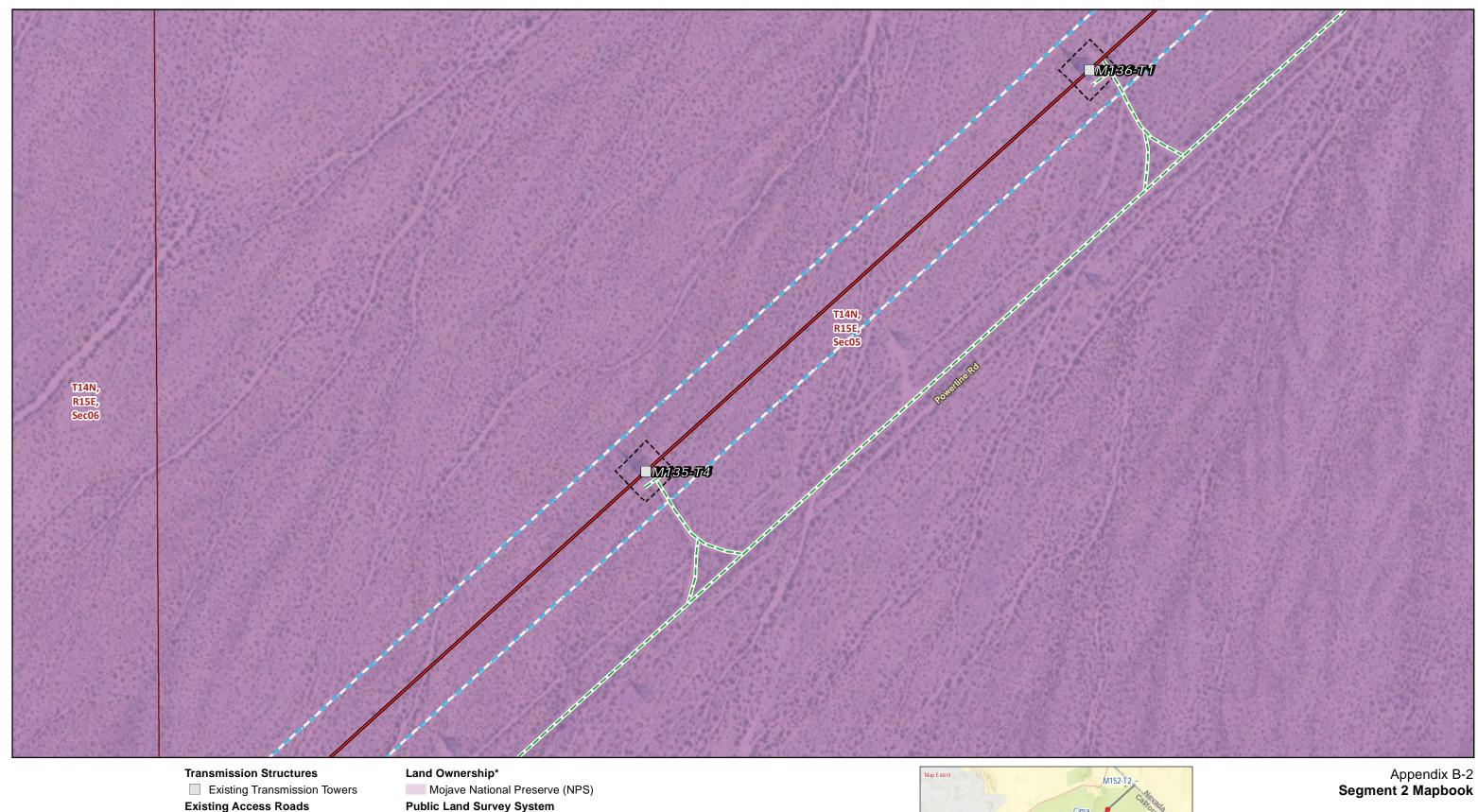
**Construction Areas** 

Helicopter Landing Zone Structure Work Area



Segment 2 Mapbook

Page 147 of 192



\* Areas with no color fill

Source: SCE, BLM, ESRI

**Public Land Survey System** 

Township, Range and Section

**Transmission New Optical Ground Wire** 

Overhead

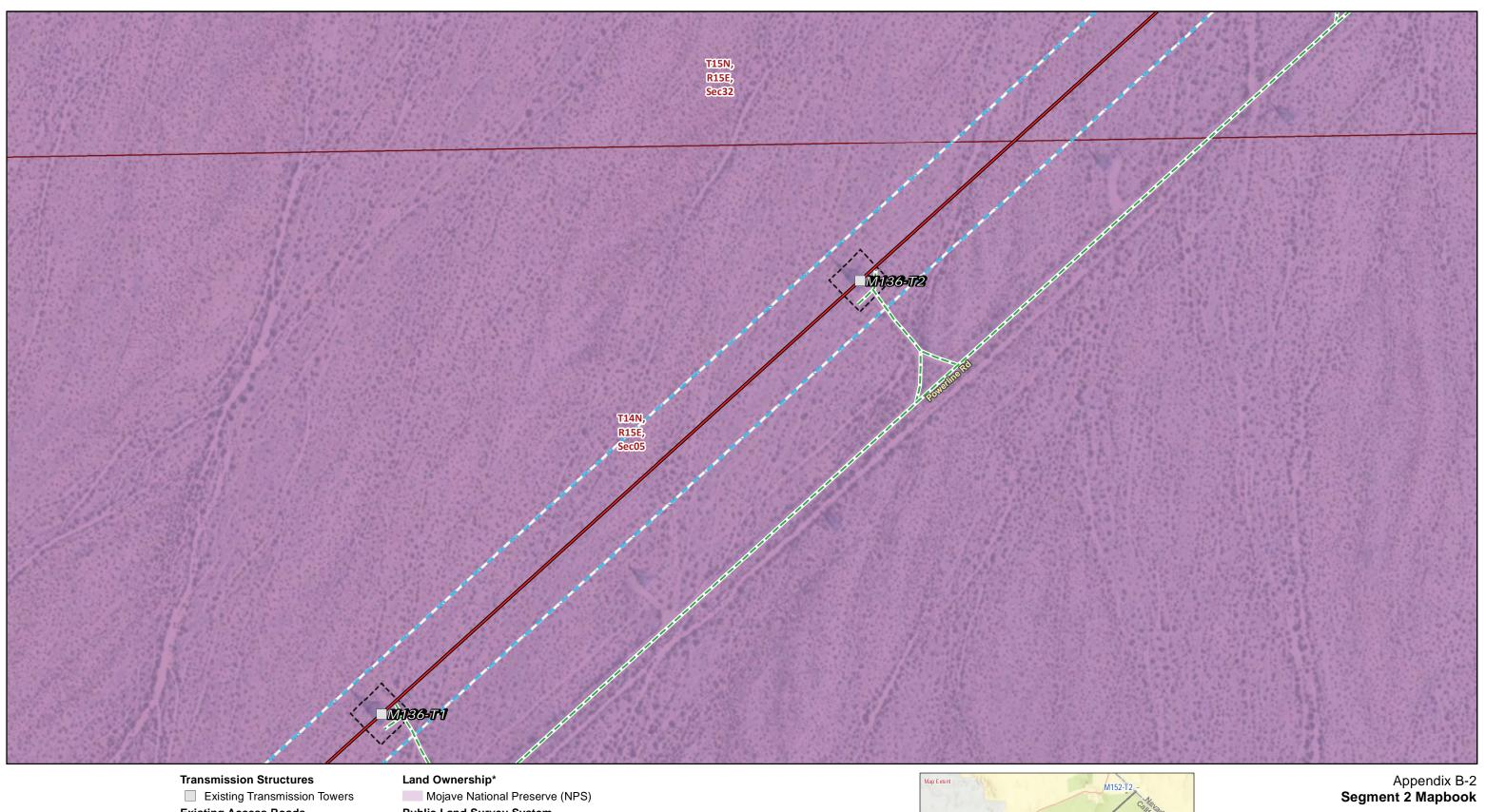
-- Access Road

**Construction Areas** 

Structure Work Area Right of Way



Page 148 of 192



\* Areas with no color fill

Source: SCE, BLM, ESRI

#### **Existing Access Roads Public Land Survey System** -- Access Road

Township, Range and Section

**Transmission New Optical Ground Wire** 

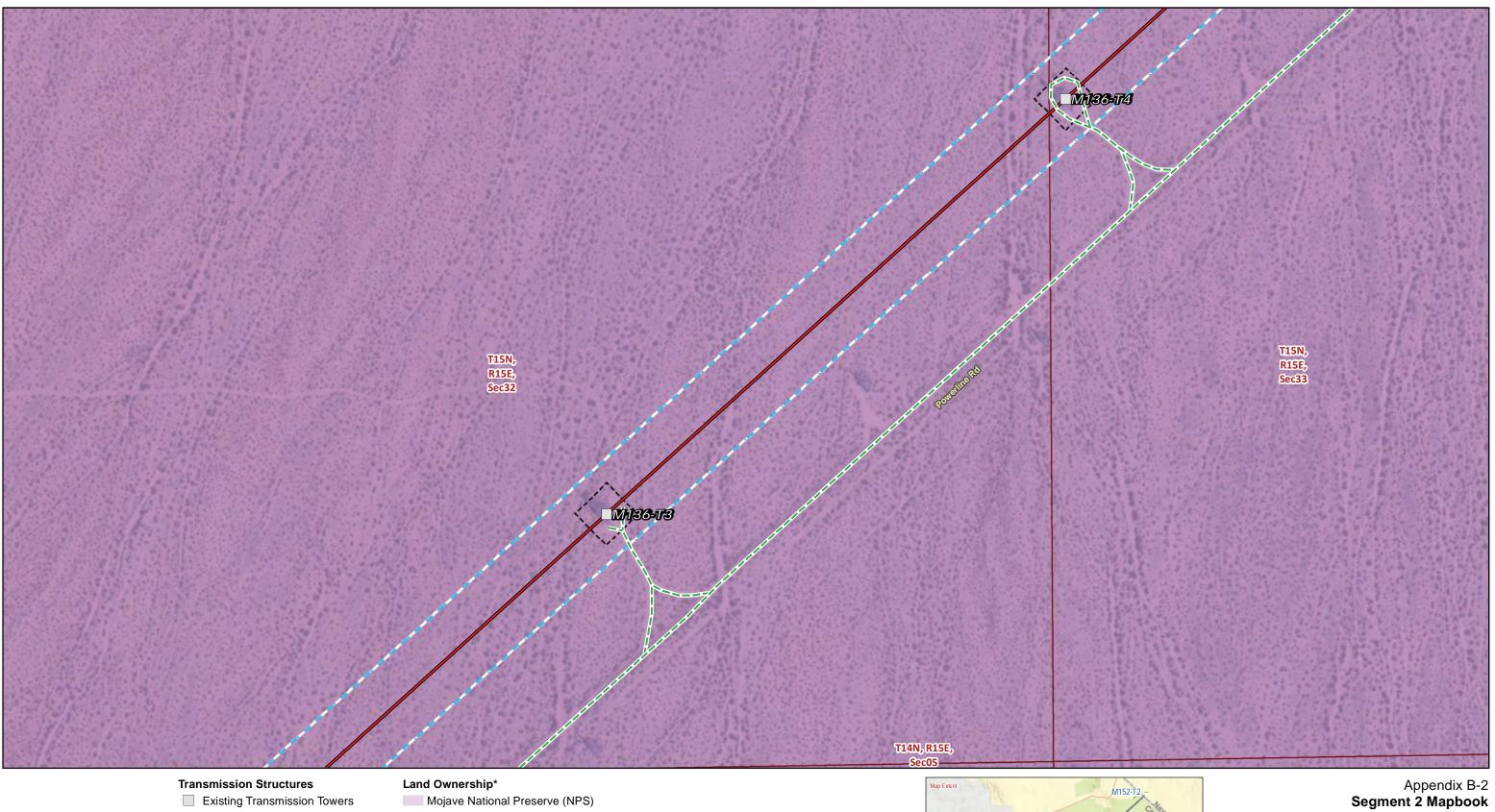
Overhead **Construction Areas** 


# Structure Work Area


Right of Way



Page 149 of 192







**Existing Access Roads Public Land Survey System** 

Township, Range and Section

-- Access Road **Transmission New Optical Ground Wire** 

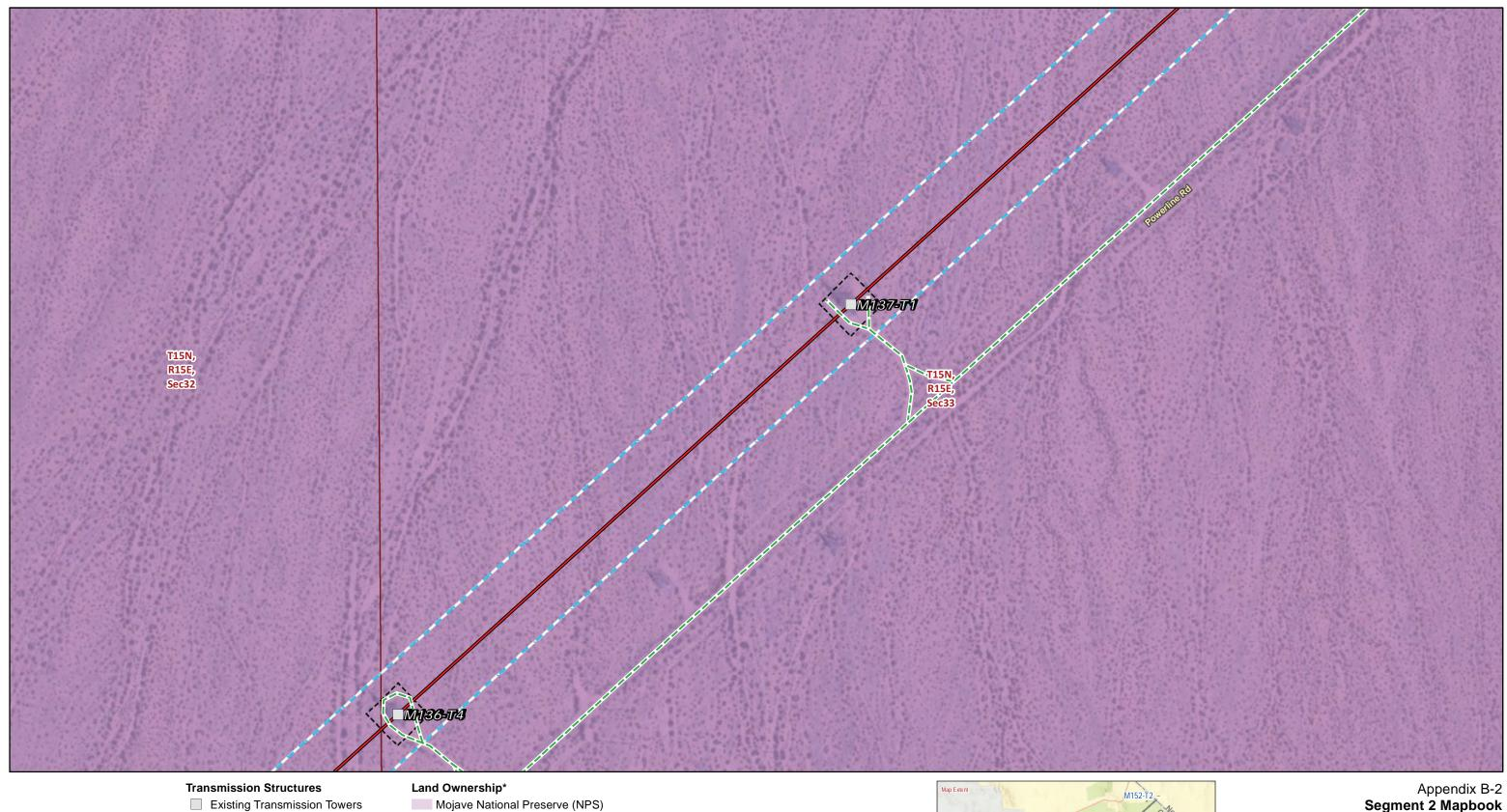
#### Overhead

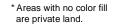
#### **Construction Areas** Structure Work Area

Right of Way



Page 150 of 192







**Public Land Survey System** 

Township, Range and Section

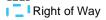


#### Overhead

**Construction Areas** 

Structure Work Area

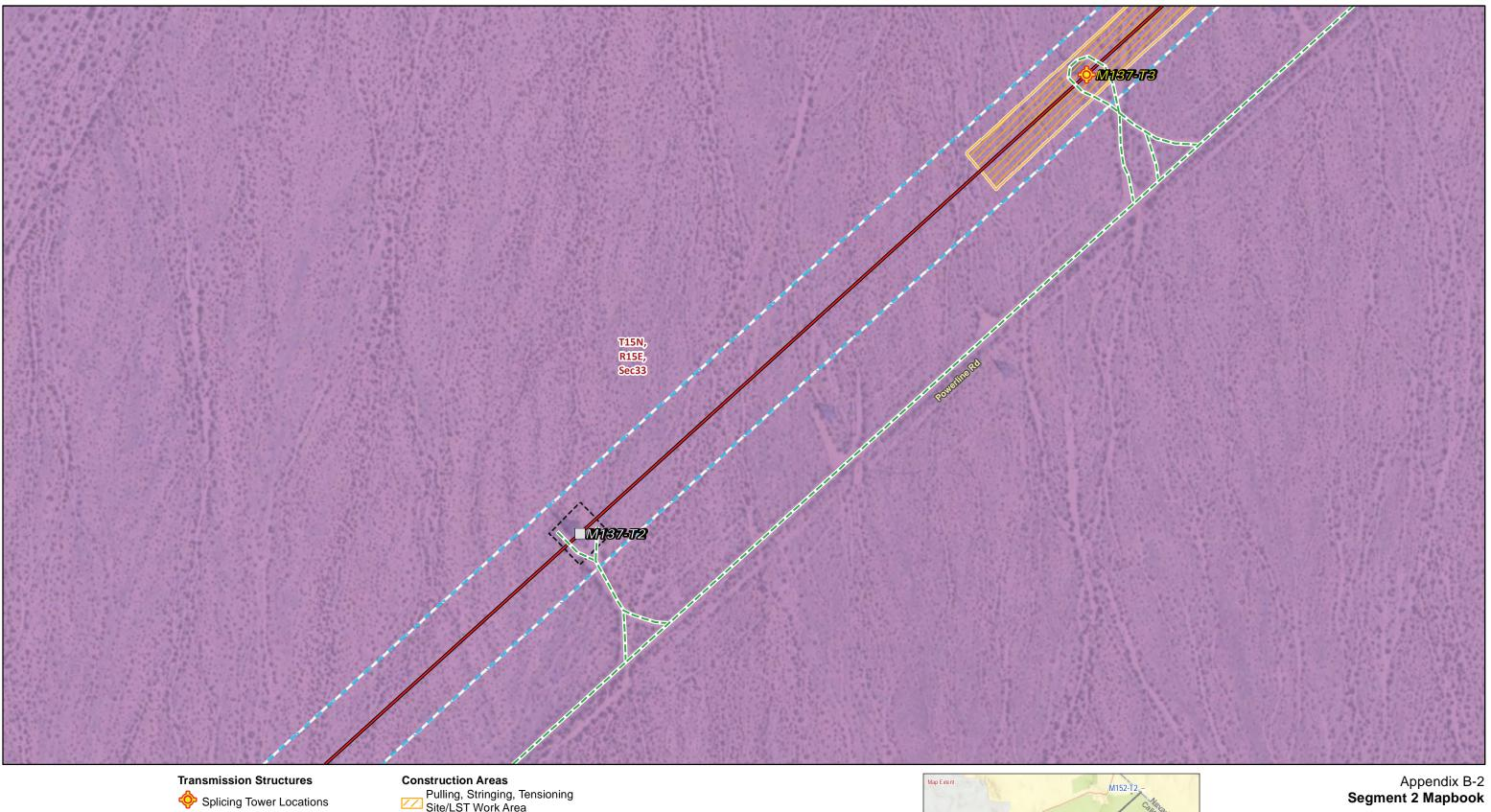
**Existing Access Roads** 

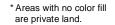


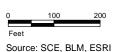


Segment 2 Mapbook

Page 151 of 192







Existing Transmission Towers

**Existing Access Roads** 

-- Access Road

Overhead

Pulling, Stringing, Tensioning
Site/LST Work Area

Structure Work Area

Right of Way

Land Ownership\*

Transmission New Optical Ground Wire \_\_\_\_\_ Mojave National Preserve (NPS)

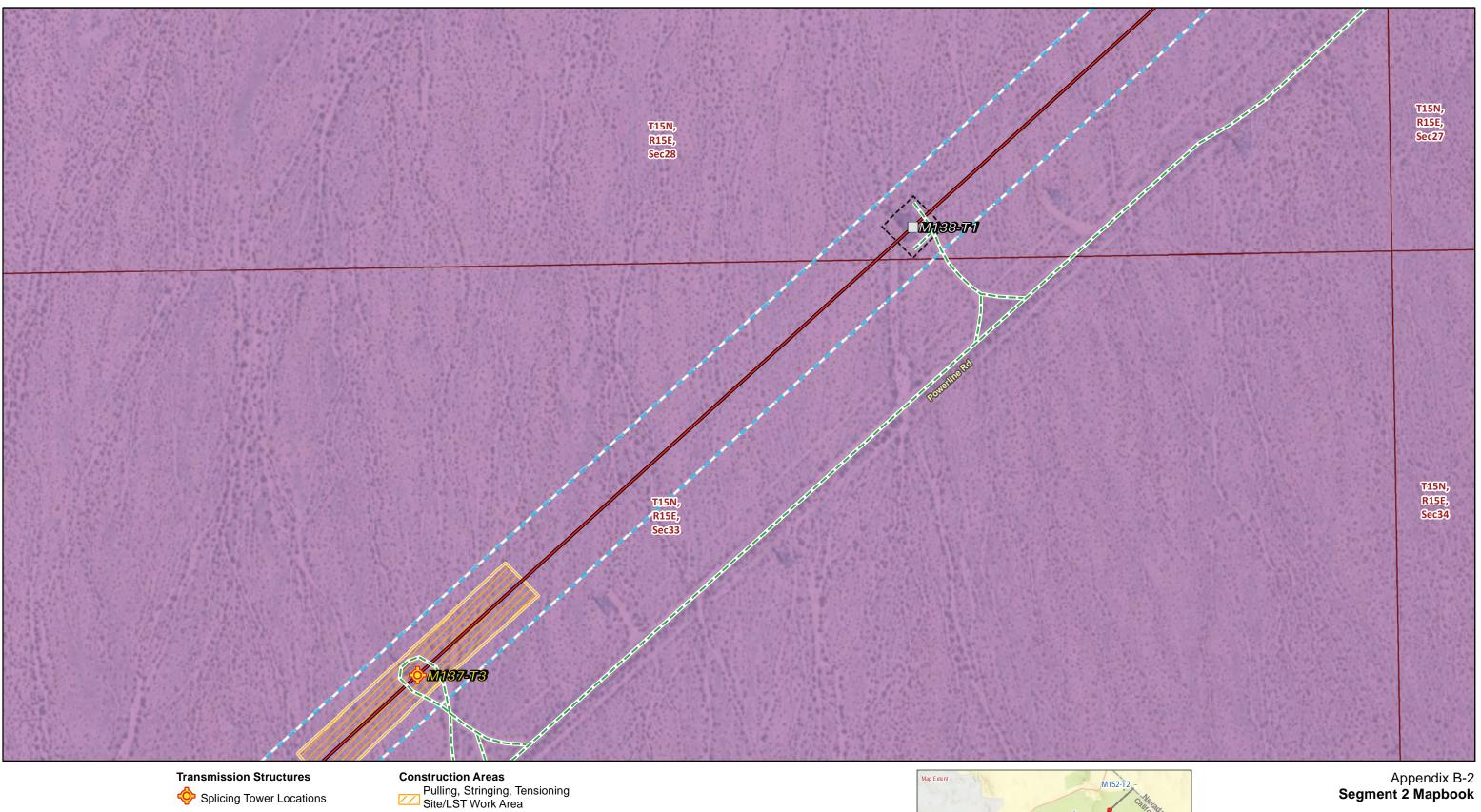
**Public Land Survey System** 


Township, Range and Section

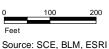


Segment 2 Mapbook

Page 152 of 192







Structure Work Area

Right of Way

Existing Transmission Towers

**Existing Access Roads** 

-- Access Road

Overhead

Land Ownership\*

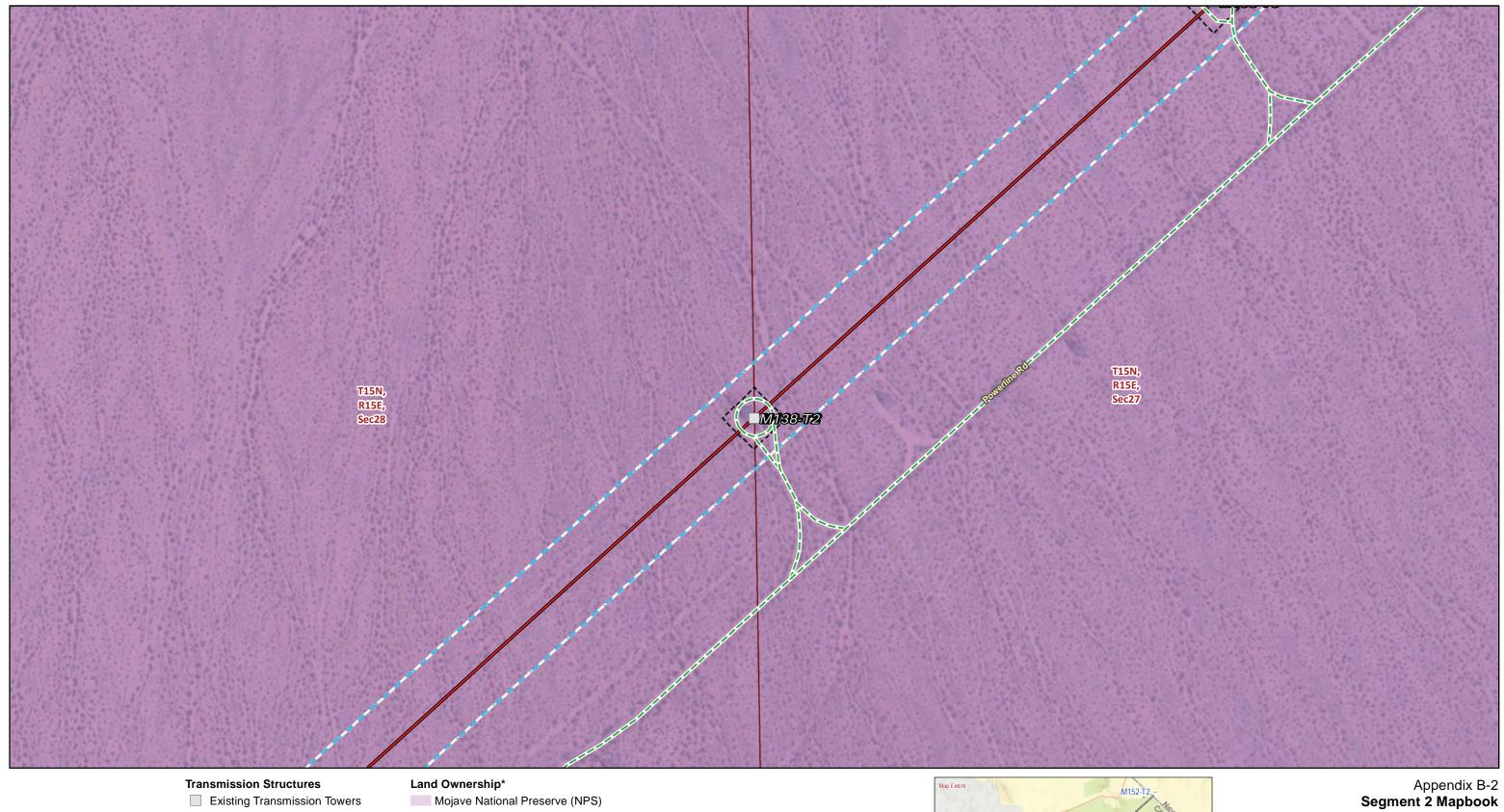
Transmission New Optical Ground Wire Mojave National Preserve (NPS)


**Public Land Survey System** 

Township, Range and Section



Page 153 of 192







**Existing Access Roads** 

-- Access Road

**Transmission New Optical Ground Wire** 

**Public Land Survey System** 

Township, Range and Section

Overhead

**Construction Areas** 


Structure Work Area

Right of Way



Page 154 of 192







Source: SCE, BLM, ESRI

Existing Transmission Towers

**Existing Access Roads** 

-- Access Road

**Transmission New Optical Ground Wire** 

Overhead

**Construction Areas** 

Structure Work Area Right of Way

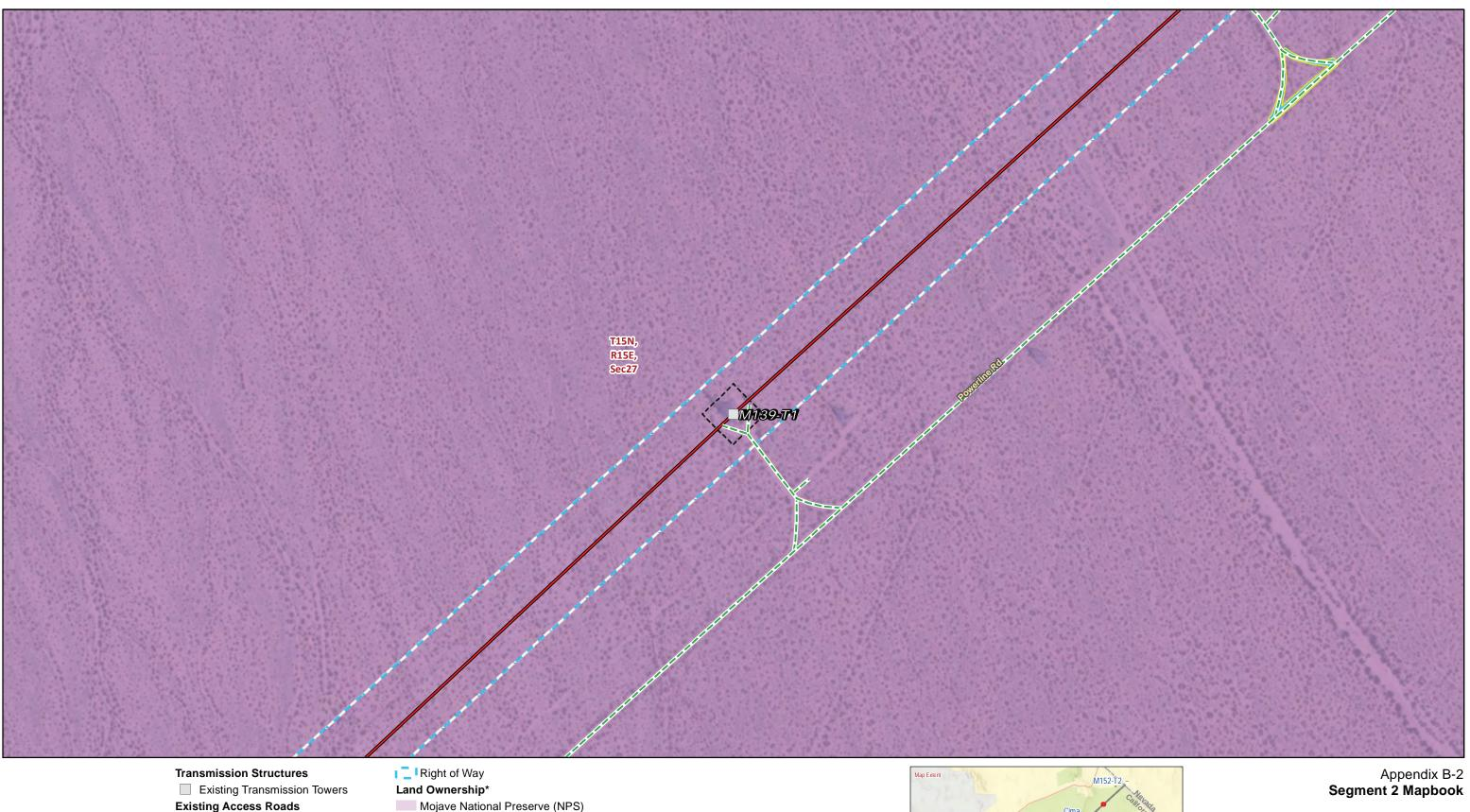
#### **Public Land Survey System**

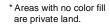
Township, Range and Section



Segment 2 Mapbook

Page 155 of 192







 $\bigcirc$ 

-- Access Road Public Land Survey System

Transmission New Optical Ground Wire Township, Range and Section

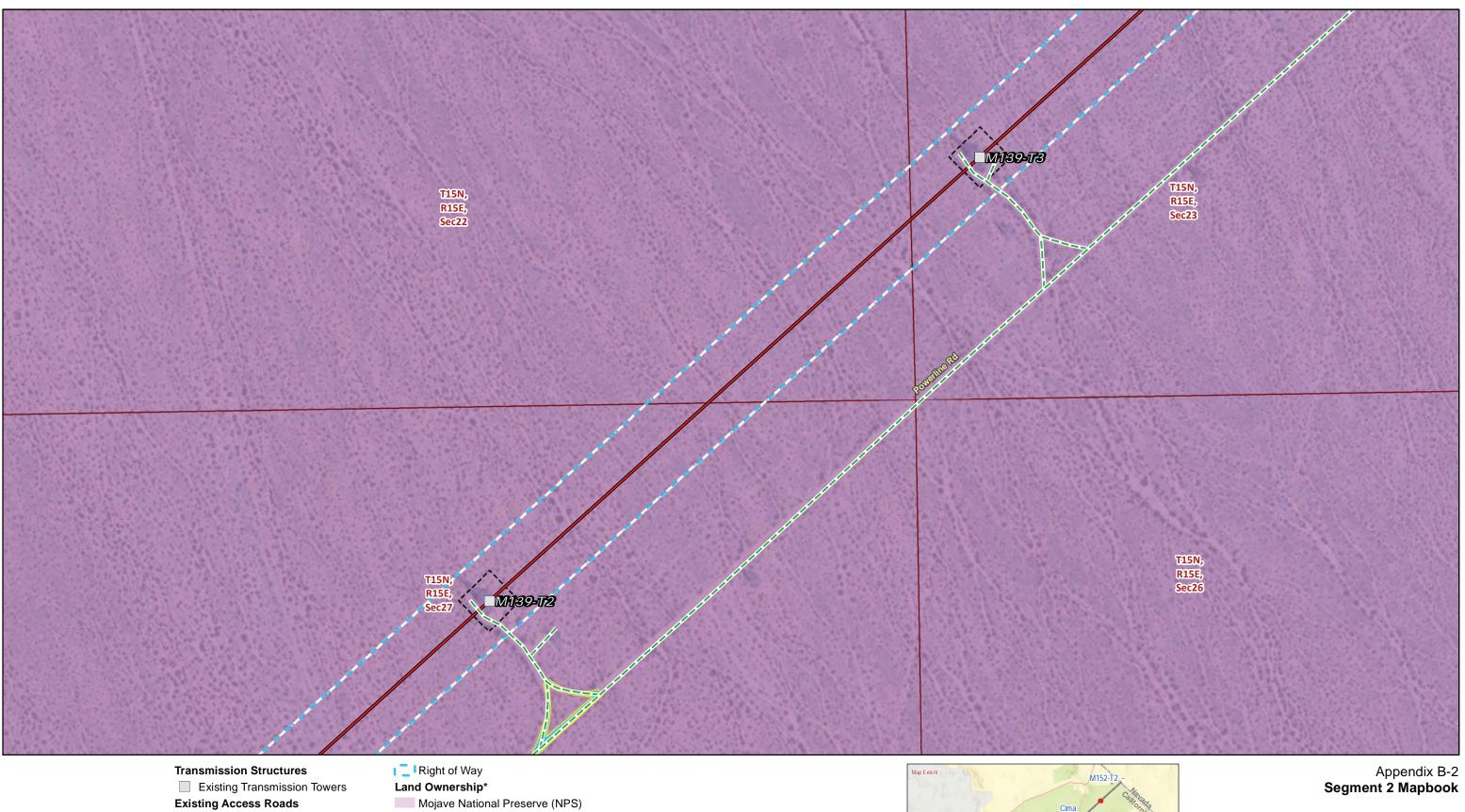
Overhead

**Construction Areas** 

Helicopter Landing Zone
Structure Work Area



Page 156 of 192



\* Areas with no color fill are private land.

0 100 200 Feet Source: SCE, BLM, ESRI  $\Diamond$ 

Overhead
Construction Areas

**Public Land Survey System** 

Transmission New Optical Ground Wire Township, Range and Section

Helicopter Landing Zone
Structure Work Area

-- Access Road

Map Extent

Mischart

Cima Substation

Substation

Preserve


Pisgah Substation

Substation

Preserve

Page 157 of 192







**Construction Areas** Structure Work Area

**Transmission New Optical Ground Wire** 

Right of Way

-- Access Road

Overhead


#### **Public Land Survey System**


Township, Range and Section



Page 158 of 192







Overhead

**Construction Areas** 

Right of Way

Structure Work Area

Existing Transmission Towers Mojave National Preserve (NPS)

**Existing Access Roads Public Land Survey System** 

Township, Range and Section

-- Access Road **Transmission New Optical Ground Wire** 



Appendix B-2
Segment 2 Mapbook

Page 159 of 192



\* Areas with no color fill

Source: SCE, BLM, ESRI

Existing Transmission Towers

**Existing Access Roads** -- Access Road

**Public Land Survey System** Transmission New Optical Ground Wire Township, Range and Section

Mojave National Preserve (NPS)

Overhead

**Construction Areas** 

Guard Structure Structure Work Area



Page 160 of 192