



- -- Access Road Transmission New Optical Ground Wire USAGE No. of the U.S.
- Overhead
- **Construction Areas**
- Contingency LST Work Area
- Right of Way

Source: SCE, BLM, ESRI

 $\bigcirc$ 

are private land.

Fee

# **Jurisdictional Features**

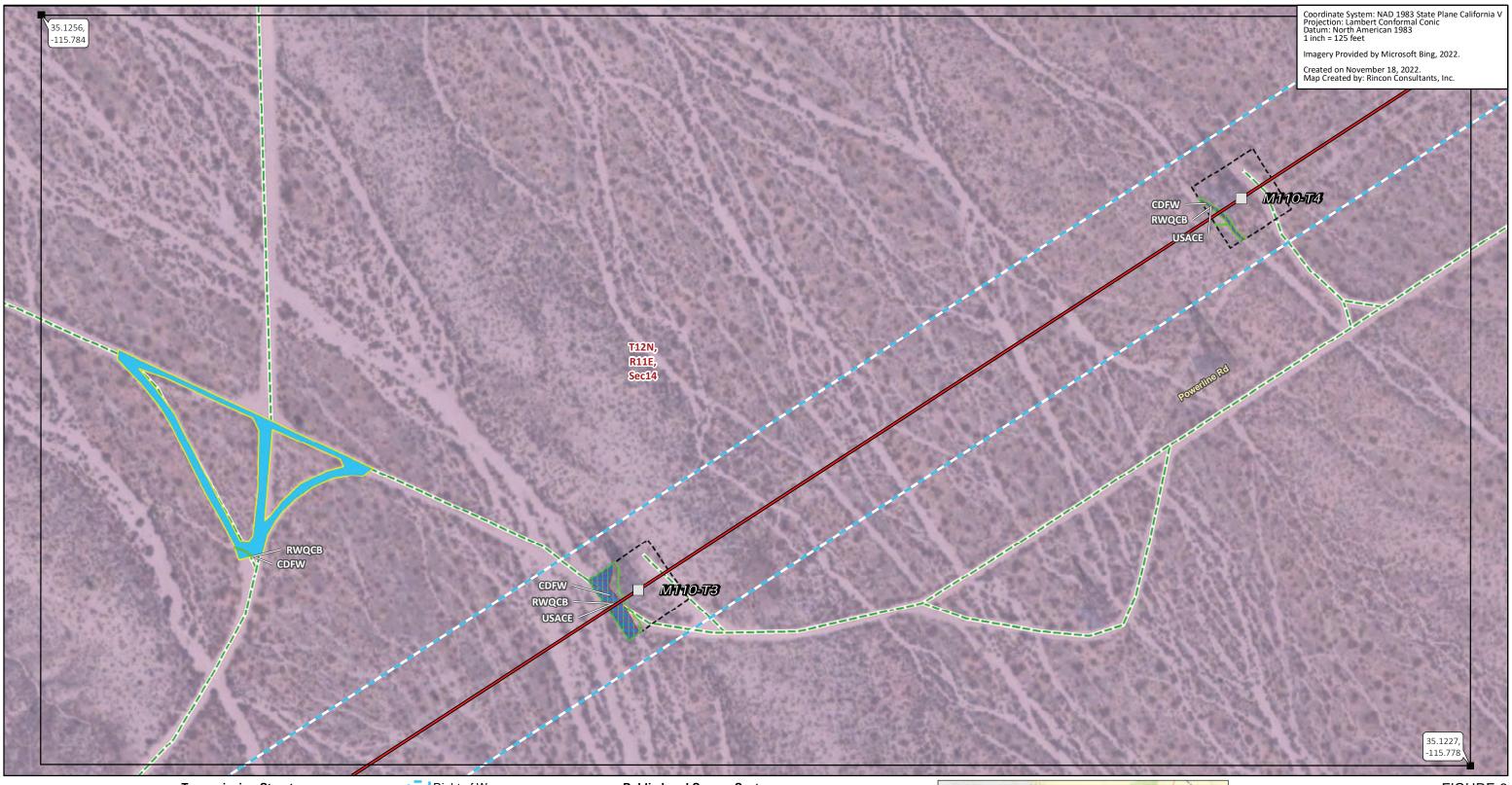
- CDFW-jurisdictional Streambed
- RWQCB-jurisdictional Non-wetland
- Waters of the State USACE Non-wetland Waters
- Land Ownership\*
- Mojave National Preserve (NPS)
- Public Land Survey System
- Township, Range and Section



FIGURE 6 **Jurisdictional Waters Mapbook** 

Page 201 of 332





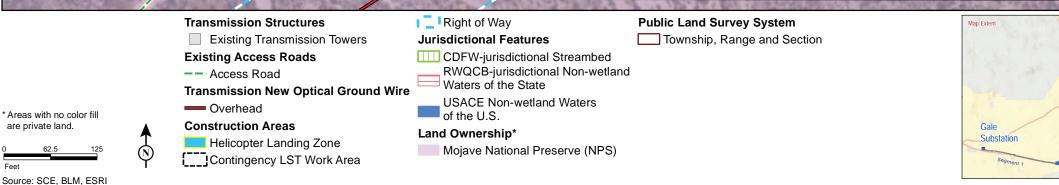


FIGURE 6 Jurisdictional Waters Mapbook

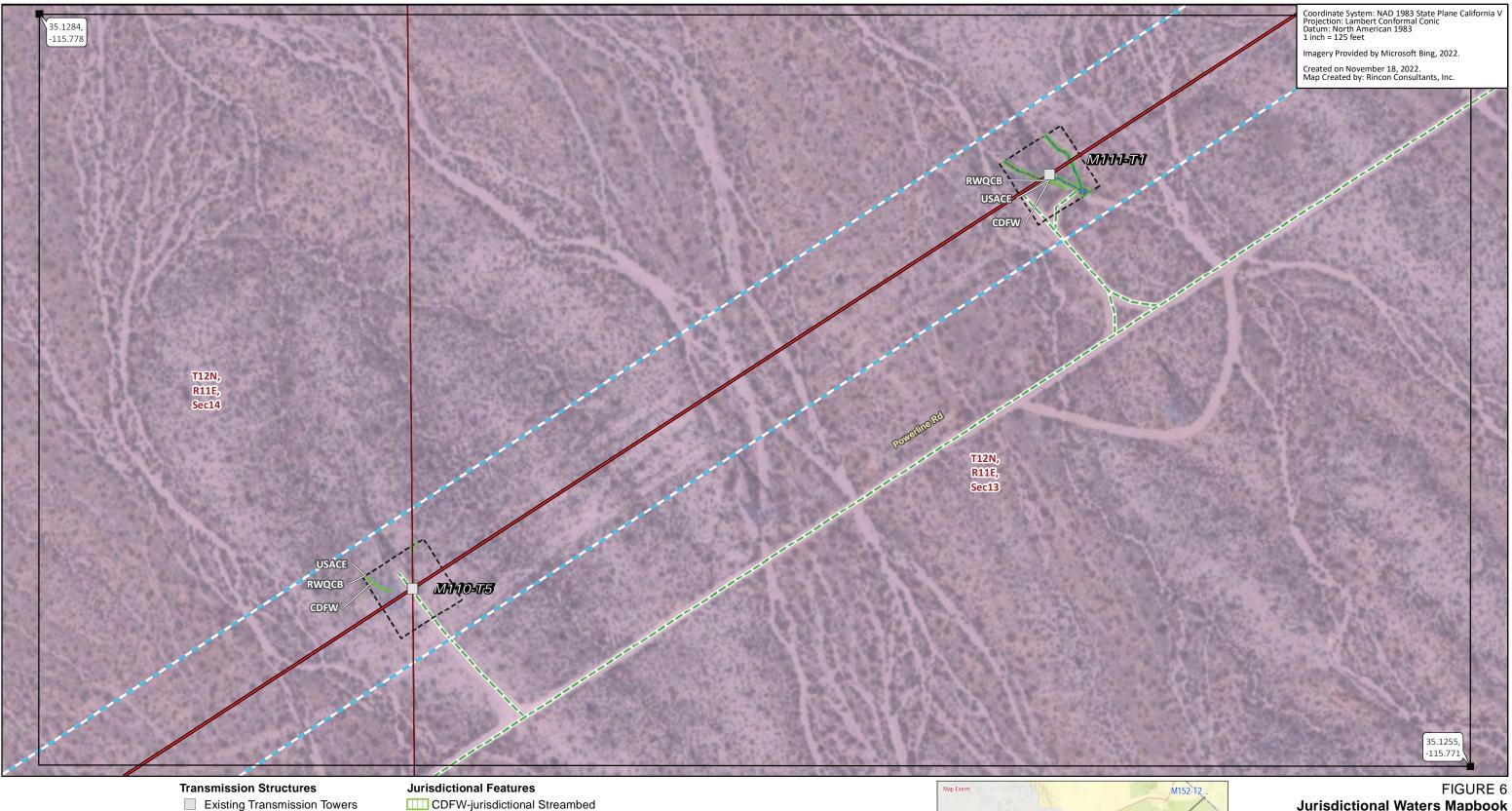
Page 202 of 332

Southern California Edison Lugo-Victorville 500 kV Transmission Line Remedial Action Scheme Project



Pisgah

Subst



- Existing Transmission Towers
  - **Existing Access Roads** -- Access Road

Source: SCE, BLM, ESRI

are private land.

- Transmission New Optical Ground Wire USAGE No. of the U.S.
- Overhead
- **Construction Areas**
- Contingency LST Work Area
- Right of Way

- RWQCB-jurisdictional Non-wetland Waters of the State
- USACE Non-wetland Waters

# Land Ownership\*

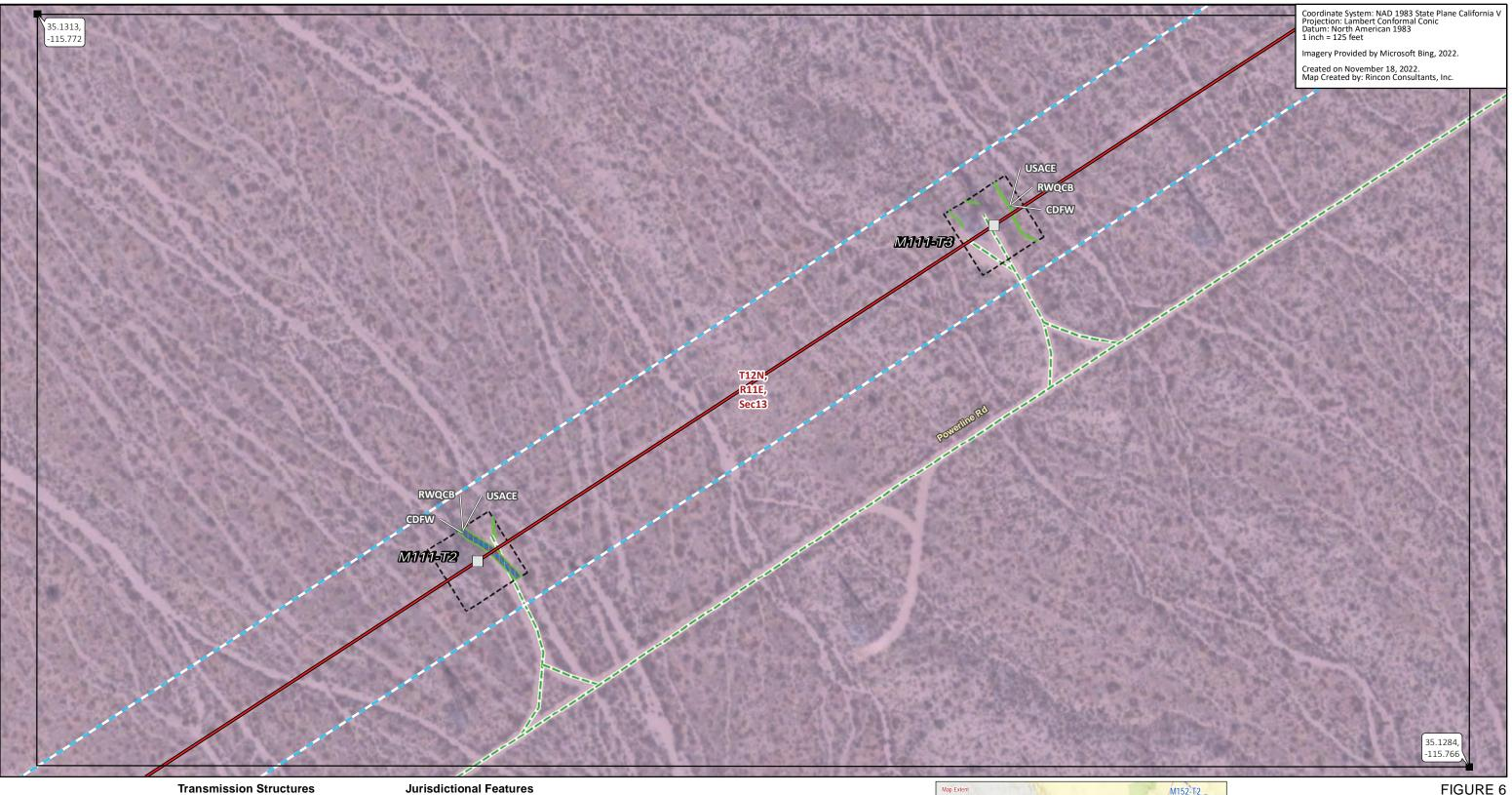
- Mojave National Preserve (NPS)
- Public Land Survey System
- Township, Range and Section

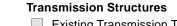


**Jurisdictional Waters Mapbook** 

Page 203 of 332







- Existing Transmission Towers
- **Existing Access Roads** -- Access Road

Source: SCE, BLM, ESRI

are private land.

- Transmission New Optical Ground Wire USAGE No. of the U.S.
- Overhead
- **Construction Areas**
- Contingency LST Work Area
- Right of Way

 $\odot$ 

# CDFW-jurisdictional Streambed

- RWQCB-jurisdictional Non-wetland Waters of the State
- **USACE Non-wetland Waters**

# Land Ownership\*

Mojave National Preserve (NPS)

# Public Land Survey System

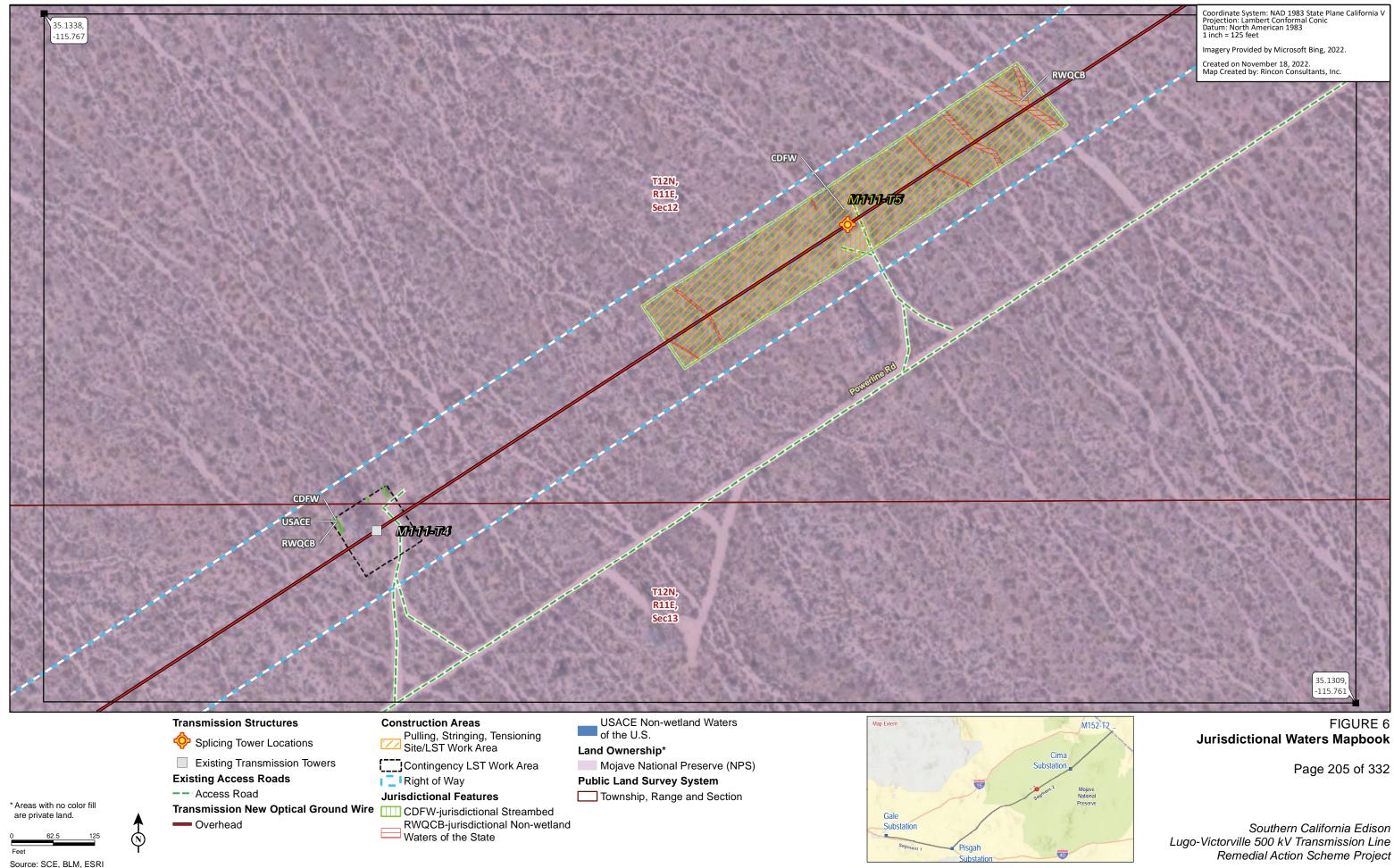
Township, Range and Section



FIGURE 6 **Jurisdictional Waters Mapbook** 

Page 204 of 332









Source: SCE, BLM, ESRI

are private land.

- CDFW-jurisdictional Streambed RWQCB-jurisdictional Non-wetland
- **USACE Non-wetland Waters**

# Land Ownership\*

- Mojave National Preserve (NPS)
- Public Land Survey System
- Township, Range and Section



**Jurisdictional Waters Mapbook** 

Page 206 of 332





- **Transmission Structures** Existing Transmission Towers Existing Access Roads -- Access Road **Transmission New Optical Ground Wire** 
  - Overhead **Construction Areas**

- Right of Way

- Land Ownership\*
- Mojave National Preserve (NPS) Public Land Survey System
- Township, Range and Section
- Contingency LST Work Area
- Feet Source: SCE, BLM, ESRI

are private land.

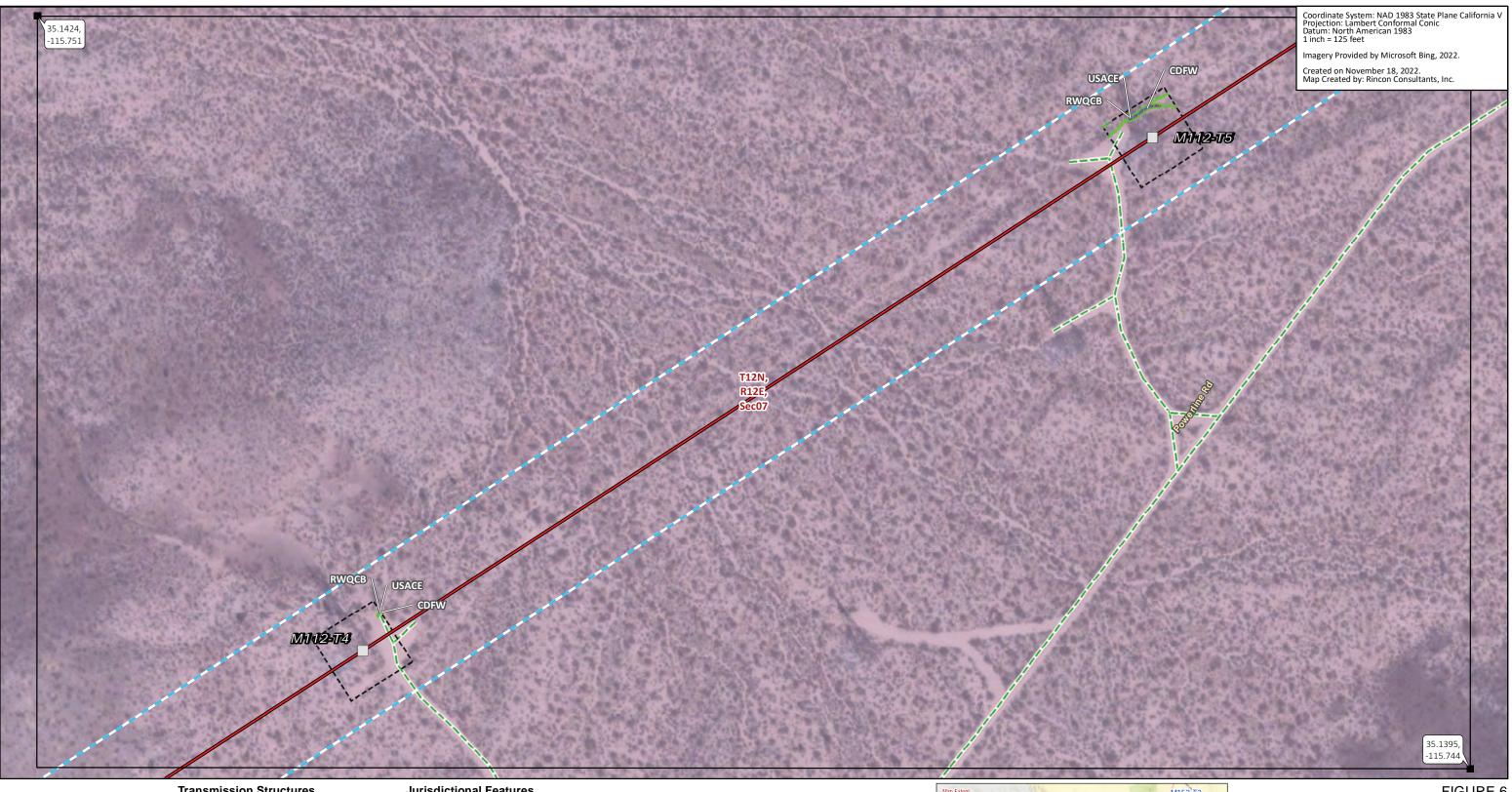




FIGURE 6 **Jurisdictional Waters Mapbook** 

Page 207 of 332





- Transmission Structures
  Existing Transmission Towers
  - Existing Access Roads

Source: SCE, BLM, ESRI

 $\odot$ 

are private land.

Fee

- Transmission New Optical Ground Wire USAGE No. of the U.S.
- Overhead
   Construction Areas
- Contingency LST Work Area
- Right of Way

# Jurisdictional Features

- CDFW-jurisdictional Streambed RWQCB-jurisdictional Non-wetland
- Waters of the State
- USACE Non-wetland Waters

# Land Ownership\*

- Mojave National Preserve (NPS)
- Public Land Survey System
- Township, Range and Section

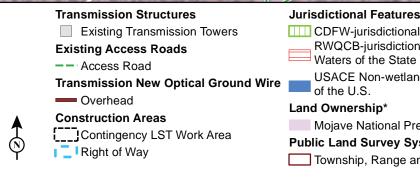


FIGURE 6 Jurisdictional Waters Mapbook

Page 208 of 332







Source: SCE, BLM, ESRI

are private land.

# **Jurisdictional Features**

- CDFW-jurisdictional Streambed RWQCB-jurisdictional Non-wetland
- **USACE Non-wetland Waters**

# Land Ownership\*

Mojave National Preserve (NPS)

# Public Land Survey System

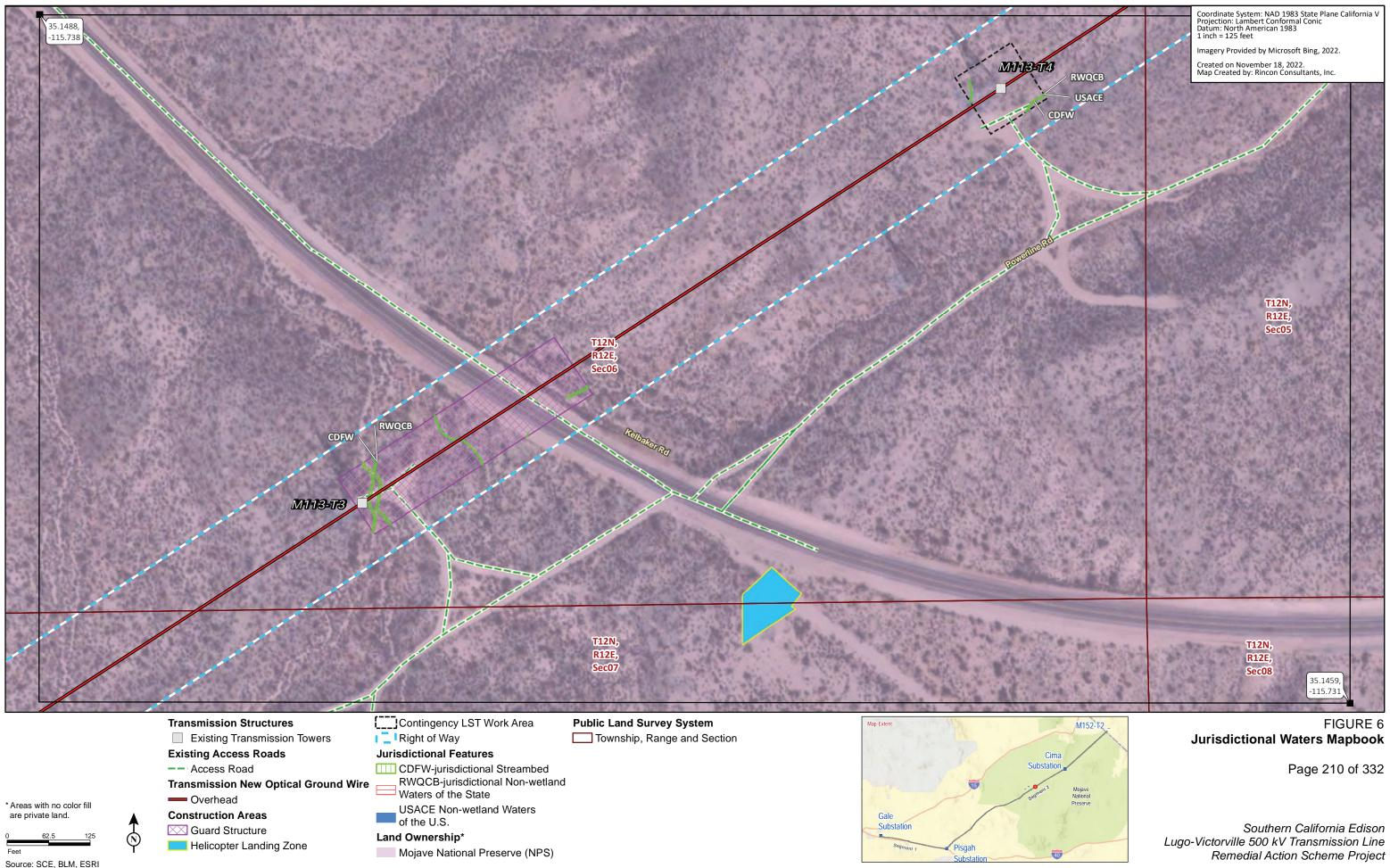
Township, Range and Section

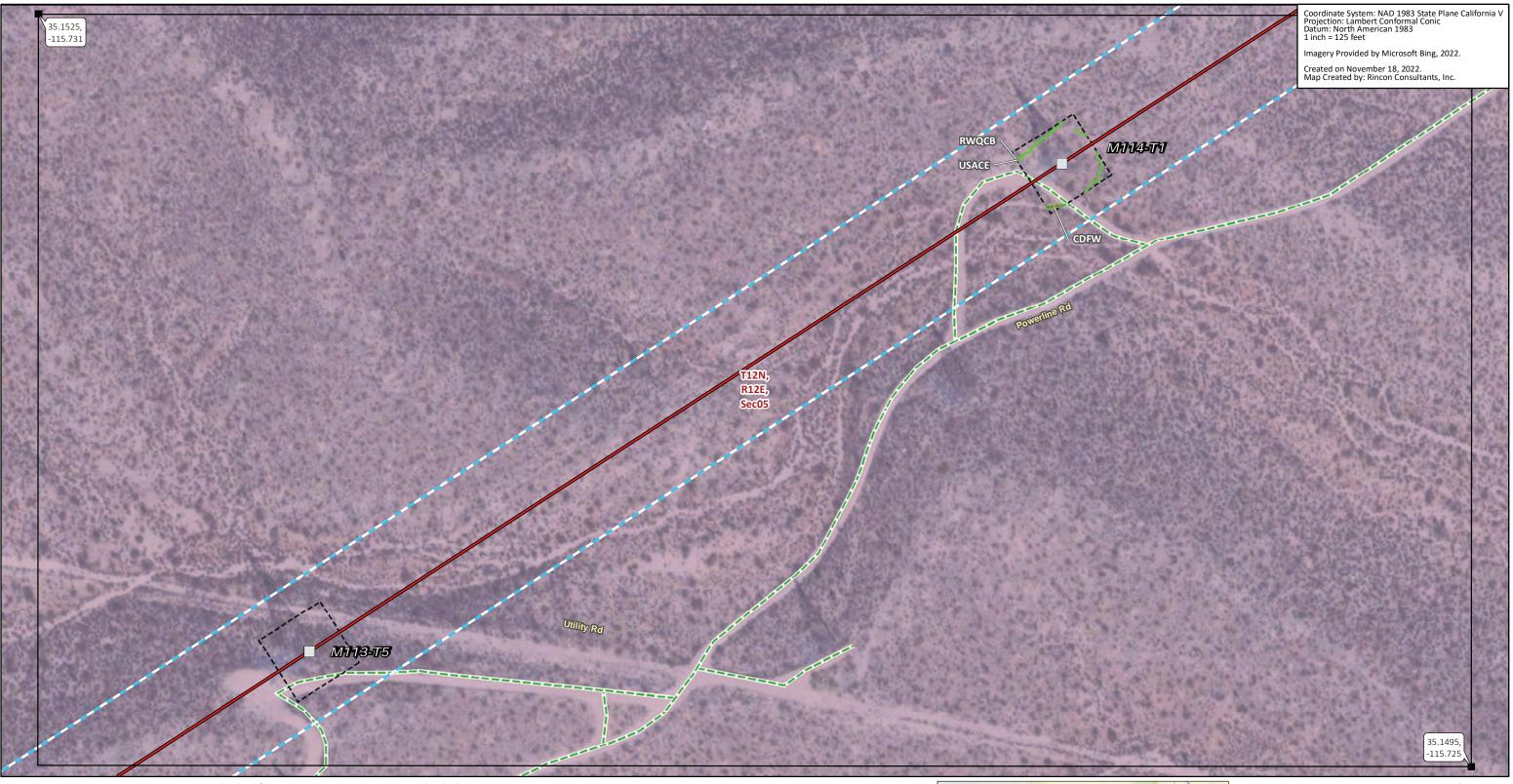
Map Extent Gale Pisgah Subst

FIGURE 6 **Jurisdictional Waters Mapbook** 

Page 209 of 332









- \* Areas with no color fill are private land.
- Source: SCE, BLM, ESRI

### **Construction Areas** Contingency LST Work Area $\bigcirc$ Right of Way

# **Jurisdictional Features**

- CDFW-jurisdictional Streambed
- RWQCB-jurisdictional Non-wetland Waters of the State
- USACE Non-wetland Waters

# Land Ownership\*

Mojave National Preserve (NPS)

# Public Land Survey System

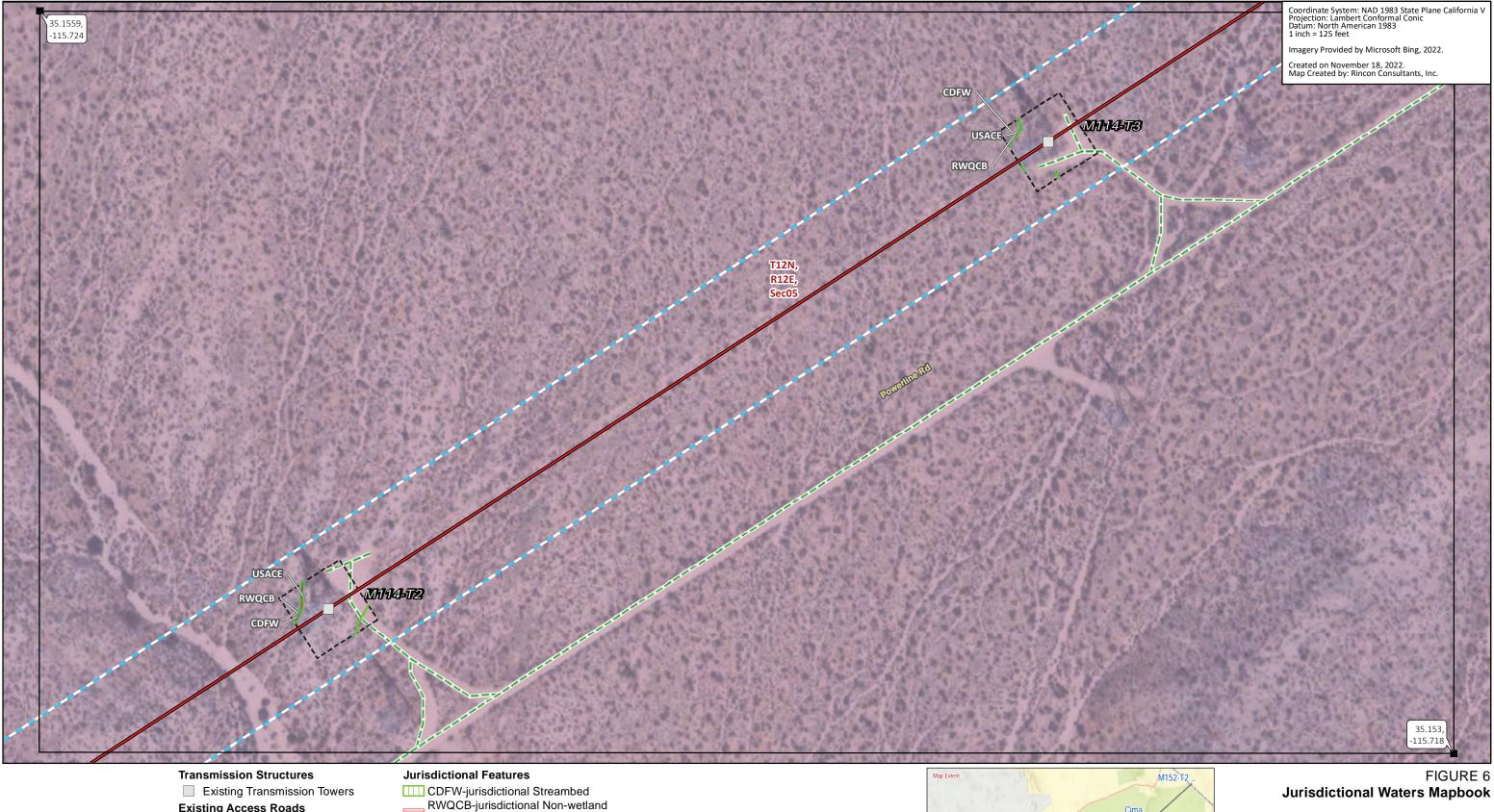
Township, Range and Section



FIGURE 6 **Jurisdictional Waters Mapbook** 

Page 211 of 332





- **Existing Access Roads**
- -- Access Road Transmission New Optical Ground Wire USAGE No. of the U.S.
- Overhead
- **Construction Areas**
- Contingency LST Work Area
- Right of Way

 $\bigcirc$ 

\* Areas with no color fill

Source: SCE, BLM, ESRI

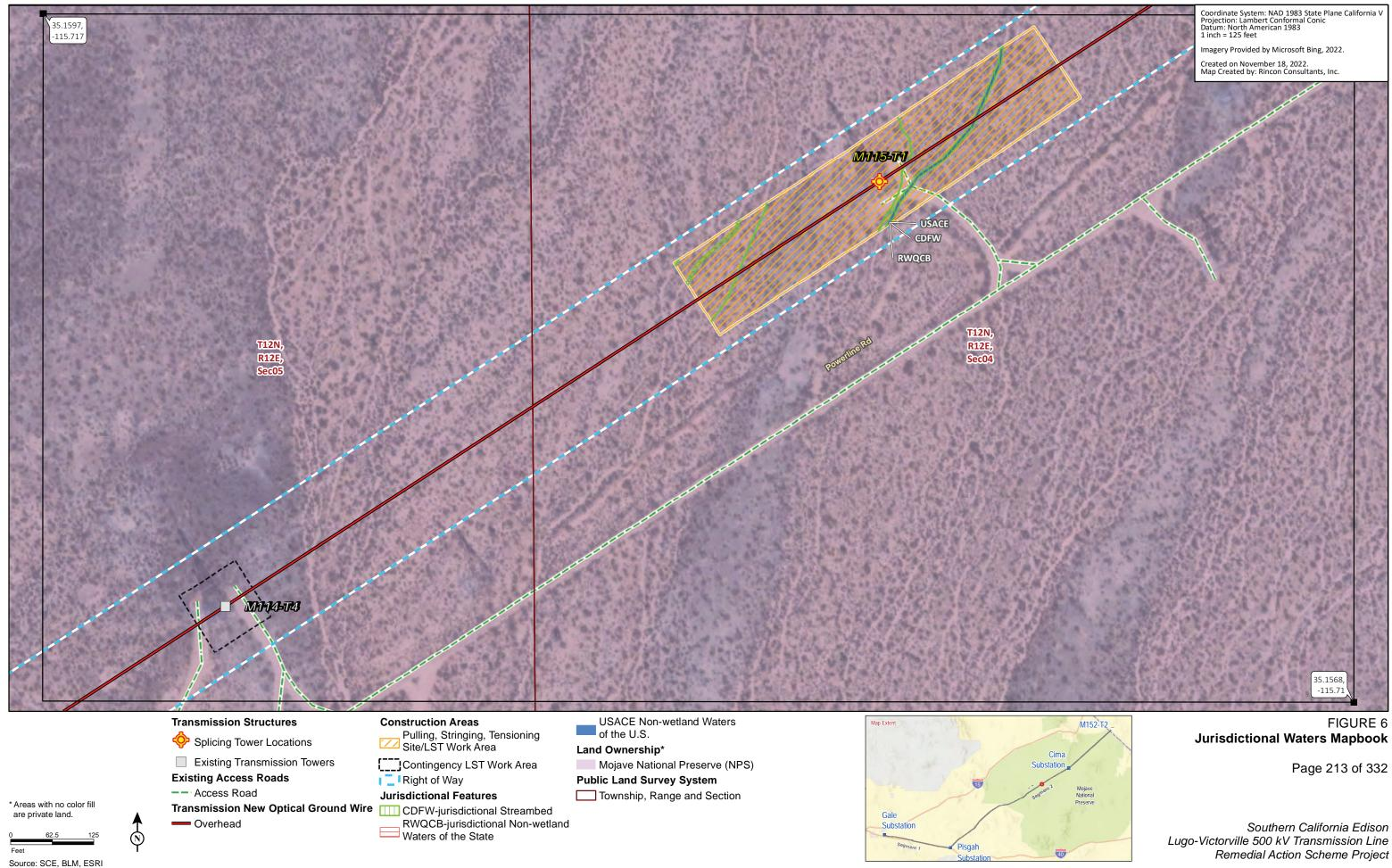
are private land.

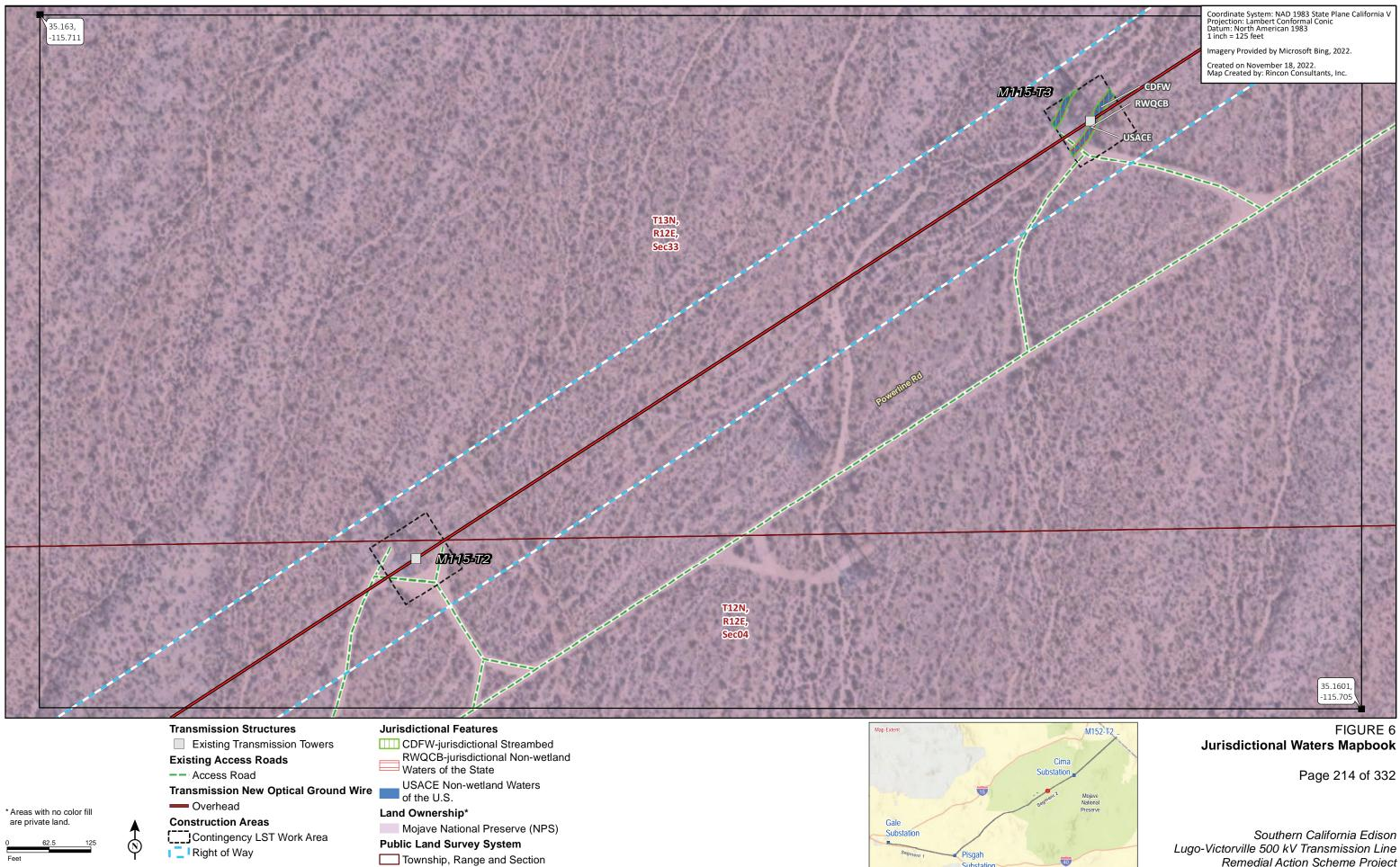
- Waters of the State
- **USACE Non-wetland Waters** 
  - Land Ownership\*
    - Mojave National Preserve (NPS)
    - Public Land Survey System
    - Township, Range and Section

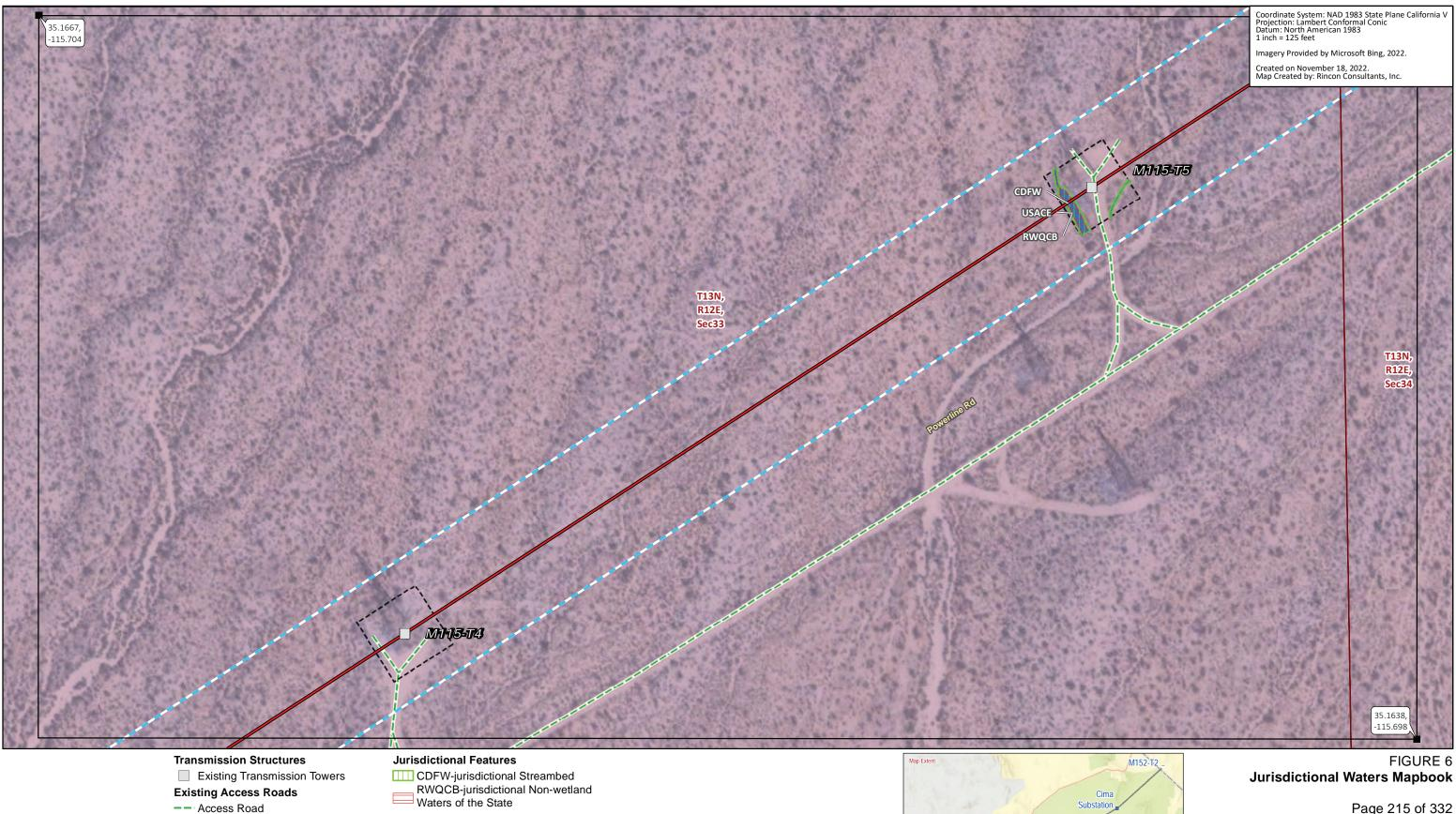


Page 212 of 332









- \* Areas with no color fill are private land.
- Source: SCE, BLM, ESRI

 $\bigcirc$ 

- Transmission New Optical Ground Wire USAGE No. of the U.S. - Overhead **Construction Areas** Contingency LST Work Area Right of Way
- Waters of the State
  - **USACE** Non-wetland Waters

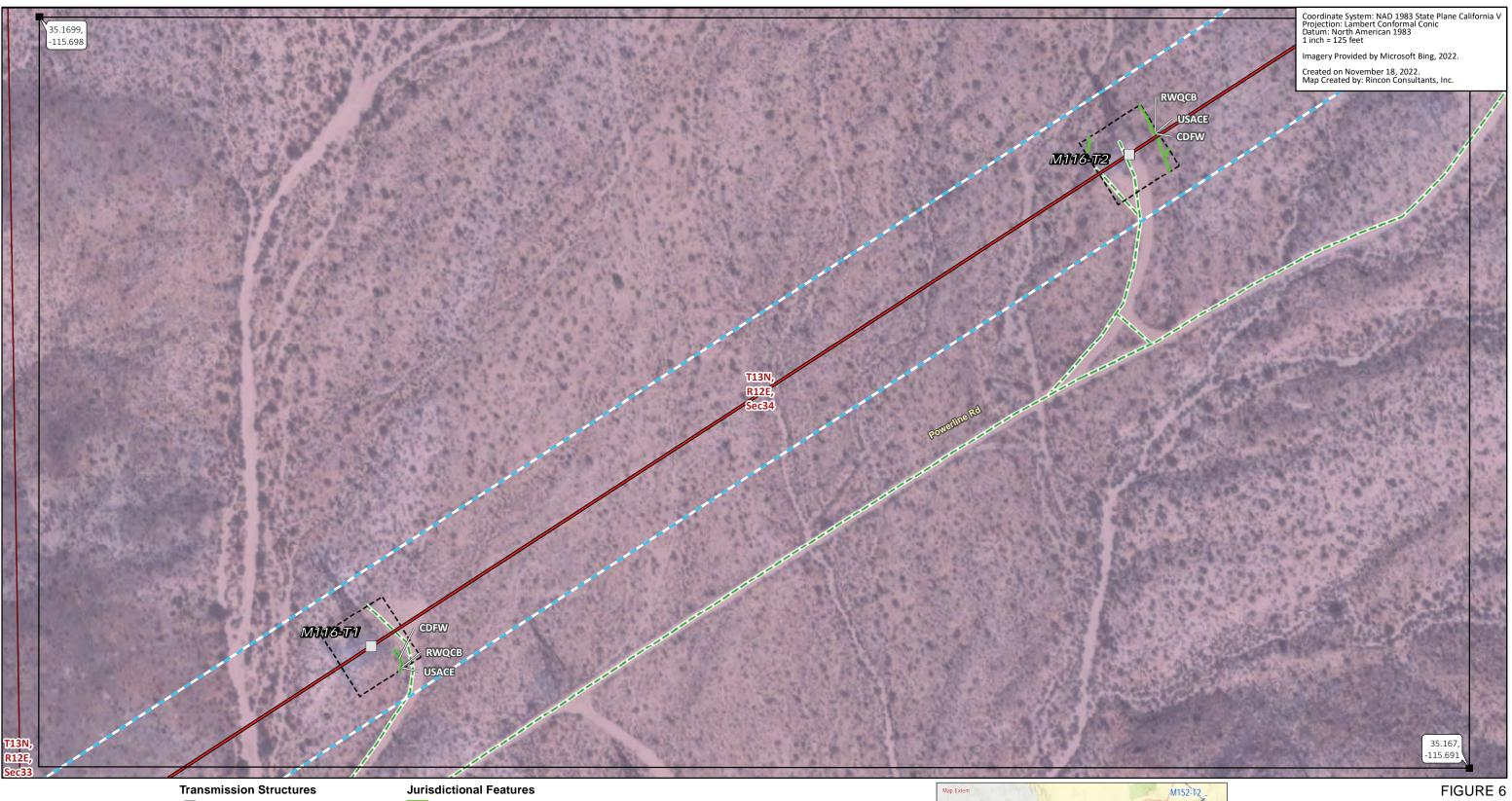
# Land Ownership\*

- Mojave National Preserve (NPS)
- Public Land Survey System
- Township, Range and Section

Gal Pisgah Subst

Page 215 of 332





- Existing Transmission Towers
- **Existing Access Roads** -- Access Road

Source: SCE, BLM, ESRI

 $\bigcirc$ 

are private land.

- Transmission New Optical Ground Wire USAGE No. of the U.S.
- Overhead
- **Construction Areas**
- Contingency LST Work Area
- Right of Way

- CDFW-jurisdictional Streambed
- RWQCB-jurisdictional Non-wetland Waters of the State
- **USACE** Non-wetland Waters

# Land Ownership\*

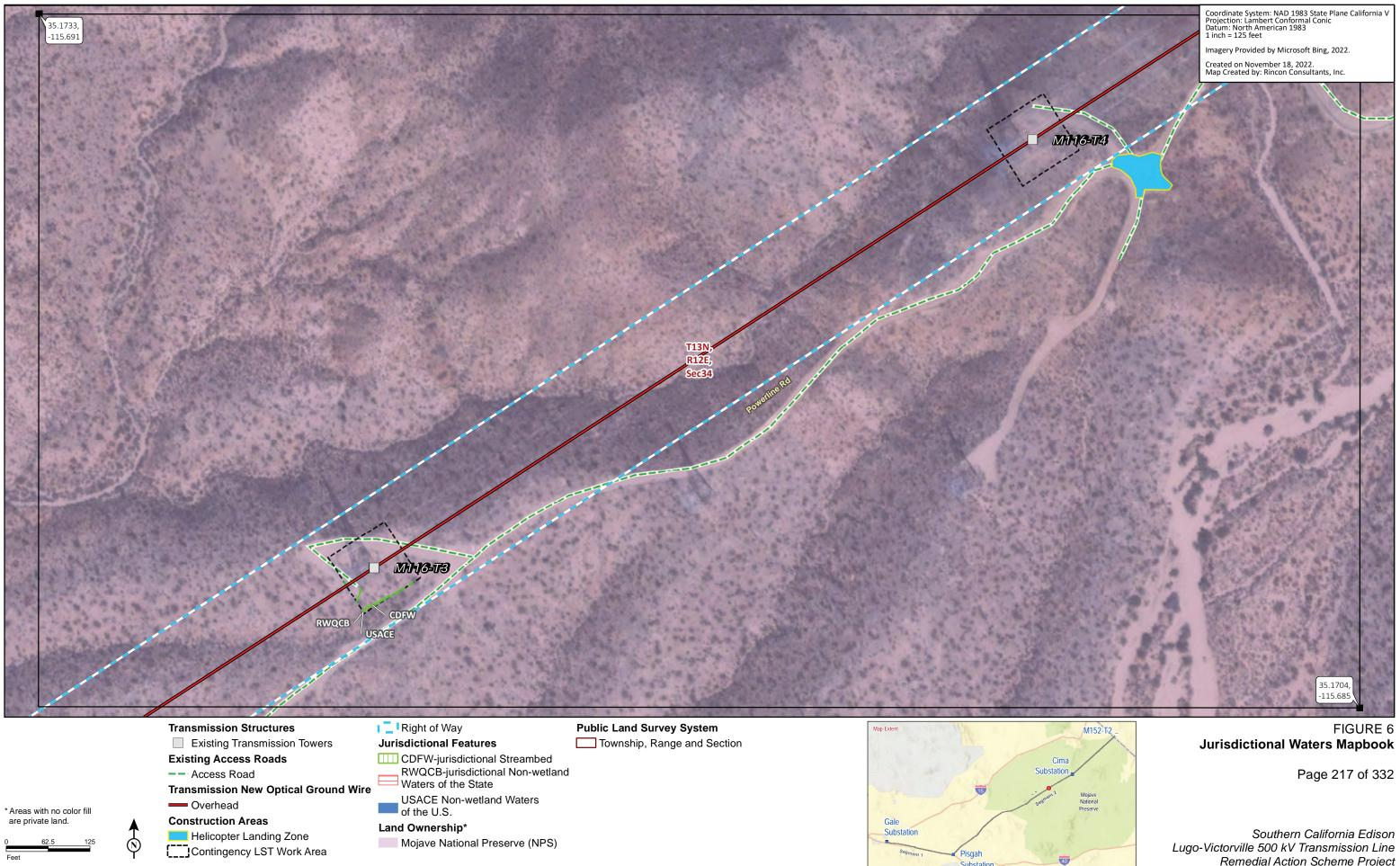
- Mojave National Preserve (NPS)
- Public Land Survey System
- Township, Range and Section

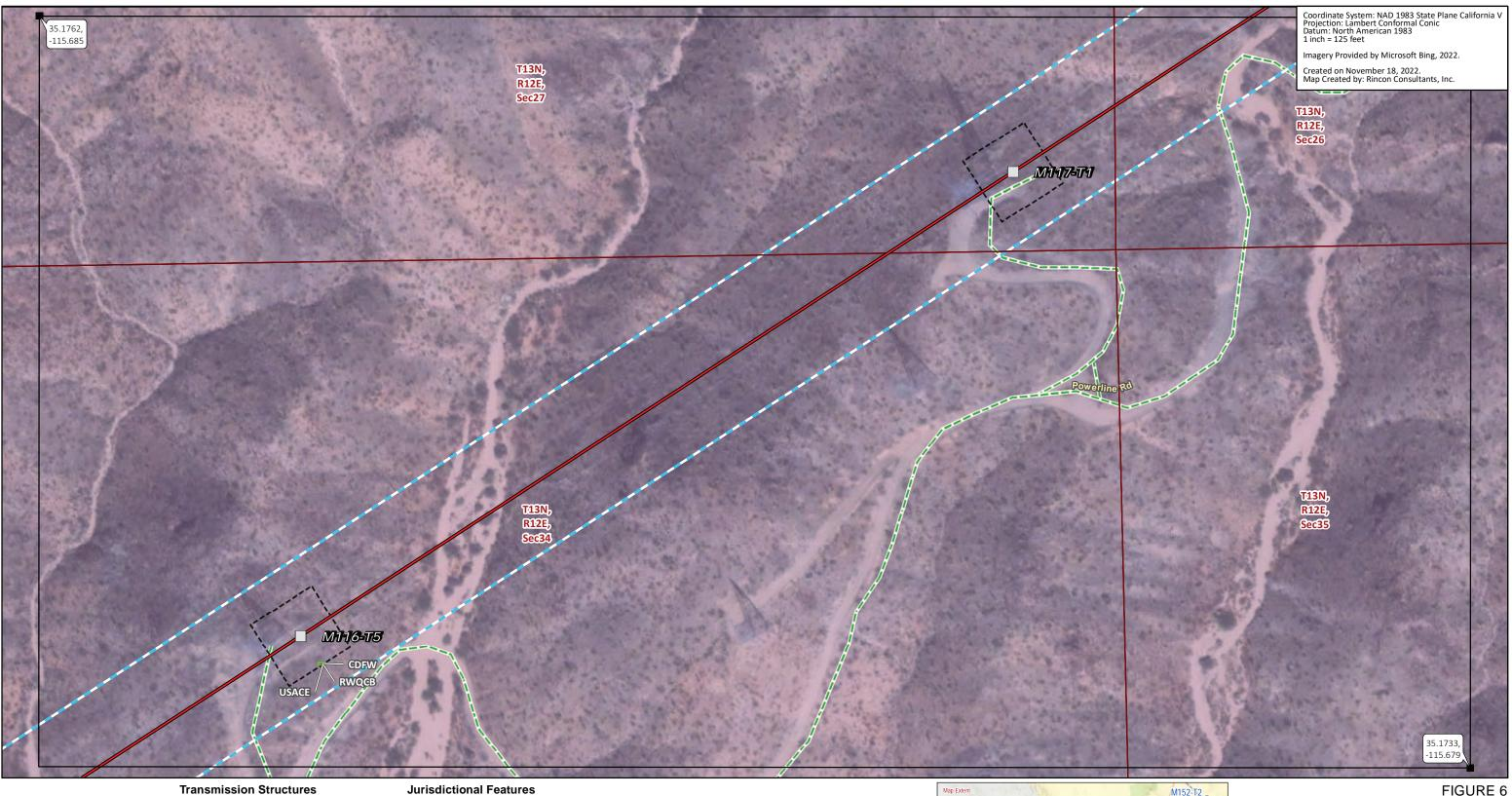


**Jurisdictional Waters Mapbook** 

Page 216 of 332







# **Transmission Structures** Existing Transmission Towers **Existing Access Roads**

- -- Access Road
- Transmission New Optical Ground Wire USAGE No. of the U.S. - Overhead
- **Construction Areas**
- Contingency LST Work Area
- Right of Way

\* Areas with no color fill

Source: SCE, BLM, ESRI

(

are private land.

- - Land Ownership\*

Waters of the State

Mojave National Preserve (NPS)

**USACE** Non-wetland Waters

CDFW-jurisdictional Streambed

RWQCB-jurisdictional Non-wetland

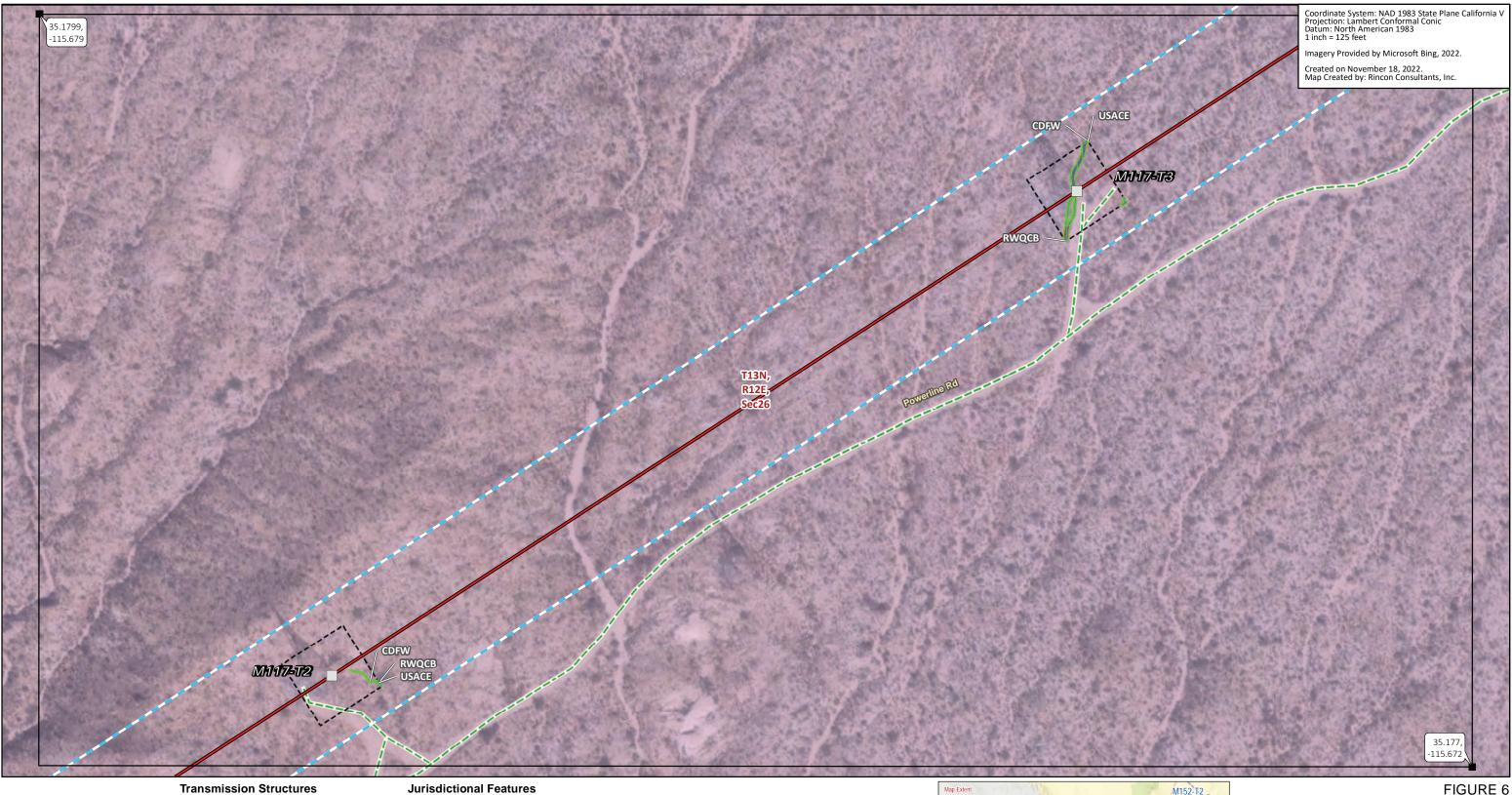
- Public Land Survey System
- Township, Range and Section



FIGURE 6 **Jurisdictional Waters Mapbook** 

Page 218 of 332





- **Transmission Structures** Existing Transmission Towers Existing Access Roads -- Access Road Transmission New Optical Ground Wire USAGE No. of the U.S. - Overhead **Construction Areas** 
  - Contingency LST Work Area
  - Right of Way

Source: SCE, BLM, ESRI

 $\bigcirc$ 

are private land.

- Public Land Survey System
  - Township, Range and Section

CDFW-jurisdictional Streambed

**USACE** Non-wetland Waters

Mojave National Preserve (NPS)

Waters of the State

Land Ownership\*

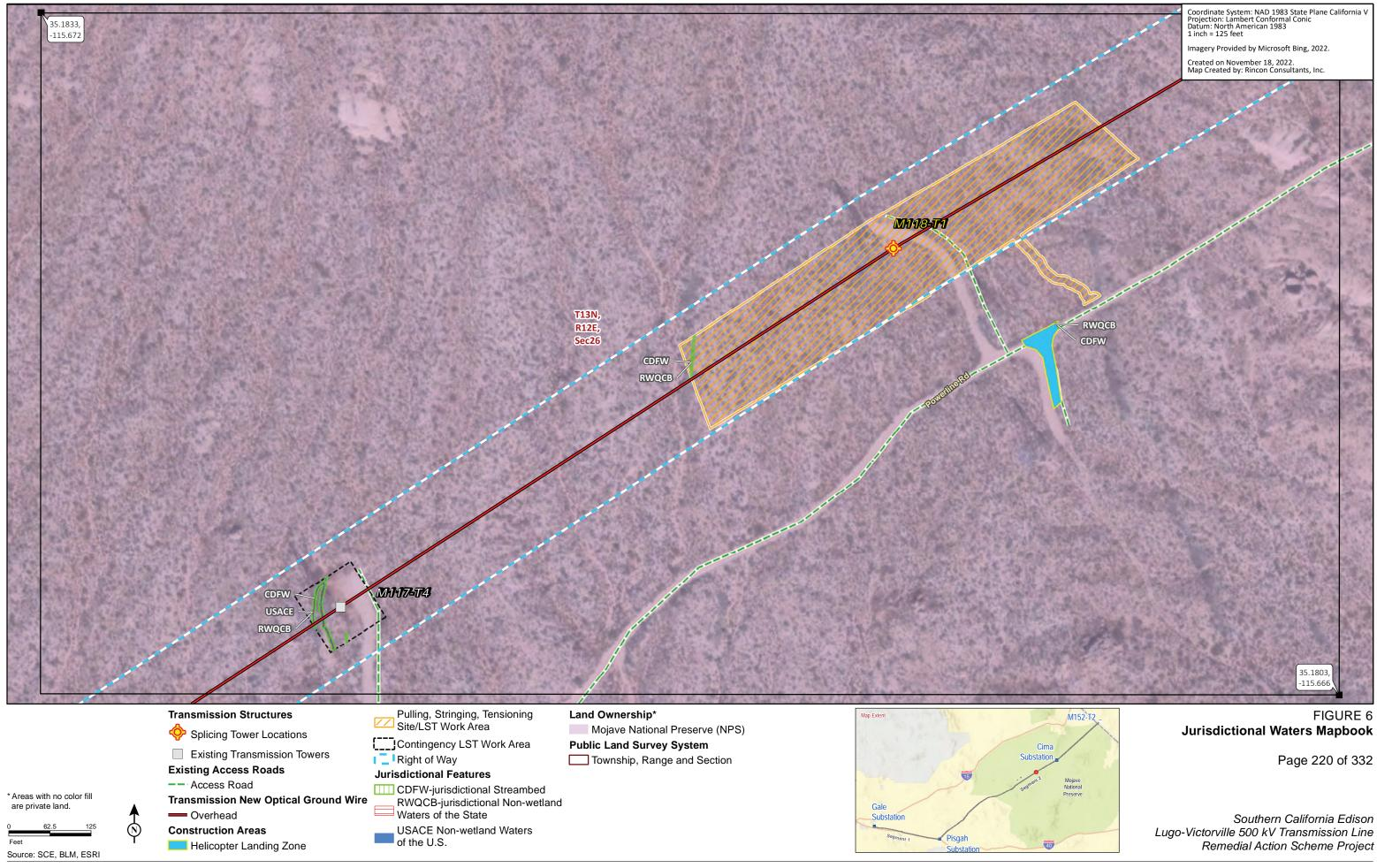
RWQCB-jurisdictional Non-wetland

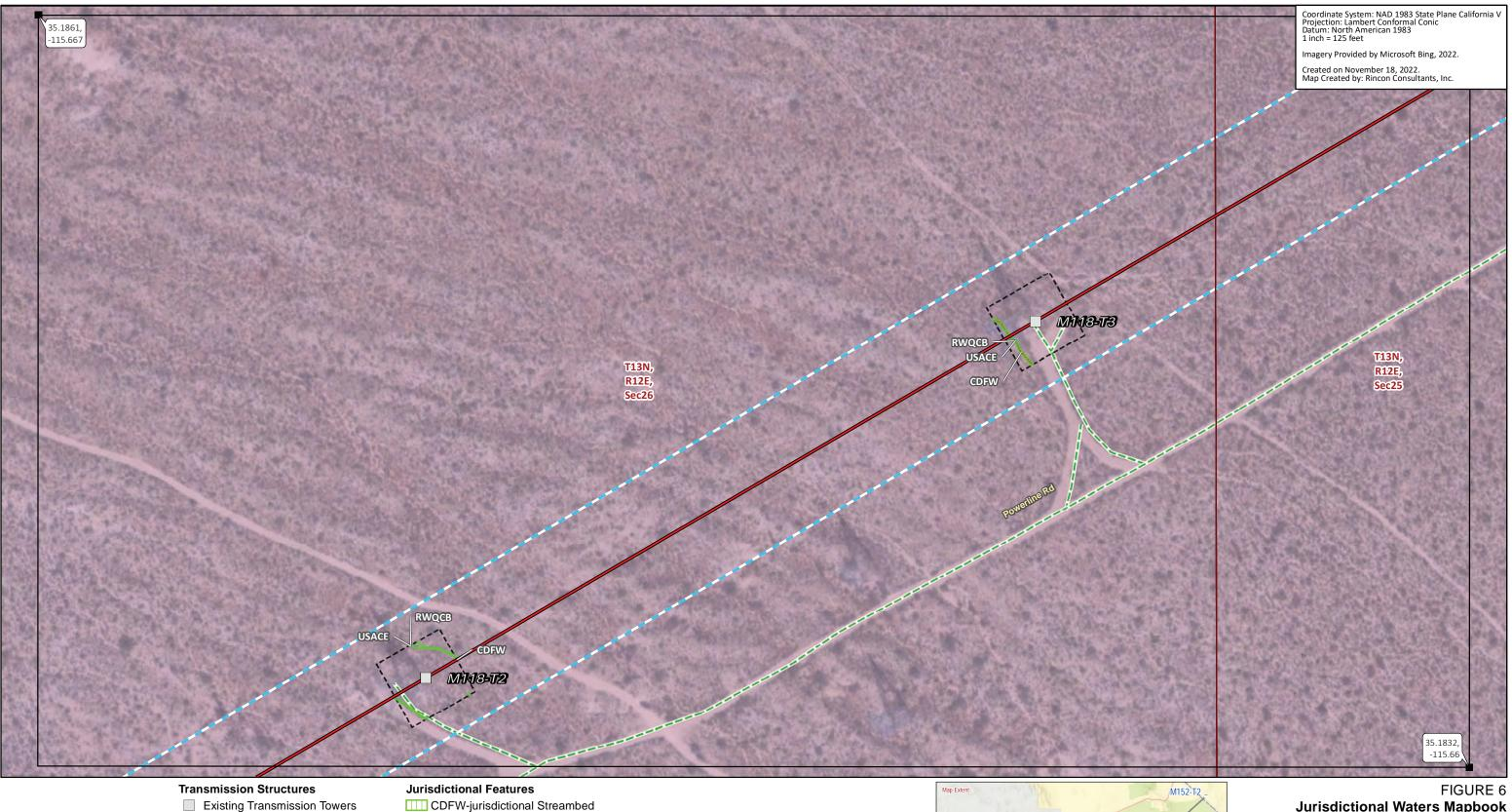
Map Extent Gale Pisgah Suhst

FIGURE 6 **Jurisdictional Waters Mapbook** 

Page 219 of 332







- **Existing Access Roads** -- Access Road

Source: SCE, BLM, ESRI

are private land.

Fee

- Transmission New Optical Ground Wire USAGE No. of the U.S.
- Overhead
- **Construction Areas**
- Contingency LST Work Area
- Right of Way

(

- RWQCB-jurisdictional Non-wetland
- Waters of the State
- **USACE** Non-wetland Waters

# Land Ownership\*

- Mojave National Preserve (NPS)
- Public Land Survey System
- Township, Range and Section



Cima

40

Mojave National Preserve

Substatio

**Jurisdictional Waters Mapbook** 

Page 221 of 332





Right of Way

### **Jurisdictional Features**

- CDFW-jurisdictional Streambed RWQCB-jurisdictional Non-wetland
- Waters of the State
- **USACE** Non-wetland Waters

### Land Ownership\*

- Mojave National Preserve (NPS)
- Public Land Survey System
- Township, Range and Section



Source: SCE, BLM, ESRI

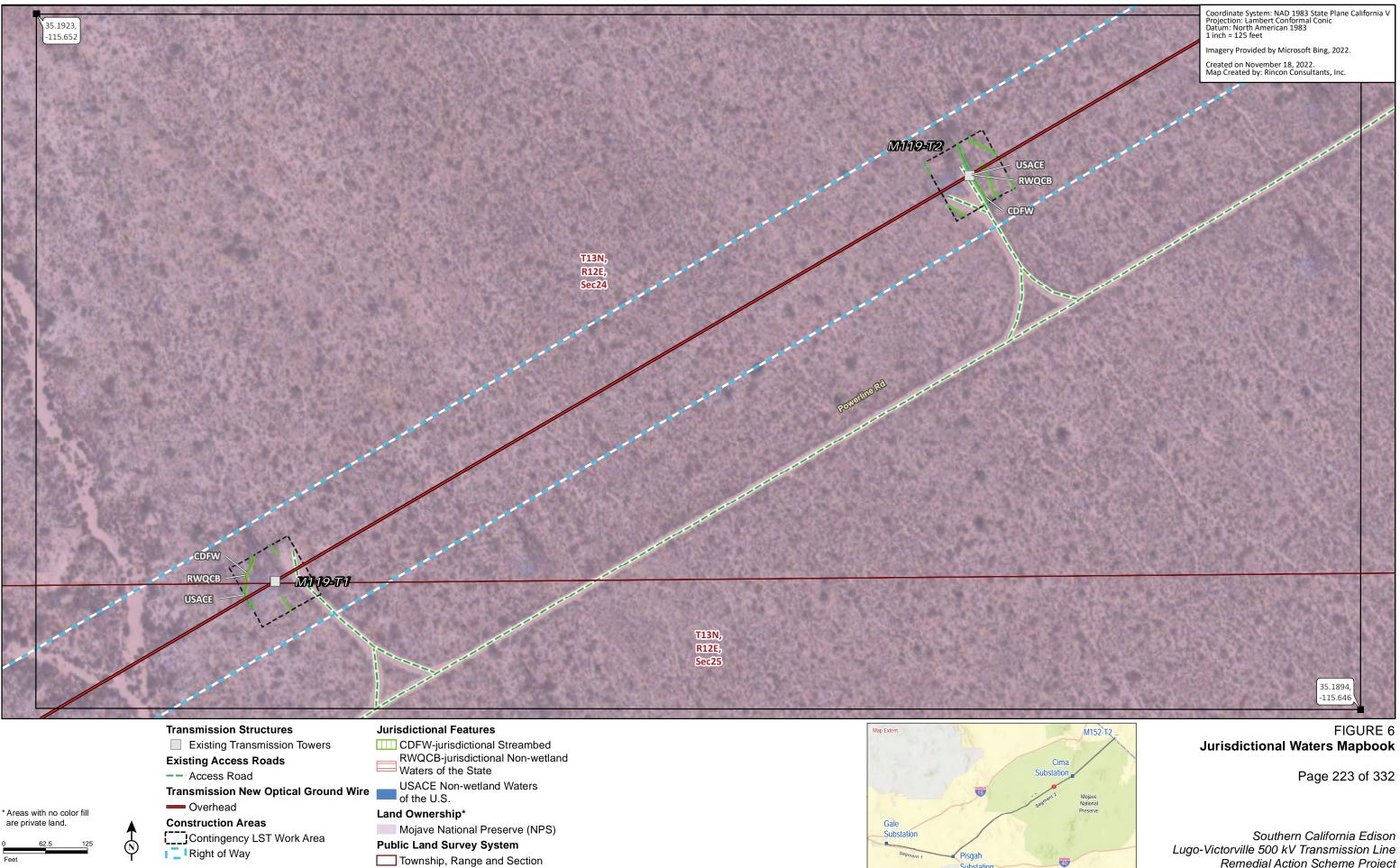
\* Areas with no color fill

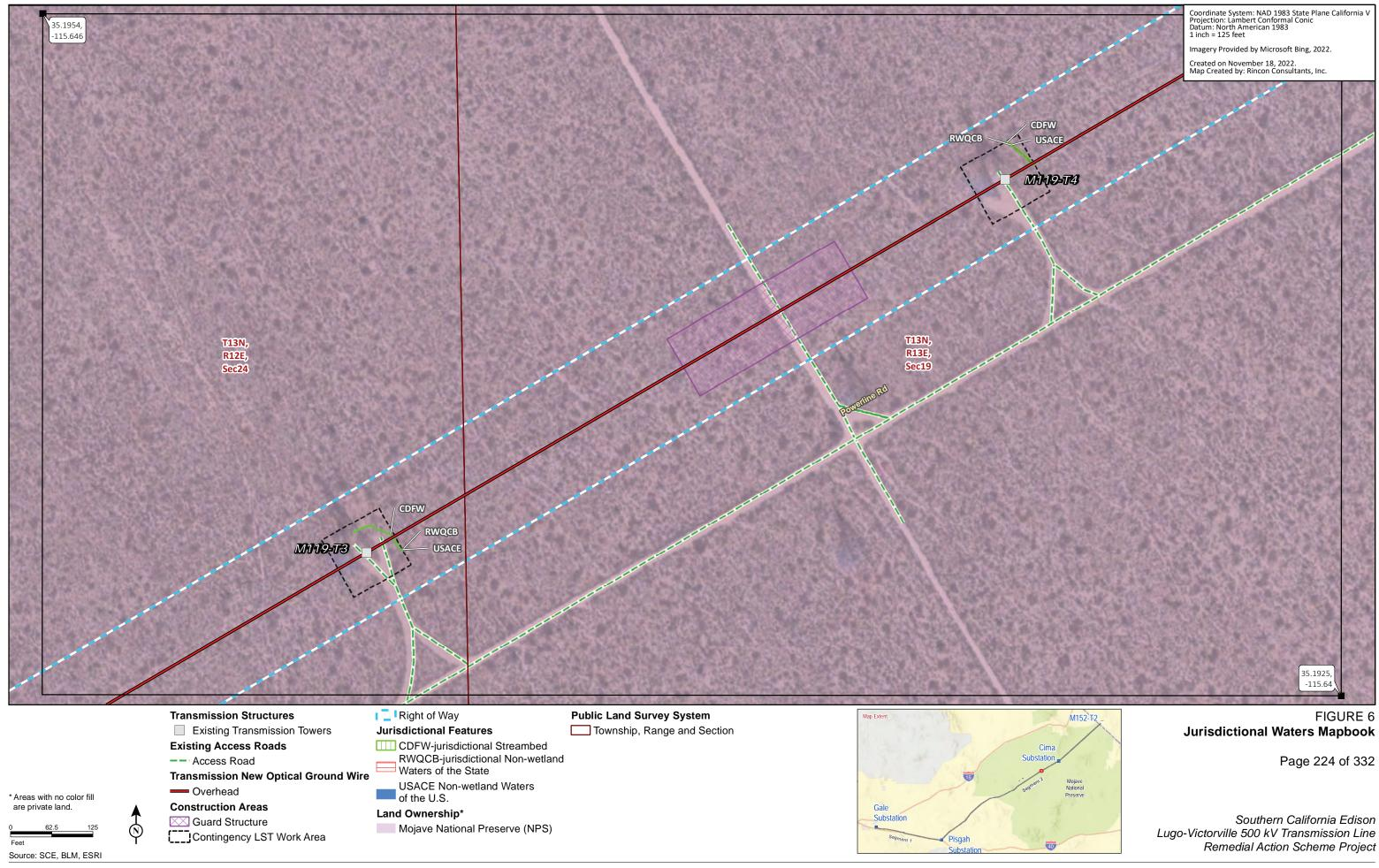
are private land.

FIGURE 6 **Jurisdictional Waters Mapbook** 

Page 222 of 332









- **Transmission Structures** Existing Transmission Towers
- **Existing Access Roads**
- -- Access Road
- **Transmission New Optical Ground Wire**
- Overhead
- **Construction Areas**

- Helicopter Landing Zone
- Contingency LST Work Area

- Right of Way **Jurisdictional Features**
- CDFW-jurisdictional Streambed
- RWQCB-jurisdictional Non-wetland Waters of the State
- USACE Non-wetland Waters of the U.S.
- Land Ownership\*
- Mojave National Preserve (NPS)
- Public Land Survey System Township, Range and Section



 $\bigcirc$ 

\* Areas with no color fill

are private land.

FIGURE 6 **Jurisdictional Waters Mapbook** 

Page 225 of 332





- **Transmission Structures** 
  - Existing Transmission Towers
  - **Existing Access Roads** -- Access Road

Source: SCE, BLM, ESRI

(

are private land.

Fee

- Transmission New Optical Ground Wire USAGE No. of the U.S.
- Overhead
- **Construction Areas**
- Contingency LST Work Area
- Right of Way

- **Jurisdictional Features**
- CDFW-jurisdictional Streambed
- RWQCB-jurisdictional Non-wetland Waters of the State
- USACE Non-wetland Waters

# Land Ownership\*

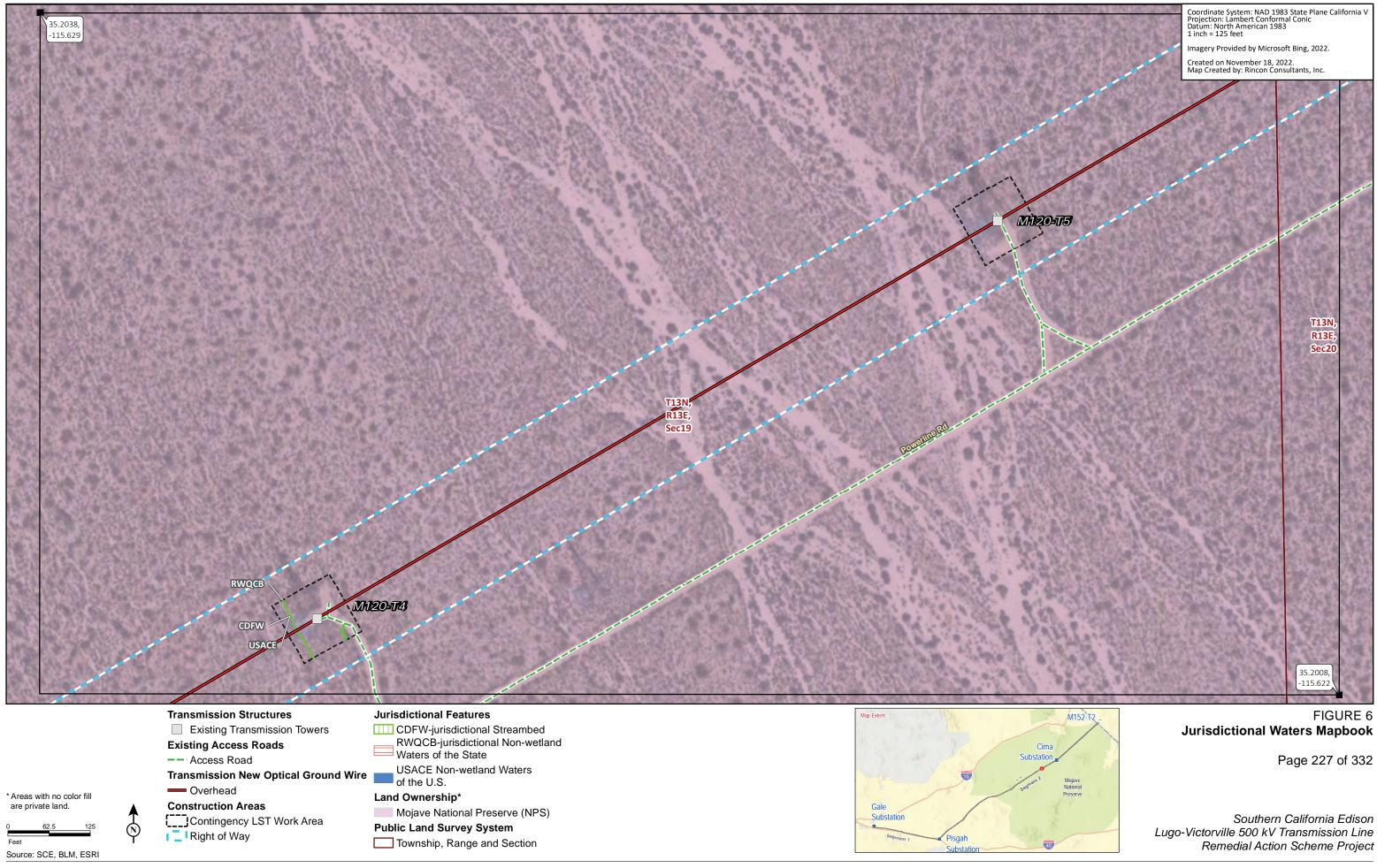
- Mojave National Preserve (NPS)
- Public Land Survey System
- Township, Range and Section

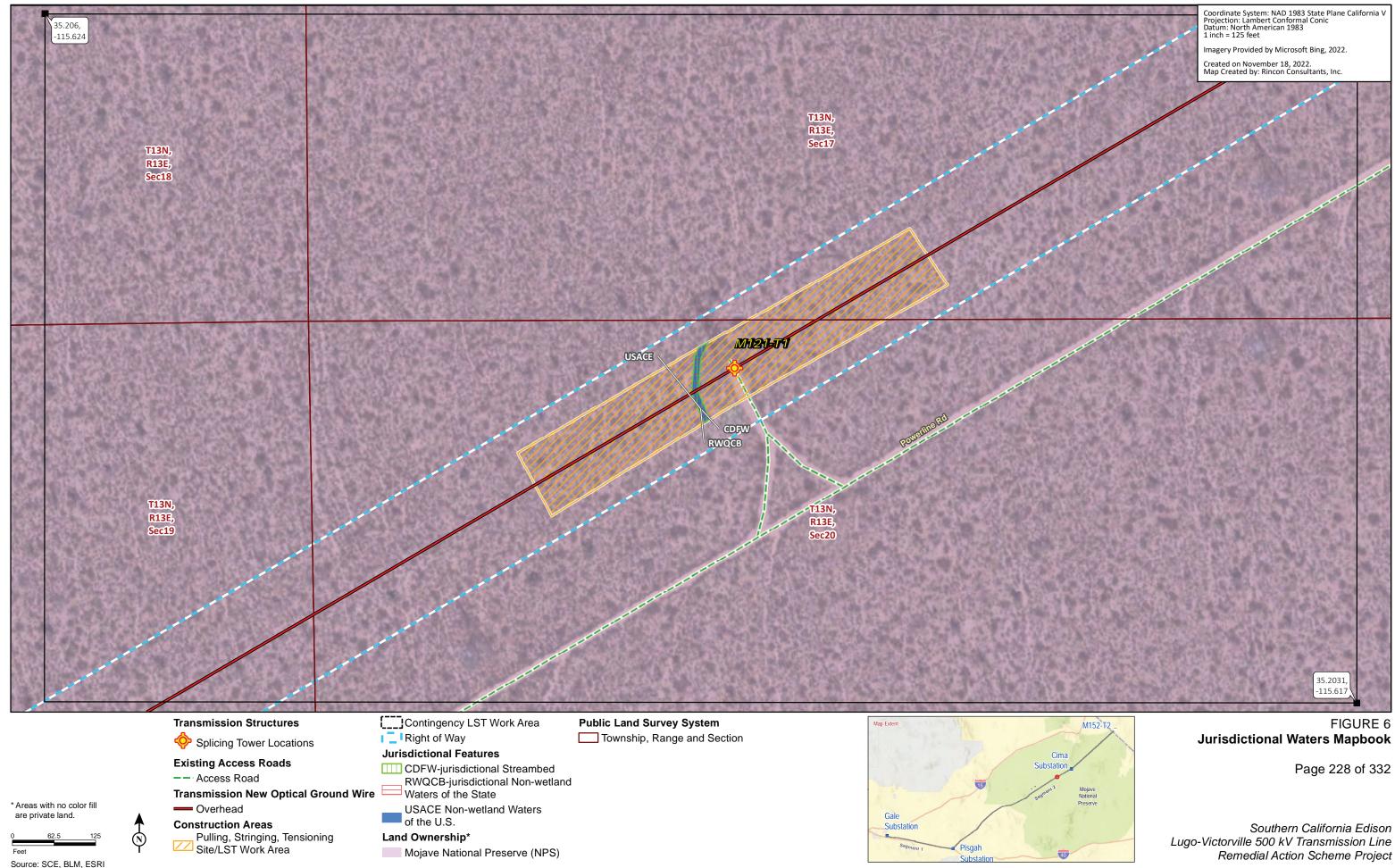


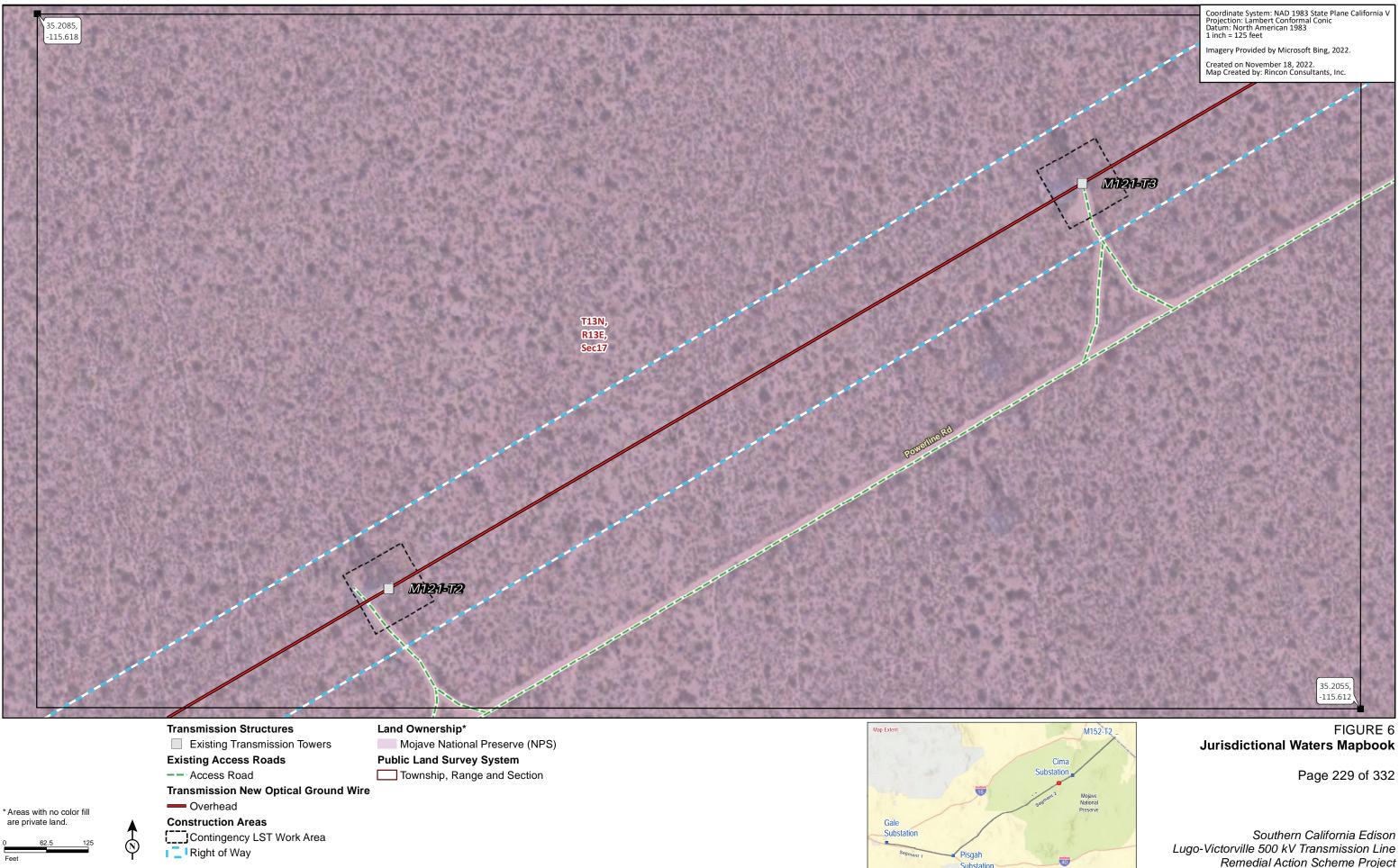
FIGURE 6 **Jurisdictional Waters Mapbook** 

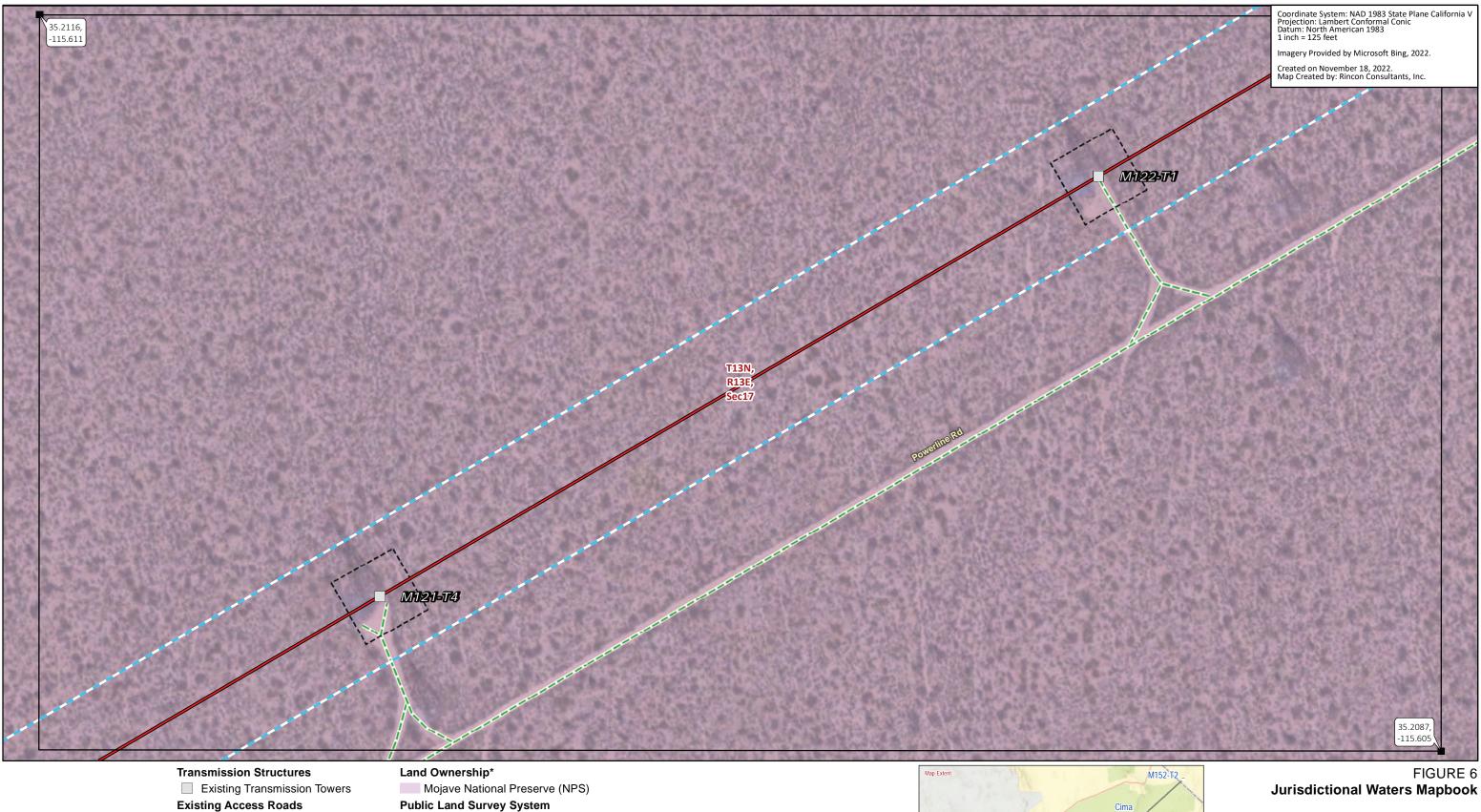
Page 226 of 332











- Public Land Survey System Township, Range and Section
- **Transmission New Optical Ground Wire**
- Overhead

-- Access Road

- **Construction Areas**
- Contingency LST Work Area
- Right of Way

\* Areas with no color fill

are private land.

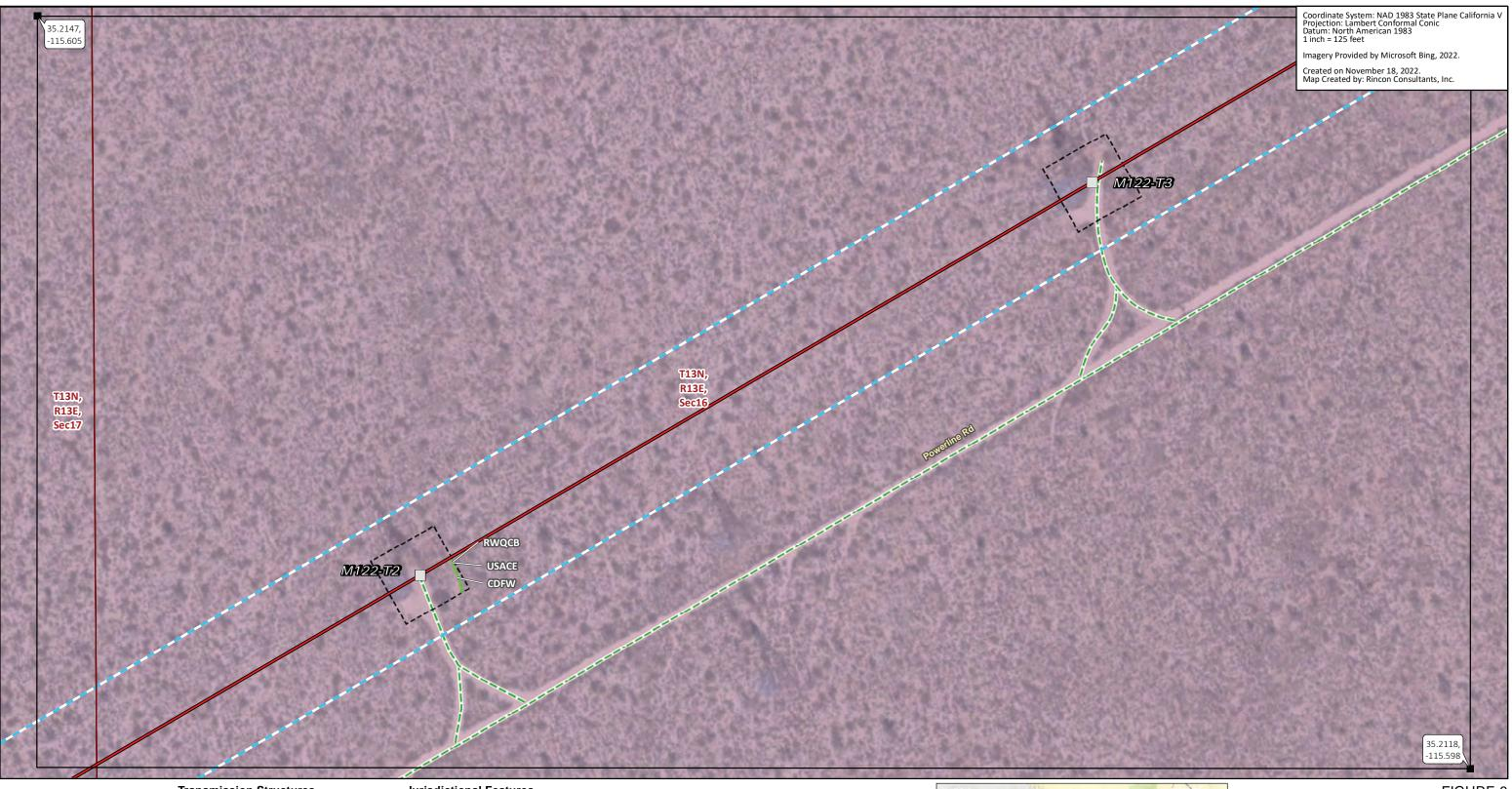
Fee

Source: SCE, BLM, ESRI

(



Page 230 of 332





- Transmission New Optical Ground Wire USAGE No. of the U.S.
- Overhead **Construction Areas**
- Contingency LST Work Area
- Right of Way

Source: SCE, BLM, ESRI

(

are private land.

Fee

# **Jurisdictional Features**

- CDFW-jurisdictional Streambed RWQCB-jurisdictional Non-wetland
- Waters of the State
- USACE Non-wetland Waters

# Land Ownership\*

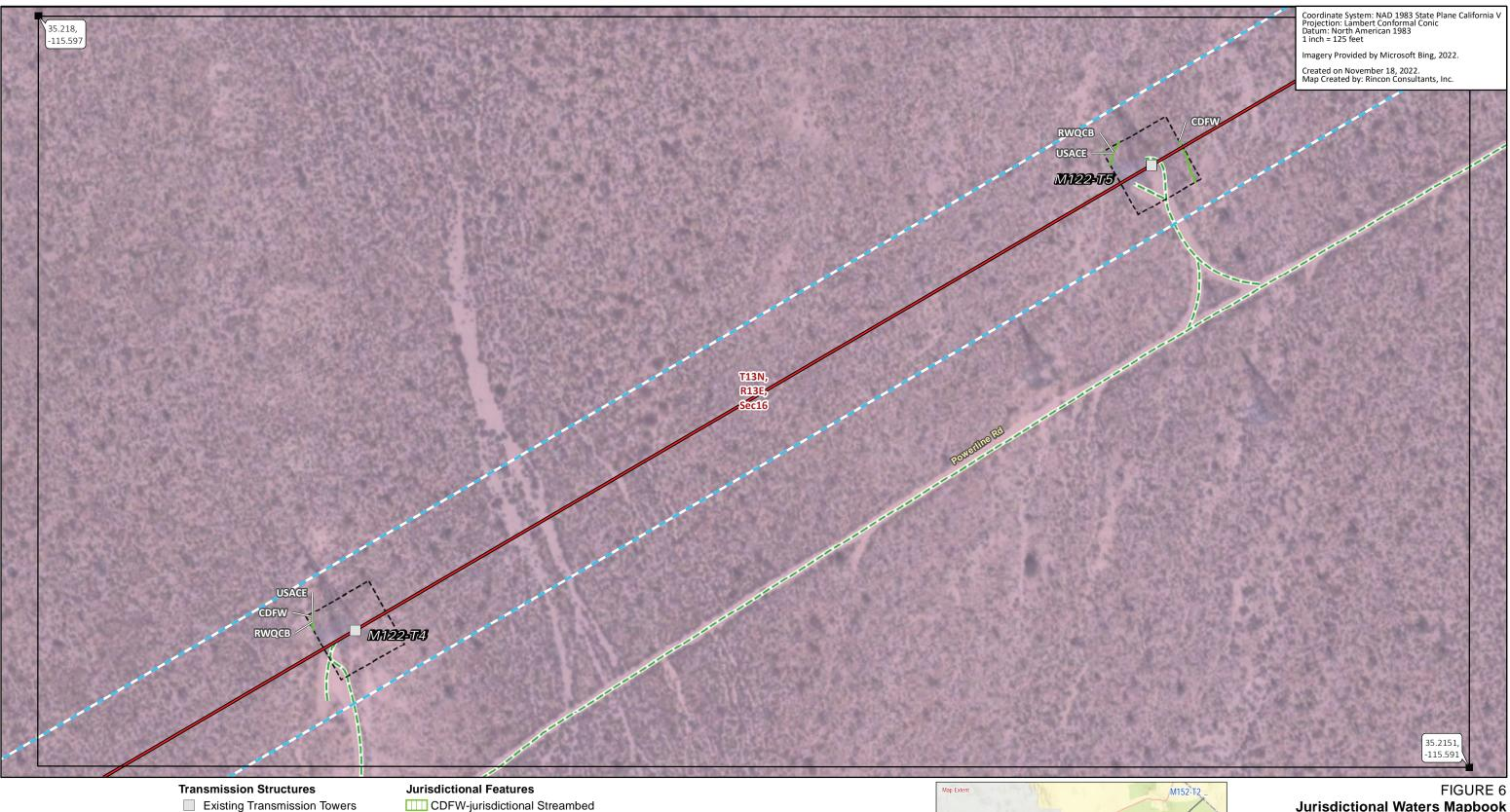
- Mojave National Preserve (NPS)
- Public Land Survey System
- Township, Range and Section



FIGURE 6 **Jurisdictional Waters Mapbook** 

Page 231 of 332





- Existing Transmission Towers
- **Existing Access Roads**
- -- Access Road

Source: SCE, BLM, ESRI

are private land.

- Transmission New Optical Ground Wire USAGE No. of the U.S.
- Overhead
- **Construction Areas**
- Contingency LST Work Area
- Right of Way

(

- RWQCB-jurisdictional Non-wetland
  - Waters of the State
  - USACE Non-wetland Waters

# Land Ownership\*

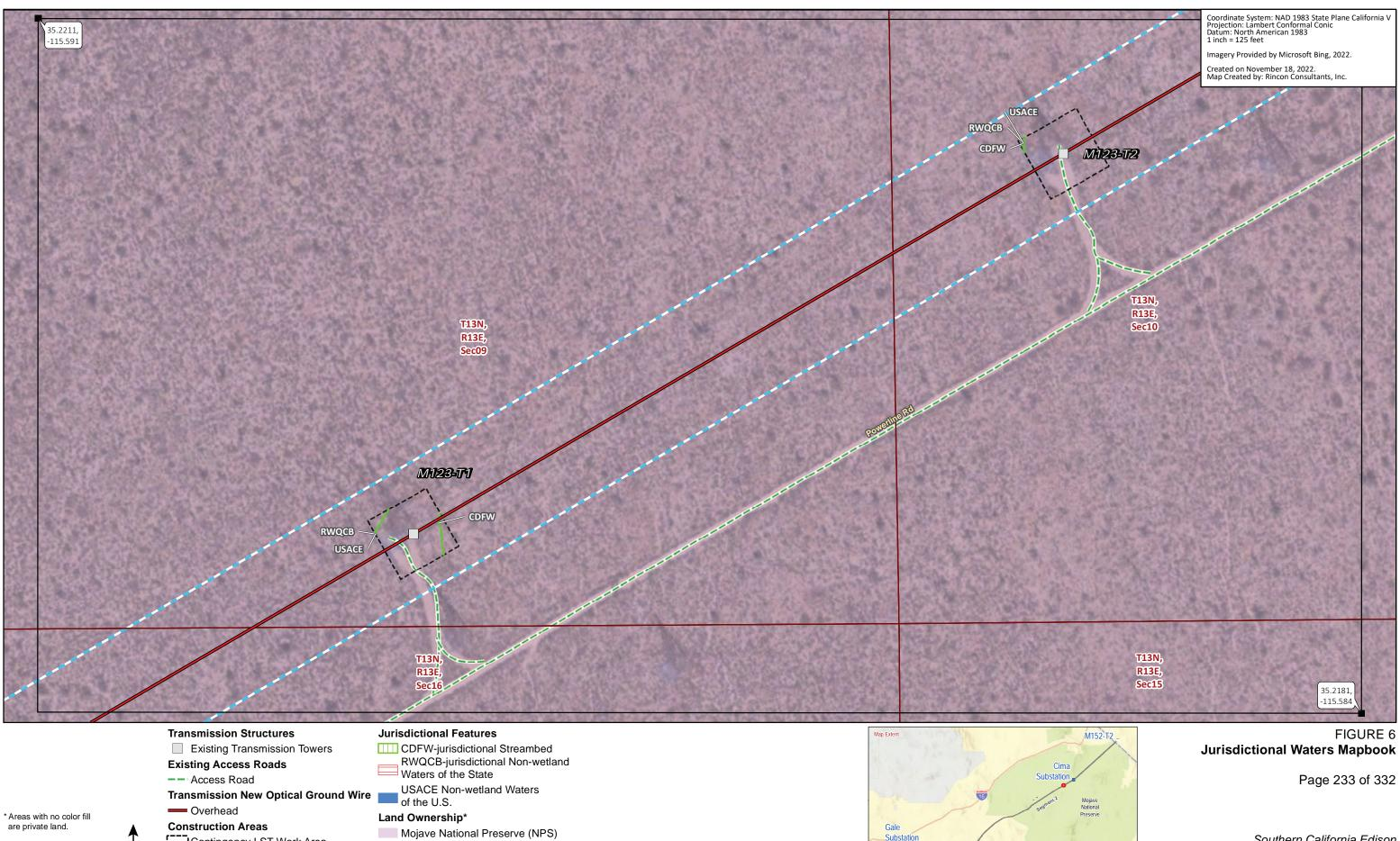
- Mojave National Preserve (NPS)
- Public Land Survey System
- Township, Range and Section



**Jurisdictional Waters Mapbook** 

Page 232 of 332





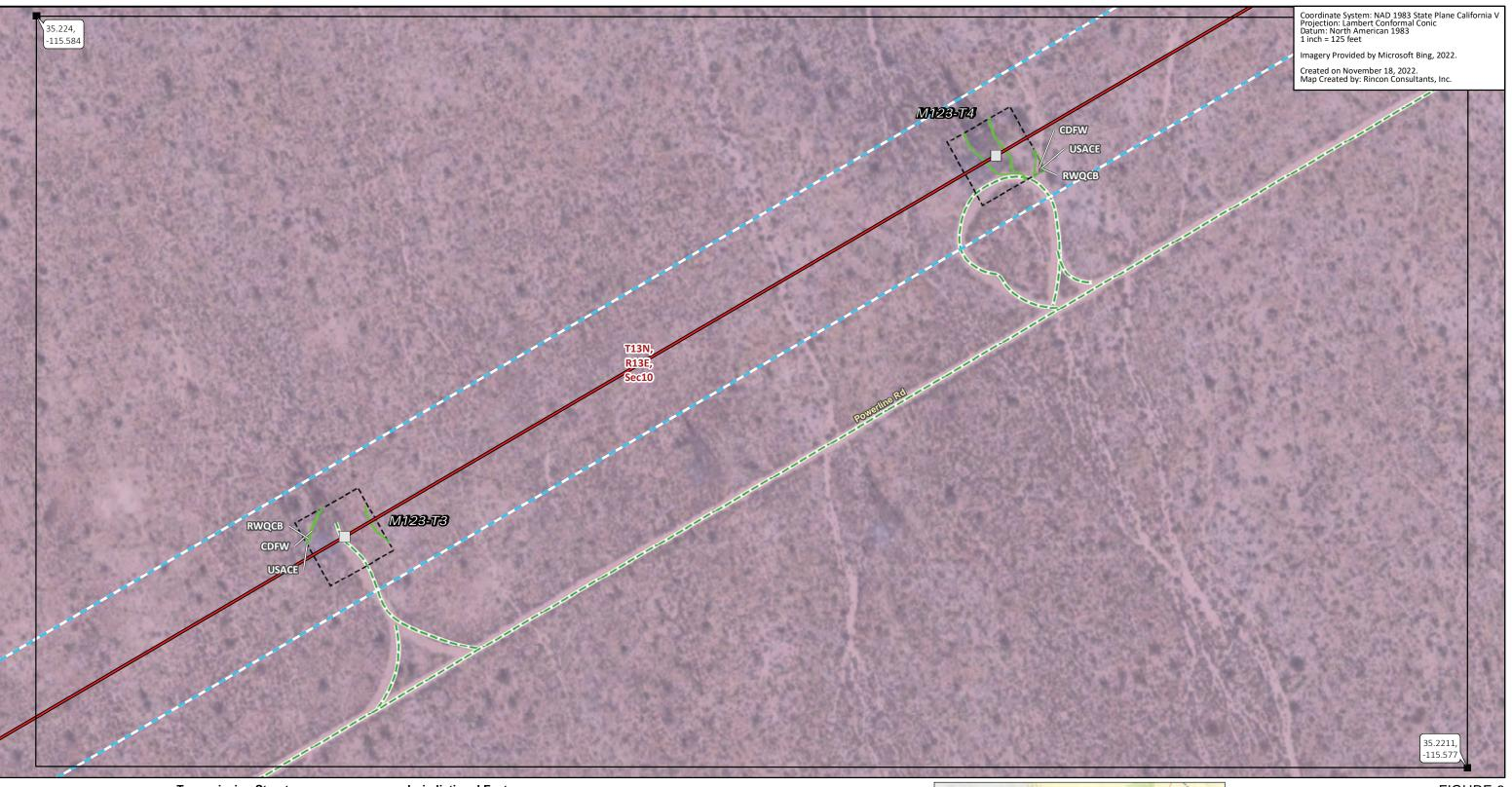
- Fee Source: SCE, BLM, ESRI

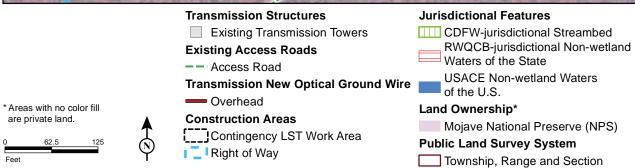
(

- Contingency LST Work Area Right of Way
- Public Land Survey System Township, Range and Section

Pisgah Subst

40





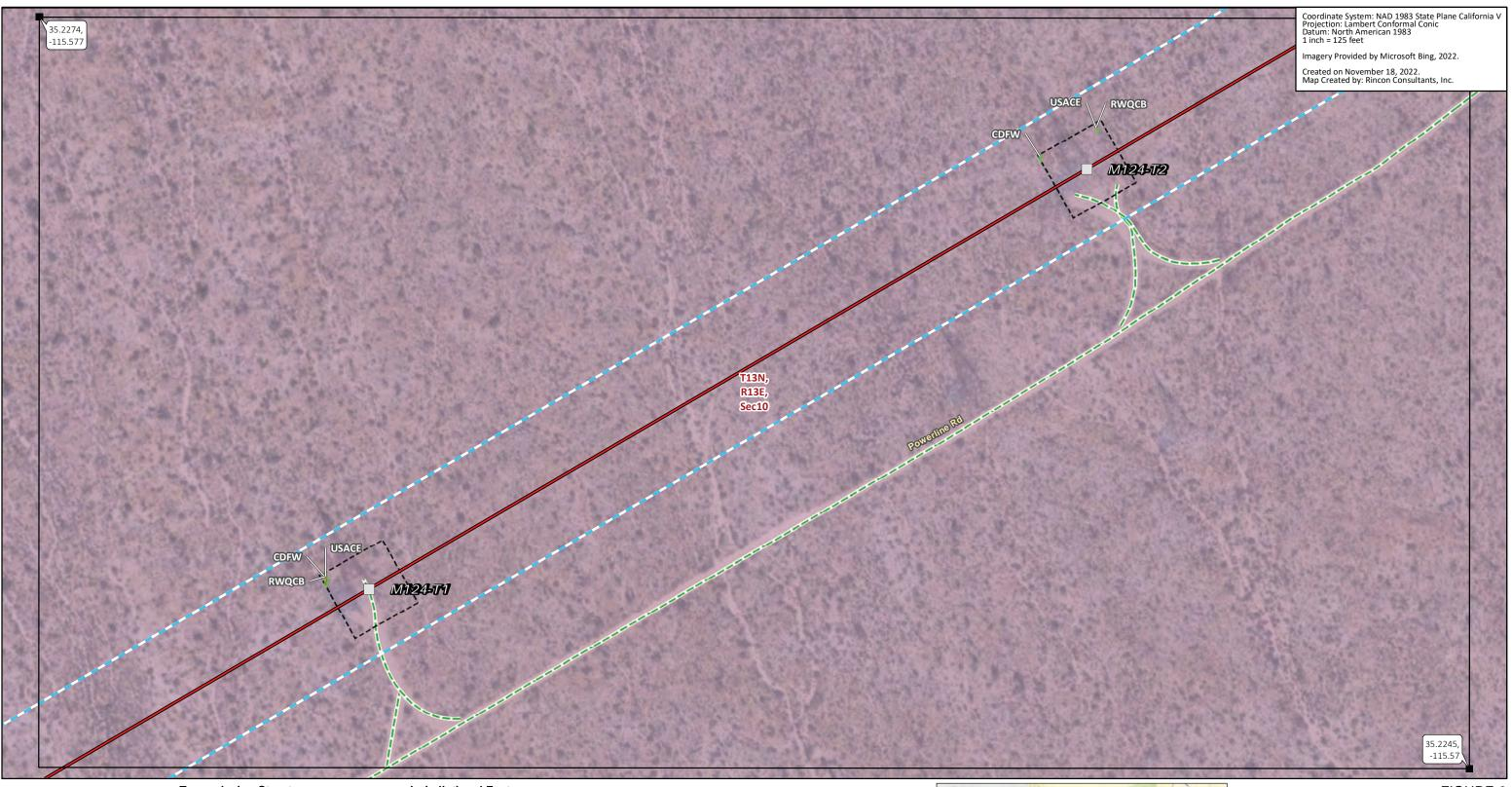


are private land.

FIGURE 6 **Jurisdictional Waters Mapbook** 

Page 234 of 332





# Transmission Structures Existing Transmission Towers

- Existing Access Roads
- -- Access Road

\* Areas with no color fill

Source: SCE, BLM, ESRI

are private land.

Fee

- Transmission New Optical Ground Wire USACE No. of the U.S.
- ---- Overhead
- Construction Areas
- Contingency LST Work Area
- Right of Way

# Jurisdictional Features

- CDFW-jurisdictional Streambed
- RWQCB-jurisdictional Non-wetland Waters of the State
- USACE Non-wetland Waters

# Land Ownership\*

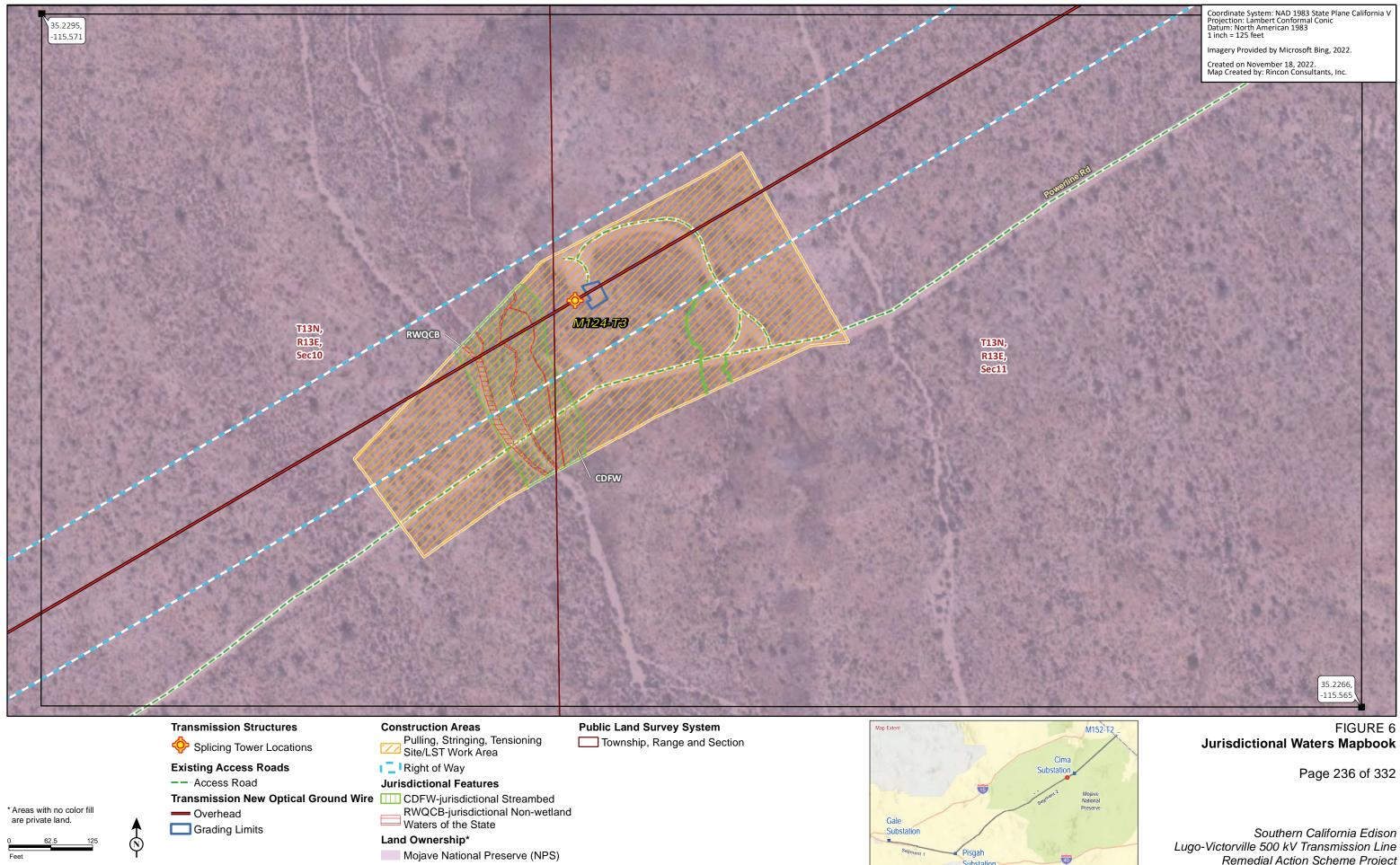
- Mojave National Preserve (NPS)
- Public Land Survey System
- Township, Range and Section

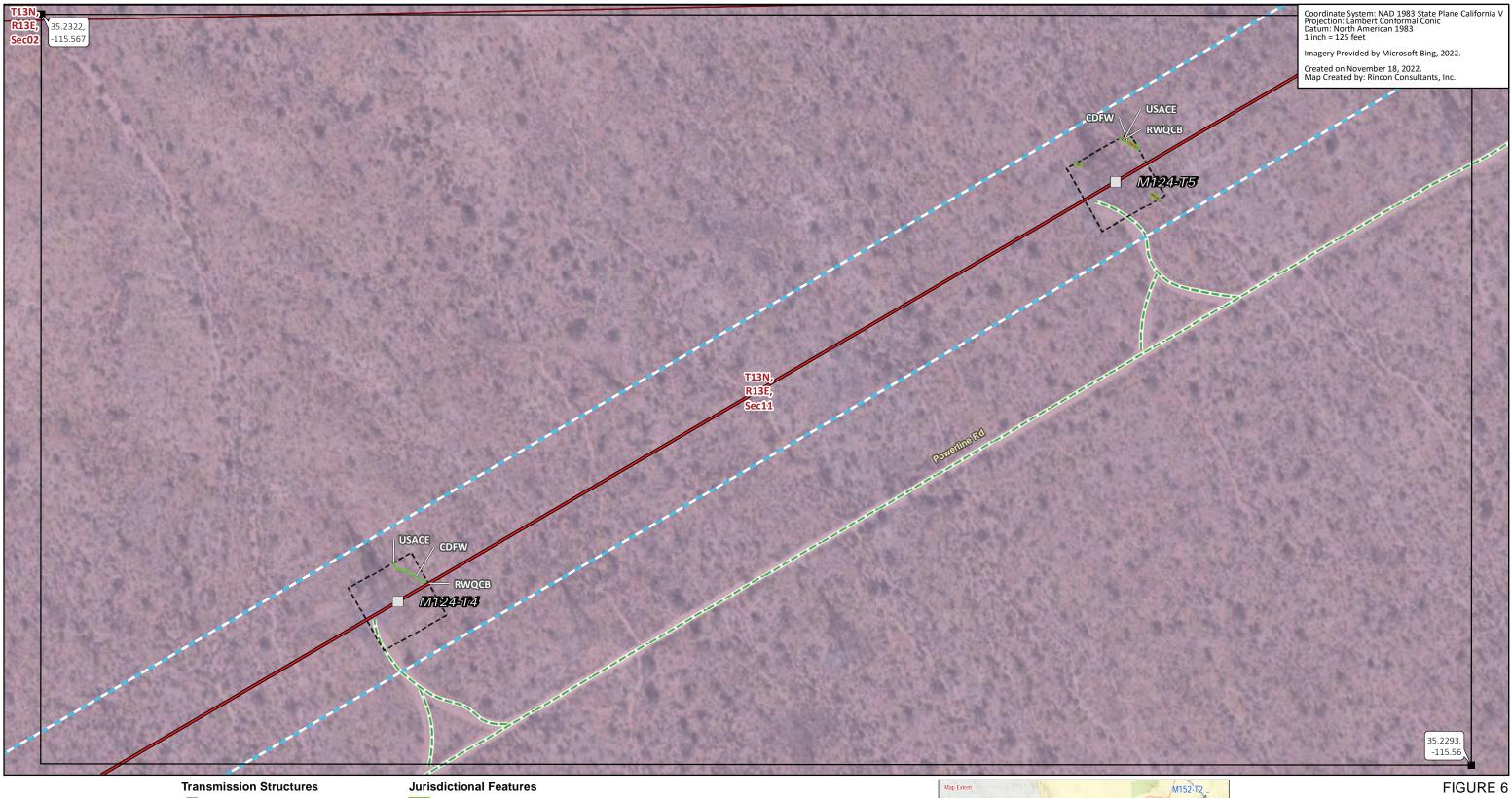


FIGURE 6 Jurisdictional Waters Mapbook

Page 235 of 332







- Existing Transmission Towers
- **Existing Access Roads** -- Access Road

Source: SCE, BLM, ESRI

are private land.

Fee

- Transmission New Optical Ground Wire USAGE No. of the U.S.
- Overhead
- **Construction Areas**
- Contingency LST Work Area
- Right of Way

- CDFW-jurisdictional Streambed
- RWQCB-jurisdictional Non-wetland Waters of the State
- USACE Non-wetland Waters

# Land Ownership\*

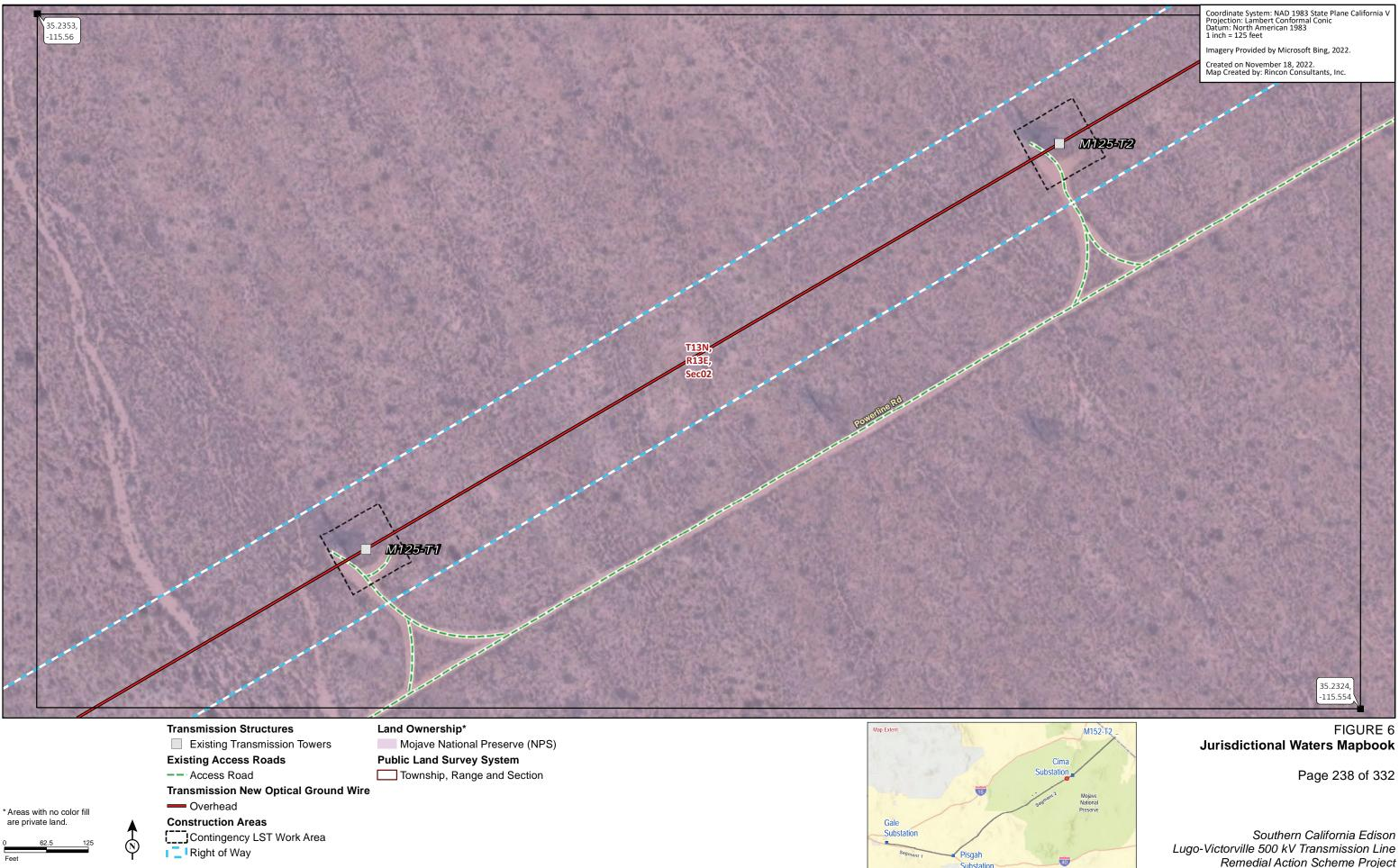
- Mojave National Preserve (NPS)
- Public Land Survey System
- Township, Range and Section




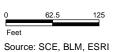
**Jurisdictional Waters Mapbook** 

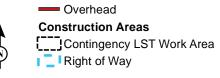
Page 237 of 332

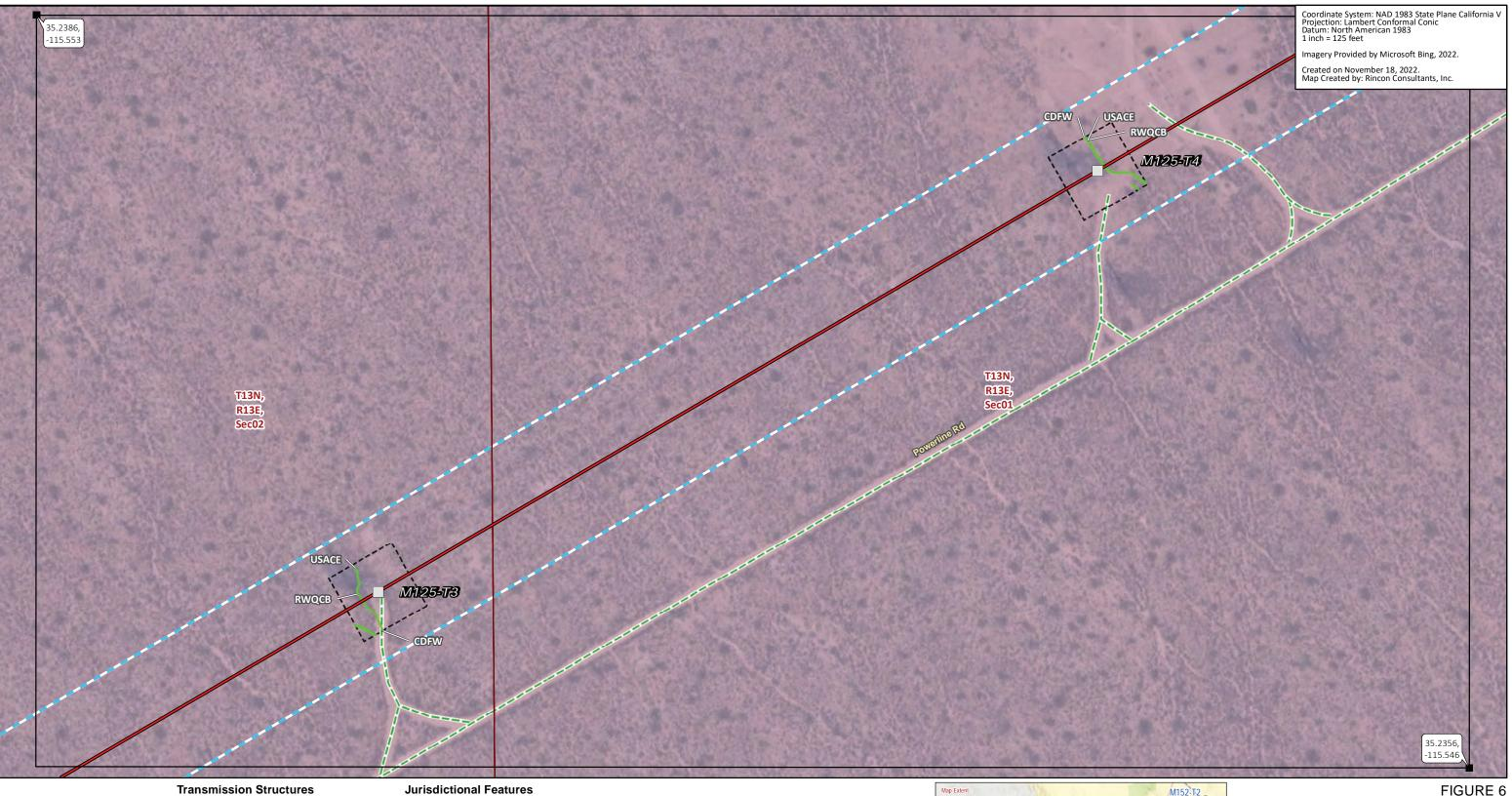












- Existing Transmission Towers **Existing Access Roads** -- Access Road Transmission New Optical Ground Wire USAGE No. of the U.S. - Overhead **Construction Areas** 
  - Contingency LST Work Area
  - Right of Way

\* Areas with no color fill

Source: SCE, BLM, ESRI

are private land.

Fee

# CDFW-jurisdictional Streambed

- RWQCB-jurisdictional Non-wetland
- Waters of the State
- **USACE** Non-wetland Waters

# Land Ownership\*

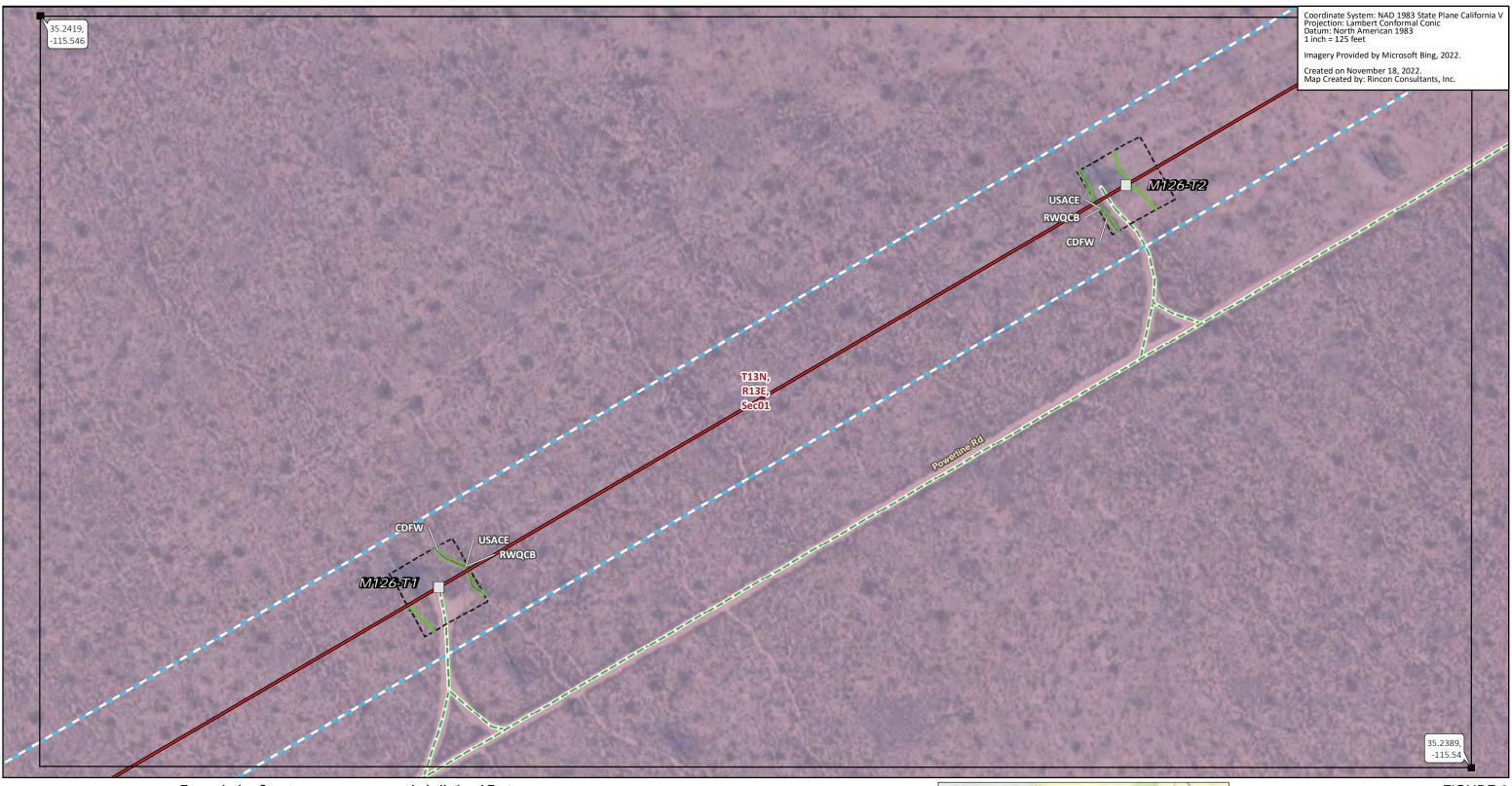
- Mojave National Preserve (NPS)
- Public Land Survey System
- Township, Range and Section

Map Extent Gale Substatio Pisgah Subst

FIGURE 6 **Jurisdictional Waters Mapbook** 

Page 239 of 332





# **Transmission Structures**

- Existing Transmission Towers
- **Existing Access Roads**

\* Areas with no color fill

Source: SCE, BLM, ESRI

 $(\mathfrak{P})$ 

are private land.

Fee

- -- Access Road
- Transmission New Optical Ground Wire USAGE No. of the U.S. - Overhead
- **Construction Areas**
- Contingency LST Work Area
- Right of Way

# **Jurisdictional Features**

- CDFW-jurisdictional Streambed RWQCB-jurisdictional Non-wetland
- Waters of the State
- USACE Non-wetland Waters

# Land Ownership\*

- Mojave National Preserve (NPS)
- Public Land Survey System
- Township, Range and Section



FIGURE 6 **Jurisdictional Waters Mapbook** 

Page 240 of 332

