



Source: SCE, BLM, ESRI

-- Access Road

Overhead

Construction Areas

Contingency LST Work Area

Right of Way

Waters of the State

Transmission New Optical Ground Wire USACE Non-wetland Waters of the U.S.

Land Ownership*

Mojave National Preserve (NPS)

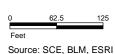
Public Land Survey System

Township, Range and Section



Page 281 of 332





Overhead **Construction Areas** Contingency LST Work Area Right of Way

-- Access Road

RWQCB-jurisdictional Non-wetland Waters of the State

Transmission New Optical Ground Wire USAGE No. of the U.S. **USACE Non-wetland Waters**

Land Ownership*

Mojave National Preserve (NPS)

Public Land Survey System

Township, Range and Section



Page 282 of 332



-- Access Road

Construction Areas

Right of Way

Contingency LST Work Area

Overhead



Source: SCE, BLM, ESRI

RWQCB-jurisdictional Non-wetland

Waters of the State

USACE Non-wetland Waters

Transmission New Optical Ground Wire USAGE No. of the U.S.

Land Ownership*

Mojave National Preserve (NPS)

Public Land Survey System

Township, Range and Section



Page 283 of 332



-- Access Road

Construction Areas

Right of Way

Contingency LST Work Area

Overhead



Feet Source: SCE, BLM, ESRI Waters of the State

Transmission New Optical Ground Wire USACE Non-wetland Waters of the U.S.

Land Ownership*

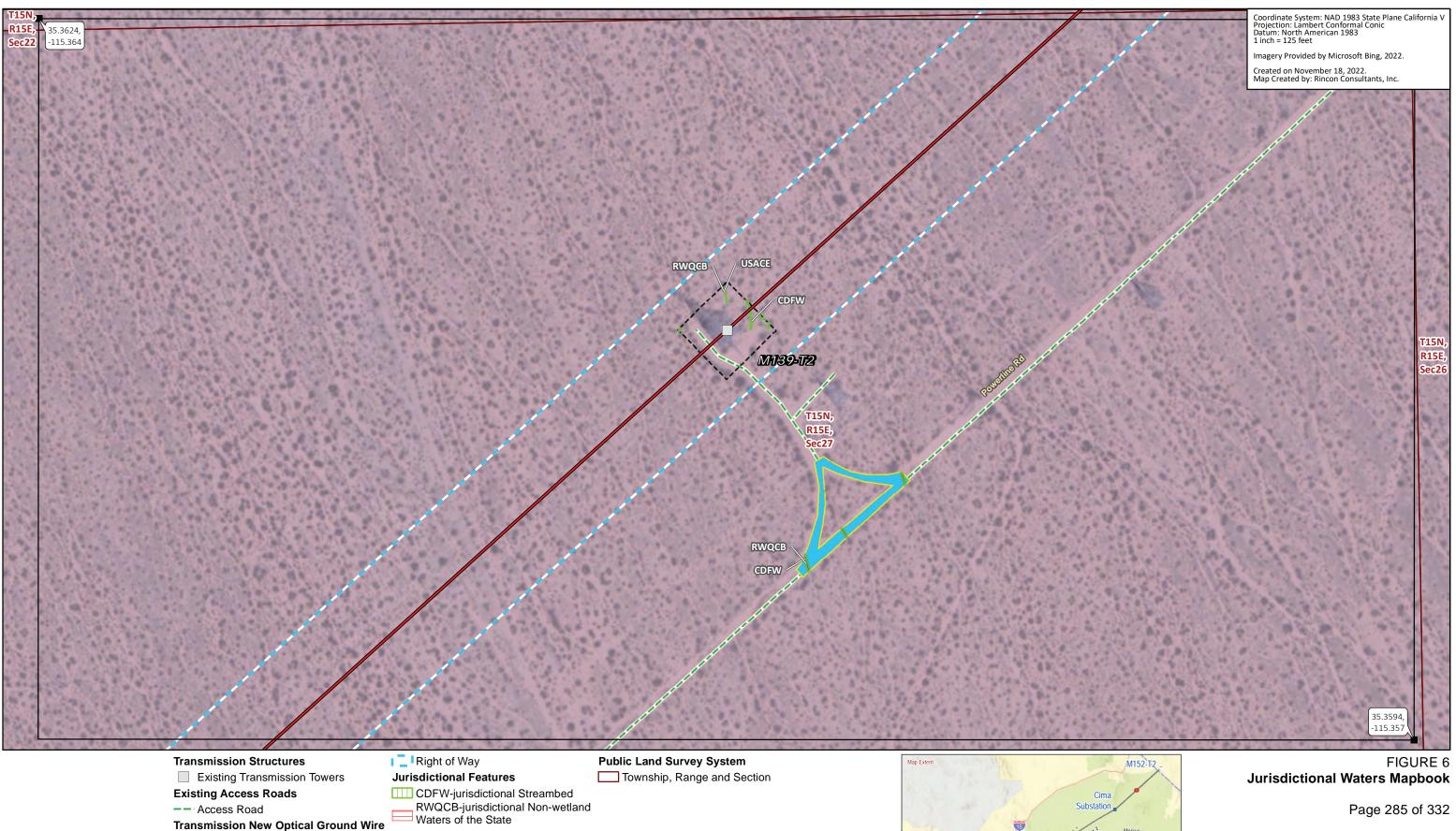
Mojave National Preserve (NPS)

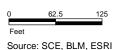
Public Land Survey System

Township, Range and Section



Page 284 of 332





Construction Areas Helicopter Landing Zone Contingency LST Work Area

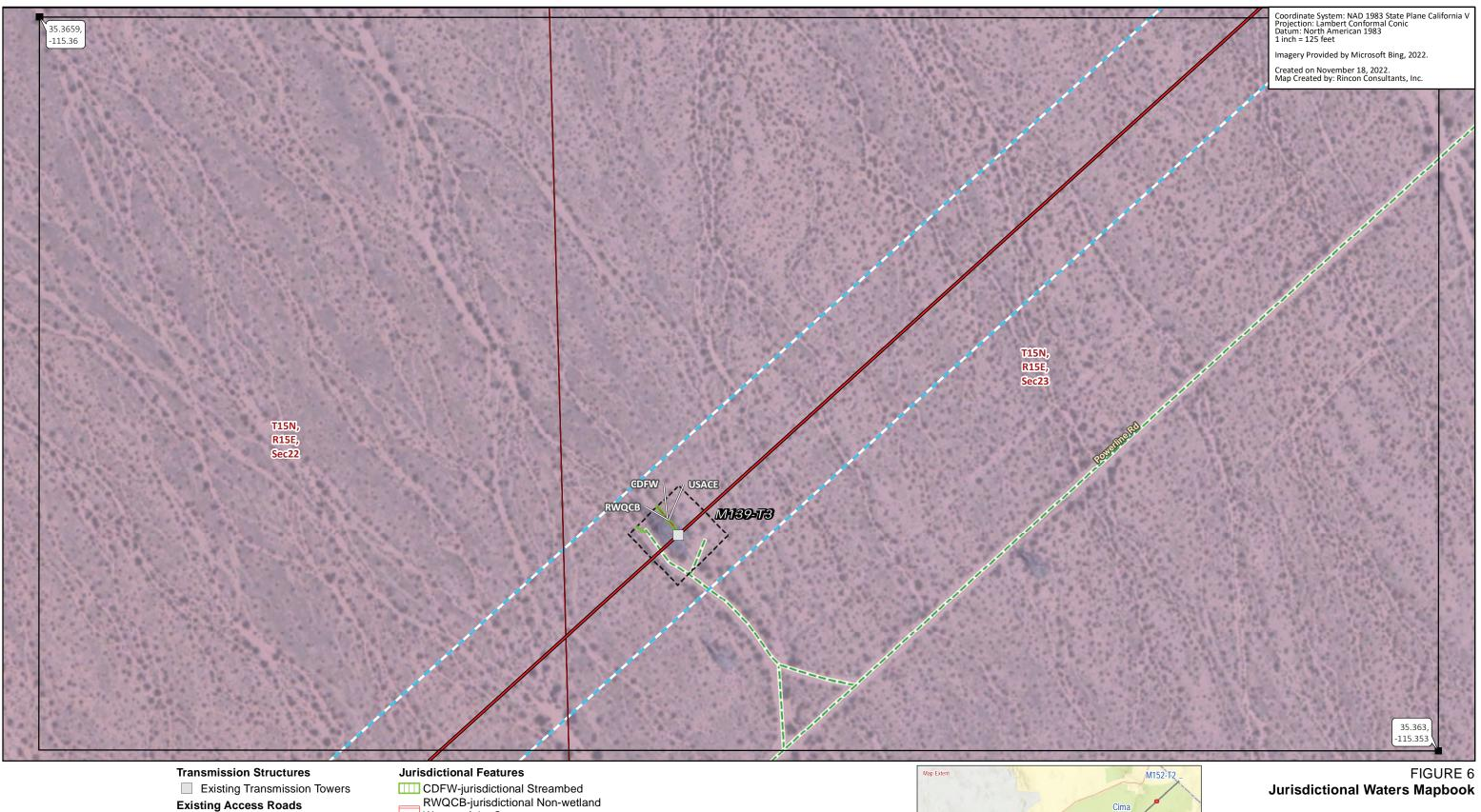
Overhead

- USACE Non-wetland Waters of the U.S.

Land Ownership*

Mojave National Preserve (NPS)





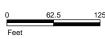
-- Access Road

Construction Areas

Right of Way

Contingency LST Work Area

Overhead



Source: SCE, BLM, ESRI

RWQCB-jurisdictional Non-wetland

Waters of the State

Transmission New Optical Ground Wire USAGE No. of the U.S. **USACE Non-wetland Waters**

Land Ownership*

Mojave National Preserve (NPS)

Public Land Survey System

Township, Range and Section



Page 286 of 332



-- Access Road

Construction Areas

Right of Way

Contingency LST Work Area

Overhead



Source: SCE, BLM, ESRI

Waters of the State

Transmission New Optical Ground Wire USAGE No. of the U.S. **USACE Non-wetland Waters**

Land Ownership*

Mojave National Preserve (NPS)

Public Land Survey System

Township, Range and Section



Page 287 of 332





Source: SCE, BLM, ESRI

Overhead **Construction Areas**

-- Access Road

Contingency LST Work Area Right of Way

Waters of the State

Transmission New Optical Ground Wire USACE Non-wetland Waters of the U.S.

Land Ownership*

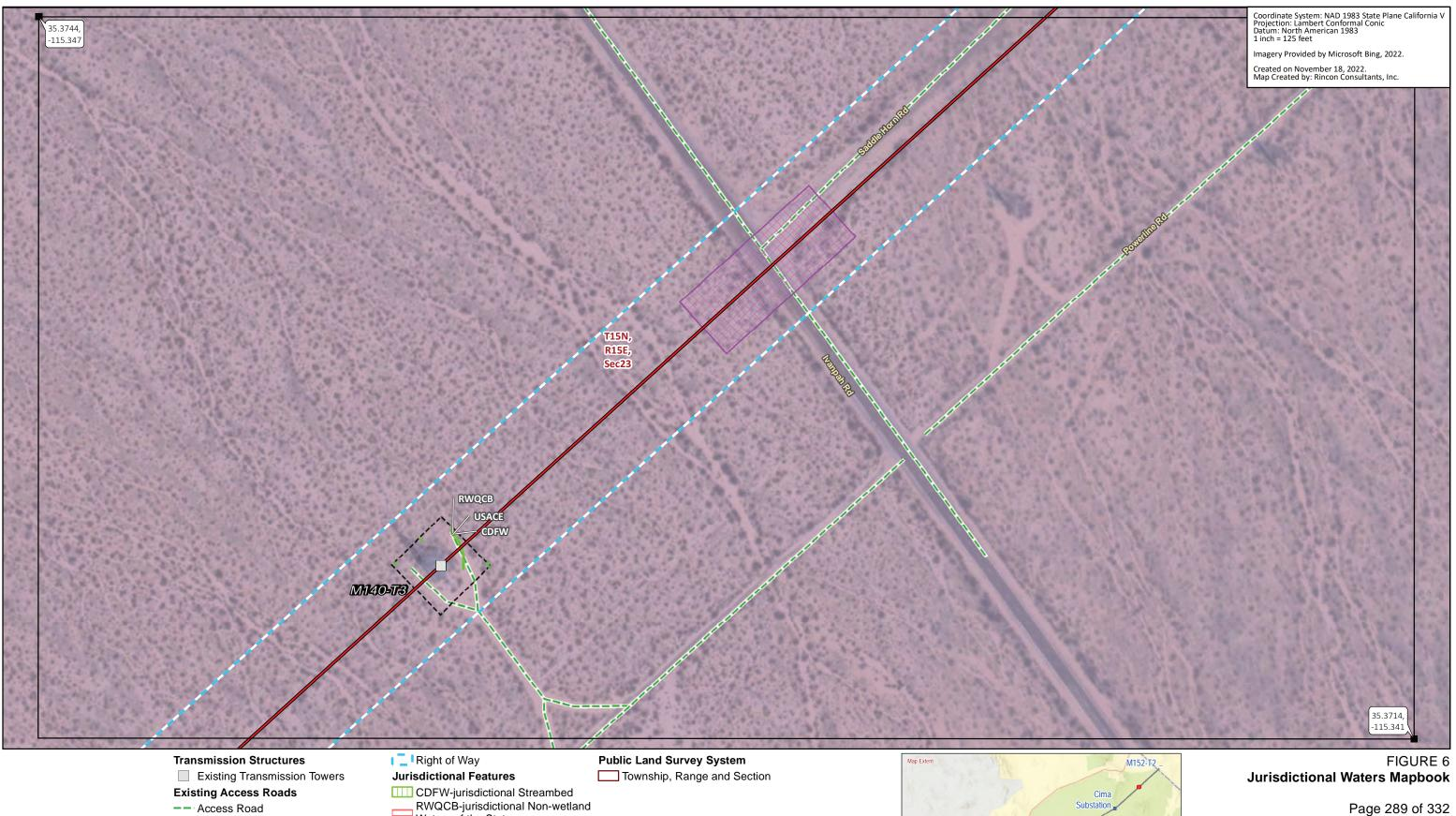
Mojave National Preserve (NPS)

Public Land Survey System

Township, Range and Section



Page 288 of 332





Source: SCE, BLM, ESRI

Transmission New Optical Ground Wire

Overhead

Construction Areas

Suard Structure Contingency LST Work Area

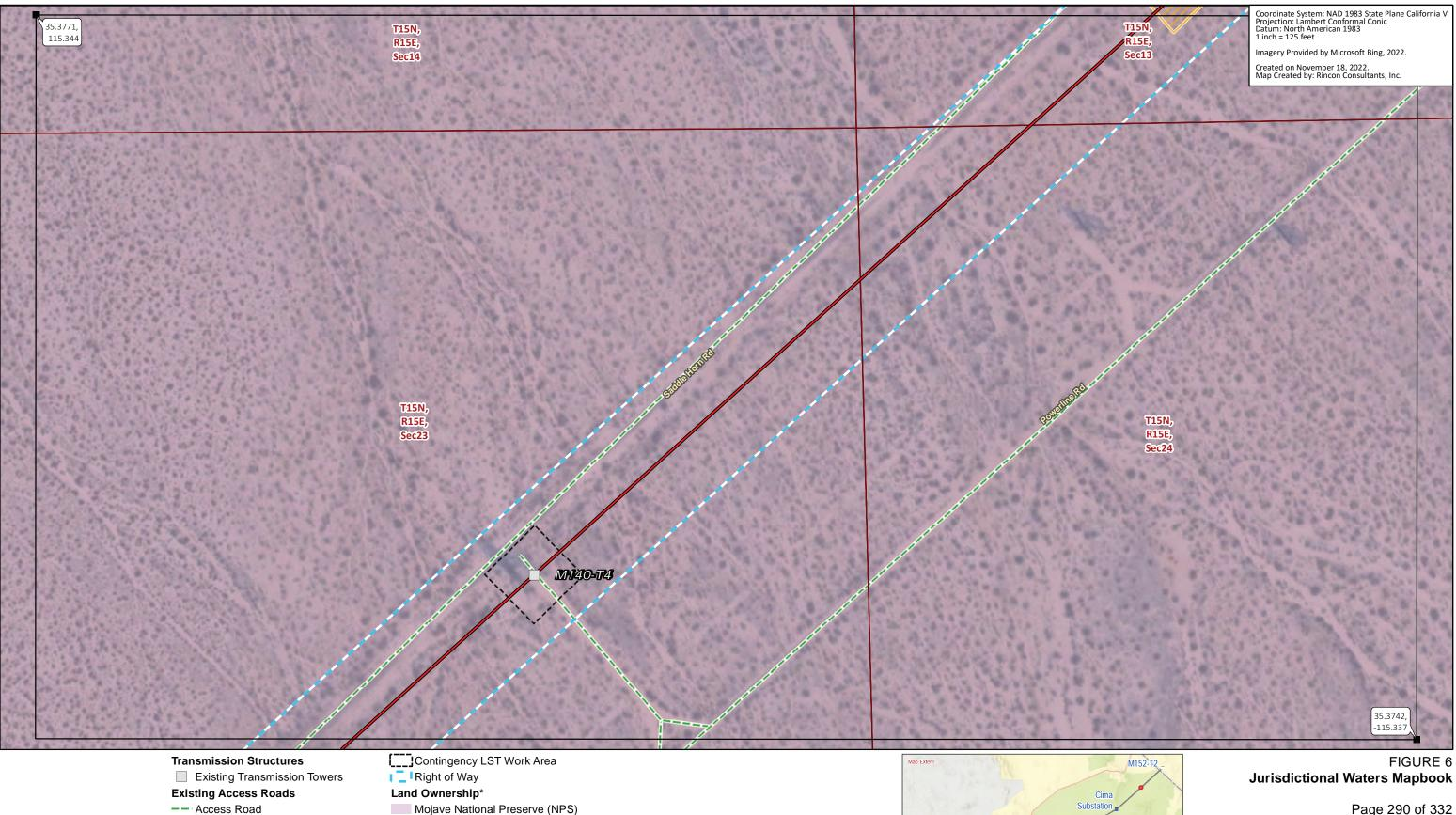
RWQCB-jurisdictional Non-wetland Waters of the State

USACE Non-wetland Waters of the U.S.

Land Ownership*

Mojave National Preserve (NPS)







Construction Areas Pulling, Stringing, Tensioning

Site/LST Work Area

Overhead

Mojave National Preserve (NPS)

Transmission New Optical Ground Wire Public Land Survey System

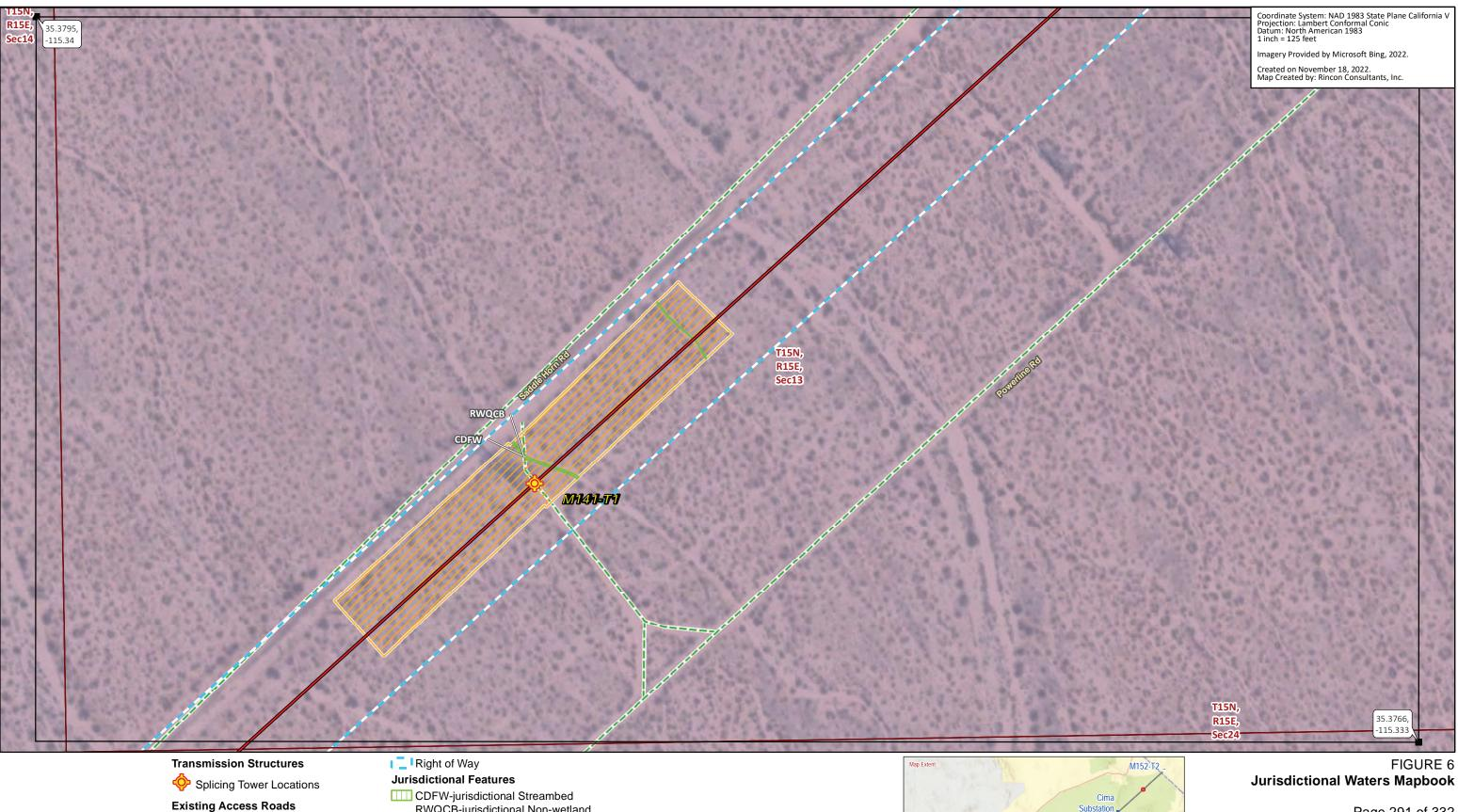


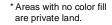


Page 290 of 332

Southern California Edison Lugo-Victorville 500 kV Transmission Line Remedial Action Scheme Project

Source: SCE, BLM, ESRI







Construction Areas

-- Access Road

Overhead

Pulling, Stringing, Tensioning Site/LST Work Area

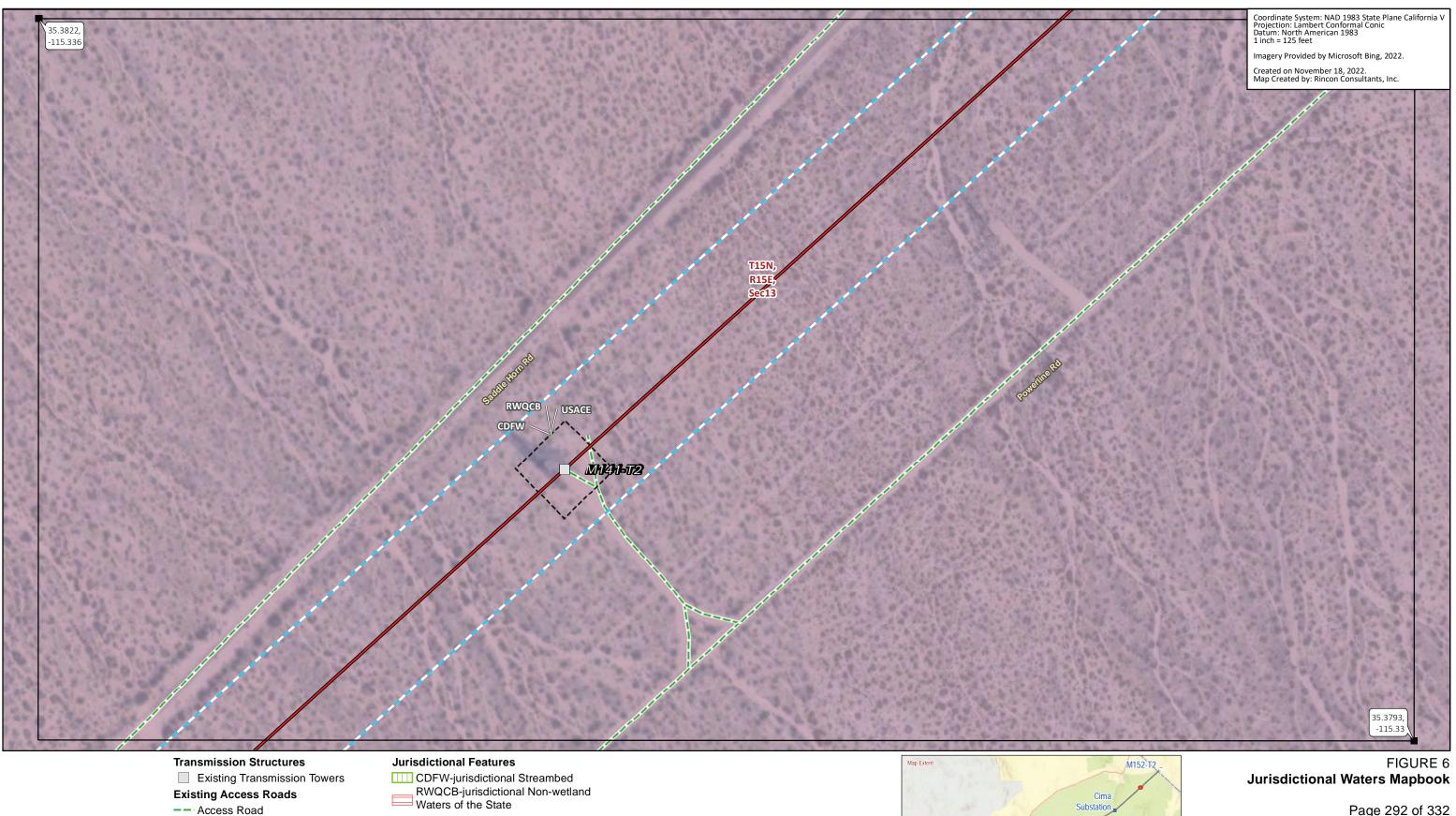
- CDFW-jurisdictional Streambed
- RWQCB-jurisdictional Non-wetland Waters of the State

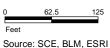
Transmission New Optical Ground Wire Land Ownership*

- Mojave National Preserve (NPS)
- **Public Land Survey System**
- Township, Range and Section



Page 291 of 332





Overhead

Construction Areas Contingency LST Work Area Right of Way

Waters of the State

Transmission New Optical Ground Wire USAGE No. of the U.S. **USACE Non-wetland Waters**

Land Ownership*

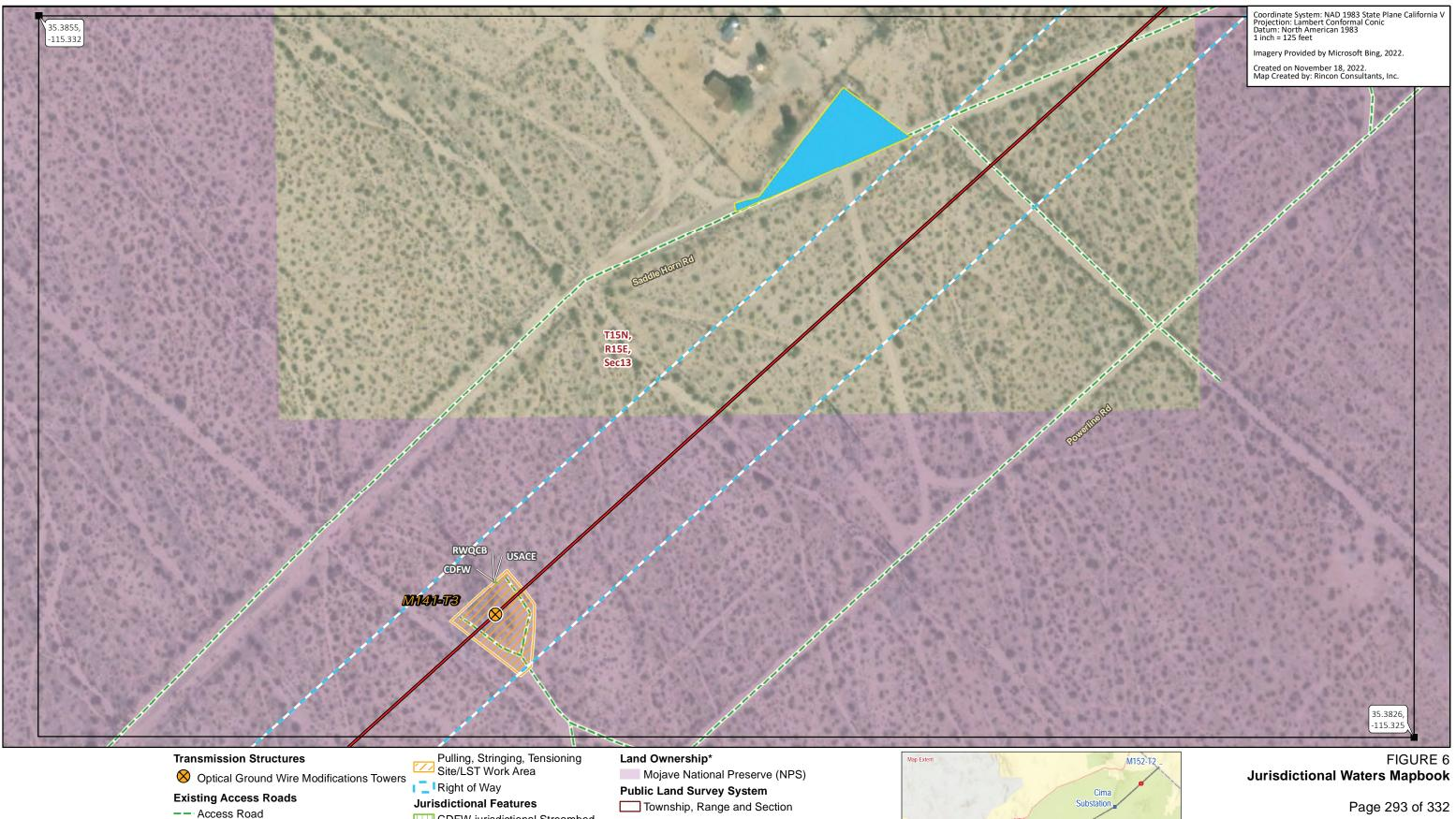
Mojave National Preserve (NPS)

Public Land Survey System

Township, Range and Section



Page 292 of 332





Helicopter Landing Zone

Construction Areas

Overhead

Transmission New Optical Ground Wire

- CDFW-jurisdictional Streambed
- RWQCB-jurisdictional Non-wetland Waters of the State
- USACE Non-wetland Waters of the U.S.

Township, Range and Section





-- Access Road

Construction Areas

Right of Way

Contingency LST Work Area

Overhead



Source: SCE, BLM, ESRI

Waters of the State

Transmission New Optical Ground Wire USAGE No. of the U.S. **USACE Non-wetland Waters**

Land Ownership*

Mojave National Preserve (NPS)

Public Land Survey System

Township, Range and Section



Page 294 of 332



-- Access Road

Construction Areas

Right of Way

Contingency LST Work Area

Overhead



Source: SCE, BLM, ESRI

RWQCB-jurisdictional Non-wetland Waters of the State

Transmission New Optical Ground Wire USAGE No. of the U.S. **USACE Non-wetland Waters**

Land Ownership*

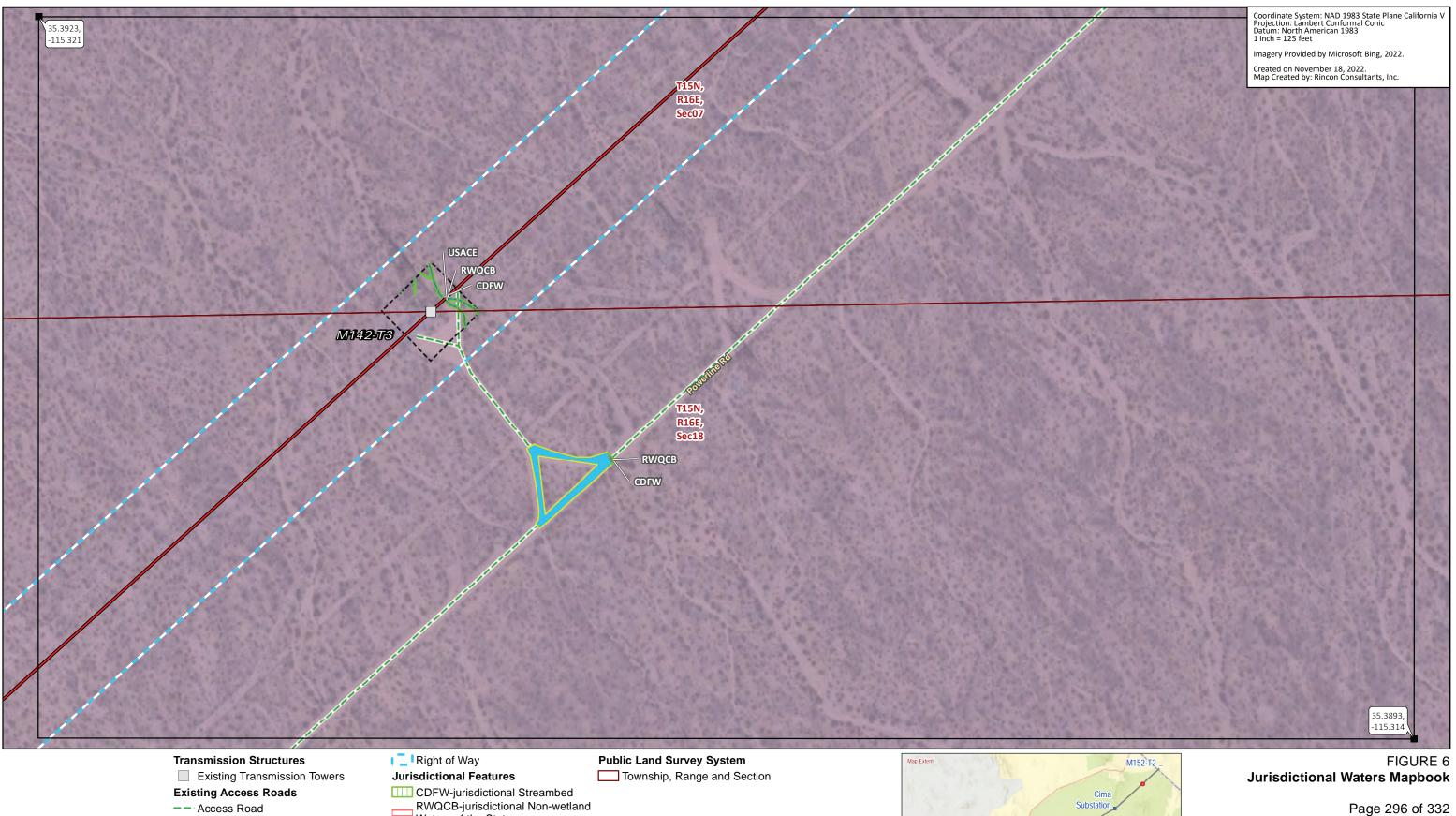
Mojave National Preserve (NPS)

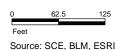
Public Land Survey System

Township, Range and Section



Page 295 of 332





Construction Areas

Overhead

Helicopter Landing Zone Contingency LST Work Area

Transmission New Optical Ground Wire

- RWQCB-jurisdictional Non-wetland Waters of the State
- USACE Non-wetland Waters of the U.S.

Land Ownership*

Mojave National Preserve (NPS)







Source: SCE, BLM, ESRI

-- Access Road

Construction Areas

Right of Way

Contingency LST Work Area

Overhead

RWQCB-jurisdictional Non-wetland

Waters of the State

Transmission New Optical Ground Wire USAGE No. of the U.S. **USACE Non-wetland Waters**

Land Ownership*

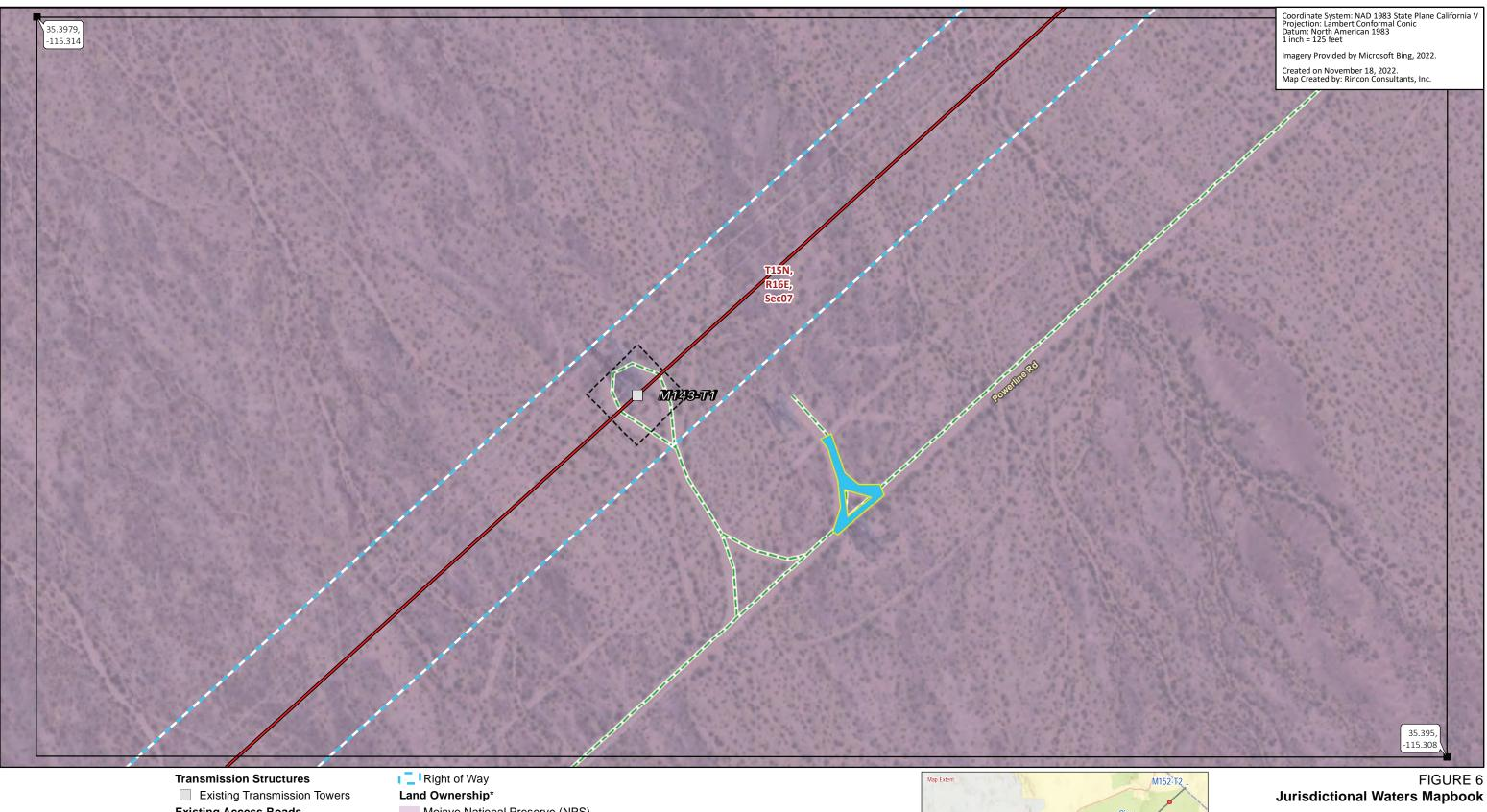
Mojave National Preserve (NPS)

Public Land Survey System

Township, Range and Section



Page 297 of 332



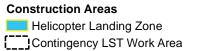


Feet
Source: SCE, BLM, ESRI

Existing Access Roads Mojave National Preserve (NPS)

-- Access Road Public Land Survey System

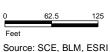
Transmission New Optical Ground Wire Township, Range and Section
— Overhead





Page 298 of 332





Construction Areas Contingency LST Work Area

-- Access Road

Overhead

Right of Way

Waters of the State

Transmission New Optical Ground Wire USAGE No. of the U.S. **USACE Non-wetland Waters**

Land Ownership*

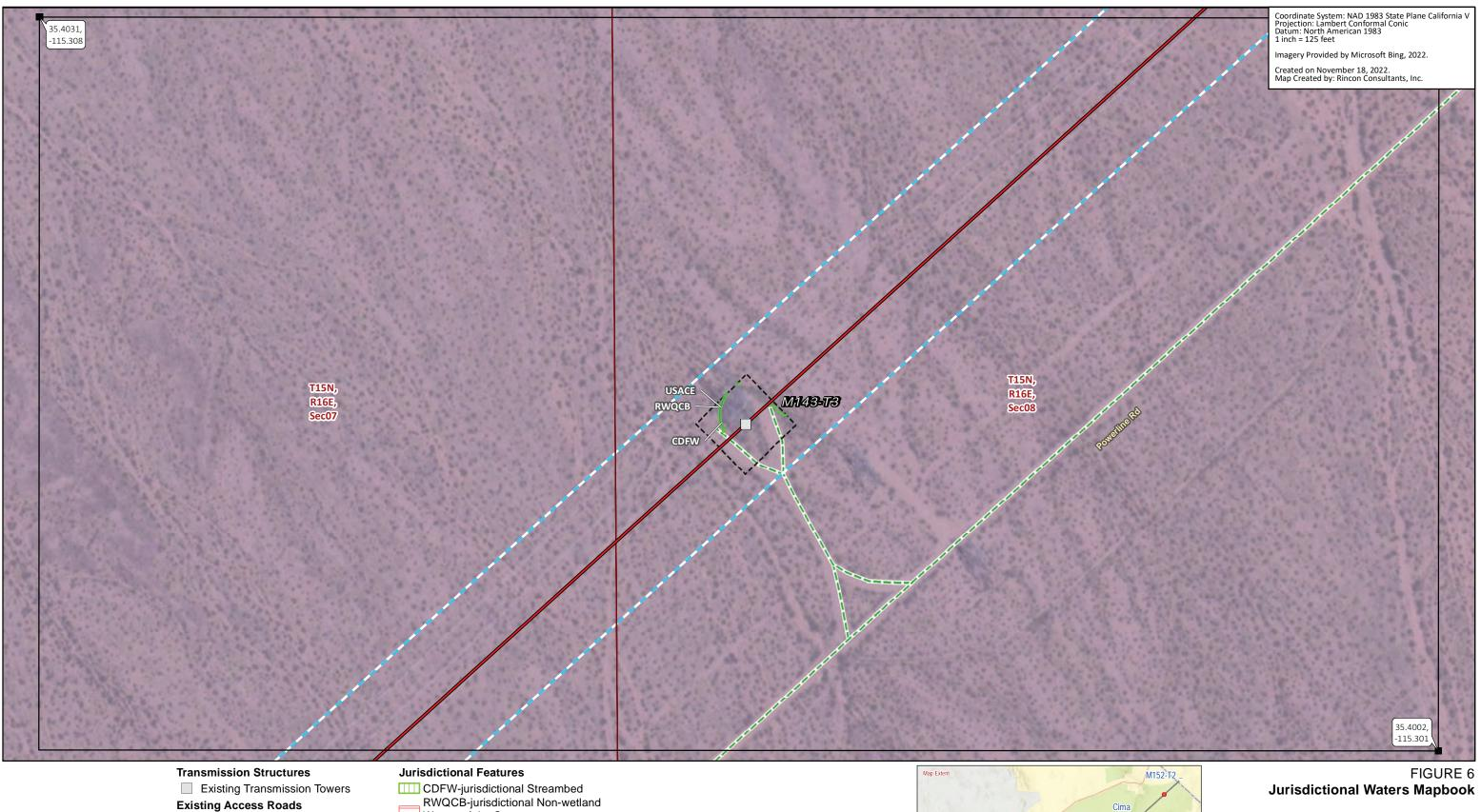
Mojave National Preserve (NPS)

Public Land Survey System

Township, Range and Section



Page 299 of 332



-- Access Road

Construction Areas

Right of Way

Contingency LST Work Area

Overhead



Source: SCE, BLM, ESRI

RWQCB-jurisdictional Non-wetland

Waters of the State

Transmission New Optical Ground Wire USAGE No. of the U.S. **USACE Non-wetland Waters**

Land Ownership*

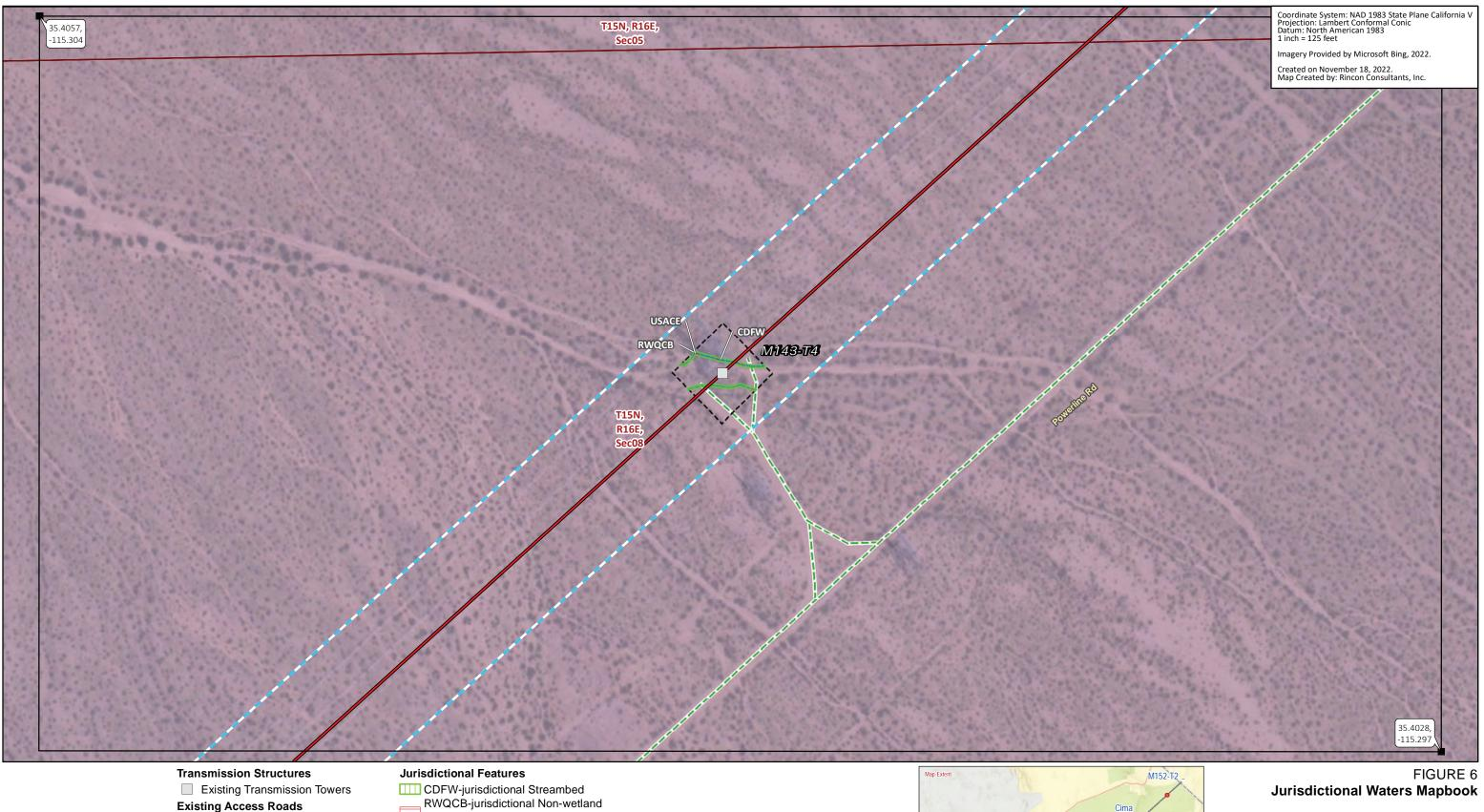
Mojave National Preserve (NPS)

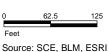
Public Land Survey System

Township, Range and Section



Page 300 of 332





Construction Areas Contingency LST Work Area

-- Access Road

Overhead

Right of Way

Waters of the State

Transmission New Optical Ground Wire USAGE No. of the U.S. **USACE Non-wetland Waters**

Land Ownership*

Mojave National Preserve (NPS)

Public Land Survey System

Township, Range and Section



Page 301 of 332





Source: SCE, BLM, ESRI

Existing Access Roads

-- Access Road

Transmission New Optical Ground Wire USAGE No. of the U.S.

Overhead

Construction Areas

Contingency LST Work Area Right of Way

Land Ownership* Mojave National Preserve (NPS)

Waters of the State

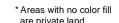
Public Land Survey System Township, Range and Section

USACE Non-wetland Waters



Page 302 of 332







Source: SCE, BLM, ESRI

- CDFW-jurisdictional Streambed **Existing Access Roads** RWQCB-jurisdictional Non-wetland
 - Waters of the State

Transmission New Optical Ground Wire Land Ownership*

Overhead Mojave National Preserve (NPS)

Construction Areas

Pulling, Stringing, Tensioning

-- Access Road

Site/LST Work Area

Public Land Survey System Township, Range and Section



Page 303 of 332





Source: SCE, BLM, ESRI

Construction Areas Contingency LST Work Area Right of Way

-- Access Road

Overhead

- RWQCB-jurisdictional Non-wetland Waters of the State
- Transmission New Optical Ground Wire USAGE No. of the U.S. **USACE Non-wetland Waters**

Land Ownership*

Mojave National Preserve (NPS)

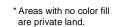
Public Land Survey System

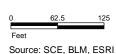
Township, Range and Section



Page 304 of 332







Overhead **Construction Areas**

-- Access Road

Existing Access Roads

Contingency LST Work Area Right of Way

RWQCB-jurisdictional Non-wetland Waters of the State

Transmission New Optical Ground Wire USAGE No. of the U.S. **USACE Non-wetland Waters**

Land Ownership*

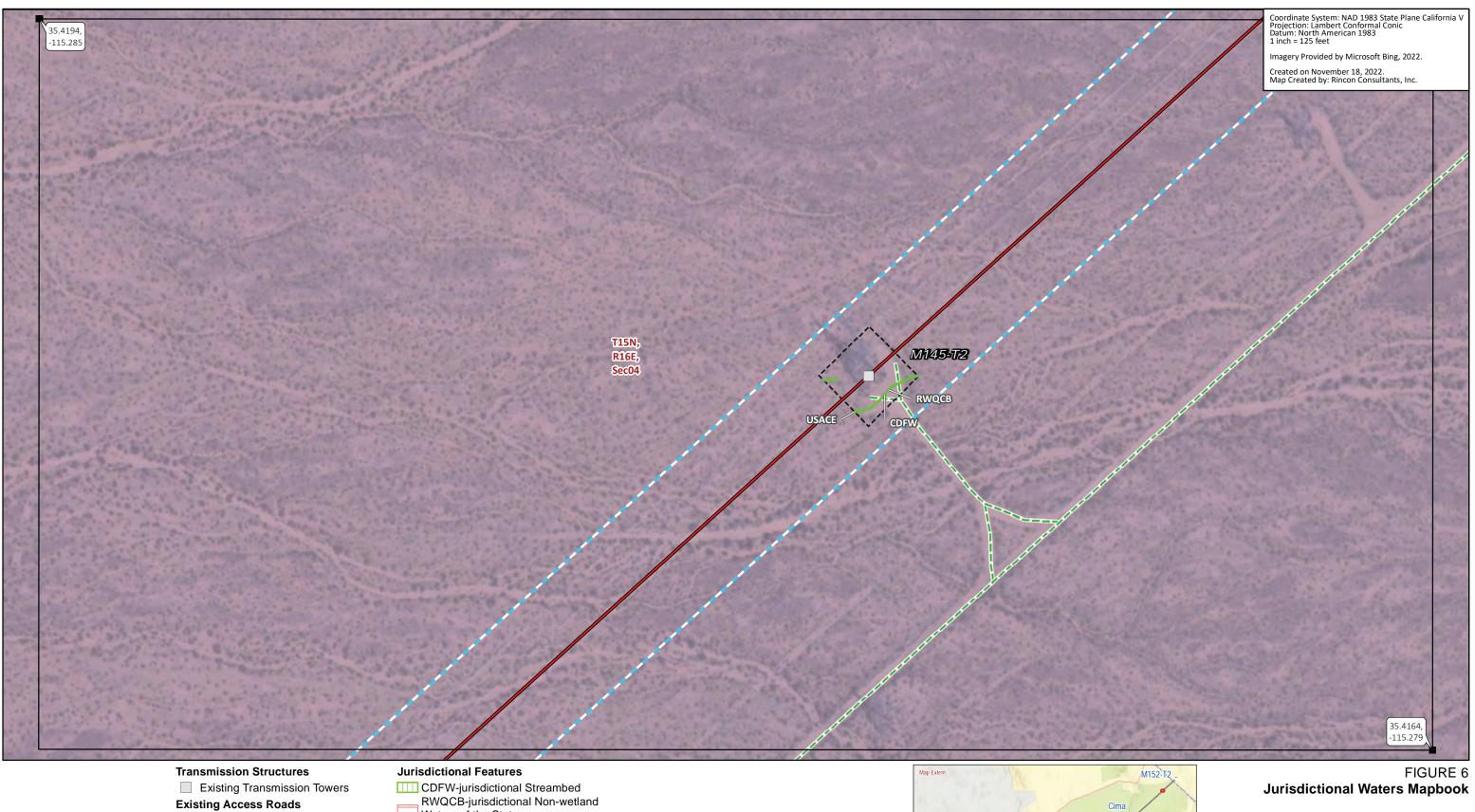
Mojave National Preserve (NPS)

Public Land Survey System

Township, Range and Section



Page 305 of 332





Source: SCE, BLM, ESRI

Construction Areas Contingency LST Work Area Right of Way

-- Access Road

Overhead

RWQCB-jurisdictional Non-wetland

Waters of the State

Transmission New Optical Ground Wire USAGE No. of the U.S. **USACE Non-wetland Waters**

Land Ownership*

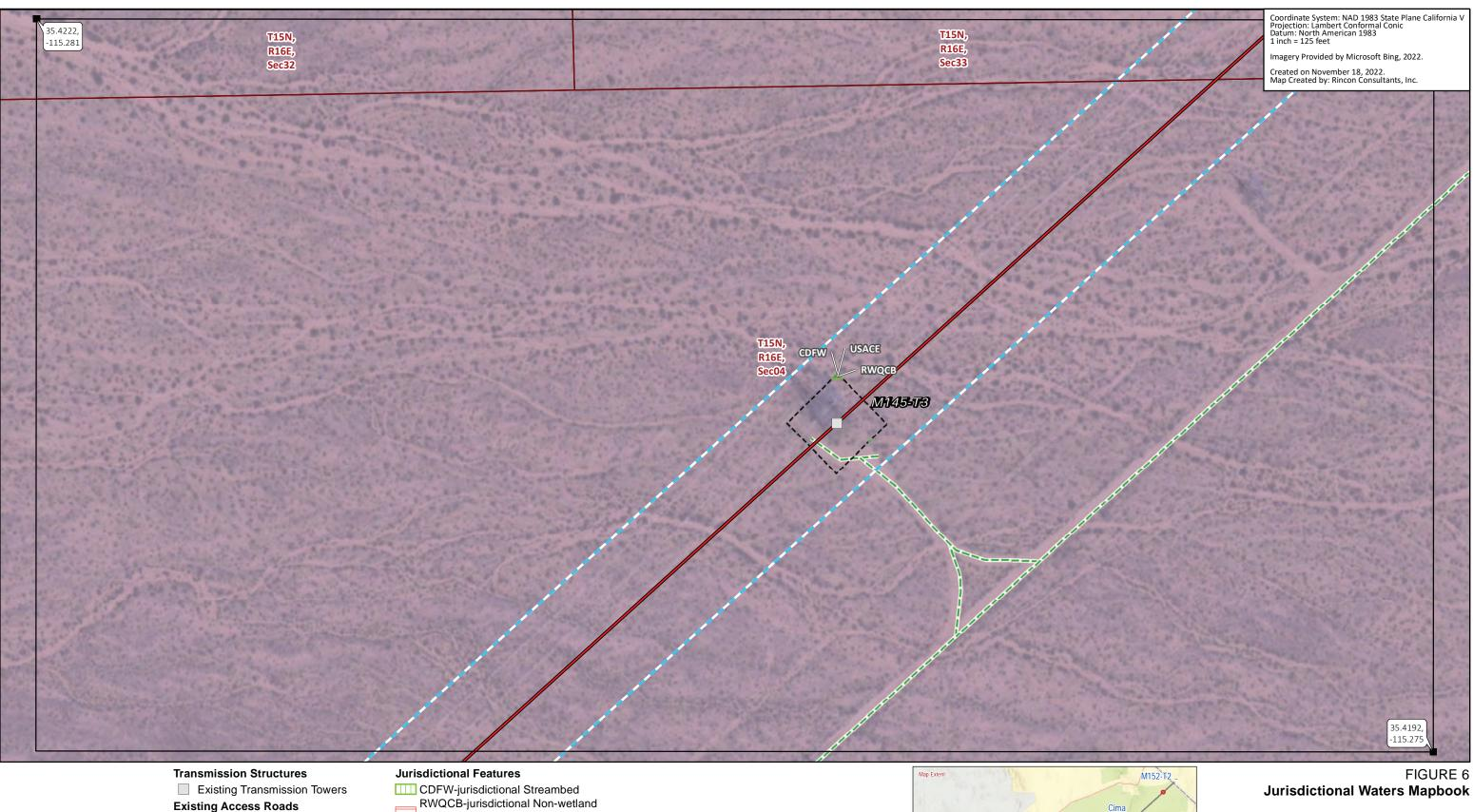
Mojave National Preserve (NPS)

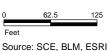
Public Land Survey System

Township, Range and Section



Page 306 of 332





Construction Areas Contingency LST Work Area Right of Way

-- Access Road

Overhead

Waters of the State

Transmission New Optical Ground Wire USAGE No. of the U.S. **USACE Non-wetland Waters**

Land Ownership*

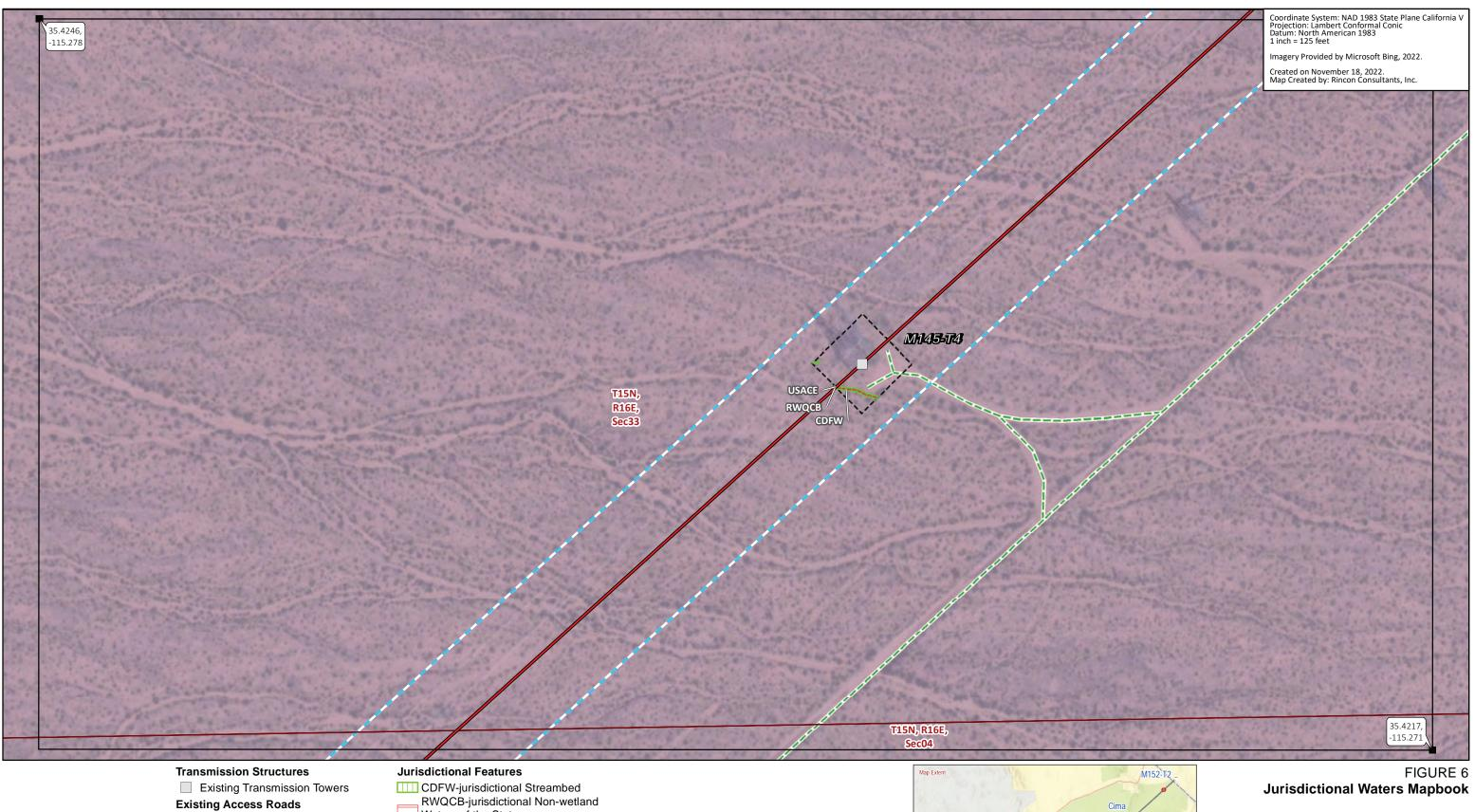
Mojave National Preserve (NPS)

Public Land Survey System

Township, Range and Section



Page 307 of 332





Source: SCE, BLM, ESRI

Construction Areas Contingency LST Work Area Right of Way

-- Access Road

Overhead

Waters of the State

Transmission New Optical Ground Wire USAGE No. of the U.S. **USACE Non-wetland Waters**

Land Ownership*

Mojave National Preserve (NPS)

Public Land Survey System

Township, Range and Section



Page 308 of 332



-- Access Road

Construction Areas

Right of Way

Contingency LST Work Area

Overhead



Source: SCE, BLM, ESRI

RWQCB-jurisdictional Non-wetland

Waters of the State

Transmission New Optical Ground Wire USAGE No. of the U.S. **USACE Non-wetland Waters**

Land Ownership*

Mojave National Preserve (NPS)


Public Land Survey System

Township, Range and Section



Page 309 of 332





Overhead **Construction Areas** Contingency LST Work Area Right of Way

-- Access Road

Waters of the State

Transmission New Optical Ground Wire USAGE No. of the U.S. **USACE Non-wetland Waters**

Land Ownership*

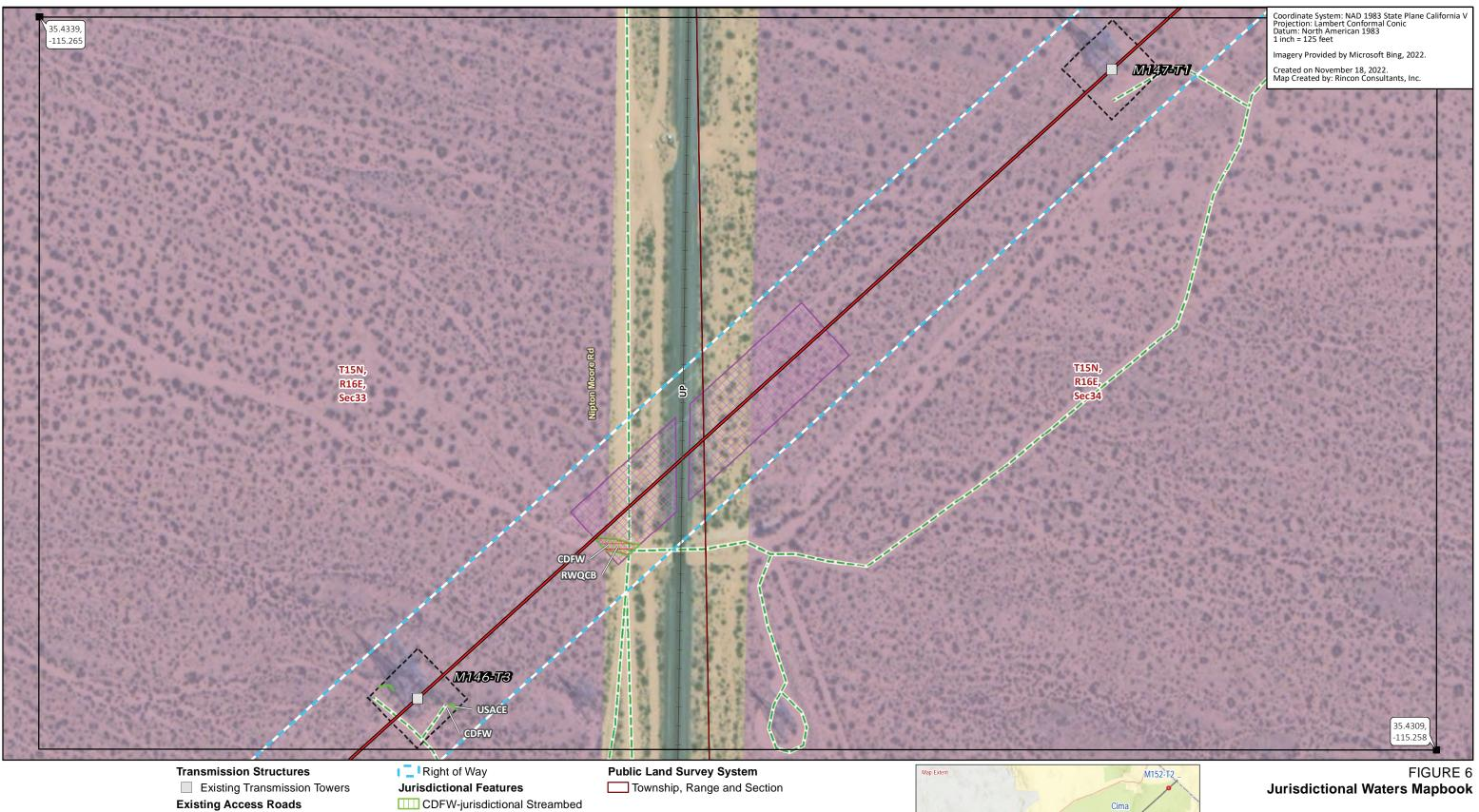
Mojave National Preserve (NPS)

Public Land Survey System

Township, Range and Section



Page 310 of 332



-- Access Road

Construction Areas

Suard Structure

Contingency LST Work Area

Overhead

Transmission New Optical Ground Wire



Source: SCE, BLM, ESRI

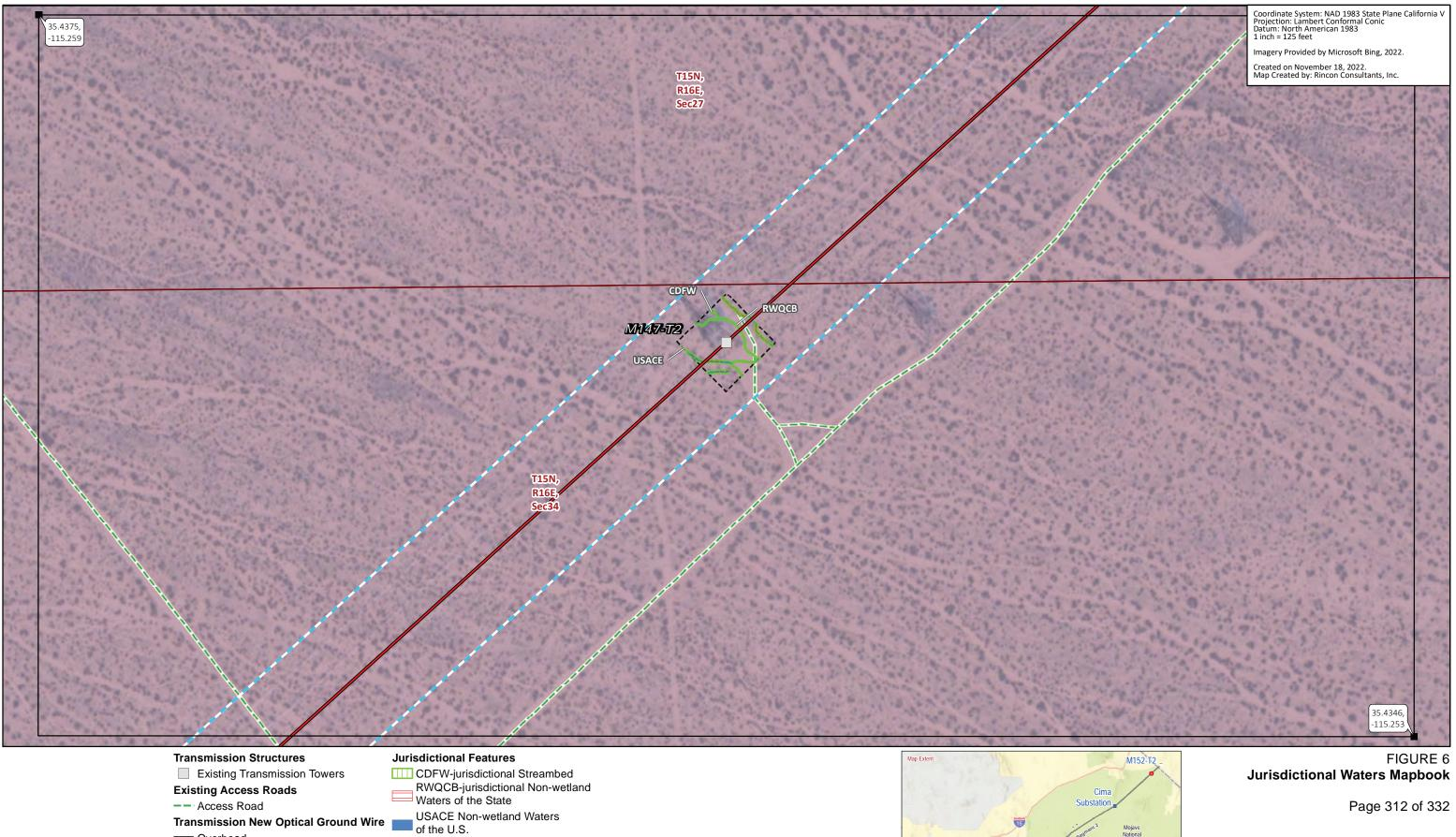
- RWQCB-jurisdictional Non-wetland Waters of the State
- USACE Non-wetland Waters of the U.S.

Land Ownership*

Mojave National Preserve (NPS)



Page 311 of 332





Source: SCE, BLM, ESRI

Overhead

Construction Areas

Right of Way

Contingency LST Work Area

USACE Non-wetland Waters

Land Ownership*


Mojave National Preserve (NPS)

Public Land Survey System

Township, Range and Section







Existing Access Roads

-- Access Road

Transmission New Optical Ground Wire USAGE INC. of the U.S.

Overhead

Construction Areas

Contingency LST Work Area

Right of Way

Waters of the State

USACE Non-wetland Waters

Land Ownership*

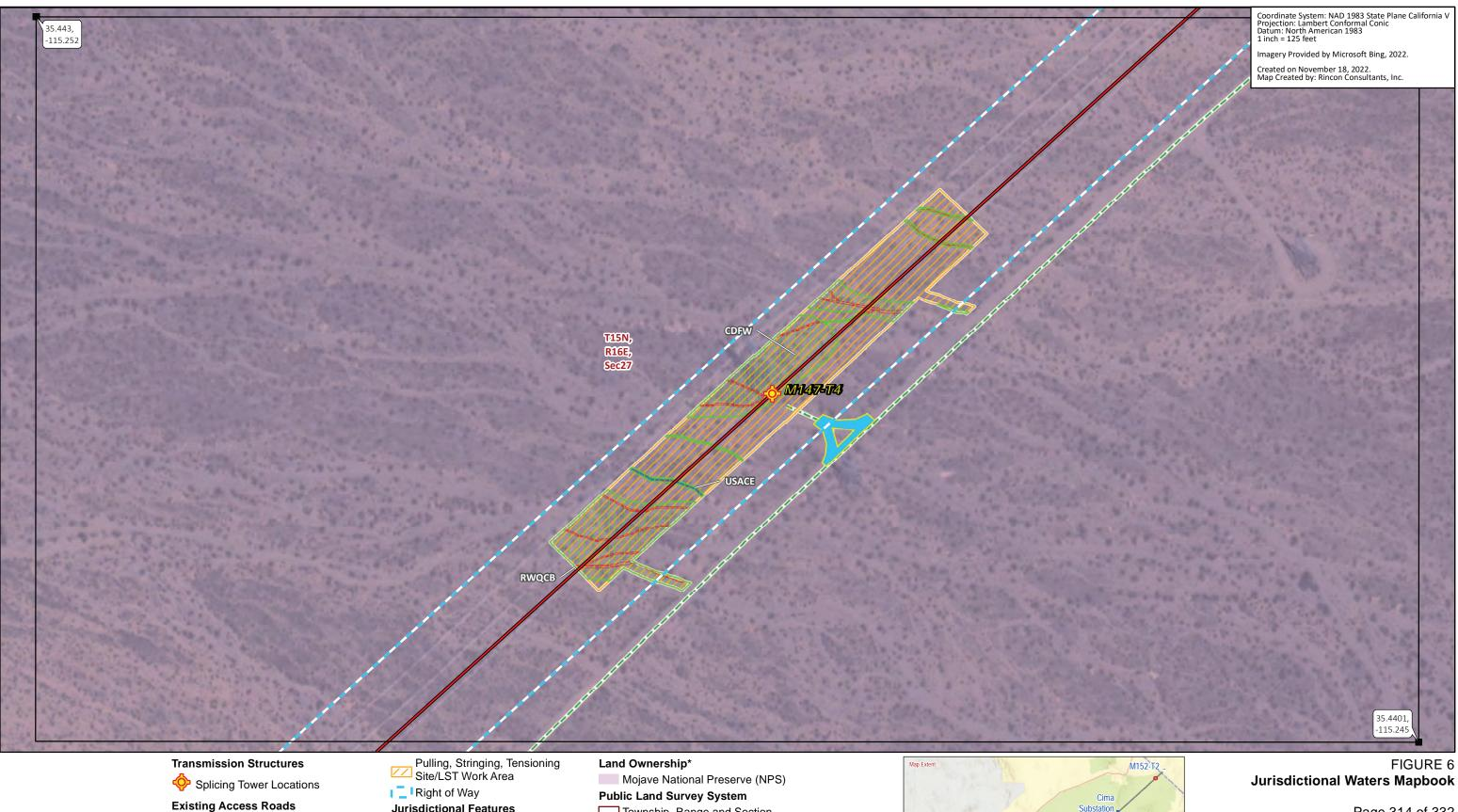
Mojave National Preserve (NPS)

Public Land Survey System

Township, Range and Section



Page 313 of 332





Construction Areas Helicopter Landing Zone

Transmission New Optical Ground Wire

-- Access Road

Overhead

Jurisdictional Features

- CDFW-jurisdictional Streambed RWQCB-jurisdictional Non-wetland
 Waters of the State
- **USACE** Non-wetland Waters of the U.S.

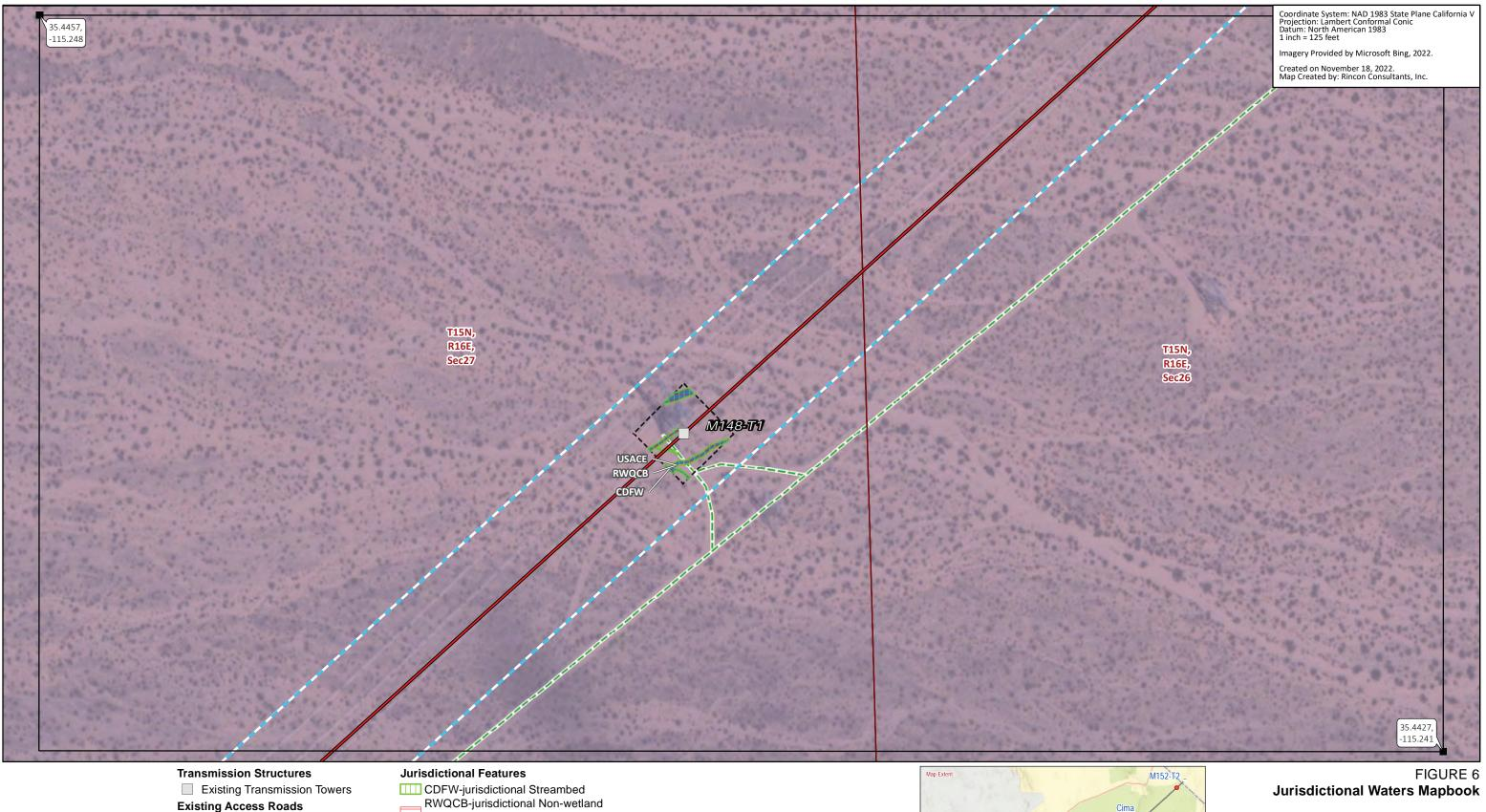
Township, Range and Section

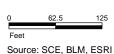


Page 314 of 332

Southern California Edison Lugo-Victorville 500 kV Transmission Line Remedial Action Scheme Project

Source: SCE, BLM, ESRI





Overhead **Construction Areas** Contingency LST Work Area Right of Way

-- Access Road

Waters of the State

Transmission New Optical Ground Wire USAGE No. of the U.S. **USACE Non-wetland Waters**

Land Ownership*

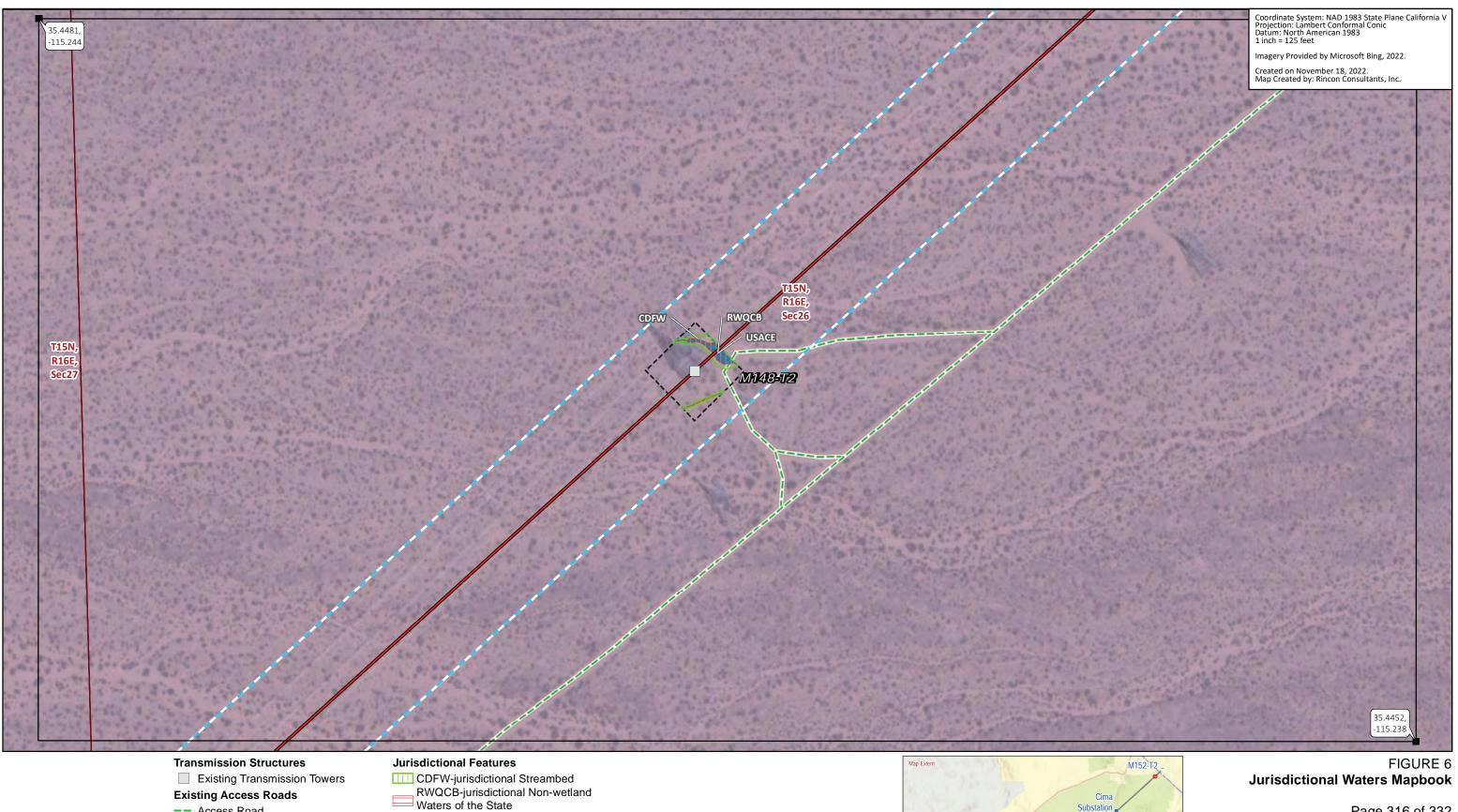
Mojave National Preserve (NPS)

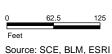
Public Land Survey System

Township, Range and Section



Page 315 of 332





Construction Areas Contingency LST Work Area

-- Access Road

Overhead

Right of Way

Transmission New Optical Ground Wire USAGE No. of the U.S. Land Ownership*

Mojave National Preserve (NPS)

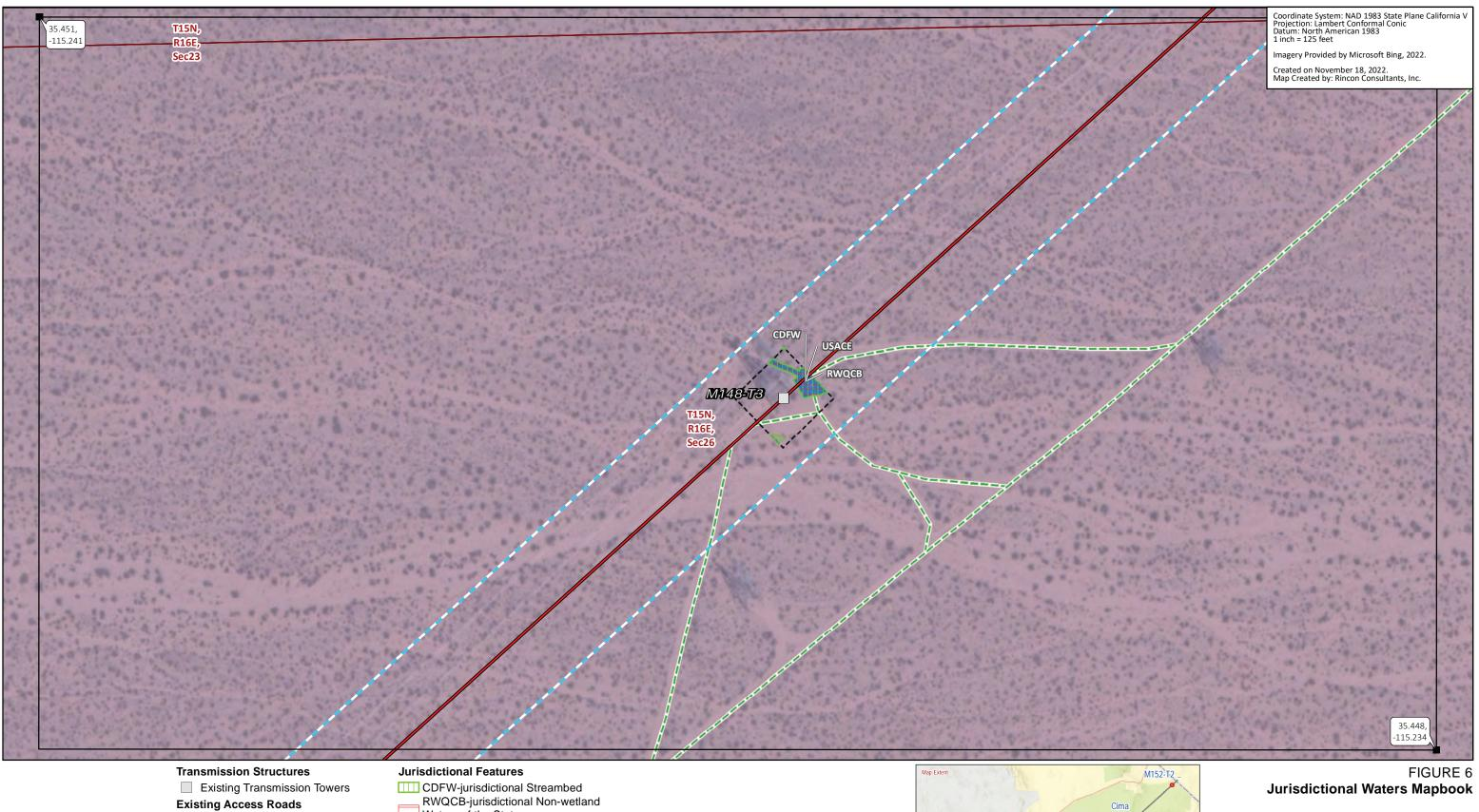
USACE Non-wetland Waters


Public Land Survey System

Township, Range and Section



Page 316 of 332





-- Access Road

Construction Areas

Right of Way

Contingency LST Work Area

Overhead

Waters of the State

Transmission New Optical Ground Wire USAGE No. of the U.S. **USACE Non-wetland Waters**

Land Ownership*

Mojave National Preserve (NPS)

Public Land Survey System

Township, Range and Section



Page 317 of 332





Source: SCE, BLM, ESRI

-- Access Road

Overhead

Construction Areas

Right of Way

Contingency LST Work Area

Transmission New Optical Ground Wire USAGE No. of the U.S. **USACE Non-wetland Waters**

Land Ownership*

Mojave National Preserve (NPS)

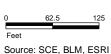
Public Land Survey System

Township, Range and Section



Page 318 of 332





Construction Areas Contingency LST Work Area

-- Access Road

Overhead

Right of Way

Land Ownership*

Transmission New Optical Ground Wire USAGE No. of the U.S.

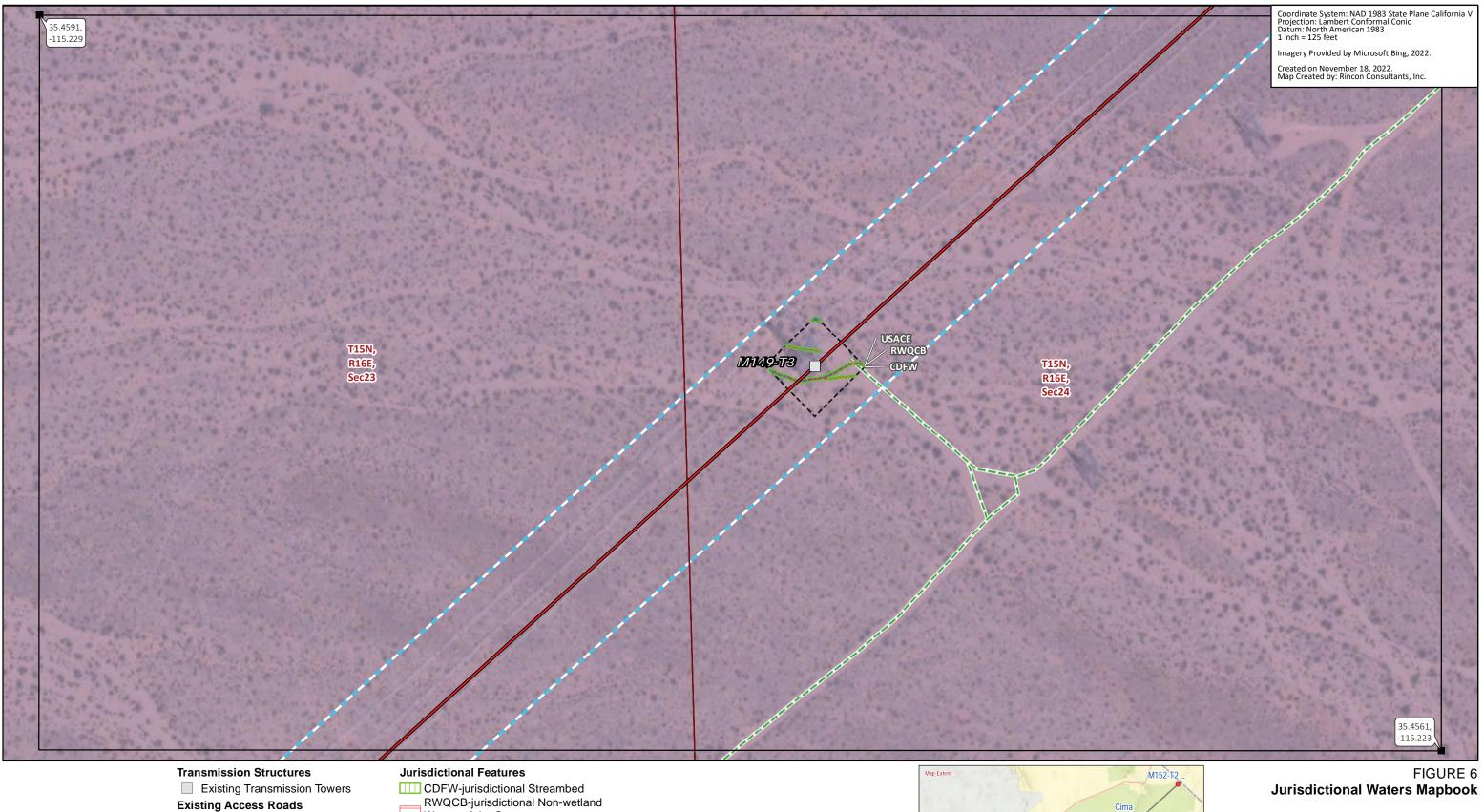
Mojave National Preserve (NPS) **Public Land Survey System**

Township, Range and Section

USACE Non-wetland Waters



Page 319 of 332



-- Access Road

Construction Areas

Right of Way

Contingency LST Work Area

Overhead



Source: SCE, BLM, ESRI

RWQCB-jurisdictional Non-wetland

Waters of the State

Transmission New Optical Ground Wire USAGE No. of the U.S. **USACE Non-wetland Waters**

Land Ownership*

Mojave National Preserve (NPS)

Public Land Survey System

Township, Range and Section



Page 320 of 332