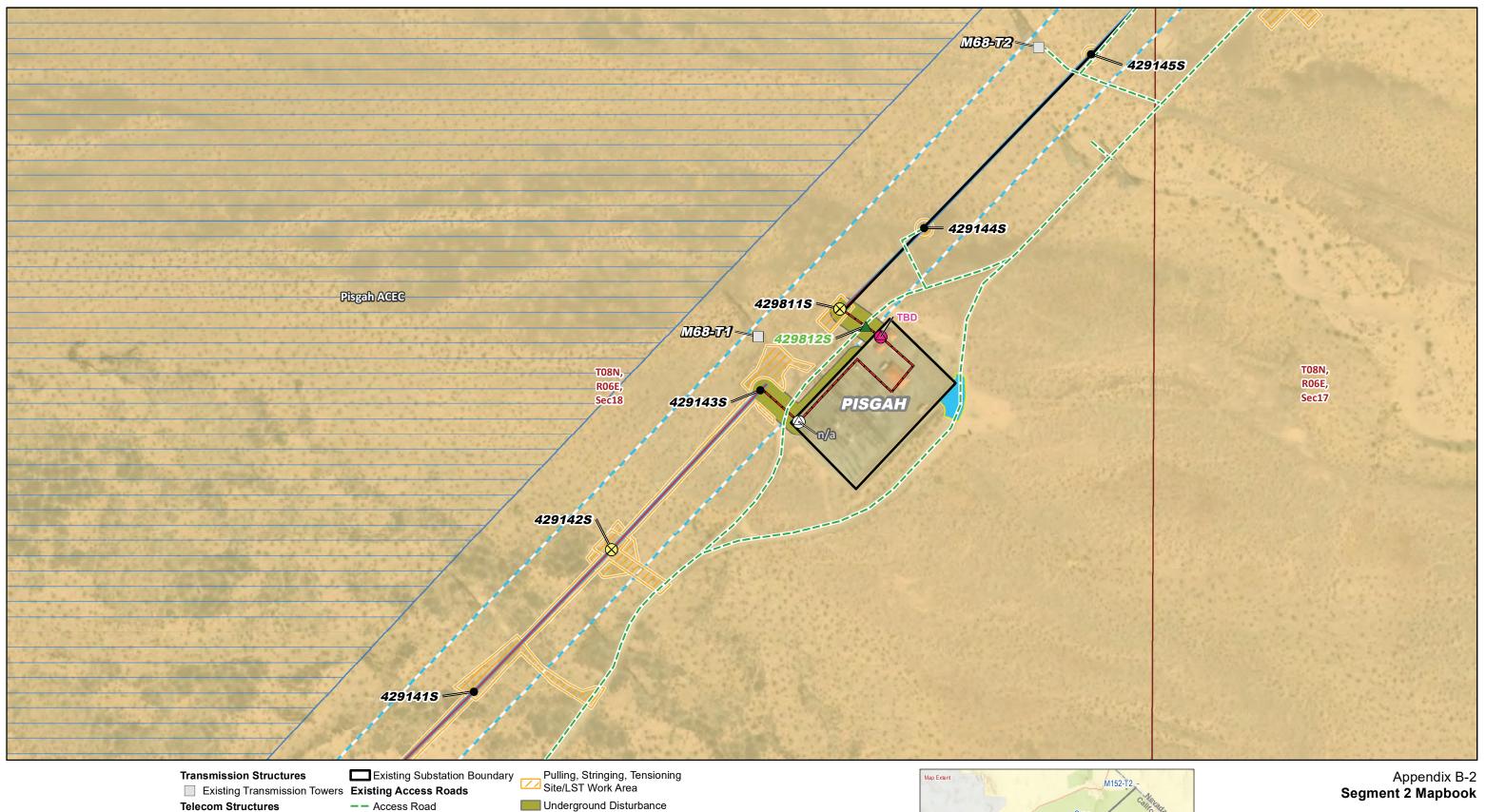
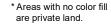
Appendix B-2Segment 2 Mapbook







Source: SCE, BLM, ESRI

-- Access Road

Existing, Manhole **Distribution Circuit**

Overhead New, Manhole

Telecommunication Lines Distribution Poles --- New, Overhead Existing

Remove/Replace

▲ Remove

--- New, Underground **Construction Areas**

Helicopter Landing Zone

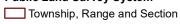
I Right of Way

Land Ownership* Bureau of Land Management

Area of Critical Environmental Concern (ACEC)

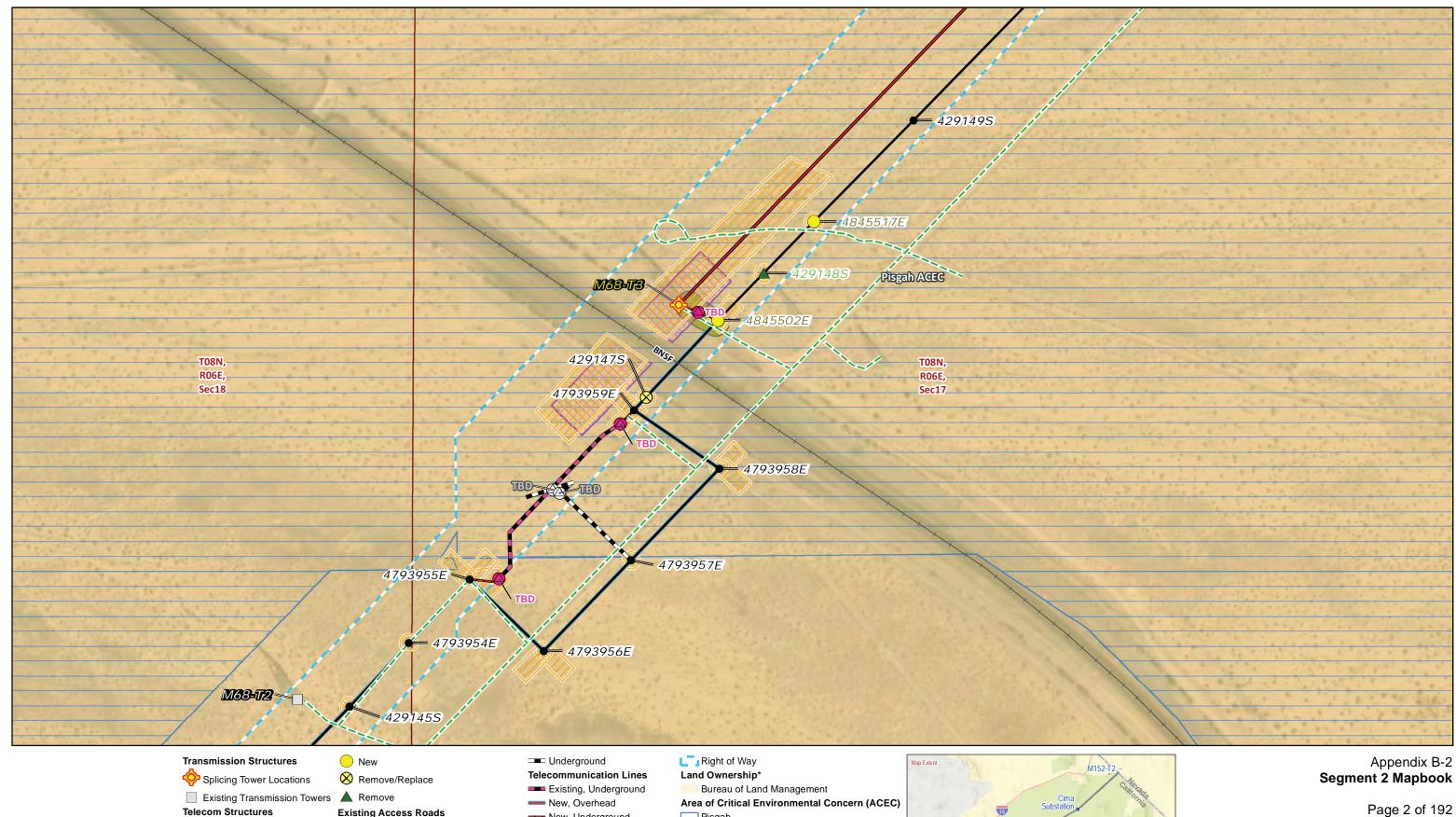
Pisgah

Public Land Survey System





Page 1 of 192



Source: SCE, BLM, ESRI

Existing Access Roads

-- Access Road

Existing, Manhole

New, Manhole

Distribution Poles

Existing

Overhead

--- New, Underground

Construction Areas

Transmission New Optical Ground Wire

Overhead

Distribution Circuit

Constructor

Guard Structure

Pulling, Stringing, Tensioning
Site/LST Work Area Underground Disturbance

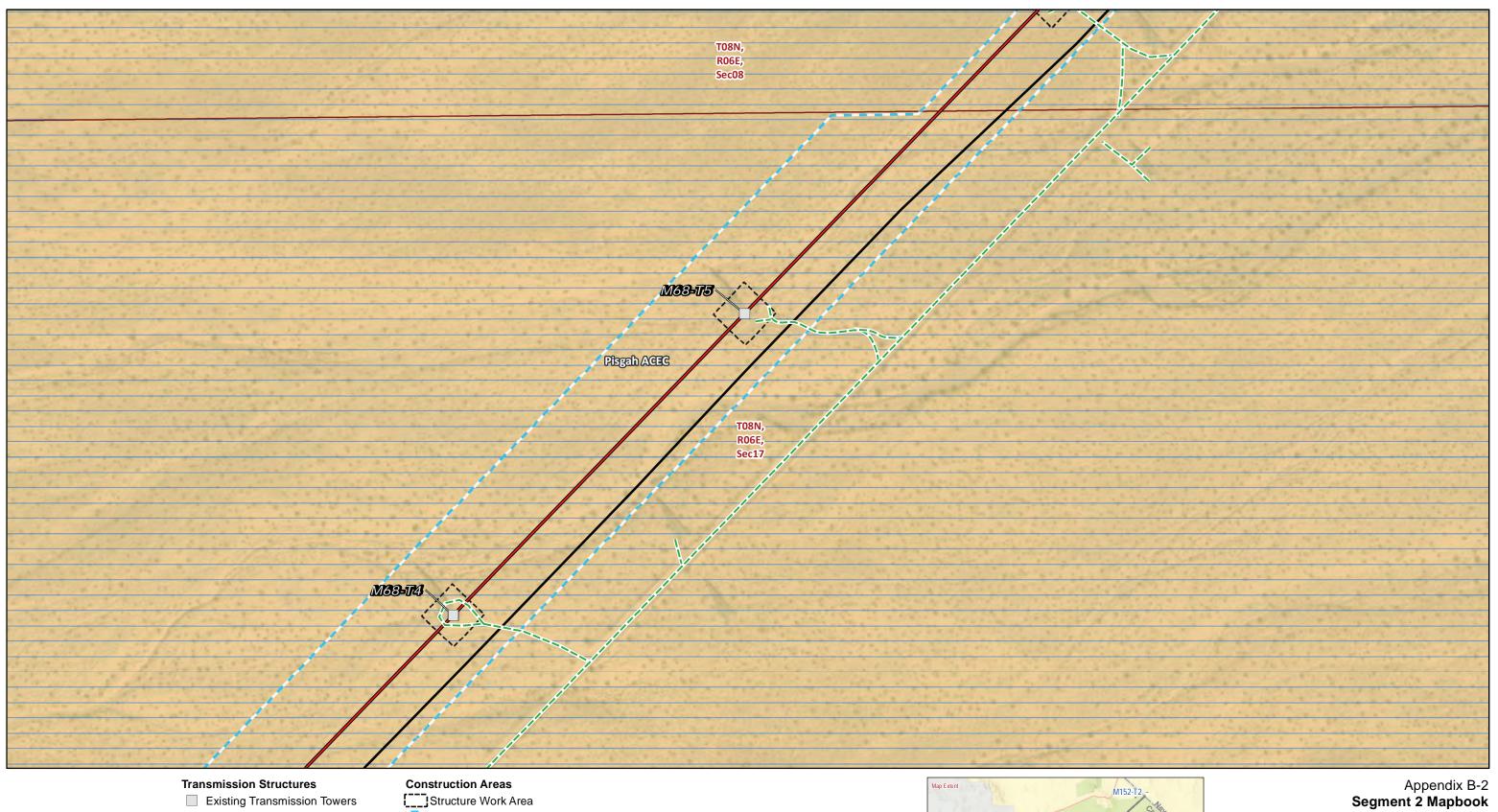
Pisgah

Public Land Survey System

Township, Range and Section



Page 2 of 192



Source: SCE, BLM, ESRI

Existing Access Roads

Transmission New Optical Ground Wire

-- Access Road

Distribution Circuit

Overhead

--- Overhead

Right of Way

Land Ownership*

Bureau of Land Management

Area of Critical Environmental Concern (ACEC)

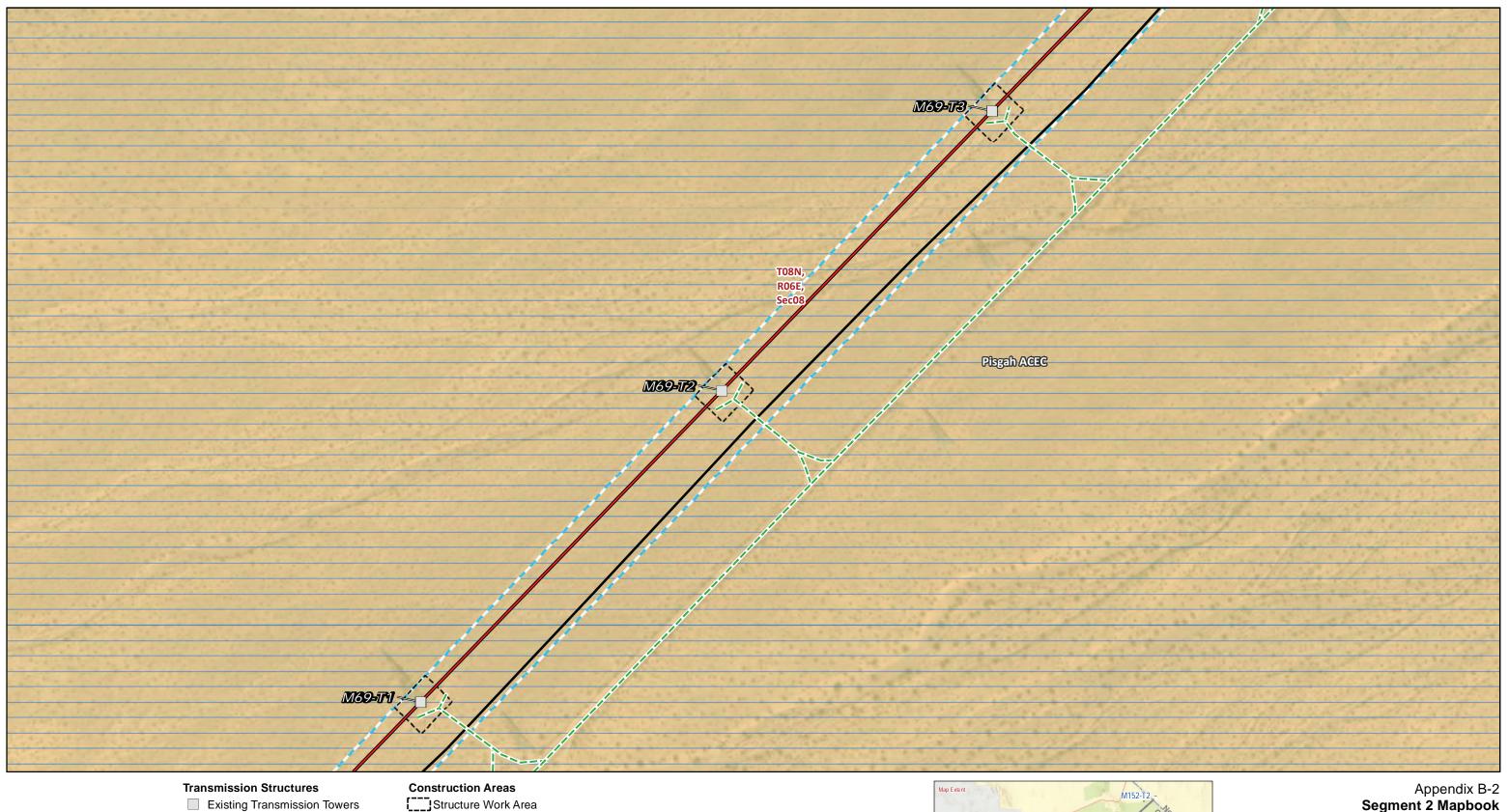
Pisgah

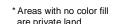
Public Land Survey System

Township, Range and Section



Page 3 of 192







Source: SCE, BLM, ESRI

Existing Access Roads

-- Access Road

Distribution Circuit

Overhead

--- Overhead

Structure Work Area

Right of Way

Land Ownership*

Transmission New Optical Ground Wire **Bureau of Land Management**

Area of Critical Environmental Concern (ACEC)

Pisgah

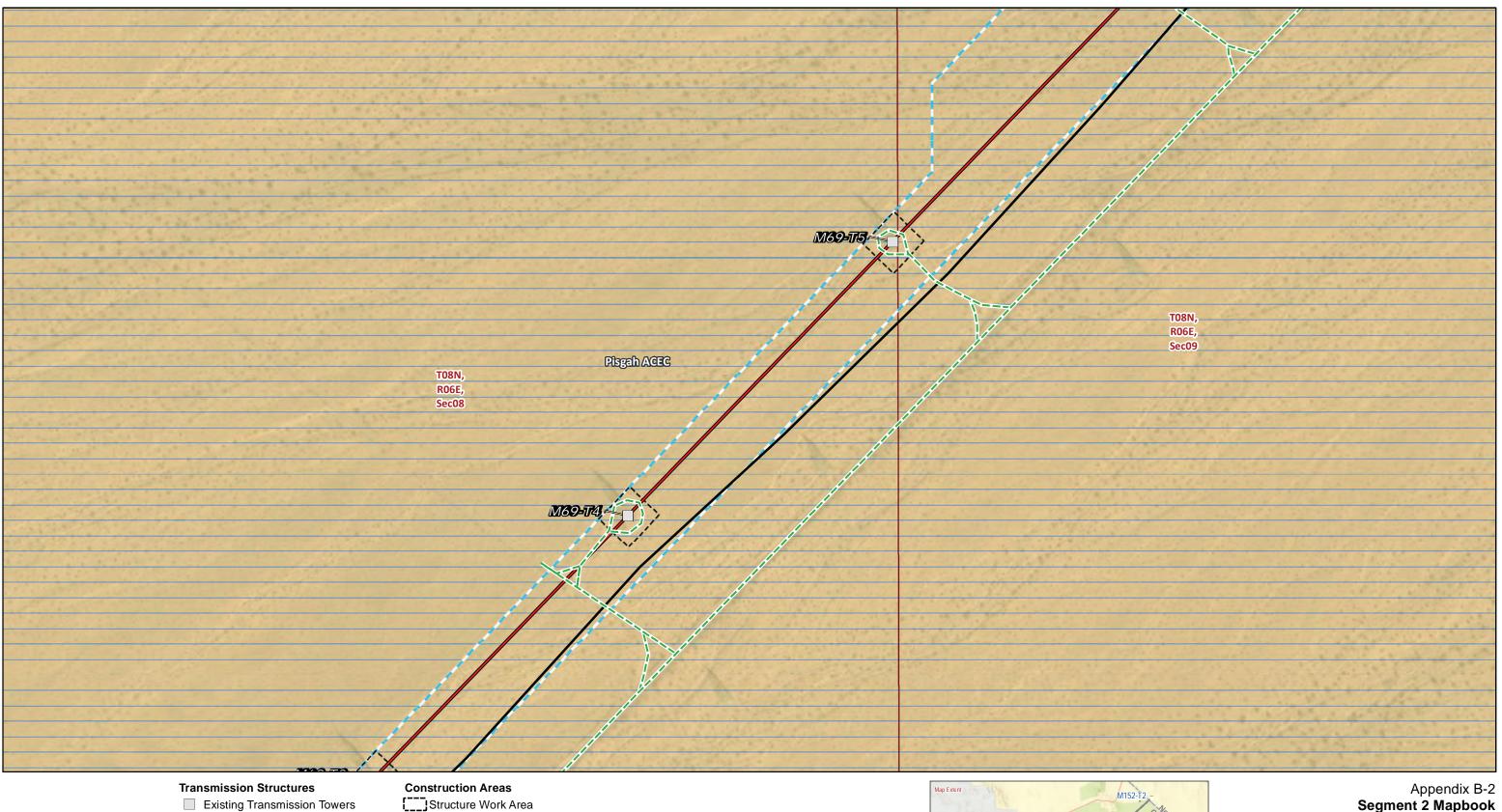
Public Land Survey System

Township, Range and Section



Appendix B-2
Segment 2 Mapbook

Page 4 of 192



Source: SCE, BLM, ESRI

Existing Access Roads

-- Access Road

Distribution Circuit

Overhead

--- Overhead

Structure Work Area

Right of Way Land Ownership*

Transmission New Optical Ground Wire Bureau of Land Management

Area of Critical Environmental Concern (ACEC)

Pisgah

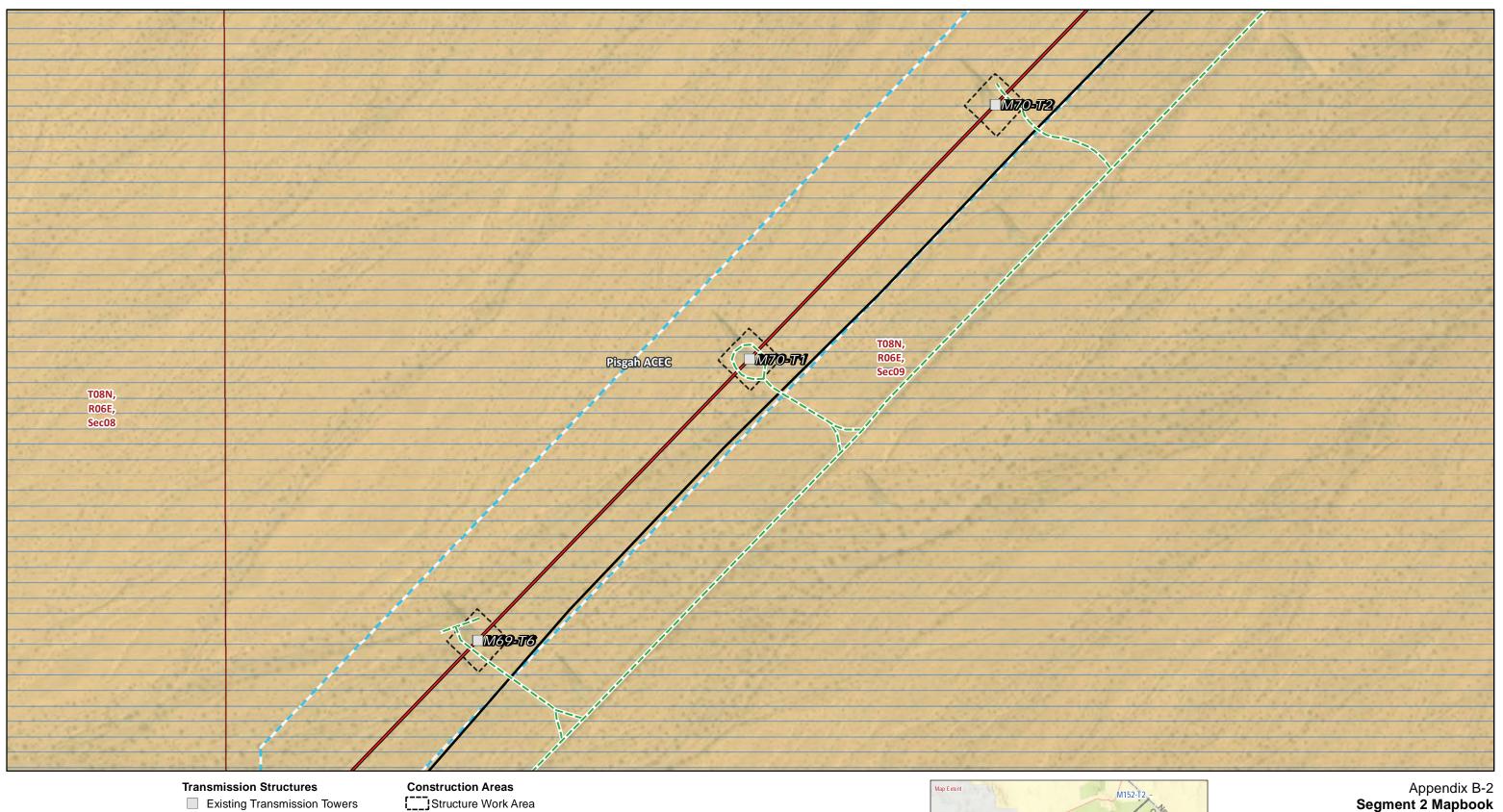
Public Land Survey System

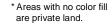
Township, Range and Section



Appendix B-2
Segment 2 Mapbook

Page 5 of 192







Existing Access Roads

Transmission New Optical Ground Wire

-- Access Road

Distribution Circuit

Overhead

--- Overhead

Structure Work Area Right of Way

Land Ownership*

Bureau of Land Management

Area of Critical Environmental Concern (ACEC)

Pisgah

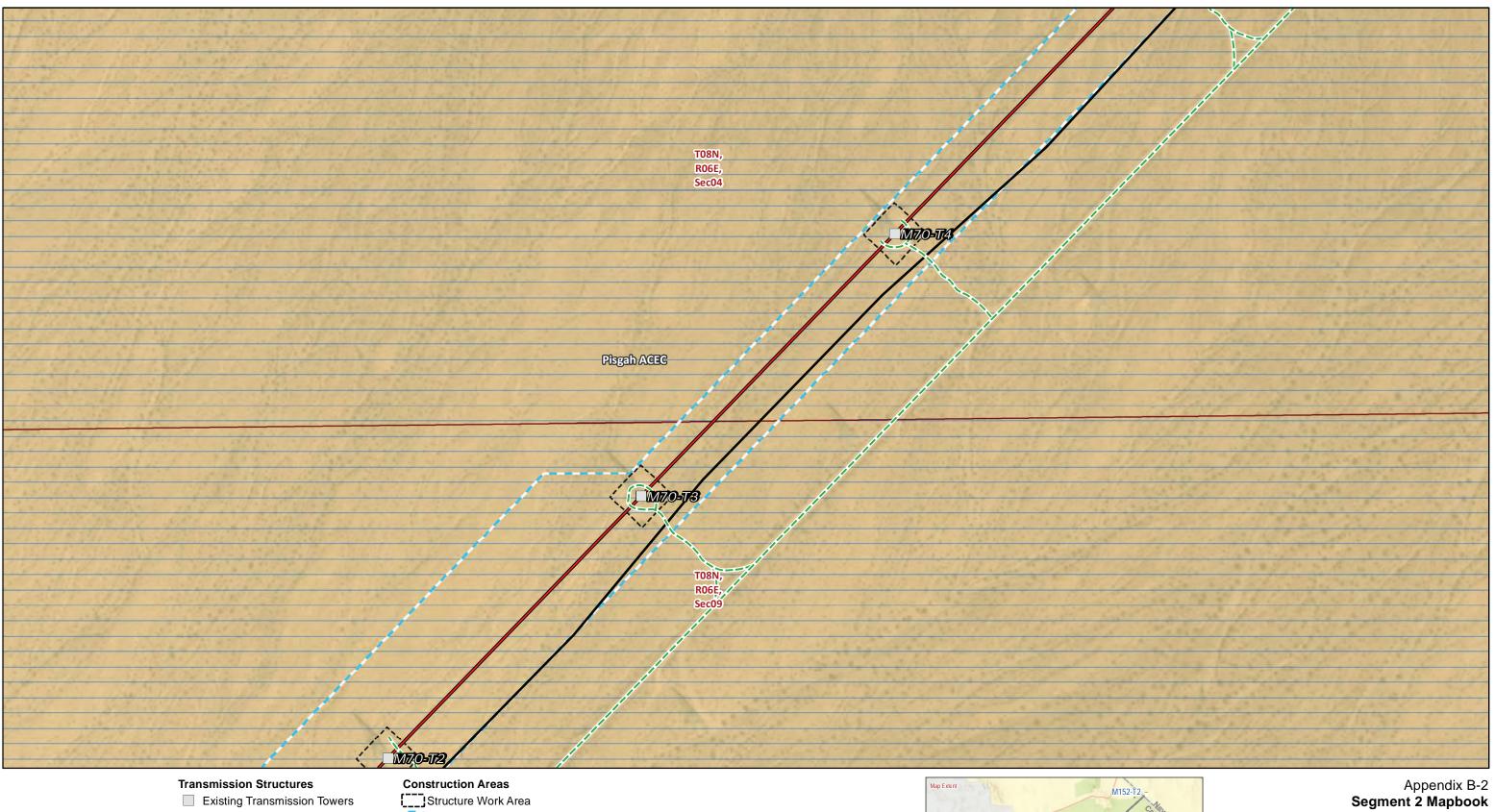
Public Land Survey System

Township, Range and Section



Appendix B-2
Segment 2 Mapbook

Page 6 of 192



Source: SCE, BLM, ESRI

Existing Access Roads

-- Access Road

Distribution Circuit

Overhead

--- Overhead

Right of Way

Land Ownership*

Transmission New Optical Ground Wire Bureau of Land Management

Area of Critical Environmental Concern (ACEC)

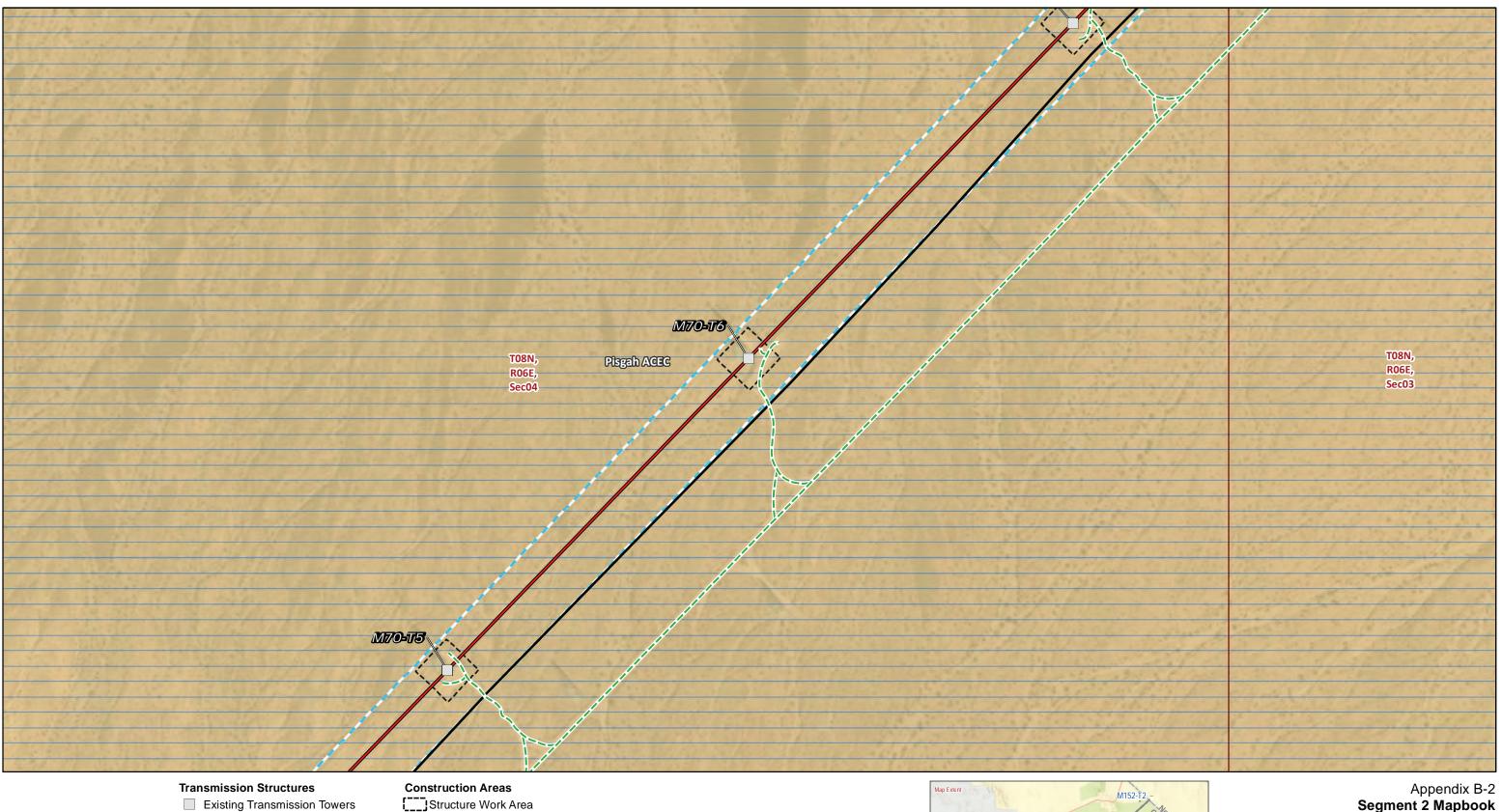
Pisgah

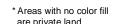
Public Land Survey System

Township, Range and Section



Page 7 of 192







Existing Access Roads

-- Access Road

Distribution Circuit

Overhead

--- Overhead

Structure Work Area

Right of Way Land Ownership*

Transmission New Optical Ground Wire Bureau of Land Management

Area of Critical Environmental Concern (ACEC)

Pisgah

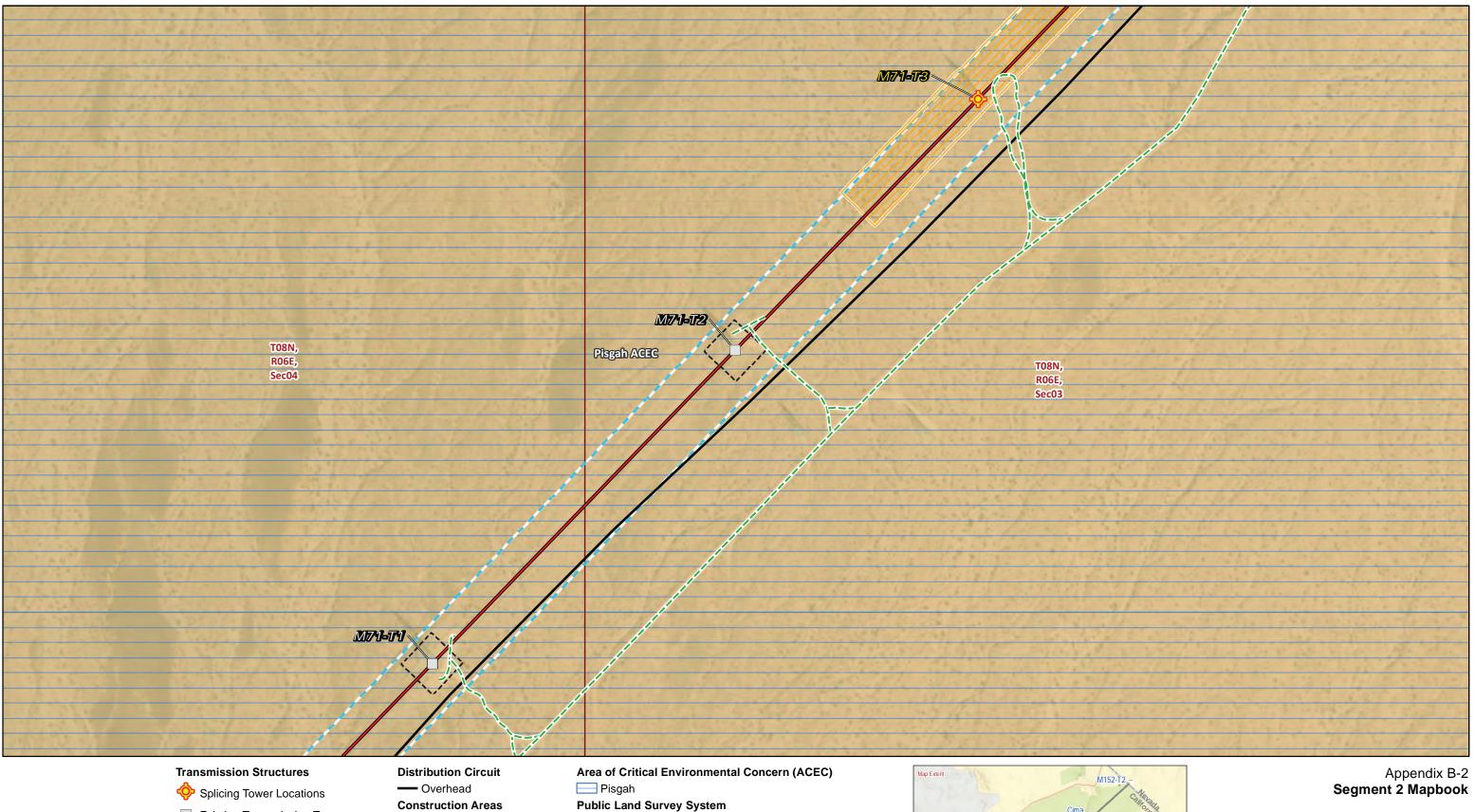
Public Land Survey System

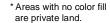
Township, Range and Section

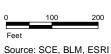


Appendix B-2
Segment 2 Mapbook

Page 8 of 192







Construction Areas

Pulling, Stringing, Tensioning Township, Range and Section Site/LST Work Area

-- Access Road [___]Structure Work Area
Transmission New Optical Ground Wire Right of Way

Land Ownership*

Existing Transmission Towers

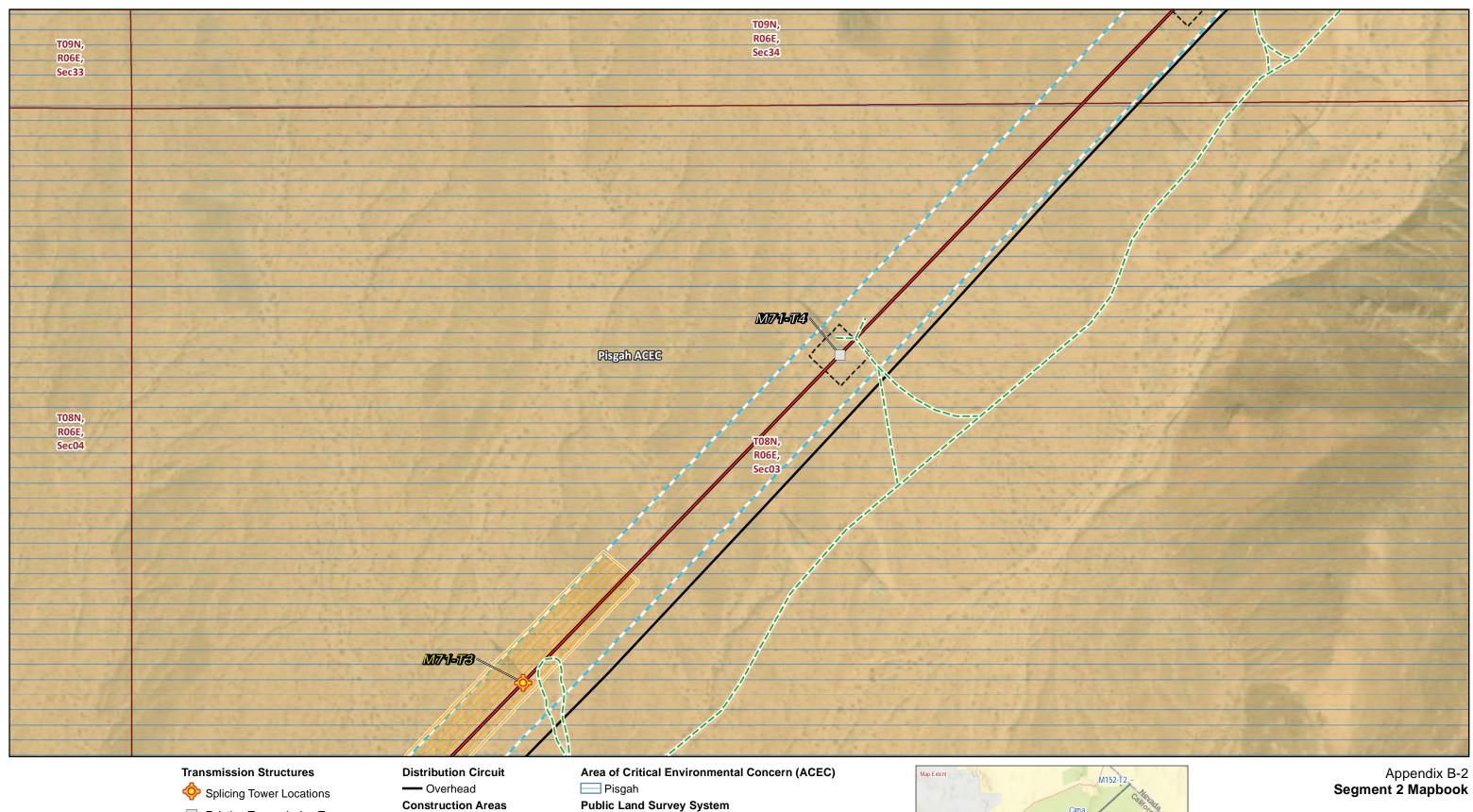
Existing Access Roads

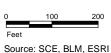
Overhead

Bureau of Land Management



Page 9 of 192





Construction Areas Pulling, Stringing, Tensioning Township, Range and Section Site/LST Work Area

-- Access Road [____]Structure Work Area
Transmission New Optical Ground Wire | Right of Way

Existing Transmission Towers

Existing Access Roads

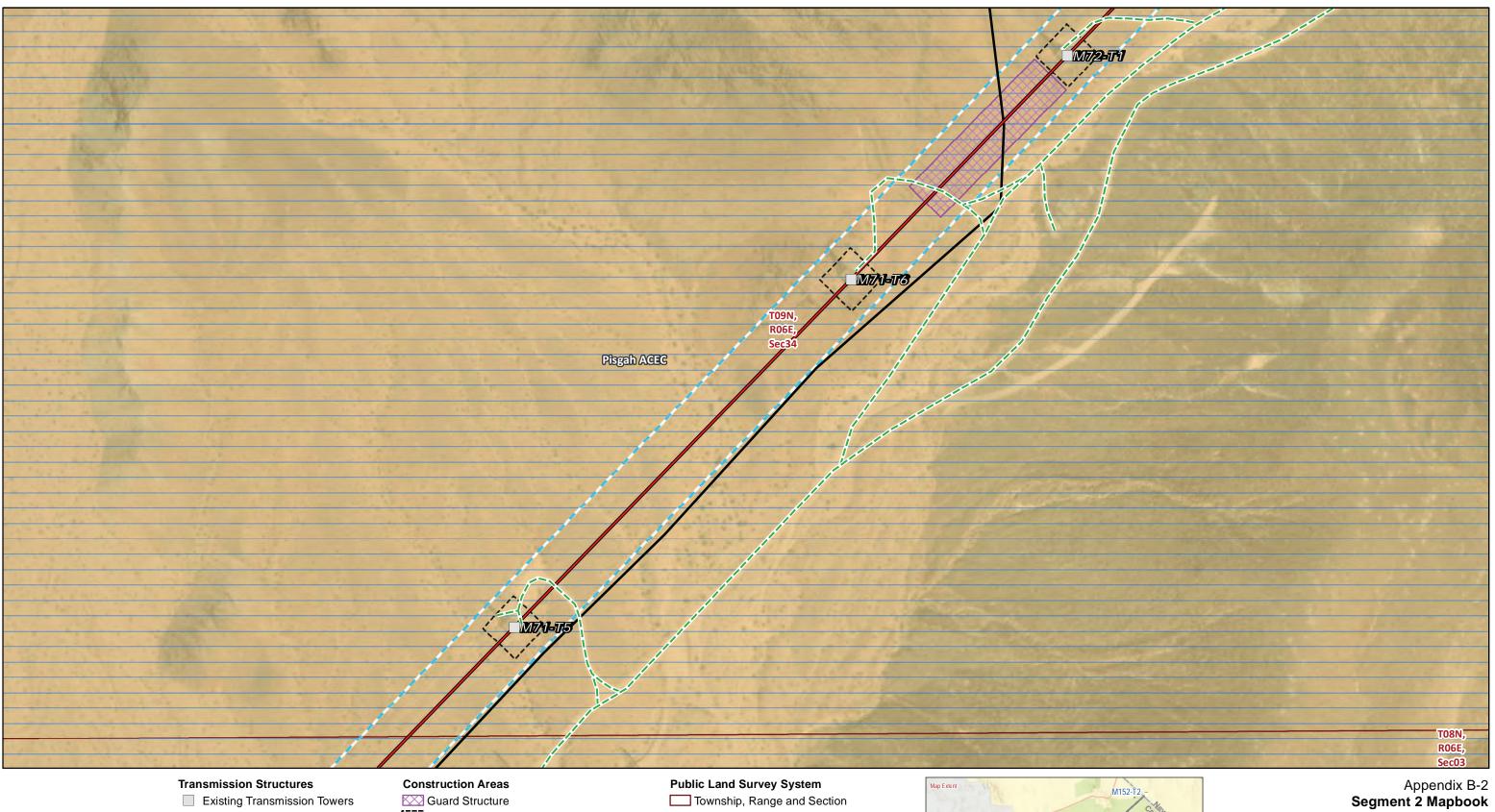
Overhead

Land Ownership*

Bureau of Land Management



Page 10 of 192



Source: SCE, BLM, ESRI

Existing Access Roads -- Access Road

Transmission New Optical Ground Wire Land Ownership*

Overhead

Distribution Circuit

--- Overhead

Structure Work Area

Right of Way

Bureau of Land Management Area of Critical Environmental Concern (ACEC)

Pisgah



Page 11 of 192



Source: SCE, BLM, ESRI

Distribution Circuit --- Overhead

Overhead

-- Access Road

Helicopter Landing Zone Structure Work Area

Transmission New Optical Ground Wire Talkight of Way

Land Ownership*

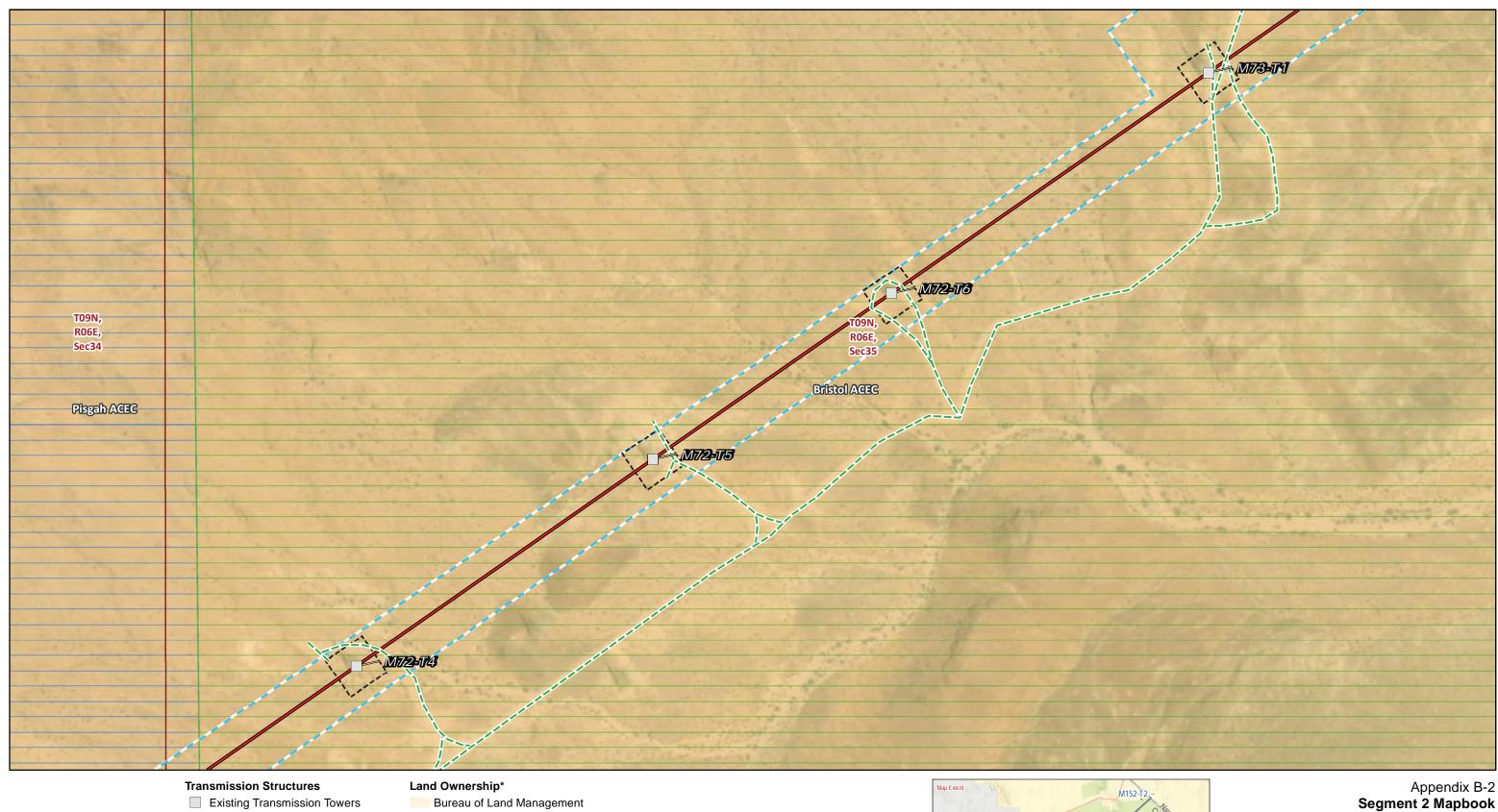
Bureau of Land Management

Area of Critical Environmental Concern (ACEC)

Bristol



Page 12 of 192



Source: SCE, BLM, ESRI

Existing Access Roads -- Access Road

Transmission New Optical Ground Wire Pisgah

Overhead

Construction Areas

Structure Work Area Right of Way

Area of Critical Environmental Concern (ACEC)

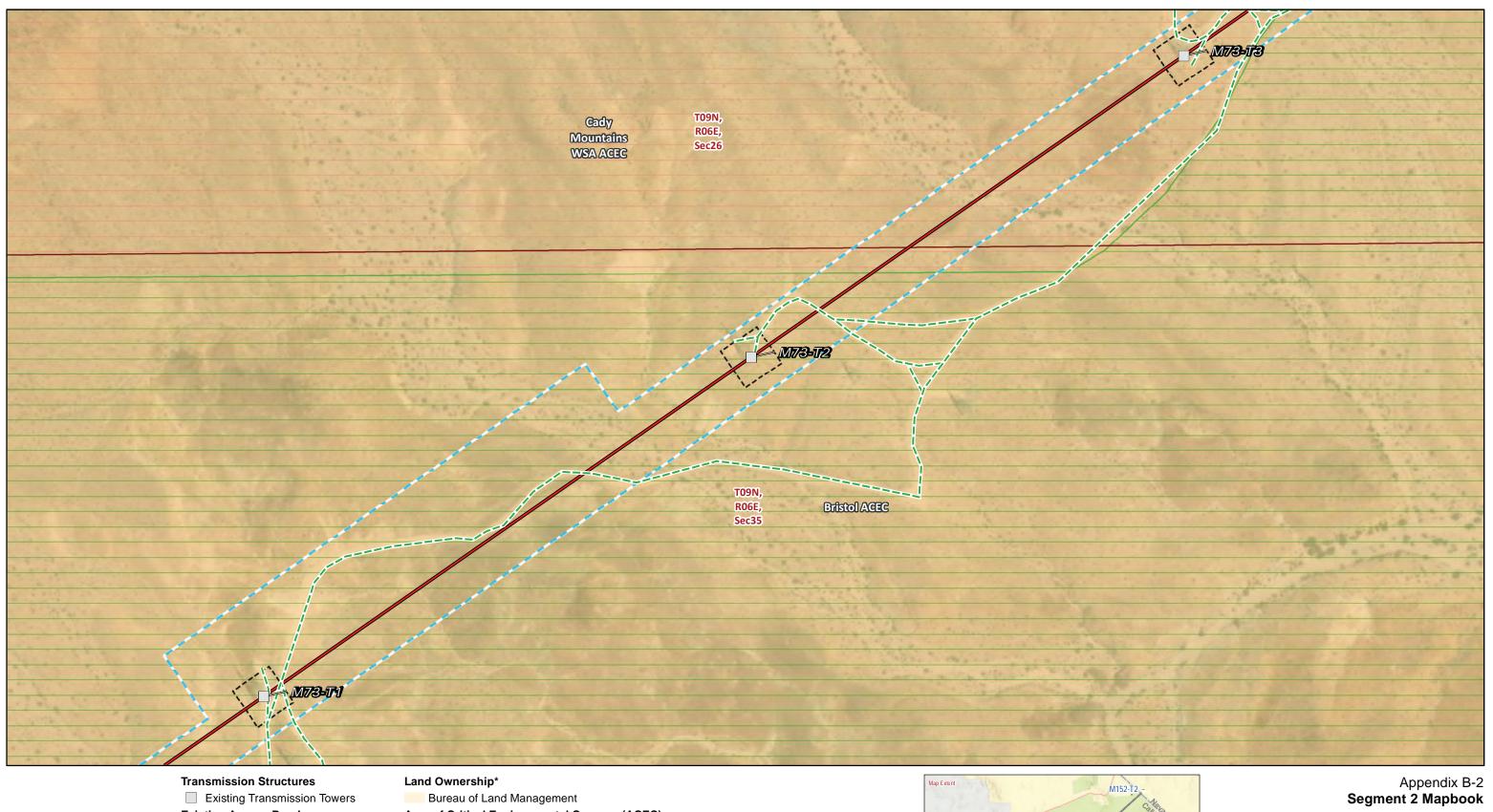
Bristol

Public Land Survey System

Township, Range and Section



Page 13 of 192



Source: SCE, BLM, ESRI

Existing Access Roads

-- Access Road

Transmission New Optical Ground Wire Cady Mountains Wilderness Study Area

Overhead

Construction Areas Structure Work Area

Right of Way

Area of Critical Environmental Concern (ACEC)

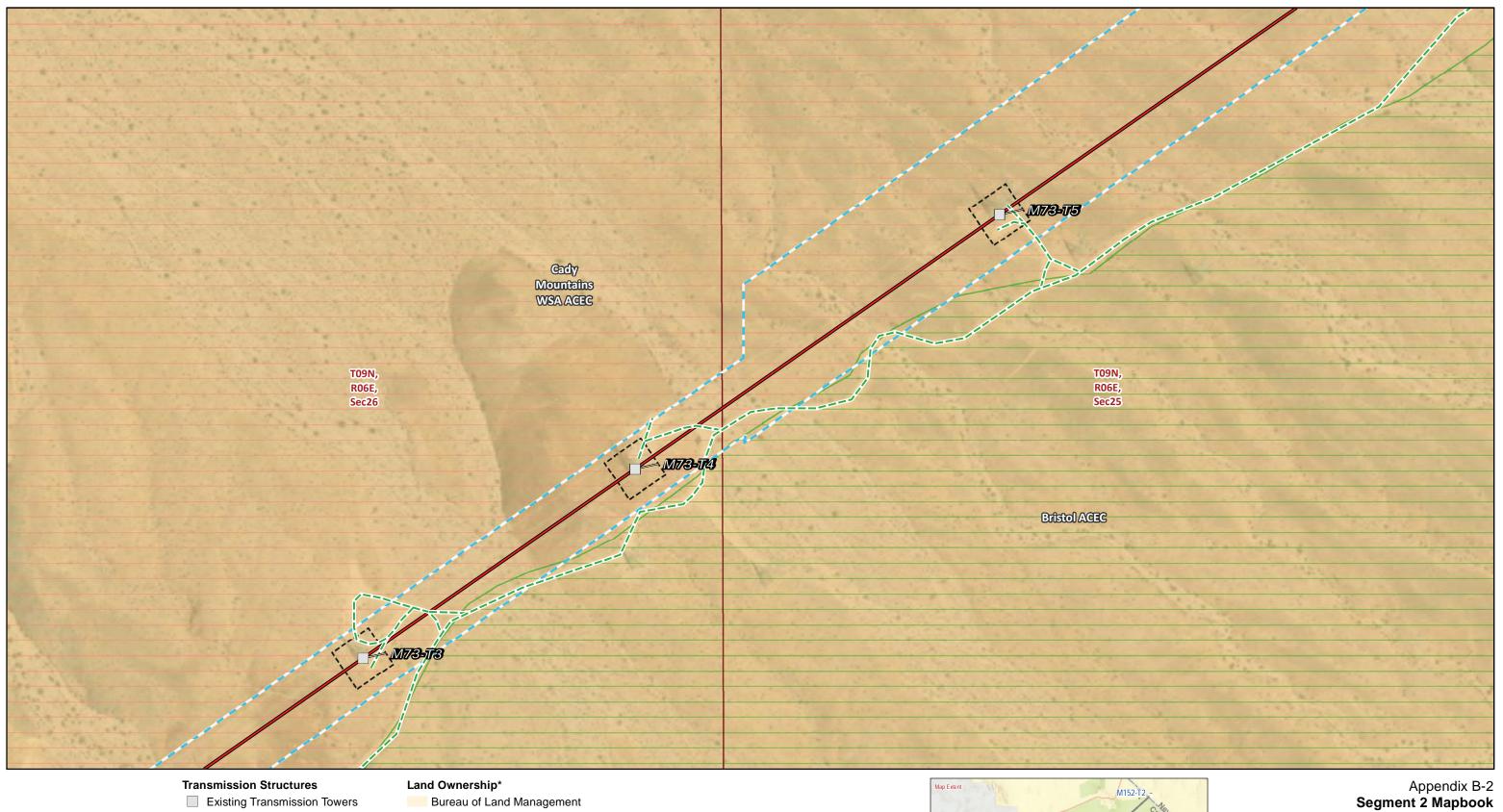
Bristol


Public Land Survey System

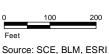
Township, Range and Section



Page 14 of 192







Existing Access Roads

-- Access Road

Construction Areas

Right of Way

Structure Work Area

Overhead

Area of Critical Environmental Concern (ACEC)

Bristol

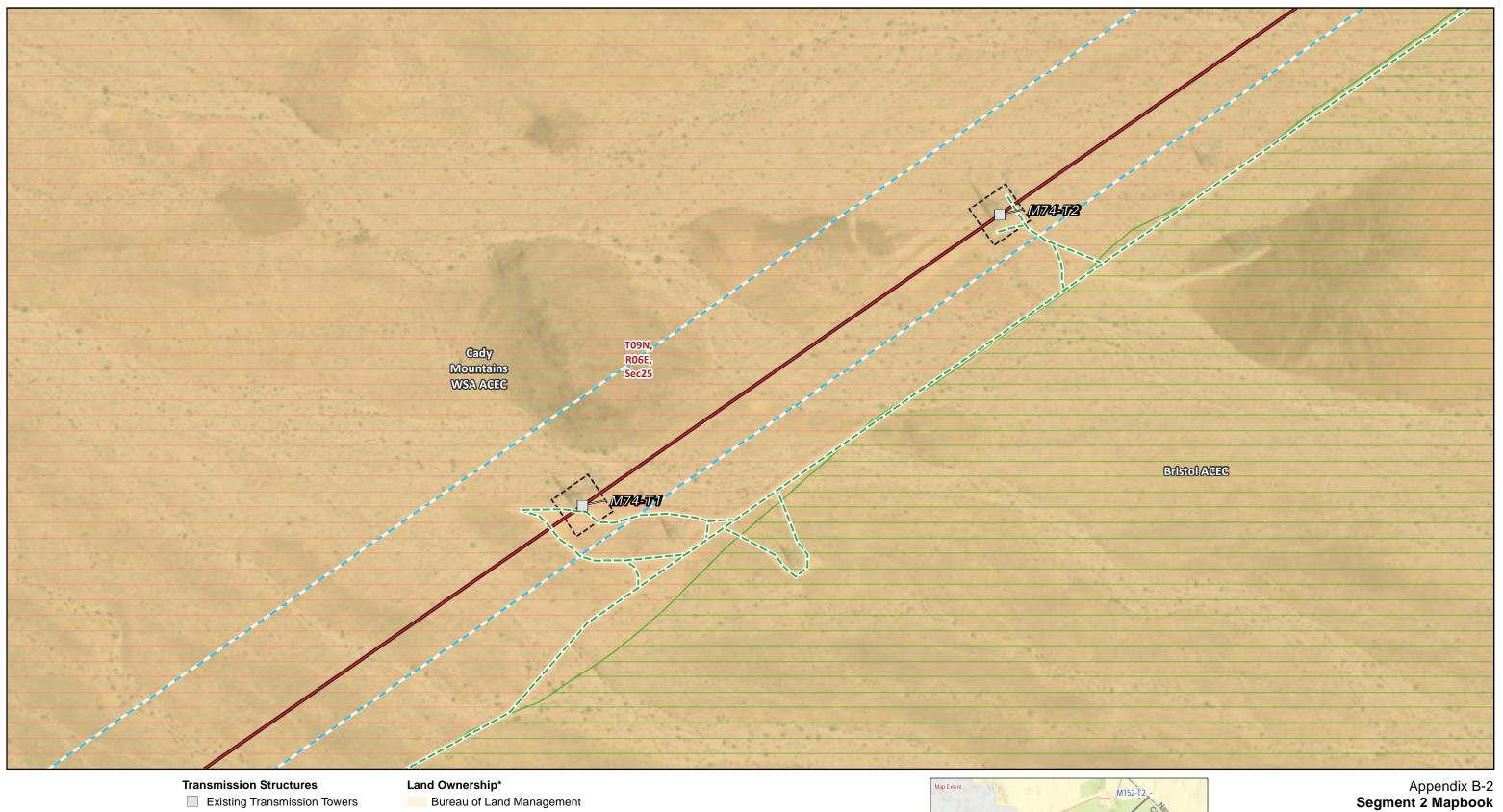
Transmission New Optical Ground Wire Cady Mountains Wilderness Study Area

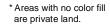
Public Land Survey System

Township, Range and Section



Page 15 of 192







Source: SCE, BLM, ESRI

Existing Access Roads -- Access Road

Transmission New Optical Ground Wire Cady Mountains Wilderness Study Area

Overhead

Construction Areas

Structure Work Area Right of Way

Area of Critical Environmental Concern (ACEC)

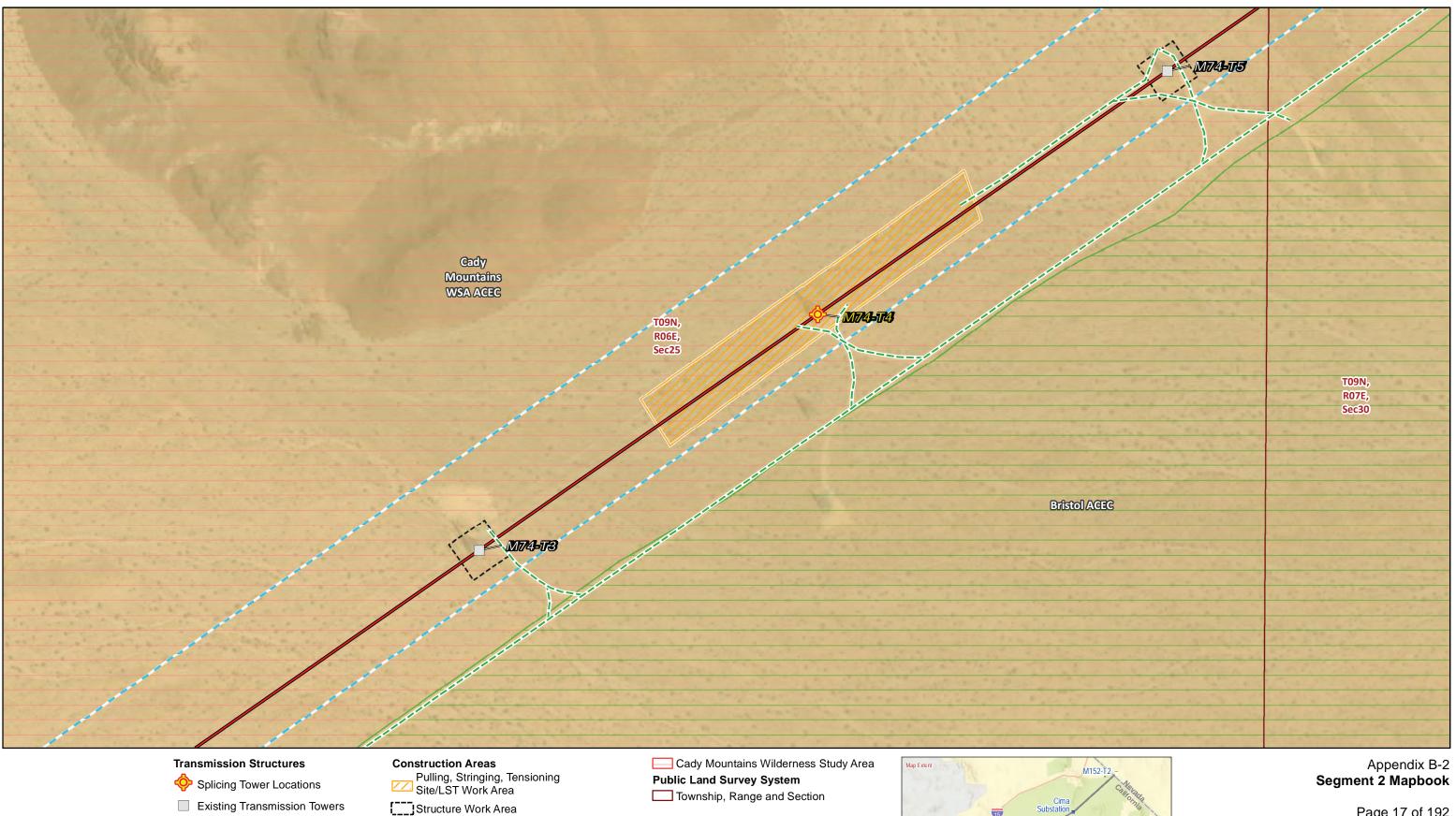
Bristol

Public Land Survey System

Township, Range and Section



Page 16 of 192



Source: SCE, BLM, ESRI

Existing Access Roads -- Access Road

Transmission New Optical Ground Wire

Overhead

Right of Way

Land Ownership*

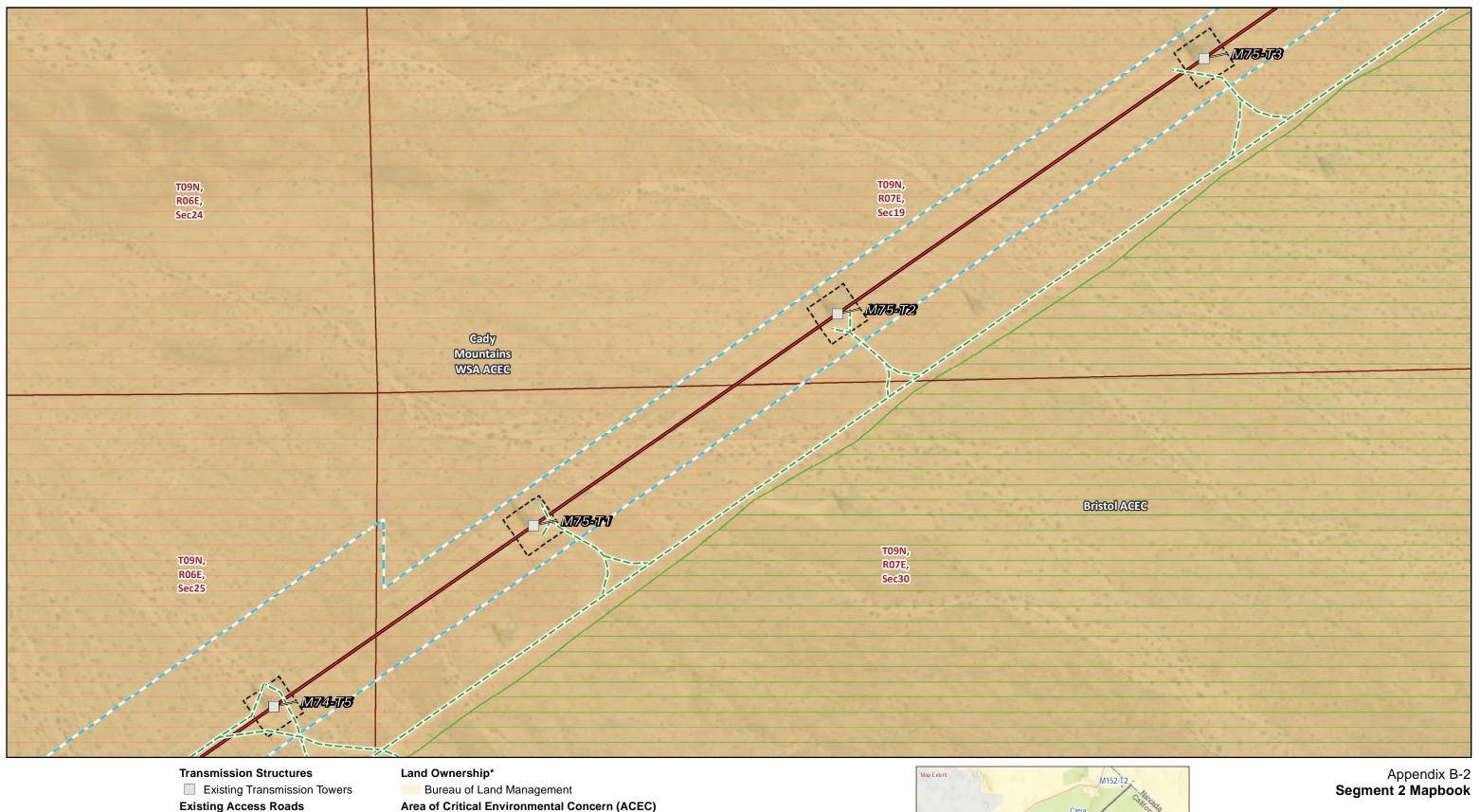
Bureau of Land Management

Area of Critical Environmental Concern (ACEC)

Bristol



Page 17 of 192



Source: SCE, BLM, ESRI

Existing Access Roads

-- Access Road

Transmission New Optical Ground Wire Cady Mountains Wilderness Study Area

Overhead

Construction Areas

Structure Work Area Right of Way

Bristol

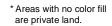
Public Land Survey System

Township, Range and Section



Page 18 of 192







Source: SCE, BLM, ESRI

Existing Access Roads

-- Access Road

Transmission New Optical Ground Wire Cady Mountains Wilderness Study Area

Overhead

Construction Areas Structure Work Area

Right of Way

Area of Critical Environmental Concern (ACEC)

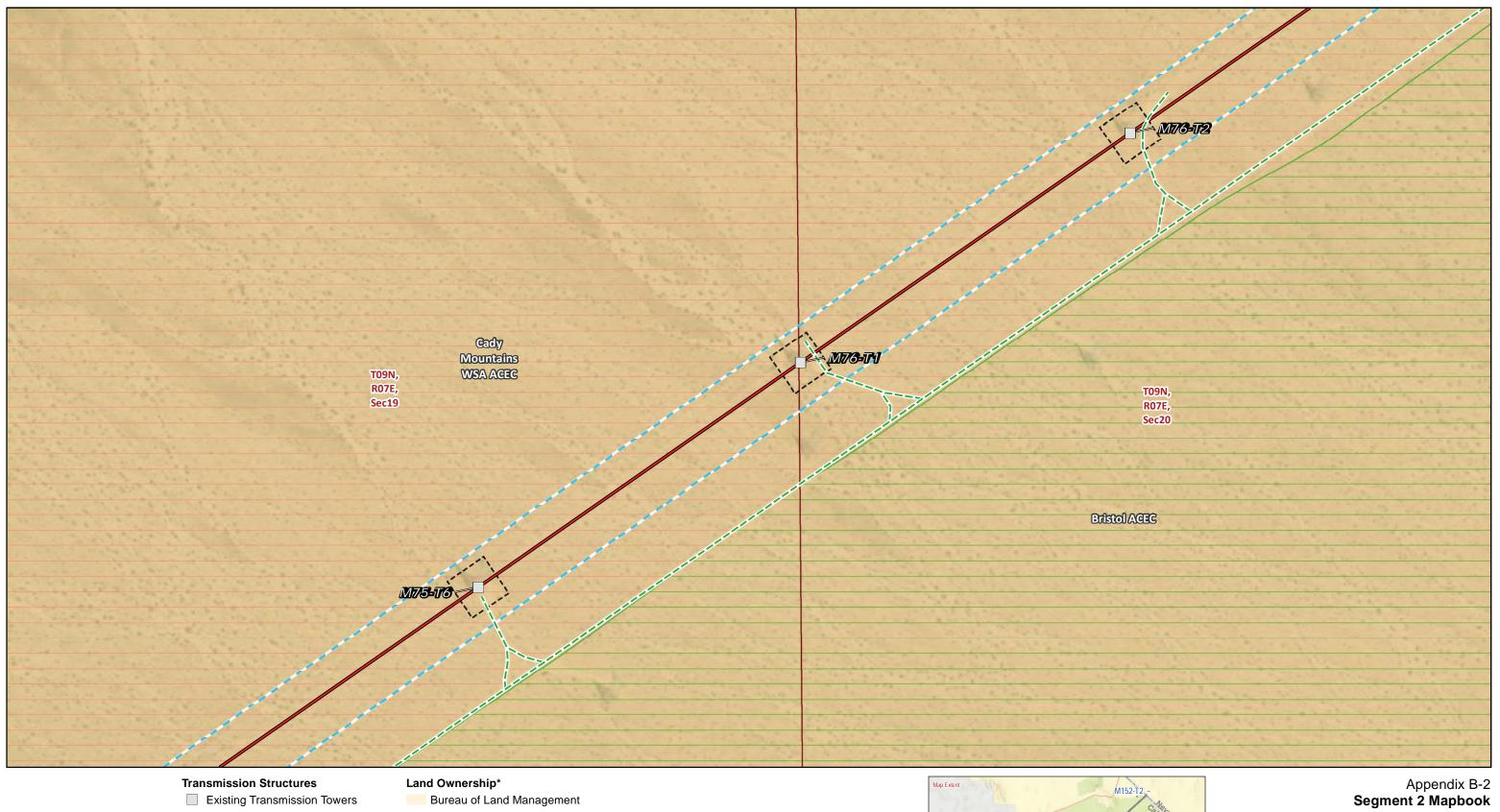
Bristol

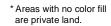
Public Land Survey System

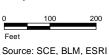
Township, Range and Section



Page 19 of 192







Existing Access Roads

-- Access Road

Transmission New Optical Ground Wire Cady Mountains Wilderness Study Area

Overhead

Construction Areas

Structure Work Area Right of Way

Area of Critical Environmental Concern (ACEC)

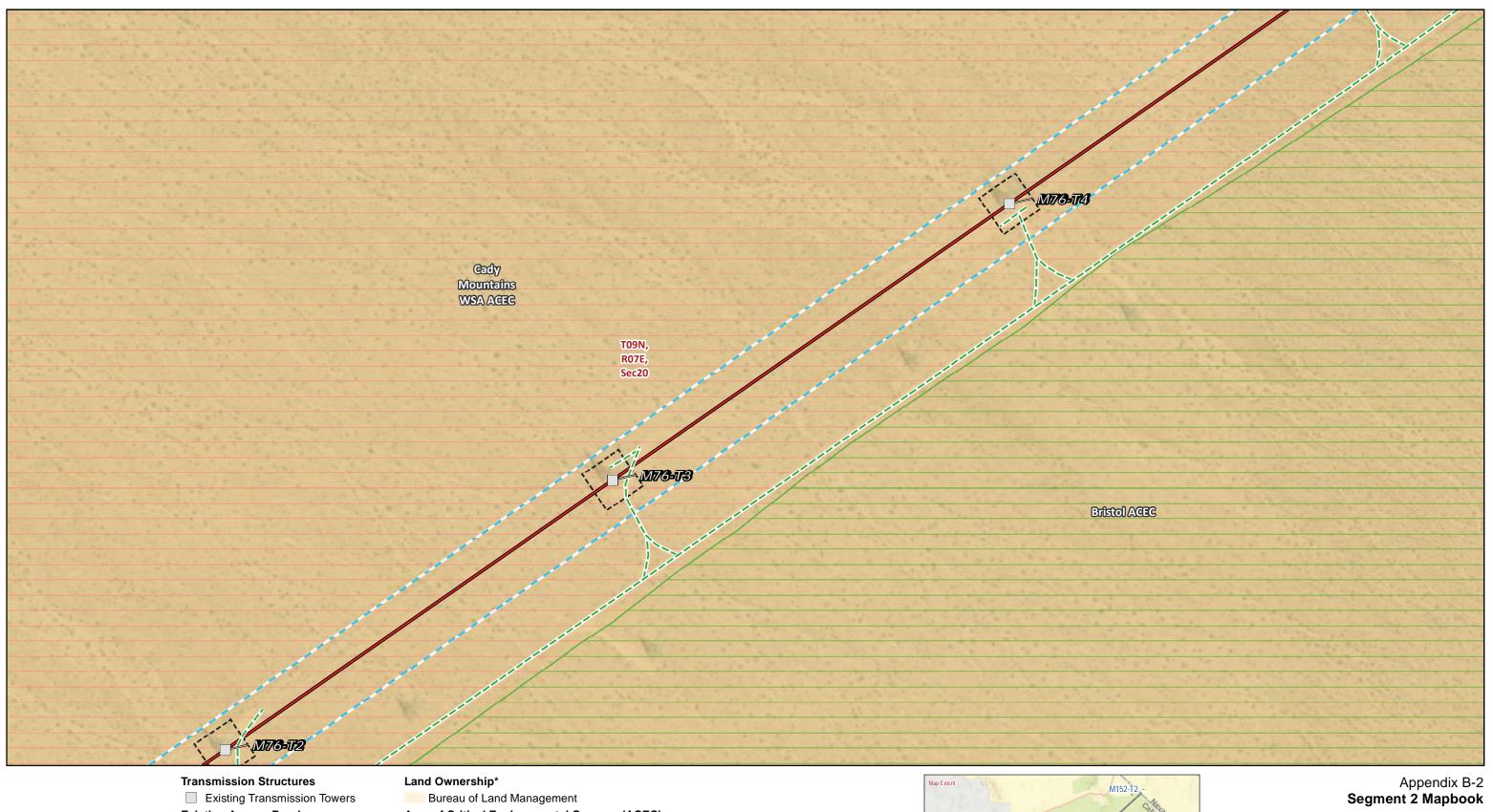
Bristol

Public Land Survey System

Township, Range and Section



Page 20 of 192



Source: SCE, BLM, ESRI

Existing Access Roads

-- Access Road

Overhead

Construction Areas Structure Work Area

Right of Way

Area of Critical Environmental Concern (ACEC)

Bristol

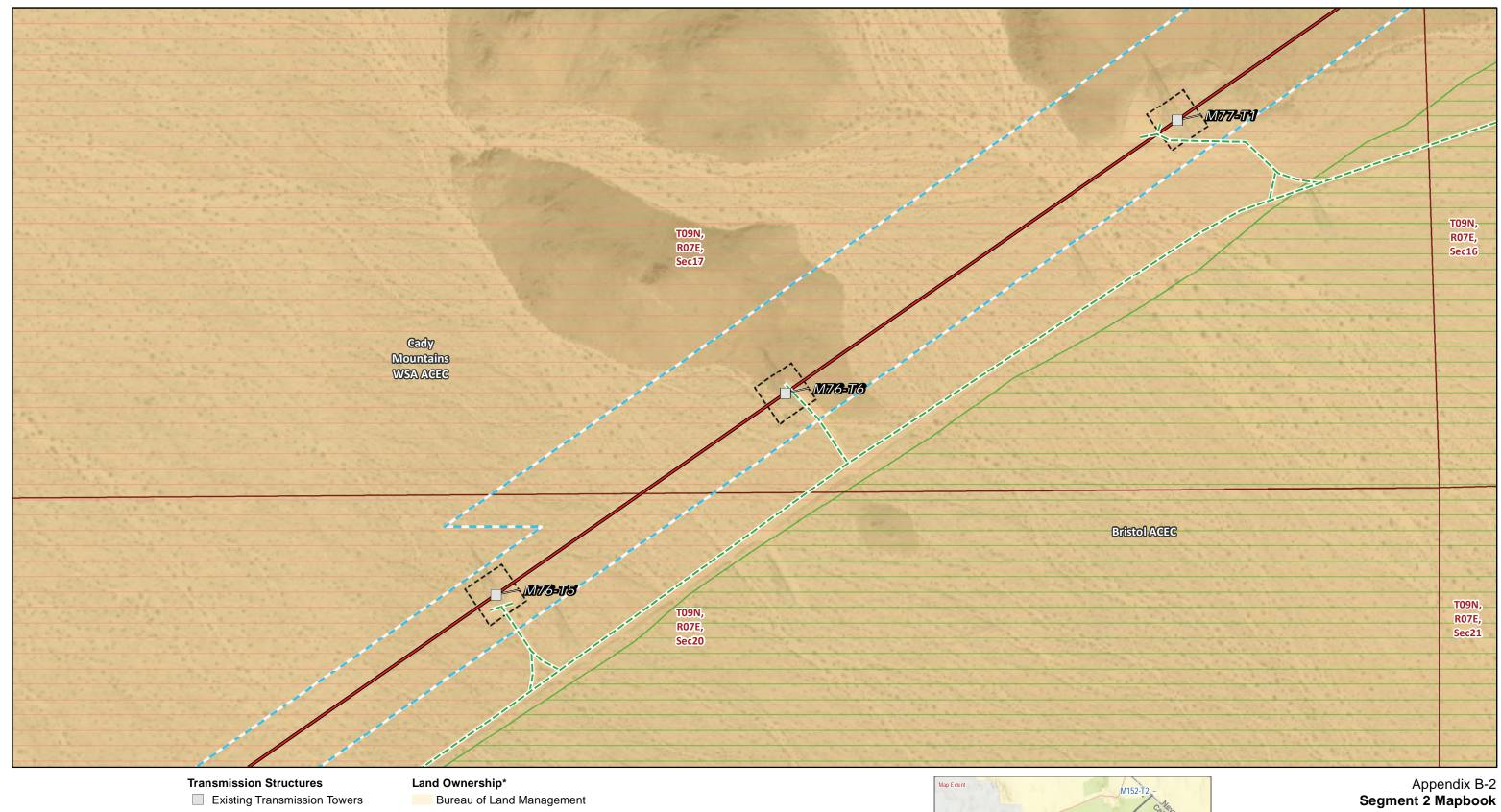
Transmission New Optical Ground Wire Cady Mountains Wilderness Study Area

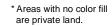
Public Land Survey System


Township, Range and Section



Page 21 of 192







↑ ③ **Existing Access Roads**

-- Access Road

Transmission New Ontical Ground Wire

Overhead

Construction Areas

Structure Work Area

Area of Critical Environmental Concern (ACEC)

Bristol

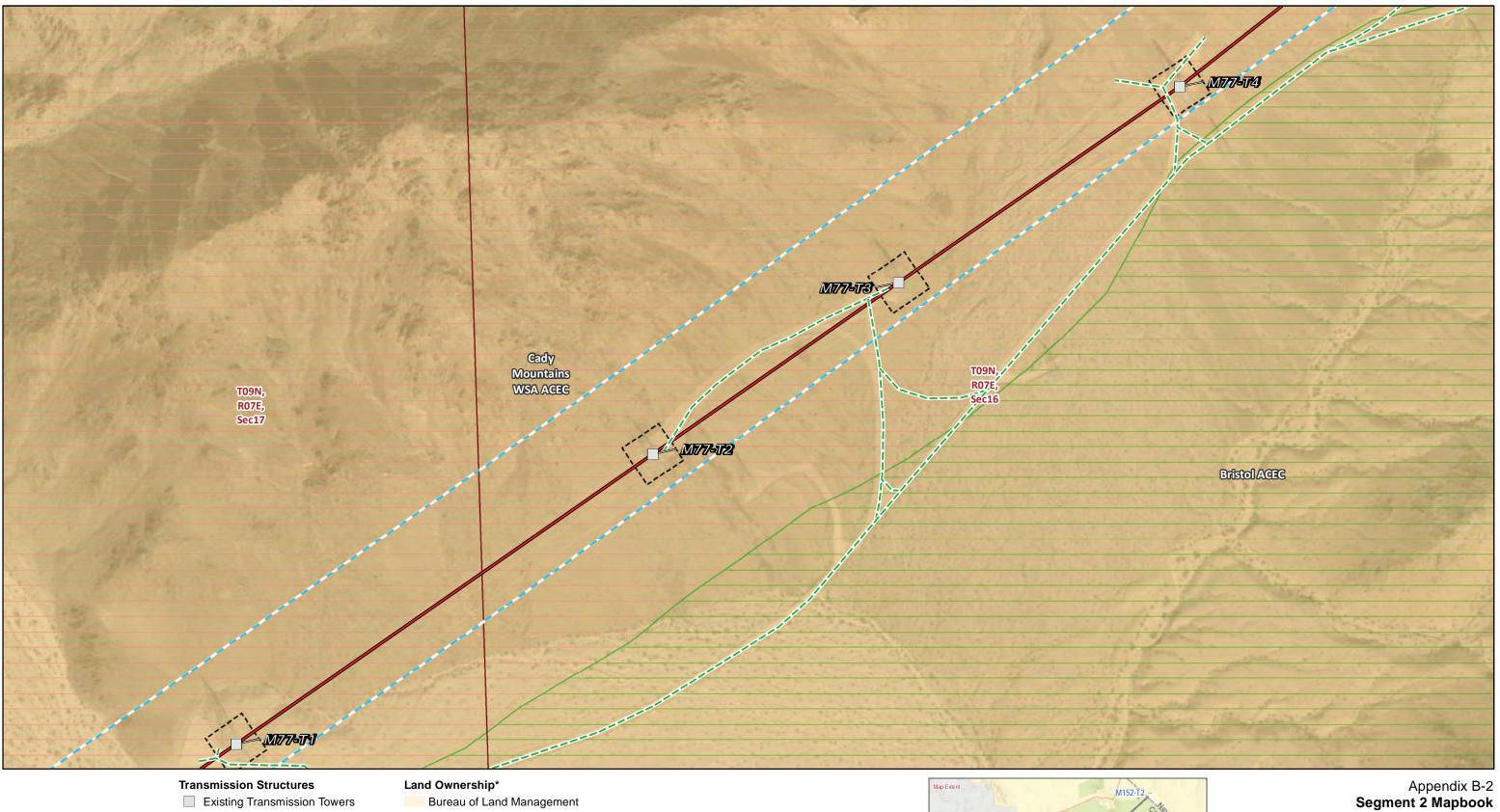
Transmission New Optical Ground Wire Cady Mountains Wilderness Study Area


Public Land Survey System


Township, Range and Section



Page 22 of 192







Construction Areas Structure Work Area Right of Way

Existing Access Roads

-- Access Road

Overhead

Area of Critical Environmental Concern (ACEC)

Bristol

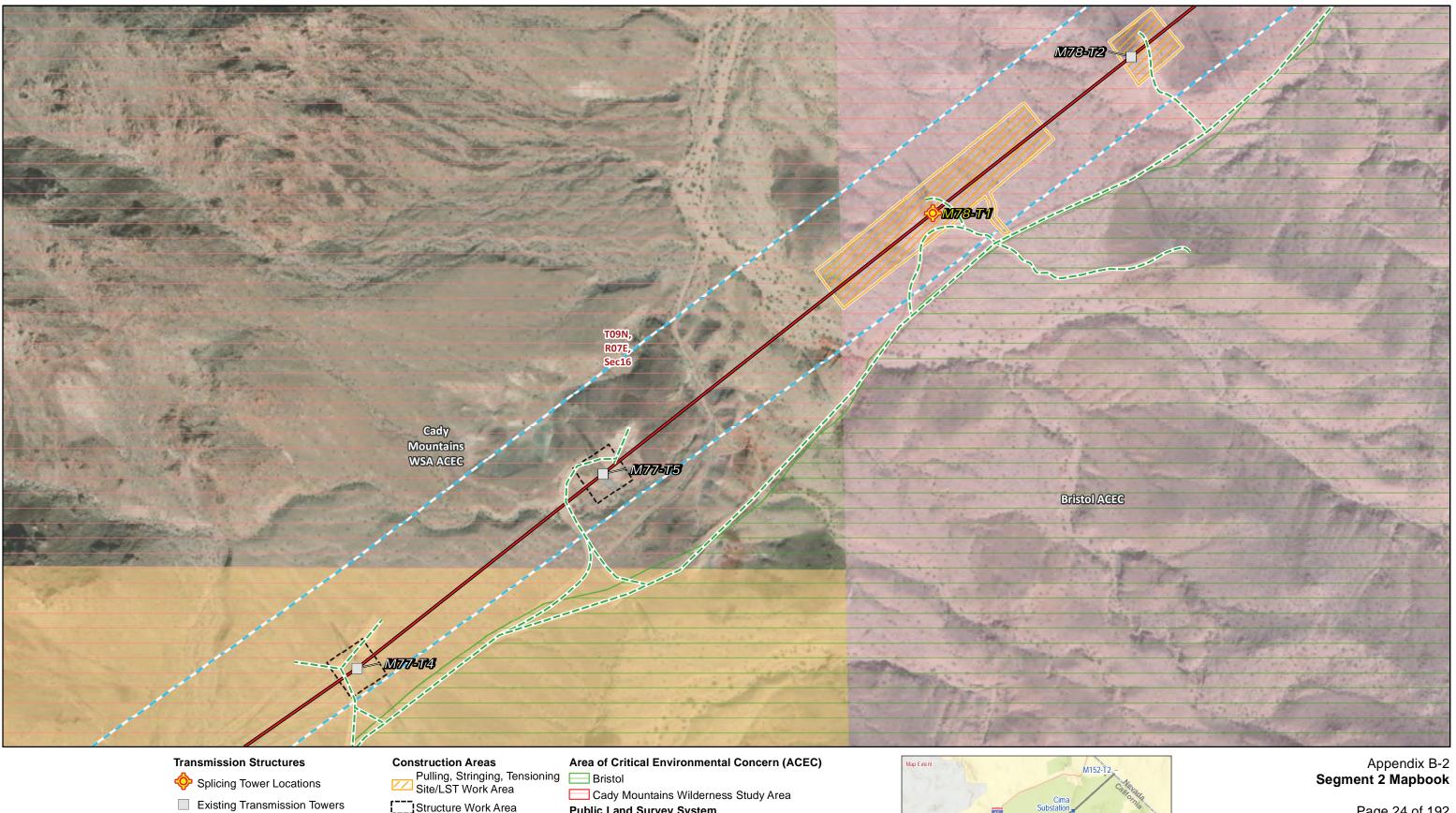
Transmission New Optical Ground Wire Cady Mountains Wilderness Study Area

Public Land Survey System

Township, Range and Section



Page 23 of 192



Source: SCE, BLM, ESRI

Existing Access Roads

-- Access Road

— Overhead

Structure Work Area Right of Way

Land Ownership* **Transmission New Optical Ground Wire**

Bureau of Land Management CA State Lands

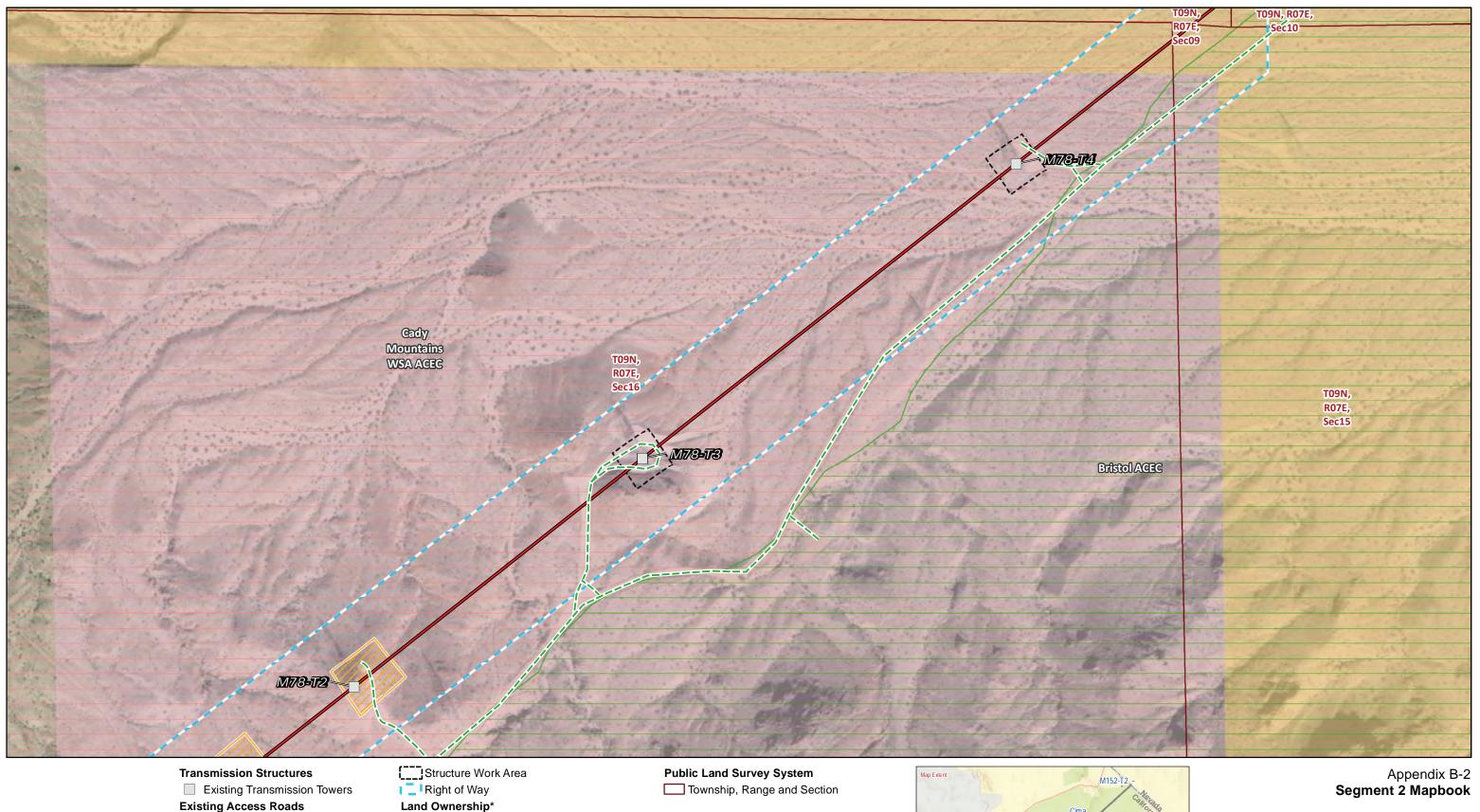
Cady Mountains Wilderness Study Area

Public Land Survey System

Township, Range and Section



Page 24 of 192



* Areas with no color fill are private land.

0 100 200 Feet Source: SCE, BLM, ESRI ♠ (N) Construction Areas
Pulling, Stringing, Tensioning
Site/LST Work Area

-- Access Road

Overhead

Bureau of Land Management

Transmission New Optical Ground Wire CA State Lands

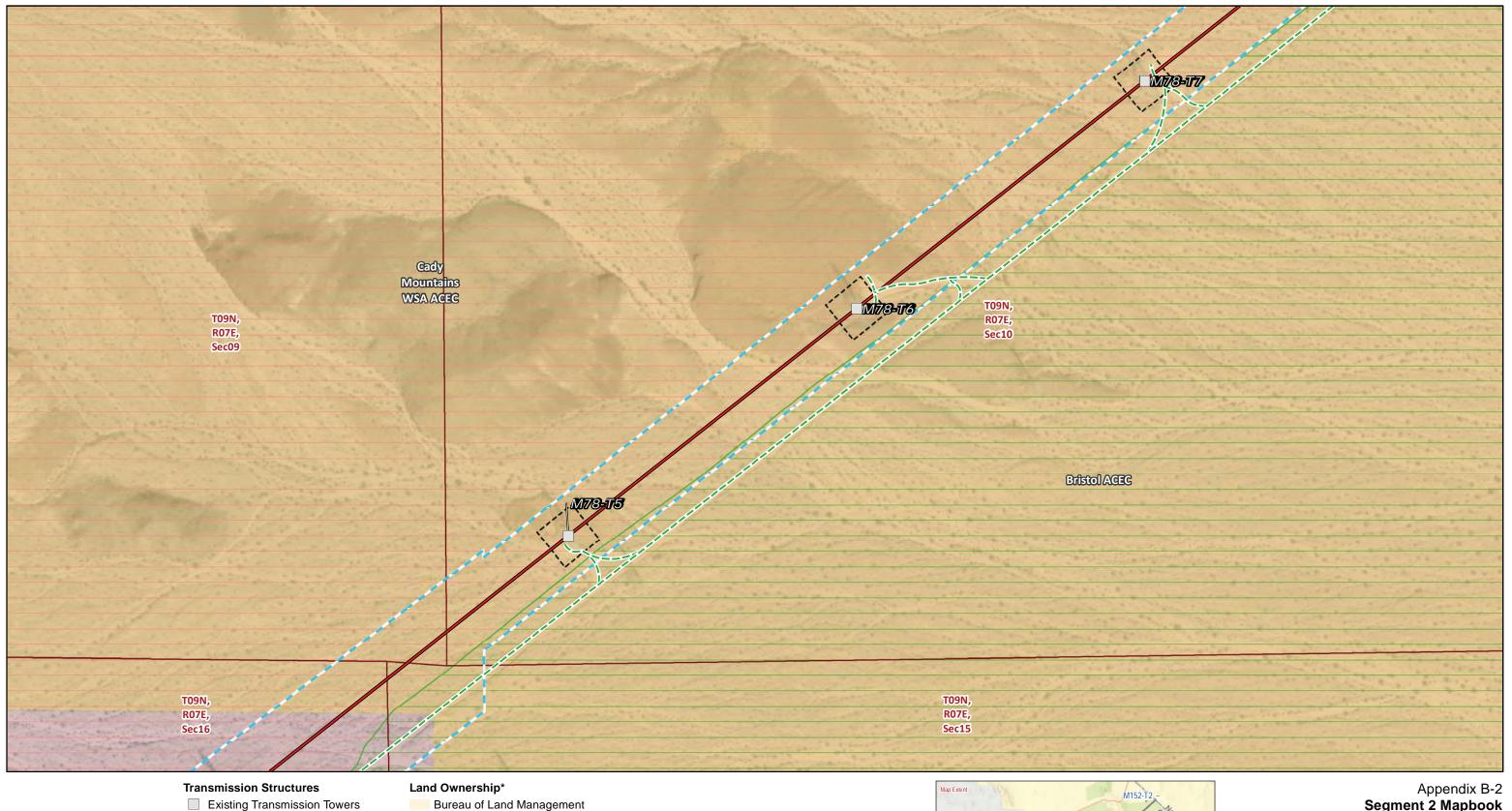
Area of Critical Environmental Concern (ACEC)

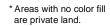
Bristol


Cady Mountains Wilderness Study Area



Page 25 of 192







Existing Access Roads

-- Access Road

Transmission New Optical Ground Wire Bristol

Overhead

Construction Areas Structure Work Area Right of Way

Bureau of Land Management

CA State Lands

Area of Critical Environmental Concern (ACEC)

Cady Mountains Wilderness Study Area

Public Land Survey System


Township, Range and Section




Segment 2 Mapbook

Page 26 of 192







-- Access Road

Construction Areas

Right of Way

Structure Work Area

Overhead

Area of Critical Environmental Concern (ACEC)

Bristol

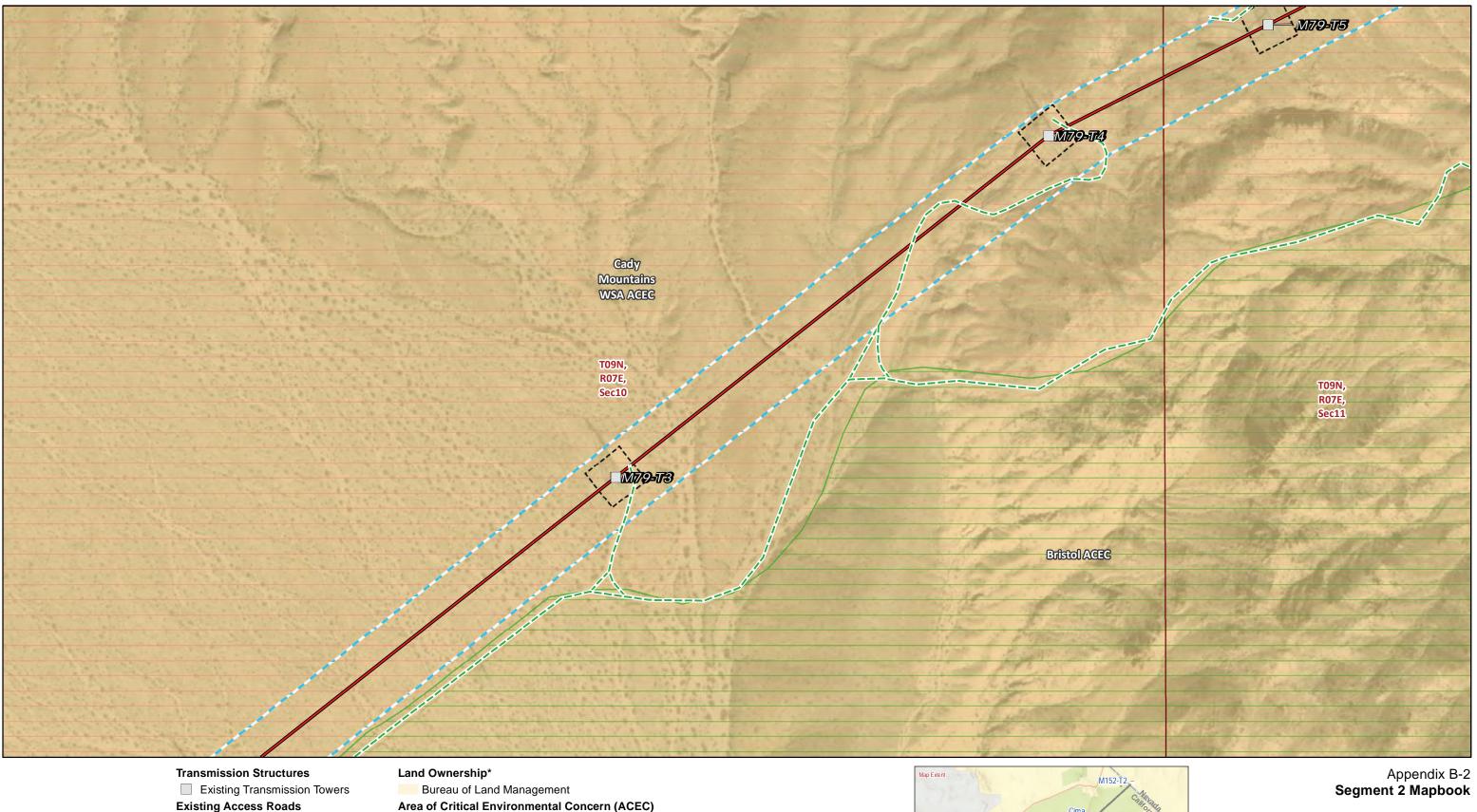
Transmission New Optical Ground Wire Cady Mountains Wilderness Study Area

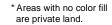
Public Land Survey System


Township, Range and Section



Page 27 of 192







♠ ⊗ -- Access Road

Construction Areas

Right of Way

Structure Work Area

Overhead

Bristol

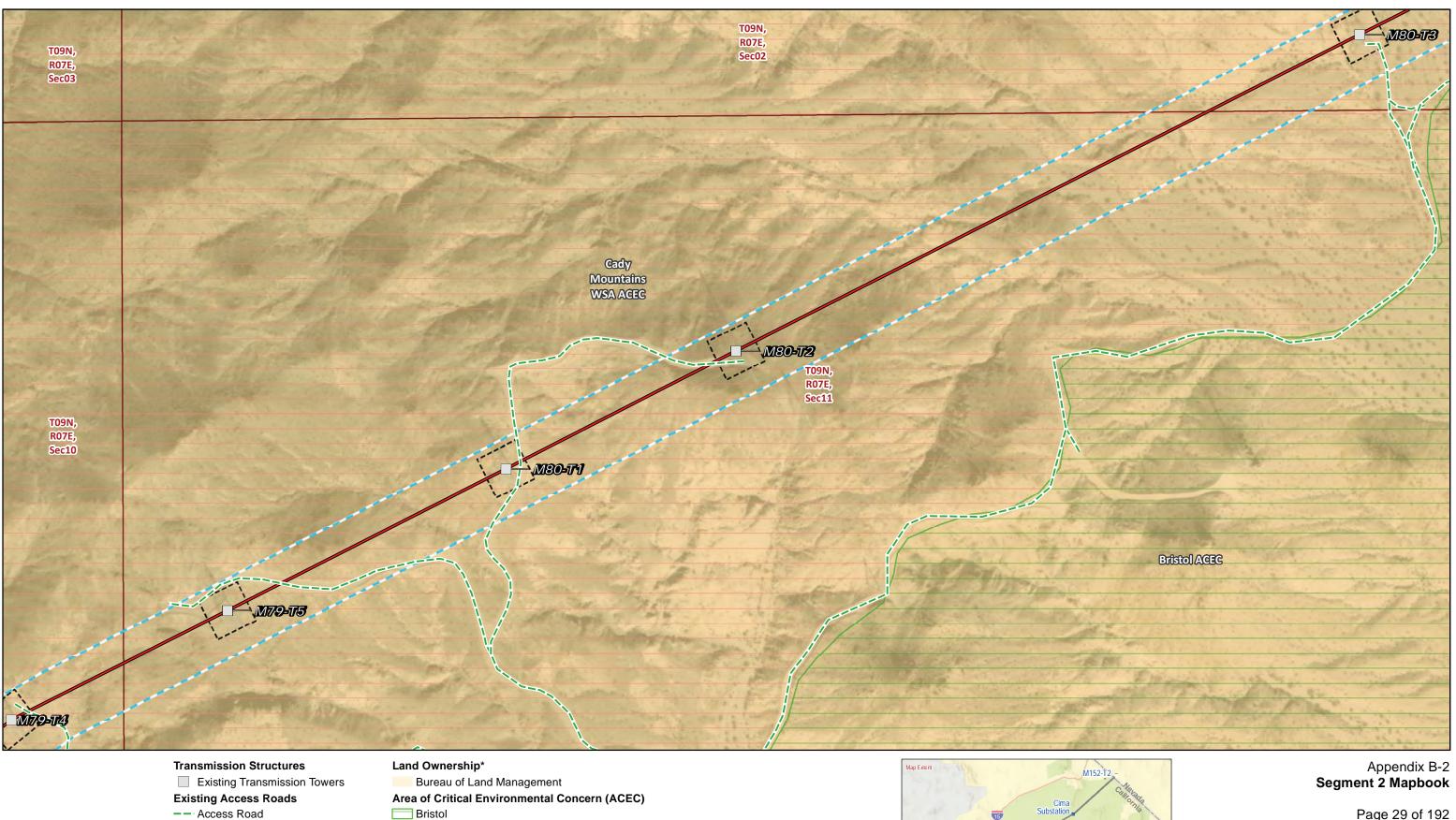
Transmission New Optical Ground Wire Cady Mountains Wilderness Study Area

Public Land Survey System

Township, Range and Section



Page 28 of 192



Source: SCE, BLM, ESRI

Construction Areas Structure Work Area

Right of Way

Overhead

Bristol

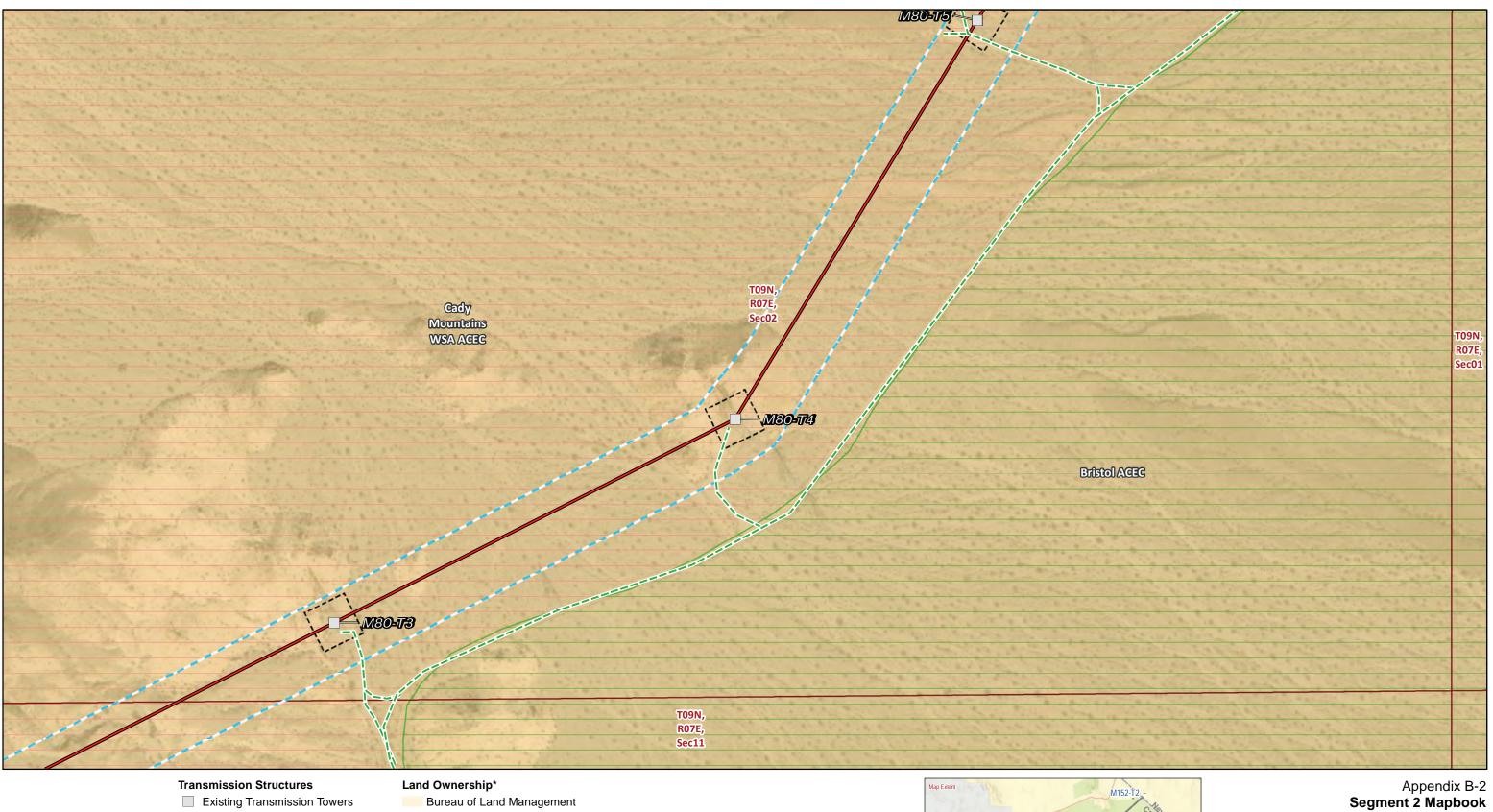
Transmission New Optical Ground Wire Cady Mountains Wilderness Study Area

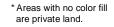
Public Land Survey System

Township, Range and Section



Page 29 of 192







Existing Transmission Towers

Existing Access Roads

-- Access Road Transmission New Optical Ground Wire Cady Mountains Wilderness Study Area

Overhead

Construction Areas Structure Work Area Right of Way

Bureau of Land Management

Area of Critical Environmental Concern (ACEC)

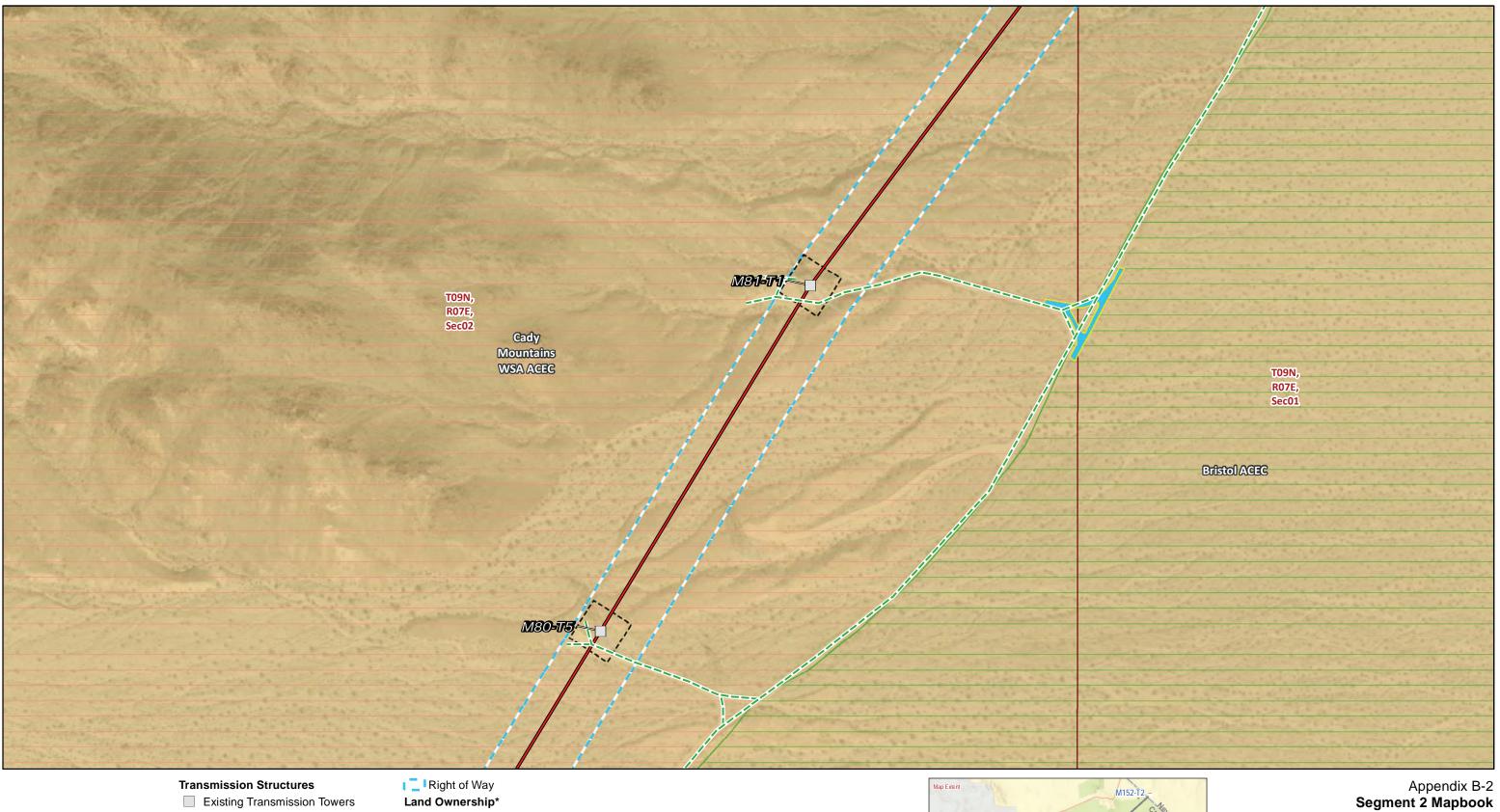
Bristol

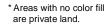
Public Land Survey System


Township, Range and Section



Page 30 of 192







Existing Access Roads

-- Access Road

Transmission New Optical Ground Wire Bristol

Overhead

Construction Areas

Helicopter Landing Zone Structure Work Area

Bureau of Land Management

Area of Critical Environmental Concern (ACEC)

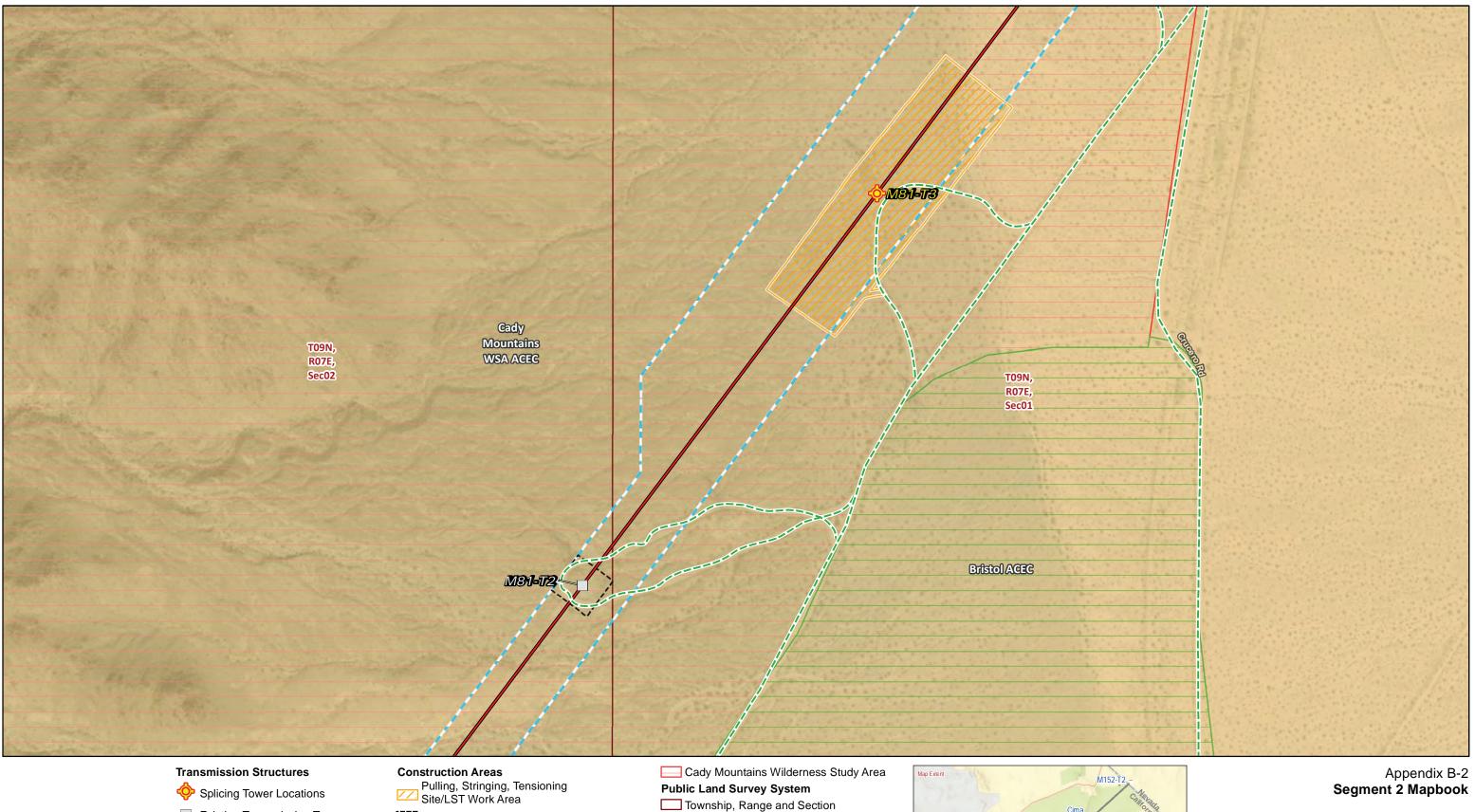
Cady Mountains Wilderness Study Area

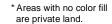
Public Land Survey System

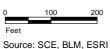
Township, Range and Section



Page 31 of 192







-- Access Road

Existing Transmission Towers

Existing Access Roads

Transmission New Optical Ground Wire Overhead

Pulling, Stringing, Tensioning
Site/LST Work Area

Structure Work Area Right of Way

Land Ownership*

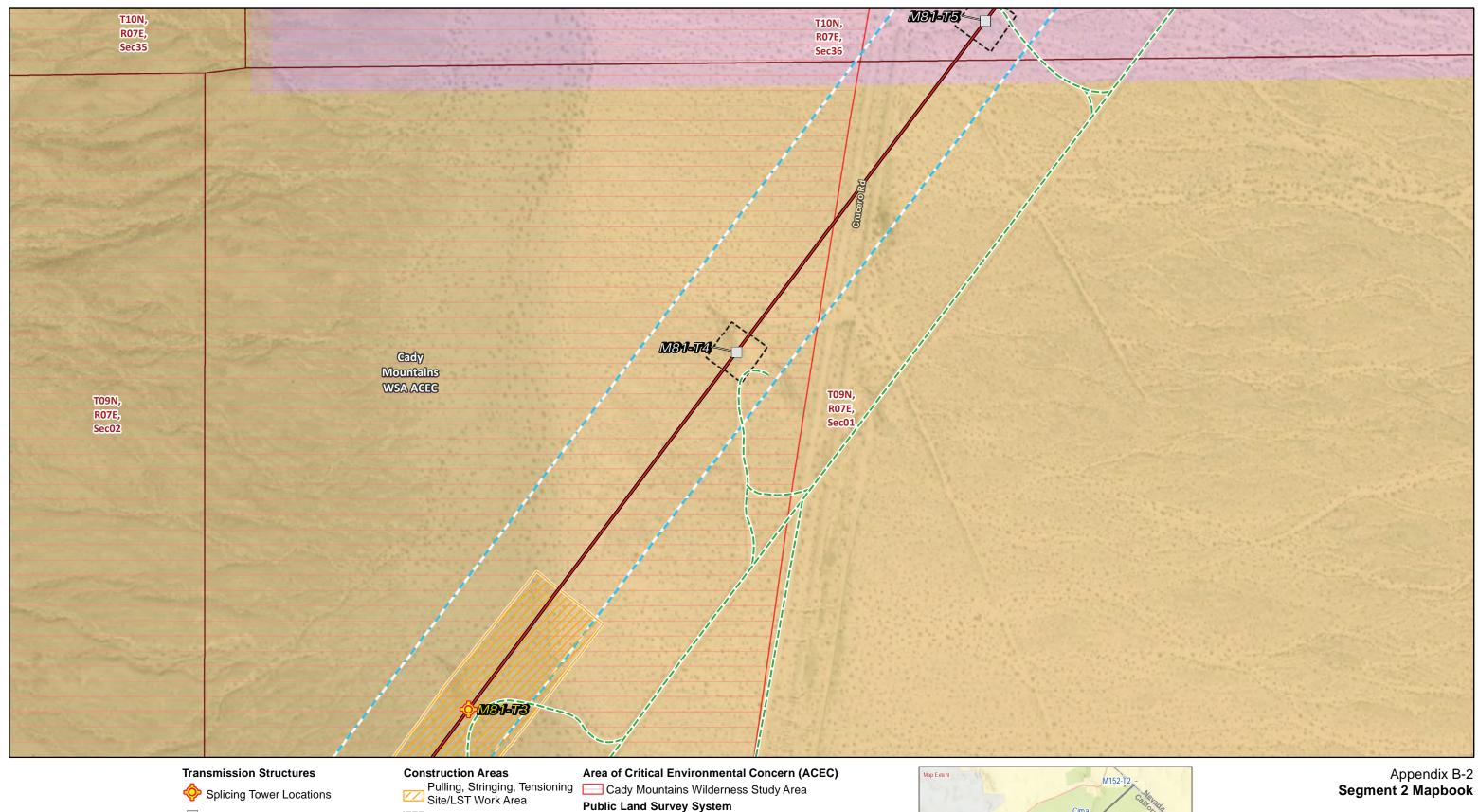
Bureau of Land Management

Area of Critical Environmental Concern (ACEC)

Bristol



Page 32 of 192





Structure Work Area Right of Way

Land Ownership* **Transmission New Optical Ground Wire**

Existing Transmission Towers

Existing Access Roads

-- Access Road

Overhead

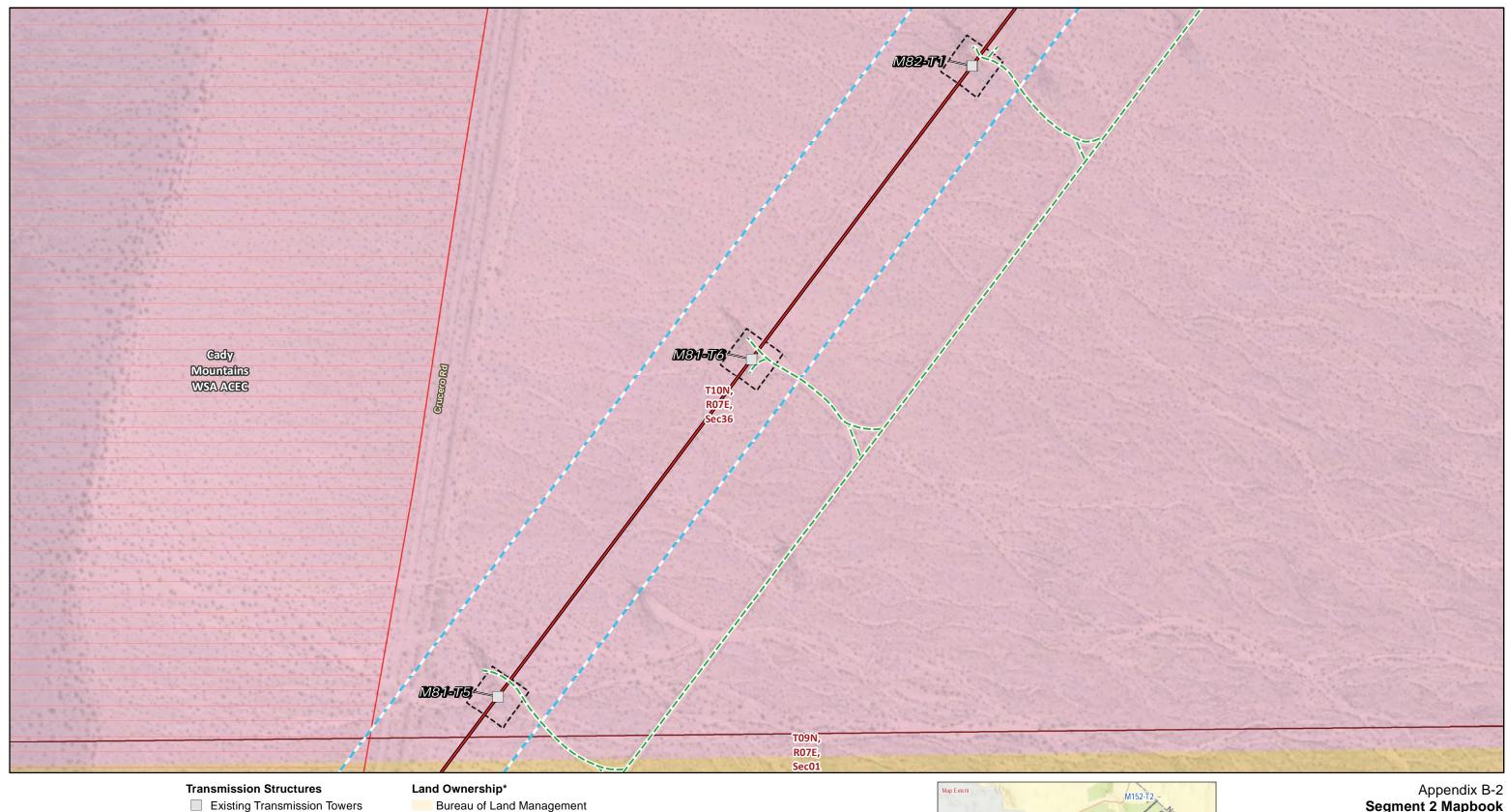
Bureau of Land Management

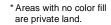
CA State Lands


Township, Range and Section



Page 33 of 192







Overhead **Construction Areas**

-- Access Road

Existing Access Roads

Structure Work Area Right of Way

Bureau of Land Management

CA State Lands

Area of Critical Environmental Concern (ACEC)

Transmission New Optical Ground Wire Cady Mountains Wilderness Study Area

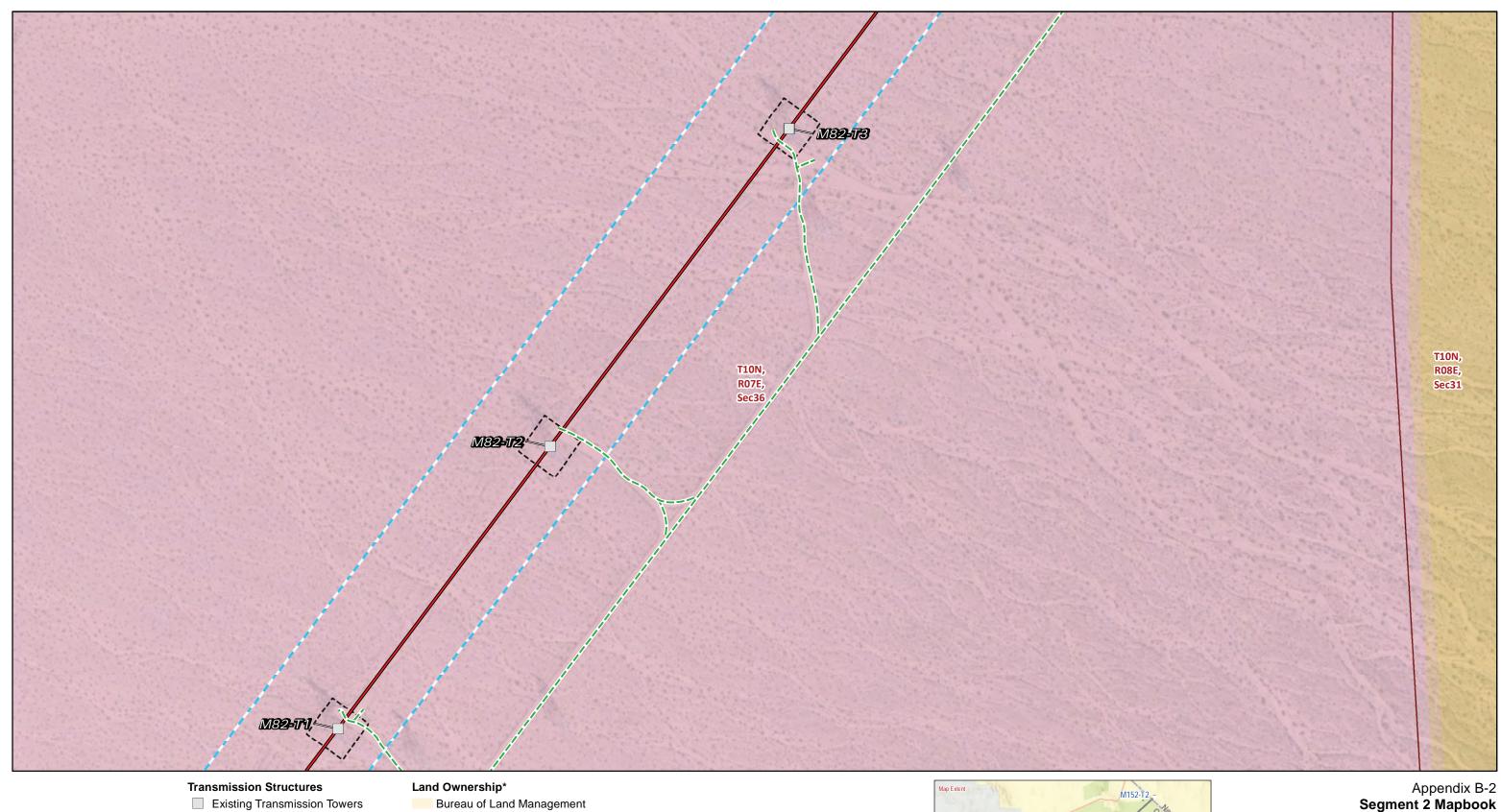
Public Land Survey System

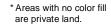
Township, Range and Section



Segment 2 Mapbook

Page 34 of 192







CA State Lands

Public Land Survey System

Transmission New Optical Ground Wire Township, Range and Section

Construction Areas

-- Access Road

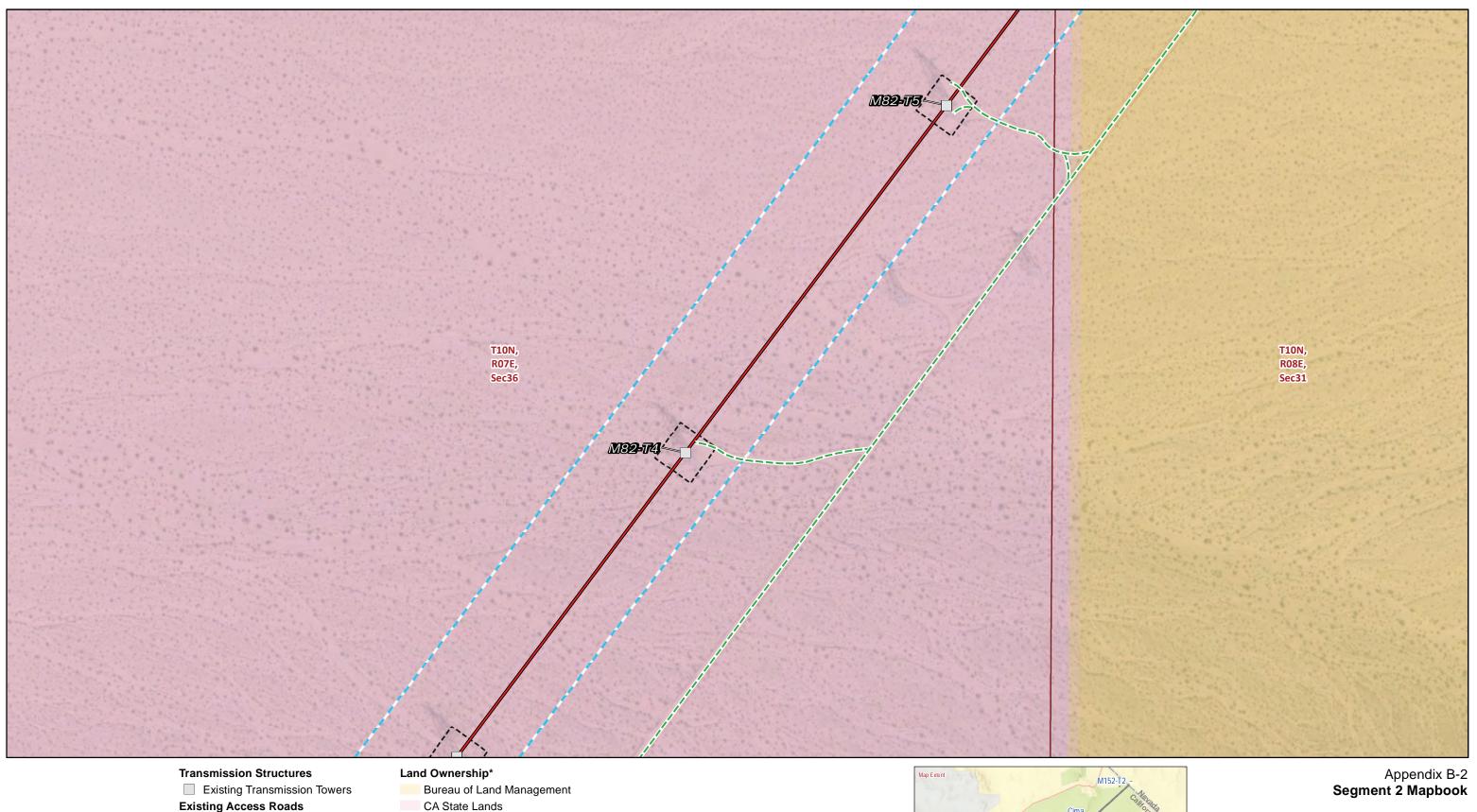
Overhead

Structure Work Area Right of Way

Existing Access Roads



Page 35 of 192



* Areas with no color fill are private land.

0 100 200 Feet Source: SCE, BLM, ESRI

↑ ⊗ Overhead

Construction Areas

Right of Way

Structure Work Area

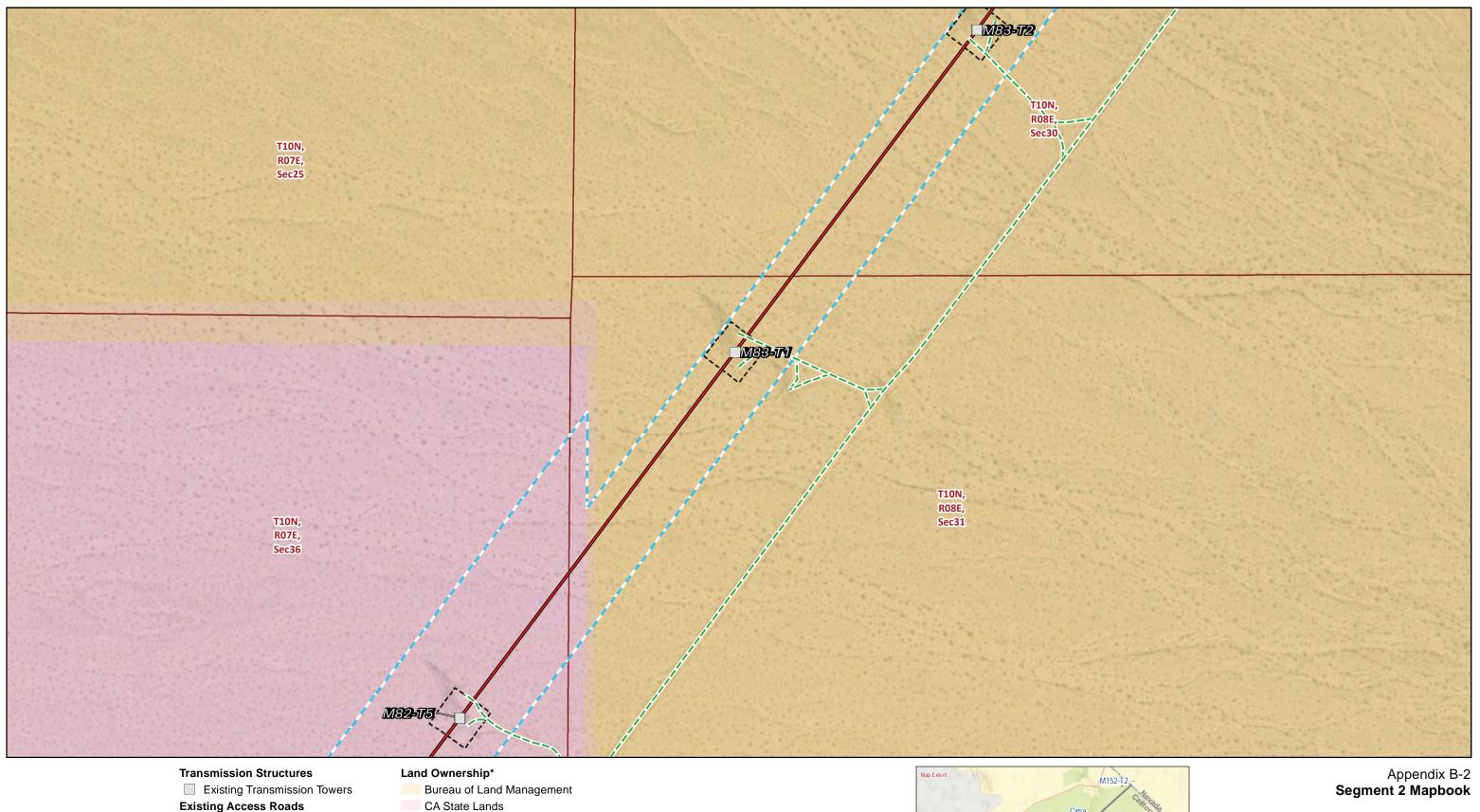
-- Access Road Public Land Survey System


Transmission New Optical Ground Wire Township, Range and Section

w Optical Ground Wire ____ Township, Range and Section



Page 36 of 192





Construction Areas

-- Access Road

Overhead

Structure Work Area Right of Way

CA State Lands

Public Land Survey System

Transmission New Optical Ground Wire Township, Range and Section



Page 37 of 192



Source: SCE, BLM, ESRI

Overhead

Construction Areas

Right of Way

Structure Work Area

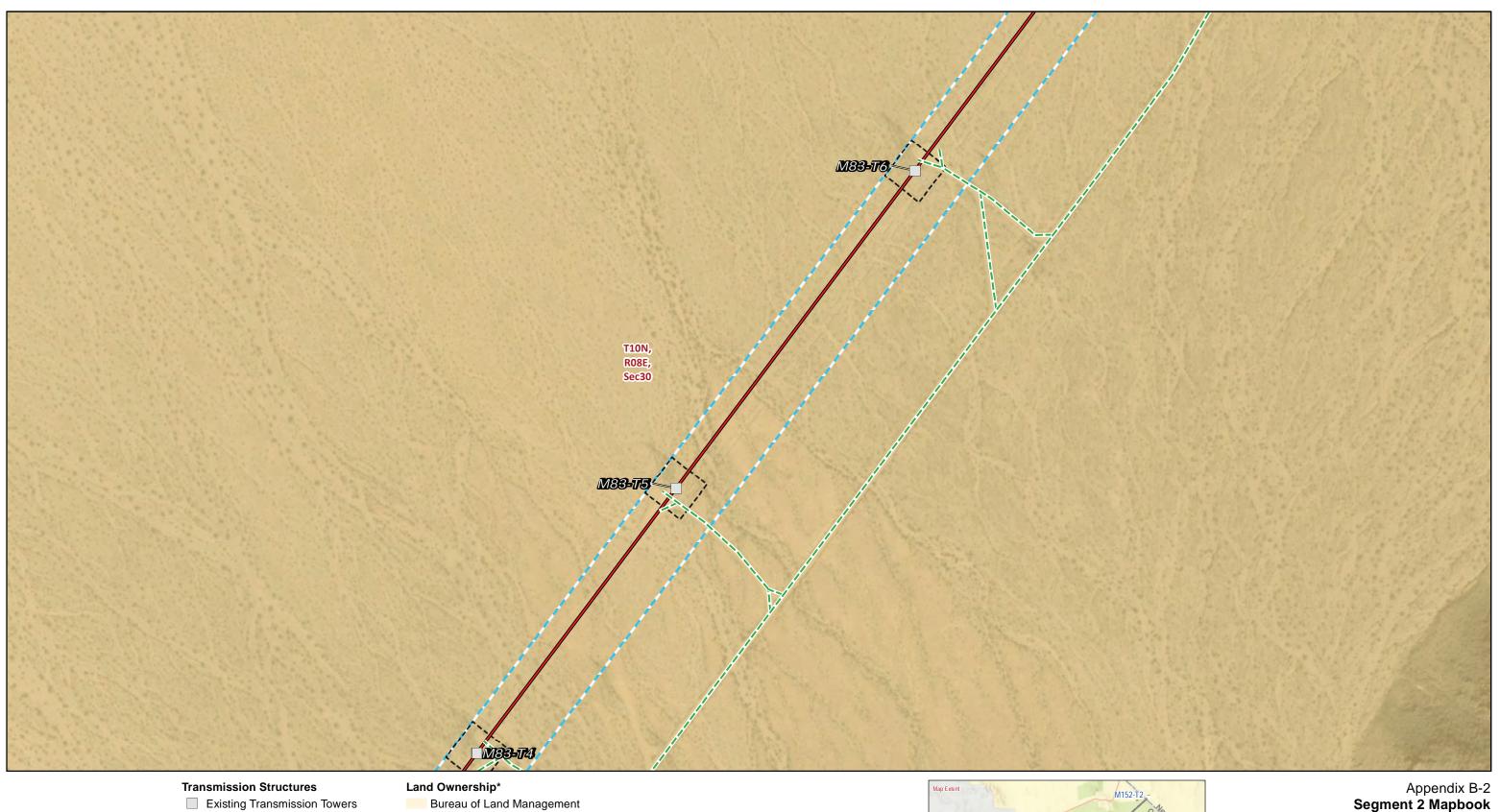
Public Land Survey System


Township, Range and Section

-- Access Road **Transmission New Optical Ground Wire**



Page 38 of 192







Source: SCE, BLM, ESRI

Public Land Survey System

Township, Range and Section

Transmission New Optical Ground Wire

Overhead

Construction Areas

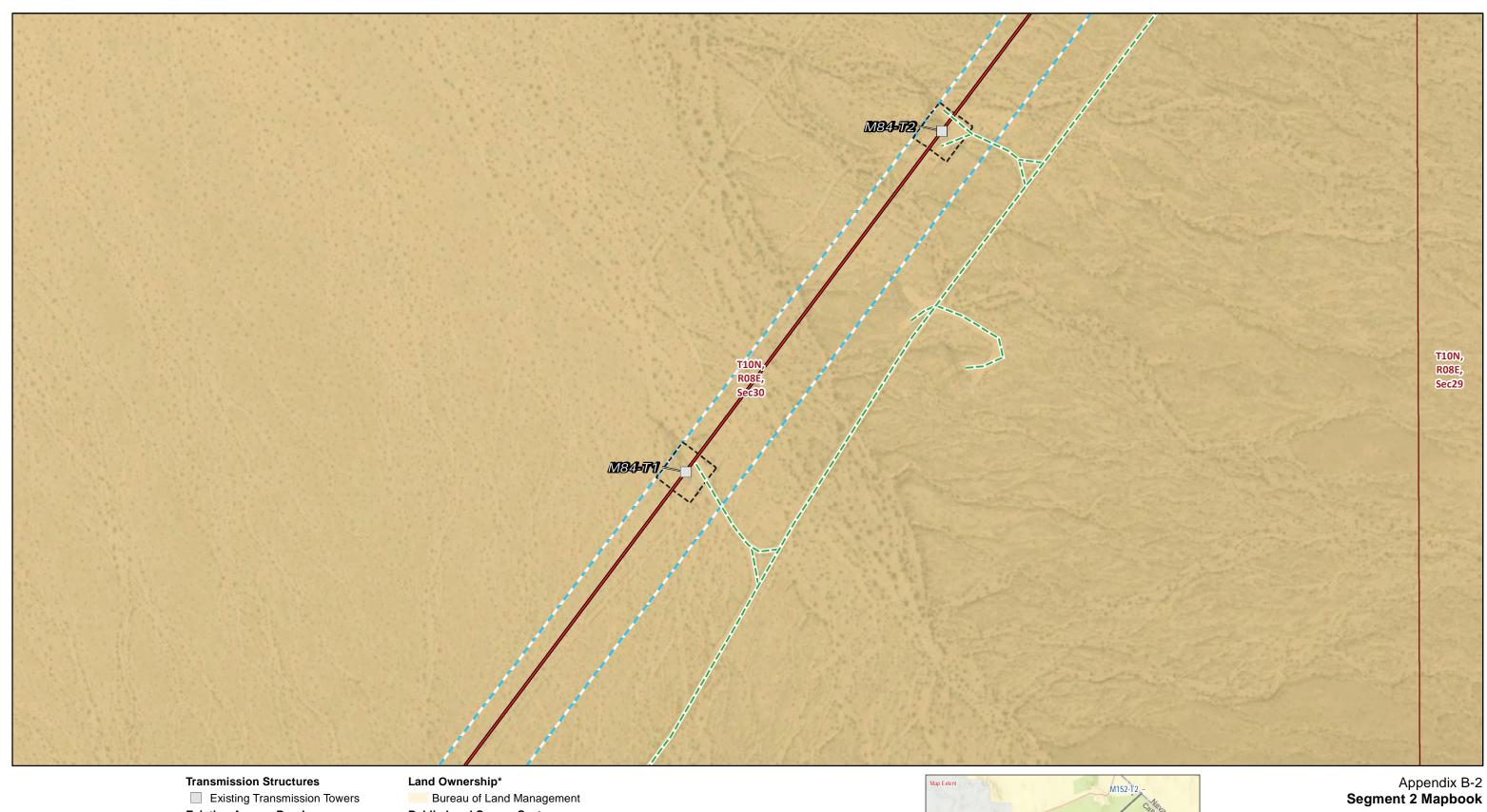
-- Access Road

Structure Work Area Right of Way

Existing Access Roads



Page 39 of 192



Source: SCE, BLM, ESRI

Existing Access Roads

-- Access Road

Transmission New Optical Ground Wire

Overhead

Construction Areas

Structure Work Area Right of Way

Public Land Survey System

Township, Range and Section



Page 40 of 192