

Remove/Replace A Remove

New, Manhole

**Distribution Poles** 

Existing

Township, Range and Section

Land Ownership\*

**Existing Access Roads** 

Helicopter Landing Zone

Underground Disturbance

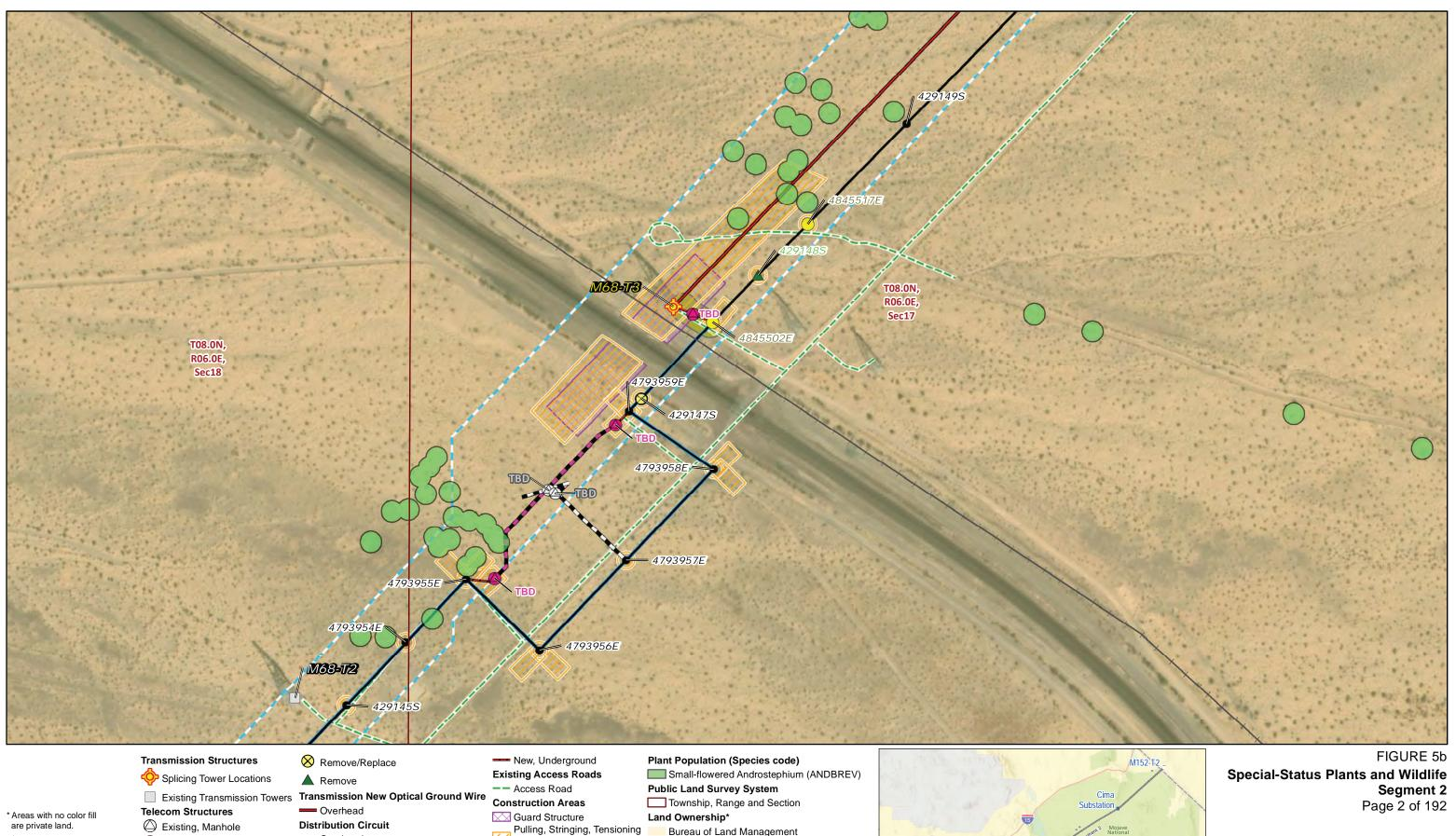
Pulling, Stringing, Tensioning
Site/Structure Work Area

-- Access Road

**Construction Areas** 

Bureau of Land Management





New, Manhole

**Distribution Poles** 

Existing

O New



Source: SCE, BLM, ESRI

Overhead

Underground

**Telecommunication Lines** 

Existing, Underground --- New, Overhead

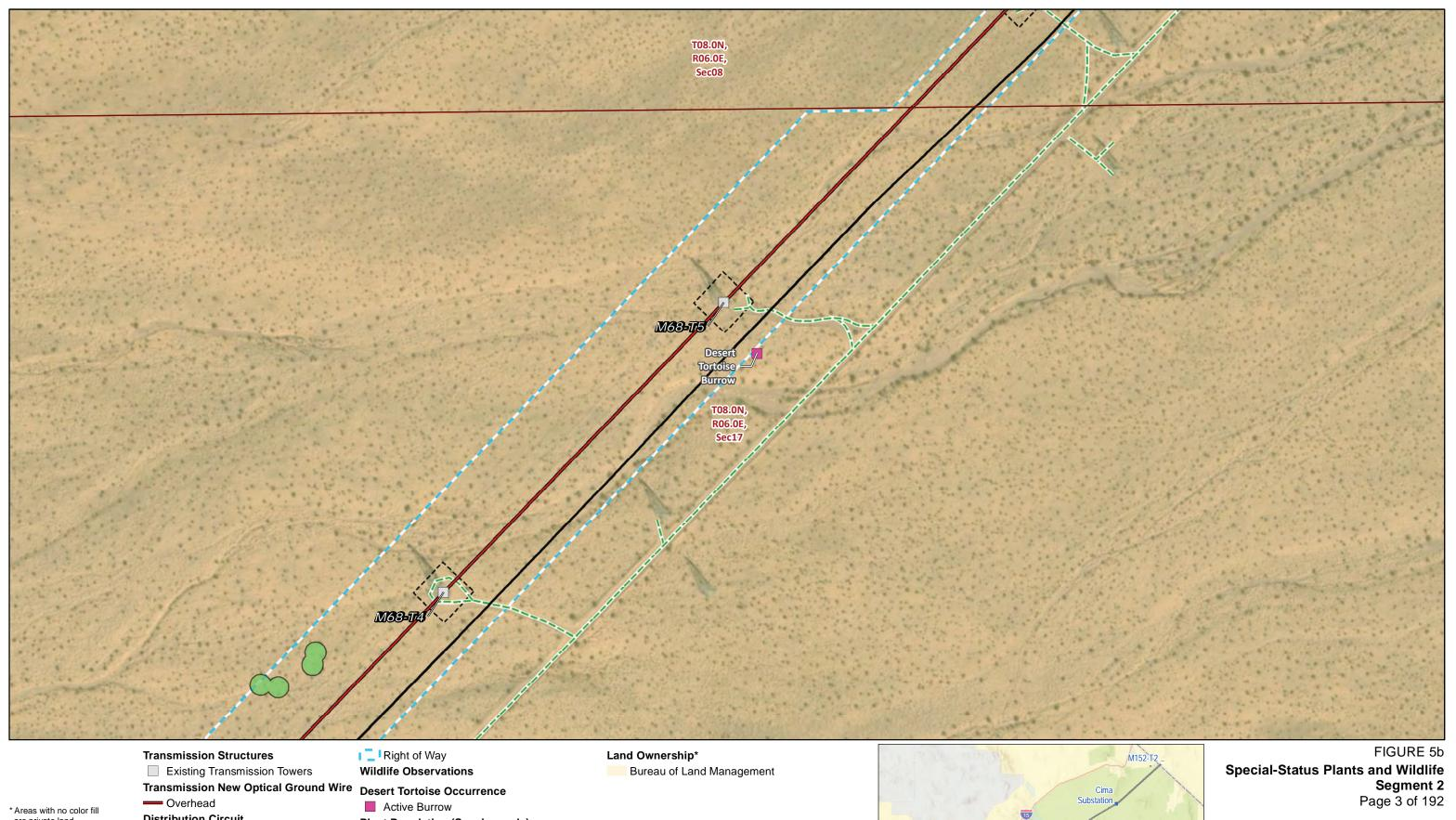
Site/Structure Work Area

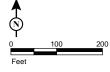
Underground Disturbance Right of Way

Wildlife Observations

Bureau of Land Management







Source: SCE, BLM, ESRI

**Distribution Circuit** 

Overhead

**Existing Access Roads** -- Access Road

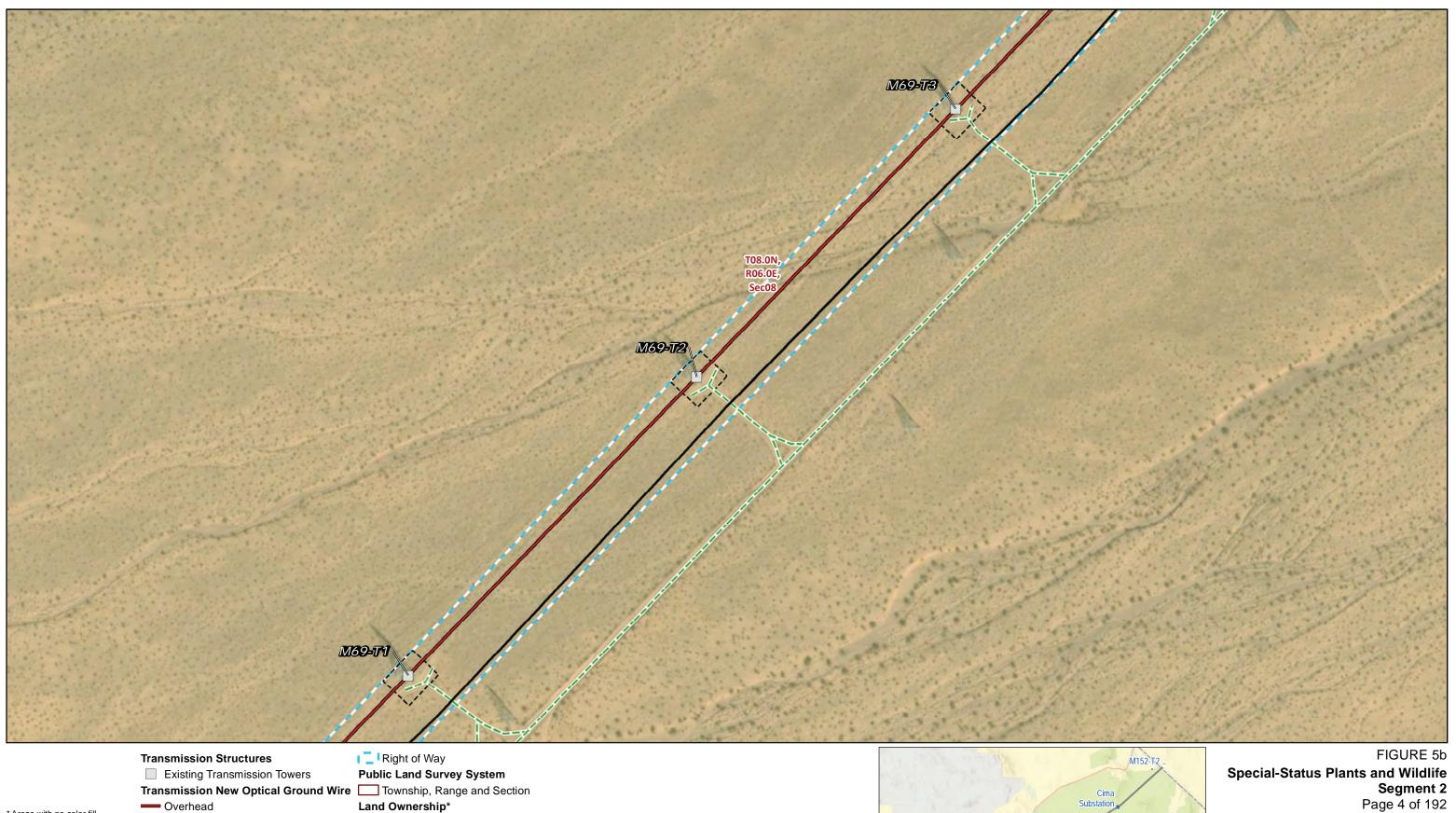
**Construction Areas** Structure Work Area Plant Population (Species code)

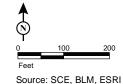
Small-flowered Androstephium (ANDBREV)

**Public Land Survey System** 

Township, Range and Section







**Existing Access Roads** 

Bureau of Land Management

**Distribution Circuit** 

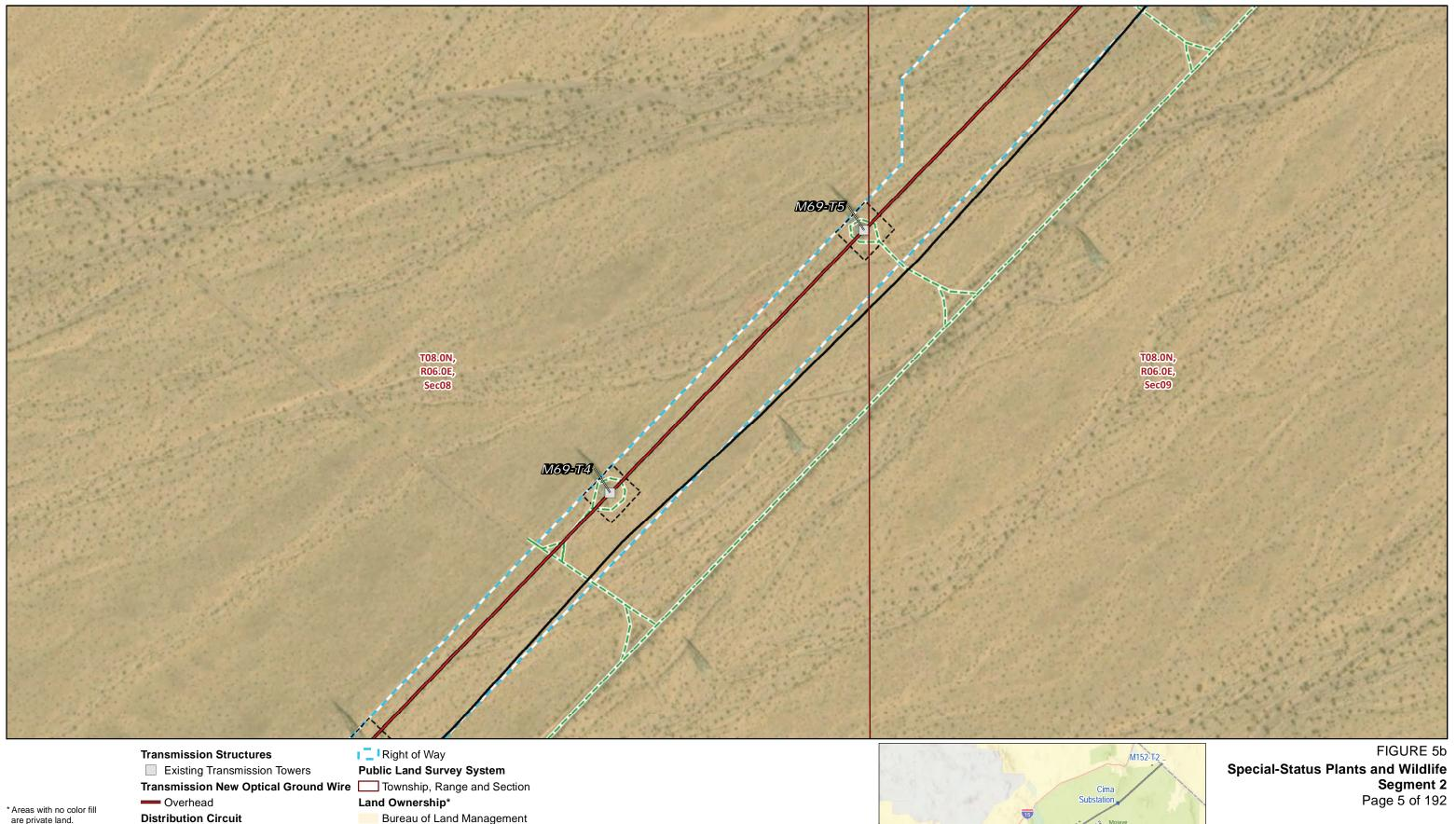
-- Access Road

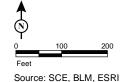
Overhead

Construction Areas

Structure Work Area







-- Access Road **Construction Areas** 

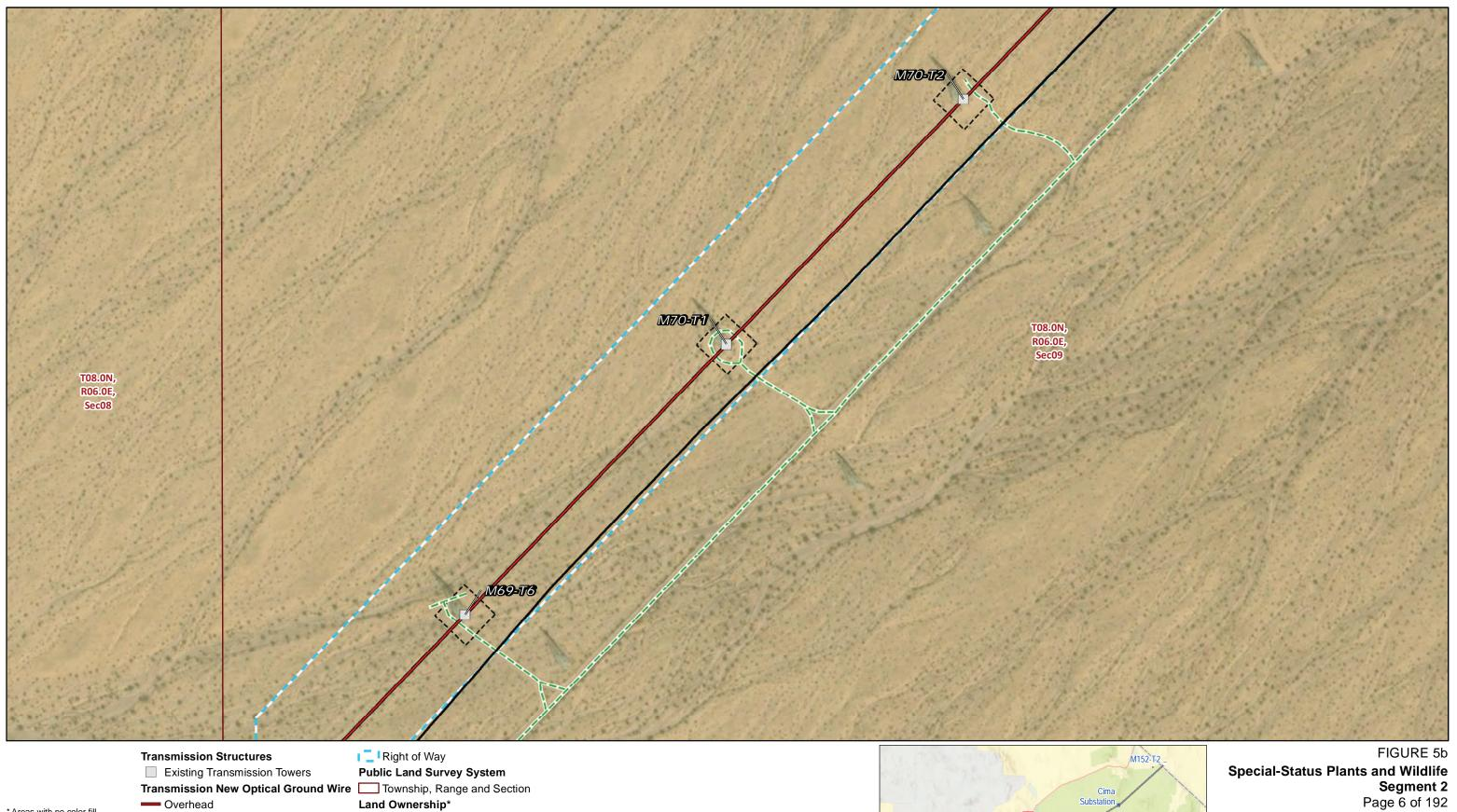
Overhead

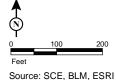
**Existing Access Roads** 

Structure Work Area

Bureau of Land Management







Cor

OverheadExisting Access Roads

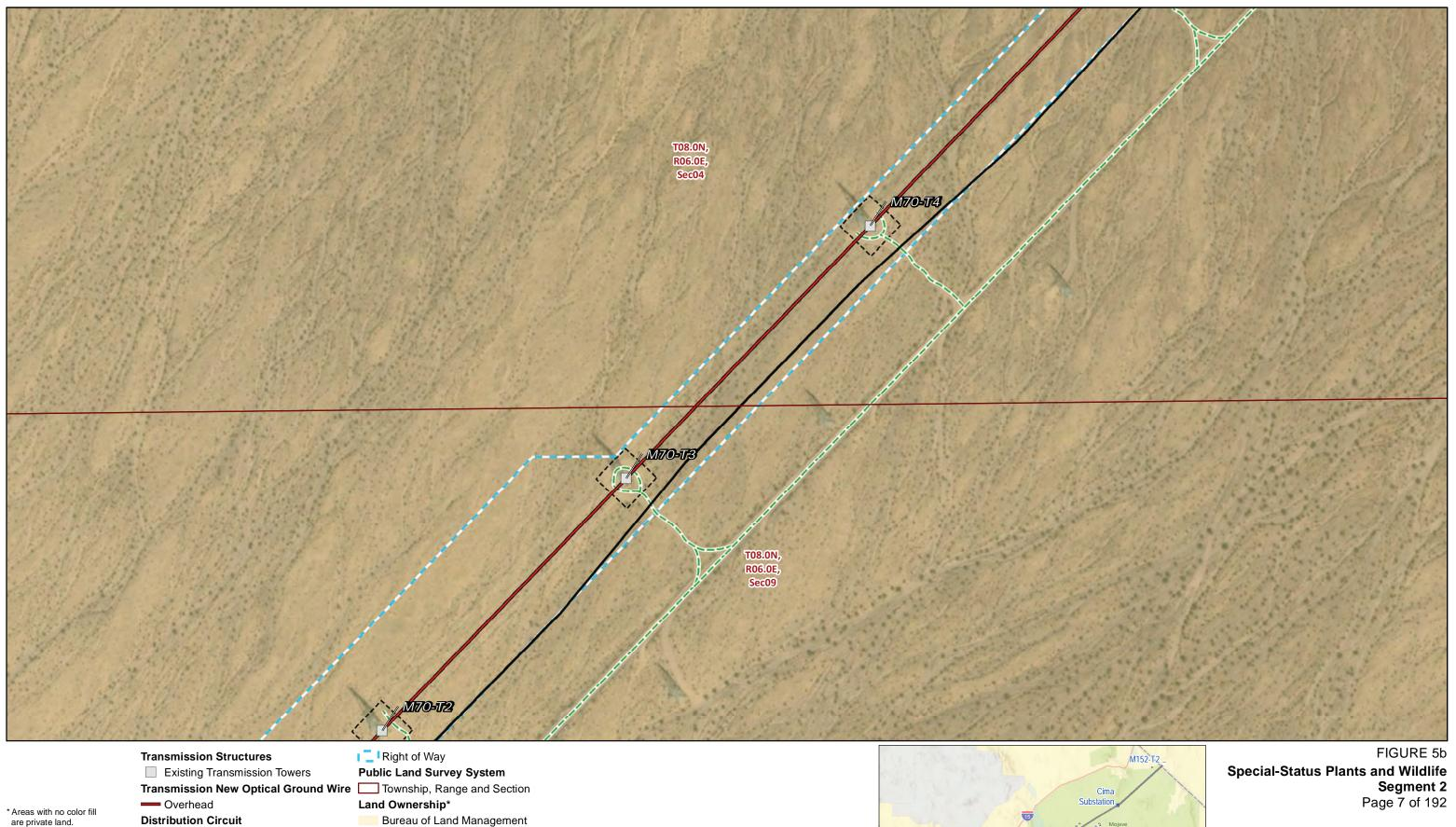
Bureau of Land Management


-- Access Road

**Distribution Circuit** 

Construction Areas
Structure Work Area







Source: SCE, BLM, ESRI

**Distribution Circuit** 

Overhead

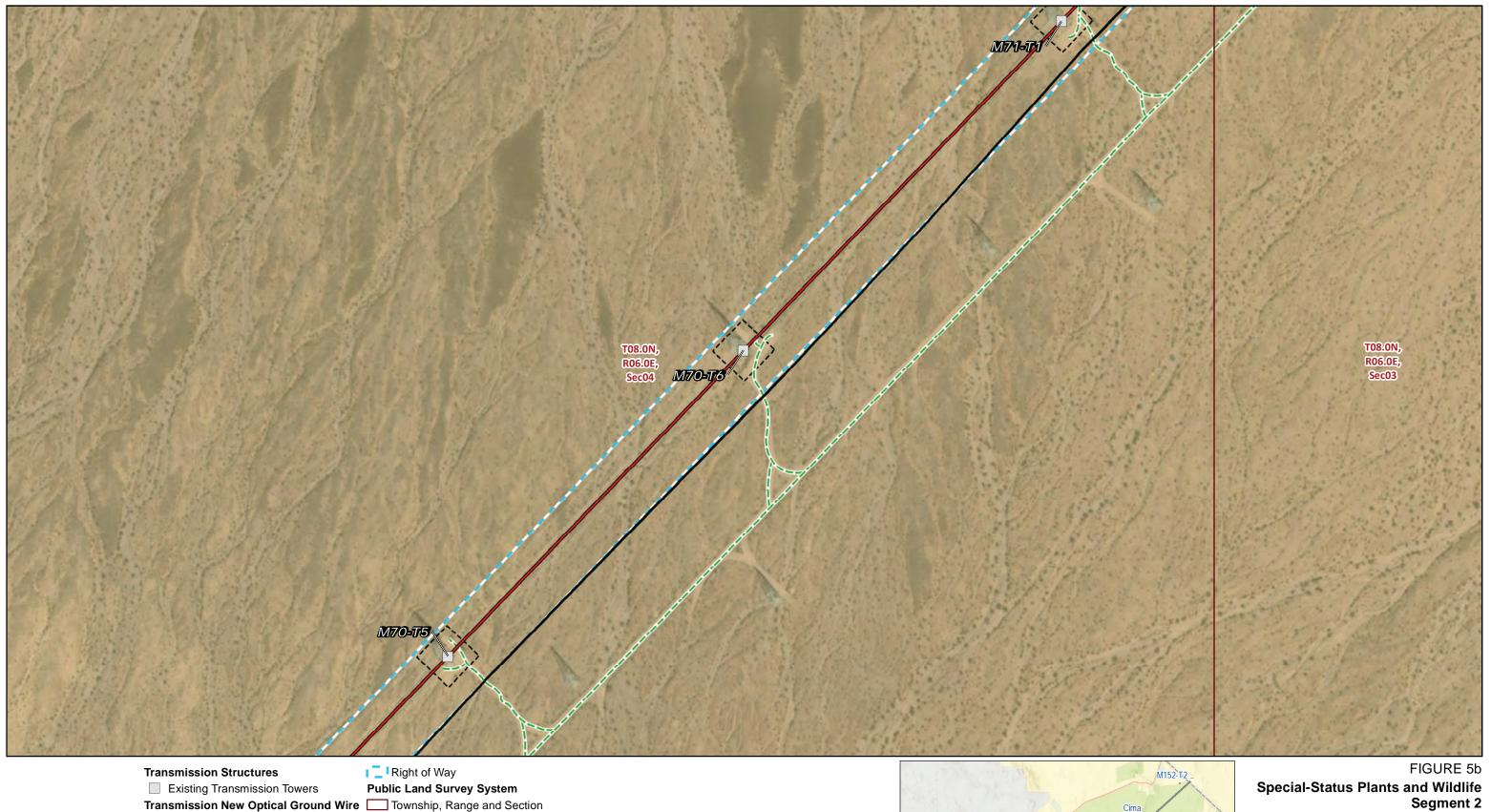
**Existing Access Roads** 

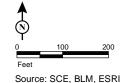
-- Access Road

**Construction Areas** 

Structure Work Area







**Existing Access Roads** -- Access Road

Land Ownership\*

Bureau of Land Management

**Distribution Circuit** 

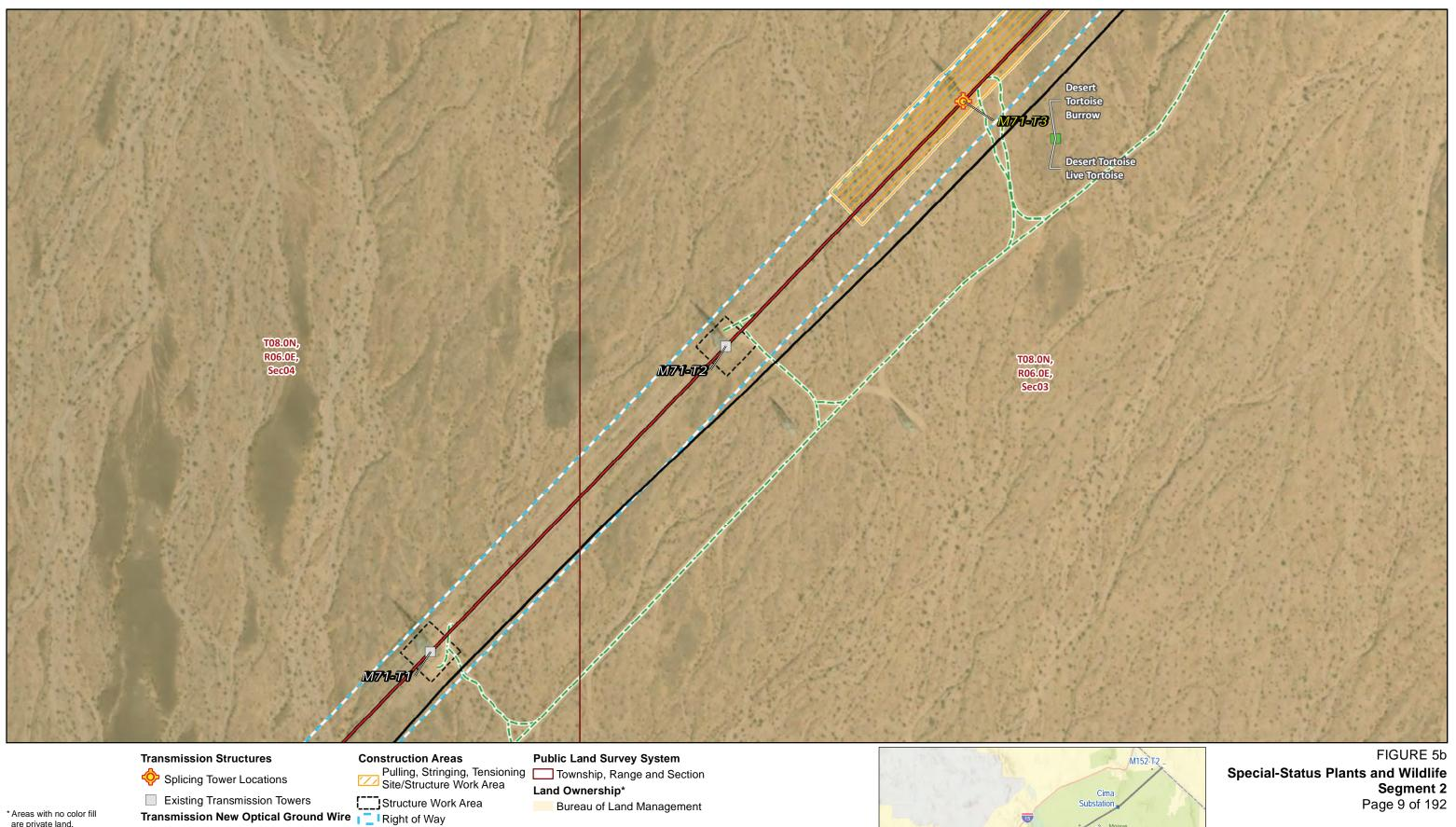
Overhead

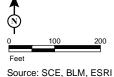
Overhead

**Construction Areas** Structure Work Area



Segment 2 Page 8 of 192





**Existing Access Roads** 

**Distribution Circuit** Overhead

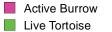
Overhead

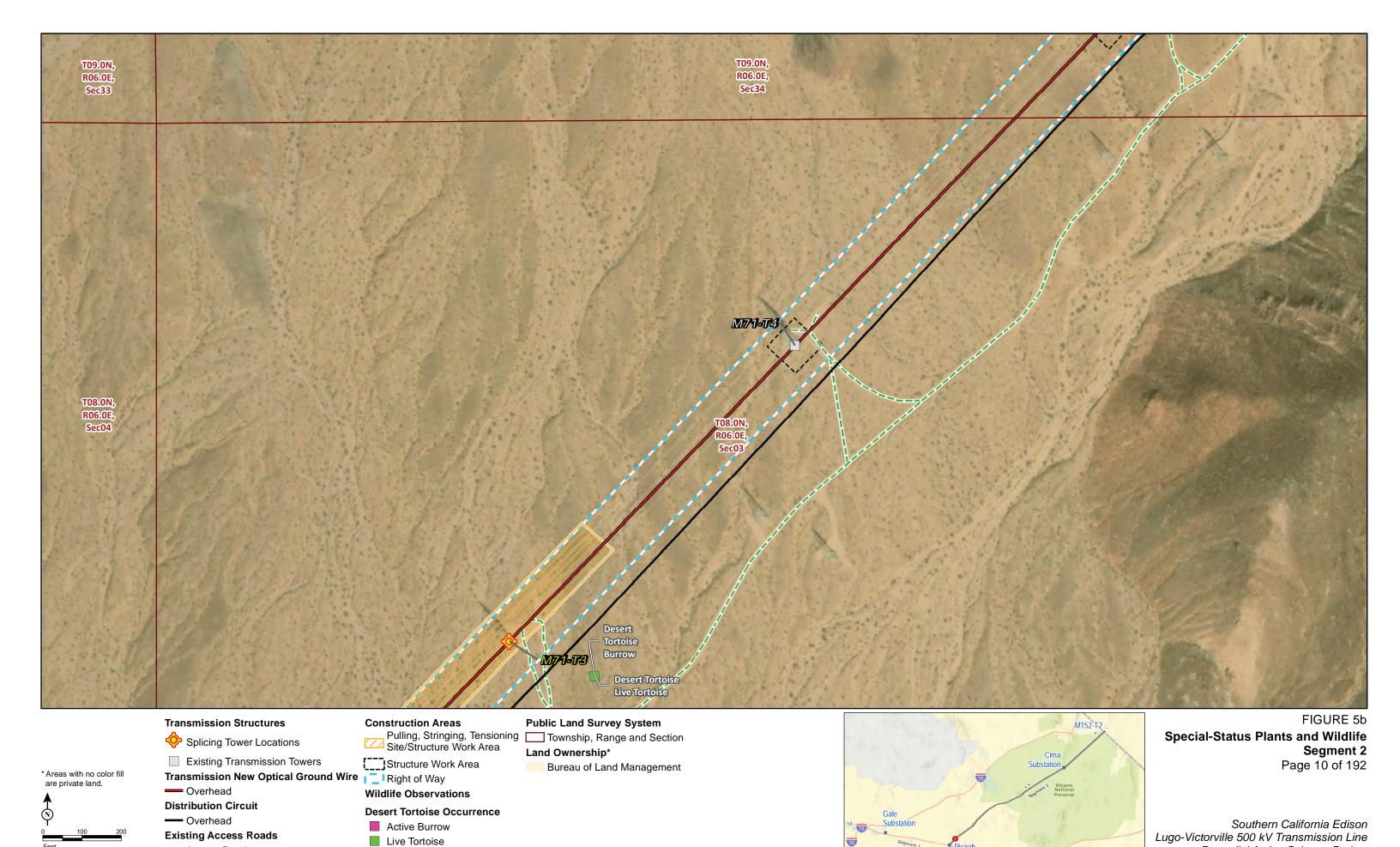
-- Access Road

**Wildlife Observations** 

Active Burrow

### **Desert Tortoise Occurrence**

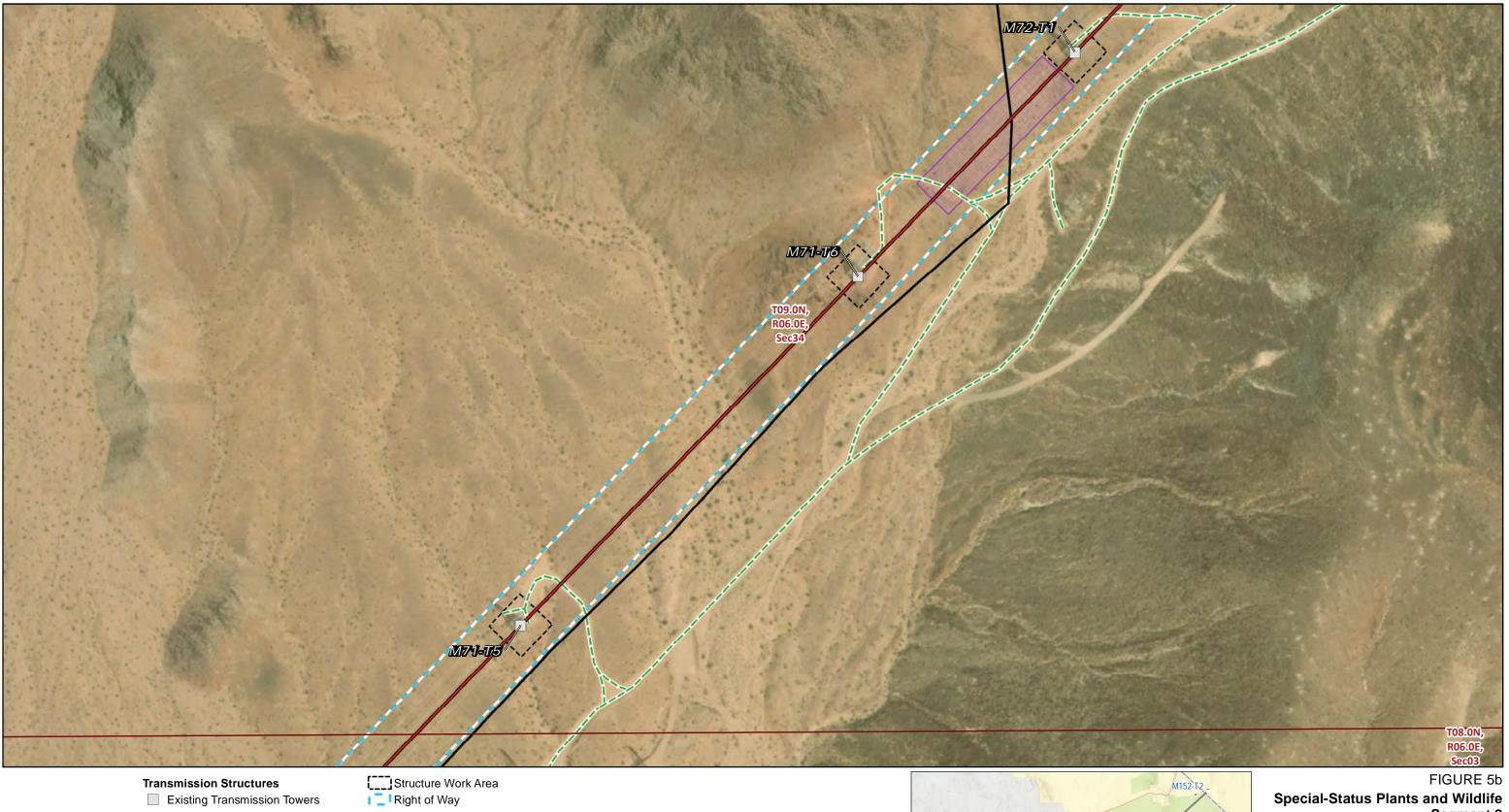


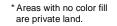


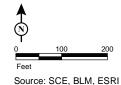
Remedial Action Scheme Project

-- Access Road

Source: SCE, BLM, ESRI







Overhead **Existing Access Roads** 

**Distribution Circuit** 

-- Access Road

Overhead

**Construction Areas** Guard Structure

Transmission New Optical Ground Wire Public Land Survey System

Township, Range and Section


Land Ownership\*

Bureau of Land Management



Segment 2 Page 11 of 192





**Existing Access Roads** -- Access Road

**Distribution Circuit** 

Overhead

Overhead

**Construction Areas** Guard Structure

**Public Land Survey System** 

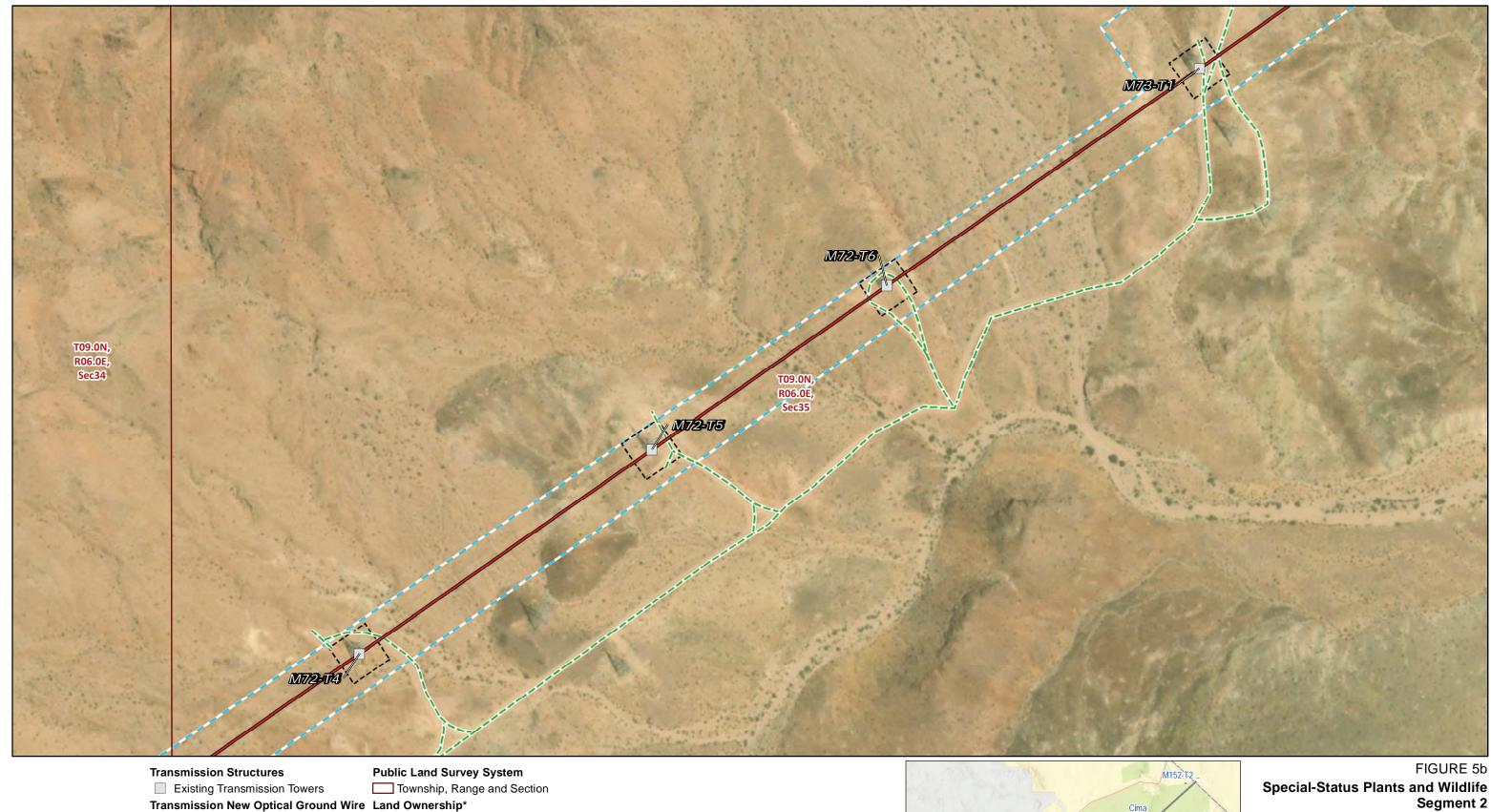
Township, Range and Section

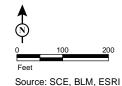
Land Ownership\*

Bureau of Land Management



Segment 2 Page 12 of 192





**Existing Access Roads** -- Access Road

Bureau of Land Management

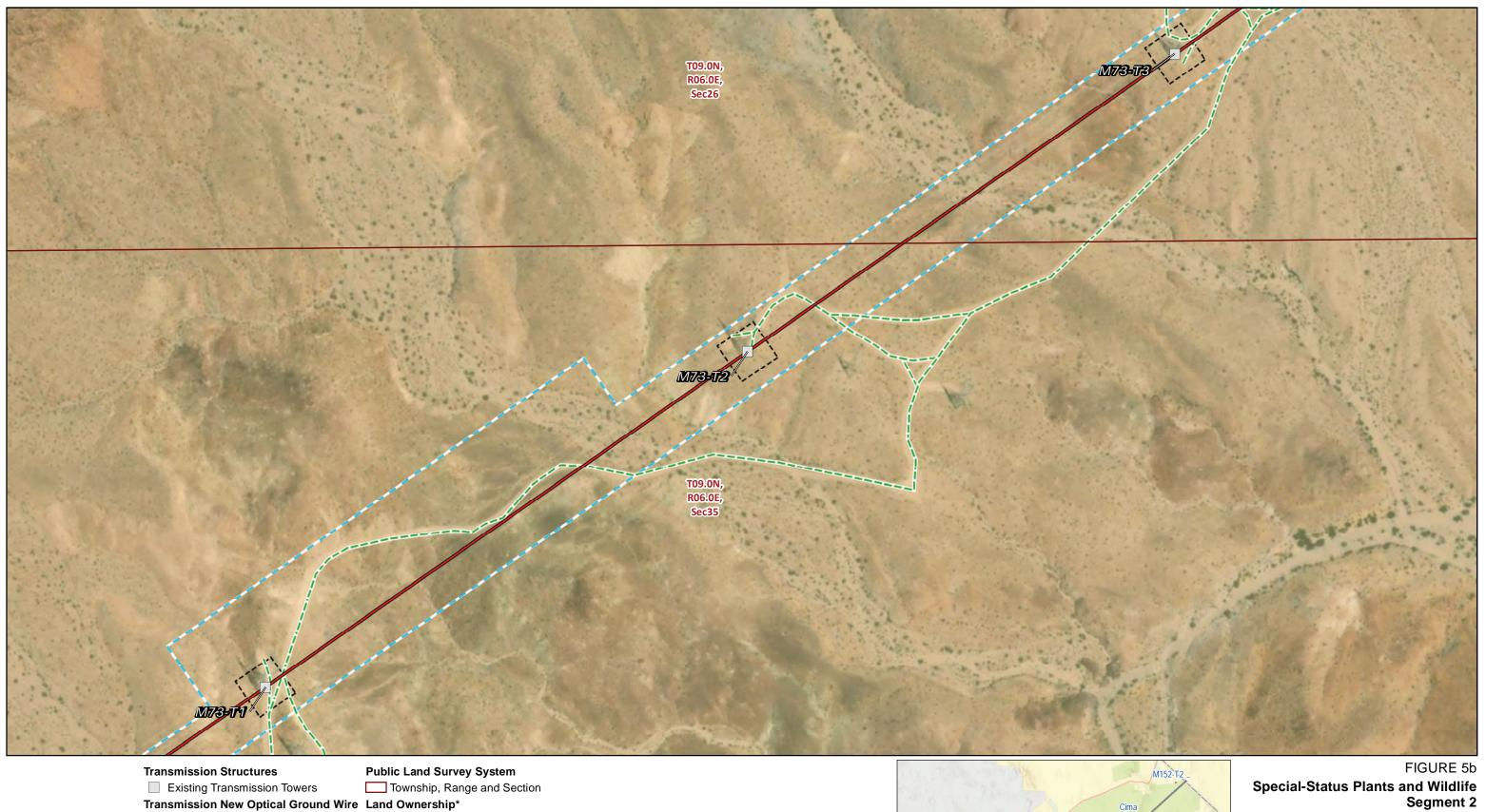
**Construction Areas** 

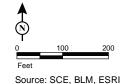
Overhead

Structure Work Area Right of Way



Segment 2 Page 13 of 192





**Existing Access Roads** -- Access Road

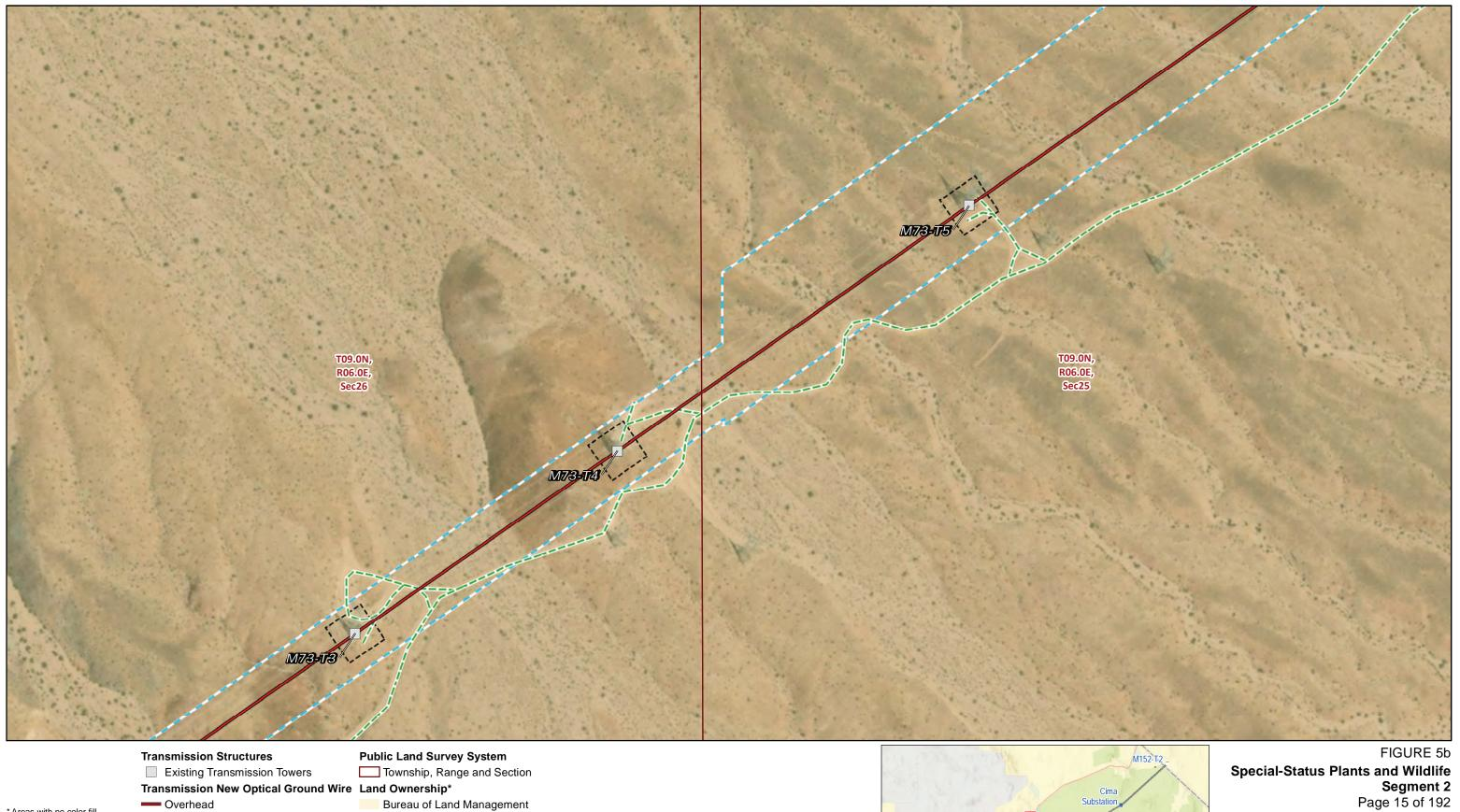
Bureau of Land Management

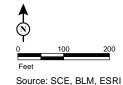
**Construction Areas** 

Overhead

Structure Work Area Right of Way

Segment 2 Page 14 of 192





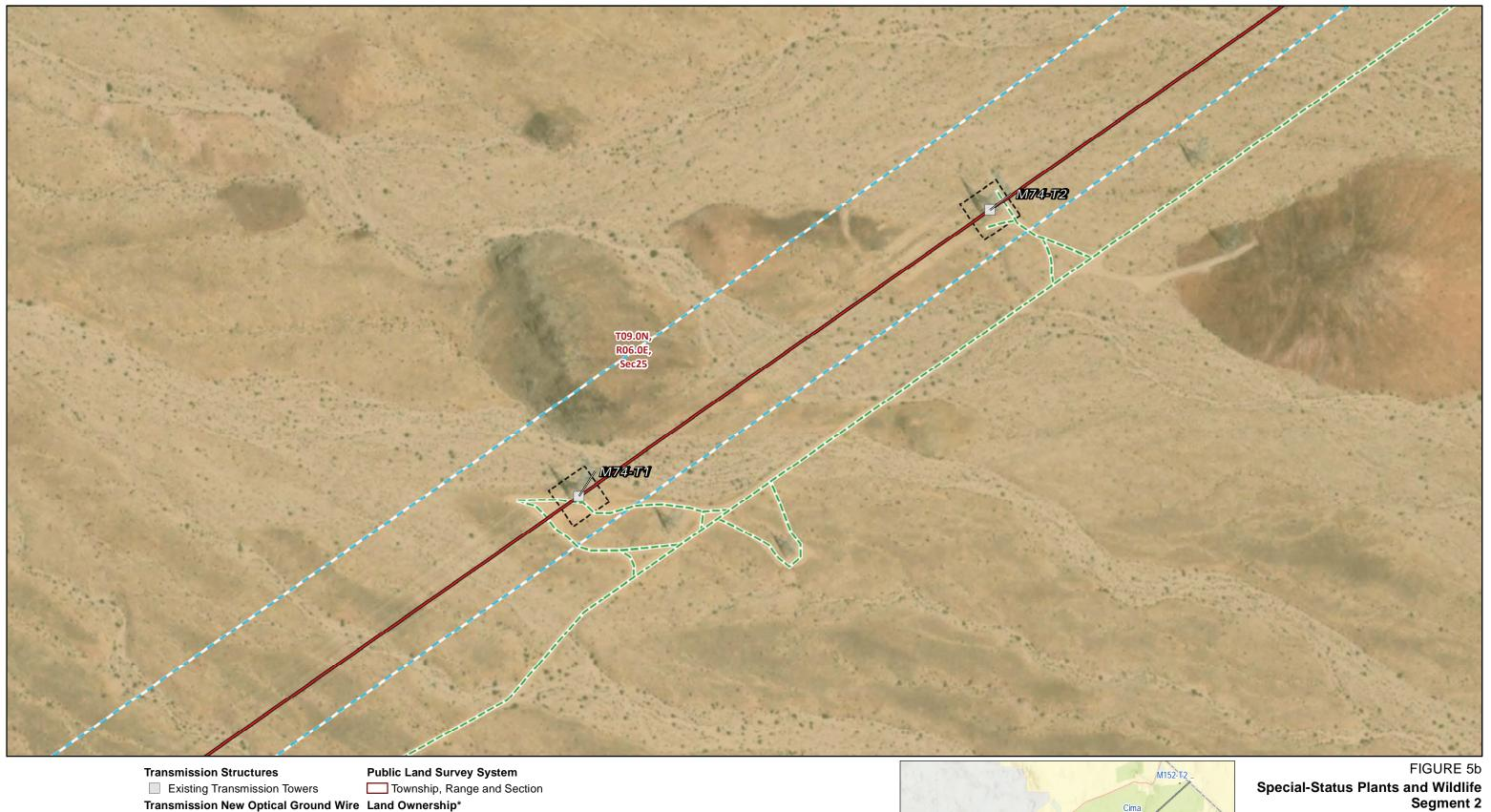
-- Access Road **Construction Areas** Structure Work Area

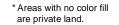
Right of Way


**Existing Access Roads** 

Bureau of Land Management









**Existing Access Roads** -- Access Road

Bureau of Land Management

Overhead

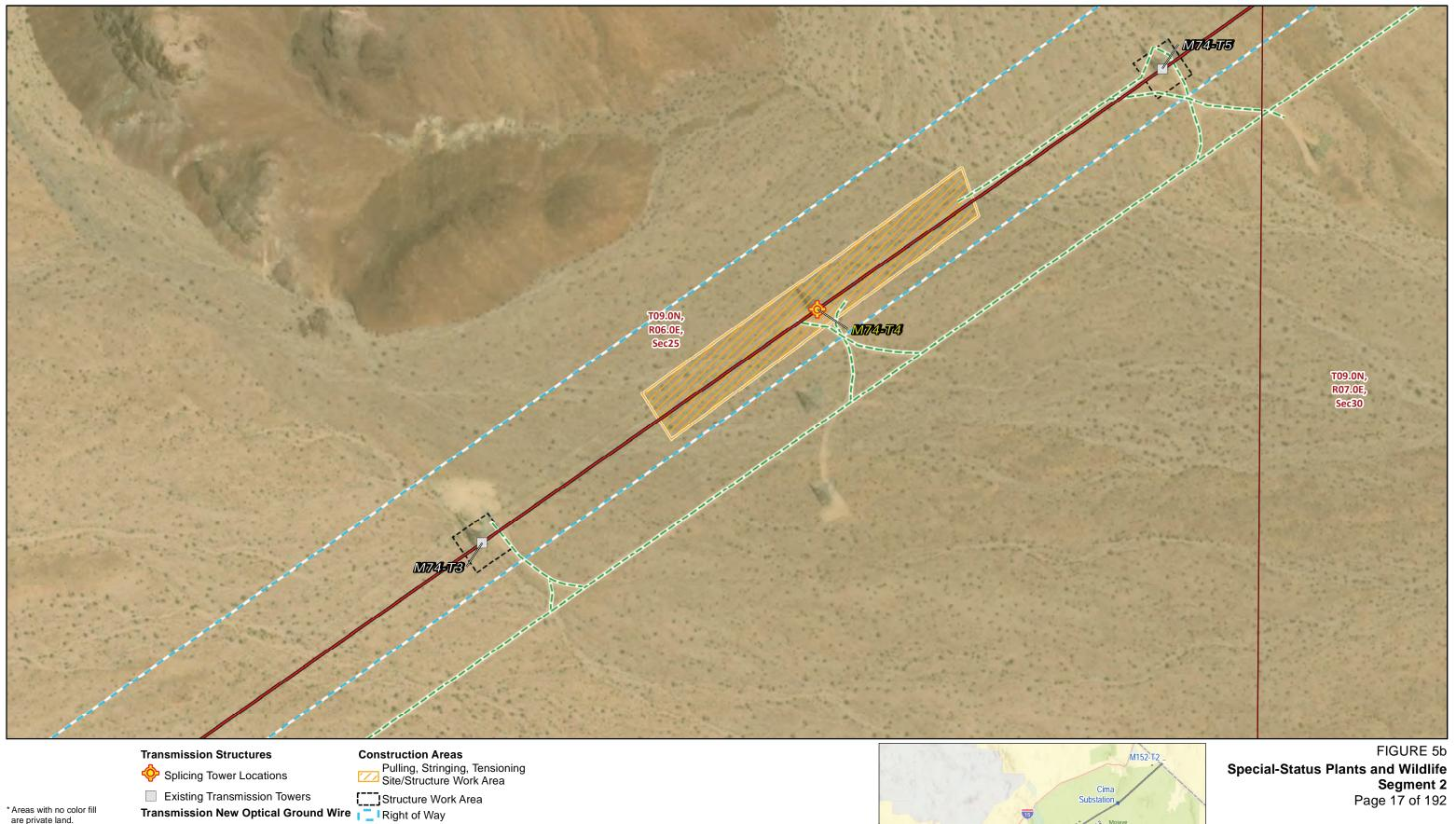
**Construction Areas** 

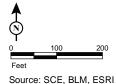
Structure Work Area

Right of Way



Segment 2 Page 16 of 192





-- Access Road

Overhead

**Existing Access Roads** 

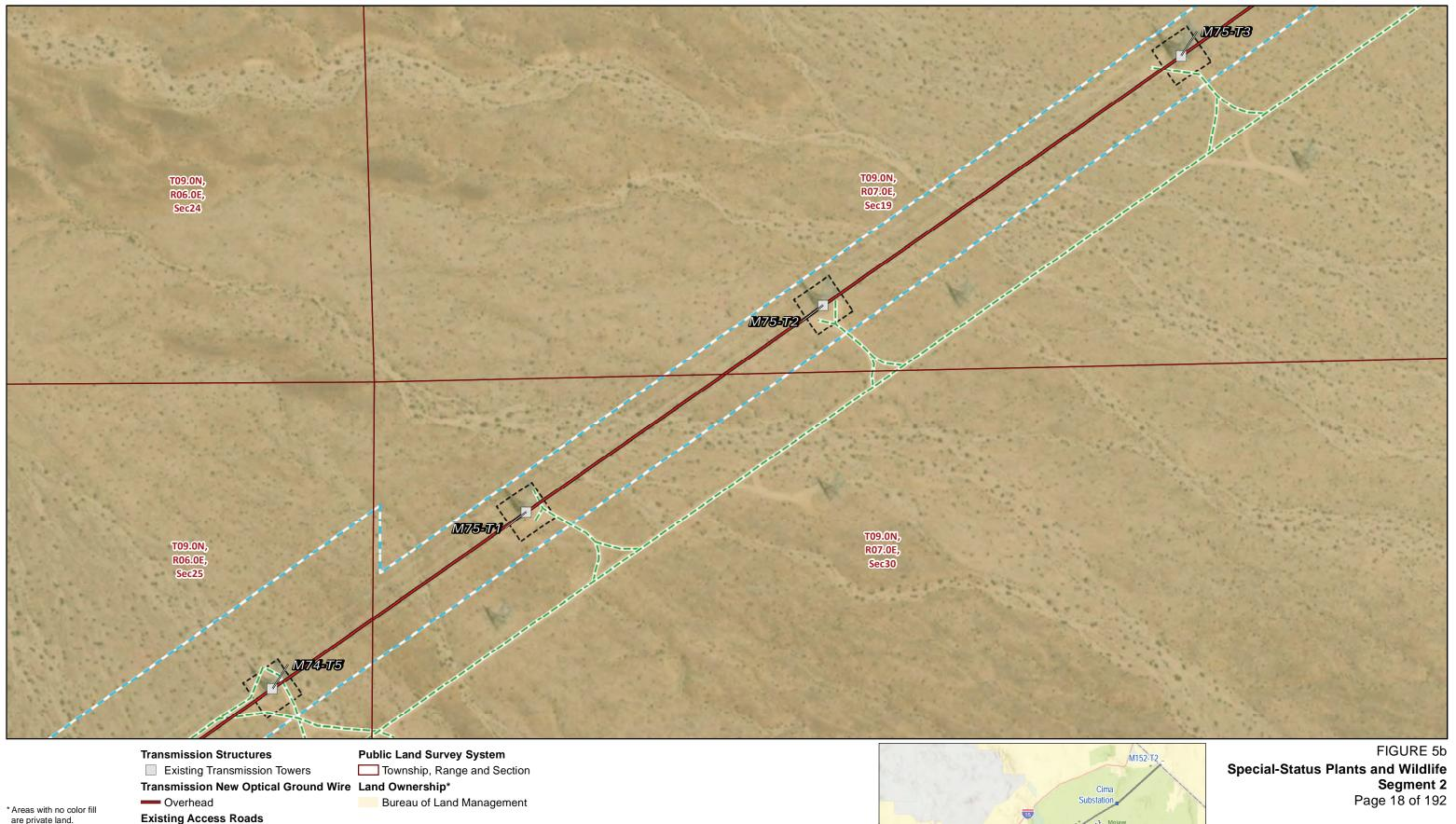
**Public Land Survey System** 

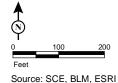
Township, Range and Section

Land Ownership\*

Bureau of Land Management





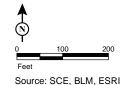


-- Access Road **Construction Areas** 

Structure Work Area Right of Way







**Existing Access Roads** 

Bureau of Land Management

-- Access Road

Overhead

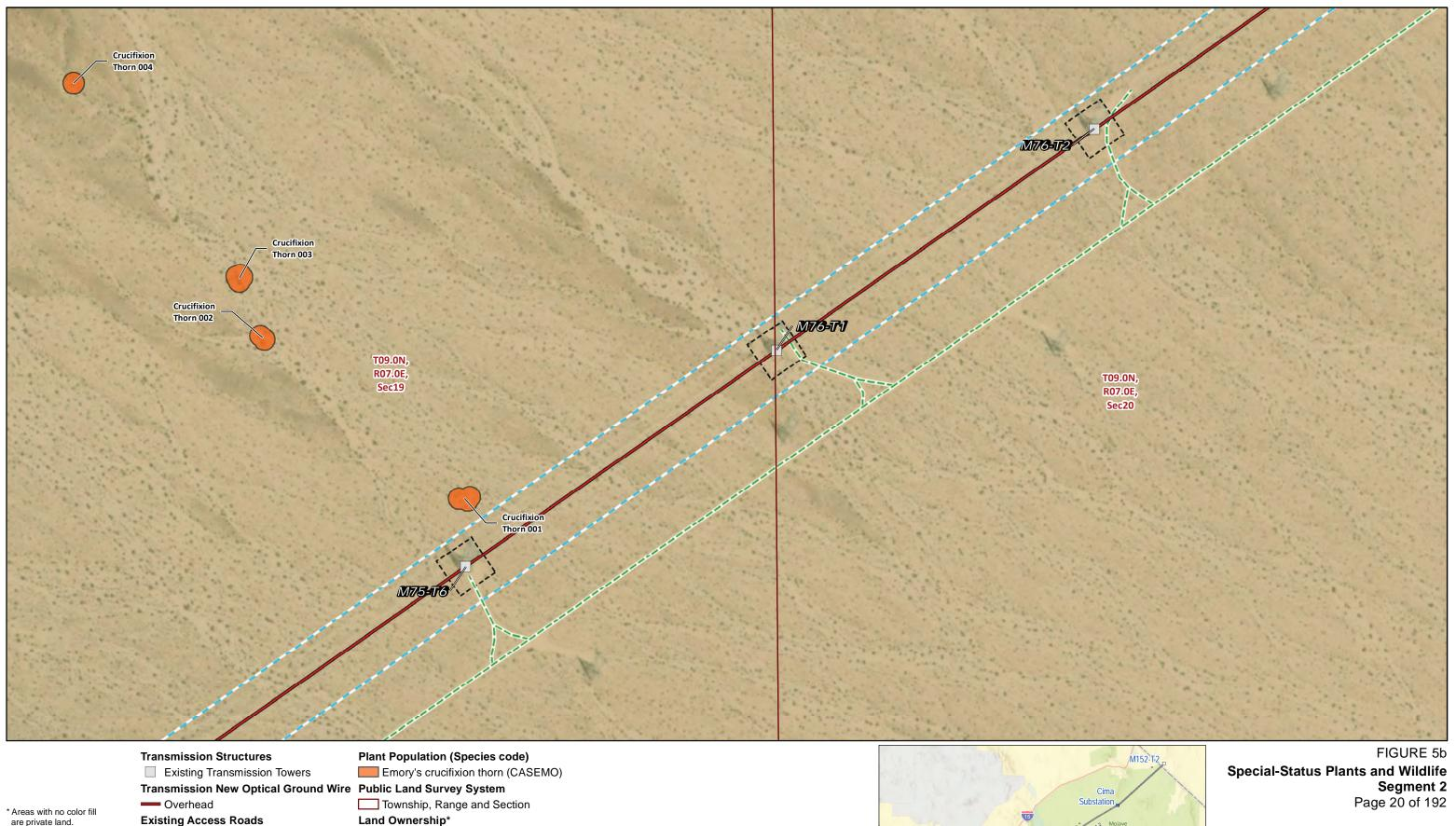
**Construction Areas** 

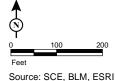
Structure Work Area

Right of Way



Segment 2 Page 19 of 192





Structure Work Area

**Construction Areas** 

Right of Way

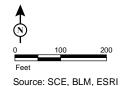
-- Access Road

Land Ownership\*

Bureau of Land Management





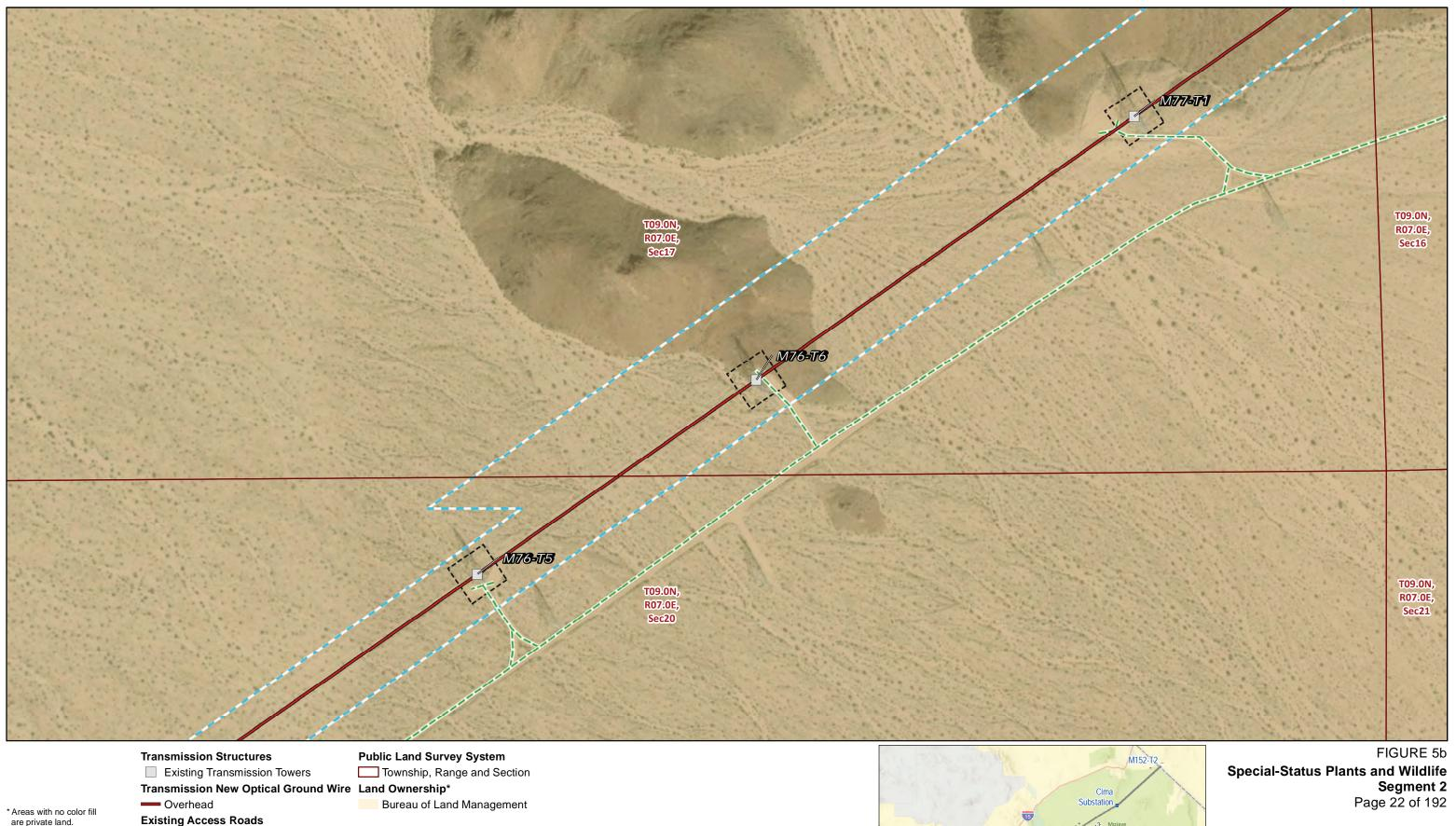


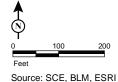
-- Access Road
Construction Areas

Structure Work Area

**Existing Access Roads** 



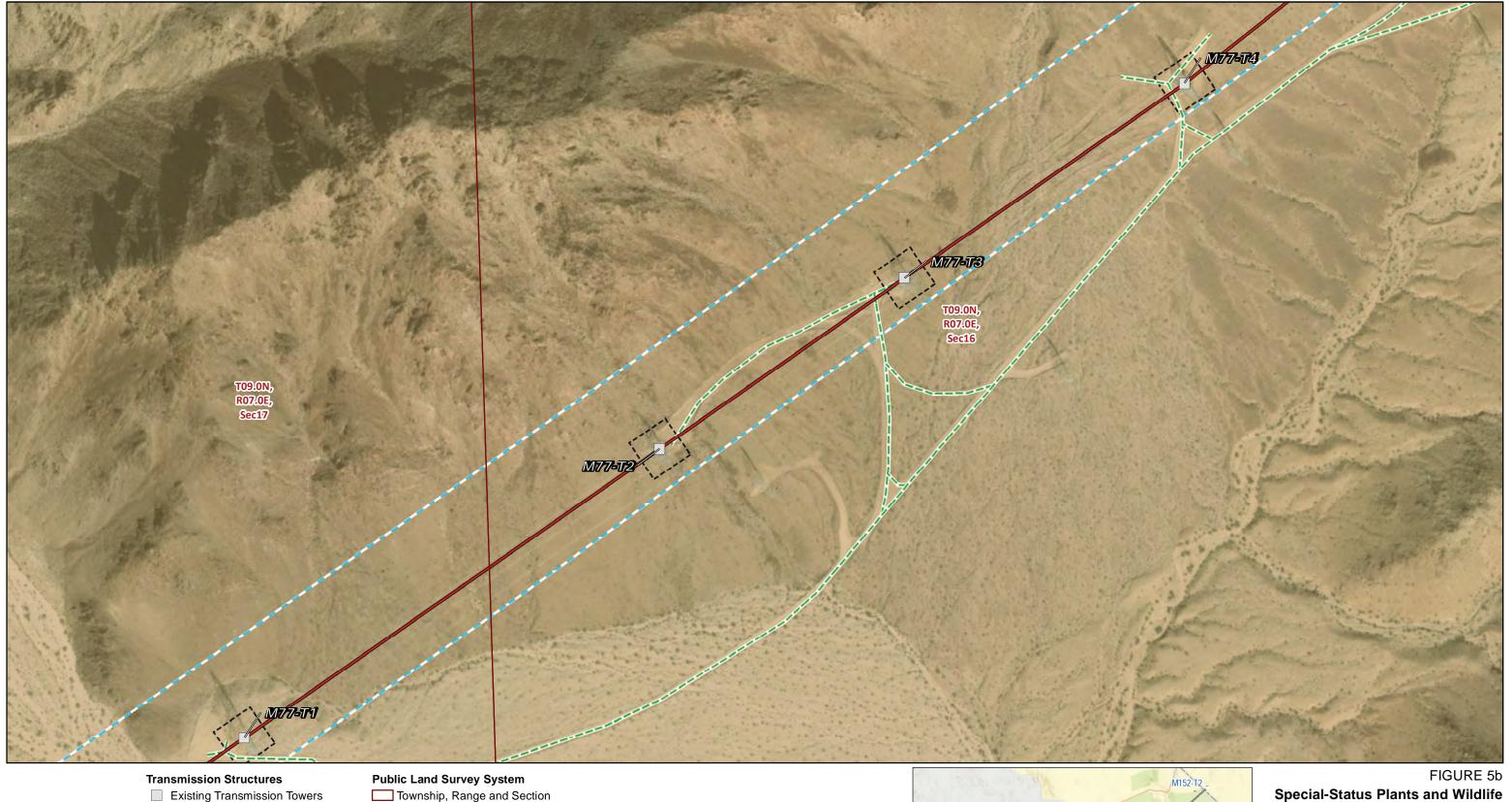


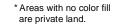



-- Access Road **Construction Areas** 

Structure Work Area Right of Way









**Existing Access Roads** 

Transmission New Optical Ground Wire Land Ownership\*

Bureau of Land Management

-- Access Road

Overhead

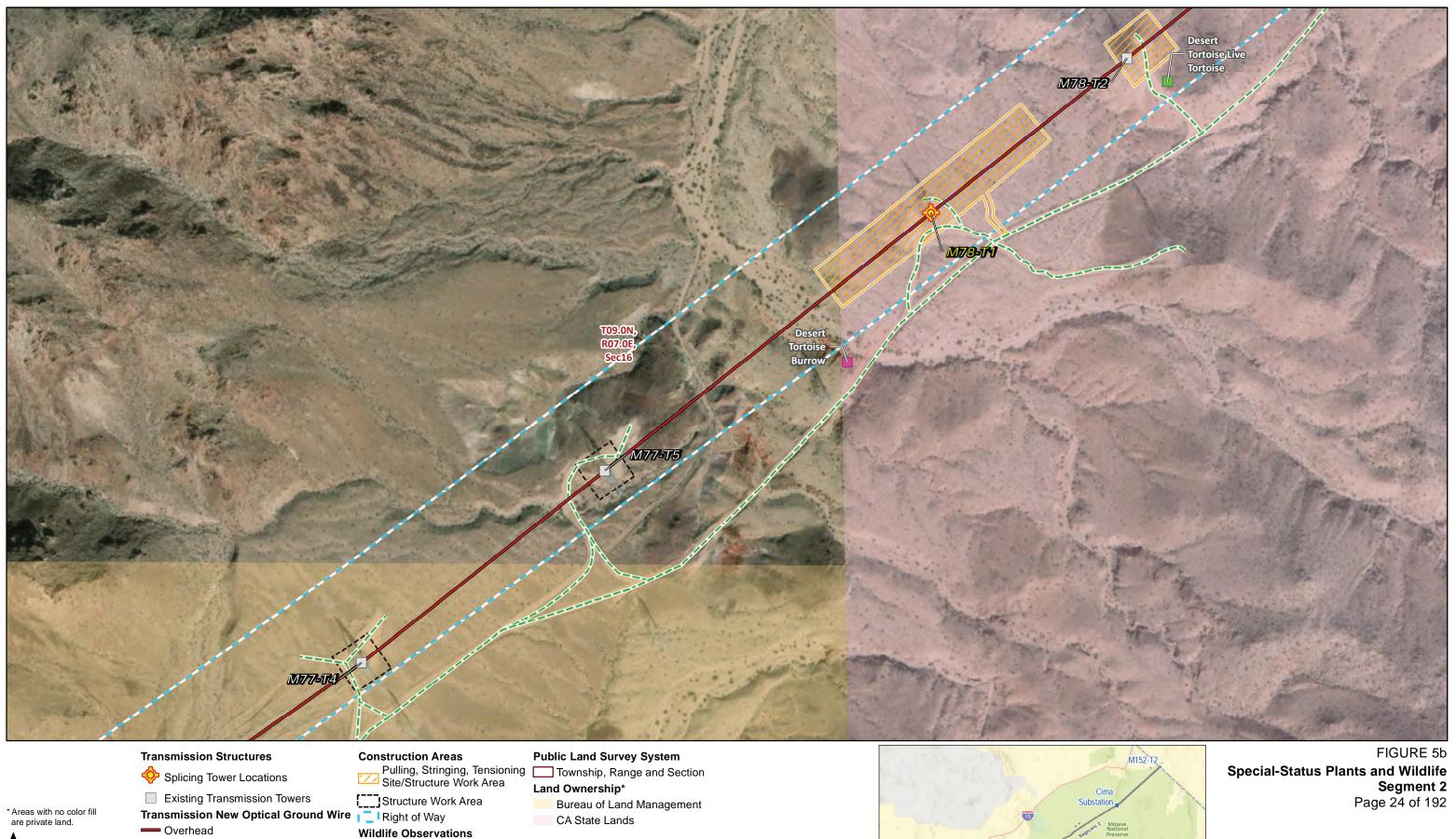
**Construction Areas** 

Structure Work Area

Right of Way



Special-Status Plants and Wildlife
Segment 2
Page 23 of 192





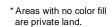
**Existing Access Roads** -- Access Road

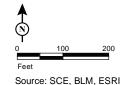
# **Desert Tortoise Occurrence**

Active Burrow Live Tortoise









**Telecommunication Lines** 

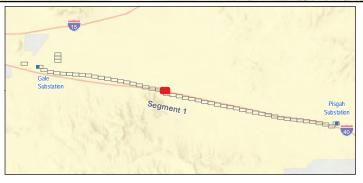
--- New, Overhead

Remove/Replace

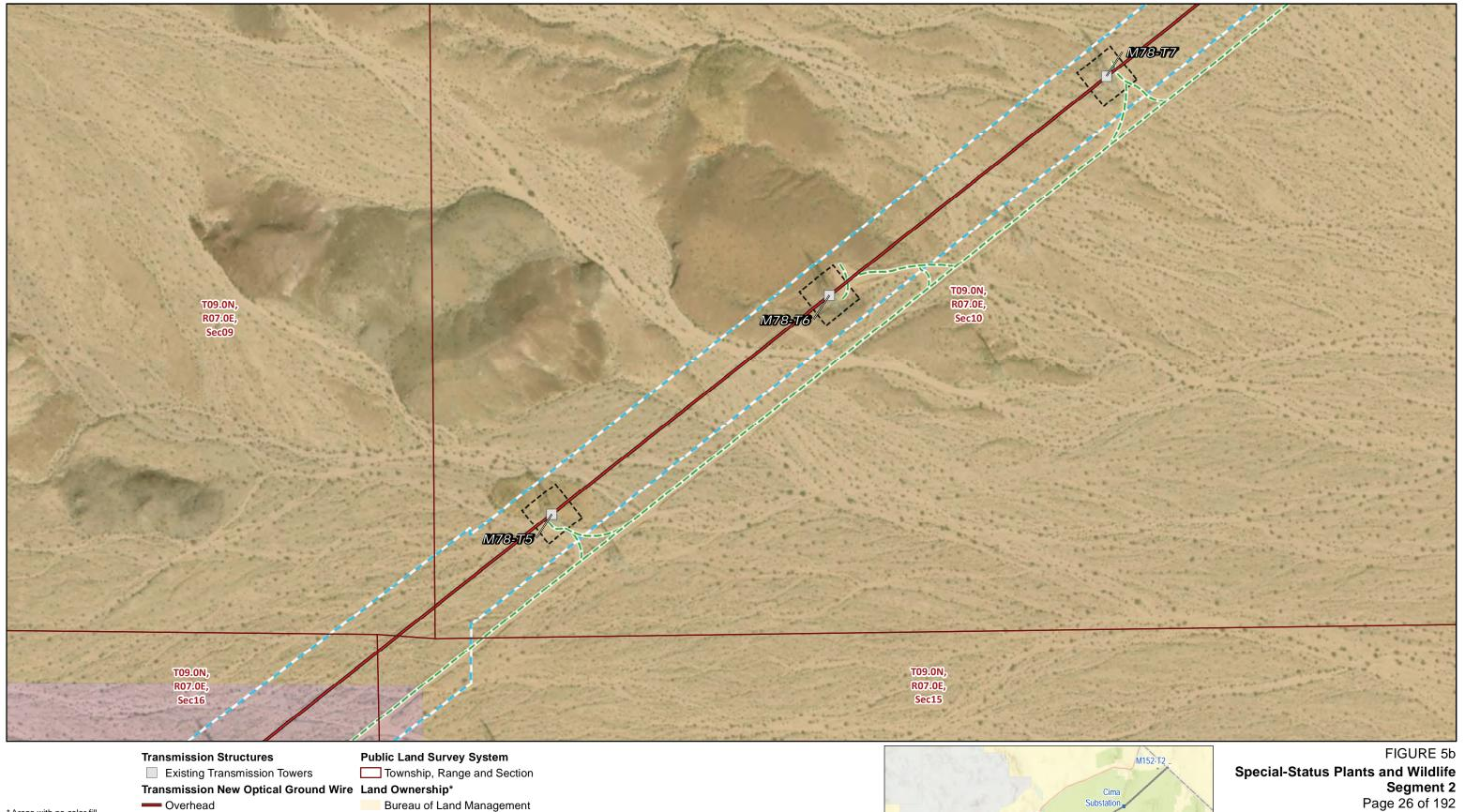
## **Construction Areas**

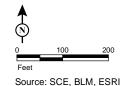
Pulling, Stringing, Tensioning Site/Structure Work Area

Right of Way



# FIGURE 5a Special-Status Plants and Wildlife Segment 1 Page 25 of 52





-- Access Road **Construction Areas** 

Structure Work Area Right of Way

**Existing Access Roads** 

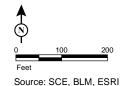
**Bureau of Land Management** 

CA State Lands



Segment 2 Page 26 of 192





**Existing Access Roads** -- Access Road

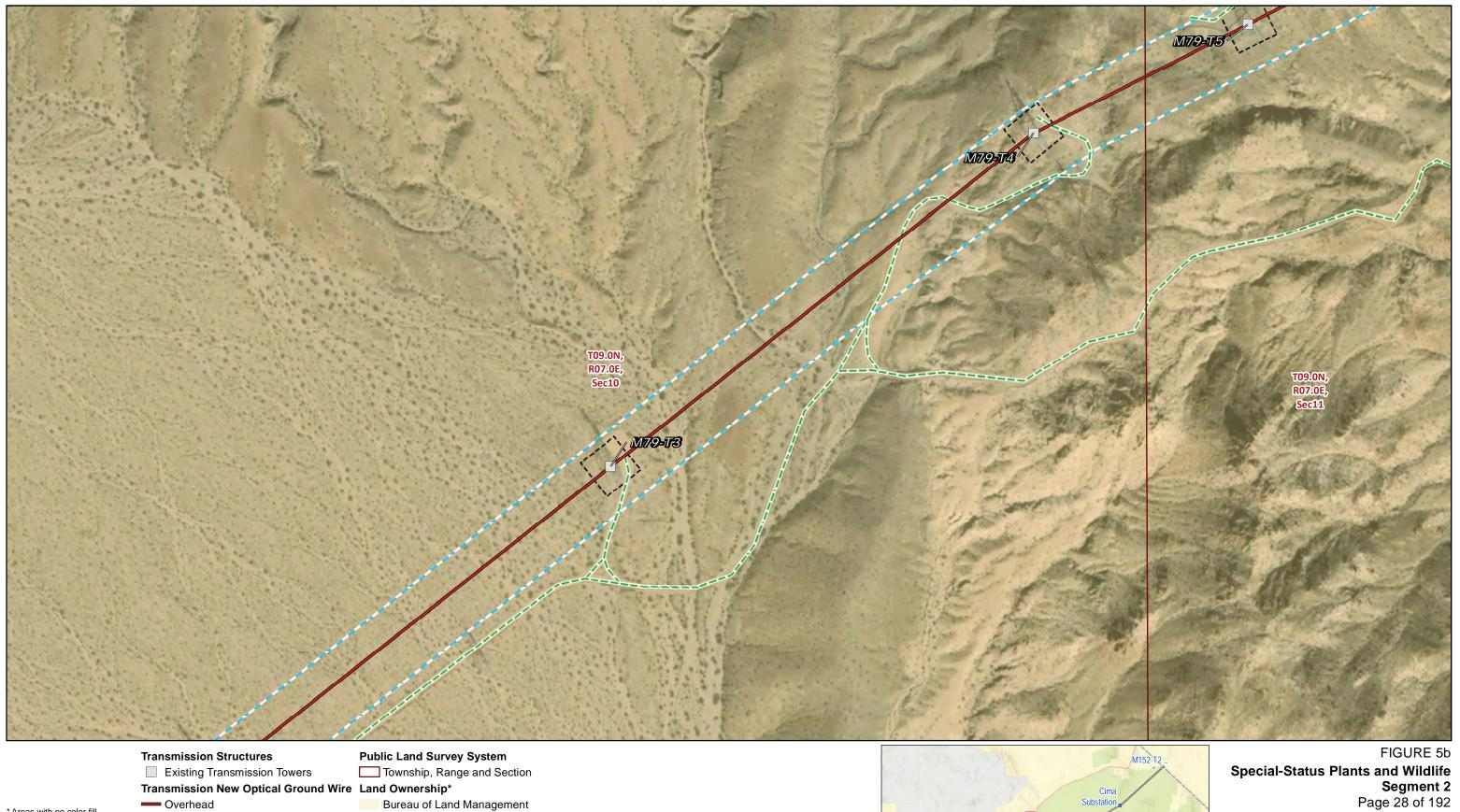
**Construction Areas** 

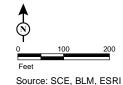
Structure Work Area

Right of Way



Segment 2 Page 27 of 192





-- Access Road **Construction Areas** 

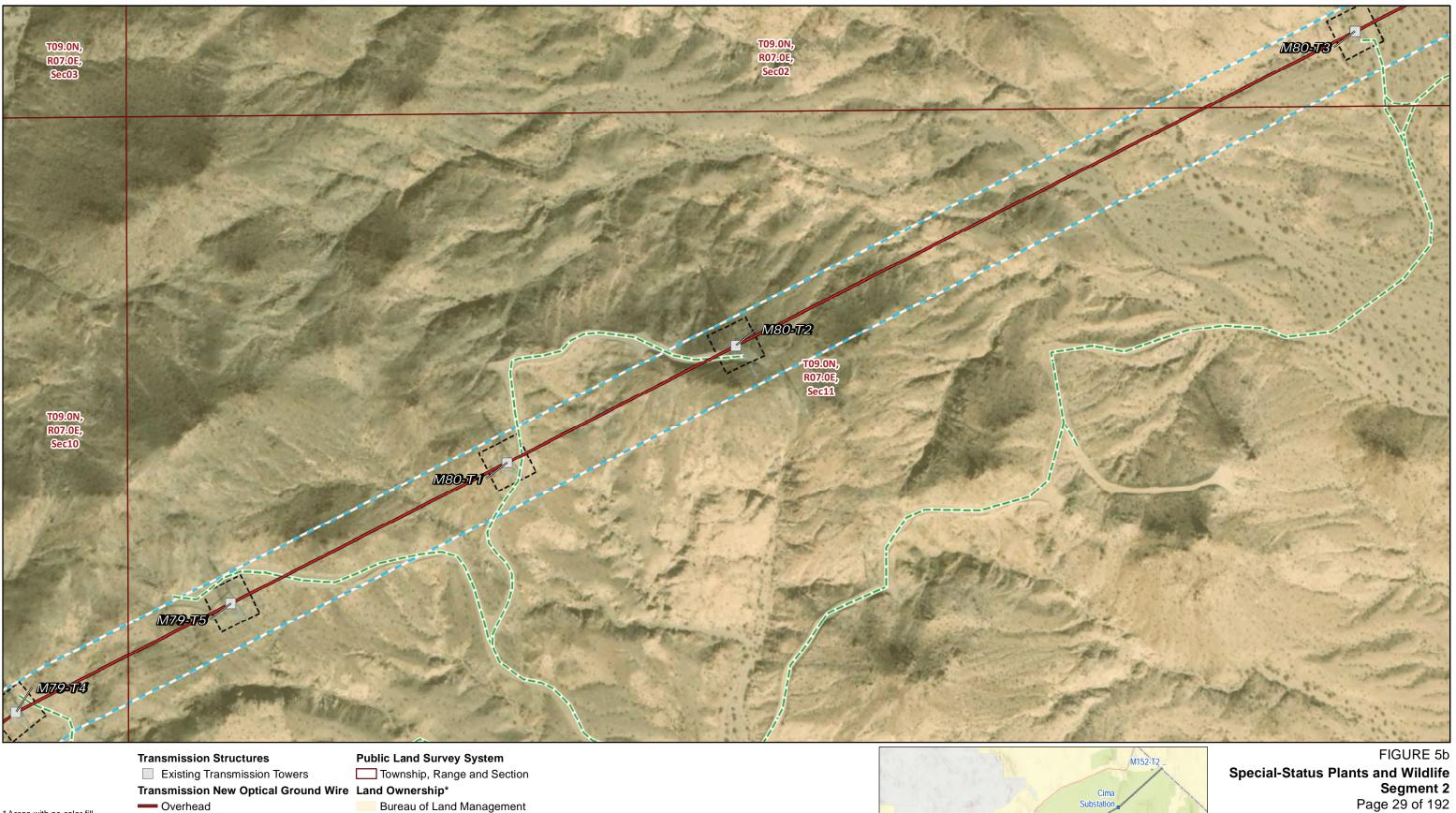
Structure Work Area


**Existing Access Roads** 

Right of Way



Segment 2 Page 28 of 192





-- Access Road **Construction Areas** 

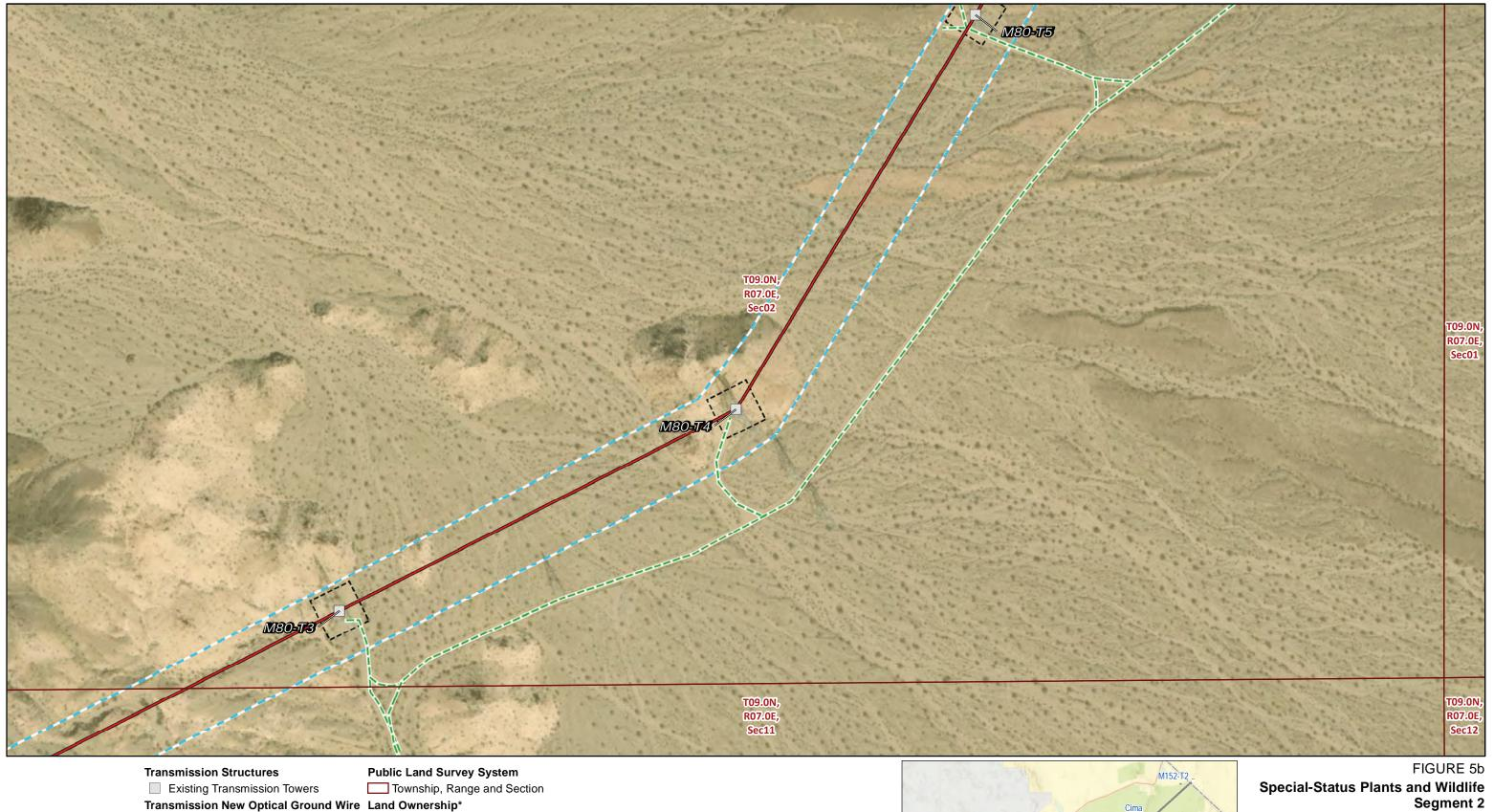
Structure Work Area Right of Way

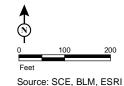
**Existing Access Roads** 

Bureau of Land Management



Segment 2 Page 29 of 192





**Existing Access Roads** 

Bureau of Land Management

-- Access Road

Overhead

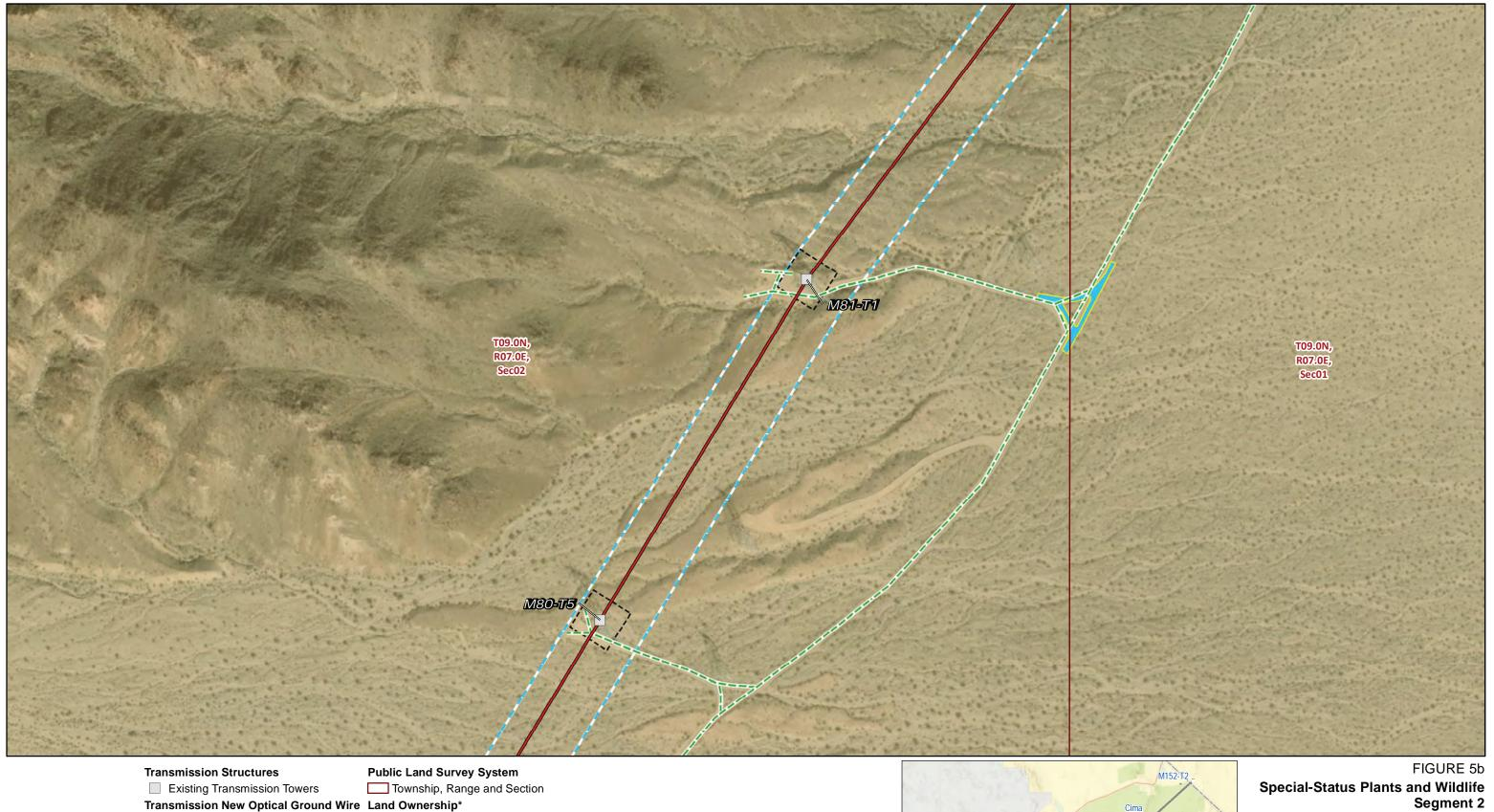
**Construction Areas** 

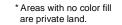
Structure Work Area

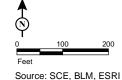
Right of Way



Segment 2 Page 30 of 192







-- Access Road **Construction Areas** 

Overhead

Helicopter Landing Zone Structure Work Area

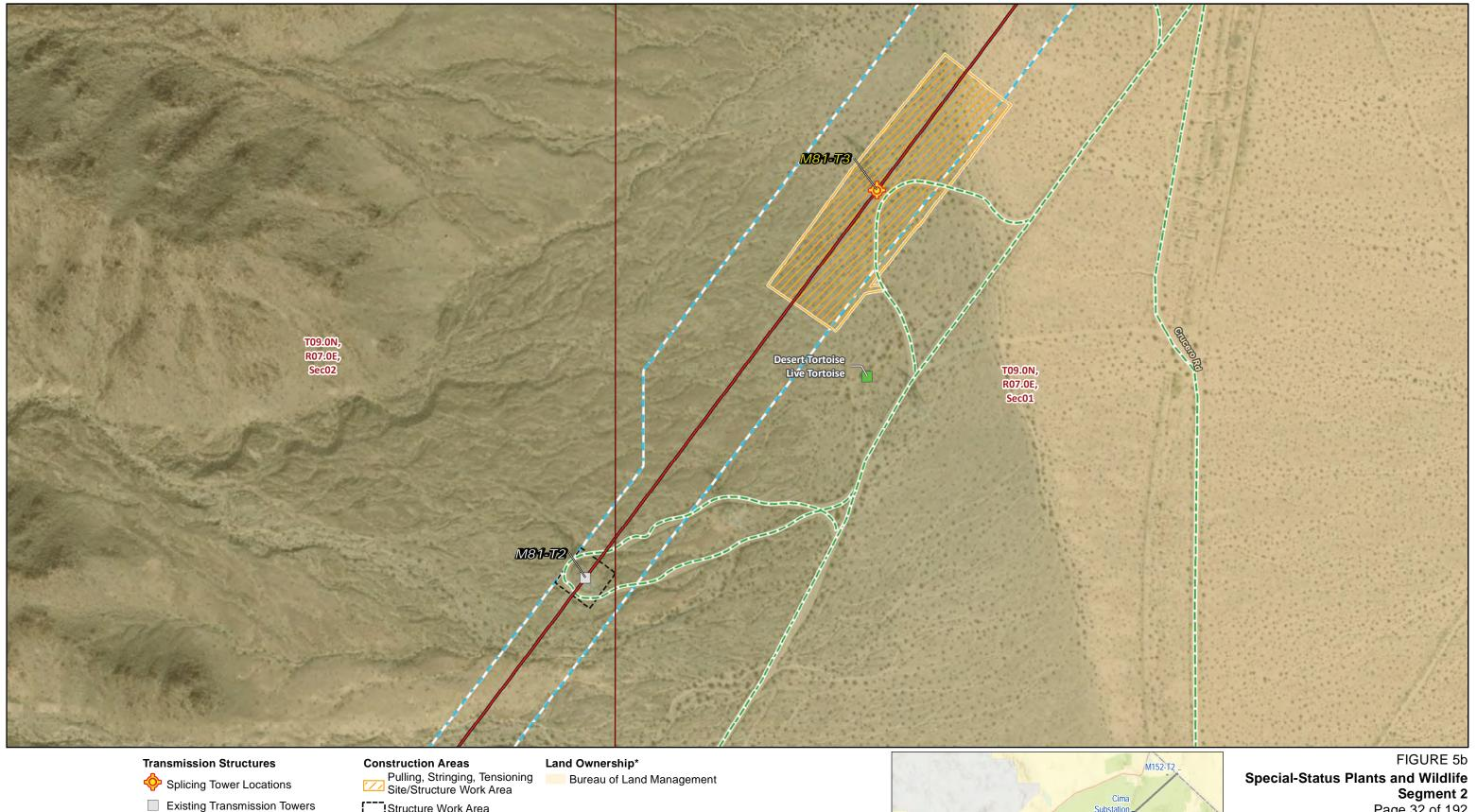
**Existing Access Roads** 

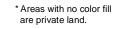
Bureau of Land Management

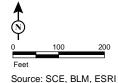
Right of Way



Segment 2 Page 31 of 192







**Existing Access Roads** -- Access Road

Overhead

Structure Work Area Transmission New Optical Ground Wire Right of Way

**Wildlife Observations** 

**Desert Tortoise Occurrence** 

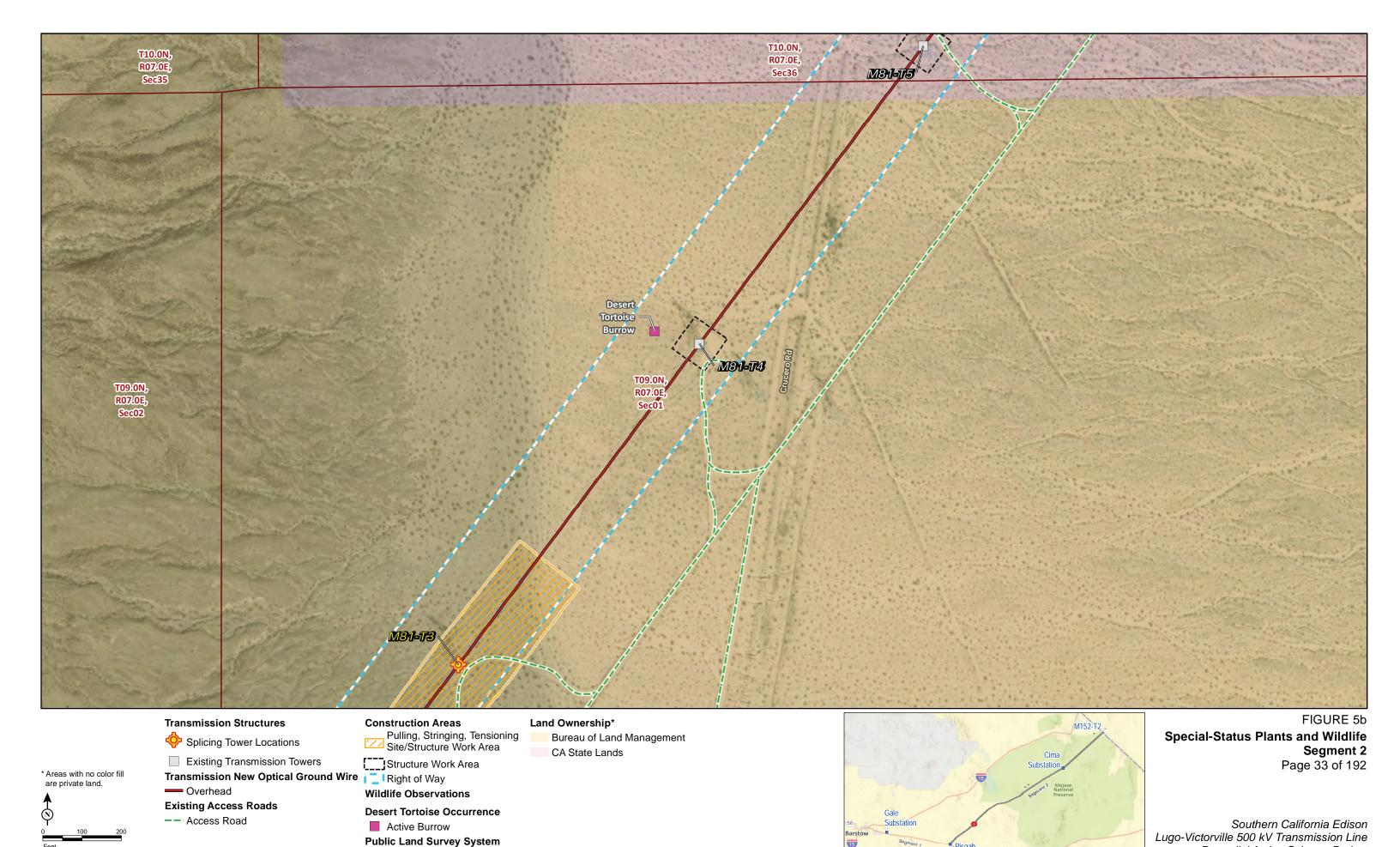
Live Tortoise

**Public Land Survey System** 

Township, Range and Section



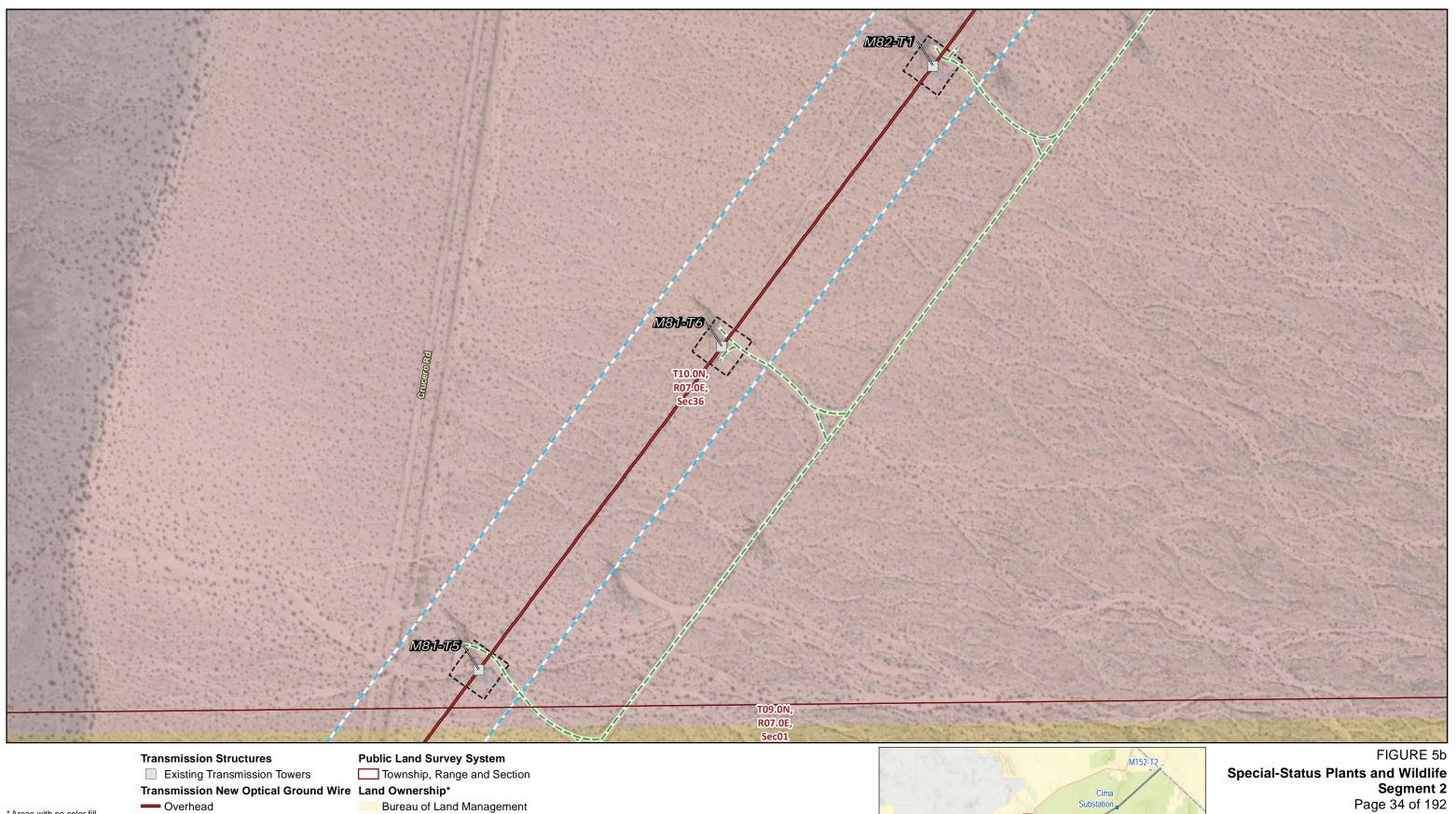
Segment 2 Page 32 of 192




Township, Range and Section

Source: SCE, BLM, ESRI

Remedial Action Scheme Project





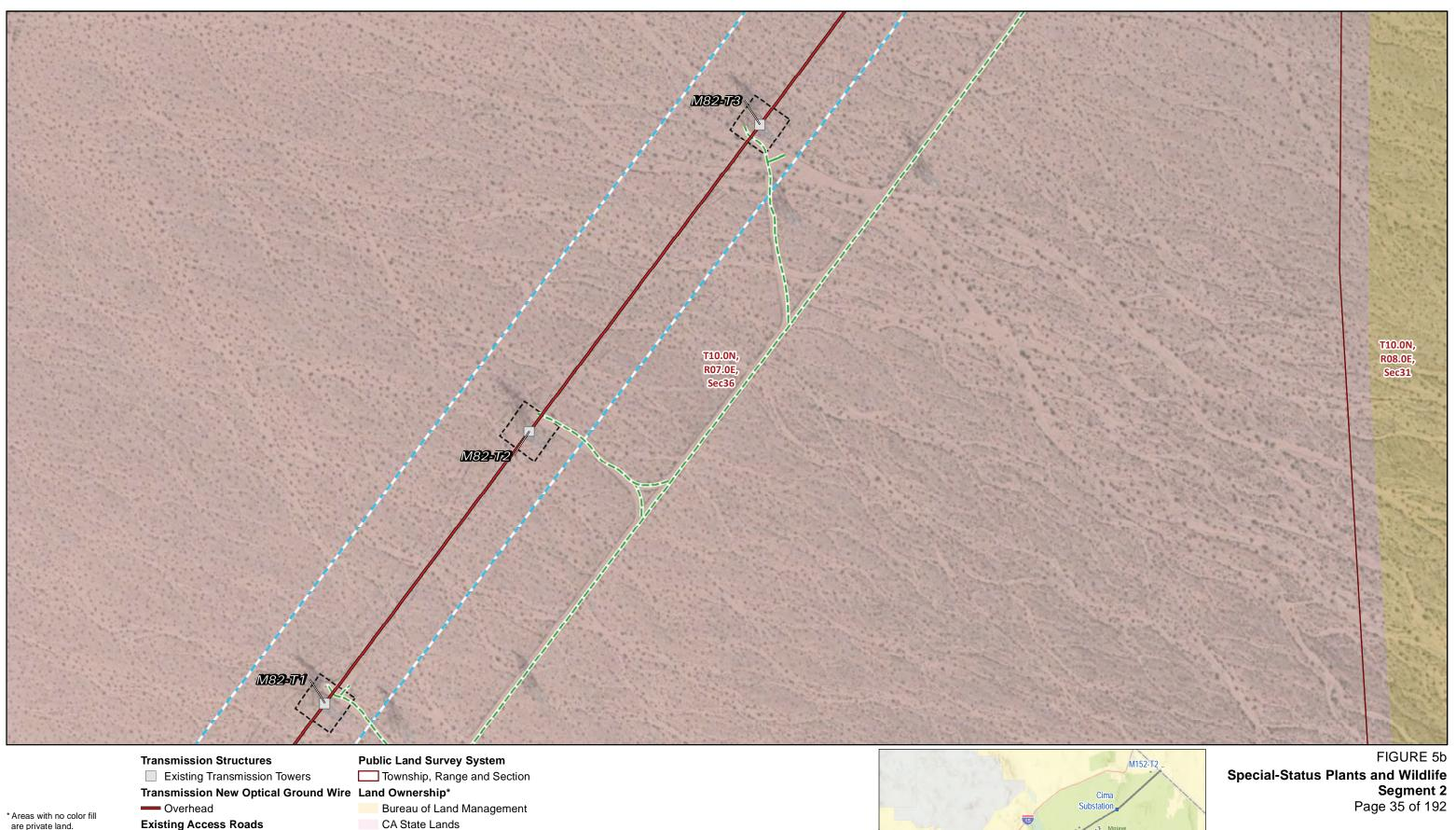
-- Access Road **Construction Areas** 

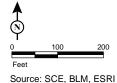
Structure Work Area Right of Way

**Existing Access Roads** 

CA State Lands







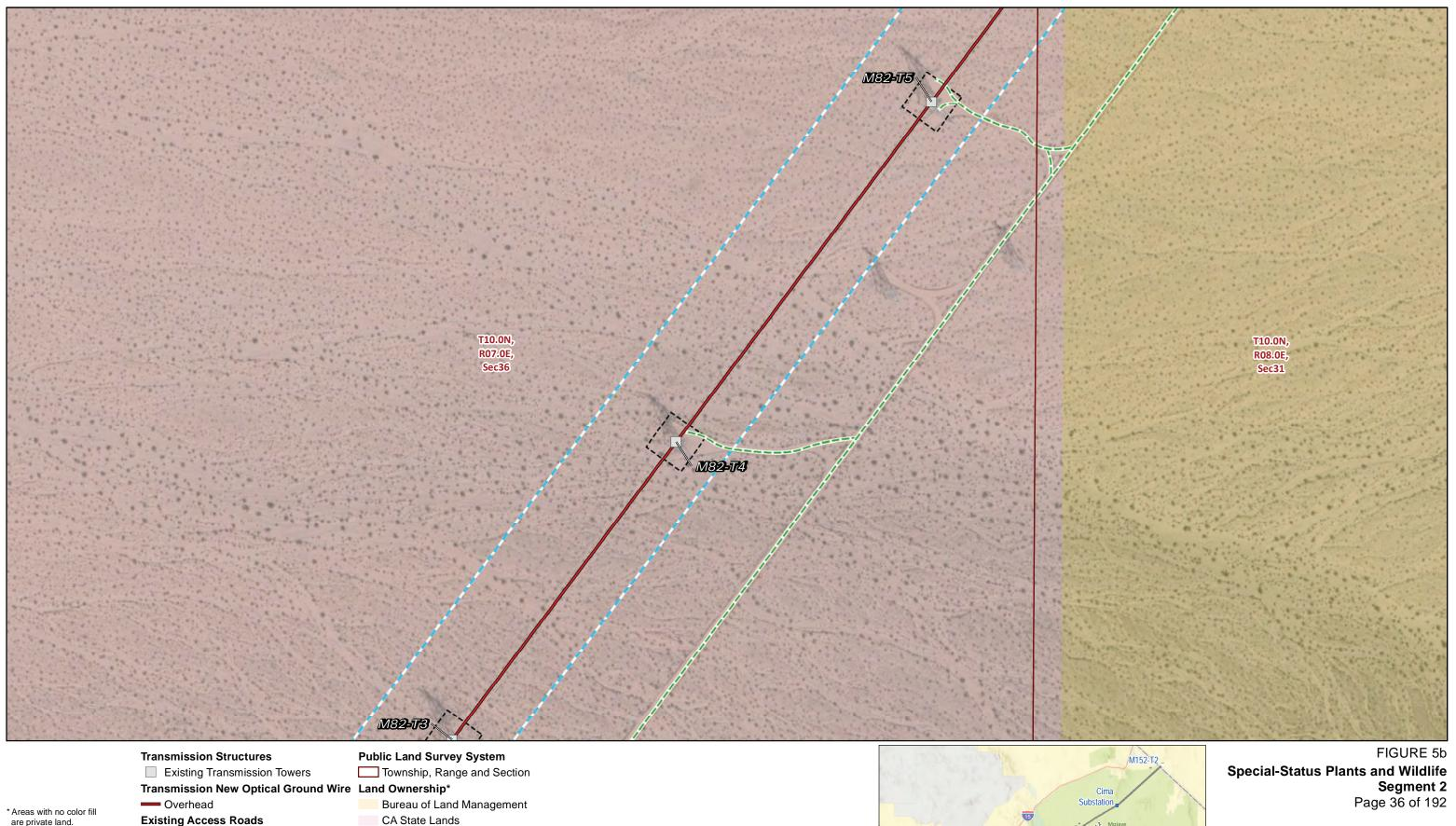
**Construction Areas** 


-- Access Road

Structure Work Area Right of Way

CA State Lands





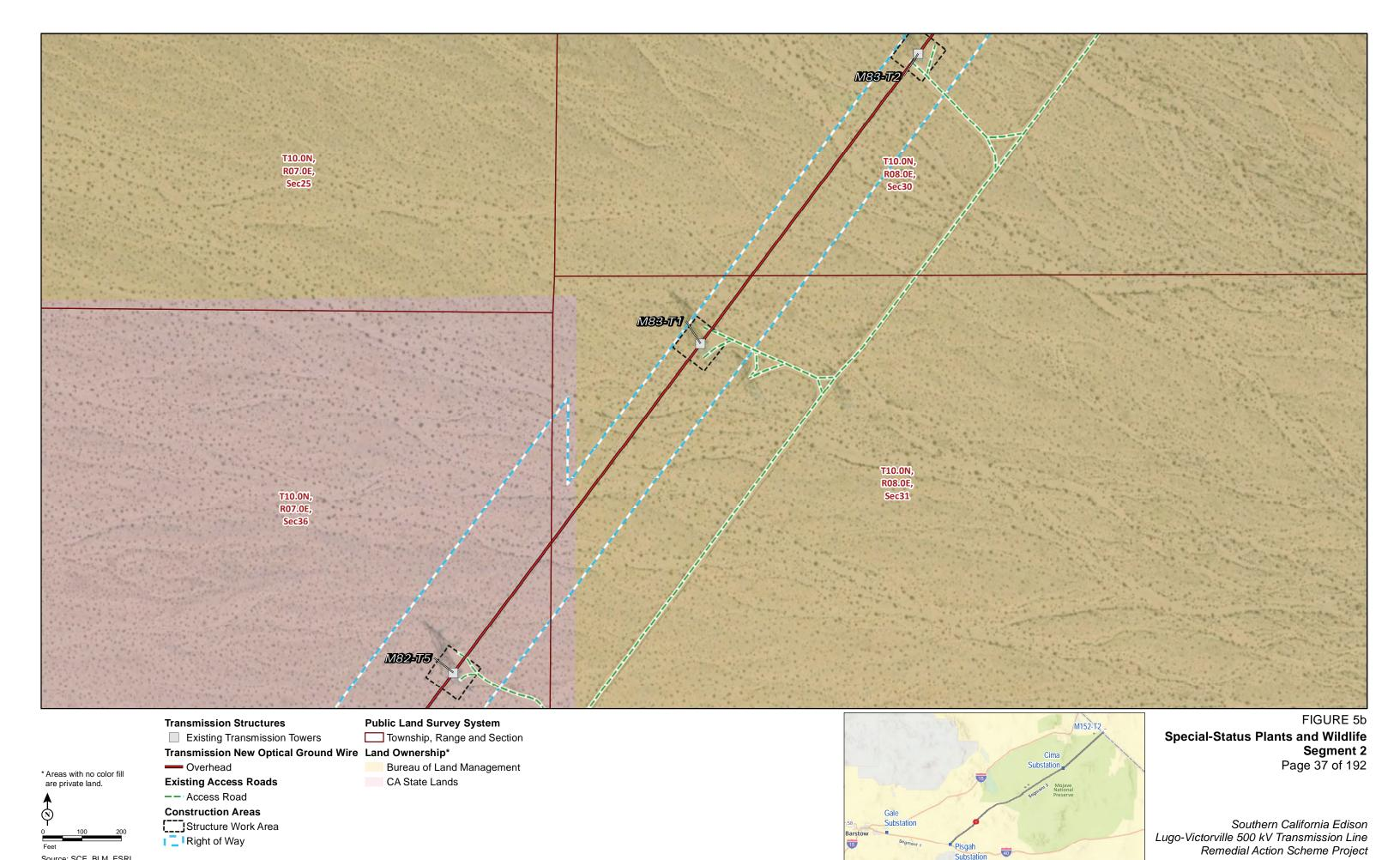


-- Access Road **Construction Areas** 

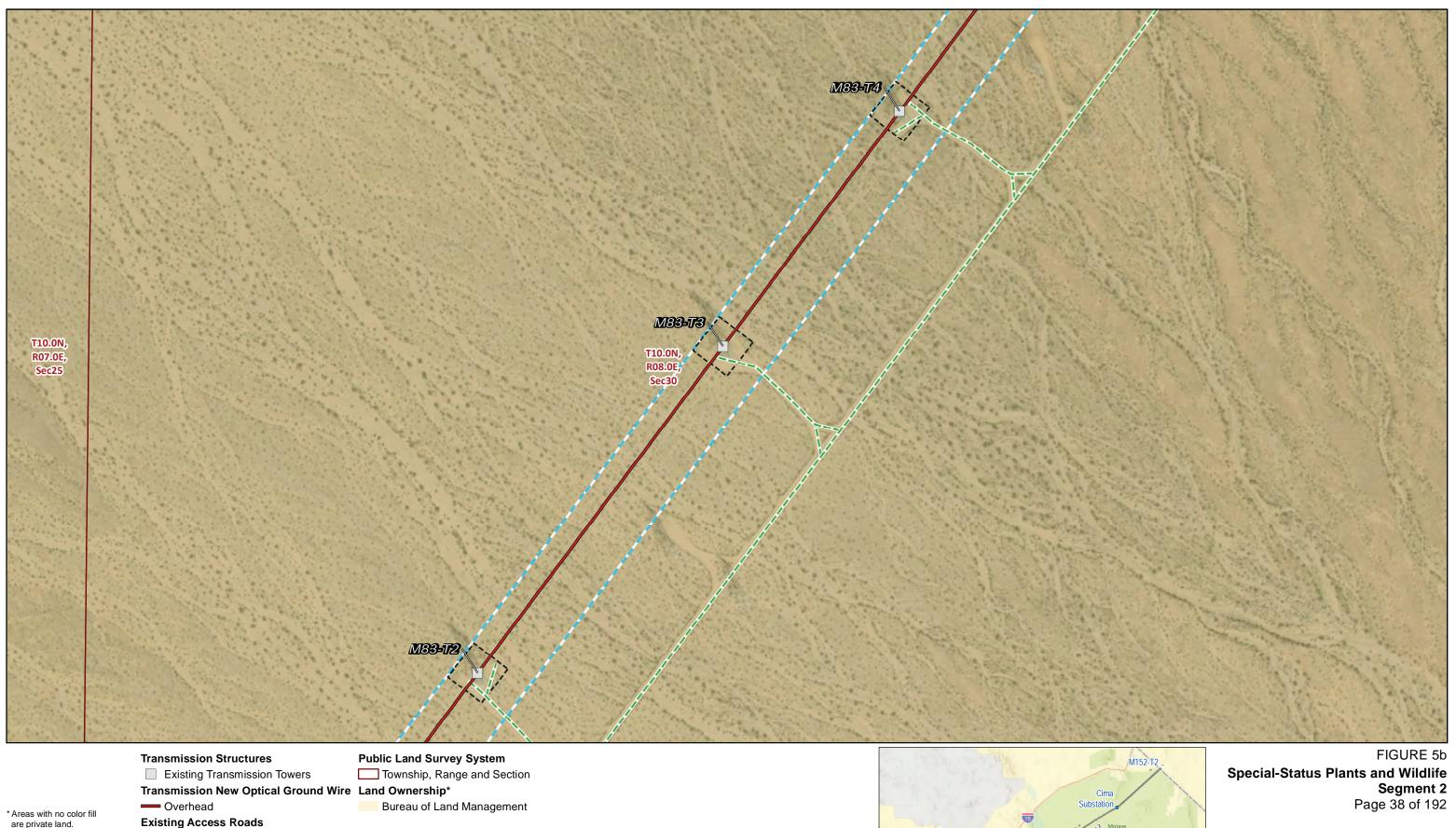
Structure Work Area Right of Way


CA State Lands





Source: SCE, BLM, ESRI



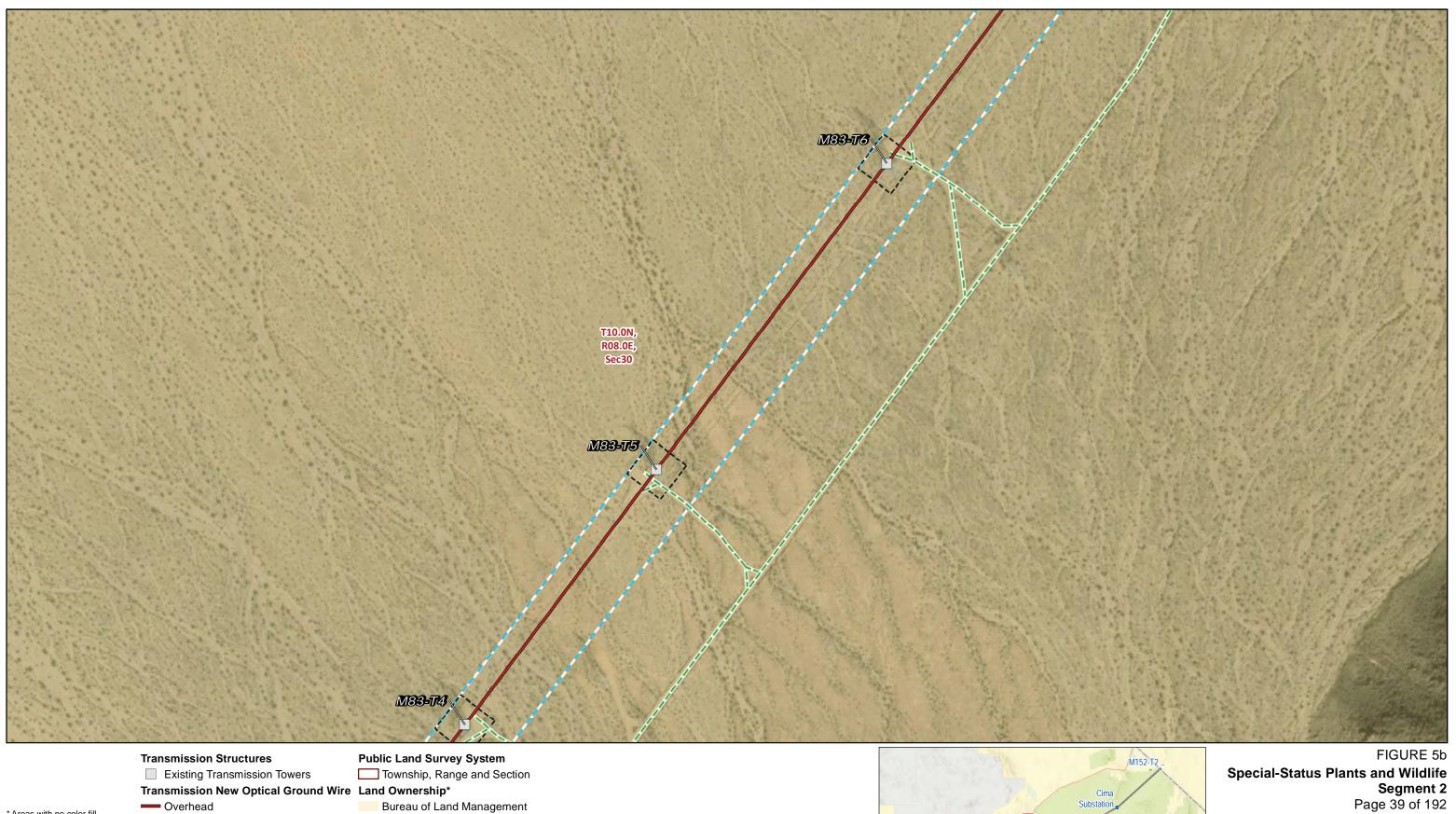


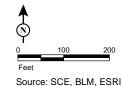
-- Access Road **Construction Areas** 

Structure Work Area

Right of Way







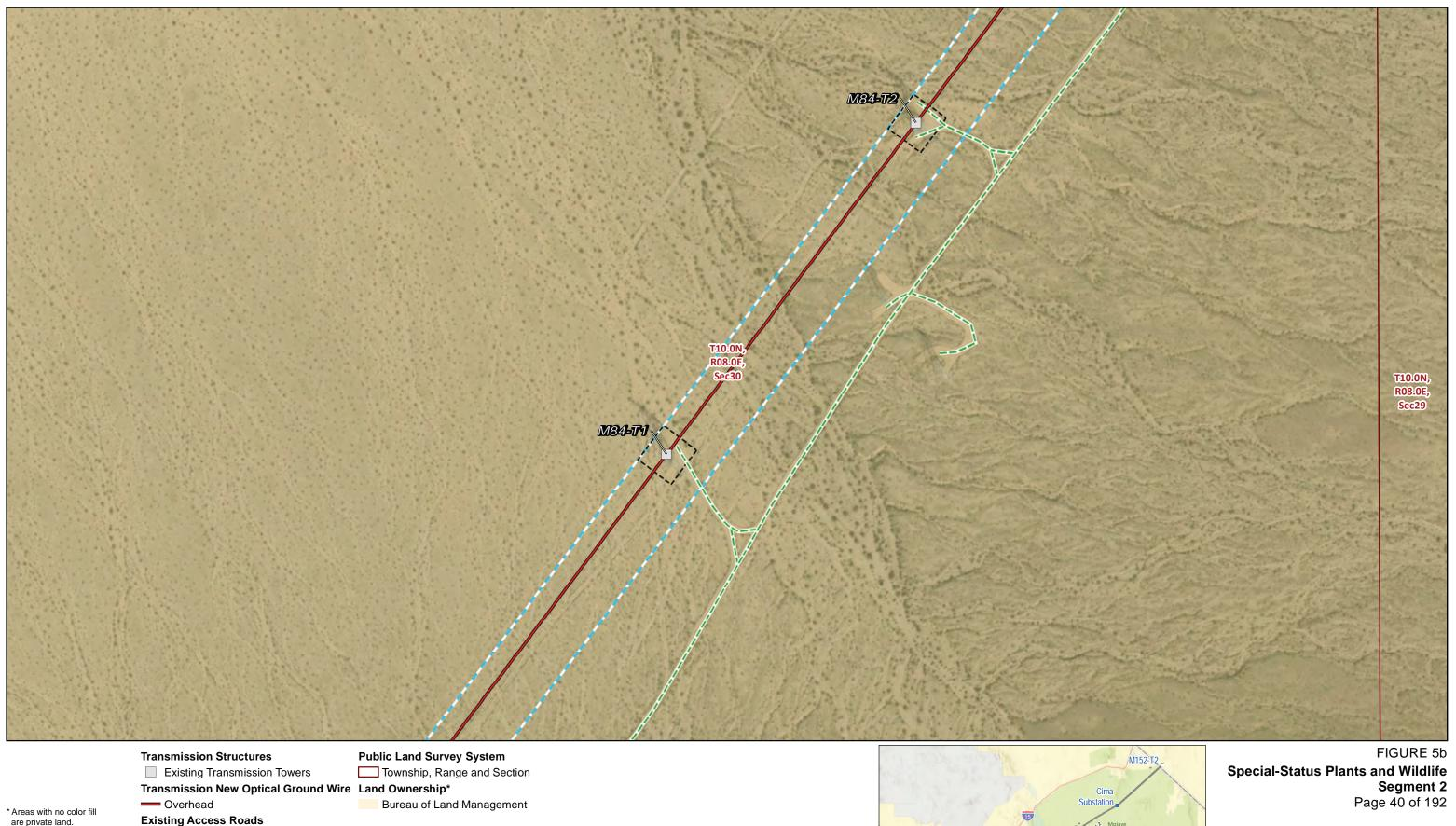
Existing Access Roads
--- Access Road


**Construction Areas** 

Structure Work Area

Right of Way







-- Access Road **Construction Areas** 

Structure Work Area Right of Way

