

Existing Transmission Towers Mojave National Preserve (NPS)

Public Land Survey System

Township, Range and Section

Existing Access Roads

-- Access Road

Transmission New Optical Ground Wire

Overhead

Construction Areas

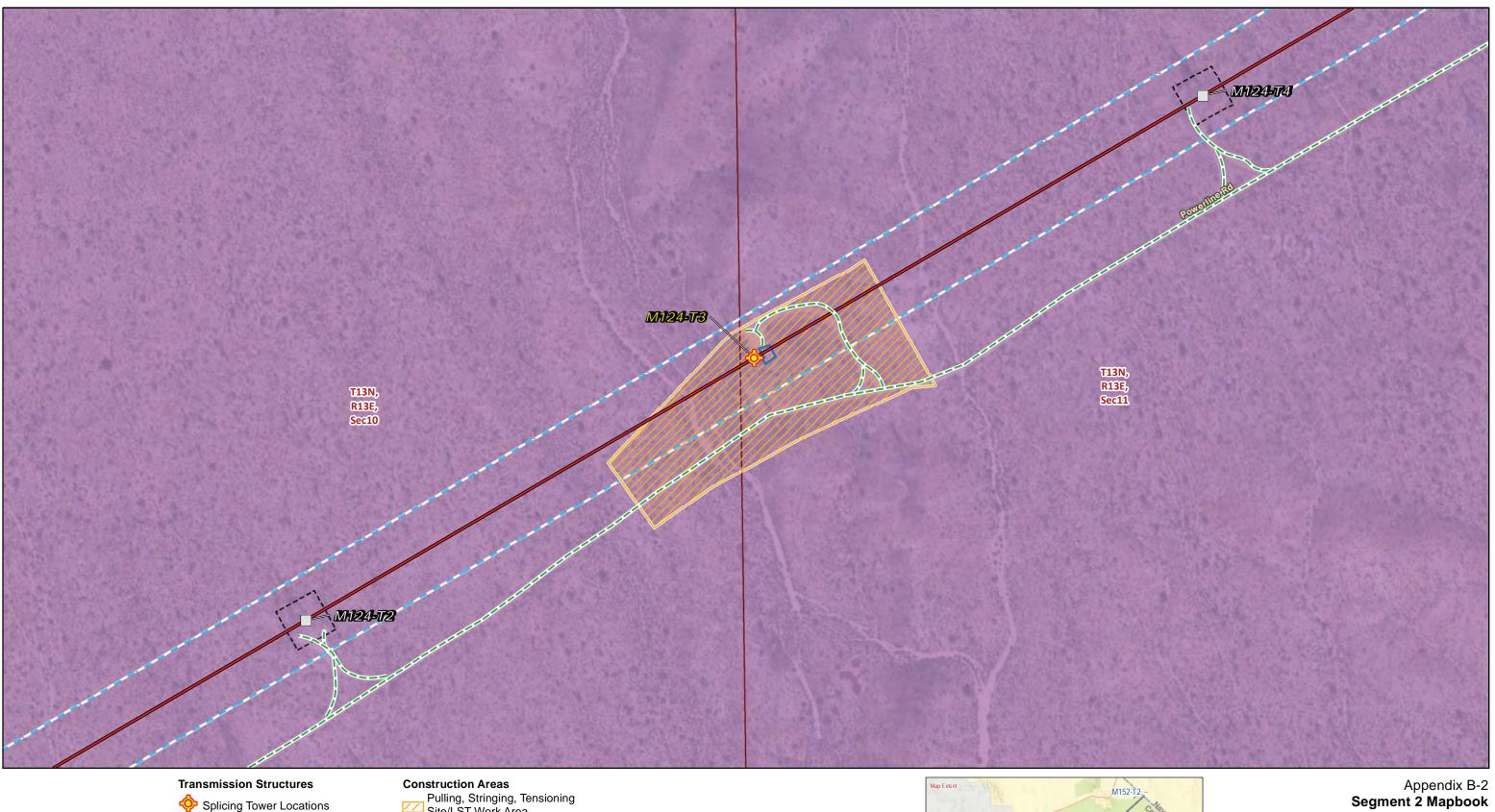
Structure Work Area

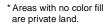
Right of Way

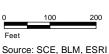


Segment 2 Mapbook

Page 121 of 192







Pulling, Stringing, Tensioning
Site/LST Work Area

Structure Work Area

Right of Way

Existing Transmission Towers

Existing Access Roads

-- Access Road

Grading Limits

Overhead

Land Ownership* Transmission New Optical Ground Wire _____ Mojave National Preserve (NPS)

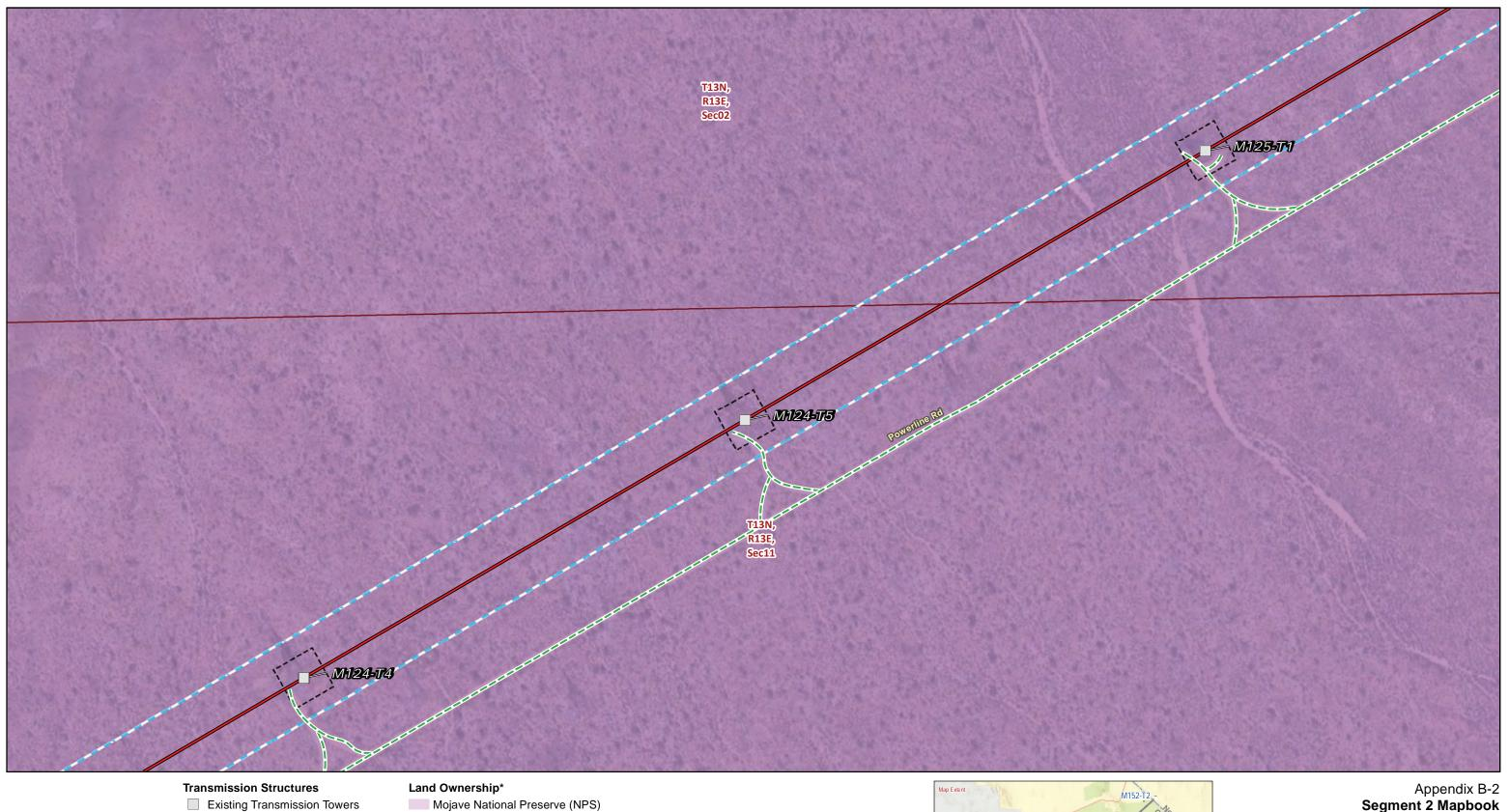
Public Land Survey System

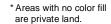
Township, Range and Section



Segment 2 Mapbook

Page 122 of 192







Existing Access Roads

-- Access Road

Transmission New Optical Ground Wire

Overhead

Construction Areas

Structure Work Area

Right of Way

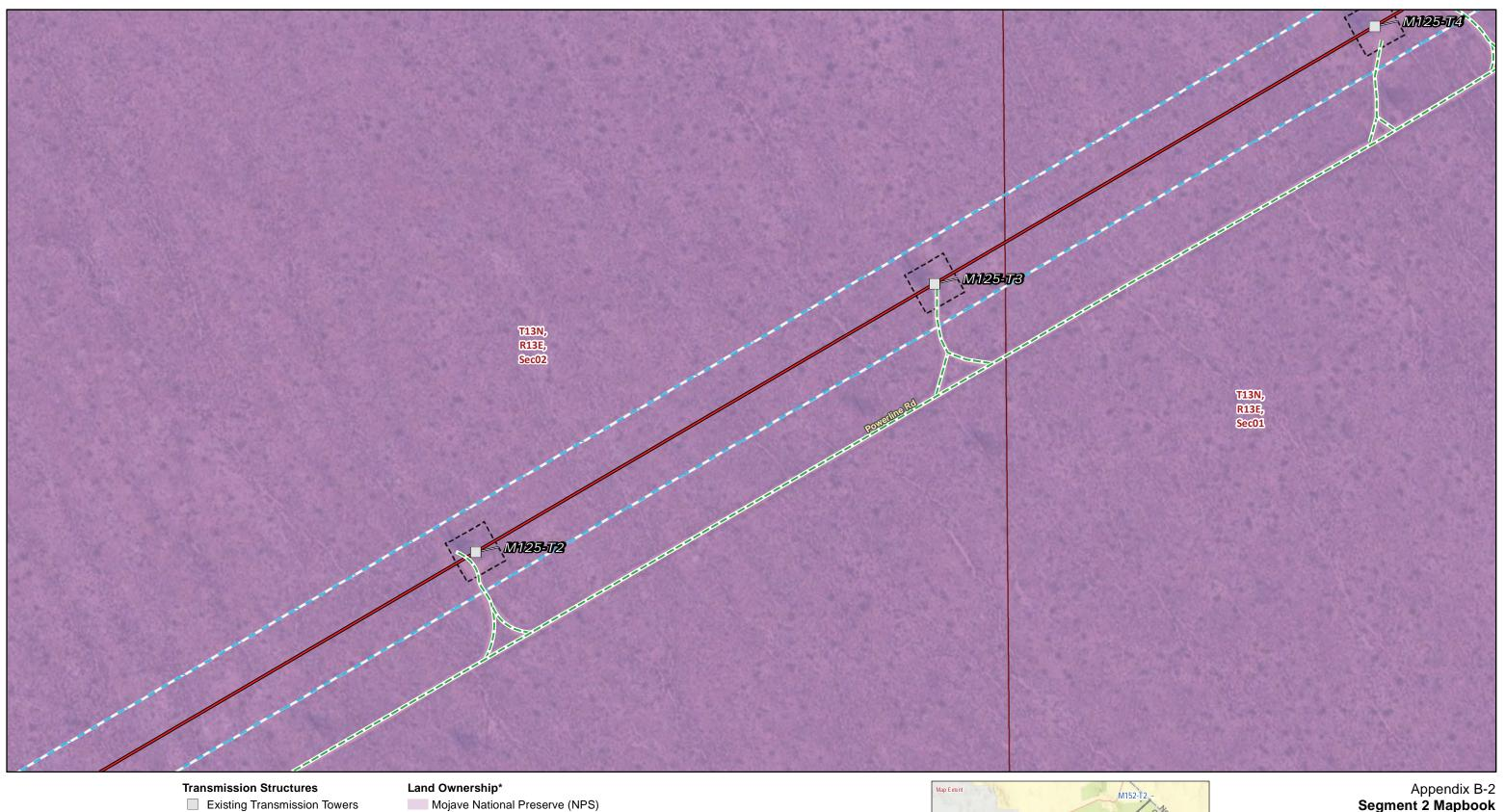
Public Land Survey System

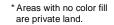
Township, Range and Section

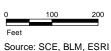


Segment 2 Mapbook

Page 123 of 192







Construction Areas Structure Work Area Right of Way

Existing Access Roads

-- Access Road

Overhead

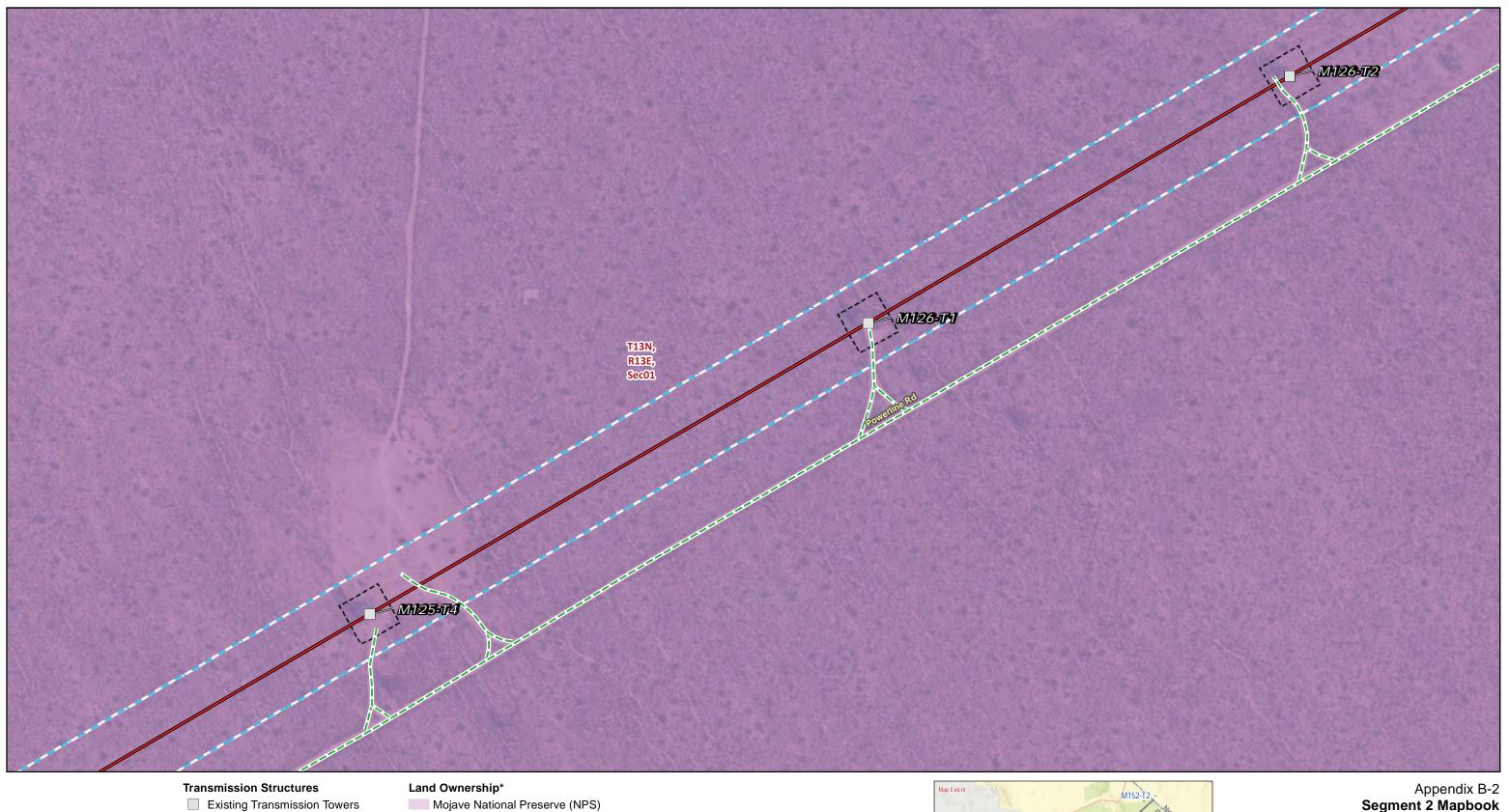
Public Land Survey System

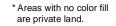


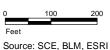


Segment 2 Mapbook

Page 124 of 192







Existing Access Roads

-- Access Road

Transmission New Optical Ground Wire

Overhead

Construction Areas

Structure Work Area

Right of Way

Mojave National Preserve (NPS)

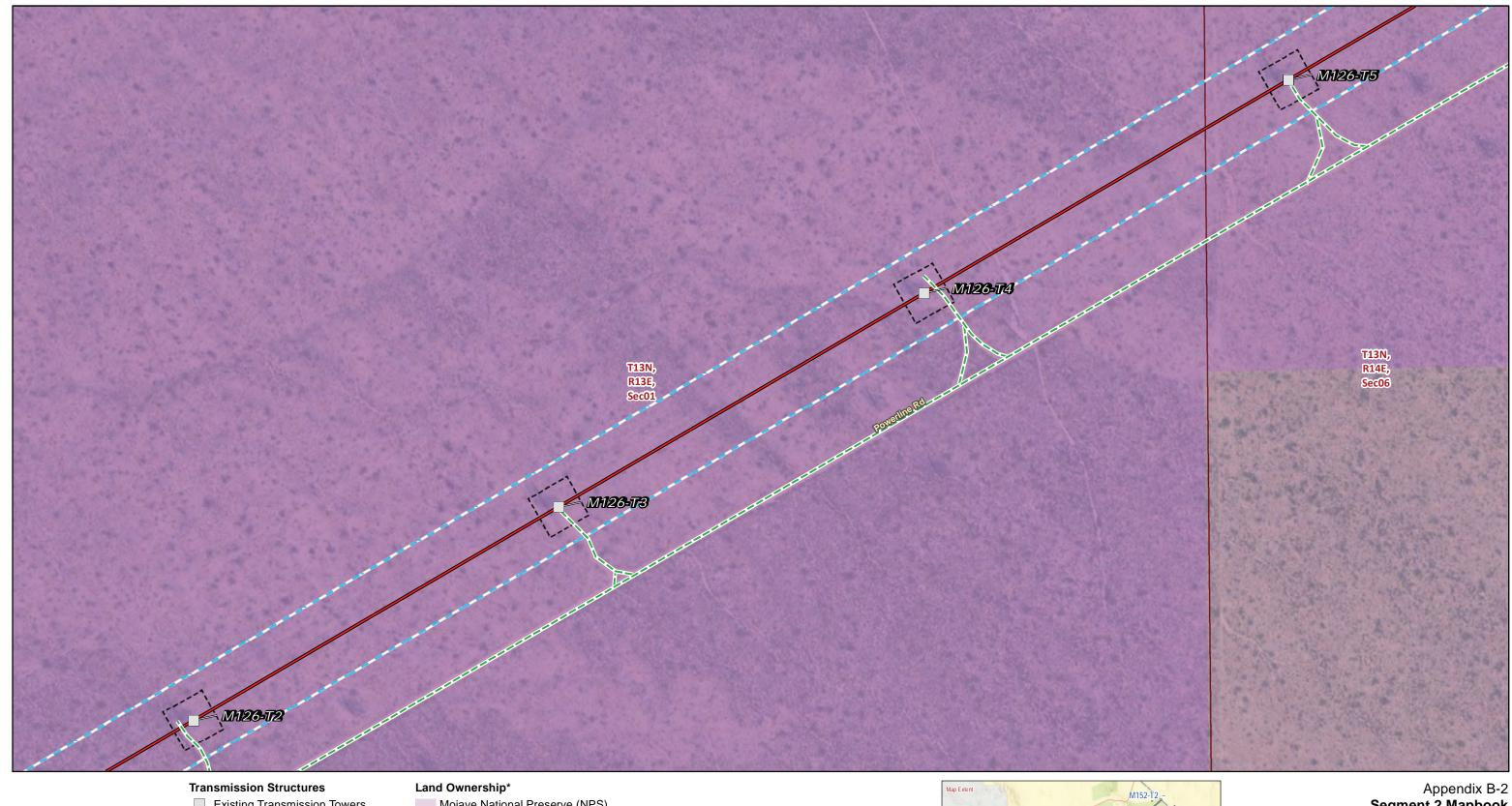
Public Land Survey System

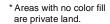
Township, Range and Section



Segment 2 Mapbook

Page 125 of 192







Source: SCE, BLM, ESRI

Existing Transmission Towers

Existing Access Roads

-- Access Road

Transmission New Optical Ground Wire

Overhead

Construction Areas

Structure Work Area

Right of Way

Mojave National Preserve (NPS)

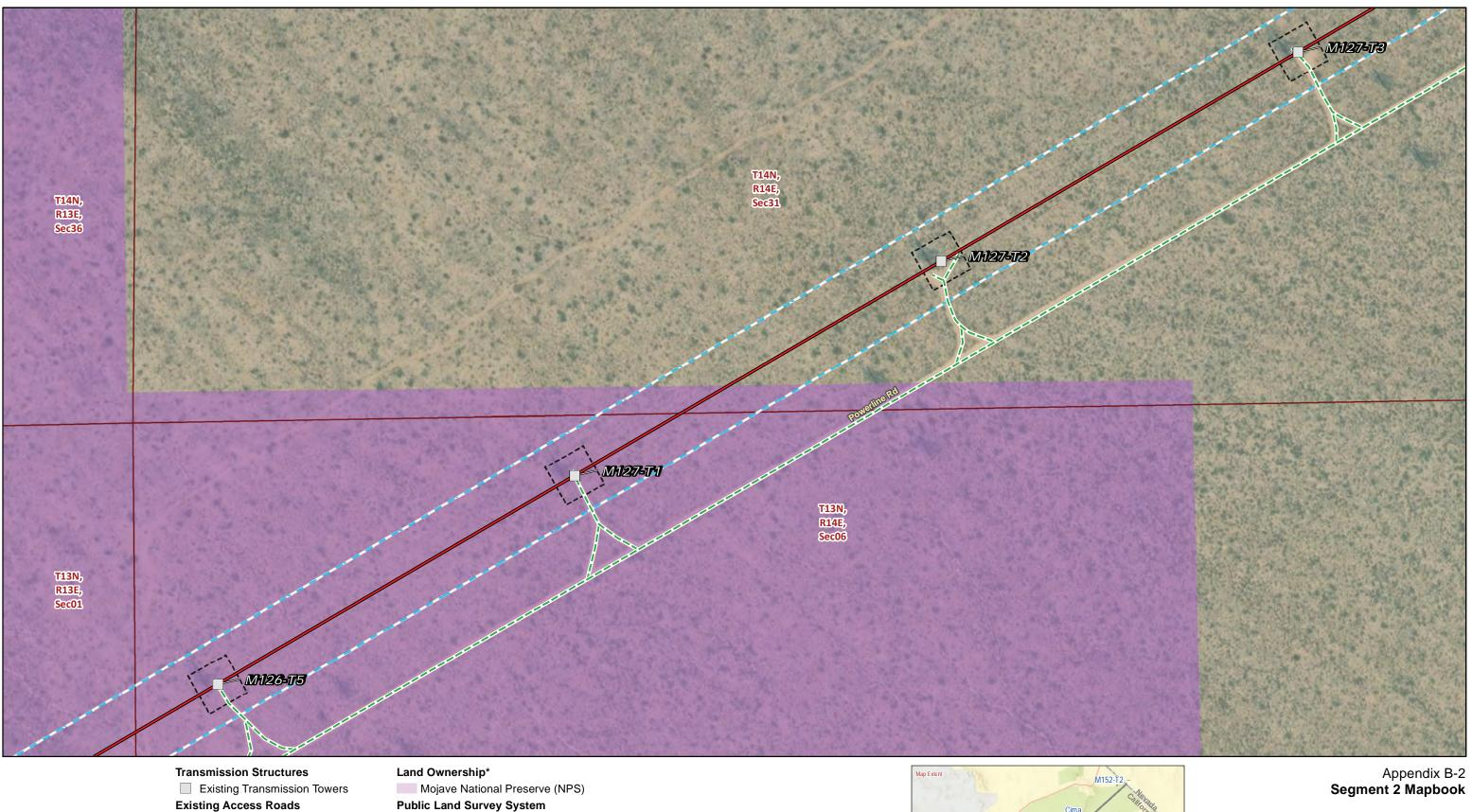
Public Land Survey System

Township, Range and Section



Segment 2 Mapbook

Page 126 of 192



* Areas with no color fill

Source: SCE, BLM, ESRI

Construction Areas Structure Work Area

-- Access Road

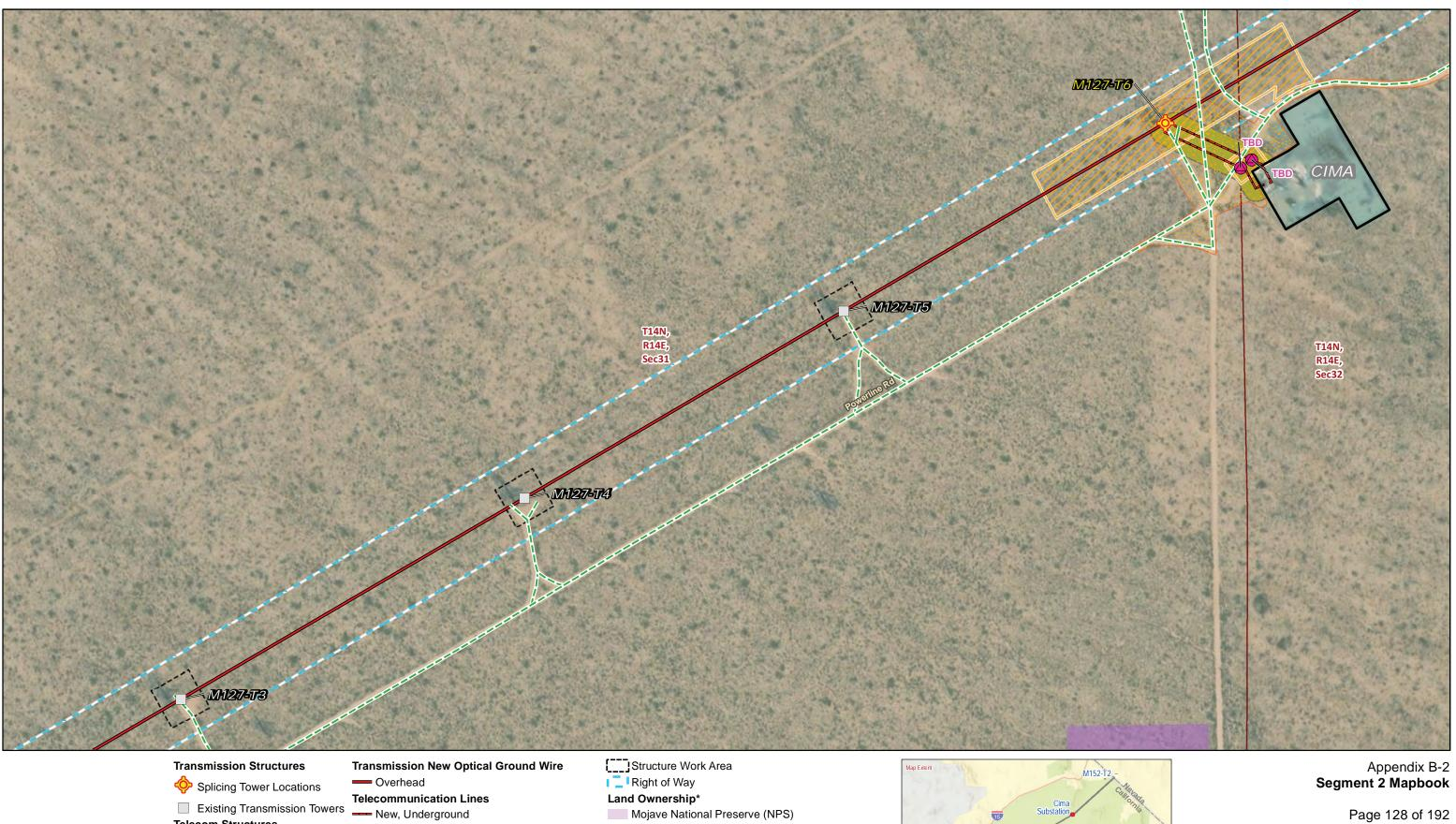
Overhead

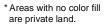
Right of Way

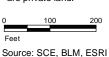
Township, Range and Section **Transmission New Optical Ground Wire**



Page 127 of 192







Telecom Structures

New, Manhole

-- Access Road

Existing Access Roads

Existing Substation Boundary

Construction Areas

Pulling, Stringing, Tensioning Site/LST Work Area

General Disturbance Area, Base Engineering Underground Disturbance

Mojave National Preserve (NPS)

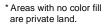
Public Land Survey System


Township, Range and Section



Page 128 of 192







Telecom Structures

New, Manhole

Telecommunication Lines Existing Transmission Towers
 New, Underground

Construction Areas

Guard Structure

Existing Substation Boundary

Helicopter Landing Zone

Existing Access Roads

Pulling, Stringing, Tensioning

Site/LST Work Area

Right of Way

Land Ownership*

Mojave National Preserve (NPS)


Public Land Survey System

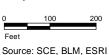
Township, Range and Section



Page 129 of 192







Existing Access Roads Mojave National Preserve (NPS)

Public Land Survey System -- Access Road

Transmission New Optical Ground Wire Township, Range and Section

Overhead

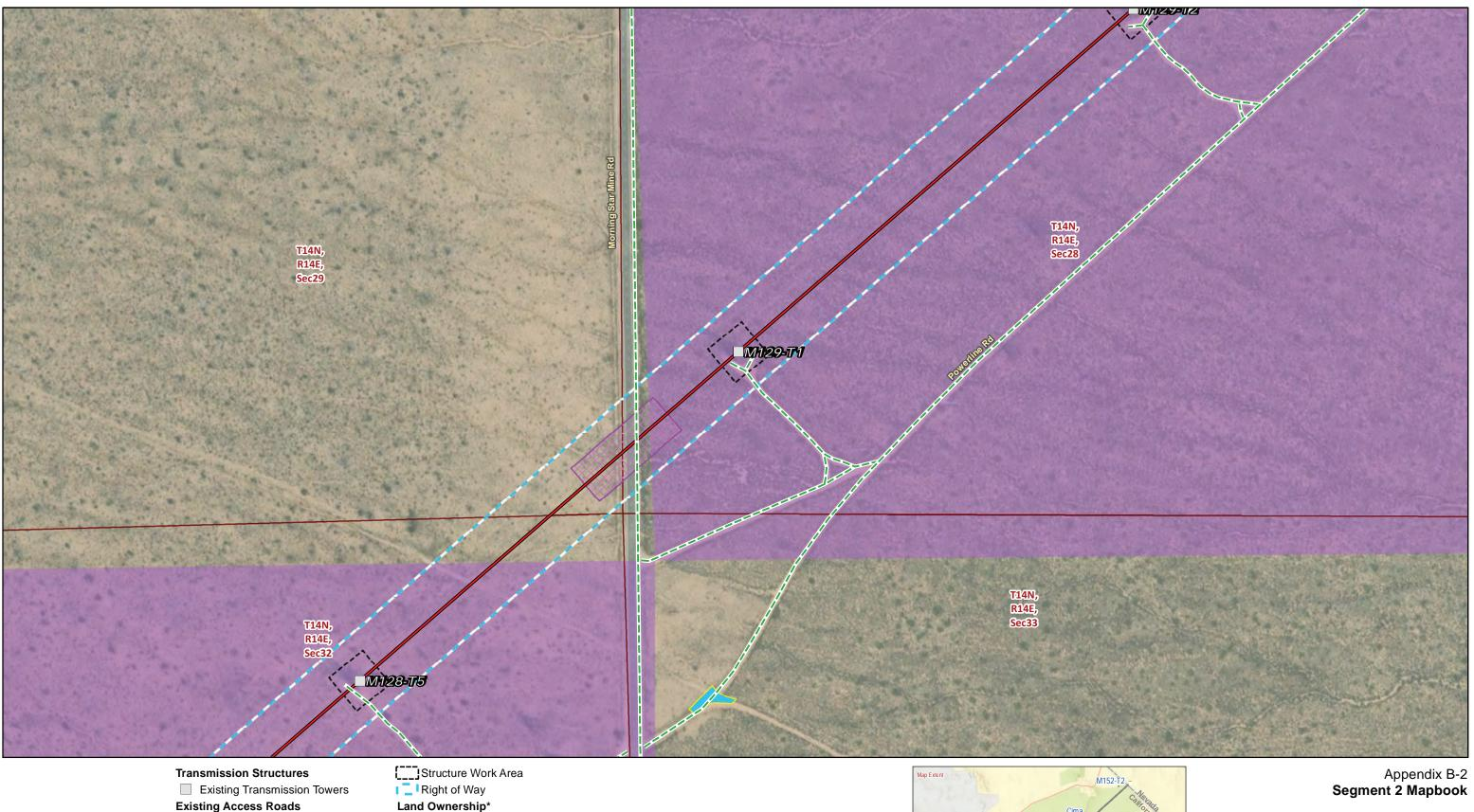
Construction Areas

Helicopter Landing Zone Structure Work Area



Segment 2 Mapbook

Page 130 of 192



* Areas with no color fill

Source: SCE, BLM, ESRI

Construction Areas

-- Access Road

Overhead

Guard Structure Helicopter Landing Zone

Land Ownership*

Mojave National Preserve (NPS)

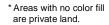
Transmission New Optical Ground Wire Public Land Survey System


Township, Range and Section



Page 131 of 192







Mojave National Preserve (NPS)

Public Land Survey System

Township, Range and Section

Transmission New Optical Ground Wire

Overhead

-- Access Road

Existing Access Roads

Construction Areas

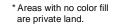


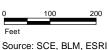


Appendix B-2
Segment 2 Mapbook

Page 132 of 192







Mojave National Preserve (NPS)

Public Land Survey System

Township, Range and Section

Transmission New Optical Ground Wire

Overhead

Existing Access Roads

Construction Areas

Structure Work Area

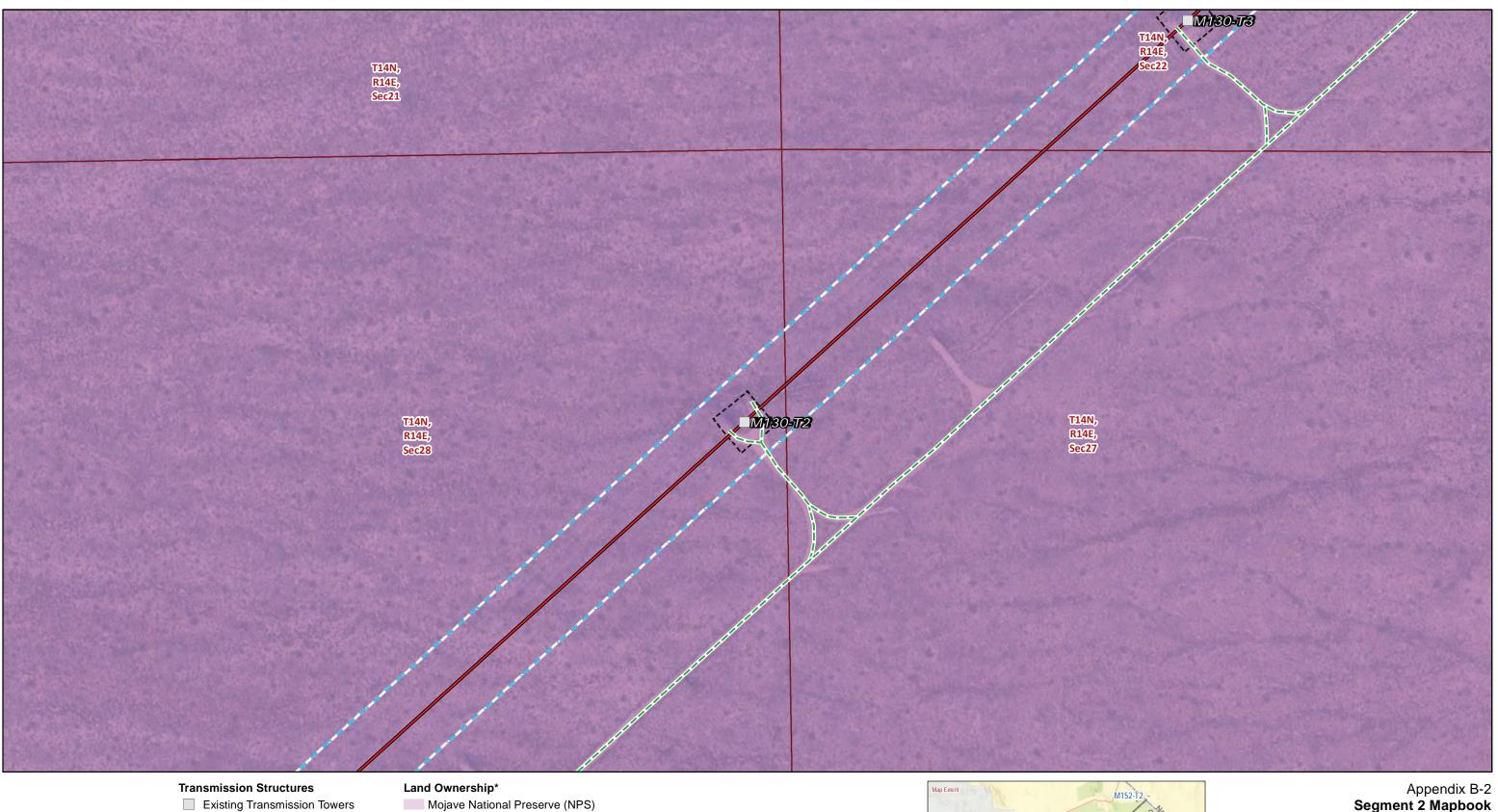
Right of Way

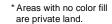
-- Access Road




Segment 2 Mapbook

Page 133 of 192







Construction Areas Structure Work Area

Existing Access Roads

Transmission New Optical Ground Wire

-- Access Road

Overhead

Right of Way

Mojave National Preserve (NPS)

Public Land Survey System

Township, Range and Section



Segment 2 Mapbook

Page 134 of 192



* Areas with no color fill

Source: SCE, BLM, ESRI

Existing Transmission Towers Mojave National Preserve (NPS)

Existing Access Roads Public Land Survey System

Township, Range and Section

Transmission New Optical Ground Wire

Overhead

-- Access Road

Construction Areas

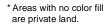
Structure Work Area Right of Way



Segment 2 Mapbook

Page 135 of 192







Source: SCE, BLM, ESRI

Splicing Tower Locations

Existing Access Roads

-- Access Road

Overhead

Construction Areas

Pulling, Stringing, Tensioning Site/LST Work Area

Land Ownership*

Mojave National Preserve (NPS)

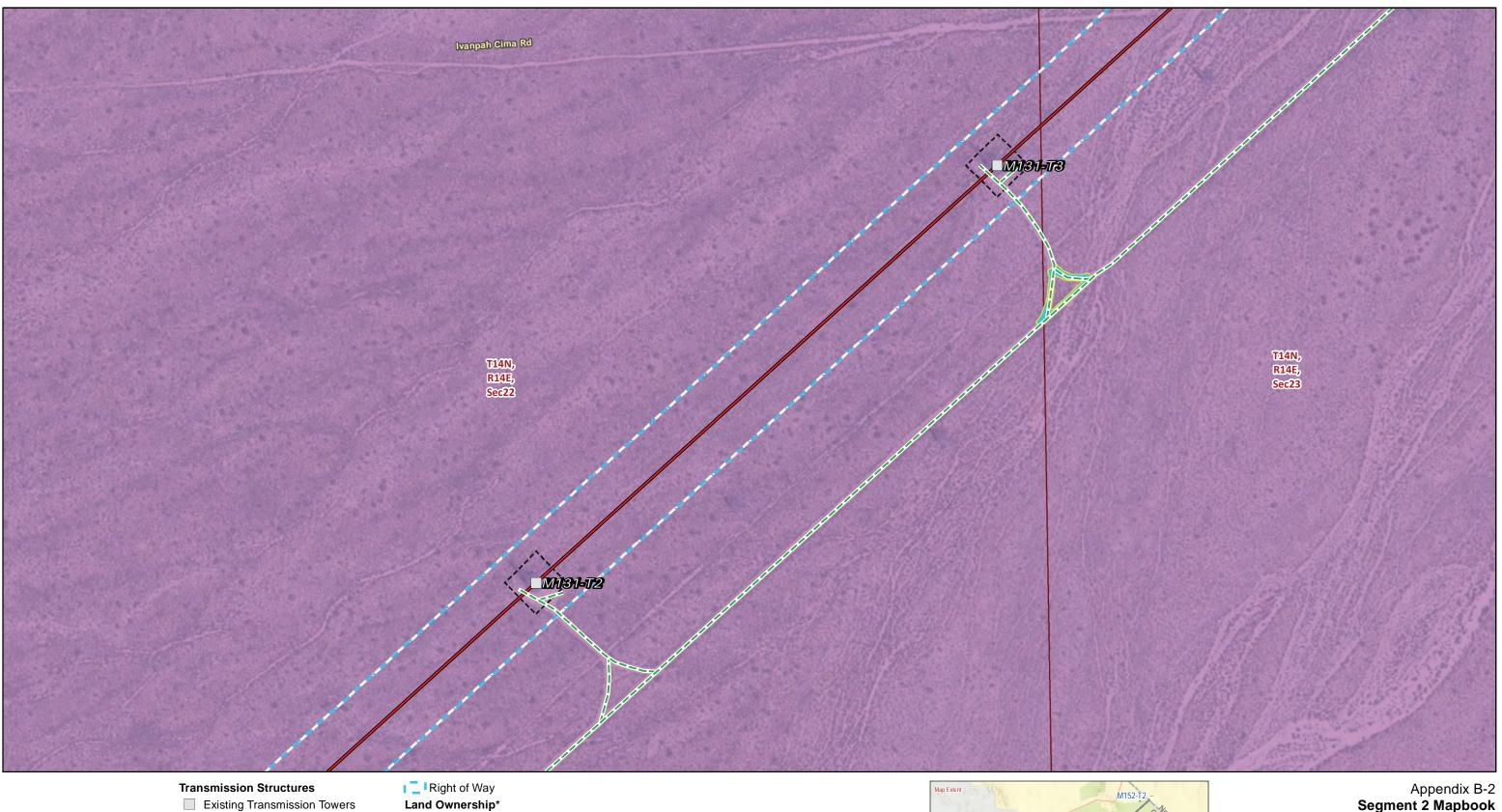
Public Land Survey System

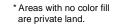





Segment 2 Mapbook

Page 136 of 192







Existing Access Roads

-- Access Road

Construction Areas

Helicopter Landing Zone

Structure Work Area

Overhead

Mojave National Preserve (NPS)

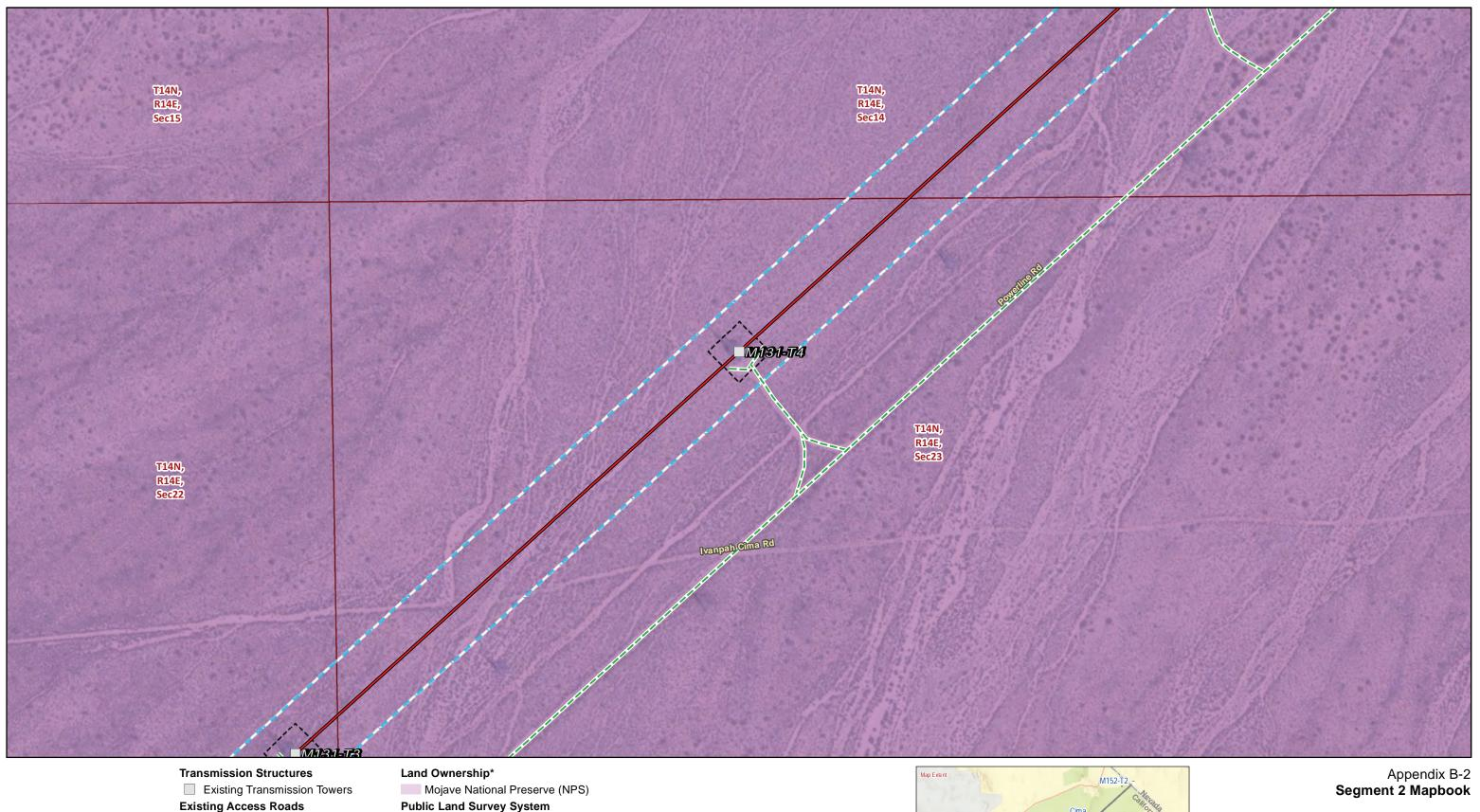
Public Land Survey System




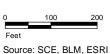


Segment 2 Mapbook

Page 137 of 192







Public Land Survey System

Township, Range and Section

Transmission New Optical Ground Wire

Overhead

Construction Areas

Structure Work Area

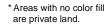
Right of Way


-- Access Road



Page 138 of 192







Mojave National Preserve (NPS)

Public Land Survey System

Township, Range and Section

-- Access Road **Transmission New Optical Ground Wire**

Overhead

Existing Access Roads

Construction Areas


Structure Work Area Right of Way




Appendix B-2
Segment 2 Mapbook

Page 139 of 192







Mojave National Preserve (NPS)

Public Land Survey System

Township, Range and Section

-- Access Road **Transmission New Optical Ground Wire**

Construction Areas Structure Work Area Right of Way

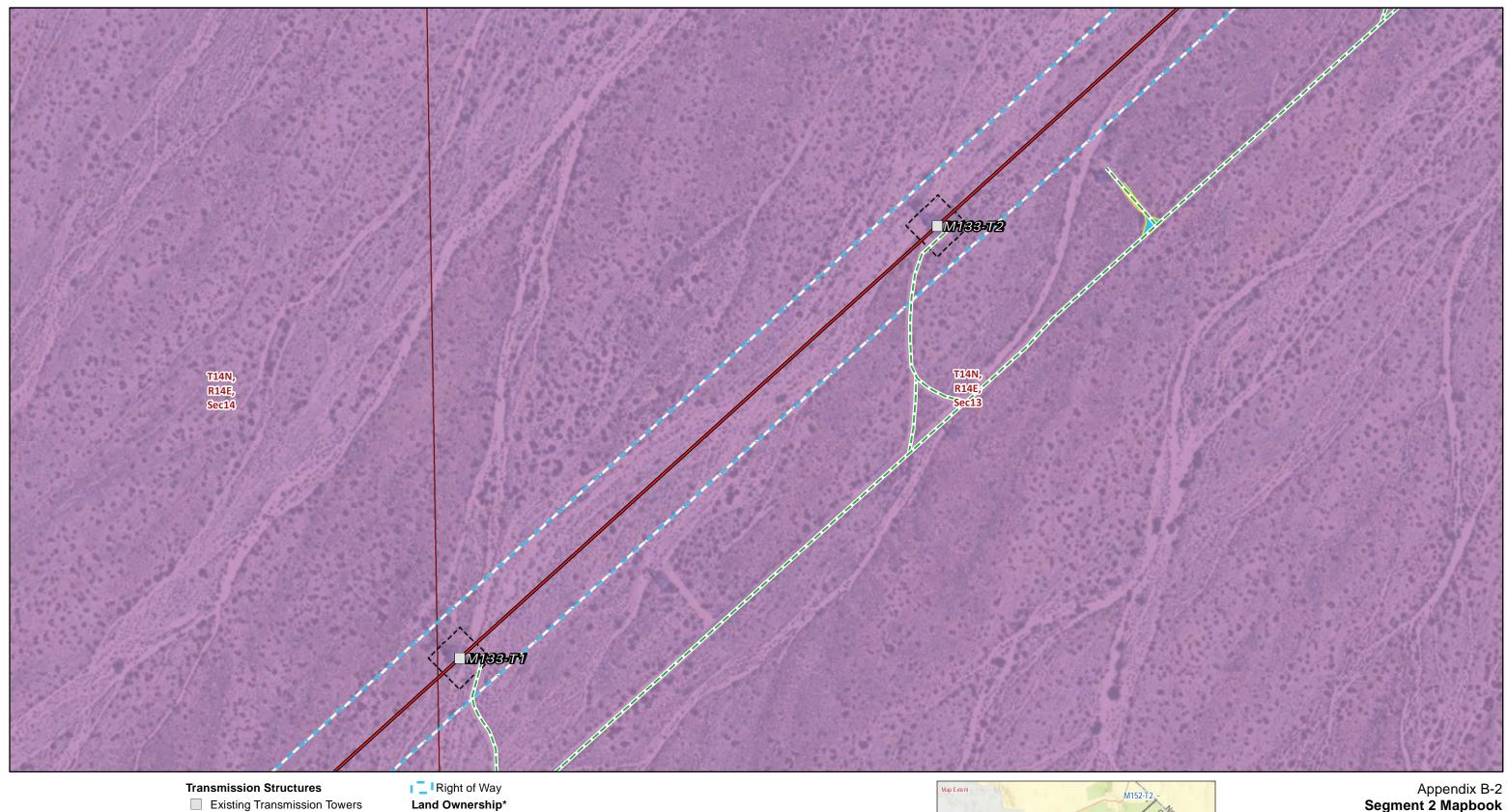
Existing Access Roads

Overhead



Appendix B-2
Segment 2 Mapbook

Page 140 of 192



* Areas with no color fill

Source: SCE, BLM, ESRI

Overhead **Construction Areas**

Existing Access Roads

-- Access Road

Mojave National Preserve (NPS)

Public Land Survey System

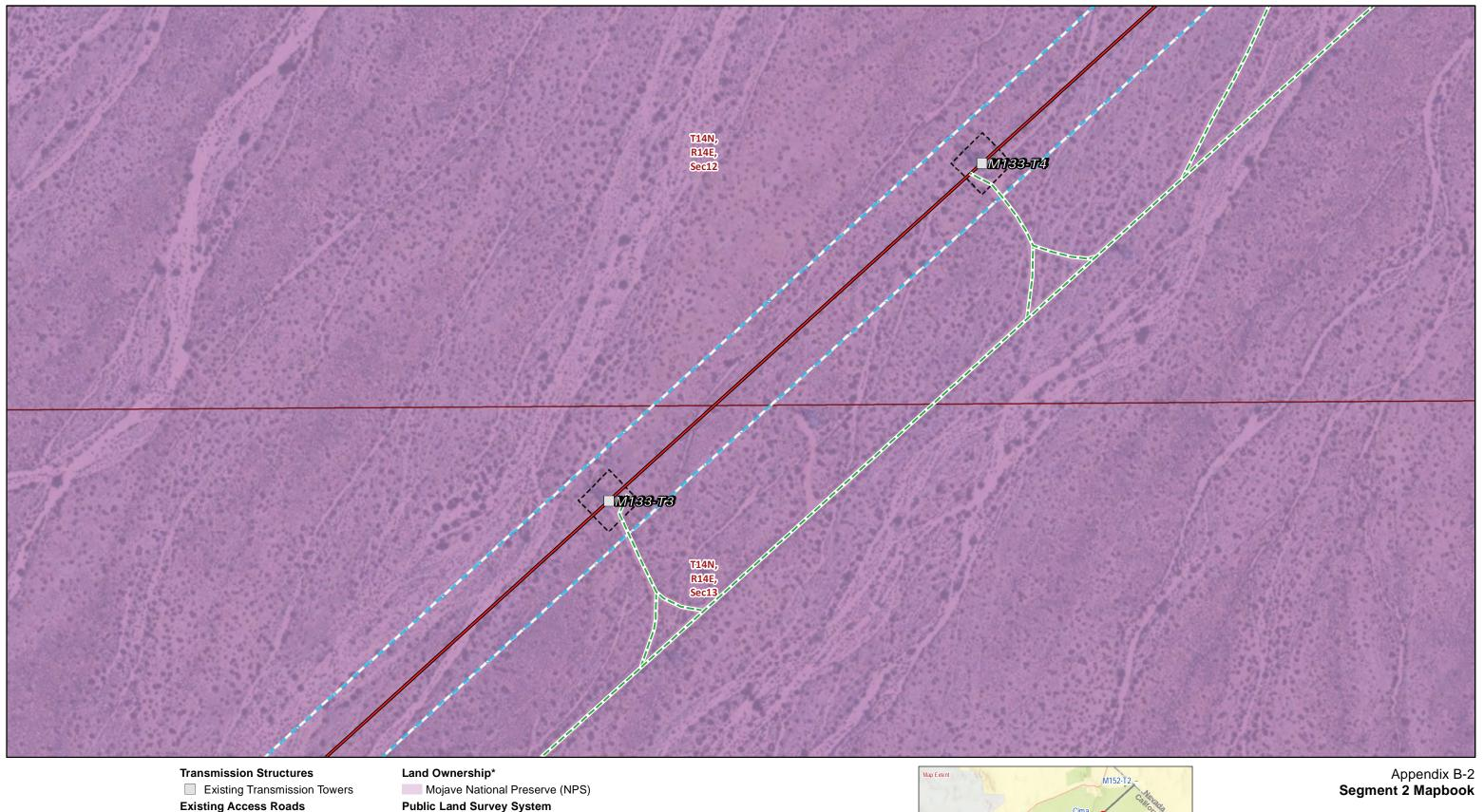
Transmission New Optical Ground Wire Township, Range and Section


Helicopter Landing Zone Structure Work Area



Segment 2 Mapbook

Page 141 of 192







Existing Access Roads

-- Access Road

Transmission New Optical Ground Wire

Township, Range and Section

Overhead

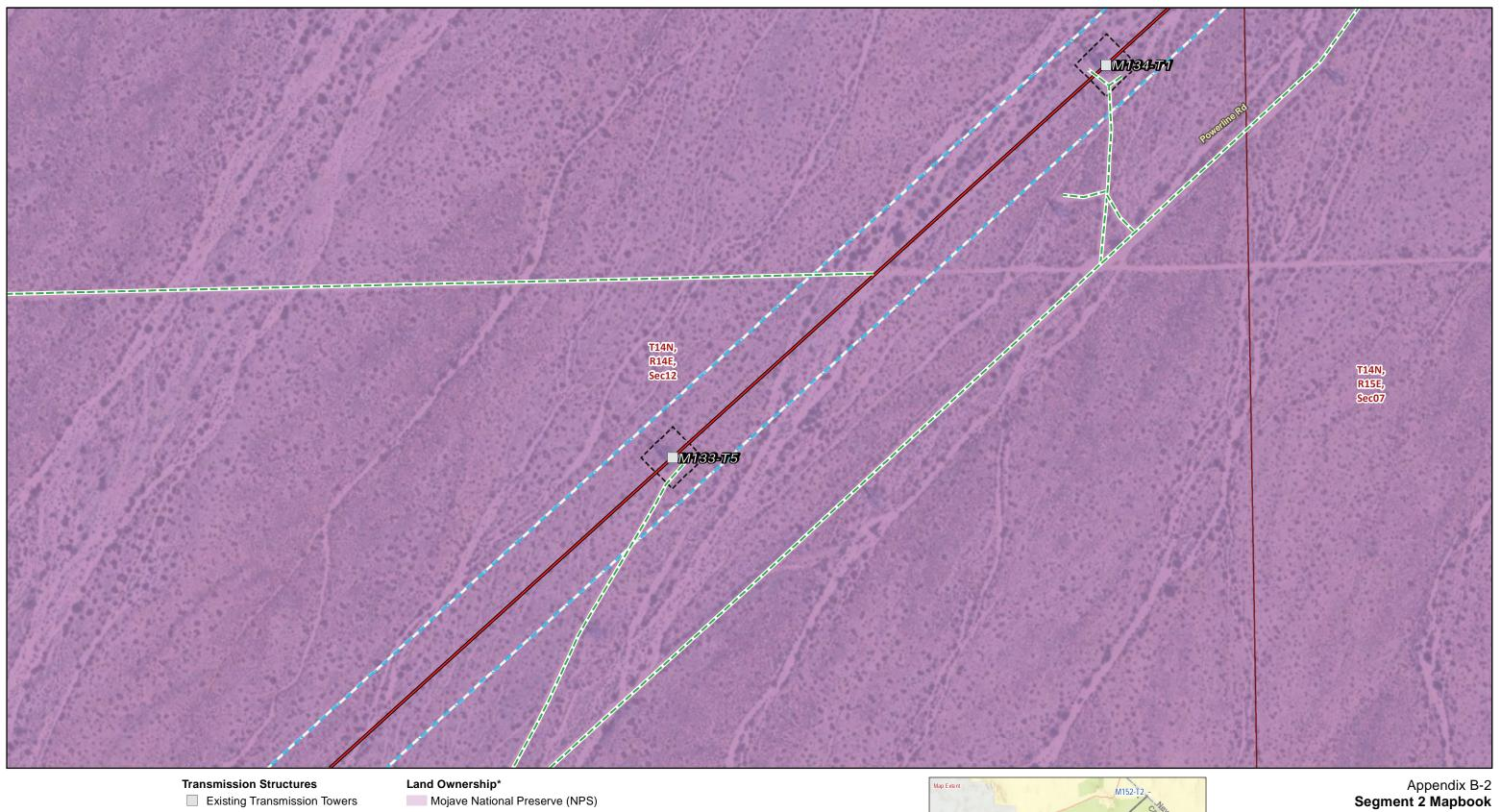
Construction Areas Structure Work Area


Right of Way






Page 142 of 192







Public Land Survey System

Township, Range and Section

Transmission New Optical Ground Wire

Overhead

-- Access Road

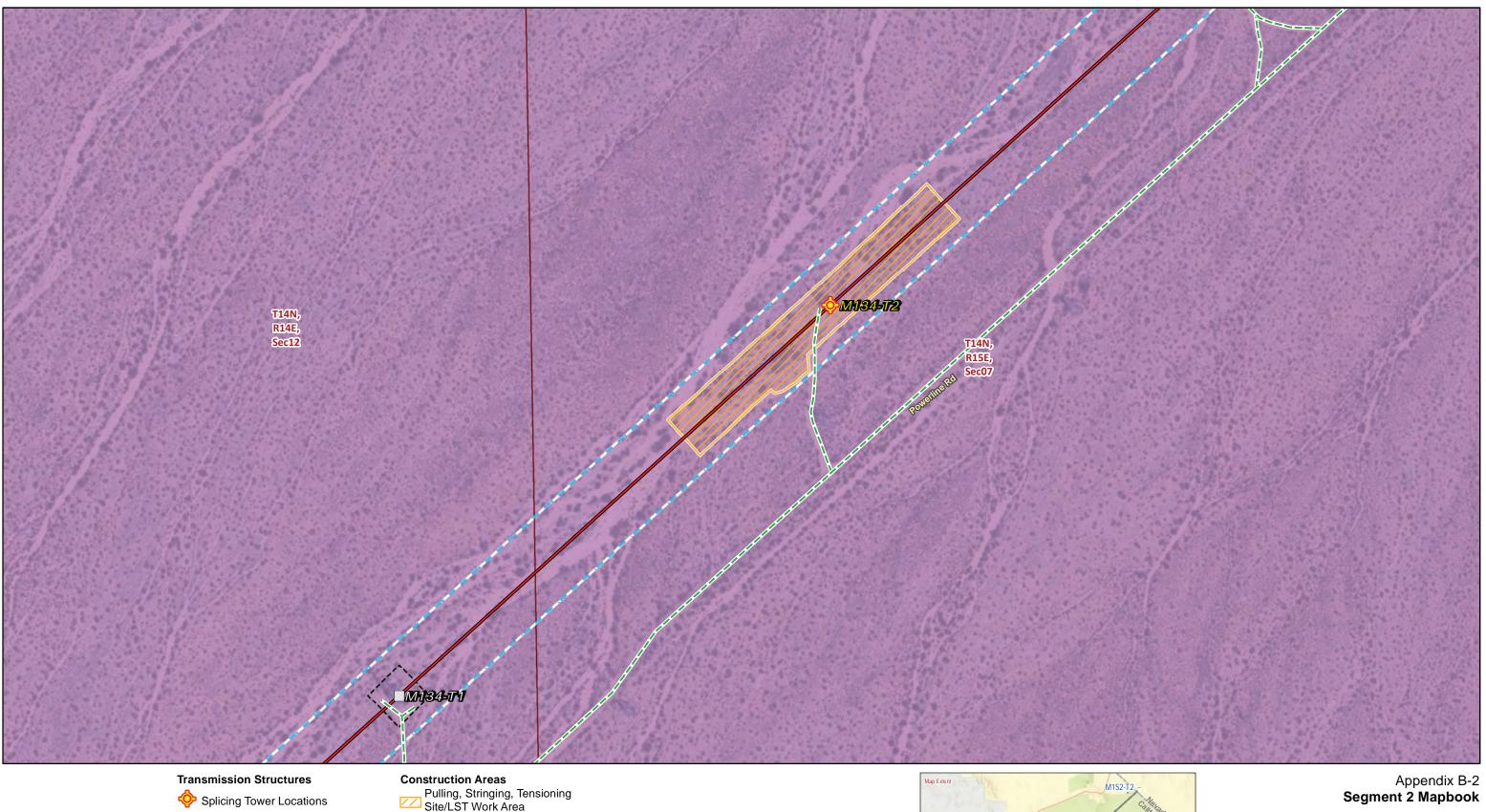
Existing Access Roads

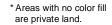
Construction Areas


Structure Work Area Right of Way



Page 143 of 192







Existing Access Roads

-- Access Road

Overhead

Pulling, Stringing, Tensioning
Site/LST Work Area

Existing Transmission Towers Structure Work Area

Right of Way Land Ownership*

Transmission New Optical Ground Wire _____ Mojave National Preserve (NPS)

Public Land Survey System

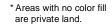
Township, Range and Section

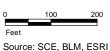


Segment 2 Mapbook

Page 144 of 192



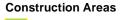




Mojave National Preserve (NPS)

Public Land Survey System -- Access Road

Transmission New Optical Ground Wire Township, Range and Section Overhead



Existing Access Roads


Helicopter Landing Zone Structure Work Area




Segment 2 Mapbook

Page 145 of 192







Existing Access Roads Public Land Survey System -- Access Road

Township, Range and Section

Transmission New Optical Ground Wire

Overhead

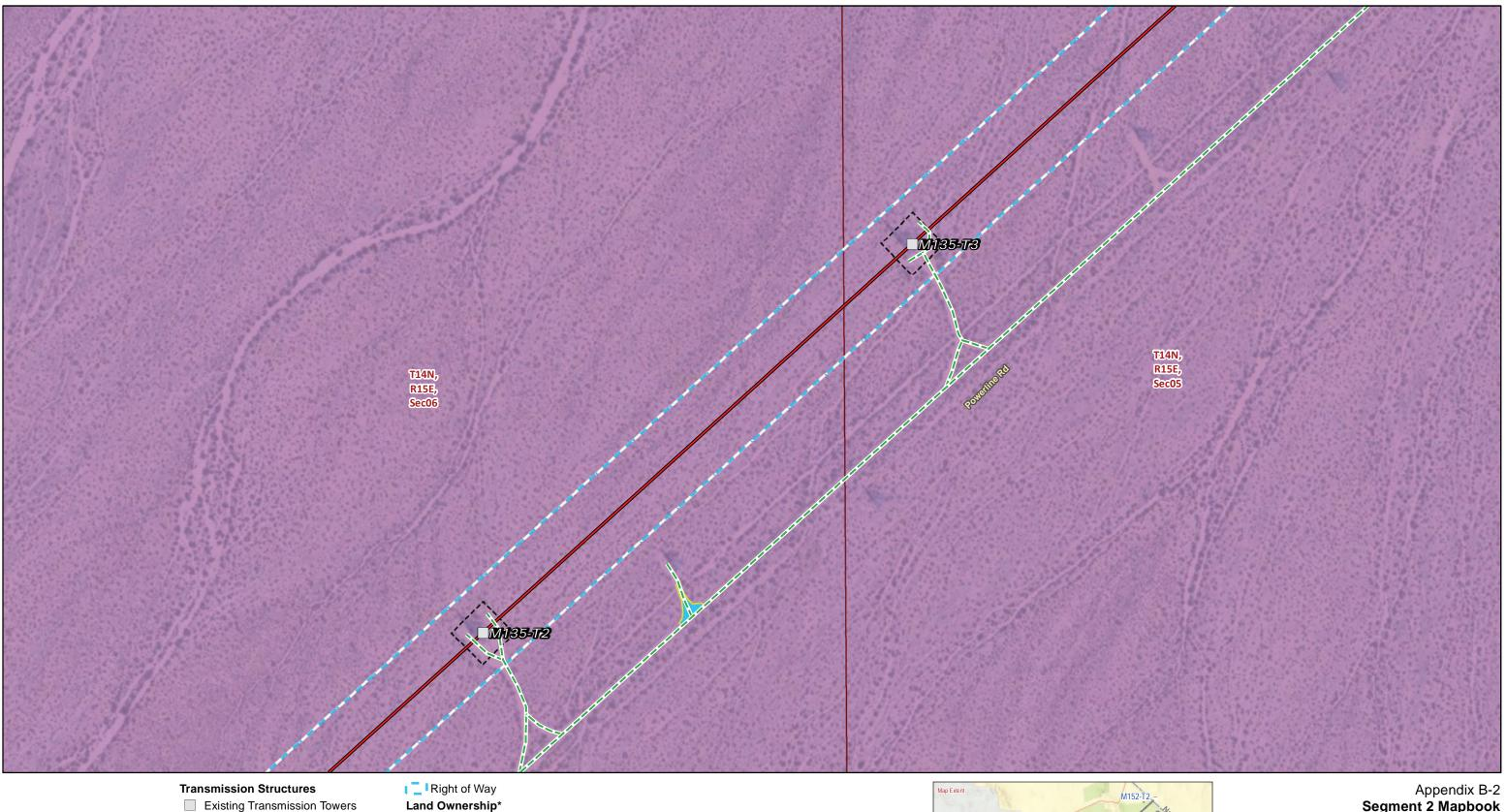
Construction Areas


Structure Work Area

Right of Way



Page 146 of 192







Source: SCE, BLM, ESRI

Existing Transmission Towers

Existing Access Roads -- Access Road

Public Land Survey System Transmission New Optical Ground Wire Township, Range and Section

Mojave National Preserve (NPS)

Overhead

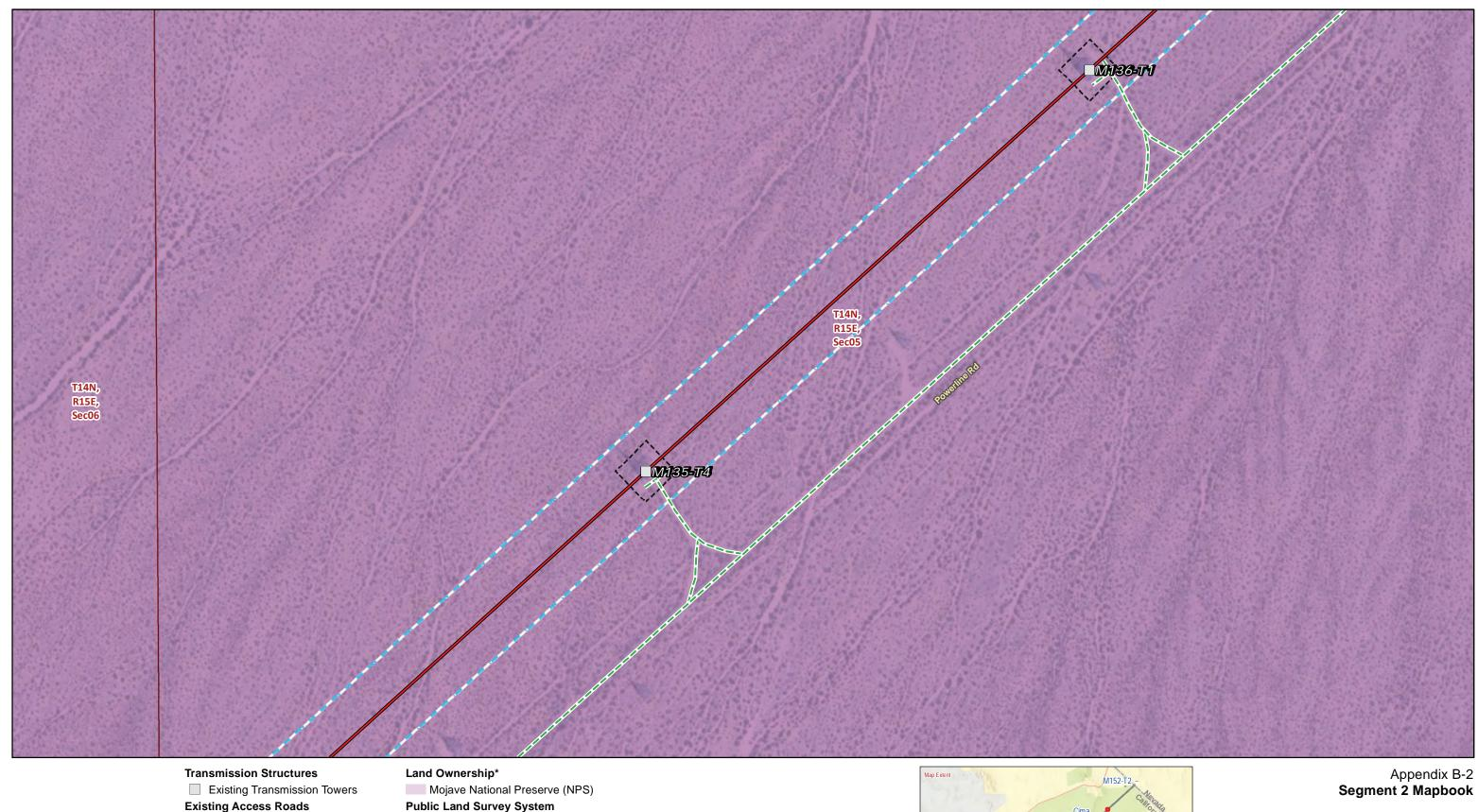
Construction Areas

Helicopter Landing Zone Structure Work Area



Segment 2 Mapbook

Page 147 of 192



* Areas with no color fill

Source: SCE, BLM, ESRI

Public Land Survey System

Township, Range and Section

Transmission New Optical Ground Wire

Overhead

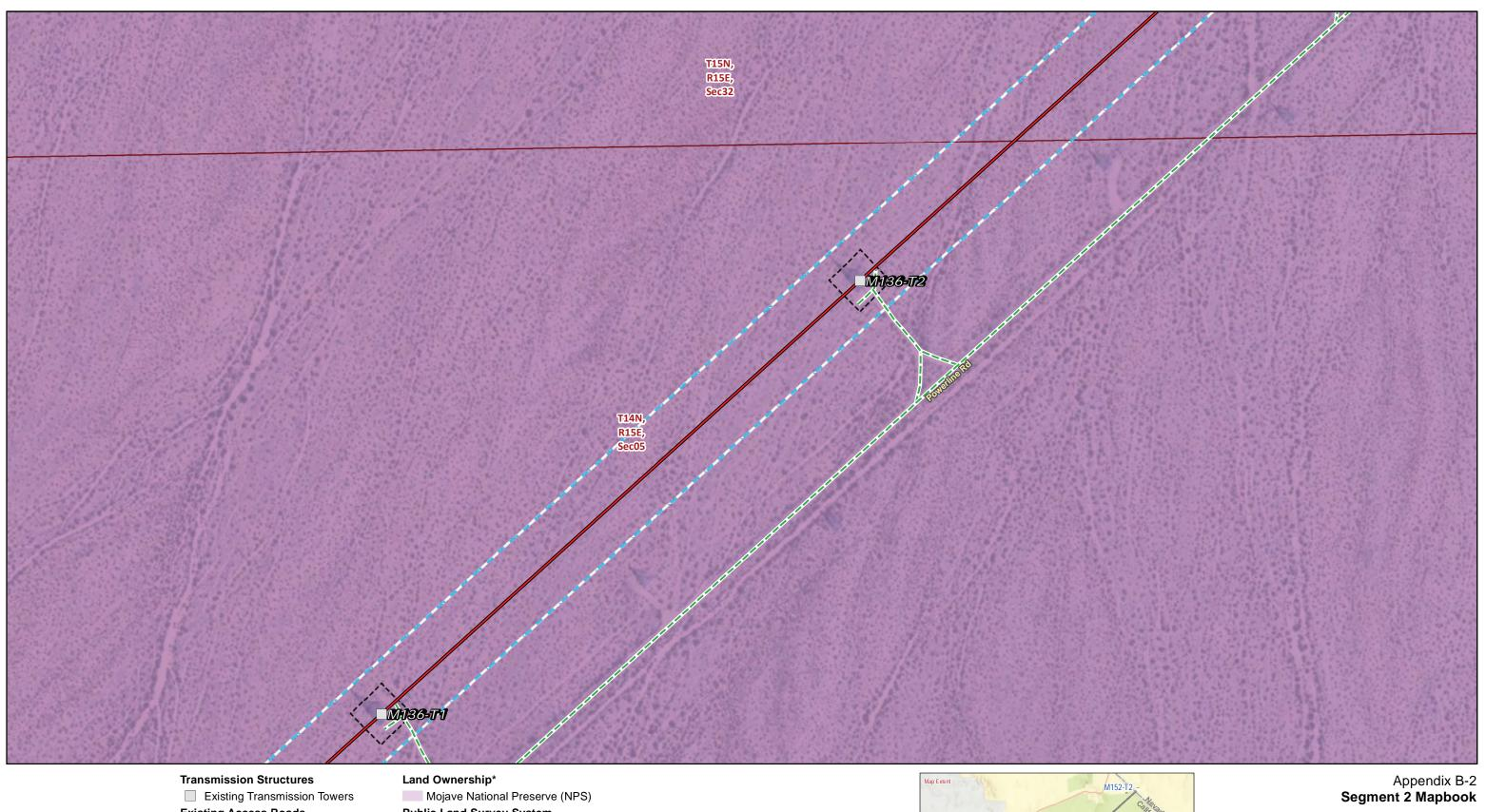
-- Access Road

Construction Areas

Structure Work Area Right of Way



Page 148 of 192



* Areas with no color fill

Source: SCE, BLM, ESRI

Existing Access Roads Public Land Survey System -- Access Road

Township, Range and Section

Transmission New Optical Ground Wire

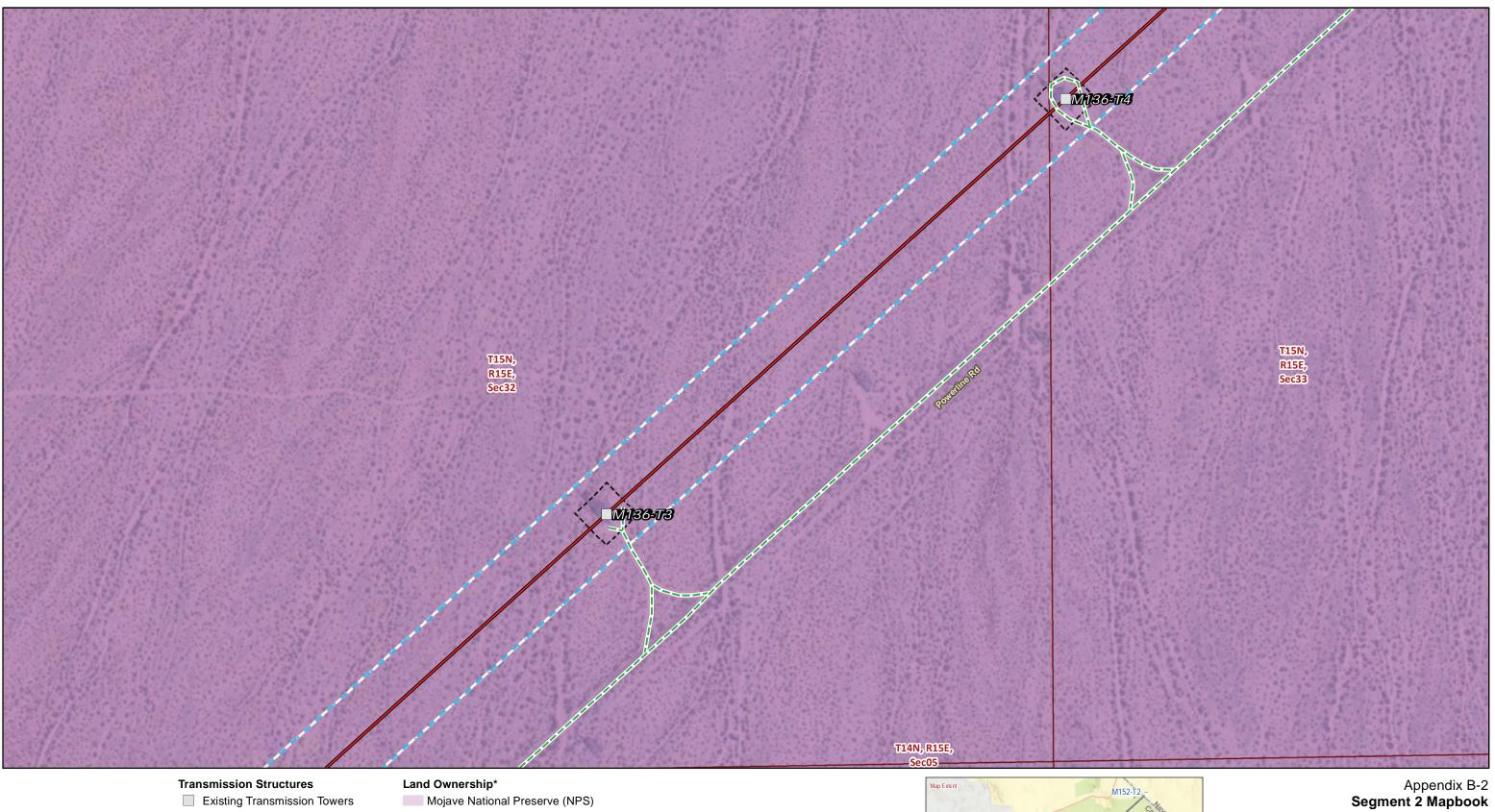
Overhead **Construction Areas**


Structure Work Area


Right of Way



Page 149 of 192







Existing Access Roads Public Land Survey System

Township, Range and Section

-- Access Road **Transmission New Optical Ground Wire**

Overhead

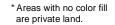
Construction Areas Structure Work Area

Right of Way



Page 150 of 192







Public Land Survey System

Township, Range and Section

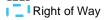


Overhead

Construction Areas

Structure Work Area

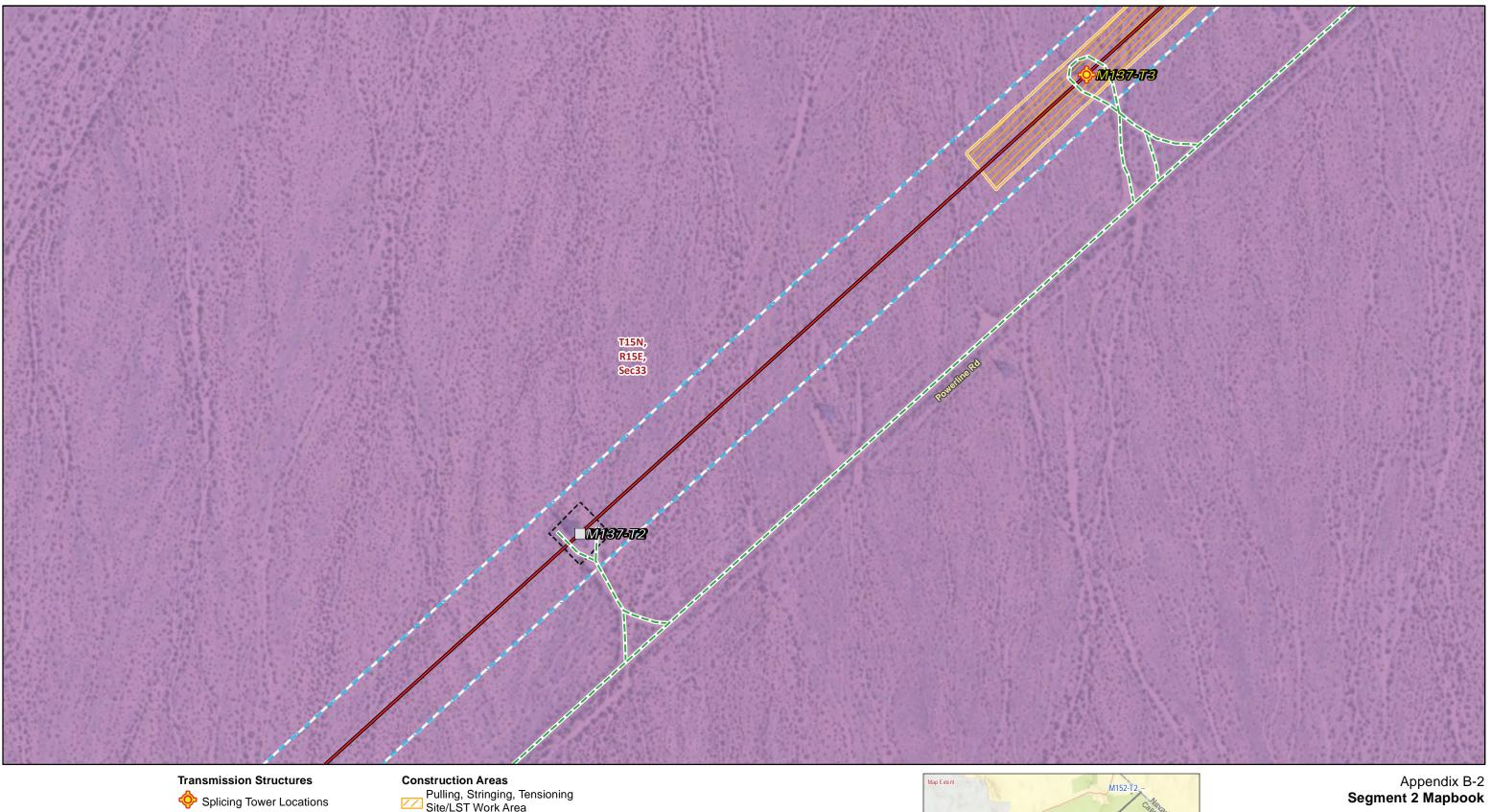
Existing Access Roads

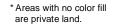


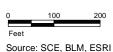


Segment 2 Mapbook

Page 151 of 192







Existing Transmission Towers

Existing Access Roads

-- Access Road

Overhead

Pulling, Stringing, Tensioning
Site/LST Work Area

Structure Work Area

Right of Way

Land Ownership*

Transmission New Optical Ground Wire _____ Mojave National Preserve (NPS)

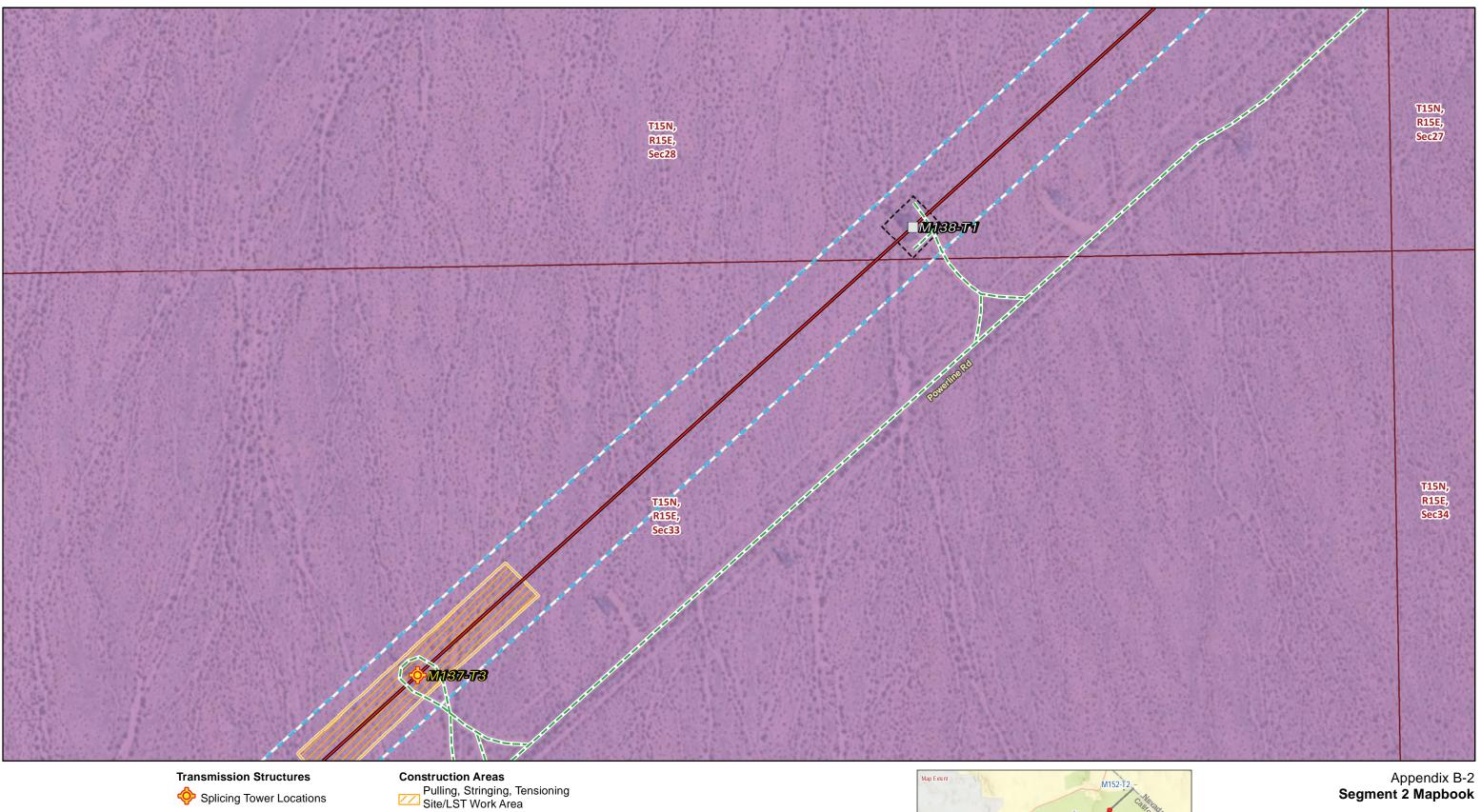
Public Land Survey System


Township, Range and Section

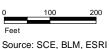


Segment 2 Mapbook

Page 152 of 192







Structure Work Area

Right of Way

Existing Transmission Towers

Existing Access Roads

-- Access Road

Overhead

Land Ownership*

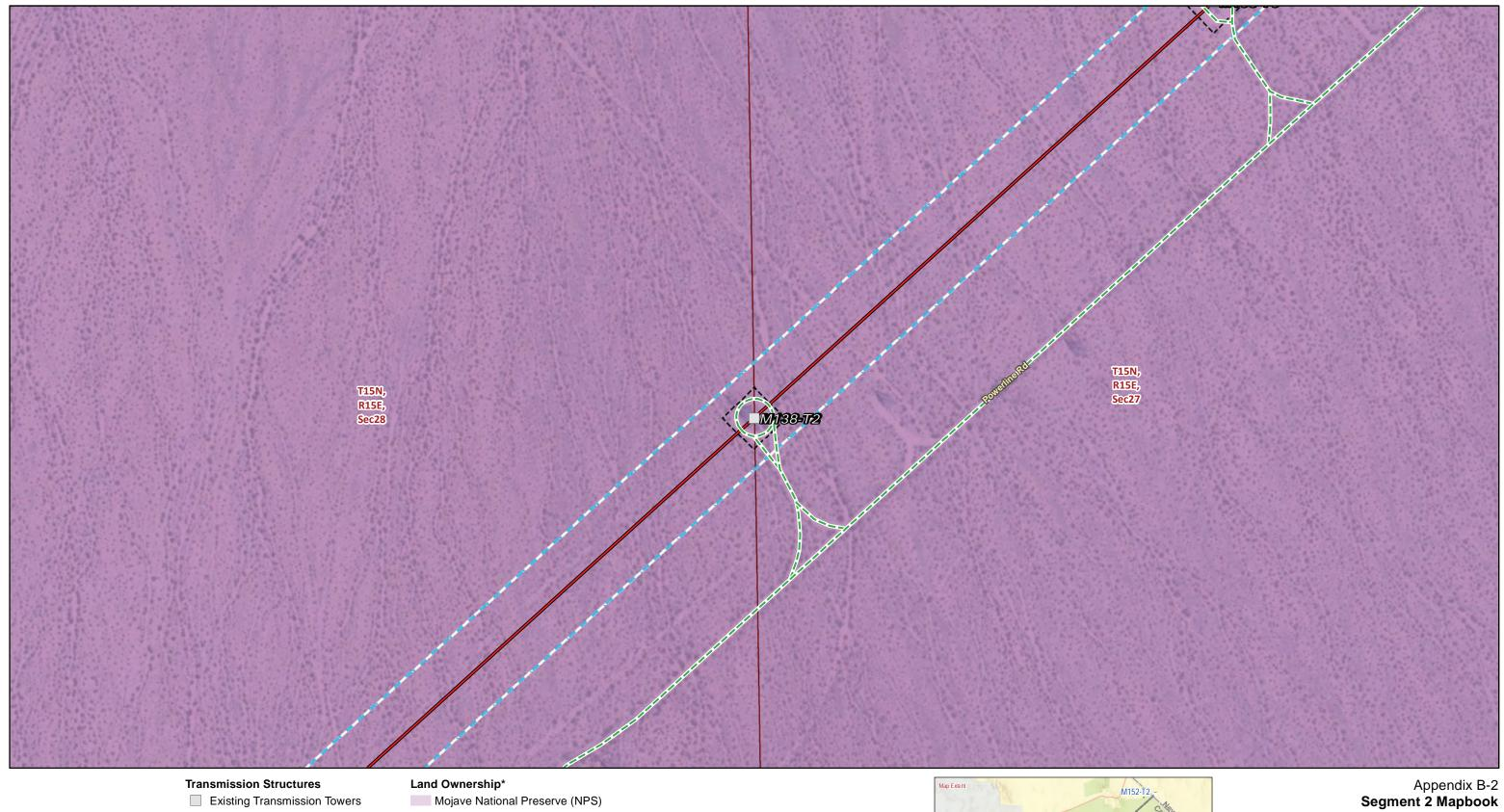
Transmission New Optical Ground Wire Mojave National Preserve (NPS)


Public Land Survey System

Township, Range and Section



Page 153 of 192







Existing Access Roads

-- Access Road

Transmission New Optical Ground Wire

Public Land Survey System

Township, Range and Section

Overhead

Construction Areas


Structure Work Area

Right of Way



Page 154 of 192







Source: SCE, BLM, ESRI

Existing Transmission Towers

Existing Access Roads

-- Access Road

Transmission New Optical Ground Wire

Overhead

Construction Areas

Structure Work Area Right of Way

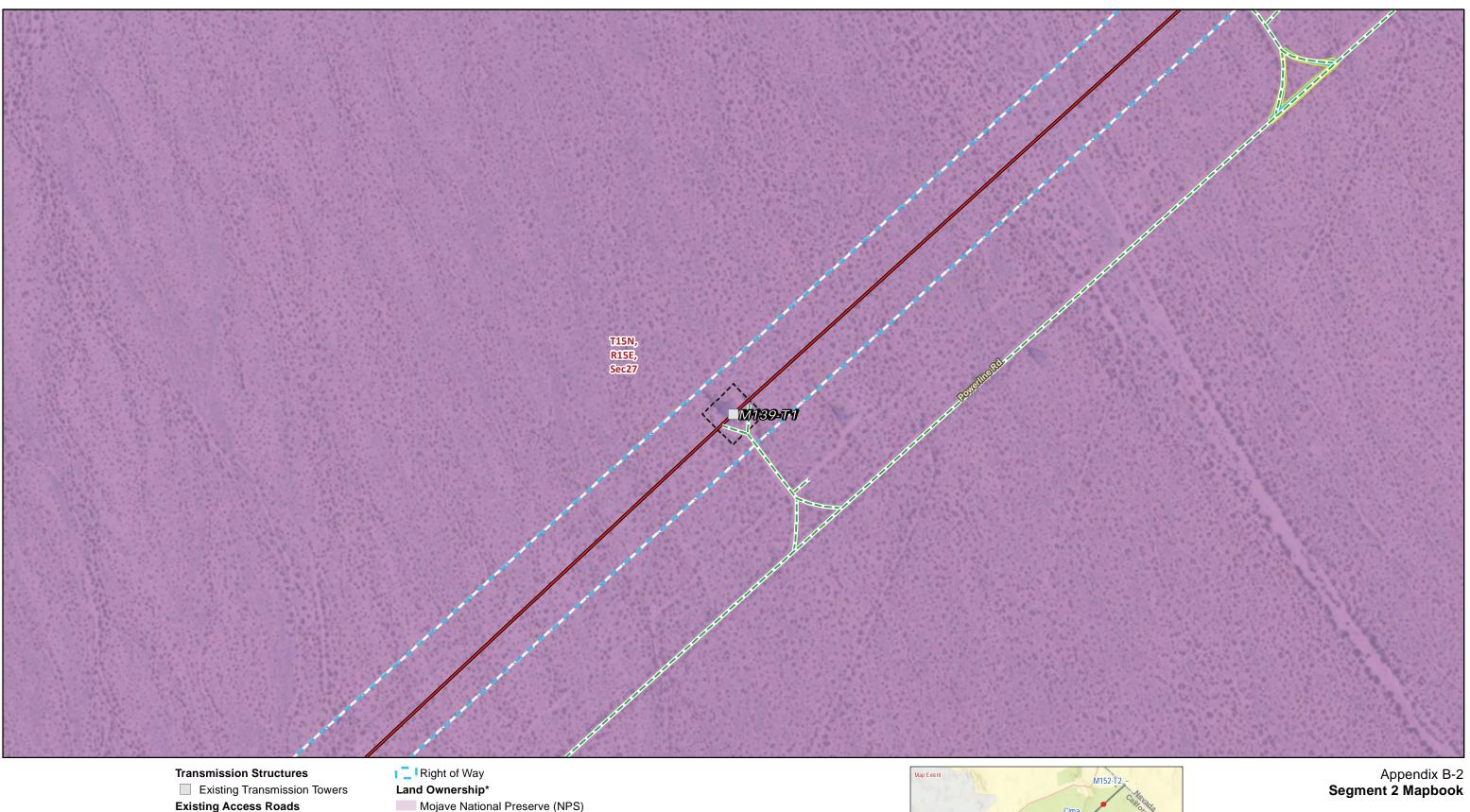
Public Land Survey System

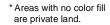
Township, Range and Section



Segment 2 Mapbook

Page 155 of 192







 \bigcirc

-- Access Road Public Land Survey System

Transmission New Optical Ground Wire Township, Range and Section

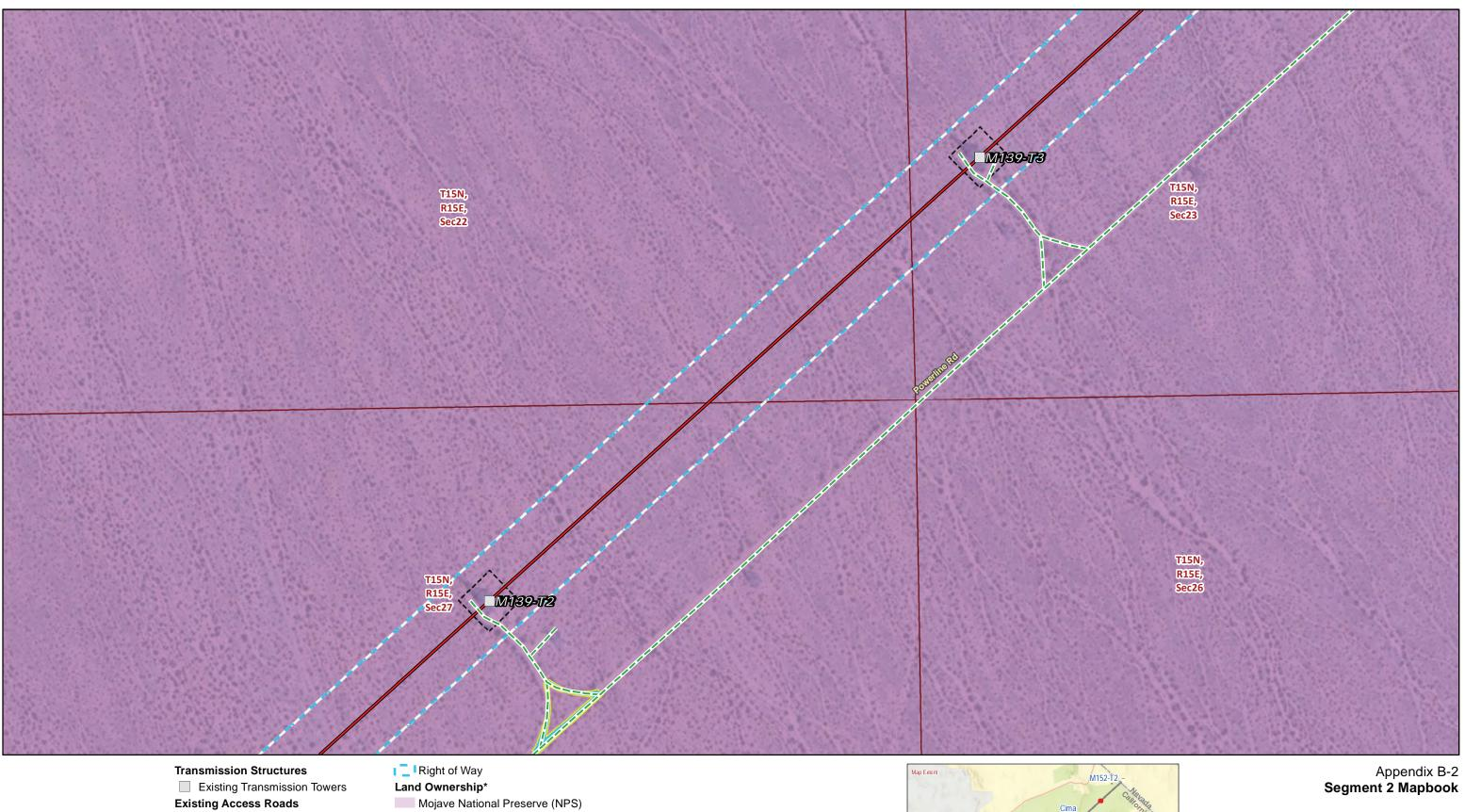
Overhead

Construction Areas

Helicopter Landing Zone
Structure Work Area



Page 156 of 192



* Areas with no color fill are private land.

0 100 200 Feet Source: SCE, BLM, ESRI \Diamond

Overhead
Construction Areas

Public Land Survey System

Transmission New Optical Ground Wire Township, Range and Section

Helicopter Landing Zone
Structure Work Area

-- Access Road

Map Extent

Mischart

Cima Substation

Substation

Preserve


Pisgah Substation


Substation

Preserve

Page 157 of 192







Construction Areas Structure Work Area

Transmission New Optical Ground Wire

Right of Way

-- Access Road

Overhead


Public Land Survey System


Township, Range and Section



Page 158 of 192







Overhead

Construction Areas

Right of Way

Structure Work Area

Existing Transmission Towers Mojave National Preserve (NPS)

Existing Access Roads Public Land Survey System

Township, Range and Section

-- Access Road **Transmission New Optical Ground Wire**



Appendix B-2
Segment 2 Mapbook

Page 159 of 192



* Areas with no color fill

Source: SCE, BLM, ESRI

Existing Transmission Towers

Existing Access Roads -- Access Road

Public Land Survey System Transmission New Optical Ground Wire Township, Range and Section

Mojave National Preserve (NPS)

Overhead

Construction Areas

Guard Structure Structure Work Area



Page 160 of 192