

Construction Areas Contingency LST Work Area Right of Way

-- Access Road

Overhead

Waters of the State

Transmission New Optical Ground Wire USAGE No. of the U.S. **USACE Non-wetland Waters**

Land Ownership*

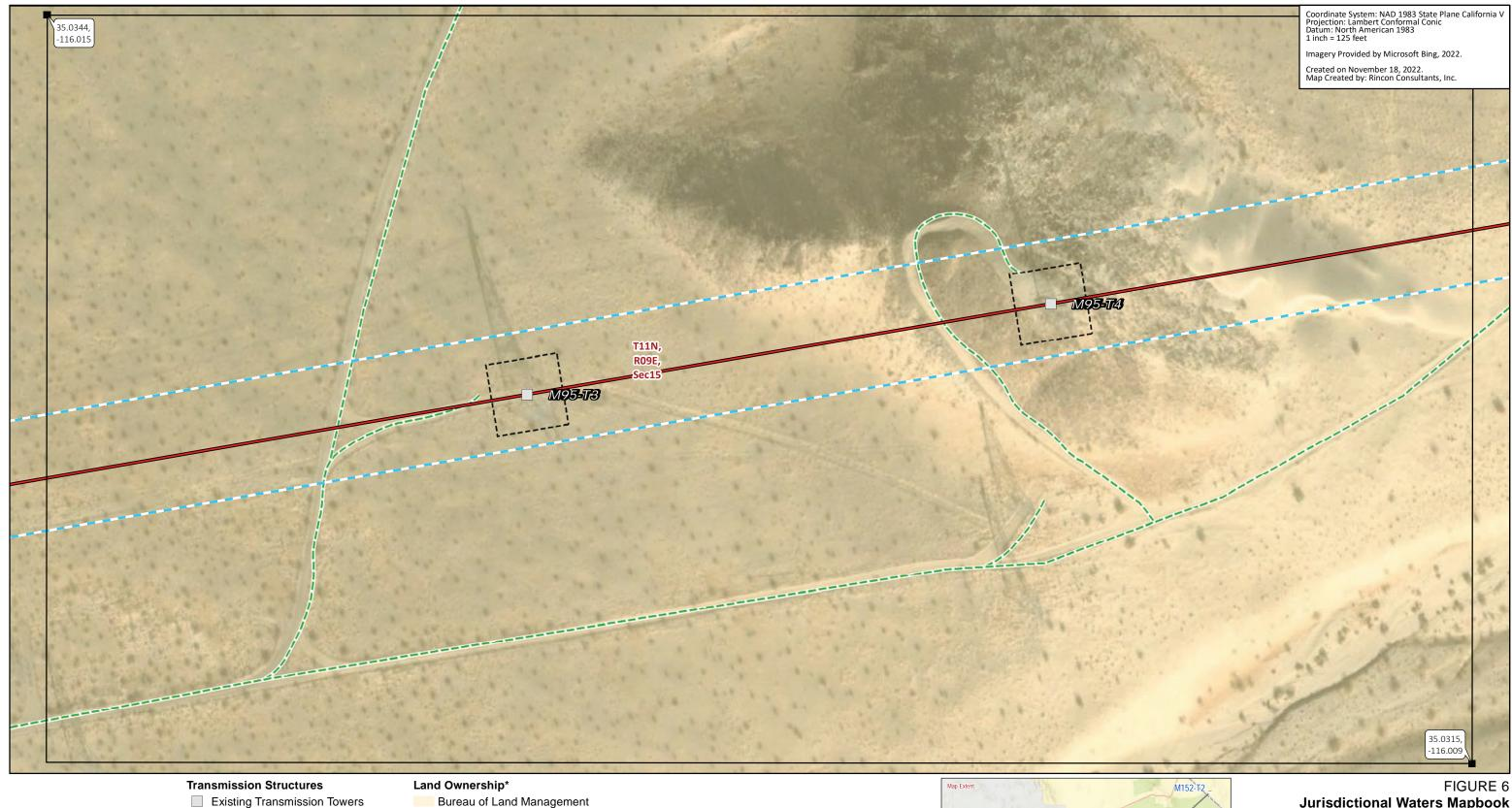
Bureau of Land Management

Public Land Survey System

Township, Range and Section



Page 161 of 332





-- Access Road

Construction Areas

Right of Way

Contingency LST Work Area

Overhead

Transmission New Optical Ground Wire

Source: SCE, BLM, ESRI

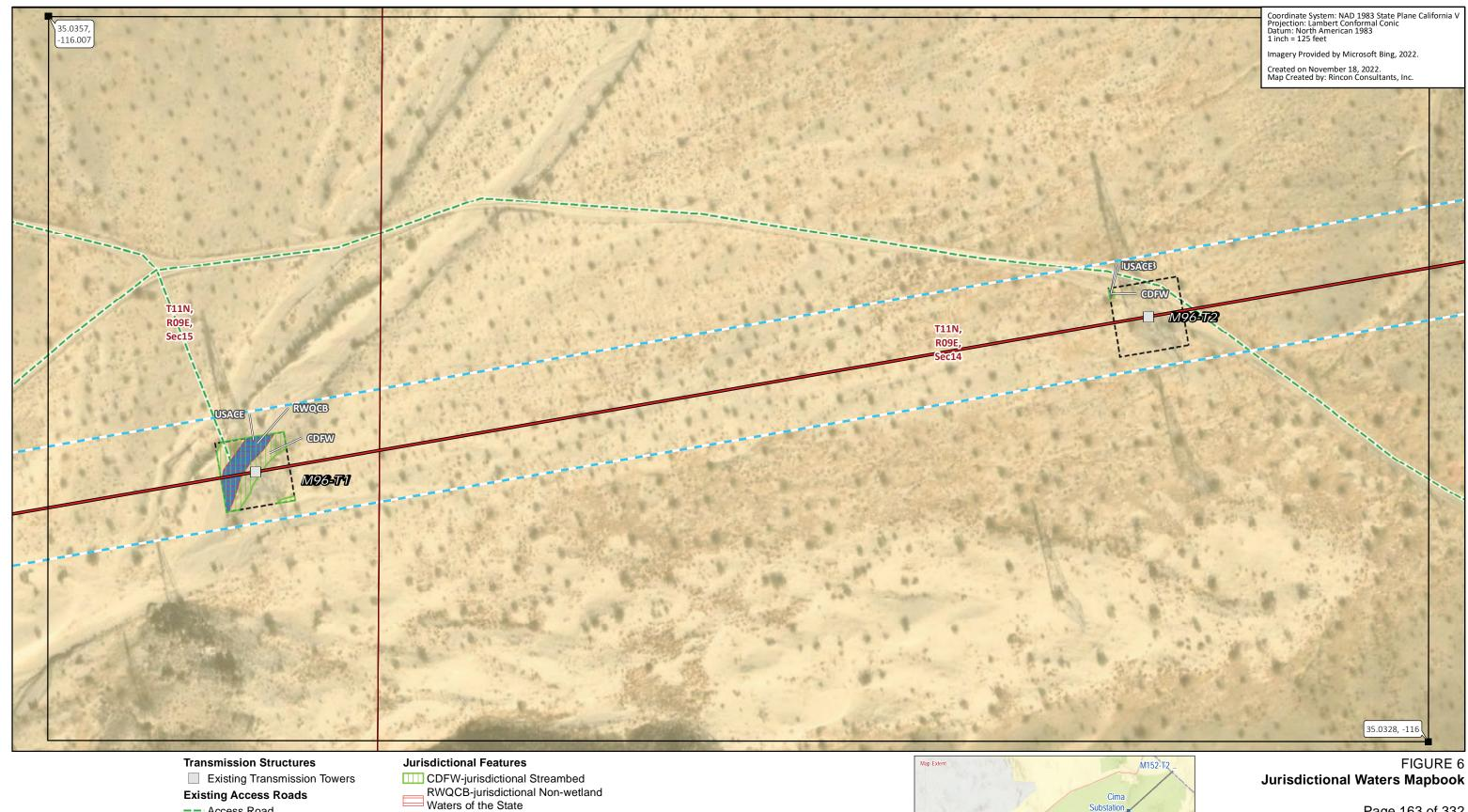
Existing Access Roads Public Land Survey System

Township, Range and Section



Jurisdictional Waters Mapbook

Page 162 of 332





Source: SCE, BLM, ESRI

-- Access Road

Overhead

Construction Areas

Contingency LST Work Area

Right of Way

- Transmission New Optical Ground Wire USACE Non-wetland Waters of the U.S.

Land Ownership*

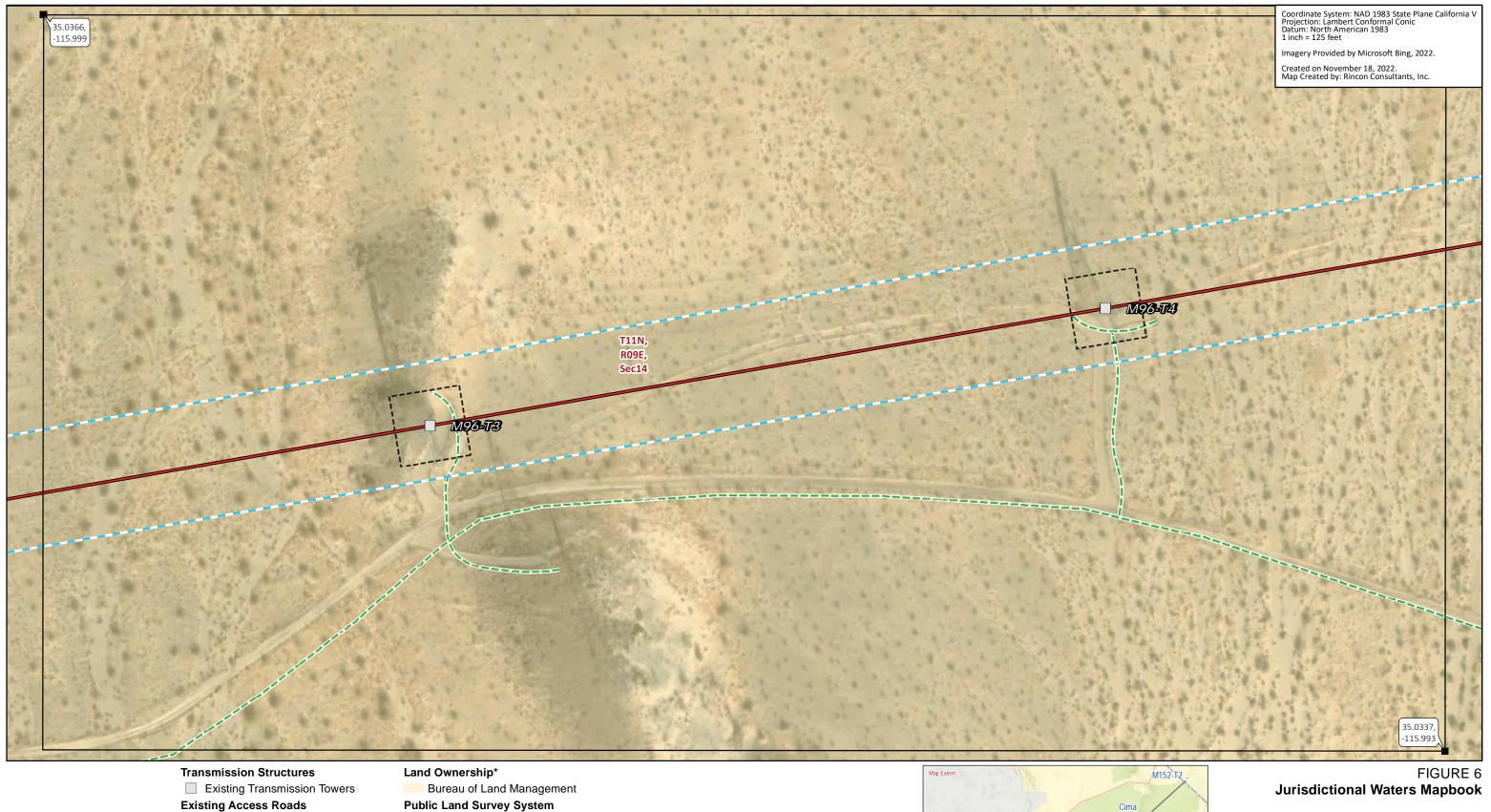
Bureau of Land Management

Public Land Survey System

Township, Range and Section



Page 163 of 332





Source: SCE, BLM, ESRI

-- Access Road

Construction Areas

Right of Way

Contingency LST Work Area

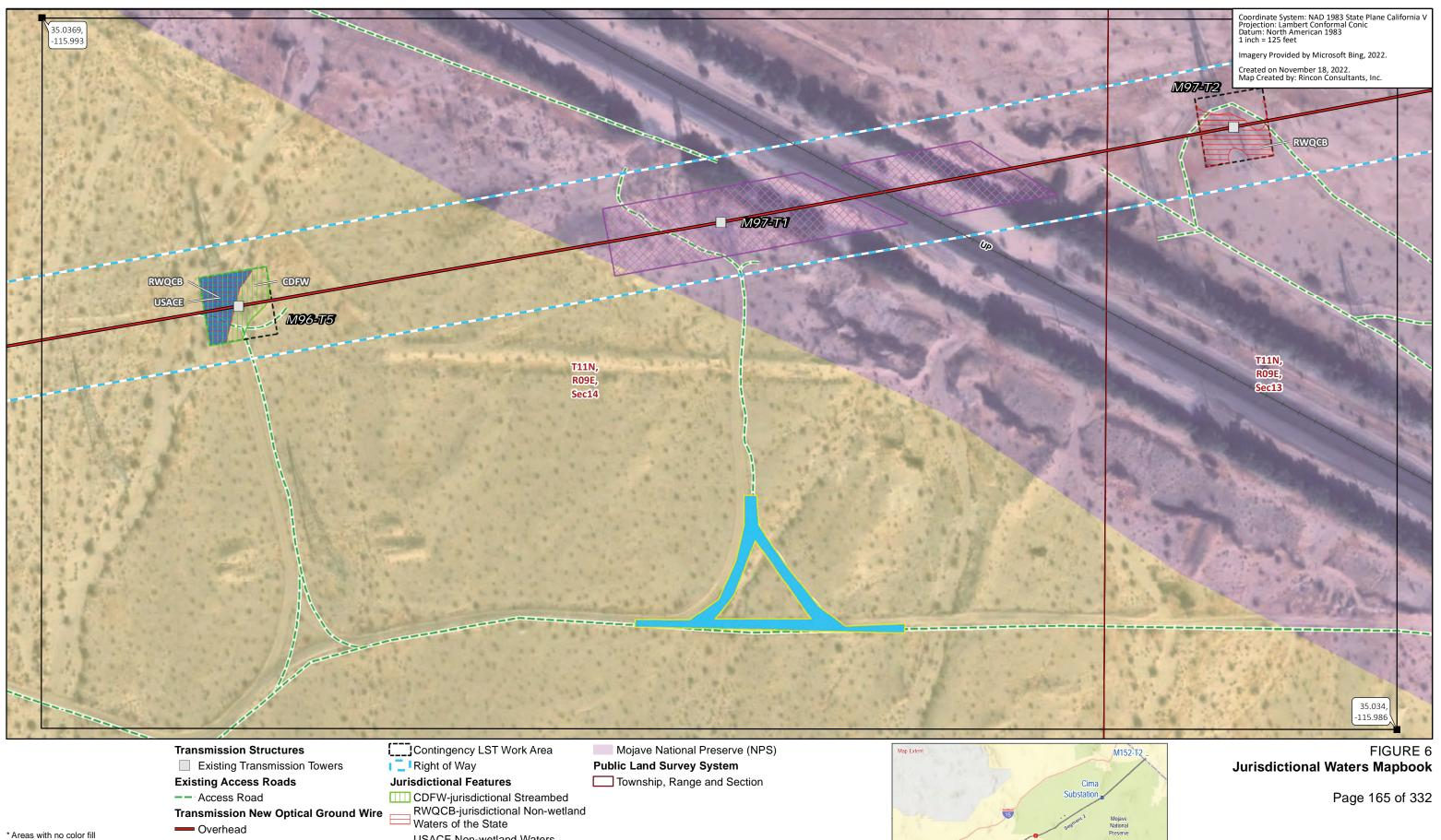
Overhead

Public Land Survey System

Township, Range and Section **Transmission New Optical Ground Wire**



Page 164 of 332



are private land.

Construction Areas

Suard Structure

Helicopter Landing Zone



Source: SCE, BLM, ESRI

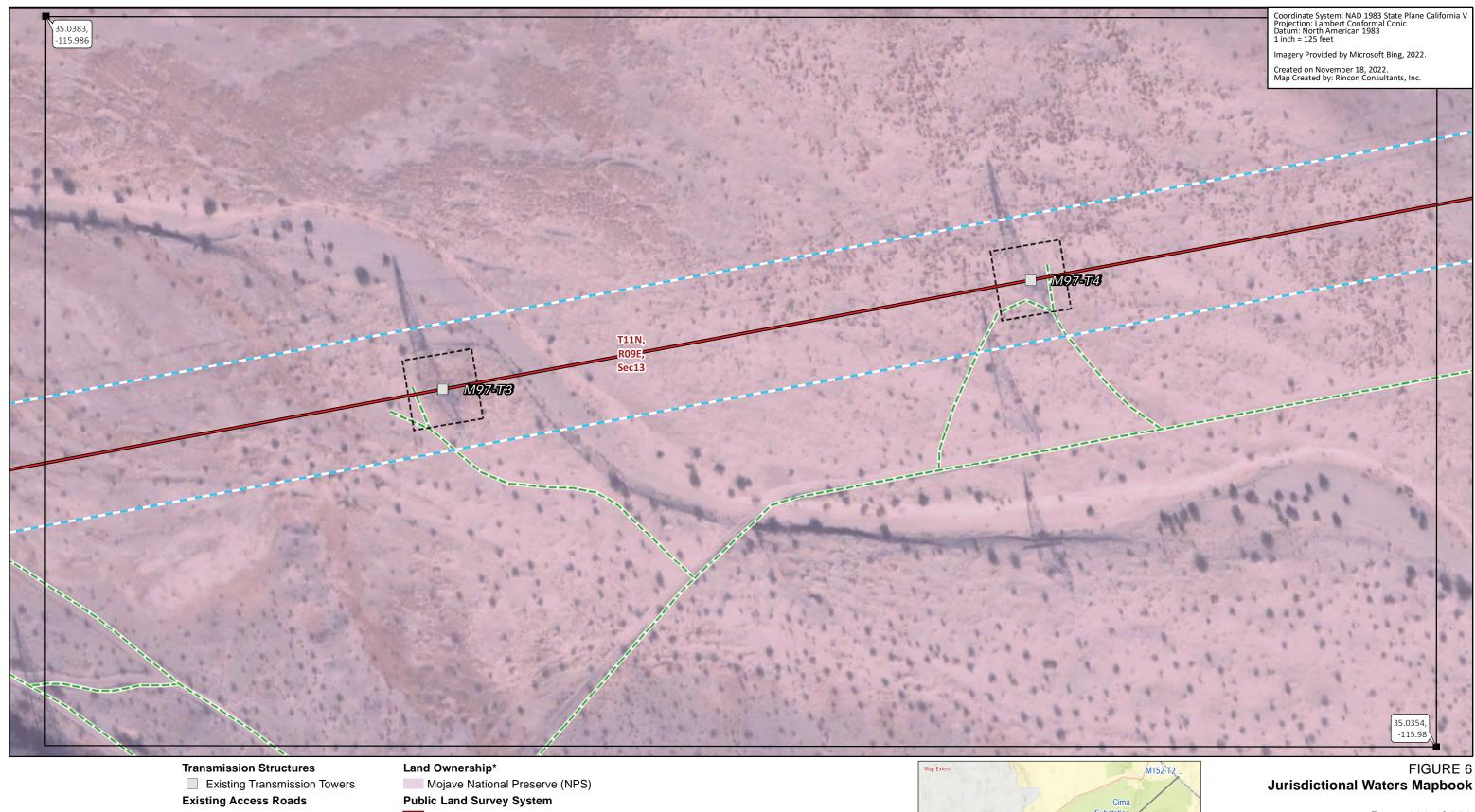
USACE Non-wetland Waters of the U.S.

Land Ownership*

Bureau of Land Management



40





Source: SCE, BLM, ESRI

-- Access Road

Transmission New Optical Ground Wire

Overhead

Construction Areas

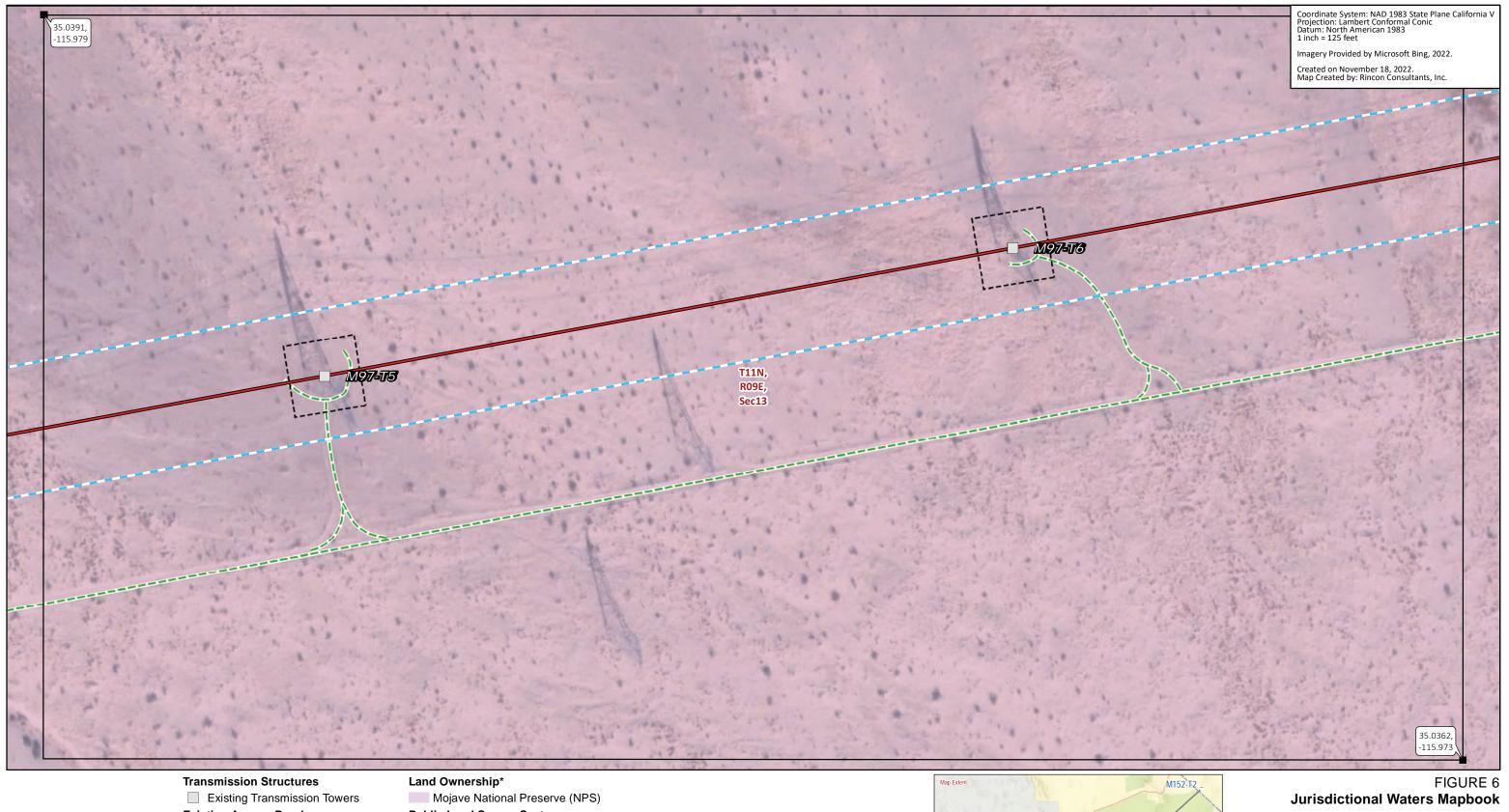
Contingency LST Work Area

Right of Way

Township, Range and Section



Page 166 of 332





Source: SCE, BLM, ESRI

Existing Access Roads Public Land Survey System

-- Access Road

Construction Areas

Right of Way

Contingency LST Work Area

Overhead

Township, Range and Section **Transmission New Optical Ground Wire**



Page 167 of 332





Source: SCE, BLM, ESRI

Existing Access Roads Public Land Survey System

-- Access Road

Construction Areas

Right of Way

Contingency LST Work Area

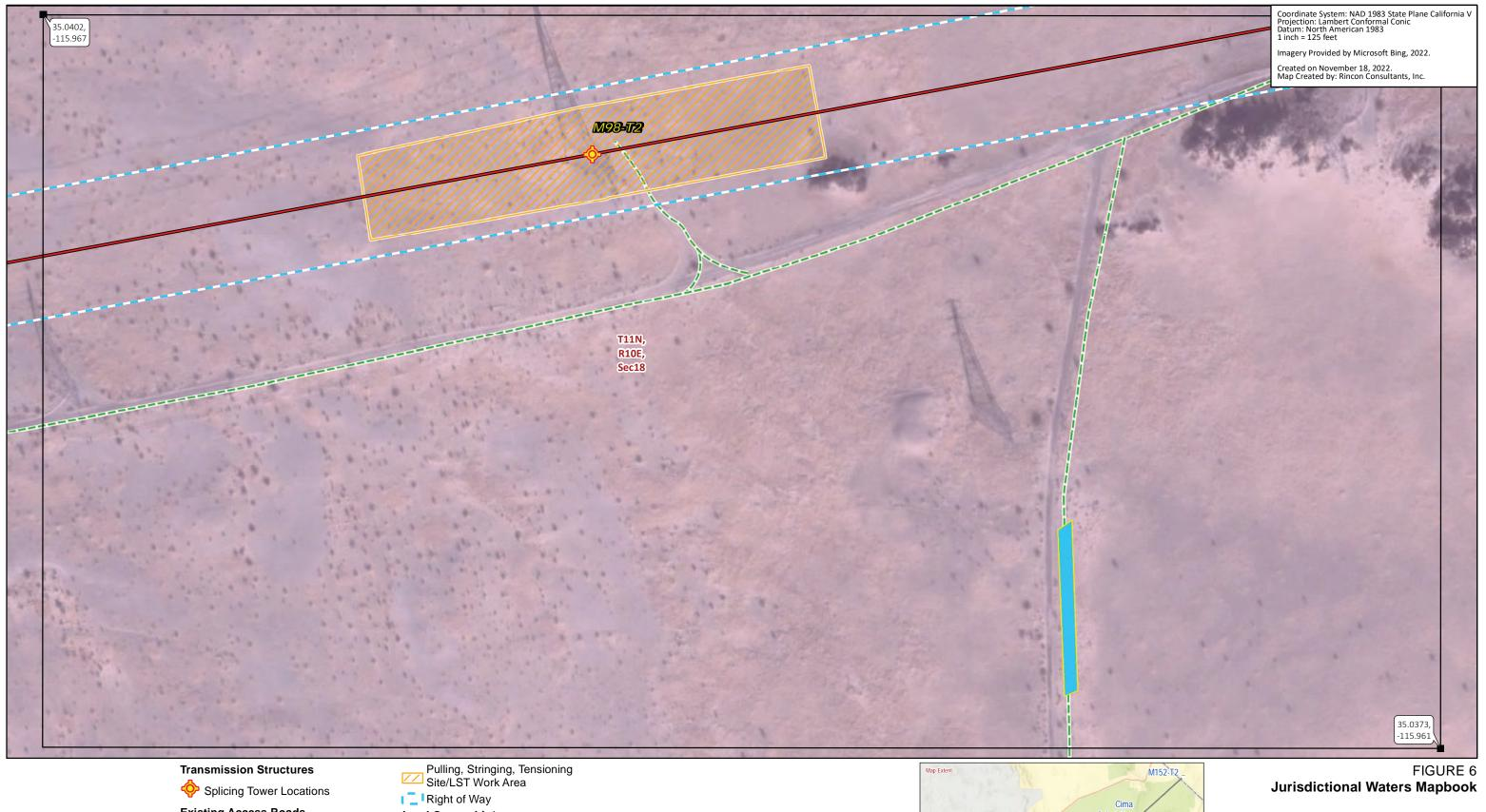
Overhead

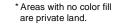
Transmission New Optical Ground Wire

Township, Range and Section



Page 168 of 332







Source: SCE, BLM, ESRI

Existing Access Roads

-- Access Road

Overhead

Helicopter Landing Zone

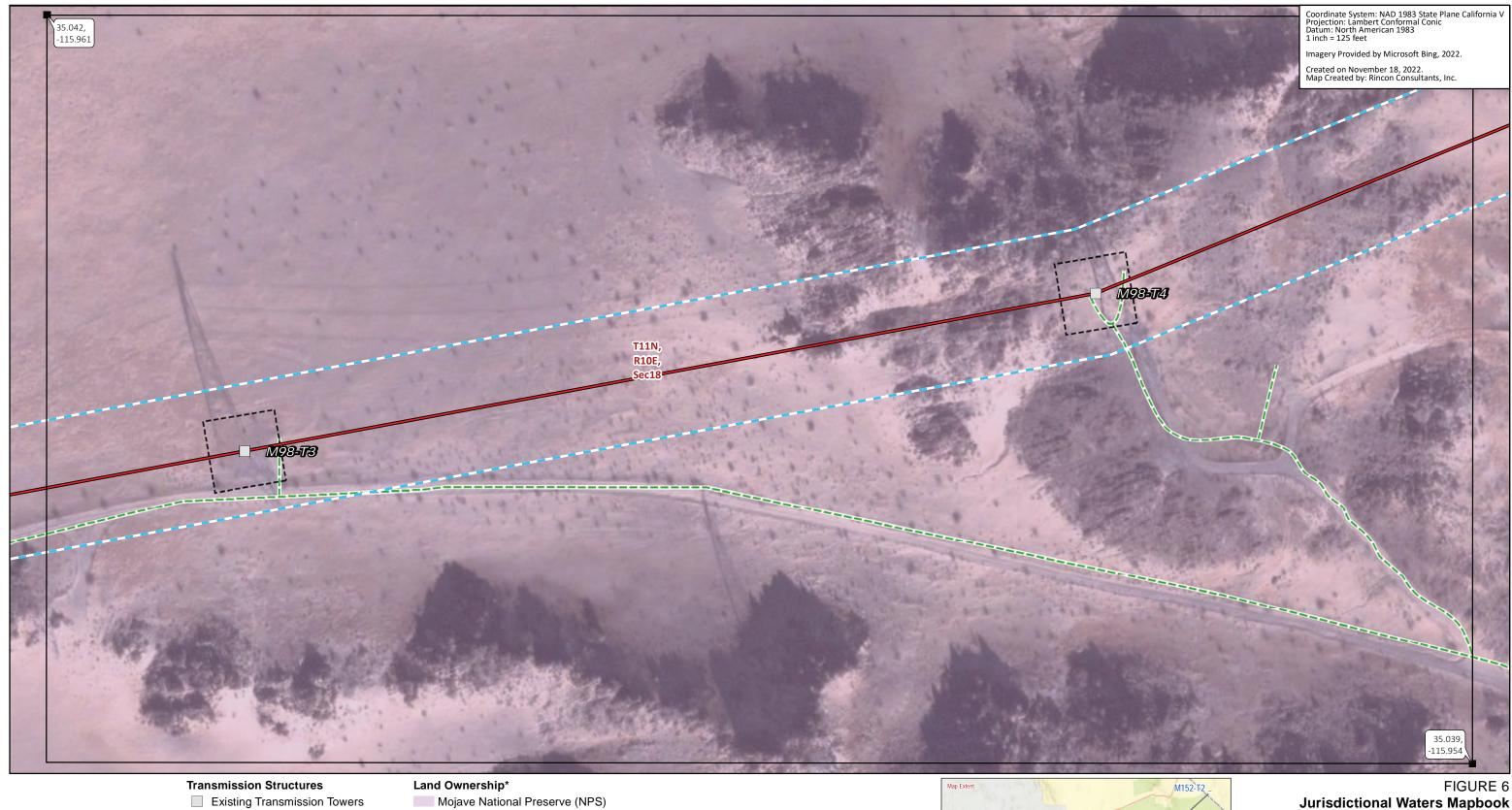
Construction Areas

Township, Range and Section

Land Ownership* Mojave National Preserve (NPS) Transmission New Optical Ground Wire Public Land Survey System



Page 169 of 332



* Areas with no color fill



Source: SCE, BLM, ESRI

Existing Access Roads

-- Access Road

Transmission New Optical Ground Wire

Public Land Survey System

Township, Range and Section

Overhead

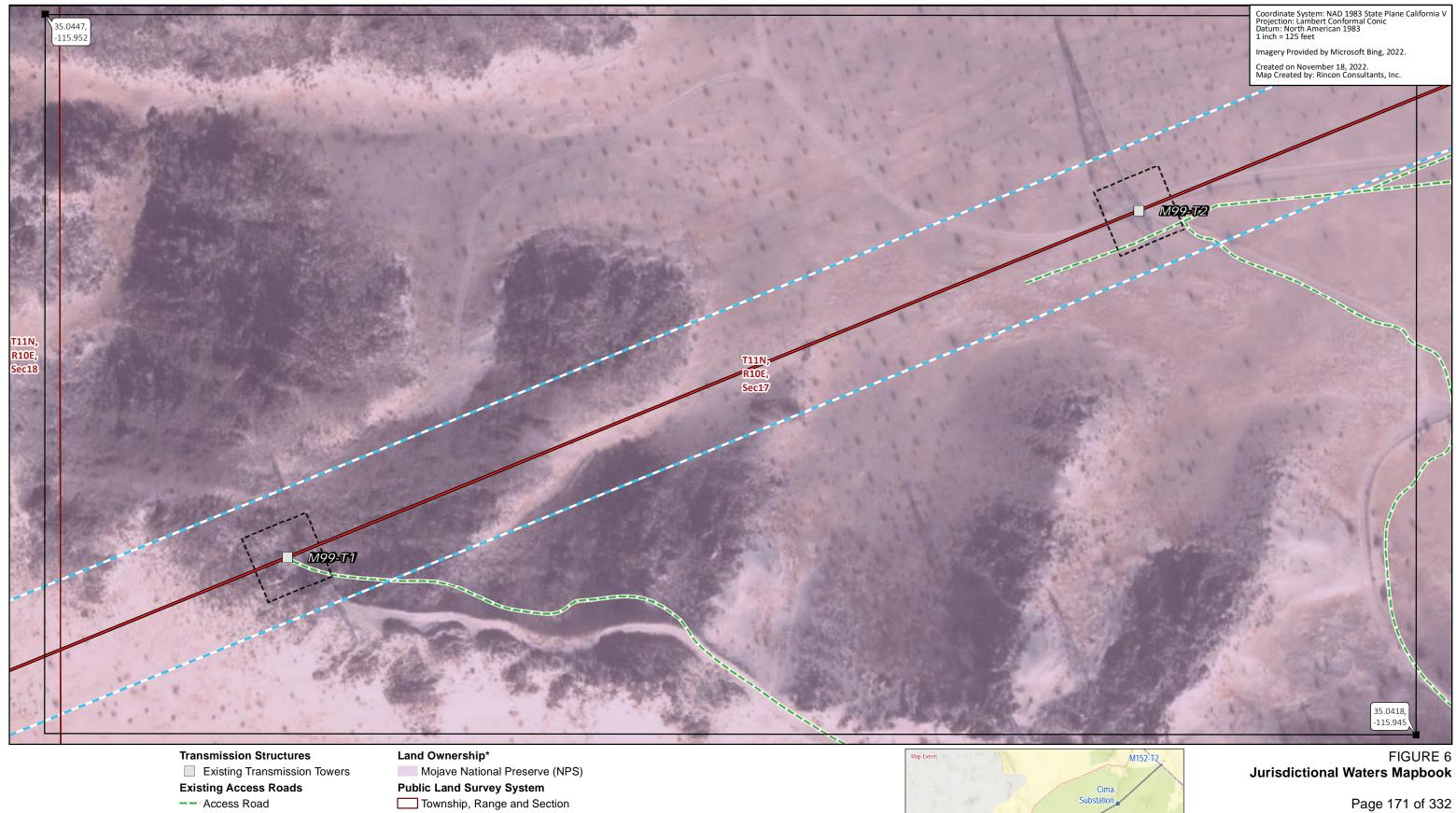
Construction Areas

Contingency LST Work Area

Right of Way



Page 170 of 332





Source: SCE, BLM, ESRI

-- Access Road

Transmission New Optical Ground Wire

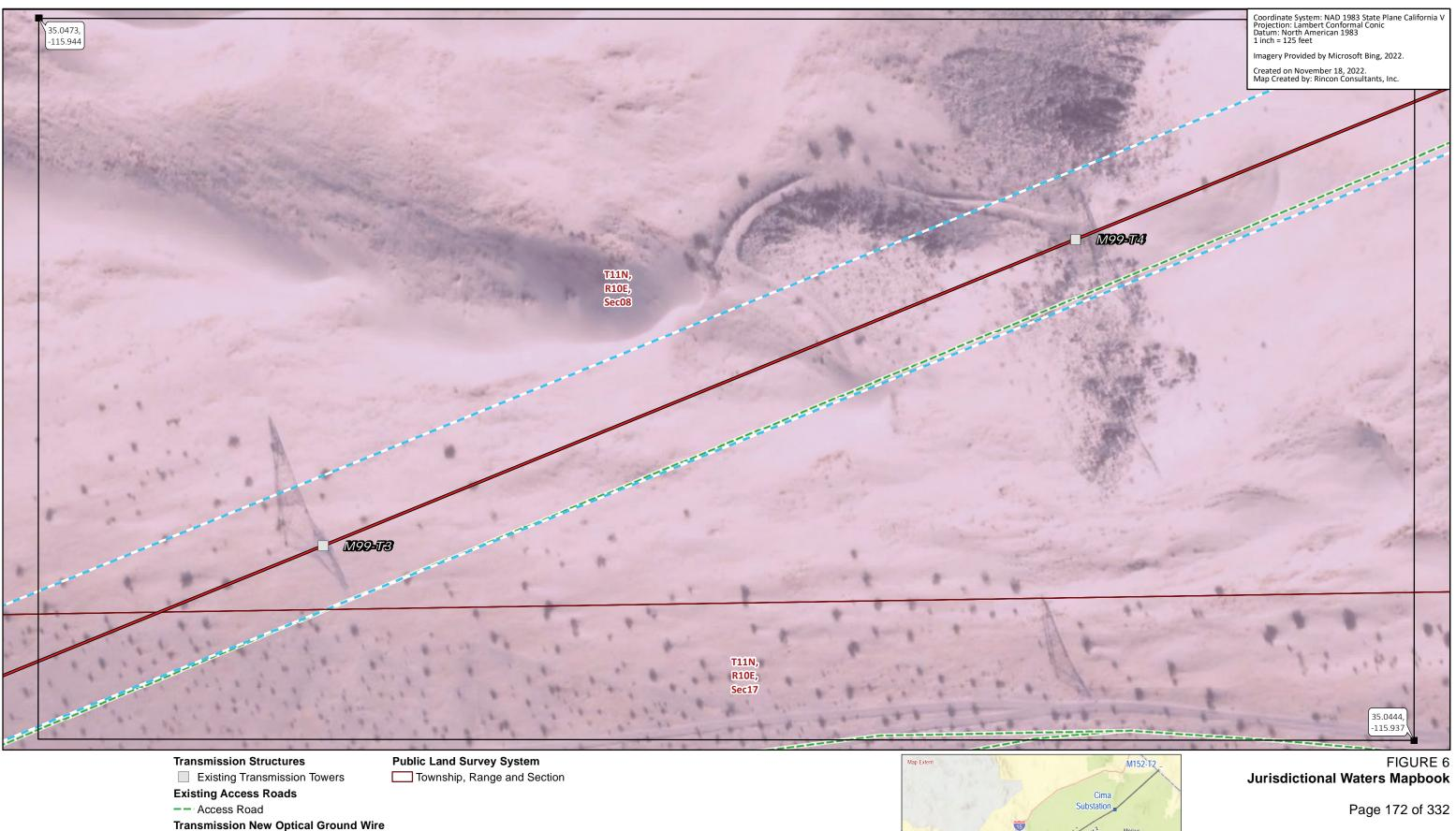
Overhead

Construction Areas

Contingency LST Work Area

Right of Way





Source: SCE, BLM, ESRI

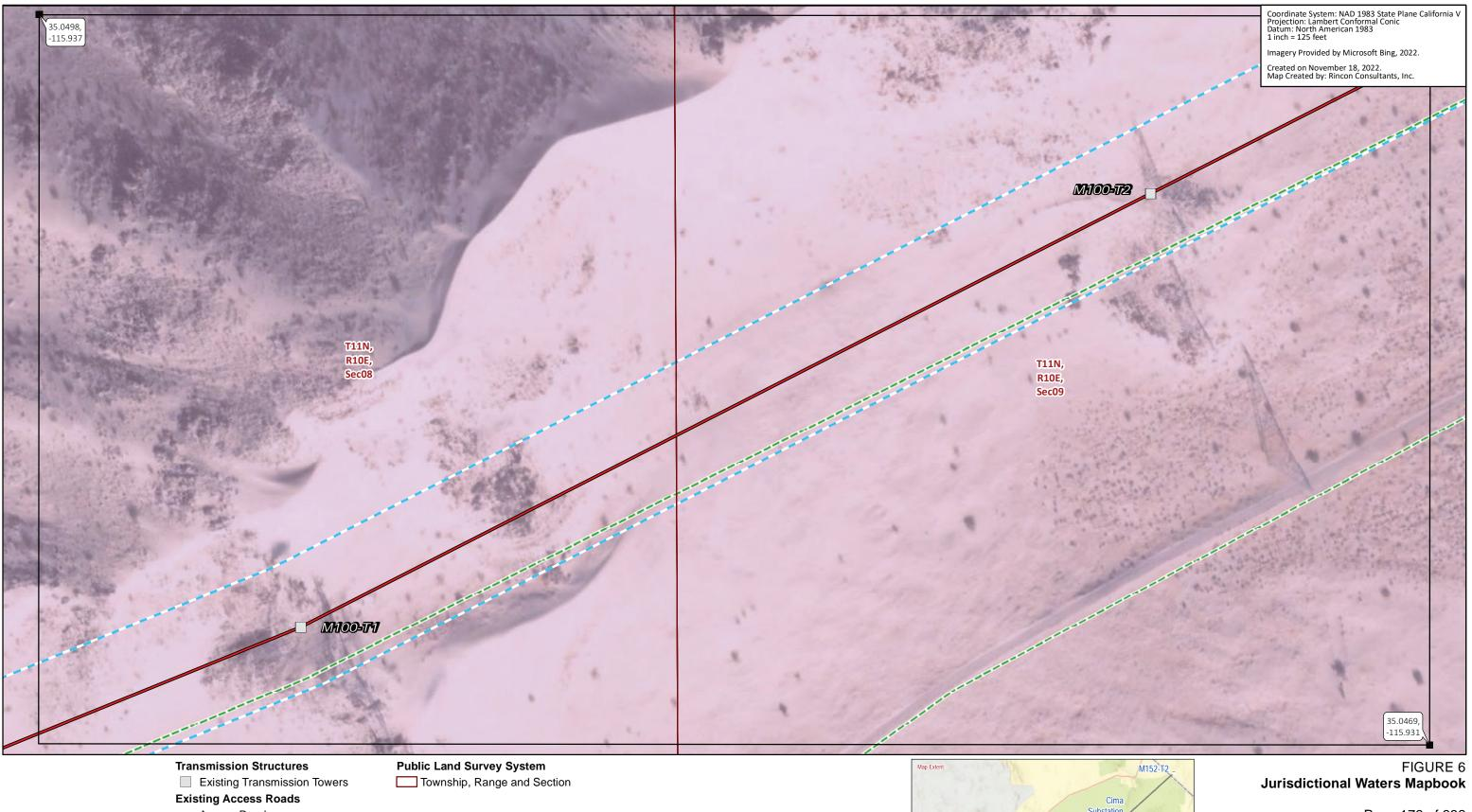
Overhead

Right of Way

Land Ownership*

Mojave National Preserve (NPS)







Feet Source: SCE, BLM, ESRI -- Access Road

Transmission New Optical Ground Wire

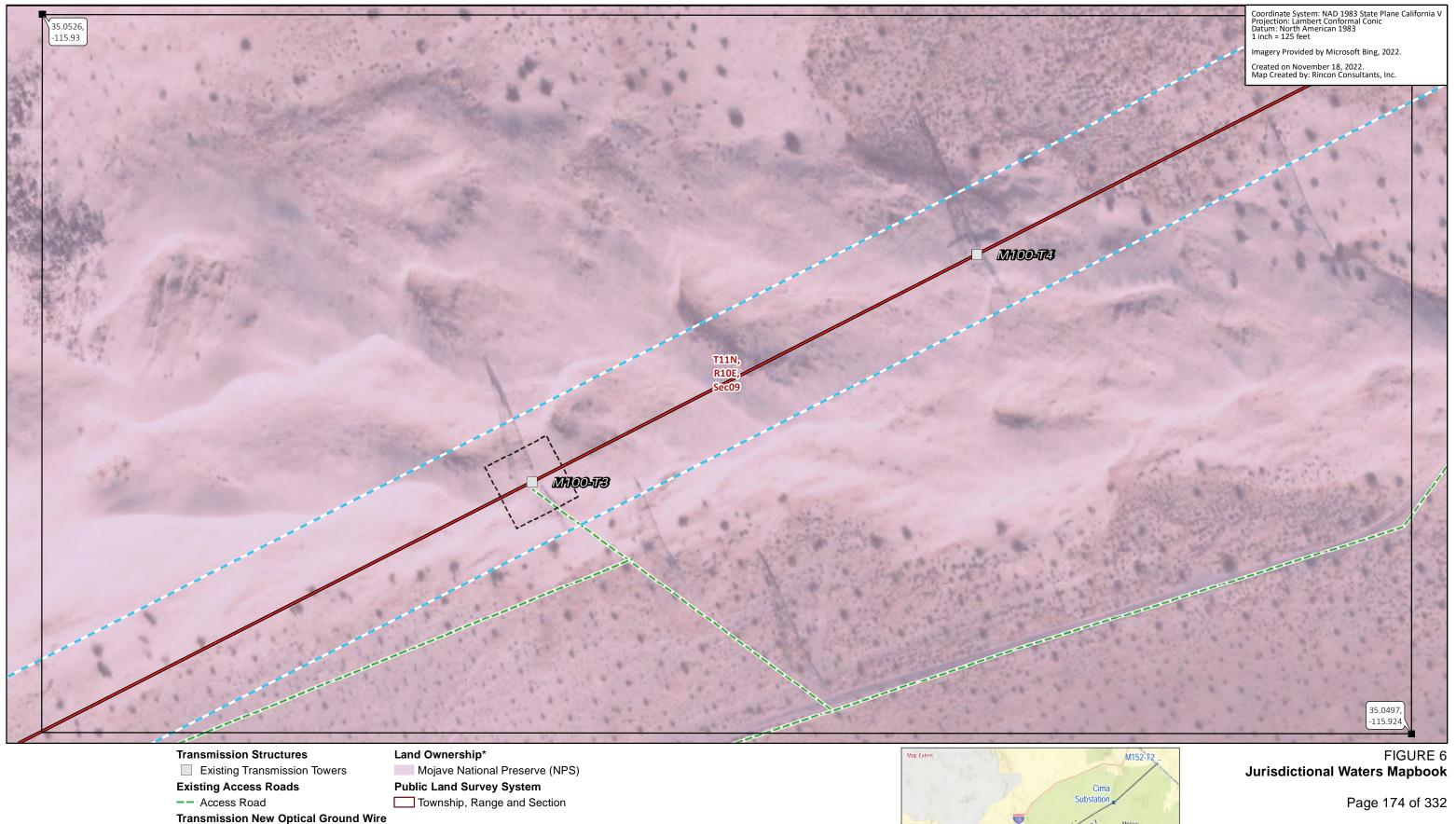
Overhead
Right of Way

Land Ownership*

Mojave National Preserve (NPS)



Page 173 of 332



Overhead

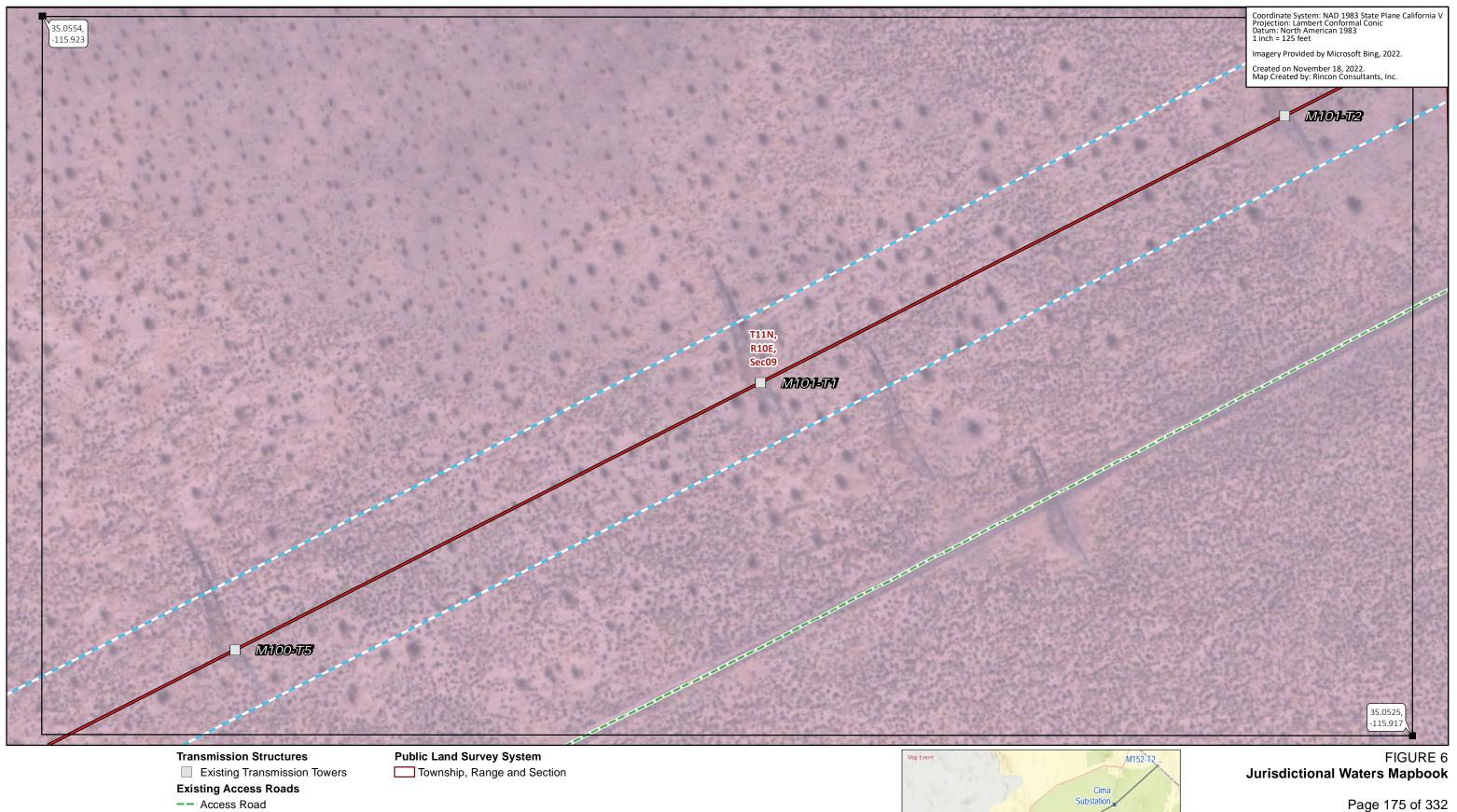
Construction Areas

Right of Way

Contingency LST Work Area

Source: SCE, BLM, ESRI





Source: SCE, BLM, ESRI

Transmission New Optical Ground Wire

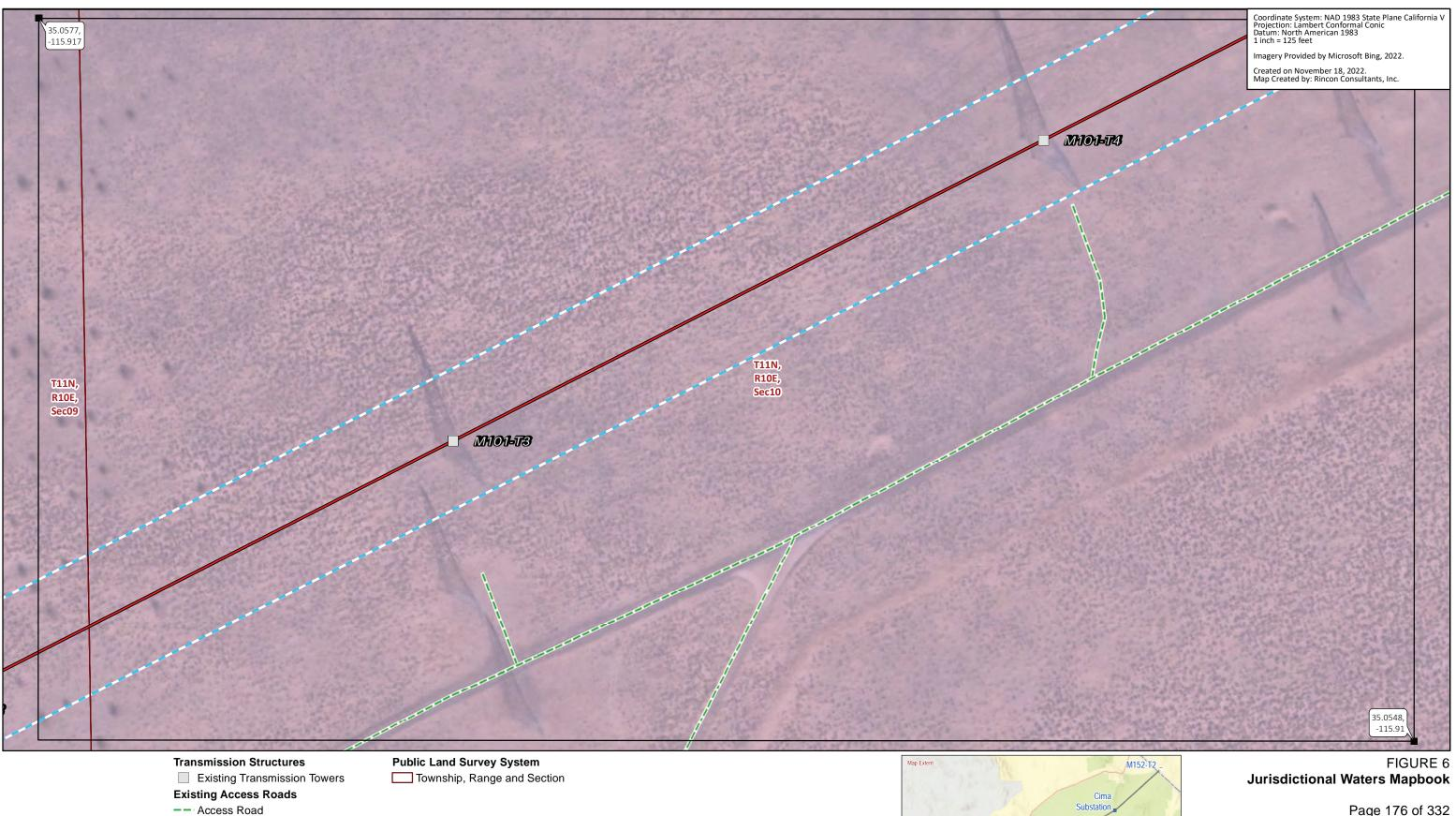
Overhead

Right of Way

Land Ownership*

Mojave National Preserve (NPS)







Source: SCE, BLM, ESRI

Transmission New Optical Ground Wire

Overhead

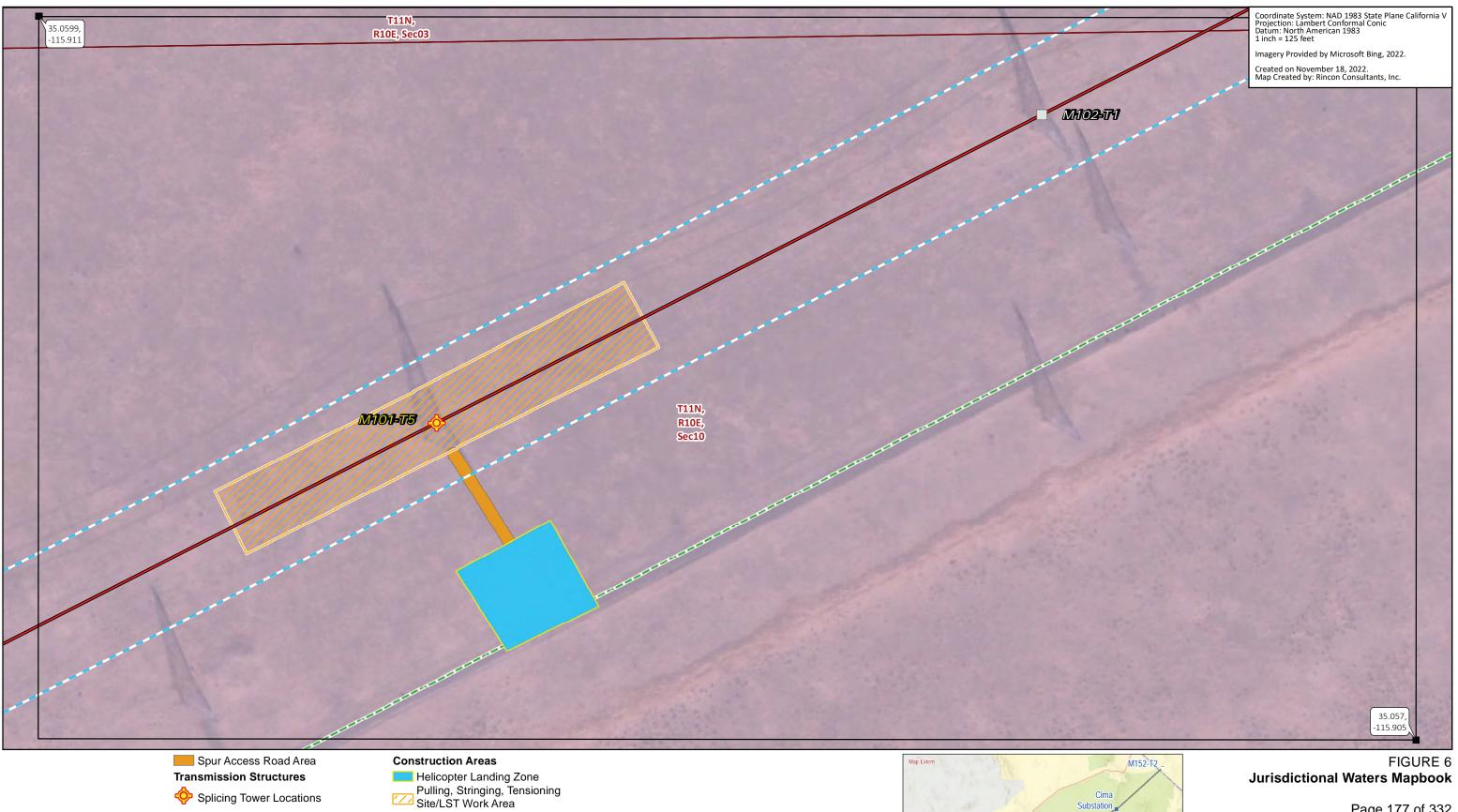
Right of Way

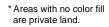
Land Ownership*

Mojave National Preserve (NPS)



Page 176 of 332







Existing Transmission Towers **Existing Access Roads** -- Access Road

Transmission New Optical Ground Wire Public Land Survey System

Overhead

Right of Way

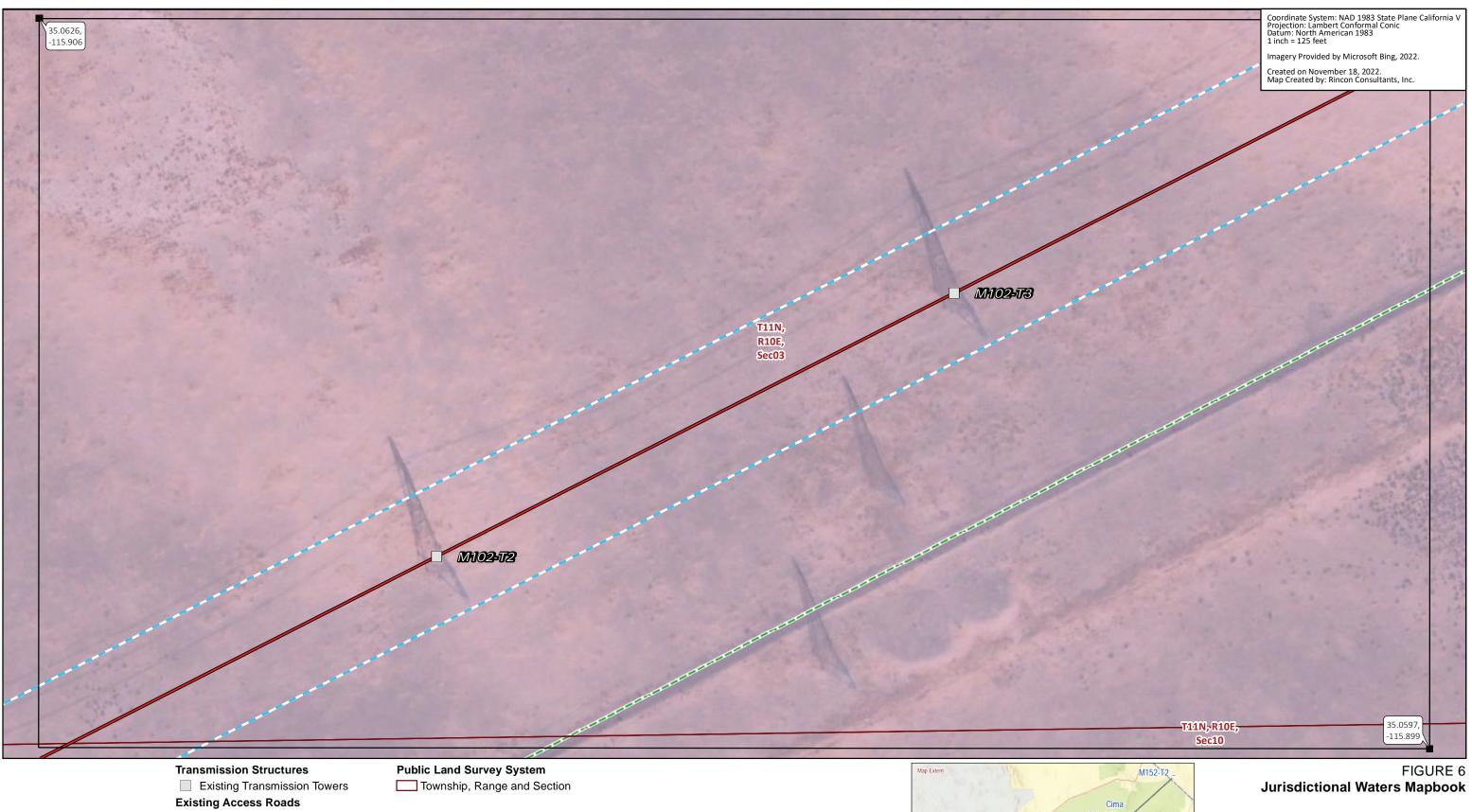
Land Ownership*

Mojave National Preserve (NPS)

Township, Range and Section



Page 177 of 332





Source: SCE, BLM, ESRI

-- Access Road **Transmission New Optical Ground Wire**

Overhead

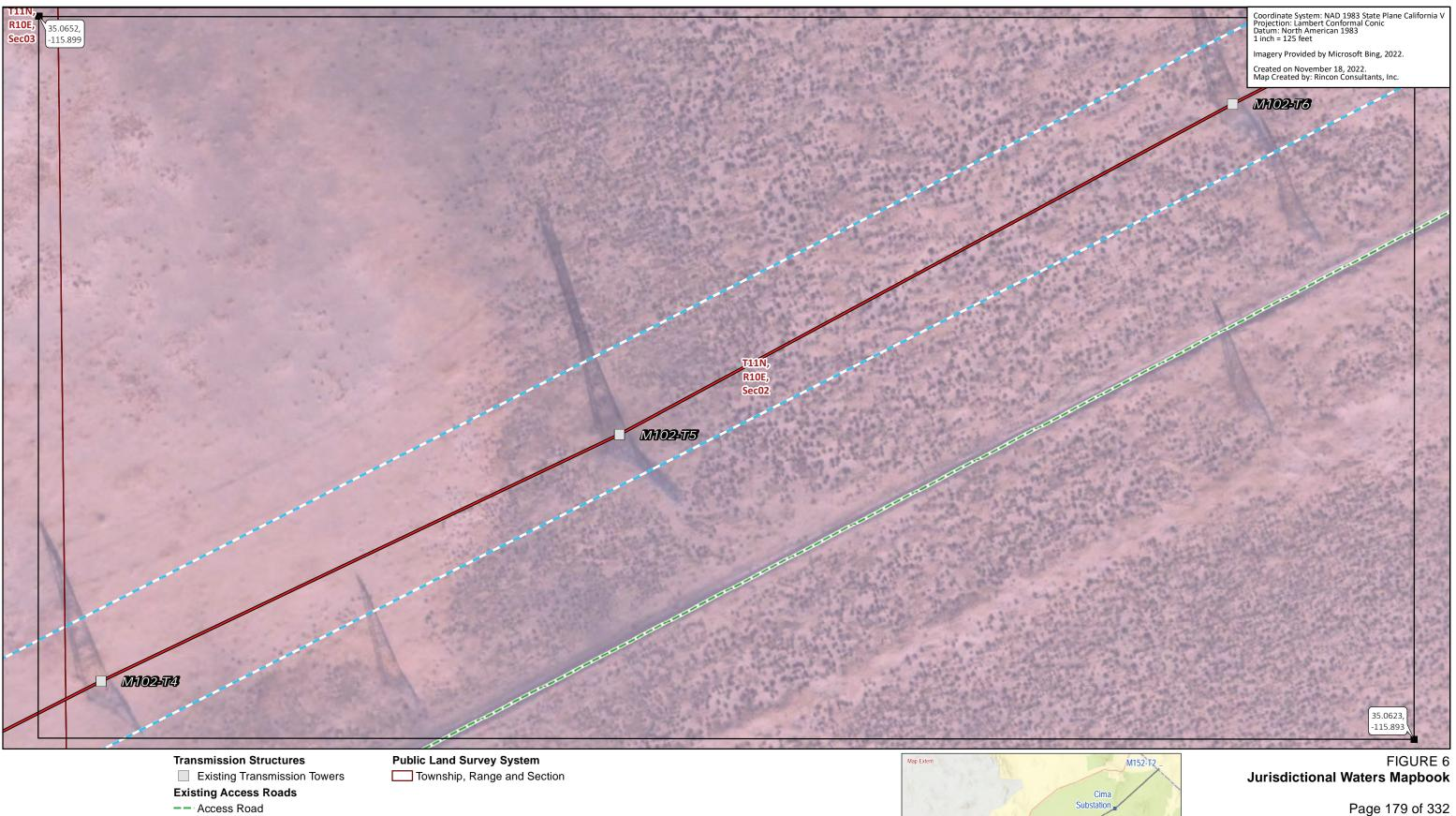
Right of Way

Land Ownership*

Mojave National Preserve (NPS)



Page 178 of 332



0 62.5 12 Feet

Source: SCE, BLM, ESRI

Transmission New Optical Ground Wire

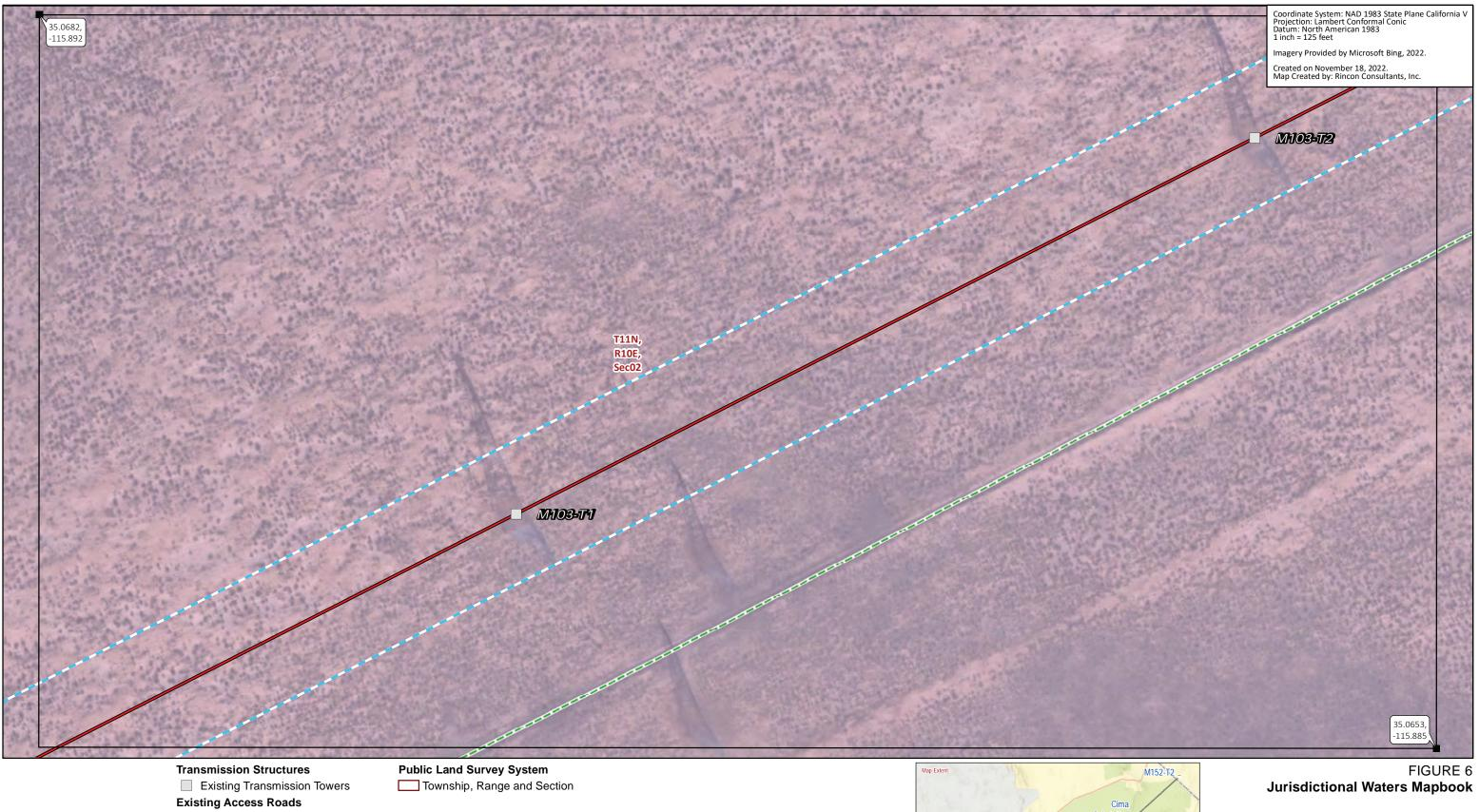
Overhead

Right of Way

Land Ownership*

Mojave National Preserve (NPS)







Source: SCE, BLM, ESRI

-- Access Road

Transmission New Optical Ground Wire

Overhead

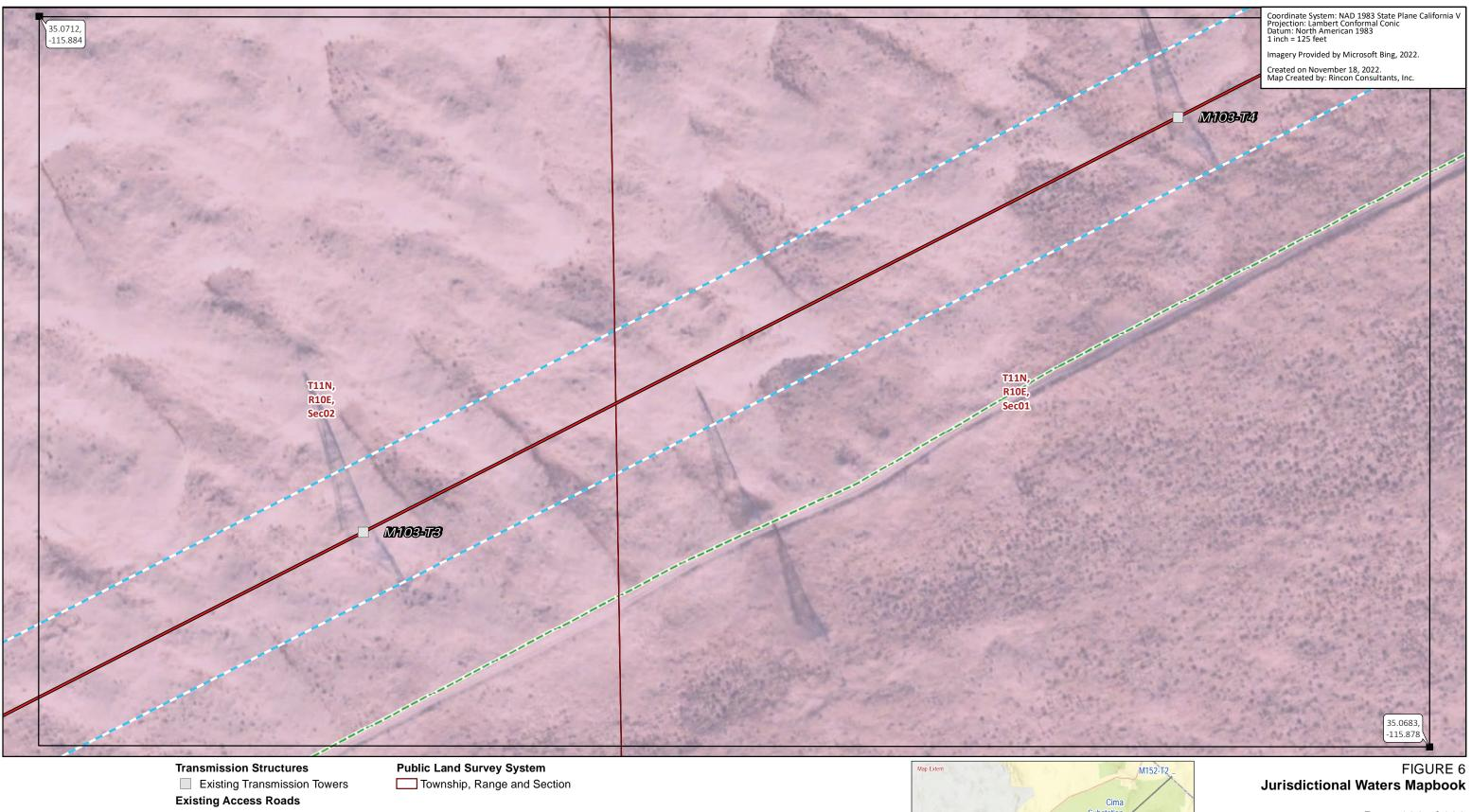
Right of Way

Land Ownership*

Mojave National Preserve (NPS)



Page 180 of 332





Source: SCE, BLM, ESRI

-- Access Road

Transmission New Optical Ground Wire

Overhead

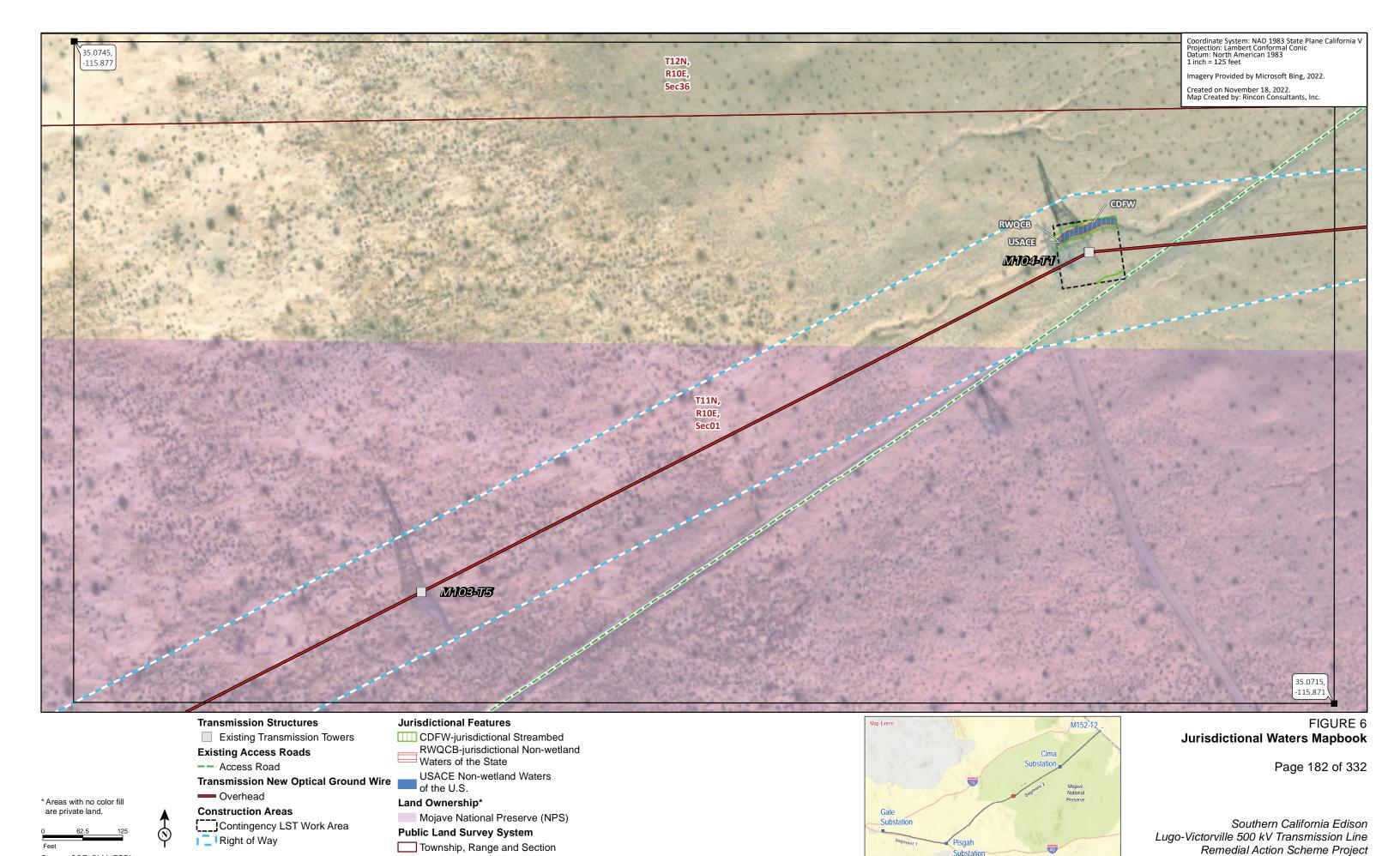
Right of Way

Land Ownership*

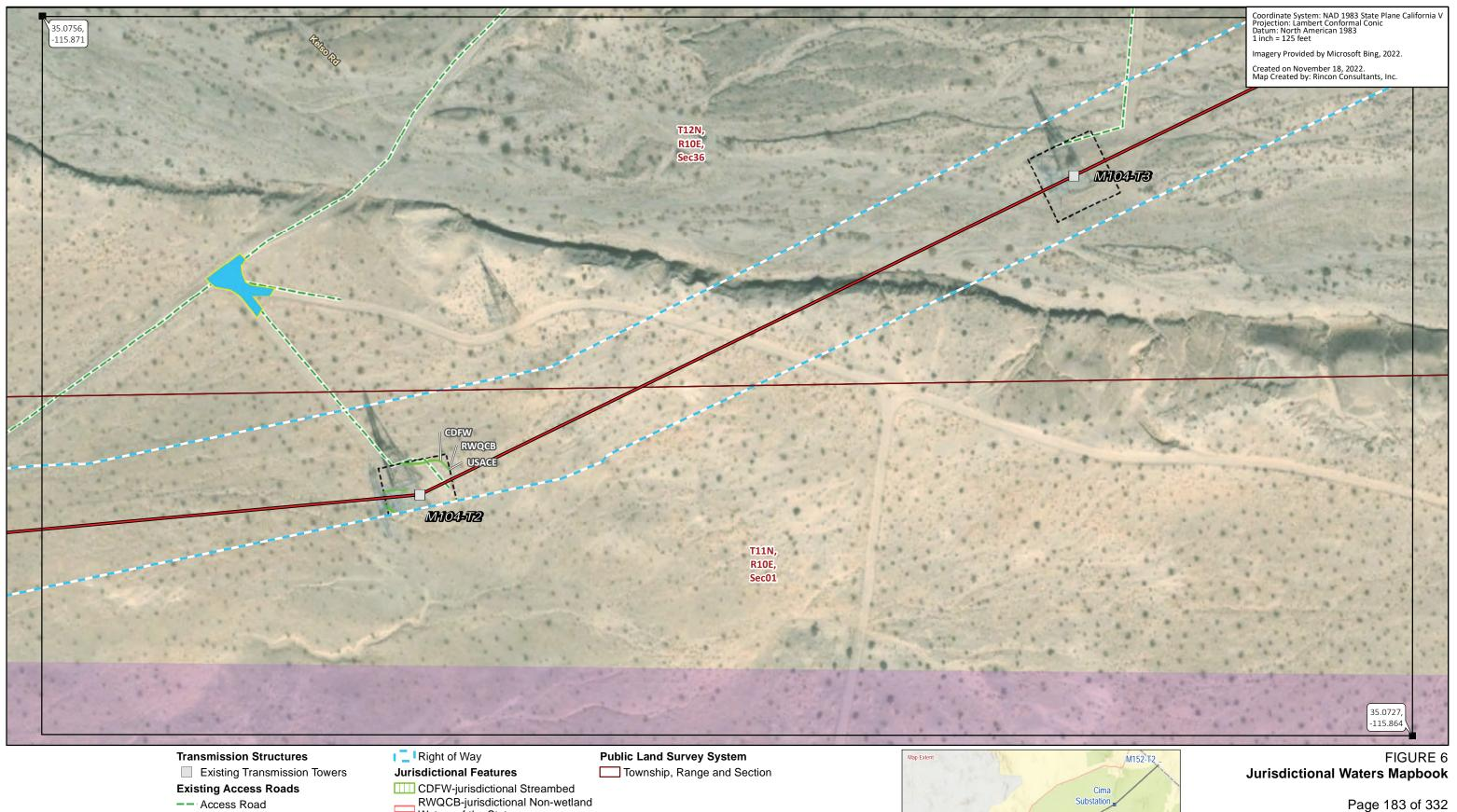
Mojave National Preserve (NPS)



Page 181 of 332



Source: SCE, BLM, ESRI





Source: SCE, BLM, ESRI

Transmission New Optical Ground Wire

Overhead

Construction Areas Helicopter Landing Zone Contingency LST Work Area RWQCB-jurisdictional Non-wetland Waters of the State

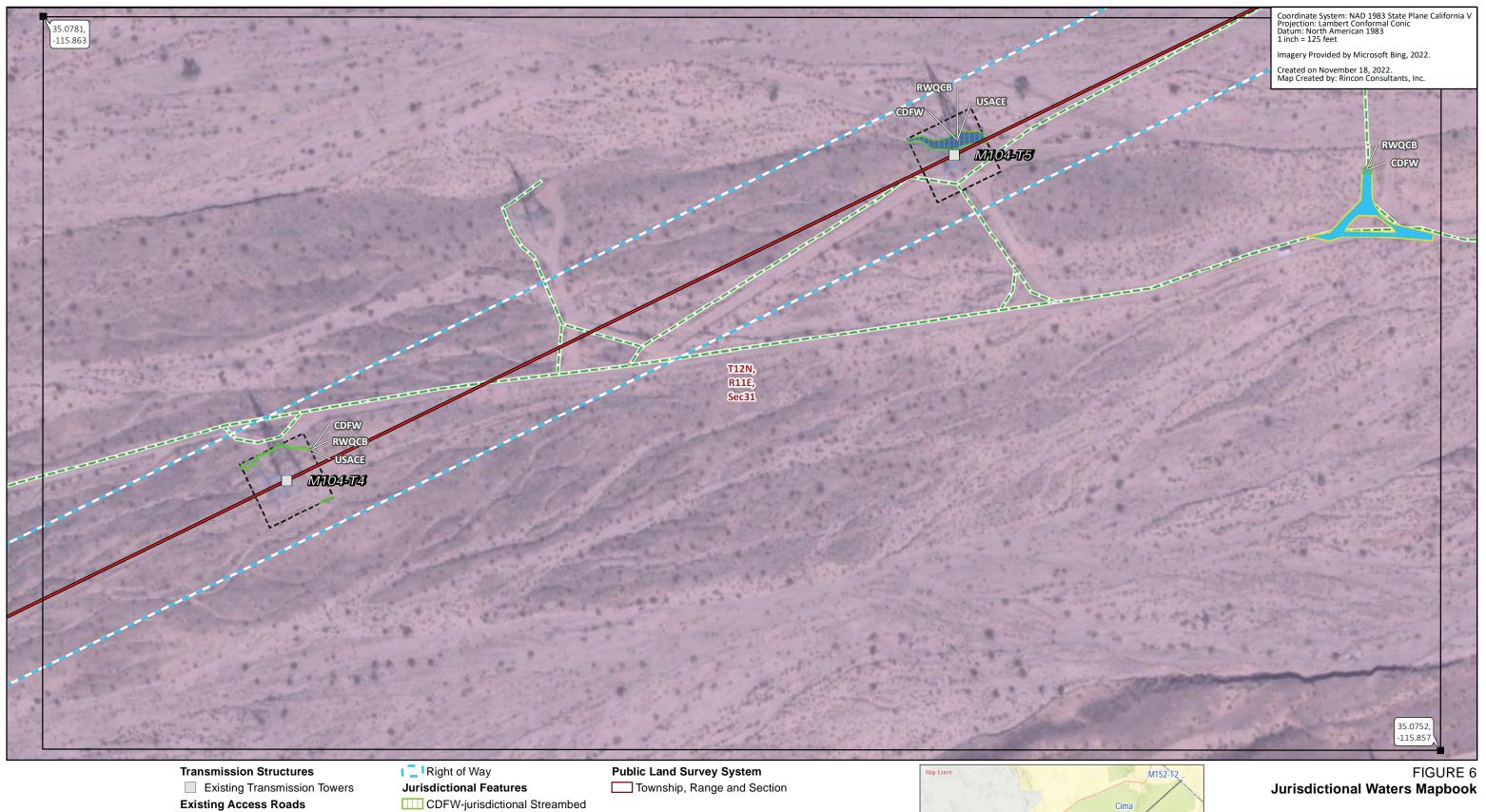
USACE Non-wetland Waters of the U.S.

Land Ownership*

Mojave National Preserve (NPS)







-- Access Road

Construction Areas

Helicopter Landing Zone

Contingency LST Work Area

Overhead



Source: SCE, BLM, ESRI

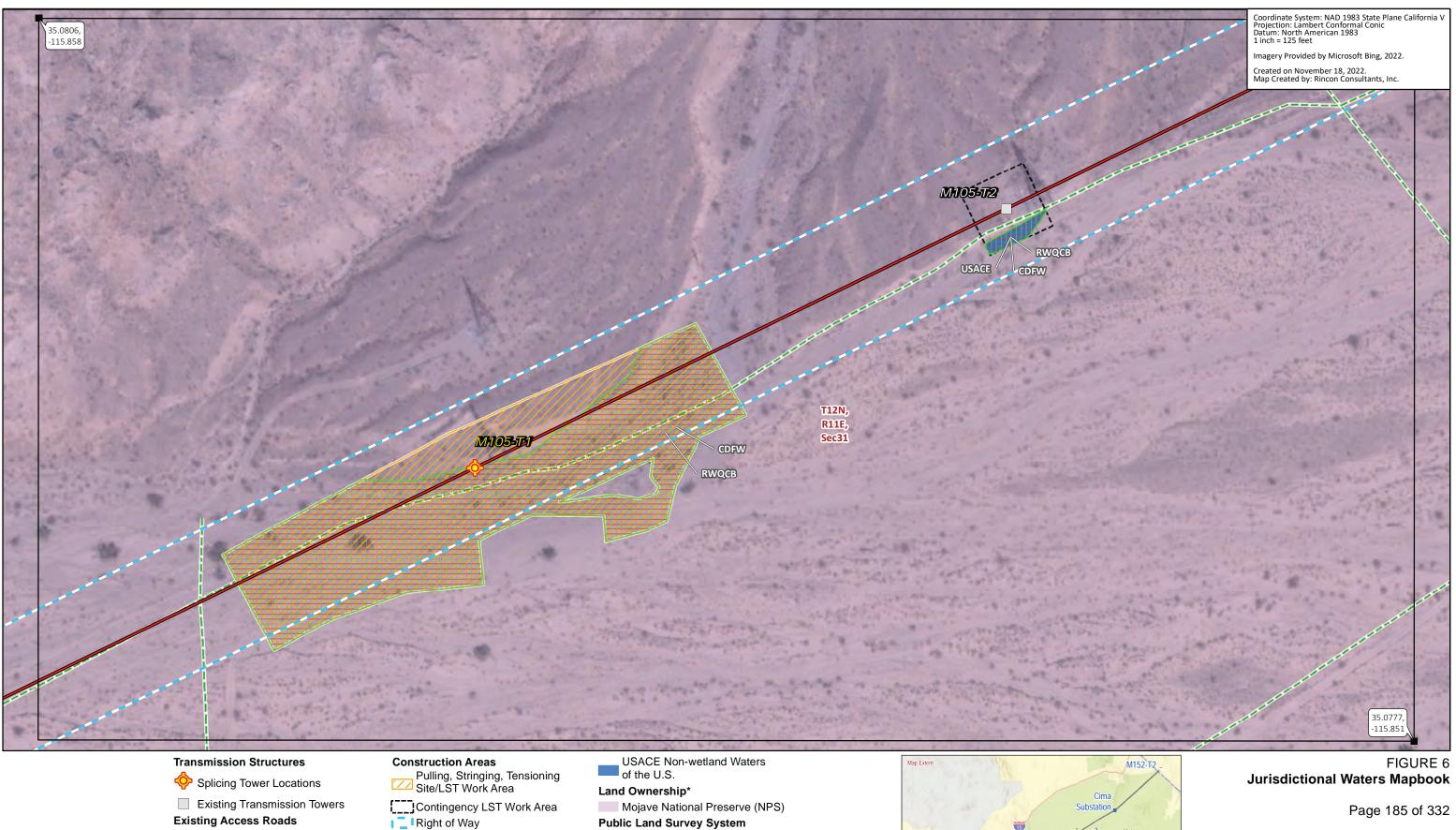
- RWQCB-jurisdictional Non-wetland Waters of the State
- **Transmission New Optical Ground Wire** USACE Non-wetland Waters of the U.S.

Land Ownership*

Mojave National Preserve (NPS)



Page 184 of 332



* Areas with no color fill



Source: SCE, BLM, ESRI

-- Access Road

Overhead

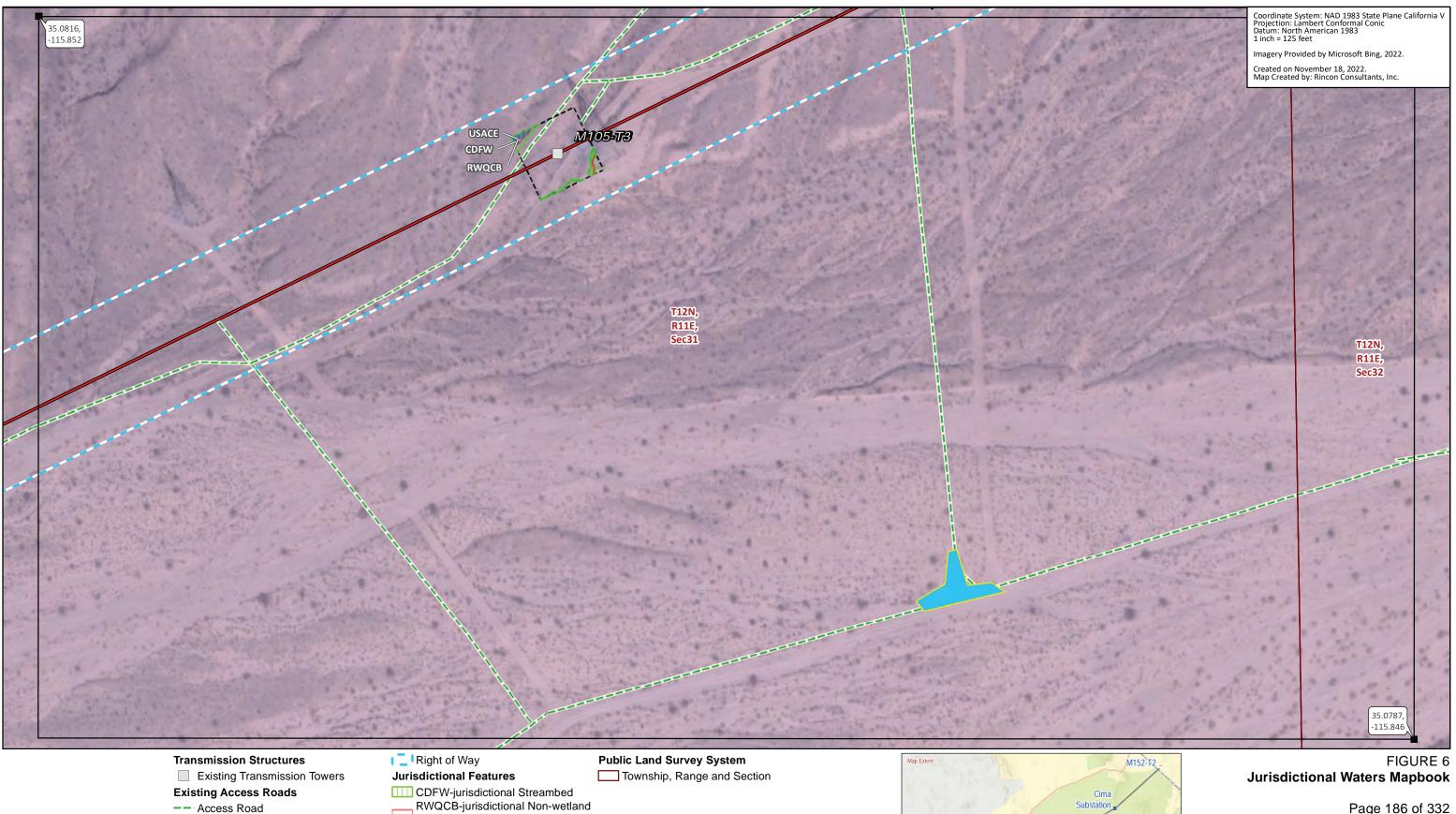
Jurisdictional Features

- Transmission New Optical Ground Wire CDFW-jurisdictional Streambed
 - RWQCB-jurisdictional Non-wetland Waters of the State

Public Land Survey System

Township, Range and Section





Overhead

Construction Areas

Helicopter Landing Zone

Contingency LST Work Area



Source: SCE, BLM, ESRI

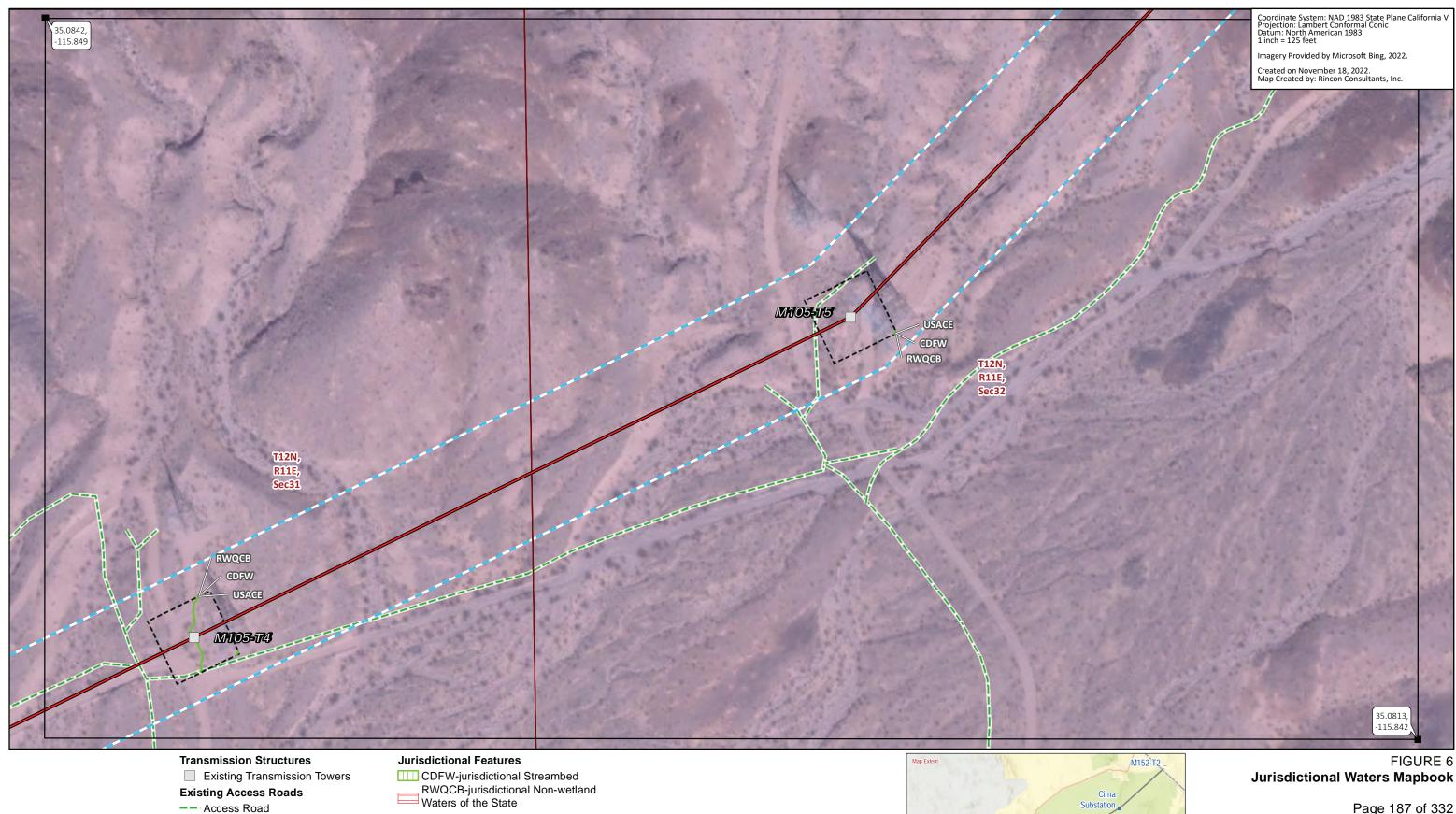
- RWQCB-jurisdictional Non-wetland Waters of the State
- **Transmission New Optical Ground Wire** USACE Non-wetland Waters of the U.S.

Land Ownership*

Mojave National Preserve (NPS)



Page 186 of 332



Overhead

Construction Areas

Right of Way

Contingency LST Work Area



Source: SCE, BLM, ESRI

Transmission New Optical Ground Wire USAGE No. of the U.S. **USACE Non-wetland Waters**

Land Ownership*

Mojave National Preserve (NPS)

Public Land Survey System

Township, Range and Section



Page 187 of 332





Source: SCE, BLM, ESRI

Overhead **Construction Areas**

Existing Access Roads

-- Access Road

Contingency LST Work Area Right of Way

RWQCB-jurisdictional Non-wetland

Waters of the State

Transmission New Optical Ground Wire USACE Non-wetland Waters of the U.S.

Land Ownership*

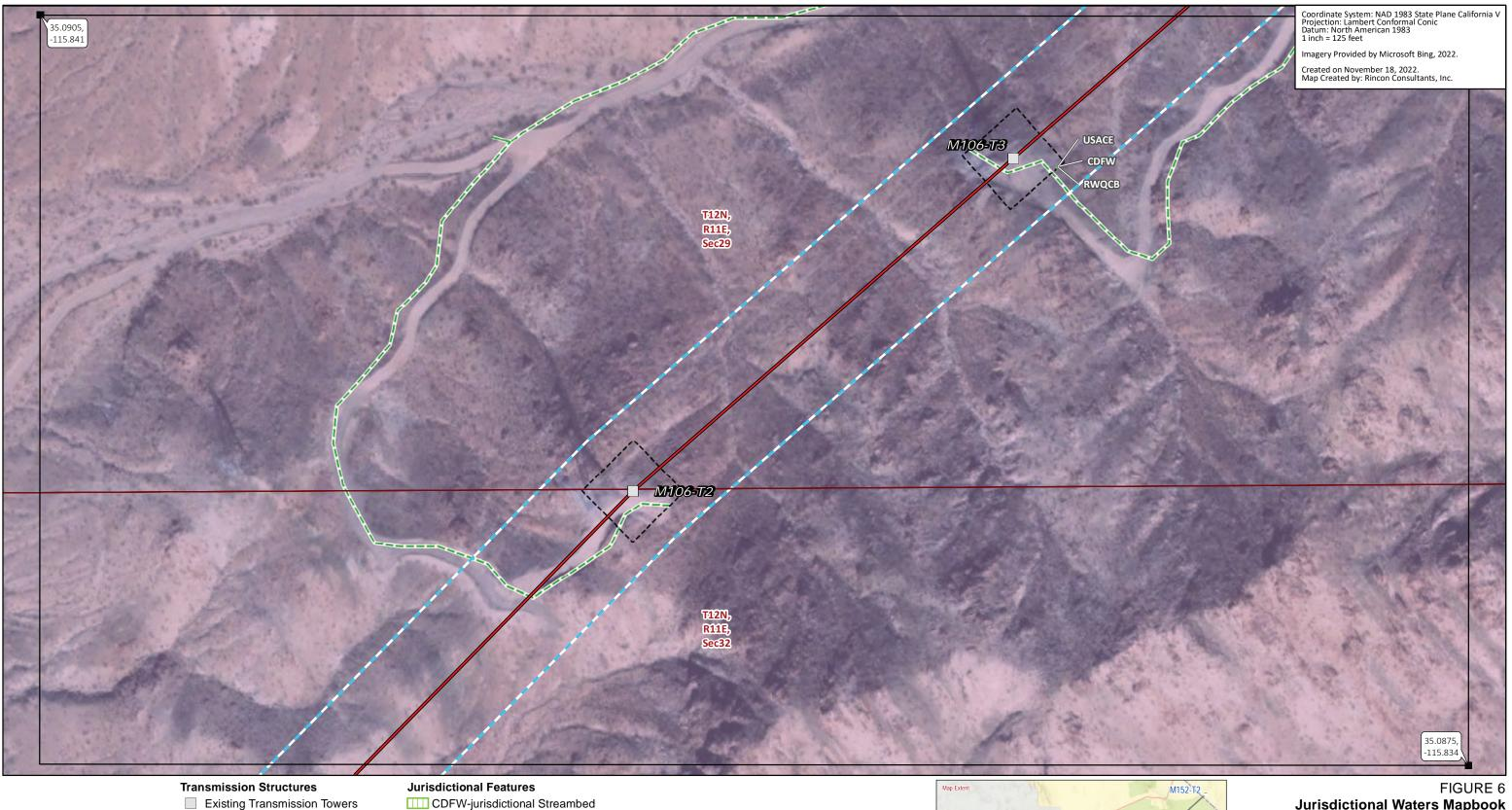
Mojave National Preserve (NPS)

Public Land Survey System

Township, Range and Section



Page 188 of 332



* Areas with no color fill



Source: SCE, BLM, ESRI

Existing Access Roads

-- Access Road

Transmission New Optical Ground Wire USAGE No. of the U.S.

Overhead

Construction Areas

Contingency LST Work Area

Right of Way

RWQCB-jurisdictional Non-wetland

Waters of the State

USACE Non-wetland Waters

Land Ownership*

Mojave National Preserve (NPS)

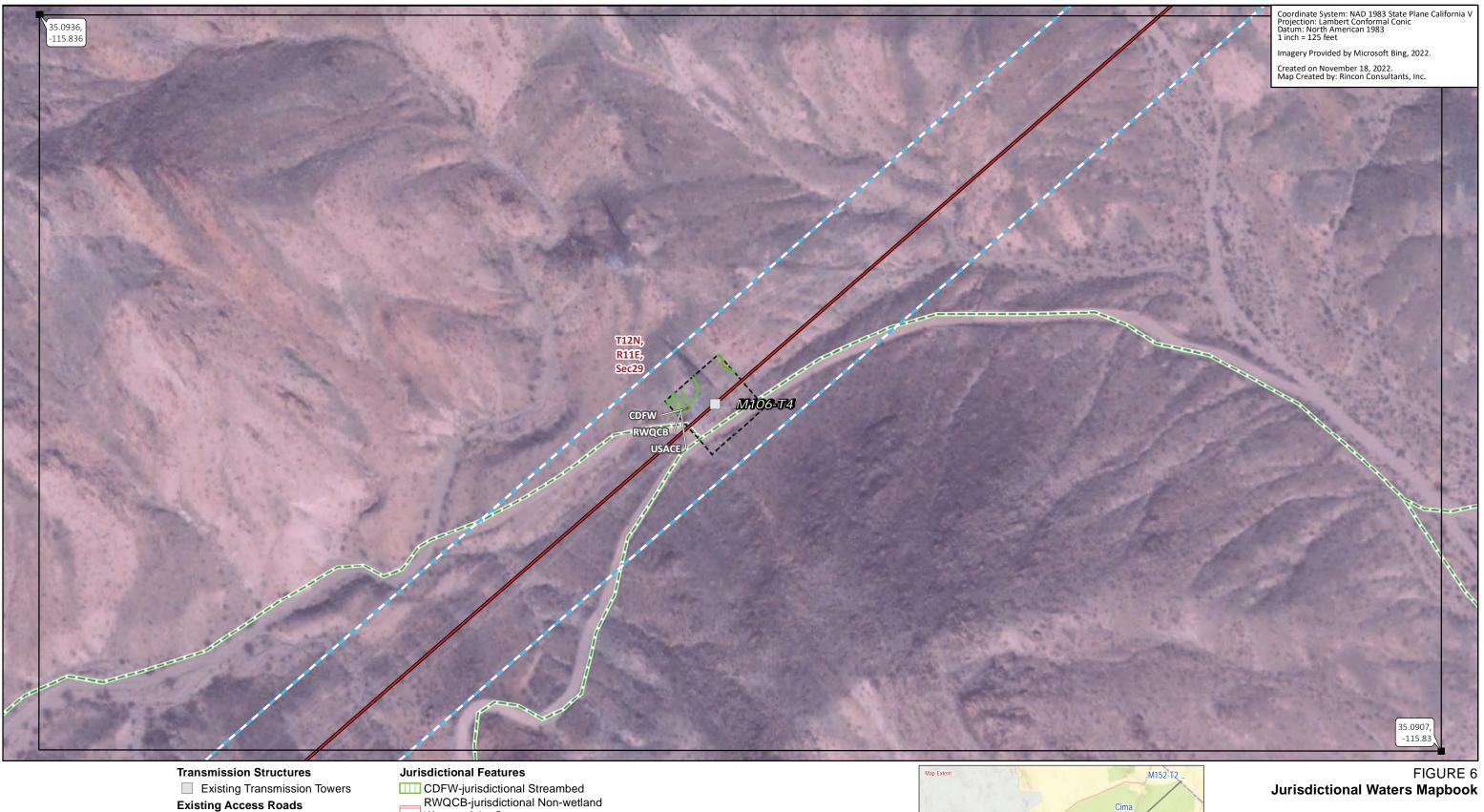
Public Land Survey System

Township, Range and Section



Jurisdictional Waters Mapbook

Page 189 of 332



-- Access Road

Construction Areas

Right of Way

Contingency LST Work Area

Overhead



Source: SCE, BLM, ESRI

RWQCB-jurisdictional Non-wetland

Waters of the State

Transmission New Optical Ground Wire USAGE No. of the U.S. **USACE Non-wetland Waters**

Land Ownership*

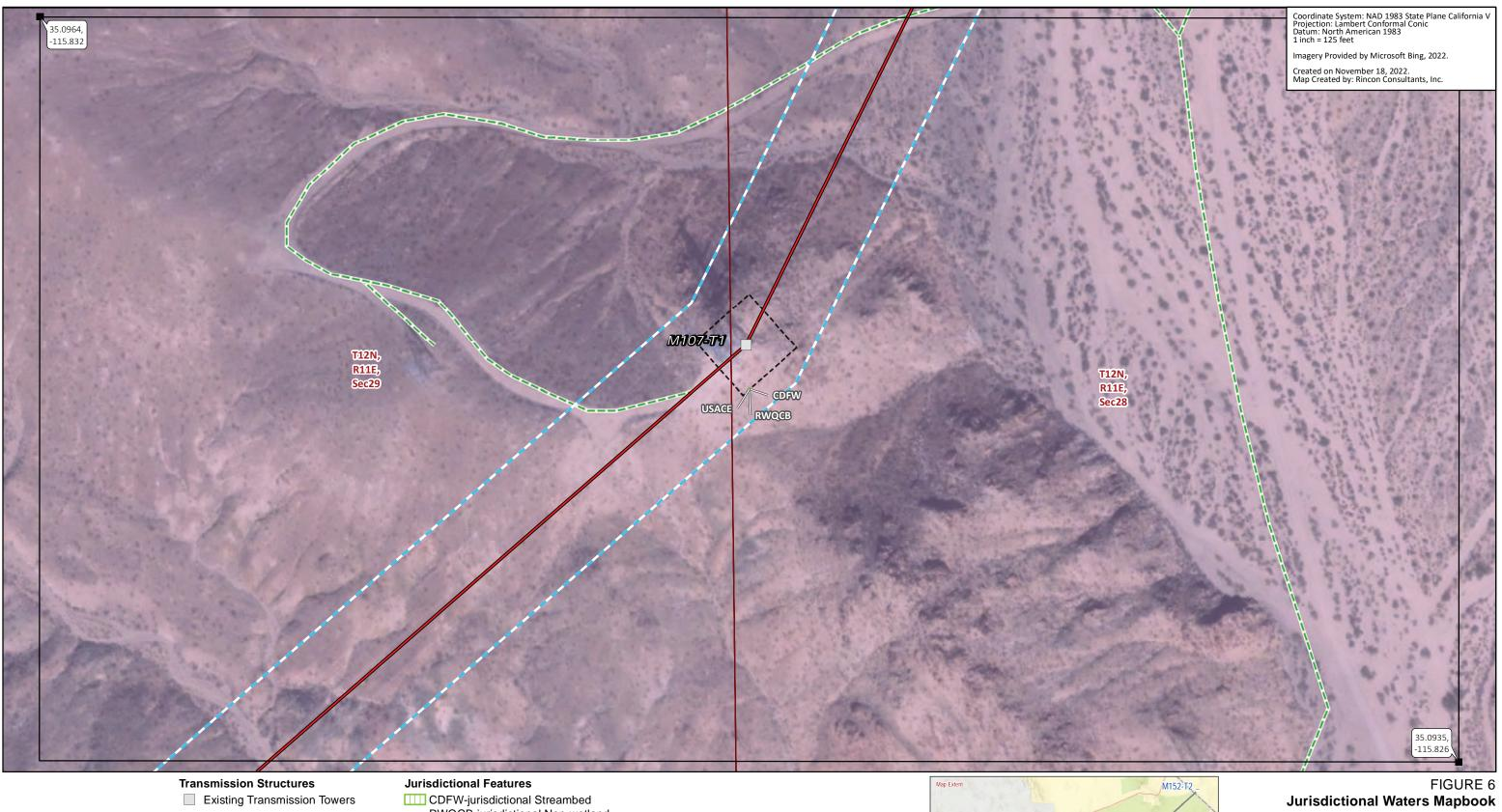
Mojave National Preserve (NPS)

Public Land Survey System

Township, Range and Section



Page 190 of 332





Source: SCE, BLM, ESRI

RWQCB-jurisdictional Non-wetland **Existing Access Roads** Waters of the State

-- Access Road

Construction Areas

Right of Way

Contingency LST Work Area

Overhead

Transmission New Optical Ground Wire USACE Non-wetland Waters of the U.S.

Land Ownership*

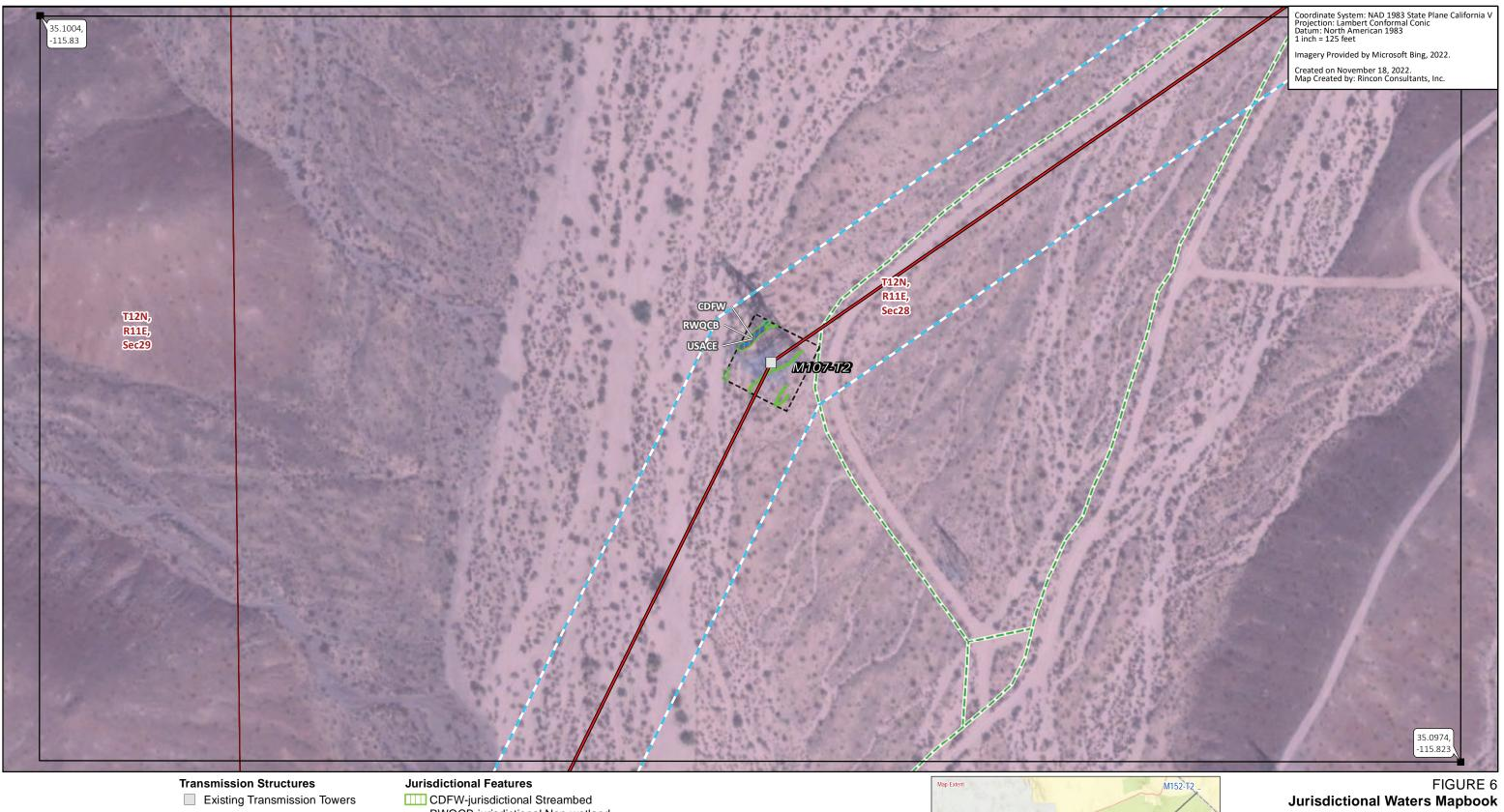
Mojave National Preserve (NPS)

Public Land Survey System

Township, Range and Section



Page 191 of 332





Feet Source: SCE, BLM, ESRI Overhead

Construction Areas

Right of Way

Contingency LST Work Area

Existing Access Roads

-- Access Road

RWQCB-jurisdictional Non-wetland Waters of the State

Transmission New Optical Ground Wire USACE Non-wetland Waters of the U.S.

Land Ownership*

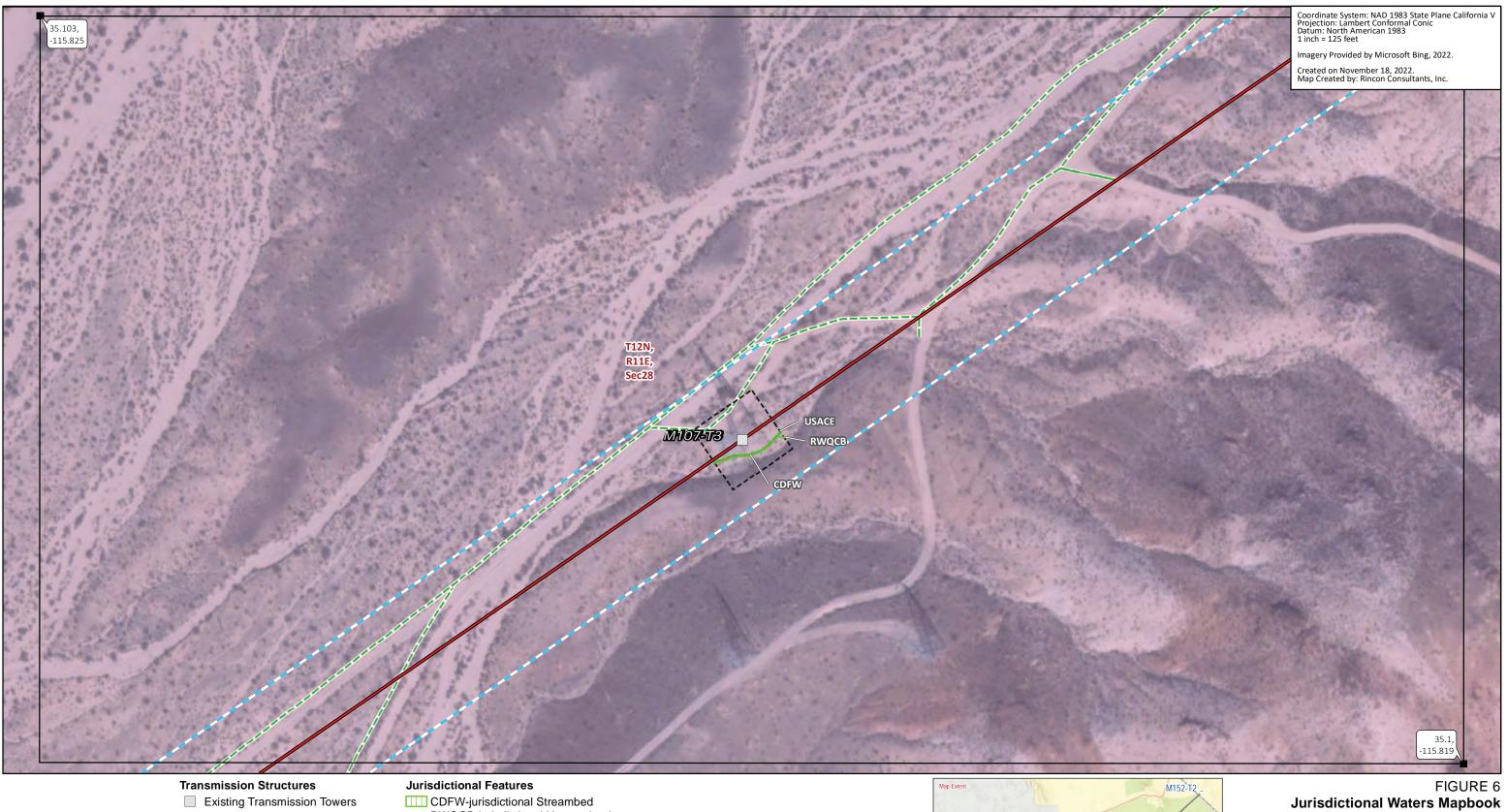
Mojave National Preserve (NPS)

Public Land Survey System

Township, Range and Section



Page 192 of 332



* Areas with no color fill



Source: SCE, BLM, ESRI

Existing Access Roads

-- Access Road

Transmission New Optical Ground Wire USAGE No. of the U.S.

Overhead

Construction Areas

Contingency LST Work Area

Right of Way

RWQCB-jurisdictional Non-wetland

Waters of the State

USACE Non-wetland Waters

Land Ownership*

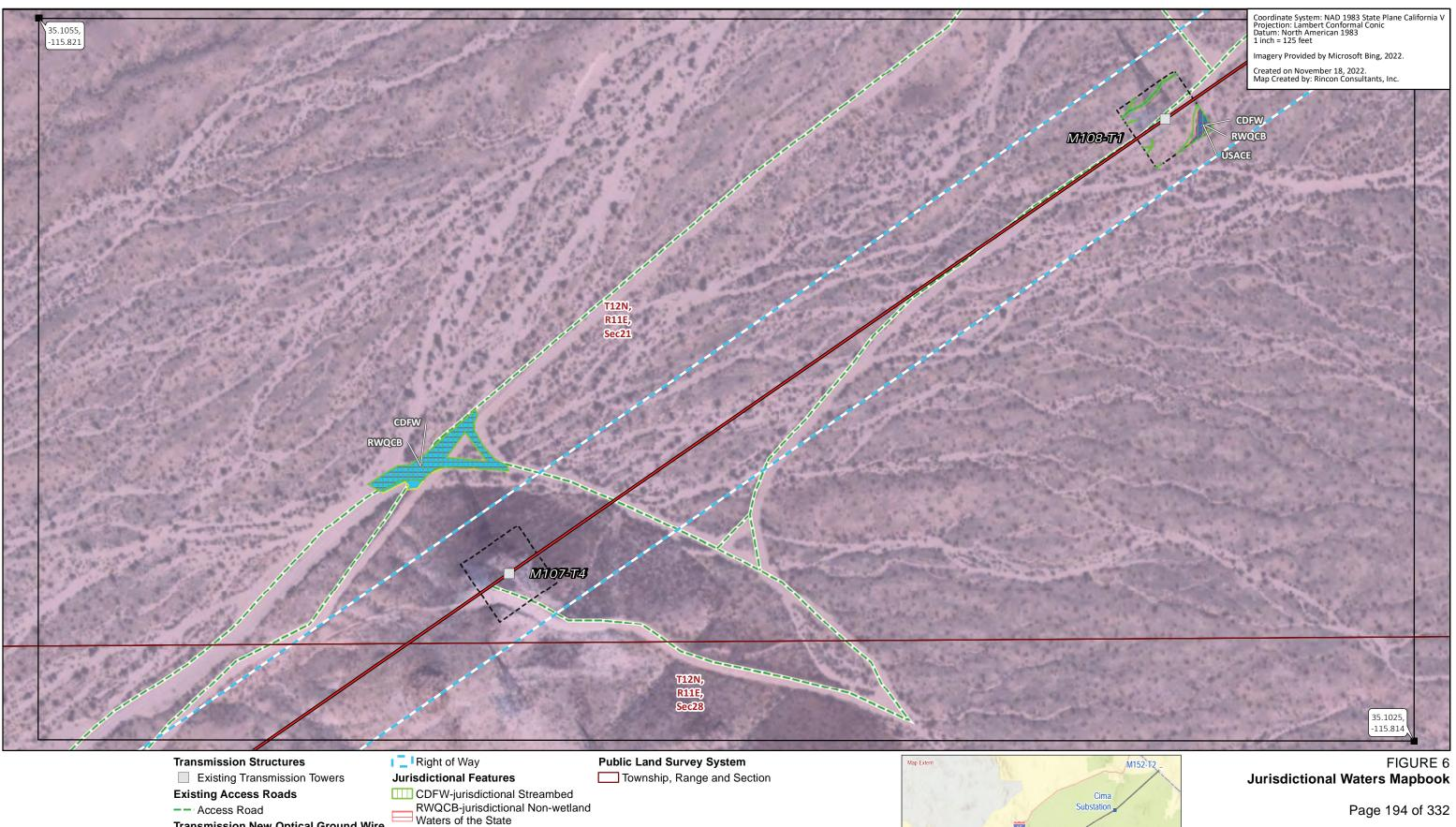
Mojave National Preserve (NPS)

Public Land Survey System

Township, Range and Section



Page 193 of 332



* Areas with no color fill



Source: SCE, BLM, ESRI

Transmission New Optical Ground Wire

Overhead

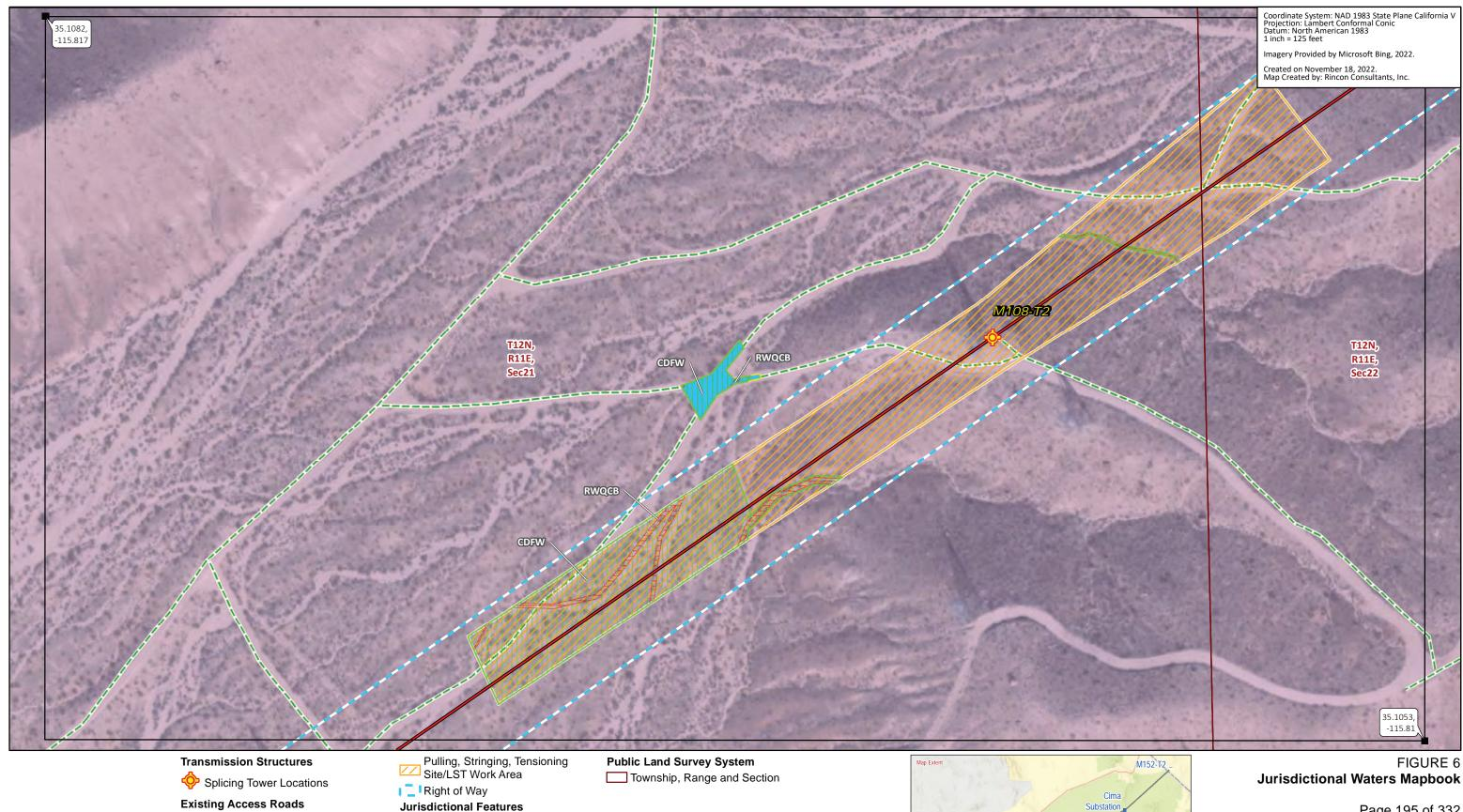
Construction Areas Helicopter Landing Zone Contingency LST Work Area

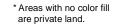
USACE Non-wetland Waters of the U.S.

Land Ownership*

Mojave National Preserve (NPS)









-- Access Road **Transmission New Optical Ground Wire** Overhead

Construction Areas Helicopter Landing Zone

CDFW-jurisdictional Streambed

RWQCB-jurisdictional Non-wetland
Waters of the State

Land Ownership*

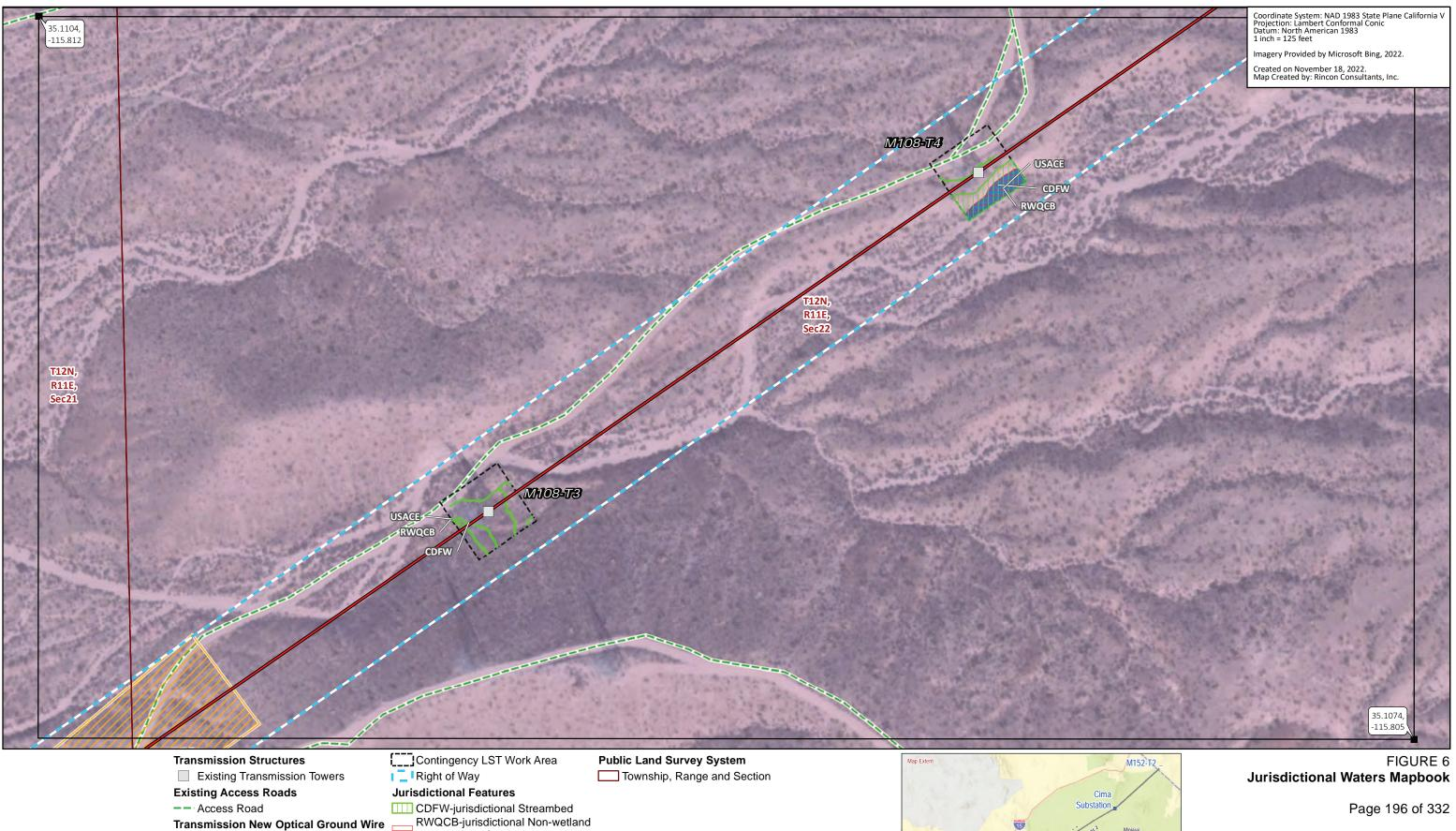
Mojave National Preserve (NPS)



Page 195 of 332

Southern California Edison Lugo-Victorville 500 kV Transmission Line Remedial Action Scheme Project

Source: SCE, BLM, ESRI



* Areas with no color fill

Overhead

Construction Areas

Site/LST Work Area

Pulling, Stringing, Tensioning



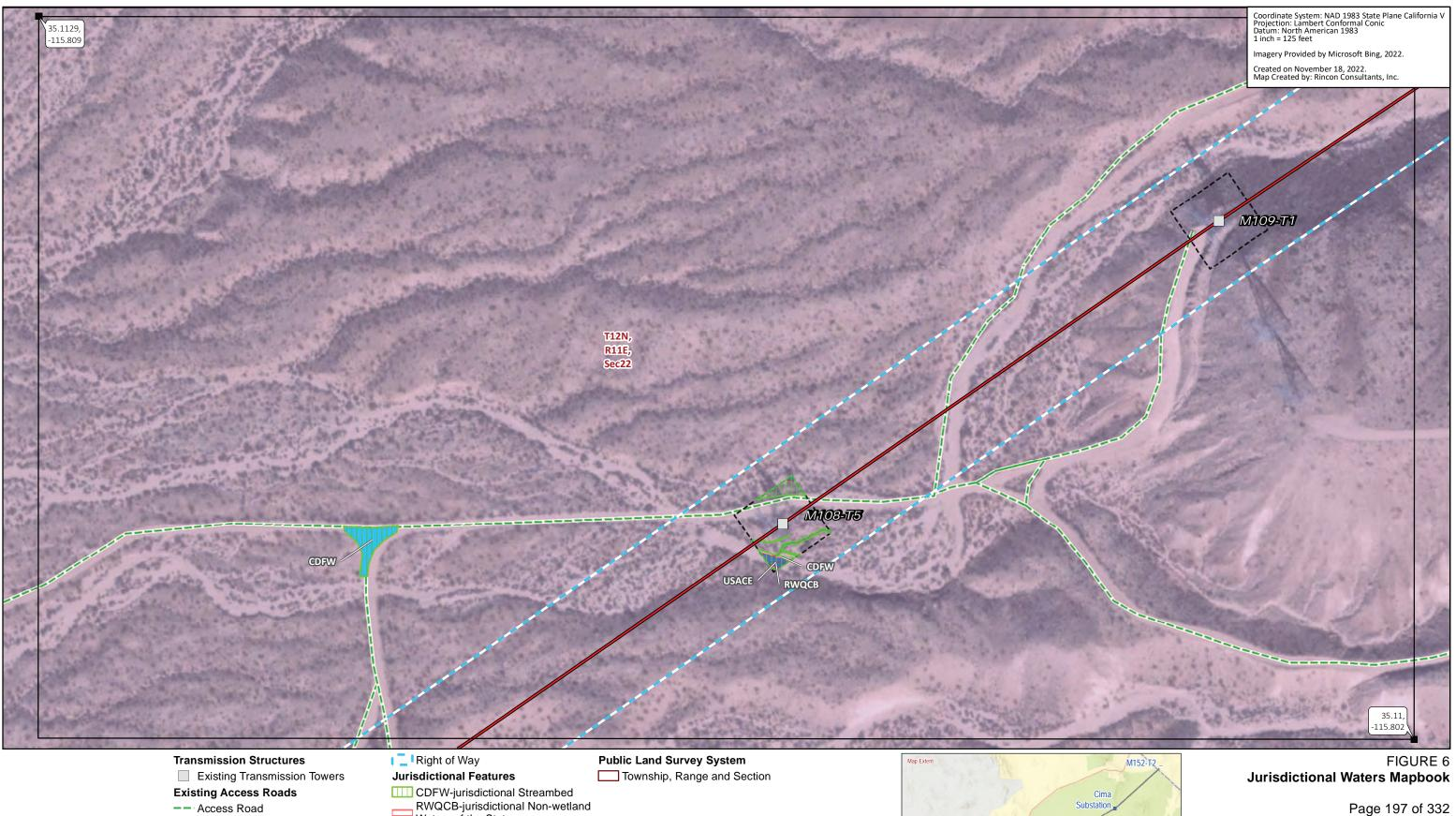
Source: SCE, BLM, ESRI

- RWQCB-jurisdictional Non-wetland
 Waters of the State
- USACE Non-wetland Waters of the U.S.

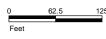
Land Ownership*

Mojave National Preserve (NPS)





* Areas with no color fill



Source: SCE, BLM, ESRI

- RWQCB-jurisdictional Non-wetland Waters of the State
- USACE Non-wetland Waters of the U.S.

Land Ownership*

Transmission New Optical Ground Wire

Overhead

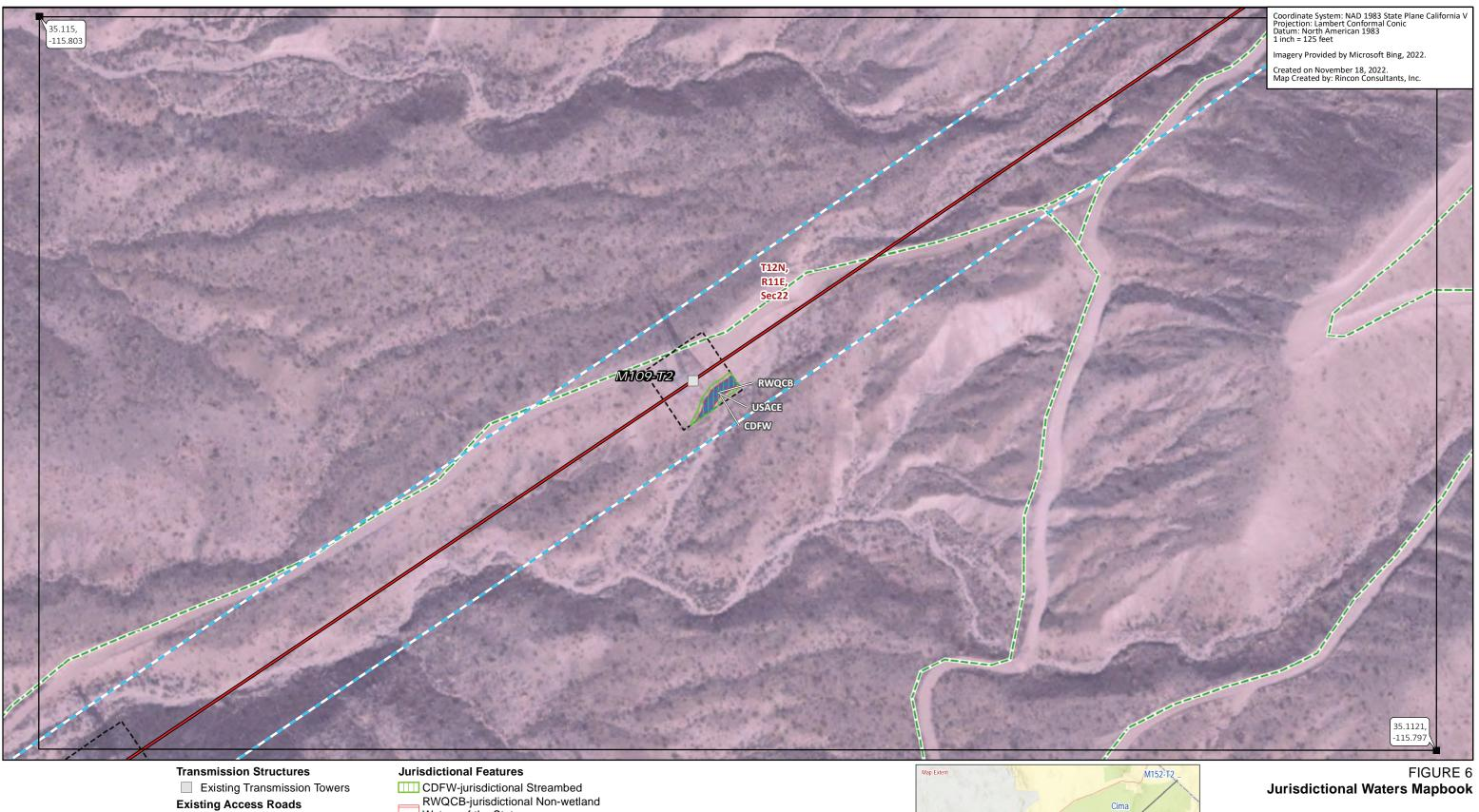
Construction Areas

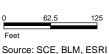
Helicopter Landing Zone

Contingency LST Work Area

Mojave National Preserve (NPS)







↑

Construction Areas
Contingency LST Work Area
Right of Way

-- Access Road

Overhead

Waters of the State

Transmission New Optical Ground Wire USACE Non-wetland Waters of the U.S.

Land Ownership*

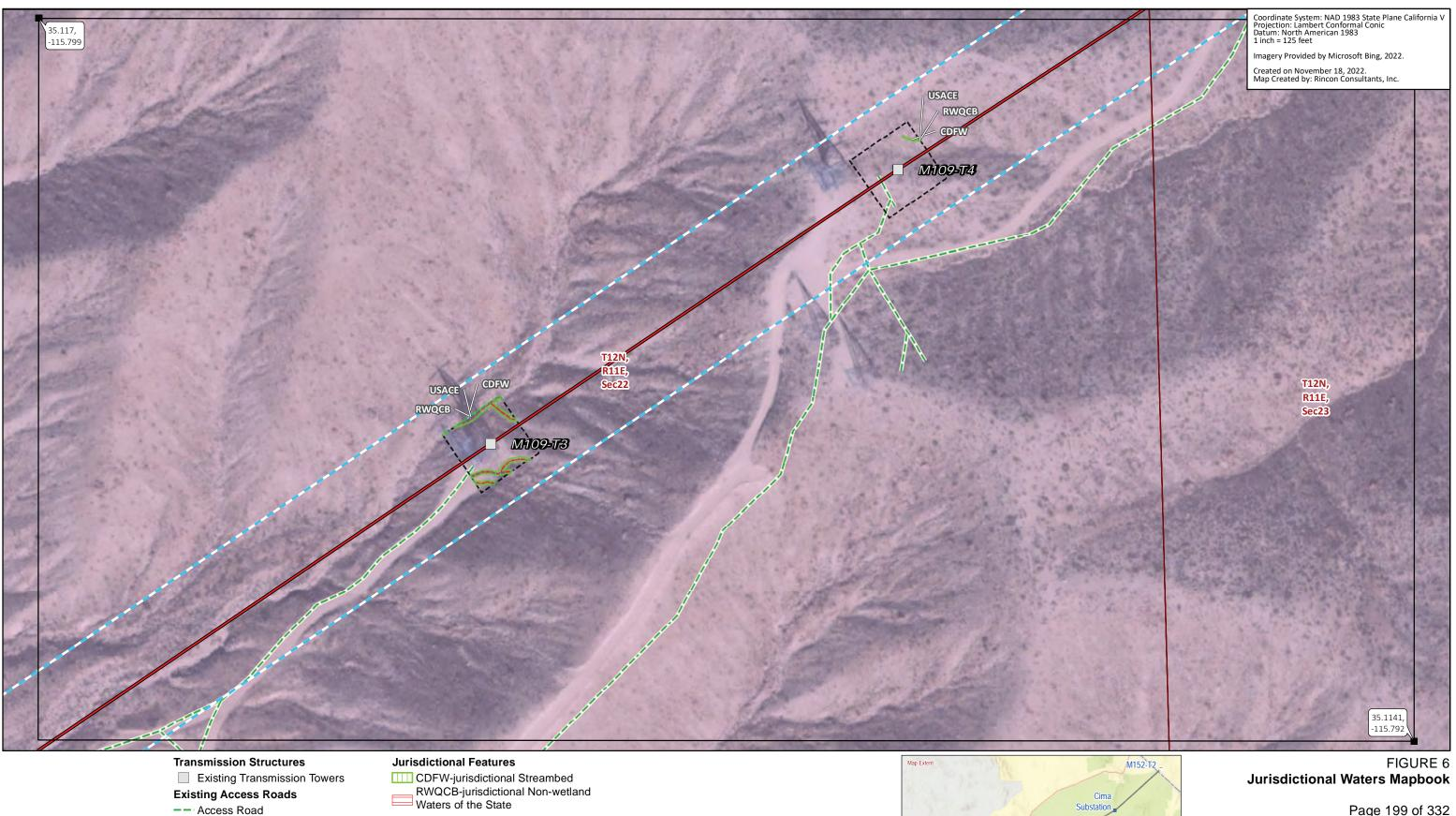
Mojave National Preserve (NPS)

Public Land Survey System

Township, Range and Section



Page 198 of 332



Overhead

Construction Areas

Right of Way

Contingency LST Work Area



Source: SCE, BLM, ESRI

Transmission New Optical Ground Wire USAGE No. of the U.S. **USACE Non-wetland Waters**

Land Ownership*

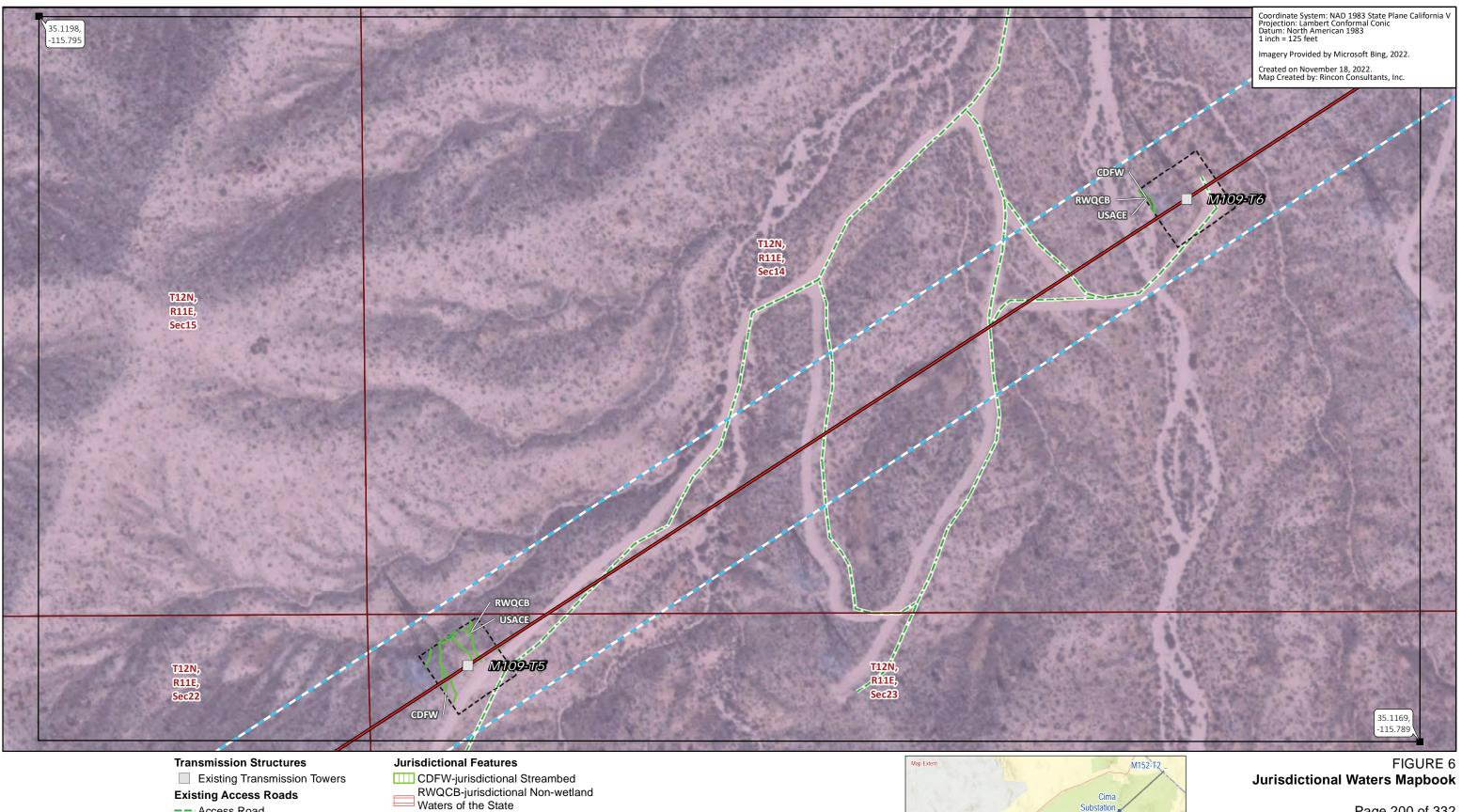
Mojave National Preserve (NPS)

Public Land Survey System

Township, Range and Section



Page 199 of 332





Source: SCE, BLM, ESRI

-- Access Road

Transmission New Optical Ground Wire USAGE No. of the U.S.

Overhead

Construction Areas

Contingency LST Work Area

Right of Way

USACE Non-wetland Waters

Land Ownership*

Mojave National Preserve (NPS)

Public Land Survey System

Township, Range and Section



Page 200 of 332