



Source: SCE, BLM, CDFW, ESRI

Overhead

Construction Areas

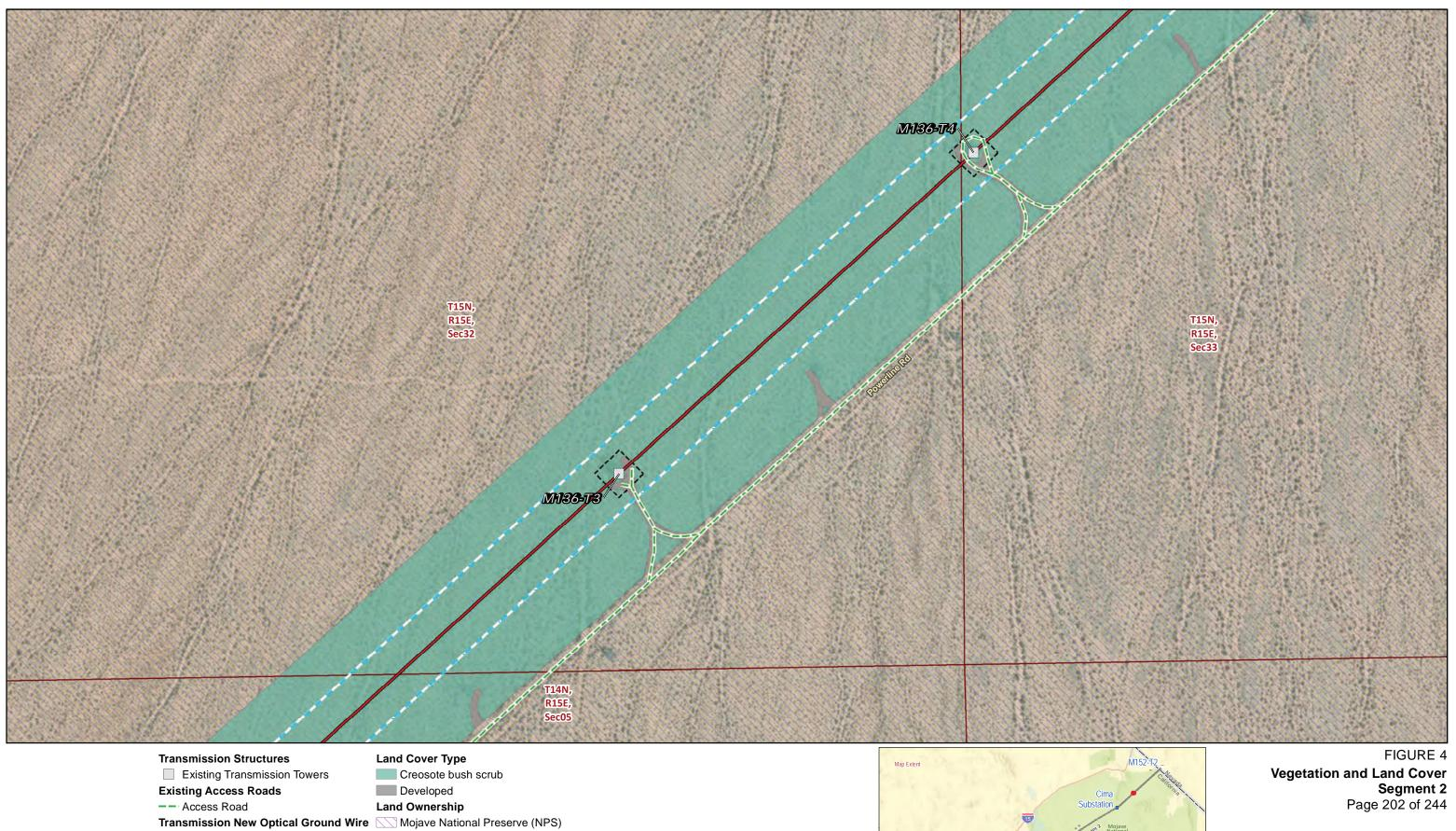
Structure Work Area

Right of Way

Public Land Survey System

Township, Range and Section





* Areas with no color fill



Overhead

Construction Areas

Right of Way

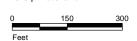
Structure Work Area

Public Land Survey System

Township, Range and Section







Source: SCE, BLM, CDFW, ESRI

Overhead

Construction Areas Structure Work Area

Right of Way

Public Land Survey System

Township, Range and Section





-- Access Road

Overhead

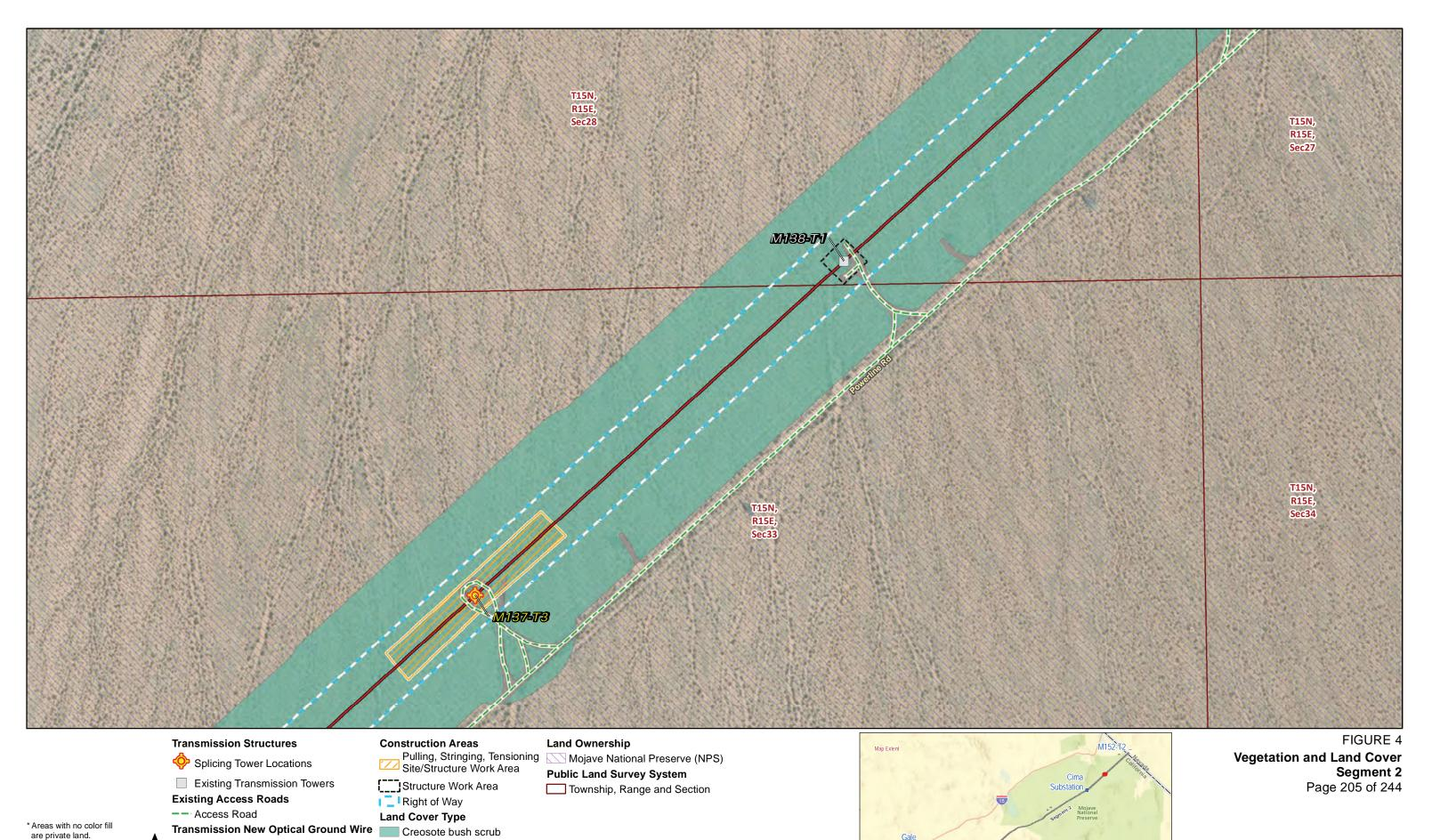
Source: SCE, BLM, CDFW, ESRI

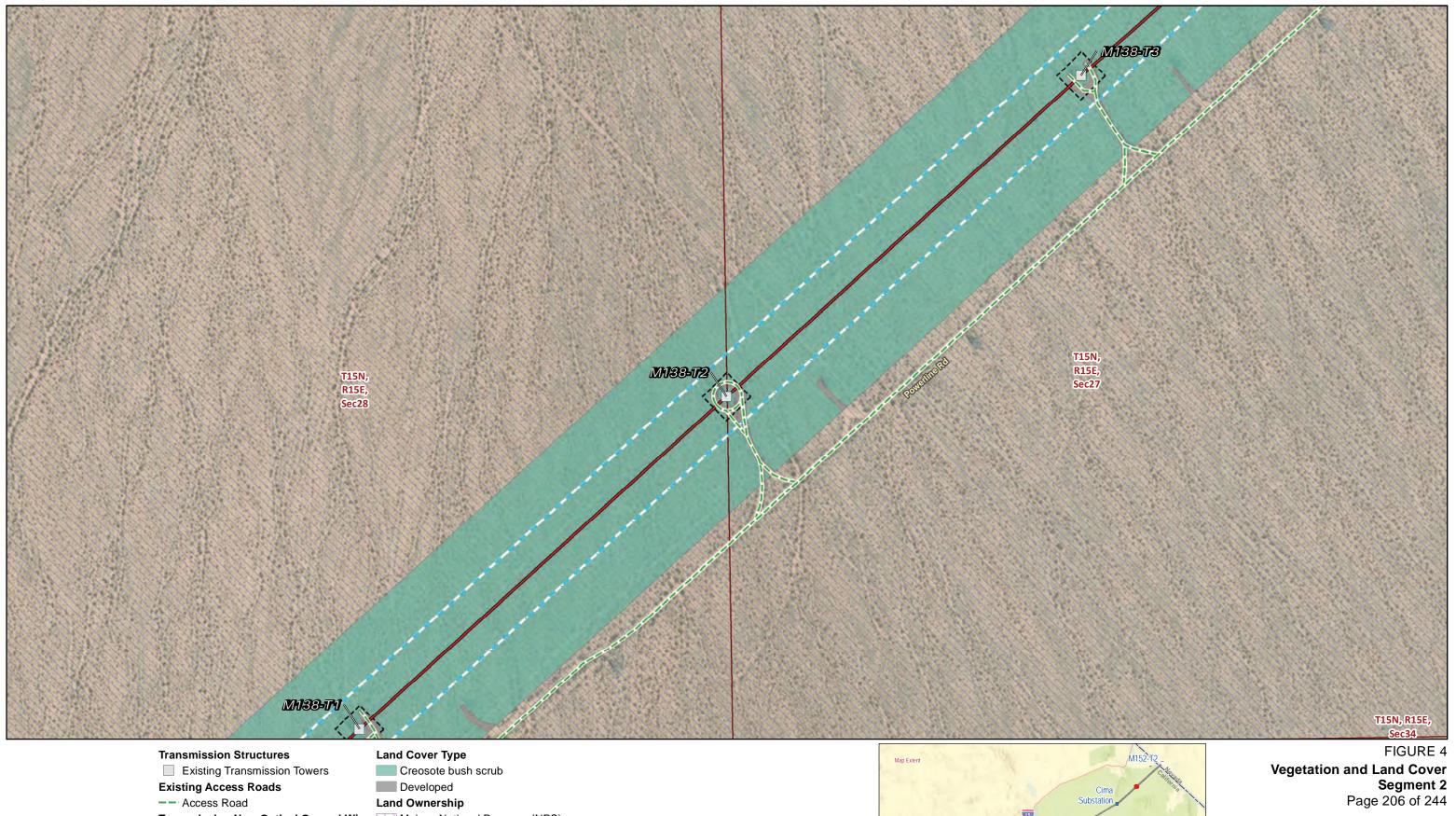
Right of Way

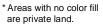
Land Cover Type

Transmission New Optical Ground Wire Creosote bush scrub Developed











Transmission New Optical Ground Wire Mojave National Preserve (NPS)

Overhead

Construction Areas

Structure Work Area

Right of Way

Public Land Survey System

Township, Range and Section







Source: SCE, BLM, CDFW, ESRI

Overhead

Construction Areas Structure Work Area

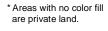
Right of Way

Public Land Survey System

Township, Range and Section









Transmission New Optical Ground Wire Land Ownership

Overhead

Construction Areas

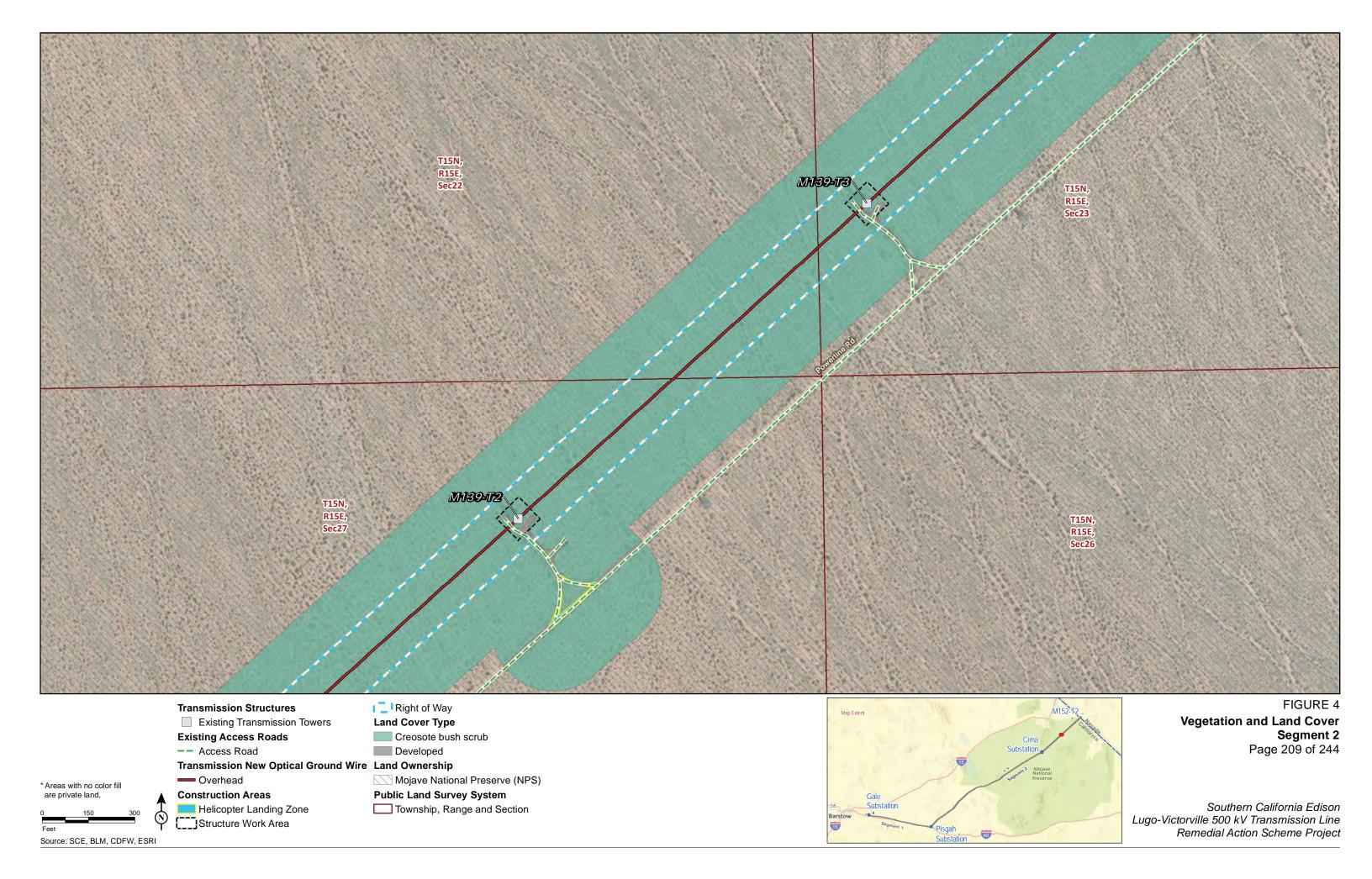
Helicopter Landing Zone ____Structure Work Area

Mojave National Preserve (NPS)

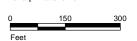
Public Land Survey System

Township, Range and Section









Source: SCE, BLM, CDFW, ESRI

Transmission New Optical Ground Wire Mojave National Preserve (NPS)

Overhead

Construction Areas

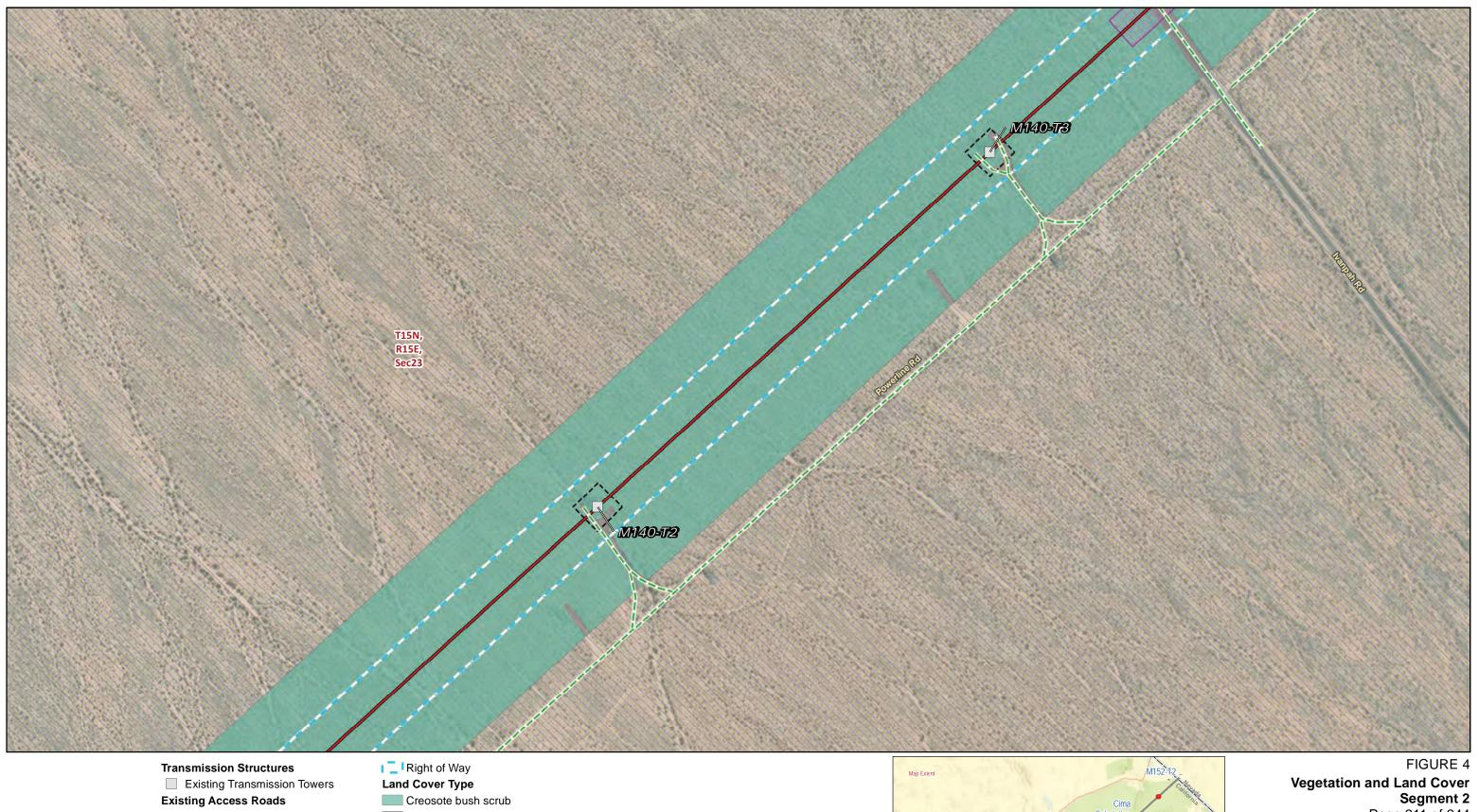
Structure Work Area

Right of Way

Public Land Survey System

Township, Range and Section







Source: SCE, BLM, CDFW, ESRI

-- Access Road

Transmission New Optical Ground Wire Land Ownership

Overhead

Construction Areas Suard Structure

Structure Work Area

Developed

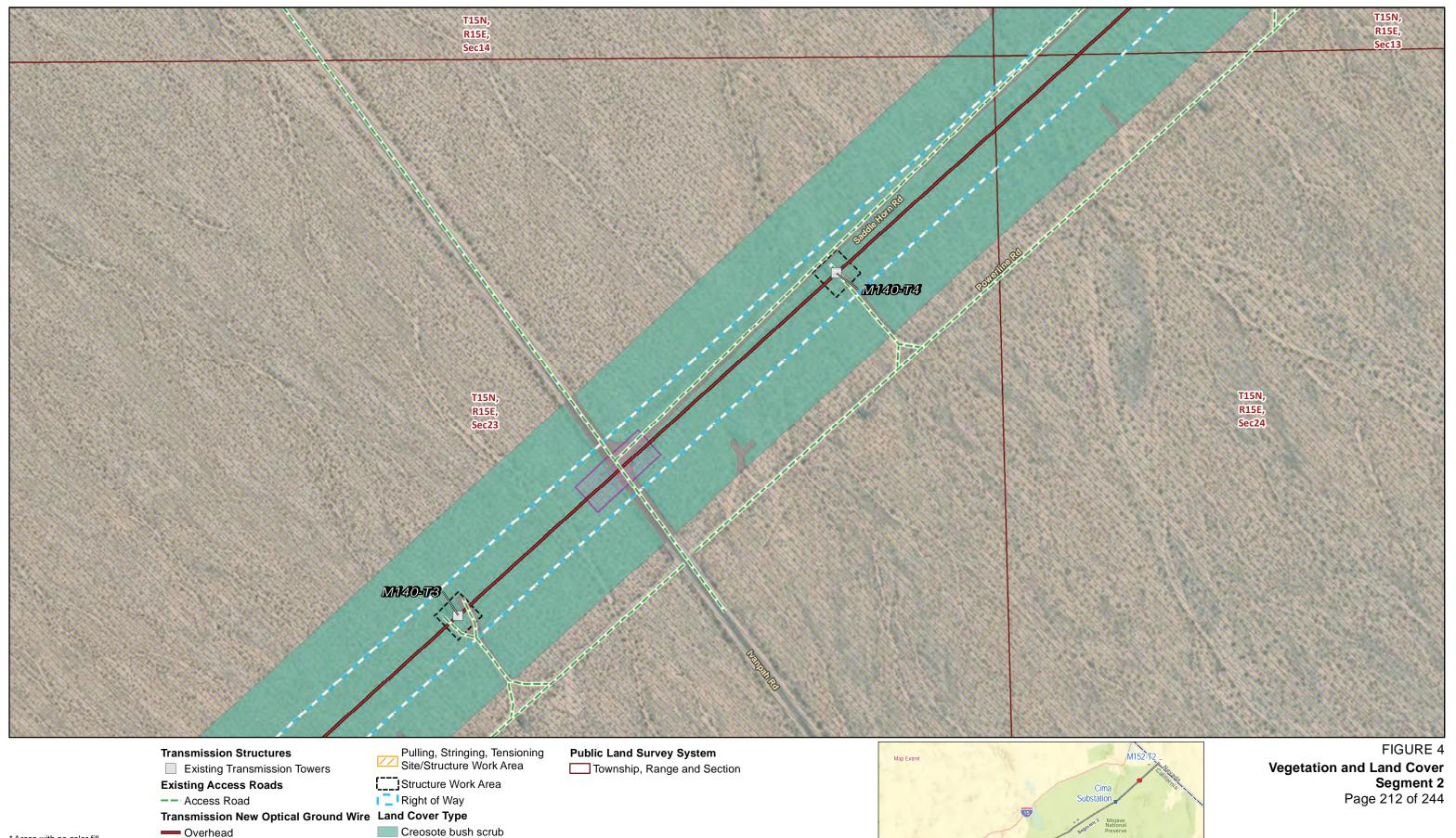
Mojave National Preserve (NPS)

Public Land Survey System

Township, Range and Section



Vegetation and Land Cover Segment 2 Page 211 of 244



Source: SCE, BLM, CDFW, ESRI

Construction Areas

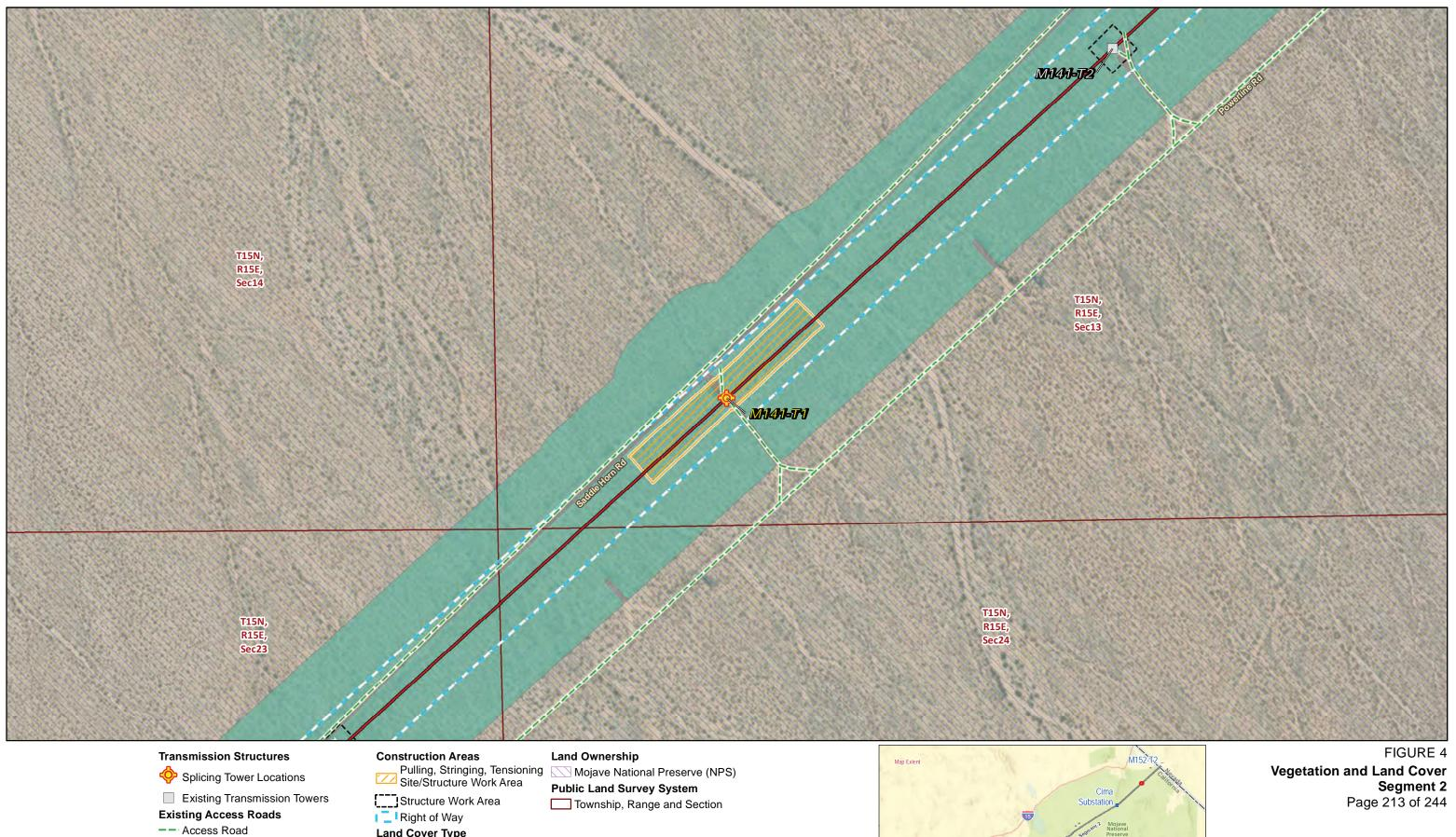
Cuard Structure

Creosote bush scrub Developed

Land Ownership

Mojave National Preserve (NPS)







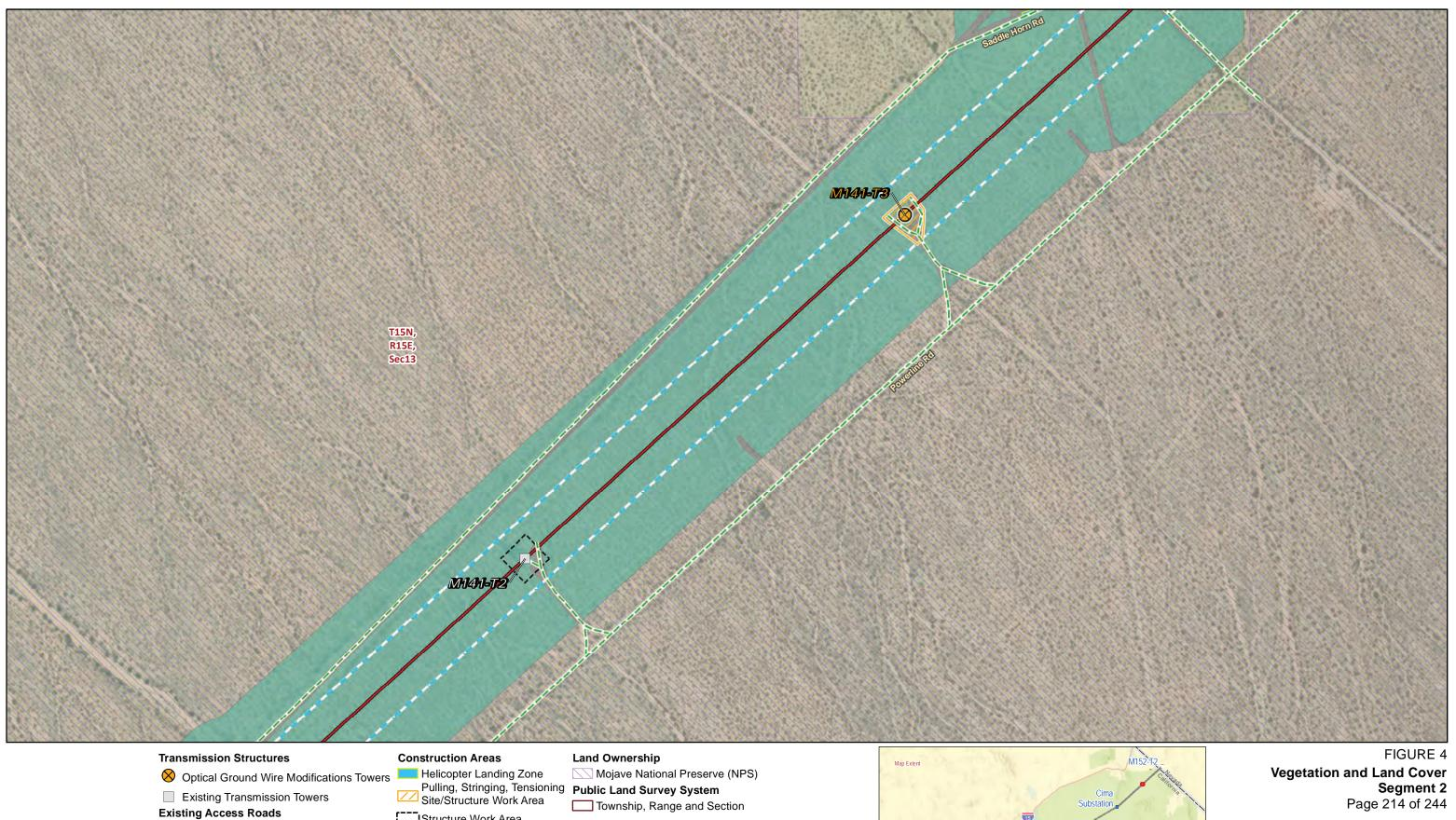
Source: SCE, BLM, CDFW, ESRI

Overhead

Land Cover Type

Transmission New Optical Ground Wire Creosote bush scrub Developed







Source: SCE, BLM, CDFW, ESRI

-- Access Road

Overhead

Transmission New Optical Ground Wire

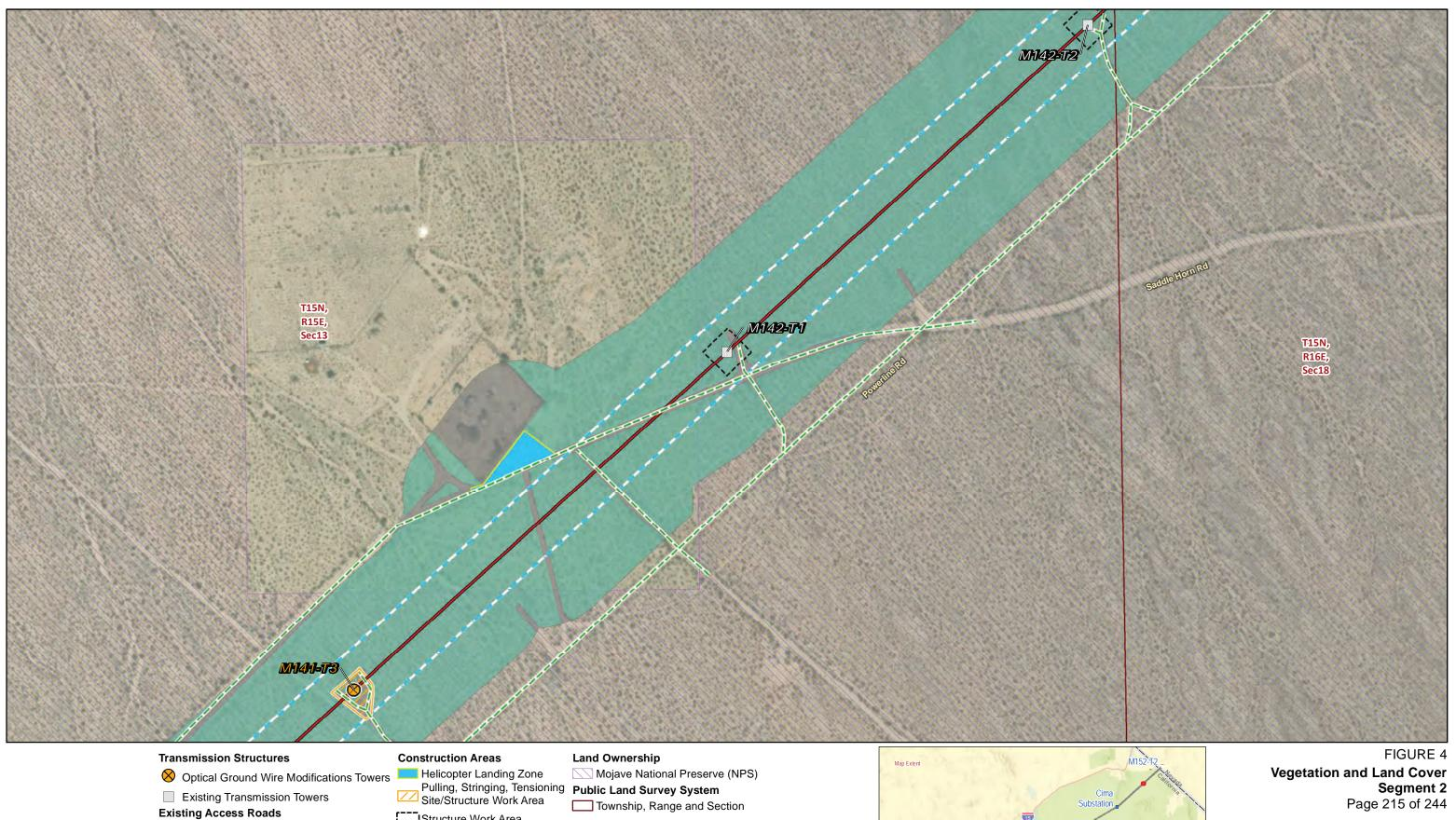
Structure Work Area

Right of Way

Land Cover Type

Creosote bush scrub Developed





* Areas with no color fill



-- Access Road

Overhead

Transmission New Optical Ground Wire

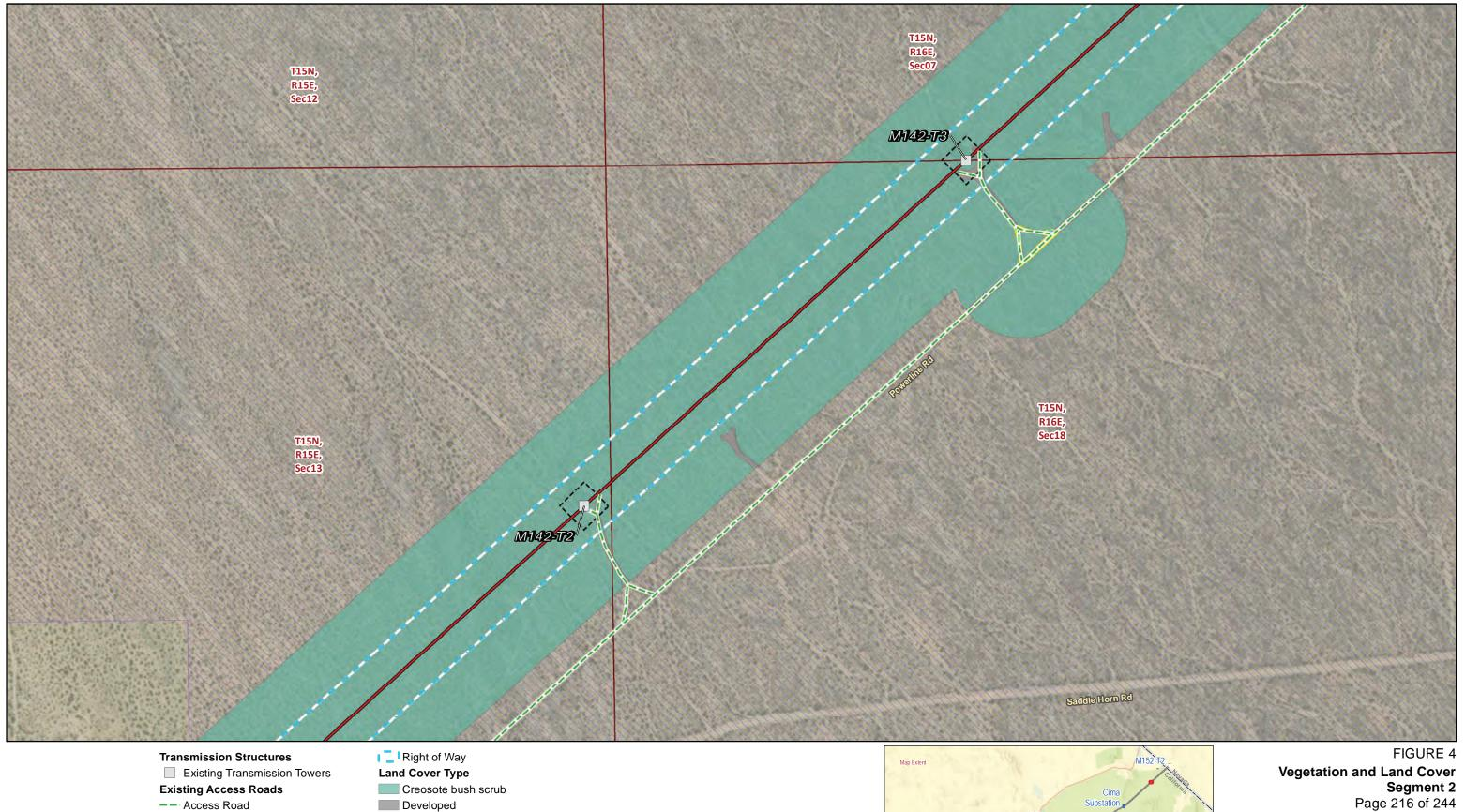
Structure Work Area

Right of Way

Land Cover Type

Creosote bush scrub Developed





* Areas with no color fill



Transmission New Optical Ground Wire Land Ownership

Overhead

Construction Areas

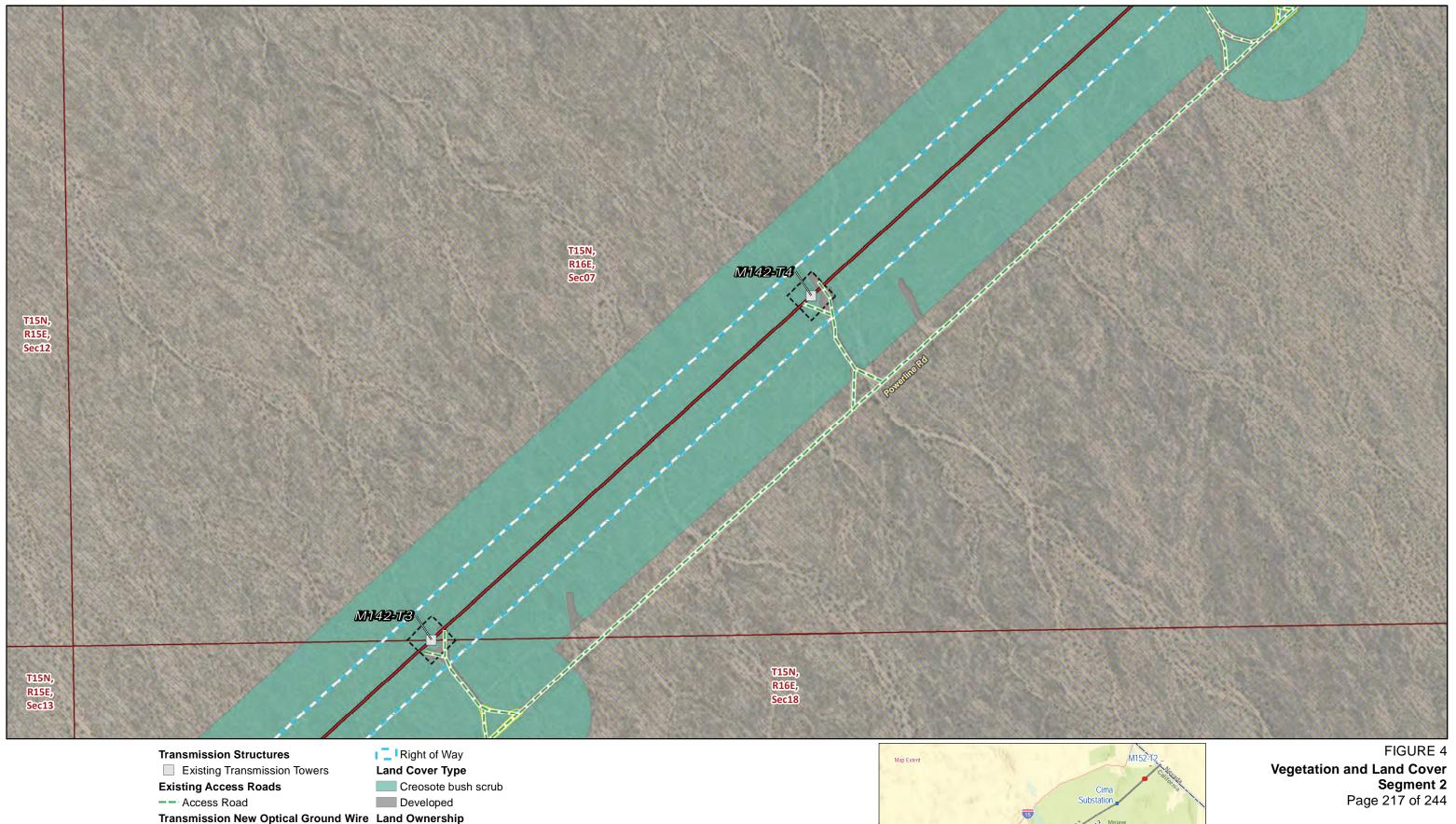
Helicopter Landing Zone Structure Work Area

Mojave National Preserve (NPS)

Public Land Survey System

Township, Range and Section







Source: SCE, BLM, CDFW, ESRI

Overhead

Construction Areas

____Structure Work Area

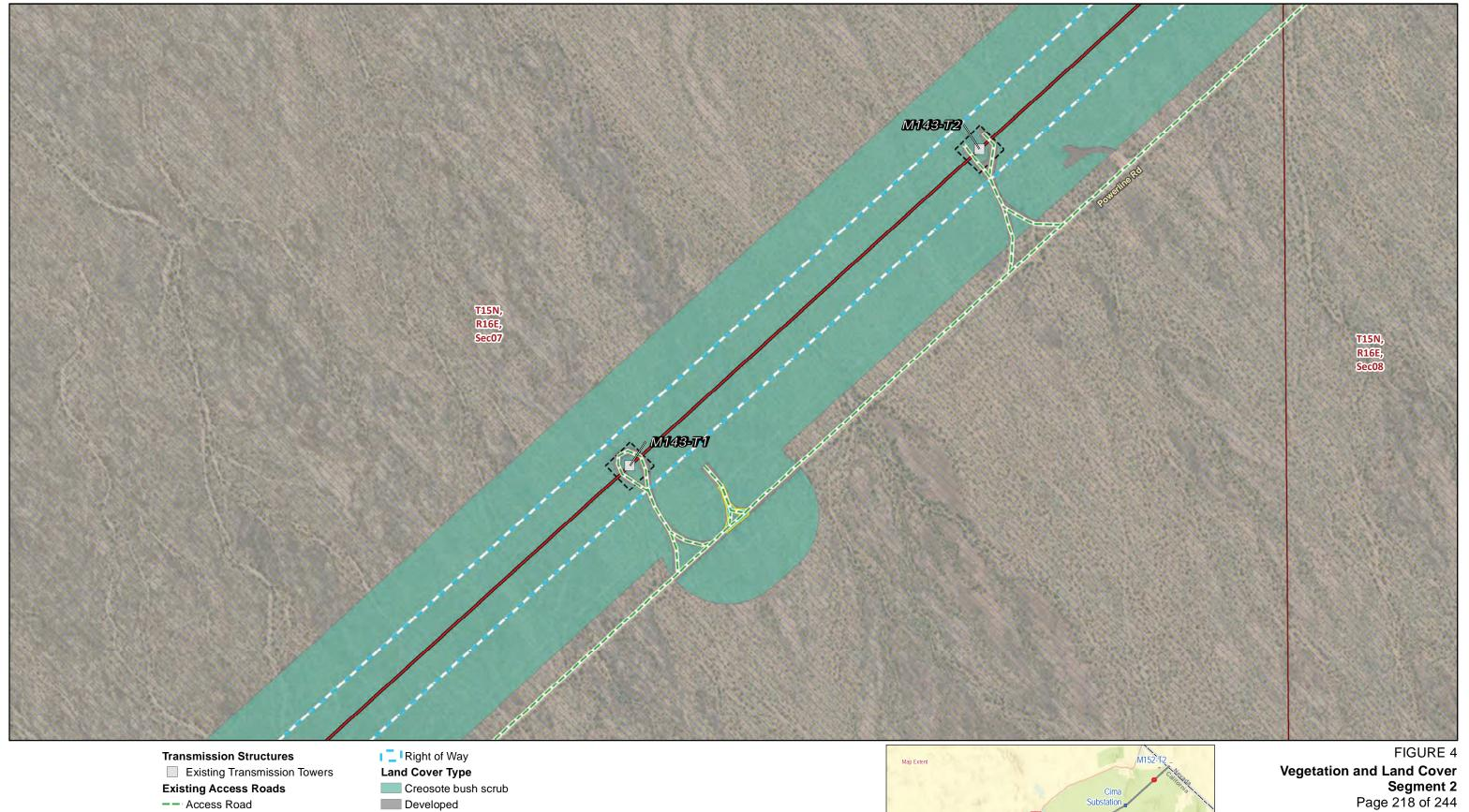
Helicopter Landing Zone

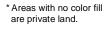
Mojave National Preserve (NPS)

Public Land Survey System

Township, Range and Section









Construction Areas

Overhead

Helicopter Landing Zone ____Structure Work Area

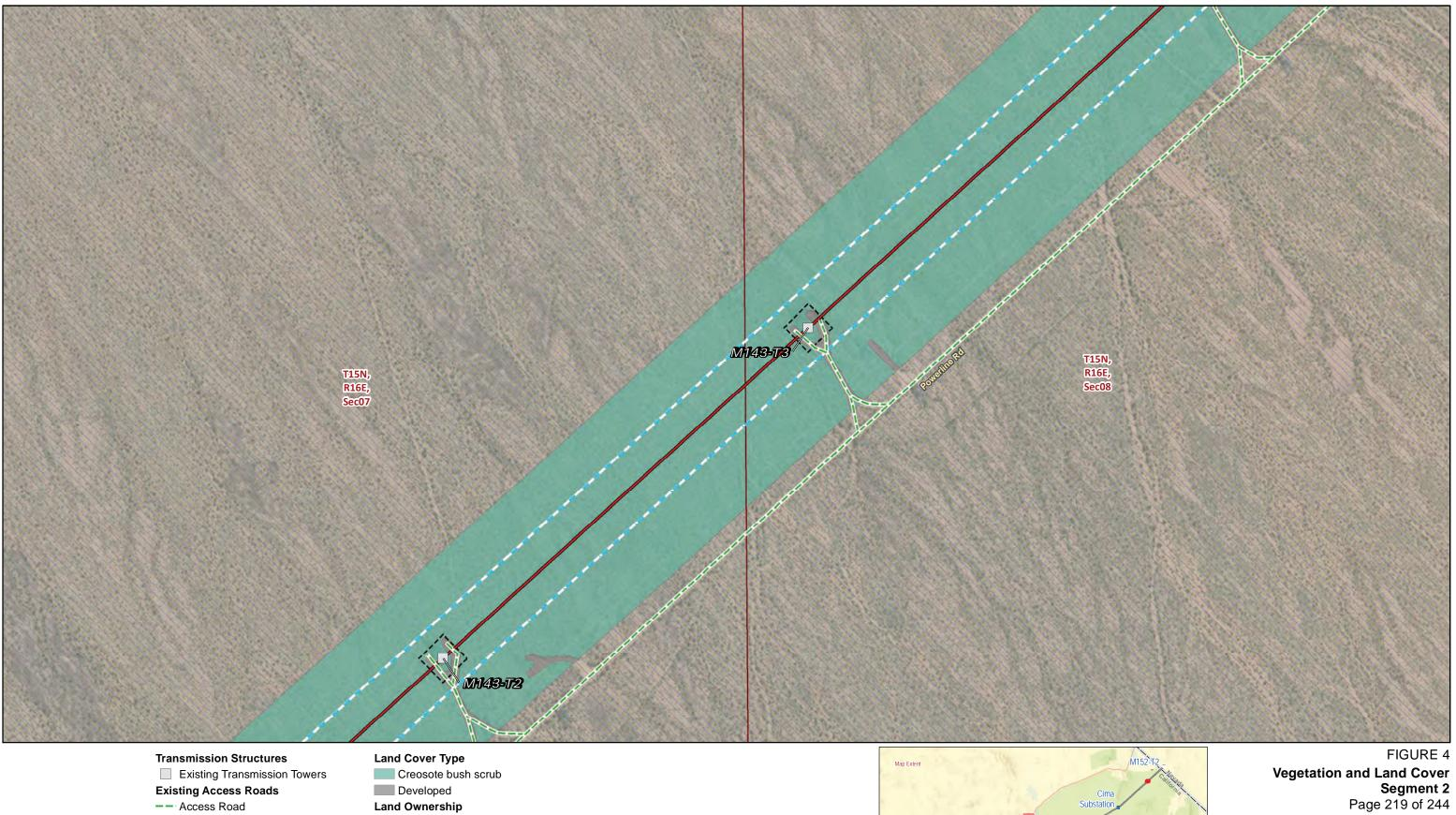
Transmission New Optical Ground Wire Land Ownership

Mojave National Preserve (NPS)

Public Land Survey System

Township, Range and Section







Source: SCE, BLM, CDFW, ESRI

Transmission New Optical Ground Wire Mojave National Preserve (NPS)

Overhead

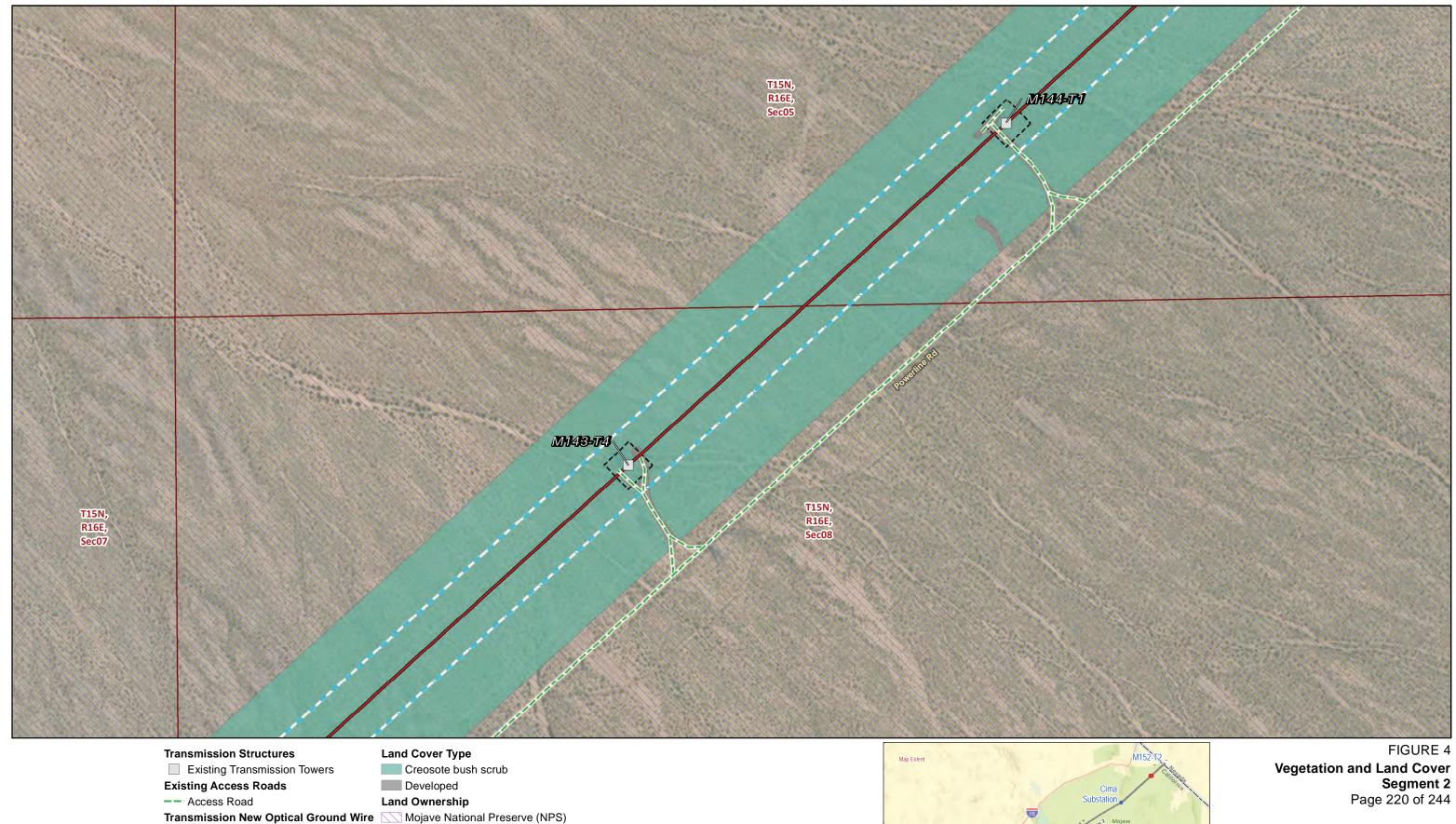
Construction Areas Structure Work Area

Right of Way

Public Land Survey System

Township, Range and Section







Source: SCE, BLM, CDFW, ESRI

Overhead

Right of Way

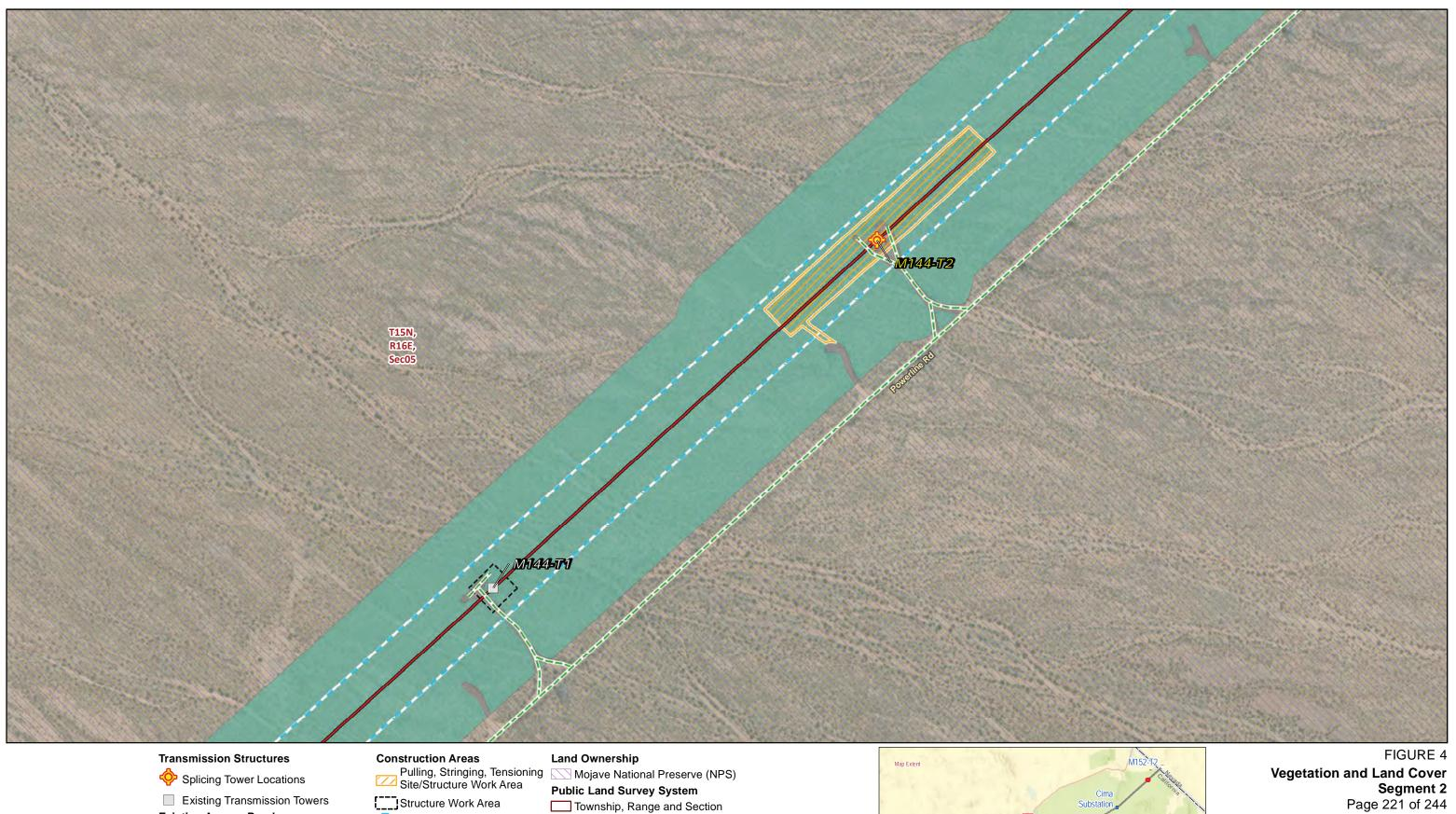
Construction Areas

Structure Work Area

Public Land Survey System

Township, Range and Section





* Areas with no color fill



Existing Access Roads

-- Access Road

Overhead

Right of Way

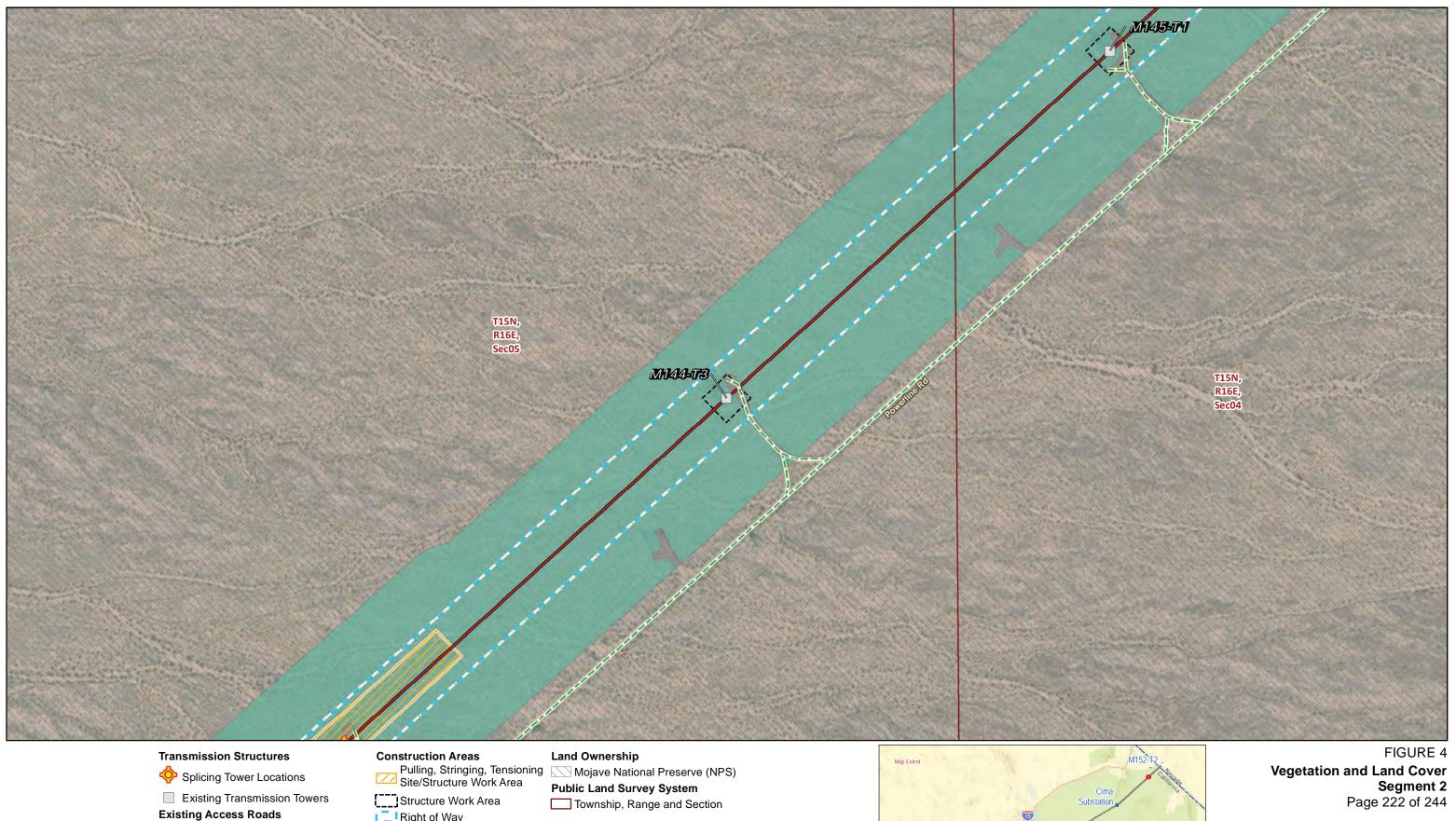
Land Cover Type

Developed

Transmission New Optical Ground Wire Creosote bush scrub

Township, Range and Section





Source: SCE, BLM, CDFW, ESRI

Overhead

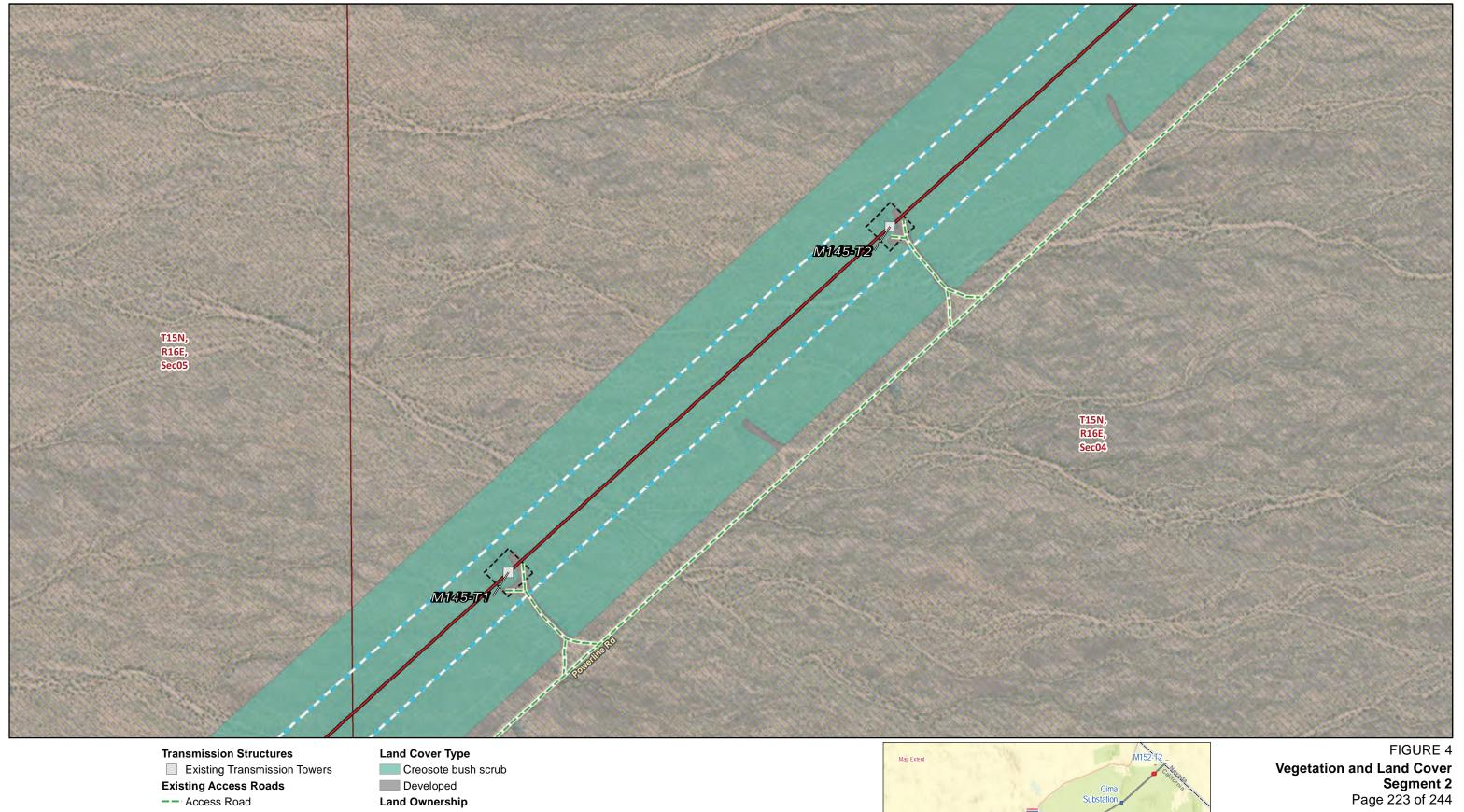
-- Access Road

Right of Way

Land Cover Type

Transmission New Optical Ground Wire Creosote bush scrub Developed







Source: SCE, BLM, CDFW, ESRI

Overhead

Construction Areas

Right of Way

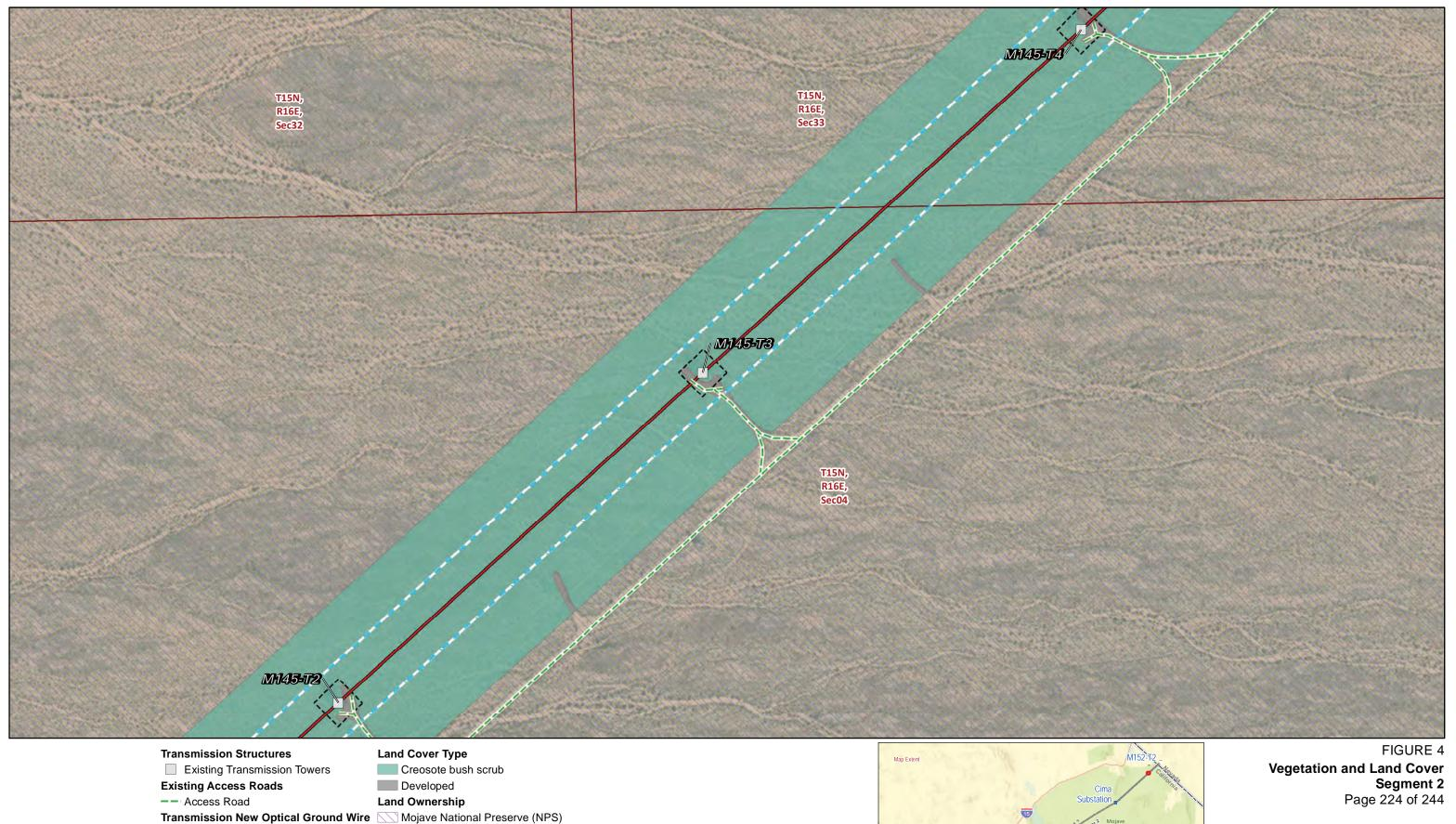
Structure Work Area

Transmission New Optical Ground Wire Mojave National Preserve (NPS)

Public Land Survey System

Township, Range and Section





Source: SCE, BLM, CDFW, ESRI

Overhead

Construction Areas

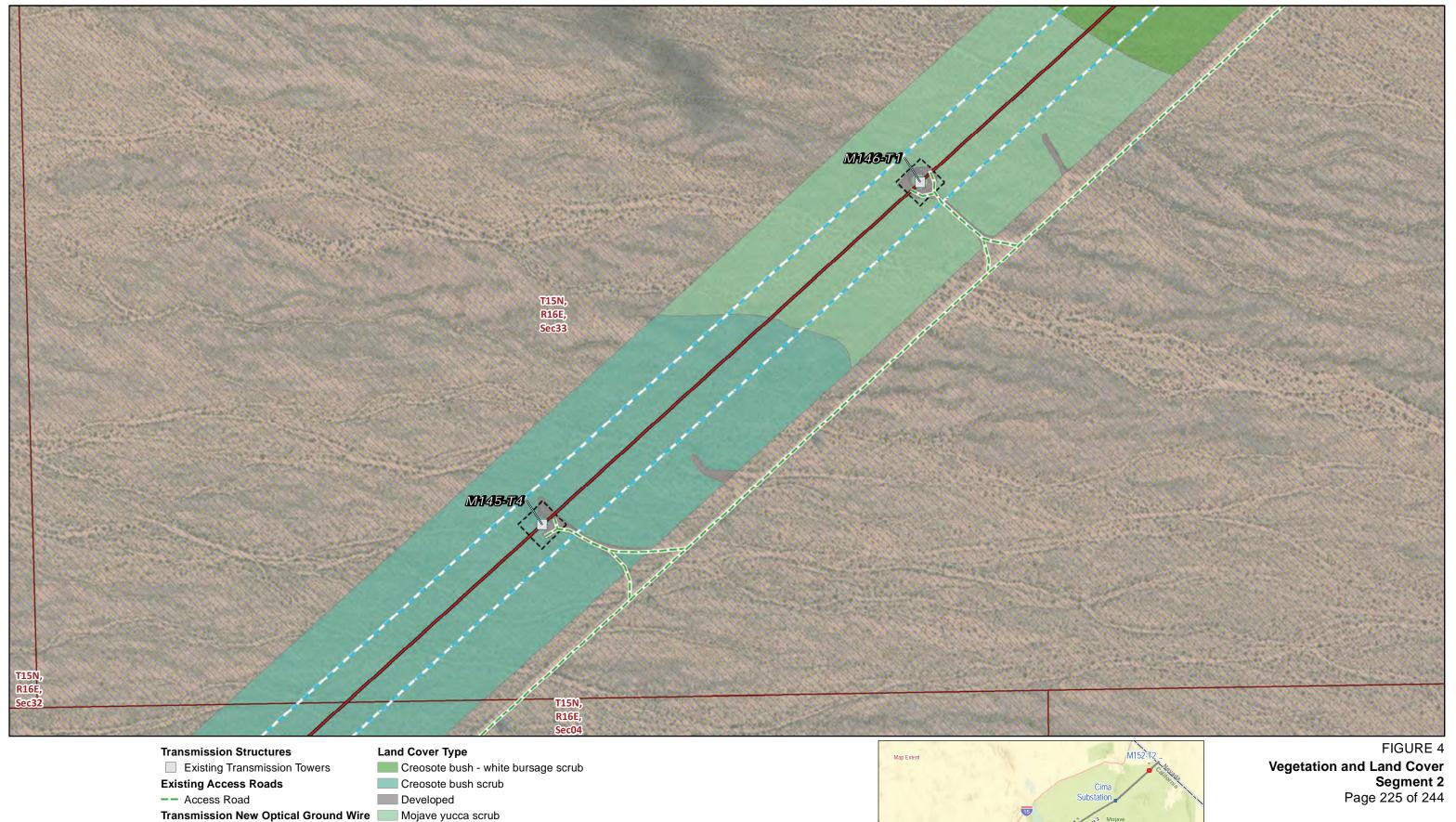
Right of Way

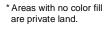
Structure Work Area


Public Land Survey System

Township, Range and Section









Overhead

Construction Areas

Right of Way

___Structure Work Area

Source: SCE, BLM, CDFW, ESRI

Land Ownership

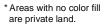
Mojave National Preserve (NPS)

Public Land Survey System

Township, Range and Section









-- Access Road

Transmission New Optical Ground Wire Land Ownership

Overhead

Construction Areas

Structure Work Area

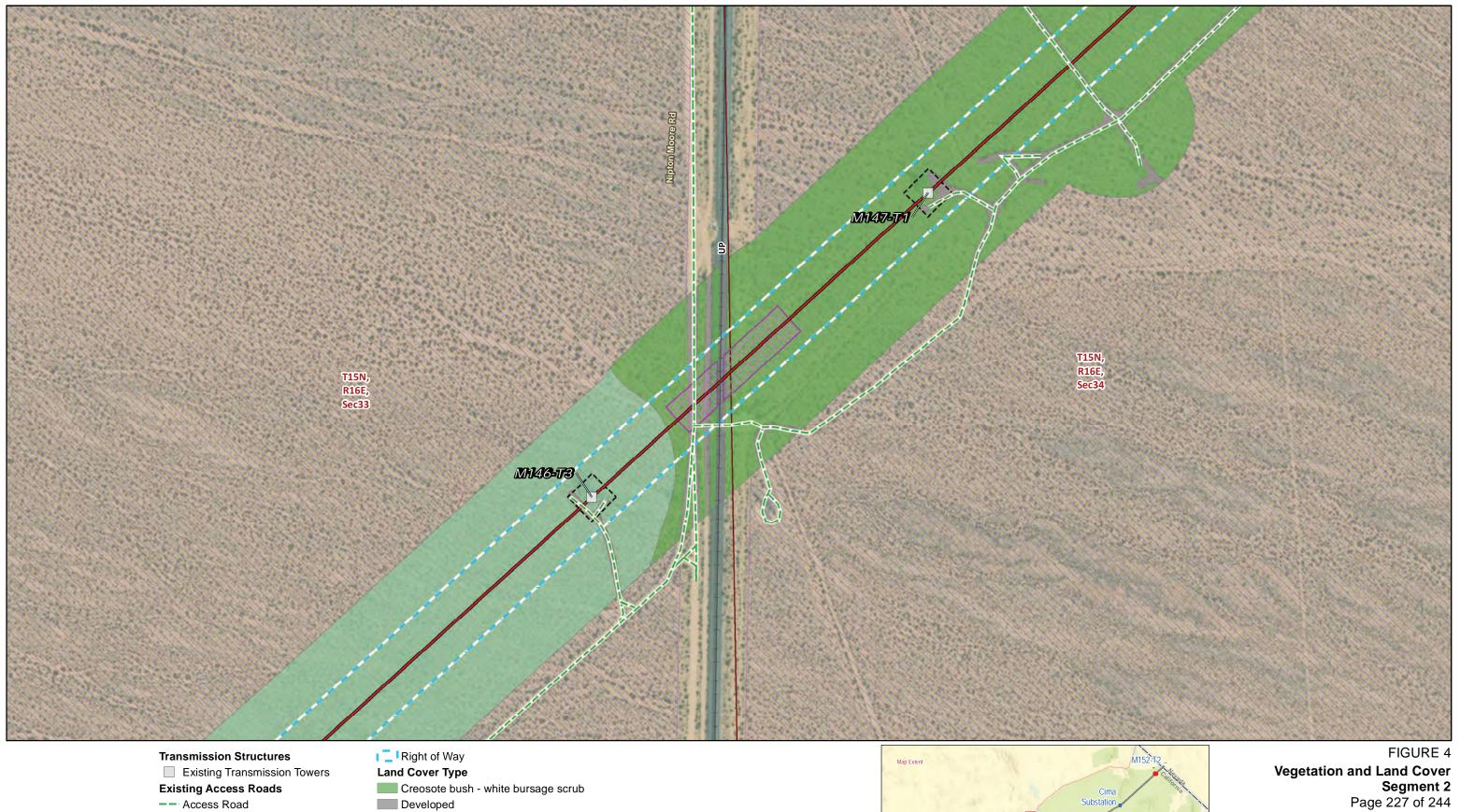
Right of Way

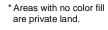
Mojave National Preserve (NPS)

Public Land Survey System

Township, Range and Section









Transmission New Optical Ground Wire Mojave yucca scrub

Overhead

Suard Structure

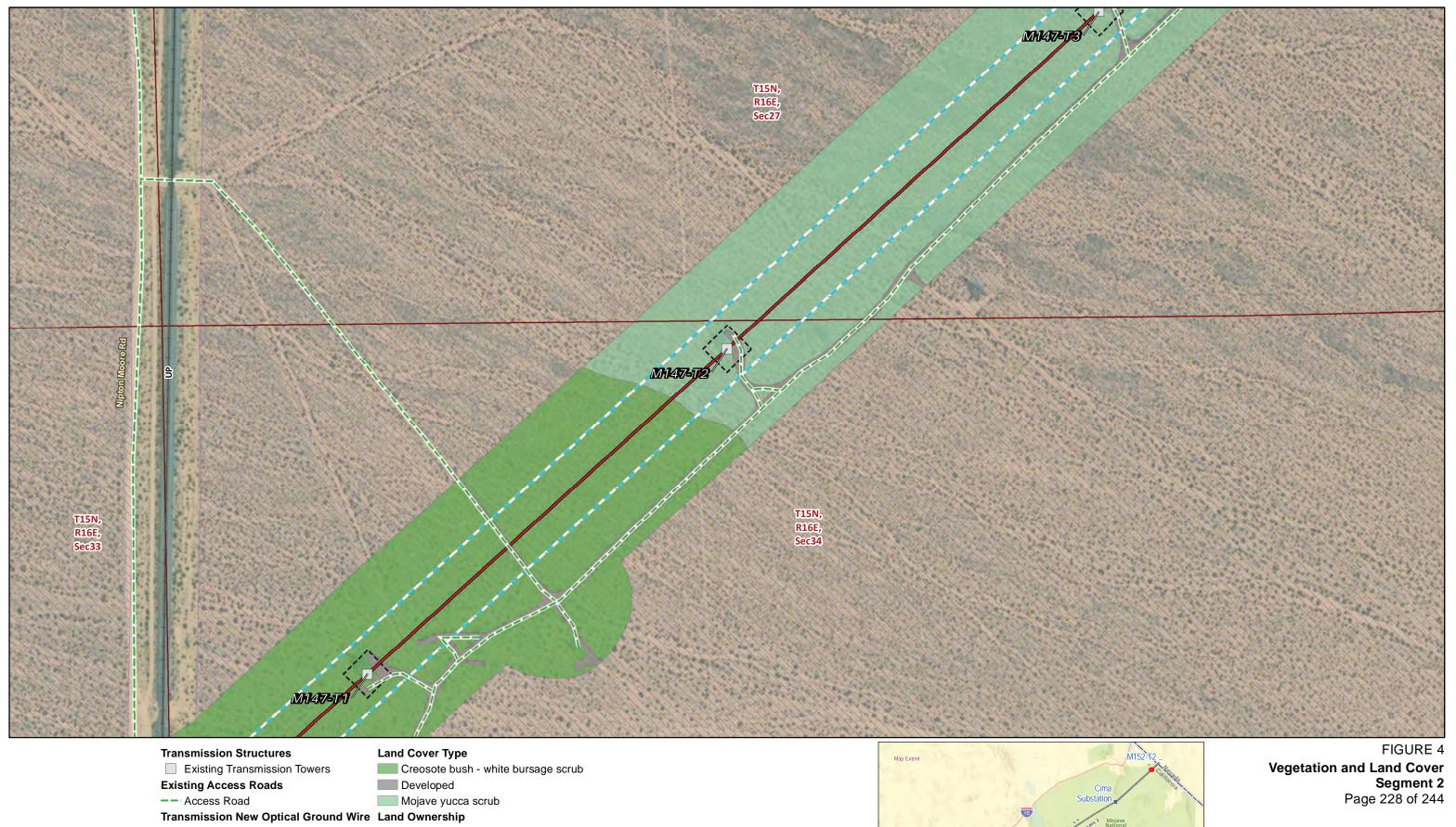
____Structure Work Area

Land Ownership Construction Areas Mojave National Preserve (NPS)

Public Land Survey System

Township, Range and Section





Source: SCE, BLM, CDFW, ESRI

Overhead

Construction Areas ___Structure Work Area

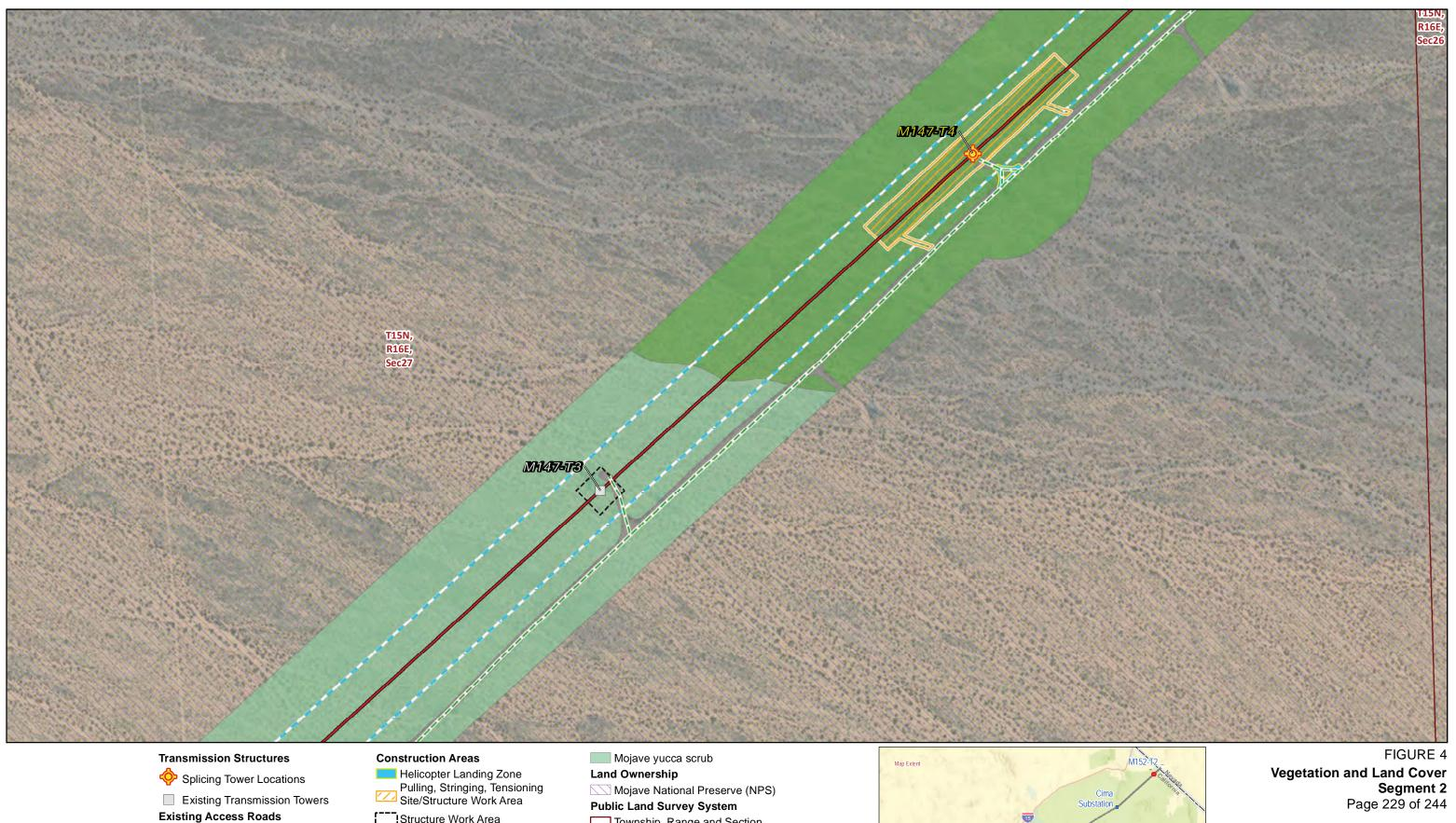
Right of Way

Mojave National Preserve (NPS)

Public Land Survey System

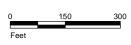
Township, Range and Section





Township, Range and Section

* Areas with no color fill



Source: SCE, BLM, CDFW, ESRI

-- Access Road

Overhead

Structure Work Area

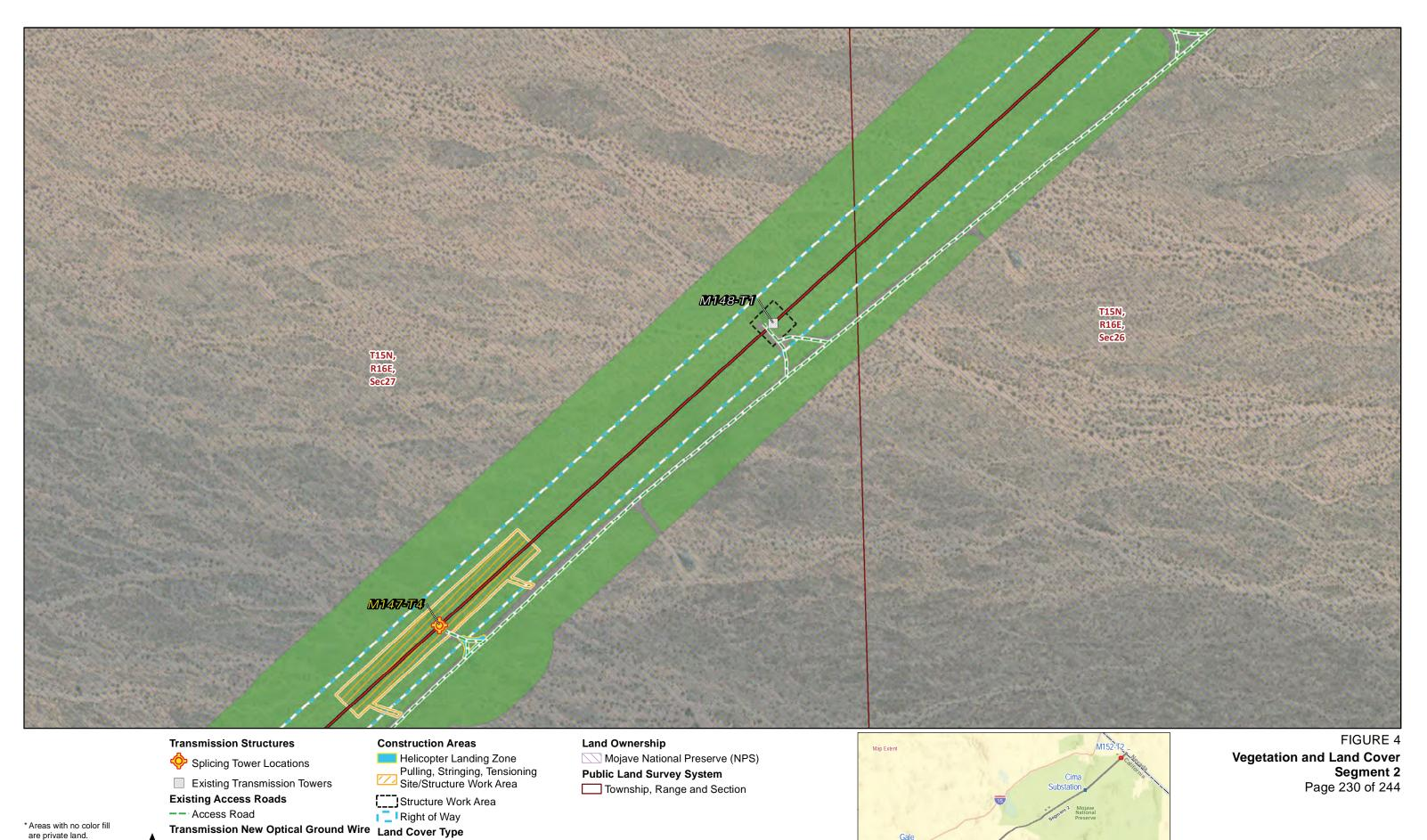
Right of Way Transmission New Optical Ground Wire Land Cover Type

Creosote bush - white bursage scrub

Developed







Southern California Edison

Remedial Action Scheme Project

Lugo-Victorville 500 kV Transmission Line

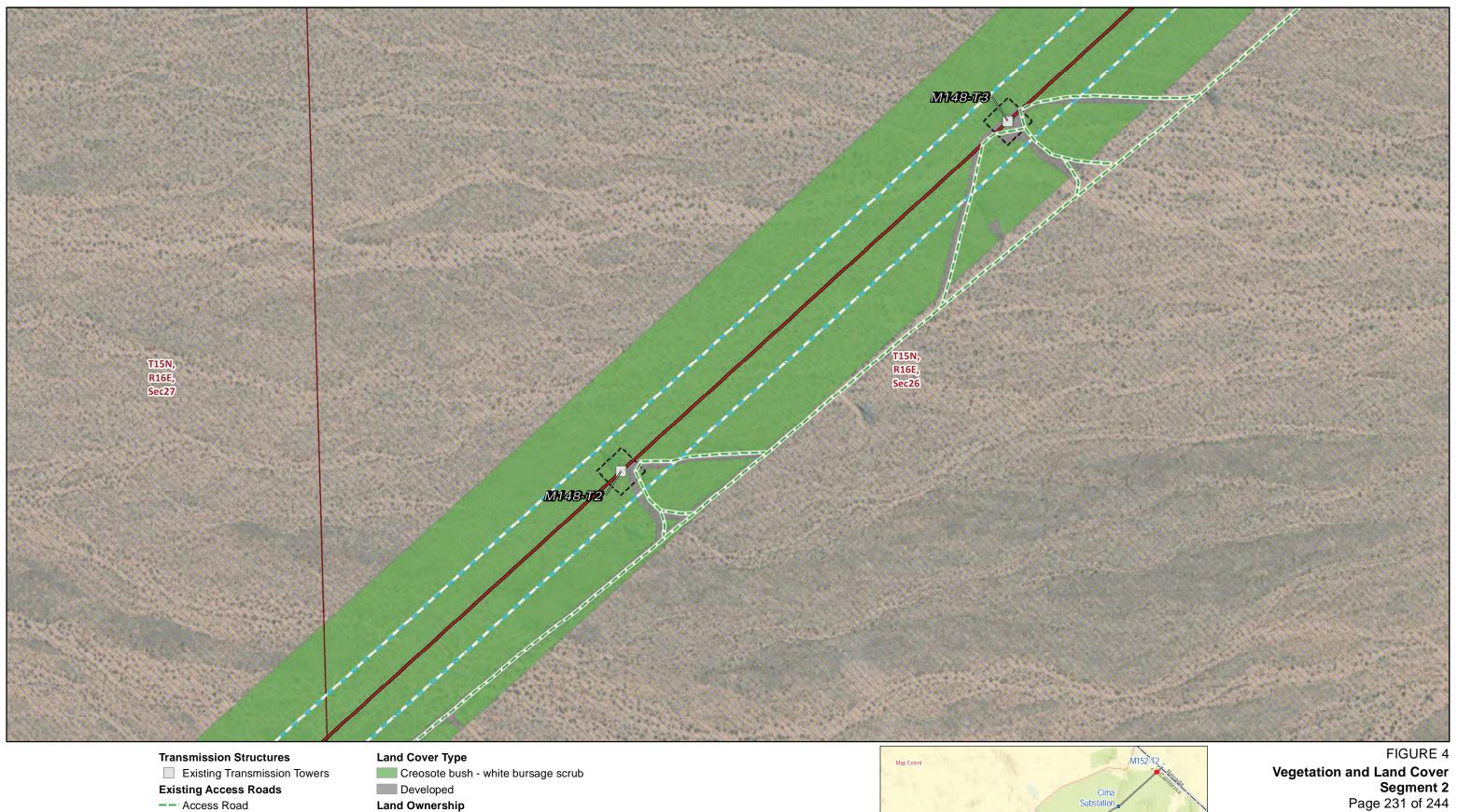
* Areas with no color fill

Source: SCE, BLM, CDFW, ESRI


Overhead

Creosote bush - white bursage scrub

Developed



* Areas with no color fill are private land.



Source: SCE, BLM, CDFW, ESRI

Overhead

Construction Areas

Right of Way

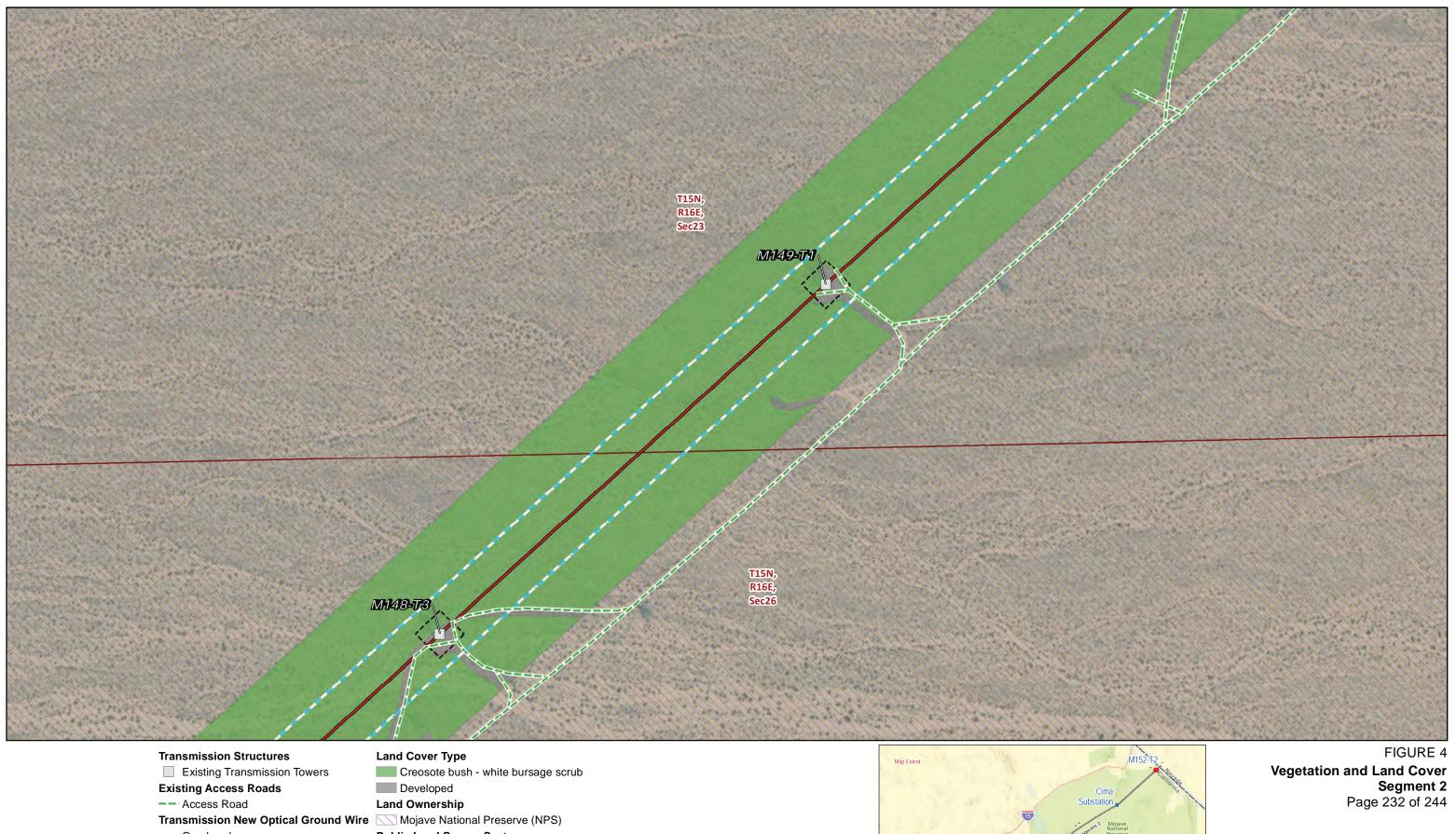
Structure Work Area

Transmission New Optical Ground Wire Mojave National Preserve (NPS)


Public Land Survey System

Township, Range and Section





* Areas with no color fill



Overhead

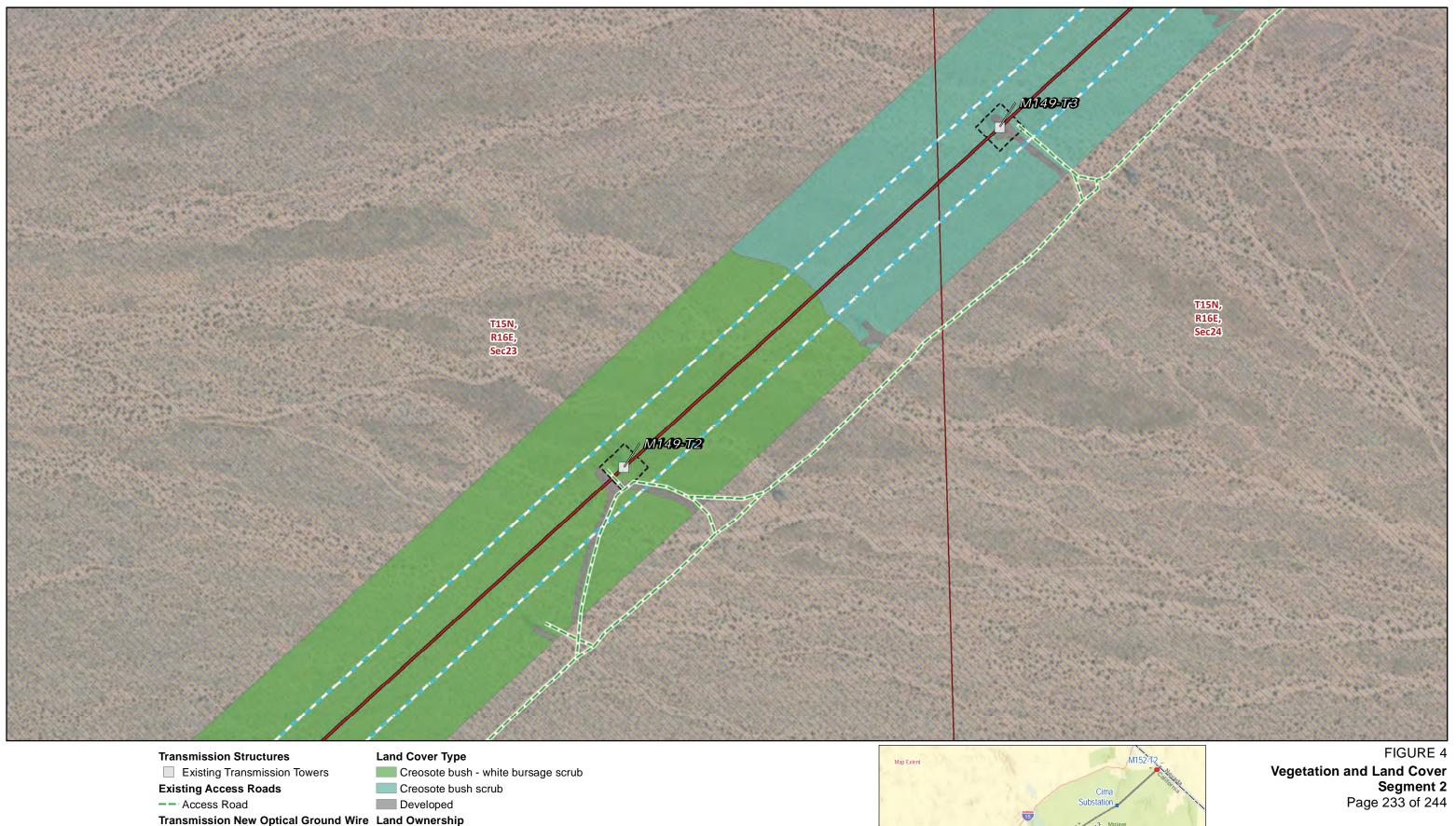
Construction Areas Structure Work Area

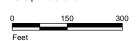
Right of Way

Public Land Survey System

Township, Range and Section







Source: SCE, BLM, CDFW, ESRI

Overhead

Construction Areas

Structure Work Area

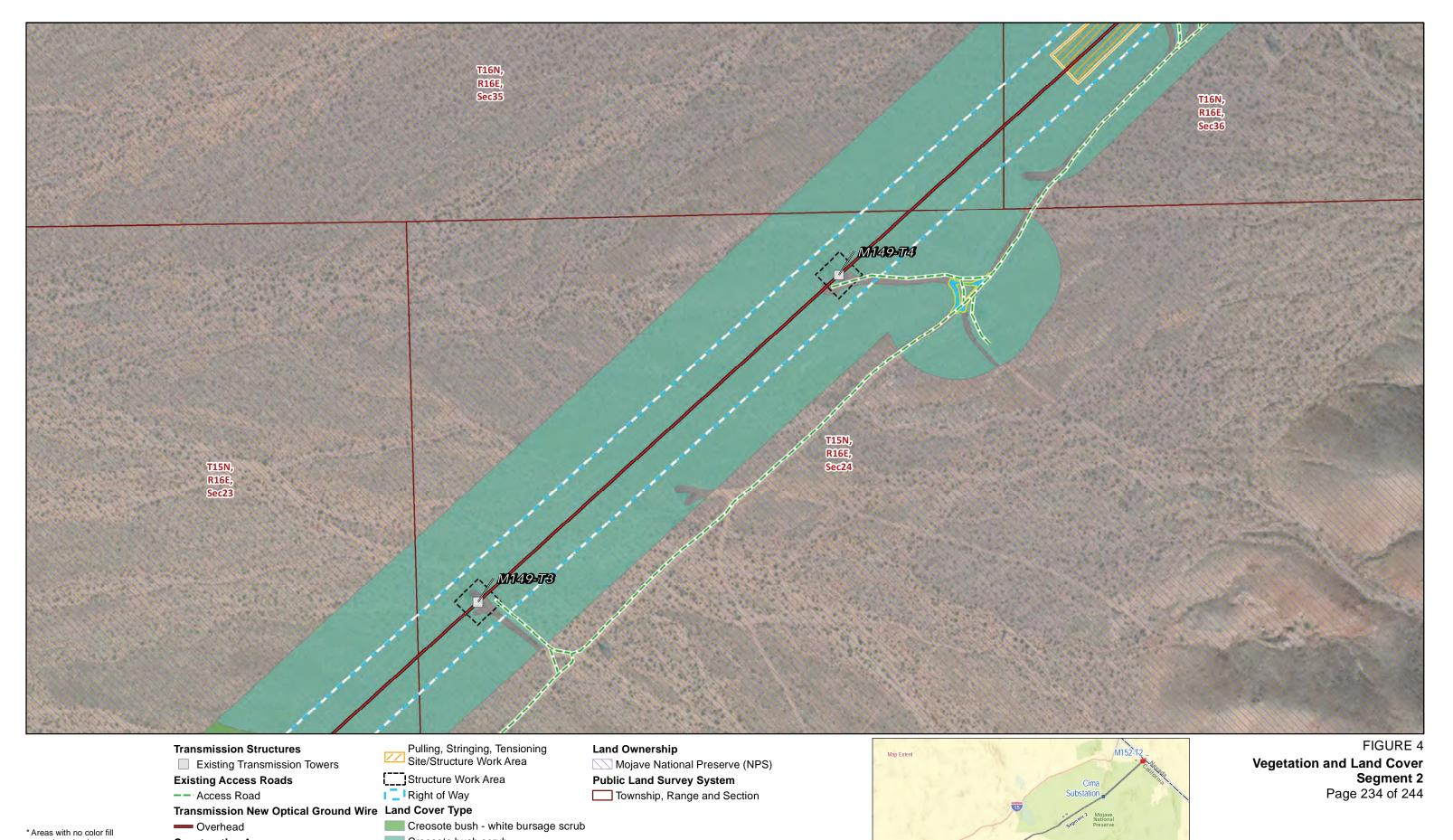
Right of Way

Mojave National Preserve (NPS)

Public Land Survey System

Township, Range and Section





are private land.

Outside Indian Substation

Feet Source: SCE, BLM, CDFW, ESRI

Source: SCE, BLM, CDFW, ESRI

Creosote bush scrub

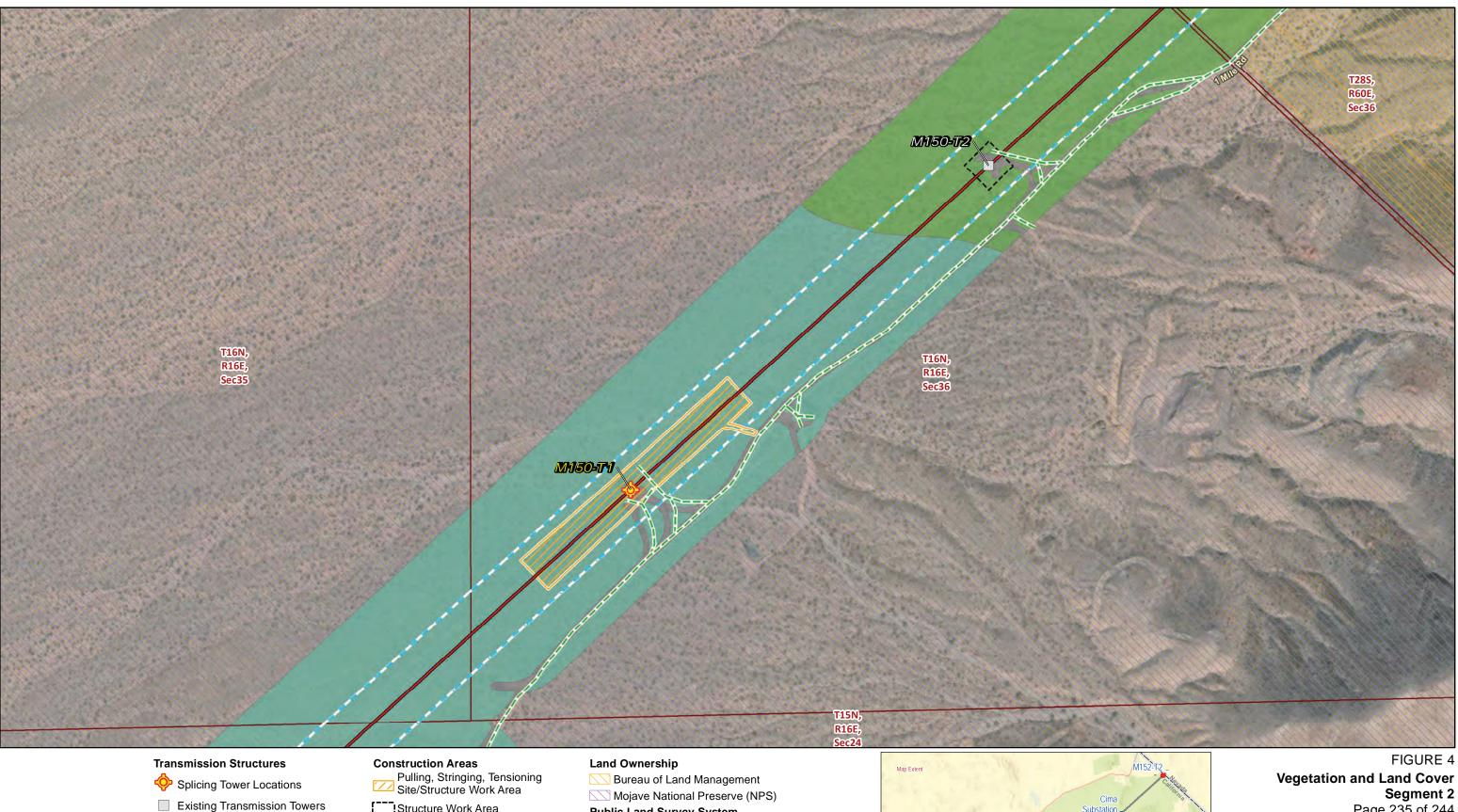
Developed

Creosote bush scrub

Developed

Lugo-Victorville 500 kV Transmission Line

Remedial Action Scheme Project





Source: SCE, BLM, CDFW, ESRI

Existing Access Roads

-- Access Road

Overhead

Structure Work Area

Right of Way

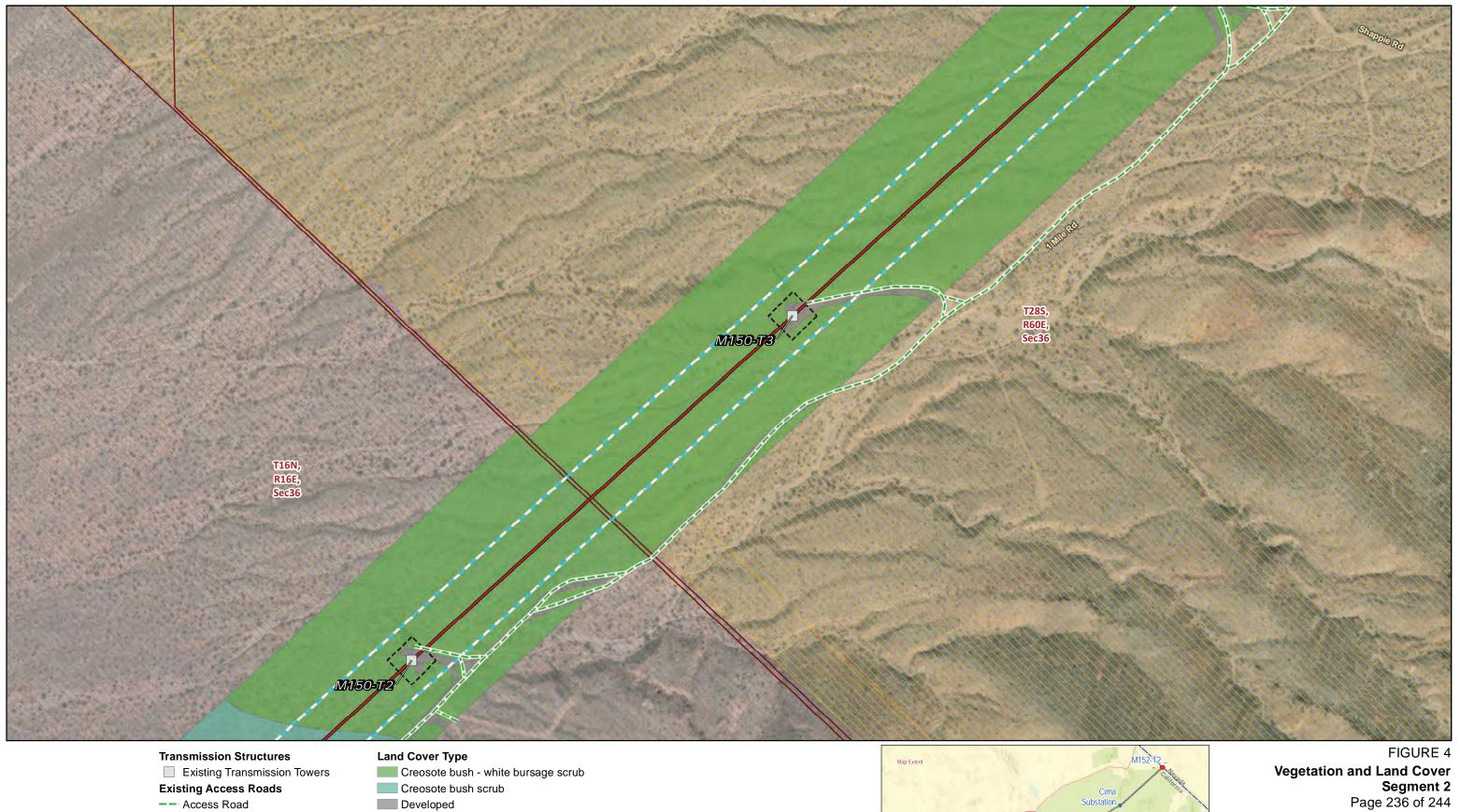
- Land Cover Type
- Transmission New Optical Ground Wire Creosote bush white bursage scrub
 - Creosote bush scrub Developed

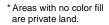
Public Land Survey System

Township, Range and Section



Segment 2 Page 235 of 244







-- Access Road

Transmission New Optical Ground Wire Land Ownership

Overhead

Right of Way

Structure Work Area

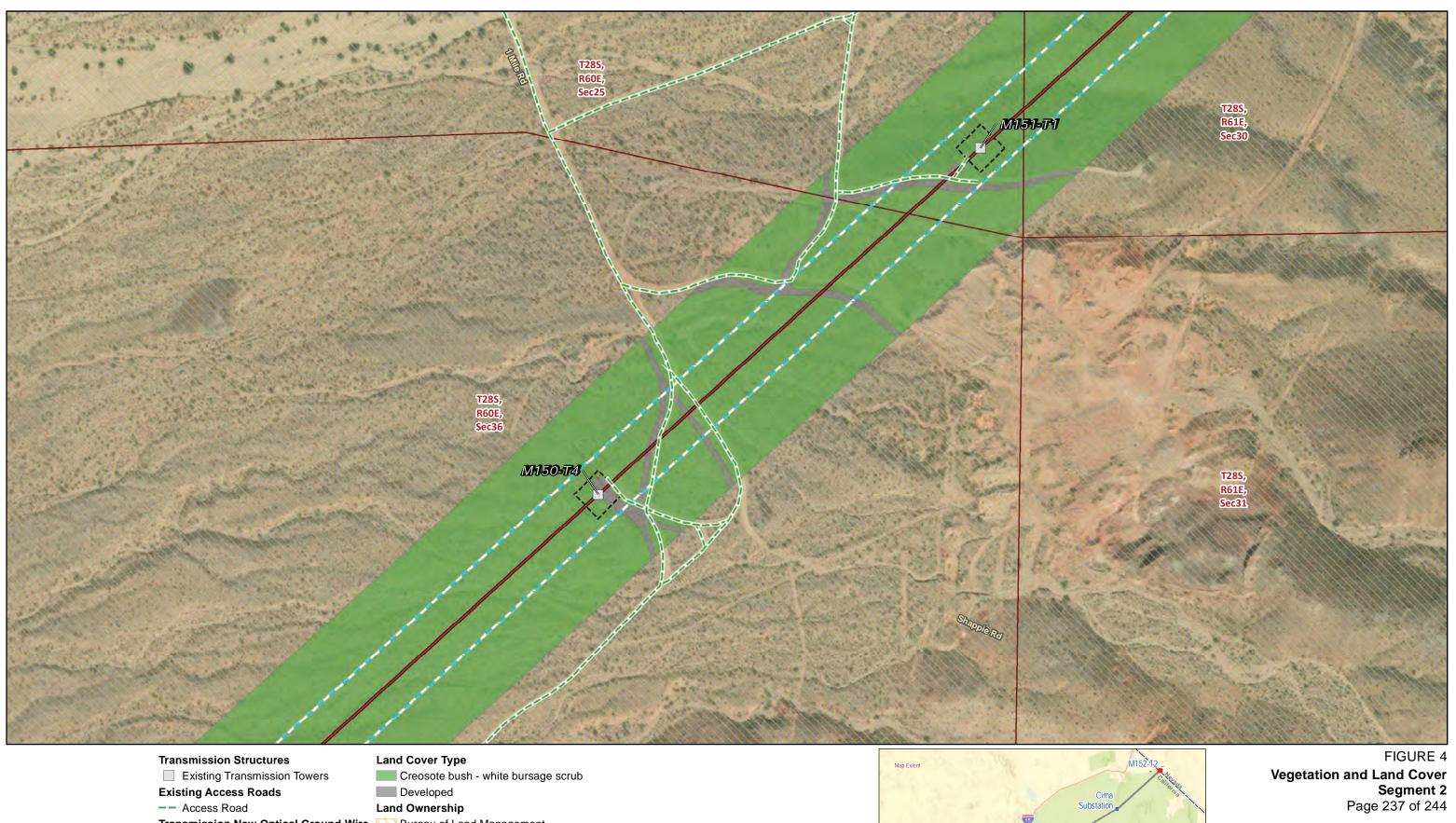
Bureau of Land Management

Construction Areas Mojave National Preserve (NPS)

Public Land Survey System

Township, Range and Section







Source: SCE, BLM, CDFW, ESRI

Transmission New Optical Ground Wire

Overhead

Construction Areas

Structure Work Area

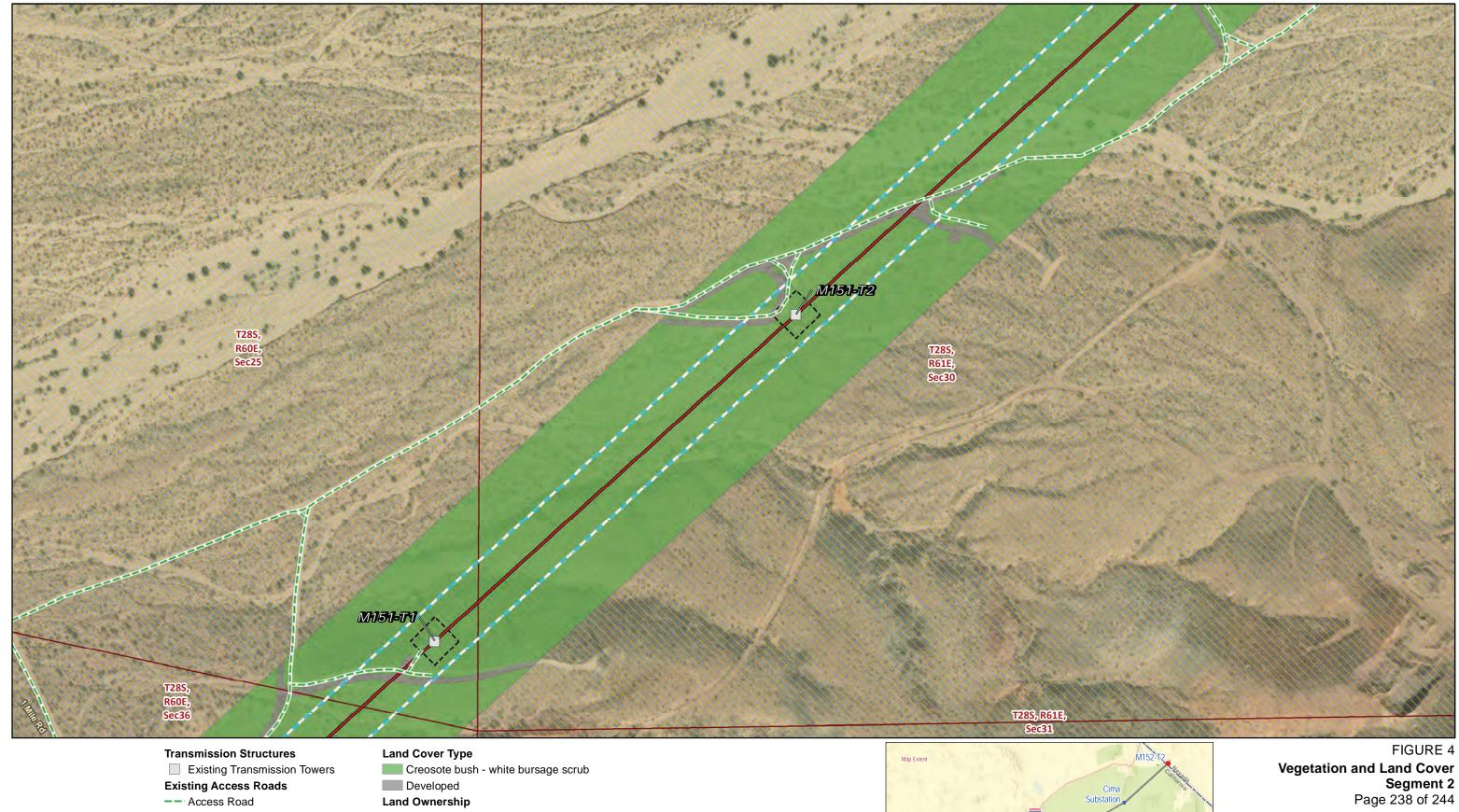
Right of Way

Bureau of Land Management

Public Land Survey System

Township, Range and Section







Source: SCE, BLM, CDFW, ESRI

Transmission New Optical Ground Wire Bureau of Land Management

Overhead

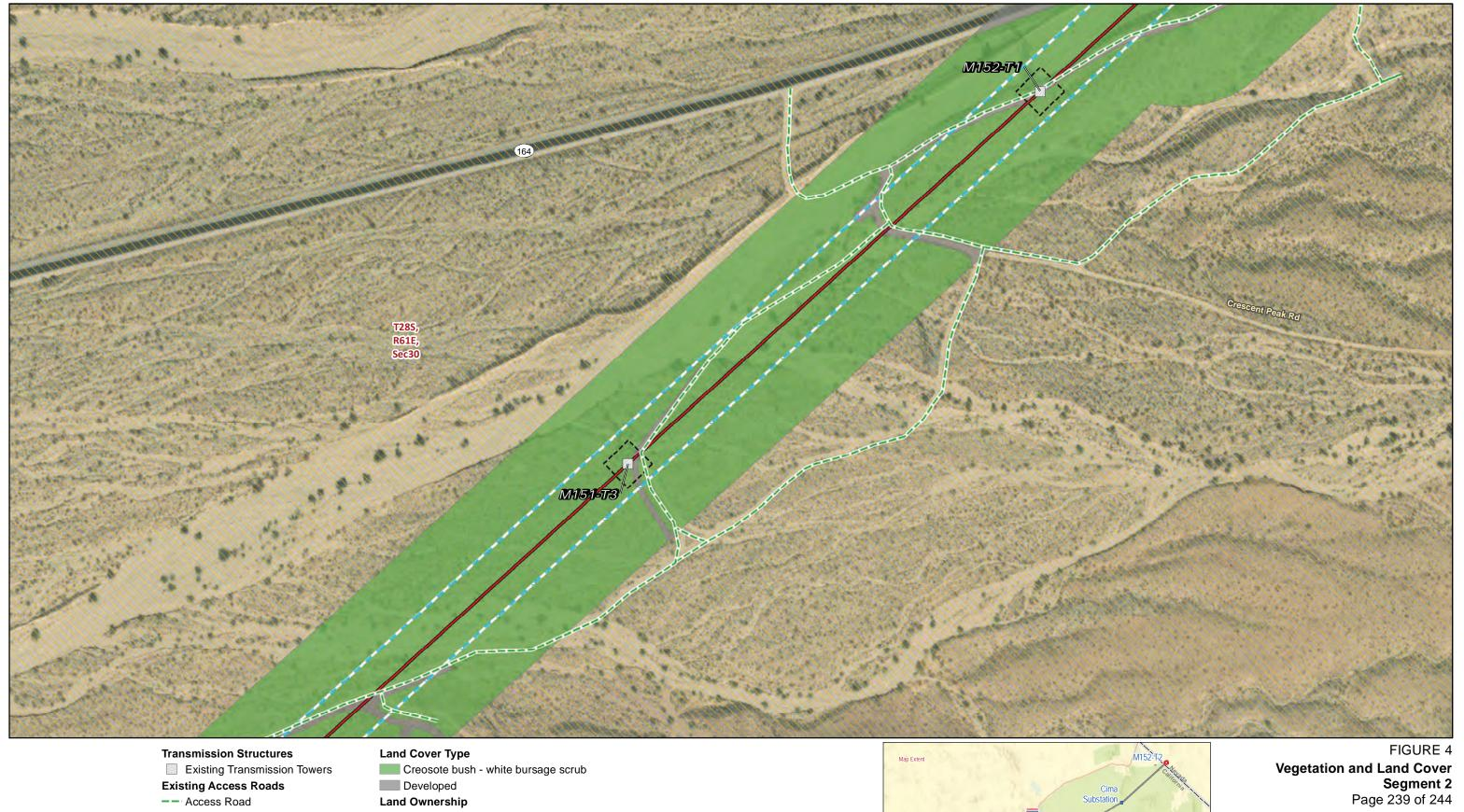
Construction Areas Structure Work Area

Right of Way


Public Land Survey System

Township, Range and Section





* Areas with no color fill



Transmission New Optical Ground Wire \times Bureau of Land Management

Overhead

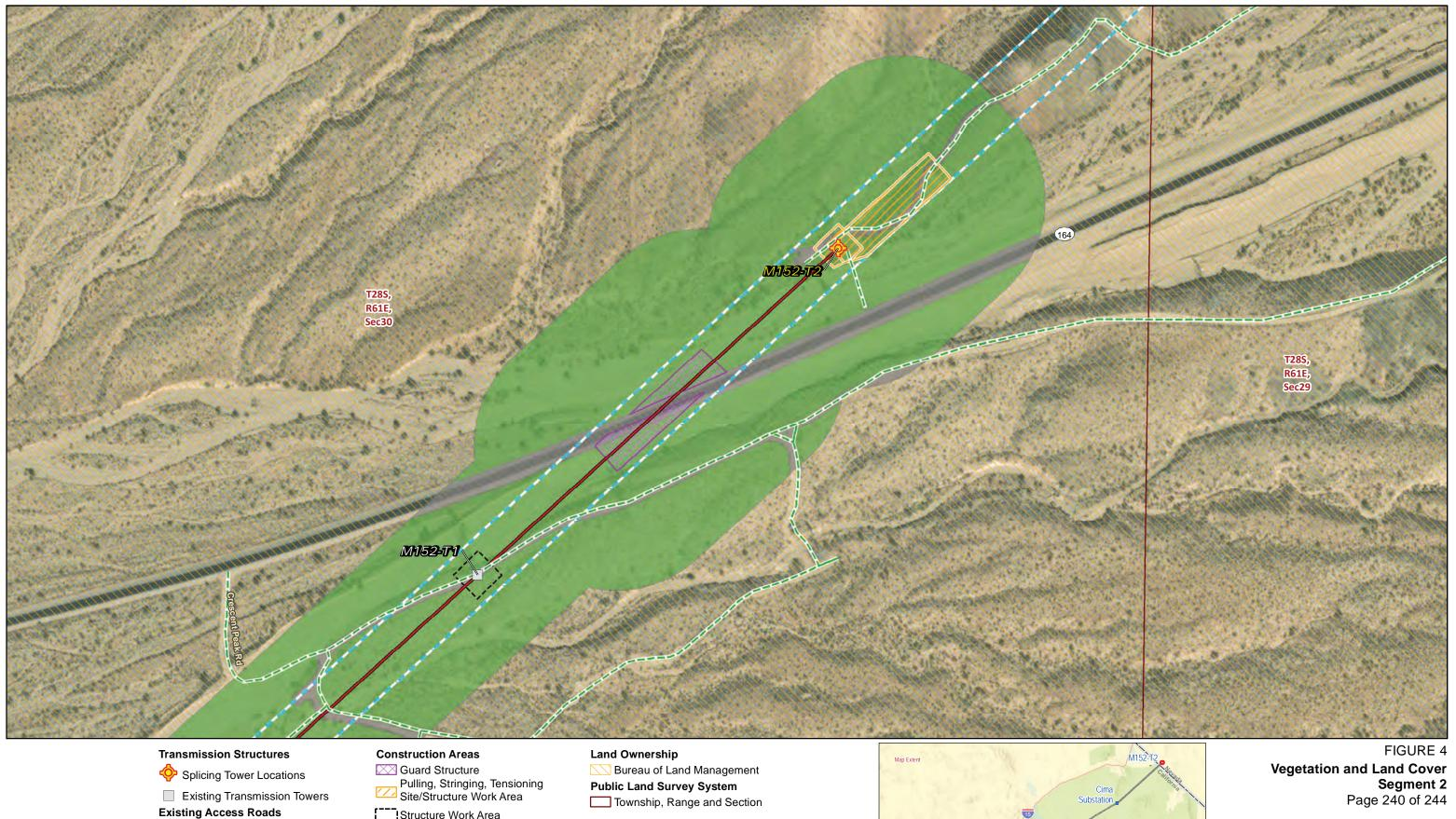
Construction Areas Structure Work Area

Right of Way

Public Land Survey System

Township, Range and Section





* Areas with no color fill



-- Access Road

Overhead

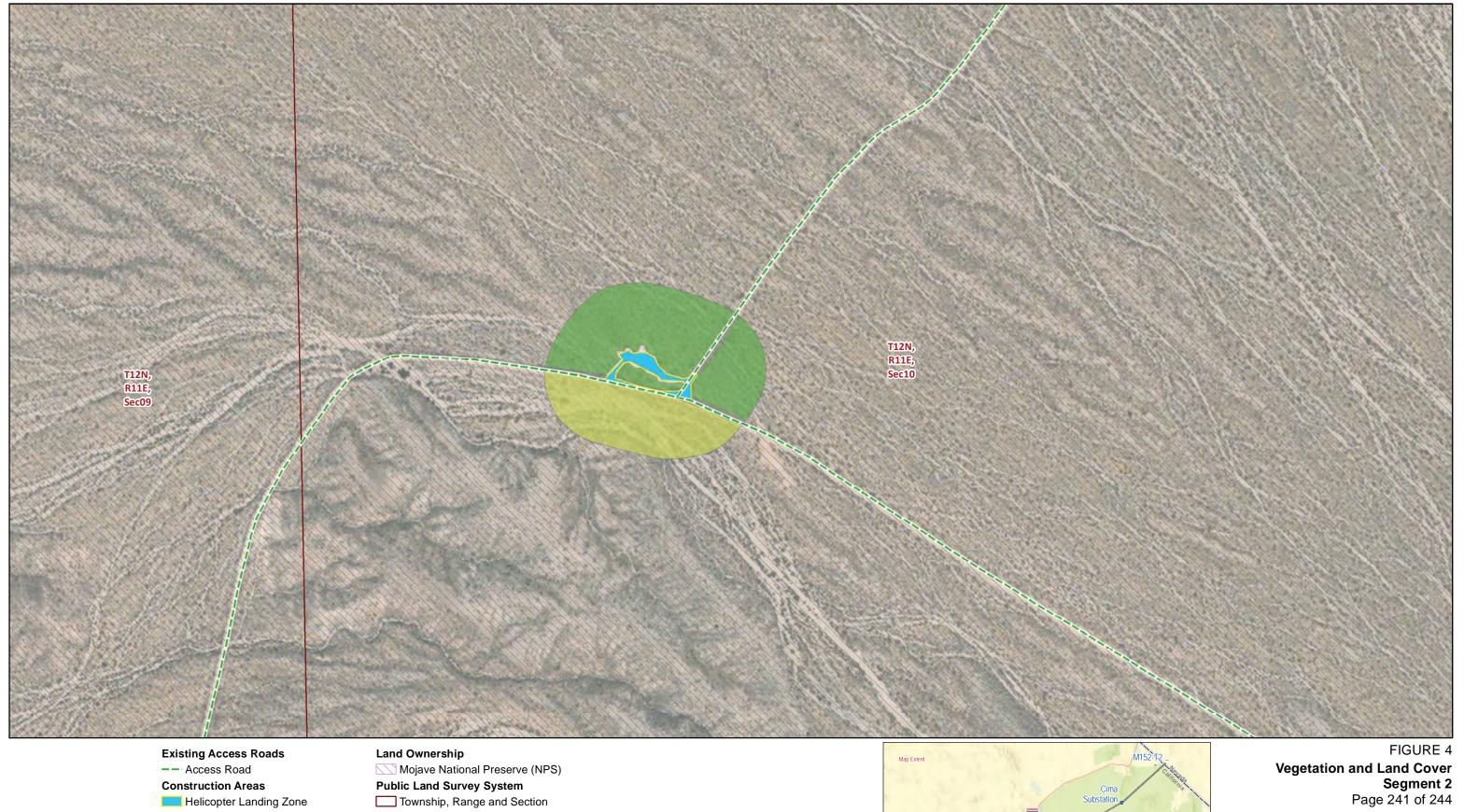
Structure Work Area

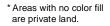
Right of Way Transmission New Optical Ground Wire Land Cover Type

Creosote bush - white bursage scrub

Developed









Land Cover Type

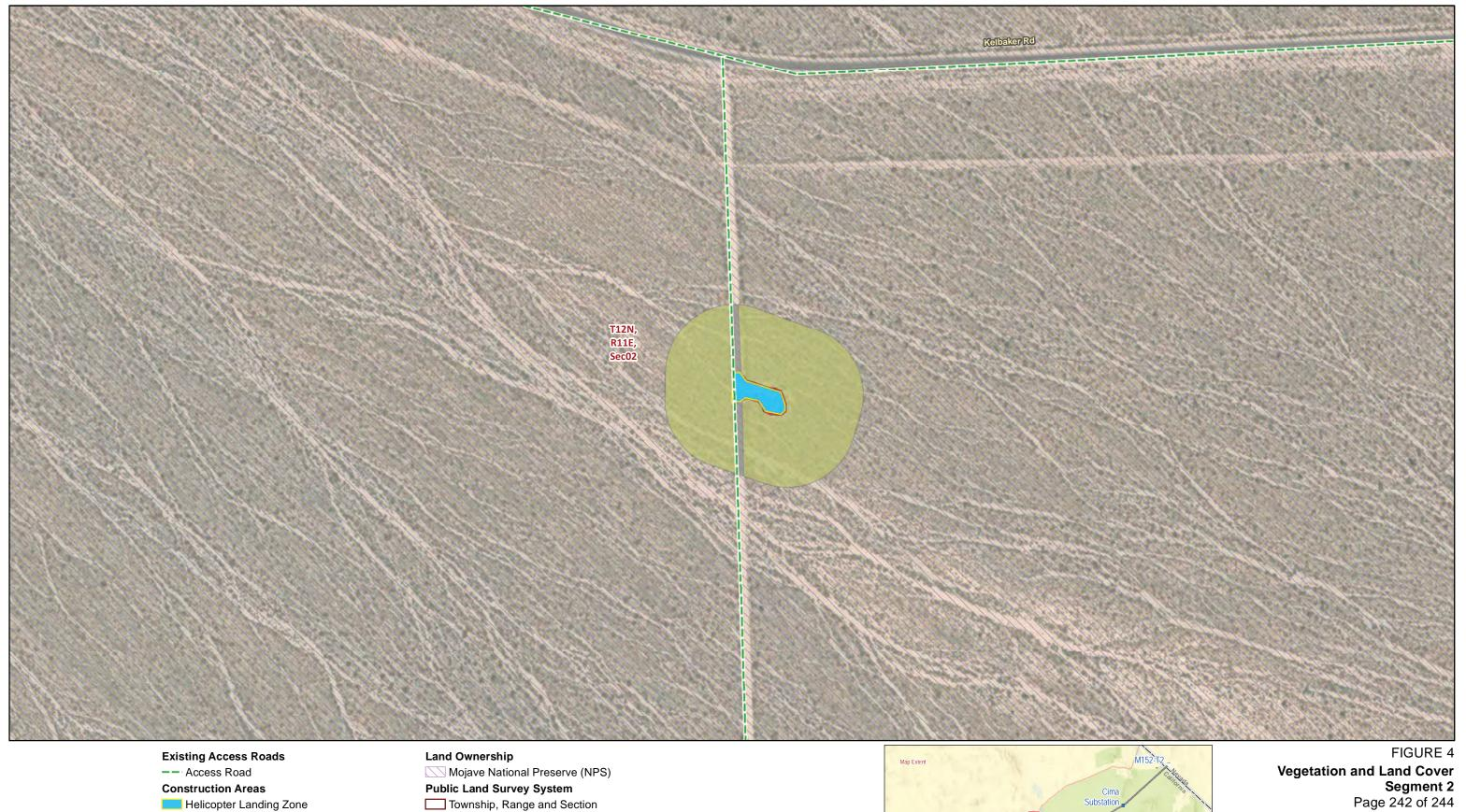
Barren-Not Developed

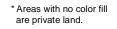
Cheesebush - sweetbush scrub

Creosote bush - white bursage scrub

Developed









Land Cover Type Developed

Joshua tree woodland

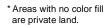
Red brome or Mediterranean grass grasslands

Township, Range and Section



Segment 2 Page 242 of 244







-- Access Road

Construction Areas

Water Source

Land Cover Type


Developed

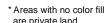
Land Ownership

Bureau of Land Management



Vegetation and Land Cover Segment 2 Page 243 of 244











Vegetation and Land Cover
Segment 2
Page 244 of 244