



### Transmission New Optical Ground Wire Land Ownership

### Overhead

Bureau of Land Management

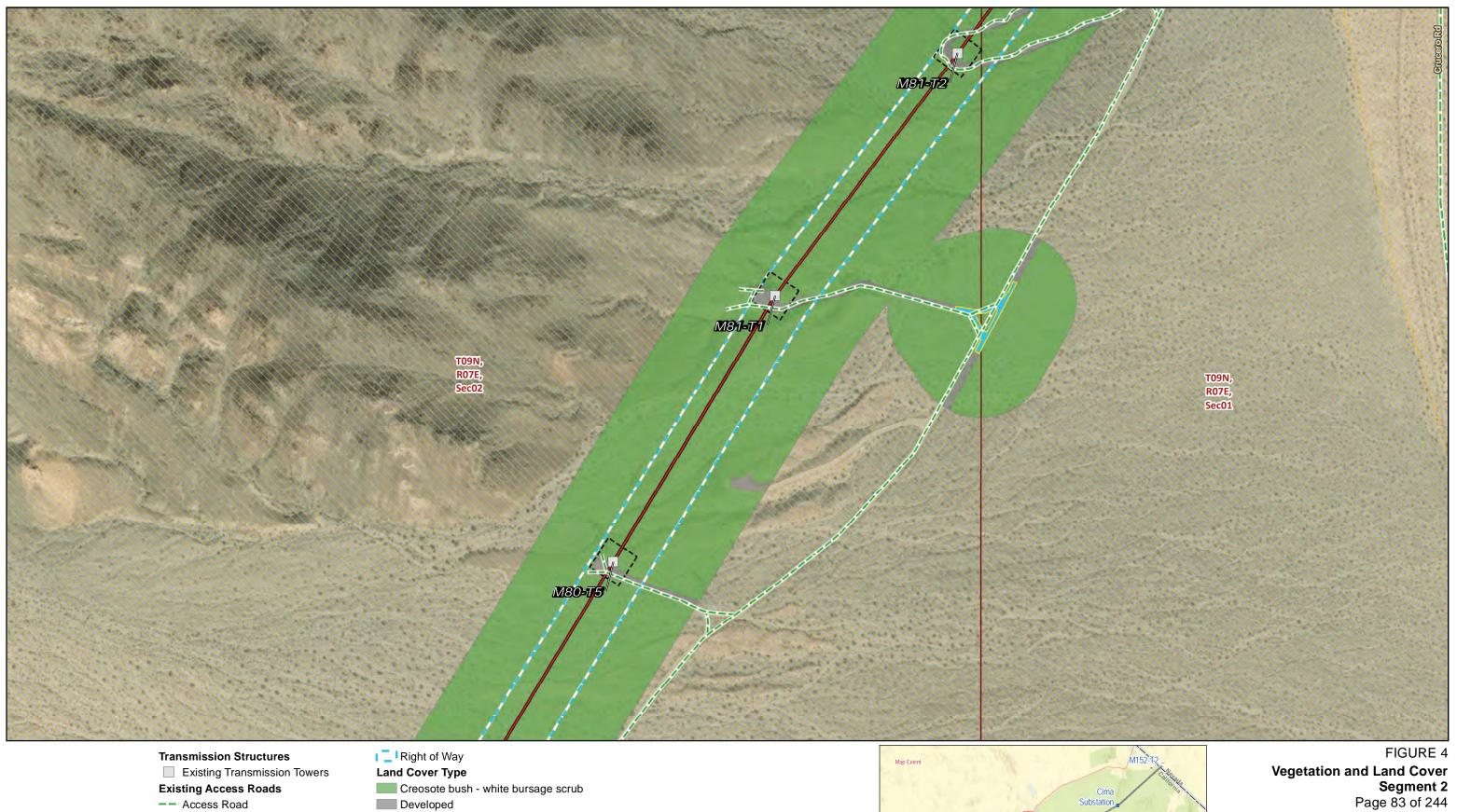
Right of Way

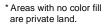
**Construction Areas** 

Structure Work Area

# **Public Land Survey System**

Township, Range and Section







### Transmission New Optical Ground Wire Land Ownership

### Overhead

Bureau of Land Management

**Public Land Survey System** 

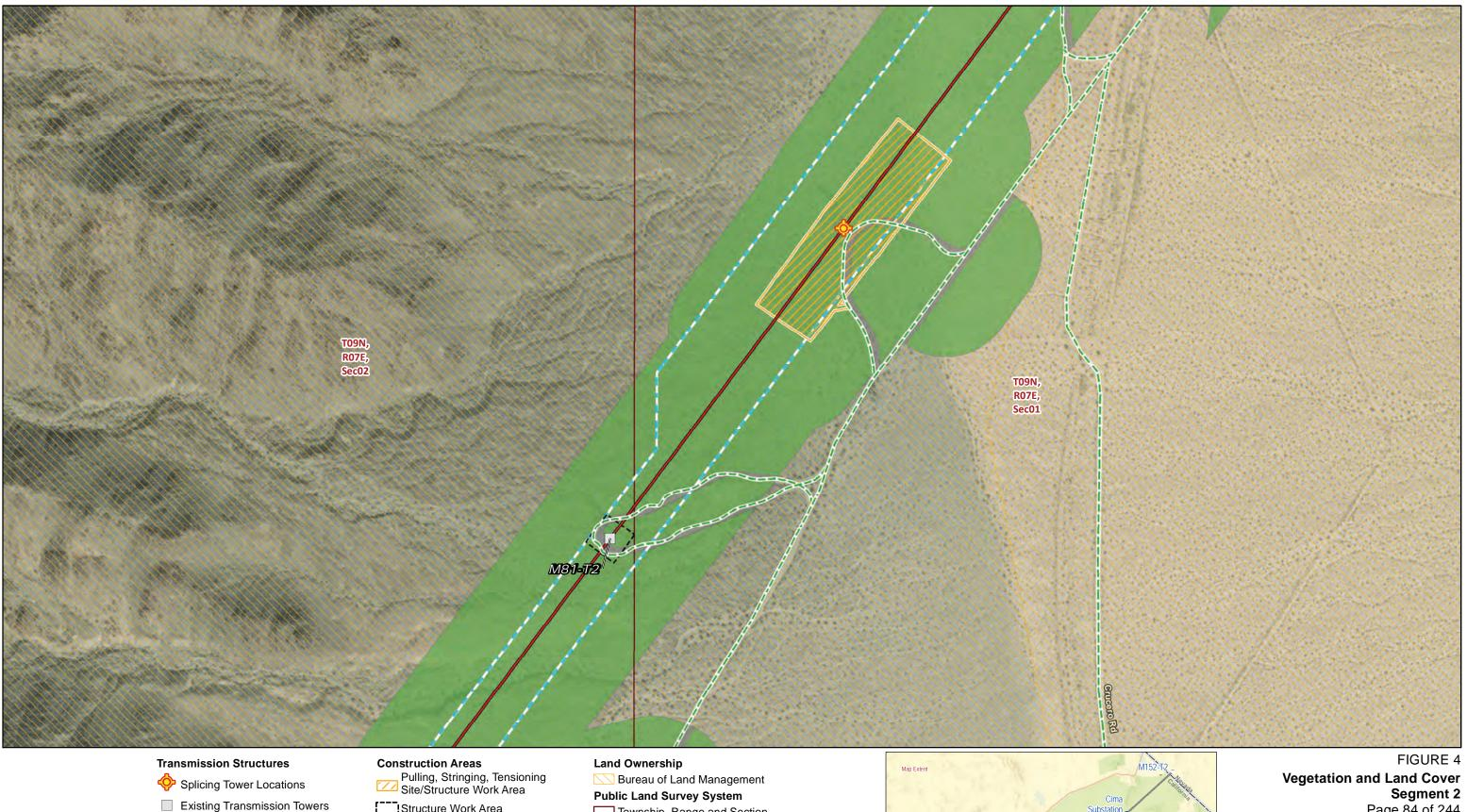
**Construction Areas** 

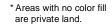
Helicopter Landing Zone

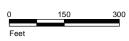
\_\_\_\_Structure Work Area











**Existing Access Roads** 

-- Access Road

Overhead

Structure Work Area

Right of Way

# Land Cover Type

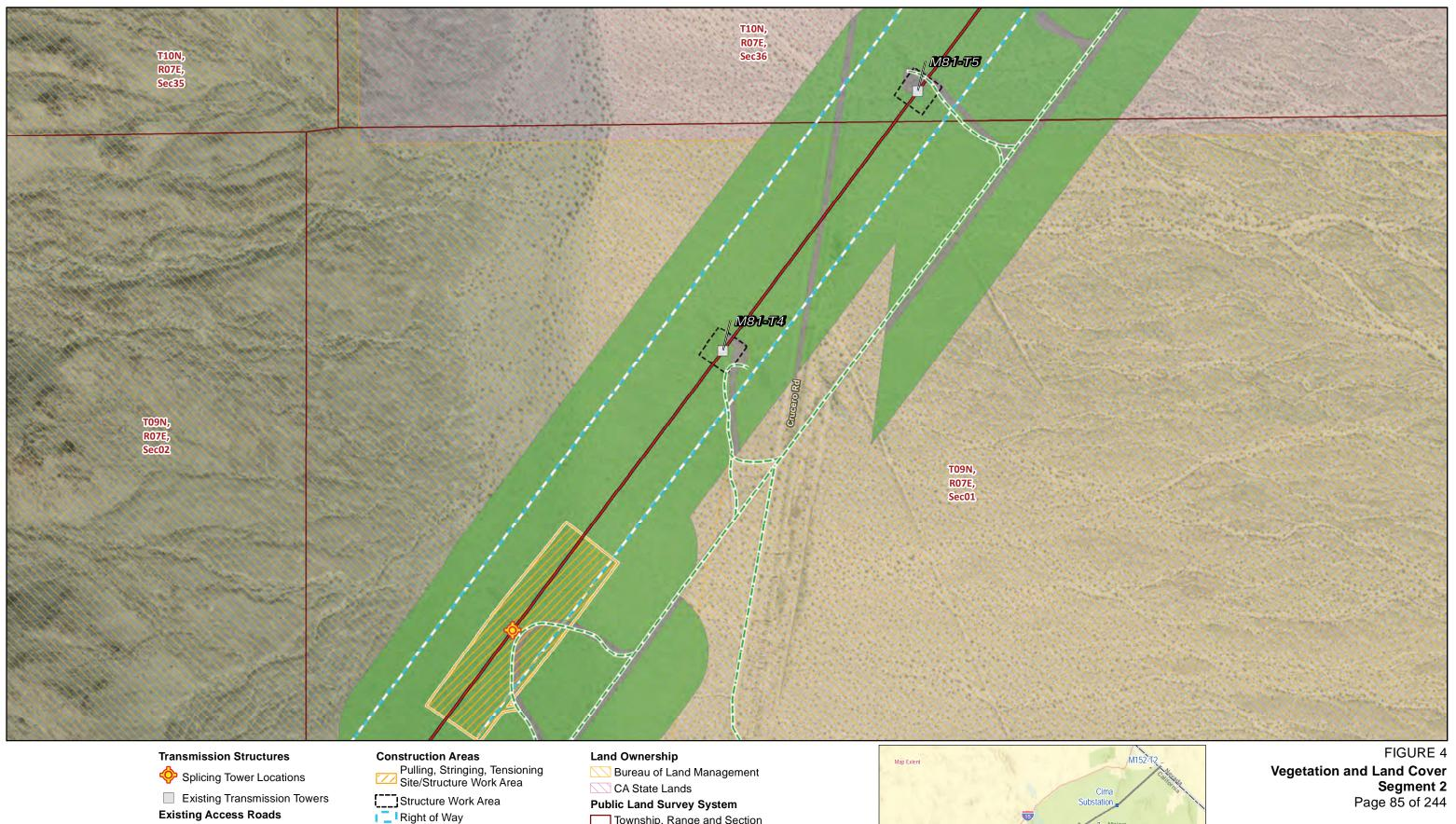
Transmission New Optical Ground Wire Creosote bush - white bursage scrub

Developed

Township, Range and Section



Segment 2 Page 84 of 244





Source: SCE, BLM, CDFW, ESRI

-- Access Road

Overhead

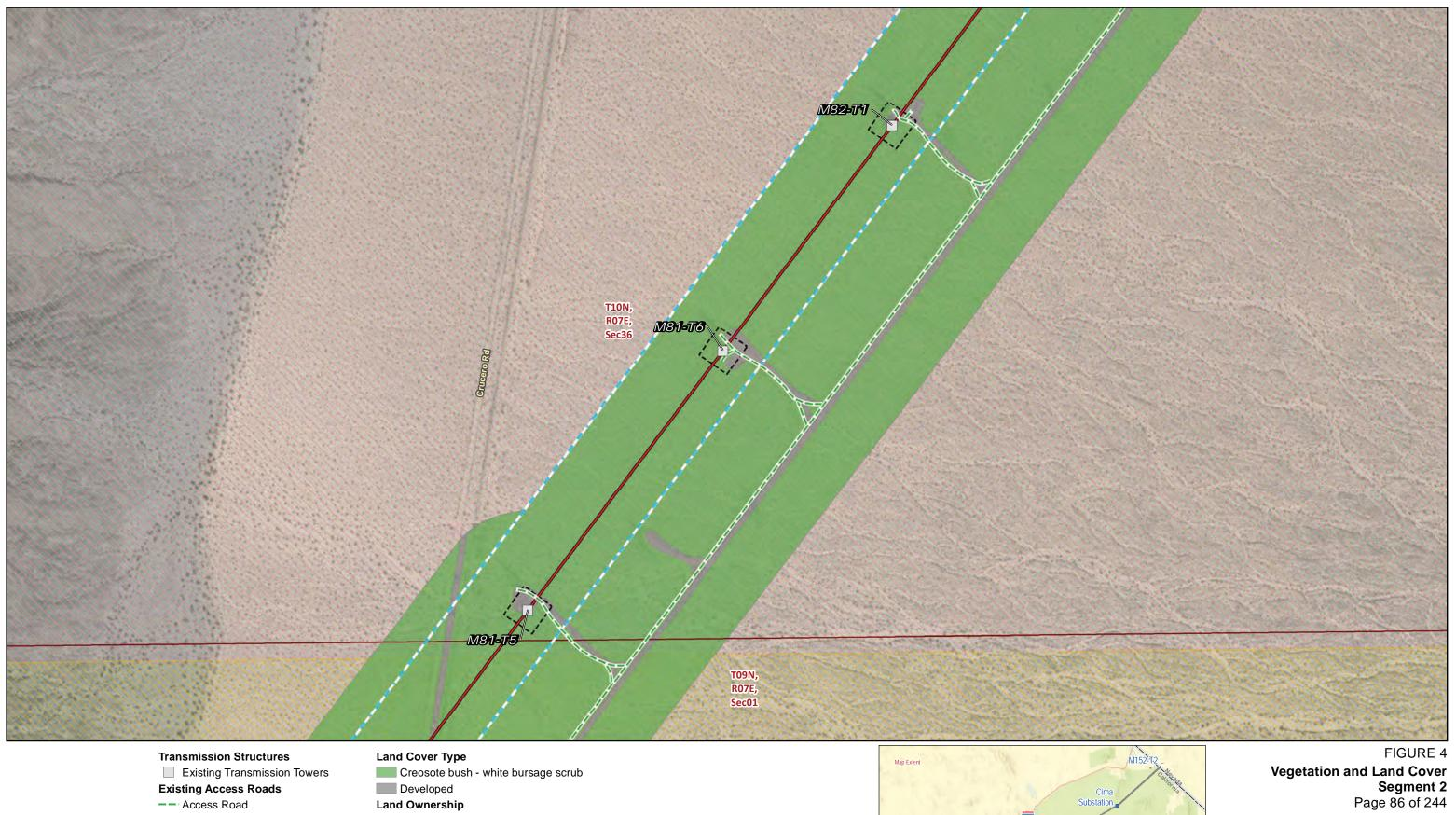
Land Cover Type

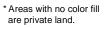
Transmission New Optical Ground Wire Creosote bush - white bursage scrub

Developed

Township, Range and Section









Transmission New Optical Ground Wire

Overhead

Construction Areas
\_\_\_\_\_Structure Work Area

Right of Way

Bureau of Land Management

CA State Lands

**Public Land Survey System** 

Township, Range and Section







Source: SCE, BLM, CDFW, ESRI

Overhead CA State Lands

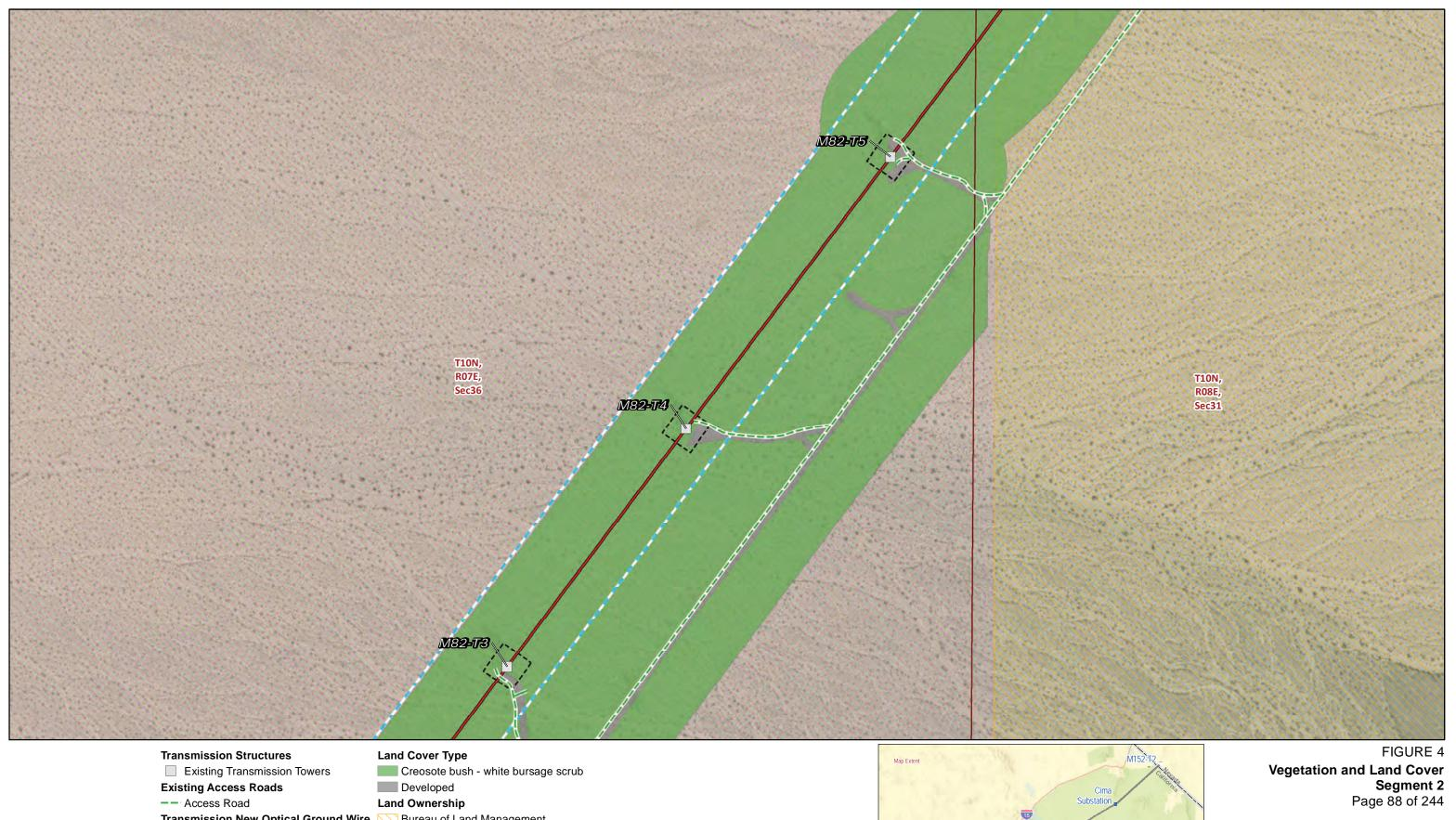
**Construction Areas** 

Right of Way

Structure Work Area

**Public Land Survey System** 

Township, Range and Section





Source: SCE, BLM, CDFW, ESRI

Transmission New Optical Ground Wire

Overhead

**Construction Areas** 

\_\_\_Structure Work Area

Right of Way

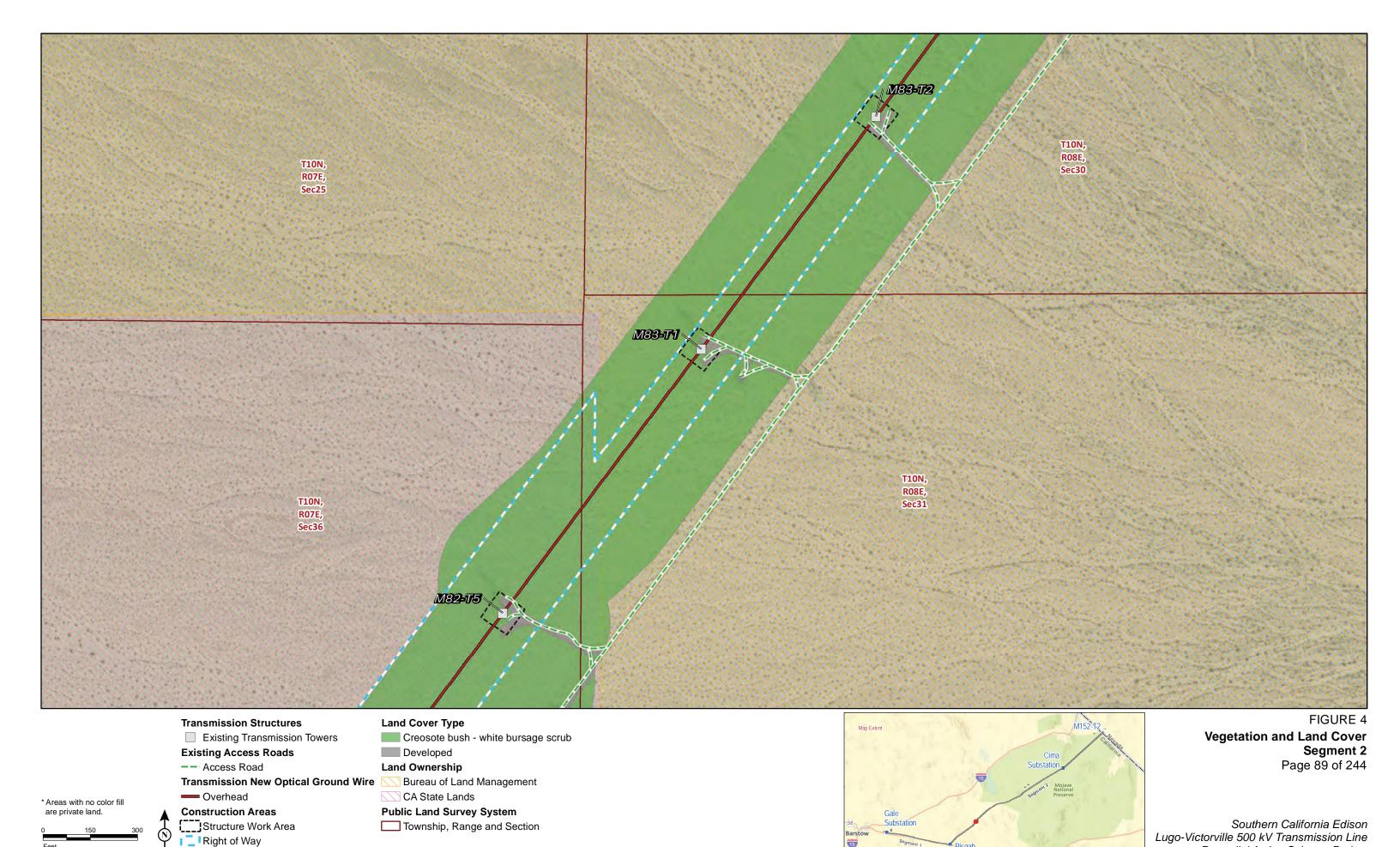
Bureau of Land Management

CA State Lands

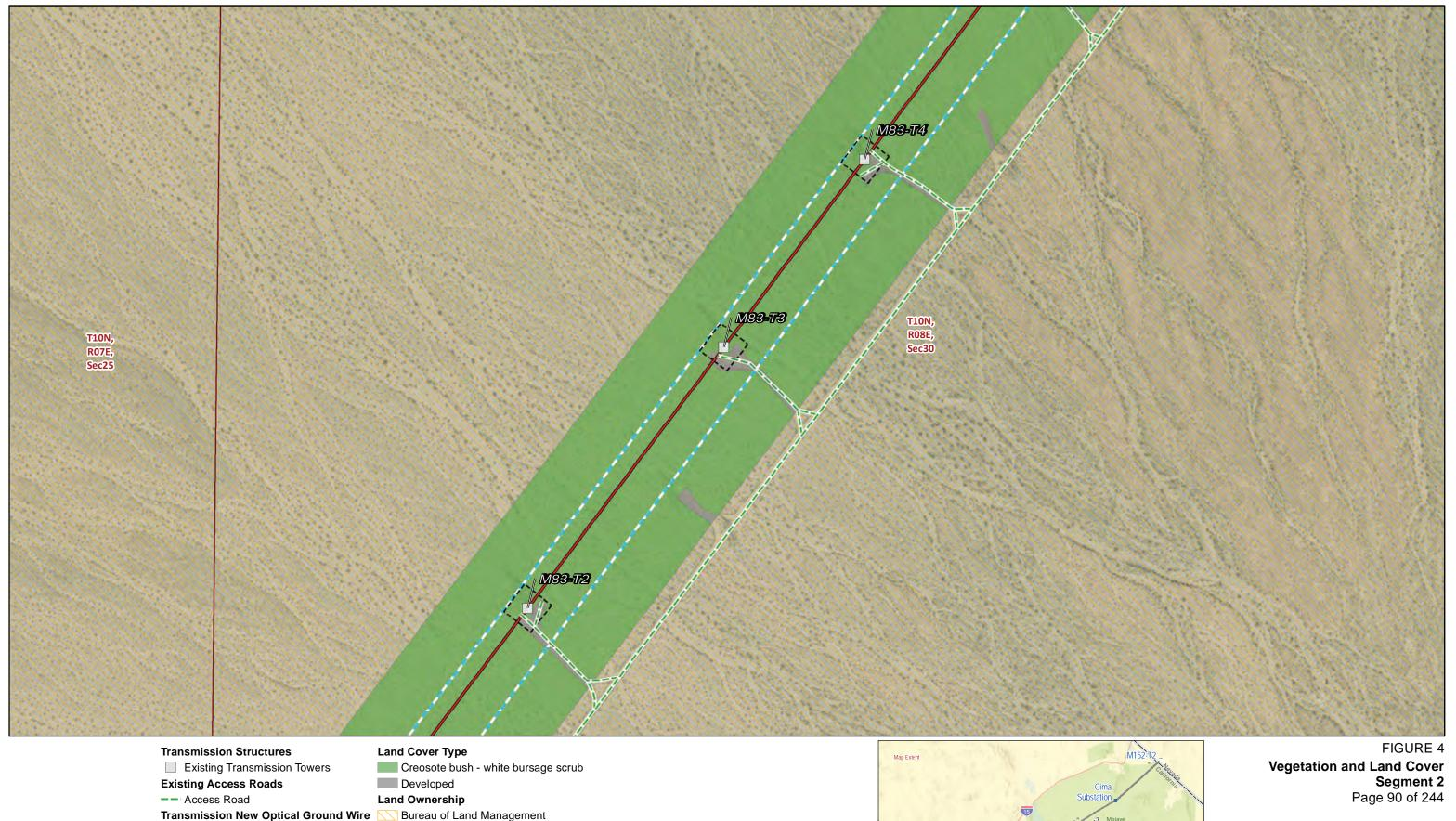
**Public Land Survey System** 

Township, Range and Section





Remedial Action Scheme Project



Source: SCE, BLM, CDFW, ESRI

Overhead

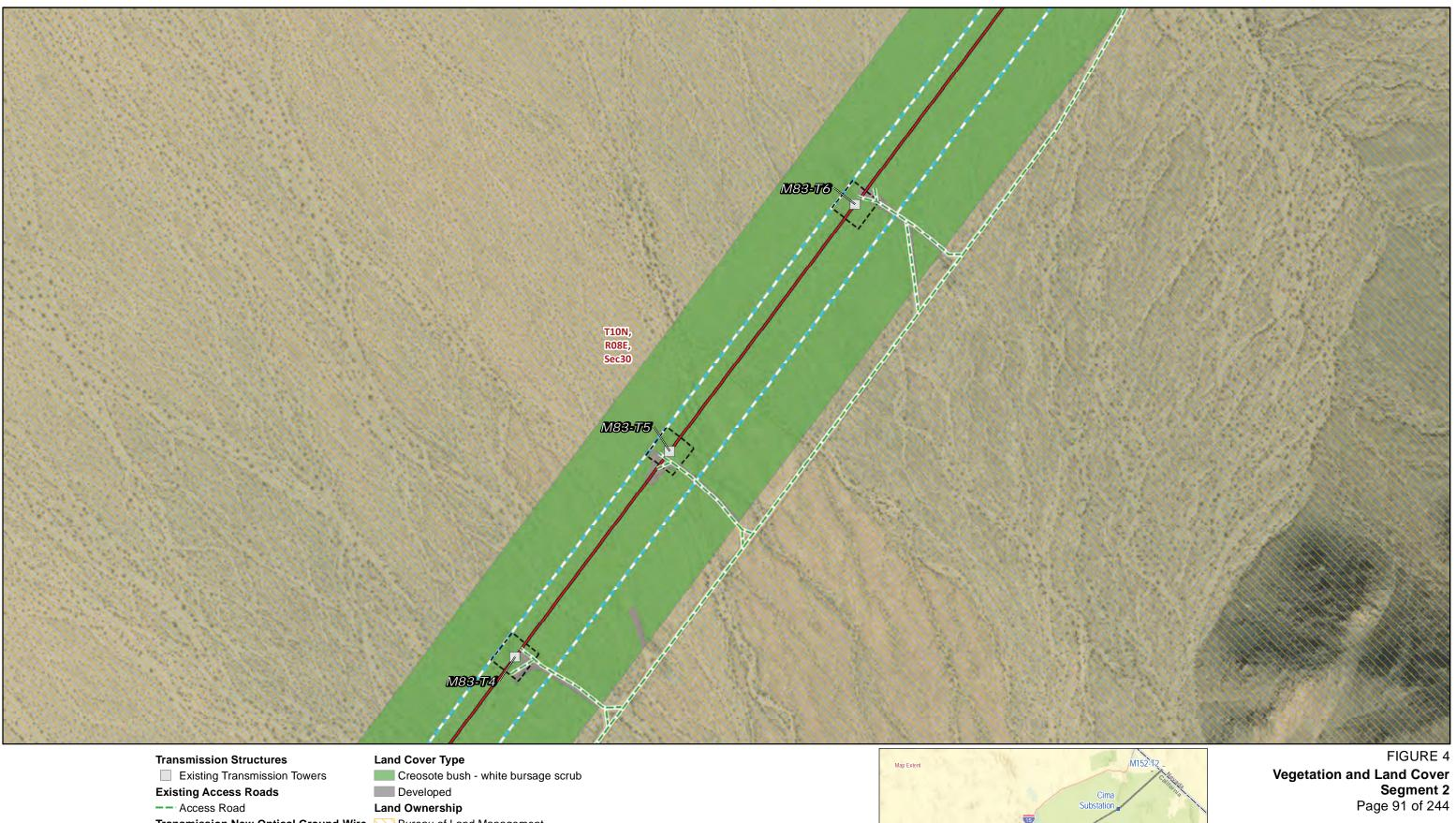
**Construction Areas** \_\_\_Structure Work Area

Right of Way

**Public Land Survey System** 

Township, Range and Section







Source: SCE, BLM, CDFW, ESRI

Transmission New Optical Ground Wire

Overhead

**Construction Areas** 

Structure Work Area

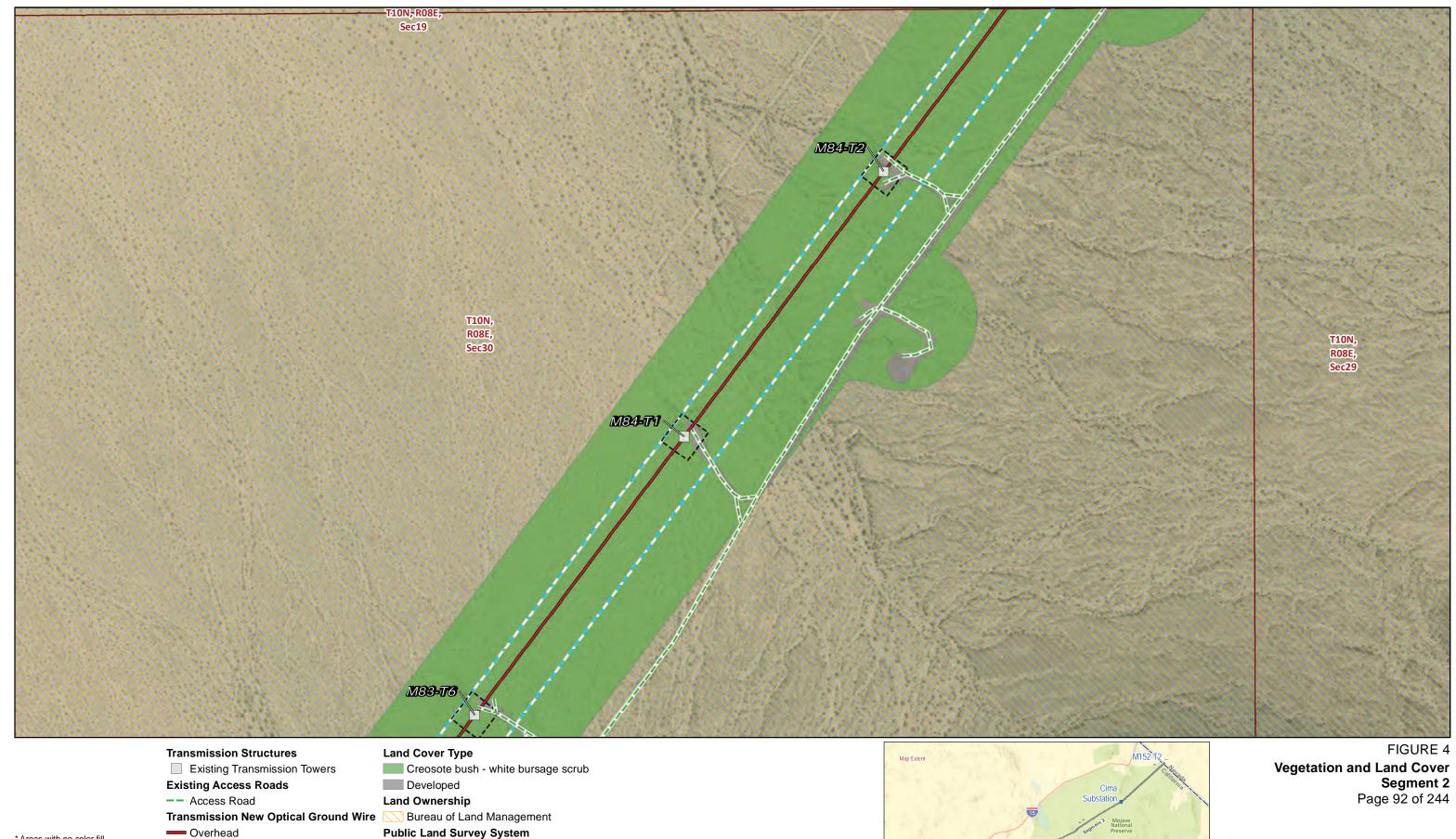
Right of Way

Bureau of Land Management

**Public Land Survey System** 

Township, Range and Section





Source: SCE, BLM, CDFW, ESRI

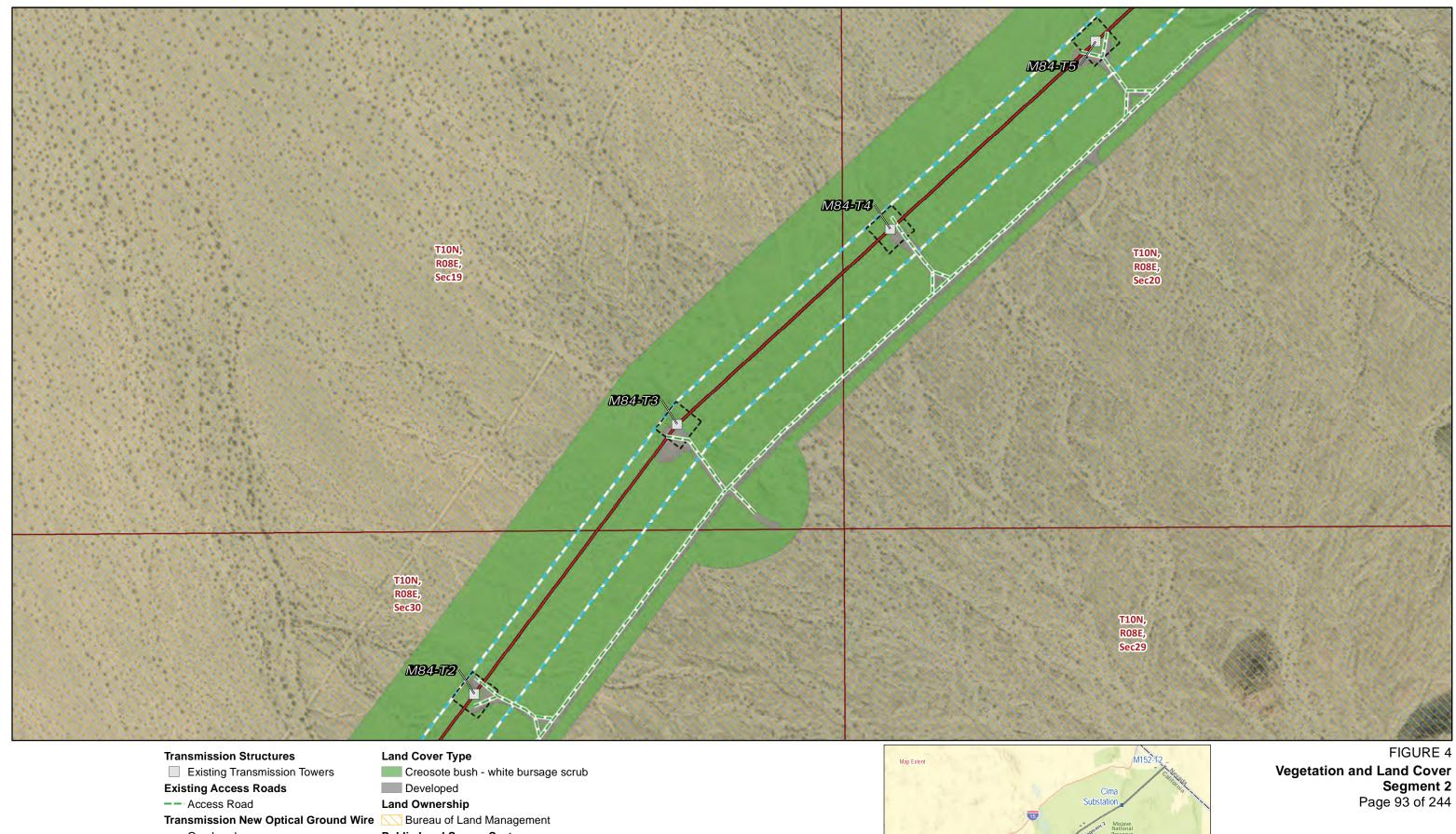
Structure Work Area

**Construction Areas** 


Right of Way

Township, Range and Section





\* Areas with no color fill



Overhead

**Construction Areas** 

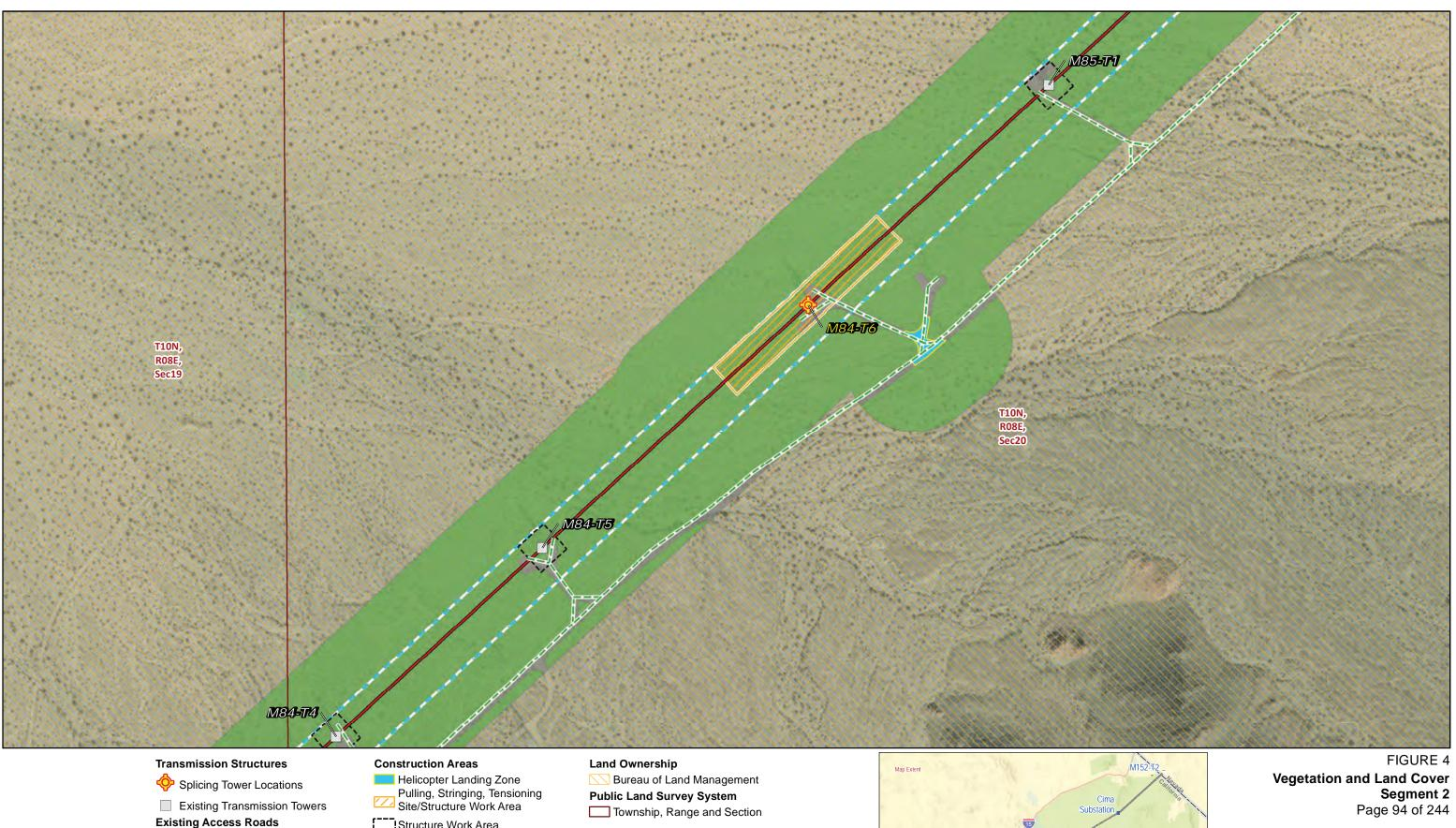
Structure Work Area

Right of Way

### **Public Land Survey System**

Township, Range and Section





\* Areas with no color fill



-- Access Road

Overhead

Structure Work Area

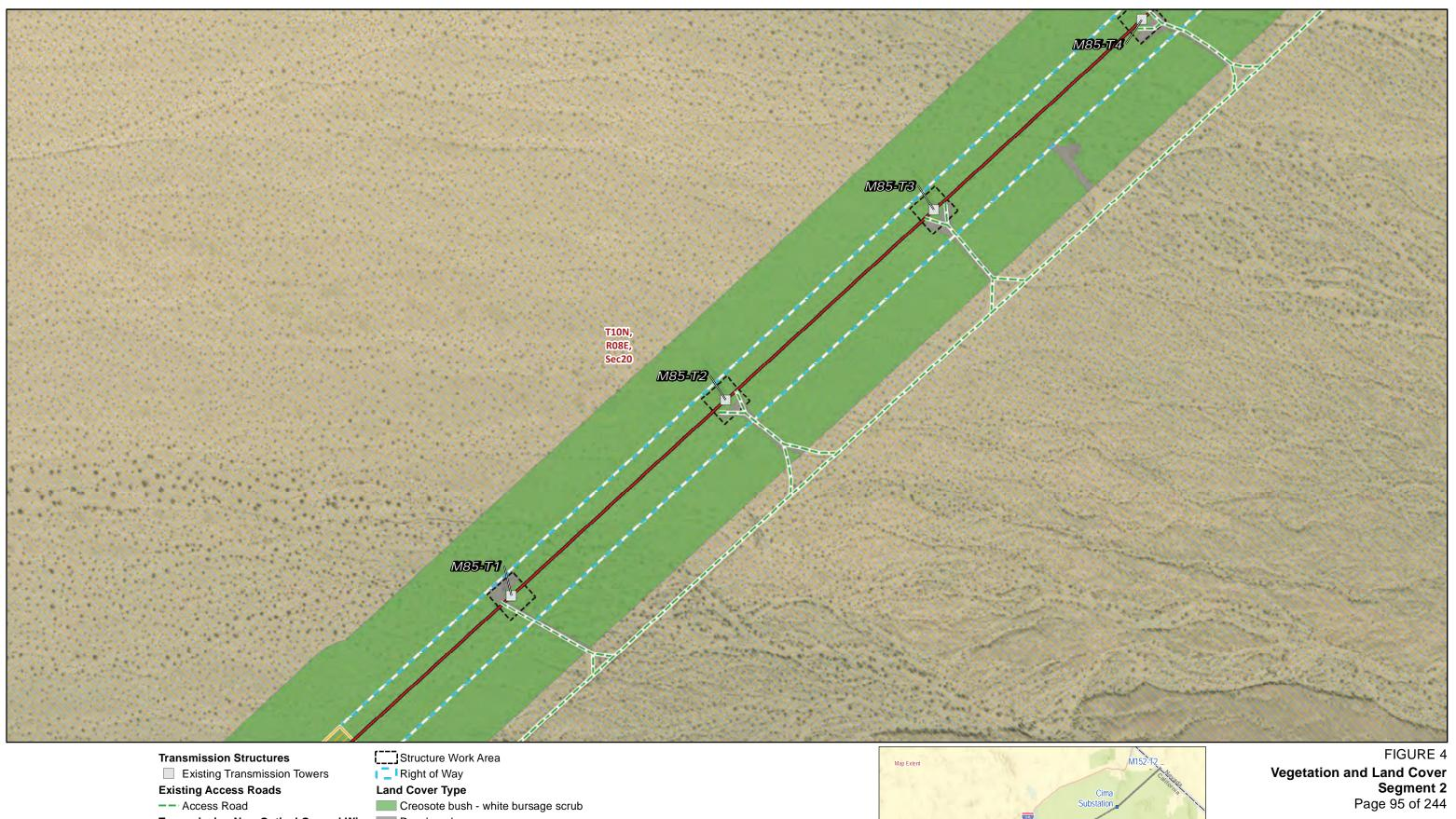
Right of Way

Transmission New Optical Ground Wire Land Cover Type

Creosote bush - white bursage scrub

Developed







Source: SCE, BLM, CDFW, ESRI

### Transmission New Optical Ground Wire Developed

Overhead

# **Construction Areas**

Pulling, Stringing, Tensioning
Site/Structure Work Area

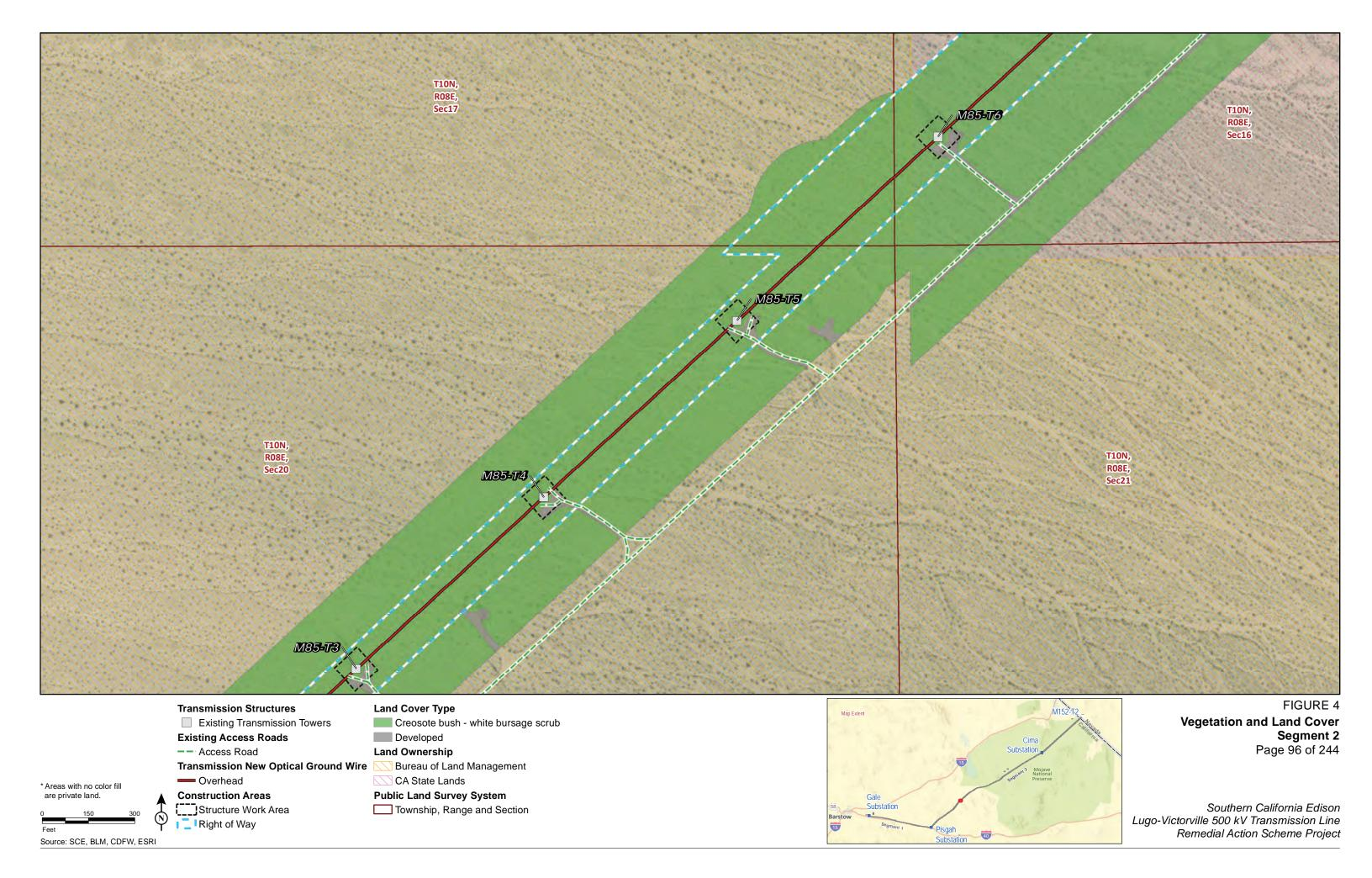
**Land Ownership** 

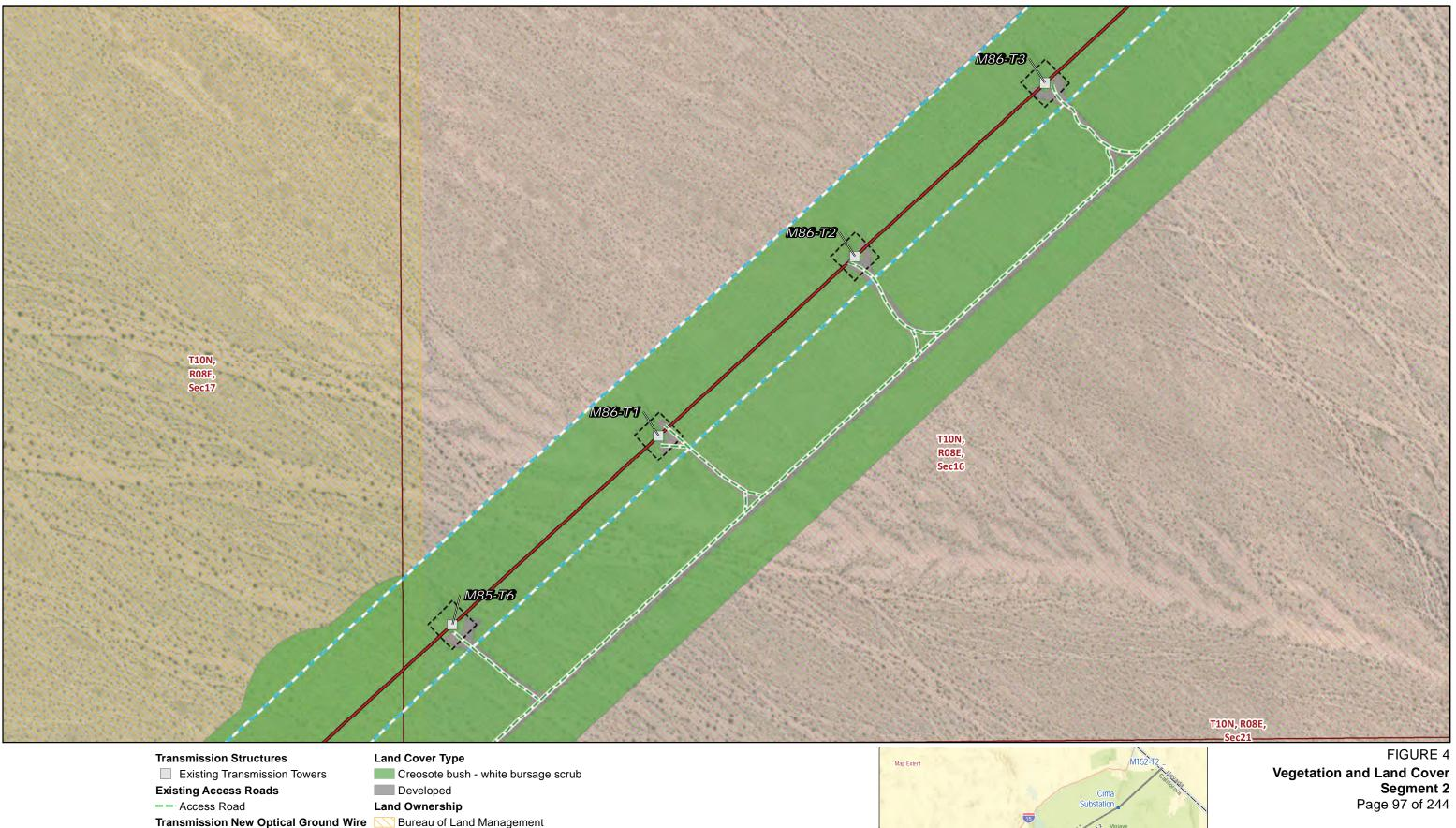
Bureau of Land Management

## **Public Land Survey System**

Township, Range and Section







Source: SCE, BLM, CDFW, ESRI

Overhead

**Construction Areas** 

Right of Way

\_\_\_Structure Work Area

Bureau of Land Management

CA State Lands

**Public Land Survey System** 

Township, Range and Section







Source: SCE, BLM, CDFW, ESRI

Overhead

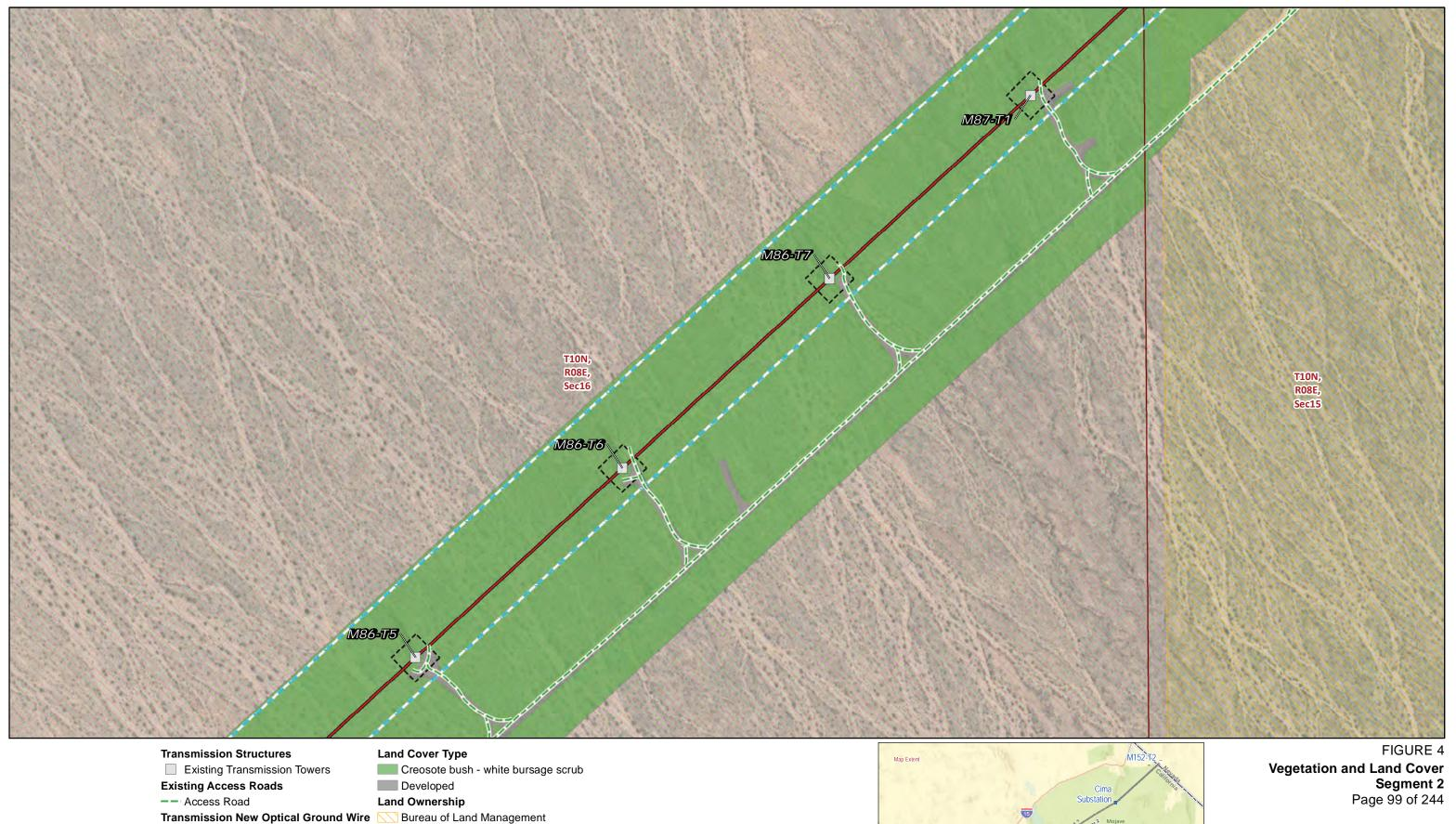
**Construction Areas** \_\_\_Structure Work Area

Right of Way

**Public Land Survey System** 

Township, Range and Section







Source: SCE, BLM, CDFW, ESRI

Overhead

**Construction Areas** 

\_\_\_Structure Work Area

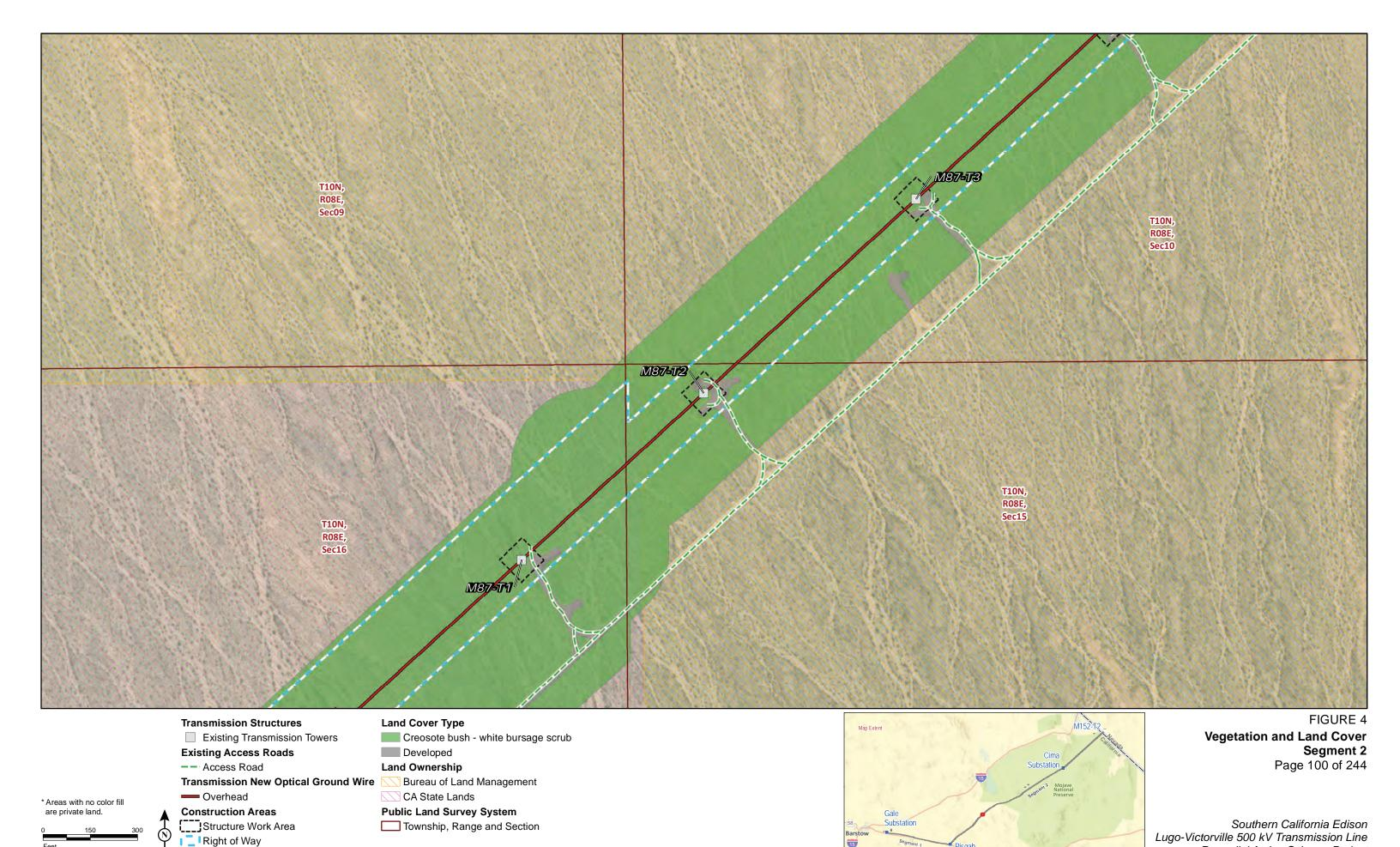
Right of Way

CA State Lands

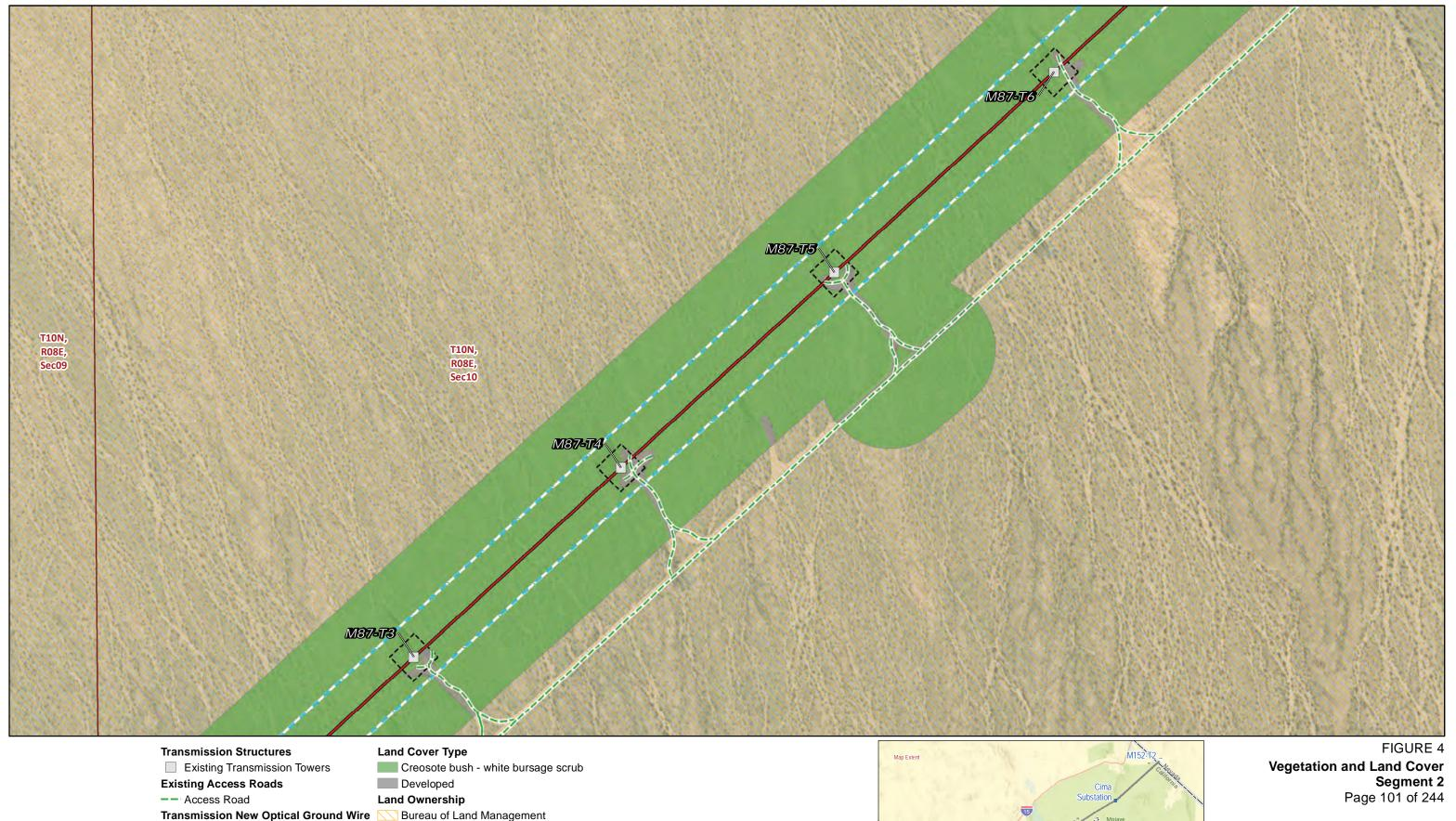
**Public Land Survey System** 

Township, Range and Section





Remedial Action Scheme Project





Source: SCE, BLM, CDFW, ESRI

Overhead

**Construction Areas** 

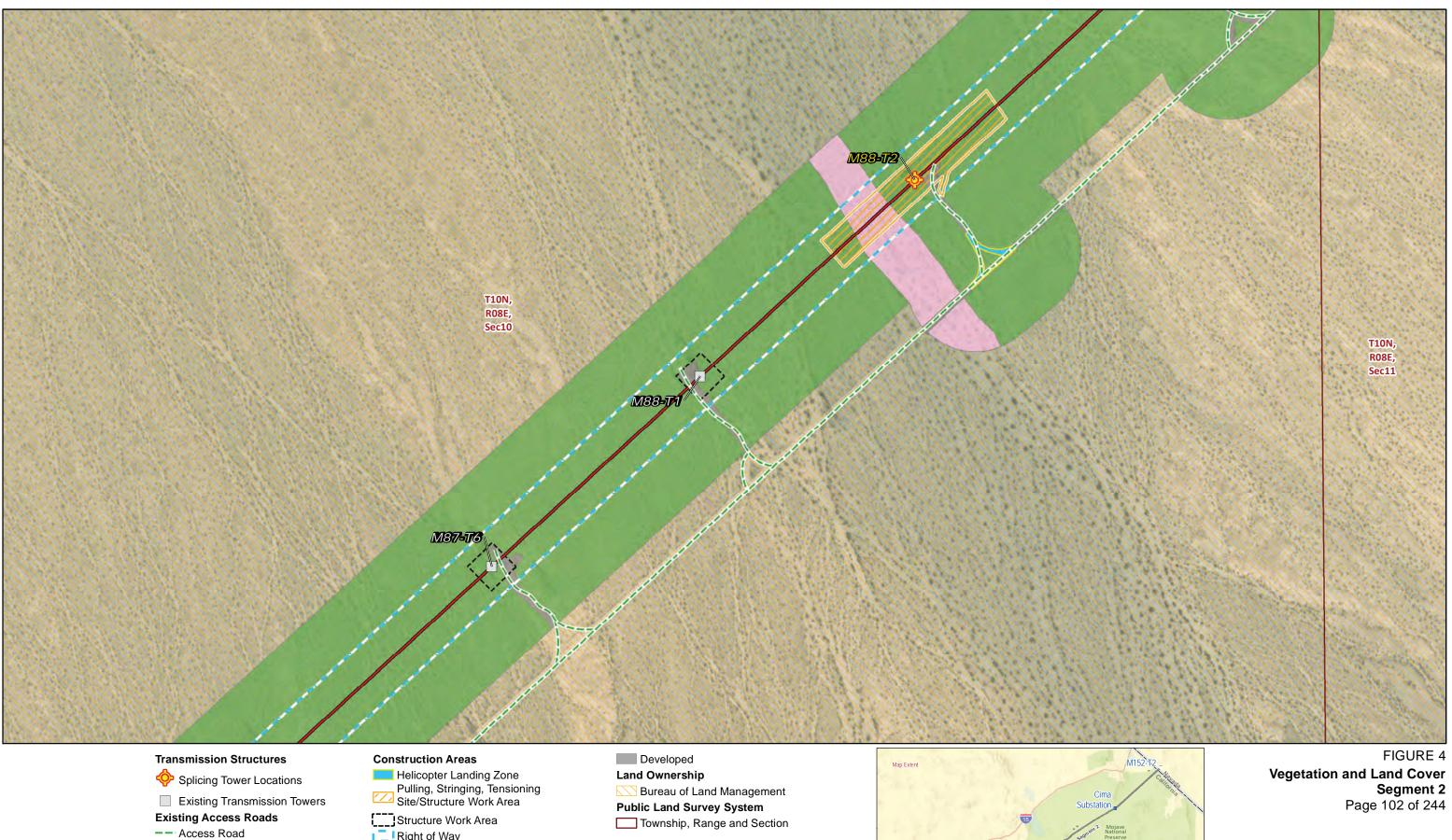
Structure Work Area

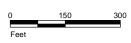
Right of Way

**Public Land Survey System** 

Township, Range and Section







Source: SCE, BLM, CDFW, ESRI

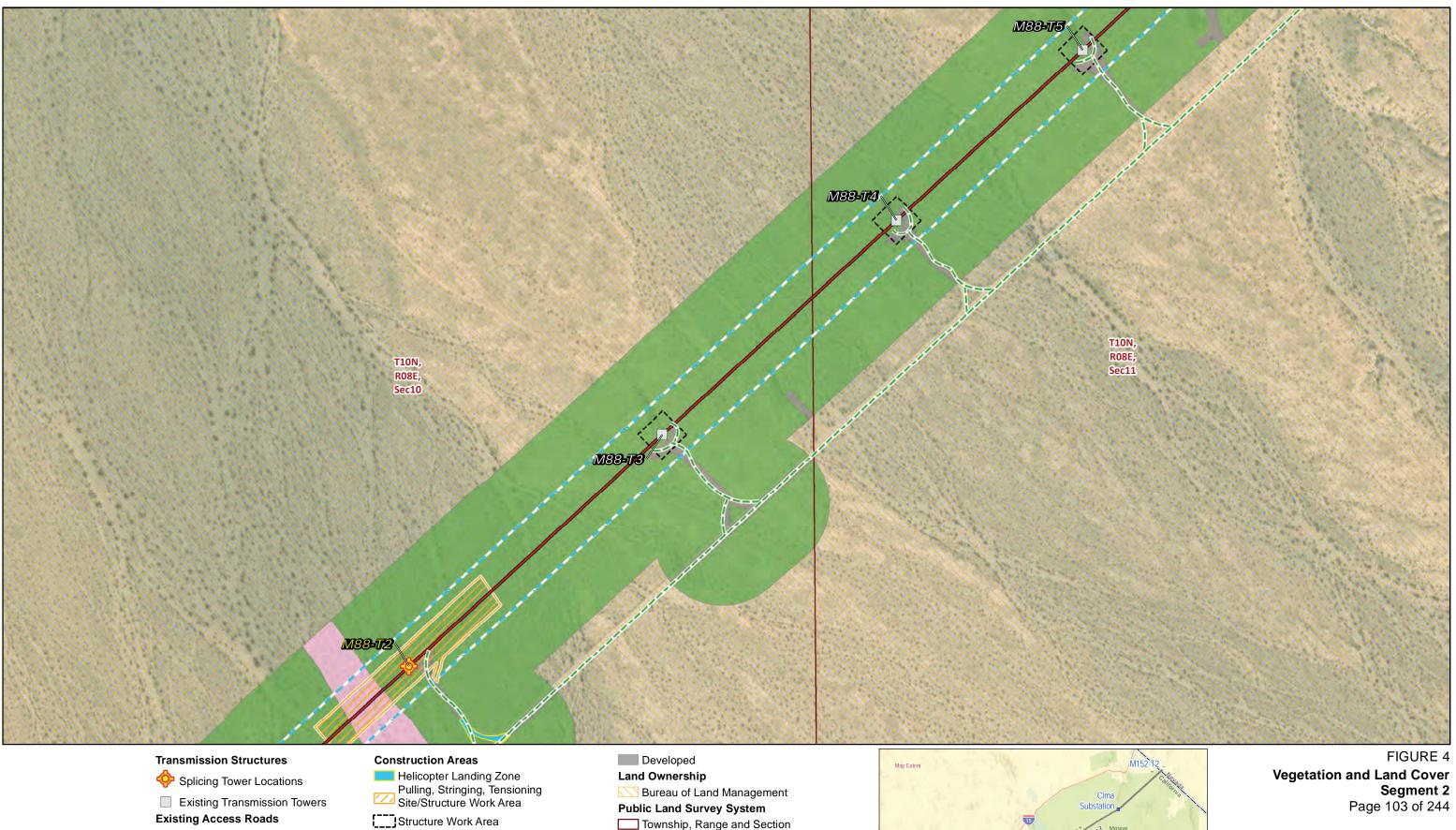
Overhead

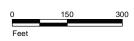
Right of Way

# Transmission New Optical Ground Wire Land Cover Type

Creosote bush - white bursage scrub Desert willow - smoke tree wash woodland







Source: SCE, BLM, CDFW, ESRI

-- Access Road

Overhead

Structure Work Area

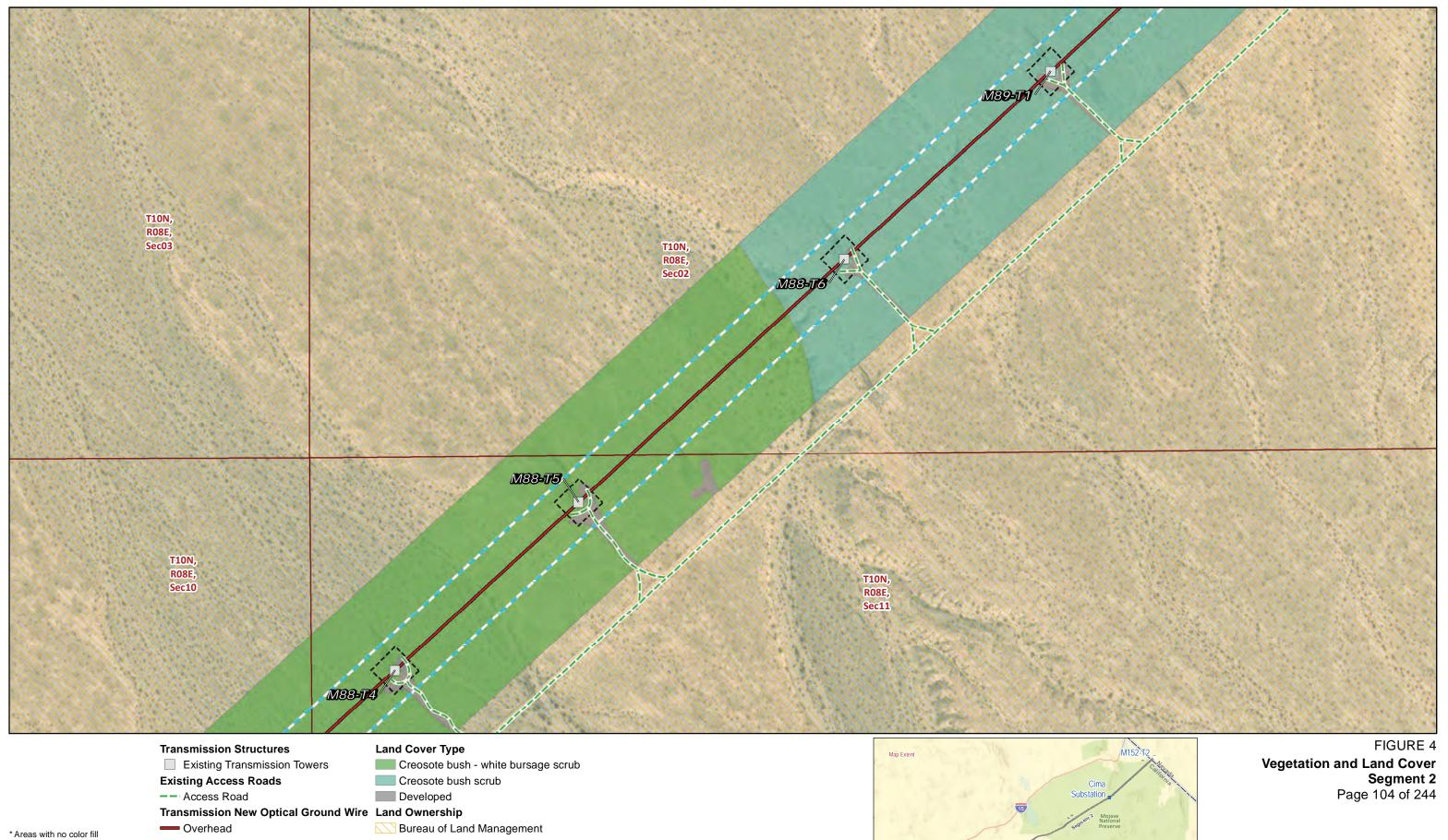
Right of Way

# Transmission New Optical Ground Wire Land Cover Type

Creosote bush - white bursage scrub

Desert willow - smoke tree wash woodland





**Construction Areas** 

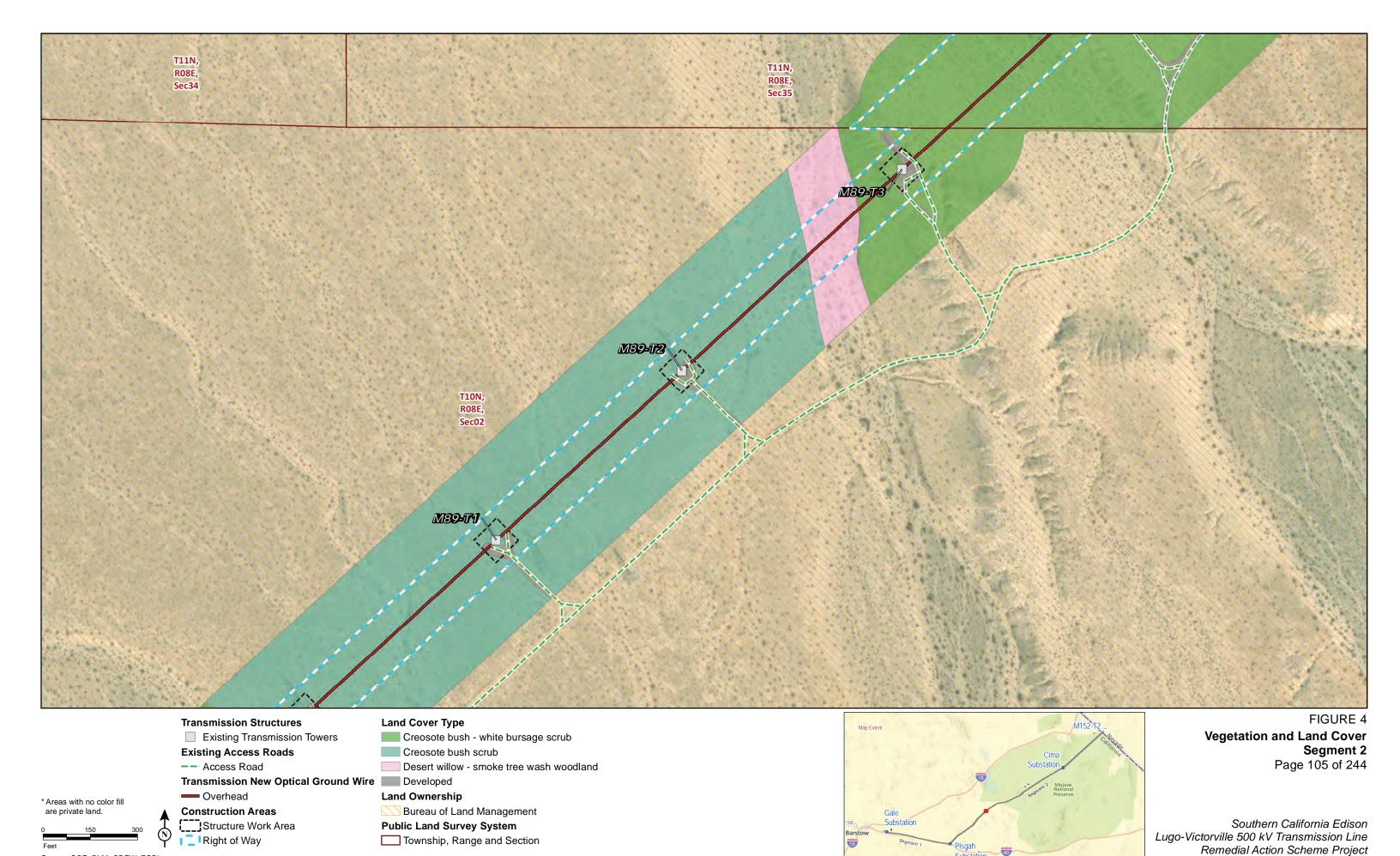
Structure Work Area

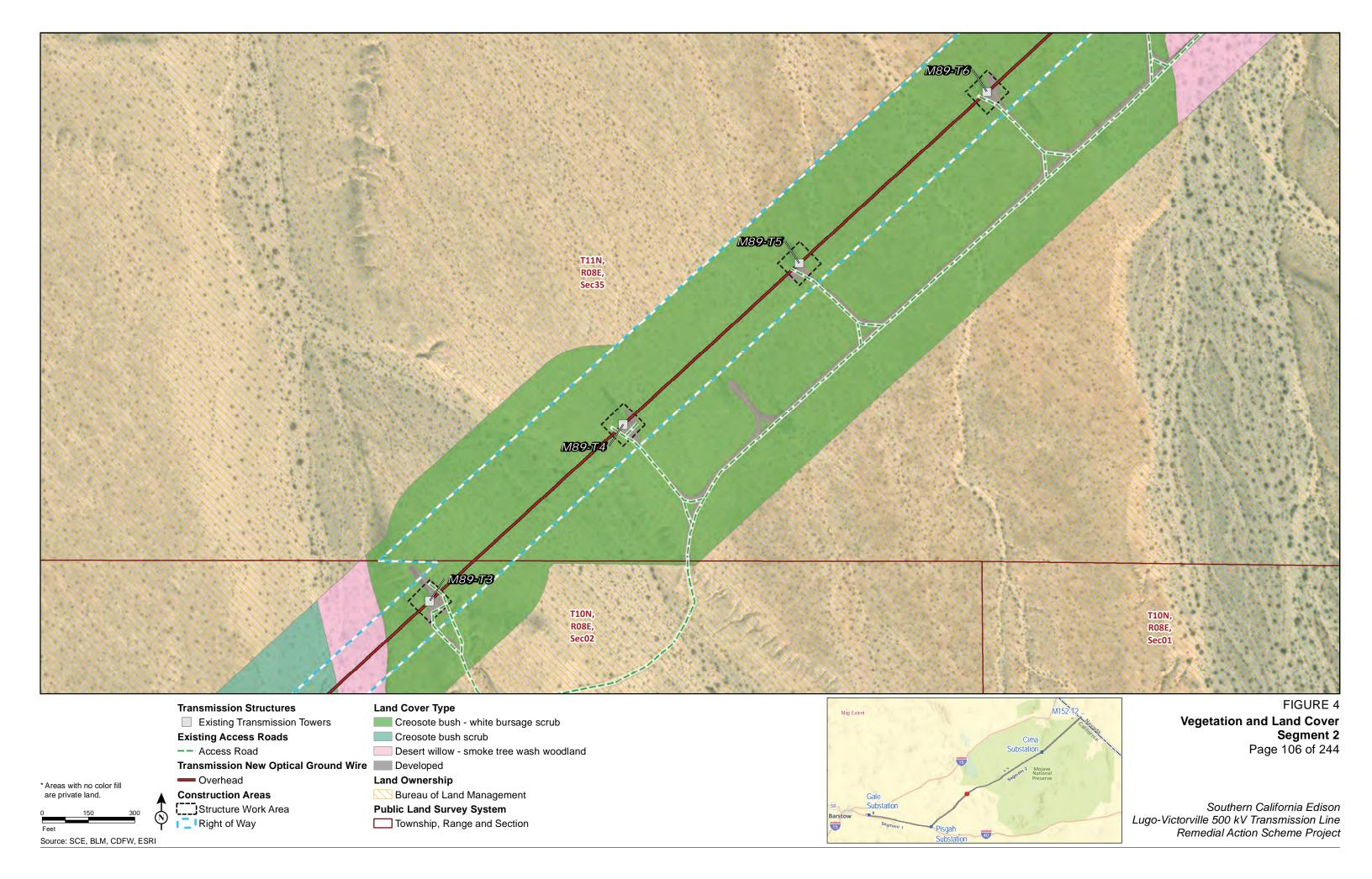
Right of Way

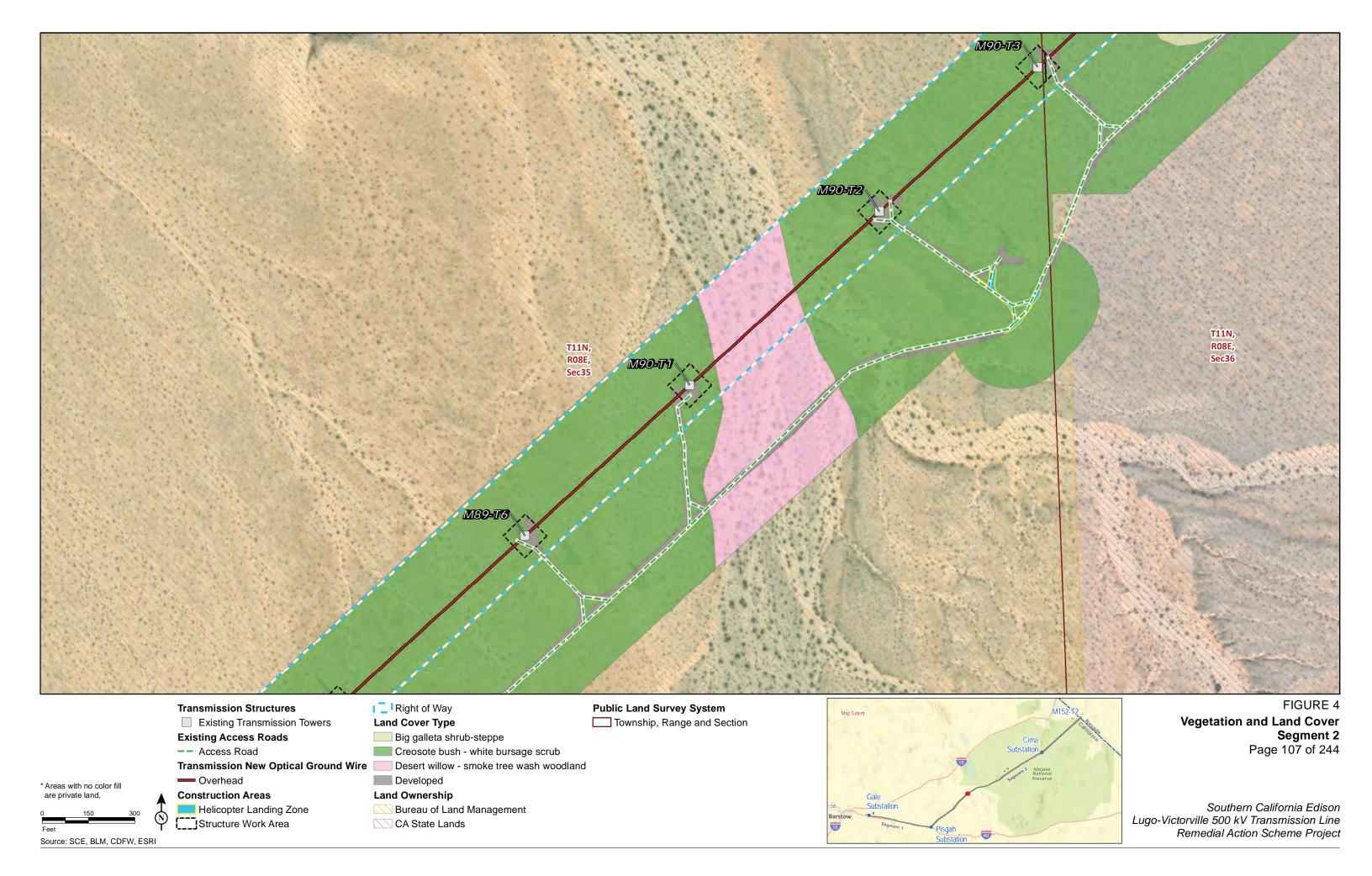
**Public Land Survey System** 

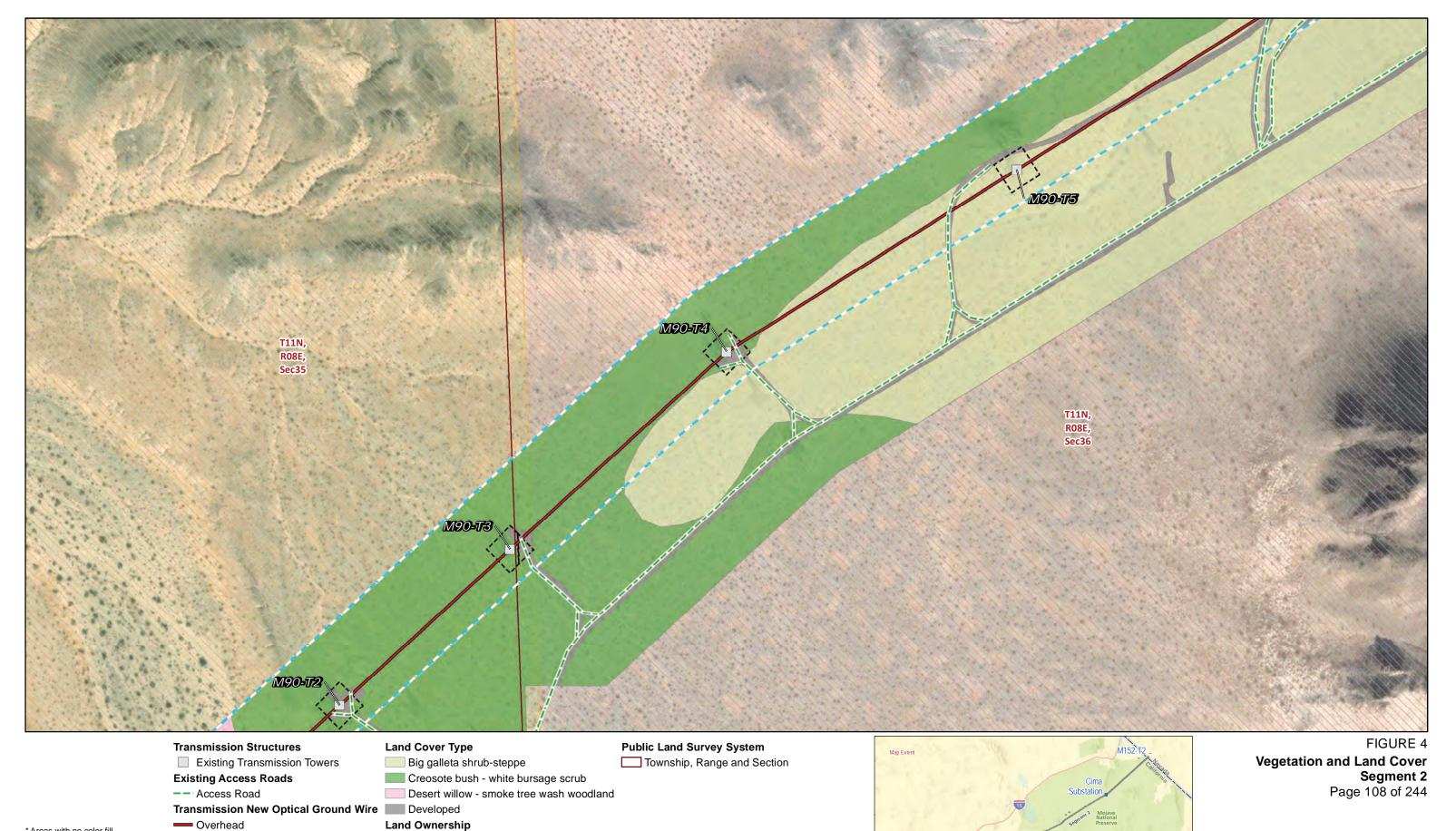
Township, Range and Section











Southern California Edison

Remedial Action Scheme Project

Lugo-Victorville 500 kV Transmission Line

\* Areas with no color fill are private land.



Source: SCE, BLM, CDFW, ESRI

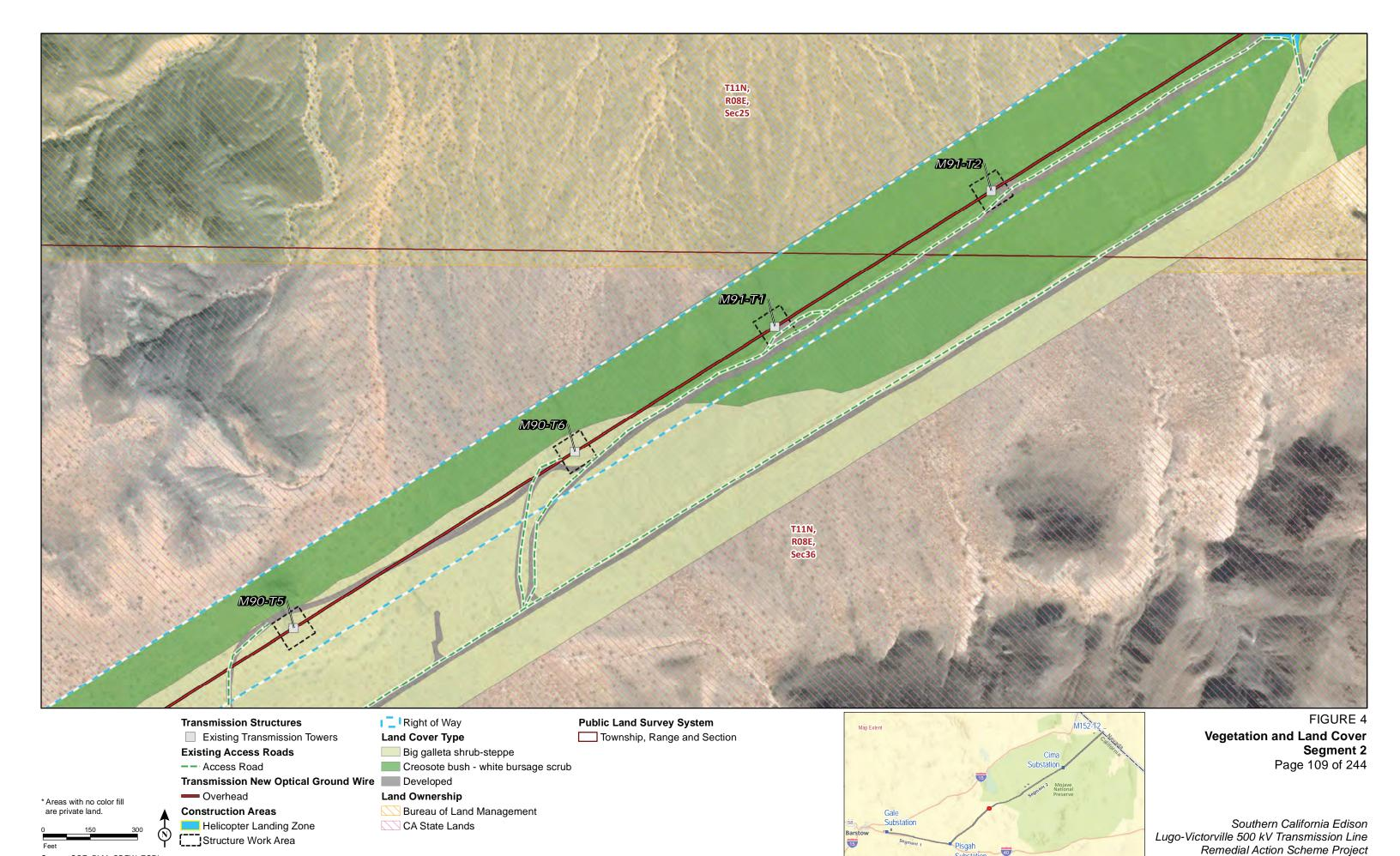
**Construction Areas** 

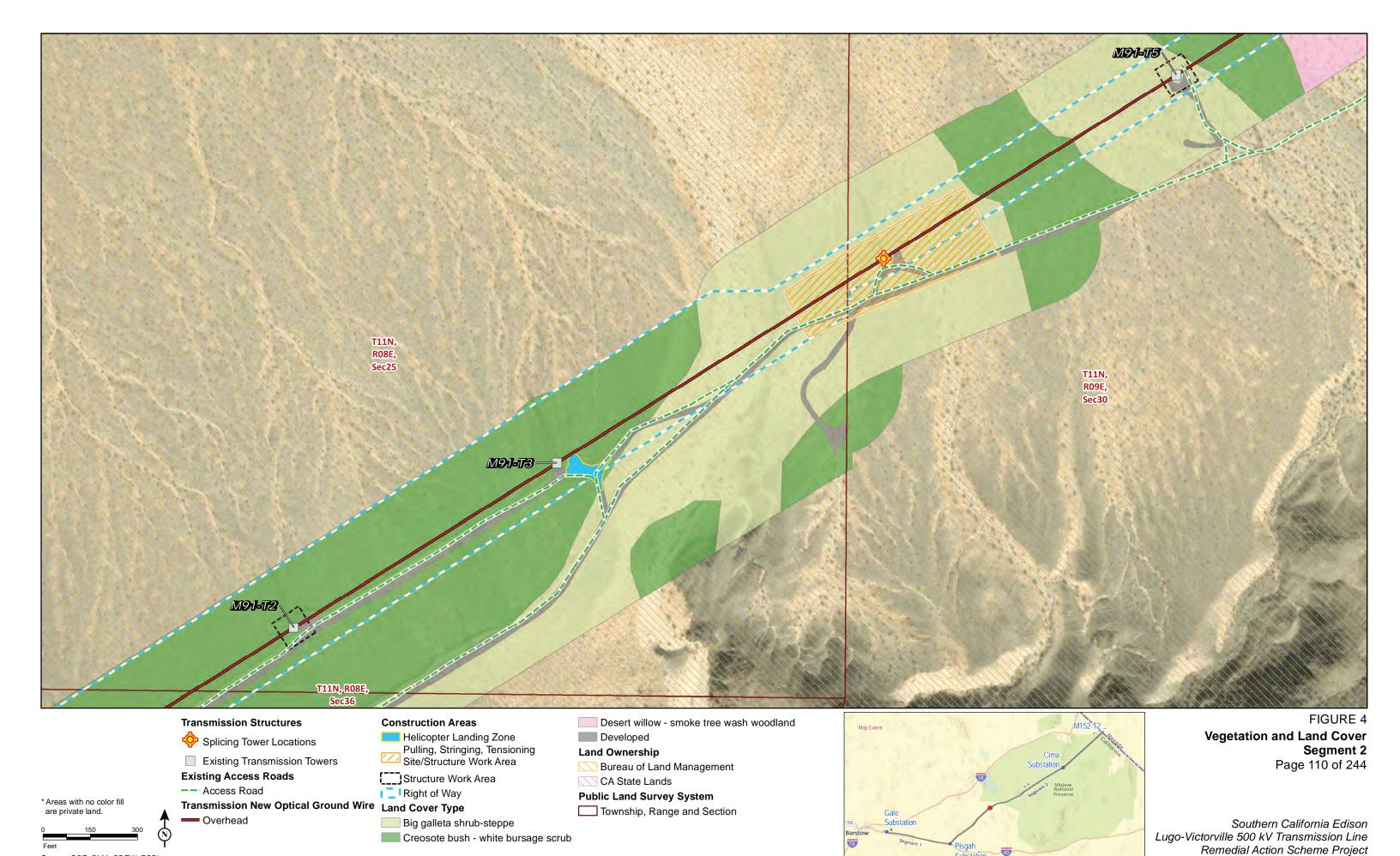
Right of Way

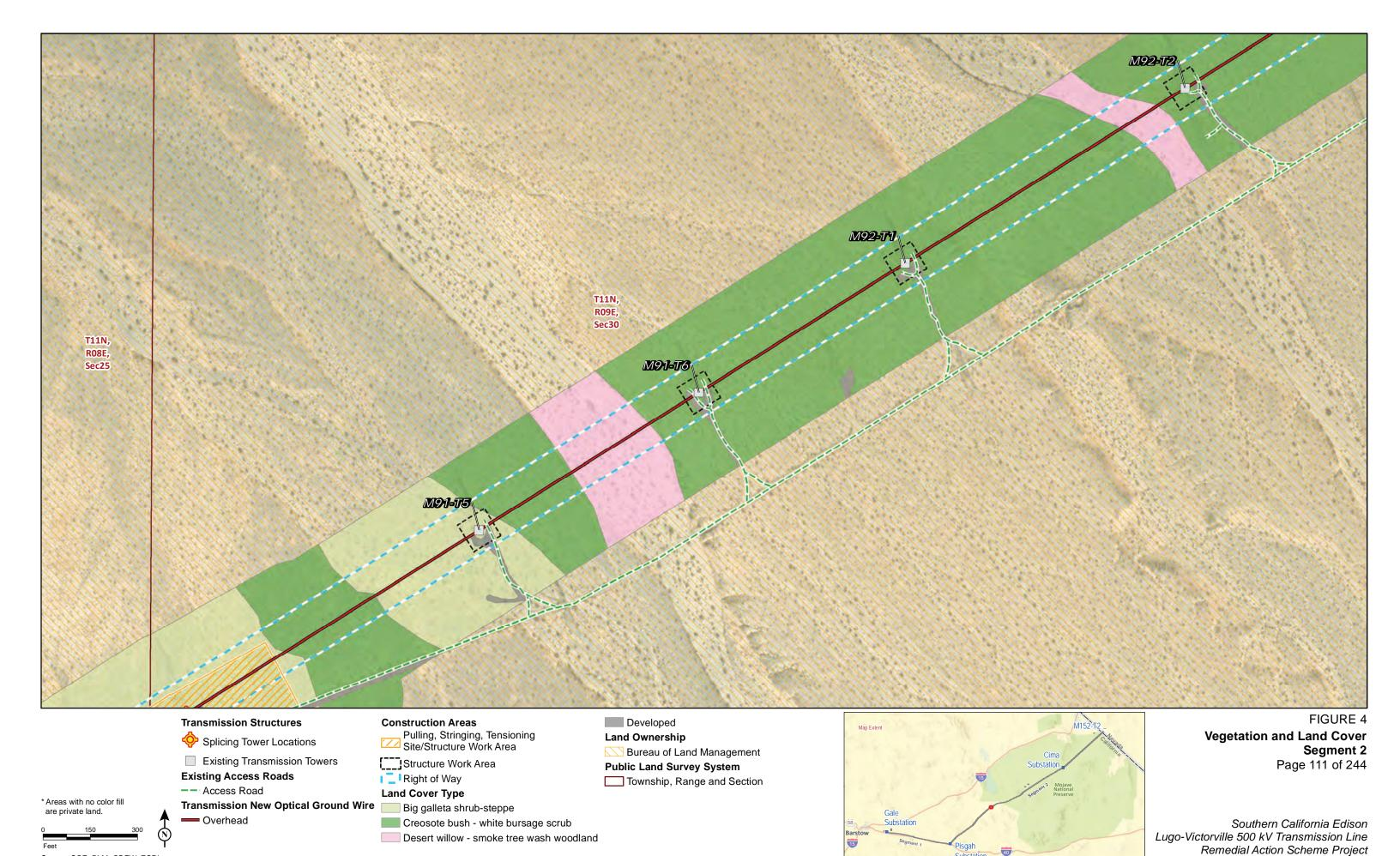
Structure Work Area

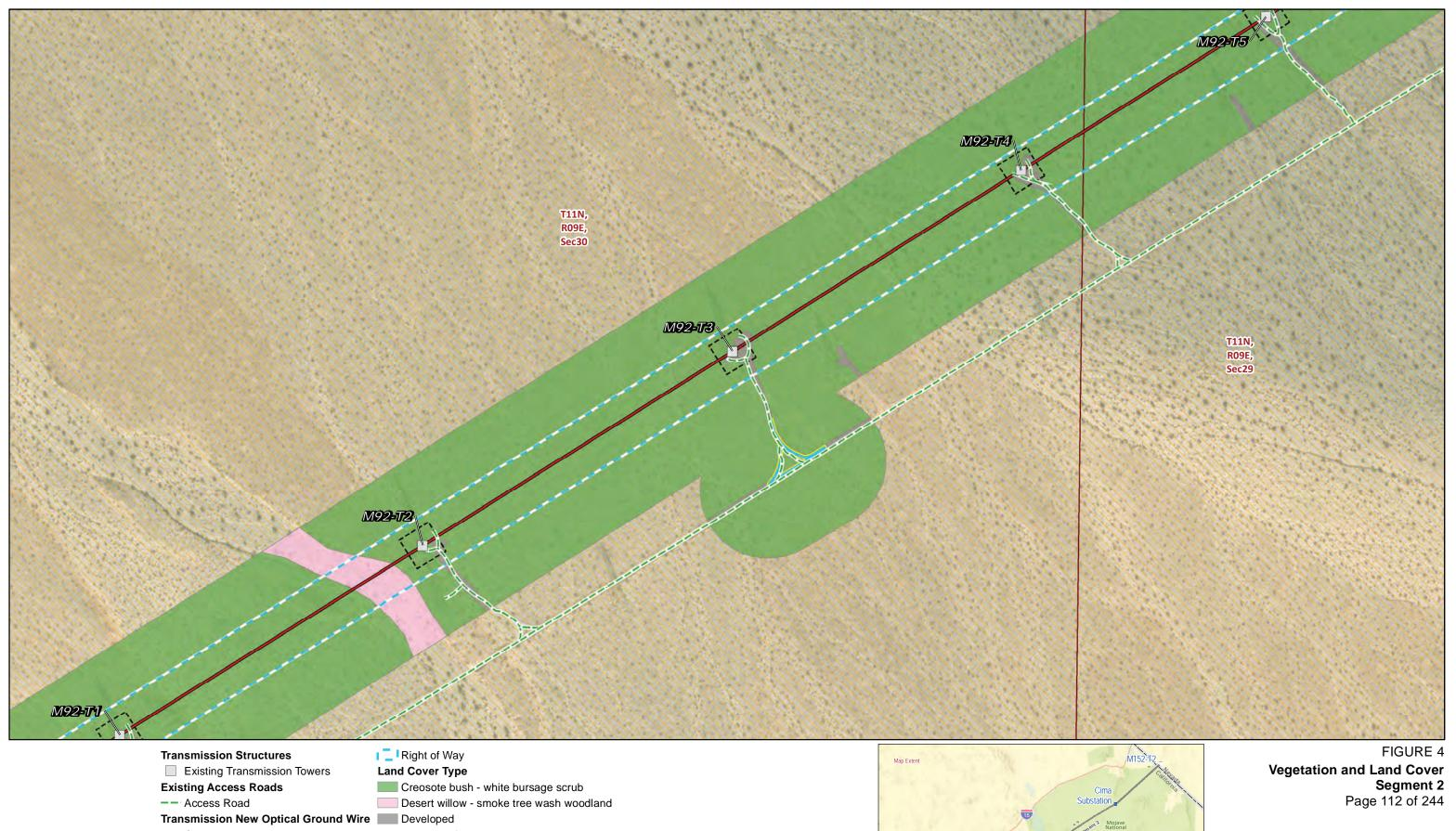
Bureau of Land Management

CA State Lands









\* Areas with no color fill



Overhead

**Construction Areas** 

Helicopter Landing Zone

Structure Work Area

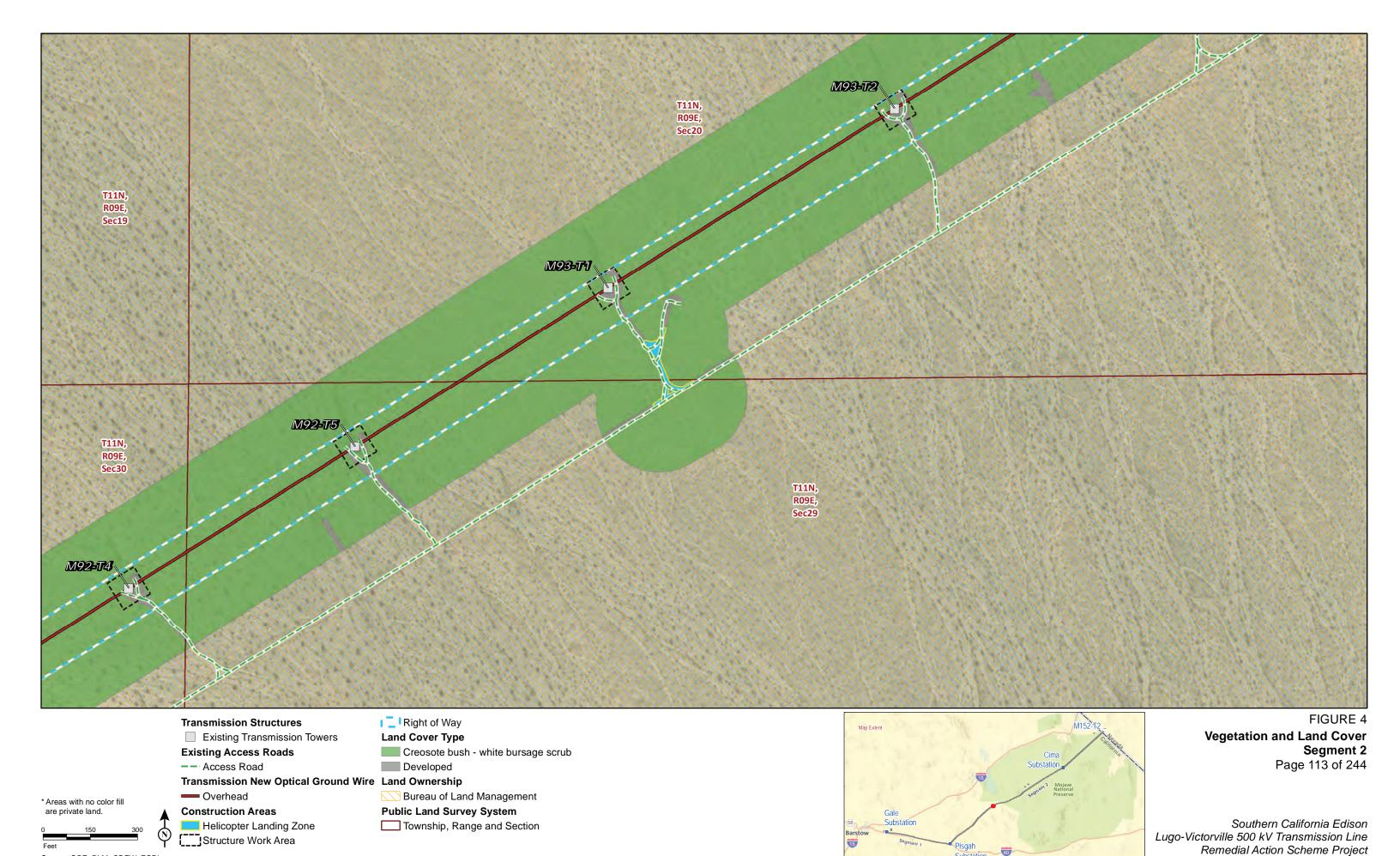
# **Land Ownership**

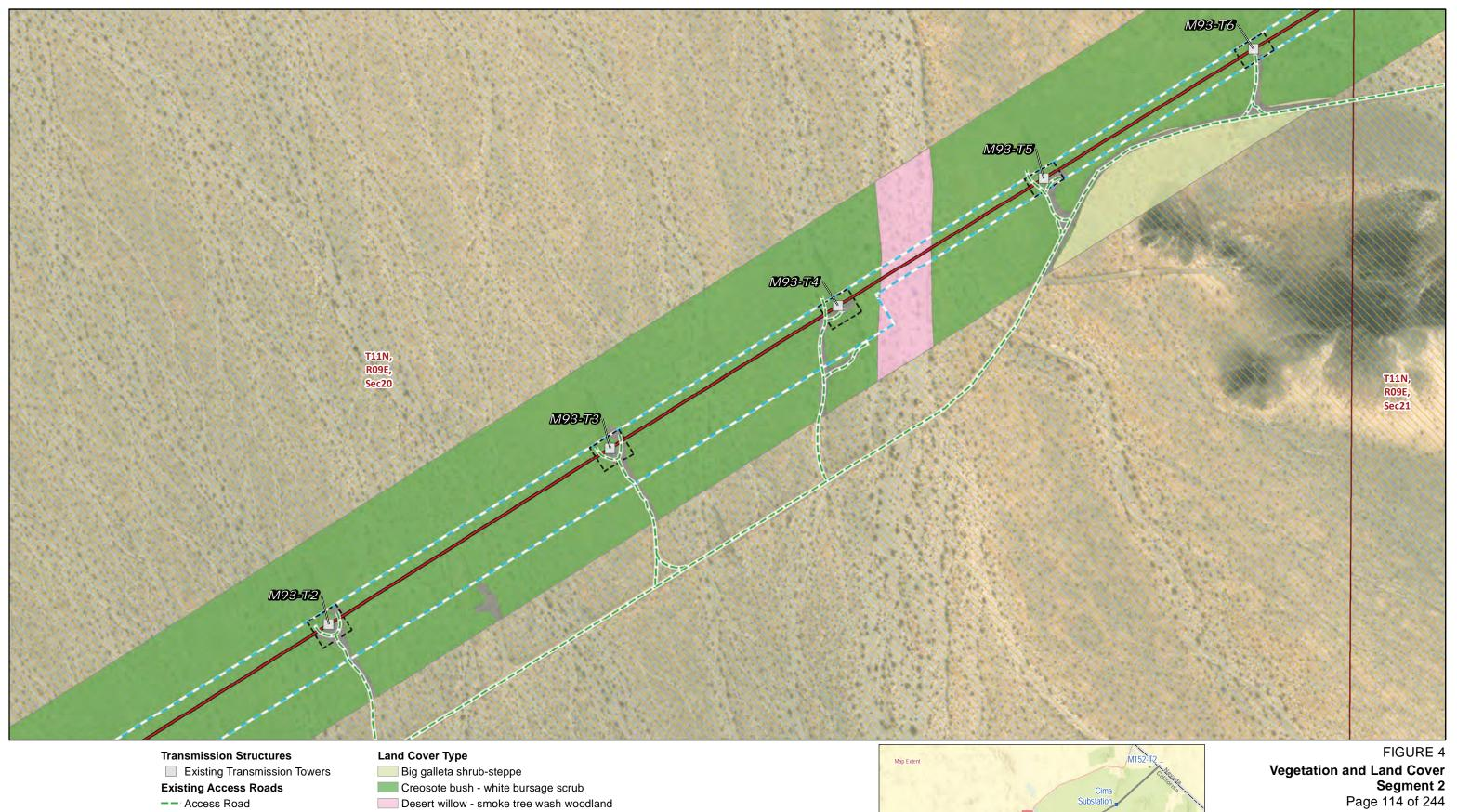
Bureau of Land Management

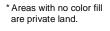
## **Public Land Survey System**

Township, Range and Section











Transmission New Optical Ground Wire Developed

Overhead

**Construction Areas** 

Structure Work Area

Right of Way

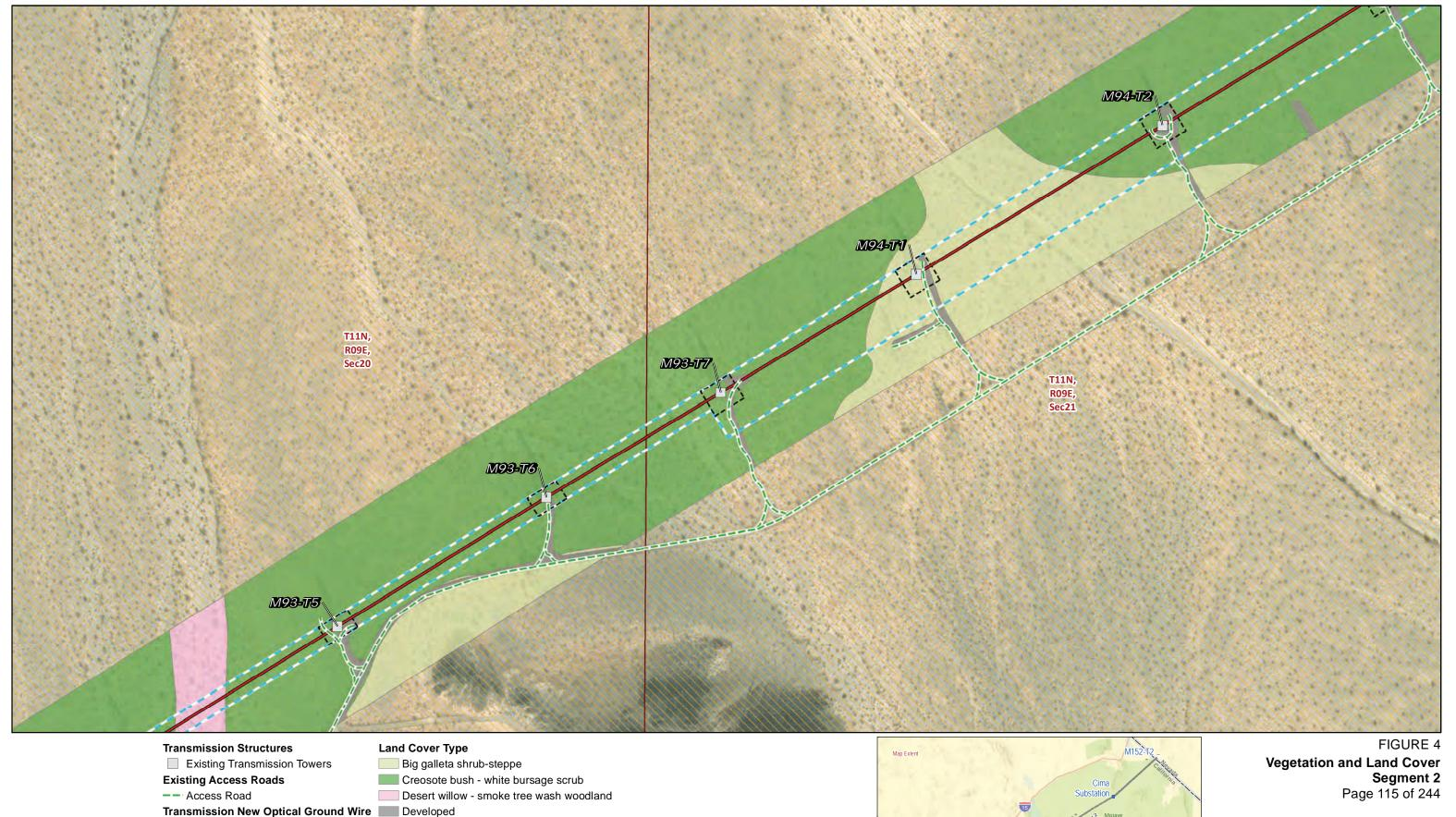
### **Land Ownership**

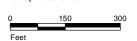
Bureau of Land Management

**Public Land Survey System** 

Township, Range and Section







Source: SCE, BLM, CDFW, ESRI

Overhead

**Construction Areas** 

Right of Way

\_\_\_Structure Work Area

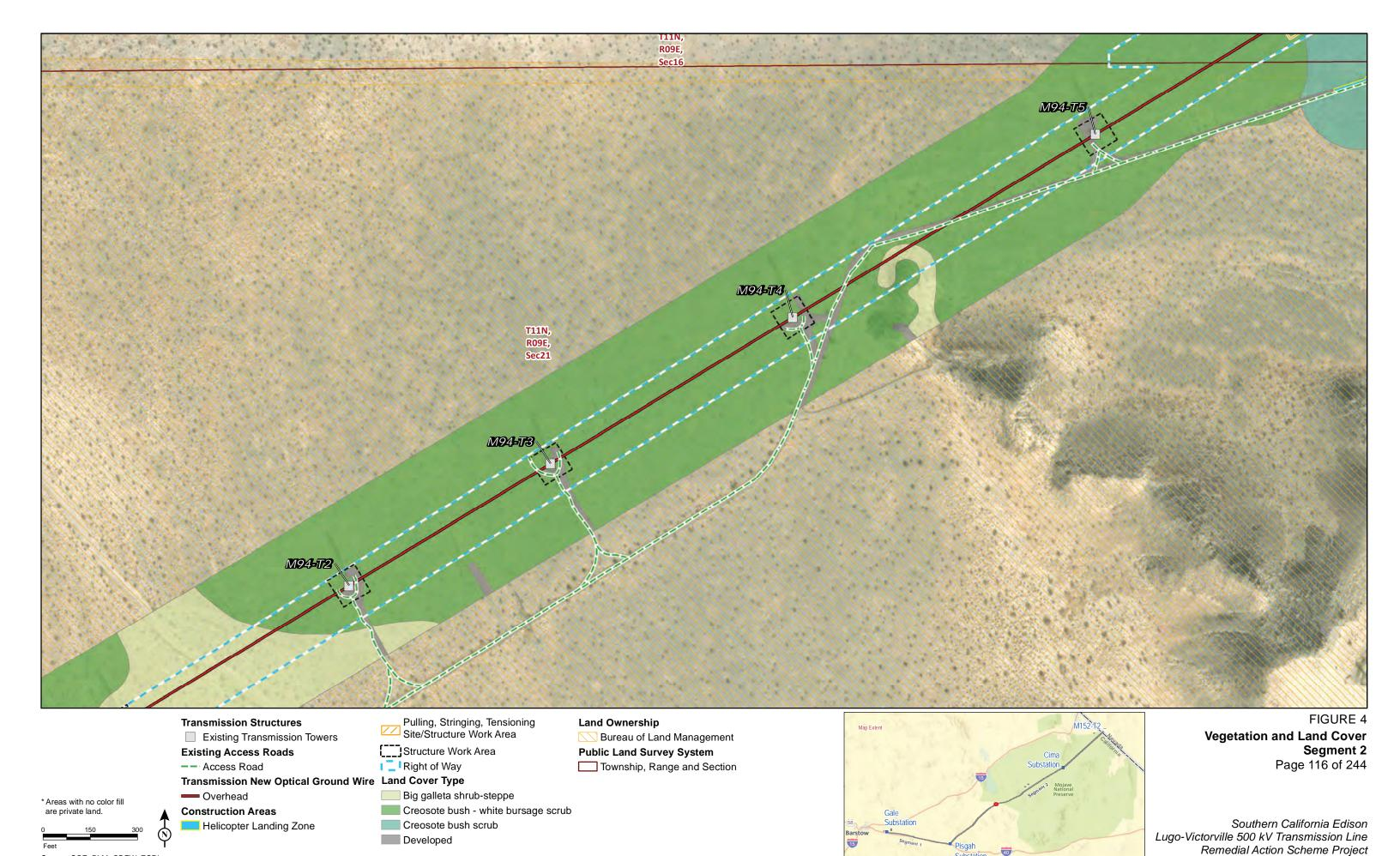
**Land Ownership** 

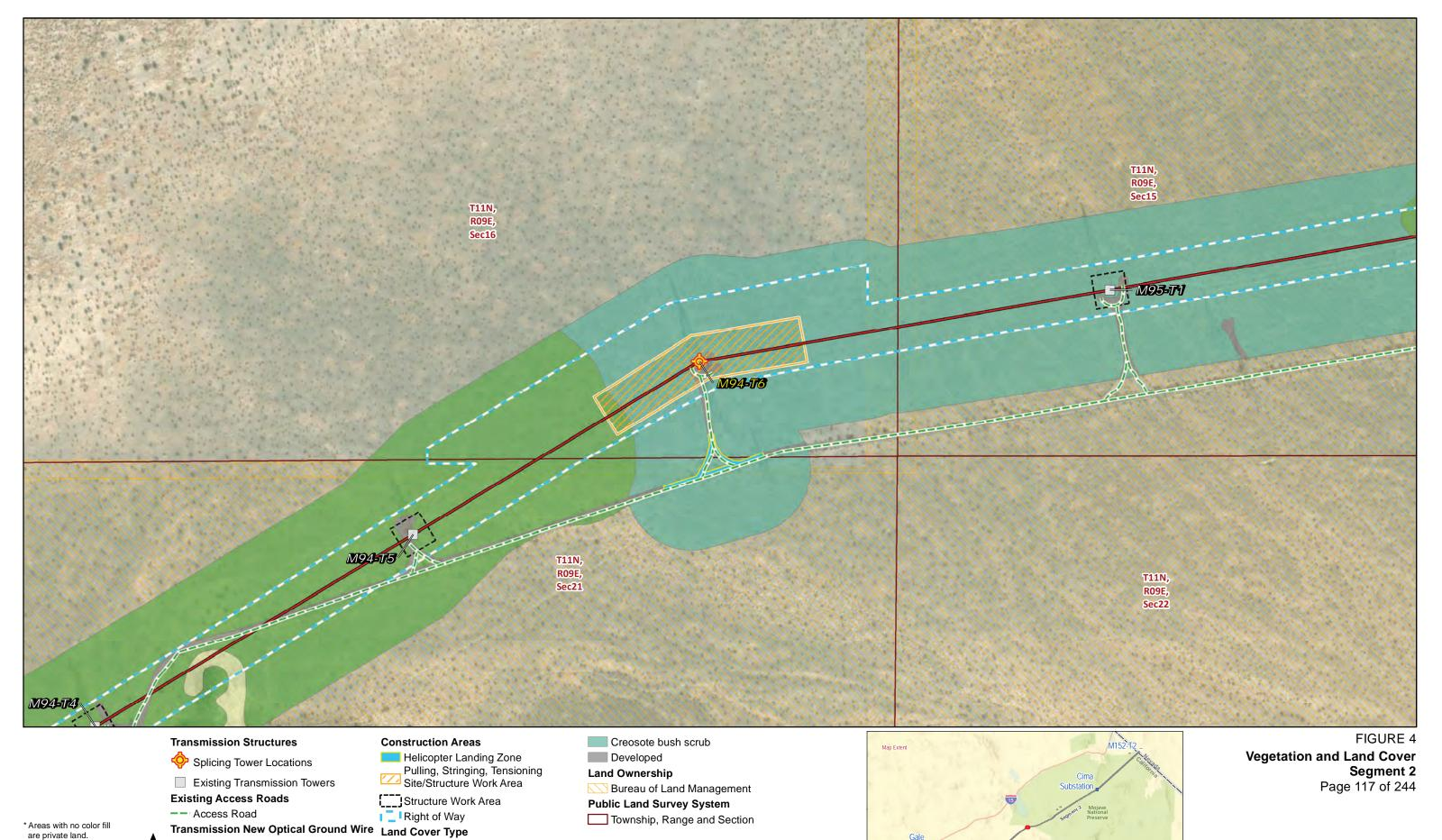
Bureau of Land Management

**Public Land Survey System** 

Township, Range and Section

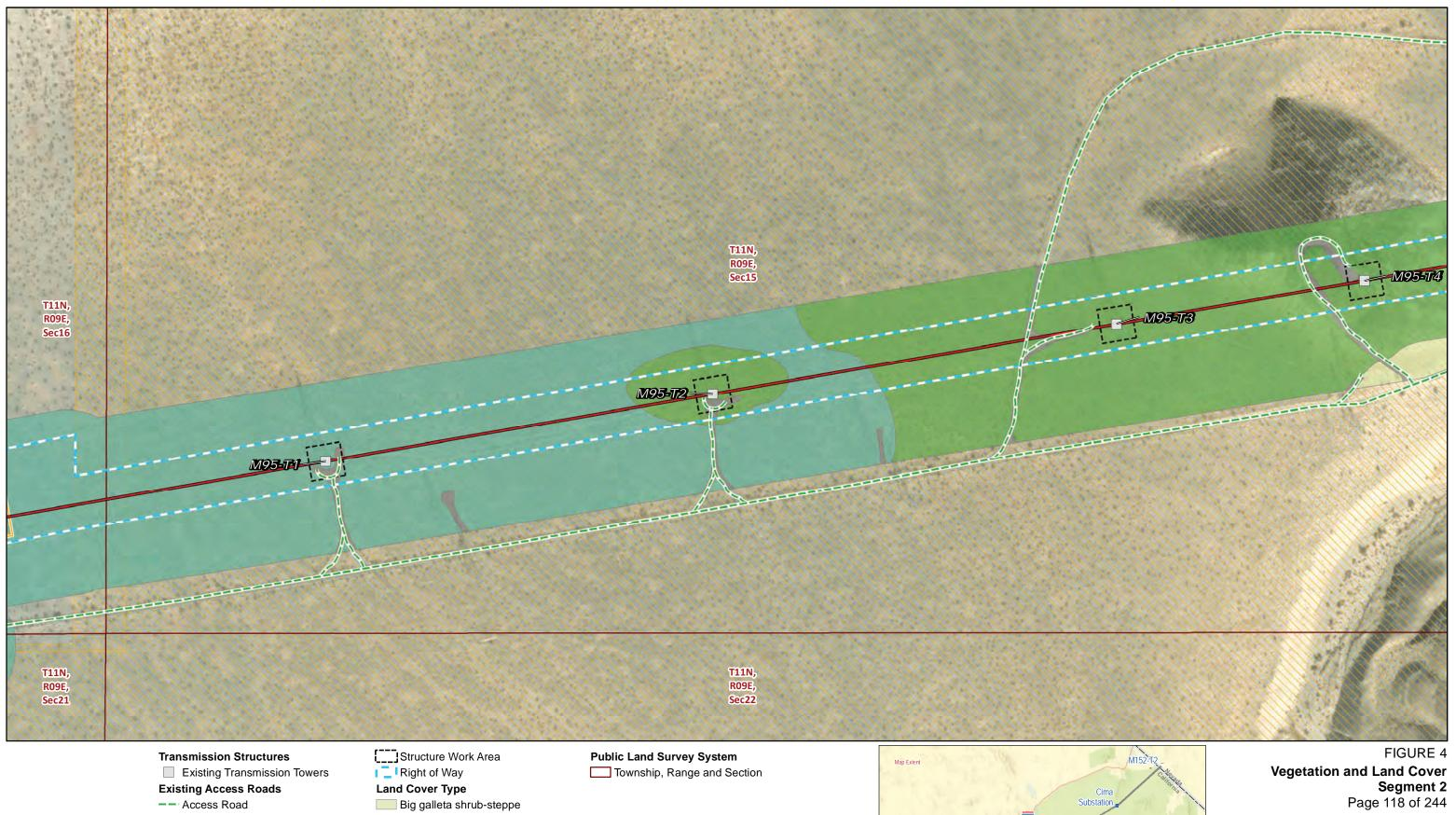


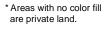




Overhead Big galleta shrub-steppe Creosote bush - white bursage scrub Lugo-Victorville 500 kV Transmission Line Remedial Action Scheme Project Source: SCE, BLM, CDFW, ESRI

Southern California Edison







Transmission New Optical Ground Wire Creosote bush - white bursage scrub

Overhead

# **Construction Areas**

Pulling, Stringing, Tensioning
Site/Structure Work Area

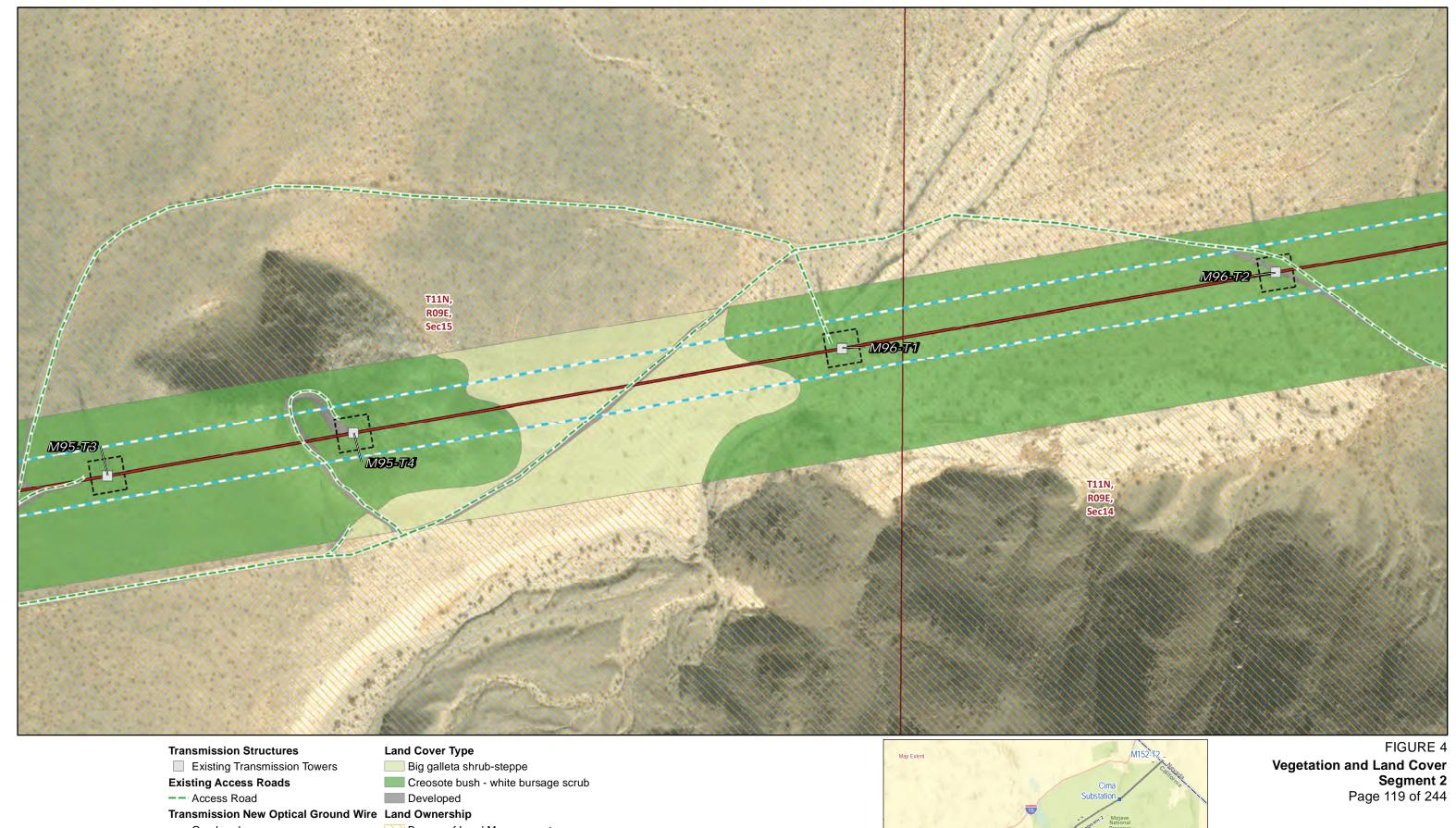
Creosote bush scrub

Developed

### **Land Ownership**

Bureau of Land Management





\* Areas with no color fill



## Overhead

# **Construction Areas**

Structure Work Area Right of Way

Bureau of Land Management

## **Public Land Survey System**

Township, Range and Section



Source: SCE, BLM, CDFW, ESRI

### Overhead

**Construction Areas** 

Suard Structure

Helicopter Landing Zone

## **Land Ownership**

Bureau of Land Management

Mojave National Preserve (NPS)

