

February 14, 2023

BIRDSEYE PLANNING GROUP

Contact: Ryan Birdseye P.O. Box 1956 Vista, California 92085

SUBJECT:

Habitat Assessment and Western Riverside County Multiple Species Habitat Conservation Plan (MSHCP) Consistency Analysis for the Proposed Commercial and Industrial Site located within Assessor Parcel Numbers 303-100-012 and -014 in the City of Perris, Riverside County, California.

Introduction

This report contains the findings of ELMT Consulting's (ELMT) habitat assessment and Western Riverside County Multiple Species Habitat Conservation Plan (MSHCP) consistency analysis for the proposed commercial and industrial site located within Assessor Parcel Numbers (APNs) 303-100-012 and -014 in the City of Perris, Riverside County, California. The field investigation was conducted by biologist Jacob H. Lloyd Davies on October 25, 2022 to document baseline conditions and assess the potential for special-status plant and wildlife species to occur within the proposed project site that could pose a constraint to implementation of the proposed project. Special attention was given to the suitability of the on-site habitat to support special-status species identified by the California Department of Fish and Wildlife's (CDFW) California Natural Diversity Database (CNDDB) and other electronic databases as potentially occurring on or within the general vicinity of the project site.

In addition, the Western Riverside County Regional Conservation Authority (RCA) MSHCP Information Map was queried to determine if the MSHCP identifies any potential survey requirements for the project. Further, the project site was reviewed against the MSHCP to determine if the site is located within any MSHCP areas including Criteria Cells (core habitat and wildlife movement corridors) or areas proposed for conservation. Based on the RCA MSHCP Information Map query and review of the MSHCP, it was determined that the project site is located within the Mead Valley Area Plan of the MSHCP but is not located within any designated Criteria Cells or conservations areas. Further, it was determined that the project site is located within the designated survey areas for the following Criteria Area Species: San Jacinto Valley crownscale (*Atriplex coronata* var. *notatior*), Parish's crownscale (*Atriplex parishii*), Davidson's saltscale (*Atriplex serenana* var. *davidsonii*), thread-leaved brodiaea (*Brodiaea filifolia*), round-leaved filaree (*California macrophylla*), smooth tarplant (*Centromadia pungens* ssp. *laevis*), Coulter's goldfields (*Lasthenia glabrata* ssp. *coulteri*), little mousetail (*Myosurus minimus* ssp. *apus*), and mud nama (*Nama*

¹ As used in this report, "special-status" refers to plant and wildlife species that are federally, State, and MSHCP listed, proposed, or candidates; plant species that have been designated with a California Native Plant Society Rare Plant Rank; wildlife species that are designated by the CDFW as fully protected, species of special concern, or watch list species; and specially protected natural vegetation communities as designated by the CDFW.

stenocarpa). The site is not located within any other designated survey areas.

Further, the proposed project is located within the boundaries of the Perris Valley Commerce Center Specific Plan (PVCCSP). The PVCCSP includes both developed and undeveloped land encompassing a patchwork of residential, commercial, and industrial development interspersed with agricultural fields and vacant land. Section 4.3, Biological Resources, of the PVCCSP Environmental Impact Report (EIR, adopted January 2012) includes an assessment of potential impacts to biological resources resulting from development of land uses allowed under the PVCCSP, including the proposed project. Section 4.3 of the PVCCSP EIR includes a discussion of the setting (existing biological resources) and related regulations that remain applicable to this project and are discussed in detail in this report.

Project Location

The project site is generally located south of State Route 60, west of State Route 79, and north and east of Interstate 215 in the City of Perris, Riverside County, California. The site is depicted on the Perris quadrangle of the United States Geological Survey's (USGS) 7.5-minute topographic map series in section 8 of Township 4 South, Range 3 West. Specifically, the project site is bounded to the north by Ramona Expressway, to the south by East Dawes Street, roughly to the west by Painted Canyon Street, and is located west of Redlands Avenue within APNs 303-100-012 and -014. Refer to Exhibits 1-3 in Attachment A.

Project Description

The Project site (APN 302-100-012 and -14) is in the eastern-central portion of the Perris Valley Commerce Center Specific Plan (PVCCSP) planning area and is comprised of approximately 17.64 acres. It is located approximately 1.5 miles east of Interstate 215 (I-215), approximately 6.5 miles south of State Route (SR-) 60 and approximately 1.6 miles south of March Air Reserve Base/Inland Port Airport (MARB/IPA). The Project site is located on the south side of Ramona Expressway, east of Painted Canyon Street, west of the Camper Resorts of America facility and north of East Dawes Street.

The proposed Project involves the adoption of a Specific Plan Amendment to the PVCCSP to change the southern parcel land use designation from Commercial to Light Industrial; a parcel map creating four separate parcels, and approval of two Development Plans; one for the industrial building and one for the restaurant and hotel component. The proposed project would construct and operate a new 275,098 square foot industrial warehouse building with tenant offices and related improvements; a 49,500 square foot, 85 room hotel and two restaurant buildings (one 4,000 square feet and one 6,000 square feet) with related improvements.

Industrial Warehouse Building

As stated, the project would construct and operate a new 275,098 (approximate) square foot industrial warehouse building for the storage of non-perishable goods. Of the 275,098 square feet, a total of 8,000 square feet would be dedicated to office space. As planned, the office space would be comprised of two separate areas; one 4,000 square foot office space would be located at the northwest corner of the building on the ground floor. Another 4,000 square foot office space would be located in a second-floor area at the southwest corner of the building. The remainder (267,098 square feet) would be used for the storage of non-perishable goods. The maximum building height would be 50 feet. Internal improvements may include constructing separate storage spaces within the building to accommodate multiple tenants. The building



would provide a total of 34 truck loading docks and 85 truck parking spaces on the east side of the building. A total of 156 employee vehicle parking spaces (including 9 ADA and 32 clean air vehicle) would be provided on the west side of the site adjacent to Painted Canyon Street.

The proposed building would be oriented north/south with an 8-foot concrete tilt-up wall and decorative pilasters around the perimeter and wrought iron gates with security mesh and two points of access from East Dawes Street. Employee/vendor access would be provided via a new driveway to a parking area and office entrance on the west side of the site. Truck access would be provided via a new gated access driveway at the eastern end of the site which would be aligned with the Whirlpool warehouse facility driveway to the south.

Hotel

The proposed hotel would be constructed along the southern boundary of the northern parcel. As stated, it would accommodate 85 rooms with a lobby area and basic amenities including an indoor pool area. The building would be 3 stories in height with a maximum height of 45 feet.

Restaurants

The restaurant buildings would be constructed in the northeastern portion of the site adjacent to Ramona Expressway. Both restaurants would provide sit down service. No drive through service would be provided. These would be single story buildings with a total of 120 parking spaces.

Site Access

Two access driveways would be provided from Ramona Expressway on the north side of the site to allow ingress/egress for the hotel and restaurant buildings. Acceleration and deceleration lanes would be provided along the south side of Ramona Expressway fronting the site. The driveway would align with the driveway anticipated for the project being proposed to the north of the project. This driveway would serve as the primary access point for the hotel and restaurant uses.

Two points of access would be provided for the industrial warehouse building from East Dawes Street via North Perris Boulevard to the west. The western most access driveway would serve the office area on the west side of the building. The eastern access driveway would be limited to truck ingress/egress only and some overflow vehicle parking, unless a 25% parking reduction would be allowed by city staff. The truck access driveway would be gated with security cameras and monitored to ensure no unauthorized entrance to the loading area.

Construction Characteristics

Construction is expected to begin in mid-2024 and be completed by late 2025 (approximately 18 months). Construction activity is regulated by the City's Municipal Code, Section 7.34.060, which allows construction activities during daytime hours (between the hours of 7:00 am and 7:00 pm), Monday through Saturday, except for legal holidays. Construction equipment is expected to operate on the Project site up to eight hours per day during the allowed days and time period; however, the typical working hours for most construction contractors are 7:00 a.m. to 4:00 p.m. and construction equipment is not in continual use. Rather each piece of equipment is used only periodically during a typical construction workday. Should



construction activities need to occur outside of the hours permitted by the Municipal Code, the applicant would be required to obtain authorization from the City of Perris. Should on-site concrete pouring activities need to occur at night to facilitate proper concrete curing, nighttime work would typically occur between the approximate hours of 2:00 am and 8:00 am.

Lights may be used within the construction areas, notably the construction staging areas, to provide security for construction equipment and construction materials. Further, in the event that construction related activities occur during nighttime hours on the Project site, temporary, overhead artificial lighting would be provided to illuminate the work area.

Construction workers would travel to the Project site by passenger vehicle and materials deliveries would occur by medium- and heavy-duty trucks. Construction of the Project would require common construction equipment.

Methodology

Literature Review

The first step in determining if a project is consistent with the above listed sections of the MSHCP is to conduct a literature review and records search for special-status biological resources potentially occurring on or within the vicinity of the project site. Previously recorded occurrences of special-status plant and wildlife species and their proximity to the project were determined through a query of the CDFWs CNDDB Rarefind 5, the California Native Plant Society (CNPS) Electronic Inventory of Rare and Endangered Vascular Plants of California, Calflora Database, compendia of special-status species published by CDFW, United States Fish and Wildlife Service (USFWS) species listings, and species covered within the MSHCP and associated technical documents.

All available reports, survey results, and literature detailing the biological resources previously observed on or within the vicinity of the project site were reviewed to understand existing site conditions and note the extent of any disturbances that have occurred on the project site that would otherwise limit the distribution of special-status biological resources. Standard field guides and texts were reviewed for specific habitat requirements of special-status and non-special-status biological resources, as well as the following resources:

- Environmental Protection Agency (EPA) Water Program "My Waters" data layers
- Google Earth Pro historic aerial imagery (1985-2021)
- United States Department of Agriculture (USDA) Natural Resource Conservation Service (NRCS), Soil Survey²;
- USFWS Critical Habitat designations for Threatened and Endangered Species;
- USFWS National Wetlands Inventory (NWI);
- Stephen's Kangaroo Rat Habitat Conservation Plan;
- Western Riverside County Regional Conservation Authority (RCA) MSHCP Information Map;
 and

² A soil series is defined as a group of soils with similar profiles developed from similar parent materials under comparable climatic and vegetation conditions. These profiles include major horizons with similar thickness, arrangement, and other important characteristics, which may promote favorable conditions for certain biological resources.



• 2006 Burrowing Owl Survey Instructions for the Western Riverside Multiple Species Habitat Conservation Plan Area.

The literature review provided a baseline from which to inventory the biological resources potentially occurring on the project site. The CNDDB database was used, in conjunction with ArcGIS software, to locate the nearest recorded occurrences of special-status species and determine the distance from the project.

Field Investigation

Following the literature review, biologist Jacob H. Lloyd Davies inventoried and evaluated the condition of the habitat within the project site on October 25, 2022. Plant communities identified on aerial photographs during the literature review were verified by walking meandering transects through the plant communities and along boundaries between plant communities. In addition, aerial photography was reviewed prior to the site investigation to locate potential natural corridors and linkages that may support the movement of wildlife through the area. These areas identified on aerial photography were then walked during the field survey.

All plant and wildlife species observed, as well as dominant plant species within each plant community, were recorded. Plant species observed during the field survey were identified by visual characteristics and morphology in the field. Unusual and less familiar plant species were photographed during the field survey and identified in the laboratory using taxonomical guides. Wildlife detections were made through observation of scat, trails, tracks, burrows, nests, and/or visual and aural observation. In addition, site characteristics such as soil condition, topography, hydrology, anthropogenic disturbances, indicator species, condition of on-site plant communities, and presence of potential jurisdictional drainage and/or wetland features were noted.

Soil Series Assessment

On-site and adjoining soils were researched prior to the field survey using the USDA NRCS Soil Survey for Western Riverside Area, California. In addition, a review of the local geological conditions and historical aerial photographs was conducted to assess the ecological changes that the project site has undergone.

Plant Communities

Plant communities were mapped using 7.5-minute USGS topographic base maps and aerial photography. The plant communities were delineated on an aerial photograph, classified in accordance with those described in the MSHCP, and then digitized into GIS Arcview. The Arcview application was used to compute the area of each plant community in acres.

<u>Plants</u>

Common plant species observed during the field survey were identified by visual characteristics and morphology in the field and recorded in a field notebook. Unusual and less-familiar plants were photographed in the field and identified in the laboratory using taxonomic guides. Taxonomic nomenclature used in this study follows the 2012 Jepson Manual (Hickman 2012). In this report, scientific names are provided immediately following common names of plant species (first reference only).



Wildlife

Wildlife species detected during field surveys by sight, calls, tracks, scat, or other sign were recorded during surveys in a field notebook. Field guides were used to assist with identification of wildlife species during the survey included The Sibley Field Guide to the Birds of Western North America (Sibley 2003), A Field Guide to Western Reptiles and Amphibians (Stebbins 2003), and A Field Guide to Mammals of North America (Reid 2006). Although common names of wildlife species are fairly well standardized, scientific names are provided immediately following common names in this report (first reference only).

Jurisdictional Drainages and Wetlands

Aerial photography was reviewed prior to conducting a field investigation in order to locate and inspect any potential natural drainage features, ponded areas, or water bodies that may fall under the jurisdiction of the United States Army Corps of Engineers (Corps), Regional Water Quality Control Board (Regional Board), or CDFW. In general, surface drainage features indicated as blue-line streams on USGS maps that are observed or expected to exhibit evidence of flow are considered potential riparian/riverine habitat and are also subject to state and federal regulatory jurisdiction. In addition, ELMT reviewed jurisdictional waters information through examining historical aerial photographs to gain an understanding of the impact of land-use on natural drainage patterns in the area. The USFWS National Wetland Inventory (NWI) and Environmental Protection Agency (EPA) Water Program "My Waters" data layers were also reviewed to determine whether any hydrologic features and wetland areas have been documented on or within the vicinity of the project site.

Topography and Soils

The project site is generally flat with limited topographic relief due remnant spoils piles. On-site elevation ranges from 1,447 to 1,456 feet above mean sea level and the site slopes marginally from east to west. Based on the NRCS USDA Web Soil Survey, the project site is underlain by Domino silt loam (saline-alkali) and Exeter sandy loam (0 to 2 percent slopes, deep). Refer to Exhibit 4, *Soils*, in Attachment A. Soils on-site have been mechanically disturbed and heavily compacted from historic land uses (i.e., historic agricultural activities, grading, routine weed abatement, illegal dumping, vehicle access and parking, and surrounding development).

Existing Site Condition

The project site occurs in an area that formerly supported large agricultural operations and has been urbanizing in recent decades. Currently, the surrounding area primarily supports warehouse and industrial developments with pockets of residential and commercial developments interspersed throughout. Undeveloped land in the vicinity is generally fallow agricultural fields with some earthen flood control infrastructure. The site is bounded to the north by Ramona Expressway with undeveloped, vacant land beyond; to the east by a recreational vehicle park; to the south by East Dawes Street with a warehouse development beyond; and to the west by residential and commercial developments. The majority of the site itself supports undeveloped land with the eastern and southern boundaries supporting developed land ornamental landscaping, recreational areas, and vehicle parking/access to the east, and portions of East Dawes Avenue to the south.

Vegetation

Due to existing land uses, no native plant communities or natural communities of special concern were



observed on or adjacent to the project site. The site consists of vacant, undeveloped land that has been subject to a variety of anthropogenic disturbances and developed land. The site is currently vacant, but has been subjected to routine weed abatement, illegal dumping, and additional disturbance associated with onsite and surrounding development. These disturbances have eliminated the natural plant communities that were once present on and surrounding the project site. Refer to Attachment B, *Site Photographs*, for representative site photographs. No native plant communities will be impacted from implementation of the proposed project.

The site supports one (1) plant community: non-native grassland. In addition, the site supports two (2) land cover types that would be classified as disturbed and developed (refer to Exhibit 5, Vegetation). The majority of the site supports a non-native grassland plant community that undergoes routine weed abatement regimes. This plant community is dominated by non-native grasses such as bromes (Bromus diandrus & B. hordeaceus), finger grass (Chloris truncata), oats (Avena sp.), and Mediterranean grass (Schismus sp.), and overlaps with portions of irrigated landscaping in the northeast portion of the site. Other plant species observed in the non-native grassland plant community include London rocket (Sisymbrium irio), sandmat (Euphorbia albomarginata), morning glory (Calystegia macrostegia), Russian thistle (Salsola tragus), puncture vine (Tribulus terrestris), fig opuntia (Opuntia ficus-indica), prostrate pigweed (Amaranthus biltoides), alkali mallow (Malvella leprosa), common heliotrope (Heliotropium curassavicum), doveweed (Croton setiger), sacred datura (Datura wrightii), and cheeseweed (Malva parviflora).

Portions of the site support disturbed land where frequent vehicle and pedestrian access, illicit dumping, and other anthropogenic disturbances prevent long-term establishment of vegetation. These areas are barren or sparsely vegetated with weedy/early successional plant species. Plant species observed in the disturbed portion of the site include those observed in the non-native grassland plant community, and a single Brazilian pepper (*Schinus terebinthia*) tree growing near the middle of the western boundary. In addition, vegetation was being removed from a section of the northeast portion of the site during the field investigation.

Developed areas generally encompass all buildings/structures or any paved or otherwise impervious surfaces. In addition, for the purposes of this report, ornamental landscaping supported along the eastern boundary of the site is referred to as developed as it is maintained to be consistent with that of the adjacent recreational and would not be considered a plant community. Plant species observed in the developed portions of the site are generally limited to Bermuda grass (*Cynodon dactylon*) lawn, non-native ornamental trees and shrubs, and scattered non-native weedy species adapted to routine landscape maintenance.

Wildlife

Plant communities provide foraging habitat, nesting/denning sites, and shelter from adverse weather or predation. This section provides a discussion of those wildlife species that were observed or are expected to occur within the project site. The discussion is to be used a general reference and is limited by the season, time of day, and weather conditions in which the field survey was conducted. Wildlife detections were based on calls, songs, scat, tracks, burrows, and direct observation.

Fish

The MSHCP does not identify any covered or special-status fish species as potentially occurring within the



project site. Further, no fish or hydrogeomorphic features (e.g., perennial creeks, ponds, lakes, reservoirs) that would provide suitable habitat for fish were observed on or within the vicinity of the site. Therefore, no fish are expected to occur and are presumed absent.

Amphibians

The MSHCP does not identify any covered or special-status amphibian species as potentially occurring within the project site. Further, no amphibians or hydrogeomorphic features (e.g., perennial creeks, ponds, lakes, reservoirs) that would provide suitable habitat for amphibian species were observed on or within the vicinity of the site. Therefore, no amphibians are expected to occur.

Reptiles

The MSHCP does not identify any covered or special-status reptilian species as potentially occurring within the project site. The site provides a limited amount of habitat for reptile species adapted to highly disturbed conditions and routine human disturbance. The only reptilian species observed during the field investigation was Great Basin fence lizard (*Sceloporus occidentalis longipes*). Common reptilian species that could be expected to occur on-site include western side-blotched lizard (*Uta stansburiana elegans*) and San Diego alligator lizard (*Elgaria multicarinata webbii*).

Birds

The MSHCP does not identify any covered or special-status avian species as potentially occurring within the project site. The project site and surrounding area provide suitable foraging and nesting habitat for bird species adapted to a high degree of human disturbance. Bird species detected during the field survey include CORA common raven (*Corvus corax*), European starling (*Sturnus vulgaris*), yellow-rumped warbler (*Setophaga coronata*), lesser goldfinch (*Spinus psaltria*), house finch (*Haemorhous mexicanus*), white-crowned sparrow (*Zonotrichia leucophrys*), Cassin's kingbird (*Tyrannus vociferans*), Say's phoebe (*Sayornis saya*), Anna's hummingbird (*Calypte anna*), and American crow (*Corvus brachyrhynchos*).

Mammals

The MSHCP does not identify any covered or special-status mammalian species as potentially occurring within the project site. The site provides limited foraging and cover habitat for mammalian species adapted to a high degree of human disturbance. The only wild mammalian species detected during the field investigation was ground squirrel (*Otospermophilus beecheyi*), however, it should be noted that several free-roaming dogs (*Canis familiaris*) were observed in the eastern portion of the site near the recreational vehicle park. Other common mammalian species that could be expected to occur include possum (*Didelphis virginiana*), raccoon (*Procyon lotor*), coyote (*Canis latrans*).

Nesting Birds and Raptors

No active nests or birds displaying nesting behavior were observed during the field survey, which was conducted outside of the breeding season. Although subjected to routine disturbance, the ornamental vegetation found on-site and in adjacent areas has potential to provide suitable nesting habitat for year-round and seasonal avian residents, as well as migrating songbirds that could occur in the area that are adapted to urban environments. In addition, portions of the site have potential to support ground-nesting species such as killdeer (*Charadrius vociferans*), although potential is limited due to the presence of free-roaming domestic dogs.



Nesting birds are protected pursuant to the Migratory Bird Treaty Act (MBTA) and California Fish and Game Code (Sections 3503, 3503.5, 3511, and 3513 prohibit the take, possession, or destruction of birds, their nests or eggs). If construction occurs between February 1st and August 31st, a pre-construction clearance survey for nesting birds should be conducted within three (3) days of the start of any vegetation removal or ground disturbing activities to ensure that no nesting birds will be disturbed during construction.

Migratory Corridors and Linkages

Habitat linkages provide connections between larger habitat areas that are separated by development. Wildlife corridors are similar to linkages but provide specific opportunities for animals to disperse or migrate between areas. A corridor can be defined as a linear landscape feature of sufficient width to allow animal movement between two comparatively undisturbed habitat fragments. Adequate cover is essential for a corridor to function as a wildlife movement area. It is possible for a habitat corridor to be adequate for one species yet still inadequate for others. Wildlife corridors are features that allow for the dispersal, seasonal migration, breeding, and foraging of a variety of wildlife species. Additionally, open space can provide a buffer against both human disturbance and natural fluctuations in resources.

The project site has not been identified as occurring in a wildlife corridor or linkage. The proposed project will be confined to existing areas that have been heavily disturbed and are isolated from regional wildlife corridors and linkages. In addition, there are no riparian corridors, creeks, or useful patches of steppingstone habitat (natural areas) within or connecting the site to a recognized wildlife corridor or linkage. As such, implementation of the proposed project is not expected to impact wildlife movement opportunities. Therefore, impacts to wildlife corridors or linkages are not expected to occur.

Jurisdictional Areas

There are three key agencies that regulate activities within inland streams, wetlands, and riparian areas in California. The Corps Regulatory Branch regulates discharge of dredge or fill materials into "waters of the United States" pursuant to Section 404 of the Clean Water Act (CWA) and Section 10 of the Rivers and Harbors Act. Of the State agencies, the CDFW regulates alterations to streambed and bank under Fish and Wildlife Code Sections 1600 et seq., and the Regional Board regulates discharges into surface waters pursuant to Section 401 of the CWA and the California Porter-Cologne Water Quality Control Act.

No jurisdictional drainage and/or wetland features were observed on the project site or within the during the field investigation. Further, no blueline streams have been recorded on the project site. As such, development of the project will not result in impacts to Corps, Regional Board, or CDFW jurisdiction and regulatory approvals will not be required.

Special-Status Biological Resources

The CNDDB was queried for reported locations of special-status plant and wildlife species as well as natural communities of special concern in the Perris USGS 7.5-minute quadrangle. Only one quadrangle was used due to the proximity of the site to quadrangle boundaries and regional topography. A search of published records within this quadrangle was conducted using the CNDDB Rarefind 5 online software and the CDFW BIOS database and the CNPS Inventory of Rare and Endangered Plants of California that supplied information regarding the distribution and habitats of vascular plants in the vicinity of the project site. The habitat assessment evaluated the conditions of the habitat(s) within the boundaries of the project site to determine if the existing plant communities, at the time of the survey, have the potential to provide suitable



habitat(s) for special-status plant and wildlife species.

The literature search identified fifteen (15) special-status plant species and seventy-three (73) special-status wildlife species as having potential to occur within the Perris quadrangle. No special-status plant communities were identified as occurring within this quadrangle. Special-status plant and wildlife species were evaluated for their potential to occur within the project site based on habitat requirements, availability and quality of suitable habitat, and known distributions. Species determined to have the potential to occur within the general vicinity are presented in *Table C-1: Potentially Occurring Special-Status Biological Resources*, provided in Attachment C. Refer to Table C-1 for a determination regarding the potential occurrence of special-status plant and wildlife species within the project site.

Special-Status Plants

According to the CNDDB and CNPS, fifteen (15) special-status plant species have been recorded in the Perris quadrangle (refer to Attachment C). No special-status plants were observed on the project site during the field investigation. Based on habitat requirements for specific species and the availability and quality of on-site habitats, it was determined no special-status plant species have potential to occur on-site due to the lack of native habitats and routine on-site disturbances and all are presumed absent.

Special-Status Wildlife

According to the CNDDB, seventy-three (73) special-status wildlife species have been reported in the Perris quadrangle (refer to Attachment C). No special-status wildlife species were observed on the project site during the field investigation. Based on habitat requirements for specific species and the availability and quality of on-site habitats, it was determined that the project site has a high potential to support Cooper's hawk (*Accipiter cooperii*) and Costa's hummingbird (*Calypte costae*); a moderate potential to support California horned lark (*Eremophila alpestris actia*); and a low potential to support sharp-shinned hawk (*Accipiter striatus*). It was further determined that the project site does not have potential to support any of the other special-status wildlife species known to occur in the vicinity of the site and all are presumed absent.

None of the aforementioned special-status wildlife species are state or federally listed as threatened or endangered. In order to ensure impacts to these avian species do not occur from implementation of the proposed project, a pre-construction nesting bird clearance survey shall be conducted prior to ground disturbance. With implementation of the pre-construction nesting bird clearance survey, impacts to special-status avian species will be less than significant and no mitigation will be required.

Based on regional significance, the potential occurrence of burrowing owl within the project site is described in further detail below:

Burrowing Owl

The burrowing owl is currently listed as a California Species of Special Concern. It is a grassland specialist distributed throughout western North America where it occupies open areas with short vegetation and bare ground within shrub, desert, and grassland environments. Burrowing owls use a wide variety of arid and semi-arid environments with well-drained, level to gently-sloping areas characterized by sparse vegetation and bare ground (Haug and Didiuk 1993; Dechant et al. 1999). Burrowing owls are dependent upon the presence of burrowing mammals (such as ground squirrels) whose burrows are used for roosting and nesting



(Haug and Didiuk 1993). The presence or absence of colonial mammal burrows is often a major factor that limits the presence or absence of burrowing owls. Where mammal burrows are scarce, burrowing owls have been found occupying man-made cavities, such as buried and non-functioning drain pipes, stand-pipes, and dry culverts. Burrowing mammals may burrow beneath rocks and debris or large, heavy objects such as abandoned cars, concrete blocks, or concrete pads. They also require open vegetation allowing line-of-sight observation of the surrounding habitat to forage as well as watch for predators.

No burrowing owls or recent sign (i.e., pellets, feathers, castings, or whitewash) were observed during the field investigation. The project site is unvegetated and/or vegetated with low-growing plant species that allow for line-of-sight observation favored by burrowing owls. Frequent foot traffic and the presence of free-roaming domestic dogs likely precludes burrowing owl from occurring. In addition, the site is surrounded by tall light poles which provide perching opportunities for larger raptor species (i.e., red-tailed hawk [*Buteo jamaicensis*]) that prey on burrowing owls. The presence of raptor perching sites significantly decreases the likelihood that burrowing owls would utilize the site.

Based on the results of the field investigation, it was determined that the project site does not have potential to support burrowing owl and focused surveys are not recommended. However, out of an abundance of caution, a preconstruction burrowing owl clearance survey shall be conducted prior to development to ensure burrowing owl remain absent from the project site.

Special-Status Plant Communities

The CNDDB does not identify any special-status plant communities as occurring within the Perris quadrangle. No CDFW special-status plant communities occur within the boundaries of the project site.

Critical Habitat

Under the federal Endangered Species Act, "Critical Habitat" is designated at the time of listing of a species or within one year of listing. Critical Habitat refers to specific areas within the geographical range of a species at the time it is listed that include the physical or biological features that are essential to the survival and eventual recovery of that species. Maintenance of these physical and biological features requires special management considerations or protection, regardless of whether individuals or the species are present or not. All federal agencies are required to consult with the United States Fish and Wildlife Service (USFWS) regarding activities they authorize, fund, or permit which may affect a federally listed species or its designated Critical Habitat. The purpose of the consultation is to ensure that projects will not jeopardize the continued existence of the listed species or adversely modify or destroy its designated Critical Habitat. The designation of Critical Habitat does not affect private landowners, unless a project they are proposing is on federal lands, uses federal funds, or requires federal authorization or permits (e.g., funding from the Federal Highways Administration or a CWA Permit from the Corps). If a there is a federal nexus, then the federal agency that is responsible for providing the funding or permit would consult with the USFWS.

The project site is not located with federally designated Critical Habitat (refer to Exhibit 6, *Critical Habitat*, in Attachment A). The nearest designated Critical Habitat is located approximately 3.7 miles to the southeast for spreading navarretia (*Navarretia fossalis*). Therefore, the loss or adverse modification of Critical Habitat will not occur as a result of the proposed project and consultation with the USFWS will not be required for implementation of the proposed project.



Western Riverside County MSHCP

The project site is located within the Mead Valley Area Plan of the MSHCP but is not located within any designated Criteria Cells (refer to Exhibit 7, *MSHCP Criteria Area*, in Attachment A). Additionally, the project site is only located within the designated survey areas for the following Criteria Area Species as depicted in Figures 6-4 within Section 6.3.2 of the MSHCP: San Jacinto Valley crownscale, Parish's brittlescale, Davidson's saltscale, thread-leaved brodiaea, round-leaved filaree, smooth tarplant, coulter's goldfields, little mousetail, and mud nama.

Since the City is a permittee under the MSHCP and, while the project is not specifically identified as a Covered Activity under Section 7.1 of the MSHCP, public and private development that are outside of Criteria Areas and Public/Quasi-Public (PQP) Lands are permitted under the MSHCP, subject to consistency with MSHCP policies that apply to area outside of Criteria Areas. As such, to achieve coverage, the project must be consistent with the following policies of the MSHCP:

- The policies for the protection of species associated with Riparian/Riverine areas and vernal pools as set forth in Section 6.1.2 of the MSHCP;
- The policies for the protection of Narrow Endemic Plant Species as set forth in Section 6.1.3 of the MSHCP;
- Guidelines pertaining to the Urban/Wildlands Interface intended to address indirect effects associated with locating Development in proximity to the MSHCP Conservation Area as detailed in Section 6.1.4 of the MSHCP;
- The requirements for conducting additional surveys as set forth in Section 6.3.2 of the MSHCP; and
- A Habitat Evaluation Acquisition Negotiation Strategy (HANS) as set forth in Section 6.1.1 of the MSHCP.

Riparian/Riverine Areas and Vernal Pools

The MSHCP requires that an assessment be completed if impacts to riparian/riverine areas and vernal pools could occur from construction of the proposed project. According to the MSHCP, the documentation for the assessment shall include mapping and a description of the functions and values of the mapped areas with respect to the species listed in Section 6.1.2 of the MSHCP, *Protection of Species Associated with Riparian/Riverine Areas and Vernal Pools*.

Riparian/Riverine Areas

As identified in Section 6.1.2 of the MSHCP, *Protection of Species Associated with Riparian/Riverine Areas and Vernal Pools*, riparian/riverine areas are defined as areas dominated by trees, shrubs, persistent emergent plants, or emergent mosses and lichens which occur close to or are dependent upon nearby freshwater, or areas with freshwater flowing during all or a portion of the year. Conservation of these areas is intended to protect habitat that is essential to a number of listed or special-status water-dependent fish, amphibian, avian, and plant species. If impacts to riparian/riverine habitat cannot be avoided, a Determination of Biologically Equivalent or Superior Preservation (DBESP) must be developed to address the replacement of lost functions of habitats in regard to the listed species. This assessment is independent from considerations given to "waters of the U.S." and "waters of the State" under the CWA and the California Fish and Game Code.



No jurisdictional drainages, riparian/riverine and/or wetland features were observed within the project site during the field investigation. Development of the proposed project will not result in impacts to riparian/riverine habitats and a DBESP will not be required for the loss of riparian/riverine habitat from development of the proposed project.

Vernal Pools

One of the factors for determining the suitability of the habitat for fairy shrimp would be demonstrable evidence of seasonal ponding in an area of topographic depression that is not subject to flowing waters. These astatic pools are typically characterized as vernal pools. More specifically, vernal pools are seasonal wetlands that occur in depression areas without a continual source of water. They have wetland indicators of all 3 parameters (soils, vegetation, and hydrology) during the wetter portion of the growing season but normally lack wetland indicators of hydrology and/or vegetation during the drier portion of the growing season. Obligate hydrophytes and facultative wetlands plant species are normally dominant during the wetter portion of the growing season. The determination that an area exhibits vernal pool characteristics and the definition of the watershed supporting vernal pool hydrology is made on a case-by-case basis. Such determinations should be considered the length of time the areas exhibit upland and wetland characteristics and the manner in which the area fits into the overall ecological system as a wetland. The seasonal hydrology of vernal pools provides for a unique environment, which supports plants and invertebrates specifically adapted to a regime of winter inundation, followed by an extended period when the pool soils are dry.

Vernal pools are seasonally inundated, ponded areas that only form in regions where specialized soil and climatic conditions exist. During fall and winter rains typical of Mediterranean climates, water collects in shallow depressions where downward percolation of water is prevented by the presence of a hard pan or clay pan layer (duripan) below the soil surface. Later in the spring when rains decrease and the weather warms, the water evaporates and the pools generally disappear by May. The shallow depressions remain relatively dry until late fall and early winter with the advent of greater precipitation and cooler temperatures. Vernal pools provide unusual "flood and drought" habitat conditions to which certain plant and wildlife species have specifically adapted as well as invertebrate species such as fairy shrimp.

The MSHCP lists two general classes of soils known to be associated with listed and special-status plant species; clay soils and Traver-Domino Willow association soils. The specific clay soils known to be associated with listed and special-status species within the MSHCP plan area include Bosanko, Auld, Altamont, and Porterville series soils, whereas Traver-Domino Willows association includes saline-alkali soils largely located along floodplain areas of the San Jacinto River and Salt Creek. Without the appropriate soils to create the impermeable restrictive layer, none of the special-status plant or wildlife species associated with vernal pools can occur on the project site. None of these soils have been documented within the project site.

A review of recent and historic aerial photographs (1985-2021) of the project site did not provide visual evidence of an astatic or vernal pool conditions within the project site. No ponding was observed, further supporting the fact that the drainage patterns currently occurring on the project site do not follow hydrologic regimes needed for vernal pools. From this review of historic aerial photographs and observations during the field investigations, it can be concluded that there is no indication of vernal pools or suitable fairy shrimp habitat occurring within the proposed project site. Therefore, the project is consistent with Section



6.1.2 of the MSHCP.

Fairy Shrimp Habitat

Riverside fairy shrimp (Streptocephalus woottoni)

Riverside fairy shrimp are restricted to deep seasonal vernal pools, vernal pool like ephemeral ponds, and stock ponds and other human modified depressions The prefer warm-water pools that have low to moderate dissolved solids, are less predictable, and remained filled for extended periods of time. Basins that support Riverside fairy shrimp are typically dry a portion of the year, but usually are filled by late fall, winter or spring rains, and may persist through May. Know habitat occur within annual grasslands, which may be interspersed through chaparral or coastal sage scrub vegetation. In Riverside County, Riverside fairy shrimp have been found in pools formed over the following soils: Murrieta stony clay loams, Las Posas series, Wyman clay loam, and Willows soils.

The project site is underlain by Greenfield sandy loam and Hanford coarse sandy loam. The aforementioned soils that Riverside fairy shrimp are typically associated with in Riverside County do not occur on-site. Soils on-site have been mechanically disturbed and heavily compacted from historic land uses (i.e., historic agricultural activities and surrounding development). Due to the lack of soils associated with Riverside fairy shrimp, on-site anthropogenic disturbances, and no indicators of water ponding or astatic water conditions, the site was determined not to provide suitable habitat for Riverside fairy shrimp.

Santa Rosa Plateau fairy shrimp (*Linderiella santarosae*)

Santa Rosa Plateau fairy shrimp are restricted to seasonal southern basalt flow vernal pools with cool clear to milky waters that are moderately predictable and remain filled for extended periods of time and are known only from vernal pool on the Santa Rosa Plateau. Since the project site is not located within the known area where Santa Rosa Plateau fairy shrimp have been documented, and no indicators of water ponding or a tatic water conditions, the site was determined not to provide suitable habitat for Santa Rosa Plateau fairy shrimp.

Vernal pool fairy shrimp (Branchinecta lynchi)

Vernal pool fairy shrimp are restricted to seasonal vernal pools (vernal pools and alkali vernal pools) and prefer cool-water pools that have low to moderate dissolved solids, are unpredictable, and often short lived. The vernal pool fairy shrimp is known from four locations in Western Riverside County MSHCP Plan Area: Skunk Hollow, the Santa Rosa Plateau, Salt Creek, and the vicinity of the Pechanga Indian Reservation. Since the project site is not located within or adjacent to the four know populations, and no indicators of water ponding or a tatic water conditions, the site was determined not to provide suitable habitat for vernal pool fairy shrimp.

Narrow Endemic Plant Species

Section 6.1.3 of the MSHCP, *Protection of Narrow Endemic Plant Species*, states that the MSHCP database does not provide sufficient detail to determine the extent of the presence/distribution of Narrow Endemic Plant Species within the MSHCP Plan Area. Additional surveys may be needed to gather information to determine the presence/absence of these species to ensure that appropriate conservation of these species occurs. Based on the RCA MSHCP Information Map query and review of the MSHCP, it was determined that the project site is not located within the designated survey area for Narrow Endemic Plant Species.



Through the field investigation, it was determined that the project site does not provide suitable habitat for any of the Narrow Endemic Plant Species listed under Section 6.1.3 of the MSHCP, and, therefore, the project is consistent with Section 6.1.3 of the MSHCP. No additional surveys or analysis is required.

Additional Survey Needs and Procedures

In accordance with Section 6.3.2 of the MSHCP, *Additional Survey Needs and Procedures*, additional surveys may be needed for certain species in order to achieve coverage for these species. The query of the RCA MSHCP Information Map and review of the MSHCP determined that the project site is only located within any the designated survey areas for Criteria Area Plant Species: San Jacinto Valley crownscale, Parish's crownscale, Davidson's saltscale, thread-leaved brodiaea, round-leaved filaree, smooth tarplant, Coulter's goldfields, little mousetail, and mud nama.

San Jacinto Valley Crownscale (Atriplex coronata var. notatior)

San Jacinto Valley crownscale is federally endangered and designated as a CNPS 1B.1 species. It is an annual herb that blooms from April to August and is restricted to highly alkaline, silty-clay soils in association with Traver-Domino-Willows soil associations. San Jacinto Valley crownscale primarily occurs in floodplains dominated by alkali scrub, alkali playas, vernal pools, and alkali grasslands. This species is endemic to Riverside County and is restricted to the San Jacinto, Perris, Menifee and Elsinore Valleys.

San Jacinto Valley Crownscale was not observed on-site during the field investigation. While portions of the site are mapped as being underlain by potentially suitable soils, on-site soils have been mechanically disturbed and heavily compacted following decades of agricultural land uses and other anthropogenic disturbances such that they no longer provide suitable habitat for this species. In addition, no native plant communities are present within the project site and the site is entirely surrounded by existing development, isolating it from potentially suitable habitat. As a result, the project site was determined not to have potential to support San Jacinto Valley crownscale.

Parish's Brittlescale (Atriplex parishii)

Parish's brittlescale is designated as a CNPS 1B.1 species. It is an annual herb that blooms from June to October and is found in alkaline habitats. In western Riverside County it is found primarily along the San Jacinto River and at Salt Creek within the Domino-Willows-Traver Soils series in association with the alkali vernal pools, alkali annual grassland, alkali playa, and alkali scrub components of alkali vernal plains. Salt Creek west of Hemet and the Winchester Valley support the only known populations of this plant.

Parish's brittlescale San Jacinto Valley Crownscale was not observed on-site during the field investigation. While portions of the site are mapped as being underlain by potentially suitable soils, on-site soils have been mechanically disturbed and heavily compacted following decades of agricultural land uses and other anthropogenic disturbances such that they no longer provide suitable habitat for this species. In addition, no native plant communities are present within the project site and the site is entirely surrounded by existing development, isolating it from potentially suitable habitat. As a result, the project site was determined not to have potential to support Parish's brittlescale.

Davidson's Saltscale (Atriplex serenana var. davidsonii)

Davidson's saltscale is designated as a CNPS 1B.2 species. It is an annual herb that blooms from April to October and occurs in coastal bluff scrub and coastal scrub in alkaline soils. In Riverside County,



Davidson's saltscale is found in the Domino-Willows-Traver Soils series in association with the alkali vernal pools, alkali annual grassland, alkali playa, and alkali scrub components of alkali vernal plains. Currently known key populations of Davidson's saltscale include Salt Creek west of Hemet, the middle segment of San Jacinto River, and the San Jacinto Wildlife Area.

Davidson's saltscale was not observed on-site during the field investigation. While portions of the site are mapped as being underlain by potentially suitable soils, on-site soils have been mechanically disturbed and heavily compacted following decades of agricultural land uses and other anthropogenic disturbances such that they no longer provide suitable habitat for this species. In addition, no native plant communities are present within the project site and the site is entirely surrounded by existing development, isolating it from potentially suitable habitat. As a result, the project site was determined not to have potential to support Davidson's saltscale.

Thread-leaved Brodiaea (Brodiaea filifolia)

Thread-leaved brodiaea is federally threatened and State endangered. It is a perennial bulbiferous herb that blooms from March to June and it typically occurs on gentle hillsides, valleys, and floodplains in semi-alkaline mudflats, vernal pools, mesic southern needlegrass grassland, mixed native-nonnative grassland and alkali grassland plant communities in association with clay, loamy sand, or alkaline silty-clay soils. Localities occupied by this species are frequently intermixed with, or near, vernal pool complexes, such as at the Santa Rosa Plateau and in the Upper Salt Creek drainage southwest of Hemet in Riverside County.

Thread-leaved brodiaea was not observed on-site during the field investigation. While portions of the site are mapped as being underlain by potentially suitable soils, on-site soils have been mechanically disturbed and heavily compacted following decades of agricultural land uses and other anthropogenic disturbances such that they no longer provide suitable habitat for this species. In addition, no native plant communities are present within the project site and the site is entirely surrounded by existing development, isolating it from potentially suitable habitat. As a result, the project site was determined not to have potential support thread-leaved Brodiaea.

Round-leaved Filaree (California macrophylla)

Round-leaved filaree typically occurs in cismontane woodland, valley grassland, and chaparral within the Riverside lowlands and Santa Ana Mountains bioregions. It is thought to prefer clay soils. Round-leaved filaree is an annual herb with a blooming period from March to May and is designated as a CNPS 1B.1 species.

Round-leaved filaree was not observed on-site during the field investigation. On-site soils have been mechanically disturbed and heavily compacted following decades of agricultural land uses and other anthropogenic disturbances such that they no longer provide suitable habitat for this species. In addition, no native plant communities are present within the project site and the site is entirely surrounded by existing development, isolating it from potentially suitable habitat. As a result, the project site was determined not to have potential to support round-leaved filaree.

Smooth Tarplant (Centromadia pungens ssp. laevis)

Smooth tarplant is designated as a CNPS 1B.1 species. It is an annual herb that blooms from April to September. Smooth tarplant is an annual member of the sunflower family (Asteraceae) that often occurs in



vernal pools, alkali playas and scrub, alkali grasslands, riparian areas, and disturbed sites in alkaline soils. However, smooth tarplant is also tolerant of disturbance, and is often found in agricultural lands or other disturbed mesic alkaline habitats. The majority of the populations in western Riverside County are associated with alkali vernal plains. Smooth tarplant is found at scattered low elevation locations throughout much of western Riverside County.

Smooth tarplant was not observed on-site during the field investigation. While portions of the site are mapped as being underlain by potentially suitable soils, on-site soils have been mechanically disturbed and heavily compacted following decades of agricultural land uses and other anthropogenic disturbances such that they no longer provide suitable habitat for this species. In addition, no native plant communities are present within the project site and the site is entirely surrounded by existing development, isolating it from potentially suitable habitat. While smooth tarplant is tolerant of growing in disturbed conditions, decades of vegetation removal is expected to have removed this species from the site and surrounding area. As a result, the project site was determined not to have potential to support smooth tarplant.

Coulter's Goldfield (Lasthenia glabrata ssp. coulteri)

Coulter's goldfields are designated as a CNPS 1B.1 species. It is an annual herb that blooms from February to June and has been found to occur in marshes and swamps, playas, and vernal pools. In Riverside County, Coulter's goldfields occur primarily in highly alkaline, silty-clay soils in association with the Traver-Domino-Willows soil association. Coulter's goldfields occur primarily in the alkali vernal plains community. These are floodplains dominated by alkali scrub, alkali playas, vernal pools, and alkali grasslands.

Coulter's goldfield was not observed on-site during the field investigation. While portions of the site are mapped as being underlain by potentially suitable soils, on-site soils have been mechanically disturbed and heavily compacted following decades of agricultural land uses and other anthropogenic disturbances such that they no longer provide suitable habitat for this species. In addition, no native plant communities are present within the project site and the site is entirely surrounded by existing development, isolating it from potentially suitable habitat. As a result, the project site was determined not to have potential to support Coulter's goldfield.

Little Mousetail (*Myosurus minimus*)

Little mousetail is a CNPS 3.1. This plant species is an annual herb that blooms from March to June and occurs in association with vernal pools and within the alkali vernal pools and alkali annual grassland components of alkali vernal plains. Little mousetail is found in areas that have semi-regular inundation. Little mousetail is known from at least nine locations in western Riverside County. The largest population complex of this plant known is found within an alkali vernal pool complex at Salt Creek west of Hemet. Two populations are on the Santa Rosa Plateau within the Santa Rosa Plateau Preserve.

Little mousetail was not observed on-site during the field investigation. While portions of the site are mapped as being underlain by potentially suitable soils, on-site soils have been mechanically disturbed and heavily compacted following decades of agricultural land uses and other anthropogenic disturbances such that they no longer provide suitable habitat for this species. In addition, no native plant communities are present within the project site and the site is entirely surrounded by existing development, isolating it from potentially suitable habitat. As a result, the project site was determined not to have potential to support little



mousetail.

Mud Nama (Nama stenocarpa)

Mud nama is an annual herb that blooms from January to July and is listed as a CNPS 2B.2 species. Mud nama is typically is found within muddy embankments of marshes and swamps, and within lake margins and riverbanks between 16 and 1,640 feet above mean sea level. Within Riverside County, this species is known from along the San Jacinto River near Gilman Springs Road and from the EL Casco quadrangle.

Mud nama was not observed on-site during the field investigation. While portions of the site are mapped as being underlain by potentially suitable soils, on-site soils have been mechanically disturbed and heavily compacted following decades of agricultural land uses and other anthropogenic disturbances such that they no longer provide suitable habitat for this species. In addition, no native plant communities are present within the project site and the site is entirely surrounded by existing development, isolating it from potentially suitable habitat. As a result, the project site was determined not to have potential to support mud nama.

Urban/Wildlands Interface Guidelines

Section 6.1.4 of the MSHCP, Guidelines Pertaining to Urban/Wildlands Interface, is intended to address indirect effects associated with development in proximity to MSHCP Conservation Areas. The Urban/Wildlife Interface Guidelines are intended to ensure that indirect project-related impacts to the MSHCP Conservation Area, including drainage, toxics, lighting, noise, invasive plant species, barriers, and grading/land development, are avoided or minimized. The project site is not located within or immediately adjacent to any Criteria Cells, corridors, or linkages. The urban/Wildlands Interface Guidelines do not apply to this project, and, therefore, the project is consistent with Section 6.1.4 of the MSHCP.

Stephen's Kangaroo Rat Habitat Conservation Plan

Separate from the consistency review against the policies of the MSHCP, Riverside County established a boundary in 1996 for protecting the Stephens' kangaroo rat (*Dipodomys stephensi*), a federally endangered and state threatened species. The Stephens' kangaroo rat is protected under the Stephens' Kangaroo Rat Habitat Conservation Plan (County Ordinance No. 663.10; SKR HCP). As described in the MSHCP Implementation Agreement, a Section 10(a) Permit, and California Fish and Game Code Section 2081 Management Authorization were issued to the Riverside County Habitat Conservation Agency (RCHCA) for the Long-Term SKR HCP and was approved by the USFWS and CDFW in August 1990 (RCHCA 1996). Relevant terms of the SKR HCP have been incorporated into the MSHCP and its Implementation Agreement. The SKR HCP will continue to be implemented as a separate HCP; however, to provide the greatest conservation for the largest number of Covered Species, the Core Reserves established by the SKR HCP are managed as part of the MSHCP Conservation Area consistent with the SKR HCP. Actions shall not be taken as part of the implementation of the SKR HCP that will significantly affect other Covered Species. Take of Stephens' kangaroo rat outside of the boundaries but within the MSHCP area is authorized under the MSHCP and the associated permits.

The project site is located within the Mitigation Fee Area of the SKR HCP. Therefore, the applicant will be required to pay the SKR HCP Mitigation Fee prior to development of the project site.



Specific Plan Compliance

The proposed project site is located within the boundaries of the PVCCSP planning area of the City of Perris. Section 4.3, Biological Resources, of the PVCCSP EIR (certified January 2012) included an assessment of potential impacts to biological resources resulting from development of land uses allowed under the PVCCSP, including the proposed project. Since the proposed project site is located within the PVCCSP planning area, development of the proposed project will need to comply with the applicable mitigation measures from the PVCCSP EIR as summarized below:

MM Bio 1: In order to avoid violation of the MBTA and the California Fish and Game Code, site preparation activities (removal of trees and vegetation) for all PVCC implementing development and infrastructure projects shall be avoided, to the greatest extent possible, during the nesting season (generally February 1 to August 31) of potentially occurring native and migratory bird species.

If site preparation activities for an implementing project are proposed during the nesting/breeding season (February 1 to August 31), a pre-activity field survey shall be conducted by a qualified biologist prior to the issuance of grading permits for such project, to determine if active nests or species protected by the MBTA or the California Fish and Game Code are present in the construction zone. If active nests are not located within the implementing project site and an appropriate buffer of 500 feet of an active listed species or raptor nest, 300 feet of other sensitive or protected bird nests (non-listed), or 100 feet of sensitive or protected songbird nests, construction may be conducted during the nesting season/breeding season. However, if active nests are located during the pre-activity field survey, no grading or heavy equipment activity shall take place within at least 500 feet of a active listed species or raptor nests, 300 feet of other sensitive or protected (under MBTA or California Fish and Game Code) bird nests (non-listed), or within 100 feet of sensitive or protected songbird nets until the nest is no longer active.

The project site has the potential to provide avian nesting opportunities. Prior to ground disturbing activities, a pre-activity field survey (pre-construction nesting bird clearance survey) shall be conducted in accordance with PVCCSP EIR mitigation measure MM Bio 1.

MM Bio 2: Project specific habitat assessments and focused surveys for burrowing owls will be conducted for implementing development or infrastructure projects within burrowing owl survey areas. A pre-construction survey for resident burrowing owls will also be conducted by qualified biologist within 30 days prior to commencement of grading and construction activities within those portions of implementing project sites containing suitable burrowing owl habitat and for those properties within an implementing project site where the biologist could not gain access. If ground disturbing activities in these areas are delayed or suspended from more than 30 days after the preconstruction survey, the area shall be resurveyed for owls. The pre-construction survey and relocation activity will be conducted in accordance with eh current Burrowing Owl Instruction for the Western Riverside MSHCP.

If active nests are identified on an implementing project site during the pre-construction survey, the nests shall be avoided, or the owls actively or passively relocated. To adequately avoid active nests, no grading or heavy equipment activity shall take place within at least 250 feet of an active nest during the breeding season (February 1 through August 31), and 160 feet during the non-



breeding season.

No burrowing owls were observed on-site or nearby during the field investigation. A burrowing owl habitat assessment was conducted during the field investigation. The project site is unvegetated and/or vegetated with low-growing plant species that allow for line-of-sight observation favored by burrowing owls. Frequent foot traffic and the presence of free-roaming domestic dogs likely precludes burrowing owl from occurring. In addition, the site is surrounded by tall light poles which provide perching opportunities for larger raptor species (i.e., red-tailed hawk [*Buteo jamaicensis*]) that prey on burrowing owls. The presence of raptor perching sites significantly decreases the likelihood that burrowing owls would utilize the site.

Prior to the commencement of ground disturbing activities, a 30-day burrowing owl pre-construction clearance survey will need to be conducted to ensure burrowing owl remain absent from the project site and shall be conducted in accordance with PVCCSP EIR MM Bio 2.

MM Bio 3: Project specific delineations will be required to determine the limits of Corps, Regional Board, and CDFW jurisdiction for implementing projects that may contain jurisdictional features. Impacts to jurisdictional waters will require authorization by the corresponding regulatory agency. If impacts are indicated in an implementing project specific delineation, prior to the issuance of a grading permit, such implementing projects will obtain the necessary authorizations from the regulatory agencies for proposed impacts to jurisdictional waters. Authorizations may include, but are not limited to, a Section 404 permit from the Corps, a Section 401 Water Quality Certification from the Regional Board, and a Section 1602 Streambed Alteration Agreement from CDFW.

As previously noted, the project site does not support any discernible drainage courses, inundated areas, wetland features, or hydric soils that would be considered jurisdictional by the Corps, Regional Board, or CDFW. Therefore, project activities will not result in impacts to Corps, Regional Board, or CDFW jurisdictional areas and regulatory approvals will not be required. Therefore, compliance with PVCCSP EIR mitigation measure MM Bio 3 is not applicable.

MM Bio 4: Project specific mapping of riparian and unvegetated riverine features will be required for implementing projects pursuant to Section 6.1.2 of the MSHCP. For areas not excluded as artificially created, the MSHCP requires 100 percent avoidance of riparian/riverine areas. If for any implementing project avoidance is not feasible, then such implementing projects will require the approval of a DBESP including appropriate mitigation to offset the loss of functions and values as they pertain to the MSHCP covered species. Riparian vegetation will also need to be evaluated for the least Bell's vireo, southwestern willow flycatcher, and western yellow-billed cuckoo.

As previously noted, no jurisdictional drainage features, riparian/riverine areas, or vernal pools were observed within the project site during the field survey. Therefore, development of the proposed project will not result in impacts to riparian/riverine habitats and a DBESP will not be required for the loss of riparian/riverine habitat from development of the proposed project. Additionally, the project site and immediately surrounding area does not support riparian vegetation with the potential to support least Bell's vireo, southwestern willow flycatcher, and western yellow-billed cuckoo. Therefore, compliance with PVCCSP EIR mitigation measure MM Bio 4 is not applicable.

MM Bio 5: Project specific mapping of vernal pools for implementing projects will be required



pursuant to Section 6.1.2 of the MSHCP. For areas not excluded as artificially created, the MSHCP requires 100 percent avoidance of vernal pools. If for any implementing project avoidance is not feasible, then such implementing projects will require the approval of a DBESP including appropriate mitigation to offset the loss of functions and values as they pertain to the MSHCP and covered species. Vernal pools and other seasonal ponding depressions will also need to be evaluated for listed fairy shrimp.

While Domino (saline-alkali) soils have been mapped as underlying the site, historic land uses and ongoing disturbances have thoroughly disturbed and heavily compacted on-site soils sufficiently as to no longer provide the conditions necessary to form vernal pools. Further, a review of aerial photographs of the project site and its immediate vicinity did not provide visual evidence of an astatic or vernal pool conditions within the project site. Therefore, it was concluded that there is no indication of vernal pools or suitable fairy shrimp habitat occurring within the proposed project site. Therefore, compliance with PVCCSP EIR mitigation MM Bio 5 is not applicable.

MM Bio 6: Within areas of suitable habitat associated with Narrow Endemic Plant Species Survey Areas (NEPSSA) and Criteria Area Plant Species Survey Area (CAPSSA), focused plant surveys will be required for implementing projects. The MSHCP requires at least 90 percent avoidance of areas providing long-term conservation value for the NEPSSA and CAPSSA target species. If avoidance is not feasible, then such implementing projects will require approval of a DBESP including appropriate mitigation.

The project site is only located within a CAPSSA. On-site disturbances have resulted in a majority of the project site being dominated by early successional and non-native vegetation, which has reduced, if not eliminated, the ability of the project site to provide suitable habitat for special-status plant species. Based on habitat requirements for specific species and the availability and quality of on-site habitat, it was determined that the project site does not provide suitable habitat for CAPS. Therefore, compliance with PVCCSP EIR mitigation measure MM Bio 6 is not applicable.

Conclusion

Based on the literature review and field survey, implementation of the project will have no significant impacts on federally, State, or MSHCP listed species known to occur in the general vicinity of the project site. Additionally, the project will have no effect on designated Critical Habitat because none exists within the area. No jurisdictional drainage and/or wetland features were observed on the project site during the field investigation. Additionally, the project site is not located within or adjacent to any criteria cell, and no riparian/riverine resources or vernal pools were found on-site. No further surveys are recommended.

With completion of the recommendations provided below and payment of the SKR HCP mitigation fee and MSHCP mitigation fee, development of the project site is fully consistent with the Western Riverside County MSHCP.

Recommendations

Migratory Bird Treaty Act and Fish and Game Code Compliance

Vegetation within and surrounding the project site has the potential to provide refuge cover from predators, perching sites and favorable conditions for avian nesting that could be impacted by construction activities



associated with the project. Nesting birds are protected pursuant to the Migratory Bird Treaty Act (MBTA) and California Fish and Game Code (Sections 3503, 3503.3, 3511, and 3513 of the California Fish and Game Code prohibit the take, possession, or destruction of birds, their nests or eggs). In order to protect migratory bird species, a nesting bird clearance survey should be conducted prior to any ground disturbance or vegetation removal activities that may disrupt the birds during the nesting season. Consequently, if avian nesting behaviors are disrupted, such as nest abandonment and/or loss of reproductive effort, it is considered "take" and is potentially punishable by fines and/or imprisonment.

If construction occurs between February 1st and August 31st, a pre-construction clearance survey for nesting birds should be conducted within three (3) days of the start of any vegetation removal or ground disturbing activities to ensure that no nesting birds will be disturbed during construction. The biologist conducting the clearance survey should document a negative survey with a brief letter report indicating that no impacts to active avian nests will occur. If an active avian nest is discovered during the pre-construction clearance survey, construction activities should stay outside of a no-disturbance buffer. The size of the no-disturbance buffer will be determined by the wildlife biologist and will depend on the level of noise and/or surrounding anthropogenic disturbances, line of sight between the nest and the construction activity, type and duration of construction activity, ambient noise, species habituation, and topographical barriers. These factors will be evaluated on a case-by-case basis when developing buffer distances. Limits of construction to avoid an active nest will be established in the field with flagging, fencing, or other appropriate barriers; and construction personnel will be instructed on the sensitivity of nest areas. A biological monitor should be present to delineate the boundaries of the buffer area and to monitor the active nest to ensure that nesting behavior is not adversely affected by the construction activity. Once the young have fledged and left the nest, or the nest otherwise becomes inactive under natural conditions, construction activities within the buffer area can occur.

Burrowing Owl Pre-Construction Clearance Survey

A 30-day pre-construction burrowing owl survey shall be conducted prior to any ground disturbing activities to avoid direct take of burrowing owls, in accordance Objectives 6 of the Species Account for the Burrowing Owl included in the Western Riverside County Multiple Species Habitat Conservation Plan (MSHCP).

Please do not hesitate to contact Tom McGill at (951) 285-6014 or tmcgill@elmtconsulting.com or Travis McGill at (909) 816-1646 or travismcgill@elmtconsulting.com should you have any questions.

Sincerely,

Thomas J. McGill, Ph.D.

James Most 11

Managing Director

Attachments:

Travis J. McGill

Director

A. Project Exhibits

B. Site Photographs

C. Potentially Occurring Special-Status Biological Resources

D. Regulations

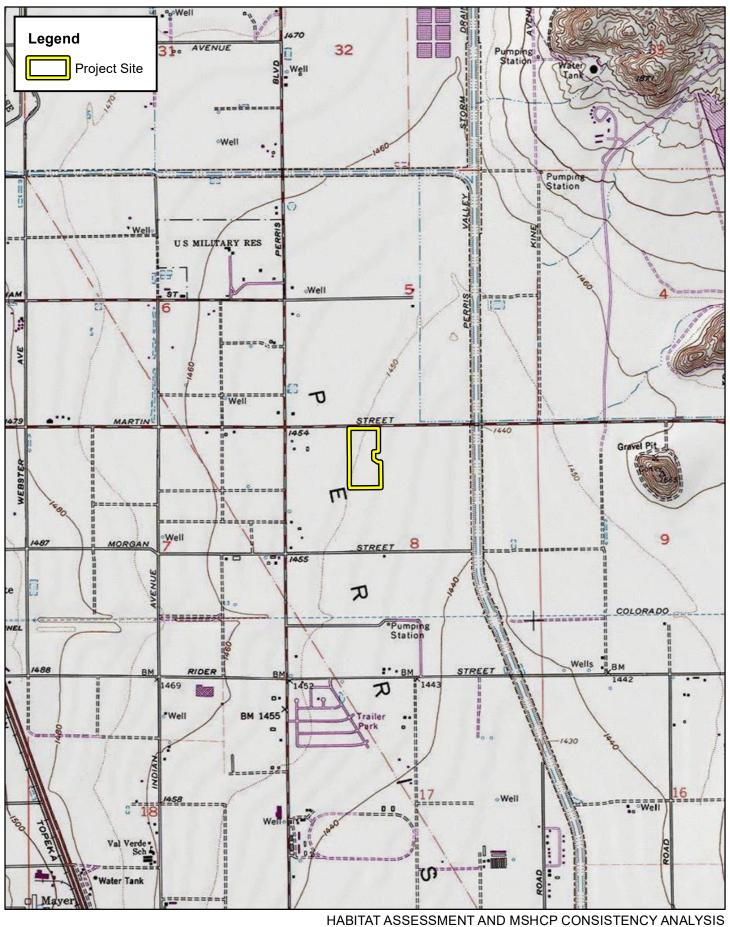
Attachment A

Project Exhibits



HABITAT ASSESSMENT AND MSHCP CONSISTENCY ANALYSIS APN 303-100-012 AND -014

Regional Vicinity

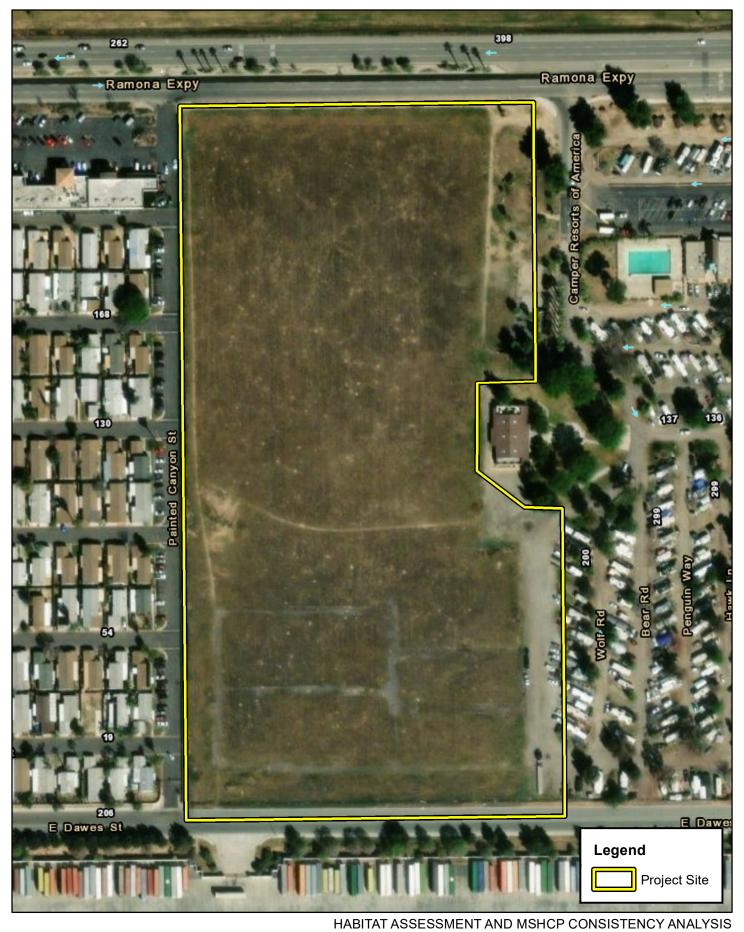


HABITAT ASSESSMENT AND MSHCP CONSISTENCY ANALYSIS
APN 303-100-012 AND -014

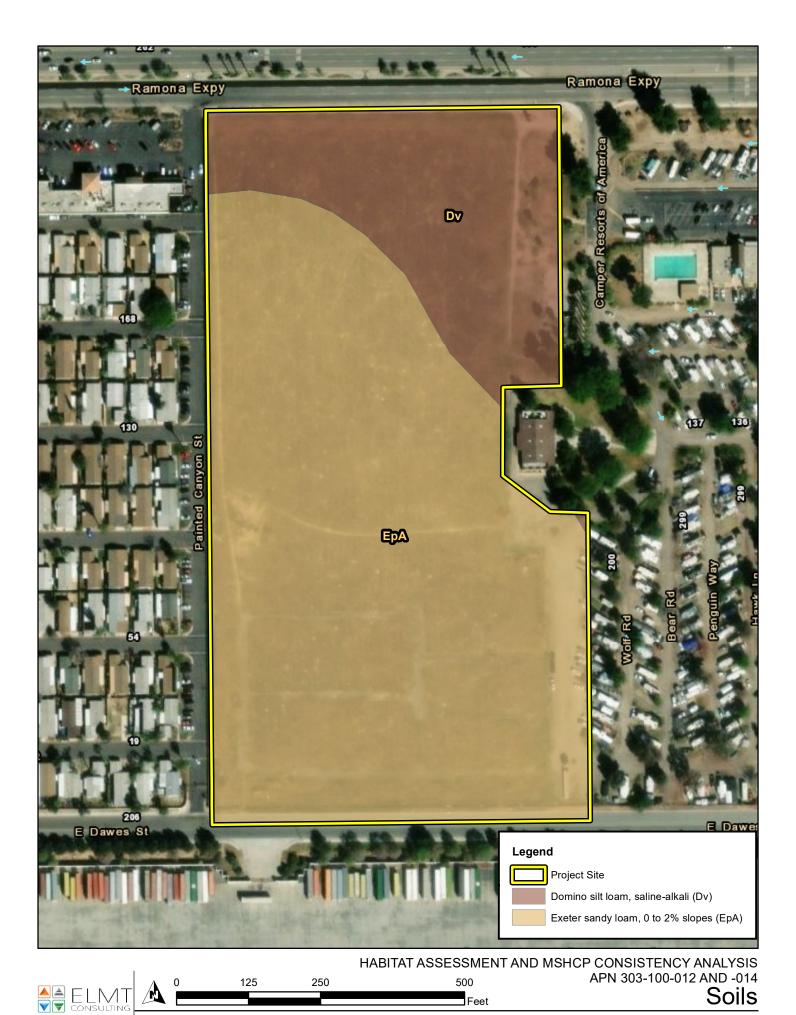
O 1,000 2,000 4,000

Feet

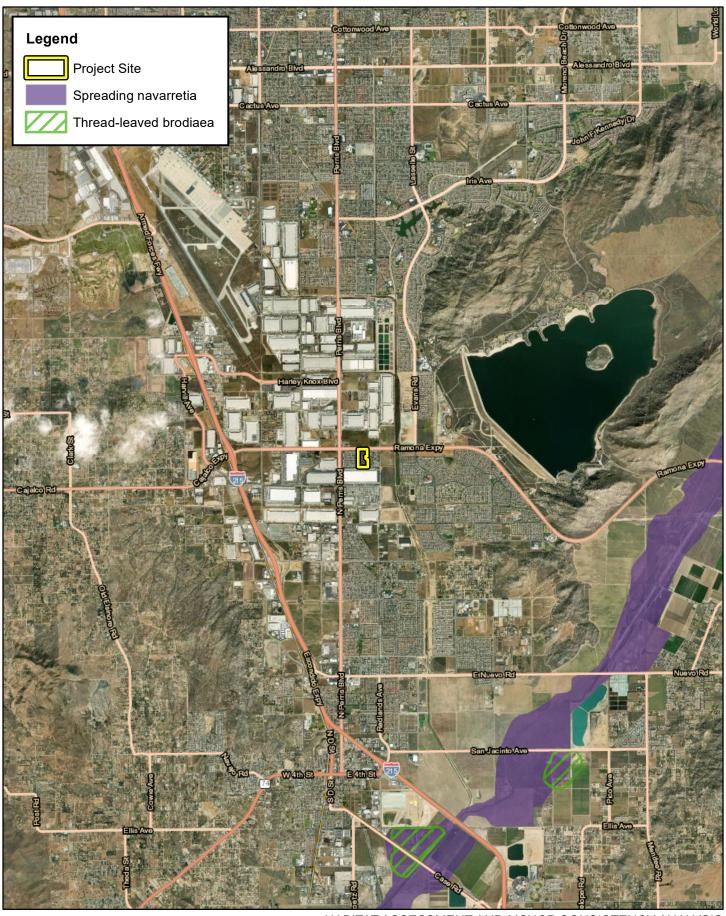
Site Vicinity



0 125 250 500 APN 303-100-012 AND -014 ▼ CONSULTING Feet Project Site



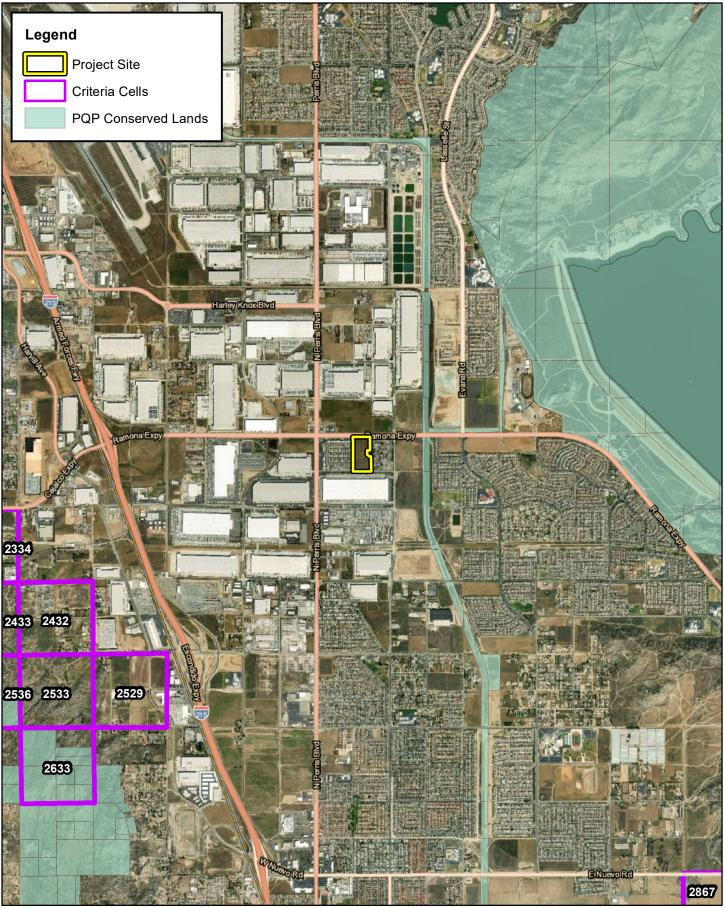




HABITAT ASSESSMENT AND MSHCP CONSISTENCY ANALYSIS

4 APN 303-100-012 AND -014

Critical Habitat



HABITAT ASSESSMENT AND MSHCP CONSISTENCY ANALYSIS
APN 303-100-012 AND -014
Miles

MSHCP Criteria Area

Attachment B

Site Photographs



Photograph 1: From the northwest corner of the project site looking south along the western boundary.



Photograph 2: From the northwest corner of the project site looking east along the northern boundary.





Photograph 3: From the northeast corner of the project site looking west along the northern boundary.



Photograph 4: From the northeast corner of the project site looking south along the eastern boundary.





Photograph 5: From the southeast corner of the project site looking north along the eastern boundary.



Photograph 6: From the southeast corner of the project site looking west along the southern boundary.





Photograph 7: From the southwest corner of the project site looking east along the southern boundary.



Photograph 8: From the southwest corner of the project site looking north along the western boundary.



Attachment C Potentially Occurring Special-Status Biological Resources

Table C-1: Potentially Occurring Special-Status Biological Resources

Scientific Name Common Name	Status	Habitat	Covered by MSHCP	Observed On-site	Potential to Occur
		WILDLIFE SPECIES			
Accipiter cooperii Cooper's hawk	Fed: None CA: WL	Generally found in forested areas up to 3,000 feet in elevation, especially near edges and rivers. Prefers hardwood stands and mature forests but can be found in urban and suburban areas where there are tall trees for nesting. Common in open areas during nesting season.	Yes	No	High Suitable foraging habitat and nesting opportunities area present within and surrounding the project site. This species is adapted to urban environments and occurs commonly.
Accipiter striatus sharp-shinned hawk	Fed: None CA: WL	Found in pine, fir and aspen forests. They can be found hunting in forest interior and edges from sea level to near alpine areas. Can also be found in rural, suburban and agricultural areas, where they often hunt at bird feeders. Typically found in southern California in the winter months.	Yes	No	Low Limited foraging habitat is present within and surrounding the project site. This species does not nest in the region.
Agelaius tricolor tricolored blackbird	Fed: None THR; SSC	Range is limited to the coastal areas of the Pacific coast of North America, from Northern California to upper Baja California. Can be found in a wide variety of habitat including annual grasslands, wet and dry vernal pools and other seasonal wetlands, agricultural fields, cattle feedlots, and dairies. Occasionally forage in riparian scrub habitats along marsh borders. Basic habitat requirements for breeding include open accessible water, protected nesting substrate (freshwater marsh dominated by cattails, willows, and bulrushes [Schoenoplectus sp.]), and either flooded or thorny or spiny vegetation and suitable foraging space providing adequate insect prey.	Yes	No	Presumed Absent There is no suitable habitat present within or adjacent to the project site.
Aimophila ruficeps canescens southern California rufous- crowned sparrow	Fed: None CA: WL	Typically found between 3,000 and 6,000 feet in elevation. Breed in sparsely vegetated scrubland on hillsides and canyons. Prefers coastal sage scrub dominated by California sagebrush (<i>Artemisia californica</i>), but they can also be found breeding in coastal bluff scrub, low-growing serpentine chaparral, and along the edges of tall chaparral habitats.	Yes	No	Presumed Absent There is no suitable habitat present within or adjacent to the project site.

Scientific Name Common Name	St	atus	Habitat	Covered by MSHCP	Observed On-site	Potential to Occur
Ammodramus savannarum grasshopper sparrow	Fed: CA:	None SSC	Occurs in grassland, upland meadow, pasture, hayfield, and old field habitats. Optimal habitat contains short- to medium-height bunch grasses interspersed with patches of bare ground, a shallow litter layer, scattered forbs, and few shrubs. May inhabit thickets, weedy lawns, vegetated landfills, fence rows, open fields, or grasslands.	Yes (e)	No	Presumed Absent There is no suitable habitat present within or adjacent to the project site.
Anniella stebbinsi southern California legless lizard	Fed: CA:	None SSC	Occurs in sparsely vegetated habitat types including coastal sand dunes, chaparral, pine-oak woodland, desert scrub, open grassland, and riparian areas. Requires sandy or loose loamy substrates conducive to burrowing.	No	No	Presumed Absent There is no suitable habitat present within or adjacent to the project site.
Aquila chrysaetos golden eagle	Fed: CA:	None FP; WL	Occupies nearly all terrestrial habitats of the western states except densely forested areas. Favors secluded cliffs with overhanging ledges and large trees for nesting and cover. Hilly or mountainous country where takeoff and soaring are supported by updrafts is generally preferred to flat habitats. Deeply cut canyons rising to open mountain slopes and crags are ideal habitat.	Yes	No	Presumed Absent There is no suitable habitat present within or adjacent to the project site.
Ardea alba great egret	Fed: CA:	None None	Yearlong resident throughout California, except for the high mountains and deserts. Feeds and rests in fresh, and saline emergent wetlands, along the margins of estuaries, lakes, and slow-moving streams, on mudflats and salt ponds, and in irrigated croplands and pastures.	No	No	Presumed Absent There is no suitable habitat present within or adjacent to the project site.
Ardea herodias great blue heron	Fed: CA:	None None	Forages along streams, marshes, lakes, and meadows. Nests colonially in tall trees (typically Eucalyptus sp.), on cliffsides, or in isolated spots in marshes.	Yes	No	Presumed Absent There is no suitable habitat present within or adjacent to the project site.
Arizona elegans occidentalis California glossy snake	Fed: CA:	None SSC	Inhabits arid scrub, rocky washes, grasslands, and chaparral habitats.	No	No	Presumed Absent There is no suitable habitat present within or adjacent to the project site.
Artemisiospiza belli belli Bell's sparrow	Fed: CA:	None WL	Generally prefers semi-open habitats with evenly spaced shrubs 1 – 2 meters in height. Dry chaparral and coastal sage scrub. Less common in tall dense, old chaparral.	Yes	No	Presumed Absent There is no suitable habitat present within or adjacent to the project site.



Scientific Name Common Name	Status	Habitat	Covered by MSHCP	Observed On-site	Potential to Occur
Asio otus long-eared owl	Fed: Non CA: SSC	resting occurs in dense trees such as oaks and whows where it	No	No	Presumed Absent There is no suitable habitat present within or adjacent to the project site.
Aspidoscelis hyperythra orangethroat whiptail	Fed: Non CA: WL	Semi-arid brushy areas typically with loose soil and rocks, including washes, streamsides, rocky hillsides, and coastal chaparral.	Yes	No	Presumed Absent There is no suitable habitat present within or adjacent to the project site.
Aspidoscelis tigris stejnegeri coastal whiptail	Fed: Non CA: SCC		Yes	No	Presumed Absent There is no suitable habitat present within or adjacent to the project site.
Athene cunicularia burrowing owl	Fed: Non CA: SSC	serue and serue and serving regulation. Bependent	Yes (c)	No	Presumed Absent The project site provides line-of-sight opportunities favored by burrowing owls and suitable burrows (>4 inches in diameter) are present in western portion of the site. Routine foot traffic and the presence of free-roaming dogs and perching opportunities for predators of burrowing owl are expected to preclude burrowing owl from establishing on-site.
Aythya americana redhead	Fed: Non CA: SSC	Typically found in shallow freshwater lakes, nonds, and marshes	No	No	Presumed Absent There is no suitable habitat present within or adjacent to the project site.
Bombus crotchii Crotch bumblebee	Fed: Non CA: CE	Exclusive to coastal California east towards the Sierra-Cascade Crest; less common in western Nevada.	No	No	Presumed Absent There is no suitable habitat present within or adjacent to the project site.



Scientific Name Common Name	Sta	atus	Habitat	Covered by MSHCP	Observed On-site	Potential to Occur
Buteo regalis ferruginous hawk	Fed: CA:	None WL	Occurs primarily in open grasslands and fields, but may be found in sagebrush flats, desert scrub, low foothills, or along the edges of pinyon-juniper woodland. Feeds primarily on small mammals and typically found in agricultural or open fields.	Yes	No	Presumed Absent There is no suitable habitat present within or adjacent to the project site.
Buteo swainsoni Swainson's hawk	Fed: CA:	None THR	Typical habitat is open desert, grassland, or cropland containing scattered, large trees or small groves. Breeds in stands with few trees in juniper-sage flats, riparian areas, and in oak savannah in the Central Valley. Forages in adjacent grassland or suitable grain or alfalfa fields or livestock pastures.	Yes	No	Presumed Absent There is no suitable habitat present within or adjacent to the project site.
Calypte costae Costa's hummingbird	Fed: CA:	None None	Desert and semi-desert, arid brushy foothills and chaparral. A desert hummingbird that breeds in the Sonoran and Mojave Deserts. Departs desert heat moving into chaparral, scrub, and woodland habitats.	No	No	High Suitable foraging and nesting habitat are present within and surrounding the project site. This species is adapted to urban environments and occurs commonly.
Chaetodipus californicus femoralis Dulzura pocket mouse	Fed: CA:	None SSC	Occurs in desert and coastal habitats in southern California, Mexico, and northern Baja California, from sea level to at least 1,400 meters. Found in a variety of temperate habitats ranging from chaparral and grasslands to scrub forests and deserts. Requires low growing vegetation or rocky outcroppings, as well as sandy soils for burrowing.	No	No	Presumed Absent There is no suitable habitat present within or adjacent to the project site.
Chaetodipus fallax fallax northwestern San Diego pocket mouse	Fed: CA:	None SSC	Occurs in desert and coastal habitats in southern California, Mexico, and northern Baja California, from sea level to at least 1,400 meters. Found in a variety of temperate habitats ranging from chaparral and grasslands to scrub forests and deserts. Requires low growing vegetation or rocky outcroppings, as well as sandy soils for burrowing.	Yes	No	Presumed Absent There is no suitable habitat present within or adjacent to the project site.
Chaetura vauxi Vaux's swift	Fed: CA:	None SSC	Prefers redwood and Douglas-fir habitats with nest-sites in large hollow trees and snags, especially tall, burned-out snags. Fairly common migrant throughout most of the state in April and May, and August and September.	No	No	Presumed Absent There is no suitable habitat present within or adjacent to the project site.



Scientific Name Common Name	Sta	atus	Habitat	Covered by MSHCP	Observed On-site	Potential to Occur
Charadrius montanus mountain plover	Fed: CA:	None SSC	Found in short grasslands, freshly-plowed fields, newly-sprouting grain fields, and sometimes in sod farms. Prefers short vegetation or bare ground with flat topography, particularly grazed areas or areas with fossorial rodents.	Yes	No	Presumed Absent There is no suitable habitat present within or adjacent to the project site.
Circus hudsonius northern harrier	Fed: CA:	None SSC	Frequents meadows, grasslands, open rangelands, desert sinks, fresh and saltwater emergent wetlands; seldom found in wooded areas. Mostly found in flat, or hummocky, open areas of tall, dense grasses moist or dry shrubs, and edges for nesting, cover, and feeding.	Yes	No	Presumed Absent There is no suitable habitat present within or adjacent to the project site.
Coleonyx variegatus abbotti San Diego banded gecko	Fed: CA:	None SCC	Occurs in coastal and cismontane southern California from interior Ventura County south, although it is absent from the extreme outer coast. It is uncommon in coastal scrub and chaparral, most often occurring in granite or rocky outcrops in these habitats.	Yes	No	Presumed Absent There is no suitable habitat present within or adjacent to the project site.
Crotalus ruber red-diamond rattlesnake	Fed: CA:	None SSC	It can be found from the desert, through dense chaparral in the foothills (it avoids the mountains above around 4,000 feet), to warm inland mesas and valleys, all the way to the cool ocean shore. It is most commonly associated with heavy brush with large rocks or boulders. Dense chaparral in the foothills, cactus or boulder associated coastal sage scrub, oak and pine woodlands, and desert slope scrub associations are known to carry populations of the northern red-diamond rattlesnake; however, chamise and red shank associations may offer better structural habitat for refuges and food resources for this species than other habitats.	Yes	No	Presumed Absent There is no suitable habitat present within or adjacent to the project site.
Diadophis punctatus modestus San Bernardino ringneck snake	Fed: CA:	None None	Common in open, relatively rocky areas within valley-foothill, mixed chaparral, and annual grass habitats.	No	No	Presumed Absent There is no suitable habitat present within or adjacent to the project site.
Diadophis punctatus similis San Diego ringneck snake	Fed: CA:	None None	Prefers moist habitats, including wet meadows, rocky hillsides, gardens, farmland, grassland, chaparral, mixed coniferous forests, and woodlands.	No	No	Presumed Absent There is no suitable habitat present within or adjacent to the project site.
Dipodomys simulans Dulzura kangaroo rat	Fed: CA:	None None	Typical habitat is open desert, grassland, or cropland containing scattered, large trees or small groves. Breeds in stands with few trees in juniper-sage flats, riparian areas, and in oak savannah in the Central Valley. Forages in adjacent grassland or suitable grain or alfalfa fields or livestock pastures.	Yes	No	Presumed Absent There is no suitable habitat present within or adjacent to the project site.



Scientific Name Common Name	Sta	ntus	Habitat	Covered by MSHCP	Observed On-site	Potential to Occur
Dipodomys stephensi Stephens' kangaroo rat	Fed: CA:	THR THR	Occur in arid and semi-arid habitats with some grass or brush. Prefer open habitats with less than 50% protective cover. Require soft, well-drained substrate for building burrows and are typically found in areas with sandy soil.	Yes	No	Presumed Absent There is no suitable habitat present within or adjacent to the project site.
Egretta thula snowy egret	Fed: CA:	None None	Widespread in California along shores of coastal estuaries, fresh and saline emergent wetlands, ponds, slow-moving rivers, irrigation ditches, and wet fields. In southern California, common yearlong in the Imperial Valley and along the Colorado River.	No	No	Presumed Absent There is no suitable habitat present within or adjacent to the project site.
Elanus leucurus white-tailed kite	Fed: CA:	None FP	Occurs in low elevation, open grasslands, savannah-like habitats, agricultural areas, wetlands, and oak woodlands. Uses trees with dense canopies for cover.	Yes	No	Presumed Absent There is no suitable habitat present within or adjacent to the project site.
Empidonax traillii willow flycatcher	Fed: CA:	None END	A rare to locally uncommon, summer resident in wet meadow and montane riparian habitats (2,000 to 8,000 ft) in the Sierra Nevada and Cascade Range. Most often occurs in broad, open river valleys or large mountain meadows with lush growth of shrubby willows.	No	No	Presumed Absent There is no suitable habitat present within or adjacent to the project site.
Empidonax traillii extimus southwestern willow flycatcher	Fed: CA:	END END	Occurs in riparian woodlands in southern California. Typically requires large areas of willow thickets in broad valleys, canyon bottoms, or around ponds and lakes. These areas typically have standing or running water, or are at least moist.	Yes (a)	No	Presumed Absent There is no suitable habitat present within or adjacent to the project site.
Emys marmorata western pond turtle	Fed: CA:	None SSC	Found in ponds, lakes, rivers, streams, creeks, marshes, and irrigation ditches, with abundant vegetation, either rocky or muddy bottoms, in woodland, forest, and grassland. In streams, prefers pools to shallower areas. Logs, rocks, cattail mats, and exposed banks are required for basking. May enter brackish water and even seawater. Found at elevations from sea level to over 5,900 feet (1,800 m).	Yes	No	Presumed Absent There is no suitable habitat present within or adjacent to the project site.
Eremophila alpestris actia California horned lark	Fed: CA:	None WL	Generally found in shortgrass prairies, grasslands, disturbed fields, or similar habitat types along the coast or in deserts. Trees are shrubs are usually scarce or absent. Generally rare in montane, coniferous, or chaparral habitats. Forms large flocks outside of the breeding season.	Yes	No	Moderate Suitable foraging and nesting habitat are present within the project site. This species is adapted to urban environments and occurs commonly.



Scientific Name Common Name	Si	tatus	Habitat	Covered by MSHCP	Observed On-site	Potential to Occur
Eumops perotis californicus western mastiff bat	Fed: CA:	None SSC	Primarily a cliff-dwelling species, roost generally under exfoliating rock slabs. Roosts are generally high above the ground, usually allowing a clear vertical drop of at least 3 meters below the entrance for flight. In California, it is most frequently encountered in broad open areas. Its foraging habitat includes dry desert washes, flood plains, chaparral, oak woodland, open ponderosa pine forest, grassland, and agricultural areas.	No	No	Presumed Absent There is no suitable habitat present within or adjacent to the project site.
Falco columbarius merlin	Fed: CA:	None WL	Nest in forested openings, edges, and along rivers across northern North America. Found in open forests, grasslands, and especially coastal areas with flocks of small songbirds or shorebirds.	Yes	No	Presumed Absent There is no suitable habitat present within or adjacent to the project site.
Falco mexicanus prairie falcon	Fed: CA:	None WL	Commonly occur in arid and semiarid shrubland and grassland community types. Also occasionally found in open parklands within coniferous forests. During the breeding season, they are found commonly in foothills and mountains which provide cliffs and escarpments suitable for nest sites.	Yes	No	Presumed Absent There is no suitable habitat present within or adjacent to the project site.
Falco peregrinus anatum American peregrine falcon	Fed: CA:	DL DL; FP	Uncommon winter resident of the inland region of southern California. Active nesting sites are known along the coast north of Santa Barbara, in the Sierra Nevada, and in other mountains of northern California. Breeds mostly in woodland, forest, and coastal habitats. Riparian areas and coastal and inland wetlands are important habitats yearlong, especially in nonbreeding seasons.	Yes	No	Presumed Absent There is no suitable habitat present within or adjacent to the project site.
Haliaeetus leucocephalus bald eagle	Fed: CA:	DL END ; FP	Occur primarily at or near seacoasts, rivers, swamps, and large lakes. Need ample foraging opportunities, typically near a large water source.	Yes	No	Presumed Absent There is no suitable habitat present within or adjacent to the project site.
Hydroprogne caspia Caspian tern	Fed: CA:	None None	Occurs near large lakes, coastal waters, beaches, and bays. Found on both fresh and salt water, favoring protected waters such as bays and lagoons, rivers, not usually foraging over open sea. Nests on open ground on islands, coasts.	No	No	Presumed Absent There is no suitable habitat present within or adjacent to the project site.
Icteria virens yellow-breasted chat	Fed: CA:	None SSC	Primarily found in tall, dense, relatively wide riparian woodlands and thickets of willows, vine tangles, and dense brush with well-developed understories. Nesting areas are associated with streams, swampy ground, and the borders of small ponds. Breeding habitat must be dense to provide shade and concealment. It winters south the Central America.	Yes	No	Presumed Absent There is no suitable habitat present within or adjacent to the project site.



Scientific Name Common Name	Statu	us	Habitat	Covered by MSHCP	Observed On-site	Potential to Occur
Lanius ludovicianus loggerhead shrike	Fed: CA:	None SSC	Often found in broken woodlands, shrublands, and other habitats. Prefers open country with scattered perches for hunting and fairly dense brush for nesting.	Yes	No	Presumed Absent There is no suitable habitat present within or adjacent to the project site.
Larus californicus California gull	Fed: CA:	None WL	Require isolated islands in rivers, reservoirs and natural lakes for nesting, where predations pressures from terrestrial mammals are diminished. Uses both fresh and saline aquatic habitats at variable elevations and degrees of aridity for nesting and for opportunistic foraging.	No	No	Presumed Absent There is no suitable habitat present within or adjacent to the project site.
Lasiurus xanthinus western yellow bat	Fed: CA:	None SSC	Roosts in palm trees in foothill riparian, desert wash, and palm oasis habitats with access to water for foraging.	No	No	Presumed Absent There is no suitable habitat present within or adjacent to the project site.
Lepus californicus bennettii San Diego black-tailed jackrabbit		None None	Occurs in diverse habitats, but primarily is found in arid regions supporting shortgrass habitats. Openness of open scrub habitat is preferred over dense chaparral.	Yes	No	Presumed Absent There is no suitable habitat present within or adjacent to the project site.
Lynx rufus pallescens pallid bobcat	Fed: CA:	None None	Found on the western edge of the great basin habitat in extreme northeast California. Live in a variety of habitats including forests, deserts, mountains, swamps and farmland.	Yes	No	Presumed Absent There is no suitable habitat present within or adjacent to the project site.
Myotis yumanensis Yuma myotis	Fed: CA:	None None	Found in forests and woodlands near water. Roosts in caves, buildings, mines, and crevices.	No	No	Presumed Absent There is no suitable habitat present within or adjacent to the project site.
Nannopterum auritum double-crested cormorant	Fed: CA:	None WL	Common yearlong resident in southern California. Occurs widely in freshwater and marine habitats along coastlines. Require open water where they can forage for schooling fish.	Yes	No	Presumed Absent There is no suitable habitat present within or adjacent to the project site.
Neolarra alba white cuckoo bee	Fed: CA:	None None	Found in dry, sandy areas (particularly deserts) in the American southwest near the host plants for <i>Perdita</i> bee species, of which it is a nest parasite.	No	No	Presumed Absent There is no suitable habitat present within or adjacent to the project site.



Scientific Name Common Name	Sta	atus	Habitat	Covered by MSHCP	Observed On-site	Potential to Occur
Neotoma lepida intermedia San Diego desert woodrat	Fed: CA:	None SSC	Occurs in coastal scrub communities between San Luis Obispo and San Diego Counties. Prefers moderate to dense canopies, and especially rocky outcrops.	Yes	No	Presumed Absent There is no suitable habitat present within or adjacent to the project site.
Numenius americanus long-billed curlew	Fed: CA:	None WL	Preferred winter habitats include large coastal estuaries, upland herbaceous areas, and croplands. On estuaries, feeding occurs mostly on intertidal mudflats.	No	No	Presumed Absent There is no suitable habitat present within or adjacent to the project site.
Nycticorax nycticorax black-crowned night heron	Fed: CA:	None None	Fairly common, yearlong resident in lowlands and foothills throughout most of California, including the Salton Sea and Colorado River areas, and very common locally in large nesting colonies. Feeds along the margins of lacustrine, large riverine, and fresh and saline emergent habitats and rarely, on kelp beds in marine sub tidal habitats. Nests and roosts in dense-foliaged trees and dense emergent wetlands.	Yes	No	Presumed Absent There is no suitable habitat present within or adjacent to the project site.
Nyctinomops femorosaccus pocketed free-tailed bat	Fed: CA:	None SSC	Often found in pinyon-juniper woodlands, desert scrub, desert succulent shrub, desert riparian, desert wash, alkali desert scrub, Joshua tree, and palm oasis.	No	No	Presumed Absent There is no suitable habitat present within or adjacent to the project site.
Onychomys torridus ramona southern grasshopper mouse	Fed: CA:	None SSC	Inhabits alkali desert scrub and other desert scrub habitats, and to a lesser extent succulent shrubs, desert washes, desert riparian, coastal scrub, mixed chaparral, and sagebrush habitats. Generally rare in valley foothill and montane riparian habitats. Prefers low to moderate shrub cover and requires friable soils.	No	No	Presumed Absent There is no suitable habitat present within or adjacent to the project site.
Pandion haliaetus osprey	Fed: CA:	None WL	Remain close to still or slow-moving bodies of water including oceans, rivers, lakes, mangroves, coastal wetlands, lagoons, reefs, estuaries and marshes. Generally nest in high places, such as trees, power poles, or cliffs.	Yes	No	Presumed Absent There is no suitable habitat present within or adjacent to the project site.
Pelecanus erythrorhynchos American white pelican	Fed: CA:	None SSC	Locally common winter resident of southern California. Typically forage in shallow inland waters, such as open areas in marshes and along lake or river edges. Also occur in shallow coastal marine habitats.	No	No	Presumed Absent There is no suitable habitat present within or adjacent to the project site.



Scientific Name Common Name	Stat	tus	Habitat	Covered by MSHCP	Observed On-site	Potential to Occur
Pelecanus occidentalis californicus California brown pelican	Fed: CA:	DL DL; FP	Coastal areas, with nesting occurring on islands. Species found occasionally along Arizona's lakes and rivers. This species inhabits shallow inshore waters, estuaries and bays, avoiding the open sea. Its diet is comprised mostly of fish, causing great congregations in areas with abundant prey. Prey species include sardines and anchovies, but has been seen to take shrimps and carrion, and even nestling egrets. It regularly feeds by plungediving and is often the victim of kleptoparasites.	No	No	Presumed Absent There is no suitable habitat present within or adjacent to the project site.
Perognathus longimembris brevinasus Los Angeles pocket mouse	Fed: CA:	None SSC	Occurs in lower elevation grasslands and coastal sage scrub communities in and around the Los Angeles Basin. Prefers open ground with fine sandy soils. May not dig extensive burrows, but instead will seek refuge under weeds and dead leaves instead.	Yes (c)	No	Presumed Absent There is no suitable habitat present within or adjacent to the project site.
Phrynosoma blainvillii coast horned lizard	Fed: CA:	None SSC	Occurs in a wide variety of vegetation types including coastal sage scrub, annual grassland, chaparral, oak woodland, riparian woodland and coniferous forest. In inland areas, this species is restricted to areas with pockets of open microhabitat, created by disturbance (i.e. fire, floods, roads, grazing, fire breaks). The key elements of such habitats are loose, fine soils with a high sand fraction; an abundance of native ants or other insects; and open areas with limited overstory for basking and low, but relatively dense shrubs for refuge.	Yes	No	Presumed Absent There is no suitable habitat present within or adjacent to the project site.
Plegadis chihi white-faced ibis	Fed: CA:	None WL	Prefers to feed in fresh emergent wetland, shallow lacustrine waters, muddy ground of wet meadows, and irrigated or flooded partures and croplands. Nests in dense, fresh emergent wetland.	Yes	No	Presumed Absent There is no suitable habitat present within or adjacent to the project site.
Polioptila californica californica coastal California gnatcatcher	Fed: CA:	THR SSC	Obligate resident of sage scrub habitats that are dominated by California sagebrush (<i>Artemisia californica</i>). This species generally occurs below 750 feet elevation in coastal regions and below 1,500 feet inland. Ranges from the Ventura County, south to San Diego County and northern Baja California and it is less common in sage scrub with a high percentage of tall shrubs. Prefers habitat with more low-growing vegetation.	Yes	No	Presumed Absent There is no suitable habitat present within or adjacent to the project site.
Pyrocephalus rubinus vermilion flycatcher	Fed: CA:	None SSC	Occupies desert riparian habitat, particularly cottonwoods, willows, mesquite, and other large desert riparian trees, in habitat adjacent to irrigated fields, irrigation ditches, pastures, and other open, mesic areas where it can forage.	No	No	Presumed Absent There is no suitable habitat present within or adjacent to the project site.



Scientific Name Common Name	Status	Habitat	Covered by MSHCP	Observed On-site	Potential to Occur
Salvadora hexalepis virgultea coast patch-nosed snake	Fed: None CA: SSC	Found in brushy or shrubby vegetation along the coast and requires small mammal burrows for refuge and overwintering.	No	No	Presumed Absent There is no suitable habitat present within or adjacent to the project site.
Setophaga petechia yellow warbler	Fed: None CA: SSC	Nests over all of California except the Central Valley, the Mojave Desert region, and high altitudes and the eastern side of the Sierra Nevada. Winters along the Colorado River and in parts of Imperial and Riverside Counties. Nests in riparian areas dominated by willows, cottonwoods, sycamores, or alders or in mature chaparral. May also use oaks, conifers, and urban areas near stream courses.	No	No	Presumed Absent There is no suitable habitat present within or adjacent to the project site.
Spea hammondii western spadefoot	Fed: None CA: SSC	Prefers open areas with sandy or gravelly soils, in a variety of habitats including mixed woodlands, grasslands, coastal sage scrub, chaparral, sandy washed, lowlands, river floodplains, alluvial fans, playas, alkali flats, foothills, and mountains. Rainpools which do not contain bullfrogs, fish, or crayfish are necessary for breeding.	Yes	No	Presumed Absent There is no suitable habitat present within or adjacent to the project site.
Spinus lawrencei Lawrence's goldfinch	Fed: None CA: None	Open woodlands, chaparral, and weedy fields. Closely associated with oaks. Nests in open oak or other arid woodland and chaparral near water.	No	No	Presumed Absent There is no suitable habitat present within or adjacent to the project site.
Streptocephalus woottoni Riverside fairy shrimp	Fed: END CA: None	Freshwater crustacean that is found in vernal pools in the coastal California area.	Yes (a)	No	Presumed Absent There is no suitable habitat present within or adjacent to the project site.
Taxidea taxus American badger	Fed: None CA: SSC	Primarily occupy grasslands, parklands, farms, tallgrass and shortgrass prairies, meadows, shrub-steppe communities and other treeless areas with sandy loam soils where it can dig more easily for its prey. Occasionally found in open chaparral (with less than 50% plant cover) and riparian zones.	No	No	Presumed Absent There is no suitable habitat present within or adjacent to the project site.
Vireo bellii pusillus least Bell's vireo	Fed: END CA: END	Primarily occupy Riverine riparian habitat that typically feature dense cover within 1-2 meters of the ground and a dense, stratified canopy. Typically it is associated with southern willow scrub, cottonwood-willow forest, mule fat scrub, sycamore alluvial woodlands, coast live oak riparian forest, arroyo willow riparian forest, or mesquite in desert localities. It uses habitat which is limited to the immediate vicinity of water courses, 2,000 feet elevation in the interior.	Yes (a)	No	Presumed Absent There is no suitable habitat present within or adjacent to the project site.



Scientific Name Common Name	Sta	atus	Habitat	Covered by MSHCP	Observed On-site	Potential to Occur
Xanthocephalus xanthocephalus yellow-headed blackbird	Fed: CA:	None SSC	Uncommon yearlong resident of southern California throughout freshwater emergent wetlands, and moist, open areas along agricultural areas, and mudflats of lacustrine habitats. Prefers to nest in dense wetland vegetation characterized by cattails, tules, or other similar plant species along the border of lakes and ponds.	No	No	Presumed Absent There is no suitable habitat present within or adjacent to the project site.
			PLANT SPECIES			
Abronia villosa var. aurita chaparral sand-verbena	Fed: CA: CNPS:	None None 1B.1	Grows in sandy soils in coastal sage scrub and in chaparral habitats. Grows in elevation from 262 to 5,249 feet. Blooming period ranges from January to September.	No	No	Presumed Absent There is no suitable habitat present within or adjacent to the project site.
Atriplex coronata var. notatior San Jacinto Valley crownscale	Fed: CA: CNPS:	END None 1B.1	Grows in alkaline conditions within playas, mesic valley and foothill grasslands, and vernal pools. Found at elevations ranging from 456 to 1,640 feet. Blooming period is from April to August.	Yes (d)	No	Presumed Absent There is no suitable habitat present within or adjacent to the project site.
Atriplex parishii Parish's brittlescale	Fed: CA: CNPS:	None None 1B.1	Habitat types include chenopod scrub, playas, and vernal pools. Found at elevations ranging from 82 to 6,234 feet. Blooming period is from June to October.	Yes (d)	No	Presumed Absent There is no suitable habitat present within or adjacent to the project site.
Atriplex serenana var. davidsonii Davidson's saltscale	Fed: CA: CNPS:	None None 1B.2	Grows in alkaline soils within coastal bluff scrub and coastal scrub. Found at elevations ranging from 33 to 656 feet. Blooming period is from April to October.	Yes (d)	No	Presumed Absent There is no suitable habitat present within or adjacent to the project site. The project site occurs outside of the known elevation range for this species.
Brodiaea filifolia thread-leaved brodiaea	Fed: CA: CNPS:	THR END 1B.1	Grows in chaparral openings, cismontane woodland, coastal scrub, playas, valley and foothill grassland, and vernal pools, often in clay soils. Found at elevations ranging from 82 to 3,675 feet. Blooming period is from March to June.	Yes (d)	No	Presumed Absent There is no suitable habitat present within or adjacent to the project site.
Caulanthus simulans Payson's jewelflower	Fed: CA: CNPS:	None None 4.2	Occurs on granitic sandy soils in chaparral and coastal scrub habitats. Found at elevations ranging from 295 to 7,218 feet. Blooming period is from February to June.	Yes	No	Presumed Absent There is no suitable habitat present within or adjacent to the project site.



Scientific Name Common Name	Status		Habitat	Covered by MSHCP	Observed On-site	Potential to Occur
Centromadia pungens ssp. laevis smooth tarplant	Fed: CA: CNPS:	None None 1B.1	Found in alkaline soils within chenopod scrub, meadows and seeps, playas, riparian woodland, valley and foothill grassland habitats. Found at elevations ranging from 0 to 2,100 feet. Blooming period is from April to September.	Yes (d)	No	Presumed Absent There is no suitable habitat present within or adjacent to the project site.
Chorizanthe polygonoides var. longispina long-spined spineflower	Fed: CA: CNPS:	None None 1B.2	Typically found on clay lenses which are largely devoid of shrubs. Can be found on the periphery of vernal pool habitat and even on the periphery of montane meadows near vernal seeps. Found at elevations ranging from 98 to 5,020 feet. Blooming period is from April to July.	Yes	No	Presumed Absent There is no suitable habitat present within or adjacent to the project site.
Deinandra paniculata paniculate tarplant	Fed: CA: CNPS:	None None 4.2	Typically found in vernally mesic, sometimes sandy soils in coastal scrub, valley and foothill grasslands, and vernal pools. Found at elevations ranging from 82 to 3,084 feet. Blooming period is from April to November.	No	No	Presumed Absent There is no suitable habitat present within or adjacent to the project site.
Hordeum intercedens vernal barley	Fed: CA: CNPS:	None None 3.2	Found in coastal dunes, coastal scrub, vernal pools, and valley and foothill grassland habitats. Found at elevations ranging from 16 to 3,281 feet. Blooming period is from March to June.	Yes	No	Presumed Absent There is no suitable habitat present within or adjacent to the project site.
Lasthenia glabrata ssp. coulteri Coulter's goldfields	Fed: CA: CNPS:	None None 1B.1	Prefers playas, vernal pools, and coastal salt marshes and swamps. Found at elevations ranging from 3 to 4,003 feet. Blooming period is from February to June.	Yes (d)	No	Presumed Absent There is no suitable habitat present within or adjacent to the project site.
Myosurus minimus ssp. apus little mousetail	Fed: CA: CNPS:	None None 3.1	Occurs in alkaline soils in valley and foothill grassland and vernal pools. Found at elevations ranging from 66 to 2,100 feet. Blooming period is from March to June.	Yes (d)	No	Presumed Absent There is no suitable habitat present within or adjacent to the project site.
Navarretia fossalis spreading navarretia	Fed: CA: CNPS:	THR None 1B.1	Grows in chenopod scrub, assorted shallow freshwater marshes and swamps, playas, and vernal pools. Found at elevations ranging from 98 to 2,149 feet. Blooming period is from April to June.	Yes (b)	No	Presumed Absent There is no suitable habitat present within or adjacent to the project site.



Scientific Name Common Name	Status		Habitat	Covered by MSHCP	Observed On-site	Potential to Occur
Tortula californica California screw moss	Fed: CA: CNPS:	None None 1B.2	Found in chenopod scrub and valley and foothill grassland. Grows on sandy soil. Found at elevations ranging from 33 to 4,790 feet.	No	No	Presumed Absent There is no suitable habitat present within or adjacent to the project site.
Trichocoronis wrightii var. wrightii Wright's trichocoronis	Fed: CA: CNPS:	None None 2B.1	Grows in alkaline soils in meadows and seeps, marshes and swamps, riparian forest, and vernal pools. Found at elevations ranging from 16 to 1,427 feet. Blooming period is from May to September.	Yes (b)	No	Presumed Absent There is no suitable habitat present within or adjacent to the project site.

U.S. Fish and Wildlife Service (Fed) - Federal END- Federal Endangered THR- Federal Threatened California Department of Fish and Wildlife (CA) - California

END- California Endangered
THR- California Threatened
Candidate- Candidate for listing
under the California Endangered
Species Act
FP- California Fully Protected
SSC- Species of Special Concern
WL- Watch List

California Native Plant Society (CNPS)
California Rare Plant Rank

- 1B Plants Rare, Threatened, or Endangered in California and Elsewhere
- 2B Plants Rare, Threatened, or Endangered in California, But More Common Elsewhere
- 3 Plants About Which More Information is Needed A Review List
- 4 Plants of Limited Distribution A Watch List

CNPS Threat Ranks

0.1- Seriously threatened in California

0.2- Moderately threatened in California

0.3- Not very threatened in California Western Riverside County MSHCP

Yes- Fully covered No- Not covered

Yes (a)- May require surveys under MSHCP Section 6.1.2

Yes (b)- May require surveys under MSHCP Section 6.1.3

Yes (c)- May require surveys under MSHCP Section 6.3.2 Yes (d)- May require surveys under MSHCP Section 6.3.2

Yes (e)- Conditionally covered pending the achievement of

species-specific conservation measures

Attachment D

Regulations

Special status species are native species that have been afforded special legal or management protection because of concern for their continued existence. There are several categories of protection at both federal and state levels, depending on the magnitude of threat to continued existence and existing knowledge of population levels.

Federal Regulations

Endangered Species Act of 1973

Federally listed threatened and endangered species and their habitats are protected under provisions of the Federal Endangered Species Act (ESA). Section 9 of the ESA prohibits "take" of threatened or endangered species. "Take" under the ESA is defined as to "harass, harm, pursue, hunt, shoot, wound, kill, trap, capture, or collect, or to attempt to engage in any of the specifically enumerated conduct." The presence of any federally threatened or endangered species that are in a project area generally imposes severe constraints on development, particularly if development would result in "take" of the species or its habitat. Under the regulations of the ESA, the United States Fish and Wildlife Service (USFWS) may authorize "take" when it is incidental to, but not the purpose of, an otherwise lawful act.

Critical Habitat is designated for the survival and recovery of species listed as threatened or endangered under the ESA. Critical Habitat includes those areas occupied by the species, in which are found physical and biological features that are essential to the conservation of an ESA listed species and which may require special management considerations or protection. Critical Habitat may also include unoccupied habitat if it is determined that the unoccupied habitat is essential for the conservation of the species.

Whenever federal agencies authorize, fund, or carry out actions that may adversely modify or destroy Critical Habitat, they must consult with USFWS under Section 7 of the ESA. The designation of Critical Habitat does not affect private landowners, unless a project they are proposing uses federal funds, or requires federal authorization or permits (e.g., funding from the Federal Highway Administration or a permit from the U.S. Army Corps of Engineers (Corps)).

If USFWS determines that Critical Habitat will be adversely modified or destroyed from a proposed action, the USFWS will develop reasonable and prudent alternatives in cooperation with the federal institution to ensure the purpose of the proposed action can be achieved without loss of Critical Habitat. If the action is not likely to adversely modify or destroy Critical Habitat, USFWS will include a statement in its biological opinion concerning any incidental take that may be authorized and specify terms and conditions to ensure the agency is in compliance with the opinion.

Migratory Bird Treaty Act

The Migratory Bird Treaty Act (MBTA) (16 U.S. Government Code [USC] 703) makes it unlawful to pursue, capture, kill, possess, or attempt to do the same to any migratory bird or part, nest, or egg of any such bird listed in wildlife protection treaties between the United States, Great Britain, Mexico, Japan, and the countries of the former Soviet Union, and authorizes the U.S. Secretary of the Interior to protect and regulate the taking of migratory birds. It establishes seasons and bag limits for hunted species and protects migratory birds, their occupied nests, and their eggs (16 USC 703; 50 CFR 10, 21).



The MBTA covers the taking of any nests or eggs of migratory birds, except as allowed by permit pursuant to 50 CFR, Part 21. Disturbances causing nest abandonment and/or loss of reproductive effort (i.e., killing or abandonment of eggs or young) may also be considered "take." This regulation seeks to protect migratory birds and active nests.

In 1972, the MBTA was amended to include protection for migratory birds of prey (e.g., raptors). Six families of raptors occurring in North America were included in the amendment: Accipitridae (kites, hawks, and eagles); Cathartidae (New World vultures); Falconidae (falcons and caracaras); Pandionidae (ospreys); Strigidae (typical owls); and Tytonidae (barn owls). The provisions of the 1972 amendment to the MBTA protects all species and subspecies of the families listed above. The MBTA protects over 800 species including geese, ducks, shorebirds, raptors, songbirds and many relatively common species.

State Regulations

California Environmental Quality Act (CEQA)

The California Environmental Quality Act (CEQA) provides for the protection of the environment within the State of California by establishing State policy to prevent significant, avoidable damage to the environment through the use of alternatives or mitigation measures for projects. It applies to actions directly undertaken, financed, or permitted by State lead agencies. If a project is determined to be subject to CEQA, the lead agency will be required to conduct an Initial Study (IS); if the IS determines that the project may have significant impacts on the environment, the lead agency will subsequently be required to write an Environmental Impact Report (EIR). A finding of non-significant effects will require either a Negative Declaration or a Mitigated Negative Declaration instead of an EIR. Section 15380 of the CEQA Guidelines independently defines "endangered" and "rare" species separately from the definitions of the California Endangered Species Act (CESA). Under CEQA, "endangered" species of plants or animals are defined as those whose survival and reproduction in the wild are in immediate jeopardy, while "rare" species are defined as those who are in such low numbers that they could become endangered if their environment worsens.

California Endangered Species Act (CESA)

In addition to federal laws, the state of California implements the CESA which is enforced by CDFW. The CESA program maintains a separate listing of species beyond the FESA, although the provisions of each act are similar.

State-listed threatened and endangered species are protected under provisions of the CESA. Activities that may result in "take" of individuals (defined in CESA as; "hunt, pursue, catch, capture, or kill, or attempt to hunt, pursue, catch, capture, or kill") are regulated by CDFW. Habitat degradation or modification is not included in the definition of "take" under CESA. Nonetheless, CDFW has interpreted "take" to include the destruction of nesting, denning, or foraging habitat necessary to maintain a viable breeding population of protected species.

The State of California considers an endangered species as one whose prospects of survival and reproduction are in immediate jeopardy. A threatened species is considered as one present in such small numbers throughout its range that it is likely to become an endangered species in the near future in the



absence of special protection or management. A rare species is one that is considered present in such small numbers throughout its range that it may become endangered if its present environment worsens. State threatened and endangered species are fully protected against take, as defined above.

The CDFW has also produced a species of special concern list to serve as a species watch list. Species on this list are either of limited distribution or their habitats have been reduced substantially, such that a threat to their populations may be imminent. Species of special concern may receive special attention during environmental review, but they do not have formal statutory protection. At the federal level, USFWS also uses the label species of concern, as an informal term that refers to species which might be in need of concentrated conservation actions. As the Species of Concern designated by USFWS do not receive formal legal protection, the use of the term does not necessarily ensure that the species will be proposed for listing as a threatened or endangered species.

Fish and Game Code

Fish and Game Code Sections 3503, 3503.5, 3511, and 3513 are applicable to natural resource management. For example, Section 3503 of the Code makes it unlawful to destroy any birds' nest or any birds' eggs that are protected under the MBTA. Further, any birds in the orders Falconiformes or Strigiformes (Birds of Prey, such as hawks, eagles, and owls) are protected under Section 3503.5 of the Fish and Game Code which makes it unlawful to take, possess, or destroy their nest or eggs. A consultation with CDFW may be required prior to the removal of any bird of prey nest that may occur on a project site. Section 3511 of the Fish and Game Code lists fully protected bird species, where the CDFW is unable to authorize the issuance of permits or licenses to take these species. Pertinent species that are State fully protected by the State include golden eagle (*Aquila chrysaetos*) and white-tailed kite (*Elanus leucurus*). Section 3513 of the Fish and Game Code makes it unlawful to take or possess any migratory nongame bird as designated in the MBTA or any part of such migratory nongame bird except as provided by rules and regulations adopted by the Secretary of the Interior under provisions of the MBTA.

Native Plant Protection Act

Sections 1900–1913 of the Fish and Game Code were developed to preserve, protect, and enhance Rare and Endangered plants in the state of California. The act requires all state agencies to use their authority to carry out programs to conserve Endangered and Rare native plants. Provisions of the Native Plant Protection Act prohibit the taking of listed plants from the wild and require notification of the CDFW at least ten days in advance of any change in land use which would adversely impact listed plants. This allows the CDFW to salvage listed plant species that would otherwise be destroyed.

California Native Plant Society Rare and Endangered Plant Species

Vascular plants listed as rare or endangered by the CNPS, but which have no designated status under FESA or CESA are defined as follows:

California Rare Plant Rank

- 1A- Plants Presumed Extirpated in California and either Rare or Extinct Elsewhere
- 1B- Plants Rare, Threatened, or Endangered in California and Elsewhere



- 2A- Plants Presumed Extirpated in California, But More Common Elsewhere
- 2B- Plants Rare, Threatened, or Endangered in California, But More Common Elsewhere
- 3- Plants about Which More Information is Needed A Review List
- 4- Plants of Limited Distribution A Watch List

Threat Ranks

- .1- Seriously threatened in California (over 80% of occurrences threatened / high degree and immediacy of threat)
- .2- Moderately threatened in California (20-80% occurrences threatened / moderate degree and immediacy of threat)
- .3- Not very threatened in California (<20% of occurrences threatened / low degree and immediacy of threat or no current threats known).

Local Policies

Western Riverside County MSHCP

The MSHCP is a comprehensive, multi-jurisdictional HCP focusing on conservation of species and their associated habitats in western Riverside County. The goal of the MSHCP is to maintain biological and ecological diversity within a rapidly urbanizing region.

The approval of the MSHCP and execution of the Implementing Agreement (IA) by the wildlife agencies allows signatories of the IA to issue "take" authorizations for all species covered by the MSHCP, including state- and federal-listed species as well as other identified sensitive species and/or their habitats. Each city or local jurisdiction will impose a Development Mitigation Fee for projects within their jurisdiction. With payment of the mitigation fee to the County and compliance with the survey requirements of the MSHCP where required, full mitigation in compliance with the California Environmental Quality Act (CEQA), National Environmental Policy Act (NEPA), CESA, and FESA will be granted. The Development Mitigation Fee varies according to project size and project description. The fee for industrial development is \$7,382 per acre (County Ordinance 810.2). Payment of the mitigation fee and compliance with the requirements of Section 6.0 of the MSHCP are intended to provide full mitigation under CEQA, NEPA, CESA, and FESA for impacts to the species and habitats covered by the MSHCP pursuant to agreements with the USFWS, the CDFW, and/or any other appropriate participating regulatory agencies and as set forth in the IA for the MSHCP.



There are three key agencies that regulate activities within inland streams, wetlands, and riparian areas in California. The Corps Regulatory Branch regulates activities pursuant to Section 404 of the Federal Clean Water Act (CWA) and Section 10 of the Rivers and Harbors Act. Of the State agencies, the CDFG regulates activities under the Fish and Game Code Section 1600-1616, and the Regional Board regulates activities pursuant to Section 401 of the CWA and the California Porter-Cologne Water Quality Control Act.

Federal Regulations

Section 404 of the Clean Water Act

Since 1972, the Corps and U.S. Environmental Protection Agency (EPA) have jointly regulated the filling of "waters of the U.S.," including wetlands, pursuant to Section 404 of the Clean Water Act (CWA). The Corps has regulatory authority over the discharge of dredged or fill material into the waters of the United States under Section 404 of the CWA. The Corps and EPA define "fill material" to include any "material placed in waters of the United States where the material has the effect of: (i) replacing any portion of a water of the United States with dry land; or (ii) changing the bottom elevation of any portion of the waters of the United States." Examples include, but are not limited to, sand, rock, clay, construction debris, wood chips, and "materials used to create any structure or infrastructure in the waters of the United States."

The Pre-2015 Regulatory definitions are as follows:

- (a) All waters which are currently used, were used in the past, or may be susceptible to use in interstate or foreign commerce, including all waters which are subject to the ebb and flow of the tide;
- (b)All interstate waters, including interstate "wetlands;"
- (c) All other waters such as intrastate lakes, rivers, streams (including intermittent streams), mudflats, sandflats, "wetlands," sloughs, prairie potholes, wet meadows, playa lakes, or natural ponds the use, degradation, or destruction of which would affect or could affect interstate or foreign commerce including any such waters:
 - (1) Which are or could be used by interstate or foreign travelers for recreational or other purposes;
 - (2) From which fish or shellfish are or could be taken and sold in interstate or foreign commerce; or
 - (3) Which are used or could be used for industrial purposes by industries in interstate commerce;
- (d) All impoundments of waters otherwise defined as waters of the United States under this definition:
- (e) Tributaries of waters identified in paragraphs (1) (4) of this definition;
- (f)The territorial sea; and
- (g) "Wetlands" adjacent to waters (other than waters that are themselves wetlands) identified in paragraphs (a) (f) of this definition.

Section 401 of the Clean Water Act

Pursuant to Section 401 of the CWA, any applicant for a federal license or permit to conduct any activity which may result in any discharge to waters of the United States must provide certification from the State or Indian tribe in which the discharge originates. This certification provides for the protection of the



physical, chemical, and biological integrity of waters, addresses impacts to water quality that may result from issuance of federal permits, and helps insure that federal actions will not violate water quality standards of the State or Indian tribe. In California, there are nine Regional Water Quality Control Boards (Regional Board) that issue or deny certification for discharges to waters of the United States and waters of the State, including wetlands, within their geographical jurisdiction. The State Water Resources Control Board assumed this responsibility when a project has the potential to result in the discharge to waters within multiple Regional Boards.

Section 401 of the Clean Water Act

Pursuant to Section 401 of the CWA, any applicant for a federal license or permit to conduct any activity which may result in any discharge to waters of the United States must provide certification from the State or Indian tribe in which the discharge originates. This certification provides for the protection of the physical, chemical, and biological integrity of waters, addresses impacts to water quality that may result from issuance of federal permits, and helps insure that federal actions will not violate water quality standards of the State or Indian tribe. In California, there are nine Regional Water Quality Control Boards (Regional Board) that issue or deny certification for discharges to waters of the United States and waters of the State, including wetlands, within their geographical jurisdiction. The State Water Resources Control Board assumed this responsibility when a project has the potential to result in the discharge to waters within multiple Regional Boards.

State Regulations

Fish and Game Code

Fish and Game Code Sections 1600 et. seq. establishes a fee-based process to ensure that projects conducted in and around lakes, rivers, or streams do not adversely impact fish and wildlife resources, or, when adverse impacts cannot be avoided, ensures that adequate mitigation and/or compensation is provided.

Fish and Game Code Section 1602 requires any person, state, or local governmental agency or public utility to notify the CDFW before beginning any activity that will do one or more of the following:

- (1) substantially obstruct or divert the natural flow of a river, stream, or lake;
- (2) substantially change or use any material from the bed, channel, or bank of a river, stream, or lake; or
- (3) deposit or dispose of debris, waste, or other material containing crumbled, flaked, or ground pavement where it can pass into a river, stream, or lake.

Fish and Game Code Section 1602 applies to all perennial, intermittent, and ephemeral rivers, streams, and lakes in the State. CDFW's regulatory authority extends to include riparian habitat (including wetlands) supported by a river, stream, or lake regardless of the presence or absence of hydric soils and saturated soil conditions. Generally, the CDFW takes jurisdiction to the top of bank of the stream or to the outer limit of the adjacent riparian vegetation (outer drip line), whichever is greater. Notification is generally required for any project that will take place in or in the vicinity of a river, stream, lake, or their tributaries. This includes rivers or streams that flow at least periodically or permanently through a bed or channel with banks that support fish or other aquatic life and watercourses having a surface or subsurface flow that support or



have supported riparian vegetation. A Section 1602 Streambed Alteration Agreement would be required if impacts to identified CDFW jurisdictional areas occur.

Porter Cologne Act

The California *Porter-Cologne Water Quality Control Act* gives the State very broad authority to regulate waters of the State, which are defined as any surface water or groundwater, including saline waters. The Porter-Cologne Act has become an important tool in the post SWANCC and Rapanos regulatory environment, with respect to the state's authority over isolated and insignificant waters. Generally, any person proposing to discharge waste into a water body that could affect its water quality must file a Report of Waste Discharge in the event that there is no Section 404/401 nexus. Although "waste" is partially defined as any waste substance associated with human habitation, the Regional Board also interprets this to include fill discharged into water bodies.

