Biological Resource Assessment And MSHCP Consistency Analysis

For

CUP #22-05023 Perris Industrial Project Southwest Corner of Mapes Road & Trumble Road APN 329-020-033, 034, 044, and 046

Prepared for

Kamran Benji Blue Marquise Investments Inc. 6300 Wilshire Blvd. #1420 Los Angeles, CA 90021

Prepared by Kinsinger Environmental Consulting 8885 Rio San Diego Dr. Ste. 237 San Diego, CA 92108 Project # KE-20210720_BIBO



September 2022

Сс	ontents	
1.0	Executive Summary	1
2.0	Introduction	8
2	2.1 Project Area and General Setting	8
2	2.1 Project Description	9
2	2.2 Project Schedule	9
2	2.3 Covered Roads	9
2	2.4 Covered Public Access Activities	9
3.0	Reserve Assembly Analysis	9
	3.1.1 Topography and Soils	10
	3.1.2 Current and Historical Uses	12
4.0	Survey Methods	13
4	4.1 Flora and Fauna Observed on Site	15
4	4.2 Vegetation Communities	20
	4.2.1 Non-native Grassland (NNG) Code 42200	21
4	4.3 Urban / Developed Habitat	21
5.0 Ass	Protection of Species Associated with Riparian/Riverine Areas and Vernal Pools – Ha	
5	5.1 Riparian/Riverine	22
	5.1.1 Methods	22
	5.1.2 Existing Conditions and Results	24
	5.1.3 Impacts	26
	5.1.4 Mitigation	26
5	5.2 Vernal Pools	26
	5.2.1 Methods	26
	5.2.2 Existing Conditions and Results	27
	5.2.3 Impacts	28
	5.2.4 Mitigation	28
5	5.3 Fairy Shrimp	28
	5.3.1 Methods	28
	5.3.2 Existing Conditions and Results	29
	5.3.3 Impacts	29
	5.3.4 Mitigation	29
5	5.4 Riparian Birds	29
	5.4.5 Methods	29

	5.4.6 Existing Conditions and Results	29
	5.4.7 Impacts	
	5.4.8 Mitigation	
5.5	5 Other Section 6.1.2 Species	
	5.5.1 Methods	31
	5.5.2 Existing Conditions and Results	31
	5.5.3 Impacts	
	5.5.4 Mitigation	
6.0	Protection of Narrow Endemic Plants	33
6.1	1 Methods	33
6.2	2 Existing Conditions and Results	33
6.3	3 Impacts	34
6.4	4 Mitigation	34
7.0	Additional Survey Needs and Procedures	34
7.1	1 Criteria Area Plant Species	34
	7.1.1 Methods	34
	7.1.2 Existing Conditions and Results	35
	7.1.3 Impacts	35
	7.1.4 Mitigation	35
7.2	2 Amphibians	35
	7.2.5 Methods	35
	7.2.6 Existing Conditions and Results	36
	7.2.7 Impacts	36
	7.2.8 Mitigation	36
7.3	3 Burrowing Owl	36
	7.3.9 Methods	36
	7.3.10 Existing Conditions and Results	36
	7.3.11 Impacts	37
	7.3.12 Mitigation	38
8.0	Mammals	38
8.1	1 Methods	
8.2	2 Existing Conditions and Results	
8.3	3 Impacts	
8.4	4 Mitigation	
9.0	Information on Other Species	

9.	1 Delhi Sands Flower Loving Fly	39
9.	2 Species Not Adequately Conserved	40
	9.2.1 Methods	40
	9.2.2 Existing Conditions and Results	40
	9.2.3 Impacts	40
	9.2.4 Mitigation	40
10.0	Guidelines Pertaining to the Urban/Wildlands Interface	41
11.0	Summary Conclusions and Recommendations	41
11	1.1 California Environmental Quality Act (CEQA)	41
	11.1.1 Mandatory Findings of Significance	41
	11.1.2 Impacts	42
	11.1.3 Mitigation Measures	42
12.0) Bibliography	45

Table of Figures

Figure 1-1 Location and Vicinity and Built Environment Around Perris Industrial Project in Perris, Californi	а
	3
Figure 1-2 Site Plan for Perris Industrial Project in Perris, CA	4
Figure 1-3 Vegetation and Habitat Map for Perris Industrial Project	5
Figure 1-4 California Natural Diversity Data Base (CNDDB) Species Distribution in Relationshp to MSHC	Ρ
Burrowing Owl and Criteria Area Species Survey Areas Within 2-Miles of the Perris Industrial Project i	n
Perris, CA	6
Figure 1-5 MSHCP Criteria Area Species Distribution In Relation to Saline/Alkaline Soils and the FEM	A
Regulatory Floodway in Perris, California	7

Appendices

Appendix A Photos	.50
Appendix B Soils	.56
Appendix C Soil Field Notes	.61
Appendix D Potentially Occurring Species	.67
Appendix E Focused Fairy Shrimp Surveys	.78
Appendix F Focused Burrowing Owl Surveys	.79

1.0 Executive Summary

This Biological Resource Assessment investigates the potential impacts to biological resources that could occur as a result of developing, the Perris Industrial Project in Perris, CA. It evaluates habitat suitability for sensitive, threatened or endangered species. It evaluates the project plans for consistency with the Western Riverside Multiple Species Habitat Conservation Plan (MSHCP).

The project site is located at the southwest corner of Mapes and Trumble Road in Perris, CA on 19.16 acres; APN 329-020-033, 034, 044, and 046 (Figure 1-1 Location and Vicinity and Built Environment Around Perris Industrial Project in Perris, California and Figure 1-2 Site Plans for Perris Industrial Project in Perris, CA). The project site is within the MSHCP "burrowing owl survey area" and supports potential habitat for burrowing owl (Athene cunicularia). It also supports potential habitat for Riverside fairy shrimp (Streptocephalus woottoni) (Figure 1-3 Vegetation Community and MicroHabitat Types within 500-Foot Survey Buffer of Perris Industrial Project in Perris, California).

Figure 1-3 uses a 2003 aerial base map that shows the site after grading altered the site for development by the Riverside County Flood Control and Water Conservation District (RCFC) of a square-shaped storm water detention basin and associated channel in the center of the site in 2002 as part of Line B of the Romoland Master Drainage Plan. The grading caused the current ponding, which was not evident prior to 2003 based on archival aerials from the Phase I Environmental Site Assessment (EMAI, 2021).

Kinsinger Environmental Consulting (KEC) conducted the biological resource assessment that included a field verification of a previous jurisdictional delineation and potential for fairy shrimp (L&L, 2016a) and a focused survey for burrowing owl (L&L, 2016b). LSA conducted a focused fairy shrimp survey that includes wet season surveys and dry season surveys (LSA, 2022). Dry season surveys were not required by regulations at the time of previous fairy shrimp surveys (Cadre, 2011). No threatened, endangered species were detected in the current focused surveys for fairy shrimp, burrowing owl or the general biological resource assessment which has been incorporated with the MSHCP Consistency Analysis.

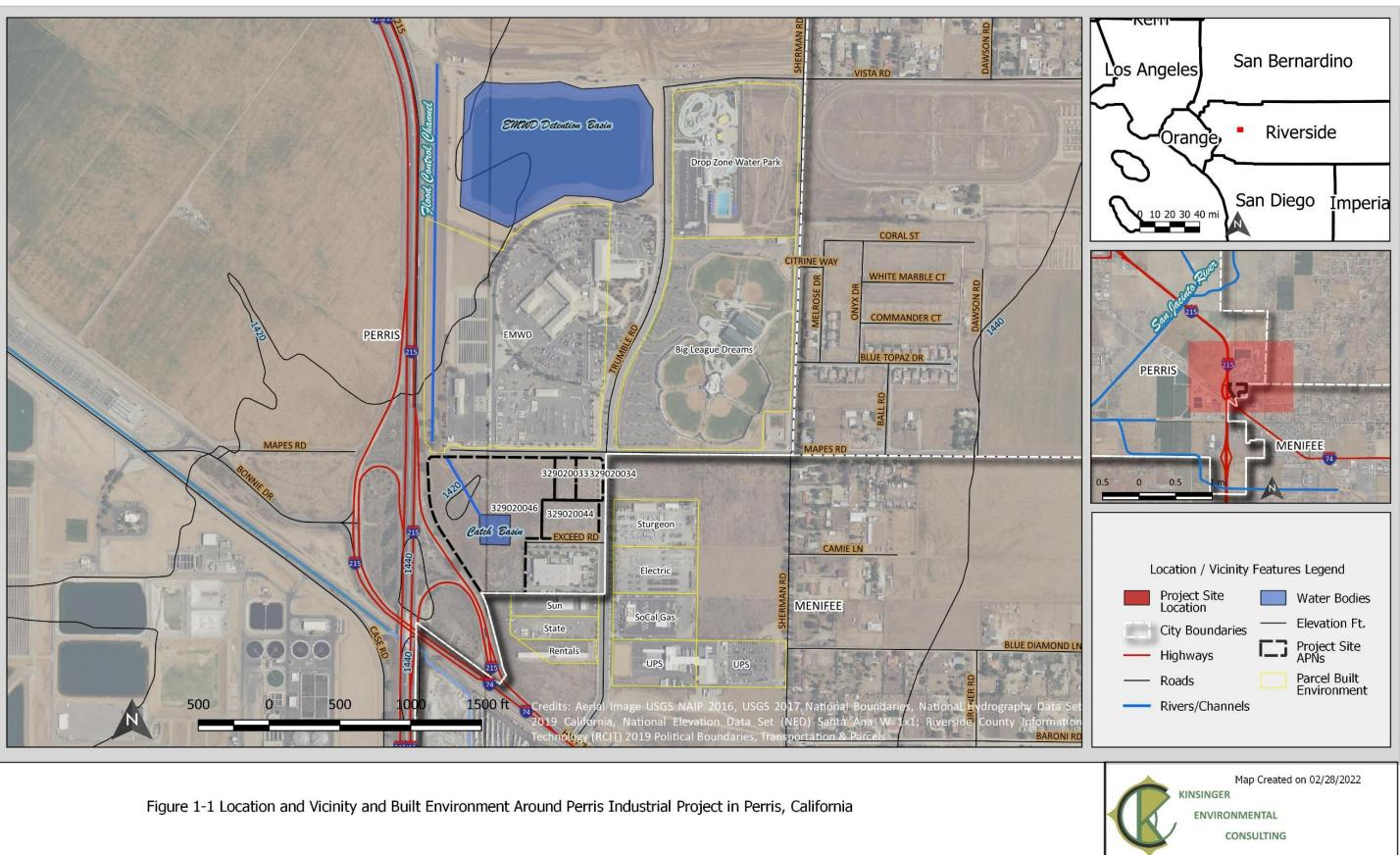
The resources evaluated are considered in relationship to the site plan to meet the criteria set forth by the City of Perris (City). As a requirement of the California Environmental Quality Act (CEQA), it also assesses the project's potential impacts for consistency within the MSHCP (RCTLMA, 2003a).

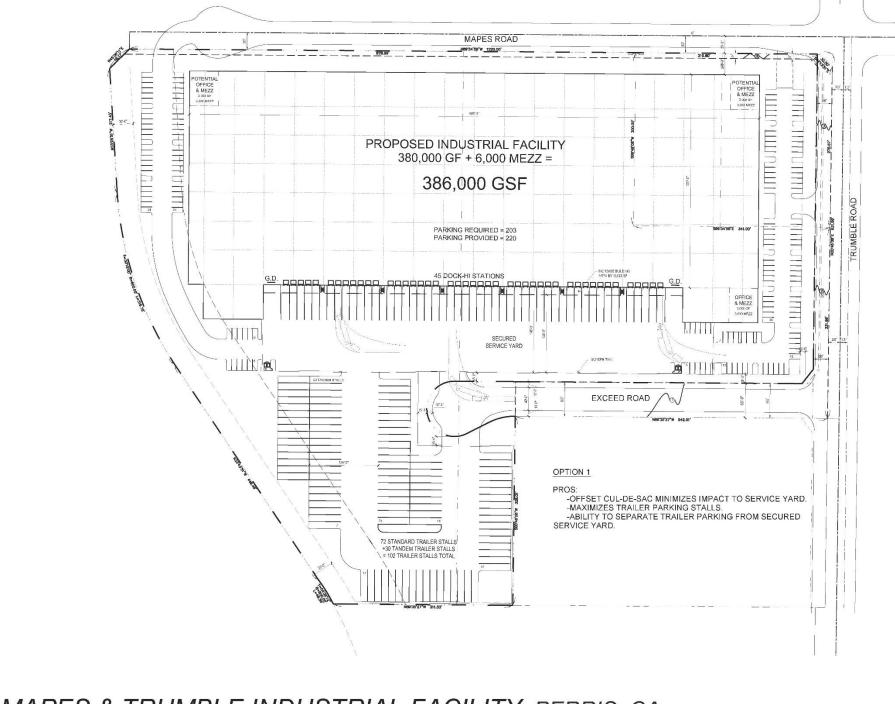
Components of the Biological Resource Assessment and MSCHP Consistency Analysis were evaluated by on-the-ground surveys and spatial analysis of species distribution shown in Figures 1-4 and 1-5. These evaluation results show that:

- The project site is not in a Criteria Cell, Conservation Area or Constrained Linkage area (RCA, 2022).
- Sensitive habitats on site include areas of seasonal inundation that do not qualify as "vernal pools" under the MSCHP. On-site drainages do not connect to the Eastern Municipal Water District (EMWD) detention basin or to US Army Corps of Engineers (USACE) or State Water Quality Control Board (WQCB), or California Department of Fish and Wildlife (CDFW) jurisdictional riparian or riverine resources. The drainage channels do not qualify as MSHCP riparian/riverine habitat (
- Figure 1-3).
- Impacts will be less-than-significant; however, these agencies should be notified.

- Surveys for listed species of vernal pool crustaceans and fairy shrimp were negative and no impacts will occur.
- No impacts to amphibians, MSHCP riparian birds, 6.1.2 species, Criteria Area Species (CAS) and Narrow Endemic Plant Species (NEPS) will occur (RCTLMA, 2003a).
- No impacts to MSCHP species associated with riparian/riverine or wetland habitat and listed or sensitive flora and fauna will occur. The potential for sensitive flora and fauna to occur on site or within the 500-foot survey buffer was considered by field surveys within the blooming period or active season and by evaluating the distribution of occurrence records within the California Natural Diversity Data Base (CNDDB) and the MSHCP (CNDDB, 2019) (RCTLMA, 2003b).
- A protocol-level focused survey for burrowing owl shows that there are no suitable ground squirrel burrows for burrowing owls on the project site, yet potentially suitable burrows occur in the survey buffer around the site. No burrowing owls were detected in focused surveys and potential impacts will be less-than-significant with mitigation.
- Impacts to all other species and habitat will be less-than-significant with mitigation
- The project site location is recognized by the Native American Heritage Commission (NAHC) as a location of cultural significance and consultation with the tribes is required. An archaeology and paleontology study did not detect historic or pre-historic resources on the site.
- The project, will be consistent with the Guidelines for Implementation of the California Environmental Quality Act (State CEQA Guidelines) (PRC, 2020) and the MSHCP with mitigation.

KEC finds the project to be consistent with the MSHCP and CEQA with impacts that will be less-thansignificant with mitigation.





MAPES & TRUMBLE INDUSTRIAL FACILITY PERRIS, CA


CONCEPTUAL SITE PLAN 9-24-2021

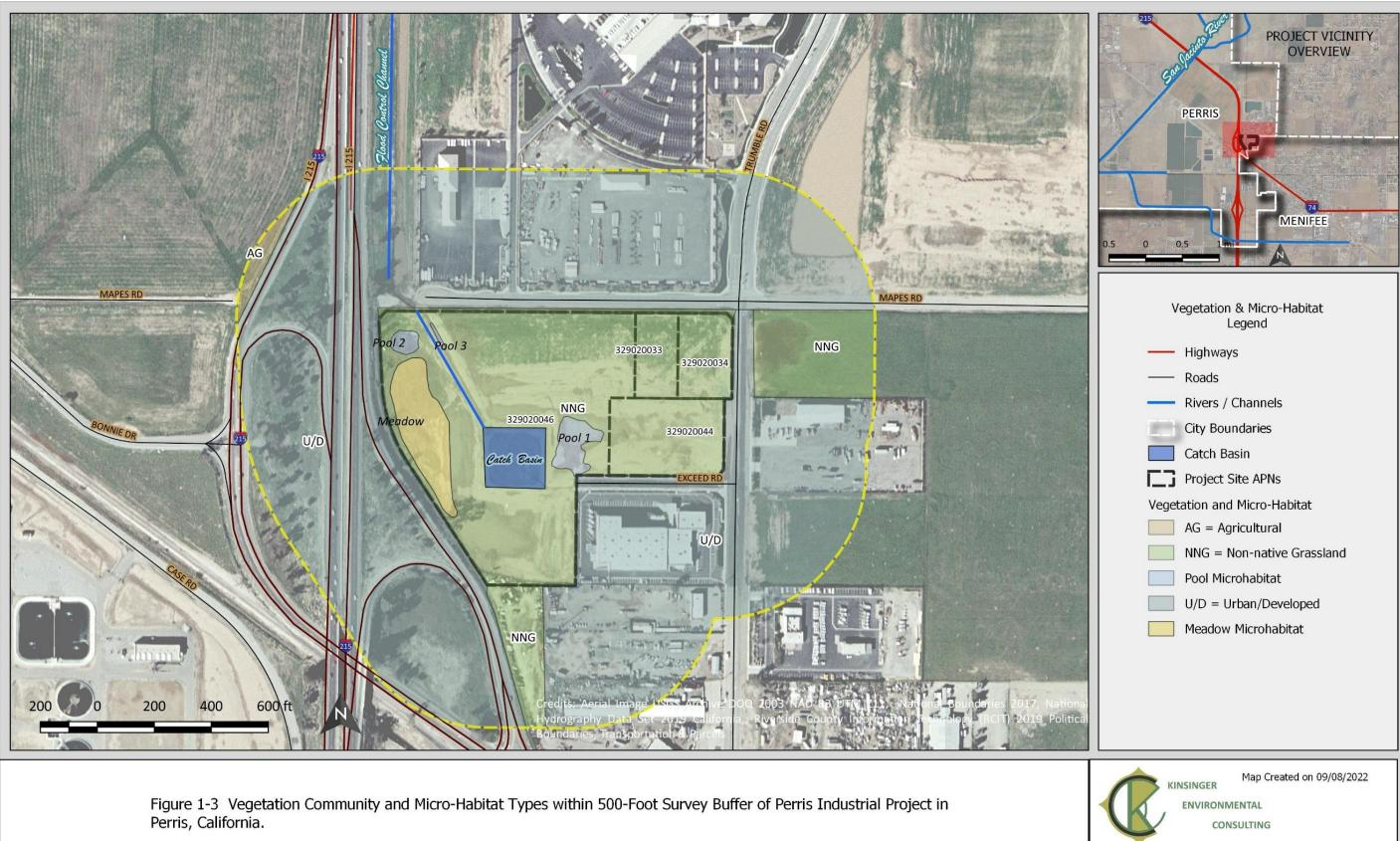
SP-OPTION 1

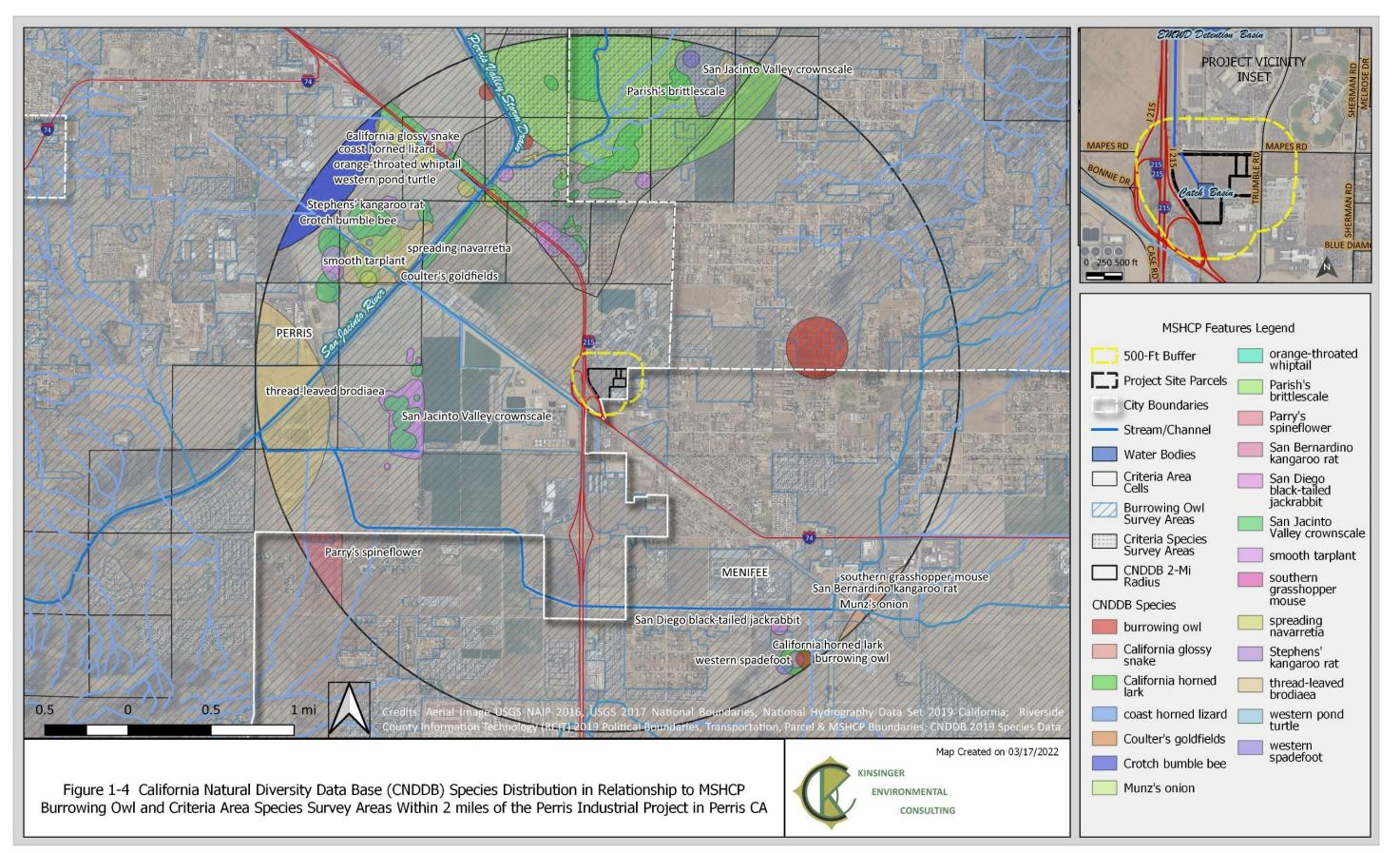
Blue Arch Investments

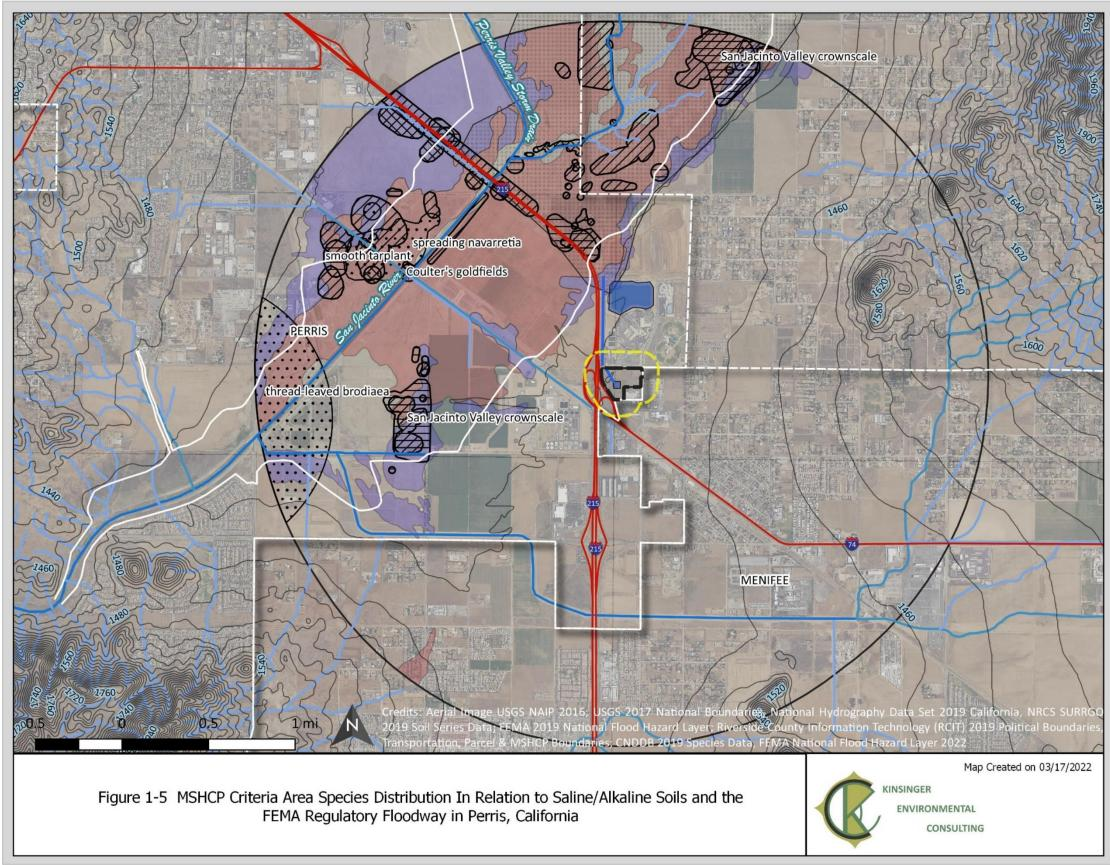
Figure 1-2 Site Plan for Perris Industrial Project in Perris, CA

PROJECT DATA:						
APN #:	329-020-0- 329-020-03	46, 329-020-033, 34, 329-020-044				
SITE ADDRESS:	MAPES RI PERRIS, C	0 & TRUMBLE RD A 92571				
SITE AREA:	± 899,088 SF 19.62 ACRES					
BUILDING AREA: WAREHOUSE: OFFICE:	XXX,000 SF XX,000 SF					
DEVELOPMENT STAND	DARDS:					
ZONING:	BP - BUSI (INDUSTR	NESS PARK IAL)				
MAX. F.A.R.:		0.75				
MAX COVERAGE:		50%				
MAX HEIGHT:		50'-0"				
BUILDING SETBACKS: FRONT: LOCAL ST: ARTERIAL ST: FREEWAY:		5' 10' 15'				
SIDE: ADJOINING NON RES: NONE IF LOADING PROVIDED: 25 STREET SIDE YARD: SEE FRONT YARD						
REAR: ADJOINING NON RES: NONE IF LOADING PROVIDED: 25'						
LANDSCAPE SETBACK FRONT: SIDE: REAR:	KS:					
LANDSCAPE REQUIRE	1 TF 25' E	EE/30 LIN FT. BUFFER WHERE RFA ABUTS STRFFT				
PARKING LOT LANDSO		EE /6 STALLS IN ISLANDS				
OFF-STREET PARKING STANDARD: PARALLEL: DRIVE AISLE: FIRE LANE:	3: 9'x1' 8'x2 26' 20'					
REQUIRED TRAILER P HIGH-CUBE:	ARKING RA	TIOS: 1/5000				
REQUIRED AUTO PAR WAREHOUSE: 1ST 20K SI 20K - 40k S	F:	IS: 1/1000 1/2000				
OVER 40K	SF:	1/5000				
OFFICE: IF LESS TH IF MORE T		INCLUDED 1/300				









1215 1215	PROJECT VICINITY INSET	SHERMAN RD MELROSE DR OO
MAPES RD 215 BONNIE DR	Catch Basin, MENIFEE	MAPES RD
	a Area Species Features Legend	

	500-Ft Buffer
	Project Site Parcels
	Elevation Ft
—	Stream/Channel
	FEMA Regulatory Floodway
	Criteria Species Survey Areas
	CNDDB 2-Mi Radius
Saline	e-Alkali Soil Series
	Domino
	Willows
CNDE	DB Criteria Area Species Distribution
	Coulter's goldfields
	San Jacinto Valley crownscale
\square	smooth tarplant
\boxtimes	spreading navarretia
	thread-leaved brodiaea

2.0 Introduction

This Biological Resources Assessment is being conducted at the request of Blue Marquise Investments Inc. as a part of its applications to build a warehouse facility at the southwest corner of Mapes and Trumble Road in Perris, CA (Figure 1-1 Location and Vicinity and Built Environment Around Perris Industrial Project in Perris, California). The survey area is located at Universal Transverse Mercator (UTM) coordinates 3735200 Northing/482700 Easting within Section 10, Township 5 South, Range 3 West, in the City of Perris, Riverside County, as shown on the U.S. Geological Survey (USGS) 7.5-minute series Perris, California quadrangle.

2.1 Project Area and General Setting

The industrial site will occupy four adjacent parcels, APN 329020046, 329020033, 329020034, and 329020044 at the Southwest corner of Mapes and Trumble Road in Perris, California The 396,000-square-foot industrial project will be built on 19.16 acres of undeveloped land (Figure 1-2 Site Plan for Perris Industrial Project in Perris, CA). It is bordered on the north by Mapes Road, Trumble Road to the east, Exceed Road and a commercial development with undeveloped property to the south, and Interstate 215 (I-215) to the west. Trumble Road forms the boundary of the City limit between Perris and the City of Menifee (Figure 1-1).

The site is zoned as "Business Park" (BP) with industrial facilities including Eastern Municipal Water District (EMWD) to the north, Big League Dreams baseball complex to the northeast, the Exceed Industries Community Employment Services and other industrial complexes to the east and south. There is a vacant field to the east of the project site that borders the southeast corner of Mapes and Trumble Roads and there is a small undeveloped parcel to the south of the project site behind Sun State Rentals and an adjacent microwave transmitter tower (Figure 1-1).

The I-215 embankment and Caltrans right-of-way is adjacent to the parcel boundaries on the east. The 2:1 embankment rises to approximately 15 feet in elevation above the site. Along its slopes there are large roadside debris, buckets, tires, pipes and trash. The slopes are eroded and there are four sets of double culverts that run under the freeway perpendicular to the project site boundary (Figure 1-3).

Along the boundary of the Caltrans right-of-way, there are two large red gum trees (Eucalyptus camaldulensis), three small red gum trees and eight Mexican paloverde trees (Parkinsonia aculeata). Nine street trees, London plane (Platanus x acerifolia), line the eastern walkway on Trumble Road and are less than 15 feet tall. Most are water deficient and two are dead. Mapes Road, on the north side of the project site, has a ditch that leads to a storm drain at the west end of the street with no walkway or curb. The stormdrain at the terminus of Mapes Road discharges to the flood control channel on the west side of the EMWD facility through a stormdrain system from the street. (Appendix A Photos)

The fenced detention or "catchment" basin at the center of the project site is connected to a ditch that flows north toward the terminus of Mapes Road. There it connects to the ditch that runs parallel to Mapes road along the north boundary of the project site. Discharge reaches the storm drain at the end of Mapes Drive when there is overflow. (Kimley Horn, 2022)

Past excavations or grading of the site have removed natural topsoil leaving hard soil that is shallow over a water limiting layer or duripan leaving it too shallow and hard for ground squirrels to build burrows. By comparison, disced fields at the southeast corner of Trumble and Mapes Roads with the same soil series retain their natural soil profile and have abundant burrows. The project site location is recognized by the Native American Heritage Commission (NAHC) as a location of cultural significance and consultation with the tribes is required. An archaeology and paleontology study did not detect historic or pre-historic resources on the site.

2.1 Project Description

The project proponent is proposing to build a 396,000-gross-square-foot industrial warehouse building. The project Site Plan includes 45 tractor loading docks (Figure 1-2 Site Plan for Perris Industrial Project in Perris, CA).

2.2 Project Schedule

Construction of the Project is anticipated to commence in early 2023 and be completed in the winter/spring of 2024, resulting in a total construction duration of approximately twelve months. Construction equipment anticipated to be used includes rubber-tired dozers, tractors/loaders/backhoes, excavators, graders, scrapers, cranes, forklifts, generators, welders, air compressors, and paving equipment.

2.3 Covered Roads

Under the MSHCP there are certain activities that are covered or "allowed" where existing roads, collector roads or freeways will be improved, lengthened or realigned, and are part of the County's General Plan circulation Element. KEC evaluated planned improvements to Mapes Road and Exceed Road to determine consistency under the MSHCP for "covered roads (Figure 1-3).

The I-215 freeway, adjacent to the western project boundary is a "covered road" under the MSHCP in some local jurisdictions but not within the Sun City, Menifee or Perris boundaries. Private roads that are lengthened to extend into to a commercial footprint such as Exceed Road are considered a "covered activity"; therefore, there is no expectation that improvements to Exceed Road will require the project to undergo review by the Joint Powers Authority (JPA) for Joint Project Review (JPR) according to Leslie Levy of the Riverside Conservation Authority (RCA) (Pers. Comm. 7/15/2022).

2.4 Covered Public Access Activities

The site does not provide adjacency or easements to any public access locations.

3.0 Reserve Assembly Analysis

The Table 1 MSHCP Project Review Checklist (below) guided which investigations are needed to determine consistency with the MSHCP. KEC conducted a jurisdictional delineation validation to respond to the Table 1, question 7 and a determine if areas of inundation on site might support habitat for sensitive species. KEC recommended focused fairy shrimp surveys and LSA conducted those studies. KEC conducted burrowing owl [BUOW, Athene cunicularia] surveys to determine if BUOW are present or active on the site if there is evidence of activity within the last three years.

MSHCP	MSHCP Project Review Checklist Questions					
1.	1. Is the project located in a Criteria Area or Public/Quasi-Public Land?					
2.	Is the project located in a Criteria Area Plant Survey Area?		٧			
3.	Is the project located in a Criteria Area Amphibian Survey Area?		v			
4.	Is the project located in a Criteria Area Mammal Survey Area?		v			
5.	Is the project located adjacent to MSHCP Conservation Areas?		v			
6.	Is the project located in a Narrow Endemic Plant Species Survey Area?		٧			
7.	Are riverine/riparian/wetland habitats or vernal pools present?		?			
8.	Is the project located in a Burrowing Owl Survey Area?	٧				

Table 1 MSHCP Project Review Checklist

The project site is located within the Mead Valley Area Plan. The Mead Valley Area Plan does not identify the project site as part of a conservation area, public/quasi-public land, criteria cell, core reserve area or linkage between core areas under Sections: 4 Assembling the MSHCP Conservation Area, 5 Management and Monitoring and 6 MSHCP Implementation Structure (RCTLMA, 2003a).

A core habitat linkage follows the path of the San Jacinto River and an area considered for core areaextension to the north of the project site. That linkage and core area extension is disjunct from the project site. It is bisected by both the I-215 freeway and the large development of the Eastern Municipal Water District (EMWD) directly across Mapes Road from the project site on the north. (RCTLMA, 2003a).

The project site does not intersect MSHCP mapped planning areas or have adjacency and therefore does not meet criteria for acquisition or conservation as part of the MSHCP reserve assembly (Figure 1-4).

3.1.1 <u>Topography and Soils</u>

There is only one soil series mapped at the Perris Industrial site. Maps show the soil series is mapped as Madera fine sandy loam 0 to 2% slope (MaA). The taxonomic classification for Madera is Fine, montmorillonitic, thermic Abruptic Durixeralfs (NRCS, 2013). However, the surface layers of soil at this site have been truncated (removed) by excavation, grading, and discing. (Appendix B Soils)

Existing Conditions

The 19.16-acre project site is nearly level with a barely perceptible downward slope from the southeast of the site at 1426 feet above mean sea level (AMSL) to 1420 AMSL at the northwest (Figure 1-1). The Base Flood Elevation (BFE) is 1,420 AMSL and the project site is partially within the 100-year and 500-year flood plains (See the Flood Insurance Rate Map FIRMette in the Preliminary Drainage Plan (Kimley Horn, 2022).

A field verification of a previous jurisdictional delineation confirmed that the soils in the wettest areas of the site failed to meet the criteria for hydric soils under the US Army Corps of Engineers (USACE) Arid West Supplement for wetland delineation (USACE, 2008). (See Appendix C Soil Field Notes.)

Vegetation on the site is predominantly non-native grass and ruderal species. There are areas of shallow seasonal ponding that support aquatic crustaceans; versatile fairy shrimp (Branchinecta lindahli) (LSA, 2022). Flowering herbs, tidy tips (Layia platyglossa) and coastal goldfields (Lasthenia gracilis) occur in these ponded areas that are typical of moist meadows and openings in sage scrub. They are sometimes indicators of vernal pools and L. platyglossa is a USACE facultative wetland species (USACE, 2016) (Figure 1-3).

Tall red gum eucalyptus trees along the western boundary of the site and Mexican palo verde are a frequent roost for foraging raptors including redtail and Cooper's hawks and typically support large flocks of Cassin's king bird. The prey base includes lizards, mice and pocket gopher. Say's phoebes routinely make use of the detention basin fence posts as a foraging roost to search for insects.

Flocks of lark sparrows and horned larks that are ground nesting birds were present and foraging in the grasslands in the spring but not detected nesting on site. A pair of killdeers, also a ground nesting bird, were observed nesting on site on March 16, in the southeast corner of the 329-020-046 parcel but were not relocated on the next site visit on April 14 after vehicles entered the site and removed a silt fence.

<u>Results</u>

KEC's, wetland delineator and professional soil scientist, Debbie Kinsinger dug three soil sample pits and characterized two soil profiles to the depth of the water-limiting layer, a "duripan". A duripan is a layer of concretions that evolve from illuviated silica. The silica precipitates from solution repeatedly at the same depth as the soil moisture evaporates. Eventually, precipitated concretions of silica aggregate forming a solid impermeable layer. A duripan has a neutral pH as opposed to the water limiting layers that underlie Willows and Domino soils which are formed from carbonate precipitants. Those soils support seasonal ponding in a saline playa habitat and also support narrow endemic plants.

The kind of ponding observed on site is uncharacteristic for Madera soils. Therefore, it was important to confirm the chemistry of the water-impermeable layer to rule out the possibility that Willows and Domino soils occur on site since the Madera series description indicates its mapping units sometimes contain inclusions of Willow and Domino soils (NRCS, 2013).

Although the surface layers of soil were truncated by grading during the building of the catchment basin on site, the water-limiting layer of silica-indurated soil persisted as the diagnostic characteristic of the soils on site (Figure 1-3).

The soil investigations revealed that the excavation for the catchment basin may have removed up to two feet of surface soil in some places, leaving the impermeable duripan within four inches of the surface and as deep as 23 inches in other locations. This uncharacteristically shallow soil causes the observed ponding. Furthermore, the diagnostic effervescence that signals the presence of carbonates in the impermeable layer was absent. Ped faces showed indications of silica and clay illuviation by coated sand grains and white or opalescent silica coatings when observed with a hand lens (Figure 1-3).

These results confirm that the soil is a Madera series soil and characteristics of Willows and Domino series soils are absent in the ponded areas¹.

¹ Although the geotechnical study by AES states that the top two feet of soil are "fill", Fred Jahani, the supervising engineer for the AES study explained that, "We call it fill if it has variable density and is unsuitable for supporting a foundation. That does not necessarily mean that two feet of soil were imported." Therefore, the conclusions of the geotechnical study do not conflict with the jurisdictional delineation validation. (AES, 2022)

3.1.2 Current and Historical Uses

When European settlers arrived in the Perris Basin and Inland Valley, they drained the vast wetlands of the alluvial plains and erosional deltas for agriculture. Eventually, the water table drew down so much that irrigation wells and many remaining springs and lakes began to dry up. The Metropolitan Water District of Southern California (MWD) exacerbated this problem with the development of the San Jacinto tunnel that carried water from the Colorado River under the San Jacinto Mountains from inland desert aqueducts. The tunnel aqueduct delivered the water to Lake Matthews Reservoir and on to member cities on the coastal side of the peninsular ranges of mountains (1933 – 1941). Battles for water rights in the basin ensued when it was discovered that local ground water sources were seeping into the tunnel and being exported to Lake Matthews and MWD's member cities (Water and Power Associates, 2020).

The EMWD was formed in 1950 to reclaim some of that water back to the Inland Valley. Their headquarters are located on the north side of Mapes Road across from the project site. Initially formed to serve agricultural interests, it now serves Inland Valley residential uses with a variety of water supplies including ground water, recycled water and water from desalination (Water and Power Associates, 2020). The basin to the north of the headquarters buildings is a recycled water storage basin for use by irrigation (EMWD, 2022).

From 1938 to the present the project site was used for hay or left fallow. The 2021 Phase I Environmental Site Assessment aerial photos indicate the site was never irrigated for row crop. By 1985 industrial developments appear adjacent to the site along Trumble Road. In 1990 EMWD began grading the site north of Mapes Road for their headquarters (EMAI, 2021). Between 2002 and 2004 the entire site was graded to build the "catchment basin" on site (Figure 1-3). It is part of the Riverside County Flood Control and Water Conservation District (RCFC) Romoland Master Drainage Plan (RCFC, 2021). The eastern portion of the site was graded in 2008 and again in 2020 (See the Aerial Image series in the Phase I ESA (EMAI, 2021)).

In 2013, piles of soil were discharged onto the north portions of the Perris Industrial project site (parcels 329-020-033 & 329-020-034) and gravel was discharged and spread over the southeast portion of parcel 329-020-036 in 2012. The soil discharge piles were graded 2021 (EMAI, 2021).

The surface horizons of the soil on the project site were completely truncated and destroyed at the time of building the "catchment" basin in the center of the project site. Aerial photos from 2003 show ponding on site for the first time. The original soil surface horizons were lost. The change in soil texture and depth can be seen by comparing the soil from the project site with that from the tilled soil on the east side of Trumble Road. That soil, which is also Madera (MaA), has structure and depth that supports California ground squirrel burrows while the soil on the project site does not.

There is no walkway or curb adjacent to Exceed Road on its north side or on the south side of Mapes Rd. Runoff from Exceed Road flows toward the storm drain and then diverts north onto the project parcel where it ponds. The stormdrain at the terminus of Mapes Road discharges into a flood control channel and stormdrain system adjacent to the west side of the EMWD headquarters.

Vegetation present on the site now is mostly ruderal except for areas where water has ponded. Some native meadow vegetation and facultative wetland plant species such as goldfields (Lasthenia gracilis), tidy tips (Layia glabrata), woolly marbles (Psilocarphus brevissimus) and salt-marsh sand spurry (Spergularia marina) occur where water ponds seasonally on the project site.

4.0 Survey Methods

The study area includes the project site and a 500-foot survey buffer north, west, east and south of the project site (Figure 1-3). The Habitat Suitability Assessment (HSA) results indicated that potential habitat for Riverside fairy shrimp (Streptocephalus woottoni) which is federally listed as endangered and habitat for BUOW are present.

Detailed results of the protocol-level focused surveys for Riverside fairy shrimp and BUOW are presented in Appendix E and F, respectively, and summarized in Sections 5.3 and 7.3 of this Biological Resources and MSHCP Consistency Analysis.

The Biological Resource Assessment field studies for this MSHCP Consistency Analysis was conducted in conjunction with HSA mapping for the 2021 – 2022 BUOW focused survey (MSHCP BUOW Protocol, Part A Step I).

KEC conducted the jurisdictional validation at the site in response to recent grading and fill and changes in federal and state laws since the previous jurisdictional delineation that was conducted by L&L Environmental in 2016 (L&L, 2016a). Soil field notes are in Appendix C.

Table 1 below lists the 2021 and 2022 field dates and weather conditions for general biology and jurisdictional delineation and the HSA BUOW, fairy shrimp, focused surveys.

Date	Survey Type	Surveyor	Time	Survey Window	Temp °F	Wind mph	Cloud cover
9/28/2021	BUOW Mapping Part A Step I CAGS burrow mapping	Debbie Kinsinger	15:20 – 16:34	n/a	73°	10-Jul	clear
10/28/2021	Jurisdictional Delineation (JD) Validation	Debbie Kinsinger	12:29 – 14:12	n/a	85°	8-10	clear
12/5/2021	Fairy Shrimp (FS) Wet Season Survey	Stanley Spencer	n/a	n/a	13	n/a	5
12/22/2021	FS Wet Season Survey	Stanley Spencer	n/a	n/a	21	n/a	95
12/27/2021	FS Wet Season Survey	Stanley Spencer	n/a	n/a	8	n/a	50
1/4/2022	FS Wet Season Survey	Stanley Spencer	n/a	n/a	18	n/a	2
1/7/2022	FS Wet Season Survey	Stanley Spencer	n/a	n/a	20	n/a	2
1/12/2022	FS Wet Season Survey	Stanley Spencer	n/a	n/a	13	n/a	80
1/18/2022	FS Wet Season Survey	Stanley Spencer	n/a	n/a	17	n/a	n/a

Table 2 Survey Dates and Weather Conditions

Date	Survey Type	Surveyor	Time	Survey Window	Temp °F	Wind mph	Cloud cover
1/26/2022	FS Wet Season Survey	Stanley Spencer	n/a	n/a	21	n/a	20
2/1/2022	FS Wet Season Survey	Stanley Spencer	n/a	n/a	16	n/a	95
3/16/2022	BUOW Mapping Part A Step I (new-season repeat)	Debbie Kinsinger	11:36 – 12:11 13:07 – 19:37	16:57 – 19:37	70°	5	clear
4/4/2022	FS Wet Season Survey	Stanley Spencer	n/a	n/a	22	n/a	5
4/14/2022	JD Validation & Plant Survey	Debbie Kinsinger	13:22 – 14:57	n/a	72 ⁰	0 - 8.3	clear
5/11/2022	FS Dry Season Collection	Stanley Spencer	n/a	n/a	n/a	n/a	clear
5/16/2022	BUOW Focused Survey Step II	Debbie Kinsinger	18:22 – 20:23	17:43 – 20:43	66 - 77º	8-10	clear
5/26/2022	BUOW Focused Survey Step II	Debbie Kinsinger	18:00 – 19:58	17:51 – 20:51	80°	3-8	clear
7/6/2022	BUOW Focused Survey Step II	Debbie Kinsinger	18:37 – 20:42	18:03 – 21:03	69°	8-10	clear and hazy
7/14/2022	BUOW Focused Survey Step II	Debbie Kinsinger	13:07 – 19:47	17:51 – 19:47	72 ⁰	5 – 10	10 % clouds
8/11/2022	JD follow-up soil sampling	Debbie Kinsinger	11:29 – 13:30	18:57 – 20:21	81 - 95 ⁰	2 – 5	clear

Biologist Debra Kinsinger conducted a literature review that includes:

- Analysis of the site by a previous owner including a:
 - Biological Resource Analysis (Cadre, 2011)
 - Focused Wet Season Fairy Shrimp Survey (Glen Lukos, 2013)
 - Jurisdictional Delineation (L&L, 2016a)
 - Focused Wet Season & Dry Season Fairy Shrimp Survey (LSA, 2022)
 - Focused Burrowing Owl Survey (L&L, 2016b)
 - Focused Burrowing Owl Survey (KEC, 2022)
- Phase I Environmental Site Assessment (EMAI, 2021)
- The California Burrowing Owl Consortium, Survey Protocol and Mitigation Guidelines (CBOC, 1993)
- The California Fish and Game, Staff Report on Burrowing Owl Mitigation (CDFW, 2012)
- CDFW current species status lists (CDFW, 2022a) (CDFW, 2022b)
- Burrowing Owl Survey Instructions for the Western Riverside Multiple Species Habitat Conservation Program (MSHCP) (RTLMA-EPD, 2006a)

California Natural Diversity Data Base (CNDDB) geographic and formula-based queries (CNDDB 2019). Details and rationale for the query size and method are presented in:

- California Native Plant Society Inventory of Rare and Endangered Plants (CNPS, 2022)
- Riverside County Authority (RCA) guidelines for biologists and map viewer (RCA, 2019) & (RCA, 2022)

4.1 Flora and Fauna Observed on Site

The vegetation communities in this document follow a Manual of California Vegetation (Sawyer, 2009). Scientific and common names of the flora follow The Vascular Plants of Western Riverside County, California (Roberts et al, 2004) with current updates to nomenclature as found in the Jepson Interchange Index to California Plant Names (Jepson Flora Project (eds.), 2021). Scientific and common names of fauna follow (NatureServe, 2022). All flora and fauna observed at the time of the field surveys are listed in Table 3. The third column in Table 2 includes the Abundance/Sensitivity and wetland status as they appear in the Arid West Regional Wetland Plant List (USACE, 2016).

Scientific Name	Common Name	Abundance/Sensitivity USACE wetland status						
Plants								
	Monocots							
	Poaceae							
Avena fatua L*	Wild oat							
Avena barbata*	Slender wild oat							
Bromus diandrus *	Ripgut Grass							
Bromus madritensis ssp. rubens*	Mediterranean (foxtail) brome							
Festuca myuros*	Rat-tail fescue							
Hordeum murinum*	Foxtail barley	FAC						
Festuca perenne*	Perennial ryegrass							
	Dicots							
	Anacardiaceae							
Schinus terebinthifolius*	Brazilian pepper tree	offsite						
	Apocynaceae							
Nerium oleander*	Common oleander							
Asteraceae [Compositae]								
Ambrosia psilostachya	Western Ragweed	FACU						
Baccharis salicifolia	Mule fat	FAC						
Cirsium vulgare*	Bull thistle							

Table 3 Flora and Fauna Observed on the Project Site

Scientific Name	Common Name	Abundance/Sensitivity USACE wetland status
Centaurea melitensis*	Tocalote	
Erigeron canadensis [Conyza canadensis]	Horseweed	
Corethrogyne filaginifolia	Sand aster	
Glebionis coronaria*	Garland chrysanthemum (crown daisy)	
Helianthus annuus	Western sunflower	FACU
Heterotheca grandiflora	Telegraph weed	
Hypochaeris glabra*	Smooth cat's ear	
Lactuca serriola*	Prickly lettuce	
<i>Lasthenia gracilis [L. coronaria</i> mis- applied in other studies]	Coastal goldfields	FACU
Layia platyglossa	Common tidy tips	
Oncosiphon piluliferum* [Matricaria discoidea misapplied in other studies]	Stink-net (Globe Chamomile)	FACU
Sonchus asper ssp. asper*	Prickly sowthistle	
Psilocarphus brevissimus	Woolly marbles / dwarf woollyheads	FACW
Uropappus lindleyi	Silver puffs	
	Boraginaceae	
Amsinckia intermedia	Small Flowered fiddleneck	
Amsinckia menziesii	Common (Menzies') fiddleneck	
Cryptantha intermedia	Common cryptantha	
Heliotropium curassavicum var. oculatum	Salt heliotrope	FACU
Plagiobothrys sp. (canescens ?)	Popcorn flower	U
	Brassicaceae (Cruciferae)	
Capsella bursa-pastoris	Shepherd's purse	FACU
Hirschfeldia incana*	Shortpod mustard	
Lepidium nitidum	Shinning peppergrass	FAC
Raphanus sativus*	Wild radish	
	Caryophyllaceae	
Spergularia bocconi*	Boccone's sand spurry	FACW
	Chenopodiaceae	
Atriplex semibaccata*	Australian saltbush	FAC
Salsola tragus*	Prickly Russian thistle	

Scientific Name	Common Name	Abundance/Sensitivity USACE wetland status
	Convolvulaceae	·
Convolvulus arvensis*	Field bindweed	
	Crassulaceae	· ·
Crassula connata	Sand Pygmyweed	FAC
	Euphorbiaceae	
Croton setiger	Doveweed, turkey-mullein	
	Fabaceae	
Parkinsonia aculeata*	Mexican paloverde (Jerusalem thorn)	onsite along I-215 fence
Medicago polymorpha*	Bur clover	
	Fagaceae	
Quercus agrifolia	Coast live oak	offsite by EMWD
	Geraniaceae	·
Erodium botrys*	Long-beak filaree	
Erodium cicutarium*	Red-stemmed filaree	
Erodium moschatum*	White-stemmed filaree	
	Lamiaceae	
Trichostema lanceolatum	Vinegar weed	FACU
	Malvaceae	·
Malva parviflora *	Cheeseweed	
	Myrtaceae	
Eucalyptus camaldulensis*	Red gum	
	Nyctaginaceae	
Nicotiana glauca	Tree tobacco	
	Oleaceae	
Fraxinus sp. (uhdei*)	Shamel ash	Questionable ID, no samaras observed on ground or in tree
	Pinaceae	
Pinus contorta	Lodgepole pine	Offsite in back of Exceed
	Platanaceae	
Platanus x acerifolia*	Hybrid plane	
	Plantaginaceae	
Veronica peregrina ssp. xalapensis	Hairy purslane speedwell	FAC
	Polygonaceae	
Eriogonum fasciculatum	California buckwheat	
Polygonum arenastrum [incl. P. aviculare] *	Prostrate (Common) knotweed	FAC

Scientific Name	Common Name	Abundance/Sensitivity USACE wetland status
Rumex crispus*	Curly doc	FAC
	Salicaceae	
Salix laevigata	Red willow	FACW
	Zygophyllaceae	
Tribulus terrestris*	Puncture vine	
	Animals	
	Mammals	
	Geomyidae	
Thomomys bottae	Pocket gopher	
	Leporidae	
Sylvilagus audubonii	Desert cottontail	
Lepus californicus bennettii	San Diego black-tailed jackrabbit	MSHCP Group 1 Species ⁺ , CDFW SSC, Observed in 2020 survey
	Sciuridae	,
Otospermophilus beecheyi	California ground squirrel	Infrequent around perimeter abundant offsite
	Vespertilionidae	
Parastrellus hesperus	Western canyon bat [Western pipistrelle]	1
	Birds	
	Acciptiridae	
Accipiter cooperii	Cooper's hawk	MSHCP species, Forages site routinely
Buteo jamaicensis	Red-tailed hawk	Nesting in cell tower with successful fledge
	Aegithalidae	
Psaltriparus minimus	Bush tit	
	Alaudidae	-
Eremophila alpestris	Horned lark	MSHCP Group 1 Species [†] , large flocks
	Anatidae	
Anas platyrhynchos	Mallard	Previous survey flyover
	Cardinalidae	
Pheucticus melanocephalus	Black-headed grosbeak	Infrequent
	Cathartidae	
Cathartes aura	Turkey vulture (fly over)	

Scientific Name	Common Name	Abundance/Sensitivity USACE wetland status
	Charadridae	
Charadrius vociferus	Killdeer	Ground nesting species; Pair observed actively nesting on site.
	Columbidae	
Columba livia	Rock Dove (Feral Pigeon)	
Streptopelia decaocto	Eurasian collared dove	
Zenaida macroura	Mourning dove	
	Corvidae	
Corvus brachyrhynchos	American crow	
Corvus corax clarionensis	Common raven	
	Emberizidae	-
Chondestes grammacus	Lark sparrow	MSHCP Group 2 Species ⁺ , CDFW SSC, Large flocks foraging on site, ground nesting species
Melozone crissalis	California towhee	Infrequent
	Falconidae	4
Falco columbarius	Merlin	Questionable ID, MSHCP Group 1 ⁺ , CDFW SSC,
	Fringillidae	
Carpodacus mexicanus	House finch	
Carduelis psaltria	Lesser goldfinch	
	Hirundinidae	-
Stelgidopteryx serripennis	Northern rough-winged swallow	Foraging on site
Petrochelidon pyrrhonota	Cliff swallow	Foraging on site
	Icteridae	
Euphagus cyanocephalus	Brewer's blackbird	
Molothrus ater	Brown-headed cowbird	
Quiscalus mixicanus	Great-tailed grackle	
	Mimidae	
Mimus polyglottos polyglottos	Northern mockingbird	
	Parulidae	•
Dendroica coronata	Yellow-rumped warbler	
	Passerellidae	

Scientific Name	Common Name	Abundance/Sensitivity USACE wetland status
Chondestes grammacus	Lark sparrow	Large flocks, ground nesting species
Passerculus sandwichensis	Savannah sparrow	Previous survey
	Passeridae	
Passer domesticus	House sparrow	
	Picidae	
Picoides nuttallii	Nuttall's woodpecker	
	Scolopacidae	
Tringa flavipes	Lesser yellowlegs	2020 fly over
	Sturnidae	
Sturnus vulgaris	European starling	
	Threskiornithidae	
Plegadis chihi	White-faced ibis	2020 (flyover)
	Trochilidae	
Calypte anna	Anna's hummingbird	
	Tyrannidae	
Sayornis nigricans	Black phoebe	
Sayornis saya	Say's phoebe	
Tyrannus vociferans	Cassin's kingbird	
	Herptofauna	
	Iguanidae	
Sceloporus occidentalis	Western fence lizard	
Uta stansburiana	Side-blotched lizard	
	Insects	1
Pogonomyrmex occidentalis	Harvester ants	Observed

* = Non-Native Species ⁺ = MSHCP Group Rankings are defined in Appendix D Potentially Occurring Species below the table.

4.2 Vegetation Communities

Non-native grassland is the only vegetation community on site. The vegetation community on site; has been altered from its original habitat prior to agricultural into non-native grassland because of disturbance from drainage and agriculture. Some intermixture of sage scrub may have occurred here at one time and a single scrub species was detected on site; California buckwheat. Within the 500-foot survey buffer are urban landscape features that are mapped as Urban/Developed and include horticultural trees, shrubs and bare ground, as well as buildings and paved surfaces.

The Figure 1-3 vegetation map also includes MSHCP features within the 500-foot survey buffer that are "micro-habitats" within the Non-native grassland vegetation communities. These are vernally moist meadows and areas of seasonal inundation, pools, that were considered for their potential to support vernal pool habitat.

4.2.1 Non-native Grassland (NNG) Code 42200

Most annual grasses are non-native grasses in California. Annual grasslands are typically dominated by non-native bromes, wild oat grass and shortpod mustard. They often include native dicots such as rancher's fiddleneck as well as ruderal dicots including filaree and mustard species which are indicators of non-native grass habitats. Annual grasslands by definition do not include any native grass species (Klein & Evens, 2005).

The project site and surrounding areas have many non-natives "ruderal" or weedy species such as: Russian thistle or tumble weed, star thistle and filaree. It is dominated by typical non-native grasses, primarily brome species. (See Table 3 Flora and Fauna Observed on the Project Site).

As a subclass of non-native grasslands, there are moist areas some of which are seasonally inundated micro-habitats. In spring, moist meadows are blanketed with yellow forbs, tidy tips and goldfields. These moist grassland meadows are characterized in section 5.1 Riparian/Riverine Areas. Consideration for the potential of the seasonally inundated areas to be vernal pool habitat is discussed in Section 5.2. Facultative wetland plants occur in the pools 1, 2 and 3. Pool 3 is in the channel that is connected to the catch basin

4.3 Urban / Developed Habitat

Urban/Developed habitat can include formal landscaping in developed sites, urban trees, roofs, and chimneys which are used by urban birds and constitute a habitat mixed in among streets, roads and freeways that imperil wildlife and are barriers to movement. At the project site, urban developed land includes commercial buildings and their parking lots adjacent to the project site on the east and south. Birds and raptors were observed using horticultural trees for roosting and cover and may be used by song birds for nesting.

Additional urban habitat that had potential to support BUOW included freeway debris scattered all along the western boundary of the site along the slopes of the I-215 Right-of-way (ROW). There were four sets of culverts that ran perpendicular under the freeway that had potential for BUOW nesting sites. All of these locations were examined routinely but none of the culverts or debris indicated use by BUOW.

Two redtail hawks were observed using the platform at the top of a wireless transmitter tower for nesting and successfully fledged a chick in 2022. Oleander shrubs along the fence line of the adjacent parcel to the south of 329-020-046 supported nesting for European starlings, Eurasian house sparrow, brewer's blackbird, brown-headed cowbird and house finches. The European starling and Eurasian house sparrow are non-native and brown-headed cowbird is native but is a bird-nest parasite that lays its eggs in the nests of other birds.

5.0 Protection of Species Associated with Riparian/Riverine Areas and Vernal Pools – Habitat Associations

Wildlife habitats such as riparian/riverine areas and vernal pools differ from vegetation communities in that a wildlife habitat may contain several plant communities, which will be similar in structure but different in their plant species composition, location, and soil substrate. This distinction becomes an important factor when assessing the sensitivity of a particular wildlife habitat. An example of this would

be a mowed lawn which does not support wildlife versus grassland that supports enough burrowing mammals to form a prey base for raptors and suitable dens for sensitive species like the Western burrowing owl.

5.1 Riparian/Riverine

Riparian habitats occur along the banks of channels and waterbodies as well as marshes and vernal pools. Many of the plant species in a riparian habitat are found only where a consistent supply of water occurs, these are obligate species. Other riparian species may be found in wet or dry areas and these are referred to as facultative species.

5.1.1 Methods

KEC biologists conducted a field reconnaissance-level validation of the previous existing jurisdictional delineation conducted by L&L (L&L, 2016a) on October 28, 2021. The site visit occurred after heavy rains when water would have been expected to saturate the soil sub-horizons throughout the profile and/or perch water at the surface. KEC Biologists used GPS to walk the limits of the soils that were inundated near the surface. They walked the perimeter of areas that were known to have ponded water in past years as well as the channels that were created as part of the Romoland Master Drainage plan while documenting plant species associated with those features (RCFC, 2022a).

Biologists collected soil and site data to classify the site's jurisdictional status using the USACE Arid West Regional Supplement forms and guidance (USACE, 2008) and the Corps of Engineers Wetlands Delineation Manual (USACE, 1987). In addition, KEC considered new guidance arising from the Clean Water Act's Clean Water Rule of 2020 (EPA, 2020) that became effective on August 8, 2022 as it applies to Section 401 Certification by the Water Resources Control Board (SWRCB, 2021).

5.1.1.1 Regulatory Environment for Jurisdictional Delineation

The County of Riverside requires development plans to be consistent with the MSHCP definitions for regulated waters as well as jurisdictional requirements of multiple local, state and federal agencies. The Riverside County Flood Control and Water Conservation District (RCFC) "provides certain non-tax supported functions such as floodplain Management, development review, NPDES compliance..." in floodways and flood zones under the regulatory authority of the Federal Emergency Management Agency (FEMA) (RCFC, 2022b). In California, the USACE, State Water Resources Control Board (SWRCB), and CDFW regulate activities within inland streams, coastal streams, wetlands, and other waters. These agencies administer the many federal and state laws, regulations, and policies that prevent further impacts to jurisdictional wetlands and waters.

5.1.1.1.1 MSHCP

The MSHCP definition for Riverine includes, "any feature that is natural in origin as well as past natural features that have been heavily modified and/or redirected and can include features indirectly created through man-made manipulation of the landscape, including channelization of a historic riverine feature." If these features connect to nearby downstream resources that are either existing or described conservation lands, they would be considered riverine."

According to the MSHCP, riparian habitats include "... lands which contain habitat dominated by trees, shrubs, persistent emergents, or emergent mosses and lichens, which occur close to or which depend upon soil moisture from a nearby fresh water source, or areas with fresh water that flows during all or a portion of the year." MSCHP Vol. 1, Section 6.1.2 (RCTLMA, 2003a).

5.1.1.1.2 USACE

The Environmental Protection Administration (EPA) and the USACE regulate the discharge of dredged or fill material into Waters of the United States (WoUS). The USACE also regulates Riverine and Riparian resources as defined by the Clean Water Act (CWA) under the Code of Federal Regulations (CFR) 33 § 328.3 and an amendment in 2015 that revises those regulations called the Clean Water Rule of 2020 (EPA, 2020).

The definition of WoUS includes Traditionally Navigable Waters (TNWs), Tributaries of TNWs and Territorial Seas. Wetlands are included when they have a "nexus" or significant connection with TNWs, tributaries or sea. Perennial or intermittent waters with a direct surface connection to a TNW are considered a WoUS but ephemeral features that only flow as a direct result of precipitation and isolated wetlands are excluded from WoUS (USACE, 2020).

The WoUS are delineated by the waterway's bed and bank, up to and including the Ordinary High Water Mark (OHWM) (USACE and EPA, 2019).

The 1987 USACE Wetlands Delineation Manual (USACE, 1987) and the USACE Arid West Regional Supplement (USACE, 2008) provide guidance to determine if a water feature satisfies the three criteria of the wetland definition for vegetation, soil and hydrology:

- A predominance of plant life that is adapted to life in wet conditions hydrophytic vegetation must be present;
- Soils must saturate, flood or pond long enough during the growing season to develop anaerobic conditions in the upper part of hydric soils; and
- Permanent or periodic inundation or soils saturation must occur at least seasonally, establishing wetland hydrology.

5.1.1.1.3 CDFW

The CDFW under §§ 1600-1616 of the California Fish and Game Code (CFGC) requires a Lake and Streambed Alteration (LSA) Agreement for activities that:

- Divert or obstruct the natural flow of any river, stream, or lake;
- Change the bed, channel, or bank of any river, stream, or lake;
- Use material from any river, stream, or lake;
- or Deposit or dispose of material into any river, stream, or lake.

The CDFW has interpreted jurisdictional boundaries to be defined by the tops of stream banks (i.e., the limit of stream influence) and/or the limit of the canopy of riparian vegetation (outer drip line) that is hydrologically connected to river, stream, or lake, whichever is greatest. As a result, the area of CDFW jurisdiction includes adjacent wetland and riparian areas of WoUS. The CDFW jurisdictional area is usually greater than the active channel and overlaps and extends beyond the USACE jurisdiction. (CDFW, 2022c)

5.1.1.1.4 SWRCB

The California State Water Resources Control Board (SWRCB) is a "designee" on behalf of the USACE for administration of the federal CWA 401 certification process to permit discharges of dredge or fill into WoUS in California. KEC considered new guidance arising from the Clean Water Act's Clean Water Rule (CWR) of 2020 and administration of the 401 Certification process (EPA, 2020) that became effective on August 8, 2022.

Simply stated, the SWRCB retains jurisdiction over all waters of the state including isolated "wetland" habitats, "dryland washes" and adjacent riparian vegetation. The SWRCB administers the State Wetland Conservation Policy to ensure "no overall net loss and long-term gain in the quantity, quality, and permanence of wetlands acreage and values in California" under Executive Order W-59-93 (no net loss of wetlands). The Porter Cologne Water Quality Act establishes the SWRCB and their authority to regulate discharges into Waters of the State (WOTS) to preserve water quality and beneficial uses of water in California. (SWRCB, 2021).

The definition of wetlands follows the same guidance as the USACE definitions and those definitions are clarified in the California Wetland And Riparian Area Protection Policy Technical Memorandum No. 2: Wetland Definition (SWRCB, 2012).

On April 6, 2021, the SWRCB adopted a resolution to confirm that the "State Wetland Definition and Procedures for Discharges of Dredged or Fill Material to Waters of the State" is in effect as a state policy for water quality control independently of the outcome of litigation over the application of the CWR of 2020 and application of its 401 Certification process. The California Office of Administrative Law (OAL) approved the procedures on August 28, 2019 and they became effective on May 28, 2020. (SWRCB, 2021)

5.1.1.1.5 RCFC and FEMA

FEMA provides the Flood Insurance Rate Maps (FIRM) that RCFC and the City of Perris use to regulate actions within flood zones and floodways. When they determine that impacts to those jurisdictional areas may occur, such as fill or excavation within flood zone boundaries, they may require a Conditional Letter of Map Review (CLOMR). The CLOMR defines horizontal elevational accuracy and hydrology changes to downstream and upstream flood zones. They provide comment to FEMA about whether the proposed construction would require an update to the FIRM maps, once completed.

Because CLOMRs are submitted to FEMA prior to construction, there is an opportunity to identify if threatened and endangered species may be affected by the potential project. If potential adverse impacts could occur, then the Services may require changes to the proposed activity and/or mitigation. FEMA will require documentation of ESA compliance for the proposed project before it will process a CLOMR request...

Documentation that the project is compliant with the ESA may be submitted in the form of a written and signed statement confirming that it has been determined that there are no endangered or threatened species present in the area or that the type of action does not have any potential to cause adverse impacts that would result in a take. (FEMA, 2016)

5.1.2 Existing Conditions and Results

KEC conducted a validation of a jurisdictional delineation conducted previously by L&L Environmental (L&L, 2016a) and concur with their conclusion that there are no state or federal jurisdictional waters on the project site nor MSHCP Riverine/Riparian features.

The project site is located outside of the regulatory floodway of the San Jacinto River which lies to the north and west of the project site (Figure 1-5). Outside the boundaries of the floodway, the FEMA map shows the boundaries of the 100- to 200-year flood "AE" zones. The project site is on the periphery of the 1% (blue) and 0.02% (tan) chance of annual flood (every 100 or 500 years) The FEMA Flood Hazard map is in Preliminary Drainage Plan for this project. (Kimley Horn, 2022).

The RCFC built channels that were intended to collect and convey surface and/or flood water to the catchment basin as part of the Romoland Master Drainage Plan (RCFC, 2006). These drainages support; facultative (FAC), facultative wetland (FACW) and facultative upland (FACU) species.

5.1.2.2 Human-constructed Channels

The channel on the north of the basin supports Boccone's sand spurry (FACW), hairy purslane speedwell (FAC), and prostrate knotweed (FAC). A single mulefat shrub, (FAC), and a red willow, (FACW), grow at the entry to the south channel. No sensitive plant or animal species were detected within any of the habitats with riparian vegetation.

5.1.2.3 Seasonally wet areas

Meadow areas experiencing periodic inundation onsite support facultative wetland forbs. Yellow coastal goldfields (FACU), yellow and white tidy tips and silvery woolly marbles (FACW) blanket these low-lying areas in spring. The bloom is brief and the soil leaves behind characteristic evidence of inundation by a hexagonal network of cracks in the silty loam. Those cracks then fill in with filaree and non-native cool-season grasses that replace the wet meadow vegetation as the soil dries. As the soil dries, it leaves on the surface a very thin dark layer that is from algae that dries. It is called a "biotic crust".

Other FACW and FAC forbs that are generally associated with seasonally wet meadows were detected that included: prostrate knotweed (FAC), hairy purslane speedwell (FAC), spreading alkali weed (FACW), and sand pygmyweed (FAC).

5.1.2.4 Riverine definitions

The human-constructed ditches on site do not qualify as jurisdictional under the USACE definition because they are not connected to an existing jurisdictional drainage network. They are "isolated" from jurisdictional WOUS. The ditches do not connect to offsite drainage networks. The flood channel to the west of the EMWD headquarters connects to the EMWD stormdrain system under the EMWD facility not to the catchment basin on the project site. Because the drainages on site do not connect to a drainage network, the project site would not meet the MSHCP criteria for "riverine" habitat.

Furthermore, these drainages do not fall under CDFW jurisdiction as "riverine" or SWRCB jurisdiction as WOTS because they were not previously natural waterways and they are isolated from streams, rivers and lakes. The channels on site are human-constructed and were not part of a historical natural drainage or flood channel. These channels are isolated from USACE and SWRCB networks of jurisdictional drainages.

Riparian habitat within channel bed and adjacent to the high bank would only remain within the jurisdiction of CDFW if they were connected to TNWs. The human-constructed channels on site do not meet that criterion.

5.1.2.5 Riparian definitions

The ephemeral wet meadows and seasonal pools on site are not covered under SWRCB rules for isolated waters because they are not wetlands under the USACE definition. (The state and federal definitions of wetlands are unified) (RCTLMA, 2003b). The meadows lack qualifying hydric soil characteristics and lack a "dominance" of facultative and/or obligate wetland species. Even though they may meet hydrology criteria by evidence of surface ponding; to qualify as hydric, the soil must satisfy all three criteria. (USACE, 2008).

There are areas of riparian vegetation in the ephemeral wet meadows where the fairy shrimp surveys were conducted. Patches of facultative wetland species also occur in the human-constructed drainage channels (Figure 1-3). These seasonal depressions fail to meet the MSHCP definition of riparian habitat as they are not dominated by "trees, shrubs, persistent emergents, or emergent mosses and lichens". (Appendix B Soils)

5.1.2.6 Jurisdictional Validation

To validate these field observations for the USACE jurisdiction, KEC examined current and historical aerial photos and topographic maps and the National Hydrology Data (NHD) set to determine if any of the onsite drainages were hydrologically connected to jurisdictional flow networks (USGS, 2022). Ditches on site, including the ditch on the south side of Mapes Road, connect to the flood control channel on the west side of the EMWD facility during overflow events when water enters the storm drain at the terminus of Mapes Road (Kimley Horn, 2022).

Furthermore, the groundwater is hydrologically disjunct from jurisdictional waterways. FEMA flood insurance maps indicate that the western portion of the project site is located within the AE base floodplain zone but is not part of a regulatory "floodway".

"The project site is in a floodplain area that gets wet due to backwater from the main San Jacinto River floodplain but does not have active flow in the main flow direction. This is known as an "ineffective flow area." (River Focus, 2022)

Therefore, neither the channels nor the areas of inundation can be described as "adjacent" or hydrologically connected to TNWs under USACE jurisdictional definitions even though there are culverts under the I-215. (USACE, 1987)

5.1.3 Impacts

There are no regional, state or federal jurisdictional waters on the site and therefore, no impacts.

5.1.4 Mitigation

No mitigation for riparian/riverine or wetland habitats is required as no qualifying habitats occur on the project site.

5.2 Vernal Pools

Saline-alkali meadows with Willows and Domino soils known to support unique vernal pool habitats occur west of the I-215 freeway and north of the project site (CNDDB, 2019). The Madera soils on site are not known to support vernal pools and the survey results from this site concur that they are not saline or alkaline (NRCS, 2013).

5.2.1 Methods

Under SWRCB jurisdiction, wetland habitat needs to exhibit diagnostic characteristics from all three criteria defined by USACE for wetlands; wetland hydrology, wetland vegetation and hydric soils. Riparian vegetation typically occurs at the boundary of the wetlands and outward to some distance or along the upper banks and areas immediately adjacent to riverine habitats.

Vernal pools are a wetland habitat that must meet these USACE wetland criteria to qualify as vernal pools. KEC sampled the soil profile at the pool labeled "feature 1" in the wet season fairy shrimp survey on October 28, 2021 (Pool 1 in Figure 1-3).

It was the only previously mapped area of inundation that was saturated at that time. Other areas where inundation had been described in the previous jurisdictional delineation were completely dry and vegetation was almost completely gone (L&L, 2016a). For that reason, KEC returned to the site to sample feature 2 from the fairy shrimp surveys on August 11, 2022, after fairy shrimp wet and dry surveys were completed and areas of most persistent inundation had been documented and vegetation identified.

5.2.2 Existing Conditions and Results

Soils on the project site are mapped in the Madera series. A water-limiting layer of lime should occur at 26 inches. It is an "indurated" layer or hardened seam of silica (opal) mineral deposits that contribute to the seasonally ponded conditions in a few areas on site. These are (NRCS, 2013).

KEC found the soil sample site, pool 1, was saturated throughout the entire profile to a depth of 23 inches. It failed to meet the diagnostic criteria for "hydrophytic vegetation" by "dominance" or "prevalence" criteria but it met the criteria for "hydric soils" as a "redox depression". It met several primary "wetland hydrology" indicators including: surface water, inundation visible on aerial imagery, and thin, dark biotic crust. (USACE, 2008). A water-limiting layer was encountered at the 23-inch depth that would account for the ponded condition of the soil at this location. Pool 1 was also receiving excess sheet runoff from Exceed Road. The stormdrain at the end of Exceed Road that should have conveyed runoff to the catchment basin was clogged with vegetation. Instead, it diverted the runoff to the site from the side of the road.

KEC sampled the fairy shrimp pool, labeled pool 2 in Figure 1-3, after the surveys were complete to avoid disturbing these pools during the survey period. This area easily met the hydrophytic vegetation criteria by the dominance test even though spreading alkali weed, a FACW species, and sand Pygmyweed, a FAC species observed in April, had dried and decomposed. There were multiple primary indicators of wetland hydrology including: surface soil cracks, inundation visible on aerial imagery, and a biotic crust. The non-sensitive versatile fairy shrimp, an aquatic invertebrate, was also present in pool 2. However, pool 2 failed to meet the hydric soils criteria. (Appendix B Soils)

The best explanation of why pool 2 failed to meet the test is the depth to a water-restricting layer is that the duripan, at only 4 inches, allowed perched water to evaporate too quickly. The duripan is an "indurated layer of silica precipitate" that would not normally develop so close to the surface. According to the Madera series description, this layer is found at 26 inches. We tested it with an acid solution to determine carbonate concentrations and found that that the duripan was not effervescent. This was anticipated since the layer is a silica or opalescent layer not containing carbonates. The surface 4 inches of soil was weakly effervescent when observed with a hand lens.

Hydric soil is defined as, "inundated for a period long enough during the growing season to produce anaerobic conditions in the upper part" (SCS, 1994). Hydric indicators develop when:

Saturation or inundation, when combined with microbial activity in the soil, causes the depletion of oxygen. This anaerobiosis promotes certain bio-geochemical processes, such as the accumulation of organic matter and the reduction, translocation, or accumulation of iron and other reducible elements. These processes result in distinctive characteristics that persist in the soil during both wet and dry periods. (USACE, 2008)

We had anticipated that the surface layer might satisfy conditions for a "redox depression", like pool 1 did, even though it was only 4 inches thick. The pool 2 soil sample had faint diffuse redox (rusty-colored) mottles that were barely perceptible without a hand lens unlike the feature 1 soil that had m 20% distinct redox mottles and 10 % low value, low chroma mottles in a brown matrix that easily met the 5% or more requirement of "distinct or prominent redox concentrations, at least 2 inches thick, within the top 6 inches of soil" (Appendix A Photos & Appendix B).

As described in Section 3.1.2 Current and Historical Uses, the site was graded in 2002 at the time the catchment basin was built. The soil profile evidence indicates that up to two (2) feet of soils was "over-excavated" or removed at that time. The Madera series description indicates it should have been 26 inches to a duripan but was only 4 inches to a duripan. Although we can only speculate on where the soil went

after excavation, we know that it did not go to any of the nearby developments that were already built by 2003.

KEC has concluded that the pools at this site are human-constructed albeit unintentionally, since the stated purpose of the Romoland Master Drainage Plan was to prevent ponding on the east site of I-215 in 100-year floods (RCFC, 2006)

The flood waters pond behind the AT&SF railroad tracks and, in the 100-year flood, inundates a path one-mile wide around McLaughlin Road. Further, culverts under Interstate 215 are undersized and water ponds behind them even under low intensity storm conditions. These floodwaters then cross Interstate 215 and cause interference to traffic. (RCFC, 2006)

No species that are "endemic" or uniquely associated with vernal pools occur on site and they would not be expected to occur given the disturbed conditions at the site and the lack of a soil types that are known to supported vernal pools and vernal-pool endemic species previous to excavation of the surface soil. While versatile fairy shrimp are present, they are not uniquely associated with vernal pools and as the name implies are more versatile in their habitat association sometimes occupying tire ruts. (LSA, 2022). None of the areas of inundation met the criteria as vernal pools according to the Arid West Regional Supplement to the Corps of Engineers Wetland Delineation Manual (USACE, 2008).

5.2.3 Impacts

There are no impacts to vernal pools as they are not present on the project site.

5.2.4 Mitigation

No mitigation is required for vernal pools as they are not present on the project site.

5.3 Fairy Shrimp

Vernal pools are a riparian/wetland habitat that may support the Riverside fairy shrimp, a species federally-listed as endangered. Other ephemeral pools, swales, tire tracks and ruts that that do not meet the criteria as a vernal pool wetland may also support Riverside fairy shrimp and other branchiopod species. KEC recommended focused fairy shrimp surveys because of on-site ponding even though no fairy shrimp records were returned within KEC's CNDDB 2-mile radius query of the CNDDB. LSA biologists conducted focused wet and dry season surveys according to the USFWS revised protocol from 2017 (LSA, 2022).

5.3.1 Methods

Previous wet season surveys were conducted at this site in 2012–2013 by Glen Lukos Associates prior to revision in the survey guidelines to include dry season surveys. Those earlier surveys observed different areas of ponding (Glen Lukos, 2013). The survey area in 2021 – 2022 includes all of the areas observed to pond water in this season; three ponding features totaling less than 0.4 acre. See the pool sample locations in Figure 1-3 and Appendix C Fairy Shrimp Wet Season Surveys, Figure 2 Features Sampled map.

Dr. Stan Spencer of LSA, holds an Endangered Species Act (ESA) Section 10(a)(1)(A) permit issued by the USFWS, # TE-777965. He conducted 10 site visits to complete the wet season surveys according to protocol between December 5, 2021 and April 4, 2022. He sampled each pool at less than 7-day intervals or until the pool dried according to current USFWS revised guidelines (USFWS, 2017).

"All features filled in December 2021 and were dry by early February 2022. Feature 2 refilled in late March and dried in early April" (LSA, 2022). He also completed the field portion of the dry season survey on May

11, 2022 while David Muth, also of LSA, conducted the lab work. Mr Muth holds a dry season USFWS permit # TE-839213.

5.3.2 Existing Conditions and Results

Two fairy shrimp surveys have been conducted at this project site, one by Glen Lukos in 2013 and the second by LSA in 2021 -2022. (Glen Lukos, 2013) (LSA, 2022)

When a project site has been disturbed, disced or has poorly drained soils known to support fairy shrimp, two seasons of surveys are required in order for the project to be determined consistent with the MSHCP. The 2021 - 2022 surveys fulfill that 2^{nd} season requirement by the MSHCP for consistency.

The survey results were negative for the endangered Riverside fairy shrimp in both the 2013 and 2021 – 2022 surveys. The non-sensitive versatile fairy shrimp was detected by both surveys.

5.3.3 Impacts

No impacts will occur to the endangered Riverside fairy shrimp since they were not detected on site after two seasons of surveys.

5.3.4 Mitigation

No mitigation is required since no impacts will occur.

5.4 Riparian Birds

There was no potential riparian habitat for the three special status MSCHP riparian bird species:

- least Bell's vireo (Vireo bellii pusillus) federal and state listed as endangered
- Southwestern willow flycatcher (Empidonax traillii extimus) federal and state listed as endangered
- Western yellow-billed cuckoo (Coccyzus americanus occidentalis) federally listed as threatened, state listed as endangered.

The CNDDB 2-mile radius query returned no riparian-specific bird records.

5.4.5 Methods

KEC conducted field surveys and prepared a map of vegetation types on site and within the 500-foot survey buffer. KEC surveyed the area of the flood control channel on the west side of the EMWD headquarters facility during all visits partially on foot and the rest by binoculars.

5.4.6 Existing Conditions and Results

There is no forest, woodland or scrub habitat on site and therefore no habitat for riparian birds such as: least Bell's vireo, Southwestern willow flycatcher, or Western yellow-billed cuckoo.

The flood channel on the west side of the EMWD facility temporarily had vegetation including ruderal shrubs growing under a canopy of eucalyptus trees but the vegetation was grubbed in the spring when nesting birds may have occurred there. This vegetation did not have habitat components suitable for the listed riparian bird species, such as riparian/willow scrub or cottonwood/willow riparian woodland. Both the channel banks and habitat on both sides of the banks were plowed so that no understory vegetation remains.

KEC took note of all species on site with each visit and specifically looked for riparian-associated species such as yellow warbler (Setophaga petechia), common yellowthroat (Geothlypis trichas) and song sparrow

(Melospiza melodia) prior to the grubbing of vegetation by EMWD. No riparian-associated common or sensitive species were detected within this potential area of habitat within the 500-foot buffer (See species list Section 4.1.2). The biologist of a previous biological resources study for this site did note a fly over of white-faced Ibis (Plegadis chihi) a riparian-associated species and CDFW watch list species (L&L, 2016b).

5.4.7 Impacts

No impacts will occur to federally and state listed riparian bird species as their specific riparian habitat does not occur on site or within the 500-foot buffer. Other riparian birds will have less-than-significant impacts with mitigation if riparian vegetation grows back in the area where it was removed along the Flood Control Channel west of the EMWD facility.

5.4.8 Mitigation

MM-1 to avoid impacts to nesting and riparian birds and a violation of the Migratory Bird Treaty Act and the California Fish and Game Code:

Site preparation activities (ground disturbance, construction activities, staging equipment, and/or removal of trees and vegetation) for the project shall be avoided, to the greatest extent possible, during the nesting season of potentially occurring native and migratory bird species.

If site-preparation activities are proposed during the nesting/breeding season, the project proponent shall retain a qualified biologist to conduct a pre-activity field survey prior to the issuance of grading permits to determine if active nests of species protected by the Migratory Bird Treaty Act or the California Fish and Game Code are present in the construction zone.

If active nests are not located within the project site and an appropriate buffer of 500 feet of an active listed species or raptor nest, 300 feet of other sensitive or protected bird nests (non-listed), or 100 feet of sensitive or protected songbird nests, construction may be conducted during the nesting/breeding season. However, if active nests are located during the pre-activity field survey, the biologist shall immediately establish a conservative avoidance buffer surrounding the nest based on their best professional judgement and experience. The biologist shall monitor the nest at the onset of project activities, and at the onset of any changes in such project activities (e.g., increase in number or type of equipment, change in equipment usage, etc.) to determine the efficacy of the buffer. If the biologist determines that such project activities may be causing an adverse reaction, the biologist shall adjust the buffer accordingly or implement alternative avoidance and minimization measures, such as redirecting or rescheduling construction or erecting sound barriers. All work within these buffers will be halted until the nesting effort is finished (i.e., the juveniles are surviving independent from the nest). The onsite qualified biologist will review and verify compliance with these nesting avoidance buffers and will verify the nesting effort has finished. Work can resume within these avoidance areas when no other active nests are found. Upon completion of the survey and nesting bird monitoring, a report shall be prepared and submitted to City for mitigation monitoring compliance record keeping.

5.5 Other Section 6.1.2 Species

The purpose of MSHCP Volume 1 Section 6.1.2 as it applies to the wet meadow habitats that occur on this project site is to "ensure that the biological functions and values of riparian/riverine areas and vernal pools throughout the MSHCP Plan Area are maintained such that habitat values are maintained for ALL 6.1.2 species" (RCA, 2019).

Although the site was determined not to support protected riparian habitats such as vernal pools, it does support riparian-associated or facultative wetland plants. The focus of Section 6.1.2 for this site is to evaluate whether it has the potential to support sensitive riparian-associated plants under different annual seasonal conditions in the past or future. This requires an understanding of the phenology, ecology and habitat criteria for each of the species on the MSHCP Section 6.1.2 list.

Of the 34 6.1.2-species, only one animal species, Cooper's hawk (Accipiter cooperi), was represented in the CNDDB 2-mile radius query. Of 23 flora species in the 6.1.2 list, records for four (4) species were returned by the CNDDB 2-mile radius query:

- San Jacinto Valley crownscale (Atriplex coronata var. notatior) Federally listed as endangered
- smooth tarplant (Centromadia pungens ssp. laevis)
- spreading navarretia (Navarretia fossalis) federally listed as threatened
- thread-leaved brodiaea (Brodiaea filifolia) federally listed as threatened and state listed as endangered

Species not returned in the CNDDB query are discussed in Section 6.0 Narrow Endemic Plants, Section 7.1 Criteria Areas Plant Species. The potential for the remaining 6.1.2-list fauna species not represented in the CNDDB query are evaluated in Section 5.3 Fairy Shrimp, Section 5.4, Riparian Birds, and Section 7.2 Amphibians and the Potentially Occurring Species Table (Appendix D).

5.5.1 Methods

KEC queried the CNDDB within a two-mile radius of the project site that included habitat types where the 34 species identified as Riparian Associated species are likely or known to occur in the Perris Valley. The 2-mile radius excluded the Santa Ana Mountains to narrow down the list of riparian species to those that occur in the Perris Basin. Surveys were conducted during the appropriate season for each species Figure 1-5

The Potentially Occurring Species Table, Appendix D, identifies the potential for a variety of sensitive flora and fauna to occur on site including those on the Section 6.1.2 list. KEC considered field survey findings and whether habitat components for the species are present on the site.

KEC mapped the spatial relationship of the FEMA regulatory floodway and soil series to recorded locations of 6.1.2 species in Figure 1-5. We identified soil chemistry and ponding patterns. We used that information to predict the potential for those species on site without bias, knowing that ponded habitat on site was artificially created. Finally, we surveyed for habitat components for 6.1.2 fauna and for 6.1.2 flora, during their bloom period, in conjunction with our other surveys throughout the phenological season of plant growth.

5.5.2 Existing Conditions and Results

Of the 6.1.2-list fauna, Cooper's hawk was the only fauna species with potential to occur on site and it does occur on site. KEC biologist, Debbie Kinsinger, observed it routinely roosting in the Eucalyptus trees on site and foraging in the area. Cooper's hawk became broadly adapted to urban habitats from 1980 through 2000. It preys on other birds, mostly in woodlands or wooded urban habitats (Unitt, 2007).

During surveys, none of the 6.1.2-list flora species were detected on site from November 2021 through August of 2022. KEC evaluated the soil chemistry that is associated with the distribution of the four 6.1.2-list species within the 2-mile query area: San Jacinto Valley crownscale, spreading navarretia, and thread-leaved brodiaea are all riparian. The fourth plant, smooth tarplant (Centromadia pungens ssp. laevis), is not riparian. After a total of nine (9) site visits by KEC and nine (9) visits by Dr. Stanley Spencer of LSA, who

was looking specifically at wetland-riparian associated species during fairy shrimp surveys, KEC classified the four as "Not-expected" to occur on site.

All of the recorded 6.1.2-list plant locations in the query area occurred within the FEMA regulatory floodway to the north and west of the project site which includes the main stem of the San Jacinto River. All of them are co-located on soil types that are associated with vernal pools; the Willow and Domino soil series (Figure 1-5).

Both Willow and Domino soils are saline/alkaline while soils at the project site are in the Madera series and have a neutral pH at the surface and throughout the rooting zone from 4 to 19 inches. Madera soils are "moderately alkaline" below 19 inches to a "duripan" (cemented layer of silica or "opal" precipitates) at 26 inches. They do not meet the definitions of "alkaline" soil, pH of 8.5 within the root zone or "saline" with an electroconductivity of 30 deciSiemens per meter (dS/m) or above.

Electrical conductivity is a measure of the quantity of salts in soil (salinity)... Soils containing excessive salts occur naturally in arid and semiarid climates. Soils that have a restrictive layer, such as a claypan, typically have higher electroconductivity. The salts accumulate on the soil surface because the restrictive layer limits water flow; thus, they cannot be leached from the root zone. (NRCS, 2014)

Willows and Domino soils form under conditions of shallow flooding where precipitated mineral salts have accumulated after the vernal pools and/or wet meadows dry in the summer. Over the evolutionary time required for these soils to develop, only those plants that could tolerate these saline/alkaline environments persisted. They diverged into genetically distinct species that only occur in these highly saline/alkaline environments. That means that they are "endemic" to the habitat. They are so uniquely adapted to vernally wet alkaline environments of the Perris valley that they occur nowhere else.

The federally-listed as endangered San Jacinto Crownscale is one of those species, "Endemic to the alkaline flats of the San Jacinto River, Hemet, and the wetland northwest of Lake Elsinore. Under heavy pressure from land development".

Smooth tarplant is "nearly endemic to the Perris Basin, with only minor extensions into San Bernardino and San Diego Counties. Fairly common in places on fine or alkaline soils and the San Jacinto River basin. Tolerant of rural and agricultural land use, but declining rapidly with urbanization".

Spreading navarretia is "local but sometimes fairly common, vernal plains west of Hemet, alkali wetlands near Elsinore. Scarce elsewhere in Perris Basin and Santa Rosa Plateau." It is federallylisted as threatened.

Thread-leaved brodiaea is California-listed as endangered and federally-listed as threatened. "Generally uncommon, but locally common in some areas where found: clay soils and vernal pools southern Santa Ana Mtns., Santa Rosa Plateau, and alkali flats, San Jacinto River floodplain and west of Hemet." (Roberts et al, 2004)

These four plants on the 6.1.2 list were considered for their potential to occur on site based on soil chemistry and hydrology requirements until field investigations determined that the soil is not saline/alkaline even though there are seasonally wet meadows that have water restrictive sub-horizons.

The chemistry of Willows and Domino series soils reduce plant nutrient availability and narrow the range of the plants that can thrive. Thus, they develop endemic plant associations that are unique to the strongly saline/alkaline soil characteristics. The distribution of 6.1.2 plants within the CNDDB query is strongly

correlated with these soils; therefore, KEC determined them as not-expected-to-occur and validated that assumption with field surveys that did not result in detections.

It should be noted that two non-living specimens of Western pond turtle (Emys marmorata) were collected in 1933 and recorded within the query area. Western pond turtle is a riparian /riverine species not included in the 6.1.2 MSHCP list but is mentioned in the MSHCP guidance manual (RCA, 2019). Western pond turtle is to be considered within this analysis since its location is outside of criteria species survey areas. Notes in the CNDDB database indicate the population for this record is extirpated. No other animal species from the 6.1.2 list were recorded within the query area. (See the 6.1.2 list in Appendix D)

5.5.3 Impacts

With the exception of the Cooper's hawk, none of the species from the 6.1.2 list are expected to occur on site based on field inventories and data base research. No impacts will occur to 6.1.2 plant species. Indirect impacts the Cooper's hawk foraging habitat will be less-than-significant. The MSHCP species monitoring program report for 2020 finds that the species objective evaluated by the Monitoring Program, to "maintain species presence and continued use at 75% of identified Core Areas is currently met with detections in 100% of core areas" (RCA, 2021).

Direct impacts to any non-game native bird are considered significant. Direct impacts to Cooper's hawk and other native birds, will be less-than-significant with mitigation.

5.5.4 Mitigation

No mitigation is required for 6.1.2 plant species since there will be no impacts. To avoid impacts to Cooper's hawk and or other nesting birds implement mitigation measure (MM) 1 (See Mitigation Monitoring Summary Section 10 Summary Conclusions and Recommendations)

6.0 Protection of Narrow Endemic Plants

This project site is not included as a Narrow Endemic Plant Species (NEPS) survey site. Munz's onion (Allium munzii) federally listed as endangered and state listed as threatened, and spreading navarretia are the only NEPS species that occurred within the CNDDB 2-mile query.

Spreading navarretia is on both the Riparian/Riverine 6.1.2 list and NEPS list and discussed above in section 5.5. Remaining NEPS species are discussed in the Potentially Occurring Species Table since focused surveys were not required.

6.1 Methods

KEC conducted floristic surveys throughout the phenological year at the project site in conjunction with the focused burrowing owl survey and jurisdictional delineation validation.

6.2 Existing Conditions and Results

Munz's onion is state listed as threatened and federally listed as endangered. Munz's onion is, "Endemic to western Riverside County. Uncommon on heavy clay, mostly in native grasslands of the Gavilan Hills, Santa Ana Mtn. (Elsinore Peak), Alberhill, and hills and valleys in the vicinity of Murrieta and Lake Skinner." (Roberts et al, 2004) "The type locality at the mouth of Indian Canyon has been greatly reduced or eliminated by residential development and construction of the I-15 Freeway" (Allen R., F. Roberts, 2013).

Munz's onion is associated with heavy clay soils in these series: Altamont, Auld, Bosanko, and Porterville (USFWS, 2013). These soils are all in the soil order "Vertisols" (NRCS, 2013). Vertisols have a clay

mineralogy that is expansive, meaning that the micro-structure lattice of clay mineralogy includes water. When these soils dry, they shrink leaving deep cracks approximately ¼ inch or wider (5 millimeters) and 10 inches or more deep either at the surface or within the top 20 inches of the surface (NRCS, 2014). Vertisols are known for having a "hummocky" relief that when combined with heavy clay, support vernal pools.

The project site does not support vernal pools or natural riparian areas or soils of the type that support Munz's onion. It has no native grasses. It would not be expected to occur on site and no plants of the genus Allium occur on site.

6.3 Impacts

No NEPS occur on site and no impacts will occur

6.4 Mitigation

No impacts will occur and no mitigation is needed

7.0 Additional Survey Needs and Procedures

7.1 Criteria Area Plant Species

Criteria Area Species (CAS) that occur within the 2-mile CNDDB data query include several wetland or facultative wetland species that were considered for their potential to occur on site. These include: thread-leaved brodiaea, San Jacinto Valley crownscale, prostrate navarretia (Navarretia Prostrata), Parish's brittlescale (Atriplex parishii), mud nama (Nama stenocarpum), Coulter's goldfields, (Lasthenia glabrata ssp. coulteri), Davidson's saltscale, (Atriplex serenana var. davidsonii), little mousetail (Myosurus minimus), and smooth tarplant. Of these, San Jacinto Valley crownscale, Parish's brittlescale, Coulter's goldfields, and smooth tarplant occur within the CNDDB 2-mile query area. Other Criteria Area Species are discussed in Appendix D.

7.1.1 Methods

KEC biologists evaluated the habitat conditions on site and the requirements of CAS species to rule out the species that would not be expected to occur. Once having made that determination, KEC surveyed the site to check if those assumptions were accurate based on the floristic species composition on the site. KEC visited the site on 9 separate occasions making the attempt to identify all species on site. KEC considered the regulatory status of species and classification of species as facultative, wetland facultative, upland facultative, or obligate wetland and how those species may be present in sensitive plant communities like vernal pools but also occur elsewhere.

San Jacinto Valley crownscale and Parish's brittlescale, both in the genus Atriplex, and Coulter's goldfields and smooth tarplant, in the family Asteraceae, share the same endemism associations with alkaline or saline/alkaline soils and/or vernal pools. KEC conducted the validation of the previous jurisdictional delineation as much to confirm that these saline/alkaline soils did not occur on the site as to determine the wetland status of the seasonal depressions.

If Willows and Domino soils occurred on a site with seasonally moist depressions, it would indicate a need for focused Criteria Area floristic surveys even if the project site wasn't within a criteria cell. Although, this year's rainy season occurred during a "severe" drought year, the floristic surveys were conducted during the peak of bloom in April (NDMC, 2022). Soil samples were taken in October of 2021 after the first rain and in August of 2022 after fairy shrimp surveys were complete.

7.1.2 Existing Conditions and Results

KEC's jurisdictional validation affirmed that the project site does not contain inclusions of saline/alkaline soils and/or vernal pools. Smooth tarplant is endemic to those soils and it is a CAS species that is also a 6.1.2 species discussed in section 5.5. No other tarplant-like species were detected on site.

KEC surveyed to disambiguate the sensitive Coulter's goldfields from Coastal goldfields. Older biology studies for this site listed Royal goldfields (Lasthenia coronaria) as occurring on site. Coulter's goldfields have fused phyllaries that are not sticky and not hairy and have linear leaves. Coastal goldfields have hairy phyllaries that are not fused and have linear leaves. Royal goldfields have sticky-tipped hairs on the phyllaries that are not fused and royal goldfields "is our only goldfields that may have pinnate leaves" (Allen R., F. Roberts, 2013). All bloom during an overlapping time period.

Phyllaries of goldfields on site were hairy, not sticky, not fused and they had linear leaves. They keyed out as Coastal goldfields. Coulter's goldfields are not expected to occur on a site that does not have saline or saline/alkali playas or vernal pools. "Most Riverside County populations are associated with the Willows soil series" (RCTLMA, 2003a) (See Figure 1-5). For these reasons, focused surveys for Coulter's goldfields are not recommended.

San Jacinto crownscale, Davidson's saltscale and Parish's brittlescale are annuals and distinguished from the Atriplex that occurs on site, Australian saltbush, which is a perennial. The project site lacks saline/alkaline soils that the CAS Atriplex species require. Australian saltbush is a low-lying but robust, shrub with large oblanceolate leaves that is much larger than the CAS Atriplex.

The CAS Atriplex sometimes occur in disturbed or even agricultural fields but always in saline/alkaline soils. Within the CNDDB query area they occur directly adjacent to the San Jacinto River on the dike. KEC has observed that those occurring in disturbed areas are generally present in a community dominated by other Atriplex species. Focused surveys for San Jacinto crownscale are not recommended because the site lacks saline/alkaline habitat and they are annuals while the of Atriplex that occurs on site is perennial.

For these reasons, CAS plants associated with vernal pools and saline playas are not expected to occur on the project site and focused surveys for these species are not recommended (See Appendix C Field Notes).

7.1.3 Impacts

No CAS occur on site and no impacts will occur

7.1.4 Mitigation

No mitigation is required since no impacts will occur.

7.2 Amphibians

Four amphibian species are covered under the MSHCP. California red-legged frog (Rana draytonii) is federally listed as threatened. Southern mountain yellow-legged frog (Rana muscosa) is both federally and state listed as endangered. The coast range newt (Taricha tarosa tarosa) and western spadefoot (Scaphiopus hammondii) are California Species of Special Concern (SSC) (RCTLMA, 2003a).

7.2.5 Methods

There are four records for Western spadefoot within the CNDDB 2-mile query. It occurs in vernal pools and human constructed pools surrounded by development. California red-legged frog occurs on the Santa Rosa Plateau and southern mountain yellow-legged frog occurs in mountain environments. Both require pristine streams that do not have bullfrogs. Arroyo toad occurs along the sandy banks of perennial rivers and streams where there is at least only limited competition with bull frogs. Coast range newt inhabits a

variety of upland habitats but relies on bodies of water for breeding purposes. It occurs on "lands adjacent to Forest Service southeast of Lake Elsinore, and along Highway 74, and southwest of Corona. Southeast of Lake Norconian and west of Highway 15. Several known citations of Forest Service lands, and at the Santa Rosa Plateau." Of the four MSHCP amphibians, coast range newt occurs within the query area. (RCTLMA, 2003b)

7.2.6 Existing Conditions and Results

These sensitive species require natural wetlands and pools or riparian/riverine habitats that do not occur on site. No common or non-sensitive amphibians were detected on site. No focused surveys are recommended. There is no potential for any of the amphibian species other than western spadefoot to occur on site because of their sensitivity to disturbance and the lack of perennial streams. The potential for western spadefoot to occur is low because of the lack of a connectivity corridor to inhabit the human-constructed habitats on site from another suitable occupied habitat. They were not detected during the fairy shrimp surveys (LSA, 2022).

7.2.7 Impacts

These species do not occur on site and no impacts will occur

7.2.8 Mitigation

No impacts will occur and no mitigation is required.

7.3 Burrowing Owl

The project site is located with the MSHCP's burrowing owl survey area Figure 1-4. Focused surveys are required in these areas. Burrowing owl is a California Species of Special Concern (SSC) and USFWS Bird of Conservation Concern (BCC). There are four records of BUOW within the CNDDB 2-mile query area mostly near channelized tributaries of the San Jacinto River to the north and south.

7.3.9 Methods

The transect paths and Survey dates for the focused BUOW survey are illustrated in the Appendix F. KEC conducted a new focused BUOW rather than a 30-day Take Analysis because it had been more than one year since the previous survey and there was both seasonal water on site and in a flood control channel offsite that make the area suitable for BUOW. In addition, there were suitable burrow locations within the 500-foot survey buffer.

Ms. Kinsinger, of KEC, conducted the habitat assessment for Western burrowing owl according to the Western Riverside MSHCP BUOW Survey Protocol (RTLMA-EPD, 2006a). Suitably sized burrows (3 inches or greater) were documented within the non-native grassland habitat, disced & mowed fields, and drainage channels. Suitably sized cavities, debris piles and culverts were recorded with GPS and photographed.

7.3.10 Existing Conditions and Results

Non-native grasslands are important habitats for raptors because they support small burrowing animals that forage on herbs and seeds. Fences and utility poles serve as perches for raptors such as burrowing owls and hawks, which prey on ground squirrels, snakes, mice, lizards and in the case of BUOW, insects.

The BUOW, is attracted to agricultural fields near irrigation canals that have water that support an insect prey base. An important component to burrowing owl success is the presence of California ground squirrels which create burrows that the BUOW modifies and uses as a natal den as well as for roosting. (CDFW, 2012)

There are two CNDDB BUOW localities on the "Perris Storm Drain" to the north that is also a channelized tributary of the San Jacinto River. The channelized tributary of the San Jacinto River to the south of SR-74 has the most recent BUOW occurrence from 2015 near the intersection of McLaughlin and Matthews Road. There is development in the area but some open fields are still present there with potential habitat.

One CNDDB BUOW locality is approximately one mile east of the project site on Mapes Road within a ruderal non-native grassland community with similar species composition to that on site. The record is from 1987 for "two burrows and two owls" but no indication if the two were breeding. Aerial photos of the site show that it is still undeveloped as of February 2022.

The project site has a water source in the EMWD flood channel to the north of the project site. The project site has suitable perches and potentially suitable artificial burrows in the form of culverts, tires and debris piles. The soil is too hard and shallow for ground squirrels to create burrows on site. Ground squirrels do occupy the vacant parcel on the southeast site of the Mapes and Trumble Road intersection within the 500-foot survey buffer.

One manmade cavity, a pile of lumber debris near the north western boundary of parcel 329-020-046, was lying horizontally on the site. It had no evidence of use by California ground squirrels or by BUOW. A couple of tires and four sets of double culverts along the base of the I-215 freeway slope provide artificial cavities as potential habitat. BUOW could use these for dens with the EMWD channel as a source of water and insect prey nearby.

KEC conducted a BUOW den mapping survey and three focused BUOW transect surveys and failed to detect evidence of BUOW activity at any of the potentially suitable den sites on the project site. (Appendix F)

The vacant parcel on the east side of Trumble, within the jurisdiction of the City of Menifee, supported several California ground squirrel burrow complexes in the softer and regularly disced soil. There were many burrows with openings between three and six inches wide or wider and burrow complexes that would be suitable habitat for BUOW. None of the burrows had evidence of BUOW pellets, den-apron decoration, feathers, white wash or tracks.

This field was mowed and used as an event parking lot for trailered horses sometime close to the July 4th holiday (based on tire/hoof tracks and manure). Afterwards, vegetation on site was nearly absent, most of the burrows were collapsed and ground squirrel activity was diminished. If BUOW were to occupy the site, this might have been a time to take over an abandoned ground squirrel den but there still was no evidence of BUOW use in the August survey.

7.3.11 Impacts

There is a moderate potential for burrowing owl to occur within the 500-foot buffer area because of its isolation from pedestrian traffic, proximity to the EMWD flood channel as a water source, and vegetation that is grassland or open. There is potentially suitable artificial habitat in freeway culverts in the I-215 right-of-way on the western boundary of the project site. There is potential for BUOW to occur within the 500-foot buffer in the field on the southeast side of the Mapes and Trumble Road intersection where there are abundant ground squirrel colonies and suitable den habitat.

There is low potential for BUOW to occur on the project site because there are no burrows on site that meet the criteria for BUOW to occupy and only one pile of discarded lumber as potential artificial burrow.

Direct impacts to potentially occurring burrowing owl within the 500-foot buffer caused by activity and noise on the project site can be avoided by mitigation.

Indirect impacts to BUOW from loss of habitat are less-than-significant because loss of the potential habitat does not fragment existing habitat and there is no evidence that the project site or suitable habitat within the 500-foot survey buffer was occupied by BUOW within the last three years (CDFW, 2012).

7.3.12 Mitigation

MM-2: The project proponent shall retain a qualified biologist to conduct a pre-construction survey for resident burrowing owls within 30 days prior to commencement of grading and construction activities at the project site. The survey shall include the project site and all suitable burrowing owl habitat within a 500-foot buffer. The results of the survey shall be submitted to the City prior to obtaining a grading permit. In addition, if burrowing owls are observed during the Migratory Bird Treaty Act nesting bird survey required by mitigation measure MM-1, to be conducted within three days of ground disturbance or vegetation clearance, the observation shall be reported to the CDFW. If ground disturbing activities in these areas are delayed or suspended for more than 30 days after the pre-construction survey, the area shall be resurveyed for owls. The pre-construction survey and any relocation activity shall be conducted in accordance with the current Burrowing Owl Instruction for the Western Riverside MSHCP.

If burrowing owl are detected, the CDFW shall be sent written notification within three days of detection of burrowing owls. If active nests are identified during the pre-construction survey, the nests shall be avoided, and the qualified biologist and project proponent shall coordinate with the City of Perris Planning Division, the USFWS, and the CDFW to develop a Burrowing Owl Plan to be approved by the City in consultation with the CDFW and the USFWS prior to commencing project activities. The Burrowing Owl Plan shall be prepared in accordance with guidelines in the CDFW Staff Report on Burrowing Owl (March 2012) and MSHCP. The Burrowing Owl Plan shall describe proposed avoidance, minimization, relocation, and monitoring as applicable. The Burrowing Owl Plan shall include the number and location of occupied burrow sites and details on proposed buffers if avoiding the burrowing owls and/or information on the adjacent or nearby suitable habitat available to owls for relocation. If no suitable habitat is available nearby for relocation, details regarding the creation and funding of artificial burrows (numbers, location, and type of burrows) and management activities for relocated owls may also be required in the Burrowing Owl Plan. The permittee shall implement the Burrowing Owl Plan following CDFW and USFWS review and concurrence. A final letter report shall be prepared by the qualified biologist documenting the results of the Burrowing Owl Plan. The letter shall be submitted to the CDFW prior to the start of project activities. When the qualified biologist determines that burrowing owls are no longer occupying the Project site per the criteria in the Burrowing Owl Plan, project activities may begin.

If burrowing owls occupy the project site after project activities have started, then construction activities shall be halted immediately. The project proponent shall notify CDFW and USFWS within 48 hours of detection. A Burrowing Owl Plan, as detailed above, shall be implemented.

8.0 Mammals

The project site is not within a criteria area for focused mammal surveys. Three mammal species that are covered under the MSHCP occurred within the CNDDB 2-mile query area; Stephens' kangaroo rat (Dipodomys stephensi) is federally and state listed as threatened. It was "reclassified" from endangered to "threatened" in February of 2022 by the USFWS along with a concurrent Endangered Species Act "4(d) rule" for management activities in approved management plans (RCHCA, 2022). It also has its own Habitat Conservation Plan independent from the MSHCP (RCHCA, 1996). San Bernardino kangaroo rat (Dipodomys merriami parvus) is both federally and state listed as endangered. San Diego black-tailed jackrabbit (Lepus californicus bennettii) and Southern grasshopper mouse (Onychomys torridus ramona) and are both

California Species of Special Concern but the San Diego black-tailed jackrabbit is also a MSHCP-covered species.

8.1 Methods

The 2-mile CNDDB query had one instance of the federally-listed as endangered San Bernardino kangaroo rat. While this species is "presumed extant", the CNDDB record is from 1932 and there are no recent updates. San Bernardino kangaroo rat (SBKR) is largely extirpated from Riverside County. A new cooperative translocation program between the San Diego Zoo and the RCA is re-introducing SBKR along the San Jacinto and Santa Ana River (RCA, 2021).

The CNDDB query returned two instances of Southern grasshopper mouse, one Stephens' kangaroo rat, one San Bernardino Kangaroo rat and one San Diego Black-tailed jackrabbit. All were located south of SR-74 in grasslands and open fields near the intersection of Matthews and McLaughlin Roads in Menifee (Figure 1-4). The location is near a channelized tributary of the San Jacinto River. There are also BUOW records there as recently as 2015.

8.2 Existing Conditions and Results

There was no suitable habitat for burrowing mammals on site other than Botta's pocket gopher. The soil was too hard and dense. Pocket gophers occurred around fence areas where soil had been disturbed and on the west side of the catchment basin where a berm to retain the water inside created a small area of disturbed soil deep enough to support pocket gophers. The habitat is not suitable for any of the four species of kangaroo rat or two pocket mouse species that are covered by the MSHCP. All require loose loamy or sandy soil for burrowing and generally occur close to riparian features. (RCTLMA, 2003b)

San Diego black-tailed jackrabbit are primarily nocturnal. "They typically are non-burrowers and take refuge under shrubs in depressions during the day." The species has a large range of habitats and dispersal area and depends on large tracts of unfragmented habitat. One San Diego black-tailed jackrabbit was observed on site by Cadre biologists in their 2011 Habitat Assessment of the site (Cadre, 2011)

8.3 Impacts

There are no sensitive mammals on site and there are no direct impacts.

The MSHCP protects large expanses of conserved habitat for that benefit mammals with large territorial ranges. Therefore, the loss of potential habitat from this site will be less-than-significant.

8.4 Mitigation

No mitigation is required because there will be no impacts.

9.0 Information on Other Species

9.1 Delhi Sands Flower Loving Fly

The project site does not occur within the MSHCP survey area for Delhi Sands Flower Loving Fly (Rhaphiomidas terminatus abdominalis) federally listed as endangered. Its range is extremely restricted to northwestern corner of the plan area, also the Jurupa Hills and Agua Mansa Industrial Center in Riverside County. It occurs in a narrow range of habitat exclusive to the Delhi Sands soil series. (RCTLMA, 2003b)

It is not expected to occur within the project area.

No Impacts will occur and no mitigation is required.

9.2 Species Not Adequately Conserved

Of the 28 MSHCP species that are not adequately conserved, nine (9) have met the conservation criterion as of the Resource Conservation Authority 2020 Report (RCA, 2021) including Parry's spineflower (Chorizanthe parryi var. parryi) and peninsular spineflower (Chorizanthe leptotheca).

The remaining 26 species are mostly associated with sage scrub, chaparral or mountain habitats outside the query area in the Santa Rosa Plateau or mountains surrounding the basin on U.S. Forest Service or State Managed Lands. Those that also occur within the Perris basin are discussed in the Appendix D Table. (RCTLMA, 2003a) Section 9.0.

9.2.1 Methods

Parry's spineflower occurs within the CNDDB 2-mile query area and peninsular spineflower does not. Because Parry's spineflower was within the query area, KEC surveyed during the blooming season to ensure that all the small-statured native forbs like Parry's spineflower and Peninsular spineflower were identified.

9.2.2 Existing Conditions and Results

Parry's spineflower was considered to have a low potential to occur on site since it was within the CNDDB 2-mile query. It "occurs within the alluvial chaparral and scrub of the San Gabriel, San Bernardino and San Jacinto Mountains, at elevations of 330 to 4,300 feet (100 to 1,300 meters) AMSL.

Peninsular spineflower is associated with granitic-derived or "old formation alluvial benches" in its lower elevations. Madera soils, are alluvial and granitic-derived, so Peninsular spineflower was considered to have a low potential to occur (RCTLMA, 2003b).

None of the similar-appearing spineflower genus, Chorizanthe, Dodecahema, Lastarriaea or Sidotheca were detected on site. KEC considered the habitat associations for all the MSHCP-covered spineflower species.

Long-spined spineflower (Chorizanthe polygonoides var. longispina) is a MSHCP-covered species that occurs just outside the query area but is not one of the 28 species "not adequately conserved". It occurs on "heavy, often rocky, clay soils in southern needlegrass grassland" (RCTLMA, 2003b). The site is a non-native grassland and doesn't have heavy clay soils so the species is not expected to occur.

Prostrate spine flower (Chorizanthe procumbens) occurs in sandy soils in Temecula and Santa Rosa Plateau (Roberts et al, 2004) and (Allen & Roberts, 2013). It is known to tolerate minimal disturbance and is found "along the margins of dirt roads or brushed chaparral and considered to have a low potential to occur" (RCTLMA, 2003b).

9.2.3 Impacts

Species on the "Not Adequately Covered" list were not detected and not expected to occur on site and there will be no impacts.

9.2.4 Mitigation

There are no potential impacts and no mitigation is required.

10.0 Guidelines Pertaining to the Urban/Wildlands Interface

This project site is not located adjacent to existing conservation land or land described for conservation. It is not next to riparian habitat. It is surrounded by industrial uses. There are no impacts or required mitigation. The best management avoidance practices for Urban/Wildlands Interface do not apply to this project site.

11.0 Summary Conclusions and Recommendations

The MSHCP is approved by the State of California and the U.S. Fish and Wildlife Service (USFWS) to cover threatened or endangered species listed under the California Endangered Species Act (CESA) (California, State of, 2014) and the federal Endangered Species Act (ESA) (U.S.C., 1973). The City may permit development without additional consultation for potentially occurring listed species, because listed species are determined to be adequately covered under their respective plans.

The MSHCP Consistency Analysis also considered the potential for impacts to jurisdictional waters as defined by the State of California the U.S. federal jurisdictional agencies, the County definitions under the MSHCP.

11.1 California Environmental Quality Act (CEQA)

CEQA requires determination of consistency with the MSHCP as well as local regulations and a significance analysis for impacts to biological and natural resources not adequately conserved under those regulations and fully protected species (PRC, 2020). This MSHCP Consistency Analysis achieves those objectives and finds the project to be consistent with CEQA including species not adequately covered by the MSHCP and fully protected species because impacts to those species and listed species are less-than-significant with mitigation as described in the recommendations below and no impacts to fully protected species will occur. No further discussion of federally or state listed or MSHCP-covered species is required because the project site is not in a criteria area species survey area.

11.1.1 Mandatory Findings of Significance

CEQA "Mandatory Findings of Significance" require evaluation of actions that may "substantially reduce the habitat of a fish or wildlife species: cause a fish or wildlife population to drop below self-sustaining levels; threaten to eliminate a plant or animal community; substantially reduce the number or restrict the range of an endangered, rare or threatened species" (PRC, 2020) CCR 15065 (a) (1)). While threatened and endangered species and many other non-listed species are covered for take and conserved within existing Habitat Conservation Plans and Mitigation Banks within Riverside County, CEQA requires that any species or population, whether covered by an HCP or not, be considered for the potential to experience "significant impacts" according to this definition.

11.1.1.1 Sensitive and Common Fauna

The list of potentially occurring listed species in Appendix D gives the rational for each species' likelihood to occur in the last column. None of the potentially occurring federal or state-listed species is expected to occur within the project survey area because there is no suitable habitat.

Several sensitive animal species do occur on the site: MSHCP covered Cooper's hawk and horned lark. Cooper's hawk forages on site but this species is not threatened by loss of habitat since it has naturalized in urban environments (Unitt, 2007). Three species of ground nesting birds were routinely active on site: horned lark, killdeer, and lark sparrow. A pair of Killdeers were observed nesting on site. All three have a NatureServe status of "G4" "apparently secure" but horned lark is covered by the MSHCP and considered sensitive.

The habitat of horned lark and other ground nesting birds is declining due to the expansion of urbanization. Birds that are common to open spaces and not adapted to urban environments such as Say's phoebe are also experiencing reductions in habitat but the MSHCP protects large expanses of conserved habitat for foraging and nesting and these species benefit even though they are not directly covered by the MSHCP. Therefore, indirect impacts from the loss of their habitat from this site will be less-than-significant to the species as a whole.

11.1.1.2 Sensitive and Common Flora

None of the potentially occurring federal or state-listed species is expected to occur within the project survey area because there is no suitable habitat. Of those potentially occurring sensitive species already discussed in this document and those discussed in Appendix D, none were detected on site. Among the species that do occur on site, none are sensitive, rare, or populations whose loss might substantially reduce the number or restrict the range of an endangered, rare or threatened species.

Of the more common species, coastal goldfields and tidy tips are the pride of Southern California's meadows and foothills. Their habitat is declining due to the expansion of urbanization but suitable habitats for these common species are protected under the MSHCP through large expanses of conserved habitat, therefore their loss from this site will be less-than-significant.

11.1.2 Impacts

Direct impacts to common flora species in meadow habitats and indirect impacts to these species from loss of habitat range is less-than-significant as a result of conservation planning through the MSHCP.

Direct impacts to sensitive and common avian species are less-than-significant with mitigation to avoid direct impacts. Indirect impacts from loss of habitat are less-than-significant as a result of conservation planning through the MSHCP.

Based on these results, KEC finds that none of the indirect, direct or cumulative incremental impacts to species and habitat are above the threshold definition for "Mandatory Findings of Significance" and impacts are substantially below this threshold for both flora and fauna.

11.1.3 Mitigation Measures

Mitigation Measures

MM-1 to avoid impacts to nesting and riparian birds and a violation of the Migratory Bird Treaty Act and the California Fish and Game Code:

Site preparation activities (ground disturbance, construction activities, staging equipment, and/or removal of trees and vegetation) for the project shall be avoided, to the greatest extent possible, during the nesting season of potentially occurring native and migratory bird species.

If site-preparation activities are proposed during the nesting/breeding season, the project proponent shall retain a qualified biologist to conduct a pre-activity field survey prior to the issuance of grading permits to determine if active nests of species protected by the Migratory Bird Treaty Act or the California Fish and Game Code are present in the construction zone.

If active nests are not located within the project site and an appropriate buffer of 500 feet of an active listed species or raptor nest, 300 feet of other sensitive or protected bird nests (non-listed), or 100 feet

of sensitive or protected songbird nests, construction may be conducted during the nesting/breeding season. However, if active nests are located during the pre-activity field survey, the biologist shall immediately establish a conservative avoidance buffer surrounding the nest based on their best professional judgement and experience. The biologist shall monitor the nest at the onset of project activities, and at the onset of any changes in such project activities (e.g., increase in number or type of equipment, change in equipment usage, etc.) to determine the efficacy of the buffer. If the biologist determines that such project activities may be causing an adverse reaction, the biologist shall adjust the buffer accordingly or implement alternative avoidance and minimization measures, such as redirecting or rescheduling construction or erecting sound barriers. All work within these buffers will be halted until the nesting effort is finished (i.e., the juveniles are surviving independent from the nest). The onsite qualified biologist will review and verify compliance with these nesting avoidance buffers and will verify the nesting effort has finished. Work can resume within these avoidance areas when no other active nests are found. Upon completion of the survey and nesting bird monitoring, a report shall be prepared and submitted to City for mitigation monitoring compliance record keeping.

MM-2: The project proponent shall retain a qualified biologist to conduct a pre-construction survey for resident burrowing owls within 30 days prior to commencement of grading and construction activities at the project site. The survey shall include the project site and all suitable burrowing owl habitat within a 500-foot buffer. The results of the survey shall be submitted to the City prior to obtaining a grading permit. In addition, if burrowing owls are observed during the Migratory Bird Treaty Act nesting bird survey required by mitigation measure MM-1, to be conducted within three days of ground disturbance or vegetation clearance, the observation shall be reported to the CDFW. If ground disturbing activities in these areas are delayed or suspended for more than 30 days after the pre-construction survey, the area shall be resurveyed for owls. The pre-construction survey and any relocation activity shall be conducted in accordance with the current Burrowing Owl Instruction for the Western Riverside MSHCP.

If burrowing owl are detected, the CDFW shall be sent written notification within three days of detection of burrowing owls. If active nests are identified during the pre-construction survey, the nests shall be avoided, and the qualified biologist and project proponent shall coordinate with the City of Perris Planning Division, the USFWS, and the CDFW to develop a Burrowing Owl Plan to be approved by the City in consultation with the CDFW and the USFWS prior to commencing project activities. The Burrowing Owl Plan shall be prepared in accordance with guidelines in the CDFW Staff Report on Burrowing Owl (March 2012) and MSHCP. The Burrowing Owl Plan shall describe proposed avoidance, minimization, relocation, and monitoring as applicable. The Burrowing Owl Plan shall include the number and location of occupied burrow sites and details on proposed buffers if avoiding the burrowing owls and/or information on the adjacent or nearby suitable habitat available to owls for relocation. If no suitable habitat is available nearby for relocation, details regarding the creation and funding of artificial burrows (numbers, location, and type of burrows) and management activities for relocated owls may also be required in the Burrowing Owl Plan. The permittee shall implement the Burrowing Owl Plan following CDFW and USFWS review and concurrence. A final letter report shall be prepared by the qualified biologist documenting the results of the Burrowing Owl Plan. The letter shall be submitted to the CDFW prior to the start of project activities. When the qualified biologist determines that burrowing owls are no longer occupying the Project site per the criteria in the Burrowing Owl Plan, project activities may begin.

If burrowing owls occupy the project site after project activities have started, then construction activities shall be halted immediately. The project proponent shall notify CDFW and USFWS within 48 hours of detection. A Burrowing Owl Plan, as detailed above, shall be implemented.

Certification

I hereby certify that the statements furnished above and in the attached exhibits/appendices present the data and information required for this The facts, statements, and information presented are true and correct to the best of my knowledge and belief.

Jubbie Kinsinge-

Date: 09/12/2022

If you have any question regarding this biological technical report, please contact Debra Kinsinger at (877)-593-6275.

12.0 Bibliography

- AES. (2022). Geotechnical Investigation Proposed New Commercial/Warehouse Building Project APN: 329-020-033, 034, 044, 046 Southwest Corner of Trumble Road and Mapes Road Perris, California 92571 Project No. 21-673-02. Applied Earth Sciences (AES).
- Allen R., F. Roberts. (2013). *Wildflowers of Orange County and Santa Ana Mountains*. Laguna Beach, CA: Laguna Wilderness Press. doi:978-0-9840007-1-5
- Allen, R. L., & Roberts, F. M. (2013). *Wildflowers of Orange county and the Santa Ana Mountains*. Laguna Beach, CA: Laguna Wilderness Press.
- Cadre. (2011). General MSHCP Habitat Assessment and Regulatory Constraints Analysis for the 2.5-Acre Wingate Project Ssite, Portion of APN 329-020-041, in Western Riverside County, California. Carlsbad, CA: Cadre Environmental, Rubin Ramirez, Jr.
- California, State of. (2014). California Endangered Species Act. California Fish and Game Code Div. 3 Sections 2050-2069. Retrieved 2014 from California Legislative Information: http://leginfo.legislature.ca.gov/faces/codes_displayexpandedbranch.xhtml
- CBOC. (1993). Burrowing Owl Survey Protocol and Mitigation Guidelines. Retrieved 2018 йил 30-07 from California Burrowing Owl Consortium: https://www.dfg.ca.gov/wildlife/nongame/survey_monitor.html
- CDFW. (2012). *Staff Report on Burrowing Owl Mitigation*. Sacramento, CA: California Department of Natural Resources. Retrieved from https://nrm.dfg.ca.gov/documents/
- CDFW. (2022a). Natural Diversity Data Base, Special Animals List. Sacramento, CA: California Department of Fish and Wildlife (CDFW). Retrieved January 2020, from https://nrm.dfg.ca.gov/FileHandler.ashx?DocumentID=109406&inline
- CDFW. (2022b). *California's Threatened and Endangered Species*. Retrieved from California Dpartment of Fish an dWildlife (CDFW): https://wildlife.ca.gov/Conservation/CESA
- CDFW. (2022c). *Lake and Streambed Alteration Program*. Retrieved from California Department of Fish and Wildlife: https://wildlife.ca.gov/Conservation/Environmental-Review/LSA
- CNDDB. (2019). California Department of Fish and Wildlife BIOS. Retrieved from State of California Resources Agency, Department of Fish and Wildlife, Biogeographic Data Branch, CNDDB: https://apps.wildlife.ca.gov/bios/
- CNPS. (2022). Inventory of Rare and Endangered Plants (online edition, v8-03 0.39). (C. N. Society, Editor, & C. Sacramento, Producer) Retrieved 8 26, 2018, from California Native Plant Society, Rare Plant Program: http://rareplants.cnps.org/
- EMAI. (2021). Phase I Environmental Site Assessment of 20 Acres of Vacant Undeveloped Land Located in the Southwest Corner of Trumble Road and Mapes Road APN 329-020-033, 034, 044, 046 Perris, CA. Calabasas, CA: Environmental Managers & Auditors Inc.
- EMWD. (2022). *Recycled Water Service*. Retrieved from Eastern Municipal Water District: https://www.emwd.org/recycled-water-service
- EPA. (2020). *Clean Water Act Scetion 401 Certification Rule.* Environmental Protection Agency (EPA). Federal Register 85FR 42210.

- FEMA. (2016). Documentation of Endangered Species Act Compliance for Conditioal Letters of Map Change; Guidance Document 48. Federal Emergeny Management Agency, Department of Homeland Security. Retrieved from https://www.fema.gov/flood-maps/change-your-floodzone/esa
- Glen Lukos. (2013). Report of Findings for Wet-Season Survey for Listed Branchiopods Conducted for Four Seasonall Ponded Features at 2.5-Acre Wingate Property, City of Perris, Riverside County, California. Lake Forest, Californa: Glen Lukos Associates.
- Jepson Flora Project (eds.). (2021). *Jepson eFlora*. Retrieved from The Jepson Herbarium: http://ucjeps.berkeley.edu/eflora/
- KEC. (2022). Focused Burrowing Survey for Perris Industrial Project. San Diego, CA: Kinsinger Environmental Consulting, Debbie Kinsinger.
- Kimley Horn. (2022). Preliminary Hydrology Report Mapes & Trumble Industrial Project APN: 329-020-033, 03 044 & 046. Orange CA.
- Klein, A., & Evens, J. (2005). Vegetation Alliances of Western Riverside County, CA. California Native Plant Society. Sacramento, CA: California Department of Fish and Game Habitat Conservation Division. Retrieved from https://www.researchgate.net/publication/264842454_Vegetation_Alliances_of_Western_River side_County_California
- L&L. (2016a). *Jurisdictional Delineation for APNs 329-020-044 & 329-020-046.* City of Perris, Riverside County CA: L&L Environmental, Inc., Leslie Irish.
- L&L. (2016b). Focused Breeding Season Burrowing Owl Habitat Assessment and Survey for APNs 329-020-033, -034, -044, & -046, City of Perris, Riverside County, California. Redlands, CA: L & L Environmental Inc., Guy Bruyea.
- LSA. (2022). Letter to USFWS: Results of the 2021-2022 Wet & Dry Season Fairy Shrimp Survey for the Mapes and Trumble Industrial Facility. Palm Springs, CA: LSA Associates; David Muth TE-839213 & Stanley Spencer TE-777965 June 22, 2022.
- NatureServe. (2022). Retrieved from NatureServe Explorer: An online encyclopedia of life [web application]: http://www.natureserve.org/explorer
- NDMC. (2022, August 18). California Drought Intensity. Retrieved from National Drought Mitigation Center (NDMC) U.S. Drought Monitor:: https://droughtmonitor.unl.edu/CurrentMap/StateDroughtMonitor.aspx?CA
- NRCS. (2013). *Riverside County, California. SSURGO metadata and GIS maps.* Retrieved 06 22, 2014, from Natural Resources Conservation Service: http://websoilsurvey.nrcs.usda.gov/app/HomePage.htm
- NRCS. (2014). Keys to Soil Taxonomy, Twelfth Edition. Natural Resources Conservation Service (NRCS), U.S. Department of Agriculture, Washington D.C. Retrieved from https://www.nrcs.usda.gov/wps/portal/nrcs/detail/soils/survey/class/taxonomy/?cid=nrcs142p 2_053580
- NRCS. (2014). Soil Electrical Conductivity: Soil Health Guides for Educators. Natural Resource Conservation Service (NRCS), United States Department of Agriculture (USDA). NRCS. Retrieved 08 08, 2022, from https://www.nrcs.usda.gov/Internet/FSE_DOCUMENTS/nrcs142p2_052803.pdf

- PRC. (2020). Public Resources Code (PRC) Section 21083; California Code of Regulations (CCR) Title 14 Division 6, Chapter 3, Sections 15000-15387. In C. R. (CRA), *California Environmental Quality Act (CEQA) Statute and Guidelines.* Sacramento, CA: California Natural Resources Agency.
- RCA. (2019, 05 01). Document Library. Retrieved from Regional Conservation Authority Western Riverside County; Consistency Analysis Report Template: https://www.wrc-rca.org/documentlibrary/
- RCA. (2021). Western Riverside County Multiple Species Habitat Conservation Plan Annual Report for the Period January 1, 2020 through December 31, 2020. Resource Conservation Authority (RCA) Western Riverside County.
- RCA. (2022). RCA MSHCP Information Map Viewer. Retrieved from Regional Conservation Authority Western Riverside County: http://wrcrca.maps.arcgis.com/apps/webappviewer/index.html?id=a73e69d2a64d41c29ebd3ac d67467abd
- RCFC. (2006). Romoland Master Drainage Plan Zone 4. Perris: Riverside County Flood Control and Water Conservation District. Retrieved 8 8, 2022, from https://content.rcflood.org/downloads/Master%20Drainage%20Plans/MDP_Reports/Zone%204 /Romoland%20MDP.pdf
- RCFC. (2021). About the District / District History / Pre-District Years. Retrieved from Riverside County Flood Control and Water Conservation District: https://rcflood.org/About-the-District/District-History
- RCFC. (2022a). *Riverside County Flood Control Master Drainage Plan*. Retrieved 09 01, 2021, from Riverside Flood Control and Water Conservation District (RCFC): https://content.rcflood.org/MDPADP/
- RCFC. (2022b). *Floodplain Management*. Retrieved from Riverside County Flood Control and Water Conservation District: https://rcflood.org/Floodplain-Management
- RCHCA. (1996). Implementation Agreement Riverside County Long Term Habitat Conservation Plan. Riverside County Habitat Conservation Agency. Retrieved from https://rchca.us/DocumentCenter/View/86/Implementation-Agreement-PDF
- RCHCA. (2022, 02 17). *The Stephens' Kangaroo Rat*. Retrieved from Riverside County Habitat Conservation Agency (RCHCA): https://rchca.us/183/Stephens-Kangaroo-Rat
- RCTLMA. (2003a). Western Riverside County Multiple Species Habitat Conservation Plan (MSHCP). Final MSHCP - Volume 1 Approved June 17, 2003. Retrieved from Riverside County Transportation and Land Management Agency: https://rctlma.org/Portals/0/mshcp/volume1/index.html
- RCTLMA. (2003b). Western Riverside County Multiple Species Habitat Conservation Plan (MSHCP). Final MSHCP - Volume 2. Approved June 17, 2003. From Riverside County Transportation and Land Management Agency: http://www.rctlma.org/Portals/0/mshcp/volume2/index.html
- River Focus. (2022). Technical Memorandum Re: Use of CLOMR-F/LOMR-F vs. CLOMR/LOMR Mapes/TRumble Warehouse, City of Perris (CUP 22-05023).
- Roberts et al, F. J. (2004). *The Vascular Plants of Western Riverside county, California An annotated Checklist*. (S. D., Ed.) San Luis Rey, California: F.M. Roberts Publications.

- RTLMA-EPD. (2006a). *Burrowing Owl Survey Instructions for the Western Riverside Multiple Species Habitat Conservation Program.* Riverside, CA: Riverside Transportation & Land Management Agency - Environmental Programs Department.
- RTLMA-EPD. (2006b, August 17). *MSHCP 30-day Pre-Construction Burrowing Owl Survey Report Format*. Retrieved from Riverside Transportation Land Management Agency - Environmental Programs Department: http://rctlma.org/epd/Consultant-Resources
- Sawyer, K.-W. E. (2009). A Manual of California Vegetation 2nd Edition (2nd ed.). Sacramento, CA: California Native Plant Society Press.
- SCS. (1994). Changes in hydric soils of the United States. Soil Conservation Service (SCS) now Natural Resource Conservation Service (NRCS), U.S. Department of Agriculture. Federal Register 59(133): 35680-35681. Retrieved from https://www.federalregister.gov/documents/1994/07/13/94-16835/changes-in-hydric-soils-of-the-united-states
- SWRCB. (2012). *California Wetland And Riparian Area Protection Policy Technical Memorandum No. 2: Wetland Definition.* Richmond, CA: San Francisco Estuary Institute and Aquatic Science Center.
- SWRCB. (2021). Wetland Riparian Area Protection Policy. Retrieved from California Water Boards, State Water Resources Control Board (SWRCB): https://www.waterboards.ca.gov/water_issues/programs/cwa401/wrapp.html#:~:text=Executiv e%20Order%20W%2D59%2D93,of%20wetland%20acreage%20in%20California.
- U.S.C. (1973). U.S. Code Chapter 35 Endangered Species. Retrieved from Cornell Law School Legal Information Institute: https://www.law.cornell.edu/uscode/text/16/chapter-35
- Unitt, P. (2007). San Diego County Bird Atlas. San Diego: San Diego Natural History Museum.
- USACE. (1987). *Corps of Engineers Wetlands Delineation Manual Technical Report Y-87-1*. Vicksburg, MS: Environmental Laboratory USACE Waterways Experiment Station .
- USACE. (2008). Regional Supplement to the Corps of Engineers Wetland Delineation Manual: Arid West Region (Version 2.0). Retrieved from US Army Corps of Engineers Headquarters: https://www.usace.army.mil/Missions/Civil-Works/Regulatory-Program-and-Permits/reg_supp/
- USACE. (2016). *Arid West 2016 Regional Wetland Plant List.* U.S. Army Corps of Engineers. Retrieved from http://wetland-plants.usace.army.mil/nwpl_static/v33/home/home.html#
- USACE. (2020). *The Navigable Waters Protection Rule: Definition of "Waters of the United States".* U. S. Army, Corps of Engineers, Department of Defense; and Environmental Protection Agency (EPA) Final Rule April 21, 2020. Federal Register 22250. Retrieved from https://www.govinfo.gov/content/pkg/FR-2020-04-21/pdf/2020-02500.pdf
- USACE and EPA. (2019). Section 404 of the Clean Water Act; Definition of Waters of the U.S.). Retrieved from Environmental Protection Agency: https://www.epa.gov/cwa-404/definition-watersunited-states-under-clean-water-act
- USFWS. (1918, July 13). *Migratory Bird Treaty Act of 1918 (16 U.S. C. 703-712; Ch. 128; July 13, 1918; 40 Stat. 755) as ammended*. Retrieved from Digest of Federal Resource Laws of Interest to the U.S. Fish and Wildlfie Service: https://www.fws.gov/laws/lawsdigest/MIGTREA.HTML
- USFWS. (2013). Endangered and Threatened Wildlife and Plants: Revised Designation of Revised Critical Habitat for Allium munzii (Munz's onion) and Atriplex coronata var. notatior (San Jacinto Valley crownscale) Final Rule. U.S. Fish and Wildlife Service, Department of the Interior. U.S. Federal

Register 78 FR 22625-22658. Retrieved from https://www.govinfo.gov/content/pkg/FR-2013-04-16/pdf/2013-08364.pdf#page=1

- USFWS. (2017). *Survey Guidelines for Listed Large Branchiopods.* Sacramento, CA: United States Department of the Interior Fish and Wildlife Service.
- USGS. (2022, 06 09). USGS National Hydrography Dataset Best Resolution (NHD) for Hydrological Unit (HU) 8 - 18070202 (published 20220609). U.S. Geological Survey, U.S. Department of the Interior. Reston VA: USGS National Geospatial Program. Retrieved from The National Map Server: https://www.usgs.gov/the-national-map-data-delivery
- Water and Power Associates. (2020). *Construction of the Colorado River Aquaduct.* Retrieved from Water and Power Associates: https://waterandpower.org/museum/Colorado%20River%20Aqueduct.html


Appendix A Photos

Perris Industrial Project Biological Resource Assessment & MSHCP Consistency Analysis



right. Emerging from cracks in areas that have already dried.

Perris Industrial Project Biological Resource Assessment & MSHCP Consistency Analysis



Perris Industrial Project Biological Resource Assessment & MSHCP Consistency Analysis



Fig 13. 3/16/2022 Pocket gopher burrows along north boundary of catchment basin fence. The soil is too shallow and/or too hard throughout most of the site for ground squirrels. The base of the catchment on the north side creates a very low berm with slightly deeper soil suitable for pocket gopher. There were some ground squirrel burrows in the ditch parallel to Mapes Road.





Fig 14. 3/16/2022 BUOW will use artificial cavaties as dens like this tire at the end of Mapes Road near the location of photos 10 - 12.



Fig 10. 3/16/2022 (left and right) Looking northeast toward Big League Dreams from vacant field at southeast corner of the intersection of Trumble Rd. and Mapes Rd. There several active California ground squirrel colonies here. The soil supports grass but is kept mowed.



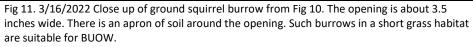


Fig 15. 3/16/2022 You can see the water in the EMWD flood channel through the brush here.



Fig 12. 3/16/2022 (Left) Discarded pile of lumber at the west end of the project site provides potential artificial den habitat for BUOW. (Right) This culvert one of several along I-215 on the west side of the project site. This one is in the vacant lot behind Sun State Rentals.



Fig 13. 11/28/2021 Soil from pool 1 on shovel blade after the first rain of the season. Note the thin dark surface coating which is a "biotic crust" of algea and silt that forms as a result of inundation. The 0-4 inch horizon has "distinct" oxidized mottles easily meeting the 5% or more requirement of "distinct or prominent redox concentrations, at least 2 inches thick, within the top 6 inches of soil"





Fig 14. 08/11/2022 Pool 2 Soil profile with whitish top of silica-indurated layer of exposed and cleaned. The top 4 inches of the profile has a consistent matrix color without "redox" mottles. This soil failed the hydric soil test because it is not saturated long enough to develop the redox mottles. The water impermeable layer did not effervese in acid. The soil is not alkaline.

soils that are also alkaline.



Fig 16. 11/28/2021 (left) Pool 1 full pedon profile, 0-4, 4-12, 12-23 boundary of impermeable layer, duripan. (right) Pool one first spade of soil shows surface black/greenish, biotic crust. This profile failed the hydric vegetation prominence test.



Fig 17. 08/11/2022 (Left) Pool 2. The soil was very hard and dry and had to be wetted to dig. Infiltration was very slow. By continuing to add water, I was able to dig a hole four inches deep to the boundary of the water impermeable layer. (Right) Scooping out the mud and breaking through the duripan to 6 inches it is evident that water perches at 4 inches.



Fig 15 . The Atriplex genus on site is a perennial bush, Australian saltbush. The endangered species of Atriplex are all annuals, somewhat diminuative but do occur in disturbed or disced

Fig 18. 11/28/2021 Looking east from the end of Exceed Road. Water sheets from the road onto the site instead of entering the storm drain at the end of the road.



19. 11/28/2021 Looking northeast from 100 feet east of the end of Exceed Road. Pool 1 can be seen in the green area. The bush to the right of the pool is a red willow growing in the ditch behind the storm drain.

20. 11/28/2021 Looking northeast past pool1 across barren field toward Big League Dreams in
the distance.21. 11/28/2021 Looking
that leads from the store



22. 11/28/2021 Looking southwest past the end of Exceed Road



23. 11/28/2021 Looking east from end of Exceed Road along the length of the south boundary
of the project site.2423. 11/28/2021 Looking east from end of Exceed Road along the length of the south boundary
E2423. 11/28/2021 Looking east from end of Exceed Road along the length of the south boundary
E2423. 11/28/2021 Looking east from end of Exceed Road along the length of the south boundary
E2424. 2021 Looking east from end of Exceed Road along the length of the south boundary
E2425. 2021 Looking east from end of Exceed Road along the length of the south boundary
E2425. 2021 Looking east from end of Exceed Road along the length of the south boundary
E2425. 2021 Looking east from end of Exceed Road along the length of the south boundary
E2426. 2021 Looking east from end of Exceed Road along the length of the south boundary
E2427. 2021 Looking east from end of Exceed Road along the length of the south boundary
E2427. 2021 Looking east from end of Exceed Road along the length of the south boundary
E2427. 2021 Looking east from end of Exceed Road along the length of the south boundary
E2427. 2021 Looking east from end of Exceed Road along the length of the south boundary
E2427. 2021 Looking east from end of Exceed Road along the length of the south boundary
E2427. 2021 Looking east from end of Exceed Road along the length of the south boundary
E2427. 2021 Looking east from end of Exceed Road along the length of the south boundary
E2427. 2021 Looking east from end east from end east from end east from end east from



Appendix B Soils



Report—Taxonomic Classification of the Soils

Taxonomic Classification of the Soils–Western Riverside Area, California		
Soil name	Family or higher taxonomic classification	
Domino	Fine-loamy, mixed, thermic Xerollic Paleorthids	
Exeter	Fine-loamy, mixed, thermic Typic Durixeralfs	
Greenfield	Coarse-loamy, mixed, thermic Typic Haploxeralfs	
Madera	Fine, montmorillonitic, thermic Abruptic Durixeralfs	
Pachappa	Coarse-loamy, mixed, thermic Mollic Haploxeralfs	
Ramona	Fine-loamy, mixed, superactive, thermic Typic Haploxeralfs	
Willows	Fine, montmorillonitic, thermic Typic Pelloxererts	

[An asterisk by the soil name indicates a taxadjunct to the series]

Data Source Information

Soil Survey Area: Western Riverside Area, California Survey Area Data: Version 14, Sep 13, 2021

References:

Soil Survey Staff. 1999. Soil taxonomy: A basic system of soil classification for making and interpreting soil surveys. 2nd edition. Natural Resources Conservation Service. U.S. Department of Agriculture Handbook 436. Soil Survey Staff. 2006. Keys to soil taxonomy. 10th edition. U.S. Department of Agriculture, Natural Resources Conservation Service. (The soils in a given survey area may have been classified according to earlier editions of this publication.)

MaA-Madera fine sandy loam, 0 to 2 percent slopes

Map Unit Setting

National map unit symbol: hcwt Elevation: 20 to 250 feet Mean annual precipitation: 14 inches Mean annual air temperature: 61 degrees F Frost-free period: 250 days Farmland classification: Farmland of statewide importance

Map Unit Composition

Madera and similar soils: 85 percent Minor components: 15 percent Estimates are based on observations, descriptions, and transects of the mapunit.

Description of Madera

Setting

Landform: Alluvial fans Landform position (three-dimensional): Tread Down-slope shape: Linear Across-slope shape: Linear Parent material: Alluvium derived from granite

Typical profile

H1 - 0 to 19 inches: fine sandy loam H2 - 19 to 26 inches: clay H3 - 26 to 37 inches: indurated

H4 - 37 to 62 inches: stratified coarse sandy loam to clay loam

Properties and qualities

Slope: 0 to 2 percent Depth to restrictive feature: More than 80 inches; 20 to 40 inches to duripan Drainage class: Moderately well drained Runoff class: Very high Capacity of the most limiting layer to transmit water (Ksat): Very low (0.00 to 0.00 in/hr) Depth to water table: More than 80 inches

Frequency of flooding: None

Frequency of ponding: None

Calcium carbonate, maximum content: 5 percent

Maximum salinity: Nonsaline to very slightly saline (0.0 to 2.0 mmhos/cm)

Available water supply, 0 to 60 inches: Very low (about 2.1 inches)

Interpretive groups

Land capability classification (irrigated): 3s Land capability classification (nonirrigated): 4e Hydrologic Soil Group: D Ecological site: R019XD061CA - CLAYPAN (1975) Hydric soil rating: No

Minor Components

Chino

Percent of map unit: 3 percent Hydric soil rating: No

Monserate

Percent of map unit: 3 percent Hydric soil rating: No

Perris Industrial Project Biological Resource Assessment & MSHCP Consistency Analysis

Willows

Percent of map unit: 3 percent Hydric soil rating: No

Exeter

Percent of map unit: 3 percent Hydric soil rating: No

Unnamed, ponded Percent of map unit: 3 percent Landform: Depressions Hydric soil rating: Yes

Appendix C Soil Field Notes

Project/sec: P or ris Industrial Prior only County & ris, Riverside (Septement Date 10/32 Applicant/Swner Blue Marquise Stato CA Sampling Perm J Investigator(s) Debbie Kinstinger Section, Iownship, Range APD 329-046 Landorm (nilsidoo terrace, etc.) Micro-depression/peak rolef (conceve, convex, none) Plat Super (%) If Subregin (RN, C It is 33, 156/55 Long -117, 1966 55 Solid (RN, Q It is 33, 156/55 Long -117, 1966 55 DatumMAD Solid (RN, Q It is a 33, 156/55 Long -117, 1966 55 DatumMAD Are climate / hydrologic constions on the site typical for this time of war? Yes X No (If ne, exclaim in Remarks) Are vegetation Solid or Hydrology agnificantly disturbed? Are Normal Creating and any answers in Romarks) SUMMARY OF FINDINGS - Attach site map showing sampling point locations, transects, important features, e hydrophyle Vegetation Present? Yes X No Hydrophyle Vegetation Present? Yes X No within a Wetland? Yes C No X Vegetation Statch site map showing sampling point locations, transects, important features, e No X No X Hydrophyle Vegetation Present? Yes X No Ves X No X No X No X
Applicant/Owner ISIUE Marguise State C.4 Stateging Peers Investigator(s) Delbhie KinSinger Soction, Township, Range APN 329-030-0446 Landtorm (hillstope terrace, otc.): Micro-depression/pacil rollef (concave, convex none) #1a+ Stope (%) 1 Submedian (IRP) C Lat 33, 756/55 Long -117, 1966/65 Soil Map Unit Name Macdera NW crossification UB 3 #36.C Are climate/ hydrologic conditions on the sco typical for this time of year? Yes X No
Investigator(s) Debbie Kinkinger Soction, Township, Range: APN 329-020-046 Landform (hillstope, torrace, etc.): Micro-Olepressic/Apoal rolled (concave, convex, none) Flat Stope (%) Subregion (IRP); C Lat 33, 756/55 Leng -117, 1966/65 Datum MADS Soil Map Unit Name Maddera Not constitution; UB 3, #BC Are climated / hydrologic concisions on the site typical for this time of year? Yes No
Landtorm (hillslope torrace, etc.): Micro - die pressio/Addai rolled (concave, convex, none): #1a+
Subregion (LRR). C Lat 33.756/55 Long -117.1966.65 Datum NADS Soil Map Unit Name Machera NV classification: UB 3 #BC Are Ubigotation: Soil or Hydrology significantly disturbed? No
Solit Name Maddera NW classification UB 3 #BC Are climate / hydrologie conditions on the site typical for this time of year? Yes No (If no. exclain in Remarks.) Are Vegetation Soli or Hydrology significantly disturbed? Are Normal Circumstances' present? Yes No Are Vegetation Soli or Hydrology naturally problemate? (If no. exclain in Remarks.) SUMMARY OF FINDINGS - Attach site map showing sampling point locations, transects, important features, e Hydrophylic Vegetation Present? Yes No Hydrophylic Vegetation Present? Yes No Remarks This Sample to cation receives Yunoff from the Remarks This Sample to cation ste samplea No X Remarks The Stratum (Plot suce 0.494 Ac Assolute Dominance Test worksheet: Iree Stratum (Plot suce 0.494 Ac Assolute Dominant Indicator Number of Dominant Species 1 2 N/A Species? Strata 3 3 3 2 N/A 1 Cation
Are climatic / hydrologic conditions on the site typical for this time of year? Yes
Are Vegetation Soil or Hydrology significantly disturbed? Are Normal Circumstances' present? Yes No Are Vegetation Soil or Hydrology naturally problematic? (If needed, explain any answers in Remarks) SUMMARY OF FINDINGS - Attach site map showing sampling point locations, transects, important features, e Hydrophylic Vegetation Present? Yes No Hydrophylic Vegetation Present? Yes No Wetland Hydrology Present? Yes No Remarks This Sample to cation receives runoff from the street additional to cation skep utel be sampled to see if they well all 3 criteria VEGETATION - Use scientific names of plants. Iree Stratum (Plot size: 0.499 Ac Apsolute Dominant Indicator Species? Status N/A Total Number of Dominant Species 1 MA Species? Status 2 M/A Species? Status 3 Accover Species? Status Minor of Dominant Species 4 Species Across All Strata 3 2 M/A Species? Status 3 Accover Operation Multiply by 4 Species? Status 2 M/A Species?
Are vegetationSoilor Hydrologynaturally problemate? (If needed, explain any answers in Remarks.) SUMMARY OF FINDINGS - Attach site map showing sampling point locations, transects, important features, e Hydric Soil Present? YesNo
SUMMARY OF FINDINGS - Attach site map showing sampling point locations, transects, important features, e Hydrophylic Vegetation Present? Yes No Hydrophylic Vegetation Present? Yes No Wettand Hydrology Present? Yes No Remarks - Thris Sample location receives runoff from the street additional location skeould be sampled to see in they melt all 3 criteria Dominance Test worksheet: No Xo Modition and todation skeould be sampled to see in they melt all 3 criteria VEGETATION - Use scientific names of plants. Dominant Indicator Species 2 Status Ince Stratum (Plot size 0.499 Ac Absolute Dominant Indicator Species Across All Strata 3
Hydrophylic Vegetation Present? Yes No Is the Sampled Area within a Wetland? Yes No Hydro Soll Present? Yes No within a Wetland? Yes No X Remarks This sample to cation receives runoff from the street additional location skould be sampled to see if they melt all 3 criteria VEGETATION - Use scientific names of plants. Incostratum (Plot size 0.49 Ac Absolute Dominant Indicator % Cover Species? Status Dominance Test worksheet: Number of Dominant NA No Ital Are OB: I ACW. of IAC Ital Are OB: I ACW. of IAC 2 NIA Ital Are OB: I ACW. of IAC 3 Intervention (Plot size 0.49 Ac Ital Are OB: I ACW. of IAC Ital
Hydric Soil Present? Yes X No within a Wetland? Yes No X Wetland Hydrology Present? Yes X No within a Wetland? Yes No X Remarks - This sample location receives runoff from the street additional location skeould be sampled to see if they melt all scriteria See if they melt all scriteria Dominance Test worksheet: Iree Stratum (Plot size 0.49 Ac Absolute Dominant Indicator % Cover Species? Status Dominance Test worksheet: 1
Wetland Hydrology Present? Yes X No No No Remarks - This sample location receives runoff from the Street additional location skeould be sampled to see if they melt all 3 criteria VEGETATION - Use scientific names of plants. Iree Stratum (Plot size 0:49 Ac Absolute Dominant Indicator % Cover Species? Status Dominance Test worksheet: Number of Dominant Species Inter Stratum (Plot size: 0:49 Ac 2 N/A Istal Number of Dominant Species Inter Are OBL + ACW, or FAC (A) 3
Remarks - This sample location receives runoff from the street additional location skepulat be sampled to see if they melt all 3 criteria VEGETATION - Use scientific names of plants. Incestratum (Plot size 0.49Ac 1 Absolute Dominant indicator % Cover Species? Status 1 Number of Dominant Sobres 1 Interview of Dominant Sobres 2 NLA 3
VEGETATION – Use scientific names of plants. Iree Stratum (Piot size O.49Ac Absolute % Cover Dominant Indicator % Cover Dominance Test worksheet: 1
VEGETATION – Use scientific names of plants. Iree Stratum (Piot size O.49Ac Absolute % Cover Dominant Indicator % Cover Dominance Test worksheet: 1
VEGETATION – Use scientific names of plants. Irec Stratum (Plot size 0.49Ac Absolute % Cover Species? Status Dominance Test worksheet: 1.
Iree Stratum (Plot size 0.49Ae Absolute % Cover Dominant Indicator Species? Dominance Test worksheet: 1
Irec Stratum (Plot size 0.49/Ac % Cover Species? Status Number of Dominant Species 1 2 N/A N/A Intervention
1. Inter Are OBL FACW. or FAC (A) 2. N/A Inter Are OBL FACW. or FAC (A) 3.
2. N/A 3. Iotal Number of Dominant 4. Species Across All Strata. 4. Percent of Dominant Species 5. Total Cover 1. N/A 2. N/A 3. Percent of Dominant Species 1. Prevalence Index worksheet: 2. N/A 3. OBL Species 4. Species 5. N/A 4. Species 5. N/A 6. N/A 7. N/A 8. N/A 9. N/A 1. N/A 2. N/A 3. N/A 3. N/A 4. Species 5. N/A 6. N/A 7. N/A 8. N/A 9. N/A 9. N/A 9. N/A 9. N/A 9. N/A 9. N/A </td
3
4. Percent of Dominant Species 33% Sapling/Shrub Stratum (Plot size: 0, 49Ac) = Total Cover Prevalence Index worksheet: 1. N/A Intal % Cover of Multiply by: 3. OBL. species 0 x1 = 0 4. Sectors Sectors 0 5. = Total Cover Prevalence Index worksheet: Nultiply by: 0BL species 0 x1 = 0 FACW species 0 x2 = 0 PAC species 20 x3 = 60 FACU species 20 x4 = 80 UPL species 53 x5 = 365 1. Horoleum murinum 20% Y FAC 2. 0 Acosi phon piluiferium 30% Y FACU
Sapling/Shrub Stratum (Plot size 0, 49Ac) = Total Cover That Are OBL FACW or FAC Stratum (Plot size 0, 49Ac) 1 2 N/A Prevalence Index worksheet: 2 N/A OBL species 0 x1 = 0 3 Sapling/Shrub Stratum (Plot size 0, 49Ac) For cleum murinum 20% Y FAC Prevalence Index worksheet: 4 Sapling/Shrub Stratum (Plot size 0, 49Ac) For cleum murinum 20% Y FAC Sapling/Shrub Stratum (Plot size 0, 49Ac) 1 Horoleum murinum 20% Y FAC Column Totals 93 (A) 405 (IIII)
1 N/R Prevalence Index worksheet: 2 N/R Intel % Cover of Multiply by: 3 OBL species $O = 10^{-10}$ $O = 10^{-10}$ 4 $O = 10^{-10}$ $O = 10^{-10}$ $O = 10^{-10}$ 5 $O = 10^{-10}$ $O = 10^{-10}$ $O = 10^{-10}$ Hero Stratum (Plot size: $O, 49^{-10}$ $O = 10^{-10}$ $O = 10^{-10}$ 1 Horoleum murinum 20% V FAC $O = 20^{-10}$ 2 $O = 10^{-10}$ $O = 10^{-10}$ $O = 10^{-10}$ 2 $O = 10^{-10}$ $O = 20^{-10}$ $O = 20^{-10}$ 1 $O = 10^{-10}$ $O = 10^{-10}$ $O = 10^{-10}$ 2 $O = 10^{-10}$ $O = 10^{-10}$ $O = 10^{-10}$ 2 $O = 10^{-10}$ $O = 10^{-10}$ $O = 10^{-10}$ 2 $O = 10^{-10}$ $O = 10^{-10}$ $O = 10^{-10}$ 2 $O = 10^{-10}$ $O = 10^{-10}$ $O = 10^{-10}$ 2 $O = 10^{-10}$ $O = 10^{-10}$ $O = 10^{-10}$ 3 $O = 10^{-10}$ $O = 10^{-10}$ $O = 10^{-10}$
2 NA Iotal % Cover of Multiply by: 3
3. OBL species X1 = 0 4. FACW species X2 = 0 5. FACW species 20 X3 = 60. 5. FAC species 20 X3 = 60. Hero Stratum (Plot size. 0, 49 As = Total Cover FACU species 20 X4 = 80. 1. Horoleum murinum 20% Y FAC Column Totals 9.3 (A) 40.5 (A) 2. Oncosiphon piluliferum 20% Y FACU FACU 1
4. 5. FACW species 0 x2 = 0 5 FACW species 20 x3 = 60. FACW species 20 x3 = 60. FACW species 20 x4 = 80. FACW species 20 x4 = 80. FACU species 53 x6 = 265. 1. HOROLOUM MURINUM 20% Y FAC Column Totals 93. 2. ONCOSI phon piluliferum 20% Y FACU FACU 1
5 = Total Cover FAC species 20 x3 = 60. Here Stratum (Plot size, 0, 49 Ac = Total Cover FACU species 20 x4 = 80. 1. Here Stratum murinum 20% V FAC Stratum Totals 53 x5 = 265. 2. Oncosi phon piluliferum 20% V FACU FACU FACU
Hero Stratum (Plot size, O, 49 Ac 1. Horoleum murinum 20% V FAC 2. Oncosiphon piluliferum 20% V FAC 2. Oncosiphon piluliferum 20% V FAC
1 Horoleum murinum 20% Y FAC Column Totais 93 (A) 405 (2 Oncosiphon piluliferum 20% Y FACU
2 Oncosiphon piluliferum 20% Y FACU
3. Festucia perennae 15% Y U Prevalence index = 8/A = 7,36 761 Burrelover Medica appalymorphis % XN U Hydrophytic Vegetation Indicators:
5. Srodium cicutatium 3% Y 4 A Dominance Test is >50%
6. Lactuca zerriola 1% U U N Prevalence Index is <30
7. Raphanus sativas 1% N U N Morphological Adaptations' (Provide supporting
8 Aromus madratensis rubers 10% XN U
Convolutions (WVersis 570 Totalcover U A Housingto Hyperson Convolution (Laplace)
Wood Was size 1990 Size 19
be present, unless disturbed or problematic
= iotal Cover Hydrophytic
% Bare Ground in Herb Stratum 72/0 % Cover of Biotic Crust 0% Vegetation Present? Yes No N
Remarks
Vegetation was conducted on April-14/2022 not the dat
soils ample which was done less than the 1st ram +1
saturated the profile to the water limiting leger @ 204
There was not enough grow that at that time to do t
usine operto to dom/prev test.

4

.

SOIL 10/28/21 Sampling Point Profile Description: (Describe to the depth needed to document the indicator or confirm the absence of indicators.) Depth **Redox** Features Matrix Color (moist) (inches) Loc2 Color (mois Type' Texture rsbk 0-4.0 7.5YR32 med fine root 10-15 Sbk 4-12,5 10 YR 3/3 TO SYR 4/4 d 20% 10VR SCI assive 125-21 104R4/5 100 no mattles SC no roots 21-23 10VR 4/3 100 11 ic indurated or Parent Material below 23" Type. C-Concentration, D=Depletion, RM-Reduced Matrix, CS=Covered or Coated Sand Grains. ²Location PL=Pore Lining, M=Matrix Hydric Soil Indicators: (Applicable to all LRRs, unless otherwise noted.) Indicators for Problematic Hydric Soils³: N Histosoi (A1) Sandy Redox (S5) 1 cm Muck (A9) (LRR C) N Histic Epipedon (A2) Stripped Matrix (S6) 2 cm Muck (A10) (LRR B) N_ Black Histic (A3) Loamy Mucky Mineral (F1) Reduced Vertic (F18) N Hydrogen Sulfide (A4) Loamy Gleyed Matrix (F2) Red Parent Material (TF2) N Stratified Layers (A5) (LRR C) Other (Explain in Remarks) Depleted Matrix (F3) 1 cm Muck (A9) (LRR D) Redox Dark Surface (F6) A1 N Depleted Below Dark Surface (A11) Depleted Dark Surface (F7) N Thick Dark Surface (A12) Redox Depressions (F8) Indicators of hydrophytic vegetation and N Sandy Mucky Mineral (S1) Vernal Pools (F9) wetland hydrology must be present, N Sandy Gleyed Matrix (S4) unless disturbed or problematic Restrictive Layer (if present): Type indurated Cor PM?) very very hard Depth (inches). 23" Hydric Soil Present? A9 Remarks A1 neval muck on sife. is <2mm=N F\$25%"d"or"p" mottles 22" thick must begin above 6" may extend below 6" 4-12.5=20% d mottles as long as there are 2" dhickness above 6" See photo HYDROLOGY Wetland Hydrology Indicators: Primary Indicators (minimum of one required; cneck all that apply) Secondary indicators (2 or more required) Surface Water (A1) N Salt Crust (B11) Water Marks (B1) (Riverine) N High Water Table (A2) Biotic Crust (B12) Sediment Deposits (B2) (Riverine) NIA N # Saturation (A3) Aquatic Invertebrates (B13) Drift Deposits (B3) (Riverine) Water Marks (B1) (Nonriverine) Hydrogen Sulfide Odor (C1) Drainage Patterns (B10) Oxidized Rhizospheres along Living Roots (C3) Sediment Deposits (I32) (Nonriverine) Dry-Season Water Table (C2) N Datt Deposits (B3) (Nonriverine) Presence of Reduced Iron (C4) N Crayfish Burrows (C8) Surface Soil Cracks (36) Recent Iron Reduction in Tilled Soils (C6) -Saturation Visible on Aenal Imagery (C9) Inundation Visible on Aerial Imagery (B7) Thin Muck Surface (C7) Shallow Aquitard (D3) Water Stained Leaves (89) Other (Explain in Remarks) FAC-Neutral Test (D5) Field Observations: Surface Water Present? Depth (inches) No * Water Table Present? No X _ Depth (inches): Yes Saturation Present? Yes X No Depth (inches): 2 Wetland Hydrology Present? Yes Y (includes capillary frince) Describe Recorded Data (stream gauge, monitoring well, aerial photos, previous inspections), if available US Army Corps of Engineers Arid West - Version 2.0

11:29 AM 93° 0% clouds clear 2-	5 mp 4
WETLAND DETERMINATION DATA FORM -	Arid West Region
Project/Site: Perris Industrial Site City/County: Perri	
Applicant/Owner: Blue Marguis Investments	S, NIOUISCOR, Sampling Date: 08/11/20
Applicant/Owner: <u>ADIAL MATCULS LITESTMENTS</u> Investigator(s): <u>Debbie Rinsinger</u> Section, Township, Rar	
Landform (hillslope, terrace, etc.): <u>flat alluviat plain</u> Local relief (concave, c	
Subregion (LRR): C Lat: <u>33,75741</u>	
Soil Map Unit Name: Modera (MaW)	NWI classification: URC 0 n
Are climatic / hydrologic conditions on the site typical for this time of year? Yes No	
	Normal Circumstances* present? Yes K
	eded, explain any answers in Remarks.)
• In the second s	na mana a su comme • come o recentar to • conservar reconceren a nanza o prese transmeter e trata. • c
SUMMARY OF FINDINGS - Attach site map showing sampling point lo	ocations, transects, important features, etc.
Hydrophytic Vegetation Present? Yes _X No Is the Sampled	A
Hydric Soil Present? Yes No within a Wetlan	and a second
Wetland Hydrology Present? Yes X No	
Remarks:	-
VEGETATION – Use scientific names of plants.	The second se
Tree Stratum (Plot size: 55 25) (D Absolute Dominant Indicator % Cover Species? Status	Dominance Test worksheet:
1	Number of Dominant Species That Are OBL, FACW, or FAC:
2	Total Number of Dominant
3	Species Across Ali Strata: (B)
4	Percent of Dominant Species <u>100%</u> (A/B)
Sapling/Shrub Stratum (Plot size: 25'0) = Total Cover	That Are OBL, FACW, or FAC: 10076 (A/B)
1	Prevalence Index worksheet:
2	Total % Cover of:Multiply by:
3	OBL species x 1 = FACW species x 2 =
5	FAC species x 3 =
251 = Total Cover	FACU species x 4 =
Herb Stratum (Plot size: 251) = Total Cover 1. Polygonum arenastrum[P. aviculare] 18.4% YFAC	UPL species x 5 =
2. Speraularia bocconi 9,7% Y FACW	Column Totals: (A) (B)
3. Psilocarphus brevissimus 7.6% N # FACW	Prevalence Index = B/A =
4. Convolulus arvensis 6.5% N. & U	Hydrophytic Vegetation Indicators:
5. Bromus madritensissoprubens <1% N # U	∠ Dominance Test is >50%
) to Trichostema lanse platum <190 N ¥ FACU	Prevalence Index is ≤3.0 ¹ Morphological Adaptations ¹ (Provide supporting
Wolf Ecolium cicutarium b-2 55% ¥	data in Remarks or on a separate sheet)
ρ^{A} 0. <u>Chrissing Control of Control of</u>	Problematic Hydrophytic Vegetation ¹ (Explain)
Woody Vine Stratum (Plot size:)	
1	Indicators of hydric soil and wetland hydrology must be present, unless disturbed or problematic.
2	Hydrophytic
= Total Cover % Base Cround in Morth Stratum $54^{\circ}/6^{\circ}$ % Cover of Biotic Crust $95^{\circ}/6^{\circ}$	Vegetation
	Present? Yes No No
Remarks: Late in the season many species hav notably CRCO, ERCI, LAPL, LAGR even of But I feel confident this seasonal pe	e dried up & blown away rasses are diminished. of met vegetat ion criter
when it was inundated as well.	
US Army Corps of Engineers	Arid West - Version 2.0

SOIL Biotic crust \$ 7,54R 2.5 Sampling Point: **Profile Description:** (Describe to the d or or confirm the absence of indicators.) Depth Redox Features (inches Remarks color (moist) Type Loc SPK Sclas 0-¢4 Ap coated grains hular POOVS fai ISa 11 tion nm ONTOO Q nces 00000 5 AL. (ba seen w/ hand 2 ²Location: PL=Pore Lining, M=Matrix ¹Type: C=Concentration, D=Depletion, RM=Reduced Matrix, CS=Covered or Coated Sand Grains Hydric Soil Indicators: (Applicable to all LRRs, unless otherwise noted.) Indicators for Problematic Hydric Soils³: Histosol (A1) 1 cm Muck (A9) (LRR C) Sandy Redox (S5) N Histic Epipedon (A2) Stripped Matrix (S6) N2 cm Muck (A10) (LRR B) Black Histic (A3) Loamy Mucky Mineral (F1) Reduced Vertic (F18) Hydrogén Sulfide (A4) Loamy Gleyed Matrix (F2) A Red Parent Material (TF2) Stratified Layers (A5) (LRR C) Depleted Matrix (F3) Other (Explain in Remarks) N 1 cm Muck (A9) (LRR D) Redox Dark Surface (F6) N Depleted Below Dark Surface (A11) Depleted Dark Surface (F Thick Dark Surface (A12) Redox Depressions (F8)-³Indicators of hydrophytic vegetation and Sandy Mucky Mineral (S1) Vernal Pools (F9) wetland hydrology must be present, Sandy Gleyed Matrix (S4) Cuppon 6" valere unless disturbed or problematic. Restrictive Layer (if present): IIN Day d Type: Depth (inches): _4 inches Hydric Soil Present? Yes No Remarks: HYDROLOGY Wetland Hydrology Indicators: Primary Indicators (minimum of one required: check all that apply) Secondary Indicators (2 or more required) Surface Water (A1) N Salt Crust (B11) Water Marks (B1) (Riverine) Biotic Crust (B12) By High Water Table (A2) Sediment Deposits (B2) (Riverine) A) Saturation (A3) Aquatic Invertebrates (B13) Drift Deposits (B3) (Riverine) N n Water Marks (B1) (Nonriverine) Hydrogen Sulfide Odor (C1) Drainage Patterns (B10) N Dry-Season Water Table (C2) Sediment Deposits (B2) (Nonriverine) Oxidized Rhizospheres along Living Roots (C3) A Drift Deposits (B3) (Nonriverine) Presence of Reduced Iron (C4) N Cravfish Burrows (C8) Saturation Visible on Aerial Imagery (C9) Surface Soil Cracks (B6) Recent Iron Reduction in Tilled Soils (C6) Inundation Visible on Aerial Imagery (B7) N Thin Muck Surface (C7) Shallow Aquitard (D3) N Water-Stained Leaves (B9) Other (Explain in Remarks) FAC-Neutral Test (D5) Field Observations: Surface Water Present? Depth (inches): Yes 'n spring Depth (inches): proh. 4" Water Table Present? Yes No V Wetland Hydrology Present? Yes Saturation Present? Yes No _ Depth (inches): (includes capillary fringe) Describe Recorded Data (stream gauge, monitoring well, aerial photos, previous inspections), if available: Remarks: 堂 US Army Corps of Engineers Arid West - Version 2.0

SS 2 pt et transect Total cover absolute ~
Polygonum knotsmartwed 0-2 Polygonum knotsmartwed 0-2 Polygonum knotsmartwed 0-2 Polygonum knotsmartwed 0-2 BRMAR #1
Poly 3 11 poly 21 COARI BRMA+1 2 spongt PSBRI PSBR+2"2" 2 spongt PSBRI
2 Poly 3 12 poly 3 Spang 2 PSBR 2 BRMAI 22 PSBR 1 SPerg 2 Spag 1 Spang 1
3 SP 2 13 sperg 2 COAKS PSBR4 poly 5 23 sperg 3 Poly 5 23 sperg 3
4 Poly 3 Coarl 29 pare 5 Poly 4 PSBR4 Itricostema @ 25"
COAR 7 1842 Poly 53/(12×24) 24 288
PSBR1 7 sperg 2 poly 3 17 sperg 1 7,6% BBR 22/(12×44) Total PSBR 3 PSBR 3 44,2°/0
8 poly 3 sporg 1 (SK22 18 COAR2 9,7%) Sporg 28 POAR 184 Sporg 3 SPRO 9.7
9 sporg/ Sporg/ Sporg/ Sporg/ Sporg/ SBR/ SBR/ SBR/ SBR/ SBR/
10 spergl 20 PSBRI poly 2 spergl

•

/

Appendix D Potentially Occurring Species

The CNDDB query used to develop this list of potentially occurring sensitive species within a 2-mile radius that resulted in 20 species: 8 plants, 1 amphibian, 4 reptiles, 2 birds, 4 mammals and 1 insect. It includes spatial data extracted from a 2-mile radius around the project site in the Perris Valley on either side of the I-215 from the north portion of Menifee just beyond the north of SR-74 highway west and slightly south of SR-74 east.

The rationale for excluding the species in the Santa Ana Mountains to the west and San Jacinto to the east in the query radius is that the ecological biome changes to one that is not representative of habitats in the valley due to elevation, temperature and precipitation differences. Although species that occur within the Santa Ana Mountains also occur in the valley, many of the sensitive species that occur are unique to the mountains have little potential to occur in the valley. Sensitive species that do occur in both biomes are likely to be represented in the query within the 2-mile radius of the project site.

A broader radius of species considerations, 9 quads, would have been used if the area was designated for Criteria Area Species surveys by the MSHCP. Although this site is not within a MSHCP Criteria Area cell, we conducted in-season surveys for Criteria Area plant species due to the presence of seasonally ponded depressions on site.

Bats are not well represented within the CNDDB data base although we typically consider the potential for Southern California species to occur. In this case there are no structures or vegetative habitat that would serve as breeding or roosting habitat on site. For this reason, we excluded bats from consideration.

Column 1, labeled "Special Status Species" identifies the potentially occurring species common name and currently accepted species name. Column 2, "Habitat and Distribution", lists appropriate habitat types and/or vegetation types for the indicated species and for plants and animals. Column 3, "Status Designation", gives the sensitivity status designated at the federal level and California level as well as the state ranking and status within the MSHCP. Plants also include a California Native Plant Society (CNPS) status (CNPS, 2022). The code descriptions for status designations and rankings are listed below the table.

The last column, "Potential for Occurrence", ranks the probability of occurrence on-site.

Present:	Observed onsite during surveys or recorded onsite by other qualified biologists.
High:	Observed in similar habitat in region by qualified biologists or often occurs in habitat similar to that onsite and within the known range of the species.
Moderate:	Reported sightings in surrounding region or site and is within the known range of the species and often occurs in habitat similar to that onsite.
Low:	Site is within the known range of the species but habitat onsite is rarely used by the species.
Absent:	A focused study failed to detect the species, no suitable habitat is present
Not Expected:	Habitat for these species does not occur on site or within the 500-foot survey buffer area and/or beyond the known extent of the species range.
Unknown:	Focused surveys have been performed in the region and the species' distribution and habitat are poorly known.

Species	Status	Activity Period	Occurrence Probability			
		Plants		I		
Allium munzii Munz's onion	FE, ST, 1B.1, MSHCP Group 3, NEPS	Mesic clay soils, coastal scrub, chaparral, cismontane woodland, pinyon-juniper, valley & foothill grassland	Blooms Mar – May Elev. 975 – 3510 ft.	Low – No native grasslands, coastal scrub or chaparral. Occurs within 2 mi.		
Atriplex coronata var. notatior San Jacinto Valley crownscale	FE, 1B.1, MSHCP Group 3, 6.1.2-list riparian/riverine, CAS, additional survey needs.	Highly alkaline, saline/alkaline, silty clay soils. Traver-Domino-Willows soil association 80% in Willows soil. Floodplains (seasonal wetlands) dominated by alkali scrub, alkali playas, vernal pools, alkali grasslands.	Annual herb Blooms Apr - Aug Elev. 455 – 1,640 ft.	Low – No alkaline soils, Traver-Domino-Willows soils not detected, seasonal pools are artificial. Distinguished from A. semibaccata, a perennial of the same genus. Occurs within 2 mi along San Jacinto River		
Atriplex serenana var. davidsonii Davidson's saltscale	1B.2, MSHCP, Group 3, CAS, additional survey needs	Alkali floodplains of the San Jacinto River, Mystic Lake and Salt Creek in association with Willows, Domino and Traver soils. Coastal scrub	Annual herb Blooms Apr -Oct Elev. 33-655 ft.	Not Expected – Out of elevation range. No alkali soils or vernal pools, playas or native grasslands on site Local records		
Atriplex parishii 1B.1, MSHCI Parish's brittlescale Group 3, CA additional su needs		Alkali vernal pools, scrub, playa and non-native grassland of vernal plains. In flood plains and Traver, Domino, Willows soil association.	Blooms Jun - Oct Elev. 80 – 6,235 ft.	Low – Alkaline soils, Traver-Domino-Willows soils not detected, seasonal pools are artificial. Distinguished from A. semibaccata, a perennial of the same genus. Occurs within 2 mi along San Jacinto River		
Brodiaea filifolia Thread-leaved brodiaea			Blooms Mar-May Elev. 50 – 3,937 ft.	Low – No native grasslands (valley and foothill grasslands have natives) or woodland, clay soils are shallow		
Calochortus weedii var. intermedius Intermediate mariposa-lily1B.2 MSHCP Group 2Centromadia pungens Smooth tarplant1B.1, MSHCP Group 3, 6.1.2-list riparian/riverine, CAS, additional survey needs		rock outcrops in coastal scrub		Low – No native grasslands, coastal scrub or chaparral.		
		Alkali meadow - playa, alkali scrub; also in disturbed places, grassland, chenopod scrub, meadow, especially San Jacinto River basin.	Blooms Apr-Sep Elev. 0 - 2,100 ft.	Low – No alkaline soils, Traver-Domino-Willows soils not detected, seasonal pools are artificial, no chenopod scrub, occurs along San Jacinto River within 2 mi.		

Species	Status	Habitat and	Activity	Occurrence		
		Distribution	Period	Probability		
Chorizanthe leptotheca Peninsular spineflower	4.2, MSHCP Group 2,	Uncommon plant of sandy or gravelly soils. Coastal scrub, chaparral, lower montane coniferous forest, on alluvial benches at the base of the Santa Ana and Agua Tibia Mountains, granitic soils	Blooms May – Aug Elev. 985 - 6235	Not Expected – No sandy gravelly soil, coastal scrub, chaparral or forest.		
Chorizanthe parryi var. parryi Parry's spineflower	1B.1, MSHCP Group 2, adequately- covered requirement met	Dry slopes and flats; sometimes at interface of two vegetation types such as chaparral and oak woodland; dry, sandy soils. Open sites often on gravelly soils	Blooms Apr-Jun Elev. 33 – 5,594 ft.	Low – No chaparral, oak woodland or sandy soil. Occurs within along San Jacinto River within 2 mi.		
Chorizanthe polygonoides var. longispina Long-spined spineflower	1B.2 MSHCP Group 2	Gabbroic clay in chaparral, coastal scrub, meadows and seeps, valley and foothill grassland, vernal pools. Temecula, Lake Skinner, and foothills of the Agua Tibia.	Blooms Mar – Jun Elev. 98 – 5,020 ft.	Not Expected – No native grassland, coastal scrub, chaparral, vernal pools, no gabbro.		
Chorizanthe procumbens Prostrate spineflower	CBR MSHCP Group 2	Sandy or gravelly soils found mostly in Santa Ana Mtns., Santa Rosa Plateau, and foothills of the Agua Tibia Mtns.	Blooms Apr – Jun Elev. 33 – 4300 ft.	Not Expected – No gabbro, not in mountains or foothills.		
Cryptantha wigginsii Wiggins' cryptantha	1B.2	Often on clay soils. Coastal scrub.	Elev. 66 – 902 ft.	Not Expected – Not in elevation range, No coastal scrub		
Erodium macrophyllum Round-leaved filaree	1B.1, MSHCP Group 3, CAS, additional survey needs,	Endemic to deep clay soils. Restricted to open cismontane woodland, & valley and foothill grassland. Temescal Valley near Lake Mathews, near Lake Skinner and Oak Mtn. near Vail Lake.	Blooms Mar-May Elev. 50 – 3,937 ft.	Low – No native grasslands (valley and foothill grasslands have natives) or woodland, clay soils are shallow. Similar species on site are E. botrys, E. moshatum, E. cicutarium		
Lasthenia glabrata ssp. coulteri1B.1, MSHCP Group 3, CAS, additional survey needsCoulter's goldfieldsadditional survey needsLepidium virginicum var. robinsonii Robinson's pepper- grass4.3		Coastal salt marshes, playas, valley and foothill grassland, vernal pools. Seasonally flooded plains of the San Jacinto River and Alberhill Creek in MSHCP plan area.	Blooms Mar-May Elev. < 4593 ft.	Low – No alkali habitats, no native grasslands. Occurs along San Jacinto River within 2 mi. similar species on site were distinguished from <i>L. g.</i> <i>coulteri.</i>		
		Dry soils, shrubland Chaparral, coastal scrub. Low- growing vegetation, on Rocky slopes, among shrubs, often in fissures of boulders or relatively sterile sites. Perris basin, Santa Ana Mtns. Foothills of the Agua Tibia in MSHCP plan area.	Present Jan-Jul Bloom Jan-Apr (annual herb) Elev. < 2,904 ft.	Not Expected – Identification of similar species is <i>Lepidium</i> <i>nitidum</i> . No coastal scrub, chaparral or rocky slopes or boulders		

	Status	Habitat and	Activity	Occurrence			
		Distribution	Period	Probability			
ssp. apus Little mousetail	1B.1, MSHCP, Group 3, 6.1.2- list riparian- riverine-vernal pool, CAS, additional survey needs	Alkali vernal pools near Hemet.	Blooms Apr – May Elev. 66 – 2,100 ft.	Not Expected – No alkali habitats, no vernal pools.			
Nama stenocarpum Mud nama	2B.2, MSHCP Group 3, 6.1.2- list riparian- riverine-vernal pool, CAS, additional survey needs	Muddy embankments of marshes and swamps, San Jacinto River, Mystic Lake	Blooms Jan – Jul Elev. 15 – 1,640 ft.	Not Expected – No marshes or swamps.			
Spreading navarretia	FT, 1B.1, MSHCP Group 3, 6.1.2-list riparian/riverine, NEPS, additional survey needs	Endemic to deep clay soils. Restricted to open cismontane woodland, & valley and foothill grassland. Temescal Valley near Lake Mathews, near Lake Skinner and Oak Mtn. near Vail Lake.	Blooms Mar-May Elev. 50 – 3,937 ft.	Low – No native grasslands (valley and foothill grasslands have natives) or woodland, clay soils are shallow. Occurs within 2 mi.			
		Crustaceans					
Vernal pool fairy shrimp	FE, MSHCP Group 3, 6.1.2- list riparian- riverine-vernal pool, CAS	Santa Rosa Plateau Ecological Reserve, Skunk Hollow, and Salt Creek in west Hemet and Pechanga Indian Reservation – vicinity. Cool-water vernal pools and one alkali pool, clay soils, Willows, Traver, and Domino soils. Cool-water vernal pool on	Elev. Less than 3,800 ft. Active during seasonal inundation, cysts (eggs) survive throughout the dry period of the year. Elev. 2,050 ft.	Low – No vernal pools, seasonal pools are artificially created and support versatile fairy shrimp, <i>Branchinecta</i> <i>lindahli. B. Lynchi</i> not detected in focused surveys. Not Expected – Out of			
santarosae Santa Rosa Plateau fairy shrimp	MSHCP Group 3, 6.1.2-list riparian- riverine-vernal pool, CAS	southern basalt flow on the Santa Rosa Plateau.	Active during seasonal inundation, cysts (eggs) survive throughout the dry period of the year.	Not Expected – Out of elevation range. No vernal pools, seasonal pools are artificially created and support versatile fairy shrimp, <i>Branchinecta</i> <i>lindahli</i> . L. santarosae not detected.			
woottoni Riverside fairy shrimp	FE, MSHCP Group 3, 6.1.2- list riparian- riverine-vernal pool, CAS	All known sites are within annual grasslands. Deep vernal pools, playas, basalt flows and clay soils (Murrieta stony clay loam, Las Posas, Wyman clay loam and Willows soils. Santa Rosa Plateau Ecological Reserve, and alkali vernal pools i.e., Skunk Hollow, and Salt Creek in west Hemet.	Elev. 98 -1,362 f t. Active during seasonal inundation, cysts (eggs) survive throughout the dry period of the year.	Low – Within known range but not in grassland or alkaline habitats, not on MSHCP-identified soils, above elevation range. seasonal pools are artificially created and support versatile fairy shrimp, <i>Branchinecta</i> <i>lindahli</i> . S. woottoni not detected in focused surveys.			
		Insects					

Species	Status	Habitat and Distribution	Activity Period	Occurrence Probability		
			renou			
Bombus crotchii Crotch bumble bee	CSE	Coastal scrub and grasslands, soft soils, using abandoned burrows of rodents for overwintering, non-migratory.	Mar - Sep	Not Expected – No coastal scrub or native grassland habitat, lack of loose soil for burrows, low abundance of nectaring food plants.		
Euphydryas editha quino Quino checkerspot butterfly	FE, MSHCP Group 3, riparian- riverine-vernal pool	Key component open- canopied habitats which may include chaparral, coastal sage scrub, desert scrubs, grasslands, peninsular juniper woodland and scrub, playas and vernal pools, and Riversidean alluvial fan sage scrub habitats with larval host species Plantago erecta, Collinsia concolor and other members of the Plantaginaceae family.	Diapause ends with fall/winter rain. Larvae feed on host plants until pupal stage Adult flight Feb – May depending on weather and elevation.	Not Expected – Habitat is not an open scrub.		
		Amphibians				
Spea hammondii (Scaphiopus hammondii) Western spadefoot	SSC, MSHCP Group 2	Occurs primarily in grassland habitats, but can be found in valley-foothill hardwood or scrub with vernal pools. Vernal pools are essential for breeding and egg-laying.	Estivates in summer. Active Oct-Apr if rain has fallen. Elev. < 4,472 ft.	Low – Although the extant locations are in ecologically functional vernal pools or along perennial streams. Seasonal pools on site are artificially created. Not detected in fairy shrimp surveys.		
Taricha tarosa SSC, MSHCP Coast range newt Group 3		"Pools and runs" stream courses (i.e., playa and vernal pools, riparian scrub, woodland and forest, and water), and secondary upland habitat, chaparral, coastal sage scrub, grasslands, Riversidean alluvial sage scrub, oak woodlands and forests. Known populations southeast of Lake Elsinore, along Hwy. 74, southwest of Corona. west of I-15, Santa Rosa Plateau.	Peak breeding in Jan-May. Elev. < 6000 ft.	Not Expected – Seasonal pools are artificially created. Known locations are west of I-15.		
		Reptiles				
Actinemys (Clemmys) marmorata Western pond turtle	SSC MSHCP Group 3, riparian- riverine-vernal pool,	Lon-term waters, ponds, marshes, rivers, permanent or intermittent streams and irrigation ditches, usually with aquatic vegetation and upland habitat up to 1.5 Km from water for egg-laying	Active Feb – Nov, nesting May – Jul. Elev. < 5,016 ft.	Not Expected – No permanent or long term water on or near site.		

Species	Status	Habitat and	Activity	Occurrence				
		Distribution	Period	Probability				
Arizona elegans occidentalis Coastal glossy snake	SSC	Western Riverside County in microhabitats of open areas with loose soil for burrowing. Coastal scrub, chaparral, grasslands, rocky washes.	Adults most active in May, Feb – Nov, oviparous Jun – Jul, nocturnal	Not Expected – Soil too hard to burrow, no cover.				
Aspidoscelis (Cnemidophorus hyperythrus) hyperythra beldingi Belding's orange- throated whiptail	SSC, MSHCP Group 1	Coastal sage and chaparral adjacent to flood plains or terraces along streams occurring in western Riverside County, perennial vegetation.	Coastal sage and chaparral adjacent to flood plains or terraces along streams occurring in western Riverside					
Aspidoscelis tigris stejnegeri (Cnemidophorus tigris multiscutatus) Coastal western	MSHCP Group 1	Shrub or grassland associations in open, rocky areas with little vegetation.	Reproduction begins May. All elevations within the plan area.	Low – No shrub grassland associations or rocky areas.				
whiptail Crotalus ruber (C. SSC, MSHCP ruber ruber) Group 2 Red-diamond rattlesnake		Occurs in rocky areas and dense vegetation, needs rodent burrows, cracks in rocks or surface cover objects. Chaparral, woodland, grassland, & desert areas from coastal San Diego county to the eastern slopes of the mountains	Year round, breeding in Apr – May. Elev. < 4000 ft.	Not Expected – No suitable den habitat, rocky outcrops, rodent burrows, or vegetative cover. Low volume prey base.				
Phrynosoma blainvillii (P. coronatum blainvillii) Coast horned lizard	SSC, MSHCP Group 1	Most MSHCP plan area habitats, lowlands along sandy washes and open scrub with patches of loose soil for burial, and abundant supply of ants and other insects.	Breeding and reproduction Mar- Jul, Elev. < 6,890 ft.	Not Expected – No sandy or loose soil although harvester ants are on site.				
Thamnophis SSC hammondii Two-stripped garter snake		Perennial and intermittent streams with rocky beds bordered by willow thickets or dense vegetation, occupies adjacent uplands in winter, Coastal sage or grassland.	Juveniles and adults emerge from hibernation in spring. Elev. < 7,848 ft.	Not Expected – Due to ephemeral nature of offsite flood channel and removal of understory vegetation.				
		Birds						
Accipiter cooperi Cooper's hawk	MSHCP Group 3, achieved status as adequately covered.	Nests in open woodlands, oak woodlands and urban forests.	Breeds Feb – Aug	Present – Occurs in 100% of criteria cells. Common throughout plan area.				
Athene cunicularia SSC, MSHCP burrowing owl Group 3, additional survey needs		Nests in ground squirrel burrows for dens. Open, dry annual or perennial grasslands deserts and scrublands characterized by low-growing vegetation.	Breeds Mar – Aug peak in Apr – May.	Low – Based on 2022 focused surveys. Not detected during focused surveys. No evidence of past or present occupation.				

Species	Status	Habitat and Distribution	Activity Period	Occurrence Probability			
		2.00.020.000					
Artemisiospiza (Amphispiza) belli belli Bell's sage sparrow	WL, MSHCP Group 2	Rocky outcrops on Gabbro based soil. Nests on the ground beneath a shrub in chaparral dominated by fairly dense stands of chamise. Found in coastal sage scrub in south of range.	Breeds Mar – Jun Elev. < 5,600 ft. (San Diego County)	Not Expected – No chaparral or sage scrub. No Gabbro-based rocky outcrops.			
Buteo regalis Ferruginous hawk	WL, MSHCP Group 1	Open grasslands, sagebrush flats, desert scrub, low foothills and pinyon-juniper habitats. Primary diet rabbits, ground squirrels and mice. Population trends may follow rabbits.	Winter migrant Oct – Mar	Moderate – Low population of diurnal mammals as prey base. Other raptors forage on this site. Not detected.			
Elanus leucurus White-tailed kite	FP, MSHCP Group 2	Rolling foothills and valley margins, open grasslands, meadows with scattered oaks and river bottomlands or marshes next to deciduous woodland for breeding.	Resident species. Breeds Feb – Oct peak May – Aug.	Moderate – Other raptors forage on this site. Suitable open grassland. Bodies of open water within CNDDB 2-mi query area. Not detected.			
Eremophila WL, MSHCP alpestris actia Group 2 California horned lark		Short-grass prairie, "bald" hills, mountain meadows, open coastal plains, fallow grain fields, alkali flats. Suitable foraging habitat includes freshly tilled soil and bare ground.	Resident species. Ground nester. Breeds Mar – Jul, peak in May.	Present – High Potential due to open disturbed non-native grasses on site. May follow bulldozer during vegetation clearing to forage for insects.			
Falco columbarius Merlin	WL, MSHCP Group 1	Agriculture, grassland, meadows and marshes, alkali marsh, freshwater marsh, playas.	Uncommon winter migrant. Sep - May	Present (Questionable ID) Low potential due to rarity, suitable open short grass habitat onsite, open water within territorial range. Questionable ID, observed on site briefly.			
Polioptila californica californica Coastal California gnatcatcher	FT SSC, MSHCP Group 2	Lowland and foothill bioregions of western Riverside county in coastal sage scrub. Core Areas between Lake Mathews and Lake Elsinore also Murrieta Hot Spring/Lake Skinner west to I-215.	Resident. Breeds Feb – Aug, peak mid Mar – May.	Not Expected – No coastal sage scrub habitat. Occurs in adjacent Criteria Area cell to west.			
Vireo bellii pusillus Least Bell's vireo	FE SE, MSHCP Group 2 riparian- riverine-vernal pool	Well-developed willow riparian scrub, woodlands, and forest.	Migrant. Breeds Apr - Jul	Not Expected – No dense multi-story willow riparian habitat. No willow riparian scrub along flood channel. Vegetation is routinely removed.			
		Mammals					

Species	Status	Habitat and Distribution	Activity Period	Occurrence Probability				
Canis latrans Coyote	MSHCP Group 1	Scrub and chaparral habitats, All upland and riparian habitat types within the MSHCP plan area.	Mates in late winter, young born Mar-May. Young leave den in fall.	High – This species has a wide home territory and is willing to travel into urbanized habitats in search of prey including domestic animals. Has adapted to forage in urban settings with open areas.				
Chaetodipus californicus femoralis Dulzura pocket mouse	SSC	Found in a variety of habitats including coastal sage scrub, chaparral, and grassland in northern Baja California, San Diego, and extreme southwestern and western Riverside Counties.	Active year-round, torpor during cold periods. Reproduction coincides with peak vegetation production.	Not Expected – No sage scrub or chaparral, no suitable burrowing habitat.				
Chaetodipus fallax fallax Northwestern San Diego pocket mouse	SSC, MSHCP Group 1	Confined to contiguous habitat in Coastal scrub– grassland ecotones, chaparral, grasslands, sagebrush, with rocks and coarse gravel. Within the MSHCP plan area they occur occupy mountain foothills and valley hills.	Active year-round, torpor during cold periods. Reproduction coincides with peak vegetation production. Elev. < 6,000 ft.	Not Expected – No sage scrub or chaparral, no suitable burrowing habitat.				
Dipodomys simulans Dulzura kangaroo rat	MSHCP	Attracted to grass-chaparral edges, open micro-habitats in mesic to xeric shrub communities throughout their range, in Western Riverside they occur in mountain foothills and valley hills.	Breeding any time of year especially after rainfall, Elev. < 2,600 ft.	Not Expected – No sage scrub or chaparral, no suitable burrowing habitat.				
DipodomysFE ST MSHCPstephensiGroup 1,Stephens'SKRHCPkangaroo ratImage: Stephens'		Open grasslands and sparse coastal scrub, chaparral, sandy and sandy loam soils, with gentle slopes. Mostly in foothill and valley scrub habitats in Western Riverside County.	Active year-round with peak breeding in winter and spring. Multiple litters per year depending on rainfall. Elev. 180 – 4,100 ft.	Not Expected – No native grasslands, sage scrub or chaparral, no suitable burrowing habitat.				
Eumops perotis SSC californicus Western mastiff bat		Occurs in many open, semi- arid to arid habitats, including conifer and deciduous woodlands, coastal scrub, grasslands, chaparral, etc.; roosts in crevices in vertical cliff faces, high buildings, and tunnels, and travels widely when foraging.	Year- round; nocturnal	Not Expected. No roosting habitat in study area. No scrub or chaparral foraging habitat.				
Lasiurus xanthinus Western yellow bat	SSC	Found in desert and riparian areas of the southwest U.S. Individuals roost in the dead fronds of palm trees, and have also been documented roosting in cottonwood trees.	Year- round; nocturnal	Not Expected. No roosting habitat in study area. Forages over open water.				

Species	Status	Habitat and Distribution	Activity Period	Occurrence Probability		
Lepus californicus bennettii San Diego black- tailed jackrabbit	SSC, MSHCP Group 1	Open shrub and short grass herbaceous habitats, edges of coastal sage and chaparral scrub with open areas allowing predator escape with fast – or long distance sprints. Occurs throughout the MSHCP plan area.	Active year-round with primary productivity during peak vegetative growth. Elev. Low mountains and valleys.	Present – The habitat is fragmented from larger blocks in Criteria cells and but was observed in earlier surveys at this site.		
Lynx rufus Bobcat	MSHCP Group 2	Rocky and brushy areas near springs or perennial water, foothills, chaparral habitats. Use rock cavities, snags, stumps and dense brush or undisturbed scrub habitat for cover.	Peak breeding season Dec-Jul Peak births Apr- Jun	Low – Site lacks cover and suitable connected habitat.		
Neotoma lepida intermedia San Diego desert woodrat	LC, SSC, MSHCP Group 1	Occurs in desert scrublands and coastal sage scrub habitats. with Opuntia and Yucca, as a source of water. Nests in these plants or in crevices of nearby rock outcroppings.	Active year-round with breeding in fall and winter.	Not Expected – No sage scrub or chaparral, no cactus or rocky outcrops.		
Nyctinomops SSC femorosaccus Pocketed free- tailed bat		Usually associated with significant high cliffs, rock outcrops, or slopes. May roost in tall buildings (including roof tiles) or caves. Southwestern United States to central Mexico.	Year- round; nocturnal	Not Expected – No potential roosting habitat on site.		
Perognathus SSC, MSHCP longimembris Group 3, brevinasus additional Los Angeles pocket survey needs mouse		Open ground, loose sandy soil, alluvial fan sage scrub that is in the pioneer phase of vegetative succession in active alluvial fan habitats, mostly on alluvial slopes of mountain range foothills.	Nocturnal - Torpor during fall and summer. Most active Apr-Aug Elev. < 6,000 ft.	Not Expected – Site lacks the loose sandy soil typical of the species or alluvial fan sage scrub.		

Federal designations: (federal Endangered Species Act, U. S. Fish and Wildlife Service)

- FE: Federally listed, endangered.
- FT: Federally listed, threatened.

State designations: (California Endangered Species Act, California Dept. of Fish and Game)

- SE: State listed, endangered.
- ST: State listed, threatened.
- CSE: Candidate for State list endangered.
- CBR: Considered But Removed from state sensitivity rankings
- R: State listed as rare. (Listed "Rare" animals have been re-designated as Threatened, but Rare plants have retained the Rare designation.)
- SSC: Species of Special Concern (DFG).
- WL: Watch List
- FP: Fully protected

CNPS: California Rare Plant Ranking System

- List 1A Plants presumed extirpated in California and either rare or extinct elsewhere
- List 1B Plants rare, threatened, or endangered in California and elsewhere
- List 2A Plants presumed extirpated in California but common elsewhere
- List 2B Plants rare, threatened, or endangered in California but more common elsewhere
- List 3 Review List: Plants about which more information is needed
- List 4 Watch List: Plants of limited distribution
- CBR Considered But Removed from rarity list

California Rare Plant threat ranking extension

- 0.1 Seriously threatened in California (over 80%) of occurrences threatened / high degree and immediacy of threat)
- 0.2 Moderately threatened in California (20-80% occurrences threatened / moderate degree and immediacy of threat)
- 0.3 Not very threatened in California (less than 20% of occurrences threatened / low degree and immediacy of threat or no current threats known)

MSHCP Ranking

Group 1 -- Take coverage is warranted based upon regional or landscape level considerations, such as healthy population levels, widespread distribution throughout the MSHCP Plan Area, and life history characteristics that respond to habitat-scale conservation and management actions.

Group 2 -- Take coverage is warranted based on regional or landscape level considerations with the addition of site-specific conservation and management requirements that are clearly identified in the MSHCP for species that are generally well-distributed, but that have Core Areas that require Conservation.

Group 3 -- Take coverage is warranted based upon site specific considerations and the identification of specific conservation and management conditions for species within a narrowly defined Habitat or limited geographic area within the MSHCP Plan Area.

MSHCP 6.1.2 Riparian /Riverine Species

MSHCP NES – For plants only, Narrow Endemic Species, requires additional focused surveys before disturbing potential habitat

MSHCP CAS – Criteria Area Species, requires additional focused surveys before disturbing habitat within Criteria Cell Blocks.

Appendix E Focused Fairy Shrimp Surveys

LSA

CARLSBAD CLOVIS IRVINE LOS ANGELES PALM SPRINGS POINT RICHMOND RIVERSIDE ROSEVILLE SAN LUIS OBISPO

June 22, 2022

Ms. Stacey Love, Recovery Permit Coordinator United States Fish and Wildlife Service 2177 Salk Avenue, Suite 250 Carlsbad, California 92008

Subject: Results of the 2020–2021 Wet Season Fairy Shrimp Survey for the Mapes and Trumble Industrial Facility Project (Trumble and Mapes Warehouse Project; LSA Project No. BAV2101)

Dear Ms. Love:

This letter provides the results of a 2021–2022 wet season presence/absence survey for vernal pool branchiopods, conducted by LSA for the Mapes and Trumble Industrial Facility Project site. The survey area is located at Universal Transverse Mercator (UTM) coordinates 3735200 Northing/ 482700 Easting within Section 10, Township 5 South, Range 3 West, in the City of Perris, Riverside County, as shown on the U.S. Geological Survey (USGS) 7.5 minute series *Perris, California* quadrangle (attached Figure 1). The survey area includes three ponding features totaling less than 0.4 acre (attached Figures 2 and 3). A wet season survey was conducted at this site in 2012–2013 by Glenn Lukos Associates. Both the 2012–2013 and the 2021–2022 survey results were negative for listed species.

METHODS

The fairy shrimp survey was conducted for Riverside fairy shrimp (*Streptocephalus woottoni*) and vernal pool fairy shrimp (*Branchinecta lynchi*) by LSA Senior Biologist Stanley Spencer under LSA Federal 10(a)(1)(A) Permit TE 777965 and in accordance with the November 13, 2017, *Survey Guidelines for the Listed Vernal Pool Branchiopods*. Site checks were conducted on December 15, 22, and 27, 2021, and on January 4, 6, 7, 12, 18, and 26, February 1, 9, and 25, and April 4 and 12, 2022, to determine if water was present in ponding features following storm events. Ponded features were sampled at required intervals until they had dried and remained dry.

Features were sampled by drawing a handheld net through the water column, occasionally bumping the bottom to stir up any benthic organisms. The net was periodically removed from the water to check for aquatic species.

Table A provides the dates and weather conditions for each site visit during which features were sampled. Wet season data sheets are attached.

Date	Air Temperature (°C)	Water Temperature (°C)	Cloud Cover	Feature Sampled
12/5/21	13	16	5	1, 2, 3
12/22/21	21	18	95	2
12/27/21	8	12	50	1, 2, 3
1/4/22	18	17	2	1, 2, 3
1/7/22	20	21	2	1, 2, 3
1/12/22	13	7	80	2
1/18/22	17	18	N/A	2
1/26/22	21	21	20	2
2/1/22	16	18	95	2
4/4/22	22	32	5	2

Table A: Survey Dates, Weather Conditions, and Features Sampled

All features filled in December 2021 and were dry by early February 2022. Feature 2 refilled in late March and dried in early April.

RESULTS AND CONCLUSIONS

Table B provides characteristics of the sampled features. Features 1 and 2 are broad, low areas. Feature 3 is a ditch. All three features appear to be artificial and associated with construction on the site in 2002 or later. Water enters the features as direct rainfall and as sheet flow from adjacent compacted areas. The features all have mixtures of native and non-native, upland and hydrophytic plant species.

Feature	Estimated Maximum Depth (centimeters)	Maximum Maximum Depth Length × Width				
1	10	30 × 20	scrape or borrow area with tire tracks	Bromus rubens Erodium cicutarium Festuca perennis Hordeum murinum Medicago polymorpha Oncosiphon pilulifer Spergularia bocconi	None	
2	15	30 × 30	scrape or borrow area	Polygonum aviculare Psilocarphus brevissimus Trichostema lanceolatum Veronica peregrina	Branchinecta lindahli	
3	15	30 × 6	ditch	Erodium cicutarium Polygonum aviculare Spergularia bocconi	Branchinecta lindahli	

Table B: Characteristics of Features Sampled

Versatile fairy shrimp (*Branchinecta lindahli*) was observed in Features 2 and 3.

LSA

Please contact me if you require any additional information.

Sincerely,

LSA ASSOCIATES, INC.

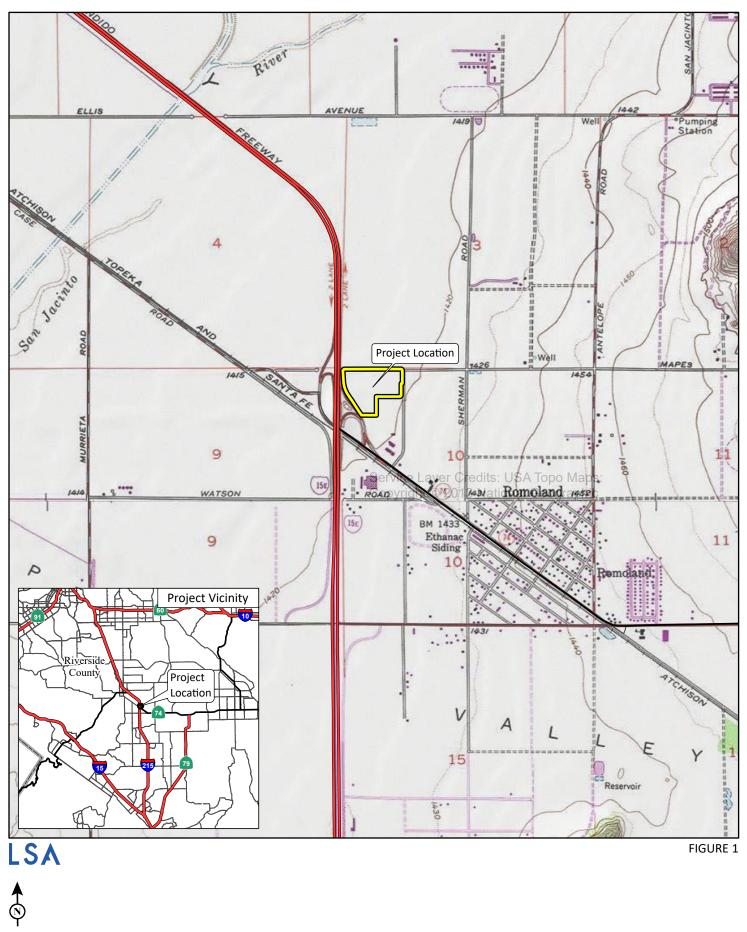
Stanley C. Spencer, Ph.D. Associate/Senior Botanist

Attachments: Figure 1: Regional and Project Location Figure 2: Features Sampled Figure 3: Site Photographs Data Sheets

cc: Melody Aimar, Western Riverside County MSHCP Biological Monitoring Program

I CERTIFY THAT THE INFORMATION IN THIS SURVEY REPORT AND ATTACHED EXHIBITS FULLY AND ACCURATELY REPRESENTS MY WORK:

SURVEYOR:	PERMIT NUMBER	DATE:
Stalc. Sm-	TE-777965	June 22, 2022
Stanley Spencer		



0 1000 2000 FEET

SOURCE: USGS 7.5' Quad - Perris (1979), CA

Mapes and Trumble Industrial Facility Project

Regional and Project Location

I:\BAV2101\GIS\Pro\Mapes and Trumble Industrial Facility Project.aprx (12/15/2021)





LEGEND Project Location

Feature





FEET

SOURCE: Google Imagery (2021)

I:\BAV2101\GIS\MXD\FeaturesSampled.mxd (6/8/2022)

200

Mapes and Trumble Industrial Facility Project **Features Sampled**



Photo 1. View of west portion of site, facing north (1/7/22).



Photo 2. View of northeast portion of site, facing east (1/7/22).



Photo 3. View of southeast portion of site and Feature 1, facing east (1/7/22).



Photo 4. View of Feature 2, facing east (1/7/22).

LSA

FIGURE 3 Page 1 of 2

Mapes and Trumble Industrial Facility Project Site Photographs



Photo 5. View of Feature 3, facing southeast (1/7/22).

LSA

FIGURE 3 Page 2 of 2

Mapes and Trumble Industrial Facility Project Site Photographs

Site or	Project Name							Cou		nty Quad Township Range						Section					
Mapes a	and Trumble Ir	ndust	rial F	acility	/ Proj	ect		Rive	rside				Perris					5S		3W	10
SURVE	YOR / Permit	Num	ber:	Sta	an Sp	encer / Tl	E-777965														
Date: 12/15/21 Time: 1418 West							Weath	ner Co	nditic	ons:			5	% c	loud co	ver					
			mp C)		pth m)		ce Area × m)		Crus	tacea	ns			In	sects		hs	tion			
Feature ID #	UTM (Northing, Easting, Datum)	Air	Water	Average	Est. Max.	Present	Est. Max.	Anostracans	Notostracans	Copepods	Ostracods	Cladocera	Coleoptera	Hemiptera	Diptera Culicidae	Diptera Chironomida	Platyhelminths	Habitat Condition	Not	Notes/Voucher Informa	
1	482710 E, 3735120 N, WGS84	13	14	2	10	30 x 20	30 x 20											D, T, TT			
2	482530 E, 3735260 N, WGS84	13	18	8	15	20 x 20	30 x 30											D, TT			
3	482570 E, 3735260 N, WGS84	13	17	6	15	10 x 2	30 x 6											D, TT			

Site or	Project Name							Cou					Quad				J	Towns		Range	Section
Mapes a	and Trumble Ir	ndust	rial Fa	acility	/ Proj	ect		Rive	rside				Perris					5S		3W	10
SURVE	YOR / Permit	Num	ber:	Sta	an Sp	encer / TE	-777965														
Date:	12/22/21	Tii	me:	14	20		Weath	ner Co	nditic	ons:			9	5%	cloud c	over					
			mp C)	De (c	pth m)	Surfac (m >			Crus	tacea	ns			In	sects		ns	tion			
Feature ID #	UTM (Northing, Easting, Datum)	Air	Water	Average	Est. Max.	Present	Est. Max.	Anostracans	Notostracans	Copepods	Ostracods	Cladocera	Coleoptera	Hemiptera	Diptera Culicidae	Diptera Chironomida	Platyhelminths	Habitat Condition	Not	tes/Voucher	Information
2	482530 E, 3735260 N, WGS84	21	18	5	15	11 x 7	30 x 30											D, TT			

Site or	Project Name		-					Cou		-			Quad					Towns	_	Range	Section
Mapes a	and Trumble Ir	ndust	rial Fa	acility	/ Proj	ect		Rive	rside				Perris					5S		3W	10
SURVE	YOR / Permit	Num	ber:	Sta	an Sp	encer / Tł	E-777965														
Date:	12/27/21	Ti	me:	10	37		Weath	ner Co	nditic	ons:			50	%	cloud c	over					
			mp C)		pth m)		e Area × m)		Crus	tacea	ns			In	sects		ns	tion			
Feature ID #	UTM (Northing, Easting, Datum)	Air	Water	Average	Est. Max.	Present	Est. Max.	Anostracans	Notostracans	Copepods	Ostracods	Cladocera	Coleoptera	Hemiptera	Diptera Culicidae	Diptera Chironomida	Platyhelminths	Habitat Condition	Not	tes/Voucher	Information
1	482710 E, 3735120 N, WGS84	8	11	6	10	30 x 20	30 x 20											D, T, TT			
2	482530 E, 3735260 N, WGS84	8	12	15	15	30 x 30	30 x 30											D, TT			
3	482570 E, 3735260 N, WGS84	8	13	10	15	30 x 6	30 x 6											D, TT			

Site or I	Project Name							Cou					Quad				3	Towns	-	Range	Section
Mapes a	and Trumble Ir	ndust	rial F	acility	/ Proj	ect		Rive	rside				Perris					5S		3W	10
SURVE	YOR / Permit	Num	ber:	Sta	an Sp	encer / Tł	E-777965														
Date:	1/4/22	Ti	me:	14	50		Weath	her Co	nditic	ons:			2	% c	loud co	ver					
			mp C)		pth m)		≿e Area × m)		Crus	tacea	ns	r		In	sects		hs	tion			
Feature ID #	UTM (Northing, Easting, Datum)	Air	Water	Average	Est. Max.	Present	Est. Max.	Anostracans	Notostracans	Copepods	Ostracods	Cladocera	Coleoptera	Hemiptera	Diptera Culicidae	Diptera Chironomida	Platyhelminths	Habitat Condition	No	tes/Voucher	Information
1	482710 E, 3735120 N, WGS84	18	14	6	10	30 x 20	30 x 20											D, T, TT			
2	482530 E, 3735260 N, WGS84	18	18	10	15	30 x 30	30 x 30	BRLI										D, TT	colle	ct 3 M, 3F for	voucher
3	482570 E, 3735260 N, WGS84	18	18	4	15	10 x 2	30 x 6	BRLI										D, TT			

Site or	Project Name							Cou		-			Quad				- J	Towns		Range	Section
Mapes a	and Trumble Ir	ndust	rial Fa	acility	/ Proj	ect		Rive	rside				Perris					5S		3W	10
SURVE	YOR / Permit	Num	ber:	Sta	an Sp	encer / TE	E-777965														
Date:	1/7/22	Ti	me:	12	40		Weat	her Co	nditic	ons:			2	% c	loud co	ver					
			mp C)		pth m)	Surfac (m ›	e Area × m)		Crus	tacea	ns			In	sects		hs	tion			
Feature ID #	UTM (Northing, Easting, Datum)	Air	Water	Average	Est. Max.	Present	Est. Max.	Anostracans	Notostracans	Copepods	Ostracods	Cladocera	Coleoptera	Hemiptera	Diptera Culicidae	Diptera Chironomida	Platyhelminths	Habitat Condition	Not	tes/Voucher	Information
1	482710 E, 3735120 N, WGS84	20	18	3	10	20 x 2	30 x 20											D, T, TT			
2	482530 E, 3735260 N, WGS84	20	23	10	15	30 x 30	30 x 30	BRLI										D, TT			
3	482570 E, 3735260 N, WGS84	20	21	2	15	3 x 1	30 x 6	BRLI										D, TT	colle	ct 3 M, 3 F fo	r voucher

Site or	Project Name							Cou					Quad					Towns		Range	Section
Mapes	and Trumble Ir	ndust	rial F	acility	/ Proj	ect		Rive	rside				Perris	;				5S		3W	10
SURVE	YOR / Permit	Num	ber:	Sta	an Sp	encer / TE	E-777965														
Date:	1/12/22	Ti	me:	09	00			her Col	nditic	ons:			80	%	cloud c	over					
			mp C)	De (ci		Surfac (m >			Crus	tacea	ns			In	sects		su	tion			
Feature ID #	UTM (Northing, Easting, Datum)	Air	Water	Average	Est. Max.	Present	Est. Max.	Anostracans	Notostracans	Copepods	Ostracods	Cladocera	Coleoptera	Hemiptera	Diptera Culicidae	Diptera Chironomida	Platyhelminths	Habitat Condition	Not	tes/Voucher	Information
2	482530 E, 3735260 N, WGS84	13	7	10	15	20 x 18	30 x 30	BRLI										D, TT			

Site or	Project Name							Cou					Quad					Towns	-	Range	Section
Mapes a	and Trumble Ir	ndust	rial F	acility	/ Proj	ect		Rive	rside				Perris					5S		3W	10
SURVE	YOR / Permit	Num	ber:	Sta	an Sp	encer / TE	-777965														
Date:	1/18/22	Tii	me:	12	10		Weath	ner Col	nditic	ons:			N	/A %	6 cloud	cover					
			mp C)	De (ci	pth m)	Surfac (m ›			Crus	tacea	ns	[In	sects		hs	tion			
Feature ID #	UTM (Northing, Easting, Datum)	Air	Water	Average	Est. Max.	Present	Est. Max.	Anostracans	Notostracans	Copepods	Ostracods	Cladocera	Coleoptera	Hemiptera	Diptera Culicidae	Diptera Chironomida	Platyhelminths	Habitat Condition	Not	tes/Voucher	Information
2	482530 E, 3735260 N, WGS84	17	18	8	15	20 x 20	30 x 30											D, TT			

Site or	Project Name							Cou					Quad				J	Towns		Range	Section
Mapes a	and Trumble Ir	ndust	rial Fa	acility	' Proj	ect		Rive	rside				Perris					5S		3W	10
SURVE	YOR / Permit	Num	ber:	Sta	n Sp	encer / TE	-777965														
Date:	1/26/22	Tii	me:	11	55		Weath	ner Co	nditic	ons:			20	%	cloud c	over					
			mp C)	De (ci		Surfac (m >			Crus	tacea	ns			In	sects		hs	tion			
Feature ID #	UTM (Northing, Easting, Datum)	Air	Water	Average	Est. Max.	Present	Est. Max.	Anostracans	Notostracans	Copepods	Ostracods	Cladocera	Coleoptera	Hemiptera	Diptera Culicidae	Diptera Chironomida	Platyhelminths	Habitat Condition	Not	tes/Voucher	Information
2	482530 E, 3735260 N, WGS84	21	21	4	15	13 x 9	30 x 30											D, TT			

Site or	Project Name							Cou					Quad				J	Towns		Range	Section
Mapes	and Trumble Ir	ndust	rial Fa	acility	/ Proj	ect		Rive	rside				Perris					5S		3W	10
SURVE	YOR / Permit	Num	ber:	Sta	an Sp	encer / TE	-777965														
Date:	2/1/22	Tii	me:	13	15		Weath	ner Co	nditic	ons:			9	5 %	cloud c	over					
			mp C)	De (ci	pth m)	Surfac (m >			Crus	tacea	ns	r		In	sects		hs	tion			
Feature ID #	UTM (Northing, Easting, Datum)	Air	Water	Average	Est. Max.	Present	Est. Max.	Anostracans	Notostracans	Copepods	Ostracods	Cladocera	Coleoptera	Hemiptera	Diptera Culicidae	Diptera Chironomida	Platyhelminths	Habitat Condition	Not	tes/Voucher	Information
2	482530 E, 3735260 N, WGS84	16	18	2	15	4 x 2	30 x 30											D, TT			

Site or	Project Name							Cou					Quad					Towns		Range	Section
Mapes	and Trumble Ir	ndust	rial F	acility	/ Proj	ect		Rive	rside				Perris					5S		3W	10
SURVE	YOR / Permit	Num	ber:	Sta	an Sp	encer / TE	E-777965														
Date:	4/4/22	Ti	me:	13	00		Weat	her Col	nditic	ons:			5	% c	loud co	ver					
			mp C)	De (ci	pth m)	Surfac (m :	e Area ≺ m)		Crus	tacea	ns	r		In	sects		su	tion			
Feature ID #	UTM (Northing, Easting, Datum)	Air	Water	Average	Est. Max.	Present	Est. Max.	Anostracans	Notostracans	Copepods	Ostracods	Cladocera	Coleoptera	Hemiptera	Diptera Culicidae	Diptera Chironomida	Platyhelminths	Habitat Condition	Not	es/Voucher	Information
2	482530 E, 3735260 N, WGS84	22	32	3	15	3 x 2	30 x 30	BRLI										D, TT			



CARLSBAD CLOVIS IRVINE LOS ANGELES PALM SPRINGS POINT RICHMOND RIVERSIDE ROSEVILLE SAN LUIS OBISPO

June 22, 2022

Ms. Stacey Love, Recovery Permit Coordinator United State Fish and Wildlife Service 2177 Salk Avenue, Suite 250 Carlsbad, California 92008

Subject: Results of the 2022 Dry Season Fairy Shrimp Survey for the Mapes and Trumble Industrial Facility Project (Trumble and Mapes Warehouse Project; LSA Project No. BAV2101)

Dear Stacey:

This letter provides the results of a 2022 dry season presence/absence survey for vernal pool branchiopods conducted by LSA for the Mapes and Trumble Industrial Facility Project site. The survey area is located at Universal Transverse Mercator (UTM) coordinates 3735200 Northing/482700 Easting within projected Section 10, Township 5 South, Range 3 West, in the City of Perris, Riverside County, as shown on the U.S. Geological Survey (USGS) 7.5 minute series *Perris, California* quadrangle (attached Figure 1). The survey area includes 3 ponding features totaling less than 0.5 acres (attached Figure 2). Wet season surveys were conducted at this site in 2012–2013 by Glenn Lukos Associates and in 2021–2022 by LSA. The results of both surveys were negative for listed species.

METHODS

The 2022 dry season survey was conducted in accordance with the terms of Federal 10(a)(1)(A) Permits TE-777965 issued to LSA biologist Stan Spencer and TE-839213-3 issued to LSA biologist David Muth, and the May 31, 2015, *Survey Guidelines for the Listed Large Branchiopods*.

Soil samples were collected by Dr. Spencer (TE-777965) on May 11, 2022. Dr. Spencer collected series of 50 0.05liter samples of soil from two of the three ponding features and a series of 25 0.05-liter samples from the remaining feature. The soil was dry at the time of collection. The samples from each feature were combined and stored in plastic zip-lock bags marked to indicate the site and date of collection.

The samples were processed by Mr. Muth (TE-839213) on May 23, 2022. The collected material from each feature was placed into a 5-gallon bucket filled with 1 to 2 gallons of 5 percent brine solution to hydrate soils. During the approximately 10- to 15-minute hydration period, the bucket was occasionally stirred to ensure all biological material was released and floated to the surface. In small aliquots, the biological material was poured through a series of four sieves with mesh sizes of 710, 355, 212, and 150 microns. The sieves were stacked with the largest mesh size at the top and the smallest mesh size on the bottom. Material was washed through the set with water. Particles trapped in the three smallest sieve sizes were saved for analysis by washing them onto blotter paper to dry.

The sieved material was examined by Mr. Muth on May 25, 2022, using a 10- to 40-power Olympus stereo microscope. A reference cyst collection was available for comparison of any cysts found in the samples. Soil material will be stored with LSA until final deposition can be arranged.

RESULTS AND CONCLUSIONS

Egg produced by the genus *Branchinecta* were detected in two (Features 2 and 3) of the three features sampled.

A total of about 390 *Branchinecta* eggs were found in the sampled features. *Branchinecta* eggs are not considered differentiated enough to make a species determination. Based on habitat conditions and the results of the wet season survey, the eggs most likely belong to versatile fairy shrimp (*Branchinecta lindahli*). No eggs of *Streptocephalus* were found. No other invertebrates were detected.

Estimated Maximum Depth (centimeters)	Estimated Maximum Length × Width (meters)	Origin	Vegetation	Soil Sample Volume	Fairy Shrimp Egg Abundance (number)
Feature 1					
10	30 × 20	scrape or borrow area with tire tracks	Bromus rubens Erodium cicutarium Festuca perennis Hordeum murinum Medicago polymorpha Oncosiphon pilulifer Spergularia bocconi	2.5 L	No species
Feature 2					
15	30 × 30	scrape or borrow area	Polygonum aviculare Psilocarphus brevissimus Trichostema lanceolatum Veronica peregrina	2.5 L	Branchinecta – Moderate (140)
Feature 3					
15	30 × 6	ditch	Erodium cicutarium Polygonum aviculare Spergularia bocconi	1.25 L	Branchinecta – High (250)

Table A: Characteristics of Features Sampled

Please contact me if you require any additional information.

Sincerely,

LSA ASSOCIATES, INC.


Stanley C. Spencer, Ph.D. Associate/Senior Botanist

Attachments: Figure 1: Regional and Project Location Figure 2: Features Sampled Data Sheet

cc: Melody Aimar, Western Riverside County MSHCP Biological Monitoring Program

WE CERTIFY THAT THE INFORMATION IN THIS SURVEY REPORT AND ATTACHED EXHIBITS FULLY AND ACCURATELY REPRESENTS OUR WORK:

SURVEYOR:	PERMIT NUMBER	DATE:
Stalc. Som	TE-777965	June 22, 2022
Stanley Spencer		
Opart.	TE-839213	June 22, 2022
David Muth		



0 1000 2000 FEET

SOURCE: USGS 7.5' Quad - Perris (1979), CA

Mapes and Trumble Industrial Facility Project

Regional and Project Location

I:\BAV2101\GIS\Pro\Mapes and Trumble Industrial Facility Project.aprx (12/15/2021)





LEGEND Project Location

Feature





FEET

SOURCE: Google Imagery (2021)

I:\BAV2101\GIS\MXD\FeaturesSampled.mxd (6/8/2022)

200

Mapes and Trumble Industrial Facility Project **Features Sampled**

U.S. Fish and Wildlife	Service - Data Sheet for Dry Season	Sample Analysis for Listed Large Branchiopods
Project Information		Biologist Information
Project Name: Mapes and Trumble Industrial Facility Project	Quad: Perris	Name and Permit Numbers of Person Who Conducted the Following Tasks:
USFWS Project Number: None issued	Township: 5S	Soil Collection: Dr. Stanley Spencer TE-777965
County: Riverside	Range: 3W	Soil Processing: David Muth TE-839213 and TE-797234
UTMs for center of site: 482700E/3735200N	Section: 10	Soil Analysis/Cysts ID: David Muth TE-839213 and TE-797234
LSA #: BAV2101		Soil Collection Date: May 11, 2022 Soil Process Date: May 23, 2022

	Invertebrates Present (X)															
	Insect	Micro-		Ostracods		Number of Large Branchiopod Cysts									Other Species]
Pool/ Habitat/		Turbellaria	Cladocera	Live/Cysts/	Copepods	Branchinecta sp.	Lepidurus	Streptocephalus	Linderiella	Lynceus	Cyzicus	Hydracarina			Species	
	Skeletons	Cysts	Ephippia	Carapaces	Live/Cysts	sp.	pack ardi	wootoni	occidentalis	brachyurus	californicus	Live	Nematoda	Collembola		Comments
1																No inverts
											1					
2						~140										No other inverts
Z						140					1					
													1			
3						~250										No other inverts
											1					
													ļ			
											ļ					
											1		1			
											l					
										1						
													1			
											1					
													1			
				l				L	l	l			 		l	
									1							
											1		1			
											1		Ì			
								[l				ļ			
								[l		ļ					

Appendix F Focused Burrowing Owl Surveys

MSHCP Focused Burrowing Owl Survey

For

CUP #22-05023 Perris Industrial Project Southwest Corner of Mapes Road & Trumble Road APN 329-020-033, 034, 044, and 046

Prepared for

Kamran Benji Blue Marquise Investments Inc. 6300 Wilshire Blvd. #1420 Los Angeles, CA 90021

Prepared by Kinsinger Environmental Consulting 8885 Rio San Diego Dr. Ste. 237 San Diego, CA 92108 KE-20210918-HSA



September 2022

Contents

1.0	Introduction1
1	.1 Project Area and General Setting1
1	.1 Project Description
1	1.2 Project Schedule
2.0	Survey Methods4
	2.1.1 Topography and Soils5
2	2.1 Vegetation Communities
2	2.2 Burrowing Owl Survey
	2.2.2 Results
	2.2.3 Impacts7
	2.2.4 Conclusions and Recommendations8
	2.2.5 Mitigation
3.0	Certification9
4.0	Bibliography

Table of Figures

Figure 1 Locations of culverts and California ground squirrel dens with potential for burrowing owls within	ı
the 500-Foot Survey Buffer of Perris Industrial Project in Perris, California	2
Figure 2 Survey transect GPS tracks and potential den sites within 500-foot survey buffer of Perris	S
Industrial Project in Perris California.	3

Appendices

Appendix A Photos	13
Appendix B Flora and Fauna Observed On Site	18

1.0 Introduction

Kinsinger Environmental Consulting conducted a focused burrowing owl (BUOW, Athene cunicularia) survey at the request of the City of Perris on behalf of the Blue Marquise Investments. The survey area is located at Universal Transverse Mercator (UTM) coordinates 3735200 Northing/482700 Easting within Section 10, Township 5 South, Range 3 West, in the City of Perris, Riverside County, as shown on the U.S. Geological Survey (USGS) 7.5-minute series Perris, California quadrangle. (Figure 1)

1.1 Project Area and General Setting

The proposed project is an industrial site that will occupy four adjacent parcels, APN 329020046, 329020033, 329020034, and 329020044 at the Southwest corner of Mapes and Trumble Road in Perris, California The 396,000-square-foot industrial project will be built on 19.16 acres of undeveloped land. It is bordered on the north by Mapes Road, Trumble Road to the East and State Route 79 (SR-79) to the South via Interstate 215 (I-215) in the City of Perris. It is directly adjacent to the northbound lanes of I-215. Trumble Road forms the boundary of the City limit between Perris and the City of Menifee.

The site is zoned as "Business Park" (BP) with industrial facilities including Eastern Municipal Water District (EMWD) to the north, Big League Dreams baseball complex to the northeast, the Exceed Industries Community Employment Services and other industrial complexes to the east and south. There is a vacant field to the east of the project site that borders the southeast corner of Mapes and Trumble Roads and there is a small undeveloped parcel to the south of the project site behind Sun State Rentals and an adjacent microwave transmitter tower.

The Interstate 215 Freeway (I-215) embankment and Caltrans right-of-way is adjacent to the parcel boundaries on the east. The 2:1 embankment rises to approximately 15 feet in elevation above the site. Along its slopes there are large roadside debris, buckets, tires, pipes and trash. The slopes are eroded and there are four sets of double culverts that run under the freeway perpendicular to the project site boundary (Figure 1).

Along the boundary of the Caltrans right-of-way, there are two large red gum trees (Eucalyptus camaldulensis), three small red gum trees and eight Mexican paloverde trees (Parkinsonia aculeata). Nine street trees, London plane (Platanus x acerifolia), line the eastern walkway on Trumble Road and are less than 15 feet tall. Most are water deficient and two are dead. Mapes Road, on the north side of the project site, has a ditch that leads to a storm drain at the west end of the street with no walkway or curb. The stormdrain at the terminus of Mapes Road discharges to the flood control channel on the west side of the EMWD facility through a stormdrain system from the street. (Appendix A Photos)

The fenced detention or "catchment" basin at the center of the project site is connected to a ditch that flows north toward the terminus of Mapes Road. There it connects to the ditch that runs parallel to Mapes road along the north boundary of the project site. Discharge reaches the storm drain at the end of Mapes Drive when there is overflow. (Kimley Horn, 2022)

Past excavations or grading of the site have removed natural topsoil leaving hard soil that is shallow over a water limiting layer or duripan leaving it too shallow and hard for ground squirrels to build burrows. By comparison, disced fields at the southeast corner of Trumble and Mapes Roads with the same soil series retain their natural soil profile and have abundant burrows.

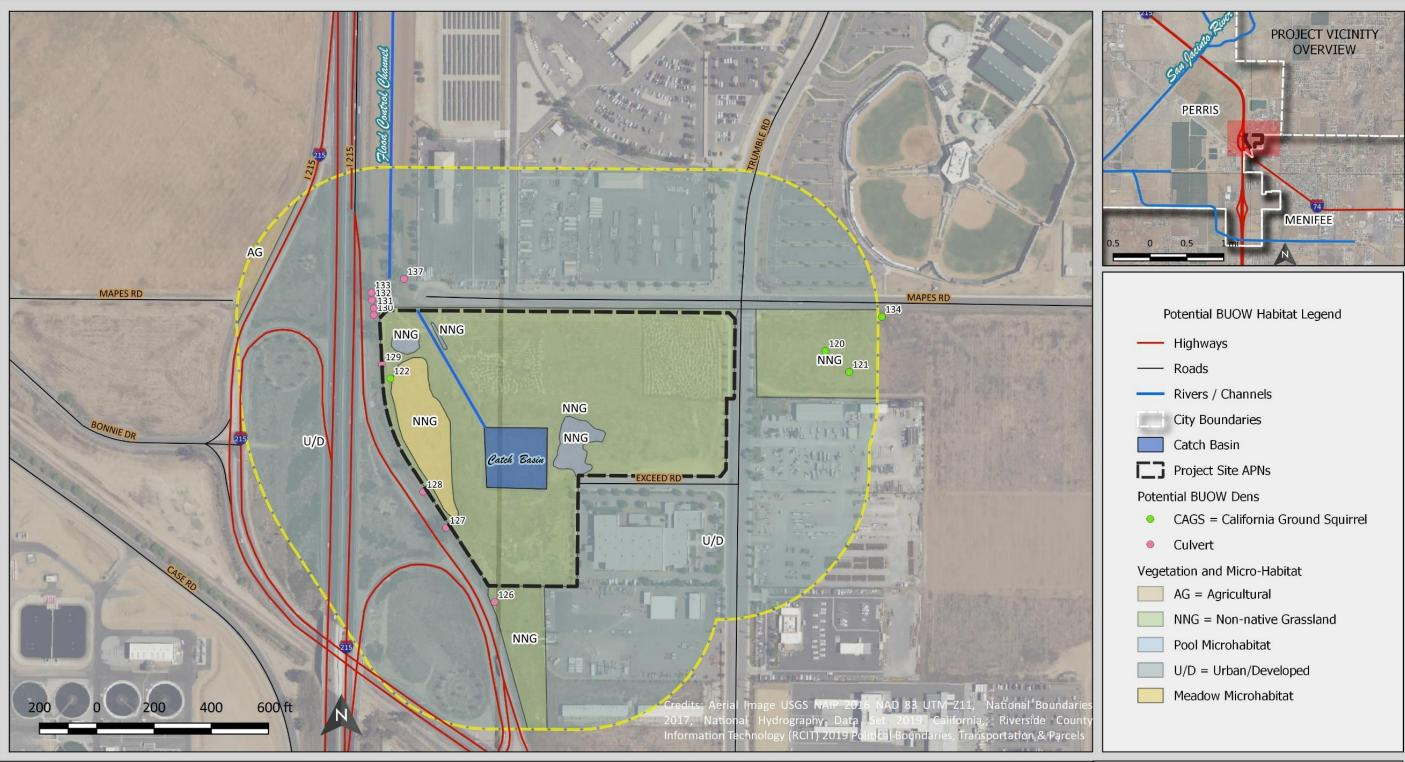
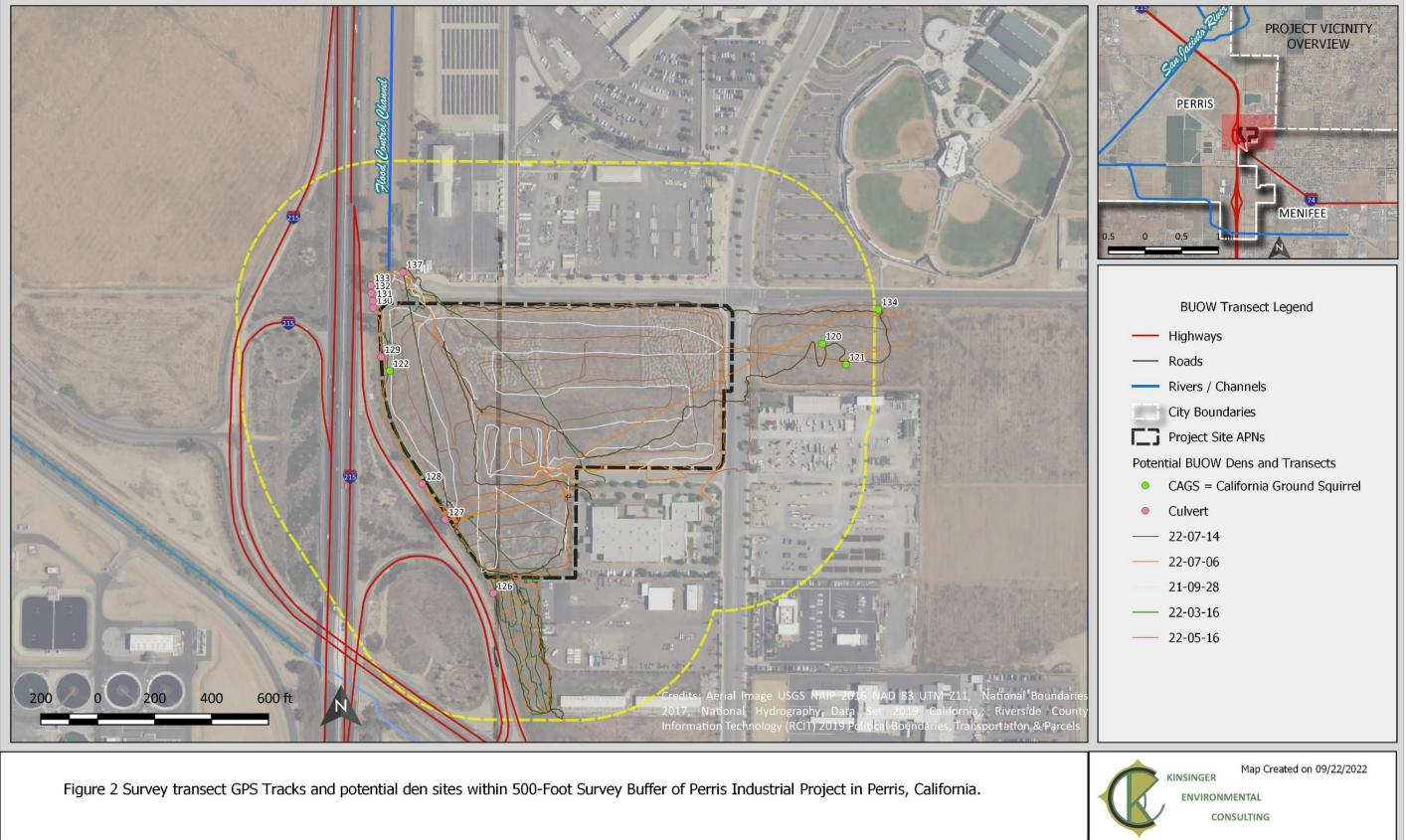


Figure 1 Locations of culverts and California ground squirrel dens with potential for burrowing owls within 500-Foot Survey Buffer of Perris Industrial Project in Perris, California.

Map Created on 09/22/2022

KINSINGER ENVIRONMENTAL

CONSULTING



1.1 Project Description

The project proponent is proposing to build a 396,000 gross square foot industrial facility, warehouse, with up to three attached office spaces. Plan alternatives include 45 tractor loading docks.

1.2 Project Schedule

Construction of the Project is anticipated to commence in early 2023 and be completed in the winter/spring of 2024, resulting in a total construction duration of approximately twelve months.

2.0 Survey Methods

The study area includes the project site and a 500-foot survey buffer north, west, east and south of the project site Figure 1. The Habitat Suitability Assessment (HSA) results in fall of 2021 indicated that, potential habitat is present for Riverside fairy shrimp (Streptocephalus woottoni) which is federally listed as endangered and BUOW.

KEC's principal biologist, Debbie Kinsinger, conducted the focused surveys according to the Western Riverside Multiple Species Habitat Conservation Plan (MSHCP) burrowing owl survey guidelines (RTLMA-EPD, 2006a)

Table 1 below lists the 2021 and 2022 field dates and weather conditions for the BUOW habitat suitability survey and focused survey den mapping. Four focused surveys were needed to cover the entire 500-foot survey area within the survey window time frame. A mapping survey (MSHCP Part A) was conducted in fall of 2021 as part of a habitat suitability assessment that determined potential BUOW habitat was present. That mapping was repeated in March during the breeding season. Four focused surveys were conducted throughout the breeding season to confirm absence for the season and to cover the entire area within the time frame of the survey window. The GPS tracks for those transects are shown in Figure 2 along with the locations of potential den sites that were limited to culverts and ground squirrel burrows.

The survey window is defined as two hours before sunset to one hour after or one hour before sunrise to two hours after. Protocol requires transects 30 meters apart on the center for 100 % visual coverage. Variations are acceptable for inaccessible areas or private property to be survey by binoculars or areas of non-habitat or inaccessibility. KEC surveyed 100% of the project site and 500-foot survey buffer on foot except for urban habitat and a binocular survey on either side of the EMWD flood control channel that was disced. All of the MSHCP Part B surveys met the weather criteria of winds less than 20 miles per hour (mph) and temperatures less than 90° Fahrenheit (F) and more than 5 days after a rain. Rain, high temperatures or excessive wind did not impact any of our surveys. (RTLMA-EPD, 2006a)

KEC recorded our survey track marked potentially suitable burrow locations using a Garmin eTrex Vista GPS. We took GPS waypoints and photographs of suitably sized burrows or artificial habitats (3 inches or greater) within the non-native grassland habitat, disced & mowed fields, and drainage channels. (Figure 1 and 2).

Date	Survey Type	Surveyor	Time	Survey Window	Temp °F	Wind mph	Cloud cover
9/28/2021	BUOW Mapping Part A Step I CAGS burrow mapping	Debbie Kinsinger	15:20 – 16:34	n/a	73°	10-Jul	clear
3/16/2022	BUOW Mapping Part A Step I (new-season repeat)	Debbie Kinsinger	11:36 – 12:11 13:07 – 19:37	16:57 – 19:37	70°	5	clear
5/16/2022	BUOW Focused Survey Step II	Debbie Kinsinger	18:22 – 20:23	17:43 – 20:43	66 - 77º	8-10	clear
5/26/2022	BUOW Focused Survey Step II	Debbie Kinsinger	18:00 – 19:58	17:51 – 20:51	80°	3-8	clear
7/6/2022	BUOW Focused Survey Step II	Debbie Kinsinger	18:37 – 20:42	18:03 – 21:03	69°	8-10	clear and hazy
7/14/2022	BUOW Focused Survey Step II	Debbie Kinsinger	13:07 – 19:47	17:51 – 19:47	72°	5 – 10	10 % clouds

Table 1 Survey Dates and Weather Conditions

KEC conducted a literature review that includes:

- Analysis of the site by a previous owner including a:
 - Biological Resource Analysis (Cadre, 2011)
 - Focused Burrowing Owl Survey (L&L, 2016b)
 - Focused Burrowing Owl Survey (KEC, 2022)
- The California Burrowing Owl Consortium, Survey Protocol and Mitigation Guidelines (CBOC, 1993)
- The California Fish and Game, Staff Report on Burrowing Owl Mitigation (CDFW, 2012)
- CDFW current species status lists (CDFW, 2022a) (CDFW, 2022b)
- Burrowing Owl Survey Instructions for the Western Riverside Multiple Species Habitat Conservation Program (MSHCP) (RTLMA-EPD, 2006a)

KEC queried the California Natural Diversity Data Base (CNDDB) geographic for a 2 mile radius to determine locations of other BUOW records (CNDDB 2019).

2.1.1 Topography and Soils

There is only one soil series mapped at the Perris Industrial site; Madera fine sandy loam 0 to 2% slope (MaA). The taxonomic classification for Madera is Fine, montmorillonitic, thermic Abruptic Durixeralfs (NRCS, 2013). However, the surface layers of soil at this site have been truncated (removed) by excavation, grading, and discing leaving the soil both too hard and too shallow to be suitable for California ground squirrels to make burrows.

Existing Conditions

The 19.16-acre project site is nearly level. Vegetation on the site is predominantly non-native grass and ruderal species. There are areas of shallow seasonal ponding that support aquatic crustaceans; versatile fairy shrimp (Branchinecta lindahli) (LSA, 2022). Flowering herbs, tidy tips (Layia platyglossa) and coastal

goldfields (Lasthenia gracilis) occur in these ponded areas that are typical of moist meadows and openings in sage scrub. They are sometimes indicators of vernal pools and L. platyglossa is a USACE facultative wetland species (USACE, 2016)

Tall red gum eucalyptus trees on the western boundary of the site and Mexican palo verde are a frequent roost for foraging raptors including redtail and Cooper's hawks and typically support large flocks of Cassin's king bird. The prey base includes lizards, mice and pocket gopher. Insects and lizards would be the potential prey base for BUOW if they were present. Say's phoebes routinely make use of the detention basin fence posts as a foraging roost to search for insects.

Flocks of lark sparrows and horned larks that are ground nesting birds were present and foraging in the grasslands in the spring but not detected nesting on site. Horned lark is an MSHCP-covered species. A pair of killdeers, also a ground nesting bird, were observed nesting on site on March 16, in the southeast corner of the 329-020-046 parcel but were not relocated on the next site visit on April 14 after vehicles entered the site and removed silt fence. (See Appendix B Species Occurring on Site)

2.1 Vegetation Communities

Non-native grassland is the only vegetation community on site. The vegetation community on site; is altered from its original habitat prior to agricultural into non-native grassland because of disturbance from drainage and agriculture. Some intermixture of sage scrub may have occurred here at one time and a single scrub species was detected on site, California buckwheat. Within the 500-foot survey buffer are urban landscape features that are mapped as Urban/Developed and include horticultural trees, shrubs and bare ground, as well as buildings and paved surfaces

The Figure 1 shows the vegetation types and also includes MSHCP features within the 500-foot survey buffer that are "micro-habitats" within the Non-native grassland vegetation communities. Potential habitats for BUOW include the culverts along the I-215 right-of-way embankment and the EMWD flood control channel (Figure 2).

Micro-habitat areas of pools ditches and culverts did not support suitable burrows for BUOW but could have provided an insect prey base if BUOW used the habitat. Potentially suitable burrows of the California ground squirrel are mapped on the east side of Trumble Road within the 500-foot survey buffer (Figure 1).

2.2 Burrowing Owl Survey

The project site is located with the MSHCP's burrowing owl survey area. Focused surveys are required in these areas. Burrowing owl is a California Species of Special Concern (SSC) and USFWS Bird of Conservation Concern (BCC). There are four records of BUOW within the CNDDB 2-mile query area mostly near channelized tributaries of the San Jacinto River to the north and south.

One CNDDB BUOW locality is approximately one mile east of the project site on Mapes Road within a ruderal non-native grassland community with similar species composition to that on site. The record is from 1987 for "two burrows and two owls" but no indication if the two were breeding. Aerial photos of the site show that it is still undeveloped as of February 2022 and a recent drive past that location on Mapes Road confirm the habitat remains extant.

2.2.2 Results

Non-native grasslands are important habitats for raptors because they support small burrowing animals that forage on herbs and seeds. Fences and utility poles serve as perches for raptors such as burrowing owls and hawks, which prey on ground squirrels, snakes, mice, lizards and in the case of BUOW, insects.

The BUOW, is attracted to agricultural fields near irrigation canals that have water that support an insect prey base. An important component to burrowing owl success is the presence of California ground squirrels which create burrows that the BUOW modifies and uses as a natal den as well as for roosting. (CDFW, 2012)

There are two CNDDB BUOW localities on the "Perris Storm Drain" to the north that is also a channelized tributary of the San Jacinto River. The channelized tributary of the San Jacinto River to the south of SR-74 has the most recent BUOW occurrence from 2015 near the intersection of McLaughlin and Matthews Road. There is development in the area but some open fields are still present there with potential habitat.

The project site has a water source in the EMWD flood channel to the north of the project site (Figure 1). The project site has suitable perches and potentially suitable artificial burrows in the form of culverts, tires and debris piles. The soil is too hard and shallow for ground squirrels to create burrows on site. Ground squirrels do occupy the vacant parcel on the southeast site of the Mapes and Trumble Road intersection within the 500-foot survey buffer.

One manmade cavity, a pile of lumber debris near the north western boundary of parcel 329-020-046, was lying horizontally on the site. It had no evidence of use by California ground squirrels or by BUOW. A couple of tires and four sets of double culverts along the base of the I-215 freeway slope provide artificial cavities as potential habitat. BUOW could use these for dens with the EMWD channel as a source of water and insect prey nearby.

KEC conducted a BUOW den mapping survey and three focused BUOW transect surveys and failed to detect evidence of BUOW activity at any of the potentially suitable den sites on the project site.

There are 3 pairs of culverts along the western boundary of the project site (127 - 129) and 4 pairs of culverts on the northwest of the site (130-133) with number 137 a double box culvert at the end of the EMWD flood control channel (Figure 1). Point 122 on the west side of the project site is a lumber pile with a potentially suitable cavity for use by BUOW. (See Photos Appendix B)

The vacant parcel on the east side of Trumble, within the jurisdiction of the City of Menifee, supported several California ground squirrel burrow complexes in the softer and regularly disced soil. There were many burrows with openings between three and six inches wide or wider and burrow complexes that would be suitable habitat for BUOW. Numbers 120, 121 and 134 in Figure 1 are the California ground squirrel burrow complexes in the field on the east side of Trumble Road. None of the burrows had evidence of BUOW pellets, den-apron decoration, feathers, white wash or tracks. (See Photos Appendix B)

This field on the east side of Trumble Road was mowed and used as an event parking lot for trailered horses sometime close to the July 4th holiday (based on tire/hoof tracks and manure). Afterwards, vegetation on site was nearly absent, most of the burrows were collapsed and ground squirrel activity was diminished. If BUOW were to occupy the site, this might have been a time to take over an abandoned ground squirrel den but there still was no evidence of BUOW use in the July survey or when we returned for other site investigations in August.

2.2.3 Impacts

There is a moderate potential for burrowing owl to occur within the 500-foot buffer area because of its isolation from pedestrian traffic, proximity to the EMWD flood channel as a water source, and vegetation that is grassland or open. There is potentially suitable artificial habitat in freeway culverts in the I-215 right-of-way on the western boundary of the project site. There is potential for BUOW to occur within the 500-foot buffer in the field on the southeast side of the Mapes and Trumble Road intersection where there are abundant ground squirrel colonies and suitable den habitat.

There is low potential for BUOW to occur on the project site because there are no burrows on site that meet the criteria for BUOW to occupy and only one pile of discarded lumber as potential artificial burrow.

Direct impacts to potentially occurring burrowing owl within the 500-foot buffer caused by activity and noise on the project site can be avoided by mitigation.

Indirect impacts to BUOW from loss of habitat are less-than-significant because loss of the potential habitat does not fragment existing habitat and there is no evidence that the project site or suitable habitat within the 500-foot survey buffer was occupied by BUOW within the last three years (CDFW, 2012).

2.2.4 Conclusions and Recommendations

There is a very low potential to impact BUOW on the project site or within the 500-foot survey buffer that can be avoided by implementing the following mitigation recommendations.

There is a moderate potential to impact ground nesting birds such as killdeer, horned lark, and lark sparrow that were observed on site that can be avoided by implementing the following mitigation recommendations.

2.2.5 Mitigation

MM-1 to avoid impacts to nesting and riparian birds and a violation of the Migratory Bird Treaty Act and the California Fish and Game Code:

Site preparation activities (ground disturbance, construction activities, staging equipment, and/or removal of trees and vegetation) for the project shall be avoided, to the greatest extent possible, during the nesting season of potentially occurring native and migratory bird species.

If site-preparation activities are proposed during the nesting/breeding season, the project proponent shall retain a qualified biologist to conduct a pre-activity field survey prior to the issuance of grading permits to determine if active nests of species protected by the Migratory Bird Treaty Act or the California Fish and Game Code are present in the construction zone.

If active nests are not located within the project site and an appropriate buffer of 500 feet of an active listed species or raptor nest, 300 feet of other sensitive or protected bird nests (non-listed), or 100 feet of sensitive or protected songbird nests, construction may be conducted during the nesting/breeding season. However, if active nests are located during the pre-activity field survey, the biologist shall immediately establish a conservative avoidance buffer surrounding the nest based on their best professional judgement and experience. The biologist shall monitor the nest at the onset of project activities, and at the onset of any changes in such project activities (e.g., increase in number or type of equipment, change in equipment usage, etc.) to determine the efficacy of the buffer. If the biologist determines that such project activities may be causing an adverse reaction, the biologist shall adjust the buffer accordingly or implement alternative avoidance and minimization measures, such as redirecting or rescheduling construction or erecting sound barriers. All work within these buffers will be halted until the nesting effort is finished (i.e., the juveniles are surviving independent from the nest). The onsite qualified biologist will review and verify compliance with these nesting avoidance buffers and will verify the nesting effort has finished. Work can resume within these avoidance areas when no other active nests are found. Upon completion of the survey and nesting bird monitoring, a report shall be prepared and submitted to City for mitigation monitoring compliance record keeping.

MM-2: The project proponent shall retain a qualified biologist to conduct a pre-construction survey for resident burrowing owls within 30 days prior to commencement of grading and construction activities at the project site. The survey shall include the project site and all suitable burrowing owl habitat within a

500-foot buffer. The results of the survey shall be submitted to the City prior to obtaining a grading permit. In addition, if burrowing owls are observed during the Migratory Bird Treaty Act nesting bird survey required by mitigation measure MM-1, to be conducted within three days of ground disturbance or vegetation clearance, the observation shall be reported to the CDFW. If ground disturbing activities in these areas are delayed or suspended for more than 30 days after the pre-construction survey, the area shall be resurveyed for owls. The pre-construction survey and any relocation activity shall be conducted in accordance with the current Burrowing Owl Instruction for the Western Riverside MSHCP.

If burrowing owl are detected, the CDFW shall be sent written notification within three days of detection of burrowing owls. If active nests are identified during the pre-construction survey, the nests shall be avoided, and the qualified biologist and project proponent shall coordinate with the City of Perris Planning Division, the USFWS, and the CDFW to develop a Burrowing Owl Plan to be approved by the City in consultation with the CDFW and the USFWS prior to commencing project activities. The Burrowing Owl Plan shall be prepared in accordance with guidelines in the CDFW Staff Report on Burrowing Owl (March 2012) and MSHCP. The Burrowing Owl Plan shall describe proposed avoidance, minimization, relocation, and monitoring as applicable. The Burrowing Owl Plan shall include the number and location of occupied burrow sites and details on proposed buffers if avoiding the burrowing owls and/or information on the adjacent or nearby suitable habitat available to owls for relocation. If no suitable habitat is available nearby for relocation, details regarding the creation and funding of artificial burrows (numbers, location, and type of burrows) and management activities for relocated owls may also be required in the Burrowing Owl Plan. The permittee shall implement the Burrowing Owl Plan following CDFW and USFWS review and concurrence. A final letter report shall be prepared by the gualified biologist documenting the results of the Burrowing Owl Plan. The letter shall be submitted to the CDFW prior to the start of project activities. When the qualified biologist determines that burrowing owls are no longer occupying the Project site per the criteria in the Burrowing Owl Plan, project activities may begin.

If burrowing owls occupy the project site after project activities have started, then construction activities shall be halted immediately. The project proponent shall notify CDFW and USFWS within 48 hours of detection. A Burrowing Owl Plan, as detailed above, shall be implemented.

3.0 Certification

I hereby certify that the statements furnished above and in the attached exhibits/appendices present the data and information required for this The facts, statements, and information presented are true and correct to the best of my knowledge and belief.

Dubbie Kinsinge-

Date: 09/23/2022

If you have any question regarding this biological technical report, please contact Debra Kinsinger at (877)-593-6275. Perris Industrial Project Focused BUOW Survey

4.0 Bibliography

- Cadre. (2011). General MSHCP Habitat Assessment and Regulatory Constraints Analysis for the 2.5-Acre Wingate Project Ssite, Portion of APN 329-020-041, in Western Riverside County, California. Carlsbad, CA: Cadre Environmental, Rubin Ramirez, Jr.
- CBOC. (1993). *Burrowing Owl Survey Protocol and Mitigation Guidelines*. Retrieved 2018 йил 30-07 from California Burrowing Owl Consortium: https://www.dfg.ca.gov/wildlife/nongame/survey_monitor.html
- CDFW. (2012). *Staff Report on Burrowing Owl Mitigation*. Sacramento, CA: California Department of Natural Resources. Retrieved from https://nrm.dfg.ca.gov/documents/
- CDFW. (2022a). Natural Diversity Data Base, Special Animals List. Sacramento, CA: California Department of Fish and Wildlife (CDFW). Retrieved January 2020, from https://nrm.dfg.ca.gov/FileHandler.ashx?DocumentID=109406&inline
- CDFW. (2022b). *California's Threatened and Endangered Species*. Retrieved from California Dpartment of Fish an dWildlife (CDFW): https://wildlife.ca.gov/Conservation/CESA
- Jepson Flora Project (eds.). (2021). Jepson eFlora. Retrieved from The Jepson Herbarium: http://ucjeps.berkeley.edu/eflora/
- KEC. (2022). Focused Burrowing Survey for Perris Industrial Project. San Diego, CA: Kinsinger Environmental Consulting, Debbie Kinsinger.
- Kimley Horn. (2022). Preliminary Hydrology Report Mapes & Trumble Industrial Project APN: 329-020-033, 03 044 & 046. Orange CA.
- L&L. (2016b). Focused Breeding Season Burrowing Owl Habitat Assessment and Survey for APNs 329-020-033, -034, -044, & -046, City of Perris, Riverside County, California. Redlands, CA: L & L Environmental Inc., Guy Bruyea.
- LSA. (2022). Letter to USFWS: Results of the 2021-2022 Wet & Dry Season Fairy Shrimp Survey for the Mapes and Trumble Industrial Facility. Palm Springs, CA: LSA Associates; David Muth TE-839213 & Stanley Spencer TE-777965 June 22, 2022.
- NatureServe. (2022). Retrieved from NatureServe Explorer: An online encyclopedia of life [web application]: http://www.natureserve.org/explorer
- NRCS. (2013). *Riverside County, California. SSURGO metadata and GIS maps.* Retrieved 06 22, 2014, from Natural Resources Conservation Service: http://websoilsurvey.nrcs.usda.gov/app/HomePage.htm
- Roberts et al, F. J. (2004). *The Vascular Plants of Western Riverside county, California An annotated Checklist.* (S. D., Ed.) San Luis Rey, California: F.M. Roberts Publications.
- RTLMA-EPD. (2006a). Burrowing Owl Survey Instrutions for the Western Riverside Multiple Species Habitat Conservation Program. Riverside, CA: Riverside Transportation & Land Management Agency - Environmental Programs Department.
- RTLMA-EPD. (2006b, August 17). *MSHCP 30-day Pre-Construction Burrowing Owl Survey Report Format*. Retrieved from Riverside Transportation Land Management Agency - Environmental Programs Department: http://rctlma.org/epd/Consultant-Resources

- Sawyer, K.-W. E. (2009). *A Manual of California Vegetation 2nd Edition* (2nd ed.). Sacramento, CA: California Native Plant Society Press.
- Unitt, P. (2007). San Diego County Bird Atlas. San Diego: San Diego Natural History Museum.
- USACE. (2016). *Arid West 2016 Regional Wetland Plant List.* U.S. Army Corps of Engineers. Retrieved from http://wetland-plants.usace.army.mil/nwpl_static/v33/home/home.html#
- USFWS. (1918, July 13). *Migratory Bird Treaty Act of 1918 (16 U.S. C. 703-712; Ch. 128; July 13, 1918; 40 Stat. 755) as ammended*. Retrieved from Digest of Federal Resource Laws of Interest to the U.S. Fish and Wildlfie Service: https://www.fws.gov/laws/lawsdigest/MIGTREA.HTML

Appendix A Photos



Fig 4. Lasthenia gracilis (Coastal goldfields) FACU left & right. Phyllaries not fused, hairy; leaves linear. L. glabrata ssp. coulteri (Coulter's goldfields) has fused phyllaries. L. coronaria (Royal goldfields) phyllaries not fused, leaves pinnate.

Fig 5. 03/16/2022 Tidy tips (Layia platyglossa) left, Woolly marbles (Psilocarphus brevisimus) FACW right

Fig 6 03/16/2022 Hairy purselane speedwell (Veronica peregrina ssp. xalapensis) FAC left & right. Emerging from cracks in areas that have already dried.






Fig 13. 3/16/2022 Pocket gopher burrows along north boundary of catchment basin fence. The soil is too shallow and/or too hard throughout most of the site for ground squirrels. The base of the catchment on the north side creates a very low berm with slightly deeper soil suitable for pocket gopher. There were some ground squirrel burrows in the ditch parallel to Mapes Road.





Fig 14. 3/16/2022 BUOW will use artificial cavaties as dens like this tire at the end of Mapes Road near the location of photos 10 - 12.



Fig 10. 3/16/2022 (left and right) Looking northeast toward Big League Dreams from vacant field at southeast corner of the intersection of Trumble Rd. and Mapes Rd. There several active California ground squirrel colonies here. The soil supports grass but is kept mowed.



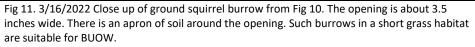


Fig 15. 3/16/2022 You can see the water in the EMWD flood channel through the brush here.



Fig 12. 3/16/2022 (Left) Discarded pile of lumber at the west end of the project site provides potential artificial den habitat for BUOW. (Right) This culvert one of several along I-215 on the west side of the project site. This one is in the vacant lot behind Sun State Rentals.



behind the storm drain.



22. 11/28/2021 Looking southwest past the end of Exceed Road



23. 11/28/2021 Looking east from end of Exceed Road along the length of the south boundary of the project site.



Appendix B Flora and Fauna Observed On Site

Flora and Fauna Observed Onsite

The vegetation communities in this document follow a Manual of California Vegetation (Sawyer, 2009). Scientific and common names of the flora follow The Vascular Plants of Western Riverside County, California (Roberts et al, 2004) with current updates to nomenclature as found in the Jepson Interchange Index to California Plant Names (Jepson Flora Project (eds.), 2021). Scientific and common names of fauna follow (NatureServe, 2022). All flora and fauna observed at the time of the field surveys are listed in Table 2. The third column in Table 2 includes the Abundance/Sensitivity and wetland status as they appear in the Arid West Regional Wetland Plant List (USACE, 2016).

Scientific Name	Common Name	Abundance/Sensitivity USACE wetland status
	Plants	
	Monocots	
	Poaceae	
Avena fatua L*	Wild oat	
Avena barbata*	Slender wild oat	
Bromus diandrus *	Ripgut Grass	
Bromus madritensis ssp. rubens*	Mediterranean (foxtail) brome	
Festuca myuros*	Rat-tail fescue	
Hordeum murinum*	Foxtail barley	FAC
Festuca perenne*	Perennial ryegrass	
	Dicots	
	Anacardiaceae	
Schinus terebinthifolius*	Brazilian pepper tree	offsite
	Apocynaceae	
Nerium oleander*	Common oleander	
	Asteraceae [Compositae]	
Ambrosia psilostachya	Western Ragweed	FACU
Baccharis salicifolia	Mule fat	FAC
Cirsium vulgare*	Bull thistle	
Centaurea melitensis*	Tocalote	
Erigeron canadensis [Conyza canadensis]	Horseweed	
Corethrogyne filaginifolia	Sand aster	
Glebionis coronaria*	Garland chrysanthemum (crown daisy)	

Table 2 Flora and Fauna Observed on the Project Site

Scientific Name	Common Name	Abundance/Sensitivity USACE wetland status	
Helianthus annuus	Western sunflower	FACU	
Heterotheca grandiflora	Telegraph weed		
Hypochaeris glabra*	Smooth cat's ear		
Lactuca serriola*	Prickly lettuce		
<i>Lasthenia gracilis [L. coronaria</i> mis- applied in other studies]	Coastal goldfields	FACU	
Layia platyglossa	Common tidy tips		
Oncosiphon piluliferum* [Matricaria discoidea misapplied in other studies]	Stink-net (Globe Chamomile)	FACU	
Sonchus asper ssp. asper*	Prickly sowthistle		
Psilocarphus brevissimus	Woolly marbles / dwarf woollyheads	FACW	
Uropappus lindleyi	Silver puffs		
	Boraginaceae		
Amsinckia intermedia	Small Flowered fiddleneck		
Amsinckia menziesii	Common (Menzies') fiddleneck		
Cryptantha intermedia	Common cryptantha		
Heliotropium curassavicum var. oculatum	Salt heliotrope	FACU	
Plagiobothrys sp. (canescens ?)	Popcorn flower	U	
	Brassicaceae (Cruciferae)		
Capsella bursa-pastoris	Shepherd's purse	FACU	
Hirschfeldia incana*	Shortpod mustard		
Lepidium nitidum	Shinning peppergrass	FAC	
Raphanus sativus*	Wild radish		
	Caryophyllaceae		
Spergularia bocconi*	Boccone's sand spurry	FACW	
	Chenopodiaceae		
Atriplex semibaccata*	accata* Australian saltbush		
Salsola tragus*	Prickly Russian thistle		
	Convolvulaceae	· ·	
Convolvulus arvensis*	Field bindweed		
	Crassulaceae		
Crassula connata	Sand Pygmyweed	FAC	
	Euphorbiaceae		
Croton setiger	Doveweed, turkey-mullein		

Scientific Name	Common Name	Abundance/Sensitivity USACE wetland status
	Fabaceae	
Parkinsonia aculeata*	Mexican paloverde (Jerusalem thorn)	onsite along I-215 fence
Medicago polymorpha*	Bur clover	
	Fagaceae	
Quercus agrifolia	Coast live oak	offsite by EMWD
	Geraniaceae	
Erodium botrys*	Long-beak filaree	
Erodium cicutarium*	Red-stemmed filaree	
Erodium moschatum*	White-stemmed filaree	
	Lamiaceae	
Trichostema lanceolatum	Vinegar weed	FACU
	Malvaceae	
Malva parviflora *	Cheeseweed	
	Myrtaceae	
Eucalyptus camaldulensis*	Red gum	
	Nyctaginaceae	
Nicotiana glauca	Tree tobacco	
	Oleaceae	
Fraxinus sp. (uhdei*)	Shamel ash	Questionable ID, no samaras observed on ground or in tree
	Pinaceae	
Pinus contorta	Lodgepole pine	Offsite in back of Exceed
	Platanaceae	
Platanus x acerifolia*	Hybrid plane	
	Plantaginaceae	· ·
Veronica peregrina ssp. xalapensis	Hairy purslane speedwell	FAC
	Polygonaceae	
Eriogonum fasciculatum	California buckwheat	
Polygonum arenastrum [incl. P. aviculare] *	Prostrate (Common) knotweed	FAC
Rumex crispus*	Curly doc	FAC
	Salicaceae	•
Salix laevigata	Red willow	FACW
	Zygophyllaceae	
Tribulus terrestris*	Puncture vine	
	Animals	

Scientific Name	Scientific Name Common Name		
	Mammals	·	
	Geomyidae		
Thomomys bottae	Pocket gopher		
	Leporidae		
Sylvilagus audubonii	Desert cottontail		
Lepus californicus bennettii	San Diego black-tailed jackrabbit	MSHCP Group 1 Species [†] , CDFW SSC, Observed in 2020 survey	
	Sciuridae		
Otospermophilus beecheyi	California ground squirrel	Infrequent around perimeter abundant offsite	
	Vespertilionidae	·	
Parastrellus hesperus	Western canyon bat [Western pipistrelle]	ו	
	Birds	÷	
	Acciptiridae		
Accipiter cooperii	Cooper's hawk	MSHCP species, Forages site routinely	
Buteo jamaicensis	Red-tailed hawk	Nesting in cell tower with successful fledge	
	Aegithalidae	÷	
Psaltriparus minimus	Bush tit		
	Alaudidae		
Eremophila alpestris	Horned lark	MSHCP Group 1 Species [†] , large flocks	
	Anatidae		
Anas platyrhynchos	Mallard	Previous survey flyover	
	Cardinalidae		
Pheucticus melanocephalus	Black-headed grosbeak	Infrequent	
	Cathartidae		
Cathartes aura	Turkey vulture (fly over)		
	Charadridae		
Charadrius vociferus	Killdeer	Ground nesting species; Pair observed actively nesting on site.	
	Columbidae		
Columba livia	Rock Dove (Feral Pigeon)		

Scientific Name Common Name		Abundance/Sensitivity USACE wetland status	
Streptopelia decaocto	Eurasian collared dove		
Zenaida macroura	Mourning dove		
	Corvidae	1	
Corvus brachyrhynchos	American crow		
Corvus corax clarionensis	Common raven		
	Emberizidae		
Chondestes grammacus Melozone crissalis	Lark sparrow California towhee	MSHCP Group 2 Species ⁺ , CDFW SSC, Large flocks foraging on site, ground nesting species Infrequent	
	Falconidae	Innequent	
		Questionable ID_MCUCD	
Falco columbarius	Merlin	Questionable ID, MSHCP Group 1 ⁺ , CDFW SSC,	
	Fringillidae		
Carpodacus mexicanus	House finch		
Carduelis psaltria	Lesser goldfinch		
	Hirundinidae		
Stelgidopteryx serripennis	Northern rough-winged swallow	Foraging on site	
Petrochelidon pyrrhonota	Cliff swallow	Foraging on site	
	Icteridae		
Euphagus cyanocephalus	Brewer's blackbird		
Molothrus ater	Brown-headed cowbird		
Quiscalus mixicanus	Great-tailed grackle		
	Mimidae	+	
Mimus polyglottos polyglottos	Northern mockingbird		
	Parulidae		
Dendroica coronata	Yellow-rumped warbler		
	Passerellidae		
Chondestes grammacus	Lark sparrow	Large flocks, ground nesting species	
Passerculus sandwichensis	Savannah sparrow	Previous survey	
	Passeridae	•	
Passer domesticus	House sparrow		

Common Name	Abundance/Sensitivity USACE wetland status
Picidae	
Nuttall's woodpecker	
Scolopacidae	
Lesser yellowlegs	2020 fly over
Sturnidae	L.
European starling	
Threskiornithidae	
White-faced ibis	2020 (flyover)
Trochilidae	
Anna's hummingbird	
Tyrannidae	
Black phoebe	
Say's phoebe	
Cassin's kingbird	
Herptofauna	
Iguanidae	
Western fence lizard	
Side-blotched lizard	
Insects	
Harvester ants	Observed
	Picidae Nuttall's woodpecker Scolopacidae Lesser yellowlegs Lesser yellowlegs European starling European starling White-faced ibis Youropean starling Anna's hummingbird Say's phoebe Say's phoebe Cassin's kingbird Herptofauna Iguanidae Western fence lizard Side-blotched lizard Insects

* = Non-Native Species + = MSHCP covered species