		Print		Finalize&Email
		RECEIPT NUM		
		41-03222023-0		
				MBER (If applicable)
SEE INSTRUCTIONS ON REVERSE. TYPE OR PRINT CLEARL	v	2		
LEAD AGENCY	LEADAGENCY EMAIL		DATE	
SAN MATEO COUNTY DEPARTMENT OF PUBLIC WORKS			03/22/2023	
COUNTY/STATE AGENCY OF FILING			DOCUMENT	NUMBER
SAN MATEO COUNTY			128571	
PROJECT TITLE				
JANUARY 2023 EMERGENCY STORM REPAIRS, DEBRIS MAN				
PROJECT APPLICANT NAME	PROJECT APPLICANT	EMAIL	PHONE NUM	BER
SAN MATEO COUNTY DEPARTMENT OF PUBLIC WORKS				
PROJECT APPLICANT ADDRESS	CITY	STATE	ZIP CODE	
PROJECT APPLICANT (Check appropriate box) Image: Construct of the second seco	Other Special District	State A	Agency	Private Entity
	Other Special District			
Local Public Agency School District CHECK APPLICABLE FEES:	Other Special District	\$ 3,839.25 \$		
Local Public Agency School District CHECK APPLICABLE FEES: Environmental Impact Report (EIR)		\$ 3,839.25 \$ \$ 2,764.00 \$		
Local Public Agency School District CHECK APPLICABLE FEES: Environmental Impact Report (EIR) Mitigated/Negative Declaration (MND)(ND)	ue directly to CDFW	\$ 3,839.25 \$ \$ 2,764.00 \$		
 Local Public Agency School District CHECK APPLICABLE FEES: Environmental Impact Report (EIR) Mitigated/Negative Declaration (MND)(ND) Certified Regulatory Program (CRP) document - payment du Exempt from fee Notice of Exemption (attach) CDFW No Effect Determination (attach) Fee previously paid (attach previously issued cash receipt c Water Right Application or Petition Fee (State Water Resource) 	ue directly to CDFW	\$ 3,839.25 \$ \$ 2,764.00 \$ \$ 1,305.25 \$ \$ 850.00 \$		
 Local Public Agency School District CHECK APPLICABLE FEES: Environmental Impact Report (EIR) Mitigated/Negative Declaration (MND)(ND) Certified Regulatory Program (CRP) document - payment do Exempt from fee Notice of Exemption (attach) CDFW No Effect Determination (attach) Fee previously paid (attach previously issued cash receipt c Water Right Application or Petition Fee (State Water Resourtion County documentary handling fee 	ue directly to CDFW opy) rces Control Board only)	\$ 3,839.25 \$ \$ 2,764.00 \$ \$ 1,305.25 \$ \$ 850.00 \$ \$ 50.00 \$		
 Local Public Agency School District CHECK APPLICABLE FEES: Environmental Impact Report (EIR) Mitigated/Negative Declaration (MND)(ND) Certified Regulatory Program (CRP) document - payment do Exempt from fee Notice of Exemption (attach) CDFW No Effect Determination (attach) Fee previously paid (attach previously issued cash receipt c Water Right Application or Petition Fee (State Water Resourtion County documentary handling fee Other 	ue directly to CDFW opy) rees Control Board only)	\$ 3,839.25 \$ \$ 2,764.00 \$ \$ 1,305.25 \$ \$ 850.00 \$		
 Local Public Agency School District CHECK APPLICABLE FEES: Environmental Impact Report (EIR) Mitigated/Negative Declaration (MND)(ND) Certified Regulatory Program (CRP) document - payment du Exempt from fee Notice of Exemption (attach) CDFW No Effect Determination (attach) Fee previously paid (attach previously issued cash receipt compared to the county documentary handling fee Other Water Right Application or Petition Fee (State Water Resourtion County documentary handling fee Other Cash Credit Check I Other 	ue directly to CDFW	\$ 3,839.25 \$ \$ 2,764.00 \$ \$ 1,305.25 \$ \$ 850.00 \$ \$ 50.00 \$		50.00
 Local Public Agency School District CHECK APPLICABLE FEES: Environmental Impact Report (EIR) Mitigated/Negative Declaration (MND)(ND) Certified Regulatory Program (CRP) document - payment du Exempt from fee Notice of Exemption (attach) CDFW No Effect Determination (attach) Fee previously paid (attach previously issued cash receipt c Water Right Application or Petition Fee (State Water Resourtion County documentary handling fee Other Arment METHOD: Cash Credit Check Other 	ue directly to CDFW	\$ 3,839.25 \$ \$ 2,764.00 \$ \$ 1,305.25 \$ \$ 850.00 \$ \$ 50.00 \$ \$ RECEIVED \$		

COPY - CDFW/ASB

1 1 1 A 1/4		of Exemption Department of Public Work
	The second second	oity, CA 94063 Phone: (650) 363-4100 Fax: (650) 361-8220
Filing of Notice of Exemption in Compliance with Section 21152(b) of the Public Resources Code (CALIFORNIA ENVIRONMENTAL QUALITY ACT). The filing of this Notice begins a 35-day Statue of Limitations on court challenges to this approval.	For Clerk U	Ise Only FILED ENDORSED IN THE OFFICE OF THE COUNTY CLERK RECORDER SAN MATEO COUNTY CALIF
Project Name:		MAR 2 2 2023
January 2023 Emergency Storm Repairs, Debris Management & Laguna Repair		MARK CHURCH, County Clerk
Project Location: Pescadero Creek at Stage Rd in Pescadero, CA Cordilleras Creek adjacent to 200 Edmonds Rd, Redwoo Laguna Drive, 0.6 miles East of Hwy 84 in La Honda, C/		Project Number: YY006 Responsible Unit: Roads
on 12/31/2022 caused debris blockage of existing trash emergency debris removal work was to eliminate active	racks which cau flooding during t	s used to clean pluck accumulated debris from the channel. At Cordilleras Creek rains sed the creek to over top and flood the surrounding facilities. The purpose of the the 12/31/2022 event and to prevent flooding at the facilities with the future storm
Debris removal continued by hand on 1/2/2023 at the tra the minimum amount of work necessary to restore flow a Additionally, a slip-out occurred on Laguna Dr., 0.6 miles with soil, and revegetated. Heavy equipment would be o repair would be covered with several inches of soil and h conserve soil resources and protect water quality. Sterile	ash grate area ar and alleviate floc s east of Hwy 84 perated from the band seeded with price straw woul	 and it is naccomplete the second and its prevent nocump at the ratings with the rating storm and its prevent nocump at the ratings with the rating storm and at an accumulation area located approximately 100 feet upstream on 1/3/2023. Only obding was conducted. There was no channel modification or fill. b. The eroded area at the slip-out will be reconstructed with rock, back-filled and capped a roadway. Following construction of the bioengineered slope, the upper portion of the h a native plant mix. Post-construction erosion control BMPs would be installed to ld be placed over the soll and covered with natural fiber jute netting, and/or hydro mulch gement practices detailed in the County of San Mateo Routine Maintenance Program
Debris removal continued by hand on 1/2/2023 at the tra the minimum amount of work necessary to restore flow a Additionally, a slip-out occurred on Laguna Dr., 0.6 miles with soil, and revegetated. Heavy equipment would be o repair would be covered with several inches of soil and h conserve soil resources and protect water quality. Sterile and seeded with native seed. Work will be conducted us Manual. Exempt Status: (check one) Ministerial [Sec. 21080(b)(1); 15268]; Declared Emergency [Sec. 21080(b)(3); Emergency Project [Sec. 21080(b)(4); 4] Categorical Exemption.	sh grate area ar and alleviate floc s east of Hwy 84 perated from the and seeded with rice straw woul sing best manag	red on 12/31/2022 by an on-site excavator. Equipment did not enter the creek channel. Ind at an accumulation area located approximately 100 feet upstream on 1/3/2023. Only obding was conducted. There was no channel modification or fill. It. The eroded area at the slip-out will be reconstructed with rock, back-filled and capped be roadway. Following construction of the bioengineered slope, the upper portion of the in a native plant mix. Post-construction erosion control BMPs would be installed to ld be placed over the soll and covered with natural fiber jute netting, and/or hydro mulch
Debris removal continued by hand on 1/2/2023 at the tratter minimum amount of work necessary to restore flow a Additionally, a slip-out occurred on Laguna Dr., 0.6 miles with soil, and revegetated. Heavy equipment would be or repair would be covered with several inches of soil and h conserve soil resources and protect water quality. Sterile and seeded with native seed. Work will be conducted us Manual. Exempt Status: (check one) Ministerial [Sec. 21080(b)(1); 15268]; Declared Emergency [Sec. 21080(b)(3); Emergency Project [Sec. 21080(b)(4); for a categorical Exemption. Class: Statutory Exemptions.	ash grate area ar and alleviate floc s east of Hwy 84 perated from the hand seeded with a rice straw woul sing best manag ; 15269(a)]; 15269(b)(c)]; ection Number: [ed on 12/31/2022 by an on-site excavator. Equipment did not enter the creek channel. Ind at an accumulation area located approximately 100 feet upstream on 1/3/2023. Only boding was conducted. There was no channel modification or fill. It. The eroded area at the slip-out will be reconstructed with rock, back-filled and capped the roadway. Following construction of the bioengineered slope, the upper portion of the the a native plant mix. Post-construction erosion control BMPs would be installed to lid be placed over the soll and covered with natural fiber jute netting, and/or hydro mulch gement practices detailed in the County of San Mateo Routine Maintenance Program

 COUNTY OF SAN MATEO
 PROOF
 [Journal Entry Set Proof]
 JWH316B3.DATA.JOB
 Page 1

 THU, MAR 16, 2023, 3:01 PM --req:
 TSEW-----leg:
 GL JL-loc:
 PUBWORKS--job:16089278
 J4073---prog:
 GL450 <2.94>--report id:
 GLJEBPRF

SORT ORDER: JEID

JE ID.	Date Description	Second Reference	2ndDt/PEID B	atch/ContNo	Prep/A	G Hit/Tp	CkNo/	'Views
JE534255 03/	16/2023 CEQA Notice of Exemp	tion pymt	J	WH316B3	TSEW	N	YYNN	
CODING STRUCTURE JOB COST ACCOUNT	SUB UNIT Title JOB ORG Title	SUB ACCT Description / JOB OBJ Description	Debit	Credit	Misc Las	st Rec.	Off.	TACO
47210-5428#R10009 YY006-20040	Road Maintenance WINTER STORM 2022	Misc Repairs & Maintenanc Licenses Permits Fees	50.00	0.00	NO) 1	1 NY 1 NY	JL
13400-2027	Business Operations	Tax Assessment/Vital Doc	0.00	50.00	NC	2	1 NY	
TEXT RECORD: JE53425 TEXT RECORD: JE53425 TEXT RECORD: JE53425 TEXT RECORD: JE53425	5 01 Exemption Fil 5 02 Debris Manage	e County Recorder's Office fo ling Fee with the January 202 ment & Laguna Repair. Y006, Option Code: 10009			of			
TEXT RECORD: JE53425	5 05 cc: Selena	Gonzalez						
TEXT RECORD: JE53425 TEXT RECORD: JE53425 J		Schaller	50.00	50.00				

Final Budget Check										
		G	RANI	: Primary	50.0	50.0	0			
JOB COST ACCOUNT	JOB ORG Tit	le J	OB OBJ	Description	Debit	Credit	Misc Last	Rec.	Off.	Note
GRAND TOTAL	 C									
JE ID. Da	ate Descri	iption		Second Reference	2ndDt/PEID	Batch/ContNo	Prep/ACC	Hit/Tp	CkNo/	Views
SORT ORDER: JEID										
THU, MAR 16, 2023, 3			GL JL1	loc: PUBWORKSjob	:16089278 J40	073prog: GL45	0 <2.94>1	eport i	d: GLJ	EBPRF
COUNTY OF SAN MATEO	PF	ROOF	Jour	nal Entry Set Pro	ofl	JWH316B3.DAT	A.JOB		P	age 2

à.

No Budget Errors

Alter and a second

COUNTY OF SAN MATEOPROOF[Journal Entry Set Proof]JWH316B3.DATA.JOBPage 3THU, MAR 16, 2023, 3:01 PM --req: TSEW----leg: GL JL--loc:PUBWORKS--job:16089278J4073---prog: GL450 <2.94>--report id: GLJEBPOF

-

1

SORT ORDER: JEID

Rec OF	CODING STRUCTURE	Description		Trns. Desc.	Debit	Credit
1 1 NY		Road Maintenance WINTER STORM 202	Misc Repairs & M Licenses Permits	CEQA Notice of	50.00	0.00
2 1 NY TTL TTL	13400-2027 00001-0111 00110-0111	Business Operati General Fund Road Fund		CEQA Notice of AutoID: JWH316B AutoID: JWH316B	0.00 50.00 0.00	50.00 0.00 50.00
Primary E Inter Fun JE JE5342 GRAND TOT	d Offset 55 TOTAL				50.00 50.00 100.00 100.00	50.00 50.00 100.00 100.00

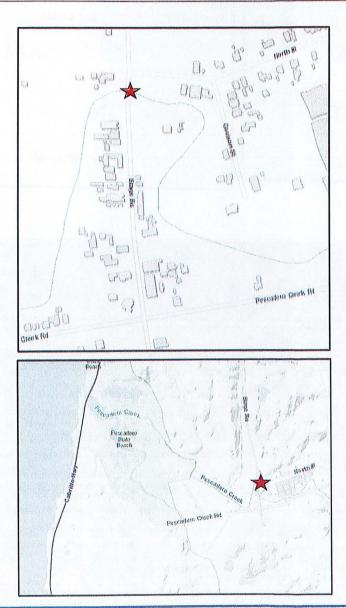
Pescadero Creek Bridge – Emergency Debris Management

Location

Pescadero Creek at the intersection of North Street and Stage Road in Pescadero, CA. The bridge is located 0.2 miles north of Pescadero Creek Road.

EMERGENCY SITE LOCATION MAP AND APPROXIMATE WORK AREA MAP

USGS Quad.	Roadway Milepost	Latitude (deg min sec)	Longitude (deg min sec)	Township	Range	Section
San Gregorio	0.2 miles north of Pescadero Creek Road	37°15'17.5"N	122°22'59.6"W	8S	5W	10



County of San Mateo Department of Public Works

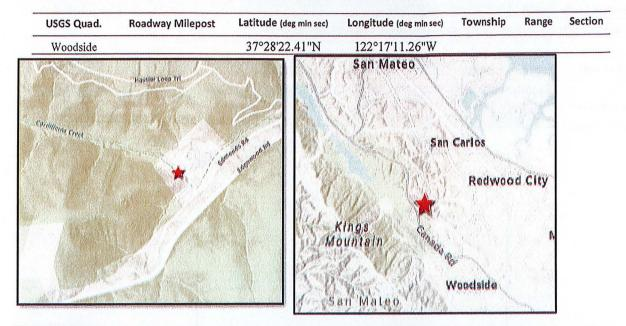
Pescadero Creek Bridge Emergency Debris Management

Cordilleras Creek – Emergency Debris Management


Location

Cordilleras Creek and tributary drainage adjacent to County facilities, located at 200 Edmonds Road, Redwood City, CA

EMERGENCY SITE LOCATION MAP AND APPROXIMATE WORK AREA MAP



DRAINAGE MAP



Laguna Drive – Emergency Road Slip-out Repair

Location

The road slip out is located on Laguna Drive approximately 0.6 miles east of Hwy 84 in La Honda, CA.

EMERGENCY SITE LOCATION MAP AND APPROXIMATE WORK AREA MAP

USGS Quad.	Roadway Milepost	Latitude (deg min sec)	Longitude (deg min sec)	Township	Range	Section
La Honda	0.6 miles east of Hwy 84 in La Honda	37°18'49.8"N	122°16'14.3"W	7S	4W	23

