# ENVIRONMENTAL DATA REVIEW, SUMMARY & PHASE I ESA UPDATE

### **VACANT PROPERTY LOCATED AT**

# SOUTHEAST CORNER 30<sup>TH</sup> ST. EAST & LANCASTER @ NUGENT STREET

APN 3150-028-005

PREPARED FOR:
MR. DANIEL SAPARZADEH
11930 SAN VICENTE BLVD.
LOS ANGELES, CA 90049

PREPARED BY:

E.W. MILNES, CEM, CHMM
CONSULTING ENVIRONMENTAL MGR. & ASSESSOR
240 CHESTNUT AVE., #705
LONG BEACH, CA 90802

SUBMITTED BY:

E. W. MILNES, CEM, CHMM

### **TABLE OF CONTENTS**

| EXE | CUTIVE SUMMARY                               | Page 3          |
|-----|--|-----------------|
| 1.0 | Summary Review of Site Description, Hydrogeo | logy, Occupant, |
|     | Setting                                      | Page 5          |
| 2.0 | Property Reconnaissance                      | Page 7          |
| 3.0 | Adjacent Properties                          | Page 8          |
| 4.0 | Summary of ERS Data Search                   | Page 9          |
| 5.0 | Other Research Sources                       | Page 10         |
| 6.0 | Conclusions and Recommendations              | Page 10         |
| Арр | endix A: ERS Environmental Data Summary      |                 |
| Арр | endix B: Aerial & Topographical Maps         |                 |
| Арр | endix C: City Directory Research             |                 |
| App | endix D: Fire Insurance Map Search           |                 |
| App | endix E: Site Photos                         |                 |
| App | endix F: Phase II Results Summary            |                 |

#### **EXECUTIVE SUMMARY**

In December 2004, a Phase I ESA was performed by California Environmental Geologists & Engineers. A Phase II survey was performed at a former agricultural site adjacent North of the current target site by Cal Env. Engineers in April 2005. That investigation found no pesticide or herbicide contaminants in collected samples that exceeded acceptable levels for residential development.

There are at least two fresh water wells on the property identified in the 2004 report, and confirmed in data researched for this report. This report is intended to update that site assessment with environmental data covering the interim period between 2004 and 2020. The 2004 report was used as source material to avoid duplication, excessive labor hours and expense. The database generated for this project was sourced from Environmental Research Services (ERS). A site overview reconnaissance and relevant, readily available information from various public agencies on the internet are included.

The principal aquifer is found from 200-350 feet below ground surface (BGS). The elevation of the property is approximately 2395 feet above mean seal level (MSL).

The approximately 26-acre property is largely vacant and covered with brown, high desert grasses and other scrub vegetation. Currently, the subject property is bounded on the east, west and south by vacant land, with residential development adjacent to the north.

There was no evidence of hazardous materials dumping, use, generation or storage observed during the site reconnaissance on 27 October 2020. No UST files for the property were found in electronic records at the Los Angeles County Public Works Department. There are no reported environmental risks located nearby or on the property, per ERS.

Issues such as air quality, Asbestos, PCBs, Radon and Lead are not considered in this summary update, as the property is, and has been, historically vacant.

### **Conclusions & Recommendations**

The assessor found that the property was free of environmental issues on site or threats from offsite activities within the limits of the research options readily available and observable on site. No further environmental investigation should be needed at this property at this time.

# 1.0 Summary Review of Site Description, Hydrogeology, Occupancy & Physical Setting

### 1.1 Geography & General Description

Property is a 26-acre rectangular shaped site in the east-central portion of Lancaster. It is located at the SE corner of the Lancaster Blvd. and 30th th Street intersection. A partially installed street, Nugent Street, extends E-W from 30th Street, providing access to the subject property and properties to the West. See Appendix B for recent aerial photos and USGS mapping.

#### 1.2 Present Tenants

The property is vacant.

### 1.3 Past Tenants/Businesses

The property is believed to have been historically vacant. No available sources document otherwise.

### 1.4 Regional Physical Setting

The surface elevation is a approximately 2400 feet above MSL, sloping slightly to the north. See Appendix A for USGS Mapping.

### 1.5 Hydrogeological Information

The site is semi-arid with average rainfall of about 10 inches per annum. The site resides in the central portion of the Antelope Valley Groundwater Basin where the principal aquifer is unconfined at 200-350 feet BGS. The groundwater generally flows slightly to the west-northwest at approximately 220 feet BGS.

### 1.6 Historical Hazardous Material Storage or Usage on Site

No records were found indicating any hazardous materials storage or use on the surveyed site. No hazardous materials incidents have been recorded for the property by reporting agencies at the city, county or state level. No dumping of hazardous materials was observed during the assessor's site reconnaissance. There was evidence of scattered trash dumping observed.

### 1.7 Permits, Licenses and Registrations

There is no record of environmental related permit, licenses or registrations found relating to the surveyed vacant site.

### 1.8 Non-Compliance or Violation Notices

No violations have been cited under current environmental regulations, per research performed in 2004 or reported by ERS in their current data

report. No environmental liens or judgements have occurred with regard to the property.

### 2.0 Property Reconnaissance

# 2.1 Underground Storage Tanks (USTs) & Above Ground Storage Tanks (ASTs)

No observable indications of USTs or ASTs, currently or historically, on the property were noted by this assessor and the assessors in 2004. There was no fuel island or hydraulic hoist residual structures, fill pipes or signs of excavations observed.

### 2.2 Petroleum Products/Hazardous Waste

There was no sign of any use, storage or dumping of containers containing or previously containing petroleum products on site. There were no visible signs of petroleum spills or liquid dumping during this assessor's site visit. There was no dumping of other types of materials or containers potentially harmful to the environment observed either. There was no sign of any of history of hazardous waste operations or dumping on site. There were no unusual stains noted.

#### 2.3 Clearance of Various Potential Environmental Concerns

None of the following potential environmental concerns were observed to be present on the property during the site reconnaissance:

- a. Distressed vegetation from environmental sources;
- b. Stockpiled soil;
- c. Wastewater treatment systems;
- d. Clarifiers;
- e. Solid waste disposal, with the exception of small amounts of household rubbish.
- f. Wells of any type were not observed during the site visit, but at least two water wells have been identified by USGS on site;
- g. Underground pipelines;
- h. Ponds, pits and lagoons were not observed on site;
- i. Use of herbicides or pesticides was not observable.

### 3.0 Adjacent Properties

### 3.1 Adjacent properties include:

- a. North-Vacant land, Lancaster Blvd., residential development
- b. South-Vacant land
- c. East-Vacant land
- d. West-30°h Street, then vacant land

### 3.2 Hazardous Materials Usage on Adjacent Properties

Although there is recent residential development north of Lancaster Blvd. and to the NW from the surveyed vacant property, the adjacent properties are historically vacant and there are no reports of dumping, illegal drug production or other such activities.

### 4.0 Summary of ERS Data Search Findings

### 4.1 Off-Site Occurrences Listed by ERS

<u>Site Address Database Status Distance Elev.</u>

No occurrences relating to this site, adjacent to this site, or within 1.0 mile of this site are listed in the ERS Data Search Report. See Appendix A.

### 4.2 On-Site Occurrences Listed by ERS

The subject site is not listed in the ERS environmental data search.

Please see Appendix A for the ERS Radius Map and records searched for this project.

### 5.0 Other Sources Reviewed

### 5.1 City Directory Research

There are no commercial or industrial addresses listed by ERS in their City Directory listings for adjacent and nearby streets.. All other listings on 30<sup>th</sup> St. E or nearby Lancaster Blvd. development is either residential or churches. See Appendix C for the City Directories.

### 5.2 Fire Insurance Maps

ERS found that no fire insurance maps were available for this site. The letter from ERS stating so is found in Appendix D.

#### 5.3 Site Photos

The assessor has included site photos in Appendix E.

#### 6.0 Conclusions & Recommendations

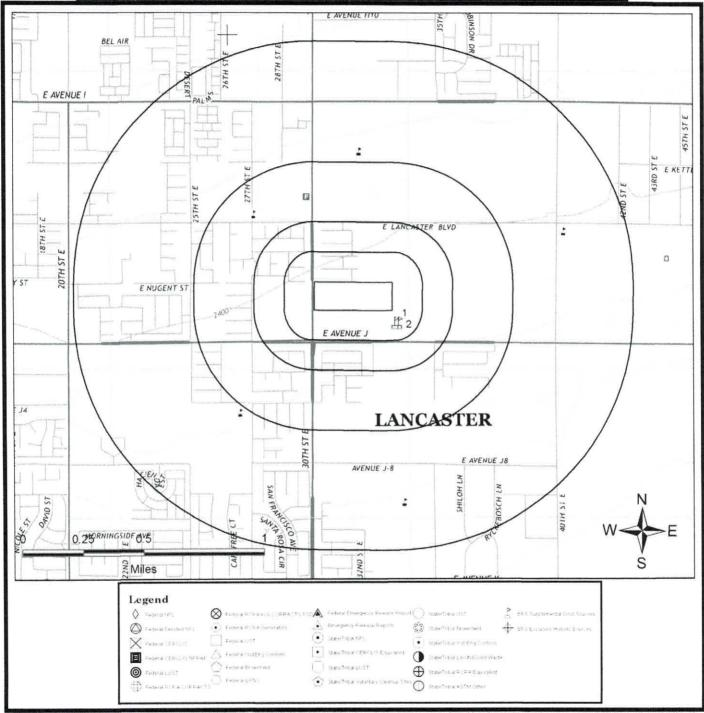
As reported in this summary, the subject site (APN 3150-028-005) is reported to be historically vacant and is not occupied currently. There is residential development at the SE corner of Lancaster Blvd. & 30<sup>th</sup> St. East, immediately adjacent to the vacant property surveyed. It is surrounded on the East, West and South by other vacant land. There are no reported hazardous materials incidents, permit violations, or other environmental concerns related to the property. No reported threats exist from off-site properties within a mile radius, according to EDR research data. It is surrounded on three sides by vacant properties, with residential development to the north.

This assessor/reviewer concludes that no further environmental investigation should be necessary at this time.

# APPENDIX A ERS ENVIRONMENTAL DATA SUMMARY



### 1-MILE TOPOGRAPHIC MAP W/OCCURRENCES (MAP4)



All plotted occurrences represent approximate locations based on geographic information provided by the respective agency. Actual locations may vary due to numerous reasons such as: the size of the property, accuracy of the provided location, accuracy of the software used to determine the location, etc. Occurrences are shown in three colors to give a visual indication of the potential risk of the listed occurrence based on the type of list and the current status of the occurrences shown in RED are locations with known contamination that have not received a "case closed" or "no further action" status. Occurrences shown in have been listed by the respective agency, but do not always represent an environmental risk. The detailed status information and description of the listing should be reviewed for further information. Occurrences shown in the location of the listing should be reviewed for further information. Occurrences shown in the location of the listing should be reviewed for further information. Occurrences shown in the location of the listing should be reviewed for further information. Occurrences shown in the location of the listing should be reviewed for further information. Occurrences shown in the location of the listing should be reviewed for further information. Occurrences shown in the location of the listing should be reviewed for further information. Occurrences shown in the location of the listing should be reviewed for further information.






## RecCheck

# Area Report Results

The Standard for ASTM/AAI Radius Searches
(One Mile Environmental Records Search, Exceeds ASTM 1527/1528 and EPA All Appropriate Inquiry)



### Site Location:

Sec Nugent St. And 30Th St. E Lancaster, CA 93535 (N 34-41-34, W 118-4-27) NAD83



## **TABLE OF CONTENTS**

| EXECUTIVE SUMMARY                                   | 1  |
|---|----|
| SUMMARY OF OCCURRENCES                              | 3  |
| POTENTIAL AREAS OF CONCERN/CONTAMINATION SUMMARY    | 4  |
| DATABASE OCCURRENCE SUMMARY                         | 4  |
| SITE LOCATION TOPOGRAPHIC MAP                       | 12 |
| SITE LOCATION MAP                                   | 13 |
| 1-MILE RADIUS STREET MAP W/OCCURRENCES (MAP1)       | 14 |
| GRID LAYOUT MAP KEY                                 | 15 |
| GRID MAP 101  | 16 |
| GRID MAP 102  | 17 |
| GRID MAP 103  | 18 |
| GRID MAP 104  | 19 |
| GRID MAP 105  | 20 |
| GRID MAP 106  | 21 |
| GRID MAP 107  | 22 |
| GRID MAP 108  | 23 |
| GRID MAP 109  | 24 |
| 1-MILE TOPOGRAPHIC MAP W/OCCURRENCES (MAP4)         | 25 |
| AGENCY DIFFERENCES IN MAPPED LOCATIONS (MAP5)       | 26 |
| SUMMARY OF AGENCY DIFFERENCES                       | 27 |
| MAPPED AIR PERMITS WITH POTENTIAL DISPERSION (MAP6) | 28 |
| LISTED OCCURRENCE DETAILS                           | 29 |
| RECORDS SOURCES SEARCHED                            | 31 |
| UN-MAPPABLE OCCURRENCES                             | 45 |
| DISCLAIMER LIMITS AND HABILITIES                    | ΔF |



## **EXECUTIVE SUMMARY**

### INFORMATION ON THE REQUESTED LOCATION

| Site Address:   | Sec Nugent St. And 30Th St. E<br>Lancaster, CA 93535  |
|---|---|
| Client Project Name/Number:   | 2104727567  |
| Coordinates:  | N 34-41-34, W 118-4-27 (NAD 83)<br>34.692678499928, -118.074027845732   |
| Date of Report  | October 19, 2020  |
| ERS Project Number:   | 2104727567  |
| Subject Site Listed on the following lists:   | Not Listed  |
| Subject Site Listed as Map ID#:   | N/A   |
| USGS 7.5 Minute Quad Map:   | Lancaster East (2015-02-23)   |
| Subject Site Located within a Potential Area of Concern:  | No  |
| Township, Section and Range:  | Township: 07N Range: 11W Section: 17 Baseline: San Bernardino   |
| Site Elevation:<br>(feet above or below (-) mean sea<br>level)  | Approximately 2404 ft near the center of the area.  |
| Flood Zone:<br>(Digital Flood Insurance Rate<br>Maps - DFIRMs)<br>Only available digital data is provided | Panel: 06037C0450F, Effective Date: 9/26/2008 Zone X - Area of minimal flood hazard, usually depicted on FIRMs as above the 500-year flood level.   |
| Fire Insurance Map Coverage:  | Coverage May Exist in Lancaster. Years: 1910, 1918, 1923, 1927, 1934. Sources: ERS; California State Univ., Northridge; California State Univ., Northridge, Stanford Univ.  |
| Radon Information:  | EPA Radon Zone: 2  (Predicted avg for county: 2 to 4 pCi/L)For zip code 93535: Number of tests per zip code: 6 Number of tests where radon is > 4 pCi/L: 0 Percentage of test where radon is > 4 pCi/L: 0.00% Other Information: Not Reported |



| Search Radius Expansion Size:<br>(In Miles)                      | 0  |
|--|--|
| Soil Type:<br>(USDA Soil Survey Geographic<br>Database) (SSURGO) | Map Unit Name: Hesperia loamy fine sand, 0 to 2 percent slopes Map Unit Type: Consociation Drainage Class - Dominant Condition: Well drained General Information: Coarse-loamy, mixed, nonacid, thermic Xeric Torriorthents Top 3 Map Unit Components are below (if available): Component Name: Greenfield, Unnamed, Hesperia Component Percentage: 5%, 9%, 85% Hydric: No, No, No |
| Zip Codes Searched for<br>"Un-Mappable" Sites:                   | Not Researched   |
| Occurrence Count:  | 2  |



## SUMMARY OF OCCURRENCES

| MAP ID             | ID/SITE NAME             | ADDRESS                   | DATABASE               | STATUS | DISTANCE<br>(MILES) | ELEV<br>DIFF<br>(FEET) |
|--------------------|--------------------------|---------------------------|------------------------|--------|---------------------|------------------------|
| 1<br>Maps:<br>1, 4 | 77262<br>007N011W17P001S | Not Reported by<br>Agency | USGS-Waterwells-<br>US | Listed | 0.05 S              | N/A                    |
| 2<br>Maps:<br>1, 4 | 77261<br>007N011W17P002S | Not Reported by<br>Agency | USGS-Waterwells-<br>US | Listed | 0.06 SE             | N/A                    |



## POTENTIAL AREAS OF CONCERN/CONTAMINATION SUMMARY

| DATABASE SEARCHED          | SUBJECT SITE WITHIN POTENTIAL AREA OF CONCERN | AREAS FOUND WITHIN 1-<br>MILE RADIUS |
|----------------------------|---|--------------------------------------|
| NPL-R9-US                  | No  | 0                                    |
| MethaneLF-CA               | No  | 0                                    |
| LA-LF-CA                   | No  | 0                                    |
| Military-Bases-US          | No  | 0                                    |
| SGV-Deep-Plumes-CA         | No  | 0                                    |
| SGV-Shallow-Plumes-Puente- | No  | 0                                    |
| Valley-CA                  |   |                                      |
| SGV-Shallow-Plumes-CA      | No  | 0                                    |

### **DATABASE OCCURRENCE SUMMARY**

| DATABASE SEARCHED        | DISTANCE SEARCHED (MILES) | HIGH RISK<br>OCCURRENCES FOUND |
|--------------------------|---------------------------|--------------------------------|
| CERCLIS-US               | 0.5                       | 0                              |
| CorAct-Open-CA           | 0.5                       | 0                              |
| County-LUST-Open-CA      | 0.5                       | 0                              |
| County-SLIC-Open-CA      | 0.5                       | 0                              |
| Eval-Hist-Active-CA      | 0.5                       | 0                              |
| Hist-UST-Cleanup-CA      | 0.5                       | 0                              |
| LUST-Open-CA             | 0.5                       | 0                              |
| Military-Active-CA       | 1                         | 0                              |
| NPL-US                   | 1                         | 0                              |
| Proposed-NPL-US          | 1                         | 0                              |
| Response-CA              | 1                         | 0                              |
| SAA-Agreements-US        | 1                         | 0                              |
| School-Active-CA         | 0.5                       | 0                              |
| SLIC-Open-CA             | 0.5                       | 0                              |
| State-Response-Active-CA | 1                         | 0                              |
| Superfund-Active-CA      | 1                         | 0                              |
| Tribal-LUST-Open-Reg9    | 0.5                       | 0                              |
| VCP-Active-CA            | 0.5                       | 0                              |

<sup>\*</sup> For the purposes of this report, "high risk" occurrences are those that have known contamination and have not received a "case closed" or "no further action" status from the agency that maintains the records.

| ASTM/AAI STANDARD RECORD SOURCES SUMMARY |   |                      |                |             |  |  |  |  |
|--|---|----------------------|----------------|-------------|--|--|--|--|
| STANDARD ENVIRONMENTAL<br>RECORD SOURCES | ASTM MIN.<br>SEARCH DIST.<br>/ ERS<br>SEARCH DIST.<br>(MILES) | ERS DATABASE<br>NAME | TOTAL LISTINGS | MAP ID #'S  |  |  |  |  |
| Federal NPL site list                    | 1.0 / 1.0   | NPL-US               | 0              | None Listed |  |  |  |  |
|  |   | Proposed-NPL-US      | 0              | None Listed |  |  |  |  |



| Federal Delisted NPL site list                              | 0.5 / 1.0  | Delisted-NPL-US              | 0 | None Listed |
|---|--|------------------------------|---|-------------|
| Federal CERCLIS list  | 0.5 / 0.5  | CERCLIS-US                   | 0 | None Listed |
| Federal CERCLIS NFRAP site                                  | 0.5 / 0.5  | CERCLIS-Archived-<br>US      | 0 | None Listed |
| Federal RCRA CORRACTS facilities list                       | 1.0 / 1.0  | RCRA-COR-US                  | 0 | None Listed |
| Federal RCRA non-CORRACTS TSD facilities list               | 0.5 / 0.5  | RCRA-TSDF-US                 | 0 | None Listed |
| Federal RCRA generators list                                | Property<br>and<br>adjoining<br>properties /<br>0.25 | RCRA-CESQG-US                | 0 | None Listed |
|   | 0.20   | RCRA-LQG-US                  | 0 | None Listed |
|   |  | RCRA-NON-US                  | 0 | None Listed |
|   |  | RCRA-SQG-US                  | 0 | None Listed |
| Federal Inst/Eng control registries                         | Property<br>Only / 0.25                              | Controls-RCRA-US             | 0 | None Listed |
| rogicanos   | 01y / 00   | Controls-US                  | 0 | None Listed |
|   |  | Hist-US-EC                   | 0 | None Listed |
|   |  | Hist-US-IC                   | 0 | None Listed |
|   |  | LIENS-US                     | 0 | None Listed |
| Federal ERNS list   | Property<br>Only /<br>0.0625                         | ERNS-US                      | 0 | None Listed |
| State and Tribal-Equivalent NPL                             | 1.0 / 1.0  | Response-CA                  | 0 | None Listed |
| otato ana mban Equivalent m                                 |  | State-Response-<br>Active-CA | 0 | None Listed |
|   |  | State-Response-NFA-<br>CA    | 0 | None Listed |
|   |  | State-Response-<br>Other-CA  | 0 | None Listed |
| State and Tribal-Equivalent CERCLIS                         | 0.5 / 0.5  | Superfund-Active-CA          | 0 | None Listed |
| 02.102.0  |  | Superfund-NFA-CA             | 0 | None Listed |
|   |  | Superfund-Other-CA           | 0 | None Listed |
| State and Tribal landfill and/or solid waste disposal sites | 0.5 / 0.5  | County-SWF-CA                | 0 | None Listed |
| Solia Madio disposal Miss                                   |  | Debris-US                    | 0 | None Listed |
|   |  | Hist-Dumps-US                | 0 | None Listed |
|   | 1  | Land-Disposal-CA             | 0 | None Listed |
|   | 1  | SWIS-CA                      | 0 | None Listed |
|   |  | SWLF-US                      | 0 | None Listed |
|   |  | Tribal-ODI-US                | 0 | None Listed |
| State and Tribal Leaking Storage<br>Tank Lists              | 0.5 / 0.5  | County-LUST-CA               | 0 | None Listed |
|   |  | County-LUST-Closed-<br>CA    | 0 | None Listed |
|   |  | County-LUST-Open-<br>CA      | 0 | None Listed |
|   |  | Hist-UST-Cleanup-CA          | 0 | None Listed |
|   |  | LUST-Closed-CA               | 0 | None Listed |
|   |  | LUST-Open-CA                 | 0 | None Listed |
|   |  | Tribal-LUST-Closed-<br>Reg9  | 0 | None Listed |



|  |  | Tribal-LUST-Open-<br>Reg9 | 0 | None Listed |
|--|--|---------------------------|---|-------------|
| State and Tribal Registered<br>Storage Tank Lists  | Property<br>and<br>adjoining<br>properties /<br>0.25 | AST-CA                    | 0 | None Listed |
|  |  | AST-CRSP-CA               | 0 | None Listed |
|  |  | City-AST-CA               | 0 | None Listed |
|  |  | City-UST-CA               | 0 | None Listed |
|  |  | County-AST-CA             | 0 | None Listed |
|  |  | County-UST-CA             | 0 | None Listed |
|  |  | FEMA-UST-US               | 0 | None Listed |
|  |  | Hist-UST-CA               | 0 | None Listed |
|  |  | Tribal-UST-Reg9           | 0 | None Listed |
|  |  | UST-Abandoned-CA          | 0 | None Listed |
|  |  | UST-CA                    | 0 | None Listed |
|  |  | UST-Closed-CA             | 0 | None Listed |
|  |  | USTComp-CA                | 0 | None Listed |
|  |  | UST-CRSP-CA               | 0 | None Listed |
|  |  | UST-Priority-CA           | 0 | None Listed |
|  |  | UST-Proposed-CA           | 0 | None Listed |
| State and Tribal Inst/Eng Control Registries   | Property<br>Only / 0.5                               | Controls-CA               | 0 | None Listed |
|  |  | Deed-CA                   | 0 | None Listed |
|  |  | Hist-Controls-CA          | 0 | None Listed |
|  |  | HWMP-Controls-CA          | 0 | None Listed |
|  |  | Liens-CA                  | 0 | None Listed |
| State and Tribal Voluntary<br>Cleanup Sites  | 0.5 / 0.5  | Military-Active-CA        | 0 | None Listed |
| and the second of the second o |  | Military-NFA-CA           | 0 | None Listed |
|  |  | Military-Other-CA         | 0 | None Listed |
|  |  | School-Active-CA          | 0 | None Listed |
|  |  | School-NFA-CA             | 0 | None Listed |
|  |  | School-Other-CA           | 0 | None Listed |
|  |  | Tribal-VCP-US             | 0 | None Listed |
|  |  | VCP-Active-CA             | 0 | None Listed |
|  |  | VCP-NFA-CA                | 0 | None Listed |
|  |  | VCP-Other-CA              | 0 | None Listed |
| State and Tribal Brownfield Sites  | 0.5 / 0.5  | BF-MOA-CA                 | 0 | None Listed |
|  |  | BF-Tribal-US              | 0 | None Listed |

| FEDERAL ASTM/AAI DATABASES |                      |                 |                |               |              |              |       |  |
|----------------------------|----------------------|-----------------|----------------|---------------|--------------|--------------|-------|--|
| DATABASE SEARCHED          | DISTANCE<br>SEARCHED | SUBJECT<br>SITE | 0.125<br>MILES | 0.25<br>MILES | 0.5<br>MILES | 1.0<br>MILES | TOTAL |  |
| BF-Tribal-US               | 0.5                  | 0               | 0              | 0             | 0            |              | 0     |  |
| BF-US                      | 0.5                  | 0               | 0              | 0             | 0            | ÷            | 0     |  |
| CERCLIS-Archived-US        | 0.5                  | 0               | 0              | 0             | 0            | -            | 0     |  |
| CERCLIS-US                 | 0.5                  | 0               | 0              | 0             | 0            |              | 0     |  |
| Controls-RCRA-US           | 0.5                  | 0               | 0              | 0             | 0            | -            | 0     |  |
| Controls-US                | 0.5                  | 0               | 0              | 0             | 0            | -            | 0     |  |
| Debris-US                  | 0.5                  | 0               | 0              | 0             | 0            | -            | 0     |  |



| FEDERAL ASTM/AAI DATABASES |                      |                 |                |               |              |              |       |
|----------------------------|----------------------|-----------------|----------------|---------------|--------------|--------------|-------|
| DATABASE SEARCHED          | DISTANCE<br>SEARCHED | SUBJECT<br>SITE | 0.125<br>MILES | 0.25<br>MILES | 0.5<br>MILES | 1.0<br>MILES | TOTAL |
| Delisted-NPL-US            | 1                    | 0               | 0              | 0             | 0            | 0            | 0     |
| ERNS-US                    | 0.0625               | 0               | 0              |               |              |              | 0     |
| FEMA-UST-US                | 0.25                 | 0               | 0              | 0             | * 1          |              | 0     |
| FTTS-ENF-US                | 0.25                 | 0               | 0              | 0             | -            | -            | 0     |
| Hist-Dumps-US              | 0.5                  | 0               | 0              | 0             | 0            | -            | 0     |
| Hist-US-EC                 | 0.5                  | 0               | 0              | 0             | 0            |              | 0     |
| Hist-US-IC                 | 0.5                  | 0               | 0              | 0             | 0            | -            | 0     |
| HMIS-US                    | 0.0625               | 0               | 0              | •             |              | -            | 0     |
| LIENS-US                   | 0.0625               | 0               | 0              | *             | -            | *            | 0     |
| NPL-US                     | 1                    | 0               | 0              | 0             | 0            | 0            | 0     |
| PADS-US                    | 0.0625               | 0               | 0              | 7-            | -            | -            | 0     |
| PCB-US                     | 0.25                 | 0               | 0              | 0             | 2=           | -            | 0     |
| Proposed-NPL-US            | 1                    | 0               | 0              | 0             | 0            | 0            | 0     |
| RCRA-CESQG-US              | 0.25                 | 0               | 0              | 0             | 78           | -            | 0     |
| RCRA-COR-US                | 1                    | 0               | 0              | 0             | 0            | 0            | 0     |
| RCRA-LQG-US                | 0.25                 | 0               | 0              | 0             | -            | -            | 0     |
| RCRA-NON-US                | 0.125                | 0               | 0              |               | , se         | -            | 0     |
| RCRA-SQG-US                | 0.25                 | 0               | 0              | 0             |              | -            | 0     |
| RCRA-TSDF-US               | 0.5                  | 0               | 0              | 0             | 0            | -            | 0     |
| SAA-Agreements-US          | 1                    | 0               | 0              | 0             | 0            | 0            | 0     |
| SWLF-US                    | 0.5                  | 0               | 0              | 0             | 0            | -            | 0     |
| Tribal-LUST-Closed-Reg9    | 0.5                  | 0               | 0              | 0             | 0            |              | 0     |
| Tribal-LUST-Open-Reg9      | 0.5                  | 0               | 0              | 0             | 0            |              | 0     |
| Tribal-ODI-US              | 0.5                  | 0               | 0              | 0             | 0            | -            | 0     |
| Tribal-UST-Reg9            | 0.25                 | 0               | 0              | 0             |              |              | 0     |
| Tribal-VCP-US              | 0.5                  | 0               | 0              | 0             | 0            | -            | 0     |

|                       | SIAIE                | ASTM/AA         | DATAD          | ASES          |              |              |       |
|-----------------------|----------------------|-----------------|----------------|---------------|--------------|--------------|-------|
| DATABASE SEARCHED     | DISTANCE<br>SEARCHED | SUBJECT<br>SITE | 0.125<br>MILES | 0.25<br>MILES | 0.5<br>MILES | 1.0<br>MILES | TOTAL |
| AST-CA                | 0.25                 | 0               | 0              | 0             | •            |              | 0     |
| AST-CRSP-CA           | 0.25                 | 0               | 0              | 0             | -            | -            | 0     |
| BF-MOA-CA             | 0.5                  | 0               | 0              | 0             | 0            | •            | 0     |
| BZ-HazWaste-CA        | 0.5                  | 0               | 0              | 0             | 0            | -            | 0     |
| CERS-CA               | 0.25                 | 0               | 0              | 0             |              |              | 0     |
| CHMIRS-CA             | 0.0625               | 0               | 0              | -             |              |              | 0     |
| City-AST-CA           | 0.25                 | 0               | 0              | 0             | =            | 22           | 0     |
| City-CUPA-CA          | 0.25                 | 0               | 0              | 0             |              |              | 0     |
| City-Others-CA        | 0.25                 | 0               | 0              | 0             | -            | -            | 0     |
| City-UST-CA           | 0.25                 | 0               | 0              | 0             | -            | 12           | 0     |
| Controls-CA           | 0.5                  | 0               | 0              | 0             | 0            |              | 0     |
| CorAct-Closed-CA      | 0.5                  | 0               | 0              | 0             | 0            | -            | 0     |
| CorAct-Open-CA        | 0.5                  | 0               | 0              | 0             | 0            |              | 0     |
| CorAct-Other-CA       | 0.5                  | 0               | 0              | 0             | 0            |              | 0     |
| CORTESE-CA            | 0.25                 | 0               | 0              | 0             |              | *            | 0     |
| County-AST-CA         | 0.25                 | 0               | 0              | 0             | -            | -            | 0     |
| County-Hist-CA        | 0.25                 | 0               | 0              | 0             |              |              | 0     |
| County-LUST-CA        | 0.5                  | 0               | 0              | 0             | 0            | -            | 0_    |
| County-LUST-Closed-CA | 0.5                  | 0               | 0              | 0             | 0            |              | 0     |
| County-LUST-Open-CA   | 0.5                  | 0               | 0              | 0             | 0            | le le        | 0     |
| County-Others-CA      | 0.25                 | 0               | 0              | 0             |              |              | 0     |
| County-SLIC-Closed-CA | 0.25                 | 0               | 0              | 0             |              | -            | 0     |
| County-SLIC-Open-CA   | 0.5                  | 0               | 0              | 0             | 0            | 12           | 0     |



| DATABASE SEARCHED         | DISTANCE | SUBJECT | 0.125 | 0.25  | 0.5      | 1.0   |       |
|---------------------------|----------|---------|-------|-------|----------|-------|-------|
|                           | SEARCHED | SITE    | MILES | MILES | MILES    | MILES | TOTAL |
| County-SML-CA             | 0.5      | 0       | 0     | 0     | 0        | -     | 0     |
| County-SWF-CA             | 0.5      | 0       | 0     | 0     | 0        | -     | 0     |
| County-UST-CA             | 0.25     | 0       | 0     | 0     |          |       | 0     |
| CRSP-CA                   | 0.25     | 0       | 0     | 0     |          |       | 0     |
| CUPA-CA                   | 0.25     | 0       | 0     | 0     |          | •     | 0     |
| Deed-CA                   | 0.5      | 0       | 0     | 0     | 0        | •     | 0     |
| ENF-CA                    | 0.25     | 0       | 0     | 0     |          |       | 0     |
| ENF-SMARTS-CA             | 0.25     | 0       | 0     | 0     |          | -     | 0     |
| ENF-Wastewater-CA         | 0.25     | 0       | 0     | 0     | -        | -     | 0     |
| Eval-Hist-Active-CA       | 0.5      | 0       | 0     | 0     | 0        | -     | 0     |
| Eval-Hist-NFA-CA          | 0.5      | 0       | 0     | 0     | 0        | TE.   | 0     |
| Eval-Hist-Other-CA        | 0.5      | 0       | 0     | 0     | 0        | -     | 0     |
| HazWaste-CA               | 0.25     | 0       | 0     | 0     | -        | •     | 0     |
| Hist-Controls-CA          | 0.5      | 0       | 0     | 0     | 0        | -     | 0     |
| Hist-Cort-CA              | 0.25     | 0       | 0     | 0     |          |       | 0     |
| HIST-R4-CA                | 0.25     | 0       | 0     | 0     |          | -     | 0     |
| HIST-SLIC-CV-CLOSED-CA    | 0.5      | 0       | 0     | 0     | 0        | -     | 0     |
| HIST-SLIC-CV-OPEN-CA      | 0.5      | 0       | 0     | 0     | 0        |       | 0     |
| Hist-UST-CA               | 0.25     | 0       | 0     | 0     |          | 1     | 0     |
| Hist-UST-Cleanup-CA       | 0.5      | 0       | 0     | 0     | 0        | -     | 0     |
| Hist-WIP-Active-CA        | 0.5      | 0       | 0     | 0     | 0        | -     | 0     |
| Hist-WIP-Backlog-CA       | 0.5      | 0       | 0     | 0     | 0        |       | 0     |
| Hist-WIP-Historical-CA    | 0.5      | 0       | 0     | 0     | 0        | -     | 0     |
| HWIS-CA                   | 0.0625   | 0       | 0     | -     | •        | -     | 0     |
| HWMP-Controls-CA          | 0.5      | 0       | 0     | 0     | 0        | -     | 0     |
| ICE-CA                    | 0.25     | 0       | 0     | 0     | •        |       | 0     |
| Land-Disposal-CA          | 0.5      | 0       | 0     | 0     | 0        | -     | 0     |
| Liens-CA                  | 0.0625   | 0       | 0     |       | <b>.</b> | L     | 0     |
| LUST-Closed-CA            | 0.5      | 0       | 0     | 0     | 0        | -     | 0     |
| LUST-Open-CA              | 0.5      | 0       | 0     | 0     | 0        | -     | 0     |
| Manifest2-RI              | 0.0625   | 0       | 0     | -     | -        |       | 0     |
| Military-Active-CA        | 1        | 0       | 0     | 0     | 0        | 0     | 0     |
| Military-NFA-CA           | 0.5      | 0       | 0     | 0     | 0        | -     | 0     |
| Military-Other-CA         | 1        | 0       | 0     | 0     | 0        | 0     | 0     |
| PR-MOA-CA                 | 0.25     | 0       | 0     | 0     | -        | -     | 0     |
| Response-CA               | 1        | 0       | 0     | 0     | 0        | 0     | 0     |
| School-Active-CA          | 0.5      | 0       | 0     | 0     | 0        | -     | 0     |
| School-NFA-CA             | 0.5      | 0       | 0     | 0     | 0        | -     | 0     |
| School-Other-CA           | 0.5      | 0       | 0     | 0     | 0        | -     | 0     |
| SLIC-Closed-CA            | 0.5      | 0       | 0     | 0     | 0        |       | 0     |
| SLIC-Open-CA              | 0.5      | 0       | 0     | 0     | 0        | -     | 0     |
| SML-CA                    | 0.5      | 0       | 0     | 0     | 0        | -     | 0     |
| State-Response-Active-CA  | 1 0.5    | 0       | 0     | 0     | 0        | 0     | 0     |
| State-Response-NFA-CA     | 0.5      |         |       |       |          |       | 0     |
| State-Response-Other-CA   | 0.5      | 0       | 0     | 0     | 0        | 0     | 0     |
| Superfund-Active-CA       | 1        | 0       | 0     | 0     | 0        |       | 0     |
| Superfund-NFA-CA          | 1        | 0       | 0     | 0     | 0        | 0     | 0     |
| Superfund-Other-CA        | 1 0.5    |         |       |       |          |       | 0     |
| SWIS-CA                   | 0.5      | 0       | 0     | 0     | 0        | -     | 0     |
| SWRCY-CA                  | 0.5      | 0       | 0     |       | 0        |       | 0     |
| UST-Abandoned-CA          | 0.25     | 0       | 0     | 0     | •        | •     |       |
| UST-CA                    | 0.25     | 0       | 0     | 0     | •        | -     | 0     |
| UST-Closed-CA             | 0.25     | 0       | 0     | 0     |          | -     | 0     |
| USTComp-CA<br>UST-CRSP-CA | 0.25     | 0       | 0     | 0     |          | -     | 0     |



|                   | STATE                | ASTM/AA         | DATAB          | ASES          |              |              |       |
|-------------------|----------------------|-----------------|----------------|---------------|--------------|--------------|-------|
| DATABASE SEARCHED | DISTANCE<br>SEARCHED | SUBJECT<br>SITE | 0.125<br>MILES | 0.25<br>MILES | 0.5<br>MILES | 1.0<br>MILES | TOTAL |
| UST-Priority-CA   | 0.5                  | 0               | 0              | 0             | 0            | -            | 0     |
| UST-Proposed-CA   | 0.25                 | 0               | 0              | 0             |              | -            | 0     |
| VCP-Active-CA     | 0.5                  | 0               | 0              | 0             | 0            |              | 0     |
| VCP-NFA-CA        | 0.5                  | 0               | 0              | 0             | 0            | _            | 0     |
| VCP-Other-CA      | 0.5                  | 0               | 0              | 0             | 0            |              | 0     |

| DATABASE SEARCHED        | DISTANCE<br>SEARCHED | SUBJECT<br>SITE | 0.125<br>MILES | 0.25<br>MILES | 0.5<br>MILES | 1.0<br>MILES | TOTAL |
|--------------------------|----------------------|-----------------|----------------|---------------|--------------|--------------|-------|
| Air-CA                   | 0.25                 | 0               | 0              | 0             |              |              | 0     |
| AIR-DIST-CA              | 0.25                 | 0               | 0              | 0             | -            | -            | 0     |
| BioFuel-US               | 0.25                 | 0               | 0              | 0             | -            |              | 0     |
| CAF-CA                   | 0.25                 | 0               | 0              | 0             | -            | -            | 0     |
| CDL-CA                   | 0.0625               | 0               | 0              | -             | -            | -            | 0     |
| CDL-US                   | 0.0625               | 0               | 0              | -             |              |              | 0     |
| CHWF-CA                  | 0.5                  | 0               | 0              | 0             | 0            | : <b>=</b>   | 0     |
| Cleaners-CA              | 0.25                 | 0               | 0              | 0             |              | -            | 0     |
| Coal-Ash-Dams-US         | 0.5                  | 0               | 0              | 0             | 0            |              | 0     |
| County-BI-CA             | 0.25                 | 0               | 0              | 0             | -            | -            | 0     |
| Dams-CA                  | 0.25                 | 0               | 0              | 0             | -            | -            | 0     |
| DPR-CA                   | 0.25                 | 0               | 0              | 0             |              | 7-           | 0     |
| DryCleaners-CA           | 0.25                 | 0               | 0              | 0             |              | -            | 0     |
| EGRID-US                 | 0.5                  | 0               | 0              | 0             | 0            |              | 0     |
| EPA-Watch-List-US        | 0.25                 | 0               | 0              | 0             | -0           | -            | 0     |
| FA-HW-CA                 | 0.0625               | 0               | 0              | -             | -            | -            | 0     |
| FA-HW-US                 | 0.0625               | 0               | 0              | *             | *            | -            | 0     |
| FA-SWF-CA                | 0.0625               | 0               | 0              |               | -            | -            | 0     |
| FRS-US                   | 0.0625               | 0               | 0              | -             | •            |              | 0     |
| FTTS-INSP-US             | 0.0625               | 0               | 0              | -             | : <b>#</b> 2 | -            | 0     |
| FUDS-US                  | 1                    | 0               | 0              | 0             | 0            | 0            | 0     |
| FUSRAP-US                | 0.25                 | 0               | 0              | 0             |              |              | 0     |
| Haulers-CA               | 0.0625               | 0               | 0              | *             | -            | -            | 0     |
| Hist-AFS2-US             | 0.25                 | 0               | 0              | 0             |              |              | 0     |
| Hist-AFS-US              | 0.25                 | 0               | 0              | 0             | •            |              | 0     |
| Hist-AST-CA              | 0.25                 | 0               | 0              | 0             |              | -            | 0     |
| Hist-AWS-CA              | 0.25                 | 0               | 0              | 0             |              | -            | 0     |
| Hist-CA                  | 0.0625               | 0               | 0              | -             | (m)          | =:           | 0     |
| Hist-CalFID-CA           | 0.25                 | 0               | 0              | 0             |              |              | 0     |
| Hist-CALSITES-CA         | 0.25                 | 0               | 0              | 0             |              | -            | 0     |
| Hist-CERCLIS-NFRAP-US    | 0.25                 | 0               | 0              | 0             | 24           | -            | 0     |
| Hist-CERCLIS-US          | 0.25                 | 0               | 0              | 0             |              |              | 0     |
| Hist-City-UST-CA         | 0.25                 | 0               | 0              | 0             |              | •            | 0     |
| Hist-Deed-CA             | 0.25                 | 0               | 0              | 0             | -            |              | 0     |
| Hist-DTG-CA              | 0.25                 | 0               | 0              | 0             | •            | -            | 0     |
| Hist-ERNS-US             | 0.0625               | 0               | 0              |               | 78           | -            | 0     |
| Hist-FIFRA-US            | 0.25                 | 0               | 0              | 0             |              | -            | 0     |
| Hist-FINDS-US            | 0.0625               | 0               | 0              |               |              |              | 0     |
| Hist-HWS-CA              | 0.25                 | 0               | 0              | 0             | •            |              | 0     |
| Hist-LUSTIS-CA           | 0.25                 | 0               | 0              | 0             |              |              | 0     |
| HIST-MLTS-US             | 0.25                 | 0               | 0              | 0             |              | -            | 0     |
| HIST-MTBE-CA             | 0.25                 | 0               | 0              | 0             |              | -            | 0     |
| Hist-NPL-US              | 0.25                 | 0               | 0              | 0             |              |              | 0     |
| Hist-Orange-County-LF-CA | 0.25                 | 0               | 0              | 0             | 1.0          | -            | 0     |

# APPENDIX B AERIAL PHOTOS & TOPO MAPS






Historical Aerial Photo Year 2017

SEC Nugent St. and 30th St. E Lancaster, CA








Historical Aerial Photo Year 2009

SEC Nugent St. and 30th St. E Lancaster, CA







Historical Aerial Photo Year 1956

SEC Nugent St. and 30th St. E Lancaster, CA



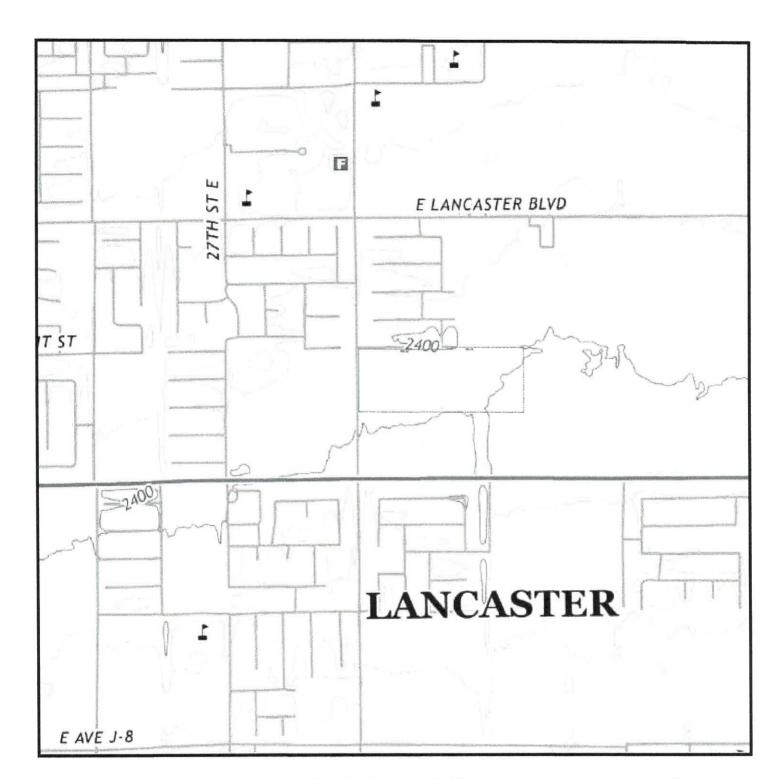




Historical Aerial Photo Year 1948

SEC Nugent St. and 30th St. E Lancaster, CA



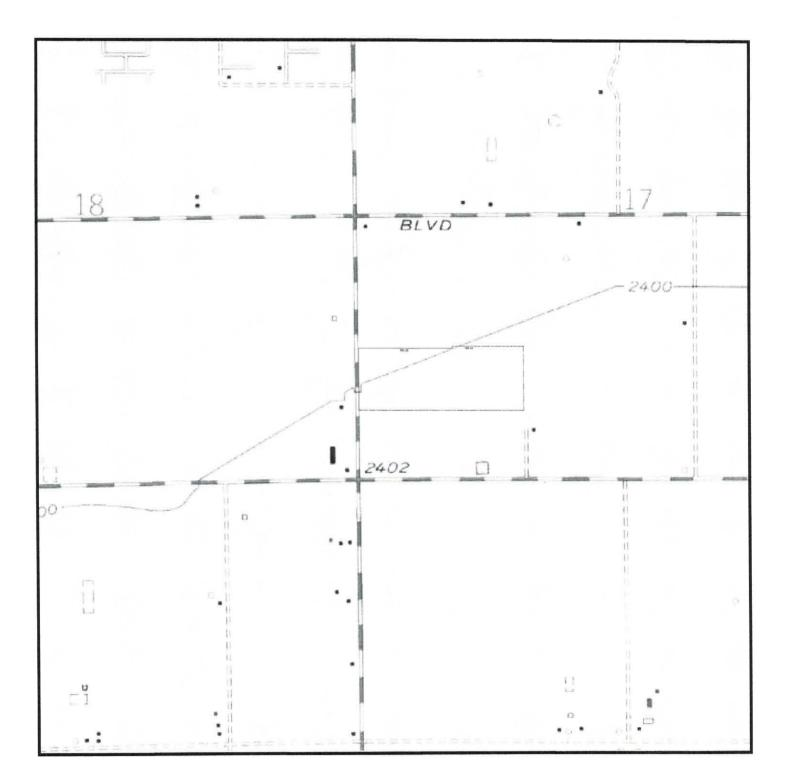




Historical Topographic Map Year 2018

SEC Nugent St. and 30th St. E Lancaster, CA







Historical Topographic Map Year 1975


SEC Nugent St. and 30th St. E Lancaster, CA



# APPENDIX C CITY DIRECTORY RESEARCH



# City Directory Research



## Report Results for:

Ed Milnes

240 Chestnut Ave #705 Long Beach, CA 90802 2104727567 CDA October 22, 2020

### Site Information:

SEC Nugent St. and 30th St. E Lancaster, CA 93535



Subject Site:

ERS Order #:

Client's Project #:

2104727567 CDAL

Address:

SEC Nugent St. and 30th St. E

City, State Zip:

Lancaster, CA 93535

Prepared For:

Date:

Name:

**Ed Milnes** 

October 22, 2020

Company:

Prepared By:

Address:

240 Chestnut Ave #705

Name:

Phone #:

Daniel Johnson (714) 669-8096

Ext. 1003

City, State Zip:

Long Beach, CA 90802

Enclosed are the results of our:

### City Directory Research

Thank you for selecting Environmental Record Search!

Included are the findings of our research of the subject site and immediate adjacent sites.

Streets Researched: (Adjacent A) 3000-3100 Block of East Nugent Street

(Adjacent B) 44700 Block of 30th Street East

Years researched which did cover your site or adjacent sites:

| The second secon |      |
|--|------|
| 2000   |      |
|  | 2000 |

Years researched which did NOT cover your site, adjacent sites, or books not available:

| 1967-2009     | 1967-1973      | 1981          | 1987-1992,     |  |
|---------------|----------------|---------------|----------------|--|
| No            | No             | Image not     | 2009-2011      |  |
| 3000-3100     | 44700 Block    | available for | No             |  |
| Block of East | of 30th Street | 30th Street   | 44700 Block    |  |
| Nugent Street | East           | East          | of 30th Street |  |
|               |                |               | East           |  |

ERS's research has been limited to the information presented in the reviewed city directories only. All terms, conditions, and limitations normally associated with work contracted by ERS and presented or associated with the city directories are in effect at all times. This letter summary, all its information, and content have been derived from and rely upon the reviewed city directories. ERS's research has only been based on these books; ERS did not perform any type of independent investigation of any type, including as to the accuracy and/or completeness of the information derived or otherwise obtained from the secondary source or sources.



| Adjacent A Street: |   | 3000-3100 Block of E Nugent St |
|--------------------|---|--------------------------------|
| Year               |   | Description                    |
| 2011               |   |                                |
|                    | 2847  | GARCIA JOSE                    |
|                    | 2849  | MARTINEZ MERLIN                |
|                    | 3005  | SANCHEZ JOSE                   |
|                    | 3011  | TRAVIS TIMOTHY                 |
|                    | 3017  | MCGILL VERNON                  |
|                    | 3023  | CLAYBON RHONDA                 |
|                    | 3029  | HERNANDEZ NESTOR               |
|                    | 3035  | THOMPSON L                     |
|                    | 3041  | MUNOZ ERICK                    |
|                    | 3047  | PORRAS LAURIE<br>ARNOLD R A    |
|                    | 3053  | STROHMER VU                    |
|                    | 3059  | PATTERSON TIFFANEY             |
|                    | 3103  | DALUMPINES JAY                 |
|                    | 0100  | MARTINEZ JANES                 |
|                    | x   | 86TH ST E                      |
| 2009               |   |                                |
|                    | 2847  | GARCIA JOSE                    |
|                    | 2849  | MARTINEZ MERLIN                |
|                    | ×   | 86TH ST E                      |
| 2000               | Light Control of the |                                |
|                    | 2638  | POTTS DAIROLD                  |
|                    | 2644  | FALLS DONALD                   |
|                    | 2650  | MACEDO NATALIA                 |
| 1992               |   |                                |
|                    | 2630  | XXXX                           |
|                    | 2650  | MURPHY MICHAEL                 |
|                    | 8525  | XXXX                           |
| 1967-1987          |   | Range Not Listed               |



| Adjacent B Street: |                | 44700 Block of 30th St E     |
|--------------------|----------------|------------------------------|
| Year               |                | Description                  |
| 2011               |                |                              |
|                    | 43933          | TAYLOR HANSEBY               |
|                    | 43941          | PHALEN BLANCHE               |
|                    |                | STIGER JEFF                  |
|                    | 43947          | FISHER W                     |
|                    | Х              | E NEWGROVE ST                |
|                    | ×              | E LANCASTER BLVD             |
|                    | 45006          | COLE                         |
|                    | 45125          | LIDO TRLR PK                 |
| 2009               |                |                              |
|                    | 43933          | TAYLOR HANSEBY               |
|                    | 43941          | PHALEN BLANCHE               |
|                    | 43947          | CONKLIN MATTHEW              |
|                    | X              | E NEWGROVE ST                |
|                    | ×              | E LANCASTER BLVD             |
|                    | 45006          | GIFFORD C COLE MIDDLE SCHOOL |
|                    | 45125          | LIDO TRLR PK                 |
| 2000               |                |                              |
|                    | 43927          | ESCOBAR ELIZABETH            |
|                    | 43933          | ESCOBAR RUDY                 |
|                    | 44760          | XXXX                         |
|                    | 44850          | XXXX                         |
|                    | 45024          | XXXX                         |
|                    | 45125          | LIDO TRLR PK                 |
| 1992               | 10007          | FOODBAR FLIZARETH            |
|                    | 43927          | ESCOBAR ELIZABETH            |
|                    | 43933<br>44850 | XXXX<br>AGORA CONSTRUCTION   |
|                    | 45024          | XXXX                         |
|                    | 45125          | LIDO TRLR PK                 |
| 1987               |                |                              |
| 1007               | 43006          | GAUDI BERNARD S              |
|                    | 43101          | XXXX                         |
|                    | 45024          | XXXX                         |
|                    | 45125          | LIDO TRLR PK                 |



| Adjacent B Street: |                     | 44700 Block of 30th St E |  |  |  |
|--------------------|---------------------|--------------------------|--|--|--|
| 1981               | Image Not Available |                          |  |  |  |
| 1973               |                     |                          |  |  |  |
| Harmon Co. Co.     | 43219               | SISK ELMER               |  |  |  |
|                    | 43505               | MILLER WM                |  |  |  |
|                    | 43507               | CROWL S                  |  |  |  |
|                    | 44101               | EISEBRAUN O              |  |  |  |
|                    | 45125               | LIDO TRLR PRK            |  |  |  |
|                    |                     |                          |  |  |  |
| 1967-1968          |                     |                          |  |  |  |
|                    | 43006               | GAUDI B                  |  |  |  |
|                    | 43101               | FLETCHER EDW             |  |  |  |
|                    | 43505               | MILLER WM                |  |  |  |
|                    | 44101               | EISENBRAUN O             |  |  |  |
|                    | 44207               | STEWART E                |  |  |  |
|                    | 44305               | VACANT                   |  |  |  |
|                    | 44307               | MARTIN GLENN             |  |  |  |
| ii.                | 44411               | HARDIMAN C               |  |  |  |
|                    | 45225               | HAMILTON K               |  |  |  |
|                    |                     |                          |  |  |  |

# APPENDIX D FIRE INSURANCE MAP SEARCH/LETTER



# Fire Insurance Map Results

REPORT RESULTS



## Report Results for:

Ed Milnes

240 Chestnut Ave #705 Long Beach, CA 90802 2104727567 FIM October 20, 2020

### Site Information:

SEC Nugent St. and 30th St. E Lancaster, CA 93535



Subject Site:

ERS Order #:

Client's Project #:

2104727567 FIM

Address:

SEC Nugent St. and 30th St. E

City. State Zip:

Lancaster, CA 93535

Prepared For:

Date:

Name:

**Ed Milnes** 

October 20, 2020

Company:

240 Chestnut Ave #705

Prepared By:

Address: City, State Zip:

Long Beach, CA 90802

Name:

Daniel Johnson

Phone #:

(714) 669-8096

Ext. 1003

Years Reviewed:

Lancaster - 1910, 1918, 1923, 1927, 1934

Historical Fire Insurance Map Search Result:

The review of collections and indexes has determined that no historical fire insurance maps are available within these collections and indexes for the referenced site; therefore they are not available and are considered not "reasonably ascertainable" according to ASTM standards. Environmental Record Search (ERS) certifies that a thorough search of our holdings, various other collections and indexes has been completed.

Note: There was coverage for the city of Lancaster but it did not extend out far enough to reach the subject site.

Thank you for selecting ERS.

Researched by:

Eric Kieselbach


Eric Kieselbach

ERS Spionard

# APPENDIX E SITE PHOTOS



Photo #1: Property looking Northeast.



**Photo #2: Property looking South** 



**Photo #3: Property looking East** 




Photo #4: Residential Development Adjacent North

### **APPENDIX F**

### **2005 PHASE II REPORT SUMMARY**

### California





May 4, 2005

CE Job No. EV1004-2643

Royal Investors Group, LLC 10100 Santa Monica Boulevard, Suite 2080 Los Angeles, California 90067

Attention: Mr. Orest Dolyniuk

Subject:

Results of Analytical Testing on Soil Samples for Pesticide Residue, Southeast Corner of

30th Street East and Lancaster Boulevard, Lancaster, California 93534

Reference:

Report by California Environmental, Preliminary Environmental Site Assessment -

Phase I, dated December 2004.

#### Dear Mr. Dolyniuk:

California Environmental is pleased to present the results of the soil sampling conducted at the subject property. The referenced Phase I report identified historic farm structures and farming operations on the subject property. It was recommended that the site be screened for chlorinated pesticide residue in the areas of the former onsite structures.

On April 27, 2005, California Environmental mobilized to the site to obtain grab soil samples from the property. Sixteen soil samples were obtained from eight sampling locations. The approximate locations of the sample points are shown on the attached **Plot Plan**. Soil samples were obtained at a depth of 6 inches and 2 feet below the ground surface. The soil was transferred to clean laboratory supplied 6 oz. glass jars, capped, placed on ice, and transferred to the state certified laboratory for analysis. Each sample was analyzed using EPA Method 8081A for pesticide residue. One of the soil samples, CEHA-3 at 6 inches contained a slight detection of 4,4-DDE at 18  $\mu$ g/Kg. The remaining soil samples were non detect for all constituents analyzed.

The compound 4,4-DDE is a breakdown product of DDT. The USEPA has established Preliminary Remediation Goals for pesticide compounds in residential soil. The recommended clean-up level for DDE is 1700 µg/Kg. This is well above the level detected at the subject property. The State of California CALEPA has also published California Human Health Screening Levels (CHHSL's) in January 2005. The soil level recommended for DDE by CALEPA is 1600 µg/Kg. Again, this is well above the very low detection found in one soil sample at the subject property.

A low level of the chlorinated pesticide breakdown product DDE was found in one soil sample at the subject property. The level detected is well below established clean-up levels for residential land use. The screening sampling conducted does not reveal evidence of significant levels of residual chlorinated pesticide at the subject property. The levels detected do not require remedial clean-up and additional assessment is not recommended.

Should you have any questions regarding this testing, please call the undersigned directly.

Respectfully submitted,

Charles I. Buckley

Certified Hydrogeologist No. 55

Registered Environmental Assessor II No. 20116

Encl. Plot Plan, Laboratory Test Report



