## COVER SHEET - Bar X Ranch Cultivation

APN: 014-250-(05, 07, 10, 14) 18655 S STATE HIGHWAY 29, MIDDLETOWN, CA

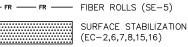
#### **PROPERTY OWNER**

Name: LAKE COUNTY NATURAL HEALTH LLC Address: 8430 ROVANA CIRCLE SACRAMENTO, CA 95828 Phone: (510) 560-6010

#### **APPLICANT**

Name: BAR X FARMS LLC Address: 20333 S. STATE STREET MIDDLETOWN, CA 95461 Email: JMORIS@GREENMATTER.COM

### STORMWATER BMPS LEGEND\*



SILT FENCE (SE-1)

ROAD / PARKING LOT

MGT (SC-40,43,44)

STOCK PILE MGT (WE-1, WM-1,3) CHEMICAL HANDLING BMP (WM-1,2,3,4,5,6)

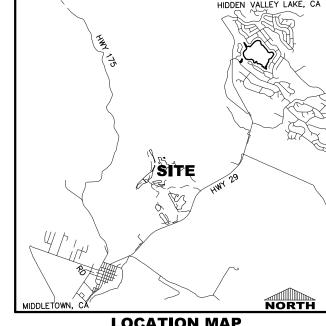
SWALE MGT (SWALE) (EC-9, SE-6,8,9)

> WASTE MANAGEMENT (WM-5,6,7, SC-3,4)

SEDIMENT TRAP/BASEIN (SF - 2.3)

WATER QUALITY MONITORING LOCATION

\* ALL STORMWATER BMPS SHALL BE INSTALLED AND MAINTAINED AS PER CALIFORNIA STORMWATER BMP HANDBOOK



**LOCATION MAP** 

## **WELL LOCATIONS**

Email:CPRICE@GREENMATTER.COM

	LATITUDE	LONGITUDE
WELL #1	38°46'05.23" N	122°35'28.41"W
WELL #2	38°46'09.56"N	122°35'49.25"W

#### **SITE PLAN DATA**

**ADDRESS** AREA OF PROPERTY **CULTIVATION AREA** N/A CANOPY AREA ZONING

20103 S STATE HWY 29 2.8 ACRES (AC)

N/A RL

014-250-07 19395 S STATE HWY 29 564.9 AC


35 ACRES 1,410,000 SF (32.4 AC) 014-250-10 18655 S STATE HWY 29 511.0 AC N/A

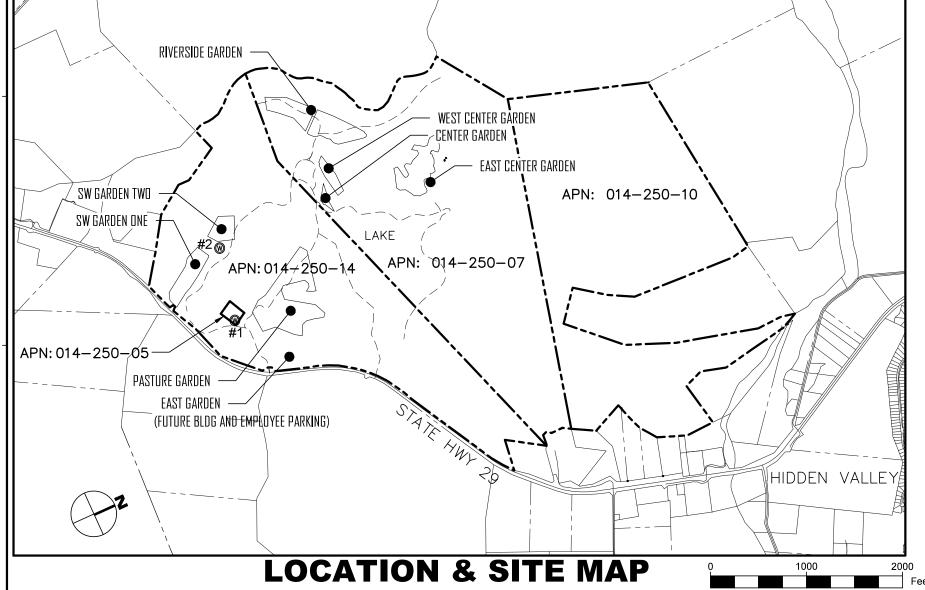
N/A

20333 S STATE HWY 29 515.9 AC 36.6 AC 1,160,000 SF (26.6 AC)

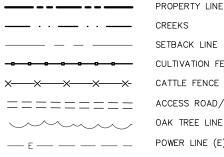
014-250-14

RL





## **LEGEND**



CREEKS SETBACK LINE

CULTIVATION FENCE CATTLE FENCE

ACCESS ROAD/DRIVEWAY OAK TREE LINE

POWER LINE (E) IRRIGATION PIPE (P) 9

UTILITY POLE (P) FIRE HOSE (E)

LANDSCAPING TREE (P)

STREET LIGHT (P)

THERMAL CAMERA VIEW SHED (P) NON-THERMAL CAMERA VIEW SHED (P)

## SITE PLAN INDEX

**COVER SHEET** SHEET 1

SHEET 2 SURROUNDING AREA AERIAL

SHEET 3 **EXISTING CONDITIONS/USGS QUAD MAP** 

SHEET 4 EXISTING RESIDENTIAL AREA SHEET 5 **SOUTHWEST GARDEN #1** SHEET 6 **SOUTHWEST GARDEN #2** 

CENTER GARDEN AND WEST CENTER GARDEN

SHEET 8 RIVERSIDE GARDEN

SHEET 9 RIVERSIDE GARDEN SETBACK DETAIL

SHEET 10PASTURE GARDEN AND EAST GARDEN PHASE 1 SHEET 10.1 PASTURE GARDEN AND EAST GARDEN PHASE 2

SHEET 11 EAST CENTER GARDEN

SHEET 12 DRY BUILDING LAYOUT SHEET 13 DETAIL DRAWINGS

SHEET 10.2 EAST GARDEN PHASE 2 DETAIL

# SHEET COVER

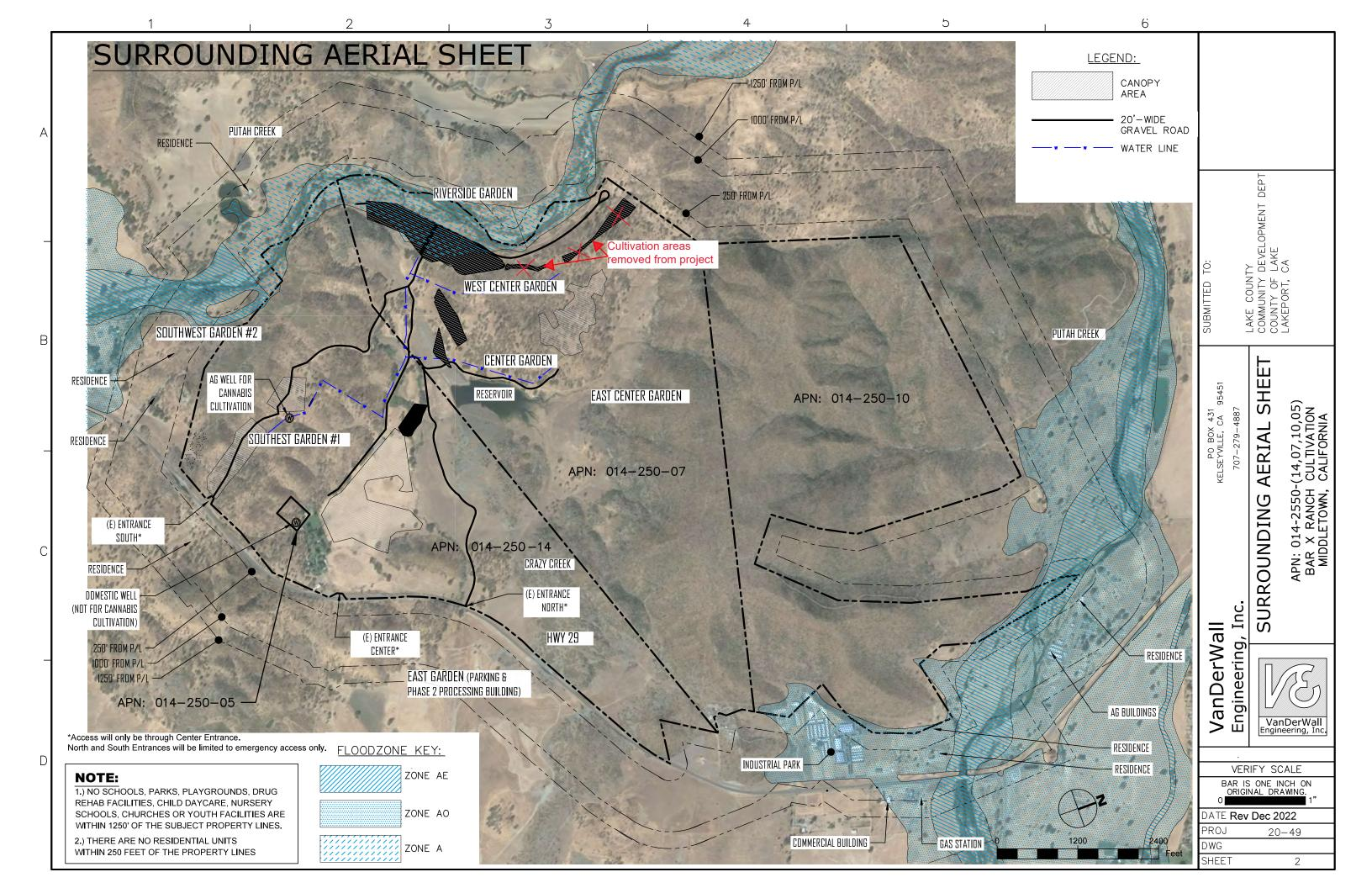
PO BOX , KELSEYVILLE, C

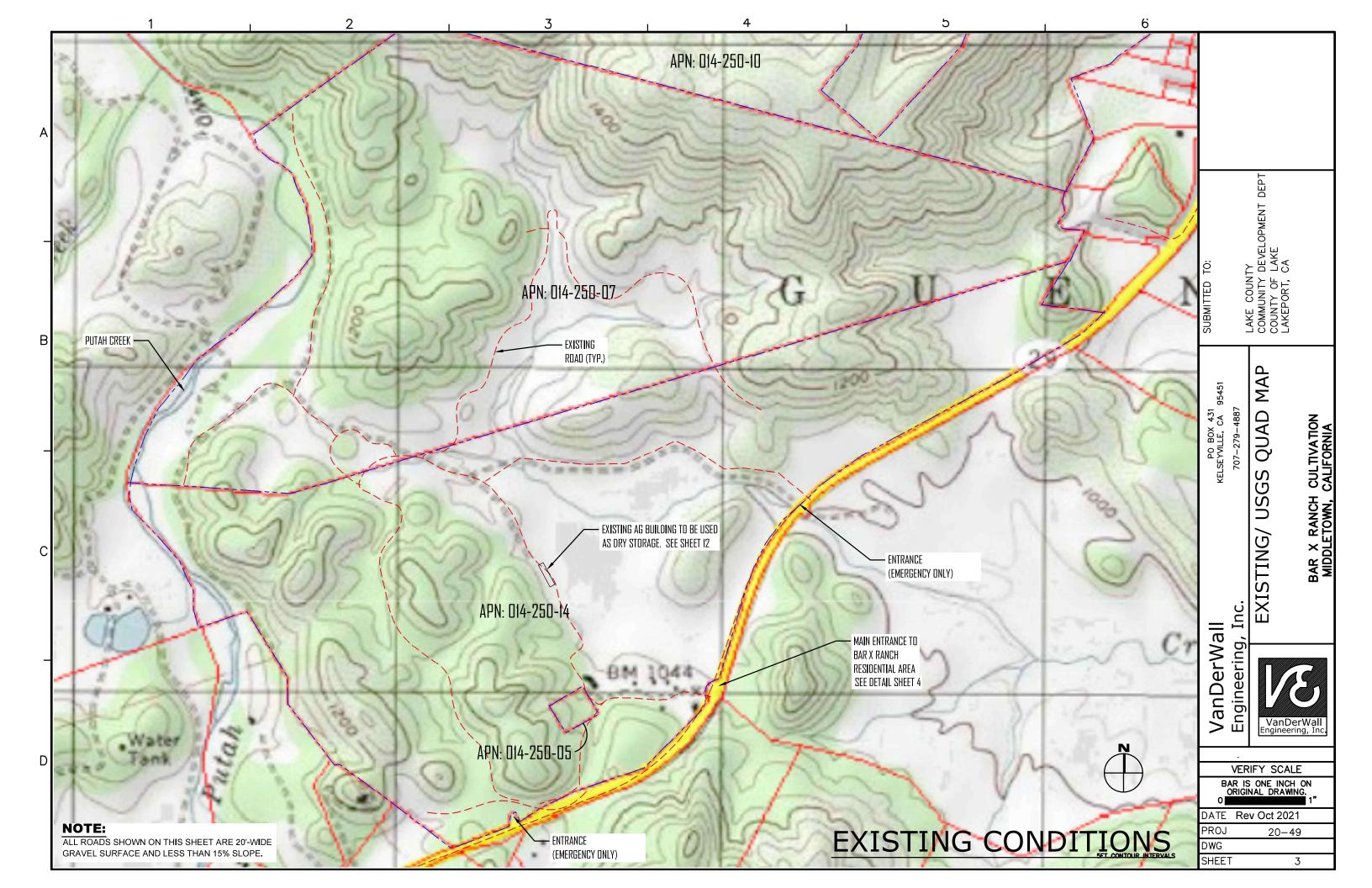
anDerWall

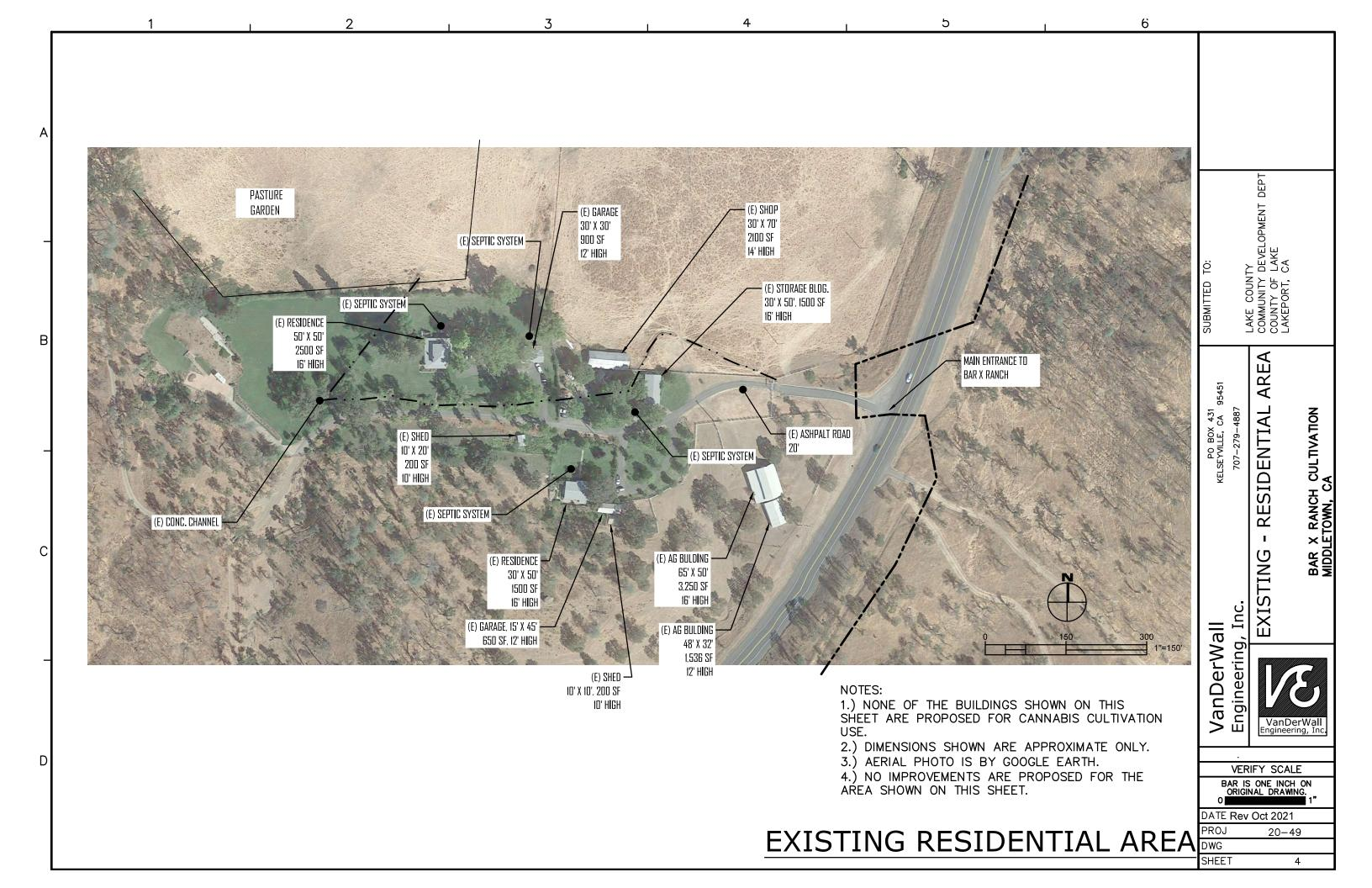
<u>VanDerWall</u>


VERIFY SCALE BAR IS ONE INCH ON

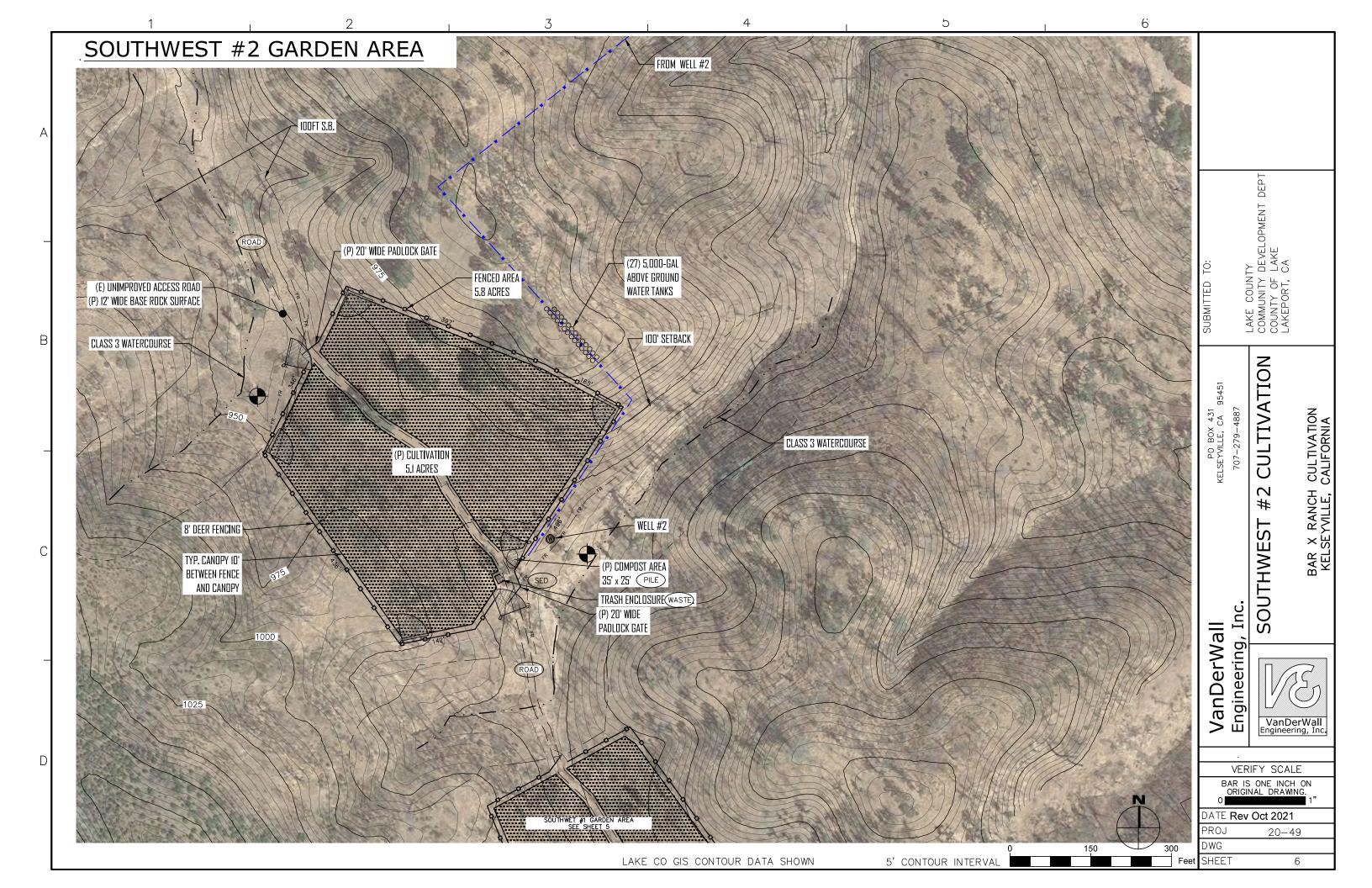
DATE Rev Dec 2022 PROJ 20 - 49DWG SHEET

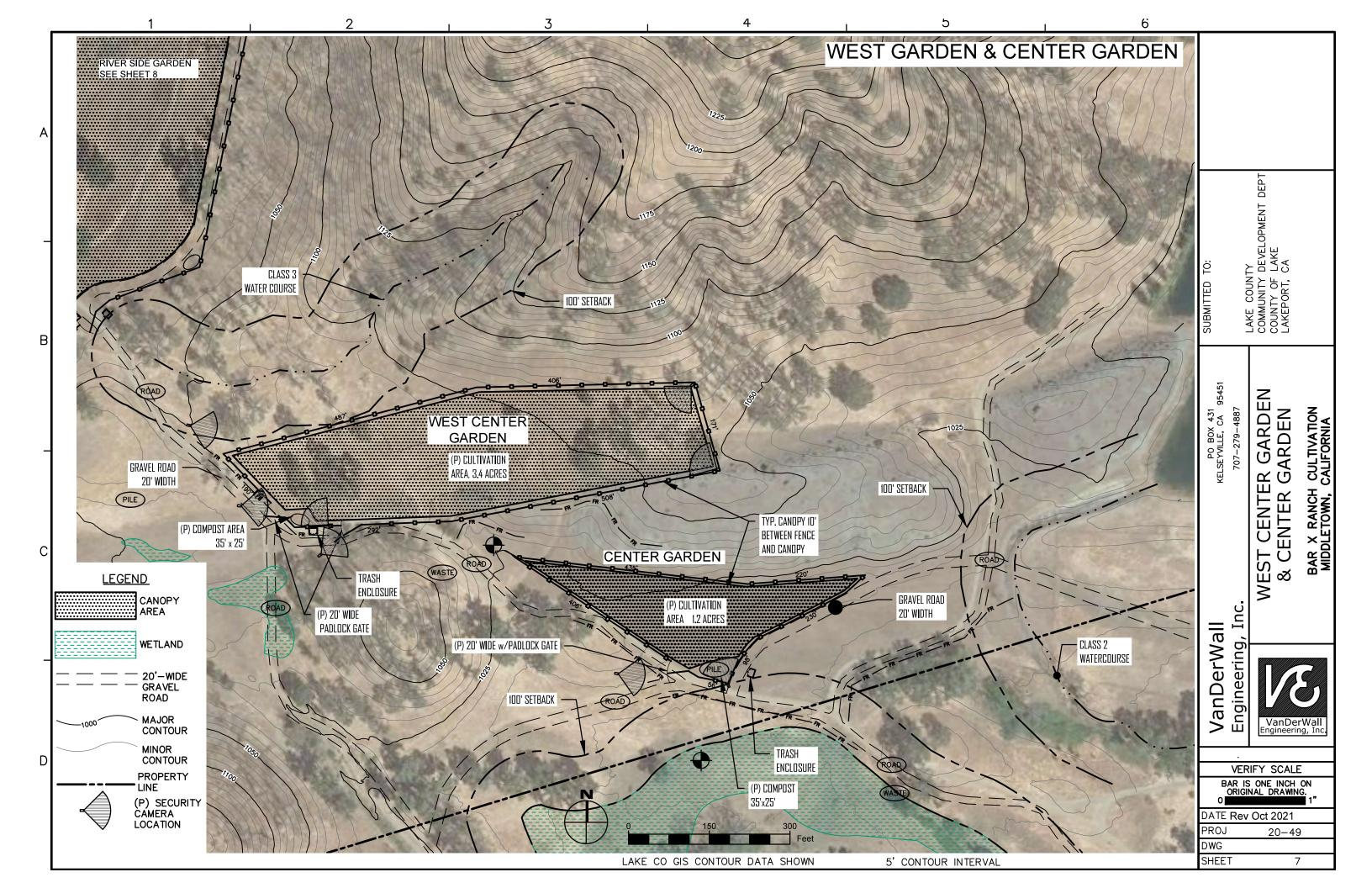


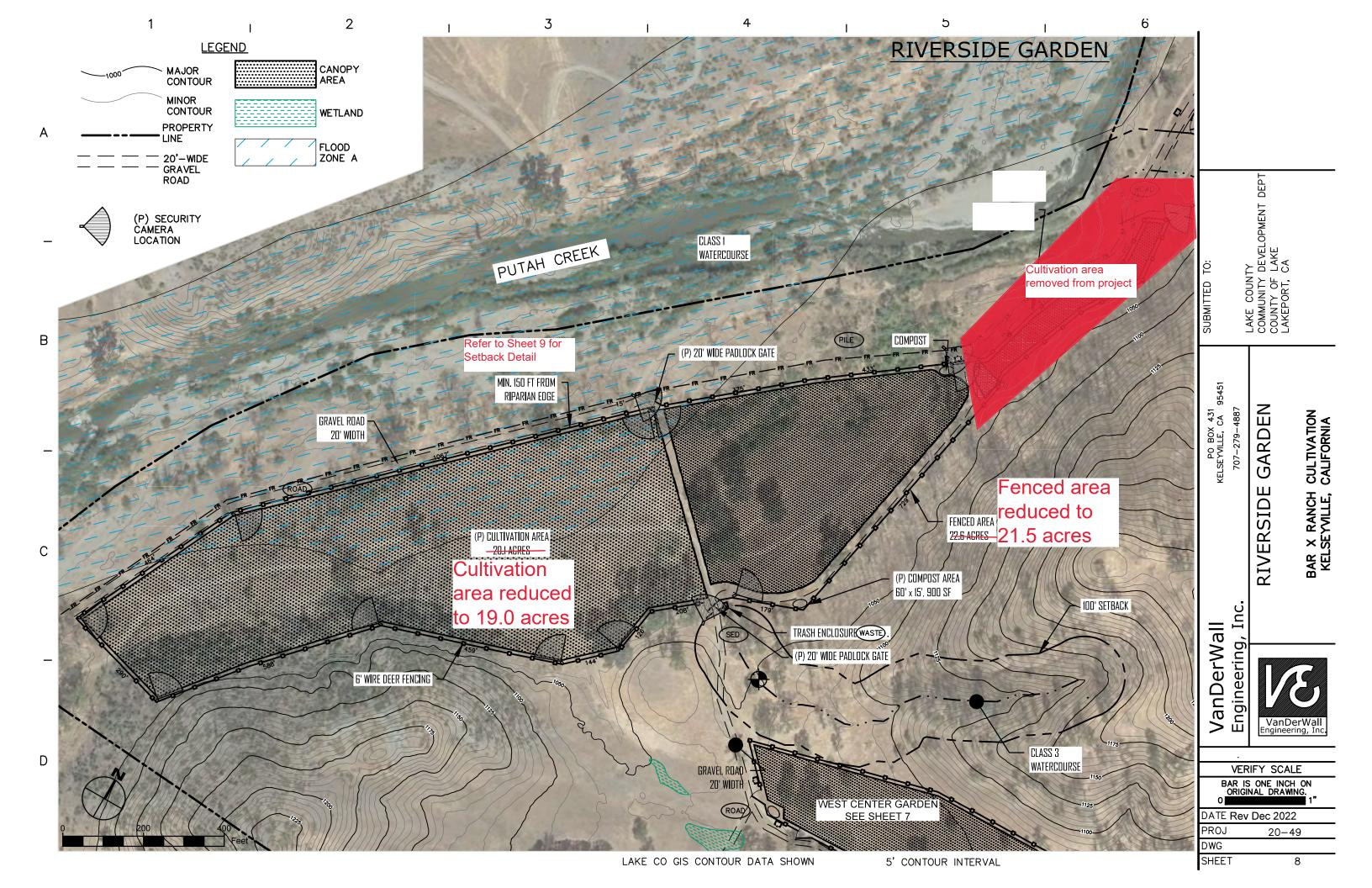


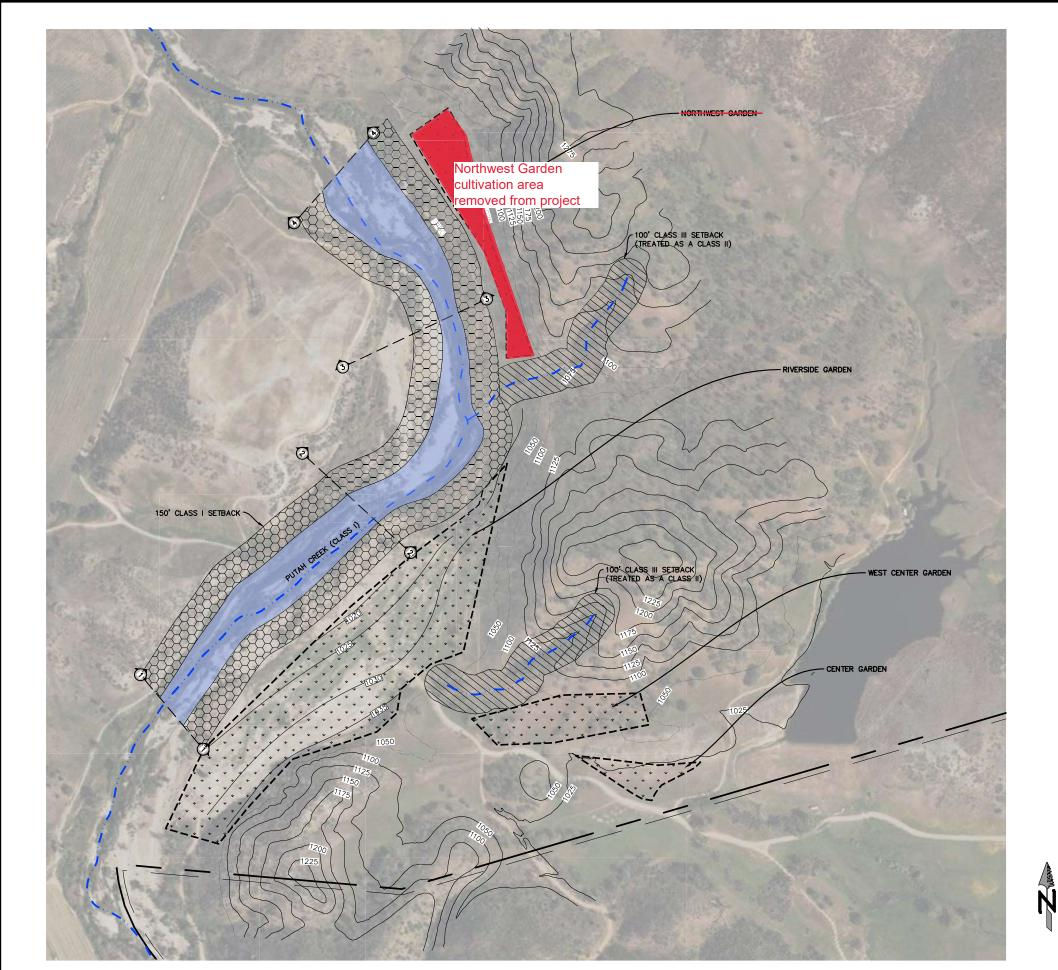














-1200- 25' CONTOUR LINES 100' SETBACK BANKFULL AREA 1 -- 1 CROSS SECTION



GROUP, INC. TING T

BAR X FARMS
2033 HWY 29 MIDDLETOWN, CA 95461
WATERBOARD SETBACKS

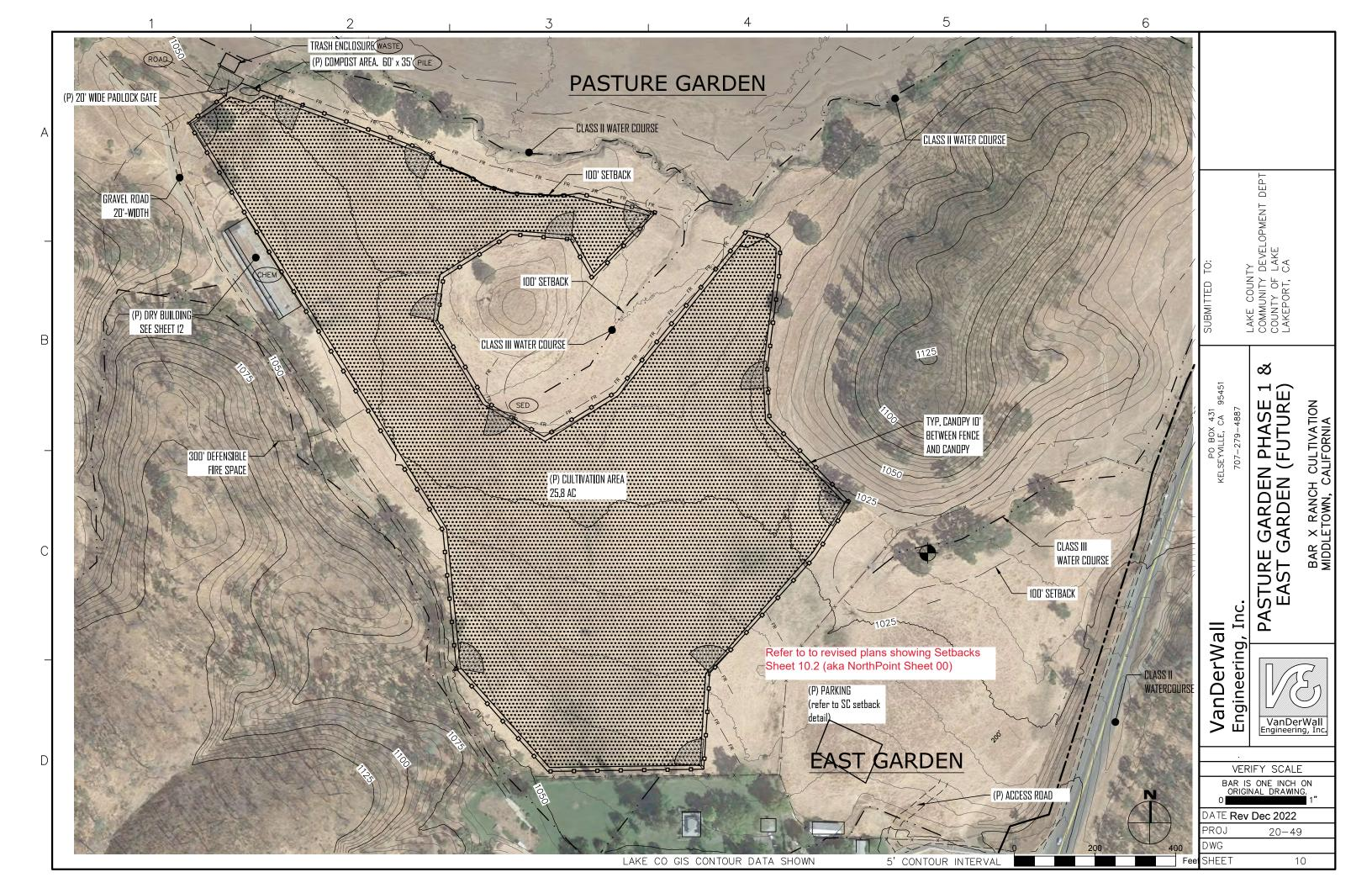
PROJ. MGR. AD

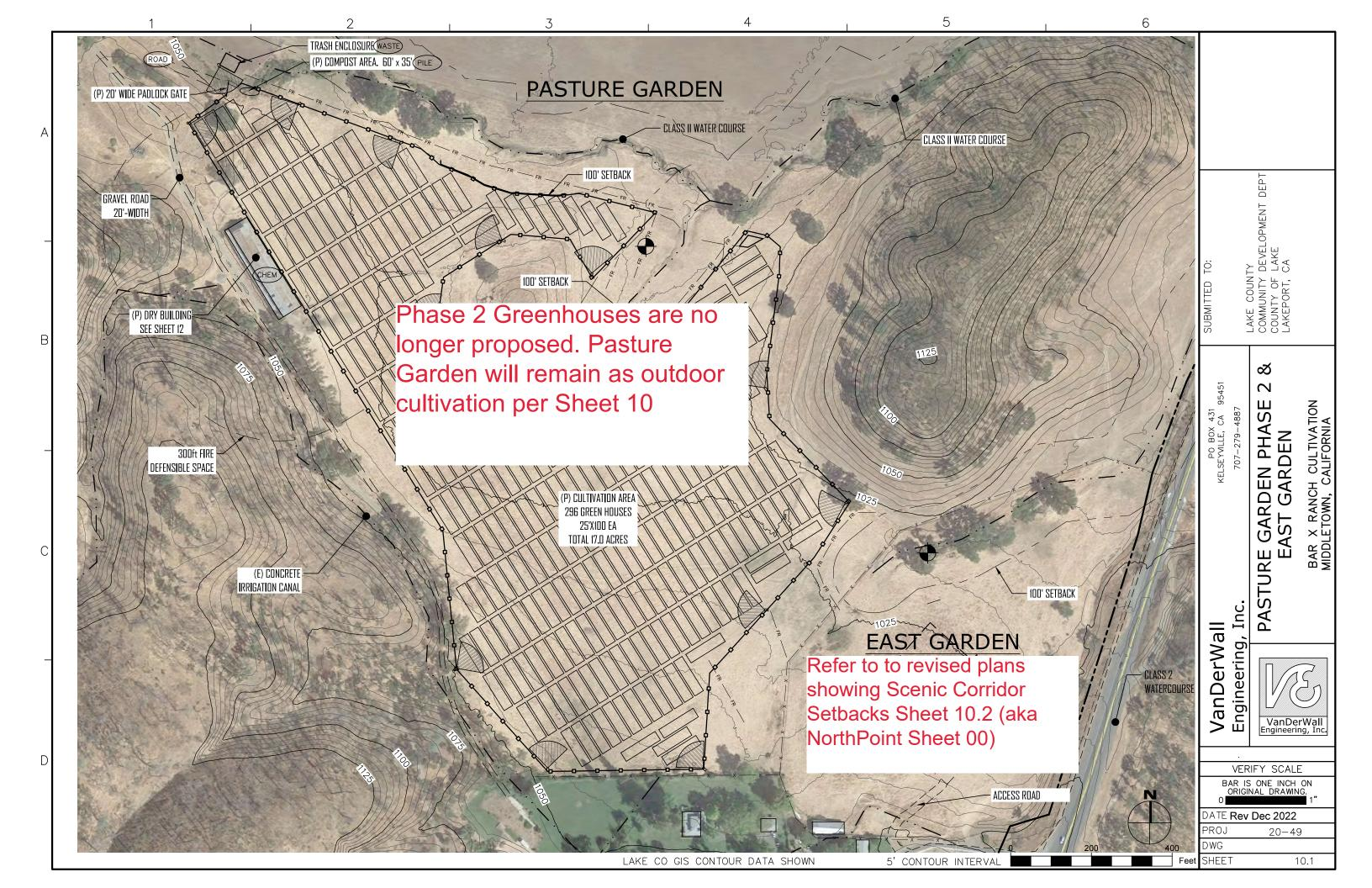
DRAWN BY: BN

DATE: 11/18/22

SCALE: AS SHOWN SHEET WB1

Sheet C9 - Riverside Garden Setback Detail





# BAR X RANCH SC SETBACK DETAIL

20333 HWY 29 MIDDLETOWN, CA 95461



Refer to Bar X On-Site Parking & Internal Traffic Circulation Plans for Phase 1 and Phase 2 Parking details

SITE PLAN

22x34 SHEET: 1"=50' 11x17 SHEET: 1"=100'



NOTES:

\* "SC" ZONE BOUNDARY LINE IS APPROXIMATE

**Sheet 10.2** 

DAVIT DAVIT PROVISED EMPLOYEE PARKING SPACES & BUILDING DISPARENT OF THE PARKING SPACES & BUILDING DISPARENT OF THE PARKING AREA DISPARENT OF THE PARKING AR

CONSULTING GROUP, IN

2033 HWY 29 MIDDLETOWN, CA 95461 SC SETBACK DETAIL

**BAR X RANCH** 

21-028

