A PHASE I CULTURAL RESOURCES ASSESSMENT FOR THE NO WORRIES! RV AND BOAT STORAGE PROJECT

PAR210025 RIVERSIDE COUNTY, CALIFORNIA

APNs 462-182-018-6 and 462-185-006-4

Project Site Location: Section 28, Township 5 South, Range 2 West, San Bernardino Base and Meridian, as shown on the *Winchester* USGS Quadrangle Topographic Map

Prepared on Behalf of:

No Worries! RV and Boat Storage, LLC 28447 Witherspoon Parkway Valencia, California 91355 (661) 433-8062

Prepared for:

Riverside County Planning Department 4080 Lemon Street, 12th Floor Riverside, California 92501 (951) 955-3200

Prepared by:

Brian F. Smith and Associates, Inc. 14010 Poway Road, Suite A Poway, California 92064 (858) 679-8218



July 26, 2021

Fieldwork Performed: July 15, 2021 Key Words: 3.53 acres; archaeological survey; Site RIV-10,454 (historic road); no significant resources; monitoring recommended.

Archaeological Report Summary Information

Authors:	Elena C. Goralogia, B.A., Brian F. Smith, M.A., and Andrew J. Garrison, M.A., RPA
Prepared by:	Brian F. Smith and Associates, Inc. 14010 Poway Road, Suite A Poway, California 92064 (858) 679-8218
Report Date:	July 26, 2021
Report Title:	A Phase I Cultural Resources Assessment for the No Worries! RV and Boat Storage Project, PAR210025, Riverside County, California
Prepared on Behalf of:	No Worries! RV and Boat Storage, LLC 28447 Witherspoon Parkway Valencia, California 91355 (661) 295-1970
Prepared for:	Riverside County Planning Department 4080 Lemon Street, 12 th Floor Riverside, California 92501 (951) 955-3200
Assessor's Parcel Numbers:	462-182-018-6 and 462-185-006-4
USGS Quadrangle:	Winchester, California (7.5-minute)
Study Area:	3.53 acres
Key Words:	Archaeological survey program; Site RIV-10,454 (historic road [Haddock Street]); no significant resources; monitoring recommended; County of Riverside; <i>Winchester</i> USGS topographic quadrangle.

Table of Contents

Section

Page

1.0	MA	NAGEMENT SUMMARY / ABSTRACT	1.0–1
	1.1	Purpose of Investigation	1.0–1
	1.2	Major Findings	1.0–1
	1.3	Recommendation Summary	1.0–2
2.0	INT	RODUCTION	2.0–1
	2.1	Previous Work	2.0–1
	2.2	Project Setting	2.0–5
	2.3	Cultural Setting – Archaeological Perspectives	2.0–5
		2.3.1 Introduction	2.0–6
		2.3.2 Paleo Indian Period (Late Pleistocene: 11,500 to circa 9,000 YI	<i>3P</i>)2.0–6
		2.3.3 Archaic Period (Early and Middle Holocene: circa 9,000 to 1,30	90
		<i>YBP</i>)	2.0–7
		2.3.4 Late Prehistoric Period (Late Holocene: 1,300 YBP to 1790)	2.0–9
		2.3.5 Protohistoric Period (Late Holocene: 1790 to Present)	2.0–10
		2.3.6 Ethnohistoric Period (1769 to Present)	2.0–17
	2.4	Research Goals	2.0–21
3.0	ME	THODOLOGY	3.0–1
	3.1	Archaeological Records Search	3.0–1
	3.2	Field Methodology	3.0–1
	3.3	Report Preparation and Recordation	3.0–1
	3.4	Native American Consultation	3.0–2
	3.5	Applicable Regulations	3.0–2
		3.5.1 California Environmental Quality Act	3.0–2
4.0	RES	ULTS	4.0–1
	4.1	Records Search Results	4.0–1
	4.2	Results of the Field Survey	4.0–4
5.0	REC	COMMENDATIONS	5.0–1
	5.1	Mitigation Monitoring	5.0–1
6.0	CEF	RTIFICATION	
7.0	REF	ERENCES	7.0–1

Appendices

Appendix A – Qualifications of Key Personnel Appendix B – Archaeological Records Search Results* Appendix C – NAHC Sacred Lands File Search Results* Appendix D – Table 4.1–2 *Deleted for public review and bound separately in the Confidential Appendix

List of Figures

Section

Figure 2.0–1General Location Map2.0–2Figure 2.0–2Project Location Map2.0–3Figure 2.0–3Project Development Map2.0–4Figure 4.2–1Historic Resource Location Map4.0–7

List of Plates

Section

Plate 4.2–1	Overview of the southwest corner of the project, facing northeast	.4.0–5
Plate 4.2–2	Overview of the project, facing south	.4.0–5
Plate 4.2–3	Overview of the previously graded road alignment, facing east	.4.0–6
Plate 4.2–4	Overview of Site RIV-10,454, facing east	.4.0–7

List of Tables

Section

Page

Page

Page

1.0 MANAGEMENT SUMMARY/ABSTRACT

The following report describes the results of the cultural resources survey conducted by Brian F. Smith and Associates, Inc. (BFSA) for the No Worries! RV and Boat Storage Project. The study area included 3.53 acres located south of Willard Street, west of State Route (SR) 79/Winchester Road, east of Garfield Avenue, and north of Haddock Road in the unincorporated community of Winchester in Riverside County, California. The project (identified as Assessor's Parcel Numbers [APNs] 462-182-018-6 and 462-185-006-4) is situated within Section 28, Township 5 South, Range 2 West, San Bernardino Base and Meridian, as seen on the 7.5-minute *Winchester, California* topographic quadrangle map. The project applicant plans to develop the property for a RV and boat storage facility. The project also includes off-site improvements to Willard Street, SR 79/Winchester Road, and Haddock Road.

BFSA conducted this assessment to locate and record any cultural resources within the project in compliance with California Environmental Quality Act (CEQA) and following County of Riverside Cultural Resource Guidelines (Draft). The archaeological investigation of the subject property included the review of an archaeological records search performed by BFSA utilizing data on-file at the Eastern Information Center (EIC) at the University of California at Riverside (UCR) in order to assess previous archaeological studies and identify any previously recorded sites within the project boundaries or in the immediate vicinity. The search results identified 52 cultural resource properties within one mile of the project, one of which, RIV-10,454 is recorded within the project's off-site road improvement area. Site RIV-10,454 consists of the actively maintained alignment of Haddock Road. The records search results also indicate that 40 cultural resource studies have been conducted within a one-mile radius of the project, one of which includes the subject property (Garrison and Smith 2017). In addition, the Native American Heritage Commission (NAHC) was contacted for a Sacred Lands File (SLF) search. In accordance with the recommendations of the NAHC, BFSA contacted all Native American consultants listed in the NAHC response letter at least two weeks prior to the initiation of the field survey.

1.1 Purpose of Investigation

The purpose of this investigation was to complete a records search of previously recorded archaeological sites on or near the property, survey the project acreage, identify any archaeological resources within the project, and test and evaluate any cultural resources that may be impacted by the proposed development. The project development map (see Figure 2.0–3) shows the configuration of the RV and boat storage facility on APNs 462-182-018-6 and 462-185-006-4.

1.2 Major Findings

Survey conditions were generally fair and ground visibility ranged from fair to poor throughout the survey area due to dense vegetation. A review of historic aerial photographs and maps indicate that historically, in 1938, the subject property did contain a residence; however, by

1953, the building had been removed. The survey of the subject property found that the project has been impacted by previous disking, clearing, and grading. Representatives from both the Pechanga Band of Luiseño Mission Indians and Soboba Band of Luiseño Indians were invited to participate in the field survey. Edward Ortiz from the Pechanga Band and Cha'ish Majel from the Soboba Band accompanied BFSA during the survey process. Site RIV-10,454, located within the off-site road improvement area of the project, was located and identified as is an actively mainatianed road and not eligible for the California Register of Historical Resources (CRHR). No significant cultural resources were identified during the survey.

1.3 Recommendation Summary

Based upon the results of the current study, mitigation monitoring is recommended for the project development. Although aerial photographs and the current survey indicate that the property has been previously disturbed, there is still a potential to encounter deposits associated with the prehistoric and historic uses of the property. Therefore, it is recommended that all earthwork required to develop the property be monitored by a qualified archaeologist and a Native American representative. The protocols to be followed for the mitigation monitoring of the property are presented in Section 5.0 of this report. A copy of this report will be permanently filed with the EIC at UCR. All notes, photographs, and other materials related to this project will be curated at the archaeological laboratory of BFSA in Poway, California.

2.0 INTRODUCTION

BFSA was retained by the project applicant to conduct a cultural resources survey of the proposed No Worries! RV and Boat Storage Project. The archaeological survey was conducted in order to comply with CEQA and County of Riverside Cultural Resource Guidelines (Draft) with regards to development-generated impacts to cultural resources. The project is located in an area of moderate cultural resource sensitivity, as is suggested by known site density and predictive modeling. Sensitivity for cultural resources in a given area is usually indicated by known settlement patterns, which in Riverside County are focused around environments with accessible food and water.

The No Worries! RV and Boat Storage Project proposes the development of a 3.53-acre property located south of Willard Street, west of SR 79/Winchester Road, east of Garfield Avenue, and north of Haddock Road in the unincorporated community of Winchester in Riverside County, California (Figure 2.0–1). The project (APNs 462-182-018-6 and 462-185-006-4) is situated within Section 28, Township 5 South, Range 2 West, San Bernardino Baseline and Meridian, as seen on the 7.5-minute *Winchester, California* topographic quadrangle map (Figure 2.0–2). The project applicant plans to develop the property for a RV and boat storage facility (Figure 2.0–3). The project also includes off-site improvements to Willard Street, SR 79/Winchester Road, and Haddock Road.

Principal Investigator Brian F. Smith directed the cultural resources study for the project. Project Archaeologist Andrew Garrison conducted the pedestrian survey on July 15, 2021. The survey was conducted in approximately 10-meter interval transects and visibility was poor. Elena Goralogia, Brian Smith, and Andrew Garrison prepared the technical report, Andrew Garrison created the report graphics, and Courtney McNair conducted technical editing and report production. Qualifications of key personnel are provided in Appendix A.

2.1 Previous Work

The EIC records search results identified 52 cultural resource properties within one mile of the project, one of which, RIV-10,454 is recorded within the off-site road improvement area of the project. Site RIV-10,454 consists of 15 meters of the actively maintained Haddock Road alignment. No cultural resources are recorded within the property boundaries. The records search results also indicate that 40 cultural resource studies have been conducted within a one-mile radius of the project, one of which includes the subject property (Garrison and Smith 2017). Prehistoric sites located within one mile are primarily situated near water sources and bedrock outcrops located to the south near the base of the foothills and the Salt Creek Channel. Historic resources are primarily clustered north of the project in the community of Winchester's traditional core. A discussion of the complete records search is provided in Section 4.1 of this report.

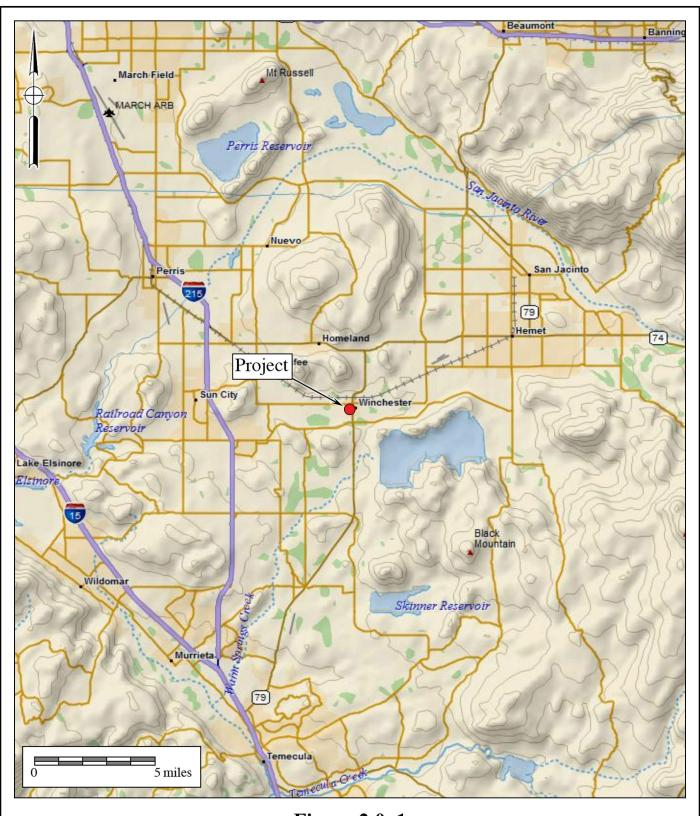




Figure 2.0–1 General Location Map

The No Worries! RV and Boat Storage Project

DeLorme (1:250,000)

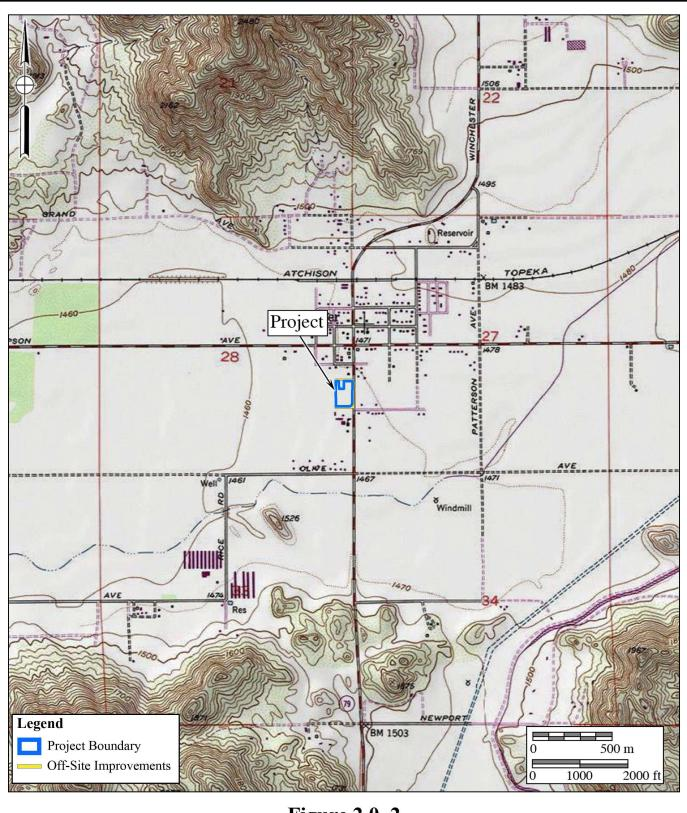




Figure 2.0–2 Project Location Map

The No Worries! RV and Boat Storage Project

USGS Winchester Quadrangle (7.5-minute series)

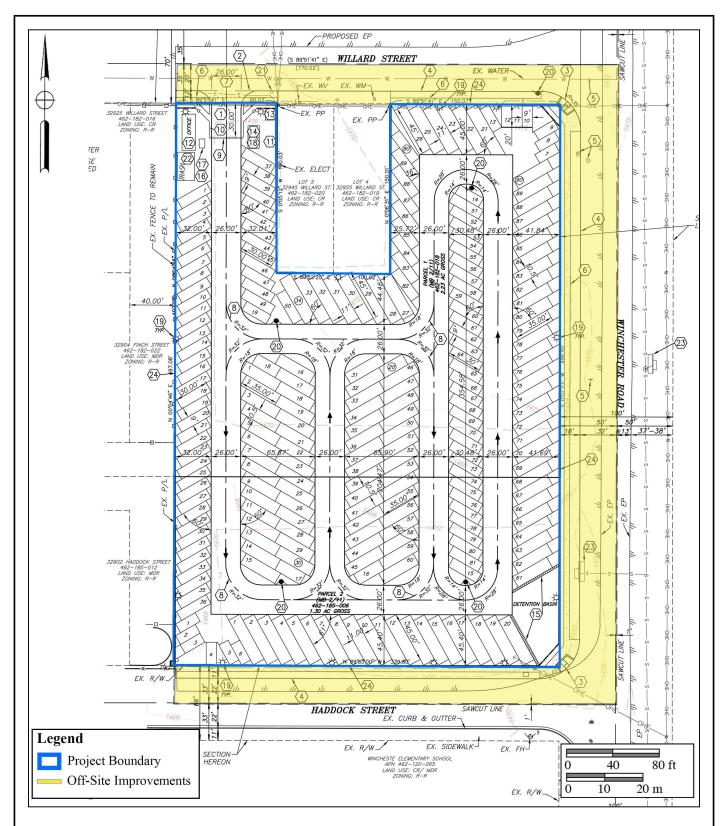




Figure 2.0–3 Project Development Map

The No Worries! RV and Boat Storage Project

2.2 Project Setting

Riverside County lies in the Peninsular Ranges Geologic Province of southern California. The range, which lies in a northwest to southeast trend through the county, extends some 1,000 miles from the Raymond-Malibu Fault Zone in western Los Angeles County to the southern tip of Baja California. The subject property consists of two flat parcels separated by a 100-foot-wide, lower elevated, graded, and unfinished road alignment that runs from east to west. Elevations within the project range between approximately 1,468 and 1,473 feet above mean sea level (AMSL). Vegetation on the property currently includes non-native weeds and grassess that range from six inches to one foot in height, along with sycamore and eucalyptus trees. The property is currently vacant.

During the prehistoric period, vegetation in the area of the project provided sufficient food resources to support prehistoric human occupants. Animals that inhabited the project area during prehistoric times included mammals such as rabbits, squirrels, gophers, mice, rats, deer, and coyotes, in addition to a variety of reptiles and amphibians. The natural setting of the project area during prehistoric occupation offered a rich nutritional resource base. Although the San Jacinto River is located near the project, fresh water could have been obtained from springs and intermittent streams located in the Double Butte area. Historically, the property likely contained the same plant and animal species as are present today.

2.3 Cultural Setting – Archaeological Perspectives

The archaeological perspective seeks to reconstruct past cultures based upon the material remains left behind. This is done by using a range of scientific methodologies, almost all of which draw from evolutionary theory as the base framework. Archaeology allows one to look deeper into history or prehistory to see where the beginnings of ideas manifest via analysis of material culture, allowing for the understanding of outside forces that shape social change. Thus, the archaeological perspective allows one to better understand the consequences of the history of a given culture upon modern cultures. Archaeologists seek to understand the effects of past contexts of a given culture upon *this* moment in time, not culture in context *in* the moment.

Despite this, a distinction exists between "emic" and "etic" ways of understanding material culture, prehistoric lifeways, and cultural phenomena in general (Harris 1991). While "emic" perspectives serve the subjective ways in which things are perceived and interpreted by the participants within a culture, "etic" perspectives are those of an outsider looking in hoping to attain a more scientific or "objective" understanding of the given phenomena. Archaeologists, by definition, will almost always serve an etic perspective as a result of the very nature of their work. As indicated by Laylander et al. (2014), it has sometimes been suggested that etic understanding, and therefore an archaeological understanding, is an imperfect and potentially ethnocentric attempt to arrive at emic understanding. In contrast to this, however, an etic understanding of material culture, cultural phenomena, and prehistoric lifeways can address significant dimensions of culture that lie entirely beyond the understanding or interest of those solely utilizing an emic perspective.

As Harris (1991:20) appropriately points out, "Etic studies often involve the measurement and juxtaposition of activities and events that native informants find inappropriate or meaningless." This is also likely true of archaeological comparisons and juxtapositions of material culture. However, culture as a whole does not occur in a vacuum and is the result of several millennia of choices and consequences influencing everything from technology, to religions, to institutions. Archaeology allows for the ability to not only see what came before, but to see how those choices, changes, and consequences affect the present. Where possible, archaeology should seek to address both emic and etic understandings to the extent that they may be recoverable from the archaeological record as manifestations of patterned human behavior (Laylander et al. 2014).

To that point, the culture history offered herein is primarily based upon archaeological (etic) and ethnographic (partially emic and partially etic) information. It is understood that the ethnographic record and early archaeological records were incompletely and imperfectly collected. In addition, in most cases, more than a century of intensive cultural change and cultural evolution had elapsed since the terminus of the prehistoric period. Coupled with the centuries and millennia of prehistoric change separating the "ethnographic present" from the prehistoric past, this has affected the emic and etic understandings of prehistoric cultural settings. Regardless, there remains a need to present the changing cultural setting within the region under investigation. As a result, both archaeological and Native American perspectives are offered when possible.

2.3.1 Introduction

Paleo Indian, Archaic Period Milling Stone Horizon, and the Late Prehistoric Takic groups are the three general cultural periods represented in Riverside County. The following discussion of the cultural history of Riverside County references the San Dieguito Complex, Encinitas Tradition, Milling Stone Horizon, La Jolla Complex, Pauma Complex, and San Luis Rey Complex, since these culture sequences have been used to describe archaeological manifestations in the region. The Late Prehistoric component present in the Riverside County area was primarily represented by the Cahuilla, Gabrielino, and Luiseño Indians.

Absolute chronological information, where possible, will be incorporated into this archaeological discussion to examine the effectiveness of continuing to interchangeably use these terms. Reference will be made to the geological framework that divides the archaeologically-based culture chronology of the area into four segments: the late Pleistocene (20,000 to 10,000 years before the present [YBP]), the early Holocene (10,000 to 6,650 YBP), the middle Holocene (6,650 to 3,350 YBP), and the late Holocene (3,350 to 200 YBP).

2.3.2 Paleo Indian Period (Late Pleistocene: 11,500 to circa 9,000 YBP)

Archaeologically, the Paleo Indian Period is associated with the terminus of the late Pleistocene (12,000 to 10,000 YBP). The environment during the late Pleistocene was cool and moist, which allowed for glaciation in the mountains and the formation of deep, pluvial lakes in the deserts and basin lands (Moratto 1984). However, by the terminus of the late Pleistocene, the

climate became warmer, which caused the glaciers to melt, sea levels to rise, greater coastal erosion, large lakes to recede and evaporate, extinction of Pleistocene megafauna, and major vegetation changes (Moratto 1984; Martin 1967, 1973; Fagan 1991). The coastal shoreline at 10,000 YBP, depending upon the particular area of the coast, was near the 30-meter isobath, or two to six kilometers further west than its present location (Masters 1983).

Paleo Indians were likely attracted to multiple habitat types, including mountains, marshlands, estuaries, and lakeshores. These people likely subsisted using a more generalized hunting, gathering, and collecting adaptation utilizing a variety of resources including birds, mollusks, and both large and small mammals (Erlandson and Colten 1991; Moratto 1984; Moss and Erlandson 1995).

2.3.3 Archaic Period (Early and Middle Holocene: circa 9,000 to 1,300 YBP)

Archaeological data indicates that between 9,000 and 8,000 YBP, a widespread complex was established in the southern California region, primarily along the coast (Warren and True 1961). This complex is locally known as the La Jolla Complex (Rogers 1939; Moriarty 1966), which is regionally associated with the Encinitas Tradition (Warren 1968) and shares cultural components with the widespread Milling Stone Horizon (Wallace 1955). The coastal expression of this complex appeared in southern California coastal areas and focused upon coastal resources and the development of deeply stratified shell middens that were primarily located around bays and lagoons. The older sites associated with this expression are located at Topanga Canyon, Newport Bay, Agua Hedionda Lagoon, and some of the Channel Islands. Radiocarbon dates from sites attributed to this complex span a period of over 7,000 years in this region, beginning over 9,000 YBP.

The Encinitas Tradition is best recognized for its pattern of large coastal sites characterized by shell middens, grinding tools that are closely associated with the marine resources of the area, cobble-based tools, and flexed human burials (Shumway et al. 1961; Smith and Moriarty 1985). While ground stone tools and scrapers are the most recognized tool types, coastal Encinitas Tradition sites also contain numerous utilized flakes, which may have been used to pry open shellfish. Artifact assemblages at coastal sites indicate a subsistence pattern focused upon shellfish collection and nearshore fishing. This suggests an incipient maritime adaptation with regional similarities to more northern sites of the same period (Koerper et al. 1986). Other artifacts associated with Encinitas Tradition sites include stone bowls, doughnut stones, discoidals, stone balls, and stone, bone, and shell beads.

The coastal lagoons in southern California supported large Milling Stone Horizon populations circa 6,000 YBP, as is shown by numerous radiocarbon dates from the many sites adjacent to the lagoons. The ensuing millennia were not stable environmentally, and by 3,000 YBP, many of the coastal sites in central San Diego County had been abandoned (Gallegos 1987, 1992). The abandonment of the area is usually attributed to the sedimentation of coastal lagoons and the resulting deterioration of fish and mollusk habitat. This is a well-documented situation at

Batiquitos Lagoon, where over a two-thousand-year period, dominant mollusk species occurring in archaeological middens shift from deep-water mollusks (*Argopecten* sp.) to species tolerant of tidal flat conditions (*Chione* sp.), indicating water depth and temperature changes (Miller 1966; Gallegos 1987).

This situation likely occurred for other small drainages (Buena Vista, Agua Hedionda, San Marcos, and Escondido creeks) along the central San Diego coast where low flow rates did not produce sufficient discharge to flush the lagoons they fed (Buena Vista, Agua Hedionda, Batiquitos, and San Elijo lagoons) (Byrd 1998). Drainages along the northern and southern San Diego coastline were larger and flushed the coastal hydrological features they fed, keeping them open to the ocean and allowing for continued human exploitation (Byrd 1998). Peñasquitos Lagoon exhibits dates as late as 2,355 YBP (Smith and Moriarty 1985) and San Diego Bay showed continuous occupation until the close of the Milling Stone Horizon (Gallegos and Kyle 1988). Additionally, data from several drainages in Camp Pendleton indicate a continued occupation of shell midden sites until the close of the period, indicating that coastal sites were not entirely abandoned during this time (Byrd 1998).

By 5,000 YBP, an inland expression of the La Jolla Complex is evident in the archaeological record, exhibiting influences from the Campbell Tradition from the north. These inland Milling Stone Horizon sites have been termed "Pauma Complex" (True 1958; Warren et al. 1961; Meighan 1954). By definition, Pauma Complex sites share a predominance of grinding implements (manos and metates), lack mollusk remains, have greater tool variety (including atlatl dart points, quarry-based tools, and crescentics), and seem to express a more sedentary lifestyle with a subsistence economy based upon the use of a broad variety of terrestrial resources. Although originally viewed as a separate culture from the coastal La Jolla Complex (True 1980), it appears that these inland sites may be part of a subsistence and settlement system utilized by the coastal peoples. Evidence from the 4S Project in inland San Diego County suggests that these inland sites may represent seasonal components within an annual subsistence round by La Jolla Complex populations (Raven-Jennings et al. 1996). Including both coastal and inland sites of this time period in discussions of the Encinitas Tradition, therefore, provides a more complete appraisal of the settlement and subsistence system exhibited by this cultural complex.

More recent work by Sutton has identified a more localized complex known as the Greven Knoll Complex. The Greven Knoll Complex is a redefined northern inland expression of the Encinitas Tradition first put forth by Mark Sutton and Jill Gardener (2010). Sutton and Gardener (2010:25) state that "[t]he early millingstone archaeological record in the northern portion of the interior southern California was not formally named but was often referred to as 'Inland Millingstone,' 'Encinitas,' or even 'Topanga.''' Therefore, they proposed that all expressions of the inland Milling Stone in southern California north of San Diego County be grouped together in the Greven Knoll Complex.

The Greven Knoll Complex, as postulated by Sutton and Gardener (2010), is broken into three phases and obtained its name from the type-site Greven Knoll located in Yucaipa, California.

Presently, the Greven Knoll Site is part of the Yukaipa't Site (SBR-1000) and was combined with the adjacent Simpson Site. Excavations at Greven Knoll recovered manos, metates, projectile points, discoidal cogged stones, and a flexed inhumation with a possible cremation (Kowta 1969:39). It is believed that the Greven Knoll Site was occupied between 5,000 and 3,500 YBP. The Simpson Site contained mortars, pestles, side-notched points, and stone and shell beads. Based upon the data recovered at these sites, Kowta (1969:39) suggested that "coastal Milling Stone Complexes extended to and interdigitated with the desert Pinto Basin Complex in the vicinity of the Cajon Pass."

Phase I of the Greven Knoll Complex is generally dominated by the presence of manos and metates, core tools, hammerstones, large dart points, flexed inhumations, and occasional cremations. Mortars and pestles are absent from this early phase, and the subsistence economy emphasized hunting. Sutton and Gardener (2010:26) propose that the similarity of the material culture of Greven Knoll Phase I and that found in the Mojave Desert at Pinto Period sites indicates that the Greven Knoll Complex was influenced by neighbors to the north at that time. Accordingly, Sutton and Gardener (2010) believe that Greven Knoll Phase I may have appeared as early as 9,400 YBP and lasted until about 4,000 YBP.

Greven Knoll Phase II is associated with a period between 4,000 and 3,000 YBP. Artifacts common to Greven Knoll Phase II include manos and metates, Elko points, core tools, and discoidals. Pestles and mortars are present; however, they are only represented in small numbers. Finally, there is an emphasis upon hunting and gathering for subsistence (Sutton and Gardener 2010:8).

Greven Knoll Phase III includes manos, metates, Elko points, scraper planes, choppers, hammerstones, and discoidals. Again, small numbers of mortars and pestles are present. Greven Knoll Phase III spans from approximately 3,000 to 1,000 YBP and shows a reliance upon seeds and yucca. Hunting is still important, but bones seem to have been processed to obtain bone grease more often in this later phase (Sutton and Gardener 2010:8).

The shifts in food processing technologies during each of these phases indicate a change in subsistence strategies; although people were still hunting for large game, plant-based foods eventually became the primary dietary resource (Sutton 2011a). Sutton's (2011b) argument posits that the development of mortars and pestles during the middle Holocene can be attributed to the year-round exploitation of acorns as a main dietary provision. Additionally, the warmer and drier climate may have been responsible for groups from the east moving toward coastal populations, which is archaeologically represented by the interchange of coastal and eastern cultural traits (Sutton 2011a).

2.3.4 Late Prehistoric Period (Late Holocene: 1,300 YBP to 1790)

Many Luiseño hold the world view that as a population they were created in southern California. Archaeological and anthropological data, however, proposes a scientific/ archaeological perspective, suggesting that at approximately 1,350 YBP, Takic-speaking groups

from the Great Basin region moved into Riverside County, marking the transition to the Late Prehistoric Period. An analysis of the Takic expansion by Sutton (2009) indicates that inland southern California was occupied by "proto-Yuman" populations before 1,000 YBP. The comprehensive, multi-phase model offered by Sutton (2009) employs linguistic, ethnographic, archaeological, and biological data to solidify a reasonable argument for population replacement of Takic groups to the north by Penutians (Laylander 1985). As a result, it is believed that Takic expansion occurred starting around 3,500 YBP moving toward southern California, with the Gabrielino language diffusing south into neighboring Yuman (Hokan) groups around 1,500 to 1,000 YBP, possibly resulting in the Luiseño dialect.

Based upon Sutton's model, the final Takic expansion would not have occurred until about 1,000 YBP, resulting in Vanyume, Serrano, Cahuilla, and Cupeño dialects. The model suggests that the Luiseño did not simply replace Hokan speakers, but were rather a northern San Diego County/southern Riverside County Yuman population who adopted the Takic language. This period is characterized by higher population densities and elaborations in social, political, and technological systems. Economic systems diversified and intensified during this period with the continued elaboration of trade networks, the use of shell-bead currency, and the appearance of more labor-intensive, yet effective, technological innovations. Technological developments during this period included the introduction of the bow and arrow between A.D. 400 and 600 and the introduction of ceramics. Atlatl darts were replaced by smaller arrow darts, including Cottonwood series points. Other hallmarks of the Late Prehistoric Period include extensive trade networks as far-reaching as the Colorado River Basin and cremation of the dead.

2.3.5 Protohistoric Period (Late Holocene: 1790 to Present)

Ethnohistoric and ethnographic evidence indicates that three Takic-speaking groups occupied portions of Riverside County: the Cahuilla, the Gabrielino, and the Luiseño. The geographic boundaries between these groups in pre- and proto-historic times are difficult to place, but the project is located well within the borders of ethnographic Luiseño territory. This group was a seasonal hunting and gathering people with cultural elements that were very distinct from Archaic Period peoples. These distinctions include cremation of the dead, the use of the bow and arrow, and exploitation of the acorn as a main food staple (Moratto 1984). Along the coast, the Luiseño made use of available marine resources by fishing and collecting mollusks for food. Seasonally available terrestrial resources, including acorns and game, were also sources of nourishment for Luiseño groups. Elaborate kinship and clan systems between the Luiseño and other groups facilitated a wide-reaching trade network that included trade of Obsidian Butte obsidian and other resources from the eastern deserts, as well as steatite from the Channel Islands.

According to Charles Handley (1967), the primary settlements of Late Prehistoric Luiseño Indians in the San Jacinto Plain were represented by Ivah and Soboba near Soboba Springs, Jusipah near the town of San Jacinto, Ararah in Webster's Canyon en route to Idyllwild, Pahsitha near Big Springs Ranch southeast of Hemet, and Corova in Castillo Canyon. These locations share features such as the availability of food and water resources. Features of this land use include petroglyphs and pictographs, as well as widespread milling, which is evident in bedrock and portable implements. Groups in the vicinity of the project, neighboring the Luiseño, include the Cahuilla and the Gabrielino. Ethnographic data for the three groups is presented below.

Luiseño: An Archaeological and Ethnographic Perspective

When contacted by the Spanish in the sixteenth century, the Luiseño occupied a territory bounded on the west by the Pacific Ocean, on the east by the Peninsular Ranges mountains at San Jacinto (including Palomar Mountain to the south and Santiago Peak to the north), on the south by Agua Hedionda Lagoon, and on the north by Aliso Creek in present-day San Juan Capistrano. The Luiseño were a Takic-speaking people more closely related linguistically and ethnographically to the Cahuilla, Gabrielino, and Cupeño to the north and east rather than the Kumeyaay who occupied territory to the south. The Luiseño differed from their neighboring Takic speakers in having an extensive proliferation of social statuses, a system of ruling families that provided ethnic cohesion within the territory, a distinct worldview that stemmed from the use of datura (a hallucinogen), and an elaborate religion that included the creation of sacred sand paintings depicting the deity Chingichngish (Bean and Shipek 1978; Kroeber 1976).

Subsistence and Settlement

The Luiseño occupied sedentary villages most often located in sheltered areas in valley bottoms, along streams, or along coastal strands near mountain ranges. Villages were located near water sources to facilitate acorn leaching and in areas that offered thermal and defensive protection. Villages were comprised of areas that were publicly and privately (by family) owned. Publicly owned areas included trails, temporary campsites, hunting areas, and quarry sites. Inland groups had fishing and gathering sites along the coast that were intensively used from January to March when inland food resources were scarce. During October and November, most of the village would relocate to mountain oak groves to harvest acorns. The Luiseño remained at village sites for the remainder of the year, where food resources were within a day's travel (Bean and Shipek 1978; Kroeber 1976).

The most important food source for the Luiseño was the acorn, six different species of which were used (*Quercus californica, Quercus agrifolia, Quercus chrysolepis, Quercus dumosa, Quercus engelmannii,* and *Quercus wislizenii*). Seeds, particularly of grasses, flowering plants, and mints, were also heavily exploited. Seed-bearing species were encouraged through controlled burns, which were conducted at least every third year. A variety of other stems, leaves, shoots, bulbs, roots, and fruits were also collected. Hunting augmented this vegetal diet. Animal species taken included deer, rabbit, hare, woodrat, ground squirrel, antelope, quail, duck, freshwater fish from mountain streams, marine mammals, and other sea creatures such as fish, crustaceans, and mollusks (particularly abalone, or *Haliotis* sp.). In addition, a variety of snakes, small birds, and rodents were eaten (Bean and Shipek 1978; Kroeber 1976).

Social Organization

Social groups within the Luiseño nation consisted of patrilinear families or clans, which were politically and economically autonomous. Several clans comprised a religious party, or nota, which was headed by a chief who organized ceremonies and controlled economics and warfare. The chief had assistants who specialized in particular aspects of ceremonial or environmental knowledge and who, with the chief, were part of a religion-based social group with special access to supernatural power, particularly that of Chingichngish. The positions of chief and assistants were hereditary, and the complexity and multiplicity of these specialists' roles likely increased in coastal and larger inland villages (Bean and Shipek 1978; Kroeber 1976; Strong 1929).

Marriages were arranged by the parents, often made to forge alliances between lineages. Useful alliances included those between groups of differing ecological niches and those that resulted in territorial expansion. Residence was patrilocal (Bean and Shipek 1978; Kroeber 1976). Women were primarily responsible for plant gathering and men principally hunted, but at times, particularly during acorn and marine mollusk harvests, there was no division of labor. Elderly women cared for children and elderly men participated in rituals, ceremonies, and political affairs. They were also responsible for manufacturing hunting and ritual implements. Children were taught subsistence skills at the earliest age possible (Bean and Shipek 1978; Kroeber 1976).

Material Culture

House structures were conical, partially subterranean, and thatched with reeds, brush, or bark. Ramadas were rectangular, protected workplaces for domestic chores such as cooking. Ceremonial sweathouses were important in purification rituals; these were round and partially subterranean thatched structures covered with a layer of mud. Another ceremonial structure was the wámkis (located in the center of the village, serving as the place of rituals), where sand paintings and other rituals associated with the Chingichngish religious group were performed (Bean and Shipek 1978; Kroeber 1976).

Clothing was minimal; women wore a cedar-bark and netted twine double apron, and men wore a waist cord. In cold weather, cloaks or robes of rabbit fur, deerskin, or sea otter fur were worn by both sexes. Footwear included deerskin moccasins and sandals fashioned from yucca fibers. Adornments included bead necklaces and pendants made of bone, clay, stone, shell, bear claw, mica, deer hooves, and abalone shell. Men wore ear and nose piercings made from cane or bone, which were sometimes decorated with beads. Other adornments were commonly decorated with semiprecious stones including quartz, topaz, garnet, opal, opalite, agate, and jasper (Bean and Shipek 1978; Kroeber 1976).

Hunting implements included the bow and arrow. Arrows were tipped with either a carved, fire-hardened wood tip or a lithic point, usually fashioned from locally available metavolcanic material or quartz. Throwing sticks fashioned from wood were used in hunting small game, while deer head decoys were used during deer hunts. Coastal groups fashioned dugout canoes for nearshore fishing and harvested fish with seines, nets, traps, and hooks made of bone or abalone

shell (Bean and Shipek 1978; Kroeber 1976).

The Luiseño had a well-developed basket industry. Baskets were used in resource gathering, food preparation, storage, and food serving. Ceramic containers were shaped by paddle and anvil and fired in shallow, open pits to be used for food storage, cooking, and serving. Other utensils included wood implements, steatite bowls, and ground stone manos, metates, mortars, and pestles (Bean and Shipek 1978; Kroeber 1976). Additional tools such as knives, scrapers, choppers, awls, and drills were also used. Shamanistic items include soapstone or clay smoking pipes and crystals made of quartz or tourmaline (Bean and Shipek 1978; Kroeber 1976).

Cahuilla: An Archaeological and Ethnographic Perspective

At the time of Spanish contact in the sixteenth century, the Cahuilla occupied territory that included the San Bernardino Mountains, Orocopia Mountain, and the Chocolate Mountains to the west, Salton Sea and Borrego Springs to the south, Palomar Mountain and Lake Mathews to the west, and the Santa Ana River to the north. The Cahuilla are a Takic-speaking people closely related to their Gabrielino and Luiseño neighbors, although relations with the Gabrielino were more intense than with the Luiseño. They differ from the Luiseño and Gabrielino in that their religion is more similar to the Mohave tribes of the eastern deserts than the Chingichngish religious group of the Luiseño and Gabrielino. The following is a summary of ethnographic data regarding this group (Bean 1978; Kroeber 1976).

Subsistence and Settlement

Cahuilla villages were typically permanent and located upon low terraces within canyons in proximity to water sources. These locations proved to be rich in food resources and also afforded protection from prevailing winds. Villages had areas that were publicly owned and areas that were privately owned by clans, families, or individuals. Each village was associated with a particular lineage and series of sacred sites that included unique petroglyphs and pictographs. Villages were occupied throughout the year; however, during a several-week period in the fall, most of the village members relocated to mountain oak groves to take part in acorn harvesting (Bean 1978; Kroeber 1976).

The Cahuilla's use of plant resources is well documented. Plant foods harvested by the Cahuilla included valley oak acorns and single-leaf pinyon pine nuts. Other important plant species included bean and screw mesquite, agave, Mohave yucca, cacti, palm, chia, quail brush, yellowray goldfield, goosefoot, manzanita, catsclaw, desert lily, mariposa lily, and several other species such as grass seed. Several agricultural domesticates were acquired from the Colorado River tribes including corn, bean, squash, and melon grown in limited amounts. Animal species taken included deer, bighorn sheep, pronghorn antelope, rabbit, hare, rat, quail, dove, duck, roadrunner, and a variety of rodents, reptiles, fish, and insects (Bean 1978; Kroeber 1976).

Social Organization

The Cahuilla was not a political nation, but rather a cultural nationality with a common language. Two non-political, non-territorial patrimoieties were recognized: the Wildcats (túktem) and the Coyotes (?ístam). Lineage and kinship were memorized at a young age among the Cahuilla, providing a backdrop for political relationships. Clans were comprised of three to 10 lineages; each lineage owned a village site and specific resource areas. Lineages within a clan cooperated in subsistence activities, defense, and rituals (Bean 1978; Kroeber 1976).

A system of ceremonial hierarchy operated within each lineage. The hierarchy included the lineage leader, who was responsible for leading subsistence activities, guarding the sacred bundle, and negotiating with other lineage leaders in matters concerning land use, boundary disputes, marriage arrangements, trade, warfare, and ceremonies. The ceremonial assistant to the lineage leader was responsible for organizing ceremonies. A ceremonial singer possessed and performed songs at rituals and trained assistant singers. The shaman cured illnesses through supernatural powers, controlled natural phenomena, and was the guardian of ceremonies, keeping evil spirits away. The diviner was responsible for finding lost objects, telling future events, and locating game and other food resources. Doctors were usually older women who cured various ailments and illnesses with their knowledge of medicinal herbs. Finally, certain Cahuilla specialized as traders, who ranged as far west as Santa Catalina and as far east as the Gila River (Bean 1978; Kroeber 1976).

Marriages were arranged by parents from opposite moieties. When a child was born, an alliance formed between the families, which included frequent reciprocal exchanges. The Cahuilla kinship system extended to relatives within five generations. Important economic decisions, primarily the distribution of goods, operated within this kinship system (Bean 1978; Kroeber 1976).

Material Culture

Cahuilla houses were dome-shaped or rectangular, thatched structures. The home of the lineage leader was the largest, located near the ceremonial house with the best access to water. Other structures within the village included the men's sweathouse and granaries (Bean 1978; Kroeber 1976).

Cahuilla clothing, like other groups in the area, was minimal. Men typically wore a loincloth and sandals; women wore skirts made from mesquite bark, animal skin, or tules. Babies wore mesquite bark diapers. Rabbit skin cloaks were worn in cold weather (Bean 1978; Kroeber 1976).

Hunting implements included the bow and arrow, throwing sticks, and clubs. Grinding tools used in food processing included manos, metates, and wood mortars. The Cahuilla were known to use long grinding implements made from wood to process mesquite beans; the mortar was typically a hollowed log buried in the ground. Other tools included steatite arrow shaft straighteners (Bean 1978; Kroeber 1976).

Baskets were made from rush, deer grass, and skunkbrush. Different species and leaves were chosen for different colors in the basket design. Coiled-ware baskets were either flat (for plates, trays, or winnowing), bowl-shaped (for food serving), deep, inverted, and cone-shaped (for transporting), or rounded and flat-bottomed for storing utensils and personal items (Bean 1978; Kroeber 1976).

Cahuilla pottery was made from a thin, red-colored ceramic ware that was often painted and incised. Four basic vessel types are known for the Cahuilla: small-mouthed jars, cooking pots, bowls, and dishes. Additionally, smoking pipes and flutes were fashioned from ceramic (Bean 1978; Kroeber 1976).

Gabrielino: An Archaeological and Ethnographic Perspective

The territory of the Gabrielino at the time of Spanish contact covers much of present-day Los Angeles and Orange counties. The southern extent of this culture area is bounded by Aliso Creek, the eastern extent is located east of present-day San Bernardino along the Santa Ana River, the northern extent includes the San Fernando Valley, and the western extent includes portions of the Santa Monica Mountains. The Gabrielino also occupied several Channel Islands including Santa Barbara Island, Santa Catalina Island, San Nicholas Island, and San Clemente Island. Because of their access to certain resources, including a steatite source from Santa Catalina Island, this group was among the wealthiest and most populous aboriginal groups in all of southern California. Trade of materials and resources controlled by the Gabrielino extended as far north as the San Joaquin Valley, as far east as the Colorado River, and as far south as Baja California (Bean and Smith 1978; Kroeber 1976).

Subsistence and Settlement

The Gabrielino lived in permanent villages and occupied smaller resource-gathering camps at various times of the year depending upon the seasonality of the resource. Larger villages were comprised of several families or clans, while smaller, seasonal camps typically housed smaller family units. The coastal area between San Pedro and Topanga Canyon was the location of primary subsistence villages, while secondary sites were located near inland sage stands, oak groves, and pine forests. Permanent villages were located along rivers and streams and in sheltered areas along the coast. As previously mentioned, the Channel Islands were also the locations of relatively large settlements (Bean and Smith 1978; Kroeber 1976).

Resources procured along the coast and on the islands were primarily marine in nature and included tuna, swordfish, ray and shark, California sea lion, Stellar sea lion, harbor seal, northern elephant seal, sea otter, dolphin and porpoise, various waterfowl species, numerous fish species, purple sea urchin, and mollusks, such as rock scallop, California mussel, and limpet. Inland resources included oak acorn, pine nut, Mohave yucca, cacti, sage, grass nut, deer, rabbit, hare, rodent, quail, duck, and a variety of reptiles such as western pond turtle and numerous snake species (Bean and Smith 1978; Kroeber 1976).

Social Organization

Little is known about the social structure of the Gabrielino; however, there appears to have been at least three social classes: 1) the elite, which included the rich, chiefs, and their immediate family; 2) a middle class, which included people of relatively high economic status or longestablished lineages; and 3) a class of people that included most other individuals in the society. Villages were politically autonomous units comprised of several lineages. During times of the year when certain seasonal resources were available, the village would divide into lineage groups and move out to exploit them, returning to the village between forays (Bean and Smith 1978; Kroeber 1976).

Each lineage had its own leader, with the village chief coming from the dominant lineage. Several villages might be allied under a paramount chief. Chiefly positions were of an ascribed status, most often passed to the eldest son. Chiefly duties included providing village cohesion, leading warfare and peace negotiations with other groups, collecting tribute from the village(s) under his jurisdiction, and arbitrating disputes within the village(s). The status of the chief was legitimized by his safekeeping of the sacred bundle, a representation of the link between the material and spiritual realms and the embodiment of power (Bean and Smith 1978; Kroeber 1976).

Shamans were leaders in the spirit realm. The duties of the shaman included conducting healing and curing ceremonies, guarding the sacred bundle, locating lost items, identifying and collecting poisons for arrows, and making rain (Bean and Smith 1978; Kroeber 1976).

Marriages were made between individuals of equal social status and, in the case of powerful lineages, marriages were arranged to establish political ties between the lineages (Bean and Smith 1978; Kroeber 1976).

Men conducted the majority of the heavy labor, hunting, fishing, and trading with other groups. Women's duties included gathering and preparing plant and animal resources, and making baskets, pots, and clothing (Bean and Smith 1978; Kroeber 1976).

Material Culture

Gabrielino houses were domed, circular structures made of thatched vegetation. Houses varied in size and could house from one to several families. Sweathouses (semicircular, earth-covered buildings) were public structures used in male social ceremonies. Other structures included menstrual huts and a ceremonial structure called a yuvar, an open-air structure built near the chief's house (Bean and Smith 1978; Kroeber 1976).

Clothing was minimal; men and children most often went naked, while women wore deerskin or bark aprons. In cold weather, deerskin, rabbit fur, or bird skin (with feathers intact) cloaks were worn. Island and coastal groups used sea otter fur for cloaks. In areas of rough terrain, yucca fiber sandals were worn. Women often used red ochre upon their faces and skin for adornment or protection from the sun. Adornment items included feathers, fur, shells, and beads (Bean and Smith 1978; Kroeber 1976).

Hunting implements included wood clubs, sinew-backed bows, slings, and throwing clubs. Maritime implements included rafts, harpoons, spears, hook and line, and nets. A variety of other tools included deer scapulae saws, bone and shell needles, bone awls, scrapers, bone or shell flakers, wedges, stone knives and drills, metates, mullers, manos, shell spoons, bark platters, and wood paddles and bowls. Baskets were made from rush, deer grass, and skunkbush. Baskets were fashioned for hoppers, plates, trays, and winnowers for leaching, straining, and gathering. Baskets were also used for storing, preparing, and serving food, and for keeping personal and ceremonial items (Bean and Smith 1978; Kroeber 1976).

The Gabrielino had exclusive access to soapstone, or steatite, procured from Santa Catalina Island quarries. This highly prized material was used for making pipes, animal carvings, ritual objects, ornaments, and cooking utensils. The Gabrielino profited well from trading steatite since it was valued so much by groups throughout southern California (Bean and Smith 1978; Kroeber 1976).

2.3.6 Ethnohistoric Period (1769 to Present)

Traditionally, the history of the state of California has been divided into three general periods: the Spanish Period (1769 to 1821), the Mexican Period (1822 to 1846), and the American Period (1848 to present) (Caughey 1970). The American Period is often further subdivided into additional phases: the nineteenth century (1848 to 1900), the early twentieth century (1900 to 1950), and the Modern Period (1950 to present). From an archaeological standpoint, all of these phases can be referred to together as the Ethnohistoric Period. This provides a valuable tool for archaeologists, as ethnohistory is directly concerned with the study of indigenous or non-Western peoples from a combined historical/anthropological viewpoint, which employs written documents, oral narrative, material culture, and ethnographic data for analysis.

European exploration along the California coast began in 1542 with the landing of Juan Rodriguez Cabrillo and his men at San Diego Bay. Sixty years after the Cabrillo expeditions, an expedition under Sebastian Viscaíno made an extensive and thorough exploration of the Pacific coast. Although the voyage did not extend beyond the northern limits of the Cabrillo track, Viscaíno had the most lasting effect upon the nomenclature of the coast. Many of his place names have survived, whereas practically every one of the names created by Cabrillo have faded from use. For instance, Cabrillo named the first (now) United States port he stopped at "San Miguel"; 60 years later, Viscaíno changed it to "San Diego" (Rolle 1969). The early European voyages observed Native Americans living in villages along the coast but did not make any substantial, long-lasting impact. At the time of contact, the Luiseño population was estimated to have ranged from 4,000 to as many as 10,000 individuals (Bean and Shipek 1978; Kroeber 1976).

The historic background of the project area began with the Spanish colonization of Alta California. The first Spanish colonizing expedition reached southern California in 1769 with the intention of converting and civilizing the indigenous populations, as well as expanding the knowledge of and access to new resources in the region (Brigandi 1998). As a result, by the late

eighteenth century, a large portion of southern California was overseen by Mission San Luis Rey (San Diego County), Mission San Juan Capistrano (Orange County), and Mission San Gabriel (Los Angeles County), who began colonizing the region and surrounding areas (Chapman 1921).

Up until this time, the only known way to feasibly travel from Sonora to Alta California was by sea. In 1774, Juan Bautista de Anza, an army captain at Tubac, requested and was given permission by the governor of the Mexican State of Sonora to establish an overland route from Sonora to Monterey (Chapman 1921). In doing so, Juan Bautista de Anza passed through Riverside County and described the area in writing for the first time (Caughey 1970; Chapman 1921). In 1797, Father Presidente Lausen (of Mission San Diego de Alcalá), Father Norberto de Santiago, and Corporal Pedro Lisalde (of Mission San Juan Capistrano) led an expedition through southwestern Riverside County in search of a new mission site to establish a presence between San Diego and San Juan Capistrano (Engelhardt 1921). Their efforts ultimately resulted in the establishment of Mission San Luis Rey in Oceanside, California.

Each mission gained power through the support of a large, subjugated Native American workforce. As the missions grew, livestock holdings increased and became increasingly vulnerable to theft. In order to protect their interests, the southern California missions began to expand inland to try and provide additional security (Beattie and Beattie 1939; Caughey 1970). In order to meet their needs, the Spaniards embarked upon a formal expedition in 1806 to find potential locations within what is now the San Bernardino Valley. As a result, by 1810, Father Francisco Dumetz of Mission San Gabriel had succeeded in establishing a religious site, or capilla, at a Cahuilla rancheria called Guachama (Beattie and Beattie 1939). San Bernardino Valley received its name from this site, which was dedicated to San Bernardino de Siena by Father Dumetz. The Guachama rancheria was located in present-day Bryn Mawr in San Bernardino County.

These early colonization efforts were followed by the establishment of estancias at Puente (circa 1816) and San Bernardino (circa 1819) near Guachama (Beattie and Beattie 1939). These efforts were soon mirrored by the Spaniards from Mission San Luis Rey, who in turn established a presence in what is now Lake Elsinore, Temecula, and Murrieta (Chapman 1921). The indigenous groups who occupied these lands were recruited by missionaries, converted, and put to work in the missions (Pourade 1961). Throughout this period, the Native American populations were decimated by introduced diseases, a drastic shift in diet resulting in poor nutrition, and social conflicts due to the introduction of an entirely new social order (Cook 1976).

Mexico achieved independence from Spain in 1822 and became a federal republic in 1824. As a result, both Baja and Alta California became classified as territories (Rolle 1969). Shortly thereafter, the Mexican Republic sought to grant large tracts of private land to its citizens to begin to encourage immigration to California and to establish its presence in the region. Part of the establishment of power and control included the desecularization of the missions circa 1832. These same missions were also located on some of the most fertile land in California and, as a result, were considered highly valuable. The resulting land grants, known as "ranchos," covered expansive portions of California and by 1846, more than 600 land grants had been issued by the Mexican government. Rancho Jurupa was the first rancho to be established and was issued to Juan Bandini in 1838. Although Bandini primarily resided in San Diego, Rancho Jurupa was located in what is now Riverside County (Pourade 1963). A review of Riverside County place names quickly illustrates that many of the ranchos in Riverside County lent their names to present-day locations, including Jurupa, El Rincon, La Sierra, El Sobrante de San Jacinto, La Laguna (Lake Elsinore), Santa Rosa, Temecula, Pauba, San Jacinto Nuevo y Potrero, and San Jacinto Viejo (Gunther 1984). As was typical of many ranchos, these were all located in the valley environments within western Riverside County.

The treatment of Native Americans grew worse during the Rancho Period. Most of the Native Americans were forced off of their land or put to work on the now privately-owned ranchos, most often as slave labor. In light of the brutal ranchos, the degree to which Native Americans had become dependent upon the mission system is evident when, in 1838, a group of Native Americans from Mission San Luis Rey petitioned government officials in San Diego to relieve suffering at the hands of the rancheros:

We have suffered incalculable losses, for some of which we are in part to be blamed for because many of us have abandoned the Mission ... We plead and beseech you ... to grant us a Rev. Father for this place. We have been accustomed to the Rev. Fathers and to their manner of managing the duties. We labored under their intelligent directions, and we were obedient to the Fathers according to the regulations, because we considered it as good for us. (Brigandi 1998:21)

Native American culture had been disrupted to the point where they could no longer rely upon prehistoric subsistence and social patterns. Not only does this illustrate how dependent the Native Americans had become upon the missionaries, but it also indicates a marked contrast in the way the Spanish treated the Native Americans compared to the Mexican and United States ranchers. Spanish colonialism (missions) is based upon utilizing human resources while integrating them into their society. The Mexican and American ranchers did not accept Native Americans into their social order and used them specifically for the extraction of labor, resources, and profit. Rather than being incorporated, they were either subjugated or exterminated (Cook 1976).

By 1846, tensions between the United States and Mexico had escalated to the point of war (Rolle 1969). In order to reach a peaceful agreement, the Treaty of Guadalupe Hidalgo was put into effect in 1848, which resulted in the annexation of California to the United States. Once California opened to the United States, waves of settlers moved in searching for gold mines, business opportunities, political opportunities, religious freedom, and adventure (Rolle 1969; Caughey 1970). By 1850, California had become a state and was eventually divided into 27 separate counties. While a much larger population was now settling in California, this was

primarily in the central valley, San Francisco, and the Gold Rush region of the Sierra Nevada mountain range (Rolle 1969; Caughey 1970). During this time, southern California grew at a much slower pace than northern California and was still dominated by the cattle industry that was established during the earlier rancho period. However, by 1859, the first United States Post Office in what would eventually become Riverside County was set up at John Magee's store on the Temecula Rancho (Gunther 1984).

During the same decade, circa 1852, the Native Americans of southern Riverside County, including the Luiseño and the Cahuilla, thought they had signed a treaty resulting in their ownership of all lands from Temecula to Aguanga east to the desert, including the San Jacinto Valley and the San Gorgonio Pass. The Temecula Treaty also included food and clothing provisions for the Native Americans. However, Congress never ratified these treaties, and the promise of one large reservation was rescinded (Brigandi 1998).

With the completion of the Southern Pacific Railroad in 1869, southern California saw its first major population expansion. The population boom continued circa 1874 with the completion of connections between the Southern Pacific Railroad in Sacramento to the transcontinental Central Pacific Railroad in Los Angeles (Rolle 1969; Caughey 1970). The population influx brought farmers, land speculators, and prospective developers to the region. As the Jurupa area became more and more populated, circa 1870, Judge John Wesley North and a group of associates founded the city of Riverside on part of the former rancho.

Although the first orange trees were planted in Riverside County circa 1871, it was not until a few years later when a small number of Brazilian navel orange trees were established that the citrus industry truly began in the region (Patterson 1971). The Brazilian navel orange was well suited to the climate of Riverside County and thrived with assistance from several extensive irrigation projects. At the close of 1882, an estimated half a million citrus trees were present in California. It is estimated that nearly half of that population was in Riverside County. Population growth and 1880s tax revenue from the booming citrus industry prompted the official formation of Riverside County in 1893 out of portions of what was once San Bernardino County (Patterson 1971).

Shortly thereafter, with the start of World War I, the United States began to develop a military presence in Riverside County with the construction of March Air Reserve Base. During World War II, Camp Haan and Camp Anza were constructed in what is now the current location of the National Veteran's Cemetery. In the decades that followed, populations spread throughout the county into Lake Elsinore, Corona, Norco, Murrieta, and Wildomar. However, a significant portion of the county remained largely agricultural well into the 1970s. Following the 1970s, Riverside saw a period of dramatic population increase as the result of new development, more than doubling the population of the county with a population of over 1.3 million residents (Patterson 1971).

General History of the Community of Winchester

The community of Winchester is located in Pleasant Valley, east of Menifee Valley, north of Domenigoni Valley, and just west of San Jacinto Valley and the city of Hemet. Winchester was founded in 1886 when the area was still located in San Diego County. Named for Mrs. Amy Winchester, the widow of Horace Winchester, the community's townsite plat was filed on January 23, 1888 (Gunther 1984). By 1890, the town had a population of 200, a Methodist church, a brick business block, two warehouses, a hotel, a store, a blacksmith shop, a tin shop, a feed stable, a wagon shop, and two physicians. At that time, it was "a shipping point for wheat and barley," shipping "200,000 sacks of grain" in 1889 (Gunther 1984).

Although Winchester was not located on any of the ranchos, Rancho San Jacinto Viejo, which was controlled by the Estudillo family, was located approximately four miles east. The Estudillos were a prominent family with ties to several of the California land grants, controlling over 100,000 acres in southern California. During the early 1880s, the Estudillo family began to sell portions of Rancho San Jacinto Viejo to wealthy entrepreneurs to capitalize on the local water resources of the San Jacinto Valley. This led to the creation of the Lake Hemet Land Company and the formation of Lake Hemet Dam, which increased agriculture in the San Jacinto Valley just east of Winchester, which in turn brought more people to the region (City of Hemet 2015). In Winchester, water was supplied by wells until 1892, when the San Jacinto and Pleasant Valley Irrigation District was formed. As a result, canals were built to bring water in from the San Jacinto River through Pleasant Valley to San Jacinto, just north of Hemet.

The newly founded irrigation capabilities facilitated agriculture in the region and created a demand for railway transportation. By the 1870s, the local economy had shifted from cattle ranching to agriculture (City of San Jacinto 2015). In 1881, the California Southern Railroad, a subsidiary of the Atchison, Topeka and Santa Fe Railway, laid the tracks for a transcontinental route through the plains. The extension of the railway through Pleasant Valley was originally known as the San Jacinto Railway, which was utilized to transport passengers until 1967 (Orange Empire Railroad Museum 2015). The railway later transported produce until it was discontinued in 1987.

Farming activities in what became the western portion of Riverside County consisted of the cultivation of crops ranging from wheat and barley to the navel orange. In addition to agricultural farming, the area is also home to numerous dairy operations and chicken farms.

2.4 Research Goals

The primary goal of the research design is to attempt to understand the way in which humans have used the land and resources within the project area through time, as well as to aid in the determination of resource significance. For the current project, the area under investigation is the southwestern portion of Riverside County. The scope of work for the archaeological program conducted for the No Worries! RV and Boat Storage Project included the survey of the 3.53-acre property. Given the area involved and the narrow focus of the cultural resources study, the research design for this project was necessarily limited and general in nature. Since the main objective of the investigation was to identify the presence of and potential impacts to cultural resources, the goal is not necessarily to answer wide-reaching theories regarding the development of early southern California, but to investigate the role and importance of the identified resources. Although survey-level investigations are limited in terms of the amount of information available, several specific research questions were developed that could be used to guide the initial investigations of any observed cultural resources. The following research questions take into account the size and location of the project.

Research Questions:

- Can located cultural resources be situated with a specific time period, population, or individual?
- Do the types of located cultural resources allow a site activity/function to be determined from a preliminary investigation? What are the site activities? What is the site function? What resources were exploited?
- How do the located sites compare to others reported from different surveys conducted in the area?
- How do the located sites fit existing models of settlement and subsistence for valley environments of the region?

<u>Data Needs</u>

At the survey level, the principal research objective is a generalized investigation of changing settlement patterns in both the prehistoric and historic periods within the study area. The overall goal is to understand settlement and resource procurement patterns of the project area occupants. Therefore, adequate information on site function, context, and chronology from an archaeological perspective is essential for the investigation. The fieldwork and archival research were undertaken with these primary research goals in mind:

- 1) To identify cultural resources occurring within the project;
- 2) To determine, if possible, site type and function, context of the deposit, and chronological placement of each cultural resource identified;
- 3) To place each cultural resource identified within a regional perspective; and
- 4) To provide recommendations for the treatment of each of the cultural resources identified.

3.0 <u>METHODOLOGY</u>

The archaeological program for the No Worries! RV and Boat Storage Project consisted of institutional records searches, an intensive pedestrian survey of the 3.53-acre project, and preparation of a technical study. This archaeological study conformed to County of Riverside Cultural Resource Guidelines (Draft). Statutory requirements of CEQA and subsequent legislation (Section 15064.5) were followed in evaluating the significance of cultural resources. Specific definitions for archaeological resource type(s) used in this report are those established by the State Historic Preservation Office (SHPO 1995).

3.1 Archaeological Records Search

The records search conducted by BFSA utilizing data held at the EIC at UCR was reviewed for an area of one mile surrounding the project in order to determine the presence of any previously recorded sites. Results of the records search are provided in Appendix B and discussed in Section 4.1. The EIC search also included a standard review of the National Register of Historic Places (NRHP) and the Office of Historic Preservation (OHP) Archaeological Determinations of Eligibility and Built Environment Resources Directory. In addition, the BFSA research library was consulted for any relevant historical information.

3.2 Field Methodology

The archaeological survey of the project was conducted on July 15, 2021 and included an intensive pedestrian reconnaissance utilizing a series of parallel transects spaced at approximately 10-meter intervals, which covered all areas of the project. Photographs were taken to document project conditions during the survey (see Section 4.2). Ground visibility throughout the property was fair to poor. Rodent spoil piles and patches of turned soil were closely inspected for evidence of subsurface archaeological materials. No constraints were encountered during the field survey.

3.3 Report Preparation and Recordation

This report contains information regarding previous studies, statutory requirements for the project, a brief description of the setting, research methods employed, and the overall results of the survey. The report includes all appropriate illustrations and tabular information needed to make a complete and comprehensive presentation of these activities, including the methodologies employed and the personnel involved. A copy of this report will be placed at the EIC at UCR. Any newly recorded sites or sites requiring updated information will be recorded on the appropriate Department of Parks and Recreation (DPR) site forms, which will be filed with the EIC.

3.4 Native American Consultation

BFSA requested a review of the SLF by the NAHC on June 24, 2021 to determine if any recorded Native American sacred sites or locations of religious or ceremonial importance are present within or near the project. The SLF search did not indicate the presence of any sacred sites or locations of religious or ceremonial importance within the vicinity of the project. In accordance with the recommendations of the NAHC, BFSA contacted all Native American consultants listed in the NAHC response letter at least two weeks prior to the initiation of the field survey. This request is not part of any Assembly Bill (AB) 52 Native American consultation.

Responses were received during the two-week interim period. The Jamul Indian Village of California, the Viejas Band of Kumeyaay Indians, and the Quechan Tribe of the Fort Yuma Reservation deferred to tribes more local to the project area. In addition, representatives from both the Pechanga Band of Luiseño Mission Indians and Soboba Band of Luiseño Indians were invited to participate in the field survey. Edward Ortiz from the Pechanga Band and Cha'ish Majel from the Soboba Band accompanied BFSA during the survey process. All correspondence is provided in Appendix C.

3.5 Applicable Regulations

Resource importance is assigned to districts, sites, buildings, structures, and objects that possess exceptional value or quality illustrating or interpreting the heritage of Riverside County in history, architecture, archaeology, engineering, and culture. A number of criteria are used in demonstrating resource importance. Specifically, criteria outlined in CEQA provide the guidance for making such a determination. The following sections detail the CEQA criteria that a resource must meet in order to be determined important.

3.5.1 California Environmental Quality Act

According to CEQA (§15064.5a), the term "historical resource" includes the following:

- 1) A resource listed in, or determined to be eligible by the State Historical Resources Commission for listing in, the California Register of Historical Resources (Public Resources Code SS5024.1, Title 14 CCR. Section 4850 et seq.).
- 2) A resource included in a local register of historical resources, as defined in Section 5020.1(k) of the Public Resources Code or identified as significant in an historical resource survey meeting the requirements of Section 5024.1(g) of the Public Resources Code, shall be presumed to be historically or culturally significant. Public agencies must treat any such resource as significant unless the preponderance of evidence demonstrates that it is not historically or culturally significant.
- 3) Any object, building, structure, site, area, place, record, or manuscript, which a lead agency determines to be historically significant or significant in the architectural, engineering, scientific, economic, agricultural, educational, social, political, military,

or cultural annals of California may be considered to be an historical resource, provided the lead agency's determination is supported by substantial evidence in light of the whole record. Generally, a resource shall be considered by the lead agency to be "historically significant" if the resource meets the criteria for listing on the California Register of Historical Resources (Public Resources Code SS5024.1, Title 14, Section 4852) including the following:

- a) Is associated with events that have made a significant contribution to the broad patterns of California's history and cultural heritage;
- b) Is associated with the lives of persons important in our past;
- c) Embodies the distinctive characteristics of a type, period, region, or method of construction, or represents the work of an important creative individual, or possesses high artistic values; or
- d) Has yielded, or may be likely to yield, information important in prehistory or history.
- 4) The fact that a resource is not listed in, or determined eligible for listing in the California Register of Historical Resources, not included in a local register of historical resources (pursuant to Section 5020.1[k] of the Public Resources Code), or identified in an historical resources survey (meeting the criteria in Section 5024.1(g) of the Public Resources Code) does not preclude a lead agency from determining that the resource may be an historical resource as defined in Public Resources Code Section 5020.1(j) or 5024.1.

According to CEQA (§15064.5b), a project with an effect that may cause a substantial adverse change in the significance of an historical resource is a project that may have a significant effect on the environment. CEQA defines a substantial adverse change as:

- 1) Substantial adverse change in the significance of an historical resource means physical demolition, destruction, relocation, or alteration of the resource or its immediate surroundings such that the significance of an historical resource would be materially impaired.
- 2) The significance of an historical resource is materially impaired when a project:
 - a) Demolishes or materially alters in an adverse manner those physical characteristics of an historical resource that convey its historical significance and that justify its inclusion in, or eligibility for, inclusion in the California Register of Historical Resources; or
 - b) Demolishes or materially alters in an adverse manner those physical

characteristics that account for its inclusion in a local register of historical resources pursuant to Section 5020.1(k) of the Public Resources Code or its identification in an historical resources survey meeting the requirements of Section 5024.1(g) of the Public Resources Code, unless the public agency reviewing the effects of the project establishes by a preponderance of evidence that the resource is not historically or culturally significant; or,

c) Demolishes or materially alters in an adverse manner those physical characteristics of an historical resource that convey its historical significance and that justify its eligibility for inclusion in the California Register of Historical Resources as determined by a lead agency for purposes of CEQA.

Section 15064.5(c) of CEQA applies to effects on archaeological sites and contains the following additional provisions regarding archaeological sites:

- 1) When a project will impact an archaeological site, a lead agency shall first determine whether the site is an historical resource, as defined in subsection (a).
- 2) If a lead agency determines that the archaeological site is an historical resource, it shall refer to the provisions of Section 21084.1 of the Public Resources Code, Section 15126.4 of the guidelines, and the limits contained in Section 21083.2 of the Public Resources Code do not apply.
- 3) If an archaeological site does not meet the criteria defined in subsection (a), but does meet the definition of a unique archaeological resource in Section 21083.2 of the Public Resources Code, the site shall be treated in accordance with the provisions of Section 21083.2. The time and cost limitations described in Public Resources Code Section 21083.2(c-f) do not apply to surveys and site evaluation activities intended to determine whether the project location contains unique archaeological resources.
- 4) If an archaeological resource is neither a unique archaeological nor historical resource, the effects of the project on those resources shall not be considered a significant effect on the environment. It shall be sufficient that both the resource and the effect on it are noted in the Initial Study or EIR, if one is prepared to address impacts on other resources, but they need not be considered further in the CEQA process.

Section 15064.5(d) and (e) contain additional provisions regarding human remains. Regarding Native American human remains, paragraph (d) provides:

(d) When an initial study identifies the existence of, or the probable likelihood, of Native American human remains within the project, a lead agency shall work with the appropriate Native Americans as identified by the NAHC as provided in Public Resources Code SS5097.98. The applicant may develop an agreement for treating or disposing of, with appropriate dignity, the human remains and any items associated with Native American burials with the appropriate Native Americans as identified by the NAHC. Action implementing such an agreement is exempt from:

- 1) The general prohibition on disinterring, disturbing, or removing human remains from any location other than a dedicated cemetery (Health and Safety Code Section 7050.5).
- 2) The requirement of CEQA and the Coastal Act.

4.0 <u>RESULTS</u>

4.1 Records Search Results

An archaeological records search for the project and the surrounding area was performed by BFSA utilizing data on-file at the EIC at UCR. The search results identified 52 cultural resource properties within one mile of the project, one of which, RIV-10,454 is recorded within the off-site road improvement area of the project. Site RIV-10,454 consists of 15 meters of the activelymaintained Haddock Road alignment which was recorded by Patrick Stanton in 2011 (Stanton 2011). Despite being described as "a well-maintained, asphalt-paved road," Stanton recorded it as historic based on the alignment of the road on the 1942 15' *Murrieta* quadrangle and did not indicate if the recorded location contained any historic character defining features (Stanton 2011).

Collectively, the cultural resources identified during the records search include a proposed archaeological district, a prehistoric cairn and burial, prehistoric bedrock milling features, some with associated lithic artifacts, prehistoric isolates, prehistoric bedrock milling features with lithic and historic refuse scatters, prehistoric bedrock milling features with a lithic scatter, linear rock alignment, historic rock quarry, and bottle fragments, prehistoric bedrock milling features with an associated flake tool, historic road segment, and historic refuse scatters, historic farmstead/ranches, historic buildings, historic railroad and road segments, a historic cinderblock wall and ring of trees, historic refuse scatters, historic isolates, and a historic irrigation ditch (Table 4.1–1).

Site	Description	Distance From the Project (m)
P-33-014370	Proposed archaeological district	596.1
RIV-5786	Prehistoric cairn and associated burial (part of P-33-014370)	636.8
RIV-6308	Prehistoric bedrock milling feature (part of P-33-014370)	1,504.6
RIV-7908	Prehistoric bedrock milling feature(s) and associated lithic artifacts	1,373.8
P-33-011249		823.8
RIV-8143	Prehistoric bedrock milling features	1,604.5
P-33-006136	Prehistoric isolate	777.4
P-33-006137		565.3
P-33-006138		720.3
P-33-006139		1,063.9
P-33-011260		1,190.1
P-33-011261		1,117.5
P-33-011262		1,025.6
P-33-011263		1,066.5

<u>Table 4.1–1</u> Archaeological Sites Located Within One Mile of the Project

Site	Description	Distance From the Project (m)
P-33-024181		1,221.6
P-33-024184		1,259.5
P-33-024186		1,122.6
RIV-5797	Prehistoric bedrock milling features, a lithic scatter, and historic refuse scatter (<i>part of P-33-014370</i>)	1,079.9
RIV-6907 (includes RIV-1163)	Prehistoric bedrock milling features, lithic scatter, linear rock alignment, historic rock quarry, and bottle fragments	751.8
RIV-5829/H	Prehistoric bedrock milling features with an associated flake tool, a historic road segment, and historic refuse scatters	1,420.4
P-33-007794	Historic Angelo Domenigoni Ranch	375.5
RIV-10,638		639.3
RIV-8196H	Historic railroad segment	639.3
RIV-10,450		768.7
RIV-10,453		111.4
RIV-10,454		Within off-site road improvement area
RIV-10,441		1509.2
RIV-10,442		1425.4
RIV-10,452H	Historic road segment	238.2
RIV-10,451		365.1
RIV-10,443		504.4
RIV-10,444		38.9
RIV-11,964		438.6
RIV-10,639H		412.7
RIV-10,641		868.9
P-33-006341		1,300.6
P-33-007791	Historic single-family residence	602.4
P-33-015747		355.7
P-33-015736		1,215.5
P-33-007790	Historic Winchester United Methodist Church	332.7
P-33-007788	Historic Winchester United Methodist Church Community Annex	335.2
P-33-007789	Historic Winchester United Methodist Church Parsonage	340.3
P-33-015745	Historic Winchester Veterans of Foreign War Hall	494.8
RIV-7906	Historic cinderblock wall and ring of eucalyptus trees	314.7
RIV-8157H	Historic farmstead remains	952.9
RIV-8156H		1,555.3
RIV-11,895	Historic refuse scatter	1,151.6
RIV-7731	Historic irrigation ditch and associated trash scatter	1,199.3

Site	Description	Distance From the Project (m)
P-33-024182	Historic isolate(s)	1,142.9
P-33-024183		1,156.8
P-33-024185		1,285.6

The records search results also indicate that 40 cultural resource studies have been conducted within a one-mile radius of the project (see Table 4.1–2 in Appendix D), one of which includes a portion of the subject property (Garrison and Smith 2017). The 2017 study by BFSA covered the southern parcel (APN 162-185-006-4) and was negative for the presence of cultural resources (Garrison and Smith 2017).

The EIC also reviewed the following historic sources:

- The NRHP Index
- The OHP, Archaeological Determinations of Eligibility (ADOE)
- The OHP, Built Environment Resources Directory (BERD)
- The 30' USGS *Elsinore* topographic map (1901)

No properties are listed on the NRHP or the ADOE. The OHP BERD lists three properties (P-33-007788, P-33-007789, and P-33-007791) that are recognized as historically significant by local government. Two properties (P-33-007790 and P-33-007794) appear eligible for the NRHP through survey evaluation.

An in-house records check included online BLM GLO records and historic aerial photographs and maps. GLO records for the property indicated it was part of a lager 5,155.29acre serial patent issued to the State of California in 1872. Historic aerial photographs ranging between 1938 and 2016 were consulted, along with the 1942 Murrieta, California 15-minute and the 1953 Winchester, California 7.5-minute USGS quadrangle maps. The 1938 historic aerial photograph and 1942 USGS Murrieta quadrangle map show Haddock Street (RIV-10,454) as a dirt road along the southern boundary of the project as well as a structure within the northern half of the subject property. By the 1953 aerial photograph and 1953 Winchester quadrangle map, Haddock Street is still visible as a dirt road, but the residence is no longer located within the property. The 1953 map and photograph also show a sparse number of structures located on neighboring parcels. The 1967 and 1972 aerial photographs show that the subject property was being utilized for agriculture and the dirt alignment of Haddock Street had been widened, but remained unpaved. By 1996, aerial photographs show structures to the west and north of the subject property; however, the project still appears vacant. Subsequent aerial photographs show some development of the surrounding area, including the paving of Haddock Street, between 1996 and 2002. The aerial photographs show that between 2003 and 2005, the entire property was subjected to some degree of grading; however, the full impacts to the property are not clear. The

2005 aerial photograph also shows that a graded, yet unfinished, road alignment bisecting the subject property was created. This road cut appears to correspond with Finch Street which is located to the east and west of the current study area and appears to have been created to extend the street through the subject property.

BFSA requested a review of the SLF by the NAHC on June 24, 2021 to determine if any recorded Native American sacred sites or locations of religious or ceremonial importance are present within or near the project. The SLF search did not indicate the presence of any sacred sites or locations of religious or ceremonial importance within the vicinity of the project. In accordance with the recommendations of the NAHC, BFSA contacted all Native American consultants listed in the NAHC response letter at least two weeks prior to the initiation of the field survey. This request is not part of any AB 52 Native American consultation.

Responses were received during the two-week interim period. The Jamul Indian Village of California, the Viejas Band of Kumeyaay Indians, and the Quechan Tribe of the Fort Yuma Reservation deferred to a closer tribe. In addition, representatives from both the Pechanga Band of Luiseño Mission Indians and Soboba Band of Luiseño Indians were invited to participate in the field survey. Edward Ortiz from the Pechanga Band and Cha'ish Majel from the Soboba Band accompanied BFSA during the survey process. All correspondence is provided in Appendix C.

The records search and literature review suggest that there is a potential primarily for historic sites to be contained within the boundaries of the property. Prehistoric sites located within one mile of the project are primarily located to the south near the base of the foothills and the Salt Creek Channel, situated near water sources and bedrock outcrops. Historic resources are clustered just north of the project in the historic core of Winchester and although subjected to some level of grading, a residence is visible within the subject property on the 1938 aerial photograph. Therefore, given the historic settlement of the region, in addition to the frequency of historic sites known to be surrounding the project, there is a potential for archaeological discoveries associated with the historic occupation of the area.

4.2 Results of the Field Survey

Principal Investigator Brian F. Smith directed the pedestrian survey which was conducted by Project Archaeologist Andrew Garrison on July 15, 2021. Aerial photographs, maps, and a compass permitted orientation and location of project boundaries and off-site road improvements. Native American representatives Edward Ortiz from the Pechanga Band and Cha'ish Majel from the Soboba Band accompanied BFSA during the survey process. The entire property was surveyed in 10-meter transects. BFSA staff carefully inspected all exposed ground surfaces, including rodent burrows and disturbed areas. A survey form, field notes, and photographs documented the survey work undertaken. Overviews of the project can be found in Plates 4.2–1 to 4.2–3.



Plate 4.2–1: Overview of the southwest corner of the project, facing northeast.



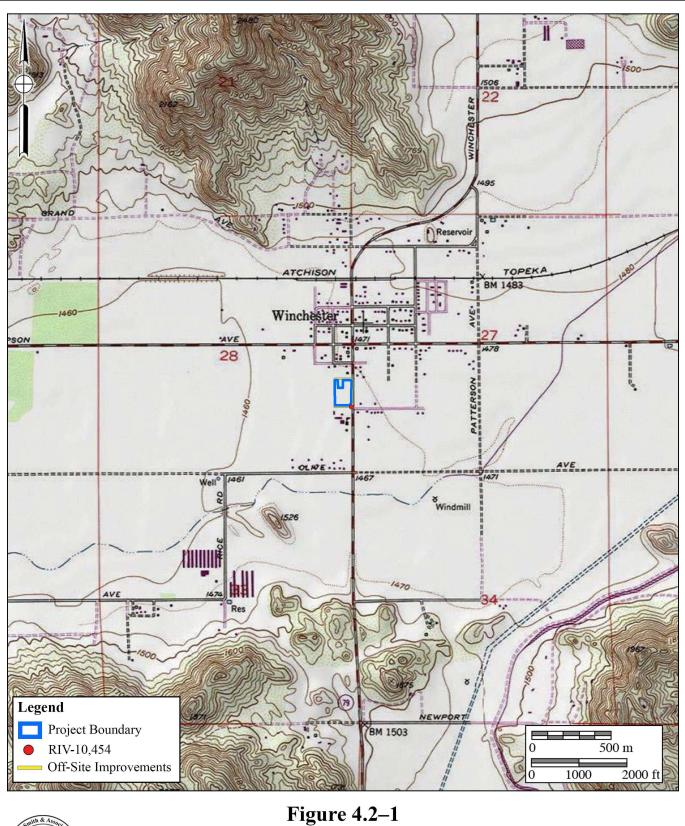
Plate 4.2–2: Overview of the project, facing south.



Plate 4.2–3: Overview of the previously graded road alignment, facing east.

During the survey, it was noted that the entire parcel had been previously impacted, confirming the results of the historic research. At the time of the survey, the southwestern quarter of the property had been partially cleared and was being utilized as a construction parking lot for a crew working on improvements to an elementary school located south of the project across Haddock Street (see Plate 4.2–1). The remainder of the subject property was covered in dense non-native vegetation which hindered ground visibility (see Plate 4.2–2). The unfinished road alignment shown on the 2005 aerial photograph which bisects the subject property was identified (Plate 4.2–3). Other noted impacts to the property included modern trash and building materials found throughout the project, but primarily located within the unfinished road alignment.

The previously recorded segment of Haddock Street, Site RIV-10,454, was located within the off-site road improvement area (Figure 4.2–1). The road was found to be an actively maintained asphalt road containing no historic character defining features (Plates 4.2–4). As such, the survey results and review of relevant historic maps and aerial photographs indicate that no elements of the original dirt road exist. Rather any elements of the resource have been paved over and widened by modern development. The integrity of RIV-10,454 has been compromised and the road is not eligible for the CRHR. Therefore, no significant cultural resources, either historic or prehistoric, were discovered during the survey.





Historic Resource Location Map

The No Worries! RV and Boat Storage Project

USGS Winchester Quadrangle (7.5-minute series)



Plate 4.2–4: Overview of Site RIV-10,454, facing east.

5.0 <u>RECOMMENDATIONS</u>

The Phase I archaeological assessment for the No Worries! RV and Boat Storage Project was negative for the presence of significant cultural resources. As stated previously, the subject property has been previously impacted by clearing, disking, and grading. When land is cleared, disked, or otherwise disturbed, evidence of surface artifact scatters is typically lost. Whether or not cultural resources beyond RIV-10,454 have ever existed within the subject property is unclear. Further, the current status of the property appears to have affected the potential to discover any surface scatters of artifacts, and cultural materials that may have been on site could have been masked by the previous land disturbance across the property. Therefore, given the uncertainty of the level of previous ground disturbance within the project, that the aerial photographs indicate the property did historically contain a residence as early as 1938, the fair to poor ground visibility during the survey, and the moderate number of both historic and prehistoric resources recorded within a one-mile radius of the project, it is recommended that the project be conditioned with a requirement for a cultural resources monitoring program. The cultural resources Mitigation Monitoring and Reporting Program (MMRP) recommended as a condition of approval for this property is presented in Section 5.1.

5.1 Mitigation Monitoring

Monitoring during ground-disturbing activities, such as grading or trenching, by a qualified archaeologist is recommended to ensure that if buried features (*i.e.*, human remains, hearths, or cultural deposits) are present, they will be handled in a timely and proper manner. The scope of the monitoring program is provided below.

Mitigation Monitoring and Reporting Program

A MMRP to mitigate potential impacts to undiscovered buried cultural resources within the No Worries! RV and Boat Storage Project shall be implemented to the satisfaction of the lead agency. This program shall include, but not be limited to, the following actions:

- Prior to issuance of a grading permit, the applicant shall provide written verification that a certified archaeologist has been retained to implement the monitoring program. This verification shall be presented in a letter from the project archaeologist to the lead agency.
- 2) The project applicant shall provide Native American monitoring during grading. The Native American monitor shall work in concert with the archaeological monitor to observe ground disturbances and search for cultural materials.
- 3) The certified archaeologist shall attend the pre-grading meeting with the contractors to explain and coordinate the requirements of the monitoring program.
- 4) During the original cutting of previously undisturbed deposits, the archaeological

monitor(s) and tribal representative shall be on-site, as determined by the consulting archaeologist, to perform periodic inspections of the excavations. The frequency of inspections will depend upon the rate of excavation, the materials excavated, and the presence and abundance of artifacts and features. The consulting archaeologist shall have the authority to modify the monitoring program if the potential for cultural resources appears to be less than anticipated.

- 5) Isolates and clearly non-significant deposits will be minimally documented in the field so the monitored grading can proceed.
- 6) In the event that previously unidentified cultural resources are discovered, the archaeologist shall have the authority to divert or temporarily halt ground disturbance operation in the area of discovery to allow for the evaluation of potentially significant cultural resources. The archaeologist shall contact the lead agency at the time of discovery. The archaeologist, in consultation with the lead agency, shall determine the significance of the discovered resources. The lead agency must concur with the evaluation before construction activities will be allowed to resume in the affected area. For significant cultural resources, a Research Design and Data Recovery Program to mitigate impacts shall be prepared by the consulting archaeologist and approved by the lead agency before being carried out using professional archaeological methods. If any human bones are discovered, the county coroner and lead agency shall be contacted. In the event that the remains are determined to be of Native American origin, the Most Likely Descendant, as identified by the NAHC, shall be contacted in order to determine proper treatment and disposition of the remains.
- 7) Before construction activities are allowed to resume in the affected area, the artifacts shall be recovered and features recorded using professional archaeological methods. The project archaeologist shall determine the amount of material to be recovered for an adequate artifact sample for analysis.
- 8) All cultural material collected during the grading monitoring program shall be processed and curated according to the current professional repository standards. The collections and associated records shall be transferred, including title, to an appropriate curation facility, to be accompanied by payment of the fees necessary for permanent curation.
- 9) A report documenting the field and analysis results and interpreting the artifact and research data within the research context shall be completed and submitted to the satisfaction of the lead agency prior to the issuance of any building permits. The report will include DPR Primary and Archaeological Site Forms.

6.0 **CERTIFICATION**

I hereby certify that the statements furnished above and in the attached exhibits present the data and information required for this archaeological report, and that the facts, statements, and information presented are true and correct to the best of my knowledge and belief.

Brian F. Smith

Principal Investigator County of Riverside Registration #168 July 26, 2021 Date

7.0 <u>REFERENCES</u>

Bean, Lowell John

1978 Cahuilla. In *California*, edited by Robert F. Heizer, pp. 575-587. Handbook of North American Indians, Vol. 8. William C. Sturtevant, general editor, Smithsonian Institution, Washington, D.C.

Bean, Lowell John and Charles R. Smith

1978 Gabrielino. In *California*, edited by R.F. Heizer. Handbook of North American Indians, Vol. 8. William C. Sturtevant, general editor, Smithsonian Institution, Washington, D.C.

Bean, Lowell John and Florence C. Shipek

1978 Luiseño. In *California*, edited by Robert F. Heizer, pp. 550-563. Handbook of North American Indians, Vol. 8. William C. Sturtevant, general editor, Smithsonian Institution, Washington, D.C.

Beattie, George W., and Helen P. Beattie

1939 Heritage of the Valley: San Bernardino's First Century. Biobooks: Oakland.

Bissell, Ronald M. and Marilyn Morgan

1990 Cultural Resources Reconnaissance of the Winchester Hills Project Area 2900 Acres in Riverside County, California. RMW Paleo Associates. Unpublished report on file at the Eastern Information Center at the University of California at Riverside, Riverside, California.

Brigandi, Phil

1998 Temecula: At the Crossroads of History. Heritage Media Corporation, Encinitas, California.

Brown, Joan

1994 Cultural Assessment and Survey of Portions of the Hemet and Salt Creek Channels for the Salt Creek Master Drainage Plan. RMW Paleo Associates. Unpublished report on file at the Eastern Information Center at the University of California at Riverside, Riverside, California.

Byrd, Brian F.

1998 Harvesting the Littoral Landscape During the Late Holocene: New Perspectives from Northern San Diego County. *Journal of California and Great Basin Anthropology* 20(2):195-218.

Caughey, John W.

1970 California, A Remarkable State's Life History. Prentice-Hall Inc., Englewood Cliffs, New Jersey.

Chapman, Charles E.

1921 A History of California: The Spanish Period. The Macmillan Company, New York.

City of Hemet.

2015 History of Hemet. Electronic document, http://www.cityofhemet.org/index.aspx? nid=120/, accessed October 2015.

City of San Jacinto

2015 History. Electronic document, http://www.ci.san-jacinto.ca.us/explore/history.html, Accessed October 2015.

Clough, Helen

1974 Field Notes for the Archaeological Survey of PL984 Water Systems Additions. Unpublished report on file at the Eastern Information Center at the University of California at Riverside, Riverside, California.

Cook, Sherburne F.

1976 *The Conflict Between the California Indian and White Civilization*. University of California Press, Berkeley and Los Angeles, California.

Craft, Andrea M. and Theodore G. Cooley

2008 Archaeological Survey Report for Southern California Edison Company Avenger 12kV DSP Project, Riverside County, California. Jones & Stokes. Unpublished report on file at the Eastern Information Center at the University of California at Riverside, Riverside, California.

Delu, Antonina and Gabrielle Duff

2014 First Supplemental Archaeological Survey Report Realign State Route 79 Between Domenigoni Parkway and Gilman Springs Road in the Cities of Hemet and San Jacinto and the County of Riverside, Riverside County, California, District 8 RIV-79-KP R25.4/R54.4 (PM R15.78/R33.80), PN 0800000784/EA 08-49400. Applied EarthWorks, Inc. Unpublished report on file at the Eastern Information Center at the University of California at Riverside, Riverside, California.

Delu, Antonina M., John J. Eddy, and Gabrielle Duff

2014 First Supplemental Historic Property Survey Report, Realign State Route 79 Between Domenigoni Parkway and Gilman Springs Road in the Cities of Hemet and San Jacinto and the County of Riverside, Riverside County, California, District 8 RIV-79-KP R25.4/R54.4 (PM R15.78/R33.80), PN 0800000784/EA 08-49400. Applied EarthWorks, Inc. Unpublished report on file at the Eastern Information Center at the University of California at Riverside, Riverside, California.

Drover, Christopher

1990 A Cultural Resource Assessment, Winchester 222 Project, Near Winchester, Riverside County, California. Unpublished report on file at the Eastern Information Center at the

University of California at Riverside, Riverside, California.

1994 Environmental Impact Evaluation: A Cultural Resources Impact Assessment of the Proposed Reach 3 Reclaimed Water Transmission Facilities Pipeline Alignment, Simpson Road Between Leon and Warren Roads. Unpublished report on file at the Eastern Information Center at the University of California at Riverside, Riverside, California.

Engelhardt, Zephyrin

1921 San Luis Rey Mission, The King of the Missions. James M. Barry Company, San Francisco, California.

Erlandson, Jon M. and Roger H. Colten (editors)

1991 An Archaeological Context for Archaeological Sites on the California Coast. In *Hunter-Gatherers of Early Holocene Coastal California*. Perspectives in California Archaeology, Volume 1, Institute of Archaeology, University of California, Los Angeles.

Fagan, B.

- 1991 Ancient North America: The Archaeology of a Continent. Thames and Hudson. London.
- Gallegos, Dennis
 - 1987 A Review and Synthesis of Environmental and Cultural Material for the Batiquitos Lagoon Region. In San Dieguito-La Jolla Chronology and Controversy, edited by Dennis R. Gallegos, pp. 23-34. San Diego Archaeological Society Research Paper No. 1.
 - 1992 Patterns and Implications of Coastal Settlement in San Diego County: 9000 to 1300 Years Ago. In *Essays on the Prehistory of Maritime California*, edited by Terry L. Jones, pp. 205-216. Center for Archaeological Research at Davis No. 10. University of California, Davis.

Gallegos, Dennis R. and Carolyn E. Kyle

1988 Five Thousand Years of Maritime Subsistence at Ballast Point Prehistoric Site SDI-48 (W-164) San Diego, California. Unpublished report on file at the South Coastal Information Center at San Diego State University, San Diego, California.

Garrison, Andrew J. and Brian F. Smith

2017 A Phase I Cultural Resources Assessment for the Winchester Dollar General store Project, PP26329, Riverside County, California. Brian F. Smith and Associates, Inc. Unpublished report on file at the Eastern Information Center at the University of California at Riverside, Riverside, California.

George, Joan and Josh Smallwood

2014 Phase I Cultural Resources Investigations for the Salt Creek Sewer Project Riverside County, California. Applied EarthWorks, Inc. Unpublished report on file at the Eastern Information Center at the University of California at Riverside, Riverside, California.

George, Joan, Vanessa Mirro, and Elizabeth Dennison

2010 Supplemental Cultural Resources Survey Report: Cultural Resources in Southern San Jacinto Valley: Realign State Route 79 Between Domenigoni Parkway and Gilman Springs Road in the Cities of Hemet and San Jacinto and the County of Riverside. Riverside County, California. Applied EarthWorks. Unpublished report on file at the Eastern Information Center at the University of California at Riverside, Riverside, California.

Gunther, Jane Davies

1984 Riverside County, California, Place Names. Rubidoux Printing, Riverside, California.

Handley, Charles

1967 The Sun City Story. Sun City News 2 February:6, 15-19. Sun City, California.

Harris, Marvin

1991 *Cultural Anthropology*. HarperCollins Publishers Inc., New York, New York.

Heidelberg, Kurt and Gabrielle Duff

2011 Archaeological Survey Report for Southern California Edison's Pole Replacement Projects for Seven Deteriorates Poles Near Perris and Hemet. Inland Environmental Associates. Unpublished report on file at the Eastern Information Center at the University of California at Riverside, Riverside, California.

Hogan, Michael and Bai Tang

2005 Letter Report: Addendum to Historical/Archaeological Resources Survey Report, Winchester Hills Community Facilities District Infrastructure Improvement Project, Winchester Area, Riverside County, California. CRM Tech. Unpublished report on file at the Eastern Information Center at the University of California at Riverside, Riverside, California.

Hogan, Michael, Bai Tang, Casey Tibbet, and John Eddy

2004 Historical/Archaeological Resources Survey Report: Winchester Hills Community Facilities District Infrastructure Improvement Project, Winchester Area, Riverside County, California. CRM Tech. Unpublished report on file at the Eastern Information Center at the University of California at Riverside, Riverside, California.

Hoover, Anna M., Kristie R. Blevins, and Hugh M. Wagner

2005 A Phase I Archaeological and Paleontological Survey Report for Tract 31537, APNs 462-090-001-6, 462-110-001 to -007, 465-120-001 to -006, -012, and -014 to 016,

Winchester, County of Riverside, California. L&L Environmental, Inc. Unpublished report on file at the Eastern Information Center at the University of California at Riverside, Riverside, California.

Irish, Leslie Nay, Anna M. Hoover, Kristie R. Blevins, and Hugh M. Wagner

2003 A Phase I Archaeological and Paleontological Survey Report for Tract 31537, APNs 462-110-001 to -007 462-120-001 to -006, -012, and -014 to -016, Winchester, County of Riverside, California. L&L Environmental, Inc. Unpublished report on file at the Eastern Information Center at the University of California at Riverside, Riverside, California.

Keller, Jean

2006 A Phase I Cultural Resources Assessment of Tentative Tract Map 33270 Approximately 5.10 of Land in Winchester Riverside County, California. Jean Keller Cultural Resource Consultants. Unpublished report on file at the Eastern Information Center at the University of California at Riverside, Riverside, California.

Koerper, Henry C., Paul E. Langenwalter II, and Adella B. Schroth

- 1986 The Agua Hedionda Project Archaeological Investigations at CA-SDI-5353 and CA-SDI-9649. Unpublished report on file at the South Coastal Information Center at San Diego State University, San Diego, California.
- Kraft, Jennifer R. and Brian F. Smith
 - 2013 Phase 1 Cultural Resources Survey for the Ecos Diamond Valley Project Community of Winchester, County of Riverside. Brian F. Smith and Associates, Inc. Unpublished report on file at the Eastern Information Center at the University of California at Riverside, Riverside, California.

Kroeber, A.L.

1976 Handbook of the Indians of California. Reprinted. Dover Editions, Dover Publications, Inc., New York. Originally published 1925, Bulletin No. 78, U.S. Government Printing Office, Washington, D.C.

Kowta, M.

1969 The Sayles Complex: A Late Milling Stone Assemblage from Cajon Pass and the Ecological Implications of Scraper Planes. University of California Publications in Anthropology 6.

Laylander, Don (editor)

- 1985 Some Linguistic Approaches to Southern California's Prehistory. San Diego State University Cultural Resource Management Casual Papers 2(1):14-58.
- Laylander, Don, Jerry Schaefer, Nick Doose, Jessica Hennessey, and Ian Scharlotta
 - 2014 A Regional Synthesis of Prehistoric Archaeological Landscapes in the Jacumba/McCain Valley Region, San Diego and Imperial Counties, California.

Prepared for the Bureau of Land Management and San Diego Gas & Electric by ASM Affiliates, Carlsbad, California.

Love, Bruce, Bai Tang, Daniel Ballester, and Mariam Dahdul

2002 Historical/Archaeological Resources Survey Report, Tentative Tract No. 30332, Near the Community of Winchester, Riverside County, California. CRM Tech. Unpublished report on file at the Eastern Information Center at the University of California at Riverside, Riverside, California.

Martin, P.S.

- 1967 Prehistoric Overkill. In *Pleistocene Extinctions: The Search for a Cause*, edited by P. Martin and H.E. Wright. Yale University Press: New Haven.
- 1973 The Discovery of America. Science 179(4077): 969-974.

Mason, Roger D.

2002 Cultural Resources Records Search and Field Survey Report for a Telecommunications Facility: Domenigoni, in the City of Winchester, Riverside County, California. Chambers Group, Inc. Unpublished report on file at the Eastern Information Center at the University of California at Riverside, Riverside, California.

Masters, Patricia M.

1983 Detection and Assessment of Prehistoric Artifact Sites off the Coast of Southern California. In *Quaternary Coastlines and Marine Archaeology: Towards the Prehistory of Land Bridges and Continental Shelves*, edited by P.M. Masters and N.C. Flemming, pp. 189-213. Academic Press, London.

McCormack, Steven, Sherri Gust, Amy Glover, and Kim Scott

2006 Cultural Resources Monitoring Report for the Newport Road Extension Project, Riverside County, California. Cogstone Resource Management, Inc. Unpublished report on file at the Eastern Information Center at the University of California at Riverside, Riverside, California.

McKenna, Jeanette A.

- 2003 Letter Report: Winchester Valley 85 Review. McKenna et al. Unpublished report on file at the Eastern Information Center at the University of California at Riverside, Riverside, California.
- 2006 Letter Report: HEM-12.iE (Records Check). McKenna et al. Unpublished report on file at the Eastern Information Center at the University of California at Riverside, Riverside, California.

Meighan, Clement W.

1954 A Late Complex in Southern California Prehistory. Southwestern Journal of Anthropology 10(2):215-227.

Miller, J.

1966 The Present and Past Molluscan Faunas and Environments of Four Southern California Coastal Lagoons. Master's thesis on file at the University of California at San Diego, San Diego, California.

Moratto, Michael J.

1984 California Archaeology. Academic Press, New York.

Moriarty, James R., III

1966 Culture Phase Divisions Suggested by Topological Change Coordinated with Stratigraphically Controlled Radiocarbon Dating in San Diego. *Anthropological Journal of Canada* 4(4):20-30.

Moss, M.L. and J. Erlandson

1995 Reflections on North American Coast Prehistory. *Journal of World Prehistory* 9(1):1-46.

Orange Empire Railroad Museum

2015 The Santa Fe Collection. Electronic document, http://www.oerm.org/collection/santafe, accessed June 2015.

Patterson, Tom

1971 A Colony for California: Riverside's First Hundred Years. Press-Enterprise, Riverside, California.

Pollock, Katherine H., Virginia Austerman, and Michael K. Lerch

2005 Deteriorated Pole Replacement Project: Archaeological Survey of Five Pole Locations on the Valley-MWD-Stetson 115 kV Transmission Line, Riverside County, California. Statistical Research, Inc. Unpublished report on file at the Eastern Information Center at the University of California at Riverside, Riverside, California.

Pourade, Richard F.

- 1961 *Time of the Bells*. The History of San Diego Volume 2. Union-Tribune Publishing Company, San Diego, California.
- 1963 *The Silver Dons.* The History of San Diego Volume 3. Union-Tribune Publishing Company, San Diego, California.

Raven-Jennings, Shelly, Brian F. Smith and Johnna L. Buysse

1996 The Results of a Cultural Resource Study at the 4S Ranch, Rancho Bernardo, County of San Diego. Unpublished report on file at the South Coastal Information Center at San Diego State University, San Diego, California.

Robinson, Marc C.

1995 Revised Draft Report Metropolitan Water District Domenigoni Valley Reservoir

Project Addendum: Cultural Resources Survey Report Number 7 Newport Road Realignment. INFOTEC Research. Unpublished report on file at the Eastern Information Center at the University of California at Riverside, Riverside, California.

Robinson, Mark

 2010 Supplemental Archaeological Survey Report State Route 79 Widening Report Between Thompson Road and Domenigoni Parkway Riverside County, California. ICF Jones & Stokes. Unpublished report on file at the Eastern Information Center at the University of California at Riverside, Riverside, California.

Robinson, Mark and Patrick Sanger

1994 Cultural Resources Survey Report Number 7 – Newport Road Realignment, Riverside County, California. InfoTec Research, Inc. Unpublished report on file at the Eastern Information Center at the University of California at Riverside, Riverside, California.

Rogers, Malcolm J.

- 1939 Early Lithic Industries of the Lower Basin of the Colorado River and Adjacent Desert Areas. In San Diego Museum Papers (No. 3 – 1989 printing). San Diego Museum of Man, San Diego, California.
- 1953 Miscellaneous Field Notes Riverside County. San Diego Museum of Man. Unpublished report on file at the Eastern Information Center at the University of California at Riverside, Riverside, California.

Romano, Melinda C.

1996 Cultural Resources Survey Report Number 15 Miscellaneous Parcels Located Outside the Original Reservoir Take-Line. Applied EarthWorks, Inc. Unpublished report on file at the Eastern Information Center at the University of California at Riverside, Riverside, California.

Rolle, Andrew F.

1969 California: A History. 2nd ed. Thomas Y. Crowell Company, New York.

Sanger, Patrick

1993 Initial Study Salt Creek Channel Excavation, Patterson Avenue to Rice Road, Cultural Resources Survey Report Number 1. InfoTec Research, Inc. Unpublished report on file at the Eastern Information Center at the University of California at Riverside, Riverside, California.

Scientific Resource Surveys, Inc.

1988 Cultural Resources Investigation of The Eastern Reservoir Studies Project Area, Western Riverside County. Unpublished report on file at the Eastern Information Center at the University of California at Riverside, Riverside, California. Shumway, George, Carl L. Hubbs, and James R. Moriarty III

1961 Scripps Estates Site, San Diego, California: A La Jolla Site Dated 5,460-7,370 Years Before the Present. In *Annals of the New York Academy of Sciences* 93(3):41-131.

Smith, Brian F.

2014 Cultural Resources Monitoring Report for the Diamond Valley Solar Project, Community of Winchester, County of Riverside. Brian F. Smith and Associates, Inc. Unpublished report on file at the Eastern Information Center at the University of California at Riverside, Riverside, California.

Smith, Brian F. and James R. Moriarty, III

1985 The Archaeological Excavations at Batiquitos Pointe and Batiquitos Bluffs. Unpublished report on file at the City of Carlsbad.

State Historic Preservation Office (SHPO)

1995 Instructions for Recording Historical Resources. Office of Historic Preservation, Sacramento.

Starzak, Richard, Noelle Storey, and Mark Robinson

2008 Historic Property Survey Report: State Route (SR) 79 Widening Between Thompson Road and Domenigoni Parkway in the County of Riverside, California. ICF Jones & Stokes. Unpublished report on file at the Eastern Information Center at the University of California at Riverside, Riverside, California.

Strong, William Duncan

1971 *Aboriginal Society in Southern California*. Reprint of 1929 Publications in American Archaeology and Ethnology No. 26, University of California, Berkeley.

Sutton, Mark Q.

- 2009 People and Language: Defining the Takic Expansion into Southern California. *Pacific Coast Archaeological Society Quarterly* 41(2&3): 33-93.
- 2011a The Palomar Tradition and Its Place in the Prehistory of Southern California. *Pacific Coast Archaeological Society Quarterly* 44(4):1-74.
- 2011b A Prehistory of North America. Routledge, New York.
- Sutton, Mark Q. and Jill K. Gardener
 - 2010 Reconceptualizing the Encinitas Tradition of Southern California. *Pacific Coast* Archaeological Society Quarterly 42(4):1-64.
- Tang, Bai, Michael Hogan, and Josh Smallwood
 - 2004 Historical/Archaeological Resources Survey Report, Tentative Tract 31632, Near the Unincorporated Community of Winchester, Riverside County, California. CRM Tech. Unpublished report on file at the Eastern Information Center at the University of

California at Riverside, Riverside, California.

- Tang, Bai, Michael Hogan, and Matthew Wetherbee
 - 2004 Historical/Archaeological Resources Survey Report, Tentative Tract Map No. 32237 Near the Community of Winchester, Riverside County, California. CRM Tech. Unpublished report on file at the Eastern Information Center at the University of California at Riverside, Riverside, California.
- Tang, Bai, Michael Hogan, Casey Tibbet, and Daniel Ballester
 - 2005 Addendum to Historical/Archaeological Resources Survey Report: Winchester Hills Community Facilities District Infrastructure Improvement Project. CRM Tech. Unpublished report on file at the Eastern Information Center at the University of California at Riverside, Riverside, California.
- Tang, Bai, Michael Hogan, Josh Smallwood, Daniel Ballester, and Terri Jacquemain
 - 2004 Historical/Archaeological Resources Survey Report, Tentative Tract Nos. 31632 and 31633, Near the Unincorporated Community of Winchester, Riverside County, California. CRM Tech. Unpublished report on file at the Eastern Information Center at the University of California at Riverside, Riverside, California.

True, Delbert L.

- 1958 An Early Complex in San Diego County, California. *American Antiquity* 23(3):255-263.
- 1980 The Pauma Complex in Northern San Diego County. *The Journal of New World Archaeology* 3(4):1-39

Wallace, William J.

1955 A Suggested Chronology for Southern California Coastal Archaeology. *Southwestern Journal of Anthropology* 11:214-230. Albuquerque.

Warren, Claude N.

1968 Cultural Tradition and Ecological Adaptation on the Southern Coast. In *Archaic Prehistory in the Western United States*, edited by Cynthia Irwin-Williams. Eastern New Mexico University Contributions in Anthropology 1(3):1-14.

Warren, Claude N. and Delbert L. True

- 1961 The San Dieguito Complex and its Place in California Prehistory, In Archaeological Survey Annual Report 1960-1961. University of California Press, Los Angeles, California.
- Warren, Claude N., Delbert L. True and Ardith A. Eudey
 - 1961 Early Gathering Complexes of Western San Diego County: Results and Interpretations of an Archaeological Survey. *Archaeological Survey Annual Report* 1960-1961. University of California, Los Angeles.

White, Robert S.

- 1992 An Archaeological Assessment of a 49.2 Acre Parcel Located Adjacent to Grand Avenue in Winchester, Riverside County. Archaeological Associates, Ltd. Unpublished report on file at the Eastern Information Center at the University of California at Riverside, Riverside, California.
- 1996 An Archaeological Assessment of The Winchester Ponds Park Project, Community of Winchester, Unincorporated Riverside County. L&L Environmental. Unpublished report on file at the Eastern Information Center at the University of California at Riverside, Riverside, California.

White, William G.

1993 Simpson Road Reclaimed Water Transmission Main, Phase I and II, Reach 6 Eastern Municipal Water District. Bureau of Reclamation Lower Colorado Region. Unpublished report on file at the Eastern Information Center at the University of California at Riverside, Riverside, California.

APPENDIX A

Qualifications of Key Personnel

Brian F. Smith, MA

Owner, Principal Investigator Brian F. Smith and Associates, Inc. 14010 Poway Road • Suite A • Phone: (858) 679-8218 • Fax: (858) 679-9896 • E-Mail: bsmith@bfsa-ca.com



Education

Master of Arts, History, University of San Diego, California	1982
Bachelor of Arts, History, and Anthropology, University of San Diego, California	1975
Professional Memberships	

Society for California Archaeology

Experience

Principal Investigator Brian F. Smith and Associates, Inc.

1977–Present Poway, California

Brian F. Smith is the owner and principal historical and archaeological consultant for Brian F. Smith and Associates. Over the past 32 years, he has conducted over 2,500 cultural resource studies in California, Arizona, Nevada, Montana, and Texas. These studies include every possible aspect of archaeology from literature searches and large-scale surveys to intensive data recovery excavations. Reports prepared by Mr. Smith have been submitted to all facets of local, state, and federal review agencies, including the US Army Corps of Engineers, the Bureau of Land Management, the Bureau of Reclamation, the Department of Defense, and the Department of Homeland Security. In addition, Mr. Smith has conducted studies for utility companies (Sempra Energy) and state highway departments (CalTrans).

Professional Accomplishments

These selected major professional accomplishments represent research efforts that have added significantly to the body of knowledge concerning the prehistoric life ways of cultures once present in the Southern California area and historic settlement since the late 18th century. Mr. Smith has been principal investigator on the following select projects, except where noted.

Downtown San Diego Mitigation and Monitoring Reporting Programs: Large numbers of downtown San Diego mitigation and monitoring projects, some of which included Broadway Block (2019), 915 Grape Street (2019), 1919 Pacific Highway (2018), Moxy Hotel (2018), Makers Quarter Block D (2017), Ballpark Village (2017), 460 16th Street (2017), Kettner and Ash (2017), Bayside Fire Station (2017), Pinnacle on the Park (2017), IDEA1 (2016), Blue Sky San Diego (2016), Pacific Gate (2016), Pendry Hotel (2015), Cisterra Sempra Office Tower (2014), 15th and Island (2014), Park and G (2014), Comm 22 (2014), 7th and F Street Parking (2013), Ariel Suites (2013), 13th and Marker (2012), Strata (2008), Hotel Indigo (2008), Lofts at 707 10th Avenue Project (2007), Breeza (2007), Bayside at the Embarcadero (2007), Aria (2007), Icon (2007), Vantage Pointe (2007), Aperture (2007), Sapphire Tower (2007), Lofts at 655 Sixth Avenue (2007), Metrowork (2007), The Legend (2006), The Mark (2006), Smart Corner (2006), Lofts at 677 7th Avenue (2005), Aloft on Cortez Hill (2005), Front and Beech Apartments (2003), Bella Via Condominiums (2003), Acqua Vista Residential Tower (2003), Northblock Lofts (2003), Westin Park Place Hotel (2001), Parkloft

Apartment Complex (2001), Renaissance Park (2001), and Laurel Bay Apartments (2001).

<u>1900 and 1912 Spindrift Drive</u>: An extensive data recovery and mitigation monitoring program at the Spindrift Site, an important prehistoric archaeological habitation site stretching across the La Jolla area. The project resulted in the discovery of over 20,000 artifacts and nearly 100,000 grams of bulk faunal remains and marine shell, indicating a substantial occupation area (2013-2014).

<u>Emerald Acres</u>: Archaeological survey and testing program of 14 archaeological sites across 333 acres in the Winchester area of Riverside County (2000-2018).

<u>San Diego Airport Development Project</u>: An extensive historic assessment of multiple buildings at the San Diego International Airport and included the preparation of Historic American Buildings Survey documentation to preserve significant elements of the airport prior to demolition (2017-2018).

<u>Citracado Parkway Extension</u>: A still-ongoing project in the city of Escondido to mitigate impacts to an important archaeological occupation site. Various archaeological studies have been conducted by BFSA resulting in the identification of a significant cultural deposit within the project area.

<u>Westin Hotel and Timeshare (Grand Pacific Resorts)</u>: Data recovery and mitigation monitoring program in the city of Carlsbad consisted of the excavation of 176 one-square-meter archaeological data recovery units which produced thousands of prehistoric artifacts and ecofacts, and resulted in the preservation of a significant prehistoric habitation site. The artifacts recovered from the site presented important new data about the prehistory of the region and Native American occupation in the area (2017).

<u>Citracado Business Park West</u>: An archaeological survey and testing program at a significant prehistoric archaeological site and historic building assessment for a 17-acre project in the city of Escondido. The project resulted in the identification of 82 bedrock milling features, two previously recorded loci and two additional and distinct loci, and approximately 2,000 artifacts (2018).

<u>The Everly Subdivision Project</u>: Data recovery and mitigation monitoring program in the city of El Cajon resulted in the identification of a significant prehistoric occupation site from both the Late Prehistoric and Archaic Periods, as well as producing historic artifacts that correspond to the use of the property since 1886. The project produced an unprecedented quantity of artifacts in comparison to the area encompassed by the site, but lacked characteristics that typically reflect intense occupation, indicating that the site was used intensively for food processing (2014-2015).

<u>Ballpark Village</u>: A mitigation and monitoring program within three city blocks in the East Village area of San Diego resulting in the discovery of a significant historic deposit. Nearly 5,000 historic artifacts and over 500,000 grams of bulk historic building fragments, food waste, and other materials representing an occupation period between 1880 and 1917 were recovered (2015-2017).

<u>Archaeology at the Padres Ballpark</u>: Involved the analysis of historic resources within a seven-block area of the "East Village" area of San Diego, where occupation spanned a period from the 1870s to the 1940s. Over a period of two years, BFSA recovered over 200,000 artifacts and hundreds of pounds of metal, construction debris, unidentified broken glass, and wood. Collectively, the Ballpark Project and the other downtown mitigation and monitoring projects represent the largest historical archaeological program anywhere in the country in the past decade (2000-2007).

<u>4S Ranch Archaeological and Historical Cultural Resources Study</u>: Data recovery program consisted of the excavation of over 2,000 square meters of archaeological deposits that produced over one million artifacts, containing primarily prehistoric materials. The archaeological program at 4S Ranch is the largest archaeological study ever undertaken in the San Diego County area and has produced data that has exceeded expectations regarding the resolution of long-standing research questions and regional prehistoric settlement patterns.

<u>Charles H. Brown Site</u>: Attracted international attention to the discovery of evidence of the antiquity of man in North America. Site located in Mission Valley, in the city of San Diego.

<u>Del Mar Man Site</u>: Study of the now famous Early Man Site in Del Mar, California, for the San Diego Science Foundation and the San Diego Museum of Man, under the direction of Dr. Spencer Rogers and Dr. James R. Moriarty.

<u>Old Town State Park Projects</u>: Consulting Historical Archaeologist. Projects completed in the Old Town State Park involved development of individual lots for commercial enterprises. The projects completed in Old Town include Archaeological and Historical Site Assessment for the Great Wall Cafe (1992), Archaeological Study for the Old Town Commercial Project (1991), and Cultural Resources Site Survey at the Old San Diego Inn (1988).

<u>Site W-20, Del Mar, California</u>: A two-year-long investigation of a major prehistoric site in the Del Mar area of the city of San Diego. This research effort documented the earliest practice of religious/ceremonial activities in San Diego County (circa 6,000 years ago), facilitated the projection of major non-material aspects of the La Jolla Complex, and revealed the pattern of civilization at this site over a continuous period of 5,000 years. The report for the investigation included over 600 pages, with nearly 500,000 words of text, illustrations, maps, and photographs documenting this major study.

<u>City of San Diego Reclaimed Water Distribution System</u>: A cultural resource study of nearly 400 miles of pipeline in the city and county of San Diego.

<u>Master Environmental Assessment Project, City of Poway</u>: Conducted for the City of Poway to produce a complete inventory of all recorded historic and prehistoric properties within the city. The information was used in conjunction with the City's General Plan Update to produce a map matrix of the city showing areas of high, moderate, and low potential for the presence of cultural resources. The effort also included the development of the City's Cultural Resource Guidelines, which were adopted as City policy.

<u>Draft of the City of Carlsbad Historical and Archaeological Guidelines</u>: Contracted by the City of Carlsbad to produce the draft of the City's historical and archaeological guidelines for use by the Planning Department of the City.

<u>The Mid-Bayfront Project for the City of Chula Vista</u>: Involved a large expanse of undeveloped agricultural land situated between the railroad and San Diego Bay in the northwestern portion of the city. The study included the analysis of some potentially historic features and numerous prehistoric

<u>Cultural Resources Survey and Test of Sites Within the Proposed Development of the Audie Murphy</u> <u>Ranch, Riverside County, California</u>: Project manager/director of the investigation of 1,113.4 acres and 43 sites, both prehistoric and historic—included project coordination; direction of field crews; evaluation of sites for significance based on County of Riverside and CEQA guidelines; assessment of cupule, pictograph, and rock shelter sites, co-authoring of cultural resources project report. February- September 2002.

<u>Cultural Resources Evaluation of Sites Within the Proposed Development of the Otay Ranch Village 13</u> <u>Project, San Diego County, California</u>: Project manager/director of the investigation of 1,947 acres and 76 sites, both prehistoric and historic—included project coordination and budgeting; direction of field crews; assessment of sites for significance based on County of San Diego and CEQA guidelines; coauthoring of cultural resources project report. May-November 2002.

<u>Cultural Resources Survey for the Remote Video Surveillance Project, El Centro Sector, Imperial County:</u> Project manager/director for a survey of 29 individual sites near the U.S./Mexico Border for proposed video surveillance camera locations associated with the San Diego Border barrier Project—project coordination and budgeting; direction of field crews; site identification and recordation; assessment of potential impacts to cultural resources; meeting and coordinating with U.S. Army Corps of Engineers, U.S. Border Patrol, and other government agencies involved; co-authoring of cultural resources project report. January, February, and July 2002.

<u>Cultural Resources Survey and Test of Sites Within the Proposed Development of the Menifee West GPA,</u> <u>Riverside County, California</u>: Project manager/director of the investigation of nine sites, both prehistoric and historic—included project coordination and budgeting; direction of field crews; assessment of sites for significance based on County of Riverside and CEQA guidelines; historic research; co-authoring of cultural resources project report. January-March 2002.

<u>Mitigation of An Archaic Cultural Resource for the Eastlake III Woods Project for the City of Chula Vista,</u> <u>California</u>: Project archaeologist/ director—included direction of field crews; development and completion of data recovery program including collection of material for specialized faunal and botanical analyses; assessment of sites for significance based on CEQA guidelines; management of artifact collections cataloging and curation; data synthesis; co-authoring of cultural resources project report, in prep. September 2001-March 2002.

<u>Cultural Resources Survey and Test of Sites Within the Proposed French Valley Specific Plan/EIR, Riverside</u> <u>County, California</u>: Project manager/director of the investigation of two prehistoric and three historic sites—included project coordination and budgeting; survey of project area; Native American consultation; direction of field crews; assessment of sites for significance based on CEQA guidelines; cultural resources project report in prep. July-August 2000.

<u>Cultural Resources Survey and Test of Sites Within the Proposed Lawson Valley Project, San Diego</u> <u>County, California</u>: Project manager/director of the investigation of 28 prehistoric and two historic sites included project coordination; direction of field crews; assessment of sites for significance based on CEQA guidelines; cultural resources project report in prep. July-August 2000.

<u>Cultural Resource Survey and Geotechnical Monitoring for the Mohyi Residence Project, La Jolla,</u> <u>California</u>: Project manager/director of the investigation of a single-dwelling parcel—included project coordination; field survey; assessment of parcel for potentially buried cultural deposits; monitoring of geotechnichal borings; authoring of cultural resources project report. Brian F. Smith and Associates, San Diego, California. June 2000.

Enhanced Cultural Resource Survey and Evaluation for the Prewitt/Schmucker/Cavadias Project, La Jolla, California: Project manager/director of the investigation of a single-dwelling parcel—included project coordination; direction of field crews; assessment of parcel for potentially buried cultural deposits; authoring of cultural resources project report. June 2000.

<u>Cultural Resources Survey and Test of Sites Within the Proposed Development of the Menifee Ranch,</u> <u>Riverside County, California</u>: Project manager/director of the investigation of one prehistoric and five historic sites—included project coordination and budgeting; direction of field crews; feature recordation; historic structure assessments; assessment of sites for significance based on CEQA guidelines; historic research; co-authoring of cultural resources project report. February-June 2000.

Salvage Mitigation of a Portion of the San Diego Presidio Identified During Water Pipe Construction for the City of San Diego, California: Project archaeologist/director—included direction of field crews; development and completion of data recovery program; management of artifact collections cataloging and curation; data synthesis and authoring of cultural resources project report in prep. April 2000.

Enhanced Cultural Resource Survey and Evaluation for the Tyrian 3 Project, La Jolla, California: Project manager/director of the investigation of a single-dwelling parcel—included project coordination; assessment of parcel for potentially buried cultural deposits; authoring of cultural resources project report. April 2000.

Enhanced Cultural Resource Survey and Evaluation for the Lamont 5 Project, Pacific Beach, California: Project manager/director of the investigation of a single-dwelling parcel—included project coordination; assessment of parcel for potentially buried cultural deposits; authoring of cultural resources project report. April 2000.

Enhanced Cultural Resource Survey and Evaluation for the Reiss Residence Project, La Jolla, California: Project manager/director of the investigation of a single-dwelling parcel—included project coordination; assessment of parcel for potentially buried cultural deposits; authoring of cultural resources project report. March-April 2000.

Salvage Mitigation of a Portion of Site SDM-W-95 (CA-SDI-211) for the Poinsettia Shores Santalina Development Project and Caltrans, Carlsbad, California: Project achaeologist/ director—included direction of field crews; development and completion of data recovery program; management of artifact collections cataloging and curation; data synthesis and authoring of cultural resources project report in prep. December 1999-January 2000.

Survey and Testing of Two Prehistoric Cultural Resources for the Airway Truck Parking Project, Otay Mesa, <u>California</u>: Project archaeologist/director—included direction of field crews; development and completion of testing recovery program; assessment of site for significance based on CEQA guidelines; authoring of cultural resources project report, in prep. December 1999-January 2000.

<u>Cultural Resources Phase I and II Investigations for the Tin Can Hill Segment of the Immigration and Naturalization Services Triple Fence Project Along the International Border, San Diego County, California:</u> Project manager/director for a survey and testing of a prehistoric quarry site along the border—NRHP eligibility assessment; project coordination and budgeting; direction of field crews; feature recordation; meeting and coordinating with U.S. Army Corps of Engineers; co-authoring of cultural resources project report. December 1999-January 2000.

<u>Mitigation of a Prehistoric Cultural Resource for the Westview High School Project for the City of San</u> <u>Diego, California</u>: Project archaeologist/ director—included direction of field crews; development and completion of data recovery program including collection of material for specialized faunal and botanical analyses; assessment of sites for significance based on CEQA guidelines; management of artifact collections cataloging and curation; data synthesis; co-authoring of cultural resources project report, in prep. October 1999-January 2000.

<u>Mitigation of a Prehistoric Cultural Resource for the Otay Ranch SPA-One West Project for the City of</u> <u>Chula Vista, California</u>: Project archaeologist/director—included direction of field crews; development of data recovery program; management of artifact collections cataloging and curation; assessment of site for significance based on CEQA guidelines; data synthesis; authoring of cultural resources project report, in prep. September 1999-January 2000.

<u>Monitoring of Grading for the Herschel Place Project, La Jolla, California</u>: Project archaeologist/ monitor included monitoring of grading activities associated with the development of a single- dwelling parcel. September 1999.

Survey and Testing of a Historic Resource for the Osterkamp Development Project, Valley Center, <u>California</u>: Project archaeologist/ director—included direction of field crews; development and completion of data recovery program; budget development; assessment of site for significance based on CEQA guidelines; management of artifact collections cataloging and curation; data synthesis; authoring of cultural resources project report. July-August 1999.

<u>Survey and Testing of a Prehistoric Cultural Resource for the Proposed College Boulevard Alignment</u> <u>Project, Carlsbad, California</u>: Project manager/director —included direction of field crews; development and completion of testing recovery program; assessment of site for significance based on CEQA guidelines; management of artifact collections cataloging and curation; data synthesis; authoring of cultural resources project report, in prep. July-August 1999.

Survey and Evaluation of Cultural Resources for the Palomar Christian Conference Center Project, Palomar Mountain, California: Project archaeologist—included direction of field crews; assessment of sites for significance based on CEQA guidelines; management of artifact collections cataloging and curation; data synthesis; authoring of cultural resources project report. July-August 1999.

Survey and Evaluation of Cultural Resources at the Village 2 High School Site, Otay Ranch, City of Chula <u>Vista</u>, <u>California</u>: Project manager/director —management of artifact collections cataloging and curation; assessment of site for significance based on CEQA guidelines; data synthesis; authoring of cultural resources project report. July 1999.

<u>Cultural Resources Phase I, II, and III Investigations for the Immigration and Naturalization Services Triple</u> <u>Fence Project Along the International Border, San Diego County, California</u>: Project manager/director for the survey, testing, and mitigation of sites along border—supervision of multiple field crews, NRHP eligibility assessments, Native American consultation, contribution to Environmental Assessment document, lithic and marine shell analysis, authoring of cultural resources project report. August 1997- January 2000.

<u>Phase I, II, and II Investigations for the Scripps Poway Parkway East Project, Poway California</u>: Project archaeologist/project director—included recordation and assessment of multicomponent prehistoric and historic sites; direction of Phase II and III investigations; direction of laboratory analyses including prehistoric and historic collections; curation of collections; data synthesis; coauthorship of final cultural resources report. February 1994; March-September 1994; September-December 1995.

<u>Archaeological Evaluation of Cultural Resources Within the Proposed Corridor for the San Elijo Water</u> <u>Reclamation System Project, San Elijo, California</u>: Project manager/director —test excavations; direction of artifact identification and analysis; graphics production; coauthorship of final cultural resources report. December 1994-July 1995.

Evaluation of Cultural Resources for the Environmental Impact Report for the Rose Canyon Trunk Sewer <u>Project, San Diego, California</u>: Project manager/Director —direction of test excavations; identification and analysis of prehistoric and historic artifact collections; data synthesis; co-authorship of final cultural resources report, San Diego, California. June 1991-March 1992.

Reports/Papers

Author, coauthor, or contributor to over 2,500 cultural resources management publications, a selection of which are presented below.

- 2019 Final Archaeological Data Recovery and Mitigation Monitoring Program for the Westin Hotel and Timeshare Project, City of Carlsbad, California.
- 2019 A Phase I and II Cultural Resources Assessment for the Jack Rabbit Trail Logistics Center Project, City of Beaumont, Riverside County, California.
- 2019 A Section 106 (NHPA) Historic Resources Study for the Altair Project, City of Temecula, California.
- 2019 Phase II Cultural Resource Study for the McElwain Project, City of Murrieta, California.
- 2019 Cultural Resources Mitigation Monitoring Report for the Family Dollar Mecca Project, Riverside County, California.

- 2019 A Cultural Resources Assessment for TR 37177, City of Riverside, Riverside County, California.
- 2019 Cultural Resources Monitoring Report for the Westlake Project (TM 33267), City of Lake Elsinore, Riverside County, California.
- 2019 A Phase I Cultural Resources Survey for the Go Fresh Gas Project, Perris, California.
- 2019 Cultural Resources Monitoring Report for the South Milliken Distribution Center Project, City of Eastvale, Riverside County, California.
- 2019 A Class III Section 106 (NHPA) Study for the Perris Valley Storm Drain Channel Widening Project, Perris, Riverside County, California.
- 2019 A Section 106 (NHPA) Historic Resources Study for the Twin Channel Project, City of San Bernardino, San Bernardino County, California.
- 2019 A Class III Archaeological Study for the Tuscany Valley (TM 33725) Project National Historic Preservation Act Section 106 Compliance, Lake Elsinore, Riverside County, California.
- 2019 A Phase I Cultural Resources Survey for the IPT Perris DC III Western/Nandina Project, Perris, California.
- 2019 A Phase I Cultural Resources Assessment for the Menifee Gateway Project, City of Menifee, Riverside County, California.
- 2019 Results of Archaeological Monitoring at the Atwell Phase 1A Project (formerly Butterfield Specific Plan), City of Banning, Riverside County, California.
- 2019 A Phase I Cultural Resource Study for the Eastvale Self Storage Project, Eastvale, California.
- 2019 A Phase I Cultural Resources Survey Report for the Commercial/Retail NWC Mountain and Lake Streets Project, City of Lake Elsinore, Riverside County, California.
- 2019 A Phase I Cultural Resources Assessment for the Anza Baptist Church Project, Riverside County, California.
- 2019 A Phase I Cultural Resources Assessment for the Inland Propane Project, Riverside County, California.
- 2019 A Phase I and II Cultural Resources Assessment for the Seaton Commerce Center Project, Riverside County, California.
- 2019 A Phase I Cultural Resources Assessment for the Val Verde Logistics Center Project, Riverside County, California.
- 2019 A Phase I Cultural Resources Assessment for the Santa Gertrudis Creek Pedestrian/Bicycle Trail Extension and Interconnect Project, City of Temecula, Riverside County, California.
- 2019 Cultural Resource Report for the U.S. Allied Carriers Project, City of Riverside, Riverside County, California.
- 2018 A Section 106 (NHPA) Historical Resources Study for the Otay Ranch Village 13 Project, County of San Diego.
- 2018 An Archaeological/Historical Study for the Citracado Business Park West Project, City of Escondido.

- 2018 Cultural Resources Monitoring Report for the Uptown Bressi Ranch Project, Carlsbad.
- 2018 A Phase I Cultural Resources Assessment for the South Pointe Banning Project, CUP 180010, Riverside County, California.
- 2018 Mitigation Monitoring Report for the Stedman Residence Project, 9030 La Jolla Shores Lane, La Jolla, California 92037.
- 2018 Historic Resources Interim Monitoring Reports No. 1 through 4 for the LADOT Bus Maintenance and CNG Fueling Facility, Los Angeles.
- 2018 A Phase I and II Cultural Resources Assessment for the Emerald Acres Project, Winchester, Riverside County.
- 2018 Mitigation Monitoring Report for the Green Dragon Project, City of San Diego.
- 2017 Cultural Resource Monitoring Report for the Moxy Hotel Project, San Diego, California.
- 2017 Mitigation Monitoring Report for the Bayside Fire Station, City of San Diego.
- 2017 Mitigation Monitoring Program for the Ballpark Village Project, City of San Diego.
- 2017 Historical Resource Research Report for the Herbert and Alexina Childs/Thomas L. Shepherd House, 210 Westbourne Street, La Jolla, California 92037.
- 2017 A Phase I and II Cultural Resources Assessment for the Alberhill Ranch Specific Plan Amendment No. 3.1 Project, City of Lake Elsinore, Riverside County, California.
- 2017 A Cultural Resources Mitigation Monitoring Report for the Golden City Project, Tracts 28532-1, -2, -3, -4, and -5, and Tract 34445, City of Murrieta, California.
- 2016 Mitigation Monitoring Report for the Blue Sky San Diego Project, City of San Diego.
- 2016 Historic Resource Research Report for the Midway Postal Service and Distribution Center, 2535 Midway Drive, San Diego, California 92138.
- 2016 Results of the Mitigation Monitoring Program for the Amitai Residence Project, 2514 Ellentown Road, La Jolla, California 92037.
- 2016 Historic American Buildings Survey, Los Angeles Memorial Sports Arena.
- 2015 An Archaeological/Historical Study for the Safari Highlands Ranch Project, City of Escondido, County of San Diego.
- 2015 A Phase I and II Cultural Resources Assessment for the Decker Parcels II Project, Planning Case No. 36962, Riverside County, California.
- 2015 A Phase I and II Cultural Resources Assessment for the Decker Parcels I Project, Planning Case No. 36950, Riverside County, California.
- 2015 Cultural Resource Data Recovery and Mitigation Monitoring Program for Site SDI-10,237 Locus F, Everly Subdivision Project, El Cajon, California.
- 2015 Phase I Cultural Resource Survey for the Woodward Street Senior Housing Project, City of San Marcos, California (APN 218-120-31).

- 2015 An Updated Cultural Resource Survey for the Box Springs Project (TR 33410), APNs 255-230-010, 255-240-005, 255-240-006, and Portions of 257-180-004, 257-180-005, and 257-180-006.
- 2015 A Phase I and II Cultural Resource Report for the Lake Ranch Project, TR 36730, Riverside County, California.
- 2015 A Phase II Cultural Resource Assessment for the Munro Valley Solar Project, Inyo County, California.
- 2014 Cultural Resources Monitoring Report for the Diamond Valley Solar Project, Community of Winchester, County of Riverside.
- 2014 National Historic Preservation Act Section 106 Compliance for the Proposed Saddleback Estates Project, Riverside County, California.
- 2014 A Phase II Cultural Resource Evaluation Report for RIV-8137 at the Toscana Project, TR 36593, Riverside County, California.
- 2014 Cultural Resources Study for the Estates at Del Mar Project, City of Del Mar, San Diego, California (TTM 14-001).
- 2014 Cultural Resources Study for the Aliso Canyon Major Subdivision Project, Rancho Santa Fe, San Diego County, California.
- 2014 Cultural Resources Due Diligence Assessment of the Ocean Colony Project, City of Encinitas.
- 2014 A Phase I and Phase II Cultural Resource Assessment for the Citrus Heights II Project, TTM 36475, Riverside County, California.
- 2013 A Phase I Cultural Resource Assessment for the Modular Logistics Center, Moreno Valley, Riverside County, California.
- 2013 A Phase I Cultural Resources Survey of the Ivey Ranch Project, Thousand Palms, Riverside County, California.
- 2013 Cultural Resources Report for the Emerald Acres Project, Riverside County, California.
- 2013 A Cultural Resources Records Search and Review for the Pala Del Norte Conservation Bank Project, San Diego County, California.
- 2013 An Updated Phase I Cultural Resources Assessment for Tentative Tract Maps 36484 and 36485, Audie Murphy Ranch, City of Menifee, County of Riverside.
- 2013 El Centro Town Center Industrial Development Project (EDA Grant No. 07-01-06386); Result of Cultural Resource Monitoring.
- 2013 Cultural Resources Survey Report for the Renda Residence Project, 9521 La Jolla Farms Road, La Jolla, California.
- 2013 A Phase I Cultural Resource Study for the Ballpark Village Project, San Diego, California.
- 2013 Archaeological Monitoring and Mitigation Program, San Clemente Senior Housing Project, 2350 South El Camino Real, City of San Clemente, Orange County, California (CUP No. 06-065; APN-060-032-04).
- 2012 Mitigation Monitoring Report for the Los Peñasquitos Recycled Water Pipeline.

- 2012 Cultural Resources Report for Menifee Heights (Tract 32277).
- 2012 A Phase I Cultural Resource Study for the Altman Residence at 9696 La Jolla Farms Road, La Jolla, California 92037.
- 2012 Mission Ranch Project (TM 5290-1/MUP P87-036W3): Results of Cultural Resources Monitoring During Mass Grading.
- 2012 A Phase I Cultural Resource Study for the Payan Property Project, San Diego, California.
- 2012 Phase I Archaeological Survey of the Rieger Residence, 13707 Durango Drive, Del Mar, California 92014, APN 300-369-49.
- 2011 Mission Ranch Project (TM 5290-1/MUP P87-036W3): Results of Cultural Resources Monitoring During Mass Grading.
- 2011 Mitigation Monitoring Report for the 1887 Viking Way Project, La Jolla, California.
- 2011 Cultural Resource Monitoring Report for the Sewer Group 714 Project.
- 2011 Results of Archaeological Monitoring at the 10th Avenue Parking Lot Project, City of San Diego, California (APNs 534-194-02 and 03).
- 2011 Archaeological Survey of the Pelberg Residence for a Bulletin 560 Permit Application; 8335 Camino Del Oro; La Jolla, California 92037 APN 346-162-01-00.
- 2011 A Cultural Resources Survey Update and Evaluation for the Robertson Ranch West Project and an Evaluation of National Register Eligibility of Archaeological sites for Sites for Section 106 Review (NHPA).
- 2011 Mitigation Monitoring Report for the 43rd and Logan Project.
- 2011 Mitigation Monitoring Report for the Sewer Group 682 M Project, City of San Diego Project #174116.
- 2011 A Phase I Cultural Resource Study for the Nooren Residence Project, 8001 Calle de la Plata, La Jolla, California, Project No. 226965.
- 2011 A Phase I Cultural Resource Study for the Keating Residence Project, 9633 La Jolla Farms Road, La Jolla, California 92037.
- 2010 Mitigation Monitoring Report for the 15th & Island Project, City of San Diego; APNs 535-365-01, 535-365-02 and 535-392-05 through 535-392-07.
- 2010 Archaeological Resource Report Form: Mitigation Monitoring of the Sewer and Water Group 772 Project, San Diego, California, W.O. Nos. 187861 and 178351.
- 2010 Pottery Canyon Site Archaeological Evaluation Project, City of San Diego, California, Contract No. H105126.
- 2010 Archaeological Resource Report Form: Mitigation Monitoring of the Racetrack View Drive Project, San Diego, California; Project No. 163216.
- 2010 A Historical Evaluation of Structures on the Butterfield Trails Property.
- 2010 Historic Archaeological Significance Evaluation of 1761 Haydn Drive, Encinitas, California (APN

260-276-07-00).

- 2010 Results of Archaeological Monitoring of the Heller/Nguyen Project, TPM 06-01, Poway, California.
- 2010 Cultural Resource Survey and Evaluation Program for the Sunday Drive Parcel Project, San Diego County, California, APN 189-281-14.
- 2010 Archaeological Resource Report Form: Mitigation Monitoring of the Emergency Garnet Avenue Storm Drain Replacement Project, San Diego, California, Project No. B10062
- 2010 An Archaeological Study for the 1912 Spindrift Drive Project
- 2009 Cultural Resource Assessment of the North Ocean Beach Gateway Project City of San Diego #64A-003A; Project #154116.
- 2009 Archaeological Constraints Study of the Morgan Valley Wind Assessment Project, Lake County, California.
- 2008 Results of an Archaeological Review of the Helen Park Lane 3.1-acre Property (APN 314-561-31), Poway, California.
- 2008 Archaeological Letter Report for a Phase I Archaeological Assessment of the Valley Park Condominium Project, Ramona, California; APN 282-262-75-00.
- 2007 Archaeology at the Ballpark. Brian F. Smith and Associates, San Diego, California. Submitted to the Centre City Development Corporation.
- 2007 Result of an Archaeological Survey for the Villages at Promenade Project (APNs 115-180-007-3,115-180-049-1, 115-180-042-4, 115-180-047-9) in the City of Corona, Riverside County.
- 2007 Monitoring Results for the Capping of Site CA-SDI-6038/SDM-W-5517 within the Katzer Jamul Center Project; P00-017.
- 2006 Archaeological Assessment for The Johnson Project (APN 322-011-10), Poway, California.
- 2005 Results of Archaeological Monitoring at the El Camino Del Teatro Accelerated Sewer Replacement Project (Bid No. K041364; WO # 177741; CIP # 46-610.6.
- 2005 Results of Archaeological Monitoring at the Baltazar Draper Avenue Project (Project No. 15857; APN: 351-040-09).
- 2004 TM 5325 ER #03-14-043 Cultural Resources.
- 2004 An Archaeological Survey and an Evaluation of Cultural Resources at the Salt Creek Project. Report on file at Brian F. Smith and Associates.
- 2003 An Archaeological Assessment for the Hidden Meadows Project, San Diego County, TM 5174, Log No. 99-08-033. Report on file at Brian F. Smith and Associates.
- 2003 An Archaeological Survey for the Manchester Estates Project, Coastal Development Permit #02-009, Encinitas, California. Report on file at Brian F. Smith and Associates.
- 2003 Archaeological Investigations at the Manchester Estates Project, Coastal Development Permit #02-009, Encinitas, California. Report on file at Brian F. Smith and Associates.
- 2003 Archaeological Monitoring of Geological Testing Cores at the Pacific Beach Christian Church Project. Report on file at Brian F. Smith and Associates.

- 2003 San Juan Creek Drilling Archaeological Monitoring. Report on file at Brian F. Smith and Associates.
- 2003 Evaluation of Archaeological Resources Within the Spring Canyon Biological Mitigation Area, Otay Mesa, San Diego County, California. Brian F. Smith and Associates, San Diego, California.
- 2002 An Archaeological/Historical Study for the Otay Ranch Village 13 Project (et al.). Brian F. Smith and Associates, San Diego, California.
- 2002 An Archaeological/Historical Study for the Audie Murphy Ranch Project (et al.). Brian F. Smith and Associates, San Diego, California.
- 2002 Results of an Archaeological Survey for the Remote Video Surveillance Project, El Centro Sector, Imperial County, California. Brian F. Smith and Associates, San Diego, California.
- 2002 A Cultural Resources Survey and Evaluation for the Proposed Robertson Ranch Project, City of Carlsbad. Brian F. Smith and Associates, San Diego, California.
- 2002 Archaeological Mitigation of Impacts to Prehistoric Site SDI-7976 for the Eastlake III Woods Project, Chula Vista, California. Brian F. Smith and Associates, San Diego, California.
- 2002 An Archaeological/Historical Study for Tract No. 29777, Menifee West GPA Project, Perris Valley, Riverside County. Brian F. Smith and Associates, San Diego, California.
- 2002 An Archaeological/Historical Study for Tract No. 29835, Menifee West GPA Project, Perris Valley, Riverside County. Brian F. Smith and Associates, San Diego, California.
- 2001 An Archaeological Survey and Evaluation of a Cultural Resource for the Moore Property, Poway. Brian F. Smith and Associates, San Diego, California.
- 2001 An Archaeological Report for the Mitigation, Monitoring, and Reporting Program at the Water and Sewer Group Job 530A, Old Town San Diego. Brian F. Smith and Associates, San Diego, California.
- 2001 A Cultural Resources Impact Survey for the High Desert Water District Recharge Site 6 Project, Yucca Valley. Brian F. Smith and Associates, San Diego, California.
- 2001 Archaeological Mitigation of Impacts to Prehistoric Site SDI-13,864 at the Otay Ranch SPA-One West Project. Brian F. Smith and Associates, San Diego, California.
- 2001 A Cultural Resources Survey and Site Evaluations at the Stewart Subdivision Project, Moreno Valley, County of San Diego. Brian F. Smith and Associates, San Diego, California.
- 2000 An Archaeological/Historical Study for the French Valley Specific Plan/EIR, French Valley, County of Riverside. Brian F. Smith and Associates, San Diego, California.
- 2000 Results of an Archaeological Survey and the Evaluation of Cultural Resources at The TPM#24003– Lawson Valley Project. Brian F. Smith and Associates, San Diego, California.
- 2000 Archaeological Mitigation of Impacts to Prehistoric Site SDI-5326 at the Westview High School Project for the Poway Unified School District. Brian F. Smith and Associates, San Diego, California.
- 2000 An Archaeological/Historical Study for the Menifee Ranch Project. Brian F. Smith and Associates, San Diego, California.
- 2000 An Archaeological Survey and Evaluation of Cultural Resources for the Bernardo Mountain Project, Escondido, California. Brian F. Smith and Associates, San Diego, California.

- 2000 A Cultural Resources Impact Survey for the Nextel Black Mountain Road Project, San Diego, California. Brian F. Smith and Associates, San Diego, California.
- 2000 A Cultural Resources Impact Survey for the Rancho Vista Project, 740 Hilltop Drive, Chula Vista, California. Brian F. Smith and Associates, San Diego, California.
- 2000 A Cultural Resources Impact Survey for the Poway Creek Project, Poway, California. Brian F. Smith and Associates, San Diego, California.
- 2000 Cultural Resource Survey and Geotechnical Monitoring for the Mohyi Residence Project. Brian F. Smith and Associates, San Diego, California.
- 2000 Enhanced Cultural Resource Survey and Evaluation for the Prewitt/Schmucker/Cavadias Project. Brian F. Smith and Associates, San Diego, California.
- 2000 Enhanced Cultural Resource Survey and Evaluation for the Lamont 5 Project. Brian F. Smith and Associates, San Diego, California.
- 2000 Salvage Excavations at Site SDM-W-95 (CA-SDI-211) for the Poinsettia Shores Santalina Development Project, Carlsbad, California. Brian F. Smith and Associates, San Diego, California.
- 2000 Enhanced Cultural Resource Survey and Evaluation for the Reiss Residence Project, La Jolla, California. Brian F. Smith and Associates, San Diego, California.
- 2000 Enhanced Cultural Resource Survey and Evaluation for the Tyrian 3 Project, La Jolla, California. Brian F. Smith and Associates, San Diego, California.
- 2000 A Report for an Archaeological Evaluation of Cultural Resources at the Otay Ranch Village Two SPA, Chula Vista, California. Brian F. Smith and Associates, San Diego, California.
- 2000 An Archaeological Evaluation of Cultural Resources for the Airway Truck Parking Project, Otay Mesa, County of San Diego. Brian F. Smith and Associates, San Diego, California.
- 2000 Results of an Archaeological Survey and Evaluation of a Resource for the Tin Can Hill Segment of the Immigration and Naturalization and Immigration Service Border Road, Fence, and Lighting Project, San Diego County, California. Brian F. Smith and Associates, San Diego, California.
- 1999 An Archaeological Survey of the Home Creek Village Project, 4600 Block of Home Avenue, San Diego, California. Brian F. Smith and Associates, San Diego, California.
- 1999 An Archaeological Survey for the Sgobassi Lot Split, San Diego County, California. Brian F. Smith and Associates, San Diego, California.
- 1999 An Evaluation of Cultural Resources at the Otay Ranch Village 11 Project. Brian F. Smith and Associates, San Diego, California.
- 1999 An Archaeological/Historical Survey and Evaluation of a Cultural Resource for The Osterkamp Development Project, Valley Center, California. Brian F. Smith and Associates, San Diego, California.
- 1999 An Archaeological Survey and Evaluation of Cultural Resources for the Palomar Christian Conference Center Project, Palomar Mountain, California. Brian F. Smith and Associates, San Diego, California.
- 1999 An Archaeological Survey and Evaluation of a Cultural Resource for the Proposed College Boulevard Alignment Project. Brian F. Smith and Associates, San Diego, California.

- 1999 Results of an Archaeological Evaluation for the Anthony's Pizza Acquisition Project in Ocean Beach, City of San Diego (with L. Pierson and B. Smith). Brian F. Smith and Associates, San Diego, California.
- 1996 An Archaeological Testing Program for the Scripps Poway Parkway East Project. Brian F. Smith and Associates, San Diego, California.
- 1995 Results of a Cultural Resources Study for the 4S Ranch. Brian F. Smith and Associates, San Diego, California.
- 1995 Results of an Archaeological Evaluation of Cultural Resources Within the Proposed Corridor for the San Elijo Water Reclamation System. Brian F. Smith and Associates, San Diego, California.
- 1994 Results of the Cultural Resources Mitigation Programs at Sites SDI-11,044/H and SDI-12,038 at the Salt Creek Ranch Project. Brian F. Smith and Associates, San Diego, California.
- 1993 Results of an Archaeological Survey and Evaluation of Cultural Resources at the Stallion Oaks Ranch Project. Brian F. Smith and Associates, San Diego, California.
- 1992 Results of an Archaeological Survey and the Evaluation of Cultural Resources at the Ely Lot Split Project. Brian F. Smith and Associates, San Diego, California.
- 1991 The Results of an Archaeological Study for the Walton Development Group Project. Brian F. Smith and Associates, San Diego, California.

Andrew J. Garríson, MA, RPA

Project Archaeologist

Brian F. Smith and Associates, Inc. 14010 Poway Road • Suite A • Phone: (858) 679-8218 • Fax: (858) 679-9896 • E-Mail: agarrison@bfsa-ca.com



Education

Master of Arts, Public History, University of California, Riverside	2009
Bachelor of Science, Anthropology, University of California, Riverside	2005
Bachelor of Arts, History, University of California, Riverside	2005

Society of Primitive Technology

California Preservation Foundation

Pacific Coast Archaeological Society

Lithic Studies Society

Professional Memberships

Register of Professional Archaeologists Society for California Archaeology Society for American Archaeology California Council for the Promotion of History

Experience

Project Archaeologist Brian F. Smith and Associates, Inc.

Project management of all phases of archaeological investigations for local, state, and federal agencies including National Register of Historic Places (NRHP) and California Environmental Quality Act (CEQA) level projects interacting with clients, sub-consultants, and lead agencies. Supervise and perform fieldwork including archaeological survey, monitoring, site testing, comprehensive site records checks, and historic building assessments. Perform and oversee technological analysis of prehistoric lithic assemblages. Author or co-author cultural resource management reports submitted to private clients and lead agencies.

Senior Archaeologist and GIS Specialist Scientific Resource Surveys, Inc.

Served as Project Archaeologist or Principal Investigator on multiple projects, including archaeological monitoring, cultural resource surveys, test excavations, and historic building assessments. Directed projects from start to finish, including budget and personnel hours proposals, field and laboratory direction, report writing, technical editing, Native American consultation, and final report submittal. Oversaw all GIS projects including data collection, spatial analysis, and map creation.

Preservation Researcher City of Riverside Modernism Survey

Completed DPR Primary, District, and Building, Structure and Object Forms for five sites for a grantfunded project to survey designated modern architectural resources within the City of Riverside.

June 2017–Present Poway, California

2009–2017 Orange, California

2009 Riverside, California

Information Officer Eastern Information Center (EIC), University of California, Riverside

2005, 2008–2009 Riverside, California

Processed and catalogued restricted and unrestricted archaeological and historical site record forms. Conducted research projects and records searches for government agencies and private cultural resource firms.

Reports/Papers

- 2019 Cultural Resource Monitoring Report for the Pipeline Rehabilitation AP-1 Project, City of San Diego, California. Brian F. Smith and Associates, Inc.
- 2019 Cultural Resources Study for the Pioneer Redlands Project, San Bernardino County, California. Brian F. Smith and Associates, Inc.
- 2019 Cultural Resource Report for the U.S. Allied Carriers Project, City of Riverside, Riverside County, California. Brian F. Smith and Associates, Inc.
- 2019 Phase I Cultural Resources Survey for the Go Fresh Gas Station Project, City of Moreno Valley, Riverside County, California. Brian F. Smith and Associates, Inc.
- 2019 A Negative Cultural Resources Survey Report for the Barnaba Soccer Fields and Event Space Project, San Diego County, California.
- 2019 Phase I Cultural Resource Survey for the 2608 South Escondido Boulevard Project, City of Escondido. Brian F. Smith and Associates, Inc.
- 2019 A Negative Cultural Resources Survey Report for the Quail Ridge Project, San Diego County, California. Brian F. Smith and Associates, Inc.
- 2019 A Phase I Cultural Resource Study for the Eastvale Self Storage Project, Eastvale, California. Brian F. Smith and Associates, Inc.
- 2019 A Class III Archaeological Study for the Tuscany Valley (TM 33725) Project National Historic Preservation Act Section 106 Compliance, Lake Elsinore, Riverside County, California. Contributing author. Brian F. Smith and Associates, Inc.
- 2019 A Phase I Cultural Resources Assessment for the Dudley Pomona Project, Pomona, California. Brian F. Smith and Associates, Inc.
- 2019 A Phase I and II Cultural Resources Assessment for the Jack Rabbit Trail Logistics Center Project, City of Beaumont, Riverside County, California. Brian F. Smith and Associates, Inc.
- 2019 A Phase I Cultural Resources Assessment for the 10575 Foothill Boulevard Project, Rancho Cucamonga, California. Brian F. Smith and Associates, Inc.
- 2019 A Phase I Cultural Resources Survey for the IDI Rider 2 & 4 High Cube Warehouses and PVSD Channel Improvement Project, Perris, California. Brian F. Smith and Associates, Inc.
- 2019 Cultural Resources Study for the County Road and East End Avenue Project, City of Chino, San Bernardino County, California. Brian F. Smith and Associates, Inc.

- 2019 A Phase I Cultural Resources Survey for the IPT Perris DC III Western/Nandina Project, Perris, California. Brian F. Smith and Associates, Inc.
- 2019 Phase II Cultural Resource Study for the McElwain Project, City of Murrieta, California. Contributing author. Brian F. Smith and Associates, Inc.
- 2019 A Section 106 (NHPA) Historic Resources Study for the McElwain Project, City of Murrieta, Riverside County, California. Brian F. Smith and Associates, Inc.
- 2019 A Phase I Cultural Resources Survey Report for the Commercial/Retail NWC Mountain and Lake Streets Project, City of Lake Elsinore, Riverside County, California. Brian F. Smith and Associates, Inc.
- 2019 A Section 106 (NHPA) Historic Resources Study for the Twin Channel Project, City of San Bernardino, San Bernardino County, California. Brian F. Smith and Associates, Inc.
- 2019 Cultural Resources Study for the 10407 Elm Avenue Project, City of Fontana, San Bernardino County, California. Brian F. Smith and Associates, Inc.
- 2019 A Phase I Cultural Resource Study for the Olivenhain Apartments Project, Encinitas, California. Brian F. Smith and Associates, Inc.
- 2019 A Phase I Cultural Resource Study for the Sanctuary Project, Encinitas, California. Brian F. Smith and Associates, Inc.
- 2019 A Cultural Resources Survey Report for the Borrego Springs 141 Project, San Diego County, California. Brian F. Smith and Associates, Inc.
- 2019 A Phase I Cultural Resources Survey for the Natwar Project, Perris, California. Brian F. Smith and Associates, Inc.
- 2019 A Phase I Cultural Resources Survey for the Morningstar Marguerite Project, Mission Viejo, California. Brian F. Smith and Associates, Inc.
- 2019 A Phase I Cultural Resources Assessment for the Anza Baptist Church Project, Riverside County. Brian F. Smith and Associates, Inc.
- 2019 A Phase I Cultural Resources Assessment for the Inland Propane Project, Riverside County, California. Brian F. Smith and Associates, Inc.
- 2019 A Phase I Cultural Resources Survey for the First Industrial Wilson Avenue Project, Perris, California. Brian F. Smith and Associates, Inc.
- 2018 A Class III Historic Resource Study for Phase 2 of the Atwell Project for Section 106 Compliance, Banning, California. Brian F. Smith and Associates, Inc.
- 2018 Cultural Resource Monitoring Report for the Sewer Group 818 Project, City of San Diego. Brian F. Smith and Associates, Inc.
- 2018 Phase I Cultural Resource Survey for the Stone Residence Project, 1525 Buckingham Drive, La Jolla, California 92037. Brian F. Smith and Associates, Inc.

- 2018 A Phase I Cultural Resources Assessment for the Hanna Banning Project, Banning, California. Brian F. Smith and Associates, Inc.
- 2018 Cultural Resources Negative Findings for the SNC Mixed Use Project, San Diego County, California. Brian F. Smith and Associates, Inc.
- 2018 Cultural Resources Study for the Perrin Oak Ranch Winery Project, San Diego County, California. Brian F. Smith and Associates, Inc.
- 2018 Phase I Cultural Resource Survey for the Stemley 42nd Street Project, San Diego, California. Brian F. Smith and Associates, Inc.
- 2018 Cultural Resource Monitoring Report for the 320 West Cedar Street Project, San Diego, California. Brian F. Smith and Associates, Inc.
- 2018 Cultural Resource Monitoring Report for the 8352 La Jolla Shores Drive Project, San Diego, California. Brian F. Smith and Associates, Inc.
- 2018 Phase I Cultural Resources Survey of APNs 316-210-032 and -033, City of Moreno Valley, County of Riverside. Contributing author. Brian F. Smith and Associates, Inc.
- 2018 A Cultural Resources Assessment for TR 37177, City of Riverside, Riverside County, California. Brian F. Smith and Associates, Inc.
- 2018 A Phase I Cultural Resources Assessment for the Seaton Commerce Center Project, Riverside County, California. Brian F. Smith and Associates, Inc.
- 2017 A Phase I Cultural Resources Assessment for the Marbella Villa Project, City of Desert Hot Springs, Riverside County, California. Brian F. Smith and Associates, Inc.
- 2017 Phase I Cultural Resources Survey for TTM 37109, City of Jurupa Valley, County of Riverside. Brian F. Smith and Associates, Inc.
- 2017 A Phase I Cultural Resources Survey for the Jefferson & Ivy Project, City of Murrieta, California. Brian F. Smith and Associates, Inc.
- 2017 A Phase I Cultural Resources Assessment for the Nuevo Dollar General Store Project, Riverside County, California. Brian F. Smith and Associates, Inc.
- 2017 A Phase I Cultural Resource Study for the Westmont Project, Encinitas, California. Brian F. Smith and Associates, Inc.
- 2017 A Phase I Cultural Resources Assessment for the Winchester Dollar General Store Project, Riverside County, California. Brian F. Smith and Associates, Inc.
- 2017 Phase I Cultural Resource Assessment for TTM 31810 (42.42 acres) Predico Properties Olive Grove Project. Scientific Resource Surveys, Inc.
- 2016 John Wayne Airport Jet Fuel Pipeline and Tank Farm Archaeological Monitoring Plan. Scientific Resource Surveys, Inc. On file at the County of Orange, California.
- 2016 Phase I Cultural Resources Assessment: All Star Super Storage City of Menifee Project, 2015-156. Scientific Resource Surveys, Inc. On file at the Eastern Information Center, University of California, Riverside.

- 2016 Historic Resource Assessment for 220 South Batavia Street, Orange, CA 92868 Assessor's Parcel Number 041-064-4. Scientific Resource Surveys, Inc. Submitted to the City of Orange as part of Mills Act application.
- 2015 Historic Resource Report: 807-813 Harvard Boulevard, Los Angeles. Scientific Resource Surveys, Inc. On file at the South Central Coastal Information Center, California State University, Fullerton.
- 2015 Exploring a Traditional Rock Cairn: Test Excavation at CA-SDI-13/RBLI-26: The Rincon Indian Reservation, San Diego County, California. Scientific Resource Surveys, Inc.
- 2015 Class III Scientific Resource Surveys, Inc. Survey for The Lynx Cat Granite Quarry and Water Valley Road Widening Project County of San Bernardino, California, Near the Community of Hinkley. Scientific Resource Surveys, Inc. On file at the South Central Coastal Information Center, California State University, Fullerton.
- 2014 Archaeological Phase I: Cultural Resource Survey of the South West Quadrant of Fairview Park, Costa Mesa. Scientific Resource Surveys, Inc. On file at the South Central Coastal Information Center, California State University, Fullerton.
- 2014 Archaeological Monitoring Results: The New Los Angeles Federal Courthouse. Scientific Resource Surveys, Inc. On file at the South Central Coastal Information Center, California State University, Fullerton.
- 2012 Bolsa Chica Archaeological Project Volume 7, Technological Analysis of Stone Tools, Lithic Technology at Bolsa Chica: Reduction Maintenance and Experimentation. Scientific Resource Surveys, Inc.
- 2010 Phase II Cultural Resources Report Site CA-RIV-2160 PM No. 35164. Scientific Resource Surveys, Inc. On file at the Eastern Information Center, University of California, Riverside.
- 2009 Riverside Modernism Context Survey, contributing author. Available online at the City of Riverside.

Presentations

- 2017 "Repair and Replace: Lithic Production Behavior as Indicated by the Debitage Assemblage from CA-MRP-283 the Hackney Site." Presented at the Society for California Archaeology Annual Meeting, Fish Camp, California.
- 2016 "Bones, Stones, and Shell at Bolsa Chica: A Ceremonial Relationship?" Presented at the Society for California Archaeology Annual Meeting, Ontario, California.
- 2016 "Markers of Time: Exploring Transitions in the Bolsa Chica Assemblage." Presented at the Society for California Archaeology Annual Meeting, Ontario, California.
- 2016 "Dating Duress: Understanding Prehistoric Climate Change at Bolsa Chica." Presented at the Society for California Archaeology Annual Meeting, Ontario, California.
- 2015 "Successive Cultural Phasing Of Prehistoric Northern Orange County, California." Presented at the Society for California Archaeology Annual Meeting, Redding, California.

- 2015 "Southern California Cogged Stone Replication: Experimentation and Results." Presented at the Society for California Archaeology Annual Meeting, Redding, California.
- 2015 "Prehistoric House Keeping: Lithic Analysis of an Intermediate Horizon House Pit." Presented at the Society for California Archaeology Annual Meeting, Redding, California.
- 2015 "Pits and Privies: The Use and Disposal of Artifacts from Historic Los Angeles." Presented at the Society for California Archaeology Annual Meeting, Redding, California.
- 2015 "Grooving in the Past: A Demonstration of the Manufacturing of OGR beads and a look at Past SRS, Inc. Replicative Studies." Demonstration of experimental manufacturing techniques at the January meeting of The Pacific Coast Archaeological Society, Irvine, California.
- 2014 "From Artifact to Replication: Examining Olivella Grooved Bead Manufacturing." Presented at the Society for California Archaeology Annual Meeting, Visalia, California.
- 2014 "New Discoveries from an Old Collection: Comparing Recently Identified OGR Beads to Those Previously Analyzed from the Encino Village Site." Presented at the Society for California Archaeology Annual Meeting, Visalia, California.
- 2012 Bolsa Chica Archaeology: Part Seven: Culture and Chronology. Lithic demonstration of experimental manufacturing techniques at the April meeting of The Pacific Coast Archaeological Society, Irvine, California.
- 2012 "Expedient Flaked Tools from Bolsa Chica: Exploring the Lithic Technological Organization." Presented at the Society for California Archaeology Annual Meeting, San Diego, California.
- 2012 "Utilitarian and Ceremonial Ground Stone Production at Bolsa Chica Identified Through Production Tools." Presented at the Society for California Archaeology Annual Meeting, San Diego, California.
- 2012 "Connecting Production Industries at Bolsa Chica: Lithic Reduction and Bead Manufacturing." Presented at the Society for California Archaeology Annual Meeting, San Diego, California.
- 2011 Bolsa Chica Archaeology: Part Four: Mesa Production Industries. Co-presenter at the April meeting of The Pacific Coast Archaeological Society, Irvine, California.
- 2011 "Hammerstones from Bolsa Chica and Their Relationship towards Site Interpretation." Presented at the Society for California Archaeology Annual Meeting, Rohnert Park, California.
- 2011 "Exploring Bipolar Reduction at Bolsa Chica: Debitage Analysis and Replication." Presented at the Society for California Archaeology Annual Meeting, Rohnert Park, California.

APPENDIX B

Archaeological Records Search Results

(Deleted for Public Review; Bound Separately)

APPENDIX C

NAHC Sacred Lands File Search Results

(Deleted for Public Review; Bound Separately)

APPENDIX D

Table 4.1–2

Table 4.1-2

Previous Studies Conducted Within One Mile of the Project

Bissell, Ronald M. and Marilyn Morgan

1990 Cultural Resources Reconnaissance of the Winchester Hills Project Area 2900 Acres In Riverside County, California. RMW Paleo Associates. Unpublished report on file at the Eastern Information Center at the University of California at Riverside, Riverside, California.

Brown, Joan

1994 Cultural Assessment and Survey of Portions of the Hemet and Salt Creek Channels for the Salt Creek Master Drainage Plan. RMW Paleo Associates. Unpublished report on file at the Eastern Information Center at the University of California at Riverside, Riverside, California.

Clough, Helen

1974 Field Notes for the Archaeological Survey of PL984 Water Systems Additions. Unpublished report on file at the Eastern Information Center at the University of California at Riverside, Riverside, California.

Craft, Andrea M. and Theodore G. Cooley

2008 Archaeological Survey Report for Southern California Edison Company Avenger 12kV DSP Project, Riverside County, California. Jones & Stokes. Unpublished report on file at the Eastern Information Center at the University of California at Riverside, Riverside, California.

Delu, Antonina and Gabrielle Duff

2014 First Supplemental Archaeological Survey Report Realign State Route 79 Between Domenigoni Parkway and Gilman Springs Road in the Cities of Hemet and San Jacinto and the County of Riverside, Riverside County, California, District 8 RIV-79-KP R25.4/R54.4 (PM R15.78/R33.80), PN 0800000784/EA 08-49400. Applied EarthWorks, Inc. Unpublished report on file at the Eastern Information Center at the University of California at Riverside, Riverside, California.

Delu, Antonina M., John J. Eddy, and Gabrielle Duff

2014 First Supplemental Historic Property Survey Report, Realign State Route 79 Between Domenigoni Parkway and Gilman Springs Road in the Cities of Hemet and San Jacinto and the County of Riverside, Riverside County, California, District 8 RIV-79-KP R25.4/R54.4 (PM R15.78/R33.80), PN 0800000784/EA 08-49400. Applied EarthWorks, Inc. Unpublished report on file at the Eastern Information Center at the University of California at Riverside, Riverside, California.

Drover, Christopher

1990 A Cultural Resource Assessment, Winchester 222 Project, Near Winchester, Riverside County, California. Unpublished report on file at the Eastern Information Center at the University of California at Riverside, Riverside, California. 1994 Environmental Impact Evaluation: A Cultural Resources Impact Assessment of the Proposed Reach 3 Reclaimed Water Transmission Facilities Pipeline Alignment, Simpson Road Between Leon and Warren Roads. Unpublished report on file at the Eastern Information Center at the University of California at Riverside, Riverside, California.

Garrison, Andrew J. and Brian F. Smith

2017 A Phase I Cultural Resources Assessment for the Winchester Dollar General store Project, PP26329, Riverside County, California. Brian F. Smith and Associates, Inc. Unpublished report on file at the Eastern Information Center at the University of California at Riverside, Riverside, California.

George, Joan and Josh Smallwood

2014 Phase I Cultural Resources Investigations for the Salt Creek Sewer Project Riverside County, California. Applied EarthWorks, Inc. Unpublished report on file at the Eastern Information Center at the University of California at Riverside, Riverside, California.

George, Joan, Vanessa Mirro, and Elizabeth Dennison

- 2010 Supplemental Cultural Resources Survey Report: Cultural Resources in Southern San Jacinto Valley: Realign State Route 79 Between Domenigoni Parkway and Gilman Springs Road in the Cities of Hemet and San Jacinto and the County of Riverside. Riverside County, California. Applied EarthWorks. Unpublished report on file at the Eastern Information Center at the University of California at Riverside, Riverside, California.
- Heidelberg, Kurt and Gabrielle Duff
 - 2011 Archaeological Survey Report for Southern California Edison's Pole Replacement Projects for Seven Deteriorates Poles Near Perris and Hemet. Inland Environmental Associates. Unpublished report on file at the Eastern Information Center at the University of California at Riverside, Riverside, California.

Hogan, Michael and Bai Tang

- 2005 Letter Report: Addendum to Historical/Archaeological Resources Survey Report, Winchester Hills Community Facilities District Infrastructure Improvement Project, Winchester Area, Riverside County, California. CRM Tech. Unpublished report on file at the Eastern Information Center at the University of California at Riverside, Riverside, California.
- Hogan, Michael, Bai Tang, Casey Tibbet, and John Eddy
 - Historical/Archaeological Resources Survey Report: Winchester Hills Community Facilities
 District Infrastructure Improvement Project, Winchester Area, Riverside County, California.
 CRM Tech. Unpublished report on file at the Eastern Information Center at the University of
 California at Riverside, Riverside, California.

Hoover, Anna M., Kristie R. Blevins, and Hugh M. Wagner

A Phase I Archaeological and Paleontological Survey Report for Tract 31537, APNs 462-090-001-6, 462-110-001 to -007, 465-120-001 to -006, -012, and -014 to 016, Winchester, County of Riverside, California. L&L Environmental, Inc. Unpublished report on file at the Eastern Information Center at the University of California at Riverside, Riverside, California.

Irish, Leslie Nay, Anna M. Hoover, Kristie R. Blevins, and Hugh M. Wagner

2003 A Phase I Archaeological and Paleontological Survey Report for Tract 31537, APNs 462-110-001 to -007 462-120-001 to -006, -012, and -014 to -016, Winchester, County of Riverside, California. L&L Environmental, Inc. Unpublished report on file at the Eastern Information Center at the University of California at Riverside, Riverside, California.

Keller, Jean

2006 A Phase I Cultural Resources Assessment of Tentative Tract Map 33270 Approximately 5.10 of Land in Winchester Riverside County, California. Jean Keller Cultural Resource Consultants. Unpublished report on file at the Eastern Information Center at the University of California at Riverside, Riverside, California.

Kraft, Jennifer R. and Brian F. Smith

2013 Phase 1 Cultural Resources Survey for the Ecos Diamond Valley Project Community of Winchester, County of Riverside. Brian F. Smith and Associates, Inc. Unpublished report on file at the Eastern Information Center at the University of California at Riverside, Riverside, California.

Love, Bruce, Bai Tang, Daniel Ballester, and Mariam Dahdul

2002 Historical/Archaeological Resources Survey Report, Tentative Tract No. 30332, Near the Community of Winchester, Riverside County, California. CRM Tech. Unpublished report on file at the Eastern Information Center at the University of California at Riverside, Riverside, California.

Mason, Roger D.

2002 Cultural Resources Records Search and Field Survey Report for a Telecommunications Facility: Domenigoni, in the City of Winchester, Riverside County, California. Chambers Group, Inc. Unpublished report on file at the Eastern Information Center at the University of California at Riverside, Riverside, California.

McCormack, Steven, Sherri Gust, Amy Glover, and Kim Scott

2006 Cultural Resources Monitoring Report for the Newport Road Extension Project, Riverside County, California. Cogstone Resource Management, Inc. Unpublished report on file at the Eastern Information Center at the University of California at Riverside, Riverside, California.

McKenna, Jeanette A.

2003 Letter Report: Winchester Valley 85 Review. McKenna et al. Unpublished report on file at the Eastern Information Center at the University of California at Riverside, Riverside, California.

2006 Letter Report: HEM-12.iE (Records Check). McKenna et al. Unpublished report on file at the Eastern Information Center at the University of California at Riverside, Riverside, California.

Pollock, Katherine H., Virginia Austerman, and Michael K. Lerch

2005 Deteriorated Pole Replacement Project: Archaeological Survey of Five Pole Locations on the Valley-MWD-Stetson 115 kV Transmission Line, Riverside County, California. Statistical Research, Inc. Unpublished report on file at the Eastern Information Center at the University of California at Riverside, Riverside, California.

Robinson, Marc C.

1995 Revised Draft Report Metropolitan Water District Domenigoni Valley Reservoir Project Addendum: Cultural Resources Survey Report Number 7 Newport Road Realignment. INFOTEC Research. Unpublished report on file at the Eastern Information Center at the University of California at Riverside, Riverside, California.

Robinson, Mark

2010 Supplemental Archaeological Survey Report State Route 79 Widening Report Between Thompson Road and Domenigoni Parkway Riverside County, California. ICF Jones & Stokes. Unpublished report on file at the Eastern Information Center at the University of California at Riverside, Riverside, California.

Robinson, Mark and Patrick Sanger

1994 Cultural Resources Survey Report Number 7 – Newport Road Realignment, Riverside County, California. InfoTec Research, Inc. Unpublished report on file at the Eastern Information Center at the University of California at Riverside, Riverside, California.

Rogers, Malcolm J.

1953 Miscellaneous Field Notes - Riverside County. San Diego Museum of Man. Unpublished report on file at the Eastern Information Center at the University of California at Riverside, Riverside, California.

Romano, Melinda C.

1996 Cultural Resources Survey Report Number 15 Miscellaneous Parcels Located Outside the Original Reservoir Take-Line. Applied EarthWorks, Inc. Unpublished report on file at the Eastern Information Center at the University of California at Riverside, Riverside, California.

Sanger, Patrick

1993 Initial Study Salt Creek Channel Excavation, Patterson Avenue to Rice Road, Cultural Resources Survey Report Number 1. InfoTec Research, Inc. Unpublished report on file at the Eastern Information Center at the University of California at Riverside, Riverside, California.

Scientific Resource Surveys, Inc.

1988 Cultural Resources Investigation of The Eastern Reservoir Studies Project Area, Western Riverside County. Unpublished report on file at the Eastern Information Center at the University of California at Riverside, Riverside, California.

Smith, Brian F.

2014 Cultural Resources Monitoring Report for the Diamond Valley Solar Project, Community of Winchester, County of Riverside. Brian F. Smith and Associates, Inc. Unpublished report on file at the Eastern Information Center at the University of California at Riverside, Riverside, California.

Starzak, Richard, Noelle Storey, and Mark Robinson

- 2008 Historic Property Survey Report: State Route (SR) 79 Widening Between Thompson Road and Domenigoni Parkway in the County of Riverside, California. ICF Jones & Stokes. Unpublished report on file at the Eastern Information Center at the University of California at Riverside, Riverside, California.
- Tang, Bai, Michael Hogan, and Josh Smallwood
 - 2004 Historical/Archaeological Resources Survey Report, Tentative Tract 31632, Near the Unincorporated Community of Winchester, Riverside County, California. CRM Tech. Unpublished report on file at the Eastern Information Center at the University of California at Riverside, Riverside, California.
- Tang, Bai, Michael Hogan, and Matthew Wetherbee
 - 2004 Historical/Archaeological Resources Survey Report, Tentative Tract Map No. 32237 Near the Community of Winchester, Riverside County, California. CRM Tech. Unpublished report on file at the Eastern Information Center at the University of California at Riverside, Riverside, California.

Tang, Bai, Michael Hogan, Casey Tibbet, and Daniel Ballester

- 2005 Addendum to Historical/Archaeological Resources Survey Report: Winchester Hills Community Facilities District Infrastructure Improvement Project. CRM Tech. Unpublished report on file at the Eastern Information Center at the University of California at Riverside, Riverside, California.
- Tang, Bai, Michael Hogan, Josh Smallwood, Daniel Ballester, and Terri Jacquemain
 - 2004 Historical/Archaeological Resources Survey Report, Tentative Tract Nos. 31632 and 31633, Near the Unincorporated Community of Winchester, Riverside County, California. CRM Tech. Unpublished report on file at the Eastern Information Center at the University of California at Riverside, Riverside, California.

White, Robert S.

1992 An Archaeological Assessment of a 49.2 Acre Parcel Located Adjacent to Grand Avenue in Winchester, Riverside County. Archaeological Associates, Ltd. Unpublished report on file at

the Eastern Information Center at the University of California at Riverside, Riverside, California.

1996 An Archaeological Assessment of The Winchester Ponds Park Project, Community of Winchester, Unincorporated Riverside County. L&L Environmental. Unpublished report on file at the Eastern Information Center at the University of California at Riverside, Riverside, California.

White, William G.

1993 Simpson Road Reclaimed Water Transmission Main, Phase I and II, Reach 6 Eastern Municipal Water District. Bureau of Reclamation Lower Colorado Region. Unpublished report on file at the Eastern Information Center at the University of California at Riverside, Riverside, California.