## **Notice of Exemption**

## Appendix E

| Р  | Office of Planning and Research<br>P.O. Box 3044, Room 113<br>Sacramento, CA 95812-3044 | × | From: (Public Agency): City of Folsom 50 Natoma Street |
|--|---|---|--|
|  |   |   | Folsom, CA 95630                                       |
|  | ounty Clerk<br>county of: Sacramento  |   | (Address)  |
| -  |   |   | ,  |
| =  |   |   |  |
| Project Title: Ashland I Water Rehabilitation Project  |   |   |  |
| Project Applicant: City of Folsom  |   |   |  |
| Project Location - Specific:   |   |   |  |
| . м  |   |   |  |
| Project Location - City: Folsom Project Location - County: Sacramento  |   |   |  |
| Description of Nature, Purpose and Beneficiaries of Project:<br>See attached project description for full detail.  |   |   |  |
| see attached project description for full detail.  |   |   |  |
|  |   |   |  |
| Name of Public Agency Approving Project: City of Folsom  |   |   |  |
|  |   |   |  |
| Name of Person or Agency Carrying Out Project:   |   |   |  |
| Exempt Status: (check one):   Ministerial (Sec. 21080(b)(1); 15268);   |   |   |  |
| ☐ Declared Emergency (Sec. 21080(b)(3); 15269(a));   |   |   |  |
|  | П Emergency Project (Sec. 21080/b)(4): 15269(b)(c)):                                    |   |  |
| ×  | Categorical Exemption. State type and section number: Class 2: 15302(c)                 |   |  |
| ☐ Statutory Exemptions. State code number:   |   |   |  |
| Reasons why project is exempt:   |   |   |  |
| The Project consists of upgrading an existing facility by replacing existing water infrastructure. The project will not significantly change the purpose or footprint of the previous infrastructure. See attached Project |   |   |  |
| Description for additional details.  |   |   |  |
|  |   |   |  |
| Lead Agency Contact Person:  Vaughn Fleischbein Area Code/Telephone/Extension:  916-351-3415   |   |   |  |
|  |   |   |  |
| If filed by applicant:  1. Attach certified document of exemption finding.   |   |   |  |
| 2. Has a Notice of Exemption been filed by the public agency approving the project? ☐ Yes ☐ No   |   |   |  |
| Signat   | ure: Mu y   |   | Date: 2/4/2025 Title: EWR Director                     |
|  |   |   |  |
| ■ Signed by Lead Agency □ Signed by Applicant  |   |   |  |
| Authority cited: Sections 21083 and 21110, Public Resources Code.  Date Received for filing at OPR:  |   |   |  |

## PROJECT DESCRIPTION

The proposed project will rehabilitate approximately 1,839 lineal feet of existing 18-inch and 21-inch waterline through a combination of both open-cut excavation and trenchless technologies on both the north and south side of Rainbow Bridge within the City of Folsom. The rehabilitation work will include the existing pipe at the north abutment of Rainbow Bridge and extend north to the intersection of Folsom-Auburn Road and Greenback Lane where it will turn north along Folsom-Auburn Road for approximately 500 feet to Hillswood Drive and the existing pipe at the south abutment of Rainbow Bridge and extend south along Greenback Lane (south) approximately 300 feet (Figure 1). At this location the project will include supervisory control and data acquisitionn (SCADA) upgrades to the existing pressure reducing value (PRV) Station and a new power service from SMUD.

The proposed project will include the following work (see attachment A for more details):

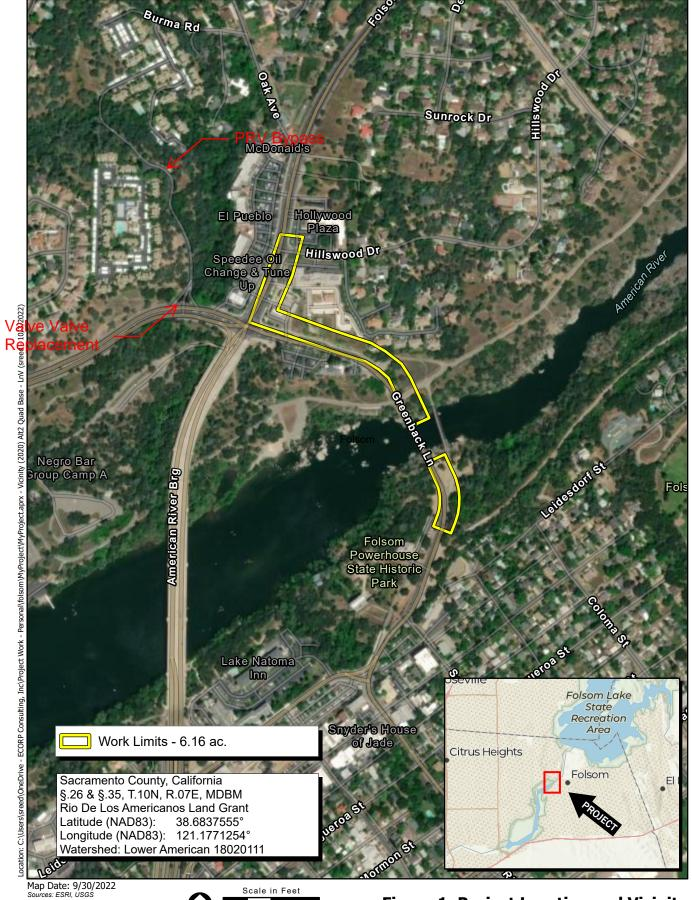
- 1. Install a new 12-inch butterfly valve for bypass isolation at the intersection of Folsom Ranch Drive and Greenback Lane.
- 2. Add a buried bypass pipe interconnection and valve for the PRV in Folsom Ranch Drive.
- 3. Within the USBR Property:
  - a. Trim and/or provide special provisions for construction around existing elderberry shrub as recommended by the project-specific valley elderberry longhorn beetle (VELB) survey and VELP avoidance measures memorandum for project activities.
  - b. Remove 21-inch welding steel pipe (WSP) and replace with 20-inch restrained ductile iron pipe (RDIP) below grade on north and south side of Rainbow Bridge.
  - c. Remove existing isolation valves.
  - d. Remove 20-inch WSP and replace with 20-inch restrained ductile iron pipe (RDIP) below grade on north and south side of Rainbow Bridge.
  - e. Remove 20-inch WSP and replace with 20-inch fusion bonded epoxy WSP above grade on north and south side of Rainbow Bridge and connect to existing pipe.
  - f. Replace existing 8-inch blowoff assembly in kind.
  - g. Weld restraint harness and existing pipe and repair coating.
- 4. Install new 20-inch butterfly valves upstream and downstream of United States Bureau of Reclamation (USBR) property.
- 5. Replace existing 8-inch blowoff valve assembly and extend discharge to back of sidewalk.
- 6. Replace existing 1-inch air/vacuum release valve assembly and extend to back of sidewalk.

- 7. Provide CCTV inspection including providing sufficient access to the existing pipeline, water removal and disposal, and rehabilitation of all associated surface features/ roadway work and existing utilities needed to provide CCTV access. Based on CCTV inspection results, rehabilitation of the inspected pipeline may occur during construction.
- 8. Replace emergency spot repair sleeve with new section of pipe and repair sleeves that include hand holes for grouting.
- 9. Replace two 18-inch butterfly valves near the intersection of Folsom-Auburn Road and Greenback Lane.
- 10. Install a new 12-inch butterfly valve on the branch tee near the intersection of Folsom-Auburn Road and Greenback Lane.
- 11. Add SCADA monitoring functionality and new power service to the existing Pressure Reducing Valve (PRV) station located south of Rainbow Bridge.
- 12. Replace PRV and PRV Enclosure.

The project will also include public notifications, environmental protection and monitoring (where necessary), SWPPP compliance, potholing/field verification, disinfection and testing, traffic and pedestrian control, tree protection/trimming/removal, surface restoration, VELB protection (as indicated above) and site security.

If project construction will take place between March 15 and August 31<sup>st</sup>, a preconstruction nesting bird survey will be conducted by a qualified biologists or ornithologist prior to the start of construction activity. If no raptor or special status bird nests are found during the surveys, construction may proceed unconstrained by conflicts with raptors and/or migratory birds. If nests are found, construction activities within 300 feet shall be postponed until the fledglings have left the nest. The time of the bird's departure must be determined by a qualified wildlife biologist. If the project will take place outsides of the nesting season the proposed project will not include a nesting bird survey.

Construction methods consist of open trenching. For work along Folsom Auburn and Greenback Lane, including work at Rainbow Bridge, construction and associated traffic control will occur at night to minimize traffic. If necessary due to lane closure during construction activities, a detour around Rainbow Bridge (as preferred by the City) will be provided. To ensure that no protected trees are impacted as a part of the proposed project, only hand digging will take place near Oaks within the project footprint.

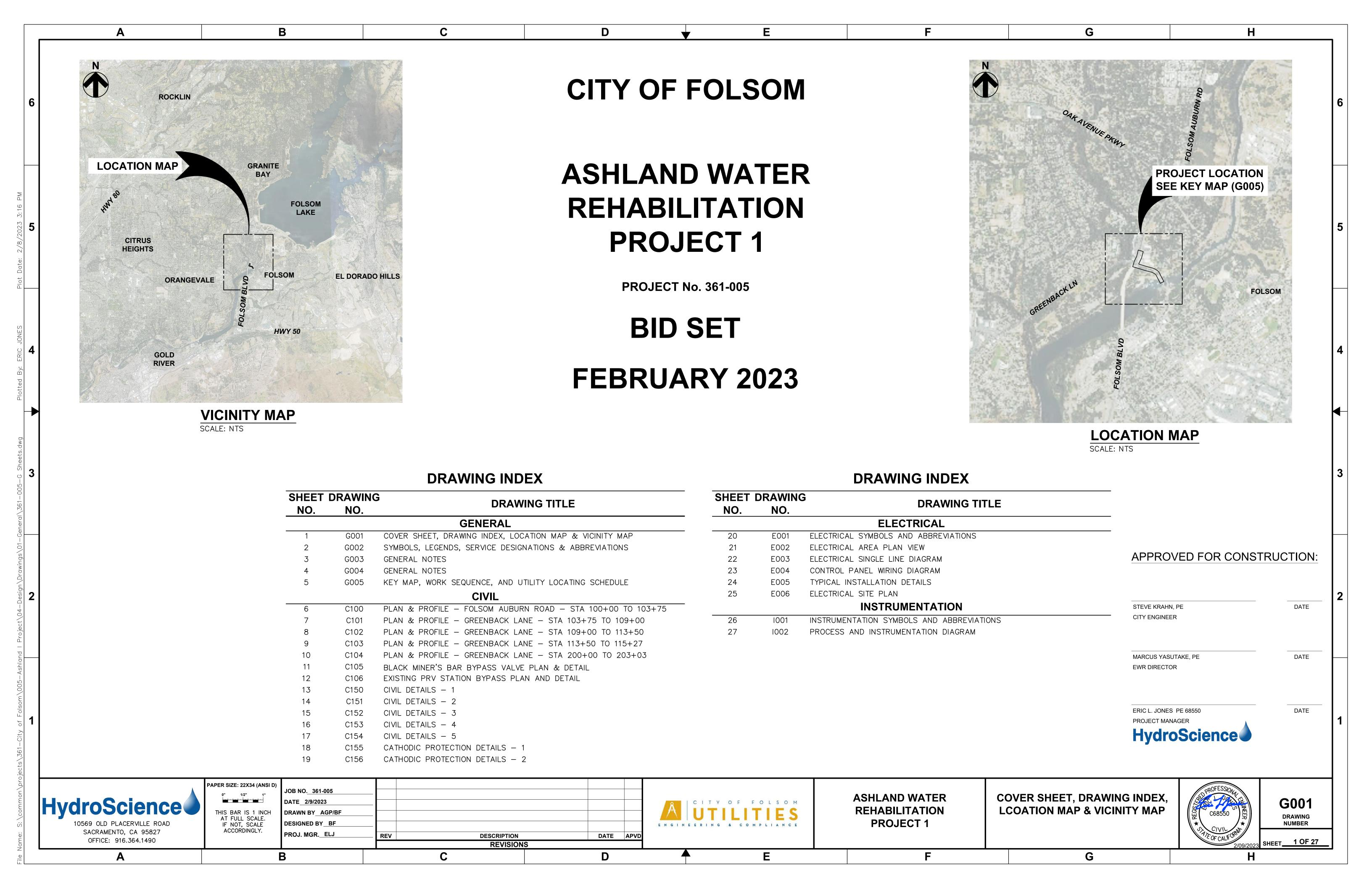


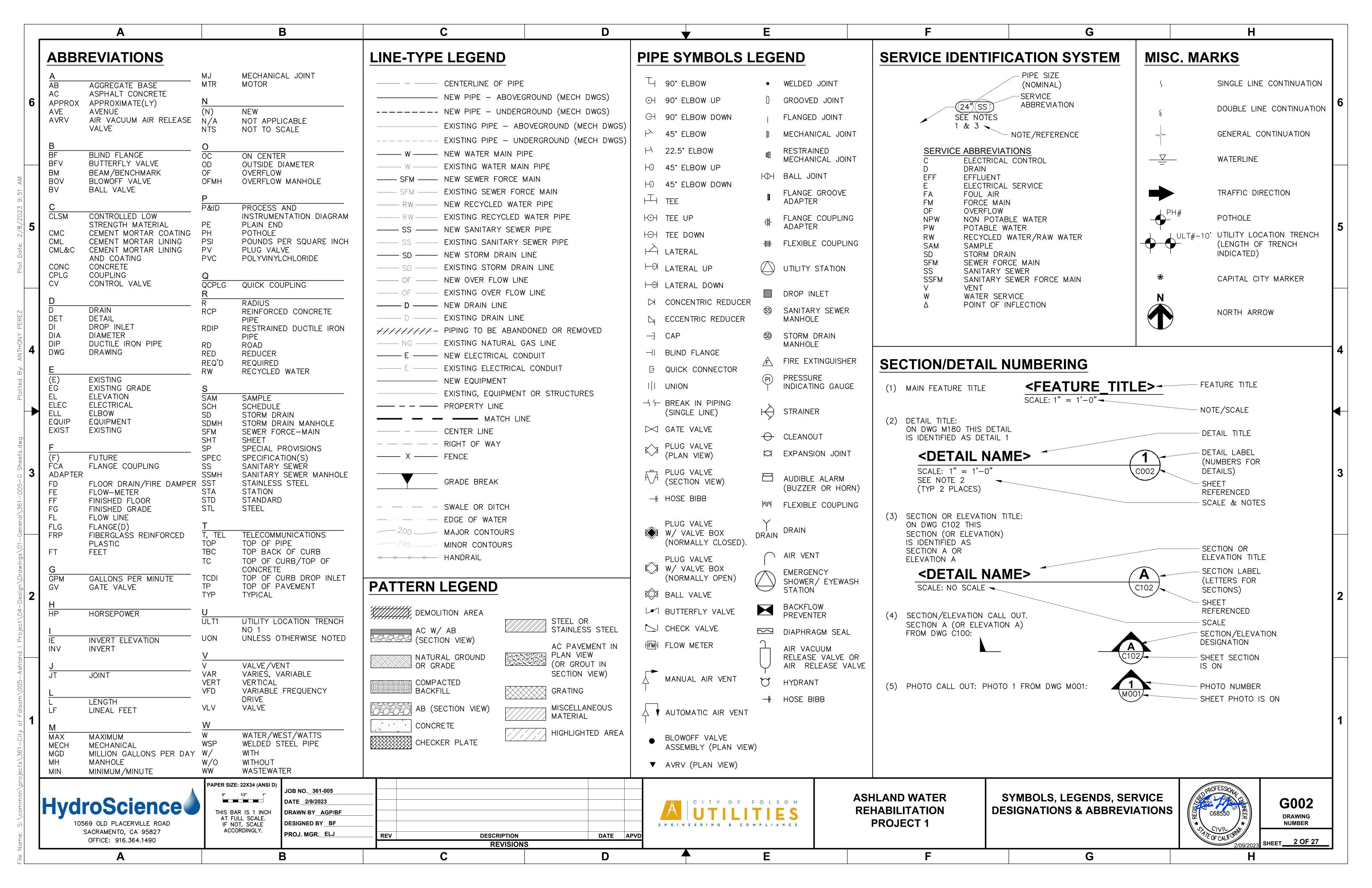
2,000

1,000

Figure 1. Project Location and Vicinity

Attachment A: Project Engineering Plans





WATER, RIGHTS OF ENTRY, APPROVALS AND LICENSES PRIOR TO BEGINNING CONSTRUCTION.

4. TO OBTAIN THE ENCROACHMENT PERMIT, THE CONTRACTOR WILL BE REQUIRED TO POST A PERFORMANCE BOND FOR THE WORK IN THE PUBLIC RIGHT-OF-WAY OR EASEMENT AND PROVIDE PROOF OF INSURANCE NAMING THE CITY OF FOLSOM AS ADDITIONALLY INSURED.

- 5. THE CONTRACTOR SHALL WARRANTY ALL WORK UNDER THE TWO (2) YEAR GUARANTEE AS DESCRIBED IN GENERAL PROVISIONS, SECTION 5.23.
- 6. THE CONTRACTOR IS RESPONSIBLE FOR PROVIDING ALL POWER, UTILITIES, AND TEMPORARY FACILITIES THAT ARE NECESSARY TO COMPLETE THE WORK.
- 7. BEFORE COMMENCING WORK. THE CONTRACTOR SHALL NOTIFY THE CITY OF FOLSOM DEPARTMENT OF PUBLIC WORKS (5) WORKING DAYS IN ADVANCE. CALL CITY OF FOLSOM PUBLIC WORKS DEPARTMENT AT (916) 351-3559.
- 8. BEFORE COMMENCEMENT OF WORK. THE CONTRACTOR SHALL PROVIDE. IN WRITING. NOTIFICATION TO RESIDENTS OR BUSINESSES WHEN CONTRACTOR IS AFFECTING RESIDENT/BUSINESSES PER GENERAL PROVISIONS SECTION 10.05 AND AS MODIFIED BELOW. THIS INCLUDES BUT IS NOT LIMITED TO COMMENCEMENT WITH CONSTRUCTION, WATER SERVICE SHUT DOWN, NIGHT WORK, ROAD WORK THAT WOULD AFFECT ACCESS TO THE RESIDENT/BUSINESS, ETC. THE COMMERCIAL NOTIFICATION SHALL INCLUDE BLACK MINOR'S CALIFORNIA STATE PARK WHEN IDENTIFIED AS AN OUT OF SERVICE PARCEL IN THE WATER SERVICE OUTAGE MAPS. THE CONTRACTOR SHALL BE REQUIRED TO PROVIDE DOOR HANGER ONLY NOTIFICATION TO RESIDENTS AND BUSINESS INCLUDING INFORMATION DESCRIBED IN IN THE GENERAL PROVISIONS BASED ON THE TIME TABLE BELOW:

30 DAYS (COMMERCIAL ONLY GENERAL NOTICE)

- 14 DAYS (RESIDENTIAL ONLY GENERAL NOTICE)
- 3 DAYS (RESIDENTIAL AND COMMERCIAL)
- DAY PRIOR TO CONSTRUCTION, KNOCK ON DOOR (COMMERCIAL AND RESIDENTIAL)
- 9. SECURITY MEASURES FOR THE SAFETY OF ALL CONSTRUCTION EQUIPMENT AND UNIT APPLIANCES SHALL BE EMPLOYED.
- 10. ALL CONSTRUCTION MATERIALS, EQUIPMENT, STORAGE, STOCKPILING AND STAGING MUST BE DONE WITHIN PRIVATE PROPERTY WITH WRITTEN PERMISSION FROM THE OWNER. THE PUBLIC RIGHT-OF-WAY/STREET MUST BE KEPT CLEAR AND FREE OF DEBRIS WHILE WORKING WITHIN.
- 11. THE CONTRACTOR MUST OBTAIN WRITTEN PERMISSION FROM THE OWNER OF ANY PRIVATELY OWNED PROPERTY PRIOR TO BEGINNING ANY WORK, STORING MATERIALS OR OTHERWISE CONDUCTING ANY OPERATIONS ON SAID PROPERTY. THE WRITTEN APPROVAL FROM THE PROPERTY OWNER MUST BE ON FILE WITH THE CITY BEFORE ANY OPERATIONS WILL BE PERMITTED ON SAID PROPERTY.
- 12. THE CONTRACTOR IS RESPONSIBLE FOR HAVING A COMPLETE SET OF CONTRACT PLANS AND SPECS, CITY PERMITS, AND THE LATEST GOVERNING STANDARD SPECIFICATIONS AT THE PROJECT SITE DURING WORK HOURS.
- 13. THE CONTRACTOR SHALL KEEP UP-TO-DATE A COMPLETE RECORD SET OF RED-LINED PRINTS OF THE CONTRACT DRAWINGS SHOWING EVERY CHANGE FROM THE ORIGINAL DRAWINGS MADE DURING THE COURSE OF CONSTRUCTION, INCLUDING EXACT LOCATIONS, SIZES, MATERIALS, AND EQUIPMENT. A COMPLETE SET OF CORRECTED AND COMPLETED RECORD DRAWINGS SHALL BE SUBMITTED TO THE CITY PRIOR TO FINAL ACCEPTANCE OF THE SYSTEM.
- 14. THE CONTRACTOR SHALL COORDINATE THROUGH THE CONSTRUCTION INSPECTOR WITH THE CITY OF FOLSOM LIGHTING AND LANDSCAPING DISTRICT (LLD) MANAGER FOR THE REMOVAL, RELOCATION, AND/OR REPLACEMENT OF ALL EXISTING PLANT MATERIAL IMPACTED BY CONSTRUCTION, WHICH IS MAINTAINED BY THE LIGHTING AND LANDSCAPING DISTRICT, AND FOR ANY SHUTDOWNS OF EXISTING IRRIGATION SYSTEMS.
- 14.1. UNLESS OTHERWISE AGREED TO IN WRITING, REPLACEMENT PLANTS SHALL BE OF THE SAME TYPE AND OF COMPARABLE SIZE TO THOSE REMOVED.
- 14.2. THE CONTRACTOR SHALL BE RESPONSIBLE FOR MAINTAINING THE EXISTING IRRIGATION SYSTEM DURING CONSTRUCTION, INCLUDING REPAIRS OF ANY CONSTRUCTION DAMAGE.
- 14.3. THE CONTRACTOR SHALL GIVE A MINIMUM OF 48 HOURS NOTICE OF INTENT TO SHUT DOWN THE EXISTING IRRIGATION SYSTEM TO THE LLD MANAGER.
- 14.4. THE CONTRACTOR WILL BE RESPONSIBLE FOR ANY PLANT MATERIAL WHICH IS DAMAGED BY CONSTRUCTION ACTIVITY, WHETHER DIRECTLY OR AS A RESULT OF INSUFFICIENT WATER OR SIMILAR CAUSES.
- 14.5. THE CONTRACTOR SHALL EXERCISE GREAT CARE WHEN CUTTING INTO EXISTING IRRIGATION

- THIS PROJECT.
- 16. IF ANY ARCHEOLOGICAL, CULTURAL, OR HISTORICAL RESOURCES, ARTIFACTS OR FEATURES ARE DISCOVERED DURING THE COURSE OF CONSTRUCTION ANYWHERE ON THE PROJECT SITE, WORK SHALL BE SUSPENDED WITHIN 150 FEET OF THAT LOCATION UNTIL A QUALIFIED PROFESSIONAL ARCHEOLOGIST ASSESSES THE SIGNIFICANCE OF THE DISCOVERY AND PROVIDES CONSULTATION WITH THE FOLSOM HISTORICAL SOCIETY AND THE COMMUNITY DEVELOPMENT DEPARTMENT. THE CITY OF FOLSOM COMMUNITY DEVELOPMENT AND THE FOLSOM HISTORICAL SOCIETY SHALL BE NOTIFIED AND ANY APPROPRIATE MEASURES AGREED UPON PRIOR TO THE RECOMMENCEMENT OF CONSTRUCTION IN THE AREA IN QUESTION.
- 17. CONSTRUCTION WORK HOURS FOR WORKING INSIDE THE ROADWAY WITHIN FOLSOM AUBURN RD, THE INTERSECTION OF FOLSOM-AUBURN RD AND GREENBACK LANE, AND SOUTH OF THIS INTERSECTION TO THE RAINBOW BRIDGE ARE LIMITED NIGHT WORK ONLY. NIGHT WORK SHALL BE LIMITED SUNDAY NIGHT THOUGH THURSDAY NIGHT, FROM 8:00 PM TO 5:30 AM, OTHER WORK THAT IS LOCATED OUTSIDE OF THE AREA DESCRIBED ABOVE FOR NIGHT WORK MAY ONLY OCCUR MONDAY THROUGH FRIDAY, FROM 8:30 AM TO 3:30 PM IF A MINIMUM OF ONE LANE IS OPEN IN EACH DIRECTION OF TRAVEL AT ALL TIMES. IF CONTRACTOR IS WORKING OUTSIDE OF THE ROADWAY WHERE TRAFFIC ISN'T IMPACTED, HOURS OF WORK ARE 7:00 AM TO 6:00 PM. FLUSHING, DISINFECTION, TIE-INS, AND WATER SHUT DOWNS ARE ONLY ALLOWED BETWEEN 8:30 AM AND 3:30 PM ON MAJOR ROADS AND 7:00 AM AND 6:00 PM ON NON-MAJOR ROADS. CONSTRUCTION IS PROHIBITED ON SATURDAY AND SUNDAYS (DURING THE DAY), CITY/FEDERAL HOLIDAYS, AND PER SPECIFICATIONS, EXCEPT WITH WRITTEN PERMISSION OF THE CITY. REQUESTS MUST BE SUBMITTED IN WRITING TO THE OWNER'S REPRESENTATIVE AT LEAST TWO (2) WORKING DAYS IN ADVANCE OF THE INTENDED WORK. IN CASE OF AN EMERGENCY THE CONTRACTOR WILL BE ALLOWED TO WORK AT NIGHT OR ON WEEKENDS OR LEGAL HOLIDAYS BUT MUST NOTIFY THE OWNER'S REPRESENTATIVE IMMEDIATELY.
- 18. COMPLIANCE WITH NOISE RESTRICTIONS SHALL BE REQUIRED. CONSTRUCTION MUST ONLY OCCUR DURING APPROVED WORK HOURS AS DESCRIBED IN NOTE 17, AND EQUIPMENT SHALL BE MUFFLED AND SHROUDED TO MINIMIZE NOISE LEVELS IN ACCORDANCE WITH MANUFACTURER'S RECOMMENDATIONS.
- 19. NO REFUELING, LUBRICATION, OR MAINTENANCE OF CONSTRUCTION VEHICLES SHALL BE DONE ANYWHERE ON THE SITE EXCEPT WITHIN APPROVED CONSTRUCTION STAGING AREAS. STAGING AREAS SHALL BE SET UP TO THE SATISFACTION OF THE CONSTRUCTION INSPECTOR AND THE FIRE DEPARTMENT.
- 20. THE CITY OF FOLSOM IS A MEMBER OF THE UNDERGROUND SERVICES ALERT (USA) ONE—CALL PROGRAM. THE CONTRACTOR OR ANY SUBCONTRACTOR FOR THIS CONTRACT SHALL NOTIFY USA TWO (2) WORKING DAYS PRIOR TO PERFORMING ANY EXCAVATION WORK BY CALLING THE TOLL-FREE NUMBER 811 OR 800-642-2444. THE CONTRACTOR SHALL BE RESPONSIBLE FOR VERIFICATION OF ALL EXISTING UNDERGROUND UTILITIES. WHETHER OR NOT THEY ARE SHOWN ON THESE PLANS.
- 21. OVERHEAD UTILITY SERVICE DROPS ARE NOT SHOWN ON THE PLANS. THE CONTRACTOR SHALL INVESTIGATE THE SITE AND BE AWARE OF ANY POSSIBLE LIMITED OVERHEAD CLEARANCES.
- 22. EXISTING UTILITIES COVER INDICATED ON THE PLAN AND SECTION DRAWINGS ARE BASED ON AS-BUILT INFORMATION. THE CONTRACTOR SHALL USE THE DEPTHS OF PIPING SHOWN PLUS 20% FOR BIDDING PURPOSES AND VERIFY DEPTHS IN THE FIELD.
- 23. THE CONTRACTOR SHALL PROTECT AND PRESERVE CITY MONUMENTS PER CITY STANDARDS. THE CONTRACTOR SHALL NOTIFY THE ENGINEER OF MONUMENTS ENCOUNTERED, AND SHALL NOT REMOVE OR DAMAGE SAID MONUMENT UNTIL THE MONUMENT CAN BE CROSS REFERENCED AND TIED OUT BY THE SURVEY PARTY. THE CONTRACTOR SHALL ALLOW A MINIMUM OF ONE WORKING DAY FOR SUCH REFERENCING TO BE ACCOMPLISHED.
- 24. THE CONTRACTOR SHALL PREPARE AND IMPLEMENT A NON-PERMITTED STORM WATER POLLUTION PREVENTION PLAN (SWPPP) PER GENERAL PROVISIONS SECTION 6.08. THE CONTRACTOR MUST ALSO COMPLY WITH SWPPP PROVISIONS FOR PROJECTS LESS THAN 1 ACRE AS OUTLINED IN APPENDIX A OF THE PROJECT MANUAL.
- 25. EROSION AND SEDIMENTATION CONTROL SHALL BE PERFORMED PER SECTION 14.29.330 OF THE FOLSOM MUNICIPAL CODE. THE SWPPP FILED FOR THIS PROJECT, AND THE LATEST EDITION OF THE COUNTY OF SACRAMENTO EROSION AND SEDIMENT CONTROL GUIDELINES. FIELD APPLICATION OF THE CONTROLS AND TIMING OF IMPLEMENTATION SHALL BE THE RESPONSIBILITY OF THE CONTRACTOR. THE SWPPP IS CONSIDERED A DYNAMIC DOCUMENT AND WILL CHANGE AS CONDITIONS WARRANT.
- 26. TARPAULINS OR OTHER EFFECTIVE COVERS SHALL BE USED ON ALL STOCKPILES OF EARTH

- 30. THE CONTRACTOR SHALL COMPLY WITH THE REGULATIONS OF THE SACRAMENTO METROPOLITAN AIR QUALITY MANAGEMENT DISTRICT.
- 31. THE CONTRACTOR SHALL PROVIDE AND MAINTAIN A TRAFFIC CONTROL PLAN FOR ALL ASPECTS WHERE THE WORK IS ON OR ADJACENT TO CITY STREETS. TRAFFIC CONTROL AND PEDESTRIAN USE DURING CONSTRUCTION SHALL BE IN ACCORDANCE WITH THE LATEST CA MUTCD AND CONFORM TO THE REQUIREMENTS OF THE AMERICAN DISABILITIES ACT (ADA) AND SHALL ACCOMMODATE PEDESTRIAN TRAFFIC THROUGH OR AROUND THE WORK ZONES. IF THE ENGINEER DETERMINES THAT THE CONTRACTOR HAS FAILED TO PERFORM THE WORK REQUIRED BY THE TRAFFIC CONTROL PLAN, THE CONTRACTOR SHALL PAY THE CITY OF FOLSOM A SUM OF FIVE HUNDRED DOLLARS (\$500.00) AS DAMAGES AND NOT AS A PENALTY FOR EACH OCCURRENCE PER CALENDAR DAY THE CONTRACTOR CONTINUES NOT TO PERFORM THE WORK REQUIRED BY THE TRAFFIC CONTROL PLAN.
- 32. THE CONTRACTOR SHALL POST "NO PARKING" SIGNS SEVENTY-TWO (72) HOURS IN ADVANCE OF CONSTRUCTION ACTIVITIES IF ON-STREET PARKING IS ALLOWED WITHIN THE PROJECT BOUNDARY. THE SIGNS SHALL CITE THE STATE OF CALIFORNIA'S VEHICLE CODE AND BE ATTACHED TO A-FRAME ROAD BARRICADES. EACH A-FRAME BARRICADE SHALL BE EQUIPPED WITH A TYPED LETTER INFORMING RESIDENTS OF THE TYPE OF WORK, THE CLOSURE DAYS AND CLOSURE TIMES AND PARKING RESTRICTIONS. THE CITY OF FOLSOM WILL BE RESPONSIBLE FOR THE REMOVAL OF ANY VEHICLES THAT IGNORE THE "NO PARKING" NOTIFICATION.
- 33. THE CONTRACTOR SHALL PROVIDE, OPERATE, AND MAINTAIN PORTABLE CHANGEABLE MESSAGE SIGNS (PCMS) IN EACH DIRECTION OF TRAVEL DURING THE LENGTH OF THE PROJECT: TWO (2) MESSAGE BOARD SIGNS WILL BE PLACED AT EACH STRAIGHT THROUGH, THREE (3) MESSAGE BOARD SIGNS WILL BE PLACED AT EACH 'T' INTERSECTION AND FOUR (4) MESSAGE BOARD SIGNS AT A CROSS INTERSECTION. THE SIGNS SHALL BE POSTED A MINIMUM OF SEVENTY-TWO (72) HOURS PRIOR TO THE BEGINNING OF THE TRAFFIC IMPACTS. PCMS'S SHALL COMPLY WITH STATE SPECIFICATION 12-3.32. ADDITIONAL SIGNS MAY BE REQUIRED TO MEET THE APPROVED TRAFFIC CONTROL PLAN AND SHALL BE PROVIDED AT NO ADDITIONAL COST TO THE CITY.
- 34. THE CONTRACTOR SHALL COVER ALL TRENCHES WITHIN IMPROVED AREAS AT THE END OF EACH WORKDAY PER CITY SPECIFICATIONS AND ANY SPECIAL PROVISIONS. ALL TRENCH PLATES NEED TO 3 BE FLUSH WITH FINISHED GRADE OF ROADWAY (RECESSED) AND STAKED. ALL TRAVELED WALKWAYS SHALL BE SAFE AND USABLE AT THE END OF EACH WORKDAY.
- 35. AC PAVEMENT OVERLAYS SHALL BE KEYED INTO EXISTING PAVEMENT AND TO THE LIP OF GUTTER AT A BUTT JOINT CREATED BY GRINDING 1-1/2 INCHES OF THE EXISTING PAVEMENT.
- 36. THE CONTRACTOR SHALL BE RESPONSIBLE FOR REPLACING ANY AND ALL BROKEN AND/OR HAZARDOUS PUBLIC SIDEWALK OR CURB AND GUTTER WITHIN THE PROJECT SITE AND ALONG THE SITE FRONTAGE. TO THE SATISFACTION OF THE CONSTRUCTION INSPECTOR.
- 37. THE CONTRACTOR SHALL BE RESPONSIBLE FOR RECYCLING/DISPOSAL OF ALL BITUMINOUS PAVEMENT, CONCRETE, REINFORCEMENT, AND SPOILS NOT NEEDED FOR BACKFILL PER THE CITY SPECIFICATIONS. MATERIAL DISPOSED OF SHALL ALSO CONFORM TO THE CITY OF FOLSOM MUNICIPAL CODE SECTION 14.29.
- 38. TRAFFIC STRIPES, RAISED PAVEMENT MARKERS AND PAVEMENT MARKINGS DAMAGED DUE TO THE CONTRACTOR'S OPERATIONS SHALL BE REPLACED PER CITY OF FOLSOM TRAFFIC STANDARDS. PATCHING OF DAMAGED MARKINGS WILL NOT BE ALLOWED WITHOUT PRIOR APPROVAL FROM THE ENGINEER. ALL DAMAGED RAISED PAVEMENT (NON-REFLECTIVE) MARKERS MUST BE CERAMIC. REFER TO SPECIFICATIONS FOR DISPOSAL OF MATERIALS WHICH CONTAIN PAVEMENT MARKINGS AS PAINT MAY CONTAIN LEAD
- 39. WHERE APPLICABLE, ALL UTILITY COVERS SHALL BE BROUGHT TO GRADE WITHIN 48 HOURS OF PAVING. ALL EXISTING UTILITY VAULTS AND/OR PULL BOXES THAT ARE LOOSE AND/OR BROKEN SHALL BE RE-SECURED AND/OR REPLACED TO THE CITY'S SATISFACTION.

10569 OLD PLACERVILLE ROAD

SACRAMENTO, CA 95827

OFFICE: 916.364.1490

PAPER SIZE: 22X34 (ANSI D) THIS BAR IS 1 INCH AT FULL SCALE. IF NOT, SCALE ACCORDINGLY.

JOB NO. 361-005 DATE 2/9/2023 DRAWN BY AGP/BF **DESIGNED BY BF** PROJ. MGR. ELJ REV DATE APVD **DESCRIPTION** REVISIONS



**ASHLAND WATER** REHABILITATION **PROJECT 1** 

**GENERAL NOTES** 

G



G003 **DRAWING** NUMBER

SHEET 3 OF 27

C Ε В D F

THE JURISDICTION SHALL BE LIABLE FOR EXPENSE ENTAILED IN THE REMOVAL OR REPLACEMENT OF ANY MATERIAL REQUIRED TO ALLOW INSPECTION. C.B.C SECTION 110

10569 OLD PLACERVILLE ROAD SACRAMENTO, CA 95827

OFFICE: 916.364.1490

PAPER SIZE: 22X34 (ANSI D) THIS BAR IS 1 INCH AT FULL SCALE. IF NOT, SCALE ACCORDINGLY.

JOB NO. 361-005 DATE 2/9/2023 DRAWN BY AGP/BF DESIGNED BY BF PROJ. MGR. ELJ REV **DESCRIPTION** DATE APVD **REVISIONS** 



**ASHLAND WATER** REHABILITATION PROJECT 1

**GENERAL NOTES** 



**G004 DRAWING** NUMBER SHEET\_\_\_\_4 OF 27

C Ε F G В D

