

Phase I Environmental Site Assessment

78201 Amboy Road APN's: 0625-071-04, 05, 07, 08, 09, 10 and 14 Totaling 134 acres San Bernardino County, California

Prepared for:

The Wonder Inn Joshua Tree c/o ELMT Consulting, Inc. 2201 North Grand Avenue, Suite 10098 Santa Ana, California 92711

Prepared by:

Ardent Environmental Group, Inc. 1827 Capital Street, Suite 103 Corona, California 92880

> July 19, 2021 Project No. 101231001



Mr. Mark Sur The Wonder Inn Joshua Tree c/o ELMT Consulting, Inc. 2201 North Grand Avenue, Suite 10098 Santa Ana, California 92711

Subject: Phase I Environmental Site Assessment

78201 Amboy Road

APN's: 0625-071-04, 05, 07, 08, 09, 10 and 14

totaling 134 acres

San Bernardino County, California

Dear Mr. Sur:

Ardent Environmental Group, Inc. (Ardent) has performed a Phase I Environmental Site Assessment (ESA) for the property located at 78201 Amboy Road in an unincorporated area of San Bernardino County, near the city of Twentynine Palms, California (site). The site encompasses APNs 0625-071-04, 05, 07, 08, 09, 10 and 14 and totals 134 acres. Work was completed in general accordance with the Authorization for Services No. 001 dated March 23, 2021 to the Professional Services Agreement dated March 23, 2021 between ELMT Consulting, Inc. (ELMT) and Ardent. The attached report presents our methodology, findings, opinions, and conclusions regarding the environmental conditions at the site. We appreciate the opportunity to be of service to you on this project. If there are any questions, please feel free to call the undersigned at your convenience.

Sincerely,

Ardent Environmental Group, Inc.

Tahsin Annoor Staff Geologist

PAR/JPA/TA/aw

Distribution: (1) Addressee

Jonathan Anderson, P.G.

Senior Staff Geologist

TABLE OF CONTENTS

		PAG	GE
EXE	CUTIVI	E SUMMARY	. 1
1.	INTRO 1.1. F 1.2. I 1.3. S 1.4. L 1.5. S 1.6. U 1.7. F	DUCTION Purpose of Phase I ESA Involved Parties Scope of Work Limitations and Exceptions Special Terms and Conditions User Reliance Physical Limitations Data Gaps	. 4 . 6 . 6 . 7 . 7
2.	2.1. L 2.2. S	RAL SITE CHARACTERISTICS Location and Legal Description Site Description and Current Site Uses/Operations 2.2.1. Site Description 2.2.2. Occupants 2.2.3. Heating and Cooling Systems 2.2.4. Sewage Disposal/Septic Systems 2.2.5. Potable Water Adjacent Properties	. 8 . 9 . 9 . 9
3.	USER I 3.1. (3.2. E 3.3. S 3.4. (3.5. \ 3.6. F	PROVIDED INFORMATION	10 10 10 10 11 11
4.	4.1. \$\\\ 4.2. \\\\ 4.3. \\\\ 4.4. \\\\\ \$\\\\ 2	CAL SETTING Site Topography Geology Oil and Gas Maps Site Hydrology 4.4.1. Surface Waters 4.4.2. Groundwater	11 11 12 12 12
5.	5.1. S 5.2. S 5.3. F 5.4. H 5.5. S 5.6. O	RICAL LAND USE	13 13 13 13 14 14



	5.8.5.9.	Interviews	15 15 15 15 15
6.	SITE	RECONNAISSANCE	15
	6.1.	Use and Storage of Hazardous Substances and Petroleum Products	
	6.2.	Storage and Disposal of Hazardous Wastes	
	6.3.	Unidentified Substance Containers	
	6.4.	Aboveground Storage Tanks (ASTs) and Underground Storage Tanks (USTs)	
	6.5.	Evidence of Releases	
	6.6.	Polychlorinated Biphenyls (PCBs)	17
	6.7.	Suspect Asbestos-Containing Building Materials (ACMs)	17
	6.8.	Lead Based Paint (LBP)	
	6.9.	Indications of Water Damage or Mold Growth	
		Wastewater Systems Stormwater Systems	
	6.11.	Wells	
		Other Subsurface Structures	
		Other Issues	
_	_		
7.		RONMENTAL DATABASE SEARCH	
	7.1.	Federal National Priorities List (NPL): Distance Searched – 1 mile	19
	7.2.	Federal Delisted NPL: Distance Searched – 1 mile	19
	7.3.	Federal Comprehensive Environmental Response, Compensation and Liability Information System (CERCLIS) List: Distance Searched – 0.5 mile	10
	7.4.	Federal Corrective Action Report (CORRACTS): Distance Searched – 0.5 mile	
	7.4. 7.5.	Federal Resource Conservation and Recovery Act (RCRA) Treatment, Storage,	
		and Disposal Facilities (TSDF) List: Distance Searched – 0.5 mile	
	7.6.	Federal RCRA Generators List: Distance Searched – Site and Adjoining Properties	20
	7.7.	Federal Institutional Control/Engineering Control Registries: Distance Searched – Site	20
	7.8.	Federal Emergency Response Notification System (ERNS) List: Distance Searched – Site	21
	7.9.	EnviroStor Database (EnviroStor) or State-Equivalent CERCLIS: Distance Searched – 1 mile	
	7.10.	State Solid Waste Landfill Sites (SWLF): Distance Searched – 0.5 mile	
		State Leaking Underground Storage Tank (LUST) Lists: Distance Searched – 0.5	22
	7.12	State Underground Storage Tank (UST) and Aboveground Storage Tank (AST)	
		Registration List: Distance Searched – Site and Adjoining Properties	22
	7.13.	State Voluntary Cleanup Programs (VCPs): Distance Searched – 0.5 mile	
		Indian Reservations: Distance Searched – 1 mile	
		Other Non-ASTM and AAI Database: Distance Searched – Site	
Ω	V/ADC	OR ENCROACHMENT CONDITION (VEC)	23



REGULATORY RECORDS REVIEW		
9.3. Department of Toxic Substances Control (DTSC)		
9.4. Regional Water Quality Control Board, Colorado River Region (CRRWQCB)	25	
9.5. Mojave Desert Air Quality Management District (MDAQMD)		
FINDINGS, OPINIONS AND CONCLUSIONS		
10.2. Conclusions	27	
RECOMMENDATIONS	27	
REFERENCES	28	
QUALIFICATIONS STATEMENT AND SIGNATURE OF ENVIRONMENTAL PROFESSIONAL	20	
	9.2. San Bernardino County Environmental Health Services (SBCEHS) 9.3. Department of Toxic Substances Control (DTSC) 9.4. Regional Water Quality Control Board, Colorado River Region (CRRWQCB) 9.5. Mojave Desert Air Quality Management District (MDAQMD) FINDINGS, OPINIONS AND CONCLUSIONS 10.1. Findings and Opinions 10.2. Conclusions RECOMMENDATIONS REFERENCES	

Figures

Figure 1 – Site Location Map Figure 2 – Site Vicinity Map

Appendices

Appendix A Appendix B Client Provided Information
 Appendix C Appendix D Appendix E Appendix E Appendix F Resumes



EXECUTIVE SUMMARY

Ardent Environmental Group, Inc. (Ardent) was retained by ELMT Consulting, Inc. (ELMT) to perform a Phase I Environmental Site Assessment (ESA) for the property located at 78201 Amboy Road in an unincorporated area of San Bernardino County, near the city of Twentynine Palms, California (site). The site encompasses APNs 0625-071-04, 05, 07, 08, 09, 10 and 14 and totals 134 acres. The site has been vacant land and used for residential and agricultural/commercial purposes. The site is planned to be redeveloped as a hotel, referred to as The Wonder Inn. The existing mid-century commercial building located on the site will be refurbished and included in the new development. The Phase I ESA is being completed as part of the California Environmental Quality Act (CEQA) requirements that will be submitted by ELMT on behalf of its client, The Wonder Inn Joshua Tree. Document review and site assessment activities for this report were conducted between March 23, 2021 and April 21, 2021.

In summary, the following items were noted:

- From at least 1948 through 1952, the site was vacant land. Sometime before 1970, the
 existing commercial building was constructed and used for residential purposes through at
 least 1983. By 1995, the northwestern portion of the site was being used for agricultural
 purposes, most recently to grow jojoba beans for use in producing jojoba oils. According to
 regulatory records, the agricultural uses ceased in 2007. At the time of Ardent's site
 reconnaissance, no jojoba production was noted, and the commercial building was vacant.
- Based on Ardent's site reconnaissance, at least two groundwater wells are located onsite. According to a historical water well permit, one of the wells was installed in 1998 to a total depth of 475 feet below ground surface (bgs) and groundwater was measured at a depth of approximately 261 feet below the ground surface (bgs). Groundwater in the site vicinity is anticipated to flow in a north to northeasterly direction following surface topography.
- In 1996, the San Bernardino County Fire Department (SBCFD) completed a site inspection of the property due to a complaint about cyanide mining wastes being present. According to the property owner, the site was formerly a mining operation for gold but ceased its operations approximately ten years before the SBCFD inspection (approximately 1986). Mercury was used to extract gold from ore, and "...cyanide was not used in any capacity." According to the SBCFD, much of the mining equipment was present, although had not been operational for years. No mining wastes or chemicals were observed on the premises. Based on this information, the SBCFD did not issue violations. Based on Ardent's review of historical aerial photographs, topographical maps, and regulatory agency files, there has been no indication of mining operations at the site. Based on this information and the SBCFD inspection report, the mining operations appear to have been minimal and very sporadic, and therefore, large quantities of chemical uses are unlikely. Based on this information, the former mining operations would not be considered an environmental concern to the site.



- According to SBCFD inspection report, the jojoba farming activities included the use of sulfuric acid to reduce the natural soil pH to neutral. According to the former property owner, the natural pH of the soil at the 40-acre jojoba farm is 8. To reduce the pH to 7 and to fertilize the field, 55-gallon containers of sulfuric acid (with a pH of 1 to 2) and urea (a crystalline compound of natural materials used as a fertilizer due to its high nitrogen levels) were mixed in a 200-gallon aboveground storage tank (AST) within secondary containment. The solution was introduced into the irrigation system (most likely through the use of a drip system) through a venturi tube. Again, no violations were issued by the SBCFD. Based on the types of chemicals used (i.e., acids which naturally degrade to neutral levels over time, and urea which is a naturally occurring fertilizer), and lack of concern by the regulatory agency, there is a low likelihood that these chemicals would have adversely impacted the site.
- Based on information obtained during this assessment, a portion of the site began being used for agricultural purposes sometime before 1995. There have been no indications in aerial photographs or regulatory agency files of large quantity storage, use, or mixing of pesticides or herbicides. Since organochlorine pesticides (OCPs) and chlorinated herbicides have been discontinued for use in the United States since the 1970s, there is a low likelihood that these chemicals have been used, stored, or mixed at the site. Based on this information, the possible use of agricultural chemical at the site would not be considered an environmental concern.
- Based on the age of the site building (pre-1970), asbestos containing materials (ACMs) and lead based paint (LBP) are likely present. Although not observed, underground asbestos-cement pipelines (ACPs) are sometimes used by agricultural activities for transferring irrigation water.
- No other on- or off-site environmental concerns were noted.

CONCLUSIONS

Ardent has performed this Phase I ESA in general conformance with the scope and limitations of the American Society for Testing and Materials (ASTM) Practice E 1527-13, ASTM Standard E 2600-15, and the EPA Standards and Practices for All Appropriate Inquiries (AAI), Final Rule (40 CFR, Part 312), for the property located at 78201 Amboy Road in an unincorporated area of San Bernardino County, near the city of Twentynine Palms, California. Any limitations or exceptions encountered during completion of this report are stated in Section 1.4. No evidence or indication of recognized environmental conditions (RECs), historical-RECs (HRECs), controlled-RECs (CRECs), or conditions indicative of releases or threatened releases of hazardous substances on, at, in, or to the site has been revealed, with the exception of the following:

RECs

• No RECs were identified during the completion of this report.



HRECs

No HRECs were identified during completion of this report.

CRECs

No CRECs were identified during completion of this report.

De-Minimis Condition

- Although not considered an environmental concern to the site by ASTM Standards, ACMs and LBP are likely present.
- Two groundwater wells and possible ACPs.

RECOMMENDATIONS

Based on the results of this Phase I ESA, Ardent recommends no further investigations at this time. Prior to major renovations of the existing building, a comprehensive asbestos and LBP survey should be completed. If present, these materials should be removed (ACMs) or stabilized (LBP) by a state-licensed abatement contractor prior to renovation activities. If the existing groundwater wells are not planned to be used and/or other wells are discovered during grading, the wells should be abandoned by a state-licensed C-57 drilling contractor in accordance with current regulatory standards. If ACPs are discovered during grading, these materials should be removed by a state-licensed abatement contractor.



1. INTRODUCTION

Ardent Environmental Group, Inc. (Ardent) was retained by ELMT Consulting, Inc. (ELMT) to perform a Phase I Environmental Site Assessment (ESA) for the property located at 78201 Amboy Road in an unincorporated area of San Bernardino County, near the city of Twentynine Palms, California (site; Figure 1). The site encompasses APNs 0625-071-04, 05, 07, 08, 09, 10 and 14 and totals 134 acres. Work was completed in general accordance with the Authorization for Services No. 001 dated March 23, 2021 to the Professional Services Agreement dated March 23, 2021 between ELMT and Ardent. The site has been vacant land and used for residential and agricultural purposes. The site is planned to be redeveloped as a hotel, referred to as The Wonder Inn. The existing mid-century commercial building (referred to herein as site building or commercial building) located on the site will be refurbished and included in the new development. The Phase I ESA is being completed as part of the California Environmental Quality Act (CEQA) requirements that will be submitted by ELMT on behalf of its client, The Wonder Inn Joshua Tree. The following sections identify the purpose, the involved parties, the scope of work, and the limitations and exceptions associated with the Phase I ESA.

1.1. Purpose of Phase I ESA

In accordance with the American Society for Testing and Materials (ASTM) E1527-13 Standard Practice for Environmental Site Assessments: Phase I Environmental Site Assessment Process (ASTM Standard E1527-13), the objective of the Phase I ESA was to identify, to the extent feasible pursuant to ASTM Standard E1527-13, recognized environmental conditions (RECs), historical-RECs (HRECs), controlled-RECs (CRECs), or conditions indicative of releases or threatened releases of hazardous substances on, at, in, or to the subject property.

ASTM defines RECs as "...the presence or likely presence of any hazardous substance or petroleum products in, on, or at a property: (1) due to any release to the environment; (2) under conditions indicative of a release to the environment; or (3) under conditions that pose a material threat of a future release to the environment." ASTM defines HRECs as "...a past release of any hazardous substances or petroleum products that has occurred in connection with the property and has been addressed to the satisfaction of the applicable regulatory authority or meeting unrestricted use criteria established by a regulatory authority, without subjecting the property to any required controls (for example, property use restrictions, activity and use limitations, institutional controls, or engineering controls)." ASTM defines



CRECs as a REC "...resulting from a past release of hazardous substances or petroleum products that has been addressed to the satisfaction of the applicable regulatory authority (for example, as evidenced by the issuance of a no further action letter or equivalent, or meeting risk-based criteria established by regulatory authority), with hazardous substances or petroleum products allowed to remain in place subject to the implementation of required controls (for example, property use restrictions, activity and use limitations, institutional controls, or engineering controls)."

Other environmental considerations include site features or conditions that may have an environmental component of interest, but which do not meet the ASTM definition of a REC, CREC, or HREC. ASTM does not necessarily require any actions to address the presence or condition, but such conditions are identified for the sake of thoroughness and completeness.

The United States Environmental Protection Agency ("USEPA" or "EPA") has stated that ASTM Standard E1527-13, is consistent with the Standards and Practices for All Appropriate Inquiries (AAI), Final Rule (40 Code of Federal Regulations [CFR], Part 312) and is compliant with the statutory criteria for all appropriate inquiries. All appropriate inquires, as defined in the AAI Final Rule, must be conducted by persons seeking the landowner liability protections under the Comprehensive Environmental Response, Compensation, and Liability Act (CERCLA) prior to acquiring a property or seeking or receiving federal Brownfields grants under the authorities of CERCLA. The purpose of AAI, as defined in the AAI Final Rule, was to identify releases and threatened releases of hazardous substances which cause or threaten to cause the incurrence of response costs.

As part of this Phase I ESA, Ardent also assessed whether a vapor encroachment condition (VEC) exists at the site. The VEC assessment was completed following the ASTM E2600-15 Standard Guide for Vapor Encroachment Screening on Property Involved in Real Estate Transactions (ASTM Standard E2600-15). The objective of this work was to evaluate the possibility that hazardous materials or other adverse environmental conditions are present due to past or present use of the site and/or properties in the site vicinity.



1.2. Involved Parties

Ms. Tahsin Annoor of Ardent conducted historical research, site reconnaissance, regulatory inquiries, and document review. Mr. Jonathan Anderson and Mr. Paul Roberts completed oversight and management. Mr. Roberts meets the definition of an *environmental professional* as set forth in the AAI Final Rule.

1.3. Scope of Work

Ardent's scope of work for this Phase I ESA is consistent with ASTM Standard E1527-13. The scope of work included the activities listed below.

- Review of User Provided Information Review of information regarding title and judicial records for environmental liens or activity and use limitations, recorded environmental liens, actual or specialized knowledge or commonly known information regarding environmental conditions at the site, the relationship of the purchase price of the property to the fair market value, readily available maps, environmental reports, and other environmental documents pertaining to the site, as available and obtained from the user/client.
- Records Review Acquisition and review of records, including federal, state, tribal, and local regulatory agency databases, for the site and for properties located within a specified radius of the site; local regulatory agency files for the site and selected nearby properties of potential environmental concern; physical setting sources, including topographic maps, geologic maps, and geologic and hydrogeologic reference documents; and historic land use information including aerial photographs, historical fire insurance rate maps, building department records, and city directories, as necessary, that are reasonably ascertainable, publicly available, can be obtained within reasonable time and cost, and are practically reviewable.
- Vapor Encroachment Condition (VEC) Review available regulatory and client provided data to assess Tier 1 non-numeric screening for the site. Ardent evaluated whether contaminants were present in soil and/or groundwater in the site vicinity which might pose a VEC at the site.
- Site Reconnaissance Performance of a site reconnaissance to visually observe the site and any structure(s) located on the site to the extent not obstructed by bodies of water, adjacent buildings, or other obstacles. The purpose of the site reconnaissance is to obtain information indicating the likelihood of identifying RECs in connection with the site, including the general site setting, site usage, use and storage of hazardous materials and petroleum products, disposal of waste products and materials, sources of polychlorinated biphenyls (PCBs), and evidence of releases and possible risks of contamination from activities at adjacent properties.
- Interviews Interviews with site representatives, including owners, occupants, and site
 managers, regarding the environmental condition of the site to the extent necessary and
 such persons are available. Interviews with state and/or local government officials, as
 necessary.



 Report – Evaluation of the information and data obtained by the Phase I ESA process outlined above and preparation of this Phase I ESA report documenting findings and providing opinions and conclusions regarding possible environmental impacts and RECs at the site.

1.4. Limitations and Exceptions

The environmental services described in this report have been conducted in general accordance with current regulatory guidelines and the standard-of-care exercised by environmental consultants performing similar work in the project area. No warranty, expressed or implied, is made regarding the professional opinions presented in this report.

This document is intended to be used only in its entirety. No portion of the document, by itself, is designed to completely represent any aspect of the project described herein. Ardent should be contacted if the reader requires any additional information or has questions regarding the content, interpretations presented, or completeness of this document.

The findings, opinions, and conclusions are based on an analysis of the observed site conditions and the referenced literature. It should be understood that the conditions of a site could change with time as a result of natural processes or the activities of man at the subject property or nearby sites. In addition, changes to the applicable laws, regulations, codes, and standards of practice may occur due to government action or the broadening of knowledge. The findings of this report may, therefore, be invalidated over time, in part or in whole, by changes over which Ardent has no control. Ardent cannot warrant or guarantee that not finding indicators of any particular hazardous material means that this particular hazardous material or any other hazardous materials do not exist on the site. Additional research, including invasive testing, can reduce the uncertainty, but no techniques now commonly employed can eliminate the uncertainty altogether.

1.5. Special Terms and Conditions

As indicated in Section 13.1.5 of ASTM Standard E1527-13, the following, which is not intended to be all inclusive, represents out-of-scope items with respect to a Phase I ESA: asbestos-containing materials (ACMs), radon, lead-based paint (LBP), lead in drinking water, wetlands, regulatory compliance, cultural and historic risk, industrial hygiene, health and safety, ecological resources, endangered species, indoor air quality unrelated to releases of hazardous substances or petroleum products into the environment, biological agents, and mold. As part of our agreement with the client, Ardent visually assessed site buildings (if

7



present) for possible ACMs, LBP, and mold and researched the potential for radon exposure at the site. In addition, ASTM Standard E2600-15 supplements the ASTM Standard E1527-13 to include evaluation of VEC using Tier 1 screening.

This study did not include an evaluation of geotechnical conditions or potential geologic hazards. In addition, Ardent did not address interpretations of zoning regulations, building code requirements, or property title issues.

1.6. User Reliance

This report may be relied upon and is intended exclusively for use by the client, its partners, members, investors, affiliates, successors and assigns, and lenders. Any use or reuse of the findings, opinions, and/or conclusions of this report by parties other than the foregoing parties is undertaken at said parties' sole risk.

1.7. Physical Limitations

As noted in Section 6, Ardent was unable to gain access to the farmhouse during its site reconnaissance. Although building access was denied, based on the use of this structure (i.e. residential and jojoba processing) and the lack of chemical uses at the site, there is a low likelihood that large quantities of chemical use, storage, or handling has occurred within the building. Based on this information, the lack of entry into this building would not be considered a data gap based on ASTM Standards and our professional judgement. No other physical limitations were encountered during the completion of this Phase I ESA report.

1.8. Data Gaps

No data gaps were noted during completion of this Phase I ESA.

2. GENERAL SITE CHARACTERISTICS

The following sections describe the location and the current uses of the site and adjacent properties. A site location map is presented as Figure 1 and a site vicinity map is presented as Figure 2. Selected photographs of the site and surrounding properties are provided in Appendix A.

2.1. Location and Legal Description

The site is located at 78201 Amboy Road in an unincorporated area of San Bernardino County, near the city of Twentynine Palms, California (Figure 1). The site is located in a remote area, approximately 6-miles from the city of Twentynine Palms. The site consists of



six parcels which have been issued the County Tax Assessor's Parcel Numbers (APNs) 625-071-04, 625-071-05, 625-071-07, 625-071-08, 625-071-09, and 625-071-10. A complete legal description is present in a Preliminary Title Report provided in Appendix B.

The site is bounded as shown on Figure 2. In general, the site is bounded by Gammel Road (a dirt road) and vacant land to the east, Vía Arenosa (a dirt road) to the west, Amboy Road and vacant land to the north, and vacant land to the south (Figure 2). Site boundary information was obtained during the site reconnaissance and from information provided by the client.

2.2. Site Description and Current Site Uses/Operations

The following paragraphs present a description of the structures present at the site, the tenants currently occupying the site, the activities being conducted on-site, the heating and cooling systems utilized in the site building, the sewage disposal system, and the potable water provider for the site, if any.

2.2.1. Site Description

The site is an "L-shaped" property comprising approximately 133-acres. Forty-acres of land in the northwestern portion of the site has been used as a jojoba farm, and one vacant commercial building is currently present on the site (Figure 2).

2.2.2. Occupants

At the time of this assessment, the site was unoccupied.

2.2.3. Heating and Cooling Systems

Heating and cooling systems are powered by electricity provided by utility purveyors. Natural gas is not provided to the site.

2.2.4. Sewage Disposal/Septic Systems

Sewage disposal at the on-site building is reportedly connected to an on-site septic system. Based on the historical land use as residential and agricultural, this feature would not be considered an environmental concern to the site.

2.2.5. Potable Water

Potable water is obtained from two on-site groundwater wells (Figure 2).



2.3. Adjacent Properties

In general, the site vicinity comprises vacant land with sparse residential buildings. No above ground storage tanks (ASTs), evidence of underground storage tanks (USTs), or possible hazardous materials or wastes were noted being used or stored by off-site properties along the site property line. These off-site properties would not be considered an environmental concern to the site.

3. USER PROVIDED INFORMATION

The following sections summarize information provided by the user to assist the environmental professional in identifying the possibility of RECs in connection with the site, and to fulfill the user's responsibilities in accordance with Section 6 of ASTM Standard E 1527-13. A copy of the user questionnaire completed by Mr. Alan Greenberg of The Wonder Inn Joshua Tree is presented in Appendix B.

3.1. Current Title Information

A Preliminary Title Report prepared by Fidelity National Title Company dated January 24, 2020, amended January 30, 2020 was provided for review during the completion of this report. According to the Preliminary Title Report, the site is currently owned by "Henry Philip Ittleson and Margot Ittleson, husband and wife as joint tenants, as to Parcels A, B, C, D, and E; Henry P. Ittleson and Margot P. Ittleson, husband and wife as joint tenants, as to Parcel F." A copy of the Preliminary Title Report is provided in Appendix B. According to ELMT's client the Mr. Alan Greenberg has since purchased the property from the owners listed in the Preliminary Title Report.

3.2. Environmental Liens or Activity and Use Limitations

Based on our review of available documentation, no records of environmental liens or activity and use limitations (AULs) were noted associated with the subject property. In addition, according to Mr. Greenberg, no environmental liens or AULs have been recorded against the site.

3.3. Specialized Knowledge

Mr. Greenberg has indicated that he has no specialized knowledge or experience pertaining to the site or the adjacent properties that are material to RECs in connection with the site.



3.4. Commonly Known or Reasonably Ascertainable Information

Mr. Greenberg is not aware of commonly known or reasonably ascertainable information pertaining to the site.

3.5. Valuation Reduction for Environmental Issues

In a transaction involving the purchase of a parcel of commercial real estate, the user shall consider the relationship of the purchase price of the property to fair market value of the property if the property was not affected by hazardous substances or petroleum products. According to Mr. Greenberg, the purchase price of the property reflects the fair market value.

3.6. Reason for Performing Phase I ESA

This Phase I ESA is being completed as part of The Wonder Inn Joshua Tree's real estate due diligence prior to purchasing the site.

3.7. Other User Provided Information

No other pertinent environmental information was provided to Ardent during the completion of this report.

4. PHYSICAL SETTING

The following sections include discussions of topographic, geologic, and hydrogeologic conditions in the vicinity of the site, based upon our document review and our visual reconnaissance of the site and adjacent areas.

4.1. Site Topography

Based on the review of the United States Geological Survey (USGS) 7.5 Minute Series, Valley Mountain, California Topographic Quadrangle Maps dated 2012; the elevation of the site and surrounding areas approximately range between 1,740 to 1,760 feet above mean sea level (msl). Surface topography generally slopes in a gradual north to northeasterly direction.

4.2. Geology

The site is located in the southwestern part of the Mojave Desert, which exists in a rain shadow created by the Transverse Ranges and the Sierra Nevada. The Mojave Desert displays typical basin and range topography where areas with higher elevation are



commonly referred to as the "High Desert." Numerous mountain ranges create valleys in the area which are internally drained into endorheic basins; therefore, precipitation within the valley does not eventually flow to the ocean. The area surrounding the site consists of coarse-grained and poorly sorted sand originating from the surrounding alluvial fans comprised of marine and nonmarine sedimentary rocks of Pleistocene-Holocene age. Below the alluvial cover, the bedrock generally encompasses older igneous and metamorphic rocks intruded by younger igneous rocks.

4.3. Oil and Gas Maps

Based on a review of the California Department of Conservation, Geologic Energy Management Division (CalGEM) online well finder, the site is not located within an active oil field and no oil or natural gas wells have been drilled on the property. The closest well is located approximately 640 feet, immediately east of the site and is considered an abandoned plugged Wildcat well. Based on this information, there is a low likelihood that a methane gas issue is present.

4.4. Site Hydrology

The following sections discuss the site hydrology in terms of both surface waters and groundwater.

4.4.1. Surface Waters

No natural and/or artificial water bodies are located on or adjacent to the site.

4.4.2. Groundwater

Groundwater information for the site was obtained from a Well Completion Report dated December 7, 1998 provided by the San Bernardino County Environmental Health Services (SBCEHS) for an on-site groundwater well located in the south-central portion of the site. (Figure 2) According to the report, groundwater was measured following its installation in 1998 at a depth of approximately 261 feet below ground surface (bgs). As noted in Section 6.12, an additional groundwater well located in the northern portion of the site was observed during Ardent's site reconnaissance (Figure 2). Groundwater is anticipated to flow in a north to northeasterly direction, following surface topography.



5. HISTORICAL LAND USE

Ardent conducted a historical record search for both the site and surrounding areas. This included a review of one or more of the following sources that were found to be both reasonably ascertainable and useful for the purposes of this Phase I ESA: historical aerial photographs, historical fire insurance maps, historical city directories, building permits and plans, topographic maps, property tax records, zoning/land use records, and a review of prior environmental assessment reports regarding the site. Copies of historical data are provided in Appendix C.

5.1. Summary of Historical Land Use of the Property

From at least 1948 through 1952, the site was vacant land. Sometime before 1970, the existing commercial building was constructed and reportedly used for commercial/residential purposes through at least 1983. By at least 1995, the northwestern portion of the site was being used for agricultural purposes, most recently to grow jojoba beans for use in producing jojoba oils. According to regulatory records, the agricultural uses ceased in 2007. At the time of Ardent's site reconnaissance, no jojoba production was noted, and the farmhouse was vacant.

5.2. Summary of Historical Land Use of Adjoining Properties

The adjoining properties are vacant land and do not appear to have been historically utilized for commercial or residential purposes. Sparse residential buildings have been noted at least 0.20-mile or greater from the site since 1970.

5.3. Fire Insurance Rate Maps

Historical Sanborn Fire Insurance Rate Maps (Sanborn maps) were requested from Environmental Database Resources (EDR) of Shelton, Connecticut. According to EDR, Sanborn maps were not available for the site or site vicinity.

5.4. Historical Aerial Photographs

Historical aerial photographs for select years between 1948 and 2016 were provided by EDR. Aerial photographs dated 1970 and 1977 provided by EDR did not include the northern portion of the site; therefore, Ardent reviewed additional historical aerial photographs from the Historic Aerials website. These photographs were dated 1970, 1983, 2010, and 2014. The following presents a review of these photographs.



- **1948 and 1952** The aerial photographs are of poor quality; however, the site and site vicinity are noted as vacant land.
- 1970 and 1983 By at least 1970, the existing commercial building located on-site is observed, and sparse residential buildings are noted in the site vicinity, at least 0.20-mile or greater from the site. No evidence of agricultural land use was noted in these aerial photographs.
- 1995, 2005, 2009, 2010, 2012, 2014 and 2016 By at least 1995, the northern portion of the site appeared to be in use for agricultural purposes as the jojoba farm. No additional development is noted for the site vicinity. The site and the site vicinity appeared similar to that noted during the site reconnaissance.

5.5. San Bernardino County Land Use Services (SBCLUS)

The SBCLUS maintains building permits for the site and properties in the site vicinity. Due to Covid-19, files were requested using the current address via email. Initial response from the SBCLUS stated that a minimum of 45 days is required to complete a search of their archive files. To-date, no additional response has been obtained. Based on information obtained from other sources during completion of this Phase I ESA, there is a low likelihood that the building permits records, if any, would change the conclusions and recommendations of this report. Based on this information, the lack of files from the SBCLUS would not be considered a data gap in accordance with ASTM Standards and our professional opinion.

5.6. City Directories

A city directory search for selected years from 1976 through 2017 was obtained from EDR for the site and immediate site vicinity. The site was not listed in the 1976 and 1980 directory. From at least 1985 to 2005, the site is listed as a residence, "George Morang," who was noted on the city directories dated 1985, 1992, and 1995, and as "John Williams" on the 2000 and 2005 directories. The 2010 directory indicated "Occupant Unknown." The site is no longer listed on the 2014 and 2017 directories.

Based on city directories, the site vicinity has been used for residential purposes since the late-1970s. No listings of potential environmental concern (such as gasoline stations, dry cleaners, automobile shops, industrial businesses, etc.) were noted in the site vicinity.

5.7. Historical Topographic Maps

Historical topographic maps were provided by EDR for review. The maps were dated 1954, 1956, and 2012. The three topographic maps show roads, elevation, and topographical



features relative to the site location. The topographic maps were large scale and did not show property details.

5.8. Interviews

Interviews were conducted by Ardent with key site personnel (e.g., past and present owners, operators, and/or occupants), with the objective of obtaining information indicating RECs in connection with the subject property. The following are the site personnel interviewed for purposes of this assessment, and a summary of their comments with regards to site conditions.

5.8.1. Interview with Owner

The owner was not available to be interviewed during this assessment.

5.8.2. Interview with Site Manager

A site manager was not available to be interviewed during this assessment.

5.8.3. Interviews with Occupant

The site was unoccupied during this assessment; as such, no occupants were available for interview.

5.8.4. Interviews with Local Government Officials

Ardent interviewed local regulatory representatives during completion of the agency file review. The results of these interviews are presented throughout the report.

5.8.5. Interviews with Others

No other interviews were conducted during the completion of this report.

5.9. Previous Reports and Documents

No other previous reports or documents were provided to Ardent.

6. SITE RECONNAISSANCE

The site and site vicinity reconnaissance were performed by Ardent personnel on April 16, 2021. The site reconnaissance involved a visual inspection of the site and a visual observation of adjoining properties. At the time of the site reconnaissance, there were no weather-related obstructions. Selected photographs taken during these activities are included in Appendix A.



At the time of the site reconnaissance, the site was unoccupied. The former jojoba farm was noted in the northwestern portion of the site and contained one vacant commercial building which was reportedly used as for commercial/residence purposes and for jojoba oil production. Based on our research, the jojoba plant is grown in arid environments and require only limited pesticides or herbicides to grow. Once mature, the seeds are harvested and pressed to produce jojoba oil which is used in various commercial, cosmetic, and industrial products. No chemical uses are needed for jojoba production. Based on our site reconnaissance, no chemicals were observed.

Two groundwater wells were noted on the property, one in the northern portion of the site and the other in the south-central portion of the site (Figure 2). Evidence of the former polyvinyl chloride (PVC) irrigation system used by the jojoba farm was evident, leading from the onsite groundwater wells to the plants.

Access into the locked on-site farmhouse building was not provided. Based on this use of the building (i.e., farmhouse and jojoba oil production), and the lack of chemicals used during the production of jojoba oil, there is a low likelihood that large quantities of chemicals have been used or stored at the site; therefore, the lack of entry into the farmhouse would not be considered a data gap in accordance with ASTM Standards and our professional judgment.

The following presents information requested by ASTM.

6.1. Use and Storage of Hazardous Substances and Petroleum Products

No use or storage of hazardous substances or petroleum products was observed.

6.2. Storage and Disposal of Hazardous Wastes

No on-site storage or disposal of hazardous waste was observed.

6.3. Unidentified Substance Containers

No unidentified containers were noted at the site.

6.4. Aboveground Storage Tanks (ASTs) and Underground Storage Tanks (USTs)

No ASTs and no evidence of USTs (fill ports, vent pipelines, manhole covers, etc.) were observed during the site reconnaissance.



6.5. Evidence of Releases

Evidence of chemical releases on the site, such as odors, stressed vegetation, stains, leaks, pools of liquids, and spills, was not observed during the site reconnaissance.

6.6. Polychlorinated Biphenyls (PCBs)

Historically, PCBs (a group of hazardous substances and suspected human carcinogens) were widely used as an additive in cooling oils for electrical components. Typical sources of PCBs can include electrical transformers. One pad-mounted electrical transformer was observed immediately east of the on-site building. The transformer appeared to be in good condition and no evidence of staining was noted in the vicinity of this feature. Based on this information, the transformer would not be considered an environmental concern to the site.

6.7. Suspect Asbestos-Containing Building Materials (ACMs)

The manufacture of most ACMs was phased out in the 1970s, ending in 1980. Previously manufactured ACMs that were in stock continued to be used through approximately 1981. Some non-friable ACMs are still manufactured (e.g., roofing mastics). In general, buildings constructed after 1981 have a negligible potential to contain friable ACMs and a low potential for most non-friable ACMs with the exception of roofing materials and mastics. Based on the age of the site building (pre-1970), ACMs are likely present. Although not observed, underground asbestos-cement pipelines (ACPs) are sometimes used by agricultural activities for transferring irrigation water.

6.8. Lead Based Paint (LBP)

The manufacture of LBP was phased out in approximately 1978. Based on the age of the site building (pre-1970), LBP is likely present.

6.9. Indications of Water Damage or Mold Growth

Although access was not provided into the on-site farmhouse, no indications of water damage or mold growth were observed around the outside of the building during the site reconnaissance.

6.10. Wastewater Systems

No active wastewater systems, such as sumps or clarifiers, were noted during the site reconnaissance.



6.11.Stormwater Systems

No stormwater systems were observed at the site during the site reconnaissance.

6.12.Wells

As noted above, two groundwater wells were noted on the property, one in the northern portion of the site near the existing site building and the other in the south-central portion of the site (Figure 2). As discussed in Sections 4.4.2 and 9.2, records obtained from the SBCEHS indicated that the well in the south-central portion of the site installed in 1998 to a depth of 475 feet bgs. According to the well permit, the well was installed for use as an agricultural water well associated with the former jojoba farm. No publicly available information was found during the completion of this report for the well in the northern portion of the site. If the existing groundwater wells are not planned to be used and/or other wells are discovered during grading, the wells should be abandoned by a state-licensed C-57 drilling contractor in accordance with current regulatory standards.

6.13.Other Subsurface Structures

No subsurface structures were noted during the site reconnaissance.

6.14. Other Issues

It should be noted that large piles of municipal trash and debris were noted in the area of the former jojoba farm, such as tires, wooden boards, rusted metal, stripped/abandoned cars, etc. No evidence of hazardous materials or wastes (such as car batteries, pesticide containers, petroleum containers, paint cans, 55-hgallon drums, etc.) were noted. Based on this information, the municipal trash and debris would not be considered an environmental concern. No other on- or off-site issues of environmental concern were noted during the site reconnaissance.

7. ENVIRONMENTAL DATABASE SEARCH

A computerized environmental information database search was performed by EDR for this Phase I ESA on March 24, 2021. The database search included federal, state, local, and tribal databases. A summary of the environmental databases searched, their corresponding search radii, and number of noted facilities of environmental concern is presented in Appendix D. In addition, a description of the assumptions and approach to the database search is provided in Appendix D. The review was conducted to evaluate whether the site or properties within the



vicinity of the site have been reported as having experienced significant unauthorized releases of hazardous substances or other events with potentially adverse environmental effects.

Two unmapped properties were identified in the database report due to poor or inadequate address information. However, based on the reviewed location information provided for the properties, and/or the type of database on which the properties are listed, there is a low likelihood that the environmental integrity of the site has been adversely impacted by these off-site sources.

The following paragraphs describe the databases that contain noted properties of environmental concern and include a discussion of the regulatory status of the facilities and potential environmental impact to the subject site.

7.1. Federal National Priorities List (NPL): Distance Searched – 1 mile

The NPL is the USEPA's database of uncontrolled or abandoned hazardous waste properties identified for priority remedial actions under the Superfund program. This database includes proposed NPL listings.

Neither the site nor properties located within the search radius are listed on this database.

7.2. Federal Delisted NPL: Distance Searched - 1 mile

This database contains delisted NPL properties under the Superfund program. The National Oil and Hazardous Substances Pollution Contingency Plan (NCP) establishes the criteria that the USEPA uses to delete properties from the NPL. In accordance with 40 Code of Federal Regulations (CFR) 300.425. (e), properties may be deleted from the NPL where no further response is appropriate.

Neither the site nor properties located within the search radius are listed on this database.

7.3. Federal Comprehensive Environmental Response, Compensation and Liability Information System (CERCLIS) List: Distance Searched – 0.5 mile

The CERCLIS database contains properties which are either proposed or on the NPL and properties which are in the screening and assessment phase for possible inclusion on the NPL. This database also includes properties listed as No Further Remedial Action Planned (NFRAP). These facilities are listed on either the Superfund Enterprise Management System (SEMS) or SEMS-Archive databases (SEMS-ARCHIVE).



Neither the site nor properties located within the search radius are listed on this database.

7.4. Federal Corrective Action Report (CORRACTS): Distance Searched – 1 mile

The USEPA maintains this database of Resource Conservation and Recovery Act (RCRA) facilities that are undergoing corrective action. A corrective action order is issued when there has been a release of hazardous waste or constituents into the environment from a RCRA facility.

Neither the site nor properties located within the search radius are listed on this database.

7.5. Federal Resource Conservation and Recovery Act (RCRA) Treatment, Storage, and Disposal Facilities (TSDF) List: Distance Searched – 0.5 mile

The RCRA TSDF database (non-CORRACTS) is a compilation by the EPA of facilities that report generation, storage, transportation, treatment, or disposal of hazardous waste.

Neither the site nor properties located within the search radius are listed on this database.

7.6. Federal RCRA Generators List: Distance Searched – Site and Adjoining Properties This list identifies sites that generate hazardous waste as defined by RCRA. Inclusion on this list is for permitting purposes and is not indicative of a release.

Neither the site nor the adjoining properties are listed on this database.

7.7. Federal Institutional Control/Engineering Control Registries: Distance Searched – Site

These lists identify properties with engineering and/or institutional controls. Engineering controls include various forms of caps, building foundations, liners, and treatment methods to create pathway elimination for regulated substances to enter environmental media or affect human health. Institutional controls include administrative measures, such as groundwater use restrictions, construction restrictions, property use restrictions, and post remediation care requirements intended to prevent exposure to contaminants remaining on the site. Deed restrictions are generally required as part of the institutional controls.

The site is not listed on this database.



7.8. Federal Emergency Response Notification System (ERNS) List: Distance Searched – Site

The ERNS database, maintained by the USEPA, contains information on reported releases of oil and hazardous substances.

The site is not listed on this database.

7.9. EnviroStor Database (EnviroStor) or State-Equivalent CERCLIS: Distance Searched – 1 mile

The Envirostor database, also known as the State-equivalent CERCLIS, is maintained by the Cal-EPA, DTSC. This database contains information on AWP and both known and potentially contaminated properties. Two-thirds of these properties have been classified, based on available information, as needing NFA and/or inactive by the DTSC. The remaining property is classified as active for review and remediation to determine if a problem exists. These properties are presented by EDR on the Historical Cal-Sites database and the Enviros-tor databases.

Neither the site nor properties located within the search radius are listed on this database.

7.10. State Solid Waste Landfill Sites (SWLF): Distance Searched – 0.5 mile

The SWLF database consists of open and closed solid waste disposal facilities and transfer stations. The data comes from the Integrated Waste Management Board's Solid Waste Information System (SWIS) and the SWRCB Waste Management Unit Database (WMUD) database.

Neither the site nor properties located within the search radius are listed on this database. It should be noted that the County of San Bernardino/29 Palms Landfill addressed 7501 Pinto Mountain Road was inaccurately listed on the database as being within the search radius (approximately 0.5-mile, west-northwest of the site); however, the correct location of the landfill is approximately 3-miles south of the site. Based on the distance, this facility would not be considered an environmental concern to the site.



7.11.State Leaking Underground Storage Tank (LUST) Lists: Distance Searched – 0.5 mile

The LUST information system is obtained from by GeoTracker, the Water Boards data management system for sites that impact, or have the potential to impact, water quality, with emphasis on groundwater.

Neither the site nor properties located within the search radius are listed on this database.

7.12. State Underground Storage Tank (UST) and Aboveground Storage Tank (AST) Registration List: Distance Searched – Site and Adjoining Properties

UST and AST databases are provided by the SWRCB. Inclusion on these lists is for permitting purposes and is not indicative of a release.

Neither the site nor the adjoining properties are listed on these databases.

7.13. State Voluntary Cleanup Programs (VCPs): Distance Searched - 0.5 mile

The State VCP database lists low threat level properties with either confirmed or unconfirmed releases. Project proponents have requested that the DTSC oversee investigation and/or cleanup activities and have agreed to provide coverage for DTSC's costs.

Neither the site nor properties located within the search radius are listed on this database.

7.14.Indian Reservations: Distance Searched – 1 mile

This list depicts Indian administered lands of the United States that have an area equal to or greater than 640-acres. No Indian Reservations are listed within a 1-mile radius from the site. Due to the lack of Indian Reservations within 1-mile of the site, other tribal database listings required by ASTM and AAI were deemed not applicable. These listings would include tribal-equivalent NPL, CERCLIS, Landfill and/or Solid Waste Disposal, LUST, UST and AST Registrations, Institutional Control/Engineering Control Registries, VCPs, and Brownfields.

7.15. Other Non-ASTM and AAI Database: Distance Searched - Site

Other databases were included in the EDR report but are not required by ASTM or AAI. W M Farms, the historical jojoba farm, is listed on the San Bernardino County Permit database for maintaining a Hazardous Material Handler Permit associated with the use of sulfuric acid and urea during farming operations. The permit was issued to George Morang (occupant of



the site) in 1996, after the SBCFD inspected the property (see Section 9.1). The permit is currently inactive. Based on the regulatory status of the permit and additional information obtained during the 1996 SBCFD inspection, the use of sulfuric acid and urea would not be considered an environmental concern to the site.

8. VAPOR ENCROACHMENT CONDITION (VEC)

Ardent completed a VEC study for the site using Tier 1 criteria as recommended by ASTM E2600-15. The Tier 1 screening identifies surrounding facilities that pose a possible vapor intrusion source to the site based on the results of the Phase I ESA investigations and certain criteria outlined by ASTM. These criteria include a certain distance from the target site (referred to by ASTM as within the "area of concern"); the types of chemicals used (referred to by ASTM as the "chemicals of concern"); and a plume test to determine if the plume associated with a source of contamination is close enough to the site to impact indoor air quality. A VEC is defined by ASTM as "...the presence or likely presence of chemicals of concern vapors in the vadose zone of the target property caused by the release of vapors from contaminated soil and/or groundwater either on or near the target property identified by the Phase I ESA." Based on the results of this assessment, no vapor intrusion issue is noted.

9. REGULATORY RECORDS REVIEW

The SBCFD, SBCEHS, DTSC, Regional Water Quality Control Board, Colorado River Region (CRRWQCB), and Mojave Desert Air Quality Management District (MDAQMD) are the lead regulatory agencies for permitting and regulating USTs, ASTs, LUST cases, and/or facilities that use, store, or generate hazardous waste or hazardous materials. Records were requested using the current site address or were obtained from on-line sources based on mapped locations. Copies of the available records are provided in Appendix E.

9.1. San Bernardino County Fire Department (SBCFD)

The SBCFD maintains USTs, ASTs, hazardous wastes, and hazardous materials inventory information. According to the SBCFD, records were available for review.

In 1996, the SBCFD completed a site inspection of the property due to a complaint about cyanide mining wastes being present. According to the property owner, the site was formerly a mining operation for gold which ceased its operations approximately ten years before the SBCFD inspection (approximately 1986). Mercury was used to extract gold from ore, and



"...cyanide was not used in any capacity." According to the SBCFD, much of the mining equipment was present, although had not been operational for years. No mining wastes or chemicals were observed on the premises. Based on this information, the SBCFD did not issue any violations. Based on Ardent's review of historical aerial photographs, topographical maps, and regulatory agency files, there has been no indication of mining operations at the site. Based on this information and the SBCFD inspection report, the mining operations appear to have been minimal and very sporadic, and therefore, large quantities of chemical uses are unlikely. Based on this information, the former mining operations would not be considered an environmental concern to the site.

Additionally, the SBCFD 1996 inspection report also indicated the use of sulfuric acid to reduce the natural soil pH to neutral during jojoba farming activities. According to the former property owner, the natural pH of the soil at the 40-acre jojoba farm is 8. To reduce the pH to 7 and to fertilize the field, 55-gallon containers of sulfuric acid (with a pH of 1 to 2) and urea (a crystalline compound of natural materials used as a fertilizer due to its high nitrogen levels) were mixed in a 200-gallon AST within secondary containment. The solution was introduced into the irrigation system (most likely through the use of a drip system) through a venturi tube. Again, no violations were issued by the SBCFD. Based on the types of chemicals used (i.e., acids which naturally degrade to neutral levels over time, and urea which is a naturally occurring fertilizer), and lack of concern by the regulatory agency, there is a low likelihood that these chemicals would have adversely impacted the site.

9.2. San Bernardino County Environmental Health Services (SBCEHS)

Ardent requested a file review from the SBCEHS. According to the SBCEHS, records were available for review.

A Well Permit dated September 30, 1998 was issued to install a new groundwater well located in the south-central portion of the site. The well was to be installed for use as an agricultural water well associated with the former jojoba farm. A Well Completion Report dated December 7, 1998 following the new agricultural water well installation was also provided. According to the report, the total depth of boring and completed well is approximately 475 feet bgs. Following installation, groundwater was measured at a depth of approximately 261 feet bgs.



No additional information of environmental concern was noted in this file. As noted in Section 6.12, an additional groundwater well was observed by Ardent during its site reconnaissance in the northern portion of the site. No public records were available for this well. If the existing groundwater wells are not planned to be used and/or other wells are discovered during grading, the wells should be abandoned by a state-licensed C-57 drilling contractor in accordance with current regulatory standards.

9.3. Department of Toxic Substances Control (DTSC)

Ardent reviewed information on the DTSC Envirostor website for possible files regarding the site and adjoining properties. No records regarding the site or adjoining properties were available.

9.4. Regional Water Quality Control Board, Colorado River Region (CRRWQCB)

Ardent requested a records review from the CRRWQCB and also reviewed information on the SWRCB GeoTracker database for records regarding the site address. No records regarding the site were available.

9.5. Mojave Desert Air Quality Management District (MDAQMD)

Ardent requested a records review from the MDAQMD. According to the MDAQMD, no records were available for the site.

10. FINDINGS, OPINIONS AND CONCLUSIONS

Based upon the results of this Phase I ESA, the following findings, opinions, and conclusions are provided.

10.1. Findings and Opinions

The following presents a summary of findings and opinions associated with this Phase I ESA performed for the subject property, including known or suspect RECs, HRECs, CRECs, and de minimis environmental conditions (i.e., conditions that generally do not present a material risk of harm to public health or the environment).

From at least 1948 through 1952, the site was vacant land. Sometime before 1970, the
existing commercial building was constructed and used for commercial/residential
purposes through at least 1983. By 1995, the northwestern portion of the site was being
used for agricultural purposes, most recently to grow jojoba beans for use in producing
jojoba oils. According to regulatory records, the agricultural uses ceased in 2007. At the



time of Ardent's site reconnaissance, no jojoba production was noted, and the commercial building was vacant.

- Based on Ardent's site reconnaissance, at least two groundwater wells are located onsite. According to a historical water well permit, one of the wells was installed in 1998 to a depth of 475 feet bgs and groundwater was measured at a depth of approximately 261 feet bgs. Groundwater in the site vicinity is anticipated to flow in a north to northeasterly direction following surface topography.
- In 1996, the SBCFD completed a site inspection of the property due to a complaint about cyanide mining wastes being present. According to the property owner, the site was formerly a mining operation for gold but ceased its operations approximately ten years before the SBCFD inspection (approximately 1986). Mercury was used to extract gold from ore, and "...cyanide was not used in any capacity." According to the SBCFD, much of the mining equipment was present, although had not been operational for years. No mining wastes or chemicals were observed on the premises. Based on this information, the SBCFD did not issue violations. Based on Ardent's review of historical aerial photographs, topographical maps, and regulatory agency files, there has been no indication of mining operations at the site. Based on this information and the SBCFD inspection report, the mining operations appear to have been minimal and very sporadic, and therefore, large quantities of chemical uses are unlikely. Based on this information, the former mining operations would not be considered an environmental concern to the site.
- According to SBCFD inspection report, the jojoba farming activities included the use of sulfuric acid to reduce the natural soil pH to neutral. According to the former property owner, the natural pH of the soil at the 40-acre jojoba farm is 8. To reduce the pH to 7 and to fertilize the field, 55-gallon containers of sulfuric acid (with a pH of 1 to 2) and urea (a crystalline compound of natural materials used as a fertilizer due to its high nitrogen levels) were mixed in a 200-gallon AST within secondary containment. The solution was introduced into the irrigation system (most likely through the use of a drip system) through a venturi tube. Again, no violations were issued by the SBCFD. Based on the types of chemicals used (i.e., acids which naturally degrade to neutral levels over time, and urea which is a naturally occurring fertilizer), and lack of concern by the regulatory agency, there is a low likelihood that these chemicals would have adversely impacted the site.
- Based on information obtained during this assessment, a portion of the site began being used for agricultural purposes sometime before 1995. There have been no indications in aerial photographs or regulatory agency files of large quantity storage, use, or mixing of pesticides or herbicides. Since OCPs and chlorinated herbicides have been discontinued for use in the United States since the 1970s, there is a low likelihood that these chemicals have been used, stored, or mixed at the site. Based on this information, the possible use of agricultural chemical at the site would not be considered an environmental concern.
- Based on the age of the site buildings (pre-1970), ACMs and LBP are likely present. Although not observed, ACPs are sometimes used by agricultural activities for transferring irrigation water.
- No other on- or off-site environmental concerns were noted.



10.2. Conclusions

Ardent has performed this Phase I ESA in general conformance with the scope and limitations of the ASTM Practice E 1527-13, ASTM Standard E 2600-15, and the EPA Standards and Practices for AAI, Final Rule (40 CFR, Part 312), for the property located at 78201 Amboy Road in an unincorporated area of San Bernardino County, near the city of Twentynine Palms, California. Any limitations or exceptions encountered during completion of this report are stated in Section 1.4. No evidence or indication of recognized RECs, HRECs, CRECs, or conditions indicative of releases or threatened releases of hazardous substances on, at, in, or to the site has been revealed, with the exception of the following:

RECs

No RECs were identified during the completion of this report.

HRECs

No HRECs were identified during completion of this report.

CRECs

No CRECs were identified during completion of this report.

De-Minimis Condition

- Although not considered an environmental concern to the site by ASTM Standards, ACMs and LBP are likely present.
- Two groundwater wells and possible ACPs.

11. RECOMMENDATIONS

Based on the results of this Phase I ESA, Ardent recommends no further investigations at this time. Prior to major renovations of the existing building, a comprehensive asbestos and LBP survey should be completed. If present, these materials should be removed (ACMs) or stabilized (LBP) by a state-licensed abatement contractor prior to renovation activities. If the existing groundwater wells are not planned to be used and/or other wells are discovered during grading, the wells should be abandoned by a state-licensed C-57 drilling contractor in accordance with current regulatory standards. If ACPs are discovered during grading, these materials should be removed by a state-licensed abatement contractor.



12. REFERENCES

Environmental Data Resources, Inc. (EDR), 2021, Regulatory Database Report, dated March 24.



13. QUALIFICATIONS STATEMENT AND SIGNATURE OF ENVIRONMENTAL PROFESSIONAL

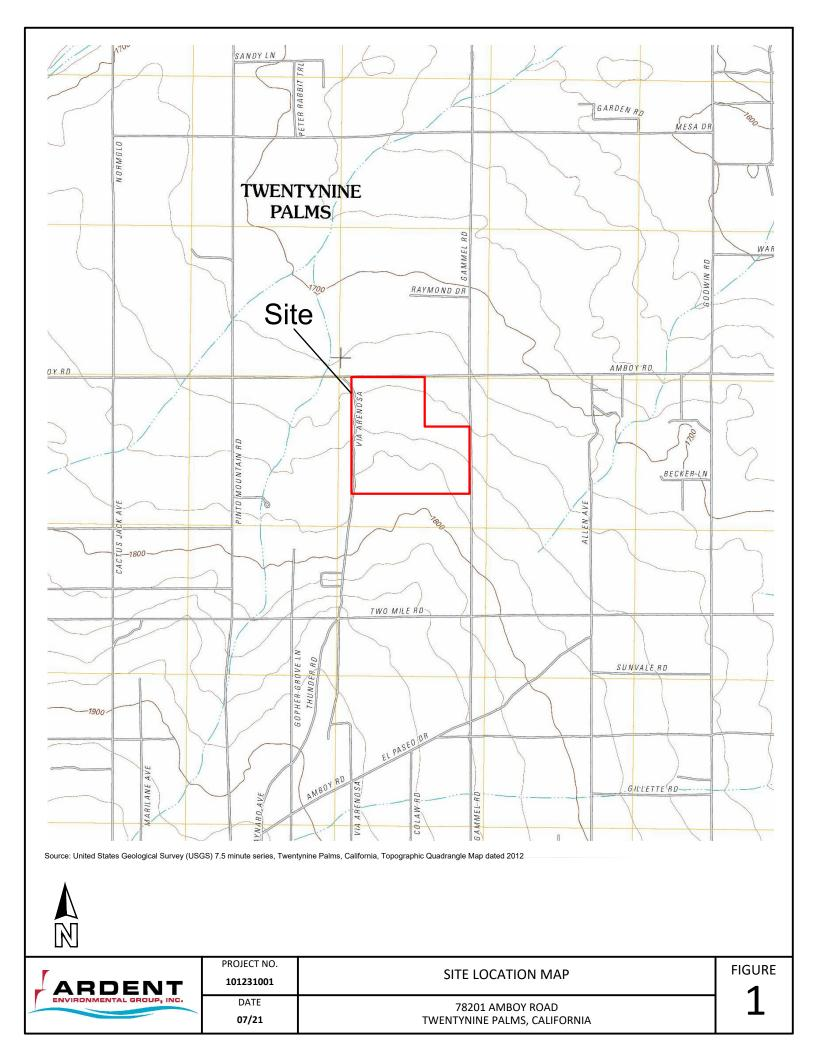
Mr. Paul Roberts states that the Phase I ESA was performed under his direct supervision, and that he has reviewed and approved the report, and the methods and procedures employed in the development of the report conform to the minimum industry standards. Mr. Roberts certifies that Ardent project personnel and subcontractors are properly licensed and/or certified to do the work described herein.

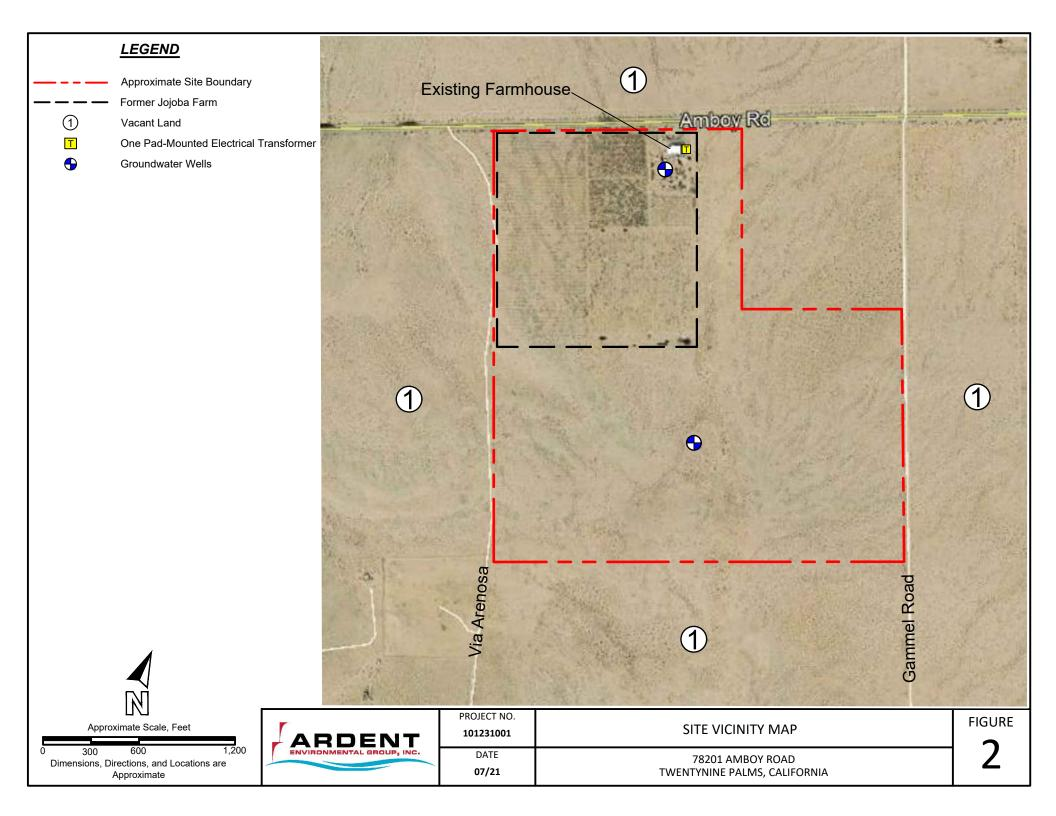
Pursuant to Paragraph 12.13 of the ASTM Standard E1527-13:

I declare that, to the best of my professional knowledge and belief, I meet the definition of *Environmental professional* as defined in §312.10 of 40 CFR 312. I have the specific qualifications based on education, training, and experience to assess a *property* of the nature, history, and setting of the subject *property*. I have developed and performed the all appropriate inquiries in conformance with the standards and practices set forth in 40 CFR Part 312.

Paul Roberts, P.G. Principle Geologist







APPENDIX A PHOTOGRAPHIC DOCUMENTATION



July 19, 2021 Project No. 101231001



Photograph No. 1: View of farmhouse facing north from Amboy Road.



Photograph No. 2: Site, facing south from Amboy Road.



Photograph No. 3: Site, facing north from southern end of former 40-acre jojoba farm.



Photograph No. 4: Site, facing south from former 40-acre jojoba farm.



Photograph No. 5: Site, facing east.



Photograph No. 6: Southern groundwater well.



Photograph No. 7: View of former 40-acre jojoba farm facing east.



Photograph No. 8: View of former 40-acre jojoba farm facing northwest from farmhouse.



Photograph No. 9: Northern groundwater well.



Photograph No. 10: View of debris piles.

APPENDIX B CLIENT PROVIDED INFORMATION



July 19, 2021 Project No. 101231001



Preliminary Report

Fidelity National Title - IE

451 E. Vanderbilt Way, Suite 350, San Bernardino, CA

92408

Phone: (909) 890-0601 Ext. 237

Title Officer: Brian Jon Smith Email: bsmith@fnf.com

Phone No.: (909) 890-0601 Ext. 237

File No.: 00096707-004-CB-BS2

Property Address: 78201 Amboy Road and 5 vacant lots, known as APN: 625-071-05, 07, 08, 09 and 10,

Twentynine

Introducing



LiveLOOK title document delivery system is designed to provide 24/7 real-time access to all information related to a title insurance transaction.

Access title reports, exception documents, an easy-to-use summary page, and more, at your fingertips and your convenience.

To view your new Fidelity National Title First Alert powered by LiveLOOK report, Click Here



Effortless, Efficient, Compliant, and Accessible

Issuing Policies of Fidelity National Title Insurance Company

TITLE OFFICER: Brian Jon Smith PHONE: (909) 890-0601 Ext. 237

FAX: (909) 890-3609

TITLE OFFICER EMAIL: bsmith@fnf.com

LOAN NO.:

ORDER NO.: 00096707-004-CB-BS2

Fidelity National Title Company

ATTN: Collette Baker 56172 29 Palms Hwy. Yucca Valley, CA 92284

ORDER NO.: 00096707-004-CB-BS2

PROPERTY: 78201 Amboy Road and 5 vacant lots, known as APN: 625-071-05, 07, 08, 09 and 10, Twentynine

Palms, CA

AMENDED PRELIMINARY REPORT

In response to the application for a policy of title insurance referenced herein, **Fidelity National Title Company** hereby reports that it is prepared to issue, or cause to be issued, as of the date hereof, a policy or policies of title insurance describing the land and the estate or interest therein hereinafter set forth, insuring against loss which may be sustained by reason of any defect, lien or encumbrance not shown or referred to as an exception herein or not excluded from coverage pursuant to the printed Schedules, Conditions and Stipulations or Conditions of said policy forms.

The printed Exceptions and Exclusions from the coverage and Limitations on Covered Risks of said policy or policies are set forth in Attachment One. The policy to be issued may contain an arbitration clause. When the Amount of Insurance is less than that set forth in the arbitration clause, all arbitrable matters shall be arbitrated at the option of either the Company or the Insured as the exclusive remedy of the parties. Limitations on Covered Risks applicable to the CLTA and ALTA Homeowner's Policies of Title Insurance which establish a Deductible Amount and a Maximum Dollar Limit of Liability for certain coverages are also set forth in Attachment One. Copies of the policy forms should be read. They are available from the office which issued this report.

This report (and any supplements or amendments hereto) is issued solely for the purpose of facilitating the issuance of a policy of title insurance and no liability is assumed hereby. If it is desired that liability be assumed prior to the issuance of a policy of title insurance, a Binder or Commitment should be requested.

The policy(s) of title insurance to be issued hereunder will be policy(s) of Fidelity National Title Insurance Company, a Florida Corporation.

Please read the exceptions shown or referred to herein and the exceptions and exclusions set forth in Attachment One of this report carefully. The exceptions and exclusions are meant to provide you with notice of matters which are not covered under the terms of the title insurance policy and should be carefully considered.

It is important to note that this preliminary report is not a written representation as to the condition of title and may not list all liens, defects and encumbrances affecting title to the land.

Countersigned by:

Authorized Signature

AMENDED PRELIMINARY REPORT

EFFECTIVE DATE: January 24, 2020 at 7:30 a.m., Amended: January 30, 2020, Amendment No. 1

ORDER NO.: 00096707-004-CB-BS2

The form of policy or policies of title insurance contemplated by this report is:

ALTA Homeowner's Policy of Title Insurance (12-2-13)

1. THE ESTATE OR INTEREST IN THE LAND HEREINAFTER DESCRIBED OR REFERRED TO COVERED BY THIS REPORT IS:

A Fee, as to Parcels A, B, C, D and E; An Easement, more fully described below, as to Parcel F

2. TITLE TO SAID ESTATE OR INTEREST AT THE DATE HEREOF IS VESTED IN:

Henry Philip Ittleson and Margot Ittleson, husband and wife as joint tenants, as to Parcels A, B, C, D and E;

Henry P. Ittleson and Margot P. Ittleson, husband and wife as joint tenants, as to Parcel F

3. THE LAND REFERRED TO IN THIS REPORT IS DESCRIBED AS FOLLOWS:

See Exhibit A attached hereto and made a part hereof.

EXHIBIT A

LEGAL DESCRIPTION

THE LAND REFERRED TO HEREIN BELOW IS SITUATED IN THE CITY OF TWENTYNINE PALMS, IN THE COUNTY OF SAN BERNARDINO, STATE OF CALIFORNIA, AND IS DESCRIBED AS FOLLOWS:

PARCEL A: 0625-071-04-0-000

PARCEL 1:

THE EAST ONE HALF OF THE NORTHWEST ONE QUARTER OF THE NORTHEAST ONE QUARTER OF SECTION 20, TOWNSHIP 1 NORTH, RANGE 10 EAST, SAN BERNARDINO BASE AND MERIDIAN, IN THE COUNTY OF SAN BERNARDINO, STATE OF CALIFORNIA, ACCORDING TO THE OFFICIAL PLAT THEREOF.

EXCEPTING THEREFROM THE NORTH 50 FEET THEREOF.

PARCEL 2:

THE NORTHWEST ONE QUARTER OF THE NORTHWEST ONE-QUARTER OF THE NORTHEAST ONE QUARTER OF SECTION 20, TOWNSHIP 1 NORTH, RANGE 10 EAST, SAN BERNARDINO BASE AND MERIDIAN, IN THE COUNTY OF SAN BERNARDINO, STATE OF CALIFORNIA, ACCORDING TO THE OFFICIAL PLAT THEREOF.

EXCEPTING THEREFROM THE NORTH 50 FEET THEREOF.

EXCEPTING AND RESERVING UNTO SOUTHERN CALIFORNIA EDISON COMPANY, ITS SUCCESSORS AND ASSIGNS, ALL URANIUM, THORIUM AND OTHER FISSIONABLE MATERIALS, ALL OIL, GAS, PETROLEUM, OTHER HYDROCARBON SUBSTANCES AND ALL UNDERGROUND WATER IN OR UNDER OR WHICH MAY BE PRODUCED FROM SUCH LOT WHICH UNDERLIES A PLANE PARALLEL TO AND 550 FEET BELOW THE PRESENT SURFACE OF SUCH LOT FOR THE PURPOSE OF PROSPECTING FOR, THE EXPLORATION, DEVELOPMENT, PRODUCTION, EXTRACTION AND TAKING OF SAID MINERALS, OIL, GAS, PETROLEUM, OTHER HYDROCARBON SUBSTANCES AND WATER FROM SUCH LOT BY MEANS OF MINES, WELLS, DERRICKS OR OTHER EQUIPMENT FROM SURFACE LOCATIONS ON ADJOINING OR NEIGHBORING LAND OR LYING OUTSIDE OF THE ABOVE DESCRIBED LOT, IT BEING UNDERSTOOD THAT THE OWNER OF SUCH MINERALS, OIL, GAS, PETROLEUM, OTHER HYDROCARBON SUBSTANCES AND WATER, AS SET FORTH ABOVE, SHALL HAVE NO RIGHT TO ENTER UPON THE SURFACE, OR ANY PORTION THEREOF ABOVE SUCH PLANE PARALLEL TO AND 550 FEET BELOW THE PRESENT SURFACE OF SUCH LOTS FOR ANY PURPOSES WHATSOEVER.

PARCEL B: 0625-071-10-0-000

THE SOUTH 1/2 OF THE SOUTH 1/2 OF THE NORTHEAST 1/4, SECTION 20, TOWNSHIP 1 NORTH, RANGE 10 EAST, SAN BERNARDINO BASE AND MERIDIAN, IN THE COUNTY OF SAN BERNARDINO, STATE OF CALIFORNIA, ACCORDING TO GOVERNMENT SURVEY.

PARCEL C: 0625-071-05-0-000

PARCEL NO. 3 AS SHOWN ON LICENSED LAND SURVEYOR'S MAP RECORDED IN <u>BOOK 17</u>, <u>RECORDS OF SURVEYS</u>, <u>PAGE 59</u>, RECORDS OF SAID COUNTY. ALSO BEING A PORTION OF THE NORTHEAST 1/4 OF SECTION 20, TOWNSHIP 1 NORTH, RANGE 10 EAST, SAN BERNARDINO BASE AND MERIDIAN, IN THE COUNTY OF SAN BERNARDINO, STATE OF CALIFORNIA, ACCORDING TO THE OFFICIAL PLAT OF SAID LAND APPROVED BY THE SURVEYOR GENERAL DATED JULY 23, 1856.

EXCEPTING THEREFROM THE NORTH 50 FEET OF THE WEST 274.83 FEET AS DEEDED TO THE COUNTY OF SAN BERNARDINO.

PARCEL D: 0625-071-07-0-000

EXHIBIT A (Continued)

THE SOUTHWEST 1/4 OF THE NORTHWEST 1/4 OF THE NORTHEAST 1/4 OF SECTION 20, TOWNSHIP 1 NORTH, RANGE 10 EAST, SAN BERNARDINO BASE AND MERIDIAN, IN THE COUNTY OF SAN BERNARDINO, STATE OF CALIFORNIA, ACCORDING TO GOVERNMENT SURVEY.

PARCEL E: 0625-071-09-0-000

THE NORTHEAST 1/4 OF THE SOUTHWEST 1/4 OF THE NORTHEAST 1/4 OF SECTION 20, TOWNSHIP 1 NORTH, RANGE 10 EAST, SAN BERNARDINO BASE AND MERIDIAN, IN THE COUNTY OF SAN BERNARDINO, STATE OF CALIFORNIA. ACCORDING TO THE OFFICIAL PLAT THEREOF.

PARCEL F: 0625-071-08-0-000

PARCEL 1:

THE NORTHWEST ONE-QUARTER OF THE SOUTHWEST ONE-QUARTER OF THE NORTHEAST ONE-QUARTER OF SECTION 20, TOWNSHIP 1 NORTH, RANGE 10 EAST, SAN BERNARDINO BASE AND MERIDIAN, IN THE COUNTY OF SAN BERNARDINO, STATE OF CALIFORNIA, ACCORDING TO THE OFFICIAL PLAT THEREOF.

PARCEL 2:

AN EASEMENT FOR ROAD PURPOSES OVER THE WEST 15 FEET OF THE NORTHWEST ONE-QUARTER OF THE NORTHEAST ONE-QUARTER OF SECTION 20, TOWNSHIP 1 NORTH, RANGE 10 EAST, SAN BERNARDINO BASE AND MERIDIAN, EXCEPT THE NORTH 50 FEET THEREOF CONVEYED FOR ROAD PURPOSES.

APN: 0625-071-09, 0625-071-05, 0625-071-07, 0625-071-08, 0625-071-10, 0625-071-04

EXCEPTIONS

AT THE DATE HEREOF, ITEMS TO BE CONSIDERED AND EXCEPTIONS TO COVERAGE IN ADDITION TO THE PRINTED EXCEPTIONS AND EXCLUSIONS IN SAID POLICY FORM WOULD BE AS FOLLOWS:

- 1. (a) Taxes or assessments that are not shown as existing liens by the records of any taxing authority that levies taxes or assessments on real property or by the Public Records; (b) proceedings by a public agency that may result in taxes or assessments, or notices of such proceedings, whether or not shown by the records of such agency or by the Public Records.
- 2. Any facts, rights, interests, or claims that are not shown by the Public Records but that could be ascertained by an inspection of the Land or that may be asserted by persons in possession of the Land.
- 3. Easements, liens or encumbrances, or claims thereof, not shown by the Public Records.
- 4. Any encroachment, encumbrance, violation, variation or adverse circumstance affecting the Title that would be disclosed by an accurate and complete land survey of the land and not shown by the Public Records.
- 5. (a) Unpatented mining claims: (b) reservations or exceptions in patents or in Acts authorizing the issuance thereof; (c) water rights, claims or title to water, whether or not the matters excepted under (a), (b) or (c) are shown by the Public Records.
- 6. Any lien or right to a lien for services, labor or material not shown by the Public Records.
- 7. Property taxes, which are a lien not yet due and payable, including any assessments collected with taxes to be levied for the fiscal year 2020-2021.
- 8. Property taxes, including any personal property taxes and any assessments collected with taxes are as follows:

Code Area: 094-118

Tax Identification No.: 0625-071-04-0-000

Fiscal Year: 2019-2020
1st Installment: \$1,125.57, Paid
2nd Installment: \$1,125.55, Unpaid

Exemption: \$0.00
Land: \$116,381.00
Improvements: \$73,502.00
Personal Property: \$0.00
Bill No.: 190503152

9. Property taxes, including any personal property taxes and any assessments collected with taxes are as follows:

Code Area: 094-118

<u>Tax Identification No.:</u> 0625-071-05-0-000

Fiscal Year: 2019-2020 1st Installment: \$487.84, Paid 2nd Installment: \$487.84, Unpaid

Exemption: \$0.00
Land: \$73,502.00
Improvements: \$0.00
Personal Property: \$0.00
Bill No.: \$190503153

EXCEPTIONS (Continued)

10. Property taxes, including any personal property taxes and any assessments collected with taxes are as follows:

Code Area: 094-118

Tax Identification No.: 0625-071-07-0-000

Fiscal Year: 2019-2020 1st Installment: \$209.81, Paid 2nd Installment: \$209.78, Unpaid

Exemption: \$0.00 Land: \$18,375.00 Improvements: \$0.00 Personal Property: \$0.00 Bill No.: 190503155

11. Property taxes, including any personal property taxes and any assessments collected with taxes are as follows:

Code Area: 094-118

Tax Identification No.: 0625-071-08-0-000

Fiscal Year: 2019-2020 1st Installment: \$175.81, Paid 2nd Installment: \$175.78, Unpaid

Exemption: \$0.00
Land: \$12,008.00
Improvements: \$0.00
Personal Property: \$0.00
Bill No.: 190503156

12. Property taxes, including any personal property taxes and any assessments collected with taxes are as follows:

Code Area: 094-118

Tax Identification No.: 0625-071-09-0-000

Fiscal Year: 2019-2020 1st Installment: \$209.81, Paid 2nd Installment: \$209.78, Unpaid

Exemption: \$0.00
Land: \$18,375.00
Improvements: \$0.00
Personal Property: \$0.00
Bill No.: 190503157

13. Property taxes, including any personal property taxes and any assessments collected with taxes are as follows:

Code Area: 094-118

Tax Identification No.: 0625-071-10-0-000

Fiscal Year: 2019-2020
1st Installment: \$602.27, Paid
2nd Installment: \$602.24, Unpaid

Exemption: \$0.00
Land: \$73,502.00
Improvements: \$18,375.00
Personal Property: \$0.00
Bill No.: 190503158

EXCEPTIONS (Continued)

- 14. The lien of supplemental or escaped assessments of property taxes, if any, made pursuant to the provisions of Chapter 3.5 (commencing with Section 75) or Part 2, Chapter 3, Articles 3 and 4, respectively, of the Revenue and Taxation Code of the State of California as a result of the transfer of title to the vestee named in Schedule A or as a result of changes in ownership or new construction occurring prior to Date of Policy.
- 15. Water rights, claims or title to water, whether or not disclosed by the public records.
- 16. Rights of the public in and to that portion of the land lying within the boundaries of any road, street or highway.
- 17. Reservations contained in the Patent

From: The United States of America

To: George H. Albro

Recording Date: May 16, 1932, Book 795, Page 48, Official Records

Which among other things recites as follows:

Subject to any vested and accrued water rights for mining, agricultural, manufacturing, or other purposes and rights to ditches and reservoirs used in connection with such water rights, as may be recognized and acknowledged by the local customs, laws and decisions of the courts, and the reservation from the lands hereby granted, a right of way thereon for ditches or canals constructed by the authority of the United States.

18. An oil and gas lease for the term therein provided with certain covenants, conditions and provisions, together with easements, if any, as set forth therein.

Dated: September 29, 1954 Lessor: George H. Albro Lessee: Wm. J. Stava

Recording Date: August 2, 1955, Book 3705, Page 367, Official Records

Note: No examination as to other matters affecting said lease have been made.

No assurance is made as to the present ownership of said leasehold or matters affecting the rights or interest of the lessor or lessee in said lease.

19. Easement(s) for the purpose(s) shown below and rights incidental thereto, as granted in a document:

Purpose: Road

Recording Date: June 18, 1956, Book 3965, Page 434, Official Records

Affects: The West 15 feet of the Northwest ¼ of the Northeast ¼ of Section 20, Township 1

North, Range 10 East

Said Matter Affects: Parcel 2 of Parcel A and Parcel D

20. Easement(s) for the purpose(s) shown below and rights incidental thereto, as granted in a document:

Purpose: Road

Recording Date: June 29, 1959, Book 4859, Page 292, Official Records

Affects: The East 30 feet Said Matter Affects: Parcel 1 of Parcel A

EXCEPTIONS (Continued)

21. Discrepancies, conflicts in boundary lines, shortage in area, encroachments, or any other matters shown on

Map: Record of Survey

Recording Date: February 10, 1960, Book 17, Page 59, Records of Survey

22. A deed of trust to secure an indebtedness in the amount shown below,

Amount: \$250,000.00 Dated: January 21, 2010

Trustor/Grantor Henry Philip Ittleson and Margot Ittleson

Trustee: Shoshone Service Corporation

Beneficiary: The Nancy Ittleson Trust dated December 20, 1976 f/b/o H. Philip Ittleson

Recording Date: January 26, 2010, Instrument No. 2010-0030915, Official Records

Affects: Parcels A, B, C, D and E

- 23. Covenants and restrictions, if any, appearing in the public records, imposed by any Land Conservation Contract executed pursuant to Government Code Sections 51200, et seq. (also called the Williamson Act), authorizing the establishment of agricultural preserves. The use of the land within the preserve may be restricted by the land contract to agricultural, recreational, open-space, and other compatible uses.
- 24. Any rights of the parties in possession of a portion of, or all of, said Land, which rights are not disclosed by the public records.

The Company will require, for review, a full and complete copy of any unrecorded agreement, contract, license and/or lease, together with all supplements, assignments and amendments thereto, before issuing any policy of title insurance without excepting this item from coverage.

The Company reserves the right to except additional items and/or make additional requirements after reviewing said documents.

PLEASE REFER TO THE "INFORMATIONAL NOTES" AND "REQUIREMENTS" SECTIONS WHICH FOLLOW FOR INFORMATION NECESSARY TO COMPLETE THIS TRANSACTION.

END OF EXCEPTIONS

REQUIREMENTS SECTION

1. In order to complete this report, the Company requires a Statement of Information to be completed by the following party(s),

Party(s): All Parties

The Company reserves the right to add additional items or make further requirements after review of the requested Statement of Information.

NOTE: The Statement of Information is necessary to complete the search and examination of title under this order. Any title search includes matters that are indexed by name only, and having a completed Statement of Information assists the Company in the elimination of certain matters which appear to involve the parties but in fact affect another party with the same or similar name. Be assured that the Statement of Information is essential and will be kept strictly confidential to this file.

END OF REQUIREMENTS

ORDER NO.: 00096707-004-CB-BS2

Fidelity National Title Company

INFORMATIONAL NOTES SECTION

- 1. Note: None of the items shown in this report will cause the Company to decline to attach CLTA Endorsement Form 100 to an Extended Coverage Loan Policy, when issued.
- 2. Note: The policy of title insurance will include an arbitration provision. The Company or the insured may demand arbitration provision. Arbitrable matters may include, but are not limited to any controversy or claim between the Company and the insured arising out of or relating to this policy, any service of the Company in connection with its issuance or the breach of a policy provision or other obligation. Please ask your escrow or title officer for a sample copy of the policy to be issued if you wish to review the arbitration provisions and any other provisions pertaining to your Title Insurance Coverage.
- 3. Note: The only conveyance(s) affecting said Land, which recorded within 24 months of the date of this report, are as follows:

Grantor: 78201, LLC

Grantee: Henry P. Ittleson and Margot P. Ittleson, husband and wife as joint tenants Recording Date: December 12, 2019, Instrument No. 2019-0459543, Official Records

- 4. Unless this company is in receipt of WRITTEN instructions authorizing a particular policy, Fidelity Title will AUTOMATICALLY issue the American Land Title Association Homeowners Policy (02/03/10) for all qualifying residential 1-4 properties/transactions to insure the buyer at the close of escrow.
- 5. Note: If a county recorder, title insurance company, escrow company, real estate broker, real estate agent or association provides a copy of a declaration, governing document or deed to any person, California law requires that the document provided shall include a statement regarding any unlawful restrictions. Said statement is to be in at least 14-point bold face type and may be stamped on the first page of any document provided or included as a cover page attached to the requested document. Should a party to this transaction request a copy of any document reported herein that fits this category, the statement is to be included in the manner described.
- 6. Any documents being executed in conjunction with this transaction must be signed in the presence of an authorized Company employee, an authorized employee of an agent, an authorized employee of the insured lender, or by using Bancserv or other approved third party service. If the above requirements cannot he met, please call the Company at the number provided in this report.
- 7. Amended Civil Code Section 2941, which becomes effective on January 1,2002, sets the fee for the processing and recordation of the reconveyance of each Deed of Trust being paid off through this transaction at \$45.00. The reconveyance fee must be clearly set forth in the Beneficiary's Payoff Demand Statement ("Demand"). In addition, an assignment or authorized release of that fee, from the Beneficiary to the Trustee of record, must be included. An example of the required language is as follows:
 - The Beneficiary identified above hereby assigns. releases or transfers to the Trustee of record, the sum of \$45.00, included herein as 'Reconveyance Fees', for the processing and recordation of the Reconveyance of the Deed of Trust securing the indebtedness covered hereby, and the escrow company or title company processing this pay-off is authorized to deduct the Reconveyance Fee from this Demand and forward said fee to the Trustee of record or the successor Trustee under the Trust Deed to be paid off in full.
- 8. In the event that the reconveyance fee and the assignment, release or transfer are not included within the demand statement, then Fidelity National Title Insurance Company and its Underwritten Agent may decline to process the reconveyance and will be forced to return all documentation directly to the Beneficiary for compliance with the requirements of the revised statute.
- 9. Notice: Please be aware that due to the conflict between federal and state laws concerning the cultivation, distribution, manufacture or sale of marijuana, the Company is not able to close or insure any transaction involving Land that is associated with these activities.

INFORMATIONAL NOTES (Continued)

10. Note: Part of the RESPA Rule to simplify and Improve the Process of Obtaining Mortgages and Reduce Consumer Settlement Costs requires the settlement agent to disclose the agent and underwriter split of title premiums, including endorsements as follows:

Line 1107 is used to record the amount of the total title insurance premium including endorsements, that is retained by the title agent. Fidelity National Title Company retains 88% of the total premium and endorsements.

Line 1108 used to record the amount of the total title insurance premium, including endorsements, that is retained by the title underwriter. Fidelity National Title Insurance Company retains 12% of the total premium and endorsements.

END OF INFORMATIONAL NOTES

Brian Jon Smith/cm



Wire Fraud Alert

This Notice is not intended to provide legal or professional advice. If you have any questions, please consult with a lawyer.

All parties to a real estate transaction are targets for wire fraud and many have lost hundreds of thousands of dollars because they simply relied on the wire instructions received via email, without further verification. If funds are to be wired in conjunction with this real estate transaction, we strongly recommend verbal verification of wire instructions through a known, trusted phone number prior to sending funds.

In addition, the following non-exclusive self-protection strategies are recommended to minimize exposure to possible wire fraud.

- NEVER RELY on emails purporting to change wire instructions. Parties to a transaction rarely change wire instructions in the course of a transaction.
- ALWAYS VERIFY wire instructions, specifically the ABA routing number and account number, by calling the party who sent the instructions to you. DO NOT use the phone number provided in the email containing the instructions, use phone numbers you have called before or can otherwise verify. Obtain the phone number of relevant parties to the transaction as soon as an escrow account is opened. DO NOT send an email to verify as the email address may be incorrect or the email may be intercepted by the fraudster.
- USE COMPLEX EMAIL PASSWORDS that employ a combination of mixed case, numbers, and symbols. Make your
 passwords greater than eight (8) characters. Also, change your password often and do NOT reuse the same password for
 other online accounts.
- USE MULTI-FACTOR AUTHENTICATION for email accounts. Your email provider or IT staff may have specific instructions on how to implement this feature.

For more information on wire-fraud scams or to report an incident, please refer to the following links:

Federal Bureau of Investigation: http://www.fbi.gov

Internet Crime Complaint Center: http://www.ic3.gov

Wire Fraud Alert
Original Effective Date: 5/11/2017

Current Version Date: 5/11/2017 WIRE0016 (DSI Rev. 12/07/17)

**TM and © Fidelity National Financial, Inc. and/or an affiliate. All rights reserved*

FIDELITY NATIONAL FINANCIAL, INC. PRIVACY NOTICE

Effective January 1, 2020

Fidelity National Financial, Inc. and its majority-owned subsidiary companies (collectively, "FNF," "our," or "we") respect and are committed to protecting your privacy. This Privacy Notice explains how we collect, use, and protect personal information, when and to whom we disclose such information, and the choices you have about the use and disclosure of that information.

A limited number of FNF subsidiaries have their own privacy notices. If a subsidiary has its own privacy notice, the privacy notice will be available on the subsidiary's website and this Privacy Notice does not apply.

Collection of Personal Information

FNF may collect the following categories of Personal Information:

- contact information (e.g., name, address, phone number, email address);
- demographic information (e.g., date of birth, gender, marital status);
- identity information (e.g. Social Security Number, driver's license, passport, or other government ID number);
- financial account information (e.g. loan or bank account information); and
- other personal information necessary to provide products or services to you.

We may collect Personal Information about you from:

- information we receive from you or your agent;
- information about your transactions with FNF, our affiliates, or others; and
- information we receive from consumer reporting agencies and/or governmental entities, either directly from these entities or through others.

Collection of Browsing Information

FNF automatically collects the following types of Browsing Information when you access an FNF website, online service, or application (each an "FNF Website") from your Internet browser, computer, and/or device:

- Internet Protocol (IP) address and operating system;
- browser version, language, and type;
- · domain name system requests; and
- browsing history on the FNF Website, such as date and time of your visit to the FNF Website and visits to the pages within the FNF Website.

Like most websites, our servers automatically log each visitor to the FNF Website and may collect the Browsing Information described above. We use Browsing Information for system administration, troubleshooting, fraud investigation, and to improve our websites. Browsing Information generally does not reveal anything personal about you, though if you have created a user account for an FNF Website and are logged into that account, the FNF Website may be able to link certain browsing activity to your user account.

Other Online Specifics

<u>Cookies</u>. When you visit an FNF Website, a "cookie" may be sent to your computer. A cookie is a small piece of data that is sent to your Internet browser from a web server and stored on your computer's hard drive. Information gathered using cookies helps us improve your user experience. For example, a cookie can help the website load properly or can customize the display page based on your browser type and user preferences. You can choose whether or not to accept cookies by changing your Internet browser settings. Be aware that doing so may impair or limit some functionality of the FNF Website.

<u>Web Beacons</u>. We use web beacons to determine when and how many times a page has been viewed. This information is used to improve our websites.

Do Not Track. Currently our FNF Websites do not respond to "Do Not Track" features enabled through your browser.

<u>Links to Other Sites</u>. FNF Websites may contain links to unaffiliated third-party websites. FNF is not responsible for the privacy practices or content of those websites. We recommend that you read the privacy policy of every website you visit.

Use of Personal Information

FNF uses Personal Information for three main purposes:

- To provide products and services to you or in connection with a transaction involving you.
- To improve our products and services.
- To communicate with you about our, our affiliates', and others' products and services, jointly or independently.

When Information Is Disclosed

We may disclose your Personal Information and Browsing Information in the following circumstances:

- to enable us to detect or prevent criminal activity, fraud, material misrepresentation, or nondisclosure;
- to nonaffiliated service providers who provide or perform services or functions on our behalf and who agree to use the information only to provide such services or functions;

- to nonaffiliated third party service providers with whom we perform joint marketing, pursuant to an agreement with them to jointly market financial products or services to you;
- to law enforcement or authorities in connection with an investigation, or in response to a subpoena or court order; or
- in the good-faith belief that such disclosure is necessary to comply with legal process or applicable laws, or to protect the rights. property, or safety of FNF, its customers, or the public.

The law does not require your prior authorization and does not allow you to restrict the disclosures described above. Additionally, we may disclose your information to third parties for whom you have given us authorization or consent to make such disclosure. We do not otherwise share your Personal Information or Browsing Information with nonaffiliated third parties, except as required or permitted by law. We do share Personal Information among affiliates (other companies owned by FNF) to directly market to you. Please see "Choices with Your Information" to learn how to restrict that sharing.

We reserve the right to transfer your Personal Information, Browsing Information, and any other information, in connection with the sale or other disposition of all or part of the FNF business and/or assets, or in the event of bankruptcy, reorganization, insolvency, receivership, or an assignment for the benefit of creditors. By submitting Personal Information and/or Browsing Information to FNF, you expressly agree and consent to the use and/or transfer of the foregoing information in connection with any of the above described proceedings.

Security of Your Information

We maintain physical, electronic, and procedural safeguards to protect your Personal Information.

Choices With Your Information

If you do not want FNF to share your information among our affiliates to directly market to you, you may send an "opt out" request by email, phone, or physical mail as directed at the end of this Privacy Notice. We do not share your Personal Information with nonaffiliates for their use to direct market to you.

Whether you submit Personal Information or Browsing Information to FNF is entirely up to you. If you decide not to submit Personal Information or Browsing Information, FNF may not be able to provide certain services or products to you.

For California Residents: We will not share your Personal Information or Browsing Information with nonaffiliated third parties, except as permitted by California law. For additional information about your California privacy rights, please visit the "California Privacy" link on our website (https://fnf.com/pages/californiaprivacy.aspx) or call (888) 413-1748.

For Nevada Residents: You may be placed on our internal Do Not Call List by calling (888) 934-3354 or by contacting us via the information set forth at the end of this Privacy Notice. Nevada law requires that we also provide you with the following contact information: Bureau of Consumer Protection, Office of the Nevada Attorney General, 555 E. Washington St., Suite 3900, Las Vegas, NV 89101; Phone number: (702) 486-3132; email: BCPINFO@ag.state.nv.us.

For Oregon Residents: We will not share your Personal Information or Browsing Information with nonaffiliated third parties for marketing purposes, except after you have been informed by us of such sharing and had an opportunity to indicate that you do not want a disclosure made for marketing purposes.

For Vermont Residents: We will not disclose information about your creditworthiness to our affiliates and will not disclose your personal information, financial information, credit report, or health information to nonaffiliated third parties to market to you, other than as permitted by Vermont law, unless you authorize us to make those disclosures.

Information From Children

The FNF Websites are not intended or designed to attract persons under the age of eighteen (18). We do not collect Personal Information from any person that we know to be under the age of thirteen (13) without permission from a parent or guardian.

International Users

FNF's headquarters is located within the United States. If you reside outside the United States and choose to provide Personal Information or Browsing Information to us, please note that we may transfer that information outside of your country of residence. By providing FNF with your Personal Information and/or Browsing Information, you consent to our collection, transfer, and use of such information in accordance with this Privacy Notice.

FNF Website Services for Mortgage Loans

Certain FNF companies provide services to mortgage loan servicers, including hosting websites that collect customer information on behalf of mortgage loan servicers (the "Service Websites"). The Service Websites may contain links to both this Privacy Notice and the mortgage loan servicer or lender's privacy notice. The sections of this Privacy Notice titled When Information is Disclosed, Choices with Your Information, and Accessing and Correcting Information do not apply to the Service Websites. The mortgage loan servicer or lender's privacy notice governs use, disclosure, and access to your Personal Information. FNF does not share Personal Information collected through the Service Websites, except as required or authorized by contract with the mortgage loan servicer or lender, or as required by law or in the good-faith belief that such disclosure is necessary: to comply with a legal process or applicable law, to enforce this Privacy Notice, or to protect the rights, property, or safety of FNF or the public.

Your Consent To This Privacy Notice; Notice Changes; Use of Comments or Feedback

By submitting Personal Information and/or Browsing Information to FNF, you consent to the collection and use of the information in accordance with this Privacy Notice. We may change this Privacy Notice at any time. The Privacy Notice's effective date will show the last date changes were made. If you provide information to us following any change of the Privacy Notice, that signifies your assent to and acceptance of the changes to the Privacy Notice. We may use comments or feedback that you submit to us in any manner without notice or compensation to you.

Accessing and Correcting Information; Contact Us

If you have questions, would like to correct your Personal Information, or want to opt-out of information sharing for affiliate marketing, send your requests to privacy@fnf.com, by phone to (888) 934-3354, or by mail to:

Fidelity National Financial, Inc. 601 Riverside Avenue Jacksonville, Florida 32204 Attn: Chief Privacy Officer

Notice of Available Discounts

Pursuant to Section 2355.3 in Title 10 of the California Code of Regulations Fidelity National Financial, Inc. and its subsidiaries ("FNF") must deliver a notice of each discount available under our current rate filing along with the delivery of escrow instructions, a preliminary report or commitment. Please be aware that the provision of this notice does not constitute a waiver of the consumer's right to be charged the field rate. As such, your transaction may not qualify for the below discounts.

You are encouraged to discuss the applicability of one or more of the below discounts with a Company representative. These discounts are generally described below; consult the rate manual for a full description of the terms, conditions and requirements for each discount. These discounts only apply to transaction involving services rendered by the FNF Family of Companies. This notice only applies to transactions involving property improved with a one-to-four family residential dwelling.

FNF Underwritten Title Company

FNF Underwriter

FNTC - Fidelity National Title Company FNTCCA - Fidelity National Title Company of California FNTIC - Fidelity National Title Insurance Company

Available Discounts

CREDIT FOR PRELIMINARY REPORTS AND/OR COMMITMENTS ON SUBSEQUENT POLICIES (FNTIC)

Where no major change in the title has occurred since the issuance of the original report or commitment, the order may be reopened within 12 months and all or a portion of the charge previously paid for the report or commitment may be credited on a subsequent policy charge within the following time period from the date of the report.

DISASTER LOANS (FNTIC)

The charge for a lender's Policy (Standard or Extended coverage) covering the financing or refinancing by an owner of record, within 24 months of the date of a declaration of a disaster area by the government of the United States or the State of California on any land located in said area, which was partially or totally destroyed in the disaster, will be 50% of the appropriate title insurance rate.

CHURCHES OR CHARITABLE NON-PROFIT ORGANIZATIONS (FNTIC)

On properties used as a church or for charitable purposes within the scope of the normal activities of such entities, provided said charge is normally the church's obligation the charge for an owner's policy shall be 50% to 70% of the appropriate title insurance rate, depending on the type of coverage selected. The charge for a lender's policy shall be 40% to 50% of the appropriate title insurance rate, depending on the type of coverage selected.

CA Discount Notice Effective Date: 1-10-2010

ATTACHMENT ONE

CALIFORNIA LAND TITLE ASSOCIATION STANDARD COVERAGE POLICY – 1990

EXCLUSIONS FROM COVERAGE

The following matters are expressly excluded from the coverage of this policy and the Company will not pay loss or damage, costs, attorneys' fees or expenses which arise by reason of:

- 1. (a) Any law, ordinance or governmental regulation (including but not limited to building or zoning laws, ordinances, or regulations) restricting, regulating, prohibiting or relating (i) the occupancy, use, or enjoyment of the land; (ii) the character, dimensions or location of any improvement now or hereafter erected on the land; (iii) a separation in ownership or a change in the dimensions or area of the land or any parcel of which the land is or was a part; or (iv) environmental protection, or the effect of any violation of these laws, ordinances or governmental regulations, except to the extent that a notice of the enforcement thereof or a notice of a defect, lien, or encumbrance resulting from a violation or alleged violation affecting the land has been recorded in the public records at Date of Policy.
 - (b) Any governmental police power not excluded by (a) above, except to the extent that a notice of the exercise thereof or notice of a defect, lien or encumbrance resulting from a violation or alleged violation affecting the land has been recorded in the public records at Date of Policy.
- Rights of eminent domain unless notice of the exercise thereof has been recorded in the public records at Date of Policy, but not excluding from coverage any taking which has occurred prior to Date of Policy which would be binding on the rights of a purchaser for value without knowledge.
- 3. Defects, liens, encumbrances, adverse claims or other matters:
 - (a) whether or not recorded in the public records at Date of Policy, but created, suffered, assumed or agreed to by the insured claimant;
 - (b) not known to the Company, not recorded in the public records at Date of Policy, but known to the insured claimant and not disclosed in writing to the Company by the insured claimant prior to the date the insured claimant became an insured under this policy;
 - (c) resulting in no loss or damage to the insured claimant;
 - (d) attaching or created subsequent to Date of Policy; or
 - (e) resulting in loss or damage which would not have been sustained if the insured claimant had paid value for the insured mortgage or for the estate or interest insured by this policy.
- 4. Unenforceability of the lien of the insured mortgage because of the inability or failure of the insured at Date of Policy, or the inability or failure of any subsequent owner of the indebtedness, to comply with the applicable doing business laws of the state in which the land is situated
- 5. Invalidity or unenforceability of the lien of the insured mortgage, or claim thereof, which arises out of the transaction evidenced by the insured mortgage and is based upon usury or any consumer credit protection or truth in lending law.
- 6. Any claim, which arises out of the transaction vesting in the insured the estate of interest insured by this policy or the transaction creating the interest of the insured lender, by reason of the operation of federal bankruptcy, state insolvency or similar creditors' rights laws.

EXCEPTIONS FROM COVERAGE - SCHEDULE B, PART I

This policy does not insure against loss or damage (and the Company will not pay costs, attorneys' fees or expenses) which arise by reason of:

- 1. Taxes or assessments which are not shown as existing liens by the records of any taxing authority that levies taxes or assessments on real property or by the public records.
 - Proceedings by a public agency which may result in taxes or assessments, or notices of such proceedings, whether or not shown by the records of such agency or by the public records.
- 2. Any facts, rights, interests, or claims which are not shown by the public records but which could be ascertained by an inspection of the land or which may be asserted by persons in possession thereof.
- 3. Easements, liens or encumbrances, or claims thereof, not shown by the public records.
- Discrepancies, conflicts in boundary lines, shortage in area, encroachments, or any other facts which a correct survey would disclose, and which are not shown by the public records.
- 5. (a) Unpatented mining claims; (b) reservations or exceptions in patents or in Acts authorizing the issuance thereof; (c) water rights, claims or title to water, whether or not the matters excepted under (a), (b) or (c) are shown by the public records.
- 6. Any lien or right to a lien for services, labor or material not shown by the public records.

CLTA HOMEOWNER'S POLICY OF TITLE INSURANCE (12-02-13) ALTA HOMEOWNER'S POLICY OF TITLE INSURANCE

EXCLUSIONS

In addition to the Exceptions in Schedule B, You are not insured against loss, costs, attorneys' fees, and expenses resulting from:

- 1. Governmental police power, and the existence or violation of those portions of any law or government regulation concerning:
 - a. building;
 - b. zoning;
 - c. land use;

- d. improvements on the Land;
- e. land division; and
- f. environmental protection.

This Exclusion does not limit the coverage described in Covered Risk 8.a., 14, 15, 16, 18, 19, 20, 23 or 27.

- 2. The failure of Your existing structures, or any part of them, to be constructed in accordance with applicable building codes. This Exclusion does not limit the coverage described in Covered Risk 14 or 15.
- 3. The right to take the Land by condemning it. This Exclusion does not limit the coverage described in Covered Risk 17.
- 4. Risks:
 - a. that are created, allowed, or agreed to by You, whether or not they are recorded in the Public Records;
 - b. that are Known to You at the Policy Date, but not to Us, unless they are recorded in the Public Records at the Policy Date;
 - c. that result in no loss to You; or
 - d. that first occur after the Policy Date this does not limit the coverage described in Covered Risk 7, 8.e., 25, 26, 27 or 28.
- 5. Failure to pay value for Your Title.
- 6. Lack of a right:
 - a. to any land outside the area specifically described and referred to in paragraph 3 of Schedule A; and
 - b. in streets, alleys, or waterways that touch the Land.

This Exclusion does not limit the coverage described in Covered Risk 11 or 21.

- 7. The transfer of the Title to You is invalid as a preferential transfer or as a fraudulent transfer or conveyance under federal bankruptcy, state insolvency, or similar creditors' rights laws.
- 8. Contamination, explosion, fire, flooding, vibration, fracturing, earthquake, or subsidence.
- 9. Negligence by a person or an Entity exercising a right to extract or develop minerals, water, or any other substances.

LIMITATIONS ON COVERED RISKS

Your insurance for the following Covered Risks is limited on the Owner's Coverage Statement as follows:

For Covered Risk 16, 18, 19, and 21 Your Deductible Amount and Our Maximum Dollar Limit of Liability shown in Schedule A

The deductible amounts and maximum dollar limits shown on Schedule A are as follows:

		Our Maximum Dollar
	Your Deductible Amount	Limit of Liability
	1.00% % of Policy Amount Shown in Schedule A or	
Covered Risk 16:	\$2,500.00 (whichever is less)	\$ 10,000.00
	1.00% % of Policy Amount Shown in Schedule A or	
Covered Risk 18:	\$5,000.00 (whichever is less)	\$ 25,000.00
	1.00% of Policy Amount Shown in Schedule A or	
Covered Risk 19:	\$5,000.00 (whichever is less)	\$ 25,000.00
	1.00% of Policy Amount Shown in Schedule A or	
Covered Risk 21:	\$2,500.00 (whichever is less)	\$ 5,000.00

2006 ALTA LOAN POLICY (06-17-06)

EXCLUSIONS FROM COVERAGE

The following matters are expressly excluded from the coverage of this policy, and the Company will not pay loss or damage, costs, attorneys' fees, or expenses that arise by reason of:

- (a) Any law, ordinance, permit, or governmental regulation (including those relating to building and zoning) restricting, regulating, prohibiting, or relating to
 - (i) the occupancy, use, or enjoyment of the Land;
 - (ii) the character, dimensions, or location of any improvement erected on the Land;
 - (iii) the subdivision of land; or
 - (iv) environmental protection;

or the effect of any violation of these laws, ordinances, or governmental regulations. This Exclusion 1(a) does not modify or limit the coverage provided under Covered Risk 5.

- (b) Any governmental police power. This Exclusion 1(b) does not modify or limit the coverage provided under Covered Risk 6.
- Rights of eminent domain. This Exclusion does not modify or limit the coverage provided under Covered Risk 7 or 8.
- 3. Defects, liens, encumbrances, adverse claims, or other matters
 - (a) created, suffered, assumed, or agreed to by the Insured Claimant;
 - (b) not Known to the Company, not recorded in the Public Records at Date of Policy, but Known to the Insured Claimant and not disclosed in writing to the Company by the Insured Claimant prior to the date the Insured Claimant became an Insured under this policy;
 - (c) resulting in no loss or damage to the Insured Claimant;
 - (d) attaching or created subsequent to Date of Policy (however, this does not modify or limit the coverage provided under Covered Risk 11, 13 or 14); or
 - (e) resulting in loss or damage that would not have been sustained if the Insured Claimant had paid value for the Insured Mortgage.

- Unenforceability of the lien of the Insured Mortgage because of the inability or failure of an Insured to comply with applicable doingbusiness laws of the state where the Land is situated.
- 5. Invalidity or unenforceability in whole or in part of the lien of the Insured Mortgage that arises out of the transaction evidenced by the Insured Mortgage and is based upon usury or any consumer credit protection or truth-in-lending law.
- 6. Any claim, by reason of the operation of federal bankruptcy, state insolvency, or similar creditors' rights laws, that the transaction creating the lien of the Insured Mortgage, is
 - (a) a fraudulent conveyance or fraudulent transfer, or
 - (b) a preferential transfer for any reason not stated in Covered Risk 13(b) of this policy.
- Any lien on the Title for real estate taxes or assessments imposed by governmental authority and created or attaching between Date of Policy and the date of recording of the Insured Mortgage in the Public Records. This Exclusion does not modify or limit the coverage provided under Covered Risk 11(b).

The above policy form may be issued to afford either Standard Coverage or Extended Coverage. In addition to the above Exclusions from Coverage, the Exceptions from Coverage in a Standard Coverage policy will also include the following Exceptions from Coverage:

EXCEPTIONS FROM COVERAGE

(Except as provided in Schedule B - Part II,(t(or T)his policy does not insure against loss or damage, and the Company will not pay costs, attorneys' fees or expenses, that arise by reason of:

(PART I

(The above policy form may be issued to afford either Standard Coverage or Extended Coverage. In addition to the above Exclusions from Coverage, the Exceptions from Coverage in a Standard Coverage policy will also include the following Exceptions from Coverage:

- (a) Taxes or assessments that are not shown as existing liens by the records of any taxing authority that levies taxes or assessments on real property or by the Public Records; (b) proceedings by a public agency that may result in taxes or assessments, or notices of such proceedings, whether or not shown by the records of such agency or by the Public Records.
- 2. Any facts, rights, interests, or claims that are not shown by the Public Records but that could be ascertained by an inspection of the Land or that may be asserted by persons in possession of the Land.
- 3. Easements, liens or encumbrances, or claims thereof, not shown by the Public Records.
- 4. Any encroachment, encumbrance, violation, variation, or adverse circumstance affecting the Title that would be disclosed by an accurate and complete land survey of the Land and not shown by the Public Records.
- 5. (a) Unpatented mining claims; (b) reservations or exceptions in patents or in Acts authorizing the issuance thereof; (c) water rights, claims or title to water, whether or not the matters excepted under (a), (b), or (c) are shown by the Public Records.
- 6. Any lien or right to a lien for services, labor or material not shown by the Public Records.

PART II

In addition to the matters set forth in Part I of this Schedule, the Title is subject to the following matters, and the Company insures against loss or damage sustained in the event that they are not subordinate to the lien of the Insured Mortgage:)

2006 ALTA OWNER'S POLICY (06-17-06)

EXCLUSIONS FROM COVERAGE

The following matters are expressly excluded from the coverage of this policy, and the Company will not pay loss or damage, costs, attorneys' fees, or expenses that arise by reason of:

- 1. (a) Any law, ordinance, permit, or governmental regulation (including those relating to building and zoning) restricting, regulating, prohibiting, or relating to
 - (i) the occupancy, use, or enjoyment of the Land;
 - (ii) the character, dimensions, or location of any improvement erected on the Land;
 - (iii) the subdivision of land; or
 - (iv) environmental protection;
 - or the effect of any violation of these laws, ordinances, or governmental regulations. This Exclusion 1(a) does not modify or limit the coverage provided under Covered Risk 5.
 - (b) Any governmental police power. This Exclusion 1(b) does not modify or limit the coverage provided under Covered Risk 6.
- 2. Rights of eminent domain. This Exclusion does not modify or limit the coverage provided under Covered Risk 7 or 8.
- 3. Defects, liens, encumbrances, adverse claims, or other matters
 - (a) created, suffered, assumed, or agreed to by the Insured Claimant;
 - (b) not Known to the Company, not recorded in the Public Records at Date of Policy, but Known to the Insured Claimant and not disclosed in writing to the Company by the Insured Claimant prior to the date the Insured Claimant became an Insured under this policy;
 - (c) resulting in no loss or damage to the Insured Claimant;
 - (d) attaching or created subsequent to Date of Policy (however, this does not modify or limit the coverage provided under Covered Risk 9 and 10); or
 - (e) resulting in loss or damage that would not have been sustained if the Insured Claimant had paid value for the Title.
- 4. Any claim, by reason of the operation of federal bankruptcy, state insolvency, or similar creditors' rights laws, that the transaction vesting the Title as shown in Schedule A, is
 - (a) a fraudulent conveyance or fraudulent transfer; or
 - (b) a preferential transfer for any reason not stated in Covered Risk 9 of this policy.

 Any lien on the Title for real estate taxes or assessments imposed by governmental authority and created or attaching between Date of Policy and the date of recording of the deed or other instrument of transfer in the Public Records that vests Title as shown in Schedule A

The above policy form may be issued to afford either Standard Coverage or Extended Coverage. In addition to the above Exclusions from Coverage, the Exceptions from Coverage in a Standard Coverage policy will also include the following Exceptions from Coverage:

EXCEPTIONS FROM COVERAGE

This policy does not insure against loss or damage, and the Company will not pay costs, attorneys' fees or expenses, that arise by reason of: (The above policy form may be issued to afford either Standard Coverage or Extended Coverage. In addition to the above Exclusions from Coverage, the Exceptions from Coverage in a Standard Coverage policy will also include the following Exceptions from Coverage:

- 1. (a) Taxes or assessments that are not shown as existing liens by the records of any taxing authority that levies taxes or assessments on real property or by the Public Records; (b) proceedings by a public agency that may result in taxes or assessments, or notices of such proceedings, whether or not shown by the records of such agency or by the Public Records.
- 2. Any facts, rights, interests, or claims that are not shown in the Public Records but that could be ascertained by an inspection of the Land or that may be asserted by persons in possession of the Land.
- 3. Easements, liens or encumbrances, or claims thereof, not shown by the Public Records.
- 4. Any encroachment, encumbrance, violation, variation, or adverse circumstance affecting the Title that would be disclosed by an accurate and complete land survey of the Land and that are not shown by the Public Records.
- 5. (a) Unpatented mining claims; (b) reservations or exceptions in patents or in Acts authorizing the issuance thereof; (c) water rights, claims or title to water, whether or not the matters excepted under (a), (b), or (c) are shown by the Public Records.
- 6. Any lien or right to a lien for services, labor or material not shown by the Public Records.
- 7. (Variable exceptions such as taxes, easements, CC&R's, etc. shown here.)

ALTA EXPANDED COVERAGE RESIDENTIAL LOAN POLICY (12-02-13)

EXCLUSIONS FROM COVERAGE

The following matters are expressly excluded from the coverage of this policy and the Company will not pay loss or damage, costs, attorneys' fees or expenses which arise by reason of:

- 1. (a) Any law, ordinance, permit, or governmental regulation (including those relating to building and zoning) restricting, regulating, prohibiting, or relating to
 - (i) the occupancy, use, or enjoyment of the Land;
 - (ii) the character, dimensions, or location of any improvement erected on the Land;
 - (iii) the subdivision of land; or
 - (iv) environmental protection;
 - or the effect of any violation of these laws, ordinances, or governmental regulations. This Exclusion 1(a) does not modify or limit the coverage provided under Covered Risk 5, 6, 13(c), 13(d), 14 or 16.
 - (b) Any governmental police power. This Exclusion 1(b) does not modify or limit the coverage provided under Covered Risk 5, 6, 13(c), 13(d), 14 or 16.
- 2. Rights of eminent domain. This Exclusion does not modify or limit the coverage provided under Covered Risk 7 or 8.
- B. Defects, liens, encumbrances, adverse claims, or other matters
 - (a) created, suffered, assumed, or agreed to by the Insured Claimant;
 - (b) not Known to the Company, not recorded in the Public Records at Date of Policy, but Known to the Insured Claimant and not disclosed in writing to the Company by the Insured Claimant prior to the date the Insured Claimant became an Insured under this policy;
 - (c) resulting in no loss or damage to the Insured Claimant;
 - (d) attaching or created subsequent to Date of Policy (however, this does not modify or limit the coverage provided under Covered Risk 11, 16, 17, 18, 19, 20, 21, 22, 23, 24, 27 or 28); or
 - (e) resulting in loss or damage that would not have been sustained if the Insured Claimant had paid value for the Insured Mortgage.
- 4. Unenforceability of the lien of the Insured Mortgage because of the inability or failure of an Insured to comply with applicable doing-business laws of the state where the Land is situated.
- 5. Invalidity or unenforceability in whole or in part of the lien of the Insured Mortgage that arises out of the transaction evidenced by the Insured Mortgage and is based upon usury, or any consumer credit protection or truth-in-lending law. This Exclusion does not modify or limit the coverage provided in Covered Risk 26.
- 6. Any claim of invalidity, unenforceability or lack of priority of the lien of the Insured Mortgage as to Advances or modifications made after the Insured has Knowledge that the vestee shown in Schedule A is no longer the owner of the estate or interest covered by this policy. This Exclusion does not modify or limit the coverage provided in Covered Risk 11.
- 7. Any lien on the Title for real estate taxes or assessments imposed by governmental authority and created or attaching subsequent to Date of Policy. This Exclusion does not modify or limit the coverage provided in Covered Risk 11(b) or 25.
- 8. The failure of the residential structure, or any portion of it, to have been constructed before, on or after Date of Policy in accordance with applicable building codes. This Exclusion does not modify or limit the coverage provided in Covered Risk 5 or 6.
- 9. Any claim, by reason of the operation of federal bankruptcy, state insolvency, or similar creditors' rights laws, that the transaction creating the lien of the Insured Mortgage, is
 - (a) a fraudulent conveyance or fraudulent transfer, or
 - (b) a preferential transfer for any reason not stated in Covered Risk 27(b) of this policy.
- 10. Contamination, explosion, fire, flooding, vibration, fracturing, earthquake, or subsidence.

1.	Negrigence by a person of an Entity	exercising a right to extract	of develop fillierals, water,	, of any other substances.	

STATEMENT OF INFORMATION

CONFIDENTIAL INFORMATION STATEMENT TO BE USED IN CONNECTION WITH ORDER NO: 00096707-004-BS2 COMPLETION OF THIS FORM WILL EXPEDITE YOUR ORDER AND WILL HELP PROTECT YOU.

THE STREET ADDRE	SS of the property in this transaction	n is:			
ADDRESS:		CITY:			
OCCUPIED BY:	E RESIDENCE	□ COMMERCIAL □ TENANTS □ YES □ NO			
NAME	ends to be open for construction.	SPOUSES NAME			
FIRST MIDDLE	E LAST	FIRST	MIDDLE	LAST	
BIRTHPLACE	BIRTH DATE	BIRTHPLACE		BIRTH DATE	
I HAVE LIVED IN CALIFORNIA SINC	E SOCIAL SECURITY NUMBER	I HAVE LIVED IN CALIFORNIA SINCE	SO	CIAL SECURITY NUMBER	
DRIVER'S LICENSE NO.		DRIVER'S LICENSE NO.			
WIFE'S MAIDEN NAME:		-			
WE WERE MARRIED ON		AT			
	RESIDENCE(S)	FOR LAST 10 YEARS			
NUMBER AND STREET	CITY		FROM	ТО	
NUMBER AND STREET	CITY		FROM	ТО	
NUMBER AND STREET	CITY		FROM	ТО	
NUMBER AND STREET	CITY		FROM	TO	
OCCUPATION(S) FOR LAST 10 YEARS HUSBAND					
PRESENT OCCUPATION	FIRM NAME	ADDRESS	NO. OF YEAR	S	
PRIOR OCCUPATION	FIRM NAME	ADDRESS	NO. OF YEAR	S	
PRIOR OCCUPATION WIFE	FIRM NAME	ADDRESS	NO. OF YEAR	S	
PRESENT OCCUPATION	FIRM NAME	ADDRESS	NO. OF YEAR	S	
PRIOR OCCUPATION	FIRM NAME	ADDRESS	NO. OF YEAR	S	
PRIOR OCCUPATION	FIRM NAME	ADDRESS	NO. OF YEAR	S	
FORMER MARRIAGES: IF NO FORMER MARRIAGES, WRITE "NONE":					
NAME OF FORMER SPOUSE					
IF DECEASED: DATE		WHERE			
CURRENT LOAN ON PROPERTY					
PAYMENTS ARE BEING MADE	TO:	2			
1		3.			
HOMEOWNERS ASSOCIATION					
DATE	SIGNATURE				
	HOME PHONE	BUSINESS PHO			

PHASE I ENVIRONMENTAL SITE ASSESSMENT (ESA) USER QUESTIONNAIRE

In order to qualify for one of the *Landowner Liability Protections (LLPs)* offered by the Small Business Liability Relief and Brownfields Revitalization Act of 2001 (the "*Brownfields Amendments*"), the *user of the Phase I ESA* must provide the following information (if available) to the *environmental professional*. Failure to provide this information could result in a determination that "*all appropriate inquiry*" is not complete.

Project Information			
Facility Name and Address:	78201 Amboy Rd, Twentynine Palms, CA		
Reason for the Phase I ESA:	Acquisition		
Type of Property:	Commercial		
Site Owner and Contact Information:	Alan R. Greenberg Alan@thewonderinn.com 310-999-1169		
Site Contact Name and Contact Information:			
Tax Assessors Parcel Number (APN):	062507104; 062507105; 062507107; 062507108; 062507109; 062507110		

	Yes	No
1. Are you aware of any environmental cleanup liens against the subject property that are filed or recorded under federal, state, or local law?		X
2. Are you aware of any activity use limitations, such as engineering controls (engineered caps, liners, treatment methods, etc.), land use restrictions, or institutional controls (administrative measures restricting groundwater use, construction, or property use, etc.) that are in place at the site and/or have been filed or recorded in a registry under federal, tribal, state, or local law?		x
3. Do you have any specialized knowledge or experience related to the subject property or nearby properties? For example, are you involved in the same line of business as the current or former occupants of the subject property so that you would have specialized knowledge of the chemicals or processes used by this type of business?		x
4a. Does the purchase price being paid for the subject property reasonably reflects the fair market value of the subject property?	X	
4b. If you conclude that there is a difference in fair market price, have you considered whether the lower purchase price is because contamination is known or believed to be present at the <i>property</i> ?		X
5. Are you aware of any commonly known or reasonably ascertainable information about the subject property that would help the environmental professional to identify conditions indicative of releases or threatened releases? For example, as a user,		x
5 (a) Do you know of the past uses of the property?		Χ
5 (b) Do you know of any specific chemicals that are present or were once present on the subject property?		Х
5 (c) Do you know of spills or other chemical releases that have taken place at the subject property?		Х
	· 	Χ

PHASE I ESA USER QUESTIONNAIRE Page 2

5 (d) Do you know of any environmental cleanups that have take the subject property?	en place at		
6. As the user of this ESA, based on your knowledge and experie to the subject property, are there any obvious indicators that p presence or likely presence of contamination at the subject property.	oint to the	Х	
If you answered "yes" to any of the questions (except 4a) aborderail below, or attach additional information to this document:	ve, please pr	ovide n	nore
Name and title of person completing questionnaire: (Please Prin Alan R. Greenberg, Owner	t)		
Signature of person completing questionnaire:	Date:		
Alan R. Greenberg	3/30/21		

APPENDIX C HISTORICAL LAND USE INFORMATION



July 19, 2021 Project No. 101231001

78201 Amboy Road

78201 Amboy Road Twentynine Palms, CA 92277

Inquiry Number: 6420625.5

March 30, 2021

The EDR-City Directory Image Report



TABLE OF CONTENTS

SECTION

Executive Summary

Findings

City Directory Images

Thank you for your business.Please contact EDR at 1-800-352-0050 with any questions or comments.

Disclaimer - Copyright and Trademark Notice

This Report contains certain information obtained from a variety of public and other sources reasonably available to Environmental Data Resources, Inc. It cannot be concluded from this Report that coverage information for the target and surrounding properties does not exist from other sources. NO WARRANTY EXPRESSED OR IMPLIED, IS MADE WHATSOEVER IN CONNECTION WITH THIS REPORT. ENVIRONMENTAL DATA RESOURCES, INC. SPECIFICALLY DISCLAIMS THE MAKING OF ANY SUCH WARRANTIES, INCLUDING WITHOUT LIMITATION, MERCHANTABILITY OR FITNESS FOR A PARTICULAR USE OR PURPOSE. ALL RISK IS ASSUMED BY THE USER. IN NO EVENT SHALL ENVIRONMENTAL DATA RESOURCES, INC. BE LIABLE TO ANYONE, WHETHER ARISING OUT OF ERRORS OR OMISSIONS, NEGLIGENCE, ACCIDENT OR ANY OTHER CAUSE, FOR ANY LOSS OR DAMAGE, INCLUDING. WITHOUT LIMITATION, SPECIAL, INCIDENTAL, CONSEQUENTIAL, OR EXEMPLARY DAMAGES. ANY LIABILITY ON THE PART OF ENVIRONMENTAL DATA RESOURCES, INC. IS STRICTLY LIMITED TO A REFUND OF THE AMOUNT PAID FOR THIS REPORT. Purchaser accepts this Report "AS IS". Any analyses, estimates, ratings, environmental risk levels or risk codes provided in this Report are provided for illustrative purposes only, and are not intended to provide, nor should they be interpreted as providing any facts regarding, or prediction orforecast of, any environmental risk for any property. Only a Phase I Environmental Site Assessment performed by an environmental professional can provide information regarding the environmental risk for any property. Additionally, the information provided in this Report is not to be construed as legal advice.

Copyright 2020 by Environmental Data Resources, Inc. All rights reserved. Reproduction in any media or format, in whole or in part, of any report or map of Environmental Data Resources, Inc. or its affiliates is prohibited without prior written permission.

EDR and its logos (including Sanborn and Sanborn Map) are trademarks of Environmental Data Resources, Inc. or its affiliates. All other trademarks used herein are the property of their respective owners.

EXECUTIVE SUMMARY

DESCRIPTION

Environmental Data Resources, Inc.'s (EDR) City Directory Report is a screening tool designed to assist environmental professionals in evaluating potential liability on a target property resulting from past activities. EDR's City Directory Report includes a search of available city directory data at 5 year intervals.

RECORD SOURCES

EDR's Digital Archive combines historical directory listings from sources such as Cole Information and Dun & Bradstreet. These standard sources of property information complement and enhance each other to provide a more comprehensive report.

EDR is licensed to reproduce certain City Directory works by the copyright holders of those works. The purchaser of this EDR City Directory Report may include it in report(s) delivered to a customer. Reproduction of City Directories without permission of the publisher or licensed vendor may be a violation of copyright.



RESEARCH SUMMARY

The following research sources were consulted in the preparation of this report. A check mark indicates where information was identified in the source and provided in this report.

<u>Year</u>	Target Street	Cross Street	<u>Source</u>
2017	\square		EDR Digital Archive
2014			EDR Digital Archive
2010	\square		EDR Digital Archive
2005			EDR Digital Archive
2000			EDR Digital Archive
1995			EDR Digital Archive
1992			EDR Digital Archive
1985			Haines Criss-Cross Directory
1980			Haines Criss-Cross Directory
1976			Haines Criss-Cross Directory
1971			Haines Criss-Cross Directory

FINDINGS

TARGET PROPERTY STREET

78201 Amboy Road Twentynine Palms, CA 92277

<u>Year</u>	CD Image	Source	
AMBOY RD			
2017	pg A1	EDR Digital Archive	
2014	pg A2	EDR Digital Archive	
2010	pg A4	EDR Digital Archive	
2005	pg A6	EDR Digital Archive	
2000	pg A8	EDR Digital Archive	
1995	pg A9	EDR Digital Archive	
1992	pg A11	EDR Digital Archive	
1985	pg A13	Haines Criss-Cross Directory	
1985	pg A14	Haines Criss-Cross Directory	
1980	pg A15	Haines Criss-Cross Directory	
1976	pg A16	Haines Criss-Cross Directory	
1976	pg A17	Haines Criss-Cross Directory	
1971	-	Haines Criss-Cross Directory	Street not listed in Source

6420625-5 Page 2

FINDINGS

CROSS STREETS

No Cross Streets Identified

6420625-5 Page 3



68439	BRITTOS, LARRY G
68483	WEAVER, JAMES R
69450	JOSLYN, CLARENCE R
69521	•
73731	
	UHAUL
73791	TWENTYNINE PALMS VAN & STORAGE INC
74685	GARZA, ELVIRA E
74040	HOPKINS, TINA
74818	VANCLEAVE, JAMIE N
74858	COLLINS, MICHAEL J
74885	KING, LAURA
75932	•
76233	STONE, DAVID M
76701	LUKE, TED T
78937	ARCHIE, B
79744	DAVIS, JILL E
82575	WONDER VALLEY CHURCH
82800	- ,
82966	- , -
83131	SHAW, KASANDRA M
83415 83475	AGUILERA, VIRGINIA
84417	MAR, JAMES
84889	HARRIS, JOSHUA H
84954	SCHUMACHER, THOMAS
85121	CLENDINNING, JAMES N
85323	DELISLE, HAROLD F
86856	•
86937	BLAU WILLIAM H PHD
87079	BLAU, SEAN A
87500	GALLOWAY, ROBERT
87533	EHRICH, PETER
87821	ZARATE, CARLOS
87875	ADAMS, ROBERT
87878	:
87908	
	COPPOCK, SHIRLEY J
	- , -

	68439	OCCUPANT UNKNOWN,	
	68483	WEAVER, JAMES R	
	69450	JOSLYN, CLARENCE R	
	69521	OCCUPANT UNKNOWN,	
	73731	BABES N BLADES	
	73791	TWENTYNINE PALMS VAN & STORAGE INC	
	73877	BURRTEC WASTE & RECYCLING	
	74685	ADAMS, TANYA	
		BANKS, GERALD	
		GARZA, ELVIRA E	
		GREENAN, DONNA M	
		JOHNSON, RENEE	
		JONES, MARK	
		KERN, RAVEN L	
		RUECKER, P	
		UYEKI, T	
		VAUGHN, SHEILA	
	74004	VOCKER, ROBERT	
	74804	OCCUPANT UNKNOWN,	
	74818	OCCUPANT UNKNOWN,	
	74858	COLLINS, MICHAEL J	
	74885	KING, KENNETH A	
	75932	OCCUPANT UNKNOWN,	
	75939	RYAN, DAVID P	
	76233	SHRYOCK, HOLLY	
	76525 76701	OCCUPANT UNKNOWN,	
	76761 76969	LUKE, TED T OCCUPANT UNKNOWN,	
		SCHUTZ, ADAM	
	77199 77828	OCCUPANT UNKNOWN,	
	78937	ARCHIE, EDWIN L	
	79579	BECKER, CLARK J	
	79850	OCCUPANT UNKNOWN,	
	80185	SHIFMAN, JAMIE Y	
	80526	COUNTY OF SAN BERNARDINO	
`	00020	WONDER VALLEY PARK & RECREATION	
;	80550	COPPOCK, SHIRLEY J	
	81242	LECHLETTER, ALBERT A	
	81448	BUSKIRK, HOLLY R	
	82525	MILLR, MARILYN A	
	82575	WONDER VALLEY CHURCH	
	82800	PELLIOR, JONATHAN M	
	82966	DEDMAN, LEANNA	
	83131	OCCUPANT UNKNOWN,	
		PALMS RESTAURANT	
;	83401	SMITH, RODNEY	
	83415	SHAW, KASANDRA M	
	83475	OCCUPANT UNKNOWN,	
	83683	OCCUPANT UNKNOWN,	
	83865	OCCUPANT UNKNOWN,	

AMBOY RD 2014 (Cont'd)

83883	OCCUPANT UNKNOWN,
84417	DEBORAH, HANSEN
84658	OCCUPANT UNKNOWN,
84788	OCCUPANT UNKNOWN,
84954	SCHUMACHER, THOMAS
85115	CARR, BILLY E
85121	CLENDINNING, JAMES N
85323	DELISLE, HAROLD F
86821	HIDAY, DOUGLAS
86856	QUAMME, MARY E
87079	BLAU, SEAN A
87332	OCCUPANT UNKNOWN,
87448	OCCUPANT UNKNOWN,
87500	GALLOWAY, ROBERT
87533	EHRICH, PETER
87574	OCCUPANT UNKNOWN,
87875	ADAMS, ROBERT
87878	DESTRA, VINCENT M
87884	BUSHONG, DUKE
88020	OCCUPANT UNKNOWN,

68439	OCCUPANT UNKNOWN,
68483	WEAVER, JAMES R
69450	JOSLYN, CLARENCE R
69521	ORTIZ, MARY
73647	OCCUPANT UNKNOWN,
73649	HALLOWAY, JAMES W
73791	TWENTYNINE PALMS VAN & STORAGE
74685	ALVARADO, ALMA
	GARZA, ELVIRA E
	HILL, VIDA
	KERN, TINA M
	RUECKER, P
	SMITH, TERESA
	UYEKI, TERESA K
	YAKOWENKO, MELINDA
74804	'
74818	OCCUPANT UNKNOWN,
74858	COLLINS COMPUTER INNOVATIONS
74005	COLLINS, MICHAEL J
74885	· ·
76421	SILVAS, JOE P
76701	LUKE, TED T
76969	OCCUPANT UNKNOWN,
77199	SCHUTZ, ADAM
77828	DAY, MARSHALL K
78201 70570	
79579 79850	BECKER, CLARK J OCCUPANT UNKNOWN,
80185	WHALEN, JEFFREY
80526	WONDER VALLEY FIRE DEPT
80550	COPPOCK, SHIRLEY J
81242	
81448	BUSKIRK, HOLLY R
82524	OCCUPANT UNKNOWN,
82525	BENSON, KIM D
82800	OCCUPANT UNKNOWN,
82966	DEDMAN, LEANNA
02000	ELLISON, LISA G
83131	PALMS RESTAURANT
	SIBLEY, JAMES L
83401	OCCUPANT UNKNOWN,
83415	HUBBARD, GEORGE B
83475	OCCUPANT UNKNOWN,
83683	OCCUPANT UNKNOWN,
83865	MAGEE, JOHN W
84417	DEBORAH, HANSEN
84658	OCCUPANT UNKNOWN,
84954	SCHUMACHER, THOMAS
85011	WASDIN, VICKI
85115	CARR, BILLY E

AMBOY RD 2010 (Cont'd)

85121	CLENDINNING, JAMES M
86821	COSBY, LAEH
86856	QUAMME, ADOLPH M
86937	BLAU CATHEY G
	BLAU WILLIAM H PHD
87079	OCCUPANT UNKNOWN,
87332	MCGRATH, TIMOTHY A
87448	OCCUPANT UNKNOWN,
87500	GALLOWAY, ROBERT S
87533	CHILTON, CHARLES E
87574	DESY, EDWARD L
87627	PARESA, DEBORAH L
87821	KHALILI, LINDA
87875	FARMER, ELAINE A
87878	DESTRA, VINCENT M
87884	BUSHONG, DUKE
88020	OCCUPANT UNKNOWN,

C0.420	DDITTOC LAWDENCE
68439	BRITTOS, LAWRENCE
	WEAVER, JAMES R
69450	JOSLYN, CLARENCE R
72922	MONROE, WILLIAM J
73647	OCCUPANT UNKNOWN,
73649	HALLOWAY, JAMES W
73791	TWENTYNINE PALMS VAN & STORAGE INC
74685	ARKO, FRANK R
	GREENAN, DONNA M
	WALKER, K
74858	COLLINS, KEVIN P
	ROSSON, DANIEL D
	LAYTON, NELL C
	LUKE, TED T
	SCHUTZ, ADAM
	DAY, MARSHALL K
78201	WILLIAMS, JOHN H
78937	ARCHIES SAW SHARPENING
79579	BECKER, CLARK J
79850	SOQUI, VERONICA
80526	SAN BERNARDINO COUNTY OF FIRE
	WONDER VALLEY NUTRITIONAL OF SENIORS
80550	COPPOCK, SHIRLEY J
81242	BEALL, HAROLD
82050	HARKNESS, C W
82524	OCCUPANT UNKNOWN,
82575	WONDER VALLEY COMMUNITY
82776	LUA DESIGN
82800	ETIMANI, LETASI
82966	ELLISON, LISA G
	GARULE, ALEX
83131	PALMS RESTAURANT
	SIBLEY, JAMES L
83401	OCCUPANT UNKNOWN,
83415	HUBBARD, GEORGE B
83475	ZUIDERWEG, GARMT
83683	CONNOR, FLOSSIE
83865	OCCUPANT UNKNOWN,
84658	HAYTON, JANE I
84889	ALLEN, PAUL R
84954	SCHUMACHER, THOMAS
85011	BECKER, C J
85121	CLENDINNING, JAMES
86200	MCGINNIS, BILLY W
86856	QUAMME, ADOLPH M
87448	BATES, WILLARD
87533	HEFFLIN, NONA K
87574	OCCUPANT UNKNOWN,
87627	PARESA, DEBORAH L
87646	DESY, EDWARD L

AMBOY RD 2005 (Cont'd)

87875 OCCUPANT UNKNOWN, 87977 THOMAS, PATRICK R 88020 PITTS, FRED 88449 GUSTAFSON, FRED I 88525 BLACKWOOD, DAVID

00450	D L DUMP CALEG & CEDVICE
69450	B J PUMP SALES & SERVICE
72922	JOSLYN, BOB MONROE, WILLIAM
73649	OCCUPANT UNKNOWN,
73049 73791	TWENTYNINE PALMS VAN & STORAGE INCORPORATED
73877	SIERRA ENVIRONMENTAL SERVICE LLC
74685	BARNERD, MARILYN
74003	HAYES, WILLIAM
	WALKER, K
74740	OCCUPANT UNKNOWN,
74858	LABENZ, GREGORY L
74885	OCCUPANT UNKNOWN,
76421	SILVAS, JOE P
76701	HARMAN, ROBERT E
. 0. 0 .	HARMON, I M
77149	OCCUPANT UNKNOWN,
78201	WILLIAMS, JOHN
78937	ARCHIE, DOROTHY F
80526	SAN BERNARDINO COUNTY OF FIRE DEPARTMENTS
82050	HARKNESS, C W
82575	DESERT BAPTIST MISSION
82966	ELLISON, TERESA
83001	CRONIN, DONNA M
83131	OCCUPANT UNKNOWN,
	PALMS RESTAURANT
83163	OCCUPANT UNKNOWN,
83401	OCCUPANT UNKNOWN,
83415	HUBBARD, GEORGE B
83683	OCCUPANT UNKNOWN,
83865	OCCUPANT UNKNOWN,
83883	KLAUSER, HENRY
84417	OCCUPANT UNKNOWN,
84630	SEEK, TONY
84658	HAYTON, THOMAS L
	TOMS TRACTOR SERVICE
86856	QUAMME, ADOLPH
86937	OCCUPANT UNKNOWN,
86952	OCCUPANT UNKNOWN,
87332	OCCUPANT UNKNOWN,
87448	BATES, WILLARD
87561	OCCUPANT UNKNOWN,
87626 97646	OCCUPANT UNKNOWN,
87646 97009	OCCUPANT UNKNOWN,
87908	DAVIS, WILLIAM M

68125	SERRADELL, SHIRLEY
68221	GAUMER, ARVID H
69450	B J PUMP SALES & SVC
	JOSLYN, BOB
72922	MONROE, WILLIAM
73731	BOWDEN, D L
73791	TWENTYNINE PALMS VAN & STORAGE
73877	SUN, I N
74685	BARNERD, MARILYN
	BRAUGHTON, DOROTHY
	COX, JOHN M
	GLADISH, TERESA
	HUBBARD, NORMA
	JORDAN, CALVIN
	WELCOME, DAVID T
74740	HUNTER, M
74885	BONEM, MICHAEL S
76233	ROOKARD, TONYA
76421	SILVAS, JOE P
76701	HARMAN, ROBERT E
	HARMON, I M
78201	MORANG, GEORGE L
80526	WONDER VALLEY FIRE DEPT
82050	HARKNESS, C W
82524	ZUIDERWEG, GARMT
82575	DESERT BAPTIST MISSION
82800	OCCUPANT UNKNOWNN
82966	ELLISON, TERESA
82978	OCCUPANT UNKNOWNN
83001	OCCUPANT UNKNOWNN
83401	ANDERSON, CAROL J
83865	LYONS, GLYNN
83883	KLAUSER, HENRY
84658	HAYTON, THOMAS L
	TOMS TRACTOR SVC
85323	GRIMES, ROLAND S
86200	BROWN, N
86821	COATES, JOHN
86856	QUAMME, ADOLPH
86925	A 1 PUMP CO
	PONCY, RUSS
86937	BLAU, BILL
86952	GEHRES, ROBERT
87079	OCCUPANT UNKNOWNN
87332	DAVENPORT, BYRON
87448	BATES, WILLARD
87579	DESERT DWELLER
87626	OCCUPANT UNKNOWNN
87627	PARESA, GREGORY
87646	OCCUPANT UNKNOWNN

<u>Target Street</u> <u>Cross Street</u> <u>Source</u>

✓ - EDR Digital Archive

AMBOY RD 1995 (Cont'd)

87908 DAVIS, WILLIAM M 88513 JONES, JEANNIE L 88525 EWASIAK, J

68125	SERRADELL, SHIRLEY	
68221	GAUMER, ARVID H	
68439	GIANELLI, PETER	
69450	B J PUMP SALES&SERV	
	JOSLYN, BOB	
72922	MONROE, WILLIAM	
73647	HOLLOWAY, ROBERT C	
73731	BOWDEN CORP LUMBER	
73791	29 PALMS VAN&STRG	
	GLOBAL VAN LINES	
73877	SUN STAR DISPOSL SV	
74685	BARNERD, MARILYN	
	BRAUGHTON, DOROTHY	
	COX, JOHN M	
	HUBBARD, NORMA	
	REASONS, ED	
	SINGING TREES HM PK	
	SNOW, MONICA	
	WELCOME, DAVID T	
74740	HUNTER, M	
74885	BONEM, MICHAEL	
76421	SILVAS, JOE P	
76701	HARMAN, ROBERT E	
78201	MORANG, GEORGE L	
78601	MARTINEZ, CYRLO	
80526	FIRE DEPARTMENTS	
	SN BDO CO FIRE DEPT	
82050	HARKNESS, C W	
82524	ZUIDERWEG, GARMT JR	
82800	SCELZA, CARMINE	
82966	ELLISON, TERESA	
83001	LEACH, JOHN	
83131	THE PALMS	
83261	ROBB, HAROLD	
83401	ANDERSON, CAROL J	
83683	CONNOR, WILLIAM J	
83865	LYONS, GLYNN	
83883	KLAUSER, HENRY	
84424	BENNETT, S	
84658	HAYTON, THOMAS L	
	TOMS TRACTOR SV	
85323	GRIMES, ROLAND S	
86151	KARPEN, SIGMUND	
86532	RICHARDSON, MYRON	
86821	COATES, JOHN	
86856	QUAMME, ADOLPH	
86925	A 1 PUMP CO	
	PONCY, RUSS	
86952	GEHRES, ROBERT	
87079	BLAU, WILLIAM H	

> **AMBOY RD** 1992 (Cont'd)

87448 CICERO, JOHNNA 87579 DESERT DWELLER 87627 PARESA, GREGORY 87646 CORN, CHARLES 87666 **BARNETTS TRADING** 87780 GIL, ALFONSO 87908 DAVIS, WILLIAM M 87979 PHELND, L 88198 MITCHELL, GARY D

AMBOY RD 1985"

AMB	OY RD 92277		
	TYNINE PLMS		
68439	STRATTON IVAN	362-4656	3
69450	THE RESERVE OF THE PARTY OF THE	362-4207	
73647	HOLLOWAY ROBT C	367-7925	
	HOLLOWAY JAS	367-1087	4
	BOWDEN LUMBER CO	367-9159	4
	DWIGHTS AUTO CENTER		3
	GLOBAL VAN LINES		1
	TWENTYNINE PM VAN		9
	TWENTYNINE PM VAN	and the same of the same of	2
73821	XXXX	00	
	XXXX	00	
74685	SINGING TRS MBL CT		
	BRAUGHTON DOROTHY	367-1594	0
	COX JOHN M	367-1594	0
	DEBORN WADE	367-7260	4
	DENNISTON WENDELL	367-2017	+5
	ELLIS BRIAN	367-6249	+5
	KLUGE VICTOR	367-1551	9
	MATTOX GENE	367-7301	0
	REASONS ED	367-1373	0
	RODGERS RUSSELL	367-4411	+5
	SINGING TREES MOBL	367-9068	0
	STEVENS RANDY	367-9982	
	WILLET JIM	367-7966	+5
74685		3,6441	
74865	XXXX	00	
74885	BECK WM	367-7004	4
75932	XXXX	00	
76233		367-6597	
76701	HARMAN ROBT E	367-9693	
78201	MORANG GEO L	367-2477	3
79744	XXXX	00	
81176	MACNEIL RUBY	367-6728	
82524	WERLAND TOD	367-2037	
82525	The second secon	367-1823	
82625		367-2506	
82800		367-6997	4
82966	ELLISON TERESA	367-9642	1

AMBO	Y FID	92277 CONT.
82998	XXXX	00
83001		00
	PALMS THE	367-2488 2
	ANDERSON CAROL J	367-1957 4
	ROBB PATRICIA	367-1032 +5
83683		367-6832 1
83865		367-6908
	KLAUSER HENRY	367-2035 +5
84224		00
	XXXX	00
	XXXX	00
	HAYTON THOMAS L	367-6457
84701		367-6907 2
85001		00
	GRIMES ROLAND S	367-6963 6
	DANIELS D E	367-1941 3
86161	XXXX	00
	XXXX	00
	RICHARDSON MYRON	367-2787 4
86611	XXXX	00
86821		367-1917 4
86856		367-2411 4
86877	DONOGHUE BERT	367-7404 1
	GEHRES ROBT	367-1398 3
87079		367-2117 +5
	XXXX	00
87484		367-9835 9
87561		00
	THOMPSON AMBROSE	367-1914 1
87626		00
87627	PARESA GREGORY	367-6536 3
87666		367-2272+5
87780		367-2185 3
87884	CHAPMAN DON	367-1073 +5
87908	DAVIS WM M	367-7694 8
87979		00
NO#		367-3679 6
		367-3245
NO#	DOTSON MIKEL S	367-6007 7
NO#	LEWIS C A	367-3820
NO#		367-7459 6
NO#		367-7651
NO#		367-7222
NO#		367-7936 0
	WONDER VLY FR DIST	
NO #	ZUIDERWEG ORWIN	367-7198 1
140 11	10 BUS 72 RES	14 NEW

		300
AMRO	OY RD 92277	
	TYNINE PLMS	
68221 69450	GAUMER ARVID H JOSLYN BOB	362-4601+0 362-4207 9
73647	HOLLOWAY ROBT C	367-7925
73773★		
73791★		367-3541 8 367-3541 9
73821	the second of th	00
74685	APARTMENTS	
	BELL TROY BRAUGHTON DOROTHY	367-9426+0 367-1594+0
	COX JOHN M	367-1594+0
	GAITAUD THIERRY	367-1157+0
	KLUGE VICTOR	367-1551 9
	MATTOX GENE MATTOX GENE	367-7301+0 367-9068+0
	REASONS ED	367-1373+0
*	SINGING TRS MBL CRT	367-9068+0
74685	STEFANKO MIKE	367-6814 +0
74865	XXXX	00
74885	BECK WILLIAM	367-7451 9
75932 76701	XXXX HARMAN ROBT E	00 367-9693 + 0
78201	XXXX	00
79744	SMITH CARL L	367-3397 8
82800	MASTERSON JOHN	367-3857 7
82998	WONDER ELECTRIC CO SOMERS DAVID	367-3857 8 367-6907 8
83001	BOTTORFF RONALD	367-7692+0
83131*	PALMS THE	367-9342 4
83865 83883	LYONS GLYNN KUHN TERRY	367-6908 4 367-9638 + 0
84224	BAKER K D	367-1704+0
	LAMB J	367-1704+0
84311 84417	KESSLER HOWARD CONSOLARO RAY	367-9318+0
84439	XXXX	367-1364 + 0
85323	GRIMES ROLAND S	367-6963 6
	XXXX	00
86200 86611	MEACHAM ZOLA WILPONEN MELBA	367-1300 9 367-1061+ 0
87400	XXXX	00
87484	AHLHEIM WILFORD J	367-9835 9
87561 87908	MINEHARDT GORDON E DAVIS WM M	367-9635 367-7694 8
88513	FERRELL KEN E	367-9762 5
NO #	BEITER JOHN C	367-3679 6
NO#	BELLOFATTO D J	367-6202
NO #	BLAU WM H CHILTON CHAS C	367-7261 5 367-3245
NO#	COX GARLON	367-3869
NO #	DOTSON MIKEL S	367-6007 7
NO #★	FIRE DP WONDER VLY HAYTON THOS L	367-3761+0 367-6457 4
NO#	KELLEY JAS W	367-6449 6
NO #	KUNS L W	367-9822 4
NO#	LEWIS C A MARQUARDT ALBERT A	367-3820 5
NO#	MCLEOD MARGUERITE	367-3757 +0 367-7459 6
NO #	RADLEY CHAS E	367-7651
NO #	RUNDQUIST STEPHEN P	367-6444 8
NO #	SCELZA CARMINE J SCHOOLER OSCAR H	367-7222 5 367-3142
NO#	SCHUTZ ADAM	367-7936+0
NO #	SLAYBAUGH AMEL	367-3391 4
NO #	WEIDER A	367-9244 5
NO#	WILLIAMS J M WONDER VLY FIRE DST	367-7208 367-3761+0
*	8 BUS 58 RES	23 NEW

AMBOY	RD 92	277	TWENTY	NINE	PLMS
69450 W					4223+
73647 H				367-	
73791*A					
			LMS VAN		
73821 B			E	367-	
73857 R		M		367-	3676
74685				00	7/51.
74885 B					7451+
75932 D 76701 T	RAKE C	M	410 5		6801 9461+
79744 S					6858+
83131*P			A		9342
83865 L					6908
	XXXX	- I MIN		00	0,00
85323 G		ROLAN	ns		6963+
86200 G					6882+
86513		JOCAS	**	00	0002
87400 L		RIC			6012+
			RDON E		
88513 F					9762
NO # A	HLHEIM	WILF	DRD J	367-	9835
NO # B	AUMAN .	JOHN I		367-	3919
NO # B	EITER .	JOHN (367-	3679+
NO # B	ELLOFA	TTO D	J	367-	
	ELMONT		ED	367-	3651
NO # B	LAU WM	Н		367-	7261 !
	HILTON		C	367-	
	OX GARL			367-	
	AVIS JO				3195
	AVIS WA				7694+1
	WASIAK				7246+1
	ELLEY .				5457
			DLUMBUS		
	UNS L V				9822
NO # L	EAHY DA	NI F		367-	
	EWIS C			367-	
	ARCOUX		0 1	367-	
			BERT A		
	ASTERSO				3857+6
	ATTOX (367-	9068
NO # M	CKENZIE	DUNG	CAN	367-	7490 !
NO # M	CLEOD M	MARGUE	ERITE	367-	7459+6
NO # M	000Y J1	M		367-	3746+6
NO # N	ORMAN F	RANK	P	367-	3315
	HILLIPS				+532+6
	ADLEY C			367-	
	UNQUIST			367-6	
	ANTOS H				9795+6
	CELZA			367-	
	CHOOLER		MBL CT	367-3	
	LAYBAUG			367-3	
	OMERS D			367-9	
	EIDER A			367-9	
NO # W	ILLIAMS	JM		367-7	7208

Target Street

Cross Street

<u>Source</u>

Haines Criss-Cross Directory

AMBOY RD 1976

..AMBOY RD 92277 CONT..

NO #*WONDER VLY FRE DIST367-3761+6

NO # ZUIDERWEG ORWIN 367-7198

* 6 BUS 52 RES 17 NEW

78201 Amboy Road

78201 Amboy Road Twentynine Palms, CA 92277

Inquiry Number: 6420625.8

March 24, 2021

The EDR Aerial Photo Decade Package



EDR Aerial Photo Decade Package

03/24/21

Site Name: Client Name:

78201 Amboy Road Ardent Environmental Group
78201 Amboy Road 1827 Capital Street
Twentynine Palms, CA 92277 Corona, CA 92880
EDR Inquiry # 6420625.8 Contact: Tahsin Annoor



Environmental Data Resources, Inc. (EDR) Aerial Photo Decade Package is a screening tool designed to assist environmental professionals in evaluating potential liability on a target property resulting from past activities. EDR's professional researchers provide digitally reproduced historical aerial photographs, and when available, provide one photo per decade.

Search Results:

<u>Year</u>	<u>Scale</u>	<u>Details</u>	Source
2016	1"=500'	Flight Year: 2016	USDA/NAIP
2012	1"=500'	Flight Year: 2012	USDA/NAIP
2009	1"=500'	Flight Year: 2009	USDA/NAIP
2005	1"=500'	Flight Year: 2005	USDA/NAIP
1995	1"=500'	Acquisition Date: October 03, 1995	USGS/DOQQ
1977	1"=500'	Flight Date: July 01, 1977	USGS
1970	1"=500'	Flight Date: April 26, 1970	USGS
1952	1"=500'	Flight Date: November 03, 1952	USDA
1948	1"=500'	Flight Date: July 13, 1948	USGS

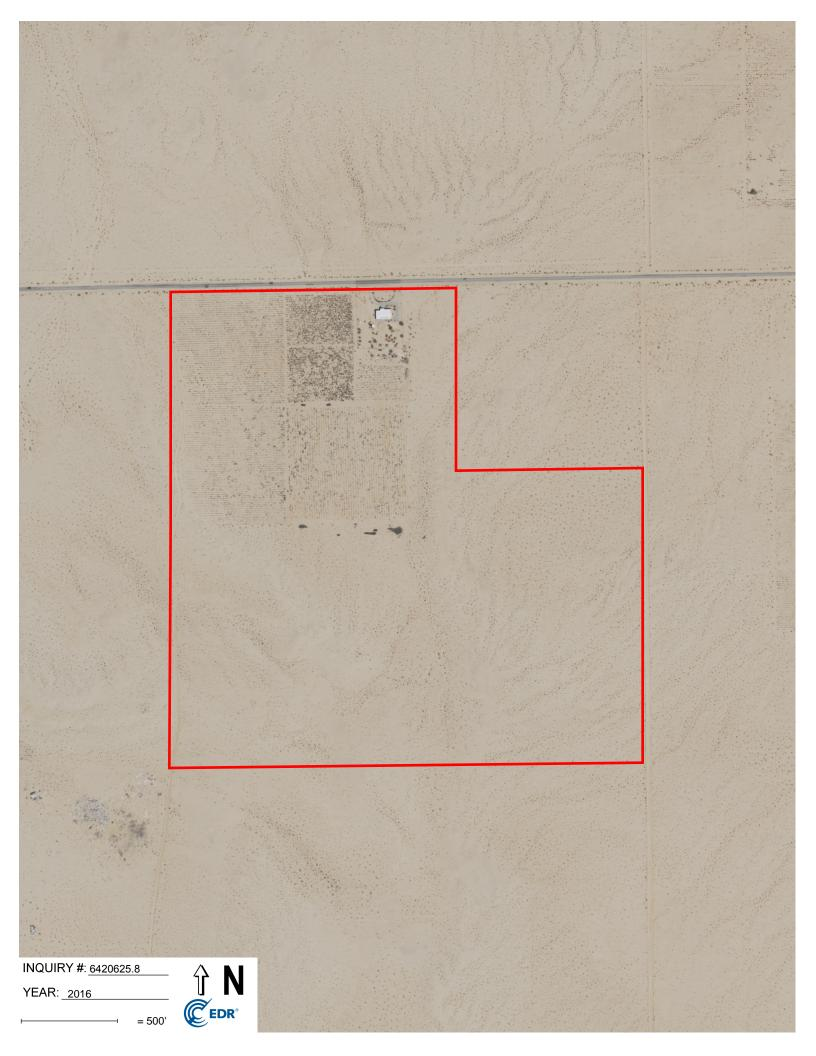
When delivered electronically by EDR, the aerial photo images included with this report are for ONE TIME USE ONLY. Further reproduction of these aerial photo images is prohibited without permission from EDR. For more information contact your EDR Account Executive.


Disclaimer - Copyright and Trademark Notice

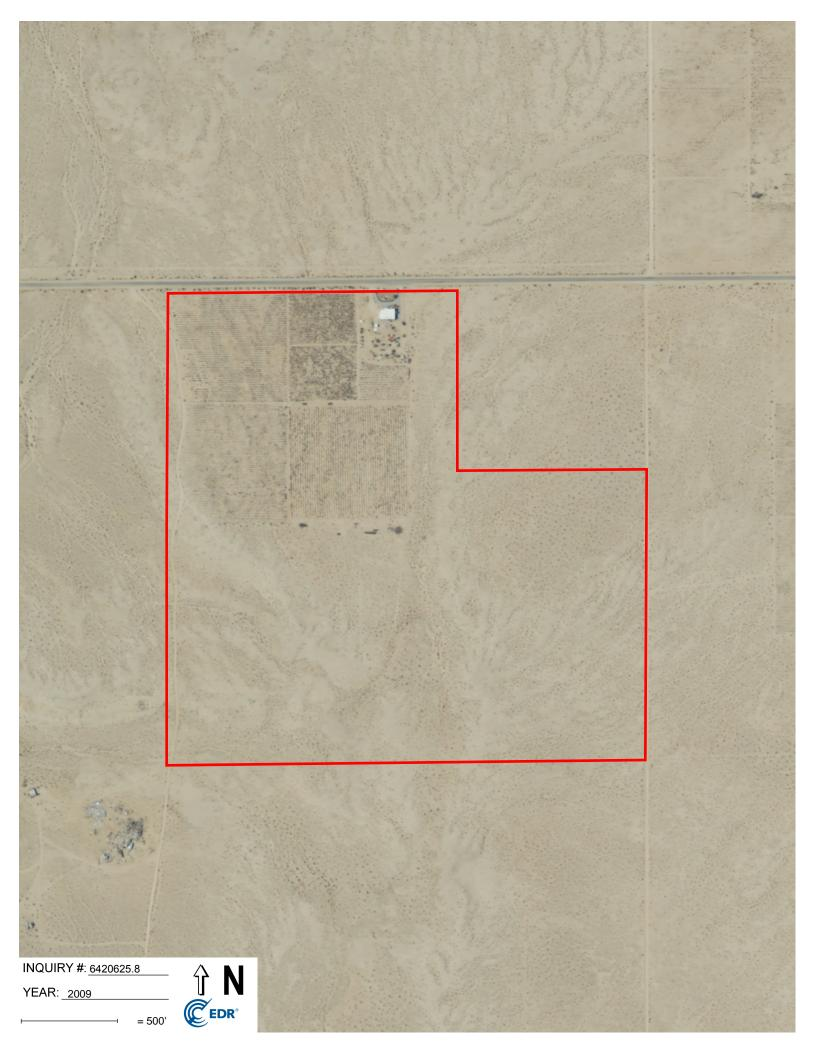
This Report contains certain information obtained from a variety of public and other sources reasonably available to Environmental Data Resources, Inc. It cannot be concluded from this Report that coverage information for the target and surrounding properties does not exist from other sources. NO WARRANTY EXPRESSED OR IMPLIED, IS MADE WHATSOEVER IN CONNECTION WITH THIS REPORT. ENVIRONMENTAL DATA RESOURCES, INC. SPECIFICALLY DISCLAIMS THE MAKING OF ANY SUCH WARRANTIES, INCLUDING WITHOUT LIMITATION, MERCHANTABILITY OR FITNESS FOR A PARTICULAR USE OR PURPOSE. ALL RISK IS ASSUMED BY THE USER. IN NO EVENT SHALL ENVIRONMENTAL DATA RESOURCES, INC. BE LIABLE TO ANYONE, WHETHER ARISING OUT OF ERRORS OR OMISSIONS, NEGLIGENCE, ACCIDENT OR ANY OTHER CAUSE, FOR ANY LOSS OF DAMAGE, INCLUDING, WITHOUT LIMITATION, SPECIAL, INCIDENTAL, CONSEQUENTIAL, OR EXEMPLARY DAMAGES. ANY LIABILITY ON THE PART OF ENVIRONMENTAL DATA RESOURCES, INC. IS STRICTLY LIMITED TO A REFUND OF THE AMOUNT PAID FOR THIS REPORT. Purchaser accepts this Report "AS IS". Any analyses, estimates, ratings, environmental risk levels or risk codes provided in this Report are provided for illustrative purposes only, and are not intended to provide, nor should they be interpreted as providing any facts regarding, or prediction or forecast of, any environmental risk for any property. Only a Phase I Environmental Site Assessment performed by an environmental professional can provide information regarding the environmental risk for any property. Additionally, the information provided in this Report is not to be construed as legal advice.

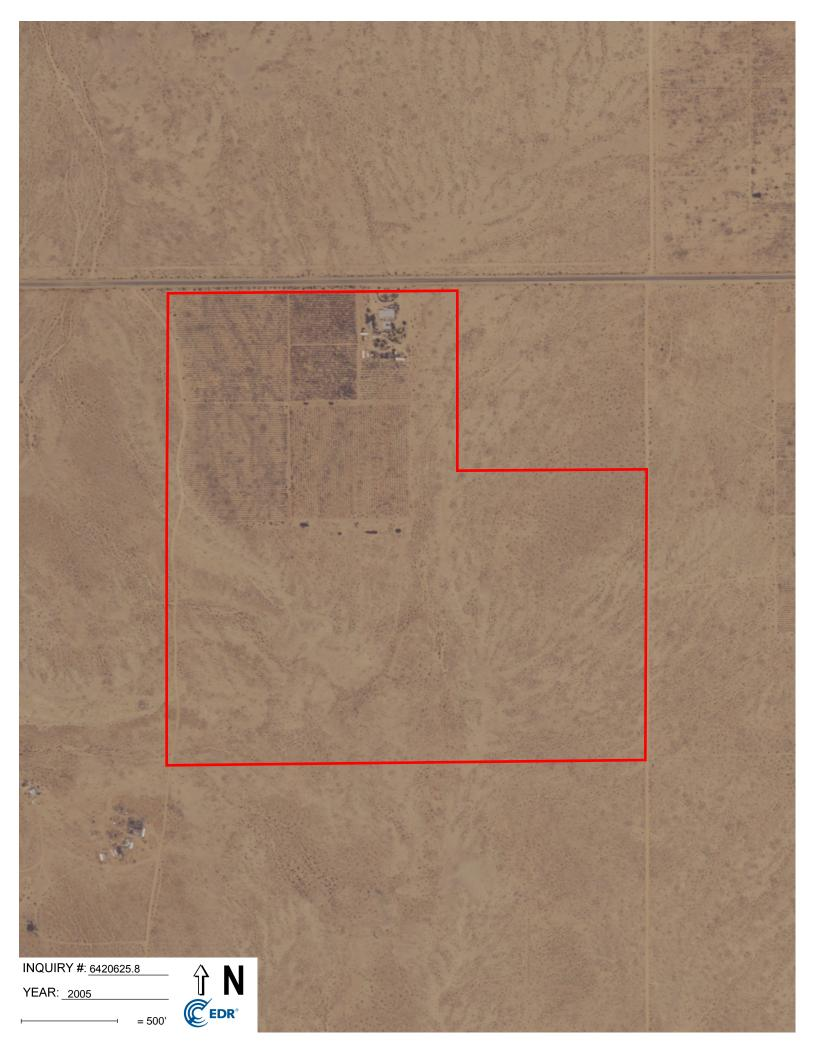
Copyright 2021 by Environmental Data Resources, Inc. All rights reserved. Reproduction in any media or format, in whole or in part, of any report or map of Environmental Data Resources, Inc., or its affiliates, is prohibited without prior written permission.

EDR and its logos (including Sanborn and Sanborn Map) are trademarks of Environmental Data Resources, Inc. or its affiliates. All other trademarks used herein are the property of their respective owners.





















INQUIRY #: 6420625.8

YEAR: 1952





INQUIRY #: 6420625.8

YEAR: 1948



78201 Amboy Road 78201 Amboy Road Twentynine Palms, CA 92277

Inquiry Number: 6420625.4

March 24, 2021

EDR Historical Topo Map Report

with QuadMatch™



EDR Historical Topo Map Report

03/24/21

Site Name: Client Name:

78201 Amboy Road 78201 Amboy Road

Twentynine Palms, CA 92277 EDR Inquiry # 6420625.4

Ardent Environmental Group 1827 Capital Street Corona, CA 92880

Contact: Tahsin Annoor



EDR Topographic Map Library has been searched by EDR and maps covering the target property location as provided by Ardent Environmental Group were identified for the years listed below. EDR's Historical Topo Map Report is designed to assist professionals in evaluating potential liability on a target property resulting from past activities. EDRs Historical Topo Map Report includes a search of a collection of public and private color historical topographic maps, dating back to the late 1800s.

Search Resi	ults:	Coordinates:	
P.O.#	NA	Latitude:	34.161527 34° 9' 41" North
Project:	101231001	Longitude:	-115.953209 -115° 57' 12" West
_		UTM Zone:	Zone 11 North
		UTM X Meters:	596487.52
		UTM Y Meters:	3780560.98
		Elevation:	1761.00' above sea level

Maps Provided:

2012

1956

1954

Disclaimer - Copyright and Trademark Notice

This Report contains certain information obtained from a variety of public and other sources reasonably available to Environmental Data Resources, Inc. It cannot be concluded from this Report that coverage information for the target and surrounding properties does not exist from other sources. NO WARRANTY EXPRESSED OR IMPLIED, IS MADE WHATSOEVER IN CONNECTION WITH THIS REPORT. ENVIRONMENTAL DATA RESOURCES, INC. SPECIFICALLY DISCLAIMS THE MAKING OF ANY SUCH WARRANTIES, INCLUDING WITHOUT LIMITATION, MERCHANTABILITY OR FITNESS FOR A PARTICULAR USE OR PURPOSE. ALL RISK IS ASSUMED BY THE USER. IN NO EVENT SHALL ENVIRONMENTAL DATA RESOURCES, INC. BE LIABLE TO ANYONE, WHETHER ARISING OUT OF ERRORS OR OMISSIONS, NEGLIGENCE, ACCIDENT OR ANY OTHER CAUSE, FOR ANY LOSS OF DAMAGE, INCLUDING, WITHOUT LIMITATION, SPECIAL, INCIDENTAL, CONSEQUENTIAL, OR EXEMPLARY DAMAGES. ANY LIABILITY ON THE PART OF ENVIRONMENTAL DATA RESOURCES, INC. IS STRICTLY LIMITED TO A REFUND OF THE AMOUNT PAID FOR THIS REPORT. Purchaser accepts this Report "AS IS". Any analyses, estimates, ratings, environmental risk levels or risk codes provided in this Report are provided for illustrative purposes only, and are not intended to provide, nor should they be interpreted as providing any facts regarding, or prediction or forecast of, any environmental risk for any property. Only a Phase I Environmental Site Assessment performed by an environmental professional can provide information regarding the environmental risk for any property. Additionally, the information provided in this Report is not to be construed as legal advice.

Copyright 2021 by Environmental Data Resources, Inc. All rights reserved. Reproduction in any media or format, in whole or in part, of any report or map of Environmental Data Resources, Inc., or its affiliates, is prohibited without prior written permission.

EDR and its logos (including Sanborn and Sanborn Map) are trademarks of Environmental Data Resources, Inc. or its affiliates. All other trademarks used herein are the property of their respective owners.

Topo Sheet Key

This EDR Topo Map Report is based upon the following USGS topographic map sheets.

2012 Source Sheets



Valley Mountain 2012 7.5-minute, 24000

1956 Source Sheets

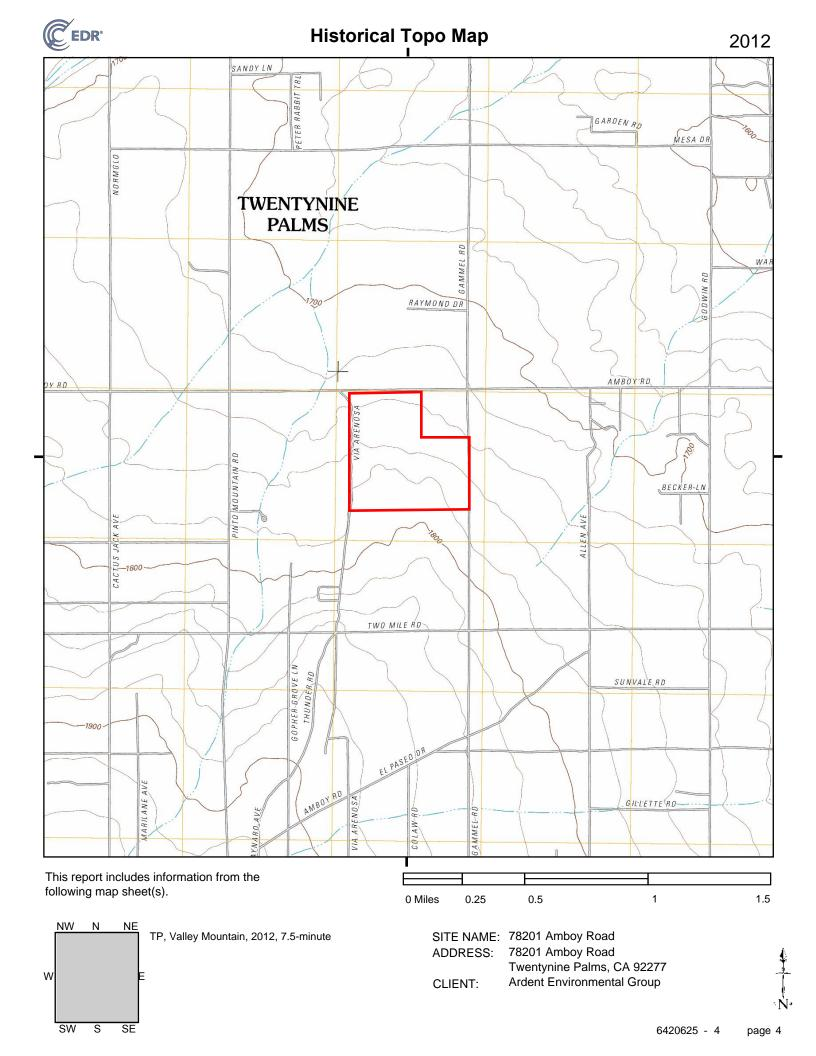


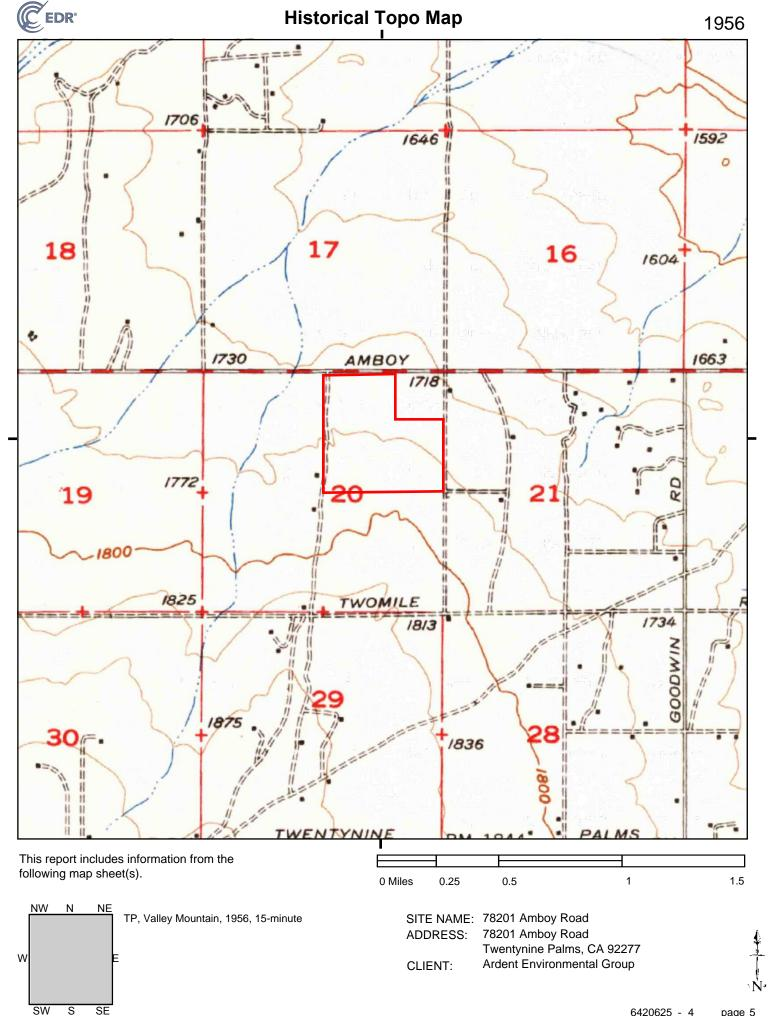
Valley Mountain 1956 15-minute, 62500 Aerial Photo Revised 1954

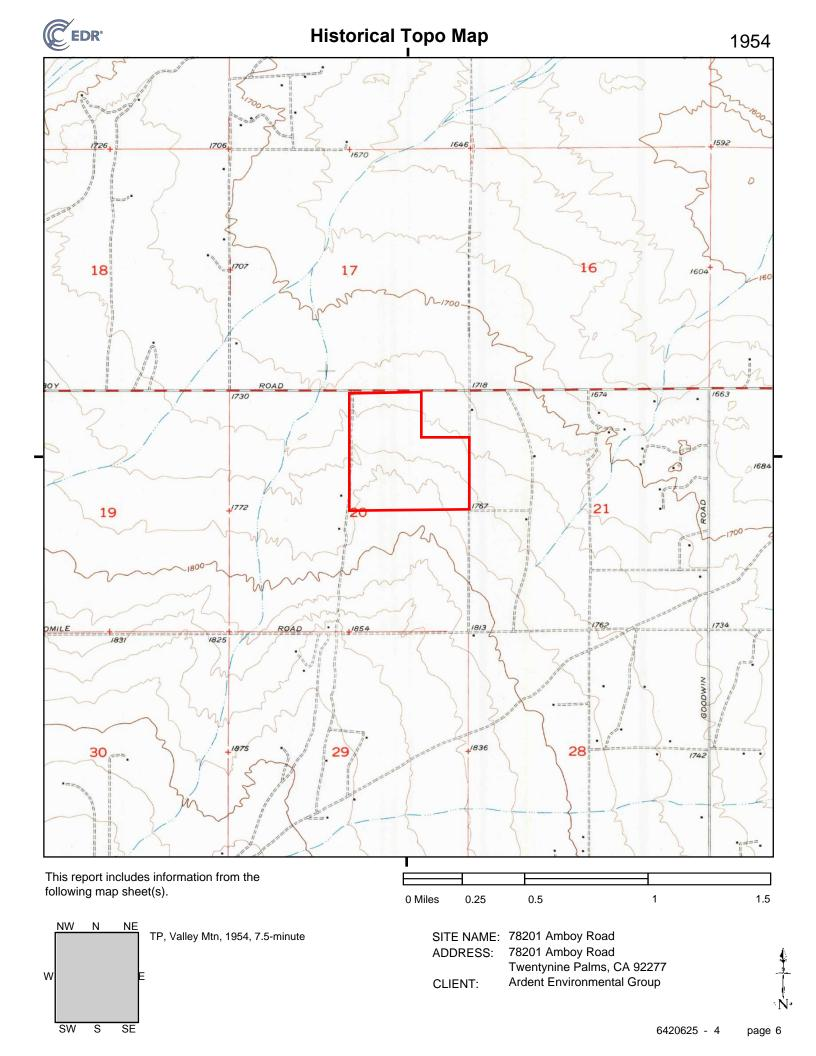
1954 Source Sheets



Valley Mtn 1954 7.5-minute, 24000 Aerial Photo Revised 1952







78201 Amboy Road 78201 Amboy Road Twentynine Palms, CA 92277

Inquiry Number: 6420625.3

March 24, 2021

Certified Sanborn® Map Report



Certified Sanborn® Map Report

03/24/21

Site Name: Client Name:

78201 Amboy Road Ardent Environmental Group
78201 Amboy Road 1827 Capital Street
Twentynine Palms, CA 92277 Corona, CA 92880
EDR Inquiry # 6420625.3 Contact: Tahsin Annoor



The Sanborn Library has been searched by EDR and maps covering the target property location as provided by Ardent Environmental Group were identified for the years listed below. The Sanborn Library is the largest, most complete collection of fire insurance maps. The collection includes maps from Sanborn, Bromley, Perris & Browne, Hopkins, Barlow, and others. Only Environmental Data Resources Inc. (EDR) is authorized to grant rights for commercial reproduction of maps by the Sanborn Library LLC, the copyright holder for the collection. Results can be authenticated by visiting www.edrnet.com/sanborn.

The Sanborn Library is continually enhanced with newly identified map archives. This report accesses all maps in the collection as of the day this report was generated.

Certified Sanborn Results:

Certification # 2783-49CA-B8D1

PO# NA

Project 101231001

UNMAPPED PROPERTY

This report certifies that the complete holdings of the Sanborn Library, LLC collection have been searched based on client supplied target property information, and fire insurance maps covering the target property were not found.



Sanborn® Library search results

Certification #: 2783-49CA-B8D1

The Sanborn Library includes more than 1.2 million fire insurance maps from Sanborn, Bromley, Perris & Browne, Hopkins, Barlow and others which track historical property usage in approximately 12,000 American cities and towns. Collections searched:

✓ Library of Congress

University Publications of America

▼ EDR Private Collection

The Sanborn Library LLC Since 1866™

Limited Permission To Make Copies

Ardent Environmental Group (the client) is permitted to make up to FIVE photocopies of this Sanborn Map transmittal and each fire insurance map accompanying this report solely for the limited use of its customer. No one other than the client is authorized to make copies. Upon request made directly to an EDR Account Executive, the client may be permitted to make a limited number of additional photocopies. This permission is conditioned upon compliance by the client, its customer and their agents with EDR's copyright policy; a copy of which is available upon request.

Disclaimer - Copyright and Trademark Notice

This Report contains certain information obtained from a variety of public and other sources reasonably available to Environmental Data Resources, Inc. It cannot be concluded from this Report that coverage information for the target and surrounding properties does not exist from other sources. NO WARRANTY EXPRESSED OR IMPLIED, IS MADE WHATSOEVER IN CONNECTION WITH THIS REPORT. ENVIRONMENTAL DATA RESOURCES, INC. SPECIFICALLY DISCLAIMS THE MAKING OF ANY SUCH WARRANTIES, INCLUDING WITHOUT LIMITATION, MERCHANTABILITY OR FITNESS FOR A PARTICULAR USE OR PURPOSE. ALL RISK IS ASSUMED BY THE USER. IN NO EVENT SHALL ENVIRONMENTAL DATA RESOURCES, INC. BE LIABLE TO ANYONE, WHETHER ARISING OUT OF ERRORS OR OMISSIONS, NEGLIGENCE, ACCIDENT OR ANY OTHER CAUSE, FOR ANY LOSS OF DAMAGE, INCLUDING, WITHOUT LIMITATION, SPECIAL, INCIDENTAL, CONSEQUENTIAL, OR EXEMPLARY DAMAGES. ANY LIABILITY ON THE PART OF ENVIRONMENTAL DATA RESOURCES, INC. IS STRICTLY LIMITED TO A REFUND OF THE AMOUNT PAID FOR THIS REPORT. Purchaser accepts this Report "AS IS". Any analyses, estimates, ratings, environmental risk levels or risk codes provided in this Report are provided for illustrative purposes only, and are not intended to provide, nor should they be interpreted as providing any facts regarding, or prediction or forecast of, any environmental risk for any property. Only a Phase I Environmental Site Assessment performed by an environmental professional can provide information regarding the environmental risk for any property. Additionally, the information provided in this Report is not to be construed as legal advice.

Copyright 2021 by Environmental Data Resources, Inc. All rights reserved. Reproduction in any media or format, in whole or in part, of any report or map of Environmental Data Resources, Inc., or its affiliates, is prohibited without prior written permission.

EDR and its logos (including Sanborn and Sanborn Map) are trademarks of Environmental Data Resources, Inc. or its affiliates. All other trademarks used herein are the property of their respective owners.

APPENDIX D ENVIRONMENTAL DATABASE REPORT



July 19, 2021 Project No. 101231001 78201 Amboy Road

78201 Amboy Road Twentynine Palms, CA 92277

Inquiry Number: 6420625.2s

March 24, 2021

The EDR Radius Map™ Report with GeoCheck®



6 Armstrong Road, 4th floor Shelton, CT 06484 Toll Free: 800.352.0050 www.edrnet.com

TABLE OF CONTENTS

SECTION	PAGE
Executive Summary	ES1
Overview Map.	2
Detail Map.	3
Map Findings Summary.	4
Map Findings.	9
Orphan Summary	
Government Records Searched/Data Currency Tracking	GR-1
GEOCHECK ADDENDUM	
Physical Setting Source Addendum	A-1
Physical Setting Source Summary	A-2
Physical Setting Source Map	A-7
Physical Setting Source Map Findings.	A-8
Physical Setting Source Records Searched	PSGR-1

Thank you for your business. Please contact EDR at 1-800-352-0050 with any questions or comments.

Disclaimer - Copyright and Trademark Notice

This Report contains certain information obtained from a variety of public and other sources reasonably available to Environmental Data Resources, Inc. It cannot be concluded from this Report that coverage information for the target and surrounding properties does not exist from other sources. NO WARRANTY EXPRESSED OR IMPLIED, IS MADE WHATSOEVER IN CONNECTION WITH THIS REPORT. ENVIRONMENTAL DATA RESOURCES, INC. SPECIFICALLY DISCLAIMS THE MAKING OF ANY SUCH WARRANTIES, INCLUDING WITHOUT LIMITATION, MERCHANTABILITY OR FITNESS FOR A PARTICULAR USE OR PURPOSE. ALL RISK IS ASSUMED BY THE USER. IN NO EVENT SHALL ENVIRONMENTAL DATA RESOURCES, INC. BE LIABLE TO ANYONE, WHETHER ARISING OUT OF ERRORS OR OMISSIONS, NEGLIGENCE, ACCIDENT OR ANY OTHER CAUSE, FOR ANY LOSS OF DAMAGE, INCLUDING, WITHOUT LIMITATION, SPECIAL, INCIDENTAL, CONSEQUENTIAL, OR EXEMPLARY DAMAGES. ANY LIABILITY ON THE PART OF ENVIRONMENTAL DATA RESOURCES, INC. IS STRICTLY LIMITED TO A REFUND OF THE AMOUNT PAID FOR THIS REPORT. Purchaser accepts this Report "AS IS". Any analyses, estimates, ratings, environmental risk levels or risk codes provided in this Report are provided for illustrative purposes only, and are not intended to provide, nor should they be interpreted as providing any facts regarding, or prediction or forecast of, any environmental risk for any property. Only a Phase I Environmental Site Assessment performed by an environmental professional can provide information regarding the environmental risk for any property. Additionally, the information provided in this Report is not to be construed as legal advice.

Copyright 2020 by Environmental Data Resources, Inc. All rights reserved. Reproduction in any media or format, in whole or in part, of any report or map of Environmental Data Resources, Inc., or its affiliates, is prohibited without prior written permission.

EDR and its logos (including Sanborn and Sanborn Map) are trademarks of Environmental Data Resources, Inc. or its affiliates. All other trademarks used herein are the property of their respective owners.

A search of available environmental records was conducted by Environmental Data Resources, Inc (EDR). The report was designed to assist parties seeking to meet the search requirements of EPA's Standards and Practices for All Appropriate Inquiries (40 CFR Part 312), the ASTM Standard Practice for Environmental Site Assessments (E 1527-13), the ASTM Standard Practice for Environmental Site Assessments for Forestland or Rural Property (E 2247-16), the ASTM Standard Practice for Limited Environmental Due Diligence: Transaction Screen Process (E 1528-14) or custom requirements developed for the evaluation of environmental risk associated with a parcel of real estate.

TARGET PROPERTY INFORMATION

ADDRESS

78201 AMBOY ROAD TWENTYNINE PALMS, CA 92277

COORDINATES

Latitude (North): 34.1615270 - 34° 9′ 41.49″ Longitude (West): 115.9532090 - 115° 57′ 11.55″

Universal Tranverse Mercator: Zone 11 UTM X (Meters): 596489.7 UTM Y (Meters): 3780366.0

Elevation: 1761 ft. above sea level

USGS TOPOGRAPHIC MAP ASSOCIATED WITH TARGET PROPERTY

Target Property Map: 5630809 VALLEY MOUNTAIN, CA

Version Date: 2012

AERIAL PHOTOGRAPHY IN THIS REPORT

Portions of Photo from: 20140525 Source: USDA

MAPPED SITES SUMMARY

Target Property Address: 78201 AMBOY ROAD TWENTYNINE PALMS, CA 92277

Click on Map ID to see full detail.

MAP				RELATIVE	DIST (ft. & mi.)
ID	SITE NAME	ADDRESS	DATABASE ACRONYMS	ELEVATION	DIRECTION
1	W M FARMS	78201 AMBOY RD	San Bern. Co. Permit		TP
2	CNTY SAN BERNARDINO/	7501 PINTO MOUNTAIN	Cortese, HAZNET, CERS, HWTS	Lower	2639. 0.500. WNW

TARGET PROPERTY SEARCH RESULTS

The target property was identified in the following records. For more information on this property see page 9 of the attached EDR Radius Map report:

Database(s) EPA ID Site

W M FARMS 78201 AMBOY RD TWENTYNINE PALMS, CA 92277 San Bern. Co. Permit Facility Status: INACTIVE Facility Id: FA0000697

N/A

DATABASES WITH NO MAPPED SITES

No mapped sites were found in EDR's search of available ("reasonably ascertainable ") government records either on the target property or within the search radius around the target property for the following databases:

STANDARD ENVIRONMENTAL RECORDS

Federal NPL site list

NPL LIENS..... Federal Superfund Liens

Federal Delisted NPL site list

Delisted NPL..... National Priority List Deletions

Federal CERCLIS list

FEDERAL FACILITY..... Federal Facility Site Information listing SEMS...... Superfund Enterprise Management System

Federal CERCLIS NFRAP site list

SEMS-ARCHIVE...... Superfund Enterprise Management System Archive

Federal RCRA CORRACTS facilities list

CORRACTS...... Corrective Action Report

Federal RCRA non-CORRACTS TSD facilities list

RCRA-TSDF...... RCRA - Treatment, Storage and Disposal

Federal RCRA generators list

RCRA-LQG..... RCRA - Large Quantity Generators

RCRA-SQG...... RCRA - Small Quantity Generators

RCRA-VSQG...... RCRA - Very Small Quantity Generators (Formerly Conditionally Exempt Small Quantity

Generators)

Federal institutional controls / engineering controls registries

LUCIS......Land Use Control Information System US ENG CONTROLS......Engineering Controls Sites List US INST CONTROLS......Institutional Controls Sites List

Federal ERNS list

ERNS..... Emergency Response Notification System

State- and tribal - equivalent NPL

RESPONSE...... State Response Sites

State- and tribal - equivalent CERCLIS

ENVIROSTOR _____ EnviroStor Database

State and tribal landfill and/or solid waste disposal site lists

SWF/LF..... Solid Waste Information System

State and tribal leaking storage tank lists

LUST...... Geotracker's Leaking Underground Fuel Tank Report INDIAN LUST..... Leaking Underground Storage Tanks on Indian Land

CPS-SLIC Statewide SLIC Cases

State and tribal registered storage tank lists

FEMA UST..... Underground Storage Tank Listing

UST..... Active UST Facilities

AST..... Aboveground Petroleum Storage Tank Facilities INDIAN UST..... Underground Storage Tanks on Indian Land

State and tribal voluntary cleanup sites

INDIAN VCP......Voluntary Cleanup Priority Listing VCP.....Voluntary Cleanup Program Properties

State and tribal Brownfields sites

BROWNFIELDS..... Considered Brownfieds Sites Listing

ADDITIONAL ENVIRONMENTAL RECORDS

Local Brownfield lists

US BROWNFIELDS..... A Listing of Brownfields Sites

Local Lists of Landfill / Solid Waste Disposal Sites

WMUDS/SWAT..... Waste Management Unit Database

SWRCY..... Recycler Database

HAULERS...... Registered Waste Tire Haulers Listing

INDIAN ODI_____ Report on the Status of Open Dumps on Indian Lands DEBRIS REGION 9..... Torres Martinez Reservation Illegal Dump Site Locations

ODI..... Open Dump Inventory IHS OPEN DUMPS..... Open Dumps on Indian Land

Local Lists of Hazardous waste / Contaminated Sites

US HIST CDL..... Delisted National Clandestine Laboratory Register

HIST Cal-Sites Historical Calsites Database

SCH...... School Property Evaluation Program

CDL..... Clandestine Drug Labs

US CDL...... National Clandestine Laboratory Register PFAS Contamination Site Location Listing

Local Lists of Registered Storage Tanks

SWEEPS UST _____ SWEEPS UST Listing

HIST UST..... Hazardous Substance Storage Container Database

CA FID UST..... Facility Inventory Database

CERS TANKS...... California Environmental Reporting System (CERS) Tanks

Local Land Records

LIENS	Environmental Liens Listing
LIENS 2	CERCLA Lien Information
DEED	Deed Restriction Listing

Records of Emergency Release Reports

HMIRS..... Hazardous Materials Information Reporting System CHMIRS...... California Hazardous Material Incident Report System

LDS.....Land Disposal Sites Listing MCS..... Military Cleanup Sites Listing SPILLS 90 data from FirstSearch

Other Ascertainable Records

RCRA NonGen / NLR______ RCRA - Non Generators / No Longer Regulated

FUDS..... Formerly Used Defense Sites DOD..... Department of Defense Sites

SCRD DRYCLEANERS...... State Coalition for Remediation of Drycleaners Listing

US FIN ASSUR..... Financial Assurance Information

EPA WATCH LIST..... EPA WATCH LIST

2020 COR ACTION...... 2020 Corrective Action Program List TSCA..... Toxic Substances Control Act

TRIS...... Toxic Chemical Release Inventory System

SSTS..... Section 7 Tracking Systems ROD...... Records Of Decision RMP..... Risk Management Plans

RAATS_____RCRA Administrative Action Tracking System

PRP...... Potentially Responsible Parties

PADS..... PCB Activity Database System

ICIS...... Integrated Compliance Information System

Act)/TSCA (Toxic Substances Control Act)

MLTS....... Material Licensing Tracking System COAL ASH DOE...... Steam-Electric Plant Operation Data

COAL ASH EPA..... Coal Combustion Residues Surface Impoundments List

PCB TRANSFORMER PCB Transformer Registration Database

RADINFO...... Radiation Information Database

HIST FTTS..... FIFRA/TSCA Tracking System Administrative Case Listing

DOT OPS..... Incident and Accident Data

CONSENT...... Superfund (CERCLA) Consent Decrees

INDIAN RESERV.....Indian Reservations

FUSRAP..... Formerly Utilized Sites Remedial Action Program

UMTRA..... Uranium Mill Tailings Sites

LEAD SMELTERS.....Lead Smelter Sites

US AIRS..... Aerometric Information Retrieval System Facility Subsystem

US MINES..... Mines Master Index File ABANDONED MINES..... Abandoned Mines

UXO...... Unexploded Ordnance Sites

FUELS PROGRAM..... EPA Fuels Program Registered Listing

ENF..... Enforcement Action Listing

Financial Assurance Information Listing HAZNET..... Facility and Manifest Data

ICE.....ICE

HIST CORTESE...... Hazardous Waste & Substance Site List HWP..... EnviroStor Permitted Facilities Listing

HWT...... Registered Hazardous Waste Transporter Database

MINES..... Mines Site Location Listing

MWMP..... Medical Waste Management Program Listing

NPDES Permits Listing

PEST LIC..... Pesticide Regulation Licenses Listing

PROC..... Certified Processors Database

Notify 65..... Proposition 65 Records

UIC Listing

WIP..... Well Investigation Program Case List MILITARY PRIV SITES...... MILITARY PRIV SITES (GEOTRACKER)

PROJECT......PROJECT (GEOTRACKER)

WDR______ Waste Discharge Requirements Listing CIWQS______ California Integrated Water Quality System

CERS..... CERS

WELL STIM PROJ	Well Stimulation Project (GEOTRACKER)
HWTS	Hazardous Waste Tracking System
	Mineral Resources Data System

EDR HIGH RISK HISTORICAL RECORDS

EDR Exclusive Records

EDR MGP	EDR Proprietary Manufactured Gas Plants
EDR Hist Auto	EDR Exclusive Historical Auto Stations
EDR Hist Cleaner	EDR Exclusive Historical Cleaners

EDR RECOVERED GOVERNMENT ARCHIVES

Exclusive Recovered Govt. Archives

RGA LF	Recovered Government Archive Solid Waste Facilities List
RGA LUST	Recovered Government Archive Leaking Underground Storage Tank

SURROUNDING SITES: SEARCH RESULTS

Surrounding sites were identified in the following databases.

Elevations have been determined from the USGS Digital Elevation Model and should be evaluated on a relative (not an absolute) basis. Relative elevation information between sites of close proximity should be field verified. Sites with an elevation equal to or higher than the target property have been differentiated below from sites with an elevation lower than the target property.

Page numbers and map identification numbers refer to the EDR Radius Map report where detailed data on individual sites can be reviewed.

Sites listed in **bold italics** are in multiple databases.

Unmappable (orphan) sites are not considered in the foregoing analysis.

ADDITIONAL ENVIRONMENTAL RECORDS

Other Ascertainable Records

Cortese: The sites for the list are designated by the State Water Resource Control Board (LUST), the Integrated Waste Board (SWF/LS), and the Department of Toxic Substances Control (Cal-Sites).

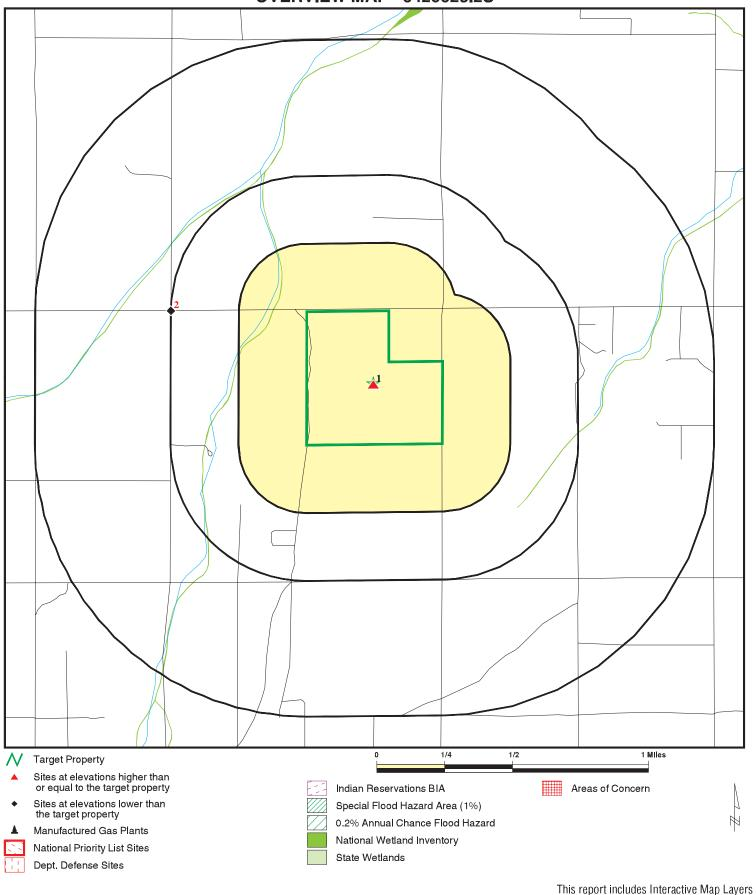
A review of the Cortese list, as provided by EDR, and dated 12/17/2020 has revealed that there is 1 Cortese site within approximately 0.5 miles of the target property.

Lower Elevation	Address	Direction / Distance	Map ID	Page
CNTY SAN BERNARDINO/	7501 PINTO MOUNTAIN	WNW 1/4 - 1/2 (0.500 mi.)	2	9

Due to poor or inadequate address information, the following sites were not mapped. Count: 2 records.

Site Name	Database(s)
AT & T MOBILITY - AMBOY ROAD TWENT	FINDS
AT & T MOBILITY - AMBOY ROAD TWENT	EMI

OVERVIEW MAP - 6420625.2S



This report includes Interactive Map Layers to display and/or hide map information. The legend includes only those icons for the default map view.

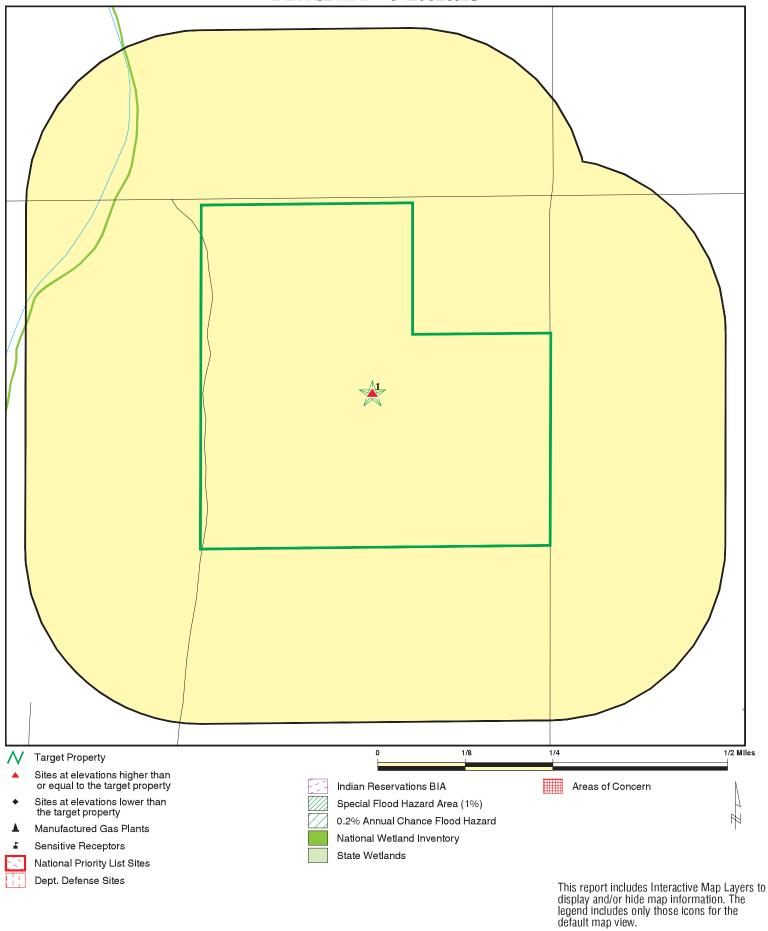
SITE NAME: 78201 Amboy Road ADDRESS:

78201 Amboy Road Twentynine Palms CA 92277 34.161527 / 115.953209 LAT/LONG:

CLIENT: Ardent Environ CONTACT: Tahsin Annoor Ardent Environmental Group

INQUIRY #: 6420625.2s March 24, 2021 4:14 pm DATE:

DETAIL MAP - 6420625.2S



SITE NAME: 78201 Amboy Road

ADDRESS: 78201 Amboy Road

Twentynine Palms CA 92277

LAT/LONG: 34.161527 / 115.953209

CLIENT: Ardent Environmental Group

CONTACT: Tahsin Annoor

INQUIRY #: 6420625.2s

DATE: March 24, 2021 4:15 pm

Database	Search Distance (Miles)	Target Property	< 1/8	1/8 - 1/4	1/4 - 1/2	1/2 - 1	> 1	Total Plotted	
STANDARD ENVIRONMENTAL RECORDS									
Federal NPL site list									
NPL Proposed NPL NPL LIENS	1.000 1.000 1.000		0 0 0	0 0 0	0 0 0	0 0 0	NR NR NR	0 0 0	
Federal Delisted NPL sit	e list								
Delisted NPL	1.000		0	0	0	0	NR	0	
Federal CERCLIS list									
FEDERAL FACILITY SEMS	0.500 0.500		0 0	0 0	0 0	NR NR	NR NR	0 0	
Federal CERCLIS NFRA	P site list								
SEMS-ARCHIVE	0.500		0	0	0	NR	NR	0	
Federal RCRA CORRACTS facilities list									
CORRACTS	1.000		0	0	0	0	NR	0	
Federal RCRA non-COR	RACTS TSD fa	acilities list							
RCRA-TSDF	0.500		0	0	0	NR	NR	0	
Federal RCRA generator	rs list								
RCRA-LQG RCRA-SQG RCRA-VSQG	0.250 0.250 0.250		0 0 0	0 0 0	NR NR NR	NR NR NR	NR NR NR	0 0 0	
Federal institutional con engineering controls reg									
LUCIS US ENG CONTROLS US INST CONTROLS	0.500 0.500 0.500		0 0 0	0 0 0	0 0 0	NR NR NR	NR NR NR	0 0 0	
Federal ERNS list									
ERNS	0.001		0	NR	NR	NR	NR	0	
State- and tribal - equiva	lent NPL								
RESPONSE	1.000		0	0	0	0	NR	0	
State- and tribal - equiva	lent CERCLIS	3							
ENVIROSTOR	1.000		0	0	0	0	NR	0	
State and tribal landfill a solid waste disposal site									
SWF/LF	0.500		0	0	0	NR	NR	0	
State and tribal leaking	storage tank l	ists							
LUST	0.500		0	0	0	NR	NR	0	

Database	Search Distance (Miles)	Target Property	< 1/8	1/8 - 1/4	1/4 - 1/2	1/2 - 1	> 1	Total Plotted
INDIAN LUST CPS-SLIC	0.500 0.500		0 0	0 0	0 0	NR NR	NR NR	0 0
State and tribal registere	d storage tar	nk lists						
FEMA UST UST AST INDIAN UST	0.250 0.250 0.250 0.250		0 0 0 0	0 0 0 0	NR NR NR NR	NR NR NR NR	NR NR NR NR	0 0 0 0
State and tribal voluntary	cleanup site	es						
INDIAN VCP VCP	0.500 0.500		0	0 0	0 0	NR NR	NR NR	0 0
State and tribal Brownfie	lds sites							
BROWNFIELDS	0.500		0	0	0	NR	NR	0
ADDITIONAL ENVIRONMEN	TAL RECORDS	<u>s</u>						
Local Brownfield lists								
US BROWNFIELDS	0.500		0	0	0	NR	NR	0
Local Lists of Landfill / S Waste Disposal Sites	olid							
WMUDS/SWAT SWRCY HAULERS INDIAN ODI DEBRIS REGION 9 ODI IHS OPEN DUMPS	0.500 0.500 0.001 0.500 0.500 0.500 0.500		0 0 0 0 0 0	0 0 NR 0 0 0	0 0 NR 0 0 0	NR NR NR NR NR NR	NR NR NR NR NR NR	0 0 0 0 0 0
Local Lists of Hazardous Contaminated Sites	waste /							
US HIST CDL HIST Cal-Sites SCH CDL Toxic Pits CERS HAZ WASTE US CDL PFAS	0.001 1.000 0.250 0.001 1.000 0.250 0.001 0.500		0 0 0 0 0 0	NR 0 0 NR 0 0 NR	NR 0 NR NR 0 NR NR	NR 0 NR NR 0 NR NR NR	NR NR NR NR NR NR NR	0 0 0 0 0 0
Local Lists of Registered	Storage Tar	iks						
SWEEPS UST HIST UST CA FID UST CERS TANKS	0.250 0.250 0.250 0.250		0 0 0	0 0 0 0	NR NR NR NR	NR NR NR NR	NR NR NR NR	0 0 0 0
Local Land Records								
LIENS	0.001		0	NR	NR	NR	NR	0

Database	Search Distance (Miles)	Target Property	< 1/8	1/8 - 1/4	1/4 - 1/2	1/2 - 1	> 1	Total Plotted
LIENS 2 DEED	0.001 0.500		0	NR 0	NR 0	NR NR	NR NR	0 0
Records of Emergency I	Release Repo	rts						
HMIRS CHMIRS LDS MCS SPILLS 90	0.001 0.001 0.001 0.001 0.001		0 0 0 0	NR NR NR NR NR	NR NR NR NR NR	NR NR NR NR NR	NR NR NR NR NR	0 0 0 0
Other Ascertainable Rec	ords							
RCRA NonGen / NLR FUDS DOD SCRD DRYCLEANERS US FIN ASSUR EPA WATCH LIST 2020 COR ACTION TSCA TRIS SSTS ROD RMP RAATS PRP PADS ICIS FTTS MLTS COAL ASH DOE COAL ASH DOE COAL ASH EPA PCB TRANSFORMER RADINFO HIST FTTS DOT OPS CONSENT INDIAN RESERV FUSRAP UMTRA	0.250 1.000 1.000 1.000 0.500 0.001 0.500 0.001 0.001 0.500 0.001 0.001 0.500 0.001 0.001 0.001 0.001			0 0 0 0 NR O NR NO NR	$\begin{matrix} N & 0 & 0 & 0 & NR & R & R & R & R & R & R & R & R & $	NR O O R NR NR NR NR O R R R R R R R R R R R R R	N	
LEAD SMELTERS US AIRS US MINES	0.001 0.001 0.250		0 0 0	NR NR 0	NR NR NR	NR NR NR	NR NR NR	0 0 0
ABANDONED MINES FINDS ECHO DOCKET HWC UXO FUELS PROGRAM CA BOND EXP. PLAN Cortese CUPA Listings	0.250 0.001 0.001 0.001 1.000 0.250 1.000 0.500 0.250		0 0 0 0 0 0	0 NR NR NR 0 0 0	NR NR NR NR 0 NR 0 NR	NR NR NR NR 0 NR 0 NR	NR NR NR NR NR NR NR NR	0 0 0 0 0 0 0 0

Database	Search Distance (Miles)	Target Property	< 1/8	1/8 - 1/4	1/4 - 1/2	1/2 - 1	> 1	Total Plotted
DDVOLEANIEDO								
DRYCLEANERS	0.250		0	0 ND	NR NR	NR	NR	0
EMI ENF	0.001 0.001		0 0	NR NR	NR	NR NR	NR NR	0 0
Financial Assurance	0.001		0	NR	NR	NR	NR	0
HAZNET	0.001		0	NR	NR	NR	NR	0
ICE	0.001		Õ	NR	NR	NR	NR	Ö
HIST CORTESE	0.500		Ō	0	0	NR	NR	Ö
HWP	1.000		0	0	0	0	NR	0
HWT	0.250		0	0	NR	NR	NR	0
MINES	0.250		0	0	NR	NR	NR	0
MWMP	0.250		0	0	NR	NR	NR	0
NPDES	0.001		0	NR	NR	NR	NR	0
San Bern. Co. Permit	0.250	1	0	0	NR	NR	NR	1
PEST LIC	0.001		0 0	NR	NR	NR	NR	0
PROC Notify 65	0.500 1.000		0	0 0	0 0	NR 0	NR NR	0 0
UIC	0.001		0	NR	NR	NR	NR	0
UIC GEO	0.001		Ö	NR	NR	NR	NR	0
WASTEWATER PITS	0.500		Ö	0	0	NR	NR	Ö
WDS	0.001		0	NR	NR	NR	NR	0
WIP	0.250		0	0	NR	NR	NR	0
MILITARY PRIV SITES	0.001		0	NR	NR	NR	NR	0
PROJECT	0.001		0	NR	NR	NR	NR	0
WDR	0.001		0	NR	NR	NR	NR	0
CIWQS CERS	0.001		0	NR	NR	NR	NR	0
NON-CASE INFO	0.001 0.001		0 0	NR NR	NR NR	NR NR	NR NR	0 0
OTHER OIL GAS	0.001		0	NR	NR	NR	NR	0
PROD WATER PONDS	0.001		0	NR	NR	NR	NR	0
SAMPLING POINT	0.001		Õ	NR	NR	NR	NR	Ö
WELL STIM PROJ	0.001		Ō	NR	NR	NR	NR	Ö
HWTS	TP		NR	NR	NR	NR	NR	0
MINES MRDS	0.001		0	NR	NR	NR	NR	0
EDR HIGH RISK HISTORICAL	RECORDS							
EDR Exclusive Records								
EDR MGP	1.000		0	0	0	0	NR	0
EDR Hist Auto	0.125		0	NR	NR	NR	NR	0
EDR Hist Cleaner	0.125		0	NR	NR	NR	NR	0
EDR RECOVERED GOVERNI	MENT ARCHIV	<u>ES</u>						
Exclusive Recovered Gov	rt. Archives							
RGA LF	0.001		0	NR	NR	NR	NR	0
RGA LUST	0.001		0	NR	NR	NR	NR	0
- Totals		1	0	0	1	0	0	2

Search

Distance (Miles)

Target Property

< 1/8 1/8 - 1/4

1/4 - 1/2

1/2 - 1 > 1

Total Plotted

NOTES:

Database

TP = Target Property

NR = Not Requested at this Search Distance

Sites may be listed in more than one database

MAP FINDINGS Map ID

Direction Distance

Actual:

EDR ID Number Elevation Site Database(s) **EPA ID Number**

W M FARMS San Bern. Co. Permit S106112309 N/A

Target 78201 AMBOY RD

Property TWENTYNINE PALMS, CA 92277

San Bern. Co. Permit:

W M FARMS Name: Address: 78201 AMBOY RD

1761 ft. City,State,Zip: TWENTYNINE PALMS, CA 92277

SAN BERNARDINO Region:

Facility ID: FA0000697

Owner: MORANG, GEORGE

Permit Number: PT0008199

Permit Category: HAZMAT HANDLER 0-10 EMPLOYEES

Facility Status: **INACTIVE** Expiration Date: 05/31/1997

2 **CNTY SAN BERNARDINO/29 PALMS LANDFILL** Cortese

WNW **7501 PINTO MOUNTAIN RD** 1/4-1/2 **TWENTYNINE PALMS, CA 92278**

0.500 mi.

2639 ft.

Relative: CORTESE: Lower Name: TWENTYNINE PALMS WMF 7501 PINTO MOUNTAIN RD Address: Actual: TWENTYNINE PALMS, CA City,State,Zip: 1735 ft.

Region: **CORTESE** Envirostor Id: Not reported Global ID: Not reported Site/Facility Type: Not reported Cleanup Status: Not reported Status Date: Not reported Not reported Site Code: Latitude: Not reported Longitude: Not reported Owner: Not reported Enf Type: Not reported Swat R: Not reported Flag: CORTESE 00-024 Order No: Not reported Waste Discharge System No: 06/28/2000 Effective Date:

Region 2: WID Id: 7A360304231

Solid Waste Id No: Not reported Waste Management Uit Name: Not reported

File Name: Cease Desist Orders & Cleanup Abatement Orders

TWENTYNINE PALMS WMF Name: Address: 7501 PINTO MOUNTAIN RD City,State,Zip: TWENTYNINE PALMS, CA

Region: CORTESE Envirostor Id: Not reported Not reported Global ID: Site/Facility Type: Not reported Cleanup Status: Not reported Status Date: Not reported Site Code: Not reported Latitude: Not reported Longitude: Not reported S113016863

N/A

HAZNET

CERS

HWTS

Direction Distance

Elevation Site Database(s) EPA ID Number

CNTY SAN BERNARDINO/29 PALMS LANDFILL (Continued)

S113016863

EDR ID Number

Owner: Not reported Enf Type: Not reported Swat R: Not reported Flag: CORTESE Order No: 00-024 Waste Discharge System No: Not reported Effective Date: 06/28/2000

Region 2:

WID Id: 7A360304231
Solid Waste Id No: Not reported
Waste Management Uit Name: Not reported

File Name: Cease Desist Orders & Cleanup Abatement Orders

HAZNET:

Name: CNTY SAN BERNARDINO/29 PALMS LANDFILL

Address: 7501 PINTO MOUNTAIN RD

Address 2: Not reported

City, State, Zip: TWENTYNINE PALMS, CA 922780000

Contact: JOSEPH QUINONES

Telephone: 9093868887 Mailing Name: Not reported

Mailing Address: 222 W HOSPITALITY LN

Year: 2017

Gepaid: CAD982495897 TSD EPA ID: CAT080025711

CA Waste Code: 221 - Waste oil and mixed oil

Disposal Method: H141 - Storage, Bulking, And/Or Transfer Off Site--No

Treatment/Reovery (H010-H129) Or (H131-H135)

Tons: 1.52

Year: 2013

 Gepaid:
 CAD982495897

 TSD EPA ID:
 CAD097030993

CA Waste Code: 352 - Other organic solids

Disposal Method: H141 - Storage, Bulking, And/Or Transfer Off Site--No

Treatment/Reovery (H010-H129) Or (H131-H135)

Tons: 0.175

Year: 1997

Gepaid: CAD982495897 TSD EPA ID: CAT080025711

CA Waste Code: 221 - Waste oil and mixed oil

Disposal Method: R01 - Recycler

Tons: 2.66

Year: 1996

 Gepaid:
 CAD982495897

 TSD EPA ID:
 CAD050806850

CA Waste Code: 331 - Off-specification, aged or surplus organics

Disposal Method: H01 - Transfer Station

Tons: 0.015

Year: 1994

 Gepaid:
 CAD982495897

 TSD EPA ID:
 CAT080011059

CA Waste Code: 223 - Unspecified oil-containing waste

Direction Distance

Elevation Site Database(s) EPA ID Number

CNTY SAN BERNARDINO/29 PALMS LANDFILL (Continued)

S113016863

EDR ID Number

Disposal Method: R01 - Recycler Tons: 0.1668

Additional Info:

Year: 1994

Gen EPA ID: CAD982495897

Shipment Date: 19941116

Creation Date: 10/19/1995 0:00:00

Receipt Date: 19941118 Manifest ID: 93118527 Trans EPA ID: CAD983668583 Trans Name: Not reported Trans 2 EPA ID: Not reported Not reported Trans 2 Name: TSDF EPA ID: CAT080011059 Trans Name: Not reported CAT080011059 TSDF Alt EPA ID: TSDF Alt Name: Not reported

Waste Code Description: 223 - Unspecified oil-containing waste

RCRA Code:

Meth Code:

Quantity Tons:

Waste Quantity:

Quantity Unit:

Not reported
R01 - Recycler
0.1668

40
G

Additional Code 1: Not reported Additional Code 2: Not reported Additional Code 3: Not reported Additional Code 4: Not reported Additional Code 5: Not reported

Additional Info:

Year: 1996

Gen EPA ID: CAD982495897

Shipment Date: 19961231

Creation Date: 5/30/1997 0:00:00 Receipt Date: 19970106

Manifest ID: 95541478 Trans EPA ID: DED980918858 Trans Name: Not reported CAD009466392 Trans 2 EPA ID: Trans 2 Name: Not reported TSDF EPA ID: CAD050806850 Trans Name: Not reported TSDF Alt EPA ID: Not reported TSDF Alt Name: Not reported

Waste Code Description: 331 - Off-specification, aged, or surplus organics

RCRA Code: Not reported

Meth Code: H01 - Transfer Station

Quantity Tons:0.005Waste Quantity:10Quantity Unit:P

Additional Code 1: Not reported Additional Code 2: Not reported

Direction Distance

Elevation Site Database(s) EPA ID Number

CNTY SAN BERNARDINO/29 PALMS LANDFILL (Continued)

S113016863

EDR ID Number

Additional Code 3: Not reported Additional Code 4: Not reported Additional Code 5: Not reported

Shipment Date: 19961231 Creation Date: 5/30/1997 0:00:00 Receipt Date: 19970106 Manifest ID: 95541478 Trans EPA ID: DED980918858 Trans Name: Not reported CAD009466392 Trans 2 EPA ID: Trans 2 Name: Not reported TSDF EPA ID: CAD050806850 Trans Name: Not reported TSDF Alt EPA ID: Not reported TSDF Alt Name: Not reported

Waste Code Description: 331 - Off-specification, aged, or surplus organics

RCRA Code: Not reported

Meth Code: H01 - Transfer Station

Quantity Tons: 0.01
Waste Quantity: 20
Quantity Unit: P

Additional Code 1: Not reported
Additional Code 2: Not reported
Additional Code 3: Not reported
Additional Code 4: Not reported
Additional Code 5: Not reported

Additional Info:

Year: 2017

Gen EPA ID: CAD982495897

Shipment Date: 20171019

 Creation Date:
 5/30/2018 18:33:39

 Receipt Date:
 20171019

 Manifest ID:
 006297122SKS

 Trans EPA ID:
 TXR000081205

 Trans Name:
 SAFETY-KLEEN SYSTEMS INC

Trans 2 EPA ID: Not reported
Trans 2 Name: Not reported
TSDF EPA ID: CAT080025711

Trans Name: ADVANCED ENVIRONMENTAL INC

TSDF Alt EPA ID: Not reported TSDF Alt Name: Not reported

Waste Code Description: 221 - Waste oil and mixed oil

RCRA Code: Not reported

Meth Code: H141 - Storage, Bulking, And/Or Transfer Off Site--No

Treatment/Reovery (H010-H129) Or (H131-H135)

Quantity Tons:1.52Waste Quantity:400Quantity Unit:G

Additional Code 1: Not reported Additional Code 2: Not reported Additional Code 3: Not reported Additional Code 4: Not reported Additional Code 5: Not reported

MAP FINDINGS Map ID

Direction Distance

EDR ID Number Elevation Site Database(s) **EPA ID Number**

CNTY SAN BERNARDINO/29 PALMS LANDFILL (Continued)

S113016863

Additional Info:

Year: 2013

Gen EPA ID: CAD982495897

Shipment Date: 20130301

5/1/2013 22:15:05 Creation Date: Receipt Date: 20130314 010874851JJK Manifest ID: Trans EPA ID: CAD028277036

Trans Name: ASBURY ENVIRONMENTAL SERVICES

Trans 2 EPA ID: Not reported Trans 2 Name: Not reported TSDF EPA ID: CAD097030993

SIEMENS INDUSTRY INC Trans Name:

TSDF Alt EPA ID: Not reported TSDF Alt Name: Not reported

352 - Other organic solids Waste Code Description:

RCRA Code: Not reported

Meth Code: H141 - Storage, Bulking, And/Or Transfer Off Site--No

Treatment/Reovery (H010-H129) Or (H131-H135)

Quantity Tons: 0.175 Waste Quantity: 350 Quantity Unit:

Additional Code 1: Not reported Additional Code 2: Not reported Additional Code 3: Not reported Additional Code 4: Not reported Additional Code 5: Not reported

Additional Info:

Year: 1997

Gen EPA ID: CAD982495897

Shipment Date: 19970611 Creation Date: 12/4/1997 0:00:00

Receipt Date: 19970611 Manifest ID: 96683676 CAD009661844 Trans EPA ID: Trans Name: Not reported Trans 2 EPA ID: Not reported Trans 2 Name: Not reported TSDF EPA ID: CAT080025711 Trans Name: Not reported TSDF Alt EPA ID: Not reported TSDF Alt Name: Not reported

Waste Code Description: 221 - Waste oil and mixed oil

RCRA Code: Not reported Meth Code: R01 - Recycler

Quantity Tons: 2.66 Waste Quantity: 700 Quantity Unit:

Additional Code 1: Not reported Additional Code 2: Not reported Additional Code 3: Not reported Additional Code 4: Not reported Additional Code 5: Not reported

Direction Distance

Elevation Site Database(s) EPA ID Number

CNTY SAN BERNARDINO/29 PALMS LANDFILL (Continued)

S113016863

EDR ID Number

CERS:

Name: CNTY SAN BERNARDINO/29 PALMS LANDFILL

Address: 7501 PINTO MOUNTAIN RD

City, State, Zip: TWENTYNINE PALMS, CA 922780000

Site ID: 461344 CERS ID: 110018989772

CERS Description: US EPA Air Emission Inventory System (EIS)

Affiliation:

Affiliation Type Desc: Environmental Contact

Entity Name: ENVIR MGMT Entity Title: Not reported

Affiliation Address: 5 MI E FROM 29 PALMS 2 MI S HWY

Affiliation City: TWENTYNINEPALMS

Affiliation State: CA

Affiliation Country: Not reported
Affiliation Zip: Not reported
Affiliation Phone: Not reported

HWTS:

Name: CNTY SAN BERNARDINO/29 PALMS LANDFILL

Address: 7501 PINTO MOUNTAIN RD

Address 2: Not reported

City, State, Zip: TWENTYNINE PALMS, CA 922780000

 EPA ID:
 CAD982495897

 Inactive Date:
 Not reported

 Create Date:
 08/14/1990

 Last Act Date:
 07/10/2020

 Mailing Name:
 Not reported

Mailing Address: 222 W HOSPITALITY LN

Mailing Address 2: 2ND FLOOR

Mailing City, State, Zip: SAN BERNARDINO, CA 924151027

Owner Name: COUNTY OF SAN BERNARDINO SOLID WAST

Owner Address: 222 W HOSPITALITY LN

Owner Address 2: 2ND FLOOR

Owner City,State,Zip: SAN BERNARDINO, CA 924150017

Contact Name: JOSEPH QUINONES

Contact Address: 222 W. HOSPITALITY LN 2ND FL

Contact Address 2: Not reported

City, State, Zip: SAN BERNARDINO, CA 924150017

NAICS:

EPA ID: CAD982495897

Create Date: 2009-12-03 12:41:18.000

NAICS Code: 56292

NAICS Description: Materials Recovery Facilities

Issued EPA ID Date: 1990-08-14 00:00:00

Inactive Date: Not reported

Facility Name: CNTY SAN BERNARDINO/29 PALMS LANDFILL

Facility Address: 7501 PINTO MOUNTAIN RD

Facility Address 2: Not reported

Facility City: TWENTYNINE PALMS

Facility County: Not reported

Facility State: CA

Facility Zip: 922780000

Count: 2 records. ORPHAN SUMMARY

City	EDR ID	Site Name	Site Address	Zip	Database(s)
TWENTYNINE PALMS	S124453564	AT & T MOBILITY - AMBOY ROAD TWENT	825 AMBOY ROAD	92277	EMI
TWENTYNINE PALMS	1025451116	AT & T MOBILITY - AMBOY ROAD TWENT	825 AMBOY ROAD	92277	FINDS

To maintain currency of the following federal and state databases, EDR contacts the appropriate governmental agency on a monthly or quarterly basis, as required.

Number of Days to Update: Provides confirmation that EDR is reporting records that have been updated within 90 days from the date the government agency made the information available to the public.

STANDARD ENVIRONMENTAL RECORDS

Federal NPL site list

NPL: National Priority List

National Priorities List (Superfund). The NPL is a subset of CERCLIS and identifies over 1,200 sites for priority cleanup under the Superfund Program. NPL sites may encompass relatively large areas. As such, EDR provides polygon coverage for over 1,000 NPL site boundaries produced by EPA's Environmental Photographic Interpretation Center (EPIC) and regional EPA offices.

Date of Government Version: 12/30/2020 Source: EPA
Date Data Arrived at EDR: 01/14/2021 Telephone: N/A

Number of Days to Update: 26 Next Scheduled EDR Contact: 04/12/2021
Data Release Frequency: Quarterly

NPL Site Boundaries

Sources:

EPA's Environmental Photographic Interpretation Center (EPIC)

Telephone: 202-564-7333

EPA Region 1 EPA Region 6

Telephone 617-918-1143 Telephone: 214-655-6659

EPA Region 3 EPA Region 7

Telephone 215-814-5418 Telephone: 913-551-7247

EPA Region 4 EPA Region 8

Telephone 404-562-8033 Telephone: 303-312-6774

EPA Region 5 EPA Region 9

Telephone 312-886-6686 Telephone: 415-947-4246

EPA Region 10

Telephone 206-553-8665

Proposed NPL: Proposed National Priority List Sites

A site that has been proposed for listing on the National Priorities List through the issuance of a proposed rule in the Federal Register. EPA then accepts public comments on the site, responds to the comments, and places on the NPL those sites that continue to meet the requirements for listing.

Date of Government Version: 12/30/2020 Source: EPA
Date Data Arrived at EDR: 01/14/2021 Telephone: N/A

Number of Days to Update: 26 Next Scheduled EDR Contact: 04/12/2021
Data Release Frequency: Quarterly

NPL LIENS: Federal Superfund Liens

Federal Superfund Liens. Under the authority granted the USEPA by CERCLA of 1980, the USEPA has the authority to file liens against real property in order to recover remedial action expenditures or when the property owner received notification of potential liability. USEPA compiles a listing of filed notices of Superfund Liens.

Date of Government Version: 10/15/1991 Date Data Arrived at EDR: 02/02/1994 Date Made Active in Reports: 03/30/1994

Number of Days to Update: 56

Source: EPA

Telephone: 202-564-4267 Last EDR Contact: 08/15/2011

Next Scheduled EDR Contact: 11/28/2011 Data Release Frequency: No Update Planned

Federal Delisted NPL site list

Delisted NPL: National Priority List Deletions

The National Oil and Hazardous Substances Pollution Contingency Plan (NCP) establishes the criteria that the EPA uses to delete sites from the NPL. In accordance with 40 CFR 300.425.(e), sites may be deleted from the NPL where no further response is appropriate.

Date of Government Version: 12/30/2020 Date Data Arrived at EDR: 01/14/2021 Date Made Active in Reports: 02/09/2021

Number of Days to Update: 26

Source: EPA Telephone: N/A

Last EDR Contact: 03/04/2021

Next Scheduled EDR Contact: 04/12/2021 Data Release Frequency: Quarterly

Federal CERCLIS list

FEDERAL FACILITY: Federal Facility Site Information listing

A listing of National Priority List (NPL) and Base Realignment and Closure (BRAC) sites found in the Comprehensive Environmental Response, Compensation and Liability Information System (CERCLIS) Database where EPA Federal Facilities Restoration and Reuse Office is involved in cleanup activities.

Date of Government Version: 04/03/2019 Date Data Arrived at EDR: 04/05/2019 Date Made Active in Reports: 05/14/2019

Number of Days to Update: 39

Source: Environmental Protection Agency Telephone: 703-603-8704

Last EDR Contact: 12/23/2020

Next Scheduled EDR Contact: 04/12/2021 Data Release Frequency: Varies

SEMS: Superfund Enterprise Management System

SEMS (Superfund Enterprise Management System) tracks hazardous waste sites, potentially hazardous waste sites, and remedial activities performed in support of EPA's Superfund Program across the United States. The list was formerly know as CERCLIS, renamed to SEMS by the EPA in 2015. The list contains data on potentially hazardous waste sites that have been reported to the USEPA by states, municipalities, private companies and private persons, pursuant to Section 103 of the Comprehensive Environmental Response, Compensation, and Liability Act (CERCLA). This dataset also contains sites which are either proposed to or on the National Priorities List (NPL) and the sites which are in the screening and assessment phase for possible inclusion on the NPL.

Date of Government Version: 12/30/2020 Date Data Arrived at EDR: 01/14/2021 Date Made Active in Reports: 02/18/2021

Number of Days to Update: 35

Source: EPA Telephone: 800-424-9346

Last EDR Contact: 03/04/2021

Next Scheduled EDR Contact: 04/26/2021 Data Release Frequency: Quarterly

Federal CERCLIS NFRAP site list

SEMS-ARCHIVE: Superfund Enterprise Management System Archive

SEMS-ARCHIVE (Superfund Enterprise Management System Archive) tracks sites that have no further interest under the Federal Superfund Program based on available information. The list was formerly known as the CERCLIS-NFRAP, renamed to SEMS ARCHIVE by the EPA in 2015. EPA may perform a minimal level of assessment work at a site while it is archived if site conditions change and/or new information becomes available. Archived sites have been removed and archived from the inventory of SEMS sites. Archived status indicates that, to the best of EPA's knowledge, assessment at a site has been completed and that EPA has determined no further steps will be taken to list the site on the National Priorities List (NPL), unless information indicates this decision was not appropriate or other considerations require a recommendation for listing at a later time. The decision does not necessarily mean that there is no hazard associated with a given site; it only means that based upon available information, the location is not judged to be potential NPL site.

Date of Government Version: 12/30/2020 Date Data Arrived at EDR: 01/14/2021 Date Made Active in Reports: 02/18/2021

Number of Days to Update: 35

Source: EPA

Telephone: 800-424-9346 Last EDR Contact: 03/04/2021

Next Scheduled EDR Contact: 04/26/2021 Data Release Frequency: Quarterly

Federal RCRA CORRACTS facilities list

CORRACTS: Corrective Action Report

CORRACTS identifies hazardous waste handlers with RCRA corrective action activity.

Date of Government Version: 12/14/2020 Date Data Arrived at EDR: 12/17/2020 Date Made Active in Reports: 12/22/2020

Number of Days to Update: 5

Source: EPA

Telephone: 800-424-9346 Last EDR Contact: 03/23/2021

Next Scheduled EDR Contact: 04/05/2021 Data Release Frequency: Quarterly

Federal RCRA non-CORRACTS TSD facilities list

RCRA-TSDF: RCRA - Treatment, Storage and Disposal

RCRAInfo is EPA's comprehensive information system, providing access to data supporting the Resource Conservation and Recovery Act (RCRA) of 1976 and the Hazardous and Solid Waste Amendments (HSWA) of 1984. The database includes selective information on sites which generate, transport, store, treat and/or dispose of hazardous waste as defined by the Resource Conservation and Recovery Act (RCRA). Transporters are individuals or entities that move hazardous waste from the generator offsite to a facility that can recycle, treat, store, or dispose of the waste. TSDFs treat, store, or dispose of the waste.

Date of Government Version: 12/14/2020 Date Data Arrived at EDR: 12/17/2020 Date Made Active in Reports: 12/22/2020

Number of Days to Update: 5

Source: Environmental Protection Agency

Telephone: (415) 495-8895 Last EDR Contact: 03/23/2021

Next Scheduled EDR Contact: 07/05/2021 Data Release Frequency: Quarterly

Federal RCRA generators list

RCRA-LQG: RCRA - Large Quantity Generators

RCRAInfo is EPA's comprehensive information system, providing access to data supporting the Resource Conservation and Recovery Act (RCRA) of 1976 and the Hazardous and Solid Waste Amendments (HSWA) of 1984. The database includes selective information on sites which generate, transport, store, treat and/or dispose of hazardous waste as defined by the Resource Conservation and Recovery Act (RCRA). Large quantity generators (LQGs) generate over 1,000 kilograms (kg) of hazardous waste, or over 1 kg of acutely hazardous waste per month.

Date of Government Version: 12/14/2020 Date Data Arrived at EDR: 12/17/2020 Date Made Active in Reports: 12/22/2020

Number of Days to Update: 5

Source: Environmental Protection Agency

Telephone: (415) 495-8895 Last EDR Contact: 03/23/2021

Next Scheduled EDR Contact: 07/05/2021 Data Release Frequency: Quarterly

RCRA-SQG: RCRA - Small Quantity Generators

RCRAInfo is EPA's comprehensive information system, providing access to data supporting the Resource Conservation and Recovery Act (RCRA) of 1976 and the Hazardous and Solid Waste Amendments (HSWA) of 1984. The database includes selective information on sites which generate, transport, store, treat and/or dispose of hazardous waste as defined by the Resource Conservation and Recovery Act (RCRA). Small quantity generators (SQGs) generate between 100 kg and 1,000 kg of hazardous waste per month.

Date of Government Version: 12/14/2020 Date Data Arrived at EDR: 12/17/2020 Date Made Active in Reports: 12/22/2020

Number of Days to Update: 5

Source: Environmental Protection Agency

Telephone: (415) 495-8895 Last EDR Contact: 03/23/2021

Next Scheduled EDR Contact: 07/05/2021 Data Release Frequency: Quarterly

RCRA-VSQG: RCRA - Very Small Quantity Generators (Formerly Conditionally Exempt Small Quantity Generators)
RCRAInfo is EPA's comprehensive information system, providing access to data supporting the Resource Conservation
and Recovery Act (RCRA) of 1976 and the Hazardous and Solid Waste Amendments (HSWA) of 1984. The database
includes selective information on sites which generate, transport, store, treat and/or dispose of hazardous waste
as defined by the Resource Conservation and Recovery Act (RCRA). Very small quantity generators (VSQGs) generate
less than 100 kg of hazardous waste, or less than 1 kg of acutely hazardous waste per month.

Date of Government Version: 12/14/2020 Date Data Arrived at EDR: 12/17/2020 Date Made Active in Reports: 12/22/2020

Number of Days to Update: 5

Source: Environmental Protection Agency

Telephone: (415) 495-8895 Last EDR Contact: 03/23/2021

Next Scheduled EDR Contact: 07/05/2021 Data Release Frequency: Quarterly

Federal institutional controls / engineering controls registries

LUCIS: Land Use Control Information System

LUCIS contains records of land use control information pertaining to the former Navy Base Realignment and Closure properties.

Date of Government Version: 02/09/2021 Date Data Arrived at EDR: 02/11/2021 Date Made Active in Reports: 03/22/2021

Number of Days to Update: 39

Source: Department of the Navy Telephone: 843-820-7326 Last EDR Contact: 02/08/2021

Next Scheduled EDR Contact: 05/24/2021 Data Release Frequency: Varies

US ENG CONTROLS: Engineering Controls Sites List

A listing of sites with engineering controls in place. Engineering controls include various forms of caps, building foundations, liners, and treatment methods to create pathway elimination for regulated substances to enter environmental media or effect human health.

Date of Government Version: 10/28/2020 Date Data Arrived at EDR: 11/05/2020 Date Made Active in Reports: 11/18/2020

Number of Days to Update: 13

Source: Environmental Protection Agency

Telephone: 703-603-0695 Last EDR Contact: 02/23/2021

Next Scheduled EDR Contact: 06/06/2021 Data Release Frequency: Varies

US INST CONTROLS: Institutional Controls Sites List

A listing of sites with institutional controls in place. Institutional controls include administrative measures, such as groundwater use restrictions, construction restrictions, property use restrictions, and post remediation care requirements intended to prevent exposure to contaminants remaining on site. Deed restrictions are generally required as part of the institutional controls.

Date of Government Version: 10/28/2020 Date Data Arrived at EDR: 11/05/2020 Date Made Active in Reports: 11/18/2020

Number of Days to Update: 13

Source: Environmental Protection Agency

Telephone: 703-603-0695 Last EDR Contact: 02/23/2021

Next Scheduled EDR Contact: 06/06/2021

Data Release Frequency: Varies

Federal ERNS list

ERNS: Emergency Response Notification System

Emergency Response Notification System. ERNS records and stores information on reported releases of oil and hazardous substances.

Date of Government Version: 12/14/2020 Date Data Arrived at EDR: 12/15/2020 Date Made Active in Reports: 12/22/2020

Number of Days to Update: 7

Source: National Response Center, United States Coast Guard

Telephone: 202-267-2180 Last EDR Contact: 12/15/2020

Next Scheduled EDR Contact: 04/05/2021 Data Release Frequency: Quarterly

State- and tribal - equivalent NPL

RESPONSE: State Response Sites

Identifies confirmed release sites where DTSC is involved in remediation, either in a lead or oversight capacity.

These confirmed release sites are generally high-priority and high potential risk.

Date of Government Version: 10/26/2020 Date Data Arrived at EDR: 10/26/2020 Date Made Active in Reports: 01/13/2021

Number of Days to Update: 79

Source: Department of Toxic Substances Control

Telephone: 916-323-3400 Last EDR Contact: 01/26/2021

Next Scheduled EDR Contact: 05/10/2021 Data Release Frequency: Quarterly

State- and tribal - equivalent CERCLIS

ENVIROSTOR: EnviroStor Database

The Department of Toxic Substances Control's (DTSC's) Site Mitigation and Brownfields Reuse Program's (SMBRP's) EnviroStor database identifes sites that have known contamination or sites for which there may be reasons to investigate further. The database includes the following site types: Federal Superfund sites (National Priorities List (NPL)); State Response, including Military Facilities and State Superfund; Voluntary Cleanup; and School sites. EnviroStor provides similar information to the information that was available in CalSites, and provides additional site information, including, but not limited to, identification of formerly-contaminated properties that have been released for reuse, properties where environmental deed restrictions have been recorded to prevent inappropriate land uses, and risk characterization information that is used to assess potential impacts to public health and the environment at contaminated sites.

Date of Government Version: 10/26/2020 Date Data Arrived at EDR: 10/26/2020 Date Made Active in Reports: 01/13/2021

Number of Days to Update: 79

Source: Department of Toxic Substances Control

Telephone: 916-323-3400 Last EDR Contact: 01/26/2021

Next Scheduled EDR Contact: 05/10/2021 Data Release Frequency: Quarterly

State and tribal landfill and/or solid waste disposal site lists

SWF/LF (SWIS): Solid Waste Information System

Active, Closed and Inactive Landfills. SWF/LF records typically contain an inventory of solid waste disposal facilities or landfills. These may be active or inactive facilities or open dumps that failed to meet RCRA Section 4004 criteria for solid waste landfills or disposal sites.

Date of Government Version: 11/09/2020 Date Data Arrived at EDR: 11/10/2020 Date Made Active in Reports: 01/14/2021

Number of Days to Update: 65

Source: Department of Resources Recycling and Recovery

Telephone: 916-341-6320 Last EDR Contact: 02/09/2021

Next Scheduled EDR Contact: 05/24/2021 Data Release Frequency: Quarterly

State and tribal leaking storage tank lists

LUST REG 2: Fuel Leak List

Leaking Underground Storage Tank locations. Alameda, Contra Costa, Marin, Napa, San Francisco, San Mateo, Santa

Clara, Solano, Sonoma counties.

Date of Government Version: 09/30/2004 Date Data Arrived at EDR: 10/20/2004 Date Made Active in Reports: 11/19/2004

Number of Days to Update: 30

Source: California Regional Water Quality Control Board San Francisco Bay Region (2)

Telephone: 510-622-2433 Last EDR Contact: 09/19/2011

Next Scheduled EDR Contact: 01/02/2012 Data Release Frequency: No Update Planned

LUST: Leaking Underground Fuel Tank Report (GEOTRACKER)

Leaking Underground Storage Tank (LUST) Sites included in GeoTracker. GeoTracker is the Water Boards data management system for sites that impact, or have the potential to impact, water quality in California, with emphasis on groundwater.

Date of Government Version: 12/04/2020 Date Data Arrived at EDR: 12/04/2020 Date Made Active in Reports: 02/18/2021

Number of Days to Update: 76

Source: State Water Resources Control Board

Telephone: see region list Last EDR Contact: 03/09/2021

Next Scheduled EDR Contact: 06/21/2021 Data Release Frequency: Quarterly

LUST REG 8: Leaking Underground Storage Tanks

California Regional Water Quality Control Board Santa Ana Region (8). For more current information, please refer to the State Water Resources Control Board's LUST database.

Date of Government Version: 02/14/2005 Date Data Arrived at EDR: 02/15/2005 Date Made Active in Reports: 03/28/2005

Number of Days to Update: 41

Source: California Regional Water Quality Control Board Santa Ana Region (8)

Telephone: 909-782-4496 Last EDR Contact: 08/15/2011

Next Scheduled EDR Contact: 11/28/2011 Data Release Frequency: No Update Planned

LUST REG 7: Leaking Underground Storage Tank Case Listing

Leaking Underground Storage Tank locations. Imperial, Riverside, San Diego, Santa Barbara counties.

Date of Government Version: 02/26/2004 Date Data Arrived at EDR: 02/26/2004 Date Made Active in Reports: 03/24/2004

Number of Days to Update: 27

Source: California Regional Water Quality Control Board Colorado River Basin Region (7)

Telephone: 760-776-8943 Last EDR Contact: 08/01/2011

Next Scheduled EDR Contact: 11/14/2011 Data Release Frequency: No Update Planned

LUST REG 5: Leaking Underground Storage Tank Database

Leaking Underground Storage Tank locations. Alameda, Alpine, Amador, Butte, Colusa, Contra Costa, Calveras, El Dorado, Fresno, Glenn, Kern, Kings, Lake, Lassen, Madera, Mariposa, Merced, Modoc, Napa, Nevada, Placer, Plumas, Sacramento, San Joaquin, Shasta, Solano, Stanislaus, Sutter, Tehama, Tulare, Tuolumne, Yolo, Yuba counties.

Date of Government Version: 07/01/2008 Date Data Arrived at EDR: 07/22/2008 Date Made Active in Reports: 07/31/2008

Number of Days to Update: 9

Source: California Regional Water Quality Control Board Central Valley Region (5)

Telephone: 916-464-4834 Last EDR Contact: 07/01/2011

Next Scheduled EDR Contact: 10/17/2011 Data Release Frequency: No Update Planned

LUST REG 4: Underground Storage Tank Leak List

Los Angeles, Ventura counties. For more current information, please refer to the State Water Resources Control Board's LUST database.

Date of Government Version: 09/07/2004 Date Data Arrived at EDR: 09/07/2004 Date Made Active in Reports: 10/12/2004

Number of Days to Update: 35

Source: California Regional Water Quality Control Board Los Angeles Region (4)

Telephone: 213-576-6710 Last EDR Contact: 09/06/2011

Next Scheduled EDR Contact: 12/19/2011 Data Release Frequency: No Update Planned

LUST REG 3: Leaking Underground Storage Tank Database

Leaking Underground Storage Tank locations. Monterey, San Benito, San Luis Obispo, Santa Barbara, Santa Cruz counties.

Date of Government Version: 05/19/2003 Date Data Arrived at EDR: 05/19/2003 Date Made Active in Reports: 06/02/2003

Number of Days to Update: 14

Source: California Regional Water Quality Control Board Central Coast Region (3)

Telephone: 805-542-4786 Last EDR Contact: 07/18/2011

Next Scheduled EDR Contact: 10/31/2011 Data Release Frequency: No Update Planned

LUST REG 1: Active Toxic Site Investigation

Del Norte, Humboldt, Lake, Mendocino, Modoc, Siskiyou, Sonoma, Trinity counties. For more current information, please refer to the State Water Resources Control Board's LUST database.

Date of Government Version: 02/01/2001 Date Data Arrived at EDR: 02/28/2001 Date Made Active in Reports: 03/29/2001

Number of Days to Update: 29

Source: California Regional Water Quality Control Board North Coast (1)

Telephone: 707-570-3769 Last EDR Contact: 08/01/2011

Next Scheduled EDR Contact: 11/14/2011 Data Release Frequency: No Update Planned

LUST REG 6V: Leaking Underground Storage Tank Case Listing

Leaking Underground Storage Tank locations. Inyo, Kern, Los Angeles, Mono, San Bernardino counties.

Date of Government Version: 06/07/2005 Date Data Arrived at EDR: 06/07/2005 Date Made Active in Reports: 06/29/2005

Number of Days to Update: 22

Source: California Regional Water Quality Control Board Victorville Branch Office (6)

Telephone: 760-241-7365 Last EDR Contact: 09/12/2011

Next Scheduled EDR Contact: 12/26/2011 Data Release Frequency: No Update Planned

LUST REG 6L: Leaking Underground Storage Tank Case Listing

For more current information, please refer to the State Water Resources Control Board's LUST database.

Date of Government Version: 09/09/2003 Date Data Arrived at EDR: 09/10/2003 Date Made Active in Reports: 10/07/2003

Number of Days to Update: 27

Source: California Regional Water Quality Control Board Lahontan Region (6)

Telephone: 530-542-5572 Last EDR Contact: 09/12/2011

Next Scheduled EDR Contact: 12/26/2011 Data Release Frequency: No Update Planned

LUST REG 9: Leaking Underground Storage Tank Report

Orange, Riverside, San Diego counties. For more current information, please refer to the State Water Resources

Control Board's LUST database.

Date of Government Version: 03/01/2001 Date Data Arrived at EDR: 04/23/2001 Date Made Active in Reports: 05/21/2001

Number of Days to Update: 28

Source: California Regional Water Quality Control Board San Diego Region (9)

Telephone: 858-637-5595 Last EDR Contact: 09/26/2011

Next Scheduled EDR Contact: 01/09/2012 Data Release Frequency: No Update Planned

INDIAN LUST R1: Leaking Underground Storage Tanks on Indian Land A listing of leaking underground storage tank locations on Indian Land.

Date of Government Version: 10/01/2020 Date Data Arrived at EDR: 12/16/2020 Date Made Active in Reports: 03/12/2021

Number of Days to Update: 86

Source: EPA Region 1 Telephone: 617-918-1313 Last EDR Contact: 12/16/2020

Next Scheduled EDR Contact: 05/03/2021 Data Release Frequency: Varies

INDIAN LUST R4: Leaking Underground Storage Tanks on Indian Land LUSTs on Indian land in Florida, Mississippi and North Carolina.

Date of Government Version: 10/02/2020 Date Data Arrived at EDR: 12/18/2020 Date Made Active in Reports: 03/12/2021

Number of Days to Update: 84

Source: EPA Region 4 Telephone: 404-562-8677 Last EDR Contact: 12/16/2020

Next Scheduled EDR Contact: 05/03/2021 Data Release Frequency: Varies

INDIAN LUST R7: Leaking Underground Storage Tanks on Indian Land LUSTs on Indian land in Iowa, Kansas, and Nebraska

Date of Government Version: 09/30/2020 Date Data Arrived at EDR: 12/22/2020 Date Made Active in Reports: 03/12/2021

Number of Days to Update: 80

Source: EPA Region 7 Telephone: 913-551-7003 Last EDR Contact: 12/16/2020

Next Scheduled EDR Contact: 05/03/2021 Data Release Frequency: Varies

INDIAN LUST R8: Leaking Underground Storage Tanks on Indian Land

LUSTs on Indian land in Colorado, Montana, North Dakota, South Dakota, Utah and Wyoming.

Date of Government Version: 10/09/2020 Date Data Arrived at EDR: 12/16/2020 Date Made Active in Reports: 03/12/2021

Number of Days to Update: 86

Source: EPA Region 8 Telephone: 303-312-6271 Last EDR Contact: 12/16/2020

Next Scheduled EDR Contact: 05/03/2021 Data Release Frequency: Varies

INDIAN LUST R9: Leaking Underground Storage Tanks on Indian Land LUSTs on Indian land in Arizona, California, New Mexico and Nevada

Date of Government Version: 10/01/2020 Date Data Arrived at EDR: 12/16/2020 Date Made Active in Reports: 03/12/2021

Number of Days to Update: 86

Source: Environmental Protection Agency Telephone: 415-972-3372

Last EDR Contact: 12/16/2020

Next Scheduled EDR Contact: 05/03/2021 Data Release Frequency: Varies

INDIAN LUST R10: Leaking Underground Storage Tanks on Indian Land LUSTs on Indian land in Alaska, Idaho, Oregon and Washington.

Date of Government Version: 11/12/2020 Date Data Arrived at EDR: 12/16/2020 Date Made Active in Reports: 03/12/2021

Number of Days to Update: 86

Source: EPA Region 10 Telephone: 206-553-2857 Last EDR Contact: 12/16/2020

Next Scheduled EDR Contact: 05/03/2021 Data Release Frequency: Varies

INDIAN LUST R6: Leaking Underground Storage Tanks on Indian Land LUSTs on Indian land in New Mexico and Oklahoma.

Date of Government Version: 04/08/2020 Date Data Arrived at EDR: 05/20/2020 Date Made Active in Reports: 08/12/2020

Number of Days to Update: 84

Source: EPA Region 6 Telephone: 214-665-6597 Last EDR Contact: 12/16/2020

Next Scheduled EDR Contact: 05/03/2021 Data Release Frequency: Varies

INDIAN LUST R5: Leaking Underground Storage Tanks on Indian Land

Leaking underground storage tanks located on Indian Land in Michigan, Minnesota and Wisconsin.

Date of Government Version: 10/07/2020 Date Data Arrived at EDR: 12/16/2020 Date Made Active in Reports: 03/12/2021

Number of Days to Update: 86

Source: EPA, Region 5 Telephone: 312-886-7439 Last EDR Contact: 12/16/2020

Next Scheduled EDR Contact: 05/03/2021 Data Release Frequency: Varies

CPS-SLIC: Statewide SLIC Cases (GEOTRACKER)

Cleanup Program Sites (CPS; also known as Site Cleanups [SC] and formerly known as Spills, Leaks, Investigations, and Cleanups [SLIC] sites) included in GeoTracker. GeoTracker is the Water Boards data management system for sites that impact, or have the potential to impact, water quality in California, with emphasis on groundwater.

Date of Government Version: 12/04/2020 Date Data Arrived at EDR: 12/04/2020 Date Made Active in Reports: 02/18/2021

Number of Days to Update: 76

Source: State Water Resources Control Board Telephone: 866-480-1028

Last EDR Contact: 03/09/2021

Next Scheduled EDR Contact: 06/21/2021

Data Release Frequency: Varies

SLIC REG 1: Active Toxic Site Investigations

The SLIC (Spills, Leaks, Investigations and Cleanup) program is designed to protect and restore water quality

from spills, leaks, and similar discharges.

Date of Government Version: 04/03/2003 Date Data Arrived at EDR: 04/07/2003 Date Made Active in Reports: 04/25/2003

Number of Days to Update: 18

Source: California Regional Water Quality Control Board, North Coast Region (1)

Telephone: 707-576-2220 Last EDR Contact: 08/01/2011

Next Scheduled EDR Contact: 11/14/2011 Data Release Frequency: No Update Planned

SLIC REG 2: Spills, Leaks, Investigation & Cleanup Cost Recovery Listing

The SLIC (Spills, Leaks, Investigations and Cleanup) program is designed to protect and restore water quality

from spills, leaks, and similar discharges.

Date of Government Version: 09/30/2004 Date Data Arrived at EDR: 10/20/2004 Date Made Active in Reports: 11/19/2004

Number of Days to Update: 30

Source: Regional Water Quality Control Board San Francisco Bay Region (2)

Telephone: 510-286-0457 Last EDR Contact: 09/19/2011

Next Scheduled EDR Contact: 01/02/2012 Data Release Frequency: No Update Planned

SLIC REG 3: Spills, Leaks, Investigation & Cleanup Cost Recovery Listing

The SLIC (Spills, Leaks, Investigations and Cleanup) program is designed to protect and restore water quality

from spills, leaks, and similar discharges.

Date of Government Version: 05/18/2006 Date Data Arrived at EDR: 05/18/2006 Date Made Active in Reports: 06/15/2006

Number of Days to Update: 28

Source: California Regional Water Quality Control Board Central Coast Region (3)

Telephone: 805-549-3147 Last EDR Contact: 07/18/2011

Next Scheduled EDR Contact: 10/31/2011 Data Release Frequency: No Update Planned

SLIC REG 4: Spills, Leaks, Investigation & Cleanup Cost Recovery Listing

The SLIC (Spills, Leaks, Investigations and Cleanup) program is designed to protect and restore water quality

from spills, leaks, and similar discharges.

Date of Government Version: 11/17/2004 Date Data Arrived at EDR: 11/18/2004 Date Made Active in Reports: 01/04/2005

Number of Days to Update: 47

Source: Region Water Quality Control Board Los Angeles Region (4)

Telephone: 213-576-6600 Last EDR Contact: 07/01/2011

Next Scheduled EDR Contact: 10/17/2011 Data Release Frequency: No Update Planned

SLIC REG 5: Spills, Leaks, Investigation & Cleanup Cost Recovery Listing

The SLIC (Spills, Leaks, Investigations and Cleanup) program is designed to protect and restore water quality

from spills, leaks, and similar discharges.

Date of Government Version: 04/01/2005 Date Data Arrived at EDR: 04/05/2005 Date Made Active in Reports: 04/21/2005

Number of Days to Update: 16

Source: Regional Water Quality Control Board Central Valley Region (5)

Telephone: 916-464-3291 Last EDR Contact: 09/12/2011

Next Scheduled EDR Contact: 12/26/2011 Data Release Frequency: No Update Planned

SLIC REG 6V: Spills, Leaks, Investigation & Cleanup Cost Recovery Listing

The SLIC (Spills, Leaks, Investigations and Cleanup) program is designed to protect and restore water quality

from spills, leaks, and similar discharges.

Date of Government Version: 05/24/2005 Date Data Arrived at EDR: 05/25/2005 Date Made Active in Reports: 06/16/2005

Number of Days to Update: 22

Source: Regional Water Quality Control Board, Victorville Branch

Telephone: 619-241-6583 Last EDR Contact: 08/15/2011

Next Scheduled EDR Contact: 11/28/2011
Data Release Frequency: No Update Planned

SLIC REG 6L: SLIC Sites

The SLIC (Spills, Leaks, Investigations and Cleanup) program is designed to protect and restore water quality

from spills, leaks, and similar discharges.

Date of Government Version: 09/07/2004 Date Data Arrived at EDR: 09/07/2004 Date Made Active in Reports: 10/12/2004

Number of Days to Update: 35

Source: California Regional Water Quality Control Board, Lahontan Region

Telephone: 530-542-5574 Last EDR Contact: 08/15/2011

Next Scheduled EDR Contact: 11/28/2011 Data Release Frequency: No Update Planned

SLIC REG 7: SLIC List

The SLIC (Spills, Leaks, Investigations and Cleanup) program is designed to protect and restore water quality

from spills, leaks, and similar discharges.

Date of Government Version: 11/24/2004 Date Data Arrived at EDR: 11/29/2004 Date Made Active in Reports: 01/04/2005

Number of Days to Update: 36

Source: California Regional Quality Control Board, Colorado River Basin Region

Telephone: 760-346-7491 Last EDR Contact: 08/01/2011

Next Scheduled EDR Contact: 11/14/2011 Data Release Frequency: No Update Planned

SLIC REG 8: Spills, Leaks, Investigation & Cleanup Cost Recovery Listing

The SLIC (Spills, Leaks, Investigations and Cleanup) program is designed to protect and restore water quality

from spills, leaks, and similar discharges.

Date of Government Version: 04/03/2008 Date Data Arrived at EDR: 04/03/2008 Date Made Active in Reports: 04/14/2008

Number of Days to Update: 11

Source: California Region Water Quality Control Board Santa Ana Region (8)

Telephone: 951-782-3298 Last EDR Contact: 09/12/2011

Next Scheduled EDR Contact: 12/26/2011 Data Release Frequency: No Update Planned

SLIC REG 9: Spills, Leaks, Investigation & Cleanup Cost Recovery Listing

The SLIC (Spills, Leaks, Investigations and Cleanup) program is designed to protect and restore water quality

from spills, leaks, and similar discharges.

Date of Government Version: 09/10/2007 Date Data Arrived at EDR: 09/11/2007 Date Made Active in Reports: 09/28/2007

Number of Days to Update: 17

Source: California Regional Water Quality Control Board San Diego Region (9)

Telephone: 858-467-2980 Last EDR Contact: 08/08/2011

Next Scheduled EDR Contact: 11/21/2011 Data Release Frequency: No Update Planned

State and tribal registered storage tank lists

FEMA UST: Underground Storage Tank Listing

A listing of all FEMA owned underground storage tanks.

Date of Government Version: 01/29/2021 Date Data Arrived at EDR: 02/17/2021 Date Made Active in Reports: 03/22/2021

Number of Days to Update: 33

Source: FEMA

Telephone: 202-646-5797 Last EDR Contact: 01/04/2021

Next Scheduled EDR Contact: 04/19/2021 Data Release Frequency: Varies

MILITARY UST SITES: Military UST Sites (GEOTRACKER)

Military ust sites

Date of Government Version: 12/04/2020 Date Data Arrived at EDR: 12/04/2020 Date Made Active in Reports: 02/18/2021

Number of Days to Update: 76

Source: State Water Resources Control Board

Telephone: 866-480-1028 Last EDR Contact: 03/09/2021

Next Scheduled EDR Contact: 06/21/2021

UST CLOSURE: Proposed Closure of Underground Storage Tank (UST) Cases

UST cases that are being considered for closure by either the State Water Resources Control Board or the Executive Director have been posted for a 60-day public comment period. UST Case Closures being proposed for consideration by the State Water Resources Control Board. These are primarily UST cases that meet closure criteria under the decisional framework in State Water Board Resolution No. 92-49 and other Board orders. UST Case Closures proposed for consideration by the Executive Director pursuant to State Water Board Resolution No. 2012-0061. These are cases that meet the criteria of the Low-Threat UST Case Closure Policy. UST Case Closure Review Denials and Approved Orders.

Date of Government Version: 12/02/2020 Date Data Arrived at EDR: 12/08/2020 Date Made Active in Reports: 02/23/2021

Number of Days to Update: 77

Source: State Water Resources Control Board

Telephone: 916-327-7844 Last EDR Contact: 03/09/2021

Next Scheduled EDR Contact: 06/21/2021 Data Release Frequency: Varies

UST: Active UST Facilities

Active UST facilities gathered from the local regulatory agencies

Date of Government Version: 12/04/2020 Date Data Arrived at EDR: 12/04/2020 Date Made Active in Reports: 02/18/2021

Number of Days to Update: 76

Source: SWRCB Telephone: 916-341-5851 Last EDR Contact: 03/09/2021

Next Scheduled EDR Contact: 06/21/2021 Data Release Frequency: Semi-Annually

AST: Aboveground Petroleum Storage Tank Facilities

A listing of aboveground storage tank petroleum storage tank locations.

Date of Government Version: 07/06/2016 Date Data Arrived at EDR: 07/12/2016 Date Made Active in Reports: 09/19/2016

Number of Days to Update: 69

Source: California Environmental Protection Agency

Telephone: 916-327-5092 Last EDR Contact: 03/12/2021

Next Scheduled EDR Contact: 06/28/2021 Data Release Frequency: Varies

INDIAN UST R10: Underground Storage Tanks on Indian Land

The Indian Underground Storage Tank (UST) database provides information about underground storage tanks on Indian land in EPA Region 10 (Alaska, Idaho, Oregon, Washington, and Tribal Nations).

Date of Government Version: 11/12/2020 Date Data Arrived at EDR: 12/16/2020 Date Made Active in Reports: 03/12/2021

Number of Days to Update: 86

Source: EPA Region 10 Telephone: 206-553-2857 Last EDR Contact: 12/15/2020

Next Scheduled EDR Contact: 05/03/2021

Data Release Frequency: Varies

INDIAN UST R1: Underground Storage Tanks on Indian Land

The Indian Underground Storage Tank (UST) database provides information about underground storage tanks on Indian land in EPA Region 1 (Connecticut, Maine, Massachusetts, New Hampshire, Rhode Island, Vermont and ten Tribal Nations).

Date of Government Version: 10/01/2020 Date Data Arrived at EDR: 12/16/2020 Date Made Active in Reports: 03/12/2021

Number of Days to Update: 86

Source: EPA, Region 1 Telephone: 617-918-1313 Last EDR Contact: 12/16/2020

Next Scheduled EDR Contact: 05/03/2021 Data Release Frequency: Varies

INDIAN UST R7: Underground Storage Tanks on Indian Land

The Indian Underground Storage Tank (UST) database provides information about underground storage tanks on Indian land in EPA Region 7 (Iowa, Kansas, Missouri, Nebraska, and 9 Tribal Nations).

Date of Government Version: 09/30/2020 Date Data Arrived at EDR: 12/22/2020 Date Made Active in Reports: 03/12/2021

Number of Days to Update: 80

Source: EPA Region 7 Telephone: 913-551-7003 Last EDR Contact: 12/16/2020

Next Scheduled EDR Contact: 05/03/2021 Data Release Frequency: Varies

INDIAN UST R9: Underground Storage Tanks on Indian Land

The Indian Underground Storage Tank (UST) database provides information about underground storage tanks on Indian land in EPA Region 9 (Arizona, California, Hawaii, Nevada, the Pacific Islands, and Tribal Nations).

Date of Government Version: 10/01/2020 Date Data Arrived at EDR: 12/16/2020 Date Made Active in Reports: 03/12/2021

Number of Days to Update: 86

Source: EPA Region 9 Telephone: 415-972-3368 Last EDR Contact: 12/16/2020

Next Scheduled EDR Contact: 05/03/2021 Data Release Frequency: Varies

INDIAN UST R5: Underground Storage Tanks on Indian Land

The Indian Underground Storage Tank (UST) database provides information about underground storage tanks on Indian land in EPA Region 5 (Michigan, Minnesota and Wisconsin and Tribal Nations).

Date of Government Version: 10/07/2020 Date Data Arrived at EDR: 12/16/2020 Date Made Active in Reports: 03/12/2021

Number of Days to Update: 86

Source: EPA Region 5 Telephone: 312-886-6136 Last EDR Contact: 12/16/2020

Next Scheduled EDR Contact: 05/03/2021 Data Release Frequency: Varies

INDIAN UST R6: Underground Storage Tanks on Indian Land

The Indian Underground Storage Tank (UST) database provides information about underground storage tanks on Indian land in EPA Region 6 (Louisiana, Arkansas, Oklahoma, New Mexico, Texas and 65 Tribes).

Date of Government Version: 04/08/2020 Date Data Arrived at EDR: 05/20/2020 Date Made Active in Reports: 08/12/2020

Number of Days to Update: 84

Source: EPA Region 6 Telephone: 214-665-7591 Last EDR Contact: 12/16/2020

Next Scheduled EDR Contact: 05/03/2021

Data Release Frequency: Varies

INDIAN UST R8: Underground Storage Tanks on Indian Land

The Indian Underground Storage Tank (UST) database provides information about underground storage tanks on Indian land in EPA Region 8 (Colorado, Montana, North Dakota, South Dakota, Utah, Wyoming and 27 Tribal Nations).

Date of Government Version: 10/09/2020 Date Data Arrived at EDR: 12/16/2020 Date Made Active in Reports: 03/12/2021

Number of Days to Update: 86

Source: EPA Region 8 Telephone: 303-312-6137 Last EDR Contact: 12/16/2020

Next Scheduled EDR Contact: 05/03/2021 Data Release Frequency: Varies

INDIAN UST R4: Underground Storage Tanks on Indian Land

The Indian Underground Storage Tank (UST) database provides information about underground storage tanks on Indian land in EPA Region 4 (Alabama, Florida, Georgia, Kentucky, Mississippi, North Carolina, South Carolina, Tennessee and Tribal Nations)

Date of Government Version: 10/02/2020 Date Data Arrived at EDR: 12/18/2020 Date Made Active in Reports: 03/12/2021

Number of Days to Update: 84

Source: EPA Region 4 Telephone: 404-562-9424 Last EDR Contact: 12/16/2020

Next Scheduled EDR Contact: 05/03/2021 Data Release Frequency: Varies

State and tribal voluntary cleanup sites

INDIAN VCP R1: Voluntary Cleanup Priority Listing

A listing of voluntary cleanup priority sites located on Indian Land located in Region 1.

Date of Government Version: 07/27/2015 Date Data Arrived at EDR: 09/29/2015 Date Made Active in Reports: 02/18/2016

Number of Days to Update: 142

Source: EPA, Region 1 Telephone: 617-918-1102 Last EDR Contact: 03/22/2021

Next Scheduled EDR Contact: 07/05/2021 Data Release Frequency: Varies

INDIAN VCP R7: Voluntary Cleanup Priority Lisitng

A listing of voluntary cleanup priority sites located on Indian Land located in Region 7.

Date of Government Version: 03/20/2008 Date Data Arrived at EDR: 04/22/2008 Date Made Active in Reports: 05/19/2008

Number of Days to Update: 27

Source: EPA, Region 7 Telephone: 913-551-7365 Last EDR Contact: 04/20/2009

Next Scheduled EDR Contact: 07/20/2009 Data Release Frequency: Varies

VCP: Voluntary Cleanup Program Properties

Contains low threat level properties with either confirmed or unconfirmed releases and the project proponents have request that DTSC oversee investigation and/or cleanup activities and have agreed to provide coverage for DTSC's costs.

Date of Government Version: 10/26/2020 Date Data Arrived at EDR: 10/26/2020 Date Made Active in Reports: 01/13/2021

Number of Days to Update: 79

Source: Department of Toxic Substances Control

Telephone: 916-323-3400 Last EDR Contact: 01/26/2021

Next Scheduled EDR Contact: 05/10/2021 Data Release Frequency: Quarterly

State and tribal Brownfields sites

BROWNFIELDS: Considered Brownfieds Sites Listing

A listing of sites the SWRCB considers to be Brownfields since these are sites have come to them through the MOA Process

Date of Government Version: 12/17/2020 Date Data Arrived at EDR: 12/17/2020 Date Made Active in Reports: 03/09/2021

Number of Days to Update: 82

Source: State Water Resources Control Board

Telephone: 916-323-7905 Last EDR Contact: 03/23/2021

Next Scheduled EDR Contact: 07/05/2021 Data Release Frequency: Quarterly

ADDITIONAL ENVIRONMENTAL RECORDS

Local Brownfield lists

US BROWNFIELDS: A Listing of Brownfields Sites

Brownfields are real property, the expansion, redevelopment, or reuse of which may be complicated by the presence or potential presence of a hazardous substance, pollutant, or contaminant. Cleaning up and reinvesting in these properties takes development pressures off of undeveloped, open land, and both improves and protects the environment. Assessment, Cleanup and Redevelopment Exchange System (ACRES) stores information reported by EPA Brownfields grant recipients on brownfields properties assessed or cleaned up with grant funding as well as information on Targeted Brownfields Assessments performed by EPA Regions. A listing of ACRES Brownfield sites is obtained from Cleanups in My Community. Cleanups in My Community provides information on Brownfields properties for which information is reported back to EPA, as well as areas served by Brownfields grant programs.

Date of Government Version: 12/11/2020 Date Data Arrived at EDR: 12/11/2020 Date Made Active in Reports: 03/02/2021

Number of Days to Update: 81

Source: Environmental Protection Agency

Telephone: 202-566-2777 Last EDR Contact: 03/16/2021

Next Scheduled EDR Contact: 06/28/2021 Data Release Frequency: Semi-Annually

Local Lists of Landfill / Solid Waste Disposal Sites

WMUDS/SWAT: Waste Management Unit Database

Waste Management Unit Database System. WMUDS is used by the State Water Resources Control Board staff and the Regional Water Quality Control Boards for program tracking and inventory of waste management units. WMUDS is composed of the following databases: Facility Information, Scheduled Inspections Information, Waste Management Unit Information, SWAT Program Information, SWAT Report Summary Information, SWAT Report Summary Data, Chapter 15 (formerly Subchapter 15) Information, Chapter 15 Monitoring Parameters, TPCA Program Information, RCRA Program Information, Closure Information, and Interested Parties Information.

Date of Government Version: 04/01/2000 Date Data Arrived at EDR: 04/10/2000 Date Made Active in Reports: 05/10/2000

Number of Days to Update: 30

Source: State Water Resources Control Board

Telephone: 916-227-4448 Last EDR Contact: 01/25/2021

Next Scheduled EDR Contact: 05/10/2021 Data Release Frequency: No Update Planned

SWRCY: Recycler Database

A listing of recycling facilities in California.

Date of Government Version: 12/07/2020 Date Data Arrived at EDR: 12/08/2020 Date Made Active in Reports: 02/22/2021

Number of Days to Update: 76

Source: Department of Conservation

Telephone: 916-323-3836 Last EDR Contact: 03/09/2021

Next Scheduled EDR Contact: 06/21/2021 Data Release Frequency: Quarterly

HAULERS: Registered Waste Tire Haulers Listing A listing of registered waste tire haulers.

Date of Government Version: 11/23/2020 Date Data Arrived at EDR: 11/23/2020 Date Made Active in Reports: 02/08/2021

Number of Days to Update: 77

Source: Integrated Waste Management Board

Telephone: 916-341-6422 Last EDR Contact: 02/08/2021

Next Scheduled EDR Contact: 05/24/2021 Data Release Frequency: Varies

INDIAN ODI: Report on the Status of Open Dumps on Indian Lands

Location of open dumps on Indian land.

Date of Government Version: 12/31/1998 Date Data Arrived at EDR: 12/03/2007 Date Made Active in Reports: 01/24/2008

Number of Days to Update: 52

Source: Environmental Protection Agency

Telephone: 703-308-8245 Last EDR Contact: 01/25/2021

Next Scheduled EDR Contact: 05/10/2021 Data Release Frequency: Varies

DEBRIS REGION 9: Torres Martinez Reservation Illegal Dump Site Locations

A listing of illegal dump sites location on the Torres Martinez Indian Reservation located in eastern Riverside County and northern Imperial County, California.

Date of Government Version: 01/12/2009 Date Data Arrived at EDR: 05/07/2009 Date Made Active in Reports: 09/21/2009

Number of Days to Update: 137

Source: EPA, Region 9 Telephone: 415-947-4219 Last EDR Contact: 01/19/2021

Next Scheduled EDR Contact: 05/03/2021 Data Release Frequency: No Update Planned

ODI: Open Dump Inventory

An open dump is defined as a disposal facility that does not comply with one or more of the Part 257 or Part 258 Subtitle D Criteria.

Date of Government Version: 06/30/1985 Date Data Arrived at EDR: 08/09/2004 Date Made Active in Reports: 09/17/2004

Number of Days to Update: 39

Source: Environmental Protection Agency

Telephone: 800-424-9346 Last EDR Contact: 06/09/2004 Next Scheduled EDR Contact: N/A

Data Release Frequency: No Update Planned

IHS OPEN DUMPS: Open Dumps on Indian Land

A listing of all open dumps located on Indian Land in the United States.

Date of Government Version: 04/01/2014
Date Data Arrived at EDR: 08/06/2014
Date Made Active in Reports: 01/29/2015

Number of Days to Update: 176

Source: Department of Health & Human Serivces, Indian Health Service

Telephone: 301-443-1452 Last EDR Contact: 01/29/2021

Next Scheduled EDR Contact: 05/10/2021 Data Release Frequency: Varies

Local Lists of Hazardous waste / Contaminated Sites

US HIST CDL: National Clandestine Laboratory Register

A listing of clandestine drug lab locations that have been removed from the DEAs National Clandestine Laboratory Register.

Date of Government Version: 12/07/2020 Date Data Arrived at EDR: 12/09/2020 Date Made Active in Reports: 03/02/2021

Number of Days to Update: 83

Source: Drug Enforcement Administration

Telephone: 202-307-1000 Last EDR Contact: 02/22/2021

Next Scheduled EDR Contact: 06/06/2021 Data Release Frequency: No Update Planned

HIST CAL-SITES: Calsites Database

The Calsites database contains potential or confirmed hazardous substance release properties. In 1996, California EPA reevaluated and significantly reduced the number of sites in the Calsites database. No longer updated by the state agency. It has been replaced by ENVIROSTOR.

Date of Government Version: 08/08/2005 Date Data Arrived at EDR: 08/03/2006 Date Made Active in Reports: 08/24/2006

Number of Days to Update: 21

Source: Department of Toxic Substance Control

Telephone: 916-323-3400 Last EDR Contact: 02/23/2009

Next Scheduled EDR Contact: 05/25/2009 Data Release Frequency: No Update Planned

SCH: School Property Evaluation Program

This category contains proposed and existing school sites that are being evaluated by DTSC for possible hazardous materials contamination. In some cases, these properties may be listed in the CalSites category depending on the level of threat to public health and safety or the environment they pose.

Date of Government Version: 10/26/2020 Date Data Arrived at EDR: 10/26/2020 Date Made Active in Reports: 01/13/2021

Number of Days to Update: 79

Source: Department of Toxic Substances Control

Telephone: 916-323-3400 Last EDR Contact: 01/26/2021

Next Scheduled EDR Contact: 05/10/2021 Data Release Frequency: Quarterly

CDL: Clandestine Drug Labs

A listing of drug lab locations. Listing of a location in this database does not indicate that any illegal drug lab materials were or were not present there, and does not constitute a determination that the location either requires or does not require additional cleanup work.

Date of Government Version: 06/30/2019 Date Data Arrived at EDR: 05/28/2020 Date Made Active in Reports: 08/12/2020

Number of Days to Update: 76

Source: Department of Toxic Substances Control

Telephone: 916-255-6504 Last EDR Contact: 01/19/2021

Next Scheduled EDR Contact: 04/19/2021 Data Release Frequency: Varies

TOXIC PITS: Toxic Pits Cleanup Act Sites

Toxic PITS Cleanup Act Sites. TOXIC PITS identifies sites suspected of containing hazardous substances where cleanup has not yet been completed.

Date of Government Version: 07/01/1995 Date Data Arrived at EDR: 08/30/1995 Date Made Active in Reports: 09/26/1995

Number of Days to Update: 27

Source: State Water Resources Control Board

Telephone: 916-227-4364 Last EDR Contact: 01/26/2009

Next Scheduled EDR Contact: 04/27/2009 Data Release Frequency: No Update Planned

CERS HAZ WASTE: CERS HAZ WASTE

List of sites in the California Environmental Protection Agency (CalEPA) Regulated Site Portal which fall under the Hazardous Chemical Management, Hazardous Waste Onsite Treatment, Household Hazardous Waste Collection, Hazardous Waste Generator, and RCRA LQ HW Generator programs.

Date of Government Version: 10/19/2020 Date Data Arrived at EDR: 10/19/2020 Date Made Active in Reports: 01/07/2021

Number of Days to Update: 80

Source: CalEPA

Telephone: 916-323-2514 Last EDR Contact: 01/20/2021

Next Scheduled EDR Contact: 05/03/2021 Data Release Frequency: Quarterly

US CDL: Clandestine Drug Labs

A listing of clandestine drug lab locations. The U.S. Department of Justice ("the Department") provides this web site as a public service. It contains addresses of some locations where law enforcement agencies reported they found chemicals or other items that indicated the presence of either clandestine drug laboratories or dumpsites. In most cases, the source of the entries is not the Department, and the Department has not verified the entry and does not guarantee its accuracy. Members of the public must verify the accuracy of all entries by, for example, contacting local law enforcement and local health departments.

Date of Government Version: 12/07/2020 Date Data Arrived at EDR: 12/09/2020 Date Made Active in Reports: 03/02/2021

Number of Days to Update: 83

Source: Drug Enforcement Administration Telephone: 202-307-1000

Last EDR Contact: 02/22/2021

Next Scheduled EDR Contact: 06/06/2021 Data Release Frequency: Quarterly

PFAS: PFAS Contamination Site Location Listing

A listing of PFAS contaminated sites included in the GeoTracker database.

Date of Government Version: 12/07/2020 Date Data Arrived at EDR: 12/08/2020 Date Made Active in Reports: 02/22/2021

Number of Days to Update: 76

Source: State Water Resources Control Board

Telephone: 866-480-1028 Last EDR Contact: 02/24/2021

Next Scheduled EDR Contact: 06/21/2021

Data Release Frequency: Varies

Local Lists of Registered Storage Tanks

SWEEPS UST: SWEEPS UST Listing

Statewide Environmental Evaluation and Planning System. This underground storage tank listing was updated and maintained by a company contacted by the SWRCB in the early 1990's. The listing is no longer updated or maintained. The local agency is the contact for more information on a site on the SWEEPS list.

Date of Government Version: 06/01/1994 Date Data Arrived at EDR: 07/07/2005 Date Made Active in Reports: 08/11/2005

Number of Days to Update: 35

Source: State Water Resources Control Board

Telephone: N/A

Last EDR Contact: 06/03/2005 Next Scheduled EDR Contact: N/A

Data Release Frequency: No Update Planned

HIST UST: Hazardous Substance Storage Container Database

The Hazardous Substance Storage Container Database is a historical listing of UST sites. Refer to local/county source for current data.

Date of Government Version: 10/15/1990 Date Data Arrived at EDR: 01/25/1991 Date Made Active in Reports: 02/12/1991

Number of Days to Update: 18

Source: State Water Resources Control Board

Telephone: 916-341-5851 Last EDR Contact: 07/26/2001 Next Scheduled EDR Contact: N/A

Data Release Frequency: No Update Planned

SAN FRANCISCO AST: Aboveground Storage Tank Site Listing

Aboveground storage tank sites

Date of Government Version: 11/05/2020 Date Data Arrived at EDR: 11/06/2020 Date Made Active in Reports: 01/26/2021

Number of Days to Update: 81

Source: San Francisco County Department of Public Health

Telephone: 415-252-3896 Last EDR Contact: 02/01/2021

Next Scheduled EDR Contact: 05/17/2021

CERS TANKS: California Environmental Reporting System (CERS) Tanks

List of sites in the California Environmental Protection Agency (CalEPA) Regulated Site Portal which fall under the Aboveground Petroleum Storage and Underground Storage Tank regulatory programs.

Date of Government Version: 10/19/2020 Date Data Arrived at EDR: 10/19/2020 Date Made Active in Reports: 01/07/2021

Number of Days to Update: 80

Source: California Environmental Protection Agency

Telephone: 916-323-2514 Last EDR Contact: 01/20/2021

Next Scheduled EDR Contact: 05/03/2021 Data Release Frequency: Quarterly

CA FID UST: Facility Inventory Database

The Facility Inventory Database (FID) contains a historical listing of active and inactive underground storage tank locations from the State Water Resource Control Board. Refer to local/county source for current data.

Date of Government Version: 10/31/1994 Date Data Arrived at EDR: 09/05/1995 Date Made Active in Reports: 09/29/1995

Number of Days to Update: 24

Source: California Environmental Protection Agency

Telephone: 916-341-5851 Last EDR Contact: 12/28/1998 Next Scheduled EDR Contact: N/A

Data Release Frequency: No Update Planned

Local Land Records

LIENS: Environmental Liens Listing

A listing of property locations with environmental liens for California where DTSC is a lien holder.

Date of Government Version: 11/24/2020 Date Data Arrived at EDR: 11/30/2020 Date Made Active in Reports: 02/10/2021

Number of Days to Update: 72

Source: Department of Toxic Substances Control

Telephone: 916-323-3400 Last EDR Contact: 02/26/2021

Next Scheduled EDR Contact: 06/14/2021 Data Release Frequency: Varies

LIENS 2: CERCLA Lien Information

A Federal CERCLA ('Superfund') lien can exist by operation of law at any site or property at which EPA has spent Superfund monies. These monies are spent to investigate and address releases and threatened releases of contamination. CERCLIS provides information as to the identity of these sites and properties.

Date of Government Version: 12/30/2020 Date Data Arrived at EDR: 01/14/2021 Date Made Active in Reports: 02/18/2021

Number of Days to Update: 35

Source: Environmental Protection Agency

Telephone: 202-564-6023 Last EDR Contact: 03/04/2021

Next Scheduled EDR Contact: 04/12/2021 Data Release Frequency: Semi-Annually

DEED: Deed Restriction Listing

Site Mitigation and Brownfields Reuse Program Facility Sites with Deed Restrictions & Hazardous Waste Management Program Facility Sites with Deed / Land Use Restriction. The DTSC Site Mitigation and Brownfields Reuse Program (SMBRP) list includes sites cleaned up under the program's oversight and generally does not include current or former hazardous waste facilities that required a hazardous waste facility permit. The list represents deed restrictions that are active. Some sites have multiple deed restrictions. The DTSC Hazardous Waste Management Program (HWMP) has developed a list of current or former hazardous waste facilities that have a recorded land use restriction at the local county recorder's office. The land use restrictions on this list were required by the DTSC HWMP as a result of the presence of hazardous substances that remain on site after the facility (or part of the facility) has been closed or cleaned up. The types of land use restriction include deed notice, deed restriction, or a land use restriction that binds current and future owners.

Date of Government Version: 11/30/2020 Date Data Arrived at EDR: 12/01/2020 Date Made Active in Reports: 02/12/2021

Number of Days to Update: 73

Source: DTSC and SWRCB Telephone: 916-323-3400 Last EDR Contact: 03/03/2021

Next Scheduled EDR Contact: 06/14/2021 Data Release Frequency: Semi-Annually

Records of Emergency Release Reports

HMIRS: Hazardous Materials Information Reporting System

Hazardous Materials Incident Report System. HMIRS contains hazardous material spill incidents reported to DOT.

Date of Government Version: 12/16/2020 Date Data Arrived at EDR: 12/17/2020 Date Made Active in Reports: 03/12/2021

Number of Days to Update: 85

Source: U.S. Department of Transportation

Telephone: 202-366-4555 Last EDR Contact: 12/17/2020

Next Scheduled EDR Contact: 04/05/2021 Data Release Frequency: Quarterly

CHMIRS: California Hazardous Material Incident Report System

California Hazardous Material Incident Reporting System. CHMIRS contains information on reported hazardous material

incidents (accidental releases or spills).

Date of Government Version: 09/30/2020 Date Data Arrived at EDR: 10/19/2020 Date Made Active in Reports: 01/07/2021

Number of Days to Update: 80

Source: Office of Emergency Services

Telephone: 916-845-8400 Last EDR Contact: 01/20/2021

Next Scheduled EDR Contact: 05/03/2021 Data Release Frequency: Semi-Annually

LDS: Land Disposal Sites Listing (GEOTRACKER)

Land Disposal sites (Landfills) included in GeoTracker. GeoTracker is the Water Boards data management system for sites that impact, or have the potential to impact, water quality in California, with emphasis on groundwater.

Date of Government Version: 12/04/2020 Date Data Arrived at EDR: 12/04/2020 Date Made Active in Reports: 02/18/2021

Number of Days to Update: 76

Source: State Water Quality Control Board

Telephone: 866-480-1028 Last EDR Contact: 03/09/2021

Next Scheduled EDR Contact: 06/21/2021 Data Release Frequency: Quarterly

MCS: Military Cleanup Sites Listing (GEOTRACKER)

Military sites (consisting of: Military UST sites; Military Privatized sites; and Military Cleanup sites [formerly known as DoD non UST]) included in GeoTracker. GeoTracker is the Water Boards data management system for sites that impact, or have the potential to impact, water quality in California, with emphasis on groundwater.

Date of Government Version: 12/04/2020 Date Data Arrived at EDR: 12/04/2020 Date Made Active in Reports: 02/18/2021

Number of Days to Update: 76

Source: State Water Resources Control Board

Telephone: 866-480-1028 Last EDR Contact: 03/09/2021

Next Scheduled EDR Contact: 06/21/2021 Data Release Frequency: Quarterly

SPILLS 90: SPILLS90 data from FirstSearch

Spills 90 includes those spill and release records available exclusively from FirstSearch databases. Typically, they may include chemical, oil and/or hazardous substance spills recorded after 1990. Duplicate records that are already included in EDR incident and release records are not included in Spills 90.

Date of Government Version: 06/06/2012 Date Data Arrived at EDR: 01/03/2013 Date Made Active in Reports: 02/22/2013

Number of Days to Update: 50

Source: FirstSearch Telephone: N/A

Last EDR Contact: 01/03/2013 Next Scheduled EDR Contact: N/A

Data Release Frequency: No Update Planned

Other Ascertainable Records

RCRA NonGen / NLR: RCRA - Non Generators / No Longer Regulated

RCRAInfo is EPA's comprehensive information system, providing access to data supporting the Resource Conservation and Recovery Act (RCRA) of 1976 and the Hazardous and Solid Waste Amendments (HSWA) of 1984. The database includes selective information on sites which generate, transport, store, treat and/or dispose of hazardous waste as defined by the Resource Conservation and Recovery Act (RCRA). Non-Generators do not presently generate hazardous waste.

Date of Government Version: 12/14/2020 Date Data Arrived at EDR: 12/17/2020 Date Made Active in Reports: 12/22/2020

Number of Days to Update: 5

Source: Environmental Protection Agency

Telephone: (415) 495-8895 Last EDR Contact: 03/23/2021

Next Scheduled EDR Contact: 07/05/2021 Data Release Frequency: Quarterly

FUDS: Formerly Used Defense Sites

The listing includes locations of Formerly Used Defense Sites properties where the US Army Corps of Engineers is actively working or will take necessary cleanup actions.

Date of Government Version: 09/29/2020 Date Data Arrived at EDR: 11/17/2020 Date Made Active in Reports: 01/25/2021

Number of Days to Update: 69

Source: U.S. Army Corps of Engineers

Telephone: 202-528-4285 Last EDR Contact: 02/17/2021

Next Scheduled EDR Contact: 05/31/2021

Data Release Frequency: Varies

DOD: Department of Defense Sites

This data set consists of federally owned or administered lands, administered by the Department of Defense, that have any area equal to or greater than 640 acres of the United States, Puerto Rico, and the U.S. Virgin Islands.

Date of Government Version: 12/31/2005
Date Data Arrived at EDR: 11/10/2006
Date Made Active in Reports: 01/11/2007

Number of Days to Update: 62

Source: USGS

Telephone: 888-275-8747 Last EDR Contact: 01/15/2021

Next Scheduled EDR Contact: 04/26/2021 Data Release Frequency: Semi-Annually

FEDLAND: Federal and Indian Lands

Federally and Indian administrated lands of the United States. Lands included are administrated by: Army Corps of Engineers, Bureau of Reclamation, National Wild and Scenic River, National Wildlife Refuge, Public Domain Land, Wilderness, Wilderness Study Area, Wildlife Management Area, Bureau of Indian Affairs, Bureau of Land Management, Department of Justice, Forest Service, Fish and Wildlife Service, National Park Service.

Date of Government Version: 04/02/2018 Date Data Arrived at EDR: 04/11/2018 Date Made Active in Reports: 11/06/2019

Number of Days to Update: 574

Source: U.S. Geological Survey Telephone: 888-275-8747 Last EDR Contact: 01/07/2021

Next Scheduled EDR Contact: 04/19/2021

Data Release Frequency: N/A

SCRD DRYCLEANERS: State Coalition for Remediation of Drycleaners Listing

The State Coalition for Remediation of Drycleaners was established in 1998, with support from the U.S. EPA Office of Superfund Remediation and Technology Innovation. It is comprised of representatives of states with established drycleaner remediation programs. Currently the member states are Alabama, Connecticut, Florida, Illinois, Kansas, Minnesota, Missouri, North Carolina, Oregon, South Carolina, Tennessee, Texas, and Wisconsin.

Date of Government Version: 01/01/2017 Date Data Arrived at EDR: 02/03/2017 Date Made Active in Reports: 04/07/2017

Number of Days to Update: 63

Source: Environmental Protection Agency

Telephone: 615-532-8599 Last EDR Contact: 02/09/2021

Next Scheduled EDR Contact: 05/24/2021 Data Release Frequency: Varies

US FIN ASSUR: Financial Assurance Information

All owners and operators of facilities that treat, store, or dispose of hazardous waste are required to provide proof that they will have sufficient funds to pay for the clean up, closure, and post-closure care of their facilities.

Date of Government Version: 12/14/2020 Date Data Arrived at EDR: 12/17/2020 Date Made Active in Reports: 03/12/2021

Number of Days to Update: 85

Source: Environmental Protection Agency

Telephone: 202-566-1917 Last EDR Contact: 03/23/2021

Next Scheduled EDR Contact: 07/05/2021 Data Release Frequency: Quarterly

EPA WATCH LIST: EPA WATCH LIST

EPA maintains a "Watch List" to facilitate dialogue between EPA, state and local environmental agencies on enforcement matters relating to facilities with alleged violations identified as either significant or high priority. Being on the Watch List does not mean that the facility has actually violated the law only that an investigation by EPA or a state or local environmental agency has led those organizations to allege that an unproven violation has in fact occurred. Being on the Watch List does not represent a higher level of concern regarding the alleged violations that were detected, but instead indicates cases requiring additional dialogue between EPA, state and local agencies - primarily because of the length of time the alleged violation has gone unaddressed or unresolved.

Date of Government Version: 08/30/2013 Date Data Arrived at EDR: 03/21/2014 Date Made Active in Reports: 06/17/2014

Number of Days to Update: 88

Source: Environmental Protection Agency

Telephone: 617-520-3000 Last EDR Contact: 02/02/2021

Next Scheduled EDR Contact: 05/17/2021 Data Release Frequency: Quarterly

2020 COR ACTION: 2020 Corrective Action Program List

The EPA has set ambitious goals for the RCRA Corrective Action program by creating the 2020 Corrective Action Universe. This RCRA cleanup baseline includes facilities expected to need corrective action. The 2020 universe contains a wide variety of sites. Some properties are heavily contaminated while others were contaminated but have since been cleaned up. Still others have not been fully investigated yet, and may require little or no remediation. Inclusion in the 2020 Universe does not necessarily imply failure on the part of a facility to meet its RCRA obligations.

Date of Government Version: 09/30/2017 Date Data Arrived at EDR: 05/08/2018 Date Made Active in Reports: 07/20/2018

Number of Days to Update: 73

Source: Environmental Protection Agency

Telephone: 703-308-4044 Last EDR Contact: 02/05/2021

Next Scheduled EDR Contact: 05/17/2021

Data Release Frequency: Varies

TSCA: Toxic Substances Control Act

Toxic Substances Control Act. TSCA identifies manufacturers and importers of chemical substances included on the TSCA Chemical Substance Inventory list. It includes data on the production volume of these substances by plant site.

Date of Government Version: 12/31/2016 Date Data Arrived at EDR: 06/17/2020 Date Made Active in Reports: 09/10/2020

Number of Days to Update: 85

Source: EPA

Telephone: 202-260-5521 Last EDR Contact: 03/19/2021

Next Scheduled EDR Contact: 06/28/2021 Data Release Frequency: Every 4 Years

TRIS: Toxic Chemical Release Inventory System

Toxic Release Inventory System. TRIS identifies facilities which release toxic chemicals to the air, water and land in reportable quantities under SARA Title III Section 313.

Date of Government Version: 12/31/2018 Date Data Arrived at EDR: 08/14/2020 Date Made Active in Reports: 11/04/2020

Number of Days to Update: 82

Source: EPA

Telephone: 202-566-0250 Last EDR Contact: 02/02/2021

Next Scheduled EDR Contact: 05/31/2021 Data Release Frequency: Annually

SSTS: Section 7 Tracking Systems

Section 7 of the Federal Insecticide, Fungicide and Rodenticide Act, as amended (92 Stat. 829) requires all registered pesticide-producing establishments to submit a report to the Environmental Protection Agency by March 1st each year. Each establishment must report the types and amounts of pesticides, active ingredients and devices being produced, and those having been produced and sold or distributed in the past year.

Date of Government Version: 01/20/2021 Date Data Arrived at EDR: 01/21/2021 Date Made Active in Reports: 03/22/2021

Number of Days to Update: 60

Source: EPA

Telephone: 202-564-4203 Last EDR Contact: 01/21/2021

Next Scheduled EDR Contact: 05/03/2021 Data Release Frequency: Annually

ROD: Records Of Decision

Record of Decision. ROD documents mandate a permanent remedy at an NPL (Superfund) site containing technical and health information to aid in the cleanup.

Date of Government Version: 12/30/2020 Date Data Arrived at EDR: 01/14/2021 Date Made Active in Reports: 02/18/2021

Number of Days to Update: 35

Source: EPA

Telephone: 703-416-0223 Last EDR Contact: 03/04/2021

Next Scheduled EDR Contact: 06/14/2021 Data Release Frequency: Annually

RMP: Risk Management Plans

When Congress passed the Clean Air Act Amendments of 1990, it required EPA to publish regulations and guidance for chemical accident prevention at facilities using extremely hazardous substances. The Risk Management Program Rule (RMP Rule) was written to implement Section 112(r) of these amendments. The rule, which built upon existing industry codes and standards, requires companies of all sizes that use certain flammable and toxic substances to develop a Risk Management Program, which includes a(n): Hazard assessment that details the potential effects of an accidental release, an accident history of the last five years, and an evaluation of worst-case and alternative accidental releases; Prevention program that includes safety precautions and maintenance, monitoring, and employee training measures; and Emergency response program that spells out emergency health care, employee training measures and procedures for informing the public and response agencies (e.g the fire department) should an accident occur.

Date of Government Version: 11/02/2020 Date Data Arrived at EDR: 11/12/2020 Date Made Active in Reports: 01/25/2021

Number of Days to Update: 74

Source: Environmental Protection Agency

Telephone: 202-564-8600 Last EDR Contact: 01/19/2021

Next Scheduled EDR Contact: 05/03/2021 Data Release Frequency: Varies

RAATS: RCRA Administrative Action Tracking System

RCRA Administration Action Tracking System. RAATS contains records based on enforcement actions issued under RCRA pertaining to major violators and includes administrative and civil actions brought by the EPA. For administration actions after September 30, 1995, data entry in the RAATS database was discontinued. EPA will retain a copy of the database for historical records. It was necessary to terminate RAATS because a decrease in agency resources made it impossible to continue to update the information contained in the database.

Date of Government Version: 04/17/1995 Date Data Arrived at EDR: 07/03/1995 Date Made Active in Reports: 08/07/1995

Number of Days to Update: 35

Source: EPA

Telephone: 202-564-4104 Last EDR Contact: 06/02/2008

Next Scheduled EDR Contact: 09/01/2008 Data Release Frequency: No Update Planned

PRP: Potentially Responsible Parties

A listing of verified Potentially Responsible Parties

Date of Government Version: 12/30/2020 Date Data Arrived at EDR: 01/14/2021 Date Made Active in Reports: 03/05/2021

Number of Days to Update: 50

Source: EPA

Telephone: 202-564-6023 Last EDR Contact: 03/11/2021

Next Scheduled EDR Contact: 05/17/2021 Data Release Frequency: Quarterly

PADS: PCB Activity Database System

PCB Activity Database. PADS Identifies generators, transporters, commercial storers and/or brokers and disposers of PCB's who are required to notify the EPA of such activities.

Date of Government Version: 11/19/2020 Date Data Arrived at EDR: 01/08/2021 Date Made Active in Reports: 03/22/2021

Number of Days to Update: 73

Source: EPA

Telephone: 202-566-0500 Last EDR Contact: 01/08/2021

Next Scheduled EDR Contact: 04/19/2021 Data Release Frequency: Annually

ICIS: Integrated Compliance Information System

The Integrated Compliance Information System (ICIS) supports the information needs of the national enforcement and compliance program as well as the unique needs of the National Pollutant Discharge Elimination System (NPDES) program.

Date of Government Version: 11/18/2016 Date Data Arrived at EDR: 11/23/2016 Date Made Active in Reports: 02/10/2017

Number of Days to Update: 79

Source: Environmental Protection Agency

Telephone: 202-564-2501 Last EDR Contact: 12/30/2020

Next Scheduled EDR Contact: 04/19/2021 Data Release Frequency: Quarterly

FTTS: FIFRA/ TSCA Tracking System - FIFRA (Federal Insecticide, Fungicide, & Rodenticide Act)/TSCA (Toxic Substances Control Act)

FTTS tracks administrative cases and pesticide enforcement actions and compliance activities related to FIFRA, TSCA and EPCRA (Emergency Planning and Community Right-to-Know Act). To maintain currency, EDR contacts the Agency on a quarterly basis.

Date of Government Version: 04/09/2009 Date Data Arrived at EDR: 04/16/2009 Date Made Active in Reports: 05/11/2009

Number of Days to Update: 25

Source: EPA/Office of Prevention, Pesticides and Toxic Substances

Telephone: 202-566-1667 Last EDR Contact: 08/18/2017

Next Scheduled EDR Contact: 12/04/2017
Data Release Frequency: No Update Planned

FTTS INSP: FIFRA/ TSCA Tracking System - FIFRA (Federal Insecticide, Fungicide, & Rodenticide Act)/TSCA (Toxic Substances Control Act)
A listing of FIFRA/TSCA Tracking System (FTTS) inspections and enforcements.

Date of Government Version: 04/09/2009 Date Data Arrived at EDR: 04/16/2009 Date Made Active in Reports: 05/11/2009

Number of Days to Update: 25

Source: EPA Telephone: 202-566-1667

Last EDR Contact: 08/18/2017

Next Scheduled EDR Contact: 12/04/2017 Data Release Frequency: No Update Planned

MLTS: Material Licensing Tracking System

MLTS is maintained by the Nuclear Regulatory Commission and contains a list of approximately 8,100 sites which possess or use radioactive materials and which are subject to NRC licensing requirements. To maintain currency, EDR contacts the Agency on a quarterly basis.

Date of Government Version: 08/05/2020 Date Data Arrived at EDR: 08/10/2020 Date Made Active in Reports: 10/08/2020

Number of Days to Update: 59

Source: Nuclear Regulatory Commission

Telephone: 301-415-7169 Last EDR Contact: 01/19/2021

Next Scheduled EDR Contact: 05/03/2021 Data Release Frequency: Quarterly

COAL ASH DOE: Steam-Electric Plant Operation Data

A listing of power plants that store ash in surface ponds.

Date of Government Version: 12/31/2019 Date Data Arrived at EDR: 12/01/2020 Date Made Active in Reports: 02/09/2021

Number of Days to Update: 70

Source: Department of Energy Telephone: 202-586-8719 Last EDR Contact: 03/05/2021

Next Scheduled EDR Contact: 06/14/2021 Data Release Frequency: Varies

COAL ASH EPA: Coal Combustion Residues Surface Impoundments List

A listing of coal combustion residues surface impoundments with high hazard potential ratings.

Date of Government Version: 01/12/2017 Date Data Arrived at EDR: 03/05/2019 Date Made Active in Reports: 11/11/2019

Number of Days to Update: 251

Source: Environmental Protection Agency

Telephone: N/A

Last EDR Contact: 03/02/2021

Next Scheduled EDR Contact: 06/14/2021

PCB TRANSFORMER: PCB Transformer Registration Database

The database of PCB transformer registrations that includes all PCB registration submittals.

Date of Government Version: 09/13/2019 Date Data Arrived at EDR: 11/06/2019 Date Made Active in Reports: 02/10/2020

Number of Days to Update: 96

Source: Environmental Protection Agency

Telephone: 202-566-0517 Last EDR Contact: 02/05/2021

Next Scheduled EDR Contact: 05/17/2021 Data Release Frequency: Varies

RADINFO: Radiation Information Database

The Radiation Information Database (RADINFO) contains information about facilities that are regulated by U.S.

Environmental Protection Agency (EPA) regulations for radiation and radioactivity.

Date of Government Version: 07/01/2019 Date Data Arrived at EDR: 07/01/2019 Date Made Active in Reports: 09/23/2019

Number of Days to Update: 84

Source: Environmental Protection Agency

Telephone: 202-343-9775 Last EDR Contact: 01/08/2021

Next Scheduled EDR Contact: 04/12/2021 Data Release Frequency: Quarterly

HIST FTTS: FIFRA/TSCA Tracking System Administrative Case Listing

A complete administrative case listing from the FIFRA/TSCA Tracking System (FTTS) for all ten EPA regions. The information was obtained from the National Compliance Database (NCDB). NCDB supports the implementation of FIFRA (Federal Insecticide, Fungicide, and Rodenticide Act) and TSCA (Toxic Substances Control Act). Some EPA regions are now closing out records. Because of that, and the fact that some EPA regions are not providing EPA Headquarters with updated records, it was decided to create a HIST FTTS database. It included records that may not be included in the newer FTTS database updates. This database is no longer updated.

Date of Government Version: 10/19/2006 Date Data Arrived at EDR: 03/01/2007 Date Made Active in Reports: 04/10/2007

Number of Days to Update: 40

Source: Environmental Protection Agency

Telephone: 202-564-2501 Last EDR Contact: 12/17/2007

Next Scheduled EDR Contact: 03/17/2008 Data Release Frequency: No Update Planned

HIST FTTS INSP: FIFRA/TSCA Tracking System Inspection & Enforcement Case Listing

A complete inspection and enforcement case listing from the FIFRA/TSCA Tracking System (FTTS) for all ten EPA regions. The information was obtained from the National Compliance Database (NCDB). NCDB supports the implementation of FIFRA (Federal Insecticide, Fungicide, and Rodenticide Act) and TSCA (Toxic Substances Control Act). Some EPA regions are now closing out records. Because of that, and the fact that some EPA regions are not providing EPA Headquarters with updated records, it was decided to create a HIST FTTS database. It included records that may not be included in the newer FTTS database updates. This database is no longer updated.

Date of Government Version: 10/19/2006 Date Data Arrived at EDR: 03/01/2007 Date Made Active in Reports: 04/10/2007

Number of Days to Update: 40

Source: Environmental Protection Agency

Telephone: 202-564-2501 Last EDR Contact: 12/17/2008

Next Scheduled EDR Contact: 03/17/2008 Data Release Frequency: No Update Planned

DOT OPS: Incident and Accident Data

Department of Transporation, Office of Pipeline Safety Incident and Accident data.

Date of Government Version: 01/02/2020 Date Data Arrived at EDR: 01/28/2020 Date Made Active in Reports: 04/17/2020

Number of Days to Update: 80

Source: Department of Transporation, Office of Pipeline Safety

Telephone: 202-366-4595 Last EDR Contact: 01/27/2021

Next Scheduled EDR Contact: 05/10/2021 Data Release Frequency: Quarterly

CONSENT: Superfund (CERCLA) Consent Decrees

Major legal settlements that establish responsibility and standards for cleanup at NPL (Superfund) sites. Released periodically by United States District Courts after settlement by parties to litigation matters.

Date of Government Version: 12/31/2020 Date Data Arrived at EDR: 01/13/2021 Date Made Active in Reports: 03/22/2021

Number of Days to Update: 68

Source: Department of Justice, Consent Decree Library

Telephone: Varies

Last EDR Contact: 01/04/2021

Next Scheduled EDR Contact: 04/19/2021 Data Release Frequency: Varies

BRS: Biennial Reporting System

The Biennial Reporting System is a national system administered by the EPA that collects data on the generation and management of hazardous waste. BRS captures detailed data from two groups: Large Quantity Generators (LQG) and Treatment, Storage, and Disposal Facilities.

Date of Government Version: 12/31/2017 Date Data Arrived at EDR: 06/22/2020 Date Made Active in Reports: 11/20/2020 Number of Days to Update: 151 Source: EPA/NTIS Telephone: 800-424-9346 Last EDR Contact: 03/23/2021

Next Scheduled EDR Contact: 07/05/2021 Data Release Frequency: Biennially

INDIAN RESERV: Indian Reservations

This map layer portrays Indian administered lands of the United States that have any area equal to or greater than 640 acres.

Date of Government Version: 12/31/2014
Date Data Arrived at EDR: 07/14/2015
Date Made Active in Reports: 01/10/2017

Number of Days to Update: 546

Source: USGS Telephone: 202-208-3710 Last EDR Contact: 01/08/2021

Next Scheduled EDR Contact: 04/19/2021 Data Release Frequency: Semi-Annually

FUSRAP: Formerly Utilized Sites Remedial Action Program

DOE established the Formerly Utilized Sites Remedial Action Program (FUSRAP) in 1974 to remediate sites where radioactive contamination remained from Manhattan Project and early U.S. Atomic Energy Commission (AEC) operations.

Date of Government Version: 08/08/2017 Date Data Arrived at EDR: 09/11/2018 Date Made Active in Reports: 09/14/2018

Number of Days to Update: 3

Source: Department of Energy Telephone: 202-586-3559 Last EDR Contact: 02/02/2021

Next Scheduled EDR Contact: 05/17/2021 Data Release Frequency: Varies

UMTRA: Uranium Mill Tailings Sites

Uranium ore was mined by private companies for federal government use in national defense programs. When the mills shut down, large piles of the sand-like material (mill tailings) remain after uranium has been extracted from the ore. Levels of human exposure to radioactive materials from the piles are low; however, in some cases tailings were used as construction materials before the potential health hazards of the tailings were recognized.

Date of Government Version: 08/30/2019 Date Data Arrived at EDR: 11/15/2019 Date Made Active in Reports: 01/28/2020

Number of Days to Update: 74

Source: Department of Energy Telephone: 505-845-0011 Last EDR Contact: 02/18/2021

Next Scheduled EDR Contact: 05/31/2021 Data Release Frequency: Varies

LEAD SMELTER 1: Lead Smelter Sites

A listing of former lead smelter site locations.

Date of Government Version: 12/30/2020 Date Data Arrived at EDR: 01/14/2021 Date Made Active in Reports: 02/09/2021

Number of Days to Update: 26

Source: Environmental Protection Agency

Telephone: 703-603-8787 Last EDR Contact: 03/04/2021

Next Scheduled EDR Contact: 04/12/2021 Data Release Frequency: Varies

LEAD SMELTER 2: Lead Smelter Sites

A list of several hundred sites in the U.S. where secondary lead smelting was done from 1931and 1964. These sites may pose a threat to public health through ingestion or inhalation of contaminated soil or dust

Date of Government Version: 04/05/2001 Date Data Arrived at EDR: 10/27/2010 Date Made Active in Reports: 12/02/2010

Number of Days to Update: 36

Source: American Journal of Public Health

Telephone: 703-305-6451 Last EDR Contact: 12/02/2009 Next Scheduled EDR Contact: N/A

Data Release Frequency: No Update Planned

US AIRS (AFS): Aerometric Information Retrieval System Facility Subsystem (AFS)

The database is a sub-system of Aerometric Information Retrieval System (AIRS). AFS contains compliance data on air pollution point sources regulated by the U.S. EPA and/or state and local air regulatory agencies. This information comes from source reports by various stationary sources of air pollution, such as electric power plants, steel mills, factories, and universities, and provides information about the air pollutants they produce. Action, air program, air program pollutant, and general level plant data. It is used to track emissions and compliance data from industrial plants.

Date of Government Version: 10/12/2016 Date Data Arrived at EDR: 10/26/2016 Date Made Active in Reports: 02/03/2017

Number of Days to Update: 100

Source: EPA

Telephone: 202-564-2496 Last EDR Contact: 09/26/2017

Next Scheduled EDR Contact: 01/08/2018 Data Release Frequency: Annually

US AIRS MINOR: Air Facility System Data A listing of minor source facilities.

Date of Government Version: 10/12/2016 Date Data Arrived at EDR: 10/26/2016 Date Made Active in Reports: 02/03/2017

Number of Days to Update: 100

Source: EPA

Telephone: 202-564-2496 Last EDR Contact: 09/26/2017

Next Scheduled EDR Contact: 01/08/2018 Data Release Frequency: Annually

US MINES: Mines Master Index File

Contains all mine identification numbers issued for mines active or opened since 1971. The data also includes violation information.

Date of Government Version: 11/03/2020 Date Data Arrived at EDR: 11/23/2020 Date Made Active in Reports: 01/25/2021

Number of Days to Update: 63

Source: Department of Labor, Mine Safety and Health Administration

Telephone: 303-231-5959 Last EDR Contact: 02/24/2021

Next Scheduled EDR Contact: 06/06/2021 Data Release Frequency: Semi-Annually

MINES VIOLATIONS: MSHA Violation Assessment Data

Mines violation and assessment information. Department of Labor, Mine Safety & Health Administration.

Date of Government Version: 11/24/2020 Date Data Arrived at EDR: 11/30/2020 Date Made Active in Reports: 01/25/2021

Number of Days to Update: 56

Source: DOL, Mine Safety & Health Admi

Telephone: 202-693-9424 Last EDR Contact: 03/01/2021

Next Scheduled EDR Contact: 06/14/2021 Data Release Frequency: Quarterly

US MINES 2: Ferrous and Nonferrous Metal Mines Database Listing

This map layer includes ferrous (ferrous metal mines are facilities that extract ferrous metals, such as iron ore or molybdenum) and nonferrous (Nonferrous metal mines are facilities that extract nonferrous metals, such as gold, silver, copper, zinc, and lead) metal mines in the United States.

Date of Government Version: 05/06/2020 Date Data Arrived at EDR: 05/27/2020 Date Made Active in Reports: 08/13/2020

Number of Days to Update: 78

Source: USGS

Telephone: 703-648-7709 Last EDR Contact: 02/26/2021

Next Scheduled EDR Contact: 06/06/2021

US MINES 3: Active Mines & Mineral Plants Database Listing

Active Mines and Mineral Processing Plant operations for commodities monitored by the Minerals Information Team of the USGS.

Date of Government Version: 04/14/2011 Date Data Arrived at EDR: 06/08/2011 Date Made Active in Reports: 09/13/2011

Number of Days to Update: 97

Source: USGS

Telephone: 703-648-7709 Last EDR Contact: 02/26/2021

Next Scheduled EDR Contact: 06/06/2021 Data Release Frequency: Varies

ABANDONED MINES: Abandoned Mines

An inventory of land and water impacted by past mining (primarily coal mining) is maintained by OSMRE to provide information needed to implement the Surface Mining Control and Reclamation Act of 1977 (SMCRA). The inventory contains information on the location, type, and extent of AML impacts, as well as, information on the cost associated with the reclamation of those problems. The inventory is based upon field surveys by State, Tribal, and OSMRE program officials. It is dynamic to the extent that it is modified as new problems are identified and existing problems are reclaimed.

Date of Government Version: 12/11/2020 Date Data Arrived at EDR: 12/11/2020 Date Made Active in Reports: 03/02/2021

Number of Days to Update: 81

Source: Department of Interior Telephone: 202-208-2609 Last EDR Contact: 03/10/2021

Next Scheduled EDR Contact: 06/21/2021 Data Release Frequency: Quarterly

FINDS: Facility Index System/Facility Registry System

Facility Index System. FINDS contains both facility information and 'pointers' to other sources that contain more detail. EDR includes the following FINDS databases in this report: PCS (Permit Compliance System), AIRS (Aerometric Information Retrieval System), DOCKET (Enforcement Docket used to manage and track information on civil judicial enforcement cases for all environmental statutes), FURS (Federal Underground Injection Control), C-DOCKET (Criminal Docket System used to track criminal enforcement actions for all environmental statutes), FFIS (Federal Facilities Information System), STATE (State Environmental Laws and Statutes), and PADS (PCB Activity Data System).

Date of Government Version: 11/04/2020 Date Data Arrived at EDR: 12/01/2020 Date Made Active in Reports: 01/25/2021

Number of Days to Update: 55

Source: EPA

Telephone: (415) 947-8000 Last EDR Contact: 03/03/2021

Next Scheduled EDR Contact: 06/14/2021 Data Release Frequency: Quarterly

UXO: Unexploded Ordnance Sites

A listing of unexploded ordnance site locations

Date of Government Version: 12/31/2018
Date Data Arrived at EDR: 07/02/2020
Date Made Active in Reports: 09/17/2020

Number of Days to Update: 77

Source: Department of Defense Telephone: 703-704-1564 Last EDR Contact: 01/15/2021

Next Scheduled EDR Contact: 04/26/2021 Data Release Frequency: Varies

DOCKET HWC: Hazardous Waste Compliance Docket Listing

A complete list of the Federal Agency Hazardous Waste Compliance Docket Facilities.

Date of Government Version: 11/03/2020 Date Data Arrived at EDR: 11/17/2020 Date Made Active in Reports: 02/09/2021

Number of Days to Update: 84

Source: Environmental Protection Agency

Telephone: 202-564-0527 Last EDR Contact: 02/26/2021

Next Scheduled EDR Contact: 06/06/2021 Data Release Frequency: Varies

ECHO: Enforcement & Compliance History Information

ECHO provides integrated compliance and enforcement information for about 800,000 regulated facilities nationwide.

Date of Government Version: 01/02/2021 Date Data Arrived at EDR: 01/08/2021 Date Made Active in Reports: 03/22/2021

Number of Days to Update: 73

Source: Environmental Protection Agency

Telephone: 202-564-2280 Last EDR Contact: 01/08/2021

Next Scheduled EDR Contact: 04/19/2021 Data Release Frequency: Quarterly

FUELS PROGRAM: EPA Fuels Program Registered Listing

This listing includes facilities that are registered under the Part 80 (Code of Federal Regulations) EPA Fuels

Programs. All companies now are required to submit new and updated registrations.

Date of Government Version: 02/17/2021 Date Data Arrived at EDR: 02/17/2021 Date Made Active in Reports: 03/22/2021

Number of Days to Update: 33

Source: EPA

Telephone: 800-385-6164 Last EDR Contact: 02/17/2021

Next Scheduled EDR Contact: 05/31/2021 Data Release Frequency: Quarterly

CA BOND EXP. PLAN: Bond Expenditure Plan

Department of Health Services developed a site-specific expenditure plan as the basis for an appropriation of

Hazardous Substance Cleanup Bond Act funds. It is not updated.

Date of Government Version: 01/01/1989 Date Data Arrived at EDR: 07/27/1994 Date Made Active in Reports: 08/02/1994

Number of Days to Update: 6

Source: Department of Health Services

Telephone: 916-255-2118 Last EDR Contact: 05/31/1994 Next Scheduled EDR Contact: N/A

Data Release Frequency: No Update Planned

CORTESE: "Cortese" Hazardous Waste & Substances Sites List

The sites for the list are designated by the State Water Resource Control Board (LUST), the Integrated Waste

Board (SWF/LS), and the Department of Toxic Substances Control (Cal-Sites).

Date of Government Version: 12/17/2020 Date Data Arrived at EDR: 12/17/2020 Date Made Active in Reports: 03/09/2021

Number of Days to Update: 82

Source: CAL EPA/Office of Emergency Information

Telephone: 916-323-3400 Last EDR Contact: 03/23/2021

Next Scheduled EDR Contact: 07/05/2021 Data Release Frequency: Quarterly

CUPA LIVERMORE-PLEASANTON: CUPA Facility Listing

list of facilities associated with the various CUPA programs in Livermore-Pleasanton

Date of Government Version: 05/01/2019 Date Data Arrived at EDR: 05/14/2019 Date Made Active in Reports: 07/17/2019

Number of Days to Update: 64

Source: Livermore-Pleasanton Fire Department

Telephone: 925-454-2361 Last EDR Contact: 02/12/2021

Next Scheduled EDR Contact: 05/24/2021 Data Release Frequency: Varies

DRYCLEAN AVAQMD: Antelope Valley Air Quality Management District Drycleaner Listing

A listing of dry cleaners in the Antelope Valley Air Quality Management District.

Date of Government Version: 11/23/2020 Date Data Arrived at EDR: 11/24/2020 Date Made Active in Reports: 02/10/2021

Number of Days to Update: 78

Source: Antelope Valley Air Quality Management District

Telephone: 661-723-8070 Last EDR Contact: 02/26/2021

Next Scheduled EDR Contact: 06/14/2021 Data Release Frequency: Varies

DRYCLEANERS: Cleaner Facilities

A list of drycleaner related facilities that have EPA ID numbers. These are facilities with certain SIC codes: power laundries, family and commercial; garment pressing and cleaner's agents; linen supply; coin-operated laundries and cleaning; drycleaning plants, except rugs; carpet and upholster cleaning; industrial launderers; laundry and garment services.

Date of Government Version: 11/23/2020 Date Data Arrived at EDR: 11/25/2020 Date Made Active in Reports: 02/10/2021

Number of Days to Update: 77

Source: Department of Toxic Substance Control

Telephone: 916-327-4498 Last EDR Contact: 02/26/2021

Next Scheduled EDR Contact: 06/14/2021 Data Release Frequency: Annually

DRYCLEAN SOUTH COAST: South Coast Air Quality Management District Drycleaner Listing

A listing of dry cleaners in the South Coast Air Quality Management District

Date of Government Version: 11/17/2020 Date Data Arrived at EDR: 11/18/2020 Date Made Active in Reports: 02/04/2021

Number of Days to Update: 78

Source: South Coast Air Quality Management District

Telephone: 909-396-3211 Last EDR Contact: 02/22/2021

Next Scheduled EDR Contact: 06/06/2021 Data Release Frequency: Varies

EMI: Emissions Inventory Data

Toxics and criteria pollutant emissions data collected by the ARB and local air pollution agencies.

Date of Government Version: 12/31/2018 Date Data Arrived at EDR: 06/16/2020 Date Made Active in Reports: 08/28/2020

Number of Days to Update: 73

Source: California Air Resources Board

Telephone: 916-322-2990 Last EDR Contact: 03/19/2021

Next Scheduled EDR Contact: 06/28/2021 Data Release Frequency: Varies

ENF: Enforcement Action Listing

A listing of Water Board Enforcement Actions. Formal is everything except Oral/Verbal Communication, Notice of Violation, Expedited Payment Letter, and Staff Enforcement Letter.

Date of Government Version: 10/16/2020

Date Data Arrived at EDR: 10/19/2020 Date Made Active in Reports: 01/07/2021

Number of Days to Update: 80

Source: State Water Resoruces Control Board

Telephone: 916-445-9379 Last EDR Contact: 01/20/2021

Next Scheduled EDR Contact: 05/03/2021

Data Release Frequency: Varies

Financial Assurance 1: Financial Assurance Information Listing

Financial Assurance information

Date of Government Version: 10/13/2020 Date Data Arrived at EDR: 10/14/2020 Date Made Active in Reports: 01/04/2021

Number of Days to Update: 82

Source: Department of Toxic Substances Control

Telephone: 916-255-3628 Last EDR Contact: 01/22/2021

Next Scheduled EDR Contact: 05/03/2021 Data Release Frequency: Varies

Financial Assurance 2: Financial Assurance Information Listing

A listing of financial assurance information for solid waste facilities. Financial assurance is intended to ensure that resources are available to pay for the cost of closure, post-closure care, and corrective measures if the owner or operator of a regulated facility is unable or unwilling to pay.

Date of Government Version: 11/12/2020 Date Data Arrived at EDR: 11/13/2020 Date Made Active in Reports: 01/29/2021

Number of Days to Update: 77

Source: California Integrated Waste Management Board

Telephone: 916-341-6066 Last EDR Contact: 02/08/2021

Next Scheduled EDR Contact: 05/24/2021 Data Release Frequency: Varies

HAZNET: Facility and Manifest Data

Facility and Manifest Data. The data is extracted from the copies of hazardous waste manifests received each year by the DTSC. The annual volume of manifests is typically 700,000 - 1,000,000 annually, representing approximately 350,000 - 500,000 shipments. Data are from the manifests submitted without correction, and therefore many contain some invalid values for data elements such as generator ID, TSD ID, waste category, and disposal method. This database begins with calendar year 1993.

Date of Government Version: 12/31/2019 Date Data Arrived at EDR: 04/15/2020 Date Made Active in Reports: 07/02/2020

Number of Days to Update: 78

Source: California Environmental Protection Agency

Telephone: 916-255-1136 Last EDR Contact: 01/05/2021

Next Scheduled EDR Contact: 04/19/2021 Data Release Frequency: Annually

ICE: ICE

Contains data pertaining to the Permitted Facilities with Inspections / Enforcements sites tracked in Envirostor.

Date of Government Version: 11/13/2020 Date Data Arrived at EDR: 11/13/2020 Date Made Active in Reports: 02/01/2021

Number of Days to Update: 80

Source: Department of Toxic Subsances Control

Telephone: 877-786-9427 Last EDR Contact: 02/17/2021

Next Scheduled EDR Contact: 05/31/2021 Data Release Frequency: Quarterly

HIST CORTESE: Hazardous Waste & Substance Site List

The sites for the list are designated by the State Water Resource Control Board [LUST], the Integrated Waste Board [SWF/LS], and the Department of Toxic Substances Control [CALSITES]. This listing is no longer updated by the

state agency.

Date of Government Version: 04/01/2001 Date Data Arrived at EDR: 01/22/2009 Date Made Active in Reports: 04/08/2009

Number of Days to Update: 76

Source: Department of Toxic Substances Control

Telephone: 916-323-3400 Last EDR Contact: 01/22/2009 Next Scheduled EDR Contact: N/A

Data Release Frequency: No Update Planned

HWP: EnviroStor Permitted Facilities Listing

Detailed information on permitted hazardous waste facilities and corrective action ("cleanups") tracked in EnviroStor.

Date of Government Version: 11/13/2020 Date Data Arrived at EDR: 11/13/2020 Date Made Active in Reports: 02/01/2021

Number of Days to Update: 80

Source: Department of Toxic Substances Control

Telephone: 916-323-3400 Last EDR Contact: 02/17/2021

Next Scheduled EDR Contact: 05/31/2021 Data Release Frequency: Quarterly

HWT: Registered Hazardous Waste Transporter Database

A listing of hazardous waste transporters. In California, unless specifically exempted, it is unlawful for any person to transport hazardous wastes unless the person holds a valid registration issued by DTSC. A hazardous waste transporter registration is valid for one year and is assigned a unique registration number.

Date of Government Version: 01/05/2021 Date Data Arrived at EDR: 01/05/2021 Date Made Active in Reports: 03/18/2021

Number of Days to Update: 72

Source: Department of Toxic Substances Control

Telephone: 916-440-7145 Last EDR Contact: 01/05/2021

Next Scheduled EDR Contact: 04/19/2021 Data Release Frequency: Quarterly

MINES: Mines Site Location Listing

A listing of mine site locations from the Office of Mine Reclamation.

Date of Government Version: 12/07/2020 Date Data Arrived at EDR: 12/08/2020 Date Made Active in Reports: 02/22/2021

Number of Days to Update: 76

Source: Department of Conservation

Telephone: 916-322-1080 Last EDR Contact: 03/09/2021

Next Scheduled EDR Contact: 06/21/2021 Data Release Frequency: Quarterly

MWMP: Medical Waste Management Program Listing

The Medical Waste Management Program (MWMP) ensures the proper handling and disposal of medical waste by permitting and inspecting medical waste Offsite Treatment Facilities (PDF) and Transfer Stations (PDF) throughout the state. MWMP also oversees all Medical Waste Transporters.

Date of Government Version: 10/30/2020 Date Data Arrived at EDR: 12/01/2020 Date Made Active in Reports: 02/12/2021

Number of Days to Update: 73

Source: Department of Public Health Telephone: 916-558-1784

Last EDR Contact: 03/03/2021
Next Scheduled EDR Contact: 06/14/2021

Data Release Frequency: Varies

NPDES: NPDES Permits Listing

A listing of NPDES permits, including stormwater.

Date of Government Version: 11/09/2020 Date Data Arrived at EDR: 11/10/2020 Date Made Active in Reports: 01/27/2021

Number of Days to Update: 78

Source: State Water Resources Control Board

Telephone: 916-445-9379 Last EDR Contact: 02/09/2021

Next Scheduled EDR Contact: 05/24/2021 Data Release Frequency: Quarterly

PEST LIC: Pesticide Regulation Licenses Listing

A listing of licenses and certificates issued by the Department of Pesticide Regulation. The DPR issues licenses and/or certificates to: Persons and businesses that apply or sell pesticides; Pest control dealers and brokers; Persons who advise on agricultural pesticide applications.

Date of Government Version: 11/30/2020 Date Data Arrived at EDR: 12/01/2020 Date Made Active in Reports: 02/12/2021

Number of Days to Update: 73

Source: Department of Pesticide Regulation

Telephone: 916-445-4038 Last EDR Contact: 03/03/2021

Next Scheduled EDR Contact: 06/14/2021 Data Release Frequency: Quarterly

PROC: Certified Processors Database A listing of certified processors.

Date of Government Version: 12/07/2020 Date Data Arrived at EDR: 12/08/2020 Date Made Active in Reports: 02/22/2021

Number of Days to Update: 76

Source: Department of Conservation

Telephone: 916-323-3836 Last EDR Contact: 03/09/2021

Next Scheduled EDR Contact: 06/21/2021 Data Release Frequency: Quarterly

NOTIFY 65: Proposition 65 Records

Listings of all Proposition 65 incidents reported to counties by the State Water Resources Control Board and the Regional Water Quality Control Board. This database is no longer updated by the reporting agency.

Date of Government Version: 12/07/2020 Date Data Arrived at EDR: 12/09/2020 Date Made Active in Reports: 12/10/2020

Number of Days to Update: 1

Source: State Water Resources Control Board

Telephone: 916-445-3846 Last EDR Contact: 03/12/2021

Next Scheduled EDR Contact: 06/28/2021 Data Release Frequency: No Update Planned

UIC: UIC Listing

A listing of wells identified as underground injection wells, in the California Oil and Gas Wells database.

Date of Government Version: 02/01/2021 Date Data Arrived at EDR: 02/19/2021 Date Made Active in Reports: 02/22/2021

Number of Days to Update: 3

Source: Deaprtment of Conservation Telephone: 916-445-2408

Last EDR Contact: 03/09/2021

Next Scheduled EDR Contact: 06/21/2021 Data Release Frequency: Varies

UIC GEO: Underground Injection Control Sites (GEOTRACKER)

Underground control injection sites

Date of Government Version: 12/04/2020 Date Data Arrived at EDR: 12/04/2020 Date Made Active in Reports: 02/18/2021

Number of Days to Update: 76

Source: State Water Resource Control Board

Telephone: 866-480-1028 Last EDR Contact: 03/09/2021

Next Scheduled EDR Contact: 06/21/2021 Data Release Frequency: Varies

WASTEWATER PITS: Oil Wastewater Pits Listing

Water officials discovered that oil producers have been dumping chemical-laden wastewater into hundreds of unlined pits that are operating without proper permits. Inspections completed by the Central Valley Regional Water Quality Control Board revealed the existence of previously unidentified waste sites. The water boards review found that more than one-third of the region's active disposal pits are operating without permission.

Date of Government Version: 11/19/2019 Date Data Arrived at EDR: 01/07/2020 Date Made Active in Reports: 03/09/2020

Number of Days to Update: 62

Source: RWQCB, Central Valley Region

Telephone: 559-445-5577 Last EDR Contact: 01/08/2021

Next Scheduled EDR Contact: 04/19/2021 Data Release Frequency: Varies

WDS: Waste Discharge System

Sites which have been issued waste discharge requirements.

Date of Government Version: 06/19/2007 Date Data Arrived at EDR: 06/20/2007 Date Made Active in Reports: 06/29/2007

Number of Days to Update: 9

Source: State Water Resources Control Board

Telephone: 916-341-5227 Last EDR Contact: 02/16/2021

Next Scheduled EDR Contact: 05/31/2021 Data Release Frequency: No Update Planned

WIP: Well Investigation Program Case List

Well Investigation Program case in the San Gabriel and San Fernando Valley area.

Date of Government Version: 07/03/2009 Date Data Arrived at EDR: 07/21/2009 Date Made Active in Reports: 08/03/2009

Number of Days to Update: 13

Source: Los Angeles Water Quality Control Board

Telephone: 213-576-6726 Last EDR Contact: 03/19/2021

Next Scheduled EDR Contact: 07/05/2021 Data Release Frequency: No Update Planned

MILITARY PRIV SITES: Military Privatized Sites (GEOTRACKER)

Military privatized sites

Date of Government Version: 12/04/2020 Date Data Arrived at EDR: 12/04/2020 Date Made Active in Reports: 02/18/2021

Number of Days to Update: 76

Source: State Water Resources Control Board

Telephone: 866-480-1028 Last EDR Contact: 03/09/2021

Next Scheduled EDR Contact: 06/21/2021 Data Release Frequency: Varies

PROJECT: Project Sites (GEOTRACKER)

Projects sites

Date of Government Version: 12/04/2020 Date Data Arrived at EDR: 12/04/2020 Date Made Active in Reports: 02/18/2021

Number of Days to Update: 76

Source: State Water Resources Control Board

Telephone: 866-480-1028 Last EDR Contact: 03/09/2021

Next Scheduled EDR Contact: 06/21/2021 Data Release Frequency: Varies

WDR: Waste Discharge Requirements Listing

In general, the Waste Discharge Requirements (WDRs) Program (sometimes also referred to as the "Non Chapter 15 (Non 15) Program") regulates point discharges that are exempt pursuant to Subsection 20090 of Title 27 and not subject to the Federal Water Pollution Control Act. Exemptions from Title 27 may be granted for nine categories of discharges (e.g., sewage, wastewater, etc.) that meet, and continue to meet, the preconditions listed for each specific exemption. The scope of the WDRs Program also includes the discharge of wastes classified as inert, pursuant to section 20230 of Title 27.

Date of Government Version: 12/07/2020 Date Data Arrived at EDR: 12/08/2020 Date Made Active in Reports: 02/22/2021

Number of Days to Update: 76

Source: State Water Resources Control Board

Telephone: 916-341-5810 Last EDR Contact: 03/09/2021

Next Scheduled EDR Contact: 06/21/2021 Data Release Frequency: Quarterly

CIWQS: California Integrated Water Quality System

The California Integrated Water Quality System (CIWQS) is a computer system used by the State and Regional Water Quality Control Boards to track information about places of environmental interest, manage permits and other orders, track inspections, and manage violations and enforcement activities.

Date of Government Version: 11/30/2020 Date Data Arrived at EDR: 12/01/2020 Date Made Active in Reports: 02/12/2021

Number of Days to Update: 73

Source: State Water Resources Control Board

Telephone: 866-794-4977 Last EDR Contact: 03/03/2021

Next Scheduled EDR Contact: 06/14/2021 Data Release Frequency: Varies

CERS: CalEPA Regulated Site Portal Data

The CalEPA Regulated Site Portal database combines data about environmentally regulated sites and facilities in California into a single database. It combines data from a variety of state and federal databases, and provides an overview of regulated activities across the spectrum of environmental programs for any given location in California. These activities include hazardous materials and waste, state and federal cleanups, impacted ground and surface waters, and toxic materials

Date of Government Version: 10/19/2020 Date Data Arrived at EDR: 10/19/2020 Date Made Active in Reports: 01/07/2021

Number of Days to Update: 80

Source: California Environmental Protection Agency

Telephone: 916-323-2514 Last EDR Contact: 01/20/2021

Next Scheduled EDR Contact: 05/03/2021 Data Release Frequency: Varies

NON-CASE INFO: Non-Case Information Sites (GEOTRACKER)

Non-Case Information sites

Date of Government Version: 12/04/2020 Date Data Arrived at EDR: 12/04/2020 Date Made Active in Reports: 02/18/2021

Number of Days to Update: 76

Source: State Water Resources Control Board

Telephone: 866-480-1028 Last EDR Contact: 03/09/2021

Next Scheduled EDR Contact: 06/21/2021 Data Release Frequency: Varies

OTHER OIL GAS: Other Oil & Gas Projects Sites (GEOTRACKER)

Other Oil & Gas Projects sites

Date of Government Version: 12/04/2020 Date Data Arrived at EDR: 12/04/2020 Date Made Active in Reports: 02/18/2021

Number of Days to Update: 76

Source: State Water Resources Control Board

Telephone: 866-480-1028 Last EDR Contact: 03/09/2021

Next Scheduled EDR Contact: 06/21/2021 Data Release Frequency: Varies

PROD WATER PONDS: Produced Water Ponds Sites (GEOTRACKER)

Produced water ponds sites

Date of Government Version: 12/04/2020 Date Data Arrived at EDR: 12/04/2020 Date Made Active in Reports: 02/18/2021

Number of Days to Update: 76

Source: State Water Resources Control Board

Telephone: 866-480-1028 Last EDR Contact: 03/09/2021

Next Scheduled EDR Contact: 06/21/2021 Data Release Frequency: Varies

SAMPLING POINT: Sampling Point? Public Sites (GEOTRACKER)

Sampling point - public sites

Date of Government Version: 12/04/2020 Date Data Arrived at EDR: 12/04/2020 Date Made Active in Reports: 02/18/2021

Number of Days to Update: 76

Source: State Water Resources Control Board

Telephone: 866-480-1028 Last EDR Contact: 03/09/2021

Next Scheduled EDR Contact: 06/21/2021

WELL STIM PROJ: Well Stimulation Project (GEOTRACKER)

Includes areas of groundwater monitoring plans, a depiction of the monitoring network, and the facilities, boundaries, and subsurface characteristics of the oilfield and the features (oil and gas wells, produced water ponds, UIC wells, water supply wells, etc?) being monitored

Date of Government Version: 12/04/2020 Date Data Arrived at EDR: 12/04/2020 Date Made Active in Reports: 02/18/2021

Number of Days to Update: 76

Source: State Water Resources Control Board

Telephone: 866-480-1028 Last EDR Contact: 03/09/2021

Next Scheduled EDR Contact: 06/21/2021 Data Release Frequency: Varies

PCS: Permit Compliance System

PCS is a computerized management information system that contains data on National Pollutant Discharge Elimination System (NPDES) permit holding facilities. PCS tracks the permit, compliance, and enforcement status of NPDES

Date of Government Version: 07/14/2011 Date Data Arrived at EDR: 08/05/2011 Date Made Active in Reports: 09/29/2011

Number of Days to Update: 55

Source: EPA, Office of Water Telephone: 202-564-2496 Last EDR Contact: 01/04/2021

Next Scheduled EDR Contact: 04/19/2021 Data Release Frequency: Semi-Annually

PCS INACTIVE: Listing of Inactive PCS Permits

An inactive permit is a facility that has shut down or is no longer discharging.

Date of Government Version: 11/05/2014 Date Data Arrived at EDR: 01/06/2015 Date Made Active in Reports: 05/06/2015

Number of Days to Update: 120

Source: EPA Telephone: 202-564-2496 Last EDR Contact: 01/04/2021

Next Scheduled EDR Contact: 04/19/2021 Data Release Frequency: Semi-Annually

PCS ENF: Enforcement data

No description is available for this data

Date of Government Version: 12/31/2014 Date Data Arrived at EDR: 02/05/2015 Date Made Active in Reports: 03/06/2015

Number of Days to Update: 29

Source: EPA

Telephone: 202-564-2497 Last EDR Contact: 12/30/2020

Next Scheduled EDR Contact: 04/19/2021 Data Release Frequency: Varies

MINES MRDS: Mineral Resources Data System

Mineral Resources Data System

Date of Government Version: 04/06/2018 Date Data Arrived at EDR: 10/21/2019 Date Made Active in Reports: 10/24/2019

Number of Days to Update: 3

Source: USGS

Telephone: 703-648-6533 Last EDR Contact: 02/26/2021

Next Scheduled EDR Contact: 09/10/2018 Data Release Frequency: Varies

HWTS: Hazardous Waste Tracking System

DTSC maintains the Hazardous Waste Tracking System that stores ID number information since the early 1980s and manifest data since 1993. The system collects both manifest copies from the generator and destination facility.

Date of Government Version: 10/13/2020 Date Data Arrived at EDR: 10/14/2020 Date Made Active in Reports: 11/03/2020

Number of Days to Update: 20

Source: Department of Toxic Substances Control

Telephone: 916-324-2444 Last EDR Contact: 01/19/2021

Next Scheduled EDR Contact: 04/19/2021

EDR HIGH RISK HISTORICAL RECORDS

EDR Exclusive Records

EDR MGP: EDR Proprietary Manufactured Gas Plants

The EDR Proprietary Manufactured Gas Plant Database includes records of coal gas plants (manufactured gas plants) compiled by EDR's researchers. Manufactured gas sites were used in the United States from the 1800's to 1950's to produce a gas that could be distributed and used as fuel. These plants used whale oil, rosin, coal, or a mixture of coal, oil, and water that also produced a significant amount of waste. Many of the byproducts of the gas production, such as coal tar (oily waste containing volatile and non-volatile chemicals), sludges, oils and other compounds are potentially hazardous to human health and the environment. The byproduct from this process was frequently disposed of directly at the plant site and can remain or spread slowly, serving as a continuous source of soil and groundwater contamination.

Date of Government Version: N/A Source: EDR, Inc.
Date Data Arrived at EDR: N/A Telephone: N/A
Date Made Active in Reports: N/A Last EDR Contact: N/A

Number of Days to Update: N/A Next Scheduled EDR Contact: N/A

Data Release Frequency: No Update Planned

EDR Hist Auto: EDR Exclusive Historical Auto Stations

EDR has searched selected national collections of business directories and has collected listings of potential gas station/filling station/service station sites that were available to EDR researchers. EDR's review was limited to those categories of sources that might, in EDR's opinion, include gas station/filling station/service station establishments. The categories reviewed included, but were not limited to gas, gas station, gasoline station, filling station, auto, automobile repair, auto service station, service station, etc. This database falls within a category of information EDR classifies as "High Risk Historical Records", or HRHR. EDR's HRHR effort presents unique and sometimes proprietary data about past sites and operations that typically create environmental concerns, but may not show up in current government records searches.

Date of Government Version: N/A Source: EDR, Inc.
Date Data Arrived at EDR: N/A Telephone: N/A
Date Made Active in Reports: N/A Last EDR Contact: N/A

Number of Days to Update: N/A Next Scheduled EDR Contact: N/A

Data Release Frequency: Varies

EDR Hist Cleaner: EDR Exclusive Historical Cleaners

EDR has searched selected national collections of business directories and has collected listings of potential dry cleaner sites that were available to EDR researchers. EDR's review was limited to those categories of sources that might, in EDR's opinion, include dry cleaning establishments. The categories reviewed included, but were not limited to dry cleaners, cleaners, laundry, laundromat, cleaning/laundry, wash & dry etc. This database falls within a category of information EDR classifies as "High Risk Historical Records", or HRHR. EDR's HRHR effort presents unique and sometimes proprietary data about past sites and operations that typically create environmental concerns, but may not show up in current government records searches.

Date of Government Version: N/A
Date Data Arrived at EDR: N/A
Date Made Active in Reports: N/A
Number of Days to Update: N/A
Source: EDR, Inc.
Telephone: N/A
Last EDR Contact: N/A
Next Scheduled EDR C

A Next Scheduled EDR Contact: N/A
Data Release Frequency: Varies

EDR RECOVERED GOVERNMENT ARCHIVES

Exclusive Recovered Govt. Archives

RGA LF: Recovered Government Archive Solid Waste Facilities List

The EDR Recovered Government Archive Landfill database provides a list of landfills derived from historical databases and includes many records that no longer appear in current government lists. Compiled from Records formerly available from the Department of Resources Recycling and Recovery in California.

Date of Government Version: N/A
Date Data Arrived at EDR: 07/01/2013
Date Made Active in Reports: 01/13/2014
Number of Days to Update: 196

Telephone: N/A Last EDR Contact: 06/01/2012

Source: Department of Resources Recycling and Recovery

Next Scheduled EDR Contact: N/A Data Release Frequency: Varies

RGA LUST: Recovered Government Archive Leaking Underground Storage Tank

The EDR Recovered Government Archive Leaking Underground Storage Tank database provides a list of LUST incidents derived from historical databases and includes many records that no longer appear in current government lists. Compiled from Records formerly available from the State Water Resources Control Board in California.

Date of Government Version: N/A
Date Data Arrived at EDR: 07/01/2013
Date Made Active in Reports: 12/30/2013
Number of Days to Update: 182

Source: State Water Resources Control Board Telephone: N/A Last EDR Contact: 06/01/2012

Next Scheduled EDR Contact: N/A
Data Release Frequency: Varies

COUNTY RECORDS

ALAMEDA COUNTY:

CS ALAMEDA: Contaminated Sites

A listing of contaminated sites overseen by the Toxic Release Program (oil and groundwater contamination from chemical releases and spills) and the Leaking Underground Storage Tank Program (soil and ground water contamination from leaking petroleum USTs).

Date of Government Version: 01/09/2019 Date Data Arrived at EDR: 01/11/2019 Date Made Active in Reports: 03/05/2019

Number of Days to Update: 53

Source: Alameda County Environmental Health Services

Telephone: 510-567-6700 Last EDR Contact: 01/04/2021

Next Scheduled EDR Contact: 04/19/2021 Data Release Frequency: Semi-Annually

UST ALAMEDA: Underground Tanks

Underground storage tank sites located in Alameda county.

Date of Government Version: 10/01/2020 Date Data Arrived at EDR: 10/06/2020 Date Made Active in Reports: 12/23/2020

Number of Days to Update: 78

Source: Alameda County Environmental Health Services

Telephone: 510-567-6700 Last EDR Contact: 03/17/2021

Next Scheduled EDR Contact: 04/19/2021 Data Release Frequency: Semi-Annually

AMADOR COUNTY:

CUPA AMADOR: CUPA Facility List

Cupa Facility List

Date of Government Version: 10/19/2020 Date Data Arrived at EDR: 10/22/2020 Date Made Active in Reports: 01/12/2021

Number of Days to Update: 82

Source: Amador County Environmental Health

Telephone: 209-223-6439 Last EDR Contact: 02/01/2021

Next Scheduled EDR Contact: 05/17/2021

Data Release Frequency: Varies

BUTTE COUNTY:

CUPA BUTTE: CUPA Facility Listing

Cupa facility list.

Date of Government Version: 04/21/2017 Date Data Arrived at EDR: 04/25/2017 Date Made Active in Reports: 08/09/2017

Number of Days to Update: 106

Source: Public Health Department Telephone: 530-538-7149 Last EDR Contact: 12/30/2020

Next Scheduled EDR Contact: 04/19/2021 Data Release Frequency: No Update Planned

CALVERAS COUNTY:

CUPA CALVERAS: CUPA Facility Listing

Cupa Facility Listing

Date of Government Version: 12/15/2020 Date Data Arrived at EDR: 12/16/2020 Date Made Active in Reports: 12/24/2020

Number of Days to Update: 8

Source: Calveras County Environmental Health

Telephone: 209-754-6399 Last EDR Contact: 03/19/2021

Next Scheduled EDR Contact: 07/05/2021

Data Release Frequency: Quarterly

COLUSA COUNTY:

CUPA COLUSA: CUPA Facility List

Cupa facility list.

Date of Government Version: 04/06/2020 Date Data Arrived at EDR: 04/23/2020 Date Made Active in Reports: 07/10/2020

Number of Days to Update: 78

Source: Health & Human Services Telephone: 530-458-0396 Last EDR Contact: 02/26/2021

Next Scheduled EDR Contact: 05/17/2021 Data Release Frequency: Semi-Annually

CONTRA COSTA COUNTY:

SL CONTRA COSTA: Site List

List includes sites from the underground tank, hazardous waste generator and business plan/2185 programs.

Date of Government Version: 10/19/2020 Date Data Arrived at EDR: 10/22/2020 Date Made Active in Reports: 01/13/2021

Number of Days to Update: 83

Source: Contra Costa Health Services Department

Telephone: 925-646-2286 Last EDR Contact: 01/25/2021

Next Scheduled EDR Contact: 05/10/2021 Data Release Frequency: Semi-Annually

DEL NORTE COUNTY:

CUPA DEL NORTE: CUPA Facility List

Cupa Facility list

Date of Government Version: 06/08/2020 Date Data Arrived at EDR: 08/13/2020 Date Made Active in Reports: 10/22/2020

Number of Days to Update: 70

Source: Del Norte County Environmental Health Division

Telephone: 707-465-0426 Last EDR Contact: 01/25/2021

Next Scheduled EDR Contact: 05/10/2021

Data Release Frequency: Varies

EL DORADO COUNTY:

CUPA EL DORADO: CUPA Facility List

CUPA facility list.

Date of Government Version: 10/22/2020 Date Data Arrived at EDR: 11/03/2020 Date Made Active in Reports: 01/20/2021

Number of Days to Update: 78

Source: El Dorado County Environmental Management Department

Telephone: 530-621-6623 Last EDR Contact: 02/08/2021

Next Scheduled EDR Contact: 05/10/2021 Data Release Frequency: Varies

FRESNO COUNTY:

CUPA FRESNO: CUPA Resources List

Certified Unified Program Agency. CUPA's are responsible for implementing a unified hazardous materials and hazardous waste management regulatory program. The agency provides oversight of businesses that deal with hazardous materials, operate underground storage tanks or aboveground storage tanks.

Date of Government Version: 10/02/2020 Date Data Arrived at EDR: 10/06/2020 Date Made Active in Reports: 12/22/2020

Number of Days to Update: 77

Source: Dept. of Community Health Telephone: 559-445-3271 Last EDR Contact: 01/15/2021

Next Scheduled EDR Contact: 04/12/2021 Data Release Frequency: Semi-Annually

GLENN COUNTY:

CUPA GLENN: CUPA Facility List

Cupa facility list

Date of Government Version: 01/22/2018 Date Data Arrived at EDR: 01/24/2018 Date Made Active in Reports: 03/14/2018

Number of Days to Update: 49

Source: Glenn County Air Pollution Control District

Telephone: 830-934-6500 Last EDR Contact: 01/19/2021

Next Scheduled EDR Contact: 05/03/2021 Data Release Frequency: No Update Planned

HUMBOLDT COUNTY:

CUPA HUMBOLDT: CUPA Facility List

CUPA facility list.

Date of Government Version: 11/18/2020 Date Data Arrived at EDR: 11/19/2020 Date Made Active in Reports: 02/04/2021

Number of Days to Update: 77

Source: Humboldt County Environmental Health

Telephone: N/A

Last EDR Contact: 02/16/2021

Next Scheduled EDR Contact: 05/31/2021 Data Release Frequency: Semi-Annually

IMPERIAL COUNTY:

CUPA IMPERIAL: CUPA Facility List

Cupa facility list.

Date of Government Version: 10/14/2020 Date Data Arrived at EDR: 10/15/2020 Date Made Active in Reports: 01/05/2021

Number of Days to Update: 82

Source: San Diego Border Field Office

Telephone: 760-339-2777 Last EDR Contact: 01/19/2021

Next Scheduled EDR Contact: 05/03/2021

Data Release Frequency: Varies

INYO COUNTY:

CUPA INYO: CUPA Facility List

Cupa facility list.

Date of Government Version: 04/02/2018 Date Data Arrived at EDR: 04/03/2018 Date Made Active in Reports: 06/14/2018

Number of Days to Update: 72

Source: Inyo County Environmental Health Services

Telephone: 760-878-0238 Last EDR Contact: 02/16/2021

Next Scheduled EDR Contact: 05/31/2021 Data Release Frequency: Varies

KERN COUNTY:

CUPA KERN: CUPA Facility List

A listing of sites included in the Kern County Hazardous Material Business Plan.

Date of Government Version: 10/29/2020 Date Data Arrived at EDR: 10/30/2020 Date Made Active in Reports: 01/15/2021

Number of Days to Update: 77

Source: Kern County Public Health Telephone: 661-321-3000 Last EDR Contact: 02/01/2021

Next Scheduled EDR Contact: 05/17/2021

Data Release Frequency: Varies

UST KERN: Underground Storage Tank Sites & Tank Listing

Kern County Sites and Tanks Listing.

Date of Government Version: 01/19/2021 Date Data Arrived at EDR: 01/21/2021 Date Made Active in Reports: 01/28/2021

Number of Days to Update: 7

Source: Kern County Environment Health Services Department

Telephone: 661-862-8700 Last EDR Contact: 02/01/2021

Next Scheduled EDR Contact: 05/17/2021 Data Release Frequency: Quarterly

KINGS COUNTY:

CUPA KINGS: CUPA Facility List

A listing of sites included in the county's Certified Unified Program Agency database. California's Secretary for Environmental Protection established the unified hazardous materials and hazardous waste regulatory program as required by chapter 6.11 of the California Health and Safety Code. The Unified Program consolidates the administration, permits, inspections, and enforcement activities.

Date of Government Version: 05/11/2020 Date Data Arrived at EDR: 05/12/2020 Date Made Active in Reports: 07/27/2020

Number of Days to Update: 76

Source: Kings County Department of Public Health

Telephone: 559-584-1411 Last EDR Contact: 02/16/2021

Next Scheduled EDR Contact: 05/31/2021 Data Release Frequency: Varies

LAKE COUNTY:

CUPA LAKE: CUPA Facility List

Cupa facility list

Date of Government Version: 02/10/2021 Date Data Arrived at EDR: 02/12/2021 Date Made Active in Reports: 03/11/2021

Number of Days to Update: 27

Source: Lake County Environmental Health

Telephone: 707-263-1164 Last EDR Contact: 01/11/2021

Next Scheduled EDR Contact: 04/26/2021

Data Release Frequency: Varies

LASSEN COUNTY:

CUPA LASSEN: CUPA Facility List

Cupa facility list

Date of Government Version: 07/31/2020 Date Data Arrived at EDR: 08/21/2020 Date Made Active in Reports: 11/09/2020

Number of Days to Update: 80

Source: Lassen County Environmental Health

Telephone: 530-251-8528 Last EDR Contact: 03/12/2021

Next Scheduled EDR Contact: 05/03/2021 Data Release Frequency: Varies

LOS ANGELES COUNTY:

AOCONCERN: Key Areas of Concerns in Los Angeles County

San Gabriel Valley areas where VOC contamination is at or above the MCL as designated by region 9 EPA office. Date of Government Version: 3/30/2009 Exide Site area is a cleanup plan of lead-impacted soil surrounding the former

Exide Facility as designated by the DTSC. Date of Government Version: 7/17/2017

Date of Government Version: 03/30/2009 Date Data Arrived at EDR: 03/31/2009 Date Made Active in Reports: 10/23/2009

Number of Days to Update: 206

Source: N/A Telephone: N/A

Last EDR Contact: 03/12/2021

Next Scheduled EDR Contact: 06/28/2021 Data Release Frequency: No Update Planned

HMS LOS ANGELES: HMS: Street Number List

Industrial Waste and Underground Storage Tank Sites.

Date of Government Version: 10/19/2020 Date Data Arrived at EDR: 10/20/2020 Date Made Active in Reports: 01/12/2021

Number of Days to Update: 84

Source: Department of Public Works

Telephone: 626-458-3517 Last EDR Contact: 01/04/2021

Next Scheduled EDR Contact: 04/19/2021 Data Release Frequency: Semi-Annually

LF LOS ANGELES: List of Solid Waste Facilities Solid Waste Facilities in Los Angeles County.

> Date of Government Version: 10/09/2020 Date Data Arrived at EDR: 10/09/2020 Date Made Active in Reports: 12/29/2020

Number of Days to Update: 81

Source: La County Department of Public Works

Telephone: 818-458-5185 Last EDR Contact: 01/12/2021

Next Scheduled EDR Contact: 04/26/2021 Data Release Frequency: Varies

LF LOS ANGELES CITY: City of Los Angeles Landfills

Landfills owned and maintained by the City of Los Angeles.

Date of Government Version: 12/31/2019 Date Data Arrived at EDR: 08/17/2020 Date Made Active in Reports: 11/05/2020

Number of Days to Update: 80

Source: Engineering & Construction Division

Telephone: 213-473-7869 Last EDR Contact: 01/11/2021

Next Scheduled EDR Contact: 04/26/2021 Data Release Frequency: Varies

LOS ANGELES AST: Active & Inactive AST Inventory

A listing of active & inactive above ground petroleum storage tank site locations, located in the City of Los Angeles.

Date of Government Version: 06/01/2019 Date Data Arrived at EDR: 06/25/2019 Date Made Active in Reports: 08/22/2019

Number of Days to Update: 58

Source: Los Angeles Fire Department

Telephone: 213-978-3800 Last EDR Contact: 12/18/2020

Next Scheduled EDR Contact: 04/05/2021

LOS ANGELES CO LF METHANE: Methane Producing Landfills

This data was created on April 30, 2012 to represent known disposal sites in Los Angeles County that may produce and emanate methane gas. The shapefile contains disposal sites within Los Angeles County that once accepted degradable refuse material. Information used to create this data was extracted from a landfill survey performed by County Engineers (Major Waste System Map, 1973) as well as historical records from CalRecycle, Regional Water Quality Control Board, and Los Angeles County Department of Public Health

Telephone: 626-458-6973

Date of Government Version: 04/30/2012 Date Data Arrived at EDR: 04/17/2019 Date Made Active in Reports: 05/29/2019 Number of Days to Update: 42

Last EDR Contact: 01/15/2021

Next Scheduled EDR Contact: 04/26/2021 Data Release Frequency: No Update Planned

Source: Los Angeles County Department of Public Works

LOS ANGELES HM: Active & Inactive Hazardous Materials Inventory

A listing of active & inactive hazardous materials facility locations, located in the City of Los Angeles.

Date of Government Version: 06/01/2019 Date Data Arrived at EDR: 06/25/2019 Date Made Active in Reports: 08/22/2019

Source: Los Angeles Fire Department Telephone: 213-978-3800

Number of Days to Update: 58

Last EDR Contact: 12/18/2020

Next Scheduled EDR Contact: 04/05/2021 Data Release Frequency: Varies

LOS ANGELES UST: Active & Inactive UST Inventory

A listing of active & inactive underground storage tank site locations and underground storage tank historical sites, located in the City of Los Angeles.

Date of Government Version: 06/01/2019 Date Data Arrived at EDR: 06/25/2019

Source: Los Angeles Fire Department

Date Made Active in Reports: 08/22/2019

Telephone: 213-978-3800 Last EDR Contact: 12/18/2020

Number of Days to Update: 58

Next Scheduled EDR Contact: 04/05/2021 Data Release Frequency: Varies

SITE MIT LOS ANGELES: Site Mitigation List

Industrial sites that have had some sort of spill or complaint.

Date of Government Version: 07/20/2020 Date Data Arrived at EDR: 10/09/2020 Date Made Active in Reports: 12/29/2020 Source: Community Health Services Telephone: 323-890-7806 Last EDR Contact: 01/12/2021

Number of Days to Update: 81

Next Scheduled EDR Contact: 04/26/2021 Data Release Frequency: Annually

UST EL SEGUNDO: City of El Segundo Underground Storage Tank Underground storage tank sites located in El Segundo city.

Date of Government Version: 01/21/2017 Date Data Arrived at EDR: 04/19/2017 Date Made Active in Reports: 05/10/2017

Source: City of El Segundo Fire Department

Telephone: 310-524-2236 Last EDR Contact: 10/07/2020

Number of Days to Update: 21

Next Scheduled EDR Contact: 01/25/2021 Data Release Frequency: No Update Planned

UST LONG BEACH: City of Long Beach Underground Storage Tank Underground storage tank sites located in the city of Long Beach.

Date of Government Version: 04/22/2019 Date Data Arrived at EDR: 04/23/2019 Date Made Active in Reports: 06/27/2019 Source: City of Long Beach Fire Department

Telephone: 562-570-2563 Last EDR Contact: 01/19/2021

Number of Days to Update: 65

Next Scheduled EDR Contact: 05/03/2021

UST TORRANCE: City of Torrance Underground Storage Tank
Underground storage tank sites located in the city of Torrance.

Date of Government Version: 09/11/2020 Date Data Arrived at EDR: 10/07/2020 Date Made Active in Reports: 12/23/2020

Number of Days to Update: 77

Source: City of Torrance Fire Department

Telephone: 310-618-2973 Last EDR Contact: 01/19/2021

Next Scheduled EDR Contact: 05/03/2021 Data Release Frequency: Semi-Annually

MADERA COUNTY:

CUPA MADERA: CUPA Facility List

A listing of sites included in the county's Certified Unified Program Agency database. California's Secretary for Environmental Protection established the unified hazardous materials and hazardous waste regulatory program as required by chapter 6.11 of the California Health and Safety Code. The Unified Program consolidates the administration, permits, inspections, and enforcement activities.

Date of Government Version: 08/10/2020 Date Data Arrived at EDR: 08/12/2020 Date Made Active in Reports: 10/23/2020

Number of Days to Update: 72

Source: Madera County Environmental Health

Telephone: 559-675-7823 Last EDR Contact: 02/16/2021

Next Scheduled EDR Contact: 05/31/2021 Data Release Frequency: Varies

MARIN COUNTY:

UST MARIN: Underground Storage Tank Sites Currently permitted USTs in Marin County.

> Date of Government Version: 09/26/2018 Date Data Arrived at EDR: 10/04/2018 Date Made Active in Reports: 11/02/2018

Number of Days to Update: 29

Source: Public Works Department Waste Management

Telephone: 415-473-6647 Last EDR Contact: 12/21/2020

Next Scheduled EDR Contact: 04/12/2021 Data Release Frequency: Semi-Annually

MENDOCINO COUNTY:

UST MENDOCINO: Mendocino County UST Database

A listing of underground storage tank locations in Mendocino County.

Date of Government Version: 12/21/2020 Date Data Arrived at EDR: 12/21/2020 Date Made Active in Reports: 03/10/2021

Number of Days to Update: 79

Source: Department of Public Health

Telephone: 707-463-4466 Last EDR Contact: 02/22/2021

Next Scheduled EDR Contact: 06/06/2021 Data Release Frequency: Annually

MERCED COUNTY:

CUPA MERCED: CUPA Facility List

CUPA facility list.

Date of Government Version: 02/04/2021 Date Data Arrived at EDR: 02/09/2021 Date Made Active in Reports: 02/18/2021

Number of Days to Update: 9

Source: Merced County Environmental Health

Telephone: 209-381-1094 Last EDR Contact: 01/29/2021

Next Scheduled EDR Contact: 05/31/2021

Data Release Frequency: Varies

MONO COUNTY:

CUPA MONO: CUPA Facility List CUPA Facility List

> Date of Government Version: 11/16/2020 Date Data Arrived at EDR: 11/23/2020 Date Made Active in Reports: 02/08/2021

Number of Days to Update: 77

Source: Mono County Health Department

Telephone: 760-932-5580 Last EDR Contact: 02/22/2021

Next Scheduled EDR Contact: 06/06/3021 Data Release Frequency: Varies

MONTEREY COUNTY:

CUPA MONTEREY: CUPA Facility Listing

CUPA Program listing from the Environmental Health Division.

Date of Government Version: 07/13/2020 Date Data Arrived at EDR: 07/15/2020 Date Made Active in Reports: 07/31/2020

Number of Days to Update: 16

Source: Monterey County Health Department

Telephone: 831-796-1297 Last EDR Contact: 12/21/2020

Next Scheduled EDR Contact: 04/12/2021 Data Release Frequency: Varies

NAPA COUNTY:

LUST NAPA: Sites With Reported Contamination

A listing of leaking underground storage tank sites located in Napa county.

Date of Government Version: 01/09/2017 Date Data Arrived at EDR: 01/11/2017 Date Made Active in Reports: 03/02/2017

Number of Days to Update: 50

Source: Napa County Department of Environmental Management

Telephone: 707-253-4269 Last EDR Contact: 02/22/2021

Next Scheduled EDR Contact: 06/06/2021 Data Release Frequency: No Update Planned

UST NAPA: Closed and Operating Underground Storage Tank Sites Underground storage tank sites located in Napa county.

Date of Government Version: 09/05/2019 Date Data Arrived at EDR: 09/09/2019

Date Made Active in Reports: 10/31/2019

Number of Days to Update: 52

Source: Napa County Department of Environmental Management

Telephone: 707-253-4269 Last EDR Contact: 02/22/2021

Next Scheduled EDR Contact: 06/06/2021 Data Release Frequency: No Update Planned

NEVADA COUNTY:

CUPA NEVADA: CUPA Facility List CUPA facility list.

Date of Government Version: 10/26/2020 Date Data Arrived at EDR: 10/28/2020 Date Made Active in Reports: 01/15/2021

Number of Days to Update: 79

Source: Community Development Agency

Telephone: 530-265-1467 Last EDR Contact: 01/25/2021

Next Scheduled EDR Contact: 05/10/2021 Data Release Frequency: Varies

ORANGE COUNTY:

IND_SITE ORANGE: List of Industrial Site Cleanups

Petroleum and non-petroleum spills.

Date of Government Version: 09/01/2020 Date Data Arrived at EDR: 11/05/2020 Date Made Active in Reports: 01/26/2021

Number of Days to Update: 82

Source: Health Care Agency Telephone: 714-834-3446 Last EDR Contact: 02/01/2021

Next Scheduled EDR Contact: 05/17/2021 Data Release Frequency: Annually

LUST ORANGE: List of Underground Storage Tank Cleanups Orange County Underground Storage Tank Cleanups (LUST).

Date of Government Version: 09/01/2020 Date Data Arrived at EDR: 11/06/2020 Date Made Active in Reports: 01/26/2021

Number of Days to Update: 81

Source: Health Care Agency Telephone: 714-834-3446 Last EDR Contact: 02/05/2021

Next Scheduled EDR Contact: 05/17/2021 Data Release Frequency: Quarterly

UST ORANGE: List of Underground Storage Tank Facilities
Orange County Underground Storage Tank Facilities (UST).

Date of Government Version: 09/01/2020 Date Data Arrived at EDR: 11/03/2020 Date Made Active in Reports: 01/21/2021

Number of Days to Update: 79

Source: Health Care Agency Telephone: 714-834-3446 Last EDR Contact: 02/02/2021

Next Scheduled EDR Contact: 05/17/2021 Data Release Frequency: Quarterly

PLACER COUNTY:

MS PLACER: Master List of Facilities

List includes aboveground tanks, underground tanks and cleanup sites.

Date of Government Version: 11/24/2020 Date Data Arrived at EDR: 11/24/2020 Date Made Active in Reports: 11/25/2020

Number of Days to Update: 1

Source: Placer County Health and Human Services

Telephone: 530-745-2363 Last EDR Contact: 02/26/2021

Next Scheduled EDR Contact: 06/14/2021 Data Release Frequency: Semi-Annually

PLUMAS COUNTY:

CUPA PLUMAS: CUPA Facility List

Plumas County CUPA Program facilities.

Date of Government Version: 03/31/2019 Date Data Arrived at EDR: 04/23/2019 Date Made Active in Reports: 06/26/2019

Number of Days to Update: 64

Source: Plumas County Environmental Health

Telephone: 530-283-6355 Last EDR Contact: 01/19/2021

Next Scheduled EDR Contact: 05/03/2021 Data Release Frequency: Varies

RIVERSIDE COUNTY:

LUST RIVERSIDE: Listing of Underground Tank Cleanup Sites

Riverside County Underground Storage Tank Cleanup Sites (LUST).

Date of Government Version: 01/13/2021 Date Data Arrived at EDR: 01/14/2021 Date Made Active in Reports: 03/10/2021

Number of Days to Update: 55

Source: Department of Environmental Health

Telephone: 951-358-5055 Last EDR Contact: 03/15/2021

Next Scheduled EDR Contact: 06/28/2021 Data Release Frequency: Quarterly

UST RIVERSIDE: Underground Storage Tank Tank List

Underground storage tank sites located in Riverside county.

Date of Government Version: 01/13/2021 Date Data Arrived at EDR: 01/14/2021 Date Made Active in Reports: 03/10/2021

Number of Days to Update: 55

Source: Department of Environmental Health

Telephone: 951-358-5055 Last EDR Contact: 03/15/2021

Next Scheduled EDR Contact: 06/28/2021 Data Release Frequency: Quarterly

SACRAMENTO COUNTY:

CS SACRAMENTO: Toxic Site Clean-Up List

List of sites where unauthorized releases of potentially hazardous materials have occurred.

Date of Government Version: 02/18/2020 Date Data Arrived at EDR: 03/31/2020 Date Made Active in Reports: 06/15/2020

Number of Days to Update: 76

Source: Sacramento County Environmental Management

Telephone: 916-875-8406 Last EDR Contact: 12/30/2020

Next Scheduled EDR Contact: 04/12/2021 Data Release Frequency: Quarterly

ML SACRAMENTO: Master Hazardous Materials Facility List

Any business that has hazardous materials on site - hazardous material storage sites, underground storage tanks,

waste generators.

Date of Government Version: 02/24/2020 Date Data Arrived at EDR: 03/31/2020 Date Made Active in Reports: 06/17/2020

Number of Days to Update: 78

Source: Sacramento County Environmental Management

Telephone: 916-875-8406 Last EDR Contact: 12/30/2020

Next Scheduled EDR Contact: 04/12/2021 Data Release Frequency: Quarterly

SAN BENITO COUNTY:

CUPA SAN BENITO: CUPA Facility List

Cupa facility list

Date of Government Version: 10/28/2020 Date Data Arrived at EDR: 10/30/2020 Date Made Active in Reports: 01/15/2021

Number of Days to Update: 77

Source: San Benito County Environmental Health

Telephone: N/A

Last EDR Contact: 02/01/2021

Next Scheduled EDR Contact: 05/17/2021 Data Release Frequency: Varies

SAN BERNARDINO COUNTY:

PERMITS SAN BERNARDINO: Hazardous Material Permits

This listing includes underground storage tanks, medical waste handlers/generators, hazardous materials handlers, hazardous waste generators, and waste oil generators/handlers.

Date of Government Version: 11/16/2020 Date Data Arrived at EDR: 11/18/2020 Date Made Active in Reports: 02/04/2021

Number of Days to Update: 78

Source: San Bernardino County Fire Department Hazardous Materials Division

Telephone: 909-387-3041 Last EDR Contact: 02/01/2021

Next Scheduled EDR Contact: 05/17/2021 Data Release Frequency: Quarterly

SAN DIEGO COUNTY:

HMMD SAN DIEGO: Hazardous Materials Management Division Database

The database includes: HE58 - This report contains the business name, site address, business phone number, establishment 'H' permit number, type of permit, and the business status. HE17 - In addition to providing the same information provided in the HE58 listing, HE17 provides inspection dates, violations received by the establishment, hazardous waste generated, the quantity, method of storage, treatment/disposal of waste and the hauler, and information on underground storage tanks. Unauthorized Release List - Includes a summary of environmental contamination cases in San Diego County (underground tank cases, non-tank cases, groundwater contamination, and soil contamination are included.)

Date of Government Version: 11/30/2020 Date Data Arrived at EDR: 12/01/2020 Date Made Active in Reports: 02/16/2021

Number of Days to Update: 77

Source: Hazardous Materials Management Division

Telephone: 619-338-2268 Last EDR Contact: 03/03/2021

Next Scheduled EDR Contact: 03/15/2021 Data Release Frequency: Quarterly

LF SAN DIEGO: Solid Waste Facilities
San Diego County Solid Waste Facilities.

Date of Government Version: 10/01/2020 Date Data Arrived at EDR: 11/23/2020 Date Made Active in Reports: 02/08/2021

Number of Days to Update: 77

Source: Department of Health Services

Telephone: 619-338-2209 Last EDR Contact: 01/19/2021

Next Scheduled EDR Contact: 05/03/2021 Data Release Frequency: Varies

SAN DIEGO CO LOP: Local Oversight Program Listing

A listing of all LOP release sites that are or were under the County of San Diego's jurisdiction. Included are closed or transferred cases, open cases, and cases that did not have a case type indicated. The cases without a case type are mostly complaints; however, some of them could be LOP cases.

Date of Government Version: 07/14/2020 Date Data Arrived at EDR: 07/16/2020 Date Made Active in Reports: 09/29/2020

Number of Days to Update: 75

Source: Department of Environmental Health

Telephone: 858-505-6874 Last EDR Contact: 02/01/2021

Next Scheduled EDR Contact: 05/03/2021 Data Release Frequency: Varies

SAN DIEGO CO SAM: Environmental Case Listing

The listing contains all underground tank release cases and projects pertaining to properties contaminated with hazardous substances that are actively under review by the Site Assessment and Mitigation Program.

Date of Government Version: 03/23/2010 Date Data Arrived at EDR: 06/15/2010 Date Made Active in Reports: 07/09/2010

Number of Days to Update: 24

Source: San Diego County Department of Environmental Health

Telephone: 619-338-2371 Last EDR Contact: 02/26/2021

Next Scheduled EDR Contact: 06/14/2021 Data Release Frequency: No Update Planned

SAN FRANCISCO COUNTY:

CUPA SAN FRANCISCO CO: CUPA Facility Listing

Cupa facilities

Date of Government Version: 11/05/2020 Date Data Arrived at EDR: 11/06/2020 Date Made Active in Reports: 01/27/2021

Number of Days to Update: 82

Source: San Francisco County Department of Environmental Health

Telephone: 415-252-3896 Last EDR Contact: 02/01/2021

Next Scheduled EDR Contact: 05/17/2021 Data Release Frequency: Varies

LUST SAN FRANCISCO: Local Oversite Facilities

A listing of leaking underground storage tank sites located in San Francisco county.

Date of Government Version: 09/19/2008 Date Data Arrived at EDR: 09/19/2008 Date Made Active in Reports: 09/29/2008

Number of Days to Update: 10

Source: Department Of Public Health San Francisco County

Telephone: 415-252-3920 Last EDR Contact: 02/01/2021

Next Scheduled EDR Contact: 05/17/2021 Data Release Frequency: No Update Planned

UST SAN FRANCISCO: Underground Storage Tank Information
Underground storage tank sites located in San Francisco county.

Date of Government Version: 11/05/2020 Date Data Arrived at EDR: 11/06/2020 Date Made Active in Reports: 01/26/2021

Number of Days to Update: 81

Source: Department of Public Health Telephone: 415-252-3920

Last EDR Contact: 02/01/2021 Next Scheduled EDR Contact: 05/17/2021 Data Release Frequency: Quarterly

SAN JOAQUIN COUNTY:

UST SAN JOAQUIN: San Joaquin Co. UST

A listing of underground storage tank locations in San Joaquin county.

Date of Government Version: 06/22/2018 Date Data Arrived at EDR: 06/26/2018 Date Made Active in Reports: 07/11/2018

Number of Days to Update: 15

Source: Environmental Health Department

Telephone: N/A

Last EDR Contact: 03/12/2021

Next Scheduled EDR Contact: 06/28/2021 Data Release Frequency: Semi-Annually

SAN LUIS OBISPO COUNTY:

CUPA SAN LUIS OBISPO: CUPA Facility List Cupa Facility List.

Date of Government Version: 11/12/2020 Date Data Arrived at EDR: 11/13/2020 Date Made Active in Reports: 02/01/2021

Number of Days to Update: 80

Source: San Luis Obispo County Public Health Department

Telephone: 805-781-5596 Last EDR Contact: 02/16/2021

Next Scheduled EDR Contact: 05/31/2021

Data Release Frequency: Varies

SAN MATEO COUNTY:

BI SAN MATEO: Business Inventory

List includes Hazardous Materials Business Plan, hazardous waste generators, and underground storage tanks.

Date of Government Version: 02/20/2020 Date Data Arrived at EDR: 02/20/2020 Date Made Active in Reports: 04/24/2020

Number of Days to Update: 64

Source: San Mateo County Environmental Health Services Division

Telephone: 650-363-1921 Last EDR Contact: 03/12/2021

Next Scheduled EDR Contact: 06/21/2021 Data Release Frequency: Annually

LUST SAN MATEO: Fuel Leak List

A listing of leaking underground storage tank sites located in San Mateo county.

Date of Government Version: 03/29/2019 Date Data Arrived at EDR: 03/29/2019 Date Made Active in Reports: 05/29/2019

Number of Days to Update: 61

Source: San Mateo County Environmental Health Services Division

Telephone: 650-363-1921 Last EDR Contact: 03/08/2021

Next Scheduled EDR Contact: 06/21/2021 Data Release Frequency: Semi-Annually

SANTA BARBARA COUNTY:

CUPA SANTA BARBARA: CUPA Facility Listing

CUPA Program Listing from the Environmental Health Services division.

Date of Government Version: 09/08/2011 Date Data Arrived at EDR: 09/09/2011 Date Made Active in Reports: 10/07/2011

Number of Days to Update: 28

Source: Santa Barbara County Public Health Department

Telephone: 805-686-8167 Last EDR Contact: 02/16/2021

Next Scheduled EDR Contact: 05/31/2021 Data Release Frequency: No Update Planned

SANTA CLARA COUNTY:

CUPA SANTA CLARA: Cupa Facility List

Cupa facility list

Date of Government Version: 11/20/2020 Date Data Arrived at EDR: 11/23/2020 Date Made Active in Reports: 02/05/2021

Number of Days to Update: 74

Source: Department of Environmental Health

Telephone: 408-918-1973 Last EDR Contact: 02/16/2021

Next Scheduled EDR Contact: 05/31/2021

Data Release Frequency: Varies

HIST LUST SANTA CLARA: HIST LUST - Fuel Leak Site Activity Report

A listing of open and closed leaking underground storage tanks. This listing is no longer updated by the county.

Leaking underground storage tanks are now handled by the Department of Environmental Health.

Date of Government Version: 03/29/2005 Date Data Arrived at EDR: 03/30/2005 Date Made Active in Reports: 04/21/2005

Number of Days to Update: 22

Source: Santa Clara Valley Water District

Telephone: 408-265-2600 Last EDR Contact: 03/23/2009

Next Scheduled EDR Contact: 06/22/2009 Data Release Frequency: No Update Planned

LUST SANTA CLARA: LOP Listing

A listing of leaking underground storage tanks located in Santa Clara county.

Date of Government Version: 03/03/2014 Date Data Arrived at EDR: 03/05/2014 Date Made Active in Reports: 03/18/2014

Number of Days to Update: 13

Source: Department of Environmental Health

Telephone: 408-918-3417 Last EDR Contact: 02/22/2021

Next Scheduled EDR Contact: 06/06/2021 Data Release Frequency: No Update Planned

SAN JOSE HAZMAT: Hazardous Material Facilities

Hazardous material facilities, including underground storage tank sites.

Date of Government Version: 11/03/2020 Date Data Arrived at EDR: 11/05/2020 Date Made Active in Reports: 01/26/2021

Number of Days to Update: 82

Source: City of San Jose Fire Department

Telephone: 408-535-7694 Last EDR Contact: 03/19/2021

Next Scheduled EDR Contact: 05/16/2021 Data Release Frequency: Annually

SANTA CRUZ COUNTY:

CUPA SANTA CRUZ: CUPA Facility List

CUPA facility listing.

Date of Government Version: 01/21/2017 Date Data Arrived at EDR: 02/22/2017 Date Made Active in Reports: 05/23/2017

Number of Days to Update: 90

Source: Santa Cruz County Environmental Health

Telephone: 831-464-2761 Last EDR Contact: 02/16/2021

Next Scheduled EDR Contact: 05/31/2021 Data Release Frequency: Varies

SHASTA COUNTY:

CUPA SHASTA: CUPA Facility List

Cupa Facility List.

Date of Government Version: 06/15/2017 Date Data Arrived at EDR: 06/19/2017 Date Made Active in Reports: 08/09/2017

Number of Days to Update: 51

Source: Shasta County Department of Resource Management

Telephone: 530-225-5789 Last EDR Contact: 02/16/2021

Next Scheduled EDR Contact: 05/31/2021 Data Release Frequency: Varies

SOLANO COUNTY:

LUST SOLANO: Leaking Underground Storage Tanks

A listing of leaking underground storage tank sites located in Solano county.

Date of Government Version: 06/04/2019 Date Data Arrived at EDR: 06/06/2019 Date Made Active in Reports: 08/13/2019

Number of Days to Update: 68

Source: Solano County Department of Environmental Management

Telephone: 707-784-6770 Last EDR Contact: 02/26/2021

Next Scheduled EDR Contact: 06/14/2021 Data Release Frequency: Quarterly

UST SOLANO: Underground Storage Tanks

Underground storage tank sites located in Solano county.

Date of Government Version: 12/03/2020 Date Data Arrived at EDR: 12/03/2020 Date Made Active in Reports: 02/18/2021

Number of Days to Update: 77

Source: Solano County Department of Environmental Management

Telephone: 707-784-6770 Last EDR Contact: 03/12/2021

Next Scheduled EDR Contact: 06/14/2021 Data Release Frequency: Quarterly

SONOMA COUNTY:

CUPA SONOMA: Cupa Facility List

Cupa Facility list

Date of Government Version: 12/15/2020 Date Data Arrived at EDR: 12/16/2020 Date Made Active in Reports: 12/23/2020

Number of Days to Update: 7

Source: County of Sonoma Fire & Emergency Services Department

Telephone: 707-565-1174 Last EDR Contact: 03/19/2021

Next Scheduled EDR Contact: 07/05/2021 Data Release Frequency: Varies

LUST SONOMA: Leaking Underground Storage Tank Sites

A listing of leaking underground storage tank sites located in Sonoma county.

Date of Government Version: 01/05/2021 Date Data Arrived at EDR: 01/06/2021 Date Made Active in Reports: 03/18/2021

Number of Days to Update: 71

Source: Department of Health Services

Telephone: 707-565-6565 Last EDR Contact: 03/19/2021

Next Scheduled EDR Contact: 07/05/2021 Data Release Frequency: Quarterly

STANISLAUS COUNTY:

CUPA STANISLAUS: CUPA Facility List

Cupa facility list

Date of Government Version: 10/01/2020 Date Data Arrived at EDR: 10/06/2020 Date Made Active in Reports: 12/22/2020

Number of Days to Update: 77

Source: Stanislaus County Department of Ennvironmental Protection

Telephone: 209-525-6751 Last EDR Contact: 01/11/2021

Next Scheduled EDR Contact: 04/26/2021 Data Release Frequency: Varies

SUTTER COUNTY:

UST SUTTER: Underground Storage Tanks

Underground storage tank sites located in Sutter county.

Date of Government Version: 11/23/2020 Date Data Arrived at EDR: 11/24/2020 Date Made Active in Reports: 02/10/2021

Number of Days to Update: 78

Source: Sutter County Environmental Health Services

Telephone: 530-822-7500 Last EDR Contact: 02/26/2021

Next Scheduled EDR Contact: 06/14/2021 Data Release Frequency: Semi-Annually

TEHAMA COUNTY:

CUPA TEHAMA: CUPA Facility List

Cupa facilities

Date of Government Version: 08/11/2020 Date Data Arrived at EDR: 08/12/2020 Date Made Active in Reports: 10/26/2020

Number of Days to Update: 75

Source: Tehama County Department of Environmental Health

Telephone: 530-527-8020 Last EDR Contact: 02/01/2021

Next Scheduled EDR Contact: 05/17/2021

Data Release Frequency: Varies

TRINITY COUNTY:

CUPA TRINITY: CUPA Facility List

Cupa facility list

Date of Government Version: 10/14/2020 Date Data Arrived at EDR: 10/15/2020 Date Made Active in Reports: 01/05/2021

Number of Days to Update: 82

Source: Department of Toxic Substances Control

Telephone: 760-352-0381 Last EDR Contact: 01/19/2021

Next Scheduled EDR Contact: 05/03/2021

Data Release Frequency: Varies

TULARE COUNTY:

CUPA TULARE: CUPA Facility List Cupa program facilities

> Date of Government Version: 10/30/2020 Date Data Arrived at EDR: 11/03/2020 Date Made Active in Reports: 01/20/2021

Number of Days to Update: 78

Source: Tulare County Environmental Health Services Division

Telephone: 559-624-7400 Last EDR Contact: 02/01/2021

Next Scheduled EDR Contact: 05/17/2021 Data Release Frequency: Varies

TUOLUMNE COUNTY:

CUPA TUOLUMNE: CUPA Facility List

Cupa facility list

Date of Government Version: 04/23/2018 Date Data Arrived at EDR: 04/25/2018 Date Made Active in Reports: 06/25/2018

Number of Days to Update: 61

Source: Divison of Environmental Health

Telephone: 209-533-5633 Last EDR Contact: 01/19/2021

Next Scheduled EDR Contact: 05/03/2021

Data Release Frequency: Varies

VENTURA COUNTY:

BWT VENTURA: Business Plan, Hazardous Waste Producers, and Operating Underground Tanks

The BWT list indicates by site address whether the Environmental Health Division has Business Plan (B), Waste

Producer (W), and/or Underground Tank (T) information.

Date of Government Version: 09/28/2020 Date Data Arrived at EDR: 10/22/2020 Date Made Active in Reports: 01/12/2021

Number of Days to Update: 82

Source: Ventura County Environmental Health Division

Telephone: 805-654-2813 Last EDR Contact: 01/19/2021

Next Scheduled EDR Contact: 05/02/2021 Data Release Frequency: Quarterly

LF VENTURA: Inventory of Illegal Abandoned and Inactive Sites

Ventura County Inventory of Closed, Illegal Abandoned, and Inactive Sites.

Date of Government Version: 12/01/2011 Date Data Arrived at EDR: 12/01/2011 Date Made Active in Reports: 01/19/2012

Number of Days to Update: 49

Source: Environmental Health Division

Telephone: 805-654-2813 Last EDR Contact: 12/21/2020

Next Scheduled EDR Contact: 04/12/2021 Data Release Frequency: No Update Planned

LUST VENTURA: Listing of Underground Tank Cleanup Sites

Ventura County Underground Storage Tank Cleanup Sites (LUST).

Date of Government Version: 05/29/2008 Date Data Arrived at EDR: 06/24/2008 Date Made Active in Reports: 07/31/2008

Number of Days to Update: 37

Source: Environmental Health Division

Telephone: 805-654-2813 Last EDR Contact: 02/08/2021

Next Scheduled EDR Contact: 05/24/2021 Data Release Frequency: No Update Planned

MED WASTE VENTURA: Medical Waste Program List

To protect public health and safety and the environment from potential exposure to disease causing agents, the Environmental Health Division Medical Waste Program regulates the generation, handling, storage, treatment and disposal of medical waste throughout the County.

Date of Government Version: 09/28/2020 Date Data Arrived at EDR: 10/22/2020 Date Made Active in Reports: 01/12/2021

Number of Days to Update: 82

Source: Ventura County Resource Management Agency

Telephone: 805-654-2813 Last EDR Contact: 01/20/2021

Next Scheduled EDR Contact: 05/03/2021 Data Release Frequency: Quarterly

UST VENTURA: Underground Tank Closed Sites List

Ventura County Operating Underground Storage Tank Sites (UST)/Underground Tank Closed Sites List.

Date of Government Version: 12/01/2020 Date Data Arrived at EDR: 12/08/2020 Date Made Active in Reports: 02/22/2021

Number of Days to Update: 76

Source: Environmental Health Division Telephone: 805-654-2813

Last EDR Contact: 03/09/2021

Next Scheduled EDR Contact: 06/21/2021 Data Release Frequency: Quarterly

YOLO COUNTY:

UST YOLO: Underground Storage Tank Comprehensive Facility Report

Underground storage tank sites located in Yolo county.

Date of Government Version: 12/21/2020 Date Data Arrived at EDR: 12/23/2020 Date Made Active in Reports: 01/04/2021

Number of Days to Update: 12

Source: Yolo County Department of Health

Telephone: 530-666-8646 Last EDR Contact: 12/20/2020

Next Scheduled EDR Contact: 04/11/2021 Data Release Frequency: Annually

YUBA COUNTY:

CUPA YUBA: CUPA Facility List

CUPA facility listing for Yuba County.

Date of Government Version: 01/26/2021 Date Data Arrived at EDR: 01/28/2021 Date Made Active in Reports: 02/03/2021

Number of Days to Update: 6

Source: Yuba County Environmental Health Department

Telephone: 530-749-7523 Last EDR Contact: 02/23/2021

Next Scheduled EDR Contact: 05/10/2021 Data Release Frequency: Varies

OTHER DATABASE(S)

Depending on the geographic area covered by this report, the data provided in these specialty databases may or may not be complete. For example, the existence of wetlands information data in a specific report does not mean that all wetlands in the area covered by the report are included. Moreover, the absence of any reported wetlands information does not necessarily mean that wetlands do not exist in the area covered by the report.

CT MANIFEST: Hazardous Waste Manifest Data

Facility and manifest data. Manifest is a document that lists and tracks hazardous waste from the generator through transporters to a tsd facility.

Date of Government Version: 08/10/2020 Date Data Arrived at EDR: 10/20/2020 Date Made Active in Reports: 11/02/2020

Number of Days to Update: 13

Source: Department of Energy & Environmental Protection

Telephone: 860-424-3375 Last EDR Contact: 02/12/2021

Next Scheduled EDR Contact: 05/24/2021 Data Release Frequency: No Update Planned

NJ MANIFEST: Manifest Information

Hazardous waste manifest information.

Date of Government Version: 12/31/2018 Date Data Arrived at EDR: 04/10/2019 Date Made Active in Reports: 05/16/2019

Number of Days to Update: 36

Source: Department of Environmental Protection

Telephone: N/A

Last EDR Contact: 01/08/2021

Next Scheduled EDR Contact: 04/19/2021 Data Release Frequency: Annually

NY MANIFEST: Facility and Manifest Data

Manifest is a document that lists and tracks hazardous waste from the generator through transporters to a TSD facility.

Date of Government Version: 01/01/2019 Date Data Arrived at EDR: 04/29/2020 Date Made Active in Reports: 07/10/2020

Number of Days to Update: 72

Source: Department of Environmental Conservation

Telephone: 518-402-8651 Last EDR Contact: 01/29/2021

Next Scheduled EDR Contact: 05/10/2021 Data Release Frequency: Quarterly

PA MANIFEST: Manifest Information

Hazardous waste manifest information.

Date of Government Version: 06/30/2018 Date Data Arrived at EDR: 07/19/2019 Date Made Active in Reports: 09/10/2019

Number of Days to Update: 53

Source: Department of Environmental Protection

Telephone: 717-783-8990 Last EDR Contact: 01/11/2021

Next Scheduled EDR Contact: 04/26/2021 Data Release Frequency: Annually

RI MANIFEST: Manifest information

Hazardous waste manifest information

Date of Government Version: 12/31/2019 Date Data Arrived at EDR: 02/11/2021 Date Made Active in Reports: 02/24/2021

Number of Days to Update: 13

Source: Department of Environmental Management

Telephone: 401-222-2797 Last EDR Contact: 02/09/2021

Next Scheduled EDR Contact: 05/31/2021 Data Release Frequency: Annually

WI MANIFEST: Manifest Information

Hazardous waste manifest information.

Date of Government Version: 05/31/2018 Date Data Arrived at EDR: 06/19/2019 Date Made Active in Reports: 09/03/2019

Number of Days to Update: 76

Source: Department of Natural Resources

Telephone: N/A

Last EDR Contact: 03/08/2021

Next Scheduled EDR Contact: 06/21/2021 Data Release Frequency: Annually

Oil/Gas Pipelines

Source: Endeavor Business Media

Petroleum Bundle (Crude Oil, Refined Products, Petrochemicals, Gas Liquids (LPG/NGL), and Specialty Gases (Miscellaneous)) N = Natural Gas Bundle (Natural Gas, Gas Liquids (LPG/NGL), and Specialty Gases (Miscellaneous)). This map includes information copyrighted by Endeavor Business Media. This information is provided on a best effort basis and Endeavor Business Media does not guarantee its accuracy nor warrant its fitness for any particular purpose. Such information has been reprinted with the permission of Endeavor Business Media.

Electric Power Transmission Line Data

Source: Endeavor Business Media

This map includes information copyrighted by Endeavor Business Media. This information is provided on a best effort basis and Endeavor Business Media does not guarantee its accuracy nor warrant its fitness for any particular purpose. Such information has been reprinted with the permission of Endeavor Business Media.

Sensitive Receptors: There are individuals deemed sensitive receptors due to their fragile immune systems and special sensitivity to environmental discharges. These sensitive receptors typically include the elderly, the sick, and children. While the location of all sensitive receptors cannot be determined, EDR indicates those buildings and facilities - schools, daycares, hospitals, medical centers, and nursing homes - where individuals who are sensitive receptors are likely to be located.

AHA Hospitals:

Source: American Hospital Association, Inc.

Telephone: 312-280-5991

The database includes a listing of hospitals based on the American Hospital Association's annual survey of hospitals.

Medical Centers: Provider of Services Listing

Source: Centers for Medicare & Medicaid Services

Telephone: 410-786-3000

A listing of hospitals with Medicare provider number, produced by Centers of Medicare & Medicaid Services,

a federal agency within the U.S. Department of Health and Human Services.

Nursing Homes

Source: National Institutes of Health

Telephone: 301-594-6248

Information on Medicare and Medicaid certified nursing homes in the United States.

Public Schools

Source: National Center for Education Statistics

Telephone: 202-502-7300

The National Center for Education Statistics' primary database on elementary

and secondary public education in the United States. It is a comprehensive, annual, national statistical database of all public elementary and secondary schools and school districts, which contains data that are comparable across all states.

Private Schools

Source: National Center for Education Statistics

Telephone: 202-502-7300

The National Center for Education Statistics' primary database on private school locations in the United States.

Daycare Centers: Licensed Facilities Source: Department of Social Services

Telephone: 916-657-4041

Flood Zone Data: This data was obtained from the Federal Emergency Management Agency (FEMA). It depicts 100-year and 500-year flood zones as defined by FEMA. It includes the National Flood Hazard Layer (NFHL) which incorporates Flood Insurance Rate Map (FIRM) data and Q3 data from FEMA in areas not covered by NFHL.

Source: FEMA

Telephone: 877-336-2627

Date of Government Version: 2003, 2015

NWI: National Wetlands Inventory. This data, available in select counties across the country, was obtained by EDR in 2002, 2005 and 2010 from the U.S. Fish and Wildlife Service.

State Wetlands Data: Wetland Inventory
Source: Department of Fish and Wildlife

Telephone: 916-445-0411

Current USGS 7.5 Minute Topographic Map Source: U.S. Geological Survey

STREET AND ADDRESS INFORMATION

© 2015 TomTom North America, Inc. All rights reserved. This material is proprietary and the subject of copyright protection and other intellectual property rights owned by or licensed to Tele Atlas North America, Inc. The use of this material is subject to the terms of a license agreement. You will be held liable for any unauthorized copying or disclosure of this material.

GEOCHECK®-PHYSICAL SETTING SOURCE ADDENDUM

TARGET PROPERTY ADDRESS

78201 AMBOY ROAD 78201 AMBOY ROAD TWENTYNINE PALMS, CA 92277

TARGET PROPERTY COORDINATES

Latitude (North): 34.161527 - 34° 9' 41.50" Longitude (West): 115.953209 - 115° 57' 11.55"

Universal Tranverse Mercator: Zone 11 UTM X (Meters): 596489.7 UTM Y (Meters): 3780366.0

Elevation: 1761 ft. above sea level

USGS TOPOGRAPHIC MAP

Target Property Map: 5630809 VALLEY MOUNTAIN, CA

Version Date: 2012

EDR's GeoCheck Physical Setting Source Addendum is provided to assist the environmental professional in forming an opinion about the impact of potential contaminant migration.

Assessment of the impact of contaminant migration generally has two principle investigative components:

- 1. Groundwater flow direction, and
- 2. Groundwater flow velocity.

Groundwater flow direction may be impacted by surface topography, hydrology, hydrogeology, characteristics of the soil, and nearby wells. Groundwater flow velocity is generally impacted by the nature of the geologic strata.

GROUNDWATER FLOW DIRECTION INFORMATION

Groundwater flow direction for a particular site is best determined by a qualified environmental professional using site-specific well data. If such data is not reasonably ascertainable, it may be necessary to rely on other sources of information, such as surface topographic information, hydrologic information, hydrogeologic data collected on nearby properties, and regional groundwater flow information (from deep aquifers).

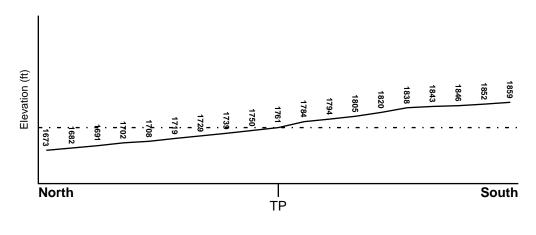
TOPOGRAPHIC INFORMATION

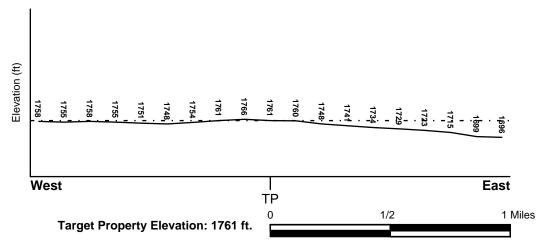
Surface topography may be indicative of the direction of surficial groundwater flow. This information can be used to assist the environmental professional in forming an opinion about the impact of nearby contaminated properties or, should contamination exist on the target property, what downgradient sites might be impacted.

TARGET PROPERTY TOPOGRAPHY

General Topographic Gradient: General NNE

SURROUNDING TOPOGRAPHY: ELEVATION PROFILES





Source: Topography has been determined from the USGS 7.5' Digital Elevation Model and should be evaluated on a relative (not an absolute) basis. Relative elevation information between sites of close proximity should be field verified.

HYDROLOGIC INFORMATION

Surface water can act as a hydrologic barrier to groundwater flow. Such hydrologic information can be used to assist the environmental professional in forming an opinion about the impact of nearby contaminated properties or, should contamination exist on the target property, what downgradient sites might be impacted.

Refer to the Physical Setting Source Map following this summary for hydrologic information (major waterways and bodies of water).

FEMA FLOOD ZONE

Flood Plain Panel at Target Property FEMA Source Type

06071C8225H FEMA FIRM Flood data

Additional Panels in search area: FEMA Source Type

Not Reported

NATIONAL WETLAND INVENTORY

NWI Quad at Target Property Data Coverage

VALLEY MOUNTAIN YES - refer to the Overview Map and Detail Map

HYDROGEOLOGIC INFORMATION

Hydrogeologic information obtained by installation of wells on a specific site can often be an indicator of groundwater flow direction in the immediate area. Such hydrogeologic information can be used to assist the environmental professional in forming an opinion about the impact of nearby contaminated properties or, should contamination exist on the target property, what downgradient sites might be impacted.

Site-Specific Hydrogeological Data*:

Search Radius: 1.25 miles Status: Not found

AQUIFLOW®

Search Radius: 1.000 Mile.

EDR has developed the AQUIFLOW Information System to provide data on the general direction of groundwater flow at specific points. EDR has reviewed reports submitted by environmental professionals to regulatory authorities at select sites and has extracted the date of the report, groundwater flow direction as determined hydrogeologically, and the depth to water table.

LOCATION GENERAL DIRECTION

MAP ID FROM TP GROUNDWATER FLOW

Not Reported

GROUNDWATER FLOW VELOCITY INFORMATION

Groundwater flow velocity information for a particular site is best determined by a qualified environmental professional using site specific geologic and soil strata data. If such data are not reasonably ascertainable, it may be necessary to rely on other sources of information, including geologic age identification, rock stratigraphic unit and soil characteristics data collected on nearby properties and regional soil information. In general, contaminant plumes move more quickly through sandy-gravelly types of soils than silty-clayey types of soils.

GEOLOGIC INFORMATION IN GENERAL AREA OF TARGET PROPERTY

Geologic information can be used by the environmental professional in forming an opinion about the relative speed at which contaminant migration may be occurring.

ROCK STRATIGRAPHIC UNIT

GEOLOGIC AGE IDENTIFICATION

Era: Cenozoic Category: Stratifed Sequence

System: Quaternary Series: Quaternary

Code: Q (decoded above as Era, System & Series)

Geologic Age and Rock Stratigraphic Unit Source: P.G. Schruben, R.E. Arndt and W.J. Bawiec, Geology of the Conterminous U.S. at 1:2,500,000 Scale - a digital representation of the 1974 P.B. King and H.M. Beikman Map, USGS Digital Data Series DDS - 11 (1994).

DOMINANT SOIL COMPOSITION IN GENERAL AREA OF TARGET PROPERTY

The U.S. Department of Agriculture's (USDA) Soil Conservation Service (SCS) leads the National Cooperative Soil Survey (NCSS) and is responsible for collecting, storing, maintaining and distributing soil survey information for privately owned lands in the United States. A soil map in a soil survey is a representation of soil patterns in a landscape. Soil maps for STATSGO are compiled by generalizing more detailed (SSURGO) soil survey maps. The following information is based on Soil Conservation Service STATSGO data.

Soil Component Name: DUNE LAND

Soil Surface Texture: sand

Hydrologic Group: Class A - High infiltration rates. Soils are deep, well drained to

excessively drained sands and gravels.

Soil Drainage Class: Not reported

Hydric Status: Soil does not meet the requirements for a hydric soil.

Corrosion Potential - Uncoated Steel: Not Reported

Depth to Bedrock Min: > 60 inches

Depth to Bedrock Max: > 60 inches

			Soil Layer	Information			
	Воц	ındary		Classi	fication		
Layer	Upper	Lower	Soil Texture Class	AASHTO Group	Unified Soil	Permeability Rate (in/hr)	Soil Reaction (pH)
1	0 inches	6 inches	sand	Granular materials (35 pct. or less passing No. 200), Fine Sand.	COARSE-GRAINED SOILS, Sands, Clean Sands, Poorly graded sand.	Max: 20.00 Min: 6.00	Max: 0.00 Min: 0.00
2	6 inches	60 inches	sand	Granular materials (35 pct. or less passing No. 200), Fine Sand.	COARSE-GRAINED SOILS, Sands, Clean Sands, Poorly graded sand.	Max: 20.00 Min: 6.00	Max: 0.00 Min: 0.00

OTHER SOIL TYPES IN AREA

Based on Soil Conservation Service STATSGO data, the following additional subordinant soil types may appear within the general area of target property.

Soil Surface Textures: gravelly - sand

loamy sand

very gravelly - sandy loam

clay

loamy fine sand

very gravelly - loamy sand

silty clay loam

Surficial Soil Types: gravelly - sand

loamy sand

very gravelly - sandy loam

clay

loamy fine sand

very gravelly - loamy sand

silty clay loam

Shallow Soil Types: loamy sand

loamy fine sand

Deeper Soil Types: stratified

gravelly - sand

very gravelly - loamy sand

clay

silty clay loam

LOCAL / REGIONAL WATER AGENCY RECORDS

EDR Local/Regional Water Agency records provide water well information to assist the environmental professional in assessing sources that may impact ground water flow direction, and in forming an opinion about the impact of contaminant migration on nearby drinking water wells.

WELL SEARCH DISTANCE INFORMATION

DATABASE SEARCH DISTANCE (miles)

Federal USGS 1.000

Federal FRDS PWS Nearest PWS within 1 mile

State Database 1.000

FEDERAL USGS WELL INFORMATION

LOCATION MAP ID WELL ID FROM TP

No Wells Found

FEDERAL FRDS PUBLIC WATER SUPPLY SYSTEM INFORMATION

MAP ID WELL ID LOCATION FROM TP

No PWS System Found

Note: PWS System location is not always the same as well location.

STATE DATABASE WELL INFORMATION

MAP ID WELL ID FROM TP

No Wells Found

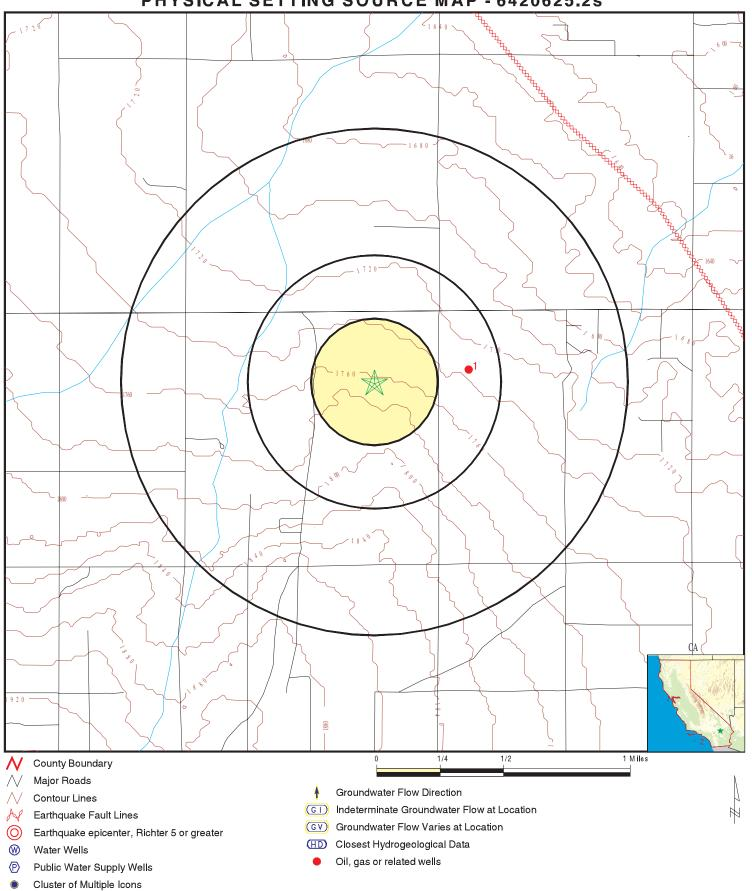
OTHER STATE DATABASE INFORMATION

STATE OIL/GAS WELL INFORMATION

LOCATION MAP ID WELL ID FROM TP

1 CAOG14000006595 1/4 - 1/2 Mile East

PHYSICAL SETTING SOURCE MAP - 6420625.2s



SITE NAME: 78201 Amboy Road ADDRESS:

78201 Amboy Road Twentynine Palms CA 92277 34.161527 / 115.953209 LAT/LONG:

CLIENT: Ardent Environ CONTACT: Tahsin Annoor Ardent Environmental Group

INQUIRY #: 6420625.2s

DATE: March 24, 2021 4:15 pm

GEOCHECK®- PHYSICAL SETTING SOURCE MAP FINDINGS

Map ID Direction Distance

Distance Database EDR ID Number

API#: 0407100104 Well #:

Well Status: Plugged Well Type: Dry Hole
Lease Name: Brady Field Name: Any Field
Area Name: Any Area GIS Source: hud
Confidential Well: N Directionally Drilled: N

Spud Date: Not Reported

GEOCHECK®- PHYSICAL SETTING SOURCE MAP FINDINGS RADON

AREA RADON INFORMATION

State Database: CA Radon

Radon Test Results

Zipcode	Num Tests	> 4 pCi/L
92277	18	0

Federal EPA Radon Zone for SAN BERNARDINO County: 2

Note: Zone 1 indoor average level > 4 pCi/L.

: Zone 2 indoor average level >= 2 pCi/L and <= 4 pCi/L.

: Zone 3 indoor average level < 2 pCi/L.

Federal Area Radon Information for SAN BERNARDINO COUNTY, CA

Number of sites tested: 18

Area	Average Activity	% <4 pCi/L	% 4-20 pCi/L	% >20 pCi/L
Living Area - 1st Floor Living Area - 2nd Floor	0.678 pCi/L Not Reported	100% Not Reported	0% Not Reported	0% Not Reported
Basement	Not Reported	Not Reported	Not Reported	Not Reported

PHYSICAL SETTING SOURCE RECORDS SEARCHED

TOPOGRAPHIC INFORMATION

USGS 7.5' Digital Elevation Model (DEM)

Source: United States Geologic Survey

EDR acquired the USGS 7.5' Digital Elevation Model in 2002 and updated it in 2006. The 7.5 minute DEM corresponds to the USGS 1:24,000- and 1:25,000-scale topographic quadrangle maps. The DEM provides elevation data with consistent elevation units and projection.

Current USGS 7.5 Minute Topographic Map Source: U.S. Geological Survey

HYDROLOGIC INFORMATION

Flood Zone Data: This data was obtained from the Federal Emergency Management Agency (FEMA). It depicts 100-year and 500-year flood zones as defined by FEMA. It includes the National Flood Hazard Layer (NFHL) which incorporates Flood Insurance Rate Map (FIRM) data and Q3 data from FEMA in areas not covered by NFHL.

Source: FEMA

Telephone: 877-336-2627

Date of Government Version: 2003, 2015

NWI: National Wetlands Inventory. This data, available in select counties across the country, was obtained by EDR in 2002, 2005 and 2010 from the U.S. Fish and Wildlife Service.

State Wetlands Data: Wetland Inventory Source: Department of Fish and Wildlife

Telephone: 916-445-0411

HYDROGEOLOGIC INFORMATION

AQUIFLOW^R Information System

Source: EDR proprietary database of groundwater flow information

EDR has developed the AQUIFLOW Information System (AIS) to provide data on the general direction of groundwater flow at specific points. EDR has reviewed reports submitted to regulatory authorities at select sites and has extracted the date of the report, hydrogeologically determined groundwater flow direction and depth to water table information.

GEOLOGIC INFORMATION

Geologic Age and Rock Stratigraphic Unit

Source: P.G. Schruben, R.E. Arndt and W.J. Bawiec, Geology of the Conterminous U.S. at 1:2,500,000 Scale - A digital representation of the 1974 P.B. King and H.M. Beikman Map, USGS Digital Data Series DDS - 11 (1994).

STATSGO: State Soil Geographic Database

Source: Department of Agriculture, Natural Resources Conservation Service (NRCS)

The U.S. Department of Agriculture's (USDA) Natural Resources Conservation Service (NRCS) leads the national Conservation Soil Survey (NCSS) and is responsible for collecting, storing, maintaining and distributing soil survey information for privately owned lands in the United States. A soil map in a soil survey is a representation of soil patterns in a landscape. Soil maps for STATSGO are compiled by generalizing more detailed (SSURGO) soil survey maps.

SSURGO: Soil Survey Geographic Database

Source: Department of Agriculture, Natural Resources Conservation Service (NRCS)

Telephone: 800-672-5559

SSURGO is the most detailed level of mapping done by the Natural Resources Conservation Service, mapping scales generally range from 1:12,000 to 1:63,360. Field mapping methods using national standards are used to construct the soil maps in the Soil Survey Geographic (SSURGO) database. SSURGO digitizing duplicates the original soil survey maps. This level of mapping is designed for use by landowners, townships and county natural resource planning and management.

PHYSICAL SETTING SOURCE RECORDS SEARCHED

LOCAL / REGIONAL WATER AGENCY RECORDS

FEDERAL WATER WELLS

PWS: Public Water Systems

Source: EPA/Office of Drinking Water

Telephone: 202-564-3750

Public Water System data from the Federal Reporting Data System. A PWS is any water system which provides water to at least 25 people for at least 60 days annually. PWSs provide water from wells, rivers and other sources.

PWS ENF: Public Water Systems Violation and Enforcement Data

Source: EPA/Office of Drinking Water

Telephone: 202-564-3750

Violation and Enforcement data for Public Water Systems from the Safe Drinking Water Information System (SDWIS) after August 1995. Prior to August 1995, the data came from the Federal Reporting Data System (FRDS).

USGS Water Wells: USGS National Water Inventory System (NWIS)

This database contains descriptive information on sites where the USGS collects or has collected data on surface water and/or groundwater. The groundwater data includes information on wells, springs, and other sources of groundwater.

OTHER STATE DATABASE INFORMATION

Groundwater Ambient Monitoring & Assessment Program

State Water Resources Control Board

Telephone: 916-341-5577

The GAMA Program is Californias comprehensive groundwater quality monitoring program. GAMA collects data by testing the untreated, raw water in different types of wells for naturally-occurring and man-made chemicals. The GAMA data includes Domestic, Monitoring and Municipal well types from the following sources, Department of Water Resources, Department of Heath Services, EDF, Agricultural Lands, Lawrence Livermore National Laboratory, Department of Pesticide Regulation, United States Geological Survey, Groundwater Ambient Monitoring and Assessment Program and Local Groundwater Projects.

Water Well Database

Source: Department of Water Resources

Telephone: 916-651-9648

California Drinking Water Quality Database Source: Department of Public Health

Telephone: 916-324-2319

The database includes all drinking water compliance and special studies monitoring for the state of California since 1984. It consists of over 3,200,000 individual analyses along with well and water system information.

California Oil and Gas Well Locations

Source: Dept of Conservation, Geologic Energy Management Division

Telephone: 916-323-1779

Oil and Gas well locations in the state.

California Earthquake Fault Lines

Source: California Division of Mines and Geology

The fault lines displayed on EDR's Topographic map are digitized quaternary fault lines prepared in 1975 by the United State Geological Survey. Additional information (also from 1975) regarding activity at specific fault lines comes from California's Preliminary Fault Activity Map prepared by the California Division of Mines and Geology.

RADON

State Database: CA Radon

Source: Department of Public Health

Telephone: 916-210-8558 Radon Database for California

PHYSICAL SETTING SOURCE RECORDS SEARCHED

Area Radon Information

Source: USGS

Telephone: 703-356-4020

The National Radon Database has been developed by the U.S. Environmental Protection Agency

(USEPA) and is a compilation of the EPA/State Residential Radon Survey and the National Residential Radon Survey. The study covers the years 1986 - 1992. Where necessary data has been supplemented by information collected at

private sources such as universities and research institutions.

EPA Radon Zones Source: EPA

Telephone: 703-356-4020

Sections 307 & 309 of IRAA directed EPA to list and identify areas of U.S. with the potential for elevated indoor

radon levels.

OTHER

Airport Landing Facilities: Private and public use landing facilities

Source: Federal Aviation Administration, 800-457-6656

Epicenters: World earthquake epicenters, Richter 5 or greater

Source: Department of Commerce, National Oceanic and Atmospheric Administration

California Earthquake Fault Lines: The fault lines displayed on EDR's Topographic map are digitized quaternary fault lines, prepared in 1975 by the United State Geological Survey. Additional information (also from 1975) regarding activity at specific fault lines comes from California's Preliminary Fault Activity Map prepared by the California Division of Mines and Geology.

STREET AND ADDRESS INFORMATION

© 2015 TomTom North America, Inc. All rights reserved. This material is proprietary and the subject of copyright protection and other intellectual property rights owned by or licensed to Tele Atlas North America, Inc. The use of this material is subject to the terms of a license agreement. You will be held liable for any unauthorized copying or disclosure of this material.

APPENDIX E REGULATORY AGENCY RECORDS



July 19, 2021 Project No. 101231001 385 N Arrowhead Ave, 2nd Floor, San Bernardino, CA 92415 | Phone: 800.442.2283 • Fax: 909.387.4323



Public Health Environmental Health Services 2021- 183 www.SBCounty.gov www.SBCounty.gov/dph/dehs

RECORDS ATTACHED. JH

REQUEST TO INSPECT/REPRODUCE PUBLIC RECORDS

Return to any of the following offices:

385 N. Arrowhead Ave. 2nd Floor, San Bernardino 92415-0160 15900 Smoke Tree St., Ste. 131, Hesperia 92345 8575 Haven Ave., Ste. 130, Rancho Cucamonga 91730

TO BE COMPLE	TED BY REQUESTER		
	R RECORDS REQUESTED		
Facility Name: (Business or Apartment Complex name)			
Location Address:78201 Amboy Road	City:Twentynine Palms	State:CA	Z ip:92277
Case/File Number: (If known)	Inspector: (If known)		
Indicate time frame of information r	• •	•	•
From: ANY To: Presen From:	To: Fro	m: To	D:
Specific information requested: (File, inspection report, complaint, etc.)			
I would like to request a search of your archives f	or any records, reports or an	v other files	s of
environmental investigations, violations, permits,	• •	•	
NOTE: EACH REQUESTER AND/OR FILE MUST HAVE PLEASE CALL (800) 442-2283.	E A SEPARATE FORM COMPLET	ED. FOR A	LIST REQUEST,
	FEES		
Copy Fee: \$.10 Per Page			
Certified Copies: Additional \$.22 Per Page			
	ER INFORMATION		
Requester Name: Tahsin Annoor			
(Include affiliation, i.e. business name, law office, owner, private citizen, Requester Address: 1827 Capital Street, Suite 103	City:Corona	State:CA	Z ip:92880
E well Address		Guato. O/ (p :32000
E-mail Address: tannoor@ardent	env.com		
Phone Number: (To notify when copies/files are ready) 213-249-3089			
	E USE ONLY		
PROGRAM	DATE		
PAID \$	# PGS		
RECEIPT #	REC'D BY		

Page 1 of 1 Rev. 093015

San Bernardino County Department of Public Health DIVISION OF ENVIRONMENTAL HEALTH SERVICES 385 North Arrowhead Avenue, San Bernardino, CA 92415-0160

	7	·	DOM ZANEORD 10/1/48 ONE
### DO NOT FILL IN Permit Number	1	PERMIT re Print)	DO NOT FILL IN Date 10-5-98 Amount \$235.2 (175.22 + \$60.82) Receipt Number 14252 Paid By \$15 Well Dailing Check
	1		# 10271
1. OWN Maili City Site Address 7820/ Ambae City 29 Palus Ca	Zip 92277	5. ANNULAR SEAL Furnished by: Driven Condu	Owner Contractor actor Diain., Wall (Gage) rial CEMEUT, Thicknessin. L (feet): Existing
2. WELL DRILLER: SAS Water we per Business National Control of Con	MDA lluig me 5 198 completion Date	7. CASING INSTAL	LED: Plastic ☐ Other To (ft.) Dia. (in.) Wall (Gage) 450 % FD (455 200)
3. WELL USE (check): Community Horizontal Individual Monitoring Agricultural Public Water Supply 4. TYPE OF WORK (check):	☐ Test ☐ Dairy ☐ Other	8. PERFORATIONS	to <u>450</u> ft. 6 (if applicable): 10 450 ft.
New • Reconstruction	☐ Destruction		to ft.
	Scale: 1 inch = 1/4 mile	(a) Township: Tier Assessor's F (b) Assessor's F (c) Latitude and Lat: Long:	### PRMATION: 150 A - 3 ### 4893-G+ #2 Parcel No. 625 ~ 071 - (0) Longitude 56,56, NE& 5ec. 20 "NS "NS "E/W iid Disposal Site within Two Miles
SW 1/4 TWO MILE RD.	SE 1/4	SealCapCheck Valve SlabTag	DO NOT FILL IN

N	11. PLOT PLAN: 1998 10:0198
Well • Site Scale: 1/2 inch = 100 feet S 12. I have read this application and agree to comply with all laws regulating the type	(a) In perspective to the well site, sketch and label the following items: well lot property lines, other wells (include abandoned wells), sewage disposal systems (sewers, septic tanks, leaching fields, seepage pits, cesspools), lakes and ponds, watercourses and animals or fowl kept. (b) Indicate the distance, in feet, of any of the following which are within 500 ft. of the well site: Other Sewers Septic tanks Leaching fields E Seepage pits Cesspools Lakes and ponds Watercourses Animals or fowl kept (c) None of the above are within 500 feet of the well site.
C-57 Contractor's Signature	Date 9/30/98
County Registration No. 20 Californ	nia License No. <u>31536の</u>
DISPOSITON OF PERMI' (For Department Use Only) Sent to Water Agency for review. NA	Т
☐ Water Agency conditions or recommendations attached.	¥
Denied	
C Matter Matter Parties and Company	ALTHOUGH WE DON'T NORMALL WITNESS 20 FT 56ALS, WE JUST WANT TO BE NOTIFIED WHEN IT IS HAPPENING.
Comments	

File with DWR WELL COMPL	CALIFORNIA ETION REPORT Iction Pampble: STATE WELL NO./STATION NO.
Owner's Well No. #2 No.	477554
Date Work Began 10/5/98 , Ended 10/19/98	LATITUDE LONGITUDE
Local Permit Agency San Bernardino County Permit No. 1998100198 Permit Date 10/5	<u> </u>
Permit No. 1996100196 Permit Date 10/5	
ORIENTATION () VERTICAL HORIZONTAL ANGLE (SPECIAL (SPECIAL (SPECIAL	
DESCRIPTION	E / 25 M 3 (3) (4)
Ft. to Ft. Describe material, grain size, color, etc.	CITY STATE ZP
0 : 93 Coarse to fine sand w/br c	1ay Address 78201 Amboy Rd
93 : 94 : Boulders	City Twentynine Palms. CA 92277
94 160 Fine to coarse clay layers	County San Bernardino, Ca
160 161 Sm rock	APN Book Page Parcel 625-071-10
161 254 Coarse to fine sand w/clay 254 264 Rock w/coarse to fine sand	- Dection
	Latitude NORTH Longitude WEST
264 330 Coarse to fine sand w/ cla 330 337 Coarse w/gray clay layers	LOCATION SKETCH — ACTIVITY (∠)
337 : 410 : Med to hard san w/clay lay	NORTH AX NEW WELL
410 425 Hard quartz layers w/ whit	Well Sive Modification/REPAIR Deepen Other (Specific)
clay	Well Deepen
425 : 475 : Med to hard coarse sand &	Other (Specify)
gravel w/br clay	CPA
	Procedures and Materials Under "GEOLOGICLOG")
1000	PLANNED USE(S) -
	MONITORING (∠)
	WATER SUPPLY
	Domestic
	DESTRICY (Describe Procedures and Materials Under "GEOLOGIC LOG") PLANNED USE(S) - (/-) MONITORING WATER SUPPLY Domestic — Public XX Irrigetion — Industrial — "TEST WELL"
	Old 1 Col PO XX Integration
	— industrial
	Illustrate or Describe Distance of Well from Landmarks — CATHODIC PROTECTION OTHER (Specity)
	Illustrate or Describe Distance of Well from Landmarks auch as Roads, Buildings, Fences, Rivers, etc. PLEASE BE ACCURATE & COMPLETE.
	DRILLING
	METHOD_COLARY FILID DORTON to
	DEPTH OF STATIC 261
	DEPTH OF STATIC 261' (FI.) & DATE MEASURED 10/19/98 ESTIMATED YELD. 150 (GPM) & TEST TYPE AIR
TOTAL DEPTH OF BORING 475 (Feet)	TEST LENGTH
TOTAL DEPTH OF COMPLETED WELL 460 (Feet)	* May not be representative of a well's long-term yield.
	you.
FROM SURFACE BORE TYPE (Z)	DEPTH ANNULAR MATERIAL
	AUGE SLOT SIZE FROM SURFACE TYPE
	KNESS (Inches) Ft to Ft MENT TONITE FILL FILTER PACK
0 475 15 3/4	0 50 X
0 : 275 XX PVC F480 8" C7	
275 : 475 X " " " " "	88 200 50 475 5/16 grave1
	hole
	10/row
ATTACHMENTS (∠)	
	CERTIFICATION STATEMENT
Geologic Log	at this report is complete and accurate to the best of my knowledge and belief.
— Well Construction Diagram Geophysical Loofs) WAME S & S DRILI (PERSON, FIRM, OR CORPOR)	LACG TONO (TYPED OR PRINTED)
Other	t View Ave., Desert Hot Springs, Ca 92240
ATTACH ADDITIONAL INFORMATION: IF IT EXISTS. Signed .	
- Indiana in the second of the	12/7/98 315300 DATE SIGNED C57 LICENSE MUMBER
OWR 188 REV. 7-90 IF ADDITIONAL SPACE IS NEEDED, USE N	CONSECUTIVELY NUMBERED FORM

ENVIRONMENTAL HEALTH SERVICES 98 DEC 18 AM 9: 39

Tahsin Annoor

From: WB-RB7-PRA <RB7-PRA@Waterboards.ca.gov>

Sent: Thursday, April 01, 2021 9:12 AM

To: Tahsin Annoor

Subject: RE: Request for Records Review

The Colorado River Basin Water Quality Control Board has received your request for records pertaining to site located at 78201 Amboy Road, Twentynine Palms, CA 92277. Upon a search of our records it was determined we do not have records for the site mentioned above.

Thank you,



From: Tahsin Annoor <tannoor@ardentenv.com>

Sent: Thursday, March 25, 2021 9:28 AM

To: WB-RB7-PRA <RB7-PRA@Waterboards.ca.gov>

Subject: Request for Records Review

EXTERNAL:

Dear RWQCB,

I am completing a Phase I Environmental Site Assessment for the property located at **78201 Amboy Road, Twentynine Palms CA 92277**.

I would like to request a search of your archives for any records, reports or any other files of environmental investigations, USTs, violations, permits, or actions related to the site.

Thank you, **Tahsin Annoor** *Staff Geologist*

Ardent Environmental Group, Inc.

Phone: (951) 736-5334 | **Mobile:** (213) 249-3089 1827 Capital Street, Suite 103 | Corona, CA 92880

Web: <u>www.ardentenv.com</u>
Email: <u>tannoor@ardentenv.com</u>



Tahsin Annoor

From: Hahn, Elena < Elena. Hahn@lus.sbcounty.gov>

Sent: Tuesday, March 30, 2021 7:59 AM

To: Tahsin Annoor

Subject: PERMIT RESEARCH REQUEST - APN 0625-071-04

Good Morning,

Please follow the instructions below. **Permit research is currently taking a minimum of 45 business days to complete.** Once research is completed, you will be contacted by staff via email with the results of our search.

PERMIT RESEARCH PAYMENT INSTRUCTIONS

Research Record Number: BMISC-2021-00078

Total Due: \$10.00

PLEASE NOTE: If payment is not received within 30 calendar days, your request will be deleted.

ONLINE PAYMENT INSTRUCTIONS

- 1. Go to https://ezop.sbcounty.gov/CitizenAccess/Default.aspx
- 2. Enter your Research Record Number into the "Search" field and click enter.
- 3. The record will populate. Click on the "Payments" drop down menu, click "Fees."
- 4. Verify amount and click on "Pay Fees."
- 5. Click on "Continue Application" and proceed with entering payment details.
- 6. Once paid, respond to this email and confirm payment.

Having trouble? View the following video on making one time payments using EZOP: https://www.youtube.com/watch?v=IS91hBoRu2c&feature=youtu.be

PAY BY MAIL INSTRUCTIONS

To pay via check or money order, please make payment payable to "County of San Bernardino" and send to the following mailing address:

County of San Bernardino Land Use Services Department ATTN: Elena Hahn/Rosie Griffith 385 N. Arrowhead Ave., 1st Floor San Bernardino, CA 92415

Please feel free to contact me if you have any questions or concerns.

Thank you,

Elena Hahn

Office Assistant III

Land Use Services Department
Phone: 909-387-8311

Fax: 909-387-3223

385 N Arrowhead Ave



Our job is to create a county in which those who reside and invest can prosper and achieve well-being. www.SBCounty.gov

County of San Bernardino Confidentiality Notice: This communication contains confidential information sent solely for the use of the intended recipient. If you are not the intended recipient of this communication, you are not authorized to use it in any manner, except to immediately destroy it and notify the sender.

Tahsin Annoor

From: PayHub <no-reply@pay-hub.net>
Sent: Tuesday, March 30, 2021 8:19 AM

To: Tahsin Annoor

Subject: San Bernardino County EZ Online Permitting Payment Confirmation



San Bernardino County

385 N. Arrowhead Ave., San Bernardino, CA 92415 (800) 722-4542| <u>Website</u>

Thank you for your payment

Confirmation number

16070288630

Items Paid

DESCRIPTION	AMOUNT	QUANTITY	SUBTOTAL
BMISC-2021-00078 Misc Fee MISC-070: \$10.00	10.00	1	10.00
Fee:			1.95
Total Charged:			11.95

Transaction Details

PaymentMasterCard CardPaid byAccountMasterCard ending in 6878Tahsin Annoor
tannoor@ardentenv.comPaid11.95

Payment Date Mar 30, 2021, 8:19 AM PDT

Recipient San Bernardino County

The payment will appear on your statement as "PMT*EZOP San Bern Permits".

For more information on payments handled by San Bernardino County EZ Online Permitting, please visit <u>our website</u>.

Your online payment was received by San Bernardino County with the transaction response code 07389Z.

Tahsin Annoor

From: County of San Bernardino <no-reply@wufoo.com>

Sent: Monday, March 29, 2021 8:49 AM

To: Tahsin Annoor

Subject: Permit Research

Your Permit Research request has been submitted to the County of San Bernardino. Please allow thirty (30) business days to process your request.

If you have any questions, please contact: luscustomerservice@lus.sbcounty.gov

Permit Research

I am the Property Owner *	No
Name *	Tahsin Annoor
Mailing Address	1827 Capital Street, Suite 103 Corona, California 92880 United States
Phone Number	(951) 736–5334
Email *	tannoor@ardentenv.com
Parcel Number *	062507104
Property Address *	78201 Amboy Road Twentynine Palms, California 92277 United States
Permit Research prior to 1987 *	No
Do you have an additional request for Permit Research *	No
Select Reason *	Other

Please Provide Detailed Reason for Request

I am completing a Phase I Environmental Site Assessment for the property located at 78201 Amboy Road, Twentynine Palms CA (APN: 062507104). I would like to request a search of your archives for any records of any building permits or actions related to the site.

Accept Terms *

• I agree to the Term of Service



1/2/2021



CUPA

San Bernardino County Fire Protection District • Hazardous Materials Division 620 S. E St., San Bernardino, CA 92415-0153 • (909) 386-8468 FAX (909) 386-8460 hazmatrecords@sbcfire.org

REQUEST FOR AN ENVIRONMENTAL AUDIT PHASE 1 CERTIFIED HAZARDOUS MATERIALS RECORDS SEARCH FINDING REPORT

The main focus of a REQUEST FOR AN ENVIRONMENTAL AUDIT PHASE 1 CERTIFIED HAZARDOUS MATERIALS RECORDS SEARCH FINDING REPORT is to determine whether there exists in San Bernardino County Fire Protection District (SBCFPD) any record relating to contamination or reports of spills at a particular site. An Environmental Phase 1 Certified Hazardous Materials Records Search Finding Report should reveal whether there are any facilities at the site that are subject to current or past regulatory activity by SBCFPD, such as underground storage tanks, hazardous material handlers, hazardous waste generators, and CalARP facilities, as well as any reports of spills, incidents, complaints, or cleanup activity, which can be a useful tool in providing a history of compliance or non-compliance.

Once SBCFPD has completed its records search, an Environmental Phase 1 Certified Hazardous Materials Records Search Finding Report will be prepared and issued. Such report will detail all SBCFPD records associated with a particular site by type, date, location, and status (where applicable). All files identified in an Environmental Phase 1 Certified Hazardous Materials Records Search Finding Report can be made available for copies and/or review upon request.

If the completed records search reveals no SBCFPD record of hazardous material activity at the site, an Environmental Phase 1 Certified Hazardous Materials Records Search Finding Report will be issued, noting that "no records" were identified.

Please provide a specific site address or location description. If a situs address does not exist or cannot be found, list another type of location identifier such as Assessor Parcel Number (preferable), cross streets or intersections (e.g., NWC 5th Ave. & Main St.), and/or legal description. If possible, please attach a map to this request form.

St.), and/or legal description. If po	ossible, piease <u>aπach</u>	a map to this	request form.	Single tam	ily residen	tial lagricult
		SITE INFOR		n		
Property Owner or Business Name	Location (Site Address (APN #) 06250	7	ssor Parcel No.) B20/ Anbou 9 Palms		City/Community Twentynine P	alms
Please provide your name, the com	npany you represent, an	d contact info	ormation below.	1		
	· RE	QUESTOR INF	ORMATION	Carry III		
NAME	TITLE (# inc	dividual, leave blank)	COMPANY (If individ	lual, leave blank)	
Tahsin Annoor	Staff 0	Geologist		Ardent Envi	ronmental Gro	up, Inc.
MAILING ADDRESS		CITY			STATE	ZIP CODE
1827 Capital Street, Suite 103		Corona			CA	92880
T.ELEPHONE FAX		EMAIL A	DDRESS			
(951) 736-5334		tan	noor@ardenter	nv.com		
So that we may provide better serv Env. Audit Phase 1 Certified Hazar	rdous Materials Record	ds Search wil		your relationshi		
1. Phase I site assessment or due dili	-		=	r operator of the fa	acility or property	
2. Environmental professional invol	•	THESITE	8. Potentia	•		
3. Phase I site assessment or due dili	_		=	ate Agent, Lender	r, Appraiser	
4. Environmental professional involv	ved with remediation NE	ARBY	10. Pending	escrow		1
5. Proposed School Site (1/4 mi. sea	rch for AHM)			d redevelopment		
6. Proposed Drinking Water Well			12. Legal of	r other reason: _C	onducting Pha	se I ESA
		AGENCY	USE		UK	12
Phase 1 Certified Record Search Finding Repo	ort issued:/_/			Re	ference No: 2/b	32602
Phase 1 Certified "No Record" Finding Report	issued://			Arr	nount Paid:	36,00
				Re	ceipt No.: 15	6091
				Da	te: 3-3/-	-2021

RECEIVED

MAR 3 1 2021

HAZARDOUS MATERIALS FIELD SERVICES PERMIT BILLING SYSTEM DATA INPUT SHEET

Street No: 7820/ Amb Fraction: Direction: Street Name: Amboy Ro Apt/Sp No: City: 29 PACMS State: Apt/Sp No: Telephone No: () Name: Goods Morands Street No: //CO2 Fraction: Direction: Street Name: PO Box 299 Apt/Sp No: City: 29 PACMS State: CA Zip Code: 92 Telephone No.: () Name: DAVID (WICCIAMS Street No.: //CO2 Fraction: Direction: Street Name: PO Box 299 Apt/Sp No: City: 29 PACMS State: CA Zip Code: 92 Telephone No.: () Program Information: Number of Employees: Number of USTs: Federal Tax I.D. Number/Social Security Number:	Name:	10)	m	FARM	S				
Street Name: AMBOY RD State: Sip Code: 92 Telephone No: () Name: GEORGE MORANG Street No: HCO2 Fraction: Direction: Street Name: PO BOX 299 Apt/Sp No: City: 29 PACMS State: CA Zip Code: 92 Telephone No.: () Name: DAVID WICCIAMS Street No.: HCO2 Fraction: Direction: Street Name: PO BOX 299 Apt/Sp No: City: 29 PACMS State: CA Zip Code: 92 Telephone No.: () Program Information: Number of Employees: State: CA Zip Code: 92 Telephone No.: () Program Information: Number of Employees: Number: Permit Information: Category Permit Number: Permit Information: Category Permit Number Exp. 90409 3820 5-3 Date Submitted: 4-5-96 Date Entered: APR 09 1996 Submitted By: Manual Entered By:						raction		Direc	tion: _
Name: GEORGE MORANG Street No: MCO2 Fraction: Direction: Street Name: POBOX 299 Apt/Sp No: City: 29 PACMS State: CA Zip Code: 92 Telephone No.:	Street N		AMB	04	RD			Apt/Sp	No:
Name: GORGE MORANG Street No: 14002 Fraction: Direction: Street Name: 100 Box 299 Apt/Sp No: City: 29 PACMS State: CM Zip Code: 92 Telephone No.:	city: _	29	PAC	ms	State	· CA	Z	ip Code:	9227
Street No: HCO2 Fraction: Direction: Street Name: PO BOX 299 Apt/Sp No: City: 29 PACMS State: CA Zip Code: 92 Telephone No.:	Telephon	e No:							
Street Name: POBOX 299 Apt/Sp No: City: 29 PACMS State: CA Zip Code: 92 Telephone No.: () Name: DAVID / U, CC/IAM S Street No.: APCO2 Fraction: Direction: Street Name: P.O. BOX 299 Apt/Sp No: City: 29 PACMS State: CA Zip Code: 92 Telephone No.: () Program Information: Number of Employees: Number of USTs: Federal Tax I.D. Number/Social Security Number: Permit Information: Category Permit Number Exp. 226009 99004093830 5-3 Date Submitted: 4-5-96 Date Entered: APR 09 100c Submitted By: Market Entered By:	Name: _	GE	0266	- mo	ORANG				
City: 29 PACMS State: CA Zip Code: 92 Telephone No.: () Name: DAVID (V,CCIMMS Street No.: 1/CO2 Fraction: Direction: Street Name: P.O. BOX 299 Apt/Sp No: City: 29 PACMS State: CA Zip Code: 92 Telephone No.: () Program Information: Number of Employees: Number of USTs: Federal Tax I.D. Number/Social Security Number: Permit Information: Category Permit Number Exp. 960409 3830 5-3 Date Submitted: 4-5-96 Date Entered: APR 09 1000 Submitted By: Manuall Entered By: Number									
Name: DAVID WICCIAMS Street No.: HCOZ Fraction: Direction: Street Name: PO BOX 298 Apt/Sp No: City: 29 MACINS State: CA Zip Code: 92 Telephone No.: () Program Information: Number of Employees: Number of USTs: Federal Tax I.D. Number/Social Security Number: Permit Information: Category Permit Number Exp. 226009 9604093820 5-3 Date Submitted: 4-5-96 Date Entered: APR 09 1000 Submitted By: Manuall Entered By:	Street N	ane: _	PO	BOX	299	0		Apt/Sp	No:
Name: DAVID (DICCIPANS Street No.: 14COZ Fraction: Direction: Street Name: P.O. BOX 298 Apt/Sp No: City: 29 PACMS State: CA Zip Code: 92 Telephone No.: () Program Information: Number of Employees: Number of USTs: Federal Tax I.D. Number/Social Security Number: Permit Information: Category Permit Number Exp. 226009 9604093830 5-3 Date Submitted: 4-5-96 Date Entered: APR 09 1005 Submitted By: Manuell Entered By: Name of USTs:	city: _	29	PACI	ns	_ State	: <u>CA</u>	_ Zi	ip Code:	9227
Street No.: //COZ Fraction: Direction: Street Name: P.O. Box 298 Apt/Sp No: City: 29	Telephon	e No.:	()					-	
Street Name: P.O. Box 298 Apt/Sp No: City: 29 PACINS State: CA Zip Code: 92 Telephone No.: () Program Information: Number of Employees: Number of USTs: Federal Tax I.D. Number/Social Security Number: Permit Information: Category Permit Number Exp. 226009 9404093820 5-34 Date Submitted: 4-5-96 Date Entered: APR 09 1006 Submitted By: M. January Entered By:									
City: 29 PACMS State: CA Zip Code: 92 Telephone No.: () Program Information: Number of Employees: Number of USTs: Federal Tax I.D. Number/Social Security Number: Permit Information: Category Permit Number Exp. 940409 3830 5-34 Date Submitted: 4-5-96 Date Entered: APR 09 1996 Submitted By: Manual Entered By:									
Program Information: Number of Employees: Number of USTs: Federal Tax I.D. Number/Social Security Number: Permit Information: Category Permit Number Exp. 226009 9404093820 5-30 Date Submitted: 4-5-96 Date Entered: APR 09 1995 Submitted By: The Famel Entered By:	Street N	ane:	F.O.	BOX	255	0		Apt/Sp	No:
Program Information: Number of Employees:	City: _	29	PACI	ns	State	·	Zi	ip Code:	9222
Number of Employees:	Telephon							_	
Submitted By: M Janell Entered By: Vani									
Comments/Remarks:	Program Number of Federal Permit I Category	Informa of Emplo Tax I.D	tion: yees: Number ion:		Security :	Number:		f USTs:	
FARM: FEE EXEMPT	Program Number of Federal Permit I Category	Information Inform	tion: yees: Number	/Social	Permit N 9604	number:	Lo ered:	f USTs:	



SAN BERNARDINO COUNTY FIRE DEPARTMENT COUNTY OF SAN BERNARDINO, CALIFORNIA



THIS PERMIT EXPIRES:

05/3 1997

K M FARMS 78201 AMBOY RD 29 PALMS+ CA 92277 EST - 96039091 PERMIT - 9604093820

PERMIT

NON-TRANSFERABLE

This permit may be suspended or revoked by the County Fire Department for cause. This permit is granted on condition that the person named in the permit will comply with the laws, ordinances and regulations that are now or may hereafter be in force by the United States Government, the State of California, the County of San Bernardino, and/or applicable cities pertaining to the above mentioned business. Penalty fees are assessed on permits renewed 30 days after expiration date indicated above, or for failure to obtain new permit in case of transfer of ownership.

TYPE OF PERHIT - HAZAR DOUS MATERIAL HANDLER, 0-10 EMPLOYEES

FEE PAID

\$0.00

MORANG GEORGE
OBA: N M FARMS
HCC2 P O BOX 299
29 PALMS CA 92277

NBR EMPLS

who

04-1804-631 REV. 8/95

PERMIT DOES NOT IMPLY APPROVAL FILE COPY

POST IN A CONSPICUOUS PLACE

COUNTY FIRE CHIEF/FIRE WARDEN



CUPA

San Bernardino County Fire Department • Hazardous Materials Division 620 South 'E' Street, San Bernardino, CA 92415-0153 • (909) 386-8401 FAX (909) 386-8460 • www.sbcfire.org

HAZARDOUS WASTE GENERATOR AND HAZARDOUS MATERIALS HANDLER INSPECTION REPORT

FA #:	697	Name: w m	PARMS						Inspection Date:	JUNE 11, 2	007	,	
Site Address:	78201 AM	1804 RO.							Phone #:	N/A			
City:	TWENTYNING					Zip	Code:	92277	EPA ID #:				
Consent	Granted by:												
☐ Inspec	t Photograph	Name: N/A				_	Title:	MA		# Er	np:		
	le 19 and Title 22 of th												
Code (CC). unknown (1	The following code se	ctions are either in V	fiolation (V) of, in Comp	oliance	∋ (C) v	vith, t	ne applic	able laws and regula	tions, or compliance is	s not applicable, no	t addre	essed	or
G	ENERAL REQUIRE	MENTS FOR GEN	NERATORS	V	С	N		GENERAL REQUI	REMENTS FOR H.	ANDLERS	V	С	N
101. Haza	rdous Waste Generator	Permit current	CC 23.0602(b)(1)			V	201. H	azardous Material Har	dler permit current	CC 23.0602(b)(3)			~
102. Facili	ty access for inspection	granted - HW only	CHSC 25185			1		usiness Plan establish		CHSC 25503.5			-
	rdous Waste determinati	ion made	CCR 66262.11				-	usiness Plan submitted		CHSC 25505			
104. EPA	ID Number obtained		CCR 66262.12(a)			-	1	azardous Materials rel		CHSC 25507			-
105. Haza	rdous Waste storage/trea	atment authorization	CHSC 25189.5(d)			-	-	acility access for inspe		CHSC 25508			\perp
106. Facili	ty operated/maintained to	o prevent release/fire	CCR 66265.31			-	206. R	egulated Substances r	egistration filed	CHSC 25533(a)			\perp
107. Conti	ngency Plan established		CCR 66265.51(a)			1	207. S	PCC Plan prepared		CHSC 25270.5(c)			\perp
108. Recy	clable materials manage	d lawfully	CHSC 25143.2				230. B	usiness Plan implemer	nted	CHSC 25503.5			\perp
	ersal Waste managed lav		CCR 66273.1			-1							1_
	STORAGE AND LA	BELING REQUIR	EMENTS	100		500			INSPECTION NAR	RATIVE			
110. Tank/	container labeled/marked	t "Hazardous Waste"	CCR			1							
111. Hazar	dous Waste label comple	ete	CCR 66262.34(f)(3)			î.	AN	INSPECTION	WAS CONOUC	TED ON JU	UE.	11,2	007
112. Accun	nulation start date on tan	k/container	CCR 66262.34(f)(2)										
113. Hazar	dous Waste accumulatio	n time not exceeded	CCR 66262.34				10 VE	RIFY IF THI	S AGRICULTU	RAL FACILL	74	'S ST	TILL
114. Hazar	dous Waste containers s	sound	CCR 66265.171										-
115. Hazar	dous Waste containers r	not leaking	CCR 66265.173(b)				1110	PERATION.					
116. Hazar	dous Waste containers of	blosed	CCR 66265.173(a)										
117. Conta	minated containers mana	aged properly	CCR 66261.7				1						
	iner storage area inspect		CCR 66265.174										
	dous Waste managed la		CHSC 25154			\top	AEI	IC LEVIEW	REVEALED A	4 consister	10 -		-11
	dous Waste abovegroun					-		DE NOTTIL	NO VENUE W	CORNECT	10 24	007	Н
	ZARDOUS WASTE			143	1200	3	FACI	IN HUMB	ER 557 (SEE	FUE FAS	-7)		
125. Hazan	dous Waste transported	with a manifest	CCR 66262.20(a)			V	7.5.0	0,7	30 / 600 6	PICE I PIO	15.		
	dous Waste manifest cor		CCR 66262.23			ī							
	dous Waste manifests se		CCR 66262.23(a)(4)			\top							
	ests retained for at least		CCR 66262.40(a)			+	ME	FACILITY AT	THIS ADDA	ECC 15 111	11	Alle	00
	al Report prepared	- ,	CCR 66262.41			+	7.16	77.0.0177 771	Inia Pipply	E 33 /3 MI	-	00	15.
	dous Waste analyses ret	ained for 3 years	CCR 66262.40(c)			+	INI .	NESTATION	NO AGMILL	HOMAL OF	2 0	THE	2
	ng documentation comple		CCR 66265.16			+	//	01 5101 110.0	101920	Cy Cyclin Co	<i>U</i>	111611	-
	of completed SB 14 avail		CCR 67100.3			+	20.00	mon alke A	CAVINES W	De - ADIO	115	ח מ	./
	oil managed properly	4010	CHSC 25250.4			+	Will	MERCUAL	CHIVITE'S W	ere obser	-4 6		•
	oil not contaminated with	Hazardous Waste	CHSC 25250.7			+	THIS	DATE MO	JAVIER VA	LIPTO WA	- 01	-56	2/2
	lidated manifesting recor		CHSC 25160.2(b)(3)			+	1-1-0	DATE, INC.	OHOTO OF	ruejo wn.	1.6	A JC	M/
	oil filters managed lawful		CCR 66266.130			+	nin	* PROPERTY	AND STAT	om ula Acc	NI	u n	nn
	lead acid batteries mana		CCR 66266.81			1	VIJ III	E 1 1-100/1	MULL SIMI	ED MO TIO	70	010	1410
100. Openi		D TRANSPORTAT		-701	30.9	530	01.0	OM MENCIA	L OPERATIO	IC ME	10	10	in
						./	000	Ommerce in	C OFFICATIO	NOS PINCE	·UIC	ne	1
145. Illegal	disposal/abandonment o	if Hazardous Waste	CHSC 25189.5(a)			,					00000		
	disposal of used oil		CHSC 25250.5(a)			+	TAKI	NG PLACE	PROPORTY HIS IS A V	OCATION.	ME		_
147. Transp	oorting Hazardous Waste	w/o valid registration	CHSC 25163			-		0	Plototti (.
	dous Waste hauled by tra					+	57470	ון דאמעו ס	tis is A V	ACANIT PI	471	47E	
149. Hazard	dous Waste transported	to an unauthorized fac	ility CHSC 25189.5(c)			ı							
NO.	IN LEGAL ACT		ONS NOTED ABOVE					-		RE TO COMPLY D NOTED ABOV		RES	JLT
Inspected	By: Bung	1.0. M	Received	d By:	F	ILE			Title: -				
\	GHEORE I	Sign Name					Si	ign Name	Report Date: J	TVAE 15 200	ρ 7		
lem Bouiss	d 1/16/2007	Print Name	15-10275-670 Ray 2	/nz			Pr	rint Name		F - 112		D4 1-	

CUPA


San Bernardino County Fire Department • Hazardous Materials Division 620 South 'E' Street, San Bernardino, CA 92415-0153 • (909) 386-8401 FAX (909) 386-8460 •www.sbcfire.org

SUPPLEMENTAL INSPECTION REPORT

Page 2 of 2

					PECTION E: JULE 11, 20	07
FACILITY ID	FACILITY NAME:	FACILITY L	OCATION:		00.00	,
697	wm FARMS	78201	MMBOY	RD.	TWENTYNING	PALM
Consent Granted by:	NAME	TITLE				
☐ Inspect ☐ Photograph	NIA	NA				
MR. VAUETO 5714 760.861.6591. J	ON THIS INFORMATION, I . TED THE PROPERTY IS NOW . PER TELEPHONE CONVERSA	OWNED BY PHI	L ITTLES	son son	OF PARM SP. FACILIM 13	rings No
	TRON AND HAS NOT BEEN					•
. 5%	TENTALS ON SITE, MID	NO COMMERCI	IAL AC	TVI	TES ALE C	Unner
TAKING PLACE						
UD FURTHER AC	TON REQUIRED AT THIS	TIME.				
SEE FILE FOR E	A 557 FOR CROSS REFER	ENCE.				
DEE FILE FUR P	a ss / for sites, refer					
						i
NOTICE OF VIOLATION:	THE VIOLATIONS NOTED ABOVE MUST B	E CORRECTED WITHIN	DAYS	. FAIL	JRE TO COMPLY MA	Y RESULT
	N. THE CERTIFICATE OF COMPLIANCE SH		ITHIN THE TIM	IE PER	IOD NOTED ABOVE.	
Fin 1	28 //-	16		T147		
pected By:	Sign Name Received By: 1	Sign Name		Title:_		
a HED COM		,	F	Report	THE IC 2007	,
GHENVOHE	Print Name	Print Name		Date:_	JUNE 15, 2007	

PHOTO NARRATIVE



Facility/Case Name:

PHOTO 1

W M Farms

Facility ID #: FA-697

Address:

78201 Amboy Rd., Twentynine Palms.

1) Description:

Front of facility as seen from Amboy Rd. Facility is no longer in operation. No hazardous substances were observed from the perimeter. Mr. Javier Vallejo was present on the property at time of inspection and he confirmed no agricultural or commercial activities at this site. The property is now a vacant private residence.

Date Taken:

June 11, 2007

Taken By:

Gheorghe Man

Signature: 8,18

A HAZA DOUS MATERIAL FIELD SERVICES COMPUTER DATABASE UPDATE AUTHORIZATION

JPDATE INVOICE MAILING CODE: (CIRCLE ONE) O F A

CURRENT INVOICE MAILING CODE: O

INACTUE

OWNER ID: OW0000604 D- OWNER INFORMATION I NAME: MORANG, GEORGE ADDRESS 2: ADDRESS 1: HCO2 P O BOX 299 STATE: CA ZIP CODE: 92277-9227 COUNTRY: CITY: TWENTYNINE PALMS EXT: FAX: PHONE: EXT:_____ DRIVER LICENSE: ALT PHONE: LAST UPDATED: 11/14/2003 TAX ID: _____ OWNER MAILING ADDRESS DBA: MORANG, GEORGE CARE OF: ADDRESS 2: ADDRESS1: HCO2 P O BOX 299 STATE: CA COUNTRY: ZIP CODE: 92277 CITY: TWENTYNINE PALMS FACILITY ID: FA0000697 F- FACILITY INFORMATION NAME: AG-W M FARMS ADDRESS 2: ADDRESS 1: 78201 AMBOY RD STATE: CA ZIP CODE: 92277-2277 CITY CODE: TWENTYNINE PALMS CITY: TWENTYNINE PALMS BUSINESS CODE: BUSINESS TYPE: 03 SIC CODE: SUPERVISORIAL DISTRICT: 001 **INSPECTION DISTRICT: 12** CENSUS: EXT: FIRE JURISDICTION: TWENTYNINE PALMS PHONE: EXT: FAX: LAST UPDATED: 11/09/2006 ALT PHONE: FACILITY MAILING ADDRESS I BUSINESS NAME: AG-W M FARMS CARE OF: ADDRESS 2: ADDRESS 1: 78201 AMBOY RD ZIP CODE: 92277-2277 CITY: TWENTYNINE PALMS STATE: CA COUNTRY: EMAIL: ACCOUNT ID: AR0000698 A- A/R INFORMATION 1 RESPONSIBLE PARTY: CARE OF: ADDRESS 1: ADDRESS 2: STATE: COUNTRY: ZIP CODE: CITY: DRIVER LICENSE: PHONE: EXT: EXT: LAST UPDATED: 06/05/2007 ALT PHONE: EXT: EXEMPT FROM BILLING: YES TAX ID: ALT PHONE: ACCOUNT STATUS: ACTIVE ACCOUNT ANNIVERSARY DATE: 05/31/1997 TOTAL DUE: 0.00

PERMIT INFORMATION	(CIRCLE THOSE:	THAT APPLY	0	INACO	ATE			
UPDATE CLOSE Z.C	D.B. PERMIT NU		ACTIVE PERMIT STATUS	ORIGINAL P.E.	J6/01/199	6 VE DATE	05/31/1997 EXPIRATION DATE	
PR0009074 GHP OR UST ID	ACTIVE, BILLAE CURRENT STATUS(B		NA GHP FOR UST(PH)	CURREN	NA T STATUS FOR US	ST(PH)	UPDATED P.E.	
ADD NEW P.E. NEW P.E. NEW P.E		NEW P.E.	NEW P.E.	NEW P.E. NEW P.E.		NEW P.E.	NEW P.E.	
NEW P.E. NEW P		NEW P.E.	NEW P.E.	NEW P.E.	NEW P.E.	NEW P.E.	NEW P.E.	
NUMBER OF EMP.		NU	MBER OF UST'S	0		MFR#		
DATE SUBMITTED:	JUNE 15, 2007	DATE ENTERED:			FISCAL DATE:			
SUBMITTED BY: 6	HEOLGHE JURN	ENTERED BY:						

COMMENTS/REMARKS:

- FER MISPECTION OF JUNE 11, 2007, FACILITY NO LONGER IN OPERATION. NO MIMODOUS SUBSTANCE OBSERVED FROM THE PERIMETE. PER PERSON ON PUDPONTY, MR. JAVIER VALLESO, NO AG. OR COMMERCIAL OPENATION IS CULTURALTY TAILING PLACE. INFERTY IS VACANT/RESIDENCE.

- CLOSE PE 4221 AND INACTIVATE AT ALL LEVELS -

MARKS,
6/15/07

T.

CURRENT INVOICE MAILING CODE: O UPDATE INVOICE MAILING CODE: (CIRCLE ONE) **OWNER ID: OW0000604** O- OWNER INFORMATION NAME: MORANG, GEORGE ADDRESS 2: ADDRESS 1: HCO2 P O BOX 299 ZIP CODE: 92277-9227 STATE: CA COUNTRY: CITY: TWENTYNINE PALMS PHONE: EXT: FAX: DRIVER LICENSE: ALT PHONE: EXT: LAST UPDATED: 11/14/2003 TAX ID: **OWNER MAILING ADDRESS** DBA: MORANG, GEORGE CARE OF: ADDRESS 2: ADDRESS1: HCO2 P O BOX 299 STATE: CA ZIP CODE: 92277 COUNTRY: CITY: TWENTYNINE PALMS FACILITY ID: FA0000697 F- FACILITY INFORMATION NAME: AG-W M FARMS ADDRESS 2: ADDRESS 1: 78201 AMBOY RD STATE: CA ZIP CODE: 92277-2277 CITY CODE: TWENTYNINE PALMS CITY: TWENTYNINE PALMS BUSINESS TYPE: 03 SIC CODE: BUSINESS CODE: SUPERVISORIAL DISTRICT: 001 **INSPECTION DISTRICT: 12** CENSUS: FIRE JURISDICTION: TWENTYNINE PALMS PHONE: EXT: ALT PHONE: EXT: FAX: LAST UPDATED: 11/09/2006 FACILITY MAILING ADDRESS BUSINESS NAME: AG-W M FARMS CARE OF: ADDRESS 2: ADDRESS 1: 78201 AMBOY RD ZIP CODE: 92277-2277 STATE: CA CITY: TWENTYNINE PALMS COUNTRY: EMAIL: ACCOUNT ID: AR0000698 A- A/R INFORMATION RESPONSIBLE PARTY: CARE OF: ADDRESS 2: ADDRESS 1: STATE: ZIP CODE: COUNTRY: CITY: PHONE: EXT: DRIVER LICENSE: ALT PHONE: EXT: LAST UPDATED: 06/05/2007 EXEMPT FROM BILLING: YES TAX ID: ALT PHONE: EXT: ACCOUNT STATUS: ACTIVE ACCOUNT ANNIVERSARY DATE: 05/31/1997 TOTAL DUE: 0.00 INACTIVE

PERMIT INFORMATION	(CIRCLE THOSE	THAT APPLY	0	INACO	y lane			
UPDATE CLOSE Z.C	D.B. PERMIT NO		AGTIVE PERMIT STATUS	4221 ORIGINAL P.E.	06/01/199	6 IVE DATE	05/31/1997 EXPIRATION DATE	
PR0009074 GHP OR UST ID	ACTIVE, BILLABLE CURRENT STATUS(BILLING)		NA GHP FOR UST(PH)	CURREN	NA T STATUS FOR U	ST(PH)	UPDATED P.E.	
ADD NEW P.E.	NEW P.E.	NEW P.E.	NEW P.E.	NEW P.E.	NEW P.E.	NEW P.E.	NEW P.E.	
	NEW P.E. NEW P.E.			NEW P.E.	NEW P.E.	NEW P.E.	NEW P.E.	
NUMBER OF EMP.		NU	MBER OF UST'S	0		MFR#		
DATE SUBMITTED: JUNE 15, 2007 DATE ENTERED: FISCAL DATE								
SUBMITTED BY: 61	HEOLGHE JUAN		ENTER	RED BY:	ullex 1	104		

COMMENTS/REMARKS: |

- PER INSPECTION OF JUNE 11, 2007, FACILITY NO LONGER IN OPERATION. NO UNIMOUUS SUBSTANCE OBSERVED FROM THE PERIMETE. PER PERSON ON PUDPONTY, MR. JAVIER VALLESO, NO AG. OR COMMERCIAL OPENATION IS CULTURALLY PALLING PLACE. INPERTY IS VACANT/RESIDENCE.

- CLOSE PE 4221 AND INACTIVATE AT ALL LEVELS -

MANUKS,

(B). 6/15/07

96039091



County of San Bernardino DEPARTMENT OF ENV...JNMENTAL HEALTH SERVICES • HAZARDOUS N. ERIALS FIELD SERVICES

385 North Arrowhead Avenue, San Bernardino, CA 92415-0160 ● (909) 387-3080 HAZARDOUS WASTE GENERATOR AND HAZARDOUS MATERIAL HANDLER INSPECTION REPORT

-		
All I	-	
(A)		W)
1		

Facility Name: W/M FARMS				Date: 4-5-96					
Street Address: 78201 Amro	4	10	-1	Establishment No.:					
City: 29 PACMS	(A	_	Zip Code: 92277 EPA No.:					
Business Contact: George Mega	-			usiness Phone No.: Number of Employees:/					
Refer to Title 19/22 of the California Code of Regulations (CCR), Chapters 6.5 and 6.95 of the Health and Safety Code (HSC). The following Code sections are either in Violation (V) of or in Compliance (C) with the Hazardous Waste or Hazardous Materials laws and regulations, or compliance is Not Applicable, Not Addressed or Unknown (N).									
GENERAL REQUIREMENTS	٧	С	N	CORRECTIONS/NARRATIVES					
No Haz Waste Generator Permit CHSC 25154			X						
2. Authority to inspect/sample/photograph CHSC 25185		×							
3. Haz Waste Determination not made (T5) CCR 66262.11			/	SEE TYPED INSPECTION					
4. No Haz Waste EPA Number (T6) CCR66262.12(a)			X	7 2 25 0 22 22 22					
5. Haz Waste treated w/o DTSC Permit (T1) CCR 66270.1			X	1417076 DATED HITCH, 1996					
LABELING AND STORAGE	100								
6. Haz Waste stored more than 90 days (T1) CCR 66262.34(a)			X						
7. Start Date not on labels (T25) CCR 66262.34(f) (2)			V						
8. Haz Waste containers mislabeled (T28) CCR 66262.34(f) (3)			V						
9. No labels on Haz Waste containers (T27) CCR 66262.34(f) (3)			()	Mal					
MANAGEMENT OF CONTAINERS				1/14:6 10					
10. Haz Waste containers not sound (T65) CCR 66265.171			X	wm FARMS					
11. Haz Waste in incompatible container (T66) CCR 66265.172		.1	X						
12. Haz Waste containers not closed (T67) CCR 66265.173(a)			X	HCO 6					
13. Haz Waste containers leaking (T68) CCR 66265.173(b)			V	120 BAY 285					
14. Storage Area not inspected weekly (T69) CCR 66265.174			V	3000000					
15. Incompatible Haz Waste storage (T73) CCR 66265.177(c)			V	27 5A CMS; CA 92277					
16. Mismanagement of Hazardous Waste CHSC 25154			R						
17. Mismanagement of Waste Batteries (T92) CCR 66266.81			X						
MANAGEMENT OF WASTE OIL		9/4	M						
18. Unlawful management of Waste Oll CHSC 25250,4			X						
19. Waste Oli contaminated w/ Haz Waste (T2) CHSC 25250.7			X						
20. Receipt for Waste Oil incomplete CHSC 25250.8(b) (4)			X						
21. Waste Oil Filters improperly managed CCR 66266.130			X						
HAZARDOUS WASTE MANIFESTS									
22. Haz Waste transported w/o Manifest (T9) CCR 66262.20(a)			X						
23. Haz Waste Manifest incomplete (T13) CCR 66262.23(a)			X						
24. No Manifest sent to DTSC (T16) CCR 66262.23(a) (4)			X						
RECORDS									
25. No Receipts for Waste Oil CHSC 25250.8(b)			X						
26. Failure to retain Manifest 3 yrs (T29) CCR 66262.40(a)			X						
27. Biennial Report not kept 3 yrs (T30) CCR 66262.40(b)			X						
28. Failure to retain Analysis 3 yrs (T31) CCR 66262.40(c)			X						
29. No Biennial Report filed w/ DTSC (T32) CCR 66262.41(a)			K						
30. Training Records unavailable (T78) CCR 66265.16		Complete Com	X						
DISPOSAL AND TRANSPORTATION			Ey						
31. Illegal disposal/abandonment of Haz Waste CHSC 25189.5(a)			X						
32. Illegal disposal Waste Oil to Ground CHSC 25250.5(a)			X						
33. Illegal transportation of Haz Waste CHSC 25163			X						
34. Haz Waste transporter Unregistered CCR 66263.17	50 B)	0.2000	K						
BUSINESS PLANS AND CONTINGENCY DOCUMENTS	M	3 4							
40. Failure to obtain Haz Mat Handlers Permit CHSC 25513									
41. Failure to establish a Business Plan (T79) CHSC 25503.5			X						
42. Failure to submit/update a Bus. Plan (T61) CHSC 25505 43. Failure to report a release of Haz Mats CHSC 25507			X	Jane,					
44. Authority to inspect facility for Haz Mats CHSC 25508			X	Inspection NOV Issued Tiered Permit					
45. Acutely Haz Mats Registration not filed CHSC 25533(a)		X		☐ ReInspection ☐ C.D. Date ☐ Total Time ☐ ☐ ☐ C.D. Date ☐ Total Time ☐ ☐ ☐ ☐ ☐ ☐ ☐ ☐ ☐ ☐ ☐ ☐ ☐ ☐ ☐ ☐ ☐ ☐ ☐					
OFFICE Man Tregistration for filed OFFICe 25535(8)		1							
Inspector Miles Fam (0	10		Received by May 1993					

COUNTY FIRE DEPARTMENT

COUNTY OF SAN BERNARDINO

HAZARDOUS MATERIALS DIVISION

385 North Arrowhead Avenue, Second Floor • San Bernardino, CA 92415-0160



RICHARD W. SEWELL Fire Chief County Fire Warden

April 4, 1996

W M Farms HCO 2 PO Box 299 78201 Amboy Rd. 29 Palms, Ca 92277

An inspection was conducted due to a complaint about cyanide mining waste at this facility. George Morang, operator, provided information during the inspection.

This facility is a 40 acre farm. The crop grown is jojoba plant. Mr. Morang stated that the soil has a pH of approximately 8. To reduce the pH to about 7, sulfuric acid is used as a soil amendment. The sulfuric acid is pumped from a 55 gallon drum to a mixing vat containing water. Urea is pumped from a 55 gallon drum to the mixing vat. (Urea is used for it's nitrogen content.) The mixing vat holds approximately 200 gallons of this solution and has secondary containment. The pH of this solution is between 1 and 2. The solution is introduced into the irrigation system through a venturi tube. The solution flow is adjusted until the irrigation water pH is 5. The irrigation water reduces the soil pH.

At the time of the inspection, the farm did not have any sulfuric acid. There were six empty 55 gallon sulfuric acid drums on the premises. There were 5 empty 55 gallon urea drums and one drum in use on the premises. Mr. Morang stated that he purchases six drums of acid and six drums of urea at a time. This amount lasts for approximately one year. The empty drums are exchanged for full drums. Due to financial problems, new acid has not been purchased.

This facility was a milling operation for precious metals at one time. According to Mr. Morang, that operation stopped more than ten years ago. Cyanide was not used in any capacity at the facility. Mercury was used to extract the gold from the ore. Much of the milling equipment is still on the premises, and it appears that it has not been operating for numerous years. The inspection did not reveal any mining wastes on the premises. Mr. Morang stated that he didn't know of any mining wastes on the premises.

There is an industrial/office type building on the premises. Mr. Morang uses the building as his home.

Page 2

W M Farms 78201 Amboy Rd 29 Palms

Sulfuric acid is on the list of acutely hazardous materials. If more than 1,000 pounds of this material is stored at a facility, then an acutely hazardous materials registration form must be completed and sent to this Department. The form will be sent with this report.

Contact Mike Farrell, 909 387-3080, if you have any questions.

Michael Farrell REHS

Hazardous Materials Section

San Bernardino County Fire Department

Michael Famell REHS

Tahsin Annoor

From: Barbara Hayes
bhayes@mdaqmd.ca.gov>

Sent: Thursday, March 25, 2021 1:28 PM

To: Tahsin Annoor Cc: Karen Nowak

Subject: Public Record's Request #21-03-25-01

Good afternoon Tahsin,

There are no records for the subject property located at 78201 Amboy Road, Twentynine Palms, CA.

If you have any questions, please contact Karen Nowak at K2Nowak@mdaqmd.ca.gov

Thank you,

ojave
esert
Air Quality
Management District
760
MDD

Barbara Hayes

Records Management Technician **760.245.1661**, ext. **2574** Office **760.245.2022** Fax

MDAQMD.ca.gov

 $\ensuremath{\textbf{@MDAQMD}}$ on $\ensuremath{\textbf{Facebook}}$, $\ensuremath{\textbf{Twitter}}$ and $\ensuremath{\textbf{Instagram}}$

July 19, 2021 Project No. 101231001

APPENDIX F

RESUMES





RESUME OF JONATHAN ANDERSON Senior Staff Geologist

EDUCATION

Bachelor of Arts, Geology, 2013, California State University, San Bernardino

REGISTRATIONS AND CERTIFICATIONS

Professional Geologist, California PG 9876
OSHA 40-Hour Health and Safety Training (with annual updates)
EPA/AHERA Building Inspector, and Contractor/Supervisor
HAZWOPER 40-Hour Training (with annual updates)

EMPLOYMENT HISTORY

2013-present – Ardent Environmental Group, Inc. (environmental consulting)

PROFESSIONAL EXPERIENCE AND RESPONSIBILITIES

Mr. Anderson has a strong background in geology, geography, chemistry, and physics which provides support in completing a variety of field and office tasks during environmental assessments, site characterization, and remediation projects. Tasks include development of work plans, drilling and sampling soil borings, installation and abandonment of groundwater monitoring wells, development and sampling of groundwater wells, collecting wipe and bulk building material samples, research and review of regulatory and historical land use records, directing subcontractors, data evaluation, and technical report preparation. Mr. Anderson's project experience includes:

- Groundwater Monitoring and Vapor Extraction Well Installation: Mr. Anderson has installed a number of groundwater monitoring wells and vapor extraction wells at properties throughout Southern California. The wells were installed to assess groundwater conditions and to characterize impacted media. Vapor extraction wells were part of a soil vapor extraction remediation systems. These tasks include obtaining well construction permits, interactions with regulatory agencies, directing drilling and surveyor contractors, and designing well construction. Following installation, groundwater monitoring wells are developed by various methods including bailing, surging, and pumping while monitoring water quality parameters.
- Monitoring Well Abandonment: Senior Staff Geologist for a property in Los Angeles involving the abandonment of groundwater monitoring and soil vapor wells. Duties include obtaining permits, directing subcontractors, and preparation of a well closure report for submittal to a regulatory agency.
- Groundwater Monitoring: Perform quarterly groundwater monitoring activities at facilities
 throughout Southern California. Depth to groundwater is measured with electric sounders
 before sampling. Wells are purged of static groundwater using submersible pumps and hand
 bailers. Groundwater is collected from monitoring wells and sent to a laboratory for analyses
 on a quarterly basis to determine the effectiveness of remedial actions at the properties.

RESUME OF JONATHAN ANDERSON Senior Staff Geologist

Continued

Quarterly monitoring reports are prepared and are uploaded to the State's GeoTracker website.

- Phase I Environmental Site Assessment: Senior Staff Geologist for Phase I Environmental Site Assessment reports throughout Southern California. Report preparation includes site reconnaissance activities involving visual site inspection, research and review of regulatory records and historical land use records, and identification of potential environmental concerns and/or impacts to the site.
- Phase II Site Characterization: Staff Geologist for projects involving the advancement of soil borings by direct-push, MIP, and hollow stem auger methods to assess the nature, magnitude, and extent of soil contamination. These duties also include conducting soil gas surveys to assess vapor concentrations of volatile organic compounds (VOCs) for human health risks.
- Asbestos Sampling: Conducts surveys of commercial buildings to identify suspect
 asbestos-containing materials (ACM) and sampling of suspect materials for asbestos
 analysis. Performs air sampling to assess the concentration of asbestos fibers in air to
 assess general building conditions and for monitoring and clearance of asbestos abatement.
- Mold Assessment: Staff Geologist for the assessment of the presence and extent of mold contamination in commercial buildings. Includes moisture surveys using infrared scanning, direct moisture measurements using handheld instruments, and the collection of air samples for assessment of mold spore concentrations in air.
- Soil Remediation: As Senior Staff Geologist, Mr. Anderson was involved with a long-term soil remediation project that included the excavation of over 50,000 cubic yards of petroleum hydrocarbon impacted soil at a property in Downtown Los Angeles. Tasks associated with this project included the preparation, submittal, and implementation of a South Coast Air Quality Management District (SCAQMD) Site Specific Soil Mitigation Plan, daily soil monitoring and quantifying of VOC impacted soil discovered during excavation, providing manifests to disposal transportation companies, interacting with contractors and clients, as well as documenting the discovery and mitigation of unknown environmental concerns discovered during project oversight, including underground storage tanks (USTs) and hydraulic lifts. Mr. Anderson documented these activities in a final environmental grading report.
- Soil Vapor Monitoring Point Installation and Sampling: Mr. Anderson installed and sampled soil vapor monitoring points at a number of properties located throughout Southern and Northern California to further assess whether a vapor intrusion issue was present due to past and/or present site activities. This task included the installation of soil vapor monitoring points, purging stagnant air, and collecting vapor samples in Tedlar bags, Summa canisters, or by glass syringe for analysis by a mobile laboratory. Installation and sampling were conducted in accordance with current Department of Toxic Substances Control (DTSC) guidelines.

ASSOCIATIONS

The Geological Society of America



RESUME OF TAHSIN ANNOOR Staff Geologist

EDUCATION

Bachelor of Science, Geology, 2018, California State Polytechnic University, Pomona

REGISTRATIONS AND CERTIFICATIONS

SCAQMD Rule 403 South Coast Air Basin Fugitive Dust Control LA County Department of Public Health Lead-Related Construction Certificate EPA/AHERA Building Inspector, and Contractor/Supervisor HAZWOPER 40-Hour Training (with annual updates)

EMPLOYMENT HISTORY

2018-2019 – National Engineering and Consulting Group, Inc. (environmental consulting) 2019-2021 – Panacea, Inc. (environmental consulting) 2021-present – Ardent Environmental Group, Inc. (environmental consulting)

PROFESSIONAL EXPERIENCE AND RESPONSIBILITIES

Ms. Annoor has a strong background in geology, geochemistry, environmental science, and industrial hygiene. As a Staff Geologist, her experience has included air monitoring, air quality analysis, lead-based paint surveys, soil sampling, and overseeing various subcontractors for projects relating to construction, soil excavation for contaminated media, and remediation projects. Her tasks also include coordinating environmental research, reviewing historical documents, data evaluation, and technical report preparation. Ms. Annoor's project experience includes:

- Phase I Environmental Site Assessment: Report preparation includes site reconnaissance, research and review of regulatory and historical land use records, and identification of potential environmental concerns and/or impacts to the site.
- **Lead-Based Paint Surveys:** Conduct surveys of commercial buildings to identify lead-based paint using handheld x-ray fluorescence (XRF) analyzers and sampling paint chips from various media for detail analysis.
- Asbestos Sampling: Conduct surveys of schools and commercial buildings to identify and
 collect samples of suspect asbestos-containing materials (ACM) and sampling of suspect
 materials for asbestos analysis. Support air sampling to assess asbestos fibers in air to
 evaluate general building conditions and for monitoring and clearance of asbestos
 abatement.
- Soil Remediation: Ms. Annoor has completed a long-term soil remediation project under the direction of the California Department of Toxic Substances Control (DTSC) that included the excavation of lead-contaminated soil from residential properties, schools, parks, and daycare centers.