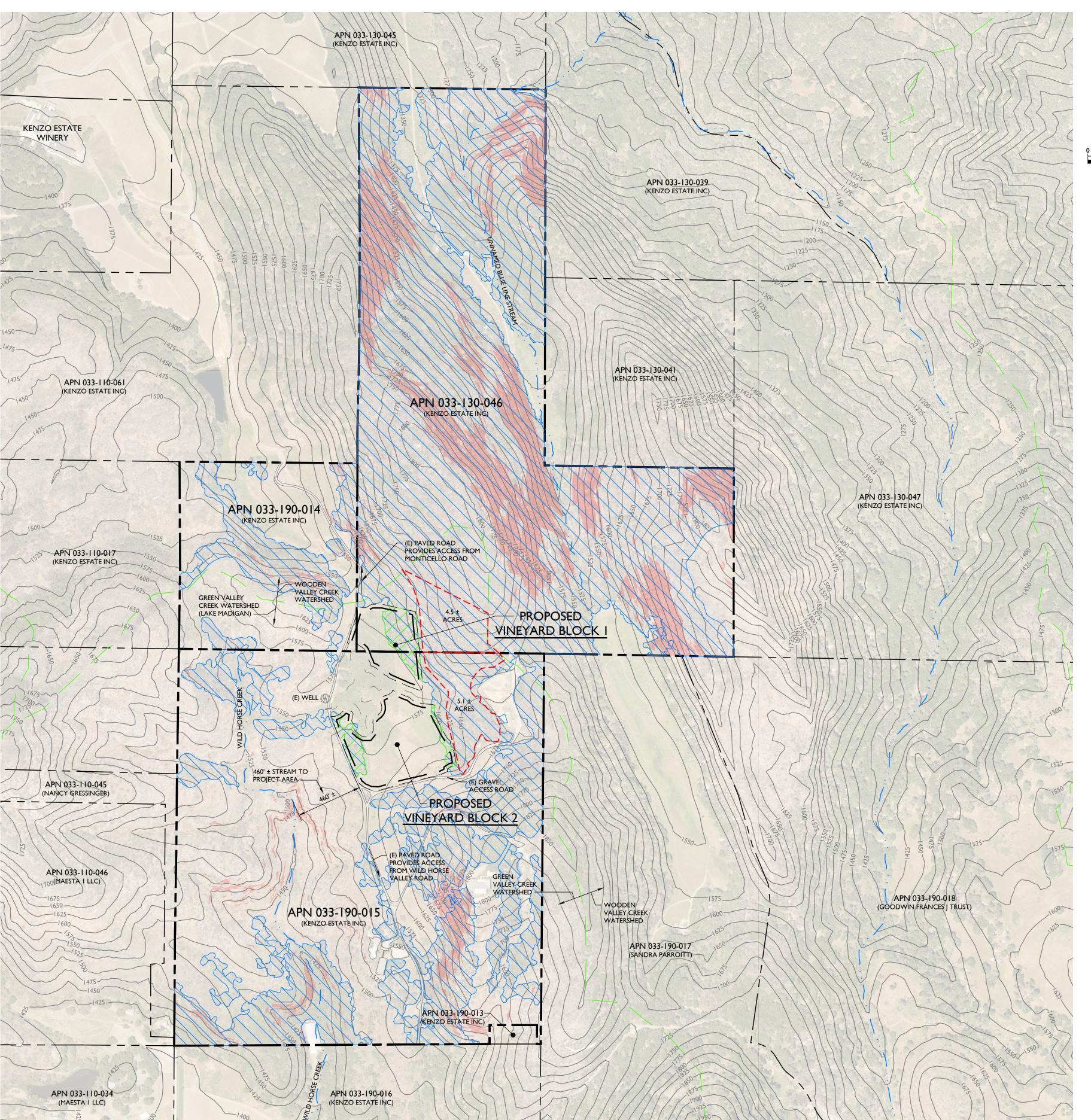
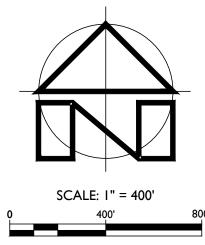
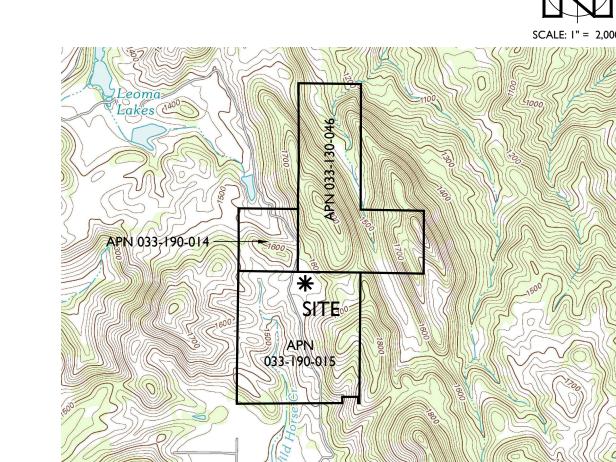
# KENZO ESTATE

# OAK WOODLAND RETENTION ANALYSIS







**LOCATION MAP** 

SCALE: I" = 2,000'

## PROJECT INFORMATION:

PROPERTY OWNER & APPLICANT: KENZO ESTATE INC 3200 MONTICELLO ROAD NAPA, CA 94558

SITE ADDRESS:

8999 WILD HORSE VALLEY ROAD NAPA, CA 94558

ASSESSOR'S PARCEL NUMBERS: 033-190-014, -015 & 033-130-046

PARCEL SIZES:

40± ACRES, 159± ACRES & 160± ACRES

PROJECT SIZE:

13.5 ± ACRES TOTAL (11 ± ACRES PLANTED)

**ZONING:** 

AGRICULTURAL WATERSHED (AW)

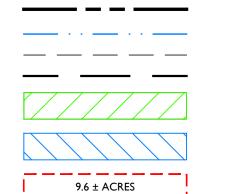
## FLOOD HAZARD NOTE:

ACCORDING TO THE FEDERAL EMERGENCY MANAGEMENT AGENCY (FEMA) FLOOD INSURANCE RATE MAP (FIRM) MAP NUMBER 06055C0550E, EFFECTIVE SEPTEMBER 26, 2008, THE PROJECT SITE IS NOT LOCATED IN A SPECIAL FLOOD HAZARD AREA.

#### NOTES:

- I. FADED BACKGROUND REPRESENTS EXISTING TOPOGRAPHIC FEATURES. TOPOGRAPHIC INFORMATION WAS TAKEN FROM THE NAPA COUNTY GEOGRAPHIC INFORMATION SYSTEM DATABASE. APPLIED CIVIL ENGINEERING INCORPORATED ASSUMES NO LIABILITY REGARDING THE ACCURACY OR COMPLETENESS OF THE TOPOGRAPHIC INFORMATION.
- 2. AERIAL PHOTOGRAPHS WERE OBTAINED FROM THE SAN FRANCISCO ESTUARY INSTITUTE (SFEI) SAN FRANCISCO BAY AREA ORTHOPHOTOS DATABASE, DATED JUNE 2018 AND MAY NOT REPRESENT CURRENT CONDITIONS.
- 3. CONTOUR INTERVAL: TWENTY FIVE (25) FEET.
- 4. BENCHMARK: NAVD 88
- 5. THE PROPERTY LINES SHOWN ON THESE PLANS DO NOT REPRESENT A BOUNDARY SURVEY. THEY ARE APPROXIMATE AND ARE PROVIDED FOR INFORMATIONAL PURPOSES ONLY.

#### LEGEND:



APPROXIMATE PROPERTY LINE **BLUE LINE STREAM** 

LIMIT OF CLEARING / VINEYARD AVENUE LIMIT OF VINEYARD BLOCK OAK WOODLAND WITHIN PROJECT AREA AS MAPPED BY WRA

OAK WOODLAND WITHIN THREE SUBJECT PARCELS AS MAPPED BY WRA


PROPOSED OAK WOODLAND PRESERVATION AREA

OAK WOOD! ANDS BY PARCE!

OAK WOODLANDS BY TAKCLE								
PARCEL (APN)	PRE-PROJECT	OAK WOODLAND	POST PROJECT	PERCENT	3:1 PRESERVATION			
TARCLE (ALTV)	OAK WOODLAND	IN PROJECT AREA	OAK WOODLAND	RETAINED	AREA REQUIRED			
APN 033-190-014	12.1 ACRES	0 ACRES	12.1 ACRES	100%	0 ACRES			
APN 033-190-015	58.7 ACRES	1.7 ACRES	57.0 ACRES	97%	5.1 ACRES			
APN 033-130-046	140.7 ACRES	1.5 ACRES	139.2 ACRES	99%	4.5 ACRES			

Slope Table					
MINIMUM SLOPE	MAXIMUM SLOPE	ACRES	COLOR		
0%	50%	310.7			
50%	50+%	42.4			

PREPARED UNDER THE



DRAWN BY: BT DRAFTING

CHECKED BY: MRM

OCTOBER 4, 2021 REVISIONS:

JOB NUMBER:

17-1<del>4</del>7 17-147EXH\_OSP.DWG

24" X 36" SHEET NUMBER:

**ORIGINAL SIZE:** 

OF

OAK WOODLAND RETENTION ANALYSIS SCALE: I" = 400'