

Appendix B-1

Harley Knox Industrial Project, General Biological Resources Assessment

Noreas Environmental Engineering and Science

December 2021

Harley Knox Industrial Project

December 2021

General Biological Resources Assessment

Perris United States Geological Survey 7.5-MinuteTopographic Quadrangle Map

Prepared By

Lenny Malo MS, Lincoln Hulse BS, Vir McCoy BS and Erin Serra BS.



16361 Scientific Way, Irvine, CA 92618 (949) 467-9100

TABLE OF CONTENTS

Section			Page
1.0	INTR	ODUCTION AND EXECUTIVE SUMMARY	1-1
2.0	PROJ	ECT AND PROPERTY DESCRIPTION	2-1
3.0	FOCI	JSED STUDY/SPECIES OF CONCERN	3-1
4.0	MET 4.1	HODS Evaluation of Wetlands and Waterways	
5.0	GENI	ERAL BIOLOGICAL SURVEY RESULTS	5-1
	5.1	Vegetation Communities and Land Cover Types	
	5.2 5.3	Wildlife	
	5.4	Special-Status Wildlife	
	5.5	Wetlands and Waterways	
6.0	CON	CLUSION AND RECOMMENDATIONS	6-1
7.0	CERT	TFICATION	7-1
FIGURE	S		
Figure 1	1	Regional Location	
Figure 2	2	Site Vicinity	2-3
Figure 3	3	Vegetation Communities and Land Cover Types	5-3
Figure 4	1	Literature Review	5-4
Figure 5	5	Critical Habitat	5-5
Figure 6	5	National Wetland Inventory	5-6
APPENI		Special-Status Species Potential for Occurrence within the Project Site	
Append Append		Photograph Log	
Append Append	lix C	Plant Species Observed within the Study Area Wildlife Species Detected within the Study Area	



1.0 INTRODUCTION AND EXECUTIVE SUMMARY

NOREAS Inc. (NOREAS) is pleased to provide this General Biological Resources Assessment for the Harley Knox Industrial Project (hereafter referred to as the "Project"). The Project is located at 150 Harley Knox Blvd (Assessor's Parcel Number [APN] 302-100-002 and 302-100-007) in Perris, California (Figures 1 and 2). This document details the methods and results of baseline biological resources surveys and habitat assessments for the Project. The intended use of this document is to disclose and evaluate the Project's biological conditions, and determine the potential for occurrence of common and special-status species and their habitats. For the purposes of this document, the "study area" includes the Project's proposed ground disturbance footprint (hereafter referred to as the Project Site), and a buffer (Figure 2). Additionally, the Project is located within the Western Riverside County Multiple Species Habitat Conservation Plan (MSHCP), within the Mead Valley Area Plan. The Project Site is not within the boundaries of any MSHCP established Subunit, Cell Group, Criteria Cell, Public/Quasi-Public Land, Linkages/Cores, Conserved Lands, or Regional Conservation Authority (RCA) Easements. With that said, a detailed MSHCP Consistency Analysis Report will be provided under a separate cover to Riverside County.

During pedestrian surveys in 2021, it was determined that greater than 99% of the Project Site was comprised of developed, disturbed and/or non-native land cover types. To that end, the Project is not collocated with any United States Fish and Wildlife Service (USFWS) designated critical habitat, nor were any special status species detected during the 2021 field surveys. No nesting birds, remnant raptor nests, or bat guano were detected within the Project Site either.

The Project Site's developed and disturbed land cover has substantially decreased its value as suitable breeding / nesting, and foraging habitat for native species. Furthermore, the Project Site has limited – if any, value as a low quality migration corridor or overland dispersal habitat for wildlife, because it is severely movement constrained by the surrounding residential, industrial and commercial developments, and public infrastructure. Nonetheless, the substantive habitat requirements needed to support the Burrowing Owl (*Athene cunicularia*) were observed within the Project Site. Burrowing Owl are of limited distribution - or occur infrequently, throughout California, and their status is therefore monitored by resource agencies. The Burrowing Owl is not a Federal and/or State listed species. This species could be important locally with deference to preparation of environmental documents relating to the California Environmental Quality Act (CEQA) - based on CEQA Guidelines §15125 (c), and/or §15380. To that end, measures are recommended for implementation during the Project as a means of avoiding and minimizing adverse effects to Burrowing Owl and other biological resources that have a reasonable presumption of occurrence within the Project Site, and on adjacent lands.

¹ For the purposes of this analysis, "special-status species" refers to any species that has been afforded special protection by federal, state, or local resource agencies (e.g., U.S. Fish and Wildlife Service [USFWS], California Department of Fish and Wildlife [CDFW]) or resource conservation organizations (e.g., California Native Plant Society [CNPS]). The term "special-status species" excludes those avian species solely identified under Section 10 of the Migratory Bird Treaty Act (MBTA) for federal protection. Nonetheless, MBTA Section 10 protected species are afforded avoidance and minimization protections per state and federal requirements.



Page 1-1

2.0 PROJECT AND PROPERTY DESCRIPTION

For the purposes of this document, the "study area" includes the Project's proposed ground disturbance footprint (Project Site) and a buffer (Figure 2). The Project can be found on the Perris United States Geological Survey (USGS) 7.5-MinuteTopographic Quadrangle Map (USGS 1981). The Project involves the construction of an industrial building and associated landscaping, parking, and drive aisles with vehicular parking stalls, plus bicycle parking stalls. Truck dock positions would be provided with trailer parking stalls in a distinct truck court as well.





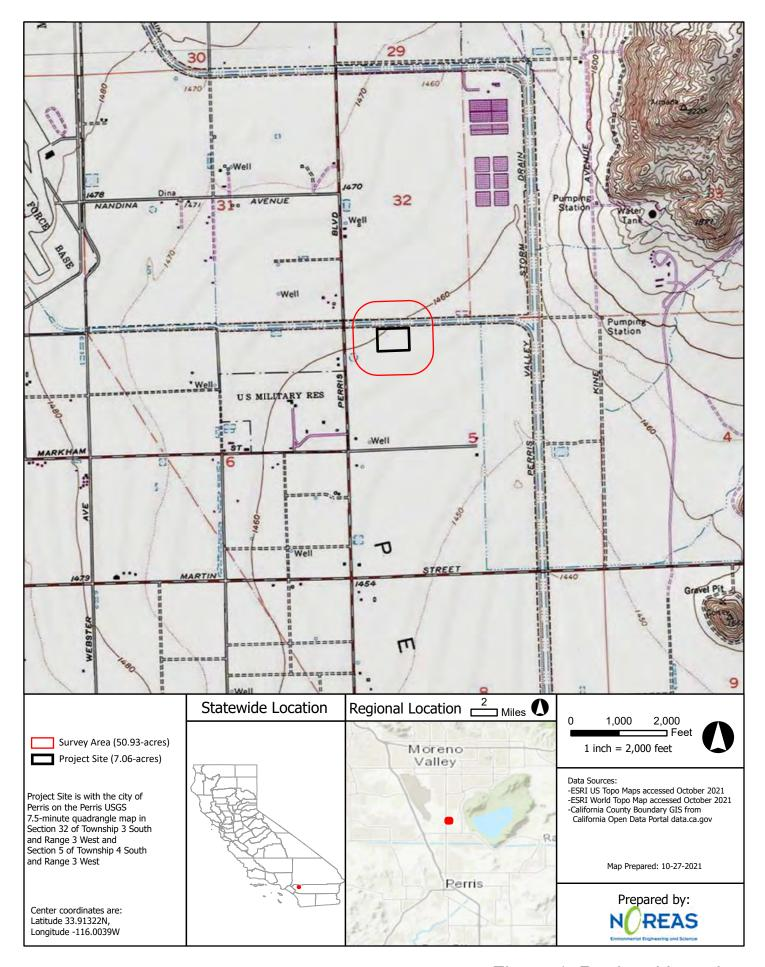


Figure 1. Regional Location




Figure 2. Site Vicinity

3.0 FOCUSED STUDY/SPECIES OF CONCERN

Prior to beginning field surveys, resource specialists were consulted and available information from resource management plans, databases and relevant documents were reviewed to determine the locations and types of biological resources² that have the potential to exist within - and adjacent to the study area. Biological resources were evaluated within several miles of the Project.

The materials reviewed included - but were not limited to, the following:

- ✓ US Fish and Wildlife Service (USFWS) Critical Habitat Mapper and File Data (USFWS 2021a);
- ✓ USFWS Riverside County Field Office Species List (USFWS 2021b);
- ✓ USFWS National Wetlands Inventory database (USFWS 2021c);
- ✓ Regional South Coast Missing Linkages Project Report (South Coast Wildlands 2008);
- ✓ California Natural Diversity Database maintained by the California Department of Fish and Wildlife (CDFW) (CDFW 2021);
- ✓ Natural Resource Conservation Service, Soil Survey Geographic Database (SSURGO) (USDA-NRCS 2021a);
- ✓ California Native Plant Society (CNPS) Electronic Inventory (CNPS 2021);
- ✓ MSHCP Transportation and Land Management Agency Geographic Information Services Database (GISD 2021);
- ✓ Regional Conservation Authority GIS Data Mapping Tool (RCA 2021, https://www.wrc-rca.org/rcamaps/);
- ✓ Western Riverside County Multiple Species Habitat Conservation Plan (Dudek 2003); and
- ✓ Aerial Photographs (Microsoft Corporation 2021).

² For the purposes of this analysis, "biological resources" refers to the plants, wildlife, and habitats that occur, or have the potential to occur, within the study area.



Page 3-1

4.0 METHODS

To support the analysis detailed within Section 3.0 above, pedestrian-based field surveys were performed to assess land cover, general and dominant vegetation communities, habitat types, and species present within communities. Community descriptions were based on observed dominant vegetation composition, and derived from the criteria and definitions of widely accepted vegetation classification systems (Holland 1986 and Sawyer et al. 2009).

Plants were identified to the lowest taxonomic level sufficient to determine whether the species observed were non-native, native, or special-status. Plants of uncertain identity were subsequently identified from taxonomic keys (Baldwin et al. 2012). Scientific and common species names were recorded according to Baldwin et al. (2012). The presence of a wildlife species was based on direct observation and/or detection of wildlife sign (e.g., tracks, burrows, nests, scat, skeletal remains or vocalization). Field data compiled for wildlife species included scientific name, and common name. Wildlife of uncertain identity were documented and subsequently identified from specialized field guides and related literature (Burt and Grossenheider 1980; Halfpenny 2000; Sibley 2000; Elbroch 2003 and Stebbins 2003).

Additionally, the Project Site was assessed for its potential to support special-status species based on habitat³ suitability comparisons with reported occupied habitats (Appendix A). The following potential for occurrence definitions were utilized within Appendix A:

- **Absent [A]** Species distribution is restricted by substantive habitat requirements which do not occur or are negligible within the Project Site, and no further survey or study is necessary to determine likely presence or absence of this species.
- **Habitat Present [HP]** Species distribution is restricted by substantive habitat requirements which occur within the Project Site, and further study may be necessary to determine likely presence or absence of species.
- **Present [P]** Species or species sign were observed within the Project Site, or historically has been documented within Project limits.
- Critical Habitat [CH] The Project Site is located within a USFWS-designated critical habitat unit.

4.1 Evaluation of Wetlands and Waterways

Based on the aforementioned review of commercially available literature and habitat assessments, the presence and/or absence of surface water conveyance features, riparian plant communities, riverine land cover types and wetlands - including vernal pools, was evaluated within the Project Site. Potential features were identified based on professional judgement, aerial photographic signatures, and the presence of a well-defined ordinary high water mark, bed, bank, channel, and/or the limits of riparian habitat in the field; with deference to vegetation, soils, and observed hydrology.

³ A "habitat" is defined as the place or type of locale where a plant or animal naturally or normally lives and grows.



Page 4-1

5.0 GENERAL BIOLOGICAL SURVEY RESULTS

Weather conditions during the October 2021 surveys included clear skies, temperatures ranging from 65–76 °F, and winds fluctuating from 0 to 10 miles per hour (mph). Representative photos of the study area are provided in Appendix B.

5.1 Vegetation Communities and Land Cover Types

Two land cover types were observed within the study area: Disturbed/Developed and Ruderal (Figure 3). These types are described below.

Developed/Disturbed

Disturbed/Developed lands within the study area include locales that have been developed, paved, cleared, graded or otherwise altered by anthropogenic activities (i.e., industrial warehouses, access roads, residential housing, ornamental landscaping, industrial facilities, storage yards, commercial enterprises, etc.). Common non-native plants species detected within this type included ripgut brome (*Bromus diandrus*), Sahara mustard (*Brassica Tournefortii*), Mexican fan palm (*Washingtonia Robusta*), and Schismus (*Schismus barbatus*).

Ruderal

The ruderal vegetation community includes locales that have been subject to recent grading, clearing, or other physical human modification of soils and/or vegetation. These lands also include areas with exposed soils with minimal vegetation, and moderate cover by various non-native annual grasses, and weeds (adapted for growth on substrates subject to disturbance). Common non-native plants species detected within this type included ripgut brome, Sahara mustard, and Schismus.

5.2 Wildlife

Wildlife species observed within the study area consisted of commonly-occurring species - including, but not limited to, rock pigeon (*Columba livia*), Red-tailed hawk (*Buteo jamaicensis*) common raven (*Corvus corax*), and Side-blotched Lizard (*Uta stansburiana*). Wildlife detected during the surveys are identified in Appendix D.

5.3 Special-Status Plants

No Federal or State listed plant species were observed within the study area during the 2021 field surveys. Nonetheless, several have been documented within 10 miles (Figure 4). The study area includes no USFWS-designated critical habitat for plants (Figure 5), and the Project Site does not include the substantive habitat requirements necessary to support special-status flora. Special-status species known to occur within 10 miles of the Project, and their potential for occurrence within the Project Site are detailed within Appendix A. Plant species observed during the surveys are listed in Appendix C.

5.4 Special-Status Wildlife

No special status wildlife species were observed within the study area during the 2021 field survey events. The study area includes no USFWS-designated critical habitat for wildlife (Figure 5). Special-status species known to occur within 10 miles of the Project, and their potential for occurrence within it is detailed within Appendix A and Figure 4. Nonetheless, the substantive habitat requirements needed to support the Burrowing Owl were observed within portions of the Project Site. The Burrowing Owl is not a Federal and/or State listed species, but they are of limited distribution and/or occur infrequently throughout California. Wildlife species detected during the surveys are listed in Appendix D.



5.5 Wetlands and Waterways

The literature review and field survey data implies it is appropriate to characterize the Project Site as an upland, since no riparian or riverine habitats - or obvious indicators of well-defined water conveyance bed, bank or channel were detected within the Project Site. The topography suggests that the Project Site lacks waters which are typically subject to Clean Water Act, or Fish and Game Code Section 1600 jurisdiction. Furthermore, the National Wetland Inventory has no records of special aquatic resources within the Project Site (Figure 6).





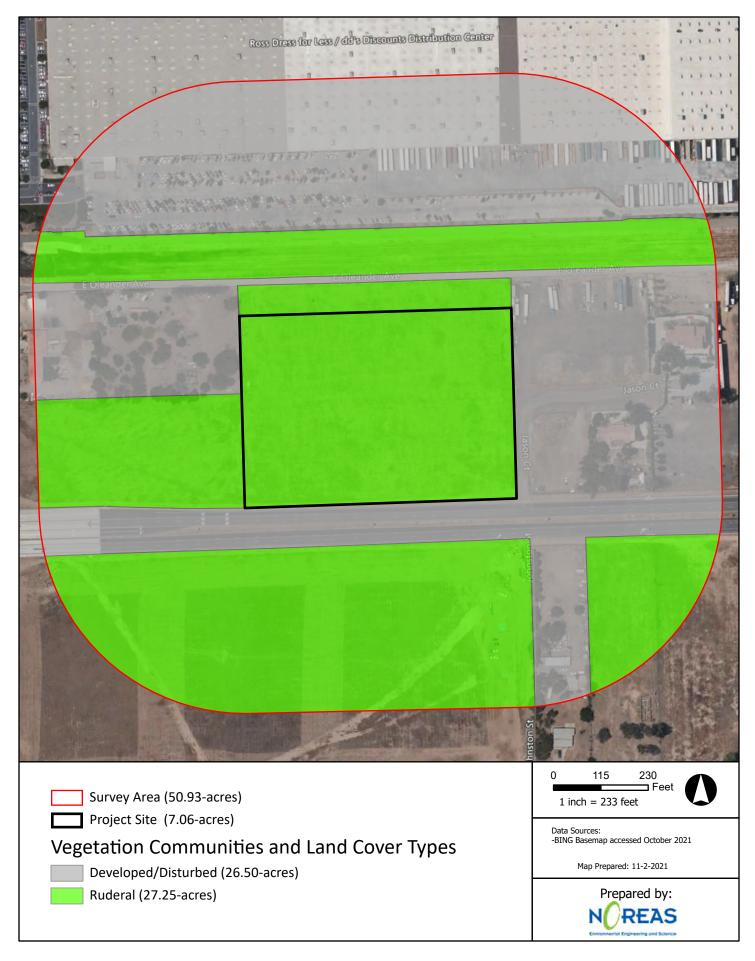


Figure 3. Vegetation Communities/Land Cover Types

Special-Status Species Occurrences 10-Mile Buffer 212M5 M2M5 12 12 M1 M1B5 P16 M1 B5 M1 P13 P13P13 M5 B10 B10 P13 R4 B5 B5 B10 B10 P13 M9 M9 B10 B10 M9 M6 **□** 5-Mile Buffer Project Site (7.06-acres) P1 California screw moss (Tortula californica) P2 chaparral ragwort (Senecio aphanactis) P3 chaparral sand-verbena (Abronia villosa var. aurita) P4 Coulter's goldfields (Lasthenia glabrata ssp. coulteri) P5 Davidson's saltscale (Atriplex serenana var. davidsonii) P6 little mousetail (Myosurus minimus ssp. apus) P7 long-spined spineflower (Chorizanthe polygonoides var. longispina) P8 marsh sandwort (Arenaria paludicola) P9 mud nama (Nama stenocarpa) P10 Munz's onion (Allium munzii) P11 Palmer's grapplinghook (Harpagonella palmeri) **B7** P12 Parish's brittlescale (Atriplex parishii) P13 Parry's spineflower (Chorizanthe parryi var. parryi) P14 Payson's iewelflower (Caulanthus simulans) P15 Plummer's mariposa-lily (Calochortus plummerae) P16 Robinson's pepper-grass (Lepidium virginicum var. robinsonii) P17 salt marsh bird's-beak (Chloropyron maritimum ssp. maritimum) P18 San Diego ambrosia (Ambrosia pumila) P19 San Jacinto Valley crownscale (Atriplex coronata var. notation P20 smooth tarplant (Centromadia pungens ssp. laevis) P21 spreading navarretia (Navarretia fossalis) Moreno Valley P22 thread-leaved brodiaea (Brodiaea filifolia) P23 woven-spored lichen (Texosporium sancti-jacobi) P24 Wright's trichocoronis (Trichocoronis wrightii var. wrightii) M10 M11 I1 Crotch bumble bee (Bombus crotchii) Delhi Sands flower-loving fly (Rhaphiomidas terminatus abdominalis) quino checkerspot butterfly (Euphydryas editha quino) I4 Riverside fairy shrimp (Streptocephalus woottoni) M9 15 white cuckoo bee (Neolarra alba) M2 M9 R2M5 R2 R2 R2_{I4} M5 R2 M4 M9 Woodcrest R1 California glossy snake (Arizona elegans occidentalis) R2 coast horned lizard (Phrynosoma blainvillii) R3 coast patch-nosed snake (Salvadora hexalepis virgultea) R4 coastal whiptail (Aspidoscelis tigris steinegeri) R5 orange-throated whiptail (Aspidoscelis hyperythra) R6 red-diamond rattlesnake (Crotalus ruber) R7 San Bernardino ringneck snake (Diadophis punctatus modestus) R8 Southern California legless lizard (Anniella stebbinsi) R9 western pond turtle (Emys marmorata) B1 bald eagle (Haliaeetus leucocephalus) B2 Bell's sage sparrow (Artemisiospiza belli belli) B13 B3^{M9} B3 E B3 burrowing owl (Athene cunicularia) B4 California horned lark (Eremophila alpestris actia) B5 coastal California gnatcatcher (Polioptila californica californica) B6 Cooper's hawk (Accipiter cooperii) B7 ferruginous hawk (Buteo regalis) B8 golden eagle (Aquila chrysaetos) B9 Lawrence's goldfinch (Spinus lawrencei) B10 least Bell's vireo (Vireo bellii pusillus) B11 loggerhead shrike (Lanius ludovicianus) B12 long-eared owl (Asio otus) B13 southern California rufous-crowned sparrow (Aimophila ruficeps canescens) B14 tricolored blackbird (Agelaius tricolor) B15 western yellow-billed cuckoo (Coccyzus americanus occidentalis) B16 white-faced ibis (Plegadis chihi) B17 white-tailed kite (Flanus leucurus) B18 yellow warbler (Setophaga petechia) B19 yellow-breasted chat (Icteria virens) M2 Los Angeles pocket mouse (Perognathus longimembris brevinasus) M3 | northwestern San Diego pocket mouse (Chaetodipus fallax fallax) M4 pocketed free-tailed bat (Nyctinomops femorosaccus) M5 San Bernardino kangaroo rat (Dipodomys merriami paryus) M6 San Diego black-tailed jackrabbit (Lepus californicus bennettii) M7 San Diego desert woodrat (Neotoma lepida intermedia) P22 P20 P19 M8 southern grasshopper mouse (Onychomys torridus ramona) M9 Stephens' kangaroo rat (Dipodomys stephensi) M10 western mastiff bat (Eumops perotis californicus) M11 western yellow bat (Lasiurus xanthinus) A1 western spadefoot \$pea hammondi Note: Resource specialists were consulted and readily available commercial data from resource Prepared by: management plans and other relevant -ESRI World Topographic Basemap accessed Nov 2021 -CNDDB 6/1/2021 N REAS documents were reviewed to determine the locations and types of resources that 1 inch = 12,458 feet

have the potential to exist in the region.

Map Prepared: 11-5-2021

Figure 4. Literature Review

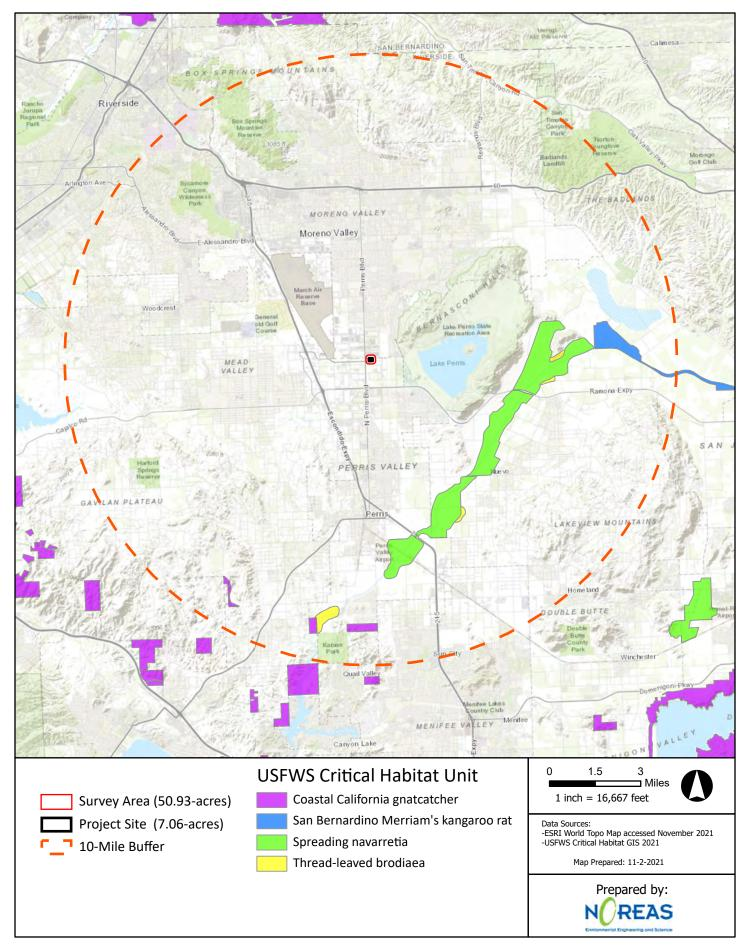


Figure 5. Critical Habitat

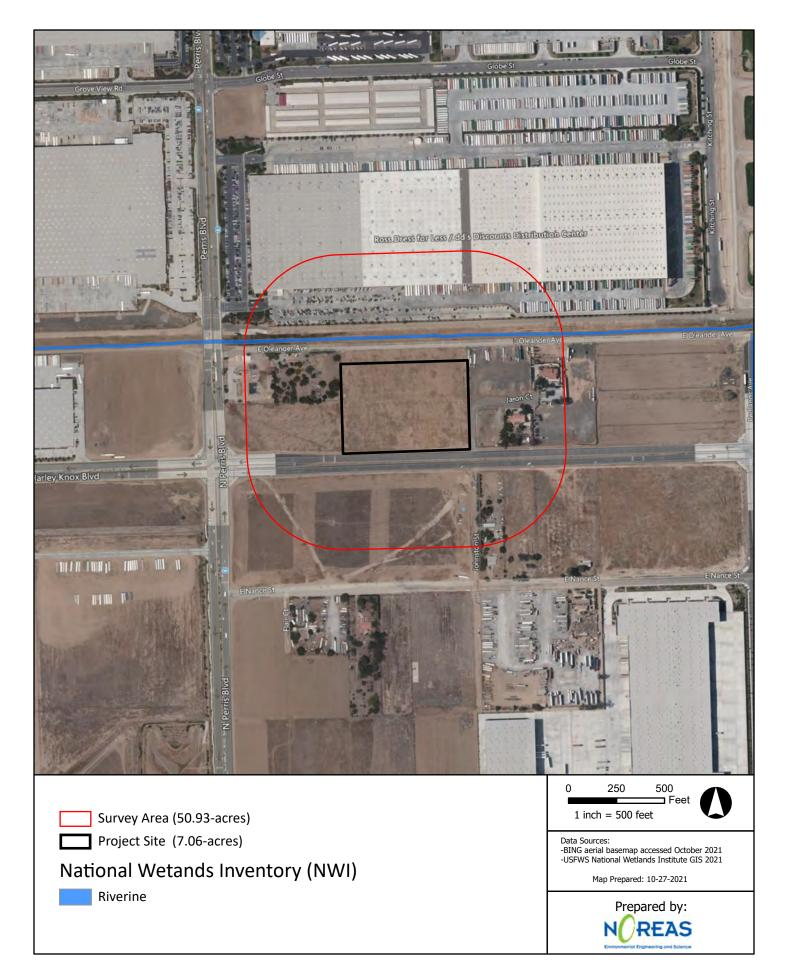


Figure 6. National Wetlands Inventory

6.0 CONCLUSION AND RECOMMENDATIONS

In 2021, it was determined that greater than 99% of the Project Site was comprised of developed, disturbed and/or non-native habitats. Additionally, the Project is not collocated with any USFWS designated critical habitat, nor were any special status species detected during the 2021 field surveys. No nesting birds, remnant raptor nests, or bat guano were detected within the Project Site either. The Project Site's developed and disturbed land cover has substantially decreased its value as suitable breeding / nesting, and foraging habitat for native species as well.

Furthermore, the Project Site has limited – if any, value as a low quality migration corridor or overland dispersal habitat for wildlife, because it is severely movement constrained by the surrounding residential, industrial and commercial developments, and public infrastructure. However, the substantive habitat requirements needed to support Burrowing Owl was observed within portions of the Project Site. With deference to the burrowing owl, it is not a Federal and/or State listed species, but it is of limited distribution and/or occurs infrequently throughout California. Therefore their status is monitored by resource agencies. The Burrowing Owl could be important locally with respect to preparation of environmental documents relating to the California Environmental Quality Act (CEQA) - based on CEQA Guidelines §15125 (c), and/or §15380. As such, measures are recommended for implementation during the Project as a means of avoiding and minimizing adverse effects to Burrowing Owl and other biological resources that have a reasonable presumption of occurrence within the Project Site, and on adjacent lands.

The following are recommended for implementation during the Project:

- Training of all field staff on applicable or relevant and appropriate local, state, and federal
 regulatory agency requirements, environmental laws, and regulations associated with working
 within special status species habitats and biological resources.
- No personnel working within Project limits will "take" or destroy plants, animals, or active nests (or eggs) of birds that are protected under the Federal or State Endangered Species Acts and Migratory Bird Treaty Act (MBTA)
- No personnel working within Project limits will handle or relocate flora or fauna.
- In order to comply with Section 10 of the Migratory Bird Treaty Act and relevant sections of the California Fish and Game Code, any vegetation clearing should take place outside of the typical avian nesting season (e.g., March 15th until September 1st).
 - If work needs to take place between March 15th and September 1st, a pre activity clearance survey for nesting birds should be completed prior to the onset of ground disturbance.
 - An activity exclusion buffer zone around occupied nests should be maintained during physical ground disturbing undertakings. Once nesting has ended, the buffer may be removed.
- No more than 72 hours prior to initiation of ground-disturbing activities, a pre-construction clearance survey shall be completed by a professional biologist. The survey will identify (if any) special status species (e.g., Burrowing Owl) are present within locales proposed for disturbance



within the Project Site. In the event no special status species are identified within the limits of disturbance, no further action is required.

o If special status species are determined to occupy the Project Site within an areas proposed for disturbance, no Project activity shall take place within 300 feet of the species, the location will be flagged for avoidance until the resource is no longer present, delineated on maps, photographed, and reported to the appropriate resource agency to determine how to proceed.

With the implementation of the measures recommended herein, there would be no presumption that the Project would result in the loss of individual species, nor that it would adversely affect local or regional populations of them.





7.0 CERTIFICATION

I hereby certify that the statements furnished above and in the attached figures present the data and information required for this resource assessment, and that the facts, statements, and information presented are true and correct to the best of my knowledge and belief. Field work conducted for this investigation was performed by me and under my direct supervision. I certify that I have not signed a nondisclosure or consultant confidentiality agreement with Lake Creek Industrial LLC Planning and Environmental representatives, and that I have no financial interest in the Project. The services performed and documented in this report have been conducted in a manner consistent with the level of care and skill ordinarily exercised by other professional consultants under similar circumstances. No other representations are either expressed or implied and no warranty or guarantee is included or intended in this report.

DATE: December 07, 2021

Lincoln Hulse

SIGNED:

The following NOREAS employees performed the field work and/or participated in preparation of this report: Lenny Malo MS, Lincoln Hulse BS, Vir McCoy BS, and Erin Serra BS.



REFERENCES

- Baldwin, J., D. Goldman, D. Keil, R. Patterson, and T. Rosatti. 2012. The Jepson Manual: Higher Plants of California. Berkeley: University of California Press.
- Burt, W. H. and R. P. Grossenheider. 1980. A Field Guide to Mammals: North America; North of Mexico. New York, NY: Houghton Mifflin Company.
- CDFW (California Department of Fish and Wildlife). 2021. RareFind. California Department of Fish and Game, Natural Diversity Database (CNDDB). Sacramento, CA: California Department of Fish and Game, Biogeographic Data Branch.
- CNPS (California Native Plant Society). 2021. CNPS Electronic Inventory of Rare and Endangered Plants: CNPS.
- Dudek. 2003. Final Western Riverside County Multiple Species Habitat Conservation Plan (MSHCP). Riverside, CA: County of Riverside.
- Geographic Information Services Database (GISD). 2021. Transportation and Land Management Agency Geographic Information Services Database.
- Elbroch, M. 2003. Mammal Tracks & Sign, A Guide to North American Species. Mechanicsburg, PA: Stackpole Books.
- Halfpenny, J.C. 2000. Scats and Tracks of the Desert Southwest, A Field Guide to the Signs of 70 Wildlife Species. Helena, MT: Falcon Publishing, Inc.
- Holland, R.F. 1986. Preliminary Descriptions of the Terrestrial Natural Communities of California (California Department of Fish and Game, The Resources Agency, ed), p. 156. Sacramento, CA.
- Microsoft Corporation. 2021. Bing Maps Aerial Imagery. Redmond, WA
- RCA. 2021. Regional Conservation Authority GIS Data Mapping Tool (RCA 2021, https://www.wrc-rca.org/rcamaps/).
- Sawyer, J., T. Keeler-Wolf, and J. Evens. 2009. A Manual of California Vegetation. Sacramento, CA: California Native Plant Society.
- Sibley, D.A. 2000. National Audubon Society. The Sibley Guide to Birds. New York, NY: Alfred A. Knopf, Inc.
- Stebbins, R.C. 2003. A Field Guide to Western Reptiles and Amphibians. New York, NY: Houghton Mifflin.
- USGS (United States Geological Service). 1981 7.5-Minute Quadrangle Perris, California.
- USFWS (United States Fish and Wildlife Service). 2021a. Critical Habitat Portal. USFWS
- USFWS (United States Fish and Wildlife Service). 2021b. Los Angeles County Fish and Wildlife Office. Endangered and Threatened Species List. In: U.S. Department of the Interior, editor. San Bernardino, CA: USFWS.



APPENDIX A SPECIAL-STATUS SPECIES POTENTIAL FOR OCCURRENCE WITHIN THE PROJECT SITE



Potential for occurrence	Common name (Scientific name)	Federal listing status	State listing status	CNPS list	Number of records within 10 miles	Year(s) sighted
А	Stephens' kangaroo rat (Dipodomys stephensi)	Endangered	Threatened		36	1923-2011
Α	Coast horned lizard (Phrynosoma blainvillii)	None	None		3	1929-2006
HP	Burrowing owl (Athene cunicularia)	None	None		17	1980-2017
Α	Riverside fairy shrimp (Streptocephalus woottoni)	Endangered	None		1	2009
Α	California glossy snake (Arizona elegans occidentalis)	None	None		8	1929-2016
Α	Orange-throated whiptail (Aspidoscelis hyperythra)	None	None		11	1918-2005
Α	Red-diamond rattlesnake (Crotalus ruber)	None	None		9	1923-2015
Α	Least Bell's vireo (Vireo bellii pusillus)	Endangered	Endangered		28	1920-2014
Α	Southern California rufous-crowned sparrow (Aimophila ruficeps canescens)	None	None		19	1992-2016
Α	Los Angeles pocket mouse (<i>Perognathus longimembris brevinasus</i>)	None	None		2	1916-2016
Α	Western mastiff bat (Eumops perotis californicus)	None	None		9	1957-1992
Α	Western yellow bat (Lasiurus xanthinus)	None	None		31	1981-1992
Α	Chaparral sand-verbena (Abronia villosa var. aurita)	None	None	1B.1	7	2004-2014
Α	Coulter's goldfields (Lasthenia glabrata ssp. coulteri)	None	None	1B.1	2	2000-2017
Α	Davidson's saltscale (Atriplex serenana var. davidsonii)	None	None	1B.2	37	1991-2013
Α	Long-spined spineflower (<i>Chorizanthe polygonoides</i> var. longispina)	None	None	1B.2	1	1980-2015
Α	Parish's brittlescale (Atriplex parishii)	None	None	1B.1	8	1999
А	San Jacinto Valley crownscale (Atriplex coronata var. notatior)	Endangered	None	1B.1	6	2000-2015
А	Smooth tarplant (Centromadia pungens ssp. laevis)	None	None	1B.1	10	1969-2015
А	Spreading navarretia (Navarretia fossalis)	Threatened	None	1B.1	5	21995-2015
А	Wright's trichocoronis (<i>Trichocoronis wrightii var.</i> wrightii)	None	None	2B.1	7	1937-2011
А	Coastal whiptail (Aspidoscelis tigris stejnegeri)	None	None		2	1993-1999
А	San Bernardino ringneck snake (<i>Diadophis punctatus modestus</i>)	None	None		9	2000
А	Western pond turtle (Emys marmorata)	None	None		5	1987
L	California horned lark (Eremophila alpestris actia)	None	None		11	1992-2015
А	Coastal California gnatcatcher (<i>Polioptila californica</i> californica)	Threatened	None		8	1928-2004
Α	Loggerhead shrike (Lanius Iudovicianus)	None	None		696	1994
А	Northwestern San Diego pocket mouse (<i>Chaetodipus</i>	None	None		295	1992-2017



Potential for occurrence	Common name (Scientific name)	Federal listing status	State listing status	CNPS list	Number of records within 10 miles	Year(s) sighted
	fallax fallax)					
Α	Pocketed free-tailed bat (Nyctinomops femorosaccus)	None	None		959	1985
Α	San Bernardino kangaroo rat (<i>Dipodomys merriami</i> parvus)	Endangered	Candidate Endangered		3	1908-2015
Α	Southern grasshopper mouse (<i>Onychomys torridus ramona</i>)	None	None		112	1908-1938
Α	Western spadefoot (Spea hammondii)	None	None		350	1958-2017
Α	California screw moss (Tortula californica)	None	None	1B.2	265	2012-2013
Α	Chaparral ragwort (Senecio aphanactis)	None	None	2B.2	156	2004
Α	Little mousetail (Myosurus minimus ssp. apus)	None	None	3.1	100	1981
А	Marsh sandwort (Arenaria paludicola)	Endangered	Endangered	1B.1	70	1899
А	Mud nama (Nama stenocarpa)	None	None	2B.2	15	2010
А	Munz's onion (Allium munzii)	Endangered	Threatened	1B.1	23	1897-2012
А	Palmer's grapplinghook (Harpagonella palmeri)	None	None	4.2	11	1986-1990
А	Parry's spineflower (Chorizanthe parryi var. parryi)	None	None	1B.1	175	1917-2012
А	Payson's jewelflower (Caulanthus simulans)	None	None	4.2	81	1982
А	Plummer's mariposa-lily (Calochortus plummerae)	None	None	4.2	69	1989-2003
А	Robinson's pepper-grass (<i>Lepidium virginicum var.</i> robinsonii)	None	None	4.3	20	1952-2004
А	Salt marsh bird's-beak (<i>Chloropyron maritimum ssp. maritimum</i>)	Endangered	Endangered	1B.2	176	1888
А	San Diego ambrosia (Ambrosia pumila)	Endangered	None	1B.1	213	2009
А	Thread-leaved brodiaea (Brodiaea filifolia)	Threatened	Endangered	1B.1	113	2000-2017
А	Woven-spored lichen (<i>Texosporium sancti-jacobi</i>)	None	None	3	50	2002
А	Delhi Sands flower-loving fly (<i>Rhaphiomidas terminatus abdominalis</i>)	Endangered	None		66	1990-2013
А	Quino checkerspot butterfly (Euphydryas editha quino)	Endangered	None		2	1945-1998
Α	Coast patch-nosed snake (Salvadora hexalepis virgultea)	None	None		31	2016
А	Southern California legless lizard (Anniella stebbinsi)	None	None		30	1967-2018
А	Bald eagle (Haliaeetus leucocephalus)	Delisted	Endangered		4	1975-1981
Α	Bell's sage sparrow (Artemisiospiza belli belli)	None	None		17	1999-2002
Α	Cooper's hawk (Accipiter cooperii)	None	None		131	1983-2001
Α	Ferruginous hawk (Buteo regalis)	None	None		53	1989-2005
A	Golden eagle (Aquila chrysaetos)	None	None		165	1974



Potential for occurrence	Common name (Scientific name)	Federal listing status	State listing status	CNPS list	Number of records within 10 miles	Year(s) sighted
А	Lawrence's goldfinch (Spinus lawrencei)	None	None		62	2001
Α	Long-eared owl (Asio otus)	None	None		89	1983
Α	Tricolored blackbird (Agelaius tricolor)	None	Threatened		57	2011-2015
А	Western yellow-billed cuckoo (<i>Coccyzus americanus occidentalis</i>)	Threatened	Endangered		138	2001
Α	White-faced ibis (Plegadis chihi)	None	None		3	1993
Α	White-tailed kite (Elanus leucurus)	None	None		10	1983
Α	Yellow warbler (Setophaga petechia)	None	None		71	2014
Α	Yellow-breasted chat (Icteria virens)	None	None		25	2001
Α	American badger (Taxidea taxus)	None	None		6	1908-1990
А	San Diego black-tailed jackrabbit (<i>Lepus californicus bennettii</i>)	None	None		84	1998-2015
Α	San Diego desert woodrat (Neotoma lepida intermedia)	None	None		58	1990

CNPS List Definitions

List 1A: Plants presumed extinct in California

List 1B.1: Plants rare, threatened, or endangered in California and elsewhere; seriously threatened in California

List 1B.2: Plants rare, threatened, or endangered in California and elsewhere, fairly threatened in California

List 1B.3: Plants rare, threatened, or endangered in California and elsewhere, not very threatened in California

List 2.1: Plants rare, threatened, or endangered in California, but more common elsewhere; seriously threatened in California

List 2.2: Plants rare, threatened, or endangered in California, but more common elsewhere; fairly threatened in California

Potential for Occurrence Definitions

Absent [A] – Species distribution is restricted by substantive habitat requirements, which do not occur – or are negligible within the Project Site, and no further survey or study is obligatory to determine likely presence or absence of this species.

Habitat Present [HP] — Species distribution is restricted by substantive habitat requirements, which occur within the Project Site, and further survey or study may be necessary to determine likely presence or absence of species.

Present [P] – Species or species sign were observed within the Project Site, or historically has been documented within Project limits Critical Habitat [CH] – The Project Site is located within a USFWS-designated critical habitat unit.



APPENDIX B PHOTOGRAPH LOG





Photograph 1. Facing North.



Photograph 2. Facing Northwest.





Photograph 3. Facing South.



Photograph 4. Facing East.



APPENDIX C PLANT SPECIES OBSERVED WITHIN THE STUDY AREA



Scientific Name	Common Name				
Anacardiace	ae (Cashew family)				
Schinus molle*	Peruvian pepper				
Arecaceae (Palm family)					
Phoenix dactylifera*	Date palm				
Washingtonia Robusta*	Mexican fan palm				
Asteraceae (Aster family)					
Ambrosia acanthicarpa *	Annual bur-sage				
Conyza canadensis	Horseweed				
Eragrostis Curvula*	Love grass				
Helianthus californicus	Sunflower				
Heterotheca grandiflora *	Telegraphweed				
Lactuca serriola *	Prickly lettuce				
Xanthium strumarium	Cocklebur				
Brassicacea	e (Mustard family)				
Brassica Tournefortii*	Sahara mustard				
Hirschfeldia incana *	Shortpod mustard				
Sisymbrium irio *	London rocket				
	ae (Goosefoot family)				
Atriplex canescens	Fourwing saltbush				
Salsola tragus*	Prickly Russian thistle				
	ne (bindweed family)				
Convolvulus Arvensis*	Field bindweed				
Geraniaceae	(Geranium family)				
Erodium cicutarium *	Redstem stork's bill				
Fabacea	e (Pea family)				
Melilotus indicus*	Sourclover				
	e (Mallow family)				
Malva neglecta*	Cheeseweed				
-					
	e (Mint family)				
Marrubium Vulgare Myrtasea	Horehound e (myrtle family)				
Eucalyptus sp.	Eucalyptus				
	ae (Plantain family)				
Plantago sp.	Narrow leaf plantai				
	e (Grass family)				
Bromus diandrus *					
	Ripgut brome				
Bromus madritensis subsp. Rubens *	Red brome				
Distichlis Spicata	Salt grass				



Scientific Name	Common Name					
Echinochloa Crus-galli*	Barnyard grass					
Hordeum marinum subsp. Gussoneanum *	Mediterranean barley					
Schismus barbatus*	Schismus					
Portulacaceae	Portulacaceae (Purslane family)					
Portulaca oleracea	Common purslane					
Solanaceae (Solanaceae (Potato family)					
Nicotiana glauca*	Tree tobacco					
Solanum elaeagnifolium*	Silverleaf nightshade					
Simaroubaceae (Tropical tree family)						
Ailanthus altissima	Tree of heaven					
Tamaricaceae (Tamaricaceae (Tamarisk family)					
Tamarix ramosissima*	Saltcedar					

Nomenclature follows the Jepson Manual, Second Edition (Baldwin et al 2011).



^{* =} naturalized, non- native plant species.

APPENDIX D WILDLIFE SPECIES OBSERVED WITHIN THE STUDY AREA



Scientific name	Common name					
Reptiles						
Sceloporus occidentalis	Western fence lizard					
Ві	Birds					
Buteo jamaicensis	Red-Tailed Hawk					
Carduelis psaltria	Lesser goldfinch					
Sayornis saya	Say's Phoebe					
Euphagus cyanocephalus	Brewer's blackbird					
Sturnus vulgaris	European starling					
Corvus corax	Common Raven					
Carpodacus mexicanus	House Finch					
Zenaida macroura	Mourning Dove					
Columba livia	Rock Pigeon					
Mammals						
Otospermophilus beecheyi	California ground squirrel					

