## **APPENDIX C-2**

BIOLOGICAL RESOURCES TECH MEMO – REFINED HABITAT DISTURBANCE AREA CALCULATIONS FOR THE MALAKOFF DIGGINS STATE HISTORIC PARK (MDSHP) SEDIMENT CONTROL BMPS PROJECT (October 2022)

## **MEMORANDUM**

то:	Mark Naugle, Golder	FROM: Erik Schmidt, Restoration Permitting Specialist, WRA			
CC:	Donna Ernst, WSP/Golder	Geoff Smick, WRA			
DATE:	October 18, 2022				
SUBJECT:	Tech Memo – Refined Habitat Disturbance Area Calculations for the Malakoff Diggins State Historic Park (MDSHP) Sediment Control BMPs Project				

California Department of Parks and Recreation (DPR) is conducting environmental review of the proposed Malakoff Diggins State Historic Park (SHP) Sediment Control Best Management Practices Plan (Project). The Project would install and maintain sediment control best management practices (BMPs) in the Malakoff Diggins pit, a former hydraulic mine pit, to control the release of sediment from the pit to downstream receiving waters in compliance with requirements of the Central Valley Regional Water Quality Control Board (RWQCB). WRA prepared a Biological Resources Assessment (BRA)¹ for the Project in support of evaluations needed for compliance with the California Environmental Quality Act (CEQA) and preparation of applications for regulatory approvals associated with the Project.

In the time since WRA's completion of the 2021 BRA and as preparation of the CEQA document and permit applications is ongoing, DPR and Golder have refined the Project design resulting in adjustments to surface disturbance and habitat impact areas as compared to those presented in the 2021 BRA. This memorandum provides updated areal data to supplement the data presented in the 2021 BRA. The changes are non-substantive in that they do not substantively change the impact analysis or conclusions in the BRA and only refine the impact area acreages and reflect the Project as currently proposed. It is anticipated that the 2021 BRA and this supplemental memorandum will be used in combination to provide information and analysis necessary for the Project's CEQA document and permit applications.

The Project area (see Figures 1 and 2) and potential impact areas from Project construction and operation have been refined during several iterations of the Project's design development and

<sup>&</sup>lt;sup>1</sup> Biological Resources Assessment of Malakoff Diggins State Historic Park Site Characterization and Remediation Project, WRA, Inc., November 2021

CAD/GIS analysis phases of work. Refinements include adjustments to the footprint disturbance areas associated with proposed BMP components in the Pit. These Project refinements are included in the updated disturbance areas and mapping presented herein. Refinements made to the Project since preparation of the 2021 BRA include those listed below, detailed in the tables and/or attachments as noted:

- BMP components: Temporary and permanent disturbance areas and quantities (Tables 1 and 2, Figure 3)
- Biological community impact areas for sensitive and non-sensitive communities based on the refined temporary and permanent disturbance areas (Table 3, Figures 5 and 6)

Table 1. BMP Component Disturbance Areas

Primary Component	Temporary Construction and BMP Disturbance Area (acres) <sup>2</sup>	Permanent Disturbance Area (acres)	Notes
Coarse Sediment Manage	ment Component		
Grade Control Structure	0	0.25	Temporary construction if mats are needed to cross pit; otherwise, cross pit on infiltration bed placed on structure footprint disturbance area.
Brush Barriers (does not include Western pit brush barriers listed below)	0	0.20	Various areas upgradient of grade control structure; minimal disturbance without vegetation clearing.
Coarse Sediment Settlement Area	15.63	0	Pit floor area east of grade control structure would naturally fill with sediment to top of grade control structure over an approximately fiveyear period based on projected sediment accumulation rates.  Vegetation will grow through and naturally recruit and establish in the settlement area annually.
Construction/ Maintenance Access	3.10 <sup>3</sup>	2.74	Causeway construction along the west and north sides of pit bottom with turn-outs. Additional temporary access across the pit using

<sup>&</sup>lt;sup>2</sup> Unless noted otherwise, temporary disturbance quantities are separate from and in addition to permanent disturbance quantities, so impacts within a given location are not accounted for twice.

<sup>&</sup>lt;sup>3</sup> Of this 3.10 ac., only 0.89 ac. are in addition to permanent impacts. The remaining acreage overlaps with permanent disturbance.

Primary Component	Temporary Construction and BMP Disturbance Area (acres) <sup>2</sup>	Permanent Disturbance Area (acres)	Notes				
Causeway with Boardwalk (in Pit)			construction mats is accounted for in Soldier Pile Wall Component, below.				
Total Coarse Sediment Management Component	18.73	3.19					
Interceptor Swale Compor	nent	-					
Drainage Channel/Earthen Berm	0	0.86	Channel excavated and material used to create adjacent berm.				
Total Interceptor Swale Component	0	0.86					
Soldier Pile Wall Compone	ent	-					
I-Beams and Wall	0.18	0.02	Temporary disturbance area would include approximately 25 feet cleared on each side of wall alignment.				
Rip Rap Scour Protection	0.08	0.04	To be placed on downgradient side of soldier pile wall.				
Construction/ Maintenance Access using Construction Mats (in Pit)	0.214	0	Access from Construction/ Maintenance Access Causeway south to soldier pile wall.				
Total Soldier Pile Wall Component	0.47	0.06					
Total Primary BMP Compo	Total Primary BMP Components						
Total Primary BMP Components	19.20	4.11					
Staging Areas							
In-Pit Construction Staging Area	0.69	0					
Boardwalk Staging Area	0.20	0					
Shooting Range Staging Area	0.65	0					

\_

 $<sup>^4</sup>$  Includes 0.02 ac. of overlap with Interceptor Swale Component permanent impacts of 0.86 ac. (thus accounted for twice in this table).

Primary Component	Temporary Construction and BMP Disturbance Area (acres) <sup>2</sup>	Permanent Disturbance Area (acres)	Notes		
Shooting Range Staging Area Access Road	0.17	0.36			
Total Staging Areas	1.71	0.36			
Supplementary Componer	nts				
Soil Stabilizer Application, Eastern Pit (impact area overlaps with Coarse Sediment Settlement Area listed above – should not be used to sum impact areas)	15.63	0	Temporary disturbance involves application areas with limited or no ground disturbance and/or vegetation clearing. Supplementary components would be installed manually or with ATVs, with no additional temporary construction disturbance.		
Soil Stabilizer Application, Western Pit	1.50	0			
Interceptor Swale Flocculant Introduction	0	0			
Western Pit Flocculant Introduction	0	0			
Western Pit Brush Barriers	0	0.06			
Total Supplementary Components	17.13	0.06			
NA = Not Applicable					

Table 2. BMP Component Quantities

BMP Components	Quantity	Units	Notes
Grade Control Structure: Large- diameter rock	700	CY	
Grade Control Structure: Bedding filter layer rock	200	CY	
Interceptor Swale: Drainage channel cut	100	CY	To be used for earthen berm.

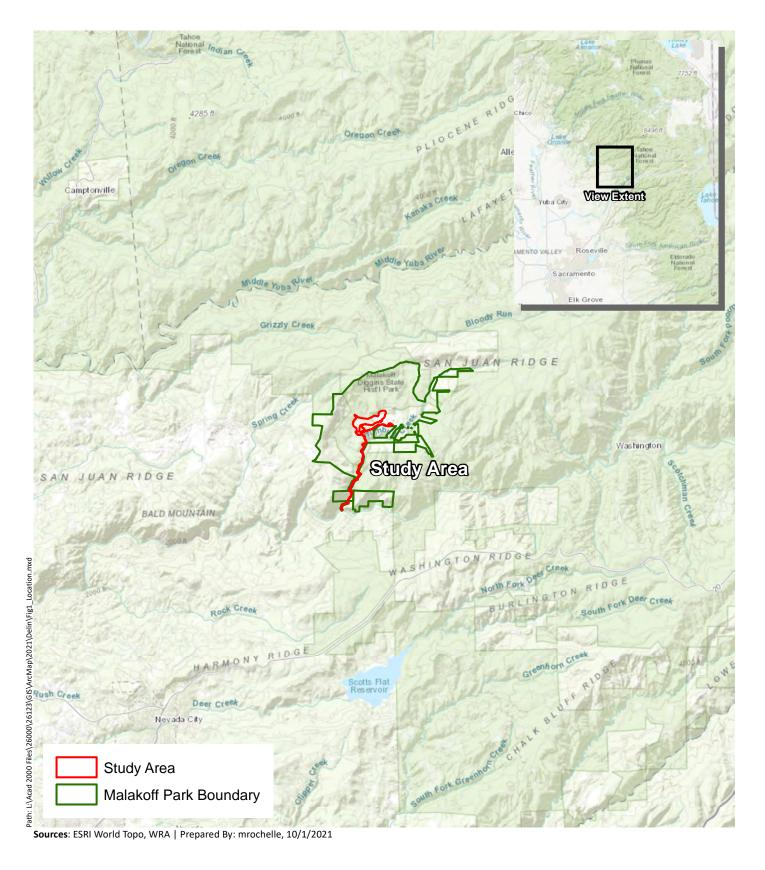
Interceptor Swale: Earthen berm fill	2,450	CY	To be obtained from drainage channel excavation (100 CY), access and other construction-related excavation, and if needed, imported fill from an off-site source.
Soldier Pile Wall: Scour pad rip rap	160	CY	
In-Pit Access Road Causeway: Base and surface gravel	2,400	tons	

Table 3. Biological Community Impact Areas

		Total in	Disturbance Area (acres [linear feet])	
Biological Community	Impact Type (P – Permanent ; T – Temporary)	Project Area (acres [linear feet])	Permanent	Temporary
NON-SENSITIVE	COMMUNITIES		,	
Ponderosa pine forest	Rock wall (P), access route (P), boardwalk (P), brush dams (P), diversion swale (P), soldier pile wall (P), staging area (T)	21.00	0.85	5.47
Developed	Rock wall (P), access route (P), boardwalk (P), brush dams (P), staging area (T)	4.14	0.74	0.26
Rock outcrop/barren	Access route (P), boardwalk (P), brush dams (P)	2.67	0.11	0.06
Whiteleaf manzanita chaparral	Rock wall (P), access route (P), brush dams (P), staging area (T)	1.29	0.11	0.06
-	Subtotal	29.10	1.81	5.85
SENSITIVE COM	MUNITIES			
Arroyo willow thickets	Access routes (P), brush dams (P), diversion swale (P), soldier pile wall (P), staging area (T), temporary road construction mats (T)	51.17	1.81	2.25
Sandbar willow thickets	Rock wall (P), access routes (P), brush dams (P)	18.04	0.91	11.95
Cattail marsh	Access routes (P), boardwalk (P), staging area (T)	4.94	0.02	0.12
Open water	Staging area (T)	1.88	0.00	<0.01
Intermittent stream	Access routes (P), brush dams (P)	0.21 (677)	<0.01 (22)	0.00

		Total in	Disturbance Area (acres [linear feet])	
Biological Community	Impact Type (P – Permanent ; T – Temporary)	Project Area (acres [linear feet])	Permanent	Temporary
Ephemeral stream	Brush dams (P)	0.06 (486)	<0.01 (17)	0.00
	Subtotal	76.30 (1,163)	2.74 (39)	14.19
	TOTAL	105.40 (1,163)	4.55 (39)	20.04

Attachments: Figures 1-6



**Figure 1. Study Area Regional Location Map** 

Malakoff Diggins State Park Wetland Delineation Report Nevada County, California





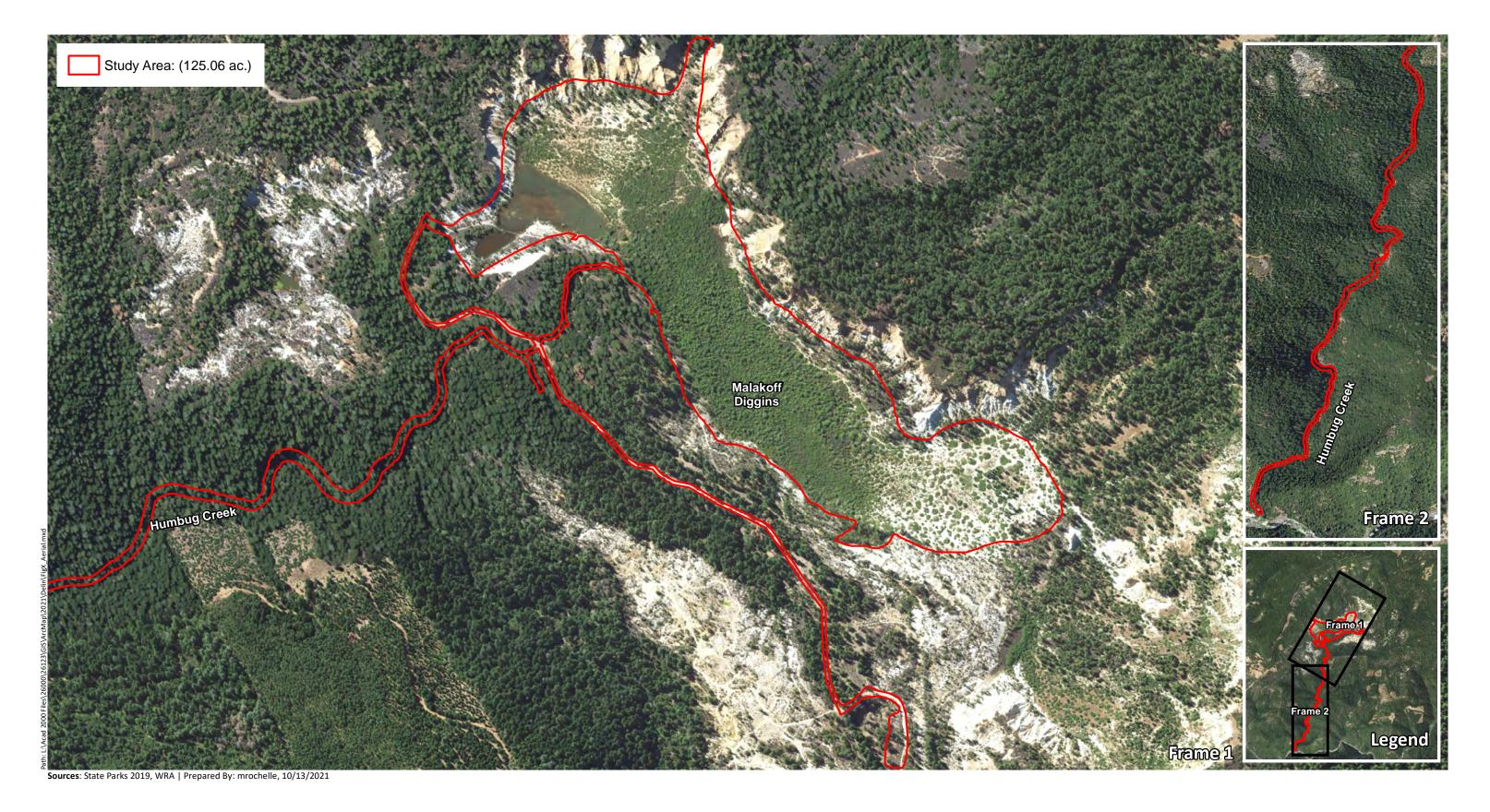
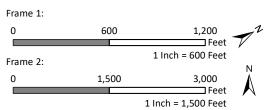
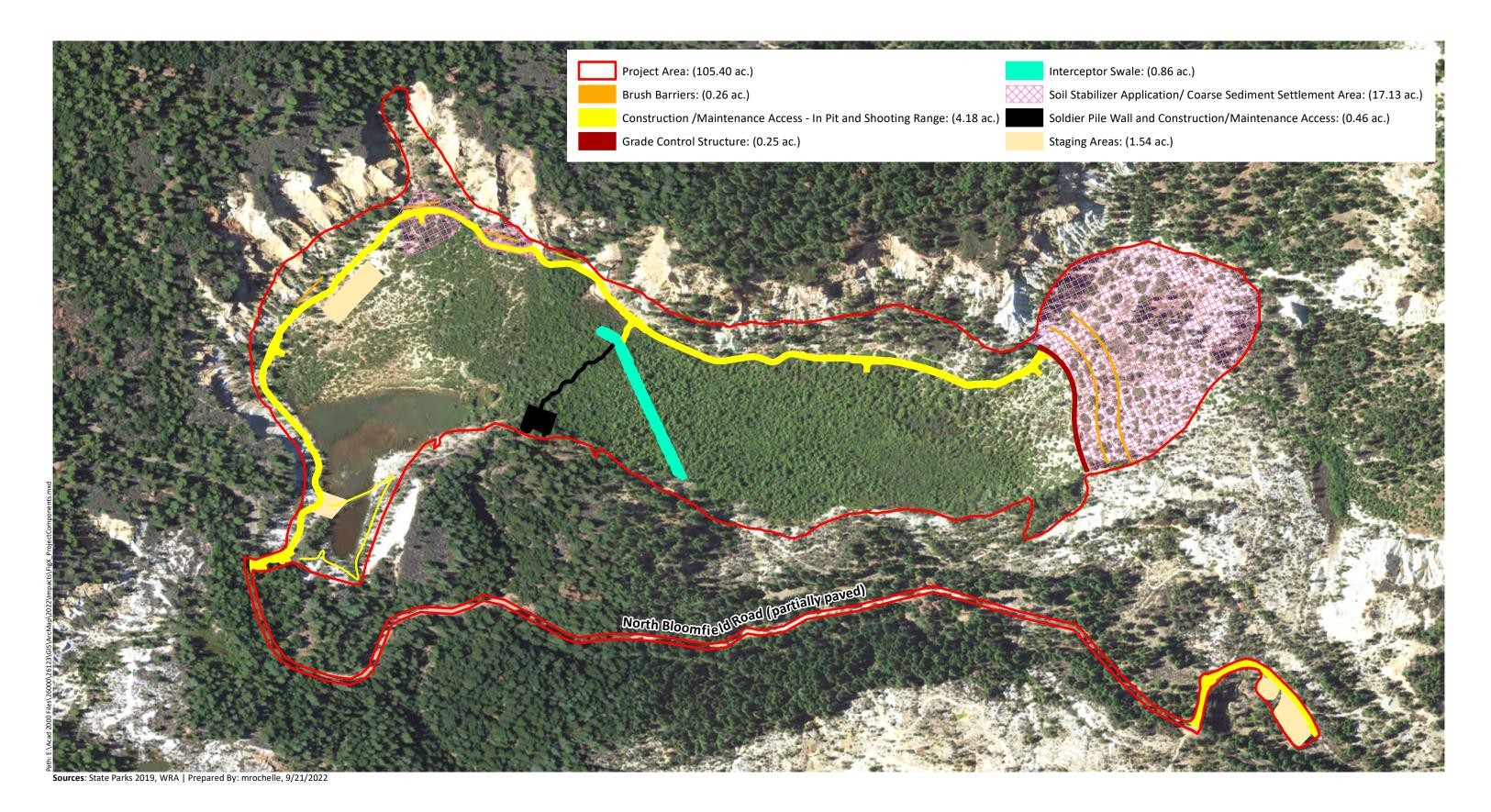


Figure 2. Study Area Map

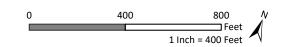
Malakoff Diggins State Park Wetland Delineation Report Nevada County, California







**Figure 3. Project Components** 





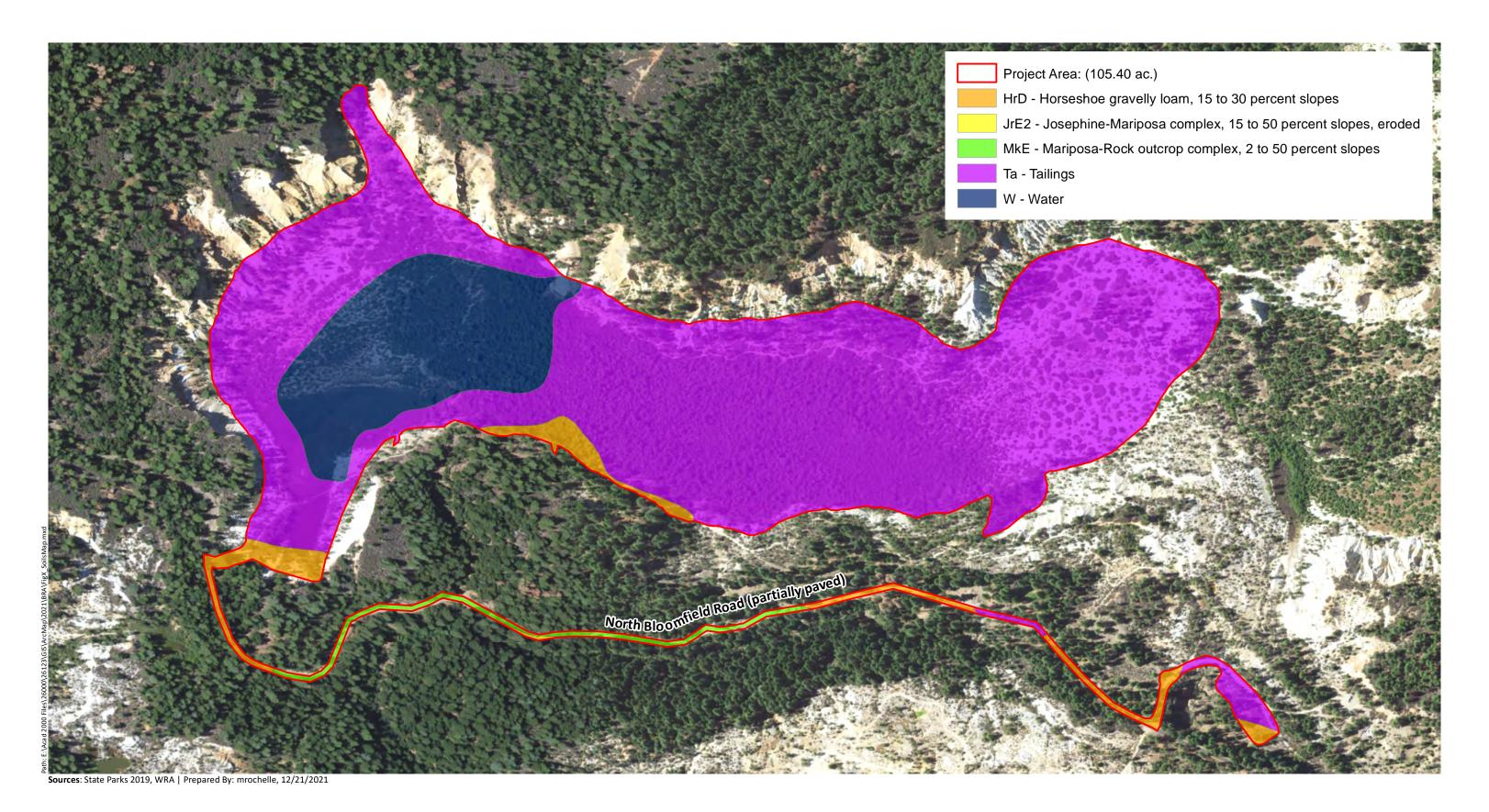
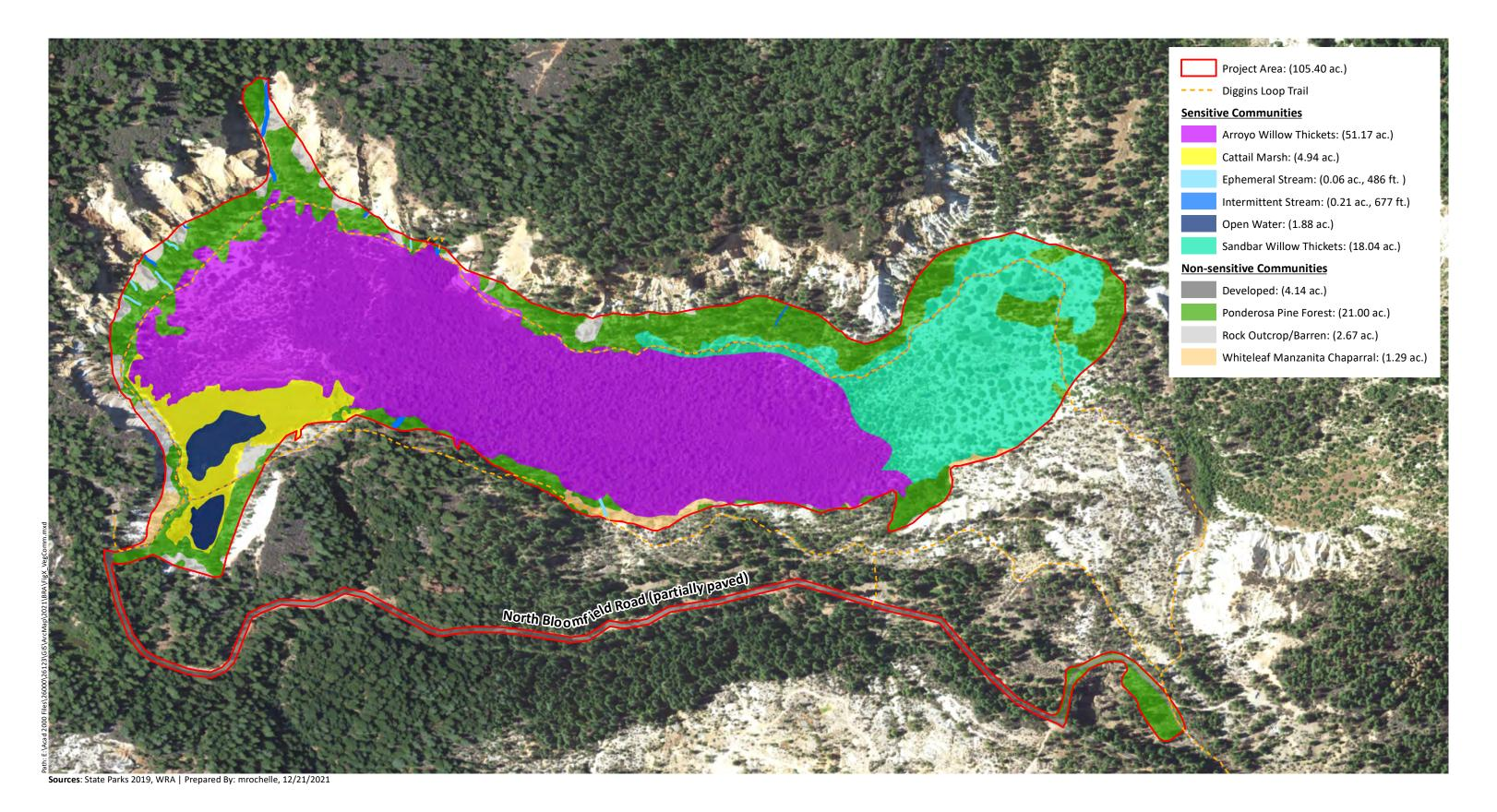


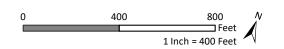
Figure 4. Soils Map



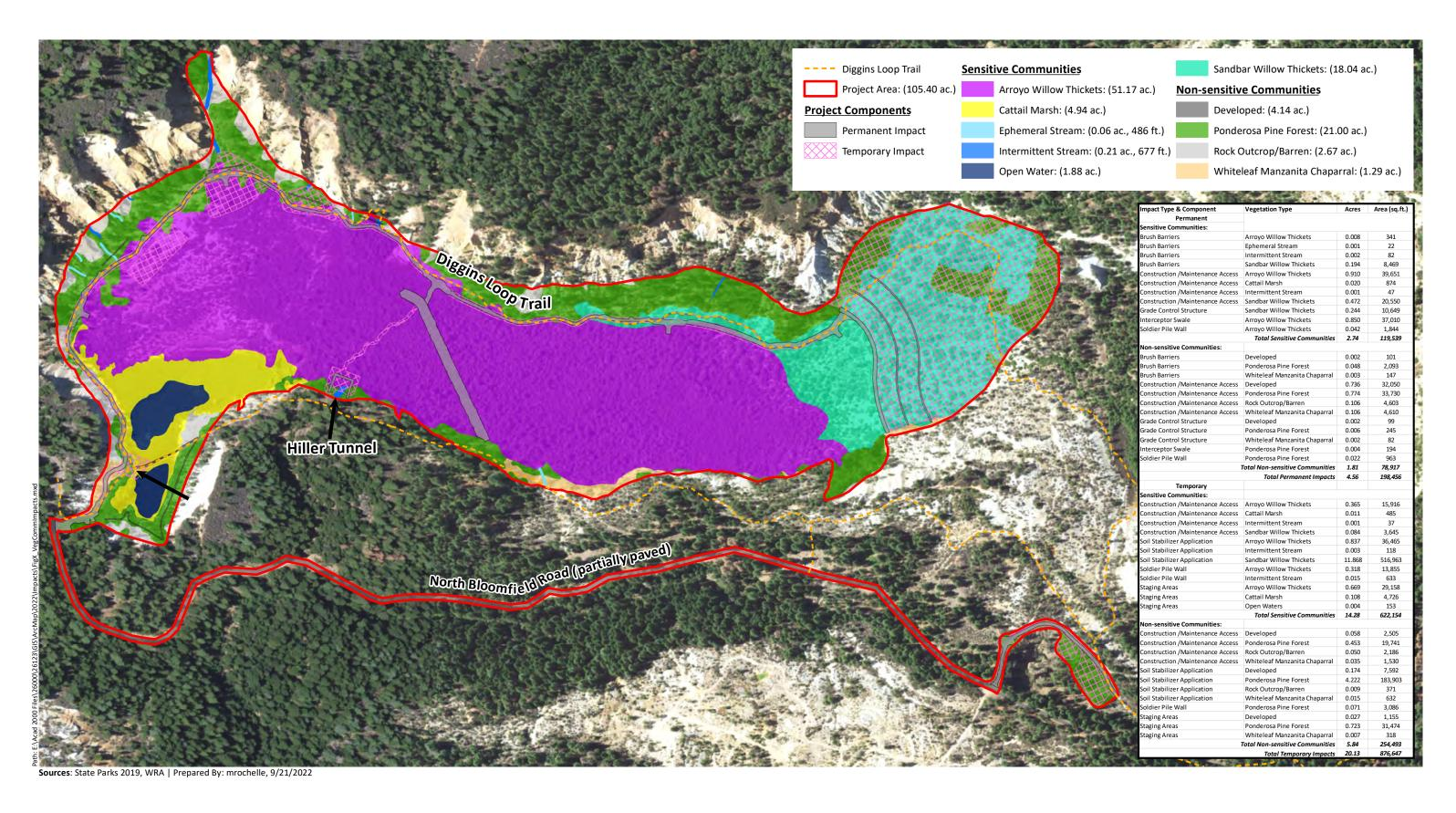




**Figure 5. Vegetation Communities** 







**Figure 6. Proposed Impacts to Vegetation Communities** 

