

INYO COUNTY CLERK CEQA FILING COVER SHEET

THIS SPACE FOR CLERK'S USE ONLY

Complete and attach this form to each CEQA Notice filed with the County Clerk

TYPE OF PRINT CLEARLY

Project Title

Tinemaha Dam Geotechnical Testing

Check Document being Filed:

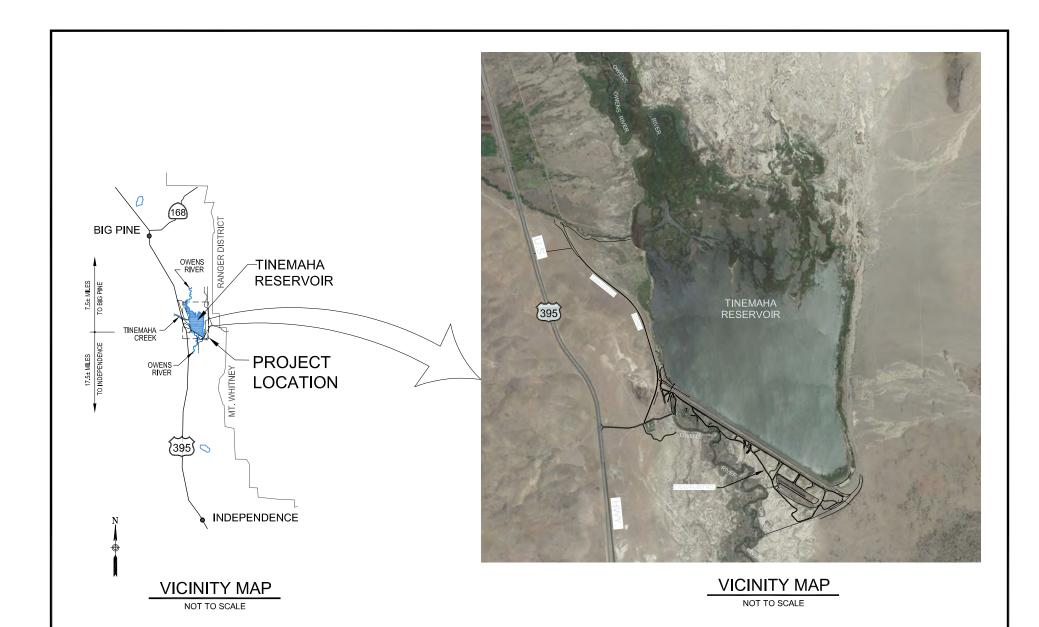
- Mitigated Negative Declaration (MND) or Negative Declaration (ND)
- Notice of Exemption (NOE)
- Other (Please fill in type):

CALIFORNIA ENVIRONMENTAL QUALITY ACT

NOTICE OF EXEMPTION

Submission of this form is optional. The form shall be filed with the County Clerk, pursuant to Public Resources Code Section 21152(b). Pursuant to Public Resources Code Section 21168(d), the filing of this notice starts a 35-day statute of limitations on Court challenges to the approval of the project. Failure to file the notice results in the statute of limitations being extended to 180 days.

LEAD AGENCY/ APPLICANT AND A	COUNCIL DISTRICT	
		N/A
111 N. Hope Street, Room 1044		
Los Angeles, CA 90012		
PROJECT TITLE		LOG REFERENCE
Tinemaha Dam Geotechnical Testing	N/A	
PROJECT LOCATION		
Tinemaha Reservoir is located in Inyo (iver approximately 8 miles south of
Big Pine, California. Please see attache	ed map.	
DESCRIPTION OF NATURE, PURPOS	SE, AND BENEFICIARIES OF P	ROJECT:
LADWP proposes to conduct geotechni	ical testing, specifically with insta	llation of eight (8) monitoring wells and
two (2) testing wells in the vicinity of the	e Tinemaha Dam under the supe	rvision of the Division of Safety of
Dams. Built in the 1920s, there are seven	eral issues with the dam and app	ourtenant works which will eventually
require replacement. The proposed geo	otechnical work will investigate th	e geology and hydrogeology
surrounding the dam and reservoir and	be used to inform how the dam v	will be replaced as a future project.
CONTACT PERSON	TELEPHONE NUMBER	
Jane Hauptman	213-367-0968	
,		STATE CEQA GUIDELNES
	,	Sec. 15268
	, , ,	Sec. 15269
	. , , , ,	Sec. 15071(b) & (c)
	•	Sec. 15060
	Art. III, Sec. 1	Sec. 15300
□ OTHER		Public Resources Code Sec. 21080(b)
JUSTIFICATION FOR PROJECT EXE		
Section 15306 - Class 6 consists of bas		
evaluation activities which do not result		
may be strictly for information gathering		eading to an action which a public
agency has not yet approved, adopted,		
SIGNATURE		DATE
	Manager of Environmental	10/28/2022
	Planning and Assessment	
Charles C. Holloway		
· · · · · · · · · · · · · · · · · · ·	REC'D BY	DATE
N/A		






DESIGNED BY: F. TATONE
DRAWN BY: R. GONZALES
CHECKED BY: N. KUGANENTHIRA
DATE: OCTOBER 26, 2022


TINEMAHA DAM LOCATION MAP
INYO COUNTY, CALIFORNIA

DEPARTMENT OF WATER AND POWER WATER SYSTEM CITY OF LOS ANGELES

FIGURE NUMBER



WELL LOCATION TABLE				
Point #	Northing	Easting	Elevation	Description
1	2266266.20	6789485.56	3862.00	TDRP-22-OW-07
2	2266328.49	6789444.19	3862.00	TDRP-22-OW-08
3	2266116.55	6789574.91	3862.00	TDRP-22-OW-09
4	2266550.42	6789243.36	3862.00	TDRP-22-OW-10
5	2267756.80	6787636.69	3860.00	TDRP-22-OW-11
6	2267717.26	6787700.33	3861.00	TDRP-22-OW-12
7	2267841.72	6787512.85	3861.00	TDRP-22-OW-13
8	2267540.69	6787973.45	3860.00	TDRP-22-OW-14
9	2266289.05	6789474.86	3862.00	TDRP-22-TW-01
10	2267731.66	6787679.79	3861.00	TDRP-22-TW-02



HORIZONTAL DATUM: N.A.D. 1983, CCS ZONE 4 HORIZONTAL SCALE

VERTICAL DATUM: USC&GS 1962 ADJUSTED VERTICAL SCALE

PROPOSED FIELD EXPLORATIONS:

TDRP-22-OW-14 • GROUNDWATER MONITORING WELL

TDRP-22-TW-02 TEST WELL



DESIGNED BY:	F. TATONE	
DRAWN BY:	R, GONZALES	
CHECKED BY:	N. KUGANENTHIRA	
DATE:	OCTORER 26, 2022	L

TINEMAHA DAM REPLACEMENT PROJECT

PROPOSED 2022 WELLS

OCTOBER 26, 2022 WATER SYSTEM CITY OF LOS ANGELES

FIGURE NUMBER
FIGURE 2