

County of Fresno

DEPARTMENT OF PUBLIC WORKS AND PLANNING STEVEN E. WHITE, DIRECTOR

DATE: June 24, 2021

TO: Department of Public Works and Planning, Attn: Steve White

Department of Public Works and Planning, Attn: Bernard Jimenez

Development Services and Capital Projects, Attn: William M. Kettler, Division

Manager

Development Services and Capital Projects, Attn: Chris Motta, Principal Planner Development Services and Capital Projects, Current Planning, Attn: David A.

Randall, Senior Planner

Development Services and Capital Projects, Policy Planning, ALCC,

Attn: Mohammad Khorsand, Senior Planner

Development Services and Capital Projects, Zoning & Permit Review, Attn: Daniel

Gutierrez; James Anders

Development Services and Capital Projects, Site Plan Review, Attn: Hector Luna

Development Services and Capital Projects, Building & Safety/Plan Check,

Attn: Dan Mather

Development Engineering, Attn: Laurie Kennedy, Grading/Mapping

Road Maintenance and Operations, Attn: Wendy Nakagawa; Nadia Lopez; Martin

Querin

Design Division, Transportation Planning, Attn: Mohammad Alimi/Dale Siemer/Brian

Spaunhurst/Gloria Hensley

Water and Natural Resources Division, Attn: Glenn Allen Division Manager; Roy

Jimenez

Department of Public Health, Environmental Health Division, Attn: Steven

Rhodes/Kevin Tsuda/Deep Sidhu

Agricultural Commissioner, Attn: Melissa Cregan

CA Regional Water Quality Control Board, Attn:

centralvalleyfresno@waterboards.ca.gov

CA Department of Transportation (CALTRANS), Attn: Dave Padilla

CA Department of Fish and Wildlife, Attn: R4CEQA@wildlife.ca.gov

US Fish & Wildlife Service, Attn: Mathew Nelson Fresno Metropolitan Flood Control District, Attn:

developmentreview@fresnofloodcontrol.org

San Joaquin Valley Unified Air Pollution Control District (PIC-CEQA Division),

Attn: PIC Supervisor

North King GSA, Attn: Kassy D. Chauhan

Fresno Irrigation District, Attn: Engr-Review@fresnoirrigation.com

Fresno County Fire Protection District, Attn: Jim McDougald, Division Chief

City of Fresno, Attn: Mike Sanchez, Scott Mozier, Louise Gilio, Jill Gormley, Andrew

Benelli

FROM: Ethan Davis. Planner

Development Services and Capital Projects Division

SUBJECT: Amendment Application No. 3846 & Initial Study No. 8045

APPLICANT: Art Lancaster

DUE DATE: July 9th, 2021

The Department of Public Works and Planning, Development Services and Capital Projects Division is reviewing the subject applications proposing to allow rezone of a 19.98-acre parcel from the AL-20 (Limited Agricultural; 20-acre minimum parcel size) Zone District to the M-2 (General Industrial) Zone District. This is a full rezone to allow all uses in the M-2 including a commercial truck maintenance facility as proposed by the Applicant (APN: 330-212-38) (Address 4780 S. Maple Avenue).

The Department is also reviewing for environmental effects, as mandated by the California Environmental Quality Act (CEQA) and for conformity with plans and policies of the County.

Based upon this review, a determination will be made regarding conditions to be imposed on the project, including necessary on-site and off-site improvements.

We must have your comments by **July 9th, 2021**. Any comments received after this date may not be used.

NOTE - THIS WILL BE OUR ONLY REQUEST FOR WRITTEN COMMENTS. If you do not have comments, please provide a "NO COMMENT" response to our office by the above deadline (e-mail is also acceptable; see email address below).

Please address any correspondence or questions related to environmental and/or policy/design issues to me, Ethan Davis, Planner, Development Services and Capital Projects Division, Fresno County Department of Public Works and Planning, 2220 Tulare Street, Sixth Floor, Fresno, CA 93721, or call (559) 600-9669 or thdavis@fresnocountyca.gov via email.

ED:

 $\verb|G:\4360Devs\&PIn\PROJSEC\PROJDOCS\AA\3800-3899\3846\Routing\AA\ 3846\ Routing\ Ltr.doc | Constraints | Constrai$

Activity Code (Internal Review): 2369

Enclosures

Fresno County Department of Public Works and Planning

AA 3846

MAILING ADDRESS: Department of Public Works and Planning **Development Services Division** 2220 Tulare St., 6th Floor

LOCATION:	(Application No.)		
Southwest corner of Tulare & "M"	Streets, Suite		

Street Level

Date Received:

Fresno Phone: (559) 600-4497

Fresno, Ca. 93721	1011 Free: 1-800-742-1011 Ext. 0-4497
APPLICATION FOR:	DESCRIPTION OF PROPOSED USE OR REQUEST:
Pre-Application (Type)	Rezone on 19.98-aute parte
Amendment Application Director Review and Approval	1
☐ Amendment to Text ☐ for 2 nd Residence	from AL-20 to M-z.
☐ Conditional Use Permit ☐ Determination of Merger	
☐ Variance (Class)/Minor Variance ☐ Agreements	
Site Plan Review/Occupancy Permit	
□ No Shoot/Dog Leash Law Boundary ☑ Other REZWF M-2	
General Plan Amendment/Specific Plan/SP Amendment)	
☐ Time Extension for	
CEQA DOCUMENTATION: Alphitial Study PER N/A	
PLEASE USE FILL-IN FORM OR PRINT IN BLACK INK. Answer all questions compand deeds as specified on the Pre-Application Review. Attach Copy of Deed,	
LOCATION OF PROPERTY: EALT side of MAPLE AURIUM	
between AMERICAN and	MALAGA
between American and Street address: 4780 Mapie Austri	t FRESNO 93725
APN: 330-212-38 Parcel size: 19.98 ACM	_ Section(s)-Twp/Rg: S 36 -T /45 S/R 20 E
ADDITIONAL APN(s):	_ section(s) Twp/ng. s Ts/n_s/n
\ \ \ \ \ \ \ \ \ \ \ \ \ \ \ \ \ \ \	
, (signature), declare that I am the	owner, or authorized representative of the owner, of
the above $oldsymbol{ ext{d}}$ escribed property and that the application and attached documen	its are in all respects true and correct to the best of my
knowledge. The foregoing declaration is made under penalty of perjury.	
Dwer (Print or Type) Address Address City Address	NAW 93723
,	Zip Phone
ACT (MCA) TM SAMF \ Applicant (Print or Type) Address City	Zip Phone
ROULSPIRE INC 4644 W. DENNIFRE AUX \$107 FRE	
Representative (Print or Type) Address City	Zip Phone
CONTACT EMAIL:	<u></u>
OFFICE USE ONLY (PRINT FORM ON GREEN PAPER)	UTILITIES AVAILABLE:
Application Type / No.: AA 3846 Fee: \$ 6,214. 0	
Application Type / No.: Fee: \$	WATER: Yes / No
Application Type / No.: As Conn Rev Fee: \$42.00	Agency:
Application Type / No.: Fee: \$ -247.00	
PER Initial Study No. Fee: \$ 3,901.0	SEWER: Yes / No
Ag Department Review: Fee: \$	Agency:
Health Department Review: Fee: \$72\.00	
Received By: Ethen David Invoice No.: TOTAL: \$10,631.	00
STAFF DETERMINATION: This permit is sought under Ordinance Section:	Sect-Twp/Rg: T S /R E
	APN#
Related Application(s):	APN#
Zone District:	APN#
	APN #

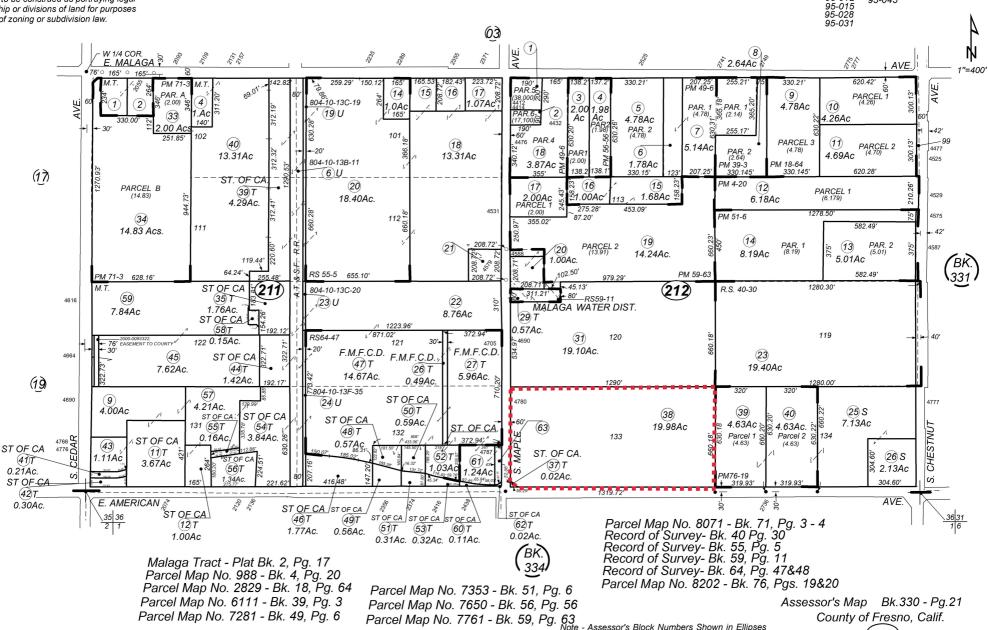
Parcel Size:

Tax Rate Area 95-004 95-042 95-012 95-045

95-045

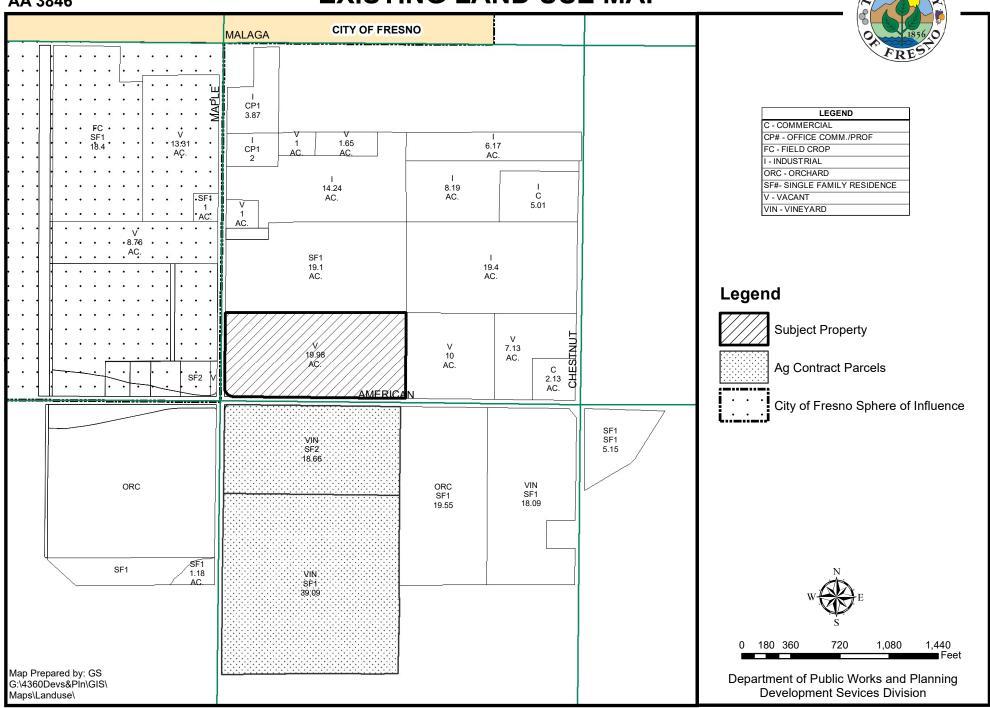
330-21

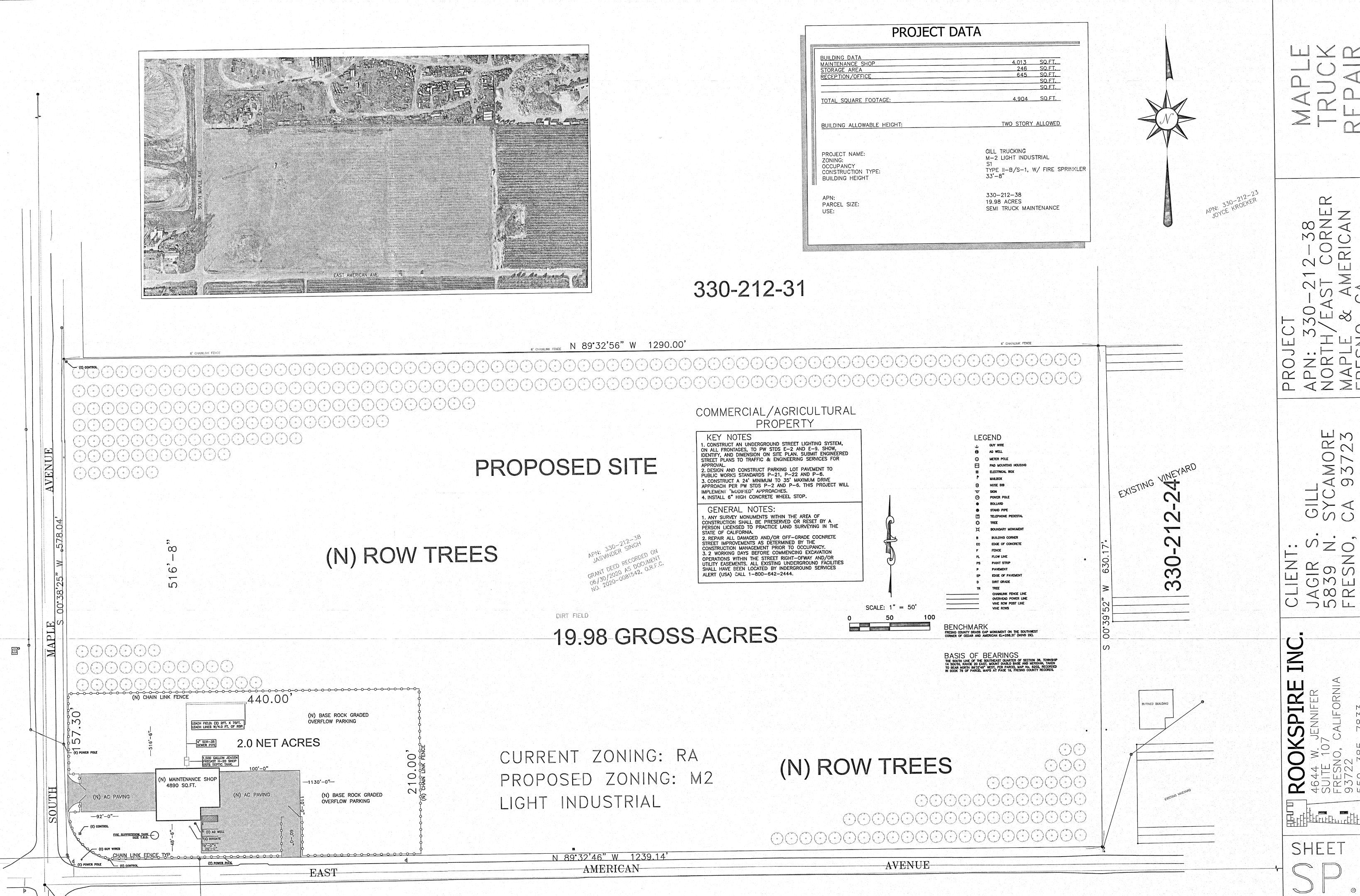
This map is for Assessment purposes only. It is not to be construed as portraying legal ownership or divisions of land for purposes of zoning or subdivision law.



Assessor's Block Numbers Shown in Ellipses Assessor's Parcel Numbers Shown in Circles

EXISTING LAND USE MAP

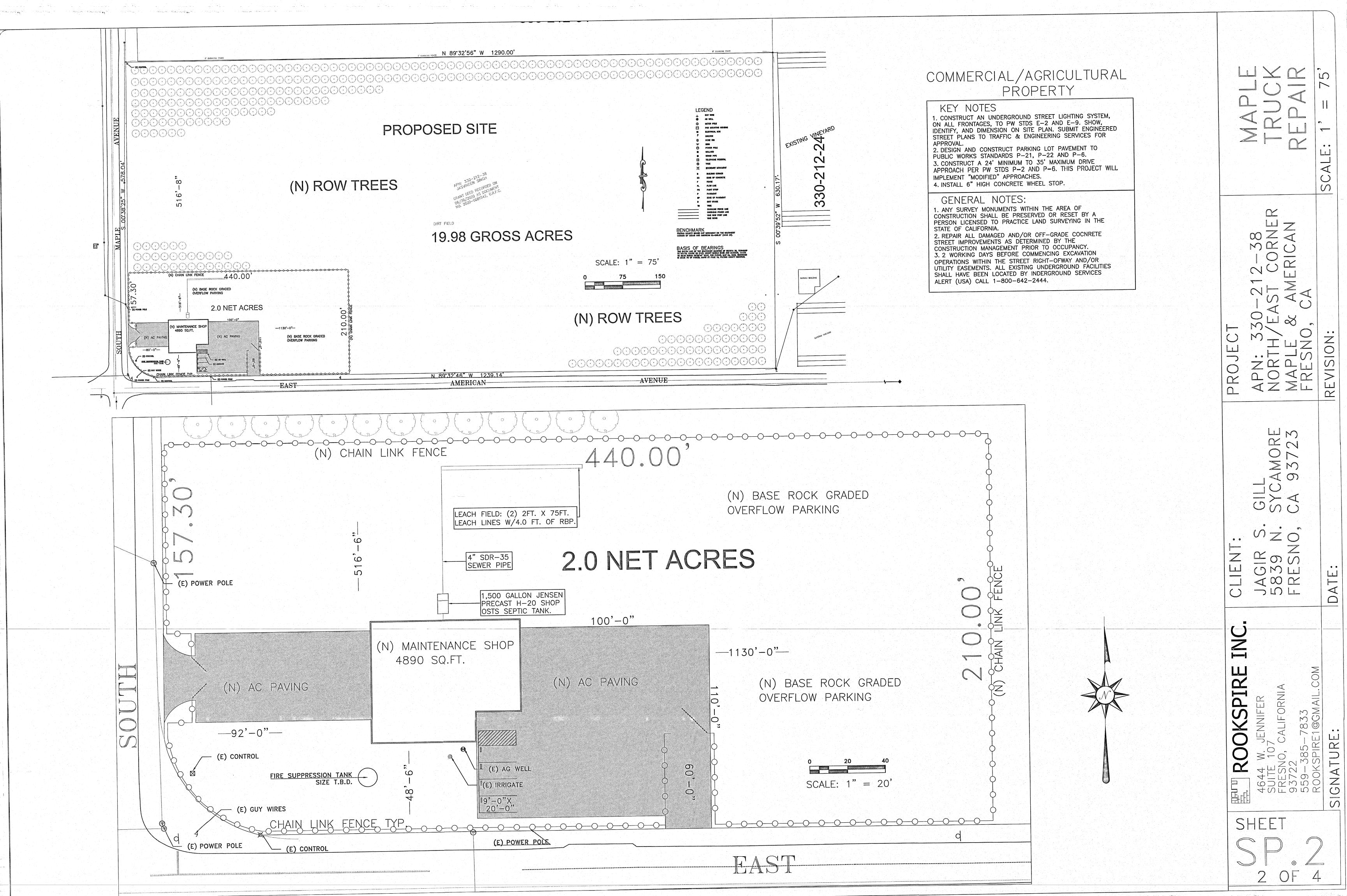


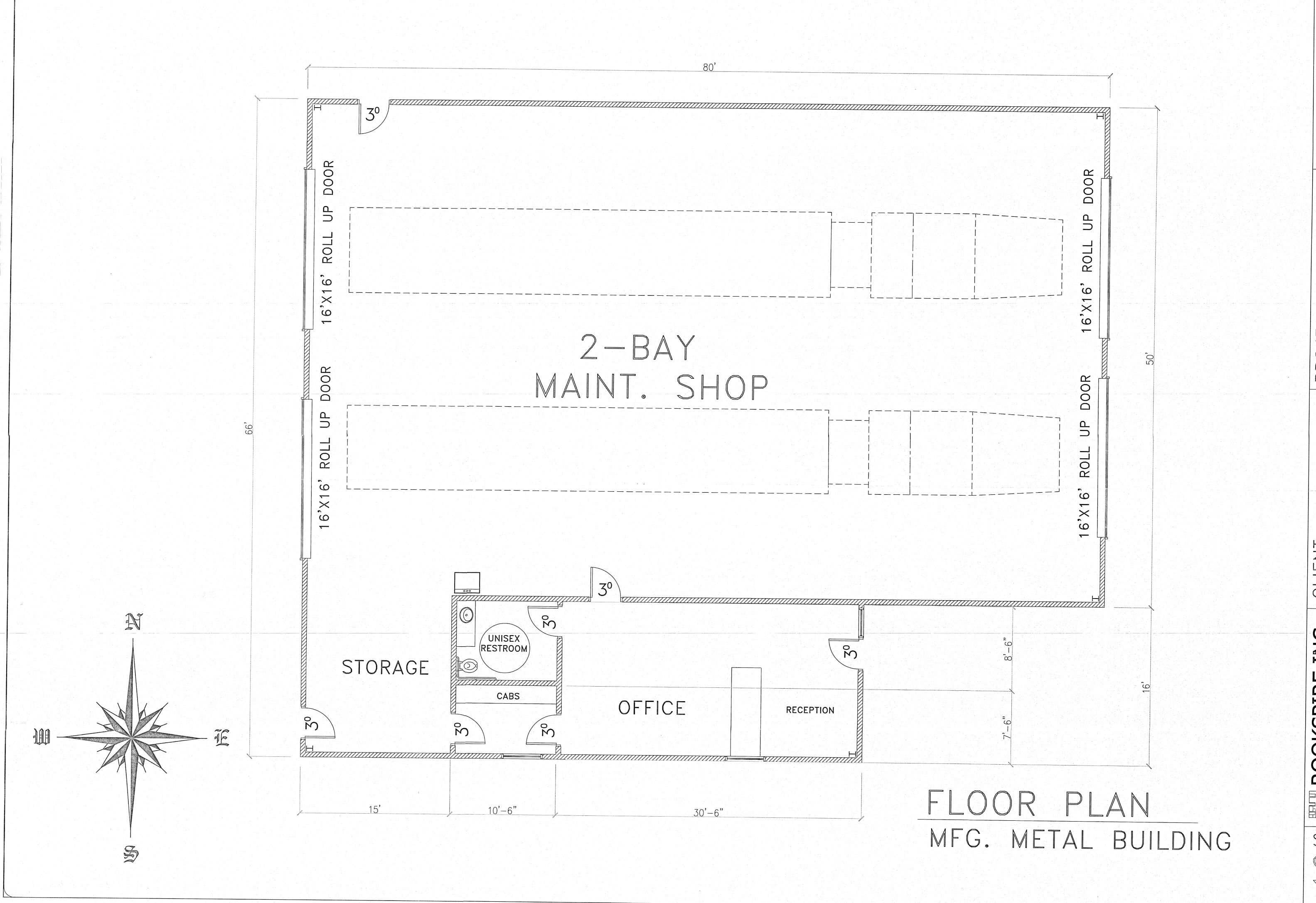


· Eoin

DATE

SHEET





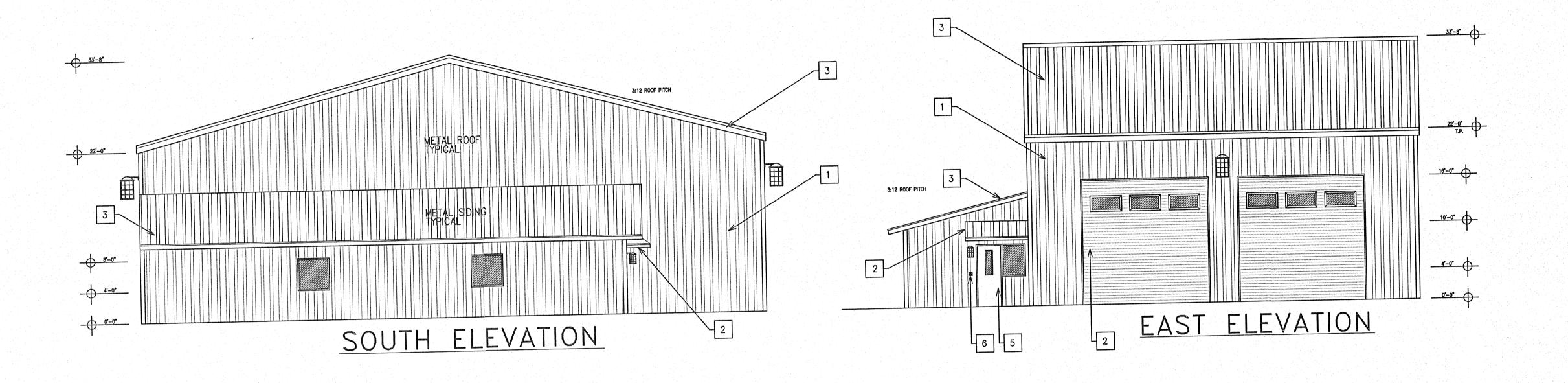
PN: 330-212-38 ORTH/EAST CORNER APLE & AMERICAN RESNO, CA

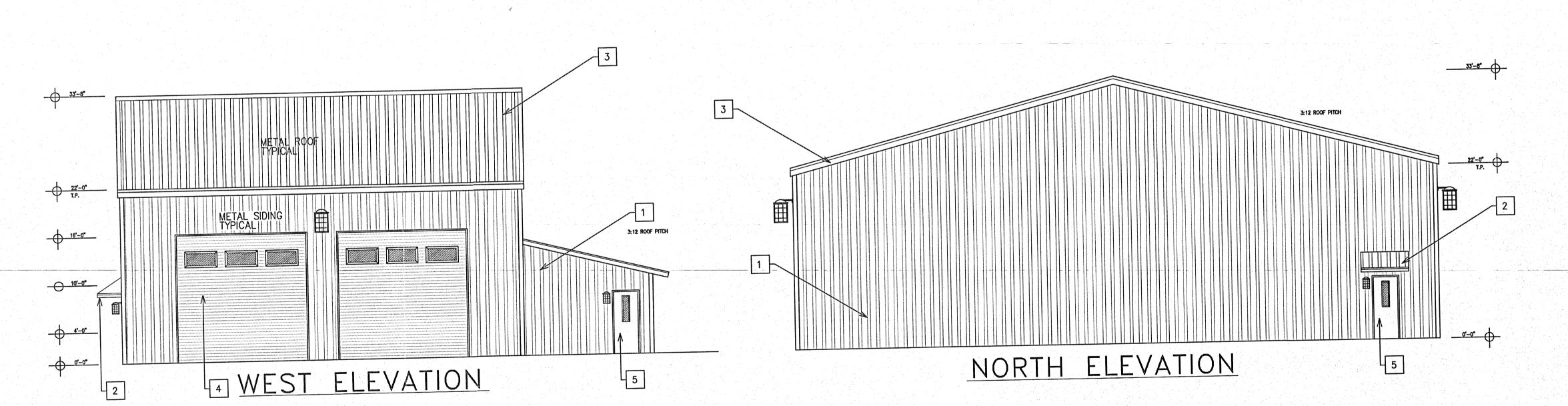
FRESNO, CA

CLIENT: JAGIR S. GILL 5839 N. SYCAMORE FRESNO, CA 93723

DATE:

3722 59-385-7833 OOKSPIRE1@GMAIL.





Material Legend

1 METAL SIDING

3 METAL ROOFING

METAL DOOR, PAINT TO MATCH ADJACENT SURFACE

6 5x5" INTERNATIONAL ACCESSIBILITY SYMBOL

GILL SYCA CA 9 CLIENT: JAGIR S. 5839 N. FRESNO,

i E

ROOKSPIRE IN
4644 W. JENNIFER
501TE 107
FRESNO, CALIFORNIA
93722
559-385-7833
ROOKSPIRE1@GMAIL.COM

DATE:



County of Fresno

DEPARTMENT OF PUBLIC WORKS AND PLANNING STEVEN E. WHITE, DIRECTOR

INITIAL STUDY APPLICATION

INSTRUCTIONS

Answer all questions completely. An incomplete form may delay processing of your application. Use additional paper if necessary and attach any supplemental information to this form. Attach an operational statement if appropriate. This application will be distributed to several agencies and persons to determine the potential environmental effects of your proposal. Please complete the form in a legible and reproducible manner (i.e., USE BLACK INK OR TYPE).

OFFICE USE ONLY	
IS No	
Project No(s).	
Application Rec'd.:	

GENERAL INFORMATION

	Property Owner: JASUINDER SINGH Phone/Fax
	Mailing Address: 5039 N. SYCAMORE AUE FRENO, CA 93723
	Street City State/Zip
	Applicant: ROOKSPIRE INC. (ART LANCASTED) Phone/Fax: (559) 385-7833
	Mailing Address: 4644 W. DENNIFFA AUE \$107 FRESNO CA 93722
	Street City State/Zip
	Representative: ART LANCASTERPhone/Fax:
	Mailing Address: SAVR
	Street City State/Zip
!.	Proposed Project: The SEMI TRUCK REPAIR FACILITY AND GENERAL AGRICULTURAL
	PROPERTY (REZONE ALZO TO M3)
•	Project Location: N/E CORNEL OF MAPLE AD AMERICAN
•	Project Address: 4780 MAPLE AUENIUE FRESNO, CA 93725
•	Section/Township/Range: 36 / 145 / 20E 8. Parcel Size: 19.98 ACRES
<u>.</u>	Assessor's Parcel No. 330-212-38

10.	Land Conservation Contract No. (If applicable): N/f				
11.	What other agencies will you need to get permits or authorization from:				
	LAFCo (annexation or extension of services)				
12.	Will the project utilize Federal funds or require other Federal authorization subject to the provisions of the National Environmental Policy Act (NEPA) of 1969? Yes No				
	If so, please provide a copy of all related grant and/or funding documents, related information and environmental review requirements.				
<i>13</i> .	Existing Zone District ¹ : $AL-2^{\circ}$				
	Existing General Plan Land Use Designation1: LIMINO AGRICULTURE,				
<u>EN</u>	VIRONMENTAL INFORMATION				
15.	Present land use: UALAT LAND Describe existing physical improvements including buildings, water (wells) and sewage facilities, roads, and lighting. Include a site plan or map showing these improvements:				
	Describe the major vegetative cover: WEPI				
	Any perennial or intermittent water courses? If so, show on map:				
	Is property in a flood-prone area? Describe:				
16.	Describe surrounding land uses (e.g., commercial, agricultural, residential, school, etc.): North: KROEKOL RECYCLING AID OLMOLITION				
	South: SFR - AGRICULTURAL LAND East: SFR - AGRICULTURAL LAND				
	East: SFR - AGRICULTURAL LAND				
	West: SFR - AGRICULTURAL LAND				

What land use(s) in the area may impact your project?: NONE			
	Transpo	ortatio	n:
4	NOTE:		information below will be used in determining traffic impacts from this project. The also show the need for a Traffic Impact Study (TIS) for the project.
	A. W		itional driveways from the proposed project site be necessary to access public roads? Yes No
	B. Do	aily tra	iffic generation:
		I.	Residential - Number of Units Lot Size Single Family Apartments
		II.	Commercial - Number of Employees Number of Salesmen Number of Delivery Trucks Total Square Footage of Building
		III.	Describe and quantify other traffic generation activities: SEMI TRUCKI ENTRUM / EXITING FACILITY FIL REPAIR, FAM VEHICLES
			ENTOLING / EXITING FACILITY FIX REPAIR, FAM VEHICLES
	**		FOR STANDAR OPERATION OF HARUESTING AND CARE
	Describe AIL (OM		ource(s) of noise from your project that may affect the surrounding area:
1	Describe MOME	e any s	ource(s) of noise in the area that may affect your project:
	Describe NoNE	e the pi	robable source(s) of air pollution from your project:

24.	Anticipated volume of water to be used (gallons per day) ² : 100 GAUNI
25.	Proposed method of liquid waste disposal: (L) septic system/individual () community system ³ -name
<i>26</i> .	Estimated volume of liquid waste (gallons per day)2: 100 GALLSN-1
27.	
28.	Anticipated type(s) of hazardous wastes2: CONTAINED OIL AND VACIOUS VEHILLE FLUIDS
29.	Anticipated volume of hazardous wastes ² : LOW
<i>30</i> .	Proposed method of hazardous waste disposal?: CONTAINIO ZORRU TO BE DISPOND AT APPROVED LOSATION
<i>31</i> .	Anticipated type(s) of solid waste: TIREJ MID GENERAL DEBRU
<i>32</i> .	Anticipated amount of solid waste (tons or cubic yards per day): 20W
<i>33.</i> .	Anticipated amount of waste that will be recycled (tons or cubic yards per day):
34.	Proposed method of solid waste disposal: TRASH PECEPTICE
<i>35</i> .	Fire protection district(s) serving this area: COUNTY FIRE
36.	Has a previous application been processed on this site? If so, list title and date:
<i>37</i> .	Do you have any underground storage tanks (except septic tanks)? Yes No_\times
38.	If yes, are they currently in use? Yes No_\times
	THE REST OF MY KNOWLEDGE, THE FOREGOING INFORMATION IS TRUE. 1/28/2021 DATE

(Revised 12/14/18)

¹Refer to Development Services and Capital Projects Conference Checklist ²For assistance, contact Environmental Health System, (559) 600-3357 ³For County Service Areas or Waterworks Districts, contact the Resources Division, (559) 600-4259

<u>NOTICE AND ACKNOWLEDGMENT</u>

INDEMNIFICATION AND DEFENSE

The Board of Supervisors has adopted a policy that applicants should be made aware that they may be responsible for participating in the defense of the County in the event a lawsuit is filed resulting from the County's action on your project. You may be required to enter into an agreement to indemnify and defend the County if it appears likely that litigation could result from the County's action. The agreement would require that you deposit an appropriate security upon notice that a lawsuit has been filed. In the event that you fail to comply with the provisions of the agreement, the County may rescind its approval of the project.

STATE FISH AND WILDLIFE FEE

State law requires that specified fees (effective January 1, 2020: \$3,343.25 for an EIR; \$2,406.75 for a Mitigated/Negative Declaration) be paid to the California Department of Fish and Wildlife (CDFW) for projects which must be reviewed for potential adverse effect on wildlife resources. The County is required to collect the fees on behalf of CDFW. A \$50.00 handling fee will also be charged, as provided for in the legislation, to defray a portion of the County's costs for collecting the fees.

The following projects are exempt from the fees:

- 1. All projects statutorily exempt from the provisions of CEQA (California Environmental Quality Act).
- 2. All projects categorically exempt by regulations of the Secretary of Resources (State of California) from the requirement to prepare environmental documents.

A fee exemption may be issued by CDFW for eligible projects determined by that agency to have "no effect on wildlife." That determination must be provided in advance from CDFW to the County at the request of the applicant. You may wish to call the local office of CDFW at (559) 222-3761 if you need more information.

Upon completion of the Initial Study you will be notified of the applicable fee. Payment of the fee will be required before your project will be forwarded to the project analyst for scheduling of any required hearings and final processing. The fee will be refunded if the project should be denied by the County.

Applicant's Signature $\frac{1/28/2021}{Date}$

G:\\4360Devs&Pln\PROJSEC\PROJDOCS\TEMPLATES\IS-CEQA TEMPLATES\Initial Study App.dotx



County of Fresno

DEPARTMENT OF PUBLIC WORKS AND PLANNING STEVEN E. WHITE, DIRECTOR

AGENT AUTHORIZATION

AUTHORIZATION OF AGENT TO ACT ON BEHALF OF PROPERTY OWNER

The Agent Authorization form is required whenever a property owner grants authority to an individual to submit and/or pursue a land use entitlement application on their behalf. This form must be completed by the property owner and submitted with the land use entitlement application to confirm that the property owner has granted authority to a representative to sign application forms on their behalf and represent them in matters related to a land use entitlement application.

The below named person is hereby authorized to act on my behalf as agent in matters related to land use entitlement applications associated with the property listed below.

ART LANCASTER	ROOKSPIRE INC.
Agent Name (Print or Type)	Company Name (Print or Type)
4644 W. JENVIFER AUG #107	FRESNO CA 93722
Mailing Address	City / State / Zip Code
(539) 385-7833	ROOKSPIRE 2 @ GMAIL, LOM
Phone Number	Émail Address
330-212-38	Project Street Address
Project APN	Project Street Address
A list consisting of additional properties is attac	ched (include the APN for each property).
Project Description (Print or Type):	
REZONE: AL-20 TO M-2/AMMENDMENT	APPLICATION
PAL APPLIANTIN REVIEW: 20-109273 &	20-109270
The undersigned declares under penalty of perjury to property referenced in this authorization and that the act on behalf of all the owners of said property. The authority to the designated agent and retains full resumakes on behalf of the owner.	that they own, possess, control or manage the ey have the authority to designate an agent to undersigned acknowledges delegation of
Owner Signature	1-29-21
	Date
DAGIA - SINGH - GI S59-57 Owner Name (Print or Type) Phone Number	7-94/2
Owner Name (Print or Type) Phone Number	Email Address
* If the legal owner of the property is a corporation, company, p	partnership or LLC, provide a copy of a legal document

G:\4360Devs&PIn\FORMS\F410 Agent Authorization 8-14-19.doc

^{*} If the legal owner of the property is a corporation, company, partnership or LLC, provide a copy of a legal document with this authorization form showing that the individual signing this authorization form is a duly authorized partner, officer or owner of said corporation, company, partnership or LLC.

AGENT AUTHORIZATION ADDITIONAL PROPERTY LIST

3/6-090-05	4849 F. ANNADACE AVENUE
Project APN	Project Street Address
330-212-38	4780 N MARCE LOT 132
Project APN	Project Street Address
Delica (ADN)	Project Object Address
Project APN	Project Street Address
G:\4360Devs&PIn\FORMS\F410 Agent Authorization 8-14-19.doc	



mv FirstAm®

Recorded Document

The Recorded Document images are displayed in the subsequent pages for the following request:

State: CA County: FRESNO

Document Number: 00000081540 Document Date: 20200630

Limitation of Liability for Informational Report

IMPORTANT - READ CAREFULLY: THIS REPORT IS NOT AN INSURED PRODUCT OR SERVICE OR A REPRESENTATION OF THE CONDITION OF TITLE TO REAL PROPERTY. IT IS NOT AN ABSTRACT, LEGAL OPINION, OPINION OF TITLE, TITLE INSURANCE COMMITMENT OR PRELIMINARY REPORT, OR ANY FORM OF TITLE INSURANCE OR GUARANTY. THIS REPORT IS ISSUED EXCLUSIVELY FOR THE BENEFIT OF THE APPLICANT THEREFOR, AND MAY NOT BE USED OR RELIED UPON BY ANY OTHER PERSON. THIS REPORT MAY NOT BE REPRODUCED IN ANY MANNER WITHOUT FIRST AMERICAN'S PRIOR WRITTEN CONSENT. FIRST AMERICAN DOES NOT REPRESENT OR WARRANT THAT THE INFORMATION HEREIN IS COMPLETE OR FREE FROM ERROR, AND THE INFORMATION HEREIN IS PROVIDED WITHOUT ANY WARRANTIES OF ANY KIND, AS-IS, AND WITH ALL FAULTS. AS A MATERIAL PART OF THE CONSIDERATION GIVEN IN EXCHANGE FOR THE ISSUANCE OF THIS REPORT, RECIPIENT AGREES THAT FIRST AMERICAN'S SOLE LIABILITY FOR ANY LOSS OR DAMAGE CAUSED BY AN ERROR OR OMISSION DUE TO INACCURATE INFORMATION OR NEGLIGENCE IN PREPARING THIS REPORT SHALL BE LIMITED TO THE FEE CHARGED FOR THE REPORT. RECIPIENT ACCEPTS THIS REPORT WITH THIS LIMITATION AND AGREES THAT FIRST AMERICAN WOULD NOT HAVE ISSUED THIS REPORT BUT FOR THE LIMITATION OF LIABILITY DESCRIBED ABOVE. FIRST AMERICAN MAKES NO REPRESENTATION OR WARRANTY AS TO THE LEGALITY OR PROPRIETY OF RECIPIENT'S USE OF THE INFORMATION HEREIN.

Fresno County Recorder Paul Dictos, CPA

2020-0081540

Recorded at the request of: FIRST AMERICAN TITLE COMPANY

06/30/2020 02:58 12 Pages: 2

CA SB2 Fees:\$0.00 Taxes: \$1120.90 Total: \$1134.90

Titles: 1 Fees: \$14.00

Space Above This Line for Recorder's Use Only

File No.: 1004-5935499 (CGRS)

MAIL TAX STATEMENT AND WHEN RECORDED MAIL DOCUMENT TO:

Jagir Singh Gill 6142 N. La Ventana Ave Fresno, CA 93723

RECORDING REQUESTED BY:

First American Title Company

A.P.N.: 330-212-38

GRANT DEED

The Undersigned Grantor(s) Declare(s): DOCUMENTARY TRANSFER TAX \$1,120,90; CITY TRANSFER TAX \$0; **SURVEY MONUMENT FEE \$0**

] computed on the consideration or full value of property conveyed, OR

computed on the consideration or full value less value of liens and/or encumbrances remaining at time of sale,

unincorporated area; [] City of , and

EXEMPT FROM BUILDING HOMES AND JOBS ACTS FEE PER GOVERNMENT CODE 27388,1(a)(2)

FOR A VALUABLE CONSIDERATION, receipt of which is hereby acknowledged, Paramiit K. Singh, an unmarried woman

hereby GRANTS to Jagir Singh Gill, a married man as his sole and separate property and Jasvinder Singh, a married man as his sole and separate property, as Tenants in Common each as to an undivided 50% interest

the following described property in the City of Fresno, County of Fresno, State of California:

LOT 133 OF MALAGA TRACT, ACCORDING TO THE MAP THEREOF RECORDED IN BOOK 2 PAGE 17 OF PLATS, FRESNO COUNTY RECORDS.

EXCEPTING THEREFROM THAT PORTION OF LAND CONVEYED TO THE STATE OF CALIFORNIA IN GRANT DEED RECORDED MAY 1, 2015 AS INSTRUMENT NO. 15-53271 OF OFFICIAL RECORDS.

Mail Tax Statements To: SAME AS ABOVE

Grant Deed - continued

Date: 06/15/2020

A.P.N.: 330-212-38

File No.: 1004-5935499 (CGRS)

Dated: June 15, 2020

Paramjit K. Singh

A notary public or other officer completing this certificate verifies only the identity of the individual who signed the document to which this certificate is attached, and not the truthfulness, accuracy, or validity of that document.

	1	/ _ /	,	
STATE OF	Cal	1-10	DIA	10

)\$\$

COUNTY OF

Fresho

o before me.

· Pho is thach a Cotary Public, personally appeared

who proved to me on the basis of satisfactory-evidence to be the person(s) whose name(s) is/are subscribed to the within instrument and acknowledged to me that he/she/they executed the same in his/be/their authorized capacity(ies), and that by his/he/their signature(s) on the instrument the person(s), or the entity upon behalf of which the person(s) acted, executed the instrument.

I certify under PENALTY OF PERJURY under the laws of the State of California that the foregoing paragraph is true and correct:

WITNESS my hand and official seal.

This area for official notarial seal.

Notary Signature/

J. PHOUTHACHACK
NOTARY PUBLIC - CALIFORNIA
COMMISSION J 2171880
FRESNO COUNTY
My Comm. Exp. November 13, 2020