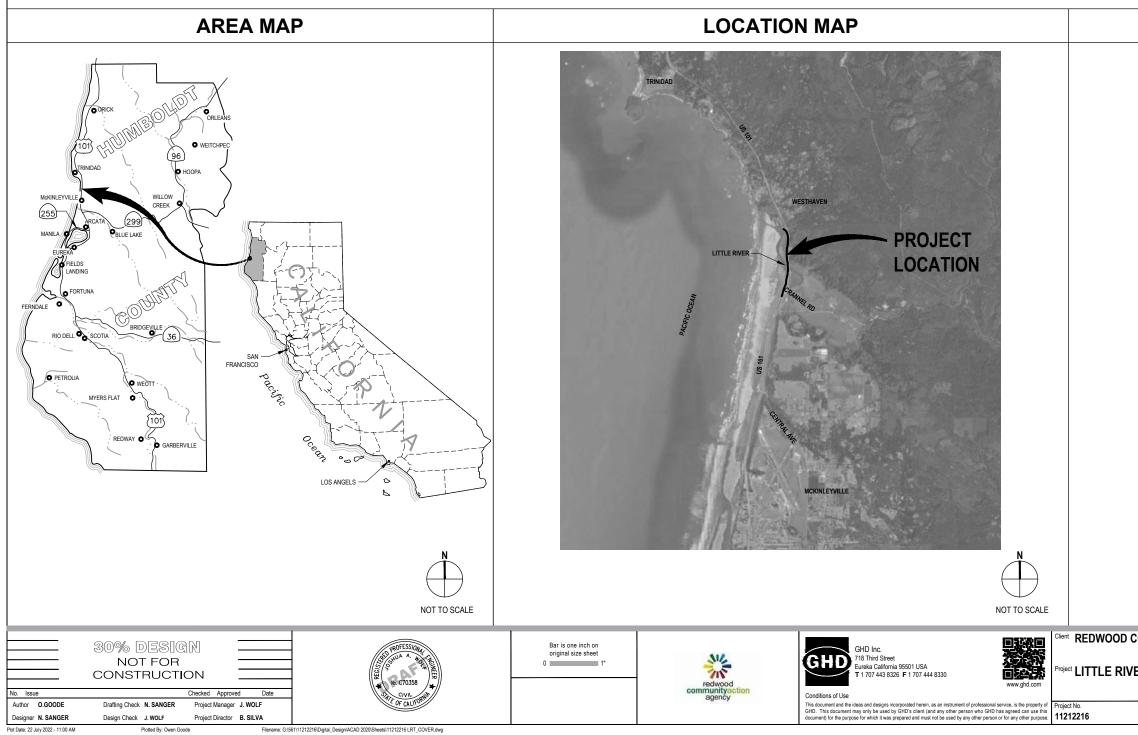
REDWOOD COMMUNITY ACTION AGENCY LITTLE RIVER TRAIL PROJECT EA 01-0J280

July 2022

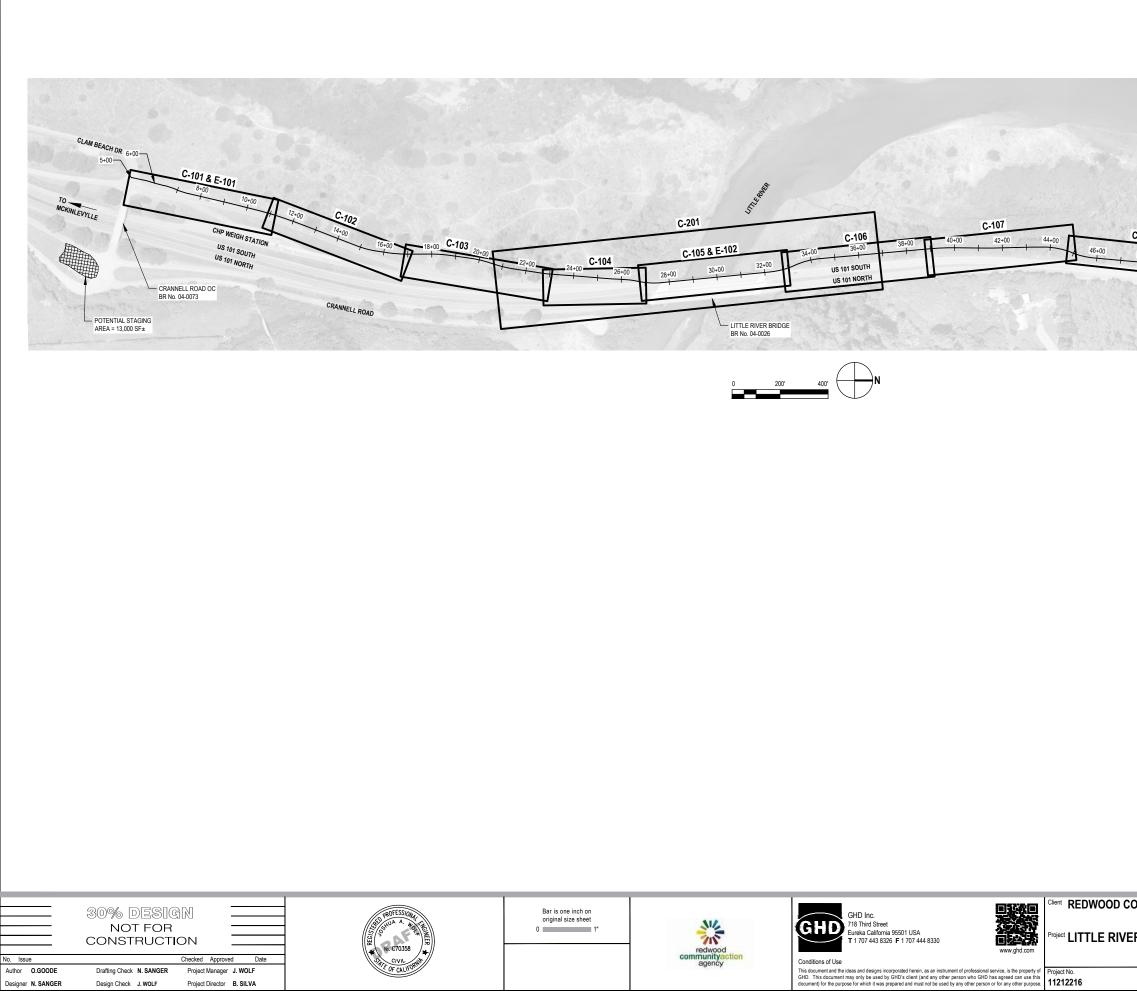


SHEET INDEX

Sheet Sheet No. Title

GENER	AL	
1	G-001	COVER SHEET
2	G-002	SHEET KEY
3	G-003	TYPICAL CROSS SECTIONS - 1 OF 4
4	G-004	TYPICAL CROSS SECTIONS - 2 OF 4
5	G-005	TYPICAL CROSS SECTIONS - 3 OF 4
6	G-006	TYPICAL CROSS SECTIONS - 4 OF 4
PATH F	PLAN & PRO	FILE
7	C-101	STA 5+37 TO STA 11+00
8	C-102	STA 11+00 TO STA 17+00
9	C-103	STA 17+00 TO STA 23+00
10	C-104	STA 23+00 TO STA 27+70
11	C-105	STA 27+70 TO STA 33+00
12	C-106	STA 33+00 TO STA 39+00
13	C-107	STA 39+00 TO STA 45+00
14	C-108	STA 45+00 TO STA 51+00
15	C-109	STA 51+00 TO STA 57+00
16	C-110	STA 57+00 TO STA 60+30
US 101	REALIGNM	ENT AT LITTLE RIVER BRIDGE
17	C-201	LITTLE RIVER BRIDGE
STRUC	TURAL PLA	NS
18	S-101	RETAINING WALL No. 1 GENERAL PLAN
19	S-102	RETAINING WALL No. 2 GENERAL PLAN No. 1
20	S-103	RETAINING WALL No. 2 GENERAL PLAN No. 2
21	S-104	RETAINING WALL No. 2 GENERAL PLAN No. 3
22	S-105	LITTLE RIVER BRIDGE GENERAL PLAN No. 1
23	S-106	LITTLE RIVER BRIDGE GENERAL PLAN No. 2
UTILITY	PLANS	
24	E-101	STREET LIGHT AT CLAM BEACH DR
25	E-102	STREET LIGHT RELOCATION 101 SOUTHBOUND OFF-RAMP
26	E-103	UTILITY RELOCATION LITTLE RIVER BRIDGE
27	E-104	STREET LIGHT AT SCENIC DR

OMMUNITY ACTION AGENCY	Tite GENERAL: COVER SHEET	Size ANSI D Status Code
Date Scale 7/22/2022 AS SHOWN		



Plot Date: 22 July 2022 - 11:02 AM

- POTENTIAL STAGING AREA = 8,000 SF± SCENIC DR 60+70-TO TRINIDA C-108 48+00

ABBREVIATIONS

AB	AGGREGATE BASE
EP ES Exist	EDGE OF PAVEMENT EDGE OF SHOULDER EXISTING
LF LT	LINEAL FEET LEFT
ME MIN MPH	MATCH EXISTING MINIMUM MILES PER HOUR
PVI	POINT OF VERTICAL INTERSECTION
RT	RIGHT
Shld	SHOULDER
TYP TW	TYPICAL TRAVELED WAY

NOTES:

1. THE ABBREVIATIONS LISTED ABOVE SUPPLEMENT THOSE LISTED IN THE CALTRANS STANDARD PLANS A3A-A3C.

30 MPH

2. CONTACT COUNTIES REPRESENTATIVE FOR ABBREVIATIONS NOT LISTED.

DESIGN BASIS

DESIGN SPEED:

Client REDWOOD COMMUNITY ACTION AGENCY

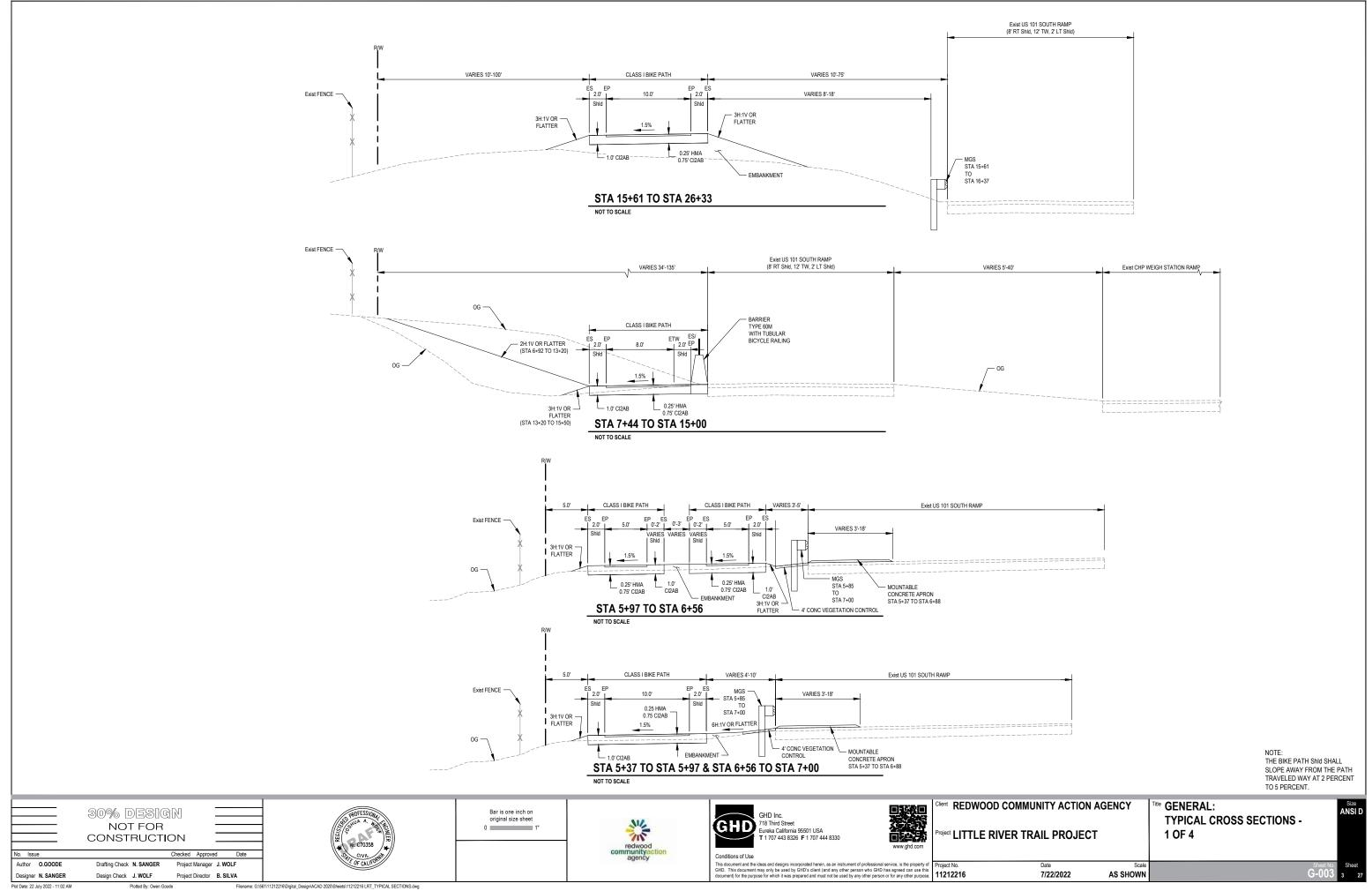
^{*} LITTLE RIVER TRAIL PROJECT

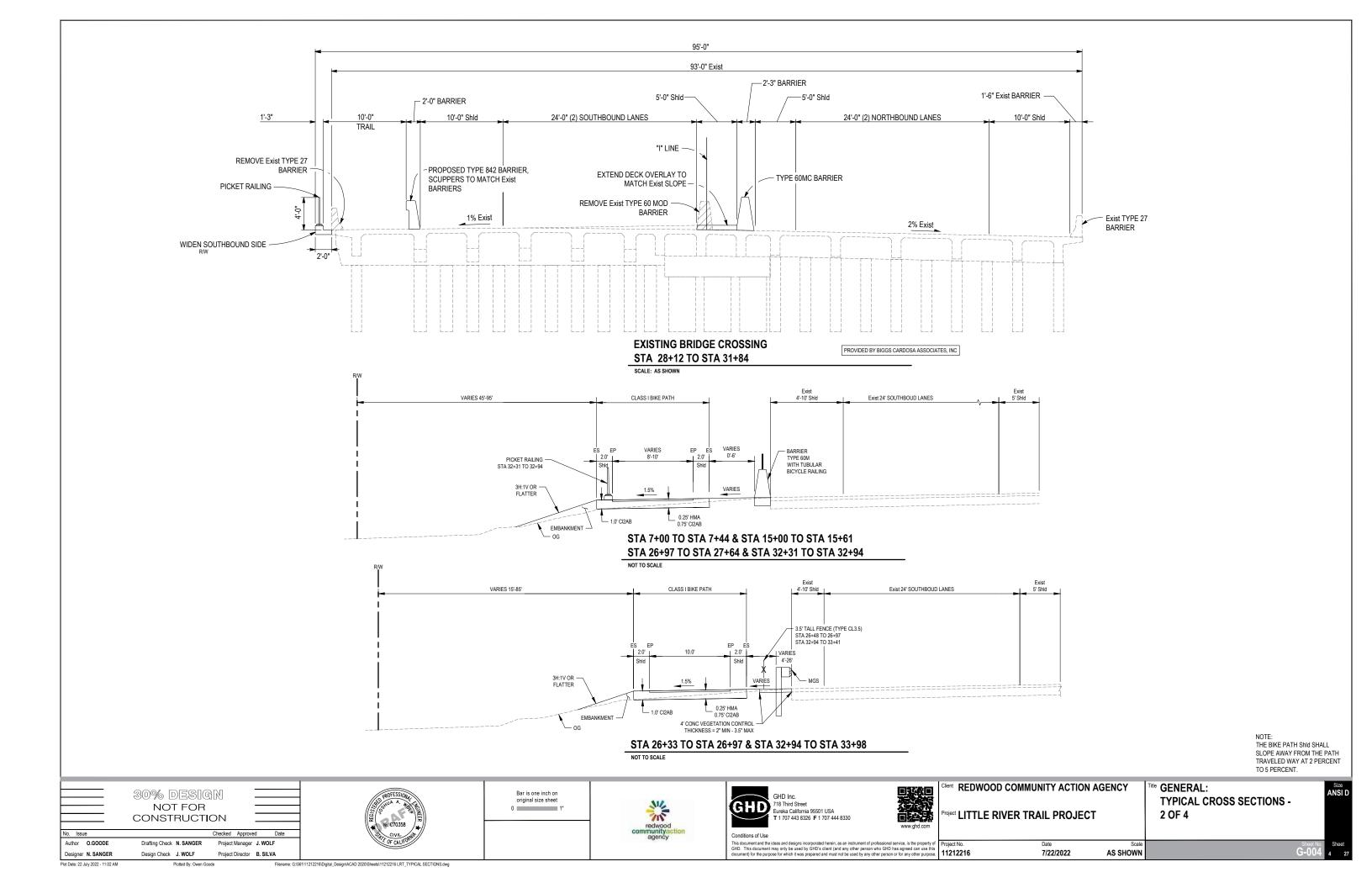
• GENERAL: SHEET KEY Size ANSI D

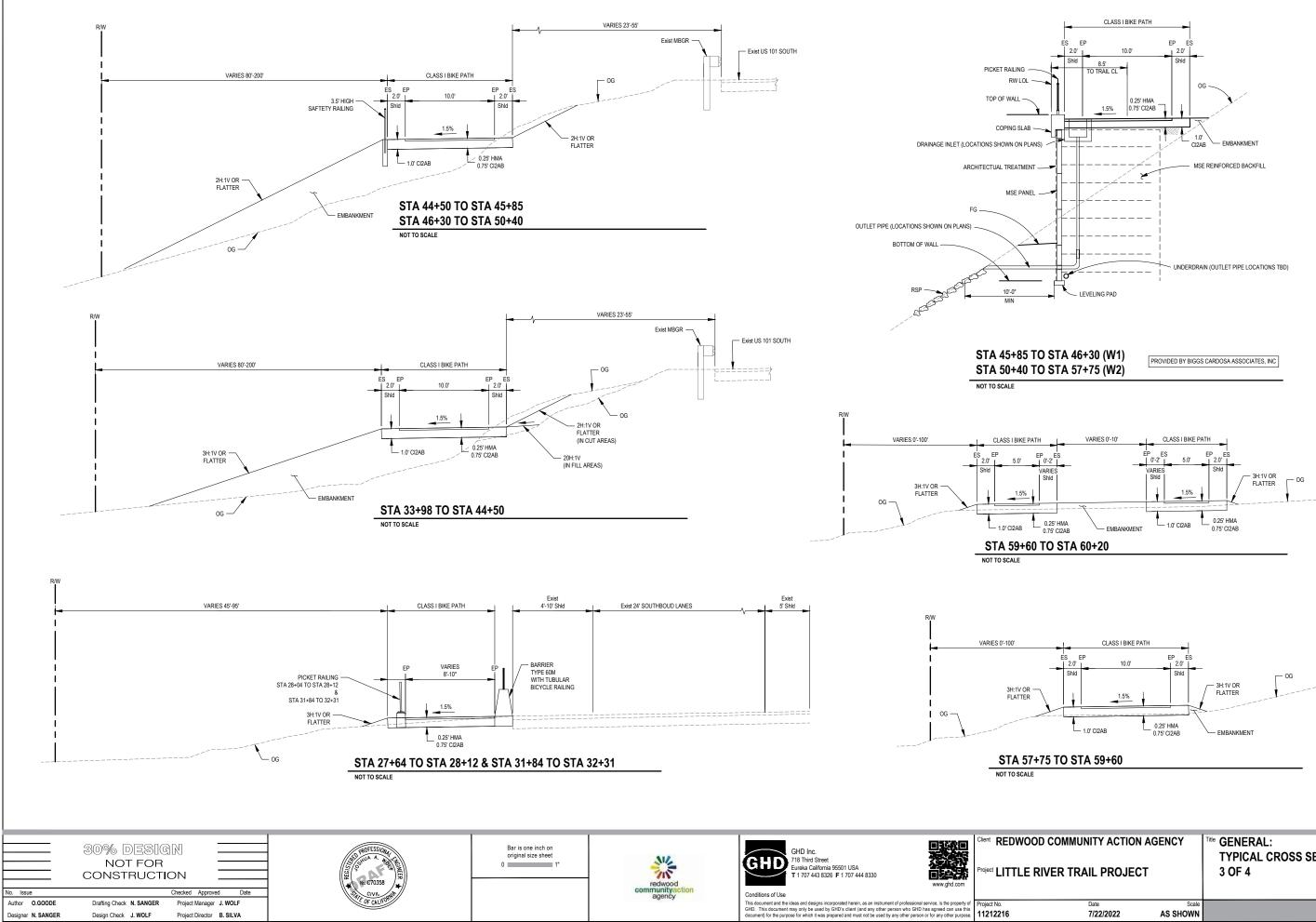
Date 7/22/2022

Scale AS SHOWN

G-0 27

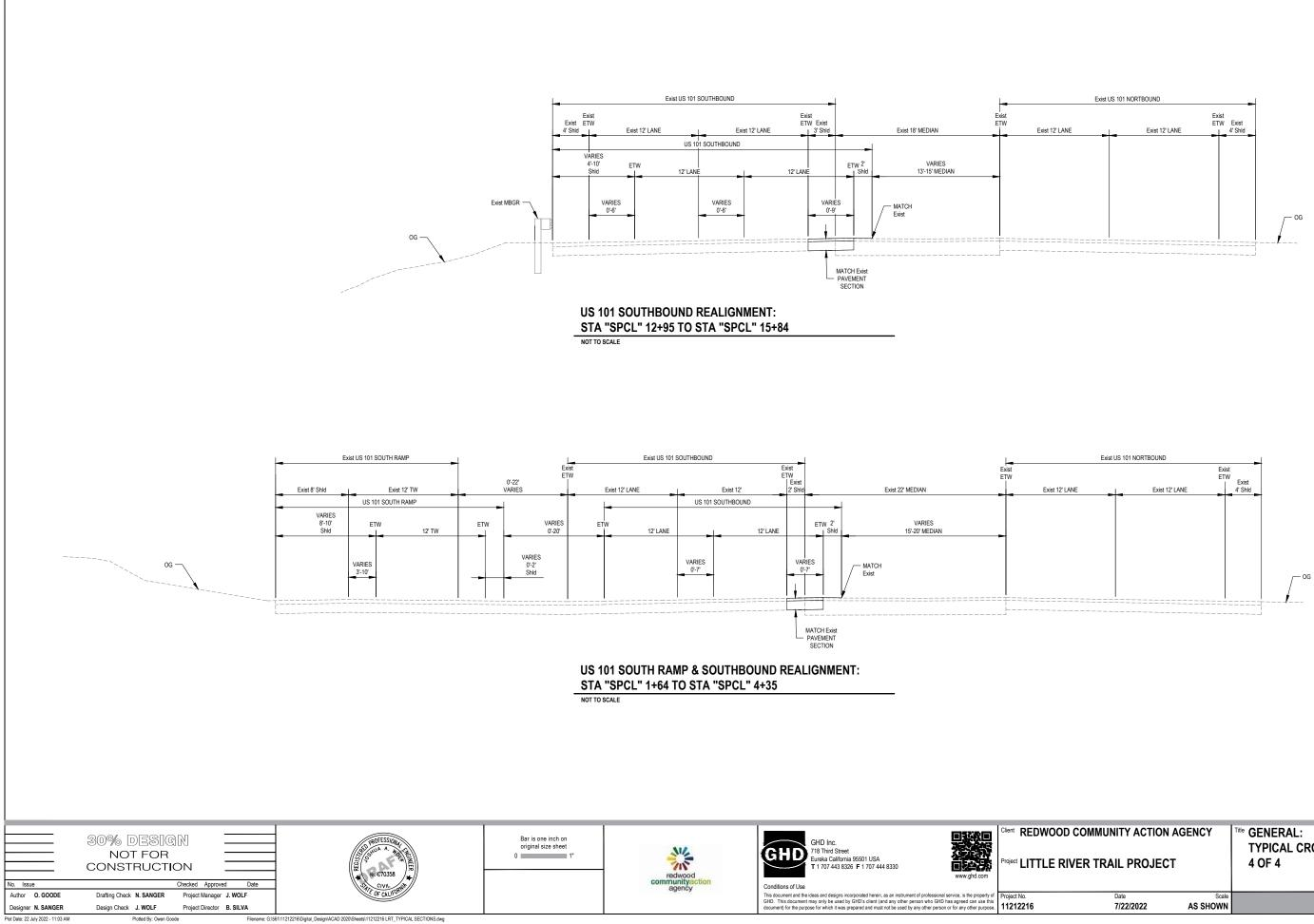






Plot Date: 22 July 2022 - 11:03 AM Plotted By: Owen Goode Filename: G\561\11212216\Digital_Design\ACAD 2020\Sheets\11212216 LRT_TYPICAL SECTIONS.dwg


ES EP EP ES 2.0° Shid Shid	√ 3H:1V OR	
1.0° CI2AB 0.25' HMA 0.75' CI2AB	EMBANKMENT	
TO STA 59+60		
		NOTE: THE BIKE PATH Shid SHALL SLOPE AWAY FROM THE PATH TRAVELED WAY AT 2 PERCENT TO 5 PERCENT.
COMMUNITY ACTION AGENCY	THE GENERAL: TYPICAL CROSS SE	Size ANSI D
ER TRAIL PROJECT	3 OF 4	
Date Scale 7/22/2022 AS SHOWN		Sheet No. Sheet G-005 5 27

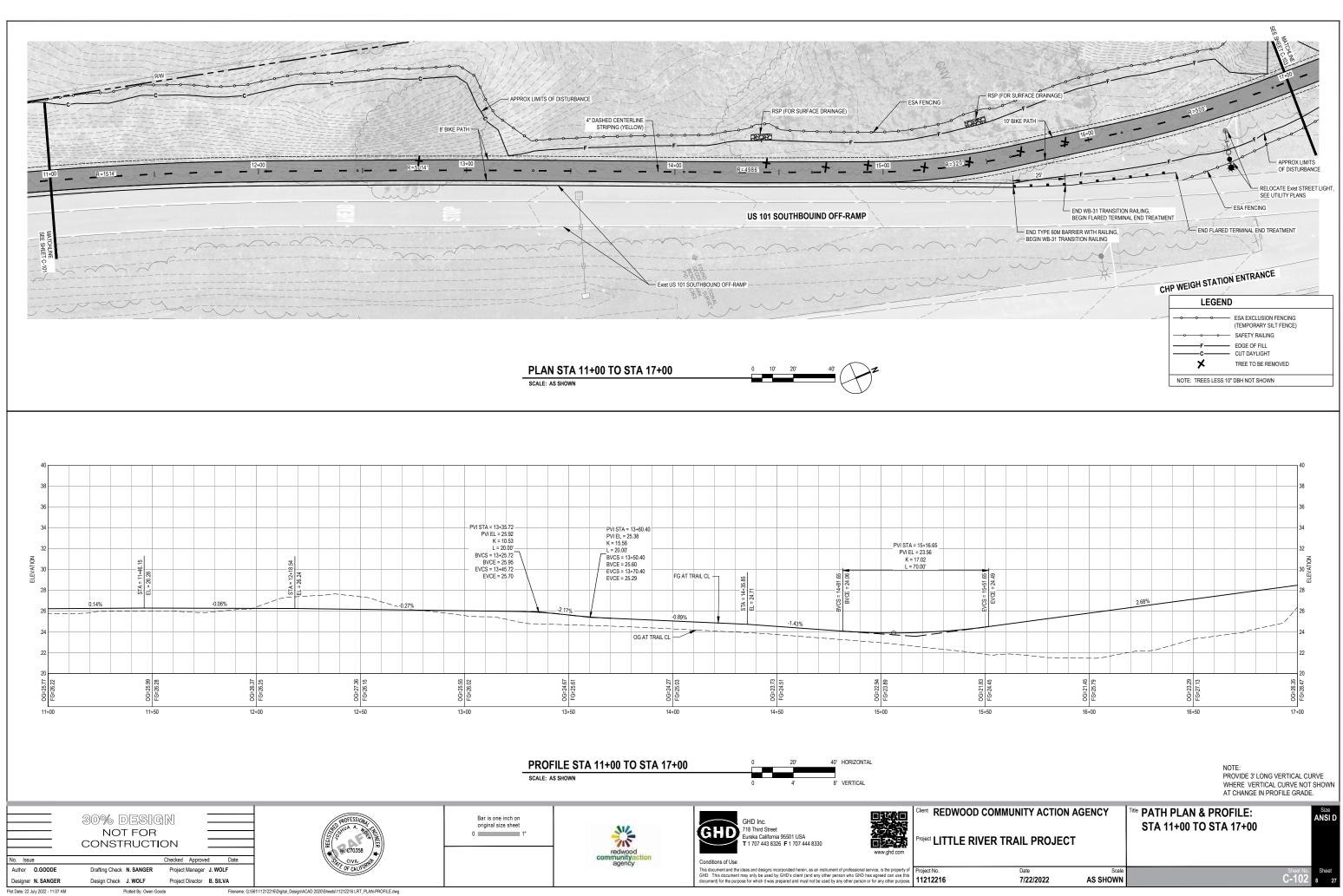


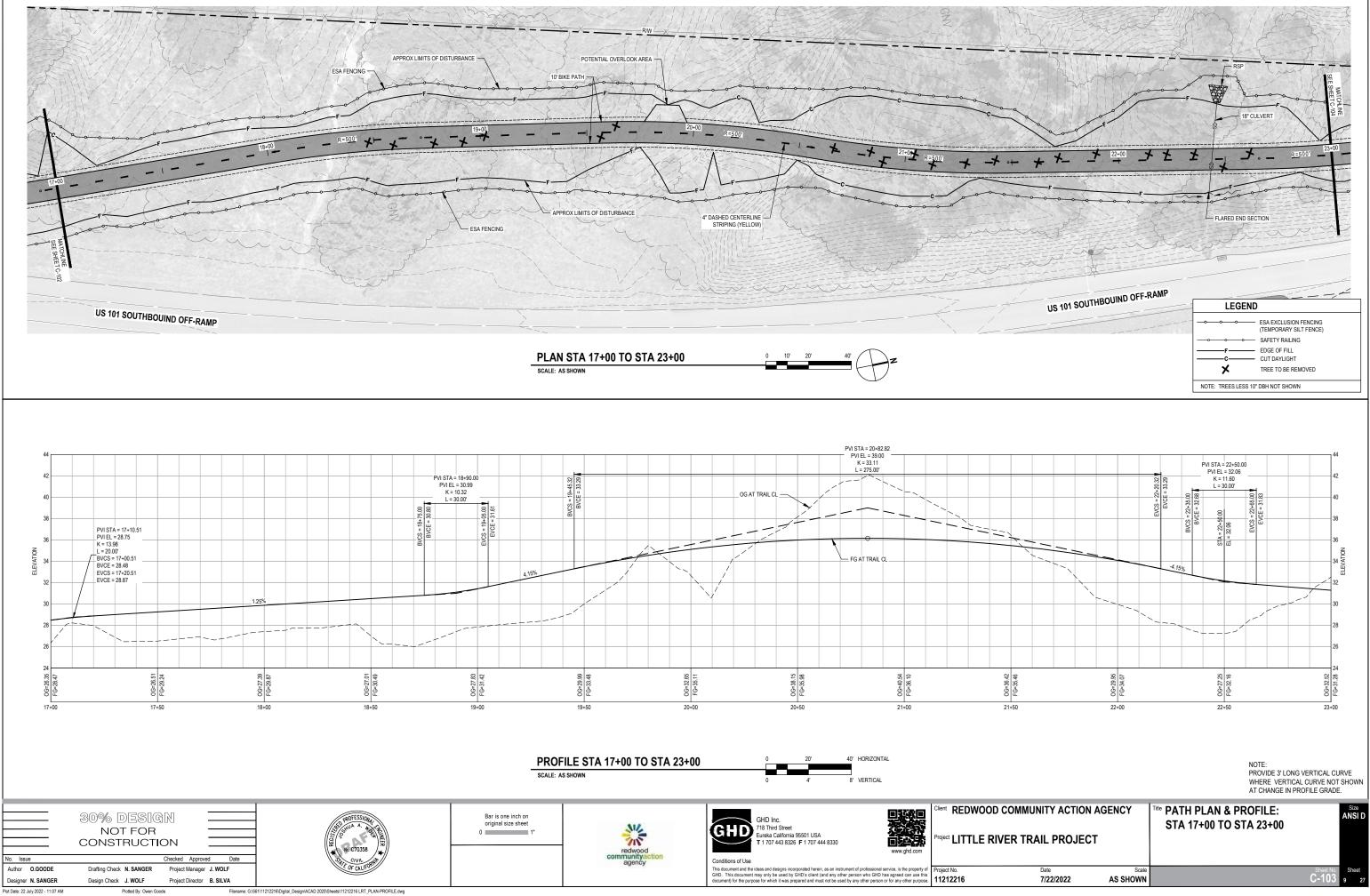
NOTE: THE BIKE PATH Shid SHALL SLOPE AWAY FROM THE PATH TRAVELED WAY AT 2 PERCENT TO 5 PERCENT.

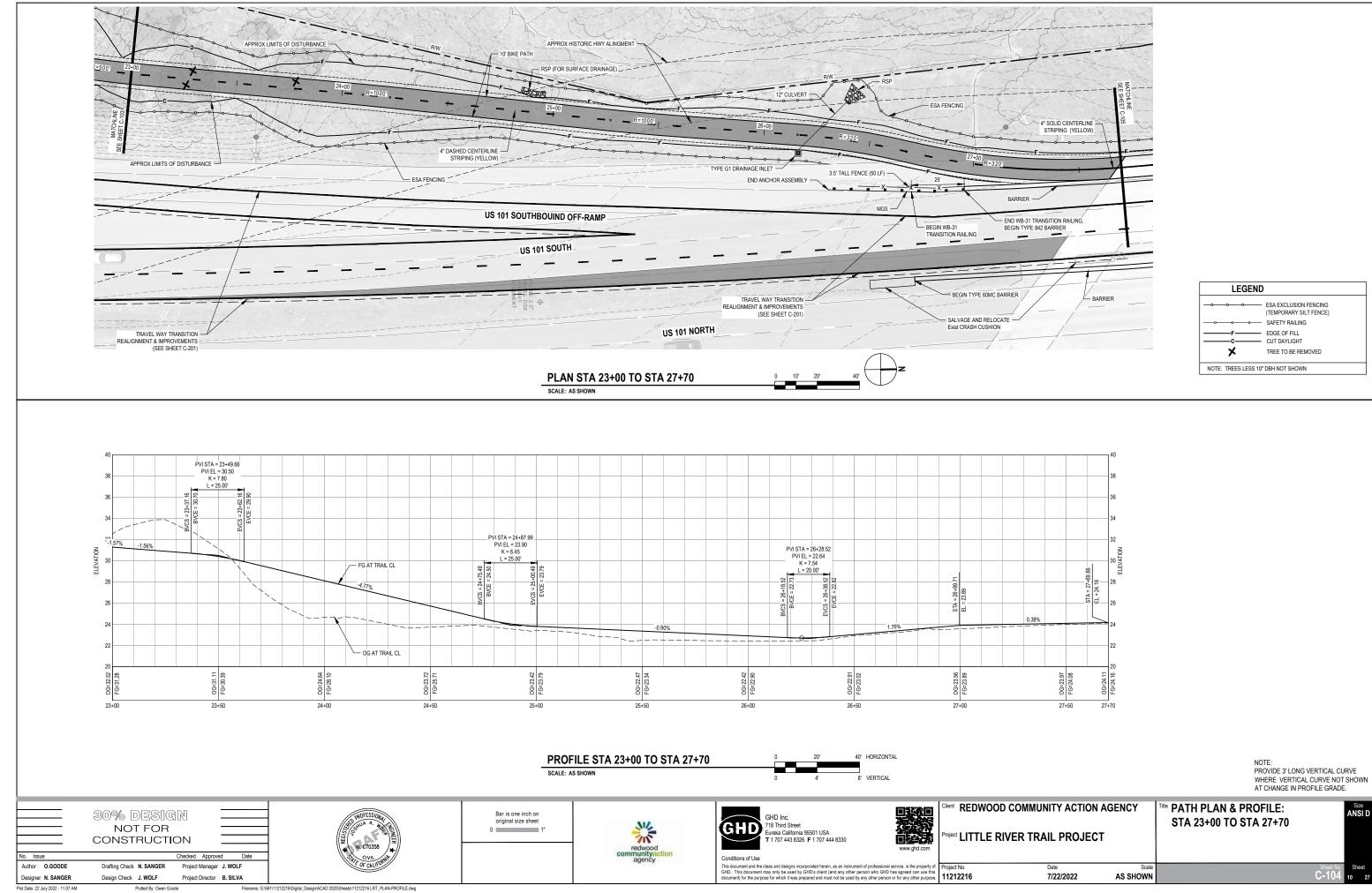
Size ANSI D **TYPICAL CROSS SECTIONS -**

Date	Scale	Sheet No.	She	et
7/22/2022	AS SHOWN	G-006	6	27
				-

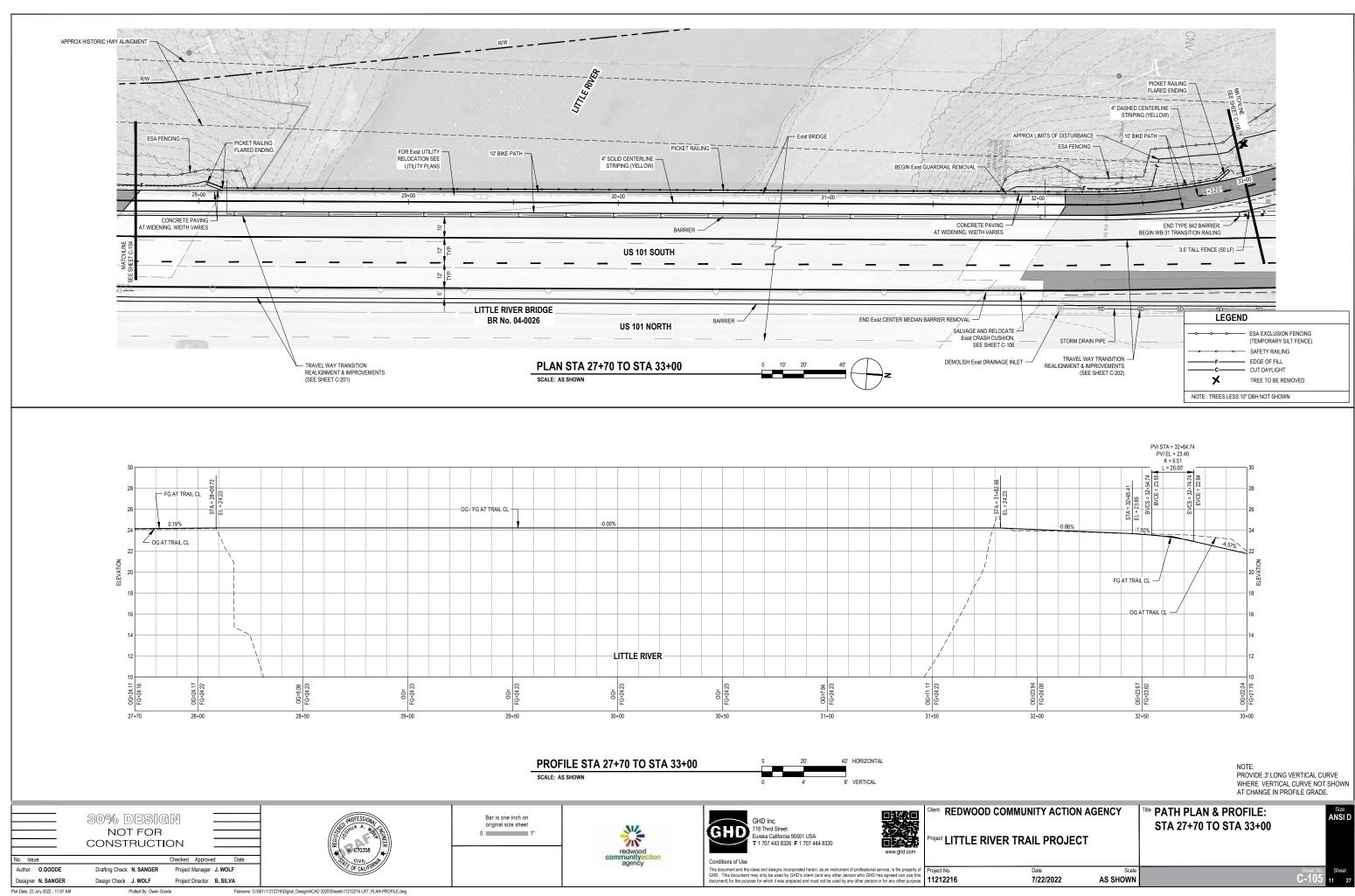


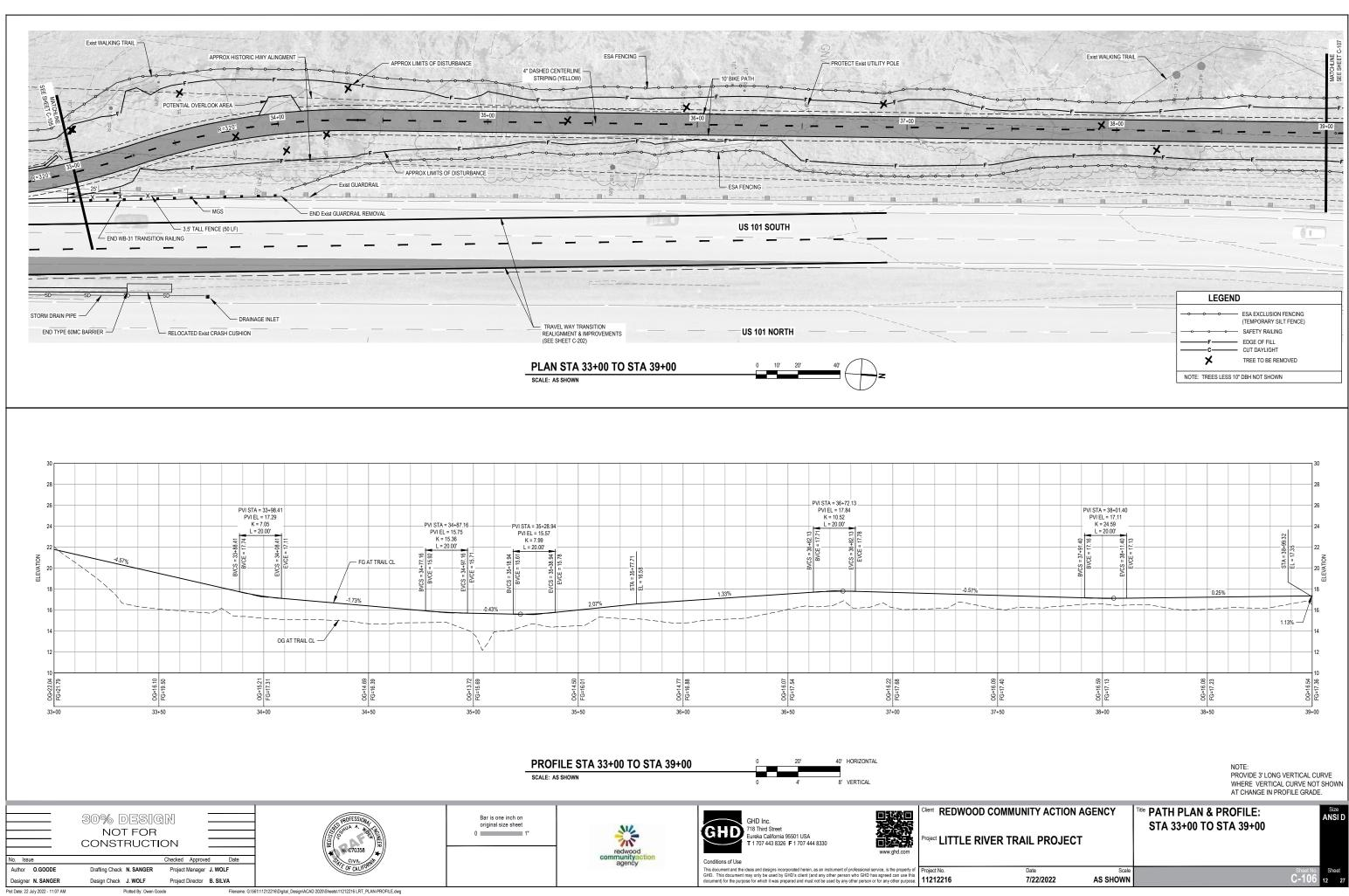


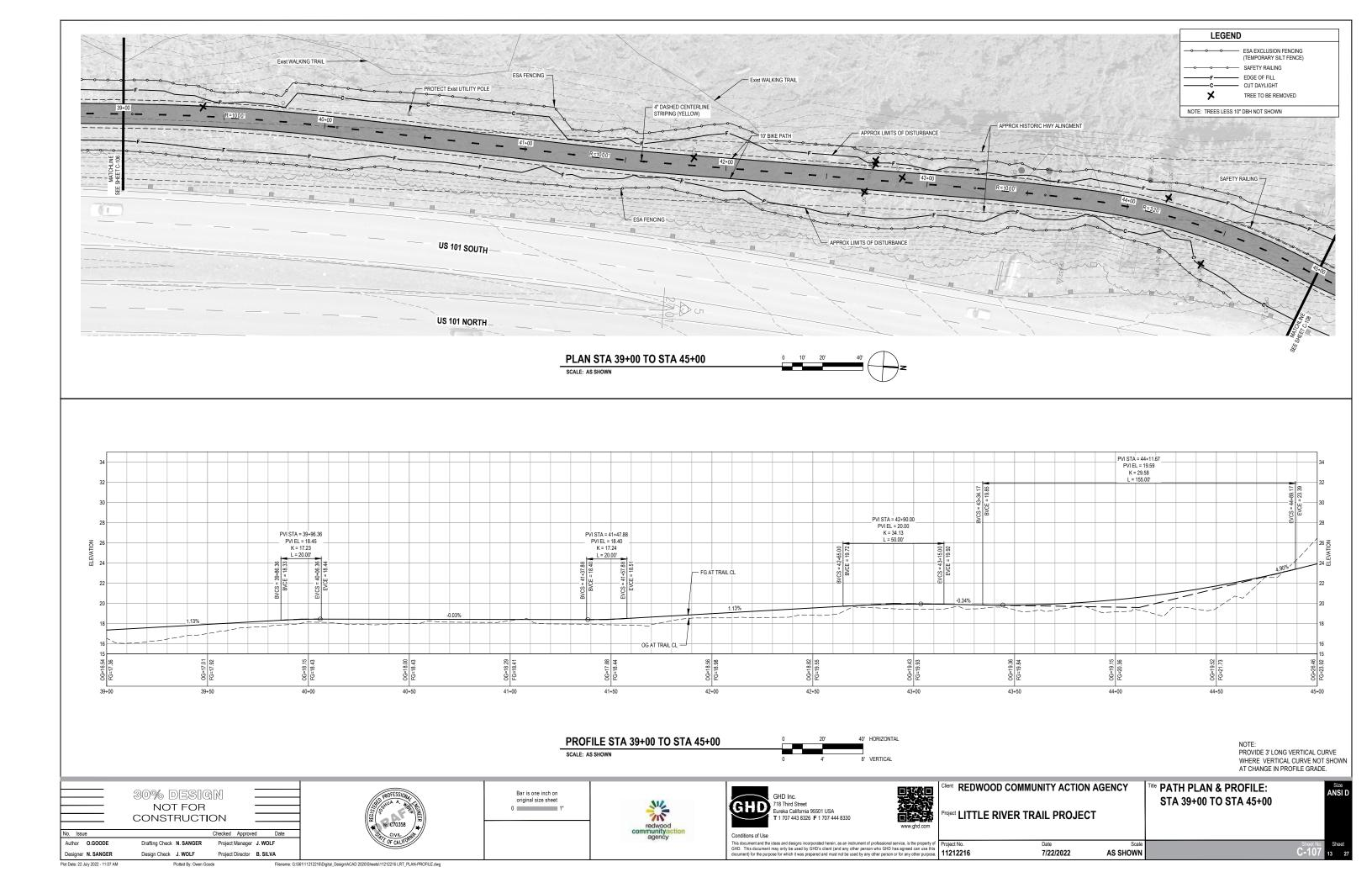





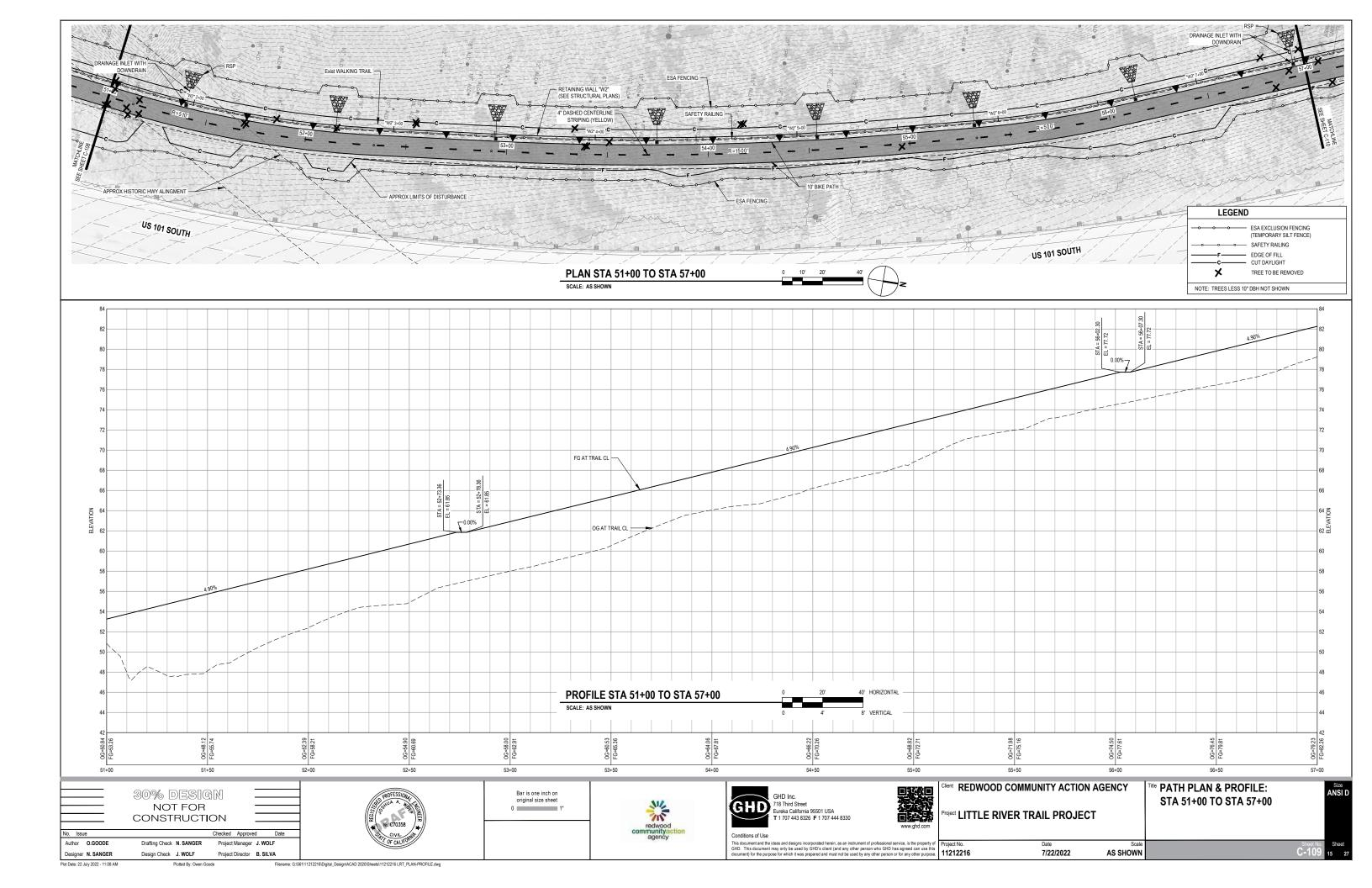
COMMUNITY ACTION A	GENCY	Tite PATH PLAN & PROFILE: STA 23+00 TO STA 27+70		Size ANS	
Date 7/22/2022	Scale AS SHOWN		Sheet No.	She	
1/22/2022	AS SHOWN		6-104	10	27

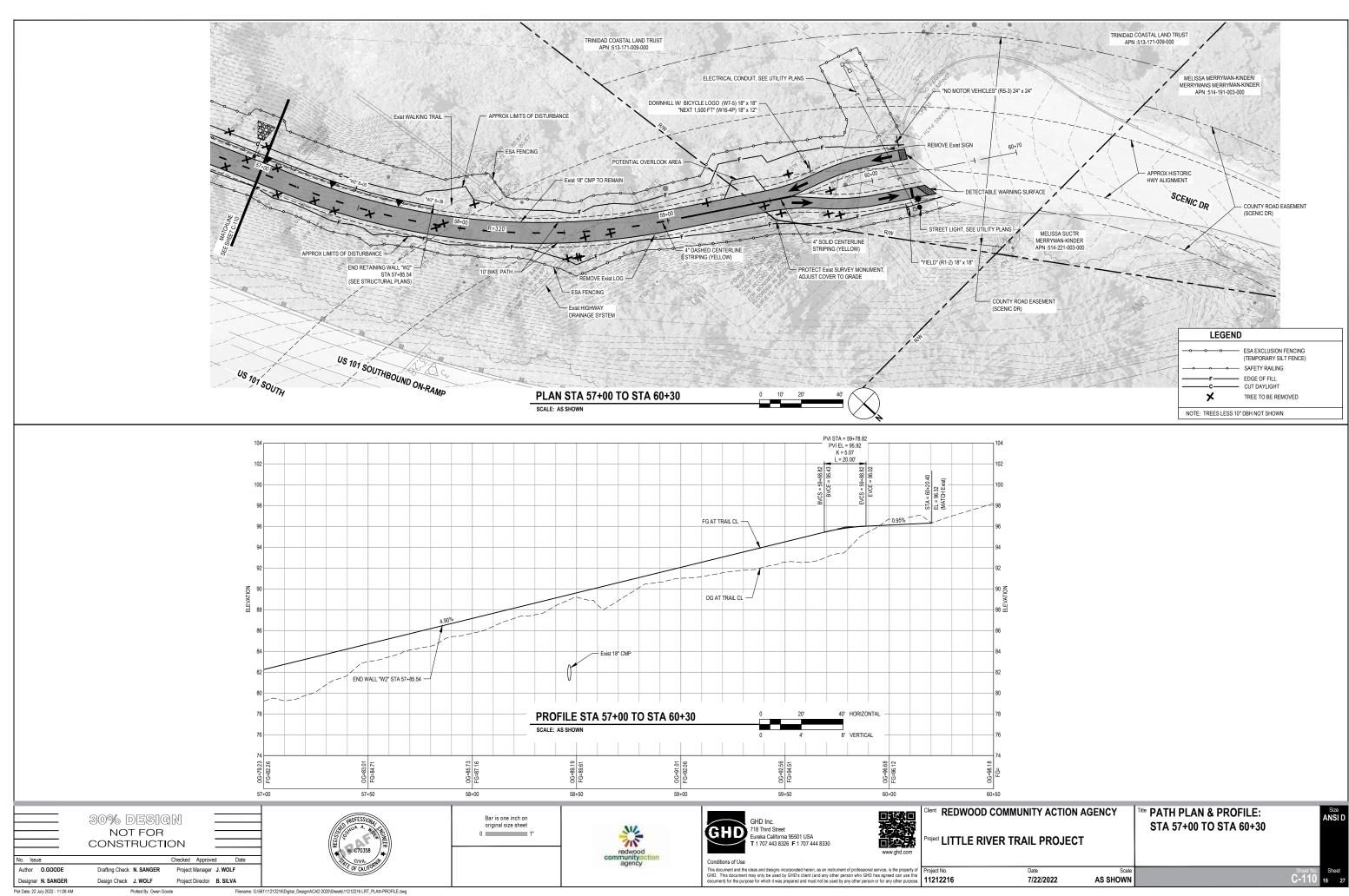




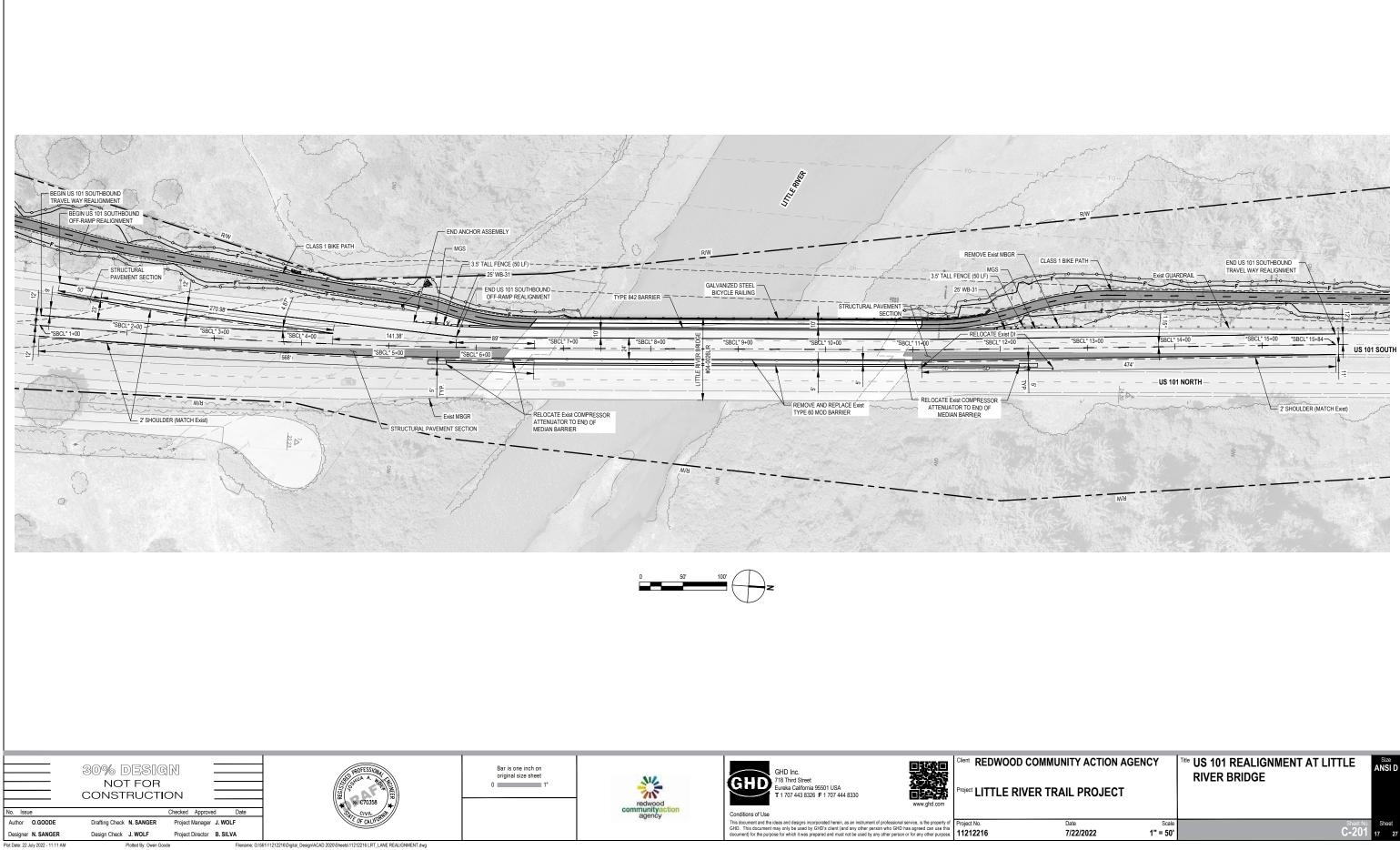




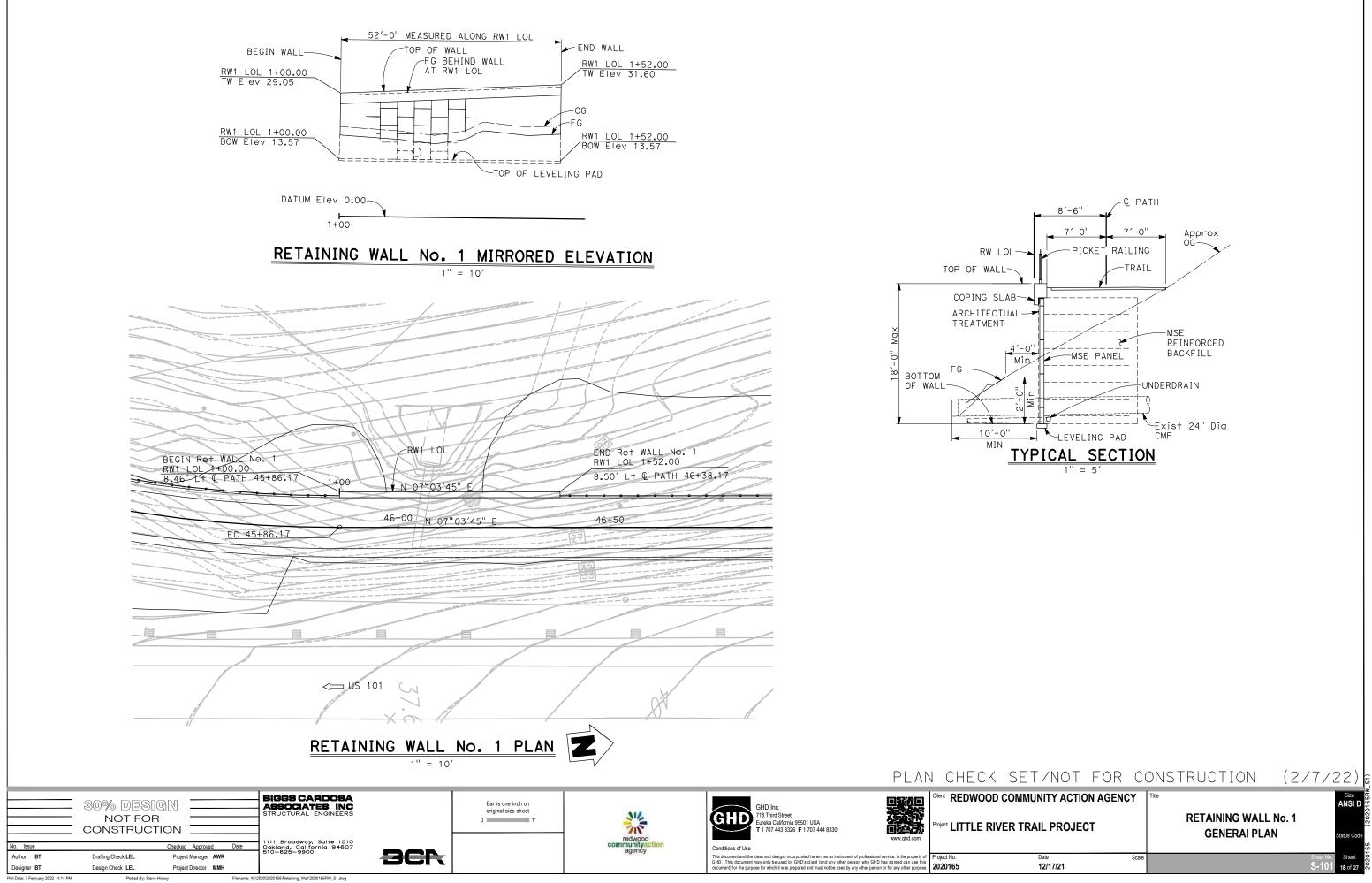




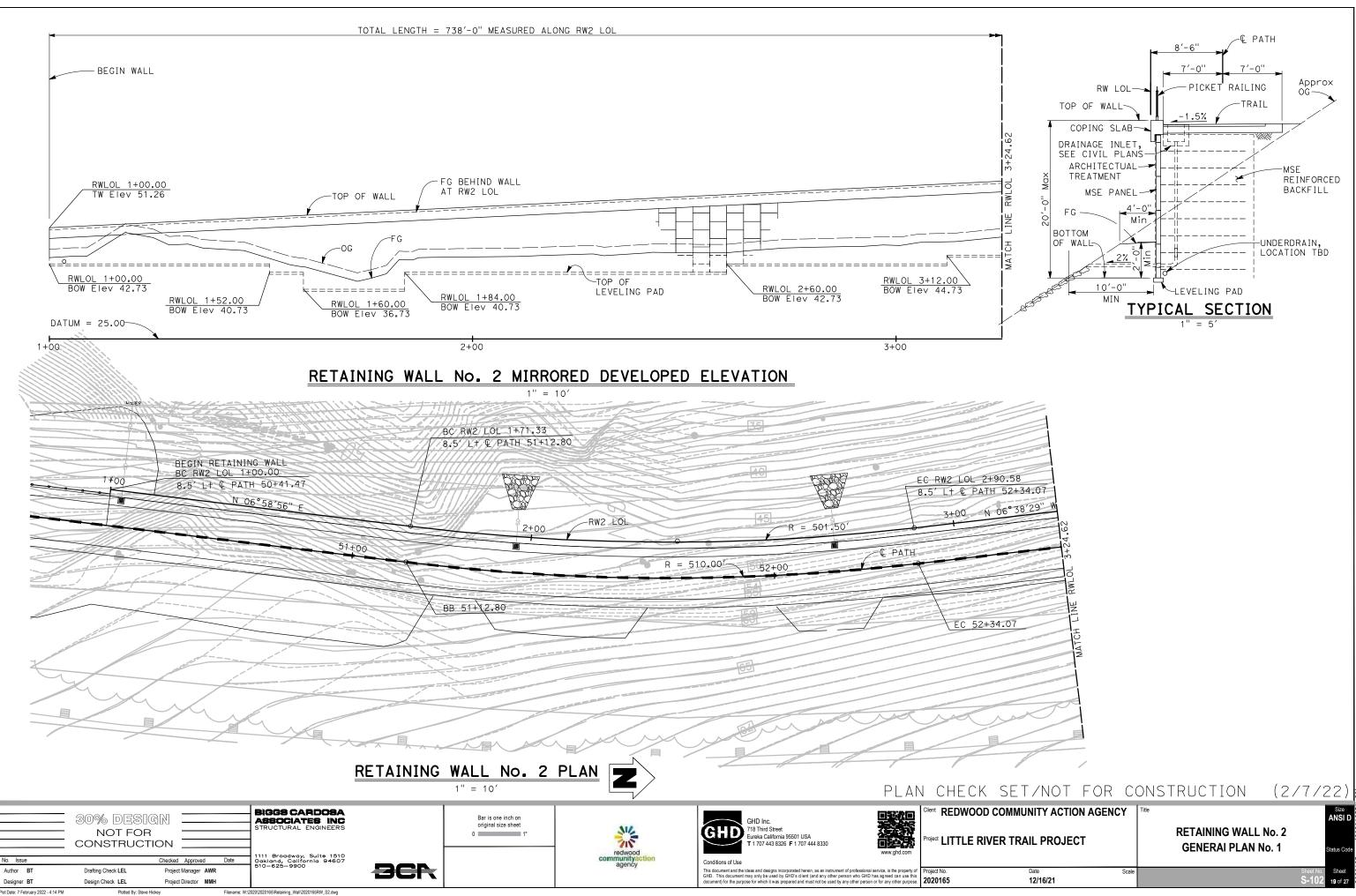
Date	Scale	Sheet No.	She	eet
7/22/2022	AS SHOWN	C-110	16	27

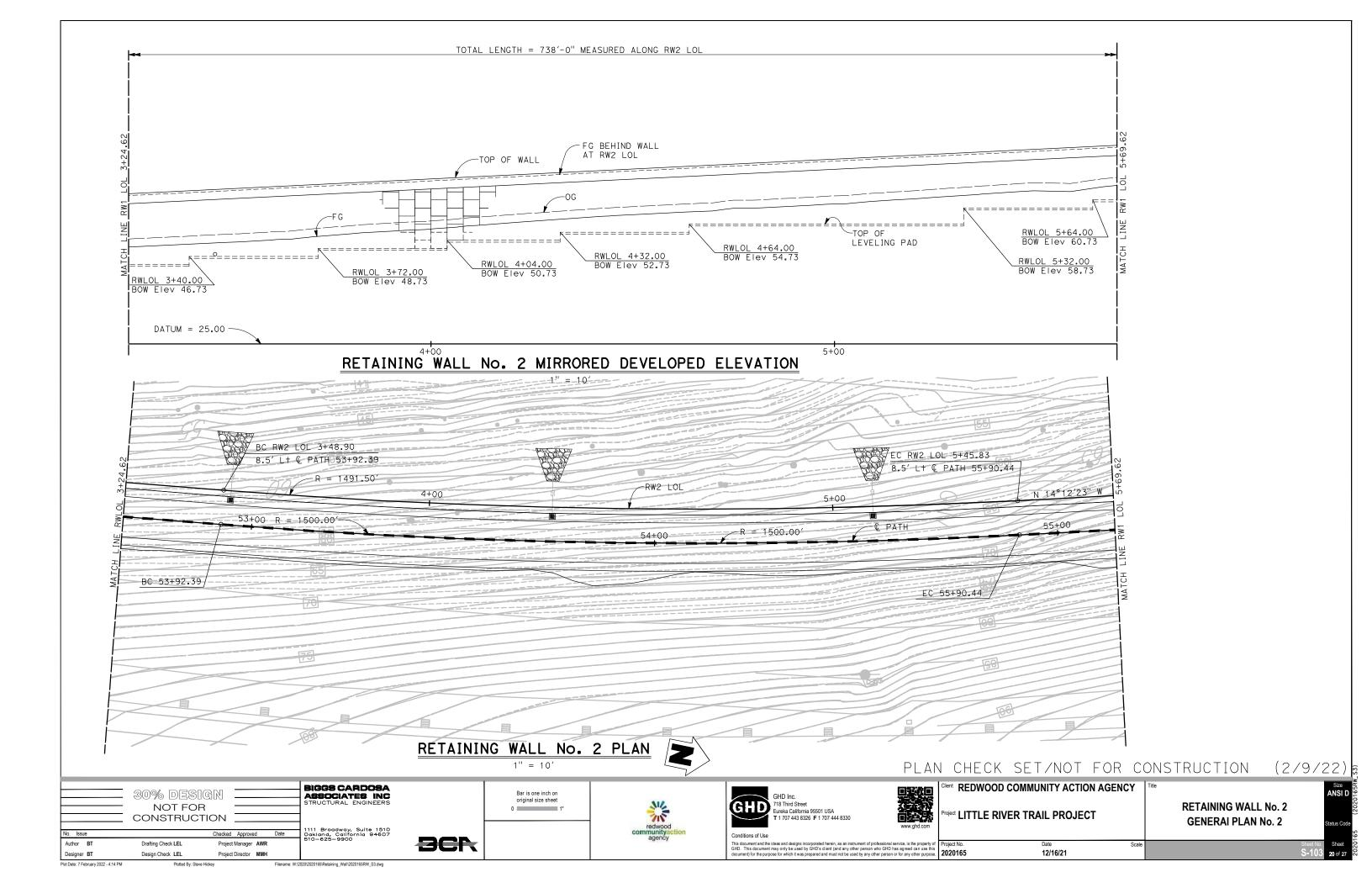


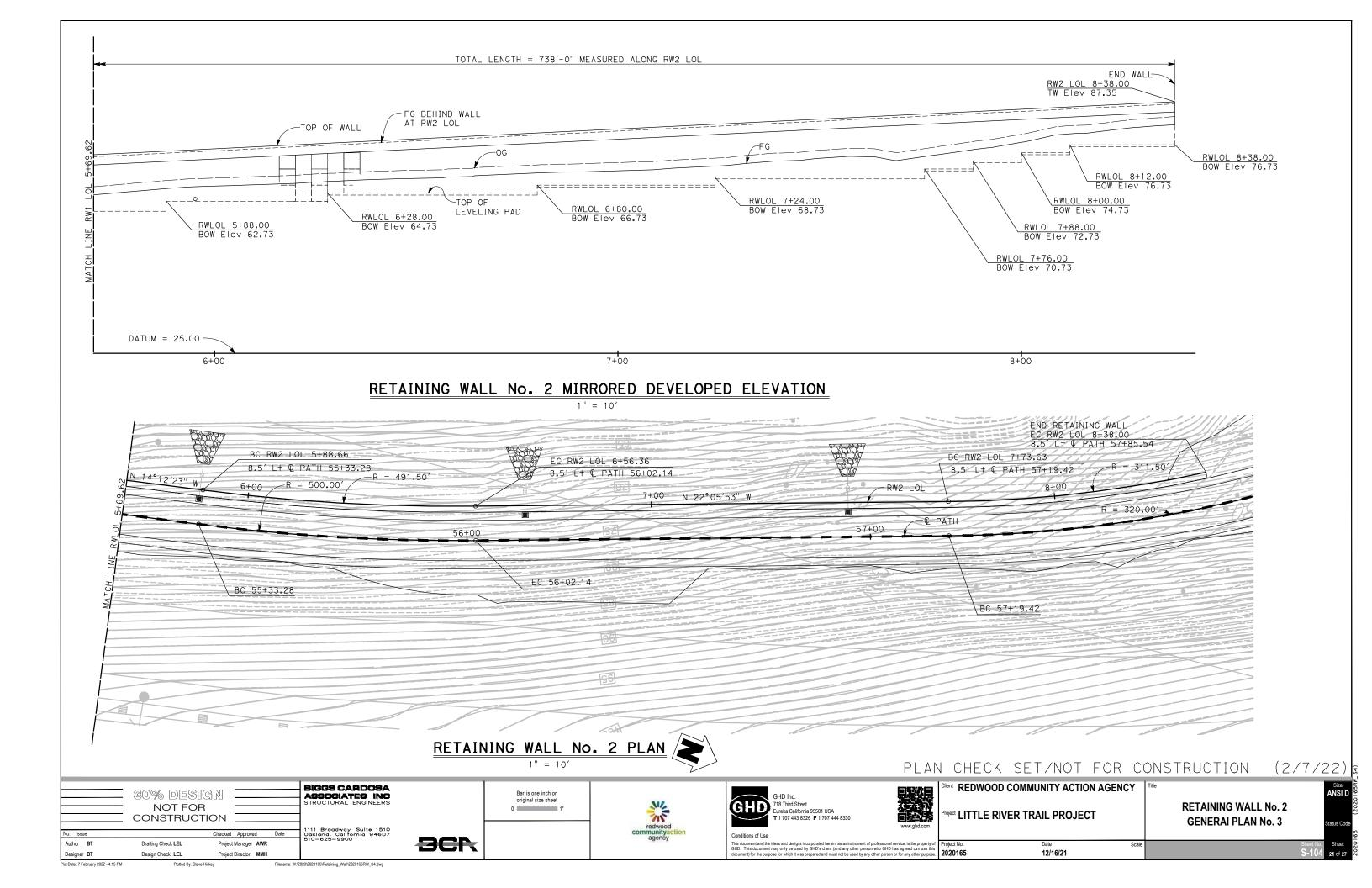
COMMUNITY ACTION AGENCY	Tile US 101 REALIGNMENT AT LITTLE RIVER BRIDGE	Size ANSI D
Date Scale	Sheet No.	Sheet
7/22/2022 1" = 50'	C-201	17 27

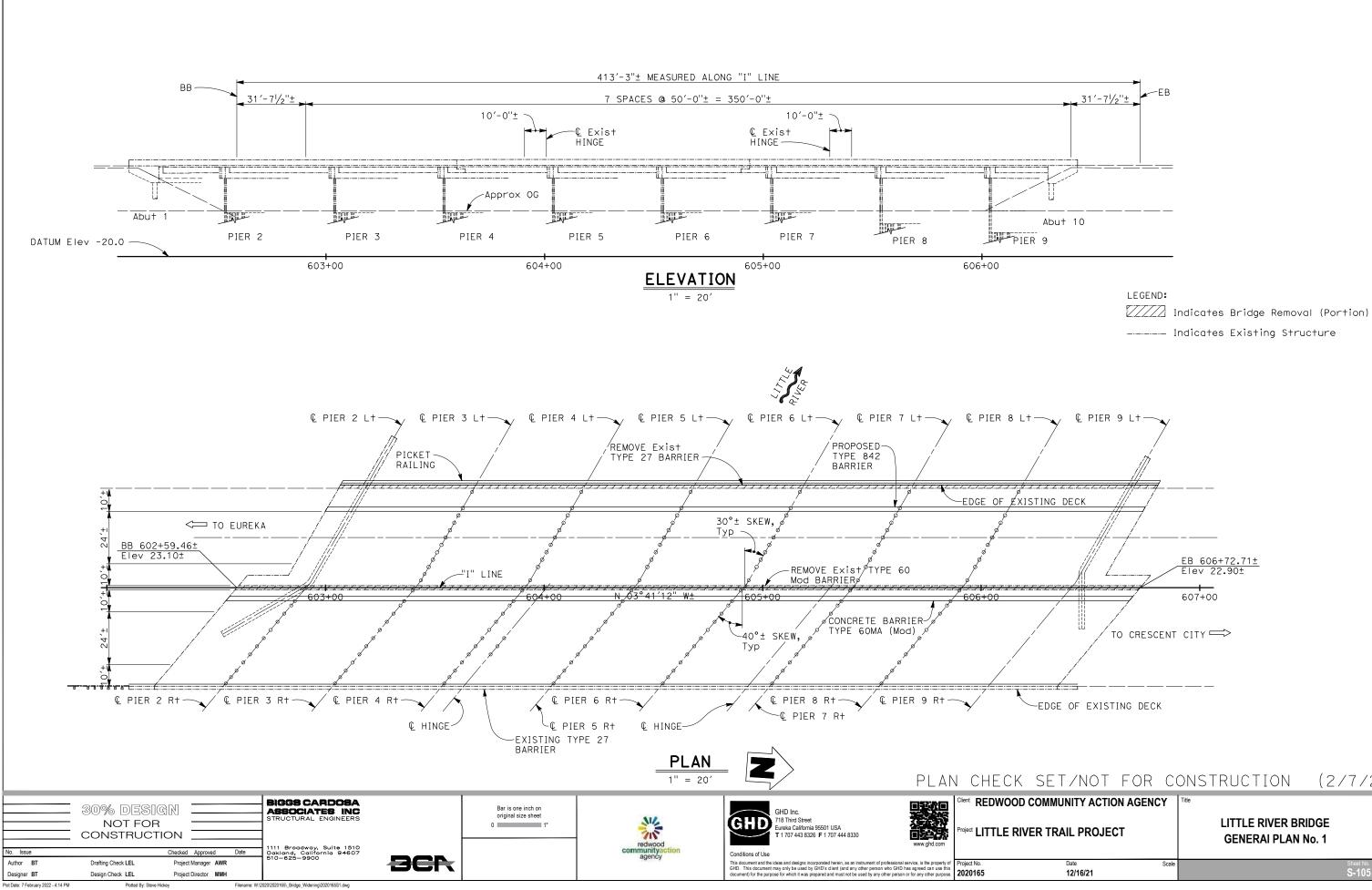


SETZNOT FOR C	JNSTRUCTION (Z/T/Z	2 / ک
COMMUNITY ACTION AGENCY	Title	Size
ER TRAIL PROJECT	RETAINING WALL No. 1	(20201
	GENERAI PLAN St	atus Code
Date Scale 12/17/21	0 404	Sheet 0202





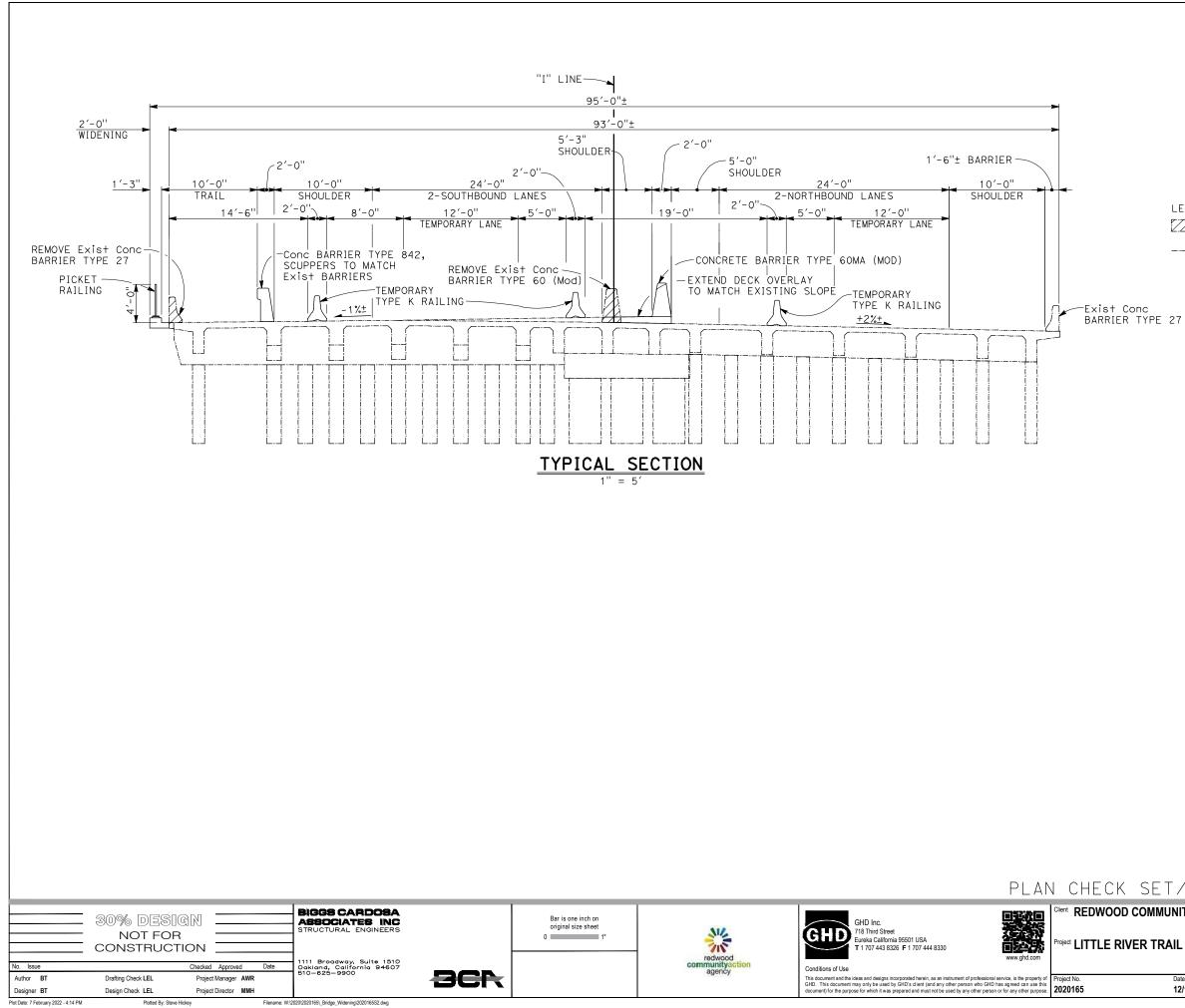




(2/7/22)

Size ANSI

22 of 2



LEGEND: Indicates Bridge Removal (Portion) ----- Indicates Existing Structure

PLAN CHECK SET/NOT FOR CONSTRUCTION (2/7/22)

Scale

Client REDWOOD COMMUNITY ACTION AGENCY

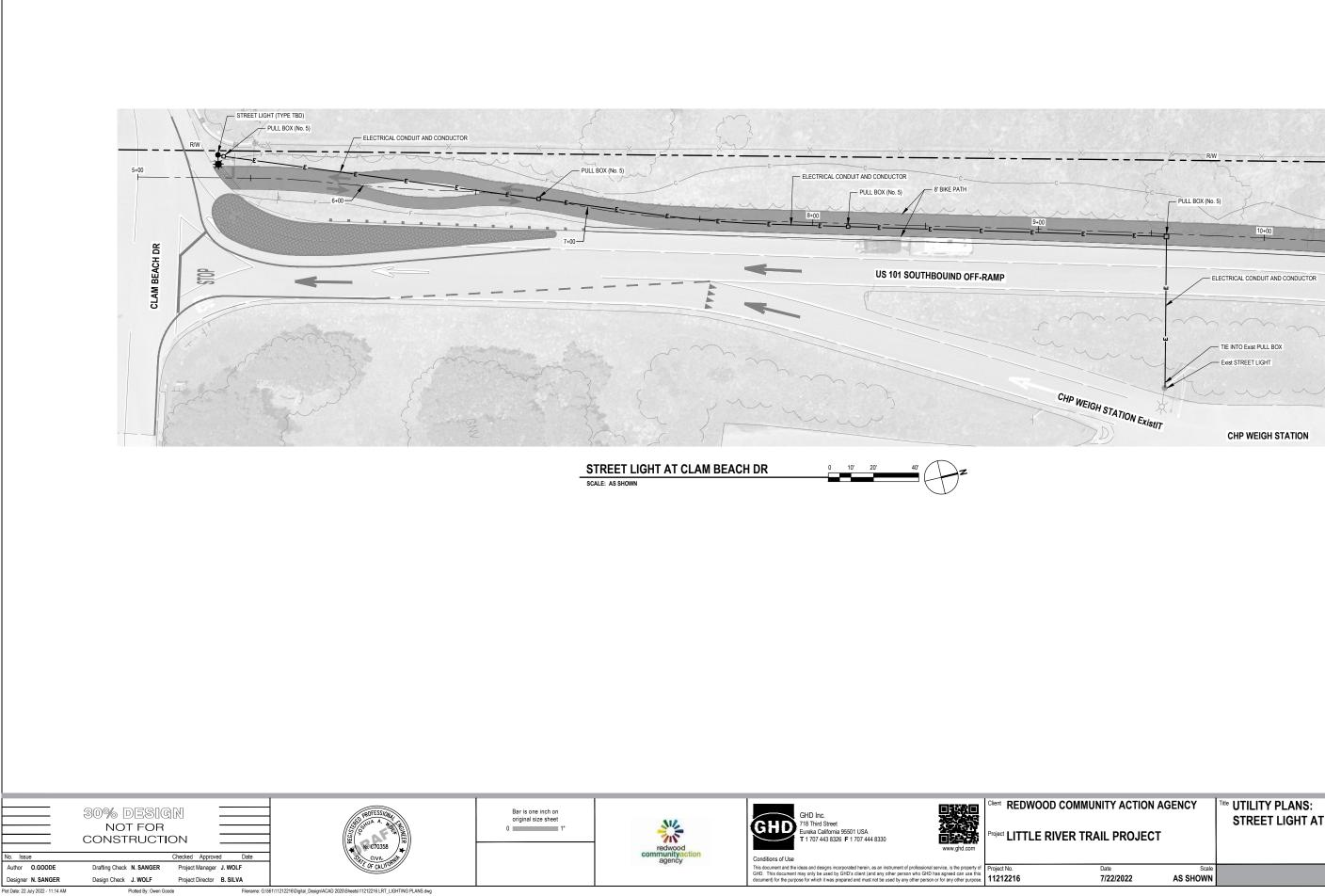
LITTLE RIVER TRAIL PROJECT

LITTLE RIVER BRIDGE GENERAI PLAN No. 2

Date 12/16/21

23 of 27

Size ANSI D

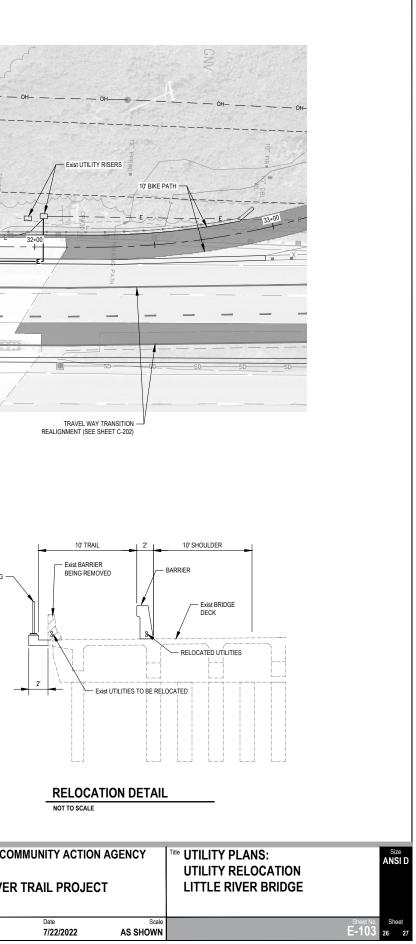


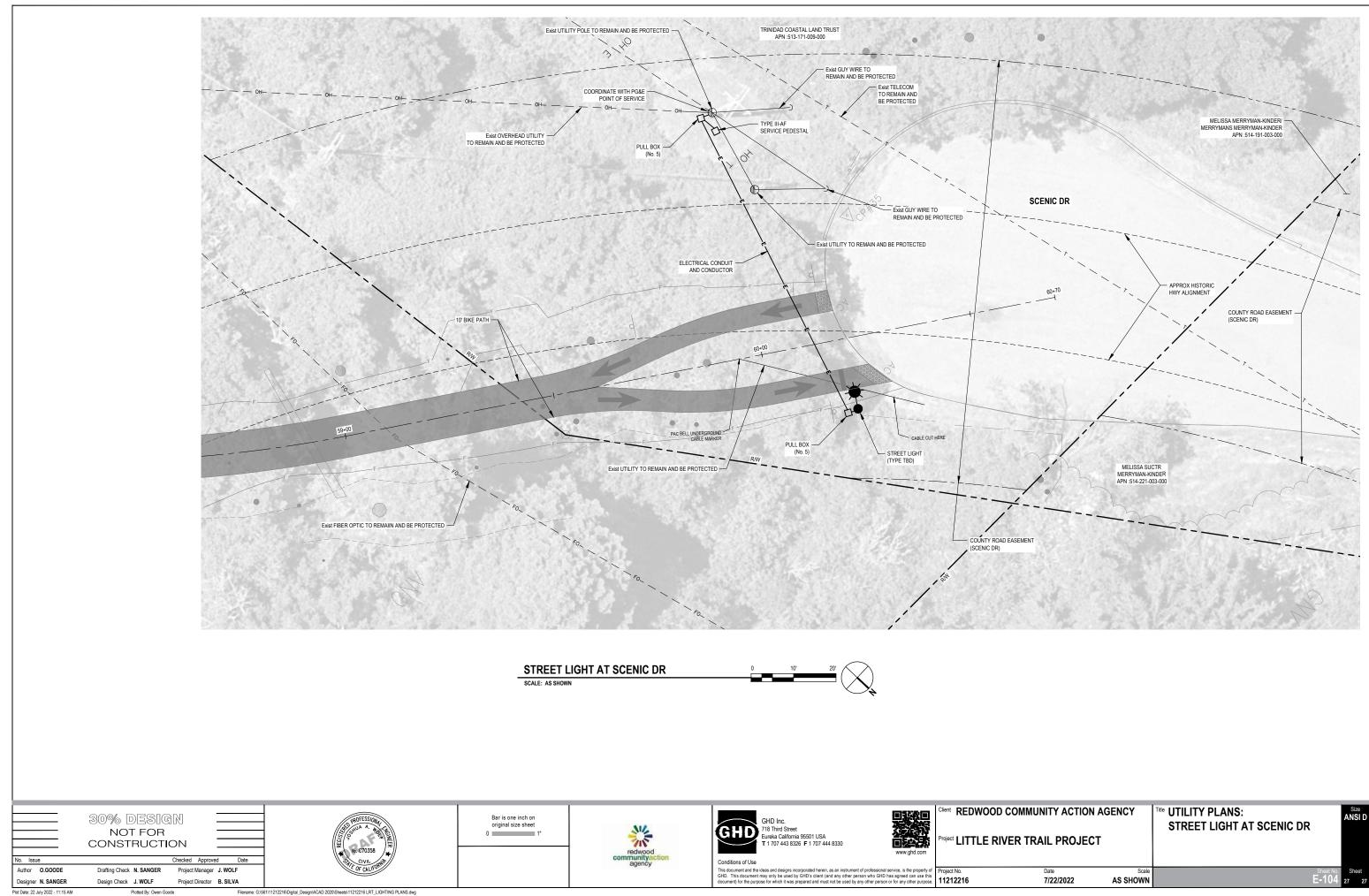
COMMUNITY ACTION	AGENCY	Tite UTILITY PLANS: STREET LIGHT AT CLAM BEACH DR	Size ANSI D
VER TRAIL PROJECT	r		
Date 7/22/2022	Scale AS SHOWN	Sheet No. E-101	Sheet 24 27

		BIKE PATH	TT-SD xist STREET LIGHT	
			US 101 SOUTHBOUIND OFF-RAMP	TRANCE
	STREET LIGH	T RELOCATION 101 SOUTHBOUNE		20'
30% DESIGN NOT FOR NOT FOR CONSTRUCTION No. Issue Author 0. GOODE Drafting Check N. SANGER Poiget Manager J. WOLF Designer N. SANGER Design Check J. WOLF Point Design Check J. WOLF Point Design Check J. WOLF Point Design Check J. WOLF	Bar is one inch on original size sheet 0 1*	redwood communityaction agency	GHD Inc. 718 Trind Street Eureka California 95501 USA T 1707 443 8326 F 1 707 444 8330 Conditions of Use This document and the ideas and designs incorporated herein, as an instrument of profes GHD. This document may only be used by GHD's client (and any other person who document) for the purpose for which it was prepared and must not be used by any other	Client REDWOOD Co Project LITTLE RIVE

REDWOOD COMMU			Title UTILITY PLANS: STREET LIGHT RELOCATION 101 SOUTHBOUND OFF-RAMP		Size ANSI D
o.	Date	Scale		Sheet No.	Sheet
216	7/22/2022	AS SHOWN		E-102	25 27

			— OH— — — — — — — — — — — — — — — — — —		— OH OH
	UTILITY RISERS	10' BIKE PATH			RELOCATE Exist UTILITIES FROM Exist BARRIER TO BARRIER. SEE RELOCATION DETAIL HEREON E E E E E
	DARRIER	LITTLE RIVER BRIDGE BR No. 04-0026	US 101 SOUTH		
		UTILITY RELOCA SCALE: AS SHOWN	ATION LITTLE RIVER BR		z
					PICKET RAILING -
30% DESIGN NOT FOR CONSTRUCTION No. Issue Checked Approved Date Author 0.GOODE Drafting Check N.SANGER Project Manager J. WOLF Designer N.SANGER Design Check J. WOLF Project Director B. SILVA Plot Date: 22 July 2022 - 11:15 AM Ploted By: Owen Goode Filename:	GIGETI11212216Digital_DesigniACAD 2020/Sheeks111212216_LRT_LIGHTING PLANS.dwg	Bar is one inch on original size sheet 0 1*	redwood communityaction agency	GHD Inc. 718 Third Street Eureka California 95501 USA T 1 707 443 8326 F 1 707 444 8330 Conditions of Use This document may only be used by GHD's client (and any other person a document) for the purpose for which it was prepared and must not be used by any off	Client REDWOOD Co Project LITTLE RIVE www.ghd.com ofessional service, is the property of aho GHD has agreed can use this her person or for any other purpose. T1212216





Plotted By: Owen Goode Filename: GI:561\11212216\Digital_Design\ACAD 2020\Sheets\11212216 LRT_LIGHTING PLANS.dwg