

### **Environmental Assessment 22-02**

Initial Study and Negative Declaration for a Rezone to Remove the X8 Overlay District on Assessor Parcel Numbers: 51-550-029, 030, 040, 041, 042, 043.

Prepared for:

City of Yuba City 1201 Civic Center Boulevard Yuba City, CA 95993

Prepared By:

Brian Millar, Leiloni Shine, and Logan Shine, Contract Planners
City of Yuba City
Development Services Department
Planning Division
1201 Civic Center Boulevard
Yuba City, CA 95993

July 7, 2022

This page intentionally left blank.

# 1. Table of Contents

2.	Intro	oduction	7
2	.1.	Introduction	7
2	.2.	Regulatory Information	7
2	.3.	Document Format	8
2	.4.	Purpose of Document	8
2	.5.	Intended Uses of this Document	8
3.	Proj	ect Description	9
3	3.1.	Project Title	9
3	3.2.	Lead Agency Name and Address	9
3	3.3.	Contact Person and Phone Number	9
3	3.4.	Project Location/Existing Use	
3	3.5.	Assessor's Parcel Number (APN)	9
3	.6.	Project Applicant	
	3.7.	Property Owner and Agent	
3	.8.	General Plan/Specific Plan Designation	
3		Zoning	
	.10.	Project Description	
3	.11.	Surrounding Land Uses & Setting	
3	.12.	Other Public Agencies Whose Approval May be Required	
3	.13.	Environmental Factors Potentially Affected:	
3	3.14.	Evaluation of Environmental Impacts:	
4.	Envi	ironmental Checklist and Impact Evaluation	
		Aesthetics	
	4.1.1	. Environmental Setting/Affected Environment	21
	4.1.2	-0	
	4.1.3		
	4.1.4	. Impact Assessment/Environmental Consequences:	22
4	.2.	Agricultural and Forestry Resources	23
	4.2.1	<u>G</u> .	
	4.2.2		
	4.2.3	-6	
	4.2.4	. Impact Assessment/Environmental Consequences:	27
4	.3.	Air Quality	
	4.3.1	5	
	4.3.2	. Federal Regulatory Setting	31

4.3.3.	State Regulatory Setting	31
4.3.4.	Regional Regulatory Setting	32
4.3.5.	Impact Assessment/Environmental Consequences:	33
4.4. B	iological Resources	35
4.4.1.	Environmental Setting/Affected Environment	
4.4.2.	Federal & State Regulatory Setting	
4.4.3.	Local Regulatory Setting	
4.4.4.	Impact Assessment/Environmental Consequences:	
4.5. C	ultural Resources	40
4.5.1.	Federal Regulatory Setting	
4.5.2.	State Regulatory Setting	
4.5.3	Native American Consultation	
4.5.4	Impact Assessment/Environmental Consequences:	
4.6. E <i>4.6.1.</i>	nergyState Regulatory Setting	
4.6.1. 4.6.2.	Impact Assessment/Environmental Consequences	
	eology and Soils	
4.6.1	Environmental Setting/Affected Environment	
4.6.2	Federal Regulatory Setting	
4.6.3	State Regulatory Setting	
4.6.4	Impact Assessment/Environmental Consequences:	
4.7 G	reenhouse Gas Emissions	
4.7.1	Federal Regulatory Setting	52
4.7.2	State & Local Regulatory Setting	52
4.7.3	Impact Assessment/Environmental Consequences:	52
4.8 H	azards and Hazardous Materials	54
4.8.1	Federal Regulatory Setting	
4.8.2	State Regulatory Setting	
4.8.3	Local Regulatory Setting	
4.8.4	Impact Assessment/Environmental Consequences:	
4.9 H	ydrology and Water Quality	60
4.9.1	Federal Regulatory Setting	
4.9.1	State Regulatory Setting	
4.9.3	Local Regulatory Setting	
4.9.3	Impact Assessment/Environmental Consequences:	
	and Use and Planning	
4.10.1	Environmental Setting/Affected Environment	
4.10.2	Federal Regulatory Setting	
4.10.3	Local Regulatory Setting	
4.10.4	Impact Assessment/Environmental Consequences:	65
	Nineral Resources	
4.11.1	Federal Regulatory Setting	66
4.11.2	State Regulatory Setting	66
4.11.3	Impact Assessment/Environmental Consequences:	
4.12 N	loise	6x
4.12.1	Environmental Setting/Affected Environment for Noise	
4.12.2	Environmental Setting/Affected Environment for Groundbourne Vibration	

4.12.3	Federal Regulatory Setting	69
4.12.4	State Regulatory Setting	69
4.12.5	Local Regulatory Setting	70
4.12.6	Impact Assessment/Environmental Consequences:	71
4.13 Po	pulation and Housing	73
4.13.1	Environmental Setting/Affected Environment	
4.13.2	Federal Regulatory Setting	73
4.13.3	State Regulatory Setting	73
4.13.4	Regional Regulatory Setting	73
4.13.5	Local Regulatory Setting	74
4.13.6	Impact Assessment/Environmental Consequences:	74
<b>4.14</b> Pu	ıblic Services	75
4.14.1	Environmental Setting/Affected Environment	75
4.14.2	Federal Regulatory Setting	
4.14.3	State Regulatory Setting	
4.14.4	Local Regulatory Setting	
4.14.5	Impact Assessment/Environmental Consequences:	76
4.15 Re	ecreation	77
4.15.1	Environmental Setting/Affected Environment	
4.15.2	Federal Regulatory Setting	
4.15.3	State Regulatory Setting	
4.15.4	Local Regulatory Setting	
4.15.5	Impact Assessment/Environmental Consequences:	78
4.16 Tr	ansportation/Traffic	
4.16.1	Federal Regulatory Setting	
4.16.2	State Regulatory Setting	
4.16.3	Local Regulatory Setting	
4.16.4	Impact Assessment/Environmental Consequences:	79
<b>4.17</b> Tri	ibal Cultural Resources	81
4.17.1	Federal Regulatory Setting	81
4.17.2	State Regulatory Setting	81
4.17.3	Cultural Setting	82
4.17.4	Summary of Native American Consultation	83
4.17.5	Tribal Cultural Resources within Project Area	
4.17.6	Thresholds of Significance	
4.17.7	Impact Assessment/Environmental Consequences:	84
4.18 Ut	ilities and Service Systems	85
4.18.1	Environmental Setting/Affected Environment	85
4.18.2	Federal Regulatory Setting	86
4.18.3	State Regulatory Setting	86
4.18.4	Local Regulatory Setting	87
4.18.5	Impact Assessment/Environmental Consequences:	87
4.19 W	ildfire	
4.19.1	Environmental Setting/Affected Environment	89
4.19.2	Impact Assessment/ Environmental Consequences	
As noted	d in Section 4.9 of this Initial Study, the project sites are located in a topographically fl	
are no s	treams or other channels that cross the site. As such, it is not expected that people or	structures

5	Section	References and/or Incorporated by Reference	92
	4.20.1		
(	4.20 Ma	Indatory Findings of Significance	90
		e exposed to significant risks from changes resulting from fires in steeper areas, including dowr stream flooding or landslides. Impacts related to these issues would be less than significant	•



#### **CITY OF YUBA CITY**

Development Services Department Planning Division

1201 Civic Center Blvd. Yuba City, CA 95993 Phone (530) 822-4700

#### 2. Introduction

#### 2.1. Introduction

This Initial Study/Negative Declaration (IS/ND) has been prepared to identify any potentially significant environmental impacts for the Rezone of 6 parcels ("project") to remove the X8 District Overlay currently affecting the site. The project APNs: 51-550-029, 030, 040, 041, 042, 043, identified as contiguous parcels located within the X8 District Overlay, may have future development requiring the removal of the Overlay District. The project will Rezone the project parcels from Office Commercial District with the X8 District Overlay (C-O, X8) to Office Commercial District (C-O) to remove the X8 District Overlay. The project site includes an existing office park and 2 vacant parcels northeast of the existing development and along the southeast corner of the intersection between Market Street and a Mobile Home Park access road. The existing development consists of 3 office buildings located on 3 separate parcels (51-550-030, -031, -39). The office buildings are located on the east side of the intersection of Market Street and Sutter Street, as shown in **Figure 1**. The properties are located within the city of limits of the City of Yuba City.

The project requires review pursuant to the California Environmental Quality Act (CEQA), as the City has discretionary authority over the project. The project requires review and recommendation by the City of Yuba City Planning Commission and review and approval by the City Council.

This IS/ND has been prepared in conformance with CEQA Guidelines Section 15070. The purpose of the IS/ND is to determine the potential significant impacts associated with the proposed project. In addition, this document is intended to provide the basis for input from public agencies, organizations, and interested members of the public.

# 2.2. Regulatory Information

An Initial Study (IS) is an environmental assessment document prepared by a lead agency to determine if a project may have a significant effect on the environment. In accordance with the California Code of Regulations Title 14 (Chapter 3, §15000 et seq.), commonly referred to as the CEQA Guidelines - Section 15064(a)(1) states an environmental impact report (EIR) must be prepared if there is substantial evidence in light of the whole record that the proposed project under review may have a significant effect on the environment and should be further analyzed to determine mitigation measures or project alternatives that might avoid or reduce project impacts to less than significant. A mitigated negative declaration may be prepared if the lead agency finds that, with mitigation measures, there is no substantial evidence, in light of the whole record that the project will have a significant effect on the environment. A mitigated negative declaration is a written statement describing the reasons why a proposed project, not exempt from CEQA pursuant to §15300 et seq. of Article 19 of the Guidelines, would not have a significant effect on the environment and, therefore, why it would not require the preparation of an EIR (CEQA Guidelines

Section 15371). According to CEQA Guidelines Section 15070, a negative declaration (or mitigated negative declaration) shall be prepared for a project subject to CEQA when either:

- A. The IS shows there is no substantial evidence, in light of the whole record before the agency, that the proposed project may have a significant effect on the environment, or
- B. The IS identified potentially significant effects, but:
  - a. Revisions in the project plans or proposals made by or agreed to by the applicant before the proposed negative declaration and initial study is released for public review would avoid the effects or mitigate the effects to a point where clearly no significant effects would occur is prepared, and
  - b. There is no substantial evidence, in light of the whole record before the agency, that the proposed project as revised may have a significant effect on the environment. If revisions are adopted by the Lead Agency into the proposed project in accordance with the CEQA Guidelines Section 15070(b), a Mitigated Negative Declaration (MND) is prepared.

#### 2.3. Document Format

This IS/ND contains four chapters. Chapter 1, Introduction, provides an overview of the proposed project and the CEQA environmental documentation process. Chapter 2, Project Description, provides a detailed description of proposed project objectives and components. Chapter 3, Impact Analysis, presents the CEQA checklist and environmental analysis for all impact areas, mandatory findings of significance, and feasible measures. If the proposed project does not have the potential to significantly impact a given issue area, the relevant section provides a brief discussion of the reasons why no impacts are expected. If the proposed project could have a potentially significant impact on a resource, the issue area discussion provides a description of potential impacts, and appropriate mitigation measures and/or permit requirements that would reduce those impacts to a less than significant level. Chapter 4, List of Preparers, provides a list of key personnel involved in the preparation of the IS/ND.

## 2.4. Purpose of Document

This document has been prepared to satisfy the California Environmental Quality Act (CEQA) (Pub. Res. Code, Section 21000 et seq.) and the State CEQA Guidelines (Title 14 CCR §15000 et seq.). CEQA requires that all state and local government agencies consider the environmental consequences of projects over which they have discretionary authority before acting on those projects.

In reviewing all of the available information for the above referenced project, the City of Yuba City Development Services Department has analyzed the potential environmental impacts which may be created by this project, and a mitigated negative declaration has been prepared.

#### 2.5. Intended Uses of this Document

In accordance with CEQA, a good-faith effort has been made during preparation of this IS/ND to contact affected public agencies, organizations, and persons who may have an interest in the proposed project. In reviewing the Draft IS/ND, affected and interested parties should focus on the sufficiency of the

document in identifying and analyzing the possible impacts on the environment and ways in which the effects of the proposed project would be avoided or mitigated.

The Draft IS/ND and associated appendices will be available for review on the City of Yuba City website at <a href="http://www.yubacity.net">http://www.yubacity.net</a>. The Draft IS/ND and associated appendixes also will be available for review during regular business hours at the City of Yuba City Development Services Department (1201 Civic Center Boulevard, Yuba City, CA 95993). The 30-day review period will commence on July 7, 2022 and end on July 27, 2022.

Written comments on the Draft IS/ND should be sent to the following address:

City of Yuba City
Attn: Ben Moody, Development Services Director
Development Services Department
1201 Civic Center Boulevard
Yuba City, CA 95991

E-mail: bmoody@yubacity.net

Phone: (530) 822-3231

# 3. Project Description

## 3.1. Project Title

Rezone to Remove the X8 District Overlay on Assessor Parcel Numbers: 51-550-029, -030, -040, -041, -042, -043.

# 3.2. Lead Agency Name and Address

City of Yuba City Development Services Department, Planning Division 1201 Civic Center Boulevard Yuba City, CA 95993

#### 3.3. Contact Person and Phone Number

Ben Moody, Director of Development Services

Ph: (530) 822-3231

Email: <a href="mailto:bmoody@yubacity.net">bmoody@yubacity.net</a>

# 3.4. Project Location/Existing Use

The project consists of six parcels, one site, listed below and as shown in Figure 1.

The site is located on Market Street, is partially developed with an office park, and contains vacant land. See further description, below.

# 3.5. Assessor's Parcel Number (APN)

Assessor's Parcel Numbers: 51-550-029, -030, -040, -041, -042, -043.

## 3.6. Project Applicant

City of Yuba City 1201 Civic Center Boulevard Yuba City, CA 95993 (530) 822-3231

## 3.7. Property Owner and Agent

Ampla Health

# 3.8. General Plan/Specific Plan Designation

The General Plan land use designation for the subject sites is Office & Office Park

## 3.9. Zoning

The Zoning District for the subject sites is C-O (Office Commercial District) and Combining District X8

## 3.10. Project Description

The project will Rezone 6 parcels from Office Commercial District with the X8 District Overlay (C-O, X8) to Office Commercial District (C-O) by removing the X8 District Overlay. The project site includes an existing Office Park and 2 vacant parcels located northeast of the Office Park and along the southeast corner of the intersection between Market Street and a Mobile Home Park access road. The Office Park contains 3 office buildings located on 3 separate parcels (51-550-030, -031, -039). The office buildings are located on the east side of the intersection of Market Street and Sutter Street, as shown in **Figure 1**. The properties are located within the city of limits of the City of Yuba City.

This Initial Study/Negative Declaration (IS/ND) has been prepared to identify any potentially significant environmental impacts in the City of Yuba City, California (City) for a proposed Rezone of Assessor Parcel Numbers (APNs) to remove an existing X8 District Overlay.

The purpose of the X8 District Overlay is to: (a) apply specific development criteria that may be important for the proper development of a parcel or group of parcels, and (b) to modify adopted development standards to accommodate innovative approaches to site design.

The X8 District Overlay is non-contiguous and specific areas are designated numerically. The X8 Overlay includes the properties adjacent to the future Sutter Street extension between its current northerly terminus at Sumner Street and its ultimate connection with Market Street. The subject properties are currently developed with the Ampla Health medical facility and administrative offices. While not being proposed as part of this rezone application, the operators of Ampla Health have provided preliminary indication to the City that they may seek to expand their administrative and medical office facilities in the future on the vacant portion of the site (APNs 51-550-029 and 51-550-043). Such action would currently require the construction of a traffic circle (roundabout) along Market Street, south of its intersection with Del Norte Avenue. Removal of the X8 District Overlay from the affected properties will eliminate the requirement of the installation of a roundabout with a radius of 55 feet or more at the intersection of Del Norte Avenue and Market Street that would be triggered upon future expansion of the existing medical

facility. Future development proposed on the site will require additional permitting and review by the City and is not currently proposed as part of this project.

#### **Site Characteristics**

The project consists of six parcels included in the X8 Zone Overlay. The subject parcels comprise a majority of the existing Ampla Health medical facility and administrative office park which consists of 3 buildings and associated parking, drive aisles, and landscaping improvements. The site includes two parcels (APNs: 51-550-029 and 51-550-043) that are currently vacant on the northern portion of the site. The site is adjacent to Lamon Construction Co., Inc. which is located to the east. The two undeveloped parcels (51-550-029 and -043) are adjacent to the Riverside Mobile Home Park to the north. Residential development is located to the west across Market Street, as shown in **Figure 1**. The properties are located within the city limits of the City of Yuba City.



Figure 1 – Location Map

Figure 2 - Rezone 22-02 General Plan Map

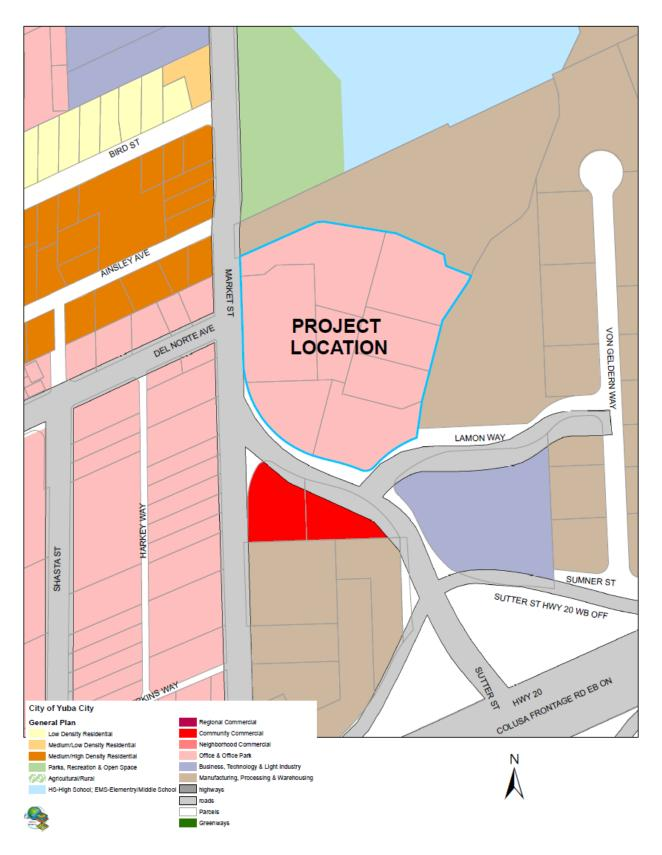


Figure 3 - Rezone 22-02 Zoning Map

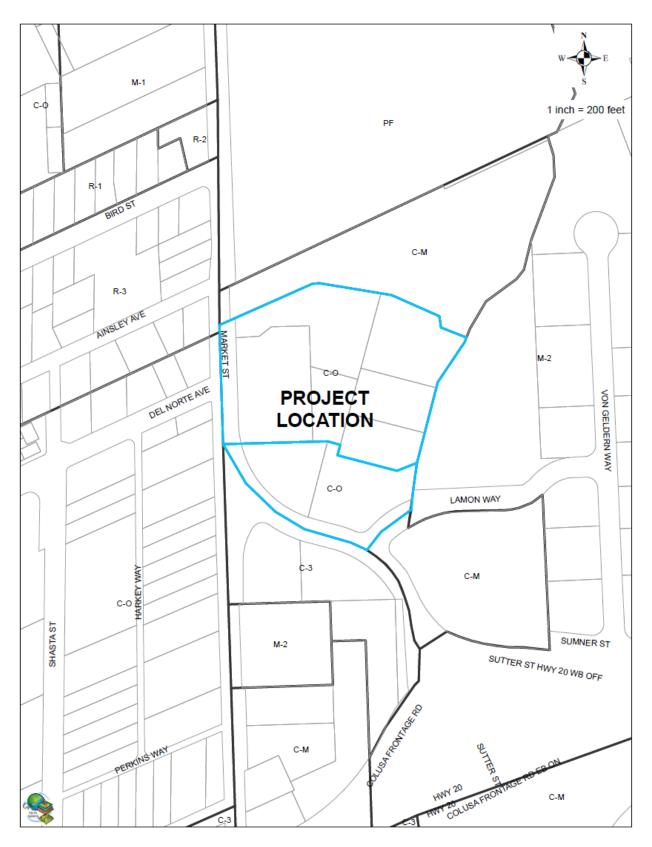



Figure 4: Northeast view



Figure 5: Western view



Figure 6: Intersection of Del Norte Avenue and Market Street



# 3.11. Surrounding Land Uses & Setting

Table 1	Table 1: Bordering Uses			
North:	Mobile Home Park			
South:	Commercial			
East:	Vacant, Industrial			
West:	Single-Family Residential			

# 3.12. Other Public Agencies Whose Approval May be Required

3.13	. Environmental Factor	s Po	tentially Affected:		
	nvironmental factors checked l necklist and subsequent discuss			d by th	nis project, as indicated by
	Aesthetics		Agriculture & Forestry Resources		Air Quality
	Biological Resources		Cultural Resources		Energy
	Geology and Geologic Hazards				
	Greenhouse Gas Emissions		Hazards & Hazardous Materials		Hydrology/Water Quality
	Land Use/Planning		Mineral Resources		Noise
	Population/Housing		Public Services		Recreation
	Transportation/Traffic		Tribal Cultural Resources		Utilities/Service Systems
	Wildfire Hazards		Mandatory Findings of Significance		
Deter	mination: On the basis of this i	nitial	evaluation:		
	and a NEGATIVE DECLARATION I find that, although the propenyironment, there will not	ON windown	project could have a significa ignificant effect in this case be eed to by the project propone	nt eff ecaus	ect on the e revisions in the

	I find that the proposed project MAY have a significant	effect on the environment, and an
	ENVIRONMENTAL IMPACT REPORT is required.	
	I find that the proposed project MAY have a "potential	ly significant impact" or "potentially
	significant unless mitigated" impact on the environment been adequately analyzed in an earlier document pursuand (2) has been addressed by mitigation measures bardescribed on the attached sheets. An ENVIRONMENTA must analyze only the effects that remain to be addressed if find that, although the proposed project could have a environment, because all potentially significant effects in an earlier EIR or NEGATIVE DECLARATION pursuant been avoided or mitigated pursuant to that earlier EIR including revisions or mitigation measures that are improported.	uant to applicable legal standards, sed on the earlier analysis as LIMPACT REPORT is required, but it ised. Is significant effect on the (a) have been analyzed adequately to applicable standards, and (b) have or NEGATIVE DECLARATION,
12	millar	
	5/1/00/000	July 7, 2022
		July 7, 2022
Signa	ature	Date
Brian	Millar, Contract Planner	
	ed Name/Position	

# 3.14. Evaluation of Environmental Impacts:

A brief explanation is required for all answers except "No Impact" answers that are adequately supported by the information sources a lead agency cites in the parentheses following each question. A "No Impact" answer is adequately supported if the referenced information sources show that the impact simply does not apply to projects like the one involved (e.g., the Project falls outside a fault rupture zone). A "No Impact" answer should be explained where it is based on project-specific factors as well as general standards (e.g., the project will not expose sensitive receptors to pollutants, based on a project-specific screening analysis).

All answers must take account of the whole action involved, including off-site as well as on-site, cumulative as well as project-level, indirect as well as direct, and construction as well as operational impacts.

Once the lead agency has determined that a particular physical impact may occur, then the checklist answers must indicate whether the impact is potentially significant, less than significant with mitigation, or less than significant. "Potentially Significant Impact" is appropriate if there is substantial evidence that an effect may be significant. If there are one or more "Potentially Significant Impact" entries when the determination is made, an EIR is required.

"Negative Declaration: Less Than Significant With Mitigation Incorporated" applies where the incorporation of mitigation measures has reduced an effect from "Potentially Significant Impact" to a "Less Than Significant Impact." The lead agency must describe the mitigation measures and briefly explain how they reduce the effect to a less than significant level (mitigation measures from "Earlier Analysis," as described below, may be cross referenced). A Mitigated Negative Declaration also requires preparation and adoption of a Mitigation Monitoring and Reporting Program (MMRP)

Earlier analysis may be used where, pursuant to the tiering, program EIR, or other CEQA process, an effect has been adequately analyzed in an earlier EIR or negative declaration. In this case, a brief discussion should identify and state where earlier analysis are available for review.

Impacts Adequately Addressed. The IS/MND should identify which effects from the above checklist were within the scope and adequately analyzed in an earlier document pursuant to applicable legal standards, and state whether such effects were addressed by mitigation measures based on the earlier analysis.

Mitigation Measures. For effects that are "Less than Significant with Mitigation Measures Incorporated," the IS/MND should describe the mitigation measures that were incorporated or refined from the earlier document and the extent to which they addressed site-specific conditions for the project.

Lead agencies are encouraged to incorporate into the checklist references to information sources for potential impacts. Reference to a previously prepared or outside document should, where appropriate, include a reference to the page or pages where the statement is substantiated.

Supporting Information Sources: A source list is attached, and other sources used or individuals contacted are cited in the discussion.

# 4. Environmental Checklist and Impact Evaluation

The following section presents the initial study checklist recommended by the California Environmental Quality Act (CEQA; Appendix G) to determine potential impacts of a project. Explanations of all answers are provided following each question, as necessary.

#### 4.1. Aesthetics

Tak	ole 3-1: Aesthetics				
Wo	ould the project:	Potentially Significant Impact	Less than Significant with Mitigation Incorporated	Less Than Significant Impact	No Impact
a)	Have a substantial adverse effect on a scenic vista?				Х
b)	Substantially damage scenic resources, including, but not limited to, trees, rock outcroppings, and historic buildings within a state scenic highway?				х
c)	Substantially degrade the existing visual character or quality of public views of the site and its surroundings? (Public views are those that are experienced from publicly accessible vantage point. If the project is in an urbanized area, would the project conflict with applicable zoning and other regulations governing scenic quality.				Х
d)	Create a new source of substantial light or glare, which would adversely affect day or nighttime views in the area?				х

#### 4.1.1. Environmental Setting/Affected Environment

Background views are generally considered to be long-range views in excess of 3 to 5 miles from a public vantage point. Background views surrounding the project site are limited due to the flat nature of the site and the surrounding urban landscape. Overall, the vast majority of Sutter County is relatively flat, with the Sutter Buttes being the exception. The Sutter Buttes comprise the long-range views to the northwest and are visible on a clear day from the majority of the City, except in areas where trees or intervening structures block views of the mountain range.

#### 4.1.2. Federal Regulatory Setting

Federal regulations relating to aesthetics include: Organic Administration Act (1897), Multiple Use – Sustained Yield Act (1960), Wilderness Act (1964), Federal Lands Policy and Management Act (1976), Wild and Scenic Rivers Act. The proposed project is not subject to these regulations since there are no federally designated lands or rivers in the vicinity.

#### 4.1.3. State Regulatory Setting

<u>The California State Scenic Highway Program</u> was created by the California Legislature in 1963 to preserve and protect scenic highway corridors from change which would diminish the aesthetic value of lands

adjacent to highways. The state laws governing the Scenic Highway Program are found in the Streets and Highways Code, Section 260 et seq. The State Scenic Highway System includes a list of highways that are either eligible for designation as scenic highways or have been so designated. These highways are identified in Section 263 of the Streets and Highways Code.

A highway may be designated scenic depending upon how much of the natural landscape can be seen by travelers, the scenic quality of the landscape, and the extent to which development intrudes upon the traveler's enjoyment of the view. When a city or county nominates an eligible scenic highway for official designation, it must identify and define the scenic corridor of the highway. A scenic corridor is the land generally adjacent to and visible from the highway. A scenic corridor is identified using a motorist's line of vision. A reasonable boundary is selected when the view extends to the distant horizon. The corridor protection program does not preclude development, but seeks to encourage quality development that does not degrade the scenic value of the corridor. Jurisdictional boundaries of the nominating agency are also considered. The agency must also adopt ordinances to preserve the scenic quality of the corridor or document such regulations that already exist in various portions of local codes. These ordinances make up the scenic corridor protection program. County roads can also become part of the Scenic Highway System. To receive official designation, the county must follow the same process required for official designation of state scenic highways. There are no designated state scenic highways in the view shed of the project site.

<u>California Building Code Title 24 Outdoor Lighting Standards:</u> Requirements vary according to which "Lighting Zone" the equipment is located within. The Standards contain lighting power allowances for newly installed equipment and specific alterations that are dependent on which Lighting Zone the project is located in. Existing outdoor lighting systems are not required to meet these lighting power allowances. However, alterations that increase the connected load, or replace more than 50 percent of the existing luminaires, for each outdoor lighting application that is regulated by the Standards, must meet the lighting power allowances for newly installed equipment.

An important part of the Standards is to base the lighting power that is allowed on how bright the surrounding conditions are. The eyes adapt to darker surrounding conditions, and less light is needed to properly see; when the surrounding conditions get brighter, more light is needed to see. The least power is allowed in Lighting Zone 1 and increasingly more power is allowed in Lighting Zones 2, 3, and 4. By default, government designated parks, recreation areas and wildlife preserves are Lighting Zone 1; rural areas are Lighting Zone 2; and urban areas are Lighting Zone 3. Lighting Zone 4 is a special use district that may be adopted by a local government. The proposed Project is located in an urban area; thereby, it is in Lighting Zone 3.

#### **4.1.4.** Impact Assessment/Environmental Consequences:

#### a) Have a substantial adverse effect on a scenic vista?

There are no designated scenic vistas within Yuba City or unincorporated Sutter County, nor is any new physical development proposed as part of this proposed project. The removal of the X8 Overlay District will not in and of itself result in the construction of future buildings that would create a significant visual impact to surrounding areas. Any such future proposal would be evaluated by the City as part of its existing review process. The aesthetics associated with future development that may result from this project are expected to be complementary to surrounding uses as new development must be consistent with the general design goals, policies and objectives of the City regarding aesthetics.

The Sutter Buttes are more distant and cannot be seen over existing development from various perspectives of the project site. If and when future development occurs, the height of the new buildings will be limited by the C-O zoning standard of four stories, not to exceed 52 feet in height, except as provided in Article 56 of the Yuba City Zoning Code. No impacts to the view of scenic vistas are anticipated.

The Yuba City Design Guidelines are intended to achieve a cohesive design that would complement existing development both adjacent to the project boundaries, as well as within the project area itself. These design objectives will be applied during subsequent design review entitlement processing if future development is proposed. These reviews will include proposed architectural styles, building massing, and materials. No impacts to the view of scenic vistas is anticipated.

b) Substantially damage scenic resources, including, but not limited to, trees, rock outcroppings, and historic buildings within a state scenic highway?

Neither the City of Yuba City nor unincorporated Sutter County have any state designated scenic highways . The project site does not contain any scenic resources such as significant trees, rock outcroppings, or historic buildings. The site characteristics consist of flat topography with undeveloped vacant land, existing landscaping improvements around existing office buildings that is part of a medical office park, and parking areas. Surrounding properties in the general vicinity of the site are mostly developed with residential and commercial/office uses, including commercial buildings. Therefore, no impacts are anticipated.

c) Substantially degrade the existing visual character or quality of public views of the site and its surroundings? (Public views are those that are experienced from publicly accessible vantage point. If the project is in an urbanized area, would the project conflict with applicable zoning and other regulations governing scenic quality.)

As noted above, see a) and b), the project is not anticipated to result in degradation of the visual quality or character of the area. Therefore, no impacts on the visual quality or character of the area are anticipated.

d) Create a new source of substantial light or glare, which would adversely affect day or nighttime views in the area. Substantially degrade the existing visual character or quality of public views of the site and its surroundings?

Existing City standards are in place to minimize potential impacts with respect to the creation of new light and glare. Future development of the subject sites will likely include the use of a combination of public street lighting, building and pole mounted onsite private lighting fixtures, or pedestrian level lighting (bollards). Any new public street lighting will be required to be shielded. Such lighting would not be allowed to create a public nuisance to surrounding properties due to light intensities. The proposed rezone does not include any new lighting and will not impact daytime or nighttime views. No impacts are anticipated.

## 4.2. Agricultural and Forestry Resources

In determining whether impacts to agricultural resources are significant environmental effects, lead agencies may refer to the California Agricultural Land Evaluation and Site Assessment Model prepared (1997) by the California Department of Conservation as an optional model to use in assessing impacts on agriculture and farmland.

Tab	le 3-2: Agricultural and Forestry Resources				
Wo	uld the project:	Potentially Significant Impact	Less than Significant with Mitigation Incorporated	Less Than Significant Impact	No Impact
a)	Convert Prime Farmland, Unique Farmland, or Farmland of Statewide Importance (Farmland), as shown on the maps prepared pursuant to the Farmland Mapping and Monitoring Program of the California Resources Agency, to non-agricultural use?				Х
b)	Conflict with existing zoning for agricultural use, or a Williamson Act contract?				Х
c)	Conflict with existing zoning for, or cause rezoning of, forestland (as defined in Public Resources Code Section 12220(g)), timberland (as defined by Public Resources Code Section 4526), or timberland zoned Timberland Production (as defined by Government Code Section 51104(g))?				Х
d)	Result in the loss of forest land or conversion of forest land to non-forest use?				Х
e)	Involve other changes in the existing environment which, due to their location or nature, could result in conversion of Farmland, to non-agricultural use or conversion of forest land to non-forest use?				Х

#### 4.2.1. Environmental Setting/Affected Environment

Sutter County is located within the northern portion of California's Central Valley, known as the Sacramento Valley. It contains some of the richest soils in the State. These soils, combined with abundant surface and subsurface water supplies and a long, warm growing season, make Sutter County's agricultural resources very productive. Sutter County is one of California's leading agricultural counties, with 83 percent of the County's total land acreage currently being used for agricultural purposes. However, while Sutter County provides rich agricultural opportunities, the subject site is in an urban area and has been designated for urban uses for several years.

#### 4.2.2. Federal Regulatory Setting

Farmland Protection Policy Act: The Natural Resources Conservation Service (NRCS), a federal agency within the U.S. Department of Agriculture (USDA), is the agency primarily responsible for implementation of the Farmland Protection Policy Act (FPPA). The FPPA was enacted after the 1981 Congressional report, Compact Cities: Energy-Saving Strategies for the Eighties indicated that a great deal of urban sprawl was the result of programs funded by the federal government. The purpose of the FPPA is to minimize federal programs' contribution to the conversion of farmland to non-agricultural uses by ensuring that federal programs are administered in a manner that is compatible with state, local, and private programs designed to protect farmland. Federal agencies are required to develop and review their policies and procures to implement the FPPA every two years (USDA-NRCS, 2011).

2014 Farm Bill: The Agricultural Act of 2014 (the Act), also known as the 2014 Farm Bill, repeals certain programs, continues some programs with modifications, and authorizes several new programs

administered by the Farm Service Agency (FSA). Most of these programs are authorized and funded through 2018.

The Farm Bill builds on historic economic gains in rural America over the past five years, while achieving meaningful reform and billions of dollars in savings for the taxpayer. It allows USDA to continue record accomplishments on behalf of the American people, while providing new opportunity and creating jobs across rural America. Additionally, it enables the USDA to further expand markets for agricultural products at home and abroad, strengthen conservation efforts, create new opportunities for local and regional food systems and grow the bio-based economy. It provides a dependable safety net for America's farmers, ranchers and growers and maintains important agricultural research, and ensure access to safe and nutritious food for all Americans.

Forestry Resources: Federal regulations regarding forestry resources are not relevant to the proposed project because no forestry resources exist on the project site or in the vicinity.

#### 4.2.3. State Regulatory Setting

California Environmental Quality Act (CEQA) Definition of Agricultural Lands: Public Resources Code Section 21060.1 defines "agricultural land" for the purposes of assessing environmental impacts using the Farmland Mapping & Monitoring Program (FMMP). The FMMP was established in 1982 to assess the location, quality, and quantity of agricultural lands and the conversion of these lands. The FMMP provides analysis of agricultural land use and land use changes throughout California.

California Department of Conservation, Division of Land Resource Protection: The California Department of Conservation (DOC) applies the NRCS soil classifications to identify agricultural lands, and these agricultural designations are used in planning for the present and future of California's agricultural land resources. Pursuant to the DOC's FMMP, these designated agricultural lands are included in the Important Farmland Maps (IFM) used in planning for the present and future of California's agricultural land resources. The FMMP was established in 1982 to assess the location, quality, and quantity of agricultural lands and the conversion of these lands. The FMMP provides analysis of agricultural land use and land use changes throughout California. The DOC has a minimum mapping unit of 10 acres, with parcels that are smaller than 10 acres being absorbed into the surrounding classifications.

The list below provides a comprehensive description of all the categories mapped by the DOC. Collectively, lands classified as Prime Farmland, Farmland of Statewide Importance, and Unique Farmland is referred to as Farmland.

- Prime Farmland. Farmland that has the best combination of physical and chemical features able
  to sustain long-term agricultural production. This land has the soil quality, growing season, and
  moisture supply needed to produce sustained high yields. Land must have been used for irrigated
  agricultural production at some time during the four years prior to the mapping date.
- Farmland of Statewide Importance. Farmland similar to Prime Farmland but with minor shortcomings, such as greater slopes or less ability to store soil moisture. Land must have been used for irrigated agricultural production at some time during the four years prior to the mapping date.
- Unique Farmland. Farmland of lesser quality soils used for the production of the State's leading agricultural crops. This land is usually irrigated, but may include non-irrigated orchards or vineyards as found in some climatic zones in California. Land must have been cropped at some time during the four years prior to the mapping date.

- Farmland of Local Importance. Land of importance to the local agricultural economy as determined by each county's board of supervisors and a local advisory committee.
- Grazing Land. Land on which the existing vegetation is suited to the grazing of livestock. This
  category was developed in cooperation with the California Cattlemen's Association, University of
  California Cooperative Extension, and other groups interested in the extent of grazing activities.
  The minimum mapping unit for Grazing Land is 40 acres.
- Urban and Built-up Land. Land occupied by structures with a building density of at least 1 unit to 1.5 acres, or approximately 6 structures to a 10-acre parcel. This land is used for residential, industrial, commercial, institutional, public administrative purposes, railroad and other transportation yards, cemeteries, airports, golf courses, sanitary landfills, sewage treatment, water control structures, and other developed purposes.
- Other Land. Land not included in any other mapping category. Common examples include low density rural developments; brush, timber, wetland, and riparian areas not suitable for livestock grazing; confined livestock, poultry or aquaculture facilities; strip mines and borrow pits; and water bodies smaller than 40 acres. Vacant and nonagricultural land surrounded on all sides by urban development and greater than 40 acres is mapped as Other Land.

California Land Conservation Act (Williamson Act): The California Land Conservation Act of 1965, commonly referred to as the Williamson Act, is promulgated in California Government Code Section 51200-51297.4, and therefore is applicable only to specific land parcels within the State of California. The Williamson Act enables local governments to enter into contracts with private landowners for the purpose of restricting specific parcels of land to agricultural or related open space uses in return for reduced property tax assessments. Private land within locally designated agricultural preserve areas is eligible for enrollment under Williamson Act contracts. However, an agricultural preserve must consist of no less than 100 acres. In order to meet this requirement two or more parcels may be combined if they are contiguous, or if they are in common ownership.

The Williamson Act program is administered by the Department of Conservation (DOC), in conjunction with local governments, which administer the individual contract arrangements with landowners. The landowner commits the parcel to a 10-year period, or a 20-year period for property restricted by a Farmland Security Zone Contract, wherein no conversion out of agricultural use is permitted. Each year the contract automatically renews unless a notice of non-renewal or cancellation is filed. In return, the land is taxed at a rate based on the actual use of the land for agricultural purposes, as opposed to its unrestricted market value. An application for immediate cancellation can also be requested by the landowner, provided that the proposed immediate cancellation application is consistent with the cancellation criteria stated in the California Land Conservation Act and those adopted by the affected county or city. Non-renewal or immediate cancellation does not change the zoning of the property. Participation in the Williamson Act program is dependent on county adoption and implementation of the program and is voluntary for landowners.

Farmland Security Zone Act: The Farmland Security Zone Act is similar to the Williamson Act and was passed by the California State Legislature in 1999 to ensure that long-term farmland preservation is part of public policy. Farmland Security Zone Act contracts are sometimes referred to as "Super Williamson Act Contracts." Under the provisions of this act, a landowner already under a Williamson Act contract can apply for Farmland Security Zone status by entering into a contract with the county. Farmland Security Zone classification automatically renews each year for an additional 20 years. In return for a further 35% reduction in the taxable value of land and growing improvements (in addition to Williamson Act tax benefits), the owner of the property promises not to develop the property into nonagricultural uses.

Forestry Resources: State regulations regarding forestry resources are not relevant to the proposed project because no forestry resources exist on the project site or in the vicinity.

#### **4.2.4.** Impact Assessment/Environmental Consequences:

a) Convert Prime Farmland, Unique Farmland, or Farmland of Statewide Importance (Farmland), as shown on the maps prepared pursuant to the Farmland Mapping and Monitoring Program of the California Resources Agency, to non-agricultural use?

The 2018 Department of Conservation Important Farmland Map classifies the project site as "Urban and Built-Up Land" and does not classify project site soils as Prime, Unique or Farmland of Statewide Importance. The project site is located within the existing Yuba City urbanized area, adjoining a mix of commercial/office development, industrial development, and vacant land. The project sites are zoned C-O, Office Commercial District with the X8 Zone Overlay, which do not permit agricultural uses, the vacant parcels are not currently used for agricultural activities. The properties have been planned for and designated by the City for urban uses, as provided in the General Plan and for which overriding considerations regarding the loss of agricultural land were previously made in the City's certification of the General Plan EIR. Therefore, no conversion or impacts on agriculture land loss will occur.

b) Conflict with existing zoning for agricultural use, or a Williamson Act contract?

The project sites are designated for and planned for urban type uses and are not encumbered by a Williamson Act contract. As a result, there will be no impacts on Williamson Act contracted lands.

- c) Conflict with existing zoning for, or cause rezoning of, forestland (as defined in Public Resources Code Section 12220(g)), timberland (as defined by Public Resources Code Section 4256), or timberland zoned Timberland Production (as defined by Government Code Section 51104(g))?
- d) This project does not conflict with existing zoning for, or cause rezoning of, forest land (as defined in Public Resources Code Section 12220(g)), timberland (as defined by Public Resources Code Section 4526), or timberland zoned Timberland Production (as defined by Government Code Section 51104(g)), because the project site and surrounding area does not contain forest land. The project site is not zoned for forest land or timberland nor is it adjacent to land that is zoned for forest land or timberland. This project is located in the Sacramento Valley, a non-forested region on land that is designated by the 2018 Department of Conservation Important Farmland Map as "Urban and Built-Up". No impacts are anticipated. Result in the loss of forestland or conversion of forest land to non-forest use?

There is no forestland on the project site or within the vicinity of the proposed project; therefore, there will be no impact to forestlands.

e) Involve other changes in the existing environment, which, due to their location or nature, could result in conversion of Farmland, to non-agricultural use or conversion of forest land to non-forest use?

While the underlying soils have agriculture qualities, the area has been planned for and designated by the City for urban development as part of the General Plan, and which were previously addressed in the City's certification of the 2004 General Plan EIR. There are no nearby agricultural uses that are anticipated to be adversely impacted by this project. The project site is surrounded by lands previously developed with residential or commercial uses and do not involve agricultural use. No development is proposed at this time, the rezoning of the property to remove the X8 District Overlay designation will not cause any surrounding farmlands or forestlands to be converted. The proposed project in and of itself will not impact

roadway segments or modify infrastructure that would result in the conversion of these lands in the vicinity of the project. There are no forestlands on the project site or in the vicinity. No properties within the area are within the Williamson Act. For these reasons, no impacts are anticipated.

## 4.3. Air Quality

Where available, the significance criteria established by the applicable air quality management or air pollution control district may be relied upon to make the following determinations.

Tak	le 3-3: Air Quality				
Wo	uld the project?	Potentially Significant Impact	Less than Significant with Mitigation Incorporated	Less Than Significant Impact	No Impact
a)	Conflict with or obstruct implementation of the applicable air quality plan?				Х
b)	Violate any air quality standards or contribute substantially to an existing or projected air quality violation?				Х
c)	Result in a cumulatively considerable net increase of any criteria pollutant for which the project region is non-attainment under an applicable federal or state ambient air quality standard (including releasing emissions which exceed quantitative thresholds for ozone precursors)?				х
d)	Expose sensitive receptors to substantial pollutant concentrations?				Х
e)	Create objectionable odors affecting a substantial number of people?				Х

#### 4.3.1. Environmental Setting/Affected Environment

Yuba City is located within the Sacramento Valley Air Basin (SVAB), which consists of the northern half of the Central Valley and approximates the drainage basin for the Sacramento River and its tributaries. The SVAB is bounded on the west by the Coast Range, on the north by the Cascade Range, on the east by the Sierra Nevada, and on the south by the San Joaquin Valley Air Basin. The intervening terrain is flat, and approximately 70 feet above sea level. The SVAB consists of the counties of Butte, Colusa, Glenn, Sacramento, Shasta, Sutter, Tehama, Yolo, and Yuba and portions of Placer and Solano Counties.

Hot dry summers and mild rainy winters characterize the Mediterranean climate of the Sacramento Valley. The climate of the SVAB is dominated by the strength and position of the semi-permanent high-pressure cell over the Pacific Ocean north of Hawaii. In summer, when the high-pressure cell is strongest and farthest north, temperatures are high and humidity is low, although the incursion of the sea breeze into the Central Valley helps moderate the summer heat. In winter, when the high-pressure cell is weakest and farthest south, conditions are characterized by occasional rainstorms interspersed with stagnant and sometimes foggy weather. Throughout the year, daily temperatures may range from summer highs often exceeding 100 degrees Fahrenheit and winter lows occasionally below freezing. Average annual rainfall is about 20 inches with snowfall being very rare. The prevailing winds are moderate in strength and vary from moist clean breezes from the south to dry land flows from the north.

In addition to prevailing wind patterns that control the rate of dispersion of local pollutant emissions, the region experiences two types of inversions that affect the vertical depth of the atmosphere through which pollutants can be mixed. In the warmer months in the SVAB (May through October), sinking air forms a "lid" over the region. These subsidence inversions contribute to summer photochemical smog problems by confining pollution to a shallow layer near the ground. These warmer months are characterized by stagnant morning air or light winds with the delta sea breeze arriving in the afternoon out of the southwest. Usually, the evening breeze transports the airborne pollutants to the north and out of the SVAB. During about half of the day from July to September, however, a phenomenon called the "Schultz Eddy" prevents this from occurring. Instead of allowing the prevailing wind patterns to move north carrying the pollutants out of the valley, the Schultz Eddy causes the wind pattern to circle back south. This phenomenon exacerbates the pollution levels in the area and increases the likelihood of violating federal or State standards. The Schultz Eddy normally dissipates around noon when the Delta sea breeze begins. In the second type of inversion, the mountains surrounding the SVAB create a barrier to airflow, which can trap air pollutants in the valley. The highest frequency of air stagnation occurs in the autumn and early winter when large high-pressure cells lie over the valley. The air near the ground cools by radiative processes, while the air aloft remains warm. The lack of surface wind during these periods and the reduced vertical flow caused by less surface heating reduces the influx of outside air and allows air pollutants to become concentrated in a stable volume of air. These inversions typically occur during winter nights and can cause localized air pollution "hot spots" near emission sources because of poor dispersion. The surface concentrations of pollutants are highest when these conditions are combined with smoke from agricultural burning or when temperature inversions trap cool air and pollutants near the ground. Although these subsidence and radiative inversions are present throughout much of the year, they are much less dominant during spring and fall, and the air quality during these seasons is generally good."

Local Climate: The climate of Sutter County is subject to hot dry summers and mild rainy winters, which characterize the Mediterranean climate of the SVAB. Summer temperatures average approximately 90 degrees Fahrenheit during the day and 50 degrees Fahrenheit at night. Winter daytime temperatures average in the low 50s and nighttime temperatures are mainly in the upper 30s. During summer, prevailing winds are from the south. This is primarily because of the north- south orientation of the valley and the location of the Carquinez Straits, a sea-level gap in the coast range that is southwest of Sutter County.

Criteria Air Pollutants: Criteria air pollutants are a group of pollutants for which federal or State regulatory agencies have adopted ambient air quality standards. Criteria air pollutants are classified in each air basin, county, or in some cases, within a specific urbanized area. The classification is determined by comparing actual monitoring data with State and federal standards. If a pollutant concentration is lower than the standard, the area is classified as "attainment" for that pollutant. If an area exceeds the standard, the area is classified as "non-attainment" for that pollutant. If there is not enough data available to determine whether the standard is exceeded in an area, the area is designated "unclassified."

Ambient Air Quality Standards: Both the federal and State government have established ambient air quality standards for outdoor concentrations of various pollutants in order to protect public health. The federal and State ambient air quality standards have been set at levels whose concentrations could be generally harmful to human health and welfare and to protect the most sensitive persons from experiencing health impacts with a margin of safety. Applicable ambient air quality standards are identified later in this section. The air pollutants for which federal and State standards have been promulgated and which are most relevant to air quality planning and regulation in the air basins include ozone, carbon monoxide, nitrogen oxides, suspended particulate matter, sulfur dioxide, and lead. In addition, toxic air contaminants are of concern in Sutter County. Each of these pollutants is briefly described below.

Ozone (O3): is a gas that is formed when reactive organic gases (ROGs) and nitrogen oxides (NOX), both byproducts of internal combustion engine exhaust and other processes undergo slow photochemical reactions in the presence of sunlight. Ozone concentrations are generally highest during the summer months when direct sunlight, light wind, and warm temperature conditions are favorable to the formation of this pollutant.

Carbon Monoxide (CO): is a colorless, odorless gas produced by the incomplete combustion of fuels. CO concentrations tend to be the highest during the winter morning, with little to no wind, when surface-based inversions trap the pollutant at ground levels. Because CO is emitted directly from internal combustion engines, unlike ozone, motor vehicles operating at slow speeds are the primary source of CO in the SVAB. The highest ambient CO concentrations are generally found near congested transportation corridors and intersections.

Nitrogen Oxides (NOX): is the generic term for a group of highly reactive gases, all of which contain nitrogen and oxygen in varying amounts. Many of the nitrogen oxides are colorless and odorless. However, one common pollutant, nitrogen dioxide (NO2) along with particles in the air can often be seen as a reddish-brown layer over many urban areas. Nitrogen oxides form when fuel is burned at high temperatures, as in a combustion process. The primary manmade sources of NOX are motor vehicles, electric utilities, and other industrial, commercial, and residential sources that burn fuels.

Nitrogen oxides can also be formed naturally.

Respirable Particulate Matter (PM10) and Fine Particulate Matter (PM2.5): consist of extremely small, suspended particles or droplets 10 microns and 2.5 microns or smaller in diameter. Some sources of suspended particulate matter, like pollen and windstorms, occur naturally. However, in populated areas, most fine suspended particulate matter is caused by road dust, diesel soot, and combustion products, abrasion of tires and brakes, and construction activities.

Sulfur Dioxide (SO2): is a colorless, extremely irritating gas or liquid. It enters the atmosphere as a pollutant mainly as a result of the burning of high sulfur-content fuel oils and coal, and from chemical processes occurring at chemical plants and refineries.

Lead: occurs in the atmosphere as particulate matter. The combustion of leaded gasoline is the primary source of airborne lead. Since the use of leaded gasoline is no longer permitted for on-road motor vehicles, lead is not a pollutant of concern in the SVAB.

Toxic Air Contaminants (TACs): are known to be highly hazardous to health, even in small quantities. TACs are airborne substances capable of causing short-term (acute) and/or long-term (chronic or carcinogenic) adverse human health effects (i.e., injury or illness). TACs can be emitted from a variety of common sources, including gasoline stations, automobiles, dry cleaners, industrial operations, and painting operations.

TAC impacts are assessed using a maximum individual cancer risk (MICR) that estimates the probability of a potential maximally exposed individual (MEI) contracting cancer as a result of sustained exposure to toxic air contaminants over a constant period of 24 hours per day for 70 years for residential receptor locations. The CARB and local air districts have determined that any stationary source posing an incremental cancer risk to the general population (above background risk levels) equal to or greater than 10 people out of 1 million to be excessive. For stationary sources, if the incremental risk of exposure to project-related TAC emissions meets or exceeds the threshold of 10 excess cancer cases per 1 million people, the CARB and local air district require the installation of best available control technology (BACT) or maximum available control technology (MACT) to reduce the risk threshold. To assess risk from ambient air concentrations, the CARB has conducted studies to determine the total cancer inhalation risk to

individuals due to outdoor toxic pollutant levels. The CARB has conducted studies to determine the total cancer inhalation risk to individuals due to outdoor toxic pollutant levels. According to the map prepared by the CARB showing the estimated inhalation cancer risk for TACs in the State of California, Sutter County has an existing estimated risk that is between 50 and 500 cancer cases per 1 million people. A significant portion of Sutter County is within the 100 to 250 cancer cases per 1 million people range. There is a higher risk around Yuba City where the cancer risk is as high as 500 cases per 1 million people. There are only very small portions of the County where the cancer risk is between 50 and 100 cases. This represents the lifetime risk that between 50 and 500 people in 1 million may contract cancer from inhalation of toxic compounds at current ambient concentrations under an MEI scenario.

#### 4.3.2. Federal Regulatory Setting

Clean Air Act: The federal Clean Air Act of 1970 (as amended in 1990) required the U.S. Environmental Protection Agency (EPA) to develop standards for pollutants considered harmful to public health or the environment. Two types of National Ambient Air Quality Standards (NAAQS) were established. Primary standards protect public health, while secondary standards protect public welfare, by including protection against decreased visibility, and damage to animals, crops, landscaping and vegetation, or buildings. NAAQS have been established for six "criteria" pollutants: carbon monoxide (CO), nitrogen dioxide (NO2), sulfur dioxide (SO2), ozone (O3), particulate matter (PM10 and PM2.5), and lead (Pb).

#### 4.3.3. State Regulatory Setting

California Air Resources Board: The California Air Resources Board (CARB) is the state agency responsible for implementing the federal and state Clean Air Acts. CARB has established California Ambient Air Quality Standards (CAAQS), which include all criteria pollutants established by the NAAQS, but with additional regulations for Visibility Reducing Particles, sulfates, hydrogen sulfide (H2S), and vinyl chloride. The proposed project is located within the Sacramento Valley Air Basin, which includes Butte, Colusa, Glenn, Tehama, Shasta, Yolo, Sacramento, Yuba Sutter and portions of Placer, El Dorado and Solano counties. Air basins are classified as attainment, nonattainment, or unclassified. The FRAQMD is comprised of Sutter and Yuba Counties. Attainment is achieved when monitored ambient air quality data is following the standards for a specified pollutant. Non-compliance with an established standard will result in a nonattainment designation and an unclassified designation indicates insufficient data is available to determine compliance for that pollutant.

California Clean Air Act: The CCAA requires that all air districts in the state endeavor to achieve and maintain CAAQS for Ozone, CO, SO2, and NO2 by the earliest practical date. The CCAA specifies that districts focus particular attention on reducing the emissions from transportation and area-wide emission sources, and the act provides districts with authority to regulate indirect sources. Each district plan is required to either (1) achieve a five percent annual reduction, averaged over consecutive 3-year periods, in district-wide emissions of each non-attainment pollutant or its precursors, or (2) to provide for implementation of all feasible measures to reduce emissions. Any planning effort for air quality attainment would thus need to consider both state and federal planning requirements.

CARB Portable Equipment Registration Program: This program was designed to allow owners and operators of portable engines and other common construction or farming equipment to register their equipment under a statewide program so they may operate it statewide without the need to obtain a permit from the local air district.

U.S. EPA/CARB Off-Road Mobile Sources Emission Reduction Program: The California Clean Air Act (CCAA) requires CARB to achieve a maximum degree of emissions reductions from off-road mobile sources to attain State Ambient Air Quality Standards (SAAQS); off- road mobile sources include most construction

equipment. Tier 1 standards for large compression-ignition engines used in off-road mobile sources went into effect in California in 1996. These standards, along with ongoing rulemaking, address emissions of nitrogen oxides (NOX) and toxic particulate matter from diesel engines. CARB is currently developing a control measure to reduce diesel PM and NOX emissions from existing off-road diesel equipment throughout the state.

California Global Warming Solutions Act: Established in 2006, Assembly Bill 32 (AB 32) requires that California's GHG emissions be reduced to 1990 levels by the year 2020. This will be implemented through a statewide cap on GHG emissions, which will be phased in, having begun in 2012. AB 32 requires CARB to develop regulations and a mandatory reporting system to monitor global warming emissions level.

#### 4.3.4. Regional Regulatory Setting

Feather River Air Quality Management District (FRAQMD): The FRAQMD is a bi-county District formed in 1991 to administer local, state, and federal air quality management programs for Yuba and Sutter Counties within the Sacramento Valley Air Basin. The goal of the FRAQMD is to improve air quality in the region through monitoring, evaluation, education and implementing control measures to reduce emissions from stationary sources, permitting and inspection of pollution sources, enforcement of air quality regulations and by supporting and implementing measures to reduce emissions from motor vehicles.

The FRAQMD adopted its Indirect Source Review guidelines document for assessment and mitigation of air quality impacts under CEQA in 1998. The guide contains criteria and thresholds for determining whether a project may have a significant adverse impact on air quality, and methods available to mitigate impacts on air quality. FRAQMD updated its Indirect Source Review Guidelines to reflect the most recent methods recommended to evaluate air quality impacts and mitigation measures for land use development projects in June 2010. This analysis uses guidance and thresholds of significance from the 2010 FRAQMD Indirect Source Review Guidelines to evaluate the proposed project's air quality impacts.

According to FRAQMD's 2010 Indirect Source Review Guidelines, a project would be considered to have a significant impact on air quality if it would:

Generate daily construction or operational emissions that would exceed 25 pounds per day for reactive organic gases (ROG), 25 pounds per day for oxides of nitrogen (NOX), or 80 pounds per day for PM10; or generate annual construction or operational emissions of ROG or NOX that exceed 4.5 tons per year.

Northern Sacramento Valley Planning Area 2015 Air Quality Attainment Plan: As specified in the California Clean Air Act of 1988 (CCAA), Chapters 1568-1588, it is the responsibility of each air district in California to attain and maintain the state's ambient air quality standards. The CCAA requires that an Attainment Plan be developed by all nonattainment districts for O3, CO, SOx, and NOx that are either receptors or contributors of transported air pollutants. The purpose of the Northern Sacramento Valley Planning Area 2015 Triennial Air Quality Attainment Plan (TAQAP) is to comply with the requirements of the CCAA as implemented through the California Health and Safety Code. Districts in the NSVPA are required to update the Plan every three years. The TAQAP is formatted to reflect the 1990 baseline emissions year with a planning horizon of 2020. The Health and Safety Code, sections 40910 and 40913, require the Districts to achieve state standards by the earliest practicable date to protect the public health, particularly that of children, the elderly, and people with respiratory illness.

Health and Safety Code Section 41503(b): Requires that control measures for the same emission sources are uniform throughout the planning area to the extent that is feasible. To meet this requirement, the

NSVPA has coordinated the development of an Attainment Plan and has set up a specific rule adoption protocol. The protocol was established by the Technical Advisory Committee of the Sacramento Valley Basin-wide Air Pollution Control Council and the Sacramento Valley Air Quality Engineering and Enforcement Professionals, which allow the Districts in the Basin to act and work as a united group with the CARB as well as with industry in the rule adoption process. Section 40912 of the Health and Safety Code states that each District responsible for, or affected by, air pollutant transport shall provide for attainment and maintenance of the state and federal standards in both upwind and downwind Districts. This section also states that each downwind District's Plan shall contain sufficient measures to reduce emissions originating in each District to below levels which violate state ambient air quality standards, assuming the absence of transport contribution

Construction Generated Emissions of Criteria Air Pollutants: The District recommends the following best management practices:

- Implement the Fugitive Dust Control Plan.
- Construction equipment exhaust emissions shall not exceed FRAQMD Regulation III, Rule 3.0,
- Visible Emissions limitations (40 percent opacity or Ringelmann 2.0).
- The contractor shall be responsible to ensure that all construction equipment is properly tuned and maintained prior to and for the duration of onsite operation.
- Limiting idling time to 5 minutes saves fuel and reduces emissions.
- Utilize existing power sources or clean fuel generators rather than temporary power generators.
- Develop a traffic plan to minimize traffic flow interference from construction activities. The plan may include advance public notice of routing, use of public transportation, and satellite parking areas with a shuttle service. Schedule operations affecting traffic for off-peak hours. Minimize obstruction of through-traffic lanes. Provide a flag person to guide traffic properly and ensure safety at construction sites.
- Portable engines and portable engine-driven equipment units used at the project work site, with the exception of on-road and off-road motor vehicles, may require California Air Resources Board (ARB) Portable Equipment Registration with the State or a local district permit. The owner/operator shall be responsible for arranging appropriate consultations with the ARB or the District to determine registration and permitting requirements prior to equipment operation at the site.

#### 4.3.5. Impact Assessment/Environmental Consequences:

#### a) Conflict with or obstruct implementation of the applicable air quality plan?

No physical development of the site is proposed as part of this project, the removal of the X8 Overlay District from the affected parcels will eliminate the requirement to construct a roundabout at the intersection of Market Street and Del Norte Avenue. Elimination of this requirement will not result in any construction or production of airborne emissions; therefore, the project does not conflict or obstruct the implementation of an air quality plan including the Northern Sacramento Valley Planning Area 2015 Triennial Air Quality Attainment Plan. Future development of the site will be reviewed for threshold emissions of criteria pollutants and greenhouse gases such as reactive organic gases, nitrogen oxides, carbon monoxide, carbon dioxide, and PM<sub>10</sub> associated with construction and long-term operation of the future development and will be subject to compliance with all standards of FRQAMD.

# b) Violate any air quality standards or contribute substantially to an existing or projected air quality violation?

Standards set by FRQAMD, CARB, and Federal agencies will apply to this project. Prior to the initiation of ground disturbance (such as grading) of any future development resulting from the proposed Rezone, a Fugitive Dust Control Plan will be submitted to FRAQMD as a part of standard measures required by the District. An Indirect Source Review (ISR) application will be filed with the Air District to address emissions from construction. FRAQMD's 2010 Screening Criteria for Air Quality Operational Impacts indicates that the threshold for significant daily emissions of criteria pollutants for Medical Office Buildings projects is 50-lbs/day or a project size exceeding 1,000 square feet.

No physical development of the site is proposed as part of this project, the removal of the X8 Overlay District from the affected parcels would eliminate the requirement to construct a round-a-bout at the intersection of Market Street and Del Norte Avenue.

#### c) Expose sensitive receptors to substantial pollutant concentrations?

No physical development is proposed as part of this project. The proposed project is to remove the X8 Overlay District from the affected parcels, that would eliminate the requirement to construct a round-about at the intersection of Market Street and Del Norte Avenue. Future commercial development of the project site could expose nearby sensitive receptors (adjacent residential) to substantial pollutant concentrations. The FRAQMD defines sensitive receptors as: facilities that house or attract children, the elderly, and people with illnesses, or others who are especially sensitive to the effects of air pollutants. The sensitive receptors located adjacent to or within 1,000 feet to the proposed project are residences within the Riverside Mobile Home Park. According to the FRAQMD's Indirect Source Review Guidelines, "Construction activity can result in emissions of particulate matter from the diesel exhaust (diesel PM) of construction equipment." Best Management Practices (BMPs) will be addressed as a project condition of approval, and used to reduce the potential impacts to sensitive receptors from off-road diesel equipment, and can include:

- Install diesel particulate filters or implement other ARB-verifies diesel emission control strategies
  on all construction equipment to further reduce diesel PM emissions beyond the 45% reduction
  required by the Districts Best Available Mitigation Measure for Construction Phase;
- Use equipment during times when receptors are not present (e.g., when school is not in session or during non-school hours; or when office building are unoccupied);
- Establish staging areas for the construction equipment that are as distant as possible from off-site receptors
- Establish an electricity supply to the construction site and use electric powered equipment instead
  of diesel-powered equipment or generators, where feasible;
- Use haul trucks with on-road engines instead of off-road engines even for on-site hauling;
- Equip nearby buildings with High Efficiency Particle Arresting (HEPA) filter systems at all mechanical air intake points to the building to reduce the levels of diesel PM that enter the buildings; and/or,
- Temporarily relocate receptors during construction.

The FRAQMD has not established a threshold of significance to evaluate the health risk resulting from projects that would locate sensitive receptors near existing non-permitted sources of TACs. In this case, the proposed project will not result in the generation of criteria pollutants during construction and maintenance because this project proposes only to remove the X8 District Overlay from the existing C-O Zoning. This application will not result in the exposure of sensitive receptors to any pollutant concentrations and a less than significant impact is anticipated.

#### d) Create objectionable odors affecting a substantial number of people?

The proposed project will allow for future development and other related, compatible uses as defined by the permitted uses of the C-O zone. It is not anticipated that any of these uses will create any objectionable odors for surrounding residents. No physical development of the site is proposed as part of this project, the removal of the X8 Overlay District from the affected parcels would eliminate the requirement to construct a roundabout at the intersection of Market Street and Del Norte Avenue. Future proposed development will be reviewed and analyzed for potential odor emissions that would be subject to additional review and mitigation if necessary.

# 4.4. Biological Resources

Table 3-4: Biological Resources				
Would the project:	Potentially Significant Impact	Less than Significant with Mitigation Incorporated	Less Than Significant Impact	No Impact
a) Have a substantial adverse effect, either directly or				
through habitat modifications, on any species				
identified as a candidate, sensitive, or special status			X	
species in local or regional plans, policies, or			^	
regulations, or by the California Department of Fish				
and Game or U.S. Fish and Wildlife Service?				
b) Have a substantial adverse effect on any riparian				
habitat or other sensitive natural community				
identified in local or regional plans, policies,				X
regulations, or by the California Department of Fish				
and Game or U.S. Fish and Wildlife Service?				
c) Have a substantial adverse effect on state or				
federally protected wetlands (including, but not				
limited to, marsh, vernal pool, coastal, etc.) through				X
direct removal, filling, hydrological interruption, or				
other means?				
d) Interfere substantially with the movement of any				
native resident or migratory fish or wildlife species				
or with established native resident or migratory				X
wildlife corridors, or impede the use of native				
wildlife nursery sites?				
e) Conflict with any local policies or ordinances				
protecting biological resources, such as a tree				X
preservation policy or ordinance?				
f) Conflict with the provisions of an adopted Habitat				Х
Conservation Plan, Natural Community				^

Conservation Plan, or other approved local,		
regional, or state habitat conservation plan?		

#### 4.4.1. Environmental Setting/Affected Environment

The project site is located within an urbanized area, surrounded by residential, industrial, and commercial land uses. The site is composed of six APNs included in the X8 Overlay District. The site contains a Medical Office Park. The proposed project will remove the X8 District Overlay from the parcels.

Biological resources were evaluated in the Yuba City General Plan EIR addressing plant communities, wildlife habitats, and special-status (i.e., rare, threatened, or endangered) species. Wildlife species associated land are, by and large, opportunistic species that have adapted to exploiting resources associated with anthropogenic (human-caused) activities within the local environment. The special-status plant species generated by the CNDDB, USFWS, and CNPS electronic inventories occur in habitats not present anywhere within the project boundaries as verified during site surveys.

No wetland features or "other waters" of the U.S. were identified within the project site boundaries during reconnaissance-level surveys. A review of aerial photographs also did not identify any wetland resources. The entire plan area has historically been used for agricultural crop production, and it unlikely that seasonal wetlands would occur in these areas due to the intensive land use activities and more recent surrounding development.

Swainson's hawk (Buteo swainsoni) is a California Threatened species and federal species of concern found throughout the Central Valley where suitable nesting and foraging habitat is available. Swainson's hawks often nest within, or on the edge of riparian areas adjacent to suitable foraging habitat, as well as in single or stands of trees in agricultural fields. They are open-country birds that forage in large, open grasslands and agricultural fields, especially after the fields have been disked or harvested. Swainson's hawks can forage as much as 10 miles from the nest.

#### 4.4.2. Federal & State Regulatory Setting

Threatened and Endangered Species: State and federal "endangered species" legislation has provided California Department of Fish & Wildlife (CDFW) and United States Fish and Wildlife Service (USFWS) with a mechanism for conserving and protecting plant and animal species of limited distribution and/or low or declining populations. Species listed as threatened or endangered under provisions of the state and federal endangered species acts, candidate species for such listing, state species of special concern, and some plants listed as endangered by the California Native Plant Society are collectively referred to as "species of special status." Permits may be required from both the CDFW and USFWS if activities associated with a proposed project will result in the "take" of a listed species. "Take" is defined by the state of California as "to hunt, pursue, catch, capture, or kill, or attempt to hunt, pursue, catch, capture or kill" (California Fish and Game Code, Section 86). "Take" is more broadly defined by the federal Endangered Species Act to include "harm" (16 USC, Section 1532(19), 50 CFR, Section 17.3). Furthermore, the CDFW and the USFWS are responding agencies under CEQA. Both agencies review CEQA documents in order to determine the adequacy of their treatment of endangered species issues and to make project-specific recommendations for their conservation.

Migratory Birds: State and federal laws also protect most birds. The Federal Migratory Bird Treaty Act (16U.S.C., scc. 703, Supp. I, 1989) prohibits killing, possessing, or trading in migratory birds, except in

accordance with regulations prescribed by the Secretary of the Interior. This act encompasses whole birds, parts of birds, and bird nests and eggs.

Birds of Prey: Birds of prey are also protected in California under provisions of the California Fish and Game Code, Section 3503.5, which states that it is "unlawful to take, possess, or destroy any birds in the order Falconiformes or Strigiformes (birds of prey) or to take, possess, or destroy the nest or eggs of any such bird except as otherwise provided by this code or any regulation adopted pursuant thereto." Construction disturbance during the breeding season could result in the incidental loss of fertile eggs or nestlings, or otherwise lead to nest abandonment. Disturbance that causes nest abandonment and/or loss of reproductive effort is considered "taking" by the CDFW.

Wetlands and Other Jurisdictional Waters: Natural drainage channels and adjacent wetlands may be considered "Waters of the United States" subject to the jurisdiction of the USACE. The extent of jurisdiction has been defined in the Code of Federal Regulations but has also been subject to interpretation of the federal courts.

# Waters of the U.S. generally include:

- All waters which are currently used, or were used in the past, or may be susceptible to use in interstate or foreign commerce, including all waters, which are subject to the ebb and flow of the tide.
- All interstate waters including interstate wetlands.
- All other waters such as intrastate lakes, rivers, streams (including intermittent streams), mudflats, sandflats, wetlands, sloughs, prairie potholes, wet meadows, playa lakes, or natural ponds, the use, degradation or destruction of which could affect interstate or foreign commerce.
- All impoundments of waters otherwise defined as waters of the United States under the definition.
- Tributaries of waters identified in the bulleted items above.

As determined by the United States Supreme Court in its 2001 Solid Waste Agency of Northern Cook County v. U.S. Army Corps of Engineers (SWANCC) decision, channels and wetlands isolated from other jurisdictional waters cannot be considered jurisdictional on the basis of their use, hypothetical or observed, by migratory birds. Similarly, in its 2006 consolidated Carabell/Rapanos decision, the U.S. Supreme Court ruled that a significant nexus between a wetland and other navigable waters must exist for the wetland itself to be considered a navigable, and therefore, jurisdictional water.

The USACE regulates the filling or grading of Waters of the U.S. under the authority of Section 404 of the Clean Water Act. The extent of jurisdiction within drainage channels is defined by "ordinary high-water marks" on opposing channel banks. All activities that involve the discharge of dredge or fill material into Waters of the U.S. are subject to the permit requirements of the USACE. Such permits are typically issued on the condition that the applicant agrees to provide mitigation that result in no net loss of wetland functions or values. No permit can be issued until the Regional Water Quality Control Board (RWQCB) issues a Section 401 Water Quality Certification (or waiver of such certification) verifying that the proposed activity will meet state water quality standards.

CEQA Guidelines Section 15380: Although threatened and endangered species are protected by specific federal and state statutes, CEQA Guidelines section 15380(d) provides that a species not listed on the federal or state list of protected species may be considered rare or endangered if the species can be shown to meet certain specific criteria that define "endangered" and "rare" as specified in CEQA Guidelines section 15380(b).

# 4.4.3. Local Regulatory Setting

The General Plan provides the following policies for the protection of biological resources within the project area that could be relevant to this project:

- 8.4-G-1 Protect special status species, in accordance with State regulatory requirements.
- 8.4-G-2 Protect and enhance the natural habitat features of the Feather River and new open space corridors within and around the urban growth area.
- 8.4-G-3 Preserve and enhance heritage oaks in the Planning Area.
- 8.4-G-4 Where appropriate, incorporate natural wildlife habitat features into public landscapes, parks, and other public facilities
- 8.4-I-1 Require protection of sensitive habitat area and special status species in new development site designs in the following order: 1) avoidance; 2) onsite mitigation; 3) offsite mitigation. Require assessments of biological resources prior to approval of any development within 300 feet of any creeks, sensitive habitat areas, or areas of potential sensitive status species.
- 8.4-I-2 Require preservation of oak trees and other native trees that are of a significant size, by requiring site designs to incorporate these trees to the maximum extent feasible.
- 8.4-I-3 Require to the extent feasible, use of drought tolerant plants in landscaping for new development, including private and public projects.

#### **4.4.4.** Impact Assessment/Environmental Consequences:

a) Have a substantial adverse effect, either directly or through habitat modifications, on any species identified as a candidate, sensitive, or special status species in local or regional plans, policies, or regulations, or by the California Department of Fish and Game or U.S. Fish and Wildlife Service?

There is no known candidate, sensitive, or special status species or nearby the project site. According to the Yuba City General Plan EIR, the only designated special status vegetation species within Yuba City and its Sphere of Influence is the Golden Sunburst, a flowering plant that occurs primarily in non-native grasslands and is threatened mostly by the conversion of habitat to urban uses. The habitat area for this particular species occurs at the extreme eastern boundary of the Planning Area at the confluence of the Feather and Yuba Rivers. The project site does not fall within this area, therefore there would a less than significant impact to special status species as a result of this project. The site is surrounded by urban development, and the site has had prior site disturbance. There are no sensitive habitat or riparian areas located on the site and this proposed project will not result in any additional land disturbance. A less than significant impact is anticipated.

b) Have a substantial adverse effect on any riparian habitat or other sensitive natural community identified in local or regional plans, policies, regulations, or by the California Department of Fish and Game or U.S. Fish and Wildlife Service?

A field inspection determined that riparian habitat is absent from the subject site. The site is located within an existing urbanized area that is partially developed with a medical Office Park. Surrounding land

uses include residential, and manufacturing/processing uses. A field inspection did not identify the presence of any sensitive natural communities or other special status species onsite. As a result, no impacts on riparian areas or other sensitive natural communities in the area are anticipated.

c) Have a substantial adverse effect on state or federally protected wetlands (including, but not limited to, marsh, vernal pool, coastal, etc.) through direct removal, filling, hydrological interruption, or other means?

The project will not impact wetlands or federal jurisdictional waters of the U.S. because there are no wetlands or federal jurisdictional waters of the U.S. present within the proposed project site or general vicinity and the proposed Project will not disturb any waterways. As a result, no impacts are anticipated.

d) Interfere substantially with the movement of any native resident or migratory fish or wildlife species or with established native resident or migratory wildlife corridors, or impede the use of native wildlife nurseries?

There are no known wildlife movement corridors associated with the project site nor resident wildlife populations. The project site is currently developed, and is located within an urban area and surrounded by existing residential, commercial/office and manufacturing development on all sides. As a result, the project will not impact known wildlife movement corridors.

e) Conflict with any local policies or ordinances protecting biological resources, such as a tree preservation policy or ordinance?

Section 8.4 (Biological Resources) of the Yuba City General Plan contains guiding measures and implementing policies with regard to biological resources. This project site is not located within an area identified in the General Plan as being habitat for special-status species for Hartweg's Golden Sunburst. Other relevant General Plan implementing policies include the requirement for biological assessment for any proposed development within 300 feet of any creeks, sensitive habitat areas, or areas of potential sensitive status species and the preservation of oak trees and other native trees that are of a significant size by requiring development to minimize impact to these resources. The project site is not adjacent to any creeks or other sensitive habitat area and no oak trees are present onsite. Additionally, the project site is more than 300-feet from the Feather River. The project will not conflict with local policies or ordinances protecting biological resources.

f) Conflict with the provisions of an adopted Habitat Conservation Plan, Natural Community Conservation Plan, or other approved local, regional, or state habitat conservation plan?

There are no adopted Habitat Conservation Plans, Natural Community Conservation Plans, or any other approved local, regional, or state habitat conservation plans affecting the project site or in the vicinity. The project will not conflict with any habitat conservation plans.

# 4.5. Cultural Resources

Tak	Table 3-5: Cultural Resources				
Wo	ould the project:	Potentially Significant Impact	Less than Significant with Mitigation Incorporated	Less Than Significant Impact	No Impact
a)	Cause a substantial adverse change in the significance of a historical resource as defined in §15064.5.				Х
b)	Cause a substantial adverse change in the significance of an archeological resource pursuant to § 15064.5.				Х
c)	Directly or indirectly destroy unique paleontological resources or site or unique geologic features?				Х
d)	Disturb any human remains, including those interred outside of formal cemeteries?				Х

### 4.5.1. Federal Regulatory Setting

National Historic Preservation Act of 1966 (as amended), Section 106: The significance of cultural resources is evaluated under the criteria for inclusion in the National Register of Historic Places (NRHP), authorized under the National Historic Preservation Act of 1966, as amended. The criteria defined in 36 CFR 60.4 are as follows:

The quality of significance in American history, architecture, archaeology, and culture is present in districts, sites, buildings, structures, and objects of state and local importance that possess integrity of location, design, setting, materials, workmanship, feeling, and association, and:

- That are associated with events that have made a significant contribution to the broad patterns of our history; or
- That are associated with the lives of persons significant in our past; or
- That embody the distinctive characteristics of a type, period, or method of construction, or that
  represent the work of a master, or that possess high artistic values, or that represent a significant
  and distinguishable entity whose components may lack individual distinction; or
- That have yielded, or may be likely to yield, information important to prehistory or history.

Sites listed or eligible for listing on the NRHP are considered to be historic properties. Sites younger than 50 years, unless of exceptional importance, are not eligible for listing in the NRHP.

## 4.5.2. State Regulatory Setting

CEQA requires consideration of project impacts on archaeological or historical sites deemed to be "historical resources." Under CEQA, a substantial adverse change in the significant qualities of a historical

resource is considered a significant effect on the environment. For the purposes of CEQA, a "historical resource" is a resource listed in, or determined to be eligible for listing in, the California Register of Historical Resources (Title 14 CCR §15064.5[a][1]-[3]). Historical resources may include, but are not limited to, "any object, building, site, area, place, record, or manuscript which is historically or archaeologically significant, or is significant in the architectural, engineering, scientific, economic, agricultural, educational, social, political, military, or cultural annals of California" (PRC §5020.1[j]).

The eligibility criteria for the California Register are the definitive criteria for assessing the significance of historical resources for the purposes of CEQA (Office of Historic Preservation). Generally, a resource is considered "historically significant" if it meets one or more of the following criteria for listing on the California Register:

- Is associated with events that have made a significant contribution to the broad patterns of California's history and cultural heritage.
- Is associated with the lives of persons important in our past.
- Embodies the distinctive characteristics of a type, period, region, or method of construction, or represents the work of an important creative individual, or possesses high artistic values.
- Has yielded, or may be likely to yield, information important in prehistory or history. (PRC §5024.1[c])

California Health and Safety Code Section 7050.5: Health and Safety Code states that in the event of discovery or recognition of any human remains in any location other than a dedicated cemetery, there shall be no further excavation or disturbance of the site, or any nearby area reasonably suspected to overlie adjacent remains until the coroner of the county in which the remains are discovered has determined whether or not the remains are subject to the coroner's authority. If the human remains are of Native American origin, the coroner must notify the Native American Heritage Commission within 24 hours of this identification. The Native American Heritage Commission will identify a Native American Most Likely Descendant (MLD) to inspect the site and provide recommendations for the proper treatment of the remains and associated grave goods.

Paleontological Resources: Paleontological resources are the fossilized remains of plants and animals and associated deposits. The Society of Vertebrate Paleontology has identified vertebrate fossils, their taphonomic and associated environmental indicators, and fossiliferous deposits as significant nonrenewable paleontological resources. Botanical and invertebrate fossils and assemblages may also be considered significant resources. CEQA requires that a determination be made as to whether a project would directly or indirectly destroy a unique paleontological resource or site or unique geological feature (CEQA Appendix G(v)(c)). If an impact is significant, CEQA requires feasible measures to minimize the impact (CCR Title 14(3) Section 15126.4 (a)(1)). California Public Resources Code Section 5097.5 (see above) also applies to paleontological resources.

#### 4.5.3 Native American Consultation

In September of 2014, the California Legislature passed Assembly Bill (AB) 52, which added provisions to the PRC regarding the evaluation of impacts on tribal cultural resources under CEQA, and consultation requirements with California Native American tribes. In particular, AB 52 now requires lead agencies to analyze project impacts on "tribal cultural resources" separately from archaeological resources (PRC § 21074; 21083.09). AB 52 also requires lead agencies to engage in additional consultation procedures with respect to California Native American tribes (PRC § 21080.3.1, 21080.3.2, 21082.3).

### 4.5.4 Impact Assessment/Environmental Consequences:

# a) Cause a substantial adverse change in the significance of a historical resource as defined in §15064.5.

There are no buildings on several areas of the site and there is no evidence that all areas of the site have historically been built on. The southern portion of the site is developed with an office park and onsite parking. The General Plan EIR did not identify any historical significance to the properties. No physical development of the project site is proposed as part of this project; however, future development of the office park areas and associated improvements will not require the removal of any existing structures. Therefore, there are no impacts anticipated on any historical resources, directly or indirectly.

According to the California Environmental Quality Act (CEQA), any demolition of structures over 50 years old shall be evaluated for historic significance.

The eligibility criteria for the California Register are the definitive criteria for assessing the significance of historical resources for the purposes of CEQA (Office of Historic Preservation). Generally, a resource is considered "historically significant" if it meets one or more of the following criteria for listing on the California Register:

- Is associated with events that have made a significant contribution to the broad patterns of California's history and cultural heritage.
- Is associated with the lives of persons important in our past.
- Embodies the distinctive characteristics of a type, period, region, or method of construction, or represents the work of an important creative individual, or possesses high artistic values.
- Has yielded, or may be likely to yield, information important in prehistory or history. (PRC §5024.1[c])

The site does not contain any existing structures not associated with the existing medical office park use. Additionally, the General Plan EIR did not identify any historical significance to the properties. Therefore, there would be no impacts on any historical resources, directly or indirectly.

# b) Cause a substantial adverse change in the significance of an archeological resource pursuant to § 15064.5.

This project will not cause a substantial adverse change in the significance of an archeological resource pursuant to § 15064.5 because the proposed project will only result in the removal of the X8 Overlay District from the existing C-O Zoning on the affected properties which will remove the requirement that a traffic circle (roundabout) be constructed along Market Street, south of its intersection with Del Norte Avenue. The removal of this requirement will have no direct physical change or impact to the environment.

Outreach to Native American tribes was completed pursuant to SB 18 and AB 52 and there were no comments or requests for consultation received by affected Tribes.

According to Chapter 8.3 (Historic and Archaeological Resources) of the Yuba City General Plan, the region within which Yuba City lies is part of a valley that was formerly composed of extensive wetlands and broad, shallow lakes. Because of this location and availability of resources, it is believed that different tribes occupied the area on a year-round basis, for about ten thousand years. However, due to siltation of the area over the years, prehistoric sites have been buried at such depths that very little, if any, evidence

remains at the surface. Original land clearing and a hundred years of farming have further diminished any likely archaeological sites. As new development occurs within the Planning Area, there is the potential to uncover archaeological sites. As a precaution, the mitigation measures will be required at the time of future proposed expansion to ensure proper protocol is implemented during any accidental discovery of archaeological resources onsite during future construction activities.

This project does not propose any development so mitigation measures are not applicable to this application.

# c) Directly or indirectly destroy unique paleontological resources or site or unique geologic features?

This application will not directly or indirectly destroy unique paleontological resources or site or unique geologic features because the proposed project will only result in the removal of the X8 Overlay District from the existing C-O Zoning on the affected properties which will remove the requirement that a traffic circle (roundabout) be constructed along Market Street, south of its intersection with Del Norte Avenue. The removal of this requirement will have no direct physical change or impact to the environment. Additionally, the Yuba City General Plan does not inventory any unique paleontological resources or unique geologic features either on the project site or in the vicinity. No impacts are anticipated.

## d) Disturb any human remains, including those interred outside of formal cemeteries?

This application is not anticipated to disturb any human remains, including those interred outside of formal cemeteries because the site was historically used for commercial purposes for many years, and subsequently the property has been previously cleared and graded by past uses. As a result, there is not expected to be any significant archeological or paleontological resources present on this site.

Outreach to Native American tribes was completed pursuant to SB 18 and AB 52 and there were no comments or requests for consultation received by affected Tribes.

No formal cemeteries or other places of human internment are known to exist on the project site. No evidence of human remains at the project site have been documented, and it is unlikely that buried human remains are present. However, there still remains the potential for previously unknown sub-surface resources to be present. In order to avoid potential impacts to unknown remains, when development is proposed in the future, mitigation Measures are recommended in order to reduce the potential impacts of the future project. No impacts are anticipated by this project.

# 4.6. Energy

Tal	Table 3-6: Energy				
Would the project:		Potentially Significant Impact	Less than Significant with Mitigation Incorporated	Less Than Significant Impact	No Impact
a)	Result in potentially significant environmental impacts due to wasteful, inefficient, or unnecessary consumption of energy resources during project construction or operation?				х
b)	Conflict with or obstruct a state or local plan for renewable energy or energy efficiency?				Х

### 4.6.1. State Regulatory Setting

California has implemented numerous energy efficiency and conservation programs that have resulted in substantial energy savings. The State has adopted comprehensive energy efficiency standards as part of its Building Standards Code, California Codes of Regulations, Title 24. In 2009, the California Building Standards Commission adopted a voluntary Green Building Standards Code, also known as CALGreen, which became mandatory in 2011. Both Title 24 and CALGreen are implemented by the City of Yuba City in conjunction with its processing of building permits.

CALGreen sets forth mandatory measures, applicable to new residential and nonresidential structures as well as additions and alterations, on water efficiency and conservation, building material conservation, interior environmental quality, and energy efficiency. California has adopted a Renewables Portfolio Standard, which requires electricity retailers in the state to generate 33% of electricity they sell from renewable energy sources (i.e., solar, wind, geothermal, hydroelectric from small generators, etc.) by the end of 2020. In 2018, SB 100 was signed into law, which increases the electricity generation requirement from renewable sources to 60% by 2030 and requires all the state's electricity to come from carbon-free resources by 2045.

# 4.6.2. Impact Assessment/Environmental Consequences

## a) Project Energy Consumption

As with air pollutant emissions, the main sources of energy consumption would be future construction activities, above and beyond those which may already be occurring at the project site.

No new development is proposed as part of this project. Future proposed construction would likely involve fuel consumption and use of other non-renewable resources. Construction equipment used for such improvements typically runs on diesel fuel or gasoline. The same fuels typically are used for vehicles that transport equipment and workers to and from a construction site. However, construction-related

fuel consumption would be finite, short-term and consistent with construction activities of a similar character. This energy use would not be considered wasteful, inefficient or unnecessary.

Electricity may be used for equipment operation during construction activities. It is expected that more electrical construction equipment would be used in the future, as it would generate fewer air pollutant and GHG emissions. This electrical consumption would be consistent with construction activities of a similar character; therefore, the use of electricity in construction activities would not be considered wasteful, inefficient or unnecessary, especially since fossil fuel consumption would be reduced. Moreover, under California's Renewables Portfolio Standard, a greater share of electricity would be provided from renewable energy sources over time, so less fossil fuel consumption to generate electricity would occur.

Future proposed development will increase the existing office park size therefore, build-out and operation of the project site will result in a slightly higher demand for natural gas and electricity to serve future development. However, this increase will represent a minimal increase compared to existing demand and supply provided by Pacific Gas and Electric. Additional long-term energy usage increases in vehicle transportation fuels would not result from an increase in daily trips due to the removal of the X8 Overlay District. No physical development of the site is proposed as part of this project. The removal of the X8 Overlay District from the affected parcels will eliminate the requirement to construct a roundabout at the intersection of Market Street and Del Norte Avenue. The anticipated development that would potentially occur in the future would result in nominal increases in fuel usage compared to surrounding uses, therefore, this is impact is considered less than significant.

Future proposed development would be required to comply with CALGreen and with the building energy efficiency standards of California Code of Regulations Title 24, Part 6 in effect at the time of project approval. Compliance with these standards would reduce energy consumption associated with project operations, although reductions from compliance cannot be readily quantified.

Overall, project construction and operations would not consume energy resources in a manner considered wasteful, inefficient, or unnecessary. This project is not anticipated to have an impact related to energy consumption.

#### b) Project Energy Consumption

In addition to reducing energy consumption, the proposed sustainability components would be consistent with state and local energy efficiency plans. All components would be consistent with the energy efficiency goals of CALGreen and Title 24, and similar measures (see Section 4.7, Greenhouse Gas Emissions). The project would be consistent with applicable state and local plans to increase energy efficiency. No development is proposed at this time, the removal of the X8 Overlay District from the affected parcels would eliminate the requirement to construct a round-a-bout at the intersection of Market Street and Del Norte Avenue. This project is not anticipated to impact energy consumption.

# 4.6 Geology and Soils

Tak	Table 3-6: Geology and Soils				
Would the project:		Potentially Significant Impact	Less than Significant with Mitigation Incorporated	Less Than Significant Impact	No Impact
a)	Expose people or structures to potential substantial adverse effects, including the risk of loss, injury, or death involving:				
	i) Rupture of a known earthquake fault, as delineated on the most recent Alquist-Priolo Earthquake Fault Zoning Map issued by the State Geologist for the area, or based on other substantial evidence of a known fault?			Х	
	ii) Strong seismic ground shaking?			Χ	
	iii) Seismic-related ground failure, including liquefaction?			X	
	iv) Landslides?				Х
b)	Result in substantial soil erosion or the loss of topsoil?			Х	
c) Be located on a geological unit or soil that is unstable, or that would become unstable as a result of the project, and potentially result in onor off-site landslide, lateral spreading, subsidence, liquefaction, or collapse?				Х	
d)	Be located on expansive soil, as defined in the California Building Code creating substantial risks to life or property?				Х
e)	Have soils incapable of adequately supporting the use of septic tanks or alternative wastewater disposal systems where sewers are not available for the disposal of waste water?			Х	

## 4.6.1 Environmental Setting/Affected Environment

Topography and Geology: According to the Sutter County General Plan, Sutter County is located in the flat surface of the Great Valley geomorphic province of California. The Great Valley is an alluvial plain approximately 50 miles wide and 400 miles long in the central portion of California. The Great Valley's northern portion is the Sacramento Valley, drained by the Sacramento River, and its southern portion is the San Joaquin Valley, drained by the San Joaquin River. The geology of the Great Valley is typified by thick sequences of alluvial sediments derived primarily from erosion of the mountains of the Sierra Nevada to the east, and to a lesser extent, erosion of the Klamath Mountains and Cascade Range to the north. These sediments were transported downstream and subsequently laid down as a river channel, floodplain deposits, and alluvial fans.

Seismic Hazards: Earthquakes are due to a sudden slip of plates along a fault. Seismic shaking is typically the greatest cause of losses to structures during earthquakes. Earthquakes can cause structural damage,

injury and loss of life, as well as damage to infrastructure networks such as water, power, gas, communication, and transportation lines. Other damage-causing effects of earthquakes include surface rupture, fissuring, settlement, and permanent horizontal and vertical shifting of the ground. Secondary impacts can include landslides, seiches, liquefaction, and dam failure.

Seismicity: Although all of California is typically regarded as seismically active, the Central Valley region does not commonly experience strong ground shaking resulting from earthquakes along known and previously unknown active faults. Though no active earthquake faults are known to exist in Yuba City, active faults in the region could generate ground motion felt within the county. Numerous earthquakes of magnitude 5.0 or greater on the Richter scale have occurred on regional faults, primarily those within the San Andreas Fault System in the region. There are several potentially active faults underlying the Sutter Buttes, which are associated with deep-seated volcanism.

The faults identified in Sutter County include the Quaternary Faults, located in the northern section of the County within the Sutter Buttes, and the Pre-Quaternary Fault, located in the southeast of the City, just east of where Highway 70 enters into the County. Both Faults are listed as non-active faults but have the potential for seismic activity.

Ground Shaking: As stated in the Sutter County Multi-Hazard Mitigation Plan, although the County has felt ground shaking from earthquakes with epicenters located elsewhere, no major earthquakes or earthquake related damage has been recorded within the County. Based on historic data and known active or potentially active faults in the region, parts of Sutter County have the potential to experience low to moderate ground shaking. The intensity of ground shaking at any specific site depends on the characteristics of the earthquake, the distance from the earthquake fault, and on the local geologic and soils conditions. Fault zone maps are used to identify where such hazards are more likely to occur based on analyses of faults, soils, topography, groundwater, and the potential for earthquake shaking sufficiently strong to trigger landslide and liquefaction.

Liquefaction: Liquefaction, which can occur in earthquakes with strong ground shaking, is mostly found in areas with sandy soil or fill and a high-water table located 50 feet or less below the ground surface. Liquefaction can cause damage to property with the ground below structures liquefying making the structure unstable causing sinking or other major structural damage. Evidence of liquefaction may be observed in "sand boils," which are expulsions of sand and water from below the surface due to increased pressure below the surface.

Liquefaction during an earthquake requires strong shaking and is not likely to occur in the city due to the relatively low occurrence of seismic activity in the area; however, the clean sandy layers paralleling the Sacramento River, Feather River, and Bear River have lower soil densities and high overall water table are potentially a higher risk area if major seismic activity were to occur. Areas of bedrock, including the Sutter Buttes have high density compacted soils and contain no liquefaction potential, although localized areas of valley fill alluvium can have moderate to high liquefaction potential.

Landslides: Landslides are downward and outward movements of slope forming materials which may be rock, soil, artificial fill, or combinations of such materials. The size of landslides varies from those containing less than a cubic yard of material to massive ones containing millions of cubic yards. Large landslides may move down slope for hundreds of yards or even several miles. A landslide may move rapidly or so slow that a change of position can be noted only over a period of weeks or years. A similar, but much slower movement is called creep. The susceptibility of a given area to landslides depends on a great many variables. With the exception of the Sutter Buttes, Yuba City is located in a landslide-free zone due to the flat topography. The Sutter Buttes are considered to be in a low landslide hazard zone as shown in Bulletin 198 by the California Division of Mines and Geology.

Soil Erosion: Erosion is a two-step process by which soils and rocks are broken down or fragmented and then transported. The breakdown processes include mechanical abrasion, dissolution, and weathering. Erosion occurs naturally in most systems but is often accelerated by human activities that disturb soil and vegetation. The rate at which erosion occurs is largely a function of climate, soil cover, slope conditions, and inherent soil properties such as texture and structure. Water is the dominant agent of erosion and is responsible for most of the breakdown processes as well as most of the transport processes that result in erosion. Wind may also be an important erosion agent. The rate of erosion depends on many variables including the soil or rock texture and composition, soil permeability, slope, extent of vegetative cover, and precipitation amounts and patterns. Erosion increases with increasing slope, increasing precipitation, and decreasing vegetative cover. Erosion can be extremely high in areas where vegetation has been removed by fire, construction, or cultivation. High rates of erosion may have several negative impacts including degradation and loss of agricultural land, degradation of streams and other water habitats, and rapid silting of reservoirs.

Subsidence: Subsidence is the sinking of a large area of ground surface in which the material is displaced vertically downward, with little or no horizontal movement. Subsidence is usually a direct result of groundwater, oil, or gas withdrawal. These activities are common in several areas of California, including parts of the Sacramento Valley and in large areas of the San Joaquin Valley. Subsidence is a greater hazard in areas where subsurface geology includes compressible layers of silt and clay. Subsidence due to groundwater withdrawal generally affects larger areas and presents a more serious hazard than does subsidence due to oil and gas withdrawal. In portions of the San Joaquin Valley, subsidence has exceeded 20 feet over the past 50 years. In the Sacramento Valley, preliminary studies suggest that much smaller levels of subsidence, up to two feet may have occurred. In most of the valley, elevation data are inadequate to determine positively if subsidence has occurred. However, groundwater withdrawal in the Sacramento Valley has been increasing and groundwater levels have declined in some areas. The amount of subsidence caused by groundwater withdrawal depends on several factors, including: (1) the extent of water level decline, (2) the thickness and depth of the water bearing strata tapped, (3) the thickness and compressibility of silt-clay layers within the vertical sections where groundwater withdrawal is occurring, (4) the duration of maintained groundwater level decline, (5) the number and magnitude of water withdrawals in a given area, and (6) the general geology and geologic structure of the groundwater basin. The damaging effects of subsidence include gradient changes in roads, streams, canals, drains, sewers, and dikes. Many such systems are constructed with slight gradients and may be significantly damaged by even small elevation changes. Other effects include damage to water wells resulting from sediment compaction and increased likelihood of flooding of low-lying areas.

Expansive Soils: Expansive soils are prone to change in volume due to the presence of moisture. Soft clay soils have the tendency to increase in volume when moisture is present and shrink when it is dry (shrink/swell). Swelling soils contain high percentages of certain kinds of clay particles that are capable of absorbing large quantities of water, expanding up to 10 percent or more as the clay becomes wet. The force of expansion is capable of exerting pressure on foundations, slabs, and other confining structures.

Soils: The Natural Resources Conservation Service (NRCS, formerly the Soil Conservation Service) has mapped over 40 individual soil units in the county. The predominant soil series in the county are the Capay, Clear Lake, Conejo, Oswald, and Olashes soils, which account for over 60 percent of the total land area. The remaining soil units each account for smaller percentages the total land area. The Capay and Clear Lake soils are generally present in the western and southern parts of the county. The Conejo soils occur in the eastern part closer to the incorporated areas of the county. Oswald and Olashes soils are located in the central portion of the county extending north to south, with scattered areas along the southeastern edge of the county. Soil descriptions for the principal soil units in the county are provided

below. These descriptions, which were developed by the NRCS, are for native, undisturbed soils and are primarily associated with agricultural suitability. Soil characteristics may vary considerably from the mapped locations and descriptions due to development and other uses. Geotechnical studies are required to identify actual engineering properties of soils at specific locations to determine whether there are specific soil characteristics that could affect foundations, drainage, infrastructure, or other structural features.

### 4.6.2 Federal Regulatory Setting

Historic Sites Act of 1935: This Act became law on August 21, 1935 (49 Stat. 666; 16 U.S.C. 461-467) and has been amended eight times. This Act establishes as a national policy to preserve for public use historic sites, buildings and objects, including geologic formations.

National Earthquake Hazards Reduction Program: The National Earthquake Hazards Reduction Program (NEHRP), which was first authorized by Congress in 1977, coordinates the earthquake-related activities of the Federal Government. The goal of NEHRP is to mitigate earthquake losses in the United States through basic and directed research and implementation activities in the fields of earthquake science and engineering. Under NEHRP, FEMA is responsible for developing effective earthquake risk reduction tools and promoting their implementation, as well as supporting the development of disaster-resistant building codes and standards. FEMA's NEHRP activities are led by the FEMA Headquarters (HQ), Federal Insurance and Mitigation Administration, Risk Reduction Division, Building Science Branch, in strong partnership with other FEMA HQ Directorates, and in coordination with the FEMA Regions, the States, the earthquake consortia, and other public and private partners.

#### 4.6.3 State Regulatory Setting

California Alquist-Priolo Earthquake Fault Zoning Act: The Alquist-Priolo Earthquake Fault Zoning Act (originally enacted in 1972 and renamed in 1994) is intended to reduce the risk to life and property from surface fault rupture during earthquakes. The statute prohibits the location of most types of structures intended for human occupancy across the traces of active faults and regulates construction in the corridors along active faults.

California Seismic Hazards Mapping Act: The Seismic Hazards Mapping Act is intended to reduce damage resulting from earthquakes. While the Alquist-Priolo Earthquake Fault Zoning Act addresses surface fault rupture, the Seismic Hazards Mapping Act addresses other earthquake-related hazards, including ground shaking, liquefaction, and seismically induced landslides. The state is charged with identifying and mapping areas at risk of strong ground shaking, liquefaction, landslides, and other hazards, and cities and counties are required to regulate development within mapped Seismic Hazard Zones.

Uniform Building Code: The California Code of Regulations (CCR) Title 24 is assigned to the California Building Standards Commission, which, by law, is responsible for coordinating all building standards. The California Building Code incorporates by reference the Uniform Building Code with necessary California amendments. The Uniform Building Code is a widely adopted model building code in the United States published by the International Conference of Building Officials. About one-third of the text within the California Building Code has been tailored for California earthquake conditions.

## 4.6.4 Impact Assessment/Environmental Consequences:

a) Expose people or structures to potential substantial adverse effects, including the risk of loss, injury, or death involving:

i. Rupture of a known earthquake fault, as delineated on the most recent Alquist-Priolo Earthquake Fault Zoning Map issued by the State Geologist for the area, or based on other substantial evidence of a known fault?

According to the Yuba City General Plan, no active earthquake faults are known to exist in Sutter County, although active faults in the region could produce ground motion in Yuba City (Dyett & Bhatia, 2004). The closest known fault zone is the Bear Mountain Fault Zone, located approximately 20 miles northeast of Yuba City (California Geological Survey [CGS], 2015). Potentially active faults do exist in the Sutter Buttes, but those faults are considered small and have not exhibited activity in recent history. Because the distance from the City to the closest known active fault zone is large, the potential for exposure of people or structures to substantial adverse effects from fault rupture is low. The project is only a request for a Rezone and does not include a specific development proposal at this time. Therefore, potential impact from an earthquake is considered to be less than significant.

# *ii.* Strong seismic ground shaking?

In the event of a major regional earthquake, fault rupture or seismic ground shaking could potentially injure people and cause collapse or structural damage to existing and proposed structures. Ground shaking could potentially expose people and property to seismic-related hazards, including localized liquefaction and ground failure. However, all new development will be required to adhere to current California Building Code standards. These standards require adequate design, construction and maintenance of structures to prevent exposure of people and structures to major geologic hazards. General Plan Implementing Policies 9.2-I-1 through 9.2-I-8 and City adopted Building Codes reduce the potential impacts to a less than significant level.

#### iii. Seismic-related ground failure, including liquefaction?

The proposed project is not located within a liquefaction zone according to the California Department of Conservation's California Geologic Survey regulatory maps. Regardless, all new structures are required to adhere to current California Building Code standards. These standards require adequate design, construction and maintenance of structures to prevent exposure of people and structures to major geologic hazards. Therefore, the potential impact from ground failure is less than significant.

## iv. Landslides?

According to the Environmental Impact Report prepared for the General Plan, due to the flat topography, erosion, landslides, and mudflows are not considered to be a significant risk in the City limits or within the City's Sphere of Influence, nor at or adjacent to the project site due to its flat terrain. The are no circumstances surrounding the project site that would likely result in a risk of property damage or loss of life due to a landslide event. As a result, no impacts are anticipated.

#### b) Result in substantial soil erosion or the loss of topsoil?

Per Chapter 9.2 (Seismic and Geologic Hazards) of the Yuba City General Plan, potential erosion within the City is considered minimal as land within the region is generally flat, with moderate annual precipitation averages (between 15 -21 inches), and generally low wind velocities. Future development of the project site resulting from the proposed rezoning would result in the need for grading and site disturbance across a minority of the parcels for the installation of infrastructure, creation of building pads, and proper site

drainage. Even though the area is relatively flat, during site grading a large storm could result in the loss of topsoil into the City drainage system. However, as part of any future construction of the candidate sites, the applicant will be subject to the National Pollutant Discharge Elimination System. This triggers the preparation of a Stormwater Pollution Prevention Plan (SWPPP) that includes Best Management Practices designed to prevent sediment and pollutants from contacting stormwaters moving offsite into receiving waters during the construction process. With these standards being met, as applied through existing standard City conditions of approval that will be attached to any future project specific approval, the impacts are considered less than significant.

c) Be located on a geological unit or soil that is unstable, or that would become unstable as a result of the project, and potentially result in on- or off-site landslide, lateral spreading, subsidence, liquefaction, or collapse?

There have not been any identified geological soil units considered to be unstable, or that would become unstable as a result of this project. This potential impact is therefore considered to be less than significant.

d) Be located on expansive soil, as defined in the California Building Code creating substantial risks to life or property?

The extreme southwest corner of the Yuba City Sphere of Influence is the only known area to have expansive soils. The project area is not located within that area, and therefore will not be impacted by the presence of expansive soils.

e) Have soils incapable of adequately supporting the use of septic tanks or alternative wastewater disposal systems where sewers are not available for the disposal of wastewater?

Future development will be required to connect to the City's wastewater collection system per the established permitting system in place. No septic systems will be utilized with future development envisioned that will satisfy the RHNA requirements. Impacts with respect to this item are considered to be less than significant.

#### 4.7 Greenhouse Gas Emissions

Table 3.7: Greenhouse Gas Emissions				
Would the project:	Potentially Significant Impact	Less than Significant with Mitigation Incorporated	Less Than Significant Impact	No Impact
a) Generate greenhouse gas emissions, either directly or indirectly, that may have a significant impact on the environment?			Х	
b) Conflict with an applicable plan, policy or regulation adopted for the purpose of reducing the emissions of greenhouse gases?			Х	

# 4.7.1 Federal Regulatory Setting

The United States Environmental Protection Agency (USEPA) Mandatory Reporting Rule (40 CFR Part 98), which became effective December 29, 2009, requires that all facilities that emit more than 25,000 metric tons CO2-equivalent per year beginning in 2010, report their emissions on an annual basis. On May 13, 2010, the USEPA issued a final rule that established an approach to addressing GHG emissions from stationary sources under the Clean Air Act (CAA) permitting programs. The final rule set thresholds for GHG emissions that define when permits under the New Source Review Prevention of Significant Deterioration and title V Operating Permit programs are required for new and existing industrial facilities.

In addition, the Supreme Court decision in Massachusetts v. EPA (Supreme Court Case 05-1120) found that the USEPA has the authority to list GHGs as pollutants and to regulate emissions of greenhouse gases (GHG) under the CAA. On April 17, 2009, the USEPA found that CO2, CH4, nitrous oxide, hydrofluorocarbons, perfluorocarbons, and sulfur hexafluoride may contribute to air pollution and may endanger public health and welfare. This finding may result in the USEPA regulating GHG emissions; however, to date the USEPA has not propose regulations based on this finding.

### 4.7.2 State & Local Regulatory Setting

The City's Resource Efficiency Plan as designed under the premise that the City, and the community it represents, is uniquely capable of addressing emissions associated with sources under the City's jurisdiction and that the City's emission reduction efforts should coordinate with the state strategies of reducing emissions in order to accomplish these reductions in an efficient and cost-effective manner. The City developed this document with the following purposes in mind:

- Local Control: The Efficiency Plan allows the City to identify strategies to reduce resource consumption, costs, and GHG emissions in all economic sectors in a way that maintains local control over the issues and fits the character of the community. It also may position the City for funding to implement programs tied to climate goals.
- Energy and Resource Efficiency: The Efficiency Plan identifies opportunities for the City to increase energy efficiency and lower GHG emissions in a manner that is most feasible within the community. Reducing energy consumption through increasing the efficiency of energy technologies, reducing energy use, and using renewable sources of energy are effective ways to reduce GHG emissions. Energy efficiency also provides opportunities for cost-savings.
- Improved Public Health: Many of the GHG reduction strategies identified in the Efficiency Plan also have local public health benefits. Benefits include local air quality improvements; creating a more active community through implementing resource-efficient living practices; and reducing health risks, such as heat stroke, that would be otherwise elevated by climate change impacts such as increased extreme heat days.

Demonstrating Consistency with State GHG Reduction Goals—A GHG reduction plan may be used as GHG mitigation in the General Plan to demonstrate that the City is aligned with State goals for reducing GHG emissions to a level considered less than cumulatively considerable.

# 4.7.3 Impact Assessment/Environmental Consequences:

a) Would the project generate greenhouse gas emissions, either directly or indirectly, that may have a significant impact on the environment?

The project is only a request for a Rezone and does not include a specific development proposal nor will approval of this project result in any construction or long-term operational activities. No physical development of the site is proposed as part of this project. The removal of the X8 Overlay District from the affected parcels will eliminate the requirement to construct a roundabout at the intersection of Market Street and Del Norte Avenue. Future development could result in an increase in construction and operational greenhouse gas emissions. The FRAQD does not yet have an established threshold of significance with regard to GHG emissions during construction or operational activities though does utilize screening criteria for new developments (see discussion under Air Quality, above).

The City also encourages the use of the following in addressing energy efficiency and greenhouse gas emissions in future development of the site, to be addressed as a condition of future commercial projects, the future application of mitigation measures would reduce the impact to less than significant.

# b) Conflict with an applicable plan, policy or regulation adopted for the purpose of reducing the emissions of greenhouse gases?

As discussed in detail in Item (a) above, the project is required to conform with established plans and ordinances related to this greenhouse gas emissions.

This project does not propose new development. The removal of the X8 Overlay District from the affected parcels will eliminate the requirement to construct a roundabout at the intersection of Market Street and Del Norte Avenue.

Future development will potentially create GHG emissions due to the use of motorized construction equipment and ongoing auto traffic generated by the commercial project as well as use of electricity, gas, and generation of wastewater and solid waste. The FRAQD does not have an established threshold of significance with regard to GHG emissions on a construction or operational scale. However, possible reasonable reductions could be applied to a future project in order to further minimize those impacts. Specifically addressing this proposal, the City's Resource Efficiency Plan addresses greenhouse gas concerns and provides a description of greenhouse gas reduction measures. The proposed project impacts are considered to be less than significant.

# 4.8 Hazards and Hazardous Materials

Tak	ole 3-8: Hazards and Hazardous Materials				
Wo	ould the project:	Potentially Significant Impact	Less than Significant with Mitigation Incorporated	Less Than Significant Impact	No Impact
a)	Create a significant hazard to the public or the environment through the routine transport, use, or disposal of hazardous materials?			Х	
b)	Create a significant hazard to the public or the environment through reasonably foreseeable upset and accident conditions involving the release of hazardous materials into the environment?			х	
c)	Emit hazardous emissions or handle hazardous or acutely hazardous materials, substances, or waste within one-quarter mile of an existing or proposed school?				Х
d)	Be located on a site, which is included on a list of hazardous materials sites compiled pursuant to Government Code Section 65962.5 and, as a result, would create a significant hazard to the public or the environment?				х
e)	For a project located within an airport land use plan or, where such a plan has not been adopted, within two miles of a public airport or public use airport, would the project result in a safety hazard for people residing or working in the project area?				Х
f)	For a project within the vicinity of a private airstrip, would the project result in a safety hazard for people residing or working in the project area?				х
g)	Impair implementation of or physically interfere with an adopted emergency response plan or emergency evacuation plan?			х	
h)	Expose people or structures to a significant risk of loss, injury or death involving wildland fires, including where wildlands are adjacent to urbanized areas or where residences are intermixed with wildlands?			х	

# 4.8.1 Federal Regulatory Setting

U.S. Environmental Protection Agency (USEPA): The USEPA was established in 1970 to consolidate in one agency a variety of federal research, monitoring, standard setting and enforcement activities to ensure environmental protection. USEPA's mission is to protect human health and to safeguard the natural environment — air, water, and land — upon which life depends. USEPA works to develop and enforce regulations that implement environmental laws enacted by Congress, is responsible for researching and

setting national standards for a variety of environmental programs, and delegates to states and tribes the responsibility for issuing permits and for monitoring and enforcing compliance. Where national standards are not met, USEPA can issue sanctions and take other steps to assist the states and tribes in reaching the desired levels of environmental quality.

Federal Toxic Substances Control Act/Resource Conservation and Recovery Act/Hazardous and Solid Waste Act: The Federal Toxic Substances Control Act (1976) and the Resource Conservation and Recovery Act of 1976 (RCRA) established a program administered by the USEPA for the regulation of the generation, transportation, treatment, storage, and disposal of hazardous waste. RCRA was amended in 1984 by the Hazardous and Solid Waste Act (HSWA), which affirmed and extended the "cradle to grave" system of regulating hazardous wastes.

Comprehensive Environmental Response, Compensation, and Liability Act/Superfund Amendments and Reauthorization Act: The Comprehensive Environmental Response, Compensation, and Liability Act (CERCLA), commonly known as Superfund, was enacted by Congress on December 11, 1980. This law (U.S. Code Title 42, Chapter 103) provides broad federal authority to respond directly to releases or threatened releases of hazardous substances that may endanger public health or the environment. CERCLA establishes requirements concerning closed and abandoned hazardous waste sites; provides for liability of persons responsible for releases of hazardous waste at these sites; and establishes a trust fund to provide for cleanup when no responsible party can be identified. CERCLA also enables the revision of the National Contingency Plan (NCP). The NCP (Title 40, Code of Federal Regulation [CFR], Part 300) provides the guidelines and procedures needed to respond to releases and threatened releases of hazardous substances, pollutants, and/or contaminants. The NCP also established the National Priorities List (NPL). CERCLA was amended by the Superfund Amendments and Reauthorization Act (SARA) on October 17, 1986.

Clean Water Act/SPCC Rule: The Clean Water Act (CWA) (33 U.S.C. Section 1251 et seq., formerly the Federal Water Pollution Control Act of 1972), was enacted with the intent of restoring and maintaining the chemical, physical, and biological integrity of the waters of the United States. As part of the Clean Water Act, the U.S. EPA oversees and enforces the Oil Pollution Prevention regulation contained in Title 40 of the CFR, Part 112 (Title 40 CFR, Part 112) which is often referred to as the "SPCC rule" because the regulations describe the requirements for facilities to prepare, amend and implement Spill Prevention, Control, and

Countermeasure (SPCC) Plans: A facility is subject to SPCC regulations if a single oil storage tank has a capacity greater than 660 gallons, or the total above ground oil storage capacity exceeds 1,320 gallons, or the underground oil storage capacity exceeds 42,000 gallons, and if, due to its location, the facility could reasonably be expected to discharge oil into or upon the "Navigable Waters" of the United States. Other federal regulations overseen by the U.S. EPA relevant to hazardous materials and environmental contamination include Title 40, CFR, Chapter 1, Subchapter D – Water Programs and Subchapter I – Solid

Wastes. Title 40, CFR, Chapter 1, Subchapter D, Parts 116 and 117 designate hazardous substances under the Federal Water Pollution Control Act: Title 40, CFR, Part 116 sets forth a determination of the reportable quantity for each substance that is designated as hazardous. Title 40, CFR, Part 117 applies to quantities of designated substances equal to or greater than the reportable quantities that may be discharged into waters of the United States.

The NFPA 70°: National Electrical Code° is adopted in all 50 states. Any electrical work associated with the proposed project is required to comply with the standards set forth in this code. Several federal regulations govern hazards as they are related to transportation issues. They include:

Title 49, CFR, Sections 171-177 (49 CFR 171-177), governs the transportation of hazardous materials, the types of materials defined as hazardous, and the marking of the transportation vehicles.

49 CFR 350-399, and Appendices A-G, Federal Motor Carrier Safety Regulations, address safety considerations for the transport of goods, materials, and substances over public highways.

49 CFR 397.9, the Hazardous Materials Transportation Act of 1974, directs the U.S. Department of Transportation to establish criteria and regulations for the safe transportation of hazardous materials.

#### 4.8.2 State Regulatory Setting

California Environmental Protection Agency (CalEPA): The California Environmental Protection Agency (CalEPA) was created in 1991 by Governor's Executive Order. The six boards, departments, and office were placed under the CalEPA umbrella to create a cabinet-level voice for the protection of human health and the environment and to assure the coordinated deployment of State resources. The mission of CalEPA is to restore, protect, and enhance the environment to ensure public health, environmental quality, and economic vitality under Title 22 of the California Code of Regulations (CCR).

Department of Toxic Substances Control (DTSC): DTSC is a department of Cal/EPA and is the primary agency in California that regulates hazardous waste, cleans-up existing contamination, and looks for ways to reduce the hazardous waste produced in California. DTSC regulates hazardous waste in California primarily under the authority of RCRA and the California Health and Safety Code. Other laws that affect hazardous waste are specific to handling, storage, transportation, disposal, treatment, reduction, cleanup, and emergency planning. Government Code Section 65962.5 (commonly referred to as the Cortese List) includes DTSC listed hazardous waste facilities and sites, DHS lists of contaminated drinking water wells, sites listed by the SWRCB as having UST leaks and which have had a discharge of hazardous wastes or materials into the water or groundwater, and lists from local regulatory agencies of sites that have had a known migration of hazardous waste/material.

Unified Program: The Unified Program (codified CCR Title 27, Division 1, Subdivision 4, Chapter 1, Sections 15100-15620) consolidates, coordinates, and makes consistent the administrative requirements, permits, inspections, and enforcement activities of the following six environmental and emergency response programs:

- Hazardous Waste Generator (HWG) program and Hazardous Waste On-site Treatment activities;
- Aboveground Storage Tank (AST) program Spill Prevention Control and Countermeasure Plan requirements;
- Underground Storage Tank (UST) program;
- Hazardous Materials Release Response Plans and Inventory (HMRRP) program;
- California Accidental Release Prevention (CalARP) program;
- Hazardous Materials Management Plans and Hazardous Materials Inventory Statement (HMMP/HMIS) requirements.

The Secretary of CalEPA is directly responsible for coordinating the administration of the Unified Program. The Unified Program requires all counties to apply to the CalEPA Secretary for the certification of a local unified program agency. Qualified cities are also permitted to apply for certification. The local Certified Unified Program Agency (CUPA) is required to consolidate, coordinate, and make consistent the administrative requirements, permits, fee structures, and inspection and enforcement activities for these

six program elements in the county. Most CUPAs have been established as a function of a local environmental health or fire department.

Hazardous Waste Management Program: The Hazardous Waste Management Program (HWMP) regulates hazardous waste through its permitting, enforcement, and Unified Program activities in accordance with California Health and Safety Code Section 25135 et seq. The main focus of HWMP is to ensure the safe storage, treatment, transportation, and disposal of hazardous wastes.

State Water Resources Control Board (SWRCB): The State Water Resources Control Board (SWRCB) was created by the California legislature in 1967. The mission of SWRCB is to ensure the highest reasonable quality for waters of the State, while allocating those waters to achieve the optimum balance of beneficial uses. The joint authority of water allocation and water quality protection enables SWRCB to provide comprehensive protection for California's waters.

California Department of Industrial Relations – Division of Occupational Safety and Health (Cal OSHA): In California, every employer has a legal obligation to provide and maintain a safe and healthful workplace for employees, according to the California Occupational Safety and Health Act of 1973 (per Title 8 of the CCR). The Division of Occupational Safety and Health (Cal/OSHA) program is responsible for enforcing California laws and regulations pertaining to workplace safety and health and for providing assistance to employers and workers about workplace safety and health issues. Cal/OSHA regulations are administered through Title 8 of the CCR. The regulations require all manufacturers or importers to assess the hazards of substances that they produce or import and all employers to provide information to their employees about the hazardous substances to which they may be exposed.

California Fire Code: The California Fire Code is Part 9 of the California Code of Regulations, Title 24, also referred to as the California Building Standards Code. The California Fire Code incorporates the Uniform Fire Code with necessary California amendments. This Code prescribes regulations consistent with nationally recognized good practice for the safeguarding to a reasonable degree of life and property from the hazards of fire explosion, and dangerous conditions arising from the storage, handling and use of hazardous materials and devices, and from conditions hazardous to life or property in the use or occupancy of buildings or premises and provisions to assist emergency response personnel.

# 4.8.3 Local Regulatory Setting

Sutter County Airport Comprehensive Land Use Plan: The SCACLUP was adopted in April 1994 by the Sacramento Area Council of Governments (SACOG). SACOG is the designated Airport Land Use Commission (ALUC) for Sacramento, Sutter, Yolo and Yuba Counties under the provisions of the California Public Utilities Code, Chapter 4, Article 3.5, Section 21670.1 Airport Land Use Commission Law. The purpose of the ALUC law is to (1) protect public health, safety, and welfare through the adoption of land use standards that minimize the public's exposure to safety hazards and excessive levels of noise, and (2) Prevent the encroachment of incompatible land uses around public-use airports, thereby preserving the utilities of these airports into the future.

#### 4.8.4 Impact Assessment/Environmental Consequences:

a) Create a significant hazard to the public or the environment through the routine transport, use, or disposal of hazardous materials?

The project will allow for the Rezone and removal of the X8 Overlay District on several properties and does not involve the routine transport, use, or disposal of hazardous materials. In the future, increased commercial use of the medical office park could develop on the proposed parcels with the approval of the

Rezone. There will be standard hazardous materials such as gasoline and diesel fuels in use during the future project development, however, regulations are in place on several levels (Federal, State, and local) which directly address potential threats associated with this item. Therefore, this potential impact is considered to be less than significant.

b) Create a significant hazard to the public or the environment through reasonably foreseeable upset and accident conditions involving the release of hazardous materials into the environment?

The presence of hazardous materials anticipated with potential future development are primarily related to construction and grading equipment which includes solvents, oil and fuel. Regulations are in place on several levels (Federal, State, and local) which directly address potential threats associated with this item. This project will allow for the Rezone and removal of the X8 Overlay District on several properties and will not result in the release of hazardous materials into the environment. Therefore, this potential impact is considered less than significant.

c) Emit hazardous emissions or handle hazardous or acutely hazardous materials, substances, or waste within one-quarter mile of an existing or proposed school?

There are no existing schools located within one-quarter mile of the project site. Mary Covillaud Elementary School is located approximately one and a half miles to the east of the project site. The proposed project is a Rezone that will remove the X8 Overlay District requirements on the project sites, though no specific development project is currently proposed as part of this project. It is anticipated that future commercial development would use household items that could contain hazardous chemicals including, but not limited to, motor oil and/ or diesel fuel, solvents, paint and paint waste, cleaning supplies, car batteries, and pesticides. The amount of materials used or stored associated with the project would be small, based on the anticipated site uses. It is anticipated that the use of such materials would be extremely limited and would not be expected to present a health risk when used according to manufacturers' instructions. No impact is anticipated.

d) Be located on a site which is included on a list of hazardous materials sites compiled pursuant to Government Code Section and, as a result, would create a significant hazard to the public or the environment?

The project site is not on any listings of sites that are contaminated by hazardous wastes, including any wastes that may relate to historic agricultural use. No significant impact is anticipated.

e) For a project located within an airport land use plan or, where such a plan has not been adopted, within two miles of a public airport or public use airport, would the project result in a safety hazard for people residing or working in the project area?

The project site is not located within the boundaries of the Sutter County Airport Land Use Plan area. Therefore, there would be no impact.

f) For a project within the vicinity of a private airstrip, would the project result in a safety hazard for people residing or working in the project area?

There are no private airports or airfields located within the city limits of Yuba City. The closest private airstrip is the Vanderford Ranch Company Airport, located approximately six miles southwest of the City, well beyond any safety or hazardous zones. Future development would also be subject to the

development standards of the C-O zone including height restrictions of new commercial buildings (4 stories not to exceed 52 feet, except as provided in Article 56). Therefore, no impacts are anticipated.

g) Impair implementation of or physically interfere with an adopted emergency response plan or emergency evacuation plan?

The Yuba City Fire and Police Departments currently provided emergency services to the project site. The project would result in a Rezone, no development of the site is proposed as part of this project. The removal of the X8 Overlay District from the affected parcels will eliminate the requirement to construct a roundabout at the intersection of Market Street and Del Norte Avenue.

Neither agency has expressed concern over impacts the project may have on any emergency response plans. There would be a less than significant impact.

h) Expose people or structures to a significant risk of loss, injury or death involving wildland fires, including where wildlands are adjacent to urbanized areas or where residences are intermixed with wildlands?

The project site is located in a planned urban area that is surrounded by a variety of land uses, including residential, commercial/office, and agricultural lands. There are no wildlands on the subject sites and the property is not mapped in a wildfire hazard area. The water side of the Feather River levee, which is in the vicinity to the east, does contain wildlands and the potential for wildfire. Although there is potential wildfire areas located to the east of this project site, the existing medical office facility has access to fire hydrant connections and future development will be required to have fire sprinklers installed. A les than significant impact is anticipated.

# 4.9 Hydrology and Water Quality

Tal	ole 3-9: Hydrology and Water Quality				
Wo	ould the project:	Potentially Significant Impact	Less than Significant with Mitigation Incorporated	Less Than Significant Impact	No Impact
a)	Violate any water quality standards or waste discharge requirements or otherwise substantially degrade surface or groundwater quality?			Х	
b)	Substantially deplete groundwater supplies or interfere substantially with groundwater recharge such that there would be a net deficit in aquifer volume or a lowering of the local groundwater table level (e.g., the production rate of pre-existing nearby wells would drop to a level that would not support existing land uses or planned uses for which permits have been granted)?				Х
c)	Substantially alter the existing drainage pattern of the site or area, including through the alteration of the course of a stream or river, in a manner that would result in substantial erosion or siltation on- or off-site in a manner that would:			Х	
	i) result in substantial erosion or siltation on- or off- site?			Х	
	ii) substantially increase the rate or amount of surface runoff in a manner which would result in flooding on- or offsite?			Х	
	iii) create or contribute runoff water which would exceed the capacity of existing or planned stormwater drainage systems or provide substantial additional sources of polluted runoff?			х	
	iv) Impede or redirect flood flows?			Х	
d)	In flood hazard, tsunami, or seiche zones, risk release of pollutants due to project inundation?			Х	
e)	Conflict with, or obstruct implementation of, a water quality control plan or sustainable groundwater management plan?			Х	

# 4.9.1 Federal Regulatory Setting

Clean Water Act: The Clean Water Act (CWA) is intended to restore and maintain the chemical, physical, and biological integrity of the nation's waters (33 CFR 1251). The regulations implementing the CWA protect waters of the U.S. including streams and wetlands (33 CFR 328.3). The CWA requires states to set standards to protect, maintain, and restore water quality by regulating point source and some non-point source discharges. Under Section 402 of the CWA, the National Pollutant Discharge Elimination System (NPDES) permit process was established to regulate these discharges.

Federal Emergency Management Agency (FEMA) Flood Zones: The National Flood Insurance Act (1968) makes available federally subsidized flood insurance to owners of flood-prone properties. To facilitate identifying areas with flood potential, Federal Emergency Management Agency (FEMA) has developed Flood Insurance Rate Maps (FIRM) that can be used for planning purposes. Flood hazard areas identified on the Flood

Insurance Rate Map are identified as a Special Flood Hazard Area (SFHA). SFHA are defined as the area that will be inundated by the flood event having a 1-percent chance of being equaled or exceeded in any given year. The 1-percent annual chance flood is also referred to as the base flood or 100-year flood. SFHAs are labeled as Zone A, Zone AO, Zone AH, Zones A1-A30, Zone AE, Zone A99, Zone AR, Zone AR/AE, Zone AR/AO, Zone AR/A1-A30, Zone AR/A, Zone V, Zone VE, and Zones V1-V30. Moderate flood hazard areas, labeled Zone B or Zone X (shaded) are also shown on the FIRM, and are the areas between the limits of the base flood and the 0.2-percent-annual-chance (or 500-year) flood. The areas of minimal flood hazard, which are the areas outside the SFHA and higher than the elevation of the 0.2-percent-annual-chance flood, are labeled Zone C or Zone X (unshaded).

### 4.9.2 State Regulatory Setting

State Water Resources Control Board: The State Water Resources Control Board (SWRCB) is the agency with jurisdiction over water quality issues in the State of California. The WRCB is governed by the Porter-Cologne Water Quality Act (Division 7 of the California Water Code), which establishes the legal framework for water quality control activities by the SWRCB. The intent of the Porter- Cologne Act is to regulate factors which may affect the quality of waters of the State to attain the highest quality which is reasonable, considering a full range of demands and values. Much of the implementation of the SWRCB's responsibilities is delegated to its nine Regional Boards. The project site is located within the Central Valley Regional Water Quality Control board.

Central Valley Regional Water Quality Control Board (CVRWQCB): administers the NPDES storm water-permitting program in the Central Valley region. Construction activities on one acre or more are subject to the permitting requirements of the NPDES General Permit for Discharges of Storm Water Runoff Associated with Construction Activity (General Construction Permit). Additionally, CVRWQCB is responsible for issuing Waste Discharge Requirements Orders under California Water Code Section 13260, Article 4, Waste Discharge Requirements.

State Department of Water Resources: California Water Code (Sections 10004 et seq.) requires that the State Department of Water Resources update the State Water Plan every five years. The 2013 update is the most current review and included (but is not limited to) the following conclusions:

- The total number of wells completed in California between 1977 and 2010 is approximately 432,469 and ranges from a high of 108,346 wells for the Sacramento River Hydrologic Region to a low of 4,069 wells for the North Lahontan Hydrologic Region.
- Based on the June 2014 California Statewide Groundwater Elevation Monitoring (CASGEM) basin prioritization for California's 515 groundwater basins, 43 basins are identified as high priority, 84 basins as medium priority, 27 basins as low priority, and the remaining 361 basins as very low priority.
- The 127 basins designated as high or medium priority account for 96 percent of the average annual statewide groundwater use and 88 percent of the 2010 population overlying the groundwater basin area.

- Depth-to-groundwater contours were developed for the unconfined aquifer system in the Central Valley. In the Sacramento Valley, the spring 2010 groundwater depths range from less than 10 feet below ground surface (bgs) to approximately 50 feet bgs, with local areas showing maximum depths of as much as 160 feet bgs.
- The most prevalent groundwater contaminants affecting California's community drinking water wells are arsenic, nitrate, gross alpha activity, and perchlorate.

California Government Code 65302 (d): The General Plan must contain a Conservation Element for the conservation, development, and utilization of natural resources including water and its hydraulic force, forests, soils, river and other waters, harbors, fisheries, wildlife, minerals, and other natural resources. That portion of the conservation element including waters shall be developed in coordination with any County-wide water agency and with all district and city agencies which have developed, served, controlled or conserved water for any purpose for the County or city for which the plan is prepared. Coordination shall include the discussion and evaluation of any water supply and demand information described in Section 65352.5, if that information has been submitted by the water agency to the city or County. The conservation element may also cover:

- The reclamation of land and waters.
- Prevention and control of the pollution of streams and other waters.
- Regulation of the use of land in stream channels and other areas required for the accomplishment of the conservation plan.
- Prevention, control, and correction of the erosion of soils, beaches, and shores.
- Protection of watersheds.
- The location, quantity and quality of the rock, sand and gravel resources.
- Flood control.

Sustainable Groundwater Management Act: On September 16, 2014 Governor Edmund G. Brown Jr. signed historic legislation to strengthen local management and monitoring of groundwater basins most critical to the state's water needs. The three bills, SB 1168 (Pavley) SB 1319 (Pavley) and AB 1739 (Dickinson) together makeup the Sustainable Groundwater Management Act. The Sustainable Groundwater Management Act comprehensively reforms groundwater management in California. The intent of the Act is to place management at the local level, although the state may intervene to manage basins when local agencies fail to take appropriate responsibility. The Act provides authority for local agency management of groundwater, and requires creation of groundwater sustainability agencies and implementation of plans to achieve groundwater sustainability within basins of high and medium-priority.

#### 4.9.3 Local Regulatory Setting

The City requires demonstration of a viable water supply, storm water treatment planning and drainage controls as part of new residential subdivisions.

## 4.9.4 Impact Assessment/Environmental Consequences:

a) Violate any water quality standards or waste discharge requirements or otherwise substantially degrade surface or groundwater quality?

Due to the potential proposal for an increase of existing commercial development that would result after the approval of this Rezone project, it is anticipated that there will be an increase in consumption of water supplies. Most of the City's public water supply comes from the Feather River. The water is pumped from the river to the Water Treatment Plant located in northern Yuba City. The plant also sometimes utilizes a well in addition to surface water supplies due to recent drought conditions. The project will have no impact on the quality of City water, as the expected uses stemming from the project will be typical commercial uses which are not expected to violate any waste discharge standards.

Even though the area is relatively flat, during site grading a large storm could result in the loss of topsoil into the City drainage system. However, as part of future development of the project sites, the developers will be subject to the National Pollutant Discharge Elimination System. This triggers the preparation of a Stormwater Pollution Prevention Plan (SWPPP) that includes City adopted Best Management Practices designed to prevent sediment and pollutants from contacting stormwaters moving offsite into receiving waters during the construction process. Assuming all necessary permits are acquired, impacts on water quality are anticipated to be less than significant.

b) Substantially deplete groundwater supplies or interfere substantially with groundwater recharge such that there would be a net deficit in aquifer volume or a lowering of the local groundwater table level (e.g., the production rate of pre-existing nearby wells would drop to a level that would not support existing land uses or planned uses for which permits have been granted)?

Water consumption will not increase as a result of this project. The elimination of the roundabout requirement for the Market Street, Del Norte intersection will not impact ground water supplies of the region or interfere with groundwater recharge. No impact will result from the proposed project.

- c) Substantially alter the existing drainage pattern of the site or area, including through the alteration of the course of a stream or river, in a manner that would result in substantial erosion or siltation on- or off-site in a manner that would:
  - i) result in substantial erosion or siltation on- or off-site?
  - ii) substantially increase the rate or amount of surface runoff in a manner which would result in flooding on- or offsite?
  - iii) create or contribute runoff water which would exceed the capacity of existing or planned stormwater drainage systems or provide substantial additional sources of polluted runoff?
  - iv) Impede or redirect flood flows?

No development is proposed as part of this project. The removal of the X8 Overlay District from the affected parcels will eliminate the requirement to construct a roundabout at the intersection of Market Street and Del Norte Avenue.

Future development will likely require the installation of storm drainage infrastructure to convey storm water runoff from the site into the City's storm drainage system. Future development is required to comply with City standards for underground utility infrastructure.

According to the Federal Emergency Management Agency, the project sites are outside of the 100- year flood plain. It is classified as such because of the extensive series of levees and dams along the Feather River, which protects the City from potential flooding. Drainage system improvements required of this project will provide storm water relief to this area. Therefore, future development at the project site will not result in placement of structures in a floodway or result in redirection of flood flows.

### d) In flood hazard, tsunami, or seiche zones, risk release of pollutants due to project inundation?

The City is not in proximity to the ocean or any large lakes, such that a seiche or tsunami is unlikely to happen in or near the City. Mudflows and landslides are unlikely to happen due to the relatively flat topography within the project area. Thus, it is unlikely that the project sites would be subject to inundation by a seiche, tsunami, or mudflow or landslide. Additionally, the future anticipated commercial development planned for the site would not contain, store or otherwise involve any large amounts of potential pollutants. Therefore, a less than significant impact is anticipated.

# e) Conflict with, or obstruct implementation of, a water quality control plan or sustainable groundwater management plan?

As previously stated, most of the City's public water supply comes from the Feather River. The water is pumped from the river to the Water Treatment Plant located in northern Yuba City. The plant also sometimes utilizes a well in addition to surface water supplies due to recent drought conditions. The City does not have an adopted groundwater management plan. Since this project site only receives water through the City system, it is unlikely that the project could impact the water quality in the city system. As a result, a less than significant impact is anticipated.

# 4.10 Land Use and Planning

Tab	Table 3-10: Land Use and Planning				
Wo	uld the project:	Potentially Significant Impact	Less than Significant with Mitigation Incorporated	Less Than Significant Impact	No Impact
a)	Physically divide an established community?				Х
b)	Cause a significant environmental impact due to a conflict with any land use plan, policy or regulation adopted for the purpose of avoiding or mitigating an environmental effect?			Х	
c)	Conflict with any applicable habitat conservation plan or natural community conservation plan?				х

# 4.10.1 Environmental Setting/Affected Environment

The project is on vacant property and an existing office park area intended for office park urban development per the Yuba City General Plan. The site is surrounded by a variety of uses, including single-family residential (Mobile Home Park), industrial, and commercial uses. The project is designed to provide a transition of uses that will be compatible with the existing neighboring uses.

## 4.10.2 Federal Regulatory Setting

There are no federal or state regulations pertaining to land use and planning relevant to the proposed project.

#### 4.10.3 Local Regulatory Setting

The Land Use Element of the General Plan establishes guidance for the ultimate pattern of growth in the City's Sphere of Influence. It provides direction regarding how lands are to be used, where growth will occur, the density/intensity and physical form of that growth, and key design considerations.

# **4.10.4** Impact Assessment/Environmental Consequences:

# a) Physically divide an established community?

The project does not propose development and will not physically divide an established community. The site is surrounded by a variety of uses, including single-family residential, commercial, office park, industrial, and vacant property. The project will amend the project site's zoning to remove the X8 Overlay District from the affected parcels. This will eliminate the requirement to construct a roundabout at the intersection of Market Street and Del Norte Avenue.

The removal of a planned (future) roundabout at the intersection of Market Street and Del Norte Avenue will not divide the community. The planned uses are compatible with the surrounding land uses, roadway network, and existing infrastructure serving the site. Additional City review and permitting will be required for any subsequent development proposals for the project sites to ensure design compatibility with the existing neighboring uses. As a result, a less than significant impact is anticipated.

The proposed Rezone is consistent with the guiding goals and policies contained within the City of Yuba City General Plan. The project supports and forwards the following highlighted goals contained within the General Plan:

- **2.5-G-7:** Enhance aspects of the community that help economic development and draw residents to Yuba City, including small-town ambience, educational, cultural, environmental and recreational resources, and affordable housing.
- **3.4-I-7:** Promote infill development that maintains the scale and character of established neighborhoods.
- **6.3-G-2:** Promote the development of medical facilities in Yuba City to serve a local and regional population.

The proposed removal of the X8 Combining Zone will not affect the current or future implementation of Land Use Implementation Policy 3.8-I-4 to ensure that neighborhood retail centers and commercial service buildings are compatible with the surrounding neighborhood and with adjacent travel corridors. Guiding Policy 5.2-G-7 of the General Plan to maximize the carrying capacity of arterial roadways by controlling the number of intersections and driveways, prohibiting residential access, and requiring sufficient off-street parking to meet the needs of each project, is not impacted by the removal of the Overlay District.

The project does not propose new development. The site is appropriately located along major transportation corridors within the City that provide an appropriate transition area from low density residential development to higher intensity uses such as commercial and industrial. Support for future development will increase the City's economic vitality in attracting new residents and enhancing the community. This project will have no physical division impacts on established communities.

b) to a conflict with any land use plan, policy or regulation adopted for the purpose of avoiding or mitigating an environmental effect?

The current General Plan designation for the properties is Office & Office Park, providing for development of professional and medical offices. This classification includes neighborhood, community, and downtown offices as well as office development in low-intensity, campus-like setting. Neighborhood and community office sites could include a mix of uses, such as small-scale support services and residential uses that are secondary to the office development. Development intensity for buildout projections is assumed at 0.30 FAR, the maximum FAR is 1.0. The proposed project will Rezone 6 parcels from C-O, X8 (Office Commercial, X8 Overlay District) to C-O (Office Commercial) by removing the X8 Overlay District. No development is proposed as part of this project as it is strictly a Rezone of the site. The proposed zoning is compatible with the surrounding residential, commercial, and office uses, and the subject parcels are appropriately situated along the intersection of major roadways (Market Street and Sutter Street) that will support the anticipated traffic, pedestrian connectivity, and infrastructure requirements associated with the removal of the X8 Overlay District from the affected parcels; the removal of the X8 District would eliminate the requirement to construct a round-a-bout at the intersection of Market Street and Del Norte Avenue.

While no physical development is proposed as part of this project, the project will result remove the requirement to construct a roundabout. The project will therefore not conflict with the City's adopted land use plan or zoning requirements and any related mitigation related to land use, making this impact less than significant.

# c) Conflict with any applicable habitat conservation plan or natural community conservation plan?

There are currently no adopted habitat conservation plans or natural community conservations plans within the City limits or the City's sphere of influence. Therefore, no impacts will result.

# 4.11 Mineral Resources

Tal	Table 3-11: Mineral Resources				
Would the project:		Potentially Significant Impact	Less than Significant with Mitigation Incorporated	Less Than Significant Impact	No Impact
a)	Result in the loss of availability of a known mineral resource that would be of value to the region and the residents of the state?				х
b)	Result in the loss of availability of a locally- important mineral resource recovery site delineated on a local general plan, specific plan, or other land use plan?				х

# 4.11.1 Federal Regulatory Setting

There are no federal regulations pertaining to mineral resources relevant to the proposed project.

## 4.11.2 State Regulatory Setting

California Surface Mining and Reclamation Act of 1975: Enacted by the State Legislature in 1975, the Surface Mining and Reclamation Act (SMARA), Public Resources Code Section 2710 et seq., insures a continuing supply of mineral resources for the State. The act also creates surface mining and reclamation policy to assure that:

- Production and conservation of minerals is encouraged;
- Environmental effects are prevented or minimized;
- Consideration is given to recreational activities, watersheds, wildlife, range and forage, and aesthetic enjoyment;
- Mined lands are reclaimed to a useable condition once mining is completed; and
- Hazards to public safety both now and in the future are eliminated.

Areas in the State (city or county) that do not have their own regulations for mining and reclamation activities rely on the Department of Conservation, Division of Mines and Geology, Office of Mine Reclamation to enforce this law. SMARA contains provisions for the inventory of mineral lands in the State of California.

The State Geologist, in accordance with the State Board's Guidelines for Classification and Designation of Mineral Lands, must classify Mineral Resource Zones (MRZ) as designated below:

- MRZ-1. Areas where available geologic information indicates that there is minimal likelihood of significant resources.
- MRZ-2. Areas underlain by mineral deposits where geologic data indicate that significant mineral deposits are located or likely to be located.
- MRZ-3. Areas where mineral deposits are found but the significance of the deposits cannot be evaluated without further exploration.
- MRZ-4. Areas where there is not enough information to assess the zone. These are areas that have unknown mineral resource significance.

SMARA only covers mining activities that impact or disturb the surface of the land. Deep mining (tunnel) or petroleum and gas production is not covered by SMARA.

#### **4.11.3** Impact Assessment/Environmental Consequences:

a) Result in the loss of availability of a known mineral resource that would be of value to the region and the residents of the state?

The subject properties contain no known mineral resources and there is little opportunity for mineral resource extraction. The Yuba City General Plan does not identify any mineral resource zones within the project boundary, and no mineral extraction facilities currently exist within the City. Additionally, the site is surrounded by uses that are generally considered incompatible with mineral extraction facilities. Therefore, no impacts are anticipated.

b) Result in the loss of availability of a locally important mineral resource recovery site delineated on a local general plan, specific plan, or other land use plan?

The properties contain no known mineral resources and there is little opportunity for mineral resource extraction. The Yuba City General Plan does not identify any mineral resource zones within the City's boundary, and no mineral extraction facilities currently exist within the City. Additionally, the sites are surrounded by uses that are generally considered incompatible with mineral extraction facilities. Therefore, no impacts are anticipated.

# **4.12** Noise

Tak	Table 3.12: Noise				
Would the project result in:		Potentially Significant Impact	Less than Significant with Mitigation Incorporated	Less Than Significant Impact	No Impact
a)	Generation of a substantial temporary or permanent increase in ambient noise levels in the vicinity of the project in excess of standards established in the local general plan or noise ordinance, or applicable standards of other agencies?			Х	
b)	Generation of excessive ground borne vibration or ground borne noise levels?			Х	
c)	For a project located within the vicinity of a private airstrip or an airport land use plan or, where such a plan has not been adopted, within two miles of a public airport or public use airport, would the project expose people residing or working in the project area to excessive noise levels?				Х

## 4.12.1 Environmental Setting/Affected Environment for Noise

Noise can be generally defined as unwanted sound. Sound, traveling in the form of waves from a source, exerts a sound pressure level (referred to as sound level) which is measured in decibels (dB), with 0 dB corresponding roughly to the threshold of human hearing and 120 to 140 dB corresponding to the threshold of pain.

Sound pressure fluctuations can be measured in units of hertz (Hz), which correspond to the frequency of a particular sound. Typically, sound does not consist of a single frequency, but rather a broad band of frequencies varying in levels of magnitude (sound power). The sound pressure level, therefore, constitutes the additive force exerted by a sound corresponding to the frequency/sound power level spectrum.

The typical human ear is not equally sensitive to all frequencies of the audible sound spectrum. As a consequence, when assessing potential noise impacts, sound is measured using an electronic filter that de-emphasizes the frequencies below 1,000 Hz and above 5,000 Hz in a manner corresponding to the human ear's decreased sensitivity to low and extremely high frequencies instead of the frequency midrange. This method of frequency weighting is referred to as A-weighting and is expressed in units of A-weighted decibels (dBA). Frequency A-weighting follows an international standard methodology of frequency de-emphasis and is typically applied to community noise measurements.

Noise exposure is a measure of noise over a period of time. Noise level is a measure of noise at a given instant in time. Community noise varies continuously over a period of time with respect to the contributing sound sources of the community noise environment. Community noise is primarily the product of many distant noise sources, which constitute a relatively stable background noise exposure, with the individual contributors unidentifiable. The background noise level changes throughout a typical day, but does so gradually, corresponding with the addition and subtraction of distant noise sources such as traffic and atmospheric conditions. What makes community noise constantly variable throughout a day, besides the slowly changing background noise, is the addition of short duration single event noise

sources (e.g., aircraft flyovers, motor vehicles, sirens), which are readily identifiable to the individual receptor. These successive additions of sound to the community noise environment vary the community noise level from instant to instant, requiring the measurement of noise exposure over a period of time to legitimately characterize a community noise environment and evaluate cumulative noise impacts.

## 4.12.2 Environmental Setting/Affected Environment for Groundbourne Vibration

Vibration is the periodic oscillation of a medium or object. Vibration sources may be continuous, such as factory machinery, or transient, such as explosions. As is the case with airborne sound, ground borne vibrations may be described by amplitude and frequency. Vibration amplitudes are usually expressed in peak particle velocity (PPV) or root mean squared (RMS), as in RMS vibration velocity. The PPV and RMS (VbA) vibration velocity are normally described in inches per second (in/sec). PPV is defined as the maximum instantaneous positive or negative peak of a vibration signal and is often used in monitoring of blasting vibration because it is related to the stresses that are experienced by buildings.

Although PPV is appropriate for evaluating the potential for building damage, it is not always suitable for evaluating human response. As it takes some time for the human body to respond to vibration signals, it is more prudent to use vibration velocity when measuring human response. The typical background vibration velocity level in residential areas is approximately 50 VdB. Groundborne vibration is normally perceptible to humans at approximately 65 VdB. For most people, a vibration-velocity level of 75 VdB is the approximate dividing line between barely perceptible and distinctly perceptible levels.

Typical outdoor sources of perceptible ground borne vibration are construction equipment, steel-wheeled trains, and traffic on rough roads. Construction vibrations can be transient, random, or continuous. The approximate threshold of vibration perception is 65 VdB, while 85 VdB is the vibration acceptable only if there are an infrequent number of events per day.

## 4.12.3 Federal Regulatory Setting

Federal Vibration Policies: The Federal Railway Administration (FRA) and the Federal Transit Administration (FTA) have published guidance relative to vibration impacts. According to the FRA, fragile buildings can be exposed to ground-borne vibration levels of 90 VdB without experiencing structural damage.97 The FTA has identified the human annoyance response to vibration levels as 75 VdB.

# 4.12.4 State Regulatory Setting

California Noise Control Act: The California Noise Control Act was enacted in 1973 (Health and Safety Code §46010 et seq.), and states that the Office of Noise Control (ONC) should provide assistance to local communities in developing local noise control programs. It also indicates that ONC staff would work with the Department of Resources Office of Planning and Research (OPR) to provide guidance for the preparation of the required noise elements in city and county General Plans, pursuant to Government Code § 65302(f). California Government Code § 65302(f) requires city and county general plans to include a noise element. The purpose of a noise element is to guide future development to enhance future land use compatibility.

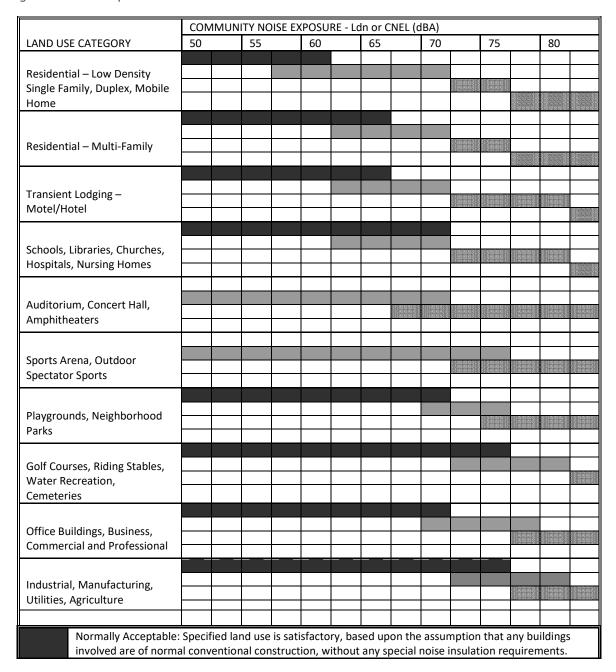
Title 24 – Sound Transmission Control: Title 24 of the California Code of Regulations (CCR) codifies Sound Transmission Control requirements, which establishes uniform minimum noise insulation performance standards for new hotels, motels, dormitories, apartment houses, and dwellings other than detached single-family dwellings. Specifically, Title 24 states that interior noise levels attributable to exterior sources shall not exceed 45 dBA CNEL in any habitable room of new dwellings Title 24, Part 2 requires an acoustical report that demonstrates the achievements of the required 45 dBA CNEL. Dwellings are

designed so that interior noise levels will meet this standard for at least ten years from the time of building permit application.

# 4.12.5 Local Regulatory Setting

City of Yuba City Municipal Code: Title 4, Chapter 17, Section 4-17.10(e) of the Yuba City Municipal Code prohibits the operation of noise-generating construction equipment before 6:00 a.m. or after 9:00 p.m. daily, except Sunday and State or federal holidays when the prohibited time is before 8:00 a.m. and after 9:00 p.m.

Figure 1: Noise Exposure



	Conditionally Acceptable: New construction or development should be undertaken only after a detailed analysis of the noise reduction requirements is made and needed noise insulation features are included in the design. Conventional construction, but with closed windows and fresh air supply systems or air conditioning will normally suffice.				
	Normally Unacceptable: New construction or development should be discouraged. If new construction or development does proceed, a detailed analysis of the noise reduction requirement must be made and needed noise insulation features included in the design.				
	Clearly Unacceptable: New construction or development generally should not be undertaken.				
Source: S	Source: State of California, Governor's Office of Planning and Research, 2003. General Plan Guidelines.				

## 4.12.6 Impact Assessment/Environmental Consequences:

a) Generation of a substantial temporary or permanent increase in ambient noise levels in the vicinity of the project in excess of standards established in the local general plan or noise ordinance, or applicable standards of other agencies?

No physical development is proposed as part of this Rezone request. The removal of the X8 Overlay District from the affected parcels would eliminate the requirement to construct a round-a-bout at the intersection of Market Street and Del Norte Avenue. The ambient noise levels will not be impacted by the removal of the requirement to add a roundabout at the Del Norte Avenue intersection for the Mobile Home Park access.

Future development could impact the nearby single-family residences located along the Riverview Mobile Home Park access road and the Mobile Home Park that is adjacent to the project site's vacant parcels.

During any future construction, which would be required to occur during daylight hours, Monday through Friday, noise from construction activities would contribute to the noise environment in the immediate project vicinity. Activities involved in construction could generate maximum noise levels, as indicated in Table 3, ranging from 79 to 91 dBA at a distance of 50 feet, without feasible noise control (e.g., mufflers) and ranging from 75 to 80 dBA at a distance of 50 feet, with feasible noise control.

Table 2: Noise Levels of Typical Construction				
Type of Equipment (1) dBA at 50 ft.				
	Without Feasible Noise Control (2)	With Feasible Noise Control		
Dozer or Tractor	80	75		
Excavator	88	80		
Scraper	88	80		
Front End Loader	79	75		
Backhoe	85	75		
Grader	85	75		
Truck	91	75		

<sup>(1)</sup>US Environmental Protection Agency. "Noise from Construction Equipment and Operations, Building Equipment and Home Appliances." Figure IV.H-4. 1971.

Compliance with City noise standards will ensure that noise generated by future project proposals would not result in a less than significant impact.

b) Exposure of persons to or generation of excessive ground borne vibration or ground borne noise levels?

<sup>(2)</sup> Feasible noise control includes the use of intake mufflers, exhaust mufflers and engine shrouds operating in accordance with manufacturers specifications

Construction activity can result in varying degrees of ground vibration, depending on the equipment and methods employed. Operation of construction equipment causes ground vibrations that spread through the ground and diminish in strength with distance. Table 4 describes the typical construction equipment vibration levels.

Table 3: Typical Construction Levels			
Equipment (1) VdB at 25 ft2			
Small Bulldozer 58			
Vibratory Roller 94			
Jackhammer	79		
Loaded Trucks	86		
(1) US Environmental Protection Agency. "Noise from Construction Equipment and			
Operations, Building Equipment and Home Appliances." Figure IV.H-4. 1971.			

The project does not propose new development, the removal of the X8 Overlay District from the affected parcels would eliminate the requirement to construct a round-a-bout at the intersection of Market Street and Del Norte Avenue.

No new construction noise associated with future development is anticipated to be on the site. As noted above, construction activities are limited to daylight hours. Infrequent construction-related vibrations would be short-term and temporary, and operation of heavy-duty construction equipment would be intermittent throughout the day during construction. Therefore, with the lack of grading activities associated with the Rezone, the temporary impact to any uses in the vicinity of the project would be less than significant.

c) For a project located within the vicinity of a private airstrip or an airport land use plan or, where such a plan has not been adopted, within two miles of a public airport or public use airport, would the project expose people residing or working in the project area to excessive noise levels?

The project site is not within the boundaries of an airport land use plan. There are no private airports or airfields located within the City limits of Yuba City. The closest private airstrip is the Vanderford Ranch Company Airport, located approximately six miles southwest of the City, well beyond any safety or hazard zones. As a result, no impacts are anticipated.

### 4.13 Population and Housing

Table 3-13: Population and Housing						
Wo	ould the project:	Potentially Significant Impact	Less than Significant with Mitigation Incorporated	Less Than Significant Impact	No Impact	
a)	Induce substantial unplanned population growth in an area, either directly (for example, by proposing new homes and businesses) or indirectly (for example, through extension of roads or other infrastructure)?				Х	
b)	Displace substantial numbers of existing people or housing, necessitating the construction of replacement housing elsewhere?				Х	

#### 4.13.1 Environmental Setting/Affected Environment

The proposed project is located in a planned urbanized area of the City and is surrounded by other commercial, residential, and industrial, uses.

#### 4.13.2 Federal Regulatory Setting

There are no federal regulations, plans, programs or guidelines associated with population or housing that are applicable to the proposed project.

#### 4.13.3 State Regulatory Setting

California law (Government Code Section 65580, et seq.) requires cities and counties to include a housing element as a part of their general plan to address housing conditions and needs in the community. Housing elements are prepared approximately every five years (eight following implementation of Senate Bill [SB] 375), following timetables set forth in the law. The housing element must identify and analyze existing and projected housing needs and "make adequate provision for the existing and projected needs of all economic segments of the community," among other requirements. The City adopted its current Housing Element in 2013.

#### 4.13.4 Regional Regulatory Setting

State law mandates that all cities and counties offer a portion of housing to accommodate the increasing needs of regional population growth. The statewide housing demand is determined by the California Department of Housing and Community Development (HCD), while local governments and councils of governments decide and manage their specific regional and jurisdictional housing needs and develop a regional housing needs assessment (RHNA).

In the greater Sacramento region, which includes the City of Yuba City, SACOG has the responsibility of developing and approving an RHNA and a Regional Housing Needs Plan (RHNP) every eight years (Government Code, Section 65580 et seq.). This document has a central role of distributing the allocation

of housing for every county and city in the SACOG region. Housing needs are assessed for very low income, low income, moderate income, and above moderate households.

As described above, SACOG is the association of local governments that includes Yuba City, along with other jurisdictions comprising the six counties in the greater Sacramento region. In addition to preparing the Metropolitan Transportation Plan and Sustainable Communities Strategy for the region, SACOG approves the distribution of affordable housing in the region through its RHNP. SACOG also assists in planning for transit, bicycle networks, clean air and serves as the Airport Land Use Commission for the region.

#### 4.13.5 Local Regulatory Setting

The City's adopted Housing Element regulates Citywide housing goals and objectives.

#### 4.13.6 Impact Assessment/Environmental Consequences:

a) Induce substantial unplanned population growth in an area, either directly (for example, by proposing new homes and businesses) or indirectly (for example, through extension of roads or other infrastructure)?

No new development is proposed as part of this project. The project site is located within an area that is currently designated for office and office park land uses and is planned by the General Plan to be built out with an urban environment supporting a mix of land uses, including professional and medical offices. The project site would utilize the existing roadways and utility infrastructure to construct and operate future development. This project will not impact population growth so no impacts are anticipated.

b) Displace substantial numbers of existing people or housing, necessitating the construction of replacement housing elsewhere?

No new development is proposed as part of this project. The project site is currently vacant with an existing Office Park and parking areas. The project will amend the zoning designation to remove the X8 Overlay District from the affected parcels, which would eliminate the requirement to construct a rounda-bout at the intersection of Market Street and Del Norte Avenue.

Future development will not displace any existing residents on the site. Therefore, no housing would be displaced. As a result, no impacts are anticipated.

#### 4.14 Public Services

Table 3-14: Public Services					
Would the project:	Potentially Significant Impact	Less than Significant with Mitigation Incorporated	Less Than Significant Impact	No Impact	
a) Result in substantial adverse physical impacts associated with the provision of new or physically altered governmental facilities, need for new or physically altered government facilities, the construction of which could cause significant environmental impacts, in order to maintain acceptable service ratios, response times or other performance objectives for any of the public services:					
i) Fire protection?			Х		
ii) Police protection?			X		
iii) Schools?			X		
iv) Parks?			X		
v) Other public facilities?			X		

#### 4.14.1 Environmental Setting/Affected Environment

Law enforcement serving the various new uses is provided by the Yuba City Police Department. Fire protection is provided by the Yuba City Fire Department. Nearby parks and other urban facilities that may be utilized by new residents and customers and employees are also provided by Yuba City.

#### 4.14.2 Federal Regulatory Setting

National Fire Protection Association: The National Fire Protection Association (NFPA) is an international nonprofit organization that provides consensus codes and standards, research, training, and education on fire prevention and public safety. The NFPA develops, publishes, and disseminates more than 300 such codes and standards intended to minimize the possibility and effects of fire and other risks. The NFPA publishes the NFPA 1, Uniform Fire Code, which provides requirements to establish a reasonable level of fire safety and property protection in new and existing buildings.

#### 4.14.3 State Regulatory Setting

California Fire Code and Building Code: The 2013 California Fire Code (Title 24, Part 9 of the California Code of Regulations) establishes regulations to safeguard against hazards of fire, explosion, or dangerous conditions in new and existing buildings, structures, and premises. The Fire Code also establishes requirements intended to provide safety and assistance to fire fighters and emergency responders during emergency operations. The provision of the Fire Code includes regulations regarding fire-resistance rated construction, fire protection systems such as alarm and sprinkler systems, fire service features such as fire apparatus access roads, fire safety during construction and demolition, and wildland urban interface areas.

California Health and Safety Code (HSC): State fire regulations are set forth in Sections 13000 *et seq.* of the California HSC, which includes regulations for building standards (as set forth in the CBC), fire protection and notification systems, fire protection devices such as extinguishers, smoke alarms, childcare facility standards, and fire suppression training.

California Master Mutual Aid Agreement: The California Master Mutual Aid Agreement is a framework agreement between the State of California and local governments for aid and assistance by the interchange of services, facilities, and equipment, including but not limited to fire, police, medical and health, communication, and transportation services and facilities to cope with the problems of emergency rescue, relief, evacuation, rehabilitation, and reconstruction.

#### 4.14.4 Local Regulatory Setting

The General Plan addresses the need for new development to be able to be serviced by the City with all essential services, including Police and Fire, before new development can be approved.

#### **4.14.5** Impact Assessment/Environmental Consequences:

a) Would the project result in substantial adverse physical impacts associated with the provision of new or physically altered governmental facilities, need for new or physically altered government facilities, the construction of which could cause significant environmental impacts, in order to maintain acceptable service ratios, response times or other performance objectives for any of the public services:

Fire Protection: The Yuba City Fire Department provides fire protection services to the subject properties. No new development is proposed as part of this project. This proposal will result in the removal of the requirement to install a roundabout at the intersection of Market Street and Del Norte Avenue.

To date, the Fire Department has not expressed any concern with respect to providing services to this project area in the future. This would be a less than significant impact.

Police Protection: The Yuba City Police Department will provide police services to the site. The Police Department reviewed the proposal and did not express concerns, though did address traffic control measures along Market Street. The removal of the X8 Overlay District from the affected parcels would eliminate the requirement to construct a roundabout at the intersection of Market Street and Del Norte Avenue. This would be a less than significant impact.

Schools: The Yuba City Unified School District did not voice any concerns over the project. As a result, a less than significant impact is anticipated.

Parks: This project does propose any physical development therefore the project would not be required to pay fees towards improvement of City parks. Future development of the project site will be required to pay park fees prior to issuance of building permits. As a result, a less than significant impact is anticipated.

Other Public Facilities: Future development would be provided with electrical and natural gas services by Pacific Gas and Electric, and communication and cable services provided by AT&T and Comcast. No physical development of the site is proposed as part of this project, the removal of the X8 Overlay District

from the affected parcels would eliminate the requirement to construct a round-a-bout at the intersection of Market Street and Del Norte Avenue. As a result, less than significant impact is anticipated.

#### 4.15 Recreation

Tal	ole 3-15: Recreation				
Wo	ould the project:	Potentially Significant Impact	Less than Significant with Mitigation Incorporated	Less Than Significant Impact	No Impact
a)	Would the project increase the use of existing neighborhood and regional parks or other recreational facilities such that substantial physical deterioration of the facility would occur or be accelerated?				Х
b)	Does the project include recreational facilities or require the construction or expansion of recreational facilities which might have an adverse physical effect on the environment?				Х

#### 4.15.1 Environmental Setting/Affected Environment

Yuba City has 22 City-owned parks and recreational areas, managed by the City's Parks and Recreation Department. This consists of 4 community parks, 15 neighborhood parks, and 3 passive or mini-parks.

#### 4.15.2 Federal Regulatory Setting

There are no federal regulations regarding parks and open space that are applicable to the proposed project.

#### 4.15.3 State Regulatory Setting

State Public Park Preservation Act: The primary instrument for protecting and preserving parkland is the Public Park Preservation Act of 1971. Under the PRC section 5400-5409, cities and counties may not acquire any real property that is in use as a public park for any non-park use unless compensation or land, or both, are provided to replace the parkland acquired. This provides no net loss of parkland and facilities.

Quimby Act: California Government Code Section 66477, referred to as the Quimby Act, permits local jurisdictions to require the dedication of land and/or the payment of in-lieu fees solely for park and recreation purposes. The required dedication and/or fee are based upon the residential density and housing type, land cost, and other factors. Land dedicated and fees collected pursuant to the Quimby Act may be used for developing new, or rehabilitating existing park or recreational facilities.

#### 4.15.4 Local Regulatory Setting

The Yuba City General Plan and the City's Parks Master Plan provide a goal of providing 5 acres of public parkland per 1,000 residents, while it also requires 1 acre of Neighborhood Park for every 1,000 residents. The City's development impact fee program collects fees for new development, which is allocated for the acquisition and development of open space in the City.

#### 4.15.5 Impact Assessment/Environmental Consequences:

a) Would the project increase the use of existing neighborhood and regional parks or other recreational facilities such that substantial physical deterioration of the facility would occur or be accelerated?

No new development is proposed as part of this project. The closest City Park to the Site is Feather River Parkway, located approximately 0.4 miles to the northeast. The City's development impact fee program requires collection of fees for new residential development and allocates fees to the acquisition and planned development and maintenance of open space/park areas in the City. Given this system, which is already in place, no new development is proposed by this application and is not anticipated to impact the existing parks or other recreational facilities.

b) Does the project include recreational facilities or require the construction or expansion of recreational facilities, which might have an adverse physical effect on the environment?

The project does not propose physical development of the sites as the project is a Rezone of the site from C-O, X8 to C-O. The City's development impact fee program collects fees for new development, which is allocated for the acquisition and development of open space in the City. Given this system which is already in place, no new development is proposed and is not anticipated to expand recreational facilities.

# 4.16 Transportation/Traffic

Tal	Table 3-16: Transportation Recreation						
Wo	ould the project:	Potentially Significant Impact	Less than Significant with Mitigation Incorporated	Less Than Significant Impact	No Impact		
a)	Conflict with a program, plan, ordinance or policy addressing the circulation system, including transit, roadway, bicycle and pedestrian facilities?			Х			
b)	Would the project conflict or be inconsistent with CEQA Guidelines section 15064.3 subdivision (b)?			Х			
c)	Substantially increase hazards due to a geometric design feature (e.g., sharp curves or dangerous intersections) or incompatible uses (e.g., farm equipment)?				Х		
d)	Result in inadequate emergency access?				Х		

#### 4.16.1 Federal Regulatory Setting

Federal Highway Administration: FHWA is the agency of the U.S. Department of Transportation (DOT) responsible for the Federally-funded roadway system, including the interstate highway network and portions of the primary State highway network. FHWA funding is provided through the Safe, Accountable, Flexible, Efficiency Transportation Equity Act: A Legacy for Users (SAFETEA-LU). SAFETEA- LU can be used to fund local transportation improvement projects, such as projects to improve the efficiency of existing roadways, traffic signal coordination, bikeways, and transit system upgrades.

Several federal regulations govern transportation issues. They include:

- Title 49, CFR, Sections 171-177 (49 CFR 171-177), governs the transportation of hazardous materials, the types of materials defined as hazardous, and the marking of the transportation vehicles.
- Title 49 CFR 350-399, and Appendices A-G, Federal Motor Carrier Safety Regulations, address safety considerations for the transport of goods, materials, and substances over public highways.
- Title 49 CFR 397.9, the Hazardous Materials Transportation Act of 1974, directs the U.S. Department of Transportation to establish criteria and regulations for the safe transportation of hazardous materials.
- Federal Aviation Administration: The Federal Aviation Administration (FAA) regulates aviation at regional, public, and private airports. The FAA regulates objects affecting navigable airspace.

#### 4.16.2 State Regulatory Setting

State of California Transportation Department Transportation Concept Reports: Each District of the State of California Transportation Department (Caltrans) prepares a Transportation Concept Report (TCR) for every state highway or portion thereof in its jurisdiction. The TCR usually represents the first step in Caltrans' long-range corridor planning process. The purpose of the TCR is to determine how a highway will be developed and managed so that it delivers the targeted LOS and quality of operations that are feasible to attain over a 20-year period, otherwise known as the "route concept" or beyond 20 years, for what is known as the "ultimate concept".

#### 4.16.3 Local Regulatory Setting

The City's General Plan Circulation Element contains a wide range of policies regulating new residential development, including provision of adequate roadways and circulation systems, provided at developer expense, to ensure safe and adequate vehicular, bicycle and pedestrian access is available.

#### 4.16.4 Impact Assessment/Environmental Consequences:

a) Conflict with a program, plan, ordinance or policy addressing the circulation system, including transit, roadway, bicycle and pedestrian facilities.

The project does not include a specific development proposal, nor will it directly result in any new construction, resulting in increased generation of vehicle trips. The removal of the X8 Overlay District will remove the requirement to install a roundabout at the intersection of Market Street and Del Norte Avenue. It is anticipated that the removal of the requirement to construct a round-a-bout would result in other potential roadway circulation improvements elsewhere along the project frontage, improving traffic circulation in the area. Therefore, there will be a less than significant impact with regard to conflicts with a program, plan, or policy addressing the circulation system from the proposed Rezone. Future commercial development projects will be conditioned to contribute their fair share to the cost of circulation improvements via the existing citywide traffic impact fees that would be assessed.

Future development would be reviewed for compliance with City Standards and conditioned to construct required improvements and/or payment of applicable traffic mitigation fees or fair-share of public improvements. The project would include new driveways connecting to public streets and an internal circulation network that would be reviewed for design adequacy based on the anticipated traffic and

parking demands of the specific project design. Additionally, the project would be reviewed and required to improve public street frontages and other facilities such as pedestrian infrastructure, public transportation improvements, and traffic signals as part of the entitlement review. This review would ensure site design is adequate to serve the project and handle the anticipated traffic volumes produced from the development. The proposed rezone of the subject sites does not create a conflict with the General Plan Circulation Element so a less than significant impact is anticipated.

#### b) Would the project conflict or be inconsistent with CEQA Guidelines section 15064.3 subdivision (b)?

The project is consistent with the CEQA Guidelines with respect to transportation, and vehicle miles traveled (VMT). No new development is proposed. The City has not adopted vehicle miles traveled (VMT) criteria, though the project is not expected to result in any adverse impacts to either the local or City-wide transportation program, nor add inappropriate or unnecessary vehicle miles to the City traffic framework based on the removal of the requirement to construct a roundabout. The elimination of this requirement to install a round-a-bout at the intersection of Market Street and Del Norte Avenue would result in other potential roadway circulation improvements elsewhere along the project frontage, improving traffic circulation in the area of the project site. The project will not conflict with a program, plan, or ordinance addressing the circulation system. The project's impact is therefore anticipated to be less than significant.

# c) Substantially increase hazards due to a design feature (e.g., sharp curves or dangerous intersections) or incompatible uses (e.g., farm equipment)?

The project site is located along Market Street which is a major arterial roadway providing key connections within the existing street network within the central portion of the City. Both the Public Works Department and the Police Department have reviewed the project and do not object to the proposed project. It is anticipated that the removal of the requirement to construct a roundabout will result in other potential roadway circulation improvements elsewhere along the project frontage, improving traffic circulation in the area. The project does not propose any physical development at this time, however it has been determined that the existing public roads fronting the project sites may be included in future roadway circulation improvement plans. Traffic circulation development along the project site frontage, without the round-a-bout at the intersection of Market Street and Del Norte Avenue is anticipated to be improved and will reduce hazards due to design features. There are no dangerous curves in the vicinity and it is anticipated there will be no conflict with uses such as farm equipment. No impact is anticipated as part of this project.

#### d) Result in inadequate emergency access?

The Fire Department and Police Departments have reviewed the requested Rezone request and do not object to the project and did not express concerns about emergency access to the project site. Traffic circulation development along the project site frontage, without the round-a-bout at the intersection of Market Street and Del Norte Avenue is anticipated to be improved and will reduce hazards due to design features. Roadways will be built to City standards, ensuring emergency vehicle access is available. No impact is anticipated as part of this project.

#### 4.17 Tribal Cultural Resources

Tak	ole 3-17: Tribal Cult				
Would the project:		Potentially Significant Impact	Less than Significant with Mitigation Incorporated	Less Than Significant Impact	No Impact
Wo	ould the project cause of substantial adverse change i	n the significar	nce of a tribal cul	tural resource	e, defined in
Pul	olic Resources Code section 21074 as either a site, fea	nture, place, cu	ıltural landscape	that is geogra	aphically
def	ined in terms of the size and scope of the landscape,	sacred place, o	or object with cu	ltural value to	) a
Cal	ifornia Native American tribe, and that is :				
a)	Listed or eligible for listing in the California				
	Register of Historical Resources, or in a local				Х
	register of historical resources as defined in Public				^
	Resources Code section 5020.1(k), or				
b)	A resource determined by the lead agency, in its discretion and supported by substantial evidence, to be significant pursuant to criteria set forth in				
	subdivision (c) of Public Resources Code Section				
	5024.1. In applying the criteria set forth in				X
	subdivision (c) of Public Resources Code Section				
	5024.1, the lead agency shall consider the				
	significance of the resource to a California Native				
	American tribe.				

#### 4.17.1 Federal Regulatory Setting

This section describes the affected environment and regulatory setting for Tribal Cultural Resources (TCRs) in the Master Plan. The following analysis of the potential environmental impacts related to TCRs is derived primarily from the following sources:

- California Native American Heritage Commission Sacred Lands File Search, December 11, 2017.
- Ethnographic overview of the Nisenan culture.
- Environmental Impact Report for the City of Yuba City General Plan (2004).
- Consultation record with California Native American tribes under Assembly Bill 52 and Senate Bill 18.

#### 4.17.2 State Regulatory Setting

Assembly Bill 52: Effective July 1, 2015, Assembly Bill 52 (AB 52) amended CEQA to require that: 1) a lead agency provide notice to any California Native American tribes that have requested notice of projects proposed by the lead agency; and 2) for any tribe that responded to the notice within 30 days of receipt with a request for consultation, the lead agency must consult with the tribe. Topics that may be addressed during consultation include TCRs, the potential significance of project impacts, type of environmental document that should be prepared, and possible mitigation measures and project alternatives.

Pursuant to AB 52, Section 21073 of the Public Resources Code defines California Native American tribes as "a Native American tribe located in California that is on the contact list maintained by the NAHC for the

purposes of Chapter 905 of the Statutes of 2004." This includes both federally and non-federally recognized tribes.

Section 21074(a) of the Public Resource Code defines TCRs for the purpose of CEQA as:

- 1) Sites, features, places, cultural landscapes (geographically defined in terms of the size and scope), sacred places, and objects with cultural value to a California Native American tribe that are either of the following:
  - a. included or determined to be eligible for inclusion in the California Register of Historical Resources; and/or
  - b. included in a local register of historical resources as defined in subdivision (k) of Section 5020.1; and/or
  - c. a resource determined by the lead agency, in its discretion and supported by substantial evidence, to be significant pursuant to criteria set forth in subdivision (c) of Section 5024.1. In applying the criteria set forth in subdivision (c) of Section 5024.1 for the purposes of this paragraph, the lead agency shall consider the significance of the resource to a California Native American tribe.

Because criteria a and b also meet the definition of a Historical Resource under CEQA, a TCR may also require additional consideration as a Historical Resource. TCRs may or may not exhibit archaeological, cultural, or physical indicators.

Recognizing that California tribes are experts in their TCRs and heritage, AB 52 requires that CEQA lead agencies initiate consultation with tribes at the commencement of the CEQA process to identify TCRs. Furthermore, because a significant effect on a TCR is considered a significant impact on the environment under CEQA, consultation is required to develop appropriate avoidance, impact minimization, and mitigation measures.

#### 4.17.3 Cultural Setting

The Nisenan (also referred to as Southern Maidu) inhabited the General Plan area prior to large-scale European and Euroamerican settlement of the surrounding area. Nisenan territory comprised the drainages of the Yuba, Bear, and American Rivers, and the lower drainages of the Feather River. The Nisenan, together with the Maidu and Konkow, their northern neighbors, form the Maiduan language family of the Penutian linguistic stock (Shipley 1978:89). Kroeber (1976:392) noted three dialects: Northern Hill Nisenan, Southern Hill Nisenan, and Valley Nisenan. Although cultural descriptions of this group in the English language are known from as early as 1849, most of our current cultural knowledge comes from various anthropologists in the early part of the 20th century (Levy 1978:413; Wilson and Towne 1978:397).

The basic subsistence strategy of the Nisenan was seasonally mobile hunting and gathering. Acorns, the primary staple of the Nisenan diet, were gathered in the valley along with seeds, buckeye, salmon, insects, and a wide variety of other plants and animals. During the warmer months, people moved to mountainous areas to hunt and collect food resources, such as pine nuts. Bedrock and portable mortars and pestles were used to process acorns. Nisenan settlement patterns were oriented to major river drainages and tributaries. In the foothills and lower Sierra Nevada, Nisenan located their villages in large flats or ridges near major streams. These villages tended to be smaller than the villages in the valley. (Wilson and Towne 1978:389–390.)

Trade provided other valuable resources that were not normally available in the Nisenan environment. The Valley Nisenan received black acorns, pine nuts, manzanita berries, skins, bows, and bow wood from

the Hill Nisenan to their east, in exchange for fish, roots, grasses, shells, beads, salt, and feathers (Wilson and Towne 1978). To obtain, process, and utilize these material resources, the Nisenan had an array of tools to assist them. Wooden digging sticks, poles for shaking acorns loose, and baskets of primarily willow and redbud were used to gather vegetal resources. Stone mortars and pestles were used to process many of the vegetal foods; baskets, heated stones, and wooden stirring sticks were used for cooking. Basalt and obsidian were primary stone materials used for making knives, arrow and spear points, clubs, arrow straighteners, and scrapers. (Wilson and Towne 1978.)

Nisenan settlement locations depended primarily on elevation, exposure, and proximity to water and other resources. Permanent villages were usually located on low rises along major watercourses. Village size ranged from three houses to 40 or 50 houses. Larger villages often had semi-subterranean dance houses that were covered in earth and tule or brush, and had a central smoke hole at the top and an entrance that faced east (Wilson and Towne 1978:388). Early Nisenan contact with Europeans appears to have been limited to the southern reaches of their territory. Spanish expeditions intruded into Nisenan territory in the early 1800s. In the two or three years following the gold discovery, Nisenan territory was overrun by immigrants from all over the world. Gold seekers and the settlements that sprang up to support them were nearly fatal to the native inhabitants. Survivors worked as wage laborers and domestic help and lived on the edges of foothill towns. Despite severe depredations, descendants of the Nisenan still live in their original land area and maintain and pass on their cultural identity.

#### 4.17.4 Summary of Native American Consultation

See discussion in Section 4.5.4 of this Initial Study.

#### 4.17.5 Tribal Cultural Resources within Project Area

See discussion in Section 4.5.4 of this Initial Study.

#### 4.17.6 Thresholds of Significance

AB 52 established that a substantial adverse change to a TCR has a significant effect on the environment. The thresholds of significance for impacts to TCRs are as follows:

Would the project cause a substantial adverse change to a TCR, defined in Section 21074 as sites, features, places, cultural landscapes, sacred places, and objects with cultural value to a Native American tribe that are:

- Included or determined to be eligible for inclusion in the California Register of Historical Resources;
- Included in a local register of historical resources as defined in subdivision k of Section 5010.1;
   and/or
- Determined by the City to be significant, as supported by substantial evidence, including:
  - o A cultural landscape with a geographically defined boundary;
  - A historical resource as described in Section 21084.1 (either eligible for or listed on the California Register of Historical Resources or listed on a local registry);
  - A unique archaeological resource as defined in Section 21083.2; and/or
  - A non-unique archaeological resource as defined in Section 21083.2.

In assessing substantial adverse change, the City must determine whether or not the project will adversely affect the qualities of the resource that convey its significance. The qualities are expressed through integrity. Integrity of a resource is evaluated with regard to the retention of location, design, setting, materials, workmanship, feeling, and association [CCR Title 14, Section 4852(c)]. Impacts are significant if the resource is demolished or destroyed or if the characteristics that made the resource eligible are materially impaired [CCR Title 14, Section 15064.5(a)]. Accordingly, impacts to a TCR would likely be significant if the project negatively affects the qualities of integrity that made it significant in the first place. In making this determination, the City need only address the aspects of integrity that are important to the TCR's significance.

#### **4.17.7** Impact Assessment/Environmental Consequences:

a) Listed or eligible for listing in the California Register of Historical Resources, or in a local register of historical resources as defined in Public Resources Code section 5020.1(k).

No known tribal cultural resources have been identified (as defined in Section 21074) on the project site or in the immediate area. There are no historical resources listed or identified as being eligible for listing in the California Register of Historical Resources or a local register are present. See discussion above, under Cultural Resources, to address potential for inadvertent discovery of cultural resources. No impact is anticipated as part of this project.

b) A resource determined by the lead agency, in its discretion and supported by substantial evidence, to be significant pursuant to criteria set forth in subdivision (c) of Public Resources Code Section 5024.1. In applying the criteria set forth in subdivision (c) of Public Resources Code Section 5024.1, the lead agency shall consider the significance of the resource to a California Native American tribe.

Research to date has not resulted in the establishment of a significant resource at the project site. See Section 4.5.4 of this Initial Study to address any potential for accidental discovery or archaeological, cultural or Tribal resources, therefore, no impacts are anticipated.

# 4.18 Utilities and Service Systems

Tak	Table 3-18: Utilities and Service Systems						
Wo	ould the project:	Potentially Significant Impact	Less than Significant with Mitigation Incorporated	Less Than Significant Impact	No Impact		
a)	Require or result in the relocation or construction of new or expanded water or wastewater treatment or storm drainage, electric power, natural gas, or telecommunications facilities, the construction or relocation of which could cause significant environmental effects?			X			
b)	Have sufficient water supplies available to serve the project and reasonably foreseeable future development during normal, dry and multiple dry years?			х			
c)	Result in a determination by the wastewater treatment provider, which serves or may serve the project that it has adequate capacity to serve the projected demand in addition to the existing commitments?			Х			
d)	Generate solid waste in excess of State or local standards, or in excess of the capacity of local infrastructure, or otherwise impair the attainment of solid waste reduction goals?			х			
e)	Comply with federal, state, and local management and reduction statutes and regulations related to solid waste?			Х			

#### 4.18.1 Environmental Setting/Affected Environment

#### Wastewater:

Yuba City owns, operates, and maintains the wastewater collection, treatment, and disposal system that provides sewer service to approximately 60,000 residents and numerous businesses. The remainder of the residents and businesses in the Yuba City Sphere of Influence (SOI) are currently serviced by private septic systems. In the early 1970s, the City's original sewage treatment plant was abandoned and the current Wastewater Treatment Facility (WWTF) was constructed.

#### Water:

The water supply source for the City is surface water from the Feather River with use of a backup groundwater well. The City of Yuba City is a public water agency with over 18,000 connections. City policy only allows areas annexed within the city limits to be served by the surface water system. The site is served by the City's water system.

#### Reuse and Recycling:

Solid waste generated in Yuba City is collected by Recology Yuba-Sutter. Recology offers residential, commercial, industrial, electronic, and hazardous waste collection, processing, recycling and disposal, as well as construction and demolition waste processing, diversion, and transfer to a disposal facility. The City's municipal solid waste is delivered to the Ostrom Road Landfill; a State-permitted solid waste facility that provides a full range of transfer and diversion services. This landfill has a remaining capacity of 39,223,000 cubic yards (90 percent remaining capacity reported in 2007).<sup>1</sup>

#### 4.18.2 Federal Regulatory Setting

National Pollutant Discharge Elimination System: Discharge of treated wastewater to surface water(s) of the U.S., including wetlands, requires an NPDES permit. In California, the RWQCB administers the issuance of these federal permits. Obtaining a NPDES permit requires preparation of detailed information, including characterization of wastewater sources, treatment processes, and effluent quality. Any future development that exceeds one acre in size would be required to comply with NPDES criteria, including preparation of a Storm water Pollution Prevention Plan (SWPPP) and the inclusion of BMPs to control erosion and offsite transport of soils.

#### 4.18.3 State Regulatory Setting

State Water Resources Control Board (SWRCB): Waste Discharge Requirements Program. State regulations pertaining to the treatment, storage, processing, or disposal of solid waste are found in Title 27, CCR, Section 20005 et seq. (hereafter Title 27). In general, the Waste Discharge Requirements (WDRs) Program (sometimes also referred to as the "Non Chapter 15 (Non 15) Program") regulates point discharges that are exempt pursuant to Subsection 20090 of Title 27 and not subject to the Federal Water Pollution Control Act. Exemptions from Title 27 may be granted for nine categories of discharges (e.g., sewage, wastewater, etc.) that meet, and continue to meet, the preconditions listed for each specific exemption. The scope of the WDRs Program also includes the discharge of wastes classified as inert, pursuant to Section 20230 of Title 27. Several programs are administered under the WDR Program, including the Sanitary Sewer Order and recycled water programs.

Department of Resources Recycling and Recovery (CalRecycle): The Department of Resources Recycling and Recovery (CalRecycle) is the State agency designated to oversee, manage, and track the 76 million tons of waste generated each year in California. CalRecycle develops laws and regulations to control and manage waste, for which enforcement authority is typically delegated to the local government. The board works jointly with local government to implement regulations and fund programs.

The Integrated Waste Management Act of 1989 (PRC 40050 et seq. or Assembly Bill (AB 939, codified in PRC 40000), administered by CalRecycle, requires all local and county governments to adopt a Source

Reduction and Recycling Element to identify means of reducing the amount of solid waste sent to landfills. This law set reduction targets at 25 percent by the year 1995 and 50 percent by the year 2000. To assist local jurisdictions in achieving these targets, the California Solid Waste Reuse and Recycling Access Act of 1991 requires all new developments to include adequate, accessible, and convenient areas for collecting and loading recyclable and green waste materials.

CalRecycle, 2017. Available: <a href="http://www.calrecycle.ca.gov/SWFacilities/Directory/58-AA-0011/Detail/">http://www.calrecycle.ca.gov/SWFacilities/Directory/58-AA-0011/Detail/</a>. Accessed August 15, 2017.

Regional Water Quality Control Boards: The primary responsibility for the protection of water quality in California rests with the State Water Resources Control Board (State Board) and nine Regional Water Quality Control Boards. The State Board sets statewide policy for the implementation of state and federal laws and regulations. The Regional Boards adopt and implement Water Quality Control Plans (Basin Plans), which recognize regional differences in natural water quality, actual and potential beneficial uses, and water quality problems associated with human activities.

National Pollutant Discharge Elimination System (NPDES) Permit: As authorized by the Clean Water Act (CWA), the National Pollutant Discharge Elimination System (NPDES) Permit Program controls water pollution by regulating point sources that discharge pollutants into water of the United States. In California, it is the responsibility of Regional Water Quality Control Boards (RWQCB) to preserve and enhance the quality of the state's waters through the development of water quality control plans and the issuance of waste discharge requirements (WDRs). WDRs for discharges to surface waters also serve as NPDES permits.

California Department of Water Resources: The California Department of Water Resources (DWR) is a department within the California Resources Agency. The DWR is responsible for the State of California's management and regulation of water usage.

#### 4.18.4 Local Regulatory Setting

The City's General Plan Public Utilities Element, along with various infrastructure Master Plans, address provision of water and wastewater services within the City.

#### **4.18.5** Impact Assessment/Environmental Consequences:

a) Require or result in the relocation or construction of new or expanded water or wastewater treatment or storm drainage, electric power, natural gas, or telecommunications facilities, the construction or relocation of which could cause significant environmental effects?

No new development is proposed as part of this project, the removal of the X8 Overlay District will eliminate the requirement to construct a roundabout at the intersection of Market Street and Del Norte Avenue. Future increased demand for treated water is not anticipated as part of this project and will therefore not exceed the capacity of the water treatment plant and distribution system. In addition, City policies provide for adequate water treatment, storage, and distribution infrastructure for new development. Noted is the presence of overhead utility lines along the property frontage along Market Street. These facilities may require relocation or undergrounding as part of a future physical development proposal on the site. This impact is considered less than significant.

b) Have sufficient water supplies available to serve the project and reasonably foreseeable future development during normal, dry and multiple dry years?

Water supplies have been determined by the City to be adequate to serve the project site, in multiple dry year conditions. No new development is proposed as part of this project and no increase in demand for water supplies is anticipated. The City's Urban Water Management Plan identifies adequate supplies to meet anticipated existing and planned demand for multiple years. This potential impact is considered to be less-than-significant impact.

c) Result in a determination by the wastewater treatment provider, which serves or may serve the project that it has adequate capacity to serve the projected demand in addition to the existing commitments?

The City's Wastewater Treatment Plan has been identified by the City as having adequate capacity to treat wastewater generated by the project site. No new development is proposed as part of this project, the removal of the X8 District will eliminate the requirement to construct a roundabout at the intersection of Market Street and Del Norte Avenue.

Additional impermeable surface that will be created by future development will generate additional storm water drainage. Future development will be subject to pay appropriate storm water drainage system impact fees which covers the project's fair share of the impact on the storm water collection system. Given this action, this impact would be considered less than significant.

d) Be served by a landfill with sufficient permitted capacity to accommodate the solid waste disposal needs?

The landfill operated by Recology Yuba-Sutter has adequate landfill capacity for multiple years to come. There would be a less than significant impact.

e) Comply with federal, state, and local management and reduction statutes and regulations related to solid waste?

Transportation and disposal of all waste due to future development of the subject site would be facilitated in accordance with all applicable federal, state and local statutes and regulations. There would be a less than significant impact.

#### 4.19 Wildfire

Tak	ole 3-20: Wildfire				
lan	ocated in or near state responsibility areas or ads classified as very high fire hazard severity nes, would the project:	Potentially Significant Impact	Less than Significant with Mitigation Incorporated	Less Than Significant Impact	No Impact
a)	Substantially impair an adopted emergency response plan or emergency evacuation plan?				Х
b)	Due to slope, prevailing winds, and other factors, exacerbate wildfire risks, and thereby expose project occupants to pollutant concentrations from a wildfire or the uncontrolled spread of a wildfire?				Х
c)	Require the installation or maintenance of associated infrastructure (such as roads, fuel breaks, emergency water sources, power lines or other utilities) that may exacerbate fire risk or that may result in temporary or ongoing impacts to the environment?			X	
d)	Expose people or structures to significant risks, including downslope or downstream flooding or landslides, as a result of runoff, post-fire slope instability, or drainage changes?			Х	

#### 4.19.1 Environmental Setting/Affected Environment

Wildland fires are an annual hazard in Sutter County and, to a lesser degree due to urbanized development, Yuba City. Wildland fires burn natural vegetation on undeveloped lands and include rangeland, brush, and grass fires. Long, hot, and dry summers with temperatures often exceeding 100°F add to the County's fire hazard. Human activities are the major causes of wildland fires, while lightning causes the remaining wildland fires.

The California Department of Forestry and Fire Protection's Fire and Resource Assessment Program identifies fire threat based on a combination of two factors: 1) fire frequency, or the likelihood of a given area burning, and 2) potential fire behavior (hazard). These two factors are combined in determining the following Fire Hazard Severity Zones: Moderate, High, Very High, Extreme. These zones apply to areas designated as State Responsibility Areas – areas in which the State has primary firefighting responsibility. The project site is not within a State Responsibility Area and therefore has not been placed in a Fire Hazard Severity Zone.

#### 4.19.2 Impact Assessment/ Environmental Consequences

#### a) Emergency Response and Emergency Evacuation Plans.

As discussed in Section 4.16 of this Initial Study, no project construction is proposed, future development is not expected to substantially obstruct emergency vehicles or any evacuations that may occur in the area. Project operations likewise would not obstruct any roadways. Impacts related to emergency response or evacuations would not be impacted.

#### b) Exposure of Project Occupants to Wildfire Hazards.

As noted in Section 4.10 of this Initial Study, the project site is in a planned urbanized area, and no development is proposed as part of this project. The project will Rezone the subject parcels to remove the X8 Overlay District to eliminate the requirement to construct a roundabout at the intersection of Market Street and Del Norte Avenue. The project site is not within a State Responsibility Area and therefore has not been placed in a Fire Hazard Severity Zone. No Impacts of the project related to wildland fire hazards would increase exposure of project occupants to wildfire hazards.

#### c) Installation and Maintenance of Infrastructure.

No physical development is proposed as part of this project. Future development will require the installation of new roadway circulation updates, and the utilization of existing utilities adjacent to the sites. The installation of these facilities is not expected to exacerbate the wildfire risk on the project site, as explained in b) above. Impacts of the project would be less than significant.

## d) Risks from Runoff, Post-Fire Slope Instability, or Drainage Changes.

As noted in Section 4.9 of this Initial Study, the project sites are located in a topographically flat area. There are no streams or other channels that cross the site. As such, it is not expected that people or structures would be exposed to significant risks from changes resulting from fires in steeper areas, including downslope or downstream flooding or landslides. Impacts related to these issues would be less than significant.

# 4.20 Mandatory Findings of Significance

Tak	Table 3-19: Mandatory Findings of Significance						
Wo	ould the Project:	Potentially Significant Impact	Less than Significant with Mitigation Incorporated	Less Than Significant Impact	No Impact		
a)	Does the project have the potential to degrade the quality of the environment, substantially reduce the habitat of a fish or wildlife species, cause a fish or wildlife population to drop below self-sustaining levels, threaten to eliminate a plant or animal community, reduce the number or restrict the range of a rare or endangered plant or animal or eliminate important example of the major periods of California history or prehistory?				Х		
b)	Have impacts that are individually limited, but cumulatively considerable? ("Cumulatively considerable" means that the incremental effects of a project are considerable when viewed in connection with the effects of past projects, the effects of other current projects, and the effects of probable future projects)			х			
c)	Have environmental effects, which will cause substantial adverse effects on human beings, either directly or indirectly?				Х		

#### **4.20.1** Impact Assessment/Environmental Consequences:

a) Does the project have the potential to degrade the quality of the environment, substantially reduce the habitat of a fish or wildlife species, cause a fish or wildlife population to drop below self-sustaining levels, threaten to eliminate a plant or animal community, reduce the number or restrict the range of a rare or endangered plant or animal or eliminate important example of the major periods of California history or prehistory?

No new development is proposed as part of this project.

The project site is on a previously disturbed site within the urbanized area and there is little plant or animal habitat value as the sites have been disturbed by historical agricultural operations. There are no wetlands or similar habitat on the project site. Therefore, future expanded development of the C-O parcels will not significantly degrade the quality of the environment, substantially reduce the habitat of a fish or wildlife species, cause a fish or wildlife population to drop below self-sustaining levels, threaten to eliminate a plant or animal community, reduce the number or restrict the range of a rare or endangered plant or animal or eliminate an important example of the major periods of California history or prehistory by removing the X8 District Overlay.

Mitigation is also included addressing potential accidental discovery of archaeological, cultural or Tribal resources. No impacts are anticipated as part of this project.

b) Does the project have impacts that are individually limited, but cumulatively considerable? ("Cumulatively considerable" means that the incremental effects of a project are considerable when viewed in connection with the effects of past projects, the effects of other current projects, and the effects of probable future projects)

CEQA Guidelines Section 15064(i) states that a Lead Agency shall consider whether the cumulative impact of a project is significant and whether the effects of the project are cumulatively considerable. The assessment of the significance of the cumulative effects of a project must, therefore, be conducted in connection with the effects of past projects, other current projects, and probable future projects.

Future development is not associated with the removal of the X8 Overlay District, including the removal of the requirement to install a round-a-bout at the intersection of Market Street and Del Norte Avenue. New construction will be required to pay transportation impact fees that offset any impacts the project may have on City streets. Therefore, there are no significant cumulative traffic impacts.

Pertaining to potential cumulative impacts associated with GHG emissions, the site grading process shall comply with the GHG Reduction Measures provided in the adopted Yuba City Resource Efficiency Plan. Future additional paving area may create some minor air quality and greenhouse gas, noise and hazardous material cumulative impacts, however those impacts have been found to be considered less than significant for the site.

c) Does the project have environmental effects, which will cause substantial adverse effects on human beings, either directly or indirectly?

The proposed project to remove the X8 Overlay District from the designated APNs in and of itself would not create a significant hazard to the public or the environment. Construction-related air quality, noise, and hazardous materials exposure impacts from future development would occur for a relatively short period and only be a minor impact during that time period. Therefore, the proposed project would not have any direct or indirect adverse impacts on humans.

# 5 Section References and/or Incorporated by Reference

According to Section 15150 of the CEQA Guidelines, an MND may incorporate by reference all or portions of another document that is a matter of public record. The incorporated language will be considered to be set forth in full as part of the text of the ND. All documents incorporated by reference are available for review at, or can be obtained through, the City of Yuba City Development Services Department located at the address provided above. The following documents are incorporated by reference:

Airport Land Use Commission. 1994. Sutter County Airport Comprehensive Land Use Plan. April 1994.

Airport Land Use Commission. 2011. Yuba County Airport Land Use Compatibility Plan. Adopted March 17, 2011

California Department of Conservation, Division of Land Resource Protection (CDC DLRP). 2014. Farmland Mapping and Monitoring Program – Sutter County Important Farmland 2018.

California Department of Conservation, Division of Land Resource Protection (CDC DLRP). 2013. Sutter County Williamson Act FY 2013/2014.

Carollo. 2011. City of Yuba City 2010 Urban Water Management Plan. June 2011.

Yuba City, City of. 2016. City of Yuba City Municipal Code. <a href="https://www.municode.com/library/ca/yuba\_city/codes/code\_of\_ordinances">https://www.municode.com/library/ca/yuba\_city/codes/code\_of\_ordinances</a>

Dyett & Bhatia. 2004. City of Yuba City General Plan. Adopted April 8, 2004.

Yuba City General Plan, 2004 Environmental Impact Report. (SCH #2001072105).

Fehr & Peers Associates, Inc. 1995. Yuba-Sutter Bikeway Master Plan. December 1995.

"Determination of 1-in-200 Year Floodplain for Yuba City Urban Level of Flood Protection Determination," prepared for Yuba City by MBK Engineers, November 2015.

Sutter County General Plan.

Feather River Air Quality Management District (FRAQMD) CEQA Significance Thresholds.

Yuba Sutter Transit Route Map.

California Department of Conservation, California Geological Survey. "Fault Zone Activity Map." Alquist-Priolo Earthquake Fault Zones.

California Department of Toxic Substances Control (DTSC). 2016. EnviroStor. Available at http://www.envirostor.dtsc.ca.gov/public/

California Department of Conservation, Division of Land Resource Protection Farmland Mapping and Monitoring Program – Sutter County Important Farmland Map.

Federal Emergency Management Agency (FEMA), Flood Insurance Rate Maps.

Carollo. 2011. City of Yuba City 2010 Urban Water Management Plan. June 2011.

City of Yuba City Wastewater Master Plan.

Sutter County Airport Comprehensive Land Use Plan, April, 1994.

Yuba County Airport Land Use Compatibility Plan, Sept., 2010.

Fehr & Peers Associates, Inc. 1995. Yuba-Sutter Bikeway Master Plan. December 1995.

California Department of Transportation (Caltrans). 2011. California Scenic Highway Mapping System website. Updated September 7, 2011. Available at <a href="http://dot.ca.gov/hq/LandArch/16">http://dot.ca.gov/hq/LandArch/16</a> livability/scenic highways/index.htm