## Phase I and Limited Phase II Environmental Site Assessment

## **MV** Whitney

SWC Alessandro Boulevard & Oliver Street Moreno Valley, Riverside County, California 92555

Prepared for
Edward R. Perez

Vice President & Environmental Manager
D.R. Horton, Inc.
1341 Horton Circle
Arlington, Texas 76011

May 7, 2021

156086.030.COR010



# **Table of Contents**

LIST	ot Fig	gures		IV
List	of Ta	bles		iv
List	of Ab	breviatio	ns	V
Exe	cutive	Summa	ry	ES-1
	Prop	erty Desc	cription	ES-1
	Site	and Area	Reconnaissance	ES-1
	Phys	ical Setti	ng	ES-1
	Reco	rds Revi	ew	ES-2
	Inter	views		ES-3
	Limit	ed Phase	e II Investigation Activities	ES-4
	Othe	r Potenti	al Issues of Concern	ES-4
	Findi	ings, Opiı	nions, and Conclusions	ES-5
1.	Intro	duction.		1-1
	1.1	Purpos	e	1-1
	1.2	Scope	of Services	1-1
	1.3	Limiting	g Conditions	1-2
	1.4	Excepti	ons or Deviations from Standard	1-3
2.	User	Provided	I Information	2-1
	2.1	Reasor	for Performing Phase I and Limited Phase II ESA	2-1
	2.2	Commo	only Known or Reasonably Ascertainable Information	2-1
	2.3	Propert	y Value Comparison to Purchase Price	2-1
	2.4	Special	ized Knowledge	2-1
	2.5	Title Re	ecords	2-1
	2.6	Enviror	mental Liens or Activity and Use Limitations	2-1
	2.7	Owner,	Property Manager, or Occupant Information	2-2
3.	Site	Physical	Setting Overview	3-1
	3.1	Locatio	n	3-1
	3.2	3.2 Current Ownership		
	3.3	Physica	al Characteristics	3-1
		3.3.1	Physical Features and Topography	3-1
		3.3.2	Geology and Hydrology	3-1
4.	Reco		ew	
	4.1	Historio	cal Use Information	4-1
		4.1.1	Chain-of-Title Report (50 Years)/Property Deed Review/Environmental Lien	
		4.4.0	Search	
		4.1.2	Historical Aerial Photographs	
		4.1.3	Historical City Directories	4-3

		4.1.4	Historical Topographic Maps	4-3
		4.1.5	Sanborn Fire Insurance Maps	4-4
	4.2	Vapor E	Encroachment Screening	4-4
	4.3		s Investigations and Assessments	
	4.4	Standa	rd Environmental Regulatory Record Sources	4-5
	4.5	Orphan	Summary	4-10
	4.6	Additio	nal Environmental Record Sources	4-10
		4.6.1	Local Fire Department	4-10
		4.6.2	Department of Health/Environmental Division	4-10
		4.6.3	Building Permit/Inspection Department	4-10
5.	Inter	views		5-1
	5.1	Intervie	ws with Owners, Occupants, and Others Knowledgeable of the Target Property	. 5-1
6.	Site a	and Area	Reconnaissance	6-1
	6.1	Method	lology and Limiting Conditions	6-1
	6.2	Site Re	connaissance	6-1
		6.2.1	Underground Storage Tanks	6-2
		6.2.2	Aboveground Storage Tanks	6-2
		6.2.3	Hazardous Materials and Waste	6-2
		6.2.4	Solid Waste	6-2
		6.2.5	PCB-Containing Fluids	6-2
		6.2.6	Water Supply/Utilities and Wells	6-2
		6.2.7	Wastewater, Sewage Disposal, and Septic Tanks	6-2
		6.2.8	Odors	6-2
		6.2.9	Pits, Ponds, Lagoons, and Other Surface Waters	6-2
		6.2.10	Heating and Air Conditioning Systems	6-2
		6.2.11	Staining and Corrosion	6-3
		6.2.12	Drains, Sumps, and Dry Wells	6-3
		6.2.13	Stained Soil or Pavement	6-3
		6.2.14	Stressed Vegetation	6-3
		6.2.15	Oil and Gas Wells and Mine Shafts	6-3
		6.2.16	Structures	6-3
	6.3	Area Re	econnaissance	6-3
		6.3.1	North	6-3
		6.3.2	East	6-3
		6.3.3	South	6-3
		6.3.4	West	6-3
7.	Othe	r Potentia	al Issues of Concern	7-1
	7.1	Suspec	t Asbestos-Containing Material	7-1
	7.2	Lead-Ba	ased Paint	7-1
	7.3	Wetlan	ds	7-1
	7.4	Threate	ened and Endangered Species	7-2



	7.5	Floodplain	7-2
	7.6	Radon	
	7.7	Builder Certification	7-2
8.	Limite	ed Phase II ESA	8-1
9.	Findir	ngs, Opinions, and Conclusions	9-1
		Summary of Findings	
		Data Failures and Gaps	
		9.2.1 Data Failures	
		9.2.2 Data Gaps	9-1
	9.3	Conclusions and Recommendations	9-2
	9.4	Environmental Professional's Statement and Signature	9-4
10.		onmental Professionals' Qualifications	
		rences	

Appendix A: Figures

Appendix B: Site and Surrounding Area Photographs

Appendix C: EDR

Appendix D: Historical Research Documentation

Appendix E: VES Report

Appendix F: User Questionnaire

Appendix G: Laboratory Data

Appendix H: Qualifications of Environmental Professionals

## List of Figures

rigure $\perp$ - vicinity ivial	Figure	1 -	Vicinity	Mag
---------------------------------	--------	-----	----------	-----

Figure 2 – Target Property Map

Figure 3 – Aerial Photograph

Figure 4 - Topographic Map

Figure 5 - Boring Location Map

## List of Tables

Table 4-1.	Historical Aerial Photographs	4-1
Table 4-2.	Historical Topographic Maps	4-3
Table 6-1.	Conditions Observed During Site Reconnaissance	6-1



## List of Abbreviations

AAI Rule	40 CFR Part 312, Standards and Practices for All Appropriate	FINDS	Facility Index System/Facility Registry System
ACM	Inquiries; Final Rule asbestos-containing material	HREC	historical recognized environmental condition
AIRS	Aerometric Information Retrieval System	HSWA	Hazardous and Solid Waste Amendment
amsl	above mean sea level	HVAC	heating, ventilation, or air conditioning
AOC	area of concern	HWTS	Hazardous Waste Tracking System
APN	Assessor's Parcel Number	LBP	lead-based paint
AST	aboveground storage tank	LNAPL	·
ASTM	American Society for Testing and Materials	LQG	light non-aqueous phase liquid large quantity generator
ASTM F 1527-13	3 ASTM Standard Practice E 1527-13	msd	minimum search distance
AUL	Activity and Use Limitation	NPL	National Priorities List
BC	Brown and Caldwell	NWI	National Wetlands Inventory
bgs	below ground surface	OSHA	Occupational Safety and Health
BMP	best management practice	OSHA	Administration
CDL	Clandestine Drug Labs	PADS	PCB Activity Data System
CERCLA	Comprehensive Environmental	PCB	polychlorinated biphenyl
OLNOLA	Response, Compensation, and	pCi/L	picocuries per liter
	Liability Act	PCS	Permit Compliance System
CERS	California Environmental Reporting System	RCRA	Resource Conservation and Recovery Act
CHMIRS	California Hazardous Material Incident Report System	REC	recognized environmental condition
COC	chemical of concern	SCH	School Property Evaluation Program
CREC	controlled recognized environmental condition	SWPPP	stormwater pollution prevention plan
CUPA	California Unified Program Agencies	U.S.	United States
DHI	D.R. Horton, Inc.	U.S.C.	United States Code
DTSC	Department of Toxic Substances Control	USEPA	United States Environmental Protection Agency
ЕСНО	Environmental Compliance and History Online	USFWS	United States Fish and Wildlife Service
EDR	Environmental Data Resources, Inc.	USGS	United States Geological Survey
EP	Environmental Professional	UST	underground storage tank
EPA	Environmental Protection Agency	VEC	vapor encroachment condition
ESA	Environmental Site Assessment	VES	vapor encroachment screening
FEMA	Federal Emergency Management Agency		
FFIS	Federal Facilities Information System		



# **Executive Summary**

Brown and Caldwell (BC) performed a Phase I and Limited Phase II Environmental Site Assessment (ESA) for the property located at 14101 Oliver Street in Moreno Valley, Riverside County, California 92555 (target property). This Phase I and Limited Phase II ESA is intended to serve D.R. Horton, Inc. (DHI) as an appropriate, commercially prudent, and reasonable inquiry regarding the potential for recognized environmental conditions (RECs) in connection with the target property. This ESA was authorized by Myra Ingersoll and confirmed by issue of BC Project Order 156086.030.COR010 on February 3, 2021. The site reconnaissance was conducted by Nathalie Romero of BC on February 18, 2021.

## **Property Description**

The target property consists of 17.65 acres of undeveloped land. The target property is located in the vicinity of latitude 33.916365 degrees north and longitude 117.183937 degrees west in Moreno Valley, Riverside County, California 92555. Access to the target property is from the north via Alessandro Boulevard and from the east via Oliver Street. See Figures 1 and 2 for a Vicinity Map and Target Property Map, respectively.

#### Site and Area Reconnaissance

BC understands that DHI is under contract to purchase the MV Whitney residential development. At the time of the site reconnaissance, the property consisted of undeveloped land. The surface sloped gently toward the south-southeast. No utilities were observed on the target property.

A buried pipeline is located on the central portion of the target property, oriented east to west.

A general review of the developer's erosion control and stormwater compliance efforts indicated no implementation of stormwater best management practices (BMPs) at the target property. However, construction of the planned residential subdivision has not occurred. As such, stormwater BMPs do not represent a concern for the target property.

The target property is bordered to the north by Alessandro Boulevard, beyond which are residential properties. The target property is bordered to the east by Oliver Street, beyond which is undeveloped land and an institutional property. The target property is bordered to the south by a buried natural gas pipeline, beyond which is agricultural land and residential properties. The target property is bordered to the west by agricultural land.

BC's site and area reconnaissance indicated no RECs to the target property.

## **Physical Setting**

According to the United States Geological Survey (USGS) topographic map Sunnymead, California dated 2012, the elevation of the target property is approximately 1,569 feet above mean sea level (amsl). The target property slopes gently toward the south-southeast with a general topographic gradient to the south-southeast.

The reported depth to groundwater for wells located within 1.0 mile of the target property varied from 100 to 159 feet below ground surface (bgs) based on information obtained from the Environmental Data Resources, Inc. (EDR) Report. The shallow hydrogeologic gradient flow is assumed to mimic the local topographic gradient in the vicinity of the target property, which is generally to the south-



southeast. It should be noted that hydraulic gradient may vary with depth, regional groundwater flow direction, and be influenced by seasonal changes, geology, or local groundwater pumping patterns.

#### **Records Review**

BC conducted a review of standard environmental (regulatory) records and specified historical records for the target property.

BC's review of historical city directories (1971, 1976, 1980, 1985, 1992, 1995, 2000, 2005, 2010, 2014, and 2017) provided by EDR identified the target property listed in the 1976, 1980, and 1985 city directories as Dairy Fresh Products, however, based on historical aerial photographs, BC does not believe dairy operations occurred on the target property, in the 2000 city directory as Nagy, Laura, and in the 2005 city directory as Nagy, Laura A. BC identified no previous use of the target property and/or adjoining properties that would represent an on-site or off-site REC during the historical city directory review.

BC's review of historical aerial photographs (1938, 1949, 1953, 1967, 1978, 1985, 1989, 1996, 2002, 2006, 2009, 2012, and 2016) provided by EDR identified no RECs to the target property. The target property was shown as agricultural land, a structure, and an orchard from 1938 to 1953. In the 1967 aerial photograph, the target property is no longer shown with an orchard, the structure has been removed, and is improved with additional structures including 14 rectangular structures that may be related to poultry or greenhouse operations. In the 1978 aerial photograph, the target property is improved with an orchard on the northern portion of the target property. In the 1989 aerial photograph, the target property is no longer shown with an orchard and half of the structures and their floors have been removed. In the 1996 aerial photograph, the target property is shown as having an additional structure removed. In the 2009 aerial photograph, the target property is shown with all structures and floors removed.

Based on the review of readily available historical aerial photographs, the surrounding areas consisted primarily of a roadway, an orchard, and a structure to the north of the target property, a roadway and agricultural land to the east of the target property, agricultural land and structures to the south of the target property, and agricultural land and an orchard to the west of the target property in the 1938 aerial photograph. In the 1953 aerial photograph, the area west of the target property is no longer shown with an orchard. In the 1967 aerial photograph, the area north of the target property is improved with a structure, and the area west of the target property is improved with structures. In the 1978 aerial photograph, the area north of the target property is no longer shown with an orchard and is improved with additional structures, the area east of the target property is improved with structures, and the area south of the target property is improved with additional structures. In the 1985 aerial photograph, the area north of the target property is improved with additional structures, the areas southeast and southwest of the target property are improved with structures, and the area west of the target property is improved with an additional structure. In the 1989 aerial photograph, the area north of the target property is improved with additional structures, the areas southeast and southwest of the target property are improved with additional structures, and the area west of the target property is shown as having a structure removed. In the 1989 aerial photograph, the areas north, southeast, and southwest of the target property is improved with additional structures, the area east of the target property is shown as having structures removed and is improved with additional structures, and the area west of the target property is shown as having all of the structures removed. In the 2006 aerial photograph, the area southeast of the target property is improved with roadways and additional structures. BC identified no previous use of the adjoining properties that would represent a REC to the target property during the historical aerial photograph review.



BC's review of historical topographic maps (1901, 1942, 1943, 1953, 1967, 1973, 1980, and 2012) indicated that the target property was historically undeveloped land with structures and a water well. Properties in the general vicinity of the target property included residential and institutional developments. BC identified no previous use of the target property and/or adjoining properties that would represent an on-site or off-site REC during the historical topographic map review.

According to EDR, Sanborn maps are not available for the target property.

BC's review of readily available regulatory information provided by EDR indicated no on-site or off-site RECs to the target property. Results of the search of the various applicable government agencies by EDR resulted in 16 facilities within the minimum search distance (msd) of the target property. The following facilities were identified within 1,000 feet of the target property during BC's review of the EDR Report:

Not Reported

14101 Oliver Street

Distance: Target Property Direction: Target Property Database listed on: CDL

Information in the above-listed database indicates this location was listed as an illegal drug lab on May 2, 1998. All structures have been removed from the target property. Based on regulatory status, this listing does not represent a REC to the target property.

No indications of vapor intrusion from nearby facilities were identified.

BC found no indications of RECs resulting from the review of environmental regulatory or historical records reviews.

#### **Interviews**

BC conducted an interview with the DHI representative, Mr. Colin Forbes, during this Phase I ESA. Mr. Forbes confirmed the target property boundaries and seller contact information. Mr. Forbes also completed the User Questionnaire for the target property. Mr. Forbes indicated that the purchase price of the target property reflected fair market value and that DHI is not aware of any known issues at the target property that may present environmental concern.

BC conducted an interview with the seller site contact, Mr. Jerry Stephens of The 26th Corporation & Granite Capital LLC, about the current and past uses of the target property during this Phase I ESA. Mr. Stephens has been familiar with the target property since 2004. To the best of his knowledge, no aboveground storage tanks (ASTs), underground storage tanks (USTs), cemeteries or gravesites have ever been located on the target property. Mr. Stephens stated that there was a former residence on the target property that was removed around 2006 but he did not know if there was a septic system or water well associated with the residence. Mr. Stephens stated that he was aware of a buried natural gas pipeline located south of the target property in the Brodiaea Avenue right-of-way. Mr. Stephens was not aware of any previous environmental investigations or assessments at the target property.

BC also contacted the Questar regarding the natural gas pipeline marker located on the eastern boundary of the target property. According to Questar, a buried pipeline is located on the central portion of the target property oriented east to west. The pipeline was installed in 1957 and was originally used for crude oil. In 1998 the pipeline was purchased by Questar for the use of natural gas but has never contained natural gas. The pipeline has been filled with nitrogen since 1998.



The results of these interviews identified no RECs or environmental risks regarding current or past operations at the target property.

## **Limited Phase II Investigation Activities**

BC conducted a Limited Phase II ESA to assess the soil conditions near the former petroleum pipeline easement, traversing east to west along the central portion of the target property, through the collection of subsurface soil samples.

On April 26, 2021, under supervision of a BC representative, Millennium Environmental, Inc. advanced five (5) soil borings via direct-push technology (DPT) with an approximate 140-215-foot spacing. The soil borings were continuously logged and inspected for evidence of a release. Inspection methods to determine possibility of impact from the pipelines included noting any discoloration, odor, and photoionization detector (PID) readings. Two (2) soil samples were collected at the location and depth with the highest possibility of impact from the pipeline: SB5-8 (8 feet bgs) and SB8-6 (6 feet bgs). Soil samples were submitted under standard chain-of-custody to Eurofins Calscience LLC in Garden Grove, California, a California-certified laboratory. The soil samples were analyzed for the following constituents: total petroleum hydro-carbons (TPH) via Method 8015 and polycyclic aromatic hydrocarbons (PAHs) via Method 8270.

Analytical results from the soil samples collected along the former petroleum pipeline easement, traversing east to west along the central portion of the target property, indicate that there were no impacts of TPH or PAHs to the soil above the environmental screening levels (ESLs).

The soil boring locations are indicated on Figure 5. The analytical laboratory reports and chain-of-custody documentation are provided in Appendix G.

## Other Potential Issues of Concern

At DHI's request, BC provides the following non-scope information with respect to the target property and surrounding properties for DHI's consideration as to whether conditions at the target property or surrounding properties exist which could impact a prospective home buyer's purchase decision.

- Are there or will there be any hazards or unusual conditions in the target property or surrounding the property such as: nearby hazards, oil sumps, oils tanks, toxic and/or solid waste dumps, USTs, soils conditions, neighboring agricultural production, or any other environmental condition which needs to be disclosed? Yes, there is agricultural land to the south and west of the target property.
- Has the target property or any surrounding property been previously used as a toxic and/or solid waste dump site, oil sump, or for military training purposes? No
- Is the target property within a Nuclear Power Plant Basic Emergency Planning Zone? No
- Are you aware of any of the following: substances, materials, or products which may be an
  environmental hazard such as, but not limited to, formaldehyde, radon gas, methane gas, leadbased paint (LBP), fuel or chemical storage tanks, and contaminated soil or water on the target
  property? No
- Are you aware, or have any reason to believe, that the target property contains any rock material which includes natural occurrences of asbestos? No
- Is the target property covered by a State-prepared map indicating the likelihood of the presence of natural occurrences of asbestos? Yes, the site is covered by a State-prepared map; however, the site is not located in an area of ultramafic rock unit.



• Has any geologic testing been conducted on the target property for the purpose of identifying the presence of asbestos fibers? No

In connection with potential submittal of MV Whitney for approval by the U.S. Department of Housing and Urban Development (HUD), BC prepared the following information requested by HUD Form 92541.

- Noise: Is the property located within the following:
  - 1,000 feet of a highway, freeway, or heavily traveled road? No
  - 3.000 feet of a railroad? No
  - 1 mile of a civil airfield? No
  - 5 miles of a military airfield? Yes, March Air Reserve Base is located 4 miles southwest of the target property.
- Runway Clear Zones/Clear Zones:
  - o Is the property within 3,000 feet of a civil or military airfield? No
  - If "Yes," is the property in a Runway Clear Zone/Clear Zone? N/A
- Explosive/Flammable Material Storage Hazard:
  - Does the property have an unobstructed view, or is it located within 2,000 feet of any facility handling or storing explosive or fire prone materials? Yes, there is a buried natural gas pipeline to the south of the target property, oriented east to west.
- Toxic Waste Hazards:
  - Is the property within 3,000 feet of a dump or landfill, or a site on an EPA Superfund (NPL) list or equivalent State list? No

## Findings, Opinions, and Conclusions

BC performed this assessment in general conformance with the scope and limitations of the ASTM International (ASTM) Standard E 1527-13 for the target property identified above to identify any RECs in connection with the target property, including the presence, or likely presence, of any hazardous substances or petroleum products on the target property under conditions that indicate an existing release, or past release, or a material threat of release into the ground, groundwater, surface water, or structures on the target property. This assessment included an evaluation to the extent practicable of the past and present land uses at the target property and on adjacent properties.

The results of this assessment have identified no evidence of on-site or off-site RECs. The following housekeeping and/or developmental conditions were identified:

- A stormwater pollution prevention plan (SWPPP) should be prepared along with the installation
  of silt fences, vehicle track-out devices, and other erosion control BMPs prior to construction.
  Furthermore, the appropriate building and environmental permits should be reviewed to
  ensure that the target property is in compliance with local, state, and federal regulations.
- According to the Federal Emergency Management Agency (FEMA) Flood Insurance Rate Map Number 06065C0770G, dated August 28, 2008, the southeastern portion of the target property is located in Zone A, areas subject to 100-year flood which have a 1 percent annual chance of flooding and a 26 percent chance of flooding over the life of a 30-year mortgage. Because detailed analyses are not performed for such areas, no depths or base flood elevations are shown within these zones. The remaining portions of the target property are located in unshaded Zone X, which includes those areas outside the 500-year floodplain with less than 0.2 percent annual probability of flooding.



- According to the EDR Report, the target property lies within Environmental Protection Agency (EPA) Radon Zone 2, areas with a predicted average indoor radon screening level between 2 and 4 pCi/L (picoCuries per liter of air). Information provided in the EDR Report indicates that a total of 12 residential sites were sampled for radon in Riverside County for target zip code 92555. Based on testing results, 100 percent of the results from first floor living areas were less than 4 pCi/L. The average indoor radon level for the first floor living areas was 0.117 pCi/L.
  - According to the County of Riverside Building and Safety Department, there are no building requirements related to elevated radon levels in the area.
- According to Questar, there is an abandoned buried pipeline is located on the central portion
  of the target property, oriented east to west. The pipeline was installed in 1957 and was
  originally used for crude oil. In 1998 the pipeline was purchased by Questar for the use of
  natural gas but has never contained natural gas. The pipeline has been filled with nitrogen
  since 1998
  - Care should be taken to ensure that the pipeline rights-of-way are not disturbed during development of the target property.

No further assessment of the target property is recommended at this time.

BC requests notification for further discussion or evaluation of any new conditions discovered during the development of the target property.

This executive summary is presented for convenience only. While the executive summary is an integral part of the report, it should not be used in lieu of reading the entire report, including the appendices.



## Introduction

## 1.1 Purpose

D.R. Horton, Inc. (DHI) has retained Brown and Caldwell (BC) to perform a Phase I and Limited Phase II Environmental Site Assessment (ESA) for the property located at 14101 Oliver Street in Moreno Valley, Riverside County, California 92555 (target property). The target property consists of 17.65 acres of rectangular shaped undeveloped land. DHI stated that the specific reason for this Phase I and Limited Phase II ESA was to evaluate environmental conditions at the target property in support of the potential purchase of the target property. This Phase I and Limited Phase II ESA is intended to serve as an appropriate, commercially prudent, and reasonable inquiry regarding the potential for recognized environmental conditions (RECs) in connection with the target property. This Phase I and Limited Phase II ESA report is intended to satisfy "all appropriate inquiry" into the previous ownership and uses of the target property as defined under the Comprehensive Environmental Response, Compensation, and Liability Act (CERCLA) at Title 42 of the United States Code (U.S.C.) §9601(35)(B) and in accordance with 40 CFR Part 312, Standards and Practices for All Appropriate Inquiries; Final Rule (AAI Rule).

## 1.2 Scope of Services

Based on the requirements presented in the American Society for Testing and Materials (ASTM) Standard Practice E 1527-13 (ASTM E 1527-13), BC performed the following tasks as part of this Phase I and Limited Phase II ESA. At DHI's request, the scope of services included the following considerations to provide them with a baseline evaluation of the environmental conditions at the target property.

- Task 1 Records Review. Obtained and reviewed records that identified potential RECs, historical RECs (HRECs), controlled RECs (CRECs), or *de minimis* conditions in connection with the target property. The minimum search distance (msd) followed ASTM E 1527-13 recommendations for standard and additional environmental record sources with the exception that State and municipal solid waste facilities will be extended to 1 mile. This may include a review of the target property's deed of record to identify environmental liens that may have been recorded for the target property. A 50-year Chain-of-Title report was reviewed as applicable, if provided by DHI.
- Task 2 Site Reconnaissance. Conducted a site reconnaissance to determine the potential that a REC was present at the target property. Also, observed neighboring properties, to the degree possible, for land uses or other aspects that indicated potential RECs that could adversely affect the target property.
- Task 3 Interviews. Interviewed individuals with knowledge of the target property to obtain information regarding the potential for RECs, HRECs, CRECs, or *de minimis* conditions.
- Task 4 Evaluation and Report Preparation. BC prepared this report detailing the findings associated with each of the above-listed tasks.



## 1.3 Limiting Conditions

This Phase I and Limited Phase II ESA report has been prepared for the exclusive use of the DHI and their assigns, in accordance with the standards of the environmental consulting industry at the time the services were performed, and in general accordance with the agreement between DHI and BC dated March 11, 2014. This work has been performed for the sole purpose of assisting in the evaluation of RECs associated with the target property. This Phase I and Limited Phase II ESA report is governed by the specific scope of work authorized by DHI and is not intended to be relied upon by any other party. The findings presented herein are based upon observations of target property conditions as of the date the assessment was performed and a review of reasonably ascertainable standard records sources. The findings and conclusions presented herein should not be assumed to apply to conditions or operating practices on this property occurring subsequent to BC's actual site reconnaissance.

The findings of the Phase I and Limited Phase II ESA, as represented within this report, must be viewed in recognition of certain limiting conditions. The scope of work commissioned for this project does not represent an exhaustive study, but rather a reasonable inquiry, consistent with good commercial practice, in general accordance with ASTM E 1527-13. In the course of this assessment, BC has relied on information provided by outside parties, such as regulatory agencies and interview sources. BC has made no independent investigation as to the validity, completeness, or accuracy of such information provided by third-party sources. For the purposes of this assessment, such third-party information is assumed to be accurate unless contradictory evidence is noted and BC does not express or imply any warranty regarding information provided by third-party sources. This Phase I and Limited Phase II ESA report makes no representation that environmental contamination does not exist at this target property beyond that described in this report.

In the following paragraphs italicized terms refer to specific definitions set forth in Section 3.2 of the ASTM Standard. The purpose of this Phase I and Limited Phase II ESA is to identify, to the extent feasible, pursuant to the scope and limitation of the guidelines set forth in the ASTM E 1527-13, RECs, HRECs, CRECs, or *de minimis* conditions in connection with the target property.

The term REC is defined by ASTM E 1527-13 as:

The presence or likely presence of any hazardous substances or petroleum products in, on, or at the property: (1) due to release to the environment; (2) under conditions indicative of a release to the environment; or (3) under conditions that pose a material threat of a future release to the environment. De minimis conditions are not recognized environmental conditions.

The term HREC is defined by ASTM E 1527-13 as:

A past release of any hazardous substances or petroleum products that has occurred in connection with the property and has been addressed to the satisfaction of the applicable regulatory authority or meeting unrestricted use criteria established by a regulatory authority, without subjecting the property to any required controls (for example, property use restriction, activity and use limitations, institutional control, or engineering controls). Before calling the past release a historical recognized environmental condition, the environmental professional must determine whether the past release is a recognized environmental condition at the time the Phase I Environmental Site Assessment is conducted (for example, if there has been a change in the regulatory criteria). If the EP considers the past release, to be a recognized environmental condition at the time the Phase I ESA is conducted, the condition shall



be included in the conclusions section of the report as a recognized environmental condition.

The term CREC is defined by ASTM E 1527-13 as:

A recognized environmental condition resulting from a past release of hazardous substances or petroleum products that has been addressed to the satisfaction of the applicable regulatory authority (for example, as evidenced by the issuance of a no further action letter or equivalent, or meeting risk-based criteria established by regulatory authority), with hazardous substance or petroleum products allowed to remain in place subject to the implementation of required controls (for example, property use restrictions, activity and use limitations, institutional controls, or engineering controls). A condition considered by the environmental professional to be a controlled recognized environmental condition shall be listed in the findings section of the Phase I Environmental Site Assessment report, and as a recognized environmental condition in the conclusions section of the Phase I Environmental Site Assessment report.

The term de minimis condition is defined by ASTM E 1527-13 as:

A condition that generally does not present a threat to human health or the *environment* and that generally would not be the subject of an enforcement action if brought to the attention of appropriate governmental agencies. Conditions determined to be *de minimis* conditions are not recognized environmental conditions or controlled recognized environmental conditions.

The term reasonably ascertainable is defined by ASTM E 1527-13 as:

Information that is *publicly available* to anyone upon request, obtainable from its source within reasonable time and cost constraints, and *practically reviewable*.

The term practically reviewable is defined by ASTM E 1527-13 as:

Information is provided by the source in a manner and in a form that, upon examination, yields information relevant to the *property* without the need for extraordinary analysis of irrelevant data. The form of the information shall be such that the user can review the records for a limited geographic area. Records that cannot be feasibly retrieved by reference to the location of the property or a geographic area in which the property is located are not generally *practically reviewable*.

Reasonable time and cost means that the information will be provided by the source within 20 calendar days of receiving a written, telephone, or in-person request at no more than a nominal cost intended to cover the source's cost of retrieving and duplicating the information.

## 1.4 Exceptions or Deviations from Standard

Exceptions or deviations for this assessment include the following:

- An Environmental LienSearch was not conducted as part of this assessment. DHI conducts
  title history research as part of their site acquisition process. BC concludes that information
  obtained through an Environmental LienSearch would not materially alter the conclusions or
  recommendations of this report.
- The msd for State and municipal solid waste facilities in Section 4.4 was extended to 2 miles.



 Flood zone information, Radon, Federal Designated Wetlands, Threatened and Endangered Species, Suspect Asbestos-Containing Material, and Lead Based Paint were included in the scope of this assessment as requested by DHI.



## **User Provided Information**

The 'User' is the party seeking to use ASTM E 1527-13 to complete an ESA of the target property. The User has specific obligations for completing a successful application of the Practice.

BC obtained a completed ASTM User Questionnaire from DHI. A copy of the completed form is included in Appendix F. The following summarizes the information provided to BC regarding the target property.

## 2.1 Reason for Performing Phase I and Limited Phase II ESA

DHI informed BC that the specific reason for this Phase I and Limited Phase II ESA was to evaluate the potential for RECs at the target property in support of the acquisition of the target property. This Phase I and Limited Phase II ESA is, therefore, intended to serve as an appropriate, commercially prudent, and reasonable inquiry regarding the potential for RECs in connection with the target property. This report will provide DHI an "all appropriate inquiry" into the previous ownership and uses of the target property defined under the CERCLA Title 42 of the U.S.C. §9601(35)(B), as clarified by the AAI Rule.

## 2.2 Commonly Known or Reasonably Ascertainable Information

Mr. Colin Forbes of DHI completed the User Questionnaire and is unaware of any other commonly known or reasonably ascertainable information regarding the target property.

## 2.3 Property Value Comparison to Purchase Price

Mr. Forbes reported to BC in the User Questionnaire that the anticipated purchase or lease price of the target property is comparable to the assessed property value. Therefore, this information appears to indicate that the price has not been lowered as a result of potential environmental concerns and/or contamination at the target property.

## 2.4 Specialized Knowledge

In the User Questionnaire, Mr. Forbes indicated that he was unaware of any specialized knowledge regarding environmental conditions at the target property.

#### 2.5 Title Records

At DHI's request, BC was not requested to obtain title records since these documents are obtained by the Client. The records will be provided to BC, if needed.

## 2.6 Environmental Liens or Activity and Use Limitations

DHI conducts title history research as part of their site acquisition process which would identify an environmental lien and will provide BC any information regarding environmental liens or activity use limitations, if identified. In the User Questionnaire, Mr. Forbes indicated that he was unaware of any environmental liens or activity and use limitations (AULs) at the target property.



## 2.7 Owner, Property Manager, or Occupant Information

DHI personnel indicated that The 26th Corporation & Granite Capital LLC is currently selling the target property. The contact information for the target property is as follows:

• Mr. Jerry Stephens

The 26th Corporation & Granite Capital LLC

Phone: (951) 567-3849



# **Site Physical Setting Overview**

#### 3.1 Location

The target property is located at 14101 Oliver Street in Moreno Valley, Riverside County, California 92555 (target property). See Figure 1 for a Vicinity Map.

**Target Property Address:** The property is addressed as 14101 Oliver Street in Moreno Valley, Riverside County, California 92555. Access to the target property is from the north via Alessandro Boulevard and from the east via Oliver Street.

**Property Uses in Surrounding Area:** The area surrounding the target property contains residential, agricultural, and institutional property in the immediate vicinity.

## 3.2 Current Ownership

According to information provided by DHI, the current owner of the target property is The 26th Corporation & Granite Capital LLC. According to the Riverside County Tax Assessor's office, the property is listed as Assessor's Parcel Numbers (APNs) 486-260-005 and 486-260-009.

## 3.3 Physical Characteristics

#### 3.3.1 Physical Features and Topography

Approximate Size of Target Property: 17.65 acres

Approximate Shape of Target Property: Rectangular

**Target Property Topography:** According to the United States Geological Survey (USGS) topographic map Sunnymead, California dated 2012, the target property slopes gently toward the south-southeast with a general topographic gradient to the south-southeast. Please refer to Figure 4, Topographic Map.

**Regional Surface Topography:** According to the Sunnymead, California map, regional surface topography appears to be toward the south.

**Approximate Elevation of Target Property:** According to the Environmental Data Resources, Inc. (EDR) Report, surface elevation for the target property is approximately 1,569 feet above mean sea level (amsl).

**Surface Drainage on the Target Property:** The general flow direction of surface stormwater across the target property appears to be toward the south-southeast.

#### 3.3.2 Geology and Hydrology

**General Regional Geology:** According to the EDR Report, the target property appeared to be in the Plutonic and Intrusive Rocks Category of the Mesozoic Era, Cretaceous System, and Cretaceous granitic rocks Series.

**Soil Conditions:** According to the Soil Conservation Service information provided in the EDR Report, there are two (2) soil components at the target property. The first soil component at the target property is Greenfield. The soil surface texture is sandy loam and noted to be a well-drained class of soils.



Greenfield soils have a reported low corrosion potential to uncoated steel and are considered not hydric. From 0 to 25 inches, Greenfield soils are sandy loam. From 25 to 42 inches, the soils are fine sandy loam. And from 42 to 59 inches, the soils are loam.

The second soil component at the target property is Hanford. The soil surface texture is coarse sandy loam and noted to be a well-drained class of soils. Hanford soils have a reported low corrosion potential to uncoated steel and are considered not hydric. From 0 to 7 inches, Hanford soils are coarse sandy loam. From 7 to 40 inches, the soils are fine sandy loam. And from 40 to 59 inches, the soils are stratified loamy sand to coarse sandy loam.

Approximate Depth and Flow Direction of Groundwater: The reported depth to groundwater for wells located within 1.0 mile of the target property varied from 100 to 159 feet below ground surface (bgs) based on information obtained from the EDR Report. The shallow hydrogeologic gradient flow is assumed to mimic the local topographic gradient in the vicinity of the target property, which is generally to the south-southeast. It should be noted that hydraulic gradient may vary with depth, regional groundwater flow direction, and be influenced by seasonal changes, geology, or local groundwater pumping patterns.

**Regional Groundwater Conditions:** Based on review of hydrogeologic data provided in the EDR Report, there are two (2) federal water wells, no federal public water supply systems, and eight (8) state water wells located within 1.0 mile of the target property. No water wells appear to be located on the target property.



## **Records Review**

## 4.1 Historical Use Information

BC reviewed reasonably ascertainable standard historical sources in an attempt to develop a history of the previous uses or occupancies of the target property and surrounding area. The objective was to identify those uses or occupancies that were likely to have led to RECs, CRECs, or HRECs in connection with the target property. BC attempted to identify uses or occupancies of the target property dating from the present back to when the property was first developed, or dating to at least 1940. These sources and findings are summarized in the sections that follow.

# 4.1.1 Chain-of-Title Report (50 Years)/Property Deed Review/Environmental Lien Search

DHI obtained a Chain-of-Title Report and an environmental lien search, which will be provided to BC should an environmental issue be identified.

#### 4.1.2 Historical Aerial Photographs

BC reviewed reasonably ascertainable aerial photographs depicting development of the target property and vicinity at a minimum of five-year intervals. The quality of evaluation of aerial photographs is controlled by the photograph's scale and quality. Copies of the aerial photographs are included in Appendix D.

Table 4-1. Historical Aerial Photographs				
Resource	Date	Scale		
	1938	1" = 500'		
	1949	1" = 500'		
	1953	1" = 500'		
	1967	1" = 500'		
	1978	1" = 500'		
	1985	1" = 500'		
Aerial photographs by EDR	1989	1" = 500'		
	1996	1" = 500'		
	2002	1" = 500'		
	2006	1" = 500'		
	2009	1" = 500'		
	2012	1" = 500'		
	2016	1" = 500'		



Review of the 1938 aerial photograph indicated that the target property contains agricultural land, a structure, and an orchard. Vehicular access is available from the north and east. The area north of the target property is shown as a roadway, an orchard, and a structure. The area east of the target property is shown as a roadway and agricultural land. The area south of the target property is shown as agricultural land and structures. The area west of the target property is shown as agricultural land and orchard.

The 1949 aerial photograph does not differ significantly from the 1938 aerial photograph.

The 1953 aerial photograph differs from the previous aerial photographs in that the area west of the target property is no longer shown with an orchard.

The 1967 aerial photograph differs from the 1953 aerial photograph in that the target property is no longer shown with an orchard, the structure has been removed, and is improved with additional structures including 14 rectangular structures that may be related to poultry or greenhouse operations. The area north of the target property is improved with a structure. The area west of the target property is improved with structures.

The 1978 aerial photograph differs from the 1967 aerial photograph in that the target property is improved with an orchard on the northern portion of the target property. The area north of the target property is no longer shown with an orchard and is improved with additional structures. The area east of the target property is improved with structures. The area south of the target property is improved with additional structures.

The 1985 aerial photograph differs from the 1978 aerial photograph in that the area north of the target property is improved with additional structures. The areas southeast and southwest of the target property are improved with structures. The area west of the target property is improved with an additional structure.

The 1989 aerial photograph differs from the 1985 aerial photograph in that the target property is no longer shown with an orchard and half of the structures and their floors have been removed. The area north of the target property is improved with additional structures. The areas southeast and southwest of the target property are improved with additional structures. The area west of the target property is shown as having a structure removed.

The 1996 aerial photograph differs from the 1989 aerial photograph in that the target property is shown as having an additional structure removed. The areas north, southeast, and southwest of the target property are improved with additional structures. The area east of the target property is shown as having structures removed and is improved with additional structures. The area west of the target property is shown as having all of the structures removed.

The 2002 aerial photograph does not differ significantly from the 1996 aerial photograph.

The 2006 aerial photograph differs from the previous aerial photographs in that the area southeast of the target property is improved with roadways and additional structures.

The 2009 aerial photograph differs from the 2006 aerial photograph in that the target property is shown with all structures and floors removed.

The 2012 and 2016 aerial photographs do not differ significantly from the 2009 aerial photograph.

BC identified no previous use of the target property and/or adjoining properties that would represent an on-site or off-site REC during the historical aerial photograph review. Aerial photographs are provided in Appendix D.



#### 4.1.3 Historical City Directories

City directories have been published for cities and towns across the United States since the 1700s, and provide a tool for the location of individuals and businesses in three sections: a business index, a list of resident names and addresses, and a street index.

BC's review of historical city directories (1971, 1976, 1980, 1985, 1992, 1995, 2000, 2005, 2010, 2014, and 2017) provided by EDR identified no RECs to the target property. The target property was listed in the 1976, 1980, and 1985 city directories as Dairy Fresh Products, however, based on historical aerial photographs, BC does not believe dairy operations occurred on the target property, in the 2000 city directory as Nagy, Laura, and in the 2005 city directory as Nagy, Laura A. Copies of the city directories are included in Appendix D.

### 4.1.4 Historical Topographic Maps

BC reviewed available historical topographic maps for the vicinity of the target property. The topographic maps were provided by EDR. Table 4-2 below provides the date, map name, and scale of the historical topographic maps reviewed. Copies of the maps are provided in Appendix D.

Table 4-2. Historical Topographic Maps				
Resource	Date	Map Name	Scale	
	1901	Elsinore, CA	1:125000	
	1942	Perris, CA	1:62500	
	1943	Perris, CA	1:62500	
	1953	Sunnymead, CA	1:24000	
EDR	1967	Sunnymead, CA	1:24000	
	1973	Sunnymead, CA	1:24000	
	1980	Sunnymead, CA	1:24000	
	2012	Sunnymead, CA	1:24000	

Review of the 1901 topographic map indicated that the target property is unimproved and contains undeveloped land and a structure. Vehicular access is available from the north, east, and south. The area north of the target property is shown as undeveloped land and roadways. The area east of the target property is shown as undeveloped land and a roadway. The area south of the target property is shown as undeveloped land and a structures. The area west of the target property is shown as undeveloped land and a structure.

The 1942 topographic map differs from the 1901 topographic map in that the target property is no longer shown with a structure. The area north of the target property is improved with an orchard. The area east of the target property is no longer shown with a structure. The area south of the target property is improved with additional structures. The area west of the target property is improved with an additional structure and a dirt roadway.

The 1943 topographic map does not differ significantly from the 1942 topographic map.

The 1953 topographic map differs from the previous topographic maps in that the target property is improved with a structure and a water well.



The 1967 topographic map differs from the 1953 topographic map in that the target property is shown as having the structure removed and is improved with additional structures and an orchard. The areas north and west of the target property is improved with an additional structure.

The 1973 topographic map does not differ significantly from the 1967 topographic map.

The 1980 topographic map differs from the previous topographic maps in that the target property is improved with additional structures. The area east of the target property is improved with structures. The area south of the target property is improved with an additional structure.

The 2012 topographic map differs from the 1980 topographic map in that the area north of the target property is improved with an additional roadway. The area southwest of the target property is improved with roadways.

BC identified no previous use of the target property and/or adjoining properties that would represent an on-site or off-site REC during the historical topographic map review. Historical topographic maps are provided in Appendix D.

#### 4.1.5 Sanborn Fire Insurance Maps

The Sanborn Fire Insurance Map series illustrates detailed historical development in some older sections of metropolitan areas. EDR maps were requested for the target property and the adjoining properties. EDR certified that there were no maps available for the target property and vicinity. The EDR document is provided in Appendix D.

## 4.2 Vapor Encroachment Screening

BC performed a Tier 1 Vapor Encroachment Screening (VES) for the target property in accordance with ASTM Standard Guide E 2600-15. This VES was completed in conjunction with ASTM E 1527-13 for Phase I ESAs. The purpose of the VES was to identify vapor encroachment conditions (VECs) for the target property.

The term VEC is defined by ASTM (2015) as:

The presence or likely presence of contaminant vapors in the subsurface of the target property caused by the release of vapors from contaminated soil and/or groundwater either on or near the target property as identified by the Tier 1 or Tier 2 procedures in ASTM Standard Guide E 2600-15.

A Tier 1 VES identifies any known or suspect contaminated facilities with volatile or semi-volatile hazardous substances or petroleum products, referred to as chemicals of concern (COCs), within an area of concern (AOC). The AOC for non-petroleum hydrocarbon COCs is a 1,760-foot (1/3-mile) radius from the contaminated facility to the boundary of the target property. For facilities with petroleum hydrocarbon COCs, the AOC is a 528-foot (1/10-mile) radius. The AOC can be reduced if groundwater flow direction is known or inferred using approximate msd of a COC. A critical distance, the estimated linear distance in any direction in which COC vapors from contaminated groundwater or soil might migrate in the vadose zone to the target property, is 100 feet for non-petroleum hydrocarbon COCs and light non-aqueous phase liquid (LNAPL) petroleum hydrocarbon COCs. The critical distance for dissolved-phase petroleum hydrocarbons is 30 feet.

According to the EDR VES Report, two (2) facilities were identified by EDR within the AOC for the target property. All facilities were eliminated as presenting a potential VEC due to distance, topographic location from the target property, or because a No Further Action has been obtained for any documented soil or groundwater contamination. No facilities were identified as potential concerns to the target property. The EDR VES Report is provided in Appendix E.



## 4.3 Previous Investigations and Assessments

No previous environmental investigations or assessments were made available to BC for review.

## 4.4 Standard Environmental Regulatory Record Sources

The purpose of the records review is to obtain and review reasonably ascertainable records that will help identify RECs, CRECs, or HRECs in connection with the target property. The EDR Report with a complete listing is included in Appendix C. Results of the search of the various applicable government agencies by EDR resulted in 16 facilities within the msd of the target property. The facilities identified in the EDR Report were listed in the following databases:

- Resource Conservation and Recovery Act Large Quantity Generators (RCRA-LQG): RCRAInfo is the Environmental Protection Agency's (EPA's) comprehensive information system, providing access to data supporting the RCRA of 1976 and the Hazardous and Solid Waste Amendments (HSWA) of 1984. The database includes selective information on sites which generate, transport, store, treat, and/or dispose of hazardous waste as defined by the RCRA. LQGs generate more than 1,000 kilograms (kg) of hazardous waste, or more than 1 kg of acutely hazardous waste per month.
- Underground Storage Tanks (UST): USTs are regulated under Subtitle I of Resource Conservation and Recovery Act (RCRA) and are registered with the state department responsible for administering the UST program.
- Facility Index System/Facility Registry System (FINDS): FINDS contains both facility information and 'pointers' to other sources that contain more detail. EDR includes the following FINDS databases in this report: PCS (Permit Compliance System), AIRS (Aerometric Information Retrieval System), DOCKET (Enforcement Docket used to manage and track information on civil judicial enforcement cases for all environmental statutes), FURS (Federal Underground Injection Control), C-DOCKET (Criminal Docket System used to track criminal enforcement actions for all environmental statutes), FFIS (Federal Facilities Information System), STATE (State Environmental Laws and Statutes), and PADS (Polychlorinated Biphenyl [PCB] Activity Data System).
- Environmental Compliance and History Online (ECHO): ECHO provides integrated compliance and enforcement information for about 800,000 regulated facilities nationwide.
- California Environmental Reporting System (CERS): A statewide web-based system to support
  California Unified Program Agencies (CUPAs) and Participating Agencies (PAs) in electronically
  collecting and reporting various hazardous material-related data.
- EnviroStor Database (ENVIROSTOR): Sites that, according to the Department of Toxic Substances Control's (DTSC's) Site Mitigation and Brownfields Reuse Program's EnviroStor, have known contamination or for which there may be reasons to investigate further.
- School Property Evaluation Program (SCH): Proposed and existing school sites that are being evaluated by DTSC for possible hazardous materials contamination.
- Clandestine Drug Labs (CDL): A list of drug lab locations.
- California Hazardous Material Incident Report System (CHMIRS): Contains information on reported hazardous material incidents (accidental releases or spills).
- Hazardous Waste Tracking System (HWTS): The system collects both manifest copies from the destination facility.

The facilities identified in the EDR Report are discussed below.



#### Not Reported

14101 Oliver Street

Distance: Target Property Direction: Target Property Database listed on: CDL

Information in the above-listed database indicates this location was listed as an illegal drug lab on May 2, 1998. All structures have been removed from the target property. Based on regulatory status, this listing does not represent a REC to the target property.

#### · La Jolla Elementary School

Oliver Street/Cactus Avenue

Distance: 1,424 feet

**Direction: South-Southwest** 

Database listed on: ENVIROSTOR and SCH Topographic Relationship: Downgradient

Information in the above-listed databases indicates this site was historically used as agricultural land. A Phase I ESA was performed and the Department of Toxic Substances Control (DTSC) determined that this school requires no action and the status was closed out on September 8, 2003. Based on distance, topographic relationship, and regulatory status, this facility does not represent a REC to the target property.

#### · Moreno Beach Market, Inc.

14025 Moreno Beach Drive

Distance: 2,632 feet

Direction: East

Database listed on: UST

Topographic Relationship: Cross-gradient

Information in the above-listed database indicates this facility is listed as having three (3) USTs with no reported capacity or contents. There are no reported spills or leaks for this facility. Based on distance, topographic relationship, and regulatory status, this facility does not represent a REC to the target property.

#### Stater Bros Markets #185

14425 Moreno Beach Drive

Distance: 2,775 feet
Direction: East-Southeast
Database listed on: RCRA-LQG

Topographic Relationship: Cross-gradient

Information in the above-listed database indicates this facility is listed as a large quantity generator of hazardous waste with no reported violations. Based on distance, topographic relationship, and regulatory status, this facility does not represent a REC to the target property.



Moreno Valley USD – New Elementary School

13636 Nason Street
Distance: 2,801 feet
Direction: Northwest

Database listed on: ENVIROSTOR and SCH Topographic Relationship: Upgradient

Information in the above-listed databases indicates this location was proposed to be a location for an elementary school. Due to the historical agricultural use of the property, a 500-gallon diesel fuel aboveground storage tank (AST), and a gasoline powered windmill, a Phase II ESA was completed, which included soil sampling in 2018. Results of the soil sampling indicated the site has been impacted by low levels of residual concentrations of agricultural chemicals and metals. In 2019, a Preliminary Environmental Assessment concluded that there is not a potential hazard to public health of the environment that would require the implementation of a response action, and no further action (NFA) was recommended. An NFA was obtained on August 29, 2019. Based on distance and regulatory status, this facility does not represent a REC to the target property.

Proposed Bay Avenue – Wilmot Street School Site

SW Corner Bay Avenue and Wilmot Street

Distance: 6,395 feet
Direction: East-Northeast

Database listed on: ENVIROSTOR and SCH Topographic Relationship: Cross-gradient

Information in the above-listed databases indicates this site was historically used as agricultural land. On March 20, 2007, ten (10) composite soil samples were collected from the site and analyzed for organochlorine pesticides, total metals, and arsenic. Based on the laboratory results DTSC determined there was neither a release of hazardous material or the presence of a naturally occurring hazardous material and it was determined that this school required no action and the status was closed out on July 27, 2007. Based on distance, topographic relationship, and regulatory status, this facility does not represent a REC to the target property.

MVUSD-Mountain View MS

13130 Morrison Street
Distance: 6,494 feet
Direction: Northwest

Database listed on: ENVIROSTOR, SCH, CHMIRS, CERS, and HWTS

Topographic Relationship: Upgradient

Information in the above-listed databases indicates this site was historically used as agricultural land. This school reported a white powdery substance on October 26, 2001, which was cleaned up by the Riverside County Environmental Health Department. The DTSC determined this school required no action and the status was closed out on June 16, 2008. Based on distance and regulatory status, this facility does not represent a REC to the target property.



#### Proposed Cactus Avenue & Wilmot Street Elementary School

Wilmot/Cactus

Distance: 6,569 feet
Direction: East-Southeast

Database listed on: ENVIROSTOR and SCH Topographic Relationship: Cross-gradient

Information in the above-listed databases indicates this site was vacant undeveloped land surrounded by vacant undeveloped land. Review of historical records indicated the site has never been developed. A Phase I ESA was performed and the DTSC determined that this school required no action and the status was closed out in November 2006. Based on distance, topographic relationship, and regulatory status, this facility does not represent a REC to the target property.

#### Kaiser Permanente Medical Offices

27200 Iris Avenue
Distance: 6,669 feet
Direction: South

Database listed on: RCRA-LQG

Topographic Relationship: Downgradient

Information in the above-listed database indicates this facility is listed as a large quantity generator of hazardous waste with no reported violations. Based on distance, topographic relationship, and regulatory status, this facility does not represent a REC to the target property.

#### Kaiser Foundation Hospital-Moreno Valley

27300 Iris Avenue
Distance: 6,801 feet
Direction: South

Database listed on: RCRA-LQG

Topographic Relationship: Downgradient

Information in the above-listed database indicates this facility is listed as a large quantity generator of hazardous waste with no reported violations. Based on distance, topographic relationship, and regulatory status, this facility does not represent a REC to the target property.

#### Target #2309 / Target Store T2309 (2 listings)

27100 Eucalyptus Avenue Distance: 7,592 feet

Direction: North-Northwest Database listed on: RCRA-LQG

Topographic Relationship: Upgradient

Information in the above-listed database indicates this facility is listed as a large quantity generator of hazardous waste with no reported violations. Based on distance and regulatory status, this facility does not represent a REC to the target property.



#### Proposed Alessandro Administration Building Expansion

Alessandro Boulevard/Chara Street

Distance: 8,531 feet Direction: West

Database listed on: ENVIROSTOR and SCH Topographic Relationship: Cross-gradient

Information in the above-listed databases indicates this location was proposed to be a location for an elementary school. Due to the historical agricultural use of the property, a Phase II ESA was completed, which included soil sampling in 2008. Results of the soil sampling indicated the site has been impacted by low levels of residual concentrations of agricultural chemicals and metals. In 2008, a Supplemental Site Investigation Report concluded that there is not a potential hazard to public health of the environment that would require the implementation of a response action and an NFA was recommended. An NFA was obtained on November 6, 2008. Based on distance, topographic relationship, and regulatory status, this facility does not represent a REC to the target property.

#### Proposed Vista Del Lago High School Expansion Site

15150 Lasselle Street Distance: 8,593 feet Direction: Southwest

Database listed on: ENVIROSTOR and SCH Topographic Relationship: Cross-gradient

Information in the above-listed databases indicates this site was historically used as agricultural land. A Phase I ESA was performed and the DTSC determined that this school required no action and the status was closed out on June 2, 2006. Based on distance, topographic relationship, and regulatory status, this facility does not represent a REC to the target property.

CVS Pharmacy #3058

26180 Iris Avenue
Distance: 9,432 feet
Direction: Southwest

Database listed on: RCRA-LQG, FINDS, and ECHO

Topographic Relationship: Cross-gradient

Information in the above-listed databases indicates this facility is listed as a large quantity generator of hazardous waste with no reported violations. Based on distance, topographic relationship, and regulatory status, this facility does not represent a REC to the target property.



Eucalyptus High School #5 Site

Redlands Boulevard/Eucalyptus Avenue

Distance: 9,562 feet Direction: Northeast

Database listed on: ENVIROSTOR and SCH Topographic Relationship: Cross-gradient

Information in the above-listed databases indicates this location was proposed to be a location for a high school. Due to the historical agricultural use of the property, a Phase II ESA was completed, which included soil sampling in 2006. Results of the soil sampling indicated the site has been impacted by low levels of residual concentrations of agricultural chemicals and metals. In 2007, a Preliminary Environmental Assessment concluded that there is not a potential hazard to public health of the environment which would require the implementation of a response action and an NFA was recommended. An NFA was obtained on February 6, 2007. Based on distance, topographic relationship, and regulatory status, this facility does not represent a REC to the target property.

## 4.5 Orphan Summary

The orphan or unmapped site list consists of sites currently listed in Federal or State databases that have inadequate address information. However, if street addresses are available, the site locations are checked against the known location of the target property to determine their relative location to the minimum ASTM search distance from the target property. The EDR Orphan Summary identified a total of one (1) orphan site with a poor or unconfirmed address, or business listing that may be in proximity to the target property. The target property was not identified on the orphan sites summary list provided by EDR. The orphan site was not observed near the target property during the site reconnaissance.

#### 4.6 Additional Environmental Record Sources

Additional sources of records that were reviewed for this assessment are briefly discussed below.

#### 4.6.1 Local Fire Department

BC contacted the Riverside County Fire Department regarding hazardous materials incidents, fires, or hazardous materials storage permits at the target property. At the time of report production, a response had not been received. Should information be received which alters the conclusions of this report, DHI shall be immediately notified and an addendum will be prepared.

#### 4.6.2 Department of Health/Environmental Division

BC contacted the County of Riverside Department of Environmental Health regarding incidents of environmental concern at the target property. At the time of report production, a response had not been received. Should information be received which alters the conclusions of this report, DHI shall be immediately notified and an addendum will be prepared.

#### 4.6.3 Building Permit/Inspection Department

BC contacted the County of Riverside Department of Environmental Health regarding incidents of environmental concern, water wells, and septic systems at the target property. At the time of report production, a response had not been received. Should information be received which alters the conclusions of this report, DHI shall be immediately notified and an addendum will be prepared.



BC also contacted the Questar regarding the natural gas pipeline marker located on the eastern boundary of the target property. According to Questar, a buried pipeline is located on the central portion of the target property, oriented east to west. The pipeline was installed in 1957 and was originally used for crude oil. In 1998 the pipeline was purchased by Questar for the use of natural gas but has never contained natural gas. The pipeline has been filled with nitrogen since 1998.



## **Interviews**

The purpose of interviews is to obtain information indicating RECs, CRECs, or HRECs in connection with the target property, as described in ASTM E 1527-13. Selected individuals who were knowledgeable about current and past site operations were interviewed. The following is a brief summary of the information obtained about the target property.

# 5.1 Interviews with Owners, Occupants, and Others Knowledgeable of the Target Property

BC contacted Mr. Colin Forbes with the local DHI Division Office regarding current and past uses of the target property. Mr. Forbes confirmed the target property boundaries and seller contact information. Mr. Forbes also completed the User Questionnaire for the target property. Mr. Forbes indicated that the purchase price of the target property reflected fair market value and that DHI is not aware of any known issues at the target property that may present environmental concern.

BC contacted Mr. Jerry Stephens with The 26th Corporation & Granite Capital LLC regarding current and past uses of the target property. Mr. Stephens has been familiar with the target property since 2004. To the best of his knowledge, no aboveground storage tanks (ASTs), USTs, cemeteries or gravesites have ever been located on the target property. Mr. Stephens stated that there was a former residence on the target property that was removed around 2006 but he did not know if there was a septic system or water well associated with the residence. Mr. Stephens stated that he was aware of a buried natural gas pipeline located south of the target property in the Brodiaea Avenue right-of-way. Mr. Stephens was not aware of any previous environmental investigations or assessments at the target property.

BC also contacted the Questar regarding the natural gas pipeline marker located on the eastern boundary of the target property. According to Questar, a buried pipeline is located on the central portion of the target property oriented east to west. The pipeline was installed in 1957 and was originally used for crude oil. In 1998 the pipeline was purchased by Questar for the use of natural gas but has never contained natural gas. The pipeline has been filled with nitrogen since 1998.

The results of these interviews identified no RECs or environmental risks regarding current or past operations at the target property.



## **Site and Area Reconnaissance**

## 6.1 Methodology and Limiting Conditions

The site and area reconnaissance were performed to identify obvious visual indications of present or past activities that have or could have contaminated the target property. The site reconnaissance was conducted on foot, unless otherwise noted, by Nathalie Romero of BC on February 18, 2021. Maps, which illustrate the general location and configuration of the target property, are presented as Figures 1 and 2, respectively. Site and area reconnaissance photographs are provided in Appendix B.

#### 6.2 Site Reconnaissance

BC understands that DHI is under contract to purchase 17.65 acres of undeveloped land. At the time of the site reconnaissance, the property consisted of undeveloped land. The surface sloped gently toward the south-southeast. No utilities were observed on the property.

A buried pipeline is located on the central portion of the target property, oriented east to west.

A general review of the developer's erosion control and stormwater compliance efforts indicated no implementation of stormwater best management practices (BMPs) at the target property. However, construction of the planned residential subdivision has not occurred. As such, stormwater BMPs do not represent a concern for the target property.

The following table summarizes conditions observed on the target property. A discussion describing the significance of each observed condition listed and results of its evaluation with respect to the target property follows.

Table 6-1. Conditions Observed During Site Reconnaissance		
Underground Storage Tanks	No	
Aboveground Storage Tanks	No	
Hazardous Materials and Wastes	No	
Solid Waste	No	
Potential Polychlorinated Biphenyls Containing Equipment	No	
Water Wells	No	
Waste Water Sewage Disposal/Septic	No	
Odors	No	
Pits, Ponds, Lagoons, and Other Surface Waters	No	
HVAC	No	
Staining and Corrosion	No	
Drains, Sumps, and Dry Wells	No	
Stained Soils or Pavements	No	
Stressed Vegetation	No	
Oil and Gas Wells / Mine Shafts	No	
Structures	No	



#### 6.2.1 Underground Storage Tanks

BC's site reconnaissance revealed no evidence of USTs containing regulated substances on the target property. No evidence of historic USTs was observed on the target property. No unusual ground conditions, which might indicate the presence of USTs, waste oil tanks, hydraulic lifts, or other obvious environmental concerns relating to USTs, were observed on the target property during BC's site reconnaissance.

#### 6.2.2 Aboveground Storage Tanks

BC's site reconnaissance revealed no evidence of ASTs on the target property. No evidence of historic ASTs was observed on the target property.

#### 6.2.3 Hazardous Materials and Waste

No hazardous materials or hazardous wastes were observed on the target property during BC's site reconnaissance.

#### 6.2.4 Solid Waste

BC's site reconnaissance revealed no evidence of solid waste, landfills, or dumping at the target property.

#### 6.2.5 **PCB-Containing Fluids**

Electrical transformers are often a source of environmental concern due to the potential presence of polychlorinated biphenyl (PCB)-containing cooling oils used in some units. Equipment containing hydraulic oil may also be PCB-containing. Utility companies will typically respond to reported spills associated with their equipment. BC did not observe any transformers on the target property during the site reconnaissance.

#### 6.2.6 Water Supply/Utilities and Wells

Potable water, electricity, or natural gas does not appear to be supplied to the target property. No water wells were observed onsite.

#### 6.2.7 Wastewater, Sewage Disposal, and Septic Tanks

Wastewater and sewage systems were not observed at the target property. No evidence of septic systems was observed onsite.

#### 6.2.8 Odors

No unusual odors were noted during BC's site reconnaissance of the target property.

#### 6.2.9 Pits, Ponds, Lagoons, and Other Surface Waters

No evidence of pits, ponds, lagoons, or other surface waters were observed on the target property during BC's site reconnaissance.

#### 6.2.10 Heating and Air Conditioning Systems

No heating, ventilation, or air conditioning (HVAC) systems were observed on the target property during BC's site reconnaissance.



#### 6.2.11 Staining and Corrosion

No staining or corroded materials were observed on the target property during BC's site reconnaissance.

#### 6.2.12 Drains, Sumps, and Dry Wells

No drains, sumps, or dry wells were observed on the target property during BC's site reconnaissance.

#### 6.2.13 Stained Soil or Pavement

No stained soil or pavement was observed on the target property during BC's site reconnaissance.

#### **6.2.14** Stressed Vegetation

No stressed vegetation was observed on the target property during BC's site reconnaissance.

#### 6.2.15 Oil and Gas Wells and Mine Shafts

No evidence of oil wells and gas wells, mine shafts, or related activities was observed on the target property during BC's site reconnaissance.

#### 6.2.16 Structures

No structures were observed on the target property during BC's site reconnaissance.

#### 6.3 Area Reconnaissance

An area reconnaissance was performed to identify obvious visual indications of present or past activities that have or could have contaminated the target property. The area reconnaissance was conducted by automobile, and/or on foot, unless otherwise noted. The findings of the area reconnaissance are presented according to the geographic relationship to the target property.

#### 6.3.1 North

The target property is bordered to the north by Alessandro Boulevard, beyond which are residential properties.

#### 6.3.2 East

The target property is bordered to the east by Oliver Street, beyond which is undeveloped land and institutional property.

The following institutional property were located within 500 feet to the east of the target property.

 Discovery Christian Church, 27555 Alessandro Boulevard, Moreno Valley, California 92555, church

#### 6.3.3 South

The target property is bordered to the south by a buried natural gas pipeline, beyond which is agricultural land and residential properties.

#### 6.3.4 West

The target property is bordered to the west by agricultural land.



## Other Potential Issues of Concern

BC also conducted a review of other potential issues of concern, which may warrant further investigation. Issues of concern may impact or affect the manner or timeline in which development of the property can occur. Other potential issues of concern may include, but are not limited to the presence of suspect asbestos-containing materials (ACMs) and damaged lead-based paint (LBP) in structures located on the property, the presence of wetlands and threatened or endangered species, and the incidence of designated 100- and 500-year flood zones in relation to the target property. Other potential issues of concern are listed in the subsections below.

## 7.1 Suspect Asbestos-Containing Material

Typical building materials that contain asbestos are found in a variety of types and uses. Frequently encountered types of ACMs used in building construction include floor tile, linoleum, mastic, ceiling tile, spray-applied acoustical or decorative ceiling materials, plaster, drywall and drywall joint compound, insulation, roofing and flashing, and many other materials in common use prior to 1978. Materials that contain over one percent asbestos fibers are considered ACMs and must be handled if disturbed according to Occupational Safety and Health Administration (OSHA) and United States Environmental Protection Agency (USEPA) regulations. ACMs identified as "friable" (capable of being crumbled, pulverized, or reduced to powder by hand pressure) have greater potential for release of fibers to the atmosphere and are, therefore, of greater concern than non-friable ACMs. Friable ACMs that are damaged require renovation or removal and are the greatest immediate concern.

The target property contained no structures; therefore, ACMs are not an environmental concern to the target property.

#### 7.2 Lead-Based Paint

The use of LBP in housing was prohibited by the USEPA in 1979. The Residential Lead-Based Paint Hazard Reduction Act, commonly known as Title X, was enacted in the US in 1992 and USEPA regulations implementing Title X as to rental property were implemented in September and December of 1996.

The target property contained no structures; therefore, LBP is not an environmental concern to the target property.

#### 7.3 Wetlands

Readily available data were reviewed to determine the site status with respect to wetland designation, or potential presence of wetlands. Data sources reviewed included an EDR Physical Setting Map, which illustrates target property conditions as reported by EDR, and an online query of the "Wetlands Interactive Mapper" made available by the United States Fish and Wildlife Service (USFWS) National Wetlands Inventory (NWI) website. According to the EDR Report and NWI mapper, no wetlands are located on the target property.



## 7.4 Threatened and Endangered Species

Readily available data were reviewed to determine the listed status of the area or county with respect to the presence of threatened or endangered species. Data sources reviewed included the USFWS endangered species protection program database obtained for Riverside County. Based on a list of endangered species for Riverside County provided by the USFWS website, there are 28 known endangered species, 11 threatened species, one (1) species in recovery, and one (1) resolved taxon species for the county.

## 7.5 Floodplain

According to the Federal Emergency Management Agency (FEMA) Flood Insurance Rate Map Number 06065C0770G, dated August 28, 2008, the southeastern portion of the target property is located in Zone A, areas subject to 100-year flood which have a 1 percent annual chance of flooding and a 26 percent chance of flooding over the life of a 30-year mortgage. Because detailed analyses are not performed for such areas, no depths or base flood elevations are shown within these zones. The remaining portions of the target property are located in unshaded Zone X, which includes those areas outside the 500-year floodplain with less than 0.2 percent annual probability of flooding.

#### 7.6 Radon

According to the EDR Report, the target property lies within Environmental Protection Agency (EPA) Radon Zone 2, areas with a predicted average indoor radon screening level between 2 and 4 pCi/L (picoCuries per liter of air). Information provided in the EDR Report indicates that a total of 12 residential sites were sampled for radon in Riverside County for target zip code 92555. Based on testing results, 100 percent of the results from first floor living areas were less than 4 pCi/L. The average indoor radon level for the first floor living areas was 0.117 pCi/L. According to the County of Riverside Building and Safety Department, there are no building requirements related to elevated radon levels in the area.

#### 7.7 Builder Certification

At DHI's request, BC provides the following non-scope information with respect to the target property and surrounding properties for DHI's consideration as to whether conditions at the target property or surrounding properties exist which could impact a prospective home buyer's purchase decision.

- Are there or will there be any hazards or unusual conditions in the target property or surrounding the property such as: nearby hazards, oil sumps, oils tanks, toxic and/or solid waste dumps, USTs, soils conditions, neighboring agricultural production, or any other environmental condition which needs to be disclosed? Yes, there is agricultural land to the south and west of the target property.
- Has the target property or any surrounding property been previously used as a toxic and/or solid waste dump site, oil sump, or for military training purposes? No
- Is the target property within a Nuclear Power Plant Basic Emergency Planning Zone? No
- Are you aware of any of the following: substances, materials, or products which may be an
  environmental hazard such as, but not limited to, formaldehyde, radon gas, methane gas, leadbased paint (LBP), fuel or chemical storage tanks, and contaminated soil or water on the target
  property? No
- Are you aware, or have any reason to believe, that the target property contains any rock material which includes natural occurrences of asbestos? No



- Is the target property covered by a State-prepared map indicating the likelihood of the presence of natural occurrences of asbestos? Yes, the site is covered by a State-prepared map; however, the site is not located in an area of ultramafic rock unit.
- Has any geologic testing been conducted on the target property for the purpose of identifying the presence of asbestos fibers? No

In connection with potential submittal of MV Whitney for approval by the U.S. Department of Housing and Urban Development (HUD), BC prepared the following information requested by HUD Form 92541.

- Noise: Is the property located within the following:
  - 1,000 feet of a highway, freeway, or heavily traveled road? No
  - o 3,000 feet of a railroad? No
  - 1 mile of a civil airfield? No
  - 5 miles of a military airfield? Yes, March Air Reserve Base is located 4 miles southwest of the target property.
- Runway Clear Zones/Clear Zones:
  - o Is the property within 3,000 feet of a civil or military airfield? No
  - o If "Yes," is the property in a Runway Clear Zone/Clear Zone? N/A
- Explosive/Flammable Material Storage Hazard:
  - Does the property have an unobstructed view, or is it located within 2,000 feet of any facility handling or storing explosive or fire prone materials? Yes, there is a buried natural gas pipeline to the south of the target property, oriented east to west.
- Toxic Waste Hazards:
  - Is the property within 3,000 feet of a dump or landfill, or a site on an EPA Superfund (NPL) list or equivalent State list? No



### **Section 8**

# **Limited Phase II ESA**

This section summarizes the results of the Limited Phase II ESA completed by BC at the target property to assess the soil conditions near the former petroleum pipeline easement, traversing east to west along the southern boundary of the target property, through the collection of subsurface soil samples. The Limited Phase II ESA was conducted by Nathalie Romero on April 26, 2021.

## 8.1 Purpose

BC conducted a Limited Phase II ESA to assess the soil conditions near the former petroleum pipeline easement, traversing east to west along the central portion of the target property, through the collection of subsurface soil samples.

## 8.2 Scope of Work

The scope of work for the Limited Phase II ESA is described below.

- Work Plan / Health and Safety Plan Development BC personnel developed a site-specific
  work plan for the target property. The work plan identified the specific issue, potential
  contaminants, and planned the sampling and analysis approach. Upon approval of the scope
  of work by DHI, a site-specific Health and Safety Plan (HASP) was generated.
- Investigation On April 26, 2021, under supervision of a BC representative, Millennium Environmental, Inc. advanced five (5) soil borings via direct-push technology (DPT) with an approximate 140 to 215-foot spacing. The soil borings were continuously logged and inspected for evidence of a release. Inspection methods to determine possibility of impact from the pipelines included noting any discoloration, odor, and photoionization detector (PID) readings. Two (2) soil samples were collected at the location and depth with the highest possibility of impact from the pipeline: SB5-8 (8 feet bgs) and SB8-6 (6 feet bgs). The soil boring locations are indicated on Figure 5.
- Laboratory Analysis Soil samples were submitted under standard chain-of-custody to Eurofins Calscience LLC in Garden Grove, California, a California-certified laboratory. The soil samples were analyzed for the following constituents: total petroleum hydrocarbons (TPH) via Method 8015 and polycyclic aromatic hydrocarbons (PAHs) via Method 8270.

## 8.3 Laboratory Analytical Results

Analytical results from the soil samples collected along the former petroleum pipeline easement, traversing east to west along the central portion of the target property, indicate that there were no impacts of TPH or PAHs to the soil above the environmental screening levels (ESLs).

The analytical laboratory report and chain-of-custody documentation are provided in Appendix G.



### **Section 9**

# Findings, Opinions, and Conclusions

## 9.1 Summary of Findings

BC performed this assessment in general conformance with the scope and limitations of the ASTM Standard E 1527-13 to identify any RECs in connection with the target property, including the presence, or likely presence, of any hazardous substances or petroleum products on the target property under conditions that indicate an existing release, or past release, or a material threat of release into the ground, groundwater, surface water, or structures on the target property. This assessment included an evaluation to the extent practicable of the past and present land uses at the target property and on adjacent properties.

## 9.2 Data Failures and Gaps

Through the course of this assessment, BC may have encountered data failures or data gaps. These failures or gaps, if any, are discussed below. The following provides the opinion of the Environmental Professional (EP) as to the significance of the data gaps in terms of defining RECs at the target property. Data failures may or may not be significant data gaps, and the discussion also provides information pertaining to whether the data failures resulted in significant data gaps.

#### 9.2.1 Data Failures

Data failure is a failure to achieve the historical (property use) research objectives specified in the ASTM Standard Practice even after reviewing the eight standard historical sources that are reasonably ascertainable and likely to be useful. Data failure is one type of data gap. No data failure was encountered.

#### 9.2.2 Data Gaps

A data gap is a lack of, or inability to obtain, information required by the ASTM Standard Practice, despite good faith efforts by the EP to gather such information. This could include any component of the Practice, e.g., standard environmental records, interviews, or a complete reconnaissance. A data gap by itself is not inherently significant, but if other information and/or the EP's experience raises reasonable concerns about the gap, it may be judged to be significant. Data gaps for this assessment include the following:

- Time gaps of more than five years were noted in available historical information. BC does not
  believe that this deviation precludes the ability to render an opinion regarding potential RECs
  or de minimis conditions for the target property or the conclusions or recommendations of this
  report.
- A search was not conducted for environmental liens as required under ASTM E 1527-13. DHI
  conducts title history research as part of their site acquisition process. BC does not believe
  that this deviation precludes the ability to render an opinion regarding potential RECs or de



- *minimis* conditions for the target property or the conclusions or recommendations of this report.
- BC contacted the Riverside County Fire Department regarding hazardous materials incidents, fires, or hazardous materials storage permits at the target property. At the time of report production, a response had not been received. BC does not believe that this deviation precludes the ability to render an opinion regarding potential RECs or de minimis conditions for the target property or the conclusions or recommendations of this report.
- BC contacted the County of Riverside Department of Environmental Health regarding incidents of environmental concern, water wells, and septic systems at the target property. At the time of report production, a response had not been received. BC does not believe that this deviation precludes the ability to render an opinion regarding potential RECs or *de minimis* conditions for the target property or the conclusions or recommendations of this report.

In summary, BC concludes that none of the above-identified data gaps are likely to alter the conclusions or concentrations of this report.

#### 9.3 Conclusions and Recommendations

The results of this assessment have identified no evidence of on-site or off-site RECs. The following housekeeping and/or developmental conditions were identified:

- A stormwater pollution prevention plan (SWPPP) should be prepared along with the installation
  of silt fences, vehicle track-out devices, and other erosion control BMPs prior to construction.
  Furthermore, the appropriate building and environmental permits should be reviewed to
  ensure that the target property is in compliance with local, state, and federal regulations.
- According to the FEMA Flood Insurance Rate Map Number 06065C0770G, dated August 28, 2008, the southeastern portion of the target property is located in Zone A, areas subject to 100-year flood which have a 1 percent annual chance of flooding and a 26 percent chance of flooding over the life of a 30-year mortgage. Because detailed analyses are not performed for such areas, no depths or base flood elevations are shown within these zones. The remaining portions of the target property are located in unshaded Zone X, which includes those areas outside the 500-year floodplain with less than 0.2 percent annual probability of flooding.
- According to the EDR Report, the target property lies within EPA Radon Zone 2, areas with a predicted average indoor radon screening level between 2 and 4 pCi/L. Information provided in the EDR Report indicates that a total of 12 residential sites were sampled for radon in Riverside County for target zip code 92555. Based on testing results, 100 percent of the results from first floor living areas were less than 4 pCi/L. The average indoor radon level for the first floor living areas was 0.117 pCi/L.
  - According to County of Riverside Building and Safety Department, there are no building requirements related to elevated radon levels in the area.
- According to Questar, there is an abandoned buried pipeline is located on the central portion
  of the target property, oriented east to west. The pipeline was installed in 1957 and was
  originally used for crude oil. In 1998 the pipeline was purchased by Questar for the use of
  natural gas but has never contained natural gas. The pipeline has been filled with nitrogen
  since 1998.
  - Care should be taken to ensure that the pipeline rights-of-way are not disturbed during development of the target property.

No further assessment of the target property is recommended at this time.



BC requests notification for further discussion or evaluation of any new conditions discovered during the development of the target property.



# 9.4 Environmental Professional's Statement and Signature

I declare that, to the best of my professional knowledge and belief, I meet the definition of Environmental Professional as defined in §312.10 of 40 CFR 312. I have the specific qualifications based on education, training, and experience to assess a property. I have developed and performed all appropriate inquiries in conformance with the standards and practices set forth in 40 CFR 312.

Jolene Koch Staff Geologist John Naș

Senior Manager, Client Services

### **Section 10**

# **Environmental Professionals' Qualifications**

BC personnel involved with this project are listed below along with pertinent information regarding their qualifications and specialized knowledge. Additional details regarding each listed professional have been included in Appendix H.

BC EPs conducting the assessment include: Nathalie Romero, Jolene Koch, and John Nash.



### **Section 11**

# References

40 CFR 312, Standards and Practices for All Appropriate Inquiries; Final Rule, November 2005 (AAI Rule).

American Society for Testing and Materials (ASTM), November 2013. Standard Practice E1527 13 for Environmental Site Assessments: Phase I Environmental Site Assessment Process.

Environmental Data Resources, Inc., *The EDR Radius Map Report with Geocheck*. Inquiry number 6366274.2s. February 12, 2021.

Environmental Data Resources, Inc., *The EDR Aerial Photo Decade Package*. Inquiry number 6366274.8. February 16, 2021.

Environmental Data Resources, Inc., EDR Historical Topo Map Report. Inquiry number 6366274.4. February 12, 2021.

Environmental Data Resources, Inc., *The EDR-City Directory Image Report*. Inquiry number 6366274.5. February 17, 2021.

Environmental Data Resources, Inc., Certified Sanborn Map Report. Inquiry number 6366274.3. February 12, 2021.

Environmental Data Resources, Inc., *EDR Vapor Encroachment Screen.* Inquiry number 6366274.2s. February 16, 2021.

Eurofins Calscience LLC, Analytical Report, Laboratory Job ID: 570-57502-1.

Federal Emergency Management Agency, <a href="http://msc.fema.gov/">http://msc.fema.gov/</a>

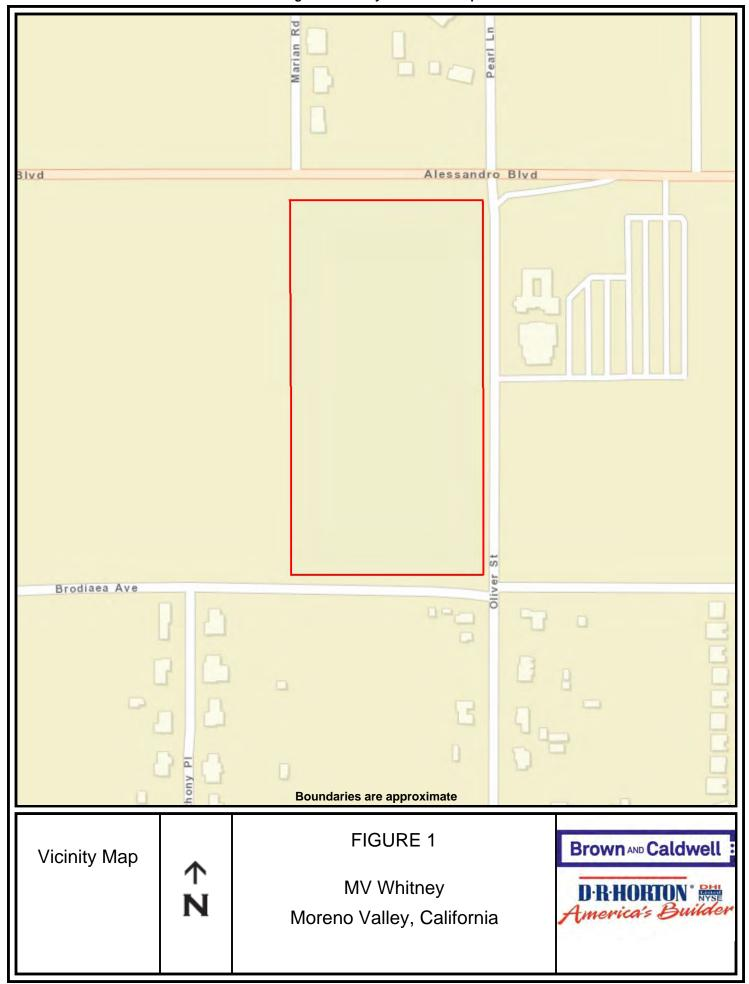
National Wetlands Inventory Maps, <a href="http://www.fws.gov/wetlands/Data/Mapper.html">http://www.fws.gov/wetlands/Data/Mapper.html</a>

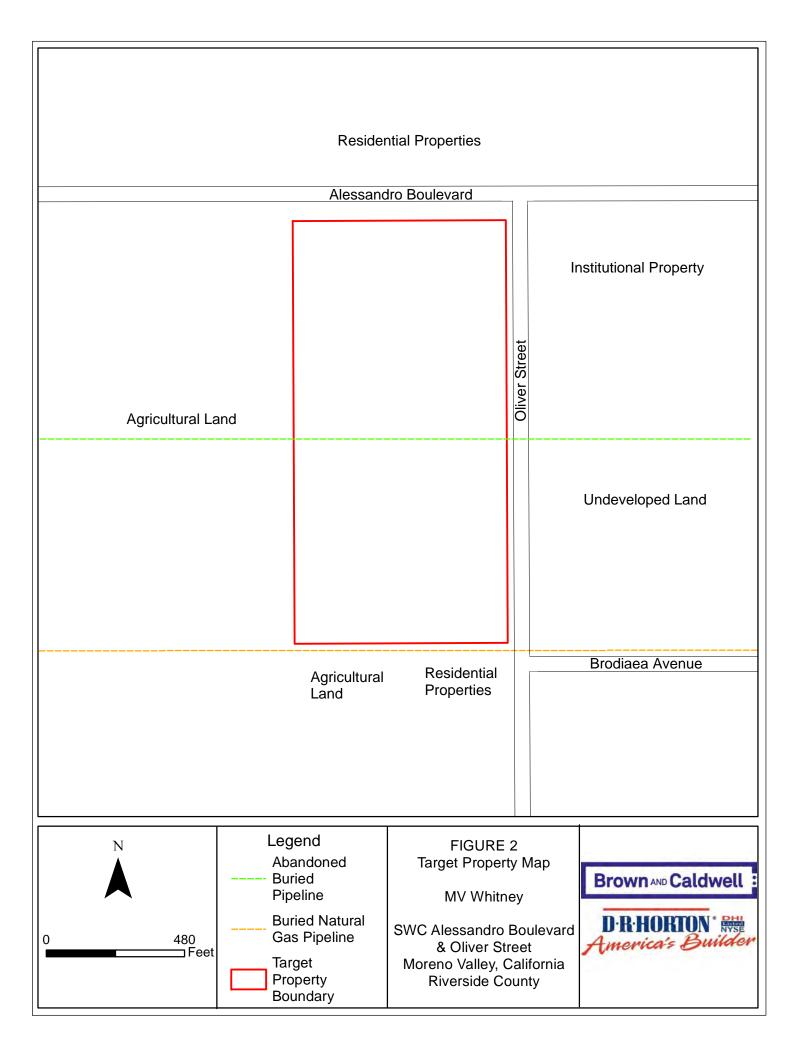
Riverside County Property Appraiser, <a href="https://ca-riverside-acr.publicaccessnow.com">https://ca-riverside-acr.publicaccessnow.com</a>

U.S. Fish and Wildlife, Threatened and Endangered Species, http://ecos.fws.gov/tess\_public/



# **Appendix A: Figures**







Aerial Photo

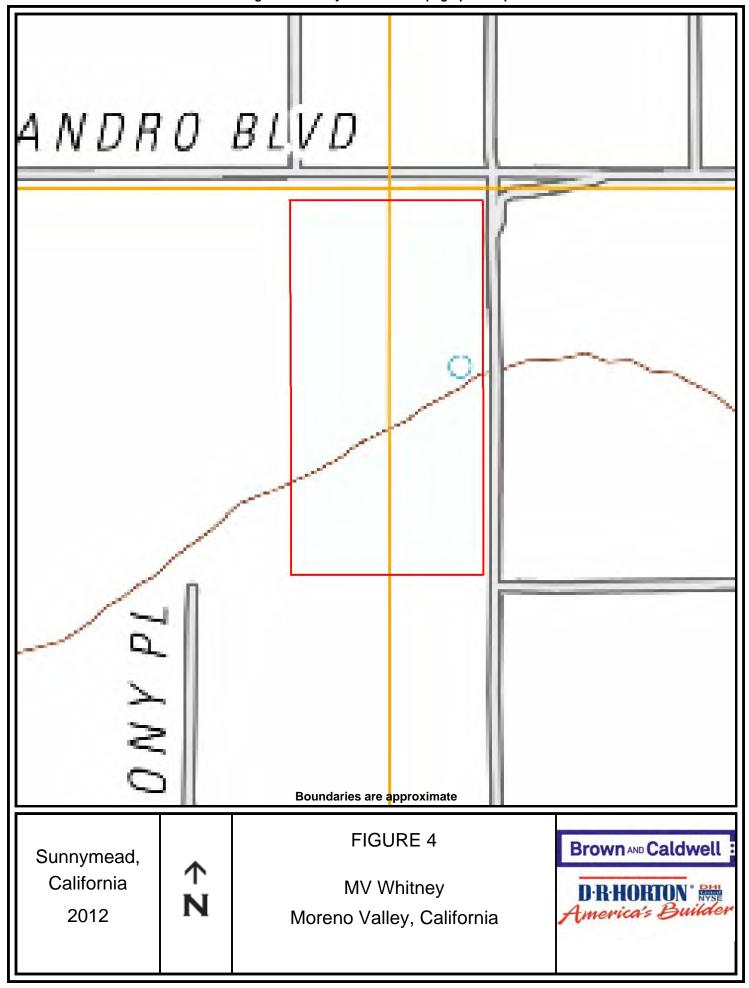
2016

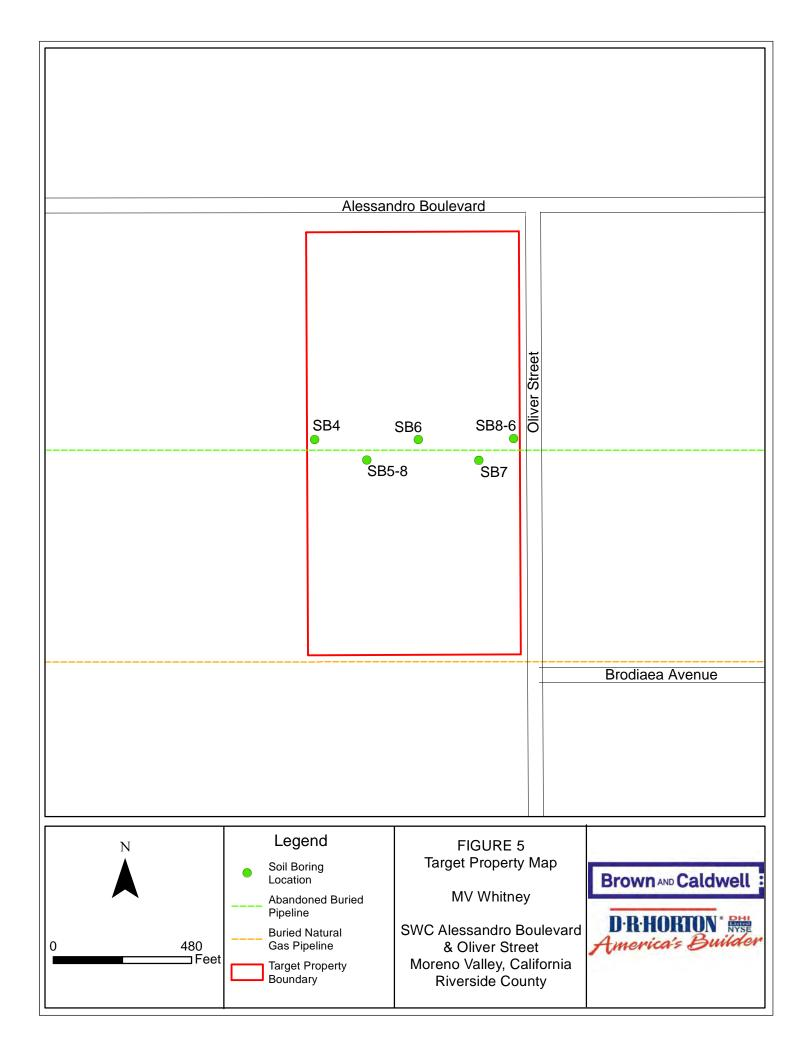


FIGURE 3

MV Whitney
Moreno Valley, California







# **Appendix B: Site and Surrounding Area Photographs**

Photo #1

Description:

Entrance to the target property from Oliver Street



**Facing Southwest** 

Photo #2

Description:

Northern portion of the target property



**Facing South** 

Photo #3

Description:

Northern portion of the target property



Facing North



Photo #4

Description:

Eastern portion of the target property



**Facing South** 

Photo #5

Description:

Eastern portion of the target property



**Facing East** 

Photo #6

Description:

Southern portion of the target property



Facing West



Moreno Valley, Riverside County, California 92555 Photo #7 Description: Southern portion of the target property **Facing South** Photo #8 Description: Western portion of the target property **Facing West** Photo #9 Description: Western portion of the target property

Facing East



Photo #10

Description:

Abandoned buried pipeline marker located on the eastern boundary of the target property



Photo #11

Description:

Gas pipeline marker located south of the target property



Photo #12

Description:
Adjacent
residential
properties to the
north of the target
property, beyond
Alessandro
Boulevard

**Facing North** 









Photo #13

Description:
Adjacent
institutional
property to the
east of the target
property



**Facing West** 

Photo #14

Description:
Adjacent
residential property
to the south of the
target property



**Facing Southwest** 

Photo #15

Description:
Adjacent
undeveloped land
to the west of the
target property



**Facing West** 



# **Appendix C: EDR**

MV Whitney 14101 Oliver Street Moreno Valley, CA 92555

Inquiry Number: 6366274.2s

February 12, 2021

# The EDR Radius Map™ Report with GeoCheck®



6 Armstrong Road, 4th floor Shelton, CT 06484 Toll Free: 800.352.0050 www.edrnet.com

#### **TABLE OF CONTENTS**

SECTION	PAGE
Executive Summary	ES1
Overview Map.	<b>2</b>
Detail Map.	3
Map Findings Summary	4
Map Findings.	8
Orphan Summary	65
Government Records Searched/Data Currency Tracking	GR-1
GEOCHECK ADDENDUM	
Physical Setting Source Addendum	A-1
Physical Setting Source Summary	A-2
Physical Setting SSURGO Soil Map	A-5
Physical Setting Source Map.	A-16
Physical Setting Source Map Findings.	A-18
Physical Setting Source Records Searched	PSGR-1

**Thank you for your business.**Please contact EDR at 1-800-352-0050 with any questions or comments.

#### **Disclaimer - Copyright and Trademark Notice**

This Report contains certain information obtained from a variety of public and other sources reasonably available to Environmental Data Resources, Inc. It cannot be concluded from this Report that coverage information for the target and surrounding properties does not exist from other sources. NO WARRANTY EXPRESSED OR IMPLIED, IS MADE WHATSOEVER IN CONNECTION WITH THIS REPORT. ENVIRONMENTAL DATA RESOURCES, INC. SPECIFICALLY DISCLAIMS THE MAKING OF ANY SUCH WARRANTIES, INCLUDING WITHOUT LIMITATION, MERCHANTABILITY OR FITNESS FOR A PARTICULAR USE OR PURPOSE. ALL RISK IS ASSUMED BY THE USER. IN NO EVENT SHALL ENVIRONMENTAL DATA RESOURCES, INC. BE LIABLE TO ANYONE, WHETHER ARISING OUT OF ERRORS OR OMISSIONS, NEGLIGENCE, ACCIDENT OR ANY OTHER CAUSE, FOR ANY LOSS OF DAMAGE, INCLUDING, WITHOUT LIMITATION, SPECIAL, INCIDENTAL, CONSEQUENTIAL, OR EXEMPLARY DAMAGES. ANY LIABILITY ON THE PART OF ENVIRONMENTAL DATA RESOURCES, INC. IS STRICTLY LIMITED TO A REFUND OF THE AMOUNT PAID FOR THIS REPORT. Purchaser accepts this Report "AS IS". Any analyses, estimates, ratings, environmental risk levels or risk codes provided in this Report are provided for illustrative purposes only, and are not intended to provide, nor should they be interpreted as providing any facts regarding, or prediction or forecast of, any environmental risk for any property. Only a Phase I Environmental Site Assessment performed by an environmental professional can provide information regarding the environmental risk for any property. Additionally, the information provided in this Report is not to be construed as legal advice.

Copyright 2020 by Environmental Data Resources, Inc. All rights reserved. Reproduction in any media or format, in whole or in part, of any report or map of Environmental Data Resources, Inc., or its affiliates, is prohibited without prior written permission.

EDR and its logos (including Sanborn and Sanborn Map) are trademarks of Environmental Data Resources, Inc. or its affiliates. All other trademarks used herein are the property of their respective owners.

A search of available environmental records was conducted by Environmental Data Resources, Inc (EDR). The report was designed to assist parties seeking to meet the search requirements of EPA's Standards and Practices for All Appropriate Inquiries (40 CFR Part 312), the ASTM Standard Practice for Environmental Site Assessments (E 1527-13), the ASTM Standard Practice for Environmental Site Assessments for Forestland or Rural Property (E 2247-16), the ASTM Standard Practice for Limited Environmental Due Diligence: Transaction Screen Process (E 1528-14) or custom requirements developed for the evaluation of environmental risk associated with a parcel of real estate.

#### TARGET PROPERTY INFORMATION

#### **ADDRESS**

14101 OLIVER STREET MORENO VALLEY, CA 92555

#### **COORDINATES**

Latitude (North): 33.9163650 - 33° 54' 58.91" Longitude (West): 117.1839370 - 117° 11' 2.17"

Universal Tranverse Mercator: Zone 11 UTM X (Meters): 482996.8 UTM Y (Meters): 3752703.8

Elevation: 1569 ft. above sea level

#### USGS TOPOGRAPHIC MAP ASSOCIATED WITH TARGET PROPERTY

Target Property Map: 5641326 SUNNYMEAD, CA

Version Date: 2012

#### **AERIAL PHOTOGRAPHY IN THIS REPORT**

Portions of Photo from: 20140530, 20140603

Source: USDA

#### MAPPED SITES SUMMARY

Target Property Address: 14101 OLIVER STREET MORENO VALLEY, CA 92555

Click on Map ID to see full detail.

MAP				RELATIVE	DIST (ft. & mi.)
<u>ID</u>	SITE NAME	ADDRESS	DATABASE ACRONYMS	ELEVATION	DIRECTION
1		14101 OLIVER ST	CDL		TP
2	LA JOLLA ELEMENTARY	OLIVER STREET/CACTUS	ENVIROSTOR, SCH	Lower	1424, 0.270, SSW
3	MORENO BEACH MARKET,	14025 MORENO BEACH D	UST	Higher	2632, 0.498, East
4	STATER BROS MARKETS	14425 MORENO BEACH D	RCRA-LQG	Lower	2775, 0.526, ESE
5	MORENO VALLEY USD -	13636 NASON STREET	ENVIROSTOR, SCH	Higher	2801, 0.530, NW
6	PROPOSED BAY AVENUE	SW CORNER BAY AVENUE	ENVIROSTOR, SCH	Higher	6395, 1.211, ENE
7	MVUSD-MOUNTAIN VIEW	13130 MORRISON ST	ENVIROSTOR, SCH, CHMIRS, CERS, HWTS	Higher	6494, 1.230, NW
8	PROPOSED CACTUS AVEN	WILMOT/CACTUS	ENVIROSTOR, SCH	Higher	6569, 1.244, ESE
9	KAISER PERMANENTE ME	27200 IRIS AVE	RCRA-LQG	Higher	6669, 1.263, South
10	KAISER FOUNDATION HO	27300 IRIS AVE	RCRA-LQG	Higher	6801, 1.288, South
A11	TARGET #2309	27100 EUCALYPTUS AVE	RCRA-LQG	Higher	7592, 1.438, NNW
A12	TARGET STORE T2309	27100 EUCALYPTUS AVE	RCRA-LQG	Higher	7592, 1.438, NNW
13	PROPOSED ALESSANDRO	ALESSANDRO BOULEVARD	ENVIROSTOR, SCH	Higher	8531, 1.616, West
14	PROPOSED VISTA DEL L	15150 LASSELLE STREE	ENVIROSTOR, SCH	Lower	8593, 1.627, SW
15	CVS PHARMACY # 3058	26180 IRIS AVE	RCRA-LQG, FINDS, ECHO	Lower	9432, 1.786, SW
16	EUCALYPTUS HIGH SCHO	REDLANDS BOULEVARD/E	ENVIROSTOR, SCH	Higher	9562, 1.811, NE

#### TARGET PROPERTY SEARCH RESULTS

The target property was identified in the following records. For more information on this property see page 8 of the attached EDR Radius Map report:

Database(s) EPA ID Site 14101 OLIVER ST CDL N/A Facility Id: 1998-05-006

14101 OLIVER ST MORENO VALLEY, CA 92555

#### **DATABASES WITH NO MAPPED SITES**

No mapped sites were found in EDR's search of available ("reasonably ascertainable ") government records either on the target property or within the search radius around the target property for the following databases:

#### STANDARD ENVIRONMENTAL RECORDS

#### Federal NPL site list

NPL..... National Priority List

Proposed NPL..... Proposed National Priority List Sites

NPL LIENS..... Federal Superfund Liens

#### Federal Delisted NPL site list

Delisted NPL..... National Priority List Deletions

#### Federal CERCLIS list

FEDERAL FACILITY..... Federal Facility Site Information listing SEMS...... Superfund Enterprise Management System

#### Federal CERCLIS NFRAP site list

SEMS-ARCHIVE..... Superfund Enterprise Management System Archive

#### Federal RCRA CORRACTS facilities list

CORRACTS..... Corrective Action Report

#### Federal RCRA non-CORRACTS TSD facilities list

RCRA-TSDF...... RCRA - Treatment, Storage and Disposal

#### Federal RCRA generators list

RCRA-SQG..... RCRA - Small Quantity Generators

Federal institutional controls / engineering controls registries

LUCIS\_\_\_\_\_\_Land Use Control Information System US ENG CONTROLS\_\_\_\_\_\_Engineering Controls Sites List US INST CONTROLS\_\_\_\_\_\_Institutional Controls Sites List

Federal ERNS list

ERNS..... Emergency Response Notification System

State- and tribal - equivalent NPL

RESPONSE...... State Response Sites

State and tribal landfill and/or solid waste disposal site lists

SWF/LF..... Solid Waste Information System

State and tribal leaking storage tank lists

LUST Geotracker's Leaking Underground Fuel Tank Report INDIAN LUST Leaking Underground Storage Tanks on Indian Land

CPS-SLIC..... Statewide SLIC Cases

State and tribal registered storage tank lists

FEMA UST..... Underground Storage Tank Listing

AST..... Aboveground Petroleum Storage Tank Facilities INDIAN UST..... Underground Storage Tanks on Indian Land

State and tribal voluntary cleanup sites

VCP......Voluntary Cleanup Program Properties INDIAN VCP......Voluntary Cleanup Priority Listing

State and tribal Brownfields sites

BROWNFIELDS..... Considered Brownfieds Sites Listing

ADDITIONAL ENVIRONMENTAL RECORDS

Local Brownfield lists

US BROWNFIELDS..... A Listing of Brownfields Sites

Local Lists of Landfill / Solid Waste Disposal Sites

WMUDS/SWAT..... Waste Management Unit Database

SWRCY...... Recycler Database

HAULERS...... Registered Waste Tire Haulers Listing

INDIAN ODI...... Report on the Status of Open Dumps on Indian Lands

DEBRIS REGION 9..... Torres Martinez Reservation Illegal Dump Site Locations

ODI...... Open Dump Inventory IHS OPEN DUMPS..... Open Dumps on Indian Land

#### Local Lists of Hazardous waste / Contaminated Sites

US HIST CDL..... Delisted National Clandestine Laboratory Register

HIST Cal-Sites Database

SCH...... School Property Evaluation Program

CERS HAZ WASTE..... CERS HAZ WÁSTE

Toxic Pits...... Toxic Pits Cleanup Act Sites

US CDL...... National Clandestine Laboratory Register PFAS Contamination Site Location Listing

#### Local Lists of Registered Storage Tanks

SWEEPS UST Listing

HIST UST..... Hazardous Substance Storage Container Database

CA FID UST..... Facility Inventory Database

CERS TANKS...... California Environmental Reporting System (CERS) Tanks

#### Local Land Records

LIENS.	Environmental Liens Listing
LIENS 2	9
DEED	Deed Restriction Listing

#### Records of Emergency Release Reports

HMIRS..... Hazardous Materials Information Reporting System CHMIRS..... California Hazardous Material Incident Report System LDS..... Land Disposal Sites Listing

MCS..... Military Cleanup Sites Listing SPILLS 90..... SPILLS 90 data from FirstSearch

#### Other Ascertainable Records

RCRA NonGen / NLR...... RCRA - Non Generators / No Longer Regulated

FUDS..... Formerly Used Defense Sites DOD...... Department of Defense Sites

SCRD DRYCLEANERS...... State Coalition for Remediation of Drycleaners Listing

US FIN ASSUR..... Financial Assurance Information

EPA WATCH LIST..... EPA WATCH LIST

2020 COR ACTION...... 2020 Corrective Action Program List

TSCA...... Toxic Substances Control Act
TRIS...... Toxic Chemical Release Inventory System

RMP..... Risk Management Plans

RAATS...... RCRA Administrative Action Tracking System

PRP..... Potentially Responsible Parties PADS..... PCB Activity Database System

ICIS..... Integrated Compliance Information System

Act)/TSCA (Toxic Substances Control Act)

COAL ASH EPA..... Coal Combustion Residues Surface Impoundments List

PCB TRANSFORMER...... PCB Transformer Registration Database

RADINFO...... Radiation Information Database

HIST FTTS..... FIFRA/TSCA Tracking System Administrative Case Listing

DOT OPS..... Incident and Accident Data

CONSENT..... Superfund (CERCLA) Consent Decrees

INDIAN RESERV.....Indian Reservations

FUSRAP..... Formerly Utilized Sites Remedial Action Program

UMTRA..... Uranium Mill Tailings Sites

LEAD SMELTERS..... Lead Smelter Sites

US AIRS...... Aerometric Information Retrieval System Facility Subsystem

US MINES..... Mines Master Index File

ABANDONED MINES..... Abandoned Mines

UXO...... Unexploded Ordnance Sites

DOCKET HWC..... Hazardous Waste Compliance Docket Listing

FUELS PROGRAM..... EPA Fuels Program Registered Listing

CA BOND EXP. PLAN..... Bond Expenditure Plan

Cortese "Cortese" Hazardous Waste & Substances Sites List

Financial Assurance Information Listing

ICE.....ICE

HIST CORTESE..... Hazardous Waste & Substance Site List HWP..... EnviroStor Permitted Facilities Listing

HWT...... Registered Hazardous Waste Transporter Database

MINES..... Mines Site Location Listing

MWMP..... Medical Waste Management Program Listing

NPDES...... NPDES Permits Listing

PEST LIC...... Pesticide Regulation Licenses Listing

PROC...... Certified Processors Database

Notify 65..... Proposition 65 Records

UIC UIC Listing

UIC GEO\_\_\_\_\_\_UIC GEO (GEOTRACKER)
WASTEWATER PITS\_\_\_\_\_\_Oil Wastewater Pits Listing
WDS\_\_\_\_\_\_Waste Discharge System

WIP...... Well Investigation Program Case List MILITARY PRIV SITES...... MILITARY PRIV SITES (GEOTRACKER)

PROJECT.....PROJECT (GEOTRACKER)

WDR\_\_\_\_\_\_ Waste Discharge Requirements Listing CIWQS\_\_\_\_\_\_ California Integrated Water Quality System

CERS..... CERS

HWTS...... Hazardous Waste Tracking System MINES MRDS...... Mineral Resources Data System

#### **EDR HIGH RISK HISTORICAL RECORDS**

#### **EDR Exclusive Records**

EDR MGP..... EDR Proprietary Manufactured Gas Plants

EDR Hist Auto\_\_\_\_\_\_EDR Exclusive Historical Auto Stations EDR Hist Cleaner\_\_\_\_\_EDR Exclusive Historical Cleaners

#### **EDR RECOVERED GOVERNMENT ARCHIVES**

#### Exclusive Recovered Govt. Archives

RGA LF	Recovered Government Archive Solid Waste Facilities List
RGA LUST	Recovered Government Archive Leaking Underground Storage Tank

#### **SURROUNDING SITES: SEARCH RESULTS**

Surrounding sites were identified in the following databases.

Elevations have been determined from the USGS Digital Elevation Model and should be evaluated on a relative (not an absolute) basis. Relative elevation information between sites of close proximity should be field verified. Sites with an elevation equal to or higher than the target property have been differentiated below from sites with an elevation lower than the target property.

Page numbers and map identification numbers refer to the EDR Radius Map report where detailed data on individual sites can be reviewed.

Sites listed in **bold italics** are in multiple databases.

Unmappable (orphan) sites are not considered in the foregoing analysis.

#### STANDARD ENVIRONMENTAL RECORDS

#### Federal RCRA generators list

RCRA-LQG: RCRAInfo is EPA's comprehensive information system, providing access to data supporting the Resource Conservation and Recovery Act (RCRA) of 1976 and the Hazardous and Solid Waste Amendments (HSWA) of 1984. The database includes selective information on sites which generate, transport, store, treat and/or dispose of hazardous waste as defined by the Resource Conservation and Recovery Act (RCRA). Large quantity generators (LQGs) generate over 1,000 kilograms (kg) of hazardous waste, or over 1 kg of acutely hazardous waste per month.

A review of the RCRA-LQG list, as provided by EDR, and dated 12/14/2020 has revealed that there are 6 RCRA-LQG sites within approximately 2 miles of the target property.

Equal/Higher Elevation	Address	Direction / Distance	Map ID	Page
KAISER PERMANENTE ME EPA ID:: CAL000378846	27200 IRIS AVE	S 1 - 2 (1.263 mi.)	9	26
KAISER FOUNDATION HO EPA ID:: CAL000333985	27300 IRIS AVE	S 1 - 2 (1.288 mi.)	10	31
TARGET #2309 EPA ID:: CAL000322046	27100 EUCALYPTUS AVE	NNW 1 - 2 (1.438 mi.)	A11	37
TARGET STORE T2309 EPA ID:: CAR000218388	27100 EUCALYPTUS AVE	NNW 1 - 2 (1.438 mi.)	A12	40
Lower Elevation	Address	Direction / Distance	Map ID	Page
STATER BROS MARKETS	14425 MORENO BEACH D	ESE 1/2 - 1 (0.526 mi.)	4	11

EPA ID:: CAL000337786

CVS PHARMACY # 3058 26180 IRIS AVE SW 1 - 2 (1.786 mi.) 15 52

EPA ID:: CAR000232876

#### State- and tribal - equivalent CERCLIS

ENVIROSTOR: The Department of Toxic Substances Control's (DTSC's) Site Mitigation and Brownfields Reuse Program's (SMBRP's) EnviroStor database identifies sites that have known contamination or sites for which there may be reasons to investigate further. The database includes the following site types: Federal Superfund sites (National Priorities List (NPL)); State Response, including Military Facilities and State Superfund; Voluntary Cleanup; and School sites. EnviroStor provides similar information to the information that was available in CalSites, and provides additional site information, including, but not limited to, identification of formerly-contaminated properties that have been released for reuse, properties where environmental deed restrictions have been recorded to prevent inappropriate land uses, and risk characterization information that is used to assess potential impacts to public health and the environment at contaminated sites.

A review of the ENVIROSTOR list, as provided by EDR, and dated 10/26/2020 has revealed that there are 8 ENVIROSTOR sites within approximately 2 miles of the target property.

Equal/Higher Elevation	Address	<b>Direction / Distance</b>	Map ID	Page
MORENO VALLEY USD - Facility Id: 60002704 Status: No Further Action	13636 NASON STREET	NW 1/2 - 1 (0.530 mi.)	5	14
PROPOSED BAY AVENUE Facility Id: 60000523 Status: No Further Action	SW CORNER BAY AVENUE	ENE 1 - 2 (1.211 mi.)	6	17
MVUSD-MOUNTAIN VIEW Facility Id: 60000825 Status: No Further Action	13130 MORRISON ST	NW 1 - 2 (1.230 mi.)	7	19
PROPOSED CACTUS AVEN Facility Id: 60000476 Status: No Action Required	WILMOT/CACTUS	ESE 1 - 2 (1.244 mi.)	8	24
PROPOSED ALESSANDRO Facility Id: 60000944 Status: No Further Action	ALESSANDRO BOULEVARD	W 1 - 2 (1.616 mi.)	13	48
<b>EUCALYPTUS HIGH SCHO</b> Facility Id: 60000326 Status: No Further Action	REDLANDS BOULEVARD/E	NE 1 - 2 (1.811 mi.)	16	61
Lower Elevation	Address	Direction / Distance	Map ID	Page
LA JOLLA ELEMENTARY Facility Id: 33010075 Status: No Action Required	OLIVER STREET/CACTUS	SSW 1/4 - 1/2 (0.270 mi.)	2	8
PROPOSED VISTA DEL L Facility Id: 60000298 Status: No Action Required	15150 LASSELLE STREE	SW 1 - 2 (1.627 mi.)	14	50

#### State and tribal registered storage tank lists

UST: The Underground Storage Tank database contains registered USTs. USTs are regulated under Subtitle I of the Resource Conservation and Recovery Act (RCRA). The data come from the State Water Resources Control Board's Hazardous Substance Storage Container Database.

A review of the UST list, as provided by EDR, has revealed that there is 1 UST site  $\,$  within approximately  $\,$  0.5 miles of the target property.

Equal/Higher Elevation	Address	Direction / Distance	Map ID	Page
MORENO BEACH MARKET,	14025 MORENO BEACH D	E 1/4 - 1/2 (0.498 mi.)	3	11
Database: RIVERSIDE CO. UST, Date of				

Database: UST, Date of Government Version: 09/08/2020

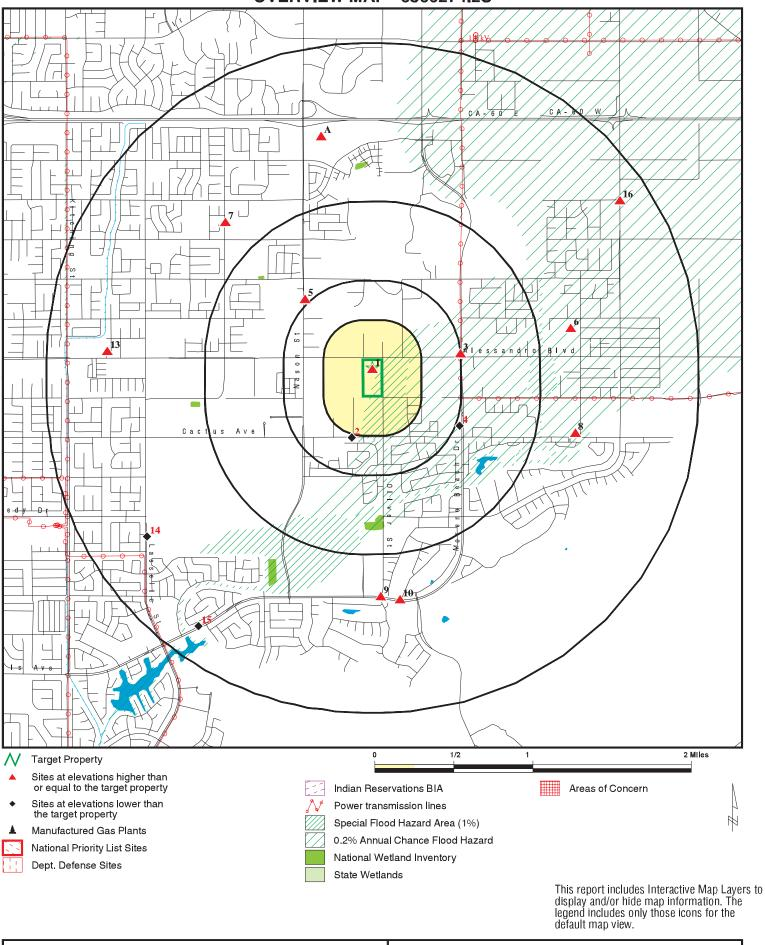
Facility Id: FA0039463

	Due to p	oor or inaded	juate address i	nformation, t	the following	sites were no	t mapped.	Count: 1	records.
--	----------	---------------	-----------------	---------------	---------------	---------------	-----------	----------	----------

Site Name Database(s)

ALESSANDRO PROPERTIES ENVIROSTOR, VCP

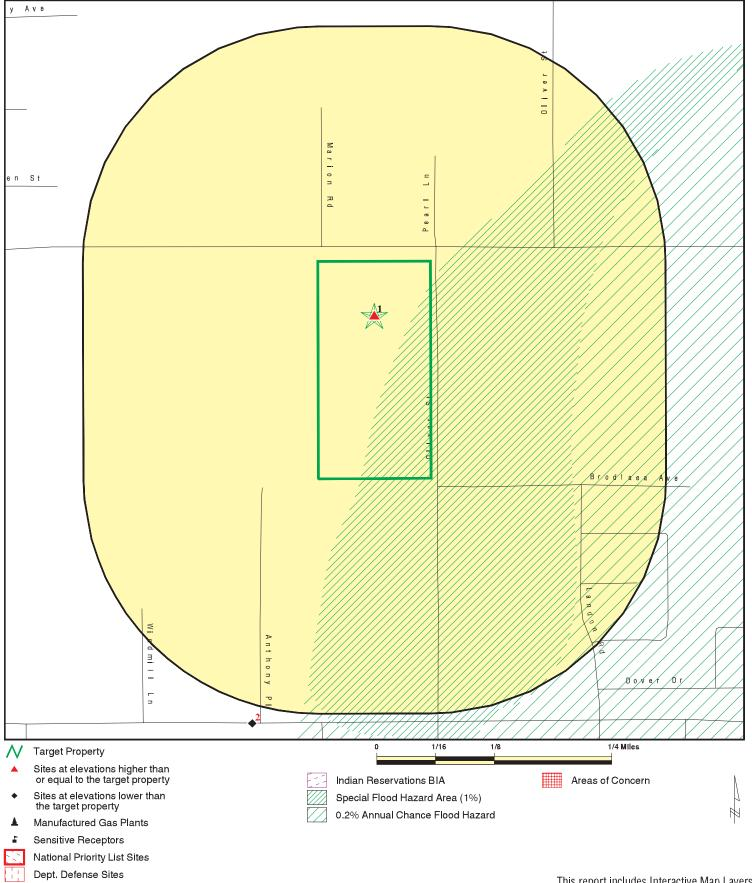
#### **OVERVIEW MAP - 6366274.2S**



CLIENT: CONTACT: Brown & Caldwell Consultants SITE NAME: MV Whitney ADDRESS: 14101 Oliver Street Jolene Koch INQUIRY#: 6366274.2s

Moreno Valley CA 92555 LAT/LONG: 33.916365 / 117.183937 DATE: February 12, 2021 9:19 am

### **DETAIL MAP - 6366274.2S**



This report includes Interactive Map Layers to display and/or hide map information. The legend includes only those icons for the default map view.

SITE NAME: MV Whitney

ADDRESS: 14101 Oliver Street

CLIENT: Brown & Caldwell Consultants
CONTACT: Jolene Koch

Moreno Valley CA 92555 INQUIRY #: 6366274.2s LAT/LONG: 33.916365 / 117.183937 DATE: February 12, 2021 9:20 am

Database	Search Distance (Miles)	Target Property	< 1/8	1/8 - 1/4	1/4 - 1/2	1/2 - 1	> 1	Total Plotted	
STANDARD ENVIRONMENT	TAL RECORDS								
Federal NPL site list									
NPL Proposed NPL NPL LIENS	2.000 2.000 TP		0 0 NR	0 0 NR	0 0 NR	0 0 NR	0 0 NR	0 0 0	
Federal Delisted NPL sit	e list								
Delisted NPL	1.000		0	0	0	0	NR	0	
Federal CERCLIS list									
FEDERAL FACILITY SEMS	0.500 2.000		0 0	0 0	0 0	NR 0	NR 0	0 0	
Federal CERCLIS NFRA	P site list								
SEMS-ARCHIVE	2.000		0	0	0	0	0	0	
Federal RCRA CORRACTS facilities list									
CORRACTS	1.000		0	0	0	0	NR	0	
Federal RCRA non-COR	RACTS TSD fa	acilities list							
RCRA-TSDF	2.000		0	0	0	0	0	0	
Federal RCRA generator	rs list								
RCRA-LQG RCRA-SQG RCRA-VSQG	2.000 0.250 0.250		0 0 0	0 0 0	0 NR NR	1 NR NR	5 NR NR	6 0 0	
Federal institutional controls / engineering controls registries									
LUCIS	0.500		0	0	0	NR	NR	0	
US ENG CONTROLS US INST CONTROLS	2.000 2.000		0 0	0 0	0 0	0 0	0 0	0 0	
Federal ERNS list									
ERNS	TP		NR	NR	NR	NR	NR	0	
State- and tribal - equiva	lent NPL								
RESPONSE	2.000		0	0	0	0	0	0	
State- and tribal - equiva	lent CERCLIS	3							
ENVIROSTOR	2.000		0	0	1	1	6	8	
State and tribal landfill and/or solid waste disposal site lists									
SWF/LF	2.000		0	0	0	0	0	0	
State and tribal leaking s	storage tank l	ists							
LUST	0.500		0	0	0	NR	NR	0	

Database	Search Distance (Miles)	Target Property	< 1/8	1/8 - 1/4	1/4 - 1/2	1/2 - 1	> 1	Total Plotted	
INDIAN LUST CPS-SLIC	2.000 0.500		0 0	0 0	0 0	0 NR	0 NR	0 0	
State and tribal registere									
FEMA UST UST AST INDIAN UST	0.500 0.500 0.250 0.500		0 0 0 0	0 0 0 0	0 1 NR 0	NR NR NR NR	NR NR NR NR	0 1 0 0	
State and tribal voluntary	/ cleanup site	es							
VCP INDIAN VCP	2.000 2.000		0	0 0	0 0	0 0	0 0	0 0	
State and tribal Brownfie	lds sites								
BROWNFIELDS	0.500		0	0	0	NR	NR	0	
ADDITIONAL ENVIRONMENTAL RECORDS									
Local Brownfield lists									
US BROWNFIELDS	TP		NR	NR	NR	NR	NR	0	
Local Lists of Landfill / S Waste Disposal Sites	olid								
WMUDS/SWAT SWRCY HAULERS INDIAN ODI DEBRIS REGION 9 ODI IHS OPEN DUMPS	0.500 0.500 TP TP 0.500 TP 0.500		0 0 NR NR 0 NR	0 0 NR NR 0 NR	0 0 NR NR 0 NR	NR NR NR NR NR NR	NR NR NR NR NR NR	0 0 0 0 0 0	
Local Lists of Hazardous waste / Contaminated Sites									
US HIST CDL HIST Cal-Sites SCH CDL CERS HAZ WASTE Toxic Pits US CDL PFAS	TP 1.000 0.250 TP 0.250 1.000 TP 0.500	1	NR 0 0 NR 0 0 NR 0	NR 0 0 NR 0 0 NR 0	NR 0 NR NR NR 0 NR 0	NR 0 NR NR NR 0 NR	NR NR NR NR NR NR NR	0 0 0 1 0 0 0	
Local Lists of Registered Storage Tanks									
SWEEPS UST HIST UST CA FID UST CERS TANKS	0.250 0.250 0.250 0.250		0 0 0 0	0 0 0 0	NR NR NR NR	NR NR NR NR	NR NR NR NR	0 0 0 0	
Local Land Records									
LIENS	2.000		0	0	0	0	0	0	

Database	Search Distance (Miles)	Target Property	< 1/8	1/8 - 1/4	1/4 - 1/2	<u>1/2 - 1</u>	> 1	Total Plotted
LIENS 2 DEED	TP 2.000		NR 0	NR 0	NR 0	NR 0	NR 0	0 0
Records of Emergency I	Release Repo	orts						
HMIRS CHMIRS LDS MCS SPILLS 90	1.000 TP TP 2.000 TP		0 NR NR 0 NR	0 NR NR 0 NR	0 NR NR 0 NR	0 NR NR 0 NR	NR NR NR 0 NR	0 0 0 0
Other Ascertainable Rec	cords							
RCRA NonGen / NLR FUDS DOD SCRD DRYCLEANERS US FIN ASSUR EPA WATCH LIST 2020 COR ACTION TSCA TRIS SSTS ROD RMP RAATS PRP PADS ICIS FTTS MLTS COAL ASH DOE COAL ASH DOE COAL ASH EPA PCB TRANSFORMER RADINFO HIST FTTS DOT OPS CONSENT INDIAN RESERV FUSRAP UMTRA LEAD SMELTERS US MINES	TP 2.000 2.000 0.250 TP TP 0.250 TP TP TP 2.000 TP TP TP 2.000 TP TP TP 2.000 2.000 TP TP TP TP 2.000 2.000 TP TP TP TP TP 2.000		NR O O O RR O RR RR O RR RR O RR RR O O O RR RR	NROOORRORRRORRRORRROORRROOOORROO	NOORRARRA ORRA ORRA OORRA OOOONROO	NR O O R R R R R R R O R R R R O R R R R	NR O O R R R R R R R O R R R R O R R R R	
ABANDONED MINES FINDS ECHO UXO DOCKET HWC FUELS PROGRAM CA BOND EXP. PLAN Cortese CUPA Listings	TP TP TP 1.000 TP 0.250 1.000 0.500 0.250		NR NR NR 0 NR 0 0	NR NR NR 0 NR 0 0	NR NR NR O NR NR O O	NR NR NR 0 NR NR NR	NR NR NR NR NR NR NR	0 0 0 0 0 0 0

Database	Search Distance (Miles)	Target Property	< 1/8	1/8 - 1/4	1/4 - 1/2	1/2 - 1	> 1	Total Plotted
DRYCLEANERS	0.250		0	0	NR	NR	NR	0
EMI	TP		NR	NR	NR	NR	NR	Ö
ENF	TP		NR	NR	NR	NR	NR	0
Financial Assurance	TP		NR	NR	NR	NR	NR	0
ICE	TP		NR	NR	NR	NR	NR	0
HIST CORTESE	0.500		0	0	0	NR	NR	0
HWP	1.000		0	0	0	0	NR	0
HWT MINES	0.250 2.000		0	0 0	NR 0	NR 0	NR 0	0
MWMP	0.250		0 0	0	NR	NR	NR	0 0
NPDES	0.230 TP		NR	NR	NR	NR	NR	0
PEST LIC	TP		NR	NR	NR	NR	NR	Õ
PROC	0.500		0	0	0	NR	NR	Ö
Notify 65	1.000		0	0	0	0	NR	0
UIC	2.000		0	0	0	0	0	0
UIC GEO	TP		NR	NR	NR	NR	NR	0
WASTEWATER PITS	2.000		0	0	0	0	0	0
WDS	TP		NR	NR	NR	NR	NR	0
WIP MILITARY PRIV SITES	0.250 TP		0 NR	0 NR	NR NR	NR NR	NR NR	0 0
PROJECT	TP		NR	NR	NR	NR	NR	0
WDR	TP		NR	NR	NR	NR	NR	0
CIWQS	TP		NR	NR	NR	NR	NR	Ö
CERS	TP		NR	NR	NR	NR	NR	0
NON-CASE INFO	TP		NR	NR	NR	NR	NR	0
OTHER OIL GAS	TP		NR	NR	NR	NR	NR	0
PROD WATER PONDS	TP		NR	NR	NR	NR	NR	0
SAMPLING POINT	TP		NR	NR	NR	NR	NR	0
WELL STIM PROJ HWTS	TP TP		NR	NR	NR	NR	NR	0
MINES MRDS	TP		NR NR	NR NR	NR NR	NR NR	NR NR	0 0
WIINES WINDS	11		INIX	INIX	INIX	INIX	INIX	U
EDR HIGH RISK HISTORICA	L RECORDS							
EDR Exclusive Records								
EDR MGP	2.000		0	0	0	0	0	0
EDR Hist Auto	0.250		Ö	0	NR	NR	NR	Ö
EDR Hist Cleaner	0.250		0	0	NR	NR	NR	0
EDR RECOVERED GOVERN	IMENT ARCHIV	/ES						
Exclusive Recovered Go								
RGA LLIGT	TP		NR	NR	NR	NR	NR	0
RGA LUST	TP		NR	NR	NR	NR	NR	0
- Totals		1	0	0	2	2	11	16

## NOTES:

TP = Target Property

NR = Not Requested at this Search Distance

Sites may be listed in more than one database

Direction Distance

**EDR ID Number** Elevation Site Database(s) **EPA ID Number** 

CDL S107528516 N/A

**Target 14101 OLIVER ST** 

**Property MORENO VALLEY, CA 92555** 

CDL:

Name: Not reported

Actual: Address: 14101 OLIVER ST

1569 ft. City,State,Zip: MORENO VALLEY, CA 92555

Facility ID: 1998-05-006 Date: 05/02/1998 Labtype: Illegal Drug lab

Lab Type: Illegal Drug Lab (L) - location where an illegal drug lab was operated

or drug lab equipment and/or materials were stored.

LA JOLLA ELEMENTARY SCHOOL **ENVIROSTOR** S118756716 SCH N/A

SSW **OLIVER STREET/CACTUS AVENUE** 

1/4-1/2 **MORENO VALLEY, CA 92555** 

0.270 mi. 1424 ft.

Relative: **ENVIROSTOR:** 

Lower LA JOLLA ELEMENTARY SCHOOL Name: Address: **OLIVER STREET/CACTUS AVENUE** Actual: City, State, Zip: MORENO VALLEY, CA 92555 1539 ft.

Facility ID: 33010075

Status: No Action Required

Status Date: 09/08/2003 Site Code: 404463

Site Type: School Investigation

Site Type Detailed: School Acres: 9 NPL: NO Regulatory Agencies: **SMBRP SMBRP** Lead Agency: Program Manager: Not reported Supervisor: Shahir Haddad

Division Branch: Southern California Schools & Brownfields Outreach

Assembly: 61 Senate: 31

Special Program: Not reported

Restricted Use: NO

Site Mgmt Req: NONE SPECIFIED Funding: School District Latitude: 33.91006 Longitude: -117.1862

APN: NONE SPECIFIED

AGRICULTURAL - ROW CROPS Past Use:

Potential COC: NONE SPECIFIED No Contaminants found

Confirmed COC: NONE SPECIFIED

Potential Description: NMA

LA JOLLA ELEMENTARY SCHOOL Alias Name:

Alias Type: Alternate Name

Alias Name: MORENO VALLEY UNIFIED SCHOOL DISTRICT

Alias Type: Alternate Name

Alias Name: MORENO VALLEY USD-PROPOSED LA JOLLA ES

Alias Type: Alternate Name

Alias Name: 404463

Alias Type: Project Code (Site Code)

Alias Name: 33010075

Alias Type: **Envirostor ID Number** 

Direction
Distance

Elevation Site Database(s) EPA ID Number

## LA JOLLA ELEMENTARY SCHOOL (Continued)

S118756716

**EDR ID Number** 

Completed Info:

Completed Area Name: PROJECT WIDE
Completed Sub Area Name: Not reported
Completed Document Type: Phase 1
Completed Date: 09/08/2003
Comments: Not reported

Completed Area Name: PROJECT WIDE
Completed Sub Area Name: Not reported
Completed Document Type: Technical Report
Completed Date: 07/29/2003

Comments: Look at DTSC Comments.

Completed Area Name: PROJECT WIDE Completed Sub Area Name: Not reported

Completed Document Type: Environmental Oversight Agreement Application

Completed Date: 06/24/2003

Comments: Environmental Oversight Program Application submitted by School

District.

Completed Area Name: PROJECT WIDE Completed Sub Area Name: Not reported

Completed Document Type: Environmental Oversight Agreement

Completed Date: 07/16/2003 Comments: Not reported

Completed Area Name: PROJECT WIDE Completed Sub Area Name: Not reported

Completed Document Type: Cost Recovery Closeout Memo

Completed Date: 09/16/2003 Comments: Not reported

Future Area Name: Not reported Not reported Future Sub Area Name: Not reported Future Document Type: Future Due Date: Not reported Schedule Area Name: Not reported Schedule Sub Area Name: Not reported Not reported Schedule Document Type: Not reported Schedule Due Date: Schedule Revised Date: Not reported

SCH:

Name: LA JOLLA ELEMENTARY SCHOOL Address: OLIVER STREET/CACTUS AVENUE City,State,Zip: MORENO VALLEY, CA 92555

Facility ID: 33010075

Site Type: School Investigation

Site Type Detail: School

Site Mgmt. Req.: NONE SPECIFIED

Acres: 9
National Priorities List: NO
Cleanup Oversight Agencies: SMBRP
Lead Agency: SMBRP

Lead Agency Description: DTSC - Site Cleanup Program

Direction Distance

Elevation Site Database(s) EPA ID Number

## LA JOLLA ELEMENTARY SCHOOL (Continued)

S118756716

**EDR ID Number** 

Project Manager: Not reported Supervisor: Shahir Haddad

Division Branch: Southern California Schools & Brownfields Outreach

 Site Code:
 404463

 Assembly:
 61

 Senate:
 31

Special Program Status: Not reported
Status: No Action Required

Status Date: 09/08/2003 Restricted Use: NO

Funding: School District
Latitude: 33.91006
Longitude: -117.1862

APN: NONE SPECIFIED

Past Use: AGRICULTURAL - ROW CROPS

Potential COC: NONE SPECIFIED, No Contaminants found

Confirmed COC: NONE SPECIFIED

Potential Description: NMA

Alias Name: LA JOLLA ELEMENTARY SCHOOL

Alias Type: Alternate Name

Alias Name: MORENO VALLEY UNIFIED SCHOOL DISTRICT

Alias Type: Alternate Name

Alias Name: MORENO VALLEY USD-PROPOSED LA JOLLA ES

Alias Type: Alternate Name

Alias Name: 404463 Alias Type: Project Code (Site Code)

Alias Name: 33010075

Alias Type: Envirostor ID Number

Completed Info:

Completed Area Name: PROJECT WIDE
Completed Sub Area Name: Not reported
Completed Document Type: Phase 1
Completed Date: 09/08/2003
Comments: Not reported

Completed Area Name: PROJECT WIDE
Completed Sub Area Name: Not reported
Completed Document Type: Technical Report
Completed Date: 07/29/2003

Comments: Look at DTSC Comments.

Completed Area Name: PROJECT WIDE Completed Sub Area Name: Not reported

Completed Document Type: Environmental Oversight Agreement Application

Completed Date: 06/24/2003

Comments: Environmental Oversight Program Application submitted by School

District.

Completed Area Name: PROJECT WIDE Completed Sub Area Name: Not reported

Completed Document Type: Environmental Oversight Agreement

Completed Date: 07/16/2003 Comments: Not reported

Completed Area Name: PROJECT WIDE Completed Sub Area Name: Not reported

Completed Document Type: Cost Recovery Closeout Memo

Direction Distance

Distance Elevation Site EDR ID Number

EDR ID Number

EPA ID Number

LA JOLLA ELEMENTARY SCHOOL (Continued)

Completed Date: 09/16/2003 Comments: Not reported

Future Area Name: Not reported Future Sub Area Name: Not reported Not reported Future Document Type: Not reported Future Due Date: Schedule Area Name: Not reported Schedule Sub Area Name: Not reported Schedule Document Type: Not reported Schedule Due Date: Not reported Schedule Revised Date: Not reported

\_\_\_\_

3 MORENO BEACH MARKET, INC. UST U004217086
East 14025 MORENO BEACH DR N/A

1/4-1/2 0.498 mi. 2632 ft.

Relative: UST:

HigherName:MORENO BEACH MARKETActual:Address:14025 MORENO BEACH DR.1596 ft.City,State,Zip:MORENO VALLEY, CA 92555

Facility ID: FA0039463

Permitting Agency: Riverside County Department of Environmental Health

Latitude: 33.91689 Longitude: -117.17422

RIVERSIDE CO. UST:

**MORENO VALLEY, CA 92555** 

Name: MORENO BEACH MARKET, INC. Address: 14025 MORENO BEACH DR City,State,Zip: MORENO VALLEY, CA 92555

Region: RIVERSIDE

Total Tanks: 3

4 STATER BROS MARKETS #185 RCRA-LQG 1016954511 ESE 14425 MORENO BEACH DR CAL000337786

1/2-1 MORENO VALLEY, CA 92555

0.526 mi. 2775 ft.

Relative: RCRA-LQG:

Lower Date Form Received by Agency: 2014-03-01 00:00:00.0

Actual: Handler Name: STATER BROS MARKETS #185

1554 ft.Handler Address:14425 MORENO BEACH DRHandler City, State, Zip:MORENO VALLEY, CA 92555

EPA ID: CAL000337786
Contact Name: CHERYL L SKALICKY

Contact Address: PO BOX 150

Contact City, State, Zip: SAN BERNARDINO, CA 92402

 Contact Telephone:
 909-733-5288

 Contact Fax:
 909-733-4288

Contact Email: CHERYL.SKALICKY@STATERBROS.COM

Contact Title: FINANCIAL SPECIALIST

EPA Region: 09
Land Type: Private

S118756716

Distance Elevation Site

tion Site Database(s) EPA ID Number

#### STATER BROS MARKETS #185 (Continued)

1016954511

**EDR ID Number** 

Federal Waste Generator Description: Large Quantity Generator

Non-Notifier:

Biennial Report Cycle:

Accessibility:

Active Site Indicator:

State District Owner:

State District:

Mot reported

Not reported

Not reported

Not reported

Not reported

Not reported

Not reported

PO BOX 150

Mailing City, State, Zip: SAN BERNARDINO, CA 92402 Owner Name: STATER BROS MARKETS

Owner Type: Private

Operator Name: STATER BROS. MARKETS

Operator Type: Private Short-Term Generator Activity: No Importer Activity: No Mixed Waste Generator: No Transporter Activity: Nο Transfer Facility Activity: No Recycler Activity with Storage: No Small Quantity On-Site Burner Exemption: No Smelting Melting and Refining Furnace Exemption: No **Underground Injection Control:** No Off-Site Waste Receipt: No Universal Waste Indicator: No Universal Waste Destination Facility: No Federal Universal Waste: Nο

Active Site Fed-Reg Treatment Storage and Disposal Facility:
Active Site Converter Treatment storage and Disposal Facility:
Active Site State-Reg Treatment Storage and Disposal Facility:
Not reported
Not reported

Active Site State-Reg Handler:

Federal Facility Indicator: Not reported

Hazardous Secondary Material Indicator: N

Sub-Part K Indicator: Not reported

Commercial TSD Indicator: No

Treatment Storage and Disposal Type: Not reported 2018 GPRA Permit Baseline: Not on the Baseline 2018 GPRA Renewals Baseline: Not on the Baseline Permit Renewals Workload Universe: Not reported Permit Workload Universe: Not reported Permit Progress Universe: Not reported Post-Closure Workload Universe: Not reported Closure Workload Universe: Not reported

202 GPRA Corrective Action Baseline:

Corrective Action Workload Universe:

No Subject to Corrective Action Universe:

Non-TSDFs Where RCRA CA has Been Imposed Universe:

TSDFs Potentially Subject to CA Under 3004 (u)/(v) Universe:

TSDFs Only Subject to CA under Discretionary Auth Universe:

No

Corrective Action Priority Ranking: No NCAPS ranking

Environmental Control Indicator:

Institutional Control Indicator:

Human Exposure Controls Indicator:

No
Groundwater Controls Indicator:

N/A

Constitutional Controls Indicator:

N/A

Operating TSDF Universe:

Full Enforcement Universe:

Not reported
Not reported

Significant Non-Complier Universe: No Unaddressed Significant Non-Complier Universe: No

Direction Distance

**EDR ID Number** Elevation Site Database(s) **EPA ID Number** 

## STATER BROS MARKETS #185 (Continued)

1016954511

Addressed Significant Non-Complier Universe: No Significant Non-Complier With a Compliance Schedule Universe: No

Financial Assurance Required: Not reported

Handler Date of Last Change: 2014-11-20 17:13:31.0

Recognized Trader-Importer: No Recognized Trader-Exporter: No Importer of Spent Lead Acid Batteries: No Exporter of Spent Lead Acid Batteries: No Recycler Activity Without Storage: No Manifest Broker: No Sub-Part P Indicator: Nο

Biennial: List of Years

Year: 2013

Click Here for Biennial Reporting System Data:

Hazardous Waste Summary:

P001 Waste Code:

Waste Description: 2H-1-BENZOPYRAN-2-ONE, 4-HYDROXY-3-(3-OXO-1-PHENYLBUTYL)-, & SALTS,

WHEN PRESENT AT CONCENTRATIONS GREATER THAN 0.3% (OR) WARFARIN, &

SALTS, WHEN PRESENT AT CONCENTRATIONS GREATER THAN 0.3%

Handler - Owner Operator:

Owner/Operator Indicator: Operator

Owner/Operator Name: STATER BROS. MARKETS

Legal Status: Private

2008-11-05 00:00:00. Date Became Current:

**Date Ended Current:** Not reported Owner/Operator Address: Not reported Owner/Operator City, State, Zip: Not reported Owner/Operator Telephone: Not reported Owner/Operator Telephone Ext: Not reported Owner/Operator Fax: Not reported Owner/Operator Email: Not reported

Owner/Operator Indicator: Owner

Owner/Operator Name: STATER BROS MARKETS

Legal Status: Private

Date Became Current: 2008-11-05 00:00:00.

**Date Ended Current:** Not reported

Owner/Operator Address: 301 S TIPPECANOE AVE SAN BERNARDINO, CA 92408 Owner/Operator City, State, Zip:

Owner/Operator Telephone: 909-733-5000 Owner/Operator Telephone Ext: Not reported Owner/Operator Fax: Not reported Owner/Operator Email: Not reported

Historic Generators:

Receive Date: 2014-03-01 00:00:00.0

STATER BROS MARKETS #185 Handler Name:

Federal Waste Generator Description: Large Quantity Generator

State District Owner: Not reported

Large Quantity Handler of Universal Waste: No Recognized Trader Importer: No

Direction Distance

**EDR ID Number** Elevation Site Database(s) **EPA ID Number** 

STATER BROS MARKETS #185 (Continued)

1016954511

S123133184

N/A

**SCH** 

Recognized Trader Exporter: No Spent Lead Acid Battery Importer: No Spent Lead Acid Battery Exporter: No Current Record: Yes

Non Storage Recycler Activity: Not reported Electronic Manifest Broker: Not reported

List of NAICS Codes and Descriptions:

NAICS Code: 44511

NAICS Description: SUPERMARKETS AND OTHER GROCERY (EXCEPT CONVENIENCE) STORES

Facility Has Received Notices of Violations:

Violations: No Violations Found

**Evaluation Action Summary:** 

No Evaluations Found Evaluations:

**ENVIROSTOR** 

MORENO VALLEY USD - NEW ELEMENTARY SCHOOL

NW **13636 NASON STREET MORENO VALLEY, CA 92553** 1/2-1

0.530 mi. 2801 ft.

Relative: **ENVIROSTOR:** Higher

MORENO VALLEY USD - NEW ELEMENTARY SCHOOL Name:

Address: 13636 NASON STREET Actual: City,State,Zip: MORENO VALLEY, CA 92553 1631 ft.

Facility ID: 60002704 Status: No Further Action Status Date: 08/29/2019 Site Code: 404953 School Cleanup Site Type: Site Type Detailed: School

Acres: 8.97 NO NPL: **SMBRP** Regulatory Agencies: Lead Agency: **SMBRP** Program Manager: Chia Rin Yen Supervisor: Yolanda Garza

Division Branch: Southern California Schools & Brownfields Outreach

Assembly: , 61 , 31 Senate:

Special Program: Not reported

Restricted Use: NO

NONE SPECIFIED Site Mgmt Req: Funding: School District Latitude: 33.92173 Longitude: -117.1904

APN: NONE SPECIFIED

Past Use: AGRICULTURAL - ORCHARD Potential COC: Chlordane Lead

Confirmed COC: NONE SPECIFIED

Potential Description: SOIL

404953 Alias Name:

Project Code (Site Code) Alias Type:

Direction Distance

Elevation Site Database(s) EPA ID Number

#### MORENO VALLEY USD - NEW ELEMENTARY SCHOOL (Continued)

S123133184

**EDR ID Number** 

Alias Name: 60002704

Alias Type: Envirostor ID Number

Completed Info:

Completed Area Name: PROJECT WIDE Completed Sub Area Name: Not reported

Completed Document Type: Environmental Oversight Agreement Application

Completed Date: 08/16/2018

Comments: Application accepted.PM will draft EOA.

Completed Area Name: PROJECT WIDE Completed Sub Area Name: Not reported

Completed Document Type: Preliminary Endangerment Assessment Report

Completed Date: 09/18/2018

Comments: Additional investigation is required for the site.

Completed Area Name: PROJECT WIDE Completed Sub Area Name: Not reported

Completed Document Type: Preliminary Endangerment Assessment Report

Completed Date: 08/29/2019
Comments: Not reported

Completed Area Name: PROJECT WIDE Completed Sub Area Name: Not reported

Completed Document Type: Environmental Oversight/Voluntary Cleanup Agreement

Completed Date: 01/28/2019

Comments: The original was received on 1/8/2019 and fully executed on 1/28/2019.

Not reported

Future Area Name: Not reported Not reported Future Sub Area Name: Future Document Type: Not reported Future Due Date: Not reported Schedule Area Name: Not reported Not reported Schedule Sub Area Name: Schedule Document Type: Not reported Schedule Due Date: Not reported Schedule Revised Date: Not reported

#### SCH:

Name: MORENO VALLEY USD - NEW ELEMENTARY SCHOOL

Address: 13636 NASON STREET
City, State, Zip: MORENO VALLEY, CA 92553

Facility ID: 60002704
Site Type: School Cleanup

Site Type Detail: School

Site Mgmt. Req.: NONE SPECIFIED

Acres: 8.97
National Priorities List: NO
Cleanup Oversight Agencies: SMBRP
Lead Agency: SMBRP

Lead Agency Description: DTSC - Site Cleanup Program

Project Manager: Chia Rin Yen Supervisor: Yolanda Garza

Division Branch: Southern California Schools & Brownfields Outreach

Site Code: 404953

Direction Distance

Elevation Site Database(s) EPA ID Number

## MORENO VALLEY USD - NEW ELEMENTARY SCHOOL (Continued)

S123133184

**EDR ID Number** 

Assembly: , 61 Senate: , 31

Special Program Status: Not reported
Status: No Further Action
Status Date: 08/29/2019

Restricted Use: NO
Funding: School District
Latitude: 33.92173
Longitude: -117.1904

APN: NONE SPECIFIED

Past Use: AGRICULTURAL - ORCHARD

Potential COC: Chlordane, Lead Confirmed COC: NONE SPECIFIED

Potential Description: SOIL Alias Name: 404953

Alias Type: Project Code (Site Code)

Alias Name: 60002704

Alias Type: Envirostor ID Number

Completed Info:

Completed Area Name: PROJECT WIDE Completed Sub Area Name: Not reported

Completed Document Type: Environmental Oversight Agreement Application

Completed Date: 08/16/2018

Comments: Application accepted.PM will draft EOA.

Completed Area Name: PROJECT WIDE Completed Sub Area Name: Not reported

Completed Document Type: Preliminary Endangerment Assessment Report

Completed Date: 09/18/2018

Comments: Additional investigation is required for the site.

Completed Area Name: PROJECT WIDE Completed Sub Area Name: Not reported

Completed Document Type: Preliminary Endangerment Assessment Report

Completed Date: 08/29/2019
Comments: Not reported

Completed Area Name: PROJECT WIDE Completed Sub Area Name: Not reported

Completed Document Type: Environmental Oversight/Voluntary Cleanup Agreement

Completed Date: 01/28/2019

Comments: The original was received on 1/8/2019 and fully executed on 1/28/2019.

Not reported

Future Area Name: Not reported Future Sub Area Name: Not reported Future Document Type: Not reported Not reported Future Due Date: Not reported Schedule Area Name: Schedule Sub Area Name: Not reported Not reported Schedule Document Type: Schedule Due Date: Not reported Schedule Revised Date: Not reported

Direction Distance

Elevation Site Database(s) **EPA ID Number** 

6 PROPOSED BAY AVENUE - WILMOT STREET SCHOOL SITE **ENVIROSTOR** S108407567 SCH N/A

**ENE** SW CORNER BAY AVENUE AND WILMOT STREET

**MORENO VALLEY, CA 92553** > 1

1.211 mi. 6395 ft.

Relative: **ENVIROSTOR:** 

Higher PROPOSED BAY AVENUE - WILMOT STREET SCHOOL SITE Name:

SW CORNER BAY AVENUE AND WILMOT STREET Address: Actual:

MORENO VALLEY, CA 92553 City,State,Zip: 1629 ft.

Facility ID: 60000523 Status: No Further Action Status Date: 07/27/2007 Site Code: 404733

Site Type: School Investigation

Site Type Detailed: School Acres: 9.1 NPL: NO **SMBRP** Regulatory Agencies: Lead Agency: **SMBRP** Program Manager: Aslam Shareef Supervisor: Shahir Haddad

Division Branch: Southern California Schools & Brownfields Outreach

Assembly: 61 Senate: 31

Special Program: Not reported

Restricted Use: NO

Site Mgmt Req: NONE SPECIFIED Funding: School District Latitude: 33.92011 Longitude: -117.1621

NONE SPECIFIED APN:

AGRICULTURAL - LIVESTOCK, AGRICULTURAL - ORCHARD Past Use:

Potential COC: Chlordane DDD DDE DDT

Confirmed COC: 30004-NO 30006-NO 30007-NO 30008-NO

Potential Description: SOIL

Alias Name: 404733

Project Code (Site Code) Alias Type:

Alias Name: 60000523

Alias Type: **Envirostor ID Number** 

Completed Info:

PROJECT WIDE Completed Area Name: Completed Sub Area Name: Not reported

Completed Document Type: **Environmental Oversight Agreement** 

Completed Date: 01/30/2007 Comments: Not reported

PROJECT WIDE Completed Area Name: Completed Sub Area Name: Not reported

Completed Document Type: Cost Recovery Closeout Memo

Completed Date: 08/09/2007 Comments: **CRU Memo** 

PROJECT WIDE Completed Area Name: Completed Sub Area Name: Not reported

Completed Document Type: Preliminary Endangerment Assessment Report

Completed Date: 03/16/2007

Comments: TM approved originally approved 03/16/2007. **EDR ID Number** 

Direction Distance

Elevation Site Database(s) EPA ID Number

#### PROPOSED BAY AVENUE - WILMOT STREET SCHOOL SITE (Continued)

S108407567

**EDR ID Number** 

Completed Area Name: PROJECT WIDE Completed Sub Area Name: Not reported

Completed Document Type: Preliminary Endangerment Assessment Report

Completed Date: 07/25/2007

Comments: Approval of PEA Report

Future Area Name: Not reported Not reported Future Sub Area Name: Future Document Type: Not reported Future Due Date: Not reported Not reported Schedule Area Name: Not reported Schedule Sub Area Name: Not reported Schedule Document Type: Schedule Due Date: Not reported Schedule Revised Date: Not reported

#### SCH:

Name: PROPOSED BAY AVENUE - WILMOT STREET SCHOOL SITE

Address: SW CORNER BAY AVENUE AND WILMOT STREET

City, State, Zip: MORENO VALLEY, CA 92553

Facility ID: 60000523

Site Type: School Investigation

Site Type Detail: School

Site Mgmt. Req.: NONE SPECIFIED

Acres: 9.1
National Priorities List: NO
Cleanup Oversight Agencies: SMBRP
Lead Agency: SMBRP

Lead Agency Description: DTSC - Site Cleanup Program

Project Manager: Aslam Shareef Supervisor: Shahir Haddad

Division Branch: Southern California Schools & Brownfields Outreach

Site Code: 404733
Assembly: 61
Senate: 31
Special Program Status: Not reported
Status: No Further A

Status: No Further Action Status Date: 07/27/2007

Restricted Use: NO

Funding: School District
Latitude: 33.92011
Longitude: -117.1621

APN: NONE SPECIFIED

Past Use: AGRICULTURAL - LIVESTOCK, AGRICULTURAL - ORCHARD

Potential COC: Chlordane, DDD, DDE, DDT

Confirmed COC: 30004-NO, 30006-NO, 30007-NO, 30008-NO

Potential Description: SOIL Alias Name: 404733

Alias Type: Project Code (Site Code)

Alias Name: 60000523

Alias Type: Envirostor ID Number

Completed Info:

Completed Area Name: PROJECT WIDE Completed Sub Area Name: Not reported

Completed Document Type: Environmental Oversight Agreement

Direction Distance

Elevation Site Database(s) EPA ID Number

#### PROPOSED BAY AVENUE - WILMOT STREET SCHOOL SITE (Continued)

S108407567

**EDR ID Number** 

Completed Date: 01/30/2007 Comments: Not reported

Completed Area Name: PROJECT WIDE Completed Sub Area Name: Not reported

Completed Document Type: Cost Recovery Closeout Memo

Completed Date: 08/09/2007 Comments: CRU Memo

Completed Area Name: PROJECT WIDE Completed Sub Area Name: Not reported

Completed Document Type: Preliminary Endangerment Assessment Report

Completed Date: 03/16/2007

Comments: TM approved originally approved 03/16/2007.

Completed Area Name: PROJECT WIDE Completed Sub Area Name: Not reported

Completed Document Type: Preliminary Endangerment Assessment Report

Completed Date: 07/25/2007

Comments: Approval of PEA Report

Future Area Name: Not reported Not reported Future Sub Area Name: Future Document Type: Not reported Future Due Date: Not reported Schedule Area Name: Not reported Schedule Sub Area Name: Not reported Schedule Document Type: Not reported Schedule Due Date: Not reported Schedule Revised Date: Not reported

7 MVUSD-MOUNTAIN VIEW MS NW 13130 MORRISON ST

> 1 MORENO VALLEY, CA 92555

1.230 mi. 6494 ft. Relative:

Higher

ENVIROSTOR:

Name: MOUNTAIN VIEW MIDDLE SCHOOL EXPANSION

Actual: Address: 13130 MORRISON AVENUE 1668 ft. City,State,Zip: MORENO VALLEY, CA 92555

 Facility ID:
 60000825

 Status:
 No Further Action

 Status Date:
 06/16/2008

 Site Code:
 404779

Site Type: School Investigation

Site Type Detailed: School
Acres: 0.42
NPL: NO
Regulatory Agencies: SMBRP
Lead Agency: SMBRP
Program Manager: Not reported
Supervisor: Shahir Haddad

Division Branch: Southern California Schools & Brownfields Outreach

Assembly: 61 Senate: 31

Special Program: Not reported

Restricted Use: NO

**ENVIROSTOR** 

SCH

**CERS** 

**HWTS** 

**CHMIRS** 

S105671052

N/A

Direction Distance

Elevation Site Database(s) EPA ID Number

## **MVUSD-MOUNTAIN VIEW MS (Continued)**

S105671052

**EDR ID Number** 

Site Mgmt Req: NONE SPECIFIED Funding: School District Latitude: 33.92983 Longitude: -117.2000

APN: NONE SPECIFIED

Past Use: AGRICULTURAL - ROW CROPS, SCHOOL - MIDDLE Potential COC: Arsenic Chlordane DDD DDE DDT Endrin Toxaphene

Confirmed COC: 30001-NO 30004-NO 30023-NO 30006-NO 30007-NO 30008-NO 30010-NO

Potential Description: SOIL
Alias Name: 404779

Alias Type: Project Code (Site Code)

Alias Name: 60000825

Alias Type: Envirostor ID Number

Completed Info:

Completed Area Name: PROJECT WIDE Completed Sub Area Name: Not reported

Completed Document Type: Environmental Oversight Agreement

Completed Date: 03/04/2008

Comments: Rec'd executed Agreement from Sharon. O/N to District.

Completed Area Name: PROJECT WIDE Completed Sub Area Name: Not reported

Completed Document Type: Cost Recovery Closeout Memo

Completed Date: 06/27/2008
Comments: Not reported

Completed Area Name: PROJECT WIDE Completed Sub Area Name: Not reported

Completed Document Type: Preliminary Endangerment Assessment Workplan

Completed Date: 03/20/2008

Comments: DTSC concurred with the proposed sampling approach.

Completed Area Name: PROJECT WIDE Completed Sub Area Name: Not reported

Completed Document Type: Preliminary Endangerment Assessment Report

Completed Date: 06/16/2008
Comments: Not reported

Future Area Name: Not reported Not reported Future Sub Area Name: Not reported Future Document Type: Future Due Date: Not reported Schedule Area Name: Not reported Schedule Sub Area Name: Not reported Schedule Document Type: Not reported Schedule Due Date: Not reported Schedule Revised Date: Not reported

SCH:

Name: MOUNTAIN VIEW MIDDLE SCHOOL EXPANSION

Address: 13130 MORRISON AVENUE City, State, Zip: MORENO VALLEY, CA 92555

Facility ID: 60000825

Site Type: School Investigation

Site Type Detail: School

Direction Distance

Elevation Site Database(s) EPA ID Number

## MVUSD-MOUNTAIN VIEW MS (Continued)

S105671052

**EDR ID Number** 

Site Mgmt. Req.: NONE SPECIFIED

Acres: 0.42
National Priorities List: NO
Cleanup Oversight Agencies: SMBRP
Lead Agency: SMBRP

Lead Agency Description: DTSC - Site Cleanup Program

Project Manager: Not reported Supervisor: Shahir Haddad

Division Branch: Southern California Schools & Brownfields Outreach

 Site Code:
 404779

 Assembly:
 61

 Senate:
 31

Special Program Status: Not reported
Status: No Further Action
Status Date: 06/16/2008

Restricted Use: NO

Funding: School District
Latitude: 33.92983
Longitude: -117.2000

APN: NONE SPECIFIED

Past Use: AGRICULTURAL - ROW CROPS, SCHOOL - MIDDLE Potential COC: Arsenic, Chlordane, DDD, DDE, DDT, Endrin, Toxaphene

Confirmed COC: 30001-NO, 30004-NO, 30023-NO, 30006-NO, 30007-NO, 30008-NO, 30010-NO

Potential Description: SOIL Alias Name: 404779

Alias Type: Project Code (Site Code)

Alias Name: 60000825

Alias Type: Envirostor ID Number

Completed Info:

Completed Area Name: PROJECT WIDE Completed Sub Area Name: Not reported

Completed Document Type: Environmental Oversight Agreement

Completed Date: 03/04/2008

Comments: Rec'd executed Agreement from Sharon. O/N to District.

Completed Area Name: PROJECT WIDE Completed Sub Area Name: Not reported

Completed Document Type: Cost Recovery Closeout Memo

Completed Date: 06/27/2008 Comments: Not reported

Completed Area Name: PROJECT WIDE Completed Sub Area Name: Not reported

Completed Document Type: Preliminary Endangerment Assessment Workplan

Completed Date: 03/20/2008

Comments: DTSC concurred with the proposed sampling approach.

Completed Area Name: PROJECT WIDE Completed Sub Area Name: Not reported

Completed Document Type: Preliminary Endangerment Assessment Report

Completed Date: 06/16/2008 Comments: Not reported

Future Area Name: Not reported
Future Sub Area Name: Not reported
Future Document Type: Not reported
Future Due Date: Not reported

Direction Distance

Elevation Site Database(s) **EPA ID Number** 

#### **MVUSD-MOUNTAIN VIEW MS (Continued)**

S105671052

**EDR ID Number** 

Schedule Area Name: Not reported Not reported Schedule Sub Area Name: Schedule Document Type: Not reported Schedule Due Date: Not reported Schedule Revised Date: Not reported

CHMIRS:

Company Name:

Facility Telephone:

Report Date:

Reporting Officer Name/ID:

Name: Not reported Address: 13130 MORRISON AV.

City,State,Zip: MORENO VALLEY, CA

**OES Incident Number:** 1-6181 OES notification: 10/26/2001 OES Date: Not reported **OES Time:** Not reported **Date Completed:** Not reported Not reported Property Use: Agency Id Number: Not reported Agency Incident Number: Not reported Time Notified: Not reported Time Completed: Not reported Not reported Surrounding Area: **Estimated Temperature:** Not reported **Property Management:** Not reported More Than Two Substances Involved?: Not reported Resp Agncy Personel # Of Decontaminated: Not reported Responding Agency Personel # Of Injuries: Not reported Responding Agency Personel # Of Fatalities: Not reported Others Number Of Decontaminated: Not reported Others Number Of Injuries: Not reported Others Number Of Fatalities: Not reported Vehicle Make/year: Not reported Vehicle License Number: Not reported Vehicle State: Not reported Vehicle Id Number: Not reported CA DOT PUC/ICC Number: Not reported

Waterway Involved: No Waterway: Not reported Spill Site: Not reported Cleanup By: Co. Health Containment: Not reported What Happened: Not reported Type: Not reported Measure: Not reported Other: Not reported Not reported Date/Time: Year: 2001

Riverside Co Fire Dept. Agency: Incident Date: 10/26/200112:00:00 AM

Admin Agency: Riverside County Environmental Health

Not reported

Not reported

Not reported

Not reported

Not reported Amount: Contained: Yes Site Type: School E Date: Not reported

Direction Distance

Elevation Site Database(s) EPA ID Number

## **MVUSD-MOUNTAIN VIEW MS (Continued)**

S105671052

**EDR ID Number** 

Substance: white powder

Ounces:16Unknown:0.000000Substance #2:Not reportedSubstance #3:Not reported

Evacuations: 0
Number of Injuries: 0
Number of Fatalities: 0

#1 Pipeline: Not reported #2 Pipeline: Not reported Not reported #3 Pipeline: #1 Vessel >= 300 Tons: Not reported #2 Vessel >= 300 Tons: Not reported #3 Vessel >= 300 Tons: Not reported Not reported Evacs: Injuries: Not reported Fatals: Not reported Comments: Not reported

Description: Per caller, a school maintenance worker located

substance and called the fire Dept.

CERS:

Name: MOUNTAIN VIEW MIDDLE
Address: 13130 MORRISON AVENUE
City,State,Zip: MORENO VALLEY, CA 92555

Site ID: 340298 CERS ID: 60000825

CERS Description: School Investigation

Affiliation:

Affiliation Type Desc: Supervisor Entity Name: SHAHIR HADDAD Entity Title: Not reported Affiliation Address: Not reported Not reported Affiliation City: Affiliation State: Not reported Affiliation Country: Not reported Affiliation Zip: Not reported Affiliation Phone: Not reported

HWTS:

Name: MVUSD-MOUNTAIN VIEW MS Address: 13130 MORRISON ST

Address 2: Not reported

City, State, Zip: MORENO VALLEY, CA 925553700

 EPA ID:
 CAL000032295

 Inactive Date:
 06/30/2014

 Create Date:
 05/10/1990

 Last Act Date:
 01/09/2015

 Mailing Name:
 Not reported

Mailing Address: 25634 ALESSANDRO BLVD

Mailing Address 2: Not reported

Mailing City, State, Zip:MORENO VALLEY, CA 92553Owner Name:MORENO VALLEY UNIFIEDOwner Address:25634 ALESSANDRO BLVD

Owner Address 2: Not reported

Direction Distance

**EDR ID Number** Elevation Site Database(s) **EPA ID Number** 

**MVUSD-MOUNTAIN VIEW MS (Continued)** 

S105671052

Owner City, State, Zip: MORENO VALLEY, CA 92553 Contact Name: NANCY ANDERSON Contact Address: 25634 ALESSANDRO BLVD

Contact Address 2: Not reported

City, State, Zip: MORENO VALLEY, CA 92553

NAICS:

EPA ID: CAL000032295

Create Date: 2004-08-12 14:40:45.463

NAICS Code: 61111

NAICS Description: Elementary and Secondary Schools

1990-05-10 00:00:00 Issued EPA ID Date: Inactive Date: 2014-06-30 00:00:00

Facility Name: MVUSD-MOUNTAIN VIEW MS

Facility Address: 13130 MORRISON ST Facility Address 2: Not reported

Facility City: MORENO VALLEY Facility County: Not reported

Facility State: CA Facility Zip: 925553700

PROPOSED CACTUS AVENUE & WILMOT STREET ELEMENTARY 8

ENVIROSTOR S118757123 **ESE** WILMOT/CACTUS SCH N/A

> 1 **MORENO VALLEY, CA 92555** 

1.244 mi. 6569 ft.

Higher

Relative: **ENVIROSTOR:** 

PROPOSED CACTUS AVENUE & WILMOT STREET ELEMENTARY SCHOOL Name:

Address: WILMOT/CACTUS Actual:

City, State, Zip: MORENO VALLEY, CA 92555 1570 ft.

Facility ID: 60000476

> No Action Required Status:

Status Date: 11/28/2006 Site Code: 404726

Site Type: School Investigation

Site Type Detailed: School Acres: 10 NPL: NO Regulatory Agencies: **SMBRP** Lead Agency: **SMBRP** Program Manager: Aslam Shareef Supervisor: Shahir Haddad

Southern California Schools & Brownfields Outreach Division Branch:

Assembly: 61 Senate: 31

Special Program: Not reported

Restricted Use: NO

Site Mamt Rea: NONE SPECIFIED Funding: School District 33.91049 Latitude: Longitude: -117.1616

APN: NONE SPECIFIED

Past Use: NONE

Potential COC: NONE SPECIFIED No Contaminants found

Confirmed COC: No Contaminants found

Potential Description: NMA

Direction Distance

Elevation Site Database(s) EPA ID Number

#### PROPOSED CACTUS AVENUE & WILMOT STREET ELEMENTARY SCHOOL (Continued)

S118757123

**EDR ID Number** 

Alias Name: 404726

Alias Type: Project Code (Site Code)

Alias Name: 60000476

Alias Type: Envirostor ID Number

Completed Info:

Completed Area Name: PROJECT WIDE Completed Sub Area Name: Not reported

Completed Document Type: Cost Recovery Closeout Memo

Completed Date: 11/29/2006 Comments: Not reported

Completed Area Name: PROJECT WIDE
Completed Sub Area Name: Not reported
Completed Document Type: Phase 1
Completed Date: 11/28/2006
Comments: Not reported

Future Area Name: Not reported Future Sub Area Name: Not reported Not reported Future Document Type: Not reported Future Due Date: Not reported Schedule Area Name: Schedule Sub Area Name: Not reported Not reported Schedule Document Type: Not reported Schedule Due Date: Schedule Revised Date: Not reported

## SCH:

Name: PROPOSED CACTUS AVENUE & WILMOT STREET ELEMENTARY SCHOOL

Address: WILMOT/CACTUS

City, State, Zip: MORENO VALLEY, CA 92555

Facility ID: 60000476

Site Type: School Investigation

Site Type Detail: School

Site Mgmt. Req.: NONE SPECIFIED

Acres: 10
National Priorities List: NO
Cleanup Oversight Agencies: SMBRP
Lead Agency: SMBRP

Lead Agency Description: DTSC - Site Cleanup Program

Project Manager: Aslam Shareef Supervisor: Shahir Haddad

Division Branch: Southern California Schools & Brownfields Outreach

Site Code: 404726
Assembly: 61
Senate: 31
Special Program Status: Not repo

Special Program Status: Not reported Status: No Action Required

Status Date: 11/28/2006
Restricted Use: NO
Funding: School District
Latitude: 33.91049
Longitude: -117.1616

APN: NONE SPECIFIED

Past Use: NONE

Direction Distance

**EDR ID Number** Elevation Site Database(s) **EPA ID Number** 

#### PROPOSED CACTUS AVENUE & WILMOT STREET ELEMENTARY SCHOOL (Continued)

S118757123

Potential COC: NONE SPECIFIED, No Contaminants found

Confirmed COC: No Contaminants found

Potential Description: NMA Alias Name: 404726

Alias Type: Project Code (Site Code)

Alias Name: 60000476

**Envirostor ID Number** Alias Type:

Completed Info:

Completed Area Name: PROJECT WIDE Completed Sub Area Name: Not reported

Completed Document Type: Cost Recovery Closeout Memo

Completed Date: 11/29/2006 Comments: Not reported

Completed Area Name: PROJECT WIDE Completed Sub Area Name: Not reported Completed Document Type: Phase 1 Completed Date: 11/28/2006 Comments: Not reported

Future Area Name: Not reported Future Sub Area Name: Not reported Future Document Type: Not reported Future Due Date: Not reported Schedule Area Name: Not reported Schedule Sub Area Name: Not reported Schedule Document Type: Not reported Schedule Due Date: Not reported Schedule Revised Date: Not reported

KAISER PERMANENTE MEDICAL OFFICES

RCRA-LQG 1024836061

CAL000378846

South **27200 IRIS AVE MORENO, CA 92555** > 1

1.263 mi. 6669 ft.

Relative: RCRA-LQG:

Higher Date Form Received by Agency: 2020-02-27 00:00:00.0

KAISER PERMANENTE MEDICAL OFFICES Handler Name: Actual:

Handler Address: **27200 IRIS AVE** 1570 ft.

> Handler City, State, Zip: MORENO, CA 92555 EPA ID: CAL000378846 Contact Name: KEVIN K MCGINTY Contact Address: MAGNOLIA AVE Contact City, State, Zip: RIVERSIDE, CA 92505 Contact Telephone: 951-353-3859

Contact Fax: 951-353-5159 Contact Email:

KEVIN.K.MCGINTY@KP.ORG Contact Title: MANAGER, EHS

EPA Region: Private Land Type:

Federal Waste Generator Description: Large Quantity Generator

Non-Notifier: Not reported Biennial Report Cycle: 2019 Accessibility: Not reported Active Site Indicator: Handler Activities State District Owner: Not reported

Distance Elevation Site

ation Site Database(s) EPA ID Number

No

## KAISER PERMANENTE MEDICAL OFFICES (Continued)

1024836061

**EDR ID Number** 

State District:Not reportedMailing Address:MAGNOLIA AVEMailing City, State, Zip:RIVERSIDE, CA 92505Owner Name:KAISER PERMANENTE

Owner Type: Private

Operator Name: KAISER PERMANENTE

Operator Type: Private Short-Term Generator Activity: No Importer Activity: No Mixed Waste Generator: No Transporter Activity: No Transfer Facility Activity: No Recycler Activity with Storage: No Small Quantity On-Site Burner Exemption: No Smelting Melting and Refining Furnace Exemption: No **Underground Injection Control:** No Off-Site Waste Receipt: Nο Universal Waste Indicator: No Universal Waste Destination Facility: No

Active Site Fed-Reg Treatment Storage and Disposal Facility:
Active Site Converter Treatment storage and Disposal Facility:
Active Site State-Reg Treatment Storage and Disposal Facility:
Not reported
Not reported

Active Site State-Reg Handler:

Federal Universal Waste:

Federal Facility Indicator: Not reported

Hazardous Secondary Material Indicator: N

Sub-Part K Indicator: Not reported

Commercial TSD Indicator: No

Treatment Storage and Disposal Type: Not reported 2018 GPRA Permit Baseline: Not on the Baseline 2018 GPRA Renewals Baseline: Not on the Baseline Permit Renewals Workload Universe: Not reported Permit Workload Universe: Not reported Permit Progress Universe: Not reported Post-Closure Workload Universe: Not reported Closure Workload Universe: Not reported

202 GPRA Corrective Action Baseline:

Corrective Action Workload Universe:

Subject to Corrective Action Universe:

No Non-TSDFs Where RCRA CA has Been Imposed Universe:

TSDFs Potentially Subject to CA Under 3004 (u)/(v) Universe:

TSDFs Only Subject to CA under Discretionary Auth Universe:

No

Corrective Action Priority Ranking: No NCAPS ranking

Environmental Control Indicator: No
Institutional Control Indicator: No
Human Exposure Controls Indicator: N/A
Groundwater Controls Indicator: N/A

Operating TSDF Universe:

Full Enforcement Universe:

Not reported

Not reported

Significant Non-Complier Universe: No Unaddressed Significant Non-Complier Universe: No Addressed Significant Non-Complier Universe: No Significant Non-Complier With a Compliance Schedule Universe: No

Financial Assurance Required: Not reported

Handler Date of Last Change: 2020-08-20 12:09:52.0

Recognized Trader-Importer: No Recognized Trader-Exporter: No

Direction Distance

**EDR ID Number** Elevation Site Database(s) **EPA ID Number** 

#### KAISER PERMANENTE MEDICAL OFFICES (Continued)

1024836061

Importer of Spent Lead Acid Batteries: No Exporter of Spent Lead Acid Batteries: No Recycler Activity Without Storage: Nο Manifest Broker: No Sub-Part P Indicator: No

Biennial: List of Years

Year: 2017

Click Here for Biennial Reporting System Data:

Hazardous Waste Summary:

Waste Code: D001

Waste Description: **IGNITABLE WASTE** 

Waste Code: D003

Waste Description: REACTIVE WASTE

Waste Code: D004 Waste Description: **ARSENIC** 

Waste Code: D005 Waste Description: **BARIUM** 

Waste Code: D007

Waste Description: **CHROMIUM** 

Waste Code: D011 Waste Description: SILVER

Waste Code:

Waste Description: LINDANE (1,2,3,4,5,6-HEXA-CHLOROCYCLOHEXANE, GAMMA ISOMER)

Waste Code: D033

**HEXACHLOROBUTADIENE** Waste Description:

Waste Code:

2H-1-BENZOPYRAN-2-ONE, 4-HYDROXY-3-(3-OXO-1-PHENYLBUTYL)-, & SALTS, Waste Description:

WHEN PRESENT AT CONCENTRATIONS GREATER THAN 0.3% (OR) WARFARIN, &

SALTS, WHEN PRESENT AT CONCENTRATIONS GREATER THAN 0.3%

Waste Code: P075

NICOTINE, & SALTS (OR) PYRIDINE, 3-(1-METHYL-2-PYRROLIDINYL)-,(S)-, & Waste Description:

**SALTS** 

Waste Code:

Waste Description: 1,2,3-PROPANETRIOL, TRINITRATE (R) (OR) NITROGLYCERINE (R)

Waste Code:

2-PROPANONE (I) (OR) ACETONE (I) Waste Description:

Waste Code: U010

Waste Description: AZIRINO [2',3':3,4]PYRROLO[1,2-A]INDOLE-4,7-DIONE,

6-AMINO-8-[[(AMINOCARBONYL)OXY]METHYL]-1,1A,2,8,8A,8B-HEXAHYDRO-8A-MET

HOXY-5-METHYL-, [1AS-(1AALPHA, 8BETA, 8AALPHA, 8BALPHA)]- (OR)

MITOMYCIN C

Direction Distance

Elevation Site Database(s) EPA ID Number

## KAISER PERMANENTE MEDICAL OFFICES (Continued)

1024836061

**EDR ID Number** 

Waste Code: U035

Waste Description: BENZENEBUTANOIC ACID, 4-[BIS(2-CHLOROETHYL)AMINO]- (OR) CHLORAMBUCIL

Waste Code: U044

Waste Description: CHLOROFORM (OR) METHANE, TRICHLORO-

Waste Code: U048

Waste Description: O-CHLOROPHENOL (OR) PHENOL, 2-CHLORO-

Waste Code: U058

Waste Description: 2H-1,3,2-OXAZAPHOSPHORIN-2-AMINE, N,N-BIS(2-CHLOROETHYL)TETRAHYDRO-,

2-OXIDE (OR) CYCLOPHOSPHAMIDE

Waste Code: U059

Waste Description: 5,12-NAPHTHACENEDIONE,

8-ACETYL-10-[(3-AMINO-2,3,6-TRIDEOXY)-ALPHA-L-LYXO-HEXOPYRANOSYL)OXY]-

7,8,9,10-TETRAHYDRO-6,8,11-TRIHYDROXY-1-METHOXY-, (8S-CIS)- (OR)

DAUNOMYCIN

Waste Code: U089

Waste Description: DIETHYLSTILBESTEROL (OR) PHENOL, 4,4'-(1,2-DIETHYL-1,2-ETHENEDIYL)BIS,

(E)-

Waste Code: U122

Waste Description: FORMALDEHYDE

Waste Code: U129

Waste Description: CYCLOHEXANE, 1,2,3,4,5,6-HEXACHLORO-, (1ALPHA, 2ALPHA, 3BETA, 4ALPHA,

5ALPHA, 6BETA)- (OR) LINDANE

Waste Code: U132

Waste Description: HEXACHLOROPHENE (OR) PHENOL, 2,2'-METHYLENEBIS[3,4,6-TRICHLORO-

Waste Code: U150

Waste Description: L-PHENYLALANINE, 4-[BIS(2-CHLOROETHYL)AMINO]- (OR) MELPHALAN

Waste Code: U188
Waste Description: PHENOL

Waste Code: U200

Waste Description: RESERPINE (OR) YOHIMBAN-16-CARBOXYLIC ACID,

11,17-DIMETHOXY-18-[(3,4,5-TRIMETHOXYBENZOYL)OXY]-, METHYL ESTER,

(3BETA, 16BETA, 17ALPHA, 18BETA, 20ALPHA)-

Waste Code: U206

Waste Description: D-GLUCOSE, 2-DEOXY-2-[[(METHYLNITROSOAMINO)-CARBONYL]AMINO]- (OR)

GLUCOPYRANOSE, 2-DEOXY-2-(3-METHYL-3-NITROSOUREIDO)-,D- (OR)

**STREPTOZOTOCIN** 

Waste Code: U210

Waste Description: ETHENE, TETRACHLORO- (OR) TETRACHLOROETHYLENE

Waste Code: U237

Waste Description: 2,4-(1H,3H)-PYRIMIDINEDIONE, 5-[BIS(2-CHLOROETHYL)AMINO]- (OR) URACIL

**MUSTARD** 

Waste Code: U248

Direction Distance Elevation

tion Site Database(s) EPA ID Number

## KAISER PERMANENTE MEDICAL OFFICES (Continued)

1024836061

**EDR ID Number** 

Waste Description: 2H-1-BENZOPYRAN-2-ONE, 4-HYDROXY-3-(3-OXO-1-PHENYL-BUTYL)-, & SALTS,

WHEN PRESENT AT CONCENTRATIONS OF 0.3% OR LESS (OR) WARFARIN, & SALTS,

WHEN PRESENT AT CONCENTRATIONS OF 0.3% OR LESS

Handler - Owner Operator:

Owner/Operator Indicator: Operator

Owner/Operator Name: KAISER PERMANENTE

Legal Status: Private

Date Became Current: 2013-04-01 00:00:00.

Date Ended Current: Not reported

Owner/Operator Address: 10800 MAGNOLIA AVE
Owner/Operator City, State, Zip: RIVERSIDE, CA 92505

Owner/Operator Telephone: 951-353-3859
Owner/Operator Telephone Ext: Not reported
Owner/Operator Fax: 951-353-5159

Owner/Operator Email: KEVIN.K.MCGINTY@KP.ORG

Owner/Operator Indicator: Owner

Owner/Operator Name: KAISER PERMANENTE

Legal Status: Private

Date Became Current: 2013-04-01 00:00:00.

Date Ended Current: Not reported

Owner/Operator Address: 10800 MAGNOLIA AVE Owner/Operator City, State, Zip: RIVERSIDE, CA 92505

Owner/Operator Telephone: 951-353-3859
Owner/Operator Telephone Ext: Not reported
Owner/Operator Fax: 951-353-5159

Owner/Operator Email: KEVIN.K.MCGINTY@KP.ORG

Owner/Operator Indicator: Operator

Owner/Operator Name: KAISER PERMANENTE

Legal Status: Private

Date Became Current: 2013-04-01 00:00:00.

Date Ended Current: Not reported

Owner/Operator Address: 10800 MAGNOLIA AVE
Owner/Operator City, State, Zip: RIVERSIDE, CA 92505

Owner/Operator Telephone: 951-353-3859
Owner/Operator Telephone Ext: Not reported
Owner/Operator Fax: 951-353-5159

Owner/Operator Email: KEVIN.K.MCGINTY@KP.ORG

Owner/Operator Indicator: Owner

Owner/Operator Name: KAISER PERMANENTE

Legal Status: Private

Date Became Current: 2013-04-01 00:00:00.

Date Ended Current: Not reported

Owner/Operator Address: 10800 MAGNOLIA AVE Owner/Operator City,State,Zip: RIVERSIDE, CA 92505

Owner/Operator Telephone: 951-353-3859
Owner/Operator Telephone Ext: Not reported
Owner/Operator Fax: 951-353-5159

Owner/Operator Email: KEVIN.K.MCGINTY@KP.ORG

Historic Generators:

Receive Date: 2018-10-18 00:00:00.0

Handler Name: KAISER PERMANENTE MEDICAL OFFICES

Direction Distance

**EDR ID Number** Elevation Site Database(s) **EPA ID Number** 

KAISER PERMANENTE MEDICAL OFFICES (Continued)

1024836061

Federal Waste Generator Description: Not a generator, verified

Not reported State District Owner:

Large Quantity Handler of Universal Waste: No Recognized Trader Importer: No Recognized Trader Exporter: No Spent Lead Acid Battery Importer: No Spent Lead Acid Battery Exporter: No Current Record: Nο Non Storage Recycler Activity: No Electronic Manifest Broker: No

Receive Date: 2020-02-27 00:00:00.0

KAISER PERMANENTE MEDICAL OFFICES Handler Name:

Federal Waste Generator Description: Large Quantity Generator

State District Owner: Not reported

Large Quantity Handler of Universal Waste: No Recognized Trader Importer: No Recognized Trader Exporter: No Spent Lead Acid Battery Importer: No Spent Lead Acid Battery Exporter: No Current Record: Yes Non Storage Recycler Activity: No Electronic Manifest Broker: No

List of NAICS Codes and Descriptions:

NAICS Code: 621111

NAICS Description: OFFICES OF PHYSICIANS (EXCEPT MENTAL HEALTH SPECIALISTS)

Facility Has Received Notices of Violations:

No Violations Found Violations:

**Evaluation Action Summary:** 

No Evaluations Found Evaluations:

KAISER FOUNDATION HOSPITAL-MORENO VALLEY RCRA-LQG 1024820540 10 CAL000333985

**27300 IRIS AVE** South **MORENO VALLEY, CA 92555** 

1.288 mi. 6801 ft.

Relative: RCRA-LQG:

Higher 2020-02-27 00:00:00.0 Date Form Received by Agency: Handler Name: KAISER FOUNDATION HOSPITAL-MORENO VALLEY Actual:

Handler Address: 27300 IRIS AVE 1593 ft. Handler City, State, Zip: MORENO VALLEY, CA 92555-4802

EPA ID: CAL000333985 Contact Name: KEVIN K MCGINTY Contact Address: MAGNOLIA AVE Contact City, State, Zip: RIVERSIDE, CA 92505

Contact Telephone: 951-353-3859 Contact Fax: 951-353-5159

Contact Email: KEVIN.K.MCGINTY@KP.ORG

Contact Title: MANAGER, EHS

EPA Region: 09 Land Type: Private Map ID MAP FINDINGS
Direction

Distance Elevation Site EDR ID Number

Database(s) EPA ID Number

## KAISER FOUNDATION HOSPITAL-MORENO VALLEY (Continued)

1024820540

Federal Waste Generator Description: Large Quantity Generator

Non-Notifier: Not reported Biennial Report Cycle: 2019 Not reported Accessibility: Active Site Indicator: Handler Activities State District Owner: Not reported State District: Not reported Mailing Address: MAGNOLIA AVE Mailing City, State, Zip: RIVERSIDE, CA 92505 Owner Name: KAISER PERMANENTE

Owner Type: Private

Operator Name: KAISER PERMANENTE

Operator Type: Private Short-Term Generator Activity: No Importer Activity: No Mixed Waste Generator: No Transporter Activity: Nο Transfer Facility Activity: No Recycler Activity with Storage: No Small Quantity On-Site Burner Exemption: No Smelting Melting and Refining Furnace Exemption: No **Underground Injection Control:** No Off-Site Waste Receipt: No Universal Waste Indicator: No Universal Waste Destination Facility: No Federal Universal Waste: Nο

Active Site Fed-Reg Treatment Storage and Disposal Facility:
Active Site Converter Treatment storage and Disposal Facility:
Active Site State-Reg Treatment Storage and Disposal Facility:
Not reported
Not reported

Active Site State-Reg Handler: -

Federal Facility Indicator: Not reported

Hazardous Secondary Material Indicator: N

Sub-Part K Indicator: Not reported

Commercial TSD Indicator: No
Treatment Storage and Disposal Type: Not reported

2018 GPRA Permit Baseline:

2018 GPRA Renewals Baseline:

Not on the Baseline
Permit Renewals Workload Universe:

Not reported
Permit Workload Universe:

Not reported
Permit Progress Universe:

Not reported
Post-Closure Workload Universe:

Not reported
Not reported
Not reported
Not reported
Not reported
Not reported

202 GPRA Corrective Action Baseline:

Corrective Action Workload Universe:

No Subject to Corrective Action Universe:

Non-TSDFs Where RCRA CA has Been Imposed Universe:

TSDFs Potentially Subject to CA Under 3004 (u)/(v) Universe:

TSDFs Only Subject to CA under Discretionary Auth Universe:

No

Corrective Action Priority Ranking: No NCAPS ranking

Environmental Control Indicator:

Institutional Control Indicator:

Human Exposure Controls Indicator:

Groundwater Controls Indicator:

N/A

Operating TSDE Universe:

Operating TSDF Universe:

Full Enforcement Universe:

Not reported

Not reported

Significant Non-Complier Universe: No Unaddressed Significant Non-Complier Universe: No

Direction Distance

**EDR ID Number** Elevation Site Database(s) **EPA ID Number** 

## KAISER FOUNDATION HOSPITAL-MORENO VALLEY (Continued)

1024820540

Addressed Significant Non-Complier Universe: No

Significant Non-Complier With a Compliance Schedule Universe: No

Financial Assurance Required: Not reported

Handler Date of Last Change: 2020-08-19 13:28:32.0

Recognized Trader-Importer: No Recognized Trader-Exporter: No Importer of Spent Lead Acid Batteries: No Exporter of Spent Lead Acid Batteries: No Recycler Activity Without Storage: No Manifest Broker: No Sub-Part P Indicator: No

Biennial: List of Years

Year: 2017

Click Here for Biennial Reporting System Data:

Hazardous Waste Summary:

D001 Waste Code:

Waste Description: **IGNITABLE WASTE** 

Waste Code:

Waste Description: **CORROSIVE WASTE** 

Waste Code: D003

Waste Description: REACTIVE WASTE

Waste Code: D004 Waste Description: **ARSENIC** 

Waste Code: D005 Waste Description: **BARIUM** 

Waste Code: D007 **CHROMIUM** Waste Description:

Waste Code: D009 Waste Description: **MERCURY** 

Waste Code: D010 Waste Description: **SELENIUM** 

Waste Code: D011 Waste Description: SILVER

Waste Code:

Waste Description: LINDANE (1,2,3,4,5,6-HEXA-CHLOROCYCLOHEXANE, GAMMA ISOMER)

Waste Code: D024 Waste Description: M-CRESOL

Waste Code: D033

Waste Description: **HEXACHLOROBUTADIENE** 

Waste Code:

Waste Description: THE FOLLOWING SPENT NONHALOGENATED SOLVENTS: XYLENE, ACETONE, ETHYL

Direction Distance Elevation

ation Site Database(s) EPA ID Number

#### KAISER FOUNDATION HOSPITAL-MORENO VALLEY (Continued)

1024820540

**EDR ID Number** 

ACETATE, ETHYL BENZENE, ETHYL ETHER, METHYL ISOBUTYL KETONE, N-BUTYL ALCOHOL, CYCLOHEXANONE, AND METHANOL; ALL SPENT SOLVENT MIXTURES/BLENDS CONTAINING, BEFORE USE, ONLY THE ABOVE SPENT NONHALOGENATED SOLVENTS; AND ALL SPENT SOLVENT MIXTURES/BLENDS CONTAINING, BEFORE USE, ONE OR MORE OF THE ABOVE NONHALOGENATED SOLVENTS, AND A TOTAL OF TEN PERCENT OR MORE (BY VOLUME) OF ONE OR MORE OF THOSE SOLVENTS LISTED IN F001, F002, F004, AND F005; AND STILL BOTTOMS FROM THE RECOVERY OF THESE SPENT SOLVENTS AND SPENT SOLVENT

MIXTURES.

Waste Code: P001

Waste Description: 2H-1-BENZOPYRAN-2-ONE, 4-HYDROXY-3-(3-OXO-1-PHENYLBUTYL)-, & SALTS,

WHEN PRESENT AT CONCENTRATIONS GREATER THAN 0.3% (OR) WARFARIN, &

SALTS, WHEN PRESENT AT CONCENTRATIONS GREATER THAN 0.3%

Waste Code: P075

Waste Description: NICOTINE, & SALTS (OR) PYRIDINE, 3-(1-METHYL-2-PYRROLIDINYL)-, (S)-, &

**SALTS** 

Waste Code: P081

Waste Description: 1,2,3-PROPANETRIOL, TRINITRATE (R) (OR) NITROGLYCERINE (R)

Waste Code: P188

Waste Description: BENZOIC ACID, 2-HYDROXY-, COMPD. WITH

(3AS-CIS)-1,2,3,3A,8,8A-HEXAHYDRO-1,3A,8-TRIMETHYLPYRROLO[2,3-B]INDOL5-YL METHYLCARBAMATE ESTER (1:1) (OR) PHYSOSTIGMINE SALICYLATE

Waste Code: U002

Waste Description: 2-PROPANONE (I) (OR) ACETONE (I)

Waste Code: U010

Waste Description: AZIRINO [2',3':3,4]PYRROLO[1,2-A]INDOLE-4,7-DIONE,

6-AMINO-8-[[(AMINOCARBONYL)OXY]METHYL]-1,1A,2,8,8A,8B-HEXAHYDRO-8A-MET

HOXY-5-METHYL-, [1AS-(1AALPHA, 8BETA, 8AALPHA, 8BALPHA)]- (OR)

MITOMYCIN C

Waste Code: U035

Waste Description: BENZENEBUTANOIC ACID, 4-[BIS(2-CHLOROETHYL)AMINO]- (OR) CHLORAMBUCIL

Waste Code: U044

Waste Description: CHLOROFORM (OR) METHANE, TRICHLORO-

Waste Code: U048

Waste Description: O-CHLOROPHENOL (OR) PHENOL, 2-CHLORO-

Waste Code: U058

Waste Description: 2H-1,3,2-OXAZAPHOSPHORIN-2-AMINE, N,N-BIS(2-CHLOROETHYL)TETRAHYDRO-,

2-OXIDE (OR) CYCLOPHOSPHAMIDE

Waste Code: U075

Waste Description: DICHLORODIFLUOROMETHANE (OR) METHANE, DICHLORODIFLUORO-

Waste Code: U089

Waste Description: DIETHYLSTILBESTEROL (OR) PHENOL, 4,4'-(1,2-DIETHYL-1,2-ETHENEDIYL)BIS,

(E)-

Waste Code: U122

Direction Distance

Elevation Site Database(s) EPA ID Number

## KAISER FOUNDATION HOSPITAL-MORENO VALLEY (Continued)

1024820540

**EDR ID Number** 

Waste Description: FORMALDEHYDE

Waste Code: U129

Waste Description: CYCLOHEXANE, 1,2,3,4,5,6-HEXACHLORO-, (1ALPHA, 2ALPHA, 3BETA, 4ALPHA,

5ALPHA, 6BETA)- (OR) LINDANE

Waste Code: U132

Waste Description: HEXACHLOROPHENE (OR) PHENOL, 2,2'-METHYLENEBIS[3,4,6-TRICHLORO-

Waste Code: U150

Waste Description: L-PHENYLALANINE, 4-[BIS(2-CHLOROETHYL)AMINO]- (OR) MELPHALAN

Waste Code: U188
Waste Description: PHENOL

Waste Code: U200

Waste Description: RESERPINE (OR) YOHIMBAN-16-CARBOXYLIC ACID,

11,17-DIMETHOXY-18-[(3,4,5-TRIMETHOXYBENZOYL)OXY]-, METHYL ESTER,

(3BETA, 16BETA, 17ALPHA, 18BETA, 20ALPHA)-

Waste Code: U210

Waste Description: ETHENE, TETRACHLORO- (OR) TETRACHLOROETHYLENE

Waste Code: U237

Waste Description: 2,4-(1H,3H)-PYRIMIDINEDIONE, 5-[BIS(2-CHLOROETHYL)AMINO]- (OR) URACIL

**MUSTARD** 

Waste Code: U248

Waste Description: 2H-1-BENZOPYRAN-2-ONE, 4-HYDROXY-3-(3-OXO-1-PHENYL-BUTYL)-, & SALTS,

WHEN PRESENT AT CONCENTRATIONS OF 0.3% OR LESS (OR) WARFARIN, & SALTS,

WHEN PRESENT AT CONCENTRATIONS OF 0.3% OR LESS

Handler - Owner Operator:

Owner/Operator Indicator: Operator

Owner/Operator Name: KAISER PERMANENTE

Legal Status: Private

Date Became Current: 2008-06-26 00:00:00.

Date Ended Current: Not reported

Owner/Operator Address: 10800 MAGNOLIA AVE
Owner/Operator City, State, Zip: RIVERSIDE, CA 92505

Owner/Operator Telephone:951-353-3859Owner/Operator Telephone Ext:Not reportedOwner/Operator Fax:951-353-5159

Owner/Operator Email: KEVIN.K.MCGINTY@KP.ORG

Owner/Operator Indicator: Owner

Owner/Operator Name: KAISER PERMANENTE

Legal Status: Private

Date Became Current: 2008-06-26 00:00:00.

Date Ended Current: Not reported

Owner/Operator Address: 10800 MAGNOLIA AVE Owner/Operator City, State, Zip: RIVERSIDE, CA 92505

Owner/Operator Telephone: 951-353-3859
Owner/Operator Telephone Ext: Not reported
Owner/Operator Fax: 951-353-5159

Owner/Operator Email: KEVIN.K.MCGINTY@KP.ORG

Direction Distance

Elevation Site Database(s) EPA ID Number

#### KAISER FOUNDATION HOSPITAL-MORENO VALLEY (Continued)

1024820540

**EDR ID Number** 

Owner/Operator Indicator: Operator

Owner/Operator Name: KAISER PERMANENTE

Legal Status: Private

Date Became Current: 2008-06-26 00:00:00.

Date Ended Current: Not reported

Owner/Operator Address: 10800 MAGNOLIA AVE Owner/Operator City,State,Zip: RIVERSIDE, CA 92505

Owner/Operator Telephone: 951-353-3859
Owner/Operator Telephone Ext: Not reported
Owner/Operator Fax: 951-353-5159

Owner/Operator Email: KEVIN.K.MCGINTY@KP.ORG

Owner/Operator Indicator: Owner

Owner/Operator Name: KAISER PERMANENTE

Legal Status: Private

Date Became Current: 2008-06-26 00:00:00.

Date Ended Current: Not reported

Owner/Operator Address: 10800 MAGNOLIA AVE
Owner/Operator City, State, Zip: RIVERSIDE, CA 92505

Owner/Operator Telephone: 951-353-3859
Owner/Operator Telephone Ext: Not reported
Owner/Operator Fax: 951-353-5159

Owner/Operator Email: KEVIN.K.MCGINTY@KP.ORG

Historic Generators:

Receive Date: 2018-10-18 00:00:00.0
Handler Name: KAISER FOUNDATION HOSPITAL-MORENO VALLEY
Federal Waste Generator Description: Not a generator, verified

State District Owner: Not reported

Large Quantity Handler of Universal Waste: No Recognized Trader Importer: No Recognized Trader Exporter: No Spent Lead Acid Battery Importer: No Spent Lead Acid Battery Exporter: No Current Record: No Non Storage Recycler Activity: No Electronic Manifest Broker: No

Receive Date: 2020-02-27 00:00:00.0
Handler Name: KAISER FOUNDATION HOSPITAL-MORENO VALLEY
Federal Waste Generator Description: Large Quantity Generator

State District Owner: Not reported

Large Quantity Handler of Universal Waste: No Recognized Trader Importer: No Recognized Trader Exporter: No Spent Lead Acid Battery Importer: No Spent Lead Acid Battery Exporter: No Current Record: Yes Non Storage Recycler Activity: No Electronic Manifest Broker: No

List of NAICS Codes and Descriptions:

NAICS Code: 621111

NAICS Description: OFFICES OF PHYSICIANS (EXCEPT MENTAL HEALTH SPECIALISTS)

Direction Distance

Elevation Site Database(s) EPA ID Number

#### KAISER FOUNDATION HOSPITAL-MORENO VALLEY (Continued)

1024820540

**EDR ID Number** 

Facility Has Received Notices of Violations:

Violations: No Violations Found

**Evaluation Action Summary:** 

Evaluations: No Evaluations Found

\_\_\_\_\_

A11 TARGET #2309 RCRA-LQG 1014386941
NNW 27100 EUCALYPTUS AVE CAL000322046

> 1 MORENO VALLEY, CA 92555

1.438 mi.

7592 ft. Site 1 of 2 in cluster A

Relative: RCRA-LQG:

Higher Date Form Received by Agency: 2010-06-24 00:00:00.0

Actual: Handler Name: TARGET #2309

1763 ft. Handler Address: 27100 EUCALYPTUS AVE

Handler City, State, Zip:

MORENO VALLEY, CA 92555
EPA ID:

CAL000322046

Contact Name: JANNA ADAIR-POTTS
Contact Address: P.O. BOX 111

Contact City, State, Zip: MINNEAPOLIS, MN 55440

Contact Telephone: 800-587-2228 Contact Fax: Not reported

Contact Email: CORPORATE.COMPLIANCE@TARGET.COM

Contact Title: SR. VP STORE OPS

EPA Region: 09
Land Type: Private

Federal Waste Generator Description:

Non-Notifier:

Large Quantity Generator
Not reported

Biennial Report Cycle: 2009
Accessibility: Not reported

Active Site Indicator:

Active Site Indicator:

State District Owner:

State District:

Not reported

Not reported

Not reported

Not reported

Not reported

Not reported

Not possible of the possible of th

Mailing City, State, Zip: MINNEAPOLIS, MN 55440
Owner Name: TARGET CORPORATION

Owner Type: Private

Operator Name: TARGET CORPORATION

Operator Type: Private Short-Term Generator Activity: No Importer Activity: Nο Mixed Waste Generator: No Transporter Activity: No Transfer Facility Activity: No Recycler Activity with Storage: No Small Quantity On-Site Burner Exemption: No Smelting Melting and Refining Furnace Exemption: No **Underground Injection Control:** No Off-Site Waste Receipt: No Universal Waste Indicator: Nο Universal Waste Destination Facility: No Federal Universal Waste: No

Active Site Fed-Reg Treatment Storage and Disposal Facility:
Active Site Converter Treatment storage and Disposal Facility:
Active Site State-Reg Treatment Storage and Disposal Facility:
Not reported
Not reported

Distance Elevation

on Site Database(s) EPA ID Number

TARGET #2309 (Continued) 1014386941

Active Site State-Reg Handler:

Federal Facility Indicator: Not reported

Hazardous Secondary Material Indicator: NN Sub-Part K Indicator: Not rei

Sub-Part K Indicator: Not reported Commercial TSD Indicator: No

Treatment Storage and Disposal Type: Not reported 2018 GPRA Permit Baseline: Not on the Baseline 2018 GPRA Renewals Baseline: Not on the Baseline Permit Renewals Workload Universe: Not reported Permit Workload Universe: Not reported Permit Progress Universe: Not reported Post-Closure Workload Universe: Not reported Closure Workload Universe: Not reported

202 GPRA Corrective Action Baseline:

Corrective Action Workload Universe:

Subject to Corrective Action Universe:

No
Non-TSDFs Where RCRA CA has Been Imposed Universe:

TSDFs Potentially Subject to CA Under 3004 (u)/(v) Universe:

No
TSDFs Only Subject to CA under Discretionary Auth Universe:

No

Corrective Action Priority Ranking: No NCAPS ranking

Environmental Control Indicator:
Institutional Control Indicator:
No
Human Exposure Controls Indicator:
N/A
Groundwater Controls Indicator:
N/A

Operating TSDF Universe:

Full Enforcement Universe:

Not reported

Not reported

Significant Non-Complier Universe: No Unaddressed Significant Non-Complier Universe: No Addressed Significant Non-Complier Universe: No Significant Non-Complier With a Compliance Schedule Universe: No

Financial Assurance Required: Not reported

Handler Date of Last Change: 2010-10-06 16:38:05.0

Recognized Trader-Importer:

Recognized Trader-Exporter:

No
Importer of Spent Lead Acid Batteries:

No
Exporter of Spent Lead Acid Batteries:

No

Recycler Activity Without Storage:

Manifest Broker:

Sub-Part P Indicator:

Not reported

Not reported

Not reported

Biennial: List of Years

Year: 2009

Click Here for Biennial Reporting System Data:

Hazardous Waste Summary:

Waste Code: D001

Waste Description: IGNITABLE WASTE

Waste Code: D002

Waste Description: CORROSIVE WASTE

Waste Code: D004
Waste Description: ARSENIC

Waste Code: D005

**EDR ID Number** 

Direction

Elevation Site Database(s) EPA ID Number

TARGET #2309 (Continued) 1014386941

Waste Description: BARIUM

Waste Code: D008
Waste Description: LEAD

Waste Code: D035

Waste Description: METHYL ETHYL KETONE

Waste Code: P001

Waste Description: 2H-1-BENZOPYRAN-2-ONE, 4-HYDROXY-3-(3-OXO-1-PHENYLBUTYL)-, & SALTS,

WHEN PRESENT AT CONCENTRATIONS GREATER THAN 0.3% (OR) WARFARIN, &

**EDR ID Number** 

SALTS, WHEN PRESENT AT CONCENTRATIONS GREATER THAN 0.3%

Waste Code: P046

Waste Description: ALPHA, ALPHA-DIMETHYLPHENETHYLAMINE (OR) BENZENEETHANAMINE, ALPHA,

ALPHA-DIMETHYL-

Waste Code: P075

Waste Description: NICOTINE, & SALTS (OR) PYRIDINE, 3-(1-METHYL-2-PYRROLIDINYL)-,(S)-, &

SALTS

Waste Code: U002

Waste Description: 2-PROPANONE (I) (OR) ACETONE (I)

Waste Code: U240

Waste Description: 2,4-D, SALTS & ESTERS (OR) ACETIC ACID, (2,4-DICHLOROPHENOXY)-, SALTS

& ESTERS (OR) DICHLOROPHENOXYACETIC ACID 2,4-D

Handler - Owner Operator:

Owner/Operator Indicator: Owner

Owner/Operator Name: TARGET CORPORATION

Legal Status: Private

Date Became Current: 2007-07-25 00:00:00.

Date Ended Current: Not reported

Owner/Operator Address: 1000 NICOLLET MALL
Owner/Operator City, State, Zip: MINNEAPOLIS, MN 55403

Owner/Operator Telephone: 800-587-2228
Owner/Operator Telephone Ext: Not reported
Owner/Operator Fax: Not reported
Owner/Operator Email: Not reported

Owner/Operator Indicator: Operator

Owner/Operator Name: TARGET CORPORATION

Legal Status: Private

Date Became Current: 2007-07-25 00:00:00.

Date Ended Current:

Owner/Operator Address:

Owner/Operator City, State, Zip:

Owner/Operator Telephone:

Owner/Operator Telephone Ext:

Owner/Operator Fax:

Owner/Operator Fax:

Owner/Operator Fax:

Not reported

Not reported

Not reported

Historic Generators:

Receive Date: 2010-06-24 00:00:00.0

Handler Name: TARGET #2309

MAP FINDINGS Map ID

Direction Distance

**EDR ID Number** Elevation Site Database(s) **EPA ID Number** 

TARGET #2309 (Continued) 1014386941

Federal Waste Generator Description: Large Quantity Generator

Not reported State District Owner:

Large Quantity Handler of Universal Waste: No Recognized Trader Importer: No Recognized Trader Exporter: No Spent Lead Acid Battery Importer: No Spent Lead Acid Battery Exporter: No Current Record: Yes

Non Storage Recycler Activity: Not reported Electronic Manifest Broker: Not reported

List of NAICS Codes and Descriptions:

NAICS Code: 452112

NAICS Description: DISCOUNT DEPARTMENT STORES

Facility Has Received Notices of Violations:

Violations: No Violations Found

**Evaluation Action Summary:** 

Evaluations: No Evaluations Found

A12 **TARGET STORE T2309 RCRA-LQG** 1014465374 NNW **27100 EUCALYPTUS AVE** CAR000218388

**MORENO VALLEY, CA 92555** > 1

1.438 mi.

7592 ft. Site 2 of 2 in cluster A

Relative: RCRA-LQG:

Higher Date Form Received by Agency: 2020-02-19 00:00:00.0

Handler Name: **TARGET STORE T2309** Actual:

27100 EUCALYPTUS AVE Handler Address: 1763 ft.

MORENO VALLEY, CA 92555-0000 Handler City, State, Zip:

EPA ID: CAR000218388 Contact Name: STEVE MUSSER Contact Address: **PO BOX 111** 

Contact City, State, Zip: MINNEAPOLIS, MN 55440

Contact Telephone: 800-587-2228 Contact Fax: Not reported Contact Email: POC@TARGET.COM

SR. COMPLIANCE DIRECTOR Contact Title:

EPA Region: 09 Land Type: Private

Federal Waste Generator Description: Large Quantity Generator

Non-Notifier: Not reported Biennial Report Cycle: 2019 Accessibility: Not reported Active Site Indicator: Handler Activities State District Owner: Not reported Not reported State District: PO BOX 111 Mailing Address:

Mailing City, State, Zip: MINNEAPOLIS, MN 55440 Owner Name: TARGET CORPORATIN

Owner Type: Private

TARGET CORPORATION Operator Name:

Operator Type: Private Map ID MAP FINDINGS
Direction

Distance EDR ID Number
Elevation Site EDR ID Number
Database(s) EPA ID Number

**TARGET STORE T2309 (Continued)** 

1014465374

Short-Term Generator Activity: No Importer Activity: No Mixed Waste Generator: Nο Transporter Activity: No Transfer Facility Activity: No Recycler Activity with Storage: No Small Quantity On-Site Burner Exemption: No Smelting Melting and Refining Furnace Exemption: Nο **Underground Injection Control:** No Off-Site Waste Receipt: No Universal Waste Indicator: No Universal Waste Destination Facility: No Federal Universal Waste: No

Active Site Fed-Reg Treatment Storage and Disposal Facility:
Active Site Converter Treatment storage and Disposal Facility:
Active Site State-Reg Treatment Storage and Disposal Facility:
Not reported
Not reported

Active Site State-Reg Handler: -

Federal Facility Indicator: Not reported

Hazardous Secondary Material Indicator: N

Sub-Part K Indicator: Not reported Commercial TSD Indicator: No

Treatment Storage and Disposal Type: Not reported

2018 GPRA Permit Baseline:Not on the Baseline2018 GPRA Renewals Baseline:Not on the BaselinePermit Renewals Workload Universe:Not reportedPermit Workload Universe:Not reported

Permit Workload Universe:

Permit Progress Universe:

Post-Closure Workload Universe:

Closure Workload Universe:

Not reported

Corrective Action Workload Universe: No Subject to Corrective Action Universe: No Non-TSDFs Where RCRA CA has Been Imposed Universe: No TSDFs Potentially Subject to CA Under 3004 (u)/(v) Universe: No TSDFs Only Subject to CA under Discretionary Auth Universe: No

Corrective Action Priority Ranking: No NCAPS ranking

Environmental Control Indicator:

Institutional Control Indicator:

No
Human Exposure Controls Indicator:

N/A
Groundwater Controls Indicator:

N/A

Operating TSDF Universe:

Full Enforcement Universe:

Not reported
Not reported

Significant Non-Complier Universe: No Unaddressed Significant Non-Complier Universe: No Addressed Significant Non-Complier Universe: No Significant Non-Complier With a Compliance Schedule Universe: No

Financial Assurance Required: Not reported

Handler Date of Last Change: 2020-10-14 13:20:37.0

Recognized Trader-Importer:

Recognized Trader-Exporter:

No
Importer of Spent Lead Acid Batteries:

No
Exporter of Spent Lead Acid Batteries:

No
Recycler Activity Without Storage:

No
Manifest Broker:

No
Sub-Part P Indicator:

No

Direction Distance Elevation

ce EDR ID Number on Site Database(s) EPA ID Number

## **TARGET STORE T2309 (Continued)**

1014465374

Biennial: List of Years

Year: 2017

Click Here for Biennial Reporting System Data: Year: 2015

Click Here for Biennial Reporting System Data: Year: 2013

Click Here for Biennial Reporting System Data:

Hazardous Waste Summary:

Waste Code: D001

Waste Description: IGNITABLE WASTE

Waste Code: D002

Waste Description: CORROSIVE WASTE

Waste Code: D003

Waste Description: REACTIVE WASTE

Waste Code: D004
Waste Description: ARSENIC

Waste Code: D005 Waste Description: BARIUM

Waste Code: D006
Waste Description: CADMIUM

Waste Code: D007

Waste Description: CHROMIUM

Waste Code: D008 Waste Description: LEAD

Waste Code: D009
Waste Description: MERCURY

Waste Code: D010
Waste Description: SELENIUM

Waste Code: D011
Waste Description: SILVER

Waste Code: D016

Waste Description: 2,4-D (2,4-DICHLOROPHENOXYACETIC ACID)

Waste Code: D018
Waste Description: BENZENE

Waste Code: D024
Waste Description: M-CRESOL

Waste Code: D026
Waste Description: CRESOL

Direction Distance Flevation

Elevation Site Database(s) EPA ID Number

**TARGET STORE T2309 (Continued)** 

1014465374

**EDR ID Number** 

Waste Code: D027

Waste Description: 1,4-DICHLOROBENZENE

Waste Code: D028

Waste Description: 1,2-DICHLOROETHANE

Waste Code: D035

Waste Description: METHYL ETHYL KETONE

Waste Code: D039

Waste Description: TETRACHLOROETHYLENE

Waste Code: P001

Waste Description: 2H-1-BENZOPYRAN-2-ONE, 4-HYDROXY-3-(3-OXO-1-PHENYLBUTYL)-, & SALTS,

WHEN PRESENT AT CONCENTRATIONS GREATER THAN 0.3% (OR) WARFARIN, &

SALTS, WHEN PRESENT AT CONCENTRATIONS GREATER THAN 0.3%

Waste Code: P042

Waste Description: 1,2-BENZENEDIOL, 4-[1-HYDROXY-2-(METHYLAMINO)ETHYL]-, (R)- (OR)

**EPINEPHRINE** 

Waste Code: P046

Waste Description: ALPHA, ALPHA-DIMETHYLPHENETHYLAMINE (OR) BENZENEETHANAMINE, ALPHA,

ALPHA-DIMETHYL-

Waste Code: P075

Waste Description: NICOTINE, & SALTS (OR) PYRIDINE, 3-(1-METHYL-2-PYRROLIDINYL)-,(S)-, &

SALTS

Waste Code: P081

Waste Description: 1,2,3-PROPANETRIOL, TRINITRATE (R) (OR) NITROGLYCERINE (R)

Waste Code: U002

Waste Description: 2-PROPANONE (I) (OR) ACETONE (I)

Waste Code: U034

Waste Description: ACETALDEHYDE, TRICHLORO- (OR) CHLORAL

Waste Code: U035

Waste Description: BENZENEBUTANOIC ACID, 4-[BIS(2-CHLOROETHYL)AMINO]- (OR) CHLORAMBUCIL

Waste Code: U044

Waste Description: CHLOROFORM (OR) METHANE, TRICHLORO-

Waste Code: U058

Waste Description: 2H-1,3,2-OXAZAPHOSPHORIN-2-AMINE, N,N-BIS(2-CHLOROETHYL)TETRAHYDRO-,

2-OXIDE (OR) CYCLOPHOSPHAMIDE

Waste Code: U072

Waste Description: BENZENE, 1,4-DICHLORO- (OR) P-DICHLOROBENZENE

Waste Code: U122

Waste Description: FORMALDEHYDE

Waste Code: U129

Waste Description: CYCLOHEXANE, 1,2,3,4,5,6-HEXACHLORO-, (1ALPHA, 2ALPHA, 3BETA, 4ALPHA,

5ALPHA, 6BETA)- (OR) LINDANE

MAP FINDINGS Map ID

Direction Distance

**EDR ID Number** Elevation Site Database(s) **EPA ID Number** 

# **TARGET STORE T2309 (Continued)**

1014465374

Waste Code: U134

Waste Description: HYDROFLUORIC ACID (C,T) (OR) HYDROGEN FLUORIDE (C,T)

Waste Code:

Waste Description: L-PHENYLALANINE, 4-[BIS(2-CHLOROETHYL)AMINO]- (OR) MELPHALAN

Waste Code: U154

METHANOL (I) (OR) METHYL ALCOHOL (I) Waste Description:

Waste Code: U188 Waste Description: **PHENOL** 

Waste Code: U200

Waste Description: RESERPINE (OR) YOHIMBAN-16-CARBOXYLIC ACID,

11,17-DIMETHOXY-18-[(3,4,5-TRIMETHOXYBENZOYL)OXY]-, METHYL ESTER,

(3BETA, 16BETA, 17ALPHA, 18BETA, 20ALPHA)-

Waste Code: U201

Waste Description: 1,3-BENZENEDIOL (OR) RESORCINOL

Waste Code: U279 Waste Description: U279

Handler - Owner Operator:

Owner/Operator Indicator: Owner

TARGET CORPORATIN Owner/Operator Name:

Legal Status: Private Date Became Current: Not reported Not reported Date Ended Current: PO BOX 111 Owner/Operator Address:

Owner/Operator City, State, Zip: MINNEAPOLIS, MN 55440

Owner/Operator Telephone: 800-587-2228 Owner/Operator Telephone Ext: Not reported Owner/Operator Fax: Not reported

Owner/Operator Email: POC@TARGET.COM

Owner/Operator Indicator: Operator

Owner/Operator Name: TARGET CORPORATION

Legal Status: Private

Date Became Current: 2007-07-25 00:00:00. Date Ended Current: Not reported Owner/Operator Address: PO BOX 111

Owner/Operator City, State, Zip: MINNEAPOLIS, MN 55440

Owner/Operator Telephone: 800-587-2228 Owner/Operator Telephone Ext: Not reported Owner/Operator Fax: Not reported

Owner/Operator Email: POC@TARGET.COM

Owner/Operator Indicator: Operator

Owner/Operator Name: TARGET CORPORATION

Legal Status: Private

2007-07-25 00:00:00. Date Became Current:

Date Ended Current: Not reported Owner/Operator Address: Not reported Owner/Operator City, State, Zip: Not reported Owner/Operator Telephone: Not reported Owner/Operator Telephone Ext: Not reported

Distance Elevation

Site Database(s) EPA ID Number

**TARGET STORE T2309 (Continued)** 

1014465374

**EDR ID Number** 

Owner/Operator Fax: Not reported Owner/Operator Email: Not reported

Owner/Operator Indicator: Owner

Owner/Operator Name: TARGET CORPORATION

Legal Status: Private

Date Became Current: 2007-07-25 00:00:00.

Date Ended Current:

Owner/Operator Address:

Not reported
PO BOX 111

Owner/Operator City, State, Zip: MINNEAPOLIS, MN 55440

Owner/Operator Telephone: 800-587-2228
Owner/Operator Telephone Ext: Not reported
Owner/Operator Fax: Not reported
Owner/Operator Email: Not reported

Owner/Operator Indicator: Operator
Owner/Operator Name: TARGET CORP

Legal Status: Private

Date Became Current: 2007-07-25 00:00:00.

Date Ended Current: Not reported

Owner/Operator Address:
Owner/Operator City, State, Zip:
Owner/Operator Telephone:
Owner/Operator Telephone Ext:
Owner/Operator Telephone Ext:
Owner/Operator Fax:
Owner/Operator Fax:
Owner/Operator Email:
Not reported
Not reported

Owner/Operator Indicator: Owner

Owner/Operator Name: TARGET CORPORATION

Legal Status: Private

Date Became Current: 2007-07-29 00:00:00.

Date Ended Current:

Owner/Operator Address:

Not reported
P.O. BOX 111

Owner/Operator City, State, Zip: MINNEAPOLIS, MN 55440

Owner/Operator Telephone: 800-587-2228
Owner/Operator Telephone Ext: Not reported
Owner/Operator Fax: Not reported
Owner/Operator Email: Not reported

Owner/Operator Indicator: Operator

Owner/Operator Name: TARGET CORPORATION

Legal Status: Private

Date Became Current:2007-07-29 00:00:00.Date Ended Current:Not reportedOwner/Operator Address:P.O. BOX 111

Owner/Operator City, State, Zip: MINNEAPOLIS, MN 55440

Owner/Operator Telephone: 800-587-2228
Owner/Operator Telephone Ext: Not reported
Owner/Operator Fax: Not reported
Owner/Operator Email: Not reported

Owner/Operator Indicator: Owner

Owner/Operator Name: TARGET CORPORATIN

Legal Status: Private

Date Became Current: 2007-07-25 00:00:00.

Date Ended Current: Not reported Owner/Operator Address: PO BOX 111

Distance Elevation

Site Database(s) EPA ID Number

**TARGET STORE T2309 (Continued)** 

**EDR ID Number** 

1014465374

Owner/Operator City,State,Zip: MINNEAPOLIS, MN 55440

Owner/Operator Telephone: 800-587-2228
Owner/Operator Telephone Ext: Not reported
Owner/Operator Fax: Not reported

Owner/Operator Email: POC@TARGET.COM

Owner/Operator Indicator: Owner

Owner/Operator Name: TARGET CORP

Legal Status: Private

Date Became Current: 2007-07-25 00:00:00.

Date Ended Current:

Owner/Operator Address:

Not reported
PO BOX 111

Owner/Operator City, State, Zip: MINNEAPOLIS, MN 55440-0111

Owner/Operator Telephone: 800-587-2228
Owner/Operator Telephone Ext: Not reported
Owner/Operator Fax: Not reported
Owner/Operator Email: Not reported

Owner/Operator Indicator: Operator

Owner/Operator Name: TARGET CORPORATION

Legal Status: Private

Date Became Current: 2007-07-25 00:00:00.

Date Ended Current: Not reported

Owner/Operator Address: PO BOX 111

Owner/Operator City,State,Zip: MINNEAPOLIS, MN 55440

Owner/Operator Telephone: 800-587-2228
Owner/Operator Telephone Ext: Not reported
Owner/Operator Fax: Not reported

Owner/Operator Email: POC@TARGET.COM

Historic Generators:

Receive Date: 2014-03-01 00:00:00.0

Handler Name: TARGET STORE T2309

Federal Waste Generator Description: Small Quantity Generator

State District Owner: Not reported

Large Quantity Handler of Universal Waste:

Recognized Trader Importer:

No
Recognized Trader Exporter:

No
Spent Lead Acid Battery Importer:

No
Spent Lead Acid Battery Exporter:

No
Current Record:

No

Non Storage Recycler Activity: Not reported Electronic Manifest Broker: Not reported

Receive Date: 2016-02-19 00:00:00.0

Handler Name: TARGET STORE T2309

Federal Waste Generator Description: Large Quantity Generator

State District Owner: Not reported

Large Quantity Handler of Universal Waste:

Recognized Trader Importer:

No
Recognized Trader Exporter:

No
Spent Lead Acid Battery Importer:

No
Spent Lead Acid Battery Exporter:

No
Current Record:

No

Non Storage Recycler Activity: Not reported Electronic Manifest Broker: Not reported

MAP FINDINGS Map ID

Direction Distance

**EDR ID Number** Elevation Site Database(s) **EPA ID Number** 

**TARGET STORE T2309 (Continued)** 

Receive Date:

2018-02-01 00:00:00.0

**TARGET STORE T2309** Handler Name:

Federal Waste Generator Description: Large Quantity Generator

State District Owner: Not reported

Large Quantity Handler of Universal Waste: No Recognized Trader Importer: No Recognized Trader Exporter: No Spent Lead Acid Battery Importer: No Spent Lead Acid Battery Exporter: No Current Record: No Non Storage Recycler Activity: No Electronic Manifest Broker: No

Receive Date: 2020-02-19 00:00:00.0

**TARGET STORE T2309** Handler Name:

Federal Waste Generator Description: Large Quantity Generator

State District Owner: Not reported

Large Quantity Handler of Universal Waste: No Recognized Trader Importer: No Recognized Trader Exporter: No Spent Lead Acid Battery Importer: No Spent Lead Acid Battery Exporter: No Current Record: Yes Non Storage Recycler Activity: No Electronic Manifest Broker: No

Receive Date: 2011-04-11 00:00:00.0

Handler Name: **TARGET STORE NO 2309** 

Federal Waste Generator Description: **Small Quantity Generator** 

State District Owner: Not reported

Large Quantity Handler of Universal Waste: No Recognized Trader Importer: No Recognized Trader Exporter: No Spent Lead Acid Battery Importer: No Spent Lead Acid Battery Exporter: No Current Record: No

Non Storage Recycler Activity: Not reported Electronic Manifest Broker: Not reported

List of NAICS Codes and Descriptions:

NAICS Code: 452112

NAICS Description: **DISCOUNT DEPARTMENT STORES** 

NAICS Code: 452210

NAICS Description: **DEPARTMENT STORES** 

Facility Has Received Notices of Violations:

Violations: No Violations Found

**Evaluation Action Summary:** 

Evaluations: No Evaluations Found 1014465374

Direction Distance

Elevation Site Database(s) EPA ID Number

13 PROPOSED ALESSANDRO ADMINISTRATION BLDG. EXPANSION ENVIROSTOR S109149568
West ALESSANDRO BOULEVARD/CHARA STREET SCH N/A

West ALESSANDRO BOULEVARD/CHARA STREET > 1 MORENO VALLEY, CA 92553

1.616 mi. 8531 ft.

Relative: ENVIROSTOR:

Higher Name: PROPOSED ALESSANDRO ADMINISTRATION BLDG. EXPANSION - EAST PROPERTY

Actual: Address: ALESSANDRO BOULEVARD/CHARA STREET

**1580 ft.** City,State,Zip: MORENO VALLEY, CA 92553

Facility ID: 60000944
Status: No Further Action
Status Date: 11/06/2008
Site Code: 404810

Site Type: School Investigation

Site Type Detailed: School
Acres: 5.1
NPL: NO
Regulatory Agencies: SMBRP
Lead Agency: SMBRP
Program Manager: Not reported
Supervisor: Shahir Haddad

Division Branch: Southern California Schools & Brownfields Outreach

Assembly: 61 Senate: 31

Special Program: Not reported

Restricted Use: NO

Site Mgmt Req: NONE SPECIFIED Funding: School District Latitude: 33.91799 Longitude: -117.2131

APN: NONE SPECIFIED

Past Use: AGRICULTURAL - ROW CROPS

Potential COC: Chlordane DDD DDE DDT Endrin Toxaphene

Confirmed COC: 30004-NO 30023-NO 30006-NO 30007-NO 30008-NO 30010-NO

Potential Description: SOIL

Alias Name: Alternative High School
Alias Type: Alternate Name

Alias Name: 404810

Alias Type: Project Code (Site Code)

Alias Name: 60000944

Alias Type: Envirostor ID Number

Completed Info:

Completed Area Name: PROJECT WIDE Completed Sub Area Name: Not reported

Completed Document Type: Environmental Oversight Agreement

Completed Date: 08/18/2008

Comments: Signed agreement sent (FedEx) to District.

Completed Area Name: PROJECT WIDE Completed Sub Area Name: Not reported

Completed Document Type: Cost Recovery Closeout Memo

Completed Date: 11/13/2008
Comments: Not reported

Completed Area Name: PROJECT WIDE Completed Sub Area Name: Not reported

Completed Document Type: Preliminary Endangerment Assessment Report

Completed Date: 09/10/2008

**EDR ID Number** 

Direction Distance

Elevation Site Database(s) EPA ID Number

### PROPOSED ALESSANDRO ADMINISTRATION BLDG. EXPANSION - EAST PR (Continued)

Comments: DTSC approved the PEA with a Further Action determination

Completed Area Name: PROJECT WIDE Completed Sub Area Name: Not reported

Completed Document Type: Supplemental Site Investigation Report

Completed Date: 11/06/2008

Comments: DTSC concurs with the SSI that No Further Action is required.

Future Area Name: Not reported Future Sub Area Name: Not reported Not reported Future Document Type: Not reported Future Due Date: Schedule Area Name: Not reported Schedule Sub Area Name: Not reported Schedule Document Type: Not reported Schedule Due Date: Not reported Schedule Revised Date: Not reported

### SCH:

Name: PROPOSED ALESSANDRO ADMINISTRATION BLDG. EXPANSION - EAST PROPERTY

Address: ALESSANDRO BOULEVARD/CHARA STREET

City, State, Zip: MORENO VALLEY, CA 92553

Facility ID: 60000944

Site Type: School Investigation

Site Type Detail: School

Site Mgmt. Req.: NONE SPECIFIED

Acres: 5.1
National Priorities List: NO
Cleanup Oversight Agencies: SMBRP
Lead Agency: SMBRP

Lead Agency Description: DTSC - Site Cleanup Program

Project Manager: Not reported Supervisor: Shahir Haddad

Division Branch: Southern California Schools & Brownfields Outreach

 Site Code:
 404810

 Assembly:
 61

 Senate:
 31

 Senate:
 10

Special Program Status: Not reported
Status: No Further Action
Status Date: 11/06/2008

Restricted Use: NO

Funding: School District
Latitude: 33.91799
Longitude: -117.2131
APN: NONE SPECIFIED

Past Use: AGRICULTURAL - ROW CROPS

Potential COC: Chlordane, DDD, DDE, DDT, Endrin, Toxaphene

Confirmed COC: 30004-NO, 30023-NO, 30006-NO, 30007-NO, 30008-NO, 30010-NO

Potential Description: SOIL

Alias Name: Alternative High School
Alias Type: Alternate Name

Alias Name: 404810

Alias Type: Project Code (Site Code)

Alias Name: 60000944

Alias Type: Envirostor ID Number

**EDR ID Number** 

S109149568

Direction Distance

Elevation Site Database(s) EPA ID Number

## PROPOSED ALESSANDRO ADMINISTRATION BLDG. EXPANSION - EAST PR (Continued)

S109149568

**EDR ID Number** 

Completed Info:

Completed Area Name: PROJECT WIDE Completed Sub Area Name: Not reported

Completed Document Type: Environmental Oversight Agreement

Completed Date: 08/18/2008

Comments: Signed agreement sent (FedEx) to District.

Completed Area Name: PROJECT WIDE Completed Sub Area Name: Not reported

Completed Document Type: Cost Recovery Closeout Memo

Completed Date: 11/13/2008
Comments: Not reported

Completed Area Name: PROJECT WIDE Completed Sub Area Name: Not reported

Completed Document Type: Preliminary Endangerment Assessment Report

Completed Date: 09/10/2008

Comments: DTSC approved the PEA with a Further Action determination

Completed Area Name: PROJECT WIDE Completed Sub Area Name: Not reported

Completed Document Type: Supplemental Site Investigation Report

Completed Date: 11/06/2008

Comments: DTSC concurs with the SSI that No Further Action is required.

Future Area Name: Not reported Not reported Future Sub Area Name: Future Document Type: Not reported Future Due Date: Not reported Not reported Schedule Area Name: Schedule Sub Area Name: Not reported Schedule Document Type: Not reported Schedule Due Date: Not reported Schedule Revised Date: Not reported

14 PROPOSED VISTA DEL LAGO HIGH SCHOOL EXPANSION SITE

ENVIROSTOR S118757098

SCH N/A

> 1 MORENO VALLEY, CA 92555

15150 LASSELLE STREET

1.627 mi. 8593 ft.

SW

Relative: ENVIROSTOR:

Lower Name: PROPOSED VISTA DEL LAGO HIGH SCHOOL EXPANSION SITE

Actual: Address: 15150 LASSELLE STREET

1520 ft. City,State,Zip: MORENO VALLEY, CA 92555

Facility ID: 60000298

Status: No Action Required Status Date: 06/02/2006

Site Code: 404707 Site Type: School Investigation

Site Type Detailed: School
Acres: 1.6
NPL: NO
Regulatory Agencies: SMBRP
Lead Agency: SMBRP
Program Manager: Not reported
Supervisor: Shahir Haddad

MAP FINDINGS Map ID

Direction Distance

**EDR ID Number** Elevation Site Database(s) **EPA ID Number** 

## PROPOSED VISTA DEL LAGO HIGH SCHOOL EXPANSION SITE (Continued)

S118757098

Division Branch: Southern California Schools & Brownfields Outreach

Assembly: 61 28 Senate:

Special Program: Not reported

Restricted Use: NO

Site Mgmt Req: NONE SPECIFIED Funding: School District Latitude: 33.96609 Longitude: -115.8439

NONE SPECIFIED APN:

Past Use: AGRICULTURAL - ROW CROPS

Potential COC: NONE SPECIFIED No Contaminants found

Confirmed COC: No Contaminants found

Potential Description: NMA

Alias Name: 404707

Alias Type: Project Code (Site Code)

Alias Name: 60000298

**Envirostor ID Number** Alias Type:

Completed Info:

PROJECT WIDE Completed Area Name: Completed Sub Area Name: Not reported

Completed Document Type: Cost Recovery Closeout Memo

Completed Date: 06/02/2006

Comments: CRU Memo completed and sent.

Completed Area Name: **PROJECT WIDE** Completed Sub Area Name: Not reported Completed Document Type: Phase 1 Completed Date: 06/02/2006

Comments: Phase I Approved with no further action. DTSC determination letter

mailed to district.

Future Area Name: Not reported Not reported Future Sub Area Name: Not reported Future Document Type: Future Due Date: Not reported Schedule Area Name: Not reported Schedule Sub Area Name: Not reported Not reported Schedule Document Type: Not reported Schedule Due Date: Schedule Revised Date: Not reported

SCH:

PROPOSED VISTA DEL LAGO HIGH SCHOOL EXPANSION SITE Name:

Address: 15150 LASSELLE STREET City,State,Zip: MORENO VALLEY, CA 92555

Facility ID: 60000298

Site Type: School Investigation

Site Type Detail: School

Site Mgmt. Req.: NONE SPECIFIED

Acres: 1.6 National Priorities List: NO Cleanup Oversight Agencies: **SMBRP SMBRP** Lead Agency:

Lead Agency Description: DTSC - Site Cleanup Program

Direction Distance

Elevation Site Database(s) EPA ID Number

## PROPOSED VISTA DEL LAGO HIGH SCHOOL EXPANSION SITE (Continued)

S118757098

**EDR ID Number** 

Project Manager: Not reported Supervisor: Shahir Haddad

Division Branch: Southern California Schools & Brownfields Outreach

 Site Code:
 404707

 Assembly:
 61

 Senate:
 28

Special Program Status: Not reported
Status: No Action Required
Status Date: 06/02/2006

Restricted Use: NO

Funding: School District
Latitude: 33.96609
Longitude: -115.8439

APN: NONE SPECIFIED

Past Use: AGRICULTURAL - ROW CROPS

Potential COC: NONE SPECIFIED, No Contaminants found

Confirmed COC: No Contaminants found

Potential Description: NMA Alias Name: 404707

Alias Type: Project Code (Site Code)

Alias Name: 60000298

Alias Type: Envirostor ID Number

Completed Info:

Completed Area Name: PROJECT WIDE Completed Sub Area Name: Not reported

Completed Document Type: Cost Recovery Closeout Memo

Completed Date: 06/02/2006

Comments: CRU Memo completed and sent.

Completed Area Name: PROJECT WIDE
Completed Sub Area Name: Not reported
Completed Document Type: Phase 1
Completed Date: 06/02/2006

Comments: Phase I Approved with no further action. DTSC determination letter

mailed to district.

Future Area Name: Not reported Future Sub Area Name: Not reported Not reported Future Document Type: Not reported Future Due Date: Not reported Schedule Area Name: Schedule Sub Area Name: Not reported Schedule Document Type: Not reported Not reported Schedule Due Date: Schedule Revised Date: Not reported

CVS PHARMACY # 3058 RCRA-LQG 1015752970
26180 IRIS AVE FINDS CAR000232876

> 1 MORENO VALLEY, CA 92555 ECHO

1.786 mi. 9432 ft.

15 SW

Relative: RCRA-LQG:

Lower Date Form Received by Agency: 2020-02-15 00:00:00.0

Actual: Handler Name: CVS PHARMACY # 3058

1498 ft. Handler Address: 26180 IRIS AVENUE

Handler City, State, Zip: MORENO VALLEY, CA 92555-0000

MAP FINDINGS Map ID Direction

Distance

Elevation Site Database(s) **EPA ID Number** 

# CVS PHARMACY # 3058 (Continued)

1015752970

**EDR ID Number** 

EPA ID: CAR000232876 NICOLE WILKINSON Contact Name:

Contact Address: **CVS DRIVE** 

WOONSOCKET, RI 02895 Contact City, State, Zip:

Contact Telephone: 401-770-7132 Contact Fax: Not reported

Contact Email: NICOLE.WILKINSON@CVSHEALTH.COM Contact Title: DIRECTOR CORPORATE ENVIRONMENTAL

EPA Region: Land Type: Private

Federal Waste Generator Description: Large Quantity Generator

Non-Notifier: Not reported Biennial Report Cycle: 2019 Accessibility: Not reported Active Site Indicator: Handler Activities State District Owner: Not reported State District: Not reported

CVS DRIVE MC2340 Mailing Address: Mailing City, State, Zip: WOONSOCKET, RI 02895

Owner Name: WELLS FARGO BANK, N.A. TRUSTEE

Owner Type: Private

Operator Name: LONGS DRUG STORES CALIFORNIA, L.L.C

Operator Type: Private Short-Term Generator Activity: No Importer Activity: No Mixed Waste Generator: Nο Transporter Activity: Nο Transfer Facility Activity: No Recycler Activity with Storage: No Small Quantity On-Site Burner Exemption: No Smelting Melting and Refining Furnace Exemption: Nο **Underground Injection Control:** No Off-Site Waste Receipt: No Universal Waste Indicator: No Universal Waste Destination Facility: No

Federal Universal Waste: No Active Site Fed-Reg Treatment Storage and Disposal Facility: Not reported Active Site Converter Treatment storage and Disposal Facility: Not reported Active Site State-Reg Treatment Storage and Disposal Facility: Not reported

Active Site State-Reg Handler:

Federal Facility Indicator: Not reported

Hazardous Secondary Material Indicator: Ν

Sub-Part K Indicator:

Not reported Commercial TSD Indicator: No

Treatment Storage and Disposal Type: Not reported 2018 GPRA Permit Baseline: Not on the Baseline 2018 GPRA Renewals Baseline: Not on the Baseline

Permit Renewals Workload Universe: Not reported Permit Workload Universe: Not reported Permit Progress Universe: Not reported Post-Closure Workload Universe: Not reported Closure Workload Universe: Not reported

202 GPRA Corrective Action Baseline: No Corrective Action Workload Universe: No Subject to Corrective Action Universe: No Non-TSDFs Where RCRA CA has Been Imposed Universe: No TSDFs Potentially Subject to CA Under 3004 (u)/(v) Universe: No

MAP FINDINGS Map ID Direction

Distance

**EDR ID Number** Elevation Site Database(s) **EPA ID Number** 

# CVS PHARMACY # 3058 (Continued)

1015752970

TSDFs Only Subject to CA under Discretionary Auth Universe: No

No NCAPS ranking Corrective Action Priority Ranking:

Environmental Control Indicator: No Institutional Control Indicator: No Human Exposure Controls Indicator: N/A Groundwater Controls Indicator: N/A

Operating TSDF Universe: Not reported Full Enforcement Universe: Not reported Significant Non-Complier Universe: No

Unaddressed Significant Non-Complier Universe: No Addressed Significant Non-Complier Universe: No Significant Non-Complier With a Compliance Schedule Universe: No

Financial Assurance Required: Not reported

Handler Date of Last Change: 2020-09-18 19:21:23.0

Recognized Trader-Importer: No Recognized Trader-Exporter: No Importer of Spent Lead Acid Batteries: No Exporter of Spent Lead Acid Batteries: No Recycler Activity Without Storage: No Manifest Broker: No Sub-Part P Indicator: No

Biennial: List of Years

2017 Year:

Click Here for Biennial Reporting System Data: Year:

Click Here for Biennial Reporting System Data: Year: 2013

Click Here for Biennial Reporting System Data:

Hazardous Waste Summary:

Waste Code: D001

Waste Description: **IGNITABLE WASTE** 

Waste Code: D002

Waste Description: **CORROSIVE WASTE** 

Waste Code:

Waste Description: REACTIVE WASTE

Waste Code: D004 **ARSENIC** Waste Description:

Waste Code: D005 Waste Description: **BARIUM** 

Waste Code: D006 Waste Description: CADMIUM

Waste Code: D007 Waste Description: **CHROMIUM** 

Waste Code: D008

MAP FINDINGS Map ID

Direction Distance

**EDR ID Number** Elevation Site Database(s) **EPA ID Number** 

## CVS PHARMACY # 3058 (Continued)

1015752970

Waste Description: **LEAD** 

D009 Waste Code: Waste Description: **MERCURY** 

Waste Code: D010 Waste Description: **SELENIUM** 

Waste Code: D011 Waste Description: SILVER

Waste Code: D016

2,4-D (2,4-DICHLOROPHENOXYACETIC ACID) Waste Description:

Waste Code: D018 Waste Description: **BENZENE** 

Waste Code: D022

Waste Description: **CHLOROFORM** 

Waste Code: D024 Waste Description: M-CRESOL

Waste Code: D025 Waste Description: P-CRESOL

Waste Code: D026 Waste Description: **CRESOL** 

Waste Code: D027

Waste Description: 1,4-DICHLOROBENZENE

Waste Code:

Waste Description: METHYL ETHYL KETONE

Waste Code:

Waste Description: **TETRACHLOROETHYLENE** 

Waste Code: P001

Waste Description: 2H-1-BENZOPYRAN-2-ONE, 4-HYDROXY-3-(3-OXO-1-PHENYLBUTYL)-, & SALTS,

WHEN PRESENT AT CONCENTRATIONS GREATER THAN 0.3% (OR) WARFARIN, &

SALTS, WHEN PRESENT AT CONCENTRATIONS GREATER THAN 0.3%

Waste Code: P012

Waste Description: ARSENIC OXIDE AS2O3 (OR) ARSENIC TRIOXIDE

Waste Code: P042

Waste Description: 1,2-BENZENEDIOL, 4-[1-HYDROXY-2-(METHYLAMINO)ETHYL]-, (R)- (OR)

**EPINEPHRINE** 

Waste Code:

Waste Description: NICOTINE, & SALTS (OR) PYRIDINE, 3-(1-METHYL-2-PYRROLIDINYL)-,(S)-, &

SALTS

Waste Code:

Waste Description: 1,2,3-PROPANETRIOL, TRINITRATE (R) (OR) NITROGLYCERINE (R)

Direction Distance

Elevation Site Database(s) EPA ID Number

CVS PHARMACY # 3058 (Continued)

1015752970

**EDR ID Number** 

Waste Code: P188

Waste Description: BENZOIC ACID, 2-HYDROXY-, COMPD. WITH

(3AS-CIS)-1,2,3,3A,8,8A-HEXAHYDRO-1,3A,8-TRIMETHYLPYRROLO[2,3-B]INDOL5-YL METHYLCARBAMATE ESTER (1:1) (OR) PHYSOSTIGMINE SALICYLATE

Waste Code: U002

Waste Description: 2-PROPANONE (I) (OR) ACETONE (I)

Waste Code: U010

Waste Description: AZIRINO [2',3':3,4]PYRROLO[1,2-A]INDOLE-4,7-DIONE,

6-AMINO-8-[[(AMINOCARBONYL)OXY]METHYL]-1,1A,2,8,8A,8B-HEXAHYDRO-8A-MET

HOXY-5-METHYL-, [1AS-(1AALPHA, 8BETA, 8AALPHA, 8BALPHA)]- (OR)

MITOMYCIN C

Waste Code: U031

Waste Description: 1-BUTANOL (I) (OR) N-BUTYL ALCOHOL (I)

Waste Code: U034

Waste Description: ACETALDEHYDE, TRICHLORO- (OR) CHLORAL

Waste Code: U035

Waste Description: BENZENEBUTANOIC ACID, 4-[BIS(2-CHLOROETHYL)AMINO]- (OR) CHLORAMBUCIL

Waste Code: U044

Waste Description: CHLOROFORM (OR) METHANE, TRICHLORO-

Waste Code: U058

Waste Description: 2H-1.3,2-OXAZAPHOSPHORIN-2-AMINE, N,N-BIS(2-CHLOROETHYL)TETRAHYDRO-,

2-OXIDE (OR) CYCLOPHOSPHAMIDE

Waste Code: U059

Waste Description: 5,12-NAPHTHACENEDIONE,

8-ACETYL-10-[(3-AMINO-2,3,6-TRIDEOXY)-ALPHA-L-LYXO-HEXOPYRANOSYL)OXY]-

7,8,9,10-TETRAHYDRO-6,8,11-TRIHYDROXY-1-METHOXY-, (8S-CIS)- (OR)

DAUNOMYCIN

Waste Code: U070

Waste Description: BENZENE, 1,2-DICHLORO- (OR) O-DICHLOROBENZENE

Waste Code: U072

Waste Description: BENZENE, 1,4-DICHLORO- (OR) P-DICHLOROBENZENE

Waste Code: U089

Waste Description: DIETHYLSTILBESTEROL (OR) PHENOL, 4,4'-(1,2-DIETHYL-1,2-ETHENEDIYL)BIS,

(E)-

Waste Code: U122

Waste Description: FORMALDEHYDE

Waste Code: U129

Waste Description: CYCLOHEXANE, 1,2,3,4,5,6-HEXACHLORO-, (1ALPHA, 2ALPHA, 3BETA, 4ALPHA,

5ALPHA, 6BETA)- (OR) LINDANE

Waste Code: U132

Waste Description: HEXACHLOROPHENE (OR) PHENOL, 2,2'-METHYLENEBIS[3,4,6-TRICHLORO-

Waste Code: U150

Direction Distance

Elevation Site Database(s) EPA ID Number

# CVS PHARMACY # 3058 (Continued)

1015752970

**EDR ID Number** 

Waste Description: L-PHENYLALANINE, 4-[BIS(2-CHLOROETHYL)AMINO]- (OR) MELPHALAN

Waste Code: U151
Waste Description: MERCURY

Waste Code: U154

Waste Description: METHANOL (I) (OR) METHYL ALCOHOL (I)

Waste Code: U165

Waste Description: NAPHTHALENE

Waste Code: U188
Waste Description: PHENOL

Waste Code: U200

Waste Description: RESERPINE (OR) YOHIMBAN-16-CARBOXYLIC ACID,

11,17-DIMETHOXY-18-[(3,4,5-TRIMETHOXYBENZOYL)OXY]-, METHYL ESTER,

(3BETA, 16BETA, 17ALPHA, 18BETA, 20ALPHA)-

Waste Code: U201

Waste Description: 1,3-BENZENEDIOL (OR) RESORCINOL

Waste Code: U204

Waste Description: SELENIOUS ACID (OR) SELENIUM DIOXIDE

Waste Code: U205

Waste Description: SELENIUM SULFIDE (OR) SELENIUM SULFIDE SES2 (R,T)

Waste Code: U206

Waste Description: D-GLUCOSE, 2-DEOXY-2-[[(METHYLNITROSOAMINO)-CARBONYL]AMINO]- (OR)

GLUCOPYRANOSE, 2-DEOXY-2-(3-METHYL-3-NITROSOUREIDO)-,D- (OR)

STREPTOZOTOCIN

Waste Code: U210

Waste Description: ETHENE, TETRACHLORO- (OR) TETRACHLOROETHYLENE

Waste Code: U279 Waste Description: U279

Waste Code: U411 Waste Description: U411

Handler - Owner Operator:

Owner/Operator Indicator: Owner

Owner/Operator Name: WELLS FARGO BANK N.A. TRUSTEE

Legal Status: Private

Date Became Current: 2004-09-22 00:00:00.

Date Ended Current: Not reported

Owner/Operator Address:

Owner/Operator City, State, Zip:

Owner/Operator Telephone:

Owner/Operator Telephone Ext:

Owner/Operator Telephone Ext:

Owner/Operator Fax:

Owner/Operator Email:

Owner/Operator Email:

422 S CORONA MALL

CORONA, CA 92879

951-279-9350

Not reported

Not reported

Owner/Operator Indicator: Owne

Owner/Operator Name: WELLS FARGO BANK, N.A. TRUSTEE

MAP FINDINGS Map ID Direction

Distance

**EDR ID Number** Elevation Site Database(s) **EPA ID Number** 

## CVS PHARMACY # 3058 (Continued)

1015752970

Legal Status: Private

2004-09-22 00:00:00. Date Became Current: Date Ended Current: Not reported Owner/Operator Address: 422 S CORONA MALL Owner/Operator City, State, Zip: **CORONA, CA 92879** Owner/Operator Telephone: 951-279-9350

Owner/Operator Telephone Ext: Not reported Owner/Operator Fax: Not reported

Owner/Operator Email: NICOLE.WILKINSON@CVSHEALTH.COM

Owner/Operator Indicator: Operator

Owner/Operator Name: LONGS DRUG STORES CALIFORNIA, L.L.C

Legal Status: Private

Date Became Current: 2008-10-22 00:00:00. Date Ended Current: Not reported 1 CVS DRIVE Owner/Operator Address:

Owner/Operator City, State, Zip: WOONSOCKET, RI 02895

Owner/Operator Telephone: 401-765-1500 Owner/Operator Telephone Ext: Not reported Owner/Operator Fax: Not reported

Owner/Operator Email: CORPORATEENVIRONMENTALTEAM@CVSHEALTH.COM

Owner/Operator Indicator: Operator

Owner/Operator Name: LONGS DRUG STORES CALIFORNIA, L.L.C

Legal Status: Private

Date Became Current: 2008-10-22 00:00:00. Date Ended Current: Not reported Owner/Operator Address: 1 CVS DRIVE

WOONSOCKET, RI 02895 Owner/Operator City, State, Zip:

Owner/Operator Telephone: 401-765-1500 Owner/Operator Telephone Ext: Not reported Owner/Operator Fax: Not reported

Owner/Operator Email: CORPORATEENVIRONMENTALTEAM@CVSHEALTH.COM

Owner/Operator Indicator: Operator

Owner/Operator Name: LONGS DRUG STORES CALIFORNIA LLC

Legal Status: Private

2008-10-22 00:00:00. Date Became Current: Date Ended Current: Not reported Owner/Operator Address: Not reported

Owner/Operator City, State, Zip: Not reported Owner/Operator Telephone: Not reported Owner/Operator Telephone Ext: Not reported Not reported Owner/Operator Fax: Owner/Operator Email: Not reported

Owner/Operator Indicator: Operator

LONGS DRUG STORES CALIFORNIA, L.L.C Owner/Operator Name:

Legal Status: Private

Date Became Current: 2008-10-22 00:00:00.

Date Ended Current: Not reported Owner/Operator Address: Not reported Owner/Operator City, State, Zip: Not reported Owner/Operator Telephone: Not reported Owner/Operator Telephone Ext: Not reported Owner/Operator Fax: Not reported Owner/Operator Email: Not reported

Direction Distance Elevation

EDR ID Number

n Site Database(s) EPA ID Number

# CVS PHARMACY # 3058 (Continued)

1015752970

Owner/Operator Indicator: Owner

Owner/Operator Name: WELLS FARGO BANK, N.A. TRUSTEE

Legal Status: Private

Date Became Current: 2004-09-22 00:00:00.

Date Ended Current: Not reported

Owner/Operator Address: 422 S CORONA MALL Owner/Operator City,State,Zip: CORONA, CA 92879

Owner/Operator Telephone:

Owner/Operator Telephone Ext:

Owner/Operator Fax:

Owner/Operator Email:

Not reported

Not reported

Not reported

Owner/Operator Indicator: Owner

Owner/Operator Name: WELLS FARGO BANK NA TRUSTEE

Legal Status: Private

Date Became Current: 2004-09-22 00:00:00.

Date Ended Current: Not reported

Owner/Operator Address:

Owner/Operator City,State,Zip:

Owner/Operator Telephone:

Owner/Operator Telephone Ext:

Owner/Operator Telephone Ext:

Owner/Operator Fax:

422 S CORONA MALL

CORONA, CA 92879

951-279-9350

Not reported

Not reported

Owner/Operator Fax: Not reported Owner/Operator Email: Not reported

Owner/Operator Indicator: Operator

Owner/Operator Name: LONGS DRUG STORES CALIFORNIA LLC

Legal Status: Private

Date Became Current: 2008-10-22 00:00:00.

Date Ended Current:

Owner/Operator Address:

Owner/Operator City, State, Zip:

Owner/Operator Telephone:

Owner/Operator Telephone Ext:

Owner/Operator Fax:

Owner/Operator Fax:

Not reported

Not reported

Not reported

Not reported

Not reported

Not reported

Owner/Operator Indicator: Owner

Owner/Operator Name: WELLS FARGO BANK, N.A. TRUSTEE

Legal Status: Private

Date Became Current: 2004-09-22 00:00:00.

Date Ended Current:

Not reported

Owner/Operator Address:

Owner/Operator City, State, Zip:

Owner/Operator Telephone:

Owner/Operator Telephone Ext:

422 S CORONA MALL

CORONA, CA 92879

951-279-9350

Not reported

Owner/Operator Fax: Not reported

Owner/Operator Email: NICOLE.WILKINSON@CVSHEALTH.COM

Historic Generators:

Receive Date: 2014-03-01 00:00:00.0

Handler Name: CVS PHARMACY #3058

Federal Waste Generator Description: Large Quantity Generator

State District Owner: Not reported

Large Quantity Handler of Universal Waste:

Recognized Trader Importer:

Recognized Trader Exporter:

No
Spent Lead Acid Battery Importer:

No

Direction Distance Elevation

ation Site Database(s) EPA ID Number

CVS PHARMACY # 3058 (Continued)

1015752970

**EDR ID Number** 

Spent Lead Acid Battery Exporter: No Current Record: No

Non Storage Recycler Activity: Not reported Electronic Manifest Broker: Not reported

Receive Date: 2016-08-30 00:00:00.0

Handler Name: CVS PHARMACY #3058

Federal Waste Generator Description: Large Quantity Generator

State District Owner: Not reported

Large Quantity Handler of Universal Waste:

Recognized Trader Importer:

No
Recognized Trader Exporter:

No
Spent Lead Acid Battery Importer:

No
Spent Lead Acid Battery Exporter:

No
Current Record:

No

Non Storage Recycler Activity: Not reported Electronic Manifest Broker: Not reported

Receive Date: 2018-03-01 00:00:00.0

Handler Name: CVS PHARMACY # 3058

Federal Waste Generator Description: Large Quantity Generator

State District Owner: Not reported

Large Quantity Handler of Universal Waste: No Recognized Trader Importer: No Recognized Trader Exporter: No Spent Lead Acid Battery Importer: No Spent Lead Acid Battery Exporter: Nο Current Record: No Non Storage Recycler Activity: No Electronic Manifest Broker: No

Receive Date: 2020-02-15 00:00:00.0

Handler Name: CVS PHARMACY # 3058

Federal Waste Generator Description: Large Quantity Generator

State District Owner: Not reported

Large Quantity Handler of Universal Waste: No Recognized Trader Importer: No Recognized Trader Exporter: No Spent Lead Acid Battery Importer: No Spent Lead Acid Battery Exporter: No Current Record: Yes Non Storage Recycler Activity: No Electronic Manifest Broker: No

Receive Date: 2012-10-25 00:00:00.0

Handler Name: CVS PHARMACY NO 3058

Federal Waste Generator Description: Large Quantity Generator

State District Owner: Not reported

Large Quantity Handler of Universal Waste:

Recognized Trader Importer:

No
Recognized Trader Exporter:

No
Spent Lead Acid Battery Importer:

No
Spent Lead Acid Battery Exporter:

No
Current Record:

No

Non Storage Recycler Activity: Not reported Electronic Manifest Broker: Not reported

MAP FINDINGS Map ID

Direction Distance

**EDR ID Number** Elevation Site Database(s) **EPA ID Number** 

# CVS PHARMACY # 3058 (Continued)

1015752970

List of NAICS Codes and Descriptions:

NAICS Code: 44611

NAICS Description: PHARMACIES AND DRUG STORES

NAICS Code: 446110

PHARMACIES AND DRUG STORES NAICS Description:

Facility Has Received Notices of Violations:

Violations: No Violations Found

**Evaluation Action Summary:** 

Evaluations: No Evaluations Found

FINDS:

Registry ID: 110054824197

Click Here:

Environmental Interest/Information System:

RCRAInfo is a national information system that supports the Resource Conservation and Recovery Act (RCRA) program through the tracking of events and activities related to facilities that generate, transport, and treat, store, or dispose of hazardous waste. RCRAInfo allows RCRA

program staff to track the notification, permit, compliance, and

corrective action activities required under RCRA. HAZARDOUS WASTE BIENNIAL REPORTER

STATE MASTER

Click this hyperlink while viewing on your computer to access additional FINDS: detail in the EDR Site Report.

ECHO:

1015752970 Envid: Registry ID: 110054824197

DFR URL: http://echo.epa.gov/detailed-facility-report?fid=110054824197

Name: CVS PHARMACY # 3058

Address: 26180 IRIS AVE

City,State,Zip: MORENO VALLEY, CA 92555

**EUCALYPTUS HIGH SCHOOL #5 SITE** 16 **REDLANDS BOULEVARD/EUCALYPTUS AVENUE** ΝE > 1

**MORENO VALLEY, CA 92553** 

1.811 mi. 9562 ft.

Relative: **ENVIROSTOR:** 

Higher **EUCALYPTUS HIGH SCHOOL #5 SITE** Name:

Address: REDLANDS BOULEVARD/EUCALYPTUS AVENUE Actual:

1707 ft. City,State,Zip: MORENO VALLEY, CA 92553

Facility ID: 60000326 Status: No Further Action Status Date: 02/06/2007 Site Code: 404711

School Investigation Site Type:

Site Type Detailed: School Acres: 70

ENVIROSTOR \$107770253

SCH

N/A

Direction Distance

Elevation Site Database(s) EPA ID Number

# **EUCALYPTUS HIGH SCHOOL #5 SITE (Continued)**

S107770253

**EDR ID Number** 

NPL: NO
Regulatory Agencies: SMBRP
Lead Agency: SMBRP
Program Manager: Not reported
Supervisor: Yolanda Garza

Division Branch: Southern California Schools & Brownfields Outreach

Assembly: 75 Senate: 28

Special Program: Not reported

Restricted Use: NO

Site Mgmt Req: NONE SPECIFIED Funding: School District 133.56029 Longitude: -117.0939

APN: NONE SPECIFIED

Past Use: AGRICULTURAL - ORCHARD, AGRICULTURAL - ROW CROPS, RESIDENTIAL AREA

Potential COC: Arsenic Chlordane DDD DDE DDT Endrin Lead Mercury (elemental Silver

Toxaphene Aldrin Antimony and compounds Barium and compounds Beryllium and compounds Cadmium and compounds Chromium III Chromium VI Cobalt Copper and compounds Dieldrin Endosulfan Heptachlor Lead, Organic (tetraethyl lead Methoxychlor Molybdenum Nickel Selenium

Thallium and compounds Vanadium and compounds Zinc

Confirmed COC: 30515-NO 30542-NO 30021-NO 30023-NO 30043-NO 30058-NO 30067-NO

30080-NO 30108-NO 30152-NO 30153-NO 30154-NO 30156-NO 30207-NO 30261-NO 30308-NO 30343-NO 30367-NO 30402-NO 30407-NO 30001-NO 30004-NO 30006-NO 30007-NO 30008-NO 30010-NO 30013-NO 30014-NO No

Contaminants found 30587-NO 30594-NO

Potential Description: SOIL

Alias Name: 404711

Alias Type: Project Code (Site Code)

Alias Name: 60000326

Alias Type: Envirostor ID Number

Completed Info:

Completed Area Name: PROJECT WIDE Completed Sub Area Name: Not reported

Completed Document Type: Preliminary Endangerment Assessment Workplan

Completed Date: 08/15/2006

Comments: PEA Tech Memo approved.

Completed Area Name: PROJECT WIDE Completed Sub Area Name: Not reported

Completed Document Type: Preliminary Endangerment Assessment Report

Completed Date: 02/05/2007

Comments: Revised Draft PEA approved 02/05/07.

Completed Area Name: PROJECT WIDE Completed Sub Area Name: Not reported

Completed Document Type: Environmental Oversight Agreement

Completed Date: 06/15/2006 Comments: Not reported

Completed Area Name: PROJECT WIDE Completed Sub Area Name: Not reported

Completed Document Type: Cost Recovery Closeout Memo

Completed Date: 02/06/2007

Comments: CRU memo prepared and submitted to Cost Recovery Unit 02/06/07.

Direction Distance

Elevation Site Database(s) EPA ID Number

## **EUCALYPTUS HIGH SCHOOL #5 SITE (Continued)**

S107770253

**EDR ID Number** 

Future Area Name: Not reported Not reported Future Sub Area Name: Future Document Type: Not reported Future Due Date: Not reported Schedule Area Name: Not reported Schedule Sub Area Name: Not reported Not reported Schedule Document Type: Schedule Due Date: Not reported Not reported Schedule Revised Date:

SCH:

Name: EUCALYPTUS HIGH SCHOOL #5 SITE

Address: REDLANDS BOULEVARD/EUCALYPTUS AVENUE

City, State, Zip: MORENO VALLEY, CA 92553

Facility ID: 60000326

Site Type: School Investigation

Site Type Detail: School

Site Mgmt. Req.: NONE SPECIFIED

Acres: 70
National Priorities List: NO
Cleanup Oversight Agencies: SMBRP
Lead Agency: SMBRP

Lead Agency Description: DTSC - Site Cleanup Program

Project Manager: Not reported Supervisor: Yolanda Garza

Division Branch: Southern California Schools & Brownfields Outreach

 Site Code:
 404711

 Assembly:
 75

 Senate:
 28

Special Program Status: Not reported Status: No Further Action 02/06/2007 Status Date: NO Restricted Use: School District Funding: 33.56029 Latitude: Longitude: -117.0939 APN: NONE SPECIFIED

Past Use: AGRICULTURAL - ORCHARD, AGRICULTURAL - ROW CROPS, RESIDENTIAL AREA

Potential COC: Arsenic, Arsenic, Chlordane, DDD, DDE, DDT, Endrin, Lead, Mercury

(elemental, Silver, Toxaphene, Aldrin, Antimony and compounds, Barium and compounds, Beryllium and compounds, Cadmium and compounds, Chromium III, Chromium VI, Cobalt, Copper and compounds, Dieldrin, Endosulfan, Heptachlor, Lead, Organic (tetraethyl lead, Methoxychlor, Molybdenum, Nickel, Selenium, Thallium and compounds, Vanadium and

compounds, Zinc

Confirmed COC: 30515-NO, 30542-NO, 30021-NO, 30023-NO, 30043-NO, 30058-NO,

30067-NO, 30080-NO, 30108-NO, 30152-NO, 30153-NO, 30154-NO, 30156-NO, 30207-NO, 30261-NO, 30308-NO, 30343-NO, 30367-NO, 30402-NO, 30407-NO, 30001-NO, 30004-NO, 30006-NO, 30007-NO, 30008-NO, 30010-NO, 30013-NO,

30014-NO, No Contaminants found, 30587-NO, 30594-NO

Potential Description: SOIL Alias Name: 404711

Alias Type: Project Code (Site Code)

Alias Name: 60000326

Alias Type: Envirostor ID Number

Direction Distance

Elevation Site Database(s) EPA ID Number

## **EUCALYPTUS HIGH SCHOOL #5 SITE (Continued)**

S107770253

**EDR ID Number** 

Completed Info:

Completed Area Name: PROJECT WIDE Completed Sub Area Name: Not reported

Completed Document Type: Preliminary Endangerment Assessment Workplan

Completed Date: 08/15/2006

Comments: PEA Tech Memo approved.

Completed Area Name: PROJECT WIDE Completed Sub Area Name: Not reported

Completed Document Type: Preliminary Endangerment Assessment Report

Completed Date: 02/05/2007

Comments: Revised Draft PEA approved 02/05/07.

Completed Area Name: PROJECT WIDE Completed Sub Area Name: Not reported

Completed Document Type: Environmental Oversight Agreement

Completed Date: 06/15/2006 Comments: Not reported

Completed Area Name: PROJECT WIDE Completed Sub Area Name: Not reported

Completed Document Type: Cost Recovery Closeout Memo

Completed Date: 02/06/2007

Comments: CRU memo prepared and submitted to Cost Recovery Unit 02/06/07.

Future Area Name: Not reported Future Sub Area Name: Not reported Future Document Type: Not reported Future Due Date: Not reported Not reported Schedule Area Name: Schedule Sub Area Name: Not reported Schedule Document Type: Not reported Schedule Due Date: Not reported Schedule Revised Date: Not reported Count: 1 records. ORPHAN SUMMARY

City	EDR ID	Site Name	Site Address	Zip	Database(s)
MORENO VALLEY	S125431918	3 ALESSANDRO PROPERTIES	14044 OLD 215 FRONTAGE ROAD AN	92553	ENVIROSTOR, VCP

To maintain currency of the following federal and state databases, EDR contacts the appropriate governmental agency on a monthly or quarterly basis, as required.

**Number of Days to Update:** Provides confirmation that EDR is reporting records that have been updated within 90 days from the date the government agency made the information available to the public.

## STANDARD ENVIRONMENTAL RECORDS

#### Federal NPL site list

NPL: National Priority List

National Priorities List (Superfund). The NPL is a subset of CERCLIS and identifies over 1,200 sites for priority cleanup under the Superfund Program. NPL sites may encompass relatively large areas. As such, EDR provides polygon coverage for over 1,000 NPL site boundaries produced by EPA's Environmental Photographic Interpretation Center (EPIC) and regional EPA offices.

Date of Government Version: 12/30/2020 Source: EPA
Date Data Arrived at EDR: 01/14/2021 Telephone: N/A

Number of Days to Update: 26 Next Scheduled EDR Contact: 04/12/2021
Data Release Frequency: Quarterly

**NPL Site Boundaries** 

Sources

EPA's Environmental Photographic Interpretation Center (EPIC)

Telephone: 202-564-7333

EPA Region 1 EPA Region 6

Telephone 617-918-1143 Telephone: 214-655-6659

EPA Region 3 EPA Region 7

Telephone 215-814-5418 Telephone: 913-551-7247

EPA Region 4 EPA Region 8

Telephone 404-562-8033 Telephone: 303-312-6774

EPA Region 5 EPA Region 9

Telephone 312-886-6686 Telephone: 415-947-4246

EPA Region 10

Telephone 206-553-8665

Proposed NPL: Proposed National Priority List Sites

A site that has been proposed for listing on the National Priorities List through the issuance of a proposed rule in the Federal Register. EPA then accepts public comments on the site, responds to the comments, and places on the NPL those sites that continue to meet the requirements for listing.

Date of Government Version: 12/30/2020 Source: EPA
Date Data Arrived at EDR: 01/14/2021 Telephone: N/A

Next Scheduled EDR Contact: 04/12/2021
Data Release Frequency: Quarterly

NPL LIENS: Federal Superfund Liens

Federal Superfund Liens. Under the authority granted the USEPA by CERCLA of 1980, the USEPA has the authority to file liens against real property in order to recover remedial action expenditures or when the property owner received notification of potential liability. USEPA compiles a listing of filed notices of Superfund Liens.

Date of Government Version: 10/15/1991 Date Data Arrived at EDR: 02/02/1994 Date Made Active in Reports: 03/30/1994

Number of Days to Update: 56

Source: EPA

Telephone: 202-564-4267 Last EDR Contact: 08/15/2011

Next Scheduled EDR Contact: 11/28/2011 Data Release Frequency: No Update Planned

### Federal Delisted NPL site list

Delisted NPL: National Priority List Deletions

The National Oil and Hazardous Substances Pollution Contingency Plan (NCP) establishes the criteria that the EPA uses to delete sites from the NPL. In accordance with 40 CFR 300.425.(e), sites may be deleted from the NPL where no further response is appropriate.

Date of Government Version: 12/30/2020 Date Data Arrived at EDR: 01/14/2021 Date Made Active in Reports: 02/09/2021

Number of Days to Update: 26

Source: EPA Telephone: N/A

Last EDR Contact: 01/14/2021

Next Scheduled EDR Contact: 04/12/2021 Data Release Frequency: Quarterly

### Federal CERCLIS list

FEDERAL FACILITY: Federal Facility Site Information listing

A listing of National Priority List (NPL) and Base Realignment and Closure (BRAC) sites found in the Comprehensive Environmental Response, Compensation and Liability Information System (CERCLIS) Database where EPA Federal Facilities Restoration and Reuse Office is involved in cleanup activities.

Date of Government Version: 04/03/2019 Date Data Arrived at EDR: 04/05/2019 Date Made Active in Reports: 05/14/2019

Number of Days to Update: 39

Source: Environmental Protection Agency Telephone: 703-603-8704

Last EDR Contact: 12/23/2020

Next Scheduled EDR Contact: 04/12/2021 Data Release Frequency: Varies

## SEMS: Superfund Enterprise Management System

SEMS (Superfund Enterprise Management System) tracks hazardous waste sites, potentially hazardous waste sites, and remedial activities performed in support of EPA's Superfund Program across the United States. The list was formerly know as CERCLIS, renamed to SEMS by the EPA in 2015. The list contains data on potentially hazardous waste sites that have been reported to the USEPA by states, municipalities, private companies and private persons, pursuant to Section 103 of the Comprehensive Environmental Response, Compensation, and Liability Act (CERCLA). This dataset also contains sites which are either proposed to or on the National Priorities List (NPL) and the sites which are in the screening and assessment phase for possible inclusion on the NPL.

Date of Government Version: 10/28/2020 Date Data Arrived at EDR: 11/05/2020 Date Made Active in Reports: 11/25/2020

Number of Days to Update: 20

Source: EPA

Telephone: 800-424-9346 Last EDR Contact: 01/14/2021

Next Scheduled EDR Contact: 04/26/2021 Data Release Frequency: Quarterly

#### Federal CERCLIS NFRAP site list

SEMS-ARCHIVE: Superfund Enterprise Management System Archive

SEMS-ARCHIVE (Superfund Enterprise Management System Archive) tracks sites that have no further interest under the Federal Superfund Program based on available information. The list was formerly known as the CERCLIS-NFRAP, renamed to SEMS ARCHIVE by the EPA in 2015. EPA may perform a minimal level of assessment work at a site while it is archived if site conditions change and/or new information becomes available. Archived sites have been removed and archived from the inventory of SEMS sites. Archived status indicates that, to the best of EPA's knowledge, assessment at a site has been completed and that EPA has determined no further steps will be taken to list the site on the National Priorities List (NPL), unless information indicates this decision was not appropriate or other considerations require a recommendation for listing at a later time. The decision does not necessarily mean that there is no hazard associated with a given site; it only means that based upon available information, the location is not judged to be potential NPL site.

Date of Government Version: 10/28/2020 Date Data Arrived at EDR: 11/05/2020 Date Made Active in Reports: 11/25/2020

Number of Days to Update: 20

Source: EPA

Telephone: 800-424-9346 Last EDR Contact: 01/14/2021

Next Scheduled EDR Contact: 04/26/2021 Data Release Frequency: Quarterly

### Federal RCRA CORRACTS facilities list

CORRACTS: Corrective Action Report

CORRACTS identifies hazardous waste handlers with RCRA corrective action activity.

Date of Government Version: 12/14/2020 Date Data Arrived at EDR: 12/17/2020 Date Made Active in Reports: 12/22/2020

Number of Days to Update: 5

Source: EPA

Telephone: 800-424-9346 Last EDR Contact: 12/17/2020

Next Scheduled EDR Contact: 04/05/2021 Data Release Frequency: Quarterly

#### Federal RCRA non-CORRACTS TSD facilities list

RCRA-TSDF: RCRA - Treatment, Storage and Disposal

RCRAInfo is EPA's comprehensive information system, providing access to data supporting the Resource Conservation and Recovery Act (RCRA) of 1976 and the Hazardous and Solid Waste Amendments (HSWA) of 1984. The database includes selective information on sites which generate, transport, store, treat and/or dispose of hazardous waste as defined by the Resource Conservation and Recovery Act (RCRA). Transporters are individuals or entities that move hazardous waste from the generator offsite to a facility that can recycle, treat, store, or dispose of the waste. TSDFs treat, store, or dispose of the waste.

Date of Government Version: 12/14/2020 Date Data Arrived at EDR: 12/17/2020 Date Made Active in Reports: 12/22/2020

Number of Days to Update: 5

Source: Environmental Protection Agency

Telephone: (415) 495-8895 Last EDR Contact: 12/17/2020

Next Scheduled EDR Contact: 04/05/2021 Data Release Frequency: Quarterly

# Federal RCRA generators list

RCRA-LQG: RCRA - Large Quantity Generators

RCRAInfo is EPA's comprehensive information system, providing access to data supporting the Resource Conservation and Recovery Act (RCRA) of 1976 and the Hazardous and Solid Waste Amendments (HSWA) of 1984. The database includes selective information on sites which generate, transport, store, treat and/or dispose of hazardous waste as defined by the Resource Conservation and Recovery Act (RCRA). Large quantity generators (LQGs) generate over 1,000 kilograms (kg) of hazardous waste, or over 1 kg of acutely hazardous waste per month.

Date of Government Version: 12/14/2020 Date Data Arrived at EDR: 12/17/2020 Date Made Active in Reports: 12/22/2020

Number of Days to Update: 5

Source: Environmental Protection Agency

Telephone: (415) 495-8895 Last EDR Contact: 12/17/2020

Next Scheduled EDR Contact: 04/05/2021 Data Release Frequency: Quarterly

#### RCRA-SQG: RCRA - Small Quantity Generators

RCRAInfo is EPA's comprehensive information system, providing access to data supporting the Resource Conservation and Recovery Act (RCRA) of 1976 and the Hazardous and Solid Waste Amendments (HSWA) of 1984. The database includes selective information on sites which generate, transport, store, treat and/or dispose of hazardous waste as defined by the Resource Conservation and Recovery Act (RCRA). Small quantity generators (SQGs) generate between 100 kg and 1,000 kg of hazardous waste per month.

Date of Government Version: 12/14/2020 Date Data Arrived at EDR: 12/17/2020 Date Made Active in Reports: 12/22/2020

Number of Days to Update: 5

Source: Environmental Protection Agency

Telephone: (415) 495-8895 Last EDR Contact: 12/17/2020

Next Scheduled EDR Contact: 04/05/2021 Data Release Frequency: Quarterly

RCRA-VSQG: RCRA - Very Small Quantity Generators (Formerly Conditionally Exempt Small Quantity Generators)
RCRAInfo is EPA's comprehensive information system, providing access to data supporting the Resource Conservation
and Recovery Act (RCRA) of 1976 and the Hazardous and Solid Waste Amendments (HSWA) of 1984. The database
includes selective information on sites which generate, transport, store, treat and/or dispose of hazardous waste
as defined by the Resource Conservation and Recovery Act (RCRA). Very small quantity generators (VSQGs) generate
less than 100 kg of hazardous waste, or less than 1 kg of acutely hazardous waste per month.

Date of Government Version: 12/14/2020 Date Data Arrived at EDR: 12/17/2020 Date Made Active in Reports: 12/22/2020

Number of Days to Update: 5

Source: Environmental Protection Agency

Telephone: (415) 495-8895 Last EDR Contact: 12/17/2020

Next Scheduled EDR Contact: 04/05/2021 Data Release Frequency: Quarterly

### Federal institutional controls / engineering controls registries

#### LUCIS: Land Use Control Information System

LUCIS contains records of land use control information pertaining to the former Navy Base Realignment and Closure properties.

Date of Government Version: 11/11/2020 Date Data Arrived at EDR: 11/17/2020 Date Made Active in Reports: 02/09/2021

Number of Days to Update: 84

Source: Department of the Navy Telephone: 843-820-7326 Last EDR Contact: 02/08/2021

Next Scheduled EDR Contact: 05/24/2021 Data Release Frequency: Varies

#### US ENG CONTROLS: Engineering Controls Sites List

A listing of sites with engineering controls in place. Engineering controls include various forms of caps, building foundations, liners, and treatment methods to create pathway elimination for regulated substances to enter environmental media or effect human health.

Date of Government Version: 10/28/2020 Date Data Arrived at EDR: 11/05/2020 Date Made Active in Reports: 11/18/2020

Number of Days to Update: 13

Source: Environmental Protection Agency

Telephone: 703-603-0695 Last EDR Contact: 11/05/2020

Next Scheduled EDR Contact: 03/08/2021 Data Release Frequency: Varies

### US INST CONTROLS: Institutional Controls Sites List

A listing of sites with institutional controls in place. Institutional controls include administrative measures, such as groundwater use restrictions, construction restrictions, property use restrictions, and post remediation care requirements intended to prevent exposure to contaminants remaining on site. Deed restrictions are generally required as part of the institutional controls.

Date of Government Version: 10/28/2020 Date Data Arrived at EDR: 11/05/2020 Date Made Active in Reports: 11/18/2020

Number of Days to Update: 13

Source: Environmental Protection Agency

Telephone: 703-603-0695 Last EDR Contact: 11/05/2020

Next Scheduled EDR Contact: 03/08/2021

Data Release Frequency: Varies

#### Federal ERNS list

ERNS: Emergency Response Notification System

Emergency Response Notification System. ERNS records and stores information on reported releases of oil and hazardous substances.

Date of Government Version: 12/14/2020 Date Data Arrived at EDR: 12/15/2020 Date Made Active in Reports: 12/22/2020

Number of Days to Update: 7

Source: National Response Center, United States Coast Guard

Telephone: 202-267-2180 Last EDR Contact: 12/15/2020

Next Scheduled EDR Contact: 04/05/2021 Data Release Frequency: Quarterly

### State- and tribal - equivalent NPL

RESPONSE: State Response Sites

Identifies confirmed release sites where DTSC is involved in remediation, either in a lead or oversight capacity.

These confirmed release sites are generally high-priority and high potential risk.

Date of Government Version: 10/26/2020 Date Data Arrived at EDR: 10/26/2020 Date Made Active in Reports: 01/13/2021

Number of Days to Update: 79

Source: Department of Toxic Substances Control

Telephone: 916-323-3400 Last EDR Contact: 01/26/2021

Next Scheduled EDR Contact: 05/10/2021 Data Release Frequency: Quarterly

### State- and tribal - equivalent CERCLIS

**ENVIROSTOR:** EnviroStor Database

The Department of Toxic Substances Control's (DTSC's) Site Mitigation and Brownfields Reuse Program's (SMBRP's) EnviroStor database identifes sites that have known contamination or sites for which there may be reasons to investigate further. The database includes the following site types: Federal Superfund sites (National Priorities List (NPL)); State Response, including Military Facilities and State Superfund; Voluntary Cleanup; and School sites. EnviroStor provides similar information to the information that was available in CalSites, and provides additional site information, including, but not limited to, identification of formerly-contaminated properties that have been released for reuse, properties where environmental deed restrictions have been recorded to prevent inappropriate land uses, and risk characterization information that is used to assess potential impacts to public health and the environment at contaminated sites.

Date of Government Version: 10/26/2020 Date Data Arrived at EDR: 10/26/2020 Date Made Active in Reports: 01/13/2021

Number of Days to Update: 79

Source: Department of Toxic Substances Control

Telephone: 916-323-3400 Last EDR Contact: 01/26/2021

Next Scheduled EDR Contact: 05/10/2021 Data Release Frequency: Quarterly

## State and tribal landfill and/or solid waste disposal site lists

SWF/LF (SWIS): Solid Waste Information System

Active, Closed and Inactive Landfills. SWF/LF records typically contain an inventory of solid waste disposal facilities or landfills. These may be active or inactive facilities or open dumps that failed to meet RCRA Section 4004 criteria for solid waste landfills or disposal sites.

Date of Government Version: 11/09/2020 Date Data Arrived at EDR: 11/10/2020 Date Made Active in Reports: 01/14/2021

Number of Days to Update: 65

Source: Department of Resources Recycling and Recovery

Telephone: 916-341-6320 Last EDR Contact: 02/09/2021

Next Scheduled EDR Contact: 05/24/2021 Data Release Frequency: Quarterly

## State and tribal leaking storage tank lists

LUST REG 9: Leaking Underground Storage Tank Report

Orange, Riverside, San Diego counties. For more current information, please refer to the State Water Resources

Control Board's LUST database.

Date of Government Version: 03/01/2001 Date Data Arrived at EDR: 04/23/2001 Date Made Active in Reports: 05/21/2001

Number of Days to Update: 28

Source: California Regional Water Quality Control Board San Diego Region (9)

Telephone: 858-637-5595 Last EDR Contact: 09/26/2011

Next Scheduled EDR Contact: 01/09/2012 Data Release Frequency: No Update Planned

LUST REG 3: Leaking Underground Storage Tank Database

Leaking Underground Storage Tank locations. Monterey, San Benito, San Luis Obispo, Santa Barbara, Santa Cruz counties.

Date of Government Version: 05/19/2003 Date Data Arrived at EDR: 05/19/2003 Date Made Active in Reports: 06/02/2003

Number of Days to Update: 14

Telephone: 805-542-4786 Last EDR Contact: 07/18/2011

Next Scheduled EDR Contact: 10/31/2011 Data Release Frequency: No Update Planned

LUST REG 6V: Leaking Underground Storage Tank Case Listing

Leaking Underground Storage Tank locations. Inyo, Kern, Los Angeles, Mono, San Bernardino counties.

Date of Government Version: 06/07/2005 Date Data Arrived at EDR: 06/07/2005 Date Made Active in Reports: 06/29/2005

Number of Days to Update: 22

Source: California Regional Water Quality Control Board Victorville Branch Office (6)

Source: California Regional Water Quality Control Board Central Coast Region (3)

Telephone: 760-241-7365 Last EDR Contact: 09/12/2011

Next Scheduled EDR Contact: 12/26/2011 Data Release Frequency: No Update Planned

LUST REG 1: Active Toxic Site Investigation

Del Norte, Humboldt, Lake, Mendocino, Modoc, Siskiyou, Sonoma, Trinity counties. For more current information,

please refer to the State Water Resources Control Board's LUST database.

Date of Government Version: 02/01/2001 Date Data Arrived at EDR: 02/28/2001 Date Made Active in Reports: 03/29/2001

Number of Days to Update: 29

Source: California Regional Water Quality Control Board North Coast (1)

Telephone: 707-570-3769 Last EDR Contact: 08/01/2011

Next Scheduled EDR Contact: 11/14/2011 Data Release Frequency: No Update Planned

LUST REG 2: Fuel Leak List

Leaking Underground Storage Tank locations. Alameda, Contra Costa, Marin, Napa, San Francisco, San Mateo, Santa

Clara, Solano, Sonoma counties.

Date of Government Version: 09/30/2004 Date Data Arrived at EDR: 10/20/2004 Date Made Active in Reports: 11/19/2004

Number of Days to Update: 30

Source: California Regional Water Quality Control Board San Francisco Bay Region (2)

Telephone: 510-622-2433 Last EDR Contact: 09/19/2011

Next Scheduled EDR Contact: 01/02/2012 Data Release Frequency: No Update Planned

LUST REG 8: Leaking Underground Storage Tanks

California Regional Water Quality Control Board Santa Ana Region (8). For more current information, please refer to the State Water Resources Control Board's LUST database.

Date of Government Version: 02/14/2005 Date Data Arrived at EDR: 02/15/2005 Date Made Active in Reports: 03/28/2005

Number of Days to Update: 41

Source: California Regional Water Quality Control Board Santa Ana Region (8)

Telephone: 909-782-4496 Last EDR Contact: 08/15/2011

Next Scheduled EDR Contact: 11/28/2011 Data Release Frequency: No Update Planned

LUST: Leaking Underground Fuel Tank Report (GEOTRACKER)

Leaking Underground Storage Tank (LUST) Sites included in GeoTracker. GeoTracker is the Water Boards data management system for sites that impact, or have the potential to impact, water quality in California, with emphasis on groundwater.

Date of Government Version: 09/08/2020 Date Data Arrived at EDR: 09/08/2020 Date Made Active in Reports: 11/30/2020

Number of Days to Update: 83

Source: State Water Resources Control Board

Telephone: see region list Last EDR Contact: 12/04/2020

Next Scheduled EDR Contact: 03/22/2021 Data Release Frequency: Quarterly

LUST REG 4: Underground Storage Tank Leak List

Los Angeles, Ventura counties. For more current information, please refer to the State Water Resources Control

Board's LUST database.

Date of Government Version: 09/07/2004 Date Data Arrived at EDR: 09/07/2004 Date Made Active in Reports: 10/12/2004

Number of Days to Update: 35

Source: California Regional Water Quality Control Board Los Angeles Region (4)

Telephone: 213-576-6710 Last EDR Contact: 09/06/2011

Next Scheduled EDR Contact: 12/19/2011
Data Release Frequency: No Update Planned

LUST REG 5: Leaking Underground Storage Tank Database

Leaking Underground Storage Tank locations. Alameda, Alpine, Amador, Butte, Colusa, Contra Costa, Calveras, El Dorado, Fresno, Glenn, Kern, Kings, Lake, Lassen, Madera, Mariposa, Merced, Modoc, Napa, Nevada, Placer, Plumas, Sacramento, San Joaquin, Shasta, Solano, Stanislaus, Sutter, Tehama, Tulare, Tuolumne, Yolo, Yuba counties.

Date of Government Version: 07/01/2008 Date Data Arrived at EDR: 07/22/2008 Date Made Active in Reports: 07/31/2008

Number of Days to Update: 9

Source: California Regional Water Quality Control Board Central Valley Region (5)

Telephone: 916-464-4834 Last EDR Contact: 07/01/2011

Next Scheduled EDR Contact: 10/17/2011 Data Release Frequency: No Update Planned

LUST REG 7: Leaking Underground Storage Tank Case Listing

Leaking Underground Storage Tank locations. Imperial, Riverside, San Diego, Santa Barbara counties.

Date of Government Version: 02/26/2004 Date Data Arrived at EDR: 02/26/2004 Date Made Active in Reports: 03/24/2004

Number of Days to Update: 27

Source: California Regional Water Quality Control Board Colorado River Basin Region (7)

Telephone: 760-776-8943 Last EDR Contact: 08/01/2011

Next Scheduled EDR Contact: 11/14/2011 Data Release Frequency: No Update Planned

LUST REG 6L: Leaking Underground Storage Tank Case Listing

For more current information, please refer to the State Water Resources Control Board's LUST database.

Date of Government Version: 09/09/2003 Date Data Arrived at EDR: 09/10/2003 Date Made Active in Reports: 10/07/2003

Number of Days to Update: 27

Source: California Regional Water Quality Control Board Lahontan Region (6)

Telephone: 530-542-5572 Last EDR Contact: 09/12/2011

Next Scheduled EDR Contact: 12/26/2011 Data Release Frequency: No Update Planned

INDIAN LUST R10: Leaking Underground Storage Tanks on Indian Land LUSTs on Indian land in Alaska, Idaho, Oregon and Washington.

Date of Government Version: 04/14/2020 Date Data Arrived at EDR: 05/20/2020 Date Made Active in Reports: 08/12/2020

Number of Days to Update: 84

Source: EPA Region 10 Telephone: 206-553-2857 Last EDR Contact: 12/16/2020

Next Scheduled EDR Contact: 05/03/2021 Data Release Frequency: Varies

INDIAN LUST R1: Leaking Underground Storage Tanks on Indian Land

A listing of leaking underground storage tank locations on Indian Land.

Date of Government Version: 04/29/2020

Source: EPA Region

Date Made Active in Reports: 08/12/2020 Number of Days to Update: 84

Date Data Arrived at EDR: 05/20/2020

Source: EPA Region 1 Telephone: 617-918-1313 Last EDR Contact: 12/16/2020

Next Scheduled EDR Contact: 05/03/2021 Data Release Frequency: Varies

INDIAN LUST R5: Leaking Underground Storage Tanks on Indian Land

Leaking underground storage tanks located on Indian Land in Michigan, Minnesota and Wisconsin.

Date of Government Version: 04/14/2020 Date Data Arrived at EDR: 05/20/2020 Date Made Active in Reports: 08/12/2020

Number of Days to Update: 84

Source: EPA, Region 5 Telephone: 312-886-7439 Last EDR Contact: 12/16/2020

Next Scheduled EDR Contact: 05/03/2021 Data Release Frequency: Varies

INDIAN LUST R4: Leaking Underground Storage Tanks on Indian Land LUSTs on Indian land in Florida, Mississippi and North Carolina.

Date of Government Version: 04/14/2020 Date Data Arrived at EDR: 05/26/2020 Date Made Active in Reports: 08/12/2020

Number of Days to Update: 78

Source: EPA Region 4 Telephone: 404-562-8677 Last EDR Contact: 12/16/2020

Next Scheduled EDR Contact: 05/03/2021 Data Release Frequency: Varies

INDIAN LUST R9: Leaking Underground Storage Tanks on Indian Land LUSTs on Indian land in Arizona, California, New Mexico and Nevada

Date of Government Version: 04/08/2020 Date Data Arrived at EDR: 05/20/2020 Date Made Active in Reports: 08/12/2020

Number of Days to Update: 84

Source: Environmental Protection Agency Telephone: 415-972-3372

Last EDR Contact: 12/16/2020 Next Scheduled EDR Contact: 05/03/2021

Data Release Frequency: Varies

INDIAN LUST R8: Leaking Underground Storage Tanks on Indian Land

LUSTs on Indian land in Colorado, Montana, North Dakota, South Dakota, Utah and Wyoming.

Date of Government Version: 04/14/2020 Date Data Arrived at EDR: 05/20/2020 Date Made Active in Reports: 08/12/2020

Number of Days to Update: 84

Source: EPA Region 8 Telephone: 303-312-6271 Last EDR Contact: 12/16/2020

Next Scheduled EDR Contact: 05/03/2021 Data Release Frequency: Varies

INDIAN LUST R7: Leaking Underground Storage Tanks on Indian Land LUSTs on Indian land in Iowa, Kansas, and Nebraska

Date of Government Version: 04/15/2020 Date Data Arrived at EDR: 05/20/2020 Date Made Active in Reports: 08/12/2020

Number of Days to Update: 84

Source: EPA Region 7 Telephone: 913-551-7003 Last EDR Contact: 12/16/2020

Next Scheduled EDR Contact: 05/03/2021 Data Release Frequency: Varies

INDIAN LUST R6: Leaking Underground Storage Tanks on Indian Land

LUSTs on Indian land in New Mexico and Oklahoma.

Date of Government Version: 04/08/2020 Date Data Arrived at EDR: 05/20/2020 Date Made Active in Reports: 08/12/2020

Number of Days to Update: 84

Source: EPA Region 6 Telephone: 214-665-6597 Last EDR Contact: 12/16/2020

Next Scheduled EDR Contact: 05/03/2021 Data Release Frequency: Varies

CPS-SLIC: Statewide SLIC Cases (GEOTRACKER)

Cleanup Program Sites (CPS; also known as Site Cleanups [SC] and formerly known as Spills, Leaks, Investigations, and Cleanups [SLIC] sites) included in GeoTracker. GeoTracker is the Water Boards data management system for sites that impact, or have the potential to impact, water quality in California, with emphasis on groundwater.

Date of Government Version: 09/08/2020 Date Data Arrived at EDR: 09/08/2020 Date Made Active in Reports: 11/30/2020

Number of Days to Update: 83

Source: State Water Resources Control Board Telephone: 866-480-1028

Last EDR Contact: 12/04/2020

Next Scheduled EDR Contact: 03/22/2021

Data Release Frequency: Varies

SLIC REG 1: Active Toxic Site Investigations

The SLIC (Spills, Leaks, Investigations and Cleanup) program is designed to protect and restore water quality

from spills, leaks, and similar discharges.

Date of Government Version: 04/03/2003 Date Data Arrived at EDR: 04/07/2003 Date Made Active in Reports: 04/25/2003

Number of Days to Update: 18

Source: California Regional Water Quality Control Board, North Coast Region (1)

Telephone: 707-576-2220 Last EDR Contact: 08/01/2011

Next Scheduled EDR Contact: 11/14/2011 Data Release Frequency: No Update Planned

SLIC REG 2: Spills, Leaks, Investigation & Cleanup Cost Recovery Listing

The SLIC (Spills, Leaks, Investigations and Cleanup) program is designed to protect and restore water quality

from spills, leaks, and similar discharges.

Date of Government Version: 09/30/2004 Date Data Arrived at EDR: 10/20/2004 Date Made Active in Reports: 11/19/2004

Number of Days to Update: 30

Source: Regional Water Quality Control Board San Francisco Bay Region (2)

Telephone: 510-286-0457 Last EDR Contact: 09/19/2011

Next Scheduled EDR Contact: 01/02/2012 Data Release Frequency: No Update Planned

SLIC REG 3: Spills, Leaks, Investigation & Cleanup Cost Recovery Listing

The SLIC (Spills, Leaks, Investigations and Cleanup) program is designed to protect and restore water quality

from spills, leaks, and similar discharges.

Date of Government Version: 05/18/2006 Date Data Arrived at EDR: 05/18/2006 Date Made Active in Reports: 06/15/2006

Number of Days to Update: 28

Source: California Regional Water Quality Control Board Central Coast Region (3)

Telephone: 805-549-3147 Last EDR Contact: 07/18/2011

Next Scheduled EDR Contact: 10/31/2011 Data Release Frequency: No Update Planned

SLIC REG 4: Spills, Leaks, Investigation & Cleanup Cost Recovery Listing

The SLIC (Spills, Leaks, Investigations and Cleanup) program is designed to protect and restore water quality

from spills, leaks, and similar discharges.

Date of Government Version: 11/17/2004 Date Data Arrived at EDR: 11/18/2004 Date Made Active in Reports: 01/04/2005

Number of Days to Update: 47

Source: Region Water Quality Control Board Los Angeles Region (4)

Telephone: 213-576-6600 Last EDR Contact: 07/01/2011

Next Scheduled EDR Contact: 10/17/2011 Data Release Frequency: No Update Planned

SLIC REG 5: Spills, Leaks, Investigation & Cleanup Cost Recovery Listing

The SLIC (Spills, Leaks, Investigations and Cleanup) program is designed to protect and restore water quality

from spills, leaks, and similar discharges.

Date of Government Version: 04/01/2005 Date Data Arrived at EDR: 04/05/2005 Date Made Active in Reports: 04/21/2005

Number of Days to Update: 16

Source: Regional Water Quality Control Board Central Valley Region (5)

Telephone: 916-464-3291 Last EDR Contact: 09/12/2011

Next Scheduled EDR Contact: 12/26/2011 Data Release Frequency: No Update Planned

SLIC REG 6V: Spills, Leaks, Investigation & Cleanup Cost Recovery Listing

The SLIC (Spills, Leaks, Investigations and Cleanup) program is designed to protect and restore water quality

from spills, leaks, and similar discharges.

Date of Government Version: 05/24/2005 Date Data Arrived at EDR: 05/25/2005 Date Made Active in Reports: 06/16/2005

Number of Days to Update: 22

Source: Regional Water Quality Control Board, Victorville Branch

Telephone: 619-241-6583 Last EDR Contact: 08/15/2011

Next Scheduled EDR Contact: 11/28/2011 Data Release Frequency: No Update Planned

SLIC REG 6L: SLIC Sites

The SLIC (Spills, Leaks, Investigations and Cleanup) program is designed to protect and restore water quality

from spills, leaks, and similar discharges.

Date of Government Version: 09/07/2004 Date Data Arrived at EDR: 09/07/2004 Date Made Active in Reports: 10/12/2004

Number of Days to Update: 35

Source: California Regional Water Quality Control Board, Lahontan Region

Telephone: 530-542-5574 Last EDR Contact: 08/15/2011

Next Scheduled EDR Contact: 11/28/2011 Data Release Frequency: No Update Planned

SLIC REG 7: SLIC List

The SLIC (Spills, Leaks, Investigations and Cleanup) program is designed to protect and restore water quality

from spills, leaks, and similar discharges.

Date of Government Version: 11/24/2004 Date Data Arrived at EDR: 11/29/2004 Date Made Active in Reports: 01/04/2005

Number of Days to Update: 36

Source: California Regional Quality Control Board, Colorado River Basin Region

Telephone: 760-346-7491 Last EDR Contact: 08/01/2011

Next Scheduled EDR Contact: 11/14/2011 Data Release Frequency: No Update Planned

SLIC REG 8: Spills, Leaks, Investigation & Cleanup Cost Recovery Listing

The SLIC (Spills, Leaks, Investigations and Cleanup) program is designed to protect and restore water quality

from spills, leaks, and similar discharges.

Date of Government Version: 04/03/2008 Date Data Arrived at EDR: 04/03/2008 Date Made Active in Reports: 04/14/2008

Number of Days to Update: 11

Source: California Region Water Quality Control Board Santa Ana Region (8)

Telephone: 951-782-3298 Last EDR Contact: 09/12/2011

Next Scheduled EDR Contact: 12/26/2011 Data Release Frequency: No Update Planned

SLIC REG 9: Spills, Leaks, Investigation & Cleanup Cost Recovery Listing

The SLIC (Spills, Leaks, Investigations and Cleanup) program is designed to protect and restore water quality

from spills, leaks, and similar discharges.

Date of Government Version: 09/10/2007 Date Data Arrived at EDR: 09/11/2007 Date Made Active in Reports: 09/28/2007

Number of Days to Update: 17

Source: California Regional Water Quality Control Board San Diego Region (9)

Telephone: 858-467-2980 Last EDR Contact: 08/08/2011

Next Scheduled EDR Contact: 11/21/2011
Data Release Frequency: No Update Planned

#### State and tribal registered storage tank lists

FEMA UST: Underground Storage Tank Listing

A listing of all FEMA owned underground storage tanks.

Date of Government Version: 07/21/2020 Date Data Arrived at EDR: 09/03/2020 Date Made Active in Reports: 11/25/2020

Number of Days to Update: 83

Source: FEMA

Telephone: 202-646-5797 Last EDR Contact: 01/04/2021

Next Scheduled EDR Contact: 04/19/2021 Data Release Frequency: Varies

UST CLOSURE: Proposed Closure of Underground Storage Tank (UST) Cases

UST cases that are being considered for closure by either the State Water Resources Control Board or the Executive Director have been posted for a 60-day public comment period. UST Case Closures being proposed for consideration by the State Water Resources Control Board. These are primarily UST cases that meet closure criteria under the decisional framework in State Water Board Resolution No. 92-49 and other Board orders. UST Case Closures proposed for consideration by the Executive Director pursuant to State Water Board Resolution No. 2012-0061. These are cases that meet the criteria of the Low-Threat UST Case Closure Policy. UST Case Closure Review Denials and Approved Orders.

Date of Government Version: 09/03/2020 Date Data Arrived at EDR: 09/08/2020 Date Made Active in Reports: 12/03/2020

Number of Days to Update: 86

Source: State Water Resources Control Board

Telephone: 916-327-7844 Last EDR Contact: 12/08/2020

Next Scheduled EDR Contact: 03/22/2021 Data Release Frequency: Varies

MILITARY UST SITES: Military UST Sites (GEOTRACKER)

Military ust sites

Date of Government Version: 09/08/2020 Date Data Arrived at EDR: 09/08/2020 Date Made Active in Reports: 11/30/2020

Number of Days to Update: 83

Source: State Water Resources Control Board

Telephone: 866-480-1028 Last EDR Contact: 12/04/2020

Next Scheduled EDR Contact: 03/22/2021 Data Release Frequency: Varies

UST: Active UST Facilities

Active UST facilities gathered from the local regulatory agencies

Date of Government Version: 09/08/2020 Date Data Arrived at EDR: 09/08/2020 Date Made Active in Reports: 11/30/2020

Number of Days to Update: 83

Source: SWRCB Telephone: 916-341-5851 Last EDR Contact: 12/04/2020

Next Scheduled EDR Contact: 03/22/2021 Data Release Frequency: Semi-Annually

AST: Aboveground Petroleum Storage Tank Facilities

A listing of aboveground storage tank petroleum storage tank locations.

Date of Government Version: 07/06/2016 Date Data Arrived at EDR: 07/12/2016 Date Made Active in Reports: 09/19/2016

Number of Days to Update: 69

Source: California Environmental Protection Agency

Telephone: 916-327-5092 Last EDR Contact: 12/09/2020

Next Scheduled EDR Contact: 03/29/2021 Data Release Frequency: Varies

INDIAN UST R7: Underground Storage Tanks on Indian Land

The Indian Underground Storage Tank (UST) database provides information about underground storage tanks on Indian land in EPA Region 7 (Iowa, Kansas, Missouri, Nebraska, and 9 Tribal Nations).

Date of Government Version: 04/03/2020 Date Data Arrived at EDR: 05/20/2020 Date Made Active in Reports: 08/12/2020

Number of Days to Update: 84

Source: EPA Region 7 Telephone: 913-551-7003 Last EDR Contact: 12/16/2020

Next Scheduled EDR Contact: 05/03/2021

Data Release Frequency: Varies

INDIAN UST R9: Underground Storage Tanks on Indian Land

The Indian Underground Storage Tank (UST) database provides information about underground storage tanks on Indian land in EPA Region 9 (Arizona, California, Hawaii, Nevada, the Pacific Islands, and Tribal Nations).

Date of Government Version: 04/08/2020 Date Data Arrived at EDR: 05/20/2020 Date Made Active in Reports: 08/12/2020

Number of Days to Update: 84

Source: EPA Region 9 Telephone: 415-972-3368 Last EDR Contact: 12/16/2020

Next Scheduled EDR Contact: 05/03/2021 Data Release Frequency: Varies

INDIAN UST R10: Underground Storage Tanks on Indian Land

The Indian Underground Storage Tank (UST) database provides information about underground storage tanks on Indian land in EPA Region 10 (Alaska, Idaho, Oregon, Washington, and Tribal Nations).

Date of Government Version: 04/14/2020 Date Data Arrived at EDR: 05/20/2020 Date Made Active in Reports: 08/12/2020

Number of Days to Update: 84

Source: EPA Region 10 Telephone: 206-553-2857 Last EDR Contact: 12/15/2020

Next Scheduled EDR Contact: 05/03/2021 Data Release Frequency: Varies

INDIAN UST R1: Underground Storage Tanks on Indian Land

The Indian Underground Storage Tank (UST) database provides information about underground storage tanks on Indian land in EPA Region 1 (Connecticut, Maine, Massachusetts, New Hampshire, Rhode Island, Vermont and ten Tribal Nations).

Date of Government Version: 04/29/2020 Date Data Arrived at EDR: 05/20/2020 Date Made Active in Reports: 08/12/2020

Number of Days to Update: 84

Source: EPA, Region 1 Telephone: 617-918-1313 Last EDR Contact: 12/16/2020

Next Scheduled EDR Contact: 05/03/2021 Data Release Frequency: Varies

INDIAN UST R8: Underground Storage Tanks on Indian Land

The Indian Underground Storage Tank (UST) database provides information about underground storage tanks on Indian land in EPA Region 8 (Colorado, Montana, North Dakota, South Dakota, Utah, Wyoming and 27 Tribal Nations).

Date of Government Version: 04/14/2020 Date Data Arrived at EDR: 05/20/2020 Date Made Active in Reports: 08/13/2020

Number of Days to Update: 85

Source: EPA Region 8 Telephone: 303-312-6137 Last EDR Contact: 12/16/2020

Next Scheduled EDR Contact: 05/03/2021 Data Release Frequency: Varies

INDIAN UST R4: Underground Storage Tanks on Indian Land

The Indian Underground Storage Tank (UST) database provides information about underground storage tanks on Indian land in EPA Region 4 (Alabama, Florida, Georgia, Kentucky, Mississippi, North Carolina, South Carolina, Tennessee and Tribal Nations)

Date of Government Version: 04/14/2020 Date Data Arrived at EDR: 05/26/2020 Date Made Active in Reports: 08/12/2020

Number of Days to Update: 78

Source: EPA Region 4 Telephone: 404-562-9424 Last EDR Contact: 12/16/2020

Next Scheduled EDR Contact: 05/03/2021 Data Release Frequency: Varies

INDIAN UST R6: Underground Storage Tanks on Indian Land

The Indian Underground Storage Tank (UST) database provides information about underground storage tanks on Indian land in EPA Region 6 (Louisiana, Arkansas, Oklahoma, New Mexico, Texas and 65 Tribes).

Date of Government Version: 04/08/2020 Date Data Arrived at EDR: 05/20/2020 Date Made Active in Reports: 08/12/2020

Number of Days to Update: 84

Source: EPA Region 6 Telephone: 214-665-7591 Last EDR Contact: 12/16/2020

Next Scheduled EDR Contact: 05/03/2021 Data Release Frequency: Varies

INDIAN UST R5: Underground Storage Tanks on Indian Land

The Indian Underground Storage Tank (UST) database provides information about underground storage tanks on Indian land in EPA Region 5 (Michigan, Minnesota and Wisconsin and Tribal Nations).

Date of Government Version: 04/14/2020 Date Data Arrived at EDR: 05/20/2020 Date Made Active in Reports: 08/12/2020

Number of Days to Update: 84

Source: EPA Region 5 Telephone: 312-886-6136 Last EDR Contact: 12/16/2020

Next Scheduled EDR Contact: 05/03/2021 Data Release Frequency: Varies

State and tribal voluntary cleanup sites

INDIAN VCP R1: Voluntary Cleanup Priority Listing

A listing of voluntary cleanup priority sites located on Indian Land located in Region 1.

Date of Government Version: 07/27/2015 Date Data Arrived at EDR: 09/29/2015 Date Made Active in Reports: 02/18/2016

Number of Days to Update: 142

Source: EPA, Region 1 Telephone: 617-918-1102 Last EDR Contact: 12/15/2020

Next Scheduled EDR Contact: 04/05/2021 Data Release Frequency: Varies

INDIAN VCP R7: Voluntary Cleanup Priority Lisitng

A listing of voluntary cleanup priority sites located on Indian Land located in Region 7.

Date of Government Version: 03/20/2008 Date Data Arrived at EDR: 04/22/2008 Date Made Active in Reports: 05/19/2008

Number of Days to Update: 27

Source: EPA, Region 7 Telephone: 913-551-7365 Last EDR Contact: 04/20/2009

Next Scheduled EDR Contact: 07/20/2009 Data Release Frequency: Varies

VCP: Voluntary Cleanup Program Properties

Contains low threat level properties with either confirmed or unconfirmed releases and the project proponents have request that DTSC oversee investigation and/or cleanup activities and have agreed to provide coverage for DTSC's costs.

Date of Government Version: 10/26/2020 Date Data Arrived at EDR: 10/26/2020 Date Made Active in Reports: 01/13/2021

Number of Days to Update: 79

Source: Department of Toxic Substances Control

Telephone: 916-323-3400 Last EDR Contact: 01/26/2021

Next Scheduled EDR Contact: 05/10/2021 Data Release Frequency: Quarterly

### State and tribal Brownfields sites

BROWNFIELDS: Considered Brownfieds Sites Listing

A listing of sites the SWRCB considers to be Brownfields since these are sites have come to them through the MOA Process

Date of Government Version: 09/21/2020 Date Data Arrived at EDR: 09/22/2020 Date Made Active in Reports: 12/11/2020

Number of Days to Update: 80

Source: State Water Resources Control Board

Telephone: 916-323-7905 Last EDR Contact: 12/17/2020

Next Scheduled EDR Contact: 04/05/2021 Data Release Frequency: Quarterly

### ADDITIONAL ENVIRONMENTAL RECORDS

#### Local Brownfield lists

US BROWNFIELDS: A Listing of Brownfields Sites

Brownfields are real property, the expansion, redevelopment, or reuse of which may be complicated by the presence or potential presence of a hazardous substance, pollutant, or contaminant. Cleaning up and reinvesting in these properties takes development pressures off of undeveloped, open land, and both improves and protects the environment. Assessment, Cleanup and Redevelopment Exchange System (ACRES) stores information reported by EPA Brownfields grant recipients on brownfields properties assessed or cleaned up with grant funding as well as information on Targeted Brownfields Assessments performed by EPA Regions. A listing of ACRES Brownfield sites is obtained from Cleanups in My Community. Cleanups in My Community provides information on Brownfields properties for which information is reported back to EPA, as well as areas served by Brownfields grant programs.

Date of Government Version: 09/14/2020 Date Data Arrived at EDR: 09/15/2020 Date Made Active in Reports: 12/10/2020

Number of Days to Update: 86

Source: Environmental Protection Agency

Telephone: 202-566-2777 Last EDR Contact: 12/11/2020

Next Scheduled EDR Contact: 03/29/2021 Data Release Frequency: Semi-Annually

### Local Lists of Landfill / Solid Waste Disposal Sites

WMUDS/SWAT: Waste Management Unit Database

Waste Management Unit Database System. WMUDS is used by the State Water Resources Control Board staff and the Regional Water Quality Control Boards for program tracking and inventory of waste management units. WMUDS is composed of the following databases: Facility Information, Scheduled Inspections Information, Waste Management Unit Information, SWAT Program Information, SWAT Report Summary Information, SWAT Report Summary Data, Chapter 15 (formerly Subchapter 15) Information, Chapter 15 Monitoring Parameters, TPCA Program Information, RCRA Program Information, Closure Information, and Interested Parties Information.

Date of Government Version: 04/01/2000 Date Data Arrived at EDR: 04/10/2000 Date Made Active in Reports: 05/10/2000

Number of Days to Update: 30

Source: State Water Resources Control Board

Telephone: 916-227-4448 Last EDR Contact: 01/25/2021

Next Scheduled EDR Contact: 05/10/2021 Data Release Frequency: No Update Planned

SWRCY: Recycler Database

A listing of recycling facilities in California.

Date of Government Version: 09/08/2020 Date Data Arrived at EDR: 09/08/2020 Date Made Active in Reports: 11/30/2020

Number of Days to Update: 83

Source: Department of Conservation

Telephone: 916-323-3836 Last EDR Contact: 12/08/2020

Next Scheduled EDR Contact: 03/22/2021 Data Release Frequency: Quarterly

HAULERS: Registered Waste Tire Haulers Listing A listing of registered waste tire haulers.

Date of Government Version: 11/23/2020 Date Data Arrived at EDR: 11/23/2020 Date Made Active in Reports: 02/08/2021

Number of Days to Update: 77

Source: Integrated Waste Management Board

Telephone: 916-341-6422 Last EDR Contact: 02/08/2021

Next Scheduled EDR Contact: 05/24/2021 Data Release Frequency: Varies

INDIAN ODI: Report on the Status of Open Dumps on Indian Lands

Location of open dumps on Indian land.

Date of Government Version: 12/31/1998 Date Data Arrived at EDR: 12/03/2007 Date Made Active in Reports: 01/24/2008

Number of Days to Update: 52

Source: Environmental Protection Agency

Telephone: 703-308-8245 Last EDR Contact: 01/25/2021

Next Scheduled EDR Contact: 05/10/2021 Data Release Frequency: Varies

ODI: Open Dump Inventory

An open dump is defined as a disposal facility that does not comply with one or more of the Part 257 or Part 258

Subtitle D Criteria.

Date of Government Version: 06/30/1985 Date Data Arrived at EDR: 08/09/2004 Date Made Active in Reports: 09/17/2004

Number of Days to Update: 39

Source: Environmental Protection Agency

Telephone: 800-424-9346 Last EDR Contact: 06/09/2004 Next Scheduled EDR Contact: N/A

Data Release Frequency: No Update Planned

DEBRIS REGION 9: Torres Martinez Reservation Illegal Dump Site Locations

A listing of illegal dump sites location on the Torres Martinez Indian Reservation located in eastern Riverside County and northern Imperial County, California.

Date of Government Version: 01/12/2009 Date Data Arrived at EDR: 05/07/2009 Date Made Active in Reports: 09/21/2009

Number of Days to Update: 137

Source: EPA, Region 9 Telephone: 415-947-4219 Last EDR Contact: 01/19/2021

Next Scheduled EDR Contact: 05/03/2021 Data Release Frequency: No Update Planned

IHS OPEN DUMPS: Open Dumps on Indian Land

A listing of all open dumps located on Indian Land in the United States.

Date of Government Version: 04/01/2014 Date Data Arrived at EDR: 08/06/2014 Date Made Active in Reports: 01/29/2015

Number of Days to Update: 176

Source: Department of Health & Human Serivces, Indian Health Service

Telephone: 301-443-1452 Last EDR Contact: 01/29/2021

Next Scheduled EDR Contact: 05/10/2021
Data Release Frequency: Varies

#### Local Lists of Hazardous waste / Contaminated Sites

US HIST CDL: National Clandestine Laboratory Register

A listing of clandestine drug lab locations that have been removed from the DEAs National Clandestine Laboratory Register.

Date of Government Version: 03/18/2020 Date Data Arrived at EDR: 03/19/2020 Date Made Active in Reports: 06/09/2020

Number of Days to Update: 82

Source: Drug Enforcement Administration

Telephone: 202-307-1000 Last EDR Contact: 11/16/2020

Next Scheduled EDR Contact: 03/08/2021 Data Release Frequency: No Update Planned

HIST CAL-SITES: Calsites Database

The Calsites database contains potential or confirmed hazardous substance release properties. In 1996, California EPA reevaluated and significantly reduced the number of sites in the Calsites database. No longer updated by the state agency. It has been replaced by ENVIROSTOR.

Date of Government Version: 08/08/2005 Date Data Arrived at EDR: 08/03/2006 Date Made Active in Reports: 08/24/2006

Number of Days to Update: 21

Source: Department of Toxic Substance Control

Telephone: 916-323-3400 Last EDR Contact: 02/23/2009

Next Scheduled EDR Contact: 05/25/2009 Data Release Frequency: No Update Planned

SCH: School Property Evaluation Program

This category contains proposed and existing school sites that are being evaluated by DTSC for possible hazardous materials contamination. In some cases, these properties may be listed in the CalSites category depending on the level of threat to public health and safety or the environment they pose.

Date of Government Version: 10/26/2020 Date Data Arrived at EDR: 10/26/2020 Date Made Active in Reports: 01/13/2021

Number of Days to Update: 79

Source: Department of Toxic Substances Control

Telephone: 916-323-3400 Last EDR Contact: 01/26/2021

Next Scheduled EDR Contact: 05/10/2021 Data Release Frequency: Quarterly

CDL: Clandestine Drug Labs

A listing of drug lab locations. Listing of a location in this database does not indicate that any illegal drug lab materials were or were not present there, and does not constitute a determination that the location either requires or does not require additional cleanup work.

Date of Government Version: 06/30/2019 Date Data Arrived at EDR: 05/28/2020 Date Made Active in Reports: 08/12/2020

Number of Days to Update: 76

Source: Department of Toxic Substances Control

Telephone: 916-255-6504 Last EDR Contact: 01/19/2021

Next Scheduled EDR Contact: 04/19/2021 Data Release Frequency: Varies

CERS HAZ WASTE: CERS HAZ WASTE

List of sites in the California Environmental Protection Agency (CalEPA) Regulated Site Portal which fall under the Hazardous Chemical Management, Hazardous Waste Onsite Treatment, Household Hazardous Waste Collection, Hazardous Waste Generator, and RCRA LQ HW Generator programs.

Date of Government Version: 10/19/2020 Date Data Arrived at EDR: 10/19/2020 Date Made Active in Reports: 01/07/2021

Number of Days to Update: 80

Source: CalEPA Telephone: 916-323-2514 Last EDR Contact: 01/20/2021

Next Scheduled EDR Contact: 05/03/2021 Data Release Frequency: Quarterly

TOXIC PITS: Toxic Pits Cleanup Act Sites

Toxic PITS Cleanup Act Sites. TOXIC PITS identifies sites suspected of containing hazardous substances where cleanup has not yet been completed.

Date of Government Version: 07/01/1995 Date Data Arrived at EDR: 08/30/1995 Date Made Active in Reports: 09/26/1995

Number of Days to Update: 27

Source: State Water Resources Control Board

Telephone: 916-227-4364 Last EDR Contact: 01/26/2009

Next Scheduled EDR Contact: 04/27/2009 Data Release Frequency: No Update Planned

### US CDL: Clandestine Drug Labs

A listing of clandestine drug lab locations. The U.S. Department of Justice ("the Department") provides this web site as a public service. It contains addresses of some locations where law enforcement agencies reported they found chemicals or other items that indicated the presence of either clandestine drug laboratories or dumpsites. In most cases, the source of the entries is not the Department, and the Department has not verified the entry and does not guarantee its accuracy. Members of the public must verify the accuracy of all entries by, for example, contacting local law enforcement and local health departments.

Date of Government Version: 03/18/2020 Date Data Arrived at EDR: 03/19/2020 Date Made Active in Reports: 06/09/2020

Number of Days to Update: 82

Source: Drug Enforcement Administration

Telephone: 202-307-1000 Last EDR Contact: 11/16/2020

Next Scheduled EDR Contact: 03/08/2021 Data Release Frequency: Quarterly

### PFAS: PFAS Contamination Site Location Listing

A listing of PFAS contaminated sites included in the GeoTracker database.

Date of Government Version: 09/08/2020 Date Data Arrived at EDR: 09/08/2020 Date Made Active in Reports: 12/01/2020

Number of Days to Update: 84

Source: State Water Resources Control Board

Telephone: 866-480-1028 Last EDR Contact: 12/08/2020

Next Scheduled EDR Contact: 03/22/2021 Data Release Frequency: Varies

### Local Lists of Registered Storage Tanks

### SWEEPS UST: SWEEPS UST Listing

Statewide Environmental Evaluation and Planning System. This underground storage tank listing was updated and maintained by a company contacted by the SWRCB in the early 1990's. The listing is no longer updated or maintained. The local agency is the contact for more information on a site on the SWEEPS list.

Date of Government Version: 06/01/1994 Date Data Arrived at EDR: 07/07/2005 Date Made Active in Reports: 08/11/2005

Number of Days to Update: 35

Source: State Water Resources Control Board

Telephone: N/A

Last EDR Contact: 06/03/2005 Next Scheduled EDR Contact: N/A

Data Release Frequency: No Update Planned

### UST MENDOCINO: Mendocino County UST Database

A listing of underground storage tank locations in Mendocino County.

Date of Government Version: 05/20/2020 Date Data Arrived at EDR: 05/20/2020 Date Made Active in Reports: 08/06/2020

Number of Days to Update: 78

Source: Department of Public Health Telephone: 707-463-4466

Last EDR Contact: 11/16/2020

Next Scheduled EDR Contact: 03/08/2021 Data Release Frequency: Annually

### HIST UST: Hazardous Substance Storage Container Database

The Hazardous Substance Storage Container Database is a historical listing of UST sites. Refer to local/county source for current data.

Date of Government Version: 10/15/1990 Date Data Arrived at EDR: 01/25/1991 Date Made Active in Reports: 02/12/1991

Number of Days to Update: 18

Source: State Water Resources Control Board

Telephone: 916-341-5851 Last EDR Contact: 07/26/2001 Next Scheduled EDR Contact: N/A

Data Release Frequency: No Update Planned

SAN FRANCISCO AST: Aboveground Storage Tank Site Listing

Aboveground storage tank sites

Date of Government Version: 11/05/2020 Date Data Arrived at EDR: 11/06/2020 Date Made Active in Reports: 01/26/2021

Number of Days to Update: 81

Source: San Francisco County Department of Public Health

Telephone: 415-252-3896 Last EDR Contact: 02/01/2021

Next Scheduled EDR Contact: 05/17/2021 Data Release Frequency: Varies

CERS TANKS: California Environmental Reporting System (CERS) Tanks

List of sites in the California Environmental Protection Agency (CalEPA) Regulated Site Portal which fall under the Aboveground Petroleum Storage and Underground Storage Tank regulatory programs.

Date of Government Version: 10/19/2020 Date Data Arrived at EDR: 10/19/2020 Date Made Active in Reports: 01/07/2021

Number of Days to Update: 80

Source: California Environmental Protection Agency

Telephone: 916-323-2514 Last EDR Contact: 01/20/2021

Next Scheduled EDR Contact: 05/03/2021 Data Release Frequency: Quarterly

CA FID UST: Facility Inventory Database

The Facility Inventory Database (FID) contains a historical listing of active and inactive underground storage tank locations from the State Water Resource Control Board. Refer to local/county source for current data.

Date of Government Version: 10/31/1994 Date Data Arrived at EDR: 09/05/1995 Date Made Active in Reports: 09/29/1995

Number of Days to Update: 24

Source: California Environmental Protection Agency

Telephone: 916-341-5851 Last EDR Contact: 12/28/1998 Next Scheduled EDR Contact: N/A

Data Release Frequency: No Update Planned

### Local Land Records

LIENS: Environmental Liens Listing

A listing of property locations with environmental liens for California where DTSC is a lien holder.

Date of Government Version: 11/24/2020 Date Data Arrived at EDR: 11/30/2020 Date Made Active in Reports: 02/10/2021

Number of Days to Update: 72

Source: Department of Toxic Substances Control

Telephone: 916-323-3400 Last EDR Contact: 11/23/2020

Next Scheduled EDR Contact: 03/15/2021

Data Release Frequency: Varies

#### LIENS 2: CERCLA Lien Information

A Federal CERCLA ('Superfund') lien can exist by operation of law at any site or property at which EPA has spent Superfund monies. These monies are spent to investigate and address releases and threatened releases of contamination. CERCLIS provides information as to the identity of these sites and properties.

Date of Government Version: 10/28/2020 Date Data Arrived at EDR: 11/05/2020 Date Made Active in Reports: 11/25/2020

Number of Days to Update: 20

Source: Environmental Protection Agency

Telephone: 202-564-6023 Last EDR Contact: 01/14/2021

Next Scheduled EDR Contact: 04/12/2021 Data Release Frequency: Semi-Annually

**DEED: Deed Restriction Listing** 

Site Mitigation and Brownfields Reuse Program Facility Sites with Deed Restrictions & Hazardous Waste Management Program Facility Sites with Deed / Land Use Restriction. The DTSC Site Mitigation and Brownfields Reuse Program (SMBRP) list includes sites cleaned up under the program's oversight and generally does not include current or former hazardous waste facilities that required a hazardous waste facility permit. The list represents deed restrictions that are active. Some sites have multiple deed restrictions. The DTSC Hazardous Waste Management Program (HWMP) has developed a list of current or former hazardous waste facilities that have a recorded land use restriction at the local county recorder's office. The land use restrictions on this list were required by the DTSC HWMP as a result of the presence of hazardous substances that remain on site after the facility (or part of the facility) has been closed or cleaned up. The types of land use restriction include deed notice, deed restriction, or a land use restriction that binds current and future owners.

Date of Government Version: 08/31/2020 Date Data Arrived at EDR: 08/31/2020 Date Made Active in Reports: 11/20/2020

Number of Days to Update: 81

Source: DTSC and SWRCB Telephone: 916-323-3400 Last EDR Contact: 12/01/2020

Next Scheduled EDR Contact: 03/15/2021 Data Release Frequency: Semi-Annually

### Records of Emergency Release Reports

HMIRS: Hazardous Materials Information Reporting System

Hazardous Materials Incident Report System. HMIRS contains hazardous material spill incidents reported to DOT.

Date of Government Version: 09/20/2020 Date Data Arrived at EDR: 09/22/2020 Date Made Active in Reports: 12/14/2020

Number of Days to Update: 83

Source: U.S. Department of Transportation

Telephone: 202-366-4555 Last EDR Contact: 12/17/2020

Next Scheduled EDR Contact: 04/05/2021 Data Release Frequency: Quarterly

CHMIRS: California Hazardous Material Incident Report System

California Hazardous Material Incident Reporting System. CHMIRS contains information on reported hazardous material incidents (accidental releases or spills).

Date of Government Version: 09/30/2020 Date Data Arrived at EDR: 10/19/2020 Date Made Active in Reports: 01/07/2021

Number of Days to Update: 80

Source: Office of Emergency Services

Telephone: 916-845-8400 Last EDR Contact: 01/20/2021

Next Scheduled EDR Contact: 05/03/2021 Data Release Frequency: Semi-Annually

LDS: Land Disposal Sites Listing (GEOTRACKER)

Land Disposal sites (Landfills) included in GeoTracker. GeoTracker is the Water Boards data management system for sites that impact, or have the potential to impact, water quality in California, with emphasis on groundwater.

Date of Government Version: 09/08/2020 Date Data Arrived at EDR: 09/08/2020 Date Made Active in Reports: 11/30/2020

Number of Days to Update: 83

Source: State Water Qualilty Control Board

Telephone: 866-480-1028 Last EDR Contact: 12/04/2020

Next Scheduled EDR Contact: 03/22/2021 Data Release Frequency: Quarterly

MCS: Military Cleanup Sites Listing (GEOTRACKER)

Military sites (consisting of: Military UST sites; Military Privatized sites; and Military Cleanup sites [formerly known as DoD non UST]) included in GeoTracker. GeoTracker is the Water Boards data management system for sites that impact, or have the potential to impact, water quality in California, with emphasis on groundwater.

Date of Government Version: 09/08/2020 Date Data Arrived at EDR: 09/08/2020 Date Made Active in Reports: 11/30/2020

Number of Days to Update: 83

Source: State Water Resources Control Board

Telephone: 866-480-1028 Last EDR Contact: 12/04/2020

Next Scheduled EDR Contact: 03/22/2021 Data Release Frequency: Quarterly

#### SPILLS 90: SPILLS90 data from FirstSearch

Spills 90 includes those spill and release records available exclusively from FirstSearch databases. Typically, they may include chemical, oil and/or hazardous substance spills recorded after 1990. Duplicate records that are already included in EDR incident and release records are not included in Spills 90.

Date of Government Version: 06/06/2012 Date Data Arrived at EDR: 01/03/2013 Date Made Active in Reports: 02/22/2013

Number of Days to Update: 50

Source: FirstSearch Telephone: N/A

Last EDR Contact: 01/03/2013 Next Scheduled EDR Contact: N/A

Data Release Frequency: No Update Planned

#### Other Ascertainable Records

### RCRA NonGen / NLR: RCRA - Non Generators / No Longer Regulated

RCRAInfo is EPA's comprehensive information system, providing access to data supporting the Resource Conservation and Recovery Act (RCRA) of 1976 and the Hazardous and Solid Waste Amendments (HSWA) of 1984. The database includes selective information on sites which generate, transport, store, treat and/or dispose of hazardous waste as defined by the Resource Conservation and Recovery Act (RCRA). Non-Generators do not presently generate hazardous waste.

Date of Government Version: 12/14/2020 Date Data Arrived at EDR: 12/17/2020 Date Made Active in Reports: 12/22/2020

Number of Days to Update: 5

Source: Environmental Protection Agency

Telephone: (415) 495-8895 Last EDR Contact: 12/17/2020

Next Scheduled EDR Contact: 04/05/2021 Data Release Frequency: Quarterly

### FUDS: Formerly Used Defense Sites

The listing includes locations of Formerly Used Defense Sites properties where the US Army Corps of Engineers is actively working or will take necessary cleanup actions.

Date of Government Version: 09/29/2020 Date Data Arrived at EDR: 11/17/2020 Date Made Active in Reports: 01/25/2021

Number of Days to Update: 69

Source: U.S. Army Corps of Engineers

Telephone: 202-528-4285 Last EDR Contact: 11/17/2020

Next Scheduled EDR Contact: 03/01/2021 Data Release Frequency: Varies

## DOD: Department of Defense Sites

This data set consists of federally owned or administered lands, administered by the Department of Defense, that have any area equal to or greater than 640 acres of the United States, Puerto Rico, and the U.S. Virgin Islands.

Date of Government Version: 12/31/2005 Date Data Arrived at EDR: 11/10/2006 Date Made Active in Reports: 01/11/2007

Number of Days to Update: 62

Source: USGS

Telephone: 888-275-8747 Last EDR Contact: 01/15/2021

Next Scheduled EDR Contact: 04/26/2021 Data Release Frequency: Semi-Annually

### FEDLAND: Federal and Indian Lands

Federally and Indian administrated lands of the United States. Lands included are administrated by: Army Corps of Engineers, Bureau of Reclamation, National Wild and Scenic River, National Wildlife Refuge, Public Domain Land, Wilderness, Wilderness Study Area, Wildlife Management Area, Bureau of Indian Affairs, Bureau of Land Management, Department of Justice, Forest Service, Fish and Wildlife Service, National Park Service.

Date of Government Version: 04/02/2018
Date Data Arrived at EDR: 04/11/2018
Date Made Active in Reports: 11/06/2019

Number of Days to Update: 574

Source: U.S. Geological Survey Telephone: 888-275-8747 Last EDR Contact: 01/07/2021

Next Scheduled EDR Contact: 04/19/2021

Data Release Frequency: N/A

## SCRD DRYCLEANERS: State Coalition for Remediation of Drycleaners Listing

The State Coalition for Remediation of Drycleaners was established in 1998, with support from the U.S. EPA Office of Superfund Remediation and Technology Innovation. It is comprised of representatives of states with established drycleaner remediation programs. Currently the member states are Alabama, Connecticut, Florida, Illinois, Kansas, Minnesota, Missouri, North Carolina, Oregon, South Carolina, Tennessee, Texas, and Wisconsin.

Date of Government Version: 01/01/2017 Date Data Arrived at EDR: 02/03/2017 Date Made Active in Reports: 04/07/2017

Number of Days to Update: 63

Source: Environmental Protection Agency

Telephone: 615-532-8599 Last EDR Contact: 02/09/2021

Next Scheduled EDR Contact: 05/24/2021 Data Release Frequency: Varies

### US FIN ASSUR: Financial Assurance Information

All owners and operators of facilities that treat, store, or dispose of hazardous waste are required to provide proof that they will have sufficient funds to pay for the clean up, closure, and post-closure care of their facilities.

Date of Government Version: 09/21/2020 Date Data Arrived at EDR: 09/22/2020 Date Made Active in Reports: 12/14/2020

Number of Days to Update: 83

Source: Environmental Protection Agency

Telephone: 202-566-1917 Last EDR Contact: 12/17/2020

Next Scheduled EDR Contact: 04/05/2021 Data Release Frequency: Quarterly

## EPA WATCH LIST: EPA WATCH LIST

EPA maintains a "Watch List" to facilitate dialogue between EPA, state and local environmental agencies on enforcement matters relating to facilities with alleged violations identified as either significant or high priority. Being on the Watch List does not mean that the facility has actually violated the law only that an investigation by EPA or a state or local environmental agency has led those organizations to allege that an unproven violation has in fact occurred. Being on the Watch List does not represent a higher level of concern regarding the alleged violations that were detected, but instead indicates cases requiring additional dialogue between EPA, state and local agencies - primarily because of the length of time the alleged violation has gone unaddressed or unresolved.

Date of Government Version: 08/30/2013 Date Data Arrived at EDR: 03/21/2014 Date Made Active in Reports: 06/17/2014

Number of Days to Update: 88

Source: Environmental Protection Agency

Telephone: 617-520-3000 Last EDR Contact: 02/02/2021

Next Scheduled EDR Contact: 05/17/2021 Data Release Frequency: Quarterly

### 2020 COR ACTION: 2020 Corrective Action Program List

The EPA has set ambitious goals for the RCRA Corrective Action program by creating the 2020 Corrective Action Universe. This RCRA cleanup baseline includes facilities expected to need corrective action. The 2020 universe contains a wide variety of sites. Some properties are heavily contaminated while others were contaminated but have since been cleaned up. Still others have not been fully investigated yet, and may require little or no remediation. Inclusion in the 2020 Universe does not necessarily imply failure on the part of a facility to meet its RCRA obligations.

Date of Government Version: 09/30/2017 Date Data Arrived at EDR: 05/08/2018 Date Made Active in Reports: 07/20/2018

Number of Days to Update: 73

Source: Environmental Protection Agency

Telephone: 703-308-4044 Last EDR Contact: 02/05/2021

Next Scheduled EDR Contact: 05/17/2021 Data Release Frequency: Varies

### TSCA: Toxic Substances Control Act

Toxic Substances Control Act. TSCA identifies manufacturers and importers of chemical substances included on the TSCA Chemical Substance Inventory list. It includes data on the production volume of these substances by plant site.

Date of Government Version: 12/31/2016 Date Data Arrived at EDR: 06/17/2020 Date Made Active in Reports: 09/10/2020

Number of Days to Update: 85

Source: EPA

Telephone: 202-260-5521 Last EDR Contact: 12/18/2020

Next Scheduled EDR Contact: 03/29/2021 Data Release Frequency: Every 4 Years

## TRIS: Toxic Chemical Release Inventory System

Toxic Release Inventory System. TRIS identifies facilities which release toxic chemicals to the air, water and land in reportable quantities under SARA Title III Section 313.

Date of Government Version: 12/31/2018 Date Data Arrived at EDR: 08/14/2020 Date Made Active in Reports: 11/04/2020

Number of Days to Update: 82

Source: EPA

Telephone: 202-566-0250 Last EDR Contact: 02/02/2021

Next Scheduled EDR Contact: 03/01/2021 Data Release Frequency: Annually

### SSTS: Section 7 Tracking Systems

Section 7 of the Federal Insecticide, Fungicide and Rodenticide Act, as amended (92 Stat. 829) requires all registered pesticide-producing establishments to submit a report to the Environmental Protection Agency by March 1st each year. Each establishment must report the types and amounts of pesticides, active ingredients and devices being produced, and those having been produced and sold or distributed in the past year.

Date of Government Version: 10/19/2020 Date Data Arrived at EDR: 10/19/2020 Date Made Active in Reports: 01/04/2021

Number of Days to Update: 77

Source: EPA Telephone: 202-564-4203

Last EDR Contact: 01/21/2021

Next Scheduled EDR Contact: 05/03/2021 Data Release Frequency: Annually

### ROD: Records Of Decision

Record of Decision. ROD documents mandate a permanent remedy at an NPL (Superfund) site containing technical and health information to aid in the cleanup.

Date of Government Version: 10/28/2020 Date Data Arrived at EDR: 11/05/2020 Date Made Active in Reports: 11/25/2020

Number of Days to Update: 20

Source: EPA

Telephone: 703-416-0223 Last EDR Contact: 01/14/2021

Next Scheduled EDR Contact: 03/15/2021 Data Release Frequency: Annually

#### RMP: Risk Management Plans

When Congress passed the Clean Air Act Amendments of 1990, it required EPA to publish regulations and guidance for chemical accident prevention at facilities using extremely hazardous substances. The Risk Management Program Rule (RMP Rule) was written to implement Section 112(r) of these amendments. The rule, which built upon existing industry codes and standards, requires companies of all sizes that use certain flammable and toxic substances to develop a Risk Management Program, which includes a(n): Hazard assessment that details the potential effects of an accidental release, an accident history of the last five years, and an evaluation of worst-case and alternative accidental releases; Prevention program that includes safety precautions and maintenance, monitoring, and employee training measures; and Emergency response program that spells out emergency health care, employee training measures and procedures for informing the public and response agencies (e.g the fire department) should an accident occur.

Date of Government Version: 11/02/2020 Date Data Arrived at EDR: 11/12/2020 Date Made Active in Reports: 01/25/2021

Number of Days to Update: 74

Source: Environmental Protection Agency

Telephone: 202-564-8600 Last EDR Contact: 01/19/2021

Next Scheduled EDR Contact: 05/03/2021 Data Release Frequency: Varies

### RAATS: RCRA Administrative Action Tracking System

RCRA Administration Action Tracking System. RAATS contains records based on enforcement actions issued under RCRA pertaining to major violators and includes administrative and civil actions brought by the EPA. For administration actions after September 30, 1995, data entry in the RAATS database was discontinued. EPA will retain a copy of the database for historical records. It was necessary to terminate RAATS because a decrease in agency resources made it impossible to continue to update the information contained in the database.

Date of Government Version: 04/17/1995 Date Data Arrived at EDR: 07/03/1995 Date Made Active in Reports: 08/07/1995

Number of Days to Update: 35

Source: EPA

Telephone: 202-564-4104 Last EDR Contact: 06/02/2008

Next Scheduled EDR Contact: 09/01/2008 Data Release Frequency: No Update Planned

PRP: Potentially Responsible Parties

A listing of verified Potentially Responsible Parties

Date of Government Version: 04/27/2020 Date Data Arrived at EDR: 05/06/2020 Date Made Active in Reports: 06/09/2020

Number of Days to Update: 34

Source: EPA

Telephone: 202-564-6023 Last EDR Contact: 01/14/2021

Next Scheduled EDR Contact: 05/17/2021 Data Release Frequency: Quarterly

PADS: PCB Activity Database System

PCB Activity Database. PADS Identifies generators, transporters, commercial storers and/or brokers and disposers of PCB's who are required to notify the EPA of such activities.

Date of Government Version: 10/09/2019 Date Data Arrived at EDR: 10/11/2019 Date Made Active in Reports: 12/20/2019

Number of Days to Update: 70

Source: EPA

Telephone: 202-566-0500 Last EDR Contact: 01/08/2021

Next Scheduled EDR Contact: 04/19/2021 Data Release Frequency: Annually

ICIS: Integrated Compliance Information System

The Integrated Compliance Information System (ICIS) supports the information needs of the national enforcement and compliance program as well as the unique needs of the National Pollutant Discharge Elimination System (NPDES) program.

Date of Government Version: 11/18/2016 Date Data Arrived at EDR: 11/23/2016 Date Made Active in Reports: 02/10/2017

Number of Days to Update: 79

Source: Environmental Protection Agency

Telephone: 202-564-2501 Last EDR Contact: 12/30/2020

Next Scheduled EDR Contact: 04/19/2021 Data Release Frequency: Quarterly

FTTS: FIFRA/ TSCA Tracking System - FIFRA (Federal Insecticide, Fungicide, & Rodenticide Act)/TSCA (Toxic Substances Control Act)

FTTS tracks administrative cases and pesticide enforcement actions and compliance activities related to FIFRA, TSCA and EPCRA (Emergency Planning and Community Right-to-Know Act). To maintain currency, EDR contacts the Agency on a quarterly basis.

Date of Government Version: 04/09/2009 Date Data Arrived at EDR: 04/16/2009 Date Made Active in Reports: 05/11/2009

Number of Days to Update: 25

Source: EPA/Office of Prevention, Pesticides and Toxic Substances

Telephone: 202-566-1667 Last EDR Contact: 08/18/2017

Next Scheduled EDR Contact: 12/04/2017 Data Release Frequency: No Update Planned

FTTS INSP: FIFRA/ TSCA Tracking System - FIFRA (Federal Insecticide, Fungicide, & Rodenticide Act)/TSCA (Toxic Substances Control Act) A listing of FIFRA/TSCA Tracking System (FTTS) inspections and enforcements.

Date of Government Version: 04/09/2009 Date Data Arrived at EDR: 04/16/2009 Date Made Active in Reports: 05/11/2009

Number of Days to Update: 25

Source: EPA

Telephone: 202-566-1667 Last EDR Contact: 08/18/2017

Next Scheduled EDR Contact: 12/04/2017 Data Release Frequency: No Update Planned

MLTS: Material Licensing Tracking System

MLTS is maintained by the Nuclear Regulatory Commission and contains a list of approximately 8,100 sites which possess or use radioactive materials and which are subject to NRC licensing requirements. To maintain currency, EDR contacts the Agency on a quarterly basis.

Date of Government Version: 08/05/2020 Date Data Arrived at EDR: 08/10/2020 Date Made Active in Reports: 10/08/2020

Number of Days to Update: 59

Source: Nuclear Regulatory Commission Telephone: 301-415-7169

Last EDR Contact: 01/19/2021

Next Scheduled EDR Contact: 05/03/2021 Data Release Frequency: Quarterly

COAL ASH DOE: Steam-Electric Plant Operation Data
A listing of power plants that store ash in surface ponds.

Date of Government Version: 12/31/2019 Date Data Arrived at EDR: 12/01/2020 Date Made Active in Reports: 02/09/2021

Number of Days to Update: 70

Source: Department of Energy Telephone: 202-586-8719 Last EDR Contact: 12/01/2020

Next Scheduled EDR Contact: 03/15/2021 Data Release Frequency: Varies

COAL ASH EPA: Coal Combustion Residues Surface Impoundments List

A listing of coal combustion residues surface impoundments with high hazard potential ratings.

Date of Government Version: 01/12/2017 Date Data Arrived at EDR: 03/05/2019 Date Made Active in Reports: 11/11/2019

Number of Days to Update: 251

Source: Environmental Protection Agency

Telephone: N/A

Last EDR Contact: 11/30/2020

Next Scheduled EDR Contact: 03/15/2021 Data Release Frequency: Varies

PCB TRANSFORMER: PCB Transformer Registration Database

The database of PCB transformer registrations that includes all PCB registration submittals.

Date of Government Version: 09/13/2019 Date Data Arrived at EDR: 11/06/2019 Date Made Active in Reports: 02/10/2020

Number of Days to Update: 96

Source: Environmental Protection Agency

Telephone: 202-566-0517 Last EDR Contact: 02/05/2021

Next Scheduled EDR Contact: 05/17/2021 Data Release Frequency: Varies

**RADINFO: Radiation Information Database** 

The Radiation Information Database (RADINFO) contains information about facilities that are regulated by U.S. Environmental Protection Agency (EPA) regulations for radiation and radioactivity.

Date of Government Version: 07/01/2019 Date Data Arrived at EDR: 07/01/2019 Date Made Active in Reports: 09/23/2019

Number of Days to Update: 84

Source: Environmental Protection Agency

Telephone: 202-343-9775 Last EDR Contact: 01/08/2021

Next Scheduled EDR Contact: 04/12/2021 Data Release Frequency: Quarterly

HIST FTTS: FIFRA/TSCA Tracking System Administrative Case Listing

A complete administrative case listing from the FIFRA/TSCA Tracking System (FTTS) for all ten EPA regions. The information was obtained from the National Compliance Database (NCDB). NCDB supports the implementation of FIFRA (Federal Insecticide, Fungicide, and Rodenticide Act) and TSCA (Toxic Substances Control Act). Some EPA regions are now closing out records. Because of that, and the fact that some EPA regions are not providing EPA Headquarters with updated records, it was decided to create a HIST FTTS database. It included records that may not be included in the newer FTTS database updates. This database is no longer updated.

Date of Government Version: 10/19/2006 Date Data Arrived at EDR: 03/01/2007 Date Made Active in Reports: 04/10/2007

Number of Days to Update: 40

Source: Environmental Protection Agency

Telephone: 202-564-2501 Last EDR Contact: 12/17/2007

Next Scheduled EDR Contact: 03/17/2008

Data Release Frequency: No Update Planned

HIST FTTS INSP: FIFRA/TSCA Tracking System Inspection & Enforcement Case Listing

A complete inspection and enforcement case listing from the FIFRA/TSCA Tracking System (FTTS) for all ten EPA regions. The information was obtained from the National Compliance Database (NCDB). NCDB supports the implementation of FIFRA (Federal Insecticide, Fungicide, and Rodenticide Act) and TSCA (Toxic Substances Control Act). Some EPA regions are now closing out records. Because of that, and the fact that some EPA regions are not providing EPA Headquarters with updated records, it was decided to create a HIST FTTS database. It included records that may not be included in the newer FTTS database updates. This database is no longer updated.

Date of Government Version: 10/19/2006 Date Data Arrived at EDR: 03/01/2007 Date Made Active in Reports: 04/10/2007

Number of Days to Update: 40

Source: Environmental Protection Agency

Telephone: 202-564-2501 Last EDR Contact: 12/17/2008

Next Scheduled EDR Contact: 03/17/2008 Data Release Frequency: No Update Planned

DOT OPS: Incident and Accident Data

Department of Transporation, Office of Pipeline Safety Incident and Accident data.

Date of Government Version: 01/02/2020 Date Data Arrived at EDR: 01/28/2020 Date Made Active in Reports: 04/17/2020

Number of Days to Update: 80

Source: Department of Transporation, Office of Pipeline Safety

Telephone: 202-366-4595 Last EDR Contact: 01/27/2021

Next Scheduled EDR Contact: 05/10/2021 Data Release Frequency: Quarterly

CONSENT: Superfund (CERCLA) Consent Decrees

Major legal settlements that establish responsibility and standards for cleanup at NPL (Superfund) sites. Released periodically by United States District Courts after settlement by parties to litigation matters.

Date of Government Version: 09/30/2020 Date Data Arrived at EDR: 10/08/2020 Date Made Active in Reports: 01/04/2021

Number of Days to Update: 88

Source: Department of Justice, Consent Decree Library

Telephone: Varies

Last EDR Contact: 01/04/2021

Next Scheduled EDR Contact: 04/19/2021

Data Release Frequency: Varies

BRS: Biennial Reporting System

The Biennial Reporting System is a national system administered by the EPA that collects data on the generation and management of hazardous waste. BRS captures detailed data from two groups: Large Quantity Generators (LQG) and Treatment, Storage, and Disposal Facilities.

Date of Government Version: 12/31/2017 Date Data Arrived at EDR: 06/22/2020 Date Made Active in Reports: 11/20/2020

Number of Days to Update: 151

Source: EPA/NTIS Telephone: 800-424-9346 Last EDR Contact: 12/23/2020

Next Scheduled EDR Contact: 04/05/2021 Data Release Frequency: Biennially

INDIAN RESERV: Indian Reservations

This map layer portrays Indian administered lands of the United States that have any area equal to or greater than 640 acres.

Date of Government Version: 12/31/2014 Date Data Arrived at EDR: 07/14/2015 Date Made Active in Reports: 01/10/2017

Number of Days to Update: 546

Source: USGS

Telephone: 202-208-3710 Last EDR Contact: 01/08/2021

Next Scheduled EDR Contact: 04/19/2021 Data Release Frequency: Semi-Annually

FUSRAP: Formerly Utilized Sites Remedial Action Program

DOE established the Formerly Utilized Sites Remedial Action Program (FUSRAP) in 1974 to remediate sites where radioactive contamination remained from Manhattan Project and early U.S. Atomic Energy Commission (AEC) operations.

Date of Government Version: 08/08/2017 Date Data Arrived at EDR: 09/11/2018 Date Made Active in Reports: 09/14/2018

Number of Days to Update: 3

Source: Department of Energy Telephone: 202-586-3559 Last EDR Contact: 02/02/2021

Next Scheduled EDR Contact: 05/17/2021 Data Release Frequency: Varies

UMTRA: Uranium Mill Tailings Sites

Uranium ore was mined by private companies for federal government use in national defense programs. When the mills shut down, large piles of the sand-like material (mill tailings) remain after uranium has been extracted from the ore. Levels of human exposure to radioactive materials from the piles are low; however, in some cases tailings were used as construction materials before the potential health hazards of the tailings were recognized.

Date of Government Version: 08/30/2019 Date Data Arrived at EDR: 11/15/2019 Date Made Active in Reports: 01/28/2020

Number of Days to Update: 74

Source: Department of Energy Telephone: 505-845-0011 Last EDR Contact: 11/20/2020

Next Scheduled EDR Contact: 03/01/2021 Data Release Frequency: Varies

LEAD SMELTER 1: Lead Smelter Sites

A listing of former lead smelter site locations.

Date of Government Version: 12/30/2020 Date Data Arrived at EDR: 01/14/2021 Date Made Active in Reports: 02/09/2021

Number of Days to Update: 26

Source: Environmental Protection Agency

Telephone: 703-603-8787 Last EDR Contact: 01/14/2021

Next Scheduled EDR Contact: 04/12/2021 Data Release Frequency: Varies

LEAD SMELTER 2: Lead Smelter Sites

A list of several hundred sites in the U.S. where secondary lead smelting was done from 1931and 1964. These sites

may pose a threat to public health through ingestion or inhalation of contaminated soil or dust

Date of Government Version: 04/05/2001 Date Data Arrived at EDR: 10/27/2010 Date Made Active in Reports: 12/02/2010

Number of Days to Update: 36

Source: American Journal of Public Health

Telephone: 703-305-6451 Last EDR Contact: 12/02/2009 Next Scheduled EDR Contact: N/A

Data Release Frequency: No Update Planned

US AIRS (AFS): Aerometric Information Retrieval System Facility Subsystem (AFS)

The database is a sub-system of Aerometric Information Retrieval System (AIRS). AFS contains compliance data on air pollution point sources regulated by the U.S. EPA and/or state and local air regulatory agencies. This information comes from source reports by various stationary sources of air pollution, such as electric power plants, steel mills, factories, and universities, and provides information about the air pollutants they produce. Action, air program, air program pollutant, and general level plant data. It is used to track emissions and compliance data from industrial plants.

Date of Government Version: 10/12/2016 Date Data Arrived at EDR: 10/26/2016 Date Made Active in Reports: 02/03/2017

Number of Days to Update: 100

Source: EPA

Telephone: 202-564-2496 Last EDR Contact: 09/26/2017

Next Scheduled EDR Contact: 01/08/2018 Data Release Frequency: Annually

US AIRS MINOR: Air Facility System Data A listing of minor source facilities.

Date of Government Version: 10/12/2016 Date Data Arrived at EDR: 10/26/2016 Date Made Active in Reports: 02/03/2017

Number of Days to Update: 100

Source: EPA

Telephone: 202-564-2496 Last EDR Contact: 09/26/2017

Next Scheduled EDR Contact: 01/08/2018 Data Release Frequency: Annually

US MINES: Mines Master Index File

Contains all mine identification numbers issued for mines active or opened since 1971. The data also includes violation information.

Date of Government Version: 11/03/2020 Date Data Arrived at EDR: 11/23/2020 Date Made Active in Reports: 01/25/2021

Number of Days to Update: 63

Source: Department of Labor, Mine Safety and Health Administration

Telephone: 303-231-5959 Last EDR Contact: 11/23/2020

Next Scheduled EDR Contact: 03/08/2021 Data Release Frequency: Semi-Annually

MINES VIOLATIONS: MSHA Violation Assessment Data

Mines violation and assessment information. Department of Labor, Mine Safety & Health Administration.

Date of Government Version: 11/24/2020 Date Data Arrived at EDR: 11/30/2020 Date Made Active in Reports: 01/25/2021

Number of Days to Update: 56

Source: DOL, Mine Safety & Health Admi

Telephone: 202-693-9424 Last EDR Contact: 11/24/2020

Next Scheduled EDR Contact: 03/15/2021 Data Release Frequency: Quarterly

### US MINES 2: Ferrous and Nonferrous Metal Mines Database Listing

This map layer includes ferrous (ferrous metal mines are facilities that extract ferrous metals, such as iron ore or molybdenum) and nonferrous (Nonferrous metal mines are facilities that extract nonferrous metals, such as gold, silver, copper, zinc, and lead) metal mines in the United States.

Source: USGS

Date of Government Version: 05/06/2020 Date Data Arrived at EDR: 05/27/2020 Date Made Active in Reports: 08/13/2020 Number of Days to Update: 78

Telephone: 703-648-7709 Last EDR Contact: 11/25/2020

Next Scheduled EDR Contact: 03/08/2021 Data Release Frequency: Varies

#### US MINES 3: Active Mines & Mineral Plants Database Listing

Active Mines and Mineral Processing Plant operations for commodities monitored by the Minerals Information Team of the USGS.

Date of Government Version: 04/14/2011 Date Data Arrived at EDR: 06/08/2011 Date Made Active in Reports: 09/13/2011

Number of Days to Update: 97

Source: USGS Telephone: 703-648-7709

Last EDR Contact: 11/25/2020

Next Scheduled EDR Contact: 03/08/2021 Data Release Frequency: Varies

#### ABANDONED MINES: Abandoned Mines

An inventory of land and water impacted by past mining (primarily coal mining) is maintained by OSMRE to provide information needed to implement the Surface Mining Control and Reclamation Act of 1977 (SMCRA). The inventory contains information on the location, type, and extent of AML impacts, as well as, information on the cost associated with the reclamation of those problems. The inventory is based upon field surveys by State, Tribal, and OSMRE program officials. It is dynamic to the extent that it is modified as new problems are identified and existing problems are reclaimed.

Date of Government Version: 09/16/2020 Date Data Arrived at EDR: 09/17/2020 Date Made Active in Reports: 12/10/2020

Number of Days to Update: 84

Source: Department of Interior Telephone: 202-208-2609 Last EDR Contact: 12/10/2020

Next Scheduled EDR Contact: 03/22/2021
Data Release Frequency: Quarterly

## FINDS: Facility Index System/Facility Registry System

Facility Index System. FINDS contains both facility information and 'pointers' to other sources that contain more detail. EDR includes the following FINDS databases in this report: PCS (Permit Compliance System), AIRS (Aerometric Information Retrieval System), DOCKET (Enforcement Docket used to manage and track information on civil judicial enforcement cases for all environmental statutes), FURS (Federal Underground Injection Control), C-DOCKET (Criminal Docket System used to track criminal enforcement actions for all environmental statutes), FFIS (Federal Facilities Information System), STATE (State Environmental Laws and Statutes), and PADS (PCB Activity Data System).

Date of Government Version: 11/04/2020 Date Data Arrived at EDR: 12/01/2020 Date Made Active in Reports: 01/25/2021

Number of Days to Update: 55

Source: EPA

Telephone: (415) 947-8000 Last EDR Contact: 12/01/2020

Next Scheduled EDR Contact: 03/15/2021 Data Release Frequency: Quarterly

UXO: Unexploded Ordnance Sites

A listing of unexploded ordnance site locations

Date of Government Version: 12/31/2018 Date Data Arrived at EDR: 07/02/2020 Date Made Active in Reports: 09/17/2020

Number of Days to Update: 77

Source: Department of Defense Telephone: 703-704-1564 Last EDR Contact: 01/15/2021

Next Scheduled EDR Contact: 04/26/2021 Data Release Frequency: Varies

ECHO: Enforcement & Compliance History Information

ECHO provides integrated compliance and enforcement information for about 800,000 regulated facilities nationwide.

Date of Government Version: 10/03/2020 Date Data Arrived at EDR: 10/06/2020 Date Made Active in Reports: 01/04/2021

Number of Days to Update: 90

Source: Environmental Protection Agency

Telephone: 202-564-2280 Last EDR Contact: 01/08/2021

Next Scheduled EDR Contact: 04/19/2021 Data Release Frequency: Quarterly

DOCKET HWC: Hazardous Waste Compliance Docket Listing

A complete list of the Federal Agency Hazardous Waste Compliance Docket Facilities.

Date of Government Version: 11/03/2020 Date Data Arrived at EDR: 11/17/2020 Date Made Active in Reports: 02/09/2021

Number of Days to Update: 84

Source: Environmental Protection Agency

Telephone: 202-564-0527 Last EDR Contact: 11/17/2020

Next Scheduled EDR Contact: 03/08/2021 Data Release Frequency: Varies

FUELS PROGRAM: EPA Fuels Program Registered Listing

This listing includes facilities that are registered under the Part 80 (Code of Federal Regulations) EPA Fuels

Programs. All companies now are required to submit new and updated registrations.

Date of Government Version: 11/13/2020 Date Data Arrived at EDR: 11/13/2020 Date Made Active in Reports: 01/25/2021

Number of Days to Update: 73

Source: EPA

Telephone: 800-385-6164 Last EDR Contact: 11/13/2020

Next Scheduled EDR Contact: 03/01/2021 Data Release Frequency: Quarterly

CA BOND EXP. PLAN: Bond Expenditure Plan

Department of Health Services developed a site-specific expenditure plan as the basis for an appropriation of

Hazardous Substance Cleanup Bond Act funds. It is not updated.

Date of Government Version: 01/01/1989 Date Data Arrived at EDR: 07/27/1994 Date Made Active in Reports: 08/02/1994

Number of Days to Update: 6

Source: Department of Health Services

Telephone: 916-255-2118 Last EDR Contact: 05/31/1994 Next Scheduled EDR Contact: N/A

Data Release Frequency: No Update Planned

CORTESE: "Cortese" Hazardous Waste & Substances Sites List

The sites for the list are designated by the State Water Resource Control Board (LUST), the Integrated Waste

Board (SWF/LS), and the Department of Toxic Substances Control (Cal-Sites).

Date of Government Version: 06/22/2020 Date Data Arrived at EDR: 06/22/2020 Date Made Active in Reports: 09/04/2020

Number of Days to Update: 74

Source: CAL EPA/Office of Emergency Information

Telephone: 916-323-3400 Last EDR Contact: 12/17/2020

Next Scheduled EDR Contact: 04/05/2021 Data Release Frequency: Quarterly

CUPA LIVERMORE-PLEASANTON: CUPA Facility Listing

list of facilities associated with the various CUPA programs in Livermore-Pleasanton

Date of Government Version: 05/01/2019 Date Data Arrived at EDR: 05/14/2019 Date Made Active in Reports: 07/17/2019

Number of Days to Update: 64

Source: Livermore-Pleasanton Fire Department

Telephone: 925-454-2361 Last EDR Contact: 11/13/2020

Next Scheduled EDR Contact: 02/22/2021 Data Release Frequency: Varies

DRYCLEAN SOUTH COAST: South Coast Air Quality Management District Drycleaner Listing

A listing of dry cleaners in the South Coast Air Quality Management District

Date of Government Version: 11/17/2020 Date Data Arrived at EDR: 11/18/2020 Date Made Active in Reports: 02/04/2021

Number of Days to Update: 78

Source: South Coast Air Quality Management District

Telephone: 909-396-3211 Last EDR Contact: 11/16/2020

Next Scheduled EDR Contact: 03/08/2021 Data Release Frequency: Varies

DRYCLEANERS: Cleaner Facilities

A list of drycleaner related facilities that have EPA ID numbers. These are facilities with certain SIC codes: power laundries, family and commercial; garment pressing and cleaner's agents; linen supply; coin-operated laundries and cleaning; drycleaning plants, except rugs; carpet and upholster cleaning; industrial launderers; laundry and garment services.

Date of Government Version: 11/23/2020 Date Data Arrived at EDR: 11/25/2020 Date Made Active in Reports: 02/10/2021

Number of Days to Update: 77

Source: Department of Toxic Substance Control

Telephone: 916-327-4498 Last EDR Contact: 11/23/2020

Next Scheduled EDR Contact: 03/15/2021 Data Release Frequency: Annually

DRYCLEAN AVAQMD: Antelope Valley Air Quality Management District Drycleaner Listing A listing of dry cleaners in the Antelope Valley Air Quality Management District.

Date of Government Version: 11/23/2020 Date Data Arrived at EDR: 11/24/2020 Date Made Active in Reports: 02/10/2021

Number of Days to Update: 78

Source: Antelope Valley Air Quality Management District

Telephone: 661-723-8070 Last EDR Contact: 11/23/2020

Next Scheduled EDR Contact: 03/15/2021 Data Release Frequency: Varies

EMI: Emissions Inventory Data

Toxics and criteria pollutant emissions data collected by the ARB and local air pollution agencies.

Date of Government Version: 12/31/2018 Date Data Arrived at EDR: 06/16/2020 Date Made Active in Reports: 08/28/2020

Number of Days to Update: 73

Source: California Air Resources Board

Telephone: 916-322-2990 Last EDR Contact: 12/18/2020

Next Scheduled EDR Contact: 03/29/2021 Data Release Frequency: Varies

ENF: Enforcement Action Listing

A listing of Water Board Enforcement Actions. Formal is everything except Oral/Verbal Communication, Notice of Violation, Expedited Payment Letter, and Staff Enforcement Letter.

Date of Government Version: 10/16/2020 Date Data Arrived at EDR: 10/19/2020 Date Made Active in Reports: 01/07/2021

Number of Days to Update: 80

Source: State Water Resoruces Control Board

Telephone: 916-445-9379 Last EDR Contact: 01/20/2021

Next Scheduled EDR Contact: 05/03/2021 Data Release Frequency: Varies

Financial Assurance 1: Financial Assurance Information Listing

Financial Assurance information

Date of Government Version: 10/13/2020 Date Data Arrived at EDR: 10/14/2020 Date Made Active in Reports: 01/04/2021

Number of Days to Update: 82

Source: Department of Toxic Substances Control

Telephone: 916-255-3628 Last EDR Contact: 01/22/2021

Next Scheduled EDR Contact: 05/03/2021 Data Release Frequency: Varies

Financial Assurance 2: Financial Assurance Information Listing

A listing of financial assurance information for solid waste facilities. Financial assurance is intended to ensure that resources are available to pay for the cost of closure, post-closure care, and corrective measures if the owner or operator of a regulated facility is unable or unwilling to pay.

Date of Government Version: 11/12/2020 Date Data Arrived at EDR: 11/13/2020 Date Made Active in Reports: 01/29/2021

Number of Days to Update: 77

Source: California Integrated Waste Management Board

Telephone: 916-341-6066 Last EDR Contact: 02/08/2021

Next Scheduled EDR Contact: 05/24/2021 Data Release Frequency: Varies

ICE: ICE

Contains data pertaining to the Permitted Facilities with Inspections / Enforcements sites tracked in Envirostor.

Date of Government Version: 11/13/2020 Date Data Arrived at EDR: 11/13/2020 Date Made Active in Reports: 02/01/2021

Number of Days to Update: 80

Source: Department of Toxic Subsances Control

Telephone: 877-786-9427 Last EDR Contact: 11/13/2020

Next Scheduled EDR Contact: 03/01/2021 Data Release Frequency: Quarterly

HIST CORTESE: Hazardous Waste & Substance Site List

The sites for the list are designated by the State Water Resource Control Board [LUST], the Integrated Waste Board [SWF/LS], and the Department of Toxic Substances Control [CALSITES]. This listing is no longer updated by the

state agency.

Date of Government Version: 04/01/2001 Date Data Arrived at EDR: 01/22/2009 Date Made Active in Reports: 04/08/2009

Number of Days to Update: 76

Source: Department of Toxic Substances Control

Telephone: 916-323-3400 Last EDR Contact: 01/22/2009 Next Scheduled EDR Contact: N/A

Data Release Frequency: No Update Planned

HWP: EnviroStor Permitted Facilities Listing

Detailed information on permitted hazardous waste facilities and corrective action ("cleanups") tracked in EnviroStor.

Date of Government Version: 11/13/2020 Date Data Arrived at EDR: 11/13/2020 Date Made Active in Reports: 02/01/2021

Number of Days to Update: 80

Source: Department of Toxic Substances Control

Telephone: 916-323-3400 Last EDR Contact: 11/13/2020

Next Scheduled EDR Contact: 03/01/2021 Data Release Frequency: Quarterly

HWT: Registered Hazardous Waste Transporter Database

A listing of hazardous waste transporters. In California, unless specifically exempted, it is unlawful for any person to transport hazardous wastes unless the person holds a valid registration issued by DTSC. A hazardous waste transporter registration is valid for one year and is assigned a unique registration number.

Date of Government Version: 10/05/2020 Date Data Arrived at EDR: 10/06/2020 Date Made Active in Reports: 12/23/2020

Number of Days to Update: 78

Source: Department of Toxic Substances Control

Telephone: 916-440-7145 Last EDR Contact: 01/05/2021

Next Scheduled EDR Contact: 04/19/2021 Data Release Frequency: Quarterly

MINES: Mines Site Location Listing

A listing of mine site locations from the Office of Mine Reclamation.

Date of Government Version: 09/08/2020 Date Data Arrived at EDR: 09/08/2020 Date Made Active in Reports: 11/30/2020

Number of Days to Update: 83

Source: Department of Conservation

Telephone: 916-322-1080 Last EDR Contact: 12/08/2020

Next Scheduled EDR Contact: 03/22/2021 Data Release Frequency: Quarterly

MWMP: Medical Waste Management Program Listing

The Medical Waste Management Program (MWMP) ensures the proper handling and disposal of medical waste by permitting and inspecting medical waste Offsite Treatment Facilities (PDF) and Transfer Stations (PDF) throughout the state. MWMP also oversees all Medical Waste Transporters.

TC6366274.2s Page GR-29

Date of Government Version: 08/31/2020 Date Data Arrived at EDR: 08/31/2020 Date Made Active in Reports: 11/20/2020

Number of Days to Update: 81

Source: Department of Public Health Telephone: 916-558-1784 Last EDR Contact: 12/01/2020

Next Scheduled EDR Contact: 03/15/2021 Data Release Frequency: Varies

NPDES: NPDES Permits Listing

A listing of NPDES permits, including stormwater.

Date of Government Version: 11/09/2020 Date Data Arrived at EDR: 11/10/2020 Date Made Active in Reports: 01/27/2021

Number of Days to Update: 78

Source: State Water Resources Control Board

Telephone: 916-445-9379 Last EDR Contact: 02/09/2021

Next Scheduled EDR Contact: 05/24/2021 Data Release Frequency: Quarterly

PEST LIC: Pesticide Regulation Licenses Listing

A listing of licenses and certificates issued by the Department of Pesticide Regulation. The DPR issues licenses and/or certificates to: Persons and businesses that apply or sell pesticides; Pest control dealers and brokers; Persons who advise on agricultural pesticide applications.

Date of Government Version: 08/31/2020 Date Data Arrived at EDR: 08/31/2020 Date Made Active in Reports: 11/20/2020

Number of Days to Update: 81

Source: Department of Pesticide Regulation

Telephone: 916-445-4038 Last EDR Contact: 12/01/2020

Next Scheduled EDR Contact: 03/15/2021 Data Release Frequency: Quarterly

PROC: Certified Processors Database A listing of certified processors.

> Date of Government Version: 09/08/2020 Date Data Arrived at EDR: 09/08/2020 Date Made Active in Reports: 12/01/2020

Number of Days to Update: 84

Source: Department of Conservation

Telephone: 916-323-3836 Last EDR Contact: 12/08/2020

Next Scheduled EDR Contact: 03/22/2021 Data Release Frequency: Quarterly

NOTIFY 65: Proposition 65 Records

Listings of all Proposition 65 incidents reported to counties by the State Water Resources Control Board and the Regional Water Quality Control Board. This database is no longer updated by the reporting agency.

Date of Government Version: 12/07/2020 Date Data Arrived at EDR: 12/09/2020 Date Made Active in Reports: 12/10/2020

Number of Days to Update: 1

Source: State Water Resources Control Board

Telephone: 916-445-3846 Last EDR Contact: 12/07/2020

Next Scheduled EDR Contact: 03/29/2021 Data Release Frequency: No Update Planned

UIC: UIC Listing

A listing of wells identified as underground injection wells, in the California Oil and Gas Wells database.

Date of Government Version: 09/08/2020 Date Data Arrived at EDR: 09/08/2020 Date Made Active in Reports: 12/01/2020

Number of Days to Update: 84

Source: Deaprtment of Conservation Telephone: 916-445-2408

Last EDR Contact: 12/08/2020

Next Scheduled EDR Contact: 03/22/2021 Data Release Frequency: Varies

UIC GEO: Underground Injection Control Sites (GEOTRACKER)

Underground control injection sites

Date of Government Version: 09/08/2020 Date Data Arrived at EDR: 09/08/2020 Date Made Active in Reports: 11/30/2020

Number of Days to Update: 83

Source: State Water Resource Control Board

Telephone: 866-480-1028 Last EDR Contact: 12/04/2020

Next Scheduled EDR Contact: 03/22/2021 Data Release Frequency: Varies

### WASTEWATER PITS: Oil Wastewater Pits Listing

Water officials discovered that oil producers have been dumping chemical-laden wastewater into hundreds of unlined pits that are operating without proper permits. Inspections completed by the Central Valley Regional Water Quality Control Board revealed the existence of previously unidentified waste sites. The water boards review found that more than one-third of the region's active disposal pits are operating without permission.

Date of Government Version: 11/19/2019 Date Data Arrived at EDR: 01/07/2020 Date Made Active in Reports: 03/09/2020

Number of Days to Update: 62

Source: RWQCB, Central Valley Region

Telephone: 559-445-5577 Last EDR Contact: 01/08/2021

Next Scheduled EDR Contact: 04/19/2021 Data Release Frequency: Varies

WDS: Waste Discharge System

Sites which have been issued waste discharge requirements.

Date of Government Version: 06/19/2007 Date Data Arrived at EDR: 06/20/2007 Date Made Active in Reports: 06/29/2007

Number of Days to Update: 9

Source: State Water Resources Control Board

Telephone: 916-341-5227 Last EDR Contact: 11/13/2020

Next Scheduled EDR Contact: 03/01/2021 Data Release Frequency: No Update Planned

WIP: Well Investigation Program Case List

Well Investigation Program case in the San Gabriel and San Fernando Valley area.

Date of Government Version: 07/03/2009 Date Data Arrived at EDR: 07/21/2009 Date Made Active in Reports: 08/03/2009

Number of Days to Update: 13

Source: Los Angeles Water Quality Control Board

Telephone: 213-576-6726 Last EDR Contact: 12/15/2020

Next Scheduled EDR Contact: 04/05/2021 Data Release Frequency: No Update Planned

MILITARY PRIV SITES: Military Privatized Sites (GEOTRACKER)

Military privatized sites

Date of Government Version: 09/08/2020 Date Data Arrived at EDR: 09/08/2020 Date Made Active in Reports: 11/30/2020

Number of Days to Update: 83

Source: State Water Resources Control Board

Telephone: 866-480-1028 Last EDR Contact: 12/04/2020

Next Scheduled EDR Contact: 03/22/2021 Data Release Frequency: Varies

PROJECT: Project Sites (GEOTRACKER)

Projects sites

Date of Government Version: 09/08/2020 Date Data Arrived at EDR: 09/08/2020 Date Made Active in Reports: 11/30/2020

Number of Days to Update: 83

Source: State Water Resources Control Board

Telephone: 866-480-1028 Last EDR Contact: 12/04/2020

Next Scheduled EDR Contact: 03/22/2021 Data Release Frequency: Varies

WDR: Waste Discharge Requirements Listing

In general, the Waste Discharge Requirements (WDRs) Program (sometimes also referred to as the "Non Chapter 15 (Non 15) Program") regulates point discharges that are exempt pursuant to Subsection 20090 of Title 27 and not subject to the Federal Water Pollution Control Act. Exemptions from Title 27 may be granted for nine categories of discharges (e.g., sewage, wastewater, etc.) that meet, and continue to meet, the preconditions listed for each specific exemption. The scope of the WDRs Program also includes the discharge of wastes classified as inert, pursuant to section 20230 of Title 27.

Date of Government Version: 09/08/2020 Date Data Arrived at EDR: 09/08/2020 Date Made Active in Reports: 12/01/2020

Number of Days to Update: 84

Source: State Water Resources Control Board

Telephone: 916-341-5810 Last EDR Contact: 12/08/2020

Next Scheduled EDR Contact: 03/22/2021 Data Release Frequency: Quarterly

CIWQS: California Integrated Water Quality System

The California Integrated Water Quality System (CIWQS) is a computer system used by the State and Regional Water Quality Control Boards to track information about places of environmental interest, manage permits and other orders, track inspections, and manage violations and enforcement activities.

Date of Government Version: 08/31/2020 Date Data Arrived at EDR: 08/31/2020 Date Made Active in Reports: 11/20/2020

Number of Days to Update: 81

Source: State Water Resources Control Board

Telephone: 866-794-4977 Last EDR Contact: 12/01/2020

Next Scheduled EDR Contact: 03/01/2021 Data Release Frequency: Varies

CERS: CalEPA Regulated Site Portal Data

The CalEPA Regulated Site Portal database combines data about environmentally regulated sites and facilities in California into a single database. It combines data from a variety of state and federal databases, and provides an overview of regulated activities across the spectrum of environmental programs for any given location in California. These activities include hazardous materials and waste, state and federal cleanups, impacted ground and surface waters, and toxic materials

Date of Government Version: 10/19/2020 Date Data Arrived at EDR: 10/19/2020 Date Made Active in Reports: 01/07/2021

Number of Days to Update: 80

Source: California Environmental Protection Agency

Telephone: 916-323-2514 Last EDR Contact: 01/20/2021

Next Scheduled EDR Contact: 05/03/2021 Data Release Frequency: Varies

NON-CASE INFO: Non-Case Information Sites (GEOTRACKER)

Non-Case Information sites

Date of Government Version: 09/08/2020 Date Data Arrived at EDR: 09/08/2020 Date Made Active in Reports: 11/30/2020

Number of Days to Update: 83

Source: State Water Resources Control Board

Telephone: 866-480-1028 Last EDR Contact: 12/04/2020

Next Scheduled EDR Contact: 03/22/2021 Data Release Frequency: Varies

OTHER OIL GAS: Other Oil & Gas Projects Sites (GEOTRACKER)

Other Oil & Gas Projects sites

Date of Government Version: 09/08/2020 Date Data Arrived at EDR: 09/08/2020 Date Made Active in Reports: 11/30/2020

Number of Days to Update: 83

Source: State Water Resources Control Board

Telephone: 866-480-1028 Last EDR Contact: 12/04/2020

Next Scheduled EDR Contact: 03/22/2021 Data Release Frequency: Varies

PROD WATER PONDS: Produced Water Ponds Sites (GEOTRACKER)

Produced water ponds sites

Date of Government Version: 09/08/2020 Date Data Arrived at EDR: 09/08/2020 Date Made Active in Reports: 11/30/2020

Number of Days to Update: 83

Source: State Water Resources Control Board

Telephone: 866-480-1028 Last EDR Contact: 12/04/2020

Next Scheduled EDR Contact: 03/22/2021 Data Release Frequency: Varies

SAMPLING POINT: Sampling Point? Public Sites (GEOTRACKER)

Sampling point - public sites

Date of Government Version: 09/08/2020 Date Data Arrived at EDR: 09/08/2020 Date Made Active in Reports: 11/30/2020

Number of Days to Update: 83

Source: State Water Resources Control Board

Telephone: 866-480-1028 Last EDR Contact: 12/04/2020

Next Scheduled EDR Contact: 03/22/2021

Data Release Frequency: Varies

WELL STIM PROJ: Well Stimulation Project (GEOTRACKER)

Includes areas of groundwater monitoring plans, a depiction of the monitoring network, and the facilities, boundaries, and subsurface characteristics of the oilfield and the features (oil and gas wells, produced water ponds, UIC wells, water supply wells, etc?) being monitored

Date of Government Version: 09/08/2020 Date Data Arrived at EDR: 09/08/2020 Date Made Active in Reports: 11/30/2020

Number of Days to Update: 83

Source: State Water Resources Control Board

Telephone: 866-480-1028 Last EDR Contact: 12/04/2020

Next Scheduled EDR Contact: 03/22/2021 Data Release Frequency: Varies

HWTS: Hazardous Waste Tracking System

DTSC maintains the Hazardous Waste Tracking System that stores ID number information since the early 1980s and manifest data since 1993. The system collects both manifest copies from the generator and destination facility.

Date of Government Version: 10/13/2020 Date Data Arrived at EDR: 10/14/2020 Date Made Active in Reports: 11/03/2020

Number of Days to Update: 20

Source: Department of Toxic Substances Control

Telephone: 916-324-2444 Last EDR Contact: 01/19/2021

Next Scheduled EDR Contact: 04/19/2021 Data Release Frequency: Varies

MINES MRDS: Mineral Resources Data System

Mineral Resources Data System

Date of Government Version: 04/06/2018 Date Data Arrived at EDR: 10/21/2019 Date Made Active in Reports: 10/24/2019

Number of Days to Update: 3

Source: USGS

Telephone: 703-648-6533 Last EDR Contact: 11/25/2020

Next Scheduled EDR Contact: 03/08/2021 Data Release Frequency: Varies

PCS ENF: Enforcement data

No description is available for this data

Date of Government Version: 12/31/2014 Date Data Arrived at EDR: 02/05/2015 Date Made Active in Reports: 03/06/2015

Number of Days to Update: 29

Source: FPA

Telephone: 202-564-2497 Last EDR Contact: 12/30/2020

Next Scheduled EDR Contact: 04/19/2021 Data Release Frequency: Varies

PCS INACTIVE: Listing of Inactive PCS Permits

An inactive permit is a facility that has shut down or is no longer discharging.

Date of Government Version: 11/05/2014 Date Data Arrived at EDR: 01/06/2015 Date Made Active in Reports: 05/06/2015

Number of Days to Update: 120

Source: EPA

Telephone: 202-564-2496 Last EDR Contact: 01/04/2021

Next Scheduled EDR Contact: 04/19/2021 Data Release Frequency: Semi-Annually

PCS: Permit Compliance System

PCS is a computerized management information system that contains data on National Pollutant Discharge Elimination System (NPDES) permit holding facilities. PCS tracks the permit, compliance, and enforcement status of NPDES facilities.

Date of Government Version: 07/14/2011 Date Data Arrived at EDR: 08/05/2011 Date Made Active in Reports: 09/29/2011

Number of Days to Update: 55

Source: EPA, Office of Water Telephone: 202-564-2496 Last EDR Contact: 01/04/2021

Next Scheduled EDR Contact: 04/19/2021 Data Release Frequency: Semi-Annually

#### **EDR HIGH RISK HISTORICAL RECORDS**

### **EDR Exclusive Records**

EDR MGP: EDR Proprietary Manufactured Gas Plants

The EDR Proprietary Manufactured Gas Plant Database includes records of coal gas plants (manufactured gas plants) compiled by EDR's researchers. Manufactured gas sites were used in the United States from the 1800's to 1950's to produce a gas that could be distributed and used as fuel. These plants used whale oil, rosin, coal, or a mixture of coal, oil, and water that also produced a significant amount of waste. Many of the byproducts of the gas production, such as coal tar (oily waste containing volatile and non-volatile chemicals), sludges, oils and other compounds are potentially hazardous to human health and the environment. The byproduct from this process was frequently disposed of directly at the plant site and can remain or spread slowly, serving as a continuous source of soil and groundwater contamination.

Date of Government Version: N/A Source: EDR, Inc.
Date Data Arrived at EDR: N/A Telephone: N/A
Date Made Active in Reports: N/A Last EDR Contact: N/A

Number of Days to Update: N/A Next Scheduled EDR Contact: N/A

Data Release Frequency: No Update Planned

### EDR Hist Auto: EDR Exclusive Historical Auto Stations

EDR has searched selected national collections of business directories and has collected listings of potential gas station/filling station/service station sites that were available to EDR researchers. EDR's review was limited to those categories of sources that might, in EDR's opinion, include gas station/filling station/service station establishments. The categories reviewed included, but were not limited to gas, gas station, gasoline station, filling station, auto, automobile repair, auto service station, service station, etc. This database falls within a category of information EDR classifies as "High Risk Historical Records", or HRHR. EDR's HRHR effort presents unique and sometimes proprietary data about past sites and operations that typically create environmental concerns, but may not show up in current government records searches.

Date of Government Version: N/A Source: EDR, Inc.
Date Data Arrived at EDR: N/A Telephone: N/A
Date Made Active in Reports: N/A Last EDR Contact: N/A

Number of Days to Update: N/A Next Scheduled EDR Contact: N/A

Data Release Frequency: Varies

#### EDR Hist Cleaner: EDR Exclusive Historical Cleaners

EDR has searched selected national collections of business directories and has collected listings of potential dry cleaner sites that were available to EDR researchers. EDR's review was limited to those categories of sources that might, in EDR's opinion, include dry cleaning establishments. The categories reviewed included, but were not limited to dry cleaners, cleaners, laundry, laundromat, cleaning/laundry, wash & dry etc. This database falls within a category of information EDR classifies as "High Risk Historical Records", or HRHR. EDR's HRHR effort presents unique and sometimes proprietary data about past sites and operations that typically create environmental concerns, but may not show up in current government records searches.

Date of Government Version: N/A
Date Data Arrived at EDR: N/A
Date Made Active in Reports: N/A
Number of Days to Update: N/A
Source: EDR, Inc.
Telephone: N/A
Last EDR Contact: N/A
Next Scheduled EDR C

Jpdate: N/A Next Scheduled EDR Contact: N/A
Data Release Frequency: Varies

### **EDR RECOVERED GOVERNMENT ARCHIVES**

### Exclusive Recovered Govt. Archives

RGA LF: Recovered Government Archive Solid Waste Facilities List

The EDR Recovered Government Archive Landfill database provides a list of landfills derived from historical databases and includes many records that no longer appear in current government lists. Compiled from Records formerly available from the Department of Resources Recycling and Recovery in California.

Date of Government Version: N/A
Date Data Arrived at EDR: 07/01/2013
Date Made Active in Reports: 01/13/2014
Number of Days to Update: 196

Source: Department of Resources Recycling and Recovery Telephone: N/A
Last EDR Contact: 06/01/2012
Next Scheduled EDR Contact: N/A
Data Release Frequency: Varies

RGA LUST: Recovered Government Archive Leaking Underground Storage Tank

The EDR Recovered Government Archive Leaking Underground Storage Tank database provides a list of LUST incidents derived from historical databases and includes many records that no longer appear in current government lists. Compiled from Records formerly available from the State Water Resources Control Board in California.

Date of Government Version: N/A
Date Data Arrived at EDR: 07/01/2013
Date Made Active in Reports: 12/30/2013
Number of Days to Update: 182

Source: State Water Resources Control Board Telephone: N/A Last EDR Contact: 06/01/2012 Next Scheduled EDR Contact: N/A Data Release Frequency: Varies

### **COUNTY RECORDS**

### ALAMEDA COUNTY:

CS ALAMEDA: Contaminated Sites

A listing of contaminated sites overseen by the Toxic Release Program (oil and groundwater contamination from chemical releases and spills) and the Leaking Underground Storage Tank Program (soil and ground water contamination from leaking petroleum USTs).

Date of Government Version: 01/09/2019 Date Data Arrived at EDR: 01/11/2019 Date Made Active in Reports: 03/05/2019

Number of Days to Update: 53

Source: Alameda County Environmental Health Services

Telephone: 510-567-6700 Last EDR Contact: 01/04/2021

Next Scheduled EDR Contact: 04/19/2021 Data Release Frequency: Semi-Annually

UST ALAMEDA: Underground Tanks

Underground storage tank sites located in Alameda county.

Date of Government Version: 10/01/2020 Date Data Arrived at EDR: 10/06/2020 Date Made Active in Reports: 12/23/2020

Number of Days to Update: 78

Source: Alameda County Environmental Health Services

Telephone: 510-567-6700 Last EDR Contact: 01/04/2021

Next Scheduled EDR Contact: 04/19/2021 Data Release Frequency: Semi-Annually

### AMADOR COUNTY:

CUPA AMADOR: CUPA Facility List

Cupa Facility List

Date of Government Version: 10/19/2020 Date Data Arrived at EDR: 10/22/2020 Date Made Active in Reports: 01/12/2021

Number of Days to Update: 82

Source: Amador County Environmental Health

Telephone: 209-223-6439 Last EDR Contact: 02/01/2021

Next Scheduled EDR Contact: 05/17/2021

Data Release Frequency: Varies

### **BUTTE COUNTY:**

CUPA BUTTE: CUPA Facility Listing

Cupa facility list.

Date of Government Version: 04/21/2017 Date Data Arrived at EDR: 04/25/2017 Date Made Active in Reports: 08/09/2017

Number of Days to Update: 106

Source: Public Health Department Telephone: 530-538-7149 Last EDR Contact: 12/30/2020

Next Scheduled EDR Contact: 04/19/2021
Data Release Frequency: No Update Planned

### CALVERAS COUNTY:

CUPA CALVERAS: CUPA Facility Listing

**Cupa Facility Listing** 

Date of Government Version: 12/15/2020 Date Data Arrived at EDR: 12/16/2020 Date Made Active in Reports: 12/24/2020

Number of Days to Update: 8

Source: Calveras County Environmental Health

Telephone: 209-754-6399 Last EDR Contact: 12/15/2020

Next Scheduled EDR Contact: 04/05/2021

Next Scheduled EDR Contact: 04/05/202

Data Release Frequency: Quarterly

### COLUSA COUNTY:

CUPA COLUSA: CUPA Facility List

Cupa facility list.

Date of Government Version: 04/06/2020 Date Data Arrived at EDR: 04/23/2020 Date Made Active in Reports: 07/10/2020

Number of Days to Update: 78

Source: Health & Human Services Telephone: 530-458-0396 Last EDR Contact: 02/01/2021

Next Scheduled EDR Contact: 05/17/2021 Data Release Frequency: Semi-Annually

#### CONTRA COSTA COUNTY:

SL CONTRA COSTA: Site List

List includes sites from the underground tank, hazardous waste generator and business plan/2185 programs.

Date of Government Version: 10/19/2020 Date Data Arrived at EDR: 10/22/2020 Date Made Active in Reports: 01/13/2021

Number of Days to Update: 83

Source: Contra Costa Health Services Department

Telephone: 925-646-2286 Last EDR Contact: 01/25/2021

Next Scheduled EDR Contact: 05/10/2021 Data Release Frequency: Semi-Annually

#### **DEL NORTE COUNTY:**

CUPA DEL NORTE: CUPA Facility List

Cupa Facility list

Date of Government Version: 06/08/2020 Date Data Arrived at EDR: 08/13/2020 Date Made Active in Reports: 10/22/2020

Number of Days to Update: 70

Source: Del Norte County Environmental Health Division

Telephone: 707-465-0426 Last EDR Contact: 01/25/2021

Next Scheduled EDR Contact: 05/10/2021

Data Release Frequency: Varies

### EL DORADO COUNTY:

CUPA EL DORADO: CUPA Facility List

CUPA facility list.

Date of Government Version: 10/22/2020 Date Data Arrived at EDR: 11/03/2020 Date Made Active in Reports: 01/20/2021

Number of Days to Update: 78

Source: El Dorado County Environmental Management Department

Telephone: 530-621-6623 Last EDR Contact: 02/08/2021

Next Scheduled EDR Contact: 05/10/2021 Data Release Frequency: Varies

### FRESNO COUNTY:

CUPA FRESNO: CUPA Resources List

Certified Unified Program Agency. CUPA's are responsible for implementing a unified hazardous materials and hazardous waste management regulatory program. The agency provides oversight of businesses that deal with hazardous materials, operate underground storage tanks or aboveground storage tanks.

Date of Government Version: 10/02/2020 Date Data Arrived at EDR: 10/06/2020 Date Made Active in Reports: 12/22/2020

Number of Days to Update: 77

Source: Dept. of Community Health Telephone: 559-445-3271 Last EDR Contact: 01/15/2021

Next Scheduled EDR Contact: 04/12/2021 Data Release Frequency: Semi-Annually

#### GLENN COUNTY:

CUPA GLENN: CUPA Facility List

Cupa facility list

Date of Government Version: 01/22/2018 Date Data Arrived at EDR: 01/24/2018 Date Made Active in Reports: 03/14/2018

Number of Days to Update: 49

Source: Glenn County Air Pollution Control District

Telephone: 830-934-6500 Last EDR Contact: 01/19/2021

Next Scheduled EDR Contact: 05/03/2021 Data Release Frequency: No Update Planned

### **HUMBOLDT COUNTY:**

CUPA HUMBOLDT: CUPA Facility List

CUPA facility list.

Date of Government Version: 11/18/2020 Date Data Arrived at EDR: 11/19/2020 Date Made Active in Reports: 02/04/2021

Number of Days to Update: 77

Last EDR Contact: 11/11/2020

Telephone: N/A

Next Scheduled EDR Contact: 03/01/2021 Data Release Frequency: Semi-Annually

Source: Humboldt County Environmental Health

## IMPERIAL COUNTY:

CUPA IMPERIAL: CUPA Facility List

Cupa facility list.

Date of Government Version: 10/14/2020 Date Data Arrived at EDR: 10/15/2020 Date Made Active in Reports: 01/05/2021

Number of Days to Update: 82

Source: San Diego Border Field Office Telephone: 760-339-2777

Last EDR Contact: 01/19/2021

Next Scheduled EDR Contact: 05/03/2021 Data Release Frequency: Varies

INYO COUNTY:

CUPA INYO: CUPA Facility List

Cupa facility list.

Date of Government Version: 04/02/2018 Date Data Arrived at EDR: 04/03/2018 Date Made Active in Reports: 06/14/2018

Number of Days to Update: 72

Source: Inyo County Environmental Health Services

Telephone: 760-878-0238 Last EDR Contact: 11/11/2020

Next Scheduled EDR Contact: 03/01/2021 Data Release Frequency: Varies

KERN COUNTY:

CUPA KERN: CUPA Facility List

A listing of sites included in the Kern County Hazardous Material Business Plan.

Date of Government Version: 10/29/2020 Date Data Arrived at EDR: 10/30/2020 Date Made Active in Reports: 01/15/2021

Number of Days to Update: 77

Source: Kern County Public Health Telephone: 661-321-3000 Last EDR Contact: 02/01/2021

Next Scheduled EDR Contact: 05/17/2021

Data Release Frequency: Varies

UST KERN: Underground Storage Tank Sites & Tank Listing

Kern County Sites and Tanks Listing.

Date of Government Version: 01/19/2021 Date Data Arrived at EDR: 01/21/2021 Date Made Active in Reports: 01/28/2021

Number of Days to Update: 7

Source: Kern County Environment Health Services Department

Telephone: 661-862-8700 Last EDR Contact: 02/01/2021

Next Scheduled EDR Contact: 05/17/2021 Data Release Frequency: Quarterly

KINGS COUNTY:

CUPA KINGS: CUPA Facility List

A listing of sites included in the county's Certified Unified Program Agency database. California's Secretary for Environmental Protection established the unified hazardous materials and hazardous waste regulatory program as required by chapter 6.11 of the California Health and Safety Code. The Unified Program consolidates the administration, permits, inspections, and enforcement activities.

Date of Government Version: 05/11/2020 Date Data Arrived at EDR: 05/12/2020 Date Made Active in Reports: 07/27/2020

Number of Days to Update: 76

Source: Kings County Department of Public Health

Telephone: 559-584-1411 Last EDR Contact: 01/25/2021

Next Scheduled EDR Contact: 03/01/2021 Data Release Frequency: Varies

LAKE COUNTY:

CUPA LAKE: CUPA Facility List

Cupa facility list

Date of Government Version: 08/13/2020 Date Data Arrived at EDR: 08/13/2020 Date Made Active in Reports: 10/23/2020

Number of Days to Update: 71

Source: Lake County Environmental Health

Telephone: 707-263-1164 Last EDR Contact: 01/11/2021

Next Scheduled EDR Contact: 04/26/2021

Data Release Frequency: Varies

LASSEN COUNTY:

CUPA LASSEN: CUPA Facility List

Cupa facility list

Date of Government Version: 07/31/2020 Date Data Arrived at EDR: 08/21/2020 Date Made Active in Reports: 11/09/2020

Number of Days to Update: 80

Source: Lassen County Environmental Health

Telephone: 530-251-8528 Last EDR Contact: 02/01/2021

Next Scheduled EDR Contact: 05/03/2021 Data Release Frequency: Varies

#### LOS ANGELES COUNTY:

AOCONCERN: Key Areas of Concerns in Los Angeles County

San Gabriel Valley areas where VOC contamination is at or above the MCL as designated by region 9 EPA office. Date of Government Version: 3/30/2009 Exide Site area is a cleanup plan of lead-impacted soil surrounding the former

Exide Facility as designated by the DTSC. Date of Government Version: 7/17/2017

Date of Government Version: 03/30/2009 Date Data Arrived at EDR: 03/31/2009 Date Made Active in Reports: 10/23/2009

Number of Days to Update: 206

Source: N/A Telephone: N/A

Last EDR Contact: 12/09/2020

Next Scheduled EDR Contact: 03/29/2021 Data Release Frequency: No Update Planned

HMS LOS ANGELES: HMS: Street Number List

Industrial Waste and Underground Storage Tank Sites.

Date of Government Version: 10/19/2020 Date Data Arrived at EDR: 10/20/2020 Date Made Active in Reports: 01/12/2021

Number of Days to Update: 84

Source: Department of Public Works

Telephone: 626-458-3517 Last EDR Contact: 01/04/2021

Next Scheduled EDR Contact: 04/19/2021 Data Release Frequency: Semi-Annually

LF LOS ANGELES: List of Solid Waste Facilities Solid Waste Facilities in Los Angeles County.

> Date of Government Version: 10/09/2020 Date Data Arrived at EDR: 10/09/2020 Date Made Active in Reports: 12/29/2020

Number of Days to Update: 81

Source: La County Department of Public Works

Telephone: 818-458-5185 Last EDR Contact: 01/12/2021

Next Scheduled EDR Contact: 04/26/2021 Data Release Frequency: Varies

LF LOS ANGELES CITY: City of Los Angeles Landfills

Landfills owned and maintained by the City of Los Angeles.

Date of Government Version: 12/31/2019 Date Data Arrived at EDR: 08/17/2020 Date Made Active in Reports: 11/05/2020

Number of Days to Update: 80

Source: Engineering & Construction Division

Telephone: 213-473-7869 Last EDR Contact: 01/11/2021

Next Scheduled EDR Contact: 04/26/2021 Data Release Frequency: Varies

LOS ANGELES AST: Active & Inactive AST Inventory

A listing of active & inactive above ground petroleum storage tank site locations, located in the City of Los Angeles.

Date of Government Version: 06/01/2019 Date Data Arrived at EDR: 06/25/2019 Date Made Active in Reports: 08/22/2019

Number of Days to Update: 58

Source: Los Angeles Fire Department

Telephone: 213-978-3800 Last EDR Contact: 12/18/2020

Next Scheduled EDR Contact: 04/05/2021

Data Release Frequency: Varies

#### LOS ANGELES CO LF METHANE: Methane Producing Landfills

This data was created on April 30, 2012 to represent known disposal sites in Los Angeles County that may produce and emanate methane gas. The shapefile contains disposal sites within Los Angeles County that once accepted degradable refuse material. Information used to create this data was extracted from a landfill survey performed by County Engineers (Major Waste System Map, 1973) as well as historical records from CalRecycle, Regional Water Quality Control Board, and Los Angeles County Department of Public Health

Date of Government Version: 04/30/2012 Date Data Arrived at EDR: 04/17/2019 Date Made Active in Reports: 05/29/2019 Number of Days to Update: 42

Telephone: 626-458-6973

Last EDR Contact: 01/15/2021

Next Scheduled EDR Contact: 04/26/2021 Data Release Frequency: No Update Planned

Source: Los Angeles County Department of Public Works

#### LOS ANGELES HM: Active & Inactive Hazardous Materials Inventory

A listing of active & inactive hazardous materials facility locations, located in the City of Los Angeles.

Date of Government Version: 06/01/2019 Date Data Arrived at EDR: 06/25/2019 Date Made Active in Reports: 08/22/2019 Number of Days to Update: 58 Source: Los Angeles Fire Department Telephone: 213-978-3800

Last EDR Contact: 12/18/2020 Next Scheduled EDR Contact: 04/05/2021

Data Release Frequency: Varies

#### LOS ANGELES UST: Active & Inactive UST Inventory

A listing of active & inactive underground storage tank site locations and underground storage tank historical sites, located in the City of Los Angeles.

Date of Government Version: 06/01/2019 Date Data Arrived at EDR: 06/25/2019 Date Made Active in Reports: 08/22/2019 Source: Los Angeles Fire Department

Telephone: 213-978-3800 Last EDR Contact: 12/18/2020

Number of Days to Update: 58

Next Scheduled EDR Contact: 04/05/2021 Data Release Frequency: Varies

### SITE MIT LOS ANGELES: Site Mitigation List

Industrial sites that have had some sort of spill or complaint.

Date of Government Version: 07/20/2020 Date Data Arrived at EDR: 10/09/2020 Date Made Active in Reports: 12/29/2020 Source: Community Health Services Telephone: 323-890-7806 Last EDR Contact: 01/12/2021

Number of Days to Update: 81 Next Scheduled EDR Contact: 04/26/2021
Data Release Frequency: Annually

UST EL SEGUNDO: City of El Segundo Underground Storage Tank Underground storage tank sites located in El Segundo city.

Date of Government Version: 01/21/2017 Date Data Arrived at EDR: 04/19/2017 Date Made Active in Reports: 05/10/2017

Source: City of El Segundo Fire Department

Telephone: 310-524-2236 Last EDR Contact: 10/07/2020

Number of Days to Update: 21 Next Scheduled EDR Contact: 01/25/2021
Data Release Frequency: No Update Planned

UST LONG BEACH: City of Long Beach Underground Storage Tank
Underground storage tank sites located in the city of Long Beach.

Date of Government Version: 04/22/2019 Date Data Arrived at EDR: 04/23/2019 Date Made Active in Reports: 06/27/2019 Source: City of Long Beach Fire Department

Telephone: 562-570-2563 Last EDR Contact: 01/19/2021

Number of Days to Update: 65 Next Scheduled EDR Contact: 05/03/2021

Data Release Frequency: Varies

UST TORRANCE: City of Torrance Underground Storage Tank
Underground storage tank sites located in the city of Torrance.

Date of Government Version: 09/11/2020 Date Data Arrived at EDR: 10/07/2020 Date Made Active in Reports: 12/23/2020

Number of Days to Update: 77

Source: City of Torrance Fire Department

Telephone: 310-618-2973 Last EDR Contact: 01/19/2021

Next Scheduled EDR Contact: 05/03/2021 Data Release Frequency: Semi-Annually

#### MADERA COUNTY:

CUPA MADERA: CUPA Facility List

A listing of sites included in the county's Certified Unified Program Agency database. California's Secretary for Environmental Protection established the unified hazardous materials and hazardous waste regulatory program as required by chapter 6.11 of the California Health and Safety Code. The Unified Program consolidates the administration, permits, inspections, and enforcement activities.

Date of Government Version: 08/10/2020 Date Data Arrived at EDR: 08/12/2020 Date Made Active in Reports: 10/23/2020

Number of Days to Update: 72

Source: Madera County Environmental Health

Telephone: 559-675-7823 Last EDR Contact: 11/11/2020

Next Scheduled EDR Contact: 03/01/2021 Data Release Frequency: Varies

### MARIN COUNTY:

UST MARIN: Underground Storage Tank Sites Currently permitted USTs in Marin County.

> Date of Government Version: 09/26/2018 Date Data Arrived at EDR: 10/04/2018 Date Made Active in Reports: 11/02/2018

Number of Days to Update: 29

Source: Public Works Department Waste Management

Telephone: 415-473-6647 Last EDR Contact: 12/21/2020

Next Scheduled EDR Contact: 04/12/2021 Data Release Frequency: Semi-Annually

### MERCED COUNTY:

CUPA MERCED: CUPA Facility List CUPA facility list.

Date of Government Version: 07/28/2020 Date Data Arrived at EDR: 07/30/2020 Date Made Active in Reports: 07/31/2020

Number of Days to Update: 1

Source: Merced County Environmental Health

Telephone: 209-381-1094 Last EDR Contact: 01/29/2021

Next Scheduled EDR Contact: 03/01/2021 Data Release Frequency: Varies

### MONO COUNTY:

CUPA MONO: CUPA Facility List CUPA Facility List

> Date of Government Version: 11/16/2020 Date Data Arrived at EDR: 11/23/2020 Date Made Active in Reports: 02/08/2021

Number of Days to Update: 77

Source: Mono County Health Department

Telephone: 760-932-5580 Last EDR Contact: 11/15/2020

Next Scheduled EDR Contact: 03/08/3021 Data Release Frequency: Varies

#### MONTEREY COUNTY:

CUPA MONTEREY: CUPA Facility Listing

CUPA Program listing from the Environmental Health Division.

Date of Government Version: 07/13/2020 Date Data Arrived at EDR: 07/15/2020 Date Made Active in Reports: 07/31/2020

Number of Days to Update: 16

Source: Monterey County Health Department

Telephone: 831-796-1297 Last EDR Contact: 12/21/2020

Next Scheduled EDR Contact: 04/12/2021 Data Release Frequency: Varies

#### NAPA COUNTY:

LUST NAPA: Sites With Reported Contamination

A listing of leaking underground storage tank sites located in Napa county.

Date of Government Version: 01/09/2017 Date Data Arrived at EDR: 01/11/2017 Date Made Active in Reports: 03/02/2017

Number of Days to Update: 50

Source: Napa County Department of Environmental Management

Telephone: 707-253-4269 Last EDR Contact: 11/16/2020

Next Scheduled EDR Contact: 03/08/2021 Data Release Frequency: No Update Planned

UST NAPA: Closed and Operating Underground Storage Tank Sites Underground storage tank sites located in Napa county.

Date of Government Version: 09/05/2019
Date Data Arrived at EDR: 09/09/2019

Date Made Active in Reports: 10/31/2019 Number of Days to Update: 52 Source: Napa County Department of Environmental Management

Telephone: 707-253-4269 Last EDR Contact: 11/16/2020

Next Scheduled EDR Contact: 03/08/2021 Data Release Frequency: No Update Planned

### **NEVADA COUNTY:**

CUPA NEVADA: CUPA Facility List

CUPA facility list.

Date of Government Version: 10/26/2020 Date Data Arrived at EDR: 10/28/2020 Date Made Active in Reports: 01/15/2021

Number of Days to Update: 79

Source: Community Development Agency

Telephone: 530-265-1467 Last EDR Contact: 01/25/2021

Next Scheduled EDR Contact: 05/10/2021 Data Release Frequency: Varies

### ORANGE COUNTY:

IND\_SITE ORANGE: List of Industrial Site Cleanups

Petroleum and non-petroleum spills.

Date of Government Version: 09/01/2020 Date Data Arrived at EDR: 11/05/2020 Date Made Active in Reports: 01/26/2021

Number of Days to Update: 82

Source: Health Care Agency Telephone: 714-834-3446 Last EDR Contact: 02/01/2021

Next Scheduled EDR Contact: 05/17/2021 Data Release Frequency: Annually

LUST ORANGE: List of Underground Storage Tank Cleanups Orange County Underground Storage Tank Cleanups (LUST).

Date of Government Version: 09/01/2020 Date Data Arrived at EDR: 11/06/2020 Date Made Active in Reports: 01/26/2021

Number of Days to Update: 81

Source: Health Care Agency Telephone: 714-834-3446 Last EDR Contact: 02/05/2021

Next Scheduled EDR Contact: 05/17/2021 Data Release Frequency: Quarterly

UST ORANGE: List of Underground Storage Tank Facilities
Orange County Underground Storage Tank Facilities (UST).

Date of Government Version: 09/01/2020 Date Data Arrived at EDR: 11/03/2020 Date Made Active in Reports: 01/21/2021

Number of Days to Update: 79

Source: Health Care Agency Telephone: 714-834-3446 Last EDR Contact: 02/02/2021

Next Scheduled EDR Contact: 05/17/2021 Data Release Frequency: Quarterly

#### PLACER COUNTY:

MS PLACER: Master List of Facilities

List includes aboveground tanks, underground tanks and cleanup sites.

Date of Government Version: 11/24/2020 Date Data Arrived at EDR: 11/24/2020 Date Made Active in Reports: 11/25/2020

Number of Days to Update: 1

Source: Placer County Health and Human Services

Telephone: 530-745-2363 Last EDR Contact: 11/23/2020

Next Scheduled EDR Contact: 03/15/2021 Data Release Frequency: Semi-Annually

#### PLUMAS COUNTY:

CUPA PLUMAS: CUPA Facility List

Plumas County CUPA Program facilities.

Date of Government Version: 03/31/2019 Date Data Arrived at EDR: 04/23/2019 Date Made Active in Reports: 06/26/2019

Number of Days to Update: 64

Source: Plumas County Environmental Health

Telephone: 530-283-6355 Last EDR Contact: 01/19/2021

Next Scheduled EDR Contact: 05/03/2021

Data Release Frequency: Varies

#### RIVERSIDE COUNTY:

LUST RIVERSIDE: Listing of Underground Tank Cleanup Sites

Riverside County Underground Storage Tank Cleanup Sites (LUST).

Date of Government Version: 10/06/2020 Date Data Arrived at EDR: 10/07/2020 Date Made Active in Reports: 11/03/2020

Number of Days to Update: 27

Source: Department of Environmental Health

Telephone: 951-358-5055 Last EDR Contact: 12/09/2020

Next Scheduled EDR Contact: 03/29/2021 Data Release Frequency: Quarterly

UST RIVERSIDE: Underground Storage Tank Tank List

Underground storage tank sites located in Riverside county.

Date of Government Version: 10/06/2020 Date Data Arrived at EDR: 10/07/2020 Date Made Active in Reports: 11/03/2020

Number of Days to Update: 27

Source: Department of Environmental Health

Telephone: 951-358-5055 Last EDR Contact: 12/09/2020

Next Scheduled EDR Contact: 03/29/2021 Data Release Frequency: Quarterly

### SACRAMENTO COUNTY:

CS SACRAMENTO: Toxic Site Clean-Up List

List of sites where unauthorized releases of potentially hazardous materials have occurred.

Date of Government Version: 02/18/2020 Date Data Arrived at EDR: 03/31/2020 Date Made Active in Reports: 06/15/2020

Number of Days to Update: 76

Source: Sacramento County Environmental Management

Telephone: 916-875-8406 Last EDR Contact: 12/30/2020

Next Scheduled EDR Contact: 04/12/2021 Data Release Frequency: Quarterly

ML SACRAMENTO: Master Hazardous Materials Facility List

Any business that has hazardous materials on site - hazardous material storage sites, underground storage tanks, waste generators.

Date of Government Version: 02/24/2020 Date Data Arrived at EDR: 03/31/2020 Date Made Active in Reports: 06/17/2020

Number of Days to Update: 78

Source: Sacramento County Environmental Management

Telephone: 916-875-8406 Last EDR Contact: 12/30/2020

Next Scheduled EDR Contact: 04/12/2021 Data Release Frequency: Quarterly

SAN BENITO COUNTY:

CUPA SAN BENITO: CUPA Facility List

Cupa facility list

Date of Government Version: 10/28/2020 Date Data Arrived at EDR: 10/30/2020 Date Made Active in Reports: 01/15/2021

Number of Days to Update: 77

Source: San Benito County Environmental Health

Telephone: N/A

Last EDR Contact: 02/01/2021

Next Scheduled EDR Contact: 05/17/2021

Data Release Frequency: Varies

SAN BERNARDINO COUNTY:

PERMITS SAN BERNARDINO: Hazardous Material Permits

This listing includes underground storage tanks, medical waste handlers/generators, hazardous materials handlers, hazardous waste generators, and waste oil generators/handlers.

Date of Government Version: 11/16/2020 Date Data Arrived at EDR: 11/18/2020 Date Made Active in Reports: 02/04/2021

Number of Days to Update: 78

Source: San Bernardino County Fire Department Hazardous Materials Division

Telephone: 909-387-3041 Last EDR Contact: 02/01/2021

Next Scheduled EDR Contact: 05/17/2021 Data Release Frequency: Quarterly

SAN DIEGO COUNTY:

HMMD SAN DIEGO: Hazardous Materials Management Division Database

The database includes: HE58 - This report contains the business name, site address, business phone number, establishment 'H' permit number, type of permit, and the business status. HE17 - In addition to providing the same information provided in the HE58 listing, HE17 provides inspection dates, violations received by the establishment, hazardous waste generated, the quantity, method of storage, treatment/disposal of waste and the hauler, and information on underground storage tanks. Unauthorized Release List - Includes a summary of environmental contamination cases in San Diego County (underground tank cases, non-tank cases, groundwater contamination, and soil contamination are included.)

Date of Government Version: 08/31/2020 Date Data Arrived at EDR: 08/31/2020 Date Made Active in Reports: 11/23/2020

Number of Days to Update: 84

Source: Hazardous Materials Management Division

Telephone: 619-338-2268 Last EDR Contact: 12/01/2020

Next Scheduled EDR Contact: 03/15/2021 Data Release Frequency: Quarterly

LF SAN DIEGO: Solid Waste Facilities

San Diego County Solid Waste Facilities.

Date of Government Version: 10/01/2020 Date Data Arrived at EDR: 11/23/2020 Date Made Active in Reports: 02/08/2021

Number of Days to Update: 77

Source: Department of Health Services

Telephone: 619-338-2209 Last EDR Contact: 01/19/2021

Next Scheduled EDR Contact: 05/03/2021 Data Release Frequency: Varies

SAN DIEGO CO LOP: Local Oversight Program Listing

A listing of all LOP release sites that are or were under the County of San Diego's jurisdiction. Included are closed or transferred cases, open cases, and cases that did not have a case type indicated. The cases without a case type are mostly complaints; however, some of them could be LOP cases.

Date of Government Version: 07/14/2020 Date Data Arrived at EDR: 07/16/2020 Date Made Active in Reports: 09/29/2020

Number of Days to Update: 75

Source: Department of Environmental Health

Telephone: 858-505-6874 Last EDR Contact: 02/01/2021

Next Scheduled EDR Contact: 05/03/2021 Data Release Frequency: Varies

SAN DIEGO CO SAM: Environmental Case Listing

The listing contains all underground tank release cases and projects pertaining to properties contaminated with hazardous substances that are actively under review by the Site Assessment and Mitigation Program.

Date of Government Version: 03/23/2010 Date Data Arrived at EDR: 06/15/2010 Date Made Active in Reports: 07/09/2010

Number of Days to Update: 24

Source: San Diego County Department of Environmental Health

Telephone: 619-338-2371 Last EDR Contact: 11/23/2020

Next Scheduled EDR Contact: 03/15/2021 Data Release Frequency: No Update Planned

SAN FRANCISCO COUNTY:

CUPA SAN FRANCISCO CO: CUPA Facility Listing

Cupa facilities

Date of Government Version: 11/05/2020 Date Data Arrived at EDR: 11/06/2020 Date Made Active in Reports: 01/27/2021

Number of Days to Update: 82

Source: San Francisco County Department of Environmental Health

Telephone: 415-252-3896 Last EDR Contact: 02/01/2021

Next Scheduled EDR Contact: 05/17/2021 Data Release Frequency: Varies

LUST SAN FRANCISCO: Local Oversite Facilities

A listing of leaking underground storage tank sites located in San Francisco county.

Date of Government Version: 09/19/2008 Date Data Arrived at EDR: 09/19/2008 Date Made Active in Reports: 09/29/2008

Number of Days to Update: 10

Source: Department Of Public Health San Francisco County

Telephone: 415-252-3920 Last EDR Contact: 02/01/2021

Next Scheduled EDR Contact: 05/17/2021 Data Release Frequency: No Update Planned

UST SAN FRANCISCO: Underground Storage Tank Information

Underground storage tank sites located in San Francisco county.

Date of Government Version: 11/05/2020 Date Data Arrived at EDR: 11/06/2020 Date Made Active in Reports: 01/26/2021

Number of Days to Update: 81

Source: Department of Public Health Telephone: 415-252-3920 Last EDR Contact: 02/01/2021

Next Scheduled EDR Contact: 05/17/2021 Data Release Frequency: Quarterly

SAN JOAQUIN COUNTY:

UST SAN JOAQUIN: San Joaquin Co. UST

A listing of underground storage tank locations in San Joaquin county.

Date of Government Version: 06/22/2018 Date Data Arrived at EDR: 06/26/2018 Date Made Active in Reports: 07/11/2018

Number of Days to Update: 15

Source: Environmental Health Department

Telephone: N/A

Last EDR Contact: 12/09/2020

Next Scheduled EDR Contact: 03/29/2021 Data Release Frequency: Semi-Annually

#### SAN LUIS OBISPO COUNTY:

CUPA SAN LUIS OBISPO: CUPA Facility List

Cupa Facility List.

Date of Government Version: 11/12/2020 Date Data Arrived at EDR: 11/13/2020 Date Made Active in Reports: 02/01/2021

Number of Days to Update: 80

Source: San Luis Obispo County Public Health Department

Telephone: 805-781-5596 Last EDR Contact: 11/11/2020

Next Scheduled EDR Contact: 03/01/2021

Data Release Frequency: Varies

#### SAN MATEO COUNTY:

BI SAN MATEO: Business Inventory

List includes Hazardous Materials Business Plan, hazardous waste generators, and underground storage tanks.

Date of Government Version: 02/20/2020 Date Data Arrived at EDR: 02/20/2020 Date Made Active in Reports: 04/24/2020

Number of Days to Update: 64

Source: San Mateo County Environmental Health Services Division

Telephone: 650-363-1921 Last EDR Contact: 12/11/2020

Next Scheduled EDR Contact: 03/22/2021 Data Release Frequency: Annually

LUST SAN MATEO: Fuel Leak List

A listing of leaking underground storage tank sites located in San Mateo county.

Date of Government Version: 03/29/2019 Date Data Arrived at EDR: 03/29/2019 Date Made Active in Reports: 05/29/2019

Number of Days to Update: 61

Source: San Mateo County Environmental Health Services Division

Telephone: 650-363-1921 Last EDR Contact: 12/01/2020

Next Scheduled EDR Contact: 03/22/2021 Data Release Frequency: Semi-Annually

### SANTA BARBARA COUNTY:

CUPA SANTA BARBARA: CUPA Facility Listing

CUPA Program Listing from the Environmental Health Services division.

Date of Government Version: 09/08/2011 Date Data Arrived at EDR: 09/09/2011 Date Made Active in Reports: 10/07/2011

Number of Days to Update: 28

Source: Santa Barbara County Public Health Department

Telephone: 805-686-8167 Last EDR Contact: 11/11/2020

Next Scheduled EDR Contact: 03/01/2021 Data Release Frequency: No Update Planned

### SANTA CLARA COUNTY:

CUPA SANTA CLARA: Cupa Facility List

Cupa facility list

Date of Government Version: 11/20/2020 Date Data Arrived at EDR: 11/23/2020 Date Made Active in Reports: 02/05/2021

Number of Days to Update: 74

Source: Department of Environmental Health

Telephone: 408-918-1973 Last EDR Contact: 11/11/2020

Next Scheduled EDR Contact: 03/01/2021 Data Release Frequency: Varies

HIST LUST SANTA CLARA: HIST LUST - Fuel Leak Site Activity Report

A listing of open and closed leaking underground storage tanks. This listing is no longer updated by the county. Leaking underground storage tanks are now handled by the Department of Environmental Health.

Leaking underground storage tanks are now handled by the Department of Environmental Health

Date of Government Version: 03/29/2005 Date Data Arrived at EDR: 03/30/2005 Date Made Active in Reports: 04/21/2005

Number of Days to Update: 22

Source: Santa Clara Valley Water District

Telephone: 408-265-2600 Last EDR Contact: 03/23/2009

Next Scheduled EDR Contact: 06/22/2009

Data Release Frequency: No Update Planned

LUST SANTA CLARA: LOP Listing

A listing of leaking underground storage tanks located in Santa Clara county.

Date of Government Version: 03/03/2014 Date Data Arrived at EDR: 03/05/2014 Date Made Active in Reports: 03/18/2014

Number of Days to Update: 13

Source: Department of Environmental Health

Telephone: 408-918-3417 Last EDR Contact: 11/16/2020

Next Scheduled EDR Contact: 03/08/2021 Data Release Frequency: No Update Planned

SAN JOSE HAZMAT: Hazardous Material Facilities

Hazardous material facilities, including underground storage tank sites.

Date of Government Version: 11/03/2020 Date Data Arrived at EDR: 11/05/2020 Date Made Active in Reports: 01/26/2021

Number of Days to Update: 82

Source: City of San Jose Fire Department

Telephone: 408-535-7694 Last EDR Contact: 02/01/2021

Next Scheduled EDR Contact: 05/17/2021 Data Release Frequency: Annually

SANTA CRUZ COUNTY:

CUPA SANTA CRUZ: CUPA Facility List CUPA facility listing.

Date of Government Version: 01/21/2017 Date Data Arrived at EDR: 02/22/2017 Date Made Active in Reports: 05/23/2017

Number of Days to Update: 90

Source: Santa Cruz County Environmental Health

Telephone: 831-464-2761 Last EDR Contact: 11/11/2020

Next Scheduled EDR Contact: 03/01/2021

Data Release Frequency: Varies

SHASTA COUNTY:

CUPA SHASTA: CUPA Facility List

Cupa Facility List.

Date of Government Version: 06/15/2017 Date Data Arrived at EDR: 06/19/2017 Date Made Active in Reports: 08/09/2017

Number of Days to Update: 51

Source: Shasta County Department of Resource Management

Telephone: 530-225-5789 Last EDR Contact: 11/11/2020

Next Scheduled EDR Contact: 03/01/2021

Data Release Frequency: Varies

SOLANO COUNTY:

LUST SOLANO: Leaking Underground Storage Tanks

A listing of leaking underground storage tank sites located in Solano county.

Date of Government Version: 06/04/2019 Date Data Arrived at EDR: 06/06/2019 Date Made Active in Reports: 08/13/2019

Number of Days to Update: 68

Source: Solano County Department of Environmental Management

Telephone: 707-784-6770 Last EDR Contact: 06/03/2019

Next Scheduled EDR Contact: 03/15/2021 Data Release Frequency: Quarterly

UST SOLANO: Underground Storage Tanks

Underground storage tank sites located in Solano county.

Date of Government Version: 08/25/2020 Date Data Arrived at EDR: 08/26/2020 Date Made Active in Reports: 09/16/2020

Number of Days to Update: 21

Source: Solano County Department of Environmental Management

Telephone: 707-784-6770 Last EDR Contact: 12/03/2020

Next Scheduled EDR Contact: 03/15/2021 Data Release Frequency: Quarterly

SONOMA COUNTY:

CUPA SONOMA: Cupa Facility List

Cupa Facility list

Date of Government Version: 12/15/2020 Date Data Arrived at EDR: 12/16/2020 Date Made Active in Reports: 12/23/2020

Number of Days to Update: 7

Source: County of Sonoma Fire & Emergency Services Department

Telephone: 707-565-1174 Last EDR Contact: 12/15/2020

Next Scheduled EDR Contact: 04/05/2021 Data Release Frequency: Varies

LUST SONOMA: Leaking Underground Storage Tank Sites

A listing of leaking underground storage tank sites located in Sonoma county.

Date of Government Version: 09/18/2020 Date Data Arrived at EDR: 09/22/2020 Date Made Active in Reports: 12/14/2020

Number of Days to Update: 83

Source: Department of Health Services

Telephone: 707-565-6565 Last EDR Contact: 12/15/2020

Next Scheduled EDR Contact: 04/05/2021 Data Release Frequency: Quarterly

STANISLAUS COUNTY:

CUPA STANISLAUS: CUPA Facility List

Cupa facility list

Date of Government Version: 10/01/2020 Date Data Arrived at EDR: 10/06/2020 Date Made Active in Reports: 12/22/2020

Number of Days to Update: 77

Source: Stanislaus County Department of Ennvironmental Protection

Telephone: 209-525-6751 Last EDR Contact: 01/11/2021

Next Scheduled EDR Contact: 04/26/2021 Data Release Frequency: Varies

SUTTER COUNTY:

UST SUTTER: Underground Storage Tanks

Underground storage tank sites located in Sutter county.

Date of Government Version: 11/23/2020 Date Data Arrived at EDR: 11/24/2020 Date Made Active in Reports: 02/10/2021

Number of Days to Update: 78

Source: Sutter County Environmental Health Services

Telephone: 530-822-7500 Last EDR Contact: 11/23/2020

Next Scheduled EDR Contact: 03/15/2021 Data Release Frequency: Semi-Annually

TEHAMA COUNTY:

CUPA TEHAMA: CUPA Facility List

Cupa facilities

Date of Government Version: 08/11/2020 Date Data Arrived at EDR: 08/12/2020 Date Made Active in Reports: 10/26/2020

Number of Days to Update: 75

Source: Tehama County Department of Environmental Health

Telephone: 530-527-8020 Last EDR Contact: 02/01/2021

Next Scheduled EDR Contact: 05/17/2021

Data Release Frequency: Varies

#### TRINITY COUNTY:

CUPA TRINITY: CUPA Facility List

Cupa facility list

Date of Government Version: 10/14/2020 Date Data Arrived at EDR: 10/15/2020 Date Made Active in Reports: 01/05/2021

Number of Days to Update: 82

Source: Department of Toxic Substances Control

Telephone: 760-352-0381 Last EDR Contact: 01/19/2021

Next Scheduled EDR Contact: 05/03/2021

Data Release Frequency: Varies

#### TULARE COUNTY:

CUPA TULARE: CUPA Facility List Cupa program facilities

> Date of Government Version: 10/30/2020 Date Data Arrived at EDR: 11/03/2020 Date Made Active in Reports: 01/20/2021

Number of Days to Update: 78

Source: Tulare County Environmental Health Services Division

Telephone: 559-624-7400 Last EDR Contact: 02/01/2021

Next Scheduled EDR Contact: 05/17/2021

Data Release Frequency: Varies

#### TUOLUMNE COUNTY:

CUPA TUOLUMNE: CUPA Facility List

Cupa facility list

Date of Government Version: 04/23/2018 Date Data Arrived at EDR: 04/25/2018 Date Made Active in Reports: 06/25/2018

Number of Days to Update: 61

Source: Divison of Environmental Health

Telephone: 209-533-5633 Last EDR Contact: 01/19/2021

Next Scheduled EDR Contact: 05/03/2021 Data Release Frequency: Varies

#### VENTURA COUNTY:

BWT VENTURA: Business Plan, Hazardous Waste Producers, and Operating Underground Tanks

The BWT list indicates by site address whether the Environmental Health Division has Business Plan (B), Waste Producer (W), and/or Underground Tank (T) information.

Troducer (VV), and/or oriderground rank (T) information

Date of Government Version: 09/28/2020 Date Data Arrived at EDR: 10/22/2020 Date Made Active in Reports: 01/12/2021

Number of Days to Update: 82

Source: Ventura County Environmental Health Division

Telephone: 805-654-2813 Last EDR Contact: 01/19/2021

Next Scheduled EDR Contact: 05/02/2021 Data Release Frequency: Quarterly

LF VENTURA: Inventory of Illegal Abandoned and Inactive Sites

Ventura County Inventory of Closed, Illegal Abandoned, and Inactive Sites.

Date of Government Version: 12/01/2011 Date Data Arrived at EDR: 12/01/2011 Date Made Active in Reports: 01/19/2012

Number of Days to Update: 49

Source: Environmental Health Division Telephone: 805-654-2813

Last EDR Contact: 12/21/2020

Next Scheduled EDR Contact: 04/12/2021 Data Release Frequency: No Update Planned

LUST VENTURA: Listing of Underground Tank Cleanup Sites

Ventura County Underground Storage Tank Cleanup Sites (LUST).

Date of Government Version: 05/29/2008 Date Data Arrived at EDR: 06/24/2008 Date Made Active in Reports: 07/31/2008

Number of Days to Update: 37

Source: Environmental Health Division

Telephone: 805-654-2813 Last EDR Contact: 02/08/2021

Next Scheduled EDR Contact: 05/24/2021 Data Release Frequency: No Update Planned

MED WASTE VENTURA: Medical Waste Program List

To protect public health and safety and the environment from potential exposure to disease causing agents, the Environmental Health Division Medical Waste Program regulates the generation, handling, storage, treatment and

disposal of medical waste throughout the County.

Date of Government Version: 09/28/2020 Date Data Arrived at EDR: 10/22/2020 Date Made Active in Reports: 01/12/2021

Number of Days to Update: 82

Source: Ventura County Resource Management Agency

Telephone: 805-654-2813 Last EDR Contact: 01/20/2021

Next Scheduled EDR Contact: 05/03/2021 Data Release Frequency: Quarterly

UST VENTURA: Underground Tank Closed Sites List

Ventura County Operating Underground Storage Tank Sites (UST)/Underground Tank Closed Sites List.

Date of Government Version: 08/26/2020 Date Data Arrived at EDR: 09/08/2020 Date Made Active in Reports: 12/01/2020

Number of Days to Update: 84

Source: Environmental Health Division

Telephone: 805-654-2813 Last EDR Contact: 12/08/2020

Next Scheduled EDR Contact: 03/22/2021 Data Release Frequency: Quarterly

## YOLO COUNTY:

UST YOLO: Underground Storage Tank Comprehensive Facility Report Underground storage tank sites located in Yolo county.

Date of Government Version: 12/21/2020 Date Data Arrived at EDR: 12/23/2020 Date Made Active in Reports: 01/04/2021

Number of Days to Update: 12

Source: Yolo County Department of Health

Telephone: 530-666-8646 Last EDR Contact: 12/20/2020

Next Scheduled EDR Contact: 04/11/2021 Data Release Frequency: Annually

#### YUBA COUNTY:

CUPA YUBA: CUPA Facility List

CUPA facility listing for Yuba County.

Date of Government Version: 01/26/2021 Date Data Arrived at EDR: 01/28/2021 Date Made Active in Reports: 02/03/2021

Number of Days to Update: 6

Source: Yuba County Environmental Health Department

Telephone: 530-749-7523 Last EDR Contact: 01/25/2021

Next Scheduled EDR Contact: 05/10/2021

Data Release Frequency: Varies

#### OTHER DATABASE(S)

Depending on the geographic area covered by this report, the data provided in these specialty databases may or may not be complete. For example, the existence of wetlands information data in a specific report does not mean that all wetlands in the area covered by the report are included. Moreover, the absence of any reported wetlands information does not necessarily mean that wetlands do not exist in the area covered by the report.

CT MANIFEST: Hazardous Waste Manifest Data

Facility and manifest data. Manifest is a document that lists and tracks hazardous waste from the generator through transporters to a tsd facility.

Date of Government Version: 08/10/2020 Date Data Arrived at EDR: 10/20/2020 Date Made Active in Reports: 11/02/2020

Number of Days to Update: 13

Source: Department of Energy & Environmental Protection

Telephone: 860-424-3375 Last EDR Contact: 11/09/2020

Next Scheduled EDR Contact: 02/22/2021 Data Release Frequency: No Update Planned

NJ MANIFEST: Manifest Information

Hazardous waste manifest information.

Date of Government Version: 12/31/2018 Date Data Arrived at EDR: 04/10/2019 Date Made Active in Reports: 05/16/2019

Number of Days to Update: 36

Source: Department of Environmental Protection

Telephone: N/A

Last EDR Contact: 01/08/2021

Next Scheduled EDR Contact: 04/19/2021 Data Release Frequency: Annually

NY MANIFEST: Facility and Manifest Data

Manifest is a document that lists and tracks hazardous waste from the generator through transporters to a TSD

facility.

Date of Government Version: 01/01/2019 Date Data Arrived at EDR: 04/29/2020 Date Made Active in Reports: 07/10/2020

Number of Days to Update: 72

Source: Department of Environmental Conservation

Telephone: 518-402-8651 Last EDR Contact: 01/29/2021

Next Scheduled EDR Contact: 05/10/2021 Data Release Frequency: Quarterly

PA MANIFEST: Manifest Information

Hazardous waste manifest information.

Date of Government Version: 06/30/2018 Date Data Arrived at EDR: 07/19/2019 Date Made Active in Reports: 09/10/2019

Number of Days to Update: 53

Source: Department of Environmental Protection

Telephone: 717-783-8990 Last EDR Contact: 01/11/2021

Next Scheduled EDR Contact: 04/26/2021 Data Release Frequency: Annually

RI MANIFEST: Manifest information

Hazardous waste manifest information

Date of Government Version: 12/31/2018 Date Data Arrived at EDR: 10/02/2019 Date Made Active in Reports: 12/10/2019

Number of Days to Update: 69

Source: Department of Environmental Management

Telephone: 401-222-2797 Last EDR Contact: 02/09/2021

Next Scheduled EDR Contact: 03/01/2021 Data Release Frequency: Annually

WI MANIFEST: Manifest Information

Hazardous waste manifest information.

Date of Government Version: 05/31/2018 Date Data Arrived at EDR: 06/19/2019 Date Made Active in Reports: 09/03/2019

Number of Days to Update: 76

Source: Department of Natural Resources

Telephone: N/A

Last EDR Contact: 12/03/2020

Next Scheduled EDR Contact: 03/22/2021 Data Release Frequency: Annually

#### Oil/Gas Pipelines

Source: Endeavor Business Media

Petroleum Bundle (Crude Oil, Refined Products, Petrochemicals, Gas Liquids (LPG/NGL), and Specialty Gases (Miscellaneous)) N = Natural Gas Bundle (Natural Gas, Gas Liquids (LPG/NGL), and Specialty Gases (Miscellaneous)). This map includes information copyrighted by Endeavor Business Media. This information is provided on a best effort basis and Endeavor Business Media does not guarantee its accuracy nor warrant its fitness for any particular purpose. Such information has been reprinted with the permission of Endeavor Business Media.

Electric Power Transmission Line Data

Source: Endeavor Business Media

This map includes information copyrighted by Endeavor Business Media. This information is provided on a best effort basis and Endeavor Business Media does not guarantee its accuracy nor warrant its fitness for any particular purpose. Such information has been reprinted with the permission of Endeavor Business Media.

Sensitive Receptors: There are individuals deemed sensitive receptors due to their fragile immune systems and special sensitivity to environmental discharges. These sensitive receptors typically include the elderly, the sick, and children. While the location of all sensitive receptors cannot be determined, EDR indicates those buildings and facilities - schools, daycares, hospitals, medical centers, and nursing homes - where individuals who are sensitive receptors are likely to be located.

#### AHA Hospitals:

Source: American Hospital Association, Inc.

Telephone: 312-280-5991

The database includes a listing of hospitals based on the American Hospital Association's annual survey of hospitals.

Medical Centers: Provider of Services Listing

Source: Centers for Medicare & Medicaid Services

Telephone: 410-786-3000

A listing of hospitals with Medicare provider number, produced by Centers of Medicare & Medicaid Services,

a federal agency within the U.S. Department of Health and Human Services.

#### **Nursing Homes**

Source: National Institutes of Health

Telephone: 301-594-6248

Information on Medicare and Medicaid certified nursing homes in the United States.

#### Public Schools

Source: National Center for Education Statistics

Telephone: 202-502-7300

The National Center for Education Statistics' primary database on elementary

and secondary public education in the United States. It is a comprehensive, annual, national statistical database of all public elementary and secondary schools and school districts, which contains data that are comparable across all states.

Private Schools

Source: National Center for Education Statistics

Telephone: 202-502-7300

The National Center for Education Statistics' primary database on private school locations in the United States.

Daycare Centers: Licensed Facilities
Source: Department of Social Services

Telephone: 916-657-4041

Flood Zone Data: This data was obtained from the Federal Emergency Management Agency (FEMA). It depicts 100-year and 500-year flood zones as defined by FEMA. It includes the National Flood Hazard Layer (NFHL) which incorporates Flood Insurance Rate Map (FIRM) data and Q3 data from FEMA in areas not covered by NFHL.

Source: FEMA

Telephone: 877-336-2627

Date of Government Version: 2003, 2015

NWI: National Wetlands Inventory. This data, available in select counties across the country, was obtained by EDR in 2002, 2005 and 2010 from the U.S. Fish and Wildlife Service.

State Wetlands Data: Wetland Inventory
Source: Department of Fish and Wildlife

Telephone: 916-445-0411

Current USGS 7.5 Minute Topographic Map Source: U.S. Geological Survey

## STREET AND ADDRESS INFORMATION

© 2015 TomTom North America, Inc. All rights reserved. This material is proprietary and the subject of copyright protection and other intellectual property rights owned by or licensed to Tele Atlas North America, Inc. The use of this material is subject to the terms of a license agreement. You will be held liable for any unauthorized copying or disclosure of this material.

# **GEOCHECK®-PHYSICAL SETTING SOURCE ADDENDUM**

#### **TARGET PROPERTY ADDRESS**

MV WHITNEY 14101 OLIVER STREET MORENO VALLEY, CA 92555

#### **TARGET PROPERTY COORDINATES**

Latitude (North): 33.916365 - 33° 54' 58.91" Longitude (West): 117.183937 - 117° 11' 2.17"

Universal Tranverse Mercator: Zone 11 UTM X (Meters): 482996.8 UTM Y (Meters): 3752703.8

Elevation: 1569 ft. above sea level

#### **USGS TOPOGRAPHIC MAP**

Target Property Map: 5641326 SUNNYMEAD, CA

Version Date: 2012

EDR's GeoCheck Physical Setting Source Addendum is provided to assist the environmental professional in forming an opinion about the impact of potential contaminant migration.

Assessment of the impact of contaminant migration generally has two principle investigative components:

- 1. Groundwater flow direction, and
- 2. Groundwater flow velocity.

Groundwater flow direction may be impacted by surface topography, hydrology, hydrogeology, characteristics of the soil, and nearby wells. Groundwater flow velocity is generally impacted by the nature of the geologic strata.

## **GROUNDWATER FLOW DIRECTION INFORMATION**

Groundwater flow direction for a particular site is best determined by a qualified environmental professional using site-specific well data. If such data is not reasonably ascertainable, it may be necessary to rely on other sources of information, such as surface topographic information, hydrologic information, hydrogeologic data collected on nearby properties, and regional groundwater flow information (from deep aquifers).

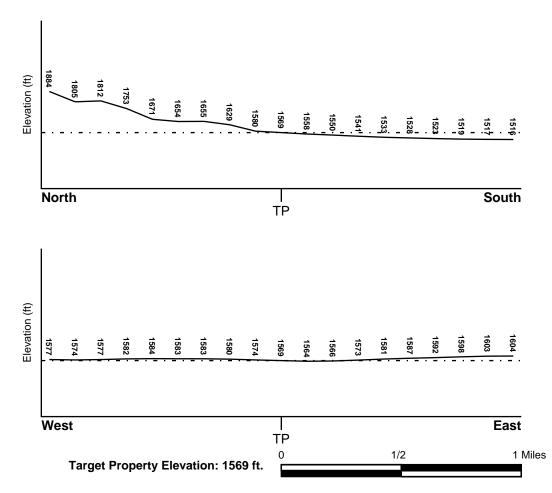
#### **TOPOGRAPHIC INFORMATION**

Surface topography may be indicative of the direction of surficial groundwater flow. This information can be used to assist the environmental professional in forming an opinion about the impact of nearby contaminated properties or, should contamination exist on the target property, what downgradient sites might be impacted.

#### TARGET PROPERTY TOPOGRAPHY

General Topographic Gradient: General South

#### SURROUNDING TOPOGRAPHY: ELEVATION PROFILES



Source: Topography has been determined from the USGS 7.5' Digital Elevation Model and should be evaluated on a relative (not an absolute) basis. Relative elevation information between sites of close proximity should be field verified.

#### HYDROLOGIC INFORMATION

Surface water can act as a hydrologic barrier to groundwater flow. Such hydrologic information can be used to assist the environmental professional in forming an opinion about the impact of nearby contaminated properties or, should contamination exist on the target property, what downgradient sites might be impacted.

Refer to the Physical Setting Source Map following this summary for hydrologic information (major waterways and bodies of water).

#### **FEMA FLOOD ZONE**

Flood Plain Panel at Target Property FEMA Source Type

06065C0770G FEMA FIRM Flood data

Additional Panels in search area: FEMA Source Type

06065C0765G FEMA FIRM Flood data

**NATIONAL WETLAND INVENTORY** 

NWI Quad at Target Property Data Coverage

NOT AVAILABLE YES - refer to the Overview Map and Detail Map

#### HYDROGEOLOGIC INFORMATION

Hydrogeologic information obtained by installation of wells on a specific site can often be an indicator of groundwater flow direction in the immediate area. Such hydrogeologic information can be used to assist the environmental professional in forming an opinion about the impact of nearby contaminated properties or, should contamination exist on the target property, what downgradient sites might be impacted.

#### Site-Specific Hydrogeological Data\*:

Search Radius: 1.25 miles Status: Not found

#### **AQUIFLOW®**

Search Radius: 1.000 Mile.

EDR has developed the AQUIFLOW Information System to provide data on the general direction of groundwater flow at specific points. EDR has reviewed reports submitted by environmental professionals to regulatory authorities at select sites and has extracted the date of the report, groundwater flow direction as determined hydrogeologically, and the depth to water table.

LOCATION GENERAL DIRECTION

MAP ID FROM TP GROUNDWATER FLOW

Not Reported

## **GROUNDWATER FLOW VELOCITY INFORMATION**

Groundwater flow velocity information for a particular site is best determined by a qualified environmental professional using site specific geologic and soil strata data. If such data are not reasonably ascertainable, it may be necessary to rely on other sources of information, including geologic age identification, rock stratigraphic unit and soil characteristics data collected on nearby properties and regional soil information. In general, contaminant plumes move more quickly through sandy-gravelly types of soils than silty-clayey types of soils.

## GEOLOGIC INFORMATION IN GENERAL AREA OF TARGET PROPERTY

Geologic information can be used by the environmental professional in forming an opinion about the relative speed at which contaminant migration may be occurring.

#### **ROCK STRATIGRAPHIC UNIT**

#### **GEOLOGIC AGE IDENTIFICATION**

Era: Mesozoic Category: Plutonic and Intrusive Rocks

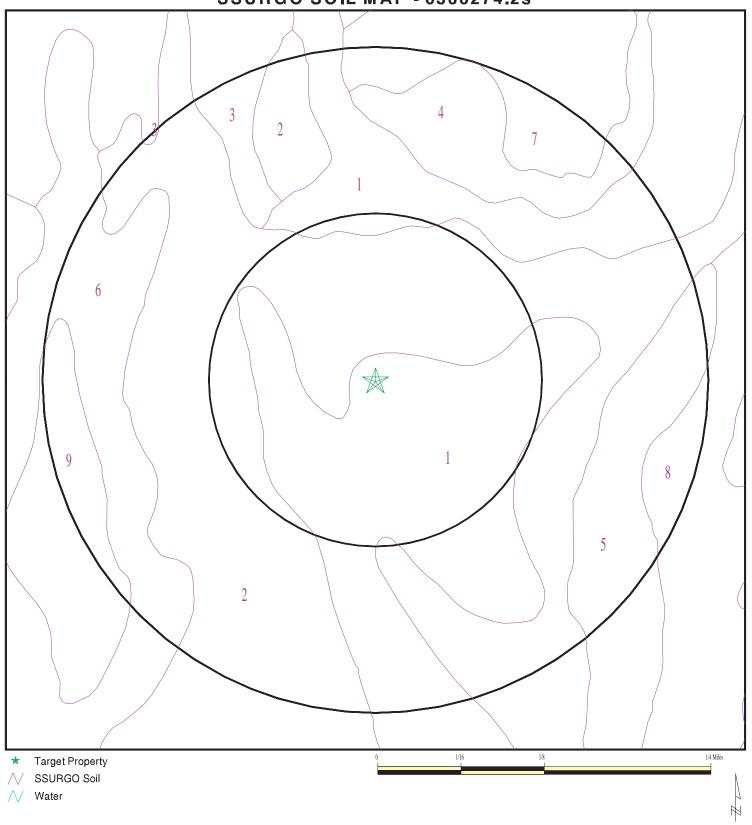
System: Cretaceous

Series: Cretaceous granitic rocks

Code: Kg (decoded above as Era, System & Series)

Geologic Age and Rock Stratigraphic Unit Source: P.G. Schruben, R.E. Arndt and W.J. Bawiec, Geology of the Conterminous U.S. at 1:2,500,000 Scale - a digital representation of the 1974 P.B. King and H.M. Beikman Map, USGS Digital Data Series DDS - 11 (1994).

# **SSURGO SOIL MAP - 6366274.2s**



SITE NAME: MV Whitney ADDRESS: 14101 Oliver Street

Moreno Valley CA 92555 LAT/LONG: 33.916365 / 117.183937

CLIENT: Brown & Cald CONTACT: Jolene Koch Brown & Caldwell Consultants

INQUIRY#: 6366274.2s

DATE: February 12, 2021 9:20 am

## DOMINANT SOIL COMPOSITION IN GENERAL AREA OF TARGET PROPERTY

The U.S. Department of Agriculture's (USDA) Soil Conservation Service (SCS) leads the National Cooperative Soil Survey (NCSS) and is responsible for collecting, storing, maintaining and distributing soil survey information for privately owned lands in the United States. A soil map in a soil survey is a representation of soil patterns in a landscape. The following information is based on Soil Conservation Service SSURGO data.

Soil Map ID: 1

Soil Component Name: GREENFIELD

Soil Surface Texture: sandy loam

Hydrologic Group: Class B - Moderate infiltration rates. Deep and moderately deep,

moderately well and well drained soils with moderately coarse

textures.

Soil Drainage Class: Well drained

Hydric Status: Not hydric

Corrosion Potential - Uncoated Steel: Low

Depth to Bedrock Min: > 0 inches

	Soil Layer Information											
	Bou	ındary		Classi	fication	Saturated hydraulic						
Layer	Upper	Lower	Soil Texture Class	AASHTO Group	Unified Soil	conductivity micro m/sec						
1	0 inches	25 inches	sandy loam	Granular materials (35 pct. or less passing No. 200), Silty, or Clayey Gravel and Sand.	COARSE-GRAINED SOILS, Sands, Sands with fines, Silty Sand.	Max: 42 Min: 14	Max: 8.4 Min: 6.6					
2	25 inches	42 inches	fine sandy loam	Granular materials (35 pct. or less passing No. 200), Silty, or Clayey Gravel and Sand.	COARSE-GRAINED SOILS, Sands, Sands with fines, Silty Sand.	Max: 42 Min: 14	Max: 8.4 Min: 6.6					
3	42 inches	59 inches	loam	Granular materials (35 pct. or less passing No. 200), Silty, or Clayey Gravel and Sand.	COARSE-GRAINED SOILS, Sands, Sands with fines, Silty Sand.	Max: 42 Min: 14	Max: 8.4 Min: 6.6					

	Soil Layer Information										
	Boundary			Classif	ication	Saturated hydraulic					
Layer	Upper	Lower	Soil Texture Class	AASHTO Group	Unified Soil	conductivity micro m/sec					
4	59 inches	72 inches	stratified loamy sand to sandy loam	Granular materials (35 pct. or less passing No. 200), Silty, or Clayey Gravel and Sand.	COARSE-GRAINED SOILS, Sands, Sands with fines, Silty Sand.	Max: 42 Min: 14	Max: 8.4 Min: 6.6				

Soil Map ID: 2

Soil Component Name: **HANFORD** 

Soil Surface Texture: coarse sandy loam

Class B - Moderate infiltration rates. Deep and moderately deep, moderately well and well drained soils with moderately coarse Hydrologic Group:

textures.

Soil Drainage Class: Well drained

Hydric Status: Not hydric

Corrosion Potential - Uncoated Steel: Low

Depth to Bedrock Min: > 0 inches Depth to Watertable Min: > 0 inches

	Soil Layer Information											
	Воц	ındary	Soil Texture Class	Classi	fication	Saturated hydraulic						
Layer	Upper	Lower		AASHTO Group	Unified Soil	conductivity micro m/sec	Soil Reaction (pH)					
1	0 inches	7 inches	coarse sandy loam	Silt-Clay Materials (more than 35 pct. passing No. 200), Silty Soils.	COARSE-GRAINED SOILS, Sands, Sands with fines, Silty Sand.	Max: 141 Min: 42	Max: 7.8 Min: 5.6					
2	7 inches	40 inches	fine sandy loam	Silt-Clay Materials (more than 35 pct. passing No. 200), Silty Soils.	COARSE-GRAINED SOILS, Sands, Sands with fines, Silty Sand.	Max: 141 Min: 42	Max: 7.8 Min: 5.6					

	Soil Layer Information										
	Boundary			Classif	ication	Saturated hydraulic					
Layer	Upper	Lower	Soil Texture Class	AASHTO Group	Unified Soil	1					
3	40 inches	59 inches	stratified loamy sand to coarse sandy loam	Silt-Clay Materials (more than 35 pct. passing No. 200), Silty Soils.	COARSE-GRAINED SOILS, Sands, Sands with fines, Silty Sand.	Max: 141 Min: 42	Max: 7.8 Min: 5.6				

Soil Map ID: 3

Soil Component Name: RAMONA

Soil Surface Texture: sandy loam

Hydrologic Group: Class B - Moderate infiltration rates. Deep and moderately deep,

moderately well and well drained soils with moderately coarse

textures.

Soil Drainage Class: Well drained

Hydric Status: Not hydric

Corrosion Potential - Uncoated Steel: Moderate

Depth to Bedrock Min: > 0 inches

Depth to Watertable Min: > 0 inches

			Soil Layer	Information			
	Воц	ındary	Soil Texture Class	Classif	fication	Saturated hydraulic	
Layer	Upper	Lower		AASHTO Group	Unified Soil	conductivity micro m/sec	Soil Reaction (pH)
1	0 inches	7 inches	sandy loam	Granular materials (35 pct. or less passing No. 200), Silty, or Clayey Gravel and Sand.	COARSE-GRAINED SOILS, Sands, Sands with fines, Clayey sand. COARSE-GRAINED SOILS, Sands, Sands with fines, Silty Sand.	Max: 4 Min: 1.4	Max: 8.4 Min: 6.6
2	7 inches	16 inches	fine sandy loam	Granular materials (35 pct. or less passing No. 200), Silty, or Clayey Gravel and Sand.	COARSE-GRAINED SOILS, Sands, Sands with fines, Clayey sand. COARSE-GRAINED SOILS, Sands, Sands with fines, Silty Sand.	Max: 4 Min: 1.4	Max: 8.4 Min: 6.6

			Soil Layer	Information			
	Bou	ındary		Classif	fication	Saturated hydraulic	
Layer	Upper	Lower	Soil Texture Class	AASHTO Group	Unified Soil	conductivity micro m/sec	Soil Reaction (pH)
3	16 inches	68 inches	sandy clay loam	Granular materials (35 pct. or less passing No. 200), Silty, or Clayey Gravel and Sand.	COARSE-GRAINED SOILS, Sands, Sands with fines, Clayey sand. COARSE-GRAINED SOILS, Sands, Sands with fines, Silty Sand.	Max: 4 Min: 1.4	Max: 8.4 Min: 6.6
4	68 inches	74 inches	gravelly sandy loam	Granular materials (35 pct. or less passing No. 200), Silty, or Clayey Gravel and Sand.	COARSE-GRAINED SOILS, Sands, Sands with fines, Clayey sand. COARSE-GRAINED SOILS, Sands, Sands with fines, Silty Sand.	Max: 4 Min: 1.4	Max: 8.4 Min: 6.6

Soil Map ID: 4

Soil Component Name: **HANFORD** 

Soil Surface Texture: coarse sandy loam

Class B - Moderate infiltration rates. Deep and moderately deep, moderately well and well drained soils with moderately coarse Hydrologic Group:

textures.

Soil Drainage Class: Somewhat excessively drained

Hydric Status: Not hydric

Corrosion Potential - Uncoated Steel: Low

Depth to Bedrock Min: > 0 inches

	Soil Layer Information										
	Вои	ındary		Classi	fication	Saturated hydraulic					
Layer	Upper	Lower	Soil Texture Class	AASHTO Group	Unified Soil	conductivity micro m/sec	Soil Reaction (pH)				
1	0 inches	7 inches	coarse sandy loam	Silt-Clay Materials (more than 35 pct. passing No. 200), Silty Soils.	COARSE-GRAINED SOILS, Sands, Sands with fines, Silty Sand.	Max: 141 Min: 42	Max: 7.8 Min: 5.6				
2	7 inches	40 inches	fine sandy loam	Silt-Clay Materials (more than 35 pct. passing No. 200), Silty Soils.	COARSE-GRAINED SOILS, Sands, Sands with fines, Silty Sand.	Max: 141 Min: 42	Max: 7.8 Min: 5.6				
3	40 inches	59 inches	stratified loamy sand to coarse sandy loam	Silt-Clay Materials (more than 35 pct. passing No. 200), Silty Soils.	COARSE-GRAINED SOILS, Sands, Sands with fines, Silty Sand.	Max: 141 Min: 42	Max: 7.8 Min: 5.6				

## Soil Map ID: 5

Soil Component Name: **PACHAPPA** 

Soil Surface Texture: fine sandy loam

Class B - Moderate infiltration rates. Deep and moderately deep, moderately well and well drained soils with moderately coarse Hydrologic Group:

textures.

Soil Drainage Class: Well drained

Hydric Status: Not hydric

Corrosion Potential - Uncoated Steel: Low

Depth to Bedrock Min: > 0 inches

	Soil Layer Information										
	Воц	ındary		Classi	fication	Saturated hydraulic					
Layer	Upper	Lower	Soil Texture Class	AASHTO Group	Unified Soil	conductivity micro m/sec	Soil Reaction (pH)				
1	0 inches	20 inches	fine sandy loam	Silt-Clay Materials (more than 35 pct. passing No. 200), Silty Soils.	COARSE-GRAINED SOILS, Sands, Sands with fines, Silty Sand.	Max: 14 Min: 4	Max: 8.4 Min: 6.6				
2	20 inches	40 inches	loam	Silt-Clay Materials (more than 35 pct. passing No. 200), Silty Soils.	COARSE-GRAINED SOILS, Sands, Sands with fines, Silty Sand.	Max: 14 Min: 4	Max: 8.4 Min: 6.6				
3	40 inches	62 inches	fine sandy loam	Silt-Clay Materials (more than 35 pct. passing No. 200), Silty Soils.	COARSE-GRAINED SOILS, Sands, Sands with fines, Silty Sand.	Max: 14 Min: 4	Max: 8.4 Min: 6.6				

## Soil Map ID: 6

Soil Component Name: **GREENFIELD** 

Soil Surface Texture: sandy loam

Class B - Moderate infiltration rates. Deep and moderately deep, moderately well and well drained soils with moderately coarse Hydrologic Group:

textures.

Soil Drainage Class: Well drained

Hydric Status: Not hydric

Corrosion Potential - Uncoated Steel: Low

Depth to Bedrock Min: > 0 inches

			Soil Layer	r Information			
	Bou	ındary		Classi	fication	Saturated hydraulic	
Layer	Upper	Lower	Soil Texture Class	AASHTO Group	Unified Soil	conductivity micro m/sec	
1	0 inches	25 inches	sandy loam	Granular materials (35 pct. or less passing No. 200), Silty, or Clayey Gravel and Sand.	COARSE-GRAINED SOILS, Sands, Sands with fines, Silty Sand.	Max: 42 Min: 14	Max: 8.4 Min: 6.6
2	25 inches	42 inches	fine sandy loam	Granular materials (35 pct. or less passing No. 200), Silty, or Clayey Gravel and Sand.	COARSE-GRAINED SOILS, Sands, Sands with fines, Silty Sand.	Max: 42 Min: 14	Max: 8.4 Min: 6.6
3	42 inches	59 inches	loam	Granular materials (35 pct. or less passing No. 200), Silty, or Clayey Gravel and Sand.	COARSE-GRAINED SOILS, Sands, Sands with fines, Silty Sand.	Max: 42 Min: 14	Max: 8.4 Min: 6.6
4	59 inches	72 inches	stratified loamy sand to sandy loam	Granular materials (35 pct. or less passing No. 200), Silty, or Clayey Gravel and Sand.	COARSE-GRAINED SOILS, Sands, Sands with fines, Silty Sand.	Max: 42 Min: 14	Max: 8.4 Min: 6.6

## Soil Map ID: 7

Soil Component Name: Cieneba

Soil Surface Texture: sandy loam

Class C - Slow infiltration rates. Soils with layers impeding downward movement of water, or soils with moderately fine or fine textures. Hydrologic Group:

Soil Drainage Class: Somewhat excessively drained

Hydric Status: Not hydric

Corrosion Potential - Uncoated Steel: Low

Depth to Bedrock Min: > 0 inches

	Soil Layer Information										
	Вои	ındary	Soil Texture Class	Classi	fication	Saturated hydraulic					
Layer	Upper	Lower		AASHTO Group	Unified Soil	conductivity micro m/sec	Soil Reaction (pH)				
1	0 inches	14 inches	sandy loam	Granular materials (35 pct. or less passing No. 200), Silty, or Clayey Gravel and Sand.	Not reported	Max: 0.42 Min: 0	Max: Min:				
2	14 inches	22 inches	weathered bedrock	Granular materials (35 pct. or less passing No. 200), Silty, or Clayey Gravel and Sand.	Not reported	Max: 0.42 Min: 0	Max: Min:				

## Soil Map ID: 8

Soil Component Name: SAN EMIGDIO

Soil Surface Texture: loam

Hydrologic Group: Class B - Moderate infiltration rates. Deep and moderately deep,

moderately well and well drained soils with moderately coarse

textures.

Soil Drainage Class: Well drained

Hydric Status: Not hydric

Corrosion Potential - Uncoated Steel: Low

Depth to Bedrock Min: > 0 inches

Depth to Watertable Min: > 0 inches

	Soil Layer Information											
	Boundary			Classi	fication	Saturated hydraulic						
Layer	Upper	Lower	Soil Texture Class	AASHTO Group	Unified Soil		Soil Reaction (pH)					
1	0 inches	7 inches	loam	Silt-Clay Materials (more than 35 pct. passing No. 200), Silty Soils.	FINE-GRAINED SOILS, Silts and Clays (liquid limit less than 50%), silt.	Max: 42 Min: 14	Max: 8.4 Min: 7.9					

	Soil Layer Information										
	Вои	ındary	Soil Texture Class	Classi	fication	Saturated hydraulic					
Layer	Upper	Lower		AASHTO Group	Unified Soil	conductivity micro m/sec	Soil Reaction (pH)				
2	7 inches	40 inches	fine sandy loam	Silt-Clay Materials (more than 35 pct. passing No. 200), Silty Soils.	FINE-GRAINED SOILS, Silts and Clays (liquid limit less than 50%), silt.	Max: 42 Min: 14	Max: 8.4 Min: 7.9				
3	40 inches	59 inches	stratified sandy loam to silt loam	Silt-Clay Materials (more than 35 pct. passing No. 200), Silty Soils.	FINE-GRAINED SOILS, Silts and Clays (liquid limit less than 50%), silt.	Max: 42 Min: 14	Max: 8.4 Min: 7.9				

Soil Map ID: 9

Soil Component Name: RAMONA

Soil Surface Texture: sandy loam

Hydrologic Group: Class B - Moderate infiltration rates. Deep and moderately deep,

moderately well and well drained soils with moderately coarse

textures.

Soil Drainage Class: Well drained

Hydric Status: Not hydric

Corrosion Potential - Uncoated Steel: Moderate

Depth to Bedrock Min: > 0 inches

			Soil Layer	Information			
Boundary		ındary		Classification		Saturated hydraulic	
Layer	Upper	Lower	Soil Texture Class	AASHTO Group	Unified Soil	conductivity micro m/sec	Oon Roadion
1	0 inches	14 inches	sandy loam	Granular materials (35 pct. or less passing No. 200), Silty, or Clayey Gravel and Sand.	COARSE-GRAINED SOILS, Sands, Sands with fines, Clayey sand. COARSE-GRAINED SOILS, Sands, Sands with fines, Silty Sand.	Max: 4 Min: 1.4	Max: 8.4 Min: 6.6

Soil Layer Information							
Boundary			Classification		Saturated hydraulic		
Layer	Upper	Lower	Soil Texture Class	AASHTO Group	Unified Soil	conductivity micro m/sec	Soil Reaction (pH)
2	14 inches	22 inches	fine sandy loam	Granular materials (35 pct. or less passing No. 200), Silty, or Clayey Gravel and Sand.	COARSE-GRAINED SOILS, Sands, Sands with fines, Clayey sand. COARSE-GRAINED SOILS, Sands, Sands with fines, Silty Sand.	Max: 4 Min: 1.4	Max: 8.4 Min: 6.6
3	22 inches	68 inches	sandy clay loam	Granular materials (35 pct. or less passing No. 200), Silty, or Clayey Gravel and Sand.	COARSE-GRAINED SOILS, Sands, Sands with fines, Clayey sand. COARSE-GRAINED SOILS, Sands, Sands with fines, Silty Sand.	Max: 4 Min: 1.4	Max: 8.4 Min: 6.6
4	68 inches	74 inches	gravelly sandy loam	Granular materials (35 pct. or less passing No. 200), Silty, or Clayey Gravel and Sand.	COARSE-GRAINED SOILS, Sands, Sands with fines, Clayey sand. COARSE-GRAINED SOILS, Sands, Sands with fines, Silty Sand.	Max: 4 Min: 1.4	Max: 8.4 Min: 6.6

# **LOCAL / REGIONAL WATER AGENCY RECORDS**

EDR Local/Regional Water Agency records provide water well information to assist the environmental professional in assessing sources that may impact ground water flow direction, and in forming an opinion about the impact of contaminant migration on nearby drinking water wells.

## WELL SEARCH DISTANCE INFORMATION

DATABASE SEARCH DISTANCE (miles)

Federal USGS 1.000

Federal FRDS PWS Nearest PWS within 1 mile

State Database 1.000

## FEDERAL USGS WELL INFORMATION

MAP ID WELL ID LOCATION FROM TP

## FEDERAL USGS WELL INFORMATION

MAP ID WELL ID FROM TP

A2 USGS40000138940 1/4 - 1/2 Mile South 6 USGS40000139052 1/2 - 1 Mile NNE

#### FEDERAL FRDS PUBLIC WATER SUPPLY SYSTEM INFORMATION

MAP ID WELL ID LOCATION FROM TP

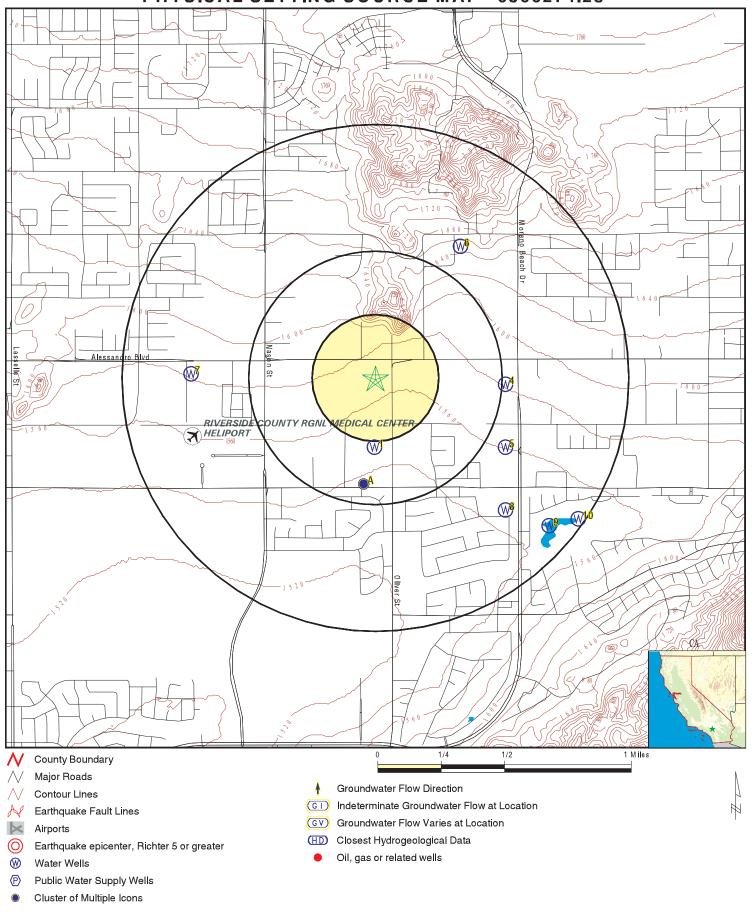
No PWS System Found

Note: PWS System location is not always the same as well location.

## STATE DATABASE WELL INFORMATION

MAP ID	WELL ID	LOCATION FROM TP
1	CADWR0000023813	1/4 - 1/2 Mile South
A3	CADWR800006072	1/4 - 1/2 Mile South
4	CADWR0000007381	1/2 - 1 Mile East
5	CADWR0000013428	1/2 - 1 Mile ESE
7	CADDW0000019863	1/2 - 1 Mile West
8	CADWR0000034939	1/2 - 1 Mile SE
9	CADWR800006060	1/2 - 1 Mile SE
10	CADWR800006061	1/2 - 1 Mile SE

# PHYSICAL SETTING SOURCE MAP - 6366274.2s



SITE NAME: MV Whitney ADDRESS: 14101 Oliver Street

Moreno Valley CA 92555 LAT/LONG: 33.916365 / 117.183937

Brown & Caldwell Consultants

CLIENT: Brown & Cald CONTACT: Jolene Koch INQUIRY #: 6366274.2s

DATE: February 12, 2021 9:20 am

Map ID Direction Distance

Elevation Database EDR ID Number

South 1/4 - 1/2 Mile

Not Reported

Lower

Well ID: 03S03W15F002S Well Type: UNK

Source: Department of Water Resources

Other Name: 03S03W15F002S GAMA PFAS Testing: Not Reported

Groundwater Quality Data: https://gamagroundwater.waterboards.ca.gov/gama/gamamap/public/GamaDataDisplay.asp?dataset=DWR&samp\_

Well Hole Depth:

date=&global\_id=&assigned\_name=03S03W15F002S&store\_num=

GeoTracker Data: Not Reported

A2 South FED USGS USGS40000138940 1/4 - 1/2 Mile

1/4 - 1/2 M Lower

Organization ID: USGS-CA

Organization Name: USGS California Water Science Center

Monitor Location: 003S003W15F001S Well Type: Description: Not Reported HUC: 18070202 Drainage Area: Not Reported **Drainage Area Units:** Not Reported Contrib Drainage Area: Not Reported Contrib Drainage Area Unts: Not Reported

Aquifer: California Coastal Basin aquifers

Formation Type: Not Reported Aquifer Type: Not Reported

Construction Date: Not Reported Well Depth: 244

Well Depth Units: ft

Well Hole Depth Units: Not Reported

Ground water levels, Number of Measurements: 71 Level reading date: 1987-10-27

Feet below surface: 137.57 Feet to sea level: Not Reported

Note: Not Reported

Level reading date: 1987-05-01 Feet below surface: 137.57

Feet to sea level: Not Reported Note: Not Reported

Level reading date: 1986-09-15 Feet below surface: 134.63

Feet to sea level: Not Reported Note: Not Reported

Level reading date: 1986-05-15 Feet below surface: 126.32

Feet to sea level: Not Reported Note: Not Reported

Level reading date: 1985-10-01 Feet below surface: 123.57

Feet to sea level: Not Reported

Note: Other conditions existed that would affect the measured water level.

Level reading date: 1985-05-10 Feet below surface: 125.74

Feet to sea level: Not Reported Note: Not Reported

Level reading date: 1984-09-21 Feet below surface: 124.87

Feet to sea level: Not Reported Note: Not Reported

Level reading date: 1984-04-11 Feet below surface: 127.37

Feet to sea level: Not Reported

Note: A nearby site that taps the same aquifer was being pumped.

Level reading date: 1983-11-30 Feet below surface: 110.60

Feet to sea level:	Not Reported	Note:	Not Reported
Level reading date:	1983-07-27	Feet below surface:	122.29
Feet to sea level:	Not Reported	Note:	Not Reported
Level reading date:	1982-09-15	Feet below surface:	113.51
Feet to sea level:	Not Reported	Note:	Not Reported
Level reading date:	1981-08-19	Feet below surface:	119.63
Feet to sea level:	Not Reported	Note:	Not Reported
Level reading date:	1980-12-04	Feet below surface:	109.90
Feet to sea level:	Not Reported	Note:	Not Reported
Level reading date:	1980-06-13	Feet below surface:	111.50
Feet to sea level:	Not Reported	Note:	Not Reported
Level reading date:	1979-08-30	Feet below surface:	113.92
Feet to sea level:	Not Reported	Note:	Not Reported
Level reading date:	1979-04-24	Feet below surface:	114.00
Feet to sea level:	Not Reported	Note:	Not Reported
Level reading date:	1978-11-16	Feet below surface:	118.70
Feet to sea level:	Not Reported	Note:	Not Reported
Level reading date:	1978-04-14	Feet below surface:	119.80
Feet to sea level:	Not Reported	Note:	Not Reported
Level reading date:	1977-10-05	Feet below surface:	126.00
Feet to sea level:	Not Reported	Note:	Not Reported
Level reading date:	1977-04-15	Feet below surface:	138.60
Feet to sea level:	Not Reported	Note:	Not Reported
Level reading date:	1976-10-22	Feet below surface:	129.60
Feet to sea level:	Not Reported	Note:	Not Reported
Level reading date:	1975-10-29	Feet below surface:	129.60
Feet to sea level:	Not Reported	Note:	Not Reported
Level reading date:	1975-04-02	Feet below surface:	127.50
Feet to sea level:	Not Reported	Note:	Not Reported
Level reading date:	1974-10-15	Feet below surface:	133.30
Feet to sea level:	Not Reported	Note:	Not Reported
Level reading date:	1974-03-25	Feet below surface:	129.10
Feet to sea level:	Not Reported	Note:	Not Reported
Level reading date:	1973-11-06	Feet below surface:	129.70
Feet to sea level:	Not Reported	Note:	Not Reported
Level reading date:	1973-04-13	Feet below surface:	131.30
Feet to sea level:	Not Reported	Note:	Not Reported
Level reading date:	1972-10-17	Feet below surface:	131.80
Feet to sea level:	Not Reported	Note:	Not Reported
Level reading date:	1972-04-26	Feet below surface:	137.70
Feet to sea level:	Not Reported	Note:	Not Reported

Level reading date:	1971-10-15	Feet below surface:	140.60
Feet to sea level:	Not Reported	Note:	Not Reported
Level reading date:	1971-04-01	Feet below surface:	137.10
Feet to sea level:	Not Reported	Note:	Not Reported
Level reading date:	1970-10-14	Feet below surface:	137.40
Feet to sea level:	Not Reported	Note:	Not Reported
Level reading date:	1970-04-08	Feet below surface:	136.50
Feet to sea level:	Not Reported	Note:	Not Reported
Level reading date:	1969-11-12	Feet below surface:	137.80
Feet to sea level:	Not Reported	Note:	Not Reported
Level reading date:	1969-04-11	Feet below surface:	129.11
Feet to sea level:	Not Reported	Note:	Not Reported
Level reading date:	1968-11-14	Feet below surface:	136.11
Feet to sea level:	Not Reported	Note:	Not Reported
Level reading date:	1968-04-03	Feet below surface:	130.41
Feet to sea level:	Not Reported	Note:	Not Reported
Level reading date:	1967-11-01	Feet below surface:	138.11
Feet to sea level:	Not Reported	Note:	Not Reported
Level reading date:	1967-03-30	Feet below surface:	140.01
Feet to sea level:	Not Reported	Note:	Not Reported
Level reading date:	1966-10-31	Feet below surface:	150.31
Feet to sea level:	Not Reported	Note:	Not Reported
Level reading date:	1966-04-26	Feet below surface:	147.91
Feet to sea level:	Not Reported	Note:	Not Reported
Level reading date:	1965-11-09	Feet below surface:	148.95
Feet to sea level:	Not Reported	Note:	Not Reported
Level reading date:	1965-04-22	Feet below surface:	129.94
Feet to sea level:	Not Reported	Note:	Not Reported
Level reading date:	1964-10-07	Feet below surface:	147.03
Feet to sea level:	Not Reported	Note:	Not Reported
Level reading date:	1964-03-26	Feet below surface:	132.04
Feet to sea level:	Not Reported	Note:	Not Reported
Level reading date:	1963-11-01	Feet below surface:	125.94
Feet to sea level:	Not Reported	Note:	Not Reported
Level reading date:	1963-04-02	Feet below surface:	114.10
Feet to sea level:	Not Reported	Note:	Not Reported
Level reading date:	1962-10-24	Feet below surface:	121.61
Feet to sea level:	Not Reported	Note:	Not Reported
Level reading date:	1961-11-09	Feet below surface:	149.46
Feet to sea level:	Not Reported	Note:	Not Reported
Level reading date:	1961-04-15	Feet below surface:	148.82
Feet to sea level:	Not Reported	Note:	Not Reported

Feet to sea level:  Not Reported  Note:  Not Reported  Level reading date: Feet to sea level:  Not Reported  Note:  Not Reported  Not Reported  Note:  Not Reported	
Feet to sea level: Not Reported Note: Not Reported  Level reading date: 1958-11-28 Feet below surface: 134.61	
·	
Level reading date: 1958-04-28 Feet below surface: 139.50	
Feet to sea level: Not Reported Note: Not Reported	
Level reading date: 1957-10-04 Feet below surface: 147.44 Feet to sea level: Not Reported Note: Not Reported	
Level reading date: 1957-04-26 Feet below surface: 148.59	
Feet to sea level: Not Reported Note: Not Reported	
Level reading date: 1956-10-23 Feet below surface: 159.09 Feet to sea level: Not Reported Note: Not Reported	
Level reading date: 1956-02-24 Feet below surface: 141.50	
Feet to sea level: Not Reported Note: Not Reported	
Level reading date: 1955-11-03 Feet below surface: 143.51 Feet to sea level: Not Reported Note: Not Reported	
Level reading date: 1955-04-08 Feet below surface: 139.43 Feet to sea level: Not Reported Note: Not Reported	
Level reading date: 1954-11-21 Feet below surface: 125.79	
Feet to sea level: Not Reported Note: Not Reported	
Level reading date: 1954-04-07 Feet below surface: 111.88 Feet to sea level: Not Reported Note: Not Reported	
Level reading date: 1953-12-23 Feet below surface: 132.11	
Feet to sea level: Not Reported Note: Not Reported	
Level reading date: 1953-10-21 Feet below surface: 134.69 Feet to sea level: Not Reported Note: Not Reported	
Level reading date: 1952-08-06 Feet below surface: 143.56 Feet to sea level: Not Reported Note: Not Reported	
Level reading date: 1952-06-10 Feet below surface: 186.46	
Feet to sea level: Not Reported Note: The site was being	pumpea.
Level reading date: 1952-05-09 Feet below surface: 128.38 Feet to sea level: Not Reported Note: Not Reported	
Level reading date: 1952-04-01 Feet below surface: 99.85 Feet to sea level: Not Reported Note: Not Reported	
Level reading date: 1952-01-24 Feet below surface: 105.51	
Feet to sea level: Not Reported Note: Not Reported	
Level reading date: 1951-06-22 Feet below surface: 140.90 Feet to sea level: Not Reported Note: Not Reported	
Level reading date: 1951-05-29 Feet below surface: 139.20 Feet to sea level: Not Reported Note: Not Reported	

Map ID Direction Distance

Database Elevation EDR ID Number

A3 South 1/4 - 1/2 Mile

**CA WELLS** CADWR8000006072

Lower

State Well #: 03S03W15F001S Station ID: 4346 Well Name: Not Reported Well Use: Unknown

Well Type: Unknown Well Depth:

Basin Name: San Jacinto Well Completion Rpt #: Not Reported

**East** 

**CA WELLS** CADWR0000007381 1/2 - 1 Mile

Higher

Well ID: 03S03W15A001S Well Type: UNK

Source: Department of Water Resources

Other Name: 03S03W15A001S GAMA PFAS Testing: Not Reported

Groundwater Quality Data: https://gamagroundwater.waterboards.ca.gov/gama/gamamap/public/GamaDataDisplay.asp?dataset=DWR&samp\_

date=&global\_id=&assigned\_name=03S03W15A001S&store\_num=

GeoTracker Data: Not Reported

ESE 1/2 - 1 Mile

CADWR0000013428 **CA WELLS** 

**FED USGS** 

USGS40000139052

Lower

Well ID: 03S03W15H001S UNK Well Type:

Source: Department of Water Resources

Other Name: 03S03W15H001S **GAMA PFAS Testing:** Not Reported

Groundwater Quality Data: https://gamagroundwater.waterboards.ca.gov/gama/gamamap/public/GamaDataDisplay.asp?dataset=DWR&samp\_

date=&global\_id=&assigned\_name=03S03W15H001S&store\_num=

GeoTracker Data: Not Reported

NNE 1/2 - 1 Mile Higher

> USGS-CA Organization ID:

Organization Name: USGS California Water Science Center Monitor Location: 010N003W27Q002S Type: Well

COMPUTER GENERATED LAT/LONG. +/- 500FT Description:

Drainage Area: Not Reported HUC: Not Reported Drainage Area Units: Not Reported Contrib Drainage Area: Not Reported

California Coastal Basin aquifers Contrib Drainage Area Unts: Not Reported Aquifer:

Formation Type: Not Reported Aquifer Type: Not Reported Construction Date: Well Depth: Not Reported Not Reported Well Depth Units: Well Hole Depth: Not Reported Not Reported

Well Hole Depth Units: Not Reported

Map ID Direction Distance

Elevation Database EDR ID Number

7 West 1/2 - 1 Mile

CA WELLS CADDW0000019863

Higher

Well ID: 3310009-009 Well Type: MUNICIPAL

Source: Department of Health Services

Other Name: WELL 75 (DESALTER SUPPLY) GAMA PFAS Testing: Not Reported

Groundwater Quality Data: https://gamagroundwater.waterboards.ca.gov/gama/gamamap/public/GamaDataDisplay.asp?dataset=DHS&samp\_

date=&global\_id=&assigned\_name=3310009-009&store\_num=

GeoTracker Data: Not Reported

8
SE CA WELLS CADWR000034939

1/2 - 1 Mile Lower

Well ID: 03S03W15J001S Well Type: UNK

Source: Department of Water Resources

Other Name: 03S03W15J001S GAMA PFAS Testing: Not Reported

Groundwater Quality Data: https://gamagroundwater.waterboards.ca.gov/gama/gamamap/public/GamaDataDisplay.asp?dataset=DWR&samp\_

date=&global\_id=&assigned\_name=03S03W15J001S&store\_num=

GeoTracker Data: Not Reported

1/2 - 1 Mile Lower

State Well #: Not Reported Station ID: 48119
Well Name: EMWD10141 Well Use: Observation

Well Type: Single Well Well Depth: 392

Basin Name: San Jacinto Well Completion Rpt #: Not Reported

10

SE CA WELLS CADWR8000006061 1/2 - 1 Mile

Lower

State Well #:Not ReportedStation ID:48118Well Name:EMWD10140Well Use:ObservationWell Type:Single WellWell Depth:490

Basin Name: San Jacinto Well Completion Rpt #: Not Reported

## AREA RADON INFORMATION

State Database: CA Radon

Radon Test Results

Zipcode	Num Tests	> 4 pCi/L
92555	4	0

Federal EPA Radon Zone for RIVERSIDE County: 2

Note: Zone 1 indoor average level > 4 pCi/L.

: Zone 2 indoor average level >= 2 pCi/L and <= 4 pCi/L.

: Zone 3 indoor average level < 2 pCi/L.

Federal Area Radon Information for RIVERSIDE COUNTY, CA

Number of sites tested: 12

Area	Average Activity	% <4 pCi/L	% 4-20 pCi/L	% >20 pCi/L	
Living Area - 1st Floor	0.117 pCi/L	100%	0%	0%	
Living Area - 2nd Floor	0.450 pCi/L	100%	0%	0%	
Basement	1.700 pCi/L	100%	0%	0%	

# PHYSICAL SETTING SOURCE RECORDS SEARCHED

#### **TOPOGRAPHIC INFORMATION**

USGS 7.5' Digital Elevation Model (DEM)

Source: United States Geologic Survey

EDR acquired the USGS 7.5' Digital Elevation Model in 2002 and updated it in 2006. The 7.5 minute DEM corresponds to the USGS 1:24,000- and 1:25,000-scale topographic quadrangle maps. The DEM provides elevation data with consistent elevation units and projection.

Current USGS 7.5 Minute Topographic Map

Source: U.S. Geological Survey

#### **HYDROLOGIC INFORMATION**

Flood Zone Data: This data was obtained from the Federal Emergency Management Agency (FEMA). It depicts 100-year and 500-year flood zones as defined by FEMA. It includes the National Flood Hazard Layer (NFHL) which incorporates Flood Insurance Rate Map (FIRM) data and Q3 data from FEMA in areas not covered by NFHL.

Source: FEMA

Telephone: 877-336-2627

Date of Government Version: 2003, 2015

NWI: National Wetlands Inventory. This data, available in select counties across the country, was obtained by EDR in 2002, 2005 and 2010 from the U.S. Fish and Wildlife Service.

State Wetlands Data: Wetland Inventory Source: Department of Fish and Wildlife

Telephone: 916-445-0411

#### HYDROGEOLOGIC INFORMATION

AQUIFLOW<sup>R</sup> Information System

Source: EDR proprietary database of groundwater flow information

EDR has developed the AQUIFLOW Information System (AIS) to provide data on the general direction of groundwater flow at specific points. EDR has reviewed reports submitted to regulatory authorities at select sites and has extracted the date of the report, hydrogeologically determined groundwater flow direction and depth to water table information.

#### **GEOLOGIC INFORMATION**

Geologic Age and Rock Stratigraphic Unit

Source: P.G. Schruben, R.E. Arndt and W.J. Bawiec, Geology of the Conterminous U.S. at 1:2,500,000 Scale - A digital representation of the 1974 P.B. King and H.M. Beikman Map, USGS Digital Data Series DDS - 11 (1994).

STATSGO: State Soil Geographic Database

Source: Department of Agriculture, Natural Resources Conservation Service (NRCS)

The U.S. Department of Agriculture's (USDA) Natural Resources Conservation Service (NRCS) leads the national Conservation Soil Survey (NCSS) and is responsible for collecting, storing, maintaining and distributing soil survey information for privately owned lands in the United States. A soil map in a soil survey is a representation of soil patterns in a landscape. Soil maps for STATSGO are compiled by generalizing more detailed (SSURGO) soil survey maps.

SSURGO: Soil Survey Geographic Database

Source: Department of Agriculture, Natural Resources Conservation Service (NRCS)

Telephone: 800-672-5559

SSURGO is the most detailed level of mapping done by the Natural Resources Conservation Service, mapping scales generally range from 1:12,000 to 1:63,360. Field mapping methods using national standards are used to construct the soil maps in the Soil Survey Geographic (SSURGO) database. SSURGO digitizing duplicates the original soil survey maps. This level of mapping is designed for use by landowners, townships and county natural resource planning and management.

# PHYSICAL SETTING SOURCE RECORDS SEARCHED

#### LOCAL / REGIONAL WATER AGENCY RECORDS

FEDERAL WATER WELLS

PWS: Public Water Systems

Source: EPA/Office of Drinking Water

Telephone: 202-564-3750

Public Water System data from the Federal Reporting Data System. A PWS is any water system which provides water to at least 25 people for at least 60 days annually. PWSs provide water from wells, rivers and other sources.

PWS ENF: Public Water Systems Violation and Enforcement Data

Source: EPA/Office of Drinking Water

Telephone: 202-564-3750

Violation and Enforcement data for Public Water Systems from the Safe Drinking Water Information System (SDWIS) after August 1995. Prior to August 1995, the data came from the Federal Reporting Data System (FRDS).

USGS Water Wells: USGS National Water Inventory System (NWIS)

This database contains descriptive information on sites where the USGS collects or has collected data on surface water and/or groundwater. The groundwater data includes information on wells, springs, and other sources of groundwater.

#### OTHER STATE DATABASE INFORMATION

Groundwater Ambient Monitoring & Assessment Program

State Water Resources Control Board

Telephone: 916-341-5577

The GAMA Program is Californias comprehensive groundwater quality monitoring program. GAMA collects data by testing the untreated, raw water in different types of wells for naturally-occurring and man-made chemicals. The GAMA data includes Domestic, Monitoring and Municipal well types from the following sources, Department of Water Resources, Department of Heath Services, EDF, Agricultural Lands, Lawrence Livermore National Laboratory, Department of Pesticide Regulation, United States Geological Survey, Groundwater Ambient Monitoring and Assessment Program and Local Groundwater Projects.

Water Well Database

Source: Department of Water Resources

Telephone: 916-651-9648

California Drinking Water Quality Database Source: Department of Public Health

Telephone: 916-324-2319

The database includes all drinking water compliance and special studies monitoring for the state of California since 1984. It consists of over 3,200,000 individual analyses along with well and water system information.

California Oil and Gas Well Locations

Source: Dept of Conservation, Geologic Energy Management Division

Telephone: 916-323-1779

Oil and Gas well locations in the state.

California Earthquake Fault Lines

Source: California Division of Mines and Geology

The fault lines displayed on EDR's Topographic map are digitized quaternary fault lines prepared in 1975 by the United State Geological Survey. Additional information (also from 1975) regarding activity at specific fault lines comes from California's Preliminary Fault Activity Map prepared by the California Division of Mines and Geology.

**RADON** 

State Database: CA Radon

Source: Department of Public Health

Telephone: 916-210-8558 Radon Database for California

## PHYSICAL SETTING SOURCE RECORDS SEARCHED

Area Radon Information

Source: USGS

Telephone: 703-356-4020

The National Radon Database has been developed by the U.S. Environmental Protection Agency

(USEPA) and is a compilation of the EPA/State Residential Radon Survey and the National Residential Radon Survey. The study covers the years 1986 - 1992. Where necessary data has been supplemented by information collected at

private sources such as universities and research institutions.

EPA Radon Zones Source: EPA

Telephone: 703-356-4020

Sections 307 & 309 of IRAA directed EPA to list and identify areas of U.S. with the potential for elevated indoor

radon levels.

#### **OTHER**

Airport Landing Facilities: Private and public use landing facilities

Source: Federal Aviation Administration, 800-457-6656

Epicenters: World earthquake epicenters, Richter 5 or greater

Source: Department of Commerce, National Oceanic and Atmospheric Administration

California Earthquake Fault Lines: The fault lines displayed on EDR's Topographic map are digitized quaternary fault lines, prepared in 1975 by the United State Geological Survey. Additional information (also from 1975) regarding activity at specific fault lines comes from California's Preliminary Fault Activity Map prepared by the California Division of Mines and Geology.

#### STREET AND ADDRESS INFORMATION

© 2015 TomTom North America, Inc. All rights reserved. This material is proprietary and the subject of copyright protection and other intellectual property rights owned by or licensed to Tele Atlas North America, Inc. The use of this material is subject to the terms of a license agreement. You will be held liable for any unauthorized copying or disclosure of this material.

# **Appendix D: Historical Research Documentation**

# **MV Whitney**

14101 Oliver Street Moreno Valley, CA 92555

Inquiry Number: 6366274.8

February 16, 2021

# The EDR Aerial Photo Decade Package



# **EDR Aerial Photo Decade Package**

02/16/21

Site Name: Client Name:

MV Whitney Brown & Caldwell Consultants

14101 Oliver Street 10777 Westheimer

Moreno Valley, CA 92555 Houston, TX 77042

EDR Inquiry # 6366274.8 Contact: Jolene Koch



Environmental Data Resources, Inc. (EDR) Aerial Photo Decade Package is a screening tool designed to assist environmental professionals in evaluating potential liability on a target property resulting from past activities. EDR's professional researchers provide digitally reproduced historical aerial photographs, and when available, provide one photo per decade.

#### Search Results:

<u>Year</u>	<u>Scale</u>	<u>Details</u>	Source
2016	1"=500'	Flight Year: 2016	USDA/NAIP
2012	1"=500'	Flight Year: 2012	USDA/NAIP
2009	1"=500'	Flight Year: 2009	USDA/NAIP
2006	1"=500'	Flight Year: 2006	USDA/NAIP
2002	1"=500'	Acquisition Date: January 01, 2002	USGS/DOQQ
1996	1"=500'	Acquisition Date: January 01, 1996	USGS/DOQQ
1989	1"=500'	Flight Date: August 15, 1989	USDA
1985	1"=500'	Flight Date: July 28, 1985	USDA
1978	1"=500'	Flight Date: September 20, 1978	USDA
1967	1"=500'	Flight Date: May 15, 1967	USDA
1953	1"=500'	Flight Date: August 28, 1953	USDA
1949	1"=500'	Flight Date: May 23, 1949	USDA
1938	1"=500'	Flight Date: June 14, 1938	USDA

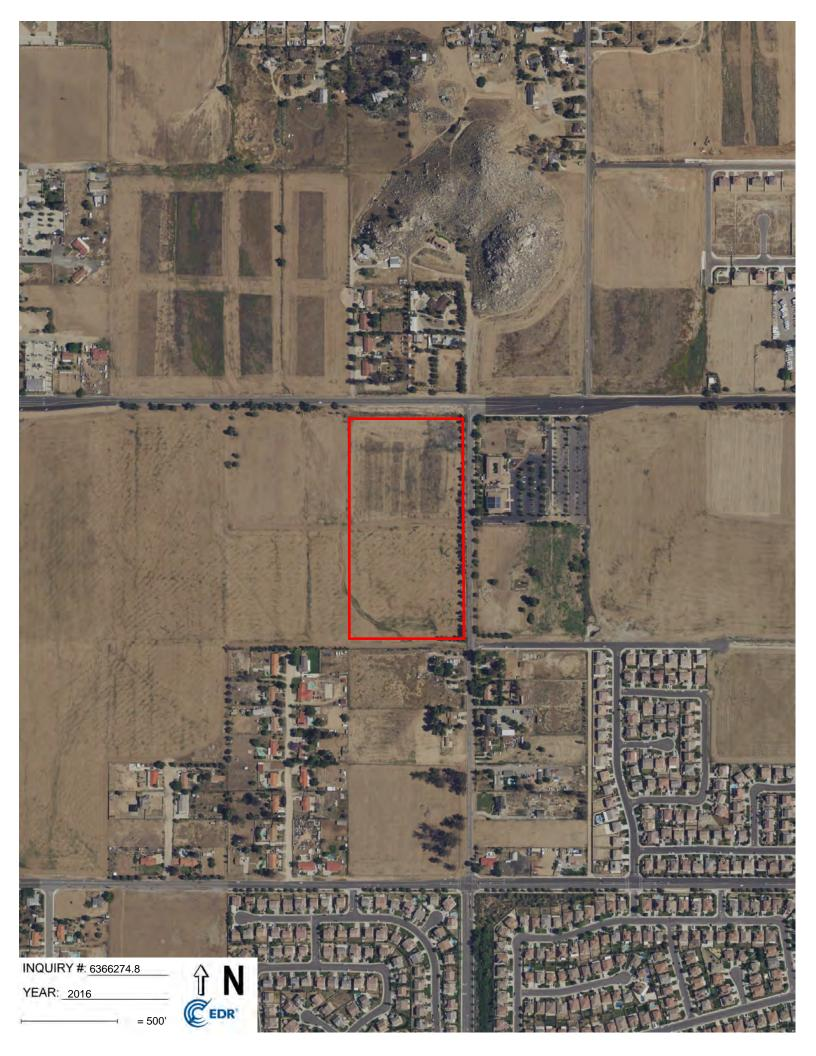
When delivered electronically by EDR, the aerial photo images included with this report are for ONE TIME USE ONLY. Further reproduction of these aerial photo images is prohibited without permission from EDR. For more information contact your EDR Account Executive.

#### **Disclaimer - Copyright and Trademark Notice**

This Report contains certain information obtained from a variety of public and other sources reasonably available to Environmental Data Resources, Inc. It cannot be concluded from this Report that coverage information for the target and surrounding properties does not exist from other sources. NO WARRANTY EXPRESSED OR IMPLIED, IS MADE WHATSOEVER IN CONNECTION WITH THIS REPORT. ENVIRONMENTAL DATA RESOURCES, INC. SPECIFICALLY DISCLAIMS THE MAKING OF ANY SUCH WARRANTIES, INCLUDING WITHOUT LIMITATION, MERCHANTABILITY OR FITNESS FOR A PARTICULAR USE OR PURPOSE. ALL RISK IS ASSUMED BY THE USER. IN NO EVENT SHALL ENVIRONMENTAL DATA RESOURCES, INC. BE LIABLE TO ANYONE, WHETHER ARISING OUT OF ERRORS OR OMISSIONS, NEGLIGENCE, ACCIDENT OR ANY OTHER CAUSE, FOR ANY LOSS OF DAMAGE, INCLUDING, WITHOUT LIMITATION, SPECIAL, INCIDENTAL, CONSEQUENTIAL, OR EXEMPLARY DAMAGES. ANY LIABILITY ON THE PART OF ENVIRONMENTAL DATA RESOURCES, INC. IS STRICTLY LIMITED TO A REFUND OF THE AMOUNT PAID FOR THIS REPORT. Purchaser accepts this Report "AS IS". Any analyses, estimates, ratings, environmental risk levels or risk codes provided in this Report are provided for illustrative purposes only, and are not intended to provide, nor should they be interpreted as providing any facts regarding, or prediction or forecast of, any environmental risk for any property. Only a Phase I Environmental Site Assessment performed by an environmental professional can provide information regarding the environmental risk for any property. Additionally, the information provided in this Report is not to be construed as legal advice.

Copyright 2021 by Environmental Data Resources, Inc. All rights reserved. Reproduction in any media or format, in whole or in part, of any report or map of Environmental Data Resources, Inc., or its affiliates, is prohibited without prior written permission.

EDR and its logos (including Sanborn and Sanborn Map) are trademarks of Environmental Data Resources, Inc. or its affiliates. All other trademarks used herein are the property of their respective owners.



















INQUIRY #: 6366274.8

YEAR: 1978

T N









MV Whitney 14101 Oliver Street Moreno Valley, CA 92555

Inquiry Number: 6366274.4

February 12, 2021

# **EDR Historical Topo Map Report**

with QuadMatch™



# **EDR Historical Topo Map Report**

02/12/21

Site Name: Client Name:

MV Whitney Brown & Caldwell Consultants
14101 Oliver Street 10777 Westheimer

Moreno Valley, CA 92555 Houston, TX 77042 EDR Inquiry # 6366274.4 Contact: Jolene Koch



EDR Topographic Map Library has been searched by EDR and maps covering the target property location as provided by Brown & Caldwell Consultants were identified for the years listed below. EDR's Historical Topo Map Report is designed to assist professionals in evaluating potential liability on a target property resulting from past activities. EDRs Historical Topo Map Report includes a search of a collection of public and private color historical topographic maps, dating back to the late 1800s.

Search Results:		Coordinates:	
P.O.#	NA	Latitude:	33.916365 33° 54' 59" North
Project:	MV Whitney	Longitude:	-117.183937 -117° 11' 2" West
	•	UTM Zone:	Zone 11 North
		UTM X Meters:	482997.18
		UTM Y Meters:	3752897.99
		Elevation:	1569.64' above sea level

#### **Maps Provided:**

2012

1980

1973

1967

1953

1943

1942 1901

#### **Disclaimer - Copyright and Trademark Notice**

This Report contains certain information obtained from a variety of public and other sources reasonably available to Environmental Data Resources, Inc. It cannot be concluded from this Report that coverage information for the target and surrounding properties does not exist from other sources. NO WARRANTY EXPRESSED OR IMPLIED, IS MADE WHATSOEVER IN CONNECTION WITH THIS REPORT. ENVIRONMENTAL DATA RESOURCES, INC. SPECIFICALLY DISCLAIMS THE MAKING OF ANY SUCH WARRANTIES, INCLUDING WITHOUT LIMITATION, MERCHANTABILITY OR FITNESS FOR A PARTICULAR USE OR PURPOSE. ALL RISK IS ASSUMED BY THE USER. IN NO EVENT SHALL ENVIRONMENTAL DATA RESOURCES, INC. BE LIABLE TO ANYONE, WHETHER ARISING OUT OF ERRORS OR OMISSIONS, NEGLIGENCE, ACCIDENT OR ANY OTHER CAUSE, FOR ANY LOSS OF DAMAGE, INCLUDING, WITHOUT LIMITATION, SPECIAL, INCIDENTAL, CONSEQUENTIAL, OR EXEMPLARY DAMAGES. ANY LIABILITY ON THE PART OF ENVIRONMENTAL DATA RESOURCES, INC. IS STRICTLY LIMITED TO A REFUND OF THE AMOUNT PAID FOR THIS REPORT. Purchaser accepts this Report "AS IS". Any analyses, estimates, ratings, environmental risk levels or risk codes provided in this Report are provided for illustrative purposes only, and are not intended to provide, nor should they be interpreted as providing any facts regarding, or prediction or forecast of, any environmental risk for any property. Only a Phase I Environmental Site Assessment performed by an environmental professional can provide information regarding the environmental risk for any property. Additionally, the information provided in this Report is not to be construed as legal advice.

Copyright 2021 by Environmental Data Resources, Inc. All rights reserved. Reproduction in any media or format, in whole or in part, of any report or map of Environmental Data Resources, Inc., or its affiliates, is prohibited without prior written permission.

EDR and its logos (including Sanborn and Sanborn Map) are trademarks of Environmental Data Resources, Inc. or its affiliates. All other trademarks used herein are the property of their respective owners.

# Topo Sheet Key

This EDR Topo Map Report is based upon the following USGS topographic map sheets.

#### 2012 Source Sheets



Sunnymead 2012 7.5-minute, 24000

#### 1980 Source Sheets



Sunnymead 1980 7.5-minute, 24000 Aerial Photo Revised 1978

## 1973 Source Sheets



Sunnymead 1973 7.5-minute, 24000 Aerial Photo Revised 1973

#### 1967 Source Sheets



Sunnymead 1967 7.5-minute, 24000 Aerial Photo Revised 1966

# Topo Sheet Key

This EDR Topo Map Report is based upon the following USGS topographic map sheets.

#### 1953 Source Sheets



Sunnymead 1953 7.5-minute, 24000 Aerial Photo Revised 1951

#### 1943 Source Sheets



PERRIS 1943 15-minute, 62500

## 1942 Source Sheets

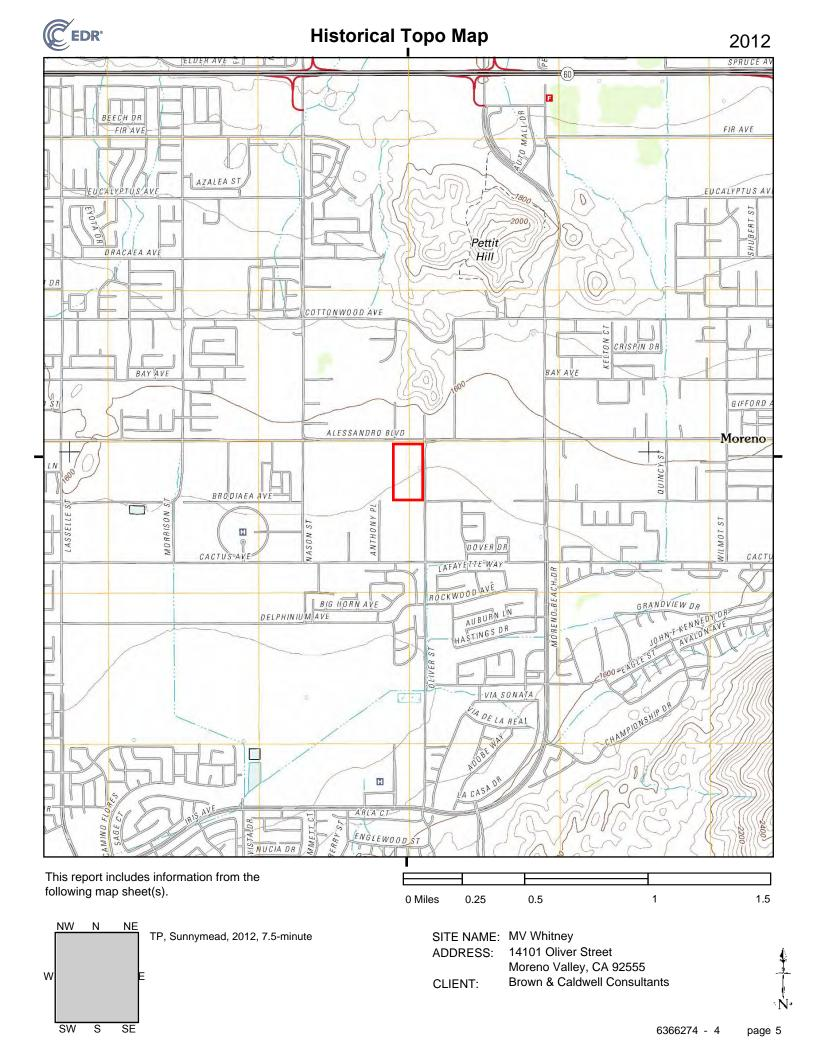


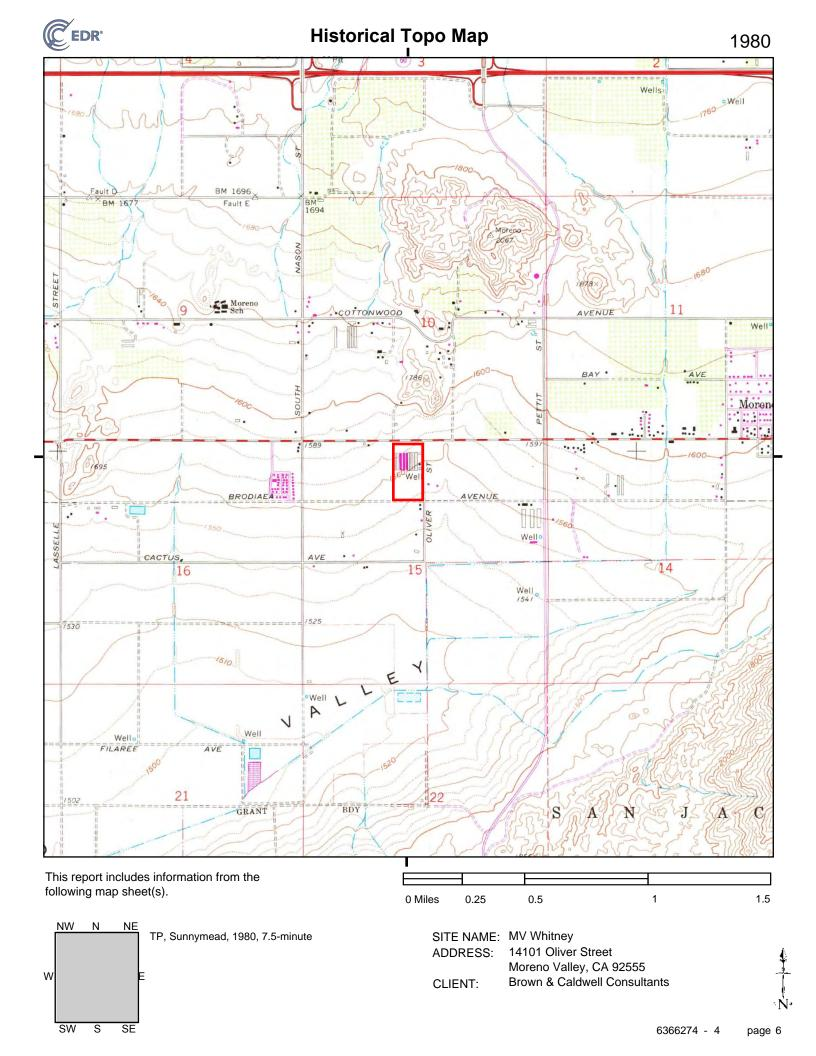
Perris 1942 15-minute, 62500 Aerial Photo Revised 1939

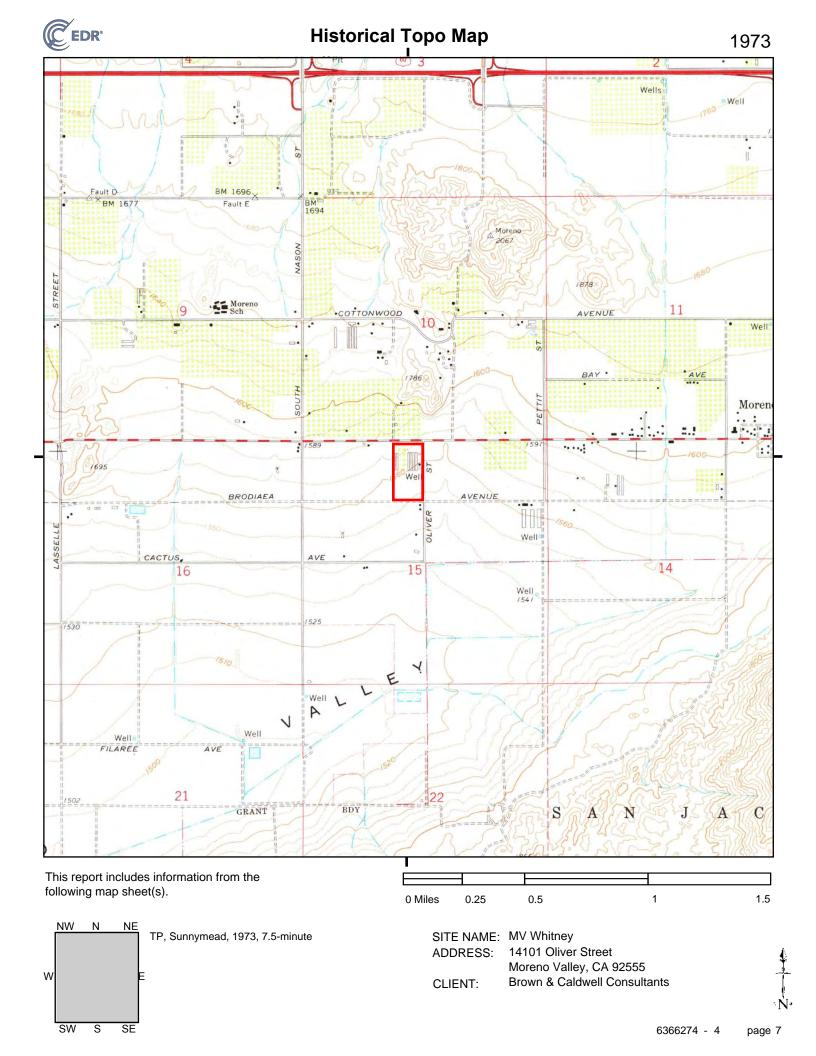
#### 1901 Source Sheets

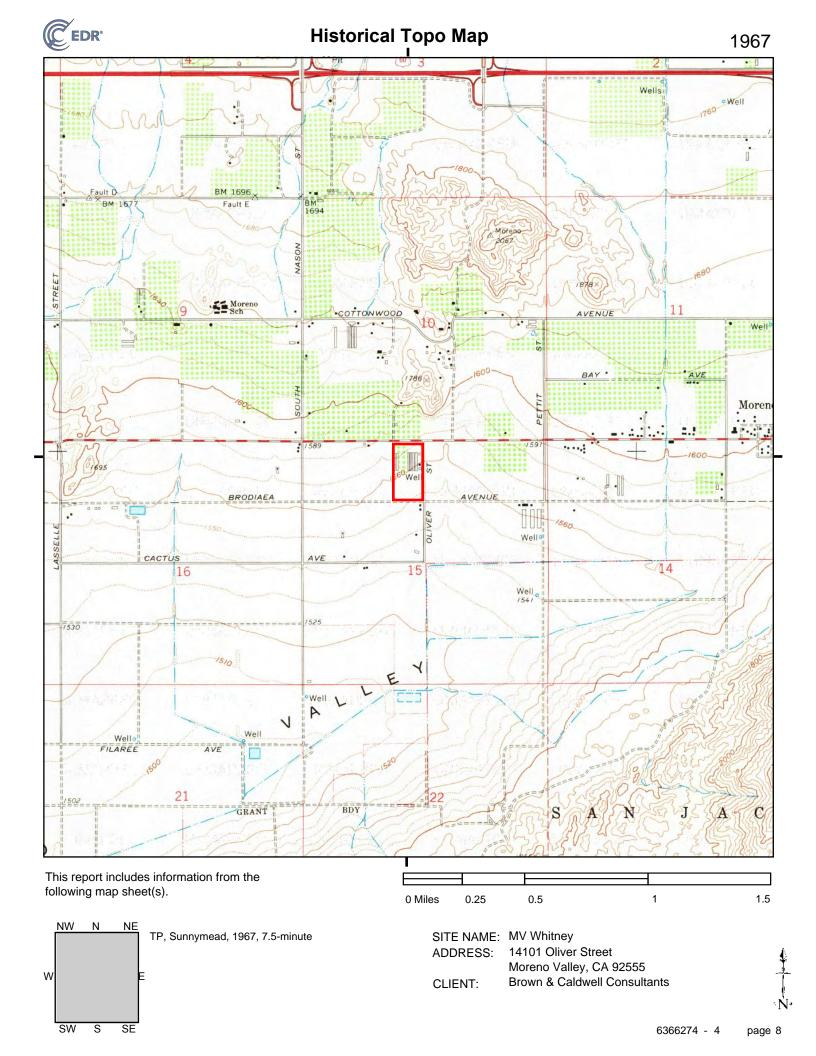


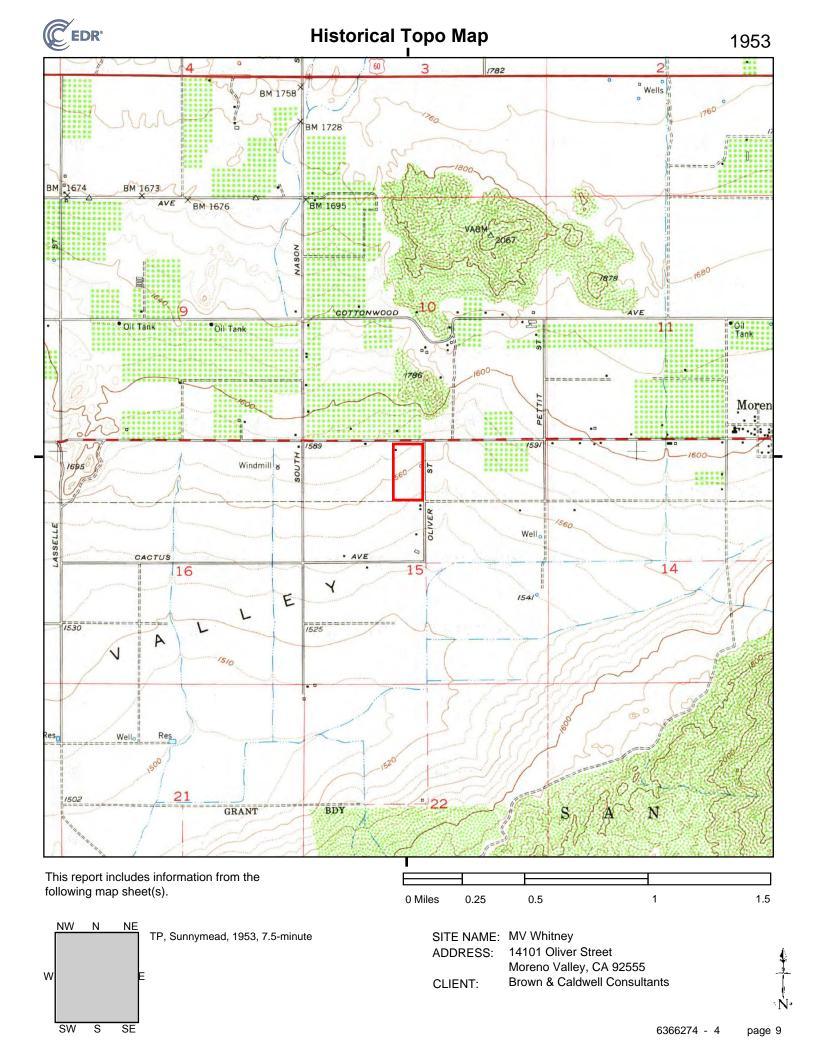
Elsinore 1901 30-minute, 125000

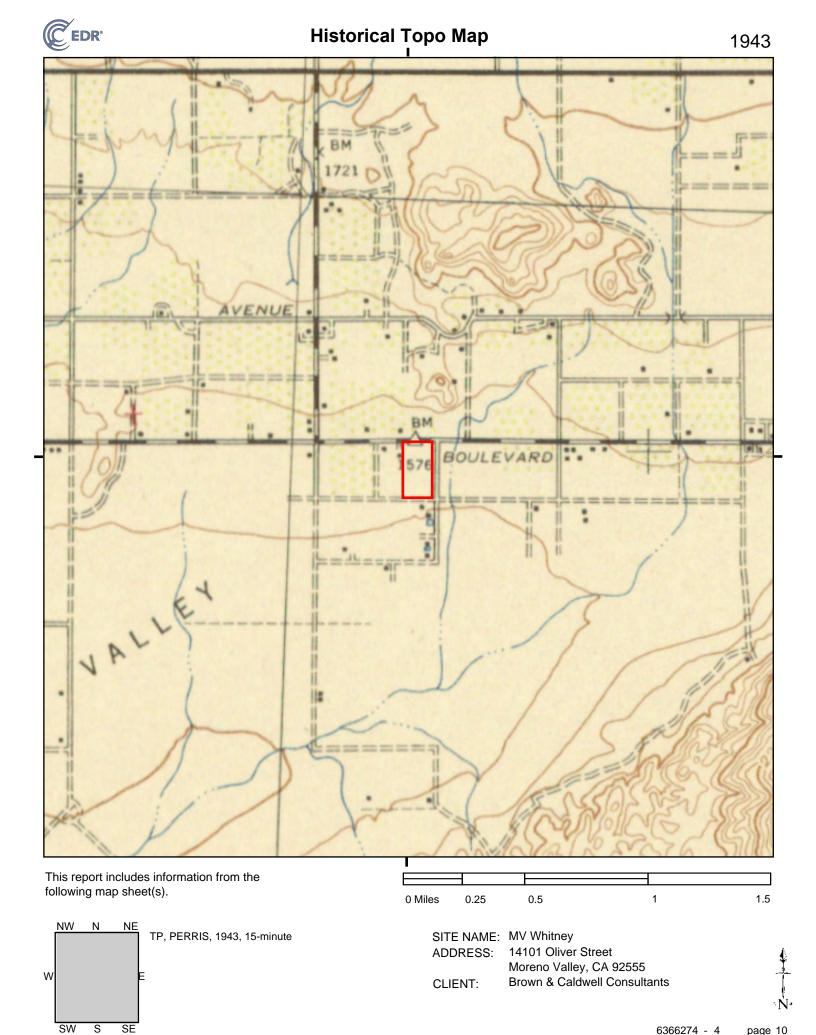


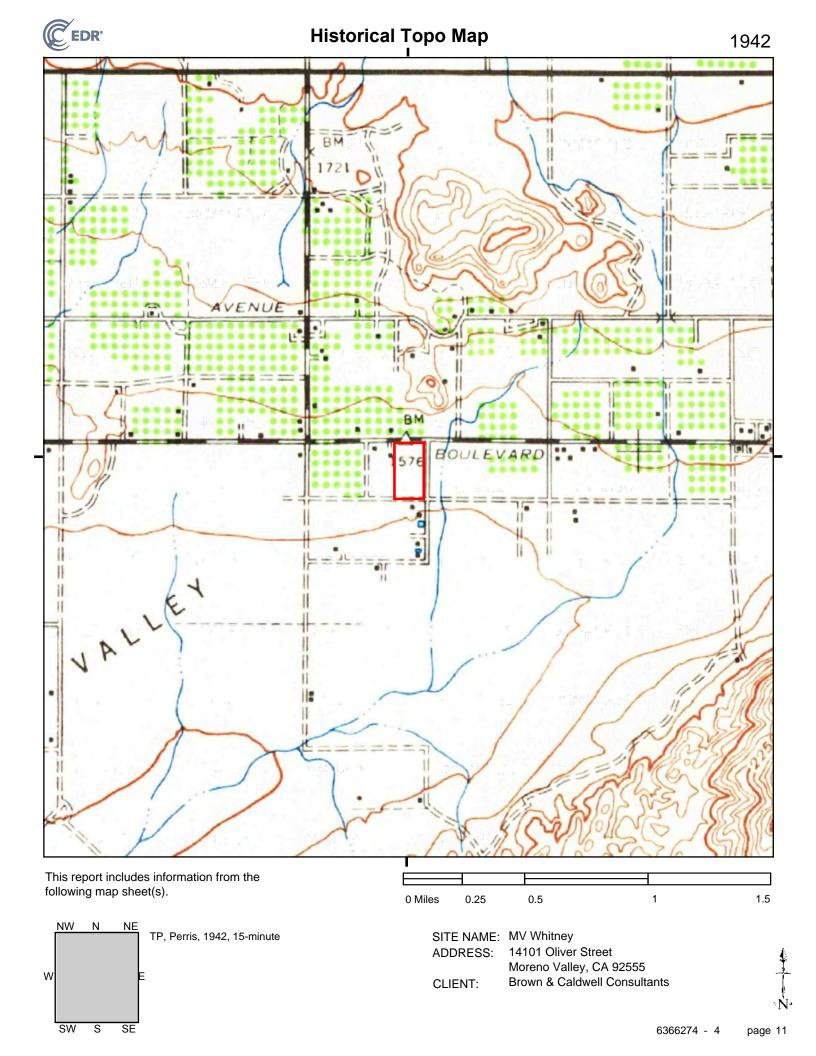




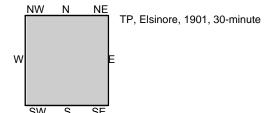








This report includes information from the following map sheet(s).



SITE NAME: MV Whitney

0.25

0 Miles

ADDRESS: 14101 Oliver Street

0.5

Moreno Valley, CA 92555

CLIENT: **Brown & Caldwell Consultants**  1.5

**MV** Whitney

14101 Oliver Street Moreno Valley, CA 92555

Inquiry Number: 6366274.5

February 17, 2021

# The EDR-City Directory Image Report



#### **TABLE OF CONTENTS**

#### **SECTION**

**Executive Summary** 

**Findings** 

**City Directory Images** 

**Thank you for your business.**Please contact EDR at 1-800-352-0050 with any questions or comments.

#### **Disclaimer - Copyright and Trademark Notice**

This Report contains certain information obtained from a variety of public and other sources reasonably available to Environmental Data Resources, Inc. It cannot be concluded from this Report that coverage information for the target and surrounding properties does not exist from other sources. NO WARRANTY EXPRESSED OR IMPLIED, IS MADE WHATSOEVER IN CONNECTION WITH THIS REPORT. ENVIRONMENTAL DATA RESOURCES, INC. SPECIFICALLY DISCLAIMS THE MAKING OF ANY SUCH WARRANTIES, INCLUDING WITHOUT LIMITATION, MERCHANTABILITY OR FITNESS FOR A PARTICULAR USE OR PURPOSE. ALL RISK IS ASSUMED BY THE USER. IN NO EVENT SHALL ENVIRONMENTAL DATA RESOURCES, INC. BE LIABLE TO ANYONE, WHETHER ARISING OUT OF ERRORS OR OMISSIONS, NEGLIGENCE, ACCIDENT OR ANY OTHER CAUSE, FOR ANY LOSS OR DAMAGE, INCLUDING. WITHOUT LIMITATION, SPECIAL, INCIDENTAL, CONSEQUENTIAL, OR EXEMPLARY DAMAGES. ANY LIABILITY ON THE PART OF ENVIRONMENTAL DATA RESOURCES, INC. IS STRICTLY LIMITED TO A REFUND OF THE AMOUNT PAID FOR THIS REPORT. Purchaser accepts this Report "AS IS". Any analyses, estimates, ratings, environmental risk levels or risk codes provided in this Report are provided for illustrative purposes only, and are not intended to provide, nor should they be interpreted as providing any facts regarding, or prediction orforecast of, any environmental risk for any property. Only a Phase I Environmental Site Assessment performed by an environmental professional can provide information regarding the environmental risk for any property. Additionally, the information provided in this Report is not to be construed as legal advice.

Copyright 2020 by Environmental Data Resources, Inc. All rights reserved. Reproduction in any media or format, in whole or in part, of any report or map of Environmental Data Resources, Inc. or its affiliates is prohibited without prior written permission.

EDR and its logos (including Sanborn and Sanborn Map) are trademarks of Environmental Data Resources, Inc. or its affiliates. All other trademarks used herein are the property of their respective owners.

#### **EXECUTIVE SUMMARY**

#### **DESCRIPTION**

Environmental Data Resources, Inc.'s (EDR) City Directory Report is a screening tool designed to assist environmental professionals in evaluating potential liability on a target property resulting from past activities. EDR's City Directory Report includes a search of available city directory data at 5 year intervals.

#### **RECORD SOURCES**

EDR's Digital Archive combines historical directory listings from sources such as Cole Information and Dun & Bradstreet. These standard sources of property information complement and enhance each other to provide a more comprehensive report.

EDR is licensed to reproduce certain City Directory works by the copyright holders of those works. The purchaser of this EDR City Directory Report may include it in report(s) delivered to a customer. Reproduction of City Directories without permission of the publisher or licensed vendor may be a violation of copyright.



# RESEARCH SUMMARY

The following research sources were consulted in the preparation of this report. A check mark indicates where information was identified in the source and provided in this report.

<u>Year</u>	Target Street	Cross Street	<u>Source</u>
2017	$\overline{\checkmark}$	$\overline{\checkmark}$	EDR Digital Archive
2014	$\overline{\checkmark}$	$\overline{\checkmark}$	EDR Digital Archive
2010	$\overline{\checkmark}$	$\overline{\checkmark}$	EDR Digital Archive
2005	$\overline{\checkmark}$	$\overline{\checkmark}$	EDR Digital Archive
2000	$\overline{\checkmark}$	$\overline{\checkmark}$	EDR Digital Archive
1995	$\overline{\checkmark}$	$\overline{\checkmark}$	EDR Digital Archive
1992	$\overline{\checkmark}$	$\overline{\checkmark}$	EDR Digital Archive
1985	$\overline{\checkmark}$	$\overline{\checkmark}$	Haines Criss-Cross Directory
1980	$\overline{\checkmark}$	$\overline{\square}$	Haines Criss-Cross Directory
1976	$\overline{\checkmark}$	$\overline{\checkmark}$	Haines Criss-Cross Directory
1971			Haines Criss-Cross Directory

# **FINDINGS**

## TARGET PROPERTY STREET

14101 Oliver Street Moreno Valley, CA 92555

<u>Year</u>	CD Image	Source	
OLIVER ST			
2017	pg A6	EDR Digital Archive	
2014	pg A12	EDR Digital Archive	
2010	pg A18	EDR Digital Archive	
2005	pg A24	EDR Digital Archive	
2000	pg A29	EDR Digital Archive	
1995	pg A34	EDR Digital Archive	
1992	pg A37	EDR Digital Archive	
1985	pg A40	Haines Criss-Cross Directory	
1980	pg A43	Haines Criss-Cross Directory	
1976	pg A46	Haines Criss-Cross Directory	
1971	-	Haines Criss-Cross Directory	Street not listed in Source

6366274-5 Page 2

# **FINDINGS**

## **CROSS STREETS**

<u>Year</u>	CD Image	Source
-------------	----------	--------

# **ALESSANDRO BLVD**

2017	pg. A2	EDR Digital Archive
2014	pg. A8	EDR Digital Archive
2010	pg. A14	EDR Digital Archive
2005	pg. A20	EDR Digital Archive
2000	pg. A26	EDR Digital Archive
1995	pg. A31	EDR Digital Archive
1992	pg. A35	EDR Digital Archive
1985	pg. A38	Haines Criss-Cross Directory
1985	pg. A39	Haines Criss-Cross Directory
1980	pg. A41	Haines Criss-Cross Directory
1980	pg. A42	Haines Criss-Cross Directory
1976	pg. A44	Haines Criss-Cross Directory
1976	pg. A45	Haines Criss-Cross Directory
1971	-	Haines Criss-Cross Directory

Street not listed in Source

6366274-5 Page 3



<u>Target Street</u> <u>Cross Street</u> <u>Source</u>
- ∠ EDR Digital Archive

#### **ALESSANDRO BLVD 2017**

26755 VALLEY CHRISTIAN ACADEMY

26871 ADEMU-JOHN, SAMUEL A

AGUAS, FRANCISCA

AIELLO, JOSEPH A

ALFARO, ADOLFO

ASHLEY, HOWARD B

AYALA, MARIA E

**BELL PLUMBING COMPANY** 

BELMAN, BLASS

BICKEL, KATHLEEN A

BRUBECK, CAROL

CALDERON, JORGE E

CAMACHO, JORGE

CANOVAS, ANA L

CANOVAS, CESAR F

CASTANEDA, CLAUDIA

CEJA, B J

CHAVEZ, JUAN J

CISNEROS, ERICK

COOK, THERESA

CORRAL, ARMANDO O

COUNTRY SQUIRE MOBILE ESTATES

DAVIS, DEMARICE M

DODSON, JEAN I

DOLAN, PATRICK

DOZIER, DAVID A

FONSECA, CRYSTAL

FRANCO, CELIA

GARCIA, BENJAMIN R

GARCIA, MIGUEL

GRANADOS, IGNACIO

HART, PAUL W

HENGLER, PAMELA J

KAISER, WILLIAM O

LEONARD, JAMES E

MCKNIGHT, TROY P

MEDINA, EDITH V

MENDOZA, ENRIQUE

MERCED, CARA M

MOORE, JAMES L

NUNEZ, MIGUEL A

OCHOA, MARIA I

OITERONG, FRANSIA

PADILLA, ENRIQUE R

PALACIOS, VICTOR M

PINEDA, RUBI

PURCELL, CAROL A

RAMOS, RAUL

RANGEL, GONZALO G

REYES, MARCO A

Target Street Cross Street Source
- CDR Digital Archive

# ALESSANDRO BLVD 2017 (Cont'd)

26871 RICO, JOAQUIN

RIOS, VICTORIA

RIVERA, EDUARDO H ROBERSON, SHERRIE A ROBERTS, ERNEST W

RODRIGUEZ, JORGE

ROJAS, KIARA

ROJAS, MARIO

ROSILES, RUTH

RUIZ, MARICELA

SALCIDO, MARIA I

SALCIDO, RICARDO

SERRANO, DAISY

SHERMAN, DESEAN

SILVA, CARLOS

SIZELOVE, LAWRENCE D

SMITH, LISA A

SOTO, ANA L

SPENCER, PAUL G

STENBACHER, GEORGE R

TANDBERG, JAMIE J

TORRES, JUAN

TORRES, LAURA P

TOTH, C

TRAN, TRANG V

VALDEZ, ADAH

VASQUEZ, JUAN C

VELASCO, ELISEO

VILLAGRANA, OMAR

VILLALPANDO, CARLOS

VODEGEL, WYNFRED H

WALTER, WENDY C

WATSON, DESIREE A

WILLIAMSON, ROBERT M

WILSON, RONALD A

ZAMBRANO, GUILLERMO

27046 JEHOVAHS WITNESS

27390 NICOLIS, ERNEST

27555 DISCOVERY CHRISTIAN CHURCH OF MORENO

28095 MARTINEZ, CARLOS M

28105 AHMED, JAVED

28119 KARLINGER, MICHAEL

O & J GOLF CONSTRRUCTION INC

28163 MOREHOUSE, LINDA M

28165 VALDES, HIPOLITO

28167 LIMOGES, LORI

28177 SANTIAGO, RUBEN

28189 KUANG, LIN Y

28235 WHEAT, CHARLES H

28300 MORTON, ROCKIE D

# ALESSANDRO BLVD 2017 (Cont'd)

28344	GOULD, BRENDAN R
28382	NIEVES, LAURA
28412	MORLEY, JOSHUA R
28432	ARDON, CAIN H
28460	MCLAUGHLIN, KYLE J
28472	DIGALIZIA, LISA M
28549	SUMMIT, NORA N
28574	SANDO, CHRISTINA
28576	YDEEN, JEREMY R
28580	CARACOZA, CHIHARU
28594	DYER, LYDIA
28614	MEZA, JAQUELINA
28700	COLLINS, CHARLES
28720	HERPICK, STANTON R
28741	HORTA, KRISTINA
	JOHNS LITE DELIVERY
28791	FLORES, GRACIELA C
28819	VALDEZ, PATRICK
28825	GONZALEZ, CLEMENTINA
28836	HILL, DELIA
28839	CORNEJO, STEVE
28850	CUNNINGHAM, JESSICA M
28851	HERNANDEZ, DAVID
28857	JACKSON, ELVINCENT
28862	SANCHEZ, RAFAEL C
28869	PRADO, JOHN J
28882	MIRANDA, RAMIRO P
28900	REISING, RICHARD R
28910	ORTIZ, GERARDO
28930	ALARCON, ANGEL R
28949	ROWAN, LAVERNE
29010	EASTER MARKET
	UHAUL
29030	HERNANDEZ, ARLENE
	PALMER, SHELIA L
29050	HUERTA, EMILIA
29062	SANDERS, N
29075	GARCIA, STEVE J
29086	MONEY, BRYAN G
29098	MONTEJANO, HECTOR
29105	REILLY, JOSEPH R
29110	BROOKS, AMY M
29124	BRYANT, JAMES D
29135	COFFER, KEVIN W
29144	DYKSTRA, EDWARD
29166	AMATULLI, PETER D
29175	DEWEES, BRENDA
29173	STEVENS, TANNER
29205	COSGROVE, MATTHEW J
29203	DANIELS, JACK C
23210	DANIELO, JAON O

Target Street Cross Street Source
- Source EDR Digital Archive

# ALESSANDRO BLVD 2017 (Cont'd)

29230 29240	RODRIGUEZ, GLADYS VALENCIA, MIGUEL S

Target Street Cross Street Source

- EDR Digital Archive

	<b>V2.172.</b>
404==	
	HOFFMAN, JACK J
	PAGELLER, FRANCIS C
13620	•
	BELCHER, MICHAEL
13635	KELLY, DANIEL
13641	BARSTOW, CHARLES L
13671	BARRAGAN, SANTOS D
13715	VILLALOBOS, JOAM
14270	HARTL, MICHAEL
14275	MCGOWAN, LINDA R
14281	HOBBS, DIANNA M
14310	VALDIVIA, OSCAR A
14330	JONES SERVICE COMPANY
	JONES, SERVICE
14335	RODRIGUEZ, VENA I
14360	FARFAN, OLGA
14420	MOORE, ROBERT W
14470	WILSON, YVETTE H
15545	VALENTINE, DUANE D
15590	KLOBUCHAR, MICHAEL E
15595	CHARLES, RALPH E
15600	KINNEY, HASIAM S
15605	BLACK, FREDERICK
15610	GUTIERREZ, OSCAR O
15615	MCMANUIS, CHARLES M
15625	SLADE, ROBERT L
15630	CHAPPELL, TRACY A
15635	MOTA, FERNANDO
15645	MORALES, JOSE M
15650	CONLEY, JOHN M
15660	MACK, SMELLEY A
15665	
15670	WARREN, VIVIAN M
15675	BOWERS, JOHN L
15680	GARCIA, PEDRO
15685	ABDELWAHAB, MOHAMED S
15690	JOHNSON, ARTIS S
15695	FUENTES, JENE
15700	WELLER, STEPHEN D
15705	
15710	GARZA, JERRY G
15720	CRAWFORD, SHAD
15730	BOWERS, MAY
15735	LESURE, DAMON Y
15740	JAVIER, ROSARIO
15745	-
15750	
15755	PHILLIPS, LEROY J
15760	CARTER, JOSEPH L
15765	SAUCEDO, FRED D
	,

Target Street Cross Street Source

→ EDR Digital Archive

OLIVER ST 2017 (Cont'd)

15770	STODDARD, PATRICK
15775	CRAWFORD, OLIVER R
15780	WARDLE, KYLE C
15785	SECCO, LOUIS
15790	SANTIBANEZ, RON P
15800	HINTON, CHARLENE L
15810	JOHNSON, EDWARD T
15820	CASTILLO, AIREL
15825	ORONA, LOUIS
15830	FEIFAY, MABEL
15835	EMANUEL, EDWIN L
15840	HAGELSTEIN, JAMES M
15845	CORNELIUS, ANDREW J
15848	RUIZ, GUDELLA R
15851	VARPETYAN, NERSES
15854	ZAVALA, MARCO
15857	DUDLEY, JAMES R
15860	WATERS, LINDA G
15863	WHITE, ANH K
15869	FAATILIGA, MILA
15875	HERRING, MICHAEL E

<u>Target Street</u> <u>Cross Street</u> <u>Source</u>
- ∠ EDR Digital Archive

#### **ALESSANDRO BLVD 2014**

26755 VALLEY CHRISTIAN ACADEMY

VALLEY CHRISTIAN CHURCH

26871 ADEMU-JOHN, SAMUEL A

AGUAS, FRANCISCA

AIELLO, JOSEPH A

ALDANA, ISRAEL A

ALLEN, CAROL H

ANGULO, RAUL C

ANTIMO, MICHAEL

ASHLEY, HOWARD B

AYALA, MARIA E

BELMAN, JACINTO

BELTRAN, LORETO

BERLANDIER, LUCY D

BILLINS, SHANNON

CALDERON, JORGE E

CANOVAS, CESAR

CARDENAS, JESS

COOK, GARY E

CORRAL, ARMANDO O

COUGHLIN, ALLISON

COUNTRY SQUIRE MOBILE ESTATES

CROCI, ROBERT

CUEVAS, GUILLERMO

CURTIS, MARY

DODSON, JEAN I

DUGGAN, JOHNNY

DUNNINGTON, DANIEL J

EDISON, BRIAN

FLORES, JIRBOFIO

FRANCO, CELIA

GRANADOS, IGNACIO

GUITRON, ANDRES

HAHN, KIMBERLY L

HARDER, DEBRA R

HENGLER, PAMELA J

HERNANDEZ, LUCIA

HINIS, RUSS

JIMENEZ, JOHN J

KAISER, WILLIAM O

LEONARD, JAMES E

MAXWELL, ANITA J

MCCOLL, PATRICK G

MCKNIGHT, TROY P

MEDINA, EDITH

MOFFITT, JAMES E

MOORE, JAMES L

MORGAN, LESLIE

MOYA, VERONICA

NUNEZ, MIGUEL A

Target Street Cross Street Source
- Coss Street EDR Digital Archive

## ALESSANDRO BLVD 2014 (Cont'd)

26871 OROZCO, FRANCISCO

PINEDA, RUBI

PURCELL, CAROL A

RANGEL, GONZALO G

REYES, MARINA L

ROBERSON, SHERRIE A

ROBERTS, ERNEST W

ROBLEDO, ENRIQUE

RODRIGUEZ, ROSARIO M

RUIZ, MARICELA

SALCIDO, RAMON

SALDANA, ARACELI

SALGADO, NICOLAS

SERRANO, DAISY

SILABAN, ABDUN H

SIZELOVE, TYLER

SPENCER, MARTHA E

STENBACHER, GEORGE R

STOWELL, SARA

TANDBERG, JAMIE J

TORRES, LAURA P

TOTH, CHRISTINA L

TRAN, TRANG V

TRIPONE, VICKI L

TURNER, CASSIOPEI T

VALENCIANO, A

VASQUEZ, JUAN C

VELASCO, ELISEO

VERDUZCO, JUAN

VILLAGRANA, OMAR

VILLALPANDO, IRMA

WALTER, WENDY C

WATSON, DESIREE A

WATTS, LEANNA S

WILSON, RONALD A

WIMATH, WILLIAM

YBARRA, TERRY

ZAMBRANO, GUILLERMO

27390 NICOLIS, ERNEST

27555 DISCOVERY CHRISTIAN CHURCH OF MORENO

27850 OCCUPANT UNKNOWN,

28095 MARTINEZ, CARLOS M

28105 AHMED, JAVED

28119 KARLINGER, MICHAEL

28137 OCCUPANT UNKNOWN,

28161 HAWKINS, LARLA L

28163 TAYLOR, PAULINE

28165 VALDES, HIPOLITO

28177 SANTIAGO, RUBEN

28189 KUANG, LIN Y

# ALESSANDRO BLVD 2014 (Cont'd)

28194	OCCUPANT UNKNOWN,
28196	•••••
28221	VANDERVRIJHOEF, GREGG V
28235	WHEAT, CHARLES H
28300	NUNEZ, ALBERTO G
28344	GOULD, BRENDAN R
28350	DUNCAN, LACEY
28356	OCCUPANT UNKNOWN,
28382	NIEVES, LAURA
28412	MORLEY, JOSHUA
28432	ARDEN, JAMIE
28446	BORIBOUN, ANOUPHONE
28460	MCLAUGHLIN, KYLE J
28470	OCCUPANT UNKNOWN,
28472	DIGALIZIA, LISA M
28549	MARTIN, JOYCE
28566	OCCUPANT UNKNOWN,
28576	DEEN, JEREMY R
28580	RIOS, JOSE
28594	OCCUPANT UNKNOWN,
28612	OCCUPANT UNKNOWN,
28614	DYER, LYDIA
28616	OCCUPANT UNKNOWN,
28700	BOND, DARLENE
28720	HERPICK, STANTON R
28741	JOHNS LITE DELIVERY
	NICHOLSON, DON E
28765	COPAS, ANNETTE
28780	CAMATO, OBED P
28791	FELAYO, MARCIAL
28819	VALDEZ, PATRICK
28820	ADIEUX TERMITE & PEST CONTROL
	GOGLIA, DJAN F
28825	GONZALEZ, CLEMENTINA
28836	HILL, DELIA
28839	CORNEJO, STEVE
28850	RUFF, ANTHONY A
28851	HERNANDEZ, HILDA I
28857	COVEY-JORDAN, CATHERINE C
28862	CHAVEZ, RAPHAEL
28869	PRADO, JOHN J
28873	ACE WEED ABATEMENT INC
	WHITAKER, SIDNEY L
28882	LUNA, JOSE L
28900	REISING, RICHARD R
28910	ROQUE, JOSE A
28915	DELLARIO, ANDREW C
28929	GONZALEZ, MARISA
28930	KNIGHT, EDWARD J
28949	ROWAN, LAVERNE

<u>Target Street</u> <u>Cross Street</u> <u>Source</u>
- EDR Digital Archive

# ALESSANDRO BLVD 2014 (Cont'd)

29010	EASTER MARKET
29050	PEREZ, GUSTAVO
29062	FREDERICK, DAVID A
29075	GARCIA, STEVE J
29076	ROBERTS, TYRON
29086	MONEY, BRYAN G
29098	OCCUPANT UNKNOWN,
29105	REILLY, JOSEPH R
29110	BURKE, BEVERLY J
29124	BRYANT, JAMES D
29135	COFFER, KEVIN W
29144	DYKSTRA, EDWARD
29155	LADAWON, NATTAPONG
29166	AMATULLI, PETER D
29175	DEWEES, BRENDA
29180	FRANKLIN, DAVID L
29205	COSGROVE, MATTHEW J
29210	DANIELS, JACK C
29220	FIERRO LORENZO
	FIERRO, LORENZO A
	GOLDEN STATE ROOFING
29230	RODRIGUEZ, GLADYS
29235	OCCUPANT UNKNOWN,
29240	VALENCIA, MIGUEL S

Target Street Cross Street Source

- EDR Digital Archive

12155	HOFFMAN, JACK J
12185	GRIFFIS, GARY W
13610	PAGELLER, FRANCIS C
13620	LUGO, DANIEL S
13625	HENSLEY, CALVIN L
13641	BARSTOW, CHARLES L
13671	OCCUPANT UNKNOWN,
13675	POLLOCK, EVAN F
13711	OCCUPANT UNKNOWN,
13715	BARRAGAN, SANTOS D
13781	HANSEN, DIANE C
14270	HARTL, MICHAEL
14275	GONZALEZ, LORENA
14281	HOBBS, DIANNA M
14310	VALDIVIA, OSCAR A
14330	KREJCI, CHRISTOPHER A
14335	OCCUPANT UNKNOWN,
14360	PEREZ, JAIME
14420	MOORE, ROBERT W
14470	HERRING, LARRY D
15545	VALANTINE, JILL A
15555	OCCUPANT UNKNOWN,
15590	KLOBUCHAR, MICHAEL E
15595	CHARLES, RALPH E
15600	OCCUPANT UNKNOWN,
15605	WILLIAMS, YOLANDA A
15610	GUTIERREZ, OSCAR O
15615	MCMANUIS, CHARLES M
15620	CAMPBELL, LARRY L
15625	SLADE, ROBERT L
15630	WILLIAMS, ELLA M
15635	MOTA, FERNANDO
15640	GALVAN, RAUL
15645	OCCUPANT UNKNOWN,
15650	CONLEY, JOHN M
15660	HENDERSON, GENVEVIE
15665	MOY, JING M
15670	DUDECK, RONALD R
15675	BOWERS, JOHN L
15680	GARCIA, PEDRO
15685	ABDELWAHAB, MOHAMED S
15690	JOHNSON, ARTIS S
15695	FUENTES, JENE
15700	WELLER, STEPHEN D
15705	•
	MITCHELL, KIM
15710	GARZA, JERRY G
15715	OVERPON, PIERRE
15720	BEAM, PHILIP L
15725	SMITH, DONALD G
	,

Target Street Cross Street Source

→ EDR Digital Archive

OLIVER ST 2014 (Cont'd)

15730	BOWERS, MAY
15735	LESURE, DAMON Y
15740	JAVIER, ROSARIO
15745	GIST, JOHN E
15750	THOMAS, DAVID J
15755	PHILLIPS, LEROY J
15760	NELSON, CHRISTOPHER A
15765	RAYMOND, OCIE A
15770	MEZA, RONALD A
15775	CRAWFORD, OLIVER R
15780	SIMMONS, JOHN M
15785	FURLONG, KIMBERLY
15790	SANTIBANEZ, RON P
15795	OCCUPANT UNKNOWN,
15800	GOFF, CHARLENE H
15810	JOHNSON, EDWARD T
15820	DO, TRAM B
15825	ORONA, LOUIS
15830	SEISAY, PRINCESS
15835	EMANUEL, EDWIN L
15840	HAGELSTEIN, JAMES M
15845	DURANT, SANDRA
15848	DAVILA, MICHAEL J
15851	GARCIA, ANTONIO
15854	KING, THOMAS
15857	DUDLEY, JAMES R
15860	TAYLOR, TATUM D
15863	WHITE, ANH K

15875 CHANG, YU J

<u>Target Street</u> <u>Cross Street</u> <u>Source</u>
- ∠ EDR Digital Archive

#### **ALESSANDRO BLVD 2010**

26755 VALLEY CHRISTIAN CHURCH

26871 AGUAS, FRANCISCA

AIELLO, JOSEPH A

ALEJANDRE, JOSEPH B

ALLEN, CAROL H

ALLEY, SUSAN M

ALLPHIN, CHERYL L

ASHLEY, HOWARD B

AVANT, MAY D

BAKER, JOHN E

BALAZS, ERICA

BARRAGAN, HERMELINDA

BELTRAN, LORETO

BICKEL, KATHLEEN A

BULLOCK, REBECCA J

BUNNING, HERBERT G

BURTON, JOYCE M

CABE, S

CANOVAS, CESAR

CARDIN, STEVEN

CLARK, PRISCILLA E

CONNER, MATTHEW

CORRAL, ARMANDO O

COUNTRY SQUIRE MOBILE ESTATES

CROCI, ROBERT

DAVIS, GERALDINE

DODSON, JEAN A

ELLISON, JEAN P

EUCEDA, ROBERTO

FRANCO, BERENICE A

GARCIA, BENJAMIN R

GLANCY, GARY

GOMEZ, MIGUEL M

GRANADOS, BONNIE

**GUTIERREZ, LETICIA** 

HARDER, DEBRA R

HARTMAN, MICHELE

HILDRETH, WILLIAM

HOOPER, KENNETH L

JACOBS, MARY L

JIMENEZ, JOHN J

JONES, CINDY G

KING, STEVE J

KNIGHT, MABLE

LASHWAY, RON G

LEONARD, JAMES E

MAXWELL, ANITA J

MEDINA, EDITH

MENDEZ, ROBIN

MOFFITT, JAMES E

**Target Street** Cross Street **Source EDR Digital Archive** 

#### (Cont'd) ALESSANDRO BLVD 2010

26871 MOORE, JAMES L

MOYA, BLANCA E

MOYER, JANET

OBAK, HAROLD

OCHOA, JOSE

PENA, ROSA M

PURCELL, CAROL A

RICO, JOAQUIN

ROEPKE, JOLYNN

ROUNDSLEY, GERALD D

RUIZ, BENJAMIN

SANCHEZ, HENRY

SIZELOVE, BUD

SMAW, JOHN

SOLORZANO, MILTON I

STEINBACHER, GEORGE R

STOWELL, SUSAN G

TORRES, LAURA

TOTH, RICHARD M

TRAN, LIEU

TRAN, TRANG V

VACA, SUZANNA

VALADEZ, JOSE A

VALENTA, BRIAN

VALERA, ANTONIO

VALLE, BELTRAN J

WALTER, WENDY C

WATSON, DESIREE A

WATTS, LEANNA S

WEBSTER, LOREN R

WHISENANT, NADINE

WILSON, RONALD A

WOODS, MICHAEL

ZAMBRANO, GUILLERMO

ZMUDKA, JAMES Y

27046 JEHOVAHS WITNESSES

27390 SIMMONS, MICHAEL G

27555 DISCOVERY CHRISTIAN CHURCH

27850 OCCUPANT UNKNOWN,

28095 MARTINEZ, CARLOS B

28105 COSTA, CHRISTA

28119 WHITE, STEPHEN

28135 OGRATTIS, LINDA D

28137 OCCUPANT UNKNOWN,

28161 HUASTE, ARTURO

28163 WILLIAMS, SHARLENE

28165 OCCUPANT UNKNOWN,

28167 PETERMAN, JAMES H

28177 SANTIAGO, CARLOS E

28189 PERALTA, PAULA

# ALESSANDRO BLVD 2010 (Cont'd)

282	221	OCCUPANT UNKNOWN,
282	235	WHEAT, CHARLES H
283	344	GOULD, BRENDAN R
284	112	MAY, JEFF C
284	132	FRANKLIN, PHYLLIS
284	146	OCCUPANT UNKNOWN,
284	160	VELASQUEZ, JUAN C
284	170	OCCUPANT UNKNOWN,
285	549	MARTIN, JOYCE
285	576	DEEN, JEREMY R
285	580	GARCIA, ANGELA
285	594	OCCUPANT UNKNOWN,
286	-	POLANCO, JOSIE
286		VILLA, RICHARD
286		SMITH, JANE
286	_	VELASQUEZ, MAURICIO
287		OCCUPANT UNKNOWN,
287		HORTA, KRISTINA
287		BANUELOS, ELIUTH V
287		OCCUPANT UNKNOWN,
287		FELAYO, MARCIAL
288	•	KUEBLER, ROBIN
288	-	OCCUPANT UNKNOWN,
288		GLOVER, BRYAN
288	_	MARTINEZ, CARLOS B
288		CORNEJO, STEVE
288		OCCUPANT UNKNOWN,
288		ORTEGA, GABINO
288	-	COVEY, JORDAN
288	-	CHAVEZ, RAFAEL
288		RANGEL, ROSA M
288		THOMAS, NAOMI
288	_	SOBERANIS, MARIA G
289		TAVERNA, LESLEY A
289		HAYHURST, JOSEPH T
289		OCCUPANT UNKNOWN,
289		WILSON, PAUL R
289		KNIGHT, EDWARD J
289		ROWAN, LAVERNE
289		CLARKSON, MARIA A
289		US POST OFFICE
290	)10	CHAU, CHANN
		EASTER MARKET
290	)30	MALDONADO, JENNY R
		TRUXEL, MARIA L
290		GARCIA, JOSE E
290	)62	D & L SATELLITE TV
_		FREDERICK, DAVID A
	)75	IRVINE, RICK A
290	)76	OCCUPANT UNKNOWN,

Target Street Cross Street Source
- Source EDR Digital Archive

# ALESSANDRO BLVD 2010 (Cont'd)

29086	MONEY, BRYAN G
29095	DRAKE, MICHAEL E
29098	GONZALEZ, MIGUEL
29105	PEREZ, ROBERT I
29110	BURKE, PATRICK H
29124	BRYANT, JAMES D
29135	COFFER, LONNIE A
29144	DYKSTRA, EDWARD
29155	KASOZI, PETER
29166	AMATULLI, PETER D
29175	DEWEES, BRENDA
29180	FRANKLIN, DAVID L
29205	LEON, E
29210	DANIELS, JACK C
29220	FIERRO, LORENZO A
	GOLDEN STATE ROOFING
29230	OCCUPANT UNKNOWN,
29235	OCCUPANT UNKNOWN,
29240	VALENCIA, MIGUEL S

Target Street Cross Street Source

→ EDR Digital Archive

	02.72.70.
12155	HOFFMAN, JACK J
12185	GRIFFIS, CANDACE L
13610	PAGELLER, FRANCIS C
13620	LUGO, DANIEL S
13625	HENSLEY, CALVIN L
13635	COTE, JOHN E
13641	BARSTOW, CHARLES L
13671	ENGLISH, T
13675	CALVERT, DAVID G
13711	OCCUPANT UNKNOWN,
13715	RAMIREZ, ROGER
13781	HANSEN, DIANE C
14270	KEZER, VICTOR K
14275	BUECHNER, T A
14281	OCCUPANT UNKNOWN,
14310	VALDIVIA, OSCAR A
14330	OCCUPANT UNKNOWN,
14335	OCCUPANT UNKNOWN,
14360	PEREZ, JAIME
14420	OCCUPANT UNKNOWN,
14470	OCCUPANT UNKNOWN,
15545	VALENTINE, DUANE D
15555	ROBERTS, CAREY W
15590	KLOBUCHAR, MICHAEL E
15595	AYALA, MICHAEL S
15600	CEDILLOS, DAVID
15605	OCCUPANT UNKNOWN,
15610	GUTIERREZ, OSCAR O
15615	MCMANUIS, CHARLES M
15620	CAMPBELL, LARRY L
15625	SLADE, ROBERT L
15630	WILLIAMS, GREGORY A
15635	MOTA, FERNANDO
15640	BALDERAS, JOSE A
15645	MCPHEDRAN, DELIA M
15650	KUBICEK, DAVE J
15660	LU, TIANHUA
15665	MOY, JING M
15670	DUDECK, RONALD R
15675	BOWERS, JOHN L
15685	MHEISEN, ETAF A
15690	JOHNSON, ARTIS S
15695	BYERS, ROBERT M
15700	WELLER, STEPHEN D
15705	JOHNSON, HARRISON C
15710	GARZA, JERRY G
15715	OVERTON, PIERRE D
15720	BEAM, PHILIP L
15725	SMITH, DOROTHY A
15730	LOURDES, ABELLA

Target Street Cross Street Source

→ EDR Digital Archive

OLIVER ST 2010 (Cont'd)

15735	LESURE, GAMALIER
15740	JAVIER, ROSA M
15745	GIST, JOHN E
15750	THOMAS, DAVID J
15755	PHILLIPS, LEROY J
15760	NELSON, CHRISTOPHER A
15765	CHERRY, CHARLES C
15770	MEVA, RONALD
15775	CRAWFORD, OLIVER R
15780	BERG, VERNON D
15785	FURLONG, KIMBERLY
15790	SANTIBANEZ, RON P
15795	YIN, KIM
15800	GOFF, CHARLENE H
15810	OCCUPANT UNKNOWN,
15825	GANDY, DANETTE
15830	,
15835	
15840	HAGELSTEIN, JAMES M
15845	CORNELIUS, ANDREW J
15848	,
15851	JOHNSON, PEGGY D
15854	BLAISDELL, DAVID F
15857	DUDLEY, JAMES R
15860	TAYLOR, DEBRA
15863	WHITE, ANH K
15869	OCCUPANT UNKNOWN,
15875	SMITH, DENNIS A

JOHNSON, RUTHIE

15890

<u>Target Street</u> <u>Cross Street</u> <u>Source</u>
- ∠ EDR Digital Archive

## **ALESSANDRO BLVD 2005**

26755 VALLEY CHRISTIAN CHURCH

26871 ACP TRUCKING

ALBERTS, ARTHUR H ALLEN L STICE TAX PREP

ALLEN, CAROL H ALLEY, ROGER G ALLPHIN, DANIEL ASHLEY, HOWARD B

AVANT, MAY

BAILEY, JOSEPH

BERNAL, ROSA M

BLAKE, DEBORAH

BROWN, THOMAS L

BRUBECK, CAROL

BULLOCK, REBECCA J

BUNNING, HERBERT G

BURTON, JOYCE M

CALDERON, JORGE

CARDIN, STEVEN

CHAPMAN, PAUL

CORBIN, LINDA S

CORDEIRO, KIMBERLY T

CORTEZ, GLORIA

COUNTRY SQUIRE MOBILE ESTATES

DEVILDISS, L

DOHS, LILLIAN L

DORRIS, LEO G

DUFF, RONALD W

DUNNINGTON, DANIEL J

ELLISON, JEAN P

FERNANDEZ, CECILIA

GARRETT, KENNETH E

HAIGHT, DORIS M

HERNANDEZ, MARIO R

HNATT, ANTHONY E

JACOBSON, ELIZABETH R

JIMENEZ, JOHN J

JOHNSON, JOHNNY R

JONES, SHIRLEY G

KAY, LINDA L

LASHWAY, RONALD G

LLOYD, LINDA L

MANLEY, JAMES

MIMS, TOMMIE

MONTGOMERY, QUENTIN R

MOYER, PENNY

MUIR, JOE I

ORIELLY, RAYMOND P

PENA, ROSA M

PORTER, ELVA A

Target Street Cross Street Source
- ✓ EDR Digital Archive

## ALESSANDRO BLVD 2005 (Cont'd)

26871 RILEY, SHANNON

RIVERA, ABEL

SANCHEZ, JOHN O

SCHIAPPA, JANE

SMAW, JOHN

SPENCER, MARTHA

SPRINGMAN, DONNA M

STAIRS, MARTHA D

STEINBACHER, GEORGE R

STEWART, NEIL M

STICE, ALLEN L

TRIFONE, GUY A

VALERA, ANTONIO

WALKER, SHAWN P

WATSON, MARJORIE L

WATTS, LEANNA L

WEBSTER, CAROL L

WILKES, RUTH A

WILLIAMS, MYRTLE

WILSON, RONALD A

ZAMBRANO, GUILLERMO

ZEPEDA, ADAM J

27390 SIMMONS, MICHAEL G

27555 DISCOVERY CHRISTIAN CHURCH OF MORENO

28095 COSTA, CRISTA

28105 OCCUPANT UNKNOWN,

28119 CHACHERE, EVELYN M

28135 OGRATTIS, LINDA D

28137 OCCUPANT UNKNOWN,

28161 OCCUPANT UNKNOWN,

28163 OCCUPANT UNKNOWN,

28167 OCCUPANT UNKNOWN,

28177 DEGEN, THOMAS E

28189 CEBALLOS, CARLOS M

28196 OCCUPANT UNKNOWN,

28221 OCCUPANT UNKNOWN,

28235 WHEAT, CHARLES H

28300 CAMPOS, L

28344 GOULD, BRENDAN R

28350 GARCIA, STELLA

28356 OCCUPANT UNKNOWN,

28382 VITERI, RAUL M

28412 PUMFORD, ANDREA L

28432 NELSON, WANDA M

28446 SERRANO, RAUL L

28460 VELASQUEZ, MAURICIO A

28470 OCCUPANT UNKNOWN,

28472 GALICIA, SANTIAGO D

28549 MARTIN, JOYCE

28566 GARRETT, BRIAN M

# ALESSANDRO BLVD 2005 (Cont'd)

	ALESSANDRO BLVD 2005 (Cont a)
28576	KORMOS, RONALD F
28580	COLLINS, SUZANNE
28594	
28671	·
28700	WILSON, TODD
28720	NEW DAWN COMMUNITY KENYA
	OCCUPANT UNKNOWN,
	WORLD CHRISTIAN OUTREACH INC
28741	OCCUPANT UNKNOWN,
28765	BANUELOS TRUCKING
	BANUELOS, ELIUTH
28780	OCCUPANT UNKNOWN,
28791	·
28819	,
28820	ADIEUX TERMITE CO
	BEADLE, TIMOTHY B
28825	GLOVER, BRYAN
28836	MARTINEZ, CELIA
28850	DAHL, JOHN G
28857	COVEY-JORDAN, CATHERINE
28862	TYE, LENA W
28869	RANGEL, GONZALO G
28873	ACE WEED ABATEMENT INC
20002	MACIEL, CHARLES A
28882	CASTRO, ANDREW
28900	TAVERNA, LESLEY A
28915	PINKERTON, JEFFREY A
28929	WILSON, PAUL R
28930 28949	OCCUPANT UNKNOWN, ROWAN, LAVERNE
28973	CLARKSON, MARIA A
28981	UNITED STATES POSTAL SERVICE
	CHAU, CHANN
23010	EASTER MARKET
	EASTER MARKET GAS STATION
29030	JACKS, ANTHONY
20000	OCCUPANT UNKNOWN,
	TRUXEL, MARIA L
29050	ROBLES, ALBERT S
29062	FREDERICK, DAVID A
29075	IRVINE, RICHARD A
29076	DUCKETT, MAURICE
29086	MONEY, DAHLIA D
29095	DRAKE, MICHAEL E
29098	GUERRA, NORMA A
29105	VANDEPOL, ROBERT A
29110	BURKE, PATRICK H
29124	BRYANT, JAMES D
29135	COFFER, WALTER A
29144	DYKSTRA, EDWARD

Target Street Cross Street Source
- Source EDR Digital Archive

# ALESSANDRO BLVD 2005 (Cont'd)

29155	BEAVER, CL L
29166	AMATULLI, PETER D
29175	MICHELSEN, NORMAN E
29180	FRANKLIN, DAVID L
29205	RULISON, RICHARD J
29210	DANIELS, JACK C
29220	FIERRO, LORENZO A
	GOLDEN STATE ROOFING
29235	OCCUPANT UNKNOWN,
29240	VALENCIA, MIGUEL S

**Target Street Cross Street EDR** Digital Archive

**Source** 

40455	LIGETAANI, JAOK I
12155	HOFFMAN, JACK J
12185 13610	VANLEEUWEN, BONITA J CARLS TOOL & TRUCK REPAIR
13620 13625	OCCUPANT UNKNOWN, HENSLEY, CALVIN L
13635	CALVERT, JERRY L
13641	BARSTOW, CHARLES L
13671	THOMAS, T
13675	OCCUPANT UNKNOWN,
13711	OCCUPANT UNKNOWN,
13715	OCCUPANT UNKNOWN,
13781	HANSEN, DIANE C
13811	COX, SETH B
14101	NAGY, LAURA A
14270	KEZER, VICTOR K
14275	LARA, PEDRO A
14281	AGUILAR, VERONICA
14310	OCCUPANT UNKNOWN,
14330	HAGUE, THOMAS L
14335	SHERWIN, JUDY E
14360	BROWN, JOEL E
14420	MOORE, JOHN W
14470	MAHER, ROBERT
15545	VALENTINE, DUANE D
15555	SULLIVAN, PREDDIS
15590	KLOBUCHAR, MICHAEL E
15595	NGUYEN, VAN L
15600	HERRADURA DE ORO
	SALDANA, CLAUDIO
15605	MCMAHAN, MARVIN
15610	GUTIERREZ, OSCAR O
15615	MCMANUIS, CHARLES M
15620	CUNNINGHAM, KEVIN
15625	SLADE, ROBERT L
15630	LIVINGSTON, DENETRA C
15635	AMAYA, ROSARIO F
15640	FREGA, ERIC
15645	OCCUPANT UNKNOWN,
15650	KUBICEK, DAVE J
15660	GUTTERUD STAR & RANDY
45005	GUTTERUD, RANDY E
15665	MOY, JING M
15670	DUDECK, RONALD R
15675	BOWERS, JOHN L
15685	GAMIL CO
15000	MUSTAFA, MOHAMED
15690	BARNETT, RUTHIE M
15695 15700	BYERS, ROBERT M HALFTIME FITNESS OF CALIFORNIA INC
13700	WELLER, STEPHEN D

**Target Street Source** Cross Street **EDR Digital Archive** 

> **OLIVER ST** 2005

(Cont'd) 15705 HAWKINS, KIM M K KIDS ACADEMY 15710 GUCCIONE, LEO A 15715 OVERTON, PIERRE D 15720 THOMPSON, BERT 15725 SMITH, DOROTHY A 15730 OCCUPANT UNKNOWN, 15735 LESURE, GAMALIER 15740 JAVIER, ROSA M 15745 GIST, JOHN E 15750 THOMAS, DAVID J 15755 PHILLIPS, LEROY J 15760 NELSON, CHRISTOPHER A 15765 OCCUPANT UNKNOWN, 15770 RENTERIA, MICHAEL M 15775 CRAWFORD, OLIVER R 15780 SIMMONS, JOHN M 15785 BADERY, SHIRSHAH S 15790 SANTIBANEZ, RON P 15795 YIN, KIM 15800 HINTON, CHARLENE L 15820 NOVOSEL, JOSEPH M 15825 GANDY, DANETTE 15830 HUYNH, KIET 15835 MARTINEZ, GREGORY A 15840 HAGELSTEIN, JAMES M 15845 SALONDAKA, HENRY 15851 PREDIUM, LIONEL J 15854 BLAISDELL, DAVID F 15857 DUDLEY, JAMES R 15863 JACKSON, FERGUSON 15869 OCCUPANT UNKNOWN, 15875 HODGES, JIM N 15890 JOHNSON, RUTHIE

<u>Target Street</u> <u>Cross Street</u> <u>Source</u>
- ∠ EDR Digital Archive

## ALESSANDRO BLVD 2000

26755 MORENO COMMUNITY CHURCH

VALLEY CHRISTIAN ACADEMY

26871 ALBERTS, ARTHUR

ALLEN, DAVIS A

ALLRED, RANDY

ANDERSON, C

ARELLANO, EDGAR

AYALA, CARLOS

BAILEY, JOSEPH

BLANCO, JOHN

BLECKERT, ROY A

BROWN, CAROL A

BRUGADA, D

BUNNING, HERBERT G

BURTON, JOYCE

CASTILLO, EMILIO G

CHALLACOMB, KAREN R

CONVER, HELEN M

CORDOVA, LUIS

CORTEZ, GLORIA

**COUNTRY SQUIRE MOBILE ESTATES** 

CURL, ROBYN

DAWSON, RILEY A

DELIND, BECKY

DORRIS, LEO

DUFF, E

DUNNINGTON, CALVIN E

ELLISON, JEAN

ENZWEILER, MARC

FIERRO, COREY A

FRAKES, JOHN L

GARRETT, KENNETH E

GELGAND, LAURA

GROVER, WALTER

GRUBB, PM

GUNNOE, JOSEPH D

HAMLIN, WILLIAM R

HNATT, ANTONY

HUTCHISON, DARREN D

JUAREZ, SIMON

KAY, LINDA

KOWALEWSKI, KAREN

LAFAVE, BRIAN

LALLI, GUSTAVO A

LINSENMAYER, CHAD

LINSENMAYER, DAVID

LYMON, IDOLINA R

MARKS, WILLIAM

MENTEAR, RAYMOND R

MOBILE MARINE

Target Street Cross Street Source
- Coss Street EDR Digital Archive

## ALESSANDRO BLVD 2000 (Cont'd)

26871 MORA, OLIVER

MUIR, JOE

MURPHY, ROBERT ORIELLY, RAYMOND P

PALACIOS, HECTOR R

PLICK, SYLVIA J

PUTMAN, MICHAEL C

RUIZ, STEPHEN M

SCHIAPPA, J

SHAVER, M E

SMITH, TERRY

STALEY, ROSETTE J

STEINBACHER, GEORGE

STEWART, NEIL M

STICE, ALLEN

SWARTS, RUTH G

VALDEZ, BEVERLY

WALKER, SHAWN

WATTS, JOHN

WEBSTER, CAROL L

WHEELER, JANET L

WILLIAMS, PAT

WILLIAMS, R E

WILLIAMS, WADE

ZAMBRANO, G

ZAMBRANO, SYLVIA

ZEPEDA, KOREEN A

27390 SIMMONS, MICHAEL

27480 RASMUSSEN, WILLIAM

28196 MAY, PERRY

28221 OCCUPANT UNKNOWN,

28235 WHEAT, MARY

28300 SAMUEL, FREDRIC

28344 OCCUPANT UNKNOWN,

28350 MARTINEZ, C L

28356 OCCUPANT UNKNOWN,

28382 NOVE, LESLI A

28432 MILLER, SHIRLEY C

28446 SERRANO, RENA

28460 PASCHALL, NANCY J

28472 MAYA, LUIS M

28549 MARTIN, JOYCE

28566 GARRETT, BRIAN

28580 PEDERSON, SUZANNE Y

28594 OCCUPANT UNKNOWN,

28612 SORICH, JOHN J

28700 OCCUPANT UNKNOWN,

28741 ELKINS, JAMES

28765 HARDIN, ERMA N

28791 OCCUPANT UNKNOWN,

Target Street Cross Street Source
- Source EDR Digital Archive

# ALESSANDRO BLVD 2000 (Cont'd)

28819	MCCANN, M
28820	OCCUPANT UNKNOWN,
28825	OCCUPANT UNKNOWN,
28836	OCCUPANT UNKNOWN,
28850	OCCUPANT UNKNOWN,
28862	TYE, LENA
28869	RANGEL, GONZALO G
28873	MACIEL, CHARLES
28882	BARTON, ROBERT D
28900	OCCUPANT UNKNOWN,
28910	OCCUPANT UNKNOWN,
28929	WILSON, PAUL R
28930	OCCUPANT UNKNOWN,
28949	OCCUPANT UNKNOWN,
28959	ZERMENO, JOSE D
28973	OCCUPANT UNKNOWN,
29022	OCCUPANT UNKNOWN,
29030	OCCUPANT UNKNOWN,
29050	OCCUPANT UNKNOWN,
29062	OCCUPANT UNKNOWN,
29068	MONEY, DAHLIA D
29075	GARCIA, STEVE
	IRVINE, RICHARD
29076	DUCKETT, MAURICE
29086	MONEY, DAHILA D
29092	OCCUPANT UNKNOWN,
29095	CERVANTES, LUIS
29098	OLSON, LAURA
29105	VANDEPOL, ROBERT A
29110	BURKE, PATRICK H
29124	BRYANT, JAMES
29135	CARR, BRIAN B
29144	ROBERTS, CRAIG
29155	OCCUPANT UNKNOWN,
29166	OCCUPANT UNKNOWN,
29175	MICHELSEN, NORMAN E
29180	BUGG, JO A
29205	CAMPANA, JOE M
29210	DANIELS, JACK
29220	FIERRO, LORENZO
20220	GOLDEN STATE ROOFING
29230	OCCUPANT UNKNOWN,
29235	SCHENK, TANYA D VALENCIA, ELENA
29240	•
30755	MEDIA IN MOTION

## Target Street

## **Cross Street**

## <u>Source</u> EDR Digital Archive

12185	- ,
13610	OCCUPANT UNKNOWN,
13620	OCCUPANT UNKNOWN,
13635	CALVERT, JERRY
13641	BARSTOW, ELEANOR L
13675	OCCUPANT UNKNOWN,
13711	OCCUPANT UNKNOWN,
13715	JONES, ROBERT
13781	BAON, BELINDA A
13811	COX, SETH
14101	NAGY, LAURA
14270	OCCUPANT UNKNOWN,
14275	LARA, PEDRO
14281	DELCAMPO, GABRIEL
14310	VALDIVIA, OSCAR A
14330	OCCUPANT UNKNOWN,
14335	SHERWIN, JUDY E
14360	BROWN, JOEL
14390	OCCUPANT UNKNOWN,
14420	MOORE, JOHN
14470	HOWARD, WOODROW
15605	OCCUPANT UNKNOWN,
15606	OCCUPANT UNKNOWN,
15615	MCMANUIS, CHARLES M
15625	SLADE, ROBERT
15635	HERRERA, YOLANDA
15670	DUDECK, RICHARD
15675	OCCUPANT UNKNOWN,
15680	OCCUPANT UNKNOWN,
15685	OCCUPANT UNKNOWN,
15690	BARNETT, RUTHIE
15695	OCCUPANT UNKNOWN,
15700	OCCUPANT UNKNOWN,
15705	MAY, BILLY L
15710	OCCUPANT UNKNOWN,
15715	OCCUPANT UNKNOWN,
15720	OCCUPANT UNKNOWN,
15725	SMITH, DONALD G
15735	LESURE, HATTIE O
15740	LOPEZ, EVA A
15745	OCCUPANT UNKNOWN,
15750	OCCUPANT UNKNOWN,
15755	PHILLIPS, L J
15760	NELSON, C A
15770	FILTZKOWSKI, LAURIE A
15775	CRAWFORD, O R
15780	SAAVEDRA, TERRI L
15790	
15795	
15800	HINTON, C L

<u>Target Street</u> <u>Cross Street</u> <u>Source</u>

✓ - EDR Digital Archive

OLIVER ST 2000 (Cont'd)

	<u> </u>	
15820	BISHOP, STEVEN C	
15825	BERNATH, LAUNI S	

<u>Target Street</u> <u>Cross Street</u> <u>Source</u>
- ∠ EDR Digital Archive

## **ALESSANDRO BLVD 1995**

26755 MORENO CHRISTIAN SCHOOL

MORENO COMMUNITY CHURCH

26871 ALLEN, DAVIS A

ANDERSON, C

ASHLEY, M G BARNES, RALPH

BATES, BRIAN

BECK, MILTON

BERTHIAUNE, CHARLES BRADFORD, WILBUR

BRUGADA, D

BRYANT, J

BUNNING, MARY

BURTON, J

BUTLER, DOROTHY

CHACON, FRANK J

CHRISMAN, D

**COUNTRY SQUIRE MOBILE ESTATES** 

DORRIS, LEO

DUFF, E

DUNNINGTON, CALVIN E

FRAHM, KT

GROOM, RAY

GRUBB, PAULINE

JACQUES, ALBERT

JONES, FLOSSIE

KAY, LINDA

KUSHNER, RONALD

LARSON, ESTHER

LINDSEY, DONALD

MARKS, WILLIAM

MASSEY, STEVEN

MAY, JOHN

MCLEAN, RICHARD J

MERCED, DEBRA

MILLER, DOROTHY H

MOBILE MARINE

NELSON, GEORGIA F

PEARSON, CARL

PERSONS, BEVERLY

PUCKETT, M J

RAWDIN, RUTH M

REDMON, NL

REUSS, CAROLYN L

ROSADO, HECTOR

ROUNSLEY, CAROL

SANTOS, MARIA E

SCOTT, FRANK S

SHAVER, M E

SMITH, REBECCA

Target Street Cross Street Source
- ✓ EDR Digital Archive

## ALESSANDRO BLVD 1995 (Cont'd)

26871 STEINBACHER, GEORGE STEVENS, DOLORES STONER, SCOTT SWARTS, R G TABLER, JOVITA TRENT, MILTON VALERA, ANTONIO WATTS, JOHN S WILKES, RUTH A WILLIAMS, R E WILLIAMS, WADE WINSTON, CALVIN WOOLEY, DON ZOOK, EDWARD 27045 MORENO BEACH CONGREGATION 27390 SIMMONS, MICHAEL 27480 RASMUSSEN, WILLIAM 27555 MORENO VALLEY CHRISTIAN CHURCH 27850 OCCUPANT UNKNOWNN 28119 DEVILLE, MURPHY 28135 QUINONES, LINDA S 28137 NICHOLS, TERRY 28161 OCCUPANT UNKNOWNN 28163 OCCUPANT UNKNOWNN 28165 BERMAN, MARK 28167 OCCUPANT UNKNOWNN 28177 DEGEN, THOMAS E 28189 CEBALLOS, CARLOS GONZALEZ, MIRTA I ZEPPENFELDP, RICHARD 28193 OCCUPANT UNKNOWNN 28194 YODER, GLENN 28196 HELM, KANDIS 28221 EDWARDS, DOUGLAS 28235 WHEAT, MARY 28300 SAMUEL, F 28344 GOULD, GENE R 28350 OCCUPANT UNKNOWNN 28356 OCCUPANT UNKNOWNN 28382 LETCHWORTH, DALE C 28412 MAY, JOHN E 28432 OCCUPANT UNKNOWNN 28446 SERRANO, RENA 28460 OCCUPANT UNKNOWNN 28470 OCCUPANT UNKNOWNN 28549 GOTTLIEB, JOHN 28566 OCCUPANT UNKNOWNN 28574 OCCUPANT UNKNOWNN 28576 OCCUPANT UNKNOWNN 28612 SORICH, JOHN J

Target Street Cross Street Source
- Source EDR Digital Archive

# ALESSANDRO BLVD 1995 (Cont'd)

28700	NELSON, BRIDGET
28720	LUTE, GWEN
28741	ELKINS, JAMES JR
28765	HARDIN, ERMA N
28780	OCCUPANT UNKNOWNN
	SUNSET HOUSE
28791	WEIR, ROBERT E
28819	VALDEZ, PATRICK
28820	OCCUPANT UNKNOWNN
28825	KAWAHARA, RANDALL
28836	OCCUPANT UNKNOWNN
28850	OCCUPANT UNKNOWNN
28862	TYE, L
28869	SCHUTTE, STEVE
28873	LAFOON, JAYE
28882	OCCUPANT UNKNOWNN
28900	OCCUPANT UNKNOWNN
28910	IMEL, BETTY
28929	WILSON, PAUL R
28949	OCCUPANT UNKNOWNN
28959	DUFF, DAVID
28973	OSTERMEYER, DELIA
28981	US POST OFFICE
29022	NAVARRETTE, GERALD
29030	BAEZ, RAFAEL
29050	OCCUPANT UNKNOWNN
29062	CHRISTIAN, THOMAS
29075	GARCIA, STEVE
	IRVINE, RICHARD
29076	MURPHY, FRED W
29086	DELISO, GEORGE R
29095	OCCUPANT UNKNOWNN
29098	POPE, DENNIS A
29105	VANDEPOL, ROBERT A
29110	BURKE, PATRICK H
29124	BRYANT, JAMES D
29135	COFFER, WALTER
29144	ROBERTS, CRAIG
29155	PLANCHAK, EUGENE
29166	CARBAJAL, ROBIN
29175	MICHELSEN, NORMAN E
29180	FRANKLIN, DAVID
29210	DANIELS, JACK
29210	GOLDEN STATE ROOFING
23220	OCCUPANT UNKNOWNN
20220	
29230	OCCUPANT UNKNOWNN
29235	MARTINEZ, SAMUEL J
29240	WALLACE, DAVID L

Target Street Cross Street Source

→ EDR Digital Archive

13619	STEPHENS, C
13620	OCCUPANT UNKNOWNN
13625	HENSLEY, CALVIN L
13635	CALVERT, JERRY
13641	BARSTOW, ELEANOR
13671	OCCUPANT UNKNOWNN
13675	CALVERT, JERRY
13781	HANSEN, BENNIE M
13811	COX, SETH
14281	FIGUEROA, JANET
14310	OCCUPANT UNKNOWNN
14330	OCCUPANT UNKNOWNN
14335	SHERWIN, JUDY E
14360	BROWN, JOEL
14390	TURMAN, PATTI
14420	MOORE, JOHN
14470	BLAKEY, GLORIA

<u>Target Street</u> <u>Cross Street</u> <u>Source</u>
- ∠ EDR Digital Archive

## **ALESSANDRO BLVD 1992**

26755 MORENO CHRISTIAN SC

26871 ALLEN, DAVIS A

ANDERSON, C

ASHLEY, M G

BARNES, RALPH

BARTON, CLAYTON M

BEAVERS, WILMA

BECK, MILTON

BERTHIAUNE, CHARLES

BRUGADA, D

BRYANT, J

BURTON, J

**BUTLER, DOROTHY** 

CARGILL, RUBY

CHURCHILL, WARREN A

CONDRON, DANIEL F

COUNTRY SQ MBL EST

DORRIS, LEO

DUNNINGTON, CALVIN E

FRAHM, KT

GERSTEL, HARRY

GRUBB, JOHN L

HAYES, FRANK E

IRISH, JOHN C

JACQUES, ALBERT

JONES, FLOSSIE

LARSON, ESTHER

MARKS, WILLIAM

MASSEY, STEVEN

MCLEAN, RICHARD J

MILLER, KENNETH C

MOBILE MARINE

PEARSON, CARL

PERSONS, BEVERLY

PETTIT, RODNEY

PUCKETT, M J

RAWDIN, RUTH M

REDMON, NL

SCOTT, FRANK S

SHAVER, M E

STEINBACHER, GEORGE

STEVENS, ELMER

SWARTS, R G

TABLER, JOVITA

VALERA, ANTONIO

WATTS, JOHN S

WILKES, RUTH A

WILLIAMS, R E

WILLIAMS, WADE

WILSON, CLARK

# ALESSANDRO BLVD 1992 (Cont'd)

	7.2200
26871	ZOOK, EDWARD
27045	MORENO BCH CNGRGTN
27390	SIMMONS, MICHAEL
27480	RASMUSSEN, WILLIAM
28095	MARTINEZ CONSTR
28119	DEVILLE, MURPHY
28163	CHANICKA, ANTHONY
28194	YODER, GLENN
28196	MAY, PERRY
28221	EDWARDS, F V
28235	WHEAT, MARY
28300	SAMUEL, F
28350	HAMMOND, JEFF
28354	CHURCH OF GOD CLVND
28356	
28432	,
28446	SERRANO, RENA
28470	MAYA, LUIS
28549	MARTIN, JOYCE
28566	NYBERG, KEVIN
28574	CONWAY, MICHAEL R
28612	SORICH, JOHN J
28720	LUTE, GWEN
28741	ELKINS, JAMES JR
28825	KAWAHARA, RANDALL
28862	TYE, JOHN
28869	BARWICK, R
28873	LAFOON, JAYE
28882	DYER, PATRICK
28900	MCCRUMB, R W
28910	IMEL BETTY
20010	IMEL, BETTY
28949	SHILLING, PEGGY
28959	DUFF, DAVID
28981	US POSTAL SERV
29062	CHRISTIAN, THOMAS
29075	GARCIA, STEVE
23013	IRVINE, RICHARD
29086	DELISO, GEORGE R
29095	SNOWDEN, F
29093	BURKE, PATRICK H
29110	BRYANT, JAMES D
29124	YOUNG, TONY
29100	DANIELS, JACK
29210	FIERRO, LORENZO
29220	GOLDEN STATE ROOFNG
00040	UELMO OLIABLEO

29240 HELMS, CHARLES

Target Street Cross Street Source

→ EDR Digital Archive

		OLIVER ST	1992	
13610 13619 13641 13675 13715 14310 14360 14420 15635	RIDGLEY, FRIEDA STEPHENS, C CALVERT, WAYNE CALVERT, JERRY JONES, ROBERT WILSON, RICHARD BROWN, JOEL MOORE, JOHN BARRATT AMERICAN	I		

# ALESSANDRO BLVD 1985

-				
	26871	COUNTRY SOR MBL EST	000 50.5	
		ALLEN DAVIS A	653-7377	3
		ASHLEY M G	653-1056	9
		AVERY J M	653-6805	2
		BALDWIN M	656-3148	
		BARNES RALPH	656-2148	2
		BARTON CLAYTON M BECK MILTON	656-1081 653-5660	4
		BENNER LONDELL	656-2507	2
		BERGER FRANK	924-1544	+5
		BRETON JOS	653-2934	+5
	37	BRYANT JACQUELINE	653-3048	
		BUCKWALD EDNA	924-2424	+5
		BUXTON L DALE	653-7769	2
		CALLAHAN C T	653-1332	3
		CAMPBELL ROBT C	653-0027	4
		CARGILL RUBY	653-8696	2
		CHILDERS CURTIS	656-3148	2
		CHILDERS G	924-3381	+5
	51	CHRISMAN WM SR CHURCHILL WARREN A	656-7912	+5
	16	COKASH JAS	653-6532 653-0716	6 9
	9	CONDRON DANL F	653-7487	9
		COUNTRY SQ MBL EST	653-7487 653-2817	
		DAHLKE HARRY	924-1322	+5
	8	DORRIS LEO	653-6047	7
		DUFF ALLEN	656-1592	+5
		DUNNINGTON CALVIN E	653-6051	3
		FLATHAU G	924-5348	
		FRAHM K T	653-6763	4
		GERSTEL HARRY	656-6531	4
		GRAY JAS D	653-6101 653-4740	2 2 3 2 3 2
		GRUBB JOHN L	653-4740	2
		GUNNOE JOS D GUSTAFSON L R	656-3183	3
		HALL HOMER	656-1933 653-3579	2
		HECK FRED	656-2312	2
		HEIL RONALD	924-4864	+5
		HELEWICZ H	653-8980	3
		HENDERSON WAYNE	653-9754	4
		HESS CHARLES	656-1030	1
		HINDS SAM	656-5702	4
		HNATT ANTONY	653-3631	+5
		IRISH JOHN C	656-2882	2
		JENSEN CALVIN	653-1460	1
	17	JONES FLOSSIE	653-7141	
		KUCERA DENNIS	656-5500	
		LARSON ESTHER	653-4792	6
	22	MARKS WM	653-3985	
	32	MCLEAN RICHARD J MENDENHALL GERALD	653-1904 653-8997	9
			653-0389	2
			653-7859	
			653-5689	
			653-5869	
		PUCKETT M J	653-7336	-
		RAWDIN RUTH M	653-3391	8
	39	SHAVER MEREDITH E	653-0267	9
	41	SPENCER BOBBY G	653-7781	7
		SWARTS R G	653-3659	0
		TABLER JOVITA	924-3748	
		TOLLEFSON THEODORE	653-7276	
		VALERA ANTONI O	656-3285	
		VANWAY VALERIE	656-5500	
	29	VEZIE J G VOGEL J P	656-1673	1
	23	WAGGONER V G	653-5821 653-6832	8 2
		WATTS JOHN S	656-1897	4
		WILKES RUTH A	653-7341	
		WILLIAMS WADE		
			653-6853	3 2
		WILSON RUBY J	653-6853 653-7218	3 2 + 5
			653-6853	3 2
		WILSON RUBY J WITHROW ALBERT	653-6853 653-7218 653-3566	3 2 + 5 1
	26871	WILSON RUBY J WITHROW ALBERT WOLDEN MARY ZOOK EDW A	653-6853 653-7218 653-3566 656-3981 653-1979	3 2 + 5 1 3
	26960	WILSON RUBY J WITHROW ALBERT WOLDEN MARY ZOOK EDW A	653-6853 653-7218 653-3566 656-3981 653-1979	3 2 + 5 1 3
	26960 26995	WILSON RUBY J WITHROW ALBERT WOLDEN MARY ZOOK EDW A	653-6853 653-7218 653-3566 656-3981 653-1979 00 00	3 2 + 5 1 3 1
	26960 26995 27241	WILSON RUBY J WITHROW ALBERT WOLDEN MARY ZOOK EDW A XXXX XXXX MARRIS VIRGIL	653-6853 653-7218 653-3566 656-3981 653-1979  00 00 653-2940	3 2 +5 1 3 1
	26960 26995 27241 27380	WILSON RUBY J WITHROW ALBERT WOLDEN MARY ZOOK EDW A  XXXX XXXX HARRIS VIRGIL GETTNER E	653-6853 653-7218 653-3566 656-3981 653-1979 00 00 653-2940 653-2457	3 2 +5 1 3 1 6 9
	26960 26995 27241 27380 27390	WILSON RUBY J WITHROW ALBERT WOLDEN MARY ZOOK EDW A  XXXX XXXX HARRIS VIRGIL GETTINER E PAXTON WM	653-6853 653-7218 653-3566 656-3981 653-1979 00 00 653-2940 653-2457 653-2070	3 2 +5 1 3 1 6 9 +5
	26960 26995 27241 27380 27390 27480	WILSON RUBY J WITHROW ALBERT WOLDEN MARY ZOOK EDW A  XXXX XXXX HARRIS VIRGIL GETTHER E PAXTON WM RASMUSSEN WILLIAM	653-6853 653-7218 653-3566 656-3981 653-1979 00 00 653-2940 653-2457 653-2070 653-9118	3 2 +5 1 3 1 6 9 +5
	26960 26995 27241 27380 27390	WILSON RUBY J WITHROW ALBERT WOLDEN MARY ZOOK EDW A  XXXX XXXX MARRIS VIRGIL GETTNER E PAXTON WM XXXX XXXX XXXX WILLIAM XXXXX XXXX XXXX XXXX XXXX XXXX XXXX	653-6853 653-7218 653-3566 656-3981 653-1979 00 00 653-2940 653-2457 653-2070 653-9118 00	3 2 +5 1 3 1 6 9 +5 1
	26960 26995 27241 27380 27390 27480 27740	WILSON RUBY J WITHROW ALBERT WOLDEN MARY ZOOK EDW A  XXXX XXXX MARRIS VIRGIL GETTNER E PAXTON WM XXXX XXXX XXXX WILLIAM XXXXX XXXX XXXX XXXX XXXX XXXX XXXX	653-6853 653-7218 653-3566 656-3981 653-1979 00 00 653-2940 653-2457 653-2070 653-9118 00	3 2 +5 1 3 1 6 9 +5 1
	26960 26995 27241 27380 27390 27480 27740 27774 27800 27850	WILSON RUBY J WITHROW ALBERT WOLDEN MARY ZOOK EDW A  XXXX XXXX MARRIS VIRGIL GETTNER E PAXTON WM XXXX XXXX XXXX WILLIAM XXXXX XXXX XXXX XXXX XXXX XXXX XXXX	653-6853 653-7218 653-3566 656-3981 653-1979 00 00 653-2940 653-2457 653-2070 653-9118 00	3 2 +5 1 3 1 6 9 +5 1
	26960 26995 27241 27380 27390 27480 27740 27774 27800 27850	WILSON RUBY J WITHROW ALBERT WOLDEN MARY ZOOK EDW A  XXXX XXXX MARRIS VIRGIL GETTNER E PAXTON WM XXXX XXXX XXXX WILLIAM XXXXX XXXX XXXX XXXX XXXX XXXX XXXX	653-6853 653-7218 653-3566 656-3981 653-1979 00 00 653-2940 653-2457 653-2070 653-9118 00	3 2 +5 1 3 1 6 9 +5 1
	26960 26995 27241 27380 27390 27480 27740 27774 27800 27850 28095	WILSON RUBY J WITHROW ALBERT WOLDEN MARY ZOOK EDW A  XXXX XXXX MARRIS VIRGIL GETTNER E PAXTON WM XXXX XXXX XXXX WILLIAM XXXXX XXXX XXXX XXXX XXXX XXXX XXXX	653-6853 653-7218 653-3566 656-3981 653-1979 00 00 653-2940 653-2457 653-2070 653-9118 00	3 2 +5 1 3 1 6 9 +5 1
	26960 26995 27241 27380 27390 27480 27740 27774 27800 27850 28095	WILSON RUBY J WITHROW ALBERT WOLDEN MARY ZOOK EDW A  XXXX XXXX HARRIS VIRGIL GETTNER E PAXTON WM RASMUSSEN WILLIAM XXXX XXXX XXXX XXXX XXXX XXXX MARRIS FOR THE PAYTON WM ASSEN WILLIAM XXXX XXXX XXXX XXXX XXXX XXXX XXXX X	653-6853 653-7218 653-3566 655-3981 653-1979 00 00 653-2940 653-2940 653-2070 653-2070 00 00 00 00 924-3963 924-4191 00	3 2 +5 1 3 1 6 9 +5 1
	26960 26995 27241 27380 27390 27480 27774 27800 27850 28095 28105 28119	WILSON RUBY J WITHROW ALBERT WOLDEN MARY ZOOK EDW A  XXXX XXXX KARRIS VIRGIL GETTHER E PAXTON WM RASMUSSEN WILLIAM XXXX XXXX XXXX XXXX XXXX XXXX XXXX X	653-7218 653-7218 653-3566 656-3981 653-1979 00 00 653-2940 653-2940 653-2940 653-2910 00 00 00 00 924-3963 924-4191 00 00	3 2 +5 1 3 1 6 9 +5 1 1 +5 +5
The same of the sa	26960 26995 27241 27380 27390 27480 27740 27774 27850 28095 28105 28119 28135	WILSON RUBY J WITHROW ALBERT WOLDEN MARY ZOOK EDW A  XXXX XXXX XXXX HARRIS VIRGIL GETTNER E PAXTON WM RASMUSSEN WILLIAM XXXX XXXX XXXX XXXX XXXX BOLTON BILL MARTINEZ CARLOS XXXX XXXX XXXX XXXX XXXX XXXX XXXX X	653-6853 653-7218 653-3566 656-3981 653-1979 00 00 653-2940 653-2457 653-2457 653-2118 00 00 00 00 924-3963 924-4191 00 00 653-9780	3 2 +5 1 3 1 6 9 +5 1
The state of the s	26960 26995 27241 27380 27390 27480 27740 27774 27870 28195 28119 28135 28137	WILSON RUBY J WITHROW ALBERT WOLDEN MARY ZOOK EDW A  XXXX XXXX XXXX HARRIS VIRGIL GETTHER E PAXTON WM RASMUSSEN WILLIAM XXXX XXXX XXXX XXXX XXXX XXXX OGRATIUS LINDA XXXX XXXX XXXX XXXX XXXX XXXX XXXX X	653-6653 653-7218 653-7218 653-3566 656-3981 653-1979 00 00 653-2940 653-2940 653-2918 00 00 924-3963 924-4191 00 00 00 653-9780 00	3 2 +5 1 3 1 6 9 +5 1 1 +5 +5
The state of the second	26960 26995 27241 27380 27390 27480 27774 27800 27850 28095 28119 28135 28137 28161	WILSON RUBY J WITHROW ALBERT WOLDEN MARY ZOOK EDW A  XXXX  XXXX HABRIS VIRGIL GETTNER E PAXTON WM RASMUSSEN WILLIAM XXXX XXXX XXXX XXXX XXXX XXXX XXXX X	653-6853 653-7218 653-3566 656-3981 653-1979 00 00 653-2457 653-2070 653-9118 00 00 00 00 924-3963 924-4191 00 00 00 653-9780 00 00	3 2 +5 1 3 1 1 6 9 +5 1 1 +5 1 1 +5 2
The same of the sa	26960 26995 27241 27380 27390 27480 27774 27774 27850 28095 28105 28119 28135 28137 28161 28163	WILSON RUBY J WITHROW ALBERT WOLDEN MARY ZOOK EDW A  XXXX  XXXX HABRIS VIRGIL GETTNER E PAXTON WM RASMUSSEN WILLIAM XXXX XXXX XXXX XXXX XXXX XXXX XXXX X	653-6853 653-7218 653-3566 656-3981 653-1979 00 00 653-2457 653-2070 653-9118 00 00 00 00 924-3963 924-4191 00 00 00 653-9780 00 00	3 2 +5 1 3 1 1 6 9 +5 1 1 +5 1 1 +5 2
The second secon	26960 26995 27241 27380 27390 27480 27774 27800 27870 28105 28105 28105 28137 28163 28163 28165	WILSON RUBY J WITHROW ALBERT WOLDEN MARY ZOOK EDW A  XXXX  XXXX HABRIS VIRGIL GETTNER E PAXTON WM RASMUSSEN WILLIAM XXXX XXXX XXXX XXXX XXXX XXXX XXXX X	653-6853 653-7218 653-3566 656-3981 653-1979 00 00 653-2457 653-2070 653-9118 00 00 00 00 924-3963 924-4191 00 00 00 653-9780 00 00	3 2 +5 1 3 1 1 6 9 +5 1 1 +5 1 1 +5 2
The second secon	26960 26995 27241 27380 27390 27740 27774 27870 28095 28105 28119 28137 28161 28163 28163 28163 28169	WILSON RUBY J WITHROW ALBERT WOLDEN MARY ZOOK EDW A  XXXX  XXXX HABRIS VIRGIL GETTNER E PAXTON WM RASMUSSEN WILLIAM XXXX XXXX XXXX XXXX XXXX XXXX XXXX X	653-6853 653-7218 653-3566 656-3981 653-1979 00 00 653-2457 653-2070 653-9118 00 00 00 00 924-3963 924-4191 00 00 00 653-9780 00 00	3 2 +5 1 3 1 1 6 9 +5 1 1 +5 1 1 +5 2
The second secon	26960 26995 27241 27380 27390 27480 27774 27800 27870 28105 28105 28105 28137 28163 28163 28165	WILSON RUBY J WITHROW ALBERT WOLDEN MARY ZOOK EDW A  XXXX  XXXX HABRIS VIRGIL GETTNER E PAXTON WM RASMUSSEN WILLIAM XXXX XXXX XXXX XXXX XXXX XXXX XXXX X	653-6853 653-7218 653-3566 656-3981 653-1979 00 00 653-2457 653-2070 653-9118 00 00 00 00 924-3963 924-4191 00 00 00 653-9780 00 00	3 2 +5 1 3 1 1 6 9 +5 1 1 +5 1 1 +5 2
The second secon	26960 26995 27241 27380 27380 27740 27740 27774 27850 28095 28119 28135 28137 28163 28165 28165 28165	WILSON RUBY J WITHROW ALBERT WOLDEN MARY ZOOK EDW A  XXXX  XXXX HABRIS VIRGIL GETTNER E PAXTON WM RASMUSSEN WILLIAM XXXX XXXX XXXX XXXX XXXX XXXX XXXX X	653-6853 653-7218 653-3566 656-3981 653-1979 00 00 653-2457 653-2070 653-9118 00 00 00 00 924-3963 924-4191 00 00 00 653-9780 00 00	3 2 +5 1 3 1 1 6 9 +5 1 1 +5 1 1 +5 2
The second secon	26960 26995 27241 27380 27390 277480 27774 27800 27850 28095 28119 28135 28161 28163	WILSON RUBY J WITHROW ALBERT WOLDEN MARY ZOOK EDW A  XXXX  XXXX HABRIS VIRGIL GETTNER E PAXTON WM RASMUSSEN WILLIAM XXXX XXXX XXXX XXXX XXXX XXXX XXXX X	653-6853 653-7218 653-3566 656-3981 653-1979 00 00 653-2457 653-2070 653-9118 00 00 00 00 924-3963 924-4191 00 00 00 653-9780 00 00	3 2 +5 1 3 1 1 6 9 +5 1 1 +5 1 1 +5 2
The second secon	26960 26995 27241 27380 27480 27774 27800 27774 27800 28095 28113 28163 28163 28163 28163 28163 28163 28163 28183 28184	WILSON RUBY J WITHROW ALBERT WOLDEN MARY ZOOK EDW A  XXXX  XXXX HABRIS VIRGIL GETTNER E PAXTON WM RASMUSSEN WILLIAM XXXX XXXX XXXX XXXX XXXX XXXX XXXX X	653-6853 653-7218 653-3566 656-3981 653-1979 00 00 653-2457 653-2070 653-9118 00 00 00 00 924-3963 924-4191 00 00 00 653-9780 00 00	3 2 +5 1 3 1 1 6 9 +5 1 1 +5 1 1 +5 2
The second secon	26960 26995 27241 27380 27480 27747 27870 27870 28095 28105 28113 28163 28165 28183 28165 28183 28165 28183 28165 28183 28165 28183 28165 28183 28165 28183 28165 28183 28165 28183 28165 28183 28165 28183 28165 28183 28165 28183 28165 28183 28165 28183	WILSON RUBY J WITHROW ALBERT WOLDEN MARY ZOOK EDW A  XXXX  XXXX HABRIS VIRGIL GETTNER E PAXTON WM RASMUSSEN WILLIAM XXXX XXXX XXXX XXXX XXXX XXXX XXXX X	653-6853 653-7218 653-3566 656-3981 653-1979 00 00 653-2457 653-2070 653-9118 00 00 00 00 924-3963 924-4191 00 00 00 653-9780 00 00	3 2 +5 1 3 1 1 6 9 +5 1 1 +5 1 1 +5 2
The second secon	26960 26995 27241 27380 27480 27740 27774 27850 28095 28105 28119 28135 28135 28136 28165 28165 28189 28225 28364 28364 28364 28364 28364 28364 28364 28364 28364 28364 28364 28364 28364 28364 28364 28384 28384 28384 28384	WILSON RUBY J WITHROW ALBERT WOLDEN MARY ZOOK EDW A  XXXX XXXX  KARRIS VIRGIL GETTNER E PAXTON WM RASMUSSEN WILLIAM XXXX XXXX BOLTON BILL MARTINEZ CARLOS XXXX XXXX OGRATTIS LINDA XXXXX XXXX SCHLEGEL NANCY XXXX SCHLEGEL NANCY XXXX SCHLEGEL NANCY XXXX SAMUEL FREDRICK GOULD GENE XXXX	653-6853 653-7218 653-7218 653-3566 655-3981 653-2940 653-297 653-2070 653-2910 00 00 00 00 00 00 00 00 00 00 00 00 0	3 2 +5 1 3 1 1 6 9 +5 1 1 +5 1 1 +5 2
The state of the s	26969 26995 27241 27380 27480 27740 27774 27780 28095 28119 28135 28135 28161 28165 28165 28165 28165 28185	WILSON RUBY J WITHROW ALBERT WOLDEN MARY ZOOK EDW A  XXXX XXXX XXXX HARRIS VIRGIL GETTNER E PAXTON WM RASMUSSEN WILLIAM XXXX XXXX XXXX XXXX XXXX XXXX XXXX X	653-6853 653-7218 653-7218 6553-7219 00 00 00 653-2940 653-2970 653-2070 653-2070 653-9118 00 00 00 924-3963 924-4191 00 00 00 653-9780 00 00 653-9780 00 00 653-9780 00 00 00 653-9780 00 00 00 00 653-9780 00 00 00 00 00 00 00 00 00 00 00 00 0	3 2 +5 1 3 1 1 6 9 +5 1 1 +5 1 1 +5 2
The state of the s	26960 26995 27241 27380 27480 27740 27774 27850 28095 28105 28119 28135 28136 28136 28163 28164 28163 28164	WILSON RUBY J WITHROW ALBERT WOLDEN MARY ZOOK EDW A  XXXX  XXXX  HARRIS VIRGIL GETTHER E PAXTON WM RASMIUSSEN WILLIAM XXXX XXXX  XXXX  XXXX  XXXX  OGRATTIS LINDA XXXX XXXX  COGRATTIS LINDA XXXX XXXX  COHEGEL NANCY XXXX  COHEGEL NANCY XXXX  COHEGEL NANCY XXXX  AND AND AND AND AND AND XXXX  AND AND AND AND XXXX  AND AND AND XXXX  XXXX  AND XXXX  XXXX  XXXX  XXXX  XXXX  XXXX  XXXX	653-6853 653-7218 653-7356 655-3981 653-2940 00 00 653-2940 653-257 653-2070 653-29118 00 00 00 00 00 00 00 00 00 00 00 00 00	3 2 +5 1 3 1 1 6 9 +5 1 1 +5 1 1 +5 2
The state of the s	26969 26996 27241 27380 27480 27740 27774 27780 28095 28109 28119 28135 28161 28165 28165 28165 28165 28185	WILSON RUBY J WITHROW ALBERT WOLDEN MARY ZOOK EDW A  XXXX XXXX KXXX HARRIS VIRGIL GETTNER E PAXTON WM RASMUSSEN WILLIAM XXXX XXXX XXXX XXXX XXXX XXXX XXXX X	653-6853 653-7218 653-7218 653-3566 655-3981 655-3981 653-2940 653-2940 653-2910 00 00 924-3963 924-4191 00 00 00 653-9780 00 00 653-9780 00 00 653-9780 00 00 00 653-9780 00 00 00 00 653-44191 00 00 00 00 00 00 00 00 00 00 00 00 00	3 2 +5 1 3 1 1 6 9 +5 1 1 +5 1 1 +5 2
The second secon	26960 269962 27241 27380 27480 27740 27774 277774 277774 27800 27850 28119 28137 28163 28165 28165 28165 28165 28189 2821 2835 2835 2835 2835 2835 2835 2835 2835	WILSON RUBY J WITHROW ALBERT WOLDEN MARY ZOOK EDW A  XXXX XXXX MARRIS VIRGIL GETTHER E PAXTON WM RASMUSSEN WILLIAM XXXX XXXX XXXX XXXX XXXX XXXX XXXX X	653-6853 653-7218 653-7218 653-3566 656-3981 653-2940 00 00 653-2940 653-2457 653-2070 653-2457 653-2070 653-9780 00 00 00 00 00 00 00 00 00 00 00 00 0	3 2 +5 1 3 1 6 9 5 1 1 +5 5 2 +5 5 +5 1 5 1 5 1 5 1 5 1 5 1 5 1 5 1 5
The second secon	26960 269960 27241 27380 27480 27774 277774 277774 27850 28095 28109 28119 28137 28161 28137 28165 28165 28183 28165 28183 28165 28183 28183 28183 28183 28183 28183 28183 28184 28221 28222 2822	WILSON RUBY J WITHROW ALBERT WOLDEN MARY ZOOK EDW A  XXXX XXXX XXXX HARRIS VIRGIL GETTNER E PAXTON WM RASMUSSEN WILLIAM XXXX XXXX XXXX XXXX XXXX XXXX XXXX X	653-6853 653-7218 653-7218 653-3566 656-3981 655-1979 00 00 653-2940 653-2970 653-2070 653-2070 653-9118 00 00 924-3963 924-4191 00 00 653-9780 00 00 653-9780 00 00 653-9780 00 00 00 653-44191 00 00 00 00 653-44191 00 00 00 00 00 00 00 00 00 00 00 00 00	3 2 + 5 1 3 1 6 9 + 5 1 + 5 5 2 + 5 5 + 5 5 + 5 5 1 5 1 5 1 5 1 5 1 5 1
And the second s	26960 269960 27241 27380 27480 27740 27774 27777 28095 28105 28113 28163 28163 28163 28163 28163 28163 28163 28163 28163 28163 28163 28163 28163 28163 28163 28164 28165	WILSON RUBY J WITHROW ALBERT WOLDEN MARY ZOOK EDW A  XXXX XXXX XXXX HARRIS VIRGIL GETTNER E PAXTON WM RASMUSSEN WILLIAM XXXX XXXX XXXX XXXX XXXX XXXX XXXX X	653-6853 653-7218 653-7218 653-3566 656-3981 655-1979 00 00 653-2940 653-2970 653-2070 653-2070 653-9118 00 00 924-3963 924-4191 00 00 653-9780 00 00 653-9780 00 00 653-9780 00 00 00 653-44191 00 00 00 00 653-44191 00 00 00 00 00 00 00 00 00 00 00 00 00	3 2 + 5 1 3 1 6 9 + 5 1 + 5 5 2 + 5 5 + 5 5 + 5 5 1 5 1 5 1 5 1 5 1 5 1
The same of the sa	26960 269960 27241 27380 27480 27774 277774 277774 27850 28095 28109 28119 28137 28161 28137 28165 28165 28183 28165 28183 28165 28183 28183 28183 28183 28183 28183 28183 28184 28221 28222 2822	WILSON RUBY J WITHROW ALBERT WOLDEN MARY ZOOK EDW A  XXXX XXXX XXXX HARRIS VIRGIL GETTNER E PAXTON WM RASMUSSEN WILLIAM XXXX XXXX XXXX XXXX XXXX XXXX XXXX X	653-6853 653-7218 653-7218 653-3566 655-381 00 00 0553-2940 653-2457 653-2070 653-9118 00 00 00 924-3963 924-4191 00 00 00 653-9780 00 00 653-9780 00 00 00 653-457 653-4097 924-4138 653-4491 924-4300 00 00 00 00 00 00 00 00 00 00 00 00	3 2 + 5 1 3 1 6 9 + 5 1 + 5 5 2 + 5 5 + 5 5 + 5 5 1 5 1 5 1 5 1 5 1 5 1
The second secon	26960 269960 27241 27380 27480 27740 27774 27777 28095 28105 28113 28163 28163 28163 28163 28163 28163 28163 28163 28163 28163 28163 28163 28163 28163 28163 28164 28165	WILSON RUBY J WITHROW ALBERT WOLDEN MARY ZOOK EDW A  XXXX XXXX XXXX HARRIS VIRGIL GETTNER E PAXTON WM RASMUSSEN WILLIAM XXXX XXXX XXXX XXXX XXXX XXXX XXXX X	653-6853 653-7218 653-7218 653-3566 656-3981 655-1979 00 00 653-2940 653-2970 653-2070 653-2070 653-9118 00 00 924-3963 924-4191 00 00 653-9780 00 00 653-9780 00 00 653-9780 00 00 00 653-44191 00 00 00 00 653-44191 00 00 00 00 00 00 00 00 00 00 00 00 00	3 2 + 5 1 3 1 6 9 + 5 1 + 5 5 2 + 5 5 + 5 5 + 5 5 1 5 1 5 1 5 1 5 1 5 1
AND ADDRESS OF THE PERSON NAMED IN COLUMN TWO IS NOT THE OWNER, THE PERSON NAMED IN COLUMN TWO IS NOT THE PERSON NAMED IN COLUMN TWO IS NAMED IN	26960 269960 27241 27380 27480 27740 27774 27777 28095 28105 28113 28163 28163 28163 28163 28163 28163 28163 28163 28163 28163 28163 28163 28163 28163 28163 28164 28165	WILSON RUBY J WITHROW ALBERT WOLDEN MARY ZOOK EDW A  XXXX XXXX MARRIS VIRGIL GETTMER E PAXTON WM RASMUSSEN WILLIAM XXXX XXXX XXXX XXXX XXXX XXXX XXXX X	653-6853 653-7218 653-3566 656-3981 653-3979 00 00 653-2940 653-2457 653-2070 653-2457 653-2070 00 00 00 00 00 00 00 00 00 00 00 00	3 2 + 5 1 3 1 6 9 + 5 1 + 5 5 2 + 5 5 + 5 5 + 5 5 1 5 1 5 1 5 1 5 1 5 1
AND ADDRESS OF THE PERSON NAMED IN COLUMN TWO IS NOT THE OWNER, THE PERSON NAMED IN COLUMN TWO IS NOT THE PERSON NAMED IN COLUMN TWO IS NAMED IN	26960 269960 27241 27380 27480 27740 27774 27777 28095 28105 28113 28163 28163 28163 28163 28163 28163 28163 28163 28163 28163 28163 28163 28163 28163 28163 28164 28165	WILSON RUBY J WITHROW ALBERT WOLDEN MARY ZOOK EDW A  XXXX XXXX XXXX HARRIS VIRGIL GETTNER E PAXTON WM RASMUSSEN WILLIAM XXXX XXXX XXXX XXXX XXXX XXXX XXXX X	653-6853 653-7218 653-3566 656-3981 653-3979 00 00 653-2940 653-2457 653-2070 653-2457 653-2070 00 00 00 00 00 00 00 00 00 00 00 00	3 2 + 5 1 3 1 6 9 + 5 1 + 5 + 5 2 + 5 5 + 5 + 5
And the second s	26960 269960 27241 27380 27480 27740 27774 27777 28095 28105 28113 28163 28163 28163 28163 28163 28163 28163 28163 28163 28163 28163 28163 28163 28163 28163 28164 28165	WILSON RUBY J WITHROW ALBERT WOLDEN MARY ZOOK EDW A  XXXX XXXX  KAXXX HARRIS VIRGIL GETTHER E PAXTON WM RASMUSSEN WILLIAM XXXX XXXX  XXXX  XXXX  XXXX  OGRATTIS LINDA XXXX XXXX  OGRATTIS LINDA XXXX XXXX  SCHLEGEL NANCY XXXX  XXXX  XXXX  XXXX  XXXX  XXXX  XXXX	653-6853 653-7218 653-3566 656-3981 653-3979 00 00 653-2940 653-2457 653-2070 653-2457 653-2070 00 00 00 00 00 00 00 00 00 00 00 00	3 2 + 5 1 3 1 6 9 + 5 1 + 5 + 5 2 + 5 5 + 5 + 5
And the state of t	26960 269960 27241 27380 27480 27740 27774 27777 28095 28105 28113 28163 28163 28163 28163 28163 28163 28163 28163 28163 28163 28163 28163 28163 28163 28163 28164 28165	WILSON RUBY J WITHROW ALBERT WOLDEN MARY ZOOK EDW A  XXXX XXXX HARRIS VIRGIL GETTHER E PAXTON WM RASMUSSEN WILLIAM XXXX XXXX BOLTON BILL MARTINEZ CARLOS XXXX XXXX OGRATTIS LINDA XXXX XXXX SCHLEGEL NANCY XXXX SCHLEGEL NANCY XXXX SCHLEGEL NANCY XXXX BOULTO GENE SAULNIER JOS R XXXX MAY JOHN E XXXXX XXXX KAUFFMAN HOWARD XXXX XXXX XXXX XXXX XXXX XXXX XXXX X	653-6853 653-7218 653-3566 656-3981 653-3979 00 00 653-2940 653-2457 653-2070 653-2457 653-2070 00 00 00 00 00 00 00 00 00 00 00 00	3 2 + 5 1 3 1 6 9 + 5 1 + 5 + 5 2 + 5 5 + 5 + 5
AND THE RESIDENCE AND ADDRESS OF THE PERSON	26960 269960 27241 27380 27480 27740 27774 27777 28095 28105 28113 28163 28163 28163 28163 28163 28163 28163 28163 28163 28163 28163 28163 28163 28163 28163 28164 28165	WILSON RUBY J WITHROW ALBERT WOLDEN MARY ZOOK EDW A  XXXX XXXX  KAXXX HARRIS VIRGIL GETTHER E PAXTON WM RASMUSSEN WILLIAM XXXX XXXX  XXXX  XXXX  XXXX  OGRATTIS LINDA XXXX XXXX  OGRATTIS LINDA XXXX XXXX  SCHLEGEL NANCY XXXX  XXXX  XXXX  XXXX  XXXX  XXXX  XXXX	653-6853 653-7218 653-3566 656-3981 653-3979 00 00 653-2940 653-2457 653-2070 653-2457 653-2070 00 00 00 00 00 00 00 00 00 00 00 00	3 2 + 5 1 3 1 6 9 + 5 1 + 5 + 5 2 + 5 5 + 5 + 5
And the second s	26960 26996 27241 27380 27480 27740 27774 27777 27800 27850 28095 28119 28137 28163 28165 28189 2821 28165 28189 28221 28350 28350 28354 28354 28354 28440 28470 28470 28472	WILSON RUBY J WITHROW ALBERT WOLDEN MARY ZOOK EDW A  XXXX  XXXX  KAXX  KARRIS VIRGIL GETTNER E PAYTON WM RASMUSSEN WILLIAM XXXX XXXX  XXXX  XXXX  XXXX  XXXX  OGRATTIS LINDA XXXX  XXXX  COGRATTIS LINDA XXXX  XXXX  COGRATTIS LINDA XXXX  XXXX  SCHLEGEL NANCY XXXX  SCHLEGEL NANCY XXXX  SCHLEGEL NANCY XXXX  SCHLEGEL NANCY XXXX  XXXX  XXXX  XXXX  XXXX  XXXX  XXXX	653-6853 653-7218 653-3566 656-3981 653-3979 00 00 653-2940 653-2457 653-2070 653-2457 653-2070 00 00 00 00 00 00 00 00 00 00 00 00	3 2 5 1 3 1 6 9 5 1 1 + 5 5 2 + 5 5 + 5 5 + 5 5 5 5 5 5 5 5 5
The second secon	26960 26996 27241 27380 27480 27740 27774 27777 27800 27850 28095 28119 28137 28163 28165 28189 2821 28165 28189 28221 28350 28350 28354 28354 28354 28440 28470 28470 28472	WILSON RUBY J WITHROW ALBERT WOLDEN MARY ZOOK EDW A  XXXX  XXXX  KAXX  KARRIS VIRGIL GETTNER E PAYTON WM RASMUSSEN WILLIAM XXXX XXXX  XXXX  XXXX  XXXX  XXXX  OGRATTIS LINDA XXXX  XXXX  COGRATTIS LINDA XXXX  XXXX  COGRATTIS LINDA XXXX  XXXX  SCHLEGEL NANCY XXXX  SCHLEGEL NANCY XXXX  SCHLEGEL NANCY XXXX  SCHLEGEL NANCY XXXX  XXXX  XXXX  XXXX  XXXX  XXXX  XXXX	653-6853 653-7218 653-7218 653-3566 655-3981 653-2940 000 0053-2270 653-2910 000 000 000 000 000 000 000 000 000	3 2 5 1 3 1 6 9 5 1 1 + 5 5 2 + 5 5 + 5 5 + 5 5 5 5 5 5 5 5 5
	26960 26996 27241 27380 27480 27740 27774 27777 27800 27850 28095 28119 28137 28163 28165 28189 2821 28165 28189 28221 28350 28350 28354 28354 28354 28440 28470 28470 28472	WILSON RUBY J WITHROW ALBERT WOLDEN MARY ZOOK EDW A  XXXX  XXXX  KAXX  KARRIS VIRGIL GETTNER E PAYTON WM RASMUSSEN WILLIAM XXXX XXXX  XXXX  XXXX  XXXX  XXXX  OGRATTIS LINDA XXXX  XXXX  COGRATTIS LINDA XXXX  XXXX  COGRATTIS LINDA XXXX  XXXX  SCHLEGEL NANCY XXXX  SCHLEGEL NANCY XXXX  SCHLEGEL NANCY XXXX  SCHLEGEL NANCY XXXX  XXXX  XXXX  XXXX  XXXX  XXXX  XXXX	653-6853 653-7218 653-7218 653-3566 655-3981 653-2940 000 0053-2270 653-2910 000 000 000 000 000 000 000 000 000	3 2 5 1 3 1 6 9 5 1 1 + 5 5 2 + 5 5 + 5 5 + 5 5 5 5 5 5 5 5 5

<u>Target Street</u> <u>Cross Street</u> <u>Source</u>
- Haines Criss-Cross Directory

## **ALESSANDRO BLVD** 1985

	ANDRO BLVD	92360 CONT
28566	XXXX	00
A	XXXX	00
	PIERSON MICHAEL	924-1427 +5
28580	XXXX	00
28594	XXXX	00
28612	SORICH JOHN J	924-4356 +5
28616	XXXX	00
28700	MICHAELS MATT	653-8832 1
28741	ELKINS JAS JR	924-4157 +5
28764	XXXX	00
	JORDAN JAS	653-9831 3
	MARTINEZ CARLOS	653-7644 0
	DAHL JOHN	653-2659 2
	TYE JOHN	653-1054
	XXXX	00
	LAFOON JAYE	924-5573 +5
	MCCRUMB R W	924-4117 +5
28910	XXXX	00
	XXXX	00
	DUFF DAVID	924-4207 +5
	MILLER LEONARD R	924-4316 +5
	XXXX	00
28981	US POSTAL SERVICE	653-7717
	XXXX	00
29050		653-8933 0
29062	XXXX	00
	IRVINE RICHARD	653-8346 1
	MURPHY FREDERICK	653-2083 3
	XXXX	00
29095	SNOWDEN FREDERICK	653-3738 0
29098	XXXX	00
29105	XXXX	00
29110		653-7832
29124		653-3431 0
29135	FLINN JOHN S	653-3292 9
29144	WARN MICHAEL E	924-4374 +5
29155	XXXX	00
29166	XXXX	00
29180	YOUNG TONY	656-2719 2
29205	XXXX	00
29210	DANIELS JACK	924-4116 +5
29220	FIERRO LORENZO	653-8135 0
29230		924-5170 +5
30250	XXXX	00
30901	AMARANTE DANL	656-5704 + 5
	173 BUS 287 RES	

Haines Criss-Cross Directory

		ER 92388 NYMEAD	
6 0 5 4 5	13641 13671 13675 13711 13715 13781 14101 14270 14275 14281	CALVERT HELEN CALVERT WAYNE XXXX CALVERT JERRY XXXX JONES ROBT HANSEN BENNIE M DAIRY FRESH PROCTS PATTISON RICHARD L	
)			

Target Street

Cross Street

<u>Source</u>

Haines Criss-Cross Directory

## **ALESSANDRO BLVD 1980**

50019	O I E I I I I I I I I I I I I I I I I I	777 6716	
26871	COUNTRY SOR MBL EST		
1000	ASHLEY M G	653-1056	9
37	BRYANT JACQUELINE	653-3048	8
50	CALLEROS GUILLERMO	653-1320	7
48	CHESTER WM A	853-3826	8
51	CHURCHILL WARREN A	663-6632	8
20	CODONA ED	653-6841	7
16	COKASH JAS	063-0716	9
9	CONDRON DANL F	863-7487	9
*	COUNTRY SQ MBL ESTS	853-2817	
1 11 11	DITTLER KERRY W	663-7035 +1	0
8	DORRIS LEO	653-6047	7
-			
			400 4

## Source Haines Criss-Cross Directory

## **ALESSANDRO BLVD 1980**

			-
.ALES	SANDRO BLVD	92388 CON	T
	DRENNAN ARTHUR	653-9261	+0
6	GULDNER KEN L HEISE HERMAN	653-2732 653-1601	
40	HILL LILY	653-6382	8
10	JACKSON ADDIE C	653-3059	8
43 17	JOHNSON JEAN JONES GUY W SR	653-3490 653-7141	9 7
4	KIGER MARK	653-0327	9
23	LARSON OSCAR L LAUDICINA PETER	653-4792 653-2657	
38	MACKAY DONALD M	653-2657	+0
31	MATE JOHN R	853-7270	
32	MCLEAN RICHARD J MORTON JOHN C	653-1904 653-3593	9
24	NICHOLSON TOM	653-2527	0
11	NOLL PHILIP F PETTY WALTER W	653-8141	+0
49	PUCKETT JOS JR	653-0261 653-7336	9
	PUCKETT JOS JR RANDALL FRED L	653-9479	+0
18	RAWDIN RUTH M SHAVER MEREDITH E	653-3391 653-0267	8
41	SPENCER BOBBY G	653-7781	7
30	STEPHENS W R STRENG REX	653-8661	+0
30	SWARTS LEWIS E	653-8029 653-3659	+0
29	VOGEL J P	653-5821	8
46	WATSON KRIS WEISBROD M W	653-6988 653-8807	9 8
26	WELCH M C	653-7480	9
26	WELCH PAUL R	653-7480	9
26871	WILSON PAUL	653-1240	6
26960	XXXX	00	
26996	SCOTT O H	653-2647	
27241 27380	HARRIS VIRGIL GETTNER E	653-2940 653-2457	6
27740	XXXX	00	ľ
27774 27800	XXXX	00	
27850	XXXX	00	
28095	MARTINEZ CARLOS	653-3081	5
28105 28135	XXXX	00	
28161	PRIMITIVE PREBOT	653-2869	8
28163	HERRING THADDEUS JR	653-3512	9
28165 28167	XXXX	00	
28189	XXXX	00	
28221	EDWARDS F V SAMUEL FREDRICK	653-6228	5
28300 28344	XXXX	653-4697 00	
28350	SAULNIER JOSEPH R	653-9130	9
28354 28382	STEWART LEWIS	653-1032 00	
28430	XXXX	00	
28432	KAUFFMAN HOWARD	653-7171	
28448	METCALF ED E		- 8
28480	COUMB LEANORD	653-4787	0
28480	CRUMB LEANORD PALMER CHAS	653-5859 653-1708	9+0
	PALMER CHAS	653-5859	
28470	FALMER CHAS	653-5859 653-1708	
28470	FALMER CHAS	653-5859 653-1708	
28470	PALMER CHAS XXXX	653-5859 653-1708 00	
28470	ZIP CODE 923	653-5859 653-1708 00	
28470	PALMER CHAS XXXX	653-5859 653-1708 00	
28470	ZIP CODE 923	653-5859 653-1708 00	
28470 28472	ZIP CODE 923 MORENO	653-5859 653-1708 00	+0
28470 28472	ZIP CODE 923 MORENO	653-5859 653-1708 00	+0
28470 28472	ZIP CODE 923 MORENO	653-5859 653-1708 00	+0
28470 28472	ZIP CODE 923 MORENO	653-5859 653-1708 00	+0
28470 28472	ZIP CODE 923 MORENO	653-5859 653-1708 00	+0
28470 28472	ZIP CODE 923 MORENO	653-5859 653-1708 00	+0
28470 28472	ZIP CODE 923 MORENO	653-5859 653-1708 00	+0
28470 28472	ZIP CODE 923 MORENO	653-5859 653-1708 00	+0
28470 28472	ZIP CODE 923 MORENO	653-5859 653-1708 00	+0
28470 28472	ZIP CODE 923 MORENO	653-5859 653-1708 00	+0
28470 28472	ZIP CODE 923 MORENO	653-5859 653-1708 00	+0
28470 28472	ZIP CODE 923 MORENO	653-5859 653-1708 00	+0
28470 28472	ZIP CODE 923 MORENO	653-5859 653-1708 00	+0
28470 28472	ZIP CODE 923 MORENO	653-5859 653-1708 00	+0
28470 28472	ZIP CODE 923 MORENO	653-5859 653-1708 00	+0
28470 28472	ZIP CODE 923 MORENO	653-5859 653-1708 00	+0
28470 28472	ZIP CODE 923 MORENO	653-5859 653-1708 00	+0
28470 28472	ZIP CODE 923 MORENO	653-5859 653-1708 00	+0
28470 28472	ZIP CODE 923 MORENO	653-5859 653-1708 00	+0
28470 28472	ZIP CODE 923 MORENO	653-5859 653-1708 00	+0
28470 28472	ZIP CODE 923 MORENO	653-5859 653-1708 00	+0
28470 28472	ZIP CODE 923 MORENO	653-5859 653-1708 00	+0
28470 28472	ZIP CODE 923 MORENO	653-5859 653-1708 00	+0
28470 28472	ZIP CODE 923 MORENO	653-5859 653-1708 00	+0
28470 28472	ZIP CODE 923 MORENO	653-5859 653-1708 00	+0
28470 28472	ZIP CODE 923 MORENO	653-5859 653-1708 00	+0
28470 28472	ZIP CODE 923 MORENO	653-5859 653-1708 00	+0
28470 28472	ZIP CODE 923 MORENO	653-5859 653-1708 00	+0
28470 28472	ZIP CODE 923 MORENO	653-5859 653-1708 00	+0
28470 28472	ZIP CODE 923 MORENO	653-5859 653-1708 00	+0
28470 28472	ZIP CODE 923 MORENO	653-5859 653-1708 00	+0
28470 28472	ZIP CODE 923 MORENO  MARTIN JOYCE	653-5859 653-1708 00	+0

Haines Criss-Cross Directory

OLIVER ST 1980

	ER 923		
SOM	MINEAL	,	
13619	BRADSHAW	MICHAEL	653-0859+0
13635	CALVERTH	IELEN	653-2929
13641	CALVERT W	VAYNE	653-5402
13671	SHASKY PA	TRICK	653-8300+0
13675	CALVERT J	ERRY	653-4385
13711	XXXX		00
14101*	DAIRY FRE	SH PRDCTS	653-4000
14275	MEARES CE	ECIL	653-2945
14281	LEONARD T	HOMAS E	653-9225
14335	XXXX		00
*	1 BUS	9 RES	2 NEW

Haines Criss-Cross Directory

## **ALESSANDRO BLVD** 1976

100			
Н		COUNTRY SQR MBL	EST
		BORUNDA TILLIE	
- 1		CHURCHILL WARREN A	
п		COUNTRY SOR MBL ES	
1		DENNEY T A	
п		DILLON JAS R	
F.		ENGLAND MICHAEL C	
F	- 3-3-	HAIGHT DORIS M	653-3088+6
н	8	HAWCK ALBERT	653-2795
	19		653-1601
		HELDMAN JOHN C	
			653-6425 4
		KESSLER HARVEY P	
1			
١		LARSON OSCAR L	
н			653-2460
ш	37	MATE JOHN R	653-7270
	17279	MORTON JOHN C	653-3593+6
ķ	24	NICHOLSON TOM	653-2527
			653-1231+6
	49	PUCKETT JOS JR	653-7336 4
		THOMPSON DONALD	
		WILSON PAUL	
1			055-124010
1			
P		KINDELL RICHARD L	
>	26995	SCOTT O H	653-2647
É	27241	HARRIS VIRGIL	653-2940+6
н	27380	DAWSON IRVIN	653-4874
5		XXXX	00
- 1		XXXX	00
1		LAKE PERRIS MAN SPI	
П		MARTINEZ CARLOS	
п			
ш		MARTINEZ CARLOS	and the same of th
ш		XXXX	00
ш		JACKSON ADDIE C	
ш		XXXX	00
ш			00
ш	28165	HACKETT LYNN E	653-6462+6
E	28167	ADAMS DIANNE	653-8317+6
	28189	HINKER D L	653-2913+6
	28221	EDWARDS F V	653-6228 5
		SAMUELS FREDRICK	
		BERRY JOSIE C	
ш			
		JOHNSON JAS P	
			653-1032
		HALE DONALD	653-1471
			653-7171
	28446	JONES VIRGINIA	653-2034 5
		xxxx	00
	28472	XXXX	00
п		ZIP CODE 92360 MOR	FNO
		ZII CODE 32300 MOR	LITO
1			
1			
1		CHILIBALOST JOHN	
1	28566	XXXX	00

Target Street Cross Street Source
- Haines Criss-Cross Directory

## **ALESSANDRO BLVD** 1976

	*
ALESSANDRO BLVD	92360 CONT
28574 RUDY JOHN L	653-6476+6
28594 XXXX	00
28612 SORICH JOHN J	653-6736
28616 XXXX	00
28700 TODD JAS A	653-3651
28780 KIRK REGINALD	653-5450+6
28850 JOHNSON THOS	653-8153+6
28862 TYE JOHN	653-1054
28900 STEPHENS RICHAR	
28930 MORROW NITA	653-2638
28949 HARKEY RUBY	653-1056
28959 DUFF DAVID	653-1967 5
28969 MILLER L RAY	653-1026
28981*US POST OFFICE	
	653-8602+6
HAWKINS NELL C	
29030 WERNEKE JOHN	
29076*TOWN&CNTRY TRCT	
*TOWN&COUNTRY LT	
29098 GADDIS CAROL	
GADDIS JOS	653-6667+6
29110 BURKE PATRICK N	
30250 XXXX	00
* 76 BUS 193 R	
10 003 133 K	LO 75 NEW
-	

Haines Criss-Cross Directory

OLIVER ST 1976

OLIVER	92388	SUNNYME	LAD .	
13635 (	ALVERT H		653-	2929
	ALVERT W	AYNE	653-	
	ALVERT J		653-	
13711	XXXX		00	
14101*D	AIRY FRE	SH PRODE	CTS653-	4000
14275 M	EARES CE	CIL	653-	2945
14281 S	PENCER E	LVAA	653-	3840
14335	XXXX		00	
*	1 BUS	7 RE	S 0	NEW

MV Whitney 14101 Oliver Street Moreno Valley, CA 92555

Inquiry Number: 6366274.3

February 12, 2021

# **Certified Sanborn® Map Report**



### **Certified Sanborn® Map Report**

02/12/21

Site Name: Client Name:

MV Whitney Brown & Caldwell Consultants

14101 Oliver Street10777 WestheimerMoreno Valley, CA 92555Houston, TX 77042EDR Inquiry # 6366274.3Contact: Jolene Koch



The Sanborn Library has been searched by EDR and maps covering the target property location as provided by Brown & Caldwell Consultants were identified for the years listed below. The Sanborn Library is the largest, most complete collection of fire insurance maps. The collection includes maps from Sanborn, Bromley, Perris & Browne, Hopkins, Barlow, and others. Only Environmental Data Resources Inc. (EDR) is authorized to grant rights for commercial reproduction of maps by the Sanborn Library LLC, the copyright holder for the collection. Results can be authenticated by visiting www.edrnet.com/sanborn.

The Sanborn Library is continually enhanced with newly identified map archives. This report accesses all maps in the collection as of the day this report was generated.

#### Certified Sanborn Results:

Certification # 6DF7-4903-AE64

PO# NA

Project MV Whitney

#### **UNMAPPED PROPERTY**

This report certifies that the complete holdings of the Sanborn Library, LLC collection have been searched based on client supplied target property information, and fire insurance maps covering the target property were not found.



Sanborn® Library search results

Certification #: 6DF7-4903-AE64

The Sanborn Library includes more than 1.2 million fire insurance maps from Sanborn, Bromley, Perris & Browne, Hopkins, Barlow and others which track historical property usage in approximately 12,000 American cities and towns. Collections searched:

✓ Library of Congress

University Publications of America

EDR Private Collection

The Sanborn Library LLC Since 1866™

#### **Limited Permission To Make Copies**

Brown & Caldwell Consultants (the client) is permitted to make up to FIVE photocopies of this Sanborn Map transmittal and each fire insurance map accompanying this report solely for the limited use of its customer. No one other than the client is authorized to make copies. Upon request made directly to an EDR Account Executive, the client may be permitted to make a limited number of additional photocopies. This permission is conditioned upon compliance by the client, its customer and their agents with EDR's copyright policy; a copy of which is available upon request.

#### **Disclaimer - Copyright and Trademark Notice**

This Report contains certain information obtained from a variety of public and other sources reasonably available to Environmental Data Resources, Inc. It cannot be concluded from this Report that coverage information for the target and surrounding properties does not exist from other sources. NO WARRANTY EXPRESSED OR IMPLIED, IS MADE WHATSOEVER IN CONNECTION WITH THIS REPORT. ENVIRONMENTAL DATA RESOURCES, INC. SPECIFICALLY DISCLAIMS THE MAKING OF ANY SUCH WARRANTIES, INCLUDING WITHOUT LIMITATION, MERCHANTABILITY OR FITNESS FOR A PARTICULAR USE OR PURPOSE. ALL RISK IS ASSUMED BY THE USER. IN NO EVENT SHALL ENVIRONMENTAL DATA RESOURCES, INC. BE LIABLE TO ANYONE, WHETHER ARISING OUT OF ERRORS OR OMISSIONS, NEGLIGENCE, ACCIDENT OR ANY OTHER CAUSE, FOR ANY LOSS OF DAMAGE, INCLUDING, WITHOUT LIMITATION, SPECIAL, INCIDENTAL, CONSEQUENTIAL, OR EXEMPLARY DAMAGES. ANY LIABILITY ON THE PART OF ENVIRONMENTAL DATA RESOURCES, INC. IS STRICTLY LIMITED TO A REFUND OF THE AMOUNT PAID FOR THIS REPORT. Purchaser accepts this Report "AS IS". Any analyses, estimates, ratings, environmental risk levels or risk codes provided in this Report are provided for illustrative purposes only, and are not intended to provide, nor should they be interpreted as providing any facts regarding, or prediction or forecast of, any environmental risk for any property. Only a Phase I Environmental Site Assessment performed by an environmental professional can provide information regarding the environmental risk for any property. Additionally, the information provided in this Report is not to be construed as legal advice.

Copyright 2021 by Environmental Data Resources, Inc. All rights reserved. Reproduction in any media or format, in whole or in part, of any report or map of Environmental Data Resources, Inc., or its affiliates, is prohibited without prior written permission.

EDR and its logos (including Sanborn and Sanborn Map) are trademarks of Environmental Data Resources, Inc. or its affiliates. All other trademarks used herein are the property of their respective owners.

## **Appendix E: VES Report**

**MV** Whitney

14101 Oliver Street Moreno Valley, CA 92555

Inquiry Number: 6366274.2s

February 16, 2021

## **EDR Vapor Encroachment Screen**

**Prepared using EDR's Vapor Encroachment Worksheet** 



#### **TABLE OF CONTENTS**

SECTION	PAGE
Executive Summary	ES1
Primary Map	2
Secondary Map	3
Map Findings	4
Record Sources and Currency	GR-1

## *Thank you for your business.* Please contact EDR at 1-800-352-0050

vith any questions or comments.

#### **Disclaimer - Copyright and Trademark Notice**

The EDR Vapor Encroachment Worksheet enables EDR's customers to make certain online modifications that effects maps, text and calculations contained in this Report. As a result, maps, text and calculations contained in this Report may have been so modified. EDR has not taken any action to verify any such modifications, and this report and the findings set forth herein must be read in light of this fact. Environmental Data Resources shall not be responsible for any customer's decision to include or not include in any final report any records determined to be within the relevant minimum search distances.

This report contains information obtained from a variety of public and other sources reasonably available to Environmental Data Resources, Inc. It cannot be concluded from this Report that coverage information for the target and surrounding properties does not exist from other sources. NO WARRANTY EXPRESSED OR IMPLIED, IS MADE WHATSOEVER IN CONNECTION WITH THIS REPORT. ENVIRONMENTAL DATA RESOURCES, INC. SPECIFICALLY DISCLAIMS THE MAKING OF ANYSUCH WARRANTIES, INCLUDING WITHOUT LIMITATION, MERCHANTABILITY OR FITNESS FOR A PARTICULAR USE OR PURPOSE. ALL RISK IS ASSUMED BY THE USER. IN NO EVENT SHALL ENVIRONMENTAL DATA RESOURCES, INC. BE LIABLE TO ANYONE, WHETHER ARISING OUT OF ERRORS OR OMISSIONS, NEGLIGENCE, ACCIDENT OR ANY OTHER CAUSE, FOR ANY LOSS OR DAMAGE, INCLUDING, WITHOUT LIMITATION, SPECIAL, INCIDENTAL, CONSEQUENTIAL, OR EXEMPLARY DAMAGES.ANY LIABILITY ON THE PART OF ENVIRONMENTAL DATA RESOURCES, INC. IS STRICTLY LIMITED TO A REFUND OF THE AMOUNT PAID FOR THIS REPORT. Purchaser accepts this report "AS IS". Any analyses, estimates, ratings, or risk codes provided in this report are provided for illustrative purposes only, and are not intended to provide, nor should they be interpreted as providing any facts regarding, or rediction or forecast of, any environmental risk for any property. Only a Phase I Environmental Site Assessment performed by an environmental professional can produce information regarding the environmental risk for any property. Additionally, the

Copyright 2021 by Environmental Data Resources, Inc. All rights reserved. Reproduction in any media or format, in whole or in part, of any report or map of Environmental Data Resources, Inc., or its affiliates, is prohibited without prior written permission.

information provided in this Report is not to be construed as legal advice.

EDR and its logos (including Sanborn and Sanborn Map) are trademarks of Environmental Data Resources, Inc. or its affiliates. All other trademarks used herein are the property of their respective owners.

A search of available environmental records was conducted by EDR. The report was designed to assist parties seeking to meet the search requirements of the ASTM Standard Practice for Assessment of Vapor Encroachment into Structures on Property Involved in Real Estate Transactions (E 2600).

STANDARD ENVIRONMENTAL RECORDS	Default Area of Concern (Miles)*	property	1/10	> 1/10
Federal NPL site list	2.0	0	0	0
Federal Delisted NPL site list	1.0	0	0	0
Federal CERCLIS list	2.0	0	0	0
Federal CERCLIS NFRAP site list	2.0	0	0	0
Federal RCRA CORRACTS facilities list	1.0	0	0	0
Federal RCRA non-CORRACTS TSD facilities list	2.0	0	0	0
Federal RCRA generators list	2.0	0	0	0
Federal institutional controls / engineering controls registries	2.0	0	0	0
Federal ERNS list	property	0	-	-
State- and tribal - equivalent NPL	2.0	0	0	0
State- and tribal - equivalent CERCLIS	2.0	0	0	1
State and tribal landfill and/or solid waste disposal site lists	2.0	0	0	0
State and tribal leaking storage tank lists	2.0	0	0	0
State and tribal registered storage tank lists	0.5	0	0	0
State and tribal institutional control / engineering control registries	not searched	-	-	-
State and tribal voluntary cleanup sites	2.0	0	0	0
State and tribal Brownfields sites	0.5	0	0	0

#### ADDITIONAL ENVIRONMENTAL RECORDS

Local Brownfield lists	property	0	-	-
Local Lists of Landfill / Solid Waste Disposal Sites	0.5	0	0	0
Local Lists of Hazardous waste / Contaminated Sites	1.0	1	0	1
Local Lists of Registered Storage Tanks	0.25	0	0	0
Local Land Records	2.0	0	0	0
Records of Emergency Release Reports	2.0	0	0	0
Other Ascertainable Records	2.0	0	0	0

#### **EDR HIGH RISK HISTORICAL RECORDS**

EDR Exclusive Records	2.0	0	0	0
Exclusive Recovered Govt. Archives	property	0	-	-

#### **EDR RECOVERED GOVERNMENT ARCHIVES**

EDR Exclusive Records	2.0	0	0	0	
Exclusive Recovered Govt. Archives	property	0	-	-	

<sup>\*</sup>The Default Area of Concern may be adjusted by the environmental professional using experience and professional judgement. Each category may include several databases, and each database may have a different distance. A list of individual databases is provided at the back of this report.

#### TARGET PROPERTY INFORMATION

#### **ADDRESS**

MV WHITNEY 14101 OLIVER STREET MORENO VALLEY, CA 92555

#### **COORDINATES**

Latitude (North): 33.916365 - 33° 54′ 58.919678″ Longitude (West): 117.183937 - 117° 11′ 2.173462″

Elevation: 1569 ft. above sea level

#### TARGET PROPERTY SEARCH RESULTS

The target property was identified in the following records.

Site Database(s)

14101 OLIVER ST 14101 OLIVER ST MORENO VALLEY, CA 92555 CDL

#### SEARCH RESULTS

Unmappable (orphan) sites are not considered in the foregoing analysis.

#### STANDARD ENVIRONMENTAL RECORDS

**EDR RECOVERED GOVERNMENT ARCHIVES** 

Name

Not Reported

Name	<u>Address</u>	Dist/Dir	Map ID	Page
LA JOLLA ELEMENTARY SCHOOL	OLIVER STREET/CACTUS AVENUE	1/10 - 1/3 SSW	<b>♦</b> 2	8
ENVIROSTOR: ENVIROSTOR SCH: SCH				
ADDITIONAL ENVIRONMENTAL RECORDS				
Name	Address	Dist/Dir	Map ID	Page
14101 OLIVER ST CDL: CDL	14101 OLIVER ST	Property	<b>1</b>	8
LA JOLLA ELEMENTARY SCHOOL	OLIVER STREET/CACTUS AVENUE	1/10 - 1/3 SSW	<b>♦</b> 2	8
ENVIROSTOR: ENVIROSTOR SCH: SCH				
EDR HIGH RISK HISTORICAL RECORDS				
Name	Address	Dist/Dir	Map ID	Page
Not Reported				

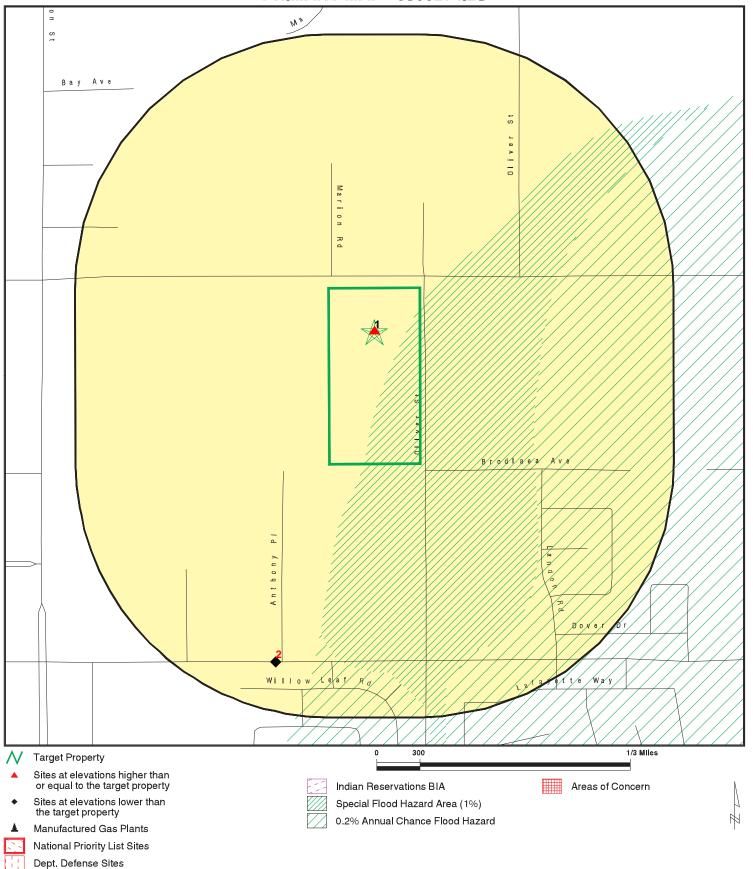
Address

Map ID

Page

Dist/Dir

#### **PRIMARY MAP - 6366274.2S**



This report includes Interactive Map Layers to display and/or hide map information. The legend includes only those icons for the default map view.

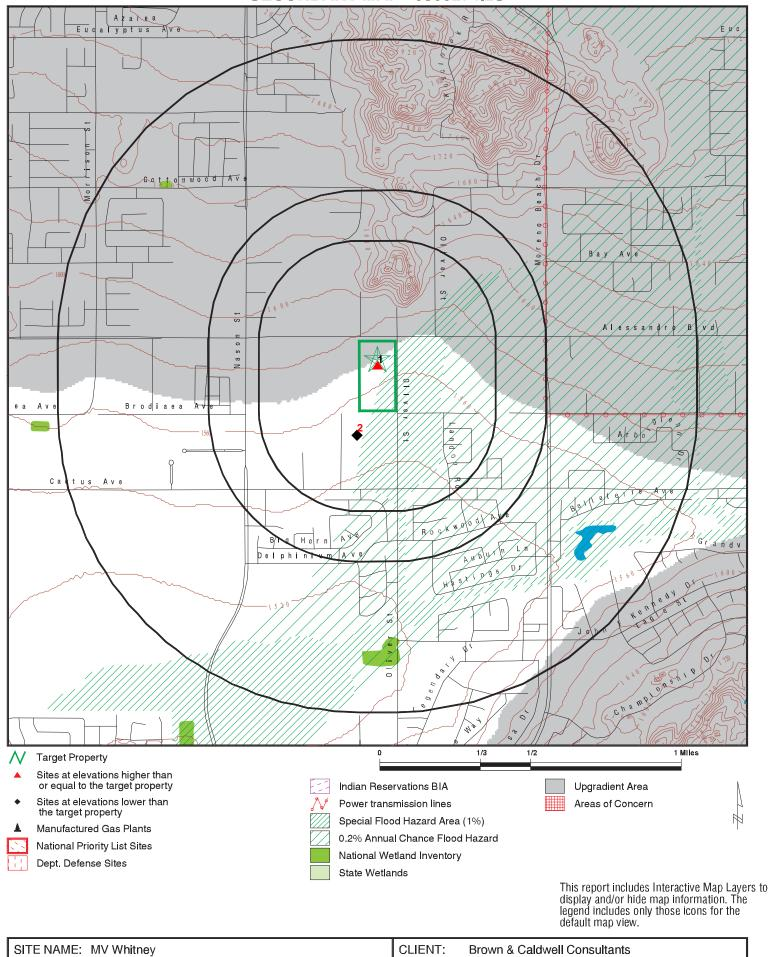
SITE NAME: MV Whitney

ADDRESS: 14101 Oliver Street

CLIENT: Brown & Caldwell Consultants
CONTACT: Jolene Koch

Moreno Valley CA 92555 INQUIRY #: 6366274.2s LAT/LONG: 33.916365 / 117.183937 DATE: February 12, 2021 9:19 am

#### **SECONDARY MAP - 6366274.2S**



February 12, 2021 9:18 am Copyright © 2021 EDR, Inc. © 2015 TomTom Rel. 2015.

Jolene Koch

CONTACT:

DATE:

INQUIRY#: 6366274.2s

ADDRESS:

LAT/LONG:

14101 Oliver Street

Moreno Valley CA 92555

33.916365 / 117.183937

#### MAP FINDINGS

#### **LEGEND**

FACILITY NAME FACILITY ADDRE	ESS, CITY, ST, ZIP		EDR SITE ID NUMBER		
► MAP ID#  Direction Distance Range (Distance feet / miles)  Relative Elevation Feet Above Sea Level  ASTM 2600 Record Sources found in this report. Each database searched has been assigned to one or more categories. For detailed information about categorization, see the section of the report Records Searched and Currency.					
Worksheet:  Comments: Comments may be added on the online Vapor Encroachment Worksheet.					

DATABASE ACRONYM: Applicable categories (A hoverbox with database description).

14101 OLIVER ST 14101 OLIVER ST, MORENO VALLEY, CA, 92555		\$107528516	
	Target Property	Local Lists of Hazardous waste / Contaminated Sites	
<b>1</b>	1569 ft. Above Sea Level		

#### Worksheet:

Impact on Target Property: VEC does not exist

Comments: Chemicals of concern are not likely to be present at this source.

**Groundwater Flow Gradient:** 

Upgradient or Indeterminate: YES

Topographically: YES

LA JOLLA ELEMENTARY SCHOOL OLIVER STREET/CACTUS AVENUE, MORENO VALLEY, CA, 92555			S118756716
<b>♦</b> 2	SSW 1/10 - 1/3	(1424 ft. / 0.27 mi.)	State- and tribal - equivalent CERCLIS  Local Lists of Hazardous waste / Contaminated Sites
	30 ft. Lower Elevation	1539 ft. Above Sea Level	Local Eloc of Flazardous waster Contaminated Gres

#### Worksheet:

Impact on Target Property: VEC does not exist

Comments: Chemicals of concern are not likely to be present at this source.

**Groundwater Flow Gradient:** 

Downgradient: YES
Topographically: YES

St Acronym	Full Name	Government Agency	Gov Date	Arvl. Date	Active Date
ENVIRONMENTAL RECORDS					
Federal NPL site list US NPL US Proposed NPL US NPL LIENS	National Priority List Proposed National Priority List Sites Federal Superfund Liens	EPA EPA EPA	12/30/2020 12/30/2020 10/15/1991	01/14/2021 01/14/2021 02/02/1994	02/09/2021 02/09/2021 03/30/1994
Federal CERCLIS list US SEMS	Superfund Enterprise Management System	EPA	10/28/2020	11/05/2020	11/25/2020
Federal RCRA CORRACTS facilities In US CORRACTS	ist Corrective Action Report	EPA	12/14/2020	12/17/2020	12/22/2020
Federal RCRA TSD facilities list US RCRA-TSDF	RCRA - Treatment, Storage and Disposal	Environmental Protection Agency	12/14/2020	12/17/2020	12/22/2020
Federal RCRA generators list US RCRA-LQG US RCRA-SQG US RCRA-VSQG	RCRA - Large Quantity Generators RCRA - Small Quantity Generators RCRA - Very Small Quantity Generators (Formerly Conditionall	Environmental Protection Agency Environmental Protection Agency Environmental Protection Agency	12/14/2020 12/14/2020 12/14/2020	12/17/2020 12/17/2020 12/17/2020	12/22/2020 12/22/2020 12/22/2020
Federal institutional controls / engine US LUCIS US US ENG CONTROLS US US INST CONTROLS	Land Use Control Information System Engineering Controls Sites List Institutional Controls Sites List	Department of the Navy Environmental Protection Agency Environmental Protection Agency	11/11/2020 10/28/2020 10/28/2020	11/17/2020 11/05/2020 11/05/2020	02/09/2021 11/18/2020 11/18/2020
Federal ERNS list US ERNS	Emergency Response Notification System	National Response Center, United States Coast	12/14/2020	12/15/2020	12/22/2020
State and tribal - equivalent NPL CA RESPONSE	State Response Sites	Department of Toxic Substances Control	10/26/2020	10/26/2020	01/13/2021
State and tribal - equivalent CERCLIS CA ENVIROSTOR	EnviroStor Database	Department of Toxic Substances Control	10/26/2020	10/26/2020	01/13/2021
State and tribal landfill / solid waste of CA SWF/LF (SWIS)	lisposal Solid Waste Information System	Department of Resources Recycling and Recover	11/09/2020	11/10/2020	01/14/2021
State and tribal leaking storage tank if CA LUST REG 9 CA LUST REG 7 CA LUST REG 4 CA LUST REG 6V CA LUST REG 1 CA LUST REG 2 CA LUST REG 8	Leaking Underground Storage Tank Report Leaking Underground Storage Tank Case Listing Underground Storage Tank Leak List Leaking Underground Storage Tank Case Listing Active Toxic Site Investigation Fuel Leak List Leaking Underground Storage Tanks	California Regional Water Quality Control Boa California Regional Water Quality Control Boa	03/01/2001 02/26/2004 09/07/2004 06/07/2005 02/01/2001 09/30/2004 02/14/2005	04/23/2001 02/26/2004 09/07/2004 06/07/2005 02/28/2001 10/20/2004 02/15/2005	05/21/2001 03/24/2004 10/12/2004 06/29/2005 03/29/2001 11/19/2004 03/28/2005

St	Acronym	Full Name	Government Agency	Gov Date	Arvl. Date	Active Date
CA	LUST	Leaking Underground Fuel Tank Report (GEOTRACKER)	State Water Resources Control Board	09/08/2020	09/08/2020	11/30/2020
CA	LUST REG 5	Leaking Underground Storage Tank Database	California Regional Water Quality Control Boa	07/01/2008	07/22/2008	07/31/2008
CA	LUST REG 3	Leaking Underground Storage Tank Database	California Regional Water Quality Control Boa	05/19/2003	05/19/2003	06/02/2003
CA	LUST REG 6L	Leaking Underground Storage Tank Case Listing	California Regional Water Quality Control Boa	09/09/2003	09/10/2003	10/07/2003
US	INDIAN LUST R10	Leaking Underground Storage Tanks on Indian Land	EPA Region 10	04/14/2020	05/20/2020	08/12/2020
US	INDIAN LUST R1	Leaking Underground Storage Tanks on Indian Land	EPA Region 1	04/29/2020	05/20/2020	08/12/2020
US	INDIAN LUST R5	Leaking Underground Storage Tanks on Indian Land	EPA, Region 5	04/14/2020	05/20/2020	08/12/2020
US	INDIAN LUST R4	Leaking Underground Storage Tanks on Indian Land	EPA Region 4	04/14/2020	05/26/2020	08/12/2020
US	INDIAN LUST R7	Leaking Underground Storage Tanks on Indian Land	EPA Region 7	04/15/2020	05/20/2020	08/12/2020
US	INDIAN LUST R6	Leaking Underground Storage Tanks on Indian Land	EPA Region 6	04/08/2020	05/20/2020	08/12/2020
US	INDIAN LUST R8	Leaking Underground Storage Tanks on Indian Land	EPA Region 8	04/14/2020	05/20/2020	08/12/2020
US	INDIAN LUST R9	Leaking Underground Storage Tanks on Indian Land	Environmental Protection Agency	04/08/2020	05/20/2020	08/12/2020
CA	CPS-SLIC	Statewide SLIC Cases (GEOTRACKER)	State Water Resources Control Board	09/08/2020	09/08/2020	11/30/2020
CA	SLIC REG 1	Active Toxic Site Investigations	California Regional Water Quality Control Boa	04/03/2003	04/07/2003	04/25/2003
CA	SLIC REG 2	Spills, Leaks, Investigation & Cleanup Cost Recovery Listing	Regional Water Quality Control Board San Fran	09/30/2004	10/20/2004	11/19/2004
CA	SLIC REG 3	Spills, Leaks, Investigation & Cleanup Cost Recovery Listing	California Regional Water Quality Control Boa	05/18/2006	05/18/2006	06/15/2006
CA	SLIC REG 4	Spills, Leaks, Investigation & Cleanup Cost Recovery Listing	Region Water Quality Control Board Los Angele	11/17/2004	11/18/2004	01/04/2005
CA	SLIC REG 5	Spills, Leaks, Investigation & Cleanup Cost Recovery Listing	Regional Water Quality Control Board Central	04/01/2005	04/05/2005	04/21/2005
CA	SLIC REG 6V	Spills, Leaks, Investigation & Cleanup Cost Recovery Listing	Regional Water Quality Control Board, Victorv	05/24/2005	05/25/2005	06/16/2005
CA	SLIC REG 6L	SLIC Sites	California Regional Water Quality Control Boa	09/07/2004	09/07/2004	10/12/2004
CA	SLIC REG 7	SLIC List	California Regional Quality Control Board, Co	11/24/2004	11/29/2004	01/04/2005
CA	SLIC REG 8	Spills, Leaks, Investigation & Cleanup Cost Recovery Listing	California Region Water Quality Control Board	04/03/2008	04/03/2008	04/14/2008
CA	SLIC REG 9	Spills, Leaks, Investigation & Cleanup Cost Recovery Listing	California Regional Water Quality Control Boa	09/10/2007	09/11/2007	09/28/2007
Stat	te and tribal registered storage tan	nk lists				
CA	UST	Active UST Facilities	SWRCB	09/08/2020	09/08/2020	11/30/2020
CA	MILITARY UST SITES	Military UST Sites (GEOTRACKER)	State Water Resources Control Board	09/08/2020	09/08/2020	11/30/2020
CA	UST CLOSURE	Proposed Closure of Underground Storage Tank (UST) Cases	State Water Resources Control Board	09/03/2020	09/08/2020	12/03/2020
CA	UST MENDOCINO	Mendocino County UST Database	Department of Public Health	05/20/2020	05/20/2020	08/06/2020
CA	AST	Aboveground Petroleum Storage Tank Facilities	California Environmental Protection Agency	07/06/2016	07/12/2016	09/19/2016
US	INDIAN UST R9	Underground Storage Tanks on Indian Land	EPA Region 9	04/08/2020	05/20/2020	08/12/2020
US	INDIAN UST R6	Underground Storage Tanks on Indian Land	EPA Region 6	04/08/2020	05/20/2020	08/12/2020
US	INDIAN UST R7	Underground Storage Tanks on Indian Land	EPA Region 7	04/03/2020	05/20/2020	08/12/2020
US	INDIAN UST R1	Underground Storage Tanks on Indian Land	EPA, Region 1	04/29/2020	05/20/2020	08/12/2020
US	INDIAN UST R8	Underground Storage Tanks on Indian Land	EPA Region 8	04/14/2020	05/20/2020	08/13/2020
US	INDIAN UST R4	Underground Storage Tanks on Indian Land	EPA Region 4	04/14/2020	05/26/2020	08/12/2020
US	INDIAN UST R5	Underground Storage Tanks on Indian Land	EPA Region 5	04/14/2020	05/20/2020	08/12/2020
US	INDIAN UST R10	Underground Storage Tanks on Indian Land	EPA Region 10	04/14/2020	05/20/2020	08/12/2020
US	FEMA UST	Underground Storage Tank Listing	FEMA	07/21/2020	09/03/2020	11/25/2020

St	Acronym	Full Name	Government Agency	Gov Date	Arvl. Date	Active Date	
Sta	State and tribal voluntary cleanup sites						
CA	VCP	Voluntary Cleanup Program Properties	Department of Toxic Substances Control	10/26/2020	10/26/2020	01/13/2021	
US	INDIAN VCP R1	Voluntary Cleanup Priority Listing	EPA, Region 1	07/27/2015	09/29/2015	02/18/2016	
US	INDIAN VCP R7	Voluntary Cleanup Priority Lisitng	EPA, Region 7	03/20/2008	04/22/2008	05/19/2008	
Sta	te and tribal Brownfields sites						
	BROWNFIELDS	Considered Proyentiade Sites Listing	State Water Resources Control Board	09/21/2020	09/22/2020	12/11/2020	
CA	BROWNFIELDS	Considered Brownfieds Sites Listing	State Water Resources Control Board	09/21/2020	09/22/2020	12/11/2020	
Oth	er Records						
US	CONSENT	Superfund (CERCLA) Consent Decrees	Department of Justice, Consent Decree Library	09/30/2020	10/08/2020	01/04/2021	
US	ROD	Records Of Decision	EPA	10/28/2020	11/05/2020	11/25/2020	
US	LIENS 2	CERCLA Lien Information	Environmental Protection Agency	10/28/2020	11/05/2020	11/25/2020	
CA	HIST CAL-SITES	Calsites Database	Department of Toxic Substance Control	08/08/2005	08/03/2006	08/24/2006	
US	DEBRIS REGION 9	Torres Martinez Reservation Illegal Dump Site Locations	EPA, Region 9	01/12/2009	05/07/2009	09/21/2009	
CA	SWRCY	Recycler Database	Department of Conservation	09/08/2020	09/08/2020	11/30/2020	
CA	CA FID UST	Facility Inventory Database	California Environmental Protection Agency	10/31/1994	09/05/1995	09/29/1995	
CA	HIST UST	Hazardous Substance Storage Container Database	State Water Resources Control Board	10/15/1990	01/25/1991	02/12/1991	
CA	SAN FRANCISCO AST	Aboveground Storage Tank Site Listing	San Francisco County Department of Public Hea	11/05/2020	11/06/2020	01/26/2021	
CA	SWEEPS UST	SWEEPS UST Listing	State Water Resources Control Board	06/01/1994	07/07/2005	08/11/2005	
US	LEAD SMELTER 1	Lead Smelter Sites	Environmental Protection Agency	12/30/2020	01/14/2021	02/09/2021	
US	2020 COR ACTION	2020 Corrective Action Program List	Environmental Protection Agency	09/30/2017	05/08/2018	07/20/2018	
US	LEAD SMELTER 2	Lead Smelter Sites	American Journal of Public Health	04/05/2001	10/27/2010	12/02/2010	
US	COAL ASH DOE	Steam-Electric Plant Operation Data	Department of Energy	12/31/2019	12/01/2020	02/09/2021	
US	PCB TRANSFORMER	PCB Transformer Registration Database	Environmental Protection Agency	09/13/2019	11/06/2019	02/10/2020	
US	COAL ASH EPA	Coal Combustion Residues Surface Impoundments List	Environmental Protection Agency	01/12/2017	03/05/2019	11/11/2019	
US	US FIN ASSUR	Financial Assurance Information	Environmental Protection Agency	09/21/2020	09/22/2020	12/14/2020	
US	SCRD DRYCLEANERS	State Coalition for Remediation of Drycleaners Listing	Environmental Protection Agency	01/01/2017	02/03/2017	04/07/2017	
US	US AIRS (AFS)	Aerometric Information Retrieval System Facility Subsystem (	EPA	10/12/2016	10/26/2016	02/03/2017	
US	US AIRS MINOR	Air Facility System Data	EPA	10/12/2016	10/26/2016	02/03/2017	
US		EPA WATCH LIST	Environmental Protection Agency	08/30/2013	03/21/2014	06/17/2014	
US		Formerly Utilized Sites Remedial Action Program	Department of Energy	08/08/2017	09/11/2018	09/14/2018	
US		National Clandestine Laboratory Register	Drug Enforcement Administration	03/18/2020	03/19/2020	06/09/2020	
US	Delisted NPL	National Priority List Deletions	EPA	12/30/2020	01/14/2021	02/09/2021	
US		Superfund Enterprise Management System Archive	EPA	10/28/2020	11/05/2020	11/25/2020	
US	RCRA NonGen / NLR	RCRA - Non Generators / No Longer Regulated	Environmental Protection Agency	12/14/2020	12/17/2020	12/22/2020	
US	HMIRS	Hazardous Materials Information Reporting System	U.S. Department of Transportation	09/20/2020	09/22/2020	12/14/2020	
US	DOT OPS	Incident and Accident Data	Department of Transporation, Office of Pipeli	01/02/2020	01/28/2020	04/17/2020	
US		Clandestine Drug Labs	Drug Enforcement Administration	03/18/2020	03/19/2020	06/09/2020	
US		A Listing of Brownfields Sites	Environmental Protection Agency	09/14/2020	09/15/2020	12/10/2020	
US		Department of Defense Sites	USGS	12/31/2005	11/10/2006	01/11/2007	
US	_	Federal and Indian Lands	U.S. Geological Survey	04/02/2018	04/11/2018	11/06/2019	
US		Formerly Used Defense Sites	U.S. Army Corps of Engineers	09/29/2020	11/17/2020	01/25/2021	
US		Uranium Mill Tailings Sites	Department of Energy	08/30/2019	11/17/2020	01/28/2020	
US		Open Dump Inventory	Environmental Protection Agency	06/30/1985	08/09/2004	09/17/2004	
US		MSHA Violation Assessment Data	DOL, Mine Safety & Health Admi	11/24/2020	11/30/2020	01/25/2021	
US		Mines Master Index File	Department of Labor, Mine Safety and Health A	11/24/2020	11/30/2020	01/25/2021	
US	US IVIINES	WILLES MASIEL HINEX FILE	Department of Labor, while Salety and Health A	11/03/2020	11/23/2020	01/23/2021	

US I NIMES 2	St	Acronym	Full Name	Government Agency	Gov Date	Arvl. Date	Active Date
SPR	US	US MINES 2	Ferrous and Nonferrous Metal Mines Database Listing	USGS	05/06/2020	05/27/2020	08/13/2020
INSING	US	US MINES 3	Active Mines & Mineral Plants Database Listing	USGS	04/14/2011	06/08/2011	09/13/2011
US   TRIS	US	PRP	Potentially Responsible Parties	EPA	04/27/2020	05/06/2020	06/09/2020
US   FITS   FIFRANTSCA Tracking System - FIFRAN (Federal Insecticide, Fu	US	TRIS		EPA	12/31/2018	08/14/2020	11/04/2020
SFTTS   FIFRA/ TSCA Tracking System - FIFRA (Federal Insecticide, F.	US	TSCA		EPA			
IS				EPA/Office of Prevention, Pesticides and Toxi			
US         HIST FTTS         FIFRA/TSCA Tracking System Administrative Case Listing         Environmental Protection Agency         101/92/000         03/01/2007         4/10/2007           US         SRTS         Section 7 Tracking Systems         Environmental Protection Agency         10/19/2002		FTTS INSP		•			
ISS   ISS   FIFRATSCA Tracking System Inspection & Enforcement Case Lis   Environmental Protection Agency   1019/2000   001/02/02/07   US   STS   Section of Tracking Systems   Environmental Protection Agency   1118/2016   1178/2016   0210/02/07   US   PADS   PCB Activity Database System   Environmental Protection Agency   1178/2016   0210/02/07   US   RADINFO   Radiation Information Database   Environmental Protection Agency   0701/12/19   0701/12/019   0701				Environmental Protection Agency			
US         SSTS         Section 7 Tracking Systems         EPA         1019/2020         2019/2020         1019/2020 <th< td=""><td>US</td><td>HIST FTTS INSP</td><td></td><td></td><td></td><td></td><td></td></th<>	US	HIST FTTS INSP					
Integrated Compliance Information System							
SPADS   PCB Activity Database System   EPA   1009/2019   0/11/2019   1/21/2012   1/21/20							
US   RADINFO   Radiation Information Database   Environmental Protection Agency   07/01/2019							
US FINDS		_					
SFINDS	US	RADINFO		· ,		07/01/2019	
US RATE   RORA Administrative Action Tracking System   EPA   C4/77/1995   C7/37/1995   C7/37/1							
US   BRS   Biennial Reporting System   Environmental Protection Agency   11/02/2021   11/12/2020   11/12/2020   US   BRS   Biennial Reporting System   Data   EPA/NTIS   12/11/2011   11/12/2012   11/12/2020   11/12/2020   US   PWS   Public Water System Data   EPA   12/11/2013   11/12/2014   10/15/2014   US   INDIAN RESERV   Indian Reservations   USGS   12/31/2014   17/12/2013   11/12/2020   11/12/2020   11/12/2020   US   INDIAN DDI   Report on the Status of Open Dumps on Indian Lands   Environmental Protection Agency   12/31/19/98   12/31/2014   07/14/2015							
US   PWS							
US   NDIAN RESERV   Indian Reservations   USGS   12/17/2013   10/15/2014   10/15/2014   US   NDIAN DDI   Report on the Status of Open Dumps on Indian Lands   Environmental Protection Agency   12/31/1919   12/03/2007   01/12/2008   US   IHS OPEN DUMPS   Open Dumps on Indian Land   Department of Health & Human Serivces, Indian   04/01/2014   08/06/2014   01/29/2015   01/29/2015   08/06/2014   01/29/2015   08/06/2014   01/29/2015   08/06/2014   01/29/2015   08/06/2014   01/29/2015   08/06/2014   01/29/2015   08/06/2014   01/29/2015   08/06/2014   01/29/2015   08/06/2014   01/29/2015   08/06/2014   01/29/2015   08/06/2014   01/29/2015   08/06/2014   01/29/2015   08/06/2014   01/29/2015   08/06/2014   01/29/2015   08/06/2014   01/29/2015   01/29/2015   08/06/2014   01/29/2015   08/06/2014   01/29/2015   01/29/2015   01/29/2015   01/29/2015   01/29/2015   01/29/2015			•	<b>5</b> ,			
USGS			, , ,				
INDIAN ODI		_	•				
US ABANDONED MINES   Open Dumps on Indian Land   Department of Health & Human Serivces, Indian   04/01/2014   08/06/2014   01/29/2015   02/02/2020		_					
US         ABANDONED MINES         Abandoned Mines         Department of Interior         09/16/2020         90/17/2020         12/10/2020           CA         CA BOND EXP. PLAN         Bond Expenditure Plan         Department of Toxic Substances Control         00/10/1989         07/27/1994         08/02/1994           CA         CDL         Claindestine Drug Labs         Department of Toxic Substances Control         06/30/2019         05/28/2020         08/12/2020           CA         CORTESE         "Cortese" Hazardous Waste & Substances Sites List         CAL EPA/Office of Emergency Information         06/22/2020         06/22/2020         08/04/2020           CA         CORTESE         "Cortese" Hazardous Waste & Substances Sites List         CAL EPA/Office of Emergency Information         06/02/2020         06/22/2020         09/04/2020           CA         CORTESE         "Cortese" Hazardous Waste & Substances Sites List         CAL EPA/Office of Emergency Information         06/02/2020         06/22/2020         06/22/2020         06/22/2020         06/22/2020         06/02/2020         06/02/2020         06/02/2020         06/02/2020         06/02/2020         06/04/2020         07/17/2019           CA         DCRYCLEAN SCOTH         Cleaner Facilities         Department of Toxic Substance Control         11/23/2020         11/25/2020         02/10/2020 <tr< td=""><td></td><td></td><td>·</td><td></td><td></td><td></td><td></td></tr<>			·				
CA         CA BOND EXP. PLAN         Bond Expenditure Plan         Department of Health Services         01/01/1989         07/27/1994         08/02/1994           CA         CDL         Clandestine Drug Labs         Department of Toxic Substances Control         06/30/2019         05/28/2020         08/12/2020           CA         CHMIRS         California Hazardous Material Incident Report System         Office of Emergency Services         09/30/2020         10/19/2020         01/07/2021           CA         CORTESE         "Cortese" Hazardous Waste & Substances Sites List         CAL EPA/Office of Emergency Information         06/22/2020         06/22/2020         09/04/2020           CA         DEED         Deed Restriction Listing         DTSC and SWRCB         08/31/2020         08/31/2020         08/31/2020         09/17/2019           CA         DRYCLEANRES         Cleaner Facilities         Department of Toxic Substance Control         11/23/2020         11/25/2020         02/10/2021           CA         DRYCLEAN SOUTH COAST         Cleaner Facilities         South Coast Air Quality Management District         11/12/2020         11/26/2020         02/10/2021           CA         EMI         Emissions Inventory Data         California Air Resources Board         12/31/2018         06/16/2020         08/28/2/202         02/04/2021			·				
CA         CDL         Clandestine Drug Labs         Department of Toxic Substances Control         06/30/2019         05/28/2020         08/12/2020           CA         CHMIRS         California Hazardous Water & Substances Sites List         Office of Emergency Services         09/30/2020         10/19/2020         06/30/2020         06/30/2020         06/30/2020         06/30/2020         06/30/2020         06/30/2020         06/30/2020         06/30/2020         06/30/2020         06/30/2020         06/30/2020         06/30/2020         06/30/2020         06/30/2020         06/30/2020         06/30/2020         06/30/2020         01/07/2021           CA         CORTESE         "Cortese" Hazardous Waste & Substances Sites List         CAL ExpA/Office of Emergency Information         CAL EmpA/Office of Emergency Information         06/30/201         06/30/201         07/17/2019         05/14/2010         06/30/201         06/30/201         06/30/201         06/30/201         06/30/201         06/30/201         06/30/201         06/30/201         07/17/201           CA         CUPS LEVEAN ACK         Callean Expanded         Department of Toxic Substance Control         10/12/2020         11/12/2020         11/12/2020         11/12/2020         11/12/2020         11/12/2020         11/12/2020         11/12/2020         11/12/2020         11/12/2020         11/12/2020         <				·			
CA         CHMIRS         California Hazardous Material Incident Report System         Office of Emergency Services         09/30/2020         10/19/2020         01/07/2021           CA         CORTESE         "Cortese" Hazardous Waste & Substances Sites List         CAL EPA/Office of Emergency Information         06/22/2020         06/22/2020         09/04/2020           CA         CUPA LIVERMORE-PLEASANTON CUPA Facility Listing         Livermore-Pleasanton Fire Department         05/01/2019         05/14/2019         07/01/2020           CA         DEFD         Deed Restriction Listing         DTSC and SWRCB         08/31/2020         08/31/2020         11/25/2020         11/25/2020         11/25/2020         11/25/2020         11/25/2020         11/25/2020         11/25/2020         02/10/2021			•	·			
CA         CORTESE         "Cortese" Hazardous Waste & Substance's Sites List         CAL EPA/Office of Émergency Information         06/22/2020         06/22/2020         09/04/2020           CA         CUPA LIVERMORE-PLEASANTON CUPA Facility Listing         Livermore-Pleasanton Fire Department         05/01/2019         05/14/2019         07/17/2019		CHMIRS	· · · · · · · · · · · · · · · · · · ·	·			
CA CUPA LIVERMORE-PLEASANTON CUPA Facility Listing Livermore-Pleasanton Fire Department Dec Restriction Listing Dec Restriction Listing DFSC and SWRCB Department of Toxic Substance Control 11/23/2020 11/25/2020 11/25/2020 02/10/2021 CA DRYCLEAN AVAQMD Antelope Valley Air Quality Management District Drycleaner L Antelope Valley Air Quality Management District Drycleaner Listi Department of Toxic Substance Sontrol CA EMI Emissions Inventory Data Emissions Inventory Data Emissions Inventory Data CA ENF Emissions Inventory Data CA ENF Eninancial Assurance 1 Financial Assurance Information Listing State Water Resources Control Department of Toxic Substances Control OHIVIZ/2020 11/12/2020 11/12/2020 11/12/2020 02/10/2021 CA Financial Assurance 2 Financial Assurance Information Listing CA HUST CORTESE Hazardous Waste & Substance Site List Department of Toxic Substances Control OHIVIZ/2020 OHIVIZ/2020 OHIVIZ/2021 CA HWP EnviroStor Permitted Facilities Listing Department of Toxic Substances Control OHIVIZ/2020 OHIVIZ/2020 OHIVIZ/2021 CA HWP EnviroStor Permitted Facilities Listing Department of Toxic Substances Control OHIVIZ/2020 OHIVIZ/			· · ·	• ,			
CA DEED Deed Restriction Listing DTSC and SWRCB 08/31/2020 08/31/2020 11/20/2020 CA DRYCLEAN ANAQMD Antelope Valley Air Quality Management District Drycleaner L Antelope Valley Air Quality Management District Drycleaner L South Coast Air Quality Management District Drycleaner L South Coast Air Quality Management District Drycleaner Listi South Coast Air Quality Management District Drycleaner Listing California Air Resources Board 12/31/2018 06/16/2020 08/28/2020 CA ENF Enforcement Action Listing Department of Toxic Substances Control David Drycleaner Department of Toxic Substances Control David Drycleaner Department Of David David Drycleaner Department David Drycleaner Department Of David D				<b>0</b> ,			
CA DRYCLEAN RES Cleaner Facilities  Antelope Valley Air Quality Management District Drycleaner L  Antelope Valley Air Quality Management District Drycleaner L  Antelope Valley Air Quality Management District  CA DRYCLEAN SOUTH COAST  South Coast Air Quality Management District  CA DRYCLEAN SOUTH COAST  South Coast Air Quality Management District  South Coast Air Quality Management District  South Coast Air Quality Management District  CA EMI  Emissions Inventory Data  Enforcement Action Listing  CA Financial Assurance 1  Financial Assurance 1  Financial Assurance 1  Financial Assurance 1  Financial Assurance 2  Financial Assurance 2  Financial Assurance 2  CA HULLERS  Registered Waste Tire Haulers Listing  CA HULLERS  CA HURT  CA HURT  CA HURT  CA HWP  EnviroStor Permitted Facilities Listing  CA HWT  Registered Hazardous Waste Transporter Database  CA LIE  CA LIE  Department of Toxic Substances Control  10/13/2020  11/13/2020  1			, ,	·			
CA DRYCLEAN AVAQMD Antelope Valley Air Quality Management District Drycleaner L CA DRYCLEAN SOUTH COAST South Coast Air Quality Management District CA EMI Emissions Inventory Data CA ENF Enforcement Action Listing CA Financial Assurance 1 Financial Assurance Information Listing CA Financial Assurance 2 CA Financial Assurance 2 CA HULERS CA HULERS CA HUP EnviroStor Permitted Facilities Listing CA HWP EnviroStor Permitted Facilities Listing CA LICE CA MCS Milhes Mines Site Location Listing CA MUMP Medical Waste Management District District Drycleaner Listi South Coast Air Quality Management District 11/17/2020 11/18/2020 11/18/2020 02/04/2020 CA EMF California Air Resources Control Department of Toxic Substances Control 10/18/2020 10/19/2020 10/19/2020 10/10/2021 11/18/2020 11/	CA	DRYCLEANERS	•				
CA DRYCLEAN SOUTH COAST CA EMI Emissions Inventory Data California Air Resources Board California Air Resources Control CA ENF Ennancial Assurance 1 Financial Assurance Information Listing CA Financial Assurance 2 CA Financial Assurance 2 CA HUERS CA HUER	CA	DRYCLEAN AVAQMD	Antelope Valley Air Quality Management District Drycleaner L	·		11/24/2020	02/10/2021
CA EMI Emissions Inventory Data California Air Resources Board 12/31/2018 06/16/2020 08/28/2020 CA ENF Enforcement Action Listing State Water Resoruces Control Board 10/16/2020 10/19/2020 01/07/2021 CA Financial Assurance 1 Financial Assurance Information Listing Department of Toxic Substances Control 10/13/2020 10/14/2020 01/04/2021 CA Financial Assurance 2 Financial Assurance Information Listing California Integrated Waste Management Board 11/12/2020 11/13/2020 02/08/2021 CA HAULERS Registered Waste Tire Haulers Listing Integrated Waste Management Board 11/23/2020 11/23/2020 02/08/2021 CA HIST CORTESE Hazardous Waste & Substance Site List Department of Toxic Substances Control 04/01/2010 01/22/2009 04/08/2009 CA HWP EnviroStor Permitted Facilities Listing Department of Toxic Substances Control 11/13/2020 11/13/2020 02/01/2021 CA HWT Registered Hazardous Waste Transporter Database Department of Toxic Substances Control 11/13/2020 11/13/2020 02/01/2021 CA LDS Land Disposal Sites Listing (GEOTRACKER) State Water Qualility Control Board 09/08/2020 09/08/2020 02/01/2021 CA LIENS Environmental Liens Listing Department of Toxic Substances Control 11/24/2020 11/30/2020 CA MINES Mines Site Location Listing Department of Conservation 09/08/2020 09/08/2020 11/30/2020 CA MWMP Medical Waste Management Program Listing Department of Public Health 08/31/2020 08/31/2020 11/20/2020	CA	DRYCLEAN SOUTH COAST			11/17/2020	11/18/2020	02/04/2021
CA ENF Enforcement Action Listing State Water Resoruces Control Board 10/16/2020 10/19/2020 01/07/2021 CA Financial Assurance 1 Financial Assurance Information Listing Department of Toxic Substances Control 10/13/2020 10/14/2020 01/04/2021 CA Financial Assurance 2 Financial Assurance Information Listing California Integrated Waste Management Board 11/12/2020 11/13/2020 01/29/2021 CA HAULERS Registered Waste Tire Haulers Listing Integrated Waste Management Board 11/23/2020 11/23/2020 02/08/2021 CA HIST CORTESE Hazardous Waste & Substance Site List Department of Toxic Substances Control 04/01/2001 01/22/2009 04/08/2009 CA HWP EnviroStor Permitted Facilities Listing Department of Toxic Substances Control 11/13/2020 11/13/2020 02/01/2021 CA HWT Registered Hazardous Waste Transporter Database Department of Toxic Substances Control 10/05/2020 10/06/2020 12/23/2020 CA ICE ICE Department of Toxic Substances Control 11/13/2020 02/01/2021 CA LDS Land Disposal Sites Listing (GEOTRACKER) State Water Quality Control Board 09/08/2020 09/08/2020 11/30/2020 CA MCS Military Cleanup Sites Listing (GEOTRACKER) State Water Resources Control 11/12/2020 11/30/2020 02/10/2021 CA MCS Military Cleanup Sites Listing (GEOTRACKER) State Water Resources Control Board 09/08/2020 09/08/2020 11/30/2020 CA MINES Mines Site Location Listing Department of Conservation 09/08/2020 09/08/2020 11/30/2020 CA MWMP Medical Waste Management Program Listing Department of Public Health 08/31/2020 08/31/2020 11/20/2020				, ,			
CA Financial Assurance 2 Financial Assurance Information Listing California Integrated Waste Management Board 11/12/2020 11/13/2020 02/08/2021 CA HAULERS Registered Waste Tire Haulers Listing Integrated Waste Management Board 11/23/2020 11/23/2020 02/08/2021 CA HIST CORTESE Hazardous Waste & Substance Site List Department of Toxic Substances Control 04/01/2001 01/22/2009 04/08/2009 CA HWP EnviroStor Permitted Facilities Listing Department of Toxic Substances Control 11/13/2020 11/13/2020 02/01/2021 CA HWT Registered Hazardous Waste Transporter Database Department of Toxic Substances Control 10/05/2020 10/06/2020 12/23/2020 CA ICE ICE Department of Toxic Substances Control 11/13/2020 02/01/2021 CA LDS Land Disposal Sites Listing (GEOTRACKER) State Water Qualility Control Board 09/08/2020 09/08/2020 02/10/2021 CA MCS Military Cleanup Sites Listing (GEOTRACKER) State Water Resources Control Department of Toxic Substances Control 09/08/2020 09/08/2020 02/10/2021 CA MINES Mines Site Location Listing Department of Conservation 09/08/2020 09/08/2020 11/30/2020 CA MWMP Medical Waste Management Program Listing Department of Public Health 08/31/2020 08/31/2020 11/20/2020	CA	ENF	•	State Water Resoruces Control Board	10/16/2020	10/19/2020	01/07/2021
CA HAULERS Registered Waste Tire Haulers Listing Integrated Waste Management Board 11/23/2020 02/08/2021 CA HIST CORTESE Hazardous Waste & Substance Site List Department of Toxic Substances Control 04/01/2001 01/22/2009 04/08/2009 CA HWP EnviroStor Permitted Facilities Listing Department of Toxic Substances Control 11/13/2020 11/13/2020 02/01/2021 CA HWT Registered Hazardous Waste Transporter Database Department of Toxic Substances Control 10/05/2020 10/06/2020 12/23/2020 CA ICE ICE Department of Toxic Substances Control 11/13/2020 11/13/2020 02/01/2021 CA LDS Land Disposal Sites Listing (GEOTRACKER) State Water Qualility Control Board 09/08/2020 09/08/2020 11/30/2020 CA LIENS Environmental Liens Listing Department of Toxic Substances Control 11/24/2020 11/30/2020 02/10/2021 CA MCS Military Cleanup Sites Listing (GEOTRACKER) State Water Resources Control Board 09/08/2020 09/08/2020 11/30/2020 CA MINES Mines Site Location Listing Department of Conservation 09/08/2020 09/08/2020 11/30/2020 CA MWMP Medical Waste Management Program Listing Department of Public Health 08/31/2020 08/31/2020 11/20/2020	CA	Financial Assurance 1	· · · · · · · · · · · · · · · · · · ·	Department of Toxic Substances Control	10/13/2020	10/14/2020	01/04/2021
CA HAULERS Registered Waste Tire Haulers Listing Integrated Waste Management Board 11/23/2020 02/08/2021 CA HIST CORTESE Hazardous Waste & Substance Site List Department of Toxic Substances Control 04/01/2001 01/22/2009 04/08/2009 CA HWP EnviroStor Permitted Facilities Listing Department of Toxic Substances Control 11/13/2020 11/13/2020 02/01/2021 CA HWT Registered Hazardous Waste Transporter Database Department of Toxic Substances Control 10/05/2020 10/06/2020 12/23/2020 CA ICE ICE Department of Toxic Substances Control 11/13/2020 11/13/2020 02/01/2021 CA LDS Land Disposal Sites Listing (GEOTRACKER) State Water Qualility Control Board 09/08/2020 09/08/2020 11/30/2020 CA LIENS Environmental Liens Listing Department of Toxic Substances Control 11/24/2020 11/30/2020 02/10/2021 CA MCS Military Cleanup Sites Listing (GEOTRACKER) State Water Resources Control Board 09/08/2020 09/08/2020 11/30/2020 CA MINES Mines Site Location Listing Department of Conservation 09/08/2020 09/08/2020 11/30/2020 CA MWMP Medical Waste Management Program Listing Department of Public Health 08/31/2020 08/31/2020 11/20/2020	CA	Financial Assurance 2	Financial Assurance Information Listing	California Integrated Waste Management Board	11/12/2020	11/13/2020	01/29/2021
CA HIST CORTESE Hazardous Waste & Substance Site List Department of Toxic Substances Control HWP EnviroStor Permitted Facilities Listing Department of Toxic Substances Control Department of Toxic Substances Control 11/13/2020	CA	HAULERS	Registered Waste Tire Haulers Listing		11/23/2020	11/23/2020	02/08/2021
CA         HWP         EnviroStor Permitted Facilities Listing         Department of Toxic Substances Control         11/13/2020         11/13/2020         02/01/2021           CA         HWT         Registered Hazardous Waste Transporter Database         Department of Toxic Substances Control         10/05/2020         10/06/2020         12/23/2020           CA         ICE         ICE         Department of Toxic Substances Control         11/13/2020         02/01/2021           CA         LDS         Land Disposal Sites Listing (GEOTRACKER)         State Water Qualility Control Board         09/08/2020         09/08/2020         01/30/2020           CA         LIENS         Environmental Liens Listing         Department of Toxic Substances Control         11/24/2020         11/30/2020         02/10/2021           CA         MCS         Military Cleanup Sites Listing (GEOTRACKER)         State Water Resources Control Board         09/08/2020         09/08/2020         09/08/2020         11/30/2020           CA         MINES         Mines Site Location Listing         Department of Conservation         09/08/2020         09/08/2020         11/30/2020           CA         MWMP         Medical Waste Management Program Listing         Department of Public Health         08/31/2020         08/31/2020         11/20/2020	CA	HIST CORTESE	ŭ .				
CA         HWT         Registered Hazardous Waste Transporter Database         Department of Toxic Substances Control         10/05/2020         10/06/2020         12/23/2020           CA         ICE         ICE         Department of Toxic Subsances Control         11/13/2020         11/13/2020         02/01/2021           CA         LDS         Land Disposal Sites Listing (GEOTRACKER)         State Water Quality Control Board         09/08/2020         09/08/2020         11/30/2020           CA         LIENS         Environmental Liens Listing         Department of Toxic Substances Control         11/24/2020         11/30/2020         02/10/2021           CA         MCS         Military Cleanup Sites Listing (GEOTRACKER)         State Water Resources Control Board         09/08/2020         09/08/2020         09/08/2020         09/08/2020         11/30/2020           CA         MINES         Mines Site Location Listing         Department of Conservation         09/08/2020         09/08/2020         09/08/2020         11/30/2020           CA         MWMP         Medical Waste Management Program Listing         Department of Public Health         08/31/2020         08/31/2020         11/20/2020	CA	HWP	EnviroStor Permitted Facilities Listing	·	11/13/2020	11/13/2020	02/01/2021
CA LDS Land Disposal Sites Listing (GEOTRACKER) State Water Qualility Control Board 09/08/2020 09/08/2020 11/30/2020 CA LIENS Environmental Liens Listing Department of Toxic Substances Control 11/24/2020 11/30/2020 02/10/2021 CA MCS Military Cleanup Sites Listing (GEOTRACKER) State Water Resources Control Board 09/08/2020 09/08/2020 11/30/2020 CA MINES Mines Site Location Listing Department of Conservation 09/08/2020 09/08/2020 11/30/2020 CA MWMP Medical Waste Management Program Listing Department of Public Health 08/31/2020 08/31/2020 11/20/2020	CA	HWT	g	·	10/05/2020	10/06/2020	
CA         LDS         Land Disposal Sites Listing (GEOTRACKER)         State Water Quality Control Board         09/08/2020         09/08/2020         11/30/2020           CA         LIENS         Environmental Liens Listing         Department of Toxic Substances Control         11/24/2020         11/30/2020         02/10/2021           CA         MCS         Military Cleanup Sites Listing (GEOTRACKER)         State Water Resources Control Board         09/08/2020         09/08/2020         11/30/2020           CA         MINES         Mines Site Location Listing         Department of Conservation         09/08/2020         09/08/2020         11/30/2020           CA         MWMP         Medical Waste Management Program Listing         Department of Public Health         08/31/2020         08/31/2020         11/20/2020	CA	ICE	ICE	Department of Toxic Subsances Control	11/13/2020	11/13/2020	02/01/2021
CA         LIENS         Environmental Liens Listing         Department of Toxic Substances Control         11/24/2020         11/30/2020         02/10/2021           CA         MCS         Military Cleanup Sites Listing (GEOTRACKER)         State Water Resources Control Board         09/08/2020         09/08/2020         11/30/2020           CA         MINES         Mines Site Location Listing         Department of Conservation         09/08/2020         09/08/2020         11/30/2020           CA         MWMP         Medical Waste Management Program Listing         Department of Public Health         08/31/2020         08/31/2020         11/20/2020	CA	LDS	Land Disposal Sites Listing (GEOTRACKER)	State Water Quality Control Board	09/08/2020	09/08/2020	11/30/2020
CA MCS Military Cleanup Sites Listing (GEOTRACKER) State Water Resources Control Board 09/08/2020 09/08/2020 11/30/2020 CA MINES Mines Site Location Listing Department of Conservation 09/08/2020 09/08/2020 11/30/2020 CA MWMP Medical Waste Management Program Listing Department of Public Health 08/31/2020 08/31/2020 11/20/2020	CA	LIENS					
CA MINES Mines Site Location Listing Department of Conservation 09/08/2020 09/08/2020 11/30/2020 CA MWMP Medical Waste Management Program Listing Department of Public Health 08/31/2020 08/31/2020 11/20/2020	CA	MCS					
CA MWMP Medical Waste Management Program Listing Department of Public Health 08/31/2020 08/31/2020 11/20/2020	CA	MINES		Department of Conservation	09/08/2020	09/08/2020	11/30/2020
	CA	MWMP		Department of Public Health	08/31/2020	08/31/2020	11/20/2020
1 = = 1	CA	NPDES	NPDES Permits Listing	State Water Resources Control Board	11/09/2020	11/10/2020	01/27/2021

St	Acronym	Full Name	Government Agency	Gov Date	Arvl. Date	<b>Active Date</b>
CA	PEST LIC	Pesticide Regulation Licenses Listing	Department of Pesticide Regulation	08/31/2020	08/31/2020	11/20/2020
CA	PROC	Certified Processors Database	Department of Conservation	09/08/2020	09/08/2020	12/01/2020
CA	NOTIFY 65	Proposition 65 Records	State Water Resources Control Board	12/07/2020	12/09/2020	12/10/2020
CA	SCH	School Property Evaluation Program	Department of Toxic Substances Control	10/26/2020	10/26/2020	01/13/2021
CA	SPILLS 90	SPILLS90 data from FirstSearch	FirstSearch	06/06/2012	01/03/2013	02/22/2013
CA	TOXIC PITS	Toxic Pits Cleanup Act Sites	State Water Resources Control Board	07/01/1995	08/30/1995	09/26/1995
CA	UIC	UIC Listing	Deaprtment of Conservation	09/08/2020	09/08/2020	12/01/2020
CA	WASTEWATER PITS	Oil Wastewater Pits Listing	RWQCB, Central Valley Region	11/19/2019	01/07/2020	03/09/2020
CA	WDS	Waste Discharge System	State Water Resources Control Board	06/19/2007	06/20/2007	06/29/2007
CA	WIP	Well Investigation Program Case List	Los Angeles Water Quality Control Board	07/03/2009	07/21/2009	08/03/2009
CA	WMUDS/SWAT	Waste Management Unit Database	State Water Resources Control Board	04/01/2000	04/10/2000	05/10/2000
CA	CERS	CalEPA Regulated Site Portal Data	California Environmental Protection Agency	10/19/2020	10/19/2020	01/07/2021
CA	PROJECT	Project Sites (GEOTRACKER)	State Water Resources Control Board	09/08/2020	09/08/2020	11/30/2020
CA	SAMPLING POINT	Sampling Point ? Public Sites (GEOTRACKER)	State Water Resources Control Board	09/08/2020	09/08/2020	11/30/2020
CA	MILITARY PRIV SITES	Military Privatized Sites (GEOTRACKER)	State Water Resources Control Board	09/08/2020	09/08/2020	11/30/2020
CA	NON-CASE INFO	Non-Case Information Sites (GEOTRACKER)	State Water Resources Control Board	09/08/2020	09/08/2020	11/30/2020
US	DOCKET HWC	Hazardous Waste Compliance Docket Listing	Environmental Protection Agency	11/03/2020	11/17/2020	02/09/2021
CA	OTHER OIL GAS	Other Oil & Gas Projects Sites (GEOTRACKER)	State Water Resources Control Board	09/08/2020	09/08/2020	11/30/2020
CA	PROD WATER PONDS	Produced Water Ponds Sites (GEOTRACKER)	State Water Resources Control Board	09/08/2020	09/08/2020	11/30/2020
CA	UIC GEO	Underground Injection Control Sites (GEOTRACKER)	State Water Resource Control Board	09/08/2020	09/08/2020	11/30/2020
CA	WELL STIM PROJ	Well Stimulation Project (GEOTRACKER)	State Water Resources Control Board	09/08/2020	09/08/2020	11/30/2020
US	ECHO	Enforcement & Compliance History Information	Environmental Protection Agency	10/03/2020	10/06/2020	01/04/2021
CA	PFAS	PFAS Contamination Site Location Listing	State Water Resources Control Board	09/08/2020	09/08/2020	12/01/2020
CA	CIWQS	California Integrated Water Quality System	State Water Resources Control Board	08/31/2020	08/31/2020	11/20/2020
CA	CERS HAZ WASTE	CERS HAZ WASTE	CalEPA	10/19/2020	10/19/2020	01/07/2021
CA	HWTS	Hazardous Waste Tracking System	Department of Toxic Substances Control	10/13/2020	10/14/2020	11/03/2020
CA	WDR	Waste Discharge Requirements Listing	State Water Resources Control Board	09/08/2020	09/08/2020	12/01/2020
US	MINES MRDS	Mineral Resources Data System	USGS	04/06/2018	10/21/2019	10/24/2019
US	FUELS PROGRAM	EPA Fuels Program Registered Listing	EPA	11/13/2020	11/13/2020	01/25/2021
CA	CERS TANKS	California Environmental Reporting System (CERS) Tanks	California Environmental Protection Agency	10/19/2020	10/19/2020	01/07/2021
US	UXO	Unexploded Ordnance Sites	Department of Defense	12/31/2018	07/02/2020	09/17/2020
	TORICAL USE RECORDS					
US	EDR MGP	EDR Proprietary Manufactured Gas Plants	EDR, Inc.			
US	EDR Hist Auto	EDR Exclusive Historical Auto Stations	EDR, Inc.			
US	EDR Hist Cleaner	EDR Exclusive Historical Cleaners	EDR, Inc.		07/04/00:5	04/40/004:
CA	RGA LUCT	Recovered Government Archive Solid Waste Facilities List	Department of Resources Recycling and Recover		07/01/2013	01/13/2014
CA	RGA LUST	Recovered Government Archive Leaking Underground Storage Tan	State Water Resources Control Board		07/01/2013	12/30/2013

St	Acronym	Full Name	Government Agency	Gov Date	Arvl. Date	Active Date
COL	JNTY RECORDS					
	CS ALAMEDA	Contaminated Sites	Alameda County Environmental Health Services	01/09/2019	01/11/2019	03/05/2019
CA	UST ALAMEDA	Underground Tanks	Alameda County Environmental Health Services	10/01/2020	10/06/2020	12/23/2020
CA	CUPA AMADOR	CUPA Facility List	Amador County Environmental Health	10/19/2020	10/22/2020	01/12/2021
CA	CUPA BUTTE	CUPA Facility Listing	Public Health Department	04/21/2017	04/25/2017	08/09/2017
_	CUPA CALVERAS	CUPA Facility Listing	Calveras County Environmental Health	12/15/2020	12/16/2020	12/24/2020
CA	CUPA COLUSA	CUPA Facility List	Health & Human Services	04/06/2020	04/23/2020	07/10/2020
CA	SL CONTRA COSTA	Site List	Contra Costa Health Services Department	10/19/2020	10/22/2020	01/13/2021
CA	CUPA DEL NORTE	CUPA Facility List	Del Norte County Environmental Health Divisio	06/08/2020	08/13/2020	10/22/2020
CA	CUPA EL DORADO	CUPA Facility List	El Dorado County Environmental Management Dep	10/22/2020	11/03/2020	01/20/2021
CA	CUPA FRESNO	CUPA Resources List	Dept. of Community Health	10/02/2020	10/06/2020	12/22/2020
CA	CUPA GLENN	CUPA Facility List	Glenn County Air Pollution Control District	01/22/2018	01/24/2018	03/14/2018
CA	CUPA HUMBOLDT	CUPA Facility List	Humboldt County Environmental Health	11/18/2020	11/19/2020	02/04/2021
CA	CUPA IMPERIAL	CUPA Facility List	San Diego Border Field Office	10/14/2020	10/15/2020	01/05/2021
CA	CUPA INYO	CUPA Facility List	Inyo County Environmental Health Services	04/02/2018	04/03/2018	06/14/2018
CA	CUPA KERN	CUPA Facility List	Kern County Public Health	10/29/2020	10/30/2020	01/15/2021
CA	UST KERN	Underground Storage Tank Sites & Tank Listing	Kern County Environment Health Services Depar	01/19/2021	01/21/2021	01/28/2021
CA	CUPA KINGS	CUPA Facility List	Kings County Department of Public Health	05/11/2020	05/12/2020	07/27/2020
CA	CUPA LAKE	CUPA Facility List	Lake County Environmental Health	08/13/2020	08/13/2020	10/23/2020
CA	CUPA LASSEN	CUPA Facility List	Lassen County Environmental Health	07/31/2020	08/21/2020	11/09/2020
CA	AOCONCERN	Key Areas of Concerns in Los Angeles County	,	03/30/2009	03/31/2009	10/23/2009
CA	HMS LOS ANGELES	HMS: Street Number List	Department of Public Works	10/19/2020	10/20/2020	01/12/2021
CA	LF LOS ANGELES	List of Solid Waste Facilities	La County Department of Public Works	10/09/2020	10/09/2020	12/29/2020
CA	LF LOS ANGELES CITY	City of Los Angeles Landfills	Engineering & Construction Division	12/31/2019	08/17/2020	11/05/2020
CA	LOS ANGELES AST	Active & Inactive AST Inventory	Los Angeles Fire Department	06/01/2019	06/25/2019	08/22/2019
CA	LOS ANGELES CO LF METHANE	•	Los Angeles County Department of Public Works	04/30/2012	04/17/2019	05/29/2019
CA	LOS ANGELES HM	Active & Inactive Hazardous Materials Inventory	Los Angeles Fire Department	06/01/2019	06/25/2019	08/22/2019
CA	LOS ANGELES UST	Active & Inactive UST Inventory	Los Angeles Fire Department	06/01/2019	06/25/2019	08/22/2019
CA	SITE MIT LOS ANGELES	Site Mitigation List	Community Health Services	07/20/2020	10/09/2020	12/29/2020
CA	UST EL SEGUNDO	City of El Segundo Underground Storage Tank	City of El Segundo Fire Department	01/21/2017	04/19/2017	05/10/2017
CA	UST LONG BEACH	City of Long Beach Underground Storage Tank	City of Long Beach Fire Department	04/22/2019	04/23/2019	06/27/2019
CA	UST TORRANCE	City of Torrance Underground Storage Tank	City of Torrance Fire Department	09/11/2020	10/07/2020	12/23/2020
CA	CUPA MADERA	CUPA Facility List	Madera County Environmental Health	08/10/2020	08/12/2020	10/23/2020
CA	UST MARIN	Underground Storage Tank Sites	Public Works Department Waste Management	09/26/2018	10/04/2018	11/02/2018
CA	CUPA MERCED	CUPA Facility List	Merced County Environmental Health	07/28/2020	07/30/2020	07/31/2020
CA	CUPA MONO	CUPA Facility List	Mono County Health Department	11/16/2020	11/23/2020	02/08/2021
CA	CUPA MONTEREY	CUPA Facility Listing	Monterey County Health Department	07/13/2020	07/15/2020	07/31/2020
CA	LUST NAPA	Sites With Reported Contamination	Napa County Department of Environmental Manag	01/09/2017	01/11/2017	03/02/2017
CA	UST NAPA	Closed and Operating Underground Storage Tank Sites	Napa County Department of Environmental Manag	09/05/2019	09/09/2019	10/31/2019
CA	CUPA NEVADA	CUPA Facility List	Community Development Agency	10/26/2020	10/28/2020	01/15/2021
CA	IND_SITE ORANGE	List of Industrial Site Cleanups	Health Care Agency	09/01/2020	11/05/2020	01/26/2021
CA	LUST ORANGE	List of Underground Storage Tank Cleanups	Health Care Agency	09/01/2020	11/06/2020	01/26/2021
CA	UST ORANGE	List of Underground Storage Tank Facilities	Health Care Agency	09/01/2020	11/03/2020	01/21/2021
CA	MS PLACER	Master List of Facilities	Placer County Health and Human Services	11/24/2020	11/24/2020	11/25/2020
CA	CUPA PLUMAS	CUPA Facility List	Plumas County Environmental Health	03/31/2019	04/23/2019	06/26/2019
CA	LUST RIVERSIDE	Listing of Underground Tank Cleanup Sites	Department of Environmental Health	10/06/2020	10/07/2020	11/03/2020

St	Acronym	Full Name	Government Agency	Gov Date	Arvl. Date	Active Date
CA	UST RIVERSIDE	Underground Storage Tank Tank List	Department of Environmental Health	10/06/2020	10/07/2020	11/03/2020
CA	CS SACRAMENTO	Toxic Site Clean-Up List	Sacramento County Environmental Management	02/18/2020	03/31/2020	06/15/2020
CA	ML SACRAMENTO	Master Hazardous Materials Facility List	Sacramento County Environmental Management	02/24/2020	03/31/2020	06/17/2020
CA	CUPA SAN BENITO	CUPA Facility List	San Benito County Environmental Health	10/28/2020	10/30/2020	01/15/2021
CA	PERMITS SAN BERNARDINO	Hazardous Material Permits	San Bernardino County Fire Department Hazardo	11/16/2020	11/18/2020	02/04/2021
CA	HMMD SAN DIEGO	Hazardous Materials Management Division Database	Hazardous Materials Management Division	08/31/2020	08/31/2020	11/23/2020
CA	LF SAN DIEGO	Solid Waste Facilities	Department of Health Services	10/01/2020	11/23/2020	02/08/2021
CA	SAN DIEGO CO LOP	Local Oversight Program Listing	Department of Environmental Health	07/14/2020	07/16/2020	09/29/2020
CA	SAN DIEGO CO SAM	Environmental Case Listing	San Diego County Department of Environmental	03/23/2010	06/15/2010	07/09/2010
CA	CUPA SAN FRANCISCO CO	CUPA Facility Listing	San Francisco County Department of Environmen	11/05/2020	11/06/2020	01/27/2021
CA	LUST SAN FRANCISCO	Local Oversite Facilities	Department Of Public Health San Francisco Cou	09/19/2008	09/19/2008	09/29/2008
CA	UST SAN FRANCISCO	Underground Storage Tank Information	Department of Public Health	11/05/2020	11/06/2020	01/26/2021
CA	UST SAN JOAQUIN	San Joaquin Co. UST	Environmental Health Department	06/22/2018	06/26/2018	07/11/2018
CA	CUPA SAN LUIS OBISPO	CUPA Facility List	San Luis Obispo County Public Health Departme	11/12/2020	11/13/2020	02/01/2021
CA	BI SAN MATEO	Business Inventory	San Mateo County Environmental Health Service	02/20/2020	02/20/2020	04/24/2020
CA	LUST SAN MATEO	Fuel Leak List	San Mateo County Environmental Health Service	03/29/2019	03/29/2019	05/29/2019
CA	CUPA SANTA BARBARA	CUPA Facility Listing	Santa Barbara County Public Health Department	09/08/2011	09/09/2011	10/07/2011
CA	CUPA SANTA CLARA	Cupa Facility List	Department of Environmental Health	11/20/2020	11/23/2020	02/05/2021
CA	HIST LUST SANTA CLARA	HIST LUST - Fuel Leak Site Activity Report	Santa Clara Valley Water District	03/29/2005	03/30/2005	04/21/2005
CA	LUST SANTA CLARA	LOP Listing	Department of Environmental Health	03/03/2014	03/05/2014	03/18/2014
CA	SAN JOSE HAZMAT	Hazardous Material Facilities	City of San Jose Fire Department	11/03/2020	11/05/2020	01/26/2021
CA	CUPA SANTA CRUZ	CUPA Facility List	Santa Cruz County Environmental Health	01/21/2017	02/22/2017	05/23/2017
CA	CUPA SHASTA	CUPA Facility List	Shasta County Department of Resource Manageme	06/15/2017	06/19/2017	08/09/2017
CA	LUST SOLANO	Leaking Underground Storage Tanks	Solano County Department of Environmental Man	06/04/2019	06/06/2019	08/13/2019
CA	UST SOLANO	Underground Storage Tanks	Solano County Department of Environmental Man	08/25/2020	08/26/2020	09/16/2020
CA	CUPA SONOMA	Cupa Facility List	County of Sonoma Fire & Emergency Services De	12/15/2020	12/16/2020	12/23/2020
CA	LUST SONOMA	Leaking Underground Storage Tank Sites	Department of Health Services	09/18/2020	09/22/2020	12/14/2020
CA	CUPA STANISLAUS	CUPA Facility List	Stanislaus County Department of Ennvironmenta	10/01/2020	10/06/2020	12/22/2020
CA	UST SUTTER	Underground Storage Tanks	Sutter County Environmental Health Services	11/23/2020	11/24/2020	02/10/2021
CA	CUPA TEHAMA	CUPA Facility List	Tehama County Department of Environmental Hea	08/11/2020	08/12/2020	10/26/2020
CA	CUPA TRINITY	CUPA Facility List	Department of Toxic Substances Control	10/14/2020	10/15/2020	01/05/2021
CA	CUPA TULARE	CUPA Facility List	Tulare County Environmental Health Services D	10/30/2020	11/03/2020	01/20/2021
CA	CUPA TUOLUMNE	CUPA Facility List	Divison of Environmental Health	04/23/2018	04/25/2018	06/25/2018
CA	BWT VENTURA	Business Plan, Hazardous Waste Producers, and Operating Unde	Ventura County Environmental Health Division	09/28/2020	10/22/2020	01/12/2021
	LF VENTURA	Inventory of Illegal Abandoned and Inactive Sites	Environmental Health Division	12/01/2011	12/01/2011	01/19/2012
CA	LUST VENTURA	Listing of Underground Tank Cleanup Sites	Environmental Health Division	05/29/2008	06/24/2008	07/31/2008
CA	MED WASTE VENTURA	Medical Waste Program List	Ventura County Resource Management Agency	09/28/2020	10/22/2020	01/12/2021
CA	UST VENTURA	Underground Tank Closed Sites List	Environmental Health Division	08/26/2020	09/08/2020	12/01/2020
CA	UST YOLO	Underground Storage Tank Comprehensive Facility Report	Yolo County Department of Health	12/21/2020	12/23/2020	01/04/2021
CA	CUPA YUBA	CUPA Facility List	Yuba County Environmental Health Department	01/26/2021	01/28/2021	02/03/2021

St Acronym Full Name Government Agency Gov Date Arvl. Date Active Date

#### STREET AND ADDRESS INFORMATION

© 2015 TomTom North America, Inc. All rights reserved. This material is proprietary and the subject of copyright protection and other intellectual property rights owned by or licensed to Tele Atlas North America, Inc. The use of this material is subject to the terms of a license agreement. You will be held liable for any unauthorized copying or disclosure of this material.

## **Appendix F: User Questionnaire**



Site/Project Name:

# ENVIRONMENTAL SITE ASSESSMENT USER QUESTIONNAIRE

MV Whitney

,	-	•		
Locat	ion:	Alessandro Boulevard & Ol Riverside County, California		ey,
the S "Brow availa could	mall Business unfields Amend ble) to the en result in a det	or one of the Landowner Liability Relief and Brownfielments"), <sup>2</sup> the user must province of the land professional. The land propries if appropriate.	elds Revitalization Act or Provide the following in Failure to provide this	of 2001 (the aformation (if a information
1.	Environmenta (40 CFR 312.	al cleanup liens that are 25).	filed or recorded aga	inst the site
		e of any environmental clea corded under federal, tribal,		<i>property</i> that
			Yes	No <u>X</u>
2.	•	and use limitations (AULs) t ed or recorded in a registry (	•	e site or that
	institutional d	e of AULs, such as engineer controls that are in place at registry under federal, tribal	the site and/or have	
			Yes	No <u>X</u>
3.	Specialized k	nowledge or experience of t 312.28).	he person seeking to q	ualify for the
	specialized k properties? F	of this <i>Environmental</i> Site A knowledge or experience r For example, are you involved mer occupants of the prope	related to the <i>propert</i> d in the same line of bu	ty or nearby siness as the

you would have specialized knowledge of the chemicals and processes used

by this type of business?

Landowner Liability Protections, or LLPs, is the term used to describe the three types of potential defenses to Superfund liability in EPA's Interim Guidance Regarding Criteria Landowners Must Meet in Order to Qualify for Bona Fide Prospective Purchaser, Contiguous Property Owner, or Innocent Landowner Limitations on CERCLA Liability ("Common Elements" Guide) issued on March 6, 2003.

<sup>&</sup>lt;sup>2</sup> P.L. 107-118.



	Yes No <u>X</u>	
4.	Relationship of the purchase price to the fair market value of the <i>propert</i> it were not contaminated (40 CFR 312.29).	y if
	Does the purchase price being paid for this <i>property</i> reasonably reflect the market value of the <i>property</i> ?	fair
	Yes <u>X</u> No	
	If you conclude that there is a difference, have you considered whether to lower purchase price is because contamination is known or believed to present at the <i>property</i> ?	
	Yes No NAX_	_
5.	Commonly known or reasonably ascertainable information about property (40 CFR 312.30).	the
	Are you aware of commonly known or reasonably ascertainable informat about the property that would help the environmental professional to iden conditions indicative of releases or threatened releases?	
	Yes No <u>X</u>	
	For example, as <i>user</i> ,  (a) Do you know the past uses of the <i>property</i> ? Yes NoX	
	(b) Do you know of specific chemicals that are present or once we present at the <i>property</i> ? Yes No _X	
	(c) Do you know of spills or other chemical releases that have taken pla at the <i>property</i> ? Yes No _X	
	(d) Do you know of any environmental cleanups that have taken place the <i>property?</i> Yes No _X	



6. The degree of obviousness of the presence or likely presence of contamination at the *property*, and the ability to detect the contamination by appropriate investigation (40 CFR 312.31).

As the *user* of the *ESA* based on your knowledge and experience related to the *property* are there any obvious indicators that point to the presence or likely presence of contamination at the *property*?

Yes	No	Χ	
163	110	^	

To enable Brown and Caldwell to complete your project, please also respond to the following items.

(a) The reason why the Phase I is required:

The Phase 1 is required to identify potential environmental issues with the site and to approve feasibility for residential development.

(b) The type of *property* (e.g., industrial, commercial, vacant, agricultural, residential, etc.) and type of *property* transaction, for example, sale, purchase, exchange, etc.:

#### Vacant land purchase.

(c) The complete and correct address for the *property*, including county (a map or other documentation showing *property* location and boundaries is helpful):

APNs: 486-260-005 & 486-260-009 Property boundary provided by Jolene Koch is correct.

(d) The scope of services desired for the Phase I (including whether any parties to the *property* transaction may have a required standard scope of services or whether any considerations beyond the requirements of Practice E 1527 are to be considered):

#### Standard scope.

(e) Identification of all parties who will rely on the Phase I report:



D.R. Horton Los Angeles Holding Company, Inc. 2280 Wardlow Circle, Suite 100 Corona, CA 92878 Attn: Messrs. Jonathan R. Smith, Todd Funk and Douglas Stowell and Marianne F. Adriatico, Esq. E-mail: JRSmith@drhorton.com; TFunk@drhorton.com; DStowell@drhorton.com; MFAdriatico@drhorton.com

(f) Identification of the site contact and how the contact can be reached:

Jerry Stephens 951-567-3849 Jerry@div-re.com

(g) Any special terms and conditions which must be agreed upon by the environmental professional:

No

- (h) Any other knowledge or experience with the *property* that may be pertinent to the *environmental professional* (for example, copies of any available prior *environmental site* assessment reports, documents, correspondence, etc., concerning the *property* and its environmental conditions. These include, but are not necessarily limited to:
  - ESA reports,
  - Environment compliance audit reports,
  - Environmental permits (for example, solid waste disposal permits, hazardous waste disposal permits, wastewater permits, NPDES permits, underground injection permits),
  - Registrations for underground and above-ground storage tanks,
  - Registrations for underground injection systems,
  - Material safety data sheets.
  - Community right-to-know plan,
  - Safety plans; preparedness and prevention plans; spill prevention, countermeasure, and control plans; etc.,
  - Reports regarding hydrogeologic conditions on the property or surrounding area,
  - Notices or other correspondence from any government agency relating to past or current violations of environmental laws with respect to the *property* or relating to *environmental liens* encumbering the *property*,
  - Hazardous waste generator notices or reports,
  - Geotechnical studies.
  - Risk assessments, and



	<ul> <li>Recorded AUL</li> </ul>	S.				
(i)	Proceedings Involving the Property – whether the User knows of:					
	(a) Any pending, threatened, or past litigation relevant to hazardous substances or petroleum products in, on, or from the property;					
			Yes	No _	_X	
	to hazardous sul	eatened, or past administra bstances or petroleum pro	•	_		
	property;		Yes	No _	_X	
	(c) Any notices from any governmental entity regarding any poss violation of environmental laws or possible liability relating hazardous substances or petroleum products;					
			Yes	No _	_X	
	Please explain an Completed by:	y "Yes" answers below.				
	Completed by.	<b>. </b> 1				
	Signature	Colin Forbes  Colin Forbes		<u>-</u>		
	Printed Name	DR Horton		-		
	Organization	2/22/21		-		
	Date			-		

Please return this questionnaire to:

Jolene Koch



jkoch@brwncald.com

Brown and Caldwell
Phone - 414-203-2891

## **Appendix G: Laboratory Data**



# **Environment Testing America**

## **ANALYTICAL REPORT**

Eurofins Calscience LLC 7440 Lincoln Way Garden Grove, CA 92841 Tel: (714)895-5494

Laboratory Job ID: 570-57502-1 Client Project/Site: MV Whitney

For:

Brown and Caldwell 445 Hutchinson Ave Suite 540 Columbus, Ohio 43235

Attn: Kerri Lilly

Virenta R Paty

Authorized for release by: 5/3/2021 12:17:11 PM

Virendra Patel, Project Manager I

(714)895-5494

Virendra.Patel@eurofinset.com

LINKS .....

Review your project results through

Total Access

**Have a Question?** 



Visit us at:

www.eurofinsus.com/Env

The test results in this report meet all 2003 NELAC, 2009 TNI, and 2016 TNI requirements for accredited parameters, exceptions are noted in this report. This report may not be reproduced except in full, and with written approval from the laboratory. For questions please contact the Project Manager at the e-mail address or telephone number listed on this page.

This report has been electronically signed and authorized by the signatory. Electronic signature is intended to be the legally binding equivalent of a traditionally handwritten signature.

Results relate only to the items tested and the sample(s) as received by the laboratory.

2

3

4

0

9

11

40

14

13

Client: Brown and Caldwell Project/Site: MV Whitney

Laboratory Job ID: 570-57502-1

## **Table of Contents**

Cover Page	1
Table of Contents	2
Definitions/Glossary	3
Case Narrative	4
Detection Summary	5
Client Sample Results	6
Surrogate Summary	14
QC Sample Results	16
QC Association Summary	24
Lab Chronicle	26
Certification Summary	27
Method Summary	28
Sample Summary	29
Chain of Custody	30
Receipt Checklists	31

### **Definitions/Glossary**

Client: Brown and Caldwell Job ID: 570-57502-1 Project/Site: MV Whitney

Glossary

Glossary				
Abbreviation	These commonly used abbreviations may or may not be present in this report.			
n	Listed under the "D" column to designate that the result is reported on a dry weight basis			
%R	Percent Recovery			
CFL	Contains Free Liquid			
CFU	Colony Forming Unit			
CNF	Contains No Free Liquid			
DER	Duplicate Error Ratio (normalized absolute difference)			
Dil Fac	Dilution Factor			
DL	Detection Limit (DoD/DOE)			
DL, RA, RE, IN	Indicates a Dilution, Re-analysis, Re-extraction, or additional Initial metals/anion analysis of the sample			

Decision Level Concentration (Radiochemistry) DLC **EDL** Estimated Detection Limit (Dioxin)

LOD Limit of Detection (DoD/DOE) LOQ Limit of Quantitation (DoD/DOE)

MCL EPA recommended "Maximum Contaminant Level" MDA Minimum Detectable Activity (Radiochemistry) MDC Minimum Detectable Concentration (Radiochemistry)

MDL Method Detection Limit ML Minimum Level (Dioxin) Most Probable Number MPN MQL Method Quantitation Limit

NC Not Calculated

ND Not Detected at the reporting limit (or MDL or EDL if shown)

NEG Negative / Absent POS Positive / Present

PQL **Practical Quantitation Limit** 

**PRES** Presumptive QC **Quality Control** 

**RER** Relative Error Ratio (Radiochemistry)

RL Reporting Limit or Requested Limit (Radiochemistry)

**RPD** Relative Percent Difference, a measure of the relative difference between two points

TEF Toxicity Equivalent Factor (Dioxin) TEQ Toxicity Equivalent Quotient (Dioxin)

**TNTC** Too Numerous To Count

5/3/2021

Page 3 of 31

### **Case Narrative**

Client: Brown and Caldwell
Project/Site: MV Whitney

Job ID: 570-57502-1

Job ID: 570-57502-1

**Laboratory: Eurofins Calscience LLC** 

Narrative

Job Narrative 570-57502-1

#### Comments

No additional comments.

### Receipt

The samples were received on 4/26/2021 3:24 PM. Unless otherwise noted below, the samples arrived in good condition, and where required, properly preserved and on ice. The temperature of the cooler at receipt was 4.4° C.

#### GC/MS VOA

Method 8260B: Insufficient sample volume was available to perform a matrix spike/matrix spike duplicate/sample duplicate (MS/MSD/DUP) associated with analytical batch 570-146500.

No additional analytical or quality issues were noted, other than those described above or in the Definitions/Glossary page.

#### GC/MS Semi VOA

No analytical or quality issues were noted, other than those described in the Definitions/Glossary page.

#### **GC VOA**

Method 8015B: Insufficient sample volume was available to perform a matrix spike/matrix spike duplicate (MS/MSD) associated with analytical batch 570-146208.

No additional analytical or quality issues were noted, other than those described above or in the Definitions/Glossary page.

#### GC Semi VOA

No analytical or quality issues were noted, other than those described in the Definitions/Glossary page.

### **Organic Prep**

No analytical or quality issues were noted, other than those described in the Definitions/Glossary page.

#### VOA Prep

No analytical or quality issues were noted, other than those described in the Definitions/Glossary page.

5

3

4

E

6

7

8

10

13

14

# **Detection Summary**

Client: Brown and Caldwell
Project/Site: MV Whitney

Job ID: 570-57502-1

Client Sample ID: MVW-SB5-8 Lab Sample ID: 570-57502-1

Analyte	Result Qualifier	RL	Unit	Dil Fac D Method	Prep Type
Acetone	26	17	ug/Kg	1 8260B	Total/NA

Client Sample ID: MVW-SB8-6	Lab Sample ID: 570-57502-2

No Detections.

4

5

6

8

46

11

13

14

Client: Brown and Caldwell
Project/Site: MV Whitney

Job ID: 570-57502-1

# Method: 8260B - Volatile Organic Compounds (GC/MS)

Client Sample ID: MVW-SB5-8

Date Collected: 04/26/21 10:20

Lab Sample ID: 570-57502-1

Matrix: Solid

Date Received: 04/26/21 15:24 Analyte	Result Qualif	ier RL	Unit	D	Dropared	Analyzed	Dil Fa
1,1,1,2-Tetrachloroethane	ND Qualit	0.85	ug/Kg	_ =	Prepared 04/26/21 18:03	04/28/21 16:07	DII Fa
1,1,1-Trichloroethane	ND	0.85	ug/Kg ug/Kg			04/28/21 16:07	
1,1,2,2-Tetrachloroethane	ND	1.7	ug/Kg			04/28/21 16:07	
1,1,2-Trichloro-1,2,2-trifluoroethane	ND	8.5	ug/Kg			04/28/21 16:07	
1,1,2-Trichloroethane	ND ND	0.85	ug/Kg ug/Kg			04/28/21 16:07	
1,1-Dichloroethane	ND	0.85	ug/Kg ug/Kg			04/28/21 16:07	
1,1-Dichloroethane	ND	0.85	ug/Kg ug/Kg			04/28/21 16:07	
1,1-Dichloropropene	ND ND	1.7	ug/Kg ug/Kg			04/28/21 16:07	
1,2,3-Trichlorobenzene	ND	1.7	ug/Kg ug/Kg			04/28/21 16:07	
1,2,3-Trichloropenzene	ND	1.7	ug/Kg ug/Kg			04/28/21 16:07	
	ND	1.7	ug/Kg ug/Kg			04/28/21 16:07	
1,2,4-Trichlorobenzene	ND ND	1.7	0 0			04/28/21 16:07	
1,2,4-Trimethylbenzene			ug/Kg				
1,2-Dibromo-3-Chloropropane	ND	8.5	ug/Kg			04/28/21 16:07	
1,2-Dibromoethane	ND	0.85	ug/Kg			04/28/21 16:07	
1,2-Dichlorobenzene	ND	0.85	ug/Kg			04/28/21 16:07	
1,2-Dichloroethane	ND	0.85	ug/Kg			04/28/21 16:07	
1,2-Dichloropropane	ND	0.85	ug/Kg			04/28/21 16:07	
1,3,5-Trimethylbenzene	ND	1.7	ug/Kg			04/28/21 16:07	
1,3-Dichlorobenzene	ND	0.85	ug/Kg			04/28/21 16:07	
1,3-Dichloropropane	ND	0.85	ug/Kg			04/28/21 16:07	
1,4-Dichlorobenzene	ND	0.85	ug/Kg			04/28/21 16:07	
2,2-Dichloropropane	ND	4.2	ug/Kg			04/28/21 16:07	
2-Butanone	ND	17	ug/Kg			04/28/21 16:07	
2-Chlorotoluene	ND	0.85	ug/Kg			04/28/21 16:07	
2-Hexanone	ND	17	ug/Kg			04/28/21 16:07	
4-Chlorotoluene	ND	0.85	ug/Kg			04/28/21 16:07	
4-Methyl-2-pentanone	ND	17	ug/Kg		04/26/21 18:03	04/28/21 16:07	
Acetone	26	17	ug/Kg		04/26/21 18:03	04/28/21 16:07	
Benzene	ND	0.85	ug/Kg			04/28/21 16:07	
Bromobenzene	ND	0.85	ug/Kg		04/26/21 18:03	04/28/21 16:07	
Bromochloromethane	ND	1.7	ug/Kg		04/26/21 18:03	04/28/21 16:07	
Bromodichloromethane	ND	0.85	ug/Kg		04/26/21 18:03	04/28/21 16:07	
Bromoform	ND	4.2	ug/Kg		04/26/21 18:03	04/28/21 16:07	
Bromomethane	ND	17	ug/Kg		04/26/21 18:03	04/28/21 16:07	
cis-1,2-Dichloroethene	ND	0.85	ug/Kg		04/26/21 18:03	04/28/21 16:07	
cis-1,3-Dichloropropene	ND	0.85	ug/Kg		04/26/21 18:03	04/28/21 16:07	
Carbon disulfide	ND	8.5	ug/Kg		04/26/21 18:03	04/28/21 16:07	
Carbon tetrachloride	ND	0.85	ug/Kg		04/26/21 18:03	04/28/21 16:07	
Chlorobenzene	ND	0.85	ug/Kg		04/26/21 18:03	04/28/21 16:07	
Chloroethane	ND	1.7	ug/Kg		04/26/21 18:03	04/28/21 16:07	
Chloroform	ND	0.85	ug/Kg		04/26/21 18:03	04/28/21 16:07	
Chloromethane	ND	17	ug/Kg		04/26/21 18:03	04/28/21 16:07	
Dibromochloromethane	ND	1.7	ug/Kg		04/26/21 18:03	04/28/21 16:07	
Dibromomethane	ND	0.85	ug/Kg		04/26/21 18:03	04/28/21 16:07	
Dichlorodifluoromethane	ND	1.7	ug/Kg			04/28/21 16:07	
Di-isopropyl ether (DIPE)	ND	0.85	ug/Kg		04/26/21 18:03	04/28/21 16:07	
Ethanol	ND	210	ug/Kg			04/28/21 16:07	
Ethylbenzene	ND	0.85	ug/Kg			04/28/21 16:07	
Ethyl-t-butyl ether (ETBE)	ND	0.85	ug/Kg			04/28/21 16:07	

**Eurofins Calscience LLC** 

Page 6 of 31 5/3/2021

4

6

8

10

12

Client: Brown and Caldwell
Project/Site: MV Whitney

Job ID: 570-57502-1

### Method: 8260B - Volatile Organic Compounds (GC/MS) (Continued)

Client Sample ID: MVW-SB5-8

Date Collected: 04/26/21 10:20

Matrix: Solid

Date Received: 04/26/21 15:24

Analyte	Result	Qualifier	RL	Unit	D	Prepared	Analyzed	Dil Fa
Isopropylbenzene	ND		0.85	ug/Kg		04/26/21 18:03	04/28/21 16:07	
Methylene Chloride	ND		8.5	ug/Kg		04/26/21 18:03	04/28/21 16:07	
Methyl-t-Butyl Ether (MTBE)	ND		1.7	ug/Kg		04/26/21 18:03	04/28/21 16:07	
Naphthalene	ND		8.5	ug/Kg		04/26/21 18:03	04/28/21 16:07	
n-Butylbenzene	ND		0.85	ug/Kg		04/26/21 18:03	04/28/21 16:07	
N-Propylbenzene	ND		1.7	ug/Kg		04/26/21 18:03	04/28/21 16:07	
o-Xylene	ND		0.85	ug/Kg		04/26/21 18:03	04/28/21 16:07	
m,p-Xylene	ND		1.7	ug/Kg		04/26/21 18:03	04/28/21 16:07	
p-Isopropyltoluene	ND		0.85	ug/Kg		04/26/21 18:03	04/28/21 16:07	
sec-Butylbenzene	ND		0.85	ug/Kg		04/26/21 18:03	04/28/21 16:07	
Styrene	ND		0.85	ug/Kg		04/26/21 18:03	04/28/21 16:07	
trans-1,2-Dichloroethene	ND		0.85	ug/Kg		04/26/21 18:03	04/28/21 16:07	
trans-1,3-Dichloropropene	ND		1.7	ug/Kg		04/26/21 18:03	04/28/21 16:07	
Tert-amyl-methyl ether (TAME)	ND		0.85	ug/Kg		04/26/21 18:03	04/28/21 16:07	
tert-Butyl alcohol (TBA)	ND		17	ug/Kg		04/26/21 18:03	04/28/21 16:07	
tert-Butylbenzene	ND		0.85	ug/Kg		04/26/21 18:03	04/28/21 16:07	
Tetrachloroethene	ND		0.85	ug/Kg		04/26/21 18:03	04/28/21 16:07	
Toluene	ND		0.85	ug/Kg		04/26/21 18:03	04/28/21 16:07	
Trichloroethene	ND		1.7	ug/Kg		04/26/21 18:03	04/28/21 16:07	
Trichlorofluoromethane	ND		8.5	ug/Kg		04/26/21 18:03	04/28/21 16:07	
Vinyl acetate	ND		8.5	ug/Kg		04/26/21 18:03	04/28/21 16:07	
Vinyl chloride	ND		0.85	ug/Kg		04/26/21 18:03	04/28/21 16:07	

Surrogate	%Recovery	Qualifier	Limits	Prepared	Analyzed	Dil Fac
1,2-Dichloroethane-d4 (Surr)	110		80 - 142	04/26/21 18:03	04/28/21 16:07	1
4-Bromofluorobenzene (Surr)	101		80 - 120	04/26/21 18:03	04/28/21 16:07	1
Dibromofluoromethane (Surr)	94		80 - 123	04/26/21 18:03	04/28/21 16:07	1
Toluene-d8 (Surr)	98		80 - 120	04/26/21 18:03	04/28/21 16:07	1

Client Sample ID: MVW-SB8-6

Date Collected: 04/26/21 11:35

Date Received: 04/26/21 15:24

Lab Sample ID: 570-57502-2

Matrix: Solid

Analyte	Result (	Qualifier	RL	Unit	D	Prepared	Analyzed	Dil Fac
1,1,1,2-Tetrachloroethane	ND		0.84	ug/Kg		04/26/21 18:03	04/28/21 16:34	1
1,1,1-Trichloroethane	ND		0.84	ug/Kg		04/26/21 18:03	04/28/21 16:34	1
1,1,2,2-Tetrachloroethane	ND		1.7	ug/Kg		04/26/21 18:03	04/28/21 16:34	1
1,1,2-Trichloro-1,2,2-trifluoroethane	ND		8.4	ug/Kg		04/26/21 18:03	04/28/21 16:34	1
1,1,2-Trichloroethane	ND		0.84	ug/Kg		04/26/21 18:03	04/28/21 16:34	1
1,1-Dichloroethane	ND		0.84	ug/Kg		04/26/21 18:03	04/28/21 16:34	1
1,1-Dichloroethene	ND		0.84	ug/Kg		04/26/21 18:03	04/28/21 16:34	1
1,1-Dichloropropene	ND		1.7	ug/Kg		04/26/21 18:03	04/28/21 16:34	1
1,2,3-Trichlorobenzene	ND		1.7	ug/Kg		04/26/21 18:03	04/28/21 16:34	1
1,2,3-Trichloropropane	ND		1.7	ug/Kg		04/26/21 18:03	04/28/21 16:34	1
1,2,4-Trichlorobenzene	ND		1.7	ug/Kg		04/26/21 18:03	04/28/21 16:34	1
1,2,4-Trimethylbenzene	ND		1.7	ug/Kg		04/26/21 18:03	04/28/21 16:34	1
1,2-Dibromo-3-Chloropropane	ND		8.4	ug/Kg		04/26/21 18:03	04/28/21 16:34	1
1,2-Dibromoethane	ND		0.84	ug/Kg		04/26/21 18:03	04/28/21 16:34	1
1,2-Dichlorobenzene	ND		0.84	ug/Kg		04/26/21 18:03	04/28/21 16:34	1
1,2-Dichloroethane	ND		0.84	ug/Kg		04/26/21 18:03	04/28/21 16:34	1
1,2-Dichloropropane	ND		0.84	ug/Kg		04/26/21 18:03	04/28/21 16:34	1

**Eurofins Calscience LLC** 

Page 7 of 31 5/3/2021

2

4

6

8

10

11

13

14

Client: Brown and Caldwell Job ID: 570-57502-1 Project/Site: MV Whitney

# Method: 8260B - Volatile Organic Compounds (GC/MS) (Continued)

Client Sample ID: MVW-SB8-6 Lab Sample ID: 570-57502-2 Date Collected: 04/26/21 11:35 **Matrix: Solid** 

Analyte	Result Qualifier	RL	Unit	D Prepared	Analyzed	Dil Fac
1,3,5-Trimethylbenzene	ND	1.7	ug/Kg	04/26/21 18:03	04/28/21 16:34	1
1,3-Dichlorobenzene	ND	0.84	ug/Kg	04/26/21 18:03	04/28/21 16:34	1
1,3-Dichloropropane	ND	0.84	ug/Kg	04/26/21 18:03	04/28/21 16:34	1
1,4-Dichlorobenzene	ND	0.84	ug/Kg	04/26/21 18:03	04/28/21 16:34	1
2,2-Dichloropropane	ND	4.2	ug/Kg	04/26/21 18:03	04/28/21 16:34	1
2-Butanone	ND	17	ug/Kg	04/26/21 18:03	04/28/21 16:34	1
2-Chlorotoluene	ND	0.84	ug/Kg	04/26/21 18:03	04/28/21 16:34	1
2-Hexanone	ND	17	ug/Kg	04/26/21 18:03	04/28/21 16:34	1
4-Chlorotoluene	ND	0.84	ug/Kg	04/26/21 18:03	04/28/21 16:34	1
4-Methyl-2-pentanone	ND	17	ug/Kg	04/26/21 18:03	04/28/21 16:34	1
Acetone	ND	17	ug/Kg	04/26/21 18:03	04/28/21 16:34	1
Benzene	ND	0.84	ug/Kg	04/26/21 18:03	04/28/21 16:34	1
Bromobenzene	ND	0.84	ug/Kg	04/26/21 18:03	04/28/21 16:34	1
Bromochloromethane	ND	1.7	ug/Kg	04/26/21 18:03	04/28/21 16:34	1
Bromodichloromethane	ND	0.84	ug/Kg	04/26/21 18:03	04/28/21 16:34	1
Bromoform	ND	4.2	ug/Kg	04/26/21 18:03	04/28/21 16:34	1
Bromomethane	ND	17	ug/Kg	04/26/21 18:03	04/28/21 16:34	1
cis-1,2-Dichloroethene	ND	0.84	ug/Kg	04/26/21 18:03	04/28/21 16:34	1
cis-1,3-Dichloropropene	ND	0.84	ug/Kg	04/26/21 18:03	04/28/21 16:34	1
Carbon disulfide	ND	8.4	ug/Kg	04/26/21 18:03	04/28/21 16:34	1
Carbon tetrachloride	ND	0.84	ug/Kg	04/26/21 18:03	04/28/21 16:34	1
Chlorobenzene	ND	0.84	ug/Kg	04/26/21 18:03	04/28/21 16:34	1
Chloroethane	ND	1.7	ug/Kg	04/26/21 18:03	04/28/21 16:34	1
Chloroform	ND	0.84	ug/Kg	04/26/21 18:03	04/28/21 16:34	1
Chloromethane	ND	17	ug/Kg	04/26/21 18:03	04/28/21 16:34	1
Dibromochloromethane	ND	1.7	ug/Kg	04/26/21 18:03	04/28/21 16:34	1
Dibromomethane	ND	0.84	ug/Kg	04/26/21 18:03	04/28/21 16:34	1
Dichlorodifluoromethane	ND	1.7	ug/Kg	04/26/21 18:03	04/28/21 16:34	1
Di-isopropyl ether (DIPE)	ND	0.84	ug/Kg	04/26/21 18:03	04/28/21 16:34	1
Ethanol	ND	210	ug/Kg	04/26/21 18:03	04/28/21 16:34	1
Ethylbenzene	ND	0.84	ug/Kg	04/26/21 18:03	04/28/21 16:34	1
Ethyl-t-butyl ether (ETBE)	ND	0.84	ug/Kg	04/26/21 18:03	04/28/21 16:34	1
Isopropylbenzene	ND	0.84	ug/Kg	04/26/21 18:03	04/28/21 16:34	1
Methylene Chloride	ND	8.4	ug/Kg	04/26/21 18:03	04/28/21 16:34	1
Methyl-t-Butyl Ether (MTBE)	ND	1.7	ug/Kg	04/26/21 18:03	04/28/21 16:34	1
Naphthalene	ND	8.4	ug/Kg	04/26/21 18:03	04/28/21 16:34	1
n-Butylbenzene	ND	0.84	ug/Kg	04/26/21 18:03	04/28/21 16:34	1
N-Propylbenzene	ND	1.7	ug/Kg		04/28/21 16:34	1
o-Xylene	ND	0.84	ug/Kg	04/26/21 18:03	04/28/21 16:34	1
m,p-Xylene	ND	1.7	ug/Kg	04/26/21 18:03	04/28/21 16:34	1
p-Isopropyltoluene	ND	0.84	ug/Kg		04/28/21 16:34	1
sec-Butylbenzene	ND	0.84	ug/Kg		04/28/21 16:34	1
Styrene	ND	0.84	ug/Kg		04/28/21 16:34	1
trans-1,2-Dichloroethene	ND	0.84	ug/Kg		04/28/21 16:34	1
trans-1,3-Dichloropropene	ND	1.7	ug/Kg		04/28/21 16:34	1
Tert-amyl-methyl ether (TAME)	ND	0.84	ug/Kg		04/28/21 16:34	1
tert-Butyl alcohol (TBA)	ND	17	ug/Kg		04/28/21 16:34	· · · · · · 1
tert-Butylbenzene	ND	0.84	ug/Kg		04/28/21 16:34	1
Tetrachloroethene	ND	0.84	ug/Kg		04/28/21 16:34	1

**Eurofins Calscience LLC** 

Page 8 of 31 5/3/2021

Client: Brown and Caldwell Job ID: 570-57502-1 Project/Site: MV Whitney

Method: 8260B - Volatile Organic Compounds (GC/MS) (Continued)

Client Sample ID: MVW-SB8-6 Lab Sample ID: 570-57502-2 Date Collected: 04/26/21 11:35 **Matrix: Solid** 

Date Received: 04/26/21 15	:24							
Analyte	Result	Qualifier	RL	Unit	D	Prepared	Analyzed	Dil Fac
Toluene	ND		0.84	ug/Kg		04/26/21 18:03	04/28/21 16:34	1
Trichloroethene	ND		1.7	ug/Kg		04/26/21 18:03	04/28/21 16:34	1
Trichlorofluoromethane	ND		8.4	ug/Kg		04/26/21 18:03	04/28/21 16:34	1
Vinyl acetate	ND		8.4	ug/Kg		04/26/21 18:03	04/28/21 16:34	1
Vinyl chloride	ND		0.84	ug/Kg		04/26/21 18:03	04/28/21 16:34	1
Surrogate	%Recovery	Qualifier	Limits			Prepared	Analyzed	Dil Fac
1,2-Dichloroethane-d4 (Surr)	111		80 - 142			04/26/21 18:03	04/28/21 16:34	1
4-Bromofluorobenzene (Surr)	102		80 - 120			04/26/21 18:03	04/28/21 16:34	1
Dibromofluoromethane (Surr)	96		80 - 123			04/26/21 18:03	04/28/21 16:34	1
Toluene-d8 (Surr)	100		80 - 120			04/26/21 18:03	04/28/21 16:34	1

Client: Brown and Caldwell Job ID: 570-57502-1 Project/Site: MV Whitney

Method: 8270C SIM - PAHs (GC/MS SIM)

Client Sample ID: MVW-S					Lab San	nple ID: 570-5	
Date Collected: 04/26/21 1 Date Received: 04/26/21 1						Matrix	: Solid
Analyte	Result Qualifie	r RL	Unit	D	Prepared	Analyzed	Dil Fac
1-Methylnaphthalene	ND ND	0.020	mg/Kg		04/28/21 07:53	04/28/21 14:58	1
2-Methylnaphthalene	ND	0.020	mg/Kg		04/28/21 07:53	04/28/21 14:58	1
Acenaphthene	ND	0.020	mg/Kg		04/28/21 07:53	04/28/21 14:58	1
Acenaphthylene	ND	0.020	mg/Kg		04/28/21 07:53	04/28/21 14:58	1
Anthracene	ND	0.020	mg/Kg		04/28/21 07:53	04/28/21 14:58	1
Benzo[g,h,i]perylene	ND	0.020	mg/Kg		04/28/21 07:53	04/28/21 14:58	1
Benzo[k]fluoranthene	ND	0.020	mg/Kg		04/28/21 07:53	04/28/21 14:58	1
Benzo[a]anthracene	ND	0.020	mg/Kg		04/28/21 07:53	04/28/21 14:58	1
Benzo[a]pyrene	ND	0.020	mg/Kg		04/28/21 07:53	04/28/21 14:58	1
Benzo[b]fluoranthene	ND	0.020	mg/Kg		04/28/21 07:53	04/28/21 14:58	1
Chrysene	ND	0.020	mg/Kg		04/28/21 07:53	04/28/21 14:58	1
Dibenz(a,h)anthracene	ND	0.020	mg/Kg		04/28/21 07:53	04/28/21 14:58	1
Fluoranthene	ND	0.020	mg/Kg		04/28/21 07:53	04/28/21 14:58	1
Fluorene	ND	0.020	mg/Kg		04/28/21 07:53	04/28/21 14:58	1
Indeno[1,2,3-cd]pyrene	ND	0.020	mg/Kg		04/28/21 07:53	04/28/21 14:58	1
Naphthalene	ND	0.020	mg/Kg		04/28/21 07:53	04/28/21 14:58	1
Phenanthrene	ND	0.020	mg/Kg		04/28/21 07:53	04/28/21 14:58	1
Pyrene	ND	0.020	mg/Kg		04/28/21 07:53	04/28/21 14:58	1
Surrogate	%Recovery Qualifie	r Limits			Prepared	Analyzed	Dil Fac
2-Fluorobiphenyl (Surr)	87	22 - 130			04/28/21 07:53	04/28/21 14:58	1
Nitrobenzene-d5 (Surr)	70	20 - 145			04/28/21 07:53	04/28/21 14:58	1
p-Terphenyl-d14 (Surr)	75	33 - 147			04/28/21 07:53	04/28/21 14:58	1

**Client Sample ID: MVW-SB8-6** Lab Sample ID: 570-57502-2 Date Collected: 04/26/21 11:35 **Matrix: Solid** 

Analyte	Result Qualifier	RL	Unit	D	Prepared	Analyzed	Dil Fac
1-Methylnaphthalene	ND ND	0.020	mg/Kg		04/28/21 07:53	04/28/21 17:35	1
2-Methylnaphthalene	ND	0.020	mg/Kg		04/28/21 07:53	04/28/21 17:35	1
Acenaphthene	ND	0.020	mg/Kg		04/28/21 07:53	04/28/21 17:35	1
Acenaphthylene	ND	0.020	mg/Kg		04/28/21 07:53	04/28/21 17:35	1
Anthracene	ND	0.020	mg/Kg		04/28/21 07:53	04/28/21 17:35	1
Benzo[g,h,i]perylene	ND	0.020	mg/Kg		04/28/21 07:53	04/28/21 17:35	1
Benzo[k]fluoranthene	ND	0.020	mg/Kg		04/28/21 07:53	04/28/21 17:35	1
Benzo[a]anthracene	ND	0.020	mg/Kg		04/28/21 07:53	04/28/21 17:35	1
Benzo[a]pyrene	ND	0.020	mg/Kg		04/28/21 07:53	04/28/21 17:35	1
Benzo[b]fluoranthene	ND	0.020	mg/Kg		04/28/21 07:53	04/28/21 17:35	1
Chrysene	ND	0.020	mg/Kg		04/28/21 07:53	04/28/21 17:35	1
Dibenz(a,h)anthracene	ND	0.020	mg/Kg		04/28/21 07:53	04/28/21 17:35	1
Fluoranthene	ND	0.020	mg/Kg		04/28/21 07:53	04/28/21 17:35	1
Fluorene	ND	0.020	mg/Kg		04/28/21 07:53	04/28/21 17:35	1
Indeno[1,2,3-cd]pyrene	ND	0.020	mg/Kg		04/28/21 07:53	04/28/21 17:35	1
Naphthalene	ND	0.020	mg/Kg		04/28/21 07:53	04/28/21 17:35	1
Phenanthrene	ND	0.020	mg/Kg		04/28/21 07:53	04/28/21 17:35	1
Pyrene	ND	0.020	mg/Kg		04/28/21 07:53	04/28/21 17:35	1
Surrogate	%Recovery Qualifier	Limits			Prepared	Analyzed	Dil Fac
2-Fluorobiphenyl (Surr)	84	22 - 130			04/28/21 07:53	04/28/21 17:35	1
Nitrobenzene-d5 (Surr)	58	20 - 145			04/28/21 07:53	04/28/21 17:35	1

**Eurofins Calscience LLC** 

Page 10 of 31

5/3/2021

Client: Brown and Caldwell
Project/Site: MV Whitney

Job ID: 570-57502-1

Method: 8270C SIM - PAHs (GC/MS SIM) (Continued)

Client Sample ID: MVW-SB8-6

Date Collected: 04/26/21 11:35

Lab Sample ID: 570-57502-2

Matrix: Solid

Date Collected: 04/26/21 11:35 Date Received: 04/26/21 15:24

Surrogate %Recovery Qualifier Limits Prepared Analyzed Dil Fac

p-Terphenyl-d14 (Surr) 75 33 - 147 04/28/21 07:53 04/28/21 17:35 1

Client: Brown and Caldwell Job ID: 570-57502-1 Project/Site: MV Whitney

Method: 8015B - Gasoline Range Organics - (GC)

ND

%Recovery Qualifier

73

Gasoline Range Organics (C4-C12)

4-Bromofluorobenzene (Surr)

Client Sample ID: MVW-SB5-8 Date Collected: 04/26/21 10:20				Lab Sample ID: 570-57502- Matrix: Soli					
Date Received: 04/26/21 15:24									
Analyte	Result	Qualifier	RL	Unit	D	Prepared	Analyzed	Dil Fac	
Gasoline Range Organics (C4-C12)	ND		0.081	mg/Kg		04/26/21 18:03	04/27/21 16:41	1	
Surrogate	%Recovery	Qualifier	Limits			Prepared	Analyzed	Dil Fac	
4-Bromofluorobenzene (Surr)	66		42 - 126			04/26/21 18:03	04/27/21 16:41	1	
- Client Sample ID: MVW-SB8-6						Lab San	nple ID: 570-5	7502-2	
Date Collected: 04/26/21 11:35							Matrix	: Solid	
Date Received: 04/26/21 15:24									
Analyte	Result	Qualifier	RL	Unit	D	Prepared	Analyzed	Dil Fac	

0.078

Limits

42 - 126

mg/Kg

04/26/21 18:03 04/27/21 17:05

04/26/21 18:03 04/27/21 17:05

Analyzed

Prepared

Dil Fac

Client: Brown and Caldwell Job ID: 570-57502-1 Project/Site: MV Whitney

Method: 8015B - Diesel Range Organics (DRO) (GC)

Client Sample ID: MVW-SB8-6

Client Sample ID: MVW-SB5- Date Collected: 04/26/21 10:2 Date Received: 04/26/21 15:2	20					Lab San	nple ID: 570-5 Matrix	7502-1 :: Solid
Analyte	Result	Qualifier	RL	Unit	D	Prepared	Analyzed	Dil Fac
Diesel Range Organics [C10-C28]	ND		4.9	mg/Kg		04/28/21 20:30	04/29/21 20:21	1
TPH as Motor Oil (C17-C44)	ND		25	mg/Kg		04/28/21 20:30	04/29/21 20:21	1
Surrogate	%Recovery	Qualifier	Limits			Prepared	Analyzed	Dil Fac
n-Octacosane (Surr)	96		60 - 138			04/28/21 20:30	04/29/21 20:21	1

Date Collected: 04/26/21 11:3							Matrix	: Solid
Date Received: 04/26/21 15:2	24							
Analyte	Result	Qualifier	RL	Unit	D	Prepared	Analyzed	Dil Fac
Diesel Range Organics [C10-C28]	ND		4.9	mg/Kg		04/28/21 20:30	04/29/21 20:41	1
TPH as Motor Oil (C17-C44)	ND		24	mg/Kg		04/28/21 20:30	04/29/21 20:41	1
Surrogate	%Recovery	Qualifier	Limits			Prepared	Analyzed	Dil Fac
n-Octacosane (Surr)	93		60 - 138			04/28/21 20:30	04/29/21 20:41	

Lab Sample ID: 570-57502-2

### **Surrogate Summary**

Client: Brown and Caldwell Job ID: 570-57502-1 Project/Site: MV Whitney

Method: 8260B - Volatile Organic Compounds (GC/MS)

**Matrix: Solid Prep Type: Total/NA** 

_ 			Percent Surrogate Recovery (Acceptance				
		DCA	BFB	DBFM	TOL		
Lab Sample ID	Client Sample ID	(80-142)	(80-120)	(80-123)	(80-120)		
570-57502-1	MVW-SB5-8	110	101	94	98		
570-57502-2	MVW-SB8-6	111	102	96	100		
LCS 570-146500/4	Lab Control Sample	106	101	101	101		
LCSD 570-146500/5	Lab Control Sample Dup	105	99	102	101		
MB 570-146500/9	Method Blank	106	98	98	100		
Surrogate Legend							

DCA = 1,2-Dichloroethane-d4 (Surr)

BFB = 4-Bromofluorobenzene (Surr)

DBFM = Dibromofluoromethane (Surr)

TOL = Toluene-d8 (Surr)

Method: 8270C SIM - PAHs (GC/MS SIM)

**Matrix: Solid** Prep Type: Total/NA

			Pe	ercent Surro
		FBP	NBZ	TPHd14
Lab Sample ID	Client Sample ID	(22-130)	(20-145)	(33-147)
570-57502-1	MVW-SB5-8	87	70	75
570-57502-1 MS	MVW-SB5-8	86	71	76
570-57502-1 MSD	MVW-SB5-8	85	72	76
570-57502-2	MVW-SB8-6	84	58	75
LCS 570-146511/2-A	Lab Control Sample	104	85	96
LCSD 570-146511/3-A	Lab Control Sample Dup	112	88	101
MB 570-146511/1-A	Method Blank	93	64	96

Surrogate Legend

FBP = 2-Fluorobiphenyl (Surr)

NBZ = Nitrobenzene-d5 (Surr)

TPHd14 = p-Terphenyl-d14 (Surr)

### Method: 8015B - Gasoline Range Organics - (GC)

**Matrix: Solid** Prep Type: Total/NA

			Percent Surrogate Recovery (Acceptance	Limits)
		BFB1		
Lab Sample ID	Client Sample ID	(42-126)		
570-57502-1	MVW-SB5-8	66		
570-57502-2	MVW-SB8-6	73		
LCS 570-146208/6	Lab Control Sample	97		
LCSD 570-146208/7	Lab Control Sample Dup	99		
MB 570-146208/5	Method Blank	81		
Surrogate Legend				
BFB = 4-Bromofluorol	penzene (Surr)			

Page 14 of 31

# **Surrogate Summary**

Client: Brown and Caldwell Job ID: 570-57502-1 Project/Site: MV Whitney

Method: 8015B - Diesel Range Organics (DRO) (GC)

Prep Type: Total/NA **Matrix: Solid** 

		OTCSN1	Percent Surrogate Recovery (Acceptance Limits)
Lab Sample ID	Client Sample ID	(60-138)	
570-57502-1	MVW-SB5-8	96	
570-57502-2	MVW-SB8-6	93	
570-57604-B-2-A MS	Matrix Spike	91	
570-57604-B-2-B MSD	Matrix Spike Duplicate	86	
570-57604-B-2-C MS	Matrix Spike	82	
570-57604-B-2-D MSD	Matrix Spike Duplicate	88	
LCS 570-146552/2-A	Lab Control Sample	90	
LCS 570-146552/6-A	Lab Control Sample	87	
LCSD 570-146552/3-A	Lab Control Sample Dup	88	
LCSD 570-146552/7-A	Lab Control Sample Dup	84	
	Method Blank	93	

# **QC Sample Results**

Client: Brown and Caldwell
Project/Site: MV Whitney

Job ID: 570-57502-1

Method: 8260B - Volatile Organic Compounds (GC/MS)

Lab Sample ID: MB 570-146500/9

**Matrix: Solid** 

Client Sample ID: Method Blar	ık
Prep Type: Total/N	Α

Analysis Batch: 146500	MB	MB						
Analyte		Qualifier	RL	Unit	D	Prepared	Analyzed	Dil Fac
1,1,1,2-Tetrachloroethane	ND		1.0	ug/Kg			04/28/21 12:39	1
1,1,1-Trichloroethane	ND		1.0	ug/Kg			04/28/21 12:39	1
1,1,2,2-Tetrachloroethane	ND		2.0	ug/Kg			04/28/21 12:39	1
1,1,2-Trichloro-1,2,2-trifluoroethane	ND		10	ug/Kg			04/28/21 12:39	1
1,1,2-Trichloroethane	ND		1.0	ug/Kg			04/28/21 12:39	1
1,1-Dichloroethane	ND		1.0	ug/Kg			04/28/21 12:39	1
1,1-Dichloroethene	ND		1.0	ug/Kg			04/28/21 12:39	1
1,1-Dichloropropene	ND		2.0	ug/Kg			04/28/21 12:39	1
1,2,3-Trichlorobenzene	ND		2.0	ug/Kg			04/28/21 12:39	1
1,2,3-Trichloropropane	ND		2.0	ug/Kg			04/28/21 12:39	1
1,2,4-Trichlorobenzene	ND		2.0	ug/Kg			04/28/21 12:39	1
1,2,4-Trimethylbenzene	ND		2.0	ug/Kg			04/28/21 12:39	1
1,2-Dibromo-3-Chloropropane	ND		10	ug/Kg			04/28/21 12:39	1
1,2-Dibromoethane	ND		1.0	ug/Kg			04/28/21 12:39	1
1,2-Dichlorobenzene	ND		1.0	ug/Kg			04/28/21 12:39	1
1,2-Dichloroethane	ND		1.0	ug/Kg			04/28/21 12:39	1
1,2-Dichloropropane	ND		1.0	ug/Kg			04/28/21 12:39	1
1,3,5-Trimethylbenzene	ND		2.0	ug/Kg			04/28/21 12:39	1
1,3-Dichlorobenzene	ND		1.0	ug/Kg			04/28/21 12:39	1
1,3-Dichloropropane	ND		1.0	ug/Kg			04/28/21 12:39	1
1,4-Dichlorobenzene	ND		1.0	ug/Kg			04/28/21 12:39	1
2,2-Dichloropropane	ND		5.0	ug/Kg			04/28/21 12:39	1
2-Butanone	ND		20	ug/Kg			04/28/21 12:39	1
2-Chlorotoluene	ND		1.0	ug/Kg			04/28/21 12:39	1
2-Hexanone	ND		20	ug/Kg			04/28/21 12:39	1
4-Chlorotoluene	ND		1.0	ug/Kg			04/28/21 12:39	1
4-Methyl-2-pentanone	ND		20	ug/Kg			04/28/21 12:39	1
Acetone	ND		20	ug/Kg			04/28/21 12:39	1
Benzene	ND		1.0	ug/Kg			04/28/21 12:39	1
Bromobenzene	ND		1.0	ug/Kg			04/28/21 12:39	1
Bromochloromethane	ND		2.0	ug/Kg			04/28/21 12:39	1
Bromodichloromethane	ND		1.0	ug/Kg			04/28/21 12:39	1
Bromoform	ND		5.0	ug/Kg			04/28/21 12:39	1
Bromomethane	ND		20	ug/Kg			04/28/21 12:39	1
cis-1,2-Dichloroethene	ND		1.0	ug/Kg			04/28/21 12:39	1
cis-1,3-Dichloropropene	ND		1.0	ug/Kg			04/28/21 12:39	1
Carbon disulfide	ND		10	ug/Kg			04/28/21 12:39	1
Carbon tetrachloride	ND		1.0	ug/Kg			04/28/21 12:39	1
Chlorobenzene	ND		1.0	ug/Kg			04/28/21 12:39	1
Chloroethane	ND		2.0	ug/Kg			04/28/21 12:39	1
Chloroform	ND		1.0	ug/Kg			04/28/21 12:39	1
Chloromethane	ND		20	ug/Kg			04/28/21 12:39	1
Dibromochloromethane	ND		2.0	ug/Kg			04/28/21 12:39	1
Dibromomethane	ND		1.0	ug/Kg			04/28/21 12:39	1
Dichlorodifluoromethane	ND		2.0	ug/Kg			04/28/21 12:39	1
Di-isopropyl ether (DIPE)	ND		1.0	ug/Kg			04/28/21 12:39	· · · · · · · · · · · · · · · · · · ·
Ethanol	ND		250	ug/Kg			04/28/21 12:39	1
	140		_50	~g/1\g			3 1,23,21 12.00	

**Eurofins Calscience LLC** 

Page 16 of 31 5/3/2021

# **QC Sample Results**

Client: Brown and Caldwell Job ID: 570-57502-1 Project/Site: MV Whitney

# Method: 8260B - Volatile Organic Compounds (GC/MS) (Continued)

Lab Sample ID: MB 570-146500/9

Matrix: Solid

**Analysis Batch: 146500** 

**Client Sample ID: Method Blank** 

Prep Type: Total/NA

	MB MB						
Analyte	Result Qualifier	RL	Unit	D	Prepared	Analyzed	Dil Fac
Ethyl-t-butyl ether (ETBE)	ND	1.0	ug/Kg			04/28/21 12:39	1
Isopropylbenzene	ND	1.0	ug/Kg			04/28/21 12:39	1
Methylene Chloride	ND	10	ug/Kg			04/28/21 12:39	1
Methyl-t-Butyl Ether (MTBE)	ND	2.0	ug/Kg			04/28/21 12:39	1
Naphthalene	ND	10	ug/Kg			04/28/21 12:39	1
n-Butylbenzene	ND	1.0	ug/Kg			04/28/21 12:39	1
N-Propylbenzene	ND	2.0	ug/Kg			04/28/21 12:39	1
o-Xylene	ND	1.0	ug/Kg			04/28/21 12:39	1
m,p-Xylene	ND	2.0	ug/Kg			04/28/21 12:39	1
p-Isopropyltoluene	ND	1.0	ug/Kg			04/28/21 12:39	1
sec-Butylbenzene	ND	1.0	ug/Kg			04/28/21 12:39	1
Styrene	ND	1.0	ug/Kg			04/28/21 12:39	1
trans-1,2-Dichloroethene	ND	1.0	ug/Kg			04/28/21 12:39	1
trans-1,3-Dichloropropene	ND	2.0	ug/Kg			04/28/21 12:39	1
Tert-amyl-methyl ether (TAME)	ND	1.0	ug/Kg			04/28/21 12:39	1
tert-Butyl alcohol (TBA)	ND	20	ug/Kg			04/28/21 12:39	1
tert-Butylbenzene	ND	1.0	ug/Kg			04/28/21 12:39	1
Tetrachloroethene	ND	1.0	ug/Kg			04/28/21 12:39	1
Toluene	ND	1.0	ug/Kg			04/28/21 12:39	1
Trichloroethene	ND	2.0	ug/Kg			04/28/21 12:39	1
Trichlorofluoromethane	ND	10	ug/Kg			04/28/21 12:39	1
Vinyl acetate	ND	10	ug/Kg			04/28/21 12:39	1
Vinyl chloride	ND	1.0	ug/Kg			04/28/21 12:39	1

MB MB

Surrogate	%Recovery	Qualifier	Limits	Prepared	Analyzed	Dil Fac
1,2-Dichloroethane-d4 (Surr)	106		80 - 142		04/28/21 12:39	1
4-Bromofluorobenzene (Surr)	98		80 - 120		04/28/21 12:39	1
Dibromofluoromethane (Surr)	98		80 - 123		04/28/21 12:39	1
Toluene-d8 (Surr)	100		80 - 120		04/28/21 12:39	1

Lab Sample ID: LCS 570-146500/4

**Matrix: Solid** 

**Analysis Batch: 146500** 

Client Sample ID: Lab	Control Sample
Prep	Type: Total/NA

	Spike	LCS	LCS				%Rec.
Analyte	Added	Result	Qualifier	Unit	D	%Rec	Limits
1,1-Dichloroethene	50.0	41.13		ug/Kg		82	67 - 122
1,2-Dibromoethane	50.0	45.43		ug/Kg		91	80 - 123
1,2-Dichlorobenzene	50.0	44.93		ug/Kg		90	80 - 120
1,2-Dichloroethane	50.0	46.18		ug/Kg		92	80 - 125
Benzene	50.0	42.26		ug/Kg		85	79 - 120
Carbon tetrachloride	50.0	42.84		ug/Kg		86	69 - 132
Chlorobenzene	50.0	44.09		ug/Kg		88	80 - 120
Di-isopropyl ether (DIPE)	50.0	42.12		ug/Kg		84	62 - 128
Ethanol	500	516.6		ug/Kg		103	48 - 151
Ethylbenzene	50.0	43.21		ug/Kg		86	80 - 120
Ethyl-t-butyl ether (ETBE)	50.0	42.83		ug/Kg		86	66 - 123
Methyl-t-Butyl Ether (MTBE)	50.0	43.39		ug/Kg		87	68 - 120
o-Xylene	50.0	43.57		ug/Kg		87	79 - 120

Page 17 of 31

Client: Brown and Caldwell Job ID: 570-57502-1 Project/Site: MV Whitney

Method: 8260B - Volatile Organic Compounds (GC/MS) (Continued)

Lab Sample ID: LCS 570-146500/4

**Matrix: Solid** 

**Analysis Batch: 146500** 

**Client Sample ID: Lab Control Sample** 

Prep Type: Total/NA

LCS LCS Spike %Rec. Analyte Added Result Qualifier Unit %Rec m,p-Xylene 100 84.36 ug/Kg

Limits 84 79 - 120

LCS LCS Surrogate %Recovery Qualifier Limits 1,2-Dichloroethane-d4 (Surr) 106 80 - 142 4-Bromofluorobenzene (Surr) 101 80 - 120 Dibromofluoromethane (Surr) 101 80 - 123 101 80 - 120 Toluene-d8 (Surr)

Client Sample ID: Lab Control Sample Dup

Methyl-t-Butyl Ether (MTBE)

o-Xylene

m,p-Xylene

**Matrix: Solid** 

**Analysis Batch: 146500** 

Lab Sample ID: LCSD 570-146500/5

Prep Type: Total/NA

85

84

87

86

66 - 123

68 - 120

79 - 120

79 - 120

20

20

20

20

3

**RPD** %Rec. D %Rec Limits RPD Limit 67 - 122 2 80 - 123

Analyte Result Qualifier Unit 50.0 41.76 1,1-Dichloroethene ug/Kg 84 20 50.0 43.74 87 20 1,2-Dibromoethane ug/Kg 1,2-Dichlorobenzene 50.0 44.90 ug/Kg 90 80 - 120 0 20 50.0 46.86 80 - 125 20 1,2-Dichloroethane ug/Kg 20 Benzene 50.0 43.73 87 79 - 120 ug/Kg 3 Carbon tetrachloride 50.0 43.88 ug/Kg 88 69 - 132 20 Chlorobenzene 50.0 44.50 89 80 - 120 20 ug/Kg Di-isopropyl ether (DIPE) 50.0 42.17 ug/Kg 84 62 - 128 0 20 Ethanol 500 453.4 91 48 - 151 13 29 ug/Kg Ethylbenzene 50.0 43.83 ug/Kg 88 80 - 120 20 Ethyl-t-butyl ether (ETBE)

Spike

Added

50.0

50.0

50.0

100

LCSD LCSD

42.52

42.20

43.61

85.53

ug/Kg

ug/Kg

ug/Kg

ug/Kg

LCSD LCSD

Surrogate	%Recovery	Qualifier	Limits
1,2-Dichloroethane-d4 (Surr)	105		80 - 142
4-Bromofluorobenzene (Surr)	99		80 - 120
Dibromofluoromethane (Surr)	102		80 - 123
Toluene-d8 (Surr)	101		80 - 120

Method: 8270C SIM - PAHs (GC/MS SIM)

Lab Sample ID: MB 570-146511/1-A

**Matrix: Solid** 

**Analysis Batch: 146571** 

**Client Sample ID: Method Blank** Prep Type: Total/NA

**Prep Batch: 146511** 

D11 E
Dil Fac
1
1
1
1
1
1
1

Eurofins Calscience LLC

Page 18 of 31 5/3/2021 Client: Brown and Caldwell Job ID: 570-57502-1

Project/Site: MV Whitney

### Method: 8270C SIM - PAHs (GC/MS SIM) (Continued)

Lab Sample ID: MB 570-146511/1-A
----------------------------------

**Matrix: Solid** 

Analysis Batch: 146571

Client Sample ID: Method Blank	Client	ent Sam	ple ID:	Method	<b>Blank</b>
--------------------------------	--------	---------	---------	--------	--------------

**Prep Type: Total/NA Prep Batch: 146511** 

	MB M	МВ				
Analyte	Result Q	Qualifier RL	Unit	D Prepared	Analyzed	Dil Fac
Benzo[a]anthracene	ND	0.020	mg/Kg	04/28/21 07:53	04/28/21 14:39	
Benzo[a]pyrene	ND	0.020	mg/Kg	04/28/21 07:53	04/28/21 14:39	1
Benzo[b]fluoranthene	ND	0.020	mg/Kg	04/28/21 07:53	3 04/28/21 14:39	1
Chrysene	ND	0.020	mg/Kg	04/28/21 07:53	04/28/21 14:39	•
Dibenz(a,h)anthracene	ND	0.020	mg/Kg	04/28/21 07:53	04/28/21 14:39	1
Fluoranthene	ND	0.020	mg/Kg	04/28/21 07:53	3 04/28/21 14:39	1
Fluorene	ND	0.020	mg/Kg	04/28/21 07:53	04/28/21 14:39	1
Indeno[1,2,3-cd]pyrene	ND	0.020	mg/Kg	04/28/21 07:53	04/28/21 14:39	1
Naphthalene	ND	0.020	mg/Kg	04/28/21 07:53	3 04/28/21 14:39	1
Phenanthrene	ND	0.020	mg/Kg	04/28/21 07:53	04/28/21 14:39	1
Naphthalene	ND	0.020	mg/Kg	04/28/21 07:53	3 04/2	28/21 14:39

MB MB

ND

Surrogate	%Recovery Qualifier	Limits	Prepared	Analyzed	Dil Fac
2-Fluorobiphenyl (Surr)	93	22 - 130	04/28/21 07:53	04/28/21 14:39	1
Nitrobenzene-d5 (Surr)	64	20 - 145	04/28/21 07:53	04/28/21 14:39	1
p-Terphenyl-d14 (Surr)	96	33 - 147	04/28/21 07:53	04/28/21 14:39	1

0.020

mg/Kg

Lab Sample ID: LCS 570-146511/2-A

**Matrix: Solid** 

Pyrene

Analysis Batch: 146571

Client Sample	ID:	<b>Lab Control Sample</b>
		Daniel Tomas Tatal/NIA

04/28/21 07:53 04/28/21 14:39

**Prep Type: Total/NA** 

**Prep Batch: 146511** 

Analysis Baton: 140071	Spike	LCS	LCS				%Rec.
Analyte	Added	Result	Qualifier	Unit	D	%Rec	Limits
1-Methylnaphthalene	0.200	0.1837		mg/Kg		92	54 - 132
2-Methylnaphthalene	0.200	0.2043		mg/Kg		102	50 - 127
Acenaphthene	0.200	0.1633		mg/Kg		82	53 - 125
Acenaphthylene	0.200	0.1805		mg/Kg		90	50 - 123
Anthracene	0.200	0.1814		mg/Kg		91	50 - 132
Benzo[g,h,i]perylene	0.200	0.1738		mg/Kg		87	50 - 130
Benzo[k]fluoranthene	0.200	0.2011		mg/Kg		101	49 - 150
Benzo[a]anthracene	0.200	0.1786		mg/Kg		89	50 - 133
Benzo[a]pyrene	0.200	0.2095		mg/Kg		105	50 - 134
Benzo[b]fluoranthene	0.200	0.1873		mg/Kg		94	50 - 142
Chrysene	0.200	0.1791		mg/Kg		90	51 - 129
Dibenz(a,h)anthracene	0.200	0.1936		mg/Kg		97	50 - 133
Fluoranthene	0.200	0.1805		mg/Kg		90	55 - 127
Fluorene	0.200	0.1646		mg/Kg		82	55 - 127
Indeno[1,2,3-cd]pyrene	0.200	0.1873		mg/Kg		94	50 - 148
Naphthalene	0.200	0.1540		mg/Kg		77	51 - 129
Phenanthrene	0.200	0.1602		mg/Kg		80	50 - 122
Pyrene	0.200	0.1716		mg/Kg		86	50 - 134

LCS LCS

Surrogate	%Recovery Qua	lifier Limits
2-Fluorobiphenyl (Surr)	104	22 - 130
Nitrobenzene-d5 (Surr)	85	20 - 145
p-Terphenvl-d14 (Surr)	96	33 - 147

**Eurofins Calscience LLC** 

# **QC Sample Results**

Client: Brown and Caldwell Job ID: 570-57502-1 Project/Site: MV Whitney

### Method: 8270C SIM - PAHs (GC/MS SIM) (Continued)

Lab Sample ID: LCSD 570-146511/3-A

**Matrix: Solid** 

**Analysis Batch: 146571** 

**Client Sample ID: Lab Control Sample Dup** 

**Prep Type: Total/NA Prep Batch: 146511** 

	Spike	LCSD LCSD				%Rec.		RPD
Analyte	Added	Result Qualifier	Unit	D	%Rec	Limits	RPD	Limit
1-Methylnaphthalene	0.200	0.1998	mg/Kg		100	54 - 132	8	20
2-Methylnaphthalene	0.200	0.2218	mg/Kg		111	50 - 127	8	20
Acenaphthene	0.200	0.1779	mg/Kg		89	53 - 125	9	20
Acenaphthylene	0.200	0.1975	mg/Kg		99	50 - 123	9	20
Anthracene	0.200	0.1888	mg/Kg		94	50 - 132	4	20
Benzo[g,h,i]perylene	0.200	0.1903	mg/Kg		95	50 - 130	9	20
Benzo[k]fluoranthene	0.200	0.2191	mg/Kg		110	49 - 150	9	20
Benzo[a]anthracene	0.200	0.1953	mg/Kg		98	50 - 133	9	20
Benzo[a]pyrene	0.200	0.2297	mg/Kg		115	50 - 134	9	20
Benzo[b]fluoranthene	0.200	0.2056	mg/Kg		103	50 - 142	9	20
Chrysene	0.200	0.1943	mg/Kg		97	51 - 129	8	20
Dibenz(a,h)anthracene	0.200	0.2114	mg/Kg		106	50 - 133	9	20
Fluoranthene	0.200	0.1954	mg/Kg		98	55 - 127	8	20
Fluorene	0.200	0.1772	mg/Kg		89	55 - 127	7	20
Indeno[1,2,3-cd]pyrene	0.200	0.2067	mg/Kg		103	50 - 148	10	20
Naphthalene	0.200	0.1682	mg/Kg		84	51 - 129	9	20
Phenanthrene	0.200	0.1714	mg/Kg		86	50 - 122	7	20
Pyrene	0.200	0.1864	mg/Kg		93	50 - 134	8	20

LCSD LCSD

Surrogate %Recovery Qualifier Limits 2-Fluorobiphenyl (Surr) 112 22 - 130 Nitrobenzene-d5 (Surr) 88 20 - 145 p-Terphenyl-d14 (Surr) 101 33 - 147

Lab Sample ID: 570-57502-1 MS

**Matrix: Solid** 

Analysis Batch: 146571

<b>Client Sample</b>	ID: MVW-SB5-8
----------------------	---------------

**Prep Type: Total/NA** 

**Prep Batch: 146511** 

Analysis Batch: 1465/1	Sample	Sample	Spike	MS	MS				<b>Prep Batch: 146511</b> %Rec.
Analyte	•	Qualifier	Added		Qualifier	Unit	D	%Rec	Limits
1-Methylnaphthalene	ND		0.198	0.1501	-	mg/Kg		76	34 - 136
2-Methylnaphthalene	ND		0.198	0.1715		mg/Kg		86	29 - 137
Acenaphthene	ND		0.198	0.1341		mg/Kg		68	29 - 137
Acenaphthylene	ND		0.198	0.1509		mg/Kg		76	29 - 131
Anthracene	ND		0.198	0.1475		mg/Kg		74	26 - 134
Benzo[g,h,i]perylene	ND		0.198	0.1387		mg/Kg		70	20 - 148
Benzo[k]fluoranthene	ND		0.198	0.1436		mg/Kg		72	28 - 148
Benzo[a]anthracene	ND		0.198	0.1416		mg/Kg		71	24 - 150
Benzo[a]pyrene	ND		0.198	0.1669		mg/Kg		84	29 - 149
Benzo[b]fluoranthene	ND		0.198	0.1628		mg/Kg		82	21 - 153
Chrysene	ND		0.198	0.1425		mg/Kg		72	25 - 145
Dibenz(a,h)anthracene	ND		0.198	0.1539		mg/Kg		78	20 - 132
Fluoranthene	ND		0.198	0.1464		mg/Kg		74	20 - 151
Fluorene	ND		0.198	0.1367		mg/Kg		69	36 - 132
Indeno[1,2,3-cd]pyrene	ND		0.198	0.1481		mg/Kg		75	20 - 154
Naphthalene	ND		0.198	0.1287		mg/Kg		65	20 - 150
Phenanthrene	ND		0.198	0.1325		mg/Kg		67	20 - 144
Pyrene	ND		0.198	0.1427		mg/Kg		72	20 - 150

**Eurofins Calscience LLC** 

Page 20 of 31

Client: Brown and Caldwell Job ID: 570-57502-1 Project/Site: MV Whitney

Method: 8270C SIM - PAHs (GC/MS SIM) (Continued)

Lab Sample ID: 570-57502-1 MS

**Matrix: Solid** 

**Analysis Batch: 146571** 

Client Sample ID: MVW-SB5-8

Prep Type: Total/NA

**Prep Batch: 146511** 

MS MS %Recovery Qualifier Limits Surrogate 2-Fluorobiphenyl (Surr) 86 22 - 130 Nitrobenzene-d5 (Surr) 71 20 - 145 76 33 - 147 p-Terphenyl-d14 (Surr)

Lab Sample ID: 570-57502-1 MSD Client Sample ID: MVW-SB5-8

**Matrix: Solid** 

**Analysis Batch: 146571** 

Prep Type: Total/NA

**Prep Batch: 146511** %Rec. **RPD** %Rec Limits RPD Limit

Sample Sample Spike MSD MSD Analyte Result Qualifier Added Result Qualifier Unit 1-Methylnaphthalene ND 0.201 0.1489 mg/Kg 74 34 - 136 29 ND 2-Methylnaphthalene 0.201 0.1698 mg/Kg 85 29 - 137 31 Acenaphthene ND 0.201 0.1363 mg/Kg 68 29 - 137 28 Acenaphthylene ND 0.201 0.1515 mg/Kg 75 29 - 131 32 72 27 Anthracene ND 0.201 0.1453 mg/Kg 26 - 134 ND 70 27 Benzo[g,h,i]perylene 0.201 0.1415 mg/Kg 20 - 148 ND Benzo[k]fluoranthene 0.201 0.1531 76 28 - 148 6 26 mg/Kg Benzo[a]anthracene 74 24 ND 0.201 0.1477 mg/Kg 24 - 150 22 ND 0.201 0.1684 84 29 - 149 Benzo[a]pyrene mg/Kg Benzo[b]fluoranthene ND 0.201 0.1570 mg/Kg 78 21 - 153 26 Chrysene ND 0.201 0.1423 71 25 - 145 n 28 mg/Kg Dibenz(a,h)anthracene ND 0.201 0.1602 mg/Kg 80 20 - 132 26 Fluoranthene ND 0.201 0.1470 73 20 - 151 26 mg/Kg Fluorene ND 0.201 0.1379 mg/Kg 69 36 - 132 27 ND 0.201 0.1533 76 20 - 154 25 Indeno[1,2,3-cd]pyrene mg/Kg ND 33 Naphthalene 0.201 0.1282 mg/Kg 64 20 - 150 0 27 Phenanthrene ND 0.201 0.1310 mg/Kg 65 20 - 144 ND 70 32 Pyrene 0.201 0.1409 mg/Kg 20 - 150

MSD MSD

81

Surrogate Qualifier %Recovery Limits 2-Fluorobiphenyl (Surr) 85 22 - 130 72 Nitrobenzene-d5 (Surr) 20 - 145 p-Terphenyl-d14 (Surr) 33 - 147 76

### Method: 8015B - Gasoline Range Organics - (GC)

Lab Sample ID: MB 570-146208/5 **Client Sample ID: Method Blank Matrix: Solid Prep Type: Total/NA** 

Analysis Batch: 146208

4-Bromofluorobenzene (Surr)

Analysis Daten. 140200								
	MB	MB						
Analyte	Result	Qualifier	RL	Unit	D	Prepared	Analyzed	Dil Fac
Gasoline Range Organics (C4-C12)	ND		0.10	mg/Kg			04/27/21 11:27	1
	MB	MB						
Surrogate	%Recovery	Qualifier	Limits			Prepared	Analyzed	Dil Fac

42 - 126

Eurofins Calscience LLC

04/27/21 11:27

Page 21 of 31

Client: Brown and Caldwell Job ID: 570-57502-1 Project/Site: MV Whitney

Method: 8015B - Gasoline Range Organics - (GC) (Continued)

Lab Sample ID: LCS 570-146208/6 Client Sample ID: Lab Control Sample

**Matrix: Solid** 

**Analysis Batch: 146208** 

Spike LCS LCS %Rec. Added Result Qualifier %Rec Limits Analyte Unit Gasoline Range Organics 1.98 2.245 mg/Kg 114 70 - 124

(C4-C13)

LCS LCS Limits Surrogate %Recovery Qualifier 42 - 126 4-Bromofluorobenzene (Surr) 97

Lab Sample ID: LCSD 570-146208/7 Client Sample ID: Lab Control Sample Dup **Prep Type: Total/NA** 

**Matrix: Solid** 

**Analysis Batch: 146208** 

Spike LCSD LCSD %Rec. **RPD** Added RPD Analyte Result Qualifier Unit D %Rec Limits Limit Gasoline Range Organics 1.97 2.185 mg/Kg 111 70 - 124 3 18 (C4-C13)

LCSD LCSD

%Recovery Qualifier Surrogate Limits 42 - 126 4-Bromofluorobenzene (Surr) 99

Method: 8015B - Diesel Range Organics (DRO) (GC)

**Matrix: Solid** 

**Analysis Batch: 146609** 

Lab Sample ID: MB 570-146552/1-A

MB MB Analyte Result Qualifier RL Unit Prepared Analyzed Dil Fac 5.0 Diesel Range Organics [C10-C28] ND mg/Kg 04/28/21 09:55 04/29/21 01:05 TPH as Motor Oil (C17-C44) ND 25 mg/Kg 04/28/21 09:55 04/29/21 01:05

MB MB

%Recovery Qualifier Limits Dil Fac Surrogate Prepared Analyzed 60 - 138 n-Octacosane (Surr) 93 04/28/21 09:55 04/29/21 01:05

Lab Sample ID: LCS 570-146552/2-A

**Matrix: Solid** 

Prep Type: Total/NA **Analysis Batch: 146609 Prep Batch: 146552** LCS LCS Spike %Rec. **Analyte** Added Result Qualifier Unit %Rec Limits

Diesel Range Organics 400 406.6 mg/Kg 102 80 - 130

[C10-C28]

LCS LCS

%Recovery Surrogate Qualifier Limits n-Octacosane (Surr) 60 - 138

Lab Sample ID: LCS 570-146552/6-A **Client Sample ID: Lab Control Sample** 

**Matrix: Solid** 

Prep Type: Total/NA **Analysis Batch: 146609 Prep Batch: 146552** 

Spike LCS LCS %Rec. Limits Added Result Qualifier Unit D %Rec

TPH as Motor Oil (C17-C44) 400 425.2 mg/Kg 106 77 - 125

**Eurofins Calscience LLC** 

Prep Type: Total/NA

Client Sample ID: Method Blank

**Client Sample ID: Lab Control Sample** 

**Prep Type: Total/NA** 

**Prep Batch: 146552** 

### QC Sample Results

Client: Brown and Caldwell Job ID: 570-57502-1 Project/Site: MV Whitney

Method: 8015B - Diesel Range Organics (DRO) (GC) (Continued)

Lab Sample ID: LCS 570-146552/6-A

**Matrix: Solid** Analysis Batch: 146609

LCS LCS

Surrogate %Recovery Qualifier Limits n-Octacosane (Surr) 87 60 - 138

Lab Sample ID: LCSD 570-146552/3-A

**Matrix: Solid** 

**Analysis Batch: 146609** 

Analyte Diesel Range Organics

[C10-C28]

Surrogate

n-Octacosane (Surr)

%Recovery Qualifier

88

LCSD LCSD

84

Limits 60 - 138

Spike

Added

400

LCSD LCSD

LCSD LCSD

Result Qualifier

400.9

Result Qualifier

Lab Sample ID: LCSD 570-146552/7-A

Matrix: Solid

**Analysis Batch: 146609** 

Analyte

TPH as Motor Oil (C17-C44)

Surrogate n-Octacosane (Surr)

LCSD LCSD %Recovery Qualifier

Limits 60 - 138

Spike

Added

**Client Sample ID: Lab Control Sample** 

Prep Type: Total/NA

**Prep Batch: 146552** 

Client Sample ID: Lab Control Sample Dup

Prep Type: Total/NA

**Prep Batch: 146552** %Rec. **RPD** 

Limits RPD Limit

Unit D %Rec 80 - 130 20 mg/Kg 100

Client Sample ID: Lab Control Sample Dup

Prep Type: Total/NA

**Prep Batch: 146552** %Rec.

Limits Limit D %Rec RPD 100 77 - 125 6

400 401.9 mg/Kg

Unit

# **QC Association Summary**

Client: Brown and Caldwell Job ID: 570-57502-1 Project/Site: MV Whitney

### **GC/MS VOA**

<b>Prep Batch: 146106</b>
---------------------------

Lab Sample ID	Client Sample ID	Prep Type	Matrix	Method	Prep Batch
570-57502-1	MVW-SB5-8	Total/NA	Solid	5035	
570-57502-2	MVW-SB8-6	Total/NA	Solid	5035	

### **Analysis Batch: 146500**

Lab Sample ID	Client Sample ID	Prep Type	Matrix	Method	Prep Batch
570-57502-1	MVW-SB5-8	Total/NA	Solid	8260B	146106
570-57502-2	MVW-SB8-6	Total/NA	Solid	8260B	146106
MB 570-146500/9	Method Blank	Total/NA	Solid	8260B	
LCS 570-146500/4	Lab Control Sample	Total/NA	Solid	8260B	
LCSD 570-146500/5	Lab Control Sample Dup	Total/NA	Solid	8260B	

### GC/MS Semi VOA

### **Prep Batch: 146511**

Lab Sample ID	Client Sample ID	Prep Type	Matrix	Method	Prep Batch
570-57502-1	MVW-SB5-8	Total/NA	Solid	3546	<u> </u>
570-57502-2	MVW-SB8-6	Total/NA	Solid	3546	
MB 570-146511/1-A	Method Blank	Total/NA	Solid	3546	
LCS 570-146511/2-A	Lab Control Sample	Total/NA	Solid	3546	
LCSD 570-146511/3-A	Lab Control Sample Dup	Total/NA	Solid	3546	
570-57502-1 MS	MVW-SB5-8	Total/NA	Solid	3546	
570-57502-1 MSD	MVW-SB5-8	Total/NA	Solid	3546	

### **Analysis Batch: 146571**

Lab Sample ID	Client Sample ID	Prep Type	Matrix	Method	Prep Batch
570-57502-1	MVW-SB5-8	Total/NA	Solid	8270C SIM	146511
570-57502-2	MVW-SB8-6	Total/NA	Solid	8270C SIM	146511
MB 570-146511/1-A	Method Blank	Total/NA	Solid	8270C SIM	146511
LCS 570-146511/2-A	Lab Control Sample	Total/NA	Solid	8270C SIM	146511
LCSD 570-146511/3-A	Lab Control Sample Dup	Total/NA	Solid	8270C SIM	146511
570-57502-1 MS	MVW-SB5-8	Total/NA	Solid	8270C SIM	146511
570-57502-1 MSD	MVW-SB5-8	Total/NA	Solid	8270C SIM	146511

### **GC VOA**

### **Prep Batch: 146106**

Lab Sample ID	Client Sample ID	Prep Type	Matrix	Method	Prep Batch
570-57502-1	MVW-SB5-8	Total/NA	Solid	5035	
570-57502-2	MVW-SB8-6	Total/NA	Solid	5035	

### **Analysis Batch: 146208**

Lab Sample ID	Client Sample ID	Prep Type	Matrix	Method	Prep Batch
<del>570-57502-1</del>	MVW-SB5-8	Total/NA	Solid	8015B	146106
570-57502-2	MVW-SB8-6	Total/NA	Solid	8015B	146106
MB 570-146208/5	Method Blank	Total/NA	Solid	8015B	
LCS 570-146208/6	Lab Control Sample	Total/NA	Solid	8015B	
LCSD 570-146208/7	Lab Control Sample Dup	Total/NA	Solid	8015B	

Page 24 of 31

5/3/2021

# **QC Association Summary**

Client: Brown and Caldwell Job ID: 570-57502-1 Project/Site: MV Whitney

### **GC Semi VOA**

### **Prep Batch: 146552**

Lab Sample ID	Client Sample ID	Prep Type	Matrix	Method	Prep Batch
570-57502-1	MVW-SB5-8	Total/NA	Solid	3550C	
570-57502-2	MVW-SB8-6	Total/NA	Solid	3550C	
MB 570-146552/1-A	Method Blank	Total/NA	Solid	3550C	
LCS 570-146552/2-A	Lab Control Sample	Total/NA	Solid	3550C	
LCS 570-146552/6-A	Lab Control Sample	Total/NA	Solid	3550C	
LCSD 570-146552/3-A	Lab Control Sample Dup	Total/NA	Solid	3550C	
LCSD 570-146552/7-A	Lab Control Sample Dup	Total/NA	Solid	3550C	

### **Analysis Batch: 146609**

Lab Sample ID	Client Sample ID	Prep Type	Matrix	Method	Prep Batch
MB 570-146552/1-A	Method Blank	Total/NA	Solid	8015B	146552
LCS 570-146552/2-A	Lab Control Sample	Total/NA	Solid	8015B	146552
LCS 570-146552/6-A	Lab Control Sample	Total/NA	Solid	8015B	146552
LCSD 570-146552/3-A	Lab Control Sample Dup	Total/NA	Solid	8015B	146552
LCSD 570-146552/7-A	Lab Control Sample Dup	Total/NA	Solid	8015B	146552

### **Analysis Batch: 147031**

Lab Sample ID	Client Sample ID	Prep Type	Matrix	Method	Prep Batch
570-57502-1	MVW-SB5-8	Total/NA	Solid	8015B	146552
570-57502-2	M\/M-SB8-6	Total/NA	Solid	8015B	1/16552

### **Lab Chronicle**

Client: Brown and Caldwell Job ID: 570-57502-1 Project/Site: MV Whitney

Client Sample ID: MVW-SB5-8

Lab Sample ID: 570-57502-1 Date Collected: 04/26/21 10:20

**Matrix: Solid** 

Date Received: 04/26/21 15:24

	Batch	Batch		Dil	Initial	Final	Batch	Prepared		
Prep Type	Type	Method	Run	Factor	Amount	Amount	Number	or Analyzed	Analyst	Lab
Total/NA	Prep	5035			5.895 g	5 g	146106	04/26/21 18:03	P4DI	ECL 2
Total/NA	Analysis Instrumer	8260B at ID: GCMSLL		1	5 mL	5 mL	146500	04/28/21 16:07	BE5H	ECL 2
Total/NA	Prep	3546			10.15 g	2 mL	146511	04/28/21 07:53	F7UI	ECL 1
Total/NA	Analysis Instrumer	8270C SIM at ID: GCMSAAA		1	-		146571	04/28/21 14:58	AJ2Q	ECL 1
Total/NA	Prep	5035			6.16 g	5 g	146106	04/26/21 18:03	P4DI	ECL 2
Total/NA	Analysis Instrumer	8015B at ID: GC22		1	5 g	5 mL	146208	04/27/21 16:41	A1W	ECL 2
Total/NA	Prep	3550C			10.16 g	10 mL	146552	04/28/21 20:30	UFLU	ECL 1
Total/NA	Analysis Instrumer	8015B at ID: GC50		1			147031	04/29/21 20:21	N5Y3	ECL 1

Client Sample ID: MVW-SB8-6

Lab Sample ID: 570-57502-2 Date Collected: 04/26/21 11:35 **Matrix: Solid** 

Date Received: 04/26/21 15:24

	Batch	Batch		Dil	Initial	Final	Batch	Prepared		
Prep Type	Type	Method	Run	Factor	Amount	Amount	Number	or Analyzed	Analyst	Lab
Total/NA	Prep	5035			5.942 g	5 g	146106	04/26/21 18:03	P4DI	ECL 2
Total/NA	Analysis	8260B		1	5 mL	5 mL	146500	04/28/21 16:34	BE5H	ECL 2
	Instrumen	t ID: GCMSLL								
Total/NA	Prep	3546			9.92 g	2 mL	146511	04/28/21 07:53	F7UI	ECL 1
Total/NA	Analysis	8270C SIM		1			146571	04/28/21 17:35	AJ2Q	ECL 1
	Instrumen	t ID: GCMSAAA								
Total/NA	Prep	5035			6.433 g	5 g	146106	04/26/21 18:03	P4DI	ECL 2
Total/NA	Analysis	8015B		1	5 g	5 mL	146208	04/27/21 17:05	A1W	ECL 2
	Instrumen	t ID: GC22								
Total/NA	Prep	3550C			10.26 g	10 mL	146552	04/28/21 20:30	UFLU	ECL 1
Total/NA	Analysis	8015B		1			147031	04/29/21 20:41	N5Y3	ECL 1
	Instrumen	it ID: GC50								

### **Laboratory References:**

ECL 1 = Eurofins Calscience LLC Lincoln, 7440 Lincoln Way, Garden Grove, CA 92841, TEL (714)895-5494 ECL 2 = Eurofins Calscience LLC Lampson, 7445 Lampson Ave, Garden Grove, CA 92841, TEL (714)895-5494

# **Accreditation/Certification Summary**

Client: Brown and Caldwell
Project/Site: MV Whitney

Job ID: 570-57502-1

### **Laboratory: Eurofins Calscience LLC**

The accreditations/certifications listed below are applicable to this report.

Authority	Program	Identification Number	<b>Expiration Date</b>
California	State	2944	09-30-21

3

4

5

9

11

40

14

# **Method Summary**

Client: Brown and Caldwell Project/Site: MV Whitney

Job ID: 570-57502-1

Method	Method Description	Protocol	Laboratory
8260B	Volatile Organic Compounds (GC/MS)	SW846	ECL 2
8270C SIM	PAHs (GC/MS SIM)	SW846	ECL 1
8015B	Gasoline Range Organics - (GC)	SW846	ECL 2
8015B	Diesel Range Organics (DRO) (GC)	SW846	ECL 1
3546	Microwave Extraction	SW846	ECL 1
3550C	Ultrasonic Extraction	SW846	ECL 1
5035	Closed System Purge and Trap	SW846	ECL 2

#### **Protocol References:**

SW846 = "Test Methods For Evaluating Solid Waste, Physical/Chemical Methods", Third Edition, November 1986 And Its Updates.

### Laboratory References:

ECL 1 = Eurofins Calscience LLC Lincoln, 7440 Lincoln Way, Garden Grove, CA 92841, TEL (714)895-5494

ECL 2 = Eurofins Calscience LLC Lampson, 7445 Lampson Ave, Garden Grove, CA 92841, TEL (714)895-5494

-

3

4

5

7

8

9

12

. .

# **Sample Summary**

Client: Brown and Caldwell Project/Site: MV Whitney

Job ID: 570-57502-1

Lab Sample ID	Client Sample ID	Matrix	Collected	Received	Asset ID
570-57502-1	MVW-SB5-8	Solid	04/26/21 10:20	04/26/21 15:24	
570-57502-2	MVW-SB8-6	Solid	04/26/21 11:35	04/26/21 15:24	

3

4

0

9

11

12

14

2/207		
N OF CUSTODY RECORD	120 /21	OF OF
CHAIN OF CUS	DATE: 4/	PAGE
7440 LINCOLN WAY	GARDEN GROVE, CA 92841-1432	TEL: (714) 895-5494 . FAX: (714) 894-7501
	Eurofins Calscience	

なべ Comments grab grab ပ္ပ Fime 7 Temp = Z Virendra Patel COOLER RECEIF REQUESTED ANALYSIS 57007623  $\mathcal{F}$ LAB CONTACT COELT LOG CODE B Danny (C10-C28/C17-C44) - No Silica Ge 8270C\_SIM\_PAH - SIM PAH 8015B\_DRO - DRO/MRO × Nathalie Romero MV Whitney 570-57502 Chain of Custody Organics C4-C12 × Kerri Lilly SAMPLER(S) (NAME) 8015B\_GRO - Gasoline Range s'yxO + enituoA - 808S8 Organics C4-C12 × × Received by (Signature) Received by (Signature) Received by: (Signature) 8015B\_GRO -Gasoline Range NO, OF CONT 9 ဖ E-Mail. Klilly@brwncald com MAT-S Ś X 10 DAYS 080 135 BC\_EFWEDD Format TIME SAMPLING 4126121 412621 ☐ 5 DAYS DATE 614-410-3079 72 HR CEL SAMPLE # The matrix for these samples is solid (S). 48HR SAME DAY 24 HR 48HR SPECIAL REQUIREMENTS (ADDITIONAL COSTS MAY APPLY) MVW-588-6 451 A Street, Suite 1500 MVW-565-8 SAMPLE ID 858-514-8822 San Diego, CA 92101 **Brown and Caldwell** Refinquished by (Signature) Relinquished by: (Signature) Relinquished by (Signature) LAB USE ONLY Page 30 of 31

4.6/4.4

5/3/2021

# **Login Sample Receipt Checklist**

Client: Brown and Caldwell Job Number: 570-57502-1

Login Number: 57502 List Source: Eurofins Calscience

List Number: 1 Creator: Le, Danny

Creator: Le, Danny		
Question	Answer	Comment
Radioactivity wasn't checked or is = background as measured by a survey meter.</td <td>N/A</td> <td></td>	N/A	
The cooler's custody seal, if present, is intact.	True	
Sample custody seals, if present, are intact.	True	
The cooler or samples do not appear to have been compromised or tampered with.	True	
Samples were received on ice.	True	
Cooler Temperature is acceptable.	True	
Cooler Temperature is recorded.	True	
COC is present.	True	
COC is filled out in ink and legible.	True	
COC is filled out with all pertinent information.	True	
Is the Field Sampler's name present on COC?	True	
There are no discrepancies between the containers received and the COC.	True	
Samples are received within Holding Time (excluding tests with immediate HTs)	True	
Sample containers have legible labels.	True	
Containers are not broken or leaking.	True	
Sample collection date/times are provided.	True	
Appropriate sample containers are used.	True	
Sample bottles are completely filled.	True	
Sample Preservation Verified.	True	
There is sufficient vol. for all requested analyses, incl. any requested MS/MSDs	True	
Containers requiring zero headspace have no headspace or bubble is <6mm (1/4").	True	
Multiphasic samples are not present.	True	
Samples do not require splitting or compositing.	True	
Residual Chlorine Checked.	N/A	

3

4

6

ŏ

10

4.0

13

14

# **Appendix H: Qualifications of Environmental Professionals**



### **Experience Summary**

Nathalie Romero is an environmental engineer with experience in wastewater and renewable energy. She is effective at combining creative thinking with logical design ideas to develop solutions to challenging environmental problems. Nathalie has proven success in self-managed and team-based projects. Nathalie has a great attention to detail and has experience with data entry, QA/QC of lab and field data, report writing, FWSP and HASP preparations, and Completeness and Accuracy (C&A) checks for EQuIS. Nathalie has a proven success in self-managed and team-based projects.

### **Assignment**

Due Diligence

### **Education**

B.S., Environmental Engineering, University of California San Diego, 2015

### **Experience**

2 years

### **Training**

29 CFR 1910.120(e) 40-Hour OSHA HAZWOPER Training 49 CFR 172.704 (a) Hazardous Material Transportation Training 10-Hour OSHA Training First Aid/CPR AED Training San Diego Office's Health and Safety Specialist

#### Certification

**Environmental Management** 

### **Joined Firm**

2017

#### **Relevant Expertise**

- Stormwater, Wastewater and Groundwater Sampling
- Soil Sampling
- Subcontractor Supervision
- Technical Report writing
- Bluebeam Administrator
- Data Analysis

# NPDES Water Sampling and Reporting, SeaWorld Parks & Entertainment, San Diego, California

**Field Support**. The scope of work for this project included collecting influent and effluent samples from SeaWorld's wastewater treatment system, delivering the samples to a laboratory using analytical methods, and preparing and submitting reports of results, as required by the NPDES Permit. Brown and Caldwell developed all work plans, a standard operating procedure and the testing and associated reporting.

# Task Order 18 Industrial Facilities Research and MS4 Review, County of San Diego, San Diego, California

**Engineering Technician.** The scope of work for this project included the review and list generation of the industrial facilities listed in the State Water Quality Control Board (SWQCB) Stormwater Multiple Application and Report Tracking System (SMARTS) database system for the unincorporated areas of the County of San Diego within the Regional Water Quality Control Board (RWQCB) Region 9 (project area).

# Stormwater Sampling, San Bernandino County Flood Control District, San Bernandino, California

**Field Support.** The project focused primarily on the necessary support services for the District to meet its monitoring responsibilities. As such, the team provided sound technical professionals in the water quality field, and stormwater sampling and water quality monitoring services.

### Soil Excavation Oversight, Confidential Client, Newhall, California

Project Engineer. Duties included coordination of field staff and subcontractors, and collection of representative samples in compliance with the environmental agreement. As part of a property transaction, two oil companies were required to clean up oil accumulation sumps and abandoned oil wells at an active oil field located in northern Los Angeles County. This project led "umpire" activities, such as confirmation sampling and surveying in compliance with the environmental lease agreement signed by both parties, to ensure that the interest of both the oil companies and the buyer were being met.

# Republic San Diego Compliance, Republic Services, San Diego, California

**Engineering Support.** Brown and Caldwell has been providing comprehensive technical service and cost-effective stormwater and environmental compliance services to Republic Services. As an as-needed consultant on this project, the project requires plan updates to the facility SWPPP, SPCC and hazardous materials business plan. The SWPPP submittal to the Storm Water Multiple Application and Report Tracking System requiring a best management

practices change. ERA report and site map updates and submittals. This project also requires re-certification of the HMBP as updates are being made. This project also includes on-site inspections to review facility plans, best management practices, and reduce NAL exceedance risk. Assist with best management practice monitoring, sample analysis, and annual reporting. Provide as-needed assistance for miscellaneous compliance items.

### Lake Mary On-Site Services, Confidential Client; Lake Mary, Florida

**Field Support.** Project responsibilities included support with groundwater and soil sampling at a former network and communications equipment manufacturing site. Additional responsibilities included accurately documenting field activities and appropriate data entry, tables and figures QA/QC.

# Detailed Design, Southeast Plant (SEP) Biosolids Digester Facilities Project (BDFP), San Francisco Public Utilities Commission (SFPUC), California

Bluebeam Administrator. BC led the final design of SFPUC's Southeast Plant Biosolids Digester Facilities Project. SFPUC's objective is to assess and design the options associated with the replacement of the existing aged and failing facilities at SEP. The proposed new biosolids/solids handling treatment processes are to include solids thickening, digestion pretreatment, anaerobic digestion, gas handling, energy generation/recovery, dewatering, odor control, automated control systems and related ancillary processes. The new facilities are being designed to promote energy recovery, reuse, sustainability, and economic and environmental benefits; in addition to minimizing impacts to the local neighbors while becoming an asset to the community. Scope of work for this phase included project management, Quality Assurance/Quality Control (QA/QC), geotechnical and hazardous materials investigations, training and technology transfer, biosolids end use planning, design criteria updates, detailed design, CEQA technical support and on-call DCS assistance. Nathalie assisted in the quality assurance and quality control management procedures. She helped with efficient procedures that are part of the QA/QC process. Nathalie assisted with engineering drawing production with tools such as Bluebeam software.

### Phase I Environmental Site Assessment, Confidential Client, Southern California

**Field Engineer.** Conducted Phase I site investigation at a site in southern California. Tasks included researching regulatory records; interviewing regulators and property owners; and, reviewing Environmental Data Resource reports (EDR®), such as topographic maps, aerial photographs, Sanborn maps, city directories, and chain-of-title reports. Also performed site reconnaissance and Phase I Environmental Site Assessment report writing assistance.

### Azusa Gun Club Site Investigation and Remediation

**Field Engineer.** Project was awarded in 2018 and is ongoing. Project includes assessment of soil impacts related to former gun range activity, assistance with the voluntary assistance program, remedial investigation and feasibility studies, and cap design support. Outcome to convert property into a National Park entrance. Nathalie has been assisting with soil sampling, data entry, subcontractor's supervision, figures and QA/QC process.

### Various Phase I Environmental Site Assessments, Texas

**Technical Support**. Assisted with Phase I Environmental Site Assessment for Vulcan related to acquisitions, divestitures, and leases. Responsible for researching regulatory records, requesting and reviewing Environmental Data Resource reports (EDR®), such as topographic maps, aerial photographs, Sanborn maps, city directories, chain-of-title reports, and assisted with report writing. Phase I environmental site investigation assessments included **12** properties.

### SWPPP Update, Sea World Parks and Entertainment, San Diego, California

**Engineering Support.** Assisted with the preparation of an updated SWPPP for the facility in accordance with the 2018 IGP. Preparation of the SWPPP included a site visit, updates to the facility map, and updates to the facility SWPPP and stormwater BMPs.

### CA Waste Audits, Confidential Client, Southern California

**Field Support.** BC conducted California waste audits at fifteen retail stores across California. Tasks included selecting the most efficient groupings of site visits, coordinating with client's environmental manager to determine waste pick up days, performed site visits, collect data, compile inventory and generate report.



Nathalie supported the field team in Southern California where seven site visits where conducted. During the site visits the team audited the store's waste streams by removing all trash and trash bags from the dumpster at the project facilities. Trash and trash bags where opened, contents sorted by waste stream, photographs taken, and hazardous waste was identified and logged into inventory.

### **Memberships**

San Diego BC Green Team

San Diego BC Activities Committee

Society of Hispanic Professional Engineers, Vice Regional Student Representative and Webmaster, September 2011 – June 2014

Environmental Technology Club, Vice President, January 2017 - May 2018

### **Work History**

- 1. Brown and Caldwell, Environmental Engineer, November 2017 Present
- 2. Strategic Energy Innovations, Energize Colleges Program Coordinator, March November 2017
- 3. Perfect Smile Dental Ceramics, Receptionist, October 2015 April 2016
- 4. Mathematics Diagnostic Testing Project, Clerical Assistant, February August 2014
- 5. City of Chula Vista, Engineering Intern, Aug 2011 Sept 2012



### **Experience Summary**

Jolene is a field geologist/hydrogeologist with two years of field experience. Her experience includes the construction of production and aquifer storage and recovery wells, aquifer testing and data analyses; and geologic and hydrologic analysis and interpretation.

#### **Education**

B.S., Geological Sciences -Arizona State University, 2017

#### **Certifications and Training**

- OSHA 40-Hour HAZWOPER
- MSHA Certification
- OSHA 10-hour Construction Safety

#### **Experience**

2 years

#### Joined Firm

2017

#### **Relevant Expertise**

- · Environmental Sampling
- · Water Resources

### **Professional Experience**

# Black Canyon Texaco Investigation, Arizona Department of Environmental Quality (ADEQ), Black Canyon City, Arizona

**Field Staff.** Provided oversight of nested groundwater monitoring well installation and performed associated soil sampling. Conducted soil vapor sampling. Office tasks included creating groundwater contour maps and compiling data.

### Corns Fuel and Tire Service Investigation, ADEQ, Page, Arizona

**Field Staff.** Provided oversight of nested groundwater monitoring well installation and performed associated soil sampling. Conducted soil vapor sampling. Office tasks included creating groundwater contour maps and compiling data.

### Former Fedmart Facility #249 Investigation, ADEQ, Phoenix, Arizona

**Field Staff.** Conducted groundwater sampling from onsite monitoring wells. Office tasks included creating groundwater contour maps and compiling data.

# **Coulter 7 Partnership Property In-Situ Chemical Oxidation (ISCO) Injections, ADEQ, Phoenix, Arizona**

Field Staff. Oversight of ISCO injections.

### Former Flicks and Subs Investigation, ADEQ, Dewey, Arizona

Field Staff. Conducted soil vapor and soil sampling.

# Aquifer Storage and Recovery (ASR) Well Installation and Development, City of Phoenix, Phoenix, Arizona

**Field Staff.** Oversight of the installation, development and testing of a public supply well for a mixed commercial/residential development.

# Southwest Regional Landfill Water Supply Well Installation, Allied Waste Industries, Inc., Buckeye, Arizona

**Field Staff.** Oversight for the well siting, installation, and development of a supply well for a landfill.

# Florence Copper Groundwater Sampling, Florence Copper Inc., Florence Arizona

Field Staff. Performed groundwater sampling of several monitoring wells.

### Monitoring Well Abandonment, ADEQ, Skull Valley, Arizona

Field Staff. Oversight of the abandonment of monitoring well abandonment.

# Phase II Soil Sampling, Liquid Environmental Solutions, Phoenix, Arizona

**Field Staff.** Responsible for collecting soil samples for a Limited Phase II Environmental Site Assessment.



### **Experience Summary**

John has over 22 years of experience as an environmental professional including experience managing large, multi-task programs and hands-on field experience on hazardous waste cost-reimbursable and fixed-price projects involving site characterization. He is very knowledgeable of federal, state, and appropriate local laws and regulations. John's program management experience has encompassed the full range of environmental compliance and permitting, due diligence, site assessment, remediation services, and construction quality assurance. He has been responsible and accountable for contracts valued in excess of \$50 million, including single programs greater than \$20 million.

In the past 5 years, John has been responsible for over \$10 million in active projects. These project sites have included locations in all 50 states and involved site work at various military installations. He has managed turnkey projects ranging from \$2,000 to \$20 million. On these contracts, John served as the single point of responsibility, authority, and accountability with clients, holding scheduled status meetings, participating in partnering sessions, implementing all contractual commitments and policies, and taking immediate corrective actions when necessary. He has also conducted Department of Transportation (DOT) training programs to familiarize staff with the hazardous material shipping programs.

John has prepared estimates, proposals, and plans; supervised field work; implemented safety and quality control programs; and tracked and controlled costs and schedule for both commercial and federal clientele.

#### **Education**

B.S., Geology, University of South Florida, 1994

### **Experience**

22 years

### **Joined Firm**

2016

### **Additional Training**

- OSHA 40-hour HAZWOPER 29 CFR 1910.120, 1995
- OSHA 8-hour Supervisor Training for Hazardous Waste site, 1996
- US Army Corp Certified Construction Quality Management for Contractors, 2003
- Large Account Management Process by Miller Heiman, 2006
- First Aid/CPR/AED Certification
- DOT General Awareness DOT 49 CFR 172.704(a)(1)

### **Project Experience**

### Arc Flash Power System Studies, Confidential Commercial Client

**Project Manager.** Executed a new type of project for a longtime client to meet their OSHA compliance needs. Project involved conducting over a 140 Power System Studies along with labeling electrical equipment per NFPA 70E. Challenges overcome included integrating a service normally performed for municipal clients into a commercial, multi-location setting.

# Construction Environmental Health & Safety Compliance Audits, Confidential Commercial Client

**Project Manager.** Managed scope, schedule, budget, and quality for retail client requiring construction audits at 500 retail facilities nationwide. The audit included examination of health and safety, stormwater pollution prevention, hazardous waste management, and employee verification practices conducted by the client's general contractor during remodel activities. Able to coordinate site visits with other on-site activities to save the client cost.

### National Due Diligence Program, DR Horton

**Senior/Technical Review.** Conducted final review of multiple Phase I Environmental Site Assessment reports, ensuring technical approach was consistent with industry standards and program guidelines.

# Annual Emergency Planning and Community Right-to-Know Act (EPCRA) Tier II Reporting, Norfolk Southern Corporation

**Project Manager.** Managed and improved the data gather process, threshold determination, and report preparation and submittal process for annual EPCRA submittals.

# Resource Conservation Recovery Act (RCRA) Contingency Plan, Gulfstream Aerospace Corporation

**Project Manager.** Prepared and managed the process of preparing and updating a RCRA Contingency Plan for an aerospace location in Illinois. This involved the waste practices and procedures at the site.



### Spill Prevention, Control, and Countermeasure (SPCC) Plans, Gulfstream Aerospace Corporation

**Project Manager.** Prepared and managed the process of preparing and updating multiple SPCC plans in Georgia, Illinois, Massachusetts, and Nevada. These incorporated both administrative and technical changes at the sites.

### Stormwater Pollution Prevention (SWPP) Plans, Gulfstream Aerospace Corporation

**Project Manager.** Managed the process of updating multiple SWPP plans in Georgia, Illinois, Massachusetts, and Nevada.

### **Health and Safety Assessments, Dollar Tree**

Client Service Manager. Managed a multi-year program involving the assessment of basic health and safety elements at the retail store level. The assessments were conducted nationwide over a two-year period.

### **Annual EPCRA Tier II Reporting, Confidential Commercial Client**

**Project Manager.** Manager of EPCRA Section 311 and 312 Hazardous Chemical Inventory reporting for Fortune 100 client with over 4,500 locations nationwide. Documented and improved the data gathering process, threshold determination, and report preparation and submittal process for the annual EPCRA submittals.

### Waste Segregation and Environmental Auditing, Walgreens, California

Client Service Manager. Managed scope, schedule, and budget involving the investigation and segregation of hazardous waste found in waste receptacles at over 600 retail stores and logistics facilities. This program spanned a 5-year period, with multiple audits per site, and included the development of a specific e-reporting tool used for gathering field data, capable of being communicated quickly to the client.

### **Annual EPCRA Tier II Reporting, Lowe's Companies**

**Client Service Manager.** Managed and improved the data gather process, threshold determination, and report preparation and submittal process for the annual EPCRA submittals.

### Waste Segregation, Lowe's Companies, California

Client Service Manager. Managed scope, schedule, and budget for project involving the annual auditing of waste receptacles for the presence of hazardous waste at retail stores in California. Audits were conducted at either the transfer stations or the client sites.

# **Environmental Site Assessments in the Southeastern United States, Federal Deposit Insurance Corporation and CB Richard Ellis**

**Project Manager.** Managed local site assessors in the completion of Phase I activities including site visits, searches for historical aerial photographs, ownership records, deed searches, and regulatory review, which included the review of the Phase I Environmental Site Assessment (ESA) reports.

### Hazardous Materials Shipping Support Services, Confidential Commercial Client

**Project Manager.** Managed scope, schedule, and budget for a confidential commercial client. Visited over 4,000 facilities to assist employees in verifying that products going to a centralized return center to meet DOT requirements were packaged according to their classification (hazardous vs. non-hazardous). Responsibilities included on-site education and review of proper shipping instructions with facility representatives, and evaluation of on-site hazardous waste programs against company defined programs with real-time corrections of deviations.

### Asset Investigation and Reconciliation Project, Confidential Commercial Client

**Project Manager.** Managed scope, schedule, and budget for a confidential commercial client. Tasks included identifying potential owned/operated water sources, including wells, surface water intakes, or other third party provided water located at facilities nationwide, with a specific focus on the confirmation of the water wells previously identified.

### **Environmental Asset Inventory for Operating Facilities, Confidential Commercial Client**

**Project Manager.** Managed scope, schedule, and budget for a confidential commercial client as it applied to the inventory of environmental assets that had or may have had potential environmental ramifications such as



regulatory obligations, the potential to cause environmental releases to the soil, water or air, or the need for routine maintenance or servicing provided by Environmental Services.

### **Environmental Permitting Review, Confidential Commercial Client Store Planning Group**

**Project Manager.** Assisted in managing scope, schedule, and budget for confidential commercial client as it applied to environmental permit review and SPCC plans. The environmental permit review applied to aboveground storage tanks (ASTs), underground storage tanks (USTs), pressure vessels, waste management, wastewater discharge, stormwater discharge, air quality/air emissions. These permit reviews focused on changes caused by the remodeling of existing facilities.

### **Dye-trace Testing of Plumbing, Confidential Commercial Client**

**Project Manager.** Managed scope, schedule, and budget for the construction quality assurance of plumbing installation. Managed the oversight of plumbing contractors conducting dye-trace testing of drain lines to ensure that the construction specifications were being met and that wastewater permit limits could be met by the facility.

# Horse Pasture Site Remediation, Air Force Center for Engineering and the Environment (AFCEE), Robins Air Force Base, Georgia

**Project Manager.** Responsible for the financial success of this performance-based contract totaling \$8.6 million, as it applied to the scope, schedule, and budget. Site soils contaminated with heavy metals, volatile organic compounds (VOCs), semi-volatile organic compounds (SVOCs), and pesticides were remediated and removed from the site. Returned site groundwater impacted by VOCs (including dense non-aqueous phase liquids [DNAPLs]) to levels below remedial limits and obtained a No Further Action from Georgia Environmental Protection Division.

### Interim Measure (IM), AFCEE, Charleston Air Force Base, South Carolina

**Deputy Project Manager.** Managed the implementation of an IM, which involved the installation of a geosynthetic landfill cover. Duties included management of scope, schedule, personnel, and subcontractors; subcontractor procurement; client interface; and fieldwork implementation.

# RCRA Facility Investigations and Corrective Measure Studies, Multiple Project Sites, AFCEE, Cape Canaveral Air Force Station and Patrick Air Force Base, Florida

Project Manager. Duties included management of scope, schedule, budget, and personnel; proposal preparation; subcontractor procurement; client and regulator interface; fieldwork participation and implementation; groundwater modeling; and report completion. Work activities were completed at active and inactive launch complexes and fuel storage areas. All work activities were monitored and evaluated closely by the Canaveral Air Force Station/Patrick Air Force Base Environmental Restoration Partnering Team (Partnering Team), which consisted of representatives from the Environmental Protection Agency (EPA), the Florida Department of Environmental Protection (FDEP), the United States Air Force and various contractors.

### St. John's Water Management District, Lake Apopka North Shore Restoration Area, Florida

**Field Operations Lead.** Conducted soil and sediment sampling across 10,000 acres of former farmland. Global Positioning System units were utilized to locate and survey sampling points with sub-meter accuracy. All field activities were monitored and evaluated closely by the St. Johns River Water Management District, USEPA, FDEP, and the United States Fish and Wildlife Service.

### Environmental Services, Naval Training Center (NTC), Orlando, Florida

Scientist. Performed and developed tank closure assessments and reports, contamination assessment reports, initial remedial actions, and tank management plans for ASTs and USTs at multiple NTC Orlando sites. The contamination assessment reports addressed petroleum soil, free product, and groundwater contamination. A focused remedial investigation/feasibility study was developed to be implemented as an interim action at a base dry cleaning facility. Project focused on dissolved phase DNAPL contamination in the subsurface migrating into a surface water body. Responsibilities included: planning and implementing a focused remedial investigation and pumping test; acting as field operations lead for the investigation and test; and developing a focused feasibility study.



### Phase I/II ESAs, Multiple Clients

**Scientist.** Conducted Phase I/II ESAs for multiple clients. Phase I activities included site visits, searches for historical aerial photographs, ownership records, deed searches, and regulatory review. Preparation of the Phase I ESA reports included detailed recommendations for Phase II investigation.

