

Environmental June 26, 2020 Due Diligence PHASE I ENVIRONMENTAL SITE ASSESSMENT **Building Assessments Property Information:** 23031 Cajalco Road Perris, Riverside County, California 92570 Site Investigation & Remediation **Project Information:** AEI Project No. 423206 **Prepared For: Energy Performance** Phelan Development Company & Benchmarking 450 Newport Center Drive, Suite 405 Newport Beach, California 92660 **Prepared By:** Industrial Hygiene **AEI** Consultants 2207 West 190th Street Torrance, California 90504 Construction **Risk Management** Zoning Analysis **Reports & ALTA** 

National Presence Regional Focus Local Solutions Surveys



June 26, 2020

Ashley McKinley Phelan Development Company 450 Newport Center Drive, Suite 405 Newport Beach, California 92660

Subject: Phase I Environmental Site Assessment 23031 Cajalco Road Perris, California 92570 AEI Project No. 423206

Dear Ms. McKinley:

AEI Consultants is pleased to provide the *Phase I Environmental Site Assessment* of the above referenced property. This assessment was authorized and performed in accordance with the scope of services engaged.

We appreciate the opportunity to provide services to you. If you have any questions concerning this report, or if we can assist you in any other matter, please contact me at (925) 746-6000 or cmonheit@aeiconsultants.com.

Sincerely,

Courtney Monheit Business Development Manager AEI Consultants

# **PROJECT SUMMARY**

#### 23031 Cajalco Road, Perris, Riverside County, California 92570 AEI Project No. 423206

	Report Section	REC	CREC	HREC	OEC	Recommended Action
1.0	Introduction					None
2.0	Site and Vicinity Description					None
3.0	Historical Review of Site and Vicinity				*	None
4.0	Regulatory Agency Records Review					None
5.0	Regulatory Database Records Review					None
6.0	Interviews and User Provided Information					None
7.0	Site Reconnaissance					None
8.1	Asbestos-Containing Building Materials				*	Pre-demolition Asbestos Survey
8.2	Lead-Based Paint				>	Perform planned demolition activities in accordance with applicable regulations
8.3	Radon					None
8.4	Mold					None



# **TABLE OF CONTENTS**

	CUTIVE SUMMARY	
	lings	
	clusions, Opinions, and Recommendations	
1.0	INTRODUCTION	
1.1	Scope of Work	
1.2		
1.3	Significant Assumptions	
1.4		
1.5		
1.6	Data Failure and Data Gaps	
1.7		11
	SITE AND VICINITY DESCRIPTION	
2.1	Site Location and Description	
2.2	On-Site Utilities	12
2.3	Site and Vicinity Characteristics	
2.4	Physical Setting	13
	HISTORICAL REVIEW OF SITE AND VICINITY	
3.1		
3.2	Sanborn Fire Insurance Maps	
3.3 3.4	City Directories	
3.4 3.5	Chain of Title	
	REGULATORY AGENCY RECORDS REVIEW	10
<b>4.0</b> 4.1	Local Environmental Health Department and/or State Environmental Agency	
4.2	Fire Department	
4.3	Building Department	
4.4	Planning Department	
4.5	Assessor's Office	
4.6	Other Agencies Searched	
4.7	Oil and Gas Wells	
4.8	Oil and Gas Pipelines	
4.9	State Environmental Superliens	
	State Property Transfer Laws	
5.0	REGULATORY DATABASE RECORDS REVIEW	20
5.1	Records Summary	
5.2		
6.0	INTERVIEWS AND USER PROVIDED INFORMATION	22
6.1	Interviews	22
6.2	User Provided Information	22
6.3	Previous Reports and Other Provided Documentation	23
6.4	Environmental Lien Search	
7.0	SITE RECONNAISSANCE	24
7.1	Subject Property Reconnaissance Findings	24
7.2	Adjoining Property Reconnaissance Findings	25
8.0	NON-ASTM SERVICES	26
8.1	Asbestos-Containing Building Materials	
8.2		
8.3	Radon	
	Mold	
	SIGNATURE OF ENVIRONMENTAL PROFESSIONALS	
10.0	REFERENCES	31



APPENDIX A: FIGURES APPENDIX B: PROPERTY PHOTOGRAPHS APPENDIX C: REGULATORY DATABASE APPENDIX D: HISTORICAL SOURCES APPENDIX E: REGULATORY AGENCY RECORDS APPENDIX F: OTHER SUPPORTING DOCUMENTATION APPENDIX G: QUALIFICATIONS APPENDIX H: LIST OF COMMONLY USED ABBREVIATIONS



# EXECUTIVE SUMMARY

AEI Consultants (AEI) was retained by Phelan Development Company to conduct a Phase I ESA in conformance with AEI's contract and the scope and limitations of ASTM Standard Practice E1527-13 and the EPA Standards and Practices for All Appropriate Inquiries (40 CFR Part 312) for the property located at 23031 Cajalco Road, Perris, Riverside County, California (the "subject property"). Any exceptions to, or deletions from, this practice are described in Sections 1.4, 1.5, and 1.6 of this report.

PROPERTY INFORMATION	
Site Address(es)	23031 Cajalco Road, Perris, Riverside
	County, California 92570
Property ID (APN or Block/Lot)	317-140-044
Location	Southeast of the intersection of Cajalco Road and Seaton
	Avenue
Property Type	Residential
SITE AND BUILDING INFORMATION	
Approximate Site Acreage/Source	0.6/Assessor
Number of Buildings	One
Building Construction	1967/Assessor
Date(s)/Source	
Building Square Footage	2,361/Assessor
(SF)/Source	
Number of Floors/Stories	One
Basement or Subgrade Area(s)	None identified
Number of Units	One
Additional Improvements	Pool (filled with soil), asphalt-paved parking areas, metal
	canopies on north portion, fencing and associated
	landscaping
On-site Occupant(s)	Residence and JJ's Light Rentals
Current On-site Operations/Use	Residential, retail sales of equipment and associated
	administrative activities
Current Use of Hazardous	None identified
Substances	
REGULATORY INFORMATION	
Regulatory Database Listing(s)	None identified

Pertinent subject property information is noted below:

A chronological summary of historical subject property information is as follows:

Date Range	Subject Property Description and Occupancy (Historical Addresses)	Source(s)
Prior to 1938	Unknown use/Data failure; refer to Section 1.6.1	Aerial photographs, Sanborn maps, agency records
1938	Agricultural land	Aerial photographs
1949-1966	Unimproved land with a few scattered trees	Aerial photographs



Date Range	Subject Property Description and Occupancy (Historical Addresses)	Source(s)
1967-1969	Current building constructed for commercial use / Carries House of Beauty (23031 Cajalco Road)	Aerial photograph, Building records, City directories
1969-2016	Current building for residential use and beauty shop through 1992 (23031 Cajalco Road)	Aerial photographs, Assessor's office, Building records, City directories
2018-Present	Residence; JJ Light Rentals / Equipment rental agency (23031 Cajalco Road)	Google maps, Site observation

The immediately surrounding properties consist of the following:

Direction	Tenant/Use (Address)	Regulatory Database Listing(s)
North	Cajalco Road followed by:	None identified
	Vacant land (No Address)	
East	Lalo's Transport (23051 Cajalco Road)	None identified
South	Residence (19580 Seaton Avenue)	None identified
West	Seaton Avenue followed by:	None identified
	Vacant land (No Address)	
Northwest	Intersection of Seaton Avenue and Cajalco Road	None identified
	followed by:	
	Vacant land (No Address)	

If the surrounding properties are listed in the regulatory database, please refer to <u>Section 5.1</u> for discussion.

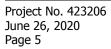
#### FINDINGS

<u>Recognized Environmental Condition (REC)</u> is defined by the ASTM Standard Practice E1527-13 as the presence or likely presence of any hazardous substances or petroleum products in, on, or at a property: (1) due to release to the environment; (2) under conditions indicative of a release to the environment; or (3) under conditions that pose a material threat of a future release to the environment.

• AEI did not identify evidence of RECs during the course of this assessment.

<u>Controlled Recognized Environmental Condition (CREC)</u> is defined by the ASTM Standard Practice E1527-13 as a past release of hazardous substances or petroleum products that has been addressed to the satisfaction of the applicable regulatory authority, with hazardous substances or petroleum products allowed to remain in place subject to the implementation of required controls.

• AEI did not identify evidence of CRECs during the course of this assessment.





<u>Historical Recognized Environmental Condition (HREC)</u> is defined by the ASTM Standard Practice E1527-13 as a past release of any hazardous substances or petroleum products that has occurred in connection with the property and has been addressed to the satisfaction of the applicable regulatory authority or meeting unrestricted use criteria established by a regulatory authority, without subjecting the property to any required controls.

• AEI did not identify evidence of HRECs during the course of this assessment.

<u>Other Environmental Considerations (OEC)</u> warrant discussion, but do not qualify as RECs as defined by the ASTM Standard Practice E1527-13. These include, but are not limited to, de minimis conditions and/or environmental considerations such as the presence of ACMs, LBP, radon, mold, and lead in drinking water, which can affect the liabilities and financial obligations of the client, the health and safety of site occupants, and the value and marketability of the subject property.

- The subject property was historically used for agricultural purposes. There is a potential that agricultural chemicals, such as pesticides, herbicides and fertilizers, were used on site. The subject property is planned for commercial development, and the entire area of the subject property will likely either be paved over or covered by improvements that make direct contact with any potential remaining concentrations in the soil unlikely. In addition, AEI contacted the Riverside County Planning Department to determine whether sampling relating to the former agricultural use of the subject property is required in preparation for development, and the agency stated that no such requirements exist at this time.
- Due to the age of the subject property building, there is a potential that ACMs are present. AEI did not observe the interior of the subject property building. However, based on the potential presence of ACMs, AEI recommends the implementation of an O&M Plan which stipulates that the repair and maintenance of damaged materials should be performed to protect the health and safety of the building occupants. In the event that building renovation or demolition activities are planned, a thorough asbestos survey to identify asbestos-containing building materials is required in accordance with the EPA NESHAP 40 CFR Part 61 prior to demolition or renovation activities that may disturb suspect ACMs.
- Due to the age of the subject property building(s), there is a potential that LBP is present. AEI understands that renovation and/or demolition activities of the subject property buildings are planned. AEI presumes that the planned renovation and/or demolition activities will be performed in accordance with applicable regulations. It should be noted that construction activities that disturb materials or paints containing any amount of lead may be subject to certain requirements of the OSHA lead standard contained in 29 CFR 1910.1025 and 1926.62.

# CONCLUSIONS, OPINIONS, AND RECOMMENDATIONS

We have performed a Phase I Environmental Site Assessment in conformance with the scope and limitations of ASTM Standard Practice E1527-13 and the EPA Standards and Practices for All Appropriate Inquiries (40 CFR Part 312) of 23031 Cajalco Road, Perris, Riverside County, California, the *subject property*. Any exceptions to, or deletions from, this practice are described in Sections 1.4, 1.5, and 1.6 of this report.



AEI did not identify evidence of RECs or CRECs in connection with the subject property during the course of this assessment. AEI recommends no further investigation for the subject property at this time.



# **1.0 INTRODUCTION**

This report documents the methods and findings of the Phase I Environmental Site Assessment performed in conformance with AEI's contract and scope and limitations of ASTM Standard Practice E1527-13 and the EPA Standards and Practices for All Appropriate Inquiries (40 CFR Part 312) for the property located at 23031 Cajalco Road, Perris, Riverside County, California (<u>Appendix A: Figures</u> and <u>Appendix B: Property Photographs</u>).

# **1.1 SCOPE OF WORK**

The purpose of the Phase I ESA is to assist the client in identifying potential RECs, in accordance with ASTM E1527-13, associated with the presence of any hazardous substances or petroleum products, their use, storage, and disposal at and in the vicinity of the subject property. Property assessment activities focused on: 1) a review of federal, state, tribal, and local databases that identify and describe underground fuel tank sites, leaking underground fuel tank sites, hazardous waste generation sites, and hazardous waste storage and disposal facility sites within the ASTM approximate minimum search distance; 2) a property and surrounding site reconnaissance, and interviews with the past and present owners and current occupants and operators to identify potential environmental contamination; and 3) a review of historical sources to help ascertain previous land use at the site and in the surrounding area.

# **1.2 ADDITIONAL SERVICES**

Other Environmental Considerations such as ACMs, LBP, lead in drinking water, radon, mold, and wetlands can result in business environmental risks for property owners which may disrupt current or planned operations or cash flow and are generally beyond the scope of a Phase I assessment as defined by ASTM E1527-13. Based upon the agreed-on scope of services this ESA did not include subsurface or other invasive assessments, business environmental risks, or other services not specifically identified and discussed herein.

# **1.3 SIGNIFICANT ASSUMPTIONS**

The following assumptions are made by AEI in this report. AEI relied on information derived from secondary sources including governmental agencies, the client, designated representatives of the client, property contact, property owner, property owner representatives, computer databases, and personal interviews. AEI has reviewed and evaluated the thoroughness and reliability of the information derived from secondary sources including government agencies, the client, designated representatives of the client, property contact, property owner, property own

Groundwater flow, unless otherwise specified by on-site well data or well data from the subject property or nearby sites, is inferred from contour information depicted on the USGS topographic maps. AEI assumes the property has been correctly and accurately identified by the client, designated representative of the client, property contact, property owner, and property owner's representatives.



# **1.4 LIMITATIONS**

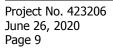
Property conditions, as well as local, state, tribal, and federal regulations can change significantly over time. Therefore, the recommendations and conclusions presented as a result of this assessment apply strictly to the environmental regulations and property conditions existing at the time the assessment was performed. Available information has been analyzed using currently accepted assessment techniques and it is believed that the inferences made are reasonably representative of the property. AEI makes no warranty, expressed or implied, except that the services have been performed in accordance with generally accepted environmental property assessment practices applicable at the time and location of the assessment.

Considerations identified by ASTM as beyond the scope of a Phase I ESA that may affect business environmental risk at a given property include the following: ACMs, radon, LBP, lead in drinking water, wetlands, regulatory compliance, cultural and historical resources, industrial hygiene, health and safety, ecological resources, endangered species, indoor air quality, mold, and high voltage lines. These environmental issues or conditions may warrant assessment based on the type of the property transaction; however, they are considered non-scope issues under ASTM Standard Practice E1527-13.

If requested by the client, these non-scope issues are discussed herein. Otherwise, the purpose of this assessment is solely to satisfy one of the requirements for qualification of the innocent landowner defense, contiguous property owner or bona fide prospective purchaser under CERCLA. ASTM Standard Practice E1527-13 and the United States EPA Standards and Practices for All Appropriate Inquiries (40 CFR Part 312) constitute the "all appropriate inquiry into the previous ownership and uses of the property consistent with good commercial or customary practice" as defined in:

- 1. 42 U.S.C. § 9601(35)(B), referenced in the ASTM Standard Practice E1527-13.
- 2. Sections 101(35)(B) (ii) and (iii) of CERCLA and referenced in the EPA Standards and Practices for All Appropriate Inquiries (40 CFR Part 312).
- 3. 42 U.S.C. § 9601(40) and 42 U.S.C. § 9607(q).

The Phase I Environmental Site Assessment is not, and should not be construed as, a warranty or guarantee about the presence or absence of environmental contaminants that may affect the property. Neither is the assessment intended to assure clear title to the property in question. The sole purpose of assessment into property title records is to ascertain a historical basis of prior land use. All findings, conclusions, and recommendations stated in this report are based upon facts, circumstances, and industry-accepted procedures for such services as they existed at the time this report was prepared (i.e., federal, state, and local laws, rules, regulations, market conditions, economic conditions, political climate, and other applicable matters). All findings, conclusions, and recommendations and conditions that existed on the date and information provided, current subject property use, and observations and conditions that existed on the date and time of the property reconnaissance.





Responses received from local, state, or federal agencies or other secondary sources of information after the issuance of this report may change certain facts, findings, conclusions, or circumstances to the report. A change in any fact, circumstance, or industry-accepted procedure upon which this report was based may adversely affect the findings, conclusions, and recommendations expressed in this report.

AEI's limited radon screening, if included, is intended to provide a preliminary screening to evaluate the potential presence of elevated radon concentrations at the site. The proposed scope is not intended to define the full extent of the presence of radon at the subject property. As such, the results should be used for lending purposes only. The recommendations and conclusions presented as a result of the limited preliminary radon screening apply strictly to the property conditions existing at the time the sampling was performed. The sample analytical results are only valid for the time, place, and condition of the site at the time of collection and AEI does not warrant that the results will be repeatable or are representative of past or future conditions.

# **1.5** LIMITING CONDITIONS/DEVIATIONS

The performance of this assessment was limited by the following:

- While additional assessments may have been conducted on the subject property, these documents must be provided for AEI's review in order for the information to be summarized/included in this report. Please refer to <u>Section 6.3</u> for a summary of previous reports and other documentation provided to AEI during this assessment.
- The User did not complete the ASTM User Questionnaire or provide the User information to AEI. AEI assumes that qualification for the LLPs is being established by the User in documentation outside of this assessment.
- AEI requested an interview with the subject property owner; however, the subject property owner has not responded as of this report date. Based on the quality of information obtained from other sources, this limitation is not expected to alter the overall findings of this assessment.
- AEI did not observe the interior of the residential subject property building. AEI observed the exterior portions of the subject property. Due to the residential nature of occupancy, this limited inspection method is expected to be adequate for the purposes of this assessment.

# **1.6 DATA FAILURE AND DATA GAPS**

According to ASTM E1527-13, data gaps occur when the Environmental Professional is unable to obtain information required by the Standard, despite good faith efforts to gather such information. Pursuant to ASTM E1527-13, only significant data gaps, defined as those that affect the ability of the Environmental Professional to identify RECs, need to be documented.

Data failure is one type of data gap. According to ASTM E1527-13, data failure occurs when all of the standard historical sources that are reasonably ascertainable and likely to be useful have been reviewed and yet the objectives have not been met. Pursuant to ASTM E1527-13, historical sources are required to document property use back to the property's first developed use or back to 1940, whichever is earlier, or periods of five years or greater.



# 1.6.1 DATA FAILURE

The following data failure was identified during the course of this assessment:

Data Failure	The earliest historical resource obtained during this assessment was an aerial photograph from 1938 indicating that the subject property was developed agriculturally. The lack of historical sources for the subject property dating back to first developed use represents historical data source failure. However, as it is assumed that the subject property would have been previously used for agricultural purposes, if not undeveloped, this data failure is not expected to significantly alter the findings of this assessment.
Information/Sources Consulted	City directories, Sanborn fire insurance maps, aerial photographs, agency records, previous reports, interviews

## **1.6.2 SIGNIFICANT DATA GAPS**

AEI did not identify significant data gaps which affected our ability to identify RECs.

# **1.7 RELIANCE**

All reports, both verbal and written, are for the benefit of Phelan Development Company. This report has no other purpose and may not be relied upon by any other person or entity without the written consent of AEI. Either verbally or in writing, third parties may come into possession of this report or all or part of the information generated as a result of this work. In the absence of a written agreement with AEI granting such rights, no third parties shall have rights of recourse or recovery whatsoever under any course of action against AEI, its officers, employees, vendors, successors or assigns. Reliance is provided in accordance with AEI's contract and Terms and Conditions executed by Phelan Development Company on June 5, 2020. The limitation of liability defined in the Terms and Conditions is the aggregate limit of AEI's liability to the client and all relying parties.



# 2.0 SITE AND VICINITY DESCRIPTION

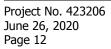
#### 2.1 SITE LOCATION AND DESCRIPTION

PROPERTY INFORMATION	
Site Address(es)	23031 Cajalco Road, Perris, Riverside
	County, California 92570
Property ID (APN or Block/Lot)	317-140-044
Location	Southeast of the intersection of Cajalco Road and Seaton
	Avenue
Property Type	Residential
SITE AND BUILDING INFORMATION	
Approximate Site Acreage/Source	0.6/Assessor
Number of Buildings	One
Building Construction	1967/Assessor
Date(s)/Source	
Building Square Footage	2,361/Assessor
(SF)/Source	
Number of Floors/Stories	One
Basement or Subgrade Area(s)	None identified
Number of Units	One
Additional Improvements	Pool (filled with soil), asphalt-paved parking areas, metal
	canopies on north portion, fencing and associated
	landscaping
On-site Occupant(s)	Residence and JJ's Light Rentals
Current On-site Operations/Use	Residential, retail sales of equipment and associated
	administrative activities
Current Use of Hazardous	None identified
Substances	
<b>REGULATORY INFORMATION</b>	
Regulatory Database Listing(s)	None identified
<b>_ _</b> _ <b>_</b> _ <b>/</b>	•

#### 2.2 ON-SITE UTILITIES

Utility	Source/System Information
Heating System	Electricity / Southern California Edison
Cooling System	Electricity / Southern California Edison
Potable Water	City of Perris
Sewage Disposal/Treatment	Eastern Municipal Water District

Utility source/system information listed in the table above is provided by Robert Ibarra, Field Personnel, unless otherwise noted above.





# 2.3 SITE AND VICINITY CHARACTERISTICS

The subject property is located in a mixed commercial-residential area of Perris, California. The immediately surrounding properties consist of the following:

Direction	Tenant/Use (Address)	Regulatory Database Listing(s)
North	Cajalco Road followed by:	None identified
	Vacant land (No Address)	
East	Lalo's Transport (23051 Cajalco Road)	None identified
South	Residence (19580 Seaton Avenue)	None identified
West	Seaton Avenue followed by:	None identified
	Vacant land (No Address)	
Northwest	Intersection of Seaton Avenue and Cajalco Road	None identified
	followed by:	
	Vacant land (No Address)	

If the surrounding properties are listed in the regulatory database, please refer to <u>Section 5.1</u> for discussion.

## 2.4 PHYSICAL SETTING

Geologic Unit:	Qoa: Dissected older alluvial sand, commonly pebbly, light reddish brown,
-	
Description/Source	arkosic, includes alluvial fan gravel at base of hill terranes undeformed, age
	late Pleistocene / USGS and United States Department of the Interior
Soil Series:	Ramona sandy loam, 2 to 5 percent slopes, eroded, parent material is alluvium
Description/Source	derived from granite on alluvial fans, terraces with well drainage and low
	runoff. Depth to water table is more than 80 inches / USDA Soil Survey
Groundwater Flow Northeast / Topographic map interpretation	
Direction/Source	
Estimated Depth to	9.59 to 12.14 feet bgs / SWRCB GeoTracker Fourth Quarter 2019 Groundwater
Groundwater/	Monitoring Report at site 21020 Cajalco Road, located west-northwest
Source	approximately 1.92 mile away from the subject property
Surface waters on	None
the subject property	
or adjoining sites	
Additional notes	None

Note: Groundwater flow direction can be influenced locally and regionally by the presence of local wetland features, surface topography, recharge and discharge areas, horizontal and vertical inconsistencies in the types and location of subsurface soils, and proximity to water pumping wells. Depth and gradient of the water table can change seasonally in response to variation in precipitation and recharge, and over time, in response to urban development such as storm water controls, impervious surfaces, pumping wells, cleanup activities, dewatering, seawater intrusion barrier projects near the coast, and other factors.



# 3.0 HISTORICAL REVIEW OF SITE AND VICINITY

Reasonably ascertainable standard historical sources as outlined in ASTM Standard E1527-13 were used to determine previous uses and occupancies of the subject property that are likely to have led to RECs in connection with the subject property. A chronological summary of historical data found, including but not limited to aerial photographs, historical city directories, Sanborn fire insurance maps, and agency records, is as follows:

Date Range	Subject Property Description and Occupancy (Historical Addresses)	Source(s)
Prior to 1938	Unknown use/Data failure; refer to Section 1.6.1	Aerial photographs, Sanborn maps, agency records
1938	Agricultural land	Aerial photographs
1949-1966	Unimproved land with a few scattered trees	Aerial photographs
1967-1969	Current building constructed for commercial use / Carries House of Beauty (23031 Cajalco Road)	Aerial photograph, Building records, City directories
1969-2016	Current building for residential use and beauty shop through 1992 (23031 Cajalco Road)	Aerial photographs, Assessor's office, Building records, City directories
2018-Present	Residence; JJ Light Rentals / Equipment rental agency (23031 Cajalco Road)	Google maps, Site observation

The subject property was historically used for agricultural purposes. There is a potential that agricultural chemicals, such as pesticides, herbicides and fertilizers, were used on site. The subject property is planned for commercial development, and the entire area of the subject property will likely either be paved over or covered by improvements that make direct contact with any potential remaining concentrations in the soil unlikely. In addition, AEI contacted the Riverside County Planning Department to determine whether sampling relating to the former agricultural use of the subject property is required in preparation for development, and the agency stated that no such requirements exist at this time.

If available, copies of historical sources are provided in <u>Appendix D</u>.

## **3.1 AERIAL PHOTOGRAPHS**

AEI reviewed aerial photographs of the subject property and surrounding area. A search was made of the EDR collection of aerial photographs. Aerial photographs were reviewed for the following years:

Year(s)	Subject Property Description	Adjoining Site Descriptions
1938	Agricultural on east and south portions;	NORTH: Roadway followed by agricultural
	northwest portion is	land
	vegetated and undeveloped land; a possible	EAST: Agricultural land
	small structure is present at the northwest	SOUTH: Agricultural land
	corner	WEST: Roadway followed by agricultural land



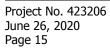
Year(s)	Subject Property Description	Adjoining Site Descriptions
		NORTHWEST: Intersection of roadways followed by agricultural land
1949 1953 1959 1961	Undeveloped land with scattered trees	NORTH: Roadway followed by agricultural land EAST: Undeveloped land SOUTH: Undeveloped land WEST: Roadway followed by agricultural land NORTHWEST: Intersection of roadways followed by agricultural land
1967 1974	Residential building on south portion, trees and undeveloped on north portion	NORTH: No significant changes EAST: No significant changes, except residence is located farther east of the vacant land SOUTH: No significant changes WEST: No significant changes NORTHWEST: No significant changes
1978 1985 1989 1990 1994	No significant changes	NORTH: No significant changes EAST: Residential building SOUTH: Residential development WEST: No significant changes NORTHWEST: No significant changes
2006 2009 2012 2016	Residence on southern portion and storage area on northern portion	NORTH: Roadway followed by current vacant land EAST: Current residential building and outbuildings SOUTH: Current residential building and stored materials WEST: Roadway followed by current vacant land NORTHWEST: Intersection of roadways followed by current vacant land

AEI did not identify potential environmental concerns in association with the historical use of the subject property during the aerial photograph review.

## **3.2 SANBORN FIRE INSURANCE MAPS**

Sanborn Fire Insurance maps were developed in the late 1800s and early 1900s for use as an assessment tool for fire insurance rates in urbanized areas. A search was made of the EDR collection of Sanborn Fire Insurance maps.

Sanborn map coverage was not available for the subject property.





# **3.3 CITY DIRECTORIES**

A search of historical city directories was conducted for the subject property utilizing EDR. No potential tenants of concern were identified based on AEI's review of the historical city directories. Directories were reviewed in approximate five-year increments from 1971 to 2017. The first listing for the subject property appeared in 1974. The following table summarizes the results of the city directory search.

Year(s)	Address - Occupant Listed			
1971-1973	23031 Cajalco Road - Address not listed			
1974, 1979, 1986, 1992	23031 Cajalco Road - Residential listing (Carrie Arnold); Carries HS of BTY			
	22021 Cajalao Dood - Occupant Unknown			
1995	23031 Cajalco Road - Occupant Unknown			
2005	23031 Cajalco Road - Residential listings (Lourdes Diaz, Luz Gonzalez); Edith			
	Concrete Pumping			
2010	23031 Cajalco Road - Residential listing (Claudia Pena)			
2014	23031 Cajalco Road - Residential listing (Veronica Guerrero)			
2017	23031 Cajalco Road - Residential listing (Andrea Guerrero)			

If listed above, XXXX indicates that the address is valid but there is no occupancy information available.

AEI did not identify potential environmental concerns in association with the historical use of the subject property during the city directory review.

# **3.4 HISTORICAL TOPOGRAPHIC MAPS**

Based on the quality of information obtained from other sources, historical topographic maps were not reviewed as a part of this assessment.

# 3.5 CHAIN OF TITLE

Based on the quality of information obtained from other sources, a chain of title search was not performed as part of this assessment.



# 4.0 REGULATORY AGENCY RECORDS REVIEW

Local and state agencies, such as environmental health departments, fire prevention bureaus, and building and planning departments are contacted to identify any current or previous reports of hazardous substance use, storage, and/or unauthorized releases that may have impacted the subject property. In addition, information pertaining to AULs, defined as legal or physical restrictions, or limitations on the use of, or access to, a site or facility, is requested.

## 4.1 LOCAL ENVIRONMENTAL HEALTH DEPARTMENT AND/OR STATE ENVIRONMENTAL AGENCY

Agency	Date Contacted	Method of Contact	Name & Title of Contact	Agency Response
Riverside County Department of	June 8,	Email	N/A	No records
Environmental Health (RCDEH)	2020			on file

## 4.2 FIRE DEPARTMENT

Agency	Date Contacted	Method of Contact	Name & Title of Contact	Agency Response
Riverside County Fire	June 8,	Website	1 '	No records on file.
Department (RCFD)	2020			See below.

The City of Perris is serviced by the Riverside County Fire Department. The Riverside County Fire Department has centralized the storage of files regarding hazardous material usage, storage and historical information with the Riverside County Department of Environmental Health. Refer to Section 4.1.

## 4.3 BUILDING DEPARTMENT

Agency	Date	Method of	Name & Title of	Agency
	Contacted	Contact	Contact	Response
Riverside County Building and Safety Department (RCBSD)	June 8, 2020	Website	, <i>'</i>	Records discussed below

Records Summary

Year(s)	Owner/Applicant	Description of Permit and Building Use
1969	Not listed	Private pool; Add two LAV's to dwelling; Special
		inspection beauty shop change to dwelling
1972	Not listed	Gas conversion
2008	Botanas	Business Registration Permit Certificate for selling
		Mexican snacks (canceled)
2010	Mami Ana Imports	Business Registration Permit Certificate for sales of
		arts & crafts (canceled)

Evidence indicating current or prior use or storage of hazardous substances was not on file for the subject property with the RCBSD.



#### 4.4 PLANNING DEPARTMENT

Agency	Date Contacted	Method of Contact	Name & Title of Contact	Agency Response
Riverside County Planning Department (RCPD)	June 8, 2020	Website	1 ·	No evidence indicating the existence of AULs on file for the subject property

## 4.5 ASSESSOR'S OFFICE

Agency	Date Contacted	Method of Contact	Name & Title of Contact	Agency Response
Riverside County Assessor's Office	June 8, 2020	Website	N/A	Information obtained is discussed below

#### Records Summary

APN	317-140-044
Acreage	0.6 acres
Construction	1967
Date	
Building	2,361 square feet
<b>Square Footage</b>	
Current Owner	Not provided
Additional	None
Information	

## 4.6 OTHER AGENCIES SEARCHED

Agency	Date Contacted	Method of Contact	Name & Title of Contact	Agency Response
CA State Water Resources Control Board (SWRCB) GeoTracker	June 8, 2020	Website	N/A	No records on file
CA Department of Toxic Substances Control (DTSC) Hazardous Waste Tracking System (HWTS)	June 8, 2020	Website	N/A	No records on file
CA DTSC EnviroStor	June 8, 2020	Website	N/A	No records on file
South Coast Air Quality Management District (SCAQMD) FIND	June 8, 2020	Website	N/A	No records on file

No other agencies were contacted during the course of this assessment.

# 4.7 OIL AND GAS WELLS

Agency	Date Referenced	Resource	Oil or gas wells located within 500 feet of the subject property
California Geologic Energy Management Division (CalGEM)	June 8, 2020	CalGEM Map	No



## 4.8 OIL AND GAS PIPELINES

Agency	Date Referenced	Resource	Pipelines located within 500 feet of the subject property
National Pipeline Mapping System (NPMS)	, ,	NPMS Public Map Viewer	No

# 4.9 STATE ENVIRONMENTAL SUPERLIENS

In accordance with our approved scope of services, AEI did not assess whether the subject property is subject to any state environmental superliens.

# 4.10 STATE PROPERTY TRANSFER LAWS

In accordance with our approved scope of services, AEI did not assess whether the subject property is subject to any state property transfer laws.



# 5.0 REGULATORY DATABASE RECORDS REVIEW

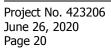
AEI contracted EDR to conduct a search of publicly available information from federal, state, tribal, and local databases containing known and suspected sites of environmental contamination and sites of potential environmental significance. Data gathered during the current regulatory database search is compiled by EDR into one regulatory database report. Location information for listed sites is designated using geocoded information provided by federal, state, or local agencies and commonly used mapping databases with the exception of "Orphan" sites. Due to poor or inadequate address information, Orphan sites are identified but not geocoded/mapped by EDR, rather, information is provided based upon vicinity zip codes, city name, and state. The number of listed sites identified within the approximate minimum search distance from the federal and state environmental records database listings specified in ASTM Standard E1527-13 is summarized in Section 5.1, along with the total number of Orphan sites. A copy of the regulatory database report, which includes detailed descriptions of the databases noted below, is included in <u>Appendix C</u> of this report.

In determining if a listed site is a potential environmental concern to the subject property, AEI generally applies the following criteria to classify the site as lower potential environmental concern: 1) the site only holds an operating permit (which does not imply a release), 2) the site's distance from, and/or topographic position relative to, the subject property, and/or 3) the site has recently been granted "No Further Action" by the appropriate regulatory agency.

Regulatory database listings associated with the subject property, adjoining site(s) and/or nearby sites of concern that were determined to warrant additional discussion are identified and further discussed in Section 5.1.

Database	Search Distance (Miles)	Listings Within Search Distance	Subject Property	Adjoining Site(s)	Other Nearby Sites of Concern
NPL	1.0	0			
DELISTED NPL	0.5	0			
SEMS/CERCLIS	0.5	0			
SEMS-ARCHIVE/CERCLIS NFRAP	0.5	0			
RCRA CORRACTS	1.0	1			
RCRA-TSDF	0.5	1			
RCRA LQG, SQG, CESQGs, NLR	SP/ADJ	0			
US ENG CONTROLS	SP	0			
US INST CONTROLS	SP	0			
ERNS	SP	0			
STATE/TRIBAL HWS	1.0	2			
STATE/TRIBAL SWLF	0.5	0			
STATE/TRIBAL REGISTERED STORAGE TANKS	SP/ADJ	0			

# 5.1 RECORDS SUMMARY





Database	Search Distance (Miles)	Listings Within Search Distance	Subject Property	Adjoining Site(s)	Other Nearby Sites of Concern
STATE/TRIBAL LUST	0.5	0			
STATE/TRIBAL EC and IC	SP	0			
STATE/TRIBAL VCP	0.5	0			
STATE/TRIBAL BROWNFIELD	0.5	0			
ORPHAN	N/A	1			
ADDITIONAL ENVIRONMENTAL RECORD SOURCES	SP/ADJ	0			

## 5.2 VAPOR MIGRATION

AEI reviewed reasonably ascertainable information for the subject and nearby properties, including a regulatory database, files for nearby release sites, and/or historical documentation, to determine if potential vapor-phase migration concerns may be present which could impact the subject property.

Based on a review of available resources as documented in this report, AEI did not identify significant on-site concerns and/or regulated listings from nearby sites which suggest that a vapor-phase migration concern currently exists at the subject property.



# 6.0 INTERVIEWS AND USER PROVIDED INFORMATION

#### 6.1 INTERVIEWS

Pursuant to ASTM E1527-13, the following interviews were performed during this assessment in order to obtain information indicating RECs in connection with the subject property.

Relation to Property	Name	Date Interviewed	Method of Contact	Year First Associated w/ Property	Notes
Owner/Owner Representative	N/A	N/A	N/A	N/A	Not interviewed; refer to Section 1.5
Key Site Manager	N/A	N/A	N/A	N/A	Not interviewed; refer to
		,.			Section 1.5

#### 6.1.1 OWNER AND KEY SITE MANAGER

#### 6.1.2 PAST OWNERS, OPERATORS, AND OCCUPANTS

AEI did not attempt to interview past owners, operators, and occupants of the subject property because information from these sources would likely be duplicative of information already obtained from other sources.

#### **6.1.3** INTERVIEW WITH OTHERS

Information obtained during interviews with local government officials is incorporated into the appropriate segments of this report.

#### 6.2 USER PROVIDED INFORMATION

User provided information is intended to help identify the possibility of RECs in connection with the subject property. According to ASTM E1527-13 and the EPA Standards and Practices for All Appropriate Inquiries (40 CFR Part 312), certain items should be researched by the prospective landowner or grantee, and the results of such inquiries may be provided to the Environmental Professional. The responsibility for qualifying for LLPs by conducting the inquiries ultimately rests with the User, and providing the information to the Environmental Professional would be prudent if such information is available.

The User did not complete the ASTM User Questionnaire or provide the User information to AEI. AEI assumes that qualification for the LLPs is being established by the User in documentation outside of this assessment.

Question	Response/ Comment
1. Environmental liens that are filed or recorded against the property (40 CFR	Information
312.25)	not
Did a search of recorded land title records (or judicial records where appropriate) identify any environmental liens filed or recorded against the property under federal, tribal, state or local law?	provided



Question	Response/ Comment
2. Activity and use limitations that are in place on the property or that have been filed or recorded against the property (40 CFR $312.26(a)(1)(v)$ and vi)).	Information not
Did a search of recorded land title records (or judicial records where appropriate) identify any AULs, such as engineering controls, land use restrictions or institutional controls that are in place at the property and/or have been filed or recorded against the property under federal, tribal, state or local law?	provided
3. Specialized knowledge or experience of the person seeking to qualify for the	Information
LLP (40 CFR 312.28).	not provided
Do you have any specialized knowledge or experience related to the property or nearby properties? For example, are you involved in the same line of business as the current or former occupants of the property or an adjoining property so that you would have specialized knowledge of the chemicals and processes used by this type of business?	provided
4. Relationship of the purchase price to the fair market value of the property if it were not contaminated (40 CFR 312.29).	Information not provided
Does the purchase price being paid for this property reasonably reflect the fair market value of the property? If you conclude that there is a difference, have you considered whether the lower purchase price is because contamination is known or believed to be present at the property?	p
5. Commonly known or reasonably ascertainable information about the property (40 CFR 312.30).	Information not provided
Are you aware of commonly known or reasonably ascertainable information about the property that would help the environmental professional to identify conditions indicative of releases or threatened releases? For example: (a) Do you know the past uses of the property? (b) Do you know of specific chemicals that are present or once were present at the property?	pronaca
<ul><li>(c) Do you know of spills or other chemical releases that have taken place at the property?</li><li>(d) Do you know of any environmental cleanups that have taken place at the property?</li></ul>	
6. The degree of obviousness of the presence or likely presence of	Information
contamination at the property, and the ability to detect the contamination by appropriate investigation (40 CFR 312.31).	not provided
Based on your knowledge and experience related to the property, are there any obvious indicators that point to the presence or likely presence of contamination at the property?	

# 6.3 PREVIOUS REPORTS AND OTHER PROVIDED DOCUMENTATION

No prior reports or other relevant documentation in association with the subject property was made available to AEI during the course of this assessment.

## 6.4 ENVIRONMENTAL LIEN SEARCH

In accordance with our approved scope of services, an environmental lien search was not performed as part of this assessment.



# 7.0 SITE RECONNAISSANCE

Site Reconnaissance Date	June 15, 2020
AEI Site Assessor(s)	Robert Ibarra
Property Escort(s)/	AEI was not escorted during the site reconnaissance
Relationship(s) to	
Property	
Units/Areas Observed	Exterior areas only
Area(s) not accessed and	Residential building
reason(s)	
	Refer to Section 1.5 for discussion of limiting condition.
<b>Other Physical Constraints</b>	None

Reconnaissance Findings Summary

Feature	Observed on Subject Property (see Section 7.1)	Observed on Adjoining Property (see Section 7.2)
Regulated Hazardous Substances/Wastes and/or Petroleum		
Products in Connection with Property Use		
Aboveground/Underground Hazardous Substance or		
Petroleum Product Storage Tanks (ASTs/USTs)		
Hazardous Substance and Petroleum Product Containers Not in Connection with Property Use		
Unidentified Substance Containers	✓	
Electrical or Mechanical Equipment Likely to Contain Fluids		✓
Interior Stains or Corrosion		
Strong, Pungent, or Noxious Odors		
Pools of Liquid		
Drains, Sumps, and Clarifiers		
Pits, Ponds, and Lagoons		
Stained Soil or Pavement		
Stressed Vegetation		
Solid Waste Disposal or Evidence of Fill Materials		
Waste Water Discharges		
Wells		
Septic Systems		
Biomedical Wastes		
Other		

#### 7.1 SUBJECT PROPERTY RECONNAISSANCE FINDINGS

During the site reconnaissance, AEI observed the items listed in the above Reconnaissance Findings Summary table, which are further discussed below.

#### 7.1.1 UNIDENTIFIED SUBSTANCE CONTAINERS

Substance/Waste (size/ quantity)	Container Condition	Location	Secondary Containment	Staining/Spills
-------------------------------------	------------------------	----------	--------------------------	-----------------



Presumed diesel fluid (275-gallon tote/1)	Closed	Exterior of canopy on north property end	No	No
--	--------	---	----	----

Based on the lack of a documented release and the lack of evidence of mismanagement, these materials are not expected to represent a significant environmental concern.

## 7.2 Adjoining Property Reconnaissance Findings

During the site reconnaissance, AEI observed the items listed in the above Reconnaissance Findings Summary table, which are further discussed below.

#### 7.2.1 ELECTRICAL OR MECHANICAL EQUIPMENT LIKELY TO CONTAIN FLUIDS

Toxic PCBs were commonly used historically in electrical equipment such as transformers, fluorescent lamp ballasts, and capacitors. According to United States EPA regulation 40 CFR, Part 761, there are three categories for classifying such equipment: <50 ppm of PCBs is considered "Non-PCB"; between 50 and 500 ppm is considered "PCB-Contaminated"; and >500 ppm is considered "PCB-Containing." Pursuant to 15 U.S.C. 2605(e)(2)(A), the manufacture, process, or distribution in commerce or use of any polychlorinated biphenyl in any manner other than in a totally enclosed manner was prohibited after January 1, 1977.

#### Transformers

The management of potential PCB-containing transformers is the responsibility of the local utility or the transformer owner. Actual material samples need to be collected to determine if transformers are PCB-containing.

One pole-mounted transformer was observed on an adjoining site during the site reconnaissance. No spills, staining, or leaks were observed on or around the transformer. Based on the good condition of the equipment, the transformer is not expected to represent a significant environmental concern.



# 8.0 NON-ASTM SERVICES

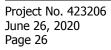
## 8.1 ASBESTOS-CONTAINING BUILDING MATERIALS

Asbestos is the name for a group of naturally occurring silicate minerals that can be separated into fibers. The fibers are strong, durable, and resistant to heat and fire. They are also long, thin and flexible, so they can even be woven into cloth. Because of these qualities, asbestos has been used in thousands of consumer, industrial, maritime, automotive, scientific and building products. During the 20th century, some 30 million tons of asbestos have been used in industrial sites, homes, schools, shipyards and commercial buildings in the United States. Commercial use of ACM began in the early 1900s and peaked in the period between 1940 and into the 1970s. Common ACMs include pipe-covering, insulating cement, insulating block, refractory and boiler insulation materials, transite board, fireproofing spray, joint compound, vinyl floor tile, ceiling tile, mastics, roofing products, and duct insulation for HVAC applications. Inhalation of asbestos fibers can result in deleterious health effects.

The potential for ACM was evaluated based the United States EPA Guidance Document: Managing Asbestos in Place - A Building Owner's Guide to Operations and Maintenance Programs for Asbestos-Containing Materials (the Green Book). In 1973 the NESHAPS banned the use of most spray-applied surfacing ACM, specifically asbestos containing spray-on fireproofing and insulation. Subsequent revisions to this regulation in 1975 and 1978 effectively eliminated the use of friable pre-molded pipe, boiler, turbine, and duct insulation; and the spray application of friable asbestos-containing materials for all uses in buildings. In 1989 the EPA issued regulations to ban some asbestos-containing products and phase out most others over a multi-year period. The "Ban and Phase-Down" rule was challenged in court and the regulation remanded to the agency. As a result, any asbestos-containing products then "in commerce" would not be banned. Those not in commerce would be banned. Those materials "banned" could not be sold. It did not affect such materials already installed, or in use. Most US firms voluntarily ceased production of asbestos containing building materials not covered by the aforementioned Federal bans by the mid-1980s. In 1994, the OSHA determined that employers and building owners are required to treat installed thermal system installation and sprayed on and troweled-on surfacing materials, as well as vinyl or asphalt flooring material, as ACM in buildings constructed no later than 1980 until tested by laboratory analysis to prove otherwise.

The information below is for general informational purposes only and does not constitute an asbestos survey. In addition, the information is not intended to comply with federal, state or local regulations in regards to ACM.

Due to the age of the subject property building, there is a potential that ACMs are present. A limited list of typical suspect ACMs is included in the following table:





Material Type	Location
Plaster (acoustical and smooth)	Walls and ceilings
Ceiling tile	Ceiling systems
Thermal systems insulations, packings, and	Heating systems, cooling systems, domestic and heating
gaskets	and cooling piping, ductwork, and other equipment
Floor tile and associate mastics, flooring	Floors
felts, and papers (under hardwood/other)	10013
Vinyl sheet flooring and adhesives	Floors
Cove base and associated mastics	Walls
Ceramic tile adhesives and grouts	Walls, floors, and ceilings
All adhesives	Mirrors, wall coverings, construction, etc.
Grout and caulking	Windows and doors
Gypsum board, tape, and joint compound	Wall and ceiling systems
Insulation materials	Walls, ceilings, and attic spaces
Roofing materials (felts, rolled, shingle,	Roof and parapet wall systems
flashings, adhesives, tar, and insulations)	Roof and parapet wall systems
Brick and block, mortars	Walls

AEI did not observe the interior of the subject property building. However, based on the potential presence of ACMs, AEI recommends the implementation of an O&M Plan which stipulates that the repair and maintenance of damaged materials should be performed to protect the health and safety of the building occupants. In the event that building renovation or demolition activities are planned, a thorough asbestos survey to identify asbestos-containing building materials is required in accordance with the EPA NESHAP 40 CFR Part 61 prior to demolition or renovation activities that may disturb suspect ACMs.

## 8.2 LEAD-BASED PAINT

Lead-based paint (LBP) is defined as any paint, varnish, stain, or other applied coating that has  $\geq 1 \text{ mg/cm}^2$  (5,000 µg/g or 5,000 ppm) or more of lead by federal guidelines; state and local definitions may differ from the federal definitions in amounts ranging from 0.5 mg/cm<sup>2</sup> to 2.0 mg/cm<sup>2</sup>. Section 1017 of the Housing and Urban Development (HUD) Guidelines, Residential Lead-Based Paint Hazard Reduction Act of 1992, otherwise known as "Title X," defines a LBP hazard as "any condition that causes exposure to lead that would result in adverse human health effects" resulting from lead-contaminated dust, bare, lead-contaminated soil, and/or lead-contaminated paint that is deteriorated or present on accessible, friction, or impact surfaces. Therefore, under Title X, intact LBP on most walls and ceilings would not be considered a "hazard," although the paint should be maintained and its condition monitored to ensure that it does not deteriorate and become a hazard. Additionally, Section 1018 of this law directed HUD and EPA to require the disclosure of known information on LBP and LBP hazards before the sale or lease of most housing built before 1978. Most private housing, public housing, or federally owned or subsidized housing is affected by this rule.

Under OSHA, lead-containing paint (LCP) is defined as any paint with any detectable amount of lead present in it. Therefore, all LBP is considered LCP. Conversely, LCP may not meet the criteria to be considered LBP in accordance with HUD guidelines or some states' definition of LBP.



It is important to note that LCP may create a lead hazard when being removed. The condition of these materials must be monitored when they are being disturbed. In the event LCP is subject to abrading, sanding, torching, and/or cutting during demolition or renovation activities, there may be regulatory issues that must be addressed.

The information below is for general informational purposes only and does not constitute a lead hazard evaluation. In addition, the information is not intended to comply with federal, state, or local regulations in regards to LBP.

In buildings constructed after 1978, it is unlikely that LBP is present; however, some paints utilized after 1978 will be LCP under OSHA. Structures built prior to 1978 and especially prior to the 1960s should be expected to contain LBP.

Due to the age of the subject property building(s), there is a potential that LBP is present. AEI understands that renovation and/or demolition activities of the subject property buildings are planned. AEI presumes that the planned renovation and/or demolition activities will be performed in accordance with applicable regulations. It should be noted that construction activities that disturb materials or paints containing any amount of lead may be subject to certain requirements of the OSHA lead standard contained in 29 CFR 1910.1025 and 1926.62.

# 8.3 RADON

Radon is a naturally-occurring, odorless, and invisible gas. Natural radon levels vary and are closely related to geologic formations. Radon may enter buildings through basement sumps or other openings.

Radon sampling was not requested as part of this assessment. According to the California Department of Health Services Radon Database, five tests were conducted for radon levels in the subject property zip code (92570) in 2016. All of these tests indicated that radon levels were below the action level of 4.0 pCi/L set forth by the US EPA. Therefore, radon is not expected to represent a significant environmental concern.

# 8.4 Mold

Molds are simple microscopic organisms which can often be seen in the form of discoloration, frequently green, gray, white, brown, or black. When excessive moisture or water accumulates indoors, mold growth may occur, particularly if the moisture problem remains undiscovered or unaddressed. As such, interior areas of buildings characterized by poor ventilation and high humidity are the most common locations of mold growth. Building materials, including drywall, wallpaper, baseboards, wood framing, insulation, and carpeting, often play host to such growth. Mold spores primarily cause health problems through the inhalation of spores or the toxins they emit when they are present in large numbers. This can occur when there is active mold growth within places where people live or work.

Mold, if present, may or may not visually manifest itself. Neither the individual completing this inspection, nor AEI has any liability for the identification of mold-related concerns except as defined in applicable industry standards. In short, this Phase I ESA should not be construed as a mold survey or inspection.



This activity was not designed to discover all areas which may be affected by mold growth on the subject property. Rather, it is intended to give the client an indication if significant (based on observed areas) mold growth is present at the subject property. Potential areas of mold growth, such as in pipe chases, HVAC systems, and behind enclosed walls and ceilings, were not observed as part of this limited assessment.

AEI did not access the interior of the subject property building. However, based on interviews with property management, there have been no reported mold issues or tenant complaints related to mold.



# 9.0 SIGNATURE OF ENVIRONMENTAL PROFESSIONALS

I declare that, to the best of my professional knowledge and belief, I meet the definition of Environmental Professional as defined in §312.10 of 40 CFR Part 312.

I have the specific qualifications based on education, training, and experience to assess a property of the nature, history and setting of the subject property. I have developed and performed the all appropriate inquiries in conformance with the standards and practices set forth in 40 CFR Part 312.

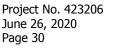
Prepared By:

Reviewed By:

Robert Ibarra Project Manager

Edna M. ficciolini

Edna Picciolini Senior Author





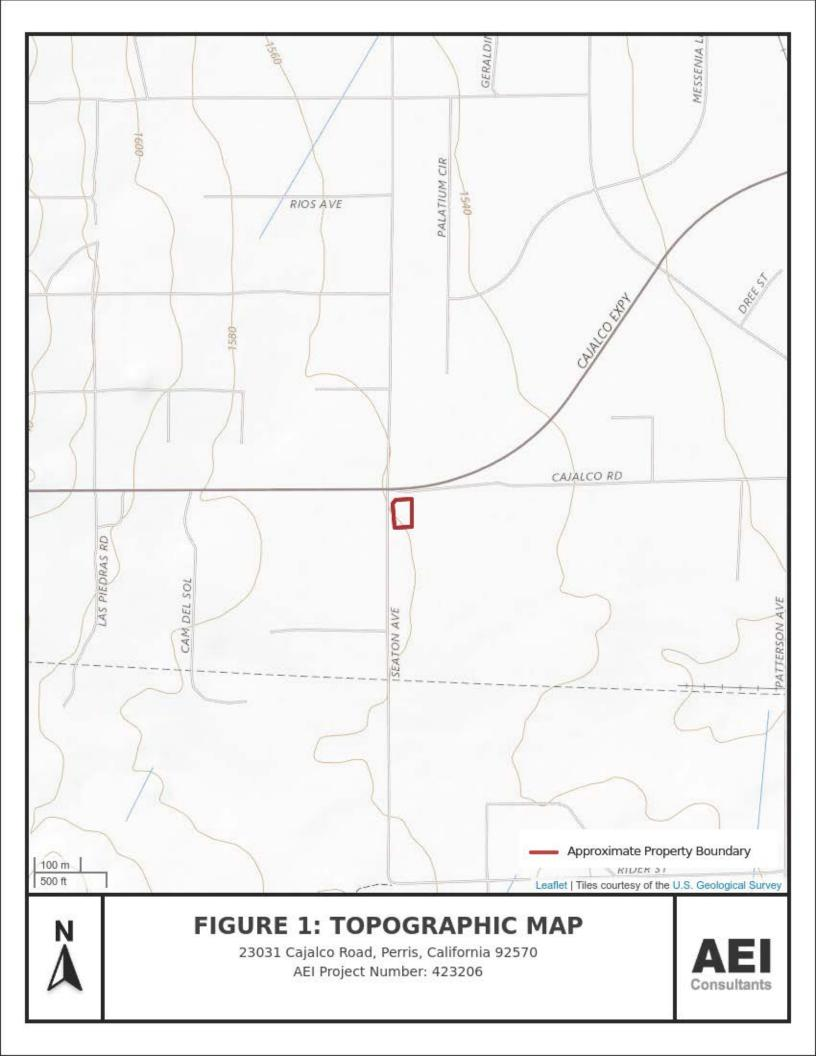
# **10.0 REFERENCES**

Item	Date(s)	Source
Soils Information	June 8, 2020	USDA Web Soil Survey
		http://websoilsurvey.nrcs.usda.gov/
		app/WebSoilSurvey.aspx
Topographic Map	2012	USGS, Steele Peak
Depth to Groundwater Information	December 17, 2019	SWRCB GeoTracker Fourth Quarter
		2019 Groundwater Monitoring
		Report at site 21020 Cajalco Road
Aerial Photographs	1938-2016 (non-inclusive)	EDR
Sanborn Map Search	June 9, 2020	EDR
City Directories	1971-2017 (non-inclusive)	EDR
Environmental Health Department	June 8, 2020	Riverside County Department of Environmental Health
Fire Department	June 8, 2020	Riverside County Fire Department
Building Department	June 8, 2020	Riverside County Building and Safety Department
Planning Department	June 8, 2020	Riverside County Planning
		Department
Assessor's Information and Parcel Map	June 8, 2020	Riverside County Assessor's Office
Other Agencies Searched	June 8, 2020	SWRCB GeoTracker, DTSC
		HWTS, DTSC EnviroStor,
	1una 0, 2020	and SCAQMD FIND databases
Oil and Gas Wells	June 8, 2020	California Geologic Energy Management Division
Oil and Gas Pipelines	June 8, 2020	NPMS Public Map Viewer
		https://www.npms.phmsa.dot.gov/
		PublicViewer/composite.jsf
Regulatory Database Report	June 9, 2020	EDR
Radon Zone Information	1993	US EPA Map of Radon Zones
		https://www.epa.gov/radon



# APPENDIX A FIGURES







# APPENDIX B PROPERTY PHOTOGRAPHS





1. Subject property entrance



2. View of front yard





3. View of backyard



4. North view of subject property building





5. East view of subject property building



6. View of garage





7. View of north portion of property from residence



8. Vacant land portion between residence and JJ Light Rentals





9. View of JJ Light Rentals from residential portion



10. JJ Light Rentals on north part of subject property





11. North adjoining vacant land across Cajalco Road



12. East adjoining Lalo's Transport





13. South adjoining residence



14. West adjoining vacant land across Seaton Avenue





15. Northwest adjoining vacant land acoss Seaton Avenue and Cajalco Road



# APPENDIX C REGULATORY DATABASE



# 423206

23031 Cajalco Road Perris, CA 92570

Inquiry Number: 6086001.2s June 09, 2020

# The EDR Radius Map<sup>™</sup> Report with GeoCheck®



6 Armstrong Road, 4th floor Shelton, CT 06484 Toll Free: 800.352.0050 www.edrnet.com

FORM-CP6-ASH

# TABLE OF CONTENTS

# SECTION

# PAGE

Executive Summary	ES1
Overview Map	2
Detail Map	3
Map Findings Summary	4
Map Findings	9
Orphan Summary	101
Government Records Searched/Data Currency Tracking	GR-1

# **GEOCHECK ADDENDUM**

Physical Setting Source Addendum	A-1
Physical Setting Source Summary	A-2
Physical Setting SSURGO Soil Map	A-5
Physical Setting Source Map	A-17
Physical Setting Source Map Findings	A-19
Physical Setting Source Records Searched	PSGR-1

*Thank you for your business.* Please contact EDR at 1-800-352-0050 with any questions or comments.

#### **Disclaimer - Copyright and Trademark Notice**

This Report contains certain information obtained from a variety of public and other sources reasonably available to Environmental Data Resources, Inc. It cannot be concluded from this Report that coverage information for the target and surrounding properties does not exist from other sources. NO WARRANTY EXPRESSED OR IMPLIED, IS MADE WHATSOEVER IN CONNECTION WITH THIS REPORT. ENVIRONMENTAL DATA RESOURCES, INC. SPECIFICALLY DISCLAIMS THE MAKING OF ANY SUCH WARRANTIES, INCLUDING WITHOUT LIMITATION, MERCHANTABILITY OR FITNESS FOR A PARTICULAR USE OR PURPOSE. ALL RISK IS ASSUMED BY THE USER. IN NO EVENT SHALL ENVIRONMENTAL DATA RESOURCES, INC. BE LIABLE TO ANYONE, WHETHER ARISING OUT OF ERRORS OR OMISSIONS, NEGLIGENCE, ACCIDENT OR ANY OTHER CAUSE, FOR ANY LOSS OF DAMAGE, INCLUDING, WITHOUT LIMITATION, SPECIAL, INCIDENTAL, CONSEQUENTIAL, OR EXEMPLARY DAMAGES. ANY LIABILITY ON THE PART OF ENVIRONMENTAL DATA RESOURCES, INC. IS STRICTLY LIMITED TO A REFUND OF THE AMOUNT PAID FOR THIS REPORT. Purchaser accepts this Report "AS IS". Any analyses, estimates, ratings, environmental risk levels or risk codes provided in this Report are provided for illustrative purposes only, and are not intended to provide, nor should they be interpreted as providing any facts regarding, or prediction or forecast of, any environmental risk for any property. Only a Phase I Environmental St Assessment performed by an environmental professional can provide information regarding the environmental risk for any property. Additionally, the information provided in this Report is not to be construed as legal advice.

Copyright 2020 by Environmental Data Resources, Inc. All rights reserved. Reproduction in any media or format, in whole or in part, of any report or map of Environmental Data Resources, Inc., or its affiliates, is prohibited without prior written permission.

EDR and its logos (including Sanborn and Sanborn Map) are trademarks of Environmental Data Resources, Inc. or its affiliates. All other trademarks used herein are the property of their respective owners.

A search of available environmental records was conducted by Environmental Data Resources, Inc (EDR). The report was designed to assist parties seeking to meet the search requirements of EPA's Standards and Practices for All Appropriate Inquiries (40 CFR Part 312), the ASTM Standard Practice for Environmental Site Assessments (E 1527-13), the ASTM Standard Practice for Environmental Site Assessments for Forestland or Rural Property (E 2247-16), the ASTM Standard Practice for Limited Environmental Due Diligence: Transaction Screen Process (E 1528-14) or custom requirements developed for the evaluation of environmental risk associated with a parcel of real estate.

## TARGET PROPERTY INFORMATION

#### ADDRESS

23031 CAJALCO ROAD PERRIS, CA 92570

### COORDINATES

Latitude (North):	33.8369180 - 33° 50' 12.90''
Longitude (West):	117.2612640 - 117° 15' 40.55''
Universal Tranverse Mercator:	Zone 11
UTM X (Meters):	475826.2
UTM Y (Meters):	3743910.8
Elevation:	1559 ft. above sea level

2012

#### USGS TOPOGRAPHIC MAP ASSOCIATED WITH TARGET PROPERTY

Target Property Map: Version Date:

> 5641330 PERRIS, CA 2012

5641324 STEELE PEAK, CA

#### **AERIAL PHOTOGRAPHY IN THIS REPORT**

East Map: Version Date:

Portions of Photo from:	20140603
Source:	USDA

Target Property Address: 23031 CAJALCO ROAD PERRIS, CA 92570

Click on Map ID to see full detail.

MAP ID	SITE NAME	ADDRESS		RELATIVE ELEVATION	DIST (ft. & mi.) DIRECTION
1	XL EQUIPMENT SALES I	19641 SEATON AVE	RCRA NonGen / NLR	Higher	474, 0.090, SSW
A2	GENISIS SUPREME RV I	23129 CAJALCO RD	RCRA NonGen / NLR	Lower	861, 0.163, East
A3	GENESIS SUPREME RV	23129 CAJALCO ROAD	CERS HAZ WASTE, EMI, HAZNET, NPDES, CIWQS, CER	S, Lower	861, 0.163, East
4	MWD - CHEMICAL UNLOA	19760 SEATON AVE	CERS HAZ WASTE, CHMIRS, CERS	Higher	862, 0.163, South
5	ECOLOGY RECYCLING SE	23332 CAJALCO RD	SWRCY, NPDES, PROC, CIWQS, CERS, HWTS	Lower	1661, 0.315, East
6	ALPHA RESINS	19991 SEATON AVE	CORRACTS, RCRA-TSDF, RCRA-LQG, ENVIROSTOR, H	ISTHigher	2047, 0.388, South
7	VAL VERDE CONTINUATI	NEVADA AVENUE/MORGAN	ENVIROSTOR, SCH	Lower	3928, 0.744, East

## TARGET PROPERTY SEARCH RESULTS

The target property was not listed in any of the databases searched by EDR.

# DATABASES WITH NO MAPPED SITES

No mapped sites were found in EDR's search of available ("reasonably ascertainable ") government records either on the target property or within the search radius around the target property for the following databases:

## STANDARD ENVIRONMENTAL RECORDS

#### Federal NPL site list

NPL	National Priority List
Proposed NPL	Proposed National Priority List Sites
NPL LIENS	

## Federal Delisted NPL site list

Delisted NPL\_\_\_\_\_ National Priority List Deletions

## Federal CERCLIS list

FEDERAL FACILITY	Federal Facility Site Information listing
SEMS	Superfund Enterprise Management System

## Federal CERCLIS NFRAP site list

SEMS-ARCHIVE\_\_\_\_\_ Superfund Enterprise Management System Archive

# Federal RCRA generators list

RCRA-LQG	RCRA - Large Quantity Generators
RCRA-SQG	RCRA - Small Quantity Generators
RCRA-VSQG	RCRA - Very Small Quantity Generators (Formerly Conditionally Exempt Small Quantity
	Generators)

## Federal institutional controls / engineering controls registries

LUCIS	Land Use Control Information System
	Engineering Controls Sites List
	Institutional Controls Sites List

## Federal ERNS list

ERNS..... Emergency Response Notification System

## State- and tribal - equivalent NPL

RESPONSE..... State Response Sites

## State and tribal landfill and/or solid waste disposal site lists

SWF/LF..... Solid Waste Information System

# State and tribal leaking storage tank lists

LUST	Geotracker's Leaking Underground Fuel Tank Report
	Leaking Underground Storage Tanks on Indian Land
CPS-SLIC	Statewide SLIC Cases

## State and tribal registered storage tank lists

FEMA UST	Underground Storage Tank Listing
UST	Active UST Facilities
AST	Aboveground Petroleum Storage Tank Facilities
INDIAN UST	. Underground Storage Tanks on Indian Land

# State and tribal voluntary cleanup sites

INDIAN VCP	Voluntary Cleanup Priority Listing
VCP	Voluntary Cleanup Program Properties

## State and tribal Brownfields sites

BROWNFIELDS..... Considered Brownfieds Sites Listing

# ADDITIONAL ENVIRONMENTAL RECORDS

# Local Brownfield lists

US BROWNFIELDS..... A Listing of Brownfields Sites

## Local Lists of Landfill / Solid Waste Disposal Sites

WMUDS/SWAT	Waste Management Unit Database
HAULERS	Registered Waste Tire Haulers Listing
INDIAN ODI	Report on the Status of Open Dumps on Indian Lands
DEBRIS REGION 9	. Torres Martinez Reservation Illegal Dump Site Locations
ODI	Open Dump Inventory
IHS OPEN DUMPS	Open Dumps on Indian Land

## Local Lists of Hazardous waste / Contaminated Sites

US HIST CDL	Delisted National Clandestine Laboratory Register
HIST Cal-Sites	Historical Calsites Database
SCH	School Property Evaluation Program
CDL	Clandestine Drug Labs
Toxic Pits	. Toxic Pits Cleanup Act Sites
US CDL	National Clandestine Laboratory Register
PFAS	PFAS Contamination Site Location Listing

# Local Lists of Registered Storage Tanks

SWEEPS UST...... SWEEPS UST Listing

HIST UST	Hazardous Substance Storage Container Database
CA FID UST	•
CERS TANKS	California Environmental Reporting System (CERS) Tanks

# Local Land Records

LIENS	Environmental Liens Listing
LIENS 2	
DEED	Deed Restriction Listing

# Records of Emergency Release Reports

HMIRS	Hazardous Materials Information Reporting System
	California Hazardous Material Incident Report System
LDS	Land Disposal Sites Listing
MCS	Military Cleanup Sites Listing
SPILLS 90	. SPILLS 90 data from FirstSearch

# Other Ascertainable Records

DOD. SCRD DRYCLEANERS US FIN ASSUR. EPA WATCH LIST. 2020 COR ACTION. TSCA. TRIS. SSTS. ROD. RMP. RAATS. PRP. PADS. ICIS. FTTS.	<ul> <li>2020 Corrective Action Program List</li> <li>Toxic Substances Control Act</li> <li>Toxic Chemical Release Inventory System</li> <li>Section 7 Tracking Systems</li> <li>Records Of Decision</li> <li>Risk Management Plans</li> <li>RCRA Administrative Action Tracking System</li> <li>Potentially Responsible Parties</li> <li>PCB Activity Database System</li> <li>Integrated Compliance Information System</li> <li>FIFRA/ TSCA Tracking System - FIFRA (Federal Insecticide, Fungicide, &amp; Rodenticide</li> </ul>
COAL ASH DOE COAL ASH EPA PCB TRANSFORMER RADINFO HIST FTTS DOT OPS CONSENT INDIAN RESERV FUSRAP UMTRA LEAD SMELTERS US AIRS US MINES ABANDONED MINES FINDS DOCKET HWC	<ul> <li>Superfund (CERCLA) Consent Decrees</li> <li>Indian Reservations</li> <li>Formerly Utilized Sites Remedial Action Program</li> <li>Uranium Mill Tailings Sites</li> <li>Lead Smelter Sites</li> <li>Aerometric Information Retrieval System Facility Subsystem</li> <li>Mines Master Index File</li> </ul>

ECHO	_ Enforcement & Compliance History Information
FUELS PROGRAM	EPA Fuels Program Registered Listing
CA BOND EXP. PLAN	Bond Expenditure Plan
Cortese	"Cortese" Hazardous Waste & Substances Sites List
CUPA Listings	
DRYCLEANERS	
EMI	
ENF	
	- Financial Assurance Information Listing
HAZNET	0
ICE	
	Hazardous Waste & Substance Site List
	Registered Hazardous Waste Transporter Database
MINES	
	_ Medical Waste Management Program Listing
NPDES	
	Pesticide Regulation Licenses Listing
Notify 65	
UIC	
UIC GEO	
WASTEWATER PITS	
WDS.	
WIP	- Well Investigation Program Case List
	_ MILITARY PRIV SITES (GEOTRACKER)
	_ PROJECT (GEOTRACKER)
	Waste Discharge Requirements Listing
CIWQS	California Integrated Water Quality System
CERS	
NON-CASE INFO	NON-CASE INFO (GEOTRACKER)
OTHER OIL GAS	_ OTHER OIL & GAS (GEOTRACKER)
	PROD WATER PONDS (GEOTRACKER)
	SAMPLING POINT (GEOTRACKER)
	Well Stimulation Project (GEOTRACKER)
	_ Mineral Resources Data System
	- Hazardous Waste Tracking System
	- nazaraodo wasto mating Oystom

# EDR HIGH RISK HISTORICAL RECORDS

#### EDR Exclusive Records

EDR MGP	EDR Proprietary Manufactured Gas Plants
EDR Hist Auto	EDR Exclusive Historical Auto Stations
EDR Hist Cleaner	EDR Exclusive Historical Cleaners

# EDR RECOVERED GOVERNMENT ARCHIVES

# **Exclusive Recovered Govt. Archives**

RGA LF	Recovered Government Archive Solid Waste Facilities List
RGA LUST	Recovered Government Archive Leaking Underground Storage Tank

# SURROUNDING SITES: SEARCH RESULTS

Surrounding sites were identified in the following databases.

Elevations have been determined from the USGS Digital Elevation Model and should be evaluated on a relative (not an absolute) basis. Relative elevation information between sites of close proximity should be field verified. Sites with an elevation equal to or higher than the target property have been differentiated below from sites with an elevation lower than the target property. Page numbers and map identification numbers refer to the EDR Radius Map report where detailed data on individual sites can be reviewed.

Sites listed in **bold italics** are in multiple databases.

Unmappable (orphan) sites are not considered in the foregoing analysis.

# STANDARD ENVIRONMENTAL RECORDS

## Federal RCRA CORRACTS facilities list

CORRACTS: CORRACTS is a list of handlers with RCRA Corrective Action Activity. This report shows which nationally-defined corrective action core events have occurred for every handler that has had corrective action activity.

A review of the CORRACTS list, as provided by EDR, and dated 03/23/2020 has revealed that there is 1 CORRACTS site within approximately 1 mile of the target property.

Equal/Higher Elevation	Address	Direction / Distance	Map ID	Page
ALPHA RESINS	19991 SEATON AVE	S 1/4 - 1/2 (0.388 mi.)	6	56
EPA ID:: CAD059270975				

## Federal RCRA non-CORRACTS TSD facilities list

RCRA-TSDF: RCRAInfo is EPA's comprehensive information system, providing access to data supporting the Resource Conservation and Recovery Act (RCRA) of 1976 and the Hazardous and Solid Waste Amendments (HSWA) of 1984. The database includes selective information on sites which generate, transport, store, treat and/or dispose of hazardous waste as defined by the Resource Conservation and Recovery Act (RCRA). Transporters are individuals or entities that move hazardous waste from the generator offsite to a facility that can recycle, treat, store, or dispose of the waste. TSDFs treat, store, or dispose of the waste.

A review of the RCRA-TSDF list, as provided by EDR, and dated 03/23/2020 has revealed that there is 1 RCRA-TSDF site within approximately 0.5 miles of the target property.

Equal/Higher Elevation	Address	Direction / Distance	Map ID	Page
ALPHA RESINS	19991 SEATON AVE	S 1/4 - 1/2 (0.388 mi.)	6	56
EPA ID:: CAD059270975				

## State- and tribal - equivalent CERCLIS

ENVIROSTOR: The Department of Toxic Substances Control's (DTSC's) Site Mitigation and Brownfields Reuse Program's (SMBRP's) EnviroStor database identifies sites that have known contamination or sites for which there may be reasons to investigate further. The database includes the following site types: Federal Superfund sites (National Priorities List (NPL)); State Response, including Military Facilities and State

Superfund; Voluntary Cleanup; and School sites. EnviroStor provides similar information to the information that was available in CalSites, and provides additional site information, including, but not limited to, identification of formerly-contaminated properties that have been released for reuse, properties where environmental deed restrictions have been recorded to prevent inappropriate land uses, and risk characterization information that is used to assess potential impacts to public health and the environment at contaminated sites.

A review of the ENVIROSTOR list, as provided by EDR, and dated 01/27/2020 has revealed that there are 2 ENVIROSTOR sites within approximately 1 mile of the target property.

Equal/Higher Elevation	Address	Direction / Distance	Map ID	Page
ALPHA RESINS Facility Id: 80001432 Status: Active	19991 SEATON AVE	S 1/4 - 1/2 (0.388 mi.)	6	56
Lower Elevation	Address	Direction / Distance	Map ID	Page
VAL VERDE CONTINUATI Facility Id: 33010050 Status: No Further Action	NEVADA AVENUE/MORGAN	E 1/2 - 1 (0.744 mi.)	7	97

#### ADDITIONAL ENVIRONMENTAL RECORDS

## Local Lists of Landfill / Solid Waste Disposal Sites

SWRCY: A listing of recycling facilities in California.

A review of the SWRCY list, as provided by EDR, and dated 03/09/2020 has revealed that there is 1 SWRCY site within approximately 0.5 miles of the target property.

Lower Elevation	Address	Direction / Distance	Map ID	Page
ECOLOGY RECYCLING SE	23332 CAJALCO RD	E 1/4 - 1/2 (0.315 mi.)	5	46
Cert Id: RC262180 001				

#### Local Lists of Hazardous waste / Contaminated Sites

CERS HAZ WASTE: List of sites in the California Environmental Protection Agency (CalEPA) Regulated Site Portal which fall under the Hazardous Chemical Management, Hazardous Waste Onsite Treatment, Household Hazardous Waste Collection, Hazardous Waste Generator, and RCRA LQ HW Generator programs.

A review of the CERS HAZ WASTE list, as provided by EDR, and dated 01/21/2020 has revealed that there are 2 CERS HAZ WASTE sites within approximately 0.25 miles of the target property.

Equal/Higher Elevation	Address	Direction / Distance	Map ID	Page	
MWD - CHEMICAL UNLOA	19760 SEATON AVE	S 1/8 - 1/4 (0.163 mi.)	4	40	
Lower Elevation	Address	Direction / Distance	Map ID	Page	
GENESIS SUPREME RV	23129 CAJALCO ROAD	E 1/8 - 1/4 (0.163 mi.)	A3	11	

## Other Ascertainable Records

RCRA NonGen / NLR: RCRAInfo is EPA's comprehensive information system, providing access to data supporting the Resource Conservation and Recovery Act (RCRA) of 1976 and the Hazardous and Solid Waste Amendments (HSWA) of 1984. The database includes selective information on sites which generate, transport, store, treat and/or dispose of hazardous waste as defined by the Resource Conservation and Recovery Act (RCRA). Non-Generators do not presently generate hazardous waste.

A review of the RCRA NonGen / NLR list, as provided by EDR, and dated 03/23/2020 has revealed that there are 2 RCRA NonGen / NLR sites within approximately 0.25 miles of the target property.

Equal/Higher Elevation	Address	Direction / Distance	Map ID	Page	
CL EQUIPMENT SALES I19641 SEATON AVEEPA ID:: CAL000446383		SSW 0 - 1/8 (0.090 mi.)	1	9	
Lower Elevation	Address	Direction / Distance	Map ID	Page	
GENISIS SUPREME RV I	23129 CAJALCO RD	E 1/8 - 1/4 (0.163 mi.)	A2	10	

HWP: Detailed information on permitted hazardous waste facilities and corrective action ("cleanups") tracked in EnviroStor.

A review of the HWP list, as provided by EDR, and dated 02/18/2020 has revealed that there is 1 HWP site within approximately 1 mile of the target property.

Equal/Higher Elevation Address		Direction / Distance	Map ID	Page	
ALPHA RESINS EPA Id: CAD059270975 Cleanup Status: CLOSED	19991 SEATON AVE	S 1/4 - 1/2 (0.388 mi.)	6	56	

PROC: A listing of certified processors.

A review of the PROC list, as provided by EDR, and dated 03/09/2020 has revealed that there is 1 PROC site within approximately 0.5 miles of the target property.

Lower Elevation	Address	Direction / Distance	Map ID	Page
ECOLOGY RECYCLING SE	23332 CAJALCO RD	E 1/4 - 1/2 (0.315 mi.)	5	46

Due to poor or inadequate address information, the following sites were not mapped. Count: 5 records.


Site Name

Database(s)

CDL CDL CDL CDL

CDL

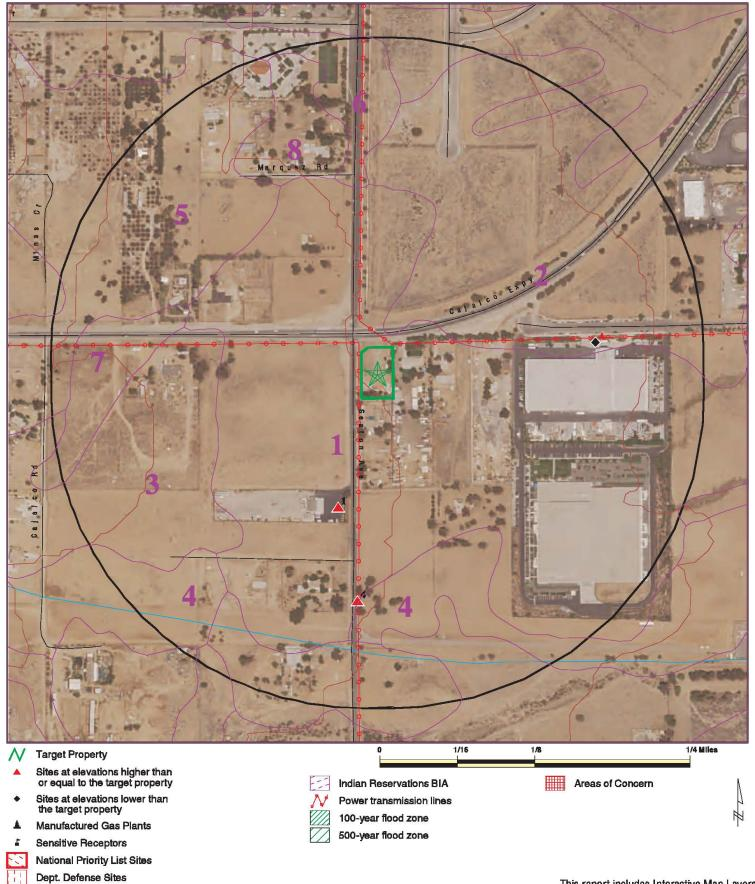
# **OVERVIEW MAP - 6086001.2S**



ADDRESS: 23031 Cajalco Road Perris CA 92570	CLIENT: AEI Consultants CONTACT: Tony Chilese INQUIRY #: 6086001.2s DATE: June 09, 2020 11:18 am

Copyright © 2020 EDR, Inc. © 2015 TomTom Rel. 2015.

# **DETAIL MAP - 6086001.2S**



This report includes Interactive Map Layers to display and/or hide map information. The legend includes only those icons for the default map view.

SITE NAME: 423206	CLIENT: AEI Consultants
ADDRESS: 23031 Cajalco Road	CONTACT: Tony Chilese
Perris CA 92570	INQUIRY #: 6086001.2s
LAT/LONG: 33.836918 / 117.261264	DATE: June 09, 2020 11:19 am
	Copyright © 2020 EDR, Inc. © 2015 TomTom Rel. 2015.

Database	Search Distance (Miles)	Target Property	< 1/8	1/8 - 1/4	1/4 - 1/2	1/2 - 1	> 1	Total Plotted				
STANDARD ENVIRONMENTAL RECORDS												
Federal NPL site list												
NPL Proposed NPL NPL LIENS	1.000 1.000 1.000		0 0 0	0 0 0	0 0 0	0 0 0	NR NR NR	0 0 0				
Federal Delisted NPL sit	te list											
Delisted NPL	1.000		0	0	0	0	NR	0				
Federal CERCLIS list												
FEDERAL FACILITY SEMS	0.500 0.500		0 0	0 0	0 0	NR NR	NR NR	0 0				
Federal CERCLIS NFRA	P site list											
SEMS-ARCHIVE	0.500		0	0	0	NR	NR	0				
Federal RCRA CORRAC	TS facilities li	st										
CORRACTS	1.000		0	0	1	0	NR	1				
Federal RCRA non-COR	RACTS TSD f	acilities list										
RCRA-TSDF	0.500		0	0	1	NR	NR	1				
Federal RCRA generato	rs list											
RCRA-LQG RCRA-SQG RCRA-VSQG	0.250 0.250 0.250		0 0 0	0 0 0	NR NR NR	NR NR NR	NR NR NR	0 0 0				
Federal institutional cor engineering controls re												
LUCIS US ENG CONTROLS US INST CONTROLS	0.500 0.500 0.500		0 0 0	0 0 0	0 0 0	NR NR NR	NR NR NR	0 0 0				
Federal ERNS list												
ERNS	TP		NR	NR	NR	NR	NR	0				
State- and tribal - equiva	alent NPL											
RESPONSE	1.000		0	0	0	0	NR	0				
State- and tribal - equiva	alent CERCLIS	6										
ENVIROSTOR	1.000		0	0	1	1	NR	2				
State and tribal landfill a solid waste disposal site												
SWF/LF	0.500		0	0	0	NR	NR	0				
State and tribal leaking	storage tank l	ists										
LUST	0.500		0	0	0	NR	NR	0				

Database	Search Distance (Miles)	Target Property	< 1/8	1/8 - 1/4	1/4 - 1/2	1/2 - 1	> 1	Total Plotted
INDIAN LUST CPS-SLIC	0.500 0.500		0 0	0 0	0 0	NR NR	NR NR	0 0
State and tribal registe	red storage tai	nk lists						
FEMA UST UST AST INDIAN UST	0.250 0.250 0.250 0.250		0 0 0 0	0 0 0 0	NR NR NR NR	NR NR NR NR	NR NR NR NR	0 0 0 0
State and tribal volunta	ary cleanup site	es						
INDIAN VCP VCP	0.500 0.500		0 0	0 0	0 0	NR NR	NR NR	0 0
State and tribal Brown	fields sites							
BROWNFIELDS	0.500		0	0	0	NR	NR	0
	ENTAL RECORD	<u>s</u>						
Local Brownfield lists								
US BROWNFIELDS	0.500		0	0	0	NR	NR	0
Local Lists of Landfill / Waste Disposal Sites	/ Solid							
WMUDS/SWAT SWRCY HAULERS INDIAN ODI DEBRIS REGION 9 ODI IHS OPEN DUMPS	0.500 0.500 TP 0.500 0.500 0.500 0.500		0 0 NR 0 0 0	0 0 NR 0 0 0 0	0 1 NR 0 0 0 0	NR NR NR NR NR NR	NR NR NR NR NR NR	0 1 0 0 0 0 0
Local Lists of Hazardo Contaminated Sites	us waste /							
US HIST CDL HIST Cal-Sites SCH CDL Toxic Pits CERS HAZ WASTE US CDL PFAS	TP 1.000 0.250 TP 1.000 0.250 TP 0.500		NR 0 0 NR 0 0 NR 0	NR 0 0 NR 0 2 NR 0	NR 0 NR 0 NR NR 0	NR 0 NR 0 NR NR NR	NR NR NR NR NR NR NR	0 0 0 0 2 0 0
Local Lists of Register	ed Storage Tai	nks						
SWEEPS UST HIST UST CA FID UST CERS TANKS	0.250 0.250 0.250 0.250		0 0 0	0 0 0 0	NR NR NR NR	NR NR NR NR	NR NR NR NR	0 0 0 0
Local Land Records								
LIENS	TP		NR	NR	NR	NR	NR	0

Database	Search Distance (Miles)	Target Property	< 1/8	1/8 - 1/4	1/4 - 1/2	1/2 - 1	> 1	Total Plotted
LIENS 2 DEED	TP 0.500		NR 0	NR 0	NR 0	NR NR	NR NR	0 0
Records of Emergency I	Release Repo	orts						
HMIRS CHMIRS LDS MCS SPILLS 90	TP TP TP TP TP		NR NR NR NR NR	NR NR NR NR NR	NR NR NR NR NR	NR NR NR NR NR	NR NR NR NR NR	0 0 0 0
Other Ascertainable Rec	ords							
RCRA NonGen / NLR FUDS DOD SCRD DRYCLEANERS US FIN ASSUR EPA WATCH LIST 2020 COR ACTION TSCA TRIS SSTS ROD RMP RAATS PRP PADS ICIS FTTS MLTS COAL ASH DOE COAL ASH DOE COAL ASH EPA PCB TRANSFORMER RADINFO HIST FTTS DOT OPS CONSENT INDIAN RESERV FUSRAP UMTRA LEAD SMELTERS US AIRS US MINES ABANDONED MINES FINDS	0.250 1.000 1.000 0.500 TP TP 0.250 TP TP TP TP TP TP TP TP TP TP		1 0 0 0 RR 0 RR R 0 RR RR RR RR NR 0 RR NR 0 0 0 0	1 0 0 0 NR N 0 NR N 0 NR N N N N N N N N	NR 0 0 0 NR RR RR 0 NR	NR 0 0 R R R R R N 0 R R R R R R R R R R	NR R R R R R R R R R R R R R R R R R R	$ \begin{array}{c} 2\\ 0\\ 0\\ 0\\ 0\\ 0\\ 0\\ 0\\ 0\\ 0\\ 0\\ 0\\ 0\\ 0\\$
DOCKET HWC UXO ECHO FUELS PROGRAM CA BOND EXP. PLAN Cortese CUPA Listings	TP 1.000 TP 0.250 1.000 0.500 0.250		NR 0 NR 0 0 0	NR 0 NR 0 0 0	NR 0 NR 0 0 NR	NR 0 NR 0 NR NR	NR NR NR NR NR NR	0 0 0 0 0 0

Database	Search Distance (Miles)	Target Property	< 1/8	1/8 - 1/4	1/4 - 1/2	1/2 - 1	<u>&gt; 1</u>	Total Plotted		
	0.250				NR					
DRYCLEANERS EMI	0.250 TP		0 NR	0 NR	NR	NR NR	NR NR	0 0		
ENF	TP		NR	NR	NR	NR	NR	0		
Financial Assurance	TP		NR	NR	NR	NR	NR	0		
HAZNET	TP		NR	NR	NR	NR	NR	0		
ICE	TP		NR	NR	NR	NR	NR	0		
HIST CORTESE	0.500		0	0	0	NR	NR	Ő		
HWP	1.000		Õ	õ	ĩ	0	NR	1		
HWT	0.250		Ō	Ō	NR	NR	NR	0		
MINES	0.250		0	0	NR	NR	NR	0		
MWMP	0.250		0	0	NR	NR	NR	0		
NPDES	TP		NR	NR	NR	NR	NR	0		
PEST LIC	TP		NR	NR	NR	NR	NR	0		
PROC	0.500		0	0	1	NR	NR	1		
Notify 65	1.000		0	0	0	0	NR	0		
UIC	TP		NR	NR	NR	NR	NR	0		
UIC GEO	TP		NR	NR	NR	NR	NR	0		
WASTEWATER PITS	0.500		0	0	0	NR	NR	0		
WDS	TP		NR	NR	NR	NR	NR	0		
	0.250		0	0	NR	NR	NR	0		
MILITARY PRIV SITES	TP		NR	NR	NR	NR	NR	0		
PROJECT WDR	TP TP		NR NR	NR NR	NR NR	NR NR	NR NR	0 0		
CIWQS	TP		NR	NR	NR	NR	NR	0		
CERS	TP		NR	NR	NR	NR	NR	0		
NON-CASE INFO	TP		NR	NR	NR	NR	NR	0 0		
OTHER OIL GAS	TP		NR	NR	NR	NR	NR	Õ		
PROD WATER PONDS	TP		NR	NR	NR	NR	NR	Ō		
SAMPLING POINT	TP		NR	NR	NR	NR	NR	0		
WELL STIM PROJ	TP		NR	NR	NR	NR	NR	0		
MINES MRDS	TP		NR	NR	NR	NR	NR	0		
HWTS	TP		NR	NR	NR	NR	NR	0		
EDR HIGH RISK HISTORICA	EDR HIGH RISK HISTORICAL RECORDS									
EDR Exclusive Records										
EDR MGP	1.000		0	0	0	0	NR	0		
EDR Hist Auto	0.125		Õ	NR	NŘ	NŘ	NR	Õ		
EDR Hist Cleaner	0.125		Ō	NR	NR	NR	NR	Ō		
EDR RECOVERED GOVERN		VES								
Exclusive Recovered Go	vt. Archives									
RGA LF	TP		NR	NR	NR	NR	NR	0		
RGA LUST	TP		NR	NR	NR	NR	NR	0		
- Totals		0	1	3	6	1	0	11		

	Search							
Database	Distance (Miles)	Target Property	< 1/8	1/8 - 1/4	1/4 - 1/2	1/2 - 1	> 1	Total Plotted
	(							

NOTES:

TP = Target Property

NR = Not Requested at this Search Distance

Sites may be listed in more than one database

Database(s)

EDR ID Number EPA ID Number

1 SSW < 1/8 0.090 mi. 474 ft.	XL EQUIPMENT SALES INC 19641 SEATON AVE PERRIS, CA 92570	RCRA NonGer	n / NLR 1025873257 CAL000446383
Relative:	RCRA NonGen / NLR:		
Higher	Date form received by agency	v:2019-05-29 00:00:00.0	
Actual:	Facility name:	XL EQUIPMENT SALES INC	
1565 ft.	Facility address:	19641 SEATON AVE	
		PERRIS, CA 92570	
	EPA ID:	CAL000446383	
	Contact: Contact address:	PAZ_TREVINO 19641 SEATON AVE	
	Contact address.	PERRIS, CA 92570	
	Contact country:	Not reported	
	Contact telephone:	818-259-3070	
	Contact email:	PAZ@XLEQUIP.COM	
	EPA Region:	09	
	Classification:	Non-Generator	vo oto
	Description:	Handler: Non-Generators do not presently generate hazardous w	asie
	Owner/Operator Summary:		
	Owner/operator name:	PAZ TREVINO	
	Owner/operator address:	19641 SEATON AVE	
		PERRIS, CA 92570	
	Owner/operator country:	Not reported	
	Owner/operator telephone:	818-259-3070	
	Owner/operator email:	Not reported	
	Owner/operator fax: Owner/operator extension:	Not reported Not reported	
	Legal status:	Other	
	Owner/Operator Type:	Operator	
	Owner/Op start date:	Not reported	
	Owner/Op end date:	Not reported	
	Owner/operator name:	PAZ TREVINO	
	Owner/operator address:	19641 SEATON AVE	
		PERRIS, CA 92570	
	Owner/operator country:	Not reported	
	Owner/operator telephone:	818-259-3070	
	Owner/operator email: Owner/operator fax:	Not reported Not reported	
	Owner/operator extension:	Not reported	
	Legal status:	Other	
	Owner/Operator Type:	Owner	
	Owner/Op start date:	Not reported	
	Owner/Op end date:	Not reported	
	Llondlor Activities Ourses		
	Handler Activities Summary: U.S. importer of hazardous w	vento: No	
	Mixed waste (haz. and radioa		
	Recycler of hazardous waste		
	Transporter of hazardous waste		
	Treater, storer or disposer of		
	Underground injection activity		
	On-site burner exemption:	No	
	Furnace exemption:	No	

Map ID Direction		MAP FINDINGS	
Distance Elevation	Site	Database(s)	EDR ID Numbe EPA ID Numbe
	XL EQUIPMENT SALES INC (Co	ontinued)	1025873257
	Used oil fuel burner: No		
	Used oil processor:	No	
	User oil refiner: Used oil fuel marketer to bur	No ner: No	
	Used oil Specification marke		
	Used oil transfer facility:	No	
	Used oil transporter:	No	
	Violation Status:	No violations found	
<b>A</b> 2	GENISIS SUPREME RV INC	RCRA NonGen / NLR	1025870708
East	23129 CAJALCO RD		CAL00042862
1/8-1/4 0.163 mi.	PERRIS, CA 92570		
361 ft.	Site 1 of 2 in cluster A		
Relative:	RCRA NonGen / NLR:		
Lower	Date form received by agend		
Actual:	Facility name:	GENISIS SUPREME RV INC	
1544 ft.	Facility address:	23129 CAJALCO RD	
	EPA ID:	PERRIS, CA 92570 CAL000428623	
	Contact:	MICHELLE TREANGEN	
	Contact address:	23129 CAJALCO RD	
		PERRIS, CA 92570	
	Contact country:	Not reported	
	Contact telephone:	951-337-0254	
	Contact email:	MTREANGEN@GENISISSUPREME.COM	
	EPA Region: Classification:	09 Non-Generator	
	Description:	Handler: Non-Generators do not presently generate hazardous waste	
	Owner/Operator Summary:		
	Owner/operator name:	MICHELLE TREANGEN	
	Owner/operator address:	23129 CAJALCO RD	
	·	PERRIS, CA 92570	
	Owner/operator country:	Not reported	
	Owner/operator telephone:	951-337-0254	
	Owner/operator email:	Not reported	
	Owner/operator fax:	Not reported	
	Owner/operator extension: Legal status:	Not reported Other	
	Owner/Operator Type:	Operator	
	Owner/Op start date:	Not reported	
	Owner/Op end date:	Not reported	
	Owner/operator name:	GENISIS SUPREME RV INC	
	Owner/operator address:	23129 CAJALCO RD PERRIS, CA 92570	
	Owner/operator country:	Not reported	
	Owner/operator telephone:	951-337-0254	
	Owner/operator email:	Not reported	
	Owner/operator fax:	Not reported	
	Owner/operator extension:	Not reported Other	
	Legal status:	Other	
	Owner/Onerator Type	Owner	
	Owner/Operator Type: Owner/Op start date:	Owner Not reported	

Map ID	
Direction	
Distance	
Elevation	Site

Database(s)

EDR ID Number EPA ID Number

U.S. importer of hazardous waste:	No
Mixed waste (haz. and radioactive):	No
Recycler of hazardous waste:	Yes
Transporter of hazardous waste:	No
Treater, storer or disposer of HW:	Yes
Underground injection activity:	No
On-site burner exemption:	No
Furnace exemption:	No
Used oil fuel burner:	No
Used oil processor:	No
User oil refiner:	No
Used oil fuel marketer to burner:	No
Used oil Specification marketer:	No
Used oil transfer facility:	No
Used oil transporter:	No

Violation Status:

No violations found

A3 East 1/8-1/4 0.163 mi. 861 ft.	GENESIS SUPREME RV 23129 CAJALCO ROAD PERRIS, CA 92570 Site 2 of 2 in cluster A		CERS HAZ WASTE EMI HAZNET NPDES CIWQS	S113798222 N/A
Relative: Lower			CERS HWTS	
Lower Actual: 1544 ft.	Address:2312City,State,Zip:PERSite ID:1622CERS ID:1032CERS Description:HazaEMI:Name:Address:City,State,Zip:Year:County Code:Air Basin:Facility ID:Air District Name:SIC Code:	6670 ardous Waste Generator WARLOCK INDUSTRIES 23129 CAJALCO RD PERRIS, CA 92570 2013 33 SC 170259 SC 3713		
	Air District Name: Community Health Air Pollution Info Syste Consolidated Emission Reporting Rule: Total Organic Hydrocarbon Gases Tons/Y Reactive Organic Gases Tons/Yr: Carbon Monoxide Emissions Tons/Yr: NOX - Oxides of Nitrogen Tons/Yr: SOX - Oxides of Sulphur Tons/Yr: Particulate Matter Tons/Yr: Part. Matter 10 Micrometers and Smllr To	Not reported r: 1.8619129682 1.84194 0.00136 0.00508 3e-005 0.08395		

HAZNET:

EDR ID Number Database(s) **EPA ID Number** 

#### **GENESIS SUPREME RV** (Continued)

Year:

Tons:

Year:

Tons:

Year:

Tons:

Year:

Tons:

Year:

Tons:

Year:

Tons:

Year:

S113798222

Name: LIMOS BY TIFFANY INC DBA TIFFANY COACHWORKS Address: 23129 CAJALCO RD Address 2: Not reported PERRIS, CA 925707298 City,State,Zip: Contact: J POWELL Telephone: 9516572680 Mailing Name: Not reported Mailing Address: PO BOX 46 2015 Gepaid: CAL000342625 TSD EPA ID: CAD044429835 CA Waste Code: 212 - Oxygenated solvents (acetone, butanol, ethyl acetate, etc.) **Disposal Method:** H141 - Storage, Bulking, And/Or Transfer Off Site--No Treatment/Reovery (H010-H129) Or (H131-H135) 0.002 2014 Gepaid: CAL000342625 TSD EPA ID: CAD044429835 CA Waste Code: 212 - Oxygenated solvents (acetone, butanol, ethyl acetate, etc.) **Disposal Method:** H141 - Storage, Bulking, And/Or Transfer Off Site--No Treatment/Reovery (H010-H129) Or (H131-H135) 0.0025 2014 Gepaid: CAL000342625 TSD EPA ID: NED981723513 CA Waste Code: 491 - Unspecified sludge waste **Disposal Method:** H040 - Incineration--Thermal Destruction Other Than Use As A Fuel 0.4 2013 Gepaid: CAL000342625 TSD EPA ID: CAT000613893 CA Waste Code: 343 - Unspecified organic liquid mixture H141 - Storage, Bulking, And/Or Transfer Off Site--No **Disposal Method:** Treatment/Reovery (H010-H129) Or (H131-H135) 0.45 2013 CAL000342625 Gepaid: TSD EPA ID: CAT000613893 CA Waste Code: 352 - Other organic solids H141 - Storage, Bulking, And/Or Transfer Off Site--No **Disposal Method:** Treatment/Reovery (H010-H129) Or (H131-H135) 0.075 2013 Gepaid: CAL000342625 TSD EPA ID: NED981723513 CA Waste Code: 491 - Unspecified sludge waste H040 - Incineration--Thermal Destruction Other Than Use As A Fuel **Disposal Method:** 1.1 2013 Gepaid: CAL000342625

EDR ID Number Database(s) EPA ID Number

# S113798222

GENESIS SUPREME RV (Cont	inued) S11:
TSD EPA ID:	CAT000613893
CA Waste Code:	- ·
Disposal Method:	H141 - Storage, Bulking, And/Or Transfer Off SiteNo Treatment/Reovery (H010-H129) Or (H131-H135)
Tons:	Not reported
Year:	2013
Gepaid:	CAL000342625
TSD EPA ID:	CAT000613893
CA Waste Code:	212 - Oxygenated solvents (acetone, butanol, ethyl acetate, etc.)
Disposal Method:	H141 - Storage, Bulking, And/Or Transfer Off SiteNo
Tons:	Treatment/Reovery (H010-H129) Or (H131-H135) 0.02
Year:	2012
Gepaid:	CAL000342625
TSD EPA ID:	CAT000613893
CA Waste Code:	223 - Unspecified oil-containing waste
Disposal Method:	H141 - Storage, Bulking, And/Or Transfer Off SiteNo
	Treatment/Reovery (H010-H129) Or (H131-H135)
Tons:	0.075
Year:	2012
Gepaid:	CAL000342625
TSD EPA ID:	TXD077603371
CA Waste Code:	343 - Unspecified organic liquid mixture
Disposal Method:	H061 - Fuel Blending Prior To Energy Recovery At Another Site
Tons:	0.325
	<u>s hyperlink</u> while viewing on your computer to access nal CA HAZNET: record(s) in the EDR Site Report.
Additional Info:	
Year:	2013
Gen EPA ID:	CAL000342625
Shipment Date:	20131122
Creation Date:	4/24/2014 22:15:02
Receipt Date:	20131127
Manifest ID:	003939257SKS
Trans EPA ID:	TXR000081205
Trans Name:	SAFETY-KLEEN SYSTEMS INC
Trans 2 EPA ID:	Not reported
Trans 2 Name:	Not reported
TSDF EPA ID:	CAT000613893
Trans Name:	SAFETY-KLEEN SYSTEMS INC
TSDF Alt EPA ID:	Not reported
TSDF Alt Name:	Not reported
CA Waste Code:	212 - Oxygenated solvents (acetone, butanol, ethyl acetate, etc.
RCRA Code:	F003
Disposal Method:	H141 - Storage, Bulking, And/Or Transfer Off SiteNo Treatment/Reovery (H010-H129) Or (H131-H135)
Quantity Tons:	0.015
Waste Quantity:	30
Quantity Unit:	P
Additional Code 1:	Г D039

Database(s)

EDR ID Number EPA ID Number

#### **GENESIS SUPREME RV** (Continued)

Additional Code 2:

Additional Code 3: Additional Code 4: Additional Code 5: Shipment Date: Creation Date: Receipt Date: Manifest ID: Trans EPA ID: Trans Name: Trans 2 EPA ID: Trans 2 Name: TSDF EPA ID: Trans Name: TSDF Alt EPA ID: TSDF Alt Name: CA Waste Code: RCRA Code: **Disposal Method:** Quantity Tons: Waste Quantity: Quantity Unit: Additional Code 1: Additional Code 2: Additional Code 3: Additional Code 4: Additional Code 5: Shipment Date: Creation Date: Receipt Date: Manifest ID: Trans EPA ID: Trans Name: Trans 2 EPA ID: Trans 2 Name: TSDF EPA ID: Trans Name: TSDF Alt EPA ID: TSDF Alt Name: CA Waste Code: RCRA Code: **Disposal Method:** Quantity Tons: Waste Quantity: Quantity Unit: Additional Code 1: Additional Code 2: Additional Code 3: Additional Code 4: Additional Code 5: Shipment Date:

Creation Date: Receipt Date: Manifest ID: D035 D018 D001 Not reported 20131122 4/24/2014 22:15:08 20131210 003939259SKS TXR000081205 SAFETY-KLEEN SYSTEMS INC AZR000508515 SLT NED981723513 CLEAN HARBORS ENVIRONMENTAL SERVICES IN Not reported Not reported 491 - Unspecified sludge waste F005 H040 - Incineration--Thermal Destruction Other Than Use As A Fuel 0.3 600 Р F003 D006 D005 D001 Not reported 20130930 2/24/2014 22:15:07 20131011 003955100SKS TXR000081205 SAFETY-KLEEN SYSTEMS INC CAR000187922 RUST AND SONS NED981723513 CLEAN HARBORS ENVIRONMENTAL SERVICES IN Not reported Not reported 491 - Unspecified sludge waste F005 H040 - Incineration--Thermal Destruction Other Than Use As A Fuel 0.15 300 Ρ F003 D006 D005 D001 Not reported

20130830 1/13/2014 22:15:22 20130912 003896432SKS

# S113798222

EDR ID Number Database(s) EPA ID Number

#### **GENESIS SUPREME RV** (Continued)

Trans EPA ID: Trans Name: Trans 2 EPA ID: Trans 2 Name: TSDF EPA ID: Trans Name: TSDF Alt EPA ID: TSDF Alt Name: CA Waste Code: RCRA Code: **Disposal Method:** Quantity Tons: Waste Quantity: Quantity Unit: Additional Code 1: Additional Code 2: Additional Code 3: Additional Code 4: Additional Code 5: Shipment Date: Creation Date: Receipt Date: Manifest ID: Trans EPA ID: Trans Name: Trans 2 EPA ID: Trans 2 Name: TSDF EPA ID: Trans Name: TSDF Alt EPA ID: TSDF Alt Name: CA Waste Code: RCRA Code: **Disposal Method:** Quantity Tons: Waste Quantity: Quantity Unit: Additional Code 1: Additional Code 2: Additional Code 3: Additional Code 4: Additional Code 5: Shipment Date: Creation Date: Receipt Date: Manifest ID: Trans EPA ID: Trans Name: Trans 2 EPA ID: Trans 2 Name: TSDF EPA ID: Trans Name: TSDF Alt EPA ID: TSDF Alt Name:

CA Waste Code:

S113798222 TXR000081205 SAFETY-KLEEN SYSTEMS INC AZR000508515 SLT NED981723513 CLEAN HARBORS ENVIRONMENTAL SERVICES IN Not reported Not reported 491 - Unspecified sludge waste F005 H040 - Incineration--Thermal Destruction Other Than Use As A Fuel 0.2 400 Ρ F003 D006 D005 D001 Not reported 20130731 12/29/2013 22:15:17 20130814 003850387SKS TXR000081205 SAFETY-KLEEN SYSTEMS INC MAD039322250 CLEAN HARBORS ENVIRONMENTAL SERVICES INC NED981723513 CLEAN HARBORS ENVIRONMENTAL SERVICES IN Not reported Not reported 491 - Unspecified sludge waste F005 H040 - Incineration--Thermal Destruction Other Than Use As A Fuel 0.25 500 Ρ F003 D006 D005 D001 Not reported 20130627 11/16/2013 22:15:06 20130717 003826634SKS TXR000081205 SAFETY-KLEEN SYSTEMS INC MAD039322250 **CLEAN HARBORS** NED981723513 CLEAN HARBORS ENVIRONMENTAL SERVICES IN Not reported Not reported 491 - Unspecified sludge waste

EDR ID Number Database(s) EPA ID Number

### **GENESIS SUPREME RV** (Continued)

RCRA Code:

**Disposal Method:** Quantity Tons: Waste Quantity: Quantity Unit: Additional Code 1: Additional Code 2: Additional Code 3: Additional Code 4: Additional Code 5: Shipment Date: Creation Date: Receipt Date: Manifest ID: Trans EPA ID: Trans Name: Trans 2 EPA ID: Trans 2 Name: TSDF EPA ID: Trans Name: TSDF Alt EPA ID: TSDF Alt Name: CA Waste Code: RCRA Code: Disposal Method: Quantity Tons: Waste Quantity: Quantity Unit: Additional Code 1: Additional Code 2: Additional Code 3: Additional Code 4: Additional Code 5: Shipment Date: Creation Date: Receipt Date: Manifest ID: Trans EPA ID: Trans Name: Trans 2 EPA ID: Trans 2 Name: TSDF EPA ID: Trans Name: TSDF Alt EPA ID: TSDF Alt Name: CA Waste Code: RCRA Code: **Disposal Method:** Quantity Tons: Waste Quantity: Quantity Unit:

Additional Code 1: Additional Code 2:

S113798222 F005 H040 - Incineration--Thermal Destruction Other Than Use As A Fuel 0.2 400 Ρ F003 D006 D005 D001 Not reported 20130423 8/23/2013 22:15:19 20130429 003636931SKS TXR000081205 SAFETY-KLEEN SYSTEMS INC Not reported Not reported CAT000613893 SAFETY-KLEEN SYSTEMS INC Not reported Not reported - Not reported Not reported H141 - Storage, Bulking, And/Or Transfer Off Site--No Treatment/Reovery (H010-H129) Or (H131-H135) Not reported 20130423 8/23/2013 22:15:19 20130429 003636931SKS TXR000081205 SAFETY-KLEEN SYSTEMS INC Not reported Not reported CAT000613893 SAFETY-KLEEN SYSTEMS INC Not reported Not reported 343 - Unspecified organic liquid mixture D001 H141 - Storage, Bulking, And/Or Transfer Off Site--No Treatment/Reovery (H010-H129) Or (H131-H135) 0.2 400 Ρ Not reported Not reported

Database(s) E

EDR ID Number EPA ID Number

S113798222

## **GENESIS SUPREME RV** (Continued)

Additional Code 3: Additional Code 4: Additional Code 5: Shipment Date: Creation Date: Receipt Date: Manifest ID: Trans EPA ID: Trans Name: Trans 2 EPA ID: Trans 2 Name: TSDF EPA ID: Trans Name: TSDF Alt EPA ID: TSDF Alt Name: CA Waste Code: RCRA Code: **Disposal Method:** Quantity Tons: Waste Quantity: Quantity Unit: Additional Code 1: Additional Code 2: Additional Code 3: Additional Code 4: Additional Code 5: Shipment Date: Creation Date: Receipt Date: Manifest ID: Trans EPA ID: Trans Name: Trans 2 EPA ID: Trans 2 Name: TSDF EPA ID: Trans Name: TSDF Alt EPA ID: TSDF Alt Name: CA Waste Code: RCRA Code: **Disposal Method:** Quantity Tons: Waste Quantity: Quantity Unit: Additional Code 1: Additional Code 2: Additional Code 3: Additional Code 4: Additional Code 5: Additional Info: Year: Gen EPA ID:

Not reported Not reported Not reported 20130423 8/23/2013 22:15:19 20130429 003569752SKS TXR000081205 SAFETY-KLEEN SYSTEMS INC Not reported Not reported CAT000613893 SAFETY-KLEEN SYSTEMS INC Not reported Not reported 212 - Oxygenated solvents (acetone, butanol, ethyl acetate, etc. F003 H141 - Storage, Bulking, And/Or Transfer Off Site--No Treatment/Reovery (H010-H129) Or (H131-H135) 0.005 10 Р D039 D035 D018 D001 Not reported 20130219 7/6/2013 22:15:13 20130226 003512812SKS TXR000081205 SAFETY-KLEEN SYSTEMS INC Not reported Not reported CAT000613893 SAFETY-KLEEN SYSTEMS INC Not reported Not reported 343 - Unspecified organic liquid mixture D001 H141 - Storage, Bulking, And/Or Transfer Off Site--No Treatment/Reovery (H010-H129) Or (H131-H135) 0.25 500 Р Not reported Not reported Not reported Not reported Not reported

2015 CAL000342625

004510763SKS

Database(s) EPA ID Nu

EDR ID Number EPA ID Number

S113798222

## **GENESIS SUPREME RV** (Continued)

Shipment Date: Creation Date: Receipt Date: Manifest ID: Trans EPA ID: Trans Name: Trans 2 EPA ID: Trans 2 Name: TSDF EPA ID: Trans Name: TSDF Alt EPA ID: TSDF Alt Name: CA Waste Code: RCRA Code: **Disposal Method:** Quantity Tons: Waste Quantity: Quantity Unit: Additional Code 1: Additional Code 2: Additional Code 3: Additional Code 4: Additional Code 5: Additional Info: Year: Gen EPA ID: Shipment Date: Creation Date: Receipt Date: Manifest ID: Trans EPA ID: Trans Name: Trans 2 EPA ID: Trans 2 Name: TSDF EPA ID: Trans Name: TSDF Alt EPA ID: TSDF Alt Name: CA Waste Code: RCRA Code: **Disposal Method:** Quantity Tons: Waste Quantity: Quantity Unit: Additional Code 1: Additional Code 2: Additional Code 3: Additional Code 4: Additional Code 5: Shipment Date: Creation Date: Receipt Date:

Manifest ID:

20150203 4/21/2015 22:14:53 20150223 004712456SKS TXR000081205 SAFETY-KLEEN SYSTEMS INC Not reported Not reported CAD044429835 CLEAN HARBORS WILMINGTON LLC Not reported Not reported 212 - Oxygenated solvents (acetone, butanol, ethyl acetate, etc. F003 H141 - Storage, Bulking, And/Or Transfer Off Site--No Treatment/Reovery (H010-H129) Or (H131-H135) 0.002 4 Р D039 D035 D018 D001 Not reported 2014 CAL000342625 20141110 6/24/2015 22:15:49 20141204 004413610SKS TXR000081205 SAFETY-KLEEN SYSTEMS INC AZR000513770 SLT NED981723513 CLEAN HARBORS ENVIRONMENTAL SERVICES IN Not reported Not reported 491 - Unspecified sludge waste F005 H040 - Incineration--Thermal Destruction Other Than Use As A Fuel 0.15 300 Р F003 D006 D005 D001 Not reported 20141110 1/22/2015 22:14:45 20141129

EDR ID Number Database(s) **EPA ID Number** 

### **GENESIS SUPREME RV** (Continued)

S113798222

Trans EPA ID: TXR000081205 SAFETY-KLEEN SYSTEMS INC Trans Name: Trans 2 EPA ID: Not reported Trans 2 Name: Not reported TSDF EPA ID: CAD044429835 CLEAN HARBORS WILMINGTON LLC Trans Name: TSDF Alt EPA ID: Not reported TSDF Alt Name: Not reported CA Waste Code: 212 - Oxygenated solvents (acetone, butanol, ethyl acetate, etc. RCRA Code: F003 H141 - Storage, Bulking, And/Or Transfer Off Site--No **Disposal Method:** Treatment/Reovery (H010-H129) Or (H131-H135) Quantity Tons: 0.0025 Waste Quantity: 5 Quantity Unit: Ρ Additional Code 1: D039 Additional Code 2: D035 D018 Additional Code 3: Additional Code 4: D001 Additional Code 5: Not reported Shipment Date: 20140331 Creation Date: 8/19/2014 22:15:10 Receipt Date: 20140414 Manifest ID: 004144958SKS Trans EPA ID: TXR000081205 Trans Name: SAFETY-KLEEN SYSTEMS INC Trans 2 EPA ID: AZR000508515 Trans 2 Name: SLT TSDF EPA ID: NED981723513 CLEAN HARBORS ENVIRONMENTAL SERVICES IN Trans Name: TSDF Alt EPA ID: Not reported **TSDF Alt Name:** Not reported CA Waste Code: 491 - Unspecified sludge waste RCRA Code: F005 H040 - Incineration--Thermal Destruction Other Than Use As A Fuel **Disposal Method:** Quantity Tons: 0.2 Waste Quantity: 400 Quantity Unit: Р Additional Code 1: F003 Additional Code 2: D006 Additional Code 3: D005 Additional Code 4: D001 Additional Code 5: Not reported Shipment Date: 20140131 Creation Date: 7/20/2014 22:15:06 Receipt Date: 20140228 Manifest ID: 004136955SKS Trans EPA ID: TXR000081205 Trans Name: SAFETY-KLEEN SYSTEMS INC Trans 2 EPA ID: NJD986607380 Trans 2 Name: MXI TSDF EPA ID: NED981723513 Trans Name: CLEAN HARBORS ENVIRONMENTAL SERVICES IN TSDF Alt EPA ID: Not reported **TSDF Alt Name:** Not reported

EDR ID Number Database(s) EPA ID Number

### **GENESIS SUPREME RV** (Continued)

CA Waste Code:

RCRA Code: Disposal Method:

Quantity Tons: Waste Quantity: Quantity Unit: Additional Code 1: Additional Code 2: Additional Code 3: Additional Code 4: Additional Code 5: Additional Info: Year: Gen EPA ID: Shipment Date: Creation Date: Receipt Date: Manifest ID: Trans EPA ID: Trans Name: Trans 2 EPA ID: Trans 2 Name: TSDF EPA ID: Trans Name: TSDF Alt EPA ID: TSDF Alt Name: CA Waste Code: RCRA Code: **Disposal Method:** Quantity Tons: Waste Quantity: Quantity Unit: Additional Code 1: Additional Code 2: Additional Code 3: Additional Code 4: Additional Code 5: Shipment Date: Creation Date: Receipt Date: Manifest ID: Trans EPA ID: Trans Name: Trans 2 EPA ID: Trans 2 Name: TSDF EPA ID: Trans Name: TSDF Alt EPA ID: **TSDF Alt Name:** CA Waste Code: RCRA Code: **Disposal Method:** 

S113798222 491 - Unspecified sludge waste F005 H040 - Incineration--Thermal Destruction Other Than Use As A Fuel 0.2 400 Р F003 D006 D005 D001 Not reported 2012 CAL000342625 20121219 5/4/2013 22:15:12 20121226 003111407SKS TXR000081205 SAFETY-KLEEN SYSTEMS INC Not reported Not reported CAT000613893 SAFETY-KLEEN SYSTEMS INC Not reported Not reported 212 - Oxygenated solvents (acetone, butanol, ethyl acetate, etc. F003 H141 - Storage, Bulking, And/Or Transfer Off Site--No Treatment/Reovery (H010-H129) Or (H131-H135) 0.01 20 Р D039 D035 D018 D001 Not reported 20121219 5/24/2013 22:15:24 20130103 003541496SKS TXR000081205 SAFETY-KLEEN SYSTEMS INC Not reported Not reported NVT330010000 US ECOLOGY NEVADA Not reported Not reported 352 - Other organic solids D007 H132 - Landfill Or Surface Impoundment That Will Be Closed As Landfill( To Include On-Site Treatment And/Or Stabilization)

0.075

Not reported

Not reported Not reported

Not reported

150

Р

Database(s)

EDR ID Number EPA ID Number

### **GENESIS SUPREME RV** (Continued)

Quantity Tons:

Waste Quantity: Quantity Unit: Additional Code 1: Additional Code 2: Additional Code 3: Additional Code 4: Additional Code 5: Shipment Date: Creation Date: Receipt Date: Manifest ID: Trans EPA ID: Trans Name: Trans 2 EPA ID: Trans 2 Name: TSDF EPA ID: Trans Name: TSDF Alt EPA ID: TSDF Alt Name: CA Waste Code: RCRA Code: **Disposal Method:** Quantity Tons: Waste Quantity: Quantity Unit: Additional Code 1: Additional Code 2: Additional Code 3: Additional Code 4: Additional Code 5: Shipment Date: Creation Date: Receipt Date: Manifest ID: Trans EPA ID: Trans Name: Trans 2 EPA ID: Trans 2 Name: TSDF EPA ID: Trans Name: TSDF Alt EPA ID: TSDF Alt Name: CA Waste Code: RCRA Code: **Disposal Method:** Quantity Tons: Waste Quantity: Quantity Unit: Additional Code 1: Additional Code 2: Additional Code 3:

Additional Code 4:

Not reported 20121101 4/17/2013 22:15:43 20121112 003313005SKS TXR000081205 SAFETY-KLEEN SYSTEMS INC OKD981588791 TRIAD TRANSPORT INC NVT330010000 US ECOLOGY NEVADA Not reported Not reported 352 - Other organic solids D007 H132 - Landfill Or Surface Impoundment That Will Be Closed As Landfill( To Include On-Site Treatment And/Or Stabilization) 0.15 300 Ρ Not reported Not reported Not reported Not reported Not reported 20120713 5/31/2013 22:15:16 20120724 003197128SKS TXR000050930 SAFETY-KLEEN SYSTEMS INC OKD981588791 TRIAD TRANSPORT INC NVT330010000 US ECOLOGY NEVADA Not reported Not reported 352 - Other organic solids D007 H132 - Landfill Or Surface Impoundment That Will Be Closed As Landfill( To Include On-Site Treatment And/Or Stabilization) 0.0375 75 D Not reported Not reported Not reported Not reported

EDR ID Number Database(s) EPA ID Number

S113798222

### **GENESIS SUPREME RV** (Continued)

Additional Code 5:

Shipment Date: Creation Date: Receipt Date: Manifest ID: Trans EPA ID: Trans Name: Trans 2 EPA ID: Trans 2 Name: TSDF EPA ID: Trans Name: TSDF Alt EPA ID: TSDF Alt Name: CA Waste Code: RCRA Code: **Disposal Method:** Quantity Tons: Waste Quantity: Quantity Unit: Additional Code 1: Additional Code 2: Additional Code 3: Additional Code 4: Additional Code 5: Shipment Date: Creation Date: Receipt Date: Manifest ID: Trans EPA ID: Trans Name: Trans 2 EPA ID: Trans 2 Name: TSDF EPA ID: Trans Name: TSDF Alt EPA ID: TSDF Alt Name: CA Waste Code: RCRA Code: **Disposal Method:** Quantity Tons: Waste Quantity: Quantity Unit: Additional Code 1: Additional Code 2: Additional Code 3: Additional Code 4: Additional Code 5: Shipment Date: Creation Date: Receipt Date: Manifest ID: Trans EPA ID:

Trans Name:

# Not reported

20120713 6/1/2013 22:15:05 20120718 003303462SKS TXR000050930 SAFETY-KLEEN SYSTEMS INC Not reported Not reported CAT000613893 SAFETY-KLEEN SYSTEMS INC Not reported Not reported 212 - Oxygenated solvents (acetone, butanol, ethyl acetate, etc. F003 H141 - Storage, Bulking, And/Or Transfer Off Site--No Treatment/Reovery (H010-H129) Or (H131-H135) 0.0135 27 Р D039 D035 D018 D001 Not reported 20120615 5/29/2013 22:15:15 20120628 003197127SKS TXR000050930 SAFETY-KLEEN SYSTEMS INC OKD981588791 TRIAD TRANSPORT INC TXD077603371 SAFETY-KLEEN SYSTEMS INC Not reported Not reported 343 - Unspecified organic liquid mixture U002 H061 - Fuel Blending Prior To Energy Recovery At Another Site 0.1 200 Ρ D001 Not reported Not reported Not reported Not reported 20120518 5/30/2013 22:15:15 20120531 003272712SKS TXR000050930 SAFETY-KLEEN SYSTEMS INC

Database(s)

EDR ID Number EPA ID Number

S113798222

## **GENESIS SUPREME RV** (Continued)

Trans 2 EPA ID: Trans 2 Name: TSDF EPA ID: Trans Name: TSDF Alt EPA ID: **TSDF Alt Name:** CA Waste Code: RCRA Code: **Disposal Method:** Quantity Tons: Waste Quantity: Quantity Unit: Additional Code 1: Additional Code 2: Additional Code 3: Additional Code 4: Additional Code 5: Shipment Date: Creation Date: Receipt Date: Manifest ID: Trans EPA ID: Trans Name: Trans 2 EPA ID: Trans 2 Name: TSDF EPA ID: Trans Name: TSDF Alt EPA ID: TSDF Alt Name: CA Waste Code: RCRA Code: **Disposal Method:** Quantity Tons: Waste Quantity: Quantity Unit: Additional Code 1: Additional Code 2: Additional Code 3: Additional Code 4: Additional Code 5: Shipment Date: Creation Date: Receipt Date: Manifest ID: Trans EPA ID: Trans Name: Trans 2 EPA ID: Trans 2 Name: TSDF EPA ID: Trans Name: TSDF Alt EPA ID: TSDF Alt Name: CA Waste Code:

OKD981588791 TRIAD TRANSPORT NVT330010000 US ECOLOGY NEVADA Not reported Not reported 352 - Other organic solids D007 H132 - Landfill Or Surface Impoundment That Will Be Closed As Landfill( To Include On-Site Treatment And/Or Stabilization) 0.05 100 Ρ Not reported Not reported Not reported Not reported Not reported 20120223 8/22/2012 22:15:08 20120306 003157321SKS TXR000050930 SAFETY-KLEEN SYSTEMS INC OKD981588791 TRIAD TRANSPORT NVT330010000 US ECOLOGY NEVADA Not reported Not reported 352 - Other organic solids D007 H132 - Landfill Or Surface Impoundment That Will Be Closed As Landfill( To Include On-Site Treatment And/Or Stabilization) 0.1 200 Ρ Not reported Not reported Not reported Not reported Not reported 20120131 6/27/2012 20:30:16 20120207 003156666SKS TXR000050930 SAFETY-KLEEN SYSTEMS INC Not reported Not reported CAT000613893 SAFETY-KLEEN SYSTEMS INC Not reported Not reported 212 - Oxygenated solvents (acetone, butanol, ethyl acetate, etc.

EDR ID Number Database(s) EPA ID Number

### **GENESIS SUPREME RV** (Continued)

RCRA Code: Disposal Method: Quantity Tons: Waste Quantity: Quantity Unit: Additional Code 1:

Additional Code 1: Additional Code 2: Additional Code 3: Additional Code 4: Additional Code 5:

Shipment Date: Creation Date: Receipt Date: Manifest ID: Trans EPA ID: Trans Name: Trans 2 EPA ID: Trans 2 Name: TSDF EPA ID: Trans Name: TSDF Alt EPA ID: **TSDF Alt Name:** CA Waste Code: RCRA Code: **Disposal Method:** Quantity Tons: Waste Quantity: Quantity Unit: Additional Code 1:

Additional Code 1: Additional Code 2: Additional Code 3: Additional Code 4: Additional Code 5:

NPDES:

Name: Address: City,State,Zip: Facility Status: NPDES Number: Region: Agency Number: **Regulatory Measure ID:** Place ID: Order Number: WDID: Regulatory Measure Type: Program Type: Adoption Date Of Regulatory Measure: Effective Date Of Regulatory Measure: Termination Date Of Regulatory Measure: Expiration Date Of Regulatory Measure: **Discharge Address:** Discharge Name:

F003 H141 - Storage, Bulking, And/Or Transfer Off Site--No Treatment/Reovery (H010-H129) Or (H131-H135) 0.005 10 Ρ D039 D035 D018 D001 Not reported 20120113 5/29/2012 20:30:08 20120118 003134765SKS TXR000050930 SAFETY-KLEEN SYSTEMS INC Not reported Not reported CAT000613893 SAFETY-KLEEN SYSTEMS INC Not reported Not reported 223 - Unspecified oil-containing waste Not reported H141 - Storage, Bulking, And/Or Transfer Off Site--No Treatment/Reovery (H010-H129) Or (H131-H135) 0.075 150 Ρ Not reported Not reported Not reported Not reported Not reported

GENESIS SUPREME RV 23129 CAJALCO ROAD PERRIS, CA 92570 Not reported 8 33 1027497 Industrial Not reported Not reported Not reported Not reported Not reported Not reported Not reported

Database(s)

EDR ID Number EPA ID Number

## **GENESIS SUPREME RV** (Continued)

**Discharge City:** Not reported **Discharge State:** Not reported Discharge Zip: Not reported Status: Active Status Date: 12/04/2017 Operator Name: Genesis Supreme RV Operator Address: 23129 Cajalco Road **Operator City:** Perris **Operator State:** California Operator Zip: 92570 NPDES as of 03/2018: NPDES Number: CAS000001 Status: Active Agency Number: 0 Region: 8 **Regulatory Measure ID:** 490765 97-03-DWQ Order Number: Regulatory Measure Type: Enrollee Place ID: Not reported WDID: 8 33 1027497 Program Type: Industrial Adoption Date Of Regulatory Measure: Not reported Effective Date Of Regulatory Measure: 12/04/2017 Expiration Date Of Regulatory Measure: Not reported Termination Date Of Regulatory Measure: Not reported Discharge Name: Genesis Supreme RV Discharge Address: 23129 Cajalco Road **Discharge City:** Perris **Discharge State:** California Discharge Zip: 92570 Received Date: Not reported Processed Date: Not reported Status: Not reported Not reported Status Date: Not reported Place Size: Place Size Unit: Not reported Contact: Not reported Contact Title: Not reported Contact Phone: Not reported Not reported Contact Phone Ext: Not reported Contact Email: **Operator Name:** Not reported **Operator Address:** Not reported Operator City: Not reported **Operator State:** Not reported Operator Zip: Not reported **Operator Contact:** Not reported Not reported **Operator Contact Title:** Not reported **Operator Contact Phone: Operator Contact Phone Ext:** Not reported **Operator Contact Email:** Not reported Operator Type: Not reported Not reported Developer: **Developer Address:** Not reported **Developer City:** Not reported **Developer State:** Not reported Developer Zip: Not reported

Database(s)

EDR ID Number **EPA ID Number** 

## **GENESIS SUPREME RV** (Continued)

**Developer Contact:** Not reported **Developer Contact Title:** Constype Linear Utility Ind: Emergency Phone: **Emergency Phone Ext:** Constype Above Ground Ind: Constype Below Ground Ind: Constype Cable Line Ind: Constype Comm Line Ind: Constype Commertial Ind: Constype Electrical Line Ind: Constype Gas Line Ind: Constype Industrial Ind: Constype Other Description: Constype Other Ind: Constype Recons Ind: Constype Residential Ind: Constype Transport Ind: Constype Utility Description: Constype Utility Ind: Constype Water Sewer Ind: Dir Discharge Uswater Ind: Receiving Water Name: Certifier: Certifier Title: Certification Date: Primary Sic: Secondary Sic: Tertiary Sic: Name: TIFFANY COACHBUILDERS Address: City,State,Zip: Facility Status: NPDES Number: Region: Agency Number: **Regulatory Measure ID:** Place ID: Order Number: WDID: Regulatory Measure Type: Program Type: Adoption Date Of Regulatory Measure: Effective Date Of Regulatory Measure: Termination Date Of Regulatory Measure: Expiration Date Of Regulatory Measure: Discharge Address: Discharge Name: **Discharge City: Discharge State:** Discharge Zip: Status: Status Date: **Operator Name: Operator Address:** 

Not reported Not reported

23129 CAJALCO RD **PERRIS, CA 92570** Not reported 8 33NEC001529 Industrial Not reported Terminated 01/17/2017 Tiffany Coachbuilders 23129 Cajalco rd

Database(s)

EDR ID Number EPA ID Number

## **GENESIS SUPREME RV** (Continued)

**Operator City:** Perris Operator State: Operator Zip: NPDES as of 03/2018: NPDES Number: Status: Agency Number: Region: 8 **Regulatory Measure ID:** Order Number: Regulatory Measure Type: Place ID: WDID: Program Type: Adoption Date Of Regulatory Measure: Effective Date Of Regulatory Measure: Expiration Date Of Regulatory Measure: Termination Date Of Regulatory Measure: Discharge Name: Discharge Address: **Discharge City: Discharge State:** Discharge Zip: Received Date: Processed Date: Status: Status Date: Place Size: 6 Place Size Unit: Contact: Contact Title: Contact Phone: Contact Phone Ext: Contact Email: **Operator Name:** Operator Address: **Operator City: Operator State:** Operator Zip: **Operator Contact: Operator Contact Title: Operator Contact Phone: Operator Contact Phone Ext: Operator Contact Email:** Operator Type: Developer: **Developer Address: Developer City:** Developer State: Developer Zip: **Developer Contact: Developer Contact Title:** Constype Linear Utility Ind: **Emergency Phone: Emergency Phone Ext:** Constype Above Ground Ind: Constype Below Ground Ind:

California 92570 Not reported Not reported Not reported 463333 Not reported Industrial Not reported 8 33NEC001529 Not reported Not reported Not reported Not reported 10/01/2016 Not reported Not reported Not reported Not reported Not reported 09/18/2015 11/18/2015 Terminated 01/17/2017 Acres Ben Clymer Not reported 951-657-2680 Not reported jim@tiffanylimo.com Tiffany Coachbuilders 23129 Cajalco rd Perris California 92570 Jim Powell Shop Mgr. 951-657-2680 Not reported Jim@tiffanylimo.com **Private Business** Not reported Not reported Not reported California Not reported Not reported

Database(s)

EDR ID Number EPA ID Number

## **GENESIS SUPREME RV** (Continued)

Constype Cable Line Ind: Not reported Constype Comm Line Ind: Not reported Constype Commertial Ind: Not reported Constype Electrical Line Ind: Not reported Constype Gas Line Ind: Not reported Not reported Constype Industrial Ind: Constype Other Description: Not reported Constype Other Ind: Not reported Constype Recons Ind: Not reported Constype Residential Ind: Not reported Constype Transport Ind: Not reported Constype Utility Description: Not reported Constype Utility Ind: Not reported Constype Water Sewer Ind: Not reported Dir Discharge Uswater Ind: Not reported **Receiving Water Name:** Not reported Ben Clymer Certifier: Certifier Title: Owner Certification Date: 18-SEP-15 3711-Motor Vehicles and Passenger Car Bodies Primary Sic: Secondary Sic: Not reported **Tertiary Sic:** Not reported NPDES Number: CAS000001 Status: Terminated Agency Number: Ο Region: 8 **Regulatory Measure ID:** 463333 Order Number: 97-03-DWQ Regulatory Measure Type: Enrollee Place ID: Not reported WDID: 8 33NEC001529 Program Type: Industrial Adoption Date Of Regulatory Measure: Not reported Effective Date Of Regulatory Measure: 11/18/2015 Expiration Date Of Regulatory Measure: Not reported Termination Date Of Regulatory Measure: 10/01/2016 **Discharge Name: Tiffany Coachbuilders Discharge Address:** 23129 Cajalco rd **Discharge City:** Perris Discharge State: California Discharge Zip: 92570 Received Date: Not reported Processed Date: Not reported Not reported Status: Status Date: Not reported Place Size: Not reported Place Size Unit: Not reported Contact: Not reported Contact Title: Not reported Contact Phone: Not reported Contact Phone Ext: Not reported Not reported Contact Email: **Operator Name:** Not reported **Operator Address:** Not reported Not reported Operator City: **Operator State:** Not reported

Not reported Not reported Database(s)

EDR ID Number **EPA ID Number** 

## **GENESIS SUPREME RV** (Continued)

Operator Zip: **Operator Contact:** Operator Contact Title: Operator Contact Phone: **Operator Contact Phone Ext: Operator Contact Email:** Operator Type: Developer: Developer Address: **Developer City:** Developer State: Developer Zip: **Developer Contact: Developer Contact Title:** Constype Linear Utility Ind: **Emergency Phone: Emergency Phone Ext:** Constype Above Ground Ind: Constype Below Ground Ind: Constype Cable Line Ind: Constype Comm Line Ind: Constype Commertial Ind: Constype Electrical Line Ind: Constype Gas Line Ind: Constype Industrial Ind: Constype Other Description: Constype Other Ind: Constype Recons Ind: Constype Residential Ind: Constype Transport Ind: Constype Utility Description: Constype Utility Ind: Constype Water Sewer Ind: Dir Discharge Uswater Ind: Receiving Water Name: Certifier: Certifier Title: Certification Date: Primary Sic: Secondary Sic: Tertiary Sic: Name: Address: City,State,Zip: Facility Status: NPDES Number: Region: Agency Number:

**Regulatory Measure ID:** 

Regulatory Measure Type:

Adoption Date Of Regulatory Measure:

Place ID:

Order Number: WDID:

Program Type:

Not reported GENESIS SUPREME RV 23129 CAJALCO ROAD **PERRIS, CA 92570** 

# Active CAS000001 0 490765 Not reported 97-03-DWQ 8 33 1027497 Enrollee Industrial Not reported

8

Database(s)

EDR ID Number EPA ID Number

## **GENESIS SUPREME RV** (Continued)

Effective Date Of Regulatory Measure: 12/04/2017 Termination Date Of Regulatory Measure: Not reported Expiration Date Of Regulatory Measure: Not reported **Discharge Address:** 23129 Cajalco Road **Discharge Name:** Genesis Supreme RV **Discharge City:** Perris Discharge State: California Discharge Zip: 92570 Status: Not reported Status Date: Not reported **Operator Name:** Not reported Operator Address: Not reported **Operator City:** Not reported **Operator State:** Not reported Operator Zip: Not reported NPDES as of 03/2018: NPDES Number: CAS000001 Status: Active Agency Number: 0 Region: 8 490765 **Regulatory Measure ID:** Order Number: 97-03-DWQ Regulatory Measure Type: Enrollee Place ID: Not reported WDID: 8 33 1027497 Program Type: Industrial Adoption Date Of Regulatory Measure: Not reported Effective Date Of Regulatory Measure: 12/04/2017 Expiration Date Of Regulatory Measure: Not reported Termination Date Of Regulatory Measure: Not reported Discharge Name: Genesis Supreme RV **Discharge Address:** 23129 Cajalco Road **Discharge City:** Perris **Discharge State:** California Discharge Zip: 92570 Received Date: Not reported Processed Date: Not reported Status: Not reported Status Date: Not reported Place Size: Not reported Place Size Unit: Not reported Contact: Not reported Contact Title: Not reported Contact Phone: Not reported Contact Phone Ext: Not reported Contact Email: Not reported **Operator Name:** Not reported **Operator Address:** Not reported **Operator City:** Not reported **Operator State:** Not reported Operator Zip: Not reported **Operator Contact:** Not reported Not reported **Operator Contact Title:** Operator Contact Phone: Not reported **Operator Contact Phone Ext:** Not reported **Operator Contact Email:** Not reported Operator Type: Not reported

Not reported

Not reported

Database(s)

EDR ID Number EPA ID Number

## **GENESIS SUPREME RV** (Continued)

Developer: **Developer Address:** Developer City: Developer State: Developer Zip: **Developer Contact: Developer Contact Title:** Constype Linear Utility Ind: Emergency Phone: **Emergency Phone Ext:** Constype Above Ground Ind: Constype Below Ground Ind: Constype Cable Line Ind: Constype Comm Line Ind: Constype Commertial Ind: Constype Electrical Line Ind: Constype Gas Line Ind: Constype Industrial Ind: Constype Other Description: Constype Other Ind: Constype Recons Ind: Constype Residential Ind: Constype Transport Ind: Constype Utility Description: Constype Utility Ind: Constype Water Sewer Ind: Dir Discharge Uswater Ind: **Receiving Water Name:** Certifier: Certifier Title: Certification Date: Primary Sic: Secondary Sic: Tertiary Sic:

### CIWQS:

Name: Address: City,State,Zip: Agency: Agency Address: Place/Project Type: SIC/NAICS: Region: Program: **Regulatory Measure Status:** Regulatory Measure Type: Order Number: WDID: NPDES Number: Adoption Date: Effective Date: Termination Date: Expiration/Review Date: Design Flow: Major/Minor:

Not reported Not reported

**GENESIS SUPREME RV** 23129 CAJALCO ROAD PERRIS, CA 92570 Genesis Supreme RV 23129 Cajalco Road, Perris, CA 92570 Industrial - Travel Trailers and Campers 3792 8 INDSTW Active Storm water industrial 2014-0057-DWQ 8 331027497 CAS000001 Not reported 12/04/2017 Not reported Not reported Not reported Not reported

Not reported

Not reported

0

0

Database(s)

EDR ID Number EPA ID Number

## S113798222

## **GENESIS SUPREME RV** (Continued)

Complexity: TTWQ: Enforcement Actions within 5 years: Violations within 5 years: Latitude: Longitude:

Name: Address: City,State,Zip: Agency: Agency Address: Place/Project Type: SIC/NAICS: Region: Program: Regulatory Measure Status: Regulatory Measure Type: Order Number: WDID: NPDES Number: Adoption Date: Effective Date: Termination Date: Expiration/Review Date: Design Flow: Major/Minor: Complexity: TTWQ: Enforcement Actions within 5 years: Violations within 5 years: Latitude: Longitude:

## CERS:

Name: Address: City,State,Zip: Site ID: CERS ID: CERS Description:

Affiliation: Affiliation Type Desc: Entity Name: Entity Title: Affiliation Address: Affiliation City: Affiliation Country: Affiliation Country: Affiliation Zip: Affiliation Phone:

> Name: Address: City,State,Zip:

33.8367 -117.25825 TIFFANY COACHBUILDERS 23129 CAJALCO RD **PERRIS, CA 92570 Tiffany Coachbuilders** 23129 Cajalco rd, Perris, CA 92570 Industrial - Motor Vehicles and Passenger Car Bodies 3711 8 INDSTW Terminated Storm water industrial 2014-0057-DWQ 8 33NEC001529 CAS000001 Not reported 11/18/2015 10/01/2016 Not reported Not reported Not reported Not reported Not reported 0 0 33.8367 -117.25825 **GENESIS SUPREME RV** 23129 CAJALCO ROAD **PERRIS, CA 92570** 532701 858706 Industrial Facility Storm Water

Owner/Operator Genesis Supreme RV Operator 23129 Cajalco Road Perris CA Not reported 92570 Not reported

GENESIS SUPREME RV INC 23129 CAJALCO RD PERRIS, CA 92570

Database(s)

EDR ID Number EPA ID Number

GENESIS SUPREME RV (Continued)		<b>S1</b> 1
Site ID:	162291	
CERS ID:	10326670	
CERS Description:	Chemical Storage Facilities	
Violations:		
Site ID:	162291	
Site Name:	Genesis Supreme RV Inc	
Violation Date:	08-28-2017	
Citation:	HSC 6.95 25508(a)(1) - California Health and Safety Code, Chapter 6.95, Section(s) 25508(a)(1)	
Violation Description:	Failure to establish and electronically submit an adequate training program in safety procedures in the event of a release or threatened release of a hazardous material.	
Violation Notes:	Returned to compliance on 01/10/2018.	
Violation Division:	Riverside County Department of Env Health	
Violation Program:	HMRRP	
Violation Source:	CERS	
Site ID:	162291	
Site Name:	Genesis Supreme RV Inc	
Violation Date:	08-28-2017	
Citation:	HSC 6.95 25508(a)(1) - California Health and Safety Code, Chapter	
	6.95, Section(s) 25508(a)(1)	
Violation Description:	Failure to establish and electronically submit an adequate emergency	/
	response plan and procedures for a release or threatened release of	а
	hazardous material.	
Violation Notes:	Returned to compliance on 01/10/2018.	
Violation Division:	Riverside County Department of Env Health	
Violation Program:	HMRRP	
Violation Source:	CERS	
Site ID:	162291	
Site Name:	Genesis Supreme RV Inc	
Violation Date:	08-28-2017	
Citation:	HSC 6.95 25507 - California Health and Safety Code, Chapter 6.95, Section(s) 25507	
Violation Description:	Failure to adequately establish and implement a business plan when storing/handling a hazardous material at or above reportable quantities.	
Violation Notes:	Returned to compliance on 01/10/2018.	
Violation Division:	Riverside County Department of Env Health	
Violation Program:	HMRRP	
Violation Source:	CERS	
Site ID:	162291	
Site Name:	Genesis Supreme RV Inc	
Violation Date:	08-28-2017	
Citation:	HSC 6.95 25508(a)(1) - California Health and Safety Code, Chapter 6.95, Section(s) 25508(a)(1)	
Violation Description:	Failure to complete and electronically submit a business plan when storing/handling a hazardous material at or above reportable quantities.	
Violation Notes:	Returned to compliance on 01/10/2018.	
Violation Division:	Riverside County Department of Env Health	
Violation Program:	HMRRP	
Violation Source:	CERS	
Site ID:	162291	

EDR ID Number Database(s) EPA ID Number

# **GENESIS SUPREME RV (Continued)**

NESIS SUPREME RV (Continued)	S113
Site Name:	Genesis Supreme RV Inc
Violation Date:	11-20-2013
Citation:	19 CCR 4 2729.5 - California Code of Regulations, Title 19, Chapter 4,
	Section(s) 2729.5
Violation Description:	Failure to submit inventory reports (Activities, Owner/Operator,
	Hazardous Materials Descriptions and Map pages, if required.
	Documentation must be resubmitted (for facilities which exceed EPCRA
	thresholds) or re-certified (for facilities which do not exceed EPCRA
	thresholds) by March 1.
Violation Notes:	Returned to compliance on 01/15/2014.
Violation Division:	Riverside County Department of Env Health
Violation Program:	HMRRP
Violation Source:	CERS
Site ID:	162291
Site Name:	Genesis Supreme RV Inc
Violation Date:	11-20-2013
Citation:	HSC 6.95 Multiple - California Health and Safety Code, Chapter 6.95,
	Section(s) Multiple
Violation Description:	Business Plan Program - Training - General
Violation Notes:	Returned to compliance on 01/15/2014.
Violation Division:	Riverside County Department of Env Health
Violation Program:	HMRRP
Violation Source:	CERS
Site ID:	162291
Site Name:	Genesis Supreme RV Inc
Violation Date:	08-28-2017
Citation:	HSC 6.95 25505(a)(4) - California Health and Safety Code, Chapter
	6.95, Section(s) 25505(a)(4)
Violation Description:	Failure to provide initial and annual training to all employees in
	safety procedures in the event of a release or threatened release of a
	hazardous material or failure to document and maintain training
	records for a minimum of three years.
Violation Notes:	Returned to compliance on 06/13/2018.
Violation Division:	Riverside County Department of Env Health
Violation Program:	HMRRP
Violation Source:	CERS
Site ID:	162291
Site Name:	Genesis Supreme RV Inc
Violation Date:	08-28-2017
Citation:	19 CCR 6.95 25508(a)(1) - California Code of Regulations, Title 19,
	Chapter 6.95, Section(s) 25508(a)(1)
Violation Description:	Failure to complete and electronically submit the Business Activities
	Page and/or Business Owner Operator Identification Page.
Violation Notes:	Returned to compliance on 01/10/2018.
Violation Division:	Riverside County Department of Env Health
Violation Program:	HMRRP
Violation Source:	CERS
Site ID:	162291
Site Name:	Genesis Supreme RV Inc
Violation Date:	08-28-2017
Citation:	HSC 6.95 25505(c) - California Health and Safety Code, Chapter 6.95,
	Section(s) 25505(c)
Violation Description:	Failure to have a business plan readily available to personnel of the

EDR ID Number Database(s) EPA ID Number

# **GENESIS SUPREME RV** (Continued)

Violation Notes:       Returned to compliance on 01/15/2014.         Violation Division:       Riverside County Department of Env Health         Violation Program:       HW         Violation Source:       CERS         Site ID:       162291         Site Name:       Genesis Supreme RV Inc         Violation Date:       08-28-2017         Citation:       HSC 6.95 25508(a)(1) - California Health and Safety Code, Chapter 6.95, Section(s) 25508(a)(1)         Violation Description:       Failure to complete and electronically submit hazardous material inventory information for all reportable hazardous materials on site at or above reportable quantities.         Violation Notes:       Returned to compliance on 01/10/2018.         Violation Notes:       Returned to compliance on 01/10/2018.         Violation Notes:       Returned to compliance on 12/2017.         Violation Date:       11-28-2017         Citation:       HSC 6.95 25508.2 - California Health and Safety Code, Chapter 6.95, Section(s) 25508.2 - California Health and Safety Code, Chapter 6.95, Section(s) 25508.2 - California Health and Safety Code, Chapter 6.95, Section(s) 25508.2 - California Health and Safety Code, Chapter 6.95, Section(s) 25508.2 - California Health and Safety Code, Chapter 6.95, Section(s) 25508.2 - California Health and Safety Code, Chapter 6.95, Section(s) 25508.2 - California Health and Safety Code, Chapter 6.95, Section(s) 25508.2 - California Health and Safety Code, Chapter 6.95, Section(s) 25508(a) - California Health and Safety Code, Chapter 6.95,	Violation Notes: Violation Division: Violation Program: Violation Source:	business or the unified program facility with responsibilities for emergency response or training. Returned to compliance on 01/10/2018. Riverside County Department of Env Health HMRRP CERS
Site Name:       Genesis Supreme RV Inc         Violation Date:       08-28-2017         Citation:       HSC 6.95 25508(a)(1) - California Health and Safety Code, Chapter 6.95, Section(s) 25508(a)(1)         Violation Description:       Failure to complete and electronically submit hazardous material inventory information for all reportable hazardous materials on site at or above reportable quantities.         Violation Notes:       Returned to compliance on 01/10/2018.         Violation Division:       Riverside County Department of Env Health         Violation Source:       CERS         Site ID:       162291         Site Name:       Genesis Supreme RV Inc         Violation Date:       11-28-2017         Citation:       HSC 6.95 25508.2 - California Health and Safety Code, Chapter 6.95, Section(s) 25508.2         Violation Description:       Failure to annually review and electronically certify that the business plan is complete and accurate on or before the annual due date.         Violation Notes:       Returned to compliance on 12/21/2017.         Violation Notes:       Returned to compliance on 12/21/2017.         Violation Darce:       CERS         Site ID:       162291         Site Name:       Genesis Supreme RV Inc         Violation Notes:       Returned to compliance on 12/21/2017.         Violation Darce:       CERS	Site Name: Violation Date: Citation: Violation Description: Violation Notes: Violation Division: Violation Program:	Genesis Supreme RV Inc 11-20-2013 HSC 6.67 Multiple - California Health and Safety Code, Chapter 6.67, Section(s) Multiple Haz Waste Generator Program - Administration/Documentation - General Returned to compliance on 01/15/2014. Riverside County Department of Env Health HW
Site Name:Genesis Supreme RV IncViolation Date:11-28-2017Citation:HSC 6.95 25508.2 - California Health and Safety Code, Chapter 6.95, Section(s) 25508.2Violation Description:Failure to annually review and electronically certify that the business plan is complete and accurate on or before the annual due date.Violation Notes:Returned to compliance on 12/21/2017.Violation Division:Riverside County Department of Env HealthViolation Program:HMRRPViolation Source:CERSSite ID:162291Site Name:Genesis Supreme RV IncViolation Date:08-28-2017Citation:HSC 6.95 25508(a)(1) - California Health and Safety Code, Chapter 6.95, Section(s) 25508(a)(1)Violation Description:Failure to complete and electronically submit a site map with all required content.Violation Notes:Returned to compliance on 01/10/2018.Violation Division:Riverside County Department of Env Health	Site Name: Violation Date: Citation: Violation Description: Violation Notes: Violation Division: Violation Program:	Genesis Supreme RV Inc 08-28-2017 HSC 6.95 25508(a)(1) - California Health and Safety Code, Chapter 6.95, Section(s) 25508(a)(1) Failure to complete and electronically submit hazardous material inventory information for all reportable hazardous materials on site at or above reportable quantities. Returned to compliance on 01/10/2018. Riverside County Department of Env Health HMRRP
Site Name:Genesis Supreme RV IncViolation Date:08-28-2017Citation:HSC 6.95 25508(a)(1) - California Health and Safety Code, Chapter 6.95, Section(s) 25508(a)(1)Violation Description:Failure to complete and electronically submit a site map with all required content.Violation Notes:Returned to compliance on 01/10/2018.Violation Division:Riverside County Department of Env Health HMRRP	Site Name: Violation Date: Citation: Violation Description: Violation Notes: Violation Division: Violation Program:	Genesis Supreme RV Inc 11-28-2017 HSC 6.95 25508.2 - California Health and Safety Code, Chapter 6.95, Section(s) 25508.2 Failure to annually review and electronically certify that the business plan is complete and accurate on or before the annual due date. Returned to compliance on 12/21/2017. Riverside County Department of Env Health HMRRP
Site ID: 162291	Site Name: Violation Date: Citation: Violation Description: Violation Notes: Violation Division: Violation Program: Violation Source:	Genesis Supreme RV Inc 08-28-2017 HSC 6.95 25508(a)(1) - California Health and Safety Code, Chapter 6.95, Section(s) 25508(a)(1) Failure to complete and electronically submit a site map with all required content. Returned to compliance on 01/10/2018. Riverside County Department of Env Health HMRRP CERS

EDR ID Number Database(s) EPA ID Number

### **GENESIS SUPREME RV** (Continued)

### S113798222

Site Name: Genesis Supreme RV Inc 11-20-2013 Violation Date: HSC 6.95 Multiple - California Health and Safety Code, Chapter 6.95, Citation: Section(s) Multiple Violation Description: Business Plan Program - Administration/Documentation - General Returned to compliance on 01/15/2014. Violation Notes: Riverside County Department of Env Health Violation Division: Violation Program: HMRRP Violation Source: CERS Site ID: 162291 Site Name: Genesis Supreme RV Inc 08-28-2017 Violation Date: Citation: **Un-Specified** Violation Description: Business Plan Program - Operations/Maintenance - General Local Ordinance Returned to compliance on 06/13/2018. Violation Notes: Violation Division: Riverside County Department of Env Health Violation Program: HMRRP Violation Source: CERS Evaluation: Eval General Type: Other/Unknown Eval Date: 07-15-2014 Violations Found: No Other, not routine, done by local agency Eval Type: Eval Notes: Not reported Eval Division: Riverside County Department of Env Health Eval Program: HMRRP Eval Source: CERS Eval General Type: **Compliance Evaluation Inspection** Eval Date: 08-28-2017 Violations Found: Yes Eval Type: Routine done by local agency Eval Notes: Not reported Eval Division: Riverside County Department of Env Health Eval Program: HMRRP CERS Eval Source: Other/Unknown Eval General Type: Eval Date: 06-13-2018 Violations Found: No Eval Type: Other, not routine, done by local agency Not reported Eval Notes: Eval Division: Riverside County Department of Env Health Eval Program: HMRRP Eval Source: CERS Eval General Type: **Compliance Evaluation Inspection** 11-20-2013 Eval Date: Violations Found: Yes Eval Type: Routine done by local agency Eval Notes: Not reported Eval Division: Riverside County Department of Env Health Eval Program: HW Eval Source: CERS

Database(s)

EDR ID Number EPA ID Number

# GENESIS SUPREME RV (Continued)

SENESIS SUPREME RV (Continued)	2
Eval General Type:	Compliance Evaluation Inspection
Eval Date:	11-20-2013
Violations Found:	Yes
Eval Type:	Routine done by local agency
Eval Notes:	Not reported
Eval Division:	Riverside County Department of Env Health
Eval Program:	HMRRP
Eval Source:	CERS
Eval General Type:	Other/Unknown
Eval Date:	11-28-2017
Violations Found:	Yes
Eval Type:	Other, not routine, done by local agency
Eval Notes:	Not reported
Eval Division:	Riverside County Department of Env Health
Eval Program:	HMRRP
Eval Source:	CERS
Eval General Type:	Other/Unknown
Eval Date:	01-15-2014
Violations Found:	No
Eval Type:	Other, not routine, done by local agency
Eval Notes:	Not reported
Eval Division: Eval Program:	Riverside County Department of Env Health HMRRP
Eval Source:	CERS
Eval General Type:	Other/Unknown
Eval Date:	01-15-2014
Violations Found:	No
Eval Type:	Other, not routine, done by local agency
Eval Notes:	Not reported
Eval Division: Eval Program:	Riverside County Department of Env Health HW
Eval Source:	CERS
Enforcement Action:	
Site ID:	162291
Site Name:	Genesis Supreme RV Inc
Site Address:	23129 CAJALCO RD
Site City:	PERRIS
Site Zip:	92570
Enf Action Date: Enf Action Type:	11-20-2013 Notice of Violation (Unified Program)
Enf Action Description:	Notice of Violation (officed Program) Notice of Violation Issued by the Inspector at the Time of Inspection
Enf Action Notes:	Not reported
Enf Action Division:	Riverside County Department of Env Health
Enf Action Program:	HMRRP
Enf Action Source:	CERS
Site ID:	162291
Site Name:	Genesis Supreme RV Inc
Site Address:	23129 CAJALCO RD
Site City:	PERRIS
Site Zip:	92570
Enf Action Date:	11-20-2013
Enf Action Type:	Notice of Violation (Unified Program)

EDR ID Number Database(s) EPA ID Number

### **GENESIS SUPREME RV** (Continued)

Enf Action Description:

Enf Action Notes:

Enf Action Division: Enf Action Program:

Enf Action Source:

### S113798222

Notice of Violation Issued by the Inspector at the Time of Inspection Not reported Riverside County Department of Env Health HW CERS

# Coordinates:

Site ID: Facility Name: Env Int Type Code: Program ID: Coord Name: Ref Point Type Desc: Latitude: Longitude:

## Affiliation:

Affiliation Type Desc: Entity Name: Entity Title: Affiliation Address: Affiliation City: Affiliation State: Affiliation Country: Affiliation Zip: Affiliation Phone:

Affiliation Type Desc: Entity Name: Entity Title: Affiliation Address: Affiliation City: Affiliation State: Affiliation Country: Affiliation Zip: Affiliation Phone:

Affiliation Type Desc: Entity Name: Entity Title: Affiliation Address: Affiliation City: Affiliation State: Affiliation Country: Affiliation Zip: Affiliation Phone:

Affiliation Type Desc: Entity Name: Entity Title: Affiliation Address: Affiliation City: Affiliation State: Affiliation Country: Affiliation Zip: Affiliation Phone: Genesis Supreme RV Inc HWG 10326670 Not reported Center of a facility or station. 33.836700 -117.258260

162291

Document Preparer Pablo Carmona Not reported Legal Owner

Pablo Carmona Not reported 23129 Cajalco Rd Perris CA United States 92570 (951) 712-7051

Operator Pablo Carmona Not reported Not reported Not reported Not reported Not reported (951) 712-7051

Parent Corporation Genesis Supreme R V Not reported Not reported Not reported Not reported Not reported Not reported Not reported

## Map ID Direction Distance Elevation Site

## MAP FINDINGS

**Environmental Contact** 

Michelle Treangen

23129 Cajalco Rd

Not reported

Perris

CA

Database(s)

EDR ID Number EPA ID Number

### **GENESIS SUPREME RV** (Continued)

Affiliation Type Desc: Entity Name: Entity Title: Affiliation Address: Affiliation City: Affiliation State: Affiliation Country: Affiliation Zip: Affiliation Phone:

Affiliation Type Desc: Entity Name: Entity Title: Affiliation Address: Affiliation City: Affiliation State: Affiliation Country: Affiliation Zip: Affiliation Phone:

Affiliation Type Desc: Entity Name: Entity Title: Affiliation Address: Affiliation City: Affiliation State: Affiliation Country: Affiliation Zip: Affiliation Phone:

Affiliation Type Desc: Entity Name: Entity Title: Affiliation Address: Affiliation City: Affiliation State: Affiliation Country: Affiliation Zip: Affiliation Phone:

Affiliation Type Desc: Entity Name: Entity Title: Affiliation Address: Affiliation City: Affiliation State: Affiliation Country: Affiliation Zip: Affiliation Phone: Not reported 92570 Not reported Facility Mailing Address Mailing Address Not reported 23129 Cajalco Rd Perris CA Not reported 92570 Not reported Identification Signer Pablo Carmona Owner

Not reported Not reported Not reported Not reported Not reported Not reported

CUPA District Riverside Cnty Env Health Not reported 4065 County Circle Drive, Room 104 Riverside CA Not reported 92503 (951) 358-5055

Property Owner Pablo Carmona Not reported 23129 Cajalco Rd Perris CA United States 92570 (951) 337-0254

HWTS:

Name: Address: Address 2: City,State,Zip: EPA ID: LIMOS BY TIFFANY INC DBA TIFFANY COACHWORKS 23129 CAJALCO RD Not reported PERRIS, CA 925707298 CAL000342625

Database(s)

EDR ID Number **EPA ID Number** 

S113798222

## **GENESIS SUPREME RV** (Continued)

Inactive Date:

Create Date: Last Act Date:

Mailing Name: Mailing Address:

Owner Name:

Owner Address:

Contact Name:

City,State,Zip:

Create Date:

NAICS Code:

Inactive Date: Facility Name:

Facility City:

Facility Address:

Facility County:

Facility State:

Facility Zip:

Facility Address 2:

NAICS Description:

Issued EPA ID Date:

NAICS: EPA ID:

Contact Address:

Contact Address 2:

Owner Address 2:

Owner City,State,Zip:

Mailing Address 2:

06/30/2013 04/28/2009 01/27/2016 Not reported PO BOX 46 Not reported Mailing City, State, Zip: PERRIS, CA 925720046 LIMOS BY TIFFANY INC 23129 CAJALCO RD Not reported PERRIS, CA 925707298 **J POWELL** 23129 CAJALCO RD Not reported PERRIS, CA 925707298 CAL000342625 2009-04-28 13:49:05 336992 Military Armored Vehicle, Tank, and Tank Component Manufacturing 2009-04-28 13:49:05 2013-06-30 00:00:00 LIMOS BY TIFFANY INC DBA TIFFANY COACHWORKS 23129 CAJALCO RD Not reported PERRIS 33 CA 925707298

#### MWD - CHEMICAL UNLOADING FACILITY (CUF) 4 South **19760 SEATON AVE** PERRIS, CA 92570 1/8-1/4 0.163 mi. 862 ft.

**Relative:** Higher

Actual: 1562 ft. CERS HAZ WASTE: Name:

Address: City,State,Zip: Site ID: CERS ID: **CERS** Description:

Name: Address: City,State,Zip: Site ID: CERS ID: **CERS** Description: MWD - CHEMICAL UNLOADING FACILITY (CUF) 19760 SEATON AVE **PERRIS, CA 92570** 50756 10033822 Hazardous Chemical Management

MWD - CHEMICAL UNLOADING FACILITY (CUF) 19760 SEATON AVE **PERRIS, CA 92570** 50756 10033822 Hazardous Waste Generator

CHMIRS:

Name: Address: City,State,Zip: **OES Incident Number:** 

Not reported 19760 SEATON AVE PERRIS, CA 18-8625

CERS HAZ WASTE **CHMIRS** N/A CERS

# MAP FINDINGS

Database(s)

EDR ID Number EPA ID Number

# MWD - CHEMICAL UNLOADING FACILITY (CUF) (Continued)

D - CHEMICAE ONEOADING I ACIEITI (COT)	(continued)
OES notification:	12/19/2018
OES Date:	Not reported
OES Time:	Not reported
Date Completed:	Not reported
Property Use:	Not reported
Agency Id Number:	Not reported
Agency Incident Number:	Not reported
Time Notified:	Not reported
Time Completed:	Not reported
Surrounding Area:	Not reported
Estimated Temperature:	Not reported
Property Management:	Not reported
More Than Two Substances Involved?:	Not reported
Resp Agncy Personel # Of Decontaminated:	Not reported
Responding Agency Personel # Of Injuries:	Not reported
Responding Agency Personel # Of Fatalities:	Not reported
Others Number Of Decontaminated:	Not reported
Others Number Of Injuries:	Not reported
Others Number Of Fatalities:	Not reported
Vehicle Make/year:	Not reported
Vehicle License Number: Vehicle State:	Not reported
Vehicle Id Number:	Not reported
CA DOT PUC/ICC Number:	Not reported Not reported
Company Name:	Not reported
Reporting Officer Name/ID:	Not reported
Report Date:	Not reported
Facility Telephone:	Not reported
Waterway Involved:	No
Waterway:	Not reported
Spill Site:	Other
Cleanup By:	Unrecoverable
Containment:	Not reported
What Happened:	Not reported
Туре:	Not reported
Measure:	Not reported
Other:	Not reported
Туре:	VAPOR
Measure:	Lbs.
Other:	Not reported
Date/Time:	1235
Year:	2018
Agency:	Municipal Water Dist.
Incident Date:	12/18/2018
Admin Agency:	Riverside County Environmental Health
Amount:	Not reported
Contained:	Stopped,Contained
Site Type: E Date:	Not reported
	Not reported
Substance:	Chlorine Gas 7.9 Parts Per Million
Quantity Released: Unknown:	Not reported
Substance #2:	Not reported
Substance #3:	Not reported
Evacuations:	Not reported
Number of Injuries:	Not reported
Number of Fatalities:	Not reported

Database(s)

EDR ID Number EPA ID Number

#1 Pipeline:	No	
#2 Pipeline:	No	
#3 Pipeline:	No	
#1 Vessel >= 300 Tons:	No	
#2 Vessel >= 300 Tons:	No	
#3 Vessel >= 300 Tons:	No	
Evacs:	No	
Injuries:	No	
Fatals:	No	
Comments:	Not reported	
Description:	Per the caller the release was due to a possible	
	loose valve resulting in the release impacting the containment area resulting ion the release being cleaned by the scrubber.	
Name:	Not reported	
Address: 19760 SEA	Not reported	
	PERRIS, CA 92570	
City,State,Zip: OES Incident Number:	18-3487	
OES notification:	05/30/2018	
OES Date:	Not reported	
OES Time:	Not reported	
Date Completed:	Not reported	
Property Use:	Not reported	
Agency Id Number:	Not reported	
Agency Incident Number:	Not reported	
Time Notified:	Not reported	
Time Completed:	Not reported	
Surrounding Area:	Not reported	
Estimated Temperature:	Not reported	
Property Management:	Not reported	
More Than Two Substances Involved?:	Not reported	
Resp Agncy Personel # Of Decontaminated:	Not reported	
Responding Agency Personel # Of Injuries:	Not reported	
Responding Agency Personel # Of Fatalities:	Not reported	
Others Number Of Decontaminated:	Not reported	
Others Number Of Injuries:	Not reported	
Others Number Of Fatalities:	Not reported	
Vehicle Make/year:	Not reported	
Vehicle License Number:	Not reported	
Vehicle State:	Not reported	
Vehicle Id Number:	Not reported	
CA DOT PUC/ICC Number:	Not reported	
Company Name:	Not reported	
Reporting Officer Name/ID:	Not reported	
Report Date:	Not reported	
Facility Telephone:	Not reported	
Waterway Involved:	No	
Waterway:	Not reported	
Spill Site:	Other	
Cleanup By:	Unrecoverable	
Containment:	Not reported	
What Happened:	Not reported	
Type:	Not reported	
Measure:	Not reported	
Other:	Not reported	

Database(s)

EDR ID Number EPA ID Number

# MWD - CHEMICAL UNLOADING FACILITY (CUF) (Continued)

WD - CHEMICAL UNLOADING FACIL	ITT (COF) (Continued)
Measure:	Lbs.
Other:	Not reported
Date/Time:	918
Year:	2018
	Metro Water District of Southern CA
Agency:	
Incident Date:	05/30/2018
Admin Agency:	Riverside County Environmental Health
Amount:	Not reported
Contained:	Yes
Site Type:	Not reported
E Date:	Not reported
Substance:	Chlorine Gas, 5.29 parts per million
Quantity Released:	Unknown
Unknown:	Not reported
Substance #2:	Not reported
Substance #3:	Not reported
Evacuations:	Not reported
Number of Injuries:	Not reported
Number of Fatalities:	Not reported
#1 Pipeline:	No
#2 Pipeline:	No
#3 Pipeline:	No
#1 Vessel >= 300 Tons:	No
#2 Vessel >= 300 Tons:	No
#2 Vessel >= 300 Tons:	No
Evacs:	No
Injuries:	No
Fatals:	No
Comments:	Not reported
Description:	RP states a flow meter flange gasket failed
	during transloading, material vented into the
	atmosphere and was contained in a room and
	dissipated, the release was isolated at 0925
	hours, the room was scrubbed and the gas was
	neutralized, RP handled containment and cleanup.
CERS:	
Name:	MWD - CHEMICAL UNLOADING FACILITY (CUF)
Address:	19760 SEATON AVE
City,State,Zip:	PERRIS, CA 92570
Site ID:	50756
CERS ID:	10033822
CERS Description:	Chemical Storage Facilities
Violations:	-
Site ID:	50756
Site Name:	MWD - Chemical Unloading Facility (CUF)
Violation Date:	07-20-2017
Citation:	19 CCR 4.5 2760.1(d)(2) - California Code of Regulations, Title 19,
	Chapter 4.5, Section(s) 2760.1(d)(2)
Violation Description:	Failure to document that equipment complies with recognized and
	generally accepted good engineering practices.
Violation Notes:	Returned to compliance on 08/07/2017.
Violation Division:	Riverside County Department of Env Health
Violation Program:	CalARP
Violation Source:	CERS

EDR ID Number Database(s) EPA ID Number

## MWD - CHEMICAL UNLOADING FACILITY (CUF) (Continued)

## S123296730

Site ID: 50756 Site Name: MWD - Chemical Unloading Facility (CUF) Violation Date: 07-20-2017 Citation: **Un-Specified** Violation Description: Business Plan Program - Operations/Maintenance - General Local Ordinance Returned to compliance on 08/07/2017. Violation Notes: Violation Division: Riverside County Department of Env Health Violation Program: HMRRP Violation Source: CERS Evaluation: Eval General Type: **Compliance Evaluation Inspection** 07-20-2017 Eval Date: Violations Found: Yes Eval Type: Routine done by local agency Eval Notes: Not reported Eval Division: Riverside County Department of Env Health Eval Program: HMRRP CERS Eval Source: Eval General Type: **Compliance Evaluation Inspection** Eval Date: 12-18-2013 Violations Found: No Eval Type: Routine done by local agency Not reported Eval Notes: Eval Division: Riverside County Department of Env Health Eval Program: HMRRP Eval Source: CERS Eval General Type: **Compliance Evaluation Inspection** Eval Date: 07-20-2017 Violations Found: Yes Eval Type: Routine done by local agency Eval Notes: Not reported Eval Division: Riverside County Department of Env Health Eval Program: CalARP CERS Eval Source: Eval General Type: **Compliance Evaluation Inspection** Eval Date: 12-18-2013 Violations Found: No Eval Type: Routine done by local agency **Eval Notes:** Not reported Eval Division: Riverside County Department of Env Health Eval Program: CalARP Eval Source: CERS Coordinates: Site ID: 50756 Facility Name: MWD - Chemical Unloading Facility (CUF) Env Int Type Code: CalARP Program ID: 10033822 Coord Name: Not reported Ref Point Type Desc: Unknown Latitude: 33.833706

Database(s)

EDR ID Number EPA ID Number

MWD - CHEMICAL UNLOADING FAC	ILITY (CUF) (Continued)	S123296730
Longitude:	-117.261539	
Affiliation:		
Affiliation Type Desc:	CUPA District	
Entity Name:	Riverside Cnty Env Health	
Entity Title:	Not reported	
Affiliation Address:	4065 County Circle Drive, Room 104	
Affiliation City:	Riverside	
Affiliation State:	CA	
Affiliation Country:	Not reported	
Affiliation Zip:	92503	
Affiliation Phone:	(951) 358-5055	
Affiliation Type Desc:	Environmental Contact	
Entity Name:	Ignacio Verduzco	
Entity Title:	Not reported	
Affiliation Address:	Post Office Box 54153 Attn: SRS/Env. Program Support	
Affiliation City:	Los Angeles	
Affiliation State:	CA	
Affiliation Country:	Not reported	
Affiliation Zip:	90054-0153	
Affiliation Phone:	Not reported	
Affiliation Type Desc:	Parent Corporation	
Entity Name:	Metropolitan Water District of Southern California	
Entity Title:	Not reported	
Affiliation Address:	Not reported	
Affiliation City:	Not reported	
Affiliation State:	Not reported	
Affiliation Country:	Not reported	
Affiliation Zip:	Not reported	
Affiliation Phone:	Not reported	
Affiliation Type Desc:	Facility Mailing Address	
Entity Name:	Mailing Address	
Entity Title:	Not reported	
Affiliation Address:	Post Office Box 54153 Attn: SRS/Env. Program Support	
Affiliation City:	Los Angeles	
Affiliation State:	CA	
Affiliation Country:	Not reported	
Affiliation Zip: Affiliation Phone:	90054-0153	
Amilation Phone.	Not reported	
Affiliation Type Desc:	Identification Signer	
Entity Name:	Annette Eckhardt	
Entity Title:	Sr. Occupational Safety and Health Specialist	
Affiliation Address:	Not reported	
Affiliation City:	Not reported	
Affiliation State:	Not reported	
Affiliation Country:	Not reported	
Affiliation Zip:	Not reported	
Affiliation Phone:	Not reported	
Affiliation Type Desc:	Document Preparer	
Entity Name:	Anthony Fang	
Entity Title:	Not reported	
Affiliation Address:	Not reported	

#### . . . . . . . . . ...

Database(s)

EDR ID Number EPA ID Number

# MWD - CHEMICAL UNLOADING FACILITY (CUF) (Continued)

# S123296730

Affiliation City:	Not reported
Affiliation State:	Not reported
Affiliation Country:	Not reported
Affiliation Zip:	Not reported
Affiliation Phone:	Not reported
Affiliation Type Desc:	Legal Owner
Entity Name:	Metropolitan Water District of Southern California
Entity Title:	Not reported
Affiliation Address:	Post Office Box 54153 Attn: SRS/Env. Program Support
Affiliation City:	Los Angeles
Affiliation State:	CA
Affiliation Country:	United States
Affiliation Zip:	90054-0153
Affiliation Phone:	(213) 217-6000
Affiliation Type Desc:	Operator
Entity Name:	Gary Syfers
Entity Title:	Not reported
Affiliation Address:	Not reported
Affiliation City:	Not reported
Affiliation State:	Not reported
Affiliation Country:	Not reported
Affiliation Zip:	Not reported
Affiliation Phone:	(951) 776-2701
Affiliation Type Desc:	Property Owner
Entity Name:	METROPOLITAN WATER DISTRICT OF SOUTHERN CALIFORNIA
Entity Title:	Not reported
Affiliation Address:	Post Office Box 54153 Attn: SES/Env. Program Support
Affiliation City:	Los Angeles
Affiliation State:	CA
Affiliation Country:	United States
Affiliation Zip:	90054-0153
Affiliation Phone:	(213) 217-6000

5 East 1/4-1/2 0.315 mi. 1661 ft.	ECOLOGY RECYCLING SERVICES LLO 23332 CAJALCO RD PERRIS, CA 92570	C	SWRCY NPDES PROC CIWQS CERS	S110733091 N/A
Relative:			HWTS	
Lower	SWRCY:			
Actual:	Name:	ECOLOGY RECYCLING SERVICES LLC		
1529 ft.	Address:	23332 CAJALCO RD		
	City,State,Zip:	PERRIS, CA 92570		
	Reg Id:	262180		
	Cert Id:	RC262180.001		
	Mailing Address:	14150 Vine Pl		
	Mailing City:	Cerritos		
	Mailing State:	CA		
	Mailing Zip Code:	90703		
	Website:	Not reported		
	Email:	Not reported		
	Phone Number:	(562) 921-9974		
	Rural:	Y		

TC6086001.2s Page 46

Database(s)

EDR ID Number EPA ID Number

COLOGY RECYCLING SERVICES LLC		S11073309 <sup>,</sup>
	10/01/2017	
	Y	
	Y	
	Y	
	Y	
	Mon - Fri 8:00 am - 4:30 pm; Sat 8:00 am - 3:00 pm; Sun Closed	
- <b>J</b>	260754	
Organization Name:	Ecology Recycling Services LLC	
NPDES:		
Name:	ECOLOGY RECYCLING SERVICES LLC	
Address:	23332 CAJALCO ROAD	
City,State,Zip:	PERRIS, CA 92570	
Facility Status:	Not reported	
NPDES Number:	Not reported	
Region:	Not reported	
Agency Number:	Not reported	
Regulatory Measure ID:	Not reported	
Place ID:	Not reported	
Order Number:	Not reported	
WDID:	8 33MR000070	
Regulatory Measure Type:	Region 8 - Scrap Metal Permit	
Program Type:	Not reported	
Adoption Date Of Regulatory Measur	•	
Effective Date Of Regulatory Measure	•	
Termination Date Of Regulatory Mea		
Expiration Date Of Regulatory Measu		
Discharge Address:	Not reported	
Discharge Name:	Not reported	
Discharge City:	Not reported	
Discharge State:	Not reported	
Discharge Zip:	Not reported	
Status:	Active	
Status Date:	01/14/2019	
Operator Name:	Ecology Recycling Services LLC	
Operator Address:	14150 Vine Place	
Operator City:	Cerritos	
Operator State:	California	
Operator Zip:	90703	
NPDES as of 03/2018:		
NPDES Number:	Not reported	
Status:	Active	
Agency Number:	0	
Region:	8	
Regulatory Measure ID:	489674	
Order Number:	Not reported	
Regulatory Measure Type:	Enrollee	
Place ID:	Not reported	
WDID:	8 33MR000070	
Program Type:	Region 8 - Scrap Metal Permit	
Adoption Date Of Regulatory Measur		
Effective Date Of Regulatory Measure		
Expiration Date Of Regulatory Measu	•	
	sure: Not reported	
Termination Date Of Regulatory Mea		
Discharge Name: Discharge Address:	Ecology Recycling Services LLC 14150 Vine Place	

# ECOLOGY RECYCLING SERVICES LLC (Continued)

Cerritos California Database(s)

EDR ID Number EPA ID Number

# ECOLOGY RECYCLING SERVICES LLC (Continued)

**Discharge City: Discharge State:** Discharge Zip: Received Date: Processed Date: Status: Status Date: Place Size: Place Size Unit: Contact: Contact Title: Contact Phone: Contact Phone Ext: Contact Email: **Operator Name: Operator Address: Operator City: Operator State:** Operator Zip: **Operator Contact: Operator Contact Title: Operator Contact Phone: Operator Contact Phone Ext: Operator Contact Email:** Operator Type: Developer: **Developer Address: Developer City: Developer State:** Developer Zip: Developer Contact: **Developer Contact Title:** Constype Linear Utility Ind: **Emergency Phone: Emergency Phone Ext:** Constype Above Ground Ind: Constype Below Ground Ind: Constype Cable Line Ind: Constype Comm Line Ind: Constype Commertial Ind: Constype Electrical Line Ind: Constype Gas Line Ind: Constype Industrial Ind: Constype Other Description: Constype Other Ind: Constype Recons Ind: Constype Residential Ind: Constype Transport Ind: Constype Utility Description: Constype Utility Ind: Constype Water Sewer Ind: Dir Discharge Uswater Ind: **Receiving Water Name:** Certifier: Certifier Title: Certification Date: Primary Sic:

90703 Not reported Not reported

Database(s)

EDR ID Number EPA ID Number

## ECOLOGY RECYCLING SERVICES LLC (Continued)

Secondary Sic: Not reported Tertiary Sic: Not reported NPDES Number: Not reported Status: Not reported Agency Number: Not reported Region: 8 **Regulatory Measure ID:** 489674 Order Number: Not reported Regulatory Measure Type: Region 8 - Scrap Metal Permit Place ID: Not reported WDID: 8 33MR000070 Program Type: Not reported Adoption Date Of Regulatory Measure: Not reported Effective Date Of Regulatory Measure: Not reported Expiration Date Of Regulatory Measure: Not reported Termination Date Of Regulatory Measure: Not reported **Discharge Name:** Not reported **Discharge Address:** Not reported **Discharge City:** Not reported Discharge State: Not reported Discharge Zip: Not reported Received Date: 08/07/2017 Processed Date: 08/10/2017 Status: Active Status Date: 08/10/2017 Place Size: 5.5 Place Size Unit: Acres Contact: Regina Coronado **Compliance Manager** Contact Title: 562-921-9974 Contact Phone: Contact Phone Ext: Not reported Contact Email: gcoronado@ecoparts.com **Operator Name:** Ecology Recycling Services LLC 14150 Vine Place **Operator Address:** Cerritos **Operator City:** Operator State: California Operator Zip: 90703 **Operator Contact:** Regina Coronado **Operator Contact Title: Compliance Manager Operator Contact Phone:** 562-921-9974 Operator Contact Phone Ext: Not reported **Operator Contact Email:** gcoronado@ecoparts.com Operator Type: **Private Business** Developer: Not reported Developer Address: Not reported **Developer City:** Not reported **Developer State:** California Developer Zip: Not reported **Developer Contact:** Not reported **Developer Contact Title:** Not reported Constype Linear Utility Ind: Not reported **Emergency Phone:** 562-544-9860 **Emergency Phone Ext:** Not reported Constype Above Ground Ind: Not reported Constype Below Ground Ind: Not reported Constype Cable Line Ind: Not reported

Database(s)

EDR ID Number EPA ID Number

## ECOLOGY RECYCLING SERVICES LLC (Continued)

Constype Comm Line Ind: Constype Commertial Ind: Constype Electrical Line Ind: Constype Gas Line Ind: Constype Industrial Ind: Constype Other Description: Constype Other Ind: Constype Recons Ind: Constype Residential Ind: Constype Transport Ind: Constype Utility Description: Constype Utility Ind: Constype Water Sewer Ind: Dir Discharge Uswater Ind: **Receiving Water Name:** Certifier: Certifier Title: Certification Date: Primary Sic: Secondary Sic: **Tertiary Sic:** Name: Address: City,State,Zip: Facility Status: NPDES Number: Region: Agency Number: Regulatory Measure ID: Place ID: Order Number: WDID: Regulatory Measure Type: Program Type: Adoption Date Of Regulatory Measure: Effective Date Of Regulatory Measure: Termination Date Of Regulatory Measure: Expiration Date Of Regulatory Measure: Discharge Address: Discharge Name: **Discharge City:** Discharge State: Discharge Zip: Status: Status Date: **Operator Name: Operator Address:** Operator City: **Operator State:** Operator Zip: NPDES as of 03/2018: NPDES Number: Status: Agency Number: Region:

Not reported Ν Santa Ana River Aaron Siroonian Manager 07-AUG-17 5093-Scrap and Waste Materials Not reported Not reported ECOLOGY RECYCLING SERVICES LLC

23332 CAJALCO ROAD PERRIS, CA 92570 Active Not reported 8 0 489674 Not reported Not reported 8 33MR000070 Enrollee Region 8 - Scrap Metal Permit Not reported 08/10/2017 Not reported Not reported 14150 Vine Place Ecology Recycling Services LLC Cerritos California 90703 Not reported Active 0

Database(s)

EDR ID Number EPA ID Number

## ECOLOGY RECYCLING SERVICES LLC (Continued)

**Regulatory Measure ID:** 489674 Order Number: Regulatory Measure Type: Enrollee Place ID: WDID: Program Type: Adoption Date Of Regulatory Measure: Effective Date Of Regulatory Measure: 08/10/2017 Expiration Date Of Regulatory Measure: Termination Date Of Regulatory Measure: Discharge Name: **Discharge Address: Discharge City:** Cerritos **Discharge State:** California Discharge Zip: 90703 Received Date: Processed Date: Status: Status Date: Place Size: Place Size Unit: Contact: Contact Title: Contact Phone: Contact Phone Ext: Contact Email: **Operator Name: Operator Address: Operator City:** Operator State: Operator Zip: **Operator Contact: Operator Contact Title: Operator Contact Phone: Operator Contact Phone Ext:** Operator Contact Email: Operator Type: Developer: **Developer Address: Developer City:** Developer State: Developer Zip: **Developer Contact: Developer Contact Title:** Constype Linear Utility Ind: **Emergency Phone: Emergency Phone Ext:** Constype Above Ground Ind: Constype Below Ground Ind: Constype Cable Line Ind: Constype Comm Line Ind: Constype Commertial Ind: Constype Electrical Line Ind: Constype Gas Line Ind: Constype Industrial Ind: Constype Other Description: Constype Other Ind:

Not reported Not reported 8 33MR000070 Region 8 - Scrap Metal Permit Not reported Not reported Not reported Ecology Recycling Services LLC 14150 Vine Place Not reported Not reported

Database(s)

EDR ID Number **EPA ID Number** 

#### ECOLOGY RECYCLING SERVICES LLC (Continued)

Constype Recons Ind: Not reported Constype Residential Ind: Not reported Constype Transport Ind: Not reported Constype Utility Description: Not reported Constype Utility Ind: Not reported Constype Water Sewer Ind: Not reported Not reported Dir Discharge Uswater Ind: Receiving Water Name: Not reported Certifier: Not reported Certifier Title: Not reported Certification Date: Not reported Not reported Primary Sic: Secondary Sic: Not reported Tertiary Sic: Not reported NPDES Number: Not reported Not reported Status: Agency Number: Not reported Region: 8 Regulatory Measure ID: 489674 Order Number: Not reported Regulatory Measure Type: Place ID: Not reported WDID: 8 33MR000070 Program Type: Not reported Adoption Date Of Regulatory Measure: Not reported Effective Date Of Regulatory Measure: Not reported Expiration Date Of Regulatory Measure: Not reported Termination Date Of Regulatory Measure: Not reported Discharge Name: Not reported Discharge Address: Not reported **Discharge City:** Not reported **Discharge State:** Not reported Discharge Zip: Not reported 08/07/2017 Received Date: Processed Date: 08/10/2017 Active Status: Status Date: 08/10/2017 Place Size: 5.5 Place Size Unit: Acres Contact: Regina Coronado Contact Title: Compliance Manager Contact Phone: 562-921-9974 Contact Phone Ext: Not reported Contact Email: **Operator Name:** Operator Address: 14150 Vine Place **Operator City:** Cerritos **Operator State:** California Operator Zip: 90703 **Operator Contact:** Regina Coronado **Operator Contact Title:** Compliance Manager 562-921-9974 **Operator Contact Phone: Operator Contact Phone Ext:** Not reported **Operator Contact Email:** Operator Type: Private Business Developer: Not reported

Region 8 - Scrap Metal Permit gcoronado@ecoparts.com Ecology Recycling Services LLC gcoronado@ecoparts.com

### S110733091

Not reported

Database(s)

EDR ID Number EPA ID Number

#### ECOLOGY RECYCLING SERVICES LLC (Continued)

**Developer Address:** Developer City: Developer State: Developer Zip: **Developer Contact: Developer Contact Title:** Constype Linear Utility Ind: Emergency Phone: Emergency Phone Ext: Constype Above Ground Ind: Constype Below Ground Ind: Constype Cable Line Ind: Constype Comm Line Ind: Constype Commertial Ind: Constype Electrical Line Ind: Constype Gas Line Ind: Constype Industrial Ind: Constype Other Description: Constype Other Ind: Constype Recons Ind: Constype Residential Ind: Constype Transport Ind: Constype Utility Description: Constype Utility Ind: Constype Water Sewer Ind: Dir Discharge Uswater Ind: **Receiving Water Name:** Certifier: Certifier Title: Certification Date: Primary Sic: Secondary Sic: **Tertiary Sic:** 

#### PROC:

Name: Address: City,State,Zip: Reg Id: Cert Id: Organization Id: Organization Name: Mailing Address: Mailing City: Mailing State: Mailing Zip Code: Website: Email: Phone Number: Rural: **Operation Begin Date:** Aluminium: Glass: Plastic: **Bimetal:** Hours of Operation:

#### Not reported California Not reported Not reported Not reported Not reported 562-544-9860 Not reported Ν Santa Ana River Aaron Siroonian Manager 07-AUG-17 5093-Scrap and Waste Materials Not reported Not reported

ECOLOGY RECYCLING SERVICES LLC 23332 CAJALCO RD **PERRIS, CA 92570** Not reported Not reported Not reported Ecology Recycling Services LLC 14150 Vine Pl Cerritos CA 90703 Not reported Not reported (562) 921-9974 N/A 10/18/2019 Not reported Not reported Not reported Not reported Mon - Fri 8:00 am - 4:30 pm; Sat 8:00 am - 3:00 pm; Sun Closed

### S110733091

Database(s)

EDR ID Number EPA ID Number

#### ECOLOGY RECYCLING SERVICES LLC (Continued)

CIWQS: ECOLOGY RECYCLING SERVICES LLC Name: Address: 23332 CAJALCO ROAD City,State,Zip: **PERRIS, CA 92570** Agency: Ecology Recycling Services LLC 14150 Vine Place, Cerritos, CA 90703 Agency Address: Place/Project Type: Industrial - Scrap and Waste Materials SIC/NAICS: 5093 Region: 8 INDSTW Program: **Regulatory Measure Status:** Active Regulatory Measure Type: Region 8 - Scrap Metal Permit Order Number: R8-2012-0012 WDID: 8 33MR000070 NPDES Number: CAG618001 Adoption Date: Not reported Effective Date: 08/10/2017 Termination Date: Not reported Expiration/Review Date: Not reported Design Flow: Not reported Major/Minor: Not reported Complexity: Not reported TTWQ: Not reported Enforcement Actions within 5 years: Violations within 5 years: 2 Latitude: 33.83895 Longitude: -117.25683 CERS: ECOLOGY RECYCLING SERVICES LLC Name: Address: 23332 CAJALCO ROAD City,State,Zip: **PERRIS, CA 92570** Site ID: 531097 CERS ID: 857888 CERS Description: Industrial Facility Storm Water Violations: Site ID: 531097 Ecology Recycling Services LLC Site Name: 08-26-2019 Violation Date: R8-2012-0012 - Scrap Metal Recyclers Permit Citation: Violation Description: SW - Deficient BMP Implementation Violation Notes: Regina Coronado collects the storm water samples. However, proof of sampling certification from a certified laboratory or from the Regional Board's Certified Persons training was not provided. The monthly inspections were conducted by Francisco Godmez, who is not a recently recertified Scrap Metal-Qualified SWPPP Practitioner or Developer. The calibration logs were unavailable upon request. Violation Division: Water Boards Violation Program: INDSTW Violation Source: SMARTS Site ID: 531097 Site Name: Ecology Recycling Services LLC Violation Date: 08-26-2019 Citation: R8-2012-0012 - Scrap Metal Recyclers Permit Violation Description: SWPPP

EDR ID Number Database(s) EPA ID Number

Violation Notes:	The facility SWPPP was last updated on July 2012 by Roger D. Griffin.
Violation Division:	Water Boards
Violation Program:	INDSTW
Violation Frogram.	SMARTS
Violation Source.	
Evaluation:	
Eval General Type:	Compliance Evaluation Inspection
Eval Date:	08-26-2019
Violations Found:	Yes
Eval Type:	Industrial Storm Water Compliance Evaluation
Eval Notes:	Regional Board staff conducted a Scrap Metal Permit storm water compliance inspection of Ecology Recycling Services LLC on August 26,
	2019. Staff met with Irene Munoz, the self-identified site manager,
	and Francisco Godmez, the self-identified site foreman. Ms. Munoz and
	Mr. Godmez provided staff a copy of the facility SWPPP, the monthly
	inspection reports, Rain Event Action Plans, training records, and
	sampling bottles. The calibration logs and sampling meters were
	unavailable upon request. The facility appeared to be entirely paved
	except for the dirt surface located on the northern portion of the
	facility. The facility was sloped so that storm water would flow in
	the direction of the infiltration basin. Regional Board staff observed
	a scrap operations and disassembly area in the center of the facility.
Eval Division:	Water Boards
Eval Program:	INDSTW
Eval Source:	SMARTS
Enforcement Action:	
Site ID:	531097
Site Name:	Ecology Recycling Services LLC
Site Address:	23332 CAJALCO ROAD
Site City:	PERRIS
Site Zip:	92570
Enf Action Date:	08-30-2019
Enf Action Type:	Industrial Storm Water Enforcement
Enf Action Description:	Industrial Storm Water Enforcement
Enf Action Notes:	The facility SWPPP was last updated on July 2012 by Roger D. Griffin.
	Regina Coronado collects the storm water samples. However, proof of
	sampling certification from a certified laboratory or from the
	Regional Board's Certified Persons training was not provided. The
	monthly inspections were conducted by Francisco Godmez, who is not a
	recently recertified Scrap Metal-Qualified SWPPP Practitioner or
	Developer. The calibration logs were unavailable upon request. A
	request via verbal communication was sent to Ms. Coronado for the
	insufficient SWPPP and deficient BMPs on 8/30/2019. The deadline for
	the requested information was on 9/13/2019.
Enf Action Division:	Water Boards
Enf Action Program:	INDSTW
Enf Action Source:	SMARTS
Affiliation:	
Affiliation Type Desc:	Owner/Operator
Entity Name:	Ecology Recycling Services LLC
Entity Title:	Operator
Affiliation Address:	14150 Vine Place
Affiliation City:	Cerritos
-	
Affiliation State:	CA

Not reported 90703

Not reported

Database(s)

EDR ID Number EPA ID Number

S110733091

#### ECOLOGY RECYCLING SERVICES LLC (Continued)

Affiliation Country: Affiliation Zip: Affiliation Phone:

#### HWTS:

Name: Address: Address 2: City,State,Zip: EPA ID: Inactive Date: Create Date: Last Act Date: Mailing Name: Mailing Address: Mailing Address 2: Mailing City, State, Zip: **Owner Name:** Owner Address: Owner Address 2: Owner City, State, Zip: Contact Name: Contact Address: Contact Address 2: City,State,Zip:

#### NAICS:

EPA ID: Create Date: NAICS Code: NAICS Description: Issued EPA ID Date: Inactive Date: Facility Name: Facility Address: Facility Address 2: Facility City: Facility County: Facility County: Facility State: Facility Zip: 23332 CAJALCO RD Not reported **PERRIS, CA 92570** CAL000428399 Not reported 06/13/2017 08/28/2019 Not reported 14150 VINE PL Not reported CERRITOS, CA 90703 ECOLOGY RECYCLING SERVICES, LLC 14150 VINE PL Not reported CERRITOS, CA 90703 **REGINA CORONADO** 14150 VINE PL Not reported CERRITOS, CA 90703 CAL000428399 2017-06-13 14:10:48

ECOLOGY RECYCLING SERVICES LLC

2017-06-13 14:10:48 42193 Recyclable Material Wholesalers 2017-06-13 14:10:48 Not reported ECOLOGY RECYCLING SERVICES LLC 23332 CAJALCO RD Not reported PERRIS 33 CA 92570

6 ALPHA RESINS South 19991 SEATON AVE 1/4-1/2 PERRIS, CA 92370 0.388 mi.

### 2047 ft. Relative: Higher

Actual: 1562 ft.

> CORRACTS: Region: Name:

09 AOC LLC CORRACTS 1000238960 RCRA-TSDF CAD059270975 RCRA-LQG ENVIROSTOR HIST UST RAATS EMI HWP NPDES CIWQS CERS

Database(s)

EDR ID Number EPA ID Number

#### 1000238960

#### **ALPHA RESINS (Continued)**

Address: Address 2: City,State,Zip: EPA ID: Area Name: Corrective Action: Actual Date: NAICS Code 1: NAICS Code 2: NAICS Code 3: NAICS Code 4: Region: Name: Address: Address 2: City,State,Zip: EPA ID: Area Name: Corrective Action: Actual Date: NAICS Code 1: NAICS Code 2: NAICS Code 3: NAICS Code 4: Region: Name: Address: Address 2: City,State,Zip: EPA ID: Area Name: Corrective Action: Actual Date: NAICS Code 1: NAICS Code 2: NAICS Code 3: NAICS Code 4: Region: Name: Address: Address 2: City,State,Zip: EPA ID: Area Name: Corrective Action:

Actual Date: NAICS Code 1: NAICS Code 2: NAICS Code 3: NAICS Code 4:

Region: Name: Address: Not reported PERRIS, CA 92370-0000 CAD059270975 ENTIRE FACILITY CA029ST 1990-01-01 00:00:00.0 325211 Not reported Not reported Not reported 09 AOC LLC 19991 SEATON AVENUE Not reported PERRIS, CA 92370-0000 CAD059270975 ENTIRE FACILITY CA050 1988-10-24 00:00:00.0 325211 Not reported Not reported Not reported 09 AOC LLC

19991 SEATON AVENUE

AUC LLC 19991 SEATON AVENUE Not reported PERRIS, CA 92370-0000 CAD059270975 ENTIRE FACILITY CA075LO 1992-07-16 00:00:00.0 325211 Not reported Not reported Not reported Not reported

09 AOC LLC 19991 SEATON AVENUE Not reported PERRIS, CA 92370-0000 CAD059270975 ENTIRE FACILITY CA225NR 1992-07-16 00:00:00.0 325211 Not reported Not reported Not reported

09 AOC LLC 19991 SEATON AVENUE

Database(s)

EDR ID Number EPA ID Number

1000238960

#### **ALPHA RESINS (Continued)**

Address 2: Not reported PERRIS, CA 92370-0000 City,State,Zip: EPA ID: CAD059270975 Area Name: ENTIRE FACILITY Corrective Action: CA999 Actual Date: 1988-10-24 00:00:00.0 325211 NAICS Code 1: NAICS Code 2: Not reported NAICS Code 3: Not reported NAICS Code 4: Not reported RCRA-TSDF: Date form received by agency: 2018-01-25 00:00:00.0 Facility name: AOC LLC Facility address: 19991 SEATON AVENUE PERRIS, CA 92370-0000 EPA ID: CAD059270975 Mailing address: SEATON AVENUE PERRIS, CA 92370-0000 Contact: JUAN F MONTALVO Contact address: SEATON AVENUE PERRIS, CA 92370-0000 Contact country: US Contact telephone: 951-943-9708 Contact email: JMONTALVO@AOC-RESINS.COM EPA Region: 09 Land type: Private Classification: TSDF Description: Handler is engaged in the treatment, storage or disposal of hazardous waste Classification: Large Quantity Generator Description: Handler: generates 1,000 kg or more of hazardous waste during any calendar month; or generates more than 1 kg of acutely hazardous waste during any calendar month; or generates more than 100 kg of any residue or contaminated soil, waste or other debris resulting from the cleanup of a spill, into or on any land or water, of acutely hazardous waste during any calendar month; or generates 1 kg or less of acutely hazardous waste during any calendar month, and accumulates more than 1 kg of acutely hazardous waste at any time; or generates 100 kg or less of any residue or contaminated soil, waste or other debris resulting from the cleanup of a spill, into or on any land or water, of acutely hazardous waste during any calendar month, and accumulates more than 100 kg of that material at any time Owner/Operator Summary: Owner/operator name: AOC, LLC Owner/operator address: SEATON AVENUE **PERRIS, CA 92370** Owner/operator country: US Owner/operator telephone: 951-943-9708 Owner/operator email: JMONTALVO@AOC-RESINS.COM Owner/operator fax: 951-657-8370 Owner/operator extension: Not reported Legal status: Private Owner/Operator Type: Operator Owner/Op start date: 1997-05-01 00:00:00.

Database(s)

EDR ID Number **EPA ID Number** 

### **ALPHA RESINS (Continued)**

Owner/Op end date:	Not reported
Owner/operator name: Owner/operator address:	THE ALPHA CORPORATION HIGHWAY 57 EAST COLLIERVILLE, TN 38017
Owner/operator country:	US
Owner/operator telephone:	901-854-2850
Owner/operator email:	JMONTALVO@AOC-RESINS.COM
Owner/operator fax:	Not reported
Owner/operator extension:	Not reported
Legal status:	Private
Owner/Operator Type:	Owner
Owner/Op start date:	1997-05-01 00:00:00.
Owner/Op end date:	Not reported
andler Activities Summary:	
U.S. importer of hazardous wa	aste: No
Mixed waste (haz. and radioad	
Recycler of hazardous waste:	
Transporter of hazardous was	
Treater, storer or disposer of H	
Underground injection activity:	: No
On-site burner exemption:	No
Furnace exemption:	No
Used oil fuel burner:	No
Used oil processor:	No
User oil refiner:	No
Used oil fuel marketer to burne	er: No

# Han

1		
	U.S. importer of hazardous waste:	No
	Mixed waste (haz. and radioactive):	No
	Recycler of hazardous waste:	No
	Transporter of hazardous waste:	No
	Treater, storer or disposer of HW:	No
	Underground injection activity:	No
	On-site burner exemption:	No
	Furnace exemption:	No
	Used oil fuel burner:	No
	Used oil processor:	No
	User oil refiner:	No
	Used oil fuel marketer to burner:	No
	Used oil Specification marketer:	No
	Used oil transfer facility:	No
	Used oil transporter:	No

Historical Generators:

Date form received by agency: Site name: Classification:	2016-01-19 00:00:00.0 AOC, LLC Large Quantity Generator
Date form received by agency: Site name: Classification:	2014-03-01 00:00:00.0 AOC, LLC Large Quantity Generator
Date form received by agency: Site name: Classification:	2012-02-28 00:00:00.0 AOC, LLC Large Quantity Generator
Date form received by agency: Site name: Classification:	2010-02-08 00:00:00.0 AOC, LLC Large Quantity Generator

Date form received by agency: 2008-02-27 00:00:00.0 Site name: AOC, L.L.C. Classification: Large Quantity Generator

Date form received by agency: 2006-02-27 00:00:00.0 Site name: AOC, L.L.C. Small Quantity Generator Classification:

Database(s)

EDR ID Number EPA ID Number

### ALPHA RESINS (Continued)

	Date form received by agency: Site name:	:2006-02-27 00:00:00.0 AOC, L.L.C.
	Classification:	Large Quantity Generator
	Date form received by agency: Site name:	:2002-03-01 00:00:00.0 AOC, L.L.C.
	Classification:	Large Quantity Generator
	Date form received by agency	
	Site name: Classification:	ALPHA/OWENS-CORNING L.L.C Large Quantity Generator
	Date form received by agency	
	Site name: Classification:	ALPHA OWENS CORNING L L C Large Quantity Generator
	Date form received by agency	
	Site name: Classification:	ALPHA OWENS CORNING L L C Small Quantity Generator
	Date form received by agency	
	Site name: Classification:	ALPHA RESINS CORP Large Quantity Generator
		5
	Date form received by agency: Site name:	ALPHA RESINS
	Classification:	Large Quantity Generator
	olabolitotiloti.	
	Date form received by agency	
	Site name:	ALPHA RESINS
	Classification:	Large Quantity Generator
Ha	azardous Waste Summary:	
	. Waste code:	122
	. Waste name:	Alkaline solution without metals (pH > 12.5)
	. Waste code:	141
	. Waste name:	Off-specification, aged, or surplus inorganics
	. Waste code:	181
	. Waste name:	Other inorganic solid waste
	. Waste code:	272
	. Waste name:	Polymeric resin waste
	. Waste code:	331
	. Waste name:	Off-specification, aged, or surplus organics
	. Waste code:	343
	. Waste name:	Unspecified organic liquid mixture
	. Waste code:	352
	. Waste name:	Other organic solids
	. Waste code:	513
	. Waste name:	Empty containers less than 30 gallons

Database(s)

EDR ID Number EPA ID Number

ALPHA RESINS (Continued)	1000238960
. Waste code:	D001
. Waste name:	IGNITABLE WASTE
. Waste code:	D009
. Waste name:	MERCURY
. Waste code:	U107
. Waste name:	1,2-BENZENEDICARBOXYLIC ACID, DIOCTYL ESTER (OR) DI-N-OCTYL PHTHALATE
. Waste code:	U147
. Waste name:	2,5-FURANDIONE (OR) MALEIC ANHYDRIDE
. Waste code:	U190
. Waste name:	1,3-ISOBENZOFURANDIONE (OR) PHTHALIC ANHYDRIDE
Biennial Reports:	
Last Biennial Reporting Year: 2	017
Annual Waste Handled: Waste code: Waste name:	D001 IGNITABLE HAZARDOUS WASTES ARE THOSE WASTES WHICH HAVE A FLASHPOINT OF
	LESS THAN 140 DEGREES FAHRENHEIT AS DETERMINED BY A PENSKY-MARTENS CLOSED CUP FLASH POINT TESTER. ANOTHER METHOD OF DETERMINING THE FLASH POINT OF A WASTE IS TO REVIEW THE MATERIAL SAFETY DATA SHEET, WHICH CAN BE OBTAINED FROM THE MANUFACTURER OR DISTRIBUTOR OF THE MATERIAL. LACQUER THINNER IS AN EXAMPLE OF A COMMONLY USED SOLVENT WHICH WOULD BE CONSIDERED AS IGNITABLE HAZARDOUS WASTE.
Amount (Lbs):	32499
Waste code:	U147
Waste name:	2,5-FURANDIONE
Amount (Lbs):	500
Waste code:	U190
Waste name:	1,3-ISOBENZOFURANDIONE
Amount (Lbs):	500
Corrective Action Summary: Event date: Event:	1988-10-24 00:00:00.0 RFA COMPLETED
Event date:	1988-10-24 00:00:00.0
Event:	CA PROCESS IS TERMINATED
Event date:	1990-01-01 00:00:00.0
Event:	LEAD AGENCY DETERMINATION
Event date: Event:	1992-07-16 00:00:00.0 STABILIZATION MEASURES EVALUATION-FACILITY NOT AMENABLE TO STABILIZATION
Event date:	1992-07-16 00:00:00.0
Event:	CA PRIORITIZATION-LOW CA PRIORITY

Database(s)

EDR ID Number EPA ID Number

#### ALPHA RESINS (Continued)

Facility Has Received Notices of Violations: Regulation violated: Not reported Area of violation: Generators - General Date violation determined: 2010-11-18 18:36:27.0 Date achieved compliance: 2009-03-06 00:00:00.0 Violation lead agency: State WRITTEN INFORMAL Enforcement action: Enforcement action date: 2009-01-06 00:00:00.0 Enf. disposition status: Not reported Enf. disp. status date: Not reported Enforcement lead agency: State Proposed penalty amount: Not reported Final penalty amount: Not reported Paid penalty amount: Not reported Regulation violated: Not reported Area of violation: Generators - Pre-transport 2009-02-09 15:28:17.0 Date violation determined: Date achieved compliance: 2009-02-19 00:00:00.0 Violation lead agency: EPA Not reported Enforcement action: Enforcement action date: Not reported Enf. disposition status: Not reported Enf. disp. status date: Not reported Not reported Enforcement lead agency: Proposed penalty amount: Not reported Final penalty amount: Not reported Paid penalty amount: Not reported Regulation violated: Not reported TSD IS-Container Use and Management Area of violation: Date violation determined: 2009-02-09 15:31:56.0 Date achieved compliance: 2009-02-19 00:00:00.0 Violation lead agency: EPA Enforcement action: Not reported Enforcement action date: Not reported Enf. disposition status: Not reported Enf. disp. status date: Not reported Enforcement lead agency: Not reported Proposed penalty amount: Not reported Final penalty amount: Not reported Paid penalty amount: Not reported Regulation violated: Not reported **TSD IS-Preparedness and Prevention** Area of violation: Date violation determined: 2009-02-09 15:31:14.0 Date achieved compliance: 2009-02-19 00:00:00.0 Violation lead agency: EPA Enforcement action: Not reported Enforcement action date: Not reported Enf. disposition status: Not reported Enf. disp. status date: Not reported Enforcement lead agency: Not reported Proposed penalty amount: Not reported Final penalty amount: Not reported Paid penalty amount: Not reported

Database(s)

EDR ID Number EPA ID Number

1000238960

#### ALPHA RESINS (Continued)

Regulation violated: Not reported Generators - General Area of violation: Date violation determined: 2005-02-17 12:07:28.0 Date achieved compliance: 2004-12-03 00:00:00.0 Violation lead agency: State WRITTEN INFORMAL Enforcement action: Enforcement action date: 2004-11-04 00:00:00.0 Enf. disposition status: Not reported Enf. disp. status date: Not reported Enforcement lead agency: State Proposed penalty amount: Not reported Not reported Final penalty amount: Paid penalty amount: Not reported Regulation violated: F - 268 ALL Area of violation: LDR - General 2003-01-10 17:20:24.0 Date violation determined: Date achieved compliance: 1989-03-24 00:00:00.0 Violation lead agency: State Enforcement action: Not reported Enforcement action date: Not reported Enf. disposition status: Not reported Enf. disp. status date: Not reported Enforcement lead agency: Not reported Proposed penalty amount: Not reported Not reported Final penalty amount: Paid penalty amount: Not reported Regulation violated: F - 262.50-60 Area of violation: Generators - General 2003-01-10 17:20:24.0 Date violation determined: Date achieved compliance: 1993-01-07 00:00:00.0 Violation lead agency: State Enforcement action: INITIAL 3008(A) COMPLIANCE 1992-12-02 00:00:00.0 Enforcement action date: Enf. disposition status: Not reported Enf. disp. status date: Not reported Enforcement lead agency: State Proposed penalty amount: 2400 Final penalty amount: Not reported Not reported Paid penalty amount: Regulation violated: F - 268.7 Area of violation: LDR - General Date violation determined: 2003-01-10 17:20:24.0 Date achieved compliance: 1988-08-01 00:00:00.0 Violation lead agency: State Enforcement action: Not reported Enforcement action date: Not reported Enf. disposition status: Not reported Enf. disp. status date: Not reported Enforcement lead agency: Not reported Proposed penalty amount: Not reported Final penalty amount: Not reported Paid penalty amount: Not reported Regulation violated: F - 268 ALL

Database(s)

EDR ID Number EPA ID Number

#### ALPHA RESINS (Continued)

Area of violation: LDR - General Date violation determined: 2003-01-10 17:20:24.0 1988-08-01 00:00:00.0 Date achieved compliance: Violation lead agency: State Enforcement action: Not reported Enforcement action date: Not reported Enf. disposition status: Not reported Enf. disp. status date: Not reported Enforcement lead agency: Not reported Proposed penalty amount: Not reported Not reported Final penalty amount: Paid penalty amount: Not reported Regulation violated: F - 262.30-34.C Area of violation: Generators - General Date violation determined: 2003-01-10 17:20:24.0 1993-01-07 00:00:00.0 Date achieved compliance: Violation lead agency: State Enforcement action: INITIAL 3008(A) COMPLIANCE Enforcement action date: 1992-12-02 00:00:00.0 Not reported Enf. disposition status: Enf. disp. status date: Not reported Enforcement lead agency: State Proposed penalty amount: 2400 Final penalty amount: Not reported Paid penalty amount: Not reported Regulation violated: F - 263 Area of violation: Transporters - General 2003-01-10 17:20:24.0 Date violation determined: Date achieved compliance: 1989-05-12 00:00:00.0 Violation lead agency: State Enforcement action: WRITTEN INFORMAL Enforcement action date: 1989-02-24 00:00:00.0 Enf. disposition status: Not reported Enf. disp. status date: Not reported Enforcement lead agency: State Proposed penalty amount: Not reported Final penalty amount: Not reported Paid penalty amount: Not reported Regulation violated: F - 263 Area of violation: Transporters - General Date violation determined: 2003-01-10 17:20:23.0 1988-08-01 00:00:00.0 Date achieved compliance: Violation lead agency: State Not reported Enforcement action: Enforcement action date: Not reported Enf. disposition status: Not reported Not reported Enf. disp. status date: Enforcement lead agency: Not reported Proposed penalty amount: Not reported Final penalty amount: Not reported Paid penalty amount: Not reported Regulation violated: F - 268.7 Area of violation: LDR - General

Database(s)

EDR ID Number EPA ID Number

### ALPHA RESINS (Continued)

LPHA RESINS (Continued)	
Date violation determined: Date achieved compliance: Violation lead agency: Enforcement action: Enforcement action date: Enf. disposition status: Enf. disp. status date: Enforcement lead agency: Proposed penalty amount: Final penalty amount: Paid penalty amount:	2003-01-10 17:20:24.0 1989-05-12 00:00:00.0 State Not reported Not reported Not reported Not reported Not reported Not reported Not reported Not reported Not reported Not reported
Regulation violated: Area of violation: Date violation determined: Date achieved compliance: Violation lead agency: Enforcement action: Enforcement action date: Enf. disposition status: Enf. disp. status date: Enforcement lead agency: Proposed penalty amount: Final penalty amount: Paid penalty amount:	F - 262.50-60 Generators - General 2003-01-10 17:20:24.0 1989-05-12 00:00:00.0 State WRITTEN INFORMAL 1989-02-24 00:00:00.0 Not reported Not reported State Not reported Not reported Not reported Not reported Not reported
Regulation violated: Area of violation: Date violation determined: Date achieved compliance: Violation lead agency: Enforcement action: Enforcement action date: Enf. disposition status: Enf. disp. status date: Enforcement lead agency: Proposed penalty amount: Final penalty amount: Paid penalty amount:	F - 262.50-60 Generators - General 2003-01-10 17:20:23.0 1988-08-01 00:00:00.0 State Not reported Not reported
Evaluation Action Summary: Evaluation date: Evaluation: Area of violation: Date achieved compliance: Evaluation lead agency:	2019-10-22 00:00:00.0 COMPLIANCE EVALUATION INSPECTION ON-SITE Not reported Not reported State
Evaluation date: Evaluation: Area of violation: Date achieved compliance: Evaluation lead agency:	2015-08-13 00:00:00.0 COMPLIANCE EVALUATION INSPECTION ON-SITE Not reported Not reported State
Evaluation date: Evaluation: Area of violation: Date achieved compliance:	2009-01-06 00:00:00.0 COMPLIANCE EVALUATION INSPECTION ON-SITE Generators - Pre-transport 2009-02-19 00:00:00.0

Database(s)

EDR ID Number EPA ID Number

### ALPHA RESINS (Continued)

HARESINS (Continued)	
Evaluation lead agency:	EPA
Evaluation date:	2009-01-06 00:00:00.0
Evaluation:	COMPLIANCE EVALUATION INSPECTION ON-SITE
Area of violation:	TSD IS-Container Use and Management
Date achieved compliance:	2009-02-19 00:00:00.0
Evaluation lead agency:	EPA
Evaluation date:	2009-01-06 00:00:00.0
Evaluation:	COMPLIANCE EVALUATION INSPECTION ON-SITE
Area of violation:	TSD IS-Preparedness and Prevention
Date achieved compliance:	2009-02-19 00:00:00.0
Evaluation lead agency:	EPA
Evaluation date:	2009-01-06 00:00:00.0
Evaluation:	COMPLIANCE EVALUATION INSPECTION ON-SITE
Area of violation:	Generators - General
Date achieved compliance:	2009-03-06 00:00:00.0
Evaluation lead agency:	State
Evaluation date:	2004-11-04 00:00:00.0
Evaluation:	COMPLIANCE EVALUATION INSPECTION ON-SITE
Area of violation:	Generators - General
Date achieved compliance:	2004-12-03 00:00:00.0
Evaluation lead agency:	State Contractor/Grantee
Evaluation date:	1992-11-06 00:00:00.0
Evaluation:	FINANCIAL RECORD REVIEW
Area of violation:	Not reported
Date achieved compliance:	Not reported
Evaluation lead agency:	State
Evaluation date:	1992-10-19 00:00:00.0
Evaluation:	COMPLIANCE EVALUATION INSPECTION ON-SITE
Area of violation:	Generators - General
Date achieved compliance:	1993-01-07 00:00:00.0
Evaluation lead agency:	State
Evaluation date:	1989-01-11 00:00:00.0
Evaluation:	COMPLIANCE EVALUATION INSPECTION ON-SITE
Area of violation:	Generators - General
Date achieved compliance:	1989-05-12 00:00:00.0
Evaluation lead agency:	State
Evaluation date:	1989-01-11 00:00:00.0
Evaluation:	COMPLIANCE EVALUATION INSPECTION ON-SITE
Area of violation:	Transporters - General
Date achieved compliance:	1989-05-12 00:00:00.0
Evaluation lead agency:	State
Evaluation date:	1989-01-11 00:00:00.0
Evaluation:	COMPLIANCE EVALUATION INSPECTION ON-SITE
Area of violation:	LDR - General
Date achieved compliance:	1989-05-12 00:00:00.0
Evaluation lead agency:	State
Evaluation date:	1989-01-11 00:00:00.0

Database(s)

EDR ID Number EPA ID Number

### ALPHA RESINS (Continued)

LPHA RESINS (Continued)		1000238960
Evaluation: Area of violation: Date achieved compliance: Evaluation lead agency:	COMPLIANCE EVALUATION INSPECTION ON-SITE LDR - General 1989-03-24 00:00:00.0 State	
Evaluation date: Evaluation: Area of violation: Date achieved compliance: Evaluation lead agency:	1989-01-09 00:00:00.0 FINANCIAL RECORD REVIEW Not reported Not reported State	
Evaluation date: Evaluation: Area of violation: Date achieved compliance: Evaluation lead agency:	1988-06-07 00:00:00.0 COMPLIANCE EVALUATION INSPECTION ON-SITE Generators - General 1988-08-01 00:00:00.0 State	
Evaluation date: Evaluation: Area of violation: Date achieved compliance: Evaluation lead agency:	1988-06-07 00:00:00.0 COMPLIANCE EVALUATION INSPECTION ON-SITE Transporters - General 1988-08-01 00:00:00.0 State	
Evaluation date: Evaluation: Area of violation: Date achieved compliance: Evaluation lead agency:	1988-06-07 00:00:00.0 COMPLIANCE EVALUATION INSPECTION ON-SITE LDR - General 1988-08-01 00:00:00.0 State	
RCRA-LQG:		
Date form received by agency	:2018-01-25 00:00:00.0	
Facility name: Facility address:	AOC LLC 19991 SEATON AVENUE PERRIS, CA 92370-0000	
EPA ID: Mailing address:	CAD059270975 SEATON AVENUE PERRIS, CA 92370-0000	
Contact:	JUAN F MONTALVO	
Contact address:	SEATON AVENUE PERRIS, CA 92370-0000	
Contact country:	US 051 043 0709	
Contact telephone: Contact email:	951-943-9708 JMONTALVO@AOC-RESINS.COM	
EPA Region:	09	
Land type:	Private	
Classification:	TSDF	
Description:	Handler is engaged in the treatment, storage or disposal of hazardous waste	
Classification: Description:	Large Quantity Generator Handler: generates 1,000 kg or more of hazardous waste during any calendar month; or generates more than 1 kg of acutely hazardous waste during any calendar month; or generates more than 100 kg of any residue or contaminated soil, waste or other debris resulting from the cleanup of a spill, into or on any land or water, of acutely hazardous waste during any calendar month; or generates 1 kg or less of acutely hazardous waste during any calendar month, and accumulates more than kg of acutely hazardous waste at any time; or generates 100 kg or less of any residue or contaminated soil, waste or other debris resulting	1

EDR ID Number Database(s) EPA ID Number

	from the cleanup of a spill, into or on any land or water, of acutely	
	hazardous waste during any calendar month, and accumulates more than 100 kg of that material at any time	
Owner/Operator Summary:		
Owner/operator name:	AOC, LLC	
Owner/operator address:	SEATON AVENUE PERRIS, CA 92370	
Owner/operator country:	US	
Owner/operator telephone:	951-943-9708	
Owner/operator email:	JMONTALVO@AOC-RESINS.COM	
Owner/operator fax:	951-657-8370	
Owner/operator extension:	Not reported	
Legal status:	Private	
Owner/Operator Type:	Operator	
Owner/Op start date:	1997-05-01 00:00:00.	
Owner/Op end date:	Not reported	
Owner/operator name:	THE ALPHA CORPORATION	
Owner/operator address:	HIGHWAY 57 EAST	
	COLLIERVILLE, TN 38017	
Owner/operator country:	US	
Owner/operator telephone:	901-854-2850	
Owner/operator email:	JMONTALVO@AOC-RESINS.COM	
Owner/operator fax:	Not reported	
Owner/operator extension:	Not reported	
Legal status:	Private	
Owner/Operator Type:	Owner	
Owner/Op start date:	1997-05-01 00:00:00.	
Owner/Op end date:	Not reported	
Handler Activities Summary:		
U.S. importer of hazardous w		
Mixed waste (haz. and radioa		
Recycler of hazardous waste		
Transporter of hazardous wa		
Treater, storer or disposer of		
Underground injection activity		
On-site burner exemption:	No	
Furnace exemption:	No	
Used oil fuel burner:	No	
Used oil processor:	No	
User oil refiner:	No	
Used oil fuel marketer to burn		
Used oil Specification market		
Used oil transfer facility:	No	
Used oil transporter:	No	
Historical Generators:		
Date form received by agenc		
Site name:	AOC, LLC	
Classification:	Large Quantity Generator	
Classification.		
Date form received by agenc		
	y:2014-03-01 00:00:00.0 AOC, LLC Large Quantity Generator	

Database(s)

EDR ID Number EPA ID Number

### ALPHA RESINS (Continued)

Date form received by agency: Site name: Classification:	2012-02-28 00:00:00.0 AOC, LLC Large Quantity Generator
Date form received by agency: Site name:	:2010-02-08 00:00:00.0 AOC, LLC
Classification:	Large Quantity Generator
Date form received by agency:	:2008-02-27 00:00:00.0
Site name: Classification:	AOC, L.L.C.
	Large Quantity Generator
Date form received by agency: Site name:	:2006-02-27 00:00:00.0 AOC, L.L.C.
Classification:	Small Quantity Generator
Date form received by agency:	2006-02-27 00.00.00 0
Site name:	AOC, L.L.C.
Classification:	Large Quantity Generator
Date form received by agency:	2002-03-01 00:00:00.0
Site name: Classification:	AOC, L.L.C. Large Quantity Generator
Date form received by agency: Site name:	:1999-03-04 00:00:00.0 ALPHA/OWENS-CORNING L.L.C
Classification:	Large Quantity Generator
Date form received by agency:	
Site name:	ALPHA OWENS CORNING L L C
Classification:	Large Quantity Generator
Date form received by agency:	:1994-10-17 00:00:00.0
Site name:	ALPHA OWENS CORNING L L C
Classification:	Small Quantity Generator
Date form received by agency:	
Site name: Classification:	ALPHA RESINS CORP Large Quantity Generator
Date form received by agency: Site name:	:1992-02-26 00:00:00.0 ALPHA RESINS
Classification:	Large Quantity Generator
Date form received by agency:	1990-04-12 00:00:00 0
Site name:	ALPHA RESINS
Classification:	Large Quantity Generator
azardous Waste Summary:	
Weste ende	100

### 1000238960

На

. Waste code:	122
. Waste name:	Alkaline solution without metals (pH > 12.5)
. Waste code:	141
. Waste name:	Off-specification, aged, or surplus inorganics
. Waste code:	181

Database(s)

EDR ID Number EPA ID Number

ALPHA RESINS (Continued)		1000238960
. Waste name:	Other inorganic solid waste	
. Waste code: . Waste name:	272 Polymeric resin waste	
. Waste code: . Waste name:	331 Off-specification, aged, or surplus organics	
. Waste code: . Waste name:	343 Unspecified organic liquid mixture	
. Waste code: . Waste name:	352 Other organic solids	
. Waste code: . Waste name:	513 Empty containers less than 30 gallons	
. Waste code: . Waste name:	D001 IGNITABLE WASTE	
. Waste code: . Waste name:	D009 MERCURY	
. Waste code: . Waste name:	U107 1,2-BENZENEDICARBOXYLIC ACID, DIOCTYL ESTER (OR) DI-N-OCT	YL PHTHALATE
. Waste code: . Waste name:	U147 2,5-FURANDIONE (OR) MALEIC ANHYDRIDE	
. Waste code: . Waste name:	U190 1,3-ISOBENZOFURANDIONE (OR) PHTHALIC ANHYDRIDE	

### **Biennial Reports:**

Last Biennial Reporting Year: 2017

Annual Waste Handled: Waste code: Waste name:	D001 IGNITABLE HAZARDOUS WASTES ARE THOSE WASTES WHICH HAVE A FLASHPOINT OF LESS THAN 140 DEGREES FAHRENHEIT AS DETERMINED BY A PENSKY-MARTENS CLOSED CUP FLASH POINT TESTER. ANOTHER METHOD OF DETERMINING THE FLASH POINT OF A WASTE IS TO REVIEW THE MATERIAL SAFETY DATA SHEET, WHICH CAN BE OBTAINED FROM THE MANUFACTURER OR DISTRIBUTOR OF THE MATERIAL. LACQUER THINNER IS AN EXAMPLE OF A COMMONLY USED SOLVENT WHICH WOULD BE CONSIDERED AS IGNITABLE HAZARDOUS WASTE.
Amount (Lbs):	32499
Waste code:	U147
Waste name:	2,5-FURANDIONE
Amount (Lbs):	500
Waste code:	U190
Waste name:	1,3-ISOBENZOFURANDIONE
Amount (Lbs):	500

Corrective Action Summary:

Database(s)

EDR ID Number EPA ID Number

#### **ALPHA RESINS (Continued)** 1000238960 Event date: 1988-10-24 00:00:00.0 **RFA COMPLETED** Event: 1988-10-24 00:00:00.0 Event date: Event: CA PROCESS IS TERMINATED Event date: 1990-01-01 00:00:00.0 Event: LEAD AGENCY DETERMINATION Event date: 1992-07-16 00:00:00.0 STABILIZATION MEASURES EVALUATION-FACILITY NOT AMENABLE TO Event: **STABILIZATION** Event date: 1992-07-16 00:00:00.0 Event: CA PRIORITIZATION-LOW CA PRIORITY Facility Has Received Notices of Violations: Regulation violated: Not reported Area of violation: Generators - General Date violation determined: 2010-11-18 18:36:27.0 2009-03-06 00:00:00.0 Date achieved compliance: Violation lead agency: State Enforcement action: WRITTEN INFORMAL Enforcement action date: 2009-01-06 00:00:00.0 Enf. disposition status: Not reported Enf. disp. status date: Not reported Enforcement lead agency: State Proposed penalty amount: Not reported Final penalty amount: Not reported Paid penalty amount: Not reported Regulation violated: Not reported Area of violation: Generators - Pre-transport Date violation determined: 2009-02-09 15:28:17.0 2009-02-19 00:00:00.0 Date achieved compliance: Violation lead agency: EPA Enforcement action: Not reported Enforcement action date: Not reported Enf. disposition status: Not reported Not reported Enf. disp. status date: Enforcement lead agency: Not reported Proposed penalty amount: Not reported Final penalty amount: Not reported Paid penalty amount: Not reported Regulation violated: Not reported Area of violation: **TSD IS-Container Use and Management** Date violation determined: 2009-02-09 15:31:56.0 2009-02-19 00:00:00.0 Date achieved compliance: Violation lead agency: EPA Enforcement action: Not reported Enforcement action date: Not reported Enf. disposition status: Not reported Not reported Enf. disp. status date: Enforcement lead agency: Not reported Proposed penalty amount: Not reported Final penalty amount: Not reported

Database(s)

EDR ID Number EPA ID Number

#### ALPHA RESINS (Continued)

Paid penalty amount: Not reported Regulation violated: Not reported TSD IS-Preparedness and Prevention Area of violation: Date violation determined: 2009-02-09 15:31:14.0 Date achieved compliance: 2009-02-19 00:00:00.0 Violation lead agency: EPA Enforcement action: Not reported Enforcement action date: Not reported Enf. disposition status: Not reported Not reported Enf. disp. status date: Enforcement lead agency: Not reported Proposed penalty amount: Not reported Final penalty amount: Not reported Paid penalty amount: Not reported Regulation violated: Not reported Area of violation: Generators - General Date violation determined: 2005-02-17 12:07:28.0 Date achieved compliance: 2004-12-03 00:00:00.0 Violation lead agency: State Enforcement action: WRITTEN INFORMAL Enforcement action date: 2004-11-04 00:00:00.0 Enf. disposition status: Not reported Enf. disp. status date: Not reported Enforcement lead agency: State Proposed penalty amount: Not reported Final penalty amount: Not reported Paid penalty amount: Not reported F - 268 ALL Regulation violated: Area of violation: LDR - General Date violation determined: 2003-01-10 17:20:24.0 Date achieved compliance: 1989-03-24 00:00:00.0 Violation lead agency: State Enforcement action: Not reported Enforcement action date: Not reported Enf. disposition status: Not reported Enf. disp. status date: Not reported Enforcement lead agency: Not reported Proposed penalty amount: Not reported Final penalty amount: Not reported Paid penalty amount: Not reported F - 262.50-60 Regulation violated: Area of violation: Generators - General Date violation determined: 2003-01-10 17:20:24.0 Date achieved compliance: 1993-01-07 00:00:00.0 Violation lead agency: State INITIAL 3008(A) COMPLIANCE Enforcement action: Enforcement action date: 1992-12-02 00:00:00.0 Enf. disposition status: Not reported Enf. disp. status date: Not reported Enforcement lead agency: State Proposed penalty amount: 2400 Final penalty amount: Not reported Paid penalty amount: Not reported

Database(s)

EDR ID Number EPA ID Number

1000238960

### ALPHA RESINS (Continued)

Regulation violated: Area of violation: Date violation determined: Date achieved compliance: Violation lead agency: Enforcement action: Enforcement action date: Enf. disposition status: Enf. disp. status date: Enforcement lead agency: Proposed penalty amount: Final penalty amount: Paid penalty amount:	F - 268.7 LDR - General 2003-01-10 17:20:24.0 1988-08-01 00:00:00.0 State Not reported Not reported
Regulation violated: Area of violation: Date violation determined: Date achieved compliance: Violation lead agency: Enforcement action: Enforcement action date: Enf. disposition status: Enf. disp. status date: Enforcement lead agency: Proposed penalty amount: Final penalty amount: Paid penalty amount:	F - 268 ALL LDR - General 2003-01-10 17:20:24.0 1988-08-01 00:00:00.0 State Not reported Not reported Not reported Not reported Not reported Not reported Not reported Not reported Not reported
Regulation violated: Area of violation: Date violation determined: Date achieved compliance: Violation lead agency: Enforcement action: Enforcement action date: Enf. disposition status: Enf. disp. status date: Enforcement lead agency: Proposed penalty amount: Final penalty amount: Paid penalty amount:	F - 262.30-34.C Generators - General 2003-01-10 17:20:24.0 1993-01-07 00:00:00.0 State INITIAL 3008(A) COMPLIANCE 1992-12-02 00:00:00.0 Not reported Not reported State 2400 Not reported Not reported Not reported Not reported
Regulation violated: Area of violation: Date violation determined: Date achieved compliance: Violation lead agency: Enforcement action: Enforcement action date: Enf. disposition status: Enf. disp. status date: Enforcement lead agency: Proposed penalty amount: Final penalty amount: Paid penalty amount:	F - 263 Transporters - General 2003-01-10 17:20:24.0 1989-05-12 00:00:00.0 State WRITTEN INFORMAL 1989-02-24 00:00:00.0 Not reported Not reported Not reported Not reported Not reported Not reported Not reported Not reported
Regulation violated:	F - 263

Database(s)

EDR ID Number EPA ID Number

1000238960

### ALPHA RESINS (Continued)

Area of violation: Date violation determined: Date achieved compliance: Violation lead agency: Enforcement action: Enforcement action date: Enf. disposition status: Enf. disp. status date: Enforcement lead agency: Proposed penalty amount: Final penalty amount: Paid penalty amount:	Transporters - General 2003-01-10 17:20:23.0 1988-08-01 00:00:00.0 State Not reported Not reported
Regulation violated: Area of violation: Date violation determined: Date achieved compliance: Violation lead agency: Enforcement action: Enforcement action date: Enf. disposition status: Enf. disp. status date: Enforcement lead agency: Proposed penalty amount: Final penalty amount: Paid penalty amount:	F - 268.7 LDR - General 2003-01-10 17:20:24.0 1989-05-12 00:00:00.0 State Not reported Not reported
Regulation violated: Area of violation: Date violation determined: Date achieved compliance: Violation lead agency: Enforcement action: Enforcement action date: Enf. disposition status: Enf. disp. status date: Enforcement lead agency: Proposed penalty amount: Final penalty amount: Paid penalty amount:	F - 262.50-60 Generators - General 2003-01-10 17:20:24.0 1989-05-12 00:00:00.0 State WRITTEN INFORMAL 1989-02-24 00:00:00.0 Not reported Not reported State Not reported Not reported Not reported Not reported Not reported
Regulation violated: Area of violation: Date violation determined: Date achieved compliance: Violation lead agency: Enforcement action: Enforcement action date: Enf. disposition status: Enf. disp. status date: Enforcement lead agency: Proposed penalty amount: Final penalty amount: Paid penalty amount:	F - 262.50-60 Generators - General 2003-01-10 17:20:23.0 1988-08-01 00:00:00.0 State Not reported Not reported

Evaluation Action Summary:

Evaluation date:

2019-10-22 00:00:00.0

Database(s)

EDR ID Number EPA ID Number

1000238960

# ALPHA RESINS (Continued)

HA RESINS (Continued)	
Evaluation:	COMPLIANCE EVALUATION INSPECTION ON-SITE
Area of violation:	Not reported
Date achieved compliance:	Not reported
Evaluation lead agency:	State
Evaluation date:	2015-08-13 00:00:00.0
Evaluation:	COMPLIANCE EVALUATION INSPECTION ON-SITE
Area of violation:	Not reported
Date achieved compliance:	Not reported
Evaluation lead agency:	State
Evaluation date:	2009-01-06 00:00:00.0
Evaluation:	COMPLIANCE EVALUATION INSPECTION ON-SITE
Area of violation:	Generators - Pre-transport
Date achieved compliance:	2009-02-19 00:00:00.0
Evaluation lead agency:	EPA
Evaluation date:	2009-01-06 00:00:00.0
Evaluation:	COMPLIANCE EVALUATION INSPECTION ON-SITE
Area of violation:	TSD IS-Container Use and Management
Date achieved compliance:	2009-02-19 00:00:00.0
Evaluation lead agency:	EPA
Evaluation date:	2009-01-06 00:00:00.0
Evaluation:	COMPLIANCE EVALUATION INSPECTION ON-SITE
Area of violation:	TSD IS-Preparedness and Prevention
Date achieved compliance:	2009-02-19 00:00:00.0
Evaluation lead agency:	EPA
Evaluation date:	2009-01-06 00:00:00.0
Evaluation:	COMPLIANCE EVALUATION INSPECTION ON-SITE
Area of violation:	Generators - General
Date achieved compliance:	2009-03-06 00:00:00.0
Evaluation lead agency:	State
Evaluation date:	2004-11-04 00:00:00.0
Evaluation:	COMPLIANCE EVALUATION INSPECTION ON-SITE
Area of violation:	Generators - General
Date achieved compliance:	2004-12-03 00:00:00.0
Evaluation lead agency:	State Contractor/Grantee
Evaluation date:	1992-11-06 00:00:00.0
Evaluation:	FINANCIAL RECORD REVIEW
Area of violation:	Not reported
Date achieved compliance:	Not reported
Evaluation lead agency:	State
Evaluation date:	1992-10-19 00:00:00.0
Evaluation:	COMPLIANCE EVALUATION INSPECTION ON-SITE
Area of violation:	Generators - General
Date achieved compliance:	1993-01-07 00:00:00.0
Evaluation lead agency:	State
Evaluation date:	1989-01-11 00:00:00.0
Evaluation:	COMPLIANCE EVALUATION INSPECTION ON-SITE
Area of violation:	Generators - General
Date achieved compliance:	1989-05-12 00:00:00.0

Database(s)

EDR ID Number EPA ID Number

### ALPHA RESINS (Continued)

	Evaluation lead agency:		State
	Evaluation date: Evaluation: Area of violation: Date achieved complianc Evaluation lead agency:	e:	1989-01-11 00:00:00.0 COMPLIANCE EVALUATION INSPECTION ON-SITE Transporters - General 1989-05-12 00:00:00.0 State
	Evaluation date: Evaluation: Area of violation: Date achieved complianc Evaluation lead agency:	e:	1989-01-11 00:00:00.0 COMPLIANCE EVALUATION INSPECTION ON-SITE LDR - General 1989-05-12 00:00:00.0 State
	Evaluation date: Evaluation: Area of violation: Date achieved complianc Evaluation lead agency:	e:	1989-01-11 00:00:00.0 COMPLIANCE EVALUATION INSPECTION ON-SITE LDR - General 1989-03-24 00:00:00.0 State
	Evaluation date: Evaluation: Area of violation: Date achieved compliand Evaluation lead agency:	e:	1989-01-09 00:00:00.0 FINANCIAL RECORD REVIEW Not reported Not reported State
	Evaluation date: Evaluation: Area of violation: Date achieved compliand Evaluation lead agency:	e:	1988-06-07 00:00:00.0 COMPLIANCE EVALUATION INSPECTION ON-SITE Generators - General 1988-08-01 00:00:00.0 State
	Evaluation date: Evaluation: Area of violation: Date achieved compliand Evaluation lead agency:	e:	1988-06-07 00:00:00.0 COMPLIANCE EVALUATION INSPECTION ON-SITE Transporters - General 1988-08-01 00:00:00.0 State
	Evaluation date: Evaluation: Area of violation: Date achieved compliand Evaluation lead agency:	e:	1988-06-07 00:00:00.0 COMPLIANCE EVALUATION INSPECTION ON-SITE LDR - General 1988-08-01 00:00:00.0 State
Е	NVIROSTOR:		
L	Name: Address: City,State,Zip: Facility ID: Status: Status Date: Site Code: Site Type: Site Type Detailed: Acres: NPL: Regulatory Agencies: Lead Agency:	1999 PEF 8000 Actir 08/1 4012 Corr Corr 10 NO	2/2009 231 rective Action rective Action
	<b>C</b> ,		

**ALPHA RESINS (Continued)** 

#### MAP FINDINGS

Database(s)

EDR ID Number EPA ID Number

#### Program Manager: Not reported Philip Chandler Supervisor: Division Branch: Cleanup Chatsworth Assembly: 61 Senate: 31 Special Program: Not reported Restricted Use: NO NONE SPECIFIED Site Mgmt Req: Funding: Not reported Latitude: 33.83099 -117.2627 Longitude: 317090029 APN: Past Use: MANUFACTURING - CHEMICALS Potential COC: Diethylene glycol, monobutyl ether Diethylene glycol, monoethyl ether Ethylene glycol Ethylene glycol, monobutyl ether Phthalic anhydride Propylene glycol Propylene glycol, monoethyl ether Propylene glycol, monomethyl ether NONE SPECIFIED Confirmed COC: Potential Description: OTH, SED, SOIL, SURFW Alias Name: 317090029 Alias Type: APN Alias Name: CAD059270975 Alias Type: **EPA Identification Number** Alias Name: 110000479385 Alias Type: EPA (FRS #) Alias Name: 401231 Alias Type: Project Code (Site Code) Alias Name: 80001432 Envirostor ID Number Alias Type: Completed Info: Completed Area Name: PROJECT WIDE Completed Sub Area Name: Not reported Completed Document Type: Interim Measures Questionnaire Completed Date: 07/16/1992 Comments: Not reported PROJECT WIDE Completed Area Name: Completed Sub Area Name: Not reported Completed Document Type: **RCRA Facility Assessment Report** Completed Date: 10/24/1988 Comments: Not reported Completed Area Name: PROJECT WIDE Completed Sub Area Name: Not reported Completed Document Type: \* CA Process is Terminated 10/24/1988 Completed Date: Comments: Not reported PROJECT WIDE Completed Area Name: Completed Sub Area Name: Not reported Completed Document Type: **RCRA Facility Assessment Report**

 Comments:
 RCRA FA was conducted by A. T. Kearney on behalf of the U.S.EPA

 Completed Area Name:
 PROJECT WIDE

 Completed Sub Area Name:
 Not reported

 Completed Document Type:
 Litigation Support

10/01/1988

Completed Date:

Database(s)

EDR ID Number EPA ID Number

ALPHA RESINS (Continued)	ALPHA	RESINS	(Continued)
--------------------------	-------	--------	-------------

PHA RESINS (Continued)	
Completed Date: Comments:	09/15/2006 DTSC issued a letter on September 15, 2006 responding a letter request, dated April 24, 2006, to provide additional information on: 1) summary report related to the DTSC March 10, 2005 on-site evaluation; 2) copies of figures indicating the location of the new areas of concerns (AOCs) identified, as referenced in Section 3 of the draft corrective action consent agreement (CACA); and 3) clarification of table 2.3 of the draft CACA
Completed Area Name: Completed Sub Area Name: Completed Document Type: Completed Date: Comments:	PROJECT WIDE Not reported Correspondence 01/11/2005 DTSC issued a letter to RP submitting a copy of the RCRA Facility Assessment report dated October 1988
Completed Area Name: Completed Sub Area Name: Completed Document Type: Completed Date: Comments:	PROJECT WIDE Not reported Annual Oversight Cost Estimate 12/16/2014 Not reported
Completed Area Name: Completed Sub Area Name: Completed Document Type: Completed Date: Comments:	PROJECT WIDE Not reported Correspondence 09/19/2006 Not reported
Completed Area Name: Completed Sub Area Name: Completed Document Type: Completed Date: Comments:	PROJECT WIDE Not reported Pre-HARP Form 01/25/2005 Signed HARP is not available in the file room
Completed Area Name: Completed Sub Area Name: Completed Document Type: Completed Date: Comments:	PROJECT WIDE Not reported Correspondence 03/07/2007 DTSC concurred with AOC's proposed schedule for submittal of the Letter Report on Current Condition at the AOC LLC Facility
Completed Area Name: Completed Sub Area Name: Completed Document Type: Completed Date: Comments:	PROJECT WIDE Not reported Correspondence 04/30/1990 DHS issued a letter on April 30, 1990 on which acknowledged the Certification of Closure Report dated December 28, 1989, for the hazardous waste incinerator that operated at the Alpha Resins Corporation. The acknowledgment of Facility closure was not a certification that the Facility did not pose any environmental or public health threat, nor did release the owner/operator from responsibilities and liabilities associated with past hazardous waste management practices that occurred at the site.
Completed Area Name: Completed Sub Area Name: Completed Document Type:	PROJECT WIDE Not reported Annual Oversight Cost Estimate

Database(s)

EDR ID Number EPA ID Number

### ALPHA RESINS (Continued)

LPHA RESINS (Continued)	
Completed Date:	09/10/2015
Comments:	Cost estimate completed
Completed Area Name:	PROJECT WIDE
Completed Sub Area Name:	Not reported
Completed Document Type:	Other Report
Completed Date:	02/04/2010
Comments:	Not reported
Completed Area Name:	PROJECT WIDE
Completed Sub Area Name:	Not reported
Completed Document Type:	Technical Report
Completed Date:	03/10/2005
Comments:	Not reported
Completed Area Name:	PROJECT WIDE
Completed Sub Area Name:	Not reported
Completed Document Type:	Other Report
Completed Date:	11/19/1980
Comments:	Not reported
Completed Area Name:	PROJECT WIDE
Completed Sub Area Name:	Not reported
Completed Document Type:	Technical Report
Completed Date:	03/30/1981
Comments:	Not reported
Future Area Name: Future Sub Area Name: Future Document Type: Future Due Date: Future Area Name: Future Sub Area Name: Future Document Type: Schedule Area Name: Schedule Document Type: Schedule Due Date: Schedule Revised Date:	PROJECT WIDE Not reported Phase 1 2020 PROJECT WIDE Not reported RFI Workplan 2020 Not reported Not reported Not reported Not reported Not reported Not reported
HIST UST: Name: Address: City,State,Zip: File Number: URL: Region: Facility ID: Facility Type: Other Type: Contact Name: Telephone: Owner Name: Owner Address: Owner City,St,Zip: Total Tanks:	ALPHA RESINS 19991 SEATON AVE PERRIS, CA 92370 0001F9FE http://geotracker.waterboards.ca.gov/ustpdfs/pdf/0001F9FE.pdf STATE 00000019398 Other RESIN PLANT JOHN HUGHES 7146575161 THE ALPHA CORPORATION HIGHWAY 57 EAST COLLIERVILLE, TN 38017 0003

Database(s)

EDR ID Number EPA ID Number

### ALPHA RESINS (Continued)

Tank Num:	001
Container Num:	01
Year Installed:	Not reported
Tank Capacity:	00010000
Tank Used for:	PRODUCT
Type of Fuel:	DIESEL
Container Construction Thickness:	1/4
Leak Detection:	Stock Inventor
Tank Num:	002
Container Num:	02
Year Installed:	Not reported
Tank Capacity:	00010000
Tank Used for:	WASTE
Type of Fuel:	Not reported
Container Construction Thickness:	1/4
Leak Detection:	Visual
Tank Num:	003
Container Num:	03
Year Installed:	Not reported
Tank Capacity:	00008000
Tank Used for:	PRODUCT
Type of Fuel:	Not reported
Container Construction Thickness:	1/4
Leak Detection:	Stock Inventor

Click here for Geo Tracker PDF:

### RAATS:

Entry No:	1
Facility ID:	CAD059270975
Type:	Not reported
Docket No:	RCRA-09-85-0001
Region:	09
Issue Date:	Not reported
Final Date:	10/12/1984
Status:	Complaint Issued
Additional:	Not reported
Action ID:	522
Action:	3008 (A)
Violation No:	Not reported
Viol No Cited:	1 3005
Total No Cited:	Not reported
Reg Type:	Federal
Prop. Penalty:	.00
Final Penalty:	.00
Total Prop. Penalty:	.00
Comments:	Not reported
Entry No:	1
Facility ID:	CAD059270975
Type:	Not reported
Docket No:	RCRA-09-85-0001
Region:	09
Issue Date:	Not reported
Final Date:	10/12/1984

Database(s)

EDR ID Number EPA ID Number

### 1000238960

### ALPHA RESINS (Continued)

Status:	Complaint Issued
Additional:	Not reported
Action ID:	522
Action:	3008 (A)
Violation No:	Not reported
Viol No Cited:	2 270.10(E)(4)
Total No Cited:	Not reported
Reg Type:	CFR
Prop. Penalty:	*
Final Penalty:	.00
Total Prop. Penalty:	.00
Comments:	Not reported

### EMI:

Name:	AOC, LLC
Address:	19991 SEATON AVE
City,State,Zip:	PERRIS, CA 92370
Year:	2002
County Code:	33
Air Basin:	SC
Facility ID:	117140
Air District Name:	SC
SIC Code:	2821
Air District Name:	SOUTH COAST AQMD
Community Health Air Pollution Info System:	Not reported
Consolidated Emission Reporting Rule:	Not reported
Total Organic Hydrocarbon Gases Tons/Yr:	15
Reactive Organic Gases Tons/Yr:	10
Carbon Monoxide Emissions Tons/Yr:	1
NOX - Oxides of Nitrogen Tons/Yr:	2
SOX - Oxides of Sulphur Tons/Yr:	0
Particulate Matter Tons/Yr:	0
Part. Matter 10 Micrometers and Smllr Tons/Y	r:0
Name:	AOC, LLC
Address:	19991 SEATON AVE
City,State,Zip:	PERRIS, CA 92370
Year:	2003
County Code:	33
Air Basin:	SC
Facility ID:	117140
Air District Name:	SC
SIC Code:	2821
Air District Name:	SOUTH COAST AQMD
Community Health Air Pollution Info System:	Not reported
Consolidated Emission Reporting Rule:	Not reported
$\mathbf{T}$	

Community nearth An Fondton mio System.	Notreponeu
Consolidated Emission Reporting Rule:	Not reported
Total Organic Hydrocarbon Gases Tons/Yr:	15
Reactive Organic Gases Tons/Yr:	10
Carbon Monoxide Emissions Tons/Yr:	1
NOX - Oxides of Nitrogen Tons/Yr: 2	
SOX - Oxides of Sulphur Tons/Yr: 0	
Particulate Matter Tons/Yr: 0	
Part. Matter 10 Micrometers and Smllr Tons/Y	′r:0

Name:	AOC, LLC
Address:	19991 SEATON AVE
City,State,Zip:	PERRIS, CA 92370

Database(s)

EDR ID Number EPA ID Number

#### **ALPHA RESINS (Continued)**

Year: 2004 County Code: 33 Air Basin: SC Facility ID: 117140 Air District Name: SC SIC Code: 2821 Air District Name: SOUTH COAST AQMD Community Health Air Pollution Info System: Not reported Consolidated Emission Reporting Rule: Not reported Total Organic Hydrocarbon Gases Tons/Yr: 14.9067966 Reactive Organic Gases Tons/Yr: 9.82 Carbon Monoxide Emissions Tons/Yr: 1.2297 NOX - Oxides of Nitrogen Tons/Yr: 2.2815 SOX - Oxides of Sulphur Tons/Yr: 0.029756 Particulate Matter Tons/Yr: 0.26499 Part. Matter 10 Micrometers and Smllr Tons/Yr:0.23 Name: AOC, LLC Address: 19991 SEATON AVE PERRIS, CA 92370 City,State,Zip: 2005 Year: County Code: 33 Air Basin: SC Facility ID: 117140 Air District Name: SC SIC Code: 2821 Air District Name: SOUTH COAST AQMD Community Health Air Pollution Info System: Not reported Consolidated Emission Reporting Rule: Not reported Total Organic Hydrocarbon Gases Tons/Yr: .889675 Reactive Organic Gases Tons/Yr: .549064262 Carbon Monoxide Emissions Tons/Yr: 1.2121 NOX - Oxides of Nitrogen Tons/Yr: 2.184545 SOX - Oxides of Sulphur Tons/Yr: .02143 Particulate Matter Tons/Yr: .261165 Part. Matter 10 Micrometers and Smllr Tons/Yr:.23025594 Name: AOC, LLC 19991 SEATON AVE Address: City,State,Zip: **PERRIS, CA 92370** 2006 Year: County Code: 33 Air Basin: SC Facility ID: 117140 Air District Name: SC SIC Code: 2821 Air District Name: SOUTH COAST AQMD Community Health Air Pollution Info System: Not reported Consolidated Emission Reporting Rule: Not reported Total Organic Hydrocarbon Gases Tons/Yr: 9.432175151723743611 Reactive Organic Gases Tons/Yr: 5.853 Carbon Monoxide Emissions Tons/Yr: 1.365 NOX - Oxides of Nitrogen Tons/Yr: 2.26 SOX - Oxides of Sulphur Tons/Yr: .023 Particulate Matter Tons/Yr: .294 Part. Matter 10 Micrometers and Smllr Tons/Yr:.2641

Database(s)

EDR ID Number EPA ID Number

#### **ALPHA RESINS (Continued)**

Name: AOC, LLC 19991 SEATON AVE Address: City,State,Zip: PERRIS, CA 92370 2007 Year: County Code: 33 Air Basin: SC 117140 Facility ID: Air District Name: SC SIC Code: 2821 Air District Name: SOUTH COAST AQMD Not reported Community Health Air Pollution Info System: Consolidated Emission Reporting Rule: Not reported Total Organic Hydrocarbon Gases Tons/Yr: 9.430036548942120371 Reactive Organic Gases Tons/Yr: 5.853 Carbon Monoxide Emissions Tons/Yr: 1.365 NOX - Oxides of Nitrogen Tons/Yr: 2.26 SOX - Oxides of Sulphur Tons/Yr: .023 Particulate Matter Tons/Yr: .294 Part. Matter 10 Micrometers and Smllr Tons/Yr:.2641 Name: AOC, LLC 19991 SEATON AVE Address: City,State,Zip: **PERRIS, CA 92570** Year: 2008 County Code: 33 Air Basin: SC Facility ID: 117140 Air District Name: SC SIC Code: 2295 Air District Name: SOUTH COAST AQMD Community Health Air Pollution Info System: Not reported Consolidated Emission Reporting Rule: Not reported Total Organic Hydrocarbon Gases Tons/Yr: 15.07811376000858083 9.963154663978917988 Reactive Organic Gases Tons/Yr: Carbon Monoxide Emissions Tons/Yr: .9653995 NOX - Oxides of Nitrogen Tons/Yr: 4.40242296085028655 SOX - Oxides of Sulphur Tons/Yr: .014278975 Particulate Matter Tons/Yr: .194995375 Part. Matter 10 Micrometers and Smllr Tons/Yr:.19497979 Name: AOC. LLC

Name.	AUC, LLC
Address:	19991 SEATON AVE
City,State,Zip:	PERRIS, CA 92570
Year:	2009
County Code:	33
Air Basin:	SC
Facility ID:	117140
Air District Name:	SC
SIC Code:	2295
Air District Name:	SOUTH COAST AQMD
Community Health Air Pollution Info System:	Not reported
Consolidated Emission Reporting Rule:	Not reported
Total Organic Hydrocarbon Gases Tons/Yr:	8.0821268014842804
Reactive Organic Gases Tons/Yr:	5.1635499999999999
Carbon Monoxide Emissions Tons/Yr:	0.6806100000000005
NOX - Oxides of Nitrogen Tons/Yr:	3.1142699999999999
SOX - Oxides of Sulphur Tons/Yr:	0.0122285

Database(s)

EDR ID Number EPA ID Number

### ALPHA RESINS (Continued)

Particulate Matter Tons/Yr: Part. Matter 10 Micrometers and Smllr Tons/Y	0.137822499999999999 r:0.13762286500000001
Nome	
Name:	AOC, LLC
Address:	19991 SEATON AVE
City,State,Zip:	PERRIS, CA 92570
Year:	2010
County Code:	33
Air Basin:	SC
Facility ID:	117140
Air District Name:	SC
SIC Code:	2295
Air District Name:	
	SOUTH COAST AQMD
Community Health Air Pollution Info System:	Not reported
Consolidated Emission Reporting Rule:	Not reported
Total Organic Hydrocarbon Gases Tons/Yr:	5.7045807250007101
Reactive Organic Gases Tons/Yr:	3.6664599999999998
Carbon Monoxide Emissions Tons/Yr:	0.72604000000000002
NOX - Oxides of Nitrogen Tons/Yr:	1.3524
SOX - Oxides of Sulphur Tons/Yr:	0.01336795
Particulate Matter Tons/Yr:	0.156579749999999999
Part. Matter 10 Micrometers and Smllr Tons/Y	
Fait. Matter TO Micrometers and Smin Tons/ F	1.0.14263007130000001
Name:	AOC, LLC
Address:	19991 SEATON AVE
City,State,Zip:	PERRIS, CA 92570
Year:	2011
County Code:	33
Air Basin:	SC
Facility ID:	117140
Air District Name:	SC
SIC Code:	2295
Air District Name:	SOUTH COAST AQMD
Community Health Air Pollution Info System:	Not reported
Consolidated Emission Reporting Rule:	Not reported
Total Organic Hydrocarbon Gases Tons/Yr:	5.8255886653
Reactive Organic Gases Tons/Yr:	3.70706
Carbon Monoxide Emissions Tons/Yr:	0.86354
NOX - Oxides of Nitrogen Tons/Yr:	1.65961
SOX - Oxides of Sulphur Tons/Yr:	0.01689
Particulate Matter Tons/Yr:	0.18962
Part. Matter 10 Micrometers and Smllr Tons/Y	
Tart. Matter To Micrometers and Smin Tons/T	1.0.17000232
Name:	
	AOC, LLC
Address:	19991 SEATON AVE
City,State,Zip:	PERRIS, CA 92570
Year:	2012
County Code:	33
Air Basin:	SC
Facility ID:	117140
Air District Name:	SC
SIC Code:	2295
Air District Name:	SOUTH COAST AQMD
Community Health Air Pollution Info System:	Not reported
Consolidated Emission Reporting Rule:	Not reported
Total Organic Hydrocarbon Gases Tons/Yr:	5.7202886107
Reactive Organic Gases Tons/Yr:	3.73289

Database(s)

EDR ID Number EPA ID Number

### ALPHA RESINS (Continued)

Carbon Monoxide Emissions Tons/Yr:	0.77024
NOX - Oxides of Nitrogen Tons/Yr:	1.4247
SOX - Oxides of Sulphur Tons/Yr:	0.01286
Particulate Matter Tons/Yr:	0.16742
Part. Matter 10 Micrometers and Smllr Tons/Y	r:0.14213816
Name:	AOC, LLC
Address:	19991 SEATON AVE
City,State,Zip:	PERRIS, CA 92570
Year:	2013
County Code:	33
Air Basin:	SC
Facility ID:	117140
Air District Name:	SC
SIC Code:	2821
Air District Name:	SOUTH COAST AQMD
Community Health Air Pollution Info System:	Not reported
Consolidated Emission Reporting Rule:	Not reported
Total Organic Hydrocarbon Gases Tons/Yr:	5.7592429067
Reactive Organic Gases Tons/Yr:	3.81681
Reactive Organic Gases Tons/Yr:	1.98159
Carbon Monoxide Emissions Tons/Yr:	1.48536
NOX - Oxides of Nitrogen Tons/Yr:	0.01438
SOX - Oxides of Sulphur Tons/Yr:	0.17037
Particulate Matter Tons/Yr:	r:0.1417864
Name:	AOC, LLC
Address:	19991 SEATON AVE
City,State,Zip:	PERRIS, CA 92570
Year:	2014
County Code:	33
Air Basin:	SC
Facility ID:	117140
Air District Name:	SC
SIC Code:	2821
Air District Name:	SOUTH COAST AQMD
Community Health Air Pollution Info System:	Not reported
Consolidated Emission Reporting Rule:	Not reported
Total Organic Hydrocarbon Gases Tons/Yr:	6.4971263252
Reactive Organic Gases Tons/Yr:	4.63982
Reactive Organic Gases Tons/Yr:	0.70304
NOX - Oxides of Nitrogen Tons/Yr:	0.70898
SOX - Oxides of Sulphur Tons/Yr:	0.01108
Particulate Matter Tons/Yr:	0.14849
Part. Matter 10 Micrometers and Smllr Tons/Y	rt.0.12351596
Name:	AOC, LLC
Address:	19991 SEATON AVE
City,State,Zip:	PERRIS, CA 92570
Year:	2015
County Code:	33
Air Basin:	SC
Facility ID:	117140
Air District Name:	SC
SIC Code:	2821
Air District Name:	SOUTH COAST AQMD
Community Health Air Pollution Info System:	Not reported

Database(s)

EDR ID Number EPA ID Number

1000238960

### ALPHA RESINS (Continued)

Consolidated Emission Reporting Rule:	Not reported
Total Organic Hydrocarbon Gases Tons/Yr:	12.673498909
Reactive Organic Gases Tons/Yr:	11.77189445
Carbon Monoxide Emissions Tons/Yr:	0.900319
NOX - Oxides of Nitrogen Tons/Yr:	0.9924485
SOX - Oxides of Sulphur Tons/Yr:	0.01402181
Particulate Matter Tons/Yr:	0.18722315
Part. Matter 10 Micrometers and Smllr Tons/Yr	:0.161949201

Nome	
Name:	AOC, LLC
Address:	19991 SEATON AVE
City,State,Zip:	PERRIS, CA 92570
Year:	2016
County Code:	33
Air Basin:	SC
Facility ID:	117140
Air District Name:	SC
SIC Code:	2821
Air District Name:	SOUTH COAST AQMD
Community Health Air Pollution Info System:	Not reported
Consolidated Emission Reporting Rule:	Not reported
Total Organic Hydrocarbon Gases Tons/Yr:	1.7742614136
Reactive Organic Gases Tons/Yr:	1.00127321
Carbon Monoxide Emissions Tons/Yr:	0.8260817
NOX - Oxides of Nitrogen Tons/Yr:	0.77
SOX - Oxides of Sulphur Tons/Yr:	0.0127233242
Particulate Matter Tons/Yr:	0.15259185
Part. Matter 10 Micrometers and Smllr Tons/Y	r:0.1294313376

Name:	AOC, LLC
Address:	19991 SEATON AVE
City,State,Zip:	PERRIS, CA 92570
Year:	2017
County Code:	33
Air Basin:	SC
Facility ID:	117140
Air District Name:	SC
SIC Code:	2821
Air District Name:	SOUTH COAST AQMD
Community Health Air Pollution Info System:	Not reported
Consolidated Emission Reporting Rule:	Not reported
Total Organic Hydrocarbon Gases Tons/Yr:	1.8833343432
Reactive Organic Gases Tons/Yr:	1.0516311
Carbon Monoxide Emissions Tons/Yr:	0.787559
NOX - Oxides of Nitrogen Tons/Yr:	1.4439181
SOX - Oxides of Sulphur Tons/Yr:	0.012990141
Particulate Matter Tons/Yr:	0.15292615
Part. Matter 10 Micrometers and Smllr Tons/Y	′r:0.129653644

### HWP:

Name:	AOC LLC
Address:	19991 SEATON AVE
City,State,Zip:	PERRIS, CA 923700000
EPA Id:	CAD059270975
Cleanup Status:	CLOSED
Latitude:	33.83099
Longitude:	-117.2627

Database(s)

EDR ID Number **EPA ID Number** 

#### **ALPHA RESINS (Continued)**

1000238960 Facility Type: Historical - Non-Operating Facility Size: Not reported Not reported Team: Supervisor: Not reported Site Code: 401231, TBD Assembly District: 61 Senate District: 31 Public Information Officer: Not reported Public Information Officer: Not reported Activities: CAD059270975 EPA Id: Facility Type: Historical - Non-Operating Unit Names: INCIN1, TANKSTR1 New Operating Permit - APPLICATION PART A RECEIVED Event Description: Actual Date: 11/19/1980 CAD059270975 EPA Id: Facility Type: Historical - Non-Operating Unit Names: INCIN1, TANKSTR1 New Operating Permit - 1ST NOTICE OF DEFICIENCY ISSUED Event Description: 02/14/1984 Actual Date: EPA Id: CAD059270975 Historical - Non-Operating Facility Type: INCIN1, TANKSTR1 Unit Names: Event Description: New Operating Permit - FINAL PERMIT - WITHDRAWAL REQUEST ACKNOWLEDGED 06/21/1989 Actual Date: EPA Id: CAD059270975 Facility Type: Historical - Non-Operating Unit Names: INCIN1, TANKSTR1 Event Description: New Operating Permit - RESPONSE TO 1ST NOD RECEIVED Actual Date: 03/28/1984 EPA Id: CAD059270975 Facility Type: Historical - Non-Operating Unit Names: INCIN1, TANKSTR1 Event Description: New Operating Permit - APPLICATION PART B RECEIVED 05/02/1983 Actual Date: CAD059270975 EPA Id: Facility Type: Historical - Non-Operating Unit Names: INCIN1, TANKSTR1 Event Description: New Operating Permit - CALL-IN LETTER ISSUED Actual Date: 09/30/1982 CAD059270975 EPA Id: Historical - Non-Operating Facility Type: INCIN1, TANKSTR1 Unit Names: Event Description: New Operating Permit - FINAL PERMIT - WITHDRAWAL REQUEST RECEIVED Actual Date: 01/01/1989 EPA Id: CAD059270975 Historical - Non-Operating Facility Type: Unit Names: INCIN1, TANKSTR1 Event Description: New Operating Permit - 2ND NOTICE OF DEFICIENCY ISSUED 10/23/1984 Actual Date:

Database(s)

EDR ID Number EPA ID Number

### ALPHA RESINS (Continued)

1000238960

Closure: CAD059270975 EPA Id: Facility Type: Historical - Non-Operating Unit Names: INCIN1, TANKSTR1 Event Description: Closure Final - CLOSURE PLAN APPROVED 06/21/1989 Actual Date: EPA Id: CAD059270975 Facility Type: Historical - Non-Operating Unit Names: INCIN1, TANKSTR1 Event Description: Closure Final - PUBLIC COMMENT (BEGIN) Actual Date: 02/06/1989 EPA Id: CAD059270975 Facility Type: Historical - Non-Operating Unit Names: INCIN1, TANKSTR1 **Closure Final - CLOSURE PLAN RECEIVED** Event Description: Actual Date: 02/19/1985 EPA Id: CAD059270975 Facility Type: Historical - Non-Operating INCIN1, TANKSTR1 Unit Names: Event Description: Closure Final - PUBLIC COMMENT (END) 03/08/1989 Actual Date: EPA Id: CAD059270975 Historical - Non-Operating Facility Type: Unit Names: INCIN1, TANKSTR1 **Closure Final - ISSUE CLOSURE VERIFICATION** Event Description: 04/30/1990 Actual Date: EPA Id: CAD059270975 Facility Type: Historical - Non-Operating Unit Names: INCIN1, TANKSTR1 Event Description: Closure Final - RECEIVE CLOSURE CERTIFICATION Actual Date: 12/28/1989 Alias: CAD059270975 EPA Id: Facility Type: Historical - Non-Operating Alias Type: FRS Alias: 110000479385 CAD059270975 EPA Id: Facility Type: Historical - Non-Operating Alias Type: Project Code (Site Code) Alias: 401231 EPA Id: CAD059270975 Historical - Non-Operating Facility Type: Alias Type: Project Code (Site Code) Alias: TBD

NPDES: Name:

AOC LLC

Database(s)

EDR ID Number EPA ID Number

#### **ALPHA RESINS (Continued)**

Address: 19991 SEATON AVENUE PERRIS, CA 92570 City,State,Zip: Facility Status: Active NPDES Number: CAS000001 Region: 8 Agency Number: 0 210684 **Regulatory Measure ID:** Place ID: Not reported Order Number: 97-03-DWQ WDID: 8 33 100 1426 Regulatory Measure Type: Enrollee Program Type: Industrial Adoption Date Of Regulatory Measure: Not reported Effective Date Of Regulatory Measure: 03/27/1992 Termination Date Of Regulatory Measure: Not reported Expiration Date Of Regulatory Measure: Not reported **Discharge Address:** 19991 Seaton Avenue **Discharge Name:** AOC LLC **Discharge City:** Perris California **Discharge State:** Discharge Zip: 92570 Status: Not reported Status Date: Not reported **Operator Name:** Not reported Operator Address: Not reported Operator City: Not reported **Operator State:** Not reported Operator Zip: Not reported NPDES as of 03/2018: NPDES Number: Not reported Not reported Status: Agency Number: Not reported Region: 8 **Regulatory Measure ID:** 210684 Order Number: Not reported Regulatory Measure Type: Industrial Not reported Place ID: WDID: 8 33 100 1426 Program Type: Not reported Adoption Date Of Regulatory Measure: Not reported Effective Date Of Regulatory Measure: Not reported Expiration Date Of Regulatory Measure: Not reported Termination Date Of Regulatory Measure: Not reported Not reported Discharge Name: **Discharge Address:** Not reported Discharge City: Not reported **Discharge State:** Not reported Discharge Zip: Not reported Received Date: 05/09/2008 Processed Date: 03/27/1992 Status: Active Status Date: 03/27/1992 Place Size: 10 Place Size Unit: Acres Contact: Juan Montalvo Contact Title: Environmental Health Safety Leader Contact Phone: 951-943-9708

Database(s)

EDR ID Number EPA ID Number

1000238960

#### **ALPHA RESINS (Continued)**

Contact Phone Ext: Contact Email: **Operator Name: Operator Address: Operator City: Operator State:** Operator Zip: Operator Contact: **Operator Contact Title: Operator Contact Phone: Operator Contact Phone Ext: Operator Contact Email:** Operator Type: Developer: **Developer Address: Developer City: Developer State:** Developer Zip: **Developer Contact: Developer Contact Title:** Constype Linear Utility Ind: **Emergency Phone: Emergency Phone Ext:** Constype Above Ground Ind: Constype Below Ground Ind: Constype Cable Line Ind: Constype Comm Line Ind: Constype Commertial Ind: Constype Electrical Line Ind: Constype Gas Line Ind: Constype Industrial Ind: Constype Other Description: Constype Other Ind: Constype Recons Ind: Constype Residential Ind: Constype Transport Ind: Constype Utility Description: Constype Utility Ind: Constype Water Sewer Ind: Dir Discharge Uswater Ind: **Receiving Water Name:** Certifier: Certifier Title: Certification Date: Primary Sic: Secondary Sic: **Tertiary Sic:** NPDES Number:

Status: Agency Number: Region: Regulatory Measure ID: Order Number: Regulatory Measure Type: Place ID: Not reported jmontalvo@aoc-resins.com AOC LLC 19991 Seaton Avenue Perris California 92570 JUAN MONTALVO EHS Leader 951-943-9708 Not reported jmontalvo@aoc-resins.com **Private Business** Not reported Not reported Not reported California Not reported N Perris JUAN MONTALVO EHS LEADER 05-MAR-15 2821-Plastics Material and Synthetic Resins, and Nonvulcanizable Elastomers Not reported Not reported CAS000001 Active 0 8 210684 97-03-DWQ Enrollee

Not reported

Database(s)

EDR ID Number EPA ID Number

## ALPHA RESINS (Continued)

WDID: Program Type: Adoption Date Of Regulatory Measure: Effective Date Of Regulatory Measure: Expiration Date Of Regulatory Measure: Termination Date Of Regulatory Measure: Discharge Name: Discharge Address: Discharge City: **Discharge State:** Discharge Zip: **Received Date:** Processed Date: Status: Status Date: Place Size: Place Size Unit: Contact: Contact Title: Contact Phone: Contact Phone Ext: Contact Email: Operator Name: **Operator Address:** Operator City: Operator State: Operator Zip: **Operator Contact: Operator Contact Title: Operator Contact Phone:** Operator Contact Phone Ext: **Operator Contact Email:** Operator Type: Developer: Developer Address: Developer City: Developer State: Developer Zip: **Developer Contact: Developer Contact Title:** Constype Linear Utility Ind: **Emergency Phone: Emergency Phone Ext:** Constype Above Ground Ind: Constype Below Ground Ind: Constype Cable Line Ind: Constype Comm Line Ind: Constype Commertial Ind: Constype Electrical Line Ind: Constype Gas Line Ind: Constype Industrial Ind: Constype Other Description: Constype Other Ind: Constype Recons Ind: Constype Residential Ind: Constype Transport Ind: Constype Utility Description:

8 33 100 1426 Industrial Not reported 03/27/1992 Not reported Not reported AOC LLC 19991 Seaton Avenue Perris California 92570 Not reported Not reported

Database(s)

EDR ID Number EPA ID Number

### **ALPHA RESINS (Continued)**

Constype Utility Ind: Constype Water Sewer Ind: Dir Discharge Uswater Ind: Receiving Water Name: Certifier: Certifier Title: Certification Date: Primary Sic: Secondary Sic: Tertiary Sic: Not reported Not reported

Name: AOC LLC Address: 19991 SEATON AVENUE City,State,Zip: PERRIS, CA 92570 Facility Status: Not reported NPDES Number: Not reported Region: Not reported Agency Number: Not reported **Regulatory Measure ID:** Not reported Place ID: Not reported Order Number: Not reported WDID: 8 33 00 1426 Regulatory Measure Type: Industrial Program Type: Not reported Adoption Date Of Regulatory Measure: Not reported Effective Date Of Regulatory Measure: Not reported Termination Date Of Regulatory Measure: Not reported Expiration Date Of Regulatory Measure: Not reported **Discharge Address:** Not reported Discharge Name: Not reported **Discharge City:** Not reported **Discharge State:** Not reported Discharge Zip: Not reported Status: Active 03/27/1992 Status Date: AOC LLC **Operator Name: Operator Address:** 19991 Seaton Avenue **Operator City:** Perris **Operator State:** California Operator Zip: 92570 NPDES as of 03/2018: NPDES Number: Not reported Status: Not reported Not reported Agency Number: Region: 8 **Regulatory Measure ID:** 210684 Not reported Order Number: Regulatory Measure Type: Industrial Place ID: Not reported WDID: 8 331001426 Program Type: Not reported Adoption Date Of Regulatory Measure: Not reported Effective Date Of Regulatory Measure: Not reported Expiration Date Of Regulatory Measure: Not reported Termination Date Of Regulatory Measure: Not reported Discharge Name: Not reported

Database(s)

EDR ID Number EPA ID Number

#### **ALPHA RESINS (Continued)**

**Discharge Address: Discharge City:** Discharge State: Discharge Zip: Received Date: Processed Date: Status: Status Date: Place Size: Place Size Unit: Contact: Contact Title: Contact Phone: Contact Phone Ext: Contact Email: **Operator Name: Operator Address: Operator City: Operator State:** Operator Zip: **Operator Contact: Operator Contact Title: Operator Contact Phone: Operator Contact Phone Ext:** Operator Contact Email: Operator Type: Developer: **Developer Address: Developer City:** Developer State: Developer Zip: **Developer Contact: Developer Contact Title:** Constype Linear Utility Ind: **Emergency Phone:** Emergency Phone Ext: Constype Above Ground Ind: Constype Below Ground Ind: Constype Cable Line Ind: Constype Comm Line Ind: Constype Commertial Ind: Constype Electrical Line Ind: Constype Gas Line Ind: Constype Industrial Ind: Constype Other Description: Constype Other Ind: Constype Recons Ind: Constype Residential Ind: Constype Transport Ind: Constype Utility Description: Constype Utility Ind: Constype Water Sewer Ind: Dir Discharge Uswater Ind: **Receiving Water Name:** Certifier: Certifier Title: Certification Date:

Not reported Not reported Not reported Not reported 05/09/2008 03/27/1992 Active 03/27/1992 10 Acres Juan Montalvo Environmental Health Safety Leader 951-943-9708 Not reported jmontalvo@aoc-resins.com AOC LLC 19991 Seaton Avenue Perris California 92570 JUAN MONTALVO EHS Leader 951-943-9708 Not reported jmontalvo@aoc-resins.com **Private Business** Not reported Not reported Not reported California Not reported Ν Perris JUAN MONTALVO EHS LEADER 05-MAR-15

EDR ID Number EPA ID Number

Database(s)

#### **ALPHA RESINS (Continued)**

Primary Sic: 2821-Plastics Material and Synthetic Resins, and Nonvulcanizable Elastomers Secondary Sic: Not reported Tertiary Sic: Not reported NPDES Number: CAS000001 Status: Active Agency Number: 0 Region: 8 **Regulatory Measure ID:** 210684 Order Number: 97-03-DWQ Regulatory Measure Type: Enrollee Place ID: Not reported WDID: 8 331001426 Program Type: Industrial Adoption Date Of Regulatory Measure: Not reported Effective Date Of Regulatory Measure: 03/27/1992 Expiration Date Of Regulatory Measure: Not reported Termination Date Of Regulatory Measure: Not reported Discharge Name: AOC LLC Discharge Address: 19991 Seaton Avenue **Discharge City:** Perris **Discharge State:** California Discharge Zip: 92570 Received Date: Not reported Processed Date: Not reported Status: Not reported Status Date: Not reported Place Size: Not reported Place Size Unit: Not reported Contact: Not reported Contact Title: Not reported Contact Phone: Not reported Contact Phone Ext: Not reported Not reported Contact Email: Not reported **Operator Name:** Not reported **Operator Address: Operator City:** Not reported **Operator State:** Not reported Operator Zip: Not reported **Operator Contact:** Not reported **Operator Contact Title:** Not reported **Operator Contact Phone:** Not reported **Operator Contact Phone Ext:** Not reported **Operator Contact Email:** Not reported Operator Type: Not reported Developer: Not reported **Developer Address:** Not reported **Developer City:** Not reported **Developer State:** Not reported Developer Zip: Not reported **Developer Contact:** Not reported **Developer Contact Title:** Not reported Constype Linear Utility Ind: Not reported **Emergency Phone:** Not reported Emergency Phone Ext: Not reported Constype Above Ground Ind: Not reported

Database(s)

EDR ID Number EPA ID Number

### 1000238960

#### **ALPHA RESINS (Continued)**

Constype Below Ground Ind: Constype Cable Line Ind: Constype Comm Line Ind: Constype Commertial Ind: Constype Electrical Line Ind: Constype Gas Line Ind: Constype Industrial Ind: Constype Other Description: Constype Other Ind: Constype Recons Ind: Constype Residential Ind: Constype Transport Ind: Constype Utility Description: Constype Utility Ind: Constype Water Sewer Ind: Dir Discharge Uswater Ind: Receiving Water Name: Certifier: Certifier Title: Certification Date: Primary Sic: Secondary Sic: **Tertiary Sic:** 

CIWQS:

Name: Address: City,State,Zip: Agency: Agency Address: Place/Project Type:

SIC/NAICS: Region: Program: **Regulatory Measure Status:** Regulatory Measure Type: Order Number: WDID: NPDES Number: Adoption Date: Effective Date: Termination Date: Expiration/Review Date: Design Flow: Major/Minor: Complexity: TTWQ: Enforcement Actions within 5 years: Violations within 5 years: Latitude: Longitude:

Not reported Not reported

AOC LLC 19991 SEATON AVENUE **PERRIS, CA 92570** AOC LLC 19991 Seaton Avenue, Perris, CA 92570 Industrial - Plastics Material and Synthetic Resins, and Nonvulcanizable Elastomers 2821 8 INDSTW Active Storm water industrial 2014-0057-DWQ 8 331001426 CAS000001 Not reported 03/27/1992 Not reported Not reported Not reported Not reported Not reported Not reported 0 0 33.83092 -117.26161

CERS:

Name:

AOC, LLC

Database(s)

EDR ID Number EPA ID Number

## ALPHA RESINS (Continued)

Address:	19991 SEATON AVENUE
City,State,Zip:	PERRIS, CA 92570-8724
Site ID:	451612
CERS ID:	110000479385
CERS Description:	US EPA Air Emission Inventory System (EIS)
Affiliation: Affiliation Type Desc: Entity Name: Entity Title: Affiliation Address: Affiliation City: Affiliation State: Affiliation Country: Affiliation Zip: Affiliation Phone:	Environmental Contact JUAN F MONTALVO ENVIRONMENTAL/SAFETY LEAD 19991 SEATON AVE PERRIS CA Not reported Not reported Not reported
Affiliation Type Desc:	Public Contact
Entity Name:	JAMES EARL
Entity Title:	Not reported
Affiliation Address:	Not reported
Affiliation City:	Not reported
Affiliation State:	Not reported
Affiliation Country:	Not reported
Affiliation Zip:	Not reported
Affiliation Phone:	Not reported
Name:	AOC LLC
Address:	19991 SEATON AVENUE
City,State,Zip:	PERRIS, CA 92570
Site ID:	526382
CERS ID:	205955
CERS Description:	Industrial Facility Storm Water
Violations: Site ID: Site Name: Violation Date: Citation: Violation Description: Violation Notes: Violation Notes: Violation Program: Violation Source:	526382 AOC LLC 07-02-1999 2014-0057-DWQ - Industrial General Permit SW - Deficient Report Non-submittal of Annual Report. Due 7//1/1999 Water Boards INDSTW SMARTS
Affiliation: Affiliation Type Desc: Entity Name: Entity Title: Affiliation Address: Affiliation City: Affiliation State: Affiliation Country: Affiliation Zip: Affiliation Phone:	Owner/Operator AOC LLC Operator 19991 Seaton Avenue Perris CA Not reported 92570 Not reported

Database(s)

EDR ID Number EPA ID Number

7 East 1/2-1 0.744 mi. 3928 ft.	VAL VERDE CONTINUATION I NEVADA AVENUE/MORGAN S PERRIS, CA 92571		IROSTOR SCH	S105628757 N/A
Relative: Lower Actual: 1499 ft.	Address:ICity,State,Zip:IFacility ID:Status:Status Date:GSite Code:ASite Type:SSite Type Detailed:AAcres:NPL:NPL:IRegulatory Agencies:ILead Agency:IProgram Manager:SDivision Branch:SSpecial Program:IRestricted Use:ISite Mgmt Req:IFunding:SLatitude:SLongitude:APN:Past Use:IConfirmed COC:S	VAL VERDE CONTINUATION HIGH SCHOOL NEVADA AVENUE/MORGAN STREET PERRIS, CA 92571-3103 33010050 No Further Action 05/23/2002 404250 School Investigation School 18 NO DTSC DTSC DTSC Not reported Javier Hinojosa Southern California Schools & Brownfields Outreach 61 31 Not reported NO NONE SPECIFIED School District 33.8217 -117.204 NONE SPECIFIED School District 33.8217 -117.204 NONE SPECIFIED AGRICULTURAL - ROW CROPS Arsenic Aldrin Chlordane DDD DDE DDT Dieldrin Endosulfan Endr (alpha HCH (beta HCH (gamma) Lindane HCH-technical Heptachlor Heptachlor epoxide Mirex Toxaphene 30001-NO 3004-NO 30006-NO 30007-NO 30008-NO 30010-NO 3 3013-NO 30314-NO 30315-NO 30316-NO 30207-NO 30400-NO 3 30043-NO 30308-NO 30023-NO	or 30309-NO	
	Alias Name: Alias Type: Alias Name: Alias Type: Completed Info: Completed Area Name:	SOIL MORGAN STREET HIGH SCHOOL SITE Alternate Name VAL VERDE CONTINUATION HIGH SCHOOL Alternate Name VAL VERDE UNIFIED SCHOOL DISTRICT Alternate Name VAL VERDE USD-CONTINUATION SCHOOL Alternate Name VAL VERDE USD-PRPSD VAL VERDE CONT. HS Alternate Name 404242 Project Code (Site Code) 404250 Project Code (Site Code) 33010050 Envirostor ID Number PROJECT WIDE		
	Completed Sub Area Nam	e: Not reported		

Database(s)

EDR ID Number EPA ID Number

## VAL VERDE CONTINUATION HIGH SCHOOL (Continued)

		()
	Completed Document Type: Completed Date: Comments:	Preliminary Endangerment Assessment Report 05/23/2002 Not reported
	Completed Area Name: Completed Sub Area Name: Completed Document Type: Completed Date: Comments:	PROJECT WIDE Not reported * Workplan 12/05/2001 Not reported
	Completed Area Name: Completed Sub Area Name: Completed Document Type: Completed Date: Comments:	PROJECT WIDE Not reported Environmental Oversight Agreement 07/13/2001 Not reported
	Completed Area Name: Completed Sub Area Name: Completed Document Type: Completed Date: Comments:	PROJECT WIDE Not reported Site Inspections/Visit (Non LUR) 09/18/2001 Not reported
	Future Area Name: Future Sub Area Name: Future Document Type: Future Due Date: Schedule Area Name: Schedule Sub Area Name: Schedule Document Type: Schedule Due Date: Schedule Revised Date:	Not reported Not reported Not reported Not reported Not reported Not reported Not reported Not reported Not reported
s	CH:	
	Name: Address: City,State,Zip: Facility ID: Site Type: Site Type Detail: Site Mgmt. Req.: Acres: National Priorities List: Cleanup Oversight Agencies: Lead Agency: Lead Agency: Lead Agency: Division Branch: Site Code: Assembly: Senate: Special Program Status: Status:	VAL VERDE CONTINUATION HIGH SCHOOL NEVADA AVENUE/MORGAN STREET PERRIS, CA 92571-3103 33010050 School Investigation School NONE SPECIFIED 18 NO DTSC DTSC Vot reported Javier Hinojosa Southern California Schools & Brownfields Outreach 404250 61 31 Not reported Not reported Not reported Not reported
	Status Date:	05/23/2002

05/23/2002

School District

NO

Status Date:

Funding:

Restricted Use:

S105628757

Database(s)

EDR ID Number EPA ID Number

#### ... VA

AL VERDE CONTINUATION HIG		
Latitude:	33.8217	
Longitude:		
APN:		
Past Use:	AGRICULTURAL - ROW CROPS	
Potential COC:	Arsenic, Aldrin, Chlordane, DDD, DDE, DDT, Dieldrin, Endosulfan, Endrin, HCH (alpha, HCH (beta, HCH (gamma) Lindane, HCH-technical, Heptachlor, Heptachlor epoxide, Mirex, Toxaphene	
Confirmed COC:	30001-NO, 30004-NO, 30006-NO, 30007-NO, 30008-NO, 30010-NO, 30309-NO, 30313-NO, 30314-NO, 30315-NO, 30316-NO, 30207-NO, 304 30261-NO, 30043-NO, 30308-NO, 30023-NO	00-NO,
Potential Description:	SOIL	
Alias Name:	MORGAN STREET HIGH SCHOOL SITE	
Alias Type:	Alternate Name	
Alias Name:	VAL VERDE CONTINUATION HIGH SCHOOL	
Alias Type:	Alternate Name	
Alias Name:	VAL VERDE UNIFIED SCHOOL DISTRICT	
Alias Type:	Alternate Name	
Alias Name:	VAL VERDE USD-CONTINUATION SCHOOL	
Alias Type: Alias Name:	Alternate Name VAL VERDE USD-PRPSD VAL VERDE CONT. HS	
	AL VERDE USD-PRPSD VAL VERDE CONT. HS	
Alias Type: Alias Name:	404242	
Alias Type:	Project Code (Site Code)	
Alias Name:	404250	
Alias Type:	Project Code (Site Code)	
Alias Name:	33010050	
Alias Type:	Envirostor ID Number	
Completed Info:		
Completed Area Name:	PROJECT WIDE	
Completed Sub Area Name:	Not reported	
Completed Document Type:	Preliminary Endangerment Assessment Report	
Completed Date:	05/23/2002	
Comments:	Not reported	
Completed Area Name:	PROJECT WIDE	
Completed Sub Area Name:	Not reported	
Completed Document Type:	* Workplan	
Completed Date:	12/05/2001	
Comments:	Not reported	
Completed Area Name:	PROJECT WIDE	
Completed Sub Area Name:	Not reported	
Completed Document Type:	Environmental Oversight Agreement	
Completed Date:	07/13/2001	
Comments:	Not reported	
Completed Area Name:	PROJECT WIDE	
Completed Sub Area Name:	Not reported	
Completed Document Type:	Site Inspections/Visit (Non LUR)	
Completed Date:	09/18/2001	
Comments:	Not reported	
Future Area Name:	Not reported	
Future Sub Area Name:	Not reported	
Future Document Type:	Not reported	
Future Due Date:	Not reported	
Schedule Area Name:	Not reported	

EDR ID Number Database(s) EPA ID Number

Schedule Sub Area Name:	Not reported
Schedule Document Type:	Not reported
Schedule Due Date:	Not reported
Schedule Revised Date:	Not reported

S105628757

### Count: 5 records.

#### ORPHAN SUMMARY

City	EDR ID Site Name	Site Address	Zip Database(s)
CORONA	S107537948	CAJALCO RD, 3 MI E OF TEMESCAL	92570 CDL
EL CERRITO	S107537950	CAJALCO RD./200 YDS E OF EAGLE	92570 CDL
LAKE MATHEWS	S107526584	1.5 MI S OF CAJALCO RD	92570 CDL
MEAD VALLEY	S108407462	LOUNSBERRY RD, 1/2 MI S OF CAJ	92570 CDL
MEAD VALLEY	S107540984	VACANT LOT NEAR RIOS AVENUE AN	92570 CDL

To maintain currency of the following federal and state databases, EDR contacts the appropriate governmental agency on a monthly or quarterly basis, as required.

**Number of Days to Update:** Provides confirmation that EDR is reporting records that have been updated within 90 days from the date the government agency made the information available to the public.

### STANDARD ENVIRONMENTAL RECORDS

### Federal NPL site list

### NPL: National Priority List

National Priorities List (Superfund). The NPL is a subset of CERCLIS and identifies over 1,200 sites for priority cleanup under the Superfund Program. NPL sites may encompass relatively large areas. As such, EDR provides polygon coverage for over 1,000 NPL site boundaries produced by EPA's Environmental Photographic Interpretation Center (EPIC) and regional EPA offices.

Date of Government Version: 04/27/2020 Date Data Arrived at EDR: 05/06/2020 Date Made Active in Reports: 05/28/2020 Number of Days to Update: 22 Source: EPA Telephone: N/A Last EDR Contact: 06/03/2020 Next Scheduled EDR Contact: 07/13/2020 Data Release Frequency: Quarterly

NPL Site Boundaries

Sources:

EPA's Environmental Photographic Interpretation Center (EPIC) Telephone: 202-564-7333

EPA Region 1 Telephone 617-918-1143

EPA Region 3 Telephone 215-814-5418

EPA Region 4 Telephone 404-562-8033

EPA Region 5 Telephone 312-886-6686

EPA Region 10 Telephone 206-553-8665 EPA Region 6 Telephone: 214-655-6659

EPA Region 7 Telephone: 913-551-7247

EPA Region 8 Telephone: 303-312-6774

EPA Region 9 Telephone: 415-947-4246

### Proposed NPL: Proposed National Priority List Sites

A site that has been proposed for listing on the National Priorities List through the issuance of a proposed rule in the Federal Register. EPA then accepts public comments on the site, responds to the comments, and places on the NPL those sites that continue to meet the requirements for listing.

Date of Government Version: 04/27/2020 Date Data Arrived at EDR: 05/06/2020 Date Made Active in Reports: 05/28/2020 Number of Days to Update: 22 Source: EPA Telephone: N/A Last EDR Contact: 06/03/2020 Next Scheduled EDR Contact: 07/13/2020 Data Release Frequency: Quarterly

NPL LIENS: Federal Superfund Liens

Federal Superfund Liens. Under the authority granted the USEPA by CERCLA of 1980, the USEPA has the authority to file liens against real property in order to recover remedial action expenditures or when the property owner received notification of potential liability. USEPA compiles a listing of filed notices of Superfund Liens.

Date of Government Version: 10/15/1991 Date Data Arrived at EDR: 02/02/1994 Date Made Active in Reports: 03/30/1994 Number of Days to Update: 56 Source: EPA Telephone: 202-564-4267 Last EDR Contact: 08/15/2011 Next Scheduled EDR Contact: 11/28/2011 Data Release Frequency: No Update Planned

## Federal Delisted NPL site list

Delisted NPL: National Priority List Deletions

The National Oil and Hazardous Substances Pollution Contingency Plan (NCP) establishes the criteria that the EPA uses to delete sites from the NPL. In accordance with 40 CFR 300.425.(e), sites may be deleted from the NPL where no further response is appropriate.

Date of Government Version: 04/27/2020 Date Data Arrived at EDR: 05/06/2020 Date Made Active in Reports: 05/28/2020 Number of Days to Update: 22 Source: EPA Telephone: N/A Last EDR Contact: 06/03/2020 Next Scheduled EDR Contact: 07/13/2020 Data Release Frequency: Quarterly

## Federal CERCLIS list

FEDERAL FACILITY: Federal Facility Site Information listing

A listing of National Priority List (NPL) and Base Realignment and Closure (BRAC) sites found in the Comprehensive Environmental Response, Compensation and Liability Information System (CERCLIS) Database where EPA Federal Facilities Restoration and Reuse Office is involved in cleanup activities.

Date of Government Version: 04/03/2019 Date Data Arrived at EDR: 04/05/2019 Date Made Active in Reports: 05/14/2019 Number of Days to Update: 39 Source: Environmental Protection Agency Telephone: 703-603-8704 Last EDR Contact: 04/03/2020 Next Scheduled EDR Contact: 07/13/2020 Data Release Frequency: Varies

### SEMS: Superfund Enterprise Management System

SEMS (Superfund Enterprise Management System) tracks hazardous waste sites, potentially hazardous waste sites, and remedial activities performed in support of EPA's Superfund Program across the United States. The list was formerly know as CERCLIS, renamed to SEMS by the EPA in 2015. The list contains data on potentially hazardous waste sites that have been reported to the USEPA by states, municipalities, private companies and private persons, pursuant to Section 103 of the Comprehensive Environmental Response, Compensation, and Liability Act (CERCLA). This dataset also contains sites which are either proposed to or on the National Priorities List (NPL) and the sites which are in the screening and assessment phase for possible inclusion on the NPL.

Date of Government Version: 04/27/2020 Date Data Arrived at EDR: 05/06/2020 Date Made Active in Reports: 05/28/2020 Number of Days to Update: 22 Source: EPA Telephone: 800-424-9346 Last EDR Contact: 06/03/2020 Next Scheduled EDR Contact: 07/27/2020 Data Release Frequency: Quarterly

### Federal CERCLIS NFRAP site list

SEMS-ARCHIVE: Superfund Enterprise Management System Archive

SEMS-ARCHIVE (Superfund Enterprise Management System Archive) tracks sites that have no further interest under the Federal Superfund Program based on available information. The list was formerly known as the CERCLIS-NFRAP, renamed to SEMS ARCHIVE by the EPA in 2015. EPA may perform a minimal level of assessment work at a site while it is archived if site conditions change and/or new information becomes available. Archived sites have been removed and archived from the inventory of SEMS sites. Archived status indicates that, to the best of EPA's knowledge, assessment at a site has been completed and that EPA has determined no further steps will be taken to list the site on the National Priorities List (NPL), unless information indicates this decision was not appropriate or other considerations require a recommendation for listing at a later time. The decision does not necessarily mean that there is no hazard associated with a given site; it only means that. based upon available information, the location is not judged to be potential NPL site.

Date of Government Version: 04/27/2020 Date Data Arrived at EDR: 05/06/2020 Date Made Active in Reports: 05/28/2020 Number of Days to Update: 22

Source: EPA Telephone: 800-424-9346 Last EDR Contact: 06/03/2020 Next Scheduled EDR Contact: 07/27/2020 Data Release Frequency: Quarterly

### Federal RCRA CORRACTS facilities list

CORRACTS: Corrective Action Report

CORRACTS identifies hazardous waste handlers with RCRA corrective action activity.

Date of Government Version: 03/23/2020	Source: EPA
Date Data Arrived at EDR: 03/25/2020	Telephone: 800-424-9346
Date Made Active in Reports: 05/21/2020	Last EDR Contact: 03/25/2020
Number of Days to Update: 57	Next Scheduled EDR Contact: 07/06/2020
	Data Release Frequency: Quarterly

## Federal RCRA non-CORRACTS TSD facilities list

RCRA-TSDF: RCRA - Treatment, Storage and Disposal

RCRAInfo is EPA's comprehensive information system, providing access to data supporting the Resource Conservation and Recovery Act (RCRA) of 1976 and the Hazardous and Solid Waste Amendments (HSWA) of 1984. The database includes selective information on sites which generate, transport, store, treat and/or dispose of hazardous waste as defined by the Resource Conservation and Recovery Act (RCRA). Transporters are individuals or entities that move hazardous waste from the generator offsite to a facility that can recycle, treat, store, or dispose of the waste. TSDFs treat, store, or dispose of the waste.

Date of Government Version: 03/23/2020 Date Data Arrived at EDR: 03/25/2020 Date Made Active in Reports: 05/21/2020 Number of Days to Update: 57

Source: Environmental Protection Agency Telephone: (415) 495-8895 Last EDR Contact: 03/25/2020 Next Scheduled EDR Contact: 07/06/2020 Data Release Frequency: Quarterly

### Federal RCRA generators list

## RCRA-LQG: RCRA - Large Quantity Generators

RCRAInfo is EPA's comprehensive information system, providing access to data supporting the Resource Conservation and Recovery Act (RCRA) of 1976 and the Hazardous and Solid Waste Amendments (HSWA) of 1984. The database includes selective information on sites which generate, transport, store, treat and/or dispose of hazardous waste as defined by the Resource Conservation and Recovery Act (RCRA). Large quantity generators (LQGs) generate over 1,000 kilograms (kg) of hazardous waste, or over 1 kg of acutely hazardous waste per month.

Date of Government Version: 03/23/2020 Date Data Arrived at EDR: 03/25/2020 Date Made Active in Reports: 05/21/2020 Number of Days to Update: 57

Source: Environmental Protection Agency Telephone: (415) 495-8895 Last EDR Contact: 03/25/2020 Next Scheduled EDR Contact: 07/06/2020 Data Release Frequency: Quarterly

### RCRA-SQG: RCRA - Small Quantity Generators

RCRAInfo is EPA's comprehensive information system, providing access to data supporting the Resource Conservation and Recovery Act (RCRA) of 1976 and the Hazardous and Solid Waste Amendments (HSWA) of 1984. The database includes selective information on sites which generate, transport, store, treat and/or dispose of hazardous waste as defined by the Resource Conservation and Recovery Act (RCRA). Small quantity generators (SQGs) generate between 100 kg and 1,000 kg of hazardous waste per month.

Date of Government Version: 03/23/2020 Date Data Arrived at EDR: 03/25/2020 Date Made Active in Reports: 05/21/2020 Number of Days to Update: 57 Source: Environmental Protection Agency Telephone: (415) 495-8895 Last EDR Contact: 03/25/2020 Next Scheduled EDR Contact: 07/06/2020 Data Release Frequency: Quarterly

RCRA-VSQG: RCRA - Very Small Quantity Generators (Formerly Conditionally Exempt Small Quantity Generators) RCRAInfo is EPA's comprehensive information system, providing access to data supporting the Resource Conservation and Recovery Act (RCRA) of 1976 and the Hazardous and Solid Waste Amendments (HSWA) of 1984. The database includes selective information on sites which generate, transport, store, treat and/or dispose of hazardous waste as defined by the Resource Conservation and Recovery Act (RCRA). Very small quantity generators (VSQGs) generate less than 100 kg of hazardous waste, or less than 1 kg of acutely hazardous waste per month.

Date of Government Version: 03/23/2020 Date Data Arrived at EDR: 03/25/2020 Date Made Active in Reports: 05/21/2020 Number of Days to Update: 57 Source: Environmental Protection Agency Telephone: (415) 495-8895 Last EDR Contact: 03/25/2020 Next Scheduled EDR Contact: 07/06/2020 Data Release Frequency: Quarterly

### Federal institutional controls / engineering controls registries

### LUCIS: Land Use Control Information System

LUCIS contains records of land use control information pertaining to the former Navy Base Realignment and Closure properties.

Date of Government Version: 11/04/2019Source: Department of the NavyDate Data Arrived at EDR: 11/13/2019Telephone: 843-820-7326Date Made Active in Reports: 01/28/2020Last EDR Contact: 05/14/2020Number of Days to Update: 76Next Scheduled EDR Contact: 08/24/2020Data Release Frequency: Varies

## US ENG CONTROLS: Engineering Controls Sites List

A listing of sites with engineering controls in place. Engineering controls include various forms of caps, building foundations, liners, and treatment methods to create pathway elimination for regulated substances to enter environmental media or effect human health.

Date of Government Version: 02/13/2020	Source: Environmental Protection Agency
Date Data Arrived at EDR: 02/20/2020	Telephone: 703-603-0695
Date Made Active in Reports: 05/15/2020	Last EDR Contact: 05/15/2020
Number of Days to Update: 85	Next Scheduled EDR Contact: 09/07/2020
	Data Release Frequency: Varies

## US INST CONTROLS: Institutional Controls Sites List

A listing of sites with institutional controls in place. Institutional controls include administrative measures, such as groundwater use restrictions, construction restrictions, property use restrictions, and post remediation care requirements intended to prevent exposure to contaminants remaining on site. Deed restrictions are generally required as part of the institutional controls.

Date of Government Version: 02/13/2020SDate Data Arrived at EDR: 02/20/2020Date Made Active in Reports: 05/15/2020Number of Days to Update: 85M

Source: Environmental Protection Agency Telephone: 703-603-0695 Last EDR Contact: 05/15/2020 Next Scheduled EDR Contact: 09/07/2020 Data Release Frequency: Varies

### Federal ERNS list

ERNS: Emergency Response Notification System

Emergency Response Notification System. ERNS records and stores information on reported releases of oil and hazardous substances.

Date of Government Version: 12/16/2019 Date Data Arrived at EDR: 12/19/2019 Date Made Active in Reports: 03/06/2020 Number of Days to Update: 78 Source: National Response Center, United States Coast Guard Telephone: 202-267-2180 Last EDR Contact: 03/24/2020 Next Scheduled EDR Contact: 07/06/2020 Data Release Frequency: Quarterly

## State- and tribal - equivalent NPL

### **RESPONSE:** State Response Sites

Identifies confirmed release sites where DTSC is involved in remediation, either in a lead or oversight capacity. These confirmed release sites are generally high-priority and high potential risk.

Date of Government Version: 01/27/2020	Source: Department of Toxic Substances Control
Date Data Arrived at EDR: 01/28/2020	Telephone: 916-323-3400
Date Made Active in Reports: 04/09/2020	Last EDR Contact: 04/28/2020
Number of Days to Update: 72	Next Scheduled EDR Contact: 08/10/2020
	Data Release Frequency: Quarterly

### State- and tribal - equivalent CERCLIS

### ENVIROSTOR: EnviroStor Database

The Department of Toxic Substances Control's (DTSC's) Site Mitigation and Brownfields Reuse Program's (SMBRP's) EnviroStor database identifes sites that have known contamination or sites for which there may be reasons to investigate further. The database includes the following site types: Federal Superfund sites (National Priorities List (NPL)); State Response, including Military Facilities and State Superfund; Voluntary Cleanup; and School sites. EnviroStor provides similar information to the information that was available in CalSites, and provides additional site information, including, but not limited to, identification of formerly-contaminated properties that have been released for reuse, properties where environmental deed restrictions have been recorded to prevent inappropriate land uses, and risk characterization information that is used to assess potential impacts to public health and the environment at contaminated sites.

Date of Government Version: 01/27/2020 Date Data Arrived at EDR: 01/28/2020 Date Made Active in Reports: 04/09/2020 Number of Days to Update: 72 Source: Department of Toxic Substances Control Telephone: 916-323-3400 Last EDR Contact: 04/28/2020 Next Scheduled EDR Contact: 08/10/2020 Data Release Frequency: Quarterly

### State and tribal landfill and/or solid waste disposal site lists

### SWF/LF (SWIS): Solid Waste Information System

Active, Closed and Inactive Landfills. SWF/LF records typically contain an inventory of solid waste disposal facilities or landfills. These may be active or i nactive facilities or open dumps that failed to meet RCRA Section 4004 criteria for solid waste landfills or disposal sites.

Date of Government Version: 02/10/2020 Date Data Arrived at EDR: 02/11/2020 Date Made Active in Reports: 04/20/2020 Number of Days to Update: 69 Source: Department of Resources Recycling and Recovery Telephone: 916-341-6320 Last EDR Contact: 05/12/2020 Next Scheduled EDR Contact: 08/24/2020 Data Release Frequency: Quarterly

### State and tribal leaking storage tank lists

	s. Imperial, Riverside, San Diego, Santa Barbara counties.
Date of Government Version: 02/26/2004 Date Data Arrived at EDR: 02/26/2004 Date Made Active in Reports: 03/24/2004 Number of Days to Update: 27	Source: California Regional Water Quality Control Board Colorado River Basin Region (7 Telephone: 760-776-8943 Last EDR Contact: 08/01/2011 Next Scheduled EDR Contact: 11/14/2011 Data Release Frequency: No Update Planned
	EOTRACKER) Sites included in GeoTracker. GeoTracker is the Water Boards data management ntial to impact, water quality in California, with emphasis on groundwater.
Date of Government Version: 05/13/2020 Date Data Arrived at EDR: 05/13/2020 Date Made Active in Reports: 05/15/2020 Number of Days to Update: 2	Source: State Water Resources Control Board Telephone: see region list Last EDR Contact: 05/13/2020 Next Scheduled EDR Contact: 06/22/2020 Data Release Frequency: Quarterly
LUST REG 8: Leaking Underground Storage Tank California Regional Water Quality Control Board's to the State Water Resources Control Board's	ard Santa Ana Region (8). For more current information, please refer
Date of Government Version: 02/14/2005 Date Data Arrived at EDR: 02/15/2005 Date Made Active in Reports: 03/28/2005 Number of Days to Update: 41	Source: California Regional Water Quality Control Board Santa Ana Region (8) Telephone: 909-782-4496 Last EDR Contact: 08/15/2011 Next Scheduled EDR Contact: 11/28/2011 Data Release Frequency: No Update Planned
LUST REG 9: Leaking Underground Storage Tank Orange, Riverside, San Diego counties. For n Control Board's LUST database.	Report nore current information, please refer to the State Water Resources
Date of Government Version: 03/01/2001 Date Data Arrived at EDR: 04/23/2001 Date Made Active in Reports: 05/21/2001 Number of Days to Update: 28	Source: California Regional Water Quality Control Board San Diego Region (9) Telephone: 858-637-5595 Last EDR Contact: 09/26/2011 Next Scheduled EDR Contact: 01/09/2012 Data Release Frequency: No Update Planned
LUST REG 1: Active Toxic Site Investigation Del Norte, Humboldt, Lake, Mendocino, Modo please refer to the State Water Resources Co	oc, Siskiyou, Sonoma, Trinity counties. For more current information, ontrol Board's LUST database.
Date of Government Version: 02/01/2001 Date Data Arrived at EDR: 02/28/2001 Date Made Active in Reports: 03/29/2001 Number of Days to Update: 29	Source: California Regional Water Quality Control Board North Coast (1) Telephone: 707-570-3769 Last EDR Contact: 08/01/2011 Next Scheduled EDR Contact: 11/14/2011 Data Release Frequency: No Update Planned
LUST REG 2: Fuel Leak List Leaking Underground Storage Tank locations Clara, Solano, Sonoma counties.	s. Alameda, Contra Costa, Marin, Napa, San Francisco, San Mateo, Santa
Date of Government Version: 09/30/2004 Date Data Arrived at EDR: 10/20/2004	Source: California Regional Water Quality Control Board San Francisco Bay Region (2) Telephone: 510-622-2433

0 0 0	. Inyo, Kern, Los Angeles, Mono, San Bernardino counties.
Date of Government Version: 06/07/2005 Date Data Arrived at EDR: 06/07/2005 Date Made Active in Reports: 06/29/2005 Number of Days to Update: 22	Source: California Regional Water Quality Control Board Victorville Branch Office ( Telephone: 760-241-7365 Last EDR Contact: 09/12/2011 Next Scheduled EDR Contact: 12/26/2011 Data Release Frequency: No Update Planned
LUST REG 6L: Leaking Underground Storage Tan For more current information, please refer to t	k Case Listing he State Water Resources Control Board's LUST database.
Date of Government Version: 09/09/2003 Date Data Arrived at EDR: 09/10/2003 Date Made Active in Reports: 10/07/2003 Number of Days to Update: 27	Source: California Regional Water Quality Control Board Lahontan Region (6) Telephone: 530-542-5572 Last EDR Contact: 09/12/2011 Next Scheduled EDR Contact: 12/26/2011 Data Release Frequency: No Update Planned
LUST REG 3: Leaking Underground Storage Tank Leaking Underground Storage Tank locations	Database . Monterey, San Benito, San Luis Obispo, Santa Barbara, Santa Cruz counties.
Date of Government Version: 05/19/2003 Date Data Arrived at EDR: 05/19/2003 Date Made Active in Reports: 06/02/2003 Number of Days to Update: 14	Source: California Regional Water Quality Control Board Central Coast Region (3) Telephone: 805-542-4786 Last EDR Contact: 07/18/2011 Next Scheduled EDR Contact: 10/31/2011 Data Release Frequency: No Update Planned
LUST REG 4: Underground Storage Tank Leak Lis Los Angeles, Ventura counties. For more curr Board's LUST database.	st ent information, please refer to the State Water Resources Control
Date of Government Version: 09/07/2004 Date Data Arrived at EDR: 09/07/2004 Date Made Active in Reports: 10/12/2004 Number of Days to Update: 35	Source: California Regional Water Quality Control Board Los Angeles Region (4) Telephone: 213-576-6710 Last EDR Contact: 09/06/2011 Next Scheduled EDR Contact: 12/19/2011 Data Release Frequency: No Update Planned
Dorado, Fresno, Glenn, Kern, Kings, Lake, La	Database . Alameda, Alpine, Amador, Butte, Colusa, Contra Costa, Calveras, El Issen, Madera, Mariposa, Merced, Modoc, Napa, Nevada, Placer, Plumas, tanislaus, Sutter, Tehama, Tulare, Tuolumne, Yolo, Yuba counties.
Date of Government Version: 07/01/2008 Date Data Arrived at EDR: 07/22/2008 Date Made Active in Reports: 07/31/2008 Number of Days to Update: 9	Source: California Regional Water Quality Control Board Central Valley Region (5) Telephone: 916-464-4834 Last EDR Contact: 07/01/2011 Next Scheduled EDR Contact: 10/17/2011 Data Release Frequency: No Update Planned
NDIAN LUST R7: Leaking Underground Storage T LUSTs on Indian land in Iowa, Kansas, and N	
Date of Government Version: 10/15/2019 Date Data Arrived at EDR: 12/17/2019 Date Made Active in Reports: 02/10/2020 Number of Days to Update: 55	Source: EPA Region 7 Telephone: 913-551-7003 Last EDR Contact: 05/20/2020 Next Scheduled EDR Contact: 08/03/2020

INDIAN LUST R9: Leaking Underground Storage Tanks on Indian Land LUSTs on Indian land in Arizona, California, New Mexico and Nevada

Date of Government Version: 10/04/2019 Date Data Arrived at EDR: 12/04/2019 Date Made Active in Reports: 02/27/2020 Number of Days to Update: 85	Source: Environmental Protection Agency Telephone: 415-972-3372 Last EDR Contact: 05/20/2020 Next Scheduled EDR Contact: 08/03/2020 Data Release Frequency: Varies	
INDIAN LUST R6: Leaking Underground Storage T LUSTs on Indian land in New Mexico and Okl		
Date of Government Version: 10/02/2019 Date Data Arrived at EDR: 12/04/2019 Date Made Active in Reports: 02/10/2020 Number of Days to Update: 68	Source: EPA Region 6 Telephone: 214-665-6597 Last EDR Contact: 05/20/2020 Next Scheduled EDR Contact: 08/03/2020 Data Release Frequency: Varies	
INDIAN LUST R8: Leaking Underground Storage T LUSTs on Indian land in Colorado, Montana,	Րanks on Indian Land North Dakota, South Dakota, Utah and Wyoming.	
Date of Government Version: 10/03/2019 Date Data Arrived at EDR: 12/04/2019 Date Made Active in Reports: 02/14/2020 Number of Days to Update: 72	Source: EPA Region 8 Telephone: 303-312-6271 Last EDR Contact: 05/20/2020 Next Scheduled EDR Contact: 08/03/2020 Data Release Frequency: Varies	
INDIAN LUST R1: Leaking Underground Storage T A listing of leaking underground storage tank		
Date of Government Version: 10/01/2019 Date Data Arrived at EDR: 12/04/2019 Date Made Active in Reports: 02/10/2020 Number of Days to Update: 68	Source: EPA Region 1 Telephone: 617-918-1313 Last EDR Contact: 05/20/2020 Next Scheduled EDR Contact: 08/03/2020 Data Release Frequency: Varies	
INDIAN LUST R10: Leaking Underground Storage LUSTs on Indian land in Alaska, Idaho, Orego		
Date of Government Version: 10/11/2019 Date Data Arrived at EDR: 12/04/2019 Date Made Active in Reports: 02/10/2020 Number of Days to Update: 68	Source: EPA Region 10 Telephone: 206-553-2857 Last EDR Contact: 05/20/2020 Next Scheduled EDR Contact: 08/03/2020 Data Release Frequency: Varies	
INDIAN LUST R4: Leaking Underground Storage Tanks on Indian Land LUSTs on Indian land in Florida, Mississippi and North Carolina.		
Date of Government Version: 10/10/2019 Date Data Arrived at EDR: 12/05/2019 Date Made Active in Reports: 02/10/2020 Number of Days to Update: 67	Source: EPA Region 4 Telephone: 404-562-8677 Last EDR Contact: 05/20/2020 Next Scheduled EDR Contact: 08/03/2020 Data Release Frequency: Varies	
INDIAN LUST R5: Leaking Underground Storage T Leaking underground storage tanks located o	Fanks on Indian Land n Indian Land in Michigan, Minnesota and Wisconsin.	
Date of Government Version: 10/01/2019 Date Data Arrived at EDR: 12/04/2019 Date Made Active in Reports: 02/10/2020 Number of Days to Update: 68	Source: EPA, Region 5 Telephone: 312-886-7439 Last EDR Contact: 05/20/2020 Next Scheduled EDR Contact: 08/03/2020 Data Belacco Ergguangy: Varias	

Data Release Frequency: Varies

TC6086001.2s Page GR-8

## CPS-SLIC: Statewide SLIC Cases (GEOTRACKER)

Cleanup Program Sites (CPS; also known as Site Cleanups [SC] and formerly known as Spills, Leaks, Investigations, and Cleanups [SLIC] sites) included in GeoTracker. GeoTracker is the Water Boards data management system for sites that impact, or have the potential to impact, water quality in California, with emphasis on groundwater.

Date Data Arrived at EDR: 05/18/2006 Date Made Active in Reports: 06/15/2006 Number of Days to Update: 28Telephone: 805-549-3147 Last EDR Contact: 07/18/2011 Next Scheduled EDR Contact: 10/31/2011 Data Release Frequency: No Update PlannedSLIC REG 4: Spills, Leaks, Investigation & Cleanup Cost Recovery Listing The SLIC (Spills, Leaks, Investigations and Cleanup) program is designed to protect and restore water quality from spills, leaks, and similar discharges.Source: Region Water Quality Control Board Los Angeles Region (4) Telephone: 213-576-6600 Last EDR Contact: 07/01/2011 Number of Days to Update: 47Source: Region Water Quality Control Board Los Angeles Region (4) Telephone: 213-576-6600 Last EDR Contact: 07/01/2011 Next Scheduled EDR Contact: 10/17/2011 Data Release Frequency: No Update PlannedSLIC REG 5: Spills, Leaks, Investigation & Cleanup Cost Recovery Listing The SLIC (Spills, Leaks, Investigation & Cleanup Cost Recovery Listing The SLIC (Spills, Leaks, Investigation & Cleanup Cost Recovery Listing The SLIC (Spills, Leaks, Investigation & Cleanup Cost Recovery Listing The SLIC (Spills, Leaks, Investigations and Cleanup) program is designed to protect and restore water quality from spills, leaks, and similar discharges. Date of Government Version: 04/01/2005 Date Data Arrived at EDR: 04/05/2005Source: Regional Water Quality Control Board Central Valley Region (5) Telephone: 916-464-3291	sites that impact, of have the potential to impa	water quality in Gamornia, with emphasis on groundwater.	
The SLIC (Spills, Leaks, Investigations and Cleanup) program is designed to protect and restore water quality from spills, leaks, and similar discharges.         Date of Government Version: 04/07/2003       Source: California Regional Water Quality Control Board, North Coast Region (1) Date Data Arrived at EDR: 04/07/2003         Date Made Active in Reports: 04/25/2003       Last EDR Contact: 08/01/2011         Number of Days to Update: 18       Next Scheduled EDR Contact: 11/14/2011         Date of Government Version: 09/02/2004       Source: Regional Water Quality Control Board San Francisco Bay Region (2) Telephone: 510-286-0457         Date of Government Version: 09/02/2004       Source: Regional Water Quality Control Board San Francisco Bay Region (2) Telephone: 510-286-0457         Date of Government Version: 09/02/2004       Source: Regional Water Quality Control Board San Francisco Bay Region (2) Telephone: 510-286-0457         Date Made Active in Reports: 11/19/2004       Last EDR Contact: 01/02/2012         Number of Days to Update: 30       Next Scheduled EDR Contact: 01/02/2012         Number of Days to Update: 30       Source: California Regional Water Quality Control Board Central Coast Region (3) Telephone: 805-549-3147         Date of Government Version: 06/18/2006       Source: California Regional Water Quality Control Board Central Coast Region (3) Telephone: 805-549-3147         Date Made Active in Reports: 06/15/2006       Last EDR Contact: 07/18/2011         Number of Days to Update: 28       Next Scheduled EDR Contact: 10/31/2011	Date Data Arrived at EDR: 05/13/2020 Date Made Active in Reports: 05/14/2020	Telephone: 866-480-1028 Last EDR Contact: 05/13/2020 Next Scheduled EDR Contact: 06/22/2020	
Date Data Arrived at EDR: 04/07/2003       Telephone: 707-576-2220         Date Made Active in Reports: 04/25/2003       Last EDR Contact: 08/01/2011         Number of Days to Update: 18       Next Scheduled EDR Contact: 11/14/2011         Date Made Active in Reports: 04/25/2003       Last EDR Contact: 08/01/2011         SLIC REG 2: Spills, Leaks, Investigations and Cleanup) program is designed to protect and restore water quality from spills, leaks, and similar discharges.       Source: Regional Water Quality Control Board San Francisco Bay Region (2)         Date Made Active in Reports: 11/19/2004       Source: Regional Water Quality Control Board San Francisco Bay Region (2)         Date Made Active in Reports: 11/19/2004       Next Scheduled EDR Contact: 01/02/2011         Number of Days to Update: 30       Next Scheduled EDR Contact: 01/02/2012         Data Made Active in Reports: 101/19/2004       Next Scheduled EDR Contact: 01/02/2012         Date Made Active in Reports: 05/18/2006       Source: California Regional Water Quality Control Board Central Coast Region (3)         Date Made Active in Reports: 06/18/2006       Source: California Regional Water Quality Control Board Central Coast Region (3)         Number of Days to Update: 28       Source: California Regional Water Quality Control Board Least Region (4)         Number of Days to Update: 28       Source: California Regional to protect and restore water quality from spills, Leaks, Investigations and Cleanup program is designed to protect and restore water quality from spills, Leaks, and similar	The SLIC (Spills, Leaks, Investigations and Cl	eanup) program is designed to protect and restore water quality	
The SLIC (Spills, Leaks, Investigations and Cleanup) program is designed to protect and restore water quality         Trom spills, leaks, and similar discharges.         Date of Government Version: 09/30/2004       Source: Regional Water Quality Control Board San Francisco Bay Region (2)         Telephone: 510-286-0457         Date Made Active in Reports: 11/19/2004       Last EDR Contact: 09/19/2011         Number of Days to Update: 30       Next Scheduled EDR Contact: 09/19/2012         Date Of Government Version: 05/18/2006       Telephone: 510-286-0457         Date Jamire of Days to Update: 30       Next Scheduled EDR Contact: 09/19/2011         Number of Days to Update: 30       Next Scheduled EDR Contact: 09/19/2012         Date of Government Version: 05/18/2006       Source: California Regional Water Quality Control Board Central Coast Region (3)         Date Data Arrived at EDR: 06/15/2006       Last EDR Contact: 07/18/2011         Number of Days to Update: 28       Next Scheduled EDR Contact: 10/31/2011         Number of Days to Update: 28       Next Scheduled EDR Contact: 10/18/2011         Date Release Frequency: No Update Planned       SLIC REG 4: Spills, Leaks, Investigation & Cleanup Dyorgram is designed to protect and restore water quality from spills, leaks, and similar discharges.         Date of Government Version: 11/17/2004       Source: Region Water Quality Control Board Los Angeles Region (4)         The SLIC (Spills, Leaks, Investigation & Cleanup Cost Recovery Listing<	Date Data Arrived at EDR: 04/07/2003 Date Made Active in Reports: 04/25/2003	Telephone: 707-576-2220 Last EDR Contact: 08/01/2011 Next Scheduled EDR Contact: 11/14/2011	
Date Data Arrived at EDR: 10/20/2004       Telephone: 510-286-0457         Date Made Active in Reports: 11/19/2004       Last EDR Contact: 09/19/2011         Number of Days to Update: 30       Next Scheduled EDR Contact: 01/02/2012         Data Release Frequency: No Update Planned       SLIC REG 3: Spills, Leaks, Investigations and Cleanup) program is designed to protect and restore water quality from spills, leaks, and similar discharges.       Source: California Regional Water Quality Control Board Central Coast Region (3)         Date of Government Version: 05/18/2006       Source: California Regional Water Quality Control Board Central Coast Region (3)         Date Made Active in Reports: 06/15/2006       Source: California Regional Water Quality Control Board Central Coast Region (3)         Date Made Active in Reports: 06/15/2006       Last EDR Contact: 10/31/2011         Number of Days to Update: 28       Next Scheduled EDR Contact: 10/31/2011         Data Release Frequency: No Update Planned       SLIC REG 4: Spills, Leaks, Investigation & Cleanup Cost Recovery Listing         The SLIC (Spills, Leaks, Investigation & Cleanup Cost Recovery Listing       Source: Region Water Quality Control Board Los Angeles Region (4)         Date of Government Version: 11/17/2004       Source: Region Water Quality Control Board Los Angeles Region (4)         Date of Government Version: 01/04/2005       Last EDR Contact: 07/01/2011         Number of Days to Update: 47       Next Scheduled EDR Contact: 10/17/2011         Number of Days	The SLIC (Spills, Leaks, Investigations and Cl		
The SLIC (Spills, Leaks, Investigations and Cleanup) program is designed to protect and restore water quality         from spills, leaks, and similar discharges.         Date of Government Version: 05/18/2006       Source: California Regional Water Quality Control Board Central Coast Region (3)         Date Data Arrived at EDR: 05/18/2006       Source: California Regional Water Quality Control Board Central Coast Region (3)         Date Data Arrived at EDR: 05/18/2006       Last EDR Contact: 07/18/2011         Number of Days to Update: 28       Next Scheduled EDR Contact: 10/31/2011         Data Release Frequency: No Update Planned       Date Arrived at EDR: 11/17/2004         SLIC REG 4: Spills, Leaks, Investigations and Cleanup) program is designed to protect and restore water quality from spills, leaks, and similar discharges.       Source: Region Water Quality Control Board Los Angeles Region (4)         Date Data Arrived at EDR: 11/17/2004       Source: Region Water Quality Control Board Los Angeles Region (4)         Date Made Active in Reports: 01/04/2005       Last EDR Contact: 07/01/2011         Number of Days to Update: 47       Next Scheduled EDR Contact: 10/17/2011         Data Release Frequency: No Update Planned       SLIC REG 5: Spills, Leaks, Investigation & Cleanup Cost Recovery Listing         The SLIC (Spills, Leaks, Investigation & Cleanup Cost Recovery Listing       Next Scheduled EDR Contact: 10/17/2011         Data Release Frequency: No Update Planned       SLIC REG 5: Spills, Leaks, Investigations and Cleanup) program i	Date Data Arrived at EDR: 10/20/2004 Date Made Active in Reports: 11/19/2004	Telephone: 510-286-0457 Last EDR Contact: 09/19/2011 Next Scheduled EDR Contact: 01/02/2012	
Date Data Arrived at EDR: 05/18/2006 Date Made Active in Reports: 06/15/2006 Number of Days to Update: 28Telephone: 805-549-3147 Last EDR Contact: 07/18/2011 Next Scheduled EDR Contact: 10/31/2011 Data Release Frequency: No Update PlannedSLIC REG 4: Spills, Leaks, Investigation & Cleanup Cost Recovery Listing The SLIC (Spills, Leaks, Investigations and Cleanup) program is designed to protect and restore water quality from spills, leaks, and similar discharges.Source: Region Water Quality Control Board Los Angeles Region (4) Telephone: 213-576-6600 Last EDR Contact: 07/01/2011 Number of Days to Update: 47Source: Region Water Quality Control Board Los Angeles Region (4) Telephone: 213-576-6600 Last EDR Contact: 07/01/2011 Next Scheduled EDR Contact: 10/17/2011 Data Release Frequency: No Update PlannedSLIC REG 5: Spills, Leaks, Investigation & Cleanup Cost Recovery Listing The SLIC (Spills, Leaks, Investigation & Cleanup Cost Recovery Listing The SLIC (Spills, Leaks, Investigation & Cleanup Cost Recovery Listing The SLIC (Spills, Leaks, Investigation & Cleanup Cost Recovery Listing The SLIC (Spills, Leaks, Investigations and Cleanup) program is designed to protect and restore water quality from spills, leaks, and similar discharges. Date of Government Version: 04/01/2005 Date Data Arrived at EDR: 04/05/2005Source: Regional Water Quality Control Board Central Valley Region (5) Telephone: 916-464-3291	The SLIC (Spills, Leaks, Investigations and Cleanup) program is designed to protect and restore water quality		
The SLIC (Spills, Leaks, Investigations and Cleanup) program is designed to protect and restore water quality from spills, leaks, and similar discharges.         Date of Government Version: 11/17/2004       Source: Region Water Quality Control Board Los Angeles Region (4)         Date Data Arrived at EDR: 11/18/2004       Telephone: 213-576-6600         Date Made Active in Reports: 01/04/2005       Last EDR Contact: 07/01/2011         Number of Days to Update: 47       Next Scheduled EDR Contact: 10/17/2011         Data Release Frequency: No Update Planned       SLIC REG 5: Spills, Leaks, Investigations & Cleanup Cost Recovery Listing         The SLIC (Spills, Leaks, Investigations and Cleanup) program is designed to protect and restore water quality       Source: Regional Water Quality Control Board Central Valley Region (5)         Date of Government Version: 04/01/2005       Source: Regional Water Quality Control Board Central Valley Region (5)         Date Data Arrived at EDR: 04/05/2005       Source: Regional Water Quality Control Board Central Valley Region (5)	Date Data Arrived at EDR: 05/18/2006 Date Made Active in Reports: 06/15/2006	Last EDR Contact: 07/18/2011 Next Scheduled EDR Contact: 10/31/2011	
Date Data Arrived at EDR: 11/18/2004       Telephone: 213-576-6600         Date Made Active in Reports: 01/04/2005       Last EDR Contact: 07/01/2011         Number of Days to Update: 47       Next Scheduled EDR Contact: 10/17/2011         Data Release Frequency: No Update Planned       Data Release Frequency: No Update Planned         SLIC REG 5: Spills, Leaks, Investigation & Cleanup Cost Recovery Listing       The SLIC (Spills, Leaks, Investigations and Cleanup) program is designed to protect and restore water quality         from spills, leaks, and similar discharges.       Date of Government Version: 04/01/2005       Source: Regional Water Quality Control Board Central Valley Region (5)         Date Data Arrived at EDR: 04/05/2005       Source: Regional Water Quality Control Board Central Valley Region (5)	The SLIC (Spills, Leaks, Investigations and Cleanup) program is designed to protect and restore water quality		
The SLIC (Spills, Leaks, Investigations and Cleanup) program is designed to protect and restore water quality from spills, leaks, and similar discharges.Date of Government Version: 04/01/2005 Date Data Arrived at EDR: 04/05/2005Source: Regional Water Quality Control Board Central Valley Region (5) Telephone: 916-464-3291	Date Data Arrived at EDR: 11/18/2004 Date Made Active in Reports: 01/04/2005	Telephone: 213-576-6600 Last EDR Contact: 07/01/2011 Next Scheduled EDR Contact: 10/17/2011	
Date Data Arrived at EDR: 04/05/2005 Telephone: 916-464-3291	The SLIC (Spills, Leaks, Investigations and Cleanup) program is designed to protect and restore water quality		
Number of Days to Update: 16       Next Scheduled EDR Contact: 12/26/2011         Data Release Frequency: No Update Planned	Date Data Arrived at EDR: 04/05/2005 Date Made Active in Reports: 04/21/2005	Telephone: 916-464-3291 Last EDR Contact: 09/12/2011 Next Scheduled EDR Contact: 12/26/2011	

SLIC REG 6V: Spills, Leaks, Investigation & Clear The SLIC (Spills, Leaks, Investigations and C from spills, leaks, and similar discharges.	nup Cost Recovery Listing Cleanup) program is designed to protect and restore water quality
Date of Government Version: 05/24/2005 Date Data Arrived at EDR: 05/25/2005 Date Made Active in Reports: 06/16/2005 Number of Days to Update: 22	Source: Regional Water Quality Control Board, Victorville Branch Telephone: 619-241-6583 Last EDR Contact: 08/15/2011 Next Scheduled EDR Contact: 11/28/2011 Data Release Frequency: No Update Planned
SLIC REG 6L: SLIC Sites The SLIC (Spills, Leaks, Investigations and C from spills, leaks, and similar discharges.	Cleanup) program is designed to protect and restore water quality
Date of Government Version: 09/07/2004 Date Data Arrived at EDR: 09/07/2004 Date Made Active in Reports: 10/12/2004 Number of Days to Update: 35	Source: California Regional Water Quality Control Board, Lahontan Region Telephone: 530-542-5574 Last EDR Contact: 08/15/2011 Next Scheduled EDR Contact: 11/28/2011 Data Release Frequency: No Update Planned
SLIC REG 7: SLIC List The SLIC (Spills, Leaks, Investigations and C from spills, leaks, and similar discharges.	Cleanup) program is designed to protect and restore water quality
Date of Government Version: 11/24/2004 Date Data Arrived at EDR: 11/29/2004 Date Made Active in Reports: 01/04/2005 Number of Days to Update: 36	Source: California Regional Quality Control Board, Colorado River Basin Region Telephone: 760-346-7491 Last EDR Contact: 08/01/2011 Next Scheduled EDR Contact: 11/14/2011 Data Release Frequency: No Update Planned
SLIC REG 8: Spills, Leaks, Investigation & Cleanu The SLIC (Spills, Leaks, Investigations and C from spills, leaks, and similar discharges.	up Cost Recovery Listing Cleanup) program is designed to protect and restore water quality
Date of Government Version: 04/03/2008 Date Data Arrived at EDR: 04/03/2008 Date Made Active in Reports: 04/14/2008 Number of Days to Update: 11	Source: California Region Water Quality Control Board Santa Ana Region (8) Telephone: 951-782-3298 Last EDR Contact: 09/12/2011 Next Scheduled EDR Contact: 12/26/2011 Data Release Frequency: No Update Planned
SLIC REG 9: Spills, Leaks, Investigation & Cleanu The SLIC (Spills, Leaks, Investigations and C from spills, leaks, and similar discharges.	up Cost Recovery Listing Cleanup) program is designed to protect and restore water quality
Date of Government Version: 09/10/2007 Date Data Arrived at EDR: 09/11/2007 Date Made Active in Reports: 09/28/2007 Number of Days to Update: 17	Source: California Regional Water Quality Control Board San Diego Region (9) Telephone: 858-467-2980 Last EDR Contact: 08/08/2011 Next Scheduled EDR Contact: 11/21/2011 Data Release Frequency: No Update Planned
State and tribal registered storage tank lists	
FEMA UST: Underground Storage Tank Listing A listing of all FEMA owned underground sto	rage tanks.
Date of Government Version: 08/27/2019	Source: FEMA

Date of Government Version: 08/27/2019 Date Data Arrived at EDR: 08/28/2019	Source: FEMA
Date Made Active in Reports: 11/11/2019	Telephone: 202-646-5797 Last EDR Contact: 03/19/2020
Number of Days to Update: 75	Next Scheduled EDR Contact: 07/20/2020 Data Release Frequency: Varies
	Data Release Frequency. Valles

UST CLOSURE: Proposed Closure of Underground Storage Tank (UST) Cases UST cases that are being considered for closure by either the State Water Resources Control Board or the Executive Director have been posted for a 60-day public comment period. UST Case Closures being proposed for consideration by the State Water Resources Control Board. These are primarily UST cases that meet closure criteria under the decisional framework in State Water Board Resolution No. 92-49 and other Board orders. UST Case Closures proposed for consideration by the Executive Director pursuant to State Water Board Resolution No. 2012-0061. These are cases that meet the criteria of the Low-Threat UST Case Closure Policy. UST Case Closure Review Denials and Approved Orders.		
Date of Government Version: 03/09/2020 Date Data Arrived at EDR: 03/11/2020 Date Made Active in Reports: 05/26/2020 Number of Days to Update: 76	Source: State Water Resources Control Board Telephone: 916-327-7844 Last EDR Contact: 03/11/2020 Next Scheduled EDR Contact: 06/22/2020 Data Release Frequency: Varies	
MILITARY UST SITES: Military UST Sites (GEOT) Military ust sites	RACKER)	
Date of Government Version: 05/13/2020 Date Data Arrived at EDR: 05/13/2020 Date Made Active in Reports: 05/15/2020 Number of Days to Update: 2	Source: State Water Resources Control Board Telephone: 866-480-1028 Last EDR Contact: 05/13/2020 Next Scheduled EDR Contact: 06/22/2020 Data Release Frequency: Varies	
UST: Active UST Facilities Active UST facilities gathered from the local regulatory agencies		
Date of Government Version: 03/09/2020 Date Data Arrived at EDR: 03/10/2020 Date Made Active in Reports: 05/20/2020 Number of Days to Update: 71	Source: SWRCB Telephone: 916-341-5851 Last EDR Contact: 03/10/2020 Next Scheduled EDR Contact: 06/22/2020 Data Release Frequency: Semi-Annually	
AST: Aboveground Petroleum Storage Tank Facilities A listing of aboveground storage tank petroleum storage tank locations.		
Date of Government Version: 07/06/2016 Date Data Arrived at EDR: 07/12/2016 Date Made Active in Reports: 09/19/2016 Number of Days to Update: 69	Source: California Environmental Protection Agency Telephone: 916-327-5092 Last EDR Contact: 03/12/2020 Next Scheduled EDR Contact: 06/29/2020 Data Release Frequency: Varies	
INDIAN UST R10: Underground Storage Tanks on Indian Land The Indian Underground Storage Tank (UST) database provides information about underground storage tanks on Indian land in EPA Region 10 (Alaska, Idaho, Oregon, Washington, and Tribal Nations).		
Date of Government Version: 10/11/2019 Date Data Arrived at EDR: 12/04/2019 Date Made Active in Reports: 02/10/2020 Number of Days to Update: 68	Source: EPA Region 10 Telephone: 206-553-2857 Last EDR Contact: 05/20/2020 Next Scheduled EDR Contact: 08/03/2020 Data Release Frequency: Varies	
INDIAN UST R1: Underground Storage Tanks on Indian Land The Indian Underground Storage Tank (UST) database provides information about underground storage tanks on Indian Iand in EPA Region 1 (Connecticut, Maine, Massachusetts, New Hampshire, Rhode Island, Vermont and ten Tribal Nations).		
Date of Government Version: 10/01/2019 Date Data Arrived at EDR: 12/04/2019 Date Made Active in Reports: 02/10/2020 Number of Days to Update: 68	Source: EPA, Region 1 Telephone: 617-918-1313 Last EDR Contact: 05/20/2020 Next Scheduled EDR Contact: 08/03/2020 Data Release Frequency: Varies	

INE	INDIAN UST R4: Underground Storage Tanks on Indian Land The Indian Underground Storage Tank (UST) database provides information about underground storage tanks on Indian Iand in EPA Region 4 (Alabama, Florida, Georgia, Kentucky, Mississippi, North Carolina, South Carolina, Tennessee and Tribal Nations)		
	Date of Government Version: 10/10/2019 Date Data Arrived at EDR: 12/05/2019 Date Made Active in Reports: 02/10/2020 Number of Days to Update: 67	Source: EPA Region 4 Telephone: 404-562-9424 Last EDR Contact: 05/20/2020 Next Scheduled EDR Contact: 08/03/2020 Data Release Frequency: Varies	
INE	DIAN UST R5: Underground Storage Tanks on I The Indian Underground Storage Tank (UST) Iand in EPA Region 5 (Michigan, Minnesota a	database provides information about underground storage tanks on Indian	
	Date of Government Version: 10/01/2019 Date Data Arrived at EDR: 12/04/2019 Date Made Active in Reports: 02/10/2020 Number of Days to Update: 68	Source: EPA Region 5 Telephone: 312-886-6136 Last EDR Contact: 05/20/2020 Next Scheduled EDR Contact: 08/03/2020 Data Release Frequency: Varies	
INE	INDIAN UST R6: Underground Storage Tanks on Indian Land The Indian Underground Storage Tank (UST) database provides information about underground storage tanks on Indian land in EPA Region 6 (Louisiana, Arkansas, Oklahoma, New Mexico, Texas and 65 Tribes).		
	Date of Government Version: 10/02/2019 Date Data Arrived at EDR: 12/04/2019 Date Made Active in Reports: 02/10/2020 Number of Days to Update: 68	Source: EPA Region 6 Telephone: 214-665-7591 Last EDR Contact: 05/20/2020 Next Scheduled EDR Contact: 08/03/2020 Data Release Frequency: Varies	
INE	INDIAN UST R7: Underground Storage Tanks on Indian Land The Indian Underground Storage Tank (UST) database provides information about underground storage tanks on Indian land in EPA Region 7 (Iowa, Kansas, Missouri, Nebraska, and 9 Tribal Nations).		
	Date of Government Version: 10/11/2019 Date Data Arrived at EDR: 12/04/2019 Date Made Active in Reports: 02/10/2020 Number of Days to Update: 68	Source: EPA Region 7 Telephone: 913-551-7003 Last EDR Contact: 05/20/2020 Next Scheduled EDR Contact: 08/03/2020 Data Release Frequency: Varies	
INDIAN UST R8: Underground Storage Tanks on Indian Land The Indian Underground Storage Tank (UST) database provides information about underground storage tanks on Indian land in EPA Region 8 (Colorado, Montana, North Dakota, South Dakota, Utah, Wyoming and 27 Tribal Nations).			
	Date of Government Version: 10/03/2019	Source: EPA Region 8	

Date of Government Version: 10/03/2019Source: EPA RegDate Data Arrived at EDR: 12/04/2019Telephone: 303-3Date Made Active in Reports: 02/14/2020Last EDR ContactNumber of Days to Update: 72Next Scheduled E

Source: EPA Region 8 Telephone: 303-312-6137 Last EDR Contact: 05/20/2020 Next Scheduled EDR Contact: 08/03/2020 Data Release Frequency: Varies

## INDIAN UST R9: Underground Storage Tanks on Indian Land

The Indian Underground Storage Tank (UST) database provides information about underground storage tanks on Indian land in EPA Region 9 (Arizona, California, Hawaii, Nevada, the Pacific Islands, and Tribal Nations).

Date of Government Version: 10/04/2019 Date Data Arrived at EDR: 12/04/2019 Date Made Active in Reports: 02/27/2020 Number of Days to Update: 85 Source: EPA Region 9 Telephone: 415-972-3368 Last EDR Contact: 05/20/2020 Next Scheduled EDR Contact: 08/03/2020 Data Release Frequency: Varies

### State and tribal voluntary cleanup sites

VCP	Voluntary	Cleanup Program Properties	
voi .	voluntary		

Contains low threat level properties with either confirmed or unconfirmed releases and the project proponents have request that DTSC oversee investigation and/or cleanup activities and have agreed to provide coverage for DTSC's costs.

Date of Government Version: 01/27/2020 Date Data Arrived at EDR: 01/28/2020 Date Made Active in Reports: 04/09/2020 Number of Days to Update: 72 Source: Department of Toxic Substances Control Telephone: 916-323-3400 Last EDR Contact: 04/28/2020 Next Scheduled EDR Contact: 08/10/2020 Data Release Frequency: Quarterly

## INDIAN VCP R7: Voluntary Cleanup Priority Lisitng

A listing of voluntary cleanup priority sites located on Indian Land located in Region 7.

Date of Government Version: 03/20/2008 Date Data Arrived at EDR: 04/22/2008 Date Made Active in Reports: 05/19/2008 Number of Days to Update: 27 Source: EPA, Region 7 Telephone: 913-551-7365 Last EDR Contact: 04/20/2009 Next Scheduled EDR Contact: 07/20/2009 Data Release Frequency: Varies

INDIAN VCP R1: Voluntary Cleanup Priority Listing

A listing of voluntary cleanup priority sites located on Indian Land located in Region 1.

Date of Government Version: 07/27/2015	Source: EPA, Region 1
Date Data Arrived at EDR: 09/29/2015	Telephone: 617-918-1102
Date Made Active in Reports: 02/18/2016	Last EDR Contact: 03/18/2020
Number of Days to Update: 142	Next Scheduled EDR Contact: 07/06/2020
- ·	Data Release Frequency: Varies

#### State and tribal Brownfields sites

BROWNFIELDS: Considered Brownfieds Sites Listing

A listing of sites the SWRCB considers to be Brownfields since these are sites have come to them through the MOA Process.

Date of Government Version: 03/23/2020 Date Data Arrived at EDR: 03/24/2020 Date Made Active in Reports: 06/05/2020 Number of Days to Update: 73 Source: State Water Resources Control Board Telephone: 916-323-7905 Last EDR Contact: 03/24/2020 Next Scheduled EDR Contact: 07/06/2020 Data Release Frequency: Quarterly

## ADDITIONAL ENVIRONMENTAL RECORDS

### Local Brownfield lists

### US BROWNFIELDS: A Listing of Brownfields Sites

Brownfields are real property, the expansion, redevelopment, or reuse of which may be complicated by the presence or potential presence of a hazardous substance, pollutant, or contaminant. Cleaning up and reinvesting in these properties takes development pressures off of undeveloped, open land, and both improves and protects the environment. Assessment, Cleanup and Redevelopment Exchange System (ACRES) stores information reported by EPA Brownfields grant recipients on brownfields properties assessed or cleaned up with grant funding as well as information on Targeted Brownfields Assessments performed by EPA Regions. A listing of ACRES Brownfield sites is obtained from Cleanups in My Community. Cleanups in My Community provides information on Brownfields properties for which information is reported back to EPA, as well as areas served by Brownfields grant programs.

Date of Government Version: 12/02/2019 Date Data Arrived at EDR: 12/16/2019 Date Made Active in Reports: 03/06/2020 Number of Days to Update: 81 Source: Environmental Protection Agency Telephone: 202-566-2777 Last EDR Contact: 06/02/2020 Next Scheduled EDR Contact: 06/29/2020 Data Release Frequency: Semi-Annually

## Local Lists of Landfill / Solid Waste Disposal Sites

## WMUDS/SWAT: Waste Management Unit Database

Waste Management Unit Database System. WMUDS is used by the State Water Resources Control Board staff and the Regional Water Quality Control Boards for program tracking and inventory of waste management units. WMUDS is composed of the following databases: Facility Information, Scheduled Inspections Information, Waste Management Unit Information, SWAT Program Information, SWAT Report Summary Information, SWAT Report Summary Data, Chapter 15 (formerly Subchapter 15) Information, Chapter 15 Monitoring Parameters, TPCA Program Information, RCRA Program Information, Closure Information, and Interested Parties Information.

Date of Government Version: 04/01/2000 Date Data Arrived at EDR: 04/10/2000 Date Made Active in Reports: 05/10/2000 Number of Days to Update: 30	Source: State Water Resources Control Board Telephone: 916-227-4448 Last EDR Contact: 04/16/2020 Next Scheduled EDR Contact: 08/10/2020 Data Release Frequency: No Update Planned	
SWRCY: Recycler Database A listing of recycling facilities in California.		
Date of Government Version: 03/09/2020 Date Data Arrived at EDR: 03/10/2020 Date Made Active in Reports: 05/19/2020 Number of Days to Update: 70	Source: Department of Conservation Telephone: 916-323-3836 Last EDR Contact: 03/10/2020 Next Scheduled EDR Contact: 06/22/2020 Data Release Frequency: Quarterly	
HAULERS: Registered Waste Tire Haulers Listing A listing of registered waste tire haulers.		
Date of Government Version: 11/15/2019 Date Data Arrived at EDR: 11/15/2019 Date Made Active in Reports: 01/23/2020 Number of Days to Update: 69	Source: Integrated Waste Management Board Telephone: 916-341-6422 Last EDR Contact: 05/06/2020 Next Scheduled EDR Contact: 08/24/2020 Data Release Frequency: Varies	
INDIAN ODI: Report on the Status of Open Dumps Location of open dumps on Indian land.	on Indian Lands	
Date of Government Version: 12/31/1998 Date Data Arrived at EDR: 12/03/2007 Date Made Active in Reports: 01/24/2008 Number of Days to Update: 52	Source: Environmental Protection Agency Telephone: 703-308-8245 Last EDR Contact: 04/16/2020 Next Scheduled EDR Contact: 08/10/2020 Data Release Frequency: Varies	
ODI: Open Dump Inventory An open dump is defined as a disposal facility that does not comply with one or more of the Part 257 or Part 258 Subtitle D Criteria.		
Date of Government Version: 06/30/1985 Date Data Arrived at EDR: 08/09/2004 Date Made Active in Reports: 09/17/2004 Number of Days to Update: 39	Source: Environmental Protection Agency Telephone: 800-424-9346 Last EDR Contact: 06/09/2004 Next Scheduled EDR Contact: N/A Data Release Frequency: No Update Planned	
DEBRIS REGION 9: Torres Martinez Reservation Illegal Dump Site Locations A listing of illegal dump sites location on the Torres Martinez Indian Reservation located in eastern Riverside County and northern Imperial County, California.		
Date of Government Version: 01/12/2009 Date Data Arrived at EDR: 05/07/2009 Date Made Active in Reports: 09/21/2009 Number of Days to Update: 137	Source: EPA, Region 9 Telephone: 415-947-4219 Last EDR Contact: 04/09/2020 Next Scheduled EDR Contact: 08/03/2020 Data Release Frequency: No Update Planned	

### IHS OPEN DUMPS: Open Dumps on Indian Land

A listing of all open dumps located on Indian Land in the United States.

Date of Government Version: 04/01/2014	Source: Department of Health & Human Serivces, Indian Health Service
Date Data Arrived at EDR: 08/06/2014	Telephone: 301-443-1452
Date Made Active in Reports: 01/29/2015	Last EDR Contact: 05/01/2020
Number of Days to Update: 176	Next Scheduled EDR Contact: 08/10/2020
	Data Release Frequency: Varies

### Local Lists of Hazardous waste / Contaminated Sites

US HIST CDL: National Clandestine Laboratory Register

A listing of clandestine drug lab locations that have been removed from the DEAs National Clandestine Laboratory Register.

Date of Government Version: 06/11/2019 Date Data Arrived at EDR: 06/13/2019 Date Made Active in Reports: 09/03/2019 Number of Days to Update: 82 Source: Drug Enforcement Administration Telephone: 202-307-1000 Last EDR Contact: 05/18/2020 Next Scheduled EDR Contact: 09/07/2020 Data Release Frequency: No Update Planned

### HIST CAL-SITES: Calsites Database

The Calsites database contains potential or confirmed hazardous substance release properties. In 1996, California EPA reevaluated and significantly reduced the number of sites in the Calsites database. No longer updated by the state agency. It has been replaced by ENVIROSTOR.

Date of Government Version: 08/08/2005 Date Data Arrived at EDR: 08/03/2006 Date Made Active in Reports: 08/24/2006 Number of Days to Update: 21 Source: Department of Toxic Substance Control Telephone: 916-323-3400 Last EDR Contact: 02/23/2009 Next Scheduled EDR Contact: 05/25/2009 Data Release Frequency: No Update Planned

### SCH: School Property Evaluation Program

This category contains proposed and existing school sites that are being evaluated by DTSC for possible hazardous materials contamination. In some cases, these properties may be listed in the CalSites category depending on the level of threat to public health and safety or the environment they pose.

Date of Government Version: 01/27/2020 Date Data Arrived at EDR: 01/28/2020 Date Made Active in Reports: 04/09/2020 Number of Days to Update: 72 Source: Department of Toxic Substances Control Telephone: 916-323-3400 Last EDR Contact: 04/28/2020 Next Scheduled EDR Contact: 08/10/2020 Data Release Frequency: Quarterly

## CDL: Clandestine Drug Labs

A listing of drug lab locations. Listing of a location in this database does not indicate that any illegal drug lab materials were or were not present there, and does not constitute a determination that the location either requires or does not require additional cleanup work.

Date of Government Version: 12/31/2018 Date Data Arrived at EDR: 02/05/2020 Date Made Active in Reports: 04/15/2020 Number of Days to Update: 70 Source: Department of Toxic Substances Control Telephone: 916-255-6504 Last EDR Contact: 05/14/2020 Next Scheduled EDR Contact: 07/20/2020 Data Release Frequency: Varies

### CERS HAZ WASTE: CERS HAZ WASTE

List of sites in the California Environmental Protection Agency (CalEPA) Regulated Site Portal which fall under the Hazardous Chemical Management, Hazardous Waste Onsite Treatment, Household Hazardous Waste Collection, Hazardous Waste Generator, and RCRA LQ HW Generator programs.

Date of Government Version: 01/21/2020 Date Data Arrived at EDR: 01/22/2020 Date Made Active in Reports: 04/01/2020 Number of Days to Update: 70

Source: CalEPA Telephone: 916-323-2514 Last EDR Contact: 04/21/2020 Next Scheduled EDR Contact: 08/03/2020 Data Release Frequency: Quarterly

TOXIC PITS: Toxic Pits Cleanup Act Sites

Toxic PITS Cleanup Act Sites. TOXIC PITS identifies sites suspected of containing hazardous substances where cleanup has not yet been completed.

Date of Government Version: 07/01/1995 Date Data Arrived at EDR: 08/30/1995 Date Made Active in Reports: 09/26/1995 Number of Days to Update: 27

Source: State Water Resources Control Board Telephone: 916-227-4364 Last EDR Contact: 01/26/2009 Next Scheduled EDR Contact: 04/27/2009 Data Release Frequency: No Update Planned

US CDL: Clandestine Drug Labs

A listing of clandestine drug lab locations. The U.S. Department of Justice ("the Department") provides this web site as a public service. It contains addresses of some locations where law enforcement agencies reported they found chemicals or other items that indicated the presence of either clandestine drug laboratories or dumpsites. In most cases, the source of the entries is not the Department, and the Department has not verified the entry and does not guarantee its accuracy. Members of the public must verify the accuracy of all entries by, for example, contacting local law enforcement and local health departments.

Date of Government Version: 06/11/2019 Date Data Arrived at EDR: 06/13/2019 Date Made Active in Reports: 09/03/2019 Number of Days to Update: 82

Source: Drug Enforcement Administration Telephone: 202-307-1000 Last EDR Contact: 05/18/2020 Next Scheduled EDR Contact: 09/07/2020 Data Release Frequency: Quarterly

## PFAS: PFAS Contamination Site Location Listing

A listing of PFAS contaminated sites included in the GeoTracker database.

Date of Government Version: 03/09/2020	Source: State Water Resources Control Board
Date Data Arrived at EDR: 03/10/2020	Telephone: 866-480-1028
Date Made Active in Reports: 05/19/2020	Last EDR Contact: 03/10/2020
Number of Days to Update: 70	Next Scheduled EDR Contact: 06/22/2020
	Data Release Frequency: Varies

### Local Lists of Registered Storage Tanks

SWEEPS UST: SWEEPS UST Listing

Statewide Environmental Evaluation and Planning System. This underground storage tank listing was updated and maintained by a company contacted by the SWRCB in the early 1990's. The listing is no longer updated or maintained. The local agency is the contact for more information on a site on the SWEEPS list.

Date of Government Version: 06/01/1994	Source: State Water Resources Control Board
Date Data Arrived at EDR: 07/07/2005	Telephone: N/A
Date Made Active in Reports: 08/11/2005	Last EDR Contact: 06/03/2005
Number of Days to Update: 35	Next Scheduled EDR Contact: N/A
	Data Release Frequency: No Update Planned

### UST MENDOCINO: Mendocino County UST Database

A listing of underground storage tank locations in Mendocino County.

Date of Government Version: 12/19/2019	Source: Department of Public Health
Date Data Arrived at EDR: 12/23/2019	Telephone: 707-463-4466
Date Made Active in Reports: 02/21/2020	Last EDR Contact: 05/15/2020
Number of Days to Update: 60	Next Scheduled EDR Contact: 09/07/2020
	Data Release Frequency: Annually

HIST UST: Hazardous Substance Storage Contain The Hazardous Substance Storage Container source for current data.	er Database r Database is a historical listing of UST sites. Refer to local/county
Date of Government Version: 10/15/1990 Date Data Arrived at EDR: 01/25/1991 Date Made Active in Reports: 02/12/1991 Number of Days to Update: 18	Source: State Water Resources Control Board Telephone: 916-341-5851 Last EDR Contact: 07/26/2001 Next Scheduled EDR Contact: N/A Data Release Frequency: No Update Planned
SAN FRANCISCO AST: Aboveground Storage Tar Aboveground storage tank sites	nk Site Listing
Date of Government Version: 08/01/2019 Date Data Arrived at EDR: 08/02/2019 Date Made Active in Reports: 10/11/2019 Number of Days to Update: 70	Source: San Francisco County Department of Public Health Telephone: 415-252-3896 Last EDR Contact: 04/23/2020 Next Scheduled EDR Contact: 08/17/2020 Data Release Frequency: Varies
	s a historical listing of active and inactive underground storage Control Board. Refer to local/county source for current data.
Date of Government Version: 10/31/1994 Date Data Arrived at EDR: 09/05/1995 Date Made Active in Reports: 09/29/1995 Number of Days to Update: 24	Source: California Environmental Protection Agency Telephone: 916-341-5851 Last EDR Contact: 12/28/1998 Next Scheduled EDR Contact: N/A Data Release Frequency: No Update Planned
CERS TANKS: California Environmental Reporting List of sites in the California Environmental Pr the Aboveground Petroleum Storage and Unc	otection Agency (CalEPA) Regulated Site Portal which fall under
Date of Government Version: 01/21/2020 Date Data Arrived at EDR: 01/22/2020 Date Made Active in Reports: 04/01/2020 Number of Days to Update: 70	Source: California Environmental Protection Agency Telephone: 916-323-2514 Last EDR Contact: 04/21/2020 Next Scheduled EDR Contact: 08/03/2020 Data Release Frequency: Quarterly
Local Land Records	
LIENS: Environmental Liens Listing A listing of property locations with environmer	ntal liens for California where DTSC is a lien holder.
Date of Government Version: 03/03/2020 Date Data Arrived at EDR: 03/05/2020	Source: Department of Toxic Substances Control Telephone: 916-323-3400

LIENS 2: CERCLA Lien Information

Number of Days to Update: 70

Date Made Active in Reports: 05/14/2020

A Federal CERCLA ('Superfund') lien can exist by operation of law at any site or property at which EPA has spent Superfund monies. These monies are spent to investigate and address releases and threatened releases of contamination. CERCLIS provides information as to the identity of these sites and properties.

Last EDR Contact: 05/27/2020

Next Scheduled EDR Contact: 09/14/2020 Data Release Frequency: Varies

Date of Government Version: 04/27/2020Source: Environmental Protection AgencyDate Data Arrived at EDR: 05/06/2020Telephone: 202-564-6023Date Made Active in Reports: 05/28/2020Last EDR Contact: 06/03/2020Number of Days to Update: 22Next Scheduled EDR Contact: 07/13/2020Data Release Frequency: Semi-Annually

### DEED: Deed Restriction Listing

Site Mitigation and Brownfields Reuse Program Facility Sites with Deed Restrictions & Hazardous Waste Management Program Facility Sites with Deed / Land Use Restriction. The DTSC Site Mitigation and Brownfields Reuse Program (SMBRP) list includes sites cleaned up under the program's oversight and generally does not include current or former hazardous waste facilities that required a hazardous waste facility permit. The list represents deed restrictions that are active. Some sites have multiple deed restrictions. The DTSC Hazardous Waste Management Program (HWMP) has developed a list of current or former hazardous waste facilities that have a recorded land use restriction at the local county recorder's office. The land use restrictions on this list were required by the DTSC HWMP as a result of the presence of hazardous substances that remain on site after the facility (or part of the facility) has been closed or cleaned up. The types of land use restriction include deed notice, deed restriction, or a land use restriction that binds current and future owners.

Date of Government Version: 03/02/2020 Date Data Arrived at EDR: 03/03/2020 Date Made Active in Reports: 05/13/2020 Number of Days to Update: 71 Source: DTSC and SWRCB Telephone: 916-323-3400 Last EDR Contact: 06/02/2020 Next Scheduled EDR Contact: 09/14/2020 Data Release Frequency: Semi-Annually

## **Records of Emergency Release Reports**

HMIRS: Hazardous Materials Information Reporting System

Hazardous Materials Incident Report System. HMIRS contains hazardous material spill incidents reported to DOT.

Date of Government Version: 12/05/2019	Source: U.S. Department of Transportation
Date Data Arrived at EDR: 12/06/2019	Telephone: 202-366-4555
Date Made Active in Reports: 02/14/2020	Last EDR Contact: 03/24/2020
Number of Days to Update: 70	Next Scheduled EDR Contact: 07/06/2020
	Data Release Frequency: Quarterly

CHMIRS: California Hazardous Material Incident Report System

California Hazardous Material Incident Reporting System. CHMIRS contains information on reported hazardous material incidents (accidental releases or spills).

Date of Government Version: 12/24/2019 Date Data Arrived at EDR: 01/22/2020 Date Made Active in Reports: 03/30/2020 Number of Days to Update: 68 Source: Office of Emergency Services Telephone: 916-845-8400 Last EDR Contact: 04/21/2020 Next Scheduled EDR Contact: 08/03/2020 Data Release Frequency: Semi-Annually

### LDS: Land Disposal Sites Listing (GEOTRACKER)

Land Disposal sites (Landfills) included in GeoTracker. GeoTracker is the Water Boards data management system for sites that impact, or have the potential to impact, water quality in California, with emphasis on groundwater.

Date of Government Version: 05/13/2020	Source: State Water Qualilty Control Board
Date Data Arrived at EDR: 05/13/2020	Telephone: 866-480-1028
Date Made Active in Reports: 05/14/2020	Last EDR Contact: 05/13/2020
Number of Days to Update: 1	Next Scheduled EDR Contact: 06/22/2020
	Data Release Frequency: Quarterly

## MCS: Military Cleanup Sites Listing (GEOTRACKER)

Military sites (consisting of: Military UST sites; Military Privatized sites; and Military Cleanup sites [formerly known as DoD non UST]) included in GeoTracker. GeoTracker is the Water Boards data management system for sites that impact, or have the potential to impact, water quality in California, with emphasis on groundwater.

Date of Government Version: 05/13/2020 Date Data Arrived at EDR: 05/13/2020 Date Made Active in Reports: 05/15/2020 Number of Days to Update: 2 Source: State Water Resources Control Board Telephone: 866-480-1028 Last EDR Contact: 05/13/2020 Next Scheduled EDR Contact: 06/22/2020 Data Release Frequency: Quarterly

### SPILLS 90: SPILLS90 data from FirstSearch

Spills 90 includes those spill and release records available exclusively from FirstSearch databases. Typically, they may include chemical, oil and/or hazardous substance spills recorded after 1990. Duplicate records that are already included in EDR incident and release records are not included in Spills 90.

Date of Government Version: 06/06/2012Source: FirstSearchDate Data Arrived at EDR: 01/03/2013Telephone: N/ADate Made Active in Reports: 02/22/2013Last EDR Contact: 01/03/2013Number of Days to Update: 50Next Scheduled EDR Contact: N/AData Release Frequency: No Update Planned

#### Other Ascertainable Records

### RCRA NonGen / NLR: RCRA - Non Generators / No Longer Regulated

RCRAInfo is EPA's comprehensive information system, providing access to data supporting the Resource Conservation and Recovery Act (RCRA) of 1976 and the Hazardous and Solid Waste Amendments (HSWA) of 1984. The database includes selective information on sites which generate, transport, store, treat and/or dispose of hazardous waste as defined by the Resource Conservation and Recovery Act (RCRA). Non-Generators do not presently generate hazardous waste.

Date of Government Version: 03/23/2020 Date Data Arrived at EDR: 03/25/2020 Date Made Active in Reports: 05/21/2020 Number of Days to Update: 57 Source: Environmental Protection Agency Telephone: (415) 495-8895 Last EDR Contact: 03/25/2020 Next Scheduled EDR Contact: 07/06/2020 Data Release Frequency: Quarterly

### FUDS: Formerly Used Defense Sites

The listing includes locations of Formerly Used Defense Sites properties where the US Army Corps of Engineers is actively working or will take necessary cleanup actions.

Date of Government Version: 01/28/2020 Date Data Arrived at EDR: 02/19/2020 Date Made Active in Reports: 05/14/2020 Number of Days to Update: 85 Source: U.S. Army Corps of Engineers Telephone: 202-528-4285 Last EDR Contact: 05/18/2020 Next Scheduled EDR Contact: 08/31/2020 Data Release Frequency: Varies

## DOD: Department of Defense Sites

This data set consists of federally owned or administered lands, administered by the Department of Defense, that have any area equal to or greater than 640 acres of the United States, Puerto Rico, and the U.S. Virgin Islands.

Date of Government Version: 12/31/2005	
Date Data Arrived at EDR: 11/10/2006	
Date Made Active in Reports: 01/11/2007	
Number of Days to Update: 62	

Source: USGS Telephone: 888-275-8747 Last EDR Contact: 04/10/2020 Next Scheduled EDR Contact: 07/20/2020 Data Release Frequency: Semi-Annually

## FEDLAND: Federal and Indian Lands

Federally and Indian administrated lands of the United States. Lands included are administrated by: Army Corps of Engineers, Bureau of Reclamation, National Wild and Scenic River, National Wildlife Refuge, Public Domain Land, Wilderness, Wilderness Study Area, Wildlife Management Area, Bureau of Indian Affairs, Bureau of Land Management, Department of Justice, Forest Service, Fish and Wildlife Service, National Park Service.

Date of Government Version: 04/02/2018		
Date Data Arrived at EDR: 04/11/2018		
Date Made Active in Reports: 11/06/2019		
Number of Days to Update: 574		

Source: U.S. Geological Survey Telephone: 888-275-8747 Last EDR Contact: 04/06/2020 Next Scheduled EDR Contact: 07/20/2020 Data Release Frequency: N/A

## SCRD DRYCLEANERS: State Coalition for Remediation of Drycleaners Listing

The State Coalition for Remediation of Drycleaners was established in 1998, with support from the U.S. EPA Office of Superfund Remediation and Technology Innovation. It is comprised of representatives of states with established drycleaner remediation programs. Currently the member states are Alabama, Connecticut, Florida, Illinois, Kansas, Minnesota, Missouri, North Carolina, Oregon, South Carolina, Tennessee, Texas, and Wisconsin.

Date of Government Version: 01/01/2017 Date Data Arrived at EDR: 02/03/2017 Date Made Active in Reports: 04/07/2017 Number of Days to Update: 63 Source: Environmental Protection Agency Telephone: 615-532-8599 Last EDR Contact: 05/15/2020 Next Scheduled EDR Contact: 08/24/2020 Data Release Frequency: Varies

US FIN ASSUR: Financial Assurance Information

All owners and operators of facilities that treat, store, or dispose of hazardous waste are required to provide proof that they will have sufficient funds to pay for the clean up, closure, and post-closure care of their facilities.

Date of Government Version: 12/16/2019 Date Data Arrived at EDR: 12/19/2019 Date Made Active in Reports: 02/27/2020 Number of Days to Update: 70 Source: Environmental Protection Agency Telephone: 202-566-1917 Last EDR Contact: 03/24/2020 Next Scheduled EDR Contact: 07/06/2020 Data Release Frequency: Quarterly

## EPA WATCH LIST: EPA WATCH LIST

EPA maintains a "Watch List" to facilitate dialogue between EPA, state and local environmental agencies on enforcement matters relating to facilities with alleged violations identified as either significant or high priority. Being on the Watch List does not mean that the facility has actually violated the law only that an investigation by EPA or a state or local environmental agency has led those organizations to allege that an unproven violation has in fact occurred. Being on the Watch List does not represent a higher level of concern regarding the alleged violations that were detected, but instead indicates cases requiring additional dialogue between EPA, state and local agencies - primarily because of the length of time the alleged violation has gone unaddressed or unresolved.

Date of Government Version: 08/30/2013 Date Data Arrived at EDR: 03/21/2014 Date Made Active in Reports: 06/17/2014 Number of Days to Update: 88 Source: Environmental Protection Agency Telephone: 617-520-3000 Last EDR Contact: 05/04/2020 Next Scheduled EDR Contact: 08/17/2020 Data Release Frequency: Quarterly

## 2020 COR ACTION: 2020 Corrective Action Program List

The EPA has set ambitious goals for the RCRA Corrective Action program by creating the 2020 Corrective Action Universe. This RCRA cleanup baseline includes facilities expected to need corrective action. The 2020 universe contains a wide variety of sites. Some properties are heavily contaminated while others were contaminated but have since been cleaned up. Still others have not been fully investigated yet, and may require little or no remediation. Inclusion in the 2020 Universe does not necessarily imply failure on the part of a facility to meet its RCRA obligations.

Date of Government Version: 09/30/2017 Date Data Arrived at EDR: 05/08/2018 Date Made Active in Reports: 07/20/2018 Number of Days to Update: 73 Source: Environmental Protection Agency Telephone: 703-308-4044 Last EDR Contact: 05/08/2020 Next Scheduled EDR Contact: 08/17/2020 Data Release Frequency: Varies

## TSCA: Toxic Substances Control Act

Toxic Substances Control Act. TSCA identifies manufacturers and importers of chemical substances included on the TSCA Chemical Substance Inventory list. It includes data on the production volume of these substances by plant site.

Date of Government Version: 12/31/2016 Date Data Arrived at EDR: 06/21/2017 Date Made Active in Reports: 01/05/2018 Number of Days to Update: 198 Source: EPA Telephone: 202-260-5521 Last EDR Contact: 03/20/2020 Next Scheduled EDR Contact: 06/29/2020 Data Release Frequency: Every 4 Years

TRIS: Toxic Chemical Release Inventory System

Toxic Release Inventory System. TRIS identifies facilities which release toxic chemicals to the air, water and land in reportable quantities under SARA Title III Section 313.

Date of Government Version: 12/31/2018 Date Data Arrived at EDR: 02/05/2020 Date Made Active in Reports: 04/24/2020 Number of Days to Update: 79 Source: EPA Telephone: 202-566-0250 Last EDR Contact: 05/21/2020 Next Scheduled EDR Contact: 08/31/2020 Data Release Frequency: Annually

SSTS: Section 7 Tracking Systems

Section 7 of the Federal Insecticide, Fungicide and Rodenticide Act, as amended (92 Stat. 829) requires all registered pesticide-producing establishments to submit a report to the Environmental Protection Agency by March 1st each year. Each establishment must report the types and amounts of pesticides, active ingredients and devices being produced, and those having been produced and sold or distributed in the past year.

Date of Government Version: 05/01/2019 Date Data Arrived at EDR: 10/23/2019 Date Made Active in Reports: 01/15/2020 Number of Days to Update: 84

Source: EPA Telephone: 202-564-4203 Last EDR Contact: 04/21/2020 Next Scheduled EDR Contact: 08/03/2020 Data Release Frequency: Annually

### ROD: Records Of Decision

Record of Decision. ROD documents mandate a permanent remedy at an NPL (Superfund) site containing technical and health information to aid in the cleanup.

Date of Government Version: 04/27/2020	Source: EPA
Date Data Arrived at EDR: 05/06/2020	Telephone: 703
Date Made Active in Reports: 05/28/2020	Last EDR Conta
Number of Days to Update: 22	Next Scheduled

Source: EPA Telephone: 703-416-0223 Last EDR Contact: 06/03/2020 Next Scheduled EDR Contact: 09/14/2020 Data Release Frequency: Annually

### RMP: Risk Management Plans

When Congress passed the Clean Air Act Amendments of 1990, it required EPA to publish regulations and guidance for chemical accident prevention at facilities using extremely hazardous substances. The Risk Management Program Rule (RMP Rule) was written to implement Section 112(r) of these amendments. The rule, which built upon existing industry codes and standards, requires companies of all sizes that use certain flammable and toxic substances to develop a Risk Management Program, which includes a(n): Hazard assessment that details the potential effects of an accidental release, an accident history of the last five years, and an evaluation of worst-case and alternative accidental releases; Prevention program that includes safety precautions and maintenance, monitoring, and employee training measures; and Emergency response program that spells out emergency health care, employee training measures and procedures for informing the public and response agencies (e.g the fire department) should an accident occur.

Date of Government Version: 11/05/2019 Date Data Arrived at EDR: 11/20/2019 Date Made Active in Reports: 04/17/2020 Number of Days to Update: 149 Source: Environmental Protection Agency Telephone: 202-564-8600 Last EDR Contact: 04/15/2020 Next Scheduled EDR Contact: 08/03/2020 Data Release Frequency: Varies

## RAATS: RCRA Administrative Action Tracking System

RCRA Administration Action Tracking System. RAATS contains records based on enforcement actions issued under RCRA pertaining to major violators and includes administrative and civil actions brought by the EPA. For administration actions after September 30, 1995, data entry in the RAATS database was discontinued. EPA will retain a copy of the database for historical records. It was necessary to terminate RAATS because a decrease in agency resources made it impossible to continue to update the information contained in the database.

Date of Government Version: 04/17/1995 Date Data Arrived at EDR: 07/03/1995 Date Made Active in Reports: 08/07/1995 Number of Days to Update: 35 Source: EPA Telephone: 202-564-4104 Last EDR Contact: 06/02/2008 Next Scheduled EDR Contact: 09/01/2008 Data Release Frequency: No Update Planned

PRP: Potentially Responsible Parties A listing of verified Potentially Responsible Parties		
Date of Government Version: 01/30/2020 Date Data Arrived at EDR: 02/06/2020 Date Made Active in Reports: 02/14/2020 Number of Days to Update: 8	Source: EPA Telephone: 202-564-6023 Last EDR Contact: 06/03/2020 Next Scheduled EDR Contact: 08/17/2020 Data Release Frequency: Quarterly	
PADS: PCB Activity Database System PCB Activity Database. PADS Identifies gene of PCB's who are required to notify the EPA o	rators, transporters, commercial storers and/or brokers and disposers f such activities.	
Date of Government Version: 10/09/2019 Date Data Arrived at EDR: 10/11/2019 Date Made Active in Reports: 12/20/2019 Number of Days to Update: 70	Source: EPA Telephone: 202-566-0500 Last EDR Contact: 04/10/2020 Next Scheduled EDR Contact: 07/20/2020 Data Release Frequency: Annually	
	m (ICIS) supports the information needs of the national enforcement e needs of the National Pollutant Discharge Elimination System (NPDES)	
Date of Government Version: 11/18/2016 Date Data Arrived at EDR: 11/23/2016 Date Made Active in Reports: 02/10/2017 Number of Days to Update: 79	Source: Environmental Protection Agency Telephone: 202-564-2501 Last EDR Contact: 03/26/2020 Next Scheduled EDR Contact: 07/20/2020 Data Release Frequency: Quarterly	
FTTS: FIFRA/ TSCA Tracking System - FIFRA (Federal Insecticide, Fungicide, & Rodenticide Act)/TSCA (Toxic Substances Control Act) FTTS tracks administrative cases and pesticide enforcement actions and compliance activities related to FIFRA, TSCA and EPCRA (Emergency Planning and Community Right-to-Know Act). To maintain currency, EDR contacts the Agency on a quarterly basis.		
Date of Government Version: 04/09/2009 Date Data Arrived at EDR: 04/16/2009 Date Made Active in Reports: 05/11/2009 Number of Days to Update: 25	Source: EPA/Office of Prevention, Pesticides and Toxic Substances Telephone: 202-566-1667 Last EDR Contact: 08/18/2017 Next Scheduled EDR Contact: 12/04/2017 Data Release Frequency: No Update Planned	
FTTS INSP: FIFRA/ TSCA Tracking System - FIFRA (Federal Insecticide, Fungicide, & Rodenticide Act)/TSCA (Toxic Substances Control Act) A listing of FIFRA/TSCA Tracking System (FTTS) inspections and enforcements.		
Date of Government Version: 04/09/2009 Date Data Arrived at EDR: 04/16/2009 Date Made Active in Reports: 05/11/2009 Number of Days to Update: 25	Source: EPA Telephone: 202-566-1667 Last EDR Contact: 08/18/2017 Next Scheduled EDR Contact: 12/04/2017 Data Release Frequency: No Update Planned	
	y Commission and contains a list of approximately 8,100 sites which ch are subject to NRC licensing requirements. To maintain currency, s.	
Date of Government Version: 10/25/2019 Date Data Arrived at EDR: 10/25/2019 Date Made Active in Reports: 01/15/2020 Number of Days to Update: 82	Source: Nuclear Regulatory Commission Telephone: 301-415-7169 Last EDR Contact: 04/10/2020 Next Scheduled EDR Contact: 08/03/2020 Data Release Frequency: Quarterly	

### COAL ASH DOE: Steam-Electric Plant Operation Data A listing of power plants that store ash in surface ponds.

Date of Government Version: 12/31/2018	Source: Department of Energy
Date Data Arrived at EDR: 12/04/2019	Telephone: 202-586-8719
Date Made Active in Reports: 01/15/2020	Last EDR Contact: 06/05/2020
Number of Days to Update: 42	Next Scheduled EDR Contact: 09/14/2020 Data Release Frequency: Varies

COAL ASH EPA: Coal Combustion Residues Surface Impoundments List A listing of coal combustion residues surface impoundments with high hazard potential ratings.

-	
Date of Government Version: 01/12/2017	Source: Environmental Protection Agency
Date Data Arrived at EDR: 03/05/2019	Telephone: N/A
Date Made Active in Reports: 11/11/2019	Last EDR Contact: 06/01/2020
Number of Days to Update: 251	Next Scheduled EDR Contact: 09/14/2020
	Data Release Frequency: Varies

### PCB TRANSFORMER: PCB Transformer Registration Database

The database of PCB transformer registrations that includes all PCB registration submittals.

Date of Government Version: 09/13/2019	Source: Environmental Protection Agency	
Date Data Arrived at EDR: 11/06/2019	Telephone: 202-566-0517	
Date Made Active in Reports: 02/10/2020	Last EDR Contact: 05/08/2020	
Number of Days to Update: 96	Next Scheduled EDR Contact: 08/17/2020	
	Data Release Frequency: Varies	

#### **RADINFO:** Radiation Information Database

The Radiation Information Database (RADINFO) contains information about facilities that are regulated by U.S. Environmental Protection Agency (EPA) regulations for radiation and radioactivity.

Date of Government Version: 07/01/2019 Date Data Arrived at EDR: 07/01/2019 Date Made Active in Reports: 09/23/2019 Number of Days to Update: 84 Source: Environmental Protection Agency Telephone: 202-343-9775 Last EDR Contact: 07/01/2019 Next Scheduled EDR Contact: 07/13/2020 Data Release Frequency: Quarterly

## HIST FTTS: FIFRA/TSCA Tracking System Administrative Case Listing

A complete administrative case listing from the FIFRA/TSCA Tracking System (FTTS) for all ten EPA regions. The information was obtained from the National Compliance Database (NCDB). NCDB supports the implementation of FIFRA (Federal Insecticide, Fungicide, and Rodenticide Act) and TSCA (Toxic Substances Control Act). Some EPA regions are now closing out records. Because of that, and the fact that some EPA regions are not providing EPA Headquarters with updated records, it was decided to create a HIST FTTS database. It included records that may not be included in the newer FTTS database updates. This database is no longer updated.

Date of Government Version: 10/19/2006	Source: Environmental Protection Agency	
Date Data Arrived at EDR: 03/01/2007	Telephone: 202-564-2501	
Date Made Active in Reports: 04/10/2007	Last EDR Contact: 12/17/2007	
Number of Days to Update: 40	Next Scheduled EDR Contact: 03/17/2008	
	Data Release Frequency: No Update Planned	

#### HIST FTTS INSP: FIFRA/TSCA Tracking System Inspection & Enforcement Case Listing

A complete inspection and enforcement case listing from the FIFRA/TSCA Tracking System (FTTS) for all ten EPA regions. The information was obtained from the National Compliance Database (NCDB). NCDB supports the implementation of FIFRA (Federal Insecticide, Fungicide, and Rodenticide Act) and TSCA (Toxic Substances Control Act). Some EPA regions are now closing out records. Because of that, and the fact that some EPA regions are not providing EPA Headquarters with updated records, it was decided to create a HIST FTTS database. It included records that may not be included in the newer FTTS database updates. This database is no longer updated.

	Date of Government Version: 10/19/2006 Date Data Arrived at EDR: 03/01/2007 Date Made Active in Reports: 04/10/2007 Number of Days to Update: 40	Source: Environmental Protection Agency Telephone: 202-564-2501 Last EDR Contact: 12/17/2008 Next Scheduled EDR Contact: 03/17/2008 Data Release Frequency: No Update Planned	
DO	COPS: Incident and Accident Data Department of Transporation, Office of Pipelin	e Safety Incident and Accident data.	
	Date of Government Version: 01/02/2020 Date Data Arrived at EDR: 01/28/2020 Date Made Active in Reports: 04/17/2020 Number of Days to Update: 80	Source: Department of Transporation, Office of Pipeline Safety Telephone: 202-366-4595 Last EDR Contact: 04/28/2020 Next Scheduled EDR Contact: 08/10/2020 Data Release Frequency: Quarterly	
COI	NSENT: Superfund (CERCLA) Consent Decree Major legal settlements that establish respons periodically by United States District Courts af	ibility and standards for cleanup at NPL (Superfund) sites. Released	
	Date of Government Version: 12/31/2019 Date Data Arrived at EDR: 01/17/2020 Date Made Active in Reports: 03/06/2020 Number of Days to Update: 49	Source: Department of Justice, Consent Decree Library Telephone: Varies Last EDR Contact: 03/26/2020 Next Scheduled EDR Contact: 07/20/2020 Data Release Frequency: Varies	
BRS	BRS: Biennial Reporting System The Biennial Reporting System is a national system administered by the EPA that collects data on the generation and management of hazardous waste. BRS captures detailed data from two groups: Large Quantity Generators (LQG) and Treatment, Storage, and Disposal Facilities.		
	Date of Government Version: 12/31/2015 Date Data Arrived at EDR: 02/22/2017 Date Made Active in Reports: 09/28/2017 Number of Days to Update: 218	Source: EPA/NTIS Telephone: 800-424-9346 Last EDR Contact: 03/25/2020 Next Scheduled EDR Contact: 07/06/2020 Data Release Frequency: Biennially	
IND	IAN RESERV: Indian Reservations This map layer portrays Indian administered la than 640 acres.	inds of the United States that have any area equal to or greater	
	Date of Government Version: 12/31/2014 Date Data Arrived at EDR: 07/14/2015 Date Made Active in Reports: 01/10/2017 Number of Days to Update: 546	Source: USGS Telephone: 202-208-3710 Last EDR Contact: 04/10/2020 Next Scheduled EDR Contact: 07/20/2020 Data Release Frequency: Semi-Annually	
FUSRAP: Formerly Utilized Sites Remedial Action Program DOE established the Formerly Utilized Sites Remedial Action Program (FUSRAP) in 1974 to remediate sites where radioactive contamination remained from Manhattan Project and early U.S. Atomic Energy Commission (AEC) operations.			
	Date of Government Version: 08/08/2017 Date Data Arrived at EDR: 09/11/2018 Date Made Active in Reports: 09/14/2018 Number of Days to Update: 3	Source: Department of Energy Telephone: 202-586-3559 Last EDR Contact: 04/29/2020 Next Scheduled EDR Contact: 08/17/2020 Data Release Frequency: Varies	
UM	TRA: Uranium Mill Tailings Sites	for fodoral government use in national defense programs. When the mills	

Uranium ore was mined by private companies for federal government use in national defense programs. When the mills shut down, large piles of the sand-like material (mill tailings) remain after uranium has been extracted from the ore. Levels of human exposure to radioactive materials from the piles are low; however, in some cases tailings were used as construction materials before the potential health hazards of the tailings were recognized.

Date of Government Version: 08/30/2019 Date Data Arrived at EDR: 11/15/2019 Date Made Active in Reports: 01/28/2020 Number of Days to Update: 74	Source: Department of Energy Telephone: 505-845-0011 Last EDR Contact: 05/18/2020 Next Scheduled EDR Contact: 08/31/2020 Data Release Frequency: Varies
LEAD SMELTER 1: Lead Smelter Sites A listing of former lead smelter site locations.	
Date of Government Version: 04/27/2020 Date Data Arrived at EDR: 05/06/2020 Date Made Active in Reports: 05/28/2020 Number of Days to Update: 22	Source: Environmental Protection Agency Telephone: 703-603-8787 Last EDR Contact: 06/03/2020 Next Scheduled EDR Contact: 07/13/2020 Data Release Frequency: Varies
	ere secondary lead smelting was done from 1931and 1964. These sites gestion or inhalation of contaminated soil or dust
Date of Government Version: 04/05/2001 Date Data Arrived at EDR: 10/27/2010 Date Made Active in Reports: 12/02/2010 Number of Days to Update: 36	Source: American Journal of Public Health Telephone: 703-305-6451 Last EDR Contact: 12/02/2009 Next Scheduled EDR Contact: N/A Data Release Frequency: No Update Planned
on air pollution point sources regulated by the information comes from source reports by var steel mills, factories, and universities, and pro	System Facility Subsystem (AFS) Information Retrieval System (AIRS). AFS contains compliance data e U.S. EPA and/or state and local air regulatory agencies. This rious stationary sources of air pollution, such as electric power plants, ovides information about the air pollutants they produce. Action, al level plant data. It is used to track emissions and compliance
Date of Government Version: 10/12/2016 Date Data Arrived at EDR: 10/26/2016 Date Made Active in Reports: 02/03/2017 Number of Days to Update: 100	Source: EPA Telephone: 202-564-2496 Last EDR Contact: 09/26/2017 Next Scheduled EDR Contact: 01/08/2018 Data Release Frequency: Annually
US AIRS MINOR: Air Facility System Data A listing of minor source facilities.	
Date of Government Version: 10/12/2016 Date Data Arrived at EDR: 10/26/2016 Date Made Active in Reports: 02/03/2017 Number of Days to Update: 100	Source: EPA Telephone: 202-564-2496 Last EDR Contact: 09/26/2017 Next Scheduled EDR Contact: 01/08/2018 Data Release Frequency: Annually
US MINES: Mines Master Index File Contains all mine identification numbers issue violation information.	ed for mines active or opened since 1971. The data also includes
Date of Government Version: 02/11/2020 Date Data Arrived at EDR: 02/25/2020 Date Made Active in Reports: 05/21/2020 Number of Days to Update: 86	Source: Department of Labor, Mine Safety and Health Administration Telephone: 303-231-5959 Last EDR Contact: 05/21/2020 Next Scheduled EDR Contact: 09/07/2020 Data Release Frequency: Semi-Annually
MINES VIOLATIONS: MSHA Violation Assessmer Mines violation and assessment information.	nt Data Department of Labor, Mine Safety & Health Administration.

Mines violation and assessment information. Department of Labor, Mine Safety & Health Administration.

Date of Government Version: 03/31/2020 Date Data Arrived at EDR: 04/01/2020 Date Made Active in Reports: 05/21/2020 Number of Days to Update: 50 Source: DOL, Mine Safety & Health Admi Telephone: 202-693-9424 Last EDR Contact: 05/27/2020 Next Scheduled EDR Contact: 09/14/2020 Data Release Frequency: Quarterly

US MINES 2: Ferrous and Nonferrous Metal Mines Database Listing

This map layer includes ferrous (ferrous metal mines are facilities that extract ferrous metals, such as iron ore or molybdenum) and nonferrous (Nonferrous metal mines are facilities that extract nonferrous metals, such as gold, silver, copper, zinc, and lead) metal mines in the United States.

Source: USGS
Telephone: 703-648-7709
Last EDR Contact: 05/27/2020
Next Scheduled EDR Contact: 09/07/2020
Data Release Frequency: Varies

#### US MINES 3: Active Mines & Mineral Plants Database Listing

Active Mines and Mineral Processing Plant operations for commodities monitored by the Minerals Information Team of the USGS.

Date of Government Version: 04/14/2011 Date Data Arrived at EDR: 06/08/2011 Date Made Active in Reports: 09/13/2011 Number of Days to Update: 97 Source: USGS Telephone: 703-648-7709 Last EDR Contact: 05/21/2020 Next Scheduled EDR Contact: 09/07/2020 Data Release Frequency: Varies

### ABANDONED MINES: Abandoned Mines

An inventory of land and water impacted by past mining (primarily coal mining) is maintained by OSMRE to provide information needed to implement the Surface Mining Control and Reclamation Act of 1977 (SMCRA). The inventory contains information on the location, type, and extent of AML impacts, as well as, information on the cost associated with the reclamation of those problems. The inventory is based upon field surveys by State, Tribal, and OSMRE program officials. It is dynamic to the extent that it is modified as new problems are identified and existing problems are reclaimed.

Date of Government Version: 03/05/2020 Date Data Arrived at EDR: 03/06/2020 Date Made Active in Reports: 05/29/2020 Number of Days to Update: 84 Source: Department of Interior Telephone: 202-208-2609 Last EDR Contact: 06/03/2020 Next Scheduled EDR Contact: 09/21/2020 Data Release Frequency: Quarterly

## FINDS: Facility Index System/Facility Registry System

Facility Index System. FINDS contains both facility information and 'pointers' to other sources that contain more detail. EDR includes the following FINDS databases in this report: PCS (Permit Compliance System), AIRS (Aerometric Information Retrieval System), DOCKET (Enforcement Docket used to manage and track information on civil judicial enforcement cases for all environmental statutes), FURS (Federal Underground Injection Control), C-DOCKET (Criminal Docket System used to track criminal enforcement actions for all environmental statutes), FFIS (Federal Facilities Information System), STATE (State Environmental Laws and Statutes), and PADS (PCB Activity Data System).

Date of Government Version: 02/03/2020 Date Data Arrived at EDR: 03/03/2020 Date Made Active in Reports: 05/28/2020 Number of Days to Update: 86 Source: EPA Telephone: (415) 947-8000 Last EDR Contact: 06/02/2020 Next Scheduled EDR Contact: 09/14/2020 Data Release Frequency: Quarterly

#### UXO: Unexploded Ordnance Sites

A listing of unexploded ordnance site locations

Date of Government Version: 12/31/2017 Date Data Arrived at EDR: 01/17/2019 Date Made Active in Reports: 04/01/2019 Number of Days to Update: 74 Source: Department of Defense Telephone: 703-704-1564 Last EDR Contact: 04/03/2020 Next Scheduled EDR Contact: 07/27/2020 Data Release Frequency: Varies

Date of Government Version: 05/31/2018	Source: Environmental Protection Agency
Date Data Arrived at EDR: 07/26/2018	Telephone: 202-564-0527
Date Made Active in Reports: 10/05/2018	Last EDR Contact: 05/18/2020
Number of Days to Update: 71	Next Scheduled EDR Contact: 09/07/2020 Data Release Frequency: Varies
CHO: Enforcement & Compliance History Inform ECHO provides integrated compliance and en	ation nforcement information for about 800,000 regulated facilities nationwide.
Date of Government Version: 01/05/2020	Source: Environmental Protection Agency
Date Data Arrived at EDR: 01/07/2020	Telephone: 202-564-2280
Date Made Active in Reports: 03/06/2020 Number of Days to Update: 59	Last EDR Contact: 04/07/2020 Next Scheduled EDR Contact: 07/20/2020
	Data Release Frequency: Quarterly
UELS PROGRAM: EPA Fuels Program Register	•
This listing includes facilities that are registered Programs. All companies now are required to	ed under the Part 80 (Code of Federal Regulations) EPA Fuels submit new and updated registrations.
Date of Government Version: 02/18/2020	Source: EPA
Date Data Arrived at EDR: 02/19/2020 Date Made Active in Reports: 05/14/2020	Telephone: 800-385-6164 Last EDR Contact: 05/19/2020
Number of Days to Update: 85	Next Scheduled EDR Contact: 08/31/2020
	Data Release Frequency: Quarterly
A BOND EXP. PLAN: Bond Expenditure Plan Department of Health Services developed a s Hazardous Substance Cleanup Bond Act fun	site-specific expenditure plan as the basis for an appropriation of ds. It is not updated.
Date of Government Version: 01/01/1989	Source: Department of Health Services
Date Data Arrived at EDR: 07/27/1994 Date Made Active in Reports: 08/02/1994	Telephone: 916-255-2118 Last EDR Contact: 05/31/1994
Number of Days to Update: 6	Next Scheduled EDR Contact: N/A
	Data Release Frequency: No Update Planned
ORTESE: "Cortese" Hazardous Waste & Substa The sites for the list are designated by the Sta Board (SWF/LS), and the Department of Toxi	ate Water Resource Control Board (LUST), the Integrated Waste
Date of Government Version: 03/23/2020	Source: CAL EPA/Office of Emergency Information
Date Data Arrived at EDR: 03/24/2020	Telephone: 916-323-3400
Date Made Active in Reports: 06/05/2020 Number of Days to Update: 73	Last EDR Contact: 03/24/2020 Next Scheduled EDR Contact: 07/06/2020
	Data Release Frequency: Quarterly
CUPA LIVERMORE-PLEASANTON: CUPA Facilit list of facilities associated with the various CU	
Date of Government Version: 05/01/2019	Source: Livermore-Pleasanton Fire Department
Date Data Arrived at EDR: 05/14/2019 Date Made Active in Reports: 07/17/2019	Telephone: 925-454-2361 Last EDR Contact: 05/15/2020
Number of Days to Update: 64	Next Scheduled EDR Contact: 08/24/2020
	Data Release Frequency: Varies

Date of Government Version: 02/03/2020 Date Data Arrived at EDR: 02/04/2020 Date Made Active in Reports: 04/09/2020 Number of Days to Update: 65	Source: San Francisco County Department of Environmental Health Telephone: 415-252-3896 Last EDR Contact: 04/23/2020 Next Scheduled EDR Contact: 08/17/2020 Data Release Frequency: Varies
DRYCLEAN SOUTH COAST: South Coast Air Qua A listing of dry cleaners in the South Coast Air	
Date of Government Version: 01/31/2020 Date Data Arrived at EDR: 01/31/2020 Date Made Active in Reports: 04/09/2020 Number of Days to Update: 69	Source: South Coast Air Quality Management District Telephone: 909-396-3211 Last EDR Contact: 05/15/2020 Next Scheduled EDR Contact: 09/07/2020 Data Release Frequency: Varies
DRYCLEAN AVAQMD: Antelope Valley Air Quality A listing of dry cleaners in the Antelope Valley	
Date of Government Version: 02/27/2020 Date Data Arrived at EDR: 02/28/2020 Date Made Active in Reports: 05/07/2020 Number of Days to Update: 69	Source: Antelope Valley Air Quality Management District Telephone: 661-723-8070 Last EDR Contact: 05/27/2020 Next Scheduled EDR Contact: 09/14/2020 Data Release Frequency: Varies
power laundries, family and commercial; garme	EPA ID numbers. These are facilities with certain SIC codes: ent pressing and cleaner's agents; linen supply; coin-operated laundries carpet and upholster cleaning; industrial launderers; laundry and
Date of Government Version: 12/04/2019 Date Data Arrived at EDR: 01/29/2020 Date Made Active in Reports: 04/09/2020 Number of Days to Update: 71	Source: Department of Toxic Substance Control Telephone: 916-327-4498 Last EDR Contact: 05/27/2020 Next Scheduled EDR Contact: 09/14/2020 Data Release Frequency: Annually
EMI: Emissions Inventory Data Toxics and criteria pollutant emissions data co	llected by the ARB and local air pollution agencies.
Date of Government Version: 12/31/2017 Date Data Arrived at EDR: 06/24/2019 Date Made Active in Reports: 08/22/2019 Number of Days to Update: 59	Source: California Air Resources Board Telephone: 916-322-2990 Last EDR Contact: 03/20/2020 Next Scheduled EDR Contact: 06/29/2020 Data Release Frequency: Varies
ENF: Enforcement Action Listing A listing of Water Board Enforcement Actions. Violation, Expedited Payment Letter, and Staff	Formal is everything except Oral/Verbal Communication, Notice of Enforcement Letter.
Date of Government Version: 04/03/2020 Date Data Arrived at EDR: 04/07/2020 Date Made Active in Reports: 04/15/2020 Number of Days to Update: 8	Source: State Water Resoruces Control Board Telephone: 916-445-9379 Last EDR Contact: 04/03/2020 Next Scheduled EDR Contact: 08/03/2020 Data Release Frequency: Varies
Financial Assurance 1: Financial Assurance Informa Financial Assurance information	ation Listing
Date of Government Version: 01/21/2020 Date Data Arrived at EDR: 01/23/2020 Date Made Active in Reports: 04/01/2020 Number of Days to Update: 69	Source: Department of Toxic Substances Control Telephone: 916-255-3628 Last EDR Contact: 04/09/2020 Next Scheduled EDR Contact: 08/03/2020 Data Release Frequency: Varies

#### Financial Assurance 2: Financial Assurance Information Listing

A listing of financial assurance information for solid waste facilities. Financial assurance is intended to ensure that resources are available to pay for the cost of closure, post-closure care, and corrective measures if the owner or operator of a regulated facility is unable or unwilling to pay.

Date of Government Version: 02/19/2020	Source: California Integrated Waste Management Board
Date Data Arrived at EDR: 02/20/2020	Telephone: 916-341-6066
Date Made Active in Reports: 04/24/2020	Last EDR Contact: 04/29/2020
Number of Days to Update: 64	Next Scheduled EDR Contact: 08/24/2020
	Data Release Frequency: Varies

### HAZNET: Facility and Manifest Data

Facility and Manifest Data. The data is extracted from the copies of hazardous waste manifests received each year by the DTSC. The annual volume of manifests is typically 700,000 - 1,000,000 annually, representing approximately 350,000 - 500,000 shipments. Data are from the manifests submitted without correction, and therefore many contain some invalid values for data elements such as generator ID, TSD ID, waste category, and disposal method. This database begins with calendar year 1993.

Date of Government Version: 12/31/2017	Source: California Environmental Protection Agency
Date Data Arrived at EDR: 05/29/2019	Telephone: 916-255-1136
Date Made Active in Reports: 07/22/2019	Last EDR Contact: 04/15/2020
Number of Days to Update: 54	Next Scheduled EDR Contact: 07/20/2020
	Data Release Frequency: Annually

## ICE: ICE

Contains data pertaining to the Permitted Facilities with Inspections / Enforcements sites tracked in Envirostor.

Date of Government Version: 02/18/2020	Source: Do
Date Data Arrived at EDR: 02/19/2020	Telephone
Date Made Active in Reports: 04/24/2020	Last EDR 0
Number of Days to Update: 65	Next Scheo
	Data Data

Source: Department of Toxic Subsances Control Telephone: 877-786-9427 Last EDR Contact: 05/18/2020 Next Scheduled EDR Contact: 08/31/2020 Data Release Frequency: Quarterly

## HIST CORTESE: Hazardous Waste & Substance Site List

The sites for the list are designated by the State Water Resource Control Board [LUST], the Integrated Waste Board [SWF/LS], and the Department of Toxic Substances Control [CALSITES]. This listing is no longer updated by the state agency.

Date of Government Version: 04/01/2001 Date Data Arrived at EDR: 01/22/2009 Date Made Active in Reports: 04/08/2009 Number of Days to Update: 76 Source: Department of Toxic Substances Control Telephone: 916-323-3400 Last EDR Contact: 01/22/2009 Next Scheduled EDR Contact: N/A Data Release Frequency: No Update Planned

## HWP: EnviroStor Permitted Facilities Listing

Detailed information on permitted hazardous waste facilities and corrective action ("cleanups") tracked in EnviroStor.

Date of Government Version: 02/18/2020	Source: Department of Toxic Substances Control
Date Data Arrived at EDR: 02/19/2020	Telephone: 916-323-3400
Date Made Active in Reports: 04/24/2020	Last EDR Contact: 05/18/2020
Number of Days to Update: 65	Next Scheduled EDR Contact: 08/31/2020
	Data Release Frequency: Quarterly

# HWT: Registered Hazardous Waste Transporter Database

A listing of hazardous waste transporters. In California, unless specifically exempted, it is unlawful for any person to transport hazardous wastes unless the person holds a valid registration issued by DTSC. A hazardous waste transporter registration is valid for one year and is assigned a unique registration number.

Date of Government Version: 01/06/2020	Source: Department of Toxic Substances Control
Date Data Arrived at EDR: 01/07/2020	Telephone: 916-440-7145
Date Made Active in Reports: 03/05/2020	Last EDR Contact: 04/09/2020
Number of Days to Update: 58	Next Scheduled EDR Contact: 07/20/2020
	Data Release Frequency: Quarterly

N	INES: Mines Site Location Listing A listing of mine site locations from the Office	of Mine Reclamation.
	Date of Government Version: 03/09/2020 Date Data Arrived at EDR: 03/10/2020 Date Made Active in Reports: 05/19/2020 Number of Days to Update: 70	Source: Department of Conservation Telephone: 916-322-1080 Last EDR Contact: 03/10/2020 Next Scheduled EDR Contact: 06/22/2020 Data Release Frequency: Quarterly
N		WMP) ensures the proper handling and disposal of medical waste by permitting nt Facilities (PDF) and Transfer Stations (PDF) throughout the
	Date of Government Version: 02/12/2020 Date Data Arrived at EDR: 03/03/2020 Date Made Active in Reports: 05/14/2020 Number of Days to Update: 72	Source: Department of Public Health Telephone: 916-558-1784 Last EDR Contact: 06/02/2020 Next Scheduled EDR Contact: 09/14/2020 Data Release Frequency: Varies
Ν	IPDES: NPDES Permits Listing A listing of NPDES permits, including stormwa	ater.
	Date of Government Version: 02/10/2020 Date Data Arrived at EDR: 02/11/2020 Date Made Active in Reports: 04/20/2020 Number of Days to Update: 69	Source: State Water Resources Control Board Telephone: 916-445-9379 Last EDR Contact: 05/12/2020 Next Scheduled EDR Contact: 08/24/2020 Data Release Frequency: Quarterly
P		the Department of Pesticide Regulation. The DPR issues licenses that apply or sell pesticides; Pest control dealers and brokers; applications.
	Date of Government Version: 03/02/2020 Date Data Arrived at EDR: 03/03/2020 Date Made Active in Reports: 05/14/2020 Number of Days to Update: 72	Source: Department of Pesticide Regulation Telephone: 916-445-4038 Last EDR Contact: 06/02/2020 Next Scheduled EDR Contact: 09/14/2020 Data Release Frequency: Quarterly
P	PROC: Certified Processors Database A listing of certified processors.	
	Date of Government Version: 03/09/2020 Date Data Arrived at EDR: 03/10/2020 Date Made Active in Reports: 05/19/2020 Number of Days to Update: 70	Source: Department of Conservation Telephone: 916-323-3836 Last EDR Contact: 03/10/2020 Next Scheduled EDR Contact: 06/22/2020 Data Release Frequency: Quarterly
Ν	<b>o</b> 1	d to counties by the State Water Resources Control Board and the atabase is no longer updated by the reporting agency.
	Date of Government Version: 03/12/2020 Date Data Arrived at EDR: 03/13/2020 Date Made Active in Reports: 05/21/2020 Number of Days to Update: 69	Source: State Water Resources Control Board Telephone: 916-445-3846 Last EDR Contact: 03/12/2020 Next Scheduled EDR Contact: 06/29/2020 Data Release Frequency: No Lindate Planned

Data Release Frequency: No Update Planned

### UIC: UIC Listing

A listing of wells identified as underground injection wells, in the California Oil and Gas Wells database.

Date of Government Version: 03/09/2020 Date Data Arrived at EDR: 03/10/2020 Date Made Active in Reports: 05/19/2020 Number of Days to Update: 70 Source: Deaprtment of Conservation Telephone: 916-445-2408 Last EDR Contact: 03/10/2020 Next Scheduled EDR Contact: 06/22/2020 Data Release Frequency: Varies

UIC GEO: Underground Injection Control Sites (GEOTRACKER) Underground control injection sites

Date of Government Version: 05/13/2020 Date Data Arrived at EDR: 05/13/2020 Date Made Active in Reports: 05/15/2020 Number of Days to Update: 2 Source: State Water Resource Control Board Telephone: 866-480-1028 Last EDR Contact: 05/13/2020 Next Scheduled EDR Contact: 06/22/2020 Data Release Frequency: Varies

## WASTEWATER PITS: Oil Wastewater Pits Listing

Water officials discovered that oil producers have been dumping chemical-laden wastewater into hundreds of unlined pits that are operating without proper permits. Inspections completed by the Central Valley Regional Water Quality Control Board revealed the existence of previously unidentified waste sites. The water boards review found that more than one-third of the region's active disposal pits are operating without permission.

Date of Government Version: 11/19/2019 Date Data Arrived at EDR: 01/07/2020 Date Made Active in Reports: 03/09/2020 Number of Days to Update: 62 Source: RWQCB, Central Valley Region Telephone: 559-445-5577 Last EDR Contact: 04/10/2020 Next Scheduled EDR Contact: 07/20/2020 Data Release Frequency: Varies

#### WDS: Waste Discharge System

Sites which have been issued waste discharge requirements.

Date of Government Version: 06/19/2007	Source: State Water Resources Control Board
Date Data Arrived at EDR: 06/20/2007	Telephone: 916-341-5227
Date Made Active in Reports: 06/29/2007	Last EDR Contact: 05/07/2020
Number of Days to Update: 9	Next Scheduled EDR Contact: 08/31/2020 Data Release Frequency: No Update Planned

### WIP: Well Investigation Program Case List

Well Investigation Program case in the San Gabriel and San Fernando Valley area.

Date of Government Version: 07/03/2009	Source: Los Angeles Water Quality Control Board
Date Data Arrived at EDR: 07/21/2009	Telephone: 213-576-6726
Date Made Active in Reports: 08/03/2009	Last EDR Contact: 03/18/2020
Number of Days to Update: 13	Next Scheduled EDR Contact: 07/06/2020
	Data Release Frequency: No Update Planned

MILITARY PRIV SITES: Military Privatized Sites (GEOTRACKER) Military privatized sites

Date of Government Version: 05/13/2020 Date Data Arrived at EDR: 05/13/2020 Date Made Active in Reports: 05/15/2020 Number of Days to Update: 2 Source: State Water Resources Control Board Telephone: 866-480-1028 Last EDR Contact: 05/13/2020 Next Scheduled EDR Contact: 06/22/2020 Data Release Frequency: Varies

PROJECT: Project Sites (GEOTRACKER) Projects sites

Date of Government Version: 05/13/2020 Date Data Arrived at EDR: 05/13/2020 Date Made Active in Reports: 05/15/2020 Number of Days to Update: 2 Source: State Water Resources Control Board Telephone: 866-480-1028 Last EDR Contact: 05/13/2020 Next Scheduled EDR Contact: 06/22/2020 Data Release Frequency: Varies

## WDR: Waste Discharge Requirements Listing

In general, the Waste Discharge Requirements (WDRs) Program (sometimes also referred to as the "Non Chapter 15 (Non 15) Program") regulates point discharges that are exempt pursuant to Subsection 20090 of Title 27 and not subject to the Federal Water Pollution Control Act. Exemptions from Title 27 may be granted for nine categories of discharges (e.g., sewage, wastewater, etc.) that meet, and continue to meet, the preconditions listed for each specific exemption. The scope of the WDRs Program also includes the discharge of wastes classified as inert, pursuant to section 20230 of Title 27.

Date of Government Version: 03/09/2020 Date Data Arrived at EDR: 03/10/2020 Date Made Active in Reports: 05/19/2020 Number of Days to Update: 70 Source: State Water Resources Control Board Telephone: 916-341-5810 Last EDR Contact: 03/10/2020 Next Scheduled EDR Contact: 06/22/2020 Data Release Frequency: Quarterly

### CIWQS: California Integrated Water Quality System

The California Integrated Water Quality System (CIWQS) is a computer system used by the State and Regional Water Quality Control Boards to track information about places of environmental interest, manage permits and other orders, track inspections, and manage violations and enforcement activities.

Date of Government Version: 03/02/2020 Date Data Arrived at EDR: 03/03/2020 Date Made Active in Reports: 05/13/2020 Number of Days to Update: 71 Source: State Water Resources Control Board Telephone: 866-794-4977 Last EDR Contact: 06/02/2020 Next Scheduled EDR Contact: 09/14/2020 Data Release Frequency: Varies

#### CERS: CalEPA Regulated Site Portal Data

The CalEPA Regulated Site Portal database combines data about environmentally regulated sites and facilities in California into a single database. It combines data from a variety of state and federal databases, and provides an overview of regulated activities across the spectrum of environmental programs for any given location in California. These activities include hazardous materials and waste, state and federal cleanups, impacted ground and surface waters, and toxic materials

Date of Government Version: 01/21/2020 Date Data Arrived at EDR: 01/22/2020 Date Made Active in Reports: 04/01/2020 Number of Days to Update: 70 Source: California Environmental Protection Agency Telephone: 916-323-2514 Last EDR Contact: 04/21/2020 Next Scheduled EDR Contact: 08/03/2020 Data Release Frequency: Varies

NON-CASE INFO: Non-Case Information Sites (GEOTRACKER) Non-Case Information sites

Date of Government Version: 05/13/2020 Date Data Arrived at EDR: 05/13/2020 Date Made Active in Reports: 05/15/2020 Number of Days to Update: 2 Source: State Water Resources Control Board Telephone: 866-480-1028 Last EDR Contact: 05/13/2020 Next Scheduled EDR Contact: 06/22/2020 Data Release Frequency: Varies

OTHER OIL GAS: Other Oil & Gas Projects Sites (GEOTRACKER) Other Oil & Gas Projects sites

Date of Government Version: 05/13/2020	Source: State Water Resources Control Board
Date Data Arrived at EDR: 05/13/2020	Telephone: 866-480-1028
Date Made Active in Reports: 05/15/2020	Last EDR Contact: 05/13/2020
Number of Days to Update: 2	Next Scheduled EDR Contact: 06/22/2020
	Data Release Frequency: Varies

PROD WATER PONDS: Produced Water Ponds S Produced water ponds sites	Sites (GEOTRACKER)
Date of Government Version: 05/13/2020 Date Data Arrived at EDR: 05/13/2020 Date Made Active in Reports: 05/15/2020 Number of Days to Update: 2	Source: State Water Resources Control Board Telephone: 866-480-1028 Last EDR Contact: 05/13/2020 Next Scheduled EDR Contact: 06/22/2020 Data Release Frequency: Varies
SAMPLING POINT: Sampling Point ? Public Sites Sampling point - public sites	(GEOTRACKER)
Date of Government Version: 05/13/2020 Date Data Arrived at EDR: 05/13/2020 Date Made Active in Reports: 05/15/2020 Number of Days to Update: 2	Source: State Water Resources Control Board Telephone: 866-480-1028 Last EDR Contact: 05/13/2020 Next Scheduled EDR Contact: 06/22/2020 Data Release Frequency: Varies
	ans, a depiction of the monitoring network, and the facilities, boundaries, and the features (oil and gas wells, produced water ponds, UIC
Date of Government Version: 05/13/2020 Date Data Arrived at EDR: 05/13/2020 Date Made Active in Reports: 05/15/2020 Number of Days to Update: 2	Source: State Water Resources Control Board Telephone: 866-480-1028 Last EDR Contact: 05/13/2020 Next Scheduled EDR Contact: 06/22/2020 Data Release Frequency: Varies
	/TS) is the Department of Toxic Substances Control?s data repository for and manifest information. HWTS generates reports on hazardous waste ISDFs.
Date of Government Version: 10/15/2019 Date Data Arrived at EDR: 11/14/2019 Date Made Active in Reports: 02/07/2020 Number of Days to Update: 85	Source: Department of Toxic Substances Control Telephone: 916-324-2444 Last EDR Contact: 03/26/2020 Next Scheduled EDR Contact: 07/20/2020 Data Release Frequency: Varies
	ation system that contains data on National Pollutant Discharge Elimination CS tracks the permit, compliance, and enforcement status of NPDES
Date of Government Version: 07/14/2011 Date Data Arrived at EDR: 08/05/2011 Date Made Active in Reports: 09/29/2011 Number of Days to Update: 55	Source: EPA, Office of Water Telephone: 202-564-2496 Last EDR Contact: 03/09/2020 Next Scheduled EDR Contact: 06/22/2020 Data Release Frequency: Semi-Annually
PCS INACTIVE: Listing of Inactive PCS Permits An inactive permit is a facility that has shut de	own or is no longer discharging.
Date of Government Version: 11/05/2014 Date Data Arrived at EDR: 01/06/2015 Date Made Active in Reports: 05/06/2015 Number of David to Lindets: 120	Source: EPA Telephone: 202-564-2496 Last EDR Contact: 03/26/2020 Nort Scheduled EDR Contact: 07/20/2020

Next Scheduled EDR Contact: 07/20/2020 Data Release Frequency: Semi-Annually

Number of Days to Update: 120

### PCS ENF: Enforcement data No description is available for this data

Date of Government Version: 12/31/2014 Date Data Arrived at EDR: 02/05/2015 Date Made Active in Reports: 03/06/2015 Number of Days to Update: 29

MINES MRDS: Mineral Resources Data System Mineral Resources Data System

> Date of Government Version: 04/06/2018 Date Data Arrived at EDR: 10/21/2019 Date Made Active in Reports: 10/24/2019 Number of Days to Update: 3

Source: EPA Telephone: 202-564-2497 Last EDR Contact: 03/26/2020 Next Scheduled EDR Contact: 07/20/2020 Data Release Frequency: Varies

Source: USGS Telephone: 703-648-6533 Last EDR Contact: 05/21/2020 Next Scheduled EDR Contact: 09/07/2020 Data Release Frequency: Varies

## EDR HIGH RISK HISTORICAL RECORDS

## EDR Exclusive Records

EDR MGP: EDR Proprietary Manufactured Gas Plants

The EDR Proprietary Manufactured Gas Plant Database includes records of coal gas plants (manufactured gas plants) compiled by EDR's researchers. Manufactured gas sites were used in the United States from the 1800's to 1950's to produce a gas that could be distributed and used as fuel. These plants used whale oil, rosin, coal, or a mixture of coal, oil, and water that also produced a significant amount of waste. Many of the byproducts of the gas production, such as coal tar (oily waste containing volatile and non-volatile chemicals), sludges, oils and other compounds are potentially hazardous to human health and the environment. The byproduct from this process was frequently disposed of directly at the plant site and can remain or spread slowly, serving as a continuous source of soil and groundwater contamination.

Date of Government Version: N/A Date Data Arrived at EDR: N/A Date Made Active in Reports: N/A Number of Days to Update: N/A Source: EDR, Inc. Telephone: N/A Last EDR Contact: N/A Next Scheduled EDR Contact: N/A Data Release Frequency: No Update Planned

## EDR Hist Auto: EDR Exclusive Historical Auto Stations

EDR has searched selected national collections of business directories and has collected listings of potential gas station/filling station/service station sites that were available to EDR researchers. EDR's review was limited to those categories of sources that might, in EDR's opinion, include gas station/filling station/service station establishments. The categories reviewed included, but were not limited to gas, gas station, gasoline station, filling station, auto, automobile repair, auto service station, service station, etc. This database falls within a category of information EDR classifies as "High Risk Historical Records", or HRHR. EDR's HRHR effort presents unique and sometimes proprietary data about past sites and operations that typically create environmental concerns, but may not show up in current government records searches.

Date of Government Version: N/A Date Data Arrived at EDR: N/A Date Made Active in Reports: N/A Number of Days to Update: N/A Source: EDR, Inc. Telephone: N/A Last EDR Contact: N/A Next Scheduled EDR Contact: N/A Data Release Frequency: Varies

## EDR Hist Cleaner: EDR Exclusive Historical Cleaners

EDR has searched selected national collections of business directories and has collected listings of potential dry cleaner sites that were available to EDR researchers. EDR's review was limited to those categories of sources that might, in EDR's opinion, include dry cleaning establishments. The categories reviewed included, but were not limited to dry cleaners, cleaners, laundry, laundromat, cleaning/laundry, wash & dry etc. This database falls within a category of information EDR classifies as "High Risk Historical Records", or HRHR. EDR's HRHR effort presents unique and sometimes proprietary data about past sites and operations that typically create environmental concerns, but may not show up in current government records searches.

Date of Government Version: N/A Date Data Arrived at EDR: N/A Date Made Active in Reports: N/A Number of Days to Update: N/A Source: EDR, Inc. Telephone: N/A Last EDR Contact: N/A Next Scheduled EDR Contact: N/A Data Release Frequency: Varies

### EDR RECOVERED GOVERNMENT ARCHIVES

## Exclusive Recovered Govt. Archives

RGA LF: Recovered Government Archive Solid Waste Facilities List

The EDR Recovered Government Archive Landfill database provides a list of landfills derived from historical databases and includes many records that no longer appear in current government lists. Compiled from Records formerly available from the Department of Resources Recycling and Recovery in California.

Date of Government Version: N/A Date Data Arrived at EDR: 07/01/2013 Date Made Active in Reports: 01/13/2014 Number of Days to Update: 196 Source: Department of Resources Recycling and Recovery Telephone: N/A Last EDR Contact: 06/01/2012 Next Scheduled EDR Contact: N/A Data Release Frequency: Varies

RGA LUST: Recovered Government Archive Leaking Underground Storage Tank

The EDR Recovered Government Archive Leaking Underground Storage Tank database provides a list of LUST incidents derived from historical databases and includes many records that no longer appear in current government lists. Compiled from Records formerly available from the State Water Resources Control Board in California.

Date of Government Version: N/A Date Data Arrived at EDR: 07/01/2013 Date Made Active in Reports: 12/30/2013 Number of Days to Update: 182 Source: State Water Resources Control Board Telephone: N/A Last EDR Contact: 06/01/2012 Next Scheduled EDR Contact: N/A Data Release Frequency: Varies

## COUNTY RECORDS

#### ALAMEDA COUNTY:

CS ALAMEDA: Contaminated Sites

A listing of contaminated sites overseen by the Toxic Release Program (oil and groundwater contamination from chemical releases and spills) and the Leaking Underground Storage Tank Program (soil and ground water contamination from leaking petroleum USTs).

Date of Government Version: 01/09/2019 Date Data Arrived at EDR: 01/11/2019 Date Made Active in Reports: 03/05/2019 Number of Days to Update: 53 Source: Alameda County Environmental Health Services Telephone: 510-567-6700 Last EDR Contact: 03/26/2020 Next Scheduled EDR Contact: 07/20/2020 Data Release Frequency: Semi-Annually

UST ALAMEDA: Underground Tanks

Underground storage tank sites located in Alameda county.

Date of Govern	nment Version: 01/06/2020	Source: Alameda County Environmental Health Services
Date Data Arri	ved at EDR: 01/07/2020	Telephone: 510-567-6700
Date Made Ac	tive in Reports: 03/06/2020	Last EDR Contact: 04/20/2020
Number of Day	/s to Update: 59	Next Scheduled EDR Contact: 07/20/2020
		Data Release Frequency: Semi-Annually

AMADOR COUNTY:

CUPA AMADOR: CUPA Facility List Cupa Facility List

> Date of Government Version: 05/18/2020 Date Data Arrived at EDR: 05/19/2020 Date Made Active in Reports: 06/01/2020 Number of Days to Update: 13

BUTTE COUNTY:

CUPA BUTTE: CUPA Facility Listing Cupa facility list.

> Date of Government Version: 04/21/2017 Date Data Arrived at EDR: 04/25/2017 Date Made Active in Reports: 08/09/2017 Number of Days to Update: 106

Source: Amador County Environmental Health Telephone: 209-223-6439 Last EDR Contact: 05/18/2020 Next Scheduled EDR Contact: 08/17/2020 Data Release Frequency: Varies

Source: Public Health Department Telephone: 530-538-7149 Last EDR Contact: 03/26/2020 Next Scheduled EDR Contact: 07/20/2020 Data Release Frequency: No Update Planned

## CALVERAS COUNTY:

CUPA CALVERAS: CUPA Facility Listing Cupa Facility Listing

> Date of Government Version: 12/02/2019 Date Data Arrived at EDR: 12/03/2019 Date Made Active in Reports: 02/04/2020 Number of Days to Update: 63

Source: Calveras County Environmental Health Telephone: 209-754-6399 Last EDR Contact: 03/18/2020 Next Scheduled EDR Contact: 07/06/2020 Data Release Frequency: Quarterly

## COLUSA COUNTY:

CUPA COLUSA: CUPA Facility List Cupa facility list.

> Date of Government Version: 03/02/2020 Date Data Arrived at EDR: 03/04/2020 Date Made Active in Reports: 06/01/2020 Number of Days to Update: 89

Source: Health & Human Services Telephone: 530-458-0396 Last EDR Contact: 04/06/2020 Next Scheduled EDR Contact: 08/17/2020 Data Release Frequency: Semi-Annually

### CONTRA COSTA COUNTY:

SL CONTRA COSTA: Site List

List includes sites from the underground tank, hazardous waste generator and business plan/2185 programs.

Date of Government Version: 02/14/2020 Date Data Arrived at EDR: 02/18/2020 Date Made Active in Reports: 04/24/2020 Number of Days to Update: 66 Source: Contra Costa Health Services Department Telephone: 925-646-2286 Last EDR Contact: 04/16/2020 Next Scheduled EDR Contact: 08/10/2020 Data Release Frequency: Semi-Annually

DEL NORTE COUNTY:

## CUPA DEL NORTE: CUPA Facility List Cupa Facility list

Date of Government Version: 12/27/2019 Date Data Arrived at EDR: 01/28/2020 Date Made Active in Reports: 04/09/2020 Number of Days to Update: 72 Source: Del Norte County Environmental Health Division Telephone: 707-465-0426 Last EDR Contact: 04/16/2020 Next Scheduled EDR Contact: 08/10/2020 Data Release Frequency: Varies

### EL DORADO COUNTY:

CUPA EL DORADO: CUPA Facility List CUPA facility list.

> Date of Government Version: 12/31/2019 Date Data Arrived at EDR: 01/03/2020 Date Made Active in Reports: 03/05/2020 Number of Days to Update: 62

Source: El Dorado County Environmental Management Department Telephone: 530-621-6623 Last EDR Contact: 05/06/2020 Next Scheduled EDR Contact: 08/10/2020 Data Release Frequency: Varies

## FRESNO COUNTY:

### CUPA FRESNO: CUPA Resources List

Certified Unified Program Agency. CUPA's are responsible for implementing a unified hazardous materials and hazardous waste management regulatory program. The agency provides oversight of businesses that deal with hazardous materials, operate underground storage tanks or aboveground storage tanks.

Date of Government Version: 10/08/2019 Date Data Arrived at EDR: 10/10/2019 Date Made Active in Reports: 12/11/2019 Number of Days to Update: 62 Source: Dept. of Community Health Telephone: 559-445-3271 Last EDR Contact: 03/31/2020 Next Scheduled EDR Contact: 07/13/2020 Data Release Frequency: Semi-Annually

## GLENN COUNTY:

CUPA GLENN: CUPA Facility List Cupa facility list

> Date of Government Version: 01/22/2018 Date Data Arrived at EDR: 01/24/2018 Date Made Active in Reports: 03/14/2018 Number of Days to Update: 49

Source: Glenn County Air Pollution Control District Telephone: 830-934-6500 Last EDR Contact: 04/09/2020 Next Scheduled EDR Contact: 08/03/2020 Data Release Frequency: No Update Planned

### HUMBOLDT COUNTY:

CUPA HUMBOLDT: CUPA Facility List CUPA facility list.

> Date of Government Version: 11/13/2019 Date Data Arrived at EDR: 11/14/2019 Date Made Active in Reports: 01/23/2020 Number of Days to Update: 70

Source: Humboldt County Environmental Health Telephone: N/A Last EDR Contact: 05/14/2020 Next Scheduled EDR Contact: 08/31/2020 Data Release Frequency: Semi-Annually

#### IMPERIAL COUNTY:

CUPA IMPERIAL: CUPA Facility List Cupa facility list.

> Date of Government Version: 01/21/2020 Date Data Arrived at EDR: 01/23/2020 Date Made Active in Reports: 03/30/2020 Number of Days to Update: 67

Source: San Diego Border Field Office Telephone: 760-339-2777 Last EDR Contact: 04/09/2020 Next Scheduled EDR Contact: 08/03/2020 Data Release Frequency: Varies

### INYO COUNTY:

CUPA INYO: CUPA Facility List Cupa facility list.

> Date of Government Version: 04/02/2018 Date Data Arrived at EDR: 04/03/2018 Date Made Active in Reports: 06/14/2018 Number of Days to Update: 72

Source: Inyo County Environmental Health Services Telephone: 760-878-0238 Last EDR Contact: 05/07/2020 Next Scheduled EDR Contact: 08/31/2020 Data Release Frequency: Varies

## KERN COUNTY:

UST KERN: Underground Storage Tank Sites & Tank Listing Kern County Sites and Tanks Listing.

Date of Government Version: 01/31/2020 Date Data Arrived at EDR: 02/05/2020 Date Made Active in Reports: 04/15/2020 Number of Days to Update: 70 Source: Kern County Environment Health Services Department Telephone: 661-862-8700 Last EDR Contact: 04/23/2020 Next Scheduled EDR Contact: 08/17/2020 Data Release Frequency: Quarterly

#### KINGS COUNTY:

CUPA KINGS: CUPA Facility List

A listing of sites included in the county's Certified Unified Program Agency database. California's Secretary for Environmental Protection established the unified hazardous materials and hazardous waste regulatory program as required by chapter 6.11 of the California Health and Safety Code. The Unified Program consolidates the administration, permits, inspections, and enforcement activities.

Date of Government Version: 02/13/2020 Date Data Arrived at EDR: 02/14/2020 Date Made Active in Reports: 04/24/2020 Number of Days to Update: 70 Source: Kings County Department of Public Health Telephone: 559-584-1411 Last EDR Contact: 05/07/2020 Next Scheduled EDR Contact: 08/31/2020 Data Release Frequency: Varies

### LAKE COUNTY:

CUPA LAKE: CUPA Facility List Cupa facility list

> Date of Government Version: 01/15/2020 Date Data Arrived at EDR: 01/16/2020 Date Made Active in Reports: 04/01/2020 Number of Days to Update: 76

Source: Lake County Environmental Health Telephone: 707-263-1164 Last EDR Contact: 04/13/2020 Next Scheduled EDR Contact: 07/27/2020 Data Release Frequency: Varies

### LASSEN COUNTY:

CUPA LASSEN: CUPA Facility List Cupa facility list	
Date of Government Version: 01/30/2020 Date Data Arrived at EDR: 01/31/2020 Date Made Active in Reports: 04/09/2020 Number of Days to Update: 69	Source: Lassen County Environmental Health Telephone: 530-251-8528 Last EDR Contact: 04/09/2020 Next Scheduled EDR Contact: 08/03/2020 Data Release Frequency: Varies
LOS ANGELES COUNTY:	
	nation is at or above the MCL as designated by region 9 EPA office. Date area is a cleanup plan of lead-impacted soil surrounding the former
Date of Government Version: 03/30/2009 Date Data Arrived at EDR: 03/31/2009 Date Made Active in Reports: 10/23/2009 Number of Days to Update: 206	Source: N/A Telephone: N/A Last EDR Contact: 03/12/2020 Next Scheduled EDR Contact: 06/29/2020 Data Release Frequency: No Update Planned
HMS LOS ANGELES: HMS: Street Number List Industrial Waste and Underground Storage Ta	nk Sites.
Date of Government Version: 01/15/2020 Date Data Arrived at EDR: 01/16/2020 Date Made Active in Reports: 02/07/2020 Number of Days to Update: 22	Source: Department of Public Works Telephone: 626-458-3517 Last EDR Contact: 03/26/2020 Next Scheduled EDR Contact: 07/20/2020 Data Release Frequency: Semi-Annually
LF LOS ANGELES: List of Solid Waste Facilities Solid Waste Facilities in Los Angeles County.	
Date of Government Version: 01/13/2020 Date Data Arrived at EDR: 01/14/2020 Date Made Active in Reports: 03/24/2020 Number of Days to Update: 70	Source: La County Department of Public Works Telephone: 818-458-5185 Last EDR Contact: 04/14/2020 Next Scheduled EDR Contact: 07/27/2020 Data Release Frequency: Varies
LF LOS ANGELES CITY: City of Los Angeles Land Landfills owned and maintained by the City of	
Date of Government Version: 01/01/2019 Date Data Arrived at EDR: 01/15/2019 Date Made Active in Reports: 03/07/2019 Number of Days to Update: 51	Source: Engineering & Construction Division Telephone: 213-473-7869 Last EDR Contact: 04/02/2020 Next Scheduled EDR Contact: 07/27/2020 Data Release Frequency: Varies
LOS ANGELES AST: Active & Inactive AST Inventor A listing of active & inactive above ground petr Angeles.	ory oleum storage tank site locations, located in the City of Los
Date of Government Version: 06/01/2019 Date Data Arrived at EDR: 06/25/2019 Date Made Active in Reports: 08/22/2019 Number of Days to Update: 58	Source: Los Angeles Fire Department Telephone: 213-978-3800 Last EDR Contact: 03/27/2020 Next Scheduled EDR Contact: 07/06/2020 Data Release Frequency: Varies

Data Release Frequency: Varies

TC6086001.2s Page GR-39

#### LOS ANGELES CO LF METHANE: Methane Producing Landfills

This data was created on April 30, 2012 to represent known disposal sites in Los Angeles County that may produce and emanate methane gas. The shapefile contains disposal sites within Los Angeles County that once accepted degradable refuse material. Information used to create this data was extracted from a landfill survey performed by County Engineers (Major Waste System Map, 1973) as well as historical records from CalRecycle, Regional Water Quality Control Board, and Los Angeles County Department of Public Health

Date of Government Version: 04/30/2012	Source: Los Angeles County Department of Public Works
Date Data Arrived at EDR: 04/17/2019	Telephone: 626-458-6973
Date Made Active in Reports: 05/29/2019	Last EDR Contact: 04/17/2020
Number of Days to Update: 42	Next Scheduled EDR Contact: 07/27/2020
	Data Release Frequency: No Update Planned

LOS ANGELES HM: Active & Inactive Hazardous Materials Inventory A listing of active & inactive hazardous materials facility locations, located in the City of Los Angeles.

Date of Government Version: 06/01/2019 Date Data Arrived at EDR: 06/25/2019 Date Made Active in Reports: 08/22/2019 Number of Days to Update: 58 Source: Los Angeles Fire Department Telephone: 213-978-3800 Last EDR Contact: 03/27/2020 Next Scheduled EDR Contact: 07/06/2020 Data Release Frequency: Varies

### LOS ANGELES UST: Active & Inactive UST Inventory

A listing of active & inactive underground storage tank site locations and underground storage tank historical sites, located in the City of Los Angeles.

Date of Government Version: 06/01/2019 Date Data Arrived at EDR: 06/25/2019 Date Made Active in Reports: 08/22/2019 Number of Days to Update: 58 Source: Los Angeles Fire Department Telephone: 213-978-3800 Last EDR Contact: 03/27/2020 Next Scheduled EDR Contact: 07/06/2020 Data Release Frequency: Varies

#### SITE MIT LOS ANGELES: Site Mitigation List Industrial sites that have had some sort of spill or complaint.

Date of Government Version: 12/31/2019Source: CommDate Data Arrived at EDR: 01/14/2020Telephone: 323Date Made Active in Reports: 03/24/2020Last EDR ContaNumber of Days to Update: 70Next Scheduled

Source: Community Health Services Telephone: 323-890-7806 Last EDR Contact: 04/14/2020 Next Scheduled EDR Contact: 07/27/2020 Data Release Frequency: Annually

UST EL SEGUNDO: City of El Segundo Underground Storage Tank Underground storage tank sites located in El Segundo city.

Date of Government Version: 01/21/2017 Date Data Arrived at EDR: 04/19/2017 Date Made Active in Reports: 05/10/2017 Number of Days to Update: 21 Source: City of El Segundo Fire Department Telephone: 310-524-2236 Last EDR Contact: 04/02/2020 Next Scheduled EDR Contact: 07/27/2020 Data Release Frequency: No Update Planned

### UST LONG BEACH: City of Long Beach Underground Storage Tank Underground storage tank sites located in the city of Long Beach.

Date of Government Version: 04/22/2019Source: City of Long Beach Fire DepartmentDate Data Arrived at EDR: 04/23/2019Telephone: 562-570-2563Date Made Active in Reports: 06/27/2019Last EDR Contact: 04/09/2020Number of Days to Update: 65Next Scheduled EDR Contact: 08/03/2020Data Release Frequency: Varies

UST TORRANCE: City of Torrance Underground Storage Tank Underground storage tank sites located in the city of Torrance.

Date of Government Version: 06/27/2019 Date Data Arrived at EDR: 07/30/2019 Date Made Active in Reports: 10/02/2019 Number of Days to Update: 64 Source: City of Torrance Fire Department Telephone: 310-618-2973 Last EDR Contact: 04/09/2020 Next Scheduled EDR Contact: 08/03/2020 Data Release Frequency: Semi-Annually

### MADERA COUNTY:

#### CUPA MADERA: CUPA Facility List

A listing of sites included in the county's Certified Unified Program Agency database. California's Secretary for Environmental Protection established the unified hazardous materials and hazardous waste regulatory program as required by chapter 6.11 of the California Health and Safety Code. The Unified Program consolidates the administration, permits, inspections, and enforcement activities.

Date of Government Version: 02/24/2020 Date Data Arrived at EDR: 02/25/2020 Date Made Active in Reports: 05/07/2020 Number of Days to Update: 72 Source: Madera County Environmental Health Telephone: 559-675-7823 Last EDR Contact: 05/07/2020 Next Scheduled EDR Contact: 08/31/2020 Data Release Frequency: Varies

## MARIN COUNTY:

UST MARIN: Underground Storage Tank Sites Currently permitted USTs in Marin County.

> Date of Government Version: 09/26/2018 Date Data Arrived at EDR: 10/04/2018 Date Made Active in Reports: 11/02/2018 Number of Days to Update: 29

Source: Public Works Department Waste Management Telephone: 415-473-6647 Last EDR Contact: 03/20/2020 Next Scheduled EDR Contact: 07/13/2020 Data Release Frequency: Semi-Annually

## MERCED COUNTY:

CUPA MERCED: CUPA Facility List CUPA facility list.

> Date of Government Version: 11/18/2019 Date Data Arrived at EDR: 11/20/2019 Date Made Active in Reports: 01/03/2020 Number of Days to Update: 44

Source: Merced County Environmental Health Telephone: 209-381-1094 Last EDR Contact: 05/06/2020 Next Scheduled EDR Contact: 08/17/2020 Data Release Frequency: Varies

### MONO COUNTY:

CUPA MONO: CUPA Facility List CUPA Facility List

> Date of Government Version: 02/21/2020 Date Data Arrived at EDR: 03/05/2020 Date Made Active in Reports: 05/13/2020 Number of Days to Update: 69

Source: Mono County Health Department Telephone: 760-932-5580 Last EDR Contact: 05/15/2020 Next Scheduled EDR Contact: 09/07/2020 Data Release Frequency: Varies

### MONTEREY COUNTY:

## CUPA MONTEREY: CUPA Facility Listing

CUPA Program listing from the Environmental Health Division.

Date of Government Version: 11/06/2019	Source: Monterey County Health Department
Date Data Arrived at EDR: 11/07/2019	Telephone: 831-796-1297
Date Made Active in Reports: 01/08/2020	Last EDR Contact: 04/13/2020
Number of Days to Update: 62	Next Scheduled EDR Contact: 07/13/2020
	Data Release Frequency: Varies

#### NAPA COUNTY:

LUST NAPA: Sites With Reported Contamination

A listing of leaking underground storage tank sites located in Napa county.

Date of Government Version: 01/09/2017 Date Data Arrived at EDR: 01/11/2017 Date Made Active in Reports: 03/02/2017 Number of Days to Update: 50

Source: Napa County Department of Environmental Management Telephone: 707-253-4269 Last EDR Contact: 05/15/2020 Next Scheduled EDR Contact: 09/07/2020 Data Release Frequency: No Update Planned

UST NAPA: Closed and Operating Underground Storage Tank Sites Underground storage tank sites located in Napa county.

Date of Government Version: 09/05/2019	Source: Napa County Department of Environmental Management
Date Data Arrived at EDR: 09/09/2019	Telephone: 707-253-4269
Date Made Active in Reports: 10/31/2019	Last EDR Contact: 05/15/2020
Number of Days to Update: 52	Next Scheduled EDR Contact: 09/07/2020
	Data Release Frequency: No Update Planned

## NEVADA COUNTY:

CUPA NEVADA: CUPA Facility List CUPA facility list.

> Date of Government Version: 02/05/2020 Date Data Arrived at EDR: 02/06/2020 Date Made Active in Reports: 04/15/2020 Number of Days to Update: 69

Source: Community Development Agency Telephone: 530-265-1467 Last EDR Contact: 05/06/2020 Next Scheduled EDR Contact: 08/10/2020 Data Release Frequency: Varies

## ORANGE COUNTY:

IND\_SITE ORANGE: List of Industrial Site Cleanups Petroleum and non-petroleum spills.

Date of Government Version: 01/02/2020 Date Data Arrived at EDR: 02/05/2020 Date Made Active in Reports: 04/15/2020 Number of Days to Update: 70

Source: Health Care Agency Telephone: 714-834-3446 Last EDR Contact: 05/04/2020 Next Scheduled EDR Contact: 08/17/2020 Data Release Frequency: Annually

### LUST ORANGE: List of Underground Storage Tank Cleanups Orange County Underground Storage Tank Cleanups (LUST).

Date of Government Version: 01/02/2020 Date Data Arrived at EDR: 02/05/2020 Date Made Active in Reports: 04/15/2020 Number of Days to Update: 70

Source: Health Care Agency Telephone: 714-834-3446 Last EDR Contact: 05/04/2020 Next Scheduled EDR Contact: 08/17/2020 Data Release Frequency: Quarterly

UST ORANGE: List of Underground Storage Tank Facilities Orange County Underground Storage Tank Facilities (UST).

Date of Government Version: 01/02/2020 Date Data Arrived at EDR: 02/04/2020 Date Made Active in Reports: 04/10/2020 Number of Days to Update: 66 Source: Health Care Agency Telephone: 714-834-3446 Last EDR Contact: 05/05/2020 Next Scheduled EDR Contact: 08/17/2020 Data Release Frequency: Quarterly

### PLACER COUNTY:

MS PLACER: Master List of Facilities

List includes aboveground tanks, underground tanks and cleanup sites.

Date of Government Version: 03/02/2020 Date Data Arrived at EDR: 03/03/2020 Date Made Active in Reports: 05/13/2020 Number of Days to Update: 71 Source: Placer County Health and Human Services Telephone: 530-745-2363 Last EDR Contact: 05/27/2020 Next Scheduled EDR Contact: 09/14/2020 Data Release Frequency: Semi-Annually

## PLUMAS COUNTY:

CUPA PLUMAS: CUPA Facility List Plumas County CUPA Program facilities.

> Date of Government Version: 03/31/2019 Date Data Arrived at EDR: 04/23/2019 Date Made Active in Reports: 06/26/2019 Number of Days to Update: 64

Source: Plumas County Environmental Health Telephone: 530-283-6355 Last EDR Contact: 04/09/2020 Next Scheduled EDR Contact: 08/03/2020 Data Release Frequency: Varies

#### RIVERSIDE COUNTY:

LUST RIVERSIDE: Listing of Underground Tank Cleanup Sites Riverside County Underground Storage Tank Cleanup Sites (LUST).

Date of Government Version: 03/10/2020 Date Data Arrived at EDR: 03/11/2020 Date Made Active in Reports: 05/20/2020 Number of Days to Update: 70 Source: Department of Environmental Health Telephone: 951-358-5055 Last EDR Contact: 02/10/2020 Next Scheduled EDR Contact: 06/29/2020 Data Release Frequency: Quarterly

UST RIVERSIDE: Underground Storage Tank Tank List Underground storage tank sites located in Riverside county.

Date of Government Version: 03/10/2020 Date Data Arrived at EDR: 03/11/2020 Date Made Active in Reports: 05/20/2020 Number of Days to Update: 70 Source: Department of Environmental Health Telephone: 951-358-5055 Last EDR Contact: 02/10/2020 Next Scheduled EDR Contact: 06/29/2020 Data Release Frequency: Quarterly

### SACRAMENTO COUNTY:

CS SACRAMENTO: Toxic Site Clean-Up List

List of sites where unauthorized releases of potentially hazardous materials have occurred.

Date of Government Version: 11/14/2019
Date Data Arrived at EDR: 12/23/2019
Date Made Active in Reports: 02/20/2020
Number of Days to Update: 59

Source: Sacramento County Environmental Management Telephone: 916-875-8406 Last EDR Contact: 03/31/2020 Next Scheduled EDR Contact: 07/13/2020 Data Release Frequency: Quarterly

## ML SACRAMENTO: Master Hazardous Materials Facility List

Any business that has hazardous materials on site - hazardous material storage sites, underground storage tanks, waste generators.

Date of Government Version: 11/14/2019 Date Data Arrived at EDR: 12/23/2019 Date Made Active in Reports: 02/21/2020 Number of Days to Update: 60 Source: Sacramento County Environmental Management Telephone: 916-875-8406 Last EDR Contact: 03/31/2020 Next Scheduled EDR Contact: 07/13/2020 Data Release Frequency: Quarterly

## SAN BENITO COUNTY:

CUPA SAN BENITO: CUPA Facility List Cupa facility list

> Date of Government Version: 02/12/2020 Date Data Arrived at EDR: 02/13/2020 Date Made Active in Reports: 04/23/2020 Number of Days to Update: 70

Source: San Benito County Environmental Health Telephone: N/A Last EDR Contact: 04/23/2020 Next Scheduled EDR Contact: 08/17/2020 Data Release Frequency: Varies

### SAN BERNARDINO COUNTY:

PERMITS SAN BERNARDINO: Hazardous Material Permits

This listing includes underground storage tanks, medical waste handlers/generators, hazardous materials handlers, hazardous waste generators, and waste oil generators/handlers.

Date of Government Version: 02/25/2020Source: San Bernardino County Fire Department Hazardous Materials DivisionDate Data Arrived at EDR: 02/26/2020Telephone: 909-387-3041Date Made Active in Reports: 05/07/2020Last EDR Contact: 04/23/2020Number of Days to Update: 71Next Scheduled EDR Contact: 08/17/2020Data Release Frequency: Quarterly

### SAN DIEGO COUNTY:

#### HMMD SAN DIEGO: Hazardous Materials Management Division Database

The database includes: HE58 - This report contains the business name, site address, business phone number, establishment 'H' permit number, type of permit, and the business status. HE17 - In addition to providing the same information provided in the HE58 listing, HE17 provides inspection dates, violations received by the establishment, hazardous waste generated, the quantity, method of storage, treatment/disposal of waste and the hauler, and information on underground storage tanks. Unauthorized Release List - Includes a summary of environmental contamination cases in San Diego County (underground tank cases, non-tank cases, groundwater contamination, and soil contamination are included.)

Date of Government Version: 03/02/2020 Date Data Arrived at EDR: 03/03/2020 Date Made Active in Reports: 05/13/2020 Number of Days to Update: 71 Source: Hazardous Materials Management Division Telephone: 619-338-2268 Last EDR Contact: 06/02/2020 Next Scheduled EDR Contact: 09/14/2020 Data Release Frequency: Quarterly

### LF SAN DIEGO: Solid Waste Facilities San Diego County Solid Waste Facilities.

Date of Government Version: 04/18/2018 Date Data Arrived at EDR: 04/24/2018 Date Made Active in Reports: 06/19/2018 Number of Days to Update: 56 Source: Department of Health Services Telephone: 619-338-2209 Last EDR Contact: 04/09/2020 Next Scheduled EDR Contact: 08/03/2020 Data Release Frequency: Varies

## SAN DIEGO CO LOP: Local Oversight Program Listing

A listing of all LOP release sites that are or were under the County of San Diego's jurisdiction. Included are closed or transferred cases, open cases, and cases that did not have a case type indicated. The cases without a case type are mostly complaints; however, some of them could be LOP cases.

Date of Government Version: 12/26/2019 Date Data Arrived at EDR: 01/22/2020 Date Made Active in Reports: 04/01/2020 Number of Days to Update: 70 Source: Department of Environmental Health Telephone: 858-505-6874 Last EDR Contact: 04/09/2020 Next Scheduled EDR Contact: 08/03/2020 Data Release Frequency: Varies

## SAN DIEGO CO SAM: Environmental Case Listing

The listing contains all underground tank release cases and projects pertaining to properties contaminated with hazardous substances that are actively under review by the Site Assessment and Mitigation Program.

Date of Government Version: 03/23/2010 Date Data Arrived at EDR: 06/15/2010 Date Made Active in Reports: 07/09/2010 Number of Days to Update: 24 Source: San Diego County Department of Environmental Health Telephone: 619-338-2371 Last EDR Contact: 05/27/2020 Next Scheduled EDR Contact: 09/14/2020 Data Release Frequency: No Update Planned

### SAN FRANCISCO COUNTY:

LUST SAN FRANCISCO: Local Oversite Facilities

A listing of leaking underground storage tank sites located in San Francisco county.

Date of Government Version: 09/19/2008	Source: Department Of Public Health San Francisco County
Date Data Arrived at EDR: 09/19/2008	Telephone: 415-252-3920
Date Made Active in Reports: 09/29/2008	Last EDR Contact: 04/23/2020
Number of Days to Update: 10	Next Scheduled EDR Contact: 08/17/2020
	Data Release Frequency: No Update Planned

#### UST SAN FRANCISCO: Underground Storage Tank Information Underground storage tank sites located in San Francisco county.

Underground storage tank sites located in San Francisco cou

Date of Government Version: 01/08/2020 Date Data Arrived at EDR: 01/09/2020 Date Made Active in Reports: 03/06/2020 Number of Days to Update: 57 Source: Department of Public Health Telephone: 415-252-3920 Last EDR Contact: 04/23/2020 Next Scheduled EDR Contact: 08/17/2020 Data Release Frequency: Quarterly

### SAN JOAQUIN COUNTY:

UST SAN JOAQUIN: San Joaquin Co. UST

A listing of underground storage tank locations in San Joaquin county.

Date of Government Version: 06/22/2018	Source: Environmental Health Department
Date Data Arrived at EDR: 06/26/2018	Telephone: N/A
Date Made Active in Reports: 07/11/2018	Last EDR Contact: 03/12/2020
Number of Days to Update: 15	Next Scheduled EDR Contact: 06/29/2020
	Data Release Frequency: Semi-Annually

SAN LUIS OBISPO COUNTY:

CUPA SAN LUIS OBISPO: CUPA Facility List Cupa Facility List.	
Date of Government Version: 02/18/2020 Date Data Arrived at EDR: 02/20/2020 Date Made Active in Reports: 04/24/2020 Number of Days to Update: 64	Source: San Luis Obispo County Public Health Department Telephone: 805-781-5596 Last EDR Contact: 05/07/2020 Next Scheduled EDR Contact: 08/31/2020 Data Release Frequency: Varies
SAN MATEO COUNTY:	
BI SAN MATEO: Business Inventory List includes Hazardous Materials Business Pla	an, hazardous waste generators, and underground storage tanks.
Date of Government Version: 02/20/2020 Date Data Arrived at EDR: 02/20/2020 Date Made Active in Reports: 04/24/2020 Number of Days to Update: 64	Source: San Mateo County Environmental Health Services Division Telephone: 650-363-1921 Last EDR Contact: 02/20/2020 Next Scheduled EDR Contact: 06/22/2020 Data Release Frequency: Annually
LUST SAN MATEO: Fuel Leak List A listing of leaking underground storage tank s	ites located in San Mateo county.
Date of Government Version: 03/29/2019 Date Data Arrived at EDR: 03/29/2019 Date Made Active in Reports: 05/29/2019 Number of Days to Update: 61	Source: San Mateo County Environmental Health Services Division Telephone: 650-363-1921 Last EDR Contact: 06/03/2020 Next Scheduled EDR Contact: 09/21/2020 Data Release Frequency: Semi-Annually
SANTA BARBARA COUNTY:	
CUPA SANTA BARBARA: CUPA Facility Listing CUPA Program Listing from the Environmental	I Health Services division.
Date of Government Version: 09/08/2011 Date Data Arrived at EDR: 09/09/2011 Date Made Active in Reports: 10/07/2011 Number of Days to Update: 28	Source: Santa Barbara County Public Health Department Telephone: 805-686-8167 Last EDR Contact: 05/07/2020 Next Scheduled EDR Contact: 08/31/2020 Data Release Frequency: No Update Planned
SANTA CLARA COUNTY:	
CUPA SANTA CLARA: Cupa Facility List Cupa facility list	
Date of Government Version: 02/14/2020 Date Data Arrived at EDR: 02/19/2020 Date Made Active in Reports: 04/24/2020 Number of Days to Update: 65	Source: Department of Environmental Health Telephone: 408-918-1973 Last EDR Contact: 05/07/2020 Next Scheduled EDR Contact: 08/31/2020 Data Release Frequency: Varies
	k Site Activity Report nd storage tanks. This listing is no longer updated by the county. andled by the Department of Environmental Health.
Date of Government Version: 03/29/2005 Date Data Arrived at EDR: 03/30/2005 Date Made Active in Reports: 04/21/2005 Number of Days to Update: 22	Source: Santa Clara Valley Water District Telephone: 408-265-2600 Last EDR Contact: 03/23/2009 Next Scheduled EDR Contact: 06/22/2009 Data Release Erequency: No Lindate Planned

Next Scheduled EDR Contact: 06/22/2009 Data Release Frequency: No Update Planned

## LUST SANTA CLARA: LOP Listing

A listing of leaking underground storage tanks located in Santa Clara county.

Date of Government Version: 03/03/2014
Date Data Arrived at EDR: 03/05/2014
Date Made Active in Reports: 03/18/2014
Number of Days to Update: 13

Source: Department of Environmental Health Telephone: 408-918-3417 Last EDR Contact: 05/15/2020 Next Scheduled EDR Contact: 09/07/2020 Data Release Frequency: No Update Planned

SAN JOSE HAZMAT: Hazardous Material Facilities Hazardous material facilities, including underground storage tank sites.

Date of Government Version: 04/22/2020 Date Data Arrived at EDR: 04/24/2020 Date Made Active in Reports: 05/07/2020 Number of Days to Update: 13	Source: City of San Jose Fire Department Telephone: 408-535-7694 Last EDR Contact: 04/23/2020 Next Scheduled EDR Contact: 08/17/2020 Data Release Frequency: Annually
	Data Release Frequency. Annually

## SANTA CRUZ COUNTY:

CUPA SANTA CRUZ: CUPA Facility List CUPA facility listing.

Date of Government Version: 01/21/2017 Date Data Arrived at EDR: 02/22/2017 Date Made Active in Reports: 05/23/2017 Number of Days to Update: 90 Source: Santa Cruz County Environmental Health Telephone: 831-464-2761 Last EDR Contact: 05/07/2020 Next Scheduled EDR Contact: 08/31/2020 Data Release Frequency: Varies

## SHASTA COUNTY:

CUPA SHASTA: CUPA Facility List Cupa Facility List.

> Date of Government Version: 06/15/2017 Date Data Arrived at EDR: 06/19/2017 Date Made Active in Reports: 08/09/2017 Number of Days to Update: 51

Source: Shasta County Department of Resource Management Telephone: 530-225-5789 Last EDR Contact: 05/07/2020 Next Scheduled EDR Contact: 08/31/2020 Data Release Frequency: Varies

## SOLANO COUNTY:

LUST SOLANO: Leaking Underground Storage Tanks

A listing of leaking underground storage tank sites located in Solano county.

Date of Government Version: 06/04/2019	Source: Solano County Department of Environmental Management
Date Data Arrived at EDR: 06/06/2019	Telephone: 707-784-6770
Date Made Active in Reports: 08/13/2019	Last EDR Contact: 05/26/2020
Number of Days to Update: 68	Next Scheduled EDR Contact: 09/13/2020
	Data Release Frequency: Quarterly

### UST SOLANO: Underground Storage Tanks

Underground storage tank sites located in Solano county.

Date of Government Version: 03/02/2020	Source: Solano County Department of Environmental Management
Date Data Arrived at EDR: 03/04/2020	Telephone: 707-784-6770
Date Made Active in Reports: 05/14/2020	Last EDR Contact: 05/27/2020
Number of Days to Update: 71	Next Scheduled EDR Contact: 09/14/2020
	Data Release Frequency: Quarterly

SONOMA COUNTY:

## CUPA SONOMA: Cupa Facility List Cupa Facility list

Date of Government Version: 02/25/2020 Date Data Arrived at EDR: 02/26/2020 Date Made Active in Reports: 03/11/2020 Number of Days to Update: 14 Source: County of Sonoma Fire & Emergency Services Department Telephone: 707-565-1174 Last EDR Contact: 03/18/2020 Next Scheduled EDR Contact: 07/06/2020 Data Release Frequency: Varies

# LUST SONOMA: Leaking Underground Storage Tank Sites

A listing of leaking underground storage tank sites located in Sonoma county.

Date of Government Version: 01/02/2020	Source: Department of Health Services
Date Data Arrived at EDR: 01/03/2020	Telephone: 707-565-6565
Date Made Active in Reports: 03/05/2020	Last EDR Contact: 04/06/2020
Number of Days to Update: 62	Next Scheduled EDR Contact: 07/06/2020
	Data Release Frequency: Quarterly

## STANISLAUS COUNTY:

CUPA STANISLAUS: CUPA Facility List Cupa facility list

> Date of Government Version: 02/04/2020 Date Data Arrived at EDR: 02/05/2020 Date Made Active in Reports: 04/15/2020 Number of Days to Update: 70

Source: Stanislaus County Department of Ennvironmental Protection Telephone: 209-525-6751 Last EDR Contact: 04/02/2020 Next Scheduled EDR Contact: 07/27/2020 Data Release Frequency: Varies

### SUTTER COUNTY:

UST SUTTER: Underground Storage Tanks Underground storage tank sites located in Sutter county.

Date of Government Version: 01/23/2020 Date Data Arrived at EDR: 03/03/2020 Date Made Active in Reports: 05/08/2020 Number of Days to Update: 66 Source: Sutter County Environmental Health Services Telephone: 530-822-7500 Last EDR Contact: 05/27/2020 Next Scheduled EDR Contact: 09/14/2020 Data Release Frequency: Semi-Annually

## TEHAMA COUNTY:

## CUPA TEHAMA: CUPA Facility List Cupa facilities

Date of Government Version: 03/16/2020 Date Data Arrived at EDR: 03/17/2020 Date Made Active in Reports: 05/26/2020 Number of Days to Update: 70 Source: Tehama County Department of Environmental Health Telephone: 530-527-8020 Last EDR Contact: 05/14/2020 Next Scheduled EDR Contact: 08/17/2020 Data Release Frequency: Varies

## TRINITY COUNTY:

CUPA TRINITY: CUPA Facility List Cupa facility list

Date of Government Version: 01/21/2020 Date Data Arrived at EDR: 01/23/2020 Date Made Active in Reports: 03/30/2020 Number of Days to Update: 67 Source: Department of Toxic Substances Control Telephone: 760-352-0381 Last EDR Contact: 04/09/2020 Next Scheduled EDR Contact: 08/03/2020 Data Release Frequency: Varies

## TULARE COUNTY:

CUPA TULARE: CUPA Facility List Cupa program facilities

> Date of Government Version: 02/10/2020 Date Data Arrived at EDR: 02/11/2020 Date Made Active in Reports: 04/20/2020 Number of Days to Update: 69

Source: Tulare County Environmental Health Services Division Telephone: 559-624-7400 Last EDR Contact: 05/14/2020 Next Scheduled EDR Contact: 08/17/2020 Data Release Frequency: Varies

### TUOLUMNE COUNTY:

CUPA TUOLUMNE: CUPA Facility List Cupa facility list

> Date of Government Version: 04/23/2018 Date Data Arrived at EDR: 04/25/2018 Date Made Active in Reports: 06/25/2018 Number of Days to Update: 61

Source: Divison of Environmental Health Telephone: 209-533-5633 Last EDR Contact: 04/09/2020 Next Scheduled EDR Contact: 08/03/2020 Data Release Frequency: Varies

### VENTURA COUNTY:

BWT VENTURA: Business Plan, Hazardous Waste Producers, and Operating Underground Tanks The BWT list indicates by site address whether the Environmental Health Division has Business Plan (B), Waste Producer (W), and/or Underground Tank (T) information.

Date of Government Version: 12/26/2019 Date Data Arrived at EDR: 01/24/2020 Date Made Active in Reports: 04/01/2020 Number of Days to Update: 68 Source: Ventura County Environmental Health Division Telephone: 805-654-2813 Last EDR Contact: 04/20/2020 Next Scheduled EDR Contact: 08/03/2020 Data Release Frequency: Quarterly

LF VENTURA: Inventory of Illegal Abandoned and Inactive Sites Ventura County Inventory of Closed, Illegal Abandoned, and Inactive Sites.

Date of Government Version: 12/01/2011SourDate Data Arrived at EDR: 12/01/2011TeleDate Made Active in Reports: 01/19/2012LastNumber of Days to Update: 49Next

Source: Environmental Health Division Telephone: 805-654-2813 Last EDR Contact: 03/20/2020 Next Scheduled EDR Contact: 07/13/2020 Data Release Frequency: No Update Planned

# LUST VENTURA: Listing of Underground Tank Cleanup Sites

Ventura County Underground Storage Tank Cleanup Sites (LUST).

Date of Government Version: 05/29/2008	Source: Environmental Health Division
Date Data Arrived at EDR: 06/24/2008	Telephone: 805-654-2813
Date Made Active in Reports: 07/31/2008	Last EDR Contact: 04/29/2020
Number of Days to Update: 37	Next Scheduled EDR Contact: 08/24/2020
	Data Release Frequency: No Update Planned

#### MED WASTE VENTURA: Medical Waste Program List

To protect public health and safety and the environment from potential exposure to disease causing agents, the Environmental Health Division Medical Waste Program regulates the generation, handling, storage, treatment and disposal of medical waste throughout the County.

Date of Government Version: 12/26/2019	Source: Ventura County Resource Management Agency
Date Data Arrived at EDR: 01/24/2020	Telephone: 805-654-2813
Date Made Active in Reports: 04/01/2020	Last EDR Contact: 04/20/2020
Number of Days to Update: 68	Next Scheduled EDR Contact: 08/03/2020
	Data Release Frequency: Quarterly

### UST VENTURA: Underground Tank Closed Sites List

Ventura County Operating Underground Storage Tank Sites (UST)/Underground Tank Closed Sites List.

Date of Government Version: 01/27/2020 Date Data Arrived at EDR: 03/10/2020 Date Made Active in Reports: 05/20/2020 Number of Days to Update: 71 Source: Environmental Health Division Telephone: 805-654-2813 Last EDR Contact: 03/10/2020 Next Scheduled EDR Contact: 06/22/2020 Data Release Frequency: Quarterly

### YOLO COUNTY:

UST YOLO: Underground Storage Tank Comprehensive Facility Report Underground storage tank sites located in Yolo county.

Date of Government Version: 12/12/2019 Date Data Arrived at EDR: 01/15/2020 Date Made Active in Reports: 03/25/2020 Number of Days to Update: 70 Source: Yolo County Department of Health Telephone: 530-666-8646 Last EDR Contact: 03/20/2020 Next Scheduled EDR Contact: 07/13/2020 Data Release Frequency: Annually

## YUBA COUNTY:

CUPA YUBA: CUPA Facility List
CUPA facility listing for Yuba County.

Date of Government Version: 01/27/2020 Date Data Arrived at EDR: 02/12/2020 Date Made Active in Reports: 04/23/2020 Number of Days to Update: 71 Source: Yuba County Environmental Health Department Telephone: 530-749-7523 Last EDR Contact: 04/16/2020 Next Scheduled EDR Contact: 08/10/2020 Data Release Frequency: Varies

## **OTHER DATABASE(S)**

Depending on the geographic area covered by this report, the data provided in these specialty databases may or may not be complete. For example, the existence of wetlands information data in a specific report does not mean that all wetlands in the area covered by the report are included. Moreover, the absence of any reported wetlands information does not necessarily mean that wetlands do not exist in the area covered by the report.

## CT MANIFEST: Hazardous Waste Manifest Data

Facility and manifest data. Manifest is a document that lists and tracks hazardous waste from the generator through transporters to a tsd facility.

Date of Government Version: 01/30/2020	Source: Department of Energy & Environmental Protection
Date Data Arrived at EDR: 01/30/2020	Telephone: 860-424-3375
Date Made Active in Reports: 03/09/2020	Last EDR Contact: 05/12/2020
Number of Days to Update: 39	Next Scheduled EDR Contact: 08/24/2020
	Data Release Frequency: No Update Planned

NJ MANIFEST: Manifest Information Hazardous waste manifest information.	
Date of Government Version: 12/31/2018 Date Data Arrived at EDR: 04/10/2019 Date Made Active in Reports: 05/16/2019 Number of Days to Update: 36	Source: Department of Environmental Protection Telephone: N/A Last EDR Contact: 04/10/2020 Next Scheduled EDR Contact: 07/20/2020 Data Release Frequency: Annually
NY MANIFEST: Facility and Manifest Data Manifest is a document that lists and tracks ha facility.	azardous waste from the generator through transporters to a TSD
Date of Government Version: 01/01/2019 Date Data Arrived at EDR: 05/01/2019 Date Made Active in Reports: 06/21/2019 Number of Days to Update: 51	Source: Department of Environmental Conservation Telephone: 518-402-8651 Last EDR Contact: 04/29/2020 Next Scheduled EDR Contact: 08/10/2020 Data Release Frequency: Quarterly
PA MANIFEST: Manifest Information Hazardous waste manifest information.	
Date of Government Version: 06/30/2018 Date Data Arrived at EDR: 07/19/2019 Date Made Active in Reports: 09/10/2019 Number of Days to Update: 53	Source: Department of Environmental Protection Telephone: 717-783-8990 Last EDR Contact: 04/02/2020 Next Scheduled EDR Contact: 07/27/2020 Data Release Frequency: Annually
RI MANIFEST: Manifest information Hazardous waste manifest information	
Date of Government Version: 12/31/2018 Date Data Arrived at EDR: 10/02/2019 Date Made Active in Reports: 12/10/2019 Number of Days to Update: 69	Source: Department of Environmental Management Telephone: 401-222-2797 Last EDR Contact: 05/14/2020 Next Scheduled EDR Contact: 08/31/2020 Data Release Frequency: Annually
WI MANIFEST: Manifest Information Hazardous waste manifest information.	
Date of Government Version: 05/31/2018 Date Data Arrived at EDR: 06/19/2019 Date Made Active in Reports: 09/03/2019 Number of Days to Update: 76	Source: Department of Natural Resources Telephone: N/A Last EDR Contact: 06/04/2020 Next Scheduled EDR Contact: 09/21/2020 Data Release Frequency: Annually
Gases (Miscellaneous)) N = Natural Gas Bundle	Petrochemicals, Gas Liquids (LPG/NGL), and Specialty (Natural Gas, Gas Liquids (LPG/NGL), and Specialty Gases

Gases (Miscellaneous)) N = Natural Gas Bundle (Natural Gas, Gas Liquids (LPG/NGL), and Specialty Gases (Miscellaneous)). This map includes information copyrighted by Endeavor Business Media. This information is provided on a best effort basis and Endeavor Business Media does not guarantee its accuracy nor warrant its fitness for any particular purpose. Such information has been reprinted with the permission of Endeavor Business Media.

## Electric Power Transmission Line Data

Source: Endeavor Business Media

This map includes information copyrighted by Endeavor Business Media. This information is provided on a best effort basis and Endeavor Business Media does not guarantee its accuracy nor warrant its fitness for any particular purpose. Such information has been reprinted with the permission of Endeavor Business Media.

Sensitive Receptors: There are individuals deemed sensitive receptors due to their fragile immune systems and special sensitivity to environmental discharges. These sensitive receptors typically include the elderly, the sick, and children. While the location of all sensitive receptors cannot be determined, EDR indicates those buildings and facilities - schools, daycares, hospitals, medical centers, and nursing homes - where individuals who are sensitive receptors are likely to be located.

AHA Hospitals: Source: American Hospital Association, Inc. Telephone: 312-280-5991 The database includes a listing of hospitals based on the American Hospital Association's annual survey of hospitals. Medical Centers: Provider of Services Listing Source: Centers for Medicare & Medicaid Services Telephone: 410-786-3000 A listing of hospitals with Medicare provider number, produced by Centers of Medicare & Medicaid Services, a federal agency within the U.S. Department of Health and Human Services. Nursing Homes Source: National Institutes of Health Telephone: 301-594-6248 Information on Medicare and Medicaid certified nursing homes in the United States. **Public Schools** Source: National Center for Education Statistics Telephone: 202-502-7300 The National Center for Education Statistics' primary database on elementary and secondary public education in the United States. It is a comprehensive, annual, national statistical database of all public elementary and secondary schools and school districts, which contains data that are comparable across all states. **Private Schools** Source: National Center for Education Statistics Telephone: 202-502-7300 The National Center for Education Statistics' primary database on private school locations in the United States. **Daycare Centers: Licensed Facilities** Source: Department of Social Services Telephone: 916-657-4041

Flood Zone Data: This data was obtained from the Federal Emergency Management Agency (FEMA). It depicts 100-year and 500-year flood zones as defined by FEMA. It includes the National Flood Hazard Layer (NFHL) which incorporates Flood Insurance Rate Map (FIRM) data and Q3 data from FEMA in areas not covered by NFHL.

Source: FEMA Telephone: 877-336-2627 Date of Government Version: 2003, 2015

NWI: National Wetlands Inventory. This data, available in select counties across the country, was obtained by EDR in 2002, 2005 and 2010 from the U.S. Fish and Wildlife Service.

State Wetlands Data: Wetland Inventory Source: Department of Fish and Wildlife Telephone: 916-445-0411

Current USGS 7.5 Minute Topographic Map Source: U.S. Geological Survey

## STREET AND ADDRESS INFORMATION

© 2015 TomTom North America, Inc. All rights reserved. This material is proprietary and the subject of copyright protection and other intellectual property rights owned by or licensed to Tele Atlas North America, Inc. The use of this material is subject to the terms of a license agreement. You will be held liable for any unauthorized copying or disclosure of this material.

# **GEOCHECK ®- PHYSICAL SETTING SOURCE ADDENDUM**

## TARGET PROPERTY ADDRESS

423206 23031 CAJALCO ROAD **PERRIS, CA 92570** 

## TARGET PROPERTY COORDINATES

Latitude (North):	33.836918 - 33° 50' 12.90''
Longitude (West):	117.261264 - 117° 15' 40.55''
Universal Tranverse Mercator:	Zone 11
UTM X (Meters):	475826.2
UTM Y (Meters):	3743910.8
Elevation:	1559 ft. above sea level

## USGS TOPOGRAPHIC MAP

Target Property Map:	5641324 STEELE PEAK, CA			
Version Date:	2012			
East Map:	5641330 PERRIS, CA			
Version Date:	2012			

EDR's GeoCheck Physical Setting Source Addendum is provided to assist the environmental professional in forming an opinion about the impact of potential contaminant migration.

Assessment of the impact of contaminant migration generally has two principle investigative components:

- Groundwater flow direction, and
   Groundwater flow velocity.

Groundwater flow direction may be impacted by surface topography, hydrology, hydrogeology, characteristics of the soil, and nearby wells. Groundwater flow velocity is generally impacted by the nature of the geologic strata.

## **GROUNDWATER FLOW DIRECTION INFORMATION**

Groundwater flow direction for a particular site is best determined by a qualified environmental professional using site-specific well data. If such data is not reasonably ascertainable, it may be necessary to rely on other sources of information, such as surface topographic information, hydrologic information, hydrogeologic data collected on nearby properties, and regional groundwater flow information (from deep aquifers).

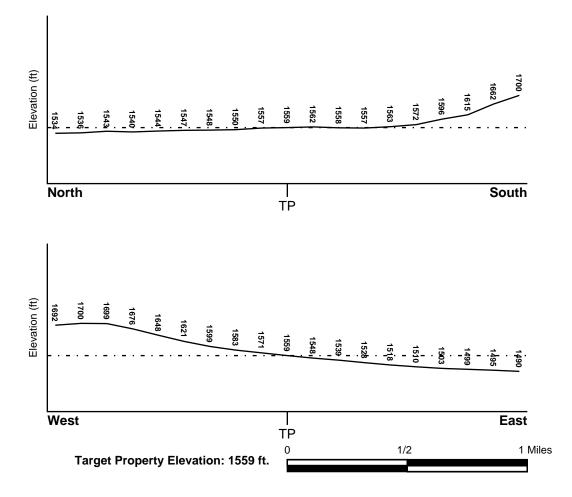
## **TOPOGRAPHIC INFORMATION**

Surface topography may be indicative of the direction of surficial groundwater flow. This information can be used to assist the environmental professional in forming an opinion about the impact of nearby contaminated properties or, should contamination exist on the target property, what downgradient sites might be impacted.

## TARGET PROPERTY TOPOGRAPHY

General Topographic Gradient: General ENE

## SURROUNDING TOPOGRAPHY: ELEVATION PROFILES



Source: Topography has been determined from the USGS 7.5' Digital Elevation Model and should be evaluated on a relative (not an absolute) basis. Relative elevation information between sites of close proximity should be field verified.

# HYDROLOGIC INFORMATION

Surface water can act as a hydrologic barrier to groundwater flow. Such hydrologic information can be used to assist the environmental professional in forming an opinion about the impact of nearby contaminated properties or, should contamination exist on the target property, what downgradient sites might be impacted.

Refer to the Physical Setting Source Map following this summary for hydrologic information (major waterways and bodies of water).

## FEMA FLOOD ZONE

Flood Plain Panel at Target Property	FEMA Source Type
06065C1410G	FEMA FIRM Flood data
Additional Panels in search area:	FEMA Source Type
06065C1430H	FEMA FIRM Flood data
NATIONAL WETLAND INVENTORY	
NWI Quad at Target Property NOT AVAILABLE	NWI Electronic <u>Data Coverage</u> YES - refer to the Overview Map and Detail Map

## HYDROGEOLOGIC INFORMATION

Hydrogeologic information obtained by installation of wells on a specific site can often be an indicator of groundwater flow direction in the immediate area. Such hydrogeologic information can be used to assist the environmental professional in forming an opinion about the impact of nearby contaminated properties or, should contamination exist on the target property, what downgradient sites might be impacted.

Site-Specific Hydrogeological Data*:		
Search Radius:	1.25 miles	
Status:	Not found	

## **AQUIFLOW**®

Search Radius: 1.000 Mile.

EDR has developed the AQUIFLOW Information System to provide data on the general direction of groundwater flow at specific points. EDR has reviewed reports submitted by environmental professionals to regulatory authorities at select sites and has extracted the date of the report, groundwater flow direction as determined hydrogeologically, and the depth to water table.

MAP ID Not Reported LOCATION FROM TP GENERAL DIRECTION GROUNDWATER FLOW

## **GROUNDWATER FLOW VELOCITY INFORMATION**

Groundwater flow velocity information for a particular site is best determined by a qualified environmental professional using site specific geologic and soil strata data. If such data are not reasonably ascertainable, it may be necessary to rely on other sources of information, including geologic age identification, rock stratigraphic unit and soil characteristics data collected on nearby properties and regional soil information. In general, contaminant plumes move more quickly through sandy-gravelly types of soils than silty-clayey types of soils.

## **GEOLOGIC INFORMATION IN GENERAL AREA OF TARGET PROPERTY**

Geologic information can be used by the environmental professional in forming an opinion about the relative speed at which contaminant migration may be occurring.

## **ROCK STRATIGRAPHIC UNIT**

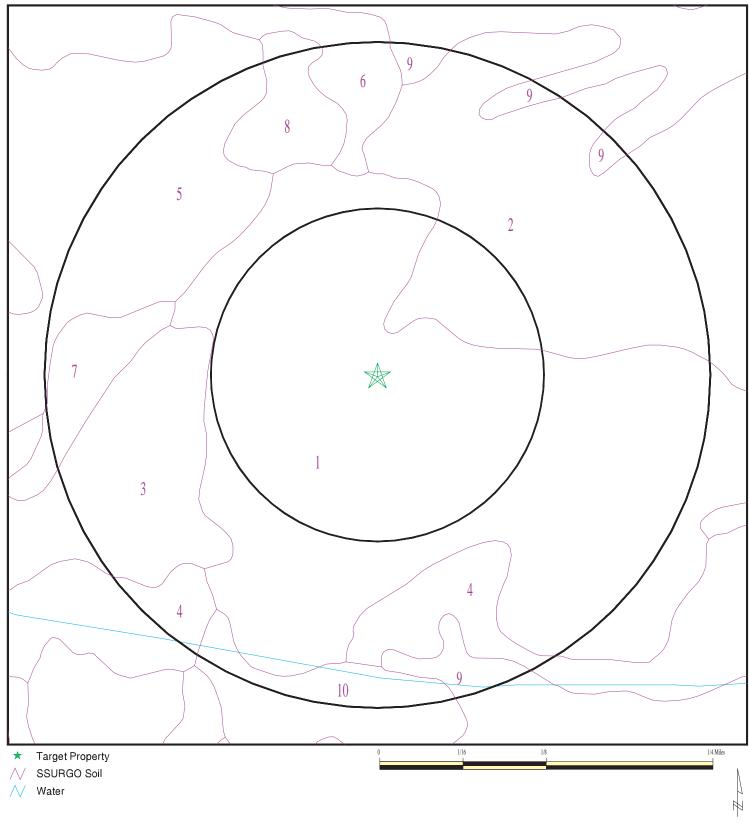
## **GEOLOGIC AGE IDENTIFICATION**

Plutonic and Intrusive Rocks

Era:	Mesozoic	Category:
System:	Cretaceous	
Series:	Cretaceous granitic rocks	
Code:	Kg (decoded above as Era, System a	& Series)

Geologic Age and Rock Stratigraphic Unit Source: P.G. Schruben, R.E. Arndt and W.J. Bawiec, Geology of the Conterminous U.S. at 1:2,500,000 Scale - a digital representation of the 1974 P.B. King and H.M. Beikman Map, USGS Digital Data Series DDS - 11 (1994).

# SSURGO SOIL MAP - 6086001.2s



	23031 Cajalco Road Perris CA 92570	CONTACT: INQUIRY #	AEI Consultants Tony Chilese 6086001.2s June 09, 2020 11
		Copyrlg	ght © 2020 EDR, Inc. © 2015 To

	6086001.2s June 09, 2020 11:19 am	
Convrid	ht © 2020 EDB Inc. © 2015 TomTom Bel. 2015	

# DOMINANT SOIL COMPOSITION IN GENERAL AREA OF TARGET PROPERTY

The U.S. Department of Agriculture's (USDA) Soil Conservation Service (SCS) leads the National Cooperative Soil Survey (NCSS) and is responsible for collecting, storing, maintaining and distributing soil survey information for privately owned lands in the United States. A soil map in a soil survey is a representation of soil patterns in a landscape. The following information is based on Soil Conservation Service SSURGO data.

Soil Map ID: 1	
Soil Component Name:	RAMONA
Soil Surface Texture:	sandy loam
Hydrologic Group:	Class B - Moderate infiltration rates. Deep and moderately deep, moderately well and well drained soils with moderately coarse textures.
Soil Drainage Class:	Well drained
Hydric Status: Not hydric	
Corrosion Potential - Uncoated Steel:	Moderate
Depth to Bedrock Min:	> 0 inches
Depth to Watertable Min:	> 0 inches

Boundary			Boundary		Classification		
Layer	Upper	Lower	Soil Texture Class	AASHTO Group	Unified Soil	hydraulic conductivity micro m/sec	Soil Reaction (pH)
1	0 inches	14 inches	sandy loam	Granular materials (35 pct. or less passing No. 200), Silty, or Clayey Gravel and Sand.	COARSE-GRAINED SOILS, Sands, Sands with fines, Clayey sand. COARSE-GRAINED SOILS, Sands, Sands with fines, Silty Sand.	Max: 4 Min: 1.4	Max: 8.4 Min: 6.6
2	14 inches	22 inches	fine sandy loam	Granular materials (35 pct. or less passing No. 200), Silty, or Clayey Gravel and Sand.	COARSE-GRAINED SOILS, Sands, Sands with fines, Clayey sand. COARSE-GRAINED SOILS, Sands, Sands with fines, Silty Sand.	Max: 4 Min: 1.4	Max: 8.4 Min: 6.6
3	22 inches	68 inches	sandy clay loam	Granular materials (35 pct. or less passing No. 200), Silty, or Clayey Gravel and Sand.	COARSE-GRAINED SOILS, Sands, Sands with fines, Clayey sand. COARSE-GRAINED SOILS, Sands, Sands with fines, Silty Sand.	Max: 4 Min: 1.4	Max: 8.4 Min: 6.6

Soil Layer Information								
	Boundary			Classification		Saturated hydraulic		
Layer	Upper	Lower	Soil Texture Class	AASHTO Group	Unified Soil	conductivity micro m/sec	Soil Reaction (pH)	
4	68 inches	74 inches	gravelly sandy loam	Granular materials (35 pct. or less passing No. 200), Silty, or Clayey Gravel and Sand.	COARSE-GRAINED SOILS, Sands, Sands with fines, Clayey sand. COARSE-GRAINED SOILS, Sands, Sands with fines, Silty Sand.	Max: 4 Min: 1.4	Max: 8.4 Min: 6.6	

Soil Map ID: 2	
Soil Component Name:	ARLINGTON
Soil Surface Texture:	fine sandy loam
Hydrologic Group:	Class B - Moderate infiltration rates. Deep and moderately deep, moderately well and well drained soils with moderately coarse textures.
Soil Drainage Class:	Well drained
Hydric Status: Not hydric	
Corrosion Potential - Uncoated Steel:	Low
Depth to Bedrock Min:	> 0 inches
Depth to Watertable Min:	> 0 inches

	Soil Layer Information							
	Βοι	Indary		Classification		Saturated hydraulic		
Layer	Upper	Lower	Soil Texture Class	AASHTO Group	Unified Soil	conductivity micro m/sec		
1	0 inches	11 inches	fine sandy loam	Silt-Clay Materials (more than 35 pct. passing No. 200), Silty Soils.	COARSE-GRAINED SOILS, Sands, Sands with fines, Silty Sand.	Max: 141 Min: 42	Max: 7.3 Min: 6.6	
2	11 inches	50 inches	sandy loam	Silt-Clay Materials (more than 35 pct. passing No. 200), Silty Soils.	COARSE-GRAINED SOILS, Sands, Sands with fines, Silty Sand.	Max: 141 Min: 42	Max: 7.3 Min: 6.6	

	Soil Layer Information							
	Bou	indary	Soil Texture Class	Classification		Saturated hydraulic		
Layer	Upper	Lower		AASHTO Group	Unified Soil	conductivity micro m/sec		
3	50 inches	59 inches	cemented	Silt-Clay Materials (more than 35 pct. passing No. 200), Silty Soils.	COARSE-GRAINED SOILS, Sands, Sands with fines, Silty Sand.	Max: 141 Min: 42	Max: 7.3 Min: 6.6	
4	59 inches	70 inches	coarse sandy loam	Silt-Clay Materials (more than 35 pct. passing No. 200), Silty Soils.	COARSE-GRAINED SOILS, Sands, Sands with fines, Silty Sand.	Max: 141 Min: 42	Max: 7.3 Min: 6.6	

Soil Map ID: 3	
Soil Component Name:	MONSERATE
Soil Surface Texture:	sandy loam
Hydrologic Group:	Class C - Slow infiltration rates. Soils with layers impeding downward movement of water, or soils with moderately fine or fine textures.
Soil Drainage Class:	Well drained
Hydric Status: Not hydric	
Corrosion Potential - Uncoated Steel:	Low
Depth to Bedrock Min:	> 0 inches
Depth to Watertable Min:	> 0 inches

Soil Layer Information								
	Boundary			Classification		Saturated hydraulic		
Layer	Upper	Lower	Soil Texture Class	AASHTO Group	Unified Soil		Soil Reaction (pH)	
1	0 inches	9 inches	sandy loam	Silt-Clay Materials (more than 35 pct. passing No. 200), Silty Soils.	COARSE-GRAINED SOILS, Sands, Sands with fines, Silty Sand.	Max: 14 Min: 4	Max: 8.4 Min: 6.6	

	Soil Layer Information								
	Βοι	Indary		Classi	fication	Saturated hydraulic			
Layer	Upper	Lower	Soil Texture Class	AASHTO Group	Unified Soil	conductivity micro m/sec	Soil Reaction (pH)		
2	9 inches	27 inches	sandy clay loam	Silt-Clay Materials (more than 35 pct. passing No. 200), Silty Soils.	COARSE-GRAINED SOILS, Sands, Sands with fines, Silty Sand.	Max: 14 Min: 4	Max: 8.4 Min: 6.6		
3	27 inches	44 inches	indurated	Silt-Clay Materials (more than 35 pct. passing No. 200), Silty Soils.	COARSE-GRAINED SOILS, Sands, Sands with fines, Silty Sand.	Max: 14 Min: 4	Max: 8.4 Min: 6.6		
4	44 inches	57 inches	cemented	Silt-Clay Materials (more than 35 pct. passing No. 200), Silty Soils.	COARSE-GRAINED SOILS, Sands, Sands with fines, Silty Sand.	Max: 14 Min: 4	Max: 8.4 Min: 6.6		
5	57 inches	70 inches	loamy coarse sand	Silt-Clay Materials (more than 35 pct. passing No. 200), Silty Soils.	COARSE-GRAINED SOILS, Sands, Sands with fines, Silty Sand.	Max: 14 Min: 4	Max: 8.4 Min: 6.6		

Soil Map ID: 4	
Soil Component Name:	MONSERATE
Soil Surface Texture:	sandy loam
Hydrologic Group:	Class C - Slow infiltration rates. Soils with layers impeding downward movement of water, or soils with moderately fine or fine textures.
Soil Drainage Class:	Well drained
Hydric Status: Not hydric	
Corrosion Potential - Uncoated Steel:	Low
Depth to Bedrock Min:	> 0 inches
Depth to Watertable Min:	> 0 inches

				r Information			
	Bou	Indary		Classi	fication	Saturated hydraulic	
Layer	Upper	Lower	Soil Texture Class	AASHTO Group	Unified Soil	conductivity micro m/sec	Soil Reaction (pH)
1	0 inches	9 inches	sandy loam	Silt-Clay Materials (more than 35 pct. passing No. 200), Silty Soils.	COARSE-GRAINED SOILS, Sands, Sands with fines, Silty Sand.	Max: 14 Min: 4	Max: 8.4 Min: 6.6
2	9 inches	27 inches	sandy clay loam	Silt-Clay Materials (more than 35 pct. passing No. 200), Silty Soils.	COARSE-GRAINED SOILS, Sands, Sands with fines, Silty Sand.	Max: 14 Min: 4	Max: 8.4 Min: 6.6
3	27 inches	44 inches	indurated	Silt-Clay Materials (more than 35 pct. passing No. 200), Silty Soils.	COARSE-GRAINED SOILS, Sands, Sands with fines, Silty Sand.	Max: 14 Min: 4	Max: 8.4 Min: 6.6
4	44 inches	57 inches	cemented	Silt-Clay Materials (more than 35 pct. passing No. 200), Silty Soils.	COARSE-GRAINED SOILS, Sands, Sands with fines, Silty Sand.	Max: 14 Min: 4	Max: 8.4 Min: 6.6
5	57 inches	70 inches	loamy coarse sand	Silt-Clay Materials (more than 35 pct. passing No. 200), Silty Soils.	COARSE-GRAINED SOILS, Sands, Sands with fines, Silty Sand.	Max: 14 Min: 4	Max: 8.4 Min: 6.6

## Soil Map ID: 5

Soil Component Name:	CIENEBA
Soil Surface Texture:	sandy loam
Hydrologic Group:	Class C - Slow infiltration rates. Soils with layers impeding downward movement of water, or soils with moderately fine or fine textures.
Soil Drainage Class:	Somewhat excessively drained
Hydric Status: Not hydric	
Corrosion Potential - Uncoated Steel:	Low
Depth to Bedrock Min:	> 0 inches
Depth to Watertable Min:	> 0 inches

	Soil Layer Information							
	Βοι	indary	Soil Texture Class	Classi	fication	Saturated hydraulic	Soil Reaction (pH)	
Layer	Upper	Lower		AASHTO Group	Unified Soil	conductivity micro m/sec		
1	0 inches	14 inches	sandy loam	Granular materials (35 pct. or less passing No. 200), Silty, or Clayey Gravel and Sand.	Not reported	Max: 0.42 Min: 0	Max: Min:	
2	14 inches	22 inches	weathered bedrock	Granular materials (35 pct. or less passing No. 200), Silty, or Clayey Gravel and Sand.	Not reported	Max: 0.42 Min: 0	Max: Min:	

Soil	Мар	ID:	6
------	-----	-----	---

Soil Component Name:	FALLBROOK
Soil Surface Texture:	fine sandy loam
Hydrologic Group:	Class C - Slow infiltration rates. Soils with layers impeding downward movement of water, or soils with moderately fine or fine textures.
Soil Drainage Class:	Well drained
Hydric Status: Not hydric	
Corrosion Potential - Uncoated Steel:	Low
Depth to Bedrock Min:	> 0 inches
Depth to Watertable Min:	> 0 inches

	Soil Layer Information											
	Boundary			Classification		Saturated hydraulic						
Layer	Upper	Lower	Soil Texture Class	AASHTO Group	Unified Soil	conductivity micro m/sec						
1	0 inches	14 inches	fine sandy loam	Silt-Clay Materials (more than 35 pct. passing No. 200), Silty Soils.	Not reported	Max: 0.42 Min: 0	Max: Min:					

	_	_				Saturated	
	Bou	indary		Classi	fication	hydraulic	
Layer	Upper	Lower	Soil Texture Class	AASHTO Group	Unified Soil	conductivity micro m/sec	Soil Reaction (pH)
2	14 inches	24 inches	sandy clay loam	Silt-Clay Materials (more than 35 pct. passing No. 200), Silty Soils.	Not reported	Max: 0.42 Min: 0	Max: Min:
3	24 inches	27 inches	weathered bedrock	Silt-Clay Materials (more than 35 pct. passing No. 200), Silty Soils.	Not reported	Max: 0.42 Min: 0	Max: Min:

Soil Map ID: 7	
Soil Component Name:	VISTA
Soil Surface Texture:	coarse sandy loam
Hydrologic Group:	Class C - Slow infiltration rates. Soils with layers impeding downward movement of water, or soils with moderately fine or fine textures.
Soil Drainage Class:	Well drained
Hydric Status: Not hydric	
Corrosion Potential - Uncoated Steel:	Low
Depth to Bedrock Min:	> 0 inches
Depth to Watertable Min:	> 0 inches

Soil Layer Information												
	Boundary			Classification		Saturated hydraulic						
Layer	Upper	Lower	Soil Texture Class	AASHTO Group	Unified Soil		Soil Reaction (pH)					
1	0 inches	14 inches	coarse sandy loam	Granular materials (35 pct. or less passing No. 200), Stone Fragments, Gravel and Sand.	Not reported	Max: 0.42 Min: 0	Max: Min:					

	Soil Layer Information											
	Boundary			Classi	Classification							
Layer	Upper	Lower	Soil Texture Class	AASHTO Group	Unified Soil	hydraulic conductivity micro m/sec	Soil Reaction (pH)					
2	14 inches	24 inches	coarse sandy loam	Granular materials (35 pct. or less passing No. 200), Stone Fragments, Gravel and Sand.	Not reported	Max: 0.42 Min: 0	Max: Min:					
3	24 inches	29 inches	weathered bedrock	Granular materials (35 pct. or less passing No. 200), Stone Fragments, Gravel and Sand.	Not reported	Max: 0.42 Min: 0	Max: Min:					

Soil Map ID: 8	
Soil Component Name:	FALLBROOK
Soil Surface Texture:	sandy loam
Hydrologic Group:	Class D - Very slow infiltration rates. Soils are clayey, have a high water table, or are shallow to an impervious layer.
Soil Drainage Class:	Well drained
Hydric Status: Not hydric	
Corrosion Potential - Uncoated Steel:	Low
Depth to Bedrock Min:	> 0 inches
Depth to Watertable Min:	> 0 inches

	Soil Layer Information												
	Boundary			Classification		Saturated hydraulic							
Layer	Upper	Lower	Soil Texture Class	AASHTO Group	Unified Soil	conductivity micro m/sec	Soil Reaction (pH)						
1	0 inches	7 inches	sandy loam	Silt-Clay Materials (more than 35 pct. passing No. 200), Silty Soils.	Not reported	Max: 0.42 Min: 0	Max: Min:						

	Soil Layer Information												
	Βοι	Indary		Classi	fication	Saturated hydraulic							
Layer	Upper	Lower	Soil Texture Class	AASHTO Group	Unified Soil	conductivity micro m/sec	Soil Reaction (pH)						
2	7 inches	18 inches	sandy clay loam	Silt-Clay Materials (more than 35 pct. passing No. 200), Silty Soils.	Not reported	Max: 0.42 Min: 0	Max: Min:						
3	18 inches	22 inches	weathered bedrock	Silt-Clay Materials (more than 35 pct. passing No. 200), Silty Soils.	Not reported	Max: 0.42 Min: 0	Max: Min:						

Soil Map ID: 9	
Soil Component Name:	HANFORD
Soil Surface Texture:	coarse sandy loam
Hydrologic Group:	Class B - Moderate infiltration rates. Deep and moderately deep, moderately well and well drained soils with moderately coarse textures.
Soil Drainage Class:	Well drained
Hydric Status: Not hydric	
Corrosion Potential - Uncoated Steel:	Low
Depth to Bedrock Min:	> 0 inches
Depth to Watertable Min:	> 0 inches

	Soil Layer Information											
	Boundary			Classification		Saturated hydraulic						
Layer	Upper	Lower	Soil Texture Class	AASHTO Group	Unified Soil		Soil Reaction (pH)					
1	0 inches	7 inches	coarse sandy loam	Silt-Clay Materials (more than 35 pct. passing No. 200), Silty Soils.	COARSE-GRAINED SOILS, Sands, Sands with fines, Silty Sand.	Max: 141 Min: 42	Max: 7.8 Min: 5.6					

	Soil Layer Information												
	Βοι	Indary	Soil Texture Class	Classi	fication	Saturated hydraulic							
Layer	Upper	Lower		AASHTO Group	Unified Soil	conductivity micro m/sec							
2	7 inches	40 inches	fine sandy loam	Silt-Clay Materials (more than 35 pct. passing No. 200), Silty Soils.	COARSE-GRAINED SOILS, Sands, Sands with fines, Silty Sand.	Max: 141 Min: 42	Max: 7.8 Min: 5.6						
3	40 inches	59 inches	stratified loamy sand to coarse sandy loam	Silt-Clay Materials (more than 35 pct. passing No. 200), Silty Soils.	COARSE-GRAINED SOILS, Sands, Sands with fines, Silty Sand.	Max: 141 Min: 42	Max: 7.8 Min: 5.6						

Soil Map ID: 10	
Soil Component Name:	MONSERATE
Soil Surface Texture:	sandy loam
Hydrologic Group:	Class C - Slow infiltration rates. Soils with layers impeding downward movement of water, or soils with moderately fine or fine textures.
Soil Drainage Class:	Well drained
Hydric Status: Not hydric	
Corrosion Potential - Uncoated Steel:	Low
Depth to Bedrock Min:	> 0 inches
Depth to Watertable Min:	> 0 inches

Soil Layer Information							
Boundary			Classification		Saturated hydraulic		
Layer	Upper	Lower	Soil Texture Class	AASHTO Group	Unified Soil	conductivity micro m/sec	
1	0 inches	9 inches	sandy loam	Silt-Clay Materials (more than 35 pct. passing No. 200), Silty Soils.	COARSE-GRAINED SOILS, Sands, Sands with fines, Silty Sand.	Max: 14 Min: 4	Max: 8.4 Min: 6.6

Boundary			Classification		Saturated		
Layer	Upper	Lower	Soil Texture Class	AASHTO Group	Unified Soil	hydraulic conductivity micro m/sec	Soil Reaction (pH)
2	9 inches	27 inches	sandy clay loam	Silt-Clay Materials (more than 35 pct. passing No. 200), Silty Soils.	COARSE-GRAINED SOILS, Sands, Sands with fines, Silty Sand.	Max: 14 Min: 4	Max: 8.4 Min: 6.6
3	27 inches	44 inches	indurated	Silt-Clay Materials (more than 35 pct. passing No. 200), Silty Soils.	COARSE-GRAINED SOILS, Sands, Sands with fines, Silty Sand.	Max: 14 Min: 4	Max: 8.4 Min: 6.6
4	44 inches	57 inches	cemented	Silt-Clay Materials (more than 35 pct. passing No. 200), Silty Soils.	COARSE-GRAINED SOILS, Sands, Sands with fines, Silty Sand.	Max: 14 Min: 4	Max: 8.4 Min: 6.6
5	57 inches	70 inches	loamy coarse sand	Silt-Clay Materials (more than 35 pct. passing No. 200), Silty Soils.	COARSE-GRAINED SOILS, Sands, Sands with fines, Silty Sand.	Max: 14 Min: 4	Max: 8.4 Min: 6.6

#### LOCAL / REGIONAL WATER AGENCY RECORDS

EDR Local/Regional Water Agency records provide water well information to assist the environmental professional in assessing sources that may impact ground water flow direction, and in forming an opinion about the impact of contaminant migration on nearby drinking water wells.

### WELL SEARCH DISTANCE INFORMATION

DATABASE	SEARCH DISTANCE (miles)
Federal USGS Federal FRDS PWS	1.000 Nearest PWS within 1 mile
State Database	1.000

#### FEDERAL USGS WELL INFORMATION

MAP ID

No Wells Found

WELL ID

LOCATION FROM TP

## FEDERAL FRDS PUBLIC WATER SUPPLY SYSTEM INFORMATION

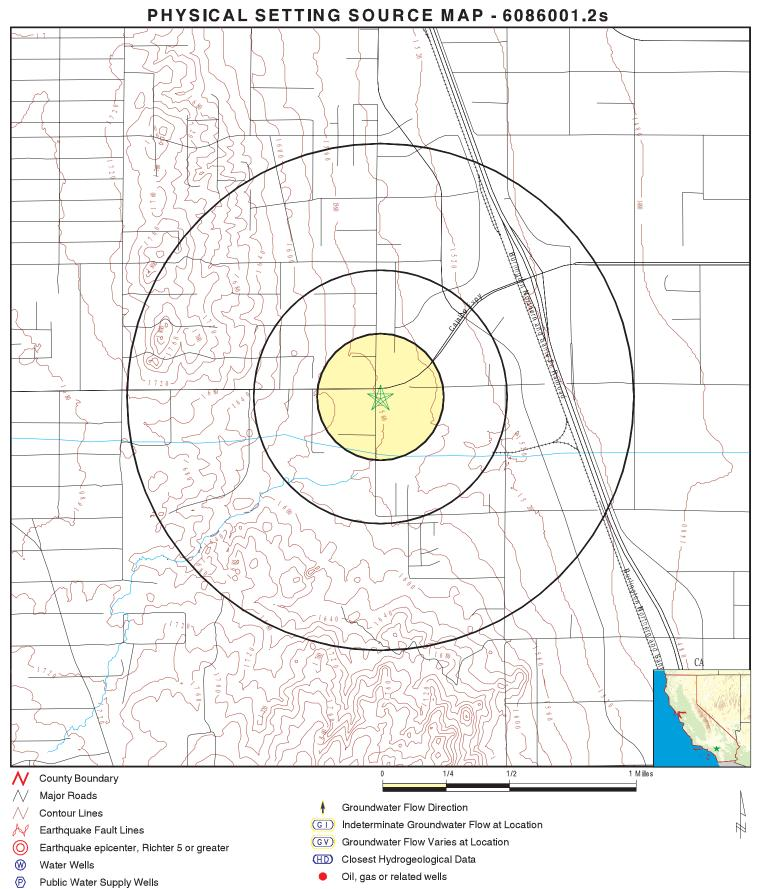
		LOCATION
MAP ID	WELL ID	FROM TP
No PWS System Found		

Note: PWS System location is not always the same as well location.

### STATE DATABASE WELL INFORMATION

MAP ID No Wells Found WELL ID

LOCATION FROM TP



Cluster of Multiple Icons 

SITE NAME: 423206

23031 Cajalco Road Perris CA 92570

33.836918 / 117.261264

ADDRESS:

LAT/LONG:

June 09, 2020 11:19 am Copyright © 2020 EDR, Inc. © 2015 TomTom Rel. 2015.

**AEI** Consultants

CLIENT: AEI Consultar CONTACT: Tony Chilese

INQUIRY #: 6086001.2s

DATE:

## GEOCHECK® - PHYSICAL SETTING SOURCE MAP FINDINGS RADON

### AREA RADON INFORMATION

State Database: CA Radon

Radon Test Results

Zipcode	Num Tests	> 4 pCi/L
92570	2	0

#### Federal EPA Radon Zone for RIVERSIDE County: 2

```
Note: Zone 1 indoor average level > 4 pCi/L.
: Zone 2 indoor average level >= 2 pCi/L and <= 4 pCi/L.
: Zone 3 indoor average level < 2 pCi/L.
```

Federal Area Radon Information for RIVERSIDE COUNTY, CA

Number of sites tested: 12

Area	Average Activity	% <4 pCi/L	% 4-20 pCi/L	% >20 pCi/L
Living Area - 1st Floor	0.117 pCi/L	100%	0%	0%
Living Area - 2nd Floor	0.450 pCi/L	100%	0%	0%
Basement	1.700 pCi/L	100%	0%	0%

#### **TOPOGRAPHIC INFORMATION**

USGS 7.5' Digital Elevation Model (DEM)

Source: United States Geologic Survey

EDR acquired the USGS 7.5' Digital Elevation Model in 2002 and updated it in 2006. The 7.5 minute DEM corresponds to the USGS 1:24,000- and 1:25,000-scale topographic quadrangle maps. The DEM provides elevation data with consistent elevation units and projection.

Current USGS 7.5 Minute Topographic Map Source: U.S. Geological Survey

#### HYDROLOGIC INFORMATION

Flood Zone Data: This data was obtained from the Federal Emergency Management Agency (FEMA). It depicts 100-year and 500-year flood zones as defined by FEMA. It includes the National Flood Hazard Layer (NFHL) which incorporates Flood Insurance Rate Map (FIRM) data and Q3 data from FEMA in areas not covered by NFHL.

Source: FEMA Telephone: 877-336-2627 Date of Government Version: 2003, 2015

NWI: National Wetlands Inventory. This data, available in select counties across the country, was obtained by EDR in 2002, 2005 and 2010 from the U.S. Fish and Wildlife Service.

State Wetlands Data: Wetland Inventory

Source: Department of Fish and Wildlife Telephone: 916-445-0411

#### HYDROGEOLOGIC INFORMATION

AQUIFLOW<sup>R</sup> Information System

Source: EDR proprietary database of groundwater flow information

EDR has developed the AQUIFLOW Information System (AIS) to provide data on the general direction of groundwater flow at specific points. EDR has reviewed reports submitted to regulatory authorities at select sites and has extracted the date of the report, hydrogeologically determined groundwater flow direction and depth to water table information.

#### **GEOLOGIC INFORMATION**

#### Geologic Age and Rock Stratigraphic Unit

Source: P.G. Schruben, R.E. Arndt and W.J. Bawiec, Geology of the Conterminous U.S. at 1:2,500,000 Scale - A digital representation of the 1974 P.B. King and H.M. Beikman Map, USGS Digital Data Series DDS - 11 (1994).

#### STATSGO: State Soil Geographic Database

Source: Department of Agriculture, Natural Resources Conservation Service (NRCS) The U.S. Department of Agriculture's (USDA) Natural Resources Conservation Service (NRCS) leads the national Conservation Soil Survey (NCSS) and is responsible for collecting, storing, maintaining and distributing soil survey information for privately owned lands in the United States. A soil map in a soil survey is a representation of soil patterns in a landscape. Soil maps for STATSGO are compiled by generalizing more detailed (SSURGO) soil survey maps.

SSURGO: Soil Survey Geographic Database

Source: Department of Agriculture, Natural Resources Conservation Service (NRCS) Telephone: 800-672-5559

SSURGO is the most detailed level of mapping done by the Natural Resources Conservation Service, mapping scales generally range from 1:12,000 to 1:63,360. Field mapping methods using national standards are used to construct the soil maps in the Soil Survey Geographic (SSURGO) database. SSURGO digitizing duplicates the original soil survey maps. This level of mapping is designed for use by landowners, townships and county natural resource planning and management.

## PHYSICAL SETTING SOURCE RECORDS SEARCHED

#### LOCAL / REGIONAL WATER AGENCY RECORDS

FEDERAL WATER WELLS

PWS: Public Water Systems

Source: EPA/Office of Drinking Water

Telephone: 202-564-3750

Public Water System data from the Federal Reporting Data System. A PWS is any water system which provides water to at least 25 people for at least 60 days annually. PWSs provide water from wells, rivers and other sources.

PWS ENF: Public Water Systems Violation and Enforcement Data

Source: EPA/Office of Drinking Water

Telephone: 202-564-3750

Violation and Enforcement data for Public Water Systems from the Safe Drinking Water Information System (SDWIS) after August 1995. Prior to August 1995, the data came from the Federal Reporting Data System (FRDS).

USGS Water Wells: USGS National Water Inventory System (NWIS) This database contains descriptive information on sites where the USGS collects or has collected data on surface water and/or groundwater. The groundwater data includes information on wells, springs, and other sources of groundwater.

STATE RECORDS

Water Well Database Source: Department of Water Resources Telephone: 916-651-9648

California Drinking Water Quality Database

Source: Department of Public Health

Telephone: 916-324-2319

The database includes all drinking water compliance and special studies monitoring for the state of California since 1984. It consists of over 3,200,000 individual analyses along with well and water system information.

#### **OTHER STATE DATABASE INFORMATION**

California Oil and Gas Well Locations

Source: Dept of Conservation, Geologic Energy Management Division Telephone: 916-323-1779 Oil and Gas well locations in the state.

California Earthquake Fault Lines

Source: California Division of Mines and Geology

The fault lines displayed on EDR's Topographic map are digitized quaternary fault lines prepared in 1975 by the United State Geological Survey. Additional information (also from 1975) regarding activity at specific fault lines comes from California's Preliminary Fault Activity Map prepared by the California Division of Mines and Geology.

#### RADON

State Database: CA Radon Source: Department of Public Health Telephone: 916-210-8558 Radon Database for California

Area Radon Information

Source: USGS Telephone: 703-356-4020

The National Radon Database has been developed by the U.S. Environmental Protection Agency

(USEPA) and is a compilation of the EPA/State Residential Radon Survey and the National Residential Radon Survey. The study covers the years 1986 - 1992. Where necessary data has been supplemented by information collected at private sources such as universities and research institutions.

## PHYSICAL SETTING SOURCE RECORDS SEARCHED

EPA Radon Zones Source: EPA Telephone: 703-356-4020 Sections 307 & 309 of IRAA directed EPA to list and identify areas of U.S. with the potential for elevated indoor radon levels.

#### OTHER

Airport Landing Facilities: Private and public use landing facilities Source: Federal Aviation Administration, 800-457-6656

Epicenters: World earthquake epicenters, Richter 5 or greater Source: Department of Commerce, National Oceanic and Atmospheric Administration

California Earthquake Fault Lines: The fault lines displayed on EDR's Topographic map are digitized quaternary fault lines, prepared in 1975 by the United State Geological Survey. Additional information (also from 1975) regarding activity at specific fault lines comes from California's Preliminary Fault Activity Map prepared by the California Division of Mines and Geology.

#### STREET AND ADDRESS INFORMATION

© 2015 TomTom North America, Inc. All rights reserved. This material is proprietary and the subject of copyright protection and other intellectual property rights owned by or licensed to Tele Atlas North America, Inc. The use of this material is subject to the terms of a license agreement. You will be held liable for any unauthorized copying or disclosure of this material.

# APPENDIX D HISTORICAL SOURCES



## 423206

23031 Cajalco Road Perris, CA 92570

Inquiry Number: 6086001.5 June 09, 2020

# **The EDR Aerial Photo Decade Package**



6 Armstrong Road, 4th floor Shelton, CT 06484 Toll Free: 800.352.0050 www.edrnet.com

## EDR Aerial Photo Decade Package

### Site Name:

### Client Name:

06/09/20

423206 23031 Cajalco Road Perris, CA 92570 EDR Inquiry # 6086001.5 AEI Consultants 2500 Camino Diablo Walnut Creek, CA 94597 Contact: Tony Chilese



Environmental Data Resources, Inc. (EDR) Aerial Photo Decade Package is a screening tool designed to assist environmental professionals in evaluating potential liability on a target property resulting from past activities. EDR's professional researchers provide digitally reproduced historical aerial photographs, and when available, provide one photo per decade.

Search	Results:			
<u>Year</u>	Scale	Details	Source	
2016	1"=500'	Flight Year: 2016	USDA/NAIP	
2012	1"=500'	Flight Year: 2012	USDA/NAIP	
2009	1"=500'	Flight Year: 2009	USDA/NAIP	
2006	1"=500'	Flight Year: 2006	USDA/NAIP	
1994	1"=500'	Acquisition Date: June 01, 1994	USGS/DOQQ	
1990	1"=500'	Flight Date: September 06, 1990	USDA	
1989	1"=500'	Flight Date: August 15, 1989	USDA	
1985	1"=500'	Flight Date: February 24, 1985	USDA	
1978	1"=500'	Flight Date: September 20, 1978	USDA	
1974	1"=500'	Flight Date: November 06, 1974	USGS	
1967	1"=500'	Flight Date: May 15, 1967	USDA	
1961	1"=500'	Flight Date: June 14, 1961	USDA	
1959	1"=500'	Flight Date: October 15, 1959	USDA	
1953	1"=500'	Flight Date: September 22, 1953	USDA	
1949	1"=500'	Flight Date: May 06, 1949	USDA	
1938	1"=500'	Flight Date: June 14, 1938	USDA	

When delivered electronically by EDR, the aerial photo images included with this report are for ONE TIME USE ONLY. Further reproduction of these aerial photo images is prohibited without permission from EDR. For more information contact your EDR Account Executive.

#### **Disclaimer - Copyright and Trademark Notice**

This Report contains certain information obtained from a variety of public and other sources reasonably available to Environmental Data Resources, Inc. It cannot be concluded from this Report that coverage information for the target and surrounding properties does not exist from other sources. NO WARRANTY EXPRESSED OR IMPLIED, IS MADE WHATSOEVER IN CONNECTION WITH THIS REPORT. ENVIRONMENTAL DATA RESOURCES, INC. SPECIFICALLY DISCLAIMS THE MAKING OF ANY SUCH WARRANTIES, INCLUDING WITHOUT LIMITATION, MERCHANTABILITY OR FITNESS FOR A PARTICULAR USE OR PURPOSE. ALL RISK IS ASSUMED BY THE USER. IN NO EVENT SHALL ENVIRONMENTAL DATA RESOURCES, INC. BE LIABLE TO ANYONE, WHETHER ARISING OUT OF ERRORS OR OMISSIONS, NEGLIGENCE, ACCIDENT OR ANY OTHER CAUSE, FOR ANY LOSS OF DAMAGE, INCLUDING, WITHOUT LIMITATION, SPECIAL, INCIDENTAL, CONSEQUENTIAL, OR EXEMPLARY DAMAGES. ANY LIABILITY ON THE PART OF ENVIRONMENTAL DATA RESOURCES, INC. IS STRICTLY LIMITED TO A REFUND OF THE AMOUNT PAID FOR THIS REPORT. Purchaser accepts this Report "AS IS". Any analyses, estimates, ratings, environmental risk levels or risk codes revision or prediction or forecast of, any environmental risk for any property. Only a Phase I Environmental Ste Assessment performed by an environmental professional can provide information regarding the environmental risk for any property. Additionally, the information provide in this Report as legal advice.

Copyright 2020 by Environmental Data Resources, Inc. All rights reserved. Reproduction in any media or format, in whole or in part, of any report or map of Environmental Data Resources, Inc., or its affiliates, is prohibited without prior written permission.

EDR and its logos (including Sanborn and Sanborn Map) are trademarks of Environmental Data Resources, Inc. or its affiliates. All other trademarks used herein are the property of their respective owners.



## Aerial Photograph



**AERIAL PHOTOGRAPH - 2016** 

0 Feet

500

1000



2000



## Aerial Photograph



# **AERIAL PHOTOGRAPH - 2012**







0 Feet

500

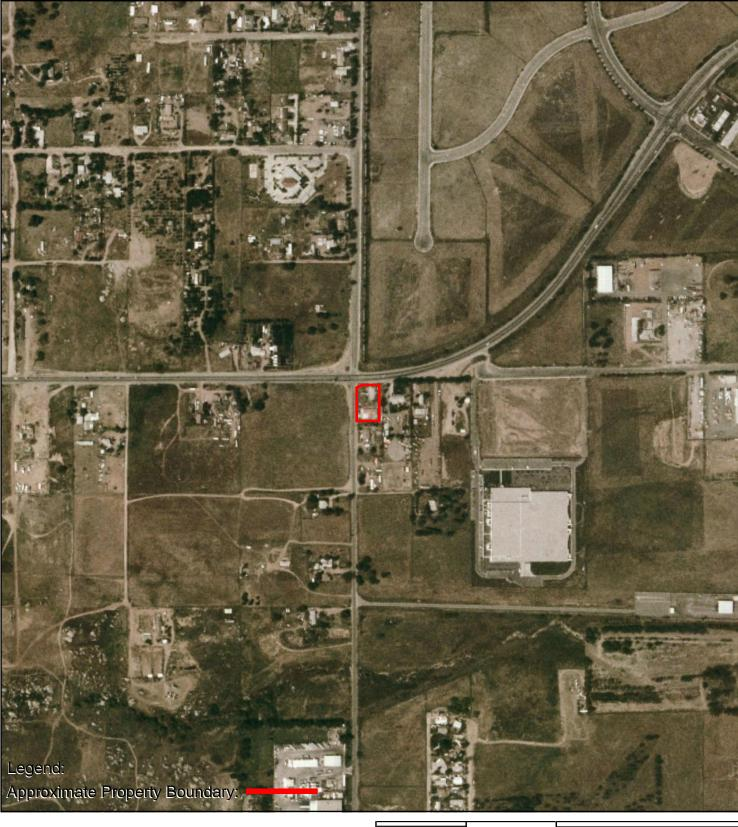
1000



2000



## Aerial Photograph



**AERIAL PHOTOGRAPH - 2006** 

0 Feet

500

1000



2000



Aerial Photograph



0 Feet

500

1000

2000

1994



# **AERIAL PHOTOGRAPH - 1994**









0 Feet

500

1000



2000

1990



Ν

# Aerial Photograph











N








Ν













# **AERIAL PHOTOGRAPH - 1974**









2000









0 Feet

1000

2000

















0 Feet

2000















N







423206 23031 Cajalco Road Perris, CA 92570

Inquiry Number: 6086001.3 June 09, 2020

# **Certified Sanborn® Map Report**



6 Armstrong Road, 4th floor Shelton, CT 06484 Toll Free: 800.352.0050 www.edrnet.com

#### Certified Sanborn® Map Report

#### Site Name:

423206 23031 Cajalco Road Perris, CA 92570 EDR Inquiry # 6086001.3 AEI Consultants 2500 Camino Diablo Walnut Creek, CA 94597 Contact: Tony Chilese

Client Name:



06/09/20

The Sanborn Library has been searched by EDR and maps covering the target property location as provided by AEI Consultants were identified for the years listed below. The Sanborn Library is the largest, most complete collection of fire insurance maps. The collection includes maps from Sanborn, Bromley, Perris & Browne, Hopkins, Barlow, and others. Only Environmental Data Resources Inc. (EDR) is authorized to grant rights for commercial reproduction of maps by the Sanborn Library LLC, the copyright holder for the collection. Results can be authenticated by visiting www.edrnet.com/sanborn.

The Sanborn Library is continually enhanced with newly identified map archives. This report accesses all maps in the collection as of the day this report was generated.

#### Certified Sanborn Results:

Certification # C7E2-46FD-9348

**PO #** 226952

**Project** 423206

#### UNMAPPED PROPERTY

This report certifies that the complete holdings of the Sanborn Library, LLC collection have been searched based on client supplied target property information, and fire insurance maps covering the target property were not found.



Sanborn® Library search results Certification #: C7E2-46FD-9348

The Sanborn Library includes more than 1.2 million fire insurance maps from Sanborn, Bromley, Perris & Browne, Hopkins, Barlow and others which track historical property usage in approximately 12,000 American cities and towns. Collections searched:

	Library of	Congress
--	------------	----------

University Publications of America

EDR Private Collection

The Sanborn Library LLC Since 1866™

#### Limited Permission To Make Copies

AEI Consultants (the client) is permitted to make up to FIVE photocopies of this Sanborn Map transmittal and each fire insurance map accompanying this report solely for the limited use of its customer. No one other than the client is authorized to make copies. Upon request made directly to an EDR Account Executive, the client may be permitted to make a limited number of additional photocopies. This permission is conditioned upon compliance by the client, its customer and their agents with EDR's copyright policy; a copy of which is available upon request.

#### **Disclaimer - Copyright and Trademark Notice**

This Report contains certain information obtained from a variety of public and other sources reasonably available to Environmental Data Resources, Inc. It cannot be concluded from this Report that coverage information for the target and surrounding properties does not exist from other sources. NO WARRANTY EXPRESSED OR IMPLIED, IS MADE WHATSOEVER IN CONNECTION WITH THIS REPORT. ENVIRONMENTAL DATA RESOURCES, INC. SPECIFICALLY DISCLAIMS THE MAKING OF ANY SUCH WARRANTIES, INCLUDING WITHOUT LIMITATION, MERCHANTABILITY OR FITNESS FOR A PARTICULAR USE OR PURPOSE. ALL RISK IS ASSUMED BY THE USER. IN NO EVENT SHALL ENVIRONMENTAL DATA RESOURCES, INC. BE LIABLE TO ANYONE, WHETHER ARISING OUT OF ERRORS OR OMISSIONS, NEGLIGENCE, ACCIDENT OR ANY OTHER CAUSE, FOR ANY LOSS OF DAMAGE, INCLUDING, WITHOUT LIMITATION, SPECIAL, INCIDENTAL, CONSEQUENTIAL, OR EXEMPLARY DAMAGES. ANY LIABILITY ON THE PART OF ENVIRONMENTAL DATA RESOURCES, INC. IS STRICTLY LIMITED TO A REFUND OF THE AMOUNT PAID FOR THIS REPORT. Purchaser accepts this Report "AS IS". Any analyses, estimates, ratings, environmental risk levels or risk codes provided in this Report are provided for illustrative purposes only, and are not intended to provide, nor should they be interpreted as providing any facts regarding, or prediction or forecast of, any environmental risk for any property. Only a Phase I Environmental Site Assessment performed by an environmental professional can provide information regarding the environmental risk for any property. Additionally, the information provide in this Report is not to be construed as legal advice.

Copyright 2020 by Environmental Data Resources, Inc. All rights reserved. Reproduction in any media or format, in whole or in part, of any report or map of Environmental Data Resources, Inc., or its affiliates, is prohibited without prior written permission.

EDR and its logos (including Sanborn and Sanborn Map) are trademarks of Environmental Data Resources, Inc. or its affiliates. All other trademarks used herein are the property of their respective owners.

423206

23031 Cajalco Road Perris, CA 92570

Inquiry Number: 6086001.6 June 11, 2020

# The EDR-City Directory Image Report



6 Armstrong Road Shelton, CT 06484 800.352.0050 www.edrnet.com

#### **TABLE OF CONTENTS**

#### **SECTION**

**Executive Summary** 

Findings

**City Directory Images** 

*Thank you for your business.* Please contact EDR at 1-800-352-0050 with any questions or comments.

#### **Disclaimer - Copyright and Trademark Notice**

This Report contains certain information obtained from a variety of public and other sources reasonably available to Environmental Data Resources, Inc. It cannot be concluded from this Report that coverage information for the target and surrounding properties does not exist from other sources. NO WARRANTY EXPRESSED OR IMPLIED, IS MADE WHATSOEVER IN CONNECTION WITH THIS REPORT. ENVIRONMENTAL DATA RESOURCES, INC. SPECIFICALLY DISCLAIMS THE MAKING OF ANY SUCH WARRANTIES, INCLUDING WITHOUT LIMITATION, MERCHANTABILITY OR FITNESS FOR A PARTICULAR USE OR PURPOSE. ALL RISK IS ASSUMED BY THE USER. IN NO EVENT SHALL ENVIRONMENTAL DATA RESOURCES, INC. BE LIABLE TO ANYONE, WHETHER ARISING OUT OF ERRORS OR OMISSIONS, NEGLIGENCE, ACCIDENT OR ANY OTHER CAUSE, FOR ANY LOSS OR DAMAGE, INCLUDING. WITHOUT LIMITATION, SPECIAL, INCIDENTAL, CONSEQUENTIAL, OR EXEMPLARY DAMAGES. ANY LIABILITY ON THE PART OF ENVIRONMENTAL DATA RESOURCES, INC. IS STRICTLY LIMITED TO A REFUND OF THE AMOUNT PAID FOR THIS REPORT. Purchaser accepts this Report "AS IS". Any analyses, estimates, ratings, environmental risk levels or risk codes provided in this Report are provided for illustrative purposes only, and are not intended to provide, nor should they be interpreted as providing any facts regarding, or prediction orforecast of, any environmental risk for any property. Only a Phase I Environmental Site Assessment performed by an environmental professional can provide information regarding the environmental risk for any property. Additionally, the information provided in this Report is not to be construed as legal advice.

Copyright 2020 by Environmental Data Resources, Inc. All rights reserved. Reproduction in any media or format, in whole or in part, of any report or map of Environmental Data Resources, Inc. or its affiliates is prohibited without prior written permission.

EDR and its logos (including Sanborn and Sanborn Map) are trademarks of Environmental Data Resources, Inc. or its affiliates. All other trademarks used herein are the property of their respective owners.

#### **EXECUTIVE SUMMARY**

#### DESCRIPTION

Environmental Data Resources, Inc.'s (EDR) City Directory Report is a screening tool designed to assist environmental professionals in evaluating potential liability on a target property resulting from past activities. EDR's City Directory Report includes a search of available city directory data at 5 year intervals.

#### **RECORD SOURCES**

EDR's Digital Archive combines historical directory listings from sources such as Cole Information and Dun & Bradstreet. These standard sources of property information complement and enhance each other to provide a more comprehensive report.

EDR is licensed to reproduce certain City Directory works by the copyright holders of those works. The purchaser of this EDR City Directory Report may include it in report(s) delivered to a customer. Reproduction of City Directories without permission of the publisher or licensed vendor may be a violation of copyright.



#### **RESEARCH SUMMARY**

The following research sources were consulted in the preparation of this report. A check mark indicates where information was identified in the source and provided in this report.

<u>Year</u>	<u>Target Street</u>	Cross Street	<u>Source</u>
2017	$\checkmark$		EDR Digital Archive
2014	$\checkmark$		EDR Digital Archive
2010	$\checkmark$		EDR Digital Archive
2005	$\checkmark$		EDR Digital Archive
2000	$\checkmark$		EDR Digital Archive
1995	$\checkmark$		EDR Digital Archive
1992	$\checkmark$		EDR Digital Archive
1986	$\checkmark$		Haines Criss-Cross Directory
1979	$\checkmark$		Haines Criss-Cross Directory
1974	$\checkmark$		Haines Criss-Cross Directory
1971			Haines Criss-Cross Directory

#### **FINDINGS**

#### TARGET PROPERTY STREET

23031 Cajalco Road Perris, CA 92570


<u>Year</u>	<u>CD Image</u>	<u>Source</u>	
CAJALCO	RD		
2017	pg A2	EDR Digital Archive	
2014	pg A5	EDR Digital Archive	
2010	pg A9	EDR Digital Archive	
2005	pg A13	EDR Digital Archive	
2000	pg A17	EDR Digital Archive	
1995	pg A19	EDR Digital Archive	
1992	pg A22	EDR Digital Archive	
1986	pg A24	Haines Criss-Cross Directory	
1986	pg A25	Haines Criss-Cross Directory	
1979	pg A26	Haines Criss-Cross Directory	
1974	pg A27	Haines Criss-Cross Directory	
1971	-	Haines Criss-Cross Directory	Target and Adjoining not listed in Source

#### FINDINGS

#### **CROSS STREETS**

No Cross Streets Identified

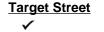
**City Directory Images** 



-

Source EDR Digital Archive

13225	LAKE MATHEWS MULTI SPECIES RES
13245	FLEMING, CHERRY
13385	MOTTA, SKIP
13391	BAUMANN, STEPHEN
13425	FRIEDL, DARREN L
13445	MENDOZA, EDDIE
13515	FRAUSTO, JESUS A
13521	RADWAY, JEFFREY W
13531	
13535	FLEMING, EDMUND T
13539	BELLEPERCHE, BRAD
13580	KNOWLES, RONALD R
16111	DELIA, DOUG D
17679	LAKE MATHEWS FEED & PET SUPPLY
	LAKE MATHEWS GENERAL STORE
17779	LICEA, TEODORO G
17801	THOMAS, PEGGY
17805	STAKE, MARILYN J
17817	JONES, WILLIAM A
17853	RODRIGUEZ, DAVID
17885	NOLASCO, SAMUEL M
17895	MENDEZ, DAVID
17898	AHMAD, ZAHUR
17911	HOWELL, BRYAN D
17940	BERARDINI, VITO
18100	SNOW, MARION V
18160	MOSCOSO, MARIA
18164	SAUCEDO, REYNALDO S
18168	SALAS, DAVID
18174	EMERY, KEVIN T
18178	HUFFMAN, JOHN
18180	NORRIS, PHILLIP A
18186	BROWN, TRINA
18194	VARGAS, SYLVIA
18200	GARCIA, ROLANDO G
18210	TRUJILLO, ERICA
18220	ROCHIN, MARTHA P
18260	CARRILLO, MARIA
18270	KEY, RENEE
18276	RODRIGUEZ, MARIA V
18282	
18286	
18294	GAONA, MIGUEL A
18310	
18318	RYE, JAMES C
18800	SAND HAVEN PINES
20195	RAMIREZ, FRANCISCO M
20211	ALVAREZ, GUADALUPE M
20221	CERVANTES, MARIA E
20245	MANZO, JOSE

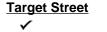


Source EDR Digital Archive

## CAJALCO RD 2017

-

20253 20281	MARTINEZ, GREGORIO F OCHOA, MOISES
20295	MARTINEZ, RENE M
202337	
20385	
20305	,
20433	VELASCO, ALFONSO
20443	VELASCO, ALFONSO
20475	•
20505	
20555	
20572	COAXUM, MATTHEW
20581	BROWN, PAT
20601	MARREN, THOMAS
20645	
20659	
20673	VAZQUEZ, JOSE C
20701	SHIREY, TIM S
20761	RODRIGEZ, JOSE G
20794	BEASLEY, MATTIE M
20810	GARCIA, JOSE
20815	GUSTAFSON, JANE A
20835	ROSALES, NIRETA
20845	ROMO, REBECA
20858	WHITE, RENE
20900	ARAIZA, DANIEL
20914	BRAVO, EVA
20931	)
20934	- ,
20950	, -
21110	MEAD VALLEY MKT
21166	JOHNSON, VICTOR J
21314	
21381	
	BREEDS MARKET & LIQUORS EXPRESSWAY COMPUTERS
21415	PALM LANE COGIC
21413	GUTIERREZ, OSCAR
21434	
21623	
21020	TERRAZAS, LISA
21705	BARBER, ARTHUR
21830	WALES, MARGARTET
21858	MILLER, EDITH
21871	HOLMES, MARCELLUS
21885	
21909	-
21912	MELENDREZ, ALDO P
21962	DEOCHOA, ADELA T
22024	

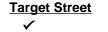


Source EDR Digital Archive

## CAJALCO RD 2017

-

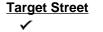
22050	ROMERO, JERRY B
22080	LEE, IM S
22115	BREWSTER, JONATHAN W
22110	LYONS, DALTON J
-	-
22160	BAUTISTA, MIGUEL F
22175	,
22185	
22191	MORALES, JOSE T
22220	PERAZA, MICHAEL
22260	TREJO, ROBERT T
22290	ARMENDARIZ, JOHNNY J
22330	SICAIROS, CARLOS
22370	CHANDLER, ROBERT A
22460	MORENO, SOCCORO
22530	KLUCK, LEANNA
22655	DELACRUZ, STREET
	-
22683	
22765	- ) -
22775	
	GRAYSON, ADRIANA
	STEPHENS, MICHAEL
22791	BAKER, GREGORY P
22820	MCANLIS, JOHN A
22840	VILLALOBOS, JOSE
23031	GUERRERO, ANDREA
23050	PUENTE, HERIBERTO
	VALLE, HERIBERTO P
23051	VALDASO, BLANCA
23052	
23113	
23129	
20120	TIFFANY COACHWORKS INC
23261	AMPM
20201	ARCO TRAVEL ZONE CENTER
	FRONTERA INVESTMENT INC
	UHAUL
23320	
23325	
23332	ECOLOGY AUTO PARTS
23447	TRUSSED INC
23451	AGUILAR, RODRIGO
23453	SCHNEIDER, AMY
	TC CONSTRUCTION COMPANY INC
23459	NELSON, GREGORY L
23471	CARO, ELIDIA C
23473	
23665	
20000	



-

Source EDR Digital Archive

13225	LAKE MATHEWS MULTI SPECIES RES
13245	FLEMING, CHERRY
13385	MOTTA, MARION R
13391	BAUMANN, STEPHEN
13425	FRIEDL, DARREN L
13440	OCCUPANT UNKNOWN,
13445	
13515	FRAUSTO, RALPH A
13521	STOLTENBERG, RONALD L
13531	BARTELS, THOMAS F
13539	-
13580	KNOWLES, RONALD R
13586	PARRISH, CINDY S
13859	MIRON, MARIO
15953	OCCUPANT UNKNOWN,
16111	BLOKZYL, PRISCILLA
16265	OCCUPANT UNKNOWN,
17650	COUNTY OF RIVERSIDE
17662	OCCUPANT UNKNOWN,
17679	LAKE MATHEWS FEED & PET SUPPLY
	LAKE MATHEWS GENERAL STORE
17779	HOOD, ANNABELLE
17801	THOMAS, NANCE M
17805	STAKE, LOWELL F
17817	JONES, WILLIAM A
17831	OCCUPANT UNKNOWN,
17853	SHAW, NATHANIAL
17885	NOLASCO, SAMUEL M
17895	ALCARAZ, CAROLINA
17898	OCCUPANT UNKNOWN,
17911	GETZ, DANIEL F
17940	BERARDINI, VITO
17941	MILLAR, SARA
	MILLER, ADAM J
17981	MIELDAZIS, GEORGE A
18100	SNOW, MARION V
18160	MENDEZ, BENITO
18164	SAUCEDO, REYNALDO S
18168	OCCUPANT UNKNOWN,
18178	ADAMS, MICHAEL P
18180	NORRIS, PHILLIP A
18184	REYES, MANUEL R
18186	BROWN, TRINA
18200	OCCUPANT UNKNOWN,
18210	TRUJILLO, ERICA
18220	MORALES, MARTHA P
18260	CARRILLO, MARIA
18270	MCCALL, TISHELLE
18276	RODRIGUEZ, MARIA V
18282	CHAVEZ, RAMONA S



Source EDR Digital Archive

## CAJALCO RD 2014

-

20415 20443 20475 20495 20505 20551 20555 20572 20581 20601 20645 20659 20673 20701 20721 20761 20761 20780 20794 20795 20810 20815 20835 20845 20845 20858 20875 20900 20914 20931	GAONA, MIGUEL A COLLINS, ANNETTE RYE, JAMES C SAND HAVEN PINES MARTIN, STEVE OCCUPANT UNKNOWN, OCCUPANT UNKNOWN, RAMIREZ, FRANCISCO M ALVAREZ, GUADALUPE M CERVANTES, MARIA E RUIZ, ARNULFO B ARIAZ, EFREN MARTINEZ, GREGORIO F OCCUPANT UNKNOWN, OCHOA, MOISES MARTINEZ, RENE M OCCUPANT UNKNOWN, DEMPSEY, ROGER D SERVILLON, ROBERTO Y GONZALEZ, JUAN R MCHENRY, C OCCUPANT UNKNOWN, DUBOIS, DOLORES HARVEY, STEVE J DICKERSON, HATTIE D BURROWS, JOHN BROWN, PAT MARREN, ARIEL M WALTER, DAVID P ZEBALLOS, ATILIANO VAZQUEZ, JOSE M SHIREY, TIM S RIVAS, ROBERTO RODRIGEZ, JOSE G OCHOA, MARTHA MCCLOUD, WILLIE R FISHER, DALE GARCIA, JOSE GUSTAFSON, JANE A ROSALES, CRISPIN S OCCUPANT UNKNOWN, WHITE, RENE GARCIA, RAFAEL OCCUPANT UNKNOWN, BRAVO, EVA LARA, CLAUDIA
20931 20934	LARA, CLAUDIA ALDRIDGE, JAMES R
20950	
21110	MEAD VALLEY MKT



✓

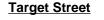
Cross Street

-

Source EDR Digital Archive

## CAJALCO RD 2014

21166	JOHNSON, LULA
21258	SALAZAR, JOSE L
21274	TOVAR, ABDON
21314	DURANT, JAMES E
21321	MORAN, CARLOS
-	BREEDS MARKET & LIQUORS
21381	
o	EXPRESSWAY COMPUTERS
-	PALM LANE COGIC
21454	,
21621	HARB, SALWA
21623	BOOST MOBILE
	MEAD VALLEY FEED
	OCCUPANT UNKNOWN,
21705	BARBER, ARTHUR
21805	OCCUPANT UNKNOWN,
21820	PUENTE, MANUEL
21830	MAIAVA, ELISE
21858	TOWNSEND, MONICA K
21871	HOLMES, MARCELLUS
21885	
21003	,
	RAMIREZ, RIGOBERTO
21912	
21962	DEOCHOA, ADELA T
22024	MAYTORENA, VICTOR
22050	,
22080	,
22095	CARREON, SALVADOR R
22105	VALENZUELA, MANUEL
22113	LEWIS, TASHIANNA
22115	RANSON, WILLIAM
22120	LYONS, DALTON J
22135	PENA, MAGDALENA
22160	RIVERA, OSMIN
22175	HART, STEVEN
22180	OCCUPANT UNKNOWN,
22220	PERAZA, MICHAEL
22260	TREJO, ROBERT T
22290	-
22230	
	CHANDLER, ROBERT A
22370	-
22460	SIFUENTES, RAUL S
22530	RAMSEY, EDGAR K
22647	
22655	DELACRUZ, STREET
22675	MOLINA, BENEDICTO D
22683	ALVAREZ, HECTOR
22697	OCCUPANT UNKNOWN,
22761	MENDOZA, SALVADOR
22765	MULDREW, DJUAN A
22775	FRAIRE, ROBERT




 $\checkmark$ 

#### CAJALCO RD 2014

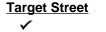
22775	STEPHENS, MICHAEL
22791	BAKER, GREGORY P

- 22810 CAMPOS, RAUL
- 22820 MCANLIS, JOHN A
- 22840 RODRIGUEZ, DIANA
- 22920 OCCUPANT UNKNOWN,
- 23031 GUERRERO, VERONICA
- 23050 NAJAR, ANA PUENTE, HERIBERTO VALLE, HERIBERTO P
- 23051 VALDASO, BLANCA
- 23052 FLORES, ANA
- 23113 ZUNIGA, DAVID R
- 23129 LIMOS BY TIFFANY
- TIFFANY COACHWORKS INC
- 23261 ARCO TRAVEL ZONE CENTER FRONTERA INVESTMENT INC UHAUL
- 23320 WARNER, PAUL N
- 23325 NCS FORMING INC
- 23330 CANNABLISS COOPERATIVE INC
- 23332 ECOLOGY AUTO PARTS
- 23447 TRUSSED INC
- 23451 CRUZ, JOSE R
- 23453 GUEL, CESAR
  - TC CONSTRUCTION COMPANY INC
- 23455 FANN, DAVID M
- 23459 PANTOJA, FRANCISCO J
- 23471 BARRERA, JOSEFINA
- 23473 DELATORRE, ANGEL M
- 23665 CALIFORNIA TRUSS CO



-

13225	LAKE MATHEWS MULTI SPECIES
	OCCUPANT UNKNOWN,
13245	FLEMING, CHERRY
13385	MOTTA, MARION R
13391	BAUMANN, STEPHEN
13425	FRIEDL, DARREN L
13440	VILLANUEVA, R A
13515	FRAUSTO, J
13521	RADWAY, JEFFREY W
13531	BARTELS CONSTRUCTION
	BARTELS, THOMAS F
13535	FLEMING, DONALD A
13539	BELLEPERCHE, JAMIE A
13586	HIRDLER, GARY J
13859	MIRON, MARIO
15953	OCCUPANT UNKNOWN,
16111	OCCUPANT UNKNOWN,
16577	OCCUPANT UNKNOWN,
17650	CAJALCO FIRE STATION
17662	OCCUPANT UNKNOWN,
17679	LAKE MATHEWS FEED & PET SUPPLY
	LAND OF THE HAWK REALTY
17770	TSAI, JAMES C
17779	HOOD, DEANNA M
17805	STAKE, LOWELL F
17817	JONES, WILLIAM A
17831	OCCUPANT UNKNOWN,
17853	OCCUPANT UNKNOWN,
17885	NOLASCO, SAMUEL A
17898	OCCUPANT UNKNOWN,
17911	GETZ, DANIEL F
17940	GRISELDA, M
17941	MILLER, ADAM
17981	MIELDAZIS, NANCY A
18100	SNOW, MARION V
18160	MENDEZ, BENITO
18164	SAUCEDO, REYNALDO S
18168	EDWARDS, KIRK
18178	WISE, BRUCE A
18180	NORRIS, PHILLIP A
	PHIL NORRIS PROFESSIONAL TRMPT
18184	SOTELO, JOAQUIN M
18186	OCCUPANT UNKNOWN,
18194	CARREON, ISRAEL
18200	OCCUPANT UNKNOWN,
18210	MARTINEZ, CONRADO
18220	KNIGHT, BRENDA
18260	HUNT, CALLIE
18270	WHITEHEAD, RICHARD A
18276	CREGGER, WESLEY J




Source EDR Digital Archive

## CAJALCO RD 2010

-

18282 18286 18294 18318 18591 18800 19203 19207 19401 20050 20195 20211 20221 20231 20245 20253 20275 20281 20295 20337 20385 20415 20433 20443 20443 20475 20433 20443 20445 20555 20551 20555 20551 20555 20551 20555 20552 20551 20555 20551 20555 20551 20555 20551 20555 20572 20581 20601 20645 20659 20673 20701 20721 20761 20775 20780 20794 20795 20810 20815 20835 20845	OCCUPANT UNKNOWN, PAYAN, JOSE BONILLA, GERRY RAMIREZ, FRANCISCO M ALVAREZ, GUADALUPE M OCCUPANT UNKNOWN, OCCUPANT UNKNOWN, SOLORZA, RICARDO MARTINEZ, GREGORIO F OCCUPANT UNKNOWN, ESPINOZA, JAIME MARTINEZ, RENE M RIVERA, JUAN Z DEMPSEY, ROGER D REYNOLDS, ROY A SCHWANZ, R OCCUPANT UNKNOWN, BARFOOT, BRYANT
	-
20875	GARCIA, RAFAEL
20895	WILKERSON, WELDON J
20900	
20914	BRAVO, EVA



Source EDR Digital Archive

## CAJALCO RD 2010

-

20931	SANCHEZ, JOSE A
20950	JIMENEZ, MARTIN
21110	MEAD VALLEY MARKET
21166	JOHNSON, BEVERLY L
21258	-
	MARQUEZ, MARIA B
21314	
21381	
21001	EXPRESSWAY COMPUTERS
21/15	PALM LANE COGIC
	TURNER, DONNIE O
	99 CENT STORE
	MEAD VALLEY FEED
21025	VALLELY, NATASHA L
21705	
	BRIBIESCA, ROSA
	TOWNSEND, MONICA K
	FERENENDEZ, FRANK G
	POWELL, IDA B
	OCCUPANT UNKNOWN,
	KEETON, ADAM
22050	
22080	
22095	,
	OCCUPANT UNKNOWN,
22115	
22120	LYONS, DALTON J
	PENA, MAGDALENA
22160	RIVERA, OSMIN
22175	
22180	
22185	
22191	JARAMILLO, GEORGE
22200	OCCUPANT UNKNOWN,
22220	MARQUEZ, RODOLFO
	PERAZA CONCRETE TRANSPORT
22260	TREJO, ROBERT T
22290	ARMENDARIZ, JOHNNY J
22330	GONZALEZ, PEDRO
22370	BOB CHANDLER STEERING
	CHANDLER, ROBERT A
22460	VALADEZ, A
22490	LEDESMA, ESPERANZA P
22530	RAMSEY, EDGAR K
22655	DELACRUZ, STREET
	PEREZ, R
	EVANS, LARRY
22691	
22697	
	· · · · · · · · · · · · · · · ·



-


Source EDR Digital Archive

(Cont'd)

#### CAJALCO RD 2010

22761	MENDOZA, SALVADOR
22765	LYNCH, TIFFANY
22775	STEPHENS, HENRIETTA L
22791	BAKER, GREGORY P
22810	CAMPOS, RAUL
22820	MCANLIS, JOHN A
22840	MARTINEZ, SARA
22920	MARTINEZ, TOMAS G
	TROPICAL GARDENS UNIQUE ORCHID
23031	PENA, CLAUDIA
23050	NAJAR, ANA
	PEREZ, CYNTHIA
	VALLE, HERIBERTO P
23051	VALDASO, BLANCA
23052	FLORES, ANA
23113	GONZALES, BENJAMIN
23129	LIMOS BY TIFFANY
23261	AMPM
	FRONTERA FINANCIAL SVC
	OCCUPANT UNKNOWN,
	NCS FORMING INC
23330	ACEVEDO, ENRIQUE E
23332	
	REYES, VIRGINIA
23453	,
	T C CONSTRUCTION CO INC
23455	POWERS, CHRISTOPHER J
23459	PIERCY, AMANDA
23471	OCCUPANT UNKNOWN,
23473	DELATORRE, ANGEL M
23510	OCCUPANT UNKNOWN,
	2765 2775 2791 2810 2820 2840 2920 23031 3050 3051 3052 3113 3052 3113 3129 3261 3325 3325 3330 23325 3330 23325 3330 23325 23451 23453 23455 23459 23471

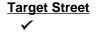
23665 CALIFORNIA TRUSS CO INC



-

Source EDR Digital Archive

13245	ROBSON, MICHAEL
13385	MOTTA, MARION R
13391	BAUMANN, STEPHEN
13425	FRIEDL, DARREN
13440	VILLANUEVA, ALBERT A
13515	FRAUSTO, MARIA D
13521	RADWAY, JEFFREY W
13531	BARTELS, THOMAS F
13535	FLEMING, DONALD A
13539	BELLEPERCHE, JAMIE A
13570	SATHER, EDWARD T
13580	KNOWLES, RONALD R
13586	JAZZ CONNECTION THE
	SANDIDGE, DAVID C
13833	EAKIN, JARMILLA A
13859	MIRON, MARIO
13871	MASON, TERRY
15953	OCCUPANT UNKNOWN,
16035	LAVERNE, OSCAR
16111	FURMAN, PAUL C
16577	OCCUPANT UNKNOWN,
17662	OCCUPANT UNKNOWN,
17679	LAKE MATHEWS FEED & PET SUPPLY
	LAKE MATHEWS GENERAL STORE
17770	TSAI, JAMES C
17779	HOOD, DEANNA M
17801	OCCUPANT UNKNOWN,
17805	STAKE, LOWELL F
17817	JONES, WILLIAM A
17831	ARREOLA, VICTOR M
17853	SNETSINGER, MARK A
17885	NOLASCO, SAMUEL A
17895	STEFFEN, GEORGE E
17898	AHMAD, ZAHUR
17911	GETZ, DANIEL F
17940	CHAPIN, DON
17941	ALVIDREZ, RICK N
17981	MIELDAZIS, GEORGE A
18100	SNOW, MARION V
18164	SAUCEDO, REYNALDO
18168	OCCUPANT UNKNOWN,
18174	HICKS, RICHARD L
18178	SPINNATO, LUANN J
18180	MORRIS, PHILLIP A
18184	REYES, MANUEL
18194	CARREON, SYLVIA
18200	PETERSON, CHARLES J
18220	HODGE, JANICE
18260	VELEZ, MIGDALIA
18276	CREGGER, WESLEY L




Source EDR Digital Archive

## CAJALCO RD 2005

-

18282	RIDENOUR, ROBIN
18286	CABALLERO, FRANCISCA
18294	MCCASKEY, PAMELA D
18310	GARCIA, MARIO
18318	RYE, JAMES C
	SAND HAVEN PINES
18591	LEE, SANG W
19203	BARRIOS, RODOLFO
	PIZZA HUT
19207	OCCUPANT UNKNOWN,
19401	PAYAN, JOSE
	SANTILLAN, FREDY
20050	
20195	OCCUPANT UNKNOWN,
20211	ALVAREZ, GUADALUPE V
	CAMPOS HOME MAKINGS
20221	CERVANTES, ROBERT R
20231	RUIZ, ARNULFO
20253	MARTINEZ, GREGORIO F
20281	OCHOA, MOISES
20295	MARTINEZ, JOSE G
20337	BERNAL, GERARDO
20385	DEMPSEY, ROGER D
20433	ROMO, T
20443	OCCUPANT UNKNOWN,
20475	BARFOOT, BRYANT
20495	SERRANO, CARLOS
20505	FORD, JASON
20572	COAXUM, ROBIN
20581	BROWN, PAT
20601	SIMONS, STEPHANIE
20645	WALTER, JOHN C
20655	MORRIS, JACK R
20659	OCCUPANT UNKNOWN,
20673	ARTEAGA, BLANCA
20680	MARTINEZ, REYES D
20701	RIVERA, ENOS C
20721	RAMIREZ, JESUS M
20761	RODRIGEZ, JOSE G
20780	SIMS, THOMAS L
20795	ROUNDPOINT, HOLLY
20810	RAUDALEZ, JOSE
20815	OCCUPANT UNKNOWN,
20835	ROSALES, CRISPIN S
20845	BARAJAS, ALFREDO
20858	OCCUPANT UNKNOWN,
20895	WILKERSON, WELDON
20900	ESPARZA, FRANCISCO N
20914	•
20931	SANCHEZ, JOSE A

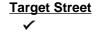


Source EDR Digital Archive

## CAJALCO RD 2005

-

20934	ALDRIDGE, JAMES
20950	MARTIN, GONZALEZ J
21110	MEAD VALLEY MARKET
21166	JOHNSON, BEVERLY L
21321	RODRIGUEZ, ANTONIO
21381	BREEDS MARKET & LIQUOR
	EXPRESSWAY COMPUTERS
21386	EXPRESS DEPOT BUILDERS SUPPLY
21000	TOSCANO, RONALD
21623	MEAD VALLEY FEED
21705	BARBER, ARTHUR
21705	BRIBIESCA, RUBEN
21800	OCCUPANT UNKNOWN,
21830	FERENENDEZ, FRANK G
21871	OCCUPANT UNKNOWN,
	POWELL, IDA B
21909	
21962	SMITH, ELIZABETH B
22024	GALVAN, MANUEL G
22050	OCCUPANT UNKNOWN,
22080	
22095	AVELAR, HILDA M
22099	
22115	
22135	OCCUPANT UNKNOWN,
22160	
22180	OCCUPANT UNKNOWN,
22185	ELLIS, ALBERT W
22191	MORALES, ANTONIO C
22260	TREJO, ROBERT T
22290	ARMENDARIZ, JOHNNY
22370	VILLA, UMBERTO
22460	MARTINEZ, FABIAN
22490	OCCUPANT UNKNOWN,
22530	RAMSEY, EDGAR K
22685	EVANS, LARRY
22691	WORTHLEY, DON
22700	CORAN, DEBRA
	MCCULLOUGH, LORENA
	NEW MILLENIUM AUTO
	WILSON, E
22761	MENDOZA, SALVADOR
22765	STEPHENS, HENRIETTA L
22810	RODRIGUEZ, RODNEY G
22820	MCANLIS, JOHN A
22840	BROWN, KYLE C
22920	MARTINEZ, TOMAS
	TROPICAL GARDENS UNIQUE ORCHIDS
23031	DIAZ, LOURDES
	EDITH CONCRETE PUMPING
	GONZALEZ, LUZ




Source EDR Digital Archive

## CAJALCO RD 2005

-


23050	S K CONCRETE
23051	VALDASO, BLANCA
23052	OCCUPANT UNKNOWN,
23113	GONZALES, BENJAMIN
23320	COOKSEY, ELMER L
23330	OCCUPANT UNKNOWN,
23332	ARLINGTON SHEET METAL CORP
23447	CALIFORNIA TRUSS CO
23451	OCCUPANT UNKNOWN,
23453	PACHECO, MANUEL
23455	FANN, DAVID M
23459	NELSON, GREGORY L
23471	HERNANDEZ, JUAN
23473	VADASZ, ESTHER A
23665	CALIFORNIA TRUSS CO



-

Source EDR Digital Archive

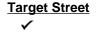
17650	RIVERSIDE COUNTY OF FIRE DEPARTMENT
17679	LAKE MATHEWS FEED & PET SUPPLY
	LAKE MATHEWS FRUIT STAND
18318	SAND HAVEN PINES
20211	ALVAREZ, C
20221	CERVANTES, ROBERT R
20231	GLENN, S L
20253	MARTINEZ, FRANCIS
20295	MARTINEZ, RENE
20401	ADKINS, BRUCE
	ADUSA LOCK & AUTOMOTIVE
20415	
20433	
20443	GONZALEZ, ROBERTO M
20505	FORD, WANDA J
20555	NUTTBROCK, JOHN H
20572	
20581	BROWN, PAT
20601	OCCUPANT UNKNOWN,
20645	
20673	OCCUPANT UNKNOWN,
20701	OCCUPANT UNKNOWN,
20721	
00704	
20761	
20780	
20794	OCCUPANT UNKNOWN,
20795	BRYSON, J P
20858	ROUNDPOINT, LOUISE MESA, E
20050	OCCUPANT UNKNOWN,
20900	JOHNSON, VANESSA
20903	ALDRIDGE, HELEN M
20954	BRYANT, LILLIE M
20350	JOHNSON, SARAH E
21274	-
21314	
21381	BREEDS MARKET & LIQUOR
21386	OCCUPANT UNKNOWN,
21415	
21419	
	TURNERS BOOKS & GIFTS
21425	CAJALCO FUNERAL HOME
	WILEYS GIFT SHOP
21705	BARBER, ARTHUR
21830	
21871	
21885	
21909	
22695	KIRKUS, AL



## CAJALCO RD 2000

-


22697	OCCUPANT UNKNOWN,
22700	MCCULLOUGH, SEABRON
22761	ORTIZ, ANGIE
22765	STEPHENS, H L
22775	STEPHENS, H L
22779	NASH, N
22810	OCCUPANT UNKNOWN,
22820	MCANLIS, JOANN S
22840	OCCUPANT UNKNOWN,
22920	OCCUPANT UNKNOWN,
23050	JUAREZ, JOSE R
23051	CARDWELL, SHANNON
23052	OCCUPANT UNKNOWN,
23113	OCCUPANT UNKNOWN,
23447	SELECT STEEL INCORPORATED
23451	ARNOLD, PAUL
23453	OCCUPANT UNKNOWN,
23455	FANN, DAVID M
23459	OCCUPANT UNKNOWN,
23471	MAGANA, LOIS
23665	CALIFORNIA TRUSS COMPANY



-

Source EDR Digital Archive

13385	CANDIVI, ALBERTO
13395	TOM, BEVERLY
13440	VILLANUEVA, R A
13515	GOUDEAU, GARY
13521	CLARKSON, TROY D
13535	MURDOCK, JUDITH
13539	BELLEPERCHE, BRAD
13570	SATHER, EDWARD T
13580	ARIAS, RICK
13586	
13681	HEDRICK, DIANA
13833	EAKIN, J A
13859	GARCIA, OSWALDO E
16035	LAVERNE, OSCAR
16111	FURMAN, PAUL C
16265	
16577	
17650	COUNTY FIRE STATION
17679	LAKE MATHEWS FEED & PET SUPPLY
	LAKE MATHEWS VIDEO
	OCCUPANT UNKNOWNN
	PAUL DANIELSON
17770	OCCUPANT UNKNOWNN
17779	WARTER, RICHARD A
17805	STAKE, LOWELL F
17831	OCCUPANT UNKNOWNN
17853	ROIG, AMI
17885	ARMSTRONG, KARIN A
17895	STEFFEN, GEORGE E
17911	GETZ, DANIEL F
17940	GUNSING, WALTER
17941	BONNETT, BARI Y
17981	GAM ELECTRICAL & GENERAL CONTR
18100	SNOW, MARION
18160	OCCUPANT UNKNOWNN
18164	SAUCEDO, R
18168	OCCUPANT UNKNOWNN
18174	HICKS, R L JR
18178	SPINNATO, COREY D
18180	NORRIS, PHILLIP A
18184	OCCUPANT UNKNOWNN
18186	OCCUPANT UNKNOWNN
18194	OCCUPANT UNKNOWNN
18200	MCCLAIN, CHARLES G
18210	FERNANDEZ, RAFAEL
18220	CARPENTER, KATHY
18260	FRY, G
18200	WHITEHEAD, RICHARD A
18276	SMITH, SUSAN
18282	OCCUPANT UNKNOWNN
10202	



Source EDR Digital Archive


## CAJALCO RD

-

(Cont'd)

1995

18286	OCCUPANT UNKNOWNN
18300	OCCUPANT UNKNOWNN
18310	NEGRETE, ANGEL
18318	RYE, JAMES C
18550	SERRATO, ROBERTO
18800	CAJALCO NURSERY
19207	
	DUPUIS, STEVEN
19401	
	KLIMPEL, WILMER
19455	OCCUPANT UNKNOWNN
20050	BONILLA, S B
20211	ALVAREZ, C
20231	OCCUPANT UNKNOWNN
20253	MARTINEZ, F
20295	MARTINEZ, RENE
20337	GARCIA, EDGAR
20385	MYLAR, JEANNE
20401	ADKINS, BRUCE
	ADUSA LOCK & AUTOMOTIVE
	GONZALEZ, F N
20415	•
20433	
20433	GONZALEZ, ROBERTO M
20475	BARFOOT, JENNIE R
20495	,
20551	
20555	
20601	OCCUPANT UNKNOWNN
20645	WALTER, ROBERT
20673	MANRIQUEZ, JAIME A
20680	CARMONA, CHRIS P
20701	PARRA, MIGUEL
20721	RAMIREZ, JESUS O
	TURTLETAUB, BERTHA H
20761	BIRDSONG, J
20780	HEMPHILL, C A
20100	JONES, DAVID
20794	MCCLOUD, JOHNNIE
20794	PATTERSON, MARY
20705	-
20795	ROUNDPOINT, LOUISE
20810	OCCUPANT UNKNOWNN
20815	GUSTAFSON, JANE
20835	OCCUPANT UNKNOWNN
20845	GERMAN, ELMER W
20858	GEIGGAR, MELVIN
20900	WEBSTER, A
20931	TAYLOR, N
20934	ALDRIDGE, HELEN M
20950	OCCUPANT UNKNOWNN
21166	JOHNSON, SARAH
·	



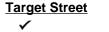
Source EDR Digital Archive

1995

## CAJALCO RD

-


21274	FERNANDEZ, RAFAEL
21314	IVERSON, CHRIS
21381	<b>BREEDS MARKET &amp; LIQUOR</b>
2.001	WESTERN UNION
21419	WHITE, HATTIE M
	,
21425	CALJALCO FUNERAL HOME
	WILEYS GIFT SHOP
21805	BRIVESCA, CARMEN
21830	OCCUPANT UNKNOWNN
21858	TORRES, ADOLFO
21860	OCCUPANT UNKNOWNN
21871	JOHNSON, WILLIAM
21885	CUMMINS, RICHARD
21909	POWELL, WILLIAM S
21962	OCCUPANT UNKNOWNN
22024	GALVAN, MANUEL
-	OCCUPANT UNKNOWNN
22050	
22080	OCCUPANT UNKNOWNN
22095	SWEAT, CURTIS E
22113	OCCUPANT UNKNOWNN
22115	RANSON, WILLIAM
22120	OCCUPANT UNKNOWNN
22175	OUGZIN, MOHAMED
22180	OCCUPANT UNKNOWNN
22185	ELLIS, ALBERT W
22200	BISHOP, DONALD W
22290	CHAVEZ, RAYMOND L
22460	RODERICK, INGRID
22530	RAMSEY, EDGAR K
2200	KEELING, ROY A
	OCCUPANT UNKNOWNN
22685	
22695	KIRKUS, AL
22697	ORTIZ, ANGIE
22700	MCCULLOUGH, SEABRON
22761	HAMPTON, T
22765	,
22775	STEPHENS, H L
22779	OCCUPANT UNKNOWNN
22820	OCCUPANT UNKNOWNN
22840	HENSLEY, HAZEL
22920	GUARACHA, RUTH G
23031	OCCUPANT UNKNOWNN
23050	KEY, ESTRAL P
23051	OLIVAREZ, LEONOR
23451	SCHNEIDER, C
23451	SMITH, ROBERT S
	-
23455	
23459	
23665	CALIFORNIA TRUSS CO



-

Source EDR Digital Archive

13395	TOM, B
13521	CLARKSON, TROY D
13570	-
13586	
13681	
16035	,
16111	
-	
16577	
17650	
17679	
	LAKE MATHEWS FEED
	REAL EST MERCHANTS
17779	WARTER, RICHARD A
17831	EDDINGS, RUTH
17885	SMITH, KAREN
17940	BEYER, V M
17981	G A M ELECTRICAL
18100	SNOW, MARION
18168	GRIFFITH, LYNFORD
18174	
18276	
18300	
18550	PINE HILL FARMS
10000	RYE, NEAL
	SERRATO, ROBERTO
18800	CAJALCO NURSERY
19401	H B RANCH
10401	KLIMPEL, WILMER
20211	
20253	MARTINEZ, F
20200	ZAINOS, RODRIGO
20295	ROBERTS, GAIL
20295	ADKINS, BRUCE
20401	ADUSA LOCK
20422	
20433	STEWART, C E
20572	
20581	MODERN OFFICE TECH
20645	WALTER, ROBERT
20680	,
20701	
20721	CARILLO, TITO
	HAMMONS, NORVELL
	RAMIREZ, JESUS O
20761	BIRDSONG, J
	LACEY, LEROY
20780	HEMPHILL, C A
	JONES, DAVID
20795	BURNETT, MICHAEL
	ROUNDPOINT, LOUISE
20810	KIDD, L



Source EDR Digital Archive

#### CAJALCO RD 1992

-

(Cont'd)

00005	
20835	IRON MASTER
20845	• = · · · · · · , = = · · · = · ·
21110	
21166	
21381	WESTRN UNION PCK UP
21425	
21805	BRIVESCA, CARMEN
21830	MENDOZA, T
21909	POWELL, WILLIAM S
22024	GALVAN, MANUEL
22095	SWEAT, CURTIS
22120	WILLIAMS, LEE
22180	TRILLO, SANDRA
22185	WILSON, JOHNNA
22200	BISHOP, DONALD W
22460	RODERICK, INGRID
22695	KIRKUS, AL
22700	LOYD, VERNA
	MCCULLOUGH, SEABRON
	PAYNE, MONIQUE
	TILLMAN, LEE
22761	HAMPTON, T
22765	STEPHENS, H L
22840	HENSLEY, H
23031	ARNOLD, CARRIE
23113	MORONES WELDG&IRON
23451	SCHNEIDER, C
23453	SMITH, ROBERT S
23455	FANN, DAVID
23510	PERRIS LUMBER CO

23665 CA TRUSS CO

Target	Street
~	

-

Source Haines Criss-Cross Directory

CAJAL	CO RD	1986
-------	-------	------

11305	****	w	a la
22024	GALVAN LORRAINE	657-9525	1
	GALVAN MANUEL	657-8525	
22050	XXXX	00	
22072	XXXX	00	
22080	SPEAR CHAS L	857-1540	9
22160	XXXX	00	
22175	XXXXX	00	
22180	XXXX	00	
22480	RODERICK INGRID	663-5225	8
22630	NICOSIA CAROL A	657-8856	4
	NICOSIA FRANK JR	667-8858	
22876	XXXX	00	
22891	XXXX	00	
22687	JOHNSTON WOODROW	657-8124	3
22700	MCCULLOUGH SEABRON	657-6582	

<b>Target</b>	Street
$\checkmark$	

-

Source Haines Criss-Cross Directory

CAJALO	CORD	92370 CONT
22785	XXXX	00
22775	STEPHEN9 HARDY	857-1385 + 6
22620	XXXX	00
22840	XXXX	00
23031	ARNOLD CARRIE	857-6259
23050	DICK CLIFTON	857-5506
23051	DELAOARZA A	943-2494 +0
23052	ADAM9 O L	943-1229 3
23113	XXXX	00
23264	XXXX	00
23280	XXXX	00
23330	XXXX	00
23451	SCHNEIDER EDW	943-1184 3
23463	9MITH ROBT 8	943-2880 4
23459	LARSON DONALD C	857-8865
	LARSON MARY R	857-8685
23471	RITCHIE DARRELL	657-1516 2
23473		857-4785 5
23510	HERNANDEZ ANDREY	
23685	CA TRUSS CO	657-7401 5
	UPTONACCONNELL	
-	18 BU9 138 R	

Target	Street
$\checkmark$	

-

6	22050	VASQUEZ RAY G	657-8576 8
4	22080	SPEAR CHARLES L	657-1540+9
_	22160	PEARSON RUTH M	657-2622
7	22175	SINCLAIR KENNETH	785-5524 8
	22180	WILLIAMS M C	657-1381+9
	22460	RODERICK INGRID	653-5225 8
6	22530	XXXX	00
	22675	EVANS BARBARA P	657-2242
	22700	MCCULLOUGH SEABRON	657-6592 6
6	22775	XXXX	00
8	22840	MATLAND MAXINE-REV	657-3493 7
5	23031	ARNOLD CARRIE	657-6259
_	*	CARRIES HSE BUTY 1	657-8034 8
5	23050	DICK CLIFTON	657-5505
	23052	XXXX	00
1	23113	OLIVAREZ GUADALUPE	657-5416+9
	23246	the set and the set of the set of the	657-7792+9
	23264	XXXX	00
	23280	XXXX	00
5	23330	ROSSER RONALD L	657-2311 8
	23451	VANHAUTE DAVID	657-2062+9
	23453	WALKER CLIFFORD	657-3717 5
1	23459	LARSON DONALD C	657-6665
	23471	VADASZ WM	653-8825 7
8	23665*	UPTON&ODONNELL	657-3828
	*	15 BUS 97 RES	23 NEW
	La		

Target	Street
$\checkmark$	

\_

Source Haines Criss-Cross Directory

2	1	2	1	6	0		P	E	1	1.F	2	5 (	10	1	1	RI	U	T	н		M	1			é	5	7	-	2	6	2	2				
2	1	21	L	8	0		۷	E	1	41	18	31	. 6		1	GI	E	0		Н					6	5	7	-	-5	9	4	4				
2	1	24	4	6	0		ι	U	١.	11	11	V.	F	Ē	2	A	N	K							6	5	7	!	.6	3	5	6				
2	2	2 1	5	3	0		U	M	1)	[	2	Ē	;	Ę	Ē	RI	L	I	N	D	A				é	5	7	-	2	7	0	0	+ 4	4		
2	2	2 (	5	7	5		E	٧	1	11	1	5	E	31	4	RI	B	٨	R	۵		P	1		6	5	7	-	2	2	4	2				2
2	2	? '	7	0	0	*	C	A	١.,	] /	11	. (	;(	)	1	M	0	Т	E	L					6	5	7	-	5	2	2	2				there is
2	2	27	7	7	5		C	C	) (	. t	. 1	1	15	ŝ	(	G,	٨	8	R	I	E	L			6	5	7	-	4	0	5	2				
2	1.1	3 (	)	3	1		A	R	h	10	)(	. [	)	(	1	A	RI	R	I	E					E	5	7	-	6	2	5	9				
						*	C	A	R	t F	1	E	: 5	ŝ.	1	43	Ś		0	F		B	T	Y	26	5	7	-	8	0	3	4				
																									6											
2	(m)	(	)	5	2		Δ	C	1	L P	15	5	0	ž	1	L									6	5	7	-	7	2	2	6	+4	4		
2	(id	5 ]	1	1	3		Μ	C	F	: /	1	20	)E	ħ	V	1	R	1	Н						6	5	7	-	3	8	5	2				
2	143	12	2	6	4			X	)	()	()	¢													C	0	f.									
2	11	13	3;	2	0		C	0	C	)  K	15	5 E	Y	P	1	EI	LI	M	E	R					6	5	7	-	2	3	7	0	+ 4	4		
2	3	4	+!	5	1		G	U	1	N	Ih	4	C	:0	)†	VI	N	I	E						6	5	7	-	3	7	8	5	+ 4	4		2
							L	A	M	P	E	R	1		1	41	4	X							6	5	7	-	2	5	8	6				-
2	143	4	+!	5	3		M	A	T	ŀ	18	•	is		C	)(	01	U	G	L	A	S			6	5	7	-	6	1	2	6	+ 4	4		1
2	3	4	•	5	9		L	A	R	15	10	1	l	C	)(	10	V.	۵	L	0		C			6	5	7	-	6	6	6	5				
2	3	16	51	6	5	*	U	P	T	C	) [	18	0	10	)(	)	N	N	E	L	L				6	5	7	-	3	8	2	8				
						-						A							-																	
						*			1	3	1	8	U	15	5				6	7		R	E	S		2	4		M	1	IE	IEW	IEW	IEW	IEW	IEW

## **APPENDIX E**

## **REGULATORY AGENCY RECORDS**





# County of Riverside DEPARTMENT OF ENVIRONMENTAL HEALTH

STEVE VAN STOCKUM, DIRECTOR

#### **RELEASE OF RECORDS RESPONSE**

June 22, 2020

Service Request No: 47970

AEI Consultants 1773 W. Evergreen St. Rialto, CA 92377 Attn: Robert Ibarra

Your request concerning **Hazardous Materials Management Records** has been received and a file search has been conducted. The appropriate action has been taken.

Site Address	City	Records Found				
23031 & 23051 Cajalco Rd.	Perris	🗆 YES 🖾 NO				
THIS IS NOT AN INVOICE	Estimated Cost	\$0.00				

If no records are found, no further action will be taken.

If records are found, please contact our office at (951) 358-5055 to schedule a file review appointment. Records will be available for 30 days from the date of this letter, after which a new Records Request will need to be submitted.

\*\* There is a clerical records research fee of \$.50 for the first page, plus \$.10 per additional

page \*\*Records will not be made available until this fee is paid\*\*

Other fees may apply

Note: Additional time for processing may be required

#### Appointments are scheduled in one (1) hour increments, not to exceed two (2) hours.

Environmental Protection & Oversight Division Hazardous Materials Management Branch Attn: Records Management P.O. Box 7909 Riverside, CA 92513-7909 Ph: (951) 358-5055 Fax (951) 358-5342

\*additional fees may include costs for appt. cancellation/no show, time per service, scan/fax/mail of documents, cd/dvd

4065 County Circle Drive, Room 104, Riverside CA 92503 (951) 358-5055 Fax (951) 358-5342 Mailing Address: P.O. Box 7909, Riverside, CA 92513-7909

www.rivcoeh.org



# County of Riverside DEPARTMENT OF ENVIRONMENTAL HEALTH

#### STEVE VAN STOCKUM, DIRECTOR

June 22, 2020

Due to the ongoing COVID-19 national state of emergency, and Orders by the Riverside County Health Officer, the Riverside County Department of Environmental Health has closed all of our offices to the public and requested that our employees work remotely to support you.

Records Request services will continue to be available but please be patient with us and understand that staff is limited.

Responses will be provided **temporarily via email** and will resume to response via US Mail once the pandemic has rectified.

During this time records will be provided in four different ways after fees are paid.

- 1) Email Only small files no larger than ¼ inch qualify
- 2) US Mail files that are appropriately sized for mailing will qualify
- 3) USPS / FedEx larger files that are unable to be mailed via US Mail will be shipped at the requestor's expense
- 4) Pick Up By appointment only

For questions please call (951) 358-5055 or visit our website for information www.rivcoeh.org

Environmental Protection & Oversight Division Hazardous Materials Management Branch Attn: Records Management P.O. Box 7909 Riverside, CA 92513-7909 Ph: (951) 358-5055 Fax (951) 358-5342

\*additional fees may include costs for appt. cancellation/no show, time per service, scan/fax/mail of documents, cd/dvd

4065 County Circle Drive, Room 104, Riverside CA 92503 (951) 358-5055 Fax (951) 358-5342 Mailing Address: P.O. Box 7909, Riverside, CA 92513-7909

www.rivcoeh.org



# Assessor - County Clerk - Recorder Riverside County, CA

HOME PROPERTY SEARCH E-FORMS CONTACT US ACR HOME

BACK	VIEW TAX INFO	VIEW SIMILAR SALES	VALUE HISTORY

**General Information** 

Property Address	23031 CAJALCO RD PERRIS, CA 92570			
Assessment No. (PIN)	317140044			
APN (GeoCode)	317140044			
Property Type	Single Family Dwelling			
TAG	098-055 VAL VERDE USD			
Acreage	0.60			
Doing Business As				
Legal Description				
.60 ACRES NET IN PAR 1 PM 096/086 PM 16093 SubdivisionName PM 16093 Acres 000.60 NET LotType Parcel Parcel 1 RecMapType				



PROPERTY REPORT

### **Transfer History**

.

Parcel Map MapPlatB 096 MapPlatP 086

Date	Document #	Sale Price
3/22/2016	2016-0111207	\$263,000
5/6/2011	2011-0202777	\$0
2/28/2005	2005-0161283	\$0
1/18/2001	2001-0020464	\$0
10/29/1999	1999-0478521	\$125,000
12/23/1993	1993-0512825	\$67,500
9/27/1993	1993-0376240	\$0
11/10/1992	1992-0429365	\$0
8/7/1991	1991-0271085	\$0
10/8/1981	1981-0190448-S	\$0
10/8/1981	1981-0190448-S	\$0

## Buildings

Building 1

Floor Areas Structura		Structural	Elements	Units/Cost	S
DE	SCRIPTION	TYPE	GROSS	FINISHED	CONSTRUCTION
Ma	ain Dwelling	Ground	1993.00	1993.00	Wood or Light Steel (D)
At	tached Garage	Ground	368.00	368.00	Wood or Light Steel (D)

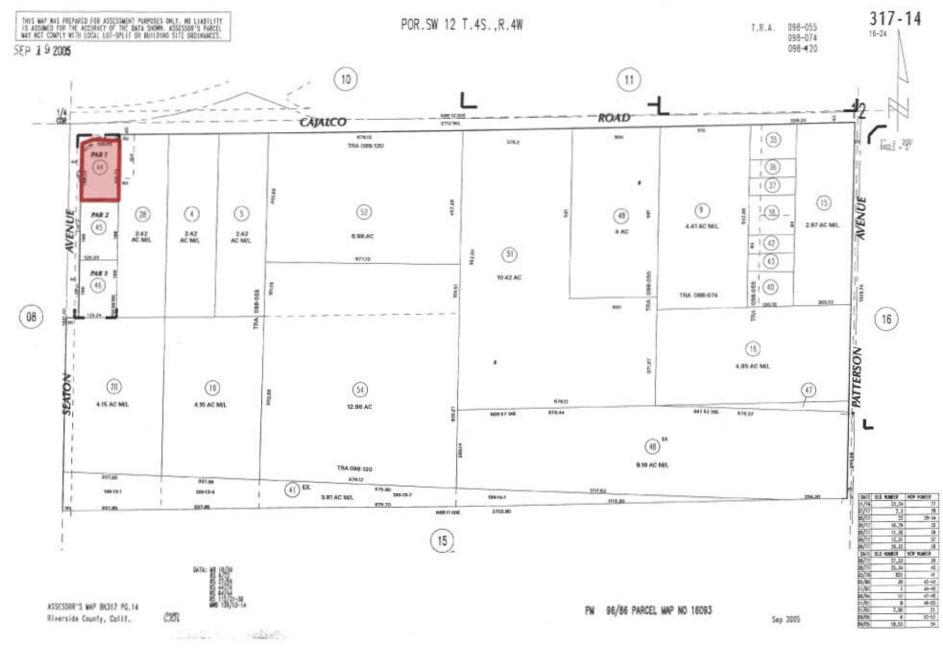
Address	23031 CAJALCO RD	Total Area	2361.00
Grade	Single Family Dwelling		
Year Built	1967	•	
٩		•	
eatures			

Code	Code Description	Year	Size	Quality	Cond. Details	Percent
YARD IMPROVEMENT	Yard Improvement (RCN)	1967	Replacement Cost New - 2838.00	N/A	Average	100.00 %
POOL	Pool (RCN)	1967	Replacement Cost New - 0.00	Average	Average	100.00 %
₄ _and						•
Primary Use	Land Type	nd Type			e Eff.	Depth
Residential	LandLine 01 / 317140044 / Res	idential	0.60	126.00	207.	00

Copyright 2020 by Aumentum Technologies

Terms Of Use Privacy Statement CR2

https://ca-riverside-acr.publicaccessnow.com/PropertySearch/Valuation.aspx?p=317140044&a=317140044&m=



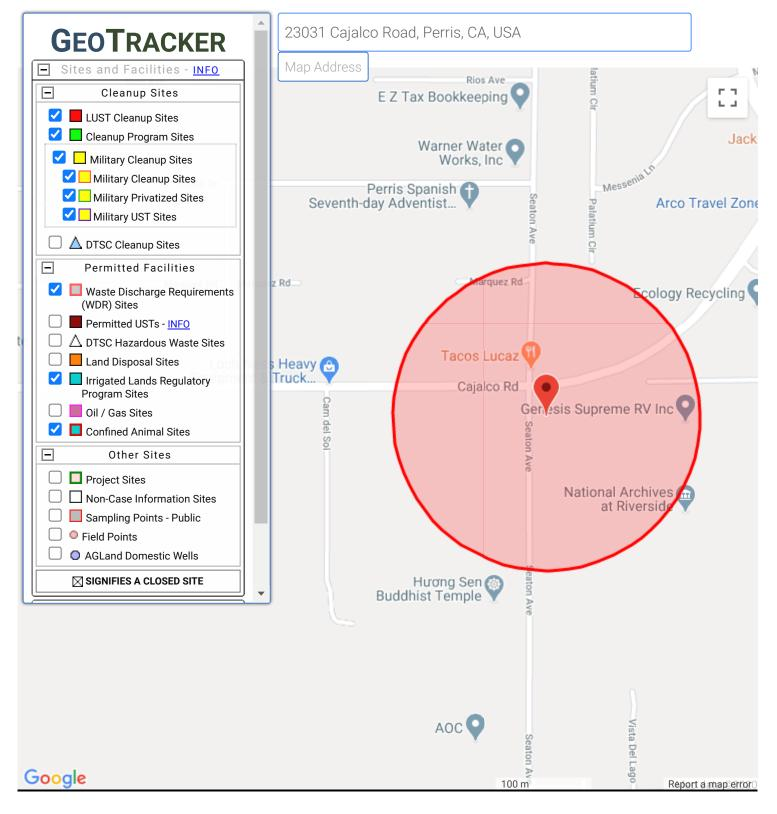
.

.

11

.

GeoTracker





Jared Blumenfeld Secretary for Environmental Protection Department of Toxic Substances Control

Meredith Williams, Ph.D., Director 1001 "I" Street P.O. Box 806 Sacramento, California 95812-0806



*Gavin Newsom* Governor

### **Facility Search Results**

#### Selection Criteria:

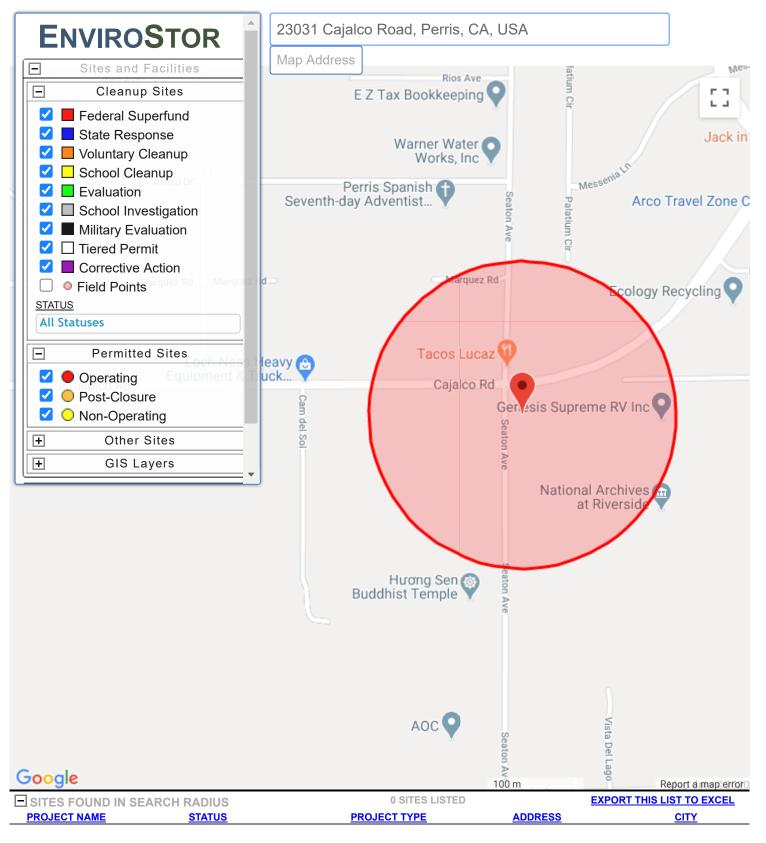
	Facility:		
	Search on:	Physical Address	
	Street:	cajalco	
	City:	perris	
	Zip:	92570	
	Status:	Active and Inactive	
	Sort Direction:	asc	
	Sorted By:	EPA ID	
	<b>Records Found:</b>	26	
	Ado	Iress	
OPERTIES	22180 CAJALCO RD		

EPA ID Number	Name	Address	City	Zip
CAC001362160	HUD INTOWN PROPERTIES	22180 CAJALCO RD	PERRIS	925700000
CAC002101808	INTOWN PROPERTIES INC/HUD	20835 CAJALCO RD	PERRIS	925700000
CAC002272457	LESTER BALDWIN	21020 CAJALCO RD	PERRIS	925700000
CAC002566553	I SAKIOKA LLC	18300 CAJALCO RD	PERRIS	92570
CAC002579899	VERIZON CALIF INC	SE CORNER OF CAJALCO S & BROWN ST	T PERRIS	92570
CAC002614252	BECKY GETZ	17911 CAJALCO RD	PERRIS	925709104
CAC002643267	TC CONSTRUCTION	23453 CAJALCO RD	PERRIS	92570
CAC002659053	RYDER TRUCK RENTAL INC	SE CORNER CAJALCO RD & PERRIS WOOD RD		92570
CAC002694590	COUNTY OF RIVERSIDE	22700 CAJALCO RD	PERRIS	92570

CAC002826456	LOUIS LAWRENCE	17662 CAJALCO RD.	PERRIS	92570
CAC002826457	LOUIS LAWRENCE	17662 CAJALCO RD.	PERRIS	92570
CAC002871256	METROPOLITAN WATER DISTRICT OF SOUTHERN CALIFORNIA	DAY STREET & CAJALCO ROAD	PERRIS	92570
CAC002923813	MCANLIS, JOANN	22820 CAJALCO ROAD	PERRIS	92570
CAC003000502	WARNER WATER WORKS INC.	23320 CAJALCO ROAD	PERRIS	92570
CAL000070504	ADUSA	20401 CAJALCO RD	PERRIS	925700000
CAL000139275	CALIFORNIA TRUSFRAME LLC	23665 CAJALCO RD	PERRIS	925700000
CAL000286469	AAA EGG FARMS PULLET RANCH	18310 CAJALCO RD	PERRIS	92570
CAL000331931	ARCO TRAVEL ZONE	23261 CAJALCO EXPY	PERRIS	925709842
CAL000342625	LIMOS BY TIFFANY INC DBA TIFFANY COACHWORKS	23129 CAJALCO RD	PERRIS	925707298
CAL000343988	TC CONSTRUCTION COMPANY INC	23453 CAJALCO RD	PERRIS	925708435
CAL000357389	ECOLOGY AUTO PARTS INC	23332 CAJALCO RD	PERRIS	925707252
CAL000405975	WARNER WATER WORKS INC	23320 OLD CAJALCO RD	PERRIS	92570
CAL000406450	BEN CLYMER'S THE BODY SHOP PERRIS INC DBA TIFFANY COACH BUILDING	23129 CAJALCO RD	PERRIS	92570
CAL000428399	ECOLOGY RECYCLING SERVICES LLC	23332 CAJALCO RD	PERRIS	92570
CAL000428623	GENISIS SUPREME RV INC	23129 CAJALCO RD	PERRIS	92570
CAL000452374	SPEEDY LUBE LLC	23261 CAJALCO RD	PERRIS	92570

The Department of Toxics Substances Control (DTSC) takes every precaution to ensure the accuracy of data in the Hazardous Waste Tracking System (HWTS). However, because of the large number of manifests handled, inaccuracies in the submitted data, limitations of the manifest system and the technical limitations of the database, DTSC cannot guarantee that the data accurately reflect what was actually transported or produced.

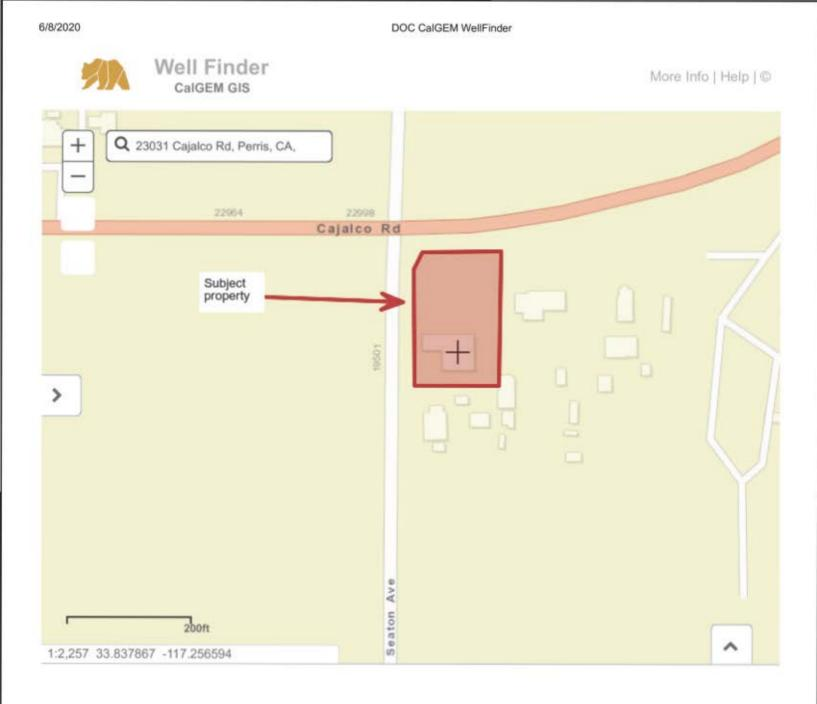
#### Report Generation Date: 06/08/2020



## **APPENDIX F**

## **OTHER SUPPORTING DOCUMENTATION**









EUSDOT PHMSA. All rights reserved.

## APPENDIX G QUALIFICATIONS



#### Robert Ibarra – Project Manager, Due Diligence

B.S. – Environmental Science, San Diego State University (SDSU)

Mr. Ibarra provides his expertise in environmental project management, consulting, and due diligence services to ensure ASTM compliance and satisfaction of client requirements for Phase I Environmental Site Assessments (ESAs), Environmental Transaction Screens, Regulatory Database and Historical Records Reviews for large and small scale industrial, commercial, multi-tenant residential, and rural properties.

Project experience for Mr. Ibarra includes:

- Phase I Environmental Site Assessments
- Limited Environmental Site Assessments
- Environmental Transaction Screens
- Records Research with Risk Assessments
- Regulatory Database Reviews
- Historical Records Reviews

Mr. Ibarra worked as an SDSU Ambassador for three years during his time at SDSU providing continued excellent customer service. As a Due Diligence Project Manager, he provides project management and technical expertise to ensure ASTM compliance and satisfaction of client requirements in the California and Nevada areas.



#### Edna M. Picciolini – National Client Manager

B.A. – Environmental Sciences, Northwestern University, 1995

Illinois Department of Public Health Asbestos Inspector USEPA Accredited Asbestos Building Inspector

Ms. Picciolini has served as a National Client Manager, Senior Project Manager and Group Leader, overseeing all aspects of Environmental Due Diligence, including Phase I Environmental Site Assessments (ESAs), Phase II ESAs, and Regulatory Compliance Ms. Picciolini has 22 years of environmental consulting experience. Audits. Her responsibilities have included coordinating Phase I Environmental Site Assessments (ESA) and Industrial Hygiene operations and managing national client accounts for sites throughout the United States, Canada and Mexico. Ms. Picciolini has produced several national client report formats for Phase I ESAs, as well as NEPA reports. She has prepared a Quality Assurance/Quality Control (QA/QC) database to track the report writing performance of internal staff. Her experience includes writing proposals, overseeing project budgets, invoicing, and reviewing Health and Safety Plans, Phase I ESAs, Asbestos and Lead Survey Reports, reviewing and writing Federal Communications (FCC) NEPA Compliance Checklists and FCC Environmental Assessments (EAs), and performing Phase I ESAs, asbestos surveys, mold inspections, hazardous materials surveys and compliance audits. She has been responsible for overall QA/QC of Phase I ESAs, Phase II ESAs, and Asbestos Surveys for multiple clients and portfolios. Ms. Picciolini has performed and managed Phase I ESAs on varied property types including retail shopping centers, commercial office buildings, high-rise structures, medical clinics, medical office buildings, manufacturing sites, industrial/warehouse structures, gas stations, automotive service stations, marinas, retail strip malls, multi-family residential buildings, railroad yards, airports, bulk oil storage terminals, cemeteries, funeral homes, and vacant parcels.

Ms. Picciolini's experience also includes FESOP and Title V air permitting, air emissions inventories, and a thorough knowledge of Comprehensive Environmental Response, Compensation, and Liability Act issues and reform options; Illinois Responsible Property Transfer Act (IRPTA) applicability; Risk Management Planning (RMP); Resource Conservation and Recovery Act (RCRA); Emergency Prevention and Community Right-To-Know Act (EPCRA) regulations; asbestos surveys; mold surveys; hazardous materials surveys, and project management.

Ms. Picciolini has a thorough knowledge of health and safety issues and regulations. She has provided Occupational Safety and Health Administration (OSHA) Asbestos Awareness Training to clients and in-house personnel, and has provided mentoring and training to junior staff. She has successfully managed and/or completed numerous multi-site portfolios within project budgets and under strict deadlines.



Project experience for Ms. Picciolini includes:

- **GMAC Commercial Mortgage Corporation** Managed many multi-site portfolios of Phase I ESAs including healthcare, and emissions testing facilities throughout the State of Illinois. These projects were performed for re-financing purposes and identified recognized environmental conditions (RECs) associated with these sites. Provided client consultation regarding next steps for Phase II ESAs.
- **Confidential Client** Managed major telecommunications account that involved over 1,300 projects, including FCC Checklist reports, FCC EAs, Phase I ESAs, and Phase II investigations, including asbestos surveys.
- **GuernseyBel** Conducted air emissions inventory and completed the Illinois Environmental Protection Agency annual emissions summary report for a regional food topping manufacturer.
- Confidential Client Completed desktop reviews of prior environmental reports, historical record reviews and database reports for 950 properties. Risk analysis of each property was performed, with information summarized in an access database. Calculated worst case environmental liability loss.
- **Confidential Client** Maintained monthly reporting requirements for an active site remediation system. Activities include submitting wastewater effluent reports in connection with the industrial waste permit for an on-site remediation system.
- **Confidential Client** Performed compliance reviews for a national drugstore's distribution warehouse facilities and an equipment rental company in Illinois, Wisconsin, and Indiana. Responsibilities included determination of compliance status and developing company-wide compliance manual.
- **Confidential Client** Prepared EAs pertaining to flood plain, wetland, archaeological, and historical issues. Acted as liaison between local telecommunications clients and United States Army Corps of Engineers, Natural Resources Conservation Service, State Historic Preservation Agency, and local agencies.
- **LaSalle Investment Management**: Managed multiple Phase I ESAs, Asbestos and Lead Surveys, and Phase II ESAs for various properties throughout the United States and Canada for purchase and sale. Inspections were performed to current ASTM Standards.
- **Military Housing** Conducted Mold Surveys in the southeast to support the privatization of base housing.
- **Client Management: Various** Managed multiple portfolios of Phase I ESAs, Asbestos and Lead Surveys, and Phase II ESAs for various properties throughout the United States, Mexico and Canada for purchase, sale and refinances. Inspections were performed to current ASTM Standards. Performed staff training, prepared report formats, project management, staff assignments, report reviews, and client communications throughout the projects. Ensured projects



were performed within budget and timelines. Communicated updates to the client and provided consultation regarding next steps. Oversaw Phase II proposals and completion of Phase II ESAs. Analyzed subsurface data to determine if a reported release had occurred and next steps. Prepared or reviewed Health and Safety Plans for each project determining whether various safety issues were adequately addressed for on-site staff performing assessments.

- **Walgreen Co.** Oversaw Due Diligence Services for a National Retail Drug Chain Account. Duties included training staff, overseeing all reporting, tracking, maintaining, developing, and providing training to the account. Oversaw project proposals, budgets, client contacts and updates, as well as made sure client performance standards were met. Sites were located throughout the United States and Puerto Rico.
- **Confidential Client** Performed a Visual Survey for suspect microbial growth on drywall, which included cuts to drywall throughout the structure. The Survey was performed for an insurance carrier to determine if the moisture infiltration was occurring in several areas, or was isolated to one portion of the building.
- **Equity** Prepared an Asbestos and Hazardous Material Survey for a defunct power plant. Oversaw basement dewatering, hazardous material identification removal, and asbestos abatement contractors throughout the project, which spanned over one year and was valued at over \$3 million in total cost. Oversaw obtaining de-watering permits from the local municipalities, as well as compliance with local, state and federal regulations throughout the project.
- Lillibridge Healthcare Services, Inc.- Provided OSHA Asbestos Awareness Training to maintenance personnel and established a Corporate Asbestos Management Plan for a healthcare property management company.
- **Albertson's** Performed an Asbestos and Hazardous Material Survey for a defunct bakery building slated for demolition. Provided detailed reporting and drawings for asbestos removal cost estimates.

#### SPECIALIZED EDUCATION

Site Remediation 40 Hour HAZWOPER Training Construction Safety 10 Hour OSHA Training Confined Space Training



## **APPENDIX H**

## LIST OF COMMONLY USED ABBREVIATIONS



UNITS			
μg/L	Micrograms per Liter	pCi/L	PicoCuries per Liter
mg/kg	Milligrams per Kilogram	ppb	Parts per Billion
mg/L	Milligrams per Liter	ppm	Parts per Million

#### **ABBREVIATIONS AND ACRONYMS**

ADDREVIE			
АСМ	Asbestos-Containing Material	NESHAP	National Emission Standards for Hazardous Air Pollutants
ADJ	Adjacent site	NFA	No Further Action
AEI	AEI Consultants	NFRAP	No Further Remedial Action Planned
AHERA	Asbestos Hazard Emergency Response Act	NLR	No Longer Reporting
APN	Assessor's Parcel Number	NOV	Notice of Violation
AST	Aboveground Storage Tank	NPL	National Priorities List
AUL	Activity and Use Limitation	O&M	Operations and Maintenance
bgs	Below Ground Surface	OEC	Other Environmental Considerations
BTEX	Benzene, Toluene, Ethylbenzene, and Xylenes	OSHA	Occupational Safety and Health Administration
CERCLA	Comprehensive Environmental Response Compensation and Liability Act	РСВ	Polychlorinated Biphenyl
CERCLIS	Comprehensive Environmental Response Compensation and Liability Information System	PCE, PERC	Perchloroethylene, Tetrachloroethylene, Tetrachloroethene
CESQGs	Conditionally Exempt Small Quantity Generators	RCRA	Resource Conservation and Recovery Act
COC	Contaminant of Concern	REC	Recognized Environmental Condition
CREC	Controlled Recognized Environmental Condition	RP	Responsible Party
EC	Engineering Controls	SDS	Safety Data Sheet
EDR	Environmental Data Resources, Inc.	SEMS	Superfund Enterprise Management System
EPA	Environmental Protection Agency	SF	Square Footage/Square Feet
ERIS	Environmental Risk Information Services	SP	Subject Property
ERNS	Emergency Response Notification System	SQG	Small Quantity Generator
ESA	Environmental Site Assessment	SWLF	Solid Waste Landfill
GPR	Ground-Penetrating Radar	SVOC	Semi-Volatile Organic Compound
HREC	Historical Recognized Environmental Condition	TCE	Trichloroethylene, Trichloroethene
HVAC	Heating, Ventilation and Air Conditioning	ТРН	Total Petroleum Hydrocarbons
HWS	Hazardous Waste Site	TPHd	Total Petroleum Hydrocarbons (diesel range)
IC	Institutional Controls	TPHg	Total Petroleum Hydrocarbons (gasoline range)
LBP	Lead-Based Paint	ТРНо	Total Petroleum Hydrocarbons (oil range)
LCP	Lead-Containing Paint	TRPH	Total Recoverable Petroleum Hydrocarbons
LLP	Landowner Liability Protection	TSDF	Treatment, Storage, and Disposal Facility
LQG	Large Quantity Generator	USDA	United States Department of Agriculture
LUST	Leaking Underground Storage Tank	USGS	United States Geological Survey
MCL	Maximum Contaminant Level	UST	Underground Storage Tank
MTBE	Methyl Tertiary Butyl Ether	VCP	Voluntary Cleanup Program
ND	None Detected	VOC	Volatile Organic Compound