Phase I Environmental Site Assessment Report

Davies Property Approximate 8-Acres 4501 Otay Valley Road Chula Vista, California

PREPARED FOR

Pardee Homes 12626 High Bluff Drive, Suite 100 San Diego, California 92130

Converse Project No. 02-41-346-01 April 15, 2003



April 15, 2003

Mr. Cesar Aranda Pardee Homes 12626 High Bluff Drive, Suite 100 San Diego, California 92130

Subject:

PHASE I ENVIRONMENTAL SITE ASSESSMENT REPORT

Davies Property-Approximate 8-Acres

4501 Otay Valley Road Chula Vista, California

Converse Project No. 02-41-346-01

Mr. Aranda:

Attached is a copy of the Phase I Environmental Site Assessment Report conducted for the referenced property.

We appreciate the opportunity to be of service to you. If you should have any questions or comments regarding the contents of this report please contact either Laura Tanaka at (626) 930-1261 or Norman Eke at (626) 930-1260.

Sincerely,

CONVERSE CONSULTANTS

Jordan B. Wilby

Staff Environmental Scientist

Laura Tahaka, REA

Senior Environmental Scientist

Norman S. Eke, REA Managing Officer

Dist.: 2/Addressee

Table of Contents

			<u>Page</u>	9	
1.0	INTRO	DDUCT	ION	1	
	1.1	Purpose and Scope of Work1			
	1.2	Non-S	cope Considerations	1	
	1.3	Signific	cant Assumptions	1	
	1.4		ions and Exceptions		
2.0	PROPERTY DESCRIPTION				
	2.1	Currer	t Uses of the Property	3	
	2.2	Location	on and Legal Description	3	
	2.3	Descri	ption of Property Structure(s)	3	
	2.4	Curren	t Uses of Adjoining Properties	1	
	2.5	Genera	al Vicinity Description	4	
3.0	USER	-PROV	IDED INFORMATION	5	
			EVIEW	3	
	4.1	Physic	al Setting	3	
		4.1.1	Geology	В	
			50 seek	8	
		4.1.3	Fault Zones		
		4.1.4 4.1.5	Potable Water Supplier		
		4.1.6	Flood Zone		
	4.2		Radon		
	4.2		cal Review		
		4.2.1 4.2.2	Aerial Photograph and Map Review		
	4.3	Regula	atory Database Search12		
	4.4	Additio	onal Regulatory Agency Record Sources14	4	
		4.4.1	Division of Oil and Gas (DOG)		
		4.4.2	California State Fire Marshall (CSFM), Pipeline Safety Division		
		4.4.3	San Diego Regional Water Quality Control Board (RWQCB)1		

		4.4.4 San Diego Air Pollution Control District (SDAPCD)	16			
		4.4.5 County of San Diego, Department of Health (DEH), Hazardous Ma Management Division (HMMD).	terials 16			
5.0	SITE	RECONNAISSANCE	20			
	5.1	Methodology	20			
	5.2	Limiting Conditions	20			
	5.3	Interior Observations	20			
	5.4	Exterior Observations	22			
6.0	INTER	RVIEWS	27			
7.0	FINDINGS, OPINIONS AND CONCLUSIONS29					
8.0	REFERENCES34					
9.0	LIST	OF PREPARERS	36			
APPE APPE	NDIX I	A – PROPERTY PLAN B – PERTINENT PROPERTY PHOTOGRAPHS C – EDR RADIUS MAP REPORT D – USER AND AGENCY DOCUMENTS				

1.1 Purpose and Scope of Work

This report presents the results of the Converse Consultants Phase I Environmental Site Assessment (ESA) performed on the approximate 8-acre Davies Property at 4501 Otay Valley Road, City of Chula Vista, San Diego County, California. Our study has been conducted in order to identify, to the extent feasible, recognized environmental conditions in connection with the subject property. The work was completed by environmental professionals and has been performed in accordance with our work order dated January 2, 2003. Our work consisted of the following and was completed in general conformance with the scope and limitations of the American Society of Testing and Materials (ASTM) Practice E 1527-00:

- Interviews with the property owner representatives
- Site and vicinity reconnaissance
- Review of regulatory agency records
- · Description of physical setting
- Historical review
- Interviews with public agency personnel
- Preparation of this report

1.2 Non-Scope Considerations

The following were non-scope considerations for this assessment:

- Wetlands
- Cultural & Historic Resources
- Industrial Hygiene
- Health & Safety
- High Voltage Powerlines
- Soil Stabilization
- Dust Permitting

- Testing or Sampling of Materials
- Lead in Drinking Water
- Regulatory Compliance
- Ecological Resources
- Endangered Species
- Indoor Air Quality

1.3 Significant Assumptions

Converse made the following assumption for this assessment:

 The subject Property was not covered on currently published groundwater contour maps, nor is there substantial regional groundwater well information available. Therefore, the direction of regional groundwater flow is inferred to follow surface topography towards the west-southwest.

1.4 Limitations and Exceptions

This report is for the sole benefit and exclusive use of Pardee Homes as it applies to the approximate 8-acre Davies Property located at 4501 Otay Valley Road in the City of Chula Vista, County of San Diego, California. Its preparation has been in accordance with generally accepted practices in environmental sciences. No other warranty, either expressed or implied, is made. This report should not be regarded as a guarantee that no further contamination beyond that which could be detected within the scope of this assessment is present at the Property.

The conclusions and recommendations presented in this report are based on the agreed upon scope of work outlined above. Converse makes no warranties or guarantees as to the accuracy or completeness of information provided or compiled by others. It is possible that information exists beyond the scope of this assessment. It is not possible to absolutely confirm that no hazardous materials and/or substances exist at the subject Property. If none are identified as part of a limited scope of work, such a conclusion should not be construed as a guaranteed absence of such materials, but merely the results of the evaluation. Also, events may occur after the Property visit, which may result in contamination of the Property. Additional information, which was not found or available to Converse at the time of report preparation, may result in a modification of the conclusions and recommendations presented. Any reliance on this report by Third Parties shall be at the Third Party's sole risk.

2.0 Property Description

2.1 Current Uses of the Property

The subject property (herein referred to as Property) is comprised of one (1) irregular-shaped parcel of land occupying approximately 8-acres. Two (2) towing/auto salvage yards (Lora's Towing and Monroy's Towing), a portable storage bin lot, and a porta pottie/portable classroom (Lamar Portable Toilets and Classrooms) storage yard occupy the Property. A portion of the Property is located in the Otay River.

A Property location map and a field generated Property Plan are provided in Appendix A. Pertinent Property photographs are provided in Appendix B.

2.2 Location and Legal Description

The Property is located at 4501 Otay Valley Road in the City of Chula Vista, San Diego County, California. The Property is located approximately ½-mile south of Otay Valley Road, and approximately 500-feet east of Interstate 805 (Jacob Dekema Freeway).

The Property and the northern adjacent Property are both currently owned by Vincent Davies, and are both located at 4501 Otay Valley Road. The subject Property described in this report refers to 8-acres of land on the southern bank of the Otay River. See Appendix A for the Property Plan.

The Property is zoned as IL – Limited Industrial.

The Property is located in Section 24, Township 18 South, Range 2 West, and Section 19, Township 18 South, Range 1 West.

2.3 Description of Property Structure(s)

Located on the central and western portions of the Property are six (6) approximate 15-foot by 15-foot sheds constructed of wood/plywood and metal siding, and four (4) approximately 10-foot by 10-foot wood framed office structures.

Five (5) small carports (approximately 20-foot by 20-foot), constructed of wood and metal siding, are located on the western and western-central portions of the Property.

One (1) large (approximately 250-foot by 20-foot) carport, also constructed of wood framing and metal siding, is located at Lora's towing on the central portion of the Property.

An approximate 20-foot by 20-foot residential structure constructed of metal siding, plywood paneling, and a wood frame is located on the southeastern portion of the Property.

2.4 Current Uses of Adjoining Properties

Based on our research and observations during our Property visit, the Property is bordered by the following:

North: Mixed commercial and industrial properties

South: Agricultural land

East: Undeveloped and residential properties

West: Undeveloped land

2.5 General Vicinity Description

The general vicinity of the Property is characterized by residential, commercial, agricultural, and undeveloped properties.

3.0 User-Provided Information

The following documents and information were requested from Pardee Homes. Pardee had no information regarding:

- Title Records
- Environmental site assessment or audit reports
- Environmental permits or hazardous waste generator notices/reports
- Aboveground and underground storage tanks
- Septic systems, oil wells, or water wells
- Material Safety Data Sheets; Community Right to Know Plans; or Safety, Preparedness and prevention Plans; Spill Protection Countermeasures and Control Plans
- Knowledge of pending, threatened or past proceedings or notices from governmental entities regarding violation, liens, and hazardous substances, or petroleum products.
- Specialized Knowledge of Property
- Valuation Reduction for Environmental Issues
- Owner, Property Manager and Occupant Information
- Environmental problems with adjacent or vicinity locations.

Pardee Homes provided Converse with topographic maps of the Property. Pardee also provided a letter from the Regional Water Quality Control Board (RWQCB) regarding Cleanup and Abatement Orders (81-13 and 81-27) for the Property. The letter was also included in the file reviewed at the San Diego Regional Water Quality Control Board (RWQCB), and is included as part of the summary in Section 4.4.3. Copies of the RWQCB letter are provided in Appendix D.

Converse reviewed Phase I ESAs previously completed by Converse for the eastern adjacent Dennery Ranch property, and the southern adjacent Nakano property. Summaries of the Phase I ESAs are provided below:

 Phase I ESA and Limited Phase II ESA, Approximate 23-Acre Nakano Property, Chula Vista, California, prepared by Converse Consultants, dated August 21, 2000.

The southern adjacent Nakano Property consists of 23-acres of agricultural land. The site was reported to be sub-divided into three (3) to four (4) individual agricultural plots with a small area used for farm operations, including equipment and a pesticide storage shed. Due to reported agricultural usage at the site, a Limited Phase II ESA was performed. Five (5) soil samples were collected and analyzed for pesticides, herbicides, total recoverable petroleum hydrocarbons (TRPH), and one (1) sample was analyzed for total petroleum hydrocarbons (TPH). Elevated levels of dichlorodiphenyldichloroethane (DDD), dichlorodiphenyldichloroethylene

(DDE), and dichlorodiphenyltrichloroethane (DDT) were encountered at the pesticide trailer. A second round of sampling consisted of collecting samples in 18 trenches during a geotechnical investigation performed by Pacific Soils. An odor was detected during trenching activities along the northern portion of the Property. Based on Converse's assessment, the following recommendations were made: further subsurface investigation along the northern side of the property to evaluate potential impacts from the historical and present uses of the northern adjacent Davies Property, further subsurface investigation in the area of the pesticide trailer, evaluation of Border Zone issues relative to Burn Ash at Dennery Ranch and the subject property, asbestos and lead-base paint survey prior to building demolition, and abandon septic system in accordance with local regulations.

- Phase I Environmental Site Assessment Report, Dennery Ranch Project, Northeast Palm Avenue and Dennery Road, prepared by Converse Consultants, dated April 14, 1997.
 Dennery Ranch is 245 acres located east of the Property. Located at the northwest corner of the Denney Ranch site is an area of dumping. Debris
 - northwest corner of the Dennry Ranch site is an area of dumping. Debris observed included roofing materials, paper, plant material, cans, bottles, and pieces of glass. On April 10, 1997 Converse completed five (5) exploratory trenches to a maximum depth of 15-feet below ground surface (bgs) in the area of the dumped material on the northwest corner of the property. Burnash soil was reported to be present in all trenches.
- Addendum No. 1- Burn Ash Fill Area, Dennery Ranch Project, San Diego, California, prepared by Converse Consultants, dated April 16, 1997.
 The report indicated that DDD, DDT, and PCB were detected at levels below the Total Threshold Limit Concentration (TTLC). The Department of Toxic Substances Control (DTSC) reclassified burn-ash soil as nonhazardous, and on February 14, 1997, DTSC approved the disposal of burn-ash soil at the Otay Annex Landfill with provisions. Converse indicated in the addendum that environmental characteristics of the burn ash are not known, and recommended that the burn-ash should be appropriately removed from the site. Converse also recommended completing test pits and soil sampling to further define the area.
- <u>Letter from the Department of Toxic Substances Control (DTSC)</u>, RE: Final Border Zone Property Determination (BZP) for the Dennery Ranch Property, dated September 15, 1999.
 - Based on a review of existing information, DTSC indicated the Vincent Davies Property, the South Bay Refuse Disposal Site, and the Omar Rendering Site will not pose a significant threat to future residents of the Dennery Ranch Development. A Voluntary Cleanup Agreement (VCA) was reported to be underway to evaluate the northwest portion of the Dennery Ranch Property which contains burn ash. The DTSC indicated a decision on

the status of this small portion will be rendered upon completion of the VCA, and that this Border zone property determination was limited only to a review of the potential impacts to Dennery Ranch from the South Bay, Vincent Davies Property, and the Omar Rendering Site.

4.0 Records Review

4.1 Physical Setting

4.1.1 Geology

The Property is located approximately 80 to 120-feet above mean sea level (MSL). Surface topography slopes gradually to the northwest towards the Otay River (United States Geological Survey [USGS] Topographic Map, Imperial Beach, 1967 photorevised 1975).

The Property is underlain predominantly by alluvium and slope wash deposits (located predominantly in and contiguous with the Otay River), and stream-terrace deposits (located along the banks of the Otay River). The deposits are composed primarily of unconsolidated sand and gravel derived locally from the sedimentary, igneous, and metamorphic rocks in the area (California Division of Mines and Geology, Otay Mesa Quadrangle, California, 1977).

4.1.2 Groundwater

The Property is not covered by current published groundwater contour maps. Regional groundwater flow is inferred to follow regional surface topography towards the west-southwest.

According to a May 30, 1996 San Diego Department of Environmental Health Closure Letter for Voluntary Assistance Program, Case #H28262-001, regarding the northern adjacent property, located at 4501 Otay Valley Road, Chula Vista, California, depth to groundwater is approximately 30 to 35-feet below ground surface.

4.1.3 Fault Zones

Located approximately ½-mile south of the Property is the La Nacion Fault Zone and Sweetwater Fault. The La Nacion Fault is an early Quaternary fault that has experienced displacement within the past 200-700,000 years (California Division of Mines and Geology [DMG], Preliminary Fault Activity Map of California, 1992). The DMG classified the La Nacion Fault as a "potentially active" fault, indicating surface displacement in Quaternary time.

The Property is not located within an Alquist-Priolo earthquake fault zone (California Department of Conservation, DMG, Official Map of Alquist-Priolo Earthquake Fault Zones, 2000).

4.1.4 Potable Water Supplier

Potable water is supplied by the Otay Water District.

4.1.5 Flood Zone

According to the Federal Emergency Management Agency (FEMA), Flood Insurance Rate Map #06073C2158 F, Panel 2158, dated June 1997, the Property is located in areas designated as Flood Zone AE and X.

Flood Zone AE is defined as where the base flood elevation is determined to be between 88 and 89-feet. Flood Zone X is defined as an area determined to be outside a 500-year floodplain.

4.1.6 Radon

The Property is located in San Diego County, which is classified as Zone 3 by the United States, Environmental Protection Agency (EPA). Zone 3 is defined as having a predicted average screening level of less than 2 pCi/L (EPA Map of Radon Zones, 1993).

4.2 Historical Review

4.2.1. Aerial Photograph and Map Review

Available historical aerial photographs were reviewed at the County of San Diego, Department of Public Works, Cartography Section. The dates of the photographs reviewed are as follows: 1928, 1945, 1968, 1973, 1978, 1983, and 1989.

Historical Sanborn Fire Insurance (Sanborn) map coverage of the Property was requested from Environmental Data Resources (EDR), Inc. According to EDR, there is no Sanborn coverage of the Property.

A USGS topographic map of the Imperial Beach quadrangle, dated 1967, photorevised 1975, was also reviewed.

A chronological summary of the aerial photograph and map review is provided below.

1928 and 1945 Aerial Photographs

The Property appeared to be undeveloped and agricultural with the Otay River running from east to west through the northern portion of the Property.

The northern adjacent property appeared to be occupied by the Otay River, and undeveloped and agricultural land. The southern adjacent property appeared to be agricultural. The eastern and western adjacent properties appeared to be undeveloped.

The general vicinity appeared to be residential and commercial to the west, and undeveloped land and agricultural properties to the east and south.

1968 Aerial Photograph

The Property appeared to be undeveloped and agricultural, with the Otay River running from east to west through the northern portion.

The northern adjacent property appeared to be occupied by approximately five (5) residential and commercial structures, undeveloped land, the Otay River, and agricultural land. The southern adjacent property appeared to be agricultural and undeveloped. The western adjacent property appeared to be undeveloped.

No apparent change was observed in the general vicinity from the previous photographs.

1973 Aerial Photograph

The Property appeared to be undeveloped and agricultural with the Otay River running from east to west through the northern portion of the Property. Unimproved roads were also observed on the Property.

No apparent change was observed on the northern, eastern, and western adjacent properties from the 1968 aerial photograph. The southern adjacent property appeared to be occupied by three (3) farm-type structures and agricultural land.

The general vicinity was observed to be residential and commercial to the north and west, with undeveloped and scattered agricultural properties to the south and east. The 805 Freeway was observed to be under construction to the west of the Property.

USGS 1967 Photorevised 1975 Topographic Map

The Property was depicted to be occupied by one (1) structure, an unimproved road, and the Otay River.

The northern adjacent property was depicted to be occupied by four (4) structures, the Otay River, and an unimproved road. The southern adjacent property was depicted to be occupied by one (1) structure. The eastern and western adjacent properties were depicted to be undeveloped.

The general vicinity was depicted to be commercial and residential to the west, and agricultural and undeveloped to the south and east. The 805 Freeway was depicted as completed.

1978 Aerial Photograph

The Property was observed to be mixed commercial/industrial and agricultural. The Property was observed to be occupied by two (2) commercial structures, the Otay River, and various trucks and automobiles.

The northern adjacent property appeared to be occupied by five (5) structures, and appeared to serve as a vehicle storage lot. The southern adjacent property appeared to be occupied by three (3) structures and tilled land. The eastern adjacent property appeared to be agricultural and undeveloped. The western adjacent property appeared to be undeveloped.

No apparent change was observed in the general vicinity from the 1967 photorevised 1975 topographic map.

1983 Aerial Photograph

The southwestern portion of the Property appeared to be agricultural. The central and eastern portion of the property appeared to be mixed commercial/industrial, with unimproved roads through the west-central portion.

The northern adjacent property appeared to be occupied by five (5) structures, and a truck and automobile storage lot. The southern adjacent Property appeared to be occupied by four (4) structures, and tilled land. No apparent change was observed in the eastern and western adjacent properties from the 1978 aerial photograph.

No apparent change was observed in the general vicinity from the 1978 aerial photograph.

1989 Aerial Photograph

The Property appeared to be mixed commercial/industrial. Trucks and trailers were also observed. One (1) structure, unimproved roads, and the Otay River were also observed on the Property.

The northern adjacent property appeared to be mixed commercial/industrial, and occupied by approximately ten (10) structures, trucks, trailers, and automobiles. The southern adjacent property appeared to be occupied by agricultural land and three (3) structures. The eastern and western adjacent properties appeared to be occupied by undeveloped land.

The general vicinity appeared to be residential and commercial to the north and west, with undeveloped land to the south and east.

4.2.2 Building Permit Review

A building permit search was performed at the City of Chula Vista Building Department. A chronological summary of the permits is provided below.

In March 1987, Aubert Davies was issued an electrical permit to install a service pole.

In July 1992, Tom Davies was issued an electrical permit to install a temporary power pole, and in October 1992, an electrical permit was issued to add a meter to the existing pole.

In March 1994, Vince Davies was issued an electrical permit to install a temporary power pole.

4.3 Regulatory Database Search

A regulatory database search was completed on the Property by EDR. The complete EDR report is provided in Appendix C, EDR-Radius Map Report.

The Property was identified in the EDR Report under current and historical addresses in the following databases:

- Vincent Davies Property, EDR Map ID # 1, located at 4501 Otay Valley Road. The current address for the Property was reported in the Cal-Sites database, which contains potential or confirmed hazardous substance release properties.
- Apache Services, EDR Map ID #2, located at 4551 Otay Valley Road. The
 historical address for the Property was reported to be part of the California
 Bond Expenditure Plan developed by the Department of Health Services,
 which is a site-expenditure plan developed as the basis for an appropriation
 of Hazardous Substance Cieanup Bond Act funds. It was reported that
 Department of Toxic Substances Control (DTSC) action was not required,
 and that the Property was referred to RWQCB lead.

Off-site locations of environmental concern identified in the EDR report include:

 Fuller Ford Honda, EDR Map ID # B9, located at 560 Auto Park Drive (approximately ¼ to ½-mile northeast of the Property), was reported to be a Resource Conservation and Recovery Information System Small Quantity Generator (RCRIS-SQG) of hazardous waste. The site was listed on the Facility Index System (FINDS) which contains both facility information and

pointers to other sources that contain more detail, the Hazardous Waste Information System (HAZNET) which extracts data from copies of hazardous waste manifests received each year by the DTSC, and the San Diego Hazardous Materials Management Division Database (HMMD). The site was reported to generate paint sludge, unspecified aqueous solution, and unspecified sludge waste. The disposal method was reported to be a recycler. The HMMD disclosure inventory includes: antifreeze, acrylic lacquer and enamel paints, helium, soap-detail chemicals/castrol, lacquer thinner-acetone. petroleum naptha, Stoddard solvent. compressed gas, argon/carbon dioxide compressed gas, dimethyl benzyl ammonium chloride, base lubricating oil, and oxygen compressed gas. The violations reported include: lack of hazardous waste manifests on-site. improper labeling of hazardous waste, hazardous waste containers not properly closed, and disposal of hazardous waste to an unauthorized point (ground, storm drain, sewer system, trash, or air).

- Peoples Chevrolet, EDR Map ID #B10, located at 580 Auto Park Drive (approximately ¼ to ½-mile northeast of the Property), was reported to be a RCRIS-SQG, and was listed as a FINDS, HAZNET, and San Diego HMMD site. The site was reported to generate unspecified organic liquid mixture, unspecified solvent mixture waste, unspecified oil-containing waste, and aqueous solution with less than 10% total organic residues. The HMMD disclosure inventory includes motor oil and grease, dichlorodifluoromethane (R-12 Freon), and antifreeze. The violations reported included used oil filters not being properly drained, stored, or labeled prior to transport, personnel training records deemed inadequate, inadequate labeling of hazardous materials, hazardous waste containers were reported to be open while in storage, business plan was not amended within 30 days for a 100% quantity increase, hazardous waste storage container was reported to be leaking or in poor condition, disposal of hazardous waste was reported to be an unauthorized point.
- Crown Chemical Corporation, EDR Map ID #28, located at 1888 Nirvana Avenue (1-mile east of the Property), was reported to be a RCRIS-SQG, and was listed as a FINDS site. The property was also reported to be a Cortese hazardous waste and substances site list, and a leaking underground storage tank (LUST) site. One RCRIS violation was reported: generator-all requirements (oversight), which was complied with in July 1985. The LUST was reported as a gasoline leak. The case type was reported to be other groundwater affected, and the status was reported to be preliminary site assessment workplan submitted.

Other off-site locations of environmental concern included in the EDR Orphan Summary include:

- Shinohara II Burnsite, located south of 4705 Otay Valley Road. The property was reported to be a solid waste facility or landfill (SWF/LF).
- Shinohara II, located on Otay Valley Road. The property was reported to be a SWF/LF.

See Section 4.4.5, County of San Diego DEH HMMD, for more information regarding the Shinohara Property.

Other off-site locations of environmental concern identified by EDR included permitted hazardous waste sites, hazardous waste generators, landfills, and leaking underground storage tank sites. The potential for environmental impact to the Property from the other off-site locations appears to be low due to one or more of the following: distance from the subject Property; location with respect to the direction of regional groundwater flow; status of the case; type of resource affected, remedial efforts being directed by a regulatory agency; and/or potential responsible parties have been identified.

4.4 Additional Regulatory Agency Record Sources

4.4.1 Division of Oil and Gas (DOG)

California Department of Conservation, DOG, Wildcat Map W1-7, San Diego and Riverside Counties, August 18, 2001. No oil or gas wells are located on the Property.

4.4.2 California State Fire Marshall (CSFM), Pipeline Safety Division

According to the CSFM, there are no pipelines in CSFM's jurisdiction in the vicinity of the Property.

4.4.3 San Diego Regional Water Quality Control Board (RWQCB)

File #06-0036.02, "Vincent Davies Apache Services Dumpsite, 09/81 – 03/85", was reviewed. A summary of the documents reviewed is provided below, and in Appendix D, User and Agency Documents.

• The RWQCB first became involved with the Property in February 1981. Cleanup and Abatement (C&A) order 81-13, "Apache Service Site," located at 4551 Otay Valley Road, was issued for a salvage operation conducted on the central and eastern portions of the Property. All containers of toxic and hazardous materials were inventoried and disposed of in late 1981. Soil samples collected by the Department of Health Services (DHS) in May 1984 indicated that the soil on the Property

was not contaminated by hazardous material. The RWQCB concurred, and considered C&A Order 81-13 to be satisfied in 1984.

C&A Order No. 81-27 "Vincent Davies Property - Otay River Valley (4501 Otay Valley Road)," was issued due to use of waste sandblasting grit as fill material on the central and eastern portions of the Property. C&A Order No. 81-27 required that the fill area surrounding the salvage yard be adequately characterized with respect to potential impacts to water resources in the area. Total concentrations of several heavy metals were found to be elevated above background levels. Three (3) monitoring wells were installed to monitor the leaching potential of the sandblast grit fill (information regarding the wells is included Section 4.4.5, County of San Diego DEH HMMD). Water samples collected from the wells in 1988 and 1989 revealed low quantities of metals. The RWQCB concluded that it was unlikely that the Otay River was being adversely affected by leachate generated from the Property. In June 1989, fish were collected from a river pond adjacent to Property. Fish tissue samples were analyzed for the presence of toxic constituents as part of the State's Toxic Substances Laboratory results received by the RWQCB Monitoring Program. indicated only very low levels of heavy metals were present within the fish. In addition, Mr. Vincent Davies placed a cap (type and depth of cap was not reported) on the fill and constructed a perimeter ditch around it to prevent the intrusion of all off-site storm water runoff. considered C&A Order 81-27 to be satisfied in July 1990.

A Report of Investigation for Otay Valley Disposal Site, performed by C.H. Wood and Associates, dated August 13, 1986 (provided in San Diego Department of Environmental Health file # H28262-001, Davies Voluntary Assistance Program Case (below), and in Appendix E) was performed to determine the extent of contaminated soil, investigate the probability of contaminants leaching into the subsoils, and to recommend remedial measures in regard to disposal or treatment of "contaminating elements." A summary of the investigation is provided below.

• Three (3) long pits (Pits #101, 102, 103) were dug on the Property in August 1985 (locations of pits included in Appendix D) to determine location of sandblast grit fill on the Property. The soils encountered at the site were reported to consist of assorted debris characteristic of a refuse disposal site for construction debris and sandblast grit fill. C.H. Wood and Associates (CHWA) indicated that native soils underlying the fill were comprised of sandy clays and clayey sands. The placing of the sandblast grit fill was reported to be random. Pit #102 was reported to contain "gray-black ash that is the result of burned debris mixed with soil." Standard tests prescribed by the Regional Board (Total Threshold Limit Concentration (TTLC) and Standard Threshold Limit Concentration

(STLC)) were performed on the sand and adjacent soils. Analytical test results are provided in Appendix D. CHWA indicated that little or no leaching had occurred because soil samples taken adjacent to obvious pockets of sandblast grit "compared well with areas where we are relatively certain that no toxic concentrations are located." CHWA indicated that additional tests of sandblast grit concentrated areas as well as adjacent areas showed that leaching potential was very low, and that existing fill soil contained large amounts of clay (low permeability). CHWA indicated leaching could be monitored by groundwater observation wells, with the alternative of removal and exportation of the contaminated fill if future leaching was detected, or as future land use and value dictated. CHWA also recommended that the sandblast grit fill be capped with 6-inches of impermeable clay, and a 6-inch protective blanket.

4.4.4 San Diego Air Pollution Control District (APCD)

The San Diego APCD records search revealed no files regarding the Property.

4.4.5 County of San Diego, Department of Health (DEH), Hazardous Materials Management Division (HMMD)

The following file regarding Paco's Truck Repair, a commercial auto repair business historically located on the Property, was reviewed. A summary of the documents reviewed is provided below.

File # H28262, Paco's Truck Repair

On March 15, 1992, a release of several hundred gallons of road topping oil/asphalt occurred near the south bank of the Otay River. A vacuum truck was able to recover 200-gallons of the spilled asphalt. The HMMD confirmed all contaminated soils had been disposed of before excavated areas were closed.

In February 1998, an HMMD inspection was conducted on the Property. Notices of Violation were issued for the following observed conditions: antifreeze on floor surface, improper labeling of hazardous waste containers, waste containers not kept closed, training records unavailable, training program inadequate, and lack of implementation of business plan.

In July 1999, an HMMD inspection was conducted on the Property. Notices of Violation were issued for the following observed conditions: improper labeling of waste materials, inadequate training records, and lack of implementation of business plan.

In October 2001, an HMMD inspection was conducted on the Property. The following notices of violation were issued: waste containers missing proper labels, lack of employee training documentation.

It should be noted that Paco's Truck Repair was not observed during Converse's Property reconnaissance.

The following files regarding adjacent properties and off-site locations of potential concern were reviewed. The following is a summary of files reviewed in addition to the files reviewed in Section 4.4.3.

 File # H28262-001, Davies Voluntary Assistance Program Case The HMMD file contained information regarding the northern adjacent property (also has address of 4501 Otay Valley Road), located north of the Otay River. According to the HMMD Closure Summary, dated May 21, 1996, the site was impacted by elevated petroleum hydrocarbons concentrations due to: former releases of used motor fuel, on-site operations, and diesel fuel from aboveground storage tanks (ASTs). The petroleum-impacted soil was excavated to a depth of 28-feet below ground surface. Groundwater was reported to be 30 to 35-feet below ground surface. Laboratory analysis of groundwater samples collected from two (2) monitoring wells (exact location not reported) indicated that toluene was present in the groundwater at a concentration of 2.5 micrograms per liter (µg/L). Aboveground passive bio-remediation treatment of the impacted soil was performed, and the treated soil was left on-site. The HMMD indicated that there was no apparent threat to public and/or environmental health, and issued a No Further Action letter on May 21, 1996.

• File #91911, Shinohara Farms, Parcel 8

This site was reported to be located between Otay Valley Road and the Otay River, approximately ¾-mile northeast of the Property. According to the HMMD file, this site consisted of approximately 18 acres. From the 1940s to the 1990s the land was used as agricultural property. Fill material was accepted by the property owner to expand the agricultural acreage along the Otay River. The fill material has been identified as burn-ash soil.

In October 1992, a limited subsurface investigation was completed at the site. Test pits revealed glass shards and fused glass in the subsurface, suggesting that fill materials were composed of burn-ash containing soils. A soil sample, collected at 16 feet, contained a concentration of lead greater than the Total Threshold Limit Concentration (TTLC) of 1,000 milligrams per kilogram (mg/kg). Subsequently, seven (7) additional borings/samples were collected and

analyzed for lead. All seven of the samples exceeded the TTLC for lead.

In October 1993, three (3) groundwater wells were installed to evaluate if groundwater in the immediate vicinity of the site had been impacted by the burn-ash. The groundwater samples collected were not reported to be impacted by the burn-ash soil at the site.

Also in October 1993, burn-ash soil at the site was reported to be excavated and stockpiled. Samples collected from stockpiled soils were not reported to exceed regulatory action levels.

In May 1994, the site was reported to be under redevelopment as an auto park.

File # H2013897011467, Shinohara Farms

The file indicated the Shinohara site was located 1/8-mile south of Otay Valley Road, and north of the Otay River. The site was issued a No Further Action letter in 1991 for the removal of a 550-gallon diesel underground storage tank (UST), and a 550-gallon gas UST.

• File # H34845, Fuller Ford

In May 1995, a HMMD inspection indicated that hazardous waste was being discharged into a storm drain, which emptied into the Otay River.

In June 1998, a routine inspection was conducted on the property. Notices of Violation were issued for improper labeling of waste, and inadequate employee training.

In September 1998, a HMMD inspection was conducted. Corrective action was suggested to label waste containers, close containers, and transfer waste from damaged containers to new ones. Otherwise Fuller Ford was noted as a clean facility.

In June 1999, a HMMD inspection was conducted. Notices of Violation were issued for missing hazardous waste labels, lack of hazardous waste manifests, open waste containers, and disposal to an unauthorized point.

In October 2002, a HMMD inspection was conducted. No violations were reported.

File # H02203, Crown Chemical Corp.

Crown Chemical Corp is located approximately 1-mile northeast of the Property.

In June 1997, removal of several chlorinated solvent and gasoline USTs revealed that petroleum hydrocarbons and chlorinated solvents had impacted the soil in the tank excavation area. Further investigation revealed that the chlorinated solvents and petroleum hydrocarbons leaked from the USTs, and reached the groundwater beneath the property. Beginning in November 2000, quarterly groundwater monitoring well samples were collected from five (5) wells located on or near the site. Analytical results from November 2000 to October 2002 revealed the following concentrations of chemicals of potential concern: tetrachloroethene concentrations from non-detect (ND) to 1,700 parts per billion (ppb), trichloroethene concentrations from ND to 79 ppb, and 1,1-dichloroethene concentrations from ND to 230 ppb.

4.4.6 County of San Diego, Department of Agriculture, Weights, and Measures

The Department of Agriculture, Weights, and Measures record search revealed no files regarding the Property.

5.1 Methodology

On Wednesday, January 15, 2003, Converse visited the Property to evaluate present use and environmental conditions at the Property. Our methodology involved walking the perimeter of the Property and accessible interior areas of buildings located on the Property while noting observed evidence of present and potential environmental concerns. A field-generated map is provided in Appendix A. Pertinent Property photographs are provided in Appendix B.

5.2 Limiting Conditions

Converse's findings are based on the Property conditions observed on Wednesday, January 15, 2003.

Converse was not provided access to the interiors of the following structures:

- Residential structure located on the southeast-central portion of the Property.
- Approximately 40 storage bins on the eastern portion of the Property.
- Residential structure on the southeast-central portion of the Property.
- A storage bin, office, and shed on the southwestern portion of the Property.

In addition to the above identified structures, the slopes and bottoms of the Otay River were also not accessed. Converse was also not permitted to speak with the tenants on the Property.

5.3 Interior Observations

During our Property visit, Converse made the following observations of the interior of the Property:

Item or Condition	Observed Evidence	Evidence Observed	Comments	
Hazardous Substances & Petroleum Products:				
Storage Tanks & Related Equipment:		\boxtimes		

Item or Condition	Observed Evidence	No Evidence Observed	Comments
Odors:		\boxtimes	
Standing Surface Water or Other Pools of Liquid:			
Drums & Other Containers of Hazardous Substances, Petroleum Products, or Other Unidentified Contents:			
Transformers or Equipment containing Polychlorinated Biphenyls (PCBs):			
Pits, Ponds, or Lagoons:		\boxtimes	
Stained Soil or Pavement:		\boxtimes	
Stressed Vegetation (other than from insufficient water):			
Evidence of Mounds, Depressions or Filled or Graded Areas Suggesting Trash or Other Solid Waste Disposal:			
Waste Water or any discharge (including storm water) into a Drain, Ditch, or Stream on or Adjacent to the Property:			
Wells (active, inactive, or abandoned):			
Septic Systems or Cesspools:			
Prior Structures:		\boxtimes	
Roads, Tracks, Railroad Tracks or Spurs:			

In addition to the above items, Converse also made the following observations:

 Several new car batteries were observed to be stored on the floor (on floor sheeting) of an office located on the southwestern portion of the Property. No staining or leaks were observed.

5.4 Exterior Observations

During our Property visit, Converse made the following observations of the exterior of the Property:

Item or Condition	Observed Evidence	No Evidence Observed	Comments
Hazardous Substances & Petroleum Products:			One (1) 5-gallon container of primer and three (3) 1-gallon containers of paint were observed on the south-central portion of the Property. Minor staining was observed.
			Three (3) 1-gallon containers of floor stripper and one (1) 1-gallon container of muriatic acid were observed on the northeastern central portion of the Property. No staining was observed.
			Approximately 200 tires were observed to be located on the southeast-central portion of the Property.
			Approximately 20 tires were observed on the southwest-central portion of the Property.
			A yellow wood box containing approximately 50 tires was observed at Lora's Towing. A 55-gallon drum and several smaller drums (20 to 40-gallons each) of waste oil were observed also observed at Lora's Towing on the southeast-central portion of the Property. Leaking and significant staining were observed.
			Approximately 150 tires were observed at Monroy's Towing.
			A paint spray area was observed on the northern portion of Monroy's Towing. Two (2) 5-gallon containers of paint thinner and 14 1-gallon containers of paint were observed in

Item or Condition	Observed Evidence	No Evidence Observed	Comments
			the immediate vicinity. Minor staining was observed. See photograph in Appendix B.
			Fourteen (14) car batteries were observed to be cleaned out on the soil on the southwestern portion of Monroy's Towing. Staining was observed. See photograph in Appendix B.
Storage Tanks & Related Equipment:		\boxtimes	5.
Odors:		\boxtimes	
Standing Surface Water or Other Pools of Liquid:			
Drums & Other Containers of Hazardous Substances, Petroleum Products, or Other			An empty 55-gallon drum was observed on the eastern portion of the Property. No staining was observed.
Unidentified Contents:			Approximately 50 portable storage bins were observed on the eastern portion of the Property. The interiors of ten (10) of the bins were accessed, and observed to be empty. Staining was observed to the ground below the bins.
			Three (3) storage bins were also observed on the eastern-central portion of the Property. No staining was observed.
			A storage bin was observed to be located on the northern central portion of the Property. No staining was observed.
			Four (4) unlabeled 55-gallon drums were observed on the western portion of Monroy's Towing. Minor staining was observed.
			Two (2) 55-gallon drums were observed on the southeastern portion of Monroy's Towing. The labels were weathered and undistinguishable. Minor staining was observed. Approximately 15 5-gallon plastic containers of waste oil were observed

Item or Condition	Observed Evidence	No Evidence Observed	Comments
			on the southeastern portion of Monroy's Towing. Leaking and staining were observed.
			One (1) 5-gallon container of roof tar was observed on the roof of the residential structure on the southeast-central portion of the Property.
Transformers or Equipment containing Polychlorinated Biphenyls (PCBs):	\boxtimes		Two (2) pole-mounted transformers were observed along the southern boundary line. No staining was observed.
Pits, Ponds, or Lagoons:			Several pools of water mixed with a cleaning solution (approximately 10-foot by 25-foot and 10-foot by 10-foot) were observed on the north-central portion of the Property in the vicinity of the porta potties. An odor was detected.
			An approximate 10-foot by 5-foot pool of water was observed just south of the bridge running over the Otay River.
			An approximate 8-foot by 8-foot pool of water was observed on the western portion of Monroy's Towing.
Stained Soil or Pavement:			Staining was observed on the soil in the vicinity of several storage bins on the eastern portion of the Property.
			Staining was observed beneath the portable classrooms on the eastern-central portion of the Property.
			Staining was observed on the soil beneath the auto vehicles stored at Monroy's Towing (southwestern portion of the Property) and Lora's Towing.
			A cement pad located in the carport of Lora's Towing was observed to be stained.
			Stained soil was observed on the northwestern portion of Monroy's Towing (southwestern portion of the Property.

Item or Condition	Observed Evidence	No Evidence Observed	Comments
Stressed Vegetation (other than from insufficient water):			
Evidence of Mounds, Depressions or Filled or Graded Areas Suggesting Trash or Other Solid	⊠		See Section 3.0, User Provided Information, regarding fill on the Property.
Waste Disposal:			Household trash and debris were observed in the northern and southwestern portions of Lora's Towing (southeast-central portion of the Property).
Waste Water or any discharge (including storm water) into a Drain,	\boxtimes		The Otay River flows through the northwestern portion of the Property.
Ditch, or Stream on or Adjacent to the Property:			A stream and associated wetland vegetation was observed along the eastern property boundary.
Wells (active, inactive, or abandoned):			Mr. Tom Davies identified a groundwater monitoring well along the southern bank of the Otay River, in the central portion of the Property.
Septic Systems or Cesspools:		\boxtimes	
Prior Structures:			Three (3) cement pads, approximately 10-feet by 10-feet to 20-feet by 20-feet, were observed on the southwest central portion of the Property.
Roads, Tracks, Railroad Tracks or Spurs:	\boxtimes		A large pile of railroad ties was observed at the southeastern corner of the Property. Minor staining was observed. See Appendix B for photographs.

In addition to the above items, Converse also made the following observations:

- The Otay River was observed to flow from northeast to southwest through the northern portion of the Property.
- A debris pile containing roofing materials was observed at the southeast corner of the Property.

 Miscellaneous vehicles and auto parts (engine and auto body parts) were observed on the central, eastern, and southwestern portions of the Property. Minor staining was observed.

6.1 Property Owner

The following documents and information were requested from the Property owner, Mr. Vince Davies. Mr. Davies had no information regarding:

- Title Records
- Environmental site assessment or audit reports
- Environmental permits or hazardous waste generator notices/reports
- Aboveground and underground storage tanks
- · Septic systems, oil wells, or water wells
- Material Safety Data Sheets; Community Right to Know Plans; or Safety, Preparedness and prevention Plans; Spill Protection Countermeasures and Control Plans
- Knowledge of pending, threatened or past proceedings or notices from governmental entities regarding violation, liens, and hazardous substances, or petroleum products.
- Valuation Reduction for Environmental Issues
- Owner, Property Manager and Occupant Information
- Environmental problems with adjacent or vicinity locations.

In the owner interview, Mr. Davies indicated that the Property is currently used for storage, auto towing, and trucking. Mr. Davies indicated that there are no sewage disposal/septic systems on the Property. During the Property reconnaissance, Mr. Davies indicated the Property was eight (8) acres total, three (3) of them being in the Otay River. He indicated the northern Property line was located from the large billboard (northwestern corner) to the fence posts (northeastern corner). Mr. Davies indicated that he has an agricultural grading permit for the fill located on the Property, and that the three (3) monitoring wells installed to monitor the sandblast-grit fill had not been removed.

Mr. Davies' son, Tom Davies, indicated there were no hazardous waste, underground storage tanks (USTs), or aboveground storage tanks (ASTs) located on the Property. Mr. Tom Davies indicated that the northeastern adjacent property was owned by Mr. Shinohara (see Figure I in Appendix A – Property Plan). Mr. Tom Davies also indicated that no burn-ash soil had been brought onto the Property. Mr. Tom Davies also identified the approximate location of the sandblast-grit fill on the Property to be the central and eastern portions of the Property, but was unable to provide the exact location. Mr. Tom Davies also indicated the location of one (1) of the monitoring wells to be located along the southern bank of the Otay River on the north-central portion of the Property.

6.2 Regulatory Agency

Converse contacted the San Diego RWQCB regarding a possible re-review of the closure for Cleanup and Abatement Order 81-27 for the Apache Services Dumpsite. A re-review of the file was requested due to concerns regarding existing on-site sandblast grit fill related to the Property's proposed redevelopment as either open space or park land. Mr. John Odermatt of the San Diego RWQCB indicated that Cleanup and Abatement Order 81-27 was satisfied as far as the RWQCB was concerned, but suggested that Converse contact the County of San Diego, Department of Environmental Health (DEH), Solid Waste Local Enforcement Agency (LEA).

Converse contacted Melissa Porter of the LEA, and she requested additional information regarding the size and quantity of the cap which was placed over the fill and how the Property would be maintained once it was redeveloped.

7.0 Findings, Opinions and Conclusions

Converse has performed a Phase I Environmental Site Assessment in general conformance with the scope and limitations of ASTM Practice E 1527-00 for 4501 Otay Valley Road, in the City of Chula Vista, San Diego County, California. Any exceptions to or deletions from this practice are described in the Limitations and Exceptions of Assessment section of this report. This assessment has revealed no evidence of recognized environmental conditions in connection with the Property except for the following:

- The following two C&A orders were issued by the RWQCB to the Property owner, Vincent Davies:
 - C&A order 81-13, "Apache Service Site" was issued for a salvage operation conducted on the central and eastern portions of the Property. All containers of toxic and hazardous materials were inventoried and disposed of in late 1981. Soil samples collected by the Department of Health Services (DHS) in May 1984 indicated that the soil on the Property was not contaminated by hazardous materials. The RWQCB issued a letter in 1984 indicating that no further assessment appeared warranted.
 - C&A Order No. 81-27 "Vincent Davies Property Otay River Valley," was issued due to use of waste sandblasting grit as fill material on the central and eastern portion of the Property. C&A Order No. 81-27 required that the fill area surrounding the salvage yard be adequately characterized with respect to potential impacts to water resources in the area. Total concentrations of several heavy metals were found to be elevated above background levels. Three monitoring wells were installed to monitor the leaching potential of the sandblast grit fill. Water samples collected from the wells in 1988 and 1989 revealed low quantities of metals. RWQCB concluded that it is unlikely that the Otay River was being adversely impacted by leachate generated from the site. In June 1989, fish were collected from a river pond adjacent to Property. samples were analyzed for the presence of toxic constituents as part of the State's Toxic Substances Monitoring Program. Laboratory results received by the RWQCB indicated only very low levels of heavy metals were present within the fish. In addition, Mr. Vincent Davies placed a cap on the fill (type of cap was not reported) and constructed a perimeter ditch around it to prevent the intrusion of all off-site storm water runoff. The RWQCB considered C&A Order 81-27 to be satisfied in July 1990. The RWQCB indicated that further assessment does not appear to be warranted.

- A C.H. Wood and Associates investigation on the Property, performed in August 1986, reported the presence of burn-ash in a pit dug on the central portion of the Property.
- The Property is currently occupied by Monroy Towing Company, an unimproved road, Lora's Towing Company, Lamar Portable Toilets and Classrooms, and a storage bin lot. The following environmental concerns are associated with current uses of the Property:
 - A 55-gallon drum and several smaller drums (20 to 40-gallons each) of waste oil were observed at Lora's Towing on the southeast-central portion of the Property. Leaking and significant staining were observed.
 - A paint spray area was observed on the northern portion of Monroy's Towing. Two (2) 5-gallon containers of paint thinner and 14 1-gallon containers of paint were also observed. Minor staining was observed in the immediate vicinity.
 - Fourteen (14) car batteries were observed to be cleaned out on the soil on the southwestern portion of Monroy's Towing. Staining was observed on the dirt beneath the batteries.
 - Approximately 50 portable storage bins were observed on the eastern portion of the Property. The interiors of ten (10) of the bins were accessed, and observed to be empty. Staining was observed on the dirt around the trailers.
 - Four (4) unlabeled 15 55-gallon drums were observed on the western portion of Monroy's Towing. Minor staining was observed.
 - Two (2) 55-gallon drums were observed on the southeastern portion of Monroy's Towing. The labels were weathered and undistinguishable. Minor staining was observed. Approximately 5-gallon plastic containers of waste oil were also observed on the southeastern portion of Monroy's Towing. Significant leaking and staining were observed.
 - Staining was observed beneath the portable classrooms on the eastern-central portion of the Property, on the soil beneath the auto vehicles stored at Monroy's Towing (southwestern portion of the Property), and at Lora's Towing. A cement pad located in the carport of Lora's Towing was observed to be stained. Stained soil was also observed on the northwestern portion of Monroy's Towing (southwestern portion of the Property).
 - Automobile tires were observed scattered throughout the Property.

- A large pile of railroad ties was observed at the southeastern corner of the Property.
- Several residential structures were observed on the Property. No septic tank, sewer system, or clarifier was observed.
- Historical information has indicated that portions of the Property were agricultural
 as early as 1928 to at least 1983. There appears to be a potential for residual
 pesticides/herbicides impact to the Property from historical agricultural usage.
- Soil containing burn ash was observed on the northeastern adjacent property approximately 25-feet east of the eastern Property boundary line. Mr. Tom Davies indicated the site was owned by Mr. Shinohara. Additional burn ash may exist in that area.
- Shinohara Parcel eight (8), consisting of 18 acres of land, located approximately 3/4-mile northeast of the Property, was reported to contain fill consisting of burnash soil. Groundwater samples collected did not indicate an impact to the groundwater due to burn-ash soil on site. Soil samples collected from stockpiled soil on-site were reported to contain concentrations below regulatory action levels. In 1994 the site was reported to be under development as an auto park.
- Shinohara farms was reported to be located 1/8-mile south of Otay Valley Road, and north of the Otay River, approximately ¾-mile northeast of the Property. The site was issued a No Further Action letter in 1991 for the removal of a 550-gallon diesel underground storage tank (UST), and 550-gallon gas UST.
- A San Diego DEH Case Closure Summary, dated May 21, 1996, reported the northern adjacent property was impacted by elevated petroleum hydrocarbons concentrations due to the following: former releases of used motor fuel, on-site operations, and diesel fuel from ASTs. The petroleum-impacted soil was excavated to a depth of 28-feet below ground surface. Laboratory analysis of groundwater samples collected from two (2) monitoring wells indicated that toluene was present in the groundwater at a concentration of 2.5 ug/L. Aboveground passive bio-remediation treatment of the impacted soil was performed, and the treated soil was left on-site. The HMMD indicated that there was no apparent threat to public and/or environmental health, and issued a No Further Action letter on May 21, 1996.
- A San Diego HMMD inspection of Fuller Ford Honda (560 Auto Park Drive) in May 1995, indicated that hazardous waste was being discharged into a storm drain which emptied into the Otay River. The Otay River makes up the northern and northwestern portions of the Property. There appears to be a potential for impact to the Property from historical dumping of hazardous materials and/or waste into the Otay River.

Based on the above information, there appears to be a potential for environmental impact to the Property from current and historical usage of the Property and adjacent properties. Further assessment appears warranted at this time. Converse recommends the following:

- Inform the San Diego County LEA as to the amount of cap and/or protective blanket placed over the sandblast grit fill located on the Property prior to redevelopment, and obtain closure for redevelopment prior to acquisition.
- Prior to acquisition of the Property, samples should be collected along the eastern boundary of the Property, and on the central portion of the Property to assess any impact to the Property from burn-ash.
- Evaluation of Border Zone issues relative to burn-ash at Dennery Ranch and the Property.
- Soil sampling in the following areas of staining: in the vicinity of the storage bins
 and railroad ties on the eastern portion of the Property, stored automobiles on
 the central and southwestern portions of the Property, waste oil drums and
 stained cement pad on the northern central portion of the Property, waste oil
 drums and unlabeled drums on the southwestern portion of the Property, a paint
 spray booth on the southwestern portion of the Property, and used car batteries
 on the southwestern portion of the Property.
- Soil sampling on the central portion of the Property beneath the porta potties due to pooling of water and cleaning agents in the immediate vicinity.
- Soil sampling on the central portion of the Property on account of Notices of Violation (related to hazardous waste) issued by San Diego Department of Environmental Health, Hazardous Materials Division, to Paco's Truck Repair (historically located on the Property).
- Sediment and water sampling in the Otay River on the northern portion of the Property due to sandblast fill located on the Property, and release of hazardous waste into the river from an upgradient off-site location.
- Sampling and abandonment of groundwater wells located on the northern portion of the Property.
- An asbestos and lead-base paint survey on roofing material debris pile and existing structures on the Property prior to demolition.
- · Removal of tires, batteries, and drums prior to acquisition of the Property.

•	 Interview occupants of residential structures on the Property to evaluate possible presence of clarifier, sewer system, or septic tank. 				

8.0 References

- California Department of Conservation, Division of Oil and Gas, Regional Wildcat Map W1-7, San Diego and Riverside Counties, August 18, 2001.
- California Division of Mines and Geology, <u>Preliminary Fault Activity Map of California</u>, 1992.
- California Division of Mines and Geology, Geology of Imperial Beach Quadrangles, California, 1977.
- California State Fire Marshall (CSFM), Pipeline Safety Division, File Review Request, January 2003.
- Chula Vista, City of, Building and Safety Department, Building Permit Review, January 2003.
- Davies, Tom, Property Owner, personal communication, January 2003.
- Davies, Vince, Property Owner, personal communication, January 2003.
- Environmental Data Resources (EDR), Inc., EDR-Radius Map Report, January 2003.
- Environmental Data Resources (EDR), Inc., Sanborn Historical Map Request, January 2003.
- Odermatt, John, San Diego Regional Water Quality Control Board, personal communication, February/March 2003.
- Porter, Melissa, County of San Diego, Department of Environmental Health, Solid Waste Local Enforcement Agency, personal communication, March 2003.
- Regional Water Quality Control Board, San Diego Region, File Review, January 2003.
- San Diego, City of, Development Services Department, Seismic Safety Study, Geologic Hazards and Faults, 1995 Edition.
- San Diego, County of, Department of Agriculture, Weights, and Measure, File Review Request, January 2003.
- San Diego, County of. Department of Public Works, Cartography Section, Aerial Photograph Review, January 2003.

- San Diego, County of, Department of Environmental Health, Hazardous Materials Management Division, File Review, January 2003.
- United States Geological Survey, 7.5 Minute Topographic Quadrangle, Imperial Beach, California, 1969 photorevised 1975.

9.0 List of Preparers

Norman S. Eke

Managing Officer

B.A., Liberal Studies, Environmental Studies Emphasis, University of California, Santa Barbara, 1988.

Cal-EPA Registered Environmental Assessor, #05654 Cal-OSHA Certified Asbestos Consultant, #96-2093

Managing Officer of the southern California environmental offices of Converse Consultants. Mr. Eke has thirteen years of experience of conducting Phase I & II Environmental Site Assessments, asbestos surveys, emergency response, hazardous waste transportation, and hazardous materials management. Current duties include managing Converse's three environmental offices, reviewing and approval of proposal and reports.

Principal area of responsibility for this ESA report: Client Point of Contact, Quality Control, and Technical Review.

Laura Tanaka

Senior Environmental Scientist

B.S., Biology, California State Polytechnic university, Pomona, 1987 Cal-EPA Registered Environmental Assessor, #06283 Cal-OSHA Site Surveillance Technician, #94-1388 DHS Certified Lead Inspector/Assessor, #I-3086 DHS Certified Project Designer, #D-3086 DHS Certified Project Monitor, #M-3086

Senior Manager of the Phase I Environmental Site Assessment department. Ms. Tanaka has twelve years experience in the conducting Phase I ESAs, asbestos surveys, lead-based paint surveys, as well as hazardous material audits, completing business plans, and AQMD permitting. Current duties at Converse include project management, business development, and conducting/managing ESAs.

Principal area of responsibility for this ESA report: Project Management, and Report Review.

Kishore H. Butani

Senior Staff Environmental Engineer

M.S., Environmental Engineering, University of Southern California, Los Angeles, 2000. B. S., Civil Engineering, University of Bombay, 1998.

Mr. Butani has performed numerous Phase I ESAs and Transaction Screens on undeveloped land to industrial facilities throughout California. He has also performed soil sampling and sub surface exploration at numerous sites.

Principal area of responsibility for this ESA report: Project Management, Report Review.

Jordan B. Wilby

Staff Environmental Scientist

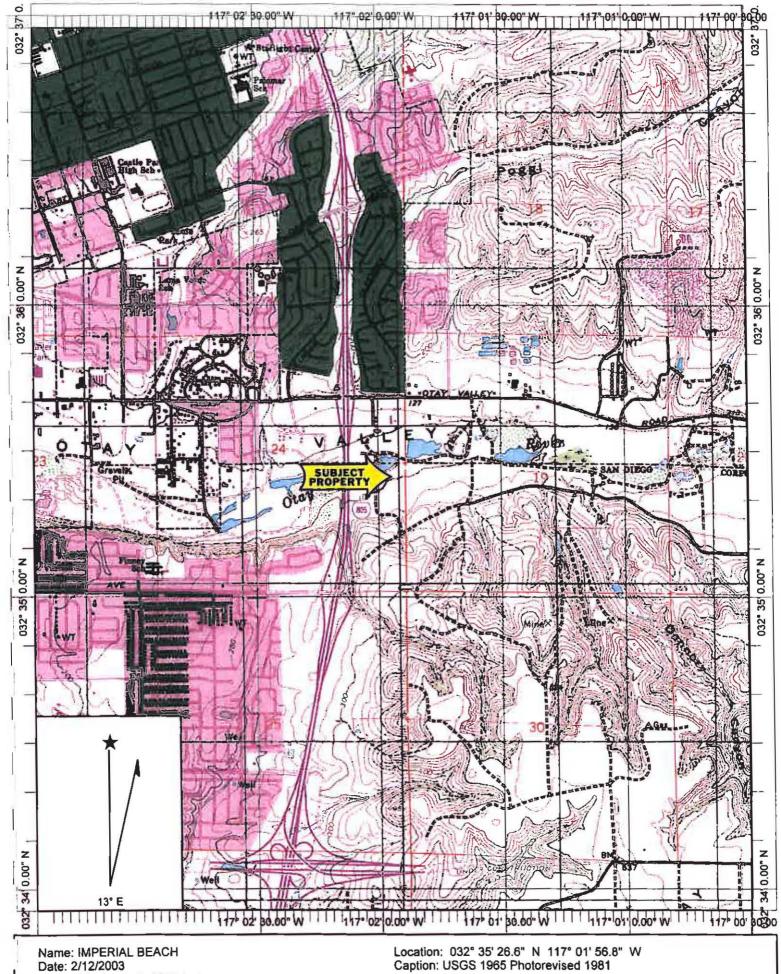
B.A., Environmental Studies/ Geography, University California, Santa Barbara, 2001.

Mr. Wilby has assisted and performed Transaction Screens, Phase I ESAs, and Phase II ESAs in and around southern California. He has also performed groundwater sampling, air sampling, hazardous waste determinations, and Border Zone Property determinations.

Principal area of responsibility for this ESA report: Research, Site Reconnaissance, and Report Generation.

Property Plan

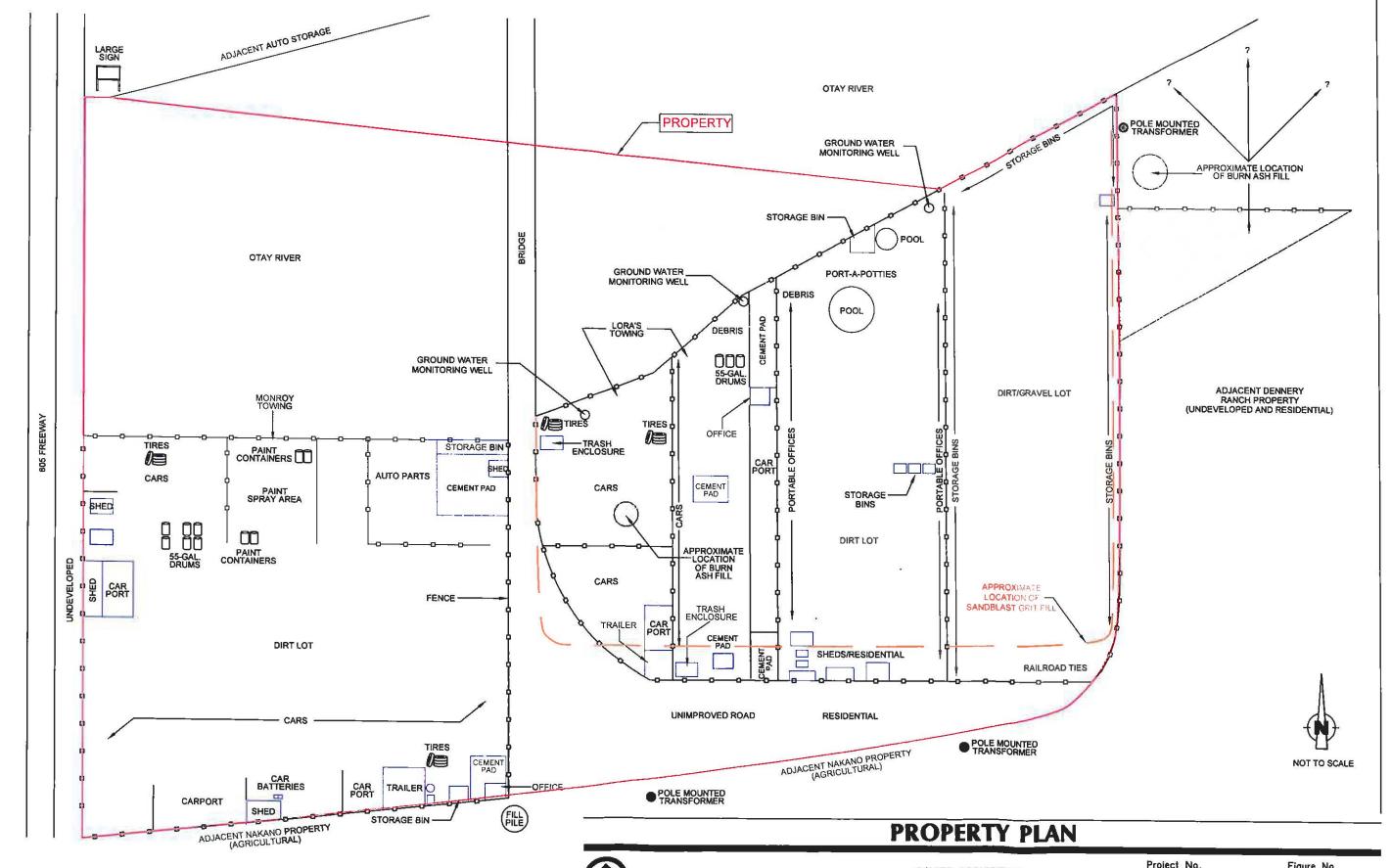
Appendix A



Scale: 1 inch equals 2000 feet

Caption: USGS 1965 Photorevised 1981

Figure 2



Pertinent Property Photographs

Appendix E



1. Railroad ties located at the southeastern corner of the Property.



3. One of several residential structures on the Property.



2. Approximate location of graded fill and storage bins on the northeastern portion of the Property.



 Porta-potties and standing pool located on central portion of the Property.



Typical auto debris pile located on the northern portion of the Property.



7. Southern adjacent agricultural property.



6. Waste oil drums and staining on the central portion of the Property.



8. Typical view of stored cars on the Property.



9. Otay River and bridge on the northern portion of the Property.



 Signpost denoting northwestern corner of boundary, with northern adjacent property in the background.



Auto parts storage at Monroy's Towing on the western portion of the Property.



12. Paint spray area at Monroy's Towing on the western portion of the Property.



Concrete construction debris in the river on the northwestern portion of the Property.



15. Cars batteries being cleaned out on the southwestern



 Leaking 5-gallon waste oil containers on the southwestern portion of the Property.



16. Trailer storage lot on the northern adjacent property.

EDR Radius Map Report

Appendix C



The EDR Radius Map with GeoCheck®

Davies Acquisition 4501 Otay Valley Road Chula Vista, CA 91911

Inquiry Number: 910223.1s

January 13, 2003

The Source For Environmental Risk Management Data

3530 Post Road Southport, Connecticut 06890

Nationwide Customer Service

Telephone: 1-800-352-0050 Fax: 1-800-231-6802 Internet: www.edrnet.com

TABLE OF CONTENTS

SECTION	PAGE
Executive Summary.	ES1
Overview Map	2
Detail Map	3
Map Findings Summary.	4
Map Findings.	6
Orphan Summary	73
Government Records Searched/Data Currency Tracking	GR-1
GEOCHECK ADDENDUM	
Physical Setting Source Addendum	A-1
Physical Setting Source Summary.	A-2
Physical Setting Source Map	A-6
Physical Setting Source Map Findings	A-7
Physical Setting Source Records Searched	A-56

Thank you for your business.
Please contact EDR at 1-800-352-0050
with any questions or comments.

Disclaimer Copyright and Trademark Notice

This report contains information obtained from a variety of public and other sources. NO WARRANTY EXPRESSED OR IMPLIED, IS MADE WHATSOEVER IN CONNECTION WITH THIS REPORT. ENVIRONMENTAL DATA RESOURCES INC. SPECIFICALLY DISCLAIMS THE MAKING OF ANY SUCH WARRANTIES, INCLUDING WITHOUT LIMITATION, MERCHANTABILITY OR FITNESS FOR A PARTICULAR USE OR PURPOSE. ALL RISK IS ASSUMED BY THE USER. IN NO EVENT SHALL EDR BE LIABLE TO ANYONE, WHETHER ARISING OUT OF ERRORS OR OMISSIONS, NEGLIGENCE, ACCIDENT OR ANY OTHER CAUSE, FOR ANY LOSS OR DAMAGE, INCLUDING, WITHOUT LIMITATION, SPECIAL, INCIDENTAL, CONSEQUENTIAL, OR EXEMPLARY DAMAGES.

Entire contents copyright 2003 by Environmental Data Resources, Inc. All rights reserved. Reproduction In any media or format, in whole or in part, of any report or map of Environmental Data Resources, Inc., or its affiliates, is prohibited without prior written permission.

EDR and the edr logos are trademarks of Environmental Data Resources, Inc. or its affiliates. All other trademarks used herein are the property of their respective owners.

A search of available environmental records was conducted by Environmental Data Resources, Inc. (EDR). The report meets the government records search requirements of ASTM Standard Practice for Environmental Site Assessments, E 1527-00. Search distances are per ASTM standard or custom distances requested by the user.

TARGET PROPERTY INFORMATION

ADDRESS

4501 OTAY VALLEY ROAD CHULA VISTA, CA 91911

COORDINATES

Latitude (North): Longitude (West):

32.591300 - 32° 35′ 28,7" 117.034600 - 117' 2' 4,6"

Universal Tranverse Mercator: Zone 11 UTM X (Meters): UTM Y (Meters):

496752.9

3605790.8

USGS TOPOGRAPHIC MAP ASSOCIATED WITH TARGET PROPERTY

Target Property:

2432117-E1 IMPERIAL BEACH, CA MX02

Source:

USGS 7.5 min quad index

TARGET PROPERTY SEARCH RESULTS

The target property was identified in the following government records. For more information on this property see page 6 of the attached EDR Radius Map report:

Site	Database(s)	EPA ID	
VINCENT DAVIES PROPERTY 4501 OTAY VALLEY ROAD	Cal-Sites	N/A	
CHILLA MISTA CA 02044			

DATABASES WITH NO MAPPED SITES

No mapped sites were found in EDR's search of available ("reasonably ascertainable ") government records either on the target property or within the ASTM E 1527-00 search radius around the target property for the following databases:

FEDERAL ASTM STANDARD

NPL	National Priority List
Proposed NPL	Proposed National Priority List Sites
CERCLIS	Comprehensive Environmental Response, Compensation, and Liability Information
	System
CERC-NFRAP	CERCLIS No Further Remedial Action Planned
	Resource Conservation and Recovery Information System
	Resource Conservation and Recovery Information System
ERNS	Emergency Response Notification System

STATE ASTM STANDARD

AWP...... Annual Workplan Sites

Notify 65______ Proposition 65 Records
Toxic Pits_____ Toxic Pits Cleanup Act Sites

VCP______Voluntary Cleanup Program Properties
INDIAN UST______Underground Storage Tanks on Indian Land

CA FID UST......Facility Inventory Database

FEDERAL ASTM SUPPLEMENTAL

CONSENT..... Superfund (CERCLA) Consent Decrees

ROD...... Records Of Decision

Delisted NPL...... National Priority List Deletions

HMIRS..... Hazardous Materials Information Reporting System

MLTS..... Material Licensing Tracking System

MINES...... Mines Master Index File
NPL Liens...... Federal Superfund Liens
PADS....... PCB Activity Database System

RAATS......RCRA Administrative Action Tracking System
TRIS.......Toxic Chemical Release Inventory System

FTTS......FIFRA/ TSCA Tracking System - FIFRA (Federal Insecticide, Fungicide, &

Rodenticide Act)/TSCA (Toxic Substances Control Act)

STATE OR LOCAL ASTM SUPPLEMENTAL

AST..... Aboveground Petroleum Storage Tank Facilities

EDR PROPRIETARY HISTORICAL DATABASES

BROWNFIELDS DATABASES

VCP......Voluntary Cleanup Program Properties

SURROUNDING SITES: SEARCH RESULTS

Surrounding sites were identified.

Elevations have been determined from the USGS 1 degree Digital Elevation Model and should be evaluated on a relative (not an absolute) basis. Relative elevation information between sites of close proximity should be field verified. EDR's definition of a site with an elevation equal to the target property includes a tolerance of +/- 10 feet. Sites with an elevation equal to or higher than the target property have been differentiated below from sites with an elevation lower than the target property (by more than 10 feet). Page numbers and map identification numbers refer to the EDR Radius Map report where detailed data on individual sites can be reviewed.

Sites listed in bold italics are in multiple databases.

Unmappable (orphan) sites are not considered in the foregoing analysis.

FEDERAL ASTM STANDARD

CORRACTS: CORRACTS is a list of handlers with RCRA Corrective Action Activity. This report shows which nationally-defined corrective action core events have occurred for every handler that has had corrective action activity.

A review of the CORRACTS list, as provided by EDR, and dated 09/29/2002 has revealed that there is 1 CORRACTS site within approximately 1.25 miles of the target property.

Equal/Higher Elevation	Address	Dist / Dir	Map ID	Page
APPROPRIATE TECHNOLOGIES II IN	1700 MAXWELL RD	1-2 ENI	G26	56

RCRIS: The Resource Conservation and Recovery Act database includes selected Information on sites that generate, store, treat, or dispose of hazardous waste as defined by the Act. The source of this database is the U.S. EPA.

A review of the RCRIS-SQG list, as provided by EDR, and dated 09/09/2002 has revealed that there are 4 RCRIS-SQG sites within approximately 0.5 miles of the target property.

Equal/Higher Elevation	Address	Dist / Dir	Map ID	Page
NYPRO SAN DIEGO INC FULLER FORD HONDA PEOPLES CHEVROLET	505 OTAY VALLEY RD 560 AUTO PARK DR	1/8 - 1/4NNE 1/4 - 1/2NE	B9	14 20
NAPA TRUCKING INC	580 AUTO PARK DR 261 RANCHO DR UNIT A	1/4 - 1/2 ENE 1/4 - 1/2 WNW	V100 TV 300	28 33

STATE ASTM STANDARD

CAL-SITES: Formerly known as ASPIS, this database contains both known and potential hazardous substance sites. The source is the California Department of Toxic Substance Control.

A review of the Cal-Sites list, as provided by EDR, has revealed that there are 2 Cal-Sites sites within approximately 1.25 miles of the target property.

Equal/Higher Elevation	Address	Dist / Dir	Map ID	Page
APACHE SERVICES	4551 OTAY VALLEY ROAD	1/8 - 1/4N	2	6
APPROPRIATE TECHNOLOGIES II IN	1700 MAXWELL RD	1 - 2 ENE	G26	56

CHMIRS: The California Hazardous Material Incident Report System contains information on reported hazardous material incidents, i.e., accidental releases or spills. The source is the California Office of Emergency Services.

A review of the CHMIRS list, as provided by EDR, and dated 12/31/1994 has revealed that there are 7 CHMIRS sites within approximately 1.25 miles of the target property.

Equal/Higher Elevation	Address	Dist / Dir	Map ID	Page
Not reported	4450 OTAY VALLEY RD	1/2 - 1 ENE	18	42
Not reported	4500 OTAY VALLEY RD	1/2 - 1 ENE	19	43
Not reported	4380 PALM AVE	1/2 - 1 SW	20	44
Not reported	245 E ORANGE AVE	1/2 - 1 NNV	V 21	45

Equal/Higher Elevation	Address	Dist /	Dir	Map ID	Page
Not reported	1700 MAXWELL RD.	1 - 2		G25	50
Not reported	1-805 AT ORANGE AVENUE	1 - 2	N	27	68
Not reported	1420 LOMA LANE	1 - 2	NW	29	71

CORTESE: This database identifies public drinking water wells with detectable levels of contamination, hazardous substance sites selected for remedial action, sites with known toxic material identified through the abandoned site assessment program, sites with USTs having a reportable release and all solid waste disposal facilities from which there is known migration. The source is the California Environmental Protection Agency/Office of Emergency Information.

A review of the Cortese list, as provided by EDR, has revealed that there are 8 Cortese sites within approximately 1.25 miles of the target property.

Equal/Higher Elevation	Address	Dist / Dir	Map ID	Page
PACIFIC BELL	490 OTAY VALLEY RD	1/8 - 1/4NNE	A4	7
SANITARY CITY DISPOSAL CO	UNKNOWN	1/4 - 1/2NE	C12	34
UNOCAL #6893	4360 PALM AVE	1/2 - 1 SSW	E16	38
TEXACO REFINING AND MARKETING	1498 MELROSE	1/2 - 1 NNW	F22	46
SOUTH BAY C&O	1800 MAXWELL RD	1/2 - 1 ENE	23	47
UNOCAL SERVICE STATION 5763	1495 MELROSE AVE	1/2 - 1 NNW	F24	49
CROWN CHEMICAL CORP	1888 NIRVANA AVE	1-2 E	28	69
Lower Elevation	Address	Dist / Dir	Map ID	Page
CARLSBAD DEVELOPMENT CORP	1820 RIOS	1/2 - 1 W	D15	38

SWF/LF: The Solid Waste Facilities/Landfill Sites records typically contain an inventory of solid waste disposal facilities or landfills in a particular state. The data come from the Integrated Waste Management Board's Solid Waste Information System (SWIS) database.

A review of the SWF/LF list, as provided by EDR, has revealed that there is 1 SWF/LF site within approximately 0.75 miles of the target property.

Equal/Higher Elevation	Address	Dist / Dir	Map ID	Page
SANITARY CITY DISPOSAL CO	UNKNOWN	1/4 - 1/2NE	C12	34

WMUDS/SWAT: The Waste Management Unit Database System is used for program tracking and inventory of waste management units. The source is the State Water Resources Control Board.

A review of the WMUDS/SWAT list, as provided by EDR, has revealed that there is 1 WMUDS/SWAT site within approximately 0.75 miles of the target property.

Equal/Higher Elevation	Address	Dist / Dir	Map ID	Page
SANITARY CITY DISPOSAL CO	UNKNOWN	1/4 - 1/2NE	C12	34

LUST: The Leaking Underground Storage Tank Incident Reports contain an Inventory of reported leaking underground storage tank incidents. The data come from the State Water Resources Control Board Leaking Underground Storage Tank Information System.

A review of the LUST list, as provided by EDR, and dated 07/11/2002 has revealed that there are 3 LUST sites within approximately 0.75 miles of the target property.

Equal/Higher Elevation	Address	Dist / Dir	. 5.5.5	Page 7 40	
PACIFIC BELL UNOCAL #6893	490 OTAY VALLEY RD 4360 PALM AVE	1/8 - 1/4NNE 1/2 - 1 SSW			
Lower Elevation	Address	Dist / Dir	Map ID	Page	
CARLSBAD DEVELOPMENT CORP.	1820 RIOS AVE	1/2 - 1 W	D14	36	

BEP: Bond Expenditure Plan comes from the Department of Health Services.

A review of the CA BOND EXP. PLAN list, as provided by EDR, has revealed that there is 1 CA BOND EXP. PLAN site within approximately 1.25 miles of the target property.

Equal/Higher Elevation	Address	Dist / Dir	Map ID	Page
APACHE SERVICES	4551 OTAY VALLEY ROAD	1/8 - 1/4N	2	6

UST: The Underground Storage Tank database contains registered USTs. USTs are regulated under Sublitie I of the Resource Conservation and Recovery Act (RCRA). The data come from the State Water Resources Control Board's Hazardous Substance Storage Container Database.

A review of the UST list, as provided by EDR, and dated 01/17/2002 has revealed that there are 2 UST sites within approximately 0.5 miles of the target property.

Equal/Higher Elevation	Address	Dist / Dir	Map ID	Page
S & L SHELL MART	4555 MAIN ST	1/8 - 1/4N	A7	15
PACIFICA MART LLC	4430 MAIN ST	1/4 - 1/2NW	8	18

HIST UST: Historical UST Registered Database.

A review of the HIST UST list, as provided by EDR, and dated 10/15/1990 has revealed that there are 2 HIST UST sites within approximately 0.5 miles of the target property.

Equal/Higher Elevation	Address	Dist / Dir	Map ID	Page
OTAY VALLEY SHELL SVC, INC	455 OTAY VALLEY RD	1/8 - 1/4N	A3	7
HYSPAN PRECISION PRODUCTS, INC	1685 BRANDYWINE AVE	1/4 - 1/2NE	C13	36

STATE OR LOCAL ASTM SUPPLEMENTAL

HAZNET: The data is extracted from the copies of hazardous waste manifests received each year by the DTSC. The annual volume of manifests is typically 700,000-1,000,000 annually, representing approximately 350,000-500,000 shipments. Data from non-California manifests & continuation sheets are not included at the present time. Data are from the manifests submitted without correction, and therefore many contain some invalid values for data elements such as generator ID, TSD ID,

waste category, & disposal method. The source is the Department of Toxic Substance Control is the agency

A review of the HAZNET list, as provided by EDR, has revealed that there are 2 HAZNET sites within approximately 0.25 miles of the target property.

Equal/Higher Elevation	Address	Dist / Dir	Map ID	Page
PACIFIC BELL	490 OTAY VALLEY ROAD	1/8 - 1/4NNE		13
NYPRO SAN DIEGO INC	505 OTAY VALLEY RD	1/8 - 1/4NNE		14

Due to poor or inadequate address information, the following sites were not mapped:

Site Name	Database(s)

SWEETWATER UNION HS DIST/HS #12 PROPOSED SHINOHARA II BURNSITE SHINOHARA II BRANDYWINE DISTRIBUTION CENTER

WALKER SCOTT PROPERTY

PLASTICS COLOR CORP
NELSON & SLOAN
RODRIGUEZ SMOG N TUNE
ART'S AUTO BODY
DALEX SAWS INC
SOUTHWEST CHROME PLATING
DESERT KING INTL LLC
TEES N THINGS ENTERPRISES
PACAFICA MART
SAN DIEGO WOOD RECYCLING
ANTEON CORPORATION
THE HOME DEPOT NO 1034
ARCO FACILITY NO 05668

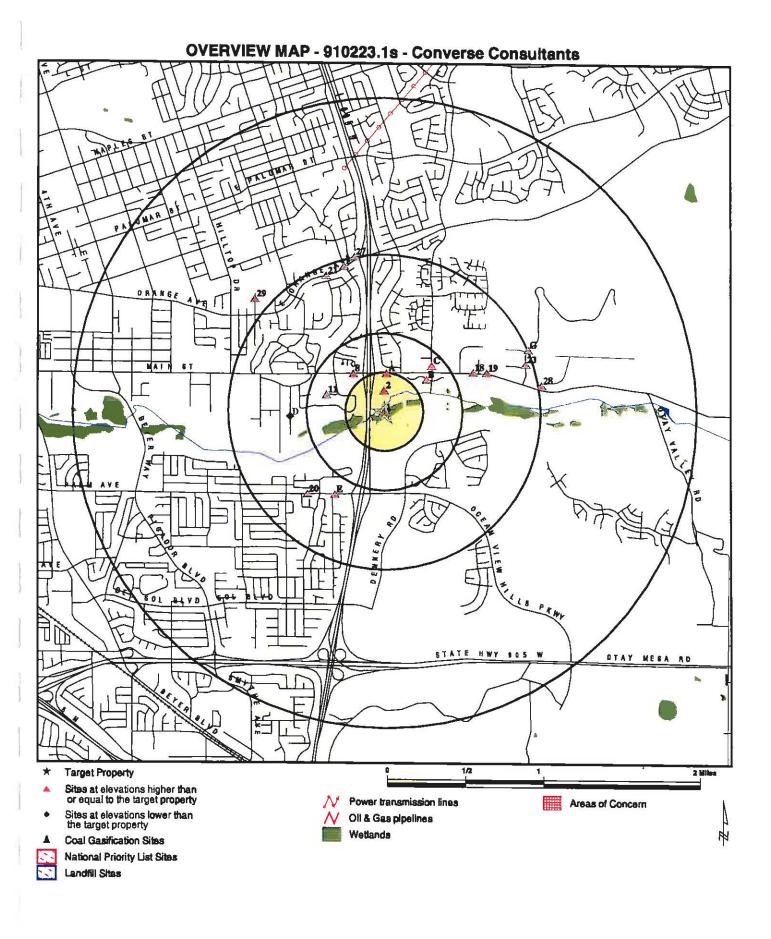
Cal-Sites SWF/LF SWF/LF

WMUDS/SWAT

WMUDS/SWAT, SAN DIEGO CO.

HMMD HAZNET HAZNET HAZNET HAZNET HAZNET HAZNET HAZNET HAZNET HAZNET

HAZNET RCRIS-SQG, FINDS RCRIS-SQG, FINDS RCRIS-SQG, FINDS



TARGET PROPERTY: ADDRESS: CITY/STATE/ZIP: LAT/LONG:

Davies Acquisition 4501 Otay Valley Road Chula Vista CA 91911 32.5913 / 117.0346

CUSTOMER:

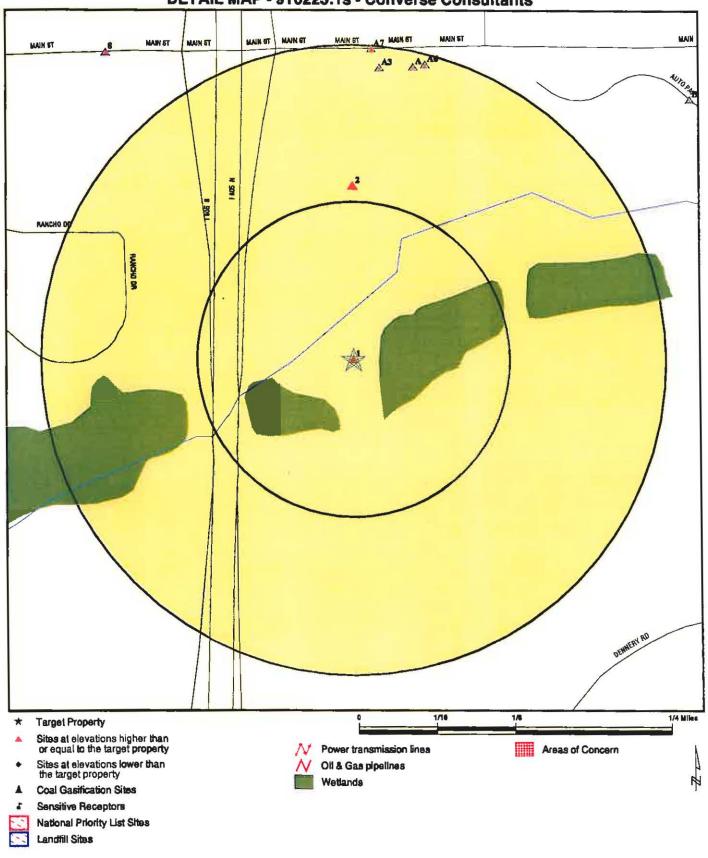
Converse Consultants Jordan Wilby

CONTACT: INQUIRY #: 910223.1s DATE:

January 13, 2003 7:03 pm

Copyright © 2003 EDR, Inc. © 2003 GDY, Inc. Rat. 07/2002. All Rights Reserved.

DETAIL MAP - 910223.1s - Converse Consultants



TARGET PROPERTY: ADDRESS:

Davies Acquisition 4501 Otay Valley Road Chula Vista CA 91911 CITY/STATE/ZIP: LAT/LONG: 32,5913/117.0346

CUSTOMER: CONTACT: INQUIRY #:

Converse Consultants Jordan Wilby 910223.18

MAP FINDINGS SUMMARY

Database	Target Property	Search Distance (Miles)	< 1/8	1/8 - 1/4	1/4 - 1/2	1/2 - 1	> 1	Total Plotted
FEDERAL ASTM STANDARD	2							
NPL Proposed NPL CERCLIS CERC-NFRAP CORRACTS RCRIS-TSD RCRIS Lg. Quan. Gen. RCRIS Sm. Quan. Gen. ERNS		1.250 1.250 0.750 0.500 1.250 0.750 0.500 0.500 0.250	0 0 0 0 0 0 0	0 0 0 0 0 0 0	0 0 0 0 0 0 0 0 3 NR	0 0 0 0 NR 0 0 NR NR NR	0 0 R NR NR 1 R NR NR NR	0 0 0 0 1 0 0 4
STATE ASTM STANDARD								
AWP Cal-Sites CHMIRS Cortese Notify 65 Toxic Pits State Landfill WMUDS/SWAT LUST CA Bond Exp. Plan UST VCP INDIAN UST CA FID UST HIST UST	X	1.250 1.250 1.250 1.250 1.250 0.750 0.750 0.750 0.500 0.500 0.500 0.500	000000000000000000000000000000000000000	0 1 0 0 0 0 1 1 1 0 0 0	000100110001	0 0 4 5 0 0 0 0 2 0 R 0 R R R N N N N N N N N N N N N N N	0 1 3 1 0 0 R R R 0 R R R R R R R R R R R R R	0 2 7 8 0 0 1 1 3 1 2 0 0 0 2
FEDERAL ASTM SUPPLEM	ENTAL							
CONSENT ROD Delisted NPL FINDS HMIRS MLTS MINES NPL Liens PADS RAATS TRIS TSCA SSTS FTTS		1.000 1.000 1.000 TP TP TP 0.250 TP TP TP TP TP	000 RRR 0 RRRRRRRRRRRRRRRRRRRRRRRRRRRR	0 0 0 RRR 0 RRRRRRRRRRRRRRRRRRRRRRRRRR	0 0 0 RR R	0 0 0 K K K K K K K K K K K K K K K K K	Z Z Z Z Z Z Z Z Z Z Z Z Z Z Z Z Z Z Z	0000000000000
STATE OR LOCAL ASTM S	UPPLEMENTA							_
AST		TP	NR	NR	NR	NR	NR	0

MAP FINDINGS SUMMARY

Database	Target Property	Search Distance (Miles)	< 1/8	1/8 - 1/4	1/4 - 1/2	1/2 - 1	> 1	Total Plotted
CLEANERS CA WDS DEED CA SLIC HAZNET San Diego Co. HMMD		0.250 TP TP 0.500 0.250 TP	O R NR O O R NR	0 NR NR 0 2 NR	NR NR NR O NR NR	RR RR RR RR RR RR RR	NR NR NR NR NR NR	0 0 0 0 2
EDR PROPRIETARY HISTO	DRICAL DATAB	<u>ASES</u> 1.000	0	0	0	0	NR	0
BROWNFIELDS DATABAS	ES	1,000	Ü	Ü	O	v		V
VCP		0.750	0	0	0	0	NR	0

NOTES:

AQUIFLOW - see EDR Physical Setting Source Addendum

TP = Target Property

NR = Not Requested at this Search Distance

Sites may be listed in more than one database

Database(s)

EDR ID Number EPA ID Number

Coal Gas Site Search: No site was found in a search of Real Property Scan's ENVIROHAZ database,

Target

VINCENT DAVIES PROPERTY

Cal-Sites

Not reported

1000483025

Property

4501 OTAY VALLEY ROAD CHULA VISTA, CA 92011

N/A

CAL-SITES:

Facility ID

37730292

08/21/1995

Status:

REFOA - DOES NOT REQUIRE DTSC ACTION OR OVERSITE ACTIVITY. REFERED TO

OTHER AGENCY LEAD

Status Date: Lead:

Region:

Not reported 4 - LONG BEACH SB - SOUTHERN CA. - B

Branch: File Name:

Not reported

Status Name:

PROPERTY/SITE REFERRED TO ANOTHER AGENCY

Lead Agency: NPL:

N/A Not reported

SIC:

73 BUSINESS SERVICES

Facility Type:

Type Name: Staff Member Responsible for Site: Not reported **JABRAHAM**

Supervisor Responsible for Site: Region Water Control Board:

MMONROY Not reported Not reported

Access: Cortese:

Not reported Not reported Not reported Not reported

Hazardous Ranking Score: Date Site Hazard Ranked: Groundwater Contamination: No. of Contamination Sources:

32° 35′ 35.50″ / 117° 2′ 0.80″

Lat/Long: Lat/long Method:

State Assembly District Code:

EPA PA Not reported Not reported

State Senate District:

The CAL-SITES database may contain additional details for this site. Please contact your EDR Account Executive for more information.

2 North 1/8-1/4 727 ft. Higher **APACHE SERVICES** 4551 OTAY VALLEY ROAD CHULA VISTA, CA 92011

Cal-Sites

S100833516 N/A

CA BOND EXP. PLAN

CAL-SITES:

Facility ID

37500032

Status:

REFRW - DOES NOT REQUIRE DTSC ACTION, REFERRED TO REGIONAL WATER QUALITY

CONTROLBOARD (RWQCB) LEAD

Status Date:

Lead:

08/27/1990 **RWQCB**

Region:

4 - LONG BEACH

Branch:

SB - SOUTHERN CA. - B

File Name:

Not reported

Status Name:

PROPERTY/SITE REFERRED TO RWQCB

Lead Agency:

REGIONAL WATER QUALITY CONTROL BOARD

Not reported

NPL:

SIC:

Not Listed 50 WHOLESALE TRADE - DURABLE GOODS

Facility Type:

N/A

Type Name:

Not reported

MAP FINDINGS

Database(s)

EDR ID Number EPA ID Number

S100833516

APACHE SERVICES (Continued)

Staff Member Responsible for Site: Supervisor Responsible for Site:

Not reported

Region Water Control Board:

SD - SAN DIEGO Not reported

Access: Cortese:

Not reported

Not reported

Hazardous Ranking Score: Date Site Hazard Ranked: Groundwater Contamination:

Not reported Not reported Unknown

No. of Contamination Sources;

Lat/Long: Lat/long Method: 0"00.00"/0"0"0.00" Not reported

State Assembly District Code:

Not reported

State Senate District:

Not reported

The CAL-SITES database may contain additional details for this site. Please contact your EDR Account Executive for more information.

Α3 North 1/8-1/4 1231 ft. Higher

OTAY VALLEY SHELL SVC, INC

455 OTAY VALLEY RD CHULA VISTA, CA 92011

HIST UST U001571104 N/A

Site 1 of 5 in cluster A

UST HIST:

Facility ID:

44031

Tank Num:

Tank Capacity: 10000

Tank Used for:

PRODUCT

Type of Fuel:

PRODUCT

REGULAR

44031

UNLEADED

Stock Inventor, GW Monitoring Well

Leak Detection:

Contact Name: SAME

Total Tanks:

3 Facility Type: 1

Facility ID: 44031

Tank Num:

2 Tank Capacity: 10000

Tank Used for:

Type of Fuel:

Leak Detection: Stock Inventor, GW Monitoring Well Contact Name: SAME

Total Tanks:

Facility Type:

1

Facility ID: Tank Num:

10000 Tank Capacity:

Tank Used for:

PRODUCT PREMIUM

3

1

Type of Fuel:

Leak Detection:

Contact Name:

Total Tanks:

Facility Type:

SAME

Stock Inventor, GW Monitoring Well

Container Num:

Year installed:

Container Num:

1978

STATE

1978

STATE

3

1978

(619) 421-6953

(619) 421-6953

Not reported

Not reported

Tank Construction: 1/4 inches

Tank Construction: 1/4 inches

Tank Construction: 1/4 inches

Year Installed:

Telephone:

Other Type:

Container Num:

Year installed:

Telephone:

Other Type:

Region:

Region:

Telephone:

(619) 421-6953 STATE

Region:

Other Type:

Not reported

Δ4 NNE 1/8-1/4 1257 ft.

Higher

PACIFIC BELL

490 OTAY VALLEY RD

CHULA VISTA, CA 92010

Site 2 of 5 in cluster A

Cortese

LUST

1000250089 N/A

SAN DIEGO CO. HMMD

Confirm Leak;

Prelim Assess:

Remed Plan:

Monitoring:

11/28/89

Not reported

Not reported

Not reported

Database(s)

EDR ID Number EPA ID Number

PACIFIC BELL (Continued)

1000250089

State LUST:

Cross Street: Qty Leaked: Case Number

Not reported Not reported 9UT1584

Reg Board:

Chemical: Lead Agency: Local Agency: Waste Oil Local Agency 37000 Soil only

Case Type: Status: County:

Workplan:

Not reported San Diego

Abate Method: Review Date:

Pollution Char:

No Action Required - incident is minor, requiring no remedial action

11/28/89 Not reported

Not reported

Remed Action: Not reported Close Date: 2/14/91 Release Date: Not reported

CLS

Cleanup Fund Id: Not reported Discover Date: 11/28/89 Enforcement Dt: Not reported Enf Type: Not reported Enter Date: 12/27/89 Funding: Responsible Party

Staff Initials:

How Discovered: Tank Closure How Stopped: Close Tank Interim: Yes Leak Cause: Unknown

Leak Source: Tank MTBE Date: Not reported Max MTBE GW: Not reported

MTBE Tested: Not Required to be Tested.

Priority: Local Case #: Low priority. Priority ranking can change over time.

Not reported Beneficial: Not reported Staff: JRO GW Qualifier: Not reported Max MTBE Soil: Not reported Soil Qualifier: Not reported Hydr Basin #: 910.2 Operator: Not reported

Oversight Prgm: Local Oversight Program UST

Oversight Prgm: LOP Review Date: 6/21/93 Stop Date: 11/8/89 Work Suspended Not reported Responsible PartyPACIFIC BELL RP Address: 525 B ST 92101 Global Id: T0607300404 Org Name: Not reported Contact Person: Not reported MTBE Conc: 0

Mtbe Fuel: Not reported

Water System Name:

TIAJUANA VALLEY COMMUNITY WATER DISTRICT

Well Name: Distance To Lust: **WELLS** 13057.87418

Database(s)

11/21/1989

Not reported

Tank Closure

Close Tank

Not reported

Not reported

Not reported

H14060-001

Not reported

2/14/91

Unknown

EDR ID Number EPA ID Number

PACIFIC BELL (Continued)

1000250089

Waste Discharge Global ID: Not reported Waste Disch Assigned Name: Not reported

LUST Region 9:

Case Number: Local Agency:

Substance;

9UT1584

37000

12035

Date Found: 11/28/1989 Date Stopped: 11/08/1989

Source: Tank Lead Agency: Local Agency Case Closed Status:

Case Type: Soil only

Abate Method: No Action Required - incident is minor, requiring no remedial action

Confirm Date: Not reported Prelim Assess: Not reported Remed Plan: Not reported Began Monitor: 2/14/91

Enforce Type: Not reported Enforce Date: Not reported Pilot Program: LOP

Basin Number: 910.20

File Dispn: File discarded, case closed Interim Remedial Actions:

Beneficial Use: Cleanup and Abatement order Number:

Waste Discharge Requirement Number: Not reported NPDES Number:

Not reported Not reported

Not reported

Yes

CORTESE:

Reg Id: 9UT1584 Region: CORTESE

Leaking Underground Storage Tanks Reg By:

HMMD:

Facility ID: H14060 Inactive Indicator: Active SIC: 4813

Owner:

PACIFIC BELL SAN RAMON

Mailing Address: CA

94583, 0995

Corporate Code: 03 Census Tract #: 13304

Inspection Date: 01/05/2000 0:00:00 Inspector Name: WALT STEPAHIM

Facility Contact: Property Owner:

ATOMIC INVESTMENTS INC

PO Address:

NATIONAL CITY 92050

Tank Owner: TO Address:

PACIFIC BELL SAN RAMON

CA 94583

Last Update: 03/15/2002 0:00:00

Last Delinquent Letter: Last Letter Type:

Violation Notice Issued: Map Code/Business Plan on File: Not reported

Not reported Not reported Not reported

Business Code: **PUBLIC UTILITIES**

Permit Expiration: 01/31

2nd Name:

Release Date:

Qty Leaked:

How Found:

Cause:

How Stopped:

Submit Workplan:

Desc Pollution:

Remed Action:

Closed Date:

Local Case:

Gwater Depth:

C/O ENV. MGMT, RM 3E000T

Fire Dept District: Not reported EPA ID: CAD980891881

Reinspection Date: 01/03 Gas Station:

Not reported Delinquent Flag: Not Delinquent

MAP FINDINGS

Database(s)

EDR ID Number EPA ID Number

1000250089

PACIFIC BELL (Continued)

Business Plan Acceptance Date: Reinspection Date Y2K Compatible:

02/28/02 Jan 2003

2000.00

280.00

FIRE HAZARD

M

Not reported

M

HMMD DISCLOSURE INVENTORY:

Chemical Name: OILS, LUBRICATING

Item Number:

D011 Stored at 1 Time: 300.00

Measurement Units 0000002000

Carcinogen:

Yes

Quantity Stored At One Time: Annual Quantity String:

Material Safety Data Sheet: 1st Hazard Category:

2nd Hazard Category:

Chemical Name: ACETYLENE

Item Number:

Stored at 1 Time: 280.00 Measurement Units0000000280

Carcinogen:

Yes Quantity Stored At One Time:

D001

Annual Quantity String: Material Safety Data Sheet:

1st Hazard Category: 2nd Hazard Category:

Chemical Name: NITROGEN Item Number:

D002

Stored at 1 Time: 19152.00 Measurement Units 0000019152

Cárcinogen: Yes

Quantity Stored At One Time: Annual Quantity String:

Material Safety Data Sheet: 1st Hazard Category:

2nd Hazard Category:

Chemical Name:

HYDRAULIC FLUID

Item Number: D003 Stored at 1 Time: 185.00

Measurement Units0000000150

11

Carcinogen: Yes Quantity Stored At One Time:

Annual Quantity String: Material Safety Data Sheet:

1st Hazard Category: 2nd Hazard Category:

Chemical Name: D-ENCAPSULANT (SEPARATE SHED) 3M HIGH GEL

Item Number: D005 Stored at 1 Time: 772.00

Measurement Units0000003088

Carcinogen: Yes Quantity Stored At One Time:

Annual Quantity String: Material Safety Data Sheet: 1st Hazard Category:

3088.00 False Not reported

Storage Method: Not reported Annual Qty String: 0000000300

8002-05-9

FIRE HAZARD

Storage Method: Not reported

Annual Qty String: 0000000280

74-86-2

Not reported

POWERS AIR TOOLS

Storage Method: Not reported Annual Qty String: 0000019152

7727-37-9 19152.00

Not reported

SUDDN RLSE OF PRES

PENNOIL #46, DEXTRON

Storage Method: Not reported

Annual Qty String: 0000000185

Not reported

FIRE HAZARD

647-42-445

150.00

Α

Storage Method: Not reported Annual Qty String: 0000000772

MIXTURE

MAP FINDINGS

Database(s)

EDR ID Number EPA ID Number

PACIFIC BELL (Continued)

1000250089

2nd Hazard Category:

FIRE HAZARD

308.00

Not reported

0000000400

0000000020

0000000075

SUDDN RLSE OF PRES

C

Chemical Name:

OXYGEN COMPRESSED GAS.

Item Number:

D009 Stored at 1 Time: 308.00 Measurement Units0000000308

Carcinogen:

Quantity Stored At One Time: 7782-44-7

Annual Quantity String: Material Safety Data Sheet:

1st Hazard Category:

2nd Hazard Category:

HMMD UNDERGROUND TANKS: T001

Tank Number: 500.00 Capacity (Gal):

Waste or Product: Waste

HMMD WASTE STREAMS: Inspection Date: 01/05/2000 0:00:00

Waste Code:

221.00 Qnty at inspection: 400.00

Measurement Unit: GAL Treatment Method: RECYCLE Waste Description: Not reported

Carcinogen:

Quantity String:

Inspection Date: 01/05/2000 0:00:00

No

Waste Code: 213.00

Onty at Inspection: 20.00 Measurement Unit: GAL Treatment Method: RECYCLE

Waste Description: PARTS CLEANER

Carcinogen:

Quantity String:

Inspection Date: 01/05/2000 0:00:00

Waste Code:

343.00

No

No

Onty at Inspection: 75,00 Measurement Unit: GAL Treatment Method: RECYCLE Waste Description: ANTIFREEZE

Carcinogen:

Quantity String:

01/05/2000 0:00:00

Inspection Date: Waste Code:

00.888 Onty at Inspection: 55.00 Measurement Unit; GAL

Treatment Method: FILTERS/METAL RECLAI

Waste Description: Not reported

Carcinogen:

Quantity String:

01/05/2000 0:00:00 Inspection Date:

Waste Code:

222.00 Qnty at Inspection: 1000.00

No

0000000055

Waste Item #:

Waste Name:

Storage Method:

Annual Quantity:

Annual Qty String: 0000000308

Tank ID Number: W-72-500

Tank Exempt:

WASTE OIL

Tank Contents:

Storage Method:

Not reported

Waste Item #: W001 Waste Name:

WASTE OIL & MIXED OIL

Annual Quantity: 300,00

Storage Method: ABVGR TNK, STEEL 10-1000 G

Haz Waste Hauler: ASBURY ENVIR. SERVICES

Annual Qty String: 0000000300

Waste Item #: W002

Waste Name: HYDROCARBON SOLVENTS

80.00

Annual Quantity:

Storage Method:

PROCESSING EQUIPMENT Haz Waste Hauler: SELF:SMALL QTY EXEMPTION

Annual Qty String: 0000000080

Waste Item #: W004

Waste Name:

UNSPEC ORGANIC LIQUID MIXTURE

Annual Quantity: 140.00

METAL DRUMS,55 GALLONS Storage Method:

Haz Waste Hauler: ASBURY ENVIR. SERVICES

Annual Qty String: 0000000140

Waste Item #: Waste Name:

W005 USED OIL FILTERS

165.00

Annual Quantity:

Haz Waste Hauler: ASBURY ENVIR. SERVICES Annual Qty String: 0000000165

METAL DRUMS,55 GALLONS

MAP FINDINGS

Database(s)

Storage Method: PROCESSING EQUIPMENT Haz Waste Hauler: ASBURY ENVIR. SERVICES

W007

800.00

USED BATTERIES

Haz Waste Hauler: UNREGISTERED HAZ WST HAUL

PROCESSING EQUIPMENT

Annual Qty String: 0000002000

Annual Qty String: 0000000800

Waste Item #:

Waste Name:

Occurrences:

Occurrences:

Annual Quantity:

Storage Method:

EDR ID Number EPA ID Number

PACIFIC BELL (Continued)

1000250089

Measurement Unit: GAL Treatment Method: RECYCLE

Waste Description: CLARIFIER

Carcinogen: Quantity String:

Inspection Date: Waste Code:

Νo

0000001000

01/05/2000 0:00:00 444,00

Qnty at Inspection: 70.00 Measurement Unit: LBS

Treatment Method: BATTERIES RECYCLED Waste Description: INTERSTATE

Carcinogen: Quantity String:

No

0000000070

HMMD VIOLATIONS:

Inspection Date: 08/21/1998 0:00:00 Waste Code: Not reported

Type of Violation: GENERAL VIOLATION

Violation Description:

GENERATOR OF A WASTE HAS NOT DETERMINED IF THAT WASTE IS A

01

HAZARDOUS WASTE AS DEFINED BY LAW

CCR 66262.11

Inspection Date: 05/01/1997 0:00:00

222

Waste Code:

Type of Violation: OIL/WATER SEPARATION SLUDGE

Violation Description:

HAZARDOUS WASTE MANIFESTS/RECEIPTS ARE NOT MAINTAINED ON SITE TO DOCUMENT PROPER DISPOSAL OF HAZARDOUS WASTE CCR 66262.40,

01

03

66272.1

Inspection Date: 08/21/1998 0:00:00

Waste Code:

Not reported

Type of Violation: GENERAL VIOLATION

PERSONNEL TRAINING IS NOT ADEQUATE TO ENSURE COMPLIANCE WITH Violation Description:

HAZARDOUS WASTES/MATERIALS REGULATIONS

Occurrences:

Occurrences:

CCR 66265.16

Inspection Date:

08/21/1998 0:00:00

Not reported

Waste Code:

Type of Violation: Violation Description:

GENERAL VIOLATION

BUSINESS PLAN DOES NOT HAVE A SITE MAP WHICH PROVIDES ADEQUATE

01

INFORMATION FOR EMERGENCY RESPONSE AGENCIES

25509(A)(5)

inspection Date:

05/01/1997 0:00:00

Occurrences:

01

Waste Code:

221

Type of Violation: WASTE OIL & MIXED OIL

Violation Description:

PERSONNEL TRAINING RECORDS ARE INADEQUATE TO DOCUMENT COMPLIANCE

WITH REQUIREMENTS FOR CURRENT AND FORMER EMPLOYEES

CCR 66265.16

Inspection Date:

05/01/1997 0:00:00

Occurrences:

02

Waste Code:

221

Type of Violation: WASTE OIL & MIXED OIL Violation Description:

BUSINESS PLAN WAS NOT AMENDED WITHIN 30 DAYS FOR A 100% QUANTITY

IN- CREASE, NEW DISCLOSABLE MATERIALS OR A CHANGE IN BUSINESS

INFO.HSC 25505

MAP FINDINGS

Database(s)

EDR ID Number EPA ID Number

PACIFIC BELL (Continued)

1000250089

\$104574036

N/A

Inspection Date: 08/21/1998 0:00:00

Occurrences:

02

Waste Code:

Not reported

Type of Violation: GENERAL VIOLATION

Violation Description:

HAZARDOUS WASTE CONTAINERS ARE MISSING LABELS, ACCUMULATION DATE

AND/OR ARE IMPROPERLY LABELED

CCR

HAZNET

66262.34

HMMD ENVIRONMENTAL ASSESSMENT INFORMATION:

Case Status Date: 02/22/1991 0:00:00 Case Type:

TANK, RELEASE

Case Status:

CLOSED

Release Occurrence Number:

Historical Name: Date Release Began: PACIFIC BELL 11/08/1989 0:00:00

Lead Agency:

DEH

001

Additional detail may be available for this site. Please contact your EDR Account Executive for more information

Α5 NNE 1/8-1/4 PACIFIC BELL

490 OTAY VALLEY ROAD CHULA VISTA, CA 92012

1257 ft. Higher

Site 3 of 5 in cluster A

HAZNET:

Gepaid:

CAD980891881

Tepaid:

CAD982444481

Gen County: Tsd County:

San Diego San Bernardino

Tons:

.0500

Category:

Other organic solids

Disposal Method: Recycler Contact:

PACIFIC BELL

Telephone:

(925) 823-6161

Mailing Address:

PO BOX 5095 SAN RAMON, CA 94583 - 0995

County

San Diego

Gepaid: Tepaid: CAD980891881 CAT080033681

Gen County:

San Diego Los Angeles

Tsd County: Tons:

.0200

Category:

Unspecified oil-containing waste

Disposal Method: Recycler Contact:

PACIFIC BELL (925) 823-6161

Telephone: Mailing Address:

PO BOX 5095

SAN RAMON, CA 94583 - 0995

County

San Diego

MAP FINDINGS

Database(s)

EDR ID Number EPA ID Number

S104574036

PACIFIC BELL (Continued)

Gepaid:

CAD980891881

Tepaid: Gen County: CAT080013352 San Diego

Tsd County:

Los Angeles

Tons:

.0000

Category:

Aqueous solution with less than 10% total organic residues

Disposal Method: Not reported Contact:

PACIFIC BELL

Telephone:

(925) 823-6161 Mailing Address: PO BOX 5095

SAN RAMON, CA 94583 - 0995

County

San Diego

Gepaid: Tepaid:

CAD980891881 CAT080013352

Gen County: Tsd County:

San Diego Los Angeles

Tons:

8.8195

Category:

Disposal Method: Recycler

Waste oil and mixed oil

Contact:

PACIFIC BELL

Telephone:

(925) 823-6161

Mailing Address: PO BOX 5095

SAN RAMON, CA 94583 - 0995

County

San Diego

Gepaid:

CAD980891881 CAT080013352

Tepaid: Gen County:

San Diego Los Angeles

Tsd County:

.0333

Tons: Category:

Aqueous solution with less than 10% total organic residues

Disposal Method: Recycler Contact;

PACIFIC BELL

Telephone: Mailing Address:

(925) 823-6161 PO BOX 5095

SAN RAMON, CA 94583 - 0995

County

San Diego

The CA HAZNET database contains 27 additional records for this site. Please contact your EDR Account Executive for more information.

A6 NNE 1/8-1/4 1278 ft.

Higher

NYPRO SAN DIEGO INC **505 OTAY VALLEY RD** CHULA VISTA, CA 91911

Site 4 of 5 in cluster A

RCRIS-SQG FINDS HAZNET

1001075603 CAR000006916

EDR ID Number EPA ID Number

NYPRO SAN DIEGO INC (Continued)

1001075603

RCRIS:

Owner:

NYPRO SAN DIEGO INC

(619) 482-7033

EPA ID:

CAR000006916

Contact:

MICHAEL LAMB (619) 482-7033

Classification:

Small Quantity Generator

Used Oil Recyc: No

TSDF Activities: Not reported

Violation Status: No violations found

FINDS:

Other Pertinent Environmental Activity Identified at Site:

Facility Registry System (FRS)

Resource Conservation and Recovery Act Information system (RCRAINFO)

HAZNET:

Gepaid:

CAR000006916

Tepaid:

CAT000613976

Gen County:

San Diego

Tsd County:

Orange

Tons:

.7672

Category:

Liquids with halogenated organic compounds > 1000 mg/l

Disposal Method: Transfer Station

Contact:

NYPRO SAN DIEGO INC (619) 482-7033

Telephone:

Mailing Address: 505 OTAY VALLEY RD

CHULA VISTA, CA 91911 - 6065

County

San Diego

Α7 North 1/8-1/4 S & L SHELL MART **4555 MAIN ST**

CHULA VISTA, CA 91911

1308 ft. Higher

Site 5 of 5 in cluster A

HMMD:

Facility ID:

H02893

Inactive Indicator: Active

5541

SIC: Owner:

EQUILON ENTERPRISES LLC **PHOENIX**

Mailing Address: ΑZ

85018

Corporate Code:

03 Census Tract #:

13305

Inspection Date: inspector Name:

07/17/2001 0:00:00

Facility Contact:

KELLEY

Property Owner:

TAMI FAHEY **EQUILON ENTERPRISES LLC**

PO Address:

HOUSTON

ŢΧ

Tank Owner.

77210 **EQUILON ENTERPRISES LLC**

TO Address:

HOUSTON

TΧ 77210

Reinspection Date: 07/02

Fire Dept District: Not reported

Business Code:

2nd Name:

EPA ID:

Gas Station:

Delinquent Flag:

Permit Expiration: 06/30

Not reported Not Delinquent

CAL000194077

UST

FUEL-DISPENSE NO REPAIR

SAN DIEGO CO. HMMD

ATTN: TAMIFAHEY

U003789087

N/A

Elevation

Database(s)

EDR ID Number EPA ID Number

U003789087

S & L SHELL MART (Continued)

Last Update:

10/21/2001 0:00:00

Last Delinquent Letter: Last Letter Type:

Not reported Not reported Violation Notice Issued: Not reported Map Code/Business Plan on File: Not reported 06/29/01

Business Plan Acceptance Date: Reinspection Date Y2K Compatible: Jul 2002

HMMD DISCLOSURE INVENTORY:

Chemical Name: ALKALI - LEMON BEAD WAX

Item Number:

D002 Stored at 1 Time: 55.00 Measurement Units0000000055

Carcinogen:

Yes

Quantity Stored At One Time: Annual Quantity String:

Material Safety Data Sheet:

1st Hazard Category:

2nd Hazard Category:

64742-96-7

55,00

111-42-2

Not reported FIRE HAZARD

55.00

Not reported FIRE HAZARD

Chemical Name:

SOLVENT - HIGH PRESSURE SOAP

D001 Item Number: Stored at 1 Time: 55.00 Measurement Units 0000000055

Carcinogen:

Yes

T002

T003

Quantity Stored At One Time: Annual Quantity String: Material Safety Data Sheet:

1st Hazard Category:

2nd Hazard Category:

HMMD UNDERGROUND TANKS: T001

Tank Number: Capacity (Gal):

10000.00 Waste or Product: Product

Tank Number:

10000.00 Capacity (Gal): Waste or Product: Product

Tank Number: Capacity (Gal):

10000.00 Waste or Product: Product

Tank Number.

T004 12000.00 Capacity (Gal): Waste or Product: Product

HMMD WASTE STREAMS:

Inspection Date: 07/17/2001 0:00:00 223.00

Waste Code:

Onty at Inspection: 300.00 Measurement Unit: GAL

Treatment Method: RECYCLE Waste Description: SUMP CLEAN UP

07/17/2001 0:00:00

Carcinogen:

Quantity String:

Inspection Date:

0000000300

Waste Item #:

Storage Method: Not reported

Annual Qty String: 0000000055

Storage Method: Not reported Annual Qty String: 0000000055

Tank iD Number: RT0829

Tank Exempt: Tank Contents:

No

REGULAR UNLEADED

Tank ID Number: RT0829

Tank Exempt: No Tank Contents:

PLUS UNLEADED

Tank ID Number: RT0829 Tank Exempt:

Tank Contents:

Tank Exempt:

Waste Item #: Waste Name:

REGULAR UNLEADED

RT0829 Tank ID Number:

Νo Tank Contents:

DIESEL

W001

UNSPECIOIL CONTAINING WASTE

Annual Quantity: 300.00

Storage Method: PROCESSING EQUIPMENT Haz Waste Hauler: ATLAS PUMPING SERVICE

Annual Qty String: 0000000300

MAP FINDINGS

Database(s)

EDR ID Number EPA ID Number

S & L SHELL MART (Continued)

U003789087

Waste Code:

352.00

Waste Name: Annual Quantity:

ORGANIC SOLIDS (OTHER) 45.00

Qnty at Inspection: 45.00

Measurement Unit: LBS Treatment Method: RECYCLE

Storage Method: METAL DRUMS 0-5 GALLONS Haz Waste Hauler: INTERFLUID RECYCLING

Annual Qty.String: 0000000045

Waste Description: FUEL FILTERS Carcinogen: No

Quantity String:

0000000045

HMMD VIOLATIONS:

Inspection Date: 01/29/1998 0:00:00 Occurrences:

01

Waste Code: Not reported Type of Violation: GENERAL VIOLATION

Violation Description:

TANK OWNER HAS FAILED TO CONDUCT AN ANNUAL INTEGRITY TEST AS

HSC

REQUIRED.

25292, CCR 2643,2645

Inspection Date:

07/17/2001 0:00:00

Occurrences:

01

Waste Code:

Not reported

Type of Violation:

GENERAL VIOLATION

Violation Description:

OWNER/OPERATOR HAS NOT PREPARED AND/OR MAINTAINED AN ADEQUATE CCR

RELEASE RECORD LOG AS REQUIRED.

2651, 2650

Inspection Date:

07/17/2001 0:00:00

Occurrences:

01

Waste Code: Not reported Type of Violation: GENERAL VIOLATION

Violation Description:

FACILITY HAS FAILED TO COMPLY WITH OPERATING PERMIT CONDITIONS.

CCR 2712

Inspection Date:

02/22/2000 0:00:00

Occurrences:

01

Waste Code:

Not reported

Type of Violation: GENERAL VIOLATION

Violation Description:

WRITTEN ROUTINE MONITORING PROCEDURE FOR THE UNDERGROUND STORAGE

TANK SYSTEM HAS NOT BEEN PREPARED AND IMPLEMENTED.

CCR2632(E)(1),2634(B)(2)

Inspection Date:

02/22/2000 0:00:00

Occurrences:

01

Waste Code:

Not reported

Type of Violation: GENERAL VIOLATION

Violation Description:

OWNER/OPERATOR HAS NOT HAD MONITORING EQUIPMENT TESTED ANNUALLY REQUIRED. 23CCR 2630, 2641 (J) AS

Inspection Date:

01/29/1998 0:00:00

Occurrences:

Waste Code:

Not reported

Type of Violation: GENERAL VIOLATION

Violation Description:

OWNER/OPERATOR HAS NOT TESTED THE PRESSURIZED PRODUCT LINE LEAK HSC 25292(B) (4)

DETECTION DEVICE ANNUALLY AS REQUIRED.

(C)

Inspection Date:

01/29/1998 0:00:00

Occurrences:

01

Waste Code:

Not reported

Type of Violation: GENERAL VIOLATION

Violation Description:

CONTINUOUS AUDIBLE/VISUAL INTERSTITIAL SPACE MONITORING SYSTEM IS NOT FUNCTIONAL.

2632(C)(2)(B), 2634(B)(1)(A)

HMMD ENVIRONMENTAL ASSESSMENT INFORMATION:

Case Status Date: Not reported

EDR ID Number EPA ID Number

U003789087

S & L SHELL MART (Continued)

Case Type:

Not reported

Case Status:

Not reported Release Occurrence Number:

Historical Name:

Not reported Not reported

Date Release Began:

Lead Agency:

Not reported Not reported

Additional detail may be available for this site. Please contact your EDR Account Executive for more information

Business Code: Permit Expiration:

Fire Dept District:

Reinspection Date: 07/02

2nd Name:

EPA ID:

Gas Station:

Delinquent Flag:

07/31

Not reported

Not reported

Not Delinquent

CAL000170646

State UST:

Facility ID:

H02893

Total Tanks:

STATE

Region: Local Agency:

37000

Я NW 1/4-1/2 1658 ft. Higher

PACIFICA MART LLC 4430 MAIN ST

CHULA VISTA, CA 91911

U003789754 UST SAN DIEGO CO. HMMD N/A

FUEL-DISPENSE/AUTO REPAIR

PACIFICA MART LLC ACA LTD

HMMD:

Facility ID:

H21459

Inactive Indicator: Active

SIC:

Not reported SUREH PATEL

Owner: Mailing Address:

SAN DIEGO

CA

92110

Corporate Code: 97

Census Tract #:

00000

Inspection Date:

07/27/2001 0:00:00 **ESTOLANO**

Inspector Name:

PAT PATEL Facility Contact: SUREH PATEL Property Owner:

PO Address:

SAN DIEGO CA

92110

Tank Owner:

SUREH PATEL

TO Address:

SAN DIEGO

CA

92110

Last Update:

11/25/2001 0:00:00

Last Delinquent Letter: Last Letter Type:

Not reported

Violation Notice Issued:

Not reported

Map Code/Business Plan on File:

Not reported 11/25/98

Business Plan Acceptance Date: Reinspection Date Y2K Compatible:

Jul 2002

HMMD DISCLOSURE INVENTORY: Chemical Name:

Item Number:

Not reported Not reported

Stored at 1 Time: Not reported

Measurement UnitsNot reported

No

Carcinogen: Quantity Stored At One Time:

Annual Quantity String:

Not reported

Not reported

Material Safety Data Sheet:

Not reported

Storage Method: Not reported

Annual Qty String: Not reported

MAP FINDINGS

Database(s)

EDR ID Number EPA ID Number

PACIFICA MART LLC (Continued)

U003789754

1st Hazard Category: 2nd Hazard Category: Not reported Not reported

HMMD UNDERGROUND TANKS:

Tank Number:

T001

Capacity (Gal): Waste or Product: Product

20000.00

Tank Exempt: Tank Contents:

Nο REGULAR UNLEADED

2

3

Tank Number: Capacity (Gal):

T002 20000.00 Waste or Product: Product

Tank ID Number: Tank Exempt: Tank Contents:

Tank ID Number:

Νo DIESEL

W002

55.00

Tank Number: Capacity (Gal): T003 12000.00

Waste or Product: Product

Tank ID Number: Tank Exempt: Tank Contents:

Waste Item #:

Waste Name:

REGULAR UNLEADED

HMMD WASTE STREAMS:

Inspection Date: 07/27/2001 0:00:00 Waste Code:

352.00 Onty at Inspection: 55.00

Measurement Unit: GAL Treatment Method: LANDFILL

Waste Description: FUEL FILTERS/ABSORBENT No

Carcinogen: Quantity String: 0000000055

Annual Quantity: Storage Method:

METAL DRUMS,55 GALLONS Haz Waste Hauler: ASBURY ENVIR, SERVICES

CCR

ORGANIC SOLIDS (OTHER)

Annual Qty String: 0000000055

HMMD VIOLATIONS:

Inspection Date: 01/26/2000 0:00:00 Waste Code:

Not reported

Type of Violation: GENERAL VIOLATION Violation Description:

OWNER/OPERATOR HAS NOT HAD MONITORING EQUIPMENT TESTED ANNUALLY

01

REQUIRED. 23CCR 2630, 2641 (J)

Inspection Date:

07/27/2001 0:00:00

Occurrences:

Occurrences:

01

Waste Code:

Not reported

Violation Description:

Type of Violation: GENERAL VIOLATION OWNER/OPERATOR HAS NOT PREPARED AND/OR MAINTAINED AN ADEQUATE

RELEASE RECORD LOG AS REQUIRED. 2651, 2650

Inspection Date: Waste Code:

07/27/2001 0:00:00 Not reported

Occurrences:

01

Type of Violation:

GENERAL VIOLATION

Violation Description:

WRITTEN RESPONSE PLAN FOR RELEASES INTO SECONDARY CONTAINMENT IS CCR 2632(E)(2),

NOT AVAILABLE.

2634(C)

Inspection Date:

07/27/2001 0:00:00

Occurrences:

01

Waste Code;

Not reported

Violation Description:

Type of Violation: GENERAL VIOLATION

DOCUMENTATION SHOWING EVIDENCE OF FINANCIAL RESPONSIBILITY IS NOT AVAILABLE.

HSC 25292.2

Inspection Date:

01/26/2000 0:00:00

Occurrences:

01

Waste Code:

Not reported

Type of Violation: GENERAL VIOLATION

Violation Description:

PERSONNEL TRAINING RECORDS NOT AVAILABLE TO SHOW THAT PERSONNEL

HAVE RECEIVED INITIAL AND ANNUAL REFRESHER TRAINING.

MAP FINDINGS

Database(s)

EDR ID Number EPA ID Number

PACIFICA MART LLC (Continued)

U003789754

CCR 2732(B)

Inspection Date:

10/13/1998 0:00:00

Occurrences:

01

Waste Code:

Not reported

Type of Violation: GENERAL VIOLATION

Violation Description:

SPILL CONTAINER/OVERFILL PREVENTION SYSTEM IS NOT PROPERLY

INSTALLED OR MAINTAINED AS REQUIRED.

CCR 2635(C)

Inspection Date:

10/13/1998 0:00:00

Occurrences:

03

Waste Code:

Not reported

Type of Violation: GENERAL VIOLATION

Violation Description:

UNDERGROUND STORAGE TANK MONITORING/MAINTENANCE/CALIBRATION

RECORDS ARE NOT MAINTAINED ON SITE.

HSC 25293; CCR

2712(B), 2641(I)

Inspection Date:

10/13/1998 0:00:00

Occurrences:

01

Waste Code:

Not reported

Type of Violation: GENERAL VIOLATION

Violation Description:

BUSINESS PLAN WAS NOT AMENDED WITHIN 30 DAYS FOR A 100% QUANTITY

IN- CREASE, NEW DISCLOSABLE MATERIALS OR A CHANGE IN BUSINESS

INFO.HSC 25505

Inspection Date:

10/13/1998 0:00:00

Occurrences:

01

Waste Code:

Not reported

Type of Violation: GENERAL VIOLATION

Violation Description:

PERSONNEL TRAINING IS NOT ADEQUATE TO ENSURE COMPLIANCE WITH

HAZARDOUS WASTES/MATERIALS REGULATIONS

CCR 66265.16

Inspection Date:

07/27/2001 0:00:00

Occurrences:

01

Waste Code:

Not reported

Type of Violation:

GENERAL VIOLATION Violation Description:

WRITTEN ROUTINE MONITORING PROCEDURE FOR THE UNDERGROUND STORAGE

TANK SYSTEM HAS NOT BEEN PREPARED AND IMPLEMENTED.

CCR2632(E)(1),2634(B)(2)

HMMD ENVIRONMENTAL ASSESSMENT INFORMATION:

Case Status Date: Not reported

Not reported

Case Type: Case Status:

Not reported

Release Occurrence Number:

Not reported

Historical Name:

Not reported

Date Release Began: Lead Agency:

Not reported Not reported

Additional detail may be available for this site. Please contact your EDR Account Executive for more information

State UST:

Facility ID: Total Tanks: H21459

Region:

STATE

Local Agency:

37000

₽9 ΝE **FULLER FORD HONDA**

560 AUTO PARK DR

RCRIS-SQG **FINDS**

HAZNET

1001023038 CAR000003897

1/4-1/2 1800 ft. Higher

CHULA VISTA, CA 91911 Site 1 of 2 in cluster B

SAN DIEGO CO. HMMD

EDR ID Number EPA ID Number

FULLER FORD HONDA (Continued)

1001023038

RCRIS:

Owner:

DOUGLAS FULLER

(619) 656-2500

EPA ID:

CAR000003897

Contact:

ANDY PAREDES

(619) 656-2500

Classification:

Small Quantity Generator

Used Oil Recyc: No

TSDF Adivities: Not reported

Violation Status: No violations found

FINDS:

Other Pertinent Environmental Activity Identified at Site:

Facility Registry System (FRS)

Resource Conservation and Recovery Act Information system (RCRAINFO)

HAZNET:

Gepaid:

CAR000003897

Tepaid: Gen County: CAD008302903 San Diego

Tsd County:

Los Angeles

Tons:

.1876

Category:

Paint sludge Disposal Method: Recycler

Contact:

DOÚGLAS FULLER

Telephone:

(619) 656-2500

Mailing Address: 540 AUTO PARK DR

CHULA VISTA, CA 91911 - 6000

County

San Diego

Gepaid:

CAR000003897

Tepaid: Gen County: CAD050806850 San Diego

Tsd County:

Los Angeles

Tons:

.7005

Category:

Paint sludge

Disposal Method: Recycler

Contact; Telephone: DOUGLAS FULLER (619) 656-2500

Mailing Address:

540 AUTO PARK DR

CHULA VISTA, CA 91911 - 6000

County

San Diego

Gepaid:

CAR000003897 CAD050806850

Tepaid: Gen County:

San Diego

Tsd County:

Los Angeles

Tons:

.2710

Category:

Paint sludge

Disposal Method: Not reported

Contact:

DOUGLAS FULLER

Telephone:

(619) 656-2500

Mailing Address:

540 AUTO PARK DR CHULA VISTA, CA 91911 - 6000

County

San Diego

MAP FINDINGS

Database(s)

EDR ID Number EPA ID Number

FULLER FORD HONDA (Continued)

1001023038

Gepaid: Tepaid:

CAR000003897 CAT080013352

Gen County: Tsd County:

San Diego Los Angeles

Tons:

5.5252

Category:

Unspecified aqueous solution

Disposal Method: Recycler

Contact: Telephone:

DOUGLAS FULLER (619) 656-2500 540 AUTO PARK DR

Mailing Address:

CHULA VISTA, CA 91911 - 6000

County

San Diego

Gepaid: Tepaid:

CAR000003897 CAD008252405 San Diego

Gen County: Tsd County:

Los Angeles

Tons:

,4587

Category:

Unspecified studge waste

Disposal Method: Recycler

Contact: Telephone: DOUGLAS FULLER (619) 656-2500

Mailing Address:

540 AUTO PARK DR

CHULA VISTA, CA 91911 - 6000

County

San Diego

The CA HAZNET database contains 39 additional records for this site. Please contact your EDR Account Executive for more information.

Business Code:

2nd Name:

EPA ID:

Gas Station:

Delinquent Flag:

Permit Expiration: 06/30

Reinspection Date: 11/02

Fire Dept District: Not reported

MACHINE SHOPS

Not reported

CAR000003897

Not reported

Not Delinquent

HMMD:

SIC:

Facility ID:

Inactive Indicator:

H34845

Active

Not reported

Owner: Mailing Address: DOUGLAS FULLER

CHULA VISTA CA

91911

Corporate Code:

Not reported Census Tract #: Not reported

Inspection Date: Inspector Name:

09/25/2001 0:00:00 **GARCHITORE**

Facility Contact: Property Owner: MIKE ODGEN Not reported

PO Address: Tank Owner:

Not reported Not reported Not reported

TO Address: Last Update:

12/08/2001 0:00:00

Last Delinquent Letter: Last Letter Type:

Not reported Not reported

Violation Notice Issued:

Not reported Not reported

Map Code/Business Plan on File: Business Plan Acceptance Date:

06/22/00 Reinspection Date Y2K Compatible: Nov 2002

HMMD DISCLOSURE INVENTORY:

Chemical Name: Item Number:

ANTIFREEZE (ETHYLENE GLYCOL)

Stored at 1 Time:

D003 350.00

MAP FINDINGS

Database(s)

EDR ID Number EPA ID Number

1001023038

FULLER FORD HONDA (Continued)

Measurement Units 0000003000 Carcinogen:

Yes

Quantity Stored At One Time: Annual Quantity String:

Material Safety Data Sheet:

1st Hazard Category:

2nd Hazard Category:

Chemical Name: Item Number:

Not reported FIRE HAZARD

ACRYLIC LACQUER AND ENAMEL PAINTS

M

107-21-1

3000.00

D007 Stored at 1 Time: 85.00

Measurement Units 00000000650

Carcinogen: Quantity Stored At One Time:

Yes

D013

Annual Quantity String: Material Safety Data Sheet:

1st Hazard Category:

2nd Hazard Category:

Chemical Name: HELIUM

Item Number; Stored at 1 Time: 3200.00

Measurement Units 0000005000 Carcinogen: Yes

Quantity Stored At One Time:

Annual Quantity String: Material Safety Data Sheet:

1st Hazard Category:

2nd Hazard Category:

Chemical Name: SOAP-DETAIL CHEMICALS/CASTROL

Item Number: D012 Stored at 1 Time: 110.00

Measurement Units 0000000660

Carcinogen: Yes Quantity Stored At One Time:

Annual Quantity String: Material Safety Data Sheet:

1st Hazard Category:

2nd Hazard Category:

Chemical Name: LACQUER THINNER---ACETONE

Item Number: D010 Stored at 1 Time: 65.00

Measurement Units 0000000350 Carcinogen: Yes

Quantity Stored At One Time: Annual Quantity String:

Material Safety Data Sheet:

1st Hazard Category: 2nd Hazard Category:

Chemical Name: PETROLEUM NAPTHA; STODDARD SOLVENT

Not reported

FIRE HAZARD

mixture

350.00

M

D009

Stored at 1 Time: 300,00 Measurement Units 0000001500

Carcinogen:

Item Number:

Yes

Annual Oty String: 0000000350

Storage Method: Not reported

Storage Method: Not reported Annual Qty String: 0000000085

MIXTURE 650.00

Not reported FIRE HAZARD

7740-59-7

MIXTURE

Not reported

FIRE HAZARD

660.00

5000.00

С

Storage Method: Not reported Annual Qty String: 0000003200

Not reported SUDDN RLSE OF PRES

Storage Method: Not reported

Annual Qty String: 0000000110

Storage Method: Not reported

Annual Qty String: 0000000065

Storage Method: Not reported Annual Qty String: 0000000300

MAP FINDINGS

Database(s)

EDR ID Number EPA ID Number

1001023038

FULLER FORD HONDA (Continued) Quantity Stored At One Time:

Annual Quantity String:

1500.00

Material Safety Data Sheet: 1st Hazard Category:

M

2nd Hazard Category:

Not reported FIRE HAZARD

8052-41-3

Chemical Name:

ACETYLENE COMPRESSED GAS

Item Number;

D006

Stored at 1 Time: 228.00 Measurement Units0000001000

Storage Method: Not reported

Annual Qty String: 0000000228

Carcinogen: Quantity Stored At One Time:

Yes

74-86-2 1000.00

Annual Quantity String: Material Safety Data Sheet:

С

1st Hazard Category: 2nd Hazard Category:

Not reported FIRE HAZARD

Chemical Name:

ARGON/CARBON DIOXIDE COMPRESSED GAS- CAS #124-38-9

Item Number:

D004 Stored at 1 Time: 645.00

Measurement Units0000007740

Storage Method:

Annual Qty String: 0000000645

Not reported

Carcinogen:

Yes

7440-37-1

Quantity Stored At One Time: Annual Quantity String:

7740.00

Material Safety Data Sheet:

С

1st Hazard Category:

Not reported

2nd Hazard Category:

SUDDN RLSE OF PRES

Chemical Name:

DIMETHYL BENZYL AMMONIUM CHLORIDE D002

Item Number:

Stored at 1 Time: 60.00

Measurement UnitsD000000360

Storage Method: Not reported

Carcinogen:

Yes

Annual Qty String: 0000000060

Quantity Stored At One Time: Annual Quantity String:

1875-92-9 360.00

Material Safety Data Sheet:

M

1st Hazard Category:

Not reported

2nd Hazard Category:

IMMED HEALTH HAZRO

Chemical Name: LUBRICATING FLUID (BASE LUBRICATING OIL)

Item Number:

Stored at 1 Time: 1975,00 Measurement Units0000016000

Annual Qty String: 0000001975

Annual Qty String: 0000000753

Storage Method: Not reported

Carcinogen:

Yes

647426-65-

Quantity Stored At One Time: Annual Quantity String:

16000,00

Material Safety Data Sheet:

1st Hazard Category:

Not reported

2nd Hazard Category:

FIRE HAZARD

Chemical Name: OXYGEN COMPRESSED GAS

Item Number:

D005

Stored at 1 Time: 753.00

Storage Method: Not reported

Measurement Units0000003000 Carcinogen:

Yes

Quantity Stored At One Time:

7782-44-7

Annual Quantity String:

3000.00

EDR ID Number EPA ID Number

1001023038

FULLER FORD HONDA (Continued)

Material Safety Data Sheet:

Not reported

1st Hazard Category: 2nd Hazard Category:

SUDDN RLSE OF PRES

HMMD UNDERGROUND TANKS:

Tank Number: Not reported Capacity (Gal): Not reported Waste or Product: Not reported

Tank ID Number: Not reported Tank Exempt: Not reported Tank Contents: Not reported

HMMD WASTE STREAMS:

Inspection Date: 09/25/2001 0:00:00

Waste Code: 221.00 Onty at Inspection: 500.00 Measurement Unit: GAL Treatment Method: RECYCLE Waste Description: Not reported

Carcinogen: Quantity String:

0000000500

Inspection Date: 09/25/2001 0:00:00

Waste Code: 888.00 Qnty at Inspection: 330.00 Measurement Unit: GAL

Treatment Method: FILTERS/METAL RECLAI

Waste Description: CRUSHED

Carcinogen:

No

Quantity String:

0000000330

Inspection Date: 09/25/2001 0:00:00 132.00

Waste Code: Qnty at Inspection: 560.00 Measurement Unit: GAL Treatment Method: RECYCLE

Waste Description: ETHYLENE GLYCOL No

Carcinogen:

Quantity String:

0000000560

Inspection Date: 09/25/2001 0:00:00

Waste Code: 223.00 Qnty at Inspection: 55.00 Measurement Unit: GAL Treatment Method: LANDFILL

Waste Description: OILY RAGS, SUMP WASTE(491) No

Carcinogen:

Quantity String:

000000055

Inspection Date: 09/25/2001 0:00:00

Waste Code: Qnty at Inspection: 55.00 Measurement Unit: GAL Treatment Method: RECYCLE Waste Description: Not reported

Carcinogen:

Quantity String:

461.00

No 0000000055

Inspection Date: 09/25/2001 0:00:00

Waste Code: 181.00 Onty at Inspection: 55.00

Waste Item #: W001

Waste Name:

WASTE OIL & MIXED OIL

Annual Quantity: 7060.00

Storage Method: ABVGR TNK, STEEL 10-1000 G Haz Waste Hauler: ASBURY ENVIR, SERVICES

Annual Qty String: 0000007060

Waste Item #: W002

Waste Name:

USED OIL FILTERS

Annual Quantity: 2915,00

Storage Method: METAL DRUMS,55 GALLONS Haz Waste Hauler: ASBURY ENVIR, SERVICES

Annual City String: 0000002915

Waste Item #: W003

Waste Name:

AQUEOUS SOL'N WITH METALS

Annual Quantity: 2489.00

Storage Method: METAL DRUMS,55 GALLONS Haz Waste Hauler: ASBURY ENVIR. SERVICES

Annual Qty String: 0000002489

Waste Item #: W004

Waste Name:

UNSPEC OIL CONTAINING WASTE

110.00

Annual Quantity:

Storage Method: METAL DRUMS,55 GALLONS Haz Waste Hauler: ASBURY ENVIR. SERVICES Annual Qty String: 0000000110

Waste Item # W005

Waste Name:

PAINT SLUDGE

Annual Quantity:

660.00

Storage Method: METAL DRUMS,55 GALLONS Haz Waste Hauler: PACIFIC COAST LACQUER CO

Annual Qty String: 0000000660

Waste Item #: W006

Waste Name:

INORGANIC SOLID WASTE (OTHER)

Annual Quantity: 220.00

MAP FINDINGS

Database(s)

EDR ID Number EPA ID Number

FULLER FORD HONDA (Continued)

Measurement Unit: GAL Treatment Method: LANDFILL

Waste Description: WASTE PAINT BOOTH FILTERS

Carcinogen:

Quantity String:

000000055

0000000012

0000000025

0000000005

0000000225

66272.1

Inspection Date: 09/25/2001 0:00:00

Waste Code: 214,00 Onty at Inspection: 12.00 Measurement Unit: GAL

Treatment Method: RECYCLE Waste Description: BRAKE WASHER

Carcinogen:

No

Quantity String:

Inspection Date: 09/25/2001 0:00:00

Waste Code: 213.00 Onty at Inspection: 25.00 Measurement Unit: GAL

Treatment Method: RECYCLE

Waste Description: HYDROCARBON SOLVENT

Carcinogen:

Quantity String:

Inspection Date: 09/25/2001 0:00:00

Waste Code: 211.00 Qnty at Inspection: 5.00

Measurement Unit: GAL Treatment Method: RECYCLE

Waste Description: CARB CLEANER (DIP)

Carcinogen:

Quantity String:

Inspection Date:

09/25/2001 0:00:00

Waste Code: 222.00 Qnty at Inspection: 225.00

Measurement Unit: GAL Treatment Method: RECYCLE

Waste Description: SLUDGE (OIL&WATER)

Carcinogen:

Quantity String:

HMMD VIOLATIONS:

Inspection Date: 05/26/1998 0:00:00

Waste Code: Not reported Type of Violation: GENERAL VIOLATION

Violation Description:

Inspection Date: 05/26/1998 0:00:00 Waste Code: Not reported

Type of Violation: GENERAL VIOLATION

Violation Description:

HAZARDOUS MATERIALS HAVE NOT BEEN ADEQUATELY LABELED WITHIN 10

DAYS AND ARE NOW DECLARED HAZARDOUS WASTE

HSC 25124(E)

Inspection Date: 05/26/1998 0:00:00

Occurrences:

Occurrences:

01

1001023038

Storage Method: METAL DRUMS,55 GALLONS Haz Waste Hauler: PACIFIC COAST LACQUER CO

Annual Qty String: 0000000220

Waste Item #: W007

Waste Name:

UNSPEC SOLVENT MIXTURE

Annual Quantity: 60.00

Storage Method: PROCESSING EQUIPMENT

Haz Waste Hauler: SAFETY-KLEEN Annual Qty String: 0000000060

Waste Item #: Waste Name:

W008

HYDROCARBON SOLVENTS

Annual Quantity: 200.00

Storage Method: PROCESSING EQUIPMENT

Haz Waste Hauler: SAFETY-KLEEN Annual Qty String: 0000000200

Waste Item #: W009

Waste Name: HALOGENATED SOLVENTS

Annual Quantity: 25.00

Storage Method: PROCESSING EQUIPMENT

Haz Waste Hauler: SAFETY-KLEEN Annual Qty String: 0000000025

Waste Item #: W010 Waste Name:

Annual Quantity:

OILWATER SEPARATION SLUDGE

1350.00

Storage Method: METAL DRUMS,55 GALLONS

Haz Waste Hauler: SAFETY KLEEN Annual Qty String: 0000001350

Occurrences:

02

HAZARDOUS WASTE MANIFESTS/RECEIPTS ARE NOT MAINTAINED ON SITE TO DOCUMENT PROPER DISPOSAL OF HAZARDOUS WASTE CCR 66262.40,

01

MAP FINDINGS

Database(s)

EDR ID Number EPA ID Number

FULLER FORD HONDA (Continued)

1001023038

Waste Code:

Not reported

Type of Violation: GENERAL VIOLATION

Violation Description:

HAZARDOUS WASTE CONTAINERS ARE NOT KEPT CLOSED WHILE IN STORAGE

CCR 66265.173

Inspection Date:

05/26/1998 0:00:00

Occurrences:

01

Waste Code:

Not reported

Type of Violation: GENERAL VIOLATION

Violation Description:

DISPOSAL OR CAUSING THE DISPOSAL OF HAZARDOUS WASTE TO AN

UNAUTHORIZED POINT(GROUND, STORM DRAIN, SEWER SYSTEM, TRASH OR

AIR) HSC 25189.5

Inspection Date:

09/02/1999 0:00:00

Occurrences:

03

Waste Code:

Not reported

Type of Violation: GENERAL VIOLATION Violation Description:

HAZARDOUS WASTE CONTAINERS ARE MISSING LABELS, ACCUMULATION DATE

AND/OR ARE IMPROPERLY LABELED

66262.34

Inspection Date:

09/02/1999 0:00:00

Occurrences:

02

Waste Code:

Not reported

Type of Violation: GENERAL VIOLATION

Violation Description:

HAZARDOUS WASTE CONTAINERS ARE NOT KEPT CLOSED WHILE IN STORAGE

CCR 66265,173

Inspection Date:

09/02/1999 0:00:00

Occurrences:

01

Waste Code:

Not reported GENERAL VIOLATION

Type of Violation: Violation Description:

HAZARDOUS WASTE STORAGE CONTAINER IS LEAKING, OR IN POOR

CONDITION (E.G., SEVERE RUSTING, APPARENT STRUCTURAL

DEFECTS) CCR 66265.171

Inspection Date:

09/25/2001 0:00:00

Occurrences:

03

Waste Code:

Not reported Type of Violation: GENERAL VIOLATION

Violation Description:

HAZARDOUS WASTE CONTAINERS ARE MISSING LABELS, ACCUMULATION DATE

AND/OR ARE IMPROPERLY LABELED

66262.34

Inspection Date:

05/26/1998 0:00:00

Occurrences:

02

Waste Code:

Not reported

GENERAL VIOLATION

Type of Violation: Violation Description:

HAZARDOUS WASTE CONTAINERS ARE MISSING LABELS, ACCUMULATION DATE

AND/OR ARE IMPROPERLY LABELED

CCR

CCR

66262.34

HMMD ENVIRONMENTAL ASSESSMENT INFORMATION:

Case Status Date: Not reported Case Type:

Not reported

Case Status:

Not reported

Release Occurrence Number:

Not reported

Historical Name:

Not reported

Date Release Began: Lead Agency:

Not reported Not reported

Additional detail may be available for this site. Please contact your EDR Account Executive for more information

Map ID Direction Distance

MAP FINDINGS

Database(s)

EDR ID Number EPA ID Number

B10 ENE 1/4-1/2

Distance (ft.)

Site

Elevation

PEOPLES CHEVROLET 580 AUTO PARK DR CHULA VISTA, CA 91911

RCRIS-SQG FINDS **HAZNET**

SAN DIEGO CO. HMMD

1000985150 CAR000002618

1961 ft. Higher

Site 2 of 2 in cluster B

RCRIS:

Owner:

EDMUND WESCHE (619) 421-3300

EPA ID:

CAR000002618

Contact:

ENVIRONMENTAL MANAGER

Classification: Small Quantity Generator

Used Oil Recyc: No

TSDF Activities: Not reported

Violation Status: No violations found

FINDS:

Other Pertinent Environmental Activity Identified at Site:

Facility Registry System (FRS)

Resource Conservation and Recovery Act Information system (RCRAINFO)

HAZNET:

Gepaid: Tepaid:

CAR000002618 CAD008252405 Gen County: San Diego

Tsd County: Tons:

Los Angeles .2293

Category:

Unspecified organic liquid mixture

Disposal Method: Recycler

Contact: Telephone:

DAVID D ODWAY (619) 421-3300 580 AUTO PARK DR

Mailing Address: CHULA VISTA, CA 91911

County

San Diego

Gepaid: Tepaid:

CAR000002618 CAD093459485

Gen County: Tsd County:

San Diego Fresno

Tons: Category: .1331

Unspecified solvent mixture Waste Disposal Method: Transfer Station

Contact: Telephone: Mailing Address:

DAVID D ODWAY (619) 421-3300 580 AUTO PARK DR

CHULA VISTA, CA 91911

County

San Diego

Gepaid: Tepaid:

CAR000002618 CAT080033681 San Diego

(619) 421-3300

Gen County: Tsd County:

Los Angeles .3544 Tons:

Category:

Unspecified oil-containing waste Disposal Method: Recycler

Contact: Telephone: DAVID D ODWAY

Mailing Address: 580 AUTO PARK DR

CHULA VISTA, CA 91911

LARGE AUTO DEALERSHIPS

Not reported

Not reported

Not reported

Not Delinquent

CAR000002618

EDR ID Number EPA ID Number

PEOPLES CHEVROLET (Continued)

County

San Diego

Gepaid: Tepaid:

CAR000002618 CAD093459485

Gen County: Tsd County:

San Diego Fresno

Tons;

.0500

Category:

Unspecified solvent mixture Waste

Disposal Method: Transfer Station Contact:

DAVID D ODWAY (619) 421-3300

Telephone: Mailing Address:

580 AUTO PARK DR CHULA VISTA, CA 91911

County

San Diego

Gepaid: Tepaid: CAR000002618 CAT000613893 San Diego Los Angeles

Tsd County: Tons:

Gen County:

.1000

Category:

Aqueous solution with less than 10% total organic residues

Disposal Method: Transfer Station Contact:

DAVID D ODWAY (619) 421-3300

Telephone: Mailing Address:

580 AUTO PARK DR CHULA VISTA, CA 91911

County

San Diego

The CA HAZNET database contains 21 additional records for this site. Please contact your EDR Account Executive for more information.

Not reported

Not reported Not reported

Not reported 12/26/00

Business Code:

Fire Dept District:

2nd Name:

EPA ID:

Gas Station:

Delinquent Flag:

Permit Expiration: 11/30

Reinspection Date: 03/03

HMMD:

SIC:

Facility ID: Inactive Indicator:

H35062 Active

Not reported

ED WESCHE Owner: CHULA VISTA

Mailing Address:

CA 91911

Corporate Code:

Not reported Census Tract #: Not reported

Not reported

Inspection Date:

01/31/2002 0:00:00

Inspector Name: CATUBAY Facility Contact: PAT MORAN

Property Owner: PO Address: Tank Owner:

Not reported Not reported TO Address: Not reported Last Update: 03/08/2002 0:00:00

Last Delinguent Letter:

Last Letter Type:

Violation Notice Issued: Map Code/Business Plan on File:

Business Plan Acceptance Date: Reinspection Date Y2K Compatible: Mar 2003

HMMD DISCLOSURE INVENTORY: OILS, LUBRICATING: MOTOR OIL & GREASE Chemical Name:

Item Number:

D001

1000985150

MAP FINDINGS

Database(s)

EDR ID Number EPA ID Number

PEOPLES CHEVROLET (Continued)

1000985150

Stored at 1 Time: 900.00

Measurement Units 0000010000

Yes

Quantity Stored At One Time: Annual Quantity String:

Material Safety Data Sheet:

1st Hazard Category: 2nd Hazard Category:

Carcinogen:

Storage Method: Not reported

Annual Qty String: 0000000900

Storage Method: Not reported Annual Qty String: 0000000415

Storage Method: Not reported

Annual Qty String: 0000000110

Not reported

Not reported

Not reported

WASTE OIL & MIXED OIL

W001

Haz Waste Hauler; SAFETY KLEEN

Annual Qty String: 0000005340

5340.00

W002

220.00

W003

Storage Method: ABVGR TNK, STEEL 10-1000 G

FIRE HAZARD DICHLORODIFLUOROMETHANE (R-12 FREON)/R-34

8002-57-9

10000.00

Not reported

Α

Chemical Name: Item Number:

D004

Stored at 1 Time: 415.00

Measurement Units 0000000415

Carcinogen: Yes Quantity Stored At One Time:

Annual Quantity String:

Material Safety Data Sheet: 1st Hazard Category:

2nd Hazard Category:

С Not reported

75-75-8

415.00

SUDDN RLSE OF PRES

Chemical Name: ETHYLENE GLYCOL, ANTIFREEZE LYCOL)

Item Number:

Stored at 1 Time: 110.00

Measurement Units0000001200

Carcinogen: Yes

Quantity Stored At One Time: Annual Quantity String:

Material Safety Data Sheet:

1st Hazard Category:

2nd Hazard Category:

Tank ID Number:

Tank Exempt:

Waste Item #;

Waste Name:

Waste Item #;

Waste Name: Annual Quantity:

Annual Quantity:

Tank Contents:

Not reported FIRE HAZARD

107-21-1

1200.00

HMMD UNDERGROUND TANKS: Not reported

Tank Number: Capacity (Gal):

Not reported Waste or Product: Not reported

HMMD WASTE STREAMS:

Inspection Date: 01/31/2002 0:00:00

221.00

Waste Code:

Onty at Inspection: 300.00

Measurement Unit: GAL

Treatment Method: RECYCLE Waste Description: Not reported

Carcinogen:

Quantity String:

0000000300

Inspection Date: 01/31/2002 0:00:00

Waste Code:

888.00 Onty at Inspection: 250.00

Measurement Unit: GAL

Treatment Method: FILTERS/METAL RECLAI Waste Description: CRUSHED OIL FILTERS

Carcinogen:

Quantity String:

0000000250

01/31/2002 0:00:00 Inspection Date:

Waste Code: 211.00

Qnty at inspection: 6.00

Waste Item #:

Waste Name:

Annual Qty String: 0000000220

Haz Waste Hauler: SAFETY KLEEN

HALOGENATED SOLVENTS 24.00

Storage Method: ABVGR TNK,NOT STL 10-1000 G

USED OIL FILTERS

Annual Quantity:

TC910223.1s Page 30

MAP FINDINGS

Database(s)

EDR ID Number EPA ID Number

1000985150

PEOPLES CHEVROLET (Continued)

Measurement Unit: GAL Treatment Method: RECYCLE

Waste Description: CARB CLEANER (1)

Carcinogen:

No

Quantity String:

000000006

Inspection Date: 01/31/2002 0:00:00

Waste Code:

213.00 Qnty at Inspection: 116,00

Measurement Unit: GAL Treatment Method: RECYCLE

Waste Description: PARTS CLEANERS (7)

Carcinogen:

No

Quantity String:

0000000116

Inspection Date: 01/31/2002 0:00:00

Waste Code:

132.00 Onty at Inspection: 110.00

Measurement Unit: GAL Treatment Method: RECYCLE Waste Description: RECYCLED ONSITE

Carcinogen:

Quantity String:

0000000110

Inspection Date:

01/31/2002 0:00:00 Waste Code: 222.00

Qnty at Inspection: 55.00 Measurement Unit: GAL Treatment Method: RECYCLE

Waste Description: SMP SLUGE & OILY ABSORBNT

Carcinogen:

Quantity String:

0000000055

Inspection Date: 01/31/2002 0:00:00

Waste Code: 214,00 Qnty at Inspection: 6.00

Measurement Unit: GAL Treatment Method: RECYCLE Waste Description: BRAKE CLEANER

Carcinogen:

Quantity String:

000000006

Inspection Date: 01/31/2002 0:00:00

Waste Code: 444.00 Qnty at Inspection: 710.00 Measurement Unit: LBS

Treatment Method: BATTERIES RECYCLED Waste Description: BACK TO VENDOR

Carcinogen:

Quantity String:

0000000710

Inspection Date: 01/31/2002 0:00:00

Waste Code: 181.00 Qnty at Inspection: 30.00 Measurement Unit: GAL

Treatment Method: INCINERATION

Waste Description: Not reported

Storage Method: PROCESSING EQUIPMENT

Haz Waste Hauler: SAFETY-KLEEN Annual Qty String: 0000000024

Waste Item #: W004

Waste Name:

HYDROCARBON SOLVENTS

Annual Quantity: 419.00

Storage Method: PROCESSING EQUIPMENT

Haz Waste Hauler: SAFETY-KLEEN

Annual Qty String: 0000000419

Waste Item #:

W005

AQUEOUS SOL'N WITH METALS

Waste Name:

Annual Quantity: 965.00

Storage Method: ABVGR TNK, NOT STL 10-1000 G

Haz Waste Hauler: SAFETY KLEEN Annual Qty String: 0000000965

Waste Item #:

W007

Waste Name:

OILWATER SEPARATION SLUDGE

Annual Quantity: 175.00

Storage Method: METAL DRUMS.55 GALLONS

Haz Waste Hauler: SAFETY KLEEN Annual Qty String: 0000000175

Waste Item #:

Waste Name:

UNSPEC SOLVENT MIXTURE

Annual Quantity: 24.00

Storage Method: PROCESSING EQUIPMENT

W008

Haz Waste Hauler: SAFETY-KLEEN Annual Qty String: 0000000024

Waste Item #:

W009

Waste Name: **USED BATTERIES**

Annual Quantity:

3540.00

Storage Method: METAL DRUMS,55 GALLONS Haz Waste Hauler: UNREGISTERED HAZ WST HAUL

Annual Qty String: 0000003540

Waste Item #:

Waste Name:

INORGANIC SOLID WASTE (OTHER) 120.00

Annual Quantity:

Storage Method: METAL DRUMS,30 GALLONS

Haz Waste Hauler: SAFETY KLEEN

MAP FINDINGS

Database(s)

EDR ID Number EPA ID Number

PEOPLES CHEVROLET (Confinued)

1000985150

Carcinogen:

No

Annual Qty String: 0000000120 000000030

Quantity String:

01/31/2002 0:00:00

Waste Item #:

W011

Inspection Date: Waste Code: Onty at Inspection: 30.00

223.00

Waste Name:

Annual Quantity:

UNSPEC OIL CONTAINING WASTE

90.00

Measurement Unit: GAL Treatment Method: INCINERATION

Storage Method: METAL DRUMS,55 GALLONS

Waste Description: Not reported Carcinogen:

No

000000030

Haz Waste Hauler: SAFETY KLEEN Annual Qty String: 0000000090

Quantity String:

Inspection Date:

HMMD VIOLATIONS:

09/14/1998 0:00:00

Occurrences:

Waste Code:

Not reported

Violation Description:

Type of Violation: GENERAL VIOLATION

USED OIL FILTERS NOT PROPERLY DRAINED, STORED, OR LABELED PRIOR

01

TRANSPORT FOR THE PURPOSE OF METAL RECLAMATION.

CCR 66266.130

Inspection Date:

01/31/2002 0:00:00

Occurrences:

03

Waste Code:

Not reported Type of Violation: GENERAL VIOLATION

Violation Description:

PERSONNEL TRAINING RECORDS ARE INADEQUATE TO DOCUMENT COMPLIANCE

WITH REQUIREMENTS FOR CURRENT AND FORMER EMPLOYEES

CCR 66265.16

Inspection Date:

01/31/2002 0:00:00

Occurrences:

01

Waste Code:

Not reported **GENERAL VIOLATION**

Type of Violation: Violation Description:

HAZARDOUS MATERIALS HAVE NOT BEEN ADEQUATELY LABELED WITHIN 10

DAYS AND ARE NOW DECLARED HAZARDOUS WASTE

HSC 25124(E)

Inspection Date:

01/05/2000 0:00:00

Occurrences:

02

Waste Code: Type of Violation:

Not reported

GENERAL VIOLATION

Violation Description:

PERSONNEL TRAINING RECORDS ARE INADEQUATE TO DOCUMENT COMPLIANCE

WITH REQUIREMENTS FOR CURRENT AND FORMER EMPLOYEES

CCR 66265.16

Inspection Date:

01/05/2000 0:00:00

Occurrences:

03

Waste Code:

Not reported

Type of Violation: GENERAL VIOLATION

Violation Description:

HAZARDOUS WASTE CONTAINERS ARE NOT KEPT CLOSED WHILE IN STORAGE

CCR 66265,173

Inspection Date:

09/14/1998 0:00:00

Occurrences:

01

Waste Code:

Not reported

Type of Violation: GENERAL VIOLATION Violation Description:

BUSINESS PLAN WAS NOT AMENDED WITHIN 30 DAYS FOR A 100% QUANTITY IN- CREASE, NEW DISCLOSABLE MATERIALS OR A CHANGE IN BUSINESS

INFO.HSC 25505

Inspection Date:

09/14/1998 0:00:00

Occurrences:

02

Waste Code:

Not reported

Type of Violation:

GENERAL VIOLATION

Violation Description:

PERSONNEL TRAINING RECORDS ARE INADEQUATE TO DOCUMENT COMPLIANCE

MAP FINDINGS

Database(s)

EDR ID Number EPA ID Number

PEOPLES CHEVROLET (Continued)

1000985150

WITH REQUIREMENTS FOR CURRENT AND FORMER EMPLOYEES

CCR 66265 16

Inspection Date:

09/14/1998 0:00:00

Occurrences:

01

Waste Code:

Not reported

Type of Violation: GENERAL VIOLATION

Violation Description:

HAZARDOUS WASTE STORAGE CONTAINER IS LEAKING, OR IN POOR (E.G., SEVERE RUSTING, APPARENT STRUCTURAL

DEFECTS) CCR 66265.171

Inspection Date:

09/14/1998 0:00:00

Occurrences:

03

Waste Code:

Not reported

Violation Description:

Type of Violation: GENERAL VIOLATION

HAZARDOUS WASTE CONTAINERS ARE NOT KEPT CLOSED WHILE IN STORAGE

CCR 66265,173

Inspection Date: Waste Code:

09/14/1998 0:00:00 Not reported

Occurrences:

03

Violation Description:

Type of Violation: GENERAL VIOLATION

HAZARDOUS WASTE CONTAINERS ARE MISSING LABELS, ACCUMULATION DATE

AND/OR ARE IMPROPERLY LABELED

CCR

Inspection Date:

09/14/1998 0:00:00

Occurrences:

02

Waste Code:

Not reported

GENERAL VIOLATION Type of Violation:

Violation Description:

DISPOSAL OR CAUSING THE DISPOSAL OF HAZARDOUS WASTE TO AN UNAUTHORIZED POINT(GROUND, STÖRM DRAIN, SEWER SYSTEM, TRASH OR

AIR) HSC 25189.5

66262.34

Inspection Date:

01/05/2000 0:00:00

Occurrences:

03

Waste Code:

Not reported

Type of Violation: GENERAL VIOLATION Violation Description:

HAZARDOUS WASTE CONTAINERS ARE MISSING LABELS, ACCUMULATION DATE

AND/OR ARE IMPROPERLY LABELED

66262.34

HMMD ENVIRONMENTAL ASSESSMENT INFORMATION:

Case Status Date: Not reported Case Type:

Not reported

Case Status:

Not reported

Release Occurrence Number:

Not reported

Historical Name:

Not reported Not reported

Date Release Began: Lead Agency:

Not reported

Additional detail may be available for this site. Please contact your EDR Account Executive for more information

11 WNW 1/4-1/2 2040 ft. Higher

NAPA TRUCKING INC 261 RANCHO DR UNIT A CHULA VISTA, CA 91911

RCRIS-SQG 1001085613 FINDS CAR000009365

CCR

EDR ID Number EPA ID Number

NAPA TRUCKING INC (Continued)

1001085613

S104163008

N/A

SWF/LF

Cortese

WMUDS/SWAT

RCRIS:

Owner:

ALICE THOMAS

(619) 424-7619

EPA ID:

CAR000009365

Contact:

PAULO GOULART

(619) 424-7619

Classification:

Small Quantity Generator

Used Oil Recyc: No

TSDF Activities: Not reported

Violation Status: No violations found

FINDS:

Other Pertinent Environmental Activity Identified at Site:

Facility Registry System (FRS)

Resource Conservation and Recovery Act Information system (RCRAINFO)

C12 ΝE 1/4-1/2 2106 ft. Higher

SANITARY CITY DISPOSAL CO

UNKNOWN

UNKNOWN, CA

Site 1 of 2 in cluster C

LF:

Facility ID: 37-CR-0072

Operator: Operator Phone: Not reported Not reported

Operator Addr:

Owner:

Not reported

Owner Address:

Not reported

Not reported

Owner Telephone:

Activity:

Not reported Solid Waste Disposal Site

Operator's Status:

Closed

Regulation Status:

To Be Determined

Region: Lat/Long: STATE 32.71667 / -117.15

Not reported

Permit Date:

Accepted Waste:

Restrictions:

Status:

Not reported Not reported

Swisnumber:

Not reported

Site Type: Aka:

Not reported

Type Of Waste:

Not reported

Disposal Area:

Not reported

SWFP Date:

Not reported

WDR Number:

Not reported

Dates Of Operation:

Not reported

Closure Approved:

Not reported

Date Of Field Units:

Not reported

Surface Condition:

Not reported

Landfill Gas:

Not reported

Leachate:

Not reported

Emergency Response: Other Recommendation: Not reported

Reassess Site:

Not reported Not reported

EDR ID Number EPA ID Number

S104163008

SANITARY CITY DISPOSAL CO (Continued)

Priority For Site Assessment: Not reported Lea Date: Not reported Explanation: Not Reported No Further Action: Not Reported Permitted Throughput with Units: 0

Permitted Throughput with Units: 0
Permitted Throughput with Units: 0
Permitted Throughput with Units: 0

Actual Throughput with Units: Not reported Actual Capacity with Units: 0

Permitted Capacity with Units:

Remaining Capacity with Units: Not reported

Permitted Total Acreage:

Inspection Frequency:

Landuse Name:

GIS Source:

Permit Status:

Category:

Unit Number:

Last Words Tire Inspection Count:

Outpublic Status:

Outpublic St

Last Waste Tire Inspection Count: 0
Last Waste Tire Inspection Date: 0

Original Waste Tire Count: Not reported Original Waste Tire Count Date: Not reported

Closure Date: / /
Closure Type; Not reported
Disposal Acreage: 0

Disposal Acreage: 0
Remaining Capacity: 0

WMUDS:

Region: 9
Date of Last Facility Edit: Not reported
Last Facility Editors: Not reported

Waste Discharge System ID: 9 370091NUR
Solid Waste Information ID: Not reported
Waste Discharge System: False
Solid Waste Assessment Test Program: True

Facility Name:

Toxic Pits Cleanup Act Program:

Resource Conservation Recovery Act Program:

False
False

Department of Defense: False
Open to Public: False

Number of WMUDS at Facility: Faise

Facility Telephone:

Primary Standard Industrial Classification:
Secondary Standard Industrial Classification:
Not reported
Solid Waste Assessment Test Program Name:
UNKNOWN
NPID:
Not reported

Tonnage: 0
Regional Board ID: Not reported
Municipal Solid Waste: False
Superorder: False
Sub Chapter 15: False

Reg. Board Project Officer:

Section Range:

RCRA Facility:

Not reported

Not reported

Waste Discharge Requirements:

Base Meridian:

Wost reported

Not reported

Waste List:

False

Facility Description: Not reported

Database(s)

EDR ID Number EPA ID Number

S104163008

SANITARY CITY DISPOSAL CO (Continued)

Self-Monitoring Rept. Frequency:

Threat to Water Quality: Not reported

UNKNOWN

Not reported

Not reported

Not reported

Not reported

UNKNOWN

Not reported

Agency:

Address:

Department: Contact:

Telephone: Landowner:

> Address: Telephone:

Not reported Contact: Not reported

CORTESE:

Reg Id:

390397 CORTESE

Region:

Reg By: Leaking Underground Storage Tanks

2098

HYSPAN PRECISION PRODUCTS, INC 1685 BRANDYWINE AVE

NE 1/4-1/2

CHULA VISTA, CA 92011 2240 ft.

Higher

C13

Site 2 of 2 in cluster C

UST HIST:

Facility ID:

Tank Num:

Tank Capacity: 1000 **PRODUCT** Tank Used for:

DIESEL Type of Fuel:

Leak Detection: Visual

Contact Name: WILLIAM T. AUSTIN, FACILITIES

Total Tanks:

Facility Type: 2

CARLSBAD DEVELOPMENT CORP.

West 1820 RIOS AVE

1/2-1 **SAN DIEGO, CA 92154**

3188 ft. Lower

D14

Site 1 of 2 in cluster D

State LUST:

Cross Street: Qty Leaked:

Not reported 9UT2411 Case Number

Not reported

Reg Board:

Chemical:

Gasoline Lead Agency: Local Agency 37000

Local Agency: Case Type: Status:

County:

Abate Method:

Excavate and Dispose - remove contaminated soil and dispose in approved

Review Date: 3/30/93 Workplan: 3/30/93 Not reported

Pollution Char. Remed Action:

Close Date: Release Date: Not reported 7/19/94

Soil only

Not reported

San Diego

site

Not reported

Not reported

HIST UST 1000345124

N/A

Container Num: Year Installed:

001 1983

Tank Construction: Not reported

Telephone: Region:

Other Type:

Confirm Leak:

Prelim Assess:

Remed Plan:

Monitoring:

(619) 421-1355

STATE

3/30/93

3/30/93

Not reported

Not reported

MANUFACTURING

LUST S102426353

N/A

EDR ID Number EPA ID Number

CARLSBAD DEVELOPMENT CORP. (Continued)

S102426353

Cleanup Fund Id: Not reported
Discover Date: 3/31/93
Enforcement Dt: Not reported
Enf Type: Not reported
Enter Date: 4/9/93
Funding: Not reported
Staff Initials: DWF

How Discovered: Tank Closure
How Stopped: Close Tank
Interim: Yes
Linknown

Interim: Yes
Leak Cause: Unknown
Leak Source: Unknown
MTBE Date: Not reported
Max MTBE GW: Not reported

MTBE Tested: Site NOT Tested for MTBE.Includes Unknown and Not Analyzed.

Priority: 2B
Local Case #: Not reported
Beneficial: Not reported
Staff: ERD
GW Qualifier: Not reported

GW Qualifier: Not reported Max MTBE Soil: Not reported Soil Qualifier: Not reported Hydr Basin #: 910.2
Operator: Not reported

Oversight Prgm: Local Oversight Program UST

Oversight Prgm: LOP
Review Date: 1/22/96
Stop Date: 3/30/93
Work Suspended Not reported

Responsible PartyCARLSBAD DEVELOPMENT CORP.

RP Address: P.O. BOX 449 92018
Global id: T0607301178
Org Name: Not reported
Contact Person: Not reported

Contact Person: Not reported MTBE Conc; 0
Mtbe Fuel: Not reported

Water System Name: TIAJUANA VALLEY COMMUNITY WATER DISTRICT

Well Name: WELLS
Distance To Lust: 13280.76794
Waste Discharge Global ID: Not reported
Waste Disch Assigned Name: Not reported

MAP FINDINGS

Database(s)

EDR ID Number EPA ID Number

CARLSBAD DEVELOPMENT CORP. (Continued)

S102426353

LUST Region 9:

Case Number: 9UT2411

37000

Release Date:

03/30/1993

Local Agency: Substance:

8006619

Qty Leaked:

Cause:

0

Date Found: Date Stopped: 03/31/1993 03/30/1993 How Found: How Stopped: Tank Closure Close Tank Unknown

Source: Lead Agency: Unknown Local Agency

Status:

Case Closed Case Type: Soil only

Abate Method:

Excavate and Dispose - remove contaminated soil and dispose in approved site Not reported

Desc Pollution:

Submit Workplan: Not reported Not reported

Confirm Date: Prelim Assess: Remed Plan:

Not reported 4/13/94

Remed Action: Closed Date:

4/13/94 7/19/94

Began Monitor: 7/19/94 Enforce Type: Not reported

Enforce Date: Not reported Pilot Program: LOP

Local Case:

H32288-001

Basin Number:

910.20

Gwater Depth:

Not reported

File Dispn: Interim Remedial Actions:

File discarded, case closed MUN

Beneficial Use: Cleanup and Abatement order Number:

Not reported Not reported

Waste Discharge Requirement Number: NPDES Number:

Not reported

D15 West CARLSBAD DEVELOPMENT CORP

Cortese

S100925906 N/A

1/2-1

1820 RIOS

CHULA VISTA, CA

3188 ft.

Lower

Site 2 of 2 in cluster D

CORTESE:

Reg Id:

9UT2411

Region:

CORTESE

Reg By:

Leaking Underground Storage Tanks

E16 SSW UNOCAL #6893

4360 PALM AVE

Cortese SAN DIEGO CO, HMMD

S104749826 N/A

1/2-1

SAN DIEGO, CA 92154

3231 ft. Higher

Site 1 of 2 in cluster E

CORTESE:

Reg Id:

9UT3209

Region:

CORTESE

Leaking Underground Storage Tanks Reg By:

HMMD:

Facility ID: Inactive Indicator:

H21349

Active

5541 TOSCO MARKETING COMPANY

Business Code: Permit Expiration: 06/30

FUEL-DISPENSE NO REPAIR

SIC: Owner:

2nd Name:

LICENSING DC36

Mailing Address:

PHOENIX

ΑZ

85072, 2085

Corporate Code:

20

Fire Dept District: SAN DIEGO FD

EDR ID Number EPA ID Number

S104749826

UNOCAL #6893 (Continued)

Census Tract #: 10001 07/26/2001 0:00:00

Inspection Date:

Inspector Name: Facility Contact:

Property Owner: PO Address:

Tank Owner:

TO Address:

Last Update:

03/15/2002 0:00:00

Last Delinquent Letter: Last Letter Type:

Violation Notice Issued: Map Code/Business Plan on File:

Business Plan Acceptance Date: Reinspection Date Y2K Compatible:

MCCULLOUGH

PHOENIX ΑZ 85072, 2085

PHOENIX 85072, 2085

FRANCISCO SORIA

TOSCO CORPORATION

TOSCO CORPORATION

Not reported

07/13/98

Jul 2002

HMMD DISCLOSURE INVENTORY:

Chemical Name: Not reported Item Number:

Not reported Stored at 1 Time: Not reported Measurement UnitsNot reported

Carcinogen: Quantity Stored At One Time:

Annual Quantity String: Material Safety Data Sheet:

1st Hazard Category: 2nd Hazard Category:

HMMD UNDERGROUND TANKS: Tank Number: T001 10000.00

Capacity (Gal): Waste or Product: Product

Tank Number:

Capacity (Gal): Waste or Product: Product

Tank Number: T003 Capacity (Gal): 12000,00 Waste or Product: Product

T002

12000.00

HMMD WASTE STREAMS:

Inspection Date: Not reported Waste Code: Not reported Onty at inspection: Not reported Measurement Unit: Not reported Treatment Method: Not reported Waste Description: Not reported

No

Carcinogen:

Quantity String:

HMMD VIOLATIONS:

Inspection Date:

Waste Code: Not reported

Type of Violation: GENERAL VIOLATION

07/26/2001 0:00:00

Not reported

EPA ID: CAL000046656

Reinspection Date: 07/02 Gas Station:

Not reported

Delinquent Flag:

Not Delinquent

Storage Method: Not reported Annual Qty String: Not reported

Tank ID Number: RT0977

Tank Exempt: Tank Contents:

DIESEL

No

Nο

RT0977

Tank ID Number: Tank Exempt:

Tank Contents: REGULAR UNLEADED

Tank ID Number: RT0977

Tank Exempt:

Tank Contents:

REGULAR UNLEADED

Waste Item #: Waste Name:

Not reported Not reported Not reported

Annual Quantity:

Storage Method: Not reported

Haz Waste Hauler: Not reported Annual Qty String: Not reported

Occurrences:

01

EDR ID Number EPA ID Number

UNOCAL #6893 (Continued)

S104749826

Violation Description:

CONTINUOUS AUDIBLE/VISUAL INTERSTITIAL SPACE MONITORING SYSTEM CCR

IS NOT FUNCTIONAL,

2632(C)(2)(B), 2634(B)(1)(A)

Inspection Date:

09/18/1997 0:00:00

Occurrences: 01

Not reported

Waste Code:

Type of Violation: GENERAL VIOLATION

Violation Description:

TANK OWNER HAS FAILED TO CONDUCT AN ANNUAL INTEGRITY TEST AS

REQUIRED. HSC

25292, CCR 2643,2645

Inspection Date:

12/04/1998 0:00:00

Occurrences:

01

Waste Code:

Not reported

Type of Violation: GENERAL VIOLATION

Violation Description:

PERSONNEL TRAINING RECORDS NOT AVAILABLE TO SHOW THAT PERSONNEL

HAVE RECEIVED INITIAL AND ANNUAL REFRESHER TRAINING.

CCR 2732(B)

Inspection Date:

07/26/2001 0:00:00

Occurrences:

01

Waste Code:

Not reported

Type of Violation: GENERAL VIOLATION

Violation Description:

DOCUMENTATION SHOWING EVIDENCE OF FINANCIAL RESPONSIBILITY IS

NOT AVAILABLE.

HSC 25292.2

HMMD ENVIRONMENTAL ASSESSMENT INFORMATION:

Case Status Date: 01/30/2002 0:00:00

TANK, RELEASE (W)

Case Type: Case Status:

OPEN

Release Occurrence Number:

002

Historical Name:

TOSCO 76 #6893

Date Release Began:

11/15/1995 0:00:00

Lead Agency:

DEH

Additional detail may be available for this site. Please contact your EDR Account Executive for more information

E17

UNOCAL #6893

SSW 1/2-1 4360 PALM AVE SAN DIEGO, CA 92154

S100732116 LUST N/A

3231 ft.

Higher

Site 2 of 2 in cluster E

State LUST:

Cross Street: Qty Leaked:

Not reported Not reported

Case Number Reg Board:

9UT3209 9

Chemical: Lead Agency: Diesel Local Agency

Local Agency: Case Type: Status:

37000 Soil only Not reported

County: Review Date: San Diego

Workplan: 11/21/95 Pollution Char.

Not reported

Not reported

Not reported

Confirm Leak:

Not reported 11/21/95

Prelim Assess: Remed Plan: Monitoring:

Not reported Not reported

Remed Action: Close Date:

Not reported

TC910223.1s Page 40

Database(s)

EDR ID Number EPA ID Number

S100732116

UNOCAL #6893 (Continued)

Release Date: Not reported Cleanup Fund Id: Not reported Discover Date: 11/15/95 Enforcement Dt: Not reported Enf Type: Not reported Enter Date: 12/24/96 Funding: Not reported Staff Initials: ICS

Staff Initials: JCS
How Discovered: Not reported
How Stopped: Not reported
Interim: Not reported
Leak Cause: Not reported
Leak Source: Not reported
MTBE Date: Not reported

Max MTBE GW: Not reported
MTBE Tested: Not Required to be Tested.

Priority: Not reported Local Case # : Not reported Beneficial: Not reported Staff : SJP

GW Qualifier: Not reported Max MTBE Soil: Not reported Soil Qualifier: Not reported Hydr Basin #: 910.2
Operator: Not reported

Oversight Prgm: Local Oversight Program UST

Oversight Prgm: LOP
Review Date: 12/24/96
Stop Date: 11/15/95
Work Suspended Not reported
Responsible PartyUNOCAL

RP Address: 3790 VIA DE LA VALLE 92014

Global Id: T0607301965
Org Name: Not reported
Contact Person: Not reported
MTBE Conc: 0
Mtbe Fuel: Not reported

Water System Name: TIAJUANA VALLEY COMMUNITY WATER DISTRICT

Well Name: WELLS
Distance To Lust: 13107.66723
Waste Discharge Global ID: Not reported
Waste Disch Assigned Name: Not reported

MAP FINDINGS

Database(s)

EDR ID Number EPA ID Number

UNOCAL #6893 (Continued)

S100732116

LUST Region 9:				
Case Number;	9UT3209		Release Date:	11/15/1995
Local Agency:	37000			
Substance:	12034	•	Qty Leaked:	0
Date Found:	11/15/1995		How Found:	Not reported
Date Stopped:	11/15/1995		How Stopped:	Not reported
Source:	Not reported		Cause:	Not reported
Lead Agency:	Local Agency			•
Status:	Preliminary site assessment underway			
Case Type:	Soil only			
Confirm Date:	11/15/95		Submit Workplan:	11/15/95
Prelim Assess:	Not reported		Desc Pollution:	Not reported
Remed Plan:	Not reported		Remed Action:	Not reported
Began Monitor:	Not reported		Closed Date:	Not reported
Enforce Type:	Not reported			·
Enforce Date:	Not reported			
Pilot Program:	LOP		Local Case:	H21349-002
Basin Number:	910.20		Gwater Depth:	Not reported
File Dispn:	Administratively opened on database, however no file physically exists			
Interim Remedial	Actions:	Not reported		·
Beneficial Use:		MUNBU		
Cleanup and Abatement order Number:		Not reported		
Waste Discharge Requirement Number:		Not reported		
NPDES Number:		Not reported		

18 ENE 1/2-1 3286 ft. Higher

4450 OTAY VALLEY RD CHULA VISTA, CA 91911

CHMIRS \$100281176

N/A

CHMIRS:

DOT ID: OES Control Number: 9992018 1282 DOT Hazard Class: Not Reported Chemical Name: **PYRIDINE** Extent of Release: Not reported CAS Number: 57-55-6 Quantity Released: Not reported Environmental Contamination: None Reported Property Use: 099 Incident Date: 02-FEB-88 Date Completed: 02-FEB-88 Time Completed: Not reported Physical State Stored: Not reported Physical State Released: Not reported Release Unit: Not reported

Container Description: 2 Container Type: 19

Container Material: Glass, Pottery and Clay Level Of Container: 10

Container Capacity: 7 Container Capacity Units (code): 2 Extent Of Release (code): 8

Agency Id Number: Not reported Agency Incident Number: Not reported OES Incident Number: 9992018 Not reported Time Notified: Surrounding Area: Not reported Estimated Temperature: Not reported Property Management: Not reported More Than Two Substances involved?: Not reported

MAP FINDINGS

Database(s)

EDR ID Number EPA ID Number

(Continued)

Special Studies 1: Not reported Special Studies 2: Not reported Special Studies 3: Not reported Special Studies 4: Not reported Special Studies 5: Not reported Special Studies 6: Not reported Responding Agency Personel # Of Injuries : Not reported Responding Agency Personel # Of Fatalities: Not reported Resp Agncy Personel # Of Decontaminated : Not reported Others Number Of Decontaminated: Not reported Others Number Of Injuries: Not reported Others Number Of Fatalities: Not reported Vehicle Make/year: Not reported Not reported

Vehicle License Number: Vehicle State: Vehicle Id Number: CA/DOT/PUC/ICC Number:

Company Name: Reporting Officer Name/ID: Report Date:

Comments: Facility Telephone Number: \$100281176

CHMIRS S100223217

N/A

19 ENE 1/2-1 3707 ft. Higher

4500 OTAY VALLEY RD CHULA VISTA, CA 91911

CHMIRS:

OES Control Number: DOT Hazard Class:

Chemical Name:

Extent of Release:

9992125

Corrosives

DOT ID:

Not reported

ACID, HYDROCHLORIC

Not reported 7647-01-0

CAS Number:

Environmental Contamination: None Reported Property Use: Incident Date: 24-JUN-88

Date Completed:

1530

2

8

Quantity Released:

County/City Road 24-JUN-88

Not reported

1789

Time Completed: Physical State Stored: Physical State Released:

Liquid Not reported Release Unit: Not reported Container Description: 2

Container Type: 02 Container Material:

Plastic Fiberglass, Rigid Level Of Container: Ground Level 55

Container Capacity: Container Capacity Units (code): Extent Of Release (code): Agency Id Number:

37717 Agency Incident Number: 88-280 OES Incident Number: 9992125 Time Notified: 1300 Surrounding Area: 600 Estimated Temperature: 80 Property Management:

More Than Two Substances Involved?: Not reported Special Studies 1: Not reported Special Studies 2: Not reported Special Studies 3: Not reported

MAP FINDINGS

Database(s)

EDR ID Number EPA ID Number

(Continued) S100223217

```
Special Studies 4:
                                            Not reported
Special Studies 5:
                                            Not reported
Special Studies 6:
                                            Not reported
Responding Agency Personel # Of Injuries :
                                            Not reported
Responding Agency Personel # Of Fatalities: Not reported
Resp Agncy Personel # Of Decontaminated :
                                           Not reported
Others Number Of Decontaminated:
                                            Not reported
Others Number Of Injuries :
                                            Not reported
Others Number Of Fatalities:
                                            Not reported
Vehicle Make/year:
                                            Not reported
Vehicle License Number:
                                            Not reported
Vehicle State:
                                            Not reported
Vehicle Id Number:
                                            Not reported
CA/DOT/PUC/ICC Number:
                                            Not reported
Company Name:
                                            Not reported
                                            NICK VENT
```

Reporting Officer Name/ID: Report Date:

Comments:

Facility Telephone Number:

CHMIRS S100275297

N/A

20 SW 1/2-1 3795 ft. Higher

4380 PALM AVE SAN DIEGO, CA 92037

CHMIRS:

OES Control Number:

8910201 Gases

DOT ID:

24-JUN-88

619 236-2222

No

1203

DOT Hazard Class:

Chemical Name:

GASOLINE

Extent of Release: CAS Number:

Time Completed:

Incident Date:

Not reported

14-MAR-89

Not reported

Environmental Contamination: Ground

Property Use:

Date Completed:

1723

Liquid

Physical State Released: Release Unit: Container Description:

Physical State Stored:

Container Type: Container Material: Level Of Container: Container Capacity:

Container Capacity Units (code): Extent Of Release (code):

Agency Id Number: Agency incident Number: OES Incident Number: Time Notified:

Surrounding Area: Estimated Temperature: Property Management:

More Than Two Substances involved?: Special Studies 1: Special Studies 2:

Special Studies 4: Special Studies 5: Special Studies 6:

Special Studies 3:

Quantity Released:

10

Mercantile, Business 14-MAR-89

Liquid Gallons

Not reported Not reported Not reported Not reported

Not reported Not reported 6

Ρ Not reported Not reported Not reported

Not reported Not reported Not reported Not reported

MAP FINDINGS

Database(s)

CHMIRS

EDR ID Number EPA ID Number

S100275297

S100223140

N/A

(Continued)

Responding Agency Personel # Of Injuries : Responding Agency Personel # Of Fatalities: 0 Resp Agncy Personel # Of Decontaminated: 0 Others Number Of Decontaminated: Others Number Of Injuries: 0 Others Number Of Fatalities: 0

Vehicle Make/year: Not reported Vehicle License Number: Not reported Vehicle State: Not reported Vehicle ld Number : Not reported Not reported

CA/DOT/PUC/ICC Number: Company Name:

Reporting Officer Name/ID:

Report Date: Comments:

Facility Telephone Number:

Not reported STEVEN W. BIXLER

14-MAR-89 Not reported

619 236-7773

21 NNW 1/2-1 4977 ft. Higher

245 E ORANGE AVE CHULA VISTA, CA 91911

CHMIRS:

OES Control Number: DOT Hazard Class:

Incident Date:

9992047

08-MAR-88

DOT ID:

1942

Gas

Gas

2 04

6

Cu. Ft

1693

TEAR GAS Chemical Name:

Extent of Release: Not reported

CAS Number: Not reported

Environmental Contamination: Air

Quantity Released: Property Use: Date Completed:

Residential

Time Completed: Physical State Stored: Physical State Released:

Release Unit: Container Description: Container Type:

Container Material: Level Of Container:

Container Capacity:

Container Capacity Units (code):

Extent Of Release (code): Agency Id Number: Agency Incident Number: OES Incident Number: Time Notified: Surrounding Area:

Estimated Temperature: Property Management:

More Than Two Substances Involved?:

Special Studies 1: Special Studies 2: Special Studies 3: Special Studies 4: Special Studies 5: Special Studies 6:

Responding Agency Personel # Of Injuries : Responding Agency Personel # Of Fatalities: Not reported Resp Agncy Personel # Of Decontaminated: Not reported

Poisonous and etiologic (infectious) material

Not reported

08-MAR-88

Not reported 10

Not reported 3

37140 045426 9992047 1826

962 Not reported

Not reported Not reported Not reported Not reported

Not reported

Not reported Not reported Not reported

MAP FINDINGS

Database(s)

EDR ID Number EPA ID Number

\$100223140

S103631570

N/A

HAZNET

Cortese

(Continued)

Others Number Of Decontaminated:

Others Number Of Injuries: Others Number Of Fatalities:

Vehicle Make/year:

Vehicle License Number: Vehicle State: Vehicle Id Number:

CA/DOT/PUC/ICC Number: Company Name:

Reporting Officer Name/ID:

Report Date: Comments:

Facility Telephone Number:

Not reported Not reported

Not reported Not reported Not reported

Not reported Not reported Not reported Not reported

WES LEIGHTON 08-MAR-88

Yes

619 236-7773

F22 NNW 1/2-1 5021 ft.

Higher

Elevation

TEXACO REFINING AND MARKETING INC

1498 MELROSE CHULA VISTA, CA 91911

Site 1 of 2 in cluster F

HAZNET:

Gepaid:

CAL000032929 CAD981696420 Tepaid: Gen County: San Diego Tsd County: Los Angeles

Tons:

.4170

Category: Oil/water separation sludge

Disposal Method: Recycler

TEXACO REFINING AND MARKETING Contact:

(818) 505-2802 Telephone:

10 UNIVERSAL CITY PLAZA 7TH FLOOR Mailing Address:

UNIVERSAL CITY, CA 91608 - 1009

County

San Diego

Gepaid: CAL000032929 Tepaid: CAT080013352 Gen County: San Diego Los Angeles

Tsd County: Tons:

2.0850 Tank bottom waste

Category: Disposal Method: Recycler

Contact:

TEXACO REFINING AND MARKETING

Telephone:

(818) 505-2802 Mailing Address: 10 UNIVERSAL CITY PLAZA 7TH FLOOR

UNIVERSAL CITY, CA 91608 - 1009

County

San Diego

Gepaid: Tepaid: Gen County:

CAL000032929 CAD028409019 San Diego Los Angeles

Tsd County: Tons: Category:

.0500 Waste oil and mixed oil

Contact:

Disposal Method: Treatment, Tank-

Telephone:

TEXACO REFINING AND MARKETING

(818) 505-2802

Mailing Address:

10 UNIVERSAL CITY PLAZA 7TH FLOOR

UNIVERSAL CITY, CA 91608 - 1009

County

San Diego

Elevation

Site

Database(s)

HAZNET

Cortese

\$100613342

N/A

EDR ID Number EPA ID Number

TEXACO REFINING AND MARKETING INC (Continued)

\$103631570

Gepaid:

Tepaid:

CAL000032929

Gen County:

CAT080013352 San Diego

Tsd County:

Los Angeles

Tons:

.4170

Category:

Waste oil and mixed oil

Disposal Method: Recycler Contact:

TEXACO REFINING AND MARKETING

Telephone:

(818) 505-2802

Mailing Address:

10 UNIVERSAL CITY PLAZA 7TH FLOOR

UNIVERSAL CITY, CA 91608 - 1009

County

San Diego

Gepaid: Tepaid:

CAL000032929 CAT080031628 San Diego

Gen County: Tsd County:

Kern

Tons:

.0792

Category:

Waste oil and mixed oil

Disposal Method: Recycler

Contact;

TEXACO REFINING AND MARKETING

Telephone:

(818) 505-2802

Mailing Address:

10 UNIVERSAL CITY PLAZA 7TH FLOOR

UNIVERSAL CITY, CA 91608 - 1009

County

San Diego

CORTESE:

Reg ld:

9UT1849 CORTESE

Region: Reg By:

Leaking Underground Storage Tanks

Reg Id: Region:

9UT2855 CORTESE

Reg By:

Leaking Underground Storage Tanks

23 ENE 1/2-1 5049 ft. **SOUTH BAY C&O** 1800 MAXWELL RD

CHULA VISTA, CA 91911

Higher

HAZNET:

Gepaid:

CAD982466740 CAD981168107

Tepaid: Gen County:

San Diego

Tsd County:

San Diego

Tons:

1,8556

Category:

Waste oil and mixed oil

Disposal Method: Transfer Station

Contact:

SAN DIEGO GAS & ELECTRIC

Telephone:

(619) 696-2000

Mailing Address: 101 ASH STREET SAN DIEGO, CA 92101 - 3017

County

San Diego

MAP FINDINGS

Database(s)

EDR ID Number EPA ID Number

SOUTH BAY C&O (Continued)

S100613342

Gepaid:

Tepaid:

CAD982466740

Gen County:

CAD981168107 San Diego San Diego

.0185

Tsd County: Tons:

Category:

Off-specification, aged, or surplus inorganics

Disposal Method: Transfer Station

SAN DIEGO GAS & ELECTRIC

Telephone: Mailing Address:

(619) 696-2000 101 ASH STREET

SAN DIEGO, CA 92101 - 3017

County

Contact:

San Diego

Gepaid: Tepaid:

CAD982466740 CAD000633164 San Diego

Gen County: Tsd County:

imperial

Tons:

.2000 Unspecified oil-containing waste

Category:

Disposal Method: Not reported

Contact:

SAN DIEGO GAS & ELECTRIC

Telephone:

(619) 696-2000

Mailing Address: 101 ASH STREET

SAN DIEGO, CA 92101 - 3017

County

San Diego

Gepaid: Tepaid:

CAD982466740 CAD000633164

Gen County: Tsd County:

San Diego Imperial

Tons:

4.2500

Category:

Unspecified oil-containing waste

Contact:

Disposal Method: Disposal, Land Fill SAN DIEGO GAS & ELECTRIC

Telephone:

(619) 696-2000

Mailing Address: 101 ASH STREET

SAN DIEGO, CA 92101 - 3017

County

San Diego

Gepaid: Tepaid:

CAD982466740 CAD000633164 San Diego

Gen County: Tsd County:

Imperial

Tons:

61.4816

Category:

Unspecified oil-containing waste

Disposal Method: Not reported

Contact:

SAN DIEGO GAS & ELECTRIC

Telephone:

(619) 696-2000 Mailing Address:

101 ASH STREET

SAN DIEGO, CA 92101 - 3017

County

San Diego

The CA HAZNET database contains 38 additional records for this site. Please contact your EDR Account Executive for more information.

CORTESE:

Reg ld:

9UT2326

Region:

CORTESE

Reg By:

Leaking Underground Storage Tanks

MAP FINDINGS

Database(s)

HAZNET

Cortese

EDR ID Number EPA ID Number

\$103993567

N/A

F24 NNW **UNOCAL SERVICE STATION 5763**

1/2-1

Elevation

1495 MELROSE AVE CHULA VISTA, CA 91911

5082 ft. Higher

Site 2 of 2 in cluster F

HAZNET:

Gepaid:

CAL000046590

Tepaid: Gen County:

CAT080013352 San Diego Los Angeles

Tsd County: Tons:

.2293

Category:

Unspecified aqueous solution

Disposal Method: Recycler

Contact:

UNION OIL COMPANY OF CALIFORNI

Telephone: Mailing Address: (714) 428-6560

PO BOX 25376

SANTA ANA, CA 92799 - 5376

County

San Diego

Gepaid: Tepaid: CAL000046590 CAT080013352 San Diego

Gen County: Tsd County:

Los Angeles .2085

Tons:

Unspecified aqueous solution

Category: Disposal Method: Recycler

Contact:

UNION OIL COMPANY OF CALIFORNI

Telephone:

(714) 428-6560

PO BOX 25376 Mailing Address:

SANTA ANA, CA 92799 - 5376

County

San Diego

Gepaid: Tepaid:

Gen County:

CAL000046590 CAT080013352 San Diego

Tsd County:

Los Angeles

Tons:

Category:

.2293 Aqueous solution with 10% or more total organic residues

Disposal Method: Recycler

Contact:

UNION OIL COMPANY OF CALIFORNI

Telephone:

(714) 428-6560

PO BOX 25376 Mailing Address: SANTA ANA, CA 92799 - 5376

County

San Diego

Gepaid: Tepaid:

CAL000046590 CAT080013352

Gen County: Tsd County:

San Diego Los Angeles

Tons:

3.9823

Category:

Aqueous solution with less than 10% total organic residues

Disposal Method: Recycler

Contact:

UNION OIL COMPANY OF CALIFORNI

Telephone:

(714) 428-6560

Mailing Address: PO BOX 25376

SANTA ANA, CA 92799 - 5376 San Diego

County

CORTESE:

Reg Id:

9UT1369

MAP FINDINGS

Database(s)

EDR ID Number EPA ID Number

UNOCAL SERVICE STATION 5763 (Continued)

Region: CORTESE

Reg By:

Leaking Underground Storage Tanks

G25

ENE >1

1700 MAXWELL RD. CHULA VISTA, CA 92011

CHMIRS

\$100204103 N/A

S103993567

SAN DIEGO CO. HMMD

5304 ft. Higher

Site 1 of 2 in cluster G

CHMIRS:

OES Control Number:

8905592

DOT ID:

1866

DOT Hazard Class: Chemical Name:

Flammable liquid RESIN

Extent of Release:

Not reported

CAS Number: Environmental Contamination; Air

Not reported

Quantity Released: Property Use: Date Completed:

Not reported Vacant Lot 11-APR-89

Incident Date:

11-APR-89

1547

Time Completed: Physical State Stored:

Liquid Gas

Physical State Released: Release Unit:

Not reported

Container Description:

2 02

55

2

9

Container Type: Container Material:

Iron Steel and Other Iron Alloys 10

Level Of Container: Container Capacity: Container Capacity Units (code):

Extent Of Release (code):

Agency Id Number: 37140 Agency Incident Number: 55034 OES Incident Number: 8905592 Time Notified: 833 Surrounding Area: 600

Estimated Temperature: 65 Property Management: K

More Than Two Substances involved?: Not reported Special Studies 1: Not reported Special Studies 2: Not reported Special Studies 3; Not reported Special Studies 4: Not reported Special Studies 5: Not reported Special Studies 6: Not reported

Responding Agency Personel # Of Injuries : Responding Agency Personel # Of Fatalities: 0 Resp Agncy Personel # Of Decontaminated : 5 Others Number Of Decontaminated: 6 Others Number Of Injuries: Others Number Of Fatalities: n

Vehicle Make/year: Not reported Vehicle License Number: Not reported Vehicle State: Not reported Vehicle Id Number: Not reported CA/DOT/PUC/ICC Number: Not reported

Company Name: DISPOSAL SERVICE CTL Reporting Officer Name/ID: CHARLES R.W. BLACK 373

Report Date: Comments: Facility Telephone Number: 11-APR-89 Not reported 619 236-7773 DOT ID:

2030

Solid

Gas

Lbs.

2

02

85

2

37717

89-092

1450

936

75

0

8910152

Not reported

NICK VENT

24-FEB-89

Not reported

619 236-2222

Database(s)

EDR ID Number EPA ID Number

(Continued) S100204103

Quantity Released:

Plastic Fiberglass, Rigid

Ground Level

Property Use:

Date Completed:

1017

400

Industrial, Utility

24-FEB-89

OES Control Number: 8910152 DOT Hazard Class: Oxidizers and organic pesticides

Chemical Name:

TRIAZANONE Extent of Release: Not reported

CAS Number: Not reported

Environmental Contamination: Air

Incident Date: 24-FEB-89 Time Completed:

Physical State Stored: Physical State Released: Release Unit: Container Description:

Container Type: Container Material:

Level Of Container: Container Capacity:

Container Capacity Units (code): Extent Of Release (code): Agency Id Number: Agency Incident Number:

OES Incident Number: Time Notified: Surrounding Area: Estimated Temperature: Property Management: More Than Two Substances Involved?:

Special Studies 1: Special Studies 2: Special Studies 3: Special Studies 4: Special Studies 5: Special Studies 6:

Responding Agency Personel # Of Injuries : Responding Agency Personel # Of Fatalities: 0 Resp Agncy Personel # Of Decontaminated: 4 Others Number Of Decontaminated: Others Number Of Injuries: Others Number Of Fatalities:

Vehicle Make/year: Vehicle License Number: Vehicle State: Vehicle Id Number: CA/DOT/PUC/ICC Number:

Company Name: Reporting Officer Name/ID: Report Date: Comments:

Facility Telephone Number:

HMMD: Facility ID:

Inactive Indicator: Inactive 4953

SIC: Owner:

Mailing Address: CA

Corporate Code:

H13935

91792, 1510

03

Business Code: Permit Expiration: 05/31

GREENFIELD ENVIRONMENTAL 2nd Name: WEST COVINA

Not reported

CHEMICAL SUPPLIERS

Fire Dept District: Not reported

EPA ID:

Gas Station:

Delinquent Flag:

Reinspection Date: 09/98

Storage Method: Not reported

Annual Qty String: Not reported

Not reported

Not reported

Not reported

METAL SLUDGE

ROLL OFF OR DROP BOXES

ROLL OFF OR DROP BOXES

W101

6.00

20.00

Haz Waste Hauler: LAIDLAW ENVIR. SERV., OF

Annual Qty String: 0000000006

Haz Waste Hauler: LAIDLAW ENVIR. SERV., OF

Tank ID Number:

Tank Exempt:

Tank Contents:

Waste Item #:

Waste Name:

Waste Item #:

Waste Name:

Annual Quantity:

Storage Method:

Annual Quantity:

Storage Method:

Database(s)

CAT080010101

Not reported

Not Delinquent

EDR ID Number EPA ID Number

S100204103

(Continued)

07/11/1997 0:00:00

ESTOLANO

Facility Contact: JOHN FAULKNER Not reported

Property Owner: PO Address:

Census Tract #:

Inspection Date:

Inspector Name:

Not reported Tank Owner: Not reported TO Address: Not reported Last Update:

Last Delinquent Letter:

07/02/1998 0:00:00

Last Letter Type:

08/06/1997 0:00:00

Violation Notice Issued: Map Code/Business Plan on File: Business Plan Acceptance Date:

Not reported Yes 08/24/97 Sep 1998

Reinspection Date Y2K Compatible:

HMMD DISCLOSURE INVENTORY: Chemical Name: Not reported Item Number: Not reported

Stored at 1 Time: Not reported Measurement Units Not reported

Carcinogen: No Quantity Stored At One Time:

Annual Quantity String: Material Safety Data Sheet: 1st Hazard Category: 2nd Hazard Category:

Not reported

Not reported Not reported Not reported Not reported

000000003

HMMD UNDERGROUND TANKS:

Tank Number: Not reported Capacity (Gal): Not reported Waste or Product: Not reported

HMMD WASTE STREAMS:

Inspection Date:

07/11/1997 0:00:00

Waste Code; 171.00 Qnty at Inspection: 3.00 Measurement Unit: TON

Treatment Method: RECYCLE Waste Description: FILTERCARE

Carcinogen:

Quantity String:

Inspection Date: 07/11/1997 0:00:00 Waste Code: 181.00

No

Qnty at Inspection: 10.00 Measurement Unit: TON Treatment Method: UNKNOWN

Waste Description: CNTMNTD METEL & DEBRIS

Carcinogen:

Quantity String:

No 0000000010

Inspection Date: 07/11/1997 0:00:00

Waste Code: 551.00 Onty at Inspection: 275.00 Measurement Unit: GAL

Treatment Method: INCINERATION Waste Description: OFF SPEC CHEMICALS No

Carcinogen:

Waste Item #:

Waste Name:

Annual Qty String: 0000000020

LABORATORY WASTE CHEMICALS

INORGANIC SOLID WASTE (OTHER)

Annual Quantity: 550.00

Storage Method: METAL DRUMS,55 GALLONS

Haz Waste Hauler: LAIDLAW ENVIR. SERV., OF

Annual Qty String: 0000000550

EDR ID Number EPA ID Number

(Continued)

S100204103

Quantity String:

0000000275

Inspection Date:

07/11/1997 0:00:00

Waste Code: 791.00

Onty at inspection: 5000.00 Measurement Unit: GAL

Treatment Method: NEUTRALIZATION Waste Description: WASTE WATER

Carcinogen: Quantity String:

No

0000005000

HMMD VIOLATIONS:

Inspection Date: Waste Code:

Not reported Not reported Type of Violation: Not reported

Violation Description:

HMMD ENVIRONMENTAL ASSESSMENT INFORMATION:

Case Status Date: Not reported Case Type:

Not reported Not reported

Case Status; Release Occurrence Number:

Historical Name:

Date Release Began: Lead Agency:

Not reported Not reported

> Not reported Not reported

Not reported

Not reported

Not reported

Not reported

05/19/00

Feb 2001

Additional detail may be available for this site. Please contact your EDR Account Executive for more information

Facility ID:

H38117

Inactive Indicator: Active

SIC:

Not reported

OTAY LANDFILL INCORPORATED Owner: SAN DIEGO

Mailing Address:

CA 92111, 1302

03

13305

MANN

Corporate Code:

Census Tract #:

Inspection Date:

Inspector Name:

Facility Contact:

PAUL LOZANO/SYLVIA SCHOCK Property Owner: Not reported

PO Address: Tank Owner: TO Address: Not reported Not reported Not reported 09/02/2001 0:00:00

12/21/1999 0:00:00

Last Update: Last Delinquent Letter:

Last Letter Type:

Violation Notice Issued: Map Code/Business Plan on File:

Business Plan Acceptance Date: Reinspection Date Y2K Compatible:

HMMD DISCLOSURE INVENTORY:

Chemical Name:

OXYGEN COMPRESSED GAS D004

Item Number:

400.00 Stored at 1 Time: Measurement Units0000001200

Carcinogen:

Yes

Annual Quantity:

Waste Item #:

Waste Name:

W104 LIQUIDS WITH PH <OR= 2

10000.00

ABVGR TNK, STEEL 1001-5000 G

MISC GENERAL BUILDING

SAN DIEGO LANDFILL SYSTEMS

11/30

Not reported

Not reported

Not reported

Not Delinguent

CAD982431793

Storage Method: Haz Waste Hauler: LAIDLAW ENVIR. SERV., OF

Annual Qty String: 0000010000

Occurrences:

Not reported

Business Code:

2nd Name:

EPA ID:

Gas Station:

Delinquent Flag:

Storage Method:

Annual Qty String: 0000000400

Permit Expiration:

Fire Dept District:

Reinspection Date: 02/01

TC910223.1s Page 53

Map ID Direction Distance Distance (ft.) Site Elevation

MAP FINDINGS

Database(s)

EDR ID Number EPA ID Number

\$100204103

(Continued)

Quantity Stored At One Time:

Annual Quantity String:

Material Safety Data Sheet:

1st Hazard Category:

2nd Hazard Category:

7782-44-7 1200.00

С

Not reported

SUDDN RLSE OF PRES

Chemical Name: STODDARD SOLVENT

Item Number: D006

Stored at 1 Time: 55,00

Carcinogen: Quantity Stored At One Time:

Yes

8052-41-3

Annual Quantity String: Material Safety Data Sheet:

1st Hazard Category:

2nd Hazard Category:

Storage Method: Not reported

30,00 M

Not reported

74-86-2

1200.00

Not reported

FIRE HAZARD

IMMED HEALTH HAZRD

Chemical Name: Item Number.

ACETYLENE COMPRESSED GAS D005

Stored at 1 Time: 400,00 Measurement Units0000001200

Carcinogen:

Yes Quantity Stored At One Time:

Annual Quantity String:

Material Safety Data Sheet:

1st Hazard Category: 2nd Hazard Category:

Chemical Name: ETHYLENE GLYCOL, ANTIFREEZE

C

Item Number:

D002 Stored at 1 Time: 140.00 Measurement Units0000000280

Carcinogen:

Yes Quantity Stored At One Time:

Annual Quantity String: Material Safety Data Sheet:

1st Hazard Category:

2nd Hazard Category:

Chemical Name: Item Number:

Stored at 1 Time: 680.00 Measurement Units 0000002000

Carcinogen: Quantity Stored At One Time:

Yes

D001

DIESEL FUEL

Annual Quantity String: Material Safety Data Sheet:

1st Hazard Category:

2nd Hazard Category:

2000.00

Not reported

68334-30-5

IMMED HEALTH HAZRD

Chemical Name: OILS, LUBRICATING: MOTOR OIL D003

Item Number:

Stored at 1 Time: 850.00 Measurement Units 0000010200

Carcinogen:

Yes

Quantity Stored At One Time:

Annual Quantity String:

8605-09-7 10200.00

Annual Qty String: 0000000055

Storage Method: Not reported Annual Qty String: 0000000400

Storage Method: Not reported

Annual Qty String: 0000000140

Not reported

107-21-1

280,00

IMMED HEALTH HAZRD

Storage Method: Not reported

Annual Qty String: 0000000680

Storage Method: Not reported

Annual Qty String: 0000000850

EDR ID Number **EPA ID Number**

S100204103

(Continued)

Material Safety Data Sheet:

1st Hazard Category:

2nd Hazard Category:

Not reported

IMMED HEALTH HAZRD

HMMD UNDERGROUND TANKS:

Tank Number: Capacity (Gal); Not reported Not reported

Waste or Product: Not reported

HMMD WASTE STREAMS:

Inspection Date:

12/21/1999 0:00:00 221.00

Waste Code: Qnty at inspection: 165,00

Measurement Unit: GAL Treatment Method: RECYCLE

Waste Description: Not reported No

Carcinogen:

Quantity String:

0000000165

Inspection Date:

12/21/1999 0:00:00 342.00

No

Waste Code:

Qnty at Inspection: 55.00 Measurement Unit: GAL Treatment Method: RECYCLE

Waste Description: WASTE ANTIFREEZE

Carcinogen:

Quantity String:

0000000055

0000000110

Inspection Date: Waste Code:

12/21/1999 0:00:00 888.00

Qnty at Inspection: 110.00

Measurement Unit: GAL

Treatment Method: FILTERS/METAL RECLAI No

Waste Description: Not reported

Carcinogen:

Quantity String:

12/21/1999 0:00:00

Inspection Date:

Waste Code: 551.00 Qnty at Inspection: 55.00

Measurement Unit: GAL Treatment Method: RECYCLE

Waste Description: LOAD HOUSEHOLD HAZ WST No

Carcinogen:

Quantity String:

0000000055

Not reported

HMMD VIOLATIONS:

Inspection Date:

Waste Code: Not reported Type of Violation: Not reported

Violation Description:

HMMD ENVIRONMENTAL ASSESSMENT INFORMATION:

Case Status Date: Not reported Case Type: Not reported Case Status: Not reported

Release Occurrence Number: Historical Name:

Date Release Began:

Not reported

Not reported Not reported Tank ID Number;

Not reported Tank Exempt: Not reported

Tank Contents:

Not reported

Waste Item #: Waste Name:

W001 WASTE OIL & MIXED OIL

Annual Quantity:

330.00

Storage Method: METAL DRUMS,55 GALLONS Haz Waste Hauler: ASBURY ENVIR, SERVICES

Annual Qty String: 0000000330

Waste Item #: W002

Waste Name:

ORGANIC LIQUIDS W/METALS

Annual Quantity:

255.00

Storage Method: METAL DRUMS,55 GALLONS

Haz Waste Hauler: ASBURY ENVIR. SERVICES

Annual Qty String: 0000000255

Waste Item #: W003

Waste Name:

USED OIL FILTERS

Annual Quantity:

110.00

Storage Method: METAL DRUMS,55 GALLONS Haz Waste Hauler: ASBURY ENVIR, SERVICES

Annual Qty String: 0000000110

Waste Item #:

Waste Name:

Won4 LABORATORY WASTE CHEMICALS Annual Quantity:

55.00

Storage Method: METAL DRUMS,55 GALLONS

Haz Waste Hauler: ASBURY ENVIR. SERVICES

Annual Qty String: 0000000055

Occurrences:

Not reported

Elevation

Database(s)

EDR ID Number EPA ID Number

(Continued)

Site

S100204103

Lead Agency:

Not reported

Additional detail may be available for this site. Please contact your EDR Account Executive for more information

G26 ENE APPROPRIATE TECHNOLOGIES II INC.

Cal-Sites

1000367959 CAT080010101

> 1

1700 MAXWELL RD CHULA VISTA, CA 91911

RCRIS-LQG

RCRIS-TSD CORRACTS **CERC-NFRAP**

5304 ft. Higher

Site 2 of 2 in cluster G

CERCLIS-NFRAP Classification Data: Site Incident Category: Not reported

Federal Facility: Not a Federal Facility

Non NPL Code: Ownership Status: DR

NPL Status:

Not on the NPL

CERCLIS-NFRAP Assessment History: Assessment:

Unknown

Assessment:

DISCOVERY

Completed: Completed: 08/01/1980

Assessment:

PRELIMINARY ASSESSMENT RCRA FACILITY ASSESSMENT

Completed:

11/01/1987 09/15/1989

Assessment: Assessment:

SITE INSPECTION ARCHIVE SITE

Completed: Completed: 09/15/1989 01/23/1996

CERCLIS-NFRAP Alias Name(s):

CHANCELLONT OGDEN

OTAY IND WASTE TRANSFER STA BKK

BKK CORP OTAY LDFL APTEC II

CORRACTS Data:

EPA Id:

CAT080010101

Region:

9

State: Area Name:

CA WASHOUT PIT & OLD UNLINED EFFLUENT PIPES

Original Scheduled Date: New Scheduled Date:

Not reported Not reported

Actual Date:

6/29/1991

CAT080010101

Corrective Action:

CA070YE - RFA Determination Of Need For An RFI, RFIis Necessary

EPA ld:

g

Region: State:

CA

Area Name:

WASHOUT PIT & OLD UNLINED EFFLUENT PIPES Not reported

Original Scheduled Date: New Scheduled Date:

Not reported 9/28/1992

Actual Date: Corrective Action:

CA075LO - CA Prioritization, Facility or area was assigned a low corrective

action priority

EPA Id:

CAT080010101

Region:

9

State:

Area Name:

WASHOUT PIT & OLD UNLINED EFFLUENT PIPES

Original Scheduled Date: New Scheduled Date:

Not reported Not reported

Actual Date: Corrective Action:

4/20/1991 CA075LO - CA Prioritization, Facility or area was assigned a low corrective

action priority

EDR ID Number EPA ID Number

APPROPRIATE TECHNOLOGIES II INC. (Continued)

1000367959

EPA ld:

CAT080010101

Region:

9

State:

CA

Area Name: Original Scheduled Date: ENTIRE FACILITY Not reported

New Scheduled Date:

Not reported 11/1/1987

Actual Date:

Corrective Action:

CA075LO - CA Prioritization, Facility or area was assigned a low corrective

action priority

EPA Id:

CAT080010101

Region:

State:

CA

Area Name:

WASHOUT PIT & OLD UNLINED EFFLUENT PIPES

Original Scheduled Date: New Scheduled Date:

Not reported

Not reported 6/24/1993

Actual Date: Corrective Action:

CA100DC - RFI Imposition, Focused data collection required for stabilization

evaluation

The CORRACTS database contains 3 additional records for this site. Please contact your EDR Account Executive for more information.

RCRIS Corrective Action Summary:

Event:

RFI Approved 02/22/1995

Event Date: Event:

RFI Workplan Approved

Event Date:

06/14/1994

Event:

RFI Imposition, Focused data collection required for stabilization

evaluation.

Event Date:

06/24/1993

Event:

CA Prioritization, Facility or area was assigned a low corrective action

priority.

Event Date:

09/28/1992

Event:

Stabilization Measures Evaluation, This facility is not amenable to stabilization activity at the present time for reasons other than 1) it appears to be technically infeasible or inappropriate (NF) or 2) there is a lack of technical information (IN). Reasons for this conclusion may be the

status of closure at the facility, the degree of risk, timing

considerations, the status of corrective action work at the facility, or

other administrative considerations.

Event Date:

09/28/1992

Event:

RFA Determination Of Need For An RFI, RFI is Necessary;

Event Date:

06/29/1991

Event:

CA Prioritization, Facility or area was assigned a low corrective action

priority.

Event Date:

04/20/1991

Map ID Direction Distance Distance (ft.) Site Elevation

MAP FINDINGS

Database(s)

EDR ID Number EPA ID Number

1000367959

APPROPRIATE TECHNOLOGIES II INC. (Continued)

Event:

CA Prioritization, Facility or area was assigned a low corrective action

Event Date: 11/01/1987

RCRIS:

Owner:

COUNTY OF SAN DIEGO

(714) 565-5338

EPA ID:

CAT080010101

Contact:

ENVIRONMENTAL MANAGER

(619) 421-1175

Rank Status:

Rank Date:

08/27/1992

Classification:

Handler transports wastes, but commercial status is unknown, Large Quantity

Generator, TSDF

Used Oil Recyc: No TSDF Activities: Not reported Violation Status; Violations exist

Regulation Violated:

264.30-37.C

Area of Violation:

TSD-OTHER REQUIREMENTS (OVERSIGHT)

Date Violation Determined:

11/29/1995 11/29/1995

Actual Date Achieved Compliance:

WRITTEN INFORMAL

Enforcement Action: Enforcement Action Date:

01/18/1994

Penalty Type:

Proposed Monetary Penalty

Enforcement Action:

INITIAL 3008(A) COMPLIANCE ORDER

Enforcement Action Date:

03/19/1994

Penalty Type:

Proposed Monetary Penalty

Enforcement Action: Enforcement Action Date: FINAL 3008(A) COMPLIANCE ORDER 04/19/1994

Penalty Type:

Proposed Monetary Penalty

Enforcement Action:

WRITTEN INFORMAL

Enforcement Action Date:

07/26/1996

Penalty Type:

Proposed Monetary Penalty

Regulation Violated:

Area of Violation: Date Violation Determined: 11/29/1995

TSD-OTHER REQUIREMENTS (OVERSIGHT)

Actual Date Achieved Compliance:

11/29/1995

Enforcement Action:

WRITTEN INFORMAL

Enforcement Action Date:

01/18/1994

Penalty Type:

Proposed Monetary Penalty

Enforcement Action:

INITIAL 3008(A) COMPLIANCE ORDER

Enforcement Action Date:

03/19/1994

Penalty Type:

Proposed Monetary Penalty

Enforcement Action:

FINAL 3008(A) COMPLIANCE ORDER 04/19/1994

Enforcement Action Date:

Proposed Monetary Penalty

Penalty Type:

WRITTEN INFORMAL

Enforcement Action:

Enforcement Action Date:

07/26/1996

Penalty Type:

Proposed Monetary Penalty

Regulation Violated:

264.70-77.E

Map ID Direction Distance Distance (ft.) Elevation

MAP FINDINGS

Database(s)

EDR ID Number EPA ID Number

1000367959

APPROPRIATE TECHNOLOGIES II INC. (Continued)

Date Violation Determined:

11/29/1995

Actual Date Achieved Compliance:

11/29/1995

Enforcement Action: Enforcement Action Date: WRITTEN INFORMAL 01/18/1994

Penalty Type:

Area of Violation:

Proposed Monetary Penalty

Enforcement Action:

Enforcement Action Date:

INITIAL 3008(A) COMPLIANCE ORDER 03/19/1994

Penalty Type:

Proposed Monetary Penalty

Enforcement Action: Enforcement Action Date: FINAL 3008(A) COMPLIANCE ORDER

04/19/1994

Penalty Type:

Proposed Monetary Penalty

Enforcement Action: Enforcement Action Date: WRITTEN INFORMAL

07/26/1996

Penalty Type:

Proposed Monetary Penalty

Regulation Violated:

264.190-201.J

Area of Violation:

TSD-OTHER REQUIREMENTS (OVERSIGHT)

TSD-OTHER REQUIREMENTS (OVERSIGHT)

Date Violation Determined: Actual Date Achieved Compliance: 11/29/1995 12/28/1995

Enforcement Action:

WRITTEN INFORMAL

Enforcement Action Date:

11/29/1995

Not reported

Penalty Type:

270

Regulation Violated: Area of Violation:

TSD-OTHER REQUIREMENTS (OVERSIGHT)

Date Violation Determined: Actual Date Achieved Compliance: 11/29/1995 12/28/1995

Enforcement Action:

WRITTEN INFORMAL

Enforcement Action Date:

11/29/1995 Not reported

Penalty Type: Regulation Violated:

264.170-177.1

Area of Violation:

Date Violation Determined:

TSD-OTHER REQUIREMENTS (OVERSIGHT) 11/29/1995

Actual Date Achieved Compliance:

12/28/1995

Enforcement Action:

WRITTEN INFORMAL

Enforcement Action Date:

11/29/1995

Penalty Type:

Not reported

Regulation Violated:

Area of Violation:

264.30-37.C

Date Violation Determined:

TSD-OTHER REQUIREMENTS (OVERSIGHT) 11/29/1995

Actual Date Achieved Compliance:

12/28/1995

Enforcement Action:

WRITTEN INFORMAL

Enforcement Action Date:

11/29/1995

Penalty Type:

Not reported

Regulation Violated:

264.170-177.1 TSD-OTHER REQUIREMENTS (OVERSIGHT)

Area of Violation:

11/28/1994

Date Violation Determined: Actual Date Achieved Compliance:

12/07/1994

Enforcement Action:

WRITTEN INFORMAL

Enforcement Action Date:

01/18/1994

Penalty Type:

Proposed Monetary Penalty

EDR ID Number EPA ID Number

1000367959

APPROPRIATE TECHNOLOGIES II INC. (Continued)

Enforcement Action:

Enforcement Action Date:

Penalty Type:

Enforcement Action:

Enforcement Action Date: Penalty Type:

Enforcement Action:

Enforcement Action Date:

Penalty Type:

Regulation Violated: Area of Violation:

Date Violation Determined:

Actual Date Achieved Compliance:

Enforcement Action: Enforcement Action Date:

Enforcement Action ()

Penalty Type:

Enforcement Action:

Enforcement Action Date:

Penalty Type:

Enforcement Action: Enforcement Action Date:

Penalty Type:

Regulation Violated:

Area of Violation:

Date Violation Determined: Actual Date Achieved Compliance:

Enforcement Action: Enforcement Action Date:

Penalty Type:

Enforcement Action:

Enforcement Action Date:

Penalty Type:

Regulation Violated:

Area of Violation:
Date Violation Determined:

Actual Date Achieved Compliance:

Enforcement Action:

Enforcement Action Date: Penalty Type:

Enforcement Action:

Enforcement Action Date: Penalty Type:

Enforcement Action: Enforcement Action Date:

Penalty Type:

Regulation Violated; Area of Violation;

Date Violation Determined: Actual Date Achieved Compliance:

ctual Date Acilieved Co

Enforcement Action:

INITIAL 3008(A) COMPLIANCE ORDER

03/19/1994

Proposed Monetary Penalty

FINAL 3008(A) COMPLIANCE ORDER

04/19/1994

Proposed Monetary Penalty

WRITTEN INFORMAL 11/28/1994

Proposed Monetary Penalty

264.170-177.1

TSD-OTHER REQUIREMENTS (OVERSIGHT)

07/12/1994 12/07/1994

WRITTEN INFORMAL

01/18/1994

Proposed Monetary Penalty

INITIAL 3008(A) COMPLIANCE ORDER

03/19/1994

Proposed Monetary Penalty

FINAL 3008(A) COMPLIANCE ORDER

04/19/1994

Proposed Monetary Penalty

262.10-12.A

GENERATOR-ALL REQUIREMENTS (OVERSIGHT)

04/20/1994 07/12/1994

INITIAL 3008(A) COMPLIANCE ORDER

07/10/1989

Final Monetary Penalty

WRITTEN INFORMAL

03/08/1990

Final Monetary Penalty

264.190-201.J

TSD-OTHER REQUIREMENTS (OVERSIGHT) 04/07/1994

04/20/1994

INITIAL 3008(A) COMPLIANCE ORDER

05/30/1991 Not reported

EPA TO STATE ADMINISTRATIVE REFERRAL

06/02/1994 Not reported

WRITTEN INFORMAL

06/02/1994

Not reported

270

TSD-OTHER REQUIREMENTS (OVERSIGHT) 04/07/1994

04/20/1994

WRITTEN INFORMAL

EDR ID Number EPA ID Number

1000367959

APPROPRIATE TECHNOLOGIES II INC. (Continued)

Enforcement Action Date:

Penalty Type:

01/18/1994 Not reported

Enforcement Action:

WRITTEN INFORMAL

Enforcement Action Date:

06/02/1994

Penalty Type:

Not reported

Regulation Violated: Area of Violation:

270

Date Violation Determined:

TSD-OTHER REQUIREMENTS (OVERSIGHT) 01/18/1994

Actual Date Achieved Compliance:

08/03/1995

Enforcement Action: Enforcement Action Date: WRITTEN INFORMAL

Penalty Type:

01/18/1994

Enforcement Action:

Proposed Monetary Penalty

Enforcement Action Date:

INITIAL 3008(A) COMPLIANCE ORDER 03/19/1994

Penalty Type:

Enforcement Action:

Proposed Monetary Penalty

FINAL 3008(A) COMPLIANCE ORDER

Enforcement Action Date:

04/19/1994

Penalty Type:

Proposed Monetary Penalty

Regulation Violated:

264,170-177,1

Area of Violation:

TSD-OTHER REQUIREMENTS (OVERSIGHT)

Date Violation Determined: Actual Date Achieved Compliance: 01/18/1994 08/03/1995

Enforcement Action:

WRITTEN INFORMAL

Enforcement Action Date:

01/18/1994

Penalty Type:

Proposed Monetary Penalty

Enforcement Action:

INITIAL 3008(A) COMPLIANCE ORDER

Enforcement Action Date:

03/19/1994

Penalty Type:

Proposed Monetary Penalty

Enforcement Action:

FINAL 3008(A) COMPLIANCE ORDER

Enforcement Action Date: Penalty Type:

04/19/1994

Enforcement Action:

Proposed Monetary Penalty

Enforcement Action Date:

WRITTEN INFORMAL 11/28/1994

Penalty Type:

Proposed Monetary Penalty

Regulation Violated:

264.50-56.D

Area of Violation:

TSD-OTHER REQUIREMENTS (OVERSIGHT)

Date Violation Determined: Actual Date Achieved Compliance:

01/18/1994 08/03/1995

Enforcement Action:

WRITTEN INFORMAL

Enforcement Action Date:

01/18/1994

Penalty Type:

Proposed Monetary Penalty

Enforcement Action:

INITIAL 3008(A) COMPLIANCE ORDER

Enforcement Action Date:

03/19/1994

Proposed Monetary Penalty

Penalty Type:

FINAL 3008(A) COMPLIANCE ORDER

Enforcement Action:

Enforcement Action Date:

04/19/1994

Penalty Type:

Proposed Monetary Penalty

WRITTEN INFORMAL

Enforcement Action:

07/26/1996

Enforcement Action Date: Penalty Type:

Proposed Monetary Penalty

Map ID Direction Distance Distance (ft.) Elevation Site MAP FINDINGS

Database(s)

EDR ID Number EPA ID Number

1000367959

APPROPRIATE TECHNOLOGIES II INC. (Continued)

Regulation Violated: Area of Violation:

264.190-201.J

Date Violation Determined:

TSD-OTHER REQUIREMENTS (OVERSIGHT)

Actual Date Achieved Compliance:

01/18/1994 08/03/1995

Enforcement Action:

WRITTEN INFORMAL

Enforcement Action Date:

01/18/1994

Penalty Type:

Proposed Monetary Penalty

Enforcement Action:

INITIAL 3008(A) COMPLIANCE ORDER

Enforcement Action Date: Penalty Type:

03/19/1994

Enforcement Action:

Proposed Monetary Penalty

Enforcement Action Date:

FINAL 3008(A) COMPLIANCE ORDER

Penalty Type:

04/19/1994

Enforcement Action:

Proposed Monetary Penalty

Enforcement Action Date:

WRITTEN INFORMAL

07/26/1996

Penalty Type:

Proposed Monetary Penalty

Regulation Violated:

Area of Violation:

264.110-120.G

TSD-CLOSURE/POST-CLOSURE REQUIREMENTS

Date Violation Determined: Actual Date Achieved Compliance:

01/18/1994 08/03/1995

Enforcement Action:

WRITTEN INFORMAL

Enforcement Action Date:

01/18/1994

Penalty Type:

Proposed Monetary Penalty

Enforcement Action:

INITIAL 3008(A) COMPLIANCE ORDER

Enforcement Action Date:

03/19/1994

Penalty Type:

Proposed Monetary Penalty

Enforcement Action:

FINAL 3008(A) COMPLIANCE ORDER 04/19/1994

Enforcement Action Date: Penalty Type:

Proposed Monetary Penalty

Enforcement Action:

WRITTEN INFORMAL

Enforcement Action Date:

07/26/1996

Penalty Type:

Proposed Monetary Penalty

Regulation Violated:

264.170-177.1

Area of Violation:

Date Violation Determined:

TSD-OTHER REQUIREMENTS (OVERSIGHT) 06/22/1993

Actual Date Achieved Compliance:

Not reported

Enforcement Action:

WRITTEN INFORMAL

Enforcement Action Date:

01/18/1994

Penalty Type:

Not reported

Enforcement Action:

WRITTEN INFORMAL 06/02/1994

Enforcement Action Date:

Not reported

Penalty Type:

Regulation Violated:

262.10-12,A

Area of Violation:

GENERATOR-ALL REQUIREMENTS (OVERSIGHT)

Date Violation Determined: Actual Date Achieved Compliance: 07/08/1992 01/21/1993

WRITTEN INFORMAL

Enforcement Action:

06/13/1988

Enforcement Action Date: Penalty Type:

Not reported

Enforcement Action:

WRITTEN INFORMAL

Map ID Direction Distance Distance (ft.) Elevation

MAP FINDINGS

Database(s)

EDR ID Number EPA ID Number

1000367959

APPROPRIATE TECHNOLOGIES II INC. (Continued)

Enforcement Action Date:

03/08/1990 Not reported

Penalty Type: Regulation Violated:

264.140-150.H

Area of Violation:

Date Violation Determined:

TSD-FINANCIAL RESPONSIBILITY REQUIREMENTS

Actual Date Achieved Compliance:

03/10/1992 12/14/1993

Enforcement Action:

INITIAL 3008(A) COMPLIANCE ORDER

Enforcement Action Date: Penalty Type:

07/10/1989

Final Monetary Penalty WRITTEN INFORMAL

Enforcement Action: Enforcement Action Date:

03/08/1990

Penalty Type:

Final Monetary Penalty

Regulation Violated:

264.140-150.H

Area of Violation:

TSD-FINANCIAL RESPONSIBILITY REQUIREMENTS

Date Violation Determined: Actual Date Achieved Compliance: 11/22/1991

Enforcement Action:

12/14/1993

Enforcement Action Date:

WRITTEN INFORMAL 06/13/1988

Penalty Type:

Not reported

Enforcement Action:

WRITTEN INFORMAL 03/08/1990

Enforcement Action Date:

Not reported

Penalty Type:

Regulation Violated: Area of Violation:

270

Date Violation Determined:

TSD-OTHER REQUIREMENTS (OVERSIGHT) 10/16/1990

Actual Date Achieved Compliance:

05/30/1991

Enforcement Action:

WRITTEN INFORMAL

Enforcement Action Date: Penalty Type:

11/29/1990 Not reported

Enforcement Action:

WRITTEN INFORMAL

Enforcement Action Date:

01/23/1991 Not reported

Penalty Type:

INITIAL 3008(A) COMPLIANCE ORDER

Enforcement Action: Enforcement Action Date:

05/30/1991

Penalty Type:

Not reported

Regulation Violated:

268,7

Area of Violation:

GENERATOR-LAND BAN REQUIREMENTS

Date Violation Determined:

10/16/1990

Actual Date Achieved Compliance:

05/30/1991

Enforcement Action:

INITIAL 3008(A) COMPLIANCE ORDER

Enforcement Action Date:

05/30/1991

Penalty Type:

Not reported

Enforcement Action:

EPA TO STATE ADMINISTRATIVE REFERRAL

Enforcement Action Date:

06/02/1994

Not reported

Penalty Type:

Enforcement Action:

WRITTEN INFORMAL

Enforcement Action Date:

06/02/1994

Penalty Type:

Not reported

Regulation Violated:

268 ALL

Area of Violation:

TSD-LAND BAN REQUIREMENTS

EDR ID Number EPA ID Number

1000367959

APPROPRIATE TECHNOLOGIES II INC. (Continued)

Date Violation Determined:

10/16/1990 05/30/1991

Actual Date Achieved Compliance:

WRITTEN INFORMAL

Enforcement Action: Enforcement Action Date:

01/23/1991

Penalty Type:

Not reported

Enforcement Action:

INITIAL 3008(A) COMPLIANCE ORDER

Enforcement Action Date: Penalty Type:

05/30/1991 Not reported

Regulation Violated:

268 ALL

Area of Violation:

TSD-LAND BAN REQUIREMENTS

Date Violation Determined: Actual Date Achieved Compliance: 09/25/1990 10/16/1990

Enforcement Action:

WRITTEN INFORMAL

Enforcement Action Date:

11/29/1990

Penalty Type:

Not reported

Enforcement Action:

WRITTEN INFORMAL

Enforcement Action Date:

01/23/1991

Penalty Type:

Not reported

Enforcement Action:

Enforcement Action Date:

INITIAL 3008(A) COMPLIANCE ORDER 05/30/1991

Penalty Type:

Not reported

Regulation Violated:

Area of Violation:

GENERATOR-LAND BAN REQUIREMENTS

Date Violation Determined: Actual Date Achieved Compliance: 09/25/1990 10/16/1990

Enforcement Action:

WRITTEN INFORMAL

Enforcement Action Date:

01/23/1991

Penalty Type:

Not reported

INITIAL 3008(A) COMPLIANCE ORDER

Enforcement Action: Enforcement Action Date:

05/30/1991 Not reported

Penalty Type: Regulation Violated:

270

Area of Violation:

TSD-OTHER REQUIREMENTS (OVERSIGHT)

Date Violation Determined: Actual Date Achieved Compliance: 04/26/1990 08/27/1990

Enforcement Action:

WRITTEN INFORMAL

Enforcement Action Date:

03/08/1990

Penalty Type:

Not reported

Enforcement Action:

WRITTEN INFORMAL

Enforcement Action Date:

06/07/1990

Penalty Type:

Not reported

Regulation Violated:

268 ALL

Area of Violation:

TSD-LAND BAN REQUIREMENTS

Date Violation Determined:

12/06/1989

Actual Date Achieved Compliance:

09/07/1990

Enforcement Action:

WRITTEN INFORMAL

Enforcement Action Date:

06/13/1988

Penalty Type:

Not reported

Enforcement Action:

WRITTEN INFORMAL

Enforcement Action Date:

03/08/1990

Map ID Direction Distance Distance (ft.) Elevation Site MAP FINDINGS

Database(s)

EDR ID Number EPA ID Number

1000367959

APPROPRIATE TECHNOLOGIES II INC. (Continued)

Not reported

Penalty Type: Regulation Violated:

270

Area of Violation:

Date Violation Determined:

TSD-OTHER REQUIREMENTS (OVERSIGHT) 12/06/1989

Actual Date Achieved Compliance:

09/07/1990

Enforcement Action: Enforcement Action Date: INITIAL 3008(A) COMPLIANCE ORDER

Penalty Type:

07/10/1989

Final Monetary Penalty

Enforcement Action: Enforcement Action Date: WRITTEN INFORMAL

03/08/1990

Penalty Type:

Final Monetary Penalty

Regulation Violated:

264.70-77.E

Area of Violation: Date Violation Determined: TSD-OTHER REQUIREMENTS (OVERSIGHT)

Actual Date Achieved Compliance:

12/06/1989 09/07/1990

Enforcement Action:

INITIAL 3008(A) COMPLIANCE ORDER

Enforcement Action Date:

07/10/1989

Penalty Type:

Final Monetary Penalty

Enforcement Action:

WRITTEN INFORMAL 03/08/1990

Enforcement Action Date:

Final Monetary Penalty

Penalty Type:

Regulation Violated: Area of Violation:

TSD-OTHER REQUIREMENTS (OVERSIGHT)

Date Violation Determined: Actual Date Achieved Compliance:

12/06/1989 09/07/1990

Enforcement Action:

WRITTEN INFORMAL

Enforcement Action Date:

03/08/1990

Penalty Type:

Not reported

Enforcement Action:

WRITTEN INFORMAL

Enforcement Action Date:

06/07/1990 Not reported

Penalty Type: Regulation Violated:

268.7

Area of Violation:

GENERATOR-LAND BAN REQUIREMENTS

Date Violation Determined: Actual Date Achieved Compliance:

12/06/1989 09/07/1990

Enforcement Action:

INITIAL 3008(A) COMPLIANCE ORDER

Enforcement Action Date:

07/10/1989

Penalty Type:

Final Monetary Penalty

WRITTEN INFORMAL

Enforcement Action:

Enforcement Action Date:

03/08/1990

Penalty Type:

Final Monetary Penalty

Regulation Violated: Area of Violation:

268 ALL

Date Violation Determined:

TSD-LAND BAN REQUIREMENTS 03/20/1989

Actual Date Achieved Compliance:

08/23/1989

Enforcement Action:

INITIAL 3008(A) COMPLIANCE ORDER

Enforcement Action Date:

07/10/1989

Penalty Type:

Final Monetary Penalty

Enforcement Action:

WRITTEN INFORMAL

Enforcement Action Date:

03/08/1990

EDR ID Number EPA ID Number

1000367959

APPROPRIATE TECHNOLOGIES II INC. (Continued)

Penalty Type:

Final Monetary Penalty

Regulation Violated:

Area of Violation:

TSD-OTHER REQUIREMENTS (OVERSIGHT)

Date Violation Determined: Actual Date Achieved Compliance: 03/20/1989

Enforcement Action:

08/23/1989

Enforcement Action Date:

INITIAL 3008(A) COMPLIANCE ORDER 07/10/1989

Penalty Type:

Final Monetary Penalty

Enforcement Action:

WRITTEN INFORMAL

Enforcement Action Date:

03/08/1990

Penalty Type:

Final Monetary Penalty

Regulation Violated:

Area of Violation:

GENERATOR-LAND BAN REQUIREMENTS

Date Violation Determined: Actual Date Achieved Compliance: 03/20/1989 08/23/1989

Enforcement Action:

INITIAL 3008(A) COMPLIANCE ORDER

Enforcement Action Date:

07/10/1989

Penalty Type:

Final Monetary Penalty

Enforcement Action:

WRITTEN INFORMAL

Enforcement Action Date:

03/08/1990

Penalty Type:

Final Monetary Penalty

Regulation Violated: Area of Violation:

Date Violation Determined:

TSD-OTHER REQUIREMENTS (OVERSIGHT)

Actual Date Achieved Compliance:

06/01/1988 08/12/1988

Enforcement Action:

WRITTEN INFORMAL

Enforcement Action Date:

06/13/1988

Penalty Type:

Not reported

Enforcement Action:

WRITTEN INFORMAL

Enforcement Action Date:

03/08/1990

Penalty Type:

Not reported

EDR ID Number EPA ID Number

APPROPRIATE TECHNOLOGIES II INC. (Continued)

1000367959

There are 36 violation record(s) reported at this site:

		Date of
Evaluation	Area of Violation	Compliance
Compliance Evaluation Inspection	TSD-OTHER REQUIREMENTS (OVERSIGHT)	19951228
	TSD-OTHER REQUIREMENTS (OVERSIGHT)	19951228
	TSD-OTHER REQUIREMENTS (OVERSIGHT)	19951228
	TSD-OTHER REQUIREMENTS (OVERSIGHT)	19951228
Compliance Evaluation Inspection	TSD-OTHER REQUIREMENTS (OVERSIGHT)	19951129
	TSD-OTHER REQUIREMENTS (OVERSIGHT)	19951129
	TSD-OTHER REQUIREMENTS (OVERSIGHT)	19951129
Compliance Evaluation Inspection	TSD-OTHER REQUIREMENTS (OVERSIGHT)	19941207
Compliance Evaluation Inspection	TSD-OTHER REQUIREMENTS (OVERSIGHT)	19941207
Compliance Evaluation Inspection	GENERATOR-ALL REQUIREMENTS (OVERSIGHT)	19940712
Compliance Evaluation Inspection	TSD-OTHER REQUIREMENTS (OVERSIGHT)	19940420
	TSD-OTHER REQUIREMENTS (OVERSIGHT)	19940420
Compliance Evaluation Inspection	TSD-OTHER REQUIREMENTS (OVERSIGHT)	19950803
	TSD-CLOSURE/POST-CLOSURE REQUIREMENTS	19950803
Compliance Evaluation Inspection	TSD-OTHER REQUIREMENTS (OVERSIGHT)	
Compliance Evaluation Inspection	GENERATOR-ALL REQUIREMENTS (OVERSIGHT)	19930121
Financial Record Review	TSD-FINANCIAL RESPONSIBILITY REQUIREMENTS	19931214
Financial Record Review	TSD-FINANCIAL RESPONSIBILITY REQUIREMENTS	19931214
Compliance Evaluation Inspection	TSD-OTHER REQUIREMENTS (OVERSIGHT)	19910530
	TSD-LAND BAN REQUIREMENTS	19910530
	GENERATOR-LAND BAN REQUIREMENTS	19910530
Compliance Evaluation Inspection	TSD-LAND BAN REQUIREMENTS	19901016
	GENERATOR-LAND BAN REQUIREMENTS	19901016
Compliance Evaluation Inspection	TSD-OTHER REQUIREMENTS (OVERSIGHT)	19900827
Compliance Evaluation Inspection	TSD-LAND BAN REQUIREMENTS	19900907
	GENERATOR-LAND BAN REQUIREMENTS	19900907
	TSD-OTHER REQUIREMENTS (OVERSIGHT)	19900907
	TSD-OTHER REQUIREMENTS (OVERSIGHT)	19900907
	TSD-OTHER REQUIREMENTS (OVERSIGHT)	19900907
Compliance Evaluation Inspection	TSD-LAND BAN REQUIREMENTS	19890823
-	GENERATOR-LAND BAN REQUIREMENTS	19890823
	TSD-OTHER REQUIREMENTS (OVERSIGHT)	19890823
Compliance Evaluation Inspection	TSD-OTHER REQUIREMENTS (OVERSIGHT)	19880812
NIVAANIEEET		

NY MANIFEST

Additional detail is available in NY MANIFEST. Please contact your EDR Account Executive for more information.

CAL-SITES:

Facility ID

Status:

REFRC - DOES NOT REQUIRE DTSC ACTION, REFERRED TO RESOURCE CONSERVATION

AND RECOVERY ACT (RCRA) LEAD

Status Date:

05/01/1995 Not reported

Lead: Region:

4 - LONG BEACH

Branch:

SB - SOUTHERN CA. - B

File Name: Status Name: Not reported

PROPERTY/SITE REFERRED TO RCRA

Lead Agency: NPL:

N/A

Not reported

Not reported

SIC:

73 BUSINESS SERVICES

Facility Type:

N/A

EDR ID Number EPA ID Number

1000367959

APPROPRIATE TECHNOLOGIES II INC. (Continued)

Type Name:

Not reported

Staff Member Responsible for Site:

Not reported

Supervisor Responsible for Site: Region Water Control Board:

MMONROY SD - SAN DIEGO

Access:

Not reported

Cortese:

Not reported

Hazardous Ranking Score: Date Site Hazard Ranked:

Not reported Not reported

Groundwater Contamination:

Not reported

No. of Contamination Sources:

Lat/Long:

0° 0′ 0.00″ / 0° 0′ 0.00″ Not reported

Lat/long Method:

Not reported

State Assembly District Code:

State Senate District:

Not reported

The CAL-SITES database may contain additional details for this site. Please contact your EDR Account Executive for more information.

27 North > 1 5312 ft. Higher

I-805 AT ORANGE AVENUE CHULA VISTA, CA 92011

CHMIRS \$100278222

N/A

CHMIRS:

OES Control Number:

9119355

DOT ID:

Not reported

DOT Hazard Class: Chemical Name:

Not Reported DIESEL FUEL

Extent of Release: CAS Number:

Not reported

Not reported

Quantity Released:

75

Environmental Contamination: Ground

Property Use:

Freeway

Incident Date: Time Completed: 25-SEP-91

Date Completed: 930

25-SEP-91

Physical State Stored:

Physical State Released:

Liquid Liquid

Release Unit:

Gallons 3

Container Description:

Veh. Fuel Tank

Container Type:

Container Material:

Aluminum and Aluminium alloys Ground Level

Level Of Container: Container Capacity:

150

Container Capacity Units (code):

2 7

Extent Of Release (code): Agency Id Number:

37717

Agency Incident Number: OES Incident Number:

UNKNOWN 9119355

Time Notified:

800 961

Surrounding Area: Estimated Temperature:

70 S

Property Management: More Than Two Substances Involved?:

Not reported Not reported

Special Studies 1: Special Studies 2:

Not reported Not reported

Special Studies 3: Special Studies 4: Special Studies 5:

Not reported Not reported Not reported

Special Studies 6: Responding Agency Personel # Of Injuries : Responding Agency Personel # Of Fatalities: 0 Map ID
Direction
Distance
Distance (ft.)
Elevation Site

MAP FINDINGS

Database(s)

EDR ID Number EPA ID Number

S100278222

(Continued)

Resp Agncy Personel # Of Decontaminated: 0
Others Number Of Decontaminated: 0

Others Number Of Injuries :

Others Number Of Fatalities :

Vehicle Make/year : Vehicle License Number :

Vehicle State : Vehicle Id Number :

CA/DOT/PUC/ICC Number : Company Name :

Reporting Officer Name/ID : Report Date :

Comments:

Facility Telephone Number :

0 Not reported

0

Not reported Not reported Not reported

Not reported Not reported UNKNOWN

04-AUG-92 No

619 236-2222

28 East > 1 5402 ft. Higher CROWN CHEMICAL CORP 1888 NIRVANA AVE CHULA VISTA, CA 91911

RCRIS-SQG 1000881000 FINDS CAT080011802 LUST

Cortese

RCRIS:

Owner:

SOCO LYNCH CHEMICAL

(619) 269-0191 EPA ID: CAT080011802

Contact:

ROBERT R MAGOON

(619) 421-6601

Classification: Ha

Handler transports wastes, but commercial status is unknown, Small Quantity

Generator

Used Oil Recyc: No

TSDF Activities: Not reported Violation Status: Violations exist

Regulation Violated:

262.10-12.A

Area of Violation:

GENERATOR-ALL REQUIREMENTS (OVERSIGHT)

Date Violation Determined: Actual Date Achieved Compliance: 05/29/1985 07/09/1985

Enforcement Action:

0170071000

Enforcement Action Date:

WRITTEN INFORMAL

Penalty Type:

06/03/1985 Not reported

There are 1 violation record(s) reported at this site:

Evaluation

Area of Violation

Financial Record Review

GENERATOR-ALL REQUIREMENTS (OVERSIGHT)

Date of Compliance 19850709

FINDS:

Other Pertinent Environmental Activity Identified at Site:

Facility Registry System (FRS)

National Compliance Database (NCDB)

Resource Conservation and Recovery Act Information system (RCRAINFO)

Toxic Chemical Release Inventory System (TRIS)

State LUST:

Cross Street: Qtv Leaked; Not reported

Case Number

9UT3504

Confirm Leak:

Prelim Assess:

Remed Plan:

Monitoring:

6/11/97

Not reported

Not reported

Not reported

Database(s)

EDR ID Number EPA ID Number

1000881000

CROWN CHEMICAL CORP (Continued)

Reg Board:

Chemical: Lead Agency: Gasoline Local Agency

Local Agency:

37000

Case Type:

Other ground water affected Not reported

Status: County:

San Diego

Abate Method:

Remove Free Product - remove floating product from water table 6/11/97

6/9/97

Review Date: Workplan:

Not reported

Pollution Char: Not reported

Remed Action:

Not reported Close Date: Not reported Release Date: Not reported Cleanup Fund Id: Not reported

Discover Date:

Enforcement Dt: 7/10/97 Enf Type: Not reported Enter Date: 7/15/97 Not reported

Funding: Staff Initials:

NSS How Discovered: Tank Closure How Stopped: Close Tank Not reported

Interim: Leak Cause: Unknown Leak Source: Tank MTBE Date: Not reported

Max MTBE GW: Not reported

MTBE Tested:

Site NOT Tested for MTBE.Includes Unknown and Not Analyzed.

Priority: Local Case #: Beneficial: Staff:

Not reported Not reported SJP

High priority

GW Qualifier : Not reported Max MTBE Soil: Not reported Soil Qualifier: Not reported Hydr Basin #: 910.2 Not reported Operator:

Oversight Prgm: Local Oversight Program UST

Oversight Prgm: LOP Review Date: Stop Date:

7/15/97 6/9/97

Work Suspended Not reported

Responsible PartyCROWN CHEMICAL CORPORATION 1888 NIRVANA AV 91911-6197 RP Address:

Global Id: Org Name: T0607302271

Contact Person:

Not reported Not reported 0

MTBE Conc: Mtbe Fuel:

Not reported

Water System Name:

Not reported Not reported

Well Name: Distance To Lust:

25810.13428

Waste Discharge Global ID: Not reported Waste Disch Assigned Name: Not reported Map ID Direction Distance Distance (ft.) Elevation Site MAP FINDINGS

Release Date:

Qty Leaked:

How Found:

Cause:

How Stopped:

Desc Pollution:

Remed Action:

Closed Date:

Local Case:

Gwater Depth:

Submit Workplan: 6/11/97

Database(s)

06/11/1997

Tank Closure

Close Tank

Not reported

Not reported

Not reported

H02203-002

>14'

Unknown

0

EDR ID Number EPA ID Number

CROWN CHEMICAL CORP (Continued)

1000881000

LUST Region 9:

Substance:

Date Found:

Status:

Case Number: Local Agency:

9UT3504

37000

8006619

06/09/1997

Date Stopped: Source: Lead Agency:

06/09/1997 Tank

Local Agency Preliminary site assessment workplan submitted

Case Type: Abate Method:

Other ground water affected Remove Free Product - remove floating product from water table

Confirm Date: 6/11/97

Prelim Assess: Not reported Remed Plan: Not reported Began Monitor: Not reported

Enforce Type: SEL Enforce Date: 7/10/97 Pilot Program: LOP

Basin Number: 910.20

File Dispn: Interim Remedial Actions:

Administratively opened on database, however no file physically exists Not reported

MUN

Beneficial Use: Cleanup and Abatement order Number: Waste Discharge Requirement Number:

NPDES Number:

Not reported Not reported Not reported

CORTESE:

Reg Id: 9UT3504 Region: CORTESE

Reg By: Leaking Underground Storage Tanks

Reg Id: Region:

9UT2517 CORTESE

Leaking Underground Storage Tanks Reg-By:

State UST:

Facility ID:

Total Tanks: Region:

Local Agency:

STATE 37000

H02203

29 NW > 1 5789 ft.

Higher

1420 LOMA LANE CHULA VISTA, CA 91910

CHMIRS;

OES Control Number:

9100931

DOT ID:

Quantity Released:

Not reported

DOT Hazard Class: Chemical Name: Extent of Release:

Not Reported TOLUENE

Not reported

CAS Number: Not reported Environmental Contamination: Other

17-OCT-91

Property Use: Date Completed: 1611

Storage 17-OCT-91

Time Completed: Physical State Stored: Physical State Released :

Liquid Liquid

Release Unit:

Incident Date:

Lbs.

CHMIRS \$100276977

N/A

Map ID
Direction
Distance
Distance (ft.)
Elevation Site

MAP FINDINGS

Cylinder

Database(s)

EDR ID Number EPA ID Number

(Continued)

Container Description: 2

Container Type :

Container Material: Aluminum and Aluminium alloys

Level Of Container : Ground Level

Container Capacity:

Container Capacity Units (code): 2

Extent Of Release (code):
Agency Id Number:
Agency Incident Number:
OES Incident Number:
9100931
Time Notified:
1443
Surrounding Area:
Not reported

Estimated Temperature : 67

Property Management: C

More Than Two Substances Involved?:

Special Studies 1:

Special Studies 2:

Special Studies 3:

Special Studies 3:

Not reported

Special Studies 4:

Special Studies 5:

Not reported

Special Studies 5:

Not reported

Special Studies 6:

Not reported

Special Studies 6: Not reported Responding Agency Personel # Of Injuries: 0
Responding Agency Personel # Of Fatalities: 0
Resp Agncy Personel # Of Decontaminated: 0
Others Number Of Decontaminated: 0
Others Number Of Injuries: 0

Company Name:

Others Number Of Fatalities:

Vehicle Make/year:

Vehicle License Number:

Vehicle State:

Vehicle Id Number:

CA/DOT/PUC/ICC Number:

Not reported

Not reported

Not reported

Not reported

Not reported

Reporting Officer Name/ID: JAMES HARDIMAN 332

Not reported

Report Date : 25-NOV-91
Comments : Yes

Facility Telephone Number: 619 961-5055

S100276977

ORPHAN SUMMARY

City		EDR ID	Site Name	Site Address	Zip	Database(s)
CHULA VISTA		1004677590	ANTEON CORPORATION	1675 BRANDYWINE STE A	91911	RCRIS-SQG, FINDS
CHULA VISTA		\$105083889	PLASTICS COLOR CORP	1675 BRANDYWINE AVE STEB	91911	HAZNET
CHULA VISTA		\$100940669	NELSON & SLOAN	E END OTAY VALLEY RD	91911	HAZNET
CHULA VISTA		S102863805	RODRIGUEZ SMOG N TUNE	2520 MAIN STEF	91911	HAZNET
CHULA VISTA		\$103951011	ART'S AUTO BODY	2827 MAIN ST STE B	91911	HAZNET
CHULA VISTA		S103959672	DALEX SAWS INC	2248 MAIN ST STE 3	91911	HAZNET
CHULA VISTA		S103988829	SOUTHWEST CHROME PLATING	2474 MAIN ST STE A	91911	HAŻNET
CHULA VISTA		S105091822	DESERT KING INTL LLC	3802 MAIN ST # 10	91911	HAZNET
CHULA VISTA		\$105093185	TEES N THINGS ENTERPRISES	2524 MAIN ST STE B	91911	HAZNET
CHULA VISTA		S105548884	SHINOHARA II BURNSITE	SOUTH OF 4705 OTAY VALLEY RD		SWF/LF
CHULA VISTA		S103980466	PACAFICA MART	4430 OLD OTAY VALLEY RD	91911	HAZNET
CHULA VISTA		\$100736552	SAN DIEGO WOOD RECYCLING	OTAY VALLEY RD 2MI E HWY 805	91911	HAZNET
CHULA VISTA		S105155605	SHINOHARA II	OTAY VALLEY RD.		SWF/LF
CHULA VISTA	CA	S103443331	BRANDYWINE DISTRIBUTION CENTER	1670 / 1690 BRANDYWINE AVE	91911	WMUDS/SWAT
CHULA VISTA	CA	S103443330	WALKER SCOTT PROPERTY	OTAY VALLEY RD	91911	WMUDS/SWAT, SAN DIEGO CO. HMI
SAN DIEGO		1004676588	THE HOME DEPOT NO 1034	950 DENNERY RD	92154	RCRIS-SQG, FINDS
SAN DIEGO		S104384595	SWEETWATER UNION HS DIST/HS #12 PROPOSED	S. OF INTER, 905 / E. OF OTAY MESA RD.	92154	Cal-Sites
SAN DIEGO		1004678079	ARCO FACILITY NO 05668	2510 OTAY CTR DR	92154	RCRIS-SQG, FINDS

To maintain currency of the following federal and state databases, EDR contacts the appropriate governmental agency on a monthly or quarterly basis, as required.

Elapsed ASTM days: Provides confirmation that this EDR report meets or exceeds the 90-day updating requirement of the ASTM standard,

FEDERAL ASTM STANDARD RECORDS

NPL: National Priority List

Source: EPA Telephone: N/A

National Priorities List (Superfund). The NPL is a subset of CERCLIS and identifies over 1,200 sites for priority cleanup under the Superfund Program. NPL sites may encompass relatively large areas. As such, EDR provides polygon coverage for over 1,000 NPL site boundaries produced by EPA's Environmental Photographic Interpretation Center (EPIC) and regional EPA offices.

Date of Government Version: 10/24/02 Date Made Active at EDR: 12/09/02

Database Release Frequency: Semi-Annually

Date of Data Arrival at EDR: 11/04/02

Elapsed ASTM days: 35

Date of Last EDR Contact; 11/04/02

NPL Site Boundaries

Sources;

EPA's Environmental Photographic Interpretation Center (EPIC)

Telephone: 202-564-7333

EPA Region 1

Telephone 617-918-1143

1 C/CPHONE 0 17 -0 10-114

EPA Region 3 Telephone 215-814-5418

EPA Region 4

Telephone 404-562-8033

EPA Region 6

Telephone: 214-655-6659

EPA Region 8

Telephone: 303-312-6774

Proposed NPL: Proposed National Priority List Sites

Source: EPA Telephone: N/A

> Date of Government Version: 10/24/02 Date Made Active at EDR: 12/09/02

Database Release Frequency: Semi-Annually

Date of Data Arrival at EDR: 11/04/02

Elapsed ASTM days: 35

Date of Last EDR Contact: 11/04/02

CERCLIS: Comprehensive Environmental Response, Compensation, and Liability Information System

Source: EPA

Telephone: 703-413-0223

CERCLIS contains data on potentially hazardous waste sites that have been reported to the USEPA by states, municipalities, private companies and private persons, pursuant to Section 103 of the Comprehensive Environmental Response, Compensation, and Liability Act (CERCLA). CERCLIS contains sites which are either proposed to or on the National Priorities

List (NPL) and sites which are in the screening and assessment phase for possible inclusion on the NPL.

Date of Government Version: 08/15/02 Date Made Active at EDR: 10/28/02

Database Release Frequency: Quarterly

Date of Data Arrival at EDR: 09/23/02

Elapsed ASTM days: 35

Date of Last EDR Contact: 12/26/02

CERCLIS-NFRAP: CERCLIS No Further Remedial Action Planned

Source: EPA

Telephone: 703-413-0223

As of February 1995, CERCLIS sites designated "No Further Remedial Action Planned" (NFRAP) have been removed from CERCLIS. NFRAP sites may be sites where, following an initial investigation, no contamination was found, contamination was removed quickly without the need for the site to be placed on the NPL, or the contamination was not serious enough to require Federal Superfund action or NPL consideration. EPA has removed approximately 25,000 NFRAP sites to lift the unintended barriers to the redevelopment of these properties and has archived them as historical records so EPA does not needlessly repeat the investigations in the future. This policy change is part of the EPA's Brownfields Redevelopment Program to help cities, states, private investors and affected citizens to promote economic redevelopment of unproductive urban sites.

Date of Government Version: 09/15/02 Date Made Active at EDR: 10/28/02 Database Release Frequency: Quarterly

Date of Data Arrival at EDR: 10/03/02 Elapsed ASTM days: 25 Date of Last EDR Contact: 12/26/02

CORRACTS: Corrective Action Report

Source: EPA

Telephone: 800-424-9346

CORRACTS identifies hazardous waste handlers with RCRA corrective action activity.

Date of Government Version: 09/29/02 Date Made Active at EDR: 12/26/02

Database Release Frequency: Semi-Annually

Date of Data Arrival at EDR: 10/15/02

Elapsed ASTM days: 72

Date of Last EDR Contact: 12/09/02

RCRIS: Resource Conservation and Recovery Information System

Source: EPA/NTIS Telephone: 800-424-9346

Resource Conservation and Recovery Information System. RCRIS includes selective information on sites which generate, transport, store, treat and/or dispose of hazardous waste as defined by the Resource Conservation and Recovery

Act (RCRA).

Date of Government Version: 09/09/02 Date Made Active at EDR: 10/28/02 Database Release Frequency: Varies

Date of Data Arrival at EDR: 09/24/02

Elapsed ASTM days: 34

Date of Last EDR Contact: 12/26/02

ERNS: Emergency Response Notification System

Source: EPA/NTIS Telephone: 202-260-2342

Emergency Response Notification System. ERNS records and stores information on reported releases of oil and hazardous

substances.

Date of Government Version: 12/31/01 Date Made Active at EDR: 07/15/02 Database Release Frequency: Varies

Date of Data Arrival at EDR: 07/02/02

Elapsed ASTM days: 13

Date of Last EDR Contact; 10/28/02

FEDERAL ASTM SUPPLEMENTAL RECORDS

BRS: Biennial Reporting System Source: EPA/NTIS

Telephone: 800-424-9346

The Biennial Reporting System is a national system administered by the EPA that collects data on the generation and management of hazardous waste. BRS captures detailed data from two groups: Large Quantity Generators (LQG) and Treatment, Storage, and Disposal Facilities.

Date of Government Version: 12/31/99

Database Release Frequency: Biennially

Date of Last EDR Contact: 12/17/02

Date of Next Scheduled EDR Contact: 03/17/03

CONSENT: Superfund (CERCLA) Consent Decrees

Source: EPA Regional Offices

Telephone: Varies

Major legal settlements that establish responsibility and standards for cleanup at NPL (Superfund) sites. Released periodically by United States District Courts after settlement by parties to litigation matters.

Date of Government Version: N/A
Database Release Frequency: Varies

Date of Last EDR Contact; N/A

Date of Next Scheduled EDR Contact: N/A

ROD: Records Of Decision

Source: EPA

Telephone: 703-416-0223

Record of Decision. ROD documents mandate a permanent remedy at an NPL (Superfund) site containing technical and health information to aid in the cleanup.

Date of Government Version: 12/21/01 Database Release Frequency: Annually Date of Last EDR Contact: 10/07/02

Date of Next Scheduled EDR Contact: 01/06/03

DELISTED NPL: National Priority List Deletions

Source: EPA Telephone: N/A

The National Oil and Hazardous Substances Pollution Contingency Plan (NCP) establishes the criteria that the EPA uses to delete sites from the NPL. In accordance with 40 CFR 300.425.(e), sites may be deleted from the

NPL where no further response is appropriate.

Date of Government Version: 10/18/02

Database Release Frequency: Quarterly

Date of Last EDR Contact: 11/04/02

Date of Next Scheduled EDR Contact: 02/03/03

FINDS: Facility Index System/Facility Identification Initiative Program Summary Report

Source: EPA Telephone: N/A

Facility Index System. FINDS contains both facility information and 'pointers' to other sources that contain more detail. EDR includes the following FINDS databases in this report: PCS (Permit Compliance System), AIRS (Aerometric Information Retrieval System), DOCKET (Enforcement Docket used to manage and track information on civil judicial enforcement cases for all environmental statutes), FURS (Federal Underground Injection Control), C-DOCKET (Criminal Docket System used to track criminal enforcement actions for all environmental statutes), FFIS (Federal Facilities Information System), STATE (State Environmental Laws and Statutes), and PADS (PCB Activity Data System).

Date of Government Version: 10/10/02 Database Release Frequency: Quarterly Date of Last EDR Contact: 10/07/02 Date of Next Scheduled EDR Contact: 01/06/03

HMIRS: Hazardous Materials Information Reporting System

Source: U.S. Department of Transportation

Telephone: 202-366-4555

Hazardous Materials Incident Report System. HMIRS contains hazardous material spill incidents reported to DOT.

Date of Government Version: 07/31/02 Database Release Frequency: Annually Date of Last EDR Contact: 10/21/02

Date of Next Scheduled EDR Contact: 01/20/03

MLTS: Material Licensing Tracking System Source: Nuclear Regulatory Commission

Telephone: 301-415-7169

MLTS is maintained by the Nuclear Regulatory Commission and contains a list of approximately 8,100 sites which possess or use radioactive materials and which are subject to NRC licensing requirements. To maintain currency, EDR contacts the Agency on a quarterly basis.

EDA Collacts the Agency on a quarterly bas

Date of Government Version: 10/21/02 Database Release Frequency: Quarterly Date of Last EDR Contact: 10/08/02

Date of Next Scheduled EDR Contact: 01/06/03

MINES: Mines Master Index File

Source: Department of Labor, Mine Safety and Health Administration

Telephone: 303-231-5959

Date of Government Version: 09/10/02 Database Release Frequency: Semi-Annually Date of Last EDR Contact: 01/03/03

Date of Next Scheduled EDR Contact: 03/31/03

NPL LIENS: Federal Superfund Liens

Source: EPA

Telephone: 205-564-4267

Federal Superfund Liens. Under the authority granted the USEPA by the Comprehensive Environmental Response, Compensation and Liability Act (CERCLA) of 1980, the USEPA has the authority to file liens against real property in order to recover remedial action expenditures or when the property owner receives notification of potential liability.

USEPA compiles a listing of filed notices of Superfund Liens.

Date of Government Version: 10/15/91

Database Release Frequency: No Update Planned

Date of Last EDR Contact: 11/25/02

Date of Next Scheduled EDR Contact: 02/24/03

PADS: PCB Activity Database System

Source: FPA

Telephone: 202-564-3887

PCB Activity Database. PADS Identifies generators, transporters, commercial storers and/or brokers and disposers

of PCB's who are required to notify the EPA of such activities.

Date of Government Version: 09/20/02 Database Release Frequency: Annually Date of Last EDR Contact: 11/13/02

Date of Next Scheduled EDR Contact: 02/10/03

RAATS: RCRA Administrative Action Tracking System

Source: EPA

Telephone: 202-564-4104

RCRA Administration Action Tracking System. RAATS contains records based on enforcement actions issued under RCRA pertaining to major violators and includes administrative and civil actions brought by the EPA. For administration actions after September 30, 1995, data entry in the RAATS database was discontinued. EPA will retain a copy of the database for historical records. It was necessary to terminate RAATS because a decrease in agency resources made it impossible to continue to update the information contained in the database.

Date of Government Version: 04/17/95

Database Release Frequency: No Update Planned

Date of Last EDR Contact: 12/10/02

Date of Next Scheduled EDR Contact: 03/10/03

TRIS: Toxic Chemical Release Inventory System

Source: EPA

Telephone: 202-260-1531

Toxic Release Inventory System. TRIS identifies facilities which release toxic chemicals to the air, water and

land in reportable quantities under SARA Title III Section 313.

Date of Government Version: 12/31/00

Database Release Frequency: Annually

Date of Last EDR Contact: 12/26/02

Date of Next Scheduled EDR Contact: 03/24/03

TSCA: Toxic Substances Control Act

Source: EPA

Telephone: 202-260-5521

Toxic Substances Control Act. TSCA identifies manufacturers and importers of chemical substances included on the TSCA Chemical Substance Inventory list. It includes data on the production volume of these substances by plant

site.

Date of Government Version: 12/31/98

Database Release Frequency: Every 4 Years

Date of Last EDR Contact: 12/10/02

Date of Next Scheduled EDR Contact: 03/10/03

FTTS INSP: FIFRA/ TSCA Tracking System - FIFRA (Federal Insecticide, Fungicide, & Rodenticide Act)/TSCA (Toxic Substances Control Act)

Source: EPA

Telephone: 202-564-2501

Date of Government Version: 10/24/02

Database Release Frequency: Quarterly

Date of Last EDR Contact: 12/26/02

Date of Next Scheduled EDR Contact: 03/24/03

SSTS: Section 7 Tracking Systems

Source: EPA

Telephone: 202-564-5008

Section 7 of the Federal Insecticide, Fungicide and Rodenticide Act, as amended (92 Stat. 829) requires all registered pesticide-producing establishments to submit a report to the Environmental Protection Agency by March 1st each year. Each establishment must report the types and amounts of pesticides, active ingredients and devices

being produced, and those having been produced and sold or distributed in the past year.

Date of Government Version: 12/31/00 Database Release Frequency: Annually Date of Last EDR Contact: 10/22/02

Date of Next Scheduled EDR Contact; 01/20/03

FTTS: FIFRA/TSCA Tracking System - FIFRA (Federal Insecticide, Fungicide, & Rodenticide Act)/TSCA (Toxic Substances Control Act)

Source: EPA/Office of Prevention, Pesticides and Toxic Substances

Telephone: 202-564-2501

FTTS tracks administrative cases and pesticide enforcement actions and compliance activities related to FIFRA, TSCA and EPCRA (Emergency Planning and Community Right-to-Know Act). To maintain currency, EDR contacts the

Agency on a quarterly basis.

Date of Government Version: 10/24/02

Database Release Frequency: Quarterly

Date of Last EDR Contact; 12/26/02

Date of Next Scheduled EDR Contact: 03/24/03

STATE OF CALIFORNIA ASTM STANDARD RECORDS

AWP: Annual Workplan Sites

Source: California Environmental Protection Agency

Telephone: 916-323-3400

Known Hazardous Waste Sites. California DTSC's Annual Workplan (AWP), formerly BEP, identifies known hazardous substance sites targeted for cleanup.

Date of Government Version: 10/04/02 Date Made Active at EDR: 10/23/02

Database Release Frequency: Annually

Date of Data Arrival at EDR: 10/07/02

Elapsed ASTM days: 16

Date of Last EDR Contact: 10/07/02

CAL-SITES: Calsites Database

Source: Department of Toxic Substance Control

Telephone: 916-323-3400

The Calsites database contains potential or confirmed hazardous substance release properties. In 1996, California

EPA reevaluated and significantly reduced the number of sites in the Calsites database.

Date of Government Version: 10/01/00 Date Made Active at EDR: 11/22/00 Database Release Frequency: Quarterly

Date of Data Arrival at EDR: 10/30/00

Elapsed ASTM days: 23

Date of Last EDR Contact: 10/08/02

CHMIRS: California Hazardous Material Incident Report System

Source: Office of Emergency Services

Telephone: 916-845-8400

California Hazardous Material Incident Reporting System. CHMIRS contains information on reported hazardous material incidents (accidental releases or spills).

Date of Government Version: 12/31/94

Date Made Active at EDR: 04/24/95 Database Release Frequency: No Update Planned Date of Data Arrival at EDR: 03/13/95

Elapsed ASTM days: 42

Date of Last EDR Contact: 11/25/02

CORTESE: "Cortese" Hazardous Waste & Substances Sites List

Source: CAL EPA/Office of Emergency Information

Telephone: 916-323-9100

The sites for the list are designated by the State Water Resource Control Board (LUST), the Integrated Waste Board (SWF/LS), and the Department of Toxic Substances Control (Cal-Sites).

Date of Government Version: 04/01/01 Date Made Active at EDR: 07/26/01 Database Release Frequency: Varies

Date of Data Arrival at EDR: 05/29/01

Elapsed ASTM days: 58

Date of Last EDR Contact: 10/28/02

NOTIFY 65: Proposition 65 Records

Source: State Water Resources Control Board

Telephone: 916-445-3846

Proposition 65 Notification Records. NOTIFY 65 contains facility notifications about any release which could impact drinking water and thereby expose the public to a potential health risk.

Date of Government Version: 10/21/93 Date Made Active at EDR: 11/19/93

Database Release Frequency: No Update Planned

Date of Data Arrival at EDR: 11/01/93

Elapsed ASTM days: 18

Date of Last EDR Contact: 10/21/02

TOXIC PITS: Toxic Pits Cleanup Act Sites Source: State Water Resources Control Board

Telephone: 916-227-4364

Toxic PITS Cleanup Act Sites. TOXIC PITS identifies sites suspected of containing hazardous substances where cleanup

has not yet been completed.

Date of Government Version: 07/01/95 Date Made Active at EDR: 09/26/95

Database Release Frequency: No Update Planned

Date of Data Arrival at EDR: 08/30/95

Elapsed ASTM days: 27

Date of Last EDR Contact: 11/04/02

SWF/LF (SWIS): Solid Waste Information System Source: Integrated Waste Management Board

Telephone: 916-341-6320

Active, Closed and Inactive Landfills. SWF/LF records typically contain an inventory of solid waste disposal facilities or landfills. These may be active or inactive facilities or open dumps that failed to meet RCRA Section 4004 criteria for solid waste landfills or disposal sites.

Date of Government Version: 09/13/02 Date Made Active at EDR: 10/08/02 Database Release Frequency: Quarterly

Date of Data Arrival at EDR: 09/16/02 Elapsed ASTM days: 22

Date of Last EDR Contact; 12/17/02

WMUDS/SWAT: Waste Management Unit Database Source: State Water Resources Control Board

Telephone: 916-227-4448

Waste Management Unit Database System. WMUDS is used by the State Water Resources Control Board staff and the Regional Water Quality Control Boards for program tracking and inventory of waste management units. WMUDS is composed of the following databases: Facility Information, Scheduled Inspections Information, Waste Management Unit Information, SWAT Program Information, SWAT Report Summary Information, SWAT Report Summary Data, Chapter 15 (formerly Subchapter 15) Information, Chapter 15 Monitoring Parameters, TPCA Program Information, RCRA Program Information, Closure Information, and Interested Parties Information.

Date of Government Version: 04/01/00 Date Made Active at EDR: 05/10/00 Database Release Frequency: Quarterly

Date of Data Arrival at EDR: 04/10/00

Elapsed ASTM days: 30

Date of Last EDR Contact: 12/10/02

LUST: Leaking Underground Storage Tank Information System

Source: State Water Resources Control Board

Telephone: 916-341-5740

Leaking Underground Storage Tank Incident Reports. LUST records contain an inventory of reported leaking underground storage tank incidents. Not all states maintain these records, and the information stored varies by state.

Date of Government Version: 07/11/02 Date Made Active at EDR: 09/03/02 Database Release Frequency: Quarterly Date of Data Arrival at EDR: 07/18/02

Elapsed ASTM days: 47

Date of Last EDR Contact: 10/11/02

CA BOND EXP. PLAN: Bond Expenditure Plan Source: Department of Health Services

Telephone: 916-255-2118

Department of Health Services developed a site-specific expenditure plan as the basis for an appropriation of Hazardous Substance Cleanup Bond Act funds. It is not updated.

Date of Government Version: 01/01/89 Date Made Active at EDR: 08/02/94

Database Release Frequency: No Update Planned

Date of Data Arrival at EDR: 07/27/94

Elapsed ASTM days: 6

Date of Last EDR Contact: 05/31/94

CA UST:

UST: Active UST Facilities Source: SWRCB Telephone: 916-341-5700

Active UST facilities gathered from the local regulatory agencies

Date of Government Version: 01/17/02 Date Made Active at EDR: 02/12/02

Database Release Frequency: Semi-Annually

Date of Data Arrival at EDR: 01/21/02

Elapsed ASTM days: 22

Date of Last EDR Contact: 10/16/02

VCP: Voluntary Cleanup Program Properties
Source: Department of Toxic Substances Control

Telephone: 916-323-3400

Contains low threat level properties with either confirmed or unconfirmed releases and the project proponents have request that DTSC oversee investigation and/or cleanup activities and have agreed to provide coverage for

DTSC's costs.

Date of Government Version: 10/10/02 Date Made Active at EDR: 10/23/02 Database Release Frequency: Quarterly Date of Data Arrival at EDR: 10/14/02

Elapsed ASTM days: 9

Date of Last EDR Contact: 10/14/02

INDIAN UST: Underground Storage Tanks on Indian Land

Source: EPA Region 9 Telephone: 415-972-3368

> Date of Government Version: N/A Date Made Active at EDR: N/A Database Release Frequency: Varies

Date of Data Arrival at EDR: N/A Elapsed ASTM days: 0 Date of Last EDR Contact: N/A

CA FID UST: Facility Inventory Database

Source: California Environmental Protection Agency

Telephone: 916-445-6532

The Facility Inventory Database (FID) contains a historical listing of active and inactive underground storage tank locations from the State Water Resource Control Board. Refer to local/county source for current data.

Date of Government Version: 10/31/94 Date Made Active at EDR: 09/29/95

Database Release Frequency: No Update Planned

Date of Data Arrival at EDR: 09/05/95

Elapsed ASTM days: 24

Date of Last EDR Contact: 12/28/98

HIST UST: Hazardous Substance Storage Container Database

Source: State Water Resources Control Board

Telephone: 916-341-5700

The Hazardous Substance Storage Container Database is a historical listing of UST sites. Refer to local/county

source for current data.

Date of Government Version: 10/15/90
Date Made Active at EDR: 02/12/91

Database Release Frequency: No Update Planned

Date of Data Arrival at EDR: 01/25/91

Elapsed ASTM days: 18

Date of Last EDR Contact: 07/26/01

STATE OF CALIFORNIA ASTM SUPPLEMENTAL RECORDS

AST: Aboveground Petroleum Storage Tank Facilities Source: State Water Resources Control Board

Telephone: 916-227-4382

Registered Aboveground Storage Tanks.

Date of Government Version: 11/20/02

Database Release Frequency: Quarterly

Date of Last EDR Contact: 11/04/02

Date of Next Scheduled EDR Contact: 02/03/03

CLEANERS: Cleaner Facilities

Source: Department of Toxic Substance Control

Telephone: 916-225-0873

A list of drycleaner related facilities that have EPA ID numbers. These are facilities with certain SIC codes: power laundries, family and commercial; garment pressing and cleaner's agents; linen supply; coin-operated laundries and cleaning; drycleaning plants, except rugs; carpet and upholster cleaning; industrial launderers; laundry and

garment services.

Date of Government Version: 03/18/02 Database Release Frequency: Annually Date of Last EDR Contact; 10/07/02

Date of Next Scheduled EDR Contact: 01/06/03

CA WDS: Waste Discharge System

Source: State Water Resources Control Board

Telephone: 916-657-1571

Sites which have been issued waste discharge requirements.

Date of Government Version: 09/16/02

Database Release Frequency: Quarterly

Date of Last EDR Contact: 12/26/02

Date of Next Scheduled EDR Contact: 03/24/03

DEED: List of Deed Restrictions

Source: Department of Toxic Substances Control

Telephone: 916-323-3400

The use of recorded land use restrictions is one of the methods the DTSC uses to protect the public from unsafe

exposures to hazardous substances and wastes.

Date of Government Version: 10/04/02 Database Release Frequency: Semi-Annually Date of Last EDR Contact: 10/07/02

Date of Next Scheduled EDR Contact: 01/06/03

HAZNET: Hazardous Waste Information System Source: California Environmental Protection Agency

Telephone: 916-255-1136

Facility and Manifest Data. The data is extracted from the copies of hazardous waste manifests received each year by the DTSC. The annual volume of manifests is typically 700,000 - 1,000,000 annually, representing approximately 350,000 - 500,000 shipments. Data are from the manifests submitted without correction, and therefore many contain some invalid values for data elements such as generator ID, TSD ID, waste category, and disposal method.

Date of Government Version: 12/31/00 Database Release Frequency: Annually

Date of Last EDR Contact: 11/12/02

Date of Next Scheduled EDR Contact: 02/10/03

LOCAL RECORDS

ALAMEDA COUNTY:

Local Oversight Program Listing of UGT Cleanup Sites Source: Alameda County Environmental Health Services

Telephone: 510-567-6700

Date of Government Version: 12/02/02 Database Release Frequency: Semi-Annually Date of Last EDR Contact: 10/28/02

Date of Next Scheduled EDR Contact: 01/27/03

Underground Tanks

Source: Alameda County Environmental Health Services

Telephone: 510-567-6700

Date of Government Version: 11/26/02 Database Release Frequency: Semi-Annually Date of Last EDR Contact: 10/28/02

Date of Next Scheduled EDR Contact: 01/27/03

CONTRA COSTA COUNTY:

Site List

Source: Contra Costa Health Services Department

Telephone: 925-646-2286

List includes sites from the underground tank, hazardous waste generator and business plan/2185 programs.

Date of Government Version: 06/05/02

Database Release Frequency: Semi-Annually

Date of Last EDR Contact: 12/02/02

Date of Next Scheduled EDR Contact: 03/03/03

FRESNO COUNTY:

CUPA Resources List

Source: Dept. of Community Health

Telephone: 559-445-3271

Certified Unified Program Agency. CUPA's are responsible for implementing a unified hazardous materials and hazardous waste management regulatory program. The agency provides oversight of businesses that deal with hazardous materials, operate underground storage tanks or aboveground storage tanks.

Date of Government Version: 10/31/02

Database Release Frequency: Semi-Annually

Date of Last EDR Contact: 11/12/02

Date of Next Scheduled EDR Contact: 02/10/03

KERN COUNTY:

Underground Storage Tank Sites & Tanks Listing

Source: Kern County Environment Health Services Department

Telephone: 661-862-8700

Kem County Sites and Tanks Listing.

Date of Government Version: 06/01/02

Database Release Frequency: Quarterly

Date of Last EDR Contact: 12/02/02

Date of Next Scheduled EDR Contact: 03/03/03

LOS ANGELES COUNTY:

List of Solid Waste Facilities

Source: La County Department of Public Works

Telephone: 818-458-5185

Date of Government Version: 10/28/02

Database Release Frequency: Varies

Date of Last EDR Contact: 11/21/02

Date of Next Scheduled EDR Contact: 02/17/03

City of El Segundo Underground Storage Tank

Source: City of El Segundo Fire Department

Telephone: 310-607-2239

Date of Government Version: 11/01/02

Database Release Frequency: Semi-Annually

Date of Last EDR Contact: 11/18/02

Date of Next Scheduled EDR Contact: 02/17/03

City of Long Beach Underground Storage Tank

Source: City of Long Beach Fire Department

Telephone: 562-570-2543

Date of Government Version: 05/30/02

Database Release Frequency: Annually

Date of Last EDR Contact: 11/25/02

Date of Next Scheduled EDR Contact; 02/24/03

City of Torrance Underground Storage Tank

Source: City of Torrance Fire Department

Telephone: 310-618-2973

Date of Government Version: 08/01/02

Database Release Frequency: Semi-Annually

Date of Last EDR Contact: 11/18/02

Date of Next Scheduled EDR Contact: 02/17/03

City of Los Angeles Landfills

Source: Engineering & Construction Division

Telephone: 213-473-7869

Date of Government Version: 03/01/02

Database Release Frequency: Varies

Date of Last EDR Contact: 12/17/02

Date of Next Scheduled EDR Contact: 03/17/03

HMS: Street Number List

Source: Department of Public Works

Telephone: 626-458-3517

Industrial Waste and Underground Storage Tank Sites.

Date of Government Version: 08/29/02

Database Release Frequency: Semi-Annually

Date of Last EDR Contact: 11/18/02

Date of Next Scheduled EDR Contact: 02/17/03

Site Mitigation List

Source: Community Health Services

Telephone: 323-890-7806

Industrial sites that have had some sort of spill or complaint.

Date of Government Version: 02/28/02

Database Release Frequency: Annually

Date of Last EDR Contact: 11/18/02

Date of Next Scheduled EDR Contact: 02/17/03

San Gabriel Valley Areas of Concern

Source: EPA Region 9 Telephone: 415-972-3178

San Gabriel Valley areas where VOC contamination is at or above the MCL as designated by region 9 EPA office.

Date of Government Version: 12/31/98

Database Release Frequency: No Update Planned

Date of Last EDR Contact: 06/29/99

Date of Next Scheduled EDR Contact: N/A

MARIN COUNTY:

Underground Storage Tank Sites

Source: Public Works Department Waste Management

Telephone: 415-499-6647

Currently permitted USTs in Marin County.

Date of Government Version: 08/06/02

Database Release Frequency: Semi-Annually

Date of Last EDR Contact: 11/04/02

Date of Next Scheduled EDR Contact: 02/03/03

NAPA COUNTY:

Sites With Reported Contamination

Source: Napa County Department of Environmental Management

Telephone: 707-253-4269

Date of Government Version: 09/30/02

Database Release Frequency: Semi-Annually

Date of Last EDR Contact: 12/30/02

Date of Next Scheduled EDR Contact: 03/31/03

Closed and Operating Underground Storage Tank Sites

Source: Napa County Department of Environmental Management

Telephone: 707-253-4269

Date of Government Version: 09/30/02 Database Release Frequency: Annually

Date of Last EDR Contact: 12/30/02 Date of Next Scheduled EDR Contact: 03/31/03

ORANGE COUNTY:

List of Underground Storage Tank Cleanups

Source: Health Care Agency Telephone: 714-834-3446

Orange County Underground Storage Tank Cleanups (LUST).

Date of Government Version: 11/27/01 Database Release Frequency: Quarterly

List of Underground Storage Tank Facilities

Source: Health Care Agency Telephone: 714-834-3446

Orange County Underground Storage Tank Facilities (UST).

Date of Government Version: 11/27/01 Database Release Frequency: Quarterly

List of Industrial Site Cleanups

Source: Health Care Agency Telephone: 714-834-3446

Petroleum and non-petroleum spills.

Date of Government Version: 10/24/00 Database Release Frequency: Annually Date of Last EDR Contact: 12/09/02

Date of Last EDR Contact: 12/09/02

Date of Last EDR Contact: 12/09/02

Date of Next Scheduled EDR Contact: 03/10/03

Date of Next Scheduled EDR Contact: 03/10/03

Date of Next Scheduled EDR Contact: 03/10/03

PLACER COUNTY:

Master List of Facilities

Source: Placer County Health and Human Services

Telephone: 530-889-7312

List includes aboveground tanks, underground tanks and cleanup sites.

Date of Government Version: 10/22/02 Database Release Frequency: Semi-Annually

Date of Last EDR Contact: 12/26/02

Date of Next Scheduled EDR Contact: 03/24/03

RIVERSIDE COUNTY:

Listing of Underground Tank Cleanup Sites

Source: Department of Public Health

Telephone: 909-358-5055

Riverside County Underground Storage Tank Cleanup Sites (LUST).

Date of Government Version: 09/26/02 Database Release Frequency: Quarterly

Date of Last EDR Contact: 10/21/02

Date of Next Scheduled EDR Contact: 01/20/03

Underground Storage Tank Tank List

Source: Health Services Agency Telephone: 909-358-5055

Date of Government Version: 09/04/02 Database Release Frequency: Quarterly

Date of Last EDR Contact: 10/21/02

Date of Next Scheduled EDR Contact: 01/20/03

SACRAMENTO COUNTY:

CS - Contaminated Sites

Source: Sacramento County Environmental Management

Telephone: 916-875-8406

Date of Government Version: 06/11/02

Database Release Frequency: Quarterly

Date of Last EDR Contact: 11/04/02

Date of Next Scheduled EDR Contact: 02/03/03

ML - Regulatory Compliance Master List

Source: Sacramento County Environmental Management

Telephone: 916-875-8406

Any business that has hazardous materials on site - hazardous material storage sites, underground storage tanks,

waste generators.

Date of Government Version: 06/11/02 Database Release Frequency: Quarterly Date of Last EDR Contact: 11/04/02

Date of Next Scheduled EDR Contact: 02/03/03

SAN BERNARDING COUNTY:

Hazardous Material Permits

Source: San Bernardino County Fire Department Hazardous Materials Division

Telephone: 909-387-3041

This listing includes underground storage tanks, medical waste handlers/generators, hazardous materials handlers,

hazardous waste generators, and waste oil generators/handlers.

Date of Government Version: 06/27/02

Date of Last EDR Contact: 12/30/02

Database Release Frequency: Quarterly

Date of Next Scheduled EDR Contact: 03/10/03

SAN DIEGO COUNTY:

Solid Waste Facilities

Source: Department of Health Services

Telephone: 619-338-2209

San Diego County Solid Waste Facilities.

Date of Government Version: 08/01/00

Database Release Frequency: Varies

Date of Last EDR Contact: 11/25/02

Date of Next Scheduled EDR Contact: 02/24/03

Hazardous Materials Management Division Database

Source: Hazardous Materials Management Division

Telephone: 619-338-2268

The database includes: HE58 - This report contains the business name, site address, business phone number, establishment "H" permit number, type of permit, and the business status. HE17 - In addition to providing the same information provided in the HE58 listing, HE17 provides inspection dates, violations received by the establishment, hazardous waste generated, the quantity, method of storage, treatment/disposal of waste and the hauler, and information on underground storage tanks. Unauthorized Release List - Includes a summary of environmental contamination cases in San Diego County (underground tank cases, non-tank cases, groundwater contamination, and soil contamination are included.)

Date of Government Version: 03/31/02 Database Release Frequency: Quarterly Date of Last EDR Contact: 10/09/02 Date of Next Scheduled EDR Contact: 01/06/03

SAN FRANCISCO COUNTY:

Local Oversite Facilities

Source: Department Of Public Health San Francisco County

Telephone: 415-252-3920

Date of Government Version: 09/16/02 Database Release Frequency: Quarterly Date of Last EDR Contact: 12/09/02 Date of Next Scheduled EDR Contact: 03/10/03

Underground Storage Tank Information

Source: Department of Public Health

Telephone: 415-252-3920

Date of Government Version: 09/16/02 Database Release Frequency: Quarterly Date of Last EDR Contact: 12/09/02

Date of Next Scheduled EDR Contact: 03/10/03

SAN MATEO COUNTY:

Fuel Leak List

Source: San Mateo County Environmental Health Services Division

Telephone: 650-363-1921

Date of Government Version: 10/28/02 Database Release Frequency: Semi-Annually Date of Last EDR Contact: 10/28/02

Date of Next Scheduled EDR Contact: 01/27/03

Business Inventory

Source: San Mateo County Environmental Health Services Division

Telephone: 650-363-1921

List includes Hazardous Materials Business Plan, hazardous waste generators, and underground storage tanks.

Date of Government Version: 05/01/02

Database Release Frequency: Annually

Date of Last EDR Contact: 01/14/02

Date of Next Scheduled EDR Contact: 01/13/03

SANTA CLARA COUNTY:

Fuel Leak Site Activity Report

Source: Santa Clara Valley Water District

Telephone: 408-265-2600

Date of Government Version: 07/23/02 Database Release Frequency: Semi-Annually

Date of Last EDR Contact: 12/30/02

Date of Next Scheduled EDR Contact: 03/31/03

Hazardous Material Facilities

Source: City of San Jose Fire Department

Telephone: 408-277-4659

Date of Government Version: 01/03/02 Database Release Frequency: Annually Date of Last EDR Contact: 12/09/02

Date of Next Scheduled EDR Contact: 03/10/03

SOLANO COUNTY:

Leaking Underground Storage Tanks

Source: Solano County Department of Environmental Management

Telephone: 707-421-6770

Date of Government Version: 06/01/02 Database Release Frequency: Quarterly Date of Last EDR Contact: 12/16/02

Date of Next Scheduled EDR Contact: 03/17/03

Underground Storage Tanks

Source: Solano County Department of Environmental Management

Telephone: 707-421-6770

Date of Government Version: 06/01/02 Database Release Frequency: Quarterly Date of Last EDR Contact: 12/16/02 Date of Next Scheduled EDR Contact: 03/17/03

SONOMA COUNTY:

Leaking Underground Storage Tank Sites

Source: Department of Health Services

Telephone: 707-565-6565

Date of Government Version: 11/29/01

Database Release Frequency: Quarterly

Date of Last EDR Contact; 10/28/02

Date of Next Scheduled EDR Contact: 01/27/03

SUTTER COUNTY:

Underground Storage Tanks

Source: Sutter County Department of Agriculture

Telephone: 530-822-7500

Date of Government Version: 07/01/01

Database Release Frequency: Semi-Annually

Date of Last EDR Contact: 10/21/02

Date of Next Scheduled EDR Contact: 01/06/03

VENTURA COUNTY:

Inventory of Illegal Abandoned and Inactive Sites

Source: Environmental Health Division

Telephone: 805-654-2813

Ventura County Inventory of Closed, Illegal Abandoned, and Inactive Sites.

Date of Government Version: 09/01/02

Database Release Frequency: Annually

Date of Last EDR Contact: 11/25/02

Date of Next Scheduled EDR Contact; 02/24/03

Listing of Underground Tank Cleanup Sites

Source: Environmental Health Division

Telephone: 805-654-2813

Ventura County Underground Storage Tank Cleanup Sites (LUST).

Date of Government Version: 09/04/02

Database Release Frequency: Quarterly

Date of Last EDR Contact: 12/17/02

Date of Next Scheduled EDR Contact: 03/17/03

Underground Tank Closed Sites List

Source: Environmental Health Division

Telephone: 805-654-2813

Ventura County Operating Underground Storage Tank Sites (UST)/Underground Tank Closed Sites List.

Date of Government Version: 10/21/02

Database Release Frequency: Quarterly

Date of Last EDR Contact: 10/14/02

Date of Next Scheduled EDR Contact: 01/13/03

Business Plan, Hazardous Waste Producers, and Operating Underground Tanks

Source: Ventura County Environmental Health Division

Telephone: 805-654-2813

The BWT list indicates by site address whether the Environmental Health Division has Business Plan (B), Waste

Producer (W), and/or Underground Tank (T) information.

Date of Government Version: 09/13/02 Database Release Frequency: Quarterly Date of Last EDR Contact: 12/17/02

Date of Next Scheduled EDR Contact: 03/17/03

YOLO COUNTY:

Underground Storage Tank Comprehensive Facility Report

Source: Yolo County Department of Health

Telephone: 530-666-8646

Date of Government Version: 10/28/02

Database Release Frequency: Annually

Date of Last EDR Contact: 10/21/02

Date of Next Scheduled EDR Contact: 01/20/03

California Regional Water Quality Control Board (RWQCB) LUST Records

LUST REG 1: Active Toxic Site Investigation

Source: California Regional Water Quality Control Board North Coast (1)

Telephone: 707-576-2220

Del Norte, Humboldt, Lake, Mendocino, Modoc, Siskiyou, Sonoma, Trinity counties. For more current information,

please refer to the State Water Resources Control Board's LUST database.

Date of Government Version: 02/01/01

Date of Last EDR Contact: 11/25/02

Database Release Frequency: No Update Planned

Date of Next Scheduled EDR Contact: 02/24/03

LUST REG 2: Fuel Leak List

Source: California Regional Water Quality Control Board San Francisco Bay Region (2)

Telephone: 510-286-0457

Date of Government Version: 07/01/02

Date of Last EDR Contact: 10/14/02 Database Release Frequency: Quarterly

Date of Next Scheduled EDR Contact: 01/13/03

LUST REG 3: Leaking Underground Storage Tank Database

Source: California Regional Water Quality Control Board Central Coast Region (3)

Telephone: 805-549-3147

Date of Government Version: 11/18/02

Database Release Frequency: Quarterly

Date of Last EDR Contact: 11/18/02

Date of Next Scheduled EDR Contact: 02/17/03

LUST REG 4: Underground Storage Tank Leak List

Source: California Regional Water Quality Control Board Los Angeles Region (4)

Telephone: 213-266-6600

Los Angeles, Ventura counties. For more current information, please refer to the State Water Resources Control

Board's LUST database.

Date of Government Version: 08/09/01

Date of Last EDR Contact: 12/30/02

Database Release Frequency: No Update Planned

Date of Next Scheduled EDR Contact: 03/31/03

LUST REG 5: Leaking Underground Storage Tank Database

Source: California Regional Water Quality Control Board Central Valley Region (5)

Telephone: 916-255-3125

Date of Government Version: 10/01/02 Database Release Frequency: Quarterly

Date of Last EDR Contact: 10/08/02

Date of Next Scheduled EDR Contact: 01/06/03

LUST REG 6L: Leaking Underground Storage Tank Case Listing

Source: California Regional Water Quality Control Board Lahontan Region (6)

Telephone: 916-542-5424

For more current information, please refer to the State Water Resources Control Board's LUST database.

Date of Government Version: 01/02/02

Date of Last EDR Contact: 10/08/02

Database Release Frequency: No Update Planned

Date of Next Scheduled EDR Contact: 01/06/03

LUST REG 6V: Leaking Underground Storage Tank Case Listing

Source: California Regional Water Quality Control Board Victorville Branch Office (6)

Telephone: 760-346-7491

Date of Government Version: 10/25/02

Database Release Frequency: Quarterly

Date of Last EDR Contact: 10/08/02

Date of Next Scheduled EDR Contact: 01/06/03

LUST REG 7: Leaking Underground Storage Tank Case Listing

Source: California Regional Water Quality Control Board Colorado River Basin Region (7)

Telephone: 760-346-7491

Date of Government Version: 07/02/02

Database Release Frequency: Semi-Annually

Date of Last EDR Contact: 12/30/02

Date of Next Scheduled EDR Contact: 03/31/03

LUST REG 8: Leaking Underground Storage Tanks

Source: California Regional Water Quality Control Board Santa Ana Region (8)

Telephone: 909-782-4498

California Regional Water Quality Control Board Santa Ana Region (8). For more current information, please refer

to the State Water Resources Control Board's LUST database.

Date of Government Version: 12/02/02

Date of Last EDR Contact; 11/13/02

Database Release Frequency: No Update Planned

Date of Next Scheduled EDR Contact: 02/10/03

LUST REG 9: Leaking Underground Storage Tank Report

Source: California Regional Water Quality Control Board San Diego Region (9)

Telephone: 858-467-2980

Orange, Riverside, San Diego counties. For more current information, please refer to the State Water Resources

Control Board's LUST database.

Date of Government Version: 03/01/01

Database Release Frequency: No Update Planned

Date of Last EDR Contact: 10/21/02

Date of Next Scheduled EDR Contact: 01/20/03

California Regional Water Quality Control Board (RWQCB) SLIC Records

SLIC REG 1: Active Toxic Site Investigations

Source: California Regional Water Quality Control Board, North Coast Region (1)

Telephone: 707-576-2220

Date of Government Version: 02/01/01

Database Release Frequency: Semi-Annually

Date of Last EDR Contact: 11/25/02

Date of Next Scheduled EDR Contact: 02/24/03

SLIC REG 2: Spills, Leaks, Investigation & Cleanup Cost Recovery Listing Source: Regional Water Quality Control Board San Francisco Bay Region (2)

Telephone: 510-286-0457

Any contaminated site that impacts groundwater or has the potential to impact groundwater.

Date of Government Version: 07/01/02 Database Release Frequency: Quarterly Date of Last EDR Contact: 10/14/02

Date of Next Scheduled EDR Contact: 01/13/03

SLIC REG 3: Spills, Leaks, Investigation & Cleanup Cost Recovery Listing

Source: California Regional Water Quality Control Board Central Coast Region (3)

Telephone: 805-549-3147

Any contaminated site that impacts groundwater or has the potential to impact groundwater.

Date of Government Version: 11/18/02 Database Release Frequency: Semi-Annually Date of Last EDR Contact: 11/18/02

Date of Next Scheduled EDR Contact: 02/17/03

SLIC REG 4: Spills, Leaks, Investigation & Cleanup Cost Recovery Listing Source: Region Water Quality Control Board Los Angeles Region (4)

Telephone: 213-576-6600

Any contaminated site that impacts groundwater or has the potential to impact groundwater.

Date of Government Version: 08/01/02 Database Release Frequency: Quarterly Date of Last EDR Contact: 10/28/02
Date of Next Scheduled EDR Contact: 01/27/03

SLIC REG 5: Spills, Leaks, Investigation & Cleanup Cost Recovery Listing
Source: Regional Water Quality Control Board Central Valley Region (5)

Telephone: 916-855-3075

Unregulated sites that impact groundwater or have the potential to impact groundwater.

Date of Government Version: 10/01/02 Database Release Frequency: Semi-Annually

Date of Last EDR Contact: 10/08/02 Date of Next Scheduled EDR Contact: 01/06/03

SLIC REG 6V: Spills, Leaks, Investigation & Cleanup Cost Recovery Listing Source: Regional Water Quality Control Board, Victorville Branch

Telephone: 619-241-6583

Date of Government Version: 07/19/01 Database Release Frequency: Semi-Annually Date of Last EDR Contact: 10/09/02
Date of Next Scheduled EDR Contact: 01/06/03

SLIC REG 8: Spills, Leaks, Investigation & Cleanup Cost Recovery Listing Source: California Region Water Quality Control Board Santa Ana Region (8)

Telephone: 909-782-3298

Date of Government Version: 06/01/02 Database Release Frequency: Semi-Annually Date of Last EDR Contact: 10/07/02 Date of Next Scheduled EDR Contact: 01/06/03

SLIC REG 9: Spills, Leaks, Investigation & Cleanup Cost Recovery Listing Source: California Regional Water Quality Control Board San Diego Region (9)

Telephone: 858-467-2980

Date of Government Version: 03/01/02 Database Release Frequency: Annually Date of Last EDR Contact: 12/02/02

Date of Next Scheduled EDR Contact: 03/03/03

EDR PROPRIETARY HISTORICAL DATABASES

Former Manufactured Gas (Coal Gas) Sites: The existence and location of Coal Gas sites is provided exclusively to EDR by Real Property Scan, Inc. ©Copyright 1993 Real Property Scan, Inc. For a technical description of the types of hazards which may be found at such sites, contact your EDR customer service representative.

Disclaimer Provided by Real Property Scan, Inc.

The information contained in this report has predominantly been obtained from publicly available sources produced by entities other than Real Property Scan. While reasonable steps have been taken to insure the accuracy of this report, Real Property Scan does not guarantee the accuracy of this report. Any liability on the part of Real Property Scan is strictly limited to a refund of the amount paid. No claim is made for the actual existence of toxins at any site. This report does not constitute a legal opinion.

STATE OF CALIFORNIA BROWNFIELDS DATABASES RECORDS

VCP: Voluntary Cleanup Program Properties Source: Department of Toxic Substances Control

Telephone: 916-323-3400

Contains low threat level properties with either confirmed or unconfirmed releases and the project proponents have request that DTSC oversee investigation and/or cleanup activities and have agreed to provide coverage for DTSC's costs.

7-4- -5 0 avaimana mt 1/- mt -- - d

Date of Government Version: 10/10/02 Database Release Frequency: Quarterly Date of Last EDR Contact: 10/14/02
Date of Next Scheduled EDR Contact: 01/06/03

OTHER DATABASE(S)

Depending on the geographic area covered by this report, the data provided in these specialty databases may or may not be complete. For example, the existence of wetlands information data in a specific report does not mean that all wetlands in the area covered by the report are included. Moreover, the absence of any reported wetlands information does not necessarily mean that wetlands do not exist in the area covered by the report.

Oil/Gas Pipelines/Electrical Transmission Lines: This data was obtained by EDR from the USGS in 1994. It is referred to by USGS as GeoData Digital Line Graphs from 1:100,000-Scale Maps. It was extracted from the transportation category including some oil, but primarily gas pipelines and electrical transmission lines.

Sensitive Receptors: There are individuals deemed sensitive receptors due to their fragile immune systems and special sensitivity to environmental discharges. These sensitive receptors typically include the elderly, the sick, and children. While the location of all sensitive receptors cannot be determined, EDR indicates those buildings and facilities - schools, daycares, hospitals, medical centers, and nursing homes - where individuals who are sensitive receptors are likely to be located.

Flood Zone Data: This data, available in select counties across the country, was obtained by EDR in 1999 from the Federal Emergency Management Agency (FEMA). Data depicts 100-year and 500-year flood zones as defined by FEMA.

NWI: National Wetlands Inventory. This data, available in select counties across the country, was obtained by EDR in 2002 from the U.S. Fish and Wildlife Service.

STREET AND ADDRESS INFORMATION

© 2003 Geographic Data Technology, Inc., Ref. 07/2001. This product contains proprietary and confidential property of Geographic Data Technology, Inc. Unauthorized use, including copying for other than testing and standard backup procedures, of this product is expressly prohibited.

GEOCHECK®- PHYSICAL SETTING SOURCE ADDENDUM

TARGET PROPERTY ADDRESS

DAVIES ACQUISITION 4501 OTAY VALLEY ROAD CHULA VISTA, CA 91911

TARGET PROPERTY COORDINATES

Latitude (North):

32.591301 - 32° 35′ 28.7″

Longitude (West):

117.034599 - 117° 2' 4.6"

Universal Tranverse Mercator: UTM X (Meters):

Zone 11 496752.9

UTM X (Meters): UTM Y (Meters):

3605790.8

EDR's GeoCheck Physical Setting Source Addendum has been developed to assist the environmental professional with the collection of physical setting source information in accordance with ASTM 1527-00, Section 7.2.3. Section 7.2.3 requires that a current USGS 7.5 Minute Topographic Map (or equivalent, such as the USGS Digital Elevation Model) be reviewed. It also requires that one or more additional physical setting sources be sought when (1) conditions have been identified in which hazardous substances or petroleum products are likely to migrate to or from the property, and (2) more information than is provided in the current USGS 7.5 Minute Topographic Map (or equivalent) is generally obtained, pursuant to local good commercial or customary practice, to assess the impact of migration of recognized environmental conditions in connection with the property. Such additional physical setting sources generally include information about the topographic, hydrologic, hydrogeologic, and geologic characteristics of a site, and wells in the area.

Assessment of the impact of contaminant migration generally has two principle investigative components:

- 1. Groundwater flow direction, and
- 2. Groundwater flow velocity.

Groundwater flow direction may be impacted by surface topography, hydrology, hydrogeology, characteristics of the soil, and nearby wells. Groundwater flow velocity is generally impacted by the nature of the geologic strata. EDR's GeoCheck Physical Setting Source Addendum is provided to assist the environmental professional in forming an opinion about the impact of potential contaminant migration.

GROUNDWATER FLOW DIRECTION INFORMATION

Groundwater flow direction for a particular site is best determined by a qualified environmental professional using site-specific well data. If such data is not reasonably ascertainable, it may be necessary to rely on other sources of information, such as surface topographic information, hydrologic information, hydrogeologic data collected on nearby properties, and regional groundwater flow information (from deep aquifers).

TOPOGRAPHIC INFORMATION

Surface topography may be indicative of the direction of surficial groundwater flow. This information can be used to assist the environmental professional in forming an opinion about the impact of nearby contaminated properties or, should contamination exist on the target property, what downgradient sites might be impacted.

USGS TOPOGRAPHIC MAP ASSOCIATED WITH THIS SITE

Target Property:

2432117-E1 IMPERIAL BEACH, CA MX02

Source: USGS 7.5 min guad index

GENERAL TOPOGRAPHIC GRADIENT AT TARGET PROPERTY

Target Property:

General NW

Source: General Topographic Gradient has been determined from the USGS 1 Degree Digital Elevation Model and should be evaluated on a relative (not an absolute) basis. Relative elevation information between sites of close proximity should be field verified.

HYDROLOGIC INFORMATION

Surface water can act as a hydrologic barrier to groundwater flow. Such hydrologic information can be used to assist the environmental professional in forming an opinion about the impact of nearby contaminated properties or, should contamination exist on the target property, what downgradient sites might be impacted.

Refer to the Physical Setting Source Map following this summary for hydrologic information (major waterways and bodies of water).

FEMA FLOOD ZONE

FEMA Flood

Target Property County

Electronic Data

SAN DIEGO, CA

Not Available

Flood Plain Panel at Target Property:

Not Reported

Additional Panels in search area:

Not Reported

NATIONAL WETLAND INVENTORY

NWI Electronic

NWI Quad at Target Property

Data Coverage

IMPERIAL BEACH

YES - refer to the Overview Map and Detail Map

HYDROGEOLOGIC INFORMATION

Hydrogeologic information obtained by installation of wells on a specific site can often be an indicator of groundwater flow direction in the immediate area. Such hydrogeologic information can be used to assist the environmental professional in forming an opinion about the impact of nearby contaminated properties or, should contamination exist on the target property, what downgradient sites might be impacted.

Site-Specific Hydrogeological Data*:

Search Radius:

2.0 miles

Location Relative to TP:

1 - 2 Miles ENE

Site Name:

APPROPRIATE TECHNOLOGIES II

Site EPA ID Number:

CAT080010101

Groundwater Flow Direction:

W TOWARD SAN DIEGO BAY.

Inferred Depth to Water:

110 to 180 feet.

Hydraulic Connection:

Information is not available regarding the hydraulic connection

between aquifer(s) underlying the site.

Sole Source Aquifer:

No information about a sole source aquifer is available

Data Quality:

information is inferred in the CERCLIS investigation report(s)

AQUIFLOW®

Search Radius: 2,000 Miles,

EDR has developed the AQUIFLOW Information System to provide data on the general direction of groundwater flow at specific points. EDR has reviewed reports submitted by environmental professionals to regulatory authorities at select sites and has extracted the date of the report, groundwater flow direction as determined hydrogeologically, and the depth to water table.

	LOCATION	GENERAL DIRECTION
MAP ID	FROM TP	GROUNDWATER FLOW
1	1/8 - 1/4 Mile North	Wsw
3 -	1/2 - 1 Mile ENE	Varies
4	1 - 2 Miles West	S
5	1 - 2 Miles West	Flat
6	1 - 2 Miles West	Not Reported
7	1 - 2 Miles WNW	W

For additional site information, refer to Physical Setting Source Map Findings.

GROUNDWATER FLOW VELOCITY INFORMATION

Groundwater flow velocity information for a particular site is best determined by a qualified environmental professional using site specific geologic and soil strata data. If such data are not reasonably ascertainable, it may be necessary to rely on other sources of information, including geologic age identification, rock stratigraphic unit and soil characteristics data collected on nearby properties and regional soil information. In general, contaminant plumes move more quickly through sandy-gravelly types of soils than silty-clayey types of soils.

GEOLOGIC INFORMATION IN GENERAL AREA OF TARGET PROPERTY

Geologic information can be used by the environmental professional in forming an opinion about the relative speed at which contaminant migration may be occurring.

ROCK STRATIGRAPHIC UNIT

GEOLOGIC AGE IDENTIFICATION

Fra: System: Cenozoic Tertiary

Category: Stratified Sequence

Series:

Pliocene

Code:

Tp (decoded above as Era, System & Series)

Geologic Age and Rock Stratigraphic Unit Source: P.G. Schruben, R.E. Arndt and W.J. Bawiec, Geology of the Conterminous U.S. at 1:2,500,000 Scale - a digital representation of the 1974 P.B. King and H.M. Beikman Map, USGS Digital Data Series DDS - 11 (1994).

ved. All of the information and opinions presented are those of the cited EPA report(s), which were completed under

DOMINANT SOIL COMPOSITION IN GENERAL AREA OF TARGET PROPERTY

The U.S. Department of Agriculture's (USDA) Soil Conservation Service (SCS) leads the National Cooperative Soil Survey (NCSS) and is responsible for collecting, storing, maintaining and distributing soil survey information for privately owned lands in the United States. A soil map in a soil survey is a representation of soil patterns in a landscape. Soil maps for STATSGO are compiled by generalizing more detailed (SSURGO) soil survey maps. The following information is based on Soil Conservation Service STATSGO data.

Soil Component Name:

URBAN LAND

Soil Surface Texture:

variable

Hydrologic Group:

Not reported

Soil Drainage Class:

Not reported

Hydric Status: Soil does not meet the requirements for a hydric soil.

110t reported

Corrosion Potential - Uncoated Steel: Not Reported

Depth to Bedrock Min:

> 10 inches

Depth to Bedrock Max:

> 10 inches

	Soil Layer Information						
	Воц	ındary		Classit	cation		
Layer	Upper	Lower	Soil Texture Class	AASHTO Group	Unified Soil	Permeability Rate (in/hr)	Soil Reaction (pH)
1	0 inches	6 inches	variable	Not reported	Not reported	Max: 0.00 Min: 0.00	Max: 0.00 Min: 0.00

OTHER SOIL TYPES IN AREA

Based on Soil Conservation Service STATSGO data, the following additional subordinant soil types may appear within the general area of target property.

Soil Surface Textures: gravelly - clay loam

loam
clay
clay loam
coarse sand
cobbly - loam

Surficial Soil Types:

gravelly - clay loam

loam clay clay loam coarse sand cobbly - loam

Shallow Soil Types:

very cobbly - clay

Deeper Soil Types:

stratified

weathered bedrock coarse sand cobbly - loam

ADDITIONAL ENVIRONMENTAL RECORD SOURCES

According to ASTM E 1527-00, Section 7.2.2, "one or more additional state or local sources of environmental records may be checked, in the discretion of the environmental professional, to enhance and supplement federal and state sources... Factors to consider in determining which local or additional state records, if any, should be checked include (1) whether they are reasonably ascertainable, (2) whether they are sufficiently useful, accurate, and complete in light of the objective of the records review (see 7.1.1), and (3) whether they are obtained, pursuant to local, good commercial or customary practice." One of the record sources listed in Section 7.2.2 is water well information. Water well information can be used to assist the environmental professional in assessing sources that may impact groundwater flow direction, and in forming an opinion about the impact of contaminant migration on nearby drinking water wells.

WELL SEARCH DISTANCE INFORMATION

DATABASE

SEARCH DISTANCE (miles)

Federal USGS

1.000

Federal FRDS PWS

Nearest PWS within 1 mile

State Database

1.000

FEDERAL USGS WELL INFORMATION

MAP ID

WELL ID

LOCATION FROM TP

No Wells Found

FEDERAL FRDS PUBLIC WATER SUPPLY SYSTEM INFORMATION

MAP ID

WELL ID

LOCATION FROM TP

No PWS System Found

Note: PWS System location is not always the same as well location.

STATE DATABASE WELL INFORMATION

MAP ID

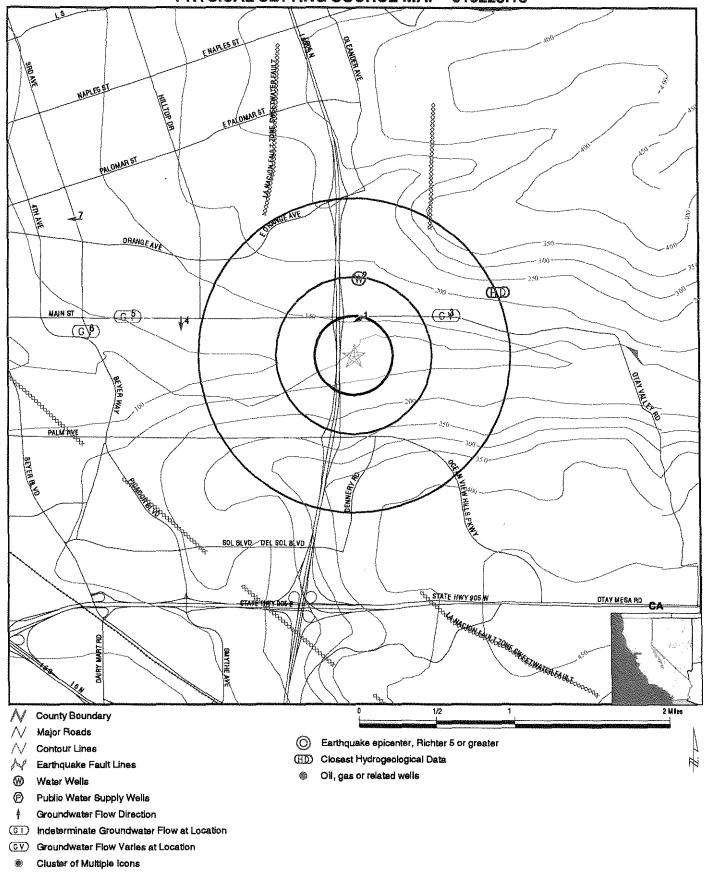
WELL ID

LOCATION FROM TP

23682

1/4 - 1/2 Mile North

PHYSICAL SETTING SOURCE MAP - 910223.1s



TARGET PROPERTY: ADDRESS: CITY/STATE/ZIP: LAT/LONG: Davies Acquisition 4501 Otay Valley Road Chula Vista CA 91911 32.5913 / 117.0346

CUSTOMER: CONTACT: INCLUDY #: Converse Consultants Jordan Wilby

INQUIRY#; DATE: 910223.1s January 13, 2003 7:04 pm

Map ID Direction		•				
Distance Elevation					Database	EDR ID Number
1 North 1/8 - 1/4 Mile Higher	Deep Wat	Vater Depth:	9UT1584 WSW 25 35 Not Reported 04/12/1990		AQUIFLOW	33964
2 North 1/4 - 1/2 Mile Higher					CA WELLS	23682
Water System Prime Stati FRDS Num District Nur Water Type Source Lat Source Na System Nu System Na Organizatio	ion Code: nber: nber: nber: e: /Long: me: imber: ime:	N37/020-OTAYII 3710020009 14 Surface Water 323554.0 11701: OTAY PLANT IN 3710020 San Diego - City erates System; 5540 Kiowa Dr.	59.0 IFLUENT - RAW of	User ID: County: Station Type: Well Status: Precision:	WAT San Diego RESVR/AMBNT Active Raw 1,000 Feet (10 Seconds)	
Pop Serve Area Serve		La Mesa, CA 919 1200000 SAN DIEGO	942-2372	Connections:	236000	
Sample Inform Sample Coll Chemical:		n ly Findings Above 05/14/1990 DIBROMOCHLOR	Detection Level A	Findings:	1,100 UG/L	
Sample Coil Chemical:	ected;	05/14/1990 TOTAL TRIHALON	METHANES	Findings:	1.600 UG/L	
Sample Coll Chemical:	ected:	06/30/1992 COLOR		Findings:	6.000 UNITS	
Sample Coll Chemical:	ected:	06/30/1992 SPECIFIC CONDU	JCTANCE	Findings:	799.000 UMHO	
Sample Coll Chemical:	ected:	06/30/1992 PH (LABORATOR	Y)	Findings:	8.390	
Sample Coll Chemical:	ected:	06/30/1992 TOTAL ALKALINIT	•	Findings:	168.000 MG/L	
Sample Coll Chemical:	ected:	06/30/1992 BICARBONATE A	,	Findings;	191.000 MG/L	
Sample Coll Chemical:	ected:	06/30/1992 CARBONATE ALK		Findings:	6.910 MG/L	
Sample Coll Chemical:	ected;	06/30/1992 TOTAL HARDNES		Findings:	210.000 MG/L	
Sample Coll Chemical:	ected:	06/30/1992 CALCIUM	, ,	Findings:	39.000 MG/L	
Sample Coll Chemical:	ected:	06/30/1992 MAGNESIUM		Findings:	27.000 MG/L	
Sample Coll Chemical:	lected:	06/30/1992 SODIUM		Findings:	93.600 MG/L	

Sample Collected: Chemical:	06/30/1992 POTASSIUM	Findings:	4.740 MG/L
Sample Collected: Chemical:	06/30/1992 CHLORIDE	Findings:	99.900 MG/L
Sample Collected: Chemical:	06/30/1992 FLUORIDE (TEMPERATURE DEPEN	Findings; IDENT)	.385 MG/L
Sample Collected: Chemical:	06/30/1992 SILICA	Findings:	14.800 MG/L
Sample Collected: Chemical:	06/30/1992 TOTAL DISSOLVED SOLIDS	Findings:	490.000 MG/L
Sample Collected: Chemical:	06/30/1992 LANGELIER INDEX @ SOURCE TEA	Findings: MP.	.760
Sample Collected: Chemical:	06/30/1992 TURBIDITY (LAB)	Findings:	.960 NTU
Sample Collected: Chemical:	06/30/1992 AGGRSSIVE INDEX (CORROSIVITY	Findings:)	7.630
Sample Collected: Chemical:	08/31/1992 COLOR	Findings:	25.000 UNITS
Sample Collected: Chemical:	08/31/1992 SPECIFIC CONDUCTANCE	Findings:	821,000 UMHO
Sample Collected: Chemical:	08/31/1992 PH (LABORATORY)	Findings:	8.310
Sample Collected: Chemical:	08/31/1992 TOTAL ALKALINITY (AS CACO3)	Findings:	168.000 MG/L
Sample Collected: Chemical:	08/31/1992 BICARBONATE ALKALINITY	Findings:	205.000 MG/L
Sample Collected: Chemical:	08/31/1992 PHOSPHATE	Findings:	.319 UG/L
Sample Collected: Chemical:	08/31/1992 TOTAL HARDNESS (AS CACO3)	Findings:	208.000 MG/L
Sample Collected: Chemical:	08/31/1992 CALCIUM	Findings:	42.000 MG/L
Sample Collected: Chemical:	08/31/1992 MAGNESIUM	Findings:	24.700 MG/L
Sample Collected: Chemical:	08/31/1992 SODIUM	Findings:	87.800 MG/L
Sample Collected: Chemical:	08/31/1992 POTASSIUM	Findings:	5.040 MG/L
Sample Collected: Chemical:	08/31/1992 CHLORIDE	Findings:	105.000 MG/L
Sample Collected: Chemical:	08/31/1992 FLUORIDE (TEMPERATURE DEPEN	Findings: NDENT)	.385 MG/L
Sample Collected: Chemical:	08/31/1992 SILICA	Findings:	15.500 MG/L
Sample Collected: Chemical:	08/31/1992 MANGANESE	Findings:	192.000 UG/L
Sample Collected: Chemical:	08/31/1992 TOTAL DISSOLVED SOLIDS	Findings:	497.000 MG/L
Sample Collected: Chemical:	08/31/1992 LANGELIER INDEX @ SOURCE TEI	Findings: MP.	.710

Sample Collected: Chemical:	08/31/1992 TURBIDITY (LAB)	Findings:	2.260 NTU
Sample Collected: Chemical:	10/31/1992 COLOR	Findings:	26.000 UNITS
Sample Collected: Chemical:	10/31/1992 SPECIFIC CONDUCTANCE	Findings:	821,000 UMHO
Sample Collected: Chemical:	10/31/1992 PH (LABORATORY)	Findings:	8.150
Sample Collected: Chemical:	10/31/1992 TOTÁL ALKALINITY (AS CACO3)	Findings:	171.000 MG/L
Sample Collected: Chemical:	10/31/1992 BICARBONATE ALKALINITY	Findings:	209.000 MG/L
Sample Collected: Chemical:	10/31/1992 PHOSPHATE	Findings:	.450 UG/L
Sample Collected: Chemical:	10/31/1992 TOTAL HARDNESS (AS CACO3)	Findings:	202.000 MG/L
Sample Collected: Chemical:	10/31/1992 CALCIUM	Findings:	38.900 MG/L
Sample Collected: Chemical:	10/31/1992 MAGNESIUM	Findings:	25.200 MG/L
Sample Collected: Chemical:	10/31/1992 SODIUM	Findings:	85.800 MG/L
Sample Collected: Chemical:	10/31/1992 POTASSIUM	Findings:	5.210 MG/L
Sample Collected: Chemical:	10/31/1992 CHLORIDE	Findings:	108.000 MG/L
Sample Collected: Chemical:	10/31/1992 FLUORIDE (TEMPERATURE DEPENI	Findings: DENT)	.370 MG/L
Sample Collected: Chemical:	10/31/1992 SILICA	Findings:	15.300 MG/L
Sample Collected: Chemical:	10/31/1992 MANGANESE	Findings:	19.900 UG/L
Sample Collected: Chemical:	10/31/1992 TOTAL DISSOLVED SOLIDS	Findings:	472.000 MG/L
Sample Collected: Chemical:	10/31/1992 LANGELIER INDEX @ SOURCE TEM	Findings: IP.	.530
Sample Collected: Chemical:	10/31/1992 TURBIDITY (LAB)	Findings:	2.480 NTU
Sample Collected: Chemical:	10/31/1992 AGGRSSIVE INDEX (CORROSIVITY)	Findings:	12.000
Sample Collected; Chemical;	11/30/1992 COLOR	Findings:	14.000 UNITS
Sample Collected; Chemical;	11/30/1992 SPECIFIC CONDUCTANCE	Findings:	848.000 UMHO
Sample Collected; Chemical;	11/30/1992 PH (LABORATORY)	Findings:	8.380
Sample Collected; Chemical;	11/30/1992 TOTAL ALKALINITY (AS CACO3)	Findings:	170.000 MG/L
Sample Collected: Chemical:	11/30/1992 BICARBONATE ALKALINITY	Findings:	207.000 MG/L

Sample Collected: Chemical:	11/30/1992 PHOSPHATE	Findings:	.420 UG/L
Sample Collected: Chemical:	11/30/1992 TOTAL HARDNESS (AS CACO3)	Findings:	213,000 MG/L
Sample Collected: Chemical:	11/30/1992 CALCIUM	Findings:	44.400 MG/L
Sample Collected: Chemical:	11/30/1992 MAGNESIUM	Findings:	24.500 MG/L
Sample Collected: Chemical:	11/30/1992 SODIUM	Findings:	85,800 MG/L
Sample Collected: Chemical:	11/30/1992 POTASSIUM	Findings;	5.900 MG/L
Sample Collected: Chemical:	11/30/1992 CHLORIDE	Findings:	107.000 MG/L
Sample Collected: Chemical:	11/30/1992 FLUORIDE (TEMPERATURE DEPEN	Findings: DENT)	.450 MG/L
Sample Collected: Chemical:	11/30/1992 SILICA	Findings:	16.700 MG/L
Sample Collected: Chemical:	11/30/1992 MANGANESE	Findings:	32.500 UG/L
Sample Collected: Chemical:	11/30/1992 TOTAL DISSOLVED SOLIDS	Findings:	485.000 MG/L
Sample Collected: Chemical:	11/30/1992 LANGELIER INDEX @ SOURCE TEN	Findings: MP.	.810
Sample Collected: Chemical:	11/30/1992 TURBIDITY (LAB)	Findings:	1.200 NTU
Sample Collected: Chemical:	11/30/1992 AGGRSSIVE INDEX (CORROSIVITY	Findings:)	12.300
Sample Collected: Chemical:	12/31/1992 COLOR	Findings:	12.000 UNITS
Sample Collected: Chemical:	12/31/1992 SPECIFIC CONDUCTANCE	Findings:	845,000 UMHO
Sample Collected: Chemical:	12/31/1992 PH (LABORATORY)	Findings:	8.340
Sample Collected: Chemical:	12/31/1992 TOTAL ALKALINITY (AS CACO3)	Findings:	176.000 MG/L
Sample Collected: Chemical:	12/31/1992 BICARBONATE ALKALINITY	Findings:	216.000 MG/L
Sample Collected: Chemical:	12/31/1992 PHOSPHATE	Findings:	.370 UG/L
Sample Collected: Chemical:	12/31/1992 TOTAL HARDNESS (AS CACO3)	Findings:	246.000 MG/L
Sample Collected: Chemical:	12/31/1992 CALCIUM	Findings:	47.200 MG/L
Sample Collected: Chemical;	12/31/1992 MAGNESIUM	Findings:	30.700 MG/L
Sample Collected: Chemical:	12/31/1992 SODIUM	Findings:	98.000 MG/L
Sample Collected: Chemical:	12/31/1992 POTASSIUM	Findings:	5.520 MG/L

Sample Collected: Chemical:	12/31/1992 CHLORIDE	Findings:	108.000 MG/L
Sample Collected: Chemical:	12/31/1992 FLUORIDE (TEMPERATURE DEPENE	Findings: DENT)	.400 MG/L
Sample Collected: Chemical:	12/31/1992 SILICA	Findings:	16.800 MG/L
Sample Collected: Chemical:	12/31/1992 MANGANESE	Findings:	19.900 UG/L
Sample Collected: Chemical:	12/31/1992 ALUMINUM	Findings:	58.700 UG/L
Sample Collected: Chemical:	12/31/1992 TOTAL DISSOLVED SOLIDS	Findings:	513,000 MG/L
Sample Collected: Chemical:	12/31/1992 LANGELIER INDEX @ SOURCE TEM	Findings: P.	.880
Sample Collected: Chemical:	12/31/1992 TURBIDITY (LAB)	Findings:	1.200 NTU
Sample Collected: Chemical:	12/31/1992 AGGRSSIVE INDEX (CORROSIVITY)	Findings:	12.300
Sample Collected: Chemical:	01/31/1993 COLOR	Findings:	120,000 UNITS
Sample Collected: Chemical:	01/31/1993 SPECIFIC CONDUCTANCE	Findings:	821.000 UMHO
Sample Collected: Chemical:	01/31/1993 PH (LABORATORY)	Findings:	8.170
Sample Collected: Chemical:	01/31/1993 TOTAL ALKALINITY (AS CACO3)	Findings:	147.000 MG/L
Sample Collected: Chemical:	01/31/1993 BICARBONATE ALKALINITY	Findings:	179.000 MG/L
Sample Collected: Chemical:	01/31/1993 PHOSPHATE	Findings:	.280 UG/L
Sample Collected: Chemical:	01/31/1993 TOTAL HARDNESS (AS CACO3)	Findings:	223.000 MG/L
Sample Collected: Chemical:	01/31/1993 CALCIUM	Findings:	55.600 MG/L
Sample Collected: Chemical:	01/31/1993 MAGNESIUM	Findings:	20.200 MG/L
Sample Collected: Chemical:	01/31/1993 SODIUM	Findings:	91.700 MG/L
Sample Collected: Chemical:	01/31/1993 POTASSIUM	Findings:	4.820 MG/L
Sample Collected: Chemical:	01/31/1993 CHLORIDE	Findings:	97.000 MG/L
Sample Collected: Chemical:	01/31/1993 FLUORIDE (TEMPERATURE DEPEN	Findings: DENT)	.330 MG/L
Sample Collected: Chemical:	01/31/1993 SILICA	Findings:	15.400 MG/L
Sample Collected: Chemical:	01/31/1993 IRON	Findings:	727.000 UG/L
Sample Collected: Chemical:	01/31/1993 MANGANESE	Findings:	19.100 UG/L

Sample Collected: Chemical:	01/31/1993 ALUMINUM	Findings:	639.000 UG/L
Sample Collected: Chemical:	01/31/1993 TOTAL DISSOLVED SOLIDS	Findings:	512,000 MG/L
Sample Collected: Chemical:	01/31/1993 LANGELIER INDEX @ SOURCE TEM	Findings: P.	.640
Sample Collected: Chemical:	01/31/1993 TURBIDITY (LAB)	Findings:	10.700 NTU
Sample Collected: Chemical:	01/31/1993 AGGRSSIVE INDEX (CORROSIVITY)	Findings:	12.100
Sample Collected: Chemical:	02/18/1993 URANIUM	Findings:	3.670 PCI/L
Sample Collected: Chemical:	02/28/1993 COLOR	Findings:	138.000 UNITS
Sample Collected: Chemical:	02/28/1993 SPECIFIC CONDUCTANCE	Findings:	620,000 UMHO
Sample Collected: Chemical;	02/28/1993 PH (LABORATORY)	Findings:	8.190
Sample Collected: Chemical:	02/28/1993 TOTAL ALKALINITY (AS CACO3)	Findings:	117.000 MG/L
Sample Collected: Chemical:	02/28/1993 BICARBONATE ALKALINITY	Findings:	143.000 MG/L
Sample Collected: Chemical;	02/28/1993 PHOSPHATE	Findings:	.530 UG/L
Sample Collected: Chemical:	02/28/1993 TOTAL HARDNESS (AS CACO3)	Findings:	164.000 MG/L
Sample Collected: Chemical:	02/28/1993 CALCIUM	Findings:	38.400 MG/L
Sample Collected: Chemical:	02/28/1993 MAGNESIUM	Findings:	16.300 MG/L
Sample Collected: Chemical:	02/28/1993 SODIUM	Findings:	66.900 MG/L
Sample Collected: Chemical:	02/28/1993 POTASSIUM	Findings:	4.240 MG/L
Sample Collected: Chemical:	02/28/1993 CHLORIDE	Findings:	76.000 MG/L
Sample Collected: Chemical:	02/28/1993 FLUORIDE (TEMPERATURE DEPENI	Findings: DENT)	.280 MG/L
Sample Collected; Chemical;	02/28/1993 SILICA	Findings:	18.200 MG/L
Sample Collected: Chemical:	02/28/1993 IRON	Findings:	403.000 UG/L
Sample Collected: Chemical:	02/28/1993 MANGANESE	Findings:	113.000 UG/L
Sample Collected: Chemical:	02/28/1993 ALUMINUM	Findings:	835.000 UG/L
Sample Collected: Chemical;	02/28/1993 TOTAL DISSOLVED SOLIDS	Findings:	388.000 MG/L
Sample Collected: Chemical:	02/28/1993 LANGELIER INDEX @ SOURCE TEM	Findings: IP,	.410

Sample Collected: Chemical:	02/28/1993 NITRATE (AS NO3)	Findings:	6.100 MG/L
Sample Collected: Chemical:	02/28/1993 TURBIDITY (LAB)	Findings:	20.000 NTU
Sample Collected: Chemical:	02/28/1993 AGGRSSIVE INDEX (CORROSIVITY)	Findings:	11.800
Sample Collected: Chemical:	03/31/1993 COLOR	Findings:	43.000 UNITS
Sample Collected: Chemical:	03/31/1993 SPECIFIC CONDUCTANCE	Findings:	583.000 UMHO
Sample Collected: Chemical:	03/31/1993 PH (LABORATORY)	Findings:	7.930
Sample Collected: Chemical:	03/31/1993 TOTAL ALKALINITY (AS CACO3)	Findings:	106.000 MG/L
Sample Collected: Chemical:	03/31/1993 BICARBONATE ALKALINITY	Findings:	129.000 MG/L
Sample Collected: Chemical:	03/31/1993 PHOSPHATE	Findings:	.510 UG/L
Sample Collected: Chemical:	03/31/1993 TOTAL HARDNESS (AS CACO3)	Findings:	149.000 MG/L
Sample Collected: Chemical:	03/31/1993 CALCIUM	Findings:	36.400 MG/L
Sample Collected: Chemical:	03/31/1993 MAGNESIUM	Findings:	13,900 MG/L
Sample Collected: Chemical:	03/31/1993 SODIUM	Findings:	74,500 MG/L
Sample Collected: Chemical:	03/31/1993 POTASSIUM	Findings:	4.680 MG/L
Sample Collected: Chemical:	03/31/1993 CHLORIDE	Findings:	69.000 MG/L
Sample Collected: Chemical:	03/31/1993 FLUORIDE (TEMPERATURE DEPEN	Findings: DENT)	.270 MG/L
Sample Collected: Chemical:	03/31/1993 SILICA	Findings:	20.700 MG/L
Sample Collected: Chemical:	03/31/1993 IRON	Findings:	774.000 UG/L
Sample Collected: Chemical:	03/31/1993 MANGANESE	Findings;	195.000 UG/L
Sample Collected: Chemical:	03/31/1993 ALUMINUM	Findings:	733.000 UG/L
Sample Collected: Chemical:	03/31/1993 TOTAL DISSOLVED SOLIDS	Findings:	358.000 MG/L
Sample Collected: Chemical:	03/31/1993 LANGELIER INDEX @ SOURCE TEN	Findings: 1P.	.080.
Sample Collected: Chemical:	03/31/1993 NITRATE (AS NO3)	Findings:	4.500 MG/L
Sample Collected: Chemical:	03/31/1993 TURBIDITY (LAB)	Findings:	17.400 NTU
Sample Collected: Chemical:	03/31/1993 AGGRSSIVE INDEX (CORROSIVITY)	Findings:	11.500

Sample Collected: Chemical:	04/30/1993 COLOR	Findings:	141.000 UNITS
Sample Collected: Chemical:	04/30/1993 SPECIFIC CONDUCTANCE	Findings;	566,000 UMHO
Sample Collected: Chemical:	04/30/1993 PH (LABORATORY)	Findings:	7.710
Sample Collected: Chemical:	04/30/1993 TOTAL ALKALINITY (AS CACO3)	Findings:	106.000 MG/L
Sample Collected: Chemical:	04/30/1993 BICARBONATE ALKALINITY	Findings:	129.000 MG/L
Sample Collected: Chemical:	04/30/1993 PHOSPHATE	Findings:	.370 UG/L
Sample Collected: Chemical:	04/30/1993 TOTAL HARDNESS (AS CACO3)	Findings:	192.000 MG/L
Sample Collected; Chemical;	04/30/1993 CALCIUM	Findings:	61.200 MG/L
Sample Collected: Chemical:	04/30/1993 MAGNESIUM	Findings:	9,400 MG/L
Sample Collected: Chemical:	04/30/1993 SODIUM	Findings:	62.400 MG/L
Sample Collected: Chemical:	04/30/1993 POTASSIUM	Findings:	4.170 MG/L
Sample Collected: Chemical:	04/30/1993 CHLORIDE	Findings:	72.000 MG/L
Sample Collected: Chemical:	04/30/1993 FLUORIDE (TEMPERATURE DEPEN	Findings: IDENT)	.270 MG/L
Sample Collected: Chemical:	04/30/1993 SILICA	Findings:	21.100 MG/L
Sample Collected: Chemical:	04/30/1993 IRON	Findings:	938.000 UG/L
Sample Collected: Chemical:	04/30/1993 MANGANESE	Findings:	273.000 UG/L
Sample Collected: Chemical:	04/30/1993 ALUMINUM	Findings:	750.000 UG/L
Sample Collected: Chemical:	04/30/1993 TOTAL DISSOLVED SOLIDS	Findings:	366.000 MG/L
Sample Collected: Chemical:	04/30/1993 LANGELIER INDEX @ SOURCE TEN	Findings: MP.	.090
Sample Collected: Chemical:	04/30/1993 NITRATE (AS NO3)	Findings:	4.700 MG/L
Sample Collected: Chemical:	04/30/1993 TURBIDITY (LAB)	Findings:	10.500 NTU
Sample Collected: Chemical:	04/30/1993 AGGRSSIVE INDEX (CORROSIVITY	Findings: ')	11.500
Sample Collected: Chemical:	05/31/1993 COLOR	Findings:	133.000 UNITS
Sample Collected: Chemical:	05/31/1993 SPECIFIC CONDUCTANCE	Findings:	577.000 UMHO
Sample Collected: Chemical:	05/31/1993 PH (LABORATORY)	Findings:	7.860

Sample Collected: Chemical:	05/31/1993 TOTAL ALKALINITY (AS CACO3)	Findings;	111.000 MG/L
Sample Collected: Chemical:	05/31/1993 BICARBONATE ALKALINITY	Findings:	135.000 MG/L
Sample Collected: Chemical:	05/31/1993 PHOSPHATE	Findings:	.440 UG/L
Sample Collected: Chemical:	05/31/1993 TOTAL HARDNESS (AS CACO3)	Findings:	210.000 MG/L
Sample Collected: Chemical:	05/31/1993 CALCIUM	Findings;	75.200 MG/L
Sample Collected: Chemical:	05/31/1993 MAGNESIUM	Findings:	5.300 MG/L
Sample Collected: Chemical:	05/31/1993 SODIUM	Findings:	53.900 MG/L
Sample Collected: Chemical:	05/31/1993 POTASSIUM	Findings:	4.500 MG/L
Sample Collected: Chemical:	05/31/1993 CHLORIDE	Findings:	72.000 MG/L
Sample Collected: Chemical:	05/31/1993 FLUORIDE (TEMPERATURE DEPEN	Findings: DENT)	.260 MG/L
Sample Collected: Chemical:	05/31/1993 SILICA	Findings:	20.000 MG/L
Sample Collected: Chemical:	05/31/1993 IRON	Findings:	1690.000 UG/L
Sample Collected: Chemical:	05/31/1993 MANGANESE	Findings:	404.000 UG/L
Sample Collected: Chemical:	05/31/1993 ALUMINUM	Findings:	201.000 UG/L
Sample Collected: Chemical:	05/31/1993 TOTAL DISSOLVED SOLIDS	Findings:	379.000 MG/L
Sample Collected: Chemical:	05/31/1993 LANGELIER INDEX @ SOURCE TEM	Findings: 1P.	.340
Sample Collected: Chemical:	05/31/1993 NITRATE (AS NO3)	Findings:	4.200 MG/L
Sample Collected: Chemical:	05/31/1993 TURBIDITY (LAB)	Findings:	13.300 NTU
Sample Collected: Chemical:	05/31/1993 AGGRSSIVE INDEX (CORROSIVITY)	Findings:	11.800
Sample Collected: Chemical:	06/30/1993 COLOR	Findings:	224.000 UNITS
Sample Collected: Chemical:	06/30/1993 SPECIFIC CONDUCTANCE	Findings:	577.000 UMHO
Sample Collected: Chemical:	06/30/1993 PH (LABORATORY)	Findings:	7.680
Sample Collected: Chemical:	06/30/1993 TOTAL ALKALINITY (AS CACO3)	Findings:	116.000 MG/L
Sample Collected: Chemical:	06/30/1993 BICARBONATE ALKALINITY	Findings:	142.000 MG/L
Sample Collected: Chemical:	06/30/1993 PHOSPHATE	Findings:	.300 UG/L

Sample Collected: Chemical:	06/30/1993 TOTAL HARDNESS (AS CACO3)	Findings:	154.000 MG/L
Sample Collected: Chemical:	06/30/1993 CALCIUM	Findings:	44.400 MG/L
Sample Collected: Chemical:	06/30/1993 MAGNESIUM	Findings:	10.300 MG/L
Sample Collected: Chemical:	06/30/1993 SODIUM	Findings:	61.000 MG/L
Sample Collected: Chemical:	06/30/1993 POTASSIUM	Findings:	4.390 MG/L
Sample Collected: Chemical:	06/30/1993 CHLORIDE	Findings:	74.500 MG/L
Sample Collected: Chemical:	06/30/1993 FLUORIDE (TEMPERATURE DEPEN	Findings; IDENT)	.270 MG/L
Sample Collected: Chemical:	06/30/1993 SILICA	Findings:	18.800 MG/L
Sample Collected: Chemical:	06/30/1993 IRON	Findings:	1120.000 UG/L
Sample Collected: Chemical:	06/30/1993 MANGANESE	Findings:	344,000 UG/L
Sample Collected: Chemical:	06/30/1993 TOTAL DISSOLVED SOLIDS	Findings:	358.000 MG/L
Sample Collected: Chemical:	06/30/1993 LANGELIER INDEX @ SOURCE TEI	Findings: MP.	040
Sample Collected: Chemical:	06/30/1993 TURBIDITY (LAB)	Findings:	8.550 NTU
Sample Collected: Chemical:	06/30/1993 AGGRSSIVE INDEX (CORROSIVITY	Findings: ()	11.400
Sample Collected: Chemical:	07/31/1993 COLOR	Findings:	40.000 UNITS
Sample Collected: Chemical:	07/31/1993 SPECIFIC CONDUCTANCE	Findings:	591.000 UMHO
Sample Collected: Chemical:	07/31/1993 PH (LABORATORY)	Findings:	7.510
Sample Collected: Chemical:	07/31/1993 TOTAL ALKALINITY (AS CACO3)	Findings:	122.000 MG/L
Sample Collected: Chemical:	07/31/1993 BICARBONATE ALKALINITY	Findings:	149.000 MG/L
Sample Collected: Chemical:	07/31/1993 PHOSPHATE	Findings:	.310 UG/L
Sample Collected: Chemical:	07/31/1993 TOTAL HARDNESS (AS CACO3)	Findings:	160.000 MG/L
Sample Collected: Chemical:	07/31/1993 CALCIUM	Findings:	46.400 MG/L
Sample Collected: Chemical:	07/31/1993 MAGNESIUM	Findings:	10.600 MG/L
Sample Collected: Chemical:	07/31/1993 SODIUM	Findings:	65.800 MG/L
Sample Collected: Chemical:	07/31/1993 POTASSIUM	Findings:	4.220 MG/L

Sample Collected: Chemical:	07/31/1993 CHLORIDE	Findings:	75.800 MG/L
Sample Collected: Chemical:	07/31/1993 FLUORIDE (TEMPERATURE DEPENI	Findings: DENT)	.260 MG/L
Sample Collected: Chemical:	07/31/1993 SILICA	Findings:	18.800 MG/L
Sample Collected: Chemical:	07/31/1993 COPPER	Findings:	66.000 UG/L
Sample Collected: Chemical:	07/31/1993 MANGANESE	Findings:	297,000 UG/L
Sample Collected: Chemical:	07/31/1993 TOTAL DISSOLVED SOLIDS	Findings;	365,000 MG/L
Sample Collected: Chemical:	07/31/1993 LANGELIER INDEX @ SOURCE TEM	Findings: P.	170
Sample Collected: Chemical:	07/31/1993 TURBIDITY (LAB)	Findings:	2.420 NTU
Sample Collected: Chemical:	07/31/1993 AGGRSSIVE INDEX (CORROSIVITY)	Findings:	11.300
Sample Collected: Chemical:	08/31/1993 COLOR	Findings:	38.000 UNITS
Sample Collected: Chemical:	08/31/1993 ODOR THRESHOLD @ 60 C	Findings:	1.900 TON
Sample Collected: Chemical:	08/31/1993 SPECIFIC CONDUCTANCE	Findings:	580,000 UMHO
Sample Collected: Chemical:	08/31/1993 PH (LABORATORY)	Findings:	8.040
Sample Collected: Chemical:	08/31/1993 TOTAL ALKALINITY (AS CACO3)	Findings:	125.000 MG/L
Sample Collected: Chemical:	08/31/1993 BICARBONATE ALKALINITY	Findings:	153.000 MG/L
Sample Collected: Chemical:	08/31/1993 PHOSPHATE	Findings:	.350 UG/L
Sample Collected: Chemical:	08/31/1993 TOTAL HARDNESS (AS CACO3)	Findings:	192,000 MG/L
Sample Collected: Chemical:	08/31/1993 CALCIUM	Findings:	70.000 MG/L
Sample Collected: Chemical:	08/31/1993 MAGNESIUM	Findings:	4.100 MG/L
Sample Collected: Chemical:	08/31/1993 SODIUM	Findings:	64.400 MG/L
Sample Collected: Chemical:	08/31/1993 POTASSIUM	Findings;	4.070 MG/L
Sample Collected: Chemical:	08/31/1993 CHLORIDE	Findings:	74.800 MG/L
Sample Collected: Chemical:	08/31/1993 FLUORIDE (TEMPERATURE DEPEN	Findings: DENT)	.280 MG/L
Sample Collected: Chemical:	08/31/1993 SILICA	Findings:	17.500 MG/L
Sample Collected: Chemical:	08/31/1993 IRON	Findings:	123.000 UG/L

Sample Collected: Chemical:	08/31/1993 MANGANESE	Findings:	291.000 UG/L
Sample Collected: Chemical:	08/31/1993 TOTAL DISSOLVED SOLIDS	Findings:	344.000 MG/L
Sample Collected: Chemical:	08/31/1993 LANGELIER INDEX @ SOURCE TEM	Findings: P.	.550
Sample Collected: Chemical:	08/31/1993 TURBIDITY (LAB)	Findings:	2.140 NTU
Sample Collected: Chemical:	08/31/1993 AGGRSSIVE INDEX (CORROSIVITY)	Findings:	12,000
Sample Collected: Chemical:	10/31/1993 COLOR	Findings:	31.000 UNITS
Sample Collected: Chemical;	10/31/1993 SPECIFIC CONDUCTANCE	Findings:	687.000 UMHO
Sample Collected: Chemical:	10/31/1993 PH (LABORATORY)	Findings:	7.980
Sample Collected: Chemical:	10/31/1993 TOTAL ALKALINITY (AS CACO3)	Findings:	130.000 MG/L
Sample Collected: Chemical:	10/31/1993 BICARBONATE ALKALINITY	Findings:	159.000 MG/L
Sample Collected: Chemical:	10/31/1993 PHOSPHATE	Findings:	.450 UG/L
Sample Collected: Chemical:	10/31/1993 TOTAL HARDNESS (AS CACO3)	Findings:	165.000 MG/L
Sample Collected; Chemical:	10/31/1993 CALCIUM	Findings:	57,600 MG/L
Sample Collected: Chemical:	10/31/1993 MAGNESIUM	Findings:	5.000 MG/L
Sample Collected: Chemical:	10/31/1993 SODIUM	Findings:	64.100 MG/L
Sample Collected: Chemical:	10/31/1993 POTASSIUM	Findings:	4.940 MG/L
Sample Collected: Chemical:	10/31/1993 CHLORIDE	Findings:	79.300 MG/L
Sample Collected: Chemical:	10/31/1993 FLUORIDE (TEMPERATURE DEPEND	Findings: DENT)	.290 MG/L
Sample Collected: Chemical:	10/31/1993 SILICA	Findings:	18.300 MG/L
Sample Collected: Chemical:	10/31/1993 IRON	Findings:	199.000 UG/L
Sample Collected: Chemical:	10/31/1993 MANGANESE	Findings:	394.000 UG/L
Sample Collected: Chemical:	10/31/1993 TOTAL DISSOLVED SOLIDS	Findings:	377.000 MG/L
Sample Collected: Chemical;	10/31/1993 LANGELIER INDEX @ SOURCE TEM	Findings: P.	.420
Sample Collected: Chemical:	10/31/1993 TURBIDITY (LAB)	Findings:	1.610 NTU
Sample Collected: Chemical;	10/31/1993 AGGRSSIVE INDEX (CORROSIVITY)	Findings:	12.300

Sample Collected: Chemical:	11/30/1993 COLOR	Findings:	35.000 UNITS
Sample Collected: Chemical:	11/30/1993 SPECIFIC CONDUCTANCE	Findings:	662,000 UMHO
Sample Collected: Chemical:	11/30/1993 PH (LABORATORY)	Findings:	7.930
Sample Collected: Chemical:	11/30/1993 TOTAL ALKALINITY (AS CACO3)	Findings:	132.000 MG/L
Sample Collected: Chemical:	11/30/1993 BICARBONATE ALKALINITY	Findings;	161.000 MG/L
Sample Collected: Chemical:	11/30/1993 PHOSPHATE	Findings:	.500 UG/L
Sample Collected: Chemical:	11/30/1993 TOTAL HARDNESS (AS CACO3)	Findings;	172.000 MG/L
Sample Collected: Chemical:	11/30/1993 CALCIUM	Findings:	61.600 MG/L
Sample Collected: Chemical:	11/30/1993 MAGNESIUM	Findings:	4.300 MG/L
Sample Collected: Chemical:	11/30/1993 SODIUM	Findings:	70.600 MG/L
Sample Collected: Chemical:	11/30/1993 POTASSIUM	Findings:	4.570 MG/L
Sample Collected: Chemical:	11/30/1993 CHLORIDE	Findings:	79.900 MG/L
Sample Collected: Chemical:	11/30/1993 FLUORIDE (TEMPERATURE DEPER	Findings: NDENT)	.260 MG/L
Sample Collected: Chemical:	11/30/1993 SILICA	Findings:	19.100 MG/L
Sample Collected: Chemical:	11/30/1993 IRON	Findings:	186.000 UG/L
Sample Collected: Chemical:	11/30/1993 MANGANESE	Findings:	189.000 UG/L
Sample Collected: Chemical:	11/30/1993 TOTAL DISSOLVED SOLIDS	Findings:	383.000 MG/L
Sample Collected: Chemical:	11/30/1993 LANGELIER INDEX @ SOURCE TE	Findings: MP.	.410
Sample Collected: Chemical:	11/30/1993 TURBIDITY (LAB)	Findings;	2.330 NTU
Sample Collected: Chemical:	11/30/1993 AGGRSSIVE INDEX (CORROSIVITY	Findings: Y)	12.200
Sample Collected: Chemical:	12/31/1993 COLOR	Findings:	30.000 UNITS
Sample Collected: Chemical:	12/31/1993 SPECIFIC CONDUCTANCE	Findings:	677.000 UMHO
Sample Collected: Chemical:	12/31/1993 PH (LABORATORY)	Findings:	8.100
Sample Collected: Chemical:	12/31/1993 TOTAL ALKALINITY (AS CACO3)	Findings:	132.000 MG/L
Sample Collected: Chemical:	12/31/1993 BICARBONATE ALKALINITY	Findings:	161.000 MG/L
	•		

Sample Collected: Chemical:	12/31/1993 PHOSPHATE	Findings:	.360 UG/L
Sample Collected: Chemical:	12/31/1993 TOTAL HARDNESS (AS CACO3)	Findings:	187.000 MG/L
Sample Collected: Chemical:	12/31/1993 CALCIUM	Findings:	56.400 MG/L
Sample Collected: Chemical:	12/31/1993 MAGNESIUM	Findings:	11,000 MG/L
Sample Collected: Chemical:	12/31/1993 SODIUM	Findings:	69.300 MG/L
Sample Collected: Chemical:	12/31/1993 POTASSIUM	Findings:	4.320 MG/L
Sample Collected: Chemical:	12/31/1993 CHLORIDE	Findings:	83.700 MG/L
Sample Collected: Chemical:	12/31/1993 FLUORIDE (TEMPERATURE DEPEN	Findings: DENT)	.310 MG/L
Sample Collected: Chemical:	12/31/1993 SILICA	Findings:	19.300 MG/L
Sample Collected: Chemical:	12/31/1993 IRON	Findings:	197.000 UG/L
Sample Collected: Chemical:	12/31/1993 MANGANESE	Findings:	107.000 UG/L
Sample Collected: Chemical:	12/31/1993 TOTAL DISSOLVED SOLIDS	Findings:	395.000 MG/L
Sample Collected: Chemical:	12/31/1993 LANGELIER INDEX @ 60 C	Findings:	12.400
Sample Collected: Chemical:	12/31/1993 LANGELIER INDEX @ SOURCE TEM	Findings; MP.	.540
Sample Collected: Chemical:	12/31/1993 TURBIDITY (LAB)	Findings:	2.390 NTU
Sample Collected: Chemical:	12/31/1993 AGGRSSIVE INDEX (CORROSIVITY	Findings:	12.400
Sample Collected: Chemical:	02/28/1994 COLOR	Findings:	31.000 UNITS
Sample Collected: Chemical:	02/28/1994 SPECIFIC CONDUCTANCE	Findings:	687.000 UMHO
Sample Collected: Chemical:	02/28/1994 PH (LABORATORY)	Findings:	8.380
Sample Collected: Chemical:	02/28/1994 TOTAL ALKALINITY (AS CACO3)	Findings:	143.000 MG/L
Sample Collected: Chemical:	02/28/1994 BICARBONATE ALKALINITY	Findings:	160.000 MG/L
Sample Collected: Chemical:	02/28/1994 CARBONATE ALKALINITY	Findings;	7.200 MG/L
Sample Collected: Chemical:	02/28/1994 PHOSPHATE	Findings:	.370 UG/L
Sample Collected: Chemical:	02/28/1994 TOTAL HARDNESS (AS CACO3)	Findings:	181,000 MG/L
Sample Collected: Chemical:	02/28/1994 CALCIUM	Findings:	60.000 MG/L

Sample Collected: Chemical:	02/28/1994 MAGNESIUM	Findings:	7.400 MG/L
Sample Collected: Chemical:	02/28/1994 SODIUM	Findings:	72.100 MG/L
Sample Collected: Chemical:	02/28/1994 POTASSIUM	Findings:	4.730 MG/L
Sample Collected: Chemical:	02/28/1994 CHLORIDE	Findings:	81.400 MG/L
Sample Collected: Chemical:	02/28/1994 FLUORIDE (TEMPERATURE DEPENI	Findings: DENT)	.290 MG/L
Sample Collected: Chemical:	02/28/1994 SILICA	Findings:	19.300 MG/L
Sample Collected: Chemical:	02/28/1994 IRON	Findings:	202.000 UG/L
Sample Collected: Chemical:	02/28/1994 MANGANESE	Findings:	113,000 UG/L
Sample Collected: Chemical:	02/28/1994 TOTAL DISSOLVED SOLIDS	Findings:	417.000 MG/L
Sample Collected: Chemical:	02/28/1994 LANGELIER INDEX @ SOURCE TEM	Findings:	.880
Sample Collected; Chemical:	02/28/1994 TURBIDITY (LAB)	Findings:	2.100 NTU
Sample Collected; Chemical:	02/28/1994 AGGRSSIVE INDEX (CORROSIVITY)	Findings:	12.700
Sample Collected: Chemical:	03/31/1994 COLOR	Findings:	31.000 UNITS
Sample Collected: Chemical:	03/31/1994 SPECIFIC CONDUCTANCE	Findings:	698.000 UMHO
Sample Collected: Chemical:	03/31/1994 PH (LABORATORY)	Findings:	8.290
Sample Collected: Chemical;	03/31/1994 TOTAL ALKALINITY (AS CACO3)	Findings:	137.000 MG/L
Sample Collected; Chemical:	03/31/1994 BICARBONATE ALKALINITY	Findings:	167.000 MG/L
Sample Collected: Chemical:	03/31/1994 PHOSPHATE	Findings:	.640 UG/L
Sample Collected: Chemical;	03/31/1994 TOTAL HARDNESS (AS CACO3)	Findings:	200.000 MG/L
Sample Collected: Chemical:	03/31/1994 CALCIUM	Findings:	71.200 MG/L
Sample Collected: Chemical:	03/31/1994 MAGNESIUM	Findings:	5.300 MG/L
Sample Collected; Chemical;	03/31/1994 SODIUM	Findings:	68.400 MG/L
Sample Collected: Chemical:	03/31/1994 POTASSIUM	Findings:	4.330 MG/L
Sample Collected: Chemical:	03/31/1994 CHLORIDE	Findings:	81.700 MG/L
Sample Collected: Chemical:	03/31/1994 FLUORIDE (TEMPERATURE DEPEN	Findings: DENT)	.280 MG/L

Sample Collected: Chemical:	03/31/1994 SILICA	Findings:	19.300 MG/L
Sample Collected: Chemical:	03/31/1994 MANGANESE	Findings;	118.000 UG/L
Sample Collected: Chemical:	03/31/1994 TOTAL DISSOLVED SOLIDS	Findings:	420.000 MG/L
Sample Collected: Chemical:	03/31/1994 LANGELIER INDEX @ SOURCE TEN	Findings; 1P.	.840
Sample Collected: Chemical:	03/31/1994 TURBIDITY (LAB)	Findings:	2.260 NTU
Sample Collected: Chemical:	03/31/1994 AGGRSSIVE INDEX (CORROSIVITY)	Findings:	12.700
Sample Collected: Chemical:	04/30/1994 COLOR	Findings:	25.000 UNITS
Sample Collected: Chemical:	04/30/1994 SPECIFIC CONDUCTANCE	Findings:	741.000 UMHO
Sample Collected: Chemical:	04/30/1994 PH (LABORATORY)	Findings:	8.190
Sample Collected: Chemical:	04/30/1994 TOTAL ALKALINITY (AS CACO3)	Findings:	130.000 MG/L
Sample Collected: Chemical:	04/30/1994 BICARBONATE ALKALINITY	Findings;	158.000 MG/L
Sample Collected: Chemical:	04/30/1994 PHOSPHATE	Findings;	.550 UG/L
Sample Collected: Chemical:	04/30/1994 TOTAL HARDNESS (AS CACO3)	Findings:	213.000 MG/L
Sample Collected: Chemical:	04/30/1994 CALCIUM	Findings:	65.200 MG/L
Sample Collected: Chemical:	04/30/1994 MAGNESIUM	Findings:	12.000 MG/L
Sample Collected: Chemical:	04/30/1994 SODIUM	Findings:	70.200 MG/L
Sample Collected: Chemical:	04/30/1994 POTASSIUM	Findings:	4.810 MG/L
Sample Collected: Chemical:	04/30/1994 CHLORIDE	Findings:	86.400 MG/L
Sample Collected: Chemical:	04/30/1994 FLUORIDE (TEMPERATURE DEPEN	Findings: DENT)	.300 MG/L
Sample Collected: Chemical:	04/30/1994 SILICA	Findings:	17.100 MG/L
Sample Collected: Chemical:	04/30/1994 IRON	Findings:	105.000 UG/L
Sample Collected: Chemical;	04/30/1994 MANGANESE	Findings:	137.000 UG/L
Sample Collected: Chemical:	04/30/1994 TOTAL DISSOLVED SOLIDS	Findings:	447.000 MG/L
Sample Collected: Chemical:	04/30/1994 LANGELIER INDEX @ SOURCE TEM	Findings: MP.	.680
Sample Collected: Chemical:	04/30/1994 TURBIDITY (LAB)	Findings:	1.910 NTU

Sample Collected: Chemical:	04/30/1994 AGGRSSIVE INDEX (CORROSIVITY)	Findings:	12.500
Sample Collected: Chemical:	05/31/1994 COLOR	Findings:	39.000 UNITS
Sample Collected: Chemical:	05/31/1994 SPECIFIC CONDUCTANCE	Findings:	724.000 UMHO
Sample Collected: Chemical:	05/31/1994 PH (LABORATORY)	Findings:	8.230
Sample Collected: Chemical:	05/31/1994 TOTAL ALKALINITY (AS CACO3)	Findings:	138.000 MG/L
Sample Collected: Chemical:	05/31/1994 BICARBONATE ALKALINITY	Findings:	168.000 MG/L
Sample Collected: Chemical:	05/31/1994 PHOSPHATE	Findings:	.370 UG/L
Sample Collected: Chemical:	05/31/1994 TOTAL HARDNESS (AS CACO3)	Findings:	208,000 MG/L
Sample Collected: Chemical:	05/31/1994 CALCIUM	Findings:	63.600 MG/L
Sample Collected: Chemical:	05/31/1994 MAGNESIUM	Findings:	11.800 MG/L
Sample Collected: Chemical:	05/31/1994 SODIUM	Findings:	69.600 MG/L
Sample Collected: Chemical:	05/31/1994 POTASSIUM	Findings:	4.710 MG/L
Sample Collected: Chemical:	05/31/1994 CHLORIDE	Findings:	83.300 MG/L
Sample Collected: Chemical:	05/31/1994 FLUORIDE (TEMPERATURE DEPEN	Findings: DENT)	.320 MG/L
Sample Collected: Chemical:	05/31/1994 SILICA	Findings:	16,000 MG/L
Sample Collected: Chemical:	05/31/1994 IRON	Findings:	131.000 UG/L
Sample Collected: Chemical:	05/31/1994 TOTAL DISSOLVED SOLIDȘ	Findings:	446.000 MG/L
Sample Collected: Chemical:	05/31/1994 LANGELIER INDEX @ SOURCE TEM	Findings: MP.	.730
Sample Collected: Chemical:	05/31/1994 TURBIDITY (LAB)	Findings:	2.750 NTU
Sample Collected: Chemical:	05/31/1994 AGGRSSIVE INDEX (CORROSIVITY	Findings:)	12.600
Sample Collected: Chemical:	06/30/1994 COLOR	Findings:	57.000 UNITS
Sample Collected: Chemical:	06/30/1994 SPECIFIC CONDUCTANCE	Findings:	753.000 UMHO
Sample Collected: Chemical:	06/30/1994 PH (LABORATORY)	Findings:	8.210
Sample Collected: Chemical:	06/30/1994 TOTAL ALKALINITY (AS CACO3)	Findings:	139.000 MG/L
Sample Collected; Chemical;	06/30/1994 BICARBONATE ALKALINITY	Findings:	170.000 MG/L

Sample Collected: Chemical:	06/30/1994 PHOSPHATE	Findings:	.400 UG/L
Sample Collected: Chemical:	06/30/1994 TOTAL HARDNESS (AS CACO3)	Findings:	199.000 MG/L
Sample Collected: Chemical:	06/30/1994 CALCIUM	Findings:	71.200 MG/L
Sample Collected: Chemical:	06/30/1994 MAGNESIUM	Findings:	5.000 MG/L
Sample Collected: Chemical:	06/30/1994 SODIUM	Findings:	77.200 MG/L
Sample Collected: Chemical:	06/30/1994 POTASSIUM	Findings:	4.730 MG/L
Sample Collected: Chemical:	06/30/1994 CHLORIDE	Findings:	89.000 MG/L
Sample Collected: Chemical:	06/30/1994 FLUORIDE (TEMPERATURE DEPEN	Findings: DENT)	,320 MG/L
Sample Collected: Chemical:	06/30/1994 SILICA	Findings:	14.500 MG/L
Sample Collected: Chemical:	06/30/1994 IRON	Findings:	178.000 UG/L
Sample Collected: Chemical:	06/30/1994 MANGANESE	Findings:	473.000 UG/L
Sample Collected: Chemical:	06/30/1994 TOTAL DISSOLVED SOLIDS	Findings:	462.000 MG/L
Sample Collected: Chemical:	06/30/1994 LANGELIER INDEX @ SOURCE TEN	Findings: MP	.760
Sample Collected: Chemical:	06/30/1994 TURBIDITY (LAB)	Findings:	3.660 NTU
Sample Collected: Chemical:	06/30/1994 AGGRSSIVE INDEX (CORROSIVITY	Findings:	12.600
Sample Collected: Chemical:	07/31/1994 COLOR	Findings:	46.000 UNITS
Sample Collected: Chemical:	07/31/1994 SPECIFIC CONDUCTANCE	Findings:	753.000 UMHO
Sample Collected: Chemical:	07/31/1994 PH (LABORATORY)	Findings:	8,100
Sample Collected: Chemical:	07/31/1994 TOTAL ALKALINITY (AS CACO3)	Findings:	137.000 MG/L
Sample Collected; Chemical:	07/31/1994 BICARBONATE ALKALINITY	Findings:	167,000 MG/L
Sample Collected: Chemical:	07/31/1994 PHOSPHATE	Findings:	.530 UG/L
Sample Collected: Chemical:	07/31/1994 TOTAL HARDNESS (AS CACO3)	Findings:	239.000 MG/L
Sample Collected: Chemical:	07/31/1994 CALCIUM	Findings;	86.800 MG/L
Sample Collected: Chemical:	07/31/1994 MAGNESIUM	Findings:	5.300 MG/L
Sample Collected: Chemical:	07/31/1994 SODIUM	Findings:	78.200 MG/L

Sample Collected: Chemical:	07/31/1994 POTASSIUM	Findings:	4.550 MG/L
Sample Collected: Chemical:	07/31/1994 CHLORIDE	Findings:	92.200 MG/L
Sample Collected: Chemical:	07/31/1994 FLUORIDE (TEMPERATURE DEPEN	Findings: DENT)	.320 MG/L
Sample Collected: Chemical:	07/31/1994 SILICA	Findings:	13.800 MG/L
Sample Collected: Chemical:	07/31/1994 ARSENIC	Findings:	3.200 UG/L
Sample Collected: Chemical:	07/31/1994 IRON	Findings:	242.000 UG/L
Sample Collected: Chemical:	07/31/1994 MANGANESE	Findings:	762.000 UG/L
Sample Collected: Chemical:	07/31/1994 TOTAL DISSOLVED SOLIDS	Findings:	472.000 MG/L
Sample Collected: Chemical:	07/31/1994 LANGELIER INDEX @ SOURCE TEA	Findings: MP.	.730
Sample Collected: Chemical:	07/31/1994 TURBIDITY (LAB)	Findings:	2.820 NTU
Sample Collected: Chemical:	07/31/1994 AGGRSSIVE INDEX (CORROSIVITY	Findings:)	12.600
Sample Collected: Chemical:	08/31/1994 COLOR	Findings:	120.000 UNITS
Sample Collected: Chemical:	08/31/1994 SPECIFIC CONDUCTANCE	Findings:	678.000 UMHO
Sample Collected: Chemical:	08/31/1994 PH (LABORATORY)	Findings:	8.090
Sample Collected: Chemical:	08/31/1994 TOTAL ALKALINITY (AS CACO3)	Findings:	137.000 MG/L
Sample Collected: Chemical:	08/31/1994 BICARBONATE ALKALINITY	Findings:	167.000 MG/L
Sample Collected: Chemical:	08/31/1994 PHOSPHATE	Findings:	.500 UG/L
Sample Collected: Chemical:	08/31/1994 TOTAL HARDNESS (AS CACO3)	Findings:	202.000 MG/L
Sample Collected: Chemical:	08/31/1994 CALCIUM	Findings:	54.800 MG/L
Sample Collected: Chemical:	08/31/1994 MAGNESIUM	Findings:	15.600 MG/L
Sample Collected: Chemical:	08/31/1994 SODIUM	Findings:	79.800 MG/L
Sample Collected: Chemical:	08/31/1994 POTASSIUM	Findings;	5.420 MG/L
Sample Collected: Chemical:	08/31/1994 CHLORIDE	Findings:	88.300 MG/L
Sample Collected: Chemical:	08/31/1994 FLUORIDE (TEMPERATURE DEPE	Findings: NDENT)	.330 MG/L
Sample Collected: Chemical:	08/31/1994 SILICA	Findings:	14.100 MG/L

Sample Collected: Chemical:	08/31/1994 IRON	Findings:	233.000 UG/L
Sample Collected: Chemical:	08/31/1994 MANGANESE	Findings:	1080.000 UG/L
Sample Collected: Chemical:	08/31/1994 TOTAL DISSOLVED SOLIDS	Findings:	473.000 MG/L
Sample Collected: Chemical:	08/31/1994 LANGELIER INDEX @ SOURCE TEI	Findings: MP.	.520
Sample Collected: Chemical:	08/31/1994 TURBIDITY (LAB)	Findings:	6.070 NTU
Sample Collected: Chemical:	08/31/1994 AGGRSSIVE INDEX (CORROSIVITY	Findings:	12,400
Sample Collected: Chemical:	09/30/1994 COLOR	Findings:	113.000 UNITS
Sample Collected: Chemical:	09/30/1994 ODOR THRESHOLD @ 60 C	Findings:	1.400 TON
Sample Collected: Chemical:	09/30/1994 SPECIFIC CONDUCTANCE	Findings:	782.000 UMHO
Sample Collected: Chemical:	09/30/1994 PH (LABORATORY)	Findings:	8.130
Sample Collected: Chemical:	09/30/1994 TOTAL ALKALINITY (AS CACO3)	Findings:	125.000 MG/L
Sample Collected: Chemical:	09/30/1994 BICARBONATE ALKALINITY	Findings:	153.000 MG/L
Sample Collected: Chemical:	09/30/1994 PHOSPHATE	Findings:	.410 UG/L
Sample Collected: Chemical:	09/30/1994 TOTAL HARDNESS (AS CACO3)	Findings:	227.000 MG/L
Sample Collected: Chemical:	09/30/1994 CALCIUM	Findings:	59.200 MG/L
Sample Collected: Chemical:	09/30/1994 MAGNESIUM	Findings:	19.000 MG/L
Sample Collected: Chemical:	09/30/1994 SODIUM	Findings;	81.800 MG/L
Sample Collected: Chemical:	09/30/1994 POTASSIUM	Findings:	4.410 MG/L
Sample Collected: Chemical:	09/30/1994 CHLORIDE	Findings:	97.000 MG/L
Sample Collected: Chemical:	09/30/1994 FLUORIDE (TEMPERATURE DEPE	Findings: NDENT)	.310 MG/L
Sample Collected: Chemical;	09/30/1994 SILICA	Findings:	11.800 MG/L
Sample Collected: Chemical:	09/30/1994 IRON	Findings:	903.000 UG/L
Sample Collected: Chemical:	09/30/1994 MANGANESE	Findings:	969.000 UG/L
Sample Collected: Chemical;	09/30/1994 TOTAL DISSOLVED SOLIDS	Findings:	481.000 MG/L
Sample Collected: Chemical:	09/30/1994 LANGELIER INDEX @ SOURCE TI	Findings: EMP.	.550

Samp Chem	ole Collected: nical:	09/30/1994 TURBIDITY (LAB)	Findings:	6.270 NTU
Samp Chem	ole Collected; nical;	09/30/1994 AGGRSSIVE INDEX (CORROSIVITY)	Findings:	12.400
Samp Chem	ele Collected: nical:	10/31/1994 COLOR	Findings:	37.000 UNITS
Samp Chem	le Collected: nicat:	10/31/1994 SPECIFIC CONDUCTANCE	Findings:	830.000 UMHO
Samp Chem	le Collected: lical:	10/31/1994 PH (LABORATORY)	Findings:	8.280
Samp Chem	le Coffected: lical:	10/31/1994 TOTAL ALKALINITY (AS CACO3)	Findings:	134.000 MG/L
Samp Chem	le Collected: ical:	10/31/1994 BICARBONATE ALKALINITY	Findings:	163.000 MG/L
Samp Chem	le Collected: ical:	10/31/1994 PHOSPHATE	Findings:	.338 UG/L
Samp Chem	le Collected: ical:	10/31/1994 TOTAL HARDNESS (AS CACO3)	Findings:	208.000 MG/L
Samp Chem	le Collected: lcal:	10/31/1994 CALCIUM	Findings:	74.000 MG/L
Samp Chem	le Collected: ical:	10/31/1994 MAGNESIUM	Findings:	5.500 MG/L
Samp Chem	le Collected: ícal:	10/31/1994 SODIUM	Findings:	84.000 MG/L
Sampi Chem	le Collected: ical:	10/31/1994 POTASSIUM	Findings:	5.050 MG/L
Samp Chem	le Collected: ical:	10/31/1994 CHLORIDE	Findings:	101.000 MG/L
Samp Chem	le Collected: ical:	10/31/1994 FLUORIDE (TEMPERATURE DEPENI	Findings: DENT)	.360 MG/L
Sampi Chem	le Collected: ical:	10/31/1994 SILICA	Findings:	11.600 MG/L
Sampi Chem	le Collected: ical:	10/31/1994 IRON	Findings:	243.000 UG/L
Sampl Chem	le Collected: ical:	10/31/1994 MANGANESE	Findings:	372.000 UG/L
Sampl Chem	le Collected: ical:	10/31/1994 TOTAL DISSOLVED SOLIDS	Findings:	495.000 MG/L
Sampl Chem	le Collected; lcal:	10/31/1994 LANGELIER INDEX @ SOURCE TEM	Findings: P.	.830
Sampl Chem	le Collected: ical:	10/31/1994 TURBIDITY (LAB)	Findings:	2.760 NTU
Sampl Chemi	le Collected: ical:	11/30/1994 COLOR	Findings:	43.000 UNITS
Sampl Chemi	le Collected: ical:	11/30/1994 SPECIFIC CONDUCTANCE	Findings:	790.000 UMHO
Sampl Chemi	le Collected: ical:	11/30/1994 PH (LABORATORY)	Findings:	7.940
Sampl Chemi	le Collected: ical:	11/30/1994 TOTAL ALKALINITY (AS CACO3)	Findings:	138.000 MG/L

Sample Collected: Chemical:	11/30/1994 BICARBONATE ALKALINITY	Findings:	168.000 MG/L
Sample Collected: Chemical:	11/30/1994 PHOSPHATE	Findings:	.680 UG/L
Sample Collected: Chemical:	11/30/1994 TOTAL HARDNESS (AS CACO3)	Findings;	209,000 MG/L
Sample Collected: Chemical:	11/30/1994 CALCIUM	Findings:	47.200 MG/L
Sample Collected: Chemical:	11/30/1994 MAGNESIUM	Findings:	21.800 MG/L
Sample Collected: Chemical:	11/30/1994 SODIUM	Findings;	75.700 MG/L
Sample Collected: Chemical:	11/30/1994 POTASSIUM	Findings:	4.890 MG/L
Sample Collected: Chemical:	11/30/1994 CHLORIDE	Findings;	97.600 MG/L
Sample Collected: Chemical:	11/30/1994 FLUORIDE (TEMPERATURE DEPEN	Findings: IDENT)	.360 MG/L
Sample Collected: Chemical:	11/30/1994 SILICA	Findings:	13.600 MG/L
Sample Collected: Chemical:	11/30/1994 IRON	Findings:	162.000 UG/L
Sample Collected: Chemical:	11/30/1994 MANGANESE	Findings:	234.000 UG/L
Sample Collected: Chemical:	11/30/1994 TOTAL DISSOLVED SOLIDS	Findings:	484,000 MG/L
Sample Collected: Chemical:	11/30/1994 LANGELIER INDEX @ SOURCE TEN	Findings: MP.	.310
Sample Collected: Chemical:	11/30/1994 TURBIDITY (LAB)	Findings:	2.820 NTU
Sample Collected: Chemical:	11/30/1994 AGGRSSIVE INDEX (CORROSIVITY	Findings:	12.200
Sample Collected: Chemical:	12/31/1994 COLOR	Findings:	44.000 UNITS
Sample Collected: Chemical:	12/31/1994 SPECIFIC CONDUCTANCE	Findings:	856.000 UMHO
Sample Collected: Chemical:	12/31/1994 PH (LABORATORY)	Findings:	8,170
Sample Collected: Chemical:	12/31/1994 TOTAL ALKALINITY (AS CACO3)	Findings:	125.000 MG/L
Sample Collected: Chemical:	12/31/1994 BICARBONATE ALKALINITY	Findings:	153.000 MG/L
Sample Collected: Chemical:	12/31/1994 PHOSPHATE	Findings:	.370 UG/L
Sample Collected: Chemical:	12/31/1994 TOTAL HARDNESS (AS CACO3)	Findings:	226.000 MG/L
Sample Collected: Chemical:	12/31/1994 CALCIUM	Findings:	47.600 MG/L
Sample Collected: Chemical:	12/31/1994 MAGNESIUM	Findings:	25.700 MG/L

Sample Collected: Chemical:	12/31/1994 SODIUM	Findings:	88.000 MG/L
Sample Collected: Chemical:	12/31/1994 POTASSIUM	Findings:	5.140 MG/L
Sample Collected: Chemical:	12/31/1994 CHLORIDE	Findings:	118.000 MG/L
Sample Collected: Chemical:	12/31/1994 SILICA	Findings:	14.600 MG/L
Sample Collected: Chemical:	12/31/1994 COPPER	Findings:	51.700 UG/L
Sample Collected: Chemical:	12/31/1994 IRON	Findings:	114.000 UG/L
Sample Collected: Chemical:	12/31/1994 MANGANESE	Findings:	121.000 UG/L
Sample Collected: Chemical:	12/31/1994 TOTAL DISSOLVED SOLIDS	Findings:	519.000 MG/L
Sample Collected: Chemical:	12/31/1994 LANGELIER INDEX @ SOURCE TEM	Findings: P.	.500
Sample Collected: Chemical:	12/31/1994 TURBIDITY (LAB)	Findings:	4.140 NTU
Sample Collected: Chemical:	12/31/1994 AGGRSSIVE INDEX (CORROSIVITY)	Findings:	12.300
Sample Collected: Chemical:	01/31/1995 COLOR	Findings:	46.000 UNITS
Sample Collected: Chemical:	01/31/1995 SPECIFIC CONDUCTANCE	Findings:	805.000 UMHO
Sample Collected: Chemical:	01/31/1995 PH (LABORATORY)	Findings:	8.120
Sample Collected: Chemical:	01/31/1995 TOTAL ALKALINITY (AS CACO3)	Findings:	140.000 MG/L
Sample Collected: Chemical:	01/31/1995 BICARBONATE ALKALINITY	Findings:	171.000 MG/L
Sample Collected: Chemical:	01/31/1995 PHOSPHATE	Findings:	.630 UG/L
Sample Collected: Chemical:	01/31/1995 TOTAL HARDNESS (AS CACO3)	Findings:	219.000 MG/L
Sample Collected: Chemical:	01/31/1995 CALCIUM	Findings:	47.200 MG/L
Sample Collected: Chemical:	01/31/1995 MAGNESIUM	Findings:	24.200 MG/L
Sample Collected: Chemical:	01/31/1995 SODIUM	Findings:	83.200 MG/L
Sample Collected: Chemical:	01/31/1995 POTASSIUM	Findings:	4.910 MG/L
Sample Collected: Chemical:	01/31/1995 CHLORIDE	Findings:	97.000 MG/L
Sample Collected: Chemical:	01/31/1995 FLUORIDE (TEMPERATURE DEPENI	Findings: DENT)	.350 MG/L
Sample Collected: Chemical:	01/31/1995 SILICA	Findings:	7.270 MG/L

Sample Collected: Chemical:	01/31/1995 IRON	Findings:	186.000 UG/L
Sample Collected: Chemical:	01/31/1995 MANGANESE	Findings:	241.000 UG/L
Sample Collected: Chemical:	01/31/1995 ALUMINUM	Findings:	53.900 UG/L
Sample Collected: Chemical:	01/31/1995 TOTAL DISSOLVED SOLIDS	Findings:	503.000 MG/L
Sample Collected: Chemical:	01/31/1995 LANGELIER INDEX @ SOURCE TEM	Findings: P.	.490
Sample Collected: Chemical:	01/31/1995 TURBIDITY (LAB)	Findings:	5.030 NTU
Sample Collected: Chemical:	01/31/1995 AGGRSSIVE INDEX (CORROSIVITY)	Findings:	12.300
Sample Collected: Chemical:	03/31/1995 COLOR	Findings:	162,000 UNITS
Sample Collected: Chemical:	03/31/1995 SPECIFIC CONDUCTANCE	Findings:	596.000 UMHO
Sample Collected: Chemical:	03/31/1995 PH (LABORATORY)	Findings:	7.690
Sample Collected: Chemical:	03/31/1995 TOTAL ALKALINITY (AS CACO3)	Findings:	104.000 MG/L
Sample Collected: Chemical:	03/31/1995 BICARBONATE ALKALINITY	Findings:	127.000 MG/L
Sample Collected: Chemical:	03/31/1995 PHOSPHATE	Findings:	.760 UG/L
Sample Collected: Chemical:	03/31/1995 TOTAL HARDNESS (AS CACO3)	Findings:	156.000 MG/L
Sample Collected: Chemical:	03/31/1995 CALCIUM	Findings:	35.100 MG/L
Sample Collected: Chemical:	03/31/1995 MAGNESIUM	Findings;	16.400 MG/L
Sample Collected: Chemical:	03/31/1995 SODIUM	Findings:	61,300 MG/L
Sample Collected: Chemical:	03/31/1995 POTASSIUM	Findings:	4.500 MG/L
Sample Collected: Chemical:	03/31/1995 CHLORIDE	Findings:	82.300 MG/L
Sample Collected: Chemical:	03/31/1995 FLUORIDE (TEMPERATURE DEPEN	Findings: DENT)	.270 MG/L
Sample Collected: Chemical:	03/31/1995 SILICA	Findings;	17.600 MG/L
Sample Collected: Chemical:	03/31/1995 IRON	Findings:	549.000 UG/L
Sample Collected: Chemical:	03/31/1995 MANGANESE	Findings:	321.000 UG/L
Sample Collected: Chemical:	03/31/1995 TOTAL DISSOLVED SOLIDS	Findings:	390.000 MG/L
Sample Collected: Chemical:	03/31/1995 LANGELIER INDEX @ SOURCE TEM	Findings: MP.	180

Sample Collected: Chemical:	03/31/1995 TURBIDITY (LAB)	Findings:	27.000 NTU
Sample Collected: Chemical:	03/31/1995 AGGRSSIVE INDEX (CORROSIVITY)	Findings:	11.700
Sample Collected: Chemical:	04/30/1995 COLOR	Findings;	92.000 UNITS
Sample Collected: Chemical:	04/30/1995 SPECIFIC CONDUCTANCE	Findings:	543.000 UMHO
Sample Collected: Chemical:	04/30/1995 PH (LABORATORY)	Findings:	8.190
Sample Collected: Chemical:	04/30/1995 TOTAL ALKALINITY (AS CACO3)	Findings:	93.000 MG/L
Sample Collected: Chemical:	04/30/1995 BICARBONATE ALKALINITY	Findings:	114.000 MG/L
Sample Collected: Chemical:	04/30/1995 PHOSPHATE	Findings:	.460 UG/L
Sample Collected: Chemical:	04/30/1995 TOTAL HARDNESS (AS CACO3)	Findings:	154.000 MG/L
Sample Collected: Chemical:	04/30/1995 CALCIUM	Findings;	35.000 MG/L
Sample Collected: Chemical:	04/30/1995 MAGNESIUM	Findings:	16.000 MG/L
Sample Collected: Chemical:	04/30/1995 SODIUM	Findings:	55.200 MG/L
Sample Collected: Chemical:	04/30/1995 POTASSIUM	Findings:	3.680 MG/L
Sample Collected: Chemical:	04/30/1995 CHLORIDE	Findings:	65.600 MG/L
Sample Collected: Chemical:	04/30/1995 FLUORIDE (TEMPERATURE DEPENI	Findings: DENT)	.250 MG/L
Sample Collected: Chemical:	04/30/1995 SILICA	Findings:	19.200 MG/L
Sample Collected: Chemical:	04/30/1995 IRON	Findings:	270.000 UG/L
Sample Collected: Chemical:	04/30/1995 MANGANESE	Findings:	363.000 UG/L
Sample Collected: Chemical:	04/30/1995 ALUMINUM	Findings:	414.000 UG/L
Sample Collected: Chemical:	04/30/1995 TOTAL DISSOLVED SOLIDS	Findings:	356.000 MG/L
Sample Collected: Chemical:	04/30/1995 LANGELIER INDEX @ SOURCE TEM	Findings: IP.	.270
Sample Collected: Chemical:	04/30/1995 TURBIDITY (LAB)	Findings:	11.200 NTU
Sample Collected: Chemical:	04/30/1995 AGGRSSIVE INDEX (CORROSIVITY)	Findings:	12.100
Sample Collected: Chemical:	05/31/1995 COLOR	Findings:	68.000 UNITS
Sample Collected: Chemical:	05/31/1995 SPECIFIC CONDUCTANCE	Findings:	550.000 UMHO

Sample Collected: Chemical:	05/31/1995 PH (LABORATORY)	Findings:	7.830
Sample Collected: Chemical:	05/31/1995 TOTAL ALKALINITY (AS CACO3)	Findings:	104.000 MG/L
Sample Collected: Chemical:	05/31/1995 BICARBONATE ALKALINITY	Findings:	127.000 MG/L
Sample Collected: Chemical:	05/31/1995 PHOSPHATE	Findings:	.400 UG/L
Sample Collected: Chemical:	05/31/1995 TOTAL HARDNESS (AS CACO3)	Findings:	157.000 MG/L
Sample Collected: Chemical:	05/31/1995 CALCIUM	Findings:	37.800 MG/L
Sample Collected: Chemical:	05/31/1995 MAGNESIUM	Findings:	15.000 MG/L
Sample Collected: Chemical:	05/31/1995 SODIUM	Findings:	56.900 MG/L
Sample Collected: Chemical:	05/31/1995 POTASSIUM	Findings:	3.990 MG/L
Sample Collected: Chemical:	05/31/1995 CHLORIDE	Findings:	66.500 MG/L
Sample Collected: Chemical:	05/31/1995 FLUORIDE (TEMPERATURE DEPEN	Findings: IDENT)	.240 MG/L
Sample Collected: Chemical:	05/31/1995 SILICA	Findings:	19.500 MG/L
Sample Collected: Chemical:	05/31/1995 COPPER	Findings:	58.100 UG/L
Sample Collected: Chemical:	05/31/1995 IRON	Findings:	132.000 UG/L
Sample Collected: Chemical:	05/31/1995 MANGANESE	Findings:	407.000 UG/L
Sample Collected: Chemical:	05/31/1995 ALUMINUM	Findings:	94.400 UG/L
Sample Collected: Chemical:	05/31/1995 TOTAL DISSOLVED SOLIDS	Findings:	375.000 MG/L
Sample Collected: Chemical:	05/31/1995 LANGELIER INDEX @ SOURCE TEI	Findings: MP.	010
Sample Collected: Chemical;	05/31/1995 NITRATE (AS NO3)	Findings:	2.030 MG/L
Sample Collected: Chemical:	05/31/1995 TURBIDITY (LAB)	Findings:	4.120 NTU
Sample Collected: Chemical:	05/31/1995 AGGRSSIVE INDEX (CORROSIVITY	Findings: ()	11.800
Sample Collected: Chemical:	06/30/1995 COLOR	Findings:	64.000 UNITS
Sample Collected: Chemical:	06/30/1995 SPECIFIC CONDUCTANCE	Findings:	548.000 UMHO
Sample Collected: Chemical:	06/30/1995 PH (LABORATORY)	Findings;	7.580
Sample Collected: Chemical:	06/30/1995 TOTAL ALKALINITY (AS CACO3)	Findings:	108.000 MG/L

Sample Collected: Chemical:	06/30/1995 BICARBONATE ALKALINITY	Findings:	132.000 MG/L
Sample Collected: Chemical:	06/30/1995 PHOSPHATE	Findings:	.440 UG/L
Sample Collected: Chemical:	06/30/1995 TOTAL HARDNESS (AS CACO3)	Findings:	161.000 MG/L
Sample Collected: Chemical:	06/30/1995 CALCIUM	Findings:	43.600 MG/L
Sample Collected: Chemical:	06/30/1995 MAGNESIUM	Findings;	12.500 MG/L
Sample Collected: Chemical:	06/30/1995 SODIUM	Findings:	56.300 MG/L
Sample Collected: Chemical:	06/30/1995 POTASSIUM	Findings:	3.800 MG/L
Sample Collected: Chemical:	06/30/1995 CHLORIDE	Findings:	67.000 MG/L
Sample Collected: Chemical:	06/30/1995 FLUORIDE (TEMPERATURE DEPENI	Findings: DENT)	.210 MG/L
Sample Collected: Chemical:	06/30/1995 SILICA	Findings:	20.100 MG/L
Sample Collected: Chemical:	06/30/1995 IRON	Findings:	125.000 UG/L
Sample Collected: Chemical:	06/30/1995 MANGANESE	Findings:	362.000 UG/L
Sample Collected: Chemical:	06/30/1995 ALUMINUM	Findings:	59.100 UG/L
Sample Collected: Chemical:	06/30/1995 TOTAL DISSOLVED SOLIDS	Findings:	340.000 MG/L
Sample Collected: Chemical:	06/30/1995 LANGELIER INDEX @ SOURCE TEM	Findings: IP.	180
Sample Collected: Chemical:	06/30/1995 TURBIDITY (LAB)	Findings:	2.850 NTU
Sample Collected: Chemical:	06/30/1995 AGGRSSIVE INDEX (CORROSIVITY)	Findings:	11.700
Sample Collected: Chemical:	07/12/1995 ARSENIC	Findings:	2.200 UG/L
Sample Collected: Chemical:	07/31/1995 COLOR	Findings:	44.000 UNITS
Sample Collected: Chemical:	07/31/1995 SPECIFIC CONDUCTANCE	Findings:	571.000 UMHO
Sample Collected: Chemical:	07/31/1995 PH (LABORATORY)	Findings:	7.810
Sample Collected: Chemical:	07/31/1995 TOTAL ALKALINITY (AS CACO3)	Findings:	106.000 MG/L
Sample Collected: Chemical:	07/31/1995 BICARBONATE ALKALINITY	Findings;	129.000 MG/L
Sample Collected: Chemical:	07/31/1995 PHOSPHATE	Findings:	.370 UG/L
Sample Collected: Chemical:	07/31/1995 TOTAL HARDNESS (AS CACO3)	Findings:	151.000 MG/L

Sample Collected: Chemical:	07/31/1995 CALCIUM	Findings:	40.400 MG/L
Sample Collected: Chemical:	07/31/1995 MAGNESIUM	Findings:	12.000 MG/L
Sample Collected: Chemical:	07/31/1995 SODIUM	Findings:	52.300 MG/L
Sample Collected: Chemical:	07/31/1995 POTASSIUM	Findings:	4.030 MG/L
Sample Collected: Chemical:	07/31/1995 CHLORIDE	Findings:	65.700 MG/L
Sample Collected: Chemical:	07/31/1995 FLUORIDE (TEMPERATURE DEPENI	Findings; DENT)	.250 MG/L
Sample Collected: Chemical:	07/31/1995 SILICA	Findings:	19.900 MG/L
Sample Collected: Chemical:	07/31/1995 MANGANESE	Findings;	385.000 UG/L
Sample Collected: Chemical:	07/31/1995 TOTAL DISSOLVED SOLIDS	Findings:	350.000 MG/L
Sample Collected: Chemical:	07/31/1995 LANGELIER INDEX @ SOURCE TEM	Findings: P.	.010
Sample Collected: Chemical:	07/31/1995 TURBIDITY (LAB)	Findings:	2.120 NTU
Sample Collected: Chemical:	07/31/1995 AGGRSSIVE INDEX (CORROSIVITY)	Findings:	11.800
Sample Collected: Chemical:	08/31/1995 COLOR	Findings:	36,000 UNITS
Sample Collected: Chemical:	08/31/1995 SPECIFIC CONDUCTANCE	Findings:	556.000 UMHO
Sample Collected: Chemical:	08/31/1995 PH (LABORATORY)	Findings:	7.400
Sample Collected: Chemical:	08/31/1995 TOTAL ALKALINITY (AS CACO3)	Findings:	110.000 MG/L
Sample Collected: Chemical:	08/31/1995 BICARBONATE ALKALINITY	Findings:	134,000 MG/L
Sample Collected: Chemical:	08/31/1995 PHOSPHATE	Findings:	.320 UG/L
Sample Collected: Chemical:	08/31/1995 TOTAL HARDNESS (AS CACO3)	Findings:	163,000 MG/L
Sample Collected: Chemical:	08/31/1995 CALCIUM	Findings:	36.200 MG/L
Sample Collected: Chemical:	08/31/1995 MAGNESIUM	Findings:	17.400 MG/L
Sample Collected: Chemical:	08/31/1995 SODIUM	Findings:	63.000 MG/L
Sample Collected: Chemical:	08/31/1995 POTASSIUM	Findings.	3,930 MG/L
Sample Collected: Chemical:	08/31/1995 CHLORIDE	Findings:	63.700 MG/L
Sample Collected: Chemical:	08/31/1995 FLUORIDE (TEMPERATURE DEPEN	Findings: DENT)	.250 MG/L

Sample Collected: Chemical:	08/31/1995 SILICA	Findings:	20.100 MG/L
Sample Collected: Chemical:	08/31/1995 IRON	Findings:	274.000 UG/L
Sample Collected: Chemical:	08/31/1995 MANGANESE	Findings:	1040.000 UG/L
Sample Collected: Chemical:	08/31/1995 TOTAL DISSOLVED SOLIDS	Findings:	353.000 MG/L
Sample Collected: Chemical:	08/31/1995 LANGELIER INDEX @ SOURCE TEM	Findings: P.	430
Sample Collected: Chemical:	08/31/1995 TURBIDITY (LAB)	Findings:	3.330 NTU
Sample Collected: Chemical:	08/31/1995 AGGRSSIVE INDEX (CORROSIVITY)	Findings:	11.400
Sample Collected: Chemical:	09/30/1995 COLOR	Findings:	49.000 UNITS
Sample Collected: Chemical:	09/30/1995 SPECIFIC CONDUCTANCE	Findings:	568.000 UMHO
Sample Collected: Chemical:	09/30/1995 PH (LABORATORY)	Findings:	7.760
Sample Collected: Chemical:	09/30/1995 TOTAL ALKALINITY (AS CACO3)	Findings:	115.000 MG/L
Sample Collected: Chemical:	09/30/1995 BICARBONATE ALKALINITY	Findings:	140,000 MG/L
Sample Collected: Chemical:	09/30/1995 PHOSPHATE	Findings:	.190 UG/L
Sample Collected: Chemical:	09/30/1995 TOTAL HARDNESS (AS CACO3)	Findings:	167.000 MG/L
Sample Collected: Chemical:	09/30/1995 CALCIUM	Findings:	53.600 MG/L
Sample Collected: Chemical:	09/30/1995 MAGNESIUM	Findings:	7.920 MG/L
Sample Collected: Chemical:	09/30/1995 SODIUM	Findings:	54.300 MG/L
Sample Collected: Chemical:	09/30/1995 POTASSIUM	Findings:	3.760 MG/L
Sample Collected: Chemical:	09/30/1995 CHLORIDE	Findings:	66.800 MG/L
Sample Collected: Chemical:	09/30/1995 FLUORIDE (TEMPERATURE DEPEN	Findings: DENT)	.260 MG/L
Sample Collected: Chemical:	09/30/1995 SILICA	Findings:	20.800 MG/L
Sample Collected: Chemical:	09/30/1995 IRON	Findings:	341.000 UG/L
Sample Collected: Chemical:	09/30/1995 MANGANESE	Findings:	1300,000 UG/L
Sample Collected: Chemical:	09/30/1995 TOTAL DISSOLVED SOLIDS	Findings:	367.000 MG/L
Sample Collected: Chemical:	09/30/1995 LANGELIER INDEX @ SOURCE TEM	Findings: 1P.	.120

Sample Collected: Chemical:	09/30/1995 TURBIDITY (LAB)	Findings:	4.130 NTU
Sample Collected: Chemical:	09/30/1995 AGGRSSIVE INDEX (CORROSIVITY)	Findings:	11.900
Sample Collected: Chemical:	10/31/1995 COLOR	Findings:	110.000 UNITS
Sample Collected: Chemical:	10/31/1995 SPECIFIC CONDUCTANCE	Findings:	572.000 UMHO
Sample Collected: Chemical:	10/31/1995 PH (LABORATORY)	Findings:	7.540
Sample Collected: Chemical:	10/31/1995 TOTAL ALKALINITY (AS CACO3)	Findings:	118.000 MG/L
Sample Collected: Chemical:	10/31/1995 BICARBONATE ALKALINITY	Findings:	144.000 MG/L
Sample Collected: Chemical:	10/31/1995 PHOSPHATE	Findings:	.360 UG/L
Sample Collected: Chemical:	10/31/1995 TOTAL HARDNESS (AS CACO3)	Findings:	188.000 MG/L
Sample Collected: Chemical:	10/31/1995 CALCIUM	Findings:	42.000 MG/L
Sample Collected: Chemical:	10/31/1995 MAGNESIUM	Findings:	19.900 MG/L
Sample Collected: Chemical:	10/31/1995 SODIUM	Findings:	53.400 MG/L
Sample Collected: Chemical:	10/31/1995 POTASSIUM	Findings:	3.320 MG/L
Sample Collected: Chemical:	10/31/1995 CHLORIDE	Findings:	64.700 MG/L
Sample Collected: Chemical:	10/31/1995 FLUORIDE (TEMPERATURE DEPEN	Findings: IDENT)	.260 MG/L
Sample Collected: Chemical:	10/31/1995 SILICA	Findings:	19.700 MG/L
Sample Collected: Chemical:	10/31/1995 IRON	Findings:	754.000 UG/L
Sample Collected: Chemical:	10/31/1995 MANGANESE	Findings:	1320,000 UG/L
Sample Collected: Chemical:	10/31/1995 TOTAL DISSOLVED SOLIDS	Findings:	370.000 MG/L
Sample Collected: Chemical:	10/31/1995 LANGELIER INDEX @ SOURCE TEM	Findings: MP.	200
Sample Collected: Chemical:	10/31/1995 TURBIDITY (LAB)	Findings:	5.730 NTU
Sample Collected: Chemical:	10/31/1995 AGGRSSIVE INDEX (CORROSIVITY	Findings:	11.600
Sample Collected: Chemical:	11/30/1995 COLOR	Findings:	148.000 UNITS
Sample Collected: Chemical:	11/30/1995 SPECIFIC CONDUCTANCE	Findings:	594.000 UMHO
Sample Collected: Chemical:	11/30/1995 PH (LABORATORY)	Findings:	7.940

Sample Collected: Chemical:	11/30/1995 TOTAL ALKALINITY (AS CACO3)	Findings:	125.000 MG/L
Sample Collected; Chemical:	11/30/1995 BICARBONATE ALKALINITY	Findings:	153.000 MG/L
Sample Collected: Chemical:	11/30/1995 PHOSPHATE	Findings:	.410 UG/L
Sample Collected: Chemical:	11/30/1995 TOTAL HARDNESS (AS CACO3)	Findings:	161.000 MG/L
Sample Collected: Chemical:	11/30/1995 CALCIUM	Findings:	38.500 MG/L
Sample Collected: Chemical:	11/30/1995 MAGNESIUM	Findings:	15,600 MG/L
Sample Collected: Chemical:	11/30/1995 SODIUM	Findings:	48.100 MG/L
Sample Collected: Chemical:	11/30/1995 POTASSIUM	Findings:	3.130 MG/L
Sample Collected: Chemical:	11/30/1995 CHLORIDE	Findings:	68.700 MG/L
Sample Collected: Chemical:	11/30/1995 FLUORIDE (TEMPERATURE DEPEN	Findings: IDENT)	.310 MG/L
Sample Collected: Chemical:	11/30/1995 SILICA	Findings:	19.200 MG/L
Sample Collected: Chemical:	11/30/1995 IRON	Findings:	669.000 UG/L
Sample Collected: Chemical:	11/30/1995 MANGANESE	Findings:	557.000 UG/L
Sample Collected: Chemical:	11/30/1995 TOTAL DISSOLVED SOLIDS	Findings:	376.000 MG/L
Sample Collected: Chemical:	11/30/1995 LANGELIER INDEX @ SOURCE TEI	Findings; MP.	.180
Sample Collected: Chemical:	11/30/1995 TURBIDITY (LAB)	Findings:	7.320 NTU
Sample Collected; Chemical:	11/30/1995 AGGRSSIVE INDEX (CORROSIVITY	Findings: ()	12.000
Sample Collected: Chemical:	01/03/1996 COLOR	Findings:	52.000 UNITS
Sample Collected; Chemical;	01/03/1996 SPECIFIC CONDUCTANCE	Findings:	609.000 UMHO
Sample Collected: Chemical:	01/03/1996 PH (LABORATORY)	Findings:	7.950
Sample Collected: Chemical:	01/03/1996 TOTAL ALKALINITY (AS CACO3)	Findings:	131.000 MG/L
Sample Collected: Chemical;	01/03/1996 BICARBONATE ALKALINITY	Findings:	160.000 MG/L
Sample Collected: Chemical:	01/03/1996 PHOSPHATE	Findings:	.370 UG/L
Sample Collected: Chemical:	01/03/1996 TOTAL HARDNESS (AS CACO3)	Findings:	165.000 MG/L
Sample Collected: Chemical:	01/03/1996 CALCIUM	Findings:	39.400 MG/L

Sample Collected: Chemical:	01/03/1996 MAGNESIUM	Findings:	16.000 MG/L
Sample Collected: Chemical:	01/03/1996 SODIUM	Findings:	54.500 MG/L
Sample Collected: Chemical:	01/03/1996 POTASSIUM	Findings:	3.450 MG/L
Sample Collected: Chemical:	01/03/1996 CHLORIDE	Findings:	76,300 MG/L
Sample Collected: Chemical:	01/03/1996 FLUORIDE (TEMPERATURE DEPEN	Findings; DENT)	.270 MG/L
Sample Collected: Chemical:	01/03/1996 SILICA	Findings:	19.100 MG/L
Sample Collected: Chemical:	01/03/1996 IRON	Findings:	291.000 UG/L
Sample Collected: Chemical:	01/03/1996 MANGANESE	Findings:	153.000 UG/L
Sample Collected: Chemical:	01/03/1996 TOTAL DISSOLVED SOLIDS	Findings:	382.000 MG/L
Sample Collected: Chemical:	01/03/1996 LANGELIER INDEX @ SOURCE TEM	Findings: IP.	.230
Sample Collected: Chemical:	01/03/1996 TURBIDITY (LAB)	Findings:	3.290 NTU
Sample Collected: Chemical:	01/03/1996 AGGRSSIVE INDEX (CORROSIVITY)	Findings:	12.100
Sample Collected: Chemical:	02/06/1996 COLOR	Findings:	53.000 UNITS
Sample Collected: Chemical:	02/06/1996 SPECIFIC CONDUCTANCE	Findings:	644.000 UMHO
Sample Collected: Chemical:	02/06/1996 PH (LABORATORY)	Findings:	7.380
Sample Collected: Chemical:	02/06/1996 TOTAL ALKALINITY (AS CACO3)	Findings:	118.000 MG/L
Sample Collected: Chemical:	02/06/1996 BICARBONATE ALKALINITY	Findings:	144.000 MG/L
Sample Collected: Chemical:	02/06/1996 PHOSPHATE	Findings:	.280 UG/L
Sample Collected: Chemical:	02/06/1996 TOTAL HARDNESS (AS CACO3)	Findings:	173.000 MG/L
Sample Collected: Chemical:	02/06/1996 CALCIUM	Findings:	50.400 MG/L
Sample Collected: Chemical:	02/06/1996 MAGNESIUM	Findings:	11.300 MG/L
Sample Collected: Chemical:	02/06/1996 SODIUM	Findings:	62.600 MG/L
Sample Collected: Chemical:	02/06/1996 POTASSIUM	Findings:	3.560 MG/L
Sample Collected: Chemical:	02/06/1996 CHLORIDE	Findings:	93.200 MG/L
Sample Collected: Chemical:	02/06/1996 FLUORIDE (TEMPERATURE DEPEN	Findings: IDENT)	,310 MG/L

Sample Collected: Chemical:	02/06/1996 SILICA	Findings:	18.300 MG/L
Sample Collected: Chemical:	02/06/1996 IRON	Findings:	2310.000 UG/L
Sample Collected: Chemical:	02/06/1996 MANGANESE	Findings:	212.000 UG/L
Sample Collected: Chemical:	02/06/1996 TOTAL DISSOLVED SOLIDS	Findings:	439.000 MG/L
Sample Collected: Chemical:	.02/06/1996 LANGELIER INDEX @ SOURCE TEM	Findings; IP.	290
Sample Collected: Chemical:	02/06/1996 TURBIDITY (LAB)	Findings:	3.290 NTU
Sample Collected: Chemical:	02/06/1996 AGGRSSIVE INDEX (CORROSIVITY	Findings:)	11.600
Sample Collected: Chemical:	03/26/1996 COLOR	Findings:	59.000 UNITS
Sample Collected: Chemical:	03/26/1996 SPECIFIC CONDUCTANCE	Findings:	620.000 UMHO
Sample Collected: Chemical:	03/26/1996 PH (LABORATORY)	Findings:	8,180
Sample Collected: Chemical:	03/26/1996 TOTAL ALKALINITY (AS CACO3)	Findings:	137.000 MG/L
Sample Collected: Chemical:	03/26/1996 BICARBONATE ALKALINITY	Findings:	167.000 MG/L
Sample Collected: Chemical:	03/26/1996 PHOSPHATE	Findings:	.240 UG/L
Sample Collected; Chemical;	03/26/1996 TOTAL HARDNESS (AS CACO3)	Findings:	170.000 MG/L
Sample Collected: Chemical:	03/26/1996 CALCIUM	Findings:	45.000 MG/L
Sample Collected: Chemical:	03/26/1996 MAGNESIUM	Findings:	13.800 MG/L
Sample Collected: Chemical:	03/26/1996 SODIUM	Findings:	61.100 MG/L
Sample Collected: Chemical:	03/26/1996 POTASSIUM	Findings:	3.210 MG/L
Sample Collected: Chemical:	03/26/1996 CHLORIDE	Findings:	72.500 MG/L
Sample Collected: Chemical:	03/26/1996 FLUORIDE (TEMPERATURE DEPEN	Findings: NDENT)	.320 MG/L
Sample Collected: Chemical:	03/26/1996 SILICA	Findings:	17.500 MG/L
Sample Collected: Chemical:	03/26/1996 IRON	Findings:	6810.000 UG/L
Sample Collected: Chemical:	03/26/1996 MANGANESE	Findings:	397,000 UG/L
Sample Collected: Chemical:	03/26/1996 TOTAL DISSOLVED SOLIDS	Findings:	383.000 MG/L
Sample Collected: Chemical:	03/26/1996 LANGELIER INDEX @ SOURCE TE	Findings: MP.	.530

Sample Collected: Chemical:	03/26/1996 TURBIDITY (LAB)	Findings:	3.450 NTU
Sample Collected: Chemical:	03/26/1996 AGGRSSIVE INDEX (CORROSIVITY)	Findings:	12,400
Sample Collected: Chemical:	04/02/1996 COLOR	Findings:	49,000 UNITS
Sample Collected: Chemical:	04/02/1996 SPECIFIC CONDUCTANCE	Findings:	626.000 UMHO
Sample Collected: Chemical:	04/02/1996 PH (LABORATORY)	Findings:	7.890
Sample Collected: Chemical:	04/02/1996 TOTAL ALKALINITY (AS CACO3)	Findings:	142.000 MG/L
Sample Collected: Chemical:	04/02/1996 BICARBONATE ALKALINITY	Findings:	173.000 MG/L
Sample Collected: Chemical:	04/02/1996 PHOSPHATE	Findings:	.300 UG/L
Sample Collected: Chemical:	04/02/1996 TOTAL HARDNESS (AS CACO3)	Findings:	165.000 MG/L
Sample Collected: Chemical:	04/02/1996 CALCIUM	Findings:	50.000 MG/L
Sample Collected: Chemical:	04/02/1996 MAGNESIUM	Findings:	9.600 MG/L
Sample Collected: Chemical:	04/02/1996 SODIUM	Findings:	58.000 MG/L
Sample Collected: Chemical:	04/02/1996 POTASSIUM	Findings:	3.500 MG/L
Sample Collected: Chemical:	04/02/1996 CHLORIDE	Findings:	73.000 MG/L
Sample Collected: Chemical:	04/02/1996 FLUORIDE (TEMPERATURE DEPEN	Findings: IDENT)	.320 MG/L
Sample Collected: Chemical:	04/02/1996 SILICA	Findings:	18.400 MG/L
Sample Collected: Chemical:	04/02/1996 IRON	Findings:	597.000 UG/L
Sample Collected: Chemical:	04/02/1996 MANGANESE	Findings:	174.000 UG/L
Sample Collected: Chemical:	04/02/1996 TOTAL DISSOLVED SOLIDS	Findings:	388.000 MG/L
Sample Collected: Chemical:	04/02/1996 LANGELIER INDEX @ SOURCE TEM	Findings: MP.	310
Sample Collected: Chemical:	04/02/1996 TURBIDITY (LAB)	Findings:	2.830 NTU
Sample Collected: Chemical:	04/02/1996 AGGRSSIVE INDEX (CORROSIVITY	Findings:)	12.100
Sample Collected: Chemical:	06/03/1996 COLOR	Findings:	44.000 UNITS
Sample Collected: Chemical:	06/03/1996 SPECIFIC CONDUCTANCE	Findings:	633.000 UMHO
Sample Collected: Chemical:	06/03/1996 PH (LABORATORY)	Findings:	8.320

06/03/1996 TOTAL ALKALINITY (AS CACO3)	Findings:	145.000 MG/L
06/03/1996 BICARBONATE ALKALINITY	Findings:	177.000 MG/L
06/03/1996 PHOSPHATE	Findings:	.360 UG/L
06/03/1996 TOTAL HARDNESS (AS CACO3)	Findings:	214.000 MG/L
06/03/1996 CALCIUM	Findings:	46.800 MG/L
06/03/1996 MAGNESIUM	Findings:	23.300 MG/L
06/03/1996 SODIUM	Findings:	64.700 MG/L
06/03/1996 POTASSIUM	Findings:	3.520 MG/L
06/03/1996 CHLORIDE	Findings:	73.400 MG/L
06/03/1996 FLUORIDE (TEMPERATURE DEPEN	Findings: DENT)	.290 MG/L
06/03/1996 SILICA	Findings;	17.700 MG/L
06/03/1996 IRON	Findings:	360.000 UG/L
06/03/1996 MANGANESE	Findings:	478.000 UG/L
06/03/1996 TOTAL DISSOLVED SOLIDS	Findings:	405.000 MG/L
06/03/1996 LANGELIER INDEX @ SOURCE TEM	Findings: IP.	.710
06/03/1996 TURBIDITY (LAB)	Findings:	2.970 NTU
06/03/1996 AGGRSSIVE INDEX (CORROSIVITY)	Findings:)	12.500
07/01/1996 COLOR	Findings:	80.000 UNITS
07/01/1996 SPECIFIC CONDUCTANCE	Findings:	625.000 UMHO
07/01/1996 PH (LABORATORY)	Findings:	7.880
07/01/1996 TOTAL ALKALINITY (AS CACO3)	Findings:	147.000 MG/L
07/01/1996 BICARBONATE ALKALINITY	Findings:	179.000 MG/L
07/01/1996 PHOSPHATE	Findings:	,590 UG/L
07/01/1996 TOTAL HARDNESS (AS CACO3)	Findings:	223,000 MG/L
07/01/1996 CALCIUM	Findings:	50.800 MG/L
	TOTAL ALKALINITY (AS CACO3) 06/03/1996 BICARBONATE ALKALINITY 06/03/1996 PHOSPHATE 06/03/1996 TOTAL HARDNESS (AS CACO3) 06/03/1996 CALCIUM 06/03/1996 MAGNESIUM 06/03/1996 SODIUM 06/03/1996 POTASSIUM 06/03/1996 FLUORIDE 06/03/1996 FLUORIDE (TEMPERATURE DEPEN 06/03/1996 SILICA 06/03/1996 IRON 06/03/1996 TOTAL DISSOLVED SOLIDS 06/03/1996 TOTAL DISSOLVED SOLIDS 06/03/1996 TURBIDITY (LAB) 06/03/1996 AGGRSSIVE INDEX @ SOURCE TEM 06/03/1996 TURBIDITY (LAB) 06/03/1996 TOTAL DISSOLVED SOLIDS 07/01/1996 SPECIFIC CONDUCTANCE 07/01/1996 PH (LABORATORY) 07/01/1996 BICARBONATE ALKALINITY 07/01/1996 PHOSPHATE 07/01/1996 TOTAL HARDNESS (AS CACO3) 07/01/1996	TOTAL ALKALINITY (AS CACO3) 06/03/1996

	•		
Sample Collected: Chemical:	07/01/1996 MAGNESIUM	Findings:	23.000 MG/L
Sample Collected: Chemical:	07/01/1996 SODIUM	Findings:	63.600 MG/L
Sample Collected: Chemical:	07/01/1996 POTASSIUM	Findings:	3.480 MG/L
Sample Collected: Chemical:	07/01/1996 CHLORIDE	Findings:	67.400 MG/L
Sample Collected: Chemical:	07/01/1996 FLUORIDE (TEMPERATURE DEPENI	Findings: DENT)	.300 MG/L
Sample Collected: Chemical:	07/01/1996 SILICA	Findings:	17.900 MG/L
Sample Collected: Chemical:	07/01/1996 IRON	Findings:	213.000 UG/L
Sample Collected: Chemical:	07/01/1996 MANGANESE	Findings:	290.000 UG/L
Sample Collected: Chemical:	07/01/1996 TOTAL DISSOLVED SOLIDS	Findings:	394.000 MG/L
Sample Collected: Chemical:	07/01/1996 LANGELIER INDEX @ SOURCE TEM	Findings: P.	.320
Sample Collected: Chemical:	07/01/1996 TURBIDITY (LAB)	Findings:	5.470 NTU
Sample Collected: Chemical:	07/01/1996 AGGRSSIVE INDEX (CORROSIVITY)	Findings:	12.200
Sample Collected: Chemical:	08/05/1996 COLOR	Findings:	318.000 UNITS
Sample Collected: Chemical:	08/05/1996 SPECIFIC CONDUCTANCE	Findings:	637.000 UMHO
Sample Collected: Chemical:	08/05/1996 PH (LABORATORY)	Findings:	7.800
Sample Collected: Chemical:	08/05/1996 TOTAL ALKALINITY (AS CACO3)	Findings:	147.000 MG/L
Sample Collected; Chemical;	08/05/1996 BICARBONATE ALKALINITY	Findings:	179.000 MG/L
Sample Collected: Chemical:	08/05/1996 PHOSPHATE	Findings:	.390 UG/L
Sample Collected: Chemical:	08/05/1996 TOTAL HARDNESS (AS CACO3)	Findings:	231.000 MG/L
Sample Collected: Chemical:	08/05/1996 CALCIUM	Findings:	45.400 MG/L
Sample Collected: Chemical:	08/05/1996 MAGNESIUM	Findings:	28.200 MG/L
Sample Collected: Chemical:	08/05/1996 SODIUM	Findings:	62.000 MG/L
Sample Collected: Chemical:	08/05/1996 POTASSIUM	Findings:	4.110 MG/L
Sample Collected: Chemical:	08/05/1996 CHLORIDE	Findings:	74.500 MG/L
Sample Collected: Chemical:	08/05/1996 FLUORIDE (TEMPERATURE DEPEN	Findings: IDENT)	.310 MG/L

Sample Collected: Chemical:	08/05/1996 SILICA	Findings:	17.600 MG/L
Sample Collected: Chemical;	08/05/1996 ARSENIC	Findings;	4.000 UG/L
Sample Collected: Chemical:	08/05/1996 IRON	Findings:	13900.000 UG/L
Sample Collected: Chemical:	08/05/1996 MANGANESE	Findings:	102.000 UG/L
Sample Collected: Chemical:	08/05/1996 TOTAL DISSOLVED SOLIDS	Findings:	461.000 MG/L
Sample Collected: Chemical:	08/05/1996 LANGELIER INDEX @ SOURCE TEM	Findings: IP.	.170
Sample Collected: Chemical:	08/05/1996 TURBIDITY (LAB)	Findings:	14,700 NTU
Sample Collected: Chemical:	08/05/1996 AGGRSSIVE INDEX (CORROSIVITY)	Findings:	12.000
Sample Collected: Chemical:	09/09/1996 COLOR	Findings:	350.000 UNITS
Sample Collected: Chemical:	09/09/1996 SPECIFIC CONDUCTANCE	Findings:	645.000 UMHO
Sample Collected: Chemical:	09/09/1996 PH (LABORATORY)	Findings:	8.110
Sample Collected: Chemical:	09/09/1996 TOTAL ALKALINITY (AS CACO3)	Findings:	151.000 MG/L
Sample Collected: Chemical:	09/09/1996 BICARBONATE ALKALINITY	Findings:	184.000 MG/L
Sample Collected: Chemical:	09/09/1996 PHOSPHATE	Findings:	.430 UG/L
Sample Collected: Chemical:	09/09/1996 TOTAL HARDNESS (AS CACO3)	Findings:	211.000 MG/L
Sample Collected: Chemical:	09/09/1996 CALCIUM	Findings:	45.600 MG/L
Sample Collected: Chemical:	09/09/1996 MAGNESIUM	Findings:	23.200 MG/L
Sample Collected: Chemical:	09/09/1996 SODIUM	Findings:	64.600 MG/L
Sample Collected: Chemical:	09/09/1996 POTASSIUM	Findings:	3.150 MG/L
Sample Collected: Chemical:	09/09/1996 CHLORIDE	Findings:	72.400 MG/L
Sample Collected: Chemical:	09/09/1996 FLUORIDE (TEMPERATURE DEPEN	Findings: IDENT)	.320 MG/L
Sample Collected: Chemical:	09/09/1996 SILICA	Findings:	18.200 MG/L
Sample Collected; Chemical:	09/09/1996 IRON	Findings:	2930.000 UG/L
Sample Collected: Chemical:	09/09/1996 MANGANESE	Findings:	1430,000 UG/L
Sample Collected: Chemical:	09/09/1996 TOTAL DISSOLVED SOLIDS	Findings:	422.000 MG/L

Sample Collected: Chemical:	09/09/1996 LANGELIER INDEX @ SOURCE TEN	Findings: MP,	.510
Sample Collected: Chemical:	09/09/1996 TURBIDITY (LAB)	Findings:	15.500 NTU
Sample Collected: Chemical:	09/09/1996 AGGRSSIVE INDEX (CORROSIVITY	Findings:	12.300
Sample Collected: Chemical:	10/01/1996 COLOR	Findings:	293.000 UNITS
Sample Collected: Chemical:	10/01/1996 SPECIFIC CONDUCTANCE	Findings:	678,000 UMHO
Sample Collected: Chemical:	10/01/1996 PH (LABORATORY)	Findings:	8.260
Sample Collected: Chemical:	10/01/1996 TOTAL ALKALINITY (AS CACO3)	Findings:	154,000 MG/L
Sample Collected: Chemical:	10/01/1996 BICARBONATE ALKALINITY	Findings:	187.000 MG/L
Sample Collected: Chemical:	10/01/1996 PHOSPHATE	Findings:	.220 UG/L
Sample Collected: Chemical:	10/01/1996 TOTAL HARDNESS (AS CACO3)	Findings:	225.000 MG/L
Sample Collected: Chemical:	10/01/1996 CALCIUM	Findings:	50.800 MG/L
Sample Collected: Chemical:	10/01/1996 MAGNESIUM	Findings:	23.500 MG/L
Sample Collected: Chemical:	10/01/1996 SODIUM	Findings:	67.400 MG/L
Sample Collected: Chemical:	10/01/1996 POTASSIUM	Findings:	3.380 MG/L
Sample Collected; Chemical;	10/01/1996 CHLORIDE	Findings:	78.600 MG/L
Sample Collected: Chemical:	10/01/1996 FLUORIDE (TEMPERATURE DEPEN	Findings: IDENT)	.360 MG/L
Sample Collected: Chemical:	10/01/1996 SILICA	Findings:	16.600 MG/L
Sample Collected: Chemical:	10/01/1996 IRON	Findings:	2210.000 UG/L
Sample Collected; Chemical:	10/01/1996 MANGANESE	Findings:	881.000 UG/L
Sample Collected: Chemical:	10/01/1996 TOTAL DISSOLVED SOLIDS	Findings:	412.000 MG/L
Sample Collected: Chemical:	10/01/1996 LANGELIER INDEX @ SOURCE TE	Findings: MP.	.720
Sample Collected: Chemical:	10/01/1996 TURBIDITY (LAB)	Findings:	10.600 NTU
Sample Collected: Chemical:	10/01/1996 AGGRSSIVE INDEX (CORROSIVITY	Findings:	12.600
Sample Collected: Chemical;	11/05/1996 COLOR	Findings:	85.000 UNITS
Sample Collected: Chemical:	11/05/1996 SPECIFIC CONDUCTANCE	Findings:	688.000 UMHO

Sample Collected: Chemical:	11/05/1996 PH (LABORATORY)	Findings:	8.110
Sample Collected: Chemical:	11/05/1996 TOTAL ALKALINITY (AS CACO3)	Findings:	153.000 MG/L
Sample Collected: Chemical:	11/05/1996 BICARBONATE ALKALINITY	Findings:	187.000 MG/L
Sample Collected: Chemical:	11/05/1996 PHOSPHATE	Findings:	.190 UG/L
Sample Collected: Chemical:	11/05/1996 TOTAL HARDNESS (AS CACO3)	Findings:	222.000 MG/L
Sample Collected: Chemical:	11/05/1996 CALCIUM	Findings:	50.400 MG/L
Sample Collected: Chemical:	11/05/1996 MAGNESIUM	Findings:	23.000 MG/L
Sample Collected: Chemical:	11/05/1996 SODIUM	Findings:	75.700 MG/L
Sample Collected: Chemical:	11/05/1996 POTASSIUM	Findings:	3.760 MG/L
Sample Collected: Chemical:	11/05/1996 CHLORIDE	Findings:	76.900 MG/L
Sample Collected: Chemical:	11/05/1996 FLUORIDE (TEMPERATURE DEPEN	Findings: IDENT)	.520 MG/L
Sample Collected: Chemical;	11/05/1996 SILICA	Findings:	16.900 MG/L
Sample Collected: Chemical:	11/05/1996 IRON	Findings:	479.000 UG/L
Sample Collected: Chemical:	11/05/1996 MANGANESE	Findings:	284.000 UG/L
Sample Collected: Chemical:	11/05/1996 TOTAL DISSOLVED SOLIDS	Findings:	420.000 MG/L
Sample Collected: Chemical:	11/05/1996 LANGELIER INDEX @ SOURCE TEM	Findings: NP.	.560
Sample Collected: Chemical:	11/05/1996 TURBIDITY (LAB)	Findings:	4.890 NTU
Sample Collected: Chemical:	11/05/1996 AGGRSSIVE INDEX (CORROSIVITY	Findings:	12.400
Sample Collected: Chemical:	12/03/1996 COLOR	Findings:	41.000 UNITS
Sample Collected; Chemical:	12/03/1996 SPECIFIC CONDUCTANCE	Findings:	686.000 UMHO
Sample Collected: Chemical:	12/03/1996 PH (LABORATORY)	Findings:	8.060
Sample Collected: Chemical:	12/03/1996 TOTAL ALKALINITY (AS CACO3)	Findings:	153.000 MG/L
Sample Collected: Chemical:	12/03/1996 BICARBONATE ALKALINITY	Findings:	187,000 MG/L
Sample Collected: Chemical:	12/03/1996 PHOSPHATE	Findings:	.350 UG/L
Sample Collected: Chemical:	12/03/1996 TOTAL HARDNESS (AS CACO3)	Findings:	213.000 MG/L

Sample Collected: Chemical:	12/03/1996 CALCIUM	Findings:	37.000 MG/L
Sample Collected: Chemical:	12/03/1996 MAGNESIUM	Findings:	28.900 MG/L
Sample Collected: Chemical:	12/03/1996 SODIUM	Findings:	64.600 MG/L
Sample Collected: Chemical:	12/03/1996 POTASSIUM	Findings;	4.010 MG/L
Sample Collected: Chemical:	12/03/1996 CHLORIDE	Findings:	76.300 MG/L
Sample Collected: Chemical:	12/03/1996 FLUORIDE (TEMPERATURE DEPEN	Findings: NDENT)	.310 MG/L
Sample Collected: Chemical:	12/03/1996 SILICA	Findings:	17.900 MG/L
Sample Collected: Chemical:	12/03/1996 MANGANESE	Findings:	167.000 UG/L
Sample Collected: Chemical:	12/03/1996 TOTAL DISSOLVED SOLIDS	Findings:	431.000 MG/L
Sample Collected: Chemical:	12/03/1996 LANGELIER INDEX @ SOURCE TEI	Findings: VP.	.370
Sample Collected: Chemical:	12/03/1996 TURBIDITY (LAB)	Findings:	3.180 NTU
Sample Collected; Chemical:	12/03/1996 AGGRSSIVE INDEX (CORROSIVITY	Findings:	12.200
Sample Collected: Chemical:	02/04/1997 COLOR	Findings;	28.000 UNITS
Sample Collected: Chemical:	02/04/1997 SPECIFIC CONDUCTANCE	Findings:	699,000 UMHO
Sample Collected: Chemical:	02/04/1997 PH (LABORATORY)	Findings:	8.190
Sample Collected: Chemical:	02/04/1997 PHOSPHATE	Findings:	.350 UG/L
Sample Collected: Chemical:	02/04/1997 TOTAL HARDNESS (AS CACO3)	Findings:	219.000 MG/L
Sample Collected: Chemical:	02/04/1997 CALCIUM	Findings:	45.200 MG/L
Sample Collected: Chemical:	02/04/1997 MAGNESIUM	Findings:	25,400 MG/L
Sample Collected: Chemical:	02/04/1997 SODIUM	Findings:	69.600 MG/L
Sample Collected: Chemical:	02/04/1997 POTASSIUM	Findings:	3.800 MG/L
Sample Collected: Chemical:	02/04/1997 CHLORIDE	Findings:	70.100 MG/L
Sample Collected: Chemical:	02/04/1997 FLUORIDE (TEMPERATURE DEPE	Findings: NDENT)	.310 MG/L
Sample Collected: Chemical:	02/04/1997 SILICA	Findings:	15.700 MG/L
Sample Collected: Chemical:	02/04/1997 ARSENIC	Findings:	2.400 UG/L

Sample Collected: Chemical:	02/04/1997 IRON	Findings:	563,000 UG/L
Sample Collected: Chemical:	02/04/1997 MANGANESE	Findings:	104.000 UG/L
Sample Collected: Chemical:	02/04/1997 TOTAL DISSOLVED SOLIDS	Findings:	431.000 MG/L
Sample Collected: Chemical:	02/04/1997 TURBIDITY (LAB)	Findings:	2.900 NTU
Sample Collected: Chemical:	02/04/1997 BROMIDE	Findings:	.240 MG/L
Sample Collected: Chemical:	03/03/1997 COLOR	Findings:	21.000 UNITS
Sample Collected: Chemical:	03/03/1997 SPECIFIC CONDUCTANCE	Findings:	696,000 UMHO
Sample Collected: Chemical:	03/03/1997 PH (LABORATORY)	Findings:	8.240
Sample Collected: Chemical:	03/03/1997 PHOSPHATE	Findings:	.260 UG/L
Sample Collected: Chemical:	03/03/1997 TOTAL HARDNESS (AS CACO3)	Findings:	198.000 MG/L
Sample Collected: Chemical:	03/03/1997 CALCIUM	Findings:	46.000 MG/L
Sample Collected: Chemical:	03/03/1997 MAGNESIUM	Findings:	19,900 MG/L
Sample Collected: Chemical:	03/03/1997 SODIUM	Findings:	69.800 MG/L
Sample Collected: Chemical:	03/03/1997 POTASSIUM	Findings:	3.610 MG/L
Sample Collected; Chemical:	03/03/1997 CHLORIDE	Findings:	82,800 MG/L
Sample Collected: Chemical:	03/03/1997 FLUORIDE (TEMPERATURE DEPEN	Findings: IDENT)	.330 MG/L
Sample Collected: Chemical:	03/03/1997 SILICA	Findings:	15.400 MG/L
Sample Collected: Chemical:	03/03/1997 IRON	Findings:	446.000 UG/L
Sample Collected: Chemical:	03/03/1997 MANGANESE	Findings:	75.600 UG/L
Sample Collected: Chemical:	03/03/1997 TOTAL DISSOLVED SOLIDS	Findings;	432.000 MG/L
Sample Collected: Chemical:	03/03/1997 TURBIDITY (LAB)	Findings:	1.680 NTU
Sample Collected: Chemical:	03/03/1997 BROMIDE	Findings:	.260 MG/L
Sample Collected; Chemical;	04/07/1997 COLOR	Findings:	13.000 UNITS
Sample Collected: Chemical:	04/07/1997 SPECIFIC CONDUCTANCE	Findings:	693.000 UMHO
Sample Collected: Chemical:	04/07/1997 PH (LABORATORY)	Findings:	8.370

Sample Collected: Chemical:	04/07/1997 PHOSPHATE	Findings:	.270 UG/L
Sample Collected: Chemical:	04/07/1997 TOTAL HARDNESS (AS CACO3)	Findings:	197.000 MG/L
Sample Collected; Chemical;	04/07/1997 CALCIUM	Findings:	66,000 MG/L
Sample Collected: Chemical:	04/07/1997 MAGNESIUM	Findings:	7.680 MG/L
Sample Collected: Chemical:	04/07/1997 SODIUM	Findings:	70,500 MG/L
Sample Collected: Chemical:	04/07/1997 POTASSIUM	Findings:	3.870 MG/L
Sample Collected: Chemicat:	04/07/1997 CHLORIDE	Findings:	83.100 MG/L
Sample Collected: Chemical:	04/07/1997 FLUORIDE (TEMPERATURE DEPEN	Findings: DENT)	.340 MG/L
Sample Collected: Chemical:	04/07/1997 SILICA	Findings:	14.700 MG/L
Sample Collected: Chemical:	04/07/1997 TOTAL DISSOLVED SOLIDS	Findings:	425,000 MG/L
Sample Collected: Chemical:	04/07/1997 TURBIDITY (LAB)	Findings:	1.140 NTU
Sample Collected; Chemical;	04/07/1997 BROMIDE	Findings:	.290 MG/L
Sample Collected: Chemical:	05/05/1997 COLOR	Findings:	13.000 UNITS
Sample Collected: Chemical:	05/05/1997 SPECIFIC CONDUCTANCE	Findings:	693.000 UMHO
Sample Collected: Chemical:	05/05/1997 PH (LABORATORY)	Findings:	8.150
Sample Collected: Chemical:	05/05/1997 PHOSPHATE	Findings:	.600 UG/L
Sample Collected: Chemical:	05/05/1997 TOTAL HARDNESS (AS CACO3)	Findings:	193.000 MG/L
Sample Collected: Chemical:	05/05/1997 CALCIUM	Findings:	49.600 MG/L
Sample Collected: Chemical:	05/05/1997 MAGNESIUM	Findings:	16.600 MG/L
Sample Collected: Chemical:	05/05/1997 SODIUM	Findings:	67,600 MG/L
Sample Collected: Chemical;	05/05/1997 POTASSIUM	Findings:	4.020 MG/L
Sample Collected: Chemical:	05/05/1997 CHLORIDE	Findings:	85.200 MG/L
Sample Collected: Chemical:	05/05/1997 FLUORIDE (TEMPERATURE DEPEN	Findings: IDENT)	.330 MG/L
Sample Collected: Chemical:	05/05/1997 SILICA	Findings:	14.900 MG/L
Sample Collected: Chemical:	05/05/1997 MANGANESE	Findings;	11.300 UG/L

05/05/1997 TOTAL DISSOLVED SOLIDS	Findings:	421.000 MG/L
05/05/1997 TURBIDITY (LAB)	Findings:	1.300 NTU
05/05/1997 BROMIDE	Findings:	.270 MG/L
06/02/1997 COLOR	Findings:	13.000 UNITS
06/02/1997 SPECIFIC CONDUCTANCE	Findings:	695.000 UMHO
06/02/1997 PH (LABORATORY)	Findings:	8.060
06/02/1997 PHOSPHATE	Findings:	.300 UG/L
06/02/1997 TOTAL HARDNESS (AS CACO3)	Findings:	206.000 MG/L
06/02/1997 CALCIUM	Findings:	57.600 MG/L
06/02/1997 MAGNESIUM	Findings:	14.900 MG/L
06/02/1997 SODIUM	Findings:	61.200 MG/L
06/02/1997 POTASSIUM	Findings:	4.180 MG/L
06/02/1997 CHLORIDE	Findings:	69.600 MG/L
06/02/1997 FLUORIDE (TEMPERATURE DEPEN	Findings: DENT)	.310 MG/L
06/02/1997 SILICA	Findings:	16.300 MG/L
06/02/1997 IRON	Findings:	194.000 UG/L
06/02/1997 MANGANESE	Findings:	55.600 UG/L
06/02/1997 TOTAL DISSOLVED SOLIDS	Findings:	422.000 MG/L
06/02/1997 TURBIDITY (LAB)	Findings:	.958 NTU
06/02/1997 BROMIDE	Findings:	.240 MG/L
07/07/1997 COLOR	Findings:	16.000 UNITS
07/07/1997 SPECIFIC CONDUCTANCE	Findings:	692.000 UMHO
07/07/1997 PH (LABORATORY)	Findings:	7.950
07/07/1997 TOTAL ALKALINITY (AS CACO3)	Findings:	164.000 MG/L
07/07/1997 BICARBONATE ALKALINITY	Findings:	202.000 MG/L
	TURBIDITY (LAB) 05/05/1997 BROMIDE 06/02/1997 SPECIFIC CONDUCTANCE 06/02/1997 PH (LABORATORY) 06/02/1997 PHOSPHATE 06/02/1997 TOTAL HARDNESS (AS CACO3) 06/02/1997 CALCIUM 06/02/1997 SODIUM 06/02/1997 POTASSIUM 06/02/1997 CHLORIDE 06/02/1997 SILICA 06/02/1997 SILICA 06/02/1997 TOTAL DISSOLVED SOLIDS 06/02/1997 PHOMOTOPY PHOMOTOP	TURBIDITY (LAB) 05/05/1997 Findings: BROMIDE 06/02/1997 Findings: SPECIFIC CONDUCTANCE 06/02/1997 Findings: PH (LABORATORY) 06/02/1997 Findings: PHOSPHATE 06/02/1997 Findings: CALCIUM 06/02/1997 Findings: CHURIDE 06/02/1997 Findings: CONDOR/02/1997 FINDING CONDOR/02/1997 FINDING CONDOR/02/1997 FINDING C

Sample Collected: Chemical;	07/07/1997 PHOSPHATE	Findings:	.300 UG/L
Sample Collected: Chemical:	07/07/1997 TOTAL HARDNESS (AS CACO3)	Findings:	201.000 MG/L
Sample Collected: Chemical:	07/07/1997 CALCIUM	Findings:	51.600 MG/L
Sample Collected: Chemical;	07/07/1997 MAGNESIUM	Findings:	18.200 MG/L
Sample Collected: Chemical:	07/07/1997 SODIUM	Findings;	61.500 MG/L
Sample Collected: Chemical:	07/07/1997 POTASSIUM	Findings:	4.180 MG/L
Sample Collected: Chemical:	07/07/1997 CHLORIDE	Findings:	75,000 MG/L
Sample Collected: Chemical:	07/07/1997 FLUORIDE (TEMPERATURE DEPENI	Findings: DENT)	.340 MG/L
Sample Collected: Chemical:	07/07/1997 SILICA	Findings:	15.000 MG/L
Sample Collected: Chemical:	07/07/1997 IRON	Findings:	121.000 UG/L
Sample Collected: Chemical:	07/07/1997 MANGANESE	Findings:	25.200 UG/L
Sample Collected: Chemical:	07/07/1997 ZINC	Findings:	323.000 UG/L
Sample Collected: Chemical:	07/07/1997 TOTAL DISSOLVED SOLIDS	Findings:	422.000 MG/L
Sample Collected: Chemical:	07/07/1997 LANGELIER INDEX @ SOURCE TEM	Findings: P.	.360
Sample Collected: Chemical:	07/07/1997 TURBIDITY (LAB)	Findings:	1.510 NTU
Sample Collected: Chemical:	07/07/1997 BROMIDE	Findings:	.260 MG/L
Sample Collected: Chemical:	07/07/1997 AGGRSSIVE INDEX (CORROSIVITY)	Findings:	12.100
Sample Collected: Chemical:	08/04/1997 COLOR	Findings;	24.000 UNITS
Sample Collected: Chemical:	08/04/1997 SPECIFIC CONDUCTANCE	Findings:	701.000 UMHO
Sample Collected: Chemical:	08/04/1997 PH (LABORATORY)	Findings:	7.960
Sample Collected: Chemical:	08/04/1997 TOTAL ALKALINITY (AS CACO3)	Findings:	165.000 MG/L
Sample Collected: Chemical:	08/04/1997 BICARBONATE ALKALINITY	Findings:	201.000 MG/L
Sample Collected: Chemical:	08/04/1997 PHOSPHATE	Findings:	.080 UG/L
Sample Collected; Chemical:	08/04/1997 TOTAL HARDNESS (AS CACO3)	Findings:	203.000 MG/L
Sample Collected: Chemical:	08/04/1997 CALCIUM	Findings:	54.000 MG/L

Sample Collected: Chemical:	08/04/1997 MAGNESIUM	Findings:	16.300 MG/L
Sample Collected: Chemical:	08/04/1997 SODIUM	Findings:	64.300 MG/L
Sample Collected: Chemical:	08/04/1997 POTASSIUM	Findings:	4.090 MG/L
Sample Collected: Chemical:	08/04/1997 CHLORIDE	Findings:	76.800 MG/L
Sample Collected: Chemical:	08/04/1997 FLUORIDE (TEMPERATURE DEPEN	Findings: DENT)	.360 MG/L
Sample Collected: Chemical:	08/04/1997 SILICA	Findings:	16.700 MG/L
Sample Collected: Chemical:	08/04/1997 ARSENIC	Findings:	2.900 UG/L
Sample Collected: Chemical:	08/04/1997 IRON	Findings:	946.000 UG/L
Sample Collected: Chemical:	08/04/1997 MANGANESE	Findings:	371.000 UG/L
Sample Collected: Chemical:	08/04/1997 ZINC	Findings:	90.000 UG/L
Sample Collected: Chemical:	08/04/1997 TOTAL DISSOLVED SOLIDS	Findings:	439.000 MG/L
Sample Collected: Chemical:	08/04/1997 LANGELIER INDEX @ SOURCE TEN	Findings: <i>I</i> IP.	.470
Sample Collected: Chemical;	08/04/1997 TURBIDITY (LAB)	Findings:	2.110 NTU
Sample Collected: Chemical:	08/04/1997 AGGRSSIVE INDEX (CORROSIVITY	Findings;)	12.300
Sample Collected: Chemical:	11/03/1997 COLOR	Findings:	6.000 UNITS
Sample Collected: Chemical:	11/03/1997 SPECIFIC CONDUCTANCE	Findings:	691.000 UMHO
Sample Collected: Chemical:	11/03/1997 PH (LABORATORY)	Findings:	8.180
Sample Collected: Chemical:	11/03/1997 TOTAL ALKALINITY (AS CACO3)	Findings:	164.000 MG/L
Sample Collected: Chemical:	11/03/1997 BICARBONATE ALKALINITY	Findings:	198.000 MG/L
Sample Collected: Chemical:	11/03/1997 PHOSPHATE	Findings:	.190 UG/L
Sample Collected: Chemical;	11/03/1997 TOTAL HARDNESS (AS CACO3)	Findings:	183.000 MG/L
Sample Collected: Chemical:	11/03/1997 CALCIUM	Findings:	41.600 MG/L
Sample Collected; Chemical;	11/03/1997 MAGNESIUM	Findings:	18.900 MG/L
Sample Collected: Chemical:	11/03/1997 SODIUM	Findings:	69.700 MG/L
Sample Collected: Chemical:	11/03/1997 POTASSIUM	Findings:	4.100 MG/L

Sample Collected: Chemical:	11/03/1997 CHLORIDE	Findings:	71.500 MG/L
Sample Collected: Chemical:	11/03/1997 FLUORIDE (TEMPERATURE DEPEND	Findings: DENT)	,380 MG/L
Sample Collected: Chemical:	11/03/1997 SILICA	Findings:	13.700 MG/L
Sample Collected: Chemical:	11/03/1997 BROMODICHLORMETHANE (THM)	Findings:	.580 UG/L
Sample Collected: Chemical:	11/03/1997 DIBROMOCHLOROMETHANE (THM)	Findings:	.690 UG/L
Sample Collected: Chemical:	11/03/1997 TOTAL DISSOLVED SOLIDS	Findings:	409.000 MG/L
Sample Collected: Chemical:	11/03/1997 LANGELIER INDEX @ SOURCE TEM	Findings: P.	.400
Sample Collected: Chemicat:	11/03/1997 TURBIDITY (LAB)	Findings:	.760 NTU
Sample Collected: Chemical:	11/03/1997 TOTAL TRIHALOMETHANES	Findings:	1.270 UG/L
Sample Collected: Chemical:	11/03/1997 BROMIDE	Findings:	.250 MG/L
Sample Collected: Chemical:	11/03/1997 AGGRSSIVE INDEX (CORROSIVITY)	Findings:	12.200
Sample Collected: Chemical;	12/01/1997 COLOR	Findings:	27.000 UNITS
Sample Collected: Chemical:	12/01/1997 SPECIFIC CONDUCTANCE	Findings:	691.000 UMHO
Sample Collected: Chemical:	12/01/1997 PH (LABORATORY)	Findings:	7.840
Sample Collected: Chemical:	12/01/1997 TOTAL ALKALINITY (AS CACO3)	Findings:	170.000 MG/L
Sample Collected: Chemical:	12/01/1997 BICARBONATE ALKALINITY	Findings:	203.000 MG/L
Sample Collected: Chemical:	12/01/1997 TOTAL HARDNESS (AS CACO3)	Findings:	187.000 MG/L
Sample Collected: Chemical:	12/01/1997 CALCIUM	Findings:	42.400 MG/L
Sample Collected: Chemical:	12/01/1997 MAGNESIUM	Findings:	18.700 MG/L
Sample Collected: Chemical:	12/01/1997 SODIUM	Findings:	76.900 MG/L
Sample Collected: Chemical:	12/01/1997 POTASSIUM	Findings:	4.400 MG/L
Sample Collected: Chemical:	12/01/1997 CHLORIDE	Findings:	72.800 MG/L
Sample Collected: Chemical:	12/01/1997 FLUORIDE (TEMPERATURE DEPEN	Findings: DENT)	.390 MG/L
Sample Collected: Chemical:	12/01/1997 SILICA	Findings:	14.800 MG/L
Sample Collected: Chemical;	12/01/1997 TOTAL DISSOLVED SOLIDS	Findings:	417.000 MG/L

Sample Collected: Chemical:	12/01/1997 LANGELIER INDEX @ SOURCE TEM	Findings: P.	.260
Sample Collected: Chemical;	12/01/1997 TURBIDITY (LAB)	Findings:	3.640 NTU
Sample Collected: Chemical:	12/01/1997 BROMIDE	Findings:	.240 MG/L
Sample Collected: Chemical:	12/01/1997 AGGRSSIVE INDEX (CORROSIVITY)	Findings:	12.000
Sample Collected: Chemical:	01/01/1998 COLOR	Findings:	9.000 UNITS
Sample Collected: Chemical:	01/01/1998 SPECIFIC CONDUCTANCE	Findings:	695.000 UMHO
Sample Collected: Chemical:	01/01/1998 PH (LABORATORY)	Findings:	7.950
Sample Collected: Chemical:	01/01/1998 TOTAL ALKALINITY (AS CACO3)	Findings:	171.000 MG/L
Sample Collected: Chemical:	01/01/1998 BICARBONATE ALKALINITY	Findings:	209.000 MG/L
Sample Collected: Chemical:	01/01/1998 PHOSPHATE	Findings:	.250 UG/L
Sample Collected: Chemical:	01/01/1998 TOTAL HARDNESS (AS CACO3)	Findings:	190.000 MG/L
Sample Collected: Chemical:	01/01/1998 CALCIUM	Findings:	49.200 MG/L
Sample Collected: Chemical:	01/01/1998 MAGNESIUM	Findings:	17.000 MG/L
Sample Collected: Chemical:	01/01/1998 SODIUM	Findings:	68.500 MG/L
Sample Collected: Chemical:	01/01/1998 POTASSIUM	Findings:	4.230 MG/L
Sample Collected: Chemical:	01/01/1998 CHLORIDE	Findings:	77.300 MG/L
Sample Collected: Chemical:	01/01/1998 FLUORIDE (TEMPERATURE DEPEN	Findings: DENT)	.380 MG/L
Sample Collected: Chemical:	01/01/1998 SILICA	Findings:	15.900 MG/L
Sample Collected: Chemical:	01/01/1998 ZINC	Findings:	54.100 UG/L
Sample Collected: Chemical:	01/01/1998 TOTAL DISSOLVED SOLIDS	Findings:	418.000 MG/L
Sample Collected: Chemical:	01/01/1998 LANGELIER INDEX @ SOURCE TEM	Findings: MP.	.390
Sample Collected: Chemical:	01/01/1998 TURBIDITY (LAB)	Findings:	1.260 NTU
Sample Collected: Chemical:	01/01/1998 BROMIDE	Findings:	.260 MG/L
Sample Collected: Chemical:	01/01/1998 AGGRSSIVE INDEX (CORROSIVITY	Findings:)	12.200

Map ID Direction Distance Elevation			Database	EDR ID Number
3 ENE 1/2 - 1 Mile Higher	Site ID: Groundwater Flow: Shallow Water Depth: Deep Water Depth: Average Water Depth: Date:	Not Reported Varies 18 35 Not Reported 07/15/1989	AQUIFLOW	34110
4 West 1 - 2 Miles Higher	Site ID: Groundwater Flow: Shallow Water Depth: Deep Water Depth: Average Water Depth: Date:	Not Reported S 12 40 Not Reported 07/21/1994	AQUIFLOW	33914
5 West 1 - 2 Miles Lower	Site ID: Groundwater Flow: Shallow Water Depth: Deep Water Depth: Average Water Depth: Date:	9UT683 Flat 28.5 31.29 Not Reported 08/01/1995	AQUIFLOW	33951
6 West 1 - 2 Miles Lower	Site ID: Groundwater Flow: Shallow Water Depth: Deep Water Depth: Average Water Depth: Date:	Not Reported Not Reported 30 50 Not Reported 12/20/1991	AQUIFLOW	34207
7 WNW 1 - 2 Miles Higher	Site ID: Groundwater Flow: Shallow Water Depth: Deep Water Depth: Average Water Depth: Date:	9UT332 W 70 130 Not Reported 07/21/1993	AQUIFLOW	26720

AREA RADON INFORMATION

Federal EPA Radon Zone for SAN DIEGO County: 3

Note: Zone 1 indoor average level > 4 pCi/L.

: Zone 2 indoor average level >= 2 pCi/L and <= 4 pCi/L.

: Zone 3 indoor average level < 2 pCi/L.

Federal Area Radon Information for SAN DIEGO COUNTY, CA

Number of sites tested: 30

Area	Average Activity	% <4 pCi/L	% 4-20 pCl/L	% >20 pCi/L
Living Area - 1st Floor	0.677 pCi/L	100%	0%	0%
Living Area - 2nd Floor	0.400 pCi/L	100%	0%	0%
Basement	Not Reported	«Not Reported	Not Reported	Not Reported

PHYSICAL SETTING SOURCE RECORDS SEARCHED

HYDROLOGIC INFORMATION

Flood Zone Data: This data, available in select counties across the country, was obtained by EDR in 1999 from the Federal Emergency Management Agency (FEMA). Data depicts 100-year and 500-year flood zones as defined by FEMA.

NWI: National Wetlands Inventory. This data, available in select counties across the country, was obtained by EDR in 2002 from the U.S. Fish and Wildlife Service.

HYDROGEOLOGIC INFORMATION

AQUIFLOWR Information System

Source: EDR proprietary database of groundwater flow information

EDR has developed the AQUIFLOW information System (AIS) to provide data on the general direction of groundwater flow at specific points. EDR has reviewed reports submitted to regulatory authorities at select sites and has extracted the date of the report, hydrogeologically determined groundwater flow direction and depth to water table information.

GEOLOGIC INFORMATION

Geologic Age and Rock Stratigraphic Unit

Source: P.G. Schruben, R.E. Amdt and W.J. Bawiec, Geology of the Conterminous U.S. at 1:2,500,000 Scale - A digital representation of the 1974 P.B. King and H.M. Beikman Map, USGS Digital Data Series DDS - 11 (1994).

STATSGO: State Soil Geographic Database

The U.S. Department of Agriculture's (USDA) Soil Conservation Service (SCS) leads the national Cooperative Soil Survey (NCSS) and is responsible for collecting, storing, maintaining and distributing soil survey information for privately owned lands in the United States. A soil map in a soil survey is a representation of soil patterns in a landscape. Soil maps for STATSGO are compiled by generalizing more detailed (SSURGO) soil survey maps.

ADDITIONAL ENVIRONMENTAL RECORD SOURCES

FEDERAL WATER WELLS

PWS: Public Water Systems

Source: EPA/Office of Drinking Water

Telephone: 202-564-4099

Public Water System data from the Federal Reporting Data System. A PWS is any water system which provides water to at least 25 people for at least 60 days annually. PWSs provide water from wells, rivers and other sources.

PWS ENF: Public Water Systems Violation and Enforcement Data

Source: EPA/Office of Drinking Water

Telephone: 202-564-4099

Violation and Enforcement data for Public Water Systems from the Safe Drinking Water Information System (SDWIS) after August 1995. Prior to August 1995, the data came from the Federal Reporting Data System (FRDS).

USGS Water Wells: In November 1971 the United States Geological Survey (USGS) implemented a national water resource information tracking system. This database contains descriptive information on sites where the USGS collects or has collected data on surface water and/or groundwater. The groundwater data includes information on more than 900,000 wells, springs, and other sources of groundwater.

PHYSICAL SETTING SOURCE RECORDS SEARCHED

STATE RECORDS

California Drinking Water Quality Database

Source: Department of Health Services

Telephone: 916-324-2319

The database includes all drinking water compliance and special studies monitoring for the state of California since 1984. It consists of over 3,200,000 individual analyses along with well and water system information.

California Oil and Gas Well Locations for District 2, 3, 5 and 6

Source: Department of Conservation

Telephone: 916-323-1779

RADON

Area Radon Information

Source: USGS

Telephone: 303-202-4210

The National Radon Database has been developed by the U.S. Environmental Protection Agency (USEPA) and is a compilation of the EPA/State Residential Radon Survey and the National Residential Radon Survey. The study covers the years 1986 - 1992. Where necessary data has been supplemented by information collected at private sources such as universities and research institutions.

EPA Radon Zones

Source: EPA

Telephone: 202-564-9370

Sections 307 & 309 of IRAA directed EPA to list and identify areas of U.S. with the potential for elevated indoor

radon levels.

OTHER

Epicenters: World earthquake epicenters, Richter 5 or greater

Source: Department of Commerce, National Oceanic and Atmospheric Administration


California Earthquake Fault Lines: The fault lines displayed on EDR's Topographic map are digitized quaternary fault lines, prepared in 1975 by the United State Geological Survey. Additional information (also from 1975) regarding activity at specific fault lines comes from California's Preliminary Fault Activity Map prepared by the California Division of Mines and Geology.

User and Agency Documents

Appendix D

CALIFORNIA REGIONAL WATER QUALITY CONTROL BOARD SAN DIEGO REGION

9771 bloirement Mess Bivc., Ste. S Sen Diago, California 92124-1331 Telephone: (619) 265-5114





, , 👺 🕽

July 13, 1990

TO: DISTRIBUTION (List Attached)

VINCENT DAVIES PROPERTY - OTAY RIVER VALLEY

The Regional Board recently received the final report on the monitoring program which has been conducted on the property of Mr. Vincent Davies, on the Otay River. After the completion of several years of activity; which has included site investigations, enforcement actions, waste characterizations, and site monitoring; the Regional Board has concluded that the fill material at this site is unlikely to adversely impact the water resources and associated beneficial uses of the Otay River.

The Regional Board has made this determination based on an extensive amount of information, starting with the Board's first involvement at this site in February 1981. Two cleanup and abatement (C&A) orders were issued. C&A Order No. 81-13, "Apache Service Site", was issued for a salvage operation being conducted on property. Within the salvage yard were containers of toxic and hazardous waste. The other C&A order, No. 81-27, "Vincent Davies Property - Otay River Valley", was issued for the use of waste sand blasting grit as fill material on the property which surrounds the salvage yard.

All containers of toxic and hazardous materials were inventoried and removed from the salvage yard in late 1981. Soil samples were collected by the Department of Health Services (DOHS) in May 1984 and the analyses indicate that the soil at the site is not contaminated by hazardous material. Concurring with the DOHS conclusion that the threat to human health presented by the hazardous wastes in the salvage yard had been eliminated, the Regional Bbard considered CSA Order No. 81-13 to be satisfied in 1984.

Compliance with C&A Order 81-27 has required that the fill material surrounding the salvage yard be adequately characterized and the potential threat to the water resources in the area be evaluated. Although the total concentrations of several heavy metals are elevated above background levels within the fill material, laboratory leaching tests have revealed that these metals are only slightly soluble. To measure the amount of

leaching which is actually occurring under real site conditions, three pairs of monitoring wells were established at the site. Water samples which have been collected from these wells in 1988 and 1989 have revealed only low levels of heavy metals, many being at or below the limit of detection. In most samples the metal concentrations would meet the proposed aphemeral stream standards proposed in the February 1990 Draft Water Quality Control Plan for Inland Surface Waters, (assuming a water hardness of 200 mg/l CaCO3). Staff concludes that given the low concentrations of heavy metals found within the water at the well sites, it is unlikely that the Otay River is being adversely impacted by leachate generated from this site.

To assist in the appraisal of possible river impacts, fish were collected from a river pond adjacent to the fill site in June 1989 and tissue samples were analyzed for the presence of toxic constituents as part of the State's Toxic Substances Monitoring Program (TSMP). The Regional Board has recently received results from 1989 TSMP sampling, which indicate that only very low levels of heavy metals were present within these fish. These results support the conclusion that there are no significant amounts of heavy metals leaching from the fill site.

To provide additional assurance that no significant metal leachate might ever be generated at the fill site, the property owner has placed a cap on the fill and constructed a perimeter ditch around it to prevent the intrusion of all offsite storm water runoff. Because of the information which has been collected on this site, and the physical protection which has been provided to the site by the land owner, the Regional Board considers that the requirements of Cleanup and Abatement Order No. 81-27 have now been satisfied.

We understand that the subject property attained its position on the State Superfund listing because of the hazardous wastes which were identified at the salvage yard in February 1981. As previously noted, the Regional Board believes that all hazardous wastes were removed from the salvage yard by late 1981. The Regional Board has never believed that the site should be included on the State's priority cleanup list on the basis of the waste sandblasting grit. The Regional Board has no objections to the site being removed from the State Superfund listing.

cuples of the final monitoring report, all progress reports the 1989 Toxic Substances Program data, and all Regional Board data and files are available for public review in the Regional Board

Office. If you should have any questions regarding this matter please do not hesitate to contact Mr. Greig Peters of my staff at 265-5114.

Very truly yours,

ARTHUR L. COE

Acting Executive Officer

đБ

Distribution List

HAZARDOUS MATERIALS MANAGEMENT DIVISION P. O. BOX 85261 SAN DIEGO, CA 92186-5261 (619) 338-2222

February 21, 1992

VINCENT DAVIES PROPERTY SUMMARY

Between 1978 and 1981, approximately 2,000 truckloads of sandblasting grit from ship yards and boat yards in the San Diego area were used as fill material on the Davies Property. This fill was deposited both north & south of the Otay Valley River which flows through the Davies Property.

The exact source(s) of this disposal is not know at this time. However, information provided to HMMD by responsible Party (RP)'s attorney (telephone conversation) has revealed that apparently a sandblasting grit waste generator and waste transporter by the name of Southwest Marine and a local waste transporter by the name of Sanitainer, Inc. (Now under the management of Laid Law Environmental Company) were among the waste disposal contributor to this sit. The RP's attorney has also indicated that his client, Mr. Vincent Davies, was not told by any of the above referenced companies about the nature of this waste and nor his client received any laboratory test results in connection with the disposed material.

In 1981, the Regional Water Quality Control Board (RWQCB) issued two cleanup and abatement (C&A) order. The first C&A order "Apache Service Site" was in connection with salvage operation located on the south side of Otay River and the second C&A order Was issued for the use of waste sandblasting grit which surrounds the salvage yard. The RWQCB considered both C&A orders to be satisfied in May 1984 and July 1990 respectively.

In 1991, RP prepared a Waste Discharge Report for sandblasting grit deposited on the northern portion of his property to RWQCB and EPA conducted a Preliminary Assessment (PA) on this property. Because of RWQCB staff limitations, the RP has requested oversight assistance from HMMD the results of EPA investigation has not been released to this date.

Laboratory results from soil samples collected from sandblast grit located in the south portion of Davies property have shown a high concentration of heavy metals above allowable levels. Having the same type of waste contamination, it is highly likely that the

sandblast grit deposited in Davies Property located in the north side of Otay Valley River is a hazard to public health and it is a potential source of hazardous waste discharge to the environment particularly Otay Valley River.

Responsible Party: Vincent Davies

4501 Otay Valley Road Chula Vista, CA 92011

Chronological Events of Davies Property 4501 Otay Valley Road Chula Vista, CA

1978-1981

Approximately 2,000 truckloads of sandblasting grit from shipyards and boatyards in the San Diego area were used as fill on the Davies property. fill was deposited both north and south of the Otay River which flows through the Davies property.

February 1981 First involvement of California Regional Water Quality Control Board (RWQCB) - San Diego Region at this site. Two cleanup and abatement order No. 81-13 and No. 81-27 were issued.

> C & A Order No. 81-13 "Apache Service Site" was issued for a salvage operation being conducted on property. Within the salvage yard were containers of toxic and hazardous waste.

> C & A Order No. 81-27 "Vincent Davies Property -Otay River Valley" was issued for the use of waste sand blasting grit as fill material on the property which surrounds the salvage yard. The subject property attained its position on the State Superfund listing because of the hazardous wastes which were identified at the salvage yard. The above C & A orders were issued to the portion of Davies property located south of Otay Valley River.

Late 1981

All containers of toxic and hazardous materials were inventoried and removed from the salvage yard in late 1981.

May 1984

Soil samples were collected by the Department of Health Services (DOHS). Analyses indicate that the soil at the site is not contaminated by Hazardous material. Concurring with the DOHS, the RWQCB considered C & A Order No. 81-13 to be satisfied in 1984.

1985

A Report of Waste Discharge in connection with the sandblasting grit on south of the Otay River was filed. Compliance with C & A Order 81-27 was required that the fill material surrounding the salvage yard be adequately characterized and the

potential threat to the water resources in the area be evaluated.

7-18-86

C.H. Wood & Associates Engineering Company reported the results of their Preliminary Findings and recommendations. Their findings included as follows: contaminants do exist in the fill, but in a form that little or no leaching has occurred or is occurring. The fill is at least 11 feet deep adjacent to the Otay River and approximately 8 feet deep on the southern border of the site. contaminants are comprised of waste sand from blasting of boat bottoms. The waste sand includes toxins consisting mainly of heavy metals such as copper, lead and zinc, which are contained in dry paint that was removed from the boat bottoms. Their recommendations were: 1) construct interceptor ditch upslope along the property line, 2) slope to drain, 3) cap the surface with 6" of relatively impervious soil, 4) place 3 observation wells along the edge of the filled pad to allow sampling and testing of the ground water. Sample and test on a six month schedule.

1988-89

Water samples from 3 observation wells revealed only low levels of heavy metals many being at or below the limit of detection. Fish were collected from a river pond adjacent to the fill site in June 1989 and tissues were analyzed as part of the State Toxic Substances Monitoring Program (TSMP). The results indicated very low levels of heavy metals were present within these fish. Owner placed a cap on the fill and constructed a perimeter ditch around it. Copies of the final monitoring report, all progress reports, the 1989 TSMP, and all RWQCB data and files are available in the RWQCB office.

7-13-1990

The RWQCB San Diego Region determined that the fill material at this site was unlikely to adversely impact the water resources and associated beneficial uses of the Otay River, and determined that Order No. 81-27 had been satisfied. (signed by Mr. Art Coe). The RWQCB also expressed their recommendation for the removal of this site from the State Superfund listing.

10-12-90

At the request of the City of Chula Vista Redevelopment Department, Dames and Moore Environmental Consultant conducted an Environmental Site Assessment on Vincent Property located on North of Otay Valley River. This investigation addressed issues relating to soil contamination associated with waste oil and diesel contamination and did not address issues relating to soil contamination associated with fill material containing

sandblasting waste. Their findings are as follows: The highest waste oil contamination detected contained 75,600 PPM waste oil contamination appears to extend to depths of 3 to 5 feet below ground surface (bgs). The highest concentration of diesel in the soil detected contained 12,000 PPM and it appears the diesel contamination extends to depth of approximately 20' bgs. estimated volume of contaminated soil is approximately 8,500 cubic yards (1,800 Diesel & 6700 cubic yards of waste oil). An unknown fraction of waste oil soils may contain heavy metals at concentration which would classify the soils as hazardous waste. In 1989-90 Dames & Moore conducted Preliminary field investigation in seven areas (identified as A through G.) north of Otay Valley River by drilling 18 shallow hand-anger borings. Drilling refusal occurred in several of the borings due to the cobbly nature of geologic formation. North of the site geology consists of sandstone member of the San Diego Formation. Ground water is generally encountered in alluvial deposits and the San Diego Formation at depths ranging from less than 25 feet to greater than 100 feet. A 300 gallon regular gasoline under-ground storage tank (UST) is located at this property. The property has a farm exemption for this tank. Approximately 18 above-ground fuel tanks ranging in capacity from 400 to greater than 10,000 gallons exist on the site. Hand anger borings and exploratory borings (maximum depth of 42 feet bgs) were drilled in all seven areas. Groundwater was encountered in several of the borings at depths ranging from 35 feet to 42 feet bgs. Perched water horizon was encountered in Boring B-2 at 9 feet Bgs. Groundwater gradient is inferred to flow to southwest. Localized metal concentration , specifically of cadmium and lead, are present at concentrations 10 times above STLC levels (Lead concentration of 68.2 PPM was detected in one of the soil samples in area B; STLC equivalent of 6.8, this is above the STLC level of 5 mg/L for lead; one soil sample from area A yielded 482 PPM lead, STLC equivalent of 48.2 PPM exceeds the STLC value of 5 PPM).

8-22-1991

Letter from attorney of the responsible party Mr. Rodney F. Lorang of Shenas, Shaw & Pievak Law Firm to RWQCB - San Diego Region. The letter states that the responsible party is now preparing the Report of Waste Discharge for sandblasting grit deposited on the northern portion of the Davies Property. The letter also indicates that diesel oil and waste crankcase oil have been spilled on the northern portion of the Davies Property by various tenants and vendors (Total of 21 tenants).

EPA's letter to responsible party (Vincent Davies)

indicating that Vincent Davies Property north of the Otay River has been listed on EPA's inventory of potential hazardous substances sites.

- 10-4-1991 Weston consultants, a contractor to the U.S. EPA informed the responsible party of their site visit for the purpose of conducting a Preliminary Assessment (PA) of the Vincent Davies Property located north of the Otay River. Weston's site visit was scheduled For 10-23-1991.
- 12-20-1991 RP's attorney letter was mailed to HMMD's Ken Calvert, requesting appropriate agency oversight for a voluntary cleanup.
- 12-31-91 Dames & Moore Phase II Environmental Site Assessment & Mitigation Proposal was submitted to RP's Attorney Mr. Rodney Lorang.
- 1-3-1992 Dames & Moore Phase II Environmental Site Assessment and Mitigation Strategy Alternatives Proposal was submitted to RP's Attorney.
- 1-14-1992 HMMD Official Notice was mailed to RP.
- 1-16-1992 Documents related to Davies Property were received by HMMD.
- (1-24-92/1-27-92) Documents For Davies Property were reviewed by the staff of HMMD, Mo. Lahsaie.
- 1-28-92 Peer Review with Darryl Fowler and Mo. Lahsaie from HMMD.
- 2-7-92 Chronological events were prepared by Mo. Lahsaie from HMMD.



Davies Realty 786 Third Avenue, Suite A Chula Vista, California 92010

Attention: Vincent Davies

SUBJECT: Report of Investigation of Contaminated Soil at the Otay

Valley Disposal Site, 4501 Otay Valley Road.

Gentlemen:

The attached report has been prepared to present the results of the subject investigation. The investigation was undertaken to comply with cleanup and abatement order for the California Regional Water Quality Control Board.

The report has been prepared with close consultation with Mr. Greg Peters of the Water Quality Control Board. It should meet with the requirements of this agency.

You should submit a copy of the attached report, including this letter of transmittal to the Water Quality Control Board as soon as possible.

If you have any questions, please to not hesitate to contact us. This opportunity to be of service is sincerely appreciated.

Respectfully,

- Markey

C. H. WOOD & ASSOCIATES, INC.

C. H. Wood, RCE 10778

CH: dfh

CC1 (4) Addressee

REPORT OF INVESTIGATION

FOR OTAY VALLEY DISPOSAL SITE

AND COMPLIANCE WITH CLEANUP AND ABATEMENT ORDER

SECTION 1. PROJECT DESCRIPTION AND SCOPE

This report presents the results of our investigation of the Otay Valley Disposal Site owned by Mr. Vincent Davies and located on the southerly side of the Otay River at 4501 Otay Valley Road.

The purpose of this investigation was to:

- A. Determine the extent of contaminated soil within the dump site.
- B. Investigate the probability of contaminants leaching into the subsoils.
- C. Recommend remedial measures in regard to disposal or treatment of the contaminating elements.

SECTION 2. FINDINGS

2.1 INVESTIGATIVE ELEMENTS:

The investigation consisted of the following elements:

- a. Review of previous reports by Alpha Laboratories, Inc.
- b. Obtaining detailed maps of the topography.
- c. Review of topographic maps prepared at different times to develop the site history.
- d. Inspection of the property.
- e. Exploration trenches by bulldozer and sampling typical deposits of soil and contaminants.
- f. Soil tests to determine the presence of contaminants and susceptibility of leaching undesirable elements

into the environment.

- g. Analysis including cross sections to interpret the data.
- h. Review of geological information and maps to relate the subsurface hydrology.

2.2 SITE DESCRIPTION

The site is located approximately 1500 feet south of the address 4501 Otay Valley Road. It is east of the access road going south from Otay Valley Road. The site is south of the Otay Valley River and on the Otay Valley River Bank with approximately 700 feet of its northern boundary adjacent to the river. The area of concern is shown on attached Plate Number 1 entitled "Site Location".

The disposal site is relatively flat due to the fill work associated with the placement of refuse and imported soils. Boring logs show the fill to be at least 11 feet deep adjacent to the Otay River Valley and approximately 8 feet deep on the southern border of the site.

Existing topography is as shown on attached Plate Number 2 entitled "Site Plan".

2.3 GEOLOGY

The subject site occupies a flat low lying area of the east-west trending drainage feature named the Otay River Valley. The Otay River which runs through this valley drains areas both south and west of the lower Otay Reservoir.

The western most branch of a fault contained within the La Nacion Fault Zone in this area is inferred to outcrop approximately 2000 feet east of the eastern most property boundary of the subject site. This fault has not been observed to offset beds younger than Pliocene. It therefore has been inactive in this area since the Pliocene.

A thin veneer of stream terrace and alluvial deposits mantle the surface of the property. These deposits have been derived from the adjacent slopes of the immediate area and from the water shed region up stream. The Otay Formation dominates the surface formational covering the region encompassing the water shed for the Otay River Valley. The Otay Formation is noted for its beds of bentonitic clays which are very impermeable to the transport of water.

Structural interpretations infer that formation units of the San Diego Formation and Mission Valley Formation occur at depth below the subject site. The San Diego Formation is comprised of sandstone which is locally cemented with a limy material. Zones of bentonite have been reported to occur in this formation. The Mission Valley Formation is a sandstone unit which locally contains inter-stratified carbonate cemented beds.

Paraeability of the soils and formation units in this area, potentially, may low. This is due to the presence of bentonitic clay material of the Otay mation and barriers of limy cemented sandstone of both the San Diego creation and Mission Valley Formation. If, however, the sandstone units are not difficiently cemented with lime, they have the potential of being fairly creable for the passage of water.

24 SOIL, DEBRIS, AND CONTAMINANTS

Three long pits were dug by means of a bulldozer at the disposal site on 188/26/85 and 08/27/85 under our direction. The location of the test pits are shown on attached Plate Number 2 entitled "Test Location and Site Plot Plan". The pits are numbered 100, 101, and 102 to differentiate them from all previous explorations.

The pits were logged and soil samples were obtained at the time that the pits were dug. These logs are presented on the attached Plates 3 through 5, inclusive. The location of the samples are indicated in both plan and profile.

The contaminants of major concern consist of dense sand blasting sand from the sand blasting of boat bottoms. This dense sand contains the residue of boat bottom paint which in turn contains significant amounts of heavy metals such as copper, lead, and zinc.

The soils encountered at the site were found to consist of assorted debris characteristics of a refuse disposal site for broken concrete, etc. The deposits of blasting sand were easily identified. Actual quantities and concentrations of toxic metals from the blasting sand is difficult to determine without laboratory tests and the quantities and concentration of blasting sand in the fill ground is also difficult to determine. The placing of the blasting sand appears to be without consistency of method or occurrence. The contaminated soil was found in thick and thin layers in the soil, large and small lense shape deposits, large and small pockets, and deposits conforming to a slope created by end dumping over a previous slope. It appears that the blasting sand is concentrated in the central portion of the fill with no blasting sand in the easterly or westerly ends.

Reference is made to attached Plates number 3, 4, and 5, containing logs of Pits number 100, 101, and 102. Exploration Pit logs #100 and #101 contained high concentrations of blasting sand. In Pit #100, the sand occurs as a deposit on a previous slope whereby successive truck loads of material was "end dumped" over the face of the existing slope. The result was the creation of the stratus shown on the cross section on Plate 3. Usually, it would appear that approximately 35 to 50 percent of the soils in Pit #100 is contaminated by blasting sand. There is a high concentration of blasting sand within the lense shape deposits shown on the log and seems segregated from adjacent soil deposits on either side. In Pit #101, the blasting sand occurs approximately 0.5 to 1.5 feet thick layers as

shown on the log. Some of the layers appear to be continuous while others are segmented. It appears that approximately 25 to 40 percent of the soils in Rit #101 are contaminated by the blasting sand and the sand deposits are not as well segregated from adjacent soils as those in Pit #100.

In contrast, Pit #102 revealed little or no blasting sand (gray-black ash that is the result of burned debris mixed with the soil might be confused for blasting sand because of color). Closer investigation identified it as ashes.

Native soils underlying the fill are comprised of sandy clays and clayey sands with very low permeability.

The soil and debris that was found to be interlaced with the blasting sand is comprised of all soil types but were predominantly fine grained soil (clays or sandy clays) and construction debris that is a result of the demolition of roads and buildings and construction debris resulting from cleanup after construction.

Standard tests that were prescribed by the Water Quality Control Board were performed on the sand and adjacent soils by another laboratory acting as our subcontractor. Two sets of tests were performed. The first test method was denoted TTLC Test Method which we understand stands for Total Threshold Limit. The elements for which tests were performed was Cadmium, Chromium, Copper, Lead, Zinc, and Arsenic. A second set of tests were run on the identical samples using the STLC Test Method (Saturated Threshold limit) which is a normal realistic value for the leaching processes. The results of these tests are presented on attached Plate Number 6 entitled "Results of Chemical Tests". The chemical tests reveal that all three pits contained deposits of blasting sand, although Pit #102 was thought to contain little or no blasting sand. Tests in the soil; were from samples taken adjacent to obvious pockets of blasting sand; and compared well with areas where we are relatively certain that no toxic concentrations are located. This reveals that little or no leaching has occurred from the blasting sand to adjacent soils.







SECTION 3. CONCLUSIONS

The information afforded us by the extensive study and review of the elements listed under Section 2.1 has allowed us to draw the following conclusions regarding the dump site:

Contaminants do exist in the fill. They exist in the residual of boat bottom paint particles. The paint vehicle that carried and carry the particles has been designed to protect the contaminants from leaching into water. They have been designed for the specific purpose of prolonging the life and effectiveness of the bottom paint.

Standard tests performed to determine the presence of the hazardous material was conducted in the pockets of blasting sand and also in the fill soil all around the known locations of the hazardous material. The tests show high concentration within the pockets of blasting sand but little or relatively none in the adjacent soil. As stated hereinbefore, no leaching has occurred in the past. Additional tests to determine the leaching potential of the concentrated areas as well as the adjacent soil were conducted. The additional tests show that the leaching potential is very low.

The existing fill soil contains large amounts of clay and it has very low permeability. Moisture migration is toward the surface through a capillary process which is not a leaching process for the contaminants. The contaminants can leave the fill only as dissolved salts and then being transported by water migration.

It is our opinion that the contaminants have not and will not leach to the ground water or migrate to the surface under the present conditions. We believe that the enhancement of the present condition (preventing water from leaching into and through the contaminated soil while allowing evaporation from the ground surface) will render the probability of the migration of the contaminants from the fill soil to be extremely remote.

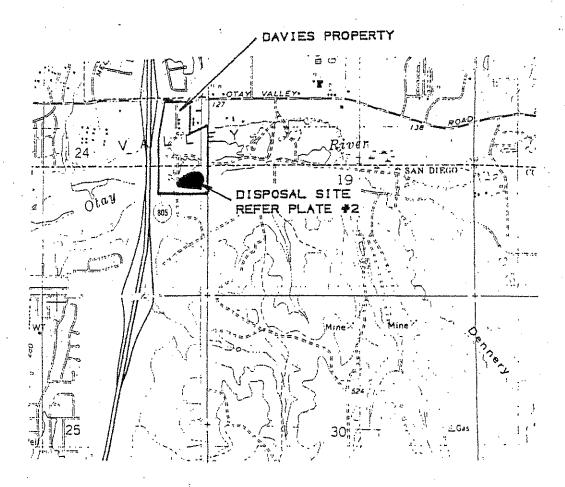
Any potential leaching can be monitored by observation wells placed adjacent to the contaminated portion of the dump site. This would insure that the leaching would be discovered soon after any leaching began and long after the level of toxins could be detrimental.

Alternatives to the prevention of leaching into the environment is removal and exportation of the contaminated fill to a dump site. This can be done in the future if leaching of the contaminants are detected or should land use and value dictate.

SECTION 4. RECOMMENDATIONS

To prevent future leaching of detrimental substances into the environment, the following recommendations are made:

- 1. Construction of an interceptor ditch up slope along the property line to intercept surface runoff and divert it away from the contaminated fill. Slope the ditch to drain. Refer to the attached Plate Number 2 and Detail A on Plate Number 7.
- 2. Grade the surface of the contaminated pad to sheet drain toward the creek channel. Cap the surface with 6 inches of impermeable clay and a 6 inch protective blanket. Refer to Plate Number 2 and Detail B of Plate Number 7.
- 3. Place three observations wells at the locations indicated on attached Plate Number 2 and constructed as detailed on attached Plate Number 8. The wells should be purged, sampled and tested after installed. After one week, they should be resampled and tested for a value to be used for future comparison. Thereafter, they should be sampled and tested on a six month schedule, preferably at the beginning and end of the rainy season. Test results should be submitted to the Water Quality Control Board. After a period of two years, the testing schedule should be re-evaluated.

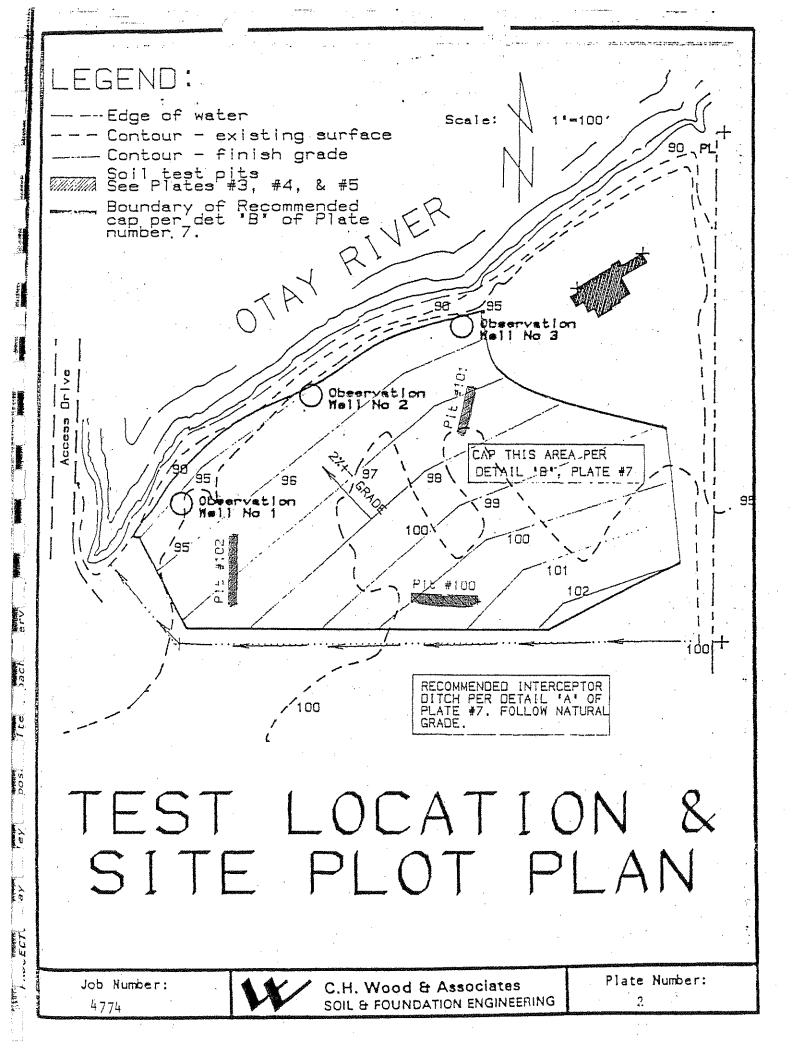


LOCATION PLAN



Job Number: 4774





85'

≡ \$6 **■ #7**

三 42 #5 **= =** #3

84 =

8'

SAMPLES #9 & #10 FROM SPOIL PILE

TRANSITION NATIVE

ELEVATION

HORIZONTAL 1 -10'

LEGEND

SAMPLE LOCATION & NUMBER

MIXED FILL SOILS



FILL SOILS CONTAINING LARGE AMOUNTS OF DEBRIS INCLUDING CONCRETE CHUNKS UP TO 5' IN SIZE



PROJECT: Otay Valley Wisposal \$1te.

SMALL AMOUNTS OF BLACK SAND-BLASTING SAND IN MIXED FILL MATRIX



PURE SAND-BLASTING SAND POCKET



NATIVE SILTY SAND



ASHES

Job Number: 4774



C.H. Wood & Associates SOIL & FOUNDATION ENGINEERING Plate Number:

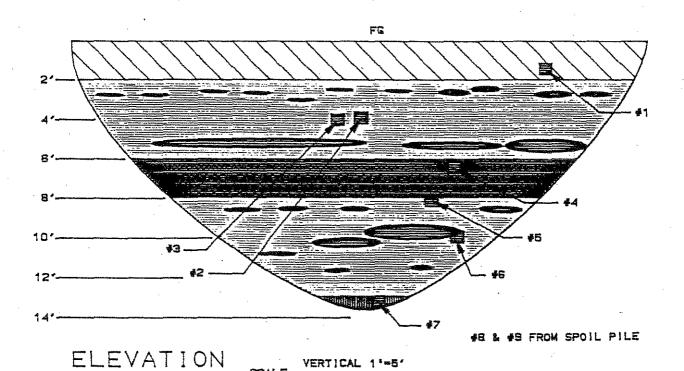
٠3

PIT #101

601

B #2 #5 目 #4 目 #1 目 #3 目 #6 目 #7

PLAN N



Job Number: 4774

JEC



C.H. Wood & Associates
SOIL & FOUNDATION ENGINEERING

HORIZONTAL 1 -10'

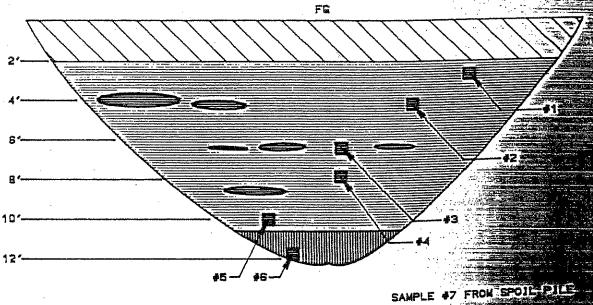
Plate Number:

8'

60'

46 篇 43 昌 42

1 =10



ELEVATION

VERTICAL 1 -5' HORIZONTAL 1'-10'

Job Number: 4774

PROJECT



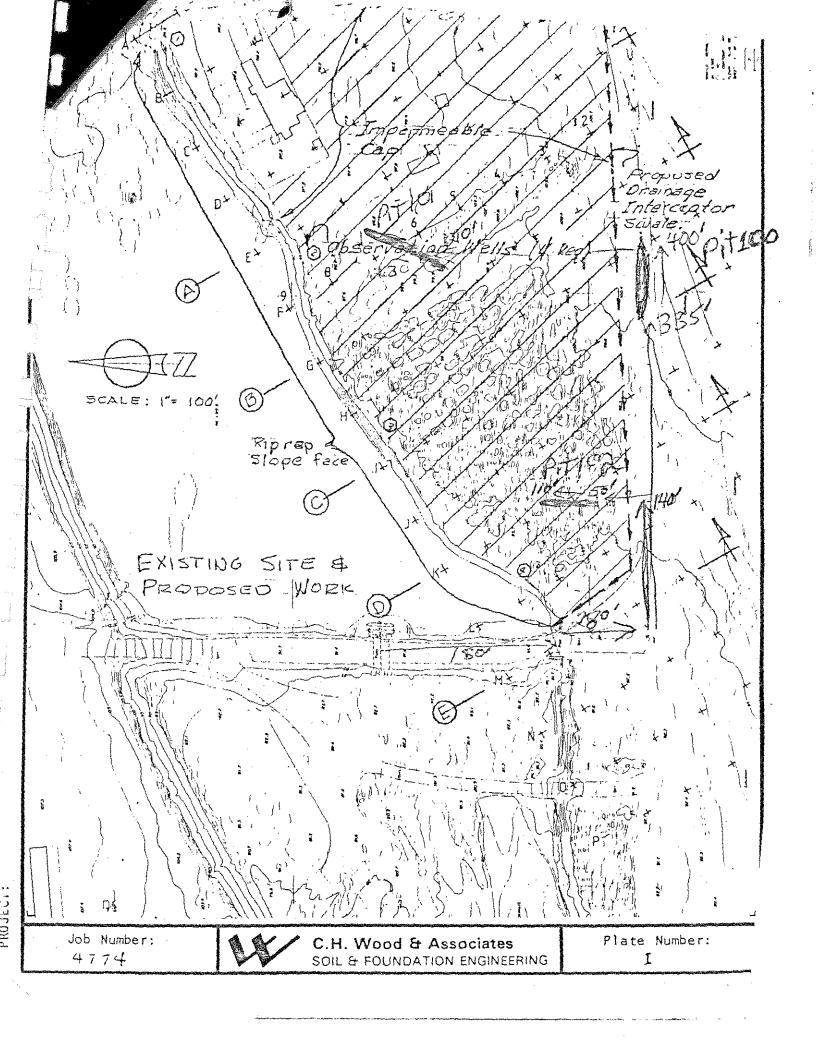
C.H. Wood & Associates
SOIL & FOUNDATION ENGINEERING


こうで 田屋の様と 母の妻とは難なって

President A	THE THE	CH TESTS	nonformed his	Auslibu	Accurance	laboratoru.

(l mg/kg, and - denotes less than l TILC test method = Hot Acid Extraction process					STLC test method = normal, realistic leaching process.						
Sample	Depth	Description													
	(Feet)	(BS= sand Blasting Sand)	Cadinus	Chrosius	Copper	Lead	linc	PH	Arsenic	Ezdimum (Aromium	Copper	Lead	linc	Aresnic
P10011	2	Pocket of black BS	1.38	258.98	686.86	617.88	416.80	8.98	1.80	8.84	8.73	4.69	3.78	3.19	8.91
P10012	3	Pocket of black BS	2.09	333,00	662.08	072.00	433.00	8.59	1.58	6.82	9.99	4.68	5.18	3.58	0.61
P10013	3	Soil. No 15. For comparison.	-1.08	100,88	28.80	18.00	72.86	8.45	3.39	-9,21	8.18	8.25	-0.0i	8.55	8.83
P12014	Ā	V Large pocket of black BS.	2.00	305.88	623.00	889.00	428.00	8.22	1.16	0.02	8.89	4.90	5.48	3.40	8.81
P18915	À	Soil. Some BS. For comparison.	-1.29	106.09	29.88	38.00	72.88	9.84	3.48	-8.01	8.12	8.87	9.26	8,48	8.93
P19914	8	Small Pocket of soil & BS mixture.	2.09	48.00	58.88	29.88	134.90	8.56	2.66	9.91	8.14	0.35	9.20	1.08	9.02
P18917	. 9	Native. For leaching potential.	-1.00	44.20	6.98	3.00	12.00	9.44	2.66	-8.01	0.14	-8.81	-8.21	8.69	9.02
P19846	18	Native. For leaching potential.	-1.00	131.08	17.28	5.80	41.98	8.56	2.19	-8.01	0.17	-0.01	-6.81	6.30	Ø. BL
P10049	1->1	From spoil pile. Average consiquence	4.00	177.20	485.08	222.08	384.80	8.55	1.79	9.13	0.58	4.00	1.30	2.78	9.91
P188018	•	of thorough blending.	3.00	177.98	491.98	211.98	364.00	8.45	2.48	8-14	8.54	3.78	9.00	2.80	6.02
P10101	1.5	Small pocket of soil & BS.	2.08	197.69	563.00	163.00	379.00	7.71	1.48	8.97	9.55	4.30	9.68	3.69	8.01
P18182	Å.	Pure 15 from very large pocket of 15	-1.90	254.80	490.06	958, 88 ·	174.00	8.43	3.88	-0.0i	8.80	3.70	5,68	1.39	9.42
P10183	i	Soil. No BS. For comparison.	2.24	127.00	183.88	250,88	292.00	7.42	3.19	8.84	0,29	1.50	1.38	2:28	8.83
PISIE4	6.5	Soil. No 1S. For comparison.	-1.BB		23.86	38.86	58.00	9.02	1.99	-0.01	0.05	0.13	8.10	8.45	8.81
P18185	g	Small pockets of BS & BS/soil mix.	-1.00	111.98	168.00	116.08	219.88	8.91	3.56	-8.81	8.35	1.00	8.78	2,88	0.83
Pieles	18	Some IS mixed with soil.	1.86	188.86	371.00	175.08	297.00	9.43	3.20	0.02	9.65	2.50	1.89	2.04	8.83
P18147	13	Native. For leaching potential.	-1.99	111.69	58.09	28.08	85.DE	18,22	1.60	-8.81	8.26	6.30	-8.81	8,68	2.32
P1#1#8	1> 1	From spoil pile. Average consiquence			219.86	158.88	245.88	7.92	1.70	-8,81	8.51	1.59	9.88	2.04	8.B1
P18189	, ,	of thorough blending.	-1.88		215.00	158.88	245.90	7.69	2.39	-8.61	8.46	1.78	8.86	2.14	9.82
P18201	1 .	Soil sample. No BS.	3.94	243,86	633,009	178.00	341.00	8.83	1.86	8,81	8.78	4.58	1,88	2.69	8.61
P18282	Ā	Soil. No BS. Black ashes in soil.	6.86	125.98	536.08	75.00	149.00	8.J8	1.08	8.32	8.38	4.10	1.18	1.29	6.91
P10203	د.ه	Soil sample. Ashes. No BS.	2.28	62.80	17.08	18.20	53.88	8.36	1.28	9.8i	8, 20	0.87	-6.81	8.37	8.81
P18284	8	Soil sample, Ashes, No IS.	-1.89	59.00	5,68	11.00	33.00	8.68	1.68	-0.01	8.13	-8.81	-8.81	0.38	8.81
P18285	18.5	. Soil sample, Ashes, No BS.	-1.89	189.88	15,98	6.86	29.98	8.01	1.30	-0 .91	8.85	-0.01	-8.81	8.15	0.BL
P19246	12.5	Soil sample. Ashes, No BS.	-1.84	53.80	9.88	2.98	23.94	8.41	2.88	-0.61	B.15	-6.81	-0.81	4.18	0.91
P19207	1> 1		-1.88	128.60	264.00	28.00	199.84	7.83	1.60	. -8. 11	8.20	2.00	8.19	1.5	9.61

Plate







Winston H. Hickox Secretary for Environmental Protection

Department of Toxic Substances Control

Edwin F. Lowry, Director 700 Heinz Avenue, Bldg. F. Suite 200 Berkeley, California 94710-2721



Gray Davis Governor

September 15, 1999

Mr. Sean M. Sherlock Snell & Wilmer 1920 Main Street, Suite 1200 Irvine, California 92614-7060

Dear Mr. Sherlock:

DENNERY RANCH PROPERTY (PALM AVENUE & OCEAN VIEW HILLS PARKWAY, SAN DIEGO) - FINAL BORDER ZONE PROPERTY DETERMINATION

This letter is in response to your request, on behalf of Pardee Construction Company (Pardee), for a border zone property determination for the Dennery Ranch property. The subject site is located to the east of Interstate 805 and north of the intersection of Palm Avenue and Ocean View Hills Parkway, San Diego and is approximately 260 acres. This property is located within 2,000 feet of several hazardous waste disposal sites as well as having one potential hazardous waste disposal site located on a portion of the subject property itself. The subject property is proposed for residential development.

The hazardous waste disposal sites located within 2000 feet of the subject property include the former South Bay Refuse Disposal site, Apache Services/Vincent Davies property and Omar Rendering. The former South Bay Refuse Disposal (South Bay) site, located to the southwest of the subject property to the southeast of the intersection of Palm Avenue with Interstate 805, was operated by the County of San Diego between 1951 and 1963. The South Bay site was granted site closure status by the County of San Diego Department of Environmental Health (DEH), the San Diego Regional Water Quality Control Board (RWQCB), and the California Integrated Waste Management Board following final removal of all burn ash and associated soil in 1994. Apache Services, a former salvage yard, is located to the northwest of the subject property to the east of Interstate 805 at 4551 Otay Valley Road. The site has been remediated and a "no further action" letter issued by DEH dated May 30, 1996.

Omar Rendering, a former animal by-product processing plant, is located to the north of the subject property at 4826 Otay Valley Road. A Class I landfill for liquid wastes was also operated on a portion of the site from 1959 to 1978. The landfill has been closed and post-closure ground water monitoring and sampling is being performed quarterly under the oversight of the RWQCB, the lead agency, pursuant to RWQCB Order No. 97-40. Although

Sean Sherlock September 15, 1999 Page Two

additional investigation is underway for the remainder of the site under RWQCB oversight, the site has been fenced and is located almost 2000 feet north of the subject site on the other side of the Otay River from the subject property. A health risk assessment for the site completed in 1996 concluded that there was no risk to off-site residents.

A small portion of the Dennery Ranch property, approximately 0.5 acres, contains burn ash material that appears to have originated at the former South Bay site. Pardee has signed a Voluntary Cleanup Agreement (VCA) with DTSC to evaluate this site and, if needed, remediate this portion of the subject property. This site has been delineated in attachments to the VCA, Exhibit 'A,' a legal description, and Exhibit 'B,' a map. Both of these documents have been included as attachments to this determination.

Decision

Based on a review of the existing information, the Department of Toxic Substances Control (DTSC) believes that the South Bay site, Apache Services/Vincent Davies property and the Omar Rendering site will not pose a significant health threat to future residents of the Dennery Ranch development. In its present state, the small portion of the Dennery Ranch that is the subject of the VCA will also not pose a significant health threat to future residents of the rest of the Dennery Ranch development. In the request for a border zone property determination, Pardee has stated that they "will not build residential structure/s] on the area impacted by burn ash." A decision on the status of this small portion of the property will be rendered upon completion of the VCA. Thus, this decision is limited to all of the remaining Dennery Ranch property and not to the approximately 0.5 acre portion delineated in the attachments to this letter. Furthermore, this decision is limited only to a review of the potential impacts from the South Bay site, Apache Services/Vincent Davies property and the Omar Rendering site to the Dennery Ranch property. This decision is limited to the information disclosed to DTSC regarding the South Bay site, Apache Services/Vincent Davies property and the Omar Rendering site. This decision should not be construed to represent a finding regarding potential health or environmental risks from the Dennery Ranch property itself. Any other potential adverse environmental conditions that may be found on the Dennery Ranch property itself have not been disclosed, have not been reviewed or have not been made available to DTSC. Unless DTSC reviews environmental documents for the entire Dennery Ranch property, it has not and cannot make any finding regarding the Dennery Ranch Development itself.

Sean Sherlock September 15, 1999 Page Three

If you have any questions concerning the VCA, please contact Mr. Johnson Abraham at (714) 484-5476. If you have any questions concerning this letter or other border zone property issues, please contact Ms. Sandra Karinen at (916) 255-3745.

Sincerely,

Barbara Coler, Chief

Statewide Cleanup Operations Division

Attachments (2)

cc: Mr. Johnson Abraham
Southern California Cleanup Operations, Branch B
Department of Toxic Substances Control
5796 Corporate Avenue
Cypress, California 90630

Ms. Nennet Alvarez, Chief Southern California Cleanup Operations, Branch B Department of Toxic Substances Control 5796 Corporate Avenue Cypress, California 90630

Mr. Haissam Salloum
Southern California Cleanup Operations, Branch B
Department of Toxic Substances Control
5796 Corporate Avenue
Cypress, California 90630

Ms. Sandra Karinen
Statewide Cleanup Operations
Department of Toxic Substances Control
10151 Croydon Way, Suite 3
Sacramento, California 95827-2106

And		
	•	
	and the entire of the first section of the section	
A+-		



County of San Biego

DANIEL J. AVERA

DEPARTMENT OF ENVIRONMENTAL HEALTH F.O. BOX 65261, SAN DIEGO, CA B2184-5251 (818) \$34-2222 FAX (818) 232-2277 SITE ASSESSMENT AND MITIGATION DIVISION

May 30, 1996

Mr. Thomas Davies Davies Enterprises 786 Third Avenue, Suite A Chula Vista, CA 91910

Dear Mr. Davies:

VOLUNTARY ASSISTANCE PROGRAM CASE #H28262-001 4501 OTAY VALLEY ROAD, CHULA VISTA, CALIFORNIA

The site remediation information submitted to this agency by Dames & Moore Environmental Consultants, summarizing the site characterization and mitigation activities at the above referenced location, has been reviewed following guidance from the Regional Water Quality Control Board. This case was also discussed with staff from the Regional Water Quality Control Board. With the provision that the information provided to this agency was accurate and representative of existing conditions, it is the position of this office that no further action is required at this time.

Please be advised that this letter does not relieve you of any liability under the California Health and Safety Code or the Porter Cologne Water Quality Control Act. If previously unidentified contamination is discovered which may affect public health, safety and/or water quality, additional site assessment and cleanup may be necessary.

Changes in the proposed use of the above site may require reevaluation to determine if the change will pess a risk to public health.

Thank you for your efforts in resolving this matter. Please contact Mo. Lahsaie of the Site Assessment and Mitigation Division, at (519) 338-2256, if you require additional assistance.

Sincerely,

CHUCK PRYATEL, Division Manager

Site Assessment and Mitigation Division

CP:jw

Englosure

cc: Regional Water Quality Control Board

Robert Johnston, Dames & Moore Environmental Consultants.

wp/x28261.cc

SITE ASSESSMENT CASE CLOSURE SUMMARY

DEH/SAM FILE: H28262-001

T75

DATE: 05/21/1996

RESPONSIBLE PARTY: Mr. Aubert V. and Margaret S. Davies

SITE/FACILITY NAME: Davies Enterprises, Inc.

SITE/FACILITY ADDRESS: 4501 Otay Valley Road, Chula Vista, California

OFF SITE IMPACTS?

BENEFICIAL USE GROUND WATER?

YES/Industrial use

GROUND WATER AFFECTED?

YES

FULL DELINEATION ACHIEVED?

YES

CONCURRENCE WITH RWQCB STAFF: Yes(R. Dimenstein)) DATE: 06/01/1995

CONCURRENCE WITH SA/M HYDROGEOLOGIST: KMA

DATE: 01/11/1996 5/28/96

CONCURRENCE WITH SA/M SUPERVISOR: DATE: 01/11/1996

DISPOSAL AND REMEDIATION SUMMARY

CAUSE AND TYPE OF RELEASE: Petroleum Hydrocarbon impacts related to former releases of used motor oil from on site maintenance operations and diesel fuel from former known on site above ground storage tanks (ASTs).

TYPE OF REMEDIATION USED AT SITE: Excavation of petroleum impacted soil and above ground passive bio-remediation treatment of contaminated soil.

QUANTITY OF SOIL/PRODUCT DISPOSED: None MANIFESTS PROVIDED?

DISPOSAL LOCATION: Treated soil was placed within the property boundary at 5 feet above ground water table and 2 feet below ground surface.

CLEANUP LEVELS ESTABLISHED: For diesel contaminated soil beneficial/industrial use ground water use area was established at 1000 mg/kg of TPH.

MAXIMUM CONCENTRATIONS REMAINING ON SITE:

	8015/DEH - TPH(D)	418.1 - TRPH	BTXE
SOIL	<1,000 mg/kg	<1,000 mg/kg	BTE=<0.05,X=<0.15
WATER	<0.50 mg/L		B=<0.50,T=2.5,X=<1 E=<0.50 μg/L,

County of San Diego Department of Environmental Health

	VOLATILE ORG.	SEMIVOLATILE ORG.	HALOGENATED ORG.
SOIL	<lab. det.="" limits<="" th=""><th><lab. det.="" limits<="" th=""><th></th></lab.></th></lab.>	<lab. det.="" limits<="" th=""><th></th></lab.>	
WATER		·	·
	PESTICIDES & PCB'S	ORGANIC/TOTAL LEAD	HEAVY METALS
SOIL	PCB=<0.05 mg/kg PESTICIDES <lab.det< th=""><th>Organic Lead=<0.3 Total Lead=8.9mg/kg</th><th></th></lab.det<>	Organic Lead=<0.3 Total Lead=8.9mg/kg	
WATER			

ADDITIONAL COMMENTS: The site is situated within 500 feet north of the Otay River and is located in the Otay Hydrographic Unit. Approximately 3,500 cubic yards (cy) of petroleum impacted soil with a mean TPH concentration greater than 1000 mg/kg down to 28 feet below ground surface were excavated and passively bio-remediated above ground surface. All the treated soil had TPH concentrations less than 1000 mg/kg and was allowed to be re-used on site. Depth to ground water is at approximately 30 to 35 feet below ground surface. Laboratory analysis from ground water samples collected from two monitoring wells showed only a toluene concentration of 2.5 $\mu \rm g/L$. The concentration of remaining aromatic compounds such as benzene, ethylbenzene and xylenes were below laboratory detection limits. Based on reported information there is no apparent threat to public and/or environmental health at this site.

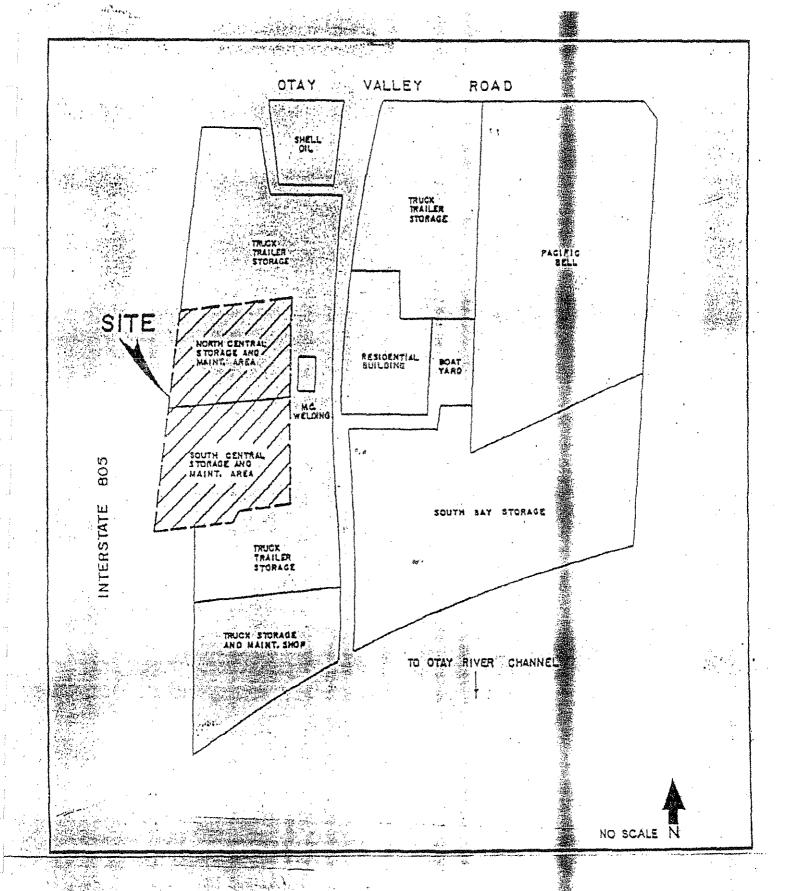


FIGURE 2