


INITIAL STUDY/MITIGATED NEGATIVE DECLARATION PACIFIC GAS & ELECTRIC COMPANY REPLACEMENT OF DISTRIBUTION FEEDER MAIN 0630 (DFM-0630/R-1385) ACROSS THE SACRAMENTO RIVER

June 2022



Lead Agency: California State Lands Commission 100 Howe Avenue, Suite 100 South Sacramento, California 95825

Applicant: Pacific Gas & Electric Company 4636 Missouri Flat Road Placerville, California 95667



MISSION STATEMENT

The California State Lands Commission provides the people of California with effective stewardship of the lands, waterways, and resources entrusted to its care based on the principles of equity, sustainability, and resiliency, through preservation, restoration, enhancement, responsible economic development, and the promotion of public access.

CEQA DOCUMENT WEBSITE

www.slc.ca.gov/ceqa/

Geographic Location (Eastern Bank)

Latitude: 39°08'49.4" N Longitude: 121°54'59.5" W WGS84 Datum

Cover Photo: Existing PG&E Pipeline Alignment Looking East Across the Sacramento River (Photo courtesy of Padre Associates, Inc.)

TABLE OF CONTENTS

LIST	OF TABLE	S	V
LIST	OF FIGUR	ES	vi
LIST		EVIATIONS AND ACRONYMS	viii
EXEC	UTIVE SU	MMARY	ES-1
1.0	PROJEC	T AND AGENCY INFORMATION	1-1
1.1	PROJEC	ſ TITLE	1-1
1.2	LEAD AG	ENCY AND PROJECT SPONSOR	1-1
1.3	PROJEC	F LOCATION	1-1
1.4	ORGANIZ	ATION OF THE MITIGATED NEGATIVE DECLARATION	1-4
1.5	PROJEC	F BACKGROUND AND OBJECTIVES	1-5
1.6	PUBLIC F	REVIEW AND COMMENT	1-5
1.7	APPROV	ALS AND REGULATORY REQUIREMENTS	1-6
	1.7.1	California State Lands Commission	1-6
	1.7.2	Other Agencies	1-6
2.0	PROJEC	T DESCRIPTION	2-1
2.1	PHASE 1	(REPLACEMENT PIPELINE INSTALLATION)	2-1
	2.1.1	HDD Work Areas	
	2.1.2	HDD Methods	2-6
	2.1.3	Pipeline Tie-In	
	2.1.4	Pipeline Removal Beneath Meridian Road	
	2.1.5	Pipeline Markers and River Safety Crossing Signs	
	2.1.6	Site Restoration.	
	2.1.7	Water and Waste Disposal Requirements	
2.2	PHASE 2	(PIPELINE DECOMMISSIONING)	
	2.2.1	Pipeline Segments Descriptions, Activities, and Final Dispo	
		Decommissioning Methods	
	2.2.3	Site Restoration and Demobilization Post-Project Surveys and Reporting	
2.3		ED AREAS AND VOLUMES	
2.4			
2.5		JECT PREPARATION ACTIVITIES AND APPROVALS	
3.0		IMENTAL CHECKLIST AND ANALYSIS	
3.1			
		Environmental Setting	

	3.1.2	Regulatory Setting	3-5
	3.1.3	Impact Analysis	3-5
	3.1.4	Mitigation Summary	3-6
3.2	AGRICUL	TURE AND FORESTRY RESOURCES	3-7
	3.2.1	Environmental Setting	3-7
	3.2.2	Regulatory Setting	3-8
	3.2.3	Impact Analysis	3-8
	3.2.4	Mitigation Summary	3-11
3.3	AIR QUAL	_ITY	3-12
	3.3.1	Environmental Setting	3-12
	3.3.2	Regulatory Setting	3-16
	3.3.3	Impact Analysis	3-20
	3.3.4	Mitigation Summary	3-24
3.4	BIOLOGI	CAL RESOURCES	3-25
	3.4.1	Environmental Setting	3-25
	3.4.2	Regulatory Setting	3-51
	3.4.3	Impact Analysis	3-52
	3.4.4	Mitigation Summary	3-64
3.5	CULTURA	AL RESOURCES	3-66
	3.5.1	Environmental Setting	3-66
	3.5.2	Regulatory Setting	
	3.5.3	Impact Analysis	
	3.5.4	Mitigation Summary	3-78
3.6	CULTURA	AL RESOURCES – TRIBAL	3-79
	3.6.1	Environmental Setting	3-79
	3.6.2	Regulatory Setting	
	3.6.3	Impact Analysis	3-82
	3.6.4	Mitigation Summary	3-84
3.7	ENERGY		3-85
	3.7.1	Environmental Setting	3-85
	3.7.2	Regulatory Setting	3-85
	3.7.3	Impact Analysis	3-86
	3.7.4	Mitigation Summary	3-86
3.8	GEOLOG	Y, SOILS, AND PALEONTOLOGICAL RESOURCES	3-87
	3.8.1	Environmental Setting	3-87
	3.8.2	Regulatory Setting	3-90
	3.8.3	Impact Analysis	
	3.8.4	Mitigation Summary	3-94

3.9	GREENH	OUSE GAS EMISSIONS	3-95
	3.9.1	Environmental Setting	3-95
	3.9.2	Regulatory Setting	3-96
	3.9.3	Impact Analysis	3-98
	3.9.4	Mitigation Summary	3-99
3.10	HAZARDS	S AND HAZARDOUS MATERIALS	3-100
	3.10.1	Environmental Setting	3-100
	3.10.2	Regulatory Setting	3-101
	3.10.3	Impact Analysis	3-101
	3.10.4	Mitigation Summary	3-106
3.11	HYDROLO	DGY AND WATER QUALITY	3-107
	3.11.1	Environmental Setting	3-107
	3.11.2	Regulatory Setting	3-111
	3.11.3	Impact Analysis	3-113
	3.11.4	Mitigation Summary	3-119
3.12	LAND USI	E AND PLANNING	3-120
	3.12.1	Environmental Setting	3-120
	3.12.2	Regulatory Setting	3-120
	3.12.3	Impact Analysis	3-120
	3.12.4	Mitigation Summary	3-121
3.13	MINERAL	RESOURCES	3-122
	3.13.1	Environmental Setting	3-122
	3.13.2	Regulatory Setting	3-123
	3.13.3	Impact Analysis	3-123
	3.13.4	Mitigation Summary	3-123
3.14	NOISE		3-124
	3.14.1	Environmental Setting	3-124
	3.14.2	Regulatory Setting	3-126
	3.14.3	Impact Analysis	3-127
	3.14.4	Mitigation Summary	3-131
3.15	POPULAT	ION AND HOUSING	3-132
	3.15.1	Environmental Setting	3-132
	3.15.2	Regulatory Setting	3-132
	3.15.3	Impact Analysis	3-132
	3.15.4	Mitigation Summary	3-133
3.16	PUBLIC S	ERVICES	3-134
	3.16.1	Environmental Setting	3-134
	3.16.2	Regulatory Setting	3-135

	3.16.3	Impact Analysis	3-135
	3.16.4	Mitigation Summary	3-136
3.17	RECREAT	ΓΙΟΝ	3-137
	3.17.1	Environmental Setting	3-137
	3.17.2	Regulatory Setting	3-137
	3.17.3	Impact Analysis	3-138
	3.17.4	Mitigation Summary	3-139
3.18	TRANSPO	ORTATION	3-140
	3.18.1	Environmental Setting	3-140
	3.18.2	Regulatory Setting	3-142
	3.18.3	Impact Analysis	3-142
	3.18.4	Mitigation Summary	3-144
3.19	UTILITIES	S AND SERVICE SYSTEMS	3-145
	3.19.1	Environmental Setting	3-145
		Regulatory Setting	
		Impact Analysis	
	3.19.4	Mitigation Summary	3-148
3.20	WILDFIRE	Ξ	3-149
	3.20.1	Environmental Setting	3-149
		Regulatory Setting	
		Impact Analysis	
	3.20.4	Mitigation Summary	3-150
3.21	MANDATO	ORY FINDINGS OF SIGNIFICANCE	3-151
	3.21.1	Impact Analysis	3-151
4.0	OTHER S	TATE LANDS COMMISSION CONSIDERATIONS	4-1
4.1	CLIMATE	CHANGE	4-1
4.2	RECREAT	FIONAL FISHING	4-1
4.3	ENVIRON	IMENTAL JUSTICE	4-2
	4.3.1	U.S. Census Bureau Statistics	4-2
	4.3.2	Population and Economic Characteristics	4-3
	4.3.3	California Office Of Environmental Health Hazard Assessment	
		(OEHHA) CalEnviroScreen Results	4-5
	4.3.4	Conclusion	4-6
4.4	SIGNIFIC	ANT LANDS INVENTORY	4-8
5.0	MND PREPARATION SOURCES AND REFERENCES		
5.1	CALIFORNIA STATE LANDS COMMISSION STAFF		
5.2	SECTION	AUTHORS AND REVIEWERS	5-1

5.3	REFERENCES CITED	5-2	2

APPENDICES

Appendix A	Abridged List of Major Federal and State Laws, Regulations, and
	Policies Potentially Applicable to the Project

- Appendix B List of Local Regulations and Policies Potentially Applicable to the Project
- Appendix C Project Plans
- Appendix D Air Quality and Greenhouse Gas Emission Calculations
- Appendix E Biological Technical Report
- Appendix F Noise Modeling Results and Vibration Calculations
- Appendix G Geotechnical Investigation Report
- Appendix H Inadvertent Release Contingency Plan
- Appendix I Mitigation Monitoring Program

LIST OF TABLES

Table ES-1. Environmental Issues and Potentially Significant Impacts E	S-4
Table ES-2. Summary of Proposed Project Mitigation Measures E	S-4
Table 1-1. Anticipated Agencies with Review/Approval over Project Activities	. 1-7
Table 2-1. Estimated Phase 1 Equipment Requirements	2-10
Table 2-2. Phase 1 Pickup and Delivery Estimates	2-10
Table 2-3. Estimated Phase 1 Personnel Requirements	2-11
Table 2-4. Estimated Phase 2 Equipment Requirements	2-27
Table 2-5. Phase 2 Pickup and Delivery Estimates	2-28
Table 2-6. Estimated Phase 2 Personnel Requirements	2-28
Table 2-7. Excavation Footprints Associated with Phase 1 Activities	2-37
Table 2-8. Excavation Footprints Associated with Phase 2 Activities	2-38
Table 3-1. Environmental Issues and Potentially Significant Impacts	. 3-2
Table 3.3-1. Ambient Air Quality Summary (Colusa Monitoring Station)	3-14
Table 3.3-2. Ambient Air Quality Standards (State and Federal)	3-17
Table 3.3-3. Estimated Air Pollutant Emissions (Tons)	3-21
Table 3.3-4. Estimated Air Pollutant Emissions (Pounds per Day)	3-22
Table 3.4-1. Potential Occurrence of Special-Status Species in the Project Area	3-33

Table 3.5-1. Summary of Previously Recorded Cultural Resources within the	ne Project
Disturbance Areas and Buffer	3-71
Table 3.9-1. Estimated GHG Emissions (Metric Tons)	
Table 3.14-1. Phase 1 Noise Modeling Results	
Table 3.14-2. Phase 1 Vibration Modeling Results	
Table 3.14-3. Phase 2 Vibration Modeling Results	
Table 4.3-1. Environmental Justice Statistics (Percent Race ^a)	4-3
Table 4.3-2. Environmental Justice Statistics (Income and Population)	
Table 4.3-3. Environmental Justice Statistics (Employment Industry - Percenter of Comparison Percenter)	centage
of Total Population)	

LIST OF FIGURES

Figure ES-1. Project Vicinity Map	ES-6
Figure ES-2. Project Overview Map	ES-7
Figure ES-3. Decommissioning Project Overview	ES-8
Figure 1-1. Project Vicinity Map	1-2
Figure 1-2. Project Overview Map	1-3
Figure 2-1. Phase 1 Project Overview	2-3
Figure 2-2. Photograph of the East Work Area	2-5
Figure 2-3. Photograph of the West Work Area	2-5
Figure 2-4. Photograph of Example Pipe Staging Area	2-6
Figure 2-5. HDD Conceptual Diagram	2-8
Figure 2-6. Conceptual HDD Worksite Layout: East Work Area	2-9
Figure 2-7. Photograph of an Example Drilling Rig and Bore Pit from a Previous	
Project	2-13
Figure 2-8. Photograph of Side-booms Supporting the Pipeline During Pullback	2-15
Figure 2-9. Compressed Natural Gas Staging Locations	2-17
Figure 2-10. Phase 2 Project Overview	2-21
Figure 2-11. Photograph of the Segment 1 Pipeline Alignment through the West Fie	
Segment	2-23
Figure 2-12. Photograph of the Segment 2 Pipeline Alignment on the Waterside Slo of Western Levee	-
Figure 2-13. Photograph of the Segment 3 Pipeline Alignment Across the Sacramer River Taken from East Side of Sacramento River	
Figure 2-14. Photograph of Segment 4 Pipeline Alignment through East Levee Take from West Side of Sacramento River	

Figure 2-15. Photograph of Segment 5 Pipeline Alignment along Meridian Road	2-27
Figure 2-16. Photograph of a Sample Pig Receiver and Associated Equipment	2-31
Figure 2-17. Artist's Depiction of Concrete Valve Box Demolition	2-32
Figure 2-18. Photograph of a Sectional Barge with Mounted Crane	2-34
Figure 2-19. Artist's Conception of Toyo Pump Being Used to Perform Underwater	
Excavation	2-35
Figure 3.2-1. Important Farmland Map	3-9
Figure 3.4-1. Phase 1 Biological Impacts Map	3-49
Figure 3.4-2. Phase 2 Biological Impacts Map	3-50
Figure 4.3-1. CalEnviroScreen Results	4-7

LIST OF ABBREVIATIONS AND ACRONYMS

Α	AB	Assembly Bill
	ACID	Anderson-Cottonwood Irrigation District
	ACOE	U.S. Army Corps of Engineers
	ACM	Asbestos Containing Material
	AE	Agricultural Exclusive
В	BLM	Bureau of Land Management
	BMP	Best Management Practices
	BSA	Biological Study Area
С	С	Celsius
	CAAQS	California Ambient Air Quality Standards
	CalEnviroScreen	California Communities Environmental Health Screening Tool
	CAL FIRE	California Department of Forestry and Fire Protection
	Caltrans	California Department of Transportation
	CARB	California Air Resources Board
	CBIA	California Building Industry Association
	CCAA	California Clean Air Act
	CCAPCD	Colusa County Air Pollution Control District
	CCRD	Confidential Cultural Resources Database
	CDC	California Department of Conservation
	CDFW	California Department of Fish and Wildlife
	CDWR	California Department of Water Resources
	CESA	California Endangered Species Act
	CEQA	California Environmental Quality Act
	CFR	Code of Federal Regulations
	CFS	Cubic feet per second
	CGS	California Geologic Society
	CH₄	Methane
	CNDDB	California Natural Diversity Database
	CNEL	Community noise equivalent level
	CO	Carbon Monoxide
	CO ₂	Carbon Dioxide
	CO ₂ E	Carbon Dioxide Equivalent
	CRHR	California Register of Historical Resources
	CRPR	California Rare Plant Rank
	CSLC	California State Lands Commission
	CV	Central Valley
	CVFPB	Central Valley Flood Protection Board
	CVFPP	Central Valley Flood Protection Plan
_	CVRWQCB	Central Valley Regional Water Quality Control Board
D	dB	Decibel
	dBA	A-weighted Decibel

	Delta	Sacramento-San Joaquin River Delta
	DEPM	Division of Environmental Planning and Management
	DPM	Diesel Particulate Matter
	DTSC	Department of Toxic Substances Control
Ε	EIR	Environmental Impact Report
	EMFAC	Emission Factors
	ESU	Evolutionary Significant Units
	ETS	Electronic Test Stations
F	FRAQMD	Feather River Air Quality Management District
	FESA	Federal Endangered Species Act
	FWARG	Far Western Anthropological Research Group, Inc.
G	GGS	Giant Gartersnake
	GHG	Greenhouse Gas
	GLO	General Land Office
	GSA	Groundwater Sustainability Agencies
Н	HCP	Habitat Conservation Plan
	HDD	Horizontal Directional Drilling
	H_2S	Hydrogen Sulfide
I	IND	Industrial
	IPaC	Information for Planning and Consultation
	IS	Initial Study
Κ	kW	Kilowatt
L	Ldn	Day-Night Average Sound Level
	Leq	Equivalent Sound Level
	L _{max}	Maximum Sound Level
	LOS	Level of Service
Μ	mg/L	micrograms per liter
	mg/m ³	Microgram per cubic meter
	MM	Mitigation Measure
	MND	Mitigated Negative Declaration
	MRHCP	Multi Region Habitat Conservation Plan
Ν	NAAQS	National Ambient Air Quality Standards
	N ₂ O	Nitrous Oxide
	NAHC	Native American Heritage Commission
	NMFS	National Marine Fisheries Service
	NO	Nitric Oxide
	NO ₂	Nitrogen Dioxide
	NOx	Nitrogen Oxides
	NOI	Notice of Intent
	NPDES	National Pollutant Discharge Elimination System
	NRCS	Natural Resources Conservation Service
	NRHP	National Register of Historic Places
	NTSB	National Transportation Safety Board
	NTU	Nephelometric Turbidity Units

0	O3	Ozone
	OEHHA	Office of Environmental Hazard Assessment Operations
	O&M	and Maintenance
	OPR	Office and Planning and Research
Ρ	PFMC	Pacific Fishery Management Council
	PG&E	Pacific Gas & Electric Company
	PM	Particulate Matter
	PM10	Particulate Matter Less Than 10 Micrometers in Diameter
	PM _{2.5}	Particulate Matter Less Than 2.5 Micrometers in Diameter
	ppb	parts per billion
	ppm	parts per million
	PPV	Peak Particle Velocity
	PRC	Public Resources Code
	PWSP	Project Work and Safety Plan
R	RD	Reclamation District
	ROG	Reactive Organic Gases
	ROC	Reactive Organic Compounds
	ROV	Remote Operated Vehicle
	RTP	Regional Transportation Plan
	RWQCB	Regional Water Quality Control Board
S	SB	Senate Bill
	SCAQMD	South Coast Air Quality Management District
	SLF	Sacred Lands File
	SMAQMD	Sacramento Metropolitan Air Quality Management District
	SO ₂	Sulfur dioxide
	SPL	Sound Pressure Level
	SR	State Route
	SRFCP	Sacramento River Flood Control Project
	SVAB	Sacramento Valley Air Basin
	SWPPP	Stormwater Pollution Prevention Plan
	SWRCB	State Water Resources Control Board
Т	TAC	Toxic Air Contaminant
	TPH	Total Petroleum Hydrocarbons
U	USEPA	U.S. Environmental Protection Agency
	USFWS	U.S. Fish and Wildlife Service
	USGS	United States Geological Survey
V	VELB	Valley Elderberry Longhorn Beetle
W	WPT	Western Pond Turtle
Υ	YSAQMD	Yolo-Solano Air Quality Management District

1 The California State Lands Commission (CSLC) is the lead agency under the California 2 Environmental Quality Act (CEQA) (Pub. Resources Code, § 21000 et seg.) and has 3 prepared this Initial Study (IS)/Mitigated Negative Declaration (MND) that analyzes and 4 discloses the environmental effects associated with the proposed Pacific Gas & Electric 5 Company (PG&E) Replacement of Distribution Feeder Main 0630 (DFM-0630/R-1385)¹ 6 across the Sacramento River Project (Project) in the town of Meridian, California. The 7 Project area is located within portions of Colusa and Sutter Counties, California (Figure 8 ES-1). The easternmost portion of the Project area is located at the northwestern side of 9 the town of Meridian, near the intersection of North Meridian Road and Alameda Street. 10 and extends from that location across the eastern levee, the Sacramento River, the

- 11 western levee, and into agricultural land west of the western levee (Project area) (Figure
- 12 ES-2).
- 13 Pipeline replacement, decommissioning, and removal activities would result in the
- 14 temporary disturbance of 4.46 acres during pipeline replacement activities (Phase 1) of
- 15 the Project and the disturbance of 8.17 acres during decommissioning activities (Phase
- 16 2) of the Project, for a total temporary disturbance footprint of approximately 11.01
- 17 acres combined and accounting for the overlap between the Phase 1 and Phase 2 work
- 18 areas. Within this temporary disturbance area, a total excavation footprint of
- 19 approximately 0.22 acre would occur, 0.01 acre of excavation associated with Phase 1
- and 0.21 acre of excavation associated with Phase 2.
- 21 CSLC has prepared this MND because it determined that, while the IS identifies
- 22 potentially significant impacts related to the Project, mitigation measures (MMs)
- 23 incorporated into the Project proposal and agreed to by the Applicant (PG&E) would
- 24 avoid or mitigate those impacts to a point where no significant impacts occur.

25 **DFM-0630 PIPELINE CONFIGURATION**

- 26 The existing DFM-0630 pipelines were originally installed by PG&E in 1938 and provide
- 27 natural gas to this area and the city of Colusa. Within the Project area, the existing
- 28 DFM-0630 consists of a single 4-inch-diameter pipeline that tees into two 3-inch-
- 29 diameter pipelines within a valve box on the western levee of the Sacramento River.
- 30 DFM-0630 runs in two parallel pipelines underneath the Sacramento River and then
- 31 merges back into a single 3-inch-diameter pipeline within a valve box on the eastern
- 32 levee (Figure ES-2).

¹ DFM-0630 refers to the name of the gas pipeline alignment. R-1385 is the PG&E project identifier.

1 **PROPOSED PROJECT**

- 2 The proposed Project would be conducted in two distinct phases. During Phase 1,
- 3 PG&E is proposing to replace the existing DFM-0630 pipelines that cross the
- 4 Sacramento River with a replacement pipeline using Horizontal Directional Drilling
- 5 (HDD) techniques in a location just north of and parallel to the existing pipeline crossing
- 6 alignment. After installation, the replacement pipeline would consist of a single 4-inch-
- 7 diameter pipeline connected (tied-in) to the existing terrestrial pipeline network on each
- 8 side of the Sacramento River. Phase 2 of the Project would include subsequent
- 9 decommissioning of the original DFM-0630 Sacramento River pipelines, which would be
- 10 conducted in five separate segments.

11 **Phase 1 of Work: Replacement Pipeline Installation**

- 12 Phase 1 consists of the construction of a 4-inch-diameter pipeline installed under the
- 13 Sacramento River using HDD methods. The length of the pipeline and tie-ins measure
- 14 approximately 1,200 feet. Following completion of the borehole and reaming of the
- 15 alignment, the newly fabricated 4-inch-diameter pipeline string would be pulled into the
- 16 boring from the West Work Area to the East Work Area. The replacement pipeline
- 17 would then be tied into the existing terrestrial pipeline network with short sections of
- 18 pipe installed in open trench connections. Once the replacement pipeline is tied into the
- 19 pipeline network, odor fade conditioning would be conducted as a standard safety
- 20 procedure.

32

33

21 Phase 2 of Work: Existing Pipeline Decommissioning

- 22 Following Phase 1, the existing DFM-0630 crossings would be decommissioned. For
- 23 planning purposes, Phase 2 has been divided into five pipeline decommissioning
- segments as further described below (Figure ES-3). Prior to the start of
- decommissioning activities, Segments 1 through 5 of the pipelines would be pigged and
- 26 flushed to remove any remaining contaminants.
- Segment 1 West Field Segment (approximately 265 feet of 4-inch-diameter pipeline):
- Segment 1 begins where the existing pipeline was capped in Phase 1
 adjacent to the west tie-in location and continues east to a point 10 feet
 away from the landside toe of the western levee.
 - This Segment would be purged of natural gas, filled with cement slurry, capped on both ends, and abandoned in place.
- Segment 2 West Levee Segment (34 feet of 4-inch-diameter pipeline and 181 feet of two, 3-inch-diameter pipelines [396 feet of total pipeline]):

1 2 3 4 5 6	 Segment 2 begins at the end of Segment 1 and continues east up the landside slope, across and down the waterside slope of the western levee, down to the waterline of the Sacramento River. At the top of the levee (levee crown), there is an existing concrete valve box. A pipeline crossing sign is located adjacent to the concrete valve box. Riprap rock is currently located along the pipeline alignment on the west bank.
7 8 9 10	 Within this Segment, the 4-inch-diameter pipeline and both 3-inch- diameter pipelines, as well as the concrete valve box within the West Levee Segment would be removed in their entirety. The pipeline crossing sign would be replaced with a new sign.
11 12	gment 3 – Submerged Pipeline Crossing Segment (approximately 240 feet two, 3-inch-diameter pipelines [480 feet of pipeline total]):
13 14 15	 Segment 3 begins at the end of Segment 2 at the waterline on the west bank of the Sacramento River and continues beneath the river to the waterside slope of the levee on the east side.
16 17 18	 Both existing 3-inch-diameter pipelines in Segment 3 would be removed in their entirety from the western to eastern shoreline through the Sacramento River.
19 20	gment 4 – East Levee Segment (approximately 105 feet of two, 3-inch- meter pipelines [210 feet total]):
21 22 23 24 25 26 27	 Segment 4 begins at the end of Segment 3 at the waterline of the Sacramento River on the east bank waterside slope of the levee. There is an existing concrete valve box on the eastern levee crown where the two, 3-inch-diameter pipelines merge back into a single 3-inch-diameter pipeline. A pipeline crossing sign is located adjacent to the concrete valve box. Grouted riprap rock is currently located along the pipeline alignment on the east bank.
28 29 30	 All 3-inch-diameter pipelines and the concrete valve box would be removed in their entirety. The pipeline crossing sign would be replaced with a new sign.
31 32	gment 5 – Meridian Road Segment (approximately 25 feet of 3-inch- meter pipeline and 15 feet of 4-inch-diameter pipeline)
33 34	 Segment 5 begins at the end of Segment 4, at the end of Meridian Road and extends to the eastern tie-in location.
35 36 37	 Decommissioning and removal of Segment 5 would occur during the Phase 1 connection/tie-in activities to prevent the need to re-excavate the paved street for removal of the pipe segment during Phase 2. Following

 the tie-in of the replacement pipeline, Segment 5 would be removed in its entirety.

3 ENVIRONMENTAL IMPACTS AND PROPOSED MITIGATION MEASURES

- 4 The environmental issues checked below in Table ES-1 would be potentially affected by
- 5 this Project; a checked box indicates that at least one impact would be a "potentially
- 6 significant impact." The Applicant has agreed to Project revisions, including the
- 7 implementation of Mitigation Measures (MMs), that would reduce the potential impacts
- 8 to "less than significant with mitigation," as detailed in Section 3.0, Environmental
- 9 Checklist and Analysis, of this MND. Table ES-2 lists the proposed MMs designed to
- 10 reduce or avoid potentially significant impacts. With implementation of the proposed
- 11 MMs, all Project-related impacts would be reduced to less than significant levels. The
- 12 Mitigation Monitoring Program is included Appendix I.

Aesthetics	Agriculture and Forestry Resources	Air Quality
Biological Resources	Cultural Resources	Cultural Resources – Tribal
Energy	Geology, Soils, and Paleontological Resources	Greenhouse Gas Emissions
Hazards and Hazardous Materials	Hydrology and Water Quality	Land Use and Planning
Mineral Resources	⊠ Noise	Population and Housing
Public Services	Recreation	☐ Transportation
Utilities and Service Systems	U Wildfire	Mandatory Findings of Significance

Table ES-1. Environmental Issues and Potentially Significant Impacts

Table ES-2. Summary of Proposed Project Mitigation Measures

Aesthetics				
MM AES-1: Nighttime Illumination Shielding				
Biological Resources				
MM BIO-1: Swainson's Hawk Nesting Season Avoidance or Pre-Construction Surveys				
MM BIO-2: Nesting Bird Season Avoidance or Pre-Construction Surveys				
MM BIO-3: Giant Gartersnake Work Window and Pre-Construction Surveys				
MM BIO-4: Western Pond Turtle Pre-Construction Surveys				
MM BIO-5: Environmental Training Program				
MM BIO-6: Biological Monitoring				
MM BIO-7: Turbidity Monitoring Plan				
MM BIO-8: Valley Elderberry Longhorn Beetle Training				

MM BIO-9: Valley Elderberry Longhorn Beetle Habitat Avoidance				
MM BIO-10: Blue Elderberry Shrub Removal Documentation and Conservation				
MMM BIO-11: Site Restoration Plan				
Cultural Resources				
MM CUL-1/TCR-1: Cultural and Tribal Cultural Resources Awareness Training				
6				
MM CUL-2/TCR-2: Cultural and Tribal Cultural Resources Management and				
Treatment Plan (CRMTP)				
MM CUL-3/TCR-3: Cultural and Tribal Cultural Resources Monitoring				
MM CUL-4/TCR-5: Discovery of Previously Unknown Cultural or Tribal Cultural				
Resources				
MM CUL-5/TCR-7: Unanticipated Discovery of Human Remains				
Cultural Resources – Tribal				
MM CUL-1/TCR-1: Cultural and Tribal Cultural Resources Awareness Training				
MM CUL-2/TCR-2: Cultural and Tribal Cultural Resources Management and				
Treatment Plan (CRMTP)				
MM CUL-3/TCR-3: Cultural and Tribal Cultural Resources Monitoring				
MM TCR-4: Monitoring and Inspection of Grading and Excavation				
MM CUL-4/TCR-5: Discovery of Previously Unknown Cultural or Tribal Cultural				
Resources				
MM TCR-6: Treatment of Tribal Cultural Resources				
MM CUL-5/TCR-7: Unanticipated Discovery of Human Remains				
Geology, Soils, and Paleontological Resources				
MM HYDRO-1: Stormwater Pollution Prevention Plan (SWPPP)				
MM BIO-11: Site Restoration Plan				
Hazards and Hazardous Materials				
MM HAZ-1: Project Work and Safety Plan				
MM HAZ-2: Inadvertent Release Contingency Plan				
MM HAZ-3: Pre- and Post-Project Bathymetric and Surficial Features Multi-Beam				
Mini HAZ-3. Pre- and Post-Project Bathymetric and Sumcial Features Multi-Beam				
Debris Survey				
Debris Survey MM HAZ-4: Asbestos Handling Procedure				
Debris Survey MM HAZ-4: Asbestos Handling Procedure Hydrology and Water Quality				
Debris Survey MM HAZ-4: Asbestos Handling Procedure Hydrology and Water Quality MM HYDRO-1: Stormwater Pollution Prevention Plan				
Debris Survey MM HAZ-4: Asbestos Handling Procedure Hydrology and Water Quality MM HYDRO-1: Stormwater Pollution Prevention Plan MM HAZ-1: Project Work and Safety Plan				
Debris Survey MM HAZ-4: Asbestos Handling Procedure Hydrology and Water Quality MM HYDRO-1: Stormwater Pollution Prevention Plan MM HAZ-1: Project Work and Safety Plan MM HAZ-2: Inadvertent Release Contingency Plan				
Debris Survey MM HAZ-4: Asbestos Handling Procedure Hydrology and Water Quality MM HYDRO-1: Stormwater Pollution Prevention Plan MM HAZ-1: Project Work and Safety Plan MM HAZ-2: Inadvertent Release Contingency Plan MM BIO-7: Turbidity Monitoring Plan				
Debris Survey MM HAZ-4: Asbestos Handling Procedure Hydrology and Water Quality MM HYDRO-1: Stormwater Pollution Prevention Plan MM HAZ-1: Project Work and Safety Plan MM HAZ-2: Inadvertent Release Contingency Plan MM BIO-7: Turbidity Monitoring Plan MM BIO-11: Site Restoration Plan				
Debris Survey MM HAZ-4: Asbestos Handling Procedure Hydrology and Water Quality MM HYDRO-1: Stormwater Pollution Prevention Plan MM HAZ-1: Project Work and Safety Plan MM HAZ-2: Inadvertent Release Contingency Plan MM BIO-7: Turbidity Monitoring Plan MM BIO-11: Site Restoration Plan Noise				
Debris Survey MM HAZ-4: Asbestos Handling Procedure Hydrology and Water Quality MM HYDRO-1: Stormwater Pollution Prevention Plan MM HAZ-1: Project Work and Safety Plan MM HAZ-2: Inadvertent Release Contingency Plan MM BIO-7: Turbidity Monitoring Plan MM BIO-11: Site Restoration Plan Noise MM N-1: Work Hours and Alternate Housing				
Debris Survey MM HAZ-4: Asbestos Handling Procedure Hydrology and Water Quality MM HYDRO-1: Stormwater Pollution Prevention Plan MM HAZ-1: Project Work and Safety Plan MM HAZ-2: Inadvertent Release Contingency Plan MM BIO-7: Turbidity Monitoring Plan MM BIO-7: Turbidity Monitoring Plan MM BIO-11: Site Restoration Plan Noise MM N-1: Work Hours and Alternate Housing Recreation				
Debris Survey MM HAZ-4: Asbestos Handling Procedure Hydrology and Water Quality MM HYDRO-1: Stormwater Pollution Prevention Plan MM HAZ-1: Project Work and Safety Plan MM HAZ-2: Inadvertent Release Contingency Plan MM BIO-7: Turbidity Monitoring Plan MM BIO-7: Turbidity Monitoring Plan MM BIO-11: Site Restoration Plan Noise MM N-1: Work Hours and Alternate Housing Recreation MM REC-1: Riverine Safety Measures				
Debris Survey MM HAZ-4: Asbestos Handling Procedure Hydrology and Water Quality MM HYDRO-1: Stormwater Pollution Prevention Plan MM HAZ-1: Project Work and Safety Plan MM HAZ-2: Inadvertent Release Contingency Plan MM BIO-7: Turbidity Monitoring Plan MM BIO-7: Turbidity Monitoring Plan MM BIO-11: Site Restoration Plan Noise MM N-1: Work Hours and Alternate Housing Recreation				
Debris Survey MM HAZ-4: Asbestos Handling Procedure Hydrology and Water Quality MM HYDRO-1: Stormwater Pollution Prevention Plan MM HAZ-1: Project Work and Safety Plan MM HAZ-2: Inadvertent Release Contingency Plan MM BIO-7: Turbidity Monitoring Plan MM BIO-7: Turbidity Monitoring Plan MM BIO-11: Site Restoration Plan Noise MM N-1: Work Hours and Alternate Housing Recreation MM REC-1: Riverine Safety Measures				
Debris Survey MM HAZ-4: Asbestos Handling Procedure Hydrology and Water Quality MM HYDRO-1: Stormwater Pollution Prevention Plan MM HAZ-1: Project Work and Safety Plan MM HAZ-2: Inadvertent Release Contingency Plan MM BIO-7: Turbidity Monitoring Plan MM BIO-11: Site Restoration Plan MM BIO-11: Site Restoration Plan MM N-1: Work Hours and Alternate Housing Recreation MM REC-1: Riverine Safety Measures MM REC-2: Advanced Notice to Mariners				

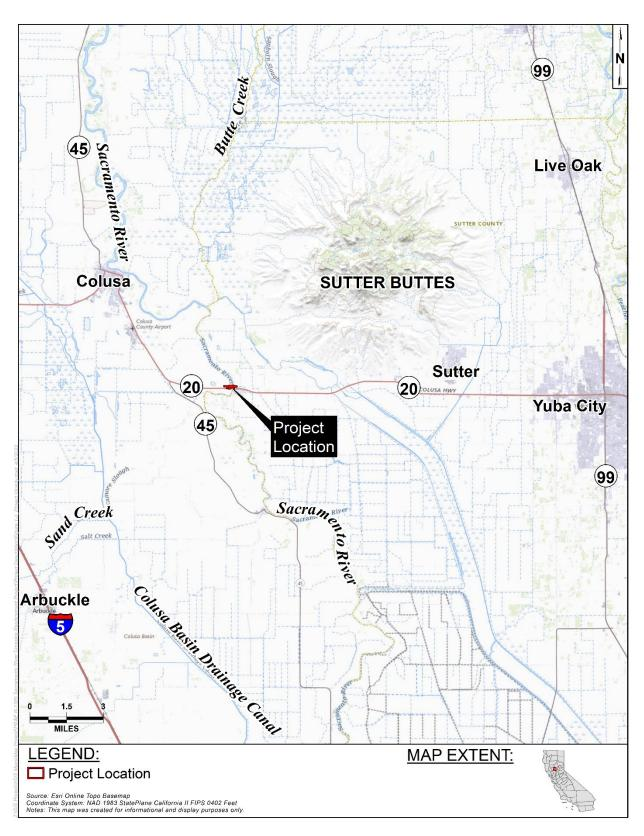
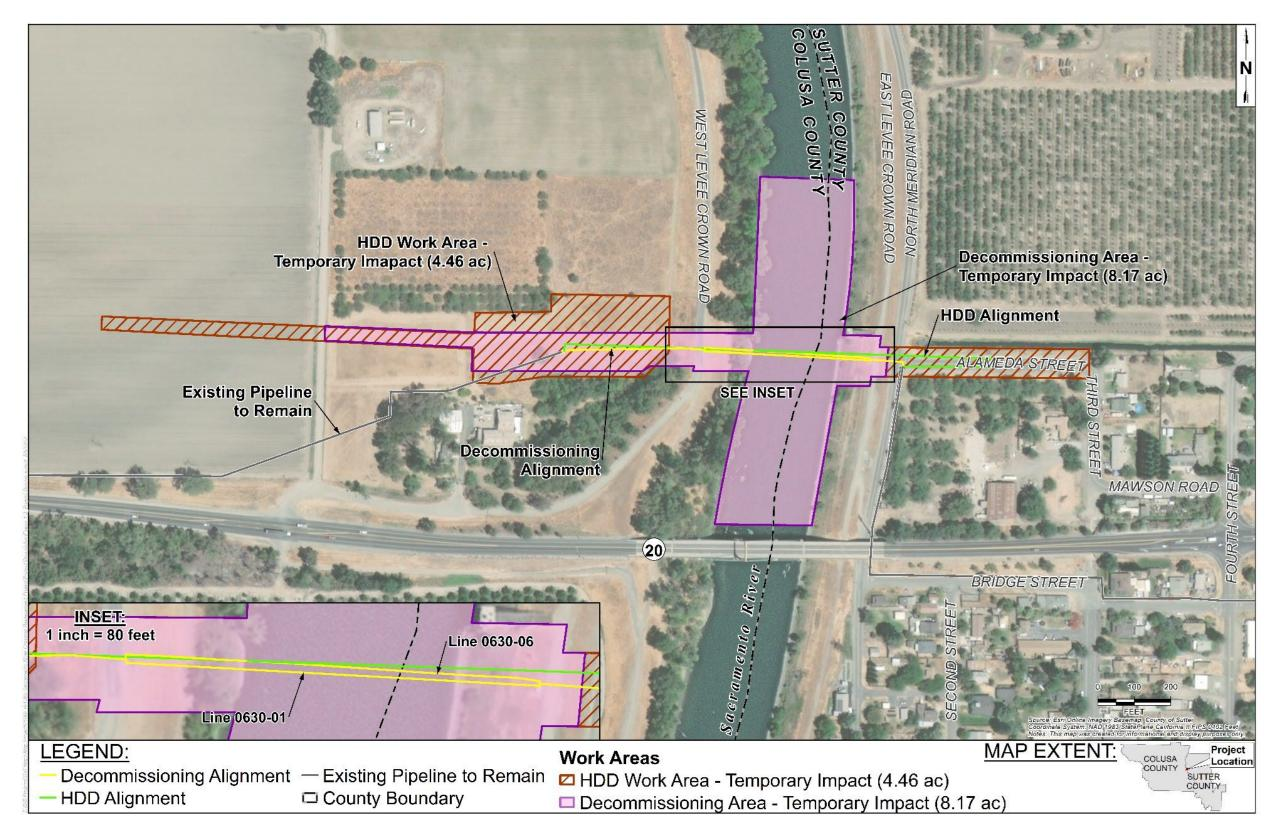


Figure ES-1. Project Vicinity Map

Figure ES-2. Project Overview Map



Executive Summary

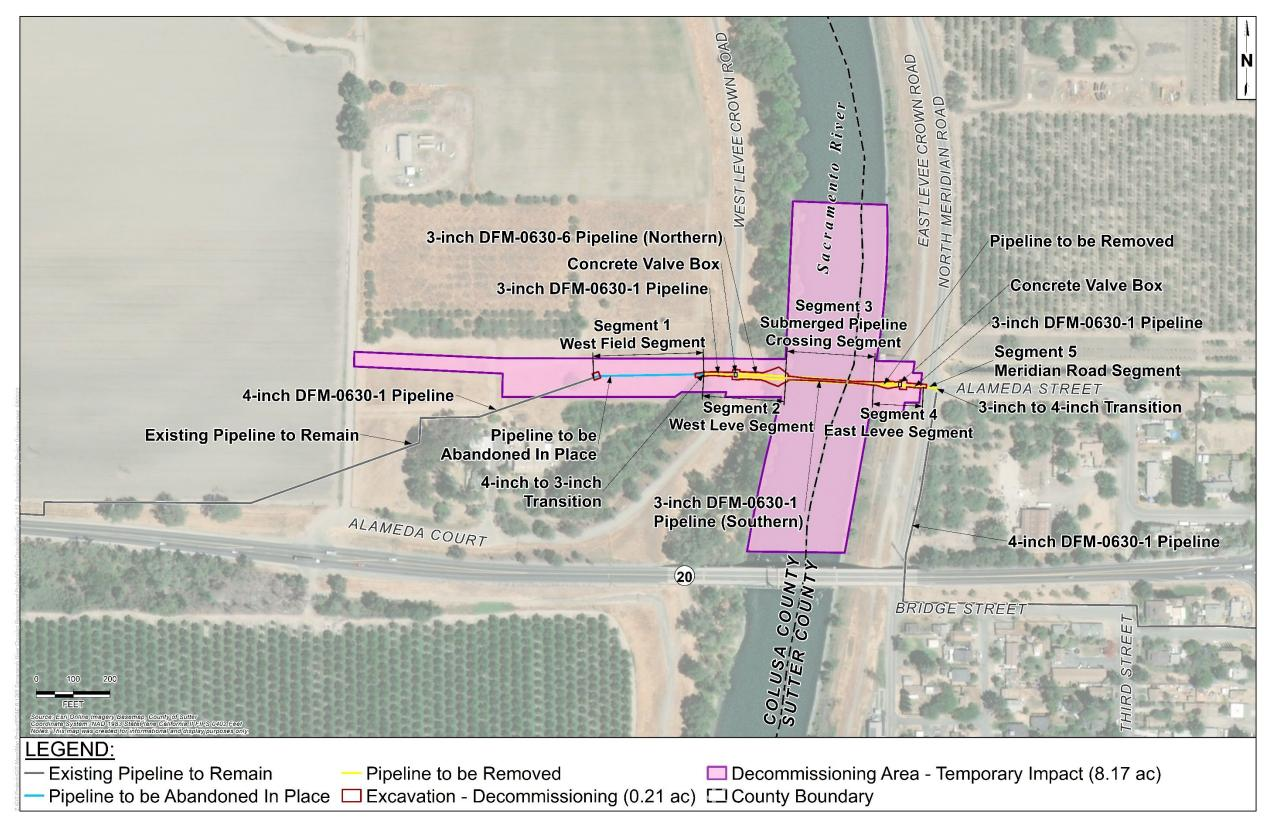


Figure ES-3. Decommissioning Project Overview

1 1.1 PROJECT TITLE

- 2 PG&E Replacement of Distribution Feeder Main 0630 (DFM-0630/R-1385)² Across the
- 3 Sacramento River (Project).

4 1.2 LEAD AGENCY AND PROJECT SPONSOR

Lead Agency

- 5 California State Lands Commission
- 6 100 Howe Avenue, Suite 100-South
- 7 Sacramento, CA 95825
- 8 Contact: Christine Day, Environmental Scientist
- 9 Environmental Planning and Management Division
- 10 Christine.Day@slc.ca.gov
- 11 (916) 562-0027

Applicant

- 12 Pacific Gas & Electric Company
- 13 4636 Missouri Flat Road
- 14 Placerville, CA 95667
- 15 Contact: Kathleen Caringi
- 16 Senior Land Planner
- 17 KMHo@pge.com
- 18 (916) 838-8712

19 1.3 PROJECT LOCATION

- 20 The Project area is located within portions of Colusa and Sutter Counties, California
- 21 (Figure 1-1). The Project area is bordered by the unincorporated town of Meridian to the
- 22 east, agricultural lands to the west, north, and south. The easternmost Project area is
- 23 located at the northwestern side of Meridian, near the intersection of North Meridian
- 24 Road and Alameda Street and extends through the eastern levee to the west across the
- 25 Sacramento River into agricultural land west of the western levee (Project area) (Figure
- 26 1-2). State Route (SR) 20 is located approximately 500 feet south of the Project area.

² DFM-0630 refers to the name of the gas pipeline alignment. R-1385 is the PG&E project identifier.

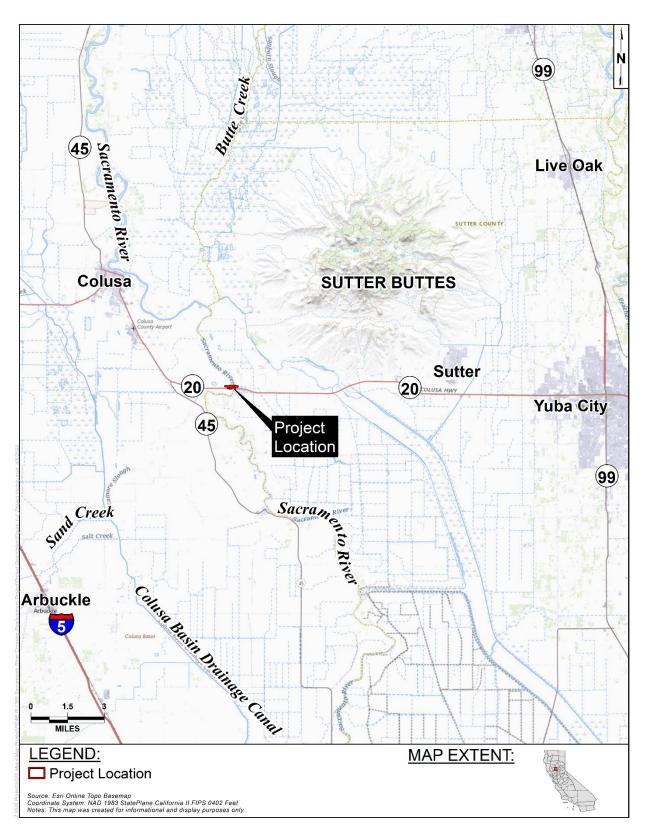


Figure 1-1. Project Vicinity Map

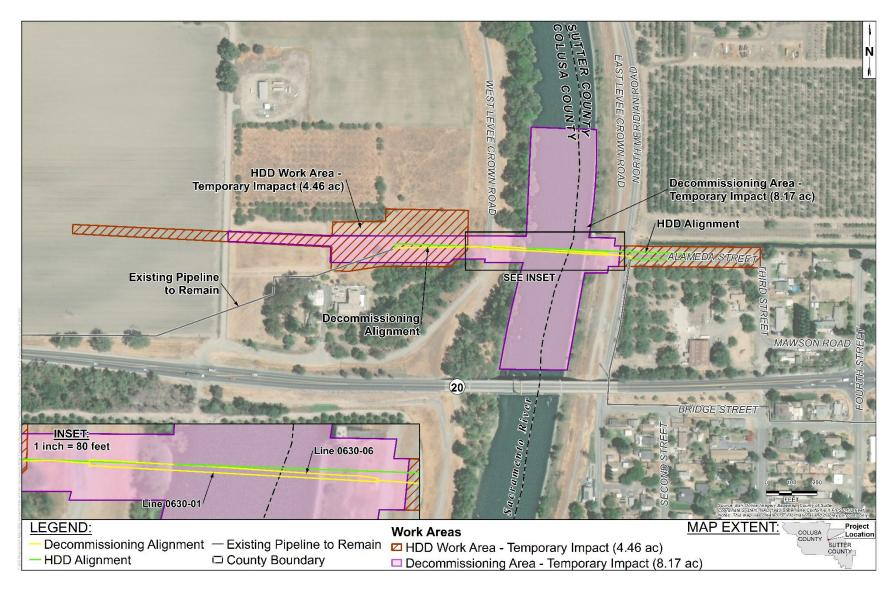


Figure 1-2. Project Overview Map

1 1.4 ORGANIZATION OF THE MITIGATED NEGATIVE DECLARATION

This Initial Study/Mitigated Negative Declaration (IS/MND) is intended to provide the
California State Lands Commission (CSLC), as lead agency under the California
Environmental Quality Act (CEQA) (Pub. Resources Code, § 21000 et seq.), and other
responsible agencies, with the information required to exercise their discretionary
responsibilities with respect to the proposed Project. The document is organized as
follows:

- Section 1 provides the Project location and background, agency and Applicant information, Project objectives, anticipated agency approvals, and a summary of the public review and comment process.
- Section 2 describes the proposed Project including its location, layout,
 equipment, facilities, operations, and schedule.
- Section 3 presents the IS, including the environmental setting, identification and analysis of potential impacts, and discussion of various Project changes and other measures that, if incorporated into the Project, would mitigate or avoid those impacts such that no significant effect on the environment would occur.
 CSLC staff prepared this IS pursuant to State CEQA Guidelines section 15063.³
- **Section 4** presents the Mitigation Monitoring Program.
- Section 5 discusses other CSLC considerations relevant to the Project, such as climate change, environmental justice, and the CSLC Significant Lands Inventory that are in addition to review required pursuant to CEQA.
- **Section 6** presents information on report preparation and references.
- Appendices include specifications, technical data, and other information
 supporting the analysis presented in this MND:
- Appendix A: Abridged List of Major Federal and State Laws, Regulations,
 and Policies Potentially Applicable to the Project
- Appendix B: List of Local Regulations and Policies Potentially Applicable
 to the Project
- 29 o Appendix C: Project Plans
- 30 Appendix D: Air Quality and Greenhouse Gas Emission Calculations
- 31 Appendix E: Biological Technical Report
- 32 Appendix F: Noise Modeling Results and Vibration Calculations
- 33 o Appendix G: Geotechnical Investigation Report

³ The State CEQA Guidelines are found in California Code of Regulations, title 14, section 15000 et seq.

- 1
- Appendix H: Inadvertent Release Contingency Plan

• Appendix I: Mitigation Monitoring Program

2

3 1.5 PROJECT BACKGROUND AND OBJECTIVES

4 The National Transportation Safety Board (NTSB) has issued a scheduled safety 5 recommendation to PG&E requiring that the existing DFM-0630 pipelines be addressed 6 by December 31, 2022. In response to this request, it was determined that an in-line 7 (internal) inspection would not be possible due to the age and small diameter of the 8 existing pipelines. In addition, portions of the existing pipelines were found to have 9 shallow depth of burial through the Sacramento River which could pose future safety or 10 service risks. PG&E therefore determined that the existing pipelines should be replaced 11 prior to the NTSB's recommended assessment date of December 31, 2022, to comply 12 with this requirement and to maintain uninterrupted natural gas service to customers. 13 Horizontal directional drilling (HDD) was selected as the preferred pipeline replacement

installation method. HDD is a trenchless construction method that is used to install
 pipes underground without disturbing the ground surface. The drill is launched from one

16 or both ends of a path and retrieved at the other end, and except for the entry and exit

17 spaces above ground, the entire process takes place underground. The HDD

18 installation method would eliminate potential temporary construction impacts, such as

19 turbidity and disturbance to aquatic habitat, associated with traditional underwater

trenching methods, and would ensure the new pipeline crossing maintains sufficient

21 river bottom depth of cover even with potential future changes to the river bottom

elevation. The 4-inch-diameter was selected for the replacement pipeline to match the

existing pipeline connection and to create a consistent diameter pipeline network for use

24 of in-line tool inspections.

25 **1.6 PUBLIC REVIEW AND COMMENT**

26 Pursuant to State CEQA Guidelines sections 15072 and 15073, a lead agency must 27 issue a proposed MND for a minimum 30-day public review period. Agencies and the 28 public will have the opportunity to review and comment on the document. Responses to 29 written comments received by the CSLC during the 30-day public review period will be 30 incorporated into the MND, if necessary, and provided in the CSLC's staff report. In 31 accordance with State CEQA Guidelines section 15074, subdivision (b), the CSLC will 32 review and consider the MND, together with any comments received during the public 33 review process, prior to taking action on the MND and Project at a noticed public 34 hearing.

1 1.7 APPROVALS AND REGULATORY REQUIREMENTS

2 1.7.1 California State Lands Commission

The State of California acquired sovereign ownership of all tidelands and submerged lands and beds of navigable lakes and waterways upon its admission to the United States in 1850. The State holds these lands for the benefit of all people of the State for statewide Public Trust purposes, which include but are not limited to waterborne commerce, navigation, fisheries, water-related recreation, habitat preservation, and open space.

9 On tidal waterways and navigable rivers, the State's sovereign fee ownership extends 10 landward to the ordinary high-water mark (OHWM), which is generally reflected by the 11 mean high-tide line, except for areas of fill or artificial accretion. For this Project, the 12 State's sovereign fee ownership includes the bed of the Sacramento River, extending 13 landward to the OHWM. The CSLC's authority is set forth in division 6 of the Public 14 Resources Code and the agency is regulated by the California Code of Regulations, title 15 2, sections 1900 through 2970. The CSLC has authority to issue leases or permits for 16 the use of sovereign lands held in the Public Trust, including all ungranted tidelands, 17 submerged lands, and the beds of navigable lakes and waterways, and retains certain 18 residual and review authority for tidelands and submerged lands legislatively granted in 19 trust to local jurisdictions (Pub. Resources Code, §§ 6009, subd. (c); 6009.1; 6301; 6306). The CSLC must comply with CEQA when it undertakes an activity defined by 20 21 CEQA as a "project" that must receive discretionary approval (i.e., the CSLC has the 22 authority to approve or deny the requested lease, permit, or other approval) and that 23 may cause either a direct physical change in the environment or a reasonably 24 foreseeable indirect change in the environment. CEQA requires the CSLC to identify the 25 significant environmental impacts of its actions and to avoid or mitigate those impacts, 26 to the extent feasible.

The Applicant submitted an application for a new lease agreement for the continuation of an existing use of State-owned land not previously under lease. The existing pipelines were installed in 1938, with permission granted by the 1938 War Department, and do not currently have a CSLC lease agreement. PG&E is seeking authorization under a new lease agreement to install a pipeline crossing under the Sacramento River in the same approximate alignment as the existing pipelines.

33 1.7.2 Other Agencies

- In addition to the CSLC, the Project is subject to the review and approval of other state
 federal, and local entities with statutory or regulatory jurisdiction over various aspects of
 the Project (Table 1-1). All permits required for the Project would be obtained before
- 37 starting any Project-related activities.

Permitting Agency	Anticipated Approvals/ Regulatory Requirements			
State				
California State Lands Commission	Lease Agreement and CEQA Lead Agency			
California Department of Fish and Wildlife	Lake and Streambed Alteration Agreement (LSAA); Section 1600 of the California Fish and Game Code			
California Office of Historic Preservation	National Historic Preservation Act; Section 106 Compliance			
Central Valley Regional Water Quality Control Board (CVRWQCB)	Section 401 Water Quality Certification (Clean Water Act); National Pollutant Discharge Elimination System (NPDES) permits			
Central Valley Flood Protection Board	California Water Code Sections 8520-8723, California Code of Regulations, Title 23; Levee Encroachment Permit			
Federal				
U.S. Army Corps of Engineers, Sacramento District	Section 404 Nationwide Permit (Clean Water Act) Section 10 Permit (Rivers and Harbors Act) 33 U.S.C. Section 408 Permission (Rivers and Harbors Act)			
U.S. Fish and Wildlife Service	Section 7 Consultation (Federal Endangered Species Act (FESA))			
National Marine Fisheries Service	Section 7 Consultation (FESA); Essential Fish Habitat Assessment			
Local				
Sacramento River West Side Levee District (west bank)	Levee Encroachment Permit / Project Endorsement			
Reclamation District 70 (east bank)	Levee Encroachment Permit / Project Endorsement			

Table 1-1. Anticipated Agencies with Review/Approval over Project Activities

PAGE INTENTIONALLY LEFT BLANK

2.0 **PROJECT DESCRIPTION**

- 1 Pacific Gas & Electric Company (PG&E) is proposing to replace their existing
- 2 Distribution Feeder Main 0630 (DFM-0630/R-1385) Sacramento River pipeline (Project)
- 3 located near the town of Meridian within Colusa and Sutter Counties. The existing
- 4 pipelines were originally installed by PG&E in 1938 and provide natural gas to this area
- 5 and the city of Colusa. The Project objective is to install a new 4-inch-diameter
- 6 replacement pipeline underneath the Sacramento River and both the east and west
- 7 levees using horizontal directional drilling (HDD) techniques, connect the replacement
- 8 pipeline into the existing terrestrial pipeline network, and then decommission the
- 9 existing pipelines. The Project would be conducted in two distinct but sequential
- 10 phases: replacement pipeline installation and then decommissioning of the existing
- 11 pipelines.

12 2.1 PHASE 1 (REPLACEMENT PIPELINE INSTALLATION)

- 13 This Phase would consist of the following major components (Figure 2-1):
- Drilling a pilot borehole for a 4-inch-diameter pipeline under the Sacramento
 River and both the east and west levees using HDD methods proceeding from
 east to west
- Pulling the 4-inch-diameter pipe string into the final borehole from West Work
 Area to East Work Area landing
- Excavating tie-in trenches along roads and in agricultural fields
- Connecting the new replacement pipeline to the existing terrestrial pipeline
 network via short sections of open trench-installed pipe
- The following sections provide additional details regarding the HDD process and pipeline installation and connection (tie-in).

24 2.1.1 HDD Work Areas

25 Three HDD Work Areas (East Work Area, West Work Area, and Pipe Staging Area) 26 occupying approximately 4.46 acres would be required during installation of the 27 replacement pipeline. These areas would provide space for a drill rig, drilling equipment 28 storage, and materials (Figure 2-1). No construction is proposed within the Sacramento 29 River during Phase 1 activities. The HDD Work Areas would not be paved or surfaced 30 with gravel. However, grading may be performed, and crane mats may be used beneath 31 specific pieces of equipment which would be removed and restored to pre-Project 32 conditions once Phase 1 of the Project has been completed.

1 2.1.1.1 East Work Area

2 The East Work Area is located along Alameda Street between Meridian Road and 3rd 3 Street in the unincorporated town of Meridian. It would be accessed using the existing 4 roads, and a traffic control plan would be developed and implemented to redirect traffic 5 around the active work area. The East Work Area is already paved and no additional 6 grading, paving, or placement of gravel is anticipated. Temporary crane mats may be 7 placed below equipment to protect the existing pavement. Project activities that would 8 occur in the East Work Area would include drilling, the construction and tie-in of open-9 trench-installed replacement pipeline, and odor fade conditioning of the pipeline. In addition, the removal of Segment 5 of the existing pipeline would occur within the East 10 11 Work Area (refer to Section 2.2.2.3). A photograph of the East Work Area is shown 12 below in Figure 2-2.

13 2.1.1.2 West Work Area

14 The West Work Area is in an agricultural field located west of the river and western

- 15 levee and would be accessed using existing private roads and designated access
- 16 routes through the agricultural field (Figure 2-3). The West Work Area would be used for
- 17 HDD drilling operations, associated pipeline string staging and welding operations, and
- 18 odor fade conditioning of the pipeline (see Sections 2.1.2 and 2.1.3 for more details). A
- 19 photograph of the West Work Area is shown in Figure 2-3.

20 2.1.1.3 Pipe Staging Area

- 21 The Pipe Staging Area is connected to the West Work Area and extends approximately
- 22 1,200 feet to the west. The Pipe Staging Area would be accessed using the same
- 23 private roads used to access the West Work Area. The Pipe Staging Area would be
- used to weld, coat, and test the pipe string that would be pulled into the HDD borehole.
- Figure 2-4 shows an example photograph of a pipe staging area that used a
- 26 configuration similar to the proposed Project but consisted of much larger diameter pipe

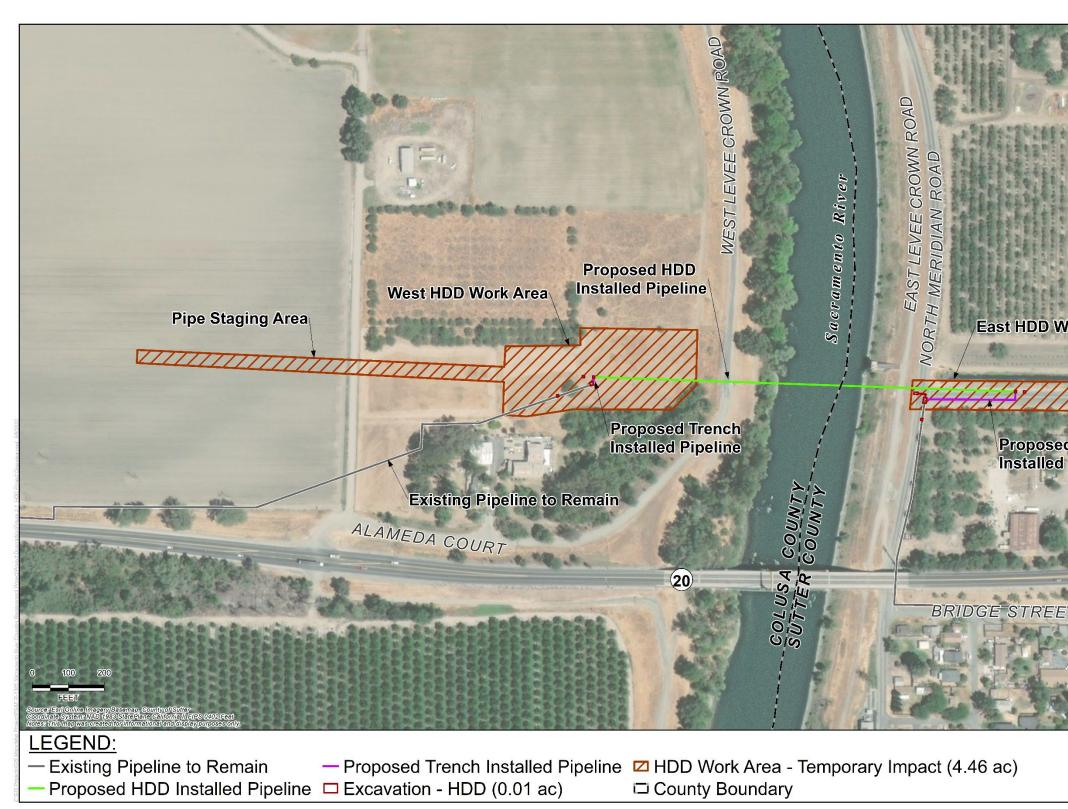
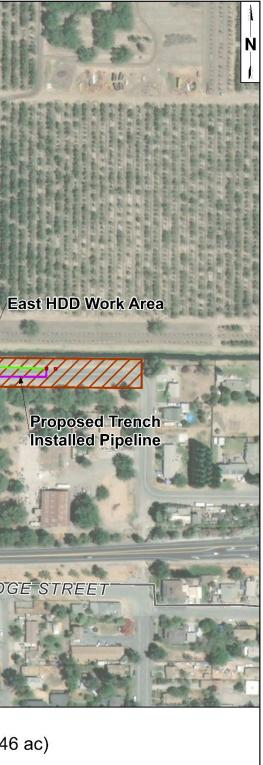


Figure 2-1. Phase 1 Project Overview



PAGE INTENTIONALLY LEFT BLANK



Figure 2-2. Photograph of the East Work Area

Figure 2-3. Photograph of the West Work Area






Figure 2-4. Photograph of Example Pipe Staging Area⁴

1 2.1.2 HDD Methods

PG&E proposes HDD construction methods that would minimize disturbance to the Sacramento River and adjacent east and west levee banks. The HDD procedures have been developed using site-specific geotechnical data to ensure the drilling would be successfully completed while minimizing the risk of inadvertent drilling fluid loss (fracouts) into the river or upland areas. The following is a summary of key HDD-related activities required to install the proposed replacement pipeline:

- Bore pits (Eastern entry pit/Western exit pit) would be excavated at each end of
 the replacement pipeline alignment.
- One directional drilling rig would be mobilized to the East Work Area and the initial HDD pilot borehole would be drilled from east to west (Figure 2-5A).
- Once the initial pilot bore is completed, subsequent drill string passes (swab or reaming operations) would be performed to widen the bore to its final diameter (Figure 2-5B).
- Simultaneously with HDD operations, the replacement pipe string would be
 assembled within the West Work Area and Pipe Staging Area. Once the pipe

⁴ Pipeline diameter represented in figure is larger than the proposed Project pipeline diameter

1 string assembly is completed, a preliminary hydrotest would be performed to 2 verify the pipe string integrity. 3 • Once the final HDD borehole and the preliminary hydrotest are completed, the 4 replacement pipe string would be pulled into the HDD borehole from west to east 5 using the drill rig at the East Work Area (Figure 2-5C). 6 • Once the replacement pipeline is in place, a cement slurry would be pumped into 7 the annulus (space between the borehole and the replacement pipeline) for a 8 minimum of 10 vertical feet from the ground surface in the West and East Work 9 Areas to secure the pipeline within the alignment. Short connection pipeline would be installed using terrestrial open trenching 10 11 methods to connect the replacement pipeline to the existing pipeline system. 12 The final hydrotest would be performed on the entire replacement pipeline 13 (including trench-installed and HDD-installed pipeline segments) prior to the final tie-in welds on each end. 14 15 • Odor fade conditioning and monitoring would be performed on the newly installed 16 pipeline.

Figure 2-5 shows a conceptual diagram of the basic HDD process. Figure 2-6 shows aconceptual HDD worksite layout.

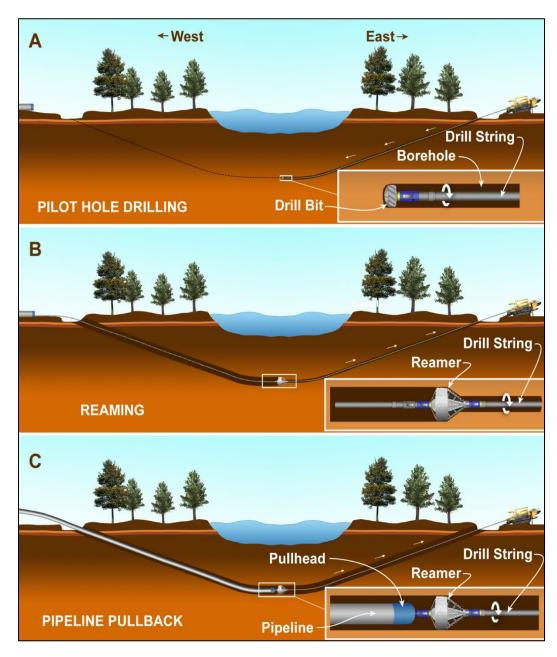
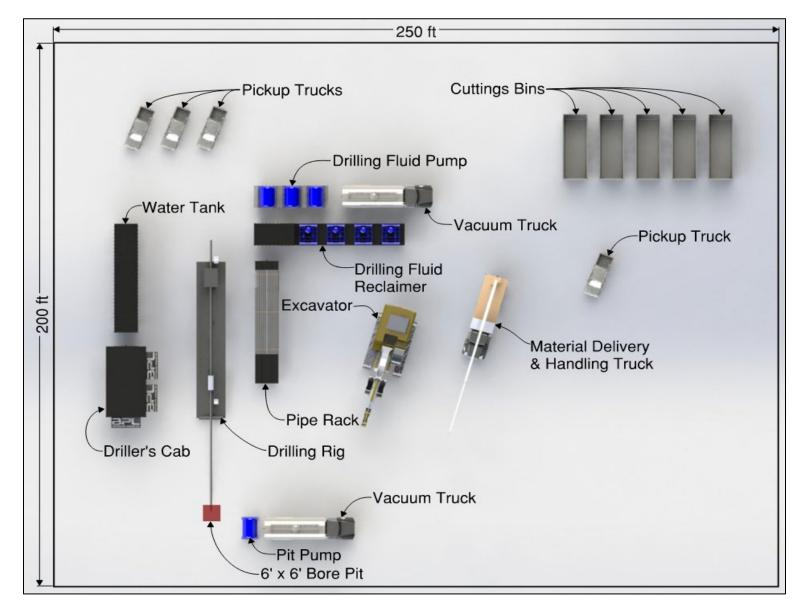


Figure 2-5. HDD Conceptual Diagram





- 1 Phase 1 equipment requirements are estimated below in Table 2-1. Phase 1 materials
- 2 pickups and deliveries are estimated separately in Table 2-2. Estimated Phase 1
- 3 personnel requirements are listed in Table 2-3.

Equipment Type	Quantity	Horsepower	Operating Hours per Day	Days
Light-Duty Truck (Crew)	6	200	2	60
Light Plant	4	15	6	60
Generator (40 kilowatt [kW])	2	60	10	45
Air Compressor (185 cfm)	2	50	2	45
Water Pump	1	20	2	45
Concrete Pump	1	250	2	2
Welding Machine	1	20	8	18
Hydroexcavator	1	300	6	2
Excavator	2	310	8	6
Wheeled Loader	2	240	8	6
Dozer	1	310	8	5
Drilling Rig	1	700	10	45
Mud Pump	2	600	10	45
Side-Boom Pipelayer	2	260	10	2

Table 2-1. Estimated Phase 1 Equipment Requirements

Table 2-2. Phase 1 Pickup and Delivery Estimates

Item	Trips	One-Way Miles per Trip
Pipe Delivery	1	60
Heavy Equipment Mobilization/	15	60
Demobilization		
Water Deliveries / Disposal	10	20
Fill Import/Export	6	30
Solid Waste Disposal	6	140
Vacuum Trucks	6	30
Concrete Truck	2	40

Task	Quantity	Hours per Day	Days
Site support/Project Manager	3	10	60
Pipe/material procurement	2	10	5
Excavation	4	10	5
Pipeline string welding	4	10	15
Pipeline installation	8	10	5
HDD operation	8	10	45
Pipeline string pull-back	15	12	1
Strength test and caliper pigging	4	10	3
Backfill/site restoration	6	10	5

Table 2-3. Estimated Phase 1 Personnel Requirements

1 2.1.2.1 Bore Pit Excavation and Site Preparation

2 The HDD process would begin with excavating the two bore pits used to support initial

3 drilling operations, including drilling fluid recovery. A bore pit approximately 6-feet wide,

4 6-feet long, and 4-feet deep would be excavated at the East Work Area HDD entry point

5 along Alameda Street between Meridian Road and 3rd Street. A second bore pit

6 approximately 6-feet wide, 6-feet long, and 4-feet deep would also be excavated at the

7 West Work Area HDD exit point. Soils excavated from the pits would be either be

8 stockpiled onsite for later backfill or transported to an offsite disposal facility.

9 Table 2-7 provides a summary of excavation footprints that would occur within the two

10 work areas associated with the Phase 1 Activities. See Appendix C, *Project Plans* for

- 11 additional detail.
- 12 2.1.2.2 Pilot Borehole Drilling

13 At the East Work Area, the drill rig would be positioned along the selected HDD

14 alignment. The drill head and steering probe would be drilled into the soil at the bottom

15 of the East entry pit. The borehole would be drilled approximately 50 feet deep beneath

- 16 the Sacramento River bottom. The actual path of the pilot borehole would be monitored
- 17 during drilling by taking periodic readings of the inclination and azimuth of the leading
- 18 edge using a tracking system to calculate the horizontal and vertical coordinates relative
- 19 to the initial entry point on the surface. Above-ground guide wires may be placed in
- 20 terrestrial areas along the bore alignment to assist with positioning and steering the drill
- 21 heads.
- 22 Water and drilling fluid additives, such as bentonite clay, would be mixed together and
- 23 added to the circulating drilling fluid as the drill string advances and increases the
- volume of the borehole, which must remain filled with drilling fluid to maintain stability.

1 Approximately 10,000 gallons of freshwater would be required to produce the necessary 2 drilling fluids and about 2,000 gallons would be required for hydrostatic pipeline testing. 3 Fresh water (typically water suitable for agricultural use or potable water, depending on 4 availability) would be trucked from an offsite source and stored in a portable water tank 5 at the drill site. Drilling fluid must be constantly circulated in a loop during the drilling 6 process. Starting at the drill head, the pressurized drilling fluid inside the drill string 7 would exit through nozzles in the drill head and sweep cuttings (solids such as gravel, 8 sand, and silt dislodged by the drill head) away from the drill head. The cuttings-laden 9 drilling fluid would then flow back through the borehole to the bore pit. A pit pump would 10 move the cuttings-laden drilling fluid from the bore pit to the reclaimer. The reclaimer 11 separates the cuttings from the drilling fluid using screens and hydrocyclones, which are 12 metal cones that use circular motion (centripetal force) to separate solids (drill cuttings) 13 from the drilling fluid. Cuttings would be temporarily stored in cutting bins prior to being 14 trucked offsite for disposal. Reclaimed drilling fluid would then be pumped back into the 15 drill string to return to the drill head and start the cycle over again. Figure 2-7 shows an 16 example photograph of an HDD drilling rig and bore pit, which was taken during a 17 previous unrelated project. The pilot bore would proceed from east to west until it nears 18 the surface in the West Work Area, where it would surface in the bore exit pit to 19 complete the borehole.

- To minimize the potential for inadvertent drilling fluid releases (unplanned movement of drilling fluid outside the pilot borehole), the annular pressure (i.e., pressure in the borehole during drilling) would be monitored and continuously recorded during drilling of the pilot borehole using an electronic sensor package and compared to a calculated expected annular pressure to maintain pressures that do not exceed the predetermined maximum annular pressure.
- 26 2.1.2.3 Reaming and Swabbing
- After the drilling of the pilot borehole has been completed, the pilot borehole would be either reamed or swabbed to confirm the boring diameter to the desired size. The pipeline to be installed is relatively small (4-inch-diameter); therefore, the pilot borehole would likely be large enough to pull the replacement pipeline through without reaming. However, a reamer may be passed through the bore hole to ensure all drilling cuttings have been removed and that the bore is a consistent diameter. This process of passing a reamer through the borehole without widening the bore is typically called swabbing.

Figure 2-7. Photograph of an Example Drilling Rig and Bore Pit from a Previous Project



1 Reaming tools would include drilling fluid jets. Drilling fluid composed of non-toxic

2 compounds, such as bentonite, would be used to help ream the pilot borehole. The

3 pressurized drilling fluid serves three purposes: to cool the cutting tools, support the

4 reamed borehole, and lubricate the trailing drill pipe. The drilling fluid returns coming

- 5 back to the drill rig side would be pumped to the reclaimer and re-circulated.
- 6 2.1.2.4 Pipeline String Assembly and Testing
- 7 The 1,200-foot-long pipeline string would be assembled from individual 40-foot-long 8 steel pipes (delivered by flatbed truck) and laid out on rollers in the Pipe Staging Area. 9 Pipe segments would arrive with a fusion-bonded epoxy pipeline coating and abrasion 10 resistant coating already applied at the factory. If needed, the rollers would be leveled 11 through minor terrestrial excavation or by placement onto shims. The pipe segments 12 would be welded together, and liquid epoxy coatings would be applied over the welded 13 areas. Both the welds and coatings would be inspected as required by federal 14 regulations and PG&E's standards. The welded pipe string would be hydrostatically 15 tested by filling the completed replacement pipeline with water, pressurizing the water, 16 and monitoring for pressure changes. The purpose of this preliminary hydrostatic test is 17 to identify any issues when repairs are easier to perform prior to pulling the replacement 18 pipeline into the bore hole. However, final hydrostatic testing would be conducted after

- 1 the pipeline replacement tie-in (see Section 2.1.3). Water used for preliminary
- 2 hydrostatic testing would be stored on-site and re-used for the final test.
- 3 2.1.2.5 Pipeline Pullback and Annulus Grouting

4 After reaming operations and preliminary hydrostatic testing are completed, the welded 5 pipe string (pull section) would be pulled into the open West Work Area borehole using 6 the drill rig located in the East Work Area. The pullback process is similar to the reaming 7 phase except that the pull section would be connected to a reamer, thus minimizing 8 forces on the pull section of pipe. This reamer would then be used to pull the pipeline 9 string back through the borehole to the east side of the Sacramento River crossing. The 10 pull section would be supported by positioned pipeline rollers along the pipeline string in 11 the West Work Area as it is pulled into the borehole. Side boom pipelayers with cradles 12 would also support the pipeline entering the borehole. The lead side boom pipelayer 13 would be used to align the pipe pullback string to the borehole. Figure 2-8 shows an 14 artist's conception of pipeline being guided into the borehole during pullback.

15 After the pipeline pullback, a small diameter pipe or tube would be inserted into the

annulus, and a cement slurry plug would be pumped into the annulus to secure the
 pipeline within the borehole.

18 2.1.3 Pipeline Tie-In

19 Trenches would be excavated from the ends of the HDD installed pipeline segment to 20 tie-in (connect) the replacement pipeline to the existing terrestrial pipeline system. The 21 western tie-in involves approximately 20 feet of open trench pipeline installation, and the 22 eastern tie-in involves approximately 230 feet of open trench pipeline installation. 23 Pipeline tie-in would require a small temporary excavation to expose the existing 24 pipeline and provide space for welding and installation. If necessary, groundwater from 25 the excavation would be dewatered into temporary tanks to create dry conditions for 26 work in the excavation. Excess groundwater from the excavation would be discharged 27 or disposed of at an approved location (see Section 2.1.8). Table 2-7 includes these 28 excavations as part of each work area's footprint. Excavations would be stabilized as 29 required by California's Occupational Safety and Health Administration (Cal/OSHA) 30 regulations, which may include sloping, use of shoring, or trench shields.

Sections of pipe and fittings, such as bends (angled sections of pipe), would be lowered
 into trenches, welded, and coated similar to the process described in Section 2.1.2.4.



Figure 2-8. Photograph of Side-booms Supporting the Pipeline During Pullback⁵

⁵ Pipeline diameter represented in photo is larger than proposed Project pipeline diameter

- 1 Prior to clearing the pipeline in preparation for the tie-ins, compressed natural gas
- 2 (CNG) would be delivered to temporarily provide PG&E customers with natural gas
- 3 service while service is disconnected from the pipeline network for the duration of the
- 4 pipeline clearance (Figure 2-9). CNG equipment will be delivered to each location and
- 5 placed in a designated staging area adjacent to existing above ground pipeline injection
- 6 points all within developed footprints that include paved parking lots, an existing valve
- 7 station and adjacent unpaved area, and an unpaved road and agricultural staging area.
- 8 No excavation is necessary for delivery of CNG. If needed, temporary construction mats
- 9 may be placed under the CNG equipment and temporary security fencing may be
- 10 installed around CNG locations.
- 11 To begin the tie-in work, natural gas would be purged from the existing pipeline with
- 12 nitrogen or other inert gas. Then the existing pipeline would be cut at the tie-in locations
- 13 and short sections of the existing pipeline would be removed to provide space for the
- 14 new pipeline to be connected. Segments of the existing pipeline that are planned for
- 15 decommissioning would be capped on each end and left deactivated prior to being
- 16 decommissioned.
- 17 Once the replacement pipeline and associated trench-installed pipeline are installed,
- 18 with the exception of the final joint to connect to the existing pipeline, the replacement
- 19 pipeline would be filled with water and hydrotested in accordance with federal, state,
- and PG&E standards. The hydrotest pressure would be at least 1.5 times the pipeline
- 21 Maximum Allowable Operating Pressure and the test duration would be at least 8 hours.
- 22 If the pressure within the pipeline section being tested falls below the minimum test
- pressure during the hydrotest, or if there are visible signs of leakage, the test would be
- considered failed, and repairs would be made prior to performing another hydrotest.
- 25 Once a successful hydrotest is complete, the water would be removed from the pipeline 26 and disposed of at an approved location (see Section 2.1.8). The final pipe joints would
- 27 then be cut to the appropriate length and welded between the existing and new pipeline
- 28 segments to complete the tie-in. The final tie-in girth welds would be coated with a liquid
- epoxy coating. At this point, gas would be reintroduced into the pipeline and the pipeline
- 30 would be put into operation.
- 31 The odor conditioning and monitoring process consists of monitoring the levels of
- 32 odorant in the pipeline at both tie-in locations and injecting additional odorant as
- 33 required to maintain the appropriate level of odorization. Newly installed pipelines must
- 34 be conditioned following their installation to ensure natural gas can be detected if there
- 35 is a leak. Odor fade occurs when there is loss of the added odorant in natural gas
- 36 pipelines to such a level that the gas becomes undetectable. To protect against
- 37 potential odor fade, the natural gas odor conditioning and monitoring process would be
- 38 implemented as a safety measure.

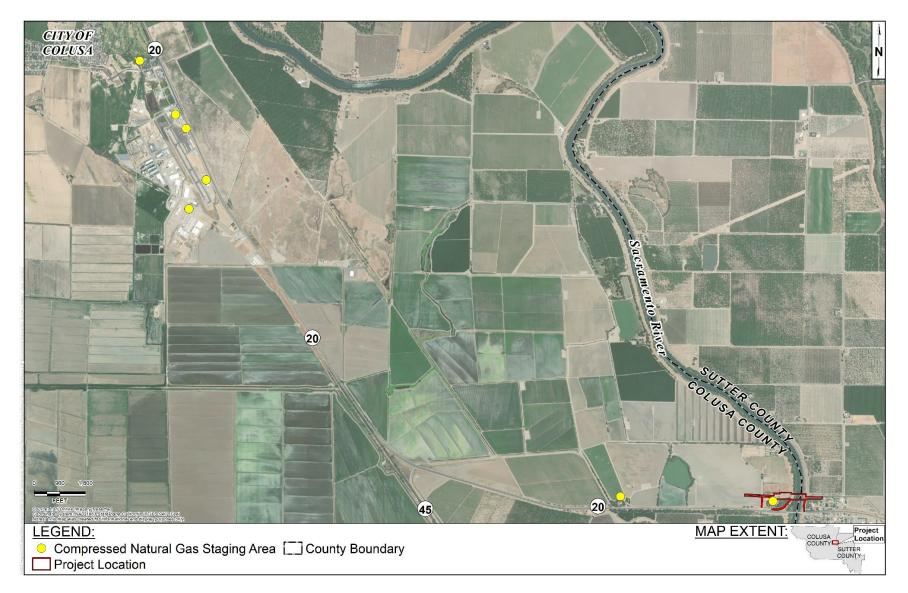


Figure 2-9. Compressed Natural Gas Staging Locations

- 1 The replacement pipeline would be odorized by dynamic conditioning, while the pipeline
- 2 is in operation, within the footprint of the West Work Area and East Work Area. Each
- 3 end of the replacement pipeline would have an injection and gas source connection to
- 4 the existing pipeline system, along with a clamp-on ultrasonic meter. Odor conditioning
- 5 and monitoring would occur until odor fade no longer occurs within the replacement
- 6 pipeline. The duration of the conditioning and monitoring is typically about 2 weeks, but
- 7 it could be substantially longer, as it is deemed complete based on the results of the
- 8 monitoring, not a predetermined time. Temporary equipment to perform odorant
- 9 measurement and injection would remain within the West Work Area and East Work
- 10 Area at the tie-in locations for the duration of the process, which would require an area
- 11 approximately 6-feet wide by 6-feet long.

12 **2.1.4** Pipeline Removal Beneath Meridian Road

- 13 While existing pipeline removal would be typically addressed during Phase 2 of this
- 14 Project, a section of the existing pipeline would be removed from beneath Meridian
- 15 Road and replaced during Phase 1 as part of tie-in activities (refer to Section 2.2.1.5).
- 16 Segment 5 of the existing pipeline would be removed during Phase 1, rather than Phase
- 17 2, to limit the street and traffic impacts to a single event. An approximately 40-foot-long
- 18 section of existing pipeline would be removed using traditional trenching methods from
- 19 the tie-in location to the edge of the pavement at the toe of the eastern levee.

20 **2.1.5** Pipeline Markers and River Safety Crossing Signs

- Pipeline markers consisting of a fiberglass stake labeled to indicate the presence of a
 natural gas pipeline and PG&E's emergency contact information would be installed
 along the replacement pipeline alignment at regular intervals so that at least one marker
- is visible from anywhere along the terrestrial, trench-installed pipeline alignment. See
 Project Plans (Appendix C), for detail.
- 26 The existing pipeline crossing signs would remain in place during Phase 1 of the
- 27 Project. See Section 2.2.2.5 for a description of the replacement of pipeline crossing28 signs.

29 2.1.6 Site Restoration

- 30 Final site restoration to pre-Project conditions would be performed once pipeline Phase
- 2 decommissioning activities are complete, but Phase 1 site restoration tasks that do
- 32 not overlap with the Phase 2 work areas would be performed prior to or in parallel with
- 33 decommissioning. All site restoration would be completed in accordance with provisions
- 34 established in conjunction with approval of pending temporary construction easements.
- 35 All Phase 1 materials, equipment and debris would be removed from the Project area
- and all work sites would be restored to pre-Project conditions.

- 1 Phase 1 excavations that occur in paved areas, such as the East Work Area, would be
- 2 backfilled with flowable fill, which does not require compaction, and the pavement and
- 3 striping would be repaired to the pre-Project condition.
- 4 Phase 1 excavations within the agricultural field in the West Work Area would be
- 5 backfilled with native soils that were stockpiled from the initial excavations. Fill may also
- 6 be imported as needed for backfilling in addition to the native soils. The excavations
- 7 would be compacted to match the surrounding undisturbed areas and contours restored
- 8 to the pre-Project conditions.

9 2.1.7 Water and Waste Disposal Requirements

- 10 Approximately 10,000 gallons of freshwater would be required to produce the necessary
- 11 drilling fluids and about 2,000 gallons would be required for hydrostatic pipeline testing.
- 12 This water would be supplied and trucked from a local residential or agricultural well, if
- 13 an agreement can be reached with a local landowner. Alternatively, water could be
- 14 trucked to the site from an off-site source (likely within 20 miles of the Project area).
- 15 Residual drilling fluid and solids would be disposed of by trucking to an appropriate
- 16 waste disposal site. It is assumed residual drilling fluid and cuttings would be
- 17 considered non-hazardous waste and would be trucked to a solid waste facility within
- 18 100 miles of the Project area.

19 The water collected from the hydrostatic testing operations would be stored in 20 temporary tanks. Water recovered from terrestrial excavations, if necessary, would be

21 stored in temporary tanks and separate from the hydrostatic test water. All water stored

- in temporary tanks would be tested to characterize the type and concentrations of any
- contaminants. The test results would be used to determine whether the water should be
- 24 treated on-site, transported to an offsite wastewater treatment facility, or a combination
- 25 thereof (on-site pre-treatment, then transportation). It is assumed hydrostatic test water
- 26 or groundwater would be trucked to a wastewater treatment facility within 20 miles of
- 27 the Project area for disposal, if required. If it is determined that on-site water could be
- 28 treated and discharged on-site, authorization under a National Pollutant Discharge
- 29 Elimination System (NPDES) permit would be obtained from the Central Valley
- 30 Regional Water Quality Control Board (CVRWQCB) for discharge of treated hydrostatic
- 31 test water or groundwater. Discharge to land may be authorized under statewide
- 32 General Order WQO-2003-003, while discharge to surface waters may be authorized
- 33 under General Order R5-2016-0076-01 (NPDES No. CAG995002). The treated water
- would be tested as required by permit conditions. If needed, hydrostatic test water or
 excavation groundwater would be stored on-site until permit authorization is obtained.
- 36 Sections of pipe removed at the tie-in locations would be loaded onto trucks and
- 37 transported to an approved recycling or disposal facility.

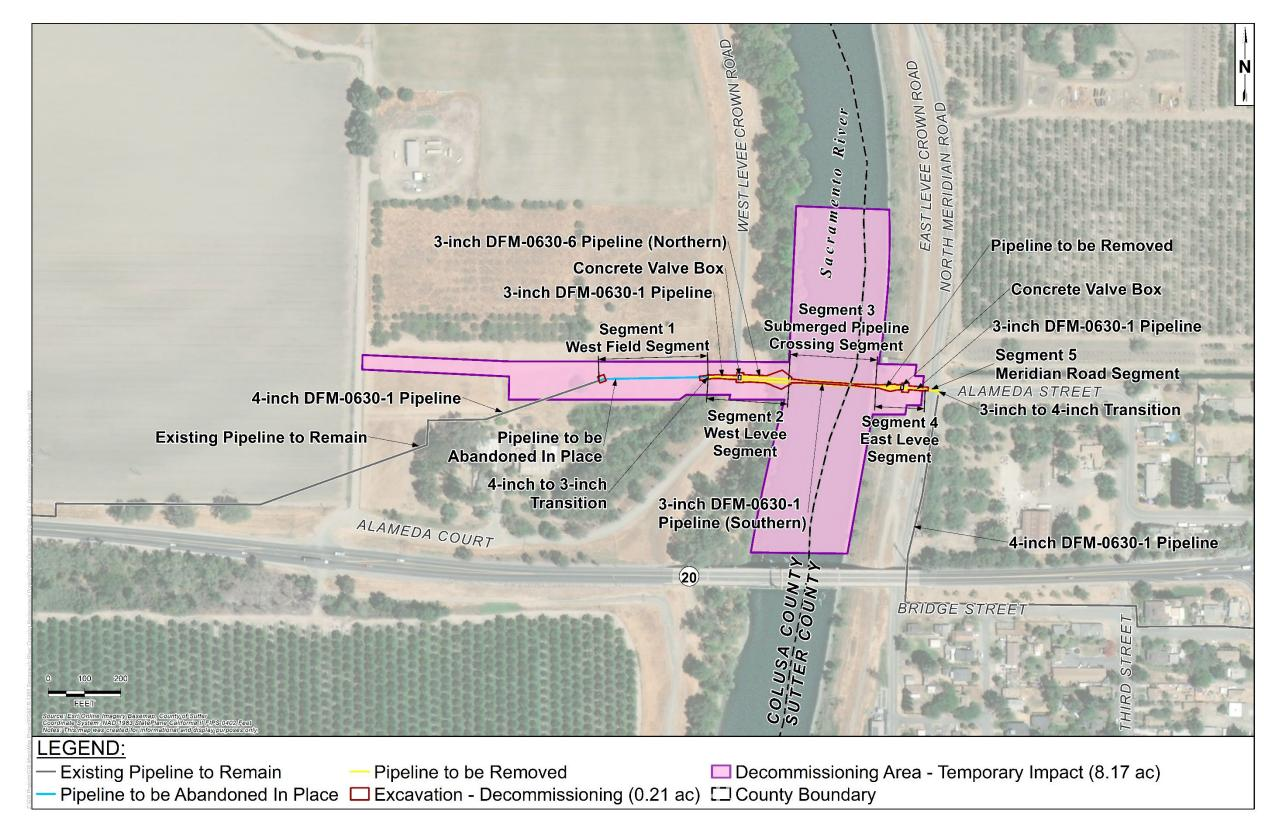
1 2.2 PHASE 2 (PIPELINE DECOMMISSIONING)

2 2.2.1 Pipeline Segments Descriptions, Activities, and Final Dispositions

3 Once the replacement pipeline has been installed and connected to the existing pipeline 4 system, decommissioning of the existing DFM-0630 pipelines would occur. Within the Project area, the existing DFM-0630 consists of a single 4-inch-diameter pipeline that 5 6 tees into two 3-inch-diameter pipelines within a valve box on the western levee of the Sacramento River. DFM-0630 runs in two parallel pipelines underneath the Sacramento 7 8 River and then merges back into a single 3-inch-diameter pipeline within a valve box on 9 the eastern levee. Figure 2-10 illustrates the pipelines' configuration and an overview of 10 the Phase 2 pipeline segments. Decommissioning would begin by pigging and flushing the existing pipelines to remove any potential contaminants. Specific pipeline segments 11 12 would then be capped and abandoned in place, and other segments would be removed 13 as described below.

- 14 All Phase 2 construction activities in surface water or on the banks of the Sacramento
- 15 River will be conducted within the agency approved aquatic work windows for
- 16 avoidance of special-status fish species (June 1 to October 31). This coincides with the
- 17 timeframe when the aquatic work area is least likely to support special-status fish
- 18 species based seasonal migration and spawning.
- 19 For planning purposes, Phase 2 is addressed in five segments that correspond with
- 20 both the proposed final dispositions and the methods required to achieve those
- 21 dispositions. The segments are numbered sequentially from the western end to the
- 22 eastern end of the decommissioned pipeline, and would have the following final
- 23 dispositions (See Project Plans (Appendix C), for additional details):
- Segment 1 West Field Segment. 265 feet of 4-inch-diameter pipeline purged of natural gas, capped on both ends, and abandoned in place (see Section 2.2.1.1).
- Segment 2 West Levee Segment. 34 feet of 4-inch-diameter pipeline, 82 feet of 3-inch-diameter pipeline west of valve box, and 140 feet of two, 3-inch-diameter pipelines east of valve box (362 feet of 3-inch-diameter total pipeline) removed in their entirety. Concrete valve box removed, and pipeline crossing sign replaced (see Section 2.2.1.2).
- Segment 3 Submerged Pipeline Crossing Segment. 240 feet of two, 3-inchdiameter pipelines removed in their entirety (480 feet of total pipeline removal) (see Section 2.2.1.3).
- Segment 4 East Levee Segment. 73 feet of two, 3-inch-diameter pipelines west of valve box, and 65 feet of 3-inch-diameter pipeline east of valve box removed in their entirety (211 feet of total pipeline removal). Concrete valve box removed, and pipeline crossing sign replaced (see Section 2.2.1.4).

Figure 2-10. Phase 2 Project Overview





PAGE INTENTIONALLY LEFT BLANK

- Segment 5 Meridian Road Segment. 25 feet of 3-inch-diameter pipeline and 15 feet of 4-inch-diameter pipeline to be removed in their entirety (40 feet of total pipeline removal) (see Section 2.2.1.5).
- 4 2.2.1.1 Segment 1 West Field Segment
- 5 Segment 1 would consist of the 4-inch-diameter pipeline beginning where the existing
- 6 pipeline was cut and capped during Phase 1 adjacent to the west tie-in location in the
- 7 West Field Segment and continuing east approximately 265 feet to a point 20 feet away
- 8 from the landside toe of the western levee. Segment 1 is buried approximately 5 to 6
- 9 feet deep. Segment 1 would be purged of natural gas, filled with cement slurry, capped
- 10 on both ends, and abandoned in place. Figure 2-11 shows the Segment 1 alignment
- 11 just west of the western levee.

Figure 2-11. Photograph of the Segment 1 Pipeline Alignment through the West Field Segment



1 2.2.1.2 Segment 2 – West Levee Segment

- 2 Segment 2 begins where Segment 1 ends, approximately 20 feet west of the landside
- 3 toe of the western levee. It continues east approximately 255 feet up the landside slope,
- 4 across the levee crown, and down the waterside slope to the Sacramento River
- 5 waterline. Segment 2 is buried approximately 3 to 15 feet deep. A photograph of
- 6 Segment 2 is shown in Figure 2-12.
- 7 There is a concrete valve box located near the top of the western levee crown. West of
- 8 the valve box is a single 4-inch-diameter pipeline. The pipeline splits into two within the
- 9 valve box, and east of the valve box there are two, 3-inch-diameter pipelines. A pipeline
- 10 crossing sign is also located adjacent to the concrete valve box. There is also riprap
- 11 located along the shoreline over the existing pipeline alignments (Figure 2-13).
- 12 The valve box, the 4-inch-diameter pipeline, and both 3-inch-diameter pipelines would
- 13 be removed within Segment 2. The riprap would be removed during excavation of the
- 14 pipeline but would be subsequently replaced in-kind along the shoreline in accordance
- 15 with the request of the local Reclamation District. The pipeline crossing sign would be
- 16 replaced with a new sign.

Figure 2-12. Photograph of the Segment 2 Pipeline Alignment on the Waterside Slope of Western Levee



1 2.2.1.3 Segment 3 – Submerged Pipeline Crossing Segment

- 2 Segment 3 begins at the Sacramento River's west levee waterside slope and continues
- 3 east beneath the river approximately 240 feet to the waterline on the waterside slope of
- 4 the levee on the east side of the river. This segment includes both 3-inch-diameter
- 5 pipelines described in Section 2.2.1.2. Segment 3 is buried approximately 1 to 4 feet
- 6 deep beneath the riverbed. Segment 3 would be removed in its entirety. A photograph
- 7 of the Segment 3 alignment is shown in Figure 2-13.

Figure 2-13. Photograph of the Segment 3 Pipeline Alignment Across the Sacramento River Taken from East Side of Sacramento River



- 8 2.2.1.4 Segment 4 East Levee Segment
- 9 Segment 4 begins at the waterline on the waterside slope of the east levee. It continues
- 10 approximately 140 feet across the levee crown and down to the landside slope of the
- 11 levee, terminating at the edge of pavement of Meridian Road. Segment 4 is buried
- 12 approximately 0 to 5 feet deep.
- 13 There is a concrete valve box located near the levee crown. West of the valve box (on 14 the waterside slope of the levee) are the two, previously described 3-inch-diameter

- 1 pipelines. The pipeline merges from two pipelines down to one within the valve box.
- 2 East of the valve box (down the landside slope of the levee) there is a single 3-inch-
- 3 diameter pipeline. A pipeline crossing sign is also located adjacent to the valve box.
- 4 There is grouted riprap located along the pipeline alignment near the shoreline. A
- 5 photograph of the Segment 4 alignment is shown as Figure 2-14.
- 6 The valve box and all 3-inch-diameter pipelines within Segment 4 would be removed in
- 7 their entirety. The riprap would be removed during excavation of the pipeline but will be
- 8 subsequently replaced in-kind along the shoreline in accordance with the request of the

9 local Reclamation District. The pipeline crossing sign would be replaced with a new

10 sign.

Figure 2-14. Photograph of Segment 4 Pipeline Alignment through East Levee Taken from West Side of Sacramento River



- 11 2.2.1.5 Segment 5 Meridian Road Segment
- 12 Segment 5 begins at the edge of Meridian Road and is approximately 40 feet long.
- 13 Segment 5 ends adjacent to the east tie-in location. Segment 5 would be removed in its
- 14 entirety following the Phase I installation and tie-in in the East Work Area; therefore,

- 1 eliminating the need to re-excavate the street during decommissioning work. Details
- 2 discussing the removal of this segment are found in Section 2.2.2. A photograph of
- 3 Segment 5 is shown in Figure 2-15.

Figure 2-15. Photograph of Segment 5 Pipeline Alignment along Meridian Road



Tables 2-4, 2-5, and 2-6 list equipment, vehicle trip, and personnel requirements for the
Phase 2 decommissioning activities.

Equipment Type	Quantity	Horsepower	Operating Hours Per Day	Days
Light-Duty Truck (Crew)	6	200	2	60
Light Plant	2	15	4	60
Air Compressor (185 cfm)	2	50	2	30
Water Pump	1	20	2	4
Welding Machine	1	20	3	2
Hydroexcavator	1	300	6	2

Equipment Type	Quantity	Horsepower	Operating Hours Per Day	Days
Excavator	2	310	8	20
Wheeled Loader	2	240	8	20
Dozer	1	310	8	10
Concrete Pump	1	250	2	2
Survey Vessel	1	270	10	2
Onshore Crane	1	500	10	2
Barge Crane	1	330	12	15
Barge Generator	1	100	12	15
Barge Outboard Engines	2	250	2	4
Support Vessel Mains	1	500	2	15
Support Vessel Generator	1	75	12	15
Diving Air Compressor	1	50	12	15
Toyo Pump Generator	1	400	4	4

Table 2-5. Phase 2 Pickup and Delivery Estimates

Item	Trips	One-Way Miles per Trip
Portable Tank Deliveries/Return	2	60
Heavy Equipment Mobilization/ Demobilization	10	60
Water Deliveries / Disposal	8	20
Concrete Deliveries	2	40
Solid Waste Disposal	6	140
Vacuum Trucks	6	40
River Spread Mobilization/ Demobilization	8	50

Table 2-6. Estimated Phase 2 Personnel Requirements

Task	Quantity	Hours/ Day	Days
Site Support/Project Manager	3	10	60
Pigging and Flushing	3	10	5
Excavation	6	10	15
Backfill/Site Restoration	6	10	5
River Decommissioning	12	12	15
Survey	2	10	2

1 2.2.2 Decommissioning Methods

- 2 Decommissioning processes and removal methods for each affected segment of the
- 3 existing pipeline are discussed below. Table 2-8 outlines the excavation footprints
- 4 associated with the decommissioning activities (Figure 2-10). See Appendix C, *Project*
- 5 *Plans* for additional detail.
- 6 2.2.2.1 Pre-Project Surveys and Notifications
- 7 A pre-Project bathymetric and surficial features debris survey of the entire underwater
- 8 worksite would be performed prior to starting in-water decommissioning activities. This
- 9 debris survey would serve as the baseline survey to be used in comparison to a post-
- 10 construction debris survey (Section 2.2.2.7).
- 11 Anticipated notifications include pre-excavation 811 (DigAlert) and the U.S. Coast
- 12 Guard Local Notice to Mariners. Other notifications to the U.S. Coast Guard would be
- 13 performed as required by the Project's U.S. Coast Guard Vessel Traffic Plan.
- 14 2.2.2.2 Pipeline Pigging and Flushing
- 15 Prior to the start of decommissioning activities, Segments 1 through 5 of the pipelines
- 16 would be pigged and flushed to remove any remaining contaminants. In preparation for
- 17 this activity, the two capped pipeline segment ends in the West Work Area and East
- 18 Work Area that were used to fill the pipeline with inert gas during HDD pipeline
- 19 replacement activities would be re-opened to verify that no flammable gas exists inside
- 20 the segments. The steel plates would be cut off the ends and flanges would be installed
- 21 to connect the pig launchers and receivers.
- 22 Pigging and flushing would be performed for four individual pipeline sections because
- the pipelines are split into two separate crossings within the valve boxes. Segment 1
- and 2 would be flushed from the west tie-in location to the western concrete valve box.
- 25 The northern and southern pipelines of Segment 3 would each be pigged and flushed
- from valve box to valve box. The valves within the valve boxes would be removed and
- 27 risers (short vertical sections of pipe with elbows and flanges that connect to pig
- 28 launchers and receivers) would be connected to existing flanges. Segments 4 and 5
- 29 would be flushed from the eastern concrete valve box to the east tie-in location.
- 30 To facilitate pigging and flushing, each of the four sections would require a water truck,
- 31 temporary tanks, pump, an empty vacuum truck, and temporary hoses and fittings that
- 32 would connect to the pig launchers and receivers. In the interest of time and minimizing
- 33 equipment requirements, sections of pipe would be pigged and flushed consecutively at
- points where the pipeline is excavated and cut to attach pig launchers. Pigs would be
- 35 inserted into the pig launchers and pushed through the pipeline by water pumped into

- 1 the launcher and pipeline behind the pigs. When pigs reach the receiver, the pump
- 2 would be shut off and a sample of water remaining in the pipeline would be obtained for
- 3 measuring the level of total petroleum hydrocarbon (TPH) within the pipeline. The water
- 4 sample would be sent to a State-certified testing laboratory. The existing pipeline
- 5 segments would then be pigged until the flush water is found to have a TPH content of
- 6 less than 15 parts per million (ppm).

7 The volume of water required to push the pigs all the way through the pipeline for one

- 8 run is approximately 500 gallons. Approximately 5,000 gallons of freshwater would be
- 9 required for pigging and flushing the five segments of pipeline. This water would be
- 10 supplied and trucked from a local well, if possible, or a municipal water connection such
- as a fire hydrant with a temporary water meter installed on it. Flush water generated by
- 12 pigging and flushing operations would be fully contained within piping, valves, and
- temporary tanks. The release of flush water to the environment from the pipeline is not
- anticipated, as the flushing would be conducted at much lower pressures than currently
- 15 present in the active pressurized pipeline.
- 16 A temporary storage tank will be set up in the West Work Area to store wastewater
- 17 generated during pigging and flushing. Wastewater may be treated on-site and
- 18 discharged to land within the agricultural field. If wastewater cannot be treated and
- discharged within the Project area, wastewater will be trucked to a wastewater
- treatment facility within 20 miles of the Project area for disposal. Figure 2-16 is a
- 21 photograph of a pig receiver and associated equipment from a previous project.
- 22 2.2.2.3 Terrestrial Pipeline and Valve Box Removal
- 23 Prior to terrestrial pipeline excavation, 0.05 acres of vegetation removal would be
- required to facilitate equipment access on the west levee waterside slope to remove
- 25 Segment 2. Vegetation removal is not required to remove the other terrestrial pipeline
- segments. Conventional terrestrial excavation equipment (Table 2-4) would be used for
- terrestrial pipeline removal in Segments 2, 4 and 5 (Table 2-5). Pipe exposure, cutting
- and extraction with the use of a hydraulic shear mounted on an excavator, and
- 29 backfilling and compaction using excavation spoils. The excavation equipment would
- then load the removed and cut pipe sections onto trucks for disposal. All excavation
- 31 methods and slopes within the levees would be in compliance with agency permit
- 32 requirements.



Figure 2-16. Photograph of a Sample Pig Receiver and Associated Equipment

- 1 Concrete valve boxes would be demolished using an excavator-mounted hydraulic
- concrete breaker. The excavator would then remove the concrete debris from the pit
 with a bucket. Concrete debris would be transported offsite to an approved disposal
- facility. Figure 2-17 is an artist's depiction of a concrete valve box demolition.
- 5 2.2.2.4 Submerged Pipeline Removal
- 6 A sectional barge would be mobilized to the worksite to support the submerged pipeline
- 7 removal operations. A sectional barge is a portable barge that is smaller than a
- 8 traditional barge and the sections of the barge can be transported on a truck. The barge
- 9 sections, equipment, and support vessels would be trucked to a boat launch facility
- 10 located upstream or downstream of the Project area where the barge would be
- assembled and launched with the assistance of a crane. The sectional barge would be
- 12 equipped with a crane, outboard engines, shallow air diving spread, underwater
- 13 excavation equipment, and spuds (movable steel piles attached to the barge which are
- 14 lowered into the riverbed to anchor the barge in place). A supporting tow vessel would
- accompany the sectional barge to assist in maneuvering the barge and to serve as a
- 16 crew transportation vessel. An inflatable skiff may also be used to support operations
- 17 and crew transport.




Figure 2-17. Artist's Depiction of Concrete Valve Box Demolition

- 1 The barge crane would remove the pipeline from the Sacramento River by connecting 2 to the end of the buried pipeline and lifting it vertically out of the riverbed to facilitate removal without excavation. Based on the small pipeline diameter and shallow depth of 3 4 burial (0 to 4 feet), underwater excavation is not anticipated. If unanticipated conditions 5 arise and underwater excavation is required, it would be limited to the segments of 6 pipeline where the depth of burial or the nature of the river bottom prevents removal by 7 vertical lifting. If excavation is required, it would be precision excavation performed 8 using a submersible dredging pump (Toyo pump), narrowly following the buried pipeline 9 alignment, and would be no deeper than necessary to remove enough excess burden 10 from over the pipeline to facilitate continued removal by vertical lifting. Divers may also 11 use hand jetting (use of a hand-held water jet to remove sediment) for underwater
- 12 excavation, if necessary; however, the Toyo pump would be the primary method for
- 13 underwater excavation.
- 14 The Toyo pump would be deployed using the barge crane, with the pump's inlet at the
- 15 bottom. The Toyo pump would pull both sediment and water into the pump inlet, which
- 16 mix and form a slurry. Hoses connected to the Toyo pump outlet would transport the

slurry away from the excavation where the slurry is released back into the water column
 and the sediment settles back to the bottom, also known as side-casting.

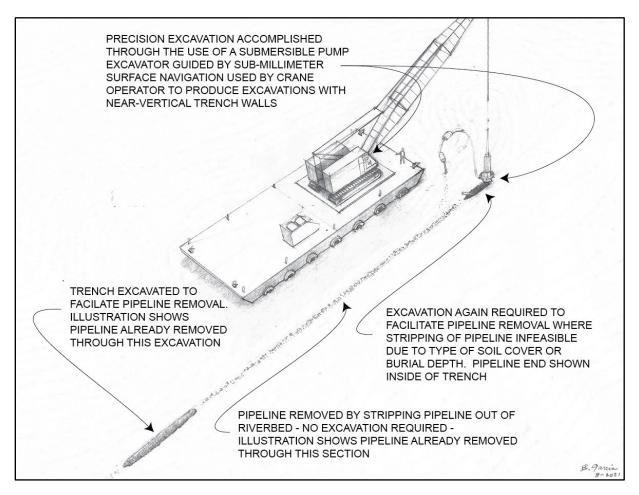
- A Turbidity Monitoring Plan would be developed prior to Project execution to confirm that increases in turbidity due to the underwater excavation remain within the limits set by the permit conditions. It would be implemented during all in-water work to ensure that turbidity levels upstream and downstream of the Project area are compliant with regulatory requirements. Turbidity curtains, if determined to be necessary and feasible by a qualified environmental monitor, shall be installed around the in-water work area prior to continued work in surface waters.
- 10 The barge would be equipped with state-of-the-art navigation equipment allowing the
- 11 crane to position the Toyo pump precisely over the pipeline's center and be slowly
- 12 lowered down onto the pipe. The pump would remove sediment as it is lowered, forming
- 13 a vertical hole approximately 5 feet in diameter. Once the Toyo pump inlet reaches the
- intended depth it is pulled back up above the riverbed, moved along the pipeline
 alignment to the next location, and lowered again to repeat the process. This process
- alignment to the next location, and lowered again to repeat the process. This process
 would create a narrow trench with shear vertical walls. Once finished, the Toyo pump
- 17 would be retrieved to the barge deck and the barge crane would resume lifting the
- 18 pipeline up to the barge and cutting it into sections.
- 19 The underwater excavation area shown in Project Plans (Appendix C) shows the most
- 20 conservative case (the largest area possible or the longest alignment possible) of
- 21 potential excavation required above the pipeline alignment across the entire river. The
- actual area that would need to be excavated would be a smaller portion (shorter than
- the full alignment) but the actual in-water excavation area cannot be determined until
- as-found conditions are determined in the field. Figure 2-18 shows a sectional barge
 removing a pipeline for a pipeline decommissioning project in the Sacramento-San
- 26 Joaquin River Delta, and Figure 2-19 is an artist's conception of a Toyo pump being
- 27 used to perform underwater excavation.



Figure 2-18. Photograph of a Sectional Barge with Mounted Crane

1 Depending on site conditions, a winch may be used to remove the submerged pipelines 2 instead of the barge. If a winch is used to remove the portions of the submerged 3 pipelines instead of the sectional barge, the winch would be trucked to the Project area 4 and a crane would unload the winch from the trailer and place it on the crown or 5 waterside slope of one of the two levees. The terrestrial pipeline segments within the 6 levees would be removed prior to mobilizing the winch. An excavator or other heavy 7 equipment already onsite would be attached to the winch as an anchor. The wire rope 8 on the winch would be connected to the submerged pipeline section near the waterline, 9 in the existing terrestrial pipeline excavation. After the pipeline had been cut on the 10 opposite side of the river, the winch would begin to pull the pipeline towards it. When 11 the end of the pipeline is pulled close to the winch, the winch would stop, the pipeline 12 would be disconnected from the winch, and the pipeline, which has been pulled onto the 13 levee waterside slope, would be cut into sections and loaded onto a truck for disposal 14 by an excavator with a hydraulic grapple. Loaded sections of pipeline would be hauled 15 offsite for disposal. The winch would then be reconnected to the remainder of the pipeline and this process would be repeated several times until the submerged pipelines 16 17 have been completely removed.

Figure 2-19. Artist's Conception of Toyo Pump Being Used to Perform Underwater Excavation



1 The recovered pipeline segments would be placed on a barge or truck and cut into

2 smaller segments for truck transport. When all other Project activities are complete, the

3 barge would be towed to a local boat landing, where the pipe sections would be

4 offloaded and transported by truck to an approved recycling or disposal facility.

- 5 2.2.2.5 Pipeline River Crossing Safety Sign Replacement and Electronic Test Station
 6 Installation
- The pipeline crossing safety signs located on either side of the river would be removed
 during valve box demolition on the levee crown and replaced with new signs that meet
 PG&E's current standards for pipeline crossing safety signs. Each sign would be 4-feet
 tall, 8-feet wide and would be supported by a wooden structure and cast-in-place
 concrete foundations.
- 12 One electronic test station (ETS) would be installed at the landside toe of the western 13 levee and connected to the abandoned in place pipeline Segment 1 with electrical

wires. This ETS can be used to connect pipeline locating equipment in the future, as
 needed.

3 **2.2.3 Site Restoration and Demobilization**

- 4 Terrestrial excavations would be backfilled and compacted to match pre-Project
- 5 conditions. Levee excavations would be backfilled in accordance with the levee
- 6 encroachment permit requirements to be issued by the Central Valley Flood Protection
- 7 Board (CVFPB) and Army Corps of Engineers (ACOE). Lastly, the top 6 to 12 inches of
- 8 topsoil would be stockpiled and replaced as the final layer of backfill. All other
- 9 excavation spoils would be disposed of offsite.
- 10 The levee crown roads and any other levee access road disturbed by the Project would
- 11 be restored to pre-Project conditions. Any riprap disturbed by Project activities would be
- 12 replaced and additional riprap may be imported as required to restore riprap to pre-
- 13 Project conditions.
- 14 In the Sacramento River, the proposed vertical pipeline removal method allows the
- 15 sediment to slough off the pipeline as it is lifted through the water column and fall back
- 16 into the narrow depression, promoting immediate and natural partial backfill with native
- 17 river sediment. Since minimal underwater excavation is anticipated, the remaining
- 18 depression would be minor and naturally backfill when the shallow trench collapses
- 19 after pipeline removal; therefore, underwater disturbances to the Sacramento Riverbed
- 20 that result from submerged pipeline removal are expected to be minor.
- 21 All site restoration requirements defined in the pending temporary construction
- 22 easements would be adhered to. All Phase 2 decommissioning materials, equipment,
- and debris would be removed from the Project area.

24 **2.2.4 Post-Project Surveys and Reporting**

- 25 After the decommissioning activities are complete, a post-Project bathymetric and
- 26 debris survey of the underwater worksite would be performed. This survey would be
- 27 compared to the pre-Project survey to verify that no debris related to the Project
- remains, and to verify the final river bottom conditions are consistent with pre-Project
- 29 conditions. Any anomalous objects not found previously in the pre-Project survey that
- 30 may be related to the Project would be positively identified by divers or remote operated
- 31 vehicle (ROV), and all Project-related debris would be recovered.
- 32 A final Project report would be compiled and submitted to the CSLC following Project
- 33 completion, including daily Project Manager's reports, representative pictures/video, as-
- 34 built drawings showing the post-Project disposition of the pipeline sections that were
- abandoned in place, surveys, and other relevant Project documentation.

1 2.3 ESTIMATED AREAS AND VOLUMES

2 Table 2-7 provides a summary of excavation footprints that would occur within the three

3 work areas (East, West, and Pipeline Staging) and existing PG&E pipeline station

4 associated with the HDD Replacement Activities. See Appendix C, *Project Plans* for

5 additional detail.

Excavation	Excavation Dimensions (ft)	Approximate Area (ft²)	Excavation Volumes (cubic yards)
HDD East Entry Bore Pit	6 x 6	36	6
East Side Tie-in	9 x 16	144	12
East Side Trench	1 x 45	45	7
East Side Bell Hole (Alameda Street)	6 x 6	36	6
East Side Bell Hole (North Meridian Road)	6 x 6	36	6
HDD West Exit Bore Pit	6 x 6	36	6
West Bell Holes	2 - 6 x 6	72	12
West Side Tie-In	9 x 9	81	6
West Side Tie-In Trench	1.5 x 15	23	5
East Side Tie-In Trench	1.5 x 265	398	74
	Total	907	140

 Table 2-7. Excavation Footprints Associated with Phase 1 Activities

Note: Dimensions based on 60 percent Design Plans prepared by Longitude 123, Inc. dated 12-23-21 (Longitude 123, Inc., 2021).

- 6 Table 2-8 provides the excavation footprints associated with Phase 2. See Appendix C,
- 7 Project Plans, for additional detail.

Excavation	Depth (feet)	Approximate Area (square feet)	Approximate Volume (cubic yards)
Segment 2 Pipeline Removal	2-15	5,822	549
Segment 3 Submerged Pipeline Removal	0-5	1,452	134
Segment 4 Pipeline Removal	0-5	2,033	140
Western Bell-hole (access for pigging and flushing)	6	324	24
Total Excavation Area		9,631	847

Note: Dimensions based on 60 percent Design Plans prepared by Longitude 123, Inc. dated 12-23-21 (Longitude 123, Inc., 2022).

1 2.4 SCHEDULE

- 2 Mobilization for the Phase 1 activities is currently planned for October 2022, with HDD
- 3 drilling operations occurring from October through December 2022. The subsequent
- 4 Phase 2 activities are currently planned to occur the following year beginning in June
- 5 and concluding in August 2023; however, the construction schedule may be adjusted
- 6 within the seasonal aquatic work window, if necessary. The decommissioning schedule
- 7 would avoid listed fish species migration and spawning periods and coincides within the
- 8 timeframe during which aquatic conditions are least favorable for listed fish that could
- 9 occur within the aquatic work area. All decommissioning activities within waterways
- 10 would occur within the seasonal aquatic work window that occurs from June 1 through
- 11 October 31 for avoidance of listed fish species migrations.
- 12 Project work activities would generally be conducted Monday through Friday for
- 13 approximately 10 hours each day. Longer shifts or additional shifts may occur, if
- 14 necessary, to complete the Project within the defined seasonal constraints.

15 2.5 PRE-PROJECT PREPARATION ACTIVITIES AND APPROVALS

- 16 Once all permits and approvals have been received, a Project Work and Safety Plan
- 17 (PWSP) would be submitted for CSLC approval prior to mobilization for the Phase 1

⁶ 1.5 Height:1 Vertical slopes were used for all terrestrial decommissioning excavation calculations on the proposed Project.

- 1 replacement activities. The PWSP would provide additional details related to the means
- 2 and methods that would be employed to comply with lease/permit conditions, safety
- 3 requirements, and would apply to both the Phase 1 and the Phase 2 scopes of work.
- 4 PG&E would also provide notices to adjacent agricultural property owners within 1,000
- 5 feet of the East Work Area and Pipe Staging Area at least 2 months prior to Project
- 6 implementation. This would allow crop planting and other cultivation practices to be
- 7 adjusted to accommodate pipeline replacement activities and minimize crop loss,
- 8 farmland access, and irrigation interference. Project notices would include PG&E
- 9 Project manager contact information, as well as specifics regarding Project schedule
- 10 and proposed hours of operation.
- 11 PG&E will also provide adjacent residents with advanced written notification of
- 12 proposed construction activities, scheduling, and hours of construction. Signage shall
- 13 also be posted at the Project area to notify the general public.
- 14 Once all regulatory permits are received, but prior to commencement of Project
- 15 activities, technical plans and surveys to perform the work safely and in compliance with
- 16 all regulatory permits and permissions, Cal/OSHA safety regulations, and owner's
- 17 safety requirements would be completed.

PAGE INTENTIONALLY LEFT BLANK

3.0 ENVIRONMENTAL CHECKLIST AND ANALYSIS

1 This section contains the Initial Study (IS) that was completed for the proposed Pacific 2 Gas & Electric Company (PG&E) Replacement of Distribution Feeder Main 0630 (DFM-3 0630/R-1385) across the Sacramento River Project (Project) in accordance with the 4 requirements of the California Environmental Quality Act (CEQA). The IS identifies site-5 specific conditions and impacts, evaluates their potential significance, and discusses 6 ways to avoid or lessen impacts that are potentially significant. The information, 7 analysis, and conclusions included in the IS provide the basis for determining the 8 appropriate document needed to comply with CEQA. For the Project, based on the 9 analysis and information contained herein, California State Lands Commission (CSLC) 10 staff has found that the IS shows that there is substantial evidence that the Project may 11 have a significant effect on the environment, but revisions to the Project would avoid the

- 12 effects or mitigate the effects to a point where no significant effect on the environment
- 13 would occur. As a result, the CSLC concluded that a Mitigated Negative Declaration
- 14 (MND) is the appropriate CEQA document for the Project.

The evaluation of environmental impacts provided in this document is based in part on
 the impact guestions contained in 2022 Appendix G of the State CEQA Guidelines;

17 these questions, which are included in an impact assessment matrix for each

18 environmental category (Aesthetics, Air Quality, Biological Resources, etc.), are

19 "intended to encourage thoughtful assessment of impacts." Each question is followed by

20 a check-marked box with column headings that are defined below.

- Potentially Significant Impact. This column is checked if there is substantial
 evidence that a Project-related environmental effect may be significant. If there
 are one or more "Potentially Significant Impacts," a Project Environmental Impact
 Report (EIR) would be prepared.
- Less than Significant with Mitigation. This column is checked when the
 Project may result in a significant environmental impact, but the incorporation of
 identified Project revisions or mitigation measures would reduce the identified
 effect(s) to a less than significant level.
- Less than Significant Impact. This column is checked when the Project would not result in any significant effects. The Project's impact is less than significant even without the incorporation of Project-specific mitigation measures.
- No Impact. This column is checked when the Project would not result in any impact in the category, or the category does not apply.

34 Where appropriate, Project impacts are evaluated per the two phases of the Project:

Phase 1 and Phase 2. Project phases may be discussed individually or combined basedon the resource discussion.

- 1 The environmental factors checked below (Table 3-1) would be potentially affected by
- 2 this Project. A checked box indicates that at least one impact would be a "Potentially
- 3 Significant Impact" except that the Applicant has agreed to Project revisions, including
- 4 the implementation of mitigation measures (MMs), that reduce the impact to "Less than
- 5 Significant with Mitigation".

		•
Aesthetics	Agriculture and Forestry Resources	Air Quality
Biological Resources	Cultural Resources	Cultural Resources – Tribal
Energy	Geology, Soils, and Paleontological Resources	Greenhouse Gas Emissions
Hazards and Hazardous Materials	Hydrology and Water Quality	Land Use and Planning
Mineral Resources	⊠ Noise	Population and Housing
Public Services	Recreation	☐ Transportation
Utilities and Service Systems	U Wildfire	Mandatory Findings of Significance

Table 3-1. Environmental Issues and Potentially Significant Impacts

- 6 Detailed descriptions and analyses of impacts from Project activities and the basis for
- 7 their significance determinations are provided for each environmental factor on the
- 8 following pages, beginning with Section 3.1, Aesthetics. Relevant laws, regulations, and
- 9 policies potentially applicable to the Project are listed in the Regulatory Setting for each
- 10 environmental factor analyzed in this IS as well as within Appendix A Abridged List of
- 11 Major Federal and State Laws, Regulations, and Policies Potentially Applicable to the
- 12 Project. Relevant regional and local laws, regulations, and policies potentially applicable
- 13 to the Project are listed in Appendix B List of Local Regulations and Policies
- 14 Potentially Applicable to the Project.

1 AGENCY DETERMINATION

- 2 Based on the environmental impact analysis provided by this Initial Study:
 - I find that the proposed project COULD NOT have a significant effect on the environment, and a NEGATIVE DECLARATION will be prepared.
 - I find that although the proposed project could have a significant effect on the environment, there will not be a significant effect in this case because revisions in the project have been made by or agreed to by the project proponent. A MITIGATED NEGATIVE DECLARATION will be prepared.
 - I find that the proposed project MAY have a significant effect on the environment, and an ENVIRONMENTAL IMPACT REPORT is required.

<u>6/3/22</u> Date

Signature Christine Day, Environmental Scientist Division of Environmental Planning and Management California State Lands Commission

1 3.1 AESTHETICS

AESTHETICS – Would the project:	Potentially Significant Impact	Less Than Significant with Mitigation	Less Than Significant Impact	No Impact
a) Have a substantial adverse effect on a scenic vista?				\boxtimes
b) Substantially damage scenic resources, including, but not limited to, trees, rock outcroppings, and historic buildings within a state scenic highway?				\boxtimes
c) In nonurbanized areas, substantially degrade the existing visual character or quality of public views of the site and its surroundings? (Public views are those that are experienced from publicly accessible vantage point). If the Project is in an urbanized area, would the project conflict with applicable zoning and other regulations governing scenic quality?				
d) Create a new source of substantial light or glare which would adversely affect day or nighttime views in the area?				

2 **3.1.1 Environmental Setting**

- 3 The Project area is bordered by the town of Meridian to the east and agricultural lands
- 4 to the west, north, and south. The East Work Area is located east of the Sacramento
- 5 River along Alameda Street between Meridian Road and 3rd Street in the
- 6 unincorporated town of Meridian. The Project area continues west across the
- 7 Sacramento River and into the West Work Area which is located in an agricultural field
- 8 west of the western levee. Figures 2-2, 2-3, 2-12, 2-13, and 2-14 provide photos that
- 9 show views of the Project area.
- 10 The nearest residence is located approximately 56 feet east of the East Work Area. The
- 11 residence is located at the end of Alameda Street and accompanies three other
- 12 residences along 3rd Street.
- 13 Public views of the Project area are limited to motorists on public roadways (Alameda
- 14 Street, North Meridian Road, and State Route (SR) 20) and boaters on the Sacramento
- 15 River. The nearest scenic highway is a section of SR 20, which is approximately 500
- 16 feet south of the Project area (Caltrans 2022).

1 **3.1.2 Regulatory Setting**

- 2 There are no federal laws, regulations, or policies pertaining to aesthetics that are
- 3 relevant to the Project. State laws and regulations pertaining to aesthetics and relevant
- 4 to the Project are identified in Appendix A. Local policies or regulations applicable to the
- 5 Project with respect to aesthetics are identified in Appendix B.

6 3.1.3 Impact Analysis

7 a) Have a substantial adverse effect on a scenic vista?

b) Substantially damage scenic resources, including, but not limited to, trees, 9 rock outcroppings, and historic buildings within a state scenic highway?

10 (a and b) No Impact

11 Phases 1 and 2

There are no scenic vistas in the Project area. In addition, there are no trees, rock outcroppings, historic buildings, or other scenic resources within SR 20 in the Project area. Project-related activities, equipment, and materials would not be visible when viewing a scenic vista, and there would be no damage to aesthetics from Project activities. Therefore, there would be no impact.

17 c) In nonurbanized areas, substantially degrade the existing visual character or

18 quality of public views of the site and its surroundings? (Public views are those

19 that are experienced from publicly accessible vantage point). If the project is in

an urbanized area, would the project conflict with applicable zoning and other

- 21 regulations governing scenic quality?
- 22 Less than Significant Impact

23 <u>Phases 1 and 2</u>

24 Project activities would temporarily introduce terrestrial and marine construction

25 equipment to these public viewsheds. However, the Project is short-term and there are

26 no above-ground permanent elements that would be visible following completion of the

- 27 Project. Additionally, vegetation disturbance would be limited to the area necessary for
- decommissioning and removal of the existing pipeline. Minor tree pruning and removal
- would occur on the west bank within the existing PG&E easement, an area that is
- 30 subject to routine vegetation removal activities associated with maintenance of the
- 31 pipeline corridor, as depicted in Figure 2-12. Project-related changes in visual quality
- 32 would be minor and temporary in nature (up to 6 non-consecutive months due to the
- 33 Project phases occurring in 2 separate years). Therefore, the impact would be less than
- 34 significant.

1 d) Create a new source of substantial light or glare which would adversely affect2 day or nighttime views in the area?

3 Less than Significant with Mitigation

4 Phases 1 and 2

5 Residential land uses in the Project area are limited to housing located within the vicinity

- 6 of the West and East Work Areas. Although Project work activities would be conducted
- 7 predominantly during daylight hours (from approximately 7:00 a.m. to 7:00 p.m. per
- 8 workday), limited nighttime operations (a few hours after sunset) may be required,
- 9 specifically during certain Project components (e.g., pipeline pullback). If needed,
- 10 lighting requirements for nighttime operations could adversely affect nighttime views
- 11 from nearby residences as well as the general public; however, **MM AES-1** would limit
- 12 lighting intensity and direct all lighting downwards and onto the work area. With the
- 13 implementation of this measure, the impact would be less than significant.

MM AES-1 Nighttime Illumination Shielding. Project lighting shall be as low in
 intensity as possible to meet Project needs and safety requirements, be
 focused on work areas, and equipped with shielding to minimize glare and
 spillover into adjacent areas.

18 **3.1.4 Mitigation Summary**

- 19 Implementation of the following MM would reduce the potential for Project-related20 impacts to aesthetic resources to less than significant.
- MM AES-1: Nighttime Illumination Shielding

1 3.2 AGRICULTURE AND FORESTRY RESOURCES

AGRICULTURE AND FORESTRY RESOURCES ⁷ - Would the project:	Potentially Significant Impact	Less Than Significant with Mitigation	Less Than Significant Impact	No Impact
a) Convert Prime Farmland, Unique Farmland, or Farmland of Statewide Importance (Farmland), as shown on the maps prepared pursuant to the Farmland Mapping and Monitoring Program of the California Natural Resources Agency, to non-agricultural use?			\boxtimes	
b) Conflict with existing zoning for agricultural use, or a Williamson Act contract?				\boxtimes
c) Conflict with existing zoning for, or cause rezoning of, forest land (as defined in Pub. Resources Code, § 12220, subd. (g)), timberland (as defined by Pub. Resources Code, § 4526), or timberland zoned Timberland Production (as defined by Gov. Code, § 51104, subd. (g))?				
d) Result in the loss of forest land or conversion of forest land to non-forest use?				\boxtimes
e) Involve other changes in the existing environment which, due to their location or nature, could result in conversion of Farmland, to non-agricultural use or conversion of forest land to non-forest use?				

2 **3.2.1 Environmental Setting**

The Project area is located within Colusa and Sutter Counties. Agriculture is an important industry in both counties. In Colusa County, 75 percent of the County's total land acreage is being used for agricultural purposes and 90 percent in Sutter County (Colusa County 2012a, Sutter County 2011a). In 2019, Colusa County was ranked 17th in the state for almonds, rice, English walnuts, and tomatoes (processing) as the leading commodities. In 2019, Sutter County was ranked 20th in the state for rice, English walnuts, dried plums, and tomatoes (processing) as the leading commodities (California

⁷ In determining whether impacts to agricultural resources are significant environmental effects, lead agencies may refer to the California Agricultural Land Evaluation and Site Assessment Model (1997) prepared by the California Department of Conservation as an optional model to use in assessing impacts on agriculture and farmland. In determining whether impacts to forest resources, including timberland, are significant environmental effects, lead agencies may refer to information compiled by the California Department of Forestry and Fire Protection regarding the State's inventory of forest land, including the Forest and Range Assessment Project and the Forest Legacy Assessment Project; and the forest carbon measurement methodology provided in Forest Protocols adopted by the California Air Resources Board (CARB).

- 1 Department of Food and Agriculture 2021). As shown in Figure 3.2-1, a portion of the
- 2 proposed Pipe.
- 3 Staging Area and East Work Area are located within designated Prime Farmlands (1.87
- 4 acres). The remaining portion of the Pipe Staging Area and the West Work Area are
- 5 located within farmlands of local importance (3.11 acres). The Prime Farmland within
- 6 the Project area is in active cultivation, with English walnuts as the main crop adjacent
- 7 to the East Work Area and row crops in the Pipe Staging Area. Remaining Project areas
- 8 are urban or other lands and water areas (California Department of Conservation 2022).
- 9 The portion of the Project within Colusa County is zoned AE or agriculture exclusive
- 10 (Colusa County 2022). The closest Williamson Act contract area in Colusa County is
- 11 located approximately 5 miles to the northwest near the town of Colusa (Colusa County
- 12 2012c, Land Use Map).
- 13 The portion of the Project within Sutter County is within an area zoned IND for industrial
- 14 use, and adjacent to agriculturally zoned land north of Alameda Street. The closest
- 15 Williamson Act contract area in Sutter County is located approximately 0.25 mile east of
- 16 Segment 5 (Sutter County 2011a, Figure 6.3-2 of the General Plan).

17 3.2.2 Regulatory Setting

- 18 There are no federal laws, regulations, or policies pertaining to agricultural resources
- 19 that are relevant to the Project. State laws and regulations pertaining to agricultural
- 20 resources and relevant to the Project are identified in Appendix A. The state Williamson
- 21 Act and Farmland Security Zone Act programs are administered locally. Colusa and
- 22 Sutter Counties are a party to and enforce the contracts on lands within their
- 23 unincorporated areas. Local policies or regulations applicable to the Project with respect
- 24 to agriculture are identified in Appendix B.

25 3.2.3 Impact Analysis

- 26 a) Convert Prime Farmland, Unique Farmland, or Farmland of Statewide
- 27 Importance (Farmland), as shown on the maps prepared pursuant to the
- 28 Farmland Mapping and Monitoring Program of the California Natural Resources
- 29 Agency, to non-agricultural use?

30 Less Than Significant Impact

- 31 The Project area is located within agricultural lands, waterways, levee embankments,
- 32 and an existing roadway. Both the West Work Area and Pipe Staging Area are located
- 33 within actively farmed areas. The East Work Area is also located adjacent to active
- 34 walnut orchards north and south of Alameda Street, which will not be impacted by the
- 35 Project.

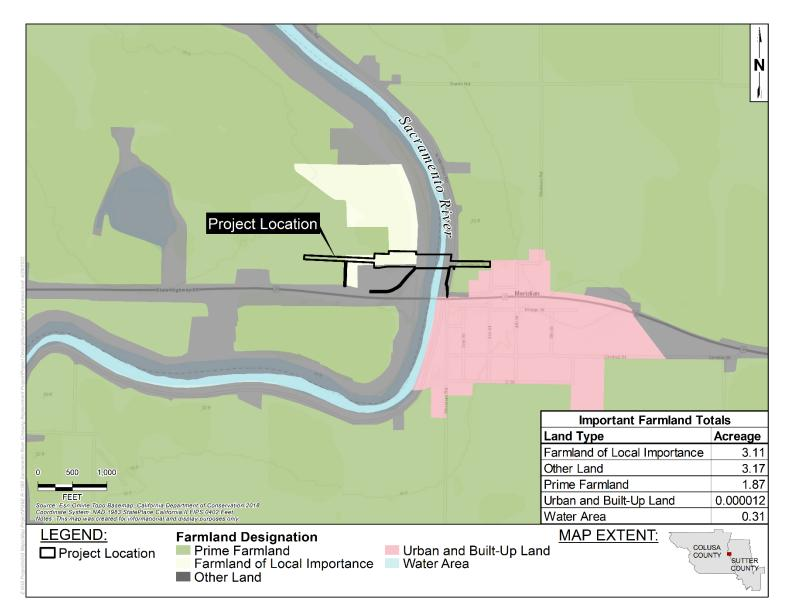


Figure 3.2-1. Important Farmland Map

1 <u>Phase 1</u>

- 2 Phase 1 Project activities on Prime Farmland are limited to staging and temporary soil
- 3 disturbance in the annual row crop field within the Pipe Staging Area during HDD
- 4 pipeline installation. Above ground facilities associated with the newly installed pipeline
- 5 would be limited to replacement pipeline markers, which would be located in areas that
- 6 do not conflict with agricultural activities. No permanent loss of agricultural soils or
- 7 conversion of farmland would occur.
- 8 Although permanent conversion of farmland is not proposed, Phase 1 activities would
- 9 require the temporary removal of 0.8-acre of crops (if present) or would prevent
- 10 production of fall and winter crops in the western extent of the Pipe Staging Area within
- 11 Prime Farmland. In addition, Project-related activities may interfere with cultivation of
- 12 adjacent farmlands since pipe laydown would restrict access to areas surrounding the
- 13 Pipe Staging Area, and construction would occur adjacent to lands in active agricultural
- 14 production. However, land use will have been coordinated with each landowner prior to
- 15 work activities. Additionally, PG&E will provide adequate noticing to adjacent property
- 16 owners within 1,000 feet of the Project area at least 2 months prior to work activities
- 17 including PG&E contact information would ensure appropriate coordination
- 18 opportunities are provided. PG&E's advance notice to local landowners would reduce
- 19 the impacts of short-term loss of crop production and access to a less than significant
- 20 impact.

21 <u>Phase 2</u>

- 22 Decommissioned pipeline segments would be removed entirely or abandoned in-place
- 23 underground. Ground disturbance in Locally Important Farmland would occur during
- 24 Phase 2 to access the cut end of the existing pipeline for pigging and flushing
- 25 operations, and to fill the pipeline with cement slurry. The total disturbance would be
- 26 approximately 324 square feet. No permanent loss of agricultural soils or conversion of
- 27 farmland would occur. Project-related activities may temporarily restrict access and any
- 28 planned cultivation; however, as discussed above, landowner coordination and
- adequate noticing to adjacent property owners will reduce the impact to less than
- 30 significant.

31 b) Conflict with existing zoning for agricultural use, or a Williamson Act contract?

32 No Impact

33 <u>Phases 1 and 2</u>

- 34 There are no Project areas within or directly adjacent to a Williamson Act contract area.
- 35 Project activities would be short-term and would not result in any permanent above-

- 1 ground impacts. The Project does not represent a change in land use and would not
- 2 conflict with existing Agricultural Exclusive (AE) zoning in Colusa County or Industrial
- 3 (IND) zoning in Sutter County, agricultural practices, or result in cancellation of any
- 4 Williamson Act contract. No impact would result.
- 5 c) Conflict with existing zoning for, or cause rezoning of, forest land (as defined
- 6 in Pub. Resources Code, § 12220, subd. (g)), timberland (as defined by Pub.
- 7 Resources Code, § 4526), or timberland zoned Timberland Production (as defined
- 8 by Gov. Code, § 51104, subd. (g))?
- 9 d) Result in the loss of forest land or conversion of forest land to non-forest use?
- 10 e) Involve other changes in the existing environment which, due to their location
- 11 or nature, could result in conversion of Farmland, to non-agricultural use or
- 12 conversion of forest land to non-forest use?
- 13 (c, d, and e) No Impact
- 14 Phases 1 and 2
- 15 Forest land or timberland does not occur in the region and would not be rezoned,
- 16 adversely affected, or converted to non-forest use. In addition, there would be no
- 17 conversion of the Project area agricultural land to non-agricultural use. Therefore, there
- 18 would be no impact.

19 3.2.4 Mitigation Summary

- 20 The Project would have no significant impact to agricultural resources; therefore, no
- 21 mitigation is required.

1 3.3 AIR QUALITY

AIR QUALITY - Where available, the significance criteria established by the applicable air quality management district or air pollution control district may be relied upon to make the following determinations. Would the project:	Potentially Significant Impact	Less Than Significant with Mitigation	Less Than Significant Impact	No Impact
a) Conflict with or obstruct implementation of the applicable air quality plan?				\boxtimes
b) Result in a cumulatively considerable net increase of any criteria pollutant for which the Project region is non-attainment under an applicable federal or state ambient air quality standard?			\boxtimes	
c) Expose sensitive receptors to substantial pollutant concentrations?			\boxtimes	
d) Result in other emissions (such as those leading to odors) adversely affecting a substantial number of people?			\boxtimes	

2 **3.3.1 Environmental Setting**

- 3 The federal government has established ambient air quality standards to protect public
- 4 health (primary standards) and welfare (secondary standards). The state of California
- 5 has established separate, more stringent standards. Federal and state standards have
- 6 been established for ozone, carbon monoxide (CO), nitrogen dioxide (NO₂), sulfur
- 7 dioxide (SO₂), suspended particulate matter (PM) (e.g., PM₁₀ refers to course particles
- 8 such as dust), and lead. In addition, California has standards for ethylene, hydrogen
- 9 sulfide, sulfates, and visibility-reducing particles.
- 10 3.3.1.1 Local Climate and Meteorology
- 11 The California Air Resources Board (CARB) has divided California into regional air
- 12 basins according to topographic air drainage features. The Project area spans the
- 13 Sacramento River which forms the boundary between Colusa County (to the west) and
- 14 Sutter County (to the east). Pipeline Segments 1 and 2 (and the West Work Area) are
- 15 located in Colusa County, pipeline Segment 3 spans the River and is located in both
- 16 counties, while pipeline Segments 4 and 5 (and the East Work Area) are located in
- 17 Sutter County (see Figures ES-3 and 2-9).
- 18 Both counties are included in the Sacramento Valley Air Basin (SVAB). The SVAB
- 19 consists of 11 counties: Placer, Sacramento, Shasta, Tehama, Colusa, Yolo, Butte,
- 20 Yuba, Sutter, Glenn, and Eastern Solano counties. The SVAB is defined by the Coast
- 21 Ranges to the west (averaging 3,000 feet in elevation), Cascade Ranges to the north
- 22 (9,000 to 14,000 feet in elevation), and the Sierra Nevada Mountains to the east (8,000
- to 14,000 feet in elevation). The Sacramento Valley could be considered a "bowl" open

- 1 only to the southwest, as it opens to the sea at the Carquinez Strait where the San
- 2 Joaquin-Sacramento River Delta empties into San Francisco Bay.
- In the summer, marine air or Delta breeze generally flows into the SVAB from the San
 Joaquin-Sacramento River Delta. Air pollution can be transported via the Delta breeze
 into the Basin from the Bay Area and the San Joaquin Valley. When the wind blows
 from the north, air from the Sacramento Metro Area can be transported to the San
 Joaquin Valley.
- 8 3.3.1.2 Criteria Pollutants
- 9 Criteria air pollutants are those contaminants for which ambient air quality standards
- 10 have been established for the protection of public health and welfare. Criteria pollutants
- 11 include CO, NO₂, SO₂, particulate matter with a diameter of 10 micrometers or less
- 12 (PM₁₀), and particulate matter with a diameter of 2.5 micrometers or less (PM_{2.5}).
- 13 **Ozone**. This pollutant is formed in the atmosphere through complex photochemical
- 14 reactions involving nitrogen oxides (NOx), reactive organic compounds (ROC), and
- 15 sunlight that occur over several hours. Since ozone is not emitted directly into the
- 16 atmosphere but is formed as a result of photochemical reactions, it is classified as a
- 17 secondary or regional pollutant. These ozone-forming reactions take time, and therefore
- 18 peak ozone levels are often found downwind of major source areas. Ozone is
- 19 considered a respiratory irritant and prolonged exposure can reduce lung function,
- aggravate asthma, and increase susceptibility to respiratory infections. Children and
- 21 those with existing respiratory diseases are at greatest risk from ozone exposure.
- 22 Carbon Monoxide. CO is primarily formed through the incomplete combustion of
- 23 organic fuels. Higher CO values are generally measured during winter when dispersion
- 24 is limited by morning surface inversions. Seasonal and diurnal variations in
- 25 meteorological conditions lead to lower values in summer and in the afternoon. CO is an
- 26 odorless, colorless gas. CO affects red blood cells in the body by binding to hemoglobin
- and reducing the amount of oxygen that can be carried to the body's organs and
- tissues, which can cause health effects for people with cardiovascular disease and can
- 29 affect mental alertness and vision.
- Nitric Oxide (NO) and Nitrogen Dioxide (NO₂). NO is a colorless gas formed during
 combustion processes which rapidly oxidizes to form NO₂, a brownish gas. The highest
- 32 nitrogen dioxide values are generally measured in urbanized areas with heavy traffic.
- 33 Exposure to NO₂ may increase the potential for respiratory infections in children and
- 34 cause difficulty in breathing even among healthy persons and especially among
- 35 asthmatics.

- 1 Sulfur Dioxide. SO₂ is a colorless, reactive gas that is produced from burning sulfur-
- 2 containing fuels, such as coal and oil, as well as by other industrial processes.
- 3 Generally, the highest concentrations of SO₂ are found near large industrial sources.
- 4 SO₂ is a respiratory irritant that can cause narrowing of the airways, leading to
- 5 wheezing and shortness of breath. Long-term exposure to SO₂ can cause respiratory
- 6 illness and aggravate existing cardiovascular disease.
- 7 **Particulate Matter**. Ambient air quality standards have been set for PM₁₀ and PM_{2.5}.
- 8 Both consist of different types of particles suspended in the air, such as metal, soot,
- 9 smoke, dust, and fine mineral particles. The particles' toxicity and chemical activity can
- 10 vary, depending on the source. The primary source of PM_{10} emissions appears to be
- 11 from the soil via road use, construction, agriculture, and natural windblown dust. Other
- sources include sea salt, combustion processes (such as those in gasoline or diesel
- vehicles), and wood burning. Primary sources of PM_{2.5} emissions come from
 construction sites, wood stoves, fireplaces, and diesel truck exhaust. Particulate matter
- construction sites, wood stoves, fireplaces, and diesel truck exhaust. Particulate matter
 is a health concern because when inhaled it can cause permanent lung damage. While
- 16 both sizes of particulates can be dangerous when inhaled, PM_{2.5} tends to be more
- 17 damaging because it remains in the lungs.
- 18 3.3.1.3 Local Air Quality
- 19 The nearest ambient air quality monitoring station is located in Colusa, approximately
- 20 5.2 miles to the northwest of the Project area. Ambient air quality data from this station
- 21 is presented in Table 3.3-1, which indicates PM₁₀ concentrations monitored at the
- 22 Colusa monitoring station regularly exceed the California ambient air quality standard
- and occasionally exceed the national ambient air quality standard.

Air Pollutant/Parameter	Standard	2018	2019	2020	
Ozone (parts per million)					
Maximum 1-hour concentration monitored (ppm)	N/A	0.073	0.062	0.085	
Number of days exceeding State standard	0.095 ppm	0	0	0	
Maximum 8-hour concentration monitored (ppm)	N/A	0.062	0.055	0.068	
Number of days exceeding 2015 Federal 8- hour standard	0.070 ppm	0	0	0	
Number of days exceeding State 8-hour standard	0.070 ppm	0	0	0	

Table 3.3-1. Ambient Air Quality Summary (Colusa Monitoring Station)

Air Pollutant/Parameter	Standard	2018	2019	2020
PM ₁₀ (micrograms/cubic meter)				
Maximum sample (µg/m³, California samplers)	N/A	274.6	119.9	299.2
Number of samples exceeding State 24- hour standard	50 µg/m³	66	45	77
Number of samples exceeding Federal 24- hour standard	150 µg/m³	2	0	7
PM _{2.5} (micrograms/cubic meter)	·			
Maximum sample (µg/m³, California samplers)	N/A	113.2	26.5	96.7
Number of samples exceeding Federal 24- hour standard	ing Federal 24- 35 μg/m ³			23
Notes:		•		•

N/A: not applicable ID: insufficient data collected ppm: parts per million µg/m³: micrograms per cubic meter air

- 1 3.3.1.4 Sensitive Receptors and Surrounding Area Land Use
- 2 Some land uses are considered more sensitive to air pollution than others due to
- 3 population groups or activities involved. Sensitive population groups include children,
- 4 the elderly, acutely ill, and chronically ill, especially those with cardio-respiratory
- 5 diseases. Residential areas are also considered to be sensitive to air pollution because
- 6 residents (including children and the elderly) tend to be at home for extended periods of
- 7 time, resulting in sustained exposure to any pollutants present.
- 8 Recreational land uses may be considered moderately sensitive to air pollution.
- 9 Although exposure periods are generally short, exercise places a high demand on
- 10 respiratory functions, which can be impaired by air pollution. In addition, noticeable air
- 11 pollution can detract from the enjoyment of recreation.
- 12 Industrial and commercial areas are considered the least sensitive to air pollution.
- 13 Exposure periods are relatively short and intermittent, as the majority of the workers
- 14 tend to stay indoors most of the time. In addition, the working population is generally the
- 15 healthiest segment of the public.
- 16 Residences of the community of Meridian (including 3rd Street, 4th Steet, and Mawson
- 17 Road) are located as close as 56 feet to the East Work Area. A residence on Alameda
- 18 Court is located 200 feet south of the West Work Area. The Meridian Elementary School
- 19 is located approximately 0.4 miles southeast of the East Work Area.

1 3.3.1.5 Toxic Air Contaminants (TAC)

- 2 Over 800 substances have been identified by the U.S. Environmental Protection Agency
- 3 (USEPA) and the CARB that are emitted into the air and may adversely affect human
- 4 health. Due to the cancer risk associated with exposure to diesel particulate matter
- 5 (DPM), this substance has been targeted for risk reduction by the CARB.
- 6 The combustion of diesel fuel in truck engines (as well as other internal combustion
- 7 engines) produces exhaust containing a number of compounds that have been
- 8 identified as hazardous air pollutants by USEPA and toxic air contaminants by the
- 9 CARB. PM from diesel exhaust has been identified as a toxic air contaminant. The
- 10 Multiple Air Toxics Exposure Study in the South Coast Air Basin (MATES IV) indicated
- 11 DPM is a major contributor to cancer risk associated with toxic air contaminants,
- 12 accounting on average for 68 percent of the total risk in the southern California group
- sampled (SCAQMD 2015). DPM is currently controlled through the use of selective
 catalytic reduction control systems (with diesel exhaust fluid) on all new diesel trucks
- catalytic reduction control systems (with diesel exhaust fluid) on all new diesel trucks
 and heavy equipment. In addition, fleets of older trucks are required to phase-in
- 16 installation of exhaust particulate filters.
- 17 Sources of TACs in the Project region include mobile sources (motor vehicles, aircraft,
- 18 trains, equipment), stationary sources such as dry cleaners (perchloroethylene
- 19 emissions), and gasoline dispensing stations (vapor emissions of benzene and other
- 20 components of gasoline).

21 3.3.2 Regulatory Setting

- 22 Federal and state laws and regulations pertaining to air quality relevant to the Project
- are identified in Appendix A. Air pollution control is administered on three governmental
- 24 levels. The USEPA has jurisdiction under the Clean Air Act. The CARB has jurisdiction
- 25 under the California Health and Safety Code and the California Clean Air Act (CCAA),
- 26 which is relegated (in part) to local air districts. The Project area is located in Colusa
- 27 County which is under the jurisdiction of the Colusa County Air Pollution Control District
- 28 (CCAPCD) and in Sutter County which is under the jurisdiction of the Feather River Air
- 29 Quality Management District (FRAQMD).
- 30 3.3.2.1 Air Quality Standards
- 31 Air basins are classified by the USEPA as in "attainment" or "non-attainment" based on
- 32 meeting the National Ambient Air Quality Standards (NAAQS). The CARB established
- 33 more stringent California Ambient Air Quality Standards (CAAQS), which also requires
- 34 air basins to be designated as in "attainment" or "non-attainment" based on meeting the
- 35 CAAQS. NAAQS and CAAQS have been established for ozone, CO, NO₂, SO₂,
- 36 suspended particulate matter (e.g., dust), and lead. In addition, California has standards

- 1 for hydrogen sulfide (H₂S), sulfates, and visibility-reducing particles. Table 3.3-2 lists
- 2 applicable ambient air quality standards.

Pollutant	Averaging Time	Averaging Time California Standard	
Ozone	1-Hour	0.09 ppm	N/A
Ozone	8-Hour	0.070 ppm	0.070 ppm
Carbon Monoxide (CO)	1-Hour	20 ppm	35 ppm
Carbon Monoxide (CO)	8-Hour	9.0 ppm	9 ppm
Nitrogen Dioxide (NO ₂)	Annual Arithmetic Mean	0.030 ppm	0.053 ppm
Nitrogen Dioxide (NO2)	1-Hour	0.18 ppm	100 ppb
Sulfur Dioxide (SO ₂)	Annual Arithmetic Mean	N/A	0.030 ppm
Sulfur Dioxide (SO2)	24-Hour	0.04 ppm	0.14 ppm
Sulfur Dioxide (SO2)	3-Hour	N/A	0.5 ppm (secondary)
Sulfur Dioxide (SO ₂)	1-Hour	0.25 ppm	75 ppb
Respirable Particulate Matter (PM ₁₀)	Annual Geometric Mean	20 µg/m³	N/A
Respirable Particulate Matter (PM ₁₀)	24-Hour	50 µg/m³	150 µg/m³
Fine Particulate Matter (PM _{2.5})	Annual Geometric Mean	12 µg/m³	12.0 µg/m ³
Fine Particulate Matter (PM _{2.5})	24-Hour	N/A	35 µg/m³
Hydrogen Sulfide (H ₂ S)	1-Hour	0.03 ppm	N/A
Vinyl Chloride	24-Hour	0.01 ppm	N/A
Sulfates	24-Hour	25 µg/m³	N/A
Lead	30-Day Average	1.5 µg/m³	N/A
Lead	Calendar Quarter	N/A	1.5 μg/m ³
Lead	Rolling 3-Month Average	N/A	0.15 µg/m³

 Table 3.3-2. Ambient Air Quality Standards (State and Federal)

Pollutant	Averaging Time	California Standard	Federal Standard
Visibility Reducing Particles	8-Hour	Extinction coefficient of 0.23 per kilometer - visibility of 10 miles or more due to particles when relative humidity is less than 70 percent.	N/A

Notes:

N/A: not applicable ppb: parts per billion ppm: parts per million µg/m³: micrograms per cubic meter air

- 1 3.3.2.2 Air Quality Regulation and Planning
- 2 The CCAA requires air districts which have been designated as a nonattainment area
- 3 for the CAAQS for ozone, CO, SO₂, or NO₂ to prepare and submit a plan for attaining
- and maintaining the standards. The CCAA also requires that districts review their
- 5 progress made toward attaining the CAAQS every 3 years. The Project area includes
- 6 portions of both Colusa County and Sutter County; therefore, local regulations are
- 7 discussed below separately for these areas.
- 8 **Colusa County**. Currently, Colusa County is designated as in attainment with respect
- 9 to the NAAQS and CAAQS, with the exception of the state PM₁₀ standard. The
- 10 CCAPCD manages stationary sources of air pollutants within the Colusa County portion
- 11 of the SVAB to protect air quality and facilitate attainment of the state PM₁₀ standard.
- 12 The CCAPCD develops regulations to improve air quality and protect the health and
- 13 welfare of Colusa County residents and their environment. The CCAPCD also monitors
- air quality, prepares clean air plans, responds to citizen complaints concerning air
- 15 quality, and regulates agricultural burning.
- 16 CCAPCD regulations include permit requirements, emissions limits for specific source
- 17 categories, requirements for open burning, and air toxics control measures for several
- 18 source categories including stationary compression ignition engines (i.e., diesel
- 19 engines). CCAPCD regulates nuisance conditions under Rule 200, which states that "no
- 20 person shall discharge from any non-vehicular source such quantities of air
- 21 contaminants or other material which cause injury, detriment, nuisance, or annoyance to
- 22 any considerable number of persons or to the public or which endanger the comfort,

- 1 repose, health or safety of any such persons or the public or which cause or have a
- 2 natural tendency to cause injury or damage to business or property."
- 3 Colusa County adopted a comprehensive update to their General Plan on July 31,
- 4 2012. The General Plan details the County's guiding principles for a variety of planning
- 5 topics and is the roadmap for future development in the county. The Conservation
- 6 Element addresses the conservation, development, and utilization of natural resources,
- 7 which includes forests, soils, rivers and other waters, wildlife, and minerals. Energy
- conservation, air quality, and the preservation of cultural and historical resources are
 also addressed in the conservation element. The Colusa County General Plan air
- 10 quality goals, policies, and actions are not applicable to the proposed Project.
- Sutter County. Currently, Sutter County is designated as in attainment with respect to
 the NAAQS and CAAQS, with the exception of:
- 13 State PM₁₀ standard
- State 1-hour ozone standard
- National 8-hour ozone standard (southern portion of the County only,
- 16 Sacramento Federal Ozone Nonattainment Area)
- 17 With respect to regional air quality, the southern portion of Sutter County has been
- 18 included within the Sacramento Federal Nonattainment Area (Feather River Air Quality
- 19 Management District), but the portion of the County that the Project area is located is
- 20 not included.
- 21 As a nonattainment area, the Sacramento Federal Ozone Nonattainment Area is
- 22 required to submit rate-of-progress milestone evaluations in accordance with the
- 23 Federal Clean Air Act. Milestone reports were prepared for 1996, 1999, 2002, 2006,
- 24 2010 and most recently in 2012 for the 8-hour ozone standard. These milestone reports
- 25 include compliance demonstrations that the requirements have been met for the
- 26 Sacramento Federal Ozone Nonattainment Area. These reports present comprehensive
- strategies to reduce emissions of ROC, NO_x , and PM_{10} from stationary, area, mobile,
- and indirect sources. Such strategies include the adoption of rules and regulations;
- 29 enhancement of CEQA participation; implementation of a new and modified indirect-
- 30 source review program; adoption of local air quality plans; and control measures for
- 31 stationary, mobile and indirect sources.
- 32 Similar to the CCAPCD, the FRAQMD manages stationary sources of air pollutants
- 33 within the Sutter County and Yuba County portion of the SVAB to protect air quality and
- 34 facilitate attainment of the NAAQS and CAAQS. FRAQMD Rule 3.16 regulates fugitive
- 35 dust emissions which would be generated by the proposed Project during pipeline
- 36 installation and decommissioning activities.

- 1 Sutter County adopted their 2030 General Plan on March 29, 2011. The General Plan
- 2 Policy Document provides goals and policies addressing air quality concerns. However,
- 3 none of these goals or policies are applicable to the proposed Project.
- 4 3.3.2.3 Significance Thresholds
- 5 **Colusa County**. CCAPCD has not developed air quality thresholds of significance. The
- 6 County's General Plan states the County should coordinate with CCAPCD to develop
- 7 thresholds associated with construction activities and to develop best management
- practices to be implemented during construction. CCAPCD has not yet developed any
 thresholds but has recommended using significance thresholds adopted by the Butte
- 10 County AQMD due to their proximity within the SVAB. The Butte County AQMD
- 11 Guidelines for Addressing Air Quality and Greenhouse Gas Impacts for Projects Subject
- 12 to CEQA include the following thresholds of significance for construction projects:
- NO_x: 137 pounds per day or 4.5 tons per year
- ROC: 137 pounds per day or 4.5 tons per year
- PM₁₀: 80 pounds per day
- Sutter County. The FRAQMD Indirect Source Review Guidelines provide the following
 thresholds of significance for Type 2 projects (no change in land use):
- NO_x: 25 pounds per calendar day averaged over the construction period, not to exceed 4.5 tons per year.
- ROC: 25 pounds per calendar day averaged over the construction period, not to exceed 4.5 tons per year.
- PM₁₀: 80 pounds per day
- As indicated in Section 2.3, the duration of both Phases 1 and 2 would be about 3
- 24 months each and completed within a 12-month period. Therefore, the NO_x and ROC $\frac{1}{25}$ threshold would be 2.25 tane (25 nounde * 180 days)? 000 nounde/tan)
- threshold would be 2.25 tons (25 pounds * 180 days/2,000 pounds/ton).
- 26 3.3.3 Impact Analysis

a) Conflict with or obstruct implementation of the applicable air quality plan?

- 28 No Impact
- 29 Phases 1 and 2
- 30 The Project is comprised of the replacement and decommissioning of a natural gas
- 31 pipeline and would not extend service into new areas or provide increased capacity into
- 32 underserved areas. Therefore, the Project would not induce population growth, would

- 1 not affect population-based emissions inventory projections or otherwise result in long-
- 2 term air pollutant emissions that may affect attainment of the NAAQS and CAAQS. The
- 3 Project does not conflict with or obstruct implementation of the Sutter or Colusa County
- 4 air district plans; therefore, no impact would result.

5 b) Result in a cumulatively considerable net increase of any criteria pollutant for

6 which the Project region is non-attainment under an applicable federal or state

7 ambient air quality standard?

8 Less than Significant Impact

9 Phases 1 and 2

- 10 The primary sources of pollutant emissions for the Project would result from the use of
- 11 internal combustion engines during pipeline replacement and decommissioning
- 12 activities. Specifically, conventional construction equipment such as, dozers,
- 13 excavators, generators, drill rigs, loaders, and trucks would be utilized during
- 14 construction activities. Additional sources of air pollutant emissions include exhaust
- 15 emissions from construction vessels, on-road motor vehicles used to transport materials
- 16 and personnel, and fugitive dust emissions from activities involving soil disturbance.
- 17 Criteria pollutant emissions for heavy construction equipment and vessels proposed to
- 18 be utilized during each major task phase for both Phases 1 and 2 were estimated using
- 19 CARB's Emission Factors (EMFAC) 2021 and OFFROAD 2021 web-based models. In
- 20 addition, exhaust emissions from engines used on construction vessels were estimated
- 21 using emissions factors from the San Pedro Bay Emissions Inventory Methodology
- 22 Report.
- 23 Tables 3.3-3 and 3.3-4 list the daily and total estimated Project air pollutant emissions
- for each work task for both Phases 1 and 2. Phase 1 (HDD Operations) and Phase 2
- 25 (pipeline decommissioning) would have the greatest daily and total air pollutant
- 26 emissions. However, CCAPCD-adopted or FRAQMD significance thresholds would not
- 27 be exceeded. The Project would not result in any change in land use or increase
- 28 pipeline maintenance activities; therefore, no new long-term emissions would be
- 29 generated. Overall, the Project would have a less than significant impact on air quality
- 30 and progress towards regional attainment of the CAAQS and NAAQS.

Table 3.3-3. Estimated Air Pollutant Emissions (Tons)

Work Task	NOx	ROC	PM ₁₀	PM _{2.5}
Phase 1 – Exhaust Emissions				
Site Mobilization and Excavation	0.033	0.003	0.001	0.001

Work Task	NOx	ROC	PM 10	PM2.5		
Pipe String Welding	0.035	0.004	0.001	0.001		
HDD Operations	0.314	0.038	0.011	0.011		
Pipe String Testing, Tie-in, Meridian Road Pipe Removal	0.014	0.004	0.001	0.001		
Demobilization and Restoration	0.021	0.002	0.001	0.001		
Phase 1 – Fugitive Dust	0.00	0.00	1.72	1.72		
Total Phase 1	0.417	0.051	1.735	1.735		
Phase 2 – Exhaust Emissions						
Mobilization, Pigging and Flushing	0.009	0.001	0.001	0.001		
Excavation	0.104	0.011	0.003	0.003		
Backfill, Restoration and Demobilization	0.017	0.002	<0.001	<0.001		
Decommissioning and Demobilization	0.217	0.069	0.025	0.025		
River Survey	0.017	0.001	0.001	0.001		
Phase 2 – Fugitive Dust	0.00	0.00	0.50	0.50		
Total Phase 2	0.364	0.085	0.503	0.503		
Total Project	0.78	0.14	2.24	2.24		
Lowest Significance Threshold	2.25	2.25				

Table 3.3-4. Estimated Air Pollutant Emissions (Pounds per Day)

Work Task	NOx	ROC	PM 10	PM _{2.5}			
Phase 1 – Exhaust Emissions							
Site Mobilization and Excavation	19.31	1.92	0.59	0.57			
Pipe String Welding	21.27	2.03	0.84	0.78			
HDD Operations	32.53	3.30	1.20	1.15			
Pipe String Testing, Tie-in, Meridian Road Pipe Removal	11.28	2.73	0.96	0.79			
Demobilization and Restoration	10.08	0.95	0.26	0.26			
Phase 1 – Fugitive Dust	0.00	0.00	69.08	69.08			
Peak Day Phase 1	32.53	3.30	70.28	70.23			
Phase 2 – Exhaust Emissions							
Mobilization, Pigging and Flushing	3.64	0.66	0.25	0.20			

Work Task	NOx	ROC	PM 10	PM2.5
Excavation	19.34	2.04	0.63	0.61
Backfill, Restoration and Demobilization	8.05	0.65	0.19	0.19
Decommissioning and Demobilization	40.71	25.69	9.31	9.22
River Survey	17.31	1.35	0.86	0.86
Phase 2 – Fugitive Dust	0.00	0.00	16.54	16.54
Peak Day Phase 2	40.71	25.69	25.85	25.76
Significance Threshold	137	137	80	

1 c) Expose sensitive receptors to substantial pollutant concentrations?

2 Less than Significant Impact

3 Phases 1 and 2

- 4 Residential receptors within the community of Meridian are located as close as 56 feet
- 5 to the East Work Area. Project-related air pollutant emissions near these residences
- 6 would be temporary and reduced by fugitive dust reduction measures required by
- 7 FRAQMD Rule 3.16. Project-related air pollutant emissions in close proximity to these
- 8 residences would be primarily associated with HDD operations and be limited to about
- 9 45 workdays. Based on data collected at the nearest weather station (Williams)
- 10 operated as part of the California Irrigation Management Information System, typical
- 11 wind speeds in the region in the fall (when HDD operations would occur) average 5.5
- miles per hour. Due to the short-term nature of exposure and expected dispersion of
- pollutants by fall winds, impacts from air pollutant emissions to nearby residential
- 14 receptors are considered less than significant.

d) Result in other emissions (such as those leading to odors) adversely affecting a substantial number of people?

17 Less than Significant Impact

- 18 Phases 1 and 2
- 19 Once operational, the pipeline will include an odor conditioning and monitoring process
- 20 that will monitor the levels of odorant in the pipeline at both tie-in locations. This odorant
- is added to the gas as a safety precaution and will only be detectable as designed in the
- event of a gas leak. Odorant levels in the pipeline will be monitored, and additional
- 23 odorant will be added as required to maintain the appropriate level of odorization.

- 1 As such, Project-related odors would be limited to construction-related diesel exhaust
- 2 and possibly reduced sulfur compounds in exposed saturated soil and sediments.
- 3 These odors would be very similar to those generated by cultivation of adjacent
- 4 agricultural fields. Persons potentially exposed to these odors would be limited to
- 5 residences located in close proximity to Project activities. Due to the temporary nature
- 6 of Project activities and small size of the affected population, odor impacts are
- 7 considered less than significant. Project-related odors would not create a nuisance or
- 8 violate CCAPCD Rule 200.

9 **3.3.4 Mitigation Summary**

10 The Project would have no significant impacts to air quality; therefore, no mitigation is 11 required.

1 3.4 BIOLOGICAL RESOURCES

BIOLOGICAL RESOURCES – Would the project:	Potentially Significant Impact	Less Than Significant with Mitigation	Less Than Significant Impact	No Impact
a) Have a substantial adverse effect, either directly or through habitat modifications, on any species identified as a candidate, sensitive, or special-status species in local or regional plans, policies, or regulations, or by the California Department of Fish and Wildlife or U.S. Fish and Wildlife Service?				
b) Have a substantial adverse effect on any riparian habitat or other sensitive natural community identified in local or regional plans, policies, regulations, or by the California Department of Fish and Wildlife, U.S. Fish and Wildlife Service, State Lands Commission, or California Coastal Commission?				
c) Have a substantial adverse effect on state or federally protected wetlands (including, but not limited to, marsh, vernal pool, coastal, etc.) through direct removal, filling, hydrological interruption, or other means?				
d) Interfere substantially with the movement of any native resident or migratory fish or wildlife species or with established native resident or migratory wildlife corridors, or impede the use of native wildlife nursery sites?				
e) Conflict with any local policies or ordinances protecting biological resources, such as a tree preservation policy or ordinance (including essential fish habitat)?				
f) Conflict with the provisions of an adopted Habitat Conservation Plan, Natural Community Conservation Plan, or other approved local, regional, or State habitat conservation plan?				

2 The following discussion contains a summary of information from the Biological

3 Technical Report prepared for the Project by Padre Associates, Inc. (2021), which is

4 included as Appendix E.

5 3.4.1 Environmental Setting

6 This section describes the ecological setting and biological resources in the terrestrial

- 7 and aquatic Project areas. The Project area spans the Sacramento River and is
- 8 bordered by the unincorporated town of Meridian to the east, and agricultural lands to
- 9 the west, north, and south. The easternmost Project area is located at the northwestern

- 1 side of Meridian, near the intersection of North Meridian Road and Alameda Street and
- 2 extends from the eastern levee to the west across the Sacramento River into
- 3 agricultural land west of the western levee (see Figures 2-1 and 2-2). Biological field
- 4 surveys were conducted on the east and west sides of the Sacramento River within the
- 5 Project area. The biological study area (BSA, Figure 3.4-1) includes all temporary
- 6 impact areas, staging areas, access routes, and the surrounding areas.
- 7 Prior to biological field surveys, the California Natural Diversity Database (CNDDB)
- 8 Biogeographic Information and Observation System (BIOS) query was reviewed to
- 9 identify occurrences of special-status plant and animal species in the Project vicinity
- 10 (CDFW 2020a) (Appendix E).
- 11 Biological field surveys were conducted on March 17, 2021, to assess the biological
- 12 resources occurring within the BSA, determine the likelihood of occurrence for special-
- 13 status species or sensitive and regulated habitats on the site, and provide a preliminary
- 14 aquatic resource delineation. Species detection methods, vegetative cover types,
- 15 significant habitat features, such as wetlands, potential nest trees, and potential dens or
- 16 burrows, and lists of plants and wildlife associated with the various cover types were
- 17 compiled and are also included in Appendix E. Plants not identified in the field were
- 18 collected and returned to the lab for identification using standard taxonomic references,
- when possible (Baldwin et. al. 2012). A targeted survey for blue elderberry (*Sambucus*
- 20 *nigra* ssp. *caerulea*) shrubs was conducted by Padre biologists on April 27, 2021, during
- 21 the shrub's blooming window, to ensure detection of all blue elderberry shrubs that were
- difficult to locate during the non-blooming season because they were covered in dense
 grape vines. Supplemental surveys for identification of biological resources within an
- 24 expanded study area were conducted on July 20, 2021.
- In addition, the BSA was examined for evidence of regulated habitats, such as waters
- and wetlands under regulatory authority of the ACOE under Section 404 of the Clean
- 27 Water Act and Section 10 of the Rivers and Harbors Act of 1899. A Preliminary Aquatic
- 28 Resource Delineation was conducted in October 2020 for the Project (Padre 2021).
- 29 3.4.1.1 Habitat Descriptions and Vegetation
- 30 The area surrounding the Project area consists of annual non-native grassland, riverine
- 31 waters, riparian forest, agricultural land, developed land, and rural residential
- 32 development. A small rural residential property is located on the west side of the
- 33 Sacramento River. On the east side, the land is predominantly residential development
- 34 surrounded by orchards.
- 35 Seven vegetation communities and cover types were identified within the BSA during
- 36 field surveys. Vegetation communities were determined based on species composition
- 37 and the Preliminary Descriptions of the Terrestrial Natural Communities of California

- 1 (Holland 1986) but were modified as needed to accurately describe the existing habitat
- 2 observed onsite. Additional detail regarding vegetation communities and plant species
- 3 lists is provided in Appendix E. Below is a brief description of the seven vegetation
- 4 communities and cover types mapped within the Project area.

5 <u>Agriculture</u>

- 6 This cover type is not a natural community and consists of land currently used in crop
- 7 cultivation that is routinely disturbed by agricultural practices. This community is located
- 8 in the westernmost portion of the Pipe Staging Area. This field was planted in melons at
- 9 the time of summer surveys.

10 Great Valley Mixed Riparian Forest

- 11 The Great Valley mixed riparian forest community is dominated by broadleaved winter-
- 12 deciduous trees that form in soil-types found on the borders of river channels. This
- 13 community often floods but not so often or severe as to cause significant losses to tree
- 14 cover. Within the Project area, this community was present on the west bank of the
- 15 Sacramento River in the West Work Area.

16 Great Valley Oak Riparian Forest

- 17 The Great Valley oak riparian forest community consists of broad-leafed, winter-
- 18 deciduous trees that form a closed canopy. The dominant tree in this community type is
- 19 the valley oak. This community is located on the highest reaches of floodplains of rivers
- 20 in California's Sacramento and San Joaquin valleys where the community is less
- 21 subject to physical disturbance from flooding. Within the Project area, this community
- 22 was present in the southernmost portion of the West Work Area within a remnant pocket
- 23 of riparian vegetation present at the landside toe of the levee. Because of the isolated
- 24 nature of this small stand, it is likely that the vegetation community present in the
- 25 Project area may be a relic riparian forest.

26 Great Valley Willow Scrub

- 27 The Great Valley willow scrub is a riparian community consisting of dense, broad-
- 28 leafed, winter-deciduous riparian thickets dominated by several willow species (Holland
- 29 1986). The community is generally sub-mature, which is maintained by frequent heavy
- 30 flooding and may transition into Great Valley riparian forests if undisturbed for several
- decades. Within the Project area, Great Valley willow scrub was present in the East
- 32 Work Area along the east bank of the Sacramento River within the active floodplain
- 33 where it is susceptible to flooding.

1 Non-Native Grassland

- 2 Non-native grasses that were introduced during European settlement of the Central
- 3 Valley dominate the grasslands in the Project area. Within the Project area, non-native
- 4 annual grassland is the predominant community in the West Work Area and occurs on
- 5 the west levee slopes and throughout the rural residential area adjacent to the
- 6 agricultural field.

7 <u>Riverine Waters</u>

- 8 The Sacramento River flows from north to south through the Project area and supports 9 an open water aquatic community. Within the area mapped as riverine waters, the 10 channel is perennial and is largely devoid of any vegetation. The Sacramento River is a 11 navigable waterway. A steeply sloped levee is present on the east bank, and a steep 12 cliff below the levee is present on the west bank of the Sacramento River in the BSA. 13 The Riverbed declines steeply below the waterline. Substrates along the Sacramento 14 Riverbed in the Project area consist of silt and clay and do not contain cobble, gravel, or 15 other hardbottom substrates. There is minimal shallow water habitat within the Project 16 area, and the area is devoid of submerged aquatic vegetation and emergent wetland 17 vegetation along the riverbank. The velocity of river currents in the Project area average 18 at 18,000 cubic feet per second (cfs) with maximum velocity of 48,800 cfs during winter
- 19 flows (USGS 2022).

20 <u>Ruderal</u>

- 21 This community is not a natural community and is typically associated with human
- 22 disturbance. In the Project area, ruderal/disturbed cover types were present in several
- 23 locations, primarily along roadways and throughout the East and West Work Areas and
- 24 support a dominance of weedy herbaceous non-grass plant species. The species
- 25 composition and cover density of this community varied significantly within the Project
- area. In the West Work Area, this cover type occurs along the gravel roadway located
- 27 on top of the levee where very limited vegetation was present. In the East Work Area,
- the ruderal/disturbed community occurs on the levee above the active floodplain andalong Alameda Street.
- C
- 30 3.4.1.2 Waters and Wetlands
- 31 A Preliminary Aquatic Resource Delineation was conducted in March 2021 for the
- 32 Project, with additional surveys completed in July 2021. The Preliminary Aquatic
- 33 Resource Delineation identified and delineated the geographic extent of Federal
- 34 jurisdictional waters of the U.S. and wetlands and aquatic features under State
- 35 jurisdiction (Padre 2021). Padre identified a total of 1.62 acres of Federal jurisdictional
- 36 waters and wetlands, 1.62 acres of waters of the State, and 1.71 acres of stream

- 1 features within the 8.46-acre wetland delineation study area. Activities within these
- 2 delineated areas are regulated by the Federal government or the State of California.

3 Within the BSA, there are two wetland types and one deep-water habitat type both of 4 which were defined as "other waters of the U.S." under the Federal jurisdictional 5 determination. Wetland types are defined both by their abiotic features such as water 6 regime and topography as well as biotic factors like vegetation communities and 7 determined by the Classification of Wetlands and Deepwater Habitats of the United 8 States (Cowardin 1979). The wetland types found within the Project area were a 9 palustrine scrub-shrub wetland and a palustrine forested wetland (Figure 3.4-2). Both 10 wetland types were located below the OHWM and are therefore considered "other 11 waters of the U.S." Neither wetland type met the three-parameter definition for 12 consideration as a federal jurisdictional wetland under Section 404 of the Clean Water 13 Act. In addition to these two vegetated areas, "other waters of the U.S." present in the 14 unvegetated portion of the BSA are classified as lower perennial riverine wetlands (in 15 the Sacramento River low flow channel). A description of the wetland types and of the

16 other waters present in the Project area can be found in Appendix E.

17 3.4.1.3 Wildlife

- 18 Wildlife observed within the Project area was characteristic of the region and of the
- 19 riverine and agricultural habitats that occur onsite. A comprehensive list of wildlife
- 20 species observed during the surveys is included in Appendix E.
- 21 The open agricultural landscape found in the western reaches of the Project area
- 22 provides forage and cover for passerine birds and small mammals. These species, in
- turn, provide a portion of the prey base that attracts common and special-status raptors
- such as northern harrier (*Circus hudsonius*) and Swainson's hawk (*Buteo swainsoni*), as
- 25 well as mammalian predators like coyote (*Canis latrans*). Agricultural production can 26 increase insect populations that can also be prev for Swainson's hawk and egrets
- increase insect populations that can also be prey for Swainson's hawk and egrets
 (*Ardea* sp). In the eastern portion of the Project area, the rural residential community
- 27 (Ardea sp). In the eastern portion of the Project area, the rural residential community 28 provides limited habitat diversity. However, there are several species present that have
- 29 adapted well to human disturbance including rock pigeon (*Columba livia*), house
- 30 sparrow (*Passer domesticus*), European starling (*Sturnus vulgaris*), Brewer's blackbird
- 31 (Euphagus cyanocephalus), and raccoon (Procyon lotor).
- 32 The Sacramento River, which bisects the Project area, provides habitat for a wide
- 33 variety of aquatic and terrestrial species that are closely tied to the aquatic environment.
- 34 A range of fish species utilize the Sacramento River at the Project area including striped
- 35 bass (Morone saxatalis), American shad (Alisa sapidissima), green sturgeon (Acipenser
- 36 *medirostris*), and salmonid species (*Oncorhynchus* sp.). Terrestrial species that are
- 37 closely tied to the water and prey upon fish species include belted kingfisher

- 1 (Megaceryle alcyon), Caspian tern (Hydroprogne caspia), double-crested cormorant
- 2 (*Phalacrocorax auritus*), and North American river otter (*Lontra canadensis*).
- 3 Within the BSA, there is limited nesting habitat that can be utilized by bird species.
- 4 However, along the west bank of the Sacramento River inside the BSA and adjacent to
- 5 the Project area, large riparian trees including California sycamore (*Platanus racemosa*)
- 6 and Fremont cottonwood (*Populus fremontii*) occur in tall enough stands to provide
- 7 potential nesting habitat for large raptors.
- 8 3.4.1.4 Special-Status Species
- 9 Special-status species include those species that are State- or federally listed as
- 10 endangered or threatened, species proposed for such listing, candidate species, and
- 11 state or local species of concern. For the purposes of this analysis, special-status
- 12 species are those species that could be found in the BSA that meet any of the following
- 13 criteria:
- Listed as endangered or threatened species under the federal Endangered
 Species Act (FESA) (50 Code of Federal Regulations [CFR] 17.11 [listed
 animals], 50 CFR 17.12 [listed plants], and various notices in the Federal
 Register [FR])
- Species that are candidates for possible future listing as threatened or
 endangered under FESA (FR, November 16, 2020)
- Species that are listed or proposed for listing by the state of California as
 threatened or endangered under the California Endangered Species Act (CESA)
 (CESA) (Cal. Code Regs, tit.14, § 670.5)
- Animals listed as fully protected species or California Species of Special Concern
 on CDFW's Special Animals List (CDFW 2022a)
- Plants listed as rare under the California Native Plant Protection Act (Fish & G.
 Code 1900 et seq.)
- Plants with a California Rare Plant Rank (CRPR) of 1A, 1B, 2A, and 2B (CDFW 2022b), and that the scientific community considers threatened or endangered in California
- Plants designated as CRPR 3 and 4 with a locally significant population that
 meets the criteria under State CEQA Guidelines, section 15380, subdivision (d)
- Species considered rare, threatened, or endangered under CEQA Guidelines
 15380(d) as the species' survival and reproduction in the wild are in immediate
 jeopardy, present in such small numbers throughout all or a significant portion of
 its range that it may become endangered, or likely to become endangered within
 the foreseeable future throughout all or a significant portion of its range

- 1 Based on the literature review and species lists obtained from U.S. Fish and Wildlife
- 2 Service (USFWS) (Information for Planning and Consultation [lpaC] Trust Resource
- 3 Report) (Sacramento Office Consultation code: 08ESMF00-2021-SLI-1157) and from
- 4 National Marine Fisheries Service (NMFS) (NMFS 2021) for Meridian quadrangle, 20
- 5 special-status species have been reported within a 5-mile radius surrounding the
- 6 Project area. The determinations for the potential to occur in the Project area are based
- 7 on the species' range and habitat requirements, the habitats present within the Project
- 8 area, and observed vegetation and wildlife present during field visits. In addition,
- 9 species typically associated with other regional habitat types may use the highly
- 10 disturbed, riparian corridor along the Sacramento River as a movement corridor. In total,
- seven federally threatened or endangered species and six State threatened or
- 12 endangered species, as well as 10 other special-status or rare species, have the
- 13 potential to occur. A complete detailed list of special-status species known to occur in
- the Project region, preferred habitat, and potential habitat occurrence in the Project area
- 15 is included in Table 3.4-1. Biological resources related to Phase 1 and Phase 2 are
- 16 illustrated in Figures 3.4-1 and 3.4-2, respectively.

17 Special-Status Plants

- 18 Padre conducted surveys of the BSA on March 17, April 27, and July 20, 2021. Field
- 19 survey and desktop study results determined that the soil and habitats within the BSA
- 20 do not provide suitable habitat for special-status plant species that occur within 5 miles
- 21 of the Project area. Based on a lack of suitable habitat, no special-status plant species
- 22 are expected to occur within the Project area.

23 Special-Status Wildlife

- 24 This section includes a discussion of special-status wildlife species that are known to 25 occur or have the potential to occur within the BSA based on habitat availability and 26 known locations of species within the vicinity. Certain species, such as vernal pool 27 invertebrate and amphibian species, may occur within the guadrangle or within 5 miles 28 of the BSA; however, based upon a thorough analysis, these species were determined 29 to be absent due to a lack of suitable habitat and therefore, are not included in this 30 section. Other species may have been eliminated from consideration because the BSA 31 is beyond the recorded geographic or elevational range for these species. Based upon 32 habitats and vegetation communities observed and the criteria described above, the 33 following special-status wildlife species have the potential to be found in the BSA: Valley 34 elderberry longhorn beetle (Desmocerus californicus dimorphus), green sturgeon 35 (Acipenser medirostris), white sturgeon (Acipenser transmontanus), Central Valley 36 steelhead (Oncorhynchus mykiss irideus), chinook salmon (Oncorhynchus tshawyscha) 37 (the Central Valley spring-, and fall-run, and Sacramento River winter-run Evolutionarily 38 Significant Units (ESU's) have the potential to occur in and around the Project area),
- 39 river lamprey (*Lampetra ayresi*), Pacific lamprey (*Entosphenus tridentatus*), Sacramento

- 1 splittail (*Pogonichthys macrolepidotus*), hardhead (*Mylopharodon conocephalus*),
- 2 western pond turtle (*Emys marmorata*), giant gartersnake (*Thamnophis gigas*),
- 3 Swainson's hawk (Buteo swainsoni), northern harrier (Circus cyaneus), western yellow-
- 4 billed cuckoo (Coccyzus americanus occidentalis), white-tailed kite (Elanus leucurus),
- 5 bank swallow (*Riparia riparia*), and western red bat (*Lasiurus blossevillii*).
- 6 Phase 1 is planned to occur between October and December 2022, depending on the
- 7 timing of regulatory permit issuance. No in-water construction would occur during Phase
- 8 1 replacement of the pipeline. All in-water work associated with Phase 2 would be
- 9 conducted during the seasonal aquatic work window of June 1 to October 31 the year
- 10 following the Phase 1 pipeline replacement. The seasonal aquatic work window is an
- 11 agency approved work window for avoidance and minimization of special-status fish 12 species seasonal migrations and spawning periods, which are discussed below. The
- 12 species seasonal migrations and spawning periods, which are discussed below. The 13 seasonal work window may be modified based on conditions of permits issued by
- 14 regulatory agencies.

Scientific Name	Common Name	Status ¹	Habitat	Probability of Occurrence
PLANTS				
Atriplex cordulata var. cordulata	Heartscale	1B.2	Chenopod scrub, valley and foothill grassland, meadows and seeps in alkaline flats and sandy soils.	Absent . Suitable soils and habitat are not present within the Project area. The nearest recent recorded occurrence is a 2002 CNDDB occurrence for which an exact location is unknown, but is mapped along SR 20, three miles southeast of Colusa and just west of the Project area (CalFlora 2021; CDFW 2021).
Hibiscus lasiocarpos var. occidentalis	Woolly rose- mallow	1B.2	Freshwater soaked riverbanks, marshes, and swamps with low peat islands in sloughs or riprap levees.	Low. Low value habitat is present in Project area. The nearest recorded occurrence is from 1977 (CNDDB Occ. #5) and located approximately four miles northeast of the Project area where it was observed in an irrigation ditch, which has likely been disturbed since the time of the recorded observation.
Trichocornonis wrightii var. wrightii	Wright's trichocoronis	2B.1	Marshes and swamps, riparian forest, meadows and seeps, mud flats of vernal lakes and drying riverbeds.	Absent. Low value habitat is present in Project area. The nearest occurrence was documented in 1953 (Occ. #7) in a rice field approximately 9.5 miles south of the Project area.

Scientific Name	Common Name	Status ¹	Habitat	Probability of Occurrence
INVERTEBRATES			-	
Branchinecta conservatio	Conservancy fairy shrimp	FE	The habitat characteristics typical of the pools that support the longhorn fairy shrimp are clear to turbid pools often in alkaline soils. These include clear-water depressions in sandstone outcroppings, grass- bottomed pools, and claypan pools.	Absent. No suitable habitat is present onsite or adjacent to the Project area for this species. Nearest recent recorded occurrence (Occ. #13) is from 2004 is approximately 21 miles northwest of the Project area in the Sacramento National Wildlife Refuge. No modeled habitat on or near site in PG&E's Multi Region Habitat Conservation Plan (MRHCP) (ICF 2020).
Branchinecta lynchi	Vernal pool fairy shrimp	FT	Endemic to the grasslands of the central valley, central coast mountains, and south coast mountains, in astatic rain-filled pools. Regionally inhabits small, clear-water sandstone depression pools and grassed swale, earth slump or basalt-flow depression pools.	Absent. No suitable habitat is present onsite or adjacent to the Project area for this species. Nearest recent recorded occurrence (Occ. #397) is from 2012 is approximately 3.5 miles northwest of the Project area at the Dolan Ranch Conservation Bank. No modeled habitat on or near site in MRHCP (ICF 2020).
Lepidurus packardi	Vernal pool tadpole shrimp	FE	Found in seasonally ponded habitats including vernal pools, swales, and ephemeral drainages. May occur in stock ponds, reservoirs, and ditches that provide suitable hydrologic	Absent. No suitable habitat is present onsite or adjacent to the Project area for this species. Nearest recent recorded occurrence (Occ. #168) is from 2012 is approximately 3.5 miles northwest of the Project area at the

Scientific Name	Common Name	Status ¹	Habitat	Probability of Occurrence
			conditions.	Dolan Ranch Conservation Bank. No modeled habitat on or near site in MRHCP (ICF 2020).
Desmocerus californicus dimorphus	Valley elderberry longhorn beetle	FT	Occurrences of the VELB are primarily in the vicinity of moist valley oak woodlands associated with riparian corridors in the lower Sacramento River and upper San Joaquin River drainages (U.S. Fish and Wildlife Service 1984). Elderberry plants are obligate hosts for the VELB, providing a source of food and brood wood.	High. VELB was not observed during biological surveys; however, two elderberry shrubs were mapped within the Project area and at least one shrub will need to be removed for completion of the Project. Nearest recent recorded occurrence of VELB (CNDDB Occ. #267) is from 2011 is approximately 2.5 miles southwest of the Project area. MRHCP modeled habitat for VELB occurs on the west bank of the Sacramento River at the Project location (ICF 2020).
FISH			-	
Acipenser medirostris	Green sturgeon – Southern DPS	FT, CSC	Anadromous fish species found in nearshore marine and estuarine environments from Alaska to Baja California, Mexico. Juveniles have been collected in the San Francisco Bay up to the lower reaches of the Sacramento and San Joaquin Rivers. Green	High. Suitable migration habitat occurs at the Project area. Juvenile and adult green sturgeon have been recorded migrating up the Sacramento River to the remaining spawning grounds north of the Highway 162 bridge; however, the Project area is south of the species' known spawning range. Green sturgeon have been detected using biotelemetry at the

Scientific Name	Common Name	Status ¹	Habitat	Probability of Occurrence
			sturgeon depend on large rivers to spawn, typically in deep pools in large turbulent mainstem rivers. Spawning is documented in Sacramento River, but little is known about specific spawning locations.	Butte City Bridge and juveniles are annually observed at the Red Bluff fish passage monitoring station, suggesting that fish move through the Project area during migration to spawning habitat (NOAA 2021).
Acipenser transmontanus	White Sturgeon	CSC	Spend most of their time in estuary habitat and migrate up the Sacramento and San Joaquin Rivers to spawn.	High. This species has been documented migrating through the Sacramento River between February and March; however, site does not provide suitable spawning habitat.
Entosphenus tridentata	Pacific lamprey	CSC	The adults live at least one to two years in the ocean and then return to fresh water to spawn. Require gravel for spawning.	Moderate . Pacific lamprey are known to occur in major river systems on the west coast, including the Sacramento and San Joaquin Rivers. The species could be found in the vicinity of the Project area; however, habitat onsite is not suitable for spawning.
Hypomesus transpacificus	Delta smelt	FT, SE	Endemic to the upper Sacramento/San Joaquin Delta, it mainly inhabits the freshwater-saltwater mixing zone of the estuary, except during its spawning season, when in moves into freshwater during the early	Absent. Suitable habitat is not present in Project area. Project area is outside of species current northern range. Nearest recorded occurrence is over 25 miles downstream of the Project area.

Scientific Name	Common Name	Status ¹	Habitat	Probability of Occurrence
			spring months from March until May. The most upstream spawning location is confluence of the Sacramento and Feather Rivers at Verona Marine, Sutter County, located downstream of the Project area (CDFG 2012).	
Lampetra ayresi	River lamprey	CSC	Lower Sacramento, San Joaquin, and Russian Rivers. Spawning may occur in gravelly riffles in permanent streams with sandy backwaters for ammocoetes (larvae).	Moderate . River lamprey is known to occur in the San Francisco Bay- Delta; however, detailed information on their distribution is lacking. Appears to be concentrated only in particular rivers, and only in the lower portions of large rivers. Nearest occurrences are reported north of the City of Sacramento in the Sacramento- Lower Thomas and Stone Corral Watersheds (CDFW 2020a). There is potential that this species could migrate through the Project area; however, habitat onsite is not suitable for spawning.
Mylopharodon conocephalus	Hardhead	CSC	Sacramento, San Joaquin, and Russian River habitats, side pools, and creeks/tributaries where clear, deep pools with sand- gravel-boulder bottoms	Moderate. This species could be found during seasonal migrations to upstream spawning tributaries. Nearest recorded occurrences (CNDDB Occ. # 19, 20, and 21) are 2007 occurrences located on

Scientific Name	Common Name	Status ¹	Habitat	Probability of Occurrence
			occur with slow water velocity. Spawn where substrates include sand, gravel, and decomposed granite.	the north fork of the Feather River approximately 55 miles northeast of the Project area.
Oncorhynchus mykiss irideus pop. 11	Central Valley DPS steelhead	FT	Sacramento and San Joaquin River systems, Sacramento-San Joaquin Delta, and San Francisco Bay	High . The species occurs in the Project area seasonally during migration to spawning habitat upstream of the Project area; however, habitat onsite is not suitable for spawning. The species was detected intermittently between late fall and early spring at the Tisdale Middle Sacramento Monitoring Station, approximately 10 miles downstream of the Project area (CDFW 2020b).
Oncorhynchus tshawytscha	Central Valley spring- run chinook salmon ESU	FT, ST	Sacramento River, Sacramento-San Joaquin Delta, and San Francisco Bay	High. The species occurs in the Project area seasonally during migration to spawning habitat upstream of the Project area. The species was detected at the Tisdale Middle Sacramento River Monitoring Station approximately 10 miles downstream of the Project area and its abundance peaks in March and April (CDFW 2020b).
	Central Valley fall-run	CSC	Sacramento River, Sacramento-San Joaquin	High. The species occurs in the Project area seasonally during

Scientific Name	Common Name	Status ¹	Habitat	Probability of Occurrence
	chinook salmon ESU		Delta, and San Francisco Bay	migration to spawning habitat upstream of the Project area. The species was detected at the Tisdale Middle Sacramento Monitoring Station between January and May (CDFW 2020b).
Oncorhynchus tshawytscha	Sacramento winter-run chinook salmon ESU	FE, SE	Sacramento River, Sacramento-San Joaquin Delta, and San Francisco Bay	High. The species is known to occur in the Sacramento River and is likely to occur in the Project area during migration to spawning habitat upstream of the Project area. Habitat onsite is not suitable for spawning. The species was detected October through March at the Tisdale Middle Sacramento River monitoring station approximately 10 miles downstream from the Project area and their abundance peaks during December (CDFW 2020b).
Pogonichthys macrolepidotus	Sacramento splittail	CSC	Commonly occur in Sacramento River, Sacramento-San Joaquin Delta. Occasionally will migrate out to San Francisco and Pablo Bay during high flow years.	High. The species is known to occur in the Sacramento-Stone Corral Watershed (HUC 18020104) and is likely to occur during migration; however, habitat on-site is not suitable for spawning.

Scientific Name	Common Name	Status ¹	Habitat	Probability of Occurrence	
AMPHIBIANS					
Ambystoma californiense	California tiger salamander	FT, ST	Occurs in grassland habitat. Needs underground refuges, especially ground squirrel burrows during summer and vernal pools or other seasonal water sources for breeding in winter.	Absent. The Project area is outside the currently recognized range for the species. Nearest recent occurrence (Occ. #1085) is recorded near the Dunnigan Hills, approximately 19 miles southwest of the Project Area in Yolo County (CDFW 2021). No modeled habitat on or near site in MRHCP (ICF 2020).	
Rana draytonii	California red-legged frog	FT, CSC	Found in marshes, lakes, reservoirs, ponds, slow parts of streams, and other usually permanent water in lowlands, foothill woodlands, and grasslands. Require areas with extensive emergent vegetation. High value habitats are deep-water ponds with dense stands of overhanging willows and a fringe of cattails.	Absent. Project area is known to be outside of species current range and no suitable habitat occurs in the Project area. Nearest recent recorded occurrence (Occ. #1657) is from 2013 is approximately 45 miles east in Yuba County. No modeled habitat on or near site in MRHCP (ICF 2020).	
REPTILES					
Emys marmorata	Western pond turtle	CSC	Ponds, marshes, rivers, streams, and irrigation ditches with aquatic vegetation. Needs basking sites and suitable upland	Moderate. Riverine habitat within the Project area provides potentially suitable habitat for the species. Basking habitat is present in the form of woody debris and	

Scientific Name	Common Name	Status ¹	Habitat	Probability of Occurrence
			habitat (sandy banks, grassy open fields) for egg laying	logs, and individuals may be able to access limited terrestrial habitat on the east bank. Upland nesting habitat in the Project area is extremely limited due to high level of human disturbance and limited access to terrestrial locations from the riverbanks at the Project area.
Thamnophis gigas	Giant gartersnake	FT, ST	Freshwater marshes and streams. Has adapted to drainage canals and irrigation ditches.	Moderate. The riverine aquatic habitat within the Project area provides atypical and marginal habitat elements for giant gartersnake. Levees on either side of the River provide marginal basking habitat and limited nearby upland refugia for protections from predators. There is no emergent wetland vegetation in the Sacramento River at this location to offer preferred foraging habitat. The west bank is steep and supports riparian cover making this area unsuitable for basking or dispersal. Aquatic habitat within an irrigation ditch adjacent to the eastern Project area supports seasonal flows associated with agricultural irrigation. The ditch is concrete- lined and managed and cleared of

Scientific Name	Common Name	Status ¹	Habitat	Probability of Occurrence
				vegetation on the banks on a regular basis.
				The adjacent agricultural land on west and east Project areas consist of pastureland and walnut orchards which does not provide suitable habitat. Rice is grown in the region and offers the most suitable giant gartersnake habitat in the area. The nearest rice fields are approximately 0.5-mile east of the Project area east of the town of Meridian.
				The nearest recorded occurrence is located about two miles south of the Project area and is a 2002 occurrence (CNDDB Occ. #218) along Buster Road. A more recent occurrence from 2015 occurs 2.5 miles southwest of the Project area on a levee road surrounded by irrigation ditches (Occ. #411). Several more occurrences are documented in the same proximity ranging from 1997 to 2015. These occurrences have restricted hydrologic connectivity to the Sacramente Pivor (Occ. #223
				Sacramento River (Occ. #223, #381). MRHCP modeled habitat

Scientific Name	Common Name	Status ¹	Habitat	Probability of Occurrence
				for giant gartersnake occurs on the Sacramento River at the Project location (ICF 2020).
BIRDS				
Agelaius tricolor	Tricolored blackbird	ST, CSC	Breeding habitat is often found near a source of water and in a grassland, woodland, or agricultural cropland.	Low. Suitable nesting habitat is not present in the Project area; however, individuals may transit through the Project area. The nearest recorded occurrence (Occ. #112) is in the town of Meridian including the Project area but was last seen in 1935.
Antigone canadensis tabida	Greater sandhill crane	ST, FP	Nests in wetland habitats in northeastern California; winters in the Central Valley where it prefers grain fields within four miles of a shallow body of water used as a communal roost; irrigated pasture used as loafing sites.	Low. Suitable nesting and roosting habitat is not present in the Project area; however, individuals may transit through the Project area in route to Gray Lodge Wildlife Management Aera colonial wintering roost. The nearest recent recorded occurrence (Occ. #530) is located at the Gray Lodge Wildlife Management Area approximately 14 miles northeast of the Project area.
Branta hutchinsii Ieucopareia	Cackling goose	FD	Winters on seasonally flooded wetlands and semi- permanent wetlands present in the Butte Sink. Forages on natural pasture or harvested grain fields. Loafs	Low. Suitable winter foraging habitat occurs in pasture adjacent to Project area; however, riverine aquatic habitat is not suitable for loafing and Project area is outside of nesting range. Nearest recorded

Scientific Name	Common Name	Status ¹	Habitat	Probability of Occurrence
			on still water including lakes, reservoirs, and ponds.	occurrence (Occ. #1) is from 1978 and is located approximately 1.2 miles southwest of the Project area within a cornfield. Geese are observed annually roosting in the Butte Sink area as well as historic records (Occ. #2 and #4 1978 and 1985), approximately 3.4 miles north of the Project area.
Buteo swainsoni	Swainson's hawk	ST	Nests in riparian forests, remnant riparian trees, planted wind breaks, residential shade trees, and solitary upland oaks. Requires adjacent suitable foraging areas such as grasslands, alfalfa, or grain fields supporting rodent populations.	Present. This species was observed during biological surveys and is likely to nest and forage within 0.5-mile of the Project area. Suitable nest trees occur on and immediately adjacent to the Project area. Nesting sites were documented in close proximity to the Project area. A 2004 nest occurrence (Occ.# 2087) was documented along SR 20 approximately 1.4 miles west of the Project area. Historic nests on the Sacramento River within 0.2 miles of the site were recorded in 1986 (Occ. # 26 and #230) within tall cottonwood trees surrounded by riparian habitat. Nesting occurrences were not observed during 2021 surveys, but mating behavior was observed during March surveys and foraging

Scientific Name	Common Name	Status ¹	Habitat	Probability of Occurrence
				individuals were observed during all survey efforts.
Circus hudsonius	Northern harrier	CSC	Forages and nests in freshwater and brackish marshes and their adjacent grasslands.	Present. Species was observed during surveys foraging in fields adjacent to the Project area. Suitable nesting habitat does not occur onsite due to the level of disturbance and lack of vegetation in terrestrial habitat within the study area, but suitable nesting habitat occurs in the area surrounding the Project area.
Coccyzus americanus occidentalis	Western yellow-billed cuckoo	FT, SE	Riparian forest nester, along broad, lower flood-bottoms of large rivers. Nest in riparian jungles of willow, often mixed with cottonwood, with a lower story of black berry, nettles, or wild grape.	Moderate. Suitable habitat for this species is present on-site; however, riparian habitat is lacking preferred size and density for nesting. Nearest recorded occurrence is from 1976 (Occ. #140) and is located approximately 4 miles north of the Project area; however, a more recent observation (Occ. #27) was documented in 2013 near the town of Colusa, approximately 7 miles northwest of the Project area.
Elanus leucurus	White-tailed kite	FP	Rolling foothills / valley margins with scattered oaks and river bottomlands or marshes next to deciduous woodland. Forages over	Moderate. The species is relatively common in the Project area and suitable nesting habitat is present in the riparian habitat on the west bank of the Sacramento

Scientific Name	Common Name	Status ¹	Habitat	Probability of Occurrence
			grasslands, marshes, and oak savannas close to isolated, dense-topped trees for nesting and perching.	River.
Riparia riparia	Bank swallow	ST	Colonial nester which nests primarily in riparian and other lowland habitats. Requires vertical banks/sheer cliffs with fine- textured/sandy soils near streams, rivers, lakes, or ocean to dig nesting hole.	Moderate. Suitable nesting habitat is not present within the Project area; however, species could forage onsite given proximity to nesting colony known to occur on the Sacramento River south of the Project area. Nearest recent occurrence (Occ. #220) is located 1.4 miles south of the Project area.
MAMMALS				
Lasiurus blossevillii	Western red bat	CSC	Roosts primarily in trees and prefers habitat edges and mosaics with trees that are protected from above and open below with open areas for foraging.	Moderate. Suitable roosting habitat in cottonwood and sycamore trees near Project area. Nearest recorded occurrence (Occ. #62) is from 1999 and is located approximately 3.2 miles northwest of the Project area within a similar riparian corridor along the Sacramento River. The Project does not involve the removal of trees that provide suitable habitat.

Status Codes¹:

BCC United States Fish and Wildlife Service (USFWS) Bird of Conservation Concern

CSC California Species of Special Concern

FD Federally Delisted

FE Federal Endangered

- FP CDFW Fully Protected
- FT Federal Threatened
- SE California State Endangered
- ST California State Threatened
- CRPR 1B.1 = Threatened in California and elsewhere, seriously threatened in California
- CRPR 1B.2 = Threatened in California and elsewhere, moderately threatened in California
- CRPR 2B = Plants rare, threatened, or endangered in California but more common elsewhere

PAGE INTENTIONALLY LEFT BLANK

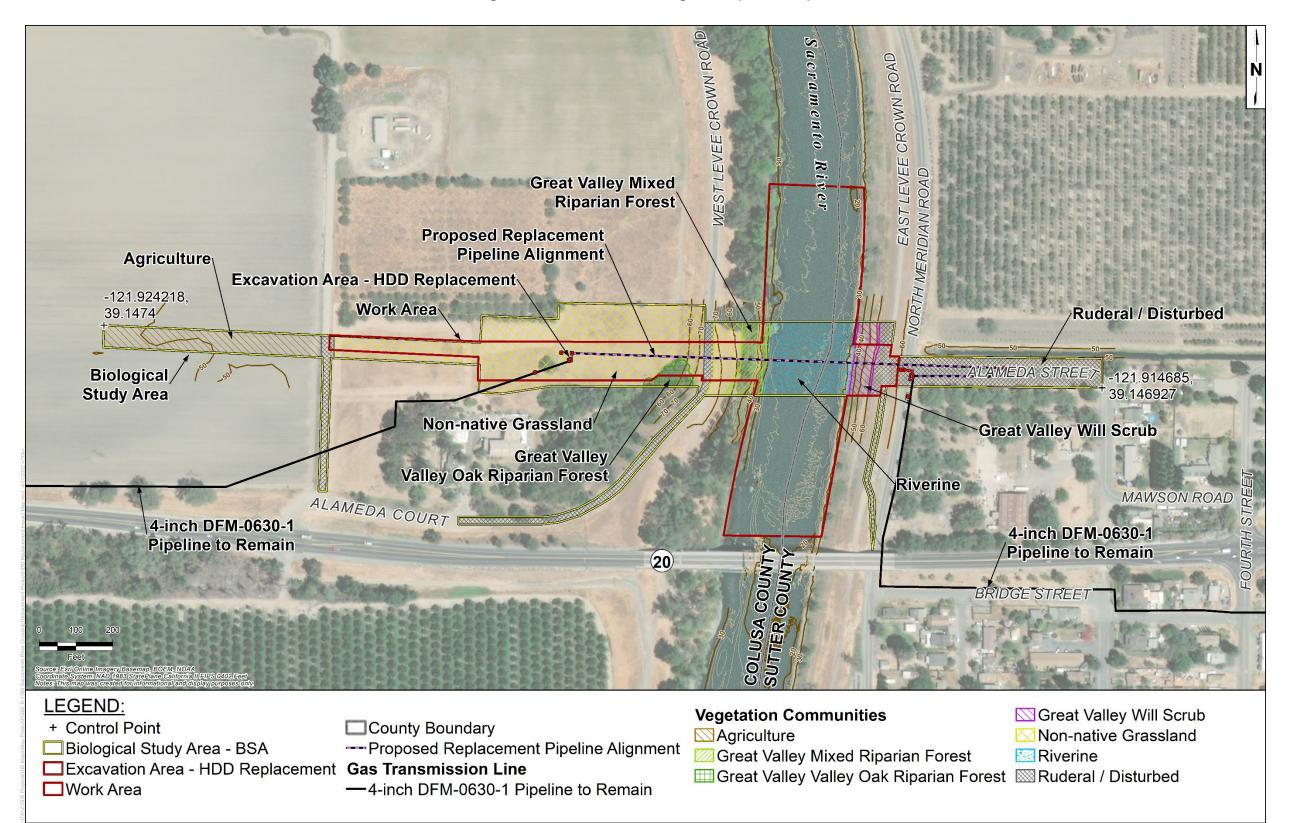


Figure 3.4-1. Phase 1 Biological Impacts Map

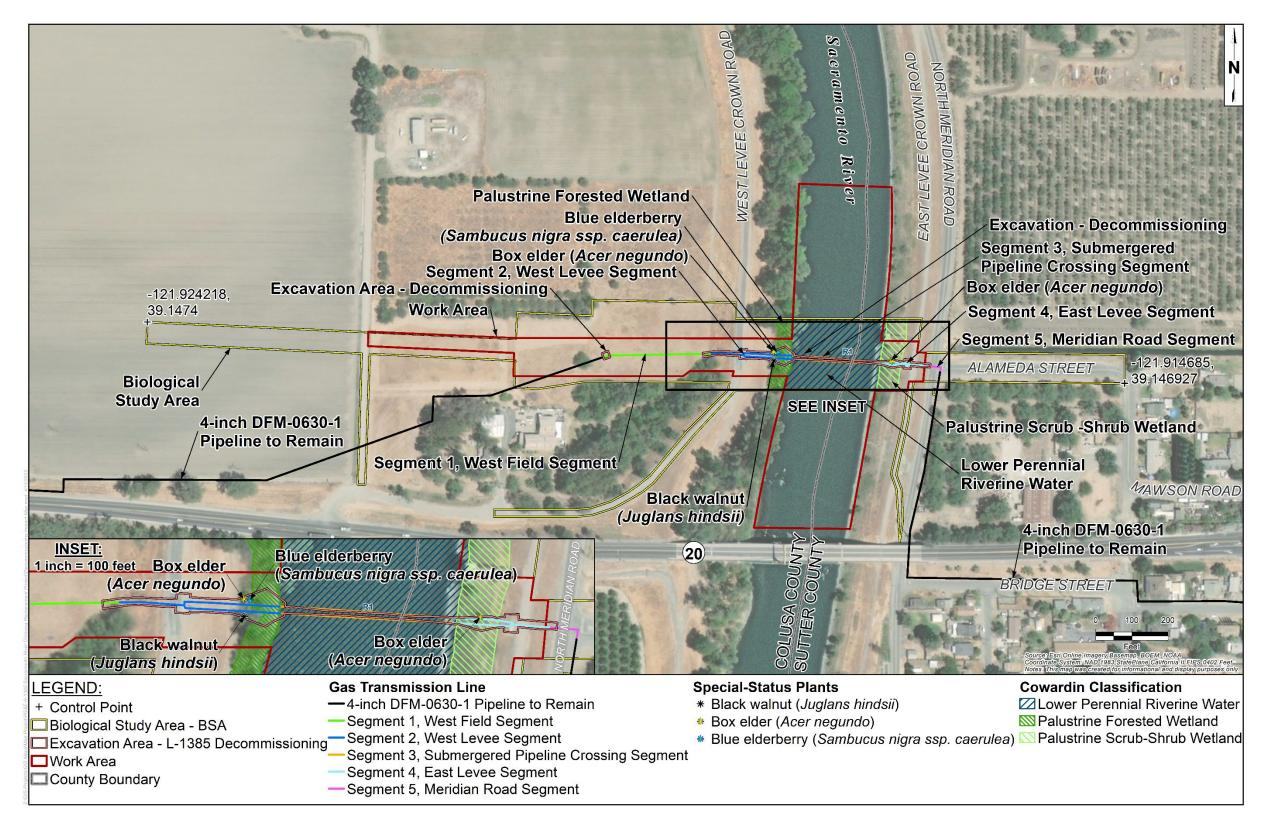


Figure 3.4-2. Phase 2 Biological Impacts Map

1 3.4.1.5 Wildlife Corridors

- 2 Wildlife migration corridors are generally defined as connections between fragmented
- 3 habitat patches that allow for physical and genetic exchange between otherwise
- 4 isolated wildlife populations. Migration corridors may be local, such as those between
- 5 foraging and nesting or denning areas, or they may be regional in extent. Migration
- 6 corridors are not unidirectional access routes; however, reference is usually made to
- 7 source and receiver areas in discussions of wildlife movement networks. "Habitat
- 8 linkages" are migration corridors that contain contiguous strips of native vegetation
 9 between source and receiver areas. Habitat linkages provide cover and forage sufficier
- 9 between source and receiver areas. Habitat linkages provide cover and forage sufficient
 10 for temporary inhabitation by a variety of ground-dwelling animal species. Wildlife
- 11 migration corridors are essential to the regional fitness of an area as they provide
- 12 avenues of genetic exchange and allow animals to access alternative territories as
- 13 fluctuating dispersal pressures dictate.
- 14 The middle reach of the Sacramento River, including the Project area, is centered
- 15 between several protected and managed wildlife refuges including the Gray Lodge
- 16 Wildlife Area and the Sacramento River, Delevan, Colusa, and Sutter National Wildlife
- 17 Refuges. The Sacramento River provides an important migration and dispersal corridor
- 18 for mammals, reptiles, and birds to these refuges, particularly areas with contiguous
- 19 riparian vegetation through a portion of the state where the majority of land is
- 20 agricultural land use. Mammals and reptiles present within this area likely use the
- 21 upland agricultural and range lands as well as riparian cover as a travel corridor
- regardless of the season. Birds such as warblers, hummingbirds, etc. migrate to higher
- elevations of the adjacent Cortina Ridge and Sierra Nevada ranges in the spring, and
 lower elevations in the fall. The riparian habitat offers shelter, forage, and water for
- 25 migrating species traversing to the Sierra Nevada Range to nest. Resident species may
- 26 make local migrations for foraging or nesting habitat along the river. Additionally, the
- 27 Sacramento River provides seasonal migration habitat for anadromous and other native
- 28 fish species moving upstream to spawning grounds and provide connections for
- 29 resident fish species to other aquatic habitats within the watershed.

30 3.4.2 Regulatory Setting

- 31 Federal and State laws and regulations pertaining to biological resources and relevant
- 32 to the Project are identified in Appendix A. Local policies or regulations applicable to the
- 33 Project with respect to biological resources identified in Appendix B.
- 34 3.4.2.1 PG&E Habitat Conservation Plans
- 35 PG&E has USFWS-approved Habitat Conservation Plans (HCPs) that provide a
- 36 comprehensive framework to conserve and protect federally listed species in support of
- a federal incidental take permit for the covered species for PG&E Operations and

- 1 Maintenance (O&M) activities in the San Joaquin Valley Region, Bay Area Region, and
- 2 Multiple Regions (Sacramento Valley and Foothills, North Coast, and Central Coast)
- 3 (Jones & Stokes 2007; ICF 2017; ICF 2020). The Project activities in both Sutter and
- 4 Colusa counties would be covered in the Multi Region Habitat Conservation Plan
- 5 (MRHCP). The PG&E MRHCP was developed in collaboration with the USFWS and
- 6 was implemented in 2020. The MRHCP is a model-based HCP that incorporates the
- vuse of modeled habitat developed in collaboration with the USFWS for covered species.
 Modeled habitat is used as a tool to facilitate automatic screening of an impact area to
- 9 determine covered species occupancy and apply take coverage of the appropriate HCP.
- 10 For the purposes of species evaluated in this analysis, the MRHCP shows modeled
- 11 habitat for two species: the VELB and GGS. Listed species-related impacts of the
- 12 Project cannot be entirely covered by the MRHCP because listed fish species that occur
- 13 within the Project area are not covered by the HCP. Because the Project area includes
- 14 modeled habitat for VELB and GGS, all relevant MRHCP field protocols and avoidance
- 15 and minimization measures would be implemented by the Project. These measures are
- 16 considered to be practicable where physically possible and not conflicting with other
- 17 regulatory obligations or safety considerations. A list of field protocols can be found in
- 18 the PG&E MRHCP and Appendix E (ICF 2020).

19 3.4.3 Impact Analysis

- 20 a) Have a substantial adverse effect, either directly or through habitat
- 21 modifications, on any species identified as a candidate, sensitive, or special-
- status species in local or regional plans, policies, or regulations, or by the
- 23 California Department of Fish and Wildlife or U.S. Fish and Wildlife Service?

24 Less than Significant with Mitigation

- 25 Heavy equipment operation and associated noise, riverbed disturbance, dust from
- 26 ground disturbance including grading and excavation, and an increase in human
- 27 presence have the potential to disrupt special-status wildlife species and their habitat.
- 28 <u>Phase 1</u>
- 29 Mobilization for the Phase 1 activities is currently planned for October 2022, with HDD
- 30 drilling operations to be completed in December 2022. No in-water construction would
- 31 occur during Phase 1. Effects on special-status species and their habitat during Phase 1
- 32 primarily include temporary impacts associated with excavation for HDD bore pits and
- 33 presence of heavy drilling equipment. Following pipeline replacement, all HDD bore pits
- 34 would be backfilled with native soils, and the site restored at the conclusion of work.
- 35 There would be no permanent impact to habitat as part of the Project. Temporary direct
- 36 impacts associated with the Project include ground disturbance and presence of work

- 1 crews and equipment in agricultural, grassland, and disturbed areas (Figure 3.4-2).
- 2 Indirect impacts include invasion of non-native plants into natural areas, noise
- 3 disturbances, and temporary declines in air quality.
- 4 Disturbance from Ground Disturbance and Construction Equipment. Construction
- 5 activities during Phase 1 have the potential to indirectly impact nesting Swainson's
- 6 hawk and other nesting birds, specifically in riparian habitats adjacent to the
- 7 Sacramento River, if they occur during the nesting season.
- 8 <u>Swainson's Hawk and Nesting Birds</u>. The State-threatened Swainson's hawk occurs in
- 9 the Project vicinity and could nest in proximity to construction areas. There are known
- 10 nesting occurrences of Swainson's hawk within 0.5 mile of the Project area and it is
- likely that active nests could occur in proximity to construction activities, if conducted
 during the nesting season. Terrestrial impacts would occur to annual grassland,
- agricultural fields, and riparian habitat in the West Work Area, all of which provide
- 14 suitable Swainson's hawk nesting and foraging habitat; however, terrestrial impacts
- suitable Swallson's naw nesting and loraging habitat, nowever, terresthal impacts
 would be short term and temporary and would not result in permanent impacts or loss of
- 16 foraging habitat. Additionally, no trees that provide suitable nesting habitat would be
- 17 removed.
- 18 Because Swainson's hawk is a State-listed species, and there are known nesting
- 19 occurrences in the vicinity of the Project area, there is the potential that construction
- 20 near a Swainson's hawk nest could disrupt breeding activities if construction occurs
- 21 during the nesting season. Any Project activities that take place outside the Swainson's
- 22 hawk nesting season would avoid potential impacts. For any construction occurring
- during the nesting season, **MM BIO-1** would require Project activity postponement or, if
- 24 infeasible, active monitoring to protect active Swainson's hawk nests and nestlings.
- 25 With the implementation of this measure, impacts would be less than significant.
- 26 MM BIO-1: Swainson's Hawk Nesting Season Avoidance or Pre-Construction
- Surveys. For Project activities within Swainson's hawk nesting season
 (March 1 to September 15), a qualified biologist, approved by CSLC staff,
 shall conduct pre-construction Swainson's hawk surveys within one week
 prior to any construction disturbance. If active Swainson's hawk nests are
 identified near the Project area, then based on nest protection buffers outlined
 in PG&E's Nesting Bird Management Plan the following shall be required:
- Postpone Project activities within 0.25 mile of the nest until after the young
 have fledged and are no longer dependent on the nest tree; and
- If it is not possible to postpone Project activities, construction activities
 may only proceed with both CDFW approval and nest monitoring by a
 qualified raptor biologist. If the monitoring biologist observes signs of

distress, then they shall have the authority to stop construction work. If the
 nest is abandoned due to Project-related disturbance, but the nestlings
 are still alive, PG&E is required to fund the nestlings' recovery, rearing in
 captivity, and subsequent controlled release.

5 Ground disturbing activities and the presence of heavy equipment during Phase 1 could 6 indirectly impact bird species protected under the Migratory Bird Treaty Act (MBTA) of 7 1918 (16 USC 703-711) and Fish and Game Code (Sections 3503, 3503.5, and 3800) 8 or raptors or other special-status bird species such as northern harrier or white-tailed 9 kite that may nest in the riparian habitats present in the Project area. The laws and 10 regulations prohibit the take, possession, or destruction of birds, their nests, or eggs. 11 Disturbance that causes nest abandonment or loss of reproductive effort could be 12 considered a "take." **MM BIO-2** would reduce impacts to less than significant levels by 13 scheduling ground disturbing activities outside of nesting season or requiring pre-14 construction surveys to identify and protect active nests, if present.

15 MM BIO-2: Nesting Bird Season Avoidance or Pre-Construction Surveys. If 16 Project-related vegetation removal and ground-clearing activities are 17 scheduled between March 1 and August 1, then pre-construction surveys 18 shall be conducted within one week prior to the start of construction in 19 potential nesting habitat within 350 feet of the Project area to identify nest 20 sites. If an active raptor or passerine bird nest is identified, an appropriate 21 species-specific nest protection buffer shall be identified based on PG&E's 22 Nesting Bird Management Plan and site-specific conditions. A pre-23 construction nesting survey report shall be prepared and submitted to CDFW 24 and CSLC within one week of pre-construction surveys, that outlines the 25 surveys conducted, nest locations identified, and recommended nest 26 protection buffers. Construction activities shall be prohibited within the 27 established buffer zones until the young have fledged.

28 Inadvertent Releases. Although Phase 1 equipment would be located in the upland 29 areas, the pilot borehole drilling and reaming have the potential for drilling fluids 30 (predominantly bentonite clay) to migrate from the drill hole to surrounding fractured 31 rock and sediments and be discharged to the surface water along the HDD alignment in 32 the Sacramento River. This inadvertent release could impact water quality and aquatic 33 species through increased turbidity. MM HAZ-2 requires an Inadvertent Release 34 Contingency Plan that monitors and records the drilling fluid volumes, pressures, and 35 flow rates as well as including equipment that will be on-site to contain and clean up a 36 drilling fluid spill. The Inadvertent Release Contingency Plan also includes the 37 procedure to follow if a release occurs, including halting drilling operations, documenting the drilling fluid release, notifying stakeholders, and containing the spill. With the 38 39 implementation of this measure, the impact would be less than significant.

1 <u>Phase 2</u>

- 2 Effects on biological resources during the Project's Decommissioning Phase include
- 3 primarily temporary impacts associated with pigging and flushing of the existing
- 4 pipeline, pumping of concrete slurry into sections of pipeline designated to be retired in
- 5 place, and excavation and removal of segments of pipeline from the Sacramento River
- 6 and adjacent upland areas. There would be no permanent impact to habitat as part of
- 7 the Project.
- 8 Temporary direct impacts associated with the Project include habitat disturbance and
- 9 vegetation removal. Indirect impacts include invasion of non-native plants into natural
- 10 areas, noise disturbances, and temporary declines in air and water quality. Removal of
- 11 pipelines and associated debris from the riverbed would result in restored underwater
- 12 habitat at these locations once the Project is complete.
- 13 All in-water work associated with Phase 2 would be conducted during the agency-
- 14 approved aquatic work window of June 1 to October 31, which is a combined species
- 15 work window for avoidance and minimization of special-status fish species seasonal
- 16 migrations and spawning periods (resident fishes and anadromous fishes). Phase 2 is
- 17 currently planned to occur the year following Phase 1, beginning in June and concluding
- 18 in August 2023; however, the construction schedule may be adjusted within the
- 19 seasonal aquatic work window, if necessary.
- 20 Habitat Disturbance and Vegetation Removal. Project decommissioning may result in
- 21 impacts to special-status raptors and nesting birds as well as reptile, fish, and insects
- that may occur within the Project area. Disturbance would occur during vegetation
- 23 removal, excavations to remove pipeline and valve boxes within levees, as well as
- 24 potential increased turbidity due to disturbance of riverbed sediments during in-water
- 25 work.
- 26 <u>Swainson's Hawk and Nesting Birds.</u> Nesting Swainson's hawks and other migratory
- 27 birds have the potential to be impacted by ground disturbance, noise, and vegetation
- 28 removal activities during Phase 2 activities. Implementation of MM BIO-1 and MM BIO-
- 29 **2** would reduce impacts to nesting birds and Swainson's hawk to less than significant
- 30 levels by scheduling vegetation removal and ground disturbance outside of nesting
- 31 season or requiring pre-construction surveys to identify and protect active nests.
- 32 Giant Gartersnake (GGS). Based on the review of pertinent literature, the proximity to
- known occurrences, and biological surveys, GGS has a moderate likelihood of
- 34 occurrence within aquatic habitat in the Project area. Furthermore, the Sacramento
- 35 River in the Project Area is modeled habitat for GGS in the PG&E MRHCP.
- 36 Implementation of the Project may result in short-term temporary impacts to the GGS
- but will not result in permanent impacts or loss of habitat. **MM BIO-3** would be

1 implemented to ensure GGS are not directly impacted, and habitat is avoided to the

extent practicable. Implementation of **MM BIO-3** is consistent with the PG&E MRHCP
 and would reduce impacts to less than significant levels.

MM BIO-3: Giant Gartersnake Work Window and Pre-Construction Surveys.
 Project activities shall be conducted during the GGS active season (May 1 to
 October 1) to the extent practicable. A qualified biologist, approved by CSLC,
 shall conduct a survey and identify where exclusion fencing is needed within
 the Project area. If needed, a solid exclusion fence shall be installed around
 the perimeter of work sites and shall be inspected weekly. Burrows and other
 refuge habitat shall be avoided to the extent practicable.

- 11 If work will be conducted during the inactive period (October 2 to April 30),
- 12 then PG&E shall conduct preparation work during the snake's active period to
- 13 make construction areas ready for work during the inactive season.
- 14 Preparation work can include, at a minimum, adding baserock to access
- 15 roads and work sites, grading access roads and work sites, and installing
- work zone exclusion fencing. If GGS are encountered during construction
 activities, snakes shall be allowed to move away from construction activities,
 or if relocation is required, a biologist shall follow USFWS handling protocols
- and move snakes to the nearest appropriate habitat out of harm's way.

20 Western Pond Turtle (WPT). Based on the review of pertinent literature, the proximity to known occurrences, and biological surveys, WPT has a moderate potential for 21 22 occurrence, particularly in aquatic habitat on the Sacramento River. Implementation of 23 the Project would result in short-term temporary impacts to WPT and is not likely to 24 impact nests due to the high level of existing human disturbance in upland habitats. 25 However, no permanent impact or loss of aquatic habitat would occur because of the 26 Project. **MM BIO-4** would ensure that impact to WPT and their habitat are reduced to 27 less than significant levels by making sure work areas near aquatic habitats are clear of individual animals prior to work and exclude WPT from work areas following clearance 28 29 surveys.

30 MM BIO-4: Western Pond Turtle (WPT) Pre-Construction Surveys. A qualified 31 biologist, approved by CSLC, shall conduct pre-construction surveys for WPT 32 within 48 hours prior to ground disturbance to ensure that individuals are not 33 present in the work area. Prior to ground disturbance activities, a barrier, such 34 as wildlife exclusion fencing, shall be placed around the excavation area to 35 prevent WPT from moving into work areas. A gualified biological monitor shall 36 be present to monitor Project activities during all in-water work and initial 37 ground disturbance that has the potential to impact special-status species. 38 Should WPT be found within the work areas, a qualified biologist shall 39 relocate the species outside of work area barriers.

- 1 <u>Special-status Fish Species.</u> The in-water work for the removal of the existing pipelines
- 2 from the Sacramento River associated with Phase 2 could impact special-status fish
- 3 species, if present, in the Project area. Water quality is an important factor in
- 4 determining habitat suitability for special-status fish species, particularly salmonids. The
- 5 primary water quality concern for fish during in-water excavation is turbidity. Bell (1991)
- 6 noted that salmon suffer more physical distress in turbid water than other species.
- 7 Harvey and White (2008) reported an overall reduced benthic feeding and drift feeding
- 8 in juvenile cutthroat trout and coho salmon in an artificial stream as turbidity increased
 9 from 0 to 400 Nephelometric Turbidity Units (NTU). No change in feeding was observed
- 10 at the 50 NTU level but declined by 15 percent in coho and 7 percent in cutthroat at 100
- 11 NTU. At 200 NTU, feeding declined precipitously by 92 percent in coho and 43 percent
- 12 in cutthroat. Neither species fed at 400 NTU. Drift feeding was more adversely affected
- 13 with increasing turbidities as salmonids rely on sight. Turbidity in the range of 50 to 100
- 14 NTU did not severely inhibit benthic feeding by juvenile salmonids, which was
- 15 consistent with data reported by Gregory and Northcote (1993) for juvenile Chinook
- 16 salmon at turbidities of 35, 70, and 150 NTU in aquaria studies. Chronic turbidity levels
- 17 of 25 to 50 NTU are physiologically damaging to salmonids and turbidity levels over 50
- 18 NTU result in decreased feeding in salmonids (Sigler et al. 1984).
- 19 Winter and spring flows associated with increased River stages result in higher turbidity 20 because increased flows have more energy to scour and suspend sediments in the 21 River. Turbidity levels are higher in the middle reach of the Sacramento River in winter. 22 probably because of upstream tributary input. Water quality data from 2020 to 2021 at 23 the Tisdale Middle Sacramento River monitoring station, report that turbidity levels can 24 range from 1.5 to 6.0 NTUs during fall and early winter, and spike to 8.0 to 23.1 NTUs, 25 presumably during discrete high flow events in late-January through March (CDFW 26 2020c). In addition, historic data from the USGS station Sacramento River at Colusa 27 (1977 to 1980) shows that historically turbidity is lower from May through November (72 28 to 97 milligrams per liter [mg/L] suspended sediment concentration) and increases 29 between December and March (143 to 259 mg/L) (USGS 2022). Increases in turbidity 30 associated with Project-related in-water excavation would be expected to result in a 31 turbidity plume in the area immediately surrounding the excavation, but typically settle 32 out of the water column within a short distance downstream. Based on previous 33 experience with similar projects, the increase in turbidity resulting from in-water 34 excavation is expected to remain within the normal range for the highly variable turbidity 35 levels that naturally occur in the Sacramento River.
- 36 In-water work would temporarily increase turbidity to the aquatic environment
- immediately surrounding the pipeline removal location. Increases in turbidity may result
- in physical effects that adversely affect habitat and temporary suspension of sediments,
- 39 organic matter, or contaminated constituents contained within the sediments could be
- 40 introduced into the water column. Large-scale increases of organic matter within a water

- 1 column, usually associated with fine sediments, such as silts and clays, may increase
- 2 dissolved nutrient concentrations, resulting in increased algal blooms and decreased
- 3 dissolved oxygen when the suspended sediments are anoxic or have a high chemical
- 4 oxygen demand.

5 Special-status fish species may use the Project area as a migration corridor; however,

- 6 the Project area does not support suitable spawning habitat and is not expected to
- 7 impact spawning populations of special-status fish. Because special-status fish species
- 8 may use the Project area as a migration corridor and thus could be adversely impacted,
- 9 the Project's in-water work window from June 1 to October 31 will avoid both
- 10 disturbance during peak fish migration and overall species impacts that would contribute
- 11 to diminished spawning success. Implementation of **MM BIO-5** through **MM BIO-7**
- would reduce impacts to less than significant levels by requiring environmental training
- 13 for all Project personnel, having biological monitors present during all in-water work to
- 14 monitor turbidity levels and recommend the use of a turbidity curtain, if determined to be 15 necessary, to be deployed at the in-water work sites to minimize the effects of increased
- 16 turbidity to surrounding areas.
- 17 **MM BIO-5 Environmental Training Program.** An environmental training program 18 shall be developed and presented by a qualified biologist, approved by CSLC. 19 All contractors and employees involved with the Project shall be required to 20 attend the training program prior to work on the Project. At a minimum, the 21 program shall cover special-status species that could occur on the site, their 22 distribution, identification characteristics, sensitivity to human activities, legal 23 protection, penalties for violation of state and federal laws, reporting 24 requirements, and required Project avoidance, minimization, and mitigation 25 measures.
- 26 MM BIO-6 Biological Monitoring. A gualified biological monitor, approved by CSLC 27 staff, shall survey the onshore work area for sensitive species or other wildlife 28 that may be present no more than 24 hours prior to the commencement of 29 Project activities. In addition, the biological monitor shall monitor Project 30 activities within surface water and sensitive habitats, and other activities that 31 have the potential to impact special-status species on a daily basis once 32 Project activity begins. If at any time during Project activities any special-33 status wildlife species are observed within the Project area, work around the 34 animal's immediate area shall be stopped or work shall be redirected to an 35 area within the Project area that would not impact these species until the 36 animal is relocated by a qualified biologist. Listed species would be allowed to 37 leave of their own volition, unless immediate action is required to avoid injury or death. Should any listed species require relocation, a qualified biologist 38 39 shall relocate the species outside of work area barriers and notify USFWS or 40 CDFW.. Work would resume once the animal is clear of the work area. In the

- unlikely event a special-status species is injured or killed by Project-related
 activities, the biological monitor would stop work and notify CSLC and consult
 with the appropriate agencies to resolve the impact prior to re-starting work in
 the area.
- 5 **MM BIO-7 Turbidity Monitoring Plan.** PG&E shall implement a Turbidity Monitoring 6 Plan during all in-water work to ensure that turbidity levels upstream and 7 downstream of the Project area are compliant with regulatory requirements. A 8 CSLC-approved environmental monitor shall be present during in-water work 9 to regularly monitor turbidity levels upstream and downstream of in-water work activities. If the results of the turbidity monitoring plan detect a Project-10 11 related increase in turbidity that exceeds the allowable thresholds for 12 increased turbidity, as defined by regulatory permits, corrective measures will 13 be implemented. Corrective measures may include the use of a turbidity 14 curtain or other sediment control devices, alteration to the timing and duration 15 of in-water work and excavation, or minor modifications in methodology that 16 result in a reduction of in-water excavation.
- 17 Valley Elderberry Longhorn Beetle. Vegetation removal activities during Phase 2 could 18 impact VELB, if they are present in the Project area. VELB was not observed during 19 biological surveys; however, two host plants, blue elderberry shrubs, were mapped 20 within the Project area and at least one blue elderberry shrub occurs on the existing 21 pipeline alignment and will need to be removed during the decommissioning phase of 22 the Project. The shrub had stems greater than 1 inch in diameter and would be 23 considered potential VELB habitat located within riparian habitat. Implementation of MM 24 BIO-8 through MM BIO-10 are consistent with the PG&E MRHCP and would reduce 25 impacts to less than significant levels by requiring environmental training for all Project personnel, identifying blue elderberry shrubs in the Project area and creating work 26 27 exclusion zones, avoiding the removal of blue elderberry shrubs where feasible, and 28 implementation of MRHCP Conservation Strategies.
- MM BIO-8 Valley Elderberry Longhorn Beetle Training. All personnel, including
 PG&E employees and contractors, who are likely to encounter blue elderberry
 plants or VELB, especially during vegetation removal activities, are required
 to receive training on VELB. A qualified biologist, approved by CSLC staff,
 shall provide training to all contractors prior to the start of work on the Project.
- MM BIO-9 Valley Elderberry Longhorn Beetle Habitat Avoidance. When ground disturbing activities will be implemented within 20 feet of blue elderberry, a
 qualified biologist, approved by CSLC staff, will identify a work exclusion zone
 (i.e., 5 to 20 feet of the dripline of all blue elderberry shrubs), with pin flagging
 or other appropriate means, within which ground disturbance, tree felling, and
 equipment and vehicle operation will be avoided or minimized. Except for cut

stump treatment of removed trees (non-elderberry), herbicides will not be
 used within this zone. When performing vegetation maintenance work in
 compliance with Public Resources Code Sections 4291–4293, pruning, rather
 than removal of blue elderberry plants, will be performed where feasible.

5 MM BIO-10 Blue Elderberry Shrub Removal Documentation and Conservation. 6 Permanent impacts due to blue elderberry shrub removal will be overseen 7 and documented by a gualified biologist, approved by CSLC, using the PG&E 8 MRHCP Valley Elderberry Longhorn Beetle Habitat Impact Report Field 9 Form. Removal of blue elderberry shrubs during Project activities will be included in the MRHCP annual report for the purposes of PG&E's regional 10 11 impact and mitigation tracking for VELB. Compensatory mitigation is provided 12 for permanent impacts to the VELB in accordance with the MRHCP 13 Conservation Strategies.

14 Western Red Bat. Large trees, such as cottonwood and sycamore, occurring in the 15 riparian corridor adjacent to the Project area may provide habitat for roosting bats, 16 including western red bat. Construction disturbance during vegetation removal and 17 ground clearing during the Phase 2 decommissioning activities could impact a maternal 18 roosting colony, if present. Although the work may be conducted during the maternal 19 roosting season (May through August), it is scheduled to occur only during daylight 20 hours when roosting bats are less sensitive to noise impacts. Additionally, vegetation 21 removal consists of California grape and Himalayan blackberry vines, small trees and 22 shrubs that do not provide suitable roosting habitat for bats and the Project would not 23 temporarily or permanently remove or destroy any potential roosting habitat. Therefore, 24 Project impacts would be less than significant.

25 b) Have a substantial adverse effect on any riparian habitat or other sensitive

natural community identified in local or regional plans, policies, regulations or by
 the California Department of Fish and Wildlife or U.S. Fish and Wildlife Service?

28 Less than Significant with Mitigation

29 <u>Phase 1</u>

- 30 Proposed ground disturbance and vegetation removal associated with Phase 1 would
- be limited to agricultural and developed areas (Figure 3.4-1). Riparian habitat or other
- 32 sensitive natural communities would not be directly affected during Phase 1. In addition,
- 33 **MM HAZ-2** would reduce the likelihood of impacts from inadvertent releases of drilling
- 34 fluids to riparian or riverine habitats to less than significant.; therefore, impacts would be
- 35 less than significant.

1 <u>Phase 2</u>

- 2 The Project will result in temporary impacts to 0.07 acre of vegetation, consisting of 0.02
- 3 acre of Great Valley willow scrub community and 0.05 acre of Great Valley mixed
- 4 riparian community, on the banks of the Sacramento River for pipeline decommissioning
- 5 and removal. These communities within the Project area are not sensitive natural
- 6 communities but are considered riparian habitat. A narrow band of riparian vegetation
- 7 occurs along the west bank of the Sacramento River at the pipeline crossing location.
- 8 Vegetation, primarily consisting of vines, shrubs, and small trees, will need to be cleared
- 9 for equipment access and removal of the decommissioned pipeline on the west bank of
- 10 the Sacramento River. One small tree will also need to be removed from the east bank.
- 11 Tree removal will include riparian species such as boxelder, Northern California black
- 12 walnut, and blue elderberry. No oak trees occur within the excavation footprint or are
- 13 planned for removal.
- 14 Implementation of **MM BIO-11** would require the preparation of a Project-specific Site
- 15 Restoration Plan to restore the temporary impact to riparian habitat to pre-Project

16 conditions and reduce potential impacts due to vegetation removal to less than

- 17 significant
- 18 **MM BIO-11: Site Restoration Plan.** A Site Restoration Plan will be developed that
- 19 will include the replacement of vegetation removed for completion of the
- 20 Project, subject to approval by levee authorities for consistency with
- 21 vegetation allowed to grow within an adopted plan of flood control. A Site
- 22 Restoration Plan shall provide for restoration of the site to pre-existing
- conditions to the extent feasible and establish performance criteria and
 monitoring to ensure restoration to pre-Project conditions. If replacement of
- large woody vegetation is restricted onsite for consistency with levee authority
 requirements, offsite replacement for tree removal may be considered. The
 Site Restoration Plan shall be submitted to the CSLC for approval 30 days
 prior to the start of construction.

29 c) Have a substantial adverse effect on state or federally protected wetlands

- 30 (including, but not limited to, marsh, vernal pool, coastal, etc.) through direct 31 removal, filling, hydrological interruption, or other means?
- 32 Less than Significant with Mitigation
- 33 <u>Phase 1</u>
- 34 Proposed ground disturbance associated with Phase 1 would be limited to agricultural
- and developed areas. State or federally protected waters and wetlands would not be
- 36 directly affected. Implementation of **MM HAZ-1** would reduce the potential for impacts

- 1 resulting from spills of other hazardous materials to less than significant. Although the
- 2 likelihood of an inadvertent release of drilling fluids is low, implementation of **MM HAZ-2**
- 3 would reduce the likelihood of impacts from inadvertent releases to protected waters
- 4 and wetlands to less than significant.

5 Phase 2

- 6 Phase 2 of the Project would result in temporary impacts to up to 0.09-acre of waters of
- 7 the U.S and waters of the State and 0.11-acre of CDFW stream features. Figure 3.4-2
- 8 depicts temporary impacts to aquatic resources during Phase 2.
- 9 These are short-term, temporary impacts, and implementation of **MM BIO-11** will
- 10 restore and revegetate the site after construction is complete. In addition, **MM HYDRO-**
- 11 **1** would reduce erosion, turbidity, and sedimentation to waters and wetlands by
- 12 ensuring that water quality is protected with standard BMPs and implementation of **MM**
- 13 **HAZ-1** would reduce the potential for impacts resulting from spills of hazardous
- 14 materials to less than significant. With the implementation of these measures, the
- 15 impacts would be less than significant.

16 d) Interfere substantially with the movement of any native resident or migratory

17 fish or wildlife species or with established native resident or migratory wildlife

18 corridors, or impede the use of native wildlife nursery sites?

19 Less than Significant with Mitigation

- 20 <u>Phase 1</u>
- 21 Proposed ground disturbance associated with Phase 1 would be limited to agricultural
- and developed areas that are characterized by open spaces and do not provide
- 23 preferred movement corridors due to their lack of cover. Heavy equipment and staging
- areas would be limited to the upland areas of the Project footprint, which would allow
- 25 wildlife to avoid work activities by transiting around the Project area in adjacent riparian
- 26 habitat corridors. Riparian or riverine habitats would not be affected by Phase 1
- activities. Work would not be conducted at night when most mammal movement occurs.
- Therefore, no impact to other fish or wildlife movement would occur during Phase 1.

29 <u>Phase 2</u>

- 30 Impacts to potential daily or seasonal migrations may occur due to ground disturbance
- 31 within GGS modeled habitat and WPT aquatic habitat, but not result in permanent
- 32 impacts or loss of habitat. **MM BIO-3** would be implemented to ensure GGS are not
- directly impacted, and habitat is avoided to the extent practicable. Implementation of
- 34 **MM BIO-4** would ensure WPT does not become trapped within work areas and if found

- 1 during work activities, is relocated to the nearest location with suitable habitat. With the
- 2 implementation of these measures, the impact would be less than significant. In
- addition, implementation of **MM BIO-3** is consistent with the PG&E MRHCP and will
- 4 reduce impacts to less than significant levels.
- 5 VELB has an active adult period from mid-March to June; outside of those months, the
- 6 species larvae is isolated within the blue elderberry host plant. Vegetation removal
- 7 associated with Phase 2 activities could occur as early as June and may overlap with
- 8 late emergent VELB. Implementation of **MM BIO-8** through **MM BIO-10** will ensure
- 9 VELB habitat is avoided outside of the designated impact areas, and where habitat is
- 10 impacted it will be compensated for through PG&E MRHCP. With the implementation of
- 11 these measures, the impacts would be less than significant.
- 12 Implementation of Phase 2 of the Project may result in short-term temporary impacts to
- 13 the special-status and native fish migrations in the Sacramento River. Decommissioning
- 14 activities within the Sacramento River would be conducted during the agency-approved
- 15 aquatic work window (June 1 to October 31) when anadromous and resident migratory
- 16 fish are unlikely to be present. In addition, in-water work activities would occupy a small
- portion of the 240-foot pipeline removal crossing at any one time, such that fish would
 have free passage during Project activities. Due to the short-term nature of the Project
- have free passage during Project activities. Due to the short-term nature of the Project
- and with implementation of **MM BIO-5** through **MM BIO-7**, as well as work within the
- agency-approved work window, fish migration impacts would be less than significant.

e) Conflict with any local policies or ordinances protecting biological resources, such as a tree preservation policy or ordinance?

23 Less than Significant with Mitigation

24 Phases 1 and 2

- 25 Colusa County and Sutter County General Plan Policies seek to protect wetlands,
- 26 riparian vegetation, oak woodlands, wildlife corridors, special-status species habitat,
- and other natural habitats. As discussed under questions a) through d), above, the
- 28 Project has the potential to adversely impact terrestrial and aquatic sensitive habitats
- and to potentially impact other sensitive terrestrial and aquatic wildlife. Implementation
- 30 of **MM BIO-1** through **MM BIO-11** would provide Project planning, surveys, and
- 31 monitoring to minimize and avoid Project impacts to wildlife and native habitats, which
- 32 would also meet the intent of the relevant local government goals, objectives, and
- 33 policies. With the implementation of these measures, the impact would be less than
- 34 significant.

1 f) Conflict with the provisions of an adopted Habitat Conservation Plan, Natural

2 Community Conservation Plan, or other approved local, regional, or State habitat 3 conservation plan?

4 Less than Significant with Mitigation

5 Phases 1 and 2

6 The Project activities in both Sutter and Colusa counties would be covered in the

7 MRHCP. The MRHCP shows modeled habitat for two species in the Project area: the

8 VELB and GGS. Implementation of MM BIO-3, MM BIO-8, MM BIO-9 and MM BIO-10

- 9 would ensure that Project avoidance of these species is consistent with the MRHCP
- 10 and would reduce Project impacts to less than significant. In addition, consistent with
- 11 implementation practices of the MRHCP, standard field protocols would be
- 12 implemented, where practicable, for all PG&E O&M Projects because they are effective
- 13 in reducing impacts to covered species. These measures are considered to be
- 14 practicable where physically possible and not conflicting with other regulatory

15 obligations or safety considerations. A list of field protocols can be found in the PG&E

16 MRHCP and Appendix E (ICF 2020). Therefore, the Project would not be in conflict with

17 these or any other HCPs.

18 3.4.4 Mitigation Summary

- 19 Implementation of the following MMs would reduce the potential for Project-related20 impacts to biological resources to less than significant.
- MM BIO-1: Swainson's Hawk Nesting Season Avoidance or Pre-Construction
 Surveys
- MM BIO-2: Nesting Bird Season Avoidance or Pre-Construction Surveys
- MM BIO-3: Giant Gartersnake Work Window and Pre-Construction Surveys
- MM BIO-4: Western Pond Turtle Pre-Construction Surveys
- MM BIO-5: Environmental Training Program
- MM BIO-6: Biological Monitoring
- MM BIO-7: Turbidity Monitoring Plan
- MM BIO-8: Valley Elderberry Longhorn Beetle Training
- MM BIO-9: Valley Elderberry Longhorn Beetle Habitat Avoidance
- MM BIO-10: Blue Elderberry Shrub Removal Documentation and Conservation
- 32 MM BIO-11: Site Restoration Plan
- MM HAZ-1: Project Work and Safety Plan

- 1 MM HAZ-2: Inadvertent Release Contingency Plan
- 2 MM HYDRO-1: Stormwater Pollution Prevention Plan

1 3.5 CULTURAL RESOURCES

CULTURAL RESOURCES- Would the project:	Potentially Significant Impact	Less Than Significant with Mitigation	Less Than Significant Impact	No Impact
a) Cause a substantial adverse change in the significance of a historical resource pursuant to Section 15064.5?			\boxtimes	
b) Cause a substantial adverse change in the significance of an archaeological resource pursuant to Section 15064.5?		\boxtimes		
c) Disturb any human remains, including those interred outside of formal cemeteries?		\boxtimes		

2 **3.5.1 Environmental Setting**

3 3.5.1.1 Precontact Context

- 4 There is no single chronology that encompasses the entire precontact record of the
- 5 Central Valley; however, a generalized cultural sequence collaborated by Rosenthal et
- 6 al. (2007) includes the Paleo-Indian Period (13,500 to 10,500 calibrated Before Present
- 7 [cal BP]), Lower Archaic Period (10,500 to 7,500 cal BP), Middle Archaic Period (7,500
- 8 to 2,500 cal BP), Upper Archaic Period (2,500 cal BP to calibrated Anno Domini [cal AD]
- 9 1000), and Emergent Period (cal AD 1000 to Historic).
- 10 Paleo-Indian Period (13,500 BP to 10,500 cal BP). Evidence of this period comes
- 11 from scattered surface locations in the southern portion of the Great Valley basin.
- 12 People during this period operated in small mobile groups with low population densities.
- 13 The dating of projectile points and analysis of obsidian artifacts from the Witt site (CA-
- 14 KIN-32) suggest that these small groups crossed very large subsistence areas with
- 15 extensive foraging ranges. This evidence indicates that wide ranging expeditions to
- 16 distant areas were made for trade or direct procurement of obsidian sources from Napa
- 17 Valley and near Tulare Lake (Rosenthal et al. 2007).

18 Lower Archaic Period (10,500 BP to 7,500 cal BP). The Lower Archaic Period is

- 19 characterized by isolated finds of stemmed points (like Borax Lake, Lake Mojave, Silver
- 20 Lake, and Pinto wide stem types), stone crescents, and other distinctive, formalized,
- 21 flaked stone artifacts (Rosenthal et al. 2007). Such artifacts were found in the
- 22 Sacramento Valley as an isolated crescent on an ancient alluvial fan, further south at
- the Buena Vista Lake Site (CA-KER-116), and the shorelines of Tulare Lake at the Witt
- 24 Site. In the foothills of the Sierra Nevada and Coast Ranges, Lower Archaic sites exhibit
- milling equipment such as handstones, milling slabs, and various cobble core tools that
- suggest an increased reliance on seasonal plant resources (Rosenthal et al. 2007).

- 1 Middle Archaic Period (7,500 BP to 2,500 cal BP). The Middle Archaic climate was
- 2 characterized by warmer and drier conditions facilitating the reduction or complete
- 3 desiccation of lakes in the Central Valley. This period is categorized by notched,
- 4 stemmed, thick-leaf, and narrow concave base projectile points, groundstone, pottery,
- twined basketry, basketry awls, and polished stone plummets (Rosenthal et al. 2007).
 During this period, the Windmiller Pattern burial mounds appear suggesting permanent,
- 7 year-round habitation sites (Rosenthal et al. 2007). The fauna and flora remains from
- 8 this period indicate the use of marshes, grasslands, and riverine forests of the valley
- 9 region (Rosenthal et al. 2007).
- 10 Upper Archaic Period (2,500 cal BP to cal AD 1,000). Specialized technologies
- 11 appeared during the Upper Archaic Period such as bone tools and implements, the
- 12 production of shell beads and ornaments, and ceremonial obsidian blades. A large
- amount of obsidian was obtained from the eastern side of the Sierra Nevada, and
- 14 lanceolate-shaped bifaces were widely traded (Rosenthal et al. 2007). Artifact
- 15 assemblages from the period include temporally diagnostic forms of beads (Olivella)
- and ornaments (Haliotis), charm stones (often found cached), cobble mortars, chisel-
- 17 ended pestles, and dart points. Other diagnostic artifacts include a wide array of bone
- tools including awls, fish spears, saws, and flake tools. Populations were characterized
 by geographically complex sociopolitical organizations as evident from archaeological
- 20 burial data (e.g., contrasting burial postures), artifact styles, and other items of material
- 20 burlar data (e.g., contrasting burlar postures), artifact styles, and other 21 culture (Rosenthal et al. 2007).
- 22 **Emergent Period (cal AD 1,000 to Historic)**. The Emergent Period is characterized by 23 the appearance of bow and arrow technology, the rise of wealth-linked social status, the 24 specialization of bead manufacturing, and increased social complexity as indicated by 25 increased variation in burial types and furnishings (Rosenthal et al. 2007). This period is 26 also marked by the importance of fish and plant resources, and the use of the mortar 27 and pestle. Archaeological deposits from this period have yielded diverse subsistence 28 resources such as fish bone, various mammal and bird remains, and plant resources 29 such as acorn, pine nut, and manzanita. Artifact assemblages are characterized by 30 small corner-notched and side-notched projectile points, Olivella lipped and clam disc 31 beads and bead drills, magnesite cylinders, hopper mortars, pottery, clay balls, and 32 village sites with house pits (Rosenthal et al. 2007).
- 33 3.5.1.2 Regional Historical Context
- 34 Spanish exploration of the Central Valley did not begin until the late 1700s, and the
- 35 eastern edges of the Central Valley and the Sierra Nevada were not explored until the
- 36 early 1800s. In 1808, Gabriel Moraga explored the Mokelumne, Cosumnes, and
- 37 American Rivers, passing near modern-day Folsom (Beck and Haase 1974).
- 38 Subsequent exploration of the area is credited to individuals such as Jedediah Smith,
- 39 Ewing Young, Joseph Walker, John Fremont, and Christopher "Kit" Carson, who soon

- 1 followed Smith. In 1844, Fremont crossed the Sierra Nevada near Lake Tahoe and
- 2 descended the west slope in proximity to the American River, which he eventually
- 3 followed to Sutter's Fort. Early explorers were soon followed by groups of Euro-
- 4 American immigrants moving west.

5 The discovery of gold at Sutter's Mill in Coloma in 1848 caused a dramatic alteration of 6 both Native American and Euro-American cultural patterns in California. Euro-American 7 immigration continued through the latter half of the nineteenth century, driven by 8 business opportunities related to gold mining, agriculture, and ranching. Steamboats 9 began traveling the Feather and Sacramento Rivers by the 1850s, though excessive 10 hydraulic mining and logging made navigating the rivers dangerous by the 1860s. In 11 1884, a court order curtailed the hydraulic mining activities to protect navigable 12 channels, and by the early 20th century, dredging became a major industry. To further 13 combat the risk of flooding in a region with constantly increasing populations, dredged 14 sediments were used to erect a system of levees along major rivers, including the 15 Sacramento River.

- 16 The Western Pacific Railroad began operating in Colusa County in 1904. Joined by the
- 17 Northern Electric Railroad in 1906 and later the Southern Pacific and Sacramento
- 18 Northern Railroads through switching agreements, railroads soon supplanted
- 19 steamboats for regional transportation, supporting the growth of a farming and ranching
- 20 economy in the upper Sacramento Valley. Railroads, in turn, faced financial hardship
- during the Great Depression and the general decline in demand following the end of
 World War II as well as competition from trucking. Rail service was steadily reduced in
- 22 World War II as well as competition from trucking. Rail service was steadily reduced in 23 response to this reduced demand, and railroads have been largely replaced by the
- 24 highway system today (Stantec 2022).
- Mexican land grants brought permanent Euro-American settlers to the area in the midnineteenth century. In 1841, Johann Sutter established a large ranch south of Yuba City
 and began to range large numbers of cattle and horses throughout the area. Initially,
 Sutter's was the only residence, but settlements were established in Grimes and
- 29 Nicolaus shortly thereafter (Doty 1964).
- 30 Jack Robinson, or Jack Donagree, settled just south of present-day Meridian in 1849
- 31 (Doty 1964). The settlement at present-day Meridian was originally called Keokuk. After
- 32 J.F. Fouts established a post office and ferry crossing in Meridian in 1857, the town
- 33 came to be called Fouts Ferry. The name was permanently changed to Meridian after
- the United States Public Land Survey System established the Mount Diablo Meridian,
- 35 which crosses just east of the town (Doty 1964).
- 36 The 1853 General Land Office (GLO) plat map depicts the Project area west of the
- 37 Sacramento River as undeveloped land in unsectioned portions of the Jimeno Rancho.
- 38 On the east side of the river, structures in Meridian and the "Fouts Ferry" crossing are

- 1 present south of the Project area prior to 1853 (Bureau of Land Management 2021).
- 2 The GLO maps do not depict any other development within or immediately adjacent to
- 3 the Project area.

4 Historic topographic maps from 1888 and 1891 depict a small number of structures

- 5 within Meridian as well as an unnamed road following the approximate alignment of
- 6 present-day SR 20. A ferry crossing is noted in 1912 near the current SR 20 bridge
- 7 location, and a road is present along the east bank of the Sacramento River within the
- 8 Project area. The 1895 topographic map depicts extensive wetlands immediately east of
- 9 the Project area. The 1912 topographic map continues to show wetlands east of the
- 10 Project area. By 1912, urban development within Meridian expanded to include
- 11 additional roads and structures.
- 12 The Sacramento River channel appears to have been generally stable from 1888 to the
- 13 present and is depicted in the same location on all available topographic maps. Levees
- 14 are visible on the 1912 topographic map but are not clearly depicted until 1952, when
- 15 improved levee crest roads are also present.
- 16 3.5.1.3 Cultural Resources Surveys
- 17 Archaeologists conducted intensive pedestrian surveys of the Project area and 100-foot
- 18 buffer around proposed excavation, staging, and laydown areas on August 13, 2020,
- and September 7, 2021. The field surveys were conducted by walking parallel transects
- spaced at 10 to 49 feet. All exposed soils, including the edges of paved areas, rodent
- spoils, and other areas of recent disturbance, were examined for evidence of precontact
- or historic-period cultural resources, including any evidence of buried cultural deposits.
- Ground visibility varied from 0 to 100 percent with gravel, asphalt, and vegetation
 accounting for areas of lesser visibility. Recent agricultural tilling, vegetation
- 24 accounting for areas of lesser visibility. Recent agricultural tilling, vegetation
 25 management, and rodent burrows provided sufficient opportunities for acil access
- 25 management, and rodent burrows provided sufficient opportunities for soil assessment 26 (Stantos 2022)
- 26 (Stantec 2022).
- 27 The entire survey area east of the river has been previously disturbed by levee and road
- construction and maintenance, the installation of existing buried utilities, and the
- construction of an approximately 15-foot-wide irrigation channel along the north side of
- 30 Alameda Street. Rodent burrows were common in the survey area west of the river, and
- 31 all spoils were spread and carefully examined in addition to regular trowel scrapes taken
- 32 where grass and other vegetation was present. No evidence of new cultural resources
- or buried deposits was observed in or around the Project area (Stantec 2022).
- 34 In 2020, archaeologists completed a cultural resources inventory for the proposed
- 35 PG&E Colusa Junction #1 60 kV (Towers A005/111 and A005/112) Mast Tower
- 36 Replacement Project, which is immediately adjacent to the current Project area (Meyer
- and Izzi 2020). During the inventory, two exploratory core samples were collected

- 1 immediately south of the current Project area on the west side of the Sacramento River
- 2 and a buried archaeological site sensitivity assessment was prepared.
- 3 Archaeologists used the core samples to prepare a buried archaeological site sensitivity
- 4 analysis to assess the likelihood of the presence of and potential for encountering
- 5 subsurface cultural resource deposits during Project construction. For the analysis, the
- 6 concept of sensitivity applies to the potential for soils to contain buried cultural
- 7 resources. For example, an area with a high potential to contain buried resources is
- 8 considered to have a high sensitivity while an area with little to no potential to contain
- 9 buried resources has low sensitivity.
- 10 Precontact or historic-period archaeological materials were not identified in recovered
- 11 core samples, and no evidence of buried soils suggesting the presence of formerly
- 12 stable landforms were identified. Observed materials were determined to have been
- 13 deposited within a formerly active channel of the Sacramento River where encountering
- 14 intact precontact archaeological materials is highly unlikely due to the dynamic nature of
- 15 the environment. For these reasons, the sensitivity for the presence of buried
- 16 archaeological sites should be considered low and further archaeological investigations
- 17 are not recommended (Meyer and Izzi 2020).
- 18 3.5.1.4 Records Search Results

19 An initial records search was conducted on August 12, 2020, using PG&E's Confidential 20 Cultural Resources Database (CCRD). A supplemental records search was performed 21 through the CCRD on August 6, 2021. The National Register of Historic Places (NRHP) 22 and the California Register of Historical Resources (CRHR) were also reviewed. The records search did not identify any previously recorded resources within the Project 23 24 area. In January 2021, an archeological historian recorded the Colusa Junction #1 60 25 kV Transmission Line, a segment of the Reclamation District (RD) 0070 and RD 1660 26 Sutter Basin North Levee System, and a segment of the Sacramento River West Bank 27 Levee System within the Project area in support of the proposed PG&E Colusa Junction 28 #1 60 kV (Towers A005/111 and A005/112) Mast Tower Replacement Project (Allen 29 2021). Six built environment resources were identified within 0.25-mile of the Project 30 area. Table 3.5-1 lists and describes all previously recorded cultural resources.

Table 3.5-1. Summary of Previously Recorded Cultural Resources within the
Project Disturbance Areas and Buffer

Primary Site Number	Description	Location
P-51-000098	The Meridian Depot, 1213 Third Street	Outside Project disturbance area
P-06-000565	Site of Former Residential Structures, 7831 SR 20	Outside Project disturbance area
-	Residential Structure, 1181 Third Street	Outside Project disturbance area
-	Residential Structure, 1180 Fourth Street	Outside Project disturbance area
-	Residential Structure, 1185 Fourth Street	Outside Project disturbance area
-	Residential Structure, 16028 Bridge Street	Outside Project disturbance area
-	Colusa Junction #1 60 kV Transmission Line	Within Project disturbance area
-	RD 0070 and RD 1660 Sutter Basin North Levee System (segment)	Within Project disturbance area
-	Sacramento River West Bank Levee System (segment)	Within Project disturbance area

Source: Stantec 2022

1 **3.5.2 Regulatory Setting**

- 2 Federal and state laws and regulations pertaining to cultural resources and relevant to
- 3 the Project are identified in Appendix A. Local policies applicable to the Project with

4 respect to cultural resources are identified in Appendix B.

5 3.5.3 Impact Analysis

a) Cause a substantial adverse change in the significance of a historical resource pursuant to § 15064.5?

8 Less than Significant

9 Phases 1 and 2

- 10 The proposed Project would impact approximately 5,845 square feet of a segment of
- 11 the Sacramento River West Bank Levee System and 2,062 square feet of a segment of
- 12 the RD 0070 and RD 1660 Sutter Basin North Levee System. The Sacramento River

- 1 West Bank Levee System was initially developed in the late nineteenth and early
- 2 twentieth centuries as part of early reclamation efforts, and the RD 0070 and RD 1660
- 3 Sutter Basin North Levee System was initially constructed by RD 0070 and RD 1660 in
- 4 the early twentieth century as part of the initial agricultural reclamation of the North
- 5 Sutter Basin. Both levees were modified and enlarged by the ACOE in the 1940s and
- 6 1950s as part of the Sacramento River Flood Control Project (SRFCP).
- 7 For the purposes of this Project, both levees are assumed eligible for listing on the
- 8 NRHP / CRHR under Criterion A/1 for their association with the SRFCP within the
- 9 context of flood control and thus qualify as historical resources under CEQA.
- 10 Phase 1 of the Project would install a new 4-inch-diameter pipeline using HDD
- 11 techniques underneath both levee segments at a depth of approximately 90 feet below
- 12 the current ground surface. A tie-in trench on the segment of the Sacramento River
- 13 West Bank Levee System would impact approximately 23 square feet and a portion of a
- bell hole would impact approximately 29 square feet of the segment of the RD 0070 and
- 15 RD 1660 Sutter Basin North Levee System.
- 16 Once Phase 1 of the Project is complete, Phase 2 would impact 5,822 square feet of
- 17 the segment of the Sacramento River West Bank Levee System and 2,033 square feet
- 18 of the segment of the RD 0070 and RD 1660 Sutter Basin North Levee System to
- 19 accommodate removal of the existing pipelines and concrete valve boxes. All
- 20 excavation is proposed to be restricted to the existing pipeline corridors and valve box
- footprints. Once Phases 1 and 2 are complete, the Project excavation areas would be
- 22 backfilled with native soils, in accordance with permit conditions, and restored to pre-
- 23 Project contours and conditions.
- The topography of these resources within the Project area has already been previously impacted by ground disturbance related to the existing pipelines and valve boxes and levee maintenance. Therefore, the Project would not cause destruction or damage to these resources, nor change their function or design. No change in setting would occur, as both resources will be returned to their pre-Project status. Finally, the Project would not result in the sale or neglect of a historic property.
- 30 The Colusa Junction #1 60 kV Transmission Line is not eligible for listing on the NRHP
- or the CRHR because of a lack of significance under any of the criteria and a lack of
- 32 physical integrity. Thus, this resource does not qualify as a historical resource under
- 33 CEQA.
- 34 A segment of the transmission line crosses over an existing private driveway that would
- 35 be used to access the Project's west work areas. One transmission pole is located
- 36 adjacent to the west side of the access route; however, no ground-based structures or
- 37 features associated with the line are in areas of planned ground disturbance. Project

- 1 activities are not expected to impact the transmission line; therefore, impacts would be
- 2 less than significant.

b) Cause a substantial adverse change in the significance of an archaeological resource pursuant to § 15064.5?

5 Less than Significant with Mitigation

6 Phases 1 and 2

- 7 No archeological resources were identified in proximity to the Project area. The buried 8 archaeological site sensitivity assessment did not identify precontact or historic-period 9 archaeological materials in recovered core samples, and no evidence of buried soils 10 suggesting the presence of formerly stable landforms were identified. Observed 11 materials were determined to have been deposited within a formerly active channel of 12 the Sacramento River, where encountering intact precontact archaeological materials is 13 highly unlikely due to the dynamic nature of the environment. For these reasons, it was determined that the sensitivity for the presence of buried archaeological sites should be 14 15 considered low (Meyer and Izzi 2020).
- However, archaeological resources may still be discovered during Project activities.
 MM-CUL-1/TCR-1 through MM-CUL-4/TCR-5 would ensure that in the event of an
 accidental discovery, further disturbance would halt until the resource had been
 appropriately assessed and treated, if necessary. With the implementation of these
 measures, impacts to archeological resources would be less than significant.

21 MM CUL-1/TCR-1: Cultural and Tribal Cultural Resources Awareness Training.

- 22 Prior to Project implementation, a consultant and construction-worker cultural 23 and tribal cultural resources awareness training program for all personnel 24 involved in Project implementation shall be developed in coordination with the 25 PG&E Cultural Resource Specialist (CRS), the qualified on-site 26 archaeologists and consulting Native American tribe, Yocha Dehe Wintun 27 Nation. The training will be conducted by the Project archaeologist and Tribal 28 Representative(s) and must be provided to all Project employees, contractors, 29 subcontractors, and other workers prior to their involvement in any ground 30 disturbing activities, with subsequent training sessions to accommodate new 31 personnel becoming involved in the Project. Evidence of compliance with this 32 mitigation measure shall be documented within pre-Project compliance 33 documentation materials prior to Phase 1 and Phase 2 mobilizations.
- The purpose of the training will be to educate on-site construction personnel
 as to the sensitivity of archaeological and tribal cultural resources in the
 Project area, including understanding the difference between non-Native

1 archaeological resources (cultural resources) and resources that are Native 2 American in nature (tribal cultural resources). The training will also cover the 3 requirements of the plan identified in MM CUL-2/TCR-2, including the 4 possibility of exposing cultural or tribal cultural resources, guidance on 5 recognizing such resources, and direction on procedures if a potential 6 resource is encountered. PG&E will instruct all Project personnel that 7 touching, collecting, or removing cultural materials from the property is strictly 8 prohibited. The program will also underscore the requirement for 9 confidentiality and culturally appropriate treatment of any find of significance 10 to Native Americans, consistent with Native American tribal values and 11 customs.

- 12 The training shall include, at a minimum:
- A brief overview of the cultural sensitivity of the Project site and surrounding area;
- 15 What resources could potentially be identified during ground disturbance;
- The protocols that apply in the event unanticipated cultural or tribal cultural
 resources are identified, including who to contact and appropriate
 avoidance measures until the find(s) can be properly evaluated;
- 19 Consequences in the event of noncompliance; and,
- 20 o Safety procedures when working with monitors.

21 MM CUL-2/TCR-2: Cultural and Tribal Cultural Resources Management and 22 Treatment Plan (CRMTP). Prior to implementation of Phase 1 and Phase 2 23 activities, PG&E shall develop a comprehensive Cultural Resources 24 Management and Treatment Plan (CRMTP) for review and concurrence by 25 CSLC staff and the consulting tribe(s). No tribal cultural resources shall be 26 collected, relocated, or otherwise impacted until the approved CRMTP is in 27 place. The purpose of the CRMTP is to describe the procedures and 28 requirements for protection and treatment of both non-Native American 29 archaeological or historic resources and tribal cultural resources that may be 30 discovered during Project implementation. The CRMTP shall be provided to 31 the CSLC and representatives from the consulting tribe (Yocha Dehe Wintun 32 Nation) for review and concurrence at least 45 days before the start of 33 construction. The Applicant shall fully carry out, implement, and comply with 34 the CRMTP throughout all phases of construction.

1 The CRMTP shall include at a minimum: 2 A description of the roles and responsibilities of cultural resources 3 personnel, including the PG&E Cultural Resource Specialist (CRS), the 4 gualified on-site archaeologists, and Tribal Representatives (who may also 5 be monitors), and the reporting relationships with Project construction 6 management, including lines of communication and notification 7 procedures; 8 Description of how the monitoring shall occur and the frequency of 9 monitoring, consistent with the recommendations submitted by the 10 consulting tribe during consultation on the Project (pursuant to Public 11 Resources Code Sections 21080.3.2 and 21082.3) and reflected in the 12 criteria listed in these mitigation measures; 13 Description of what resources may be inadvertently encountered; 14 Description of procedures for halting work on the site, establishment of 15 buffer zones around potential finds, and notification procedures; 16 Description of the respective authorities of the PG&E CRS, on-site 17 archaeologist, and Tribal Representative(s) to evaluate and determine 18 significance of discoveries, and authority to determine appropriate 19 treatment, depending on whether the discovery is Native American in 20 nature; 21 Provisions for treatment of tribal cultural resources consistent with MM 22 TCR-6 (Treatment of Tribal Cultural Resources) and the recommended 23 treatment protocols submitted by the consulting tribes during consultation 24 on the Project (pursuant to Public Resources Code Sections 21080.3.2 25 and 21082.3); 26 • Provisions for the culturally appropriate handling of tribal cultural 27 resources, if avoidance is infeasible, including procedures for temporary 28 custody, processing materials for reburial, minimizing handling of cultural 29 materials, and development of a reburial plan and agreement for returning 30 materials to a suitable location in the Project area where they would not be 31 subject to future disturbance; 32 • Procedures for the appropriate treatment of human remains, pursuant to 33 California Health and Safety Code section 7050.5 and California Public 34 Resources Code section 5097.98, which include procedures for 35 determination of a most likely descendant by the Native American 36 Heritage Commission; 37 • A description of monitoring reporting procedures including the requirement 38 that reports resulting from the Project be filed with the Northwest

1

2

3

4

- Information Center (NWIC) and the North Central Information Center (NCIC) and copies provided to CSLC, ACOE, and the consulting tribe (Yocha Dehe Wintun Nation), consistent with their geographic affiliation, within one year of Project completion.
- 5 MM CUL-3/TCR-3: Cultural and Tribal Cultural Resources Monitoring. In 6 addition to providing the training required by MM CUL-1/TCR-1, the PG&E 7 CRS, or their on-site archaeologist, shall provide monitoring during implementation of Phase 1 and Phase 2 activities, as may be specified in the 8 9 CRMTP required by MM CUL- 2/TCR-2. The Applicant shall also retain a 10 Yocha Dehe Wintun Nation Tribal Representative, if one is available, who will 11 monitor all Project construction areas. Activities to be monitored include, but 12 are not limited to, the Phase 1 HDD bore pits excavated for the East and 13 West Work Areas as well as terrestrial trenching for both Phase 1 and Phase 14 2. The Tribal Representative(s) shall each have the authority to temporarily 15 halt or redirect construction in the event that potentially significant cultural 16 resources or tribal cultural resources are discovered during Project related 17 activities. The work stoppage or redirection shall occur to an extent sufficient 18 to ensure that the resource is protected from further impacts. Detailed 19 monitoring procedures, including criteria for increasing or decreasing 20 monitoring and the location and scope of monitoring activities agreed to by 21 both PG&E CRS designated onsite archaeologist and tribal monitor(s), will be 22 outlined in the CRMTP identified in MM CUL-2/TCR-2. The Applicant shall 23 provide a minimum two week notice to the on-site archaeologist and 24 designated representatives from the consulting tribe(s) prior to all activities 25 requiring monitoring and shall provide safe and reasonable access to the 26 Project site. The monitors, if available, shall work in collaboration with the 27 inspectors, Project managers, and other consultants hired/employed by the 28 PG&E or their Contractor.

29 MM CUL-4/TCR-5: Discovery of Previously Unknown Cultural or Tribal Cultural 30 **Resources.** If any potential tribal cultural resources, archaeological 31 resources, other cultural resources, or articulated or disarticulated human 32 remains are discovered by the Tribal Monitor(s)/designated on-site 33 archaeologist, or other Project personnel during construction activities, all 34 work shall cease within 100 feet of the find, or an agreed upon distance 35 based on the Project area and nature of the find. Work stoppage shall remain 36 in place until the Tribal Monitor, PG&E CRS and the designated on-site 37 archaeologist have jointly determined the nature of the discovery, and the 38 significance of the discovery has been determined by either the 39 archaeologist/cultural resources specialist (for cultural resources) or the Tribal 40 Monitor (for tribal cultural resources), as detailed in the CRMTP identified in 41 MM CUL-2/TCR-2. Tribal cultural resources shall not be photographed nor be

- 1 subjected to any studies beyond such inspection as may be necessary to 2 determine the nature and significance of the discovery. If the discovery is 3 confirmed as potentially significant or a tribal cultural resource, an 4 Environmentally Sensitive Area (ESA) will be established using fencing or 5 other suitable material to protect the discovery during subsequent 6 investigation. No ground-disturbing activities will be permitted within the ESA 7 until the area has been cleared for construction. The exact location of the 8 resources within the ESA must be kept confidential and measures shall be 9 taken to secure the area from site disturbance and potential vandalism.
- 10 Impacts to previously unknown significant cultural and tribal cultural resources 11 shall be avoided through preservation in place if feasible. If the on-site 12 archaeologist or Tribal Monitor, as appropriate, determines that damaging 13 effects on the cultural or tribal cultural resource can be avoided in place, then 14 work in the area may resume provided the area of the discovery remains 15 clearly marked for no disturbance. Title to all archaeological sites, historic or 16 cultural resources, and tribal cultural resources on or in the tide and 17 submerged lands of California is vested in the State and under CSLC 18 jurisdiction. The final disposition of archaeological, historical, and tribal 19 cultural resources recovered on State lands under CSLC jurisdiction must be 20 approved by the CSLC.

c) Disturb any human remains, including those interred outside of dedicated cemeteries?

23 Less than Significant with Mitigation

24 Phases 1 and 2

- 25 The Project is not expected to disturb human remains. However unlikely, unmarked 26 burials could be unearthed during subsurface construction activities and consequently 27 the Project could disturb human remains, including those interred outside formal 28 cemeteries. MM CUL-5/TCR-7 would ensure that, in the event of accidental discovery, 29 further disturbance would halt until the human remains had been appropriately 30 assessed and treatment, if necessary, approved. With the implementation of this 31 measure, the impact would be less than significant. 32 MM CUL-5/TCR-7: Unanticipated Discovery of Human Remains. If human
- 32 MM COL-5/TCR-7: Unanticipated Discovery of Human Remains. If human
 33 remains or associated grave goods (e.g., non-human funerary objects,
 34 artifacts, animals, ash or other remnants of burning ceremonies) are
 35 encountered, all ground disturbing activities shall halt within 100 feet of the
 36 discovery or other agreed upon distance based on the Project area and
 37 nature of the find; the remains will be treated with respect and dignity and in

1 2 3 4 5 6 7 8 9	keeping with all applicable laws including California Health and Safety Code section 7050.5 and California Public Resources Code section 5097.98. If representatives are not already on-site when a discovery is made, the Project Archaeologist or their designated on-site cultural resources specialist, Tribal Representative(s), the Applicant, and CSLC shall be notified immediately. The archaeologist shall contact the County Coroner within 24 hours. If human remains are determined by the County Coroner to be of Native American origin, the County Coroner shall notify the Native American Heritage Commission within 24 hours of this determination, and the Native American
10	Heritage Commission shall identify a Most Likely Descendent. No work is to
11	proceed in the discovery area until consultation is complete and procedures
12	to avoid or recover the remains have been implemented. Unless otherwise
13	required by law, the site of any reburial of Native American human remains
14	shall not be disclosed and will not be governed by public disclosure
15	requirements of the California Public Records Act, Cal. Govt. Code § 6250 et
16	seq. The reburial agreement described in the CRMTP identified in MM
17	CUL2/TCR-2 shall include specific details about temporary custody of
18	remains, reburial location, confidentiality, and recordation in the California
19	Historic Resources Inventory System.

20 3.5.4 Mitigation Summary

Implementation of the following MMs would reduce the potential for Project-relatedimpacts to cultural resources to less than significant.

- MM CUL-1/TCR-1: Cultural and Tribal Cultural Resources Awareness Training
- MM CUL-2/TCR-2: Cultural and Tribal Cultural Resources Management and Treatment Plan (CRMTP)
- MM CUL-3/TCR-3: Cultural and Tribal Cultural Resources Monitoring
- MM CUL-4/TCR-5: Discovery of Previously Unknown Cultural or Tribal Cultural Resources
- MM CUL-5/TCR-7: Unanticipated Discovery of Human Remains

1 3.6 CULTURAL RESOURCES – TRIBAL

CULTURAL RESOURCES – TRIBAL	Potentially Significant Impact	Less Than Significant with Mitigation	Less Than Significant Impact	No Impact
a) Would the project cause a substantial adverse change in the significance of a tribal cultural resource, defined in Public Resources Code section 21074 as either a site, feature, place, cultural landscape that is geographically defined in terms of the size and scope of the landscape, sacred place, or object with cultural value to a California Native American tribe, and that is:				
 i) Listed or eligible for listing in the California Register of Historical Resources, or in a local register of historical resources as defined in Public Resources Code section 5020.1, subdivision (k), or 				
ii) A resource determined by the lead agency, in its discretion and supported by substantial evidence, to be significant pursuant to criteria set forth in subdivision (c) of Public Resources Code section 5024.1. In applying the criteria set forth in subdivision (c) of Public Resources Code Section 5024.1, the lead agency shall consider the significance of the resource to a California Native American tribe.				

2 **3.6.1 Environmental Setting**

- 3 3.6.1.1 Ethnographic Context
- 4 The Project area is within the traditional territory of the Patwin (Kroeber 1925; Johnson
- 5 1978). The Patwin occupied an area measuring roughly 90 miles (north-south) by 40
- 6 miles (east-west) between the Sacramento River Valley and the San Pablo and Suisun
- 7 Bays (Johnson 1978). Populations were denser along the river, and more seasonal in
- 8 the plains which was prone to flooding during the winter.
- 9 The largest Patwin political unit was the tribelet, which consisted of one primary village
- 10 and several satellite villages. Tribelets in the hills settled within numerous intermontane
- 11 valleys, particularly along the drainages of Cache and Putah creeks (Kroeber 1925).
- 12 Villages were most often located near permanent water sources and were primarily
- 13 occupied in winter with the population moving to temporary camps in the summer and
- 14 fall to take advantage of seasonally available resources (Johnson 1978). The nearest
- 15 ethnographic village location is *No'pah*, which was located approximately 0.27 mile
- 16 south of Meridian (Heizer and Hester 1970).

1 Village activities were directed by a chief, who managed a wide variety of village

- 2 economic and ceremonial activities. As with other northern Californian native groups,
- 3 the Patwin relied on hunting, fishing, and gathering a wide variety of foods, especially
- 4 deer and salmon. Acorns were a particularly important staple food. These were
- 5 gathered from hill and mountain oaks, pulverized, and leached with cold water for
- processing into bread or soup with cooking stones (Johnson 1978). Flat stone slabs and
 wooden mortars were used to process acorns. Baskets were used for transportation
- and as milling hoppers. Flaked obsidian and occasionally chert were used in the
- 9 production of scrapers, knives, projectile points, and other tools. Bone was used to
- 10 make basketry awls and harpoon points (Johnson 1978).

11 3.6.1.2 Tribal Coordination

- Pursuant to Executive Order B-10-11 and N-15-19 affirming that state policy requires
 and expects coordination with tribal governments in public decision making (Appendix
- 14 A), the CSLC follows its 2016 Tribal Consultation Policy, which provides guidance and
- 15 consistency for staff in its interactions with California Native American Tribes (CSLC
- 16 2016). The Tribal Consultation Policy, which was developed in collaboration with tribes,
- 17 other state agencies and departments, and the Governor's Tribal Advisor, recognizes
- 18 that tribes have a connection to areas that may be affected by CSLC actions and "that
- 19 these Tribes and their members have unique and valuable knowledge and practices for
- 20 conserving and using these resources sustainably" (CSLC 2016).
- Additionally, under Assembly Bill (AB) 52 (Gatto, Chapter 532, Statutes of 2014), lead
- agencies must avoid damaging effects on tribal cultural resources, when feasible,
- 23 whether consultation occurred or is required. When considering whether a resource is a
- tribal cultural resource and determining the significance of potential impacts, the CSLC
- 25 may consider, among other evidence, elder testimony, oral history, tribal archival
- 26 information, testimony of an archaeologist or other expert certified by the tribe, official
- 27 declarations or resolutions adopted by the tribe, formal statements by the tribe's historic
- 28 preservation officer, or other historical notes and anthropological records (OPR 2017).
- 29 The CSLC contacted the Native American Heritage Commission (NAHC), which
- 30 maintains two databases to assist cultural resources specialists in identifying cultural
- 31 resources of concern to California Native Americans (Sacred Lands File and Native
- 32 American Contacts). CSLC staff contacted the NAHC to obtain information about known
- 33 cultural and Tribal cultural resources and request a list of Native American Tribal
- 34 representatives who may have geographic or cultural affiliation in the Project Area. The
- 35 NAHC responded on January 21, 2022, stating that the Sacred Lands File database did
- 36 not include any previously identified sacred sites in the Project Area. The NAHC also
- 37 forward a list of 14 tribal contacts for 9 Native American tribes, which the CSLC used for
- 38 outreach and coordination. Two Tribes on the NAHC list have geographic or cultural
- 39 affiliation in Sutter or Colusa Counties and had submitted a written request to the CSLC

1 for notification of CEQA projects pursuant to AB 52 (see generally, Pub. Resources

2 Code, § 21080.3.1).

3 In March 2022, the CSLC sent Project notification letters and an invitation to consult 4 under AB 52 to the United Auburn Indian Community of the Auburn Rancheria and the 5 Wilton Rancheria. The CSLC also notified the seven other tribes on the NAHC contact 6 list to ensure those tribes would have an opportunity to provide meaningful input on the 7 potential for Tribal cultural resources to be found in the Project Area and recommend 8 steps to be taken to ensure adverse impacts to Tribal cultural resources are avoided. 9 The outreach letters sent in March 2022 included chairpersons and representatives of 10 the following:

- Cachil Dehe Band of Wintun Indians of the Colusa Indian Community
- 12 Cortina Rancheria Kletsel Dehe Band of Wintun Indians
- Estom Yumeka Maidu Tribe of the Enterprise Rancheria
- 14 Grindstone Rancheris of Wintun-Wailaki
- 15 Paskenta Band of Nomlaki Indians
- 16 Pakan'yani Maidu of Strawberry Valley Rancheria
- 17 Yocha Dehe Wintun Nation

18 The CSLC received a response to the outreach letters from the Cachil Dehe Band of 19 Wintun Indians of the Colusa Indian Community, the Estom Yumeka Maidu Tribe of the 20 Enterprise Rancheria and the Yocha Dehe Wintun Nation. Yocha Dehe Wintun Nation 21 requested consultation and is hereinafter referred to in this document as the "consulting 22 tribe." The CSLC did not receive any responses to the AB 52 notification letters. The 23 CSLC provided Project and cultural resources survey information to the consulting tribe 24 in response to their letter and held a consultation meeting with them in May 2022. The 25 consulting tribe provided recommended mitigation measures in writing and during the 26 consultation meeting. The CSLC is ensuring, pursuant to Public Resources Code 27 section 21080.3.2 and 21082.3, that the Cultural Resources Management and 28 Treatment Plan (MM CUL-2/TCR-2, below) contains provisions and protocols consistent 29 with these recommendations. The consulting tribe additionally provided information 30 related to types of Tribal cultural resources that may be present in the Project area, 31 which are briefly described in Section 3.6.3, Impact Analysis, below.

32 **3.6.2 Regulatory Setting**

- 33 Federal and state laws and regulations pertaining to tribal cultural resources and
- relevant to the Project are identified in Appendix A. Local cultural resources policies areidentified in Appendix B.
 - June 2022

1 3.6.3 Impact Analysis

a) Would the project cause a substantial adverse change in the significance of a
Tribal cultural resource, defined in Public Resources Code section 21074 as
either a site, feature, place, cultural landscape that is geographically defined in
terms of the size and scope of the landscape, sacred place, or object with cultural
value to a California Native American tribe, and that is:

- (i) Listed or eligible for listing in the California Register of Historical
 Resources (CRHR), or in a local register of historical resources as defined in
 Bublic Resources Code costion 5020.4 cubdivision (k) or
- 9 Public Resources Code section 5020.1, subdivision (k), or
- 10 *(ii)* A resource determined by the lead agency, in its discretion and supported
- 11 by substantial evidence, to be significant pursuant to criteria set forth in
- 12 subdivision (c) of Public Resources Code section 5024.1. In applying the
- 13 criteria set forth in subdivision (c) of Public Resources Code Section 5024.1,
- 14 the lead agency shall consider the significance of the resource to a California
- 15 *Native American tribe.*

16 Less than Significant with Mitigation

17 Phases 1 and 2

18 No tribal cultural resources were identified in proximity to the Project area. Precontact

- 19 archaeological materials were not identified in recovered core samples collected during
- 20 the sensitivity assessment, and no evidence of buried soils suggesting the presence of
- 21 formerly stable landforms were identified. Observed materials were determined to have
- 22 been deposited within a formerly active channel of the Sacramento River, where
- 23 encountering intact precontact archaeological materials is highly unlikely due to the
- 24 dynamic nature of the environment. For these reasons, the sensitivity for the presence
- of buried archaeological sites should be considered low (Meyer and Izzi 2020).
- 26 However, proposed pipeline replacement and decommissioning activities could impact
- 27 previously unrecorded tribal cultural resources. Potential discoveries during Project
- 28 construction could consist of historical or archaeological resources that are Native
- 29 American in nature or could consist of tribal cultural resources associated with Native
- 30 American history, culture, and habitation of the area. In particular, the consulting tribe
- indicated that the levees could contain tribal cultural materials, because the fill used for
- 32 levee construction is known to have been taken from areas of Native American
- habitation. As a result, the levees are considered sensitive for tribal cultural resources,
- 34 and mitigation measures have been developed to ensure unanticipated discoveries are
- 35 identified, protected, and treated in a culturally appropriate manner. A tribal cultural
- resource may or may not be considered an archaeological or historical resource. There
 is not complete overlap a tribal cultural resource that is evaluated and determined "not
- is not complete overlap a tribal cultural resource that is evaluated and determined "not

- 1 significant" by an archaeologist could be determined significant by a consulting tribe.
- 2 **MM-CUL-1/TCR-1** though **MM-CUL-4/TCR-5** would ensure that in the event of
- 3 accidental discovery, further disturbance would halt until the resource has been
- 4 appropriately assessed and treated, if necessary. In addition, **MM TCR-4** requires
- 5 specific monitoring protocols to address potential tribal cultural resource impacts from
- 6 grading and excavations. **MM TCR-6** ensures that any discovered tribal cultural
- 7 resources follow specific treatment protocols as set forth in the CRMTP in **MM CUL**-
- 8 **2/TCR-2**.
- 9
- 10

11

MM TCR-4: Monitoring and Inspection of Grading and Excavation. To ensure previously unknown subsurface tribal cultural resources are avoided, identified, and protected, the following procedures shall be followed:

- Should any grading be performed within the Pipe Staging Area, it shall not
 exceed the 18-inch approximate depth of prior disturbance from
 agricultural discing and grading activities;
- 15 Due to the potential for encountering buried or redeposited tribal cultural 16 resources, excavation related to establishing the HDD bore pits or tie-ins 17 shall proceed in a manner that allows for periodic inspection of the pits, 18 trenches, and spoils by the Tribal Representative(s). Specific procedures 19 for this excavation monitoring shall be detailed in the CRMTP required in 20 MM CUL2/TCR-2 and shall, at a minimum, describe the depth of each 21 "layer" that will be excavated between inspections, and procedures to 22 ensure safety of the Tribal Representative(s) inspecting the pits, trenches, 23 and spoils area.

24 MM TCR-6: Treatment of Tribal Cultural Resources. If it is determined that 25 avoidance of an unanticipated discovery of a tribal cultural resource is 26 infeasible, the resource will be treated in a culturally appropriate manner pursuant to the treatment protocols developed for the CRMTP identified in 27 28 MM CUL-2/TCR-2. Such treatment may include, subject to landowner 29 cooperation, temporary recovery and subsequent reburial of materials 30 pursuant to an excavation and reburial plan developed by the Yocha Dehe 31 Winton Nation (and other consulting tribes, as appropriate) in coordination 32 with the Project Archaeologist and CSLC. Removal of tribal cultural resources 33 shall be conducted by or in the presence of the Tribal Representative(s), 34 unless otherwise directed by the tribe(s). Removed materials shall be 35 temporarily curated on site, in a secure, climate-controlled location, or with a custodian agreed to by the Tribal Representative(s), until such time as the 36 37 materials can be reburied as close to the original location as possible. If 38 reburial within or near the original location is not feasible, reburial shall occur 39 in accordance with the reburial agreement described in the CRMTP identified

in MM CUL-2/TCR-2, which will include, at a minimum, measures and
 provisions to protect the reburial area from any future impacts (vis a vis
 Project plans, conservation/preservation or cultural easements, etc.) and
 provisions for cultural access.

5 After completion of the Project a monitoring report that details the 6 implementation of the CRMTP will be prepared and submitted to CSLC, 7 ACOE, consulting tribes, and PG&E. The methods, results, and findings of all 8 monitoring and treatment activities will be presented in this report that will 9 include background information on the Project, document methods, actions 10 implemented, results, and will summarize daily monitoring reports. The 11 gualified consultant preparing this monitoring report shall seek input from the 12 consulting tribes to ensure tribal perspectives are incorporated into the 13 discussion.

14 3.6.4 Mitigation Summary

15 Implementation of the following MMs would reduce the potential for Project-related16 impacts to tribal cultural resources to less than significant.

- MM CUL-1/TCR-1: Cultural and Tribal Cultural Resources Awareness Training
- MM CUL-2/TCR-2: Cultural and Tribal Cultural Resources Management and Treatment Plan (CRMTP)
- MM CUL-3/TCR-3: Cultural and Tribal Cultural Resources Monitoring
- MM TCR-4: Monitoring and Inspection of Grading and Excavation
- MM CUL-4/TCR-5: Discovery of Previously Unknown Cultural or Tribal Cultural Resources
- MM TCR-6: Treatment of Tribal Cultural Resources
- MM CUL-5/TCR-7: Unanticipated Discovery of Human Remains

1 3.7 ENERGY

ENERGY - Would the project:	Potentially Significant Impact	Less Than Significant with Mitigation	Less Than Significant Impact	No Impact
a) Result in potentially significant environmental impact due to wasteful, inefficient, or unnecessary consumption of energy resources, during project construction or operation?			\boxtimes	
b) Conflict with or obstruct a state or local plan for renewable energy or energy efficiency?				\boxtimes

2 3.7.1 Environmental Setting

- 3 3.7.1.1 Colusa County
- 4 PG&E is the main provider of electricity and natural gas to unincorporated Colusa
- 5 County (Colusa County 2021). Approximately 94 percent of electricity produced within
- 6 Colusa County originates from natural gas. There are two powerplants in Colusa
- 7 County: Colusa Generating Station, which is owned by PG&E and runs on natural gas,
- 8 and Wadham Energy LP, which is owned by Wadham Energy LTD Partners and runs
- 9 on agricultural by-products (Find Energy 2022a). Colusa Generating Station is the main
- 10 power plant within Colusa County and supplies energy to the vast majority of the County
- and surrounding areas. Colusa County's total energy consumption in 2020 was
- 12 322.634703 millions of Kilowatt hours (GWh) (California Energy Commission 2022a).
- 13 Natural gas is a common fuel for commercial, industrial, and residential uses as well as
- 14 electricity production. Gasoline is an important source of energy in the County as well,
- 15 primarily for transit and automobiles.
- 16 3.7.1.2 Sutter County
- 17 PG&E generates, transmits, and distributes electric power to Sutter County. The
- 18 electricity that is provided by PG&E originates from a combination of natural gas,
- 19 hydropower, geo-thermal, nuclear, wind, and solar energies (Sutter County 2022).
- 20 There are 10 power plants located in Sutter County which serve 95,583 people in 603
- 21 square miles (County Office 2022). These power plants run primarily on natural gas and
- sell any excess generated energy to PG&E. Sutter County's total energy consumption in
- 23 2020 was 672.551697 GWh (California Energy Commission 2022b).

24 **3.7.2 Regulatory Setting**

- 25 There are no federal laws, regulations, or policies pertaining to energy that are relevant
- to the Project. State laws and regulations pertaining to energy and relevant to the
- 27 Project are identified in Appendix A. Local policies pertaining to energy that are
- applicable to the Project are identified in Appendix B.

1 3.7.3 Impact Analysis

a) Result in potentially significant environmental impact due to wasteful, inefficient, or unnecessary consumption of energy resources, during project construction or operation?

5 Less than Significant Impact

6 Phases 1 and 2

- 7 The proposed Project involves the use of heavy equipment, motor vehicles, and
- 8 vessels, all powered by non-renewable petroleum-based fuel sources. As such, Project
- 9 activities would result in temporary consumption of energy resources (e.g., gasoline and
- 10 diesel fuel) for the replacement pipeline installation and removal of the existing natural
- 11 gas pipeline segments. The Project has been designed to conduct the proposed
- 12 pipeline installation and decommissioning in an efficient manner, such that consumption
- 13 of energy resources would not be wasteful, inefficient, or unnecessary. Project activities
- 14 would not draw energy from the local power grid.
- 15 The Project has been proposed to improve the current pipeline configuration and
- 16 inspection capabilities, which would benefit future maintenance needs of the pipeline
- 17 and likely reduce maintenance-related use of energy resources (gasoline and diesel
- 18 fuel) in the long term. Therefore, energy impacts would be less than significant.

b) Conflict with or obstruct a state or local plan for renewable energy or energy efficiency?

21 No Impact

22 Phases 1 and 2

The Project would not conflict with or obstruct a state or local plan for renewable energy or energy efficiency. The Project would be consistent with the policies described in the Colusa County and Sutter County General Plans. The replacement pipeline would be fully buried and compatible with surrounding land uses; therefore, there would be no impact.

28 **3.7.4 Mitigation Summary**

The Project would have no significant impacts to energy; therefore, no mitigation is required.

1 3.8 GEOLOGY, SOILS, AND PALEONTOLOGICAL RESOURCES

GEOLOGY, SOILS, AND PALEONTOLOGICAL RESOURCES - Would the project:	Potentially Significant Impact	Less Than Significant with Mitigation	Less Than Significant Impact	No Impact
a) Directly or indirectly cause potential substantial adverse effects, including the risk of loss, injury, or death involving:				
i) Rupture of a known earthquake fault, as delineated on the most recent Alquist-Priolo Earthquake Fault Zoning Map issued by the State Geologist for the area or based on other substantial evidence of a known fault? Refer to Division of Mines and Geology Special Publication 42.				
ii) Strong seismic ground shaking?			\boxtimes	
iii) Seismic-related ground failure, including liquefaction?				
iv) Landslides?				\square
b) Result in substantial soil erosion or the loss of topsoil?		\square		
c) Be located on a geologic unit or soil that is unstable, or that would become unstable as a result of the Project, and potentially result in on- or off-site landslide, lateral spreading, subsidence, liquefaction, or collapse?				
d) Be located on expansive soil, as defined in Table 18-1-B of the Uniform Building Code (1994), creating substantial direct or indirect risks to life or property?				\boxtimes
e) Have soils incapable of adequately supporting the use of septic tanks or alternative wastewater disposal systems where sewers are not available for the disposal of wastewater?				\boxtimes
f) Directly or indirectly destroy a unique paleontological resource or site or unique geologic feature?				

2 **3.8.1 Environmental Setting**

- 3 3.8.1.1 Regional Overview
- 4 The Project area is located within the central portion of the Great Valley geomorphic
- 5 province in Central California. The Great Valley geomorphic province is characterized
- 6 by a long alluvial plain that extends approximately 400 miles through central California.
- 7 The Great Valley can be further divided into the northern Sacramento Valley, drained by
- 8 the Sacramento River, and the southern San Joaquin Valley, drained by the San

- 1 Joaquin River. The valleys were created as a result of the uplift of the two mountain
- 2 ranges that flank them, the Coast Ranges to the west and the Sierra Nevada Mountain
- 3 Range to the east.

4 3.8.1.2 Topography

- 5 The Project area is characterized by relatively flat terrain within a valley with elevations
- 6 ranging from 35 to 80 feet above measured sea level. The only prominent topographic
- 7 feature nearby is the Sutter Buttes, which rises abruptly 2,000 feet above the
- 8 surrounding valley in the northern part of the County (Sutter County 2011a).
- 9 3.8.1.3 Site Geomorphology and Geology
- 10 The geology of the Great Valley is typified by thick sequences of alluvial sediments
- 11 derived primarily from erosion of the mountains of the Sierra Nevada to the east, and to
- 12 a lesser extent, erosion of the Klamath Mountains and Cascade Range to the north.
- 13 These sediments were transported downstream and subsequently laid down as a river
- 14 channel, floodplain deposits, and alluvial fans (Sutter County 2011a). The entirety of the
- 15 Project area is underlain by Quaternary alluvium sediment deposits (Pleistocene-
- 16 Holocene) on either side of the Sacramento River within the area east of the Great
- 17 Valley Syncline (CGS 2010).
- 18 3.8.1.4 Soils
- 19 Based on a review and analysis of the Natural Resources Conservation Service (NRCS)
- 20 Web Soil Survey for the Project area (NRCS 2022), the Project area in Colusa County is
- 21 underlain by Vina Loam, 0 to 2 percent slopes (Map unit symbol 171). Vina Loam soils
- are associated with floodplain splays and noted as being well drained with a low runoff
- potential. The Project area in Sutter County is underlain by Columbia Loam, 0 to 2
- percent slopes (Map unit symbol 122). Columbia Loam is associated with flood plains
- and is noted as somewhat poorly drained, with a very low runoff class.
- 26 3.8.1.5 Seismicity and Faulting
- 27 An active fault is a fault that has experienced seismic activity during historic time
- 28 (approximately within the last 200 years) or exhibits evidence of surface displacement
- 29 during the Holocene (within the last 11,700 years). There are two non-active faults
- 30 identified in Sutter County, including a series of small Quaternary faults located in the
- 31 northern section of the County within the Sutter Buttes, and another just east where
- 32 Highway 99 enters the County (Sutter County 2010). The closest active faults to the
- 33 Project area are the Hunting Creek Fault located approximately 35 miles southwest of
- 34 the Project area, the Konocti Bay Fault Zone located approximately 46 miles to the
- 35 southwest of the Project area, and the Cleveland Hill Fault located approximately 30

- 1 miles to the northeast of the Project area. There are no Alquist-Priolo earthquake
- 2 hazard zones within the vicinity of the Project area (California Department of
- 3 Conservation, California Geologic Survey 2022).

4 3.8.1.6 Subsidence

- 5 Subsidence is the gradual settling or sudden sinking of the land surface from changes
- 6 that take place underground, primarily from groundwater or oil pumping. Groundwater
- 7 extraction-induced subsidence is not considered an issue within the Project area. The
- 8 Project area is not subject to high subsidence, as a number of factors needed to cause
- 9 subsidence, such as drainage of organic soils, underground mining, and
- 10 hydrocompaction, do not exist (Sutter County 2011a; Colusa County 2010).

11 3.8.1.7 Liquefaction

- 12 Liquefaction is defined as the sudden loss of soil shear strength due to a rapid increase
- 13 of soil pore water pressures caused by cyclic loading from a seismic event. For
- 14 liquefaction to occur, loose sandy soils or non-plastic fine-grained soils need to exist
- 15 below groundwater. The California Geologic Survey (CGS) has designated certain
- 16 areas within California as potential liquefaction hazard zones. These are areas
- 17 considered at a risk of liquefaction related ground failure during a seismic event, based
- 18 upon mapped surface deposits and the presence of a relatively shallow water table.
- 19 The Project area has not been identified as a liquefaction zone due to the relatively low
- 20 occurrence of seismic activity, however the clean sandy layers paralleling the
- 21 Sacramento River have lower soil densities and high overall water table and are
- 22 potentially at a higher risk if major seismic activity were to occur (Sutter County 2011a).
- 23 This is supported by information provided by Colusa County (2010) which indicated that
- 24 logically, the Sacramento River corridor presents the greatest likelihood of loose
- sediment and saturated soils that would have the potential for liquefaction. In contrast,
- 26 eastern Colusa County is the least prone to strong seismic ground shaking.
- 27 3.8.1.8 Paleontological Resources
- 28 Paleontological resources include fossil remains, as well as fossil localities and rock or
- soil formations that have produced fossil material. Fossils are the remains or traces of
- 30 prehistoric animals and plants. The greater Sutter County area is underlain by Modesto
- 31 (alluvium), Riverbank (alluvium), and Turlock Lake (sand, silt, and gravel) formations.
- 32 The Riverbank Formation is generally located at the base of the Sutter Buttes and along
- 33 the southern portion of the County. The University of California Museum of Paleontology
- has reported fossil specimens from sediments referable to the Modesto and Riverbank
- 35 Formations. The occurrence of recorded vertebrate fossil remains in sediments
- 36 referable to these two formations elsewhere in the Central Valley suggests there is a

- 1 potential for uncovering additional similar fossil remains during construction-related
- 2 earth-moving activities within Sutter County according to their General Plan (Sutter
- 3 County 2010).
- 4 However, it has been reported that when applying the Bureau of Land Management
- 5 (BLM) Potential Fossil Yield Classification (PFYC) System, deposits such as those
- 6 underlying the Project area would present a smaller probability of encountering fossils
- 7 because they are too young to contain scientifically significant paleontological resources
- 8 and are therefore considered to have lower paleontological sensitivity (BLM 2016; Tetra
- 9 Tech 2021).

10 3.8.2 Regulatory Setting

- 11 Federal and state laws and regulations pertaining to geology, soils, and paleontological
- 12 resources and relevant to the Project are identified in Appendix A. Local policies or
- 13 regulations applicable to the Project are identified in Appendix B.
- 14 3.8.3 Impact Analysis
- a) Directly or indirectly cause potential substantial adverse effects, including the
 risk of loss, injury, or death involving:
- 17 (i) Rupture of a known earthquake fault, as delineated on the most recent
- 18 Alquist-Priolo Earthquake Fault Zoning Map issued by the State Geologist for
- 19 the area or based on other substantial evidence of a known fault? Refer to
- 20 **Division of Mines and Geology Special Publication 42.**
- 21 *(ii) Strong seismic ground shaking?*
- 22 (iii) Seismic-related ground failure, including liquefaction?
- 23 (i through iii) Less than Significant Impact
- 24 Phases 1 and 2
- 25 In accordance with CEQA, Project analysis should address the potential impacts of the
- 26 Project on the environment, not the potential impacts of the environment on the Project.
- 27 As stated by the California Supreme Court, "agencies subject to CEQA generally are
- 28 not required to analyze the impact of existing environmental conditions on a project's
- 29 future users or residents. But when a proposed project risks exacerbating those
- 30 environmental hazards or conditions that already exist, an agency must analyze the
- 31 potential impact of such hazards on future residents or users." (California Building
- 32 Industry Association v. Bay Area Air Quality Management District (2015) 62 Cal.4th 369,
- 33 386 (CBIA)).

1 Project activities would not exacerbate existing geological conditions or the potential for 2 seismic ground shaking. The HDD activities in particular would not be strong enough to 3 trigger an earthquake, liquefaction, or landslides. No Alquist-Priolo earthquake fault 4 zones occur in the Project area (California Department of Conservation, California 5 Geologic Survey 2022). The nearest known fault (Clayton Fault) is approximately 35 6 miles southwest of the Project area. No long-term impacts to the area due to loss of 7 slope stability or erosion would result from the Project. This analysis therefore does not 8 evaluate existing environmental risks that could affect the Project because the Project 9 would not exacerbate them, consistent with the Court's ruling in CBIA. Therefore, the 10 impacts would be less than significant.

11 (iv) Landslides?

12 No Impact

- 13 Phases 1 and 2
- 14 The Project area and vicinity are level, and do not have the potential to slide or
- 15 experience sliding from adjacent areas. While there are minor slopes associated with
- 16 the levees and channel banks, these are not expected to be at risk of substantial
- 17 movement during Project activities. Therefore, the Project is unlikely to result in
- 18 landslides and there would be no impact.

19 b) Result in substantial soil erosion or the loss of topsoil?

20 Less than Significant with Mitigation

21 <u>Phase 1</u>

- 22 During Phase 1, approximately 0.01 acre of topsoil would be temporarily removed
- 23 during excavation of bore pits, bell holes used for flushing and cementing pipeline
- segments, and excavations used for pipeline tie-in. However, this topsoil would be
- replaced as part of the backfilling process. Pipeline replacement activities would not
- 26 involve construction of any steep slopes or removal of substantial amounts of vegetation
- that could increase soil erosion during rain events. The Project would obtain coverage
- under the National Pollutant Discharge Elimination System (NPDES) Statewide
 Construction General Permit (Order No. 2012-0006-DWQ). The NPDES Construction
- 30 General Permit requires that a Stormwater Pollution Prevention Plan (SWPPP) be
- 31 prepared and implemented, as outlined in **MM HYDRO-1** (Section 3.11, *Hydrology and*
- 32 *Water Quality*). The SWPPP would include erosion and sediment control best
- 33 management practices and housekeeping measures for control of contaminants.
- 34 Erosion control best management practices would include source control measures
- 35 such as wetting of dry and dusty surfaces to prevent fugitive dust emissions,

- 1 preservation of existing vegetation, and effective soil cover (e.g., geotextiles, straw
- 2 mulch. hvdroseeding) for inactive areas and finished slopes to prevent sediments from
- 3 being dislodged by wind, rain, or flowing water. With implementation of **MM HYDRO-1**,
- 4 Phase 1 of the Project would have a less than significant impact due to soil erosion or
- 5 the loss of topsoil.
- 6 Phase 2
- 7 Topsoil would be temporarily removed during excavation of pipeline segments removed
- 8 and bell holes used for flushing and cementing pipeline segments to be abandoned in-
- 9 place. However, this topsoil would be replaced as part of backfilling. Pipeline segments
- 10 buried within the riverbanks would be removed and the areas backfilled, compacted,
- 11 and returned to pre-Project conditions, including the replacement of pre-Project riprap,
- 12 which would prevent possible increased soil erosion during storm runoff events. Similar
- 13 to Phase 1, PG&E would obtain coverage under the NPDES Statewide Construction
- 14 General Permit (Order No. 2012-0006-DWQ) and implement a SWPPP. In addition, as
- 15 noted in Section 3.4, Biological Resources, the pipeline decommissioning and removal
- 16 activities would result in a small temporary impact in excavation of terrestrial areas and 17
- would not result in a permanent increase in erosion. Upon completion of Phase 2
- 18 activities, all soils disturbance areas would be stabilized in accordance with the Project
- 19 Site Restoration Plan (MM BIO-11).
- 20 With implementation of **MM HYDRO-1** and **MM BIO-11**, the Project would have a less
- 21 than significant impact due to soil erosion or the loss of topsoil.
- 22 c) Be located on a geologic unit or soil that is unstable, or that would become

23 unstable as a result of the Project, and potentially result in on- or off-site

- 24 landslide, lateral spreading, subsidence, liquefaction, or collapse?
- 25 Less than Significant Impact
- 26 Phases 1 and 2
- 27 See the discussion above related to landslides and liquefaction. Project activities would
- 28 result in the short-term disturbance to the ground surface and would not result in any
- 29 permanent changes to the Project area's topographic features. Excavations and areas
- 30 of disturbance would be backfilled with native earth material and would not result in any
- 31 changes to geologic units or soils, resulting in a less than significant impact.

32 d) Be located on expansive soil, as defined in Table 18-1-B of the Uniform

- 33 Building Code (1994), creating substantial direct or indirect risks to life or 34
- property?

35 No Impact

1 Phases 1 and 2

- 2 Moderately expansive soils may occur within Project work areas. However, the
- 3 replacement pipeline would be designed to safely withstand expansive soil-related
- 4 movement, such that the Project would not increase the risk of potential pipeline failure
- 5 or leakage. Therefore, there would be no impact.

6 e) Have soils incapable of adequately supporting the use of septic tanks or

7 alternative wastewater disposal systems where sewers are not available for the

- 8 disposal of wastewater?
- 9 No Impact
- 10 Phases 1 and 2
- 11 The Project would not involve the use of septic tanks or on-site sewage disposal.
- 12 Portable restrooms would be provided on-site for workers and would be regularly
- 13 serviced to remove sewage which would be disposed of at a nearby municipal
- 14 wastewater treatment facility. Therefore, no impact would result.

f) Directly or indirectly destroy a unique paleontological resource or site or *unique geologic feature?*

17 Less than Significant Impact

18 Phases 1 and 2

- 19 All Project excavations would occur within active channel deposits or basin deposits of
- 20 the Sacramento River (Holocene age or younger Quaternary alluvium deposits).
- 21 Although there are geologic formations that may contain fossils within the greater
- 22 Project area, soils at the Project area have a low probability for paleontological
- 23 resources. A less than significant impact would result.

1 **3.8.4 Mitigation Summary**

- 2 Implementation of the following MMs would reduce the potential for Project-related
- 3 impacts to Geology, Soils, and Paleontological Resources to less than significant.
- MM HYDRO-1: Stormwater Pollution Prevention Plan (SWPPP)
- 5 MM BIO-11: Site Restoration Plan

1 **3.9 GREENHOUSE GAS EMISSIONS**

GREENHOUSE GAS EMISSIONS – Would the project:	Potentially Significant Impact	Less Than Significant with Mitigation	Less Than Significant Impact	No Impact
a) Generate greenhouse gas emissions, either directly or indirectly, that may have a significant impact on the environment?			\boxtimes	
b) Conflict with an applicable plan, policy or regulation adopted for the purpose of reducing the emissions of greenhouse gases?				

2 **3.9.1 Environmental Setting**

- 3 Greenhouse Gases (GHGs), defined as any gas that absorbs infrared radiation in the
- 4 atmosphere, include, but are not limited to, water vapor, carbon dioxide (CO₂), methane
- 5 (CH₄), nitrous oxide (N₂O), and fluorocarbons. These GHGs trap and build up heat in
- 6 the atmosphere near the earth's surface, commonly known as the Greenhouse Effect.
- 7 The atmosphere and the oceans are reaching their capacity to absorb CO_2 and other
- 8 GHGs, leading to significant global climate change in the future.
- 9 Unlike criteria pollutants and TACs, which are pollutants of regional and local concern,
- 10 GHGs and climate change are a local, regional, and global issue. There is widespread
- 11 international scientific consensus that human-caused increases in GHGs have and will
- 12 continue to contribute to climate change.
- 13 CO₂ is also used as a reference gas for climate change. To account for different GHG
- 14 global warming potentials, emissions are often quantified and reported as CO₂
- 15 equivalents (CO₂E). Currently, the CO₂ global warming potential is set at a reference
- value of 1, CH₄ has a global warming potential of 27.9 (i.e., 1 ton of methane has the
- 17 same warming potential as 27.9 tons of CO₂), while nitrous oxide has a warming
- 18 potential of 273.

19 3.9.1.1 Global Setting

- 20 Each of the last 4 decades has been successively warmer than any decade that
- 21 preceded it since 1850. Global surface temperature in the first two decades of the 21st
- 22 century (2001 to 2020) was 1.8°F higher than 1850 to 1900. Global surface temperature
- was 2.0°F higher in 2011 to 2020 than 1850 to 1900, with larger increases over land
- 24 (2.9°F) than over the ocean (1.6°F). The current estimated increase in global surface
- 25 temperature is greater than previous estimates principally due to further warming from
- 26 2003 to 2012.

- 1 Global mean sea level increased by 0.66 feet between 1901 and 2018. The average
- 2 rate of sea level rise was 0.051 inches per year between 1901 and 1971, increasing to
- 3 0.075 inches per year between 1971 and 2006, and further increasing to 0.15 inches
- 4 per year between 2006 and 2018. Human influence was very likely the main driver of
- 5 these increases since at least 1971 (IPCC 2021).

6 3.9.1.2 National Setting

- 7 In 2021, the average contiguous U.S. temperature was 54.5°F, 2.5°F above the 20th-
- 8 century average and ranked as the fourth-warmest year in the 127-year period of
- 9 record. The six warmest years on record have all occurred since 2012. The December
- 10 2021 contiguous U.S. temperature was 39.3°F, 6.7°F above average, and exceeded the
- 11 previous record set in December 2015.

12 3.9.1.3 California Setting

- 13 Climate change is having and will continue to have widespread impacts on California's
- 14 environment, water supply, energy consumption, public health, and economy. Many
- 15 impacts already occur, including increased fires, floods, severe storms, and heat waves.
- 16 Documented effects of climate change in California include increased average,
- 17 maximum, and minimum temperatures; decreased spring runoff to the Sacramento
- 18 River; shrinking glaciers in the Sierra Nevada; sea level rise at the Golden Gate Bridge
- and San Francisco Bay; warmer temperatures in Lake Tahoe, Mono Lake, and other
- 20 major lakes; and plant and animal species found at changed elevations (OPR 2018b).
- 21 3.9.1.4 Sacramento Valley Setting
- 22 Climate change is already affecting agriculture, infrastructure, transportation, energy,
- 23 recreation, industry, households, human health, and natural ecosystems in the
- 24 Sacramento Valley; extreme weather and natural hazards will continue to impact these
- 25 and other sectors in the 21st century. A general summary of climate risks facing the
- 26 Sacramento Valley Region include warming air and water temperatures, more extreme
- 27 heatwaves, drier landscapes, less snow, variable precipitation and seasonal shifts,
- 28 more intense droughts and floods with less predictability, higher Delta water levels
- compounded by subsidence, increased risk of wildfire, and loss of ecosystem habitat
- 30 (OPR 2018a).

31 3.9.2 Regulatory Setting

- 32 Federal and state laws and regulations pertaining to GHGs and relevant to the Project
- are identified in Appendix A. Various entities address this issue area at the state and
- 34 regional levels. In efforts to reduce and mitigate climate change impacts, state and local
- 35 governments are implementing policies and initiatives aimed at reducing GHG

- 1 emissions. California, one of the largest state contributors to the national GHG emission
- 2 inventory, has adopted significant reduction targets and strategies.
- 3 3.9.2.1 California Regulation Summary

4 The primary legislation affecting GHG emissions in California is the California Global

- 5 Warming Solutions Act of 2006 (Assembly Bill [AB] 32). AB 32 (Nuñez; Chapter 488,
- 6 Statutes of 2006) focused on reducing GHG emissions in California and required the
- 7 State to reduce GHG emissions to 1990 levels by 2020. CARB prepared a Draft
- 8 Scoping Plan for Climate Change in 2008 pursuant to AB 32. The Climate Change
- 9 Scoping Plan was updated in May 2014 and November 2017, and a 2022 Climate
- 10 Change Scoping Plan is in progress.

In 2016, the State met the AB 32 target, 4 years early. The State Legislature passed
 Senate Bill (SB) 32 (Pavley; Chapter 249, Statutes of 2016), which codifies a 2030 GHG

- 13 emissions reduction target of 40 percent below 1990 levels. With SB 32, the Legislature
- 14 passed companion legislation AB 197 (Garcia; Chapter 250, Statutes of 2016), which
- 15 provides additional direction for developing the Scoping Plan. The 2017 update to the
- 16 Scoping Plan focused on strategies to achieve the 2030 target set by Executive Order
- 17 B-30-15 and codified by SB 32.
- 18 3.9.2.2 Local Regulations
- The Project area includes portions of both Colusa County and Sutter County; therefore,local regulations are discussed below separately for these areas.
- 21 **Colusa County**. Colusa County has not developed a climate action plan or any 22 guidance related to the assessment of GHG emissions.
- 23 **Sutter County**. Sutter County developed a Draft Climate Action Plan in 2010, which
- 24 included GHG inventories for 1990, 2008, 2020, and 2030, and recommended GHG
- emissions reduction programs and regulations for energy, solid waste, landscape,
- agriculture, transportation, and industrial sectors. The Draft Climate Action Plan did not
- 27 include any GHG emissions reduction measures applicable to the proposed Project.
- 28 3.9.2.3 GHG Emissions Thresholds of Significance
- 29 Neither Colusa County, CCAPCD, Sutter County, or FRAQMD have adopted
- 30 significance thresholds for GHG emissions. Therefore, this analysis uses the threshold
- 31 of significance adopted by the Sacramento Metropolitan Air Quality Management
- 32 District (SMAQMD) of 1,100 metric tons CO₂E per year for construction projects
- because it is the closest area with a threshold of significant to the Project site.

1 3.9.3 Impact Analysis

a) Generate greenhouse gas emissions, either directly or indirectly, that may have a significant impact on the environment?

4 Less than Significant Impact

5 Phases 1 and 2

- 6 Given the global nature of climate change resulting from GHG emissions, GHG
- 7 emission impacts are inherently cumulative in nature. The determination whether a
- 8 project's GHG emissions impacts are significant depends on whether emissions would
- 9 be a cumulatively considerable contribution to the significant cumulative impact.
- 10 The primary sources of GHG emissions are internal combustion engines to be used
- 11 during Project implementation. Specifically, conventional construction equipment such
- 12 as dozers, excavators, drill rigs, generators, loaders, and trucks would be utilized during
- 13 construction activities. Additional sources of GHG emissions include construction
- 14 vessels and on-road motor vehicles used to transport materials and personnel.
- 15 GHG emissions for on-road motor vehicles and off-road construction equipment
- 16 proposed to be utilized for Phases 1 and 2 of the Project were estimated using
- 17 emissions factors from CARB's EMFAC 2021 and OFFROAD 2021 web-based models.
- 18 In addition, exhaust emissions from engines used on construction vessels were
- 19 estimated using emissions factors from the San Pedro Bay Emissions Inventory
- 20 Methodology Report (Starcrest, 2019). Table 3.9-1 lists the estimated GHG emissions
- 21 calculated for each work task of both Phases 1 and 2 of the Project. Since the Project's
- total GHG emissions would not exceed the SMAQMD significance threshold, the
- 23 Project's incremental increase in GHG emissions would not be cumulatively
- 24 considerable and would have a less than significant impact on global climate change.

Table 3.9-1. Estimated GHG Emissions (Metric Tons)

Work Task	CO ₂	CH₄	N ₂ O	CO ₂ E
Phase 1				
Site Mobilization and Excavation	11.3	0.0005	0.0004	11.4
Pipe String Welding	4.8	0.0002	0.0001	4.8
HDD Operations	147.9	0.0074	0.0033	149.0
Pipe String Testing, Tie-in, Meridian Road Pipe Removal	4.2	0.0002	0.0002	4.2
Demobilization and Restoration	9.2	0.0003	0.0005	9.3

Work Task	CO ₂	CH₄	N ₂ O	CO ₂ E
Total Phase 1	177.2	0.009	0.004	178.7
Phase 2				
Mobilization, Pigging and Flushing	4.8	0.0001	0.0004	4.9
Excavation	32.1	0.0017	0.0007	32.3
Backfill, Restoration and Demobilization	7.2	0.0002	0.0004	7.3
Decommissioning and Demobilization	25.0	0.0012	0.0010	25.3
Riverine Survey	1.0	<0.0001	<0.001	1.0
Total Phase 2	70.1	0.003	0.003	70.9
Total Project	247.3	0.012	0.007	249.6
SMAQMD Significance Threshold				1,100

- 1 b) Conflict with an applicable plan, policy or regulation adopted for the purpose 2 of reducing the emissions of greenhouse gases?
- 3 No Impact
- 4 Phases 1 and 2
- 5 The proposed Project would generate only temporary GHG emissions and would not
- 6 conflict with the Sutter County Draft Climate Action Plan or any state or local policies,
- 7 programs, or regulations.

8 **3.9.4 Mitigation Summary**

- 9 Project-related GHG emissions would not have a significant impact on the environment;
- 10 therefore, no mitigation is required.

1 3.10 HAZARDS AND HAZARDOUS MATERIALS

HAZARDS AND HAZARDOUS MATERIALS – Would the project:	Potentially Significant Impact	Less Than Significant with Mitigation	Less Than Significant Impact	No Impact
a) Create a significant hazard to the public or the environment through the routine transport, use, or disposal of hazardous materials?		\boxtimes		
b) Create a significant hazard to the public or the environment through reasonably foreseeable upset and accident conditions involving the release of hazardous materials into the environment?		\boxtimes		
c) Emit hazardous emissions or handle hazardous or acutely hazardous materials, substances, or waste within one-quarter mile of an existing or proposed school?				\boxtimes
d) Be located on a site which is included on a list of hazardous materials sites compiled pursuant to Government Code section 65962.5 and, as a result, would it create a significant hazard to the public or the environment?				\boxtimes
e) For a project located within an airport land use plan or, where such a plan has not been adopted, within 2 miles of a public airport or public use airport, would the project result in a safety hazard or excessive noise or people residing or working in the project area?				
f) Impair implementation of or physically interfere with an adopted emergency response plan or emergency evacuation plan?				
g) Expose people or structures, either directly or indirectly, to a significant risk of loss, injury, or death involving wildland fires?				

2 3.10.1 Environmental Setting

- 3 The Project area spans the Sacramento River, which forms the boundary between
- 4 Colusa County and Sutter County; therefore, the Project area is located in both
- 5 counties. This area is predominantly open space and agriculturally developed land with
- 6 some industrial and residential development to the south of the Project corridor in Sutter
- 7 County. The closest residence to the Project area is located approximately 56 feet east
- 8 of the East Work Area in Sutter County. There is also an existing business (SF
- 9 Metalworks) located directly adjacent to the south of the West Work Area in Colusa
- 10 County. The nearest airport (Colusa County Airport, public) is located approximately 4
- 11 miles northwest of the Project area in Colusa County. Moronis Airport (private) is
- 12 located approximately 5 miles to the southeast in Sutter County. The nearest school is

- 1 Meridian Elementary School located approximately 0.5 mile southeast of the East Work
- 2 Area in Sutter County.
- 3 The State Water Resources Control Board (SWRCB) GeoTracker database did not
- 4 identify any current hazardous waste sites within several miles of the Project area
- 5 (SWRCB 2022). The closest open case is identified as Premier Mushroom
- 6 (T1000000667) located approximately 3 miles northwest of the Project area in Colusa
- 7 County, which has been open since 2009 and is noted as a "land disposal site" which
- 8 includes solid or liquid wastes discharged to the land, which are regulated pursuant to
- 9 the California Code of Regulations or California Water Code (SWRCB 2022).
- 10 Additionally, there are no properties located within Colusa County noted on the
- 11 Department of Toxic Substances Control (DTSC) Hazardous Waste and Substances
- 12 Site List Site Cleanup (Cortese List). One active site is listed in Sutter County (Custom
- 13 Chrome and Bumper, ID number 51340009) located at 335 Garden Highway in Yuba
- 14 City, however that site is located over 15 miles east of the Project area.

15 **3.10.2 Regulatory Setting**

- 16 Federal and state laws and regulations pertaining to hazards and hazardous materials
- 17 and relevant to the Project are identified in Appendix A. Local policies pertaining to
- 18 hazards and hazardous waste are identified in Appendix B.

19 **3.10.3 Impact Analysis**

a) Create a significant hazard to the public or the environment through the routine

21 transport, use, or disposal of hazardous materials?

22 Less than Significant with Mitigation

23 <u>Phases 1 and 2</u>

- 24 The Project would involve routine storage, transport, use, and disposal of small
- 25 quantities of hazardous materials during Phases 1 and 2 of the Project. These materials
- 26 may include gasoline, diesel, hydraulic fluids, lubricants, coolants, and solvents, all of
- 27 which are regulated by federal, state, and local laws and regulations. Improper storage
- and handling of these materials during Project activities could be considered a
- 29 potentially significant impact to the environment and nearby residences. MM HAZ-1
- 30 would ensure the correct storage and handling of materials by requiring the
- 31 development and inclusion of a Project Work and Safety Plan (PWSP). The PWSP
- 32 would require separate storage for incompatible hazardous materials, secondary
- 33 containment for hazardous materials storage, trained personnel for hazardous materials
- handling, on-site spill clean-up kits, and equipment refueling stations to be in specific

- 1 sites with appropriate spill containment equipment. With the implementation of this
- 2 measure, the impact would be less than significant.

MM HAZ-1: Project Work and Safety Plan. A Project Work and Safety Plan
 (PWSP) shall be submitted to CSLC staff and all other pertinent agencies for
 review and approval at least 30 days prior to the implementation of each
 Project Phase. The PWSP shall include the following information (at a
 minimum):

- 8 o Contact information
- 9 o Hazardous Spill Response and Contingency Plan
- 10 o Emergency Action Plan
- 11 o Summary of the Project Execution Plan
- Project Management Plan, including testing and proper disposal of used
 HDD fluids and drill cuttings
- Site Safety Plan, including measures for proper handling of hazardous
 materials including, but not limited to, soils containing residual pesticides
- 16 o Permit Condition Compliance Matrix
- b) Create a significant hazard to the public or the environment through
- 18 reasonably foreseeable upset and accident conditions involving the release of 19 hazardous materials into the environment?

20 Less than Significant with Mitigation

- 21 Phase 1
- 22 As noted above, **MM HAZ-1** would require a Hazardous Spill Response and
- 23 Contingency Plan and Site Safety Plan as part of the PWSP to address the accidental
- release of hazardous materials including fuel spills. Phase 1 activities could result in the
- 25 release of hazardous materials to the environment. Although HDD activities would be
- closely monitored, the potential exists for drilling fluids (predominantly bentonite clay) to
- 27 migrate from the drill hole to surrounding fractured rock and sediments and be
- discharged to the land or surface water along the HDD alignment. Aquatic release and
- the associated biological impacts are analyzed in Section 3. Terrestrial releases of
- 30 drilling fluid would have the potential to impact agricultural soils and affect terrestrial
- 31 vegetation. However, the development and implementation of an Inadvertent Release
- 32 Contingency Plan (**MM HAZ-2**) during Phase 1 replacement pipeline installation
- activities would reduce impacts to less than significant.

MM HAZ-2: Inadvertent Release Contingency Plan. An Inadvertent Release
 Contingency Plan shall be prepared and implemented to detect and address
 any inadvertent drilling fluid migration outside of the HDD borehole, including
 potential drilling fluid migration into the Sacramento River. At least 30 days
 prior to Phase 1 implementation, PG&E shall submit a Final Inadvertent
 Release Contingency Plan to CSLC for review and approval.

7 Phase 2

8 As noted in a), **MM HAZ-1** would require a Hazardous Spill Response and Contingency

9 Plan and Site Safety Plan to address the accidental release of hazardous materials

10 including fuel spills from Phase 2 equipment. Phase 2 would include pigging and

- 11 flushing the existing pipelines to remove residual hydrocarbons, which would be
- 12 captured in temporary tanks. Flush water could contain residual pipeline liquids but
- 13 would be tested to identify levels of contamination and screened to determine if it should
- be disposed of at an appropriate facility or discharged at an authorized site. Potential
- 15 impacts to water resources associated with discharge of any flush water would be

addressed by implementation of **MM HAZ-1** and are further addressed in Section 3.11,

- 17 Hydrology and Water Quality. The Segment 3 decommissioning would remove the
- pipelines from the riverbed and could dislodge existing debris, impact existing utilities,
- or leave behind debris, all of which would constitute a potential release of hazardous

20 materials. **MM HAZ-3** would require a pre-Project Geophysical Debris Survey of the

riverbed to identify pre-Project bottom contours as well as any debris or exposed utilities

- 22 in order to avoid those areas during decommissioning. **MM HAZ-3** also includes a post-
- 23 Project survey to ensure no Project-related debris is left at the site.
- Finally, the existing pipeline may have an asbestos coating, which would be disturbed

during pipeline removal activities. A potentially significant impact to human health could

- occur if pipeline coating contains asbestos and asbestos fibers become airborne in the
- 27 vicinity of nearby residences. Therefore, Asbestos Handling Procedures (**MM HAZ-4**)
- 28 would be implemented during pipeline removal.
- 29 With implementation of MM HAZ-1, MM HAZ-2, MM HAZ-3, and MM HAZ-4, impacts
- 30 due to hazardous materials would be reduced to less than significant.

31 MM HAZ-3: Pre- and Post-Project Bathymetric and Surficial Features Multi-

32 **Beam Debris Survey.** Pre- and post-Project Bathymetric and Surficial 33 Features Multi-Beam Debris Surveys of the riverbed shall be conducted using 34 a vessel equipped with a multi-beam sonar system. The pre-Project survey, 35 used in conjunction with previously collected data, shall serve to fully identify 36 pre-Project bottom contours, debris, and any exposed utilities, and a copy of 37 the survey shall be submitted to CSLC staff for review 30 days prior to Project 38 implementation. A post-Project Bathymetric and Surficial Features MultiBeam debris survey shall also be performed, and the results compared to the
initial baseline survey. Any anomalous objects that were not already found
and identified in the pre-Project survey and that remain unidentified during the
bathymetric and debris surveys would be positively identified using methods
such as divers or ROV. All Project-related debris would be recovered. A
Project close-out report with drawings shall be submitted to the CSLC within
60 days of work completion.

8 **MM HAZ-4: Asbestos Handling Procedures.** Construction personnel shall be 9 informed of the potential presence of asbestos-containing material (ACM) at 10 the Project area prior to their assignment. After exposing the existing pipeline 11 for removal, and prior to the start of cutting and tie-in activities, a certified 12 asbestos inspector/consultant shall test whether the coating consists of ACM 13 greater than 1 percent by weight. If testing reveals the coating contains ACM 14 less than 1 percent by weight, the pipeline segment shall be treated as 15 normal construction waste and no additional measures are required. If testing 16 reveals the coating contains ACM equal to or greater than 1 percent by 17 weight, the materials shall be abated by a certified asbestos abatement 18 contractor in accordance with the regulations and notification requirements of 19 SMAQMD Rule 902 or Yolo-Solano Air Quality Management District 20 (YSAQMD) Rule 4.3, and in accordance with applicable worker safety 21 regulations. All ACM removed from the pipeline segment shall be labeled. 22 transported, and disposed of at a verified and approved ACM disposal facility.

23 c) Emit hazardous emissions or handle hazardous or acutely hazardous

24 *materials, substances, or waste within one-quarter mile of an existing or*

- 25 proposed school?
- 26 No Impact

27 <u>Phases 1 and 2</u>

- 28 The Project area is located in an agricultural and industrial area, and there are no
- 29 existing or proposed schools within 0.25 mile of the Project area. Therefore, there would
- 30 be no impact to schools.

31 d) Be located on a site which is included on a list of hazardous materials sites

- 32 compiled pursuant to Government Code section 65962.5 and, as a result, would it
- 33 create a significant hazard to the public or the environment?

34 No Impact

1 Phases 1 and 2

- 2 The Project area is not located within or near any hazardous materials sites compiled
- 3 pursuant to Government Code section 65962.5. Therefore, there would be no impact to
- 4 the public or the environment.

5 e) For a project located within an airport land use plan or, where such a plan has 6 not been adopted, within 2 miles of a public airport or public use airport, would

the project result in a safety hazard or excessive noise for people residing or

- 8 working in the project area?
- 9 No Impact
- 10 Phases 1 and 2
- 11 The Project area is not located within an airport land use plan or within 2 miles of an
- 12 airport. Therefore, there would be no airport-related safety or noise impact to the public.

f) Impair implementation of or physically interfere with an adopted emergency response plan or emergency evacuation plan?

15 Less than Significant Impact

16 Phases 1 and 2

17 The Project area is located primarily within agricultural open space and would not affect

18 any primary roadways or evacuation plans within Colusa or Sutter Counties. However,

- 19 work activities within the East Work Area for pipeline installation during Phase 1 would
- 20 necessitate closure of a portion of Alameda Street and North Meridian Road, and a
- 21 portion of North Meridian Road during Phase 2 existing pipeline removal (see Figure 2-2
- of the Project Description). Pipeline installation and removal in these areas would be
- accomplished using open trench excavation that would be hydraulically shored with
 vertical walls. During Phase 1, traffic would be redirected around the work area utilizing
- 25 the roadway shoulder and other connecting portions of North Meridian Road and
- 26 surface streets to SR 20 and the adjacent neighborhood streets. The short-term Project
- activities would not impair implementation of or physically interfere with an adopted
- 28 emergency response or excavation plan, resulting in a less than significant impact.

g) Expose people or structures, either directly or indirectly, to a significant risk of loss, injury, or death involving wildland fires?

31 Less than Significant Impact

1 Phases 1 and 2

- 2 The Project area is not considered to be a fire hazard by the California Department of
- 3 Forestry and Fire Protection (CAL FIRE) and is located within a local responsibility area
- 4 (CAL FIRE 2022). In the Project area, Colusa County is served by the Sacramento
- 5 River Fire Protection District, and Sutter County is served by the Meridian Fire
- 6 Protection District. In the event that a fire should break out at the Project area, both
- 7 locations can be accessed quickly from SR 20. Project activities would occur within
- 8 areas of irrigated agriculture or the Sacramento River floodplain, with relatively high soil
- 9 moisture.
- 10 The Project does not involve any new development that could increase the number of
- 11 persons or structures exposed to the existing wildland fire hazard. However, the Project
- 12 involves potential ignition sources such as mobile and stationary equipment, vehicles,
- 13 welders, and grinders. Standard safety features would be utilized, such as spark
- 14 arrestor mufflers and grinder shields. In addition, potentially flammable vegetation within
- 15 the designated work areas would be removed as part of work site preparation.
- 16 Therefore, the Project-related increase in risk of property loss, injury, or death from
- 17 wildland fires is considered a less than significant impact.

18 3.10.4 Mitigation Summary

- 19 Implementation of the following MMs would reduce the potential for Project-related20 impacts related to hazardous materials to less than significant.
- MM HAZ-1: Project Work and Safety Plan
- MM HAZ-2: Inadvertent Release Contingency Plan
- MM HAZ-3: Pre- and Post-Project Bathymetric and Surficial Features Multi Beam Debris Survey
- MM HAZ-4: Asbestos Handling Procedure

1 3.11 HYDROLOGY AND WATER QUALITY

HYDROLOGY AND WATER QUALITY - Would the project:	Potentially Significant Impact	Less Than Significant with Mitigation	Less Than Significant Impact	No Impact
a) Violate any water quality standards or waste discharge requirements or otherwise substantially degrade surface or groundwater quality?				
b) Substantially decrease groundwater supplies or interfere substantially with groundwater recharge such that the project may impede sustainable groundwater management of the basin?			\boxtimes	
c) Substantially alter the existing drainage pattern of the site or area, including through the alteration of the course of a stream or river or through the addition of impervious surfaces, in a manner that would:				
i) Result in substantial erosion or siltation on or off-site;				
ii) Substantially increase the rate or amount of surface runoff in a manner that would result in flooding on or off site;				\boxtimes
iii) Create or contribute runoff water that would exceed the capacity of existing or planned stormwater drainage systems or provide substantial additional sources of polluted runoff; or				
iv) Impede or redirect flood flows?				\boxtimes
d) In flood hazard, tsunami, or seiche zones, risk release of pollutants due to project inundation?				\boxtimes
e) Conflict with or obstruct implementation of a water quality control plan or sustainable groundwater management plan?				\boxtimes

2 **3.11.1 Environmental Setting**

- 3 3.11.1.1 Surface Water Characteristics
- 4 The Project area spans the Sacramento River, which is the largest river in California in
- 5 terms of flow volume, length, and drainage area. The Project area is located in the
- 6 central reach of the Sacramento River at river mile 134 (Meridian), which represents a
- 7 distance of 134 river miles from its confluence with the Sacramento/San Joaquin River
- 8 Delta at Collinsville.
- 9 The Sacramento River within the Project area is part of the Sacramento Valley
- 10 Subregion watershed that totals approximately 5,500 square miles. Shasta Dam, which

- 1 has a storage capacity of 4.5 million acre-feet, was built in 1944 and currently serves as
- 2 the largest reservoir in the Central Valley. It works in conjunction with Trinity Reservoir
- 3 which diverts its water through the Lewiston and Whiskeytown Reservoirs before it
- 4 reaches the Sacramento River. Since construction of the Shasta Dam, flow rate is
- 5 largely regulated and is typically lower in the winter months to mitigate for flooding, and
- 6 higher in the summer months to accommodate irrigation needs (Sacramento River
- 7 Watershed Program 2021).
- 8 3.11.1.2 Surface Water Quality
- 9 The Central Valley Regional Water Quality Control Board (CVRWQCB) has jurisdiction
- 10 over the entire Sacramento River and San Joaquin River basins. To protect the quality
- 11 of surface and ground waters in this region, the CVRWQCB has developed a Water
- 12 Quality Control Plan, or "Basin Plan," which outlines beneficial uses for water in the
- 13 region, establishes water quality objectives to protect beneficial uses, and describes
- 14 programs implemented to meet the Basin Plan's objectives.
- 15 The Project area includes surface water (Sacramento River) in the reach between
- 16 Knights Landing and Red Bluff which is considered impaired under Section 303(d) of
- 17 the Clean Water Act due to elevated levels of mercury, dichlorodiphenyltrichloroethane
- 18 (DDT), dieldrin, polychlorinated biphenyls (PCBs), and aquatic toxicity (SWRCB 2021).
- 19 For a body of water to have an "impaired" status, data indicates that adopted water
- 20 quality objectives are continually exceeded or that beneficial uses are not fully
- 21 protected.
- 22 3.11.1.3 Flood Hazard
- 23 The Project area is included within two Flood Insurance Rate Maps with 06011C0575F
- in Colusa County and 06039400075B in Sutter County. As shown on the respective
- 25 Flood Insurance Rate Maps, the Project area is located within Zone X (0.2 percent
- chance annual flood hazard), except the Sacramento River (extending up to 200 feet
- 27 west of the western levee) is mapped as Zone A (special flood hazard area).
- 28 Federal levees occur on both sides of the Sacramento River at this location. The levees
- are federal flood control project levees and are federally regulated in accordance with
- 30 ACOE criteria. The Central Valley Flood Protection Board (CVFPB) is the non-federal
- 31 sponsor and is responsible for issuing the encroachment permit for work involving the
- 32 federal levee and regulated stream (Sacramento River). Levee operations and
- 33 maintenance are the responsibility of local agencies, which are Reclamation District 70
- 34 and the Sacramento River West Side Levee District for the Project area.
- At the Project area, the eastern levee is known as Meridian Unit 2 of the Sutter Basin
 North levee system, which was completed in 1964 and extends approximately 15.5

- 1 miles. The CVFPB is the federal levee's non-federal sponsor, and the levee is operated
- 2 and maintained by Reclamation District 70.
- 3 The western levee is known as the Colusa Bridge to Tisdale Bypass section of the
- 4 Sacramento River West Bank levee system, which extends approximately 22.98 miles.
- 5 The CVFPB is the federal levee's non-federal sponsor, and the levee is operated and
- 6 maintained by the Sacramento River West Side Levee District.
- 7 The Project would require an encroachment permit from the CVFPB and an ACOE Civil
- 8 Works Section 408 review for both Phase 1 HDD pipeline replacement under the federal
- 9 levees and Phase 2 decommissioning and removal of the pipeline and associated
- 10 facilities from both the eastern and western levees. Both Reclamation District 70 and
- 11 the Sacramento River West Side Levee District have reviewed and endorsed the
- 12 Project as part of the CVFPB encroachment permit application.
- 13 3.11.1.4 Groundwater Environment
- 14 The Project area is located within the Sacramento Valley Groundwater Basin. The
- 15 Sacramento River forms the boundary between two subbasins: the Colusa Subbasin to
- 16 the west and the Sutter Subbasin to the east.
- 17 **Colusa Subbasin**. The Colusa Subbasin spans 1,131 square miles with approximately 18 6,092 groundwater wells. Approximately 340 square miles of the Colusa Subbasin 19 supports irrigated cropland. The total groundwater usage in the Colusa Subbasin is 20 estimated at 553,701 acre-feet per year, with nearly 99.9 percent used for agricultural 21 irrigation. Hydrographs of wells in the Colusa Subbasin show groundwater level 22 declines (California Department of Water Resources [CDWR] 2022a). Water bearing 23 formations include Holocene stream channel and basin deposits, Pleistocene Modesto 24 and Riverbank Formations, and Pliocene Tehama and Tuscan Formations. Water 25 quality impediments include high levels of electroconductivity, total dissolved soils, 26 adjusted sodium absorption ratio, nitrate, and manganese in the Colusa area (CDWR 27 2006a).
- 28 Sutter Subbasin. The Sutter Subbasin spans 446.6 square miles with approximately 29 4,468 groundwater wells. Approximately 359 square miles of the Sutter Subbasin 30 supports irrigated cropland. The total groundwater usage in the Sutter Subbasin is 31 estimated at 175.811 acre-feet per year, with 93.2 percent used for agricultural 32 irrigation. No groundwater level declines have been documented in the Sutter Subbasin 33 (CDWR 2022). Water bearing formations include pre-Cretaceous metamorphic and 34 igneous rocks of the Sierra Nevada block and continental and marine-origin deposits of sedimentary rocks (CDWR 2006b). 35

1 3.11.1.5 Groundwater Management

- 2 The Sustainable Groundwater Management Act was passed in 2014 to help protect the
- 3 State's groundwater resources. The Act focuses on local control of groundwater and
- 4 initiated a decades-long process for communities to join together to understand the
- 5 conditions of local groundwater basins, identify issues, and develop solutions. The Act
- 6 requires the formation of groundwater sustainability agencies (GSAs) in high- and
- 7 medium-priority groundwater basins and sub-basins, and preparation and submittal of
- 8 groundwater management plans to CDWR.
- 9 **Colusa Subbasin**. The Colusa Subbasin has been designated a high priority basin
- 10 such that a groundwater sustainability plan must be developed and implemented. The
- 11 Subbasin has been subdivided into four GSAs to allow local management of
- 12 groundwater resources:
- 13 Reclamation District No. 1004 GSA
- Colusa Groundwater Authority GSA
- Glenn Groundwater Authority GSA
- 16 County of Glenn GSA Colusa
- 17 The portion of the Colusa Subbasin within the Project area is managed by the Colusa
- 18 Groundwater Authority GSA. A single groundwater sustainability plan has been
- 19 prepared for the entire Colusa Subbasin which is currently under review by CDWR.
- Sutter Subbasin. The Sutter Subbasin has been designated a medium priority basin
 such that a groundwater sustainability plan must be developed and implemented. The
 Subbasin has been subdivided into five GSAs to allow local management of
 groundwater resources:
- County of Sutter GSA
- 25 Reclamation District No. 1500 GSA
- City of Yuba GSA
- Reclamation District No. 70 GSA
- e Reclamation District No. 1660 GSA
- 29 The portion of the Sutter Subbasin within the Project area is managed by the
- 30 Reclamation District No. 70 GSA. A single groundwater sustainability plan has been
- 31 prepared for the entire Sutter Subbasin which is currently under review by CDWR.

1 3.11.1.6 Potentially Affected Groundwater Basins

- 2 Phase 1 would require approximately 12,000 gallons of water. Phase 2 would require
- 3 approximately 5,000 gallons of water, equating to approximately 0.05 acre-feet in total.
- 4 Project water demands would be met by fresh water (typically water suitable for
- 5 agricultural use or potable water, depending on availability) trucked from an off-site
- 6 source, if an agreement can be reached with a local landowner. The source of this
- 7 water has not yet been determined but would likely be one of the seven agricultural
- 8 supply wells in the immediate vicinity of Meridian. Project water demands would most
- 9 likely be met by groundwater from the Sutter Subbasin. However, groundwater from the
- 10 Colusa Subbasin may be utilized.

11 **3.11.2 Regulatory Setting**

- 12 Federal and state laws and regulations pertaining to hydrology and water quality and
- 13 relevant to the Project are identified in Appendix A. Relevant regional and local permits
- 14 and plans are discussed below.
- 15 3.11.2.1 National Pollutant Discharge Elimination System General Permits
- 16 Pursuant to the Porter-Cologne Act, the Regional Water Quality Control Boards issues
- 17 National Pollutant Discharge Elimination System (NPDES) permits for discharges to
- 18 land or surface waters. The limitations placed on the discharge are designed to ensure
- 19 compliance with water quality objectives in the applicable Basin Plan. Construction
- 20 activities that disturb one or more acres of land surface are regulated under the General
- 21 Permit for Stormwater Discharges Associated with Construction and Land Disturbance
- Activities (Order No. 2012-0006-DWQ). This general permit also covers construction
- 23 activities associated with Linear Underground/Overhead Utility Projects such as
- installation of underground pipelines, trenching, excavation, boring and drilling, and
 stockpile/borrow locations. To obtain coverage under the Construction General Permit.
- 25 stockpile/borrow locations. To obtain coverage under the Construction General Permit,
- the legally responsible person must file a Notice of Intent (NOI), SWPPP, risk
- 27 assessment, site map(s), and drawings.
- 28 Statewide General Waste Discharge Requirements for Discharges to Land with a Low
- 29 Threat to Water Quality (Water Quality Order 2003-003-DWQ) address potential
- 30 discharges that have a low potential to threaten water quality. Project-related
- 31 discharges that may be covered include pipeline flush water, hydrostatic test water, and
- 32 construction dewatering (exposed groundwater within excavations). In accordance with
- this Statewide General Permit, all dischargers must comply with all applicable
- 34 provisions in the Project area's Basin Plan, including any prohibitions and water quality
- 35 objectives for surface water and groundwater. Discharges must be made to land owned
- 36 or controlled by the discharger unless the discharger has a written lease or agreement
- 37 with the landowner. An NOI must be filed with the applicable Regional Water Quality

- 1 Control Board (in this case the CVRWQCB) prior to any wastewater discharge.
- 2 Compliance with permit terms, including any monitoring and filing a notice of termination
- 3 upon completion of the activity, is also required.
- 4 Waste Discharge Requirements for Limited Threat Discharges to Surface Water (Order
- 5 No. R5-2016-0076-01) address discharges that have a low potential to threaten water
- 6 quality. Project-related discharges that may be covered include pipeline flush water,
- 7 hydrostatic test water, and construction dewatering. In accordance with this General
- 8 Permit, the discharged water must meet screening levels established in the Permit for
- 9 nitrate, residual chlorine, metals, pesticides, and other contaminants. The discharge
 10 cannot substantially affect receiving water quality including dissolved oxygen, pH, and
- 11 temperature. An NOI must be filed with the CVRWQCB prior to any wastewater
- 12 discharge. Compliance with permit terms, including a self-monitoring program with
- 13 quarterly monitoring reports and filing a notice of termination upon completion of the
- 14 activity, is also required.
- 15 3.11.2.2 Central Valley Flood Protection Plan
- 16 State Bill 5 (Central Valley Flood Protection Act of 2008, Machado; Chapter 364,
- 17 Statutes of 2007) required the CDWR and the CVFPB to prepare and adopt a Central
- 18 Valley Flood Protection Plan (CVFPP) and establish flood protection requirements for
- 19 local land use decisions consistent with the CVFPP. The CVFPP serves as the guiding
- 20 document for managing flood risk along the Sacramento and San Joaquin River
- systems, including a system-wide investment approach for sustainable, integrated flood
- 22 management in areas currently protected by facilities of the State Plan of Flood Control.
- 23 Regional flood management plans were also developed to specifically address more
- 24 local issues. The Project area is located within the Upper Sacramento River Region of
- the CVFPP.
- 26 The CVFPP includes a Conservation Strategy (CDWR 2021) that aligns with and
- 27 contributes to the attainment of all CVFPP goals, while focusing on improving
- ecosystem quality, quantity, function, and sustainability within the Systemwide Planning
- Area. Its purpose is to provide actionable and measurable targets to improve riverine,
- aquatic, wetland, and riparian habitat in the flood system through the integration of
- 31 ecological principles with flood risk reduction projects, operation and maintenance
- activities, institutional support, and other means (e.g., the removal of fish passage
 barriers). The Conservation Strategy also provides data, information, and guidance to
- 34 floodplain managers to assist in the development of multi-benefit flood infrastructure
- 35 improvement projects by integrating project components and management strategies
- 36 that benefit native species and their habitats.

1 3.11.2.3 Colusa County

- 2 Water resources and water quality policies of the Colusa County General Plan
- 3 Conservation Element do not apply to the proposed Project because it is not a new
- 4 development, would not generate a long-term water demand, or result in any long-term
- 5 discharges to surface waters.

6 3.11.2.4 Sutter County

- 7 Water resources and water quality policies of the Sutter County 2030 General Plan
- 8 Policy Document do not apply to the proposed Project because it is not a new
- 9 development, would not generate a long-term water demand, or result in any long-term
- 10 discharges to surface waters.

11 **3.11.3 Impact Analysis**

12 a) Violate any water quality standards or waste discharge requirements or

13 otherwise substantially degrade surface or groundwater quality?

14 Less than Significant with Mitigation

15 <u>Phase 1</u>

16 The HDD boring below the levees and river bottom has been designed to avoid 17 potential breaches in drilling operations that could increase turbidity and degrade 18 surface water quality. A risk analysis assessing the potential for drilling fluids to escape 19 the borehole by inadvertent fracturing of surrounding earth materials (hydro-fracture) 20 was performed for the proposed alignment for both an easterly and westerly directional 21 drill to assess risks associated with the Project's HDD activities and determine the best 22 borehole path. The potential for hydro-fracture was analyzed at the pilot borehole 23 because this step in the HDD process yields the greatest risk due to an increase in fluid 24 pressures. Risk evaluation is dependent on geotechnical condition and the geometry of 25 the bore. Based on site conditions, it is anticipated that soft clay/silt soil layers will be 26 contacted during bore drilling which increases the risk of hydro-fracture (Kleinfelder 27 2021). The hydro-fracture risk analysis indicates an elevated risk of fluid loss and poor 28 circulation on the western side of the Sacramento River below an elevation of 29 approximately 7 feet below mean sea level. The analysis also indicates that hydro-30 fracture has the potential to occur within 200 feet of the bore exit point, regardless of 31 alignment orientation, and is a common risk of HDD. These risks are addressed in the 32 Drilling Program Plan through Project design (directional drill from east to west), proper 33 drilling fluid pressure monitoring during the HDD, and the use of an exit pit at the HDD

34 exit location to provide a path of least resistance (Kleinfelder 2021).

- 1 During HDD operations, monitoring would be conducted to detect any inadvertent
- 2 drilling fluid migration outside the bore hole. As discussed in **MM HAZ-2**, an Inadvertent
- 3 Release Contingency Plan would be submitted to the CSLC at least 30 days prior to the
- 4 start of Phase 1 for review and approval and would be implemented during Phase 1 to
- 5 address possible fluid migrations during the HDD that could impact water quality.
- 6 The replacement pipeline would be hydrostatically tested before and after pullback
- 7 installation using freshwater from local wells or other sources. Discharge of hydrostatic
- 8 test water or flush water would also be conducted under the authorization of a General
- 9 Permit and would meet the required water quality limits. With the implementation of **MM**
- 10 **HAZ-2** and proposed HDD methods and monitoring, impacts to surface or groundwater
- 11 quality would be reduced to less than significant during Phase 1.
- 12 Phase 2

13 The decommissioning and removal of segments of the gas pipeline crossing as

- 14 currently proposed may require underwater excavation using a Toyo pump to expose
- 15 segments of pipeline. This method precisely and accurately exposes buried pipelines to
- 16 allow for efficient lifting by the crane through Sacramento River sediment in order to
- 17 retrieve the pipeline. As the pipeline migrates vertically, sediment would slough off the
- 18 pipeline and promote immediate and natural backfill with native Sacramento River
- 19 sediment. The remaining hole would be allowed to collapse, further promoting this
- 20 natural backfill.
- 21 As river sediment is disturbed, the concentration of local contaminants and water-born
- sediment may increase within the water column. If excavation through the use of a Toyo
- 23 pump is necessary, increases in turbidity through the creation of holes may mobilize
- these particles which would migrate downstream with river flows. This has the potential
- 25 to significantly affect surface water quality and clarity.
- Implementation of **MM BIO-7**, which incorporates the use of a Turbidity Monitoring Plan,
 would provide corrective measures for reestablishing compliance with water quality
- 28 objectives if an exceedance of the allowable threshold occurs. If an increase in turbidity
- that exceeds the allowable threshold is recorded by surface water sampling during in-
- 30 water work, downstream turbidity levels would be compared with upstream turbidity
- 31 levels to determine if the increase is a natural shift in turbidity in the waterway unrelated
- 32 to Project activities. If a similar shift in turbidity levels is recorded in both directions, it
- 33 would be assumed that this is a natural shift in background turbidity. If there is an
- 34 increase in downstream turbidity levels over upstream turbidity levels, the increase
- 35 would be assumed to be related to Project activities and turbidity would be monitored
- 36 closely to ensure that the increase does not exceed the turbidity water quality objectives
- 37 of the Basin Plan for the Central Valley Region. If an increase of turbidity exceeds the

- 1 allowable thresholds downstream of the in-water excavation, work activities would be
- 2 stopped, and additional corrective measures would be implemented.

3 Corrective measures for turbidity levels exceeding the allowable threshold are outlined 4 in **MM BIO-7** and may include the use of a turbidity curtain or other sediment control 5 devices if feasible considering site conditions at the time of construction, alteration to 6 the timing and duration of in-water work and excavation activities, or minor modifications 7 in construction methodology that result in a reduction of in-water excavation. The 8 turbidity curtain would provide a more immediate settlement of suspended sediment and 9 minimize the amount of particle and contaminant transfer downstream. If turbidity levels 10 exceed the allowable thresholds, turbidity levels would be monitored at a higher 11 frequency at the downstream sampling location until they return to the baseline 12 condition, at which time in-water work would be allowed to proceed and turbidity 13 monitoring would continue to ensure compliance with water quality objectives once the 14 corrective measures are in place. With the implementation of **MM BIO-7**, **MM HAZ-2**, 15 and **MM HYDRO-1**, impacts to hydrology and water quality would be reduced to less 16 than significant.

- MM HYDRO-1: Stormwater Pollution Prevention Plan. PG&E or their contractor
 shall develop and implement a Stormwater Pollution Prevention Plan
 (SWPPP) consistent with the Statewide NPDES Construction General Permit
 (Order No. 2012-0006-DWQ). At a minimum, the SWPPP shall include
 measures for:
- Maintaining adequate soil moisture to prevent excessive fugitive dust
 missions, preservation of existing vegetation, and effective soil cover
 (e.g., geotextiles, straw mulch, hydroseeding) for inactive areas and
 finished slopes to prevent sediments from being dislodged by wind, rain,
 or flowing water.
- 27 o Installing fiber rolls and sediment basins to capture and remove particles
 28 that have already been dislodged.
- Establishing good housekeeping measures such as construction vehicle
 storage and maintenance, handling procedures for hazardous materials,
 and waste management BMPs, including procedural and structural
 measures to prevent the release of wastes and materials used at the site.
- The SWPPP shall also detail spill prevention and control measures to identify the proper storage and handling techniques of fuels and lubricants, and the procedures to follow in the event of a spill. The SWPPP shall be provided to CSLC staff a minimum of 30 days prior to Project implementation.

1 b) Substantially decrease groundwater supplies or interfere substantially with

2 groundwater recharge such that the project may impede sustainable groundwater 3 management of the basin?

4 Less than Significant Impact

5 Phases 1 and 2

- 6 Water used for hydrostatic testing, HDD fluids, and pipe flushing would likely be
- 7 provided from groundwater resources of the Sutter Subbasin. The proposed 0.05-acre-
- 8 foot total Project water demand would represent approximately 0.00003 percent of the
- 9 annual groundwater usage (agricultural and urban) of this Subbasin (175,811 acre-feet
- 10 per year). Therefore, Project-related water use would represent a less than significant
- 11 impact to local water supplies. Such water use would not hinder sustainable
- 12 groundwater management of any groundwater basin.

13 c) Substantially alter the existing drainage pattern of the site or area, including

- 14 through the alteration of the course of a stream or river or through the addition of 15 impervious surfaces, in a manner that would:
- 16 *i)* **Result in substantial erosion or siltation on or off site;**

17 Less than Significant with Mitigation

18 <u>Phase 1</u>

- 19 The Project would not alter the drainage pattern of the Sacramento River or any other
- 20 drainage. Stormwater run-off from Project work areas may result in short-term erosion
- and siltation which would be reduced by implementation of a SWPPP (MM HYDRO-1).
- 22 Erosion and siltation caused by pipeline removal would be further minimized by the
- proposed restoration of vegetation removed by the Project (MM BIO-11), and
- 24 adherence to regulatory permit conditions. With the inclusion of MM HYDRO-1 and MM
- 25 **BIO-11**, the impact would be less than significant.

26 <u>Phase 2</u>

- 27 The proposed removal of the existing pipeline from the riverbed results in the
- elimination of a potential long-term hazard should the pipeline become exposed due to
- 29 dredging or scour during high flow events. Pipeline exposure in the riverbed has the
- 30 potential to create "debris traps" along exposed areas of the pipeline that could result in
- 31 accelerated erosion of the riverbed or banks. Complete pipeline removal within the
- 32 riverbed and adhering to the methods and measures described in this document would
- reduce impacts to the Sacramento River during Phase 2 of the Project to less than
- 34 significant.

- 1 After decommissioning and removal activities are complete, **MM BIO-11** would be
- 2 implemented and the levee disturbance areas would be restored to pre-Project contours
- 3 and conditions consistent with CVFPB and Local Maintaining Agency requirements and
- 4 encroachment permits issued for the Project.

5 *ii)* Substantially increase the rate or amount of surface runoff in a manner that 6 would result in flooding on or off site;

7 No Impact

- 8 Phases 1 and 2
- 9 The Project does not involve any new impervious surfaces or drainage features that
- 10 could alter the rate or amount of storm runoff. Therefore, there would be no impact.

11 *iii)* Create or contribute runoff water that would exceed the capacity of existing

or planned stormwater drainage systems or provide substantial additional sources of polluted runoff; or

- 14 No Impact
- 15 Phases 1 and 2
- 16 The Project does not involve any new impervious surfaces or drainage features that
- 17 could alter the rate or amount of storm runoff. All Project components would be buried
- 18 (except pipeline markers) and would not contribute any pollutants to storm runoff in the
- 19 Project area. Therefore, there would be no impact to any existing or planned drainage
- 20 systems.
- 21 *iv) Impede or redirect flood flows?*

22 No Impact

- 23 <u>Phase 1</u>
- Although the Project area is located within a flood hazard area, all Project components
- would be buried (except pipeline markers) and would not impede or redirect flood flows.
- 26 Therefore, there would be no impact.
- 27 <u>Phase 2</u>
- 28 Both the western and eastern federal levees at the pipeline crossing location are
- regulated under Section 14 of the Rivers and Harbors Act of 1899. Permission under 33
- 30 U.S.C. section 408 requires an ACOE determination that the proposed Project involving

- 1 alteration of an ACOE Civil Works project does not interfere with the public interest and
- 2 does not impair the usefulness of the Civil Works Project. Phase 2 activities involving
- 3 removal of the pipeline facilities from the federal levees requires excavation to remove
- the pipeline; however, all construction impacts are temporary and would not interfere
 with the public interest nor permanently impair the usefulness of the federal levees.
- 6 The proposed pipeline removal during Phase 2 would not significantly impact the levees
- 7 within the Project area. Pipeline decommissioning would involve shallow excavation in
- 8 the levee and temporary construction disturbance that could increase potential flood
- 9 risk; however, the proposed Project includes complete removal of the pipeline and valve
- 10 box from the levee to eliminate potential seepage points along the pipeline alignment
- 11 that may occur as a result of natural corrosion and pipeline degradation. Full removal of
- 12 the pipeline and associated facilities is also a requirement of California Code of
- 13 Regulations, Title 23, section 124(a). In order to minimize flood risk, excavation within
- the levee section for pipeline removal would be performed in small segments occurring
- 15 sequentially across the levee and would not occur during flood season (November 1 to
- July 15) without prior approval from the CVFPB. Complete removal of the pipeline from
 the levee section would improve levee integrity at this location and would not result in a
- 17 the levee section would improve levee integrity at this location and would not result in a 18 significant impact to flood facilities or increased risk of flooding.
- 19 After decommissioning and removal activities are complete, the shoreline and levee
- 20 disturbance areas would be restored to pre-Project contours and condition, consistent
- 21 with CVFPB and Local Maintaining Agency requirements and encroachment permits
- 22 issued for the Project.

d) In flood hazard, tsunami, or seiche zones, risk release of pollutants due to project inundation?

- 25 No Impact
- 26 Phases 1 and 2
- 27 Although the Project area is located within a flood hazard area, all Project components
- 28 would be buried (except pipeline markers) and would not release pollutants during
- 29 flooding events. The Project area is not located within a Tsunami Inundation Hazard
- 30 Zone or subject to seiches. Therefore, no impact would result.

e) Conflict with or obstruct implementation of a water quality control plan or

32 sustainable groundwater management plan?

33 No Impact

1 Phases 1 and 2

- 2 The Project may include discharge of hydrostatic testing water or pipeline flush water to
- 3 the Sacramento River, which could exceed the water quality objectives of the Central
- 4 Valley Region Water Quality Control Plan. However, this water would be tested and
- 5 treated as needed to ensure it complies with the waste discharge requirements of
- 6 applicable general permits. Discharge to land may be authorized under statewide
- 7 General Order WQO-2003-003, while discharge to surface waters may be authorized
- 8 under General Order R5-2016-0076-01 (NPDES No. CAG995002). Therefore, such
- 9 discharge is not anticipated to conflict with the Central Valley Region Water Quality
- 10 Control Plan.
- 11 The Project area is located within both the Colusa and Sutter subbasins of the
- 12 Sacramento Valley Groundwater Basin. Although the Project water demand is likely to
- 13 be supplied by the Sutter Subbasin, some of the water demand may be supplied from
- 14 the Colusa Subbasin. Both of these subbasins have groundwater management plans
- 15 under review by CDWR. Due to the relatively small and temporary nature of this water
- 16 demand, the Project would not conflict or obstruct groundwater management in the
- 17 area.

18 **3.11.4 Mitigation Summary**

- 19 Implementation of the following MMs would reduce the potential for Project-related20 impacts to hydrology and water quality to less than significant.
- MM HAZ-1: Project Work and Safety Plan
- MM HAZ-2: Inadvertent Release Contingency Plan
- MM BIO-7: Turbidity Monitoring Plan
- MM BIO-11: Site Restoration Plan
- MM HYDRO-1: Stormwater Pollution Prevention Plan

1 3.12 LAND USE AND PLANNING

LAND USE AND PLANNING – Would the project:	Potentially Significant Impact	Less Than Significant with Mitigation	Less Than Significant Impact	No Impact
a) Physically divide an established community?				\square
b) Cause a significant environmental impact due to a conflict with any land use plan, policy, or regulation adopted for the purpose of avoiding or mitigating an environmental effect?				\boxtimes

2 **3.12.1 Environmental Setting**

- 3 The Project area is located in both Colusa and Sutter Counties. The land use
- 4 designation within the Project area for Colusa County is Agricultural General and within
- 5 Sutter County it is Agriculture and Open Space.

6 3.12.2 Regulatory Setting

- 7 There are no state or federal laws, regulations, or policies pertaining to land use and
- 8 planning that are relevant to the Project. Since the Project does not involve a change in
- 9 land use; local goals, policies, or regulations are not applicable.

10 3.12.3 Impact Analysis

11 a) Physically divide an established community?

- 12 No Impact
- 13 Phases 1 and 2
- 14 The Project area is located in an agricultural area with the nearest community
- 15 (Meridian), immediately southeast of the East Work Area. The Project does not involve
- 16 any new structures or roadways and would not divide any community. Therefore, there
- 17 would be no impact.

18 b) Cause a significant environmental impact due to a conflict with any land use

- 19 plan, policy, or regulation adopted for the purpose of avoiding or mitigating an
- 20 environmental effect?
- 21 No Impact
- 22 <u>Phases 1 and 2</u>

- 1 The new permanent pipeline easement along the buried replacement pipeline alignment
- 2 may be required but would not result in any change in land use or conflict with existing
- 3 agricultural activities or any land use plan or policy. Therefore, there would be no
- 4 impact.

5 3.12.4 Mitigation Summary

6 The Project would have no impact to land use and planning; therefore, no mitigation is 7 required.

1 3.13 MINERAL RESOURCES

MINERAL RESOURCES – Would the project:	Potentially Significant Impact	Less Than Significant with Mitigation	Less Than Significant Impact	No Impact
a) Result in the loss of availability of a known mineral resource that would be of value to the region and the residents of the State?				\boxtimes
b) Result in the loss of availability of a locally important mineral resource recovery site delineated on a local general plan, specific plan or other land use plan?				\boxtimes

2 **3.13.1 Environmental Setting**

3 3.13.1.1 Mineral Resources

4 Colusa County

- 5 The Project area is located in Colusa and Sutter Counties. According to the California
- 6 Department of Conservation Mineral Land Classification, there are no mineral resource
- 7 zones in Colusa County and no land within its borders has been included in the
- 8 California Department of Conservation Mineral Land Classification Study Area (CDC
- 9 Mineral 2022).

10 <u>Sutter County</u>

- 11 Sutter County does not contain any areas that are designated by California's Mining and
- 12 Geology Board to have regional or statewide significance (Sutter County 2011a).
- 13 Mineral resources in Sutter County include aggregate construction fill consisting of
- 14 gravel, sand, soil, and crushed stone (Sutter County 2010). However, there is not a
- 15 sufficient amount of mineral resources within the County that would trigger the
- 16 preparation of Mineral Resource Management Policies per the Public Resources Code
- 17 section 2762. The closest significant mineral deposit area to the Project area is located
- 18 in Yuba City, approximately 12.5 miles east of the East Work Area, which includes
- 19 Portland cement concrete-grade aggregate resources (CDC Mineral 2022). Natural gas
- 20 resources in Sutter County are abundant and make up approximately five percent of all
- 21 the natural gas produced in the state from the 252 wells (CSLC 2018a).
- 22 3.13.1.2 Mines
- 23 According to the California Department of Conservation, Division of Mine Reclamation,
- 24 the closest active mine is in Sutter County and is approximately 6 miles east of the East
- 25 Work Area (Mine ID# 91-51-0003 WEST BUTTE QUARRY) (CDC Mines 2022). This
- 26 mine is an active quarry for sand and gravel.

1 3.13.1.3 Oil or Gas Wells

- 2 According to the California Department of Conservation, Geologic Energy Management
- 3 Division's online Well Finder, there are no active or idle wells near the Project area
- 4 (CalGEM 2022).

5 **3.13.2 Regulatory Setting**

6 There are no federal laws, regulations, or policies pertaining to mineral resources that 7 are relevant to the Project. State laws and regulations pertaining to mineral resources 8 and relevant to the Project area are identified in Appendix A. Since the Project does not 9 involve a change in mineral resources, local goals, policies, or regulations are not 10 applicable.

11 **3.13.3 Impact Analysis**

a) Result in the loss of availability of a known mineral resource that would be of value to the region and the residents of the State?

- 14 b) Result in the loss of availability of a locally important mineral resource
- 15 recovery site delineated on a local general plan, specific plan or other land use
- 16 *plan?*
- 17 (a and b) No Impact
- 18 Phases 1 and 2
- 19 There are no mineral resource recovery sites or known mineral resources in or near the
- 20 Project area. Project activities would not hinder access or otherwise result in the loss of
- 21 availability of known or inferred mineral resources; therefore, there would be no impact.

22 **3.13.4 Mitigation Summary**

- The Project would have no impact to mineral resources; therefore, no mitigation is
- 24 required.

1 3.14 NOISE

NOISE – Would the project:	Potentially Significant Impact	Less Than Significant with Mitigation	Less Than Significant Impact	No Impact
a) Generate a substantial temporary or permanent increase in ambient noise levels in the vicinity of the project in excess of standards established in the local general plan or noise ordinance, or applicable standards of other agencies?				
b) Generate excessive ground-borne vibration or ground-borne noise levels?			\boxtimes	
c) Be located within the vicinity of a private airstrip or an airport land use plan, or, where such a plan has not been adopted, within two miles of a public airport or public use airport and expose people residing or working in the project area to excessive noise levels?				

2 **3.14.1 Environmental Setting**

- 3 The Project area spans the Sacramento River which forms the boundary between
- 4 Colusa County (to the west) and Sutter County (to the east). As per the Sutter County
- 5 Code of Ordinances, noise sensitive uses are defined as residences, schools, motels,
- hotels, libraries, religious institutions, hospitals, and nursing homes. The nearest noisesensitive receptors are:
- Residences in the community of Meridian: within 56 feet of the East Work Area.
- Meridian Elementary School: 0.4 miles southeast of the East Work Area.
- Residence on Alameda Court: 200 feet south of the West Work Area.

11 Noise sources in the vicinity of the Project area include motor vehicle traffic on SR 20

and equipment and vehicles associated with planting, cultivation, and harvesting of

13 crops at adjacent agricultural fields. Periodic recreational boating traffic noise on the

14 Sacramento River and noise associated with occasional overflights of aircraft from the

- 15 Colusa County Airport may also occur.
- 16 3.14.1.1 Basis of Environmental Acoustics and Vibration
- 17 Sound, Noise, and Acoustics
- 18 Sound is the mechanical energy from a vibrating object that is transmitted by pressure
- 19 waves through a liquid or gaseous medium (e.g., air). Noise is defined as unwanted
- sound (i.e., loud, unexpected, or annoying). Acoustics is the physics of sound. A sound

- 1 source generates pressure waves, the amplitude of which determines the source's
- 2 perceived loudness. Sound pressure level (SPL) is described in terms of decibel (dB),
- 3 with near-total silence for human hearing corresponding to 0 dB. When two sources at
- 4 the same location each produce the same pressure waves, the resulting sound level at
- 5 a given distance from that location is approximately 3 dB higher than the sound level
- produced by only one source. For example, if one automobile produces a 70 dB sound
 pressure level when it passes an observer, two cars passing simultaneously do not
- 8 produce 140 dB; rather, they combine to produce 73 dB.
- 9 The perception of loudness can be approximated by filtering frequencies using the
- 10 standardized A-weighting network. The "A-weighted" noise level de-emphasizes low
- 11 and very high frequencies of sound in a manner similar to the human ear's de-emphasis
- 12 of these frequencies. There is a strong correlation between A-weighted sound levels
- 13 (expressed as dBA) and community response to noise. All noise levels reported in this
- 14 section are in terms of A-weighting.
- 15 In typical noisy environments, noise-level changes of 1 to 2 dB are generally not
- 16 perceptible by the healthy human ear. However, people can begin to detect 3 dB
- 17 increases in noise levels, with a 5 dB increase generally perceived as distinctly
- 18 noticeable and a 10 dB increase generally perceived as doubling the loudness. Four
- 19 sound level descriptors are commonly used in environmental noise analysis:
- Equivalent sound level (Leq): The Leq is the average sound level that contains the same acoustical energy as the time-varying sound that actually occurs during that period
- Maximum sound level (L_{max}): The highest instantaneous sound level measured during a specified period
- Day-night average sound level (Ldn): The energy average of A-weighted sound
 levels occurring over a 24-hour period, with a 10 dB penalty applied to A weighted sound levels occurring during nighttime hours (10:00 p.m. to 7:00 a.m.)
- Community noise equivalent level (CNEL): Similar to L_{dn}, CNEL is the energyaverage of the A-weighted sound levels occurring over a 24-hour period, with a 10 dB penalty applied to A-weighted sound levels occurring during the nighttime hours (10:00 p.m. to 7:00 a.m.) plus a 5 dB penalty applied to the A-weighted sound levels occurring during evening hours (7:00 p.m. to 10:00 p.m.). The CNEL is usually within one dB of the L_{dn}.
- Sound from a localized source (i.e., point source) propagates uniformly outward in a
 spherical pattern, and the sound level attenuates (decreases) at a rate of 6 dB each
 time the distance doubles from a point or stationary source. Roadways, highways, and
 moving trains (to some extent) consist of several localized noise sources on a defined
 path; these are treated as "line" sources, which approximate the effect of several point

- 1 sources. Sound levels attenuate at a rate of 3 dB for each time the distance doubles
- 2 from a line source. Therefore, noise from a line source decreases less with distance
- 3 than noise from a point source. To limit population exposure to physically or
- 4 psychologically significant noise levels, the state and various local cities and counties in
- 5 the state have established guidelines and ordinances to control noise as discussed in
- 6 the Regulatory Setting subsection below.

7 3.14.1.2 Ground-borne Vibration

- 8 In contrast to airborne noise, ground-borne vibration is not a common environmental
- 9 problem. Vibration from sources such as buses and trucks are not usually perceptible,
- 10 even in locations close to major roads. Some common sources of ground-borne
- 11 vibration are trains, buses on rough roads, and construction activities such as blasting,
- 12 pile-driving, and operating heavy earth-moving equipment.
- 13 Ground-borne vibration can cause detectable building floor movement, window rattling,
- 14 items shaking on shelves or walls, and rumbling sounds. In extreme cases, the vibration
- 15 can cause damage to buildings. Building damage is not a factor for most projects, with
- 16 the occasional exception of blasting and pile-driving during construction. Human
- 17 annoyance from vibration can often occur and can happen when the vibration exceeds
- 18 the threshold of perception by only a small margin. A vibration level that causes
- 19 annoyance would be well below the damage threshold for normal buildings.
- 20 Vibration is an oscillatory motion which can be described in terms of displacement,
- 21 velocity, or acceleration. Displacement is the easiest descriptor to understand. For a
- vibrating floor, the displacement is simply the distance that a point on the floor moves
- 23 away from its static position. The velocity represents the instantaneous speed of the
- 24 floor movement and acceleration is the rate of change of the speed. The peak particle
- 25 velocity (PPV) is defined as the maximum instantaneous positive or negative peak of
- 26 the vibration signal. PPV is often used in monitoring of blasting vibration since it is
- 27 related to the stresses that buildings undergo.

28 **3.14.2 Regulatory Setting**

- 29 Federal and state laws and regulations pertaining to noise and relevant to the Project
- 30 are identified in Appendix A. Local noise policies and standards are provided below.
- 31 3.14.2.1 Colusa County
- 32 The policies of the Colusa County General Plan Noise Element do not apply to the
- 33 proposed Project because it is not a new development and would not generate long-
- 34 term noise. However, the Project is subject to Section 13-6 of the Colusa County Code
- which limits noise to 50 dBA between 9 p.m. and 7 a.m. and 55 dBA from 7 a.m. to 9

- 1 p.m. in residential areas. Construction activities are exempt from these noise limits if
- conducted between 7 a.m. and 7 p.m. on Mondays through Fridays and between 8 a.m.
 and 8 p.m. on Saturdays and Sundays if:
- 4 1. No individual piece of equipment produces a noise level exceeding 83 dBA at a
 5 distance of 25 feet.
- 6 2. The noise level at any point of the property plane of the project does not exceed7 86 dB.
- 8 3.14.2.2 Sutter County
- 9 The noise policies of the Sutter County 2030 General Plan Policy Document do not
- 10 apply to the proposed Project because it is not a new development, would not generate
- 11 long-term noise, and would not generate transit or railroad-related vibration. In addition,
- 12 construction projects conducted between 7 a.m. and 6 p.m. on weekdays and from 8
- a.m. to 5 p.m. on Saturdays are exempted from Chapter 1500-21.5 (noise control) of the
- 14 Sutter County Code of Ordinances. Construction work on Sundays is prohibited unless
- 15 approved in advance by the County.

16 3.14.3 Impact Analysis

- 17 a) Generate a substantial temporary or permanent increase in ambient noise
- 18 levels in the vicinity of the project in excess of standards established in the local
- 19 general plan or noise ordinance, or applicable standards of other agencies?
- 20 Less than Significant with Mitigation
- 21 <u>Phase 1</u>
- 22 The Federal Highway Administration's Roadway Construction Noise Model was used to
- 23 estimate peak hour noise (L_{eq}) generated by Phase 1 activities (FHA 2006):
- HDD operations at the East HDD Work Area (Sutter County)
- Pipe stringing and welding at the West HDD Work Area and Pipe Staging Area
 (Colusa County)
- Removal of the Meridian Road pipe segment (Sutter County)
- The results of the noise modeling are presented in Table 3.14-1. Model input and output
- 29 data is provided in Appendix F.

Activity	Nearest Sensitive Receptor	Estimated Peak Hour Noise Level (dBA Leq)
HDD operations	1341 3 rd Street (residence)	71.7
HDD operations	Meridian Elementary School	52.5
Pipe stringing and welding	Residence on Alameda Court	67.5
Meridian Road pipe removal	1341 3 rd Street (residence)	57.9

Table 3.14-1. Phase 1 Noise Modeling Results

1 **Colusa County**. Phase 1 activities would generally comply with Section 13-6 of the

2 Colusa County Code in that no piece of equipment with noise levels exceeding 83 dBA

3 would be used and the estimated peak hour noise level would not exceed 86 dBA.

4 However, work in the West Work Area and pipe staging area may occasionally occur

5 before 8 a.m. on Saturdays or Sundays which would violate the Colusa County Code

6 and is considered a significant impact. **MM N-1** is provided to avoid potential noise

7 complaints and ensure noise levels would be less than significant.

- 8 Sutter County. Phase 1 activities would generally comply with the Sutter County Code
 9 of Ordinances. However, work in the East HDD Work Area may occasionally occur
 10 before 8 a.m. or after 5 p.m. on Saturdays or occur on Sundays which would violate the
 11 Sutter County Code of Ordinances and is considered a significant impact. However, MM
 12 N-1 is provided to avoid potential noise complaints and ensure noise levels would be
 13 less than significant.
- 14 **MM N-1: Work Hours and Alternate Housing.** Work involving noise-generating 15 equipment shall be conducted during the hours of 7:00 a.m. to 7:00 p.m. on weekdays and 8:00 a.m. to 5:00 p.m. on Saturdays. Work involving noise-16 17 generating equipment in Sutter County on Sundays shall be prohibited unless 18 permission is granted by Sutter County in advance. If work involving noisegenerating equipment is necessary (i.e., pipe pulling) outside of the work 19 20 windows above, then PG&E will notify residents within 100-feet of the Project 21 area and offer compensation for alternate housing for the time period when 22 noise-generating work is scheduled to occur.

No new long-term noise sources would be created nor would existing noise levels be
exacerbated. Therefore, no long-term noise impacts would result.

25 <u>Phase 2</u>

26 **Colusa County**. The Roadway Construction Noise Model was used to estimate peak 27 hour noise (L_{eq}) generated by excavation associated with removal of pipe Segment 1

- 1 (see Figure ES-3) at the nearest residence (on Alameda Court, approximately 400 feet
- 2 to the southwest). The modeled peak hour noise level is 60.6 dBA L_{eq} . Model input and
- 3 output data is provided in Appendix F. Phase 2 activities would generally comply with
- 4 Section 13-6 of the Colusa County Code in that no piece of equipment with noise levels
- 5 exceeding 83 dBA would be used and the estimated peak hour noise level would not
- 6 exceed 86 dBA. However, pipe decommissioning and removal activities may
- 7 occasionally occur before 8 a.m. on Saturdays or Sundays which would violate the
- 8 Colusa County Code and is considered a significant impact. **MM N-1** is provided to
- 9 avoid potential noise complaints and ensure noise levels would be less than significant.
- 10 **Sutter County.** Phase 2 activities would generally comply with the Sutter County Code
- 11 of Ordinances. However, pipe decommissioning and removal activities may occasionally
- 12 occur before 8 a.m. or after 5 p.m. on Saturdays or occur on Sundays which would
- 13 violate the Sutter County Code of Ordinances and is considered a significant impact.
- 14 Implementation of MM N-1 is provided to avoid potential noise complaints and ensure
- 15 noise levels would be less than significant.

16 No new long-term noise sources would be created nor would existing noise levels be

- 17 exacerbated. Therefore, no long-term noise impacts would result.
- 18 b) Generate excessive ground-borne vibration or ground-borne noise levels?
- 19 Less than Significant Impact
- 20 <u>Phase 1</u>
- 21 Methodology provided in the California Department of Transportation (Caltrans)
- 22 Transportation and Construction Vibration Guidance Manual (2013) was used to
- estimate ground borne vibration at the nearest potentially occupied structures, whichare:
- 1341 3rd Street (residence) near the East HDD Work Area
- Steel building near the West HDD Work Area and Pipe Staging Area
- 27 The results of the vibration modeling are presented in Table 3.14-2. Model input and
- 28 output data is provided in Appendix F.

Activity	Nearest Sensitive Receptor	Estimated PPV
HDD operations	1341 3rd Street (residence)	0.0413
Pipe stringing and welding	Steel building	0.0116

- 1 The estimated vibration level at 1341 3rd Street would be distinctly perceptible (>0.04
- 2 PPV) and less than required to damage older residual structures (0.3 PPV). The
- 3 estimated vibration level at the steel building would be barely perceptible (>0.01 PPV)
- 4 and less than required to damage even fragile buildings (0.1 PPV). Therefore, Phase 1-
- 5 generated vibration is considered a less than significant impact.

6 Phase 2

- 7 Methodology provided in the California Department of Transportation (Caltrans)
- 8 Transportation and Construction Vibration Guidance Manual (2013) was used to
- 9 estimate ground borne vibration at the nearest potentially occupied structures, which
- 10 are:
- Steel building near the West Levee pipe removal area
- Commercial building near the East Levee pipe removal area
- 13 The results of the vibration modeling are presented in Table 3.14-3. Model input and
- 14 output data is provided in Appendix F.

Activity	Nearest Sensitive Receptor	Estimated PPV			
West Levee pipe removal	Steel agricultural building	0.0024			
East Levee pipe removal	Commercial building	0.0026			

Table 3.14-3. Phase 2 Vibration Modeling Results

- 15 The estimated vibration level at these structures would not be perceptible (<0.01 PPV)
- 16 and much less than required to damage even fragile buildings (0.1 PPV). Therefore,
- 17 Phase 2-generated vibration is considered a less than significant impact.
- 18 c) Be located within the vicinity of a private airstrip or an airport land use plan, or,
- 19 where such a plan has not been adopted, within two miles of a public airport or
- 20 public use airport and expose people residing or working in the project area to
- 21 excessive noise levels?
- 22 No Impact
- 23 <u>Phases 1 and 2</u>

- 1 The nearest public airport (Colusa County Airport) is located approximately 4.0 miles to
- 2 the northwest of the Project area (Pipe Staging Area). The nearest private airstrip
- 3 (Sanborn) is located approximately 2.7 miles to the southeast of the Project area (East
- 4 HDD Work Area). Therefore, no impact to airports would result from the Project.

5 3.14.4 Mitigation Summary

- 6 Implementation of the following MM would reduce the potential for Project-related noise7 and vibration impacts to residential receptors to less than significant.
- 8 MM N-1: Work Hours and Alternate Housing

1 3.15 POPULATION AND HOUSING

POPULATION AND HOUSING – Would the project:	Potentially Significant Impact	Less Than Significant with Mitigation	Less Than Significant Impact	No Impact
a) Induce substantial unplanned population growth in an area, either directly (for example, by proposing new homes and businesses) or indirectly (for example, through extension of roads or other infrastructure)?				
b) Displace substantial numbers of existing people or housing, necessitating the construction of replacement housing elsewhere?				

2 **3.15.1 Environmental Setting**

- 3 According to the U.S. Census, Colusa County had a population of 21,839 in 2019.
- 4 Sutter County had a population of 99,633 in 2019. (U.S. Census Bureau 2021a, 2021b).

5 3.15.2 Regulatory Setting

- 6 No federal, state, or local laws relevant to population and housing are applicable to the
- 7 Project. Since the Project does not involve a change in land use, local goals, policies, or
- 8 regulations are not applicable.

9 **3.15.3 Impact Analysis**

10 a) Induce substantial unplanned population growth in an area, either directly (for

11 example, by proposing new homes and businesses) or indirectly (for example,

12 through extension of roads or other infrastructure)?

13 No Impact

14 Phases 1 and 2

- 15 The Project consists of replacing an existing natural gas pipeline in an agricultural area
- 16 and would not expand natural gas service into new areas. Therefore, the Project would
- 17 not induce population growth.

18 b) Displace substantial numbers of existing people or housing, necessitating the

19 construction of replacement housing elsewhere?

1 No Impact

2 Phases 1 and 2

The Project would be implemented in an agricultural area and would not displace any
housing or create a long-term demand for housing. Construction workers and other field

personnel involved with the pipeline installation and decommissioning may slightly
increase the demand for temporary housing (hotels or rental housing). However, the

7 demand would be temporary (a few months) and limited based on the small number of

8 persons involved with Project activities. The Project would not generate a need for

9 additional housing, generate new permanent jobs in the region, or displace existing

10 housing or owners/tenants. Therefore, there would be no impact.

11 **3.15.4 Mitigation Summary**

12 The Project would have no impact to population and housing; therefore, no mitigation is

13 required.

1 3.16 PUBLIC SERVICES

PUBLIC SERVICES	Potentially Significant Impact	Less Than Significant with Mitigation	Less Than Significant Impact	No Impact
a) Would the project result in substantial adverse physical impacts associated with the provision of new or physically altered governmental facilities, need for new or physically altered governmental facilities, the construction of which could cause significant environmental impacts, in order to maintain acceptable service ratios, response times or other performance objectives for any of the public services:				
Fire protection?				\boxtimes
Police protection?				\boxtimes
Schools?				\boxtimes
Parks?				\boxtimes
Other public facilities?				\boxtimes

2 3.16.1 Environmental Setting

- 3 The Project area is located in unincorporated Colusa County and Sutter County, within
- 4 an agricultural area with minimal community services. The nearest incorporated town is
- 5 Meridian, located southeast of the Project area in Sutter County.
- 6 Fire Protection. The Project area has several inhabited structures in close proximity;
- 7 however, the area has a low fire risk due to generally high soil moisture content
- 8 associated with the adjacent Sacramento River. In Sutter County, fire protection is
- 9 provided by four county service areas and two independent fire protection districts
- 10 (Sutter County 2011a). Colusa County has ten fire departments and fire stations. Fire
- 11 service within the Project area is served by the Meridian Fire Protection District.
- Police Protection. Law enforcement within unincorporated Colusa County is provided by Colusa County Sheriff's Department (Colusa County 2010). Law enforcement within unincorporated Sutter County is provided by the Sutter County Sheriff's Department. (Sutter County 2011a). The Sutter County Sheriff's Department provides specialized law enforcement convises to Sutter County and local police protection to the unincorporated.
- 16 enforcement services to Sutter County and local police protection to the unincorporated
- 17 areas of the County, including the Project area.
- 18 **Schools.** The nearest school to the Project area is Meridian Elementary School located
- 19 at 15898 Central Street in Meridian, approximately 0.4 miles southeast of the East Work 20 Area.

- 1 **Parks.** The nearest park to the Project area is Colusa Veterans Memorial Park located
- 2 in Colusa County approximately 7 miles northwest of the West Work Area. Lovey's
- 3 Landing is the nearest RV Park located approximately 2.75 miles northwest of the West
- 4 Work Area along the shoreline of the Sacramento River. Parks and recreation within
- 5 Sutter County include several facilities that are owned and operated by either state,
- 6 county, or private parties (Sutter County 2011a). Caldwell Hills is a nature preserve
- 7 within Sutter County and is located approximately 7.75 miles northeast of the Project
- 8 area.

9 **3.16.2 Regulatory Setting**

- 10 Federal and state laws and regulations pertaining to public service and relevant to the
- 11 Project are identified in Appendix A. Local policies pertaining to public services and
- 12 applicable to the Project are identified in Appendix B.

13 3.16.3 Impact Analysis

a) Would the project result in substantial adverse physical impacts associated
 with the provision of new or physically altered governmental facilities, need for
 new or physically altered governmental facilities, the construction of which could
 cause significant environmental impacts, in order to maintain acceptable service
 ratios, response times or other performance objectives for any of the public
 services:

- Fire protection?
- Police protection?
- Schools?
- e Parks?
- Other public facilities?
- 25 No Impact

26 <u>Phases 1 and 2</u>

- 27 The Project involves short-term pipeline installation and decommissioning and does not
- 28 involve the construction of any residences, buildings, or other land uses requiring public
- 29 services. The Project would not generate a need for any new government facilities or
- 30 public services during or after proposed activities are completed. Therefore, there would
- 31 be no impact.

1 **3.16.4 Mitigation Summary**

- 2 The Project would have no impact to public services; therefore, no mitigation is
- 3 required.

1 3.17 RECREATION

RECREATION	Potentially Significant Impact	Less Than Significant with Mitigation	Less Than Significant Impact	No Impact
a) Would the project increase the use of existing neighborhood and regional parks or other recreational facilities such that substantial physical deterioration of the facility would occur or be accelerated?				
b) Does the project include recreational facilities or require the construction or expansion of recreational facilities which might have an adverse physical effect on the environment?				\boxtimes
Would the project interfere with existing use of in-river recreational boating opportunities? ⁸		\boxtimes		

2 **3.17.1 Environmental Setting**

- 3 The Sacramento River is the largest river in California (Misachi 2018). It provides
- 4 extensive recreational opportunities including boating and fishing. Surrounding land-use
- 5 areas provide access to hiking, biking, camping, and wildlife viewing. Hunting also
- 6 occurs in the area but mainly on private lands (Colusa County 2012d).
- 7 The Sacramento River intersecting the Project area is publicly accessible and currently
- 8 constitutes the majority of the recreational opportunities within the vicinity of the
- 9 proposed Project. Lovey's Landing is the nearest boat dock to the Project area and is
- 10 located approximately 2.75 miles up-stream of the Project area.
- 11 As discussed in Section 3.16, *Public Services*, within Colusa County the nearest park to
- 12 the Project area is Colusa Veterans Memorial Park, located approximately seven miles
- 13 northwest of the West Work Area. Within Sutter County, Caldwell Hills is the nearest
- 14 recreational open space park and is located approximately 7.75 miles northeast of the
- 15 Project area.

16 **3.17.2 Regulatory Setting**

- 17 There are no federal or state laws, regulations, or policies pertaining to recreation that
- are relevant to the Project. Local policies with respect to recreation are identified in
- 19 Appendix B.

⁸ The CSLC has chosen to analyze this impact in addition to the impact analyses set forth in CEQA Guidelines Appendix G. Though use of the Appendix G checklist meets the requirements for an initial study, "public agencies are free to devise their own format." (State CEQA Guidelines § 15063, subd. (f).)

1 **3.17.3 Impact Analysis**

- 2 a) Would the project increase the use of existing neighborhood and regional
- 3 parks or other recreational facilities such that substantial physical deterioration
 4 of the facility would occur or be accelerated?
- 5 b) Does the project include recreational facilities or require the construction or
- 6 expansion of recreational facilities which might have an adverse physical effect 7 on the environment?
- 7 on the environment?
- 8 (a and b) No Impact
- 9 Phases 1 and 2
- 10 The Project would not result in population growth in the area or otherwise result in the
- 11 increased use of existing recreational facilities. The Project does not include any
- 12 recreational facilities and would not require the construction or expansion of recreational
- 13 facilities or restrict use of existing recreational facilities. Therefore, there would be no
- 14 impact.

c) Would the project interfere with existing use of in-river recreational boating *opportunities?*

- 17 No Impact
- 18 <u>Phase 1</u>
- 19 Mobilization for Phase 1 is currently planned for October 2022, with HDD drilling
- 20 operations occurring from October through December 2022. HDD and related pipeline
- 21 installation operations would not restrict access to terrestrial or Sacramento River-based
- 22 recreational opportunities.

23 Less than Significant with Mitigation

- 24 <u>Phase 2</u>
- 25 Phase 2 is planned to occur June through August of 2023 for approximately 30 days. All
- 26 decommissioning activities within the Sacramento River would occur within the
- 27 seasonal aquatic work window that occurs from June 1 through October 31, 2023, for
- 28 protection of listed fish species. Construction activity would take place Monday through
- 29 Friday for approximately 10 hours each day. Longer shifts or additional shifts may
- 30 occur, if necessary, to complete the Project within the defined seasonal constraints. The
- 31 presence and operation of the derrick barge, materials barge, and vessels required for
- 32 pipeline removal within the Sacramento River may temporarily limit access to

- 1 recreational activities within the Project area and raise safety concerns for recreational
- 2 boaters. Such restricted access would be short-term and would not limit access to other
- 3 surrounding recreational areas. **MM REC-1** and **MM REC-2** would be implemented to
- 4 reduce this potential impact to less than significant.
- 5 **MM REC-1. Riverine Safety Measures.** Prior to in-water activity, PG&E or its 6 designated contractor shall post information at all local marinas and launch 7 facilities concerning Project work locations, times, and other details of 8 activities that may pose hazards to recreational boaters. At all times while 9 Project activities are taking place in the Sacramento River, warning signs and 10 buoys shall be installed upstream and downstream of the work site to provide 11 notice to the public that Project activities are taking place and to exercise 12 caution.
- MM REC-2: Advanced Notice to Mariners. All in-water activity shall be described
 in a Local Notice to Mariners to be submitted to the U.S. Coast Guard at least
 15 days prior to Phase 2 activities. The Notice shall include:
- 16 Type of operation (i.e., diving operations, construction)
- Location of operation, including latitude and longitude and geographical
 position, if applicable
- Duration of operation, including start and completion dates (if these dates change, the U.S. Coast Guard needs to be notified)
- 21 Vessels involved in the operation
- 22 VHF-FM radio frequencies monitored by vessels on the scene
- 23 Point of contact and 24-hour phone number
- 24 o Chart Number for the area of operation

25 **3.17.4 Mitigation Summary**

- Implementation of the following MMs would reduce the potential for Project-relatedimpacts to recreation to less than significant.
- MM REC-1: Riverine Safety Measures
- MM REC-2: Advanced Notice to Mariners

1 3.18 TRANSPORTATION

TRANSPORTATION – Would the project:	Potentially Significant Impact	Less Than Significant with Mitigation	Less Than Significant Impact	No Impact
a) Conflict with a program, plan, ordinance, or policy addressing the circulation system, including transit, roadway, bicycle, and pedestrian facilities?				\boxtimes
b) Conflict or be inconsistent with State CEQA Guidelines section 15064.3, subdivision (b)?			\boxtimes	
c) Substantially increase hazards due to a geometric design feature (e.g., sharp curves or dangerous intersections) or incompatible uses (e.g., farm equipment)?				\boxtimes
d) Result in inadequate emergency access?		\boxtimes		

2 **3.18.1 Environmental Setting**

3 3.18.1.1 Colusa County

- 4 The West Work Area is located in an agricultural field west of the Sacramento River and
- 5 western levee. Access to the West Work Area within Colusa County would be from
- 6 existing private roads and designated access routes through the agricultural field.
- 7 Colusa County has three primary transportation corridors (Interstate 5, SR 20, and SR
- 8 45) that are operated and maintained by Caltrans. In addition to all state freeways and
- 9 highways, there are a number of Colusa County roads in unincorporated Colusa County
- 10 that mainly serve agricultural land and small communities. Colusa County covers a wide
- 11 area, and the land use changes anticipated in most of the unincorporated areas are
- 12 small in comparison to those forecasted for nearby jurisdictions and counties. This
- 13 means that the growth in traffic from cities within Colusa County and in adjacent
- 14 counties becomes the primary factor for anticipated increases in traffic volumes. Thus,
- 15 increased traffic congestion is anticipated on freeways and major arterials that run
- 16 through Colusa County, regardless of the land use activities in the unincorporated
- 17 portions of the County.
- 18 Based on aerial imagery, there are no designated bikeways located within the vicinity of
- 19 the Project area in Colusa County.
- 20 The Colusa County Transportation Commission updated the 2013 Regional
- 21 Transportation Plan (RTP), which provided improved compliance measures pursuant to
- 22 the California Transportation Commission's (CTC) 2017 RTP Guidelines (Colusa
- 23 County 2019). Colusa County incorporates information drawn from this update to shape
- 24 the circulation element of the General Plan. The RTP update:

- Emphasizes compliance with the Regional Transportation Improvement Program
 (RTIP) and the Interregional Transportation Improvement Program (ITIP), the
 land use transportation connection, and public participation activities.
- Includes additional policies and objectives, identifying feasible solutions to related issues.
- Includes programmed and recommended transportation improvements for:
- 7 o Roadways
- 8 o Public transit
- 9 o Goods movement
- 10 o Bicycle and pedestrian, and
- 11 o Aviation
- 12 3.18.1.2 Sutter County
- 13 Access to the Project area within Sutter County would be through the existing roads in
- 14 the Project vicinity. The East Work Area is located along Alameda Street between
- 15 Meridian Road and 3rd Street in the unincorporated town of Meridian.
- 16 As noted in Chapter 6 of the Sutter County General Plan, transportation systems
- 17 traversing around and through the County include state highways, local roads, urban
- 18 arterials, rural highways and streets, bus transit services, freight rail, and airports (Sutter
- 19 County 2011a). SR 20 is a major state highway that bisects Sutter County and crosses
- 20 the Sacramento River approximately 485 feet south of the Project area. SR 20 is
- 21 typically two lanes with portions built on top of levees including those within the Project
- 22 vicinity. Although sections of SR 20 are scenic corridors, none are associated with the
- 23 Project area.
- 24 Based on annual traffic counts conducted by Caltrans, the 2020 peak hour traffic
- volume on SR 20 at the Colusa/Sutter County line was 700 vehicles, with an annual
- average daily traffic count of 7,100 (Caltrans 2020).
- In 2020, the average annual daily truck volume on SR 20 at the SR 45 junction,
- approximately 2.6 miles west of the Project area in Colusa County, was 746.5 trucks
- 29 (average between two survey locations) which is 7.5 percent of the annual average
- 30 daily traffic count of 10,050 total vehicles (Caltrans 2020).
- 31 No regional rail traffic passes through the Project area. Freight rail service to Sutter
- 32 County is located in the northeastern and southeastern regions of the County and is
- 33 provided by the Union Pacific Railroad (Sutter County 2011a).

- 1 There are no commercial shipping ports on the Sacramento River in the region
- 2 surrounding the Project area.

3 3.18.2 Regulatory Setting

- 4 Federal and state laws and regulations pertaining to transportation and relevant to the
- 5 Project are identified in Appendix A. Local goals, policies, or regulations applicable to
- 6 this area with respect to transportation are identified in Appendix B.

7 3.18.3 Impact Analysis

8 a) Conflict with a program, plan, ordinance, or policy addressing the circulation 9 system, including transit, roadway, bicycle, and pedestrian facilities?

- 10 No Impact
- 11 Phases 1 and 2
- 12 The Project does not involve any new or modified land uses that may generate long-
- term vehicle trips or other features that may affect the local or regional circulation 13 14
- system.

15 b) Conflict or be inconsistent with State CEQA Guidelines section 15064.3, 16 subdivision (b)?

17 Less than Significant Impact

18 Phases 1 and 2

- 19 CEQA Guidelines section 15064.3(b) indicates that Vehicle Miles Traveled (VMT) is the
- 20 most appropriate measure for transportation impacts. In December 2018, the Office of
- 21 Planning and Research (OPR) provided an updated Technical Advisory to provide
- 22 guidance regarding the evaluation of transportation impacts under CEQA. In particular,
- 23 the Technical Advisory provides a small project screening threshold that indicates a
- 24 project generating or attracting fewer than 110 one-way trips per day generally may be
- 25 assumed to cause a less than significant transportation impact (OPR 2018c).
- 26 The Project would result in new (but temporary) vehicle trips on SR 20 within Colusa
- 27 and Sutter Counties. The maximum number of Project-related one-way vehicle trips for
- 28 deliveries and pickups is anticipated to be 88 trips during Phases 1 and 2 of the Project.
- 29 Therefore, Project-related vehicle trips would represent a small percentage of existing
- 30 trips on SR 20. Peak day trips would be below the daily level of service thresholds
- 31 identified in the 2018 Colusa County Regional Transportation Plan Update; Sutter

- 1 County General Plan does not provide a daily level of service threshold. Therefore, the
- 2 Project impacts would be less than significant.
- 3 c) Substantially increase hazards due to a geometric design feature (e.g., sharp

4 *curves or dangerous intersections) or incompatible uses (e.g., farm equipment)?*

- 5 No Impact
- 6 Phases 1 and 2
- 7 The Project would not involve any roadway modifications or incompatible uses and
 8 would not increase traffic hazards. Therefore, no impact would result.

9 d) Result in inadequate emergency access?

10 Less than Significant with Mitigation

11 <u>Phase 1</u>

- 12 During Phase 1 of the Project, Alameda Street and Meridian Road would be utilized 13 within the East Work Area to the extent shown in Figure 2-1. Activities within the East
- 14 Work Area would include excavation, drill rig operations, and removal of Segment 5 of
- 15 the existing pipeline. Alameda Street would require temporary closure during Phase 1
- 16 activities. Residential homes are located on Alameda Street and North Meridian Road
- 17 provides access to residential homes north of the Project area. Closure of Alameda
- 18 Street and its intersection with Meridian Road may impact emergency access during
- 19 Phase 1.
- 20 In addition, the pipe staging area within the West Work Area would temporarily intersect
- 21 with a dirt residential and farm access road on the west side of the Project area.
- Detour routes would be provided to ensure traffic could be easily routed around the
 Project work areas. The proposed detour for the East Work Area would address traffic
 flow from west to east: Southbound vehicles/bicycles on Meridian Road would take a
 left turn on Bridge Street, then left on 4th street, left on Mawson Road and then right on
 3rd Street to access Alameda Street. The proposed detour for the West Work Area
- would include the use of designated construction access roads so vehicles would drive
- around the staged pipe.
- 29 Impacts to traffic and circulation affecting emergency access would be addressed
- 30 through the implementation of **MM T-1**, which would provide a Traffic Control Plan
- 31 including a detour route for vehicles and bicycles within the Project's vicinity. SR 20
- 32 provides emergency access for local communities.

MM T-1: Traffic Control Plan. Prior to commencement of Project activities, a Traffic
 Control Plan shall be submitted to the CSLC for review and approval. It shall
 include measures such as appropriate signage, detour routes, and lane
 closure to reduce potential hazards to motorists and workers during the
 Project. In addition, the Traffic Control Plan shall address measures to allow
 emergency vehicle access, and reduction of impacts to circulation, potential
 hazards to motorists, bicyclists, pedestrians, and workers during the Project.

8 Less than Significant with Mitigation

9 Phase 2

- 10 During Phase 2, equipment will be working on the east levee adjacent to the
- 11 intersection of Alameda Street and Meridian Road. No road closures are warranted;
- 12 however, lane closure along Meridian Road may be necessary. There are no roads that
- 13 would be impacted on in the West Work Area during Phase 2. Implementation of MM T-
- 14 **1** would reduce circulation impacts affecting emergency access to less than significant.

15 3.18.4 Mitigation Summary

- 16 Implementation of the following MM would reduce the potential for Project-related
- 17 impacts to Transportation to less than significant.
- MM T-1: Traffic Control Plan

1 3.19 UTILITIES AND SERVICE SYSTEMS

UTILITIES AND SERVICE SYSTEMS – Would the project:	Potentially Significant Impact	Less Than Significant with Mitigation	Less Than Significant Impact	No Impact
a) Require or result in the relocation or construction of new or expanded water, wastewater treatment, stormwater drainage, electric power, natural gas, or telecommunications facilities, the construction or relocation of which could cause significant environmental effects?				
b) Have sufficient water supplies available to serve the project and reasonably foreseeable future development during normal, dry, and multiple dry years?				
c) Result in a determination by the wastewater treatment provider which serves or may serve the Project that it has adequate capacity to serve the Project's projected demand in addition to the provider's existing commitments?				
d) Generate solid waste in excess of State or local standards, or in excess of the capacity of local infrastructure, or otherwise impair the attainment of solid waste reduction goals?			\boxtimes	
e) Comply with federal, state, and local management and reduction statutes and regulations related to solid waste?				\boxtimes

2 **3.19.1 Environmental Setting**

- 3 The Project does not include components that would require or alter existing utilities or 4 service systems. However, the Project would generate solid and liquid waste during 5 construction. A discussion of liquid waste generation resulting from pipeline flushing activities is included in Section 3.11, Hydrology and Water Quality. Project-related solid 6 7 waste would be recycled to the extent feasible and transported to a solid waste facility 8 within 100 miles of the Project area. Non-recyclable, non-hazardous solid waste would 9 likely be transported to the Recology Ostrom Road Landfill which is the nearest landfill to the Project area. The Recology Ostrom Road Landfill, located in Wheatland, is 10 11 permitted for disposal of industrial and construction/demolition waste, and has 12 39,223,000 cubic vards of remaining capacity. The Recology Ostrom Landfill has 13 enough capacity to meet demand through year 2066 (CalRecycle 2022a).
- 14 Alternatively, the Western Regional Landfill is located in Placer County and is within 100
- 15 miles of the Project area. The Western Regional Landfill is a total of 281 acres in size,
- 16 with a permitted disposal area of 231 acres. The Western Regional Landfill is classified
- 17 as a Class III municipal solid waste landfill facility and is permitted to accept sludge,

- 1 mixed municipal, and construction/demolition waste. The Western Regional Landfill has
- 2 enough capacity to meet demand through the year 2058 (CalRecycle 2022b).
- 3 The nearest hazardous waste disposal site to the Project area is the Recology Butte
- 4 Colusa Counties Transfer Station in Oroville, California, which is permitted to receive
- 5 petroleum-based products such as contaminated pipeline flush water.

6 3.19.2 Regulatory Setting

- 7 Federal and state laws and regulations pertaining to utilities and service systems and
- 8 relevant to the Project are identified in Appendix A. Applicable local policies are
- 9 identified in Appendix B.

10 **3.19.3 Impact Analysis**

- 11 a) Require or result in the relocation or construction of new or expanded water,
- 12 wastewater treatment, stormwater drainage, electric power, natural gas, or
- 13 telecommunications facilities, the construction or relocation of which could
- 14 cause significant environmental effects?
- 15 No Impact

16 Phases 1 and 2

- 17 The Project consists of the replacement of an existing natural gas pipeline and does not
- 18 include activities or new facilities that require new or expanded water, wastewater
- 19 treatment, stormwater drainage, electrical power, natural gas, or telecommunications
- 20 facilities. Therefore, there would be no impact.

b) Have sufficient water supplies available to serve the project and reasonably

22 foreseeable future development during normal, dry, and multiple dry years?

23 Less than Significant Impact

24 Phases 1 and 2

- 25 The Project would require water for dust control and pipeline flushing. As discussed in
- 26 Section 2.1.7, *Water and Waste Disposal Requirements*, this water would be supplied
- 27 and trucked from a local residential or agricultural well if an agreement cannot be
- reached with a local landowner. Alternatively, water would be trucked to the site from an
- 29 off-site source (likely within 20 miles of the Project area). Approximately 10,000 gallons
- 30 of freshwater would be required to produce the necessary drilling fluids and about 2,000
- 31 gallons would be required for hydrostatic pipeline testing. Approximately 5,000 gallons
- 32 of freshwater would be required for pigging and flushing the five segments of pipeline.

- 1 No long-term water demand would be created, and no new or expanded water
- 2 infrastructure or entitlements would be needed. Therefore, a less than significant impact
- 3 would result.

4 c) Result in a determination by the wastewater treatment provider which serves or

- 5 may serve the Project that it has adequate capacity to serve the Project's
- 6 projected demand in addition to the provider's existing commitments?

7 No Impact

- 8 Phases 1 and 2
- 9 As discussed in Section 3.11, *Hydrology and Water Quality*, wastewater generated by
- 10 pipeline flushing would be treated as needed and disposed on-site under the
- 11 authorization of a general permit. Alternatively, wastewater would be disposed off-site at
- 12 a permitted facility. Portable restrooms would be provided on-site for workers and
- 13 resulting domestic wastewater/sewage would be disposed at a municipal wastewater
- 14 treatment plant located within 20 miles of the Project area. The Project would not
- 15 generate wastewater following completion of pipeline installation and decommissioning
- 16 and would not affect the capacity of any wastewater treatment providers. No impact
- 17 would result.

18 d) Generate solid waste in excess of state or local standards, or in excess of the

19 capacity of local infrastructure, or otherwise impair the attainment of solid waste

20 reduction goals?

21 Less than Significant Impact

22 Phases 1 and 2

- 23 The Project would generate solid waste including removed pipeline sections, and
- 24 miscellaneous debris and materials packaging. Steel pipe would be recycled if feasible,
- with the balance of generated solid waste disposed at a permitted landfill. Facilities
- 26 within 100 miles of the Project area have adequate remaining capacity to accept the
- 27 waste from Project activities. Therefore, the impact would be less than significant.

e) Comply with federal, state, and local management and reduction statutes and regulations related to solid waste?

30 No Impact

1 Phases 1 and 2

- 2 Solid waste would be disposed of in accordance with local, state, and federal laws and
- 3 regulations as required by the Project plans and specifications. Removed pipe and any
- 4 associated debris would be recycled to the extent feasible. Non-hazardous waste would
- be disposed at a nearby landfill. Disposal of solid waste generated by the Project would
 not affect regional compliance with state-mandated municipal solid waste diversion and
- 7 recycling requirements. Therefore, no impact would result.

8 **3.19.4 Mitigation Summary**

- 9 The Project would have no significant impact to utilities and service systems; therefore,
- 10 no mitigation is required.

1 3.20 WILDFIRE

WILDFIRE - If located in or near state responsibility areas or lands classified as very high fire hazard severity zones, would the project:	Potentially Significant Impact	Less Than Significant with Mitigation	Less Than Significant Impact	No Impact
a) Substantially impair an adopted emergency response plan or emergency evacuation plan?				\boxtimes
b) Due to slope, prevailing winds, and other factors, exacerbate wildfire risks of, and thereby expose project occupants to, pollutant concentrations from a wildfire or the uncontrolled spread of a wildfire?				
c) Require the installation or maintenance of associated infrastructure (such as roads, fuel breaks, emergency water sources, power lines, or other utilities) that may exacerbate fire risk or that may result in temporary or ongoing impacts on the environment?				
d) Expose people or structures to significant risks, including downslope or downstream flooding or landslides, as a result of runoff, post- fire slope instability, or drainage changes?				

2 3.20.1 Environmental Setting

- 3 The Project site is not located in or near a state responsibility area or in lands classified
- 4 by CAL FIRE as very high fire hazard severity zones. In addition, the Project area is
- 5 located in a local responsibility area where local municipalities have financial
- 6 responsibility for fire protection. In unincorporated Sutter County, fire protection is
- 7 provided by four county service areas and two independent fire protection districts
- 8 (Sutter County 2011b). Fire service within the Project area is served by the Meridian
- 9 Fire Protection District.

10 **3.20.2 Regulatory Setting**

- 11 There are no federal laws, regulations, or policies pertaining to wildfire that are relevant
- 12 to the Project. State laws and regulations pertaining to wildfire and relevant to Project
- 13 are identified in Appendix A. There are no additional regulations at the local level.
- 14 **3.20.3 Impact Analysis**

a) Substantially impair an adopted emergency response plan or emergency evacuation plan?

- b) Due to slope, prevailing winds, and other factors, exacerbate wildfire risks of,
- 18 and thereby expose project occupants to, pollutant concentrations from a wildfire
- 19 or the uncontrolled spread of a wildfire?

- 1 c) Require the installation or maintenance of associated infrastructure (such as
- 2 roads, fuel breaks, emergency water sources, power lines, or other utilities) that
- 3 may exacerbate fire risk or that may result in temporary or ongoing impacts on
- 4 the environment?
- 5 d) Expose people or structures to significant risks, including downslope or
- 6 downstream flooding or landslides, as a result of runoff, post-fire slope
- 7 instability, or drainage changes?
- 8 (a through d) No Impact
- 9 Phases 1 and 2
- 10 The Project is not located in or near a fire hazard severity zone or a state responsibility
- 11 area. For discussions on emergency response plans, emergency evacuations, and fire
- 12 risk see Sections 3.10, *Hazards and Hazardous Materials*, and 3.18, *Transportation*.
- 13 Therefore, there would be no impact.

14 3.20.4 Mitigation Summary

- 15 The Project would have no impacts related to wildfire; therefore, no mitigation is
- 16 required.

1 3.21 MANDATORY FINDINGS OF SIGNIFICANCE

- 2 The lead agency shall find that a project may have a significant effect on the
- 3 environment and thereby require an EIR to be prepared for the project where there is
- 4 substantial evidence, in light of the whole record, that any of the following conditions
- 5 may occur. Where, prior to commencement of the environmental analysis, a project
- 6 proponent agrees to MMs or Project modifications that would avoid any significant effect
- 7 on the environment or would mitigate the significant environmental effect, a lead agency
- 8 need not prepare an EIR solely because without mitigation, the environmental effects
- 9 would have been significant (per State CEQA Guidelines, § 15065).

MANDATORY FINDINGS OF SIGNIFICANCE –	Potentially Significant Impact	Less Than Significant with Mitigation	Less Than Significant Impact	No Impact
a) Does the project have the potential to substantially degrade the quality of the environment, substantially reduce the habitat of a fish or wildlife species, cause a fish or wildlife population to drop below self-sustaining levels, threaten to eliminate a plant or animal community, substantially reduce the number or restrict the range of a rare or endangered plant or animal or eliminate important examples of the major periods of California history or prehistory?				
b) Does the project have impacts that are individually limited, but cumulatively considerable? ("Cumulatively considerable" means that the incremental effects of a project are significant when viewed in connection with the effects of past projects, the effects of other current projects, and the effects of probable future projects.)				
c) Does the project have environmental effects which will cause substantial adverse effects on human beings, either directly or indirectly?				

10 3.21.1 Impact Analysis

- 11 a) Does the project have the potential to substantially degrade the quality of the
- 12 environment, substantially reduce the habitat of a fish or wildlife species, cause a
- 13 fish or wildlife population to drop below self-sustaining levels, threaten to
- 14 eliminate a plant or animal community, reduce the number or restrict the range of
- 15 a rare or endangered plant or animal, or eliminate important examples of the
- 16 major periods of California history or prehistory?

- 1 Less than Significant with Mitigation. As analyzed in Biological Resources (Section
- 2 3.4), the Project would not significantly adversely affect fish or wildlife habitat, cause a
- 3 fish or wildlife population to drop below self-sustaining levels, threaten to eliminate a
- 4 plant or animal community, or reduce the number or restrict the range of an
- 5 endangered, rare, or threatened species. Mitigation measures **MM BIO-1** through **MM**
- 6 **BIO-11,** as well as **MM HAZ-2**, would ensure that the minor, temporary, and localized
- 7 impacts on special-status species and their habitats would be less than significant.
- 8 The Project's potential effects on historic and archaeological resources are described in
- 9 Cultural Resources (Section 3.5) and Cultural Resources Tribal (Section 3.6). Based
- 10 on cultural resources records of the area, cultural resources are unlikely to be adversely
- 11 affected. Implementation of mitigation measures **MM CUL-1/TCR-1**, **MM CUL-2/TCR-2**,
- 12 and **MM CUL-3/TCR-3** would reduce the potential for Project-related impacts on
- 13 previously undiscovered cultural and tribal cultural resources to a less than significant
- 14 level.
- 15 b) Does the project have impacts that would be individually limited, but

16 cumulatively considerable? ("Cumulatively considerable" means that the

17 incremental effects of a project are considerable when viewed in connection with

- 18 the effects of past projects, the effects of other current projects, and the effects
- 19 of probable future projects.)
- 20 Less than Significant Impact. As provided in this MND, the Project has the potential to
- significantly impact the following environmental disciplines: Aesthetics (Section 3.1),
- 22 Biological Resources (Section 3.4); Cultural Resources (Section 3.5); Cultural
- 23 Resources Tribal (Section 3.6); Geology, Soils, and Paleontological Resources
- 24 (Section 3.8); Hazards and Hazardous Materials (Section 3.10), Hydrology and Water
- 25 Quality (Section 3.11), Noise (Section 3.14), Recreation (Section 3.17), and
- Transportation (Section 3.18). However, measures have been identified that would
- 27 reduce these impacts to less than significant with mitigation.
- 28 Upon a query of Sutter County and Colusa County, no cumulative projects were
- identified that would result in a cumulative impact to the environment. Therefore, nocumulative impact would result.
- 31 c) Does the project have environmental effects that would cause substantial
- 32 adverse effects on human beings, either directly or indirectly?
- Less than Significant with Mitigation. The Project's potential to impact human beings is addressed in Sections 3.1 through 3.20 of this document, including impacts that may affect resources used or enjoyed by the public, residents, and others in the Project area (such as aesthetics, public services, and recreation); those that are protective of public safety and well-being (such as air quality, geology and soils, GHG emissions, hydrology

- 1 and water quality, and noise); and those that address community character and
- 2 essential infrastructure (such as land use and planning, population and housing,
- 3 transportation, and utilities). None of these analyses identified a potential adverse effect
- 4 that could not be avoided or minimized through the mitigation measures described or
- 5 compliance with standard regulatory requirements. As such, with mitigation in place,
- 6 Project impacts would be less than significant.

PAGE INTENTIONALLY LEFT BLANK

4.0 OTHER STATE LANDS COMMISSION CONSIDERATIONS

1 In addition to the environmental review required pursuant to the California

2 Environmental Quality Act (CEQA), a public agency may consider other information and

3 policies in its decision-making process. This section presents information relevant to the

4 California State Lands Commission's (CSLC's) consideration of the Project. The

- 5 considerations addressed below are:
- 6 Climate change
- 7 Recreational fishing
- 8 Environmental justice
- 9 Significant Lands Inventory

Other considerations may be addressed in the staff report presented at the time of theCSLC's consideration of the Project.

12 4.1 CLIMATE CHANGE

13 The Project area is not tidally influenced and therefore not subject to the effects of sea 14 level rise. However, as stated in *Safeguarding California Plan: 2018 Update* (California

- 15 Natural Resources Agency 2018), climate change is projected to increase the frequency
- 16 and severity of natural disasters related to flooding, drought, and storms. The Project
- 17 area includes submerged land of the Sacramento River. As part of the
- 18 decommissioning, portions of the existing pipeline would be removed from below the
- 19 bed and banks of the river, and upland portions would be removed or abandoned in
- 20 place at depth. The new pipeline would be installed via HDD and would be well below
- the bed of the river and therefore would not be affected by projected flooding or drought
- 22 conditions.

23 4.2 RECREATIONAL FISHING

The Sacramento River supports recreational fishing and the closest access points for fishermen to launch their boats include Grimes Boat Landing approximately 8.6 rivermiles south of the Project area and Lovey's Landing and RV Park located approximately 2.9 river-miles north of the Project area. In-water work would be conducted during periods when migratory fish are unlikely to be present. At any one time, it is estimated that in-water pipeline removal activities would temporarily affect only a small portion of the width of the Sacramente River along Sagment 3. Therefore, fishermen would have

- 30 the width of the Sacramento River along Segment 3. Therefore, fishermen would have
- 31 free passage during Project activities. Overall, the Project is not anticipated to affect 32 recreational fishing opportunities in the affected waterway: however. MM REC-1 and
- recreational fishing opportunities in the affected waterway; however, MM REC-1 and
 MM REC-2 have been included to address in-water construction safety concerns.

1 4.3 ENVIRONMENTAL JUSTICE

2 "Environmental justice" is defined by California law as "the fair treatment and meaningful

- 3 involvement of people of all races, cultures, incomes, and national origins, with respect
- 4 to the development, adoption, implementation, and enforcement of environmental laws,
- 5 regulations, and policies" (Gov. Code, § 65040.12, subd. (e)). This definition is
- 6 consistent with the Public Trust Doctrine principle that the management of trust lands is
- 7 for the benefit of all people. The CSLC adopted an Environmental Justice Policy in
- 8 December 2018 (<u>Item 75, December 2018</u>) to ensure that environmental justice is an
- 9 essential consideration in the CSLC's processes, decisions, and programs (CSLC
- 10 2018b).⁹ Through its policy, the CSLC reaffirms its commitment to an informed and
- open process in which all people are treated equitably and with dignity, and in which its
- decisions are tempered by environmental justice considerations. Among other goals,
- 13 the policy commits the CSLC to, "Strive to minimize additional burdens on and increase
- benefits to marginalized and disadvantaged communities resulting from a proposed
- 15 project or lease."¹⁰
- 16 The available data revealed no significant environmental impact associated with the
- 17 issuance of an amendment of General Lease Right-of-Way Use, for either the
- 18 installation or removal of PG&E gas pipes associated with R-1385 in the Sacramento
- 19 River. Project staging areas and access would be coordinated with the respective
- 20 landowners prior to use. The causal relationship between access and environmental
- 21 burden appears largely unsupported by quantitative data, at this time. Therefore,
- 22 community outreach was not conducted.

23 **4.3.1 U.S. Census Bureau Statistics**

24 Tables 5.3-1 through 5.3-3 present income, employment, and race data of the regional

- and local study area in the Project vicinity, based on the most recently available
- 26 information from U.S. Census 2019 American Community Survey 1-Year and 5-Year
- 27 Estimates.¹¹ The Project corridor is located within Colusa and Sutter Counties, but
- 28 specifically falls within Census Tract No. 2 in Colusa and 509 in Sutter County; both of
- 29 which include the larger regional vicinity surrounding the Project corridor.

¹⁰ Id.

⁹ See <u>https://www.slc.ca.gov/wp-content/uploads/2018/11/EJPolicy.pdf</u>

¹¹ U.S. Census 2019 American Community Survey estimates come from a sample population but are more current than the most recent full census of 2010. Because they are based on a sample of population, a certain level of variability is associated with the estimates. Supporting documentation on American Community Survey data accuracy and statistical testing can be found on the American Community Survey website in the Data and Documentation section available here: <u>census.gov/programs-surveys/acs</u>.

1 4.3.2 Population and Economic Characteristics

2 4.3.2.1 Demographics

3 As indicated in Table 4.3-1, regionally the population in Colusa and Sutter Counties is comprised of an approximately 68.0 to 88.3 percent white and 11.7 to 32.0 percent non-4 white population. Demographics within the Census Tracts including and adjacent to the 5 6 Project corridor are also predominantly white, ranging from 89.0 percent (Tract 2 in Colusa County) to 91.8 percent (Tract 509 in Sutter County). However, it is important to 7 8 note that this area also contains a significant number of persons (up to 59.4 percent in 9 Colusa County) who classify themselves as being of Hispanic or Latino decent. That 10 percentage is consistent with the percentage of Hispanic or Latino persons within 11 Census Tract 2 (also in Colusa County), but higher than the percentage of persons 12 representing Sutter County (31.9 percent), Census Tract 509 in Sutter County (42.4

13 percent) and the State of California.

Parameter	California	Colusa County	Sutter County	Census Tract 2	Census Tract 509
White	59.4	88.3	68.0	89.0	91.8
Black or African American	5.8	1.5	1.8	1.8	0.9
American Indian and Alaska Native	0.8	1.0	0.9	1.2	2.1
Asian	14.8	1.4	16.5	1.6	0.2
Native Hawaiian	0.4	0.2	0.2	0.2	0.0
Some Other Race	13.7	4.6	5.0	2.8	2.0
Hispanic or Latino (of Any Race)	39.4	59.4	31.9	50.1	42.4

Table 4.3-1. Environmental Justice Statistics (Percent Race^a)

Note: a Race alone or in combination with one or more other races

Source: U.S. Census Bureau American Fact Finder accessed January 2022 (DP05 – ACS 5 Year Estimates Data Profiles, Demographic and Housing Estimates).

14 4.3.2.2 Socioeconomics

15 As shown in Table 4.3-2, from a regional standpoint, Sutter County has a much lower-

16 than-average median household income level (\$54,688) compared to Colusa County

17 (\$81,472) and the State of California (\$80,440). Similarly, Census Tract 2 in Colusa

18 County (\$49,464) is slightly lower than the Colusa County median and Census Tract

19 509 in Sutter County (\$54,688). With respect to populations (all families) living below

20 the established poverty level, Sutter County and Census Tract 509 in Sutter County

- 1 contain approximately 14.7 and 11.3 percent, respectively, which is higher than Colusa
- 2 County (9.5 percent), Census Tract 2 in Colusa County (10.1 percent), and the State of
- 3 California average of 8.2 percent.

Parameter	California	Colusa County	Sutter County	Census Tract 2	Census Tract 509
Total population	39,512,223	21,454	96,971	5,027	1,499
Median household income	\$80,440	\$81,472	\$67,151	\$49,464	\$54,688
Percent (%) below the poverty level (all families) ¹	8.2%	9.5%	14.7%	10.1%	11.3%

Table 4.3-2. Environmental Justice Statistics (Income and Population)

Notes:

¹ Poverty threshold as defined in the ACS is not a singular threshold but varies by family size. Census data provides the total number of persons for whom the poverty status is determined and the number of people below the threshold. The percentage is derived from this data.

Source: U.S. Census Bureau American Fact Finder accessed January 2022 (DP03 – Selected Economic Characteristics; 2019 ACS 1 Year Estimate and U.S. Census Bureau American Fact Finder accessed January 2022 (DP05 – ACS 5 Year Estimates Data Profiles, Demographic and Housing Estimates.

- 4 As shown in Table 4.3-3, Colusa and Sutter County residents are both primarily
- 5 employed in the agricultural, manufacturing, and educational/healthcare services.
- 6 Specifically, the agriculture, forestry, fishing and hunting, mining industry accounts for
- 7 the majority of employment (as high at 27.2 percent) and represents a much higher
- 8 average percent of the general population within the State of California (at 2.1 percent)
- 9 in this industry.

(Employment industry – Percentage of Total Population)					
Parameter	California	Colusa County	Sutter County	Census Tract 2	Census Tract 509
Agriculture, forestry, fishing and hunting, mining	2.1%	26.7%	11.1%	19.8%	27.2%
Construction	6.8%	4.8%	7.6%	3.1%	6.9%
Manufacturing	8.7%	11.6%	7.0%	16.2%	5.5%
Wholesale trade	2.7%	2.3%	3.5%	2.3%	1.3%
Retail trade	10.2%	10.0%	11.3%	13.3%	6.1%

Table 4.3-3. Environmental Justice Statistics (Employment Industry – Percentage of Total Population)

Parameter	California	Colusa County	Sutter County	Census Tract 2	Census Tract 509
Transportation and warehousing, and utilities	5.7%	4.6%	6.4%	3.0%	6.7%
Information	2.8%	0.3%	0.8%	0.0%	0.9%
Finance and insurance, and real estate and rental and leasing	5.8%	2.4%	4.1%	3.6%	5.0%
Professional, scientific, and management, and administrative and waste management services	14.2%	5.1%	8.0%	6.4%	12.2%
Educational services and health care and social assistance	21.2%	13.0%	21.6%	14.4%	15.8%
Arts, entertainment, and recreation, and accommodation and food services	10.3%	11.2%	8.5%	9.7%	5.8%
Other services, except public administration	5.0%	3.7%	4.0%	5.7%	1.9%
Public administration	4.5%	4.4%	6.2%	2.5%	4.8%

Source: U.S. Census Bureau American Fact Finder accessed January 2022 (DP03 – Selected Economic Characteristics; 2019 ACS 1 Year Estimate).

1 4.3.3 California Office Of Environmental Health Hazard Assessment (OEHHA) 2 CalEnviroScreen Results

- 3 According to California Office of Environmental Health Hazard Assessment (OEHHA
- 4 2022) California Communities Environmental Health Screening Tool (CalEnviroScreen)
- 5 data, the entire Project corridor is located within an area of existing environmental
- 6 burden, scoring between 61 to 62 percent (pollution burden percentile of 60 to 79
- 7 percent). This means that 38 to 39 percent of all census tracts in California have greater

- 1 population vulnerability or environmental burdens (Figure 4.3-1). This is primarily
- 2 attributed to pesticides, drinking water, groundwater threats, hazardous waste, and
- 3 impaired water as factors with the highest scores; combined with socioeconomic
- 4 community components such as education, linguistic isolation, and poverty reported by
- 5 OEHHA in the Project vicinity that could result in increased vulnerability to
- 6 environmental impacts.

7 4.3.4 Conclusion

- 8 Project activities would require short-term construction during the pipeline installation
- 9 and decommissioning activities. As noted above, the Project corridor is located within
- 10 an area that has been identified as having a higher-than-average existing environmental
- burden. Although there is a high percentage of white versus non-white population
- 12 compared to the State as a whole, in Colusa County there is also a slightly higher
- 13 percentage of people who identify themselves as being of Hispanic or Latino decent.
- 14 Additionally, the portion of the Project corridor in Sutter County and Census Tract 509 is
- 15 located within an area that has recorded significantly lower median family income and a
- 16 higher percentage of persons below the established poverty level. A large percentage of
- 17 people living within the Project area are employed in the agricultural industry, and
- 18 Project activities would partially occur adjacent to and within agriculturally developed
- areas. As noted within Section 4.3.3 above, the Project vicinity is impacted by impaired
- 20 ground, surface, and drinking water as well as pesticides and hazardous waste. As
- such, any Project activities that would have the potential to contribute to this burden
- 22 would be considered significant.
- 23 As indicated in Section 3.0, *Environmental Checklist and Analysis*, the proposed Project
- 24 would have the potential for short-term construction-related impacts to aesthetics,
- agriculture and forestry resources, biological resources, cultural resources, cultural
- 26 resources-tribal, hazards and hazardous materials, hydrology and water quality,
- 27 recreation, and noise, which have the potential to contribute to existing circumstances
- affecting environmental justice communities in this area. However, following
- 29 incorporation of identified mitigation measures, the proposed Project is not anticipated
- 30 to create new burdens or add to existing pollution burdens felt by a vulnerable
- 31 community; and there are no anticipated factors that would put any of the nearby
- 32 populations at risk from this Project. No long-term or permanent impacts would result
- 33 from incorporation of the proposed Project. The Project objective is to improve the
- inspection capabilities within the pipeline and eliminate any interference with waterway
- navigation. Completion of the Project would result in a beneficial impact to public safety,
- 36 recreation, and aesthetics by removing pipeline segments across the Project corridor
- 37 that could become exposed over time.

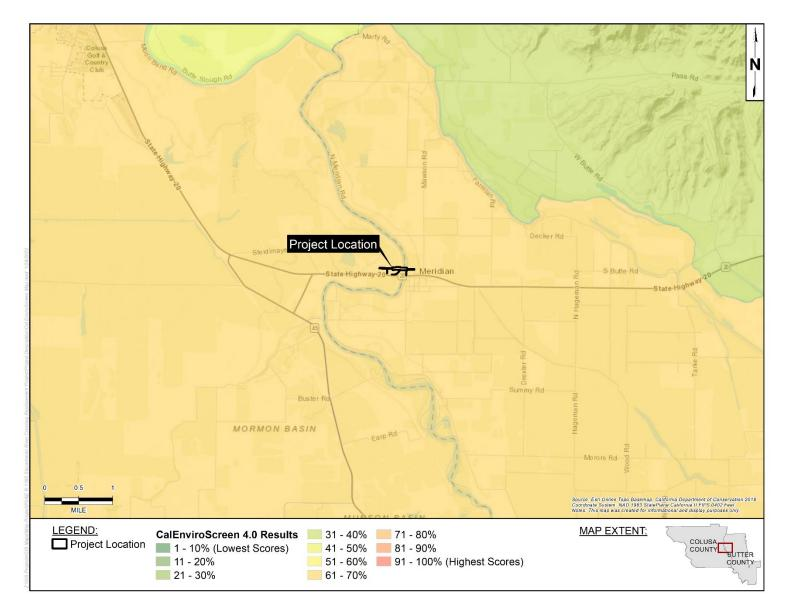


Figure 4.3-1. CalEnviroScreen Results

1 4.4 SIGNIFICANT LANDS INVENTORY

- 2 The Project involves lands identified as possessing significant environmental values
- 3 within CSLC's Significant Lands Inventory, pursuant to Public Resources Code section
- 4 6370 et seq. The Project site is in the Significant Lands Inventory as parcel numbers 06-
- 5 097-000 (Sacramento River, Colusa County) and 51-097-000 (Sacramento River, Sutter
- 6 County). The subject lands are classified as use category Class B, which authorizes
- 7 limited use. Environmental values identified for these lands are mostly biological,
- 8 including endangered species habitat, migratory path for anadromous fish spawning on
- 9 tributary streams, and riparian habitat for wildlife support, but also scenic/aesthetic and
- 10 recreational.
- 11 Based on CSLC staff's review of the Significant Lands Inventory and the CEQA analysis
- 12 provided in this MND, the Project, as proposed, would not significantly affect those
- 13 lands and is consistent with the use classification.

5.0 MND PREPARATION SOURCES AND REFERENCES

- 1 This Mitigated Negative Declaration (MND) was prepared by the staff of the California
- 2 State Lands Commission (CSLC) Division of Environmental Planning and Management
- 3 (DEPM), with the assistance of Padre Associates, Inc. The analysis in the MND is
- 4 based on information identified, acquired, reviewed, and synthesized based on DEPM
- 5 guidance and recommendations.

6 5.1 CALIFORNIA STATE LANDS COMMISSION STAFF

- 7 Christine Day, Project Manager, Environmental Scientist, DEPM
- 8 Nicole Dobroski, Chief, DEPM
- 9 Eric Gillies, Assistant Chief, DEPM
- 10 Cynthia Herzog, Senior Environmental Scientist, DEPM
- 11 Mary Griggs, Retired Annuitant, DEPM
- 12 Yessica Ramirez, Environmental Justice Liaison, Executive Office
- 13 Jennifer Mattox, Science Advisor/Tribal Liaison, Executive Office
- 14 Al Franzoia, Public Land Management Specialist, Land Management Division
- 15 Joo Chai Wong, Associate Engineer, Mineral Resources Management Division

16 5.2 SECTION AUTHORS AND REVIEWERS

Name and Title	MND Sections
Padre Associates, Inc.	
Simon Poulter, Principal	Complete document
Sarah Powell, Senior Project Manager	Complete document
Michaela Craighead, Project	Complete document and 3.4 Biological
Biologist	Resources
Crystahl Taylor, Senior Project	3.1 Aesthetics, 3.7 Energy, 3.12 Land Use and
Planner	Planning, 3.13 Mineral Resources, 3.15
	Population and Housing, 3.18 Transportation,
	3.19 Utilities and Service Systems, 3.20 Wildfire
Jennifer Leighton, Senior Project	Complete document
Planner	3.2 Agriculture and Forestry, 3.8 Geology, Soils,
	and Paleontological Resources, 3.10 Hazards
	and Hazardous Materials, Section 4.3
	Environmental Justice
Matt Ingamells, Senior Biologist	3.3 Air Quality, 3.9 Greenhouse Gas Emissions,
	3.11 Hydrology and Water Quality, 3.14 Noise
Rachael Letter, Senior	3.5, Cultural Resources; 3.6, Cultural Resources
Archaeologist	– Tribal

Name and Title	MND Sections
Padre Associates, Inc.	
Natalie Geotz, Staff Planner	 3.1 Aesthetics, 3.7 Energy, 3.12 Land Use and Planning, 3.13 Mineral Resources, 3.15 Population and Housing, 3.16 Public Services, 3.17 Recreation, 3.18 Transportation, 3.19 Utilities and Service Systems, 3.20 Wildfire
Annette Varner, Word Processor / Technical Editor	Complete document

1 5.3 REFERENCES CITED

- Allen, P. 2021. Section 106 Analysis Report, Colusa Junction #1 60 kV Mast Tower
 Replacement Project, Colusa and Sutter Counties, California. Prepared by Cardno,
 Inc. Prepared for PG&E.
- Baldwin, Bruce G., Goldman, Douglas H., Keil, David J., Rosatti, Thomas J. 2012. The
 Jepson Manual: Vascular Plants of California, Second Edition. University of
 California Press. Berkeley, CA. Digital copy of manual (Jepson eFlora) available
- 8 online at: https://ucjeps.berkeley.edu/eflora/.
- Beck, W. A. and Haase, Y. D. 1974. Historical Atlas of California. University of
 Oklahoma Press, Norman, Oklahoma.
- 11 Bell, M. 1991. Fisheries handbook of engineering requirement and biological criteria.
- U.S. Army Corps of Engineers, Fish Passage Development and Evaluation
 Program. North Pacific Division. Portland, OR.
- Bureau of Land Management (BLM). 2016. Potential Fossil Yield Classification System,
 Instruction Memorandum. https://www.blm.gov/policy/im-2016-124_
- .2021. General Land Office Plat maps for Township 15 North, Range 1 East.
 Online resource.
- https://glorecords.blm.gov/details/survey/default.aspx?dm_id=299552&sid=nidnved
 a.gpn&surveyDetailsTabIndex=1#surveyDetailsTabIndex=1.
- 19 a.gpn&surveyDetailsTabIndex=1#surveyDetailsTabIndex=1.
- CalGEM. 2022. https://maps.conservation.ca.gov/doggr/wellfinder/#openModal/ 121.84371/39.13739/16.
- CAL FIRE. 2022. Fire Hazard Severity Zone Viewer. https://egis.fire.ca.gov/FHSZ/
 Accessed online January 2022.
- California Air Resources Board (CARB). 2022a. EMFAC 2021 (v. 1.0.1) web-based
 model. Accessed February 2022 at https://arb.ca.gov/emfac/project-analysis.

1 2 3	2022b. OFFROAD 2021 (v. 1.0.1) web-based model. Accessed February 2022 https://arb.ca.gov/emfac/emissions- inventory/6e8785f23b4d1da29d0cc2e9b3b6e5d4bafe6edd.
4 5	California Department of Conservation 2022. California Important Farmland Finder. Accessed Online January 2022. www.conservation.ca.gov/dlrp/fmmp/
6 7 8	California Department of Conservation, California Geologic Survey. 2022. EQ ZAPP: California Earthquake Hazards Zone Application (maps.conservation.ca.gov/cgs/EQZApp). Accessed January 2022.
9 10	California Department of Conservation (CDC), Division of Mine Reclamation. 2022. Mines online map. https://maps.conservation.ca.gov/mol/index.html.
11 12	California Department of Conservation (CDC) Mineral. 2022. Mineral Land Classification online map.
13	https://maps.conservation.ca.gov/cgs/informationwarehouse/index.html?map=mlc.
14 15 16 17 18	California Department of Fish and Wildlife (CDFW). 2020a. Middle Sacramento River Lamprey. California Fish (CalFish). California Fish Species: River Lamprey. University of California Davis, Agriculture and Natural Resources. Website available at: http://calfish.ucdavis.edu/species/?uid=78&ds=241. Accessed on December 4, 2020
19 20	.2020b. Calfish Middle Sacramento River Salmon and Steelhead Monitoring, Data Access, Tisdale RST Catch Data 2019-2020.
21 22 23	.2021. California Natural Diversity Data Base (CNDDB) RAREFIND-4 Query within Five Mile Radius of the Project area. California Department of Fish and Game. Sacramento, CA.
24 25	2022a. Special Animals List. https://nrm.dfg.ca.gov/FileHandler.ashx?DocumentID=109406&inline.
26 27	.2022b. State and Federally Listed Endangered, Threatened, and Rare Plants of California. https://nrm.dfg.ca.gov/FileHandler.ashx?DocumentID=109390&inline.
28 29	California Department of Transportation. 2013. Transportation and Construction Vibration Guidance Manual.
30 31	California Department of Food and Agriculture. 2021. California Agricultural Statistics Review 2019-2020.

1 California Department of Water Resources (CDWR). 2006a. Sacramento Valley 2 Groundwater Basin, Colusa Subbasin (data.cnra.ca.gov/dataset/bulletin-118-3 update-2003-basin-reports). Accessed February 15, 2022. 4 . 2006b. Sacramento Valley Groundwater Basin, Sutter Subbasin 5 (data.cnra.ca.gov/dataset/bulletin-118-update-2003-basin-reports). Accessed 6 February 15, 2022. 7 . 2021. Central Valley Flood Protection Plan CVFPP Conservation Strategy 2022 8 Update, Public Draft. 9 . 2022. Sustainable Groundwater Management Act Basin Prioritization Dashboard 10 (gis.water.ca.gov/app/bp-dashboard/final). Accessed February 15, 2022. 11 California Energy Commission. 2022a. Energy Consumption by County: Report for Colusa County. http://www.ecdms.energy.ca.gov/elecbycounty.aspx. 12 13 . 2022b. Energy Consumption by County: Report for Sutter County. 14 http://www.ecdms.energy.ca.gov/elecbycounty.aspx 15 CalFlora, 2021. Taxon Report, Atriplex cordulata, Heartscale. Website available at: 16 https://www.calflora.org/app/taxon?crn=971. 17 California Geological Survey (CGS). 2010. Geologic Map of California. 2010. 18 California Natural Resources Agency. 2018. Safeguarding California Plan: 2018 19 Update. 20 https://resources.ca.gov/CNRALegacyFiles/docs/climate/safeguarding/update2018/ 21 safeguarding-california-plan-2018-update.pdf. 22 California State Lands Commission. (CSLC). 2016. Tribal Consultation Policy 23 Document. www.slc.ca.gov/tribal-consultation. 24 .2018a. PG&E Line 406/407 Natural Gas Pipeline Draft EIR. 25 https://www.slc.ca.gov/wp-content/uploads/2018/09/4.14 DEIR Mineral.pdf. 26 . 2018b. Staff Report 75: Consider Adoption of a New Environmental Justice 27 Policy and Implementation Blueprint. https://www.slc.ca.gov/wp-28 content/uploads/2019/01/12-03-18 75.pdf. 29 CalRecycle. 2022a. SWIS Facility/Site Activity Details: Recology Ostrom Road LF Inc. https://www2.calrecycle.ca.gov/SolidWaste/SiteActivity/Details/733?siteID=4075. 30 31 2022b. SWIS Facility/Site Activity Details: Western Regional Landfill. 32 https://www2.calrecycle.ca.gov/SolidWaste/SiteActivity/Details/2542?siteID=2273.

- Caltrans. 2020. Traffic Census Program. https://dot.ca.gov/programs/traffic operations/census.
- 3 _____. 2022. California State Scenic Highway Map.
- 4 https://caltrans.maps.arcgis.com/apps/webappviewer/index.htmlid=465dfd3d807c46
 5 cc8e8057116f1aacaa.
- Colusa County. 2010. Colusa County General Plan Update, Background Report June
 2010.
- 8 _____.2012a. 2030 General Plan, Agricultural Element.
- 9 _____.2012b. 2030 General Plan, Conservation Element.
- 10 _____.2012c. 2030 General Plan, Land Use Element.
- 11 _____. 2012d. 2030 General Plan, Open Space and Recreation Element.
- 12 _____. 2012e. 2030 General Plan, Safety Element.
- 13 _____.2019. 2018 Colusa County Regional Transportation Plan Update.
- 14 https://www.countyofcolusa.org/DocumentCenter/View/11093/Adopted-2018-
- 15 Colusa-County-RTP?bidId=.
- 2021. Energy Impact Assessment for the California Renewable Carbon Williams
 Production Facility Project. County of Colusa
- 18 https://countyofcolusa.org/DocumentCenter/View/14828/Appendix-D-Energy-
- 19 Impact-Assessment?bidId=.
- 20 .2022. Parcels and zoning GIS database. Accessed online January 28 2022.
 21 https://colusacountydpw.maps.arcgis.com/apps/webappviewer/index.html?id=ba6fd
 22 932ef964ce7b9f17e6fdfd2f6f2.
- Cowardin, L.M., V. Carter, F.C. Golet, and E.T. LaRoe. 1979. Classification of Wetlands
 and Deepwater Habitats of the United States. U.S. Department of the Interior, Fish
 and Wildlife Service, Office of Biological Services, FWS-OBS-79/31. Washington,
 D.C.
- 27 County Office. 2022. Utility Companies in Sutter County, California.
- 28 https://www.countyoffice.org/ca-sutter-county-utilities/.
- Doty, I. E. 1964. The Early History of Meridian, Sutter County. Sutter County Historical
 Society News Bulletin, Vol. 4, No. 1. Yuba City, California.

- 1 Find Energy. 2022. Colusa County, California Electric Profile.
- 2 https://findenergy.com/ca/colusa-county-electricity/#fuel-types.
- Federal Highway Administration (FHA). 2006. Roadway Construction Noise Model
 User's Guide.
- Governor's Office of Planning and Research (OPR). 2018a. California Fourth Climate
 Change Assessment, Statewide Summary Report. Prepared in coordination with the
- 7 California Energy Commission and California Natural Resources Agency.
- 8 _____. 2018b. California Fourth Climate Change Assessment, Sacramento Valley
 9 Region Report. Prepared in coordination with the California Energy Commission
 10 and California Natural Resources Agency.
- 2018c. Guidelines for Implementation of the California Environmental Quality Act
 (State CEQA Guidelines). Updated Guidelines, August 2018. Sacramento, CA.

Gregory, R and Northcote. 1993. The effect of turbidity on the predator avoidance
behaviour of juvenile chinook salmon (Oncorhynchus tshawytscha). Can. J. Fish.
and Aq. Sci. 50: 241-246.

- Harvey, B. and J. White. 2008. Use of benthic prey by salmonids under turbid conditions
 in a laboratory stream. Trans. Am. Fish. Soc. 137:1756-1763.
- Heizer, R. F. and Hester, T. R. 1970. Names and Locations of Some Ethnographic
 Patwin and Maidu Indian Villages. Contributions of the University of California
- 20 Archaeological Research Facility Papers on California Ethnography, pp. 79-118.
- Holland, R.F. 1986. Preliminary Descriptions of the Terrestrial Natural Communities of
 California. California Department of Fish and Game, Nongame Heritage Program.
 Sacramento, CA.
- ICF. 2017. Pacific Gas and Electric Company Bay Area Operations & Maintenance
 Habitat Conservation Plan. Final. September. (ICF 03442.03.) Sacramento, CA.
 Prepared for Pacific Gas and Electric Company, San Francisco, CA, September
 2017.
- 28 _____.2020. Multiple Region Operations & Maintenance Habitat Conservation Plan
 29 Sacramento Valley and Foothills, North Coast, Central Coast. Prepared for Pacific
 30 Gas and Electric Company, May 2020.
- Intergovernmental Panel on Climate Change (IPCC). 2021. Climate Change 2021, the
 Physical Science Basis, Summary for Policymakers. Part of the Sixth Assessment
 Report.

1 Johnson, P. J. 1978. Patwin. In California, edited by R. F. Heizer, pp. 350-360. 2 Handbook of North American Indians, Volume 8, William C. Sturtevant. general 3 editor. Smithsonian Institution, Washington, D.C. 4 Jones & Stokes. 2007. Pacific Gas & Electric Company San Joaquin Valley Operations and Maintenance Habitat Conservation Plan (includes updated Chapter 4 and 5 6 Tables 5-3, 5-4, and 5-5). December 2007. (J&S 02-067.) Sacramento, CA. 7 Kleinfelder. 2021. U.S. Army Corps of Engineers Drilling Program Plan (Regulation No. 8 1110-1-1807) PG&E Distribution Feeder Main 0630-01 Sacramento River Crossing 9 Meridian, California. September 10, 2021. 10 Kroeber, A. L., 1925. Handbook of the Indians of California. Bulletin 78 of the Bureau of 11 American Ethnology of the Smithsonian Institution, Government Printing Office, 12 Washington. Republished in 1976 by Dover Publications, Inc., New York. 13 Longitude 123, Inc. 2002. Project Execution Plan Pacific Gas & Electric Company R-14 1385 DFM-0630 Meridian Sacramento River Crossing Replacement Project. Report dated February 2022. Meyer, J. and Izzi, S. L. 2020. Cultural Resources Inventory of 15 PG&E Colusa Jct #1 60 kV (towers A005/111 and A005/112) Mast Tower 16 17 Replacement Project, Colusa and Sutter Counties, California. Prepared by Far 18 Western Anthropological Research Group, Inc. Prepared for PG&E. 19 Misachi, J. 2018. Major Rivers in California. World Atlas. 20 https://www.worldatlas.com/articles/the-10-longest-rivers-in-california.html. 21 National Marine Fisheries Service (NMFS). 2021. Official Species List for PG&E R-1385 22 Pipeline Replacement Project. Official List letter response dated May 19, 2021. 23 National Oceanic and Atmospheric Administration (NOAA). 2021. CalFishTrack Central 24 Valley Enhanced Acoustic Tagging Project, Sacramento River Green Sturgeon. 25 2019-2021 (Provisional Data). Website available at: https://oceanview.pfeg.noaa.gov/CalFishTrack/pageSRGS 2020.html#Sacramento 26 27 River Green Sturgeon. Accessed on: June 16, 2021. 28 Natural Resources Conservation Service (NRCS. 2022. USDA Natural Resources 29 Conservation Service, Web Soil Survey of Colusa and Sutter County, California. Accessed Online February 2022. 30 31 https://websoilsurvey.sc.egov.usda.gov/App/HomePage.htm. 32 Office of Environmental Health Hazard Assessment (OEHHA). 2022. CalEnviroScreen. 33 https://oehha.ca.gov/calenviroscreen/report/calenviroscreen-40. 34 . 2018b. Statewide Summary Report.

- 1 Office of Planning and Research (OPR). 2018a. Sacramento Valley Region Report.
- 2 _____. 2018b. Statewide Summary Report.

Padre Associates, Inc., (Padre). 2021. Preliminary Federal Aquatic Resources
Delineation and State Aquatic Resources Delineation Report, PG&E R-1385 DFM0630 Meridian Sacramento River Crossing Pipeline Replacement Project, Colusa
and Sutter Counties, California. September 2021. PBS&J. 2010. Draft Sutter County
Climate Action Plan. Prepared for Sutter County.

- Rosenthal, J. S., White, G. G., and Sutton, M. Q. 2007. The Central Valley: A View from
 the Catbird's Seat. In California Prehistory: Colonization, Culture, and Complexity.
- 10 T. L. Jones and K. A. Klarm eds. AltaMira Press, Lanham, Maryland.
- Sacramento River Watershed Program. 2021. Accessed December 2021 at:
 https://sacriver.org/
- Sigler, J. T. Bjornn, and F. Everest. 1984. Effects of chronic turbidity on density and
 growth of steelheads and coho salmon. Trans. Am. Fish. Soc. 113: 142-150.
- South Coast Air Quality Management District (SCAQMD). 2015. Multiple Air Toxics
 Exposure Study IV. Accessed in July 2021 at: https://www.aqmd.gov/home/air quality/air-quality-studies/health-studies/mates-iv.
- 18 Stantec Consulting Services, Inc. (Stantec). 2022. PG&E R-1385 DFM-0630-01 MP
- 19 10.67-10.85 Sacramento River Crossing Replacement (74029104) Project,
- 20 Meridian, Sutter and Colusa Counties, California. Prepared for PG&E.
- Starcrest Consulting Group (Starcrest). 2019. San Pedro Bay Emissions Inventory
 Methodology Report. Prepared for the Port of Los Angeles and the Port of Long
 Beach.
- State Water Resources Control Board (SWRCB). 2021. 2018 California Integrated
 Report (Clean Water Act Section 303(d) List and 305 (b) Report). Accessed
- 26 February 2022 at: https://www.waterboards.ca.gov/ water issues/
- 27 programs/water_quality_assessment/2018_integrated_report.html.
- 28 _____. 2022. Geotracker Database (geotracker.waterboards.ca.gov). Accessed
 29 January 2022
- 30 Stillwater Sciences. 2017. Technical Memorandum. Berkeley, California. June 2, 2017.
- 31 Sutter County. 2010. 6.8 Geology, Seismology, and Mineral Resources.
- 32 https://www.services.suttercounty.org/assets/pdf/cs/ps/gp/documents/deir/06.08%2
- 33 0Geo%20Seismic%20and%20Mineral.pdf.

- 1 _____. 2011a. Sutter County General Plan. Adopted March 29, 2011.
- 2 _____. 2011b. General Plan Final Environmental Impact Report (SCH No.
 3 2010032074), Hazards and Hazardous Materials Section.
- 4 _____. 2022. Electric Utility Service.
- 5 https://www.suttercounty.org/community/visitors/area-profile/utility-service.
- Tetra Tech. 2021. Draft Environmental Impact Report Janus Solar Project, Appendix F
 Paleontological Resources Technical Memorandum. October 2021.
- 8 U.S. Census Bureau. 2021a. American Fact Finder.
- 9 https://data.census.gov/cedsci/profile?g=0500000US06011.
- 10 _____. 2021b. https://data.census.gov/cedsci/profile?g=0500000US06101.
- 11 U.S. Geological Society (USGS). 2022. National Water Information System (NWIS)
- 12 USGS Station 11389500 SACRAMENTO R A COLUSA, California. Website
- 13 available at: https://waterdata.usgs.gov/ca/nwis/uv/?site_no=11389500 Accessed
- 14 on February 8, 2022.

PAGE INTENTIONALLY LEFT BLANK