PHASE I ENVIRONMENTAL SITE ASSESSMENT

6-ACRE SITE ASSESSOR PARCEL NUMBERS 466-050-019; -020; ANS -021 LOCATED ADJACENT TO THE SOUTHWEST CORNER OF HIGHWAY 79 AND NEWPORT ROAD RIVERSIDE COUNTY, CALIFORNIA

DIAMOND VALLEY PARTNERS, LLC c/o Cambridge Homes

April 23, 2019 J.N. 19-142



ENGINEERS + GEOLOGISTS + ENVIRONMENTAL SCIENTISTS

April 23, 2019 J.N. 19-142

DIAMOND VALLEY PARTNERS, LLC

c/o Cambridge Homes 41197 Golden Gate Circle, Suite 201 Murrieta, California 92562

Attention: Mr. Wayne Dollarhide

Subject: Phase I Environmental Site Assessment, 6-Acre Site, Assessor Parcel Numbers

(APN's) 466-050-019; -020; and -021, Located Adjacent to the Southwest Corner of

Highway 79 and Newport Road, Riverside County, California

Dear Mr. Dollarhide:

Petra Geosciences, Inc. (**Petra**) presents this Phase I Environmental Site Assessment for the above-referenced site. This assessment has been conducted in accordance with our revised proposal P.N. 19-142P, dated February 26, 2019, and in conformance with the scope and limitations of the standards set forth in the American Society for Testing and Materials (ASTM) Practice E 1527-13 and the EPA's All Appropriate Inquiry (AAI) regulations 40 CFR Part 312. This assessment has revealed no recognized environmental conditions on the subject site.

This opportunity to be of service to you is sincerely appreciated. Please do not hesitate to call this office if you have questions pertaining to this report.

Respectfully submitted,

PETRA GEOSCIENCES, INC.

Jonathan Cain

Senior Associate Geologist

Siamak Jafroudi, PhD Senior Principal Engineer

GE 2024

EXECUTIVE SUMMARY

PHASE I ENVIRONMENTAL SITE ASSESSMENT

6-Acre Site
Assessor Parcel Numbers (APN's) 466-050-019; -020; and -021
Located Adjacent the Southwest Corner of Highway 79 and Newport Road
Riverside County, California

INTRODUCTION

The information presented in this report includes the results of our recent site reconnaissance, a review of pertinent literature, and recent federal, state, and local government agency records. Our field reconnaissance was performed by Mr. Levon Holmes with data gathering, and compilation was performed by Mr. Jonathan Cain, Senior Associate Geologist, and oversight by Dr. Siamak Jafroudi President and Principal Engineer.

SITE DESCRIPTION AND GENERAL INFORMATION

- 1. The subject site is a vacant, rectangular-shaped property comprising approximately 6(±)-acres situated at the southwest corner of E. Newport Road and Winchester Road (State Highway 79) in the community of Winchester, Riverside County, California. The site consists of three parcels identified as Riverside County Assessor Parcel Numbers (APN's) 466-050-019, -020 and -21. Based upon a Riverside County Parcel Report for the site (RCIT, 2019), the north parcel, APN 466-050-019, consists of 1.77 acres. The center parcel, APN 466-050-020, consists of 1.99 acres. The south parcel, APN 466-050-021, consists of 2.04 acres. A site location map is included as Figure 1.
- 2. The site generally ascends in an overall easterly direction and at a gentle gradient in the north parcel. The south parcel has a moderate to steep gradient to the east. Elevations within the site ranging from approximately 1500 feet above mean sea level (msl) in the northeast portion of the site to approximately 1560 feet above msl in the southwest portion of the site; however, what appears to be a slight drainage swale or depression is noted in the northern parcel. The site currently consists of a large open field with well-developed weeds and grasses. Trees are located along E. Newport Road and near the western site boundary. Fencing is visible along the west boundary with the Highway 79 easement as well as locally within the site. Tubular fencing in the central portion of the property suggest animal pens. Surface rocks are scattered at various locations. Remnants of former structures are visible within the property, consisting predominantly of old walls, foundations and slabs. Wooden pole near the remnants suggest overhead lines were present.
- 3. Minor dumped trash and debris was observed throughout the site. Most of the debris encountered onsite was located in the area of former onsite structures and consisted of concrete slabs and rubble, lumber, downed wooden power poles, a rubber tire, and other limited debris along with minor amounts of windblown trash. Several piles of dumped mulch were observed west of the stand of trees in the southwestern area of the site. It is recommended that the debris be removed and disposed, in accordance with current regulations.
- 4. One rusted 55-gallon steel drum was observed within the west-central portion of the site, the contents of which are unknown but appear to be waste oil. Dark staining of the soils was observed around the 55-gallon steel drum.



- Page ii
- 5. Based on historic aerial photo information obtained during this assessment, the properly appeared to be actively utilized for dry farming from at least 1938 to sometime after 1989 and before 1996. What appeared to be one farm-related structure (barn?) along the west edge of the center parcel was first visible onsite in 1978. A small square structure with driveway access to Newport Road was also noted near the north central edge of the north parcel. Dirt roads connected the two buildings. By 1985 the structure at the north edge of the north parcels was not visible; however, a second structure was visible in the center parcel north of the barn. A third onsite structure (residence?) was noted in the western portion of the south parcel at this time. Dirt road access to the barn in the central parcel and the structure in the south parcels was from Winchester Road. A short dirt road was also noted in the northwest corner of the property. By 1989 increased vehicle and small structure activity was observed near the barn in the center parcel. Also, in 1989, an offsite building was depicted at the southeast corner of Newport Road and Winchester Road. By 1996 this offsite building was relocated to the south. Sometime after 2006 and before 2009, structures in the center parcel appeared to have been removed. Sometime between 2009 and 2012, the offsite property to the west cleared a large area of vegetation, with what appeared equipment storage and pipeline storage. A well-traveled and wide dirt road connecting the offsite property to improvements along the west edge of Newport Road (south of Newport Road) suggested use of the offsite property as an equipment and storage yard. Also, by 2012, the remaining structure within the south parcel appeared to have been removed. By 2016, at least half of the south parcel was cleared of vegetation. What appeared to be undisturbed native vegetation was observed throughout the north portion of the south parcel as well as the center and north parcels. Historical information reviewed during this assessment includes aerial photographs (dating back to 1938), USGS topographical maps (dating back to 1901), and interviews. It should be noted that EDR reports that fire insurance maps covering the target property were not found.
- 6. There was no evidence of sumps, pits, pools, or lagoons identified onsite during our site assessment. An aerial photograph from 1938 suggested a low-lying drainage area trending northwest-southeast through the north parcel, south of Newport Road and west of Winchester Road, extending offsite to the west.
- 7. No vicinity sites were identified in our search of various government agency database records, which appear to have impacted the soils or groundwater beneath the subject site.

RECOGNIZED ENVIRONMENTAL CONDITIONS

Recognized environmental conditions are defined by the American Society of Testing and Materials (ASTM) as any hazardous substance or petroleum product under conditions that indicate an existing, past, or material threat of release into the structures, ground, groundwater, or surface water at the subject site. If the presences of recognized environmental conditions are identified on a subject site, it may warrant additional research, site assessment, and/or action.

Controlled recognized environmental conditions (CREC'S) are defined by the American Society of Testing and Materials (ASTM) Practice E 1527-13 as a recognized environmental condition resulting from the past *release* of *hazardous substances* or *petroleum products* that has been addressed to the satisfaction of the applicable regulatory authority (i.e., as evidenced by the issuance of a no further action letter or equivalent, or meeting risk-based criteria established by regulatory authority), with *hazardous substances* or *petroleum*



products allowed to remain in place subject to the implementation of required controls. For example, if a leaking underground storage tank has been cleaned up to a commercial use standard but does not meet unrestricted residential cleanup criteria; this would be considered a controlled recognized environmental condition. The "control" is represented by the (inferred) restriction that the property remains commercial.

Historical recognized environmental conditions (HREC'S) are defined by the American Society of Testing and Materials (ASTM) Practice E 1527-13 as a past release of any *hazardous substances or petroleum products* that has occurred in connection with the *property* and has been addressed to the satisfaction of the applicable regulatory authority or meeting unrestricted use criteria established by a regulatory, without subjecting the *property* to any required controls (i.e., *property* use restrictions, *activity and use limitations*, *institutional controls* or *engineering controls*).

CONCLUSIONS

We have performed a Phase I Environmental Site Assessment in general conformance with the scope and limitations of ASTM Practice E 1527 for the approximately 6(±)-acres site, Assessor Parcel Numbers (APN's) 466-050-019; -020; and -021, Located Adjacent the Southwest Corner of Highway 79 and Newport Road, Riverside County, California. Any exceptions to, or deletions from, this practice are described in section titled data gaps of this report. This assessment has revealed no evidence of recognized environmental conditions in connection with the property except for the following:

• One rusted 55-gallon steel drum was observed within the west-central portion of the site, the contents of which are unknown but appear to be waste oil. Dark staining of the soils was observed around the 55-gallon steel drum which is a potential hydrocarbon spill. It is recommended that the 55-gallon steel drum be removed from the site in accordance with current regulations. Testing of the surrounding soils should then be completed to determine the limits of soil that has been contaminated.

SITE CONSIDERATIONS

The items presented below are not considered recognized environmental conditions in accordance with ASTM E 1527-13. Although these items may warrant consideration in conjunction with any planned development activities, they are not recognized environmental conditions. The information regarding possible actions relative to these items has been provided as guidance.

• Due to the age of the former structures and the absence of known sewer lines in the area, it is likely that the former onsite structures used onsite sewage disposal systems. Rural residential septic systems and those associated with small agricultural plots do not typically represent a potential environmental concern. Septic systems encountered onsite during demolition and grading should



April 23, 2019 J.N. 19-142 Page iv

be removed and abandoned in accordance with County of Riverside Health Department guidelines. In the event unusual noxious odors or staining is encountered during removal, the area should remain undisturbed until an experienced environmental professional has had an opportunity to observe the area and make appropriate findings and recommendations if needed.

- It is recommended that all vegetation, fencing, demolition debris and trash encountered on the site be removed and disposed in accordance with current local regulations.
- With redevelopment of any historically developed agricultural property, a certain amount of unknown conditions in the subsurface should be anticipated (i.e., buried debris and foundations, tree stumps, utility conduits, etc.). Any discolored soils or unanticipated buried objects should be left in place until an experienced environmental professional has had the opportunity to evaluate the conditions and provide recommendations if needed.



Page v

TABLE OF CONTENTS

	<u>Page</u>
INTRODUCTION	1
Purpose	
Involved Parties	1
SCOPE OF ASSESSMENT	2
SITE OVERVIEW	3
PREVIOUS LAND USE	4
PREVIOUS REPORTS	4
ENVIRONMENTAL SETTING	1
Geology	
Surface Water	
Groundwater	
RESULTS OF ASSESSMENT	
Site Observation	
SITE DESCRIPTION AND GENERAL INFORMATION	6
Adjacent Site and Vicinity Observations	
Government Agency Database Research	
Results of Agency Records Search	
Orphan Sites	
Local Agencies	
Vapor Migration Evaluation of Records Search Results	
Results of Aerial Photo Analysis	
Historical USGS Topographic Maps	
Environmental Liens & Activity and Use Limitations	
EDR Property Tax Map Report	
Fire Insurance Maps	
City Directory	12
Building Permits	
Interviews	
Data Failures and Data Gaps	13
DISCUSSION OF POTENTIAL ENVIRONMENTAL CONCERNS	
Regulatory Actions	14
Adjacent and Nearby Properties	
Polychlorinated Biphenyls (PCB's)	
Underground Storage Tanks	
Above Ground Storage Tanks	
Storm Water/Waste Water Discharge Pesticide and Herbicide Residues	
Asbestos-Containing Materials	
Lead-Based Paints	
Landfills	
Water Supplies	
Waste Generation and Storage	
FINDINGS	
General Site Information	
RECOGNIZED ENVIRONMENTAL CONDITIONS	17
CONCLUSIONS	18



Highway 79 and Newport Road / Riverside County

April 23, 2019 J.N. 19-142 Page vi

TABLE OF CONTENTS

	<u>Page</u>
SITE CONSIDERATIONS	18
LIMITATIONS	19
QUALIFICATIONS	20
<u>ATTACHMENTS</u>	
REFERENCES	
FIGURES	
APPENDIX A – SITE PHOTOGRAPHS	
APPENDIX B – AGENCY SEARCH RESULTS	
APPENDIX C – EDR HISTORICAL REPORTS	
APPENDIX D – INTERVIEWS	
APPENDIX E – RESUMES	



PHASE I ENVIRONMENTAL SITE ASSESSMENT

6-Acre Site

Assessor Parcel Numbers (APN's) 466-050-019; -020; and -021 Located Adjacent the Southwest Corner of Highway 79 and Newport Road

Riverside County, California

INTRODUCTION

The information presented in this report includes the results of our recent field reconnaissance, a review of various federal, state, and local government agency records, and a review of historic aerial photographs and

topographic maps for the site and vicinity. This report includes a summary of our findings, our opinion as

to the current environmental condition of the site, and recommendations for additional work, if needed.

Purpose

This assessment was conducted to determine if any recognized environmental conditions exist on the

subject site. Recognized environmental conditions are defined by the American Society for Testing and

Materials (ASTM) as any hazardous substance or petroleum product under conditions that indicate an

existing, past, or material threat of release into the structures, ground, groundwater, or surface water at the

subject site.

This assessment is also intended to satisfy the requirement for conducting all appropriate inquiries into the

previous ownership and uses of a property for the purposes of meeting the all appropriate inquiries

provisions necessary to qualify for certain landowner liability protections under the Comprehensive

Environmental Response, Compensation, and Liability Act (CERCLA).

We have performed this assessment in general conformance with the scope and limitations of the standards

set forth in the ASTM Practice E 1527-13 and the EPA's All Appropriate Inquiry (AAI) regulations 40

CFR Part 312.

Involved Parties

This report was prepared by Petra Geosciences, Inc. (Petra), at the request of Diamond Valley Partners,

LLC (c/o Cambridge Homes) for their exclusive use. Use of this report or reliance thereon by other parties

or projects is not authorized. The report may not be suitable for other parties or other purposes.

SCOPE OF ASSESSMENT

The scope of this assessment included the following:

- 1. Performing a site reconnaissance to identify the current conditions and land use of the subject site and adjoining properties, during which visual evidence of prior uses of the subject site and adjoining properties were noted. The site reconnaissance included an observation of the site surface and the site perimeter.
- 2. Researching historical land use of the subject site and vicinity by reviewing available historical aerial photographs, United States Geologic Survey (USGS) topographic maps, fire insurance maps, city directories, and other reasonably ascertainable maps and data.
- 3. Conducting a search for environmental liens and Activities and Use Limitations (AULs) for the property using the center of the three APN's.
- 4. Performing a cursory review of local and regional geological conditions as they pertain solely to commenting of recognized environmental conditions for the site.
- 5. Obtaining and reviewing a search of pertinent federal, state, and local regulatory agency databases concerning environmental conditions on and in the vicinity of the site. As specified in the ASTM and AAI standards, the following databases were searched using, at a minimum, the recommended search radius:
 - Federal National Priority List (NPL) site list,
 - Federal Delisted NPL site list.
 - Federal Comprehensive Environmental Response, Compensation, and Liability Information System (CERCLIS) site list,
 - Federal CERCLIS- No Further Remedial Action Planned (CERC-NFRAP) site list,
 - Federal Resource Conservation and Recovery Act Information (RCRA) Corrective Action Report (CORRACTS) facilities list,
 - Federal RCRA non-CORRACTS Treat, Store and Dispose (RCRA-TSD) facilities list,
 - Federal RCRA generators list,
 - Federal institutional control/engineering control registries,
 - Federal Emergency Response Notification System (ERNS) list,
 - State and tribal lists of hazardous waste sites identified for investigation or remediation including: State- and tribal-equivalent NPL, State, and tribal-equivalent CERCLIS lists,
 - State and tribal landfill and/or solid waste disposal site lists,
 - State and tribal leaking storage tank lists,
 - State and tribal registered storage tank lists,
 - State and tribal institutional control/engineering control registries,
 - State and tribal voluntary cleanup sites, and
 - State and tribal Brownfield sites.

In the interest of thoroughness, numerous non-ASTM and non-AAI required databases were also searched. These databases are listed and discussed in the database search included within this report.

6. Contacting and interviewing knowledgeable persons, such as property owners, managers, and representatives of local government agencies regarding historical site use and current site conditions, if possible.



- 7. Evaluating the presence of recognized environmental conditions at the subject site through visual observation and research of reasonably ascertainable records. Recognized environmental conditions may include the presence of hazardous materials, petroleum products, underground storage tanks, above ground storage tanks, drums, chemical containers, polychlorinated biphenyls (PCB's), liquid or solid wastes, oil wells, and areas indicative of potential contamination including stained soils and/or pavement, stressed vegetation, drains, sumps, pits, ponds, lagoons, odors, and septic systems.
- 8. Preparing this report presenting the results of our assessment.

Unless listed above, this assessment does not include any testing or sampling of materials (such as an assessment for the potential presence of methane or radon, asbestos or lead-based paints, or the sampling and testing of soil, air, surface water, or groundwater). This assessment does not include evaluating the site for the presence of wetlands, regulatory compliance, or other items beyond the scope of ASTM E 1527-13 or 40 CFR Part 312, nor is it an assessment for vapor intrusion as defined by ASTM E 2600-15.

SITE OVERVIEW

According to the DOGGR Online Mapping System (2019), the site is located in Section 4, Township 06 South, Range 02 West, San Bernardino Base and Meridian. The subject site is located adjacent the southwest corner of Highway 79 (Winchester Road) and Newport Road, in the County of Riverside, California. Elevations within the site range from approximately 1500 feet above mean sea level (msl) in the northeast portion of the site to approximately 1560 feet above msl in the southwest portion of the site; however, what appears to be a slight drainage swale or depression is noted in the northern parcel. A site location map is included as Figure 1.

The subject site is a rectangular-shaped, vacant property comprising approximately 6(±)-acres which consists of three parcels identified as Riverside County Assessor Parcel Numbers (APN's) 466-050-019, -020 and -21. Based upon a Riverside County Parcel Report for the site (RCIT, 2019), the north parcel, APN 466-050-019, consists of 1.77 acres. The center parcel, APN 466-050-020, consists of 1.99 acres. The south parcel, APN 466-050-021, consists of 2.04 acres. The site generally ascends in an overall easterly direction and at a gentle gradient in the north parcel. The south parcel has a moderate to steep gradient to the east. The site currently consists of a large open field with well-developed weeds and grasses. Trees are located along E. Newport Road and near the western site boundary. Fencing is visible along the west boundary with the Highway 79 easement as well as locally within the site. Tubular fencing in the central portion of the property suggest animal pens. Surface rocks are scattered at various locations. Remnants of former structures are visible within the property, consisting predominantly of old walls, foundations and slabs. Wooden pole near the remnants suggest overhead lines were present. A plan showing the configuration of the subject property is included as Figure 2.



PREVIOUS LAND USE

Based on historic aerial photo information obtained during this assessment, the properly appeared to be actively utilized for dry farming from at least 1938 to sometime after 1989 and before 1996. What appeared to be one farm-related structure (barn?) along the west edge of the center parcel was first visible onsite in 1978. A small square structure with driveway access to Newport Road was also noted near the north central edge of the north parcel. Dirt roads connected the two buildings. By 1985 the structure at the north edge of the north parcels was not visible; however, a second structure was visible in the center parcel north of the barn. A third onsite structure (residence?) was noted in the western portion of the south parcel at this time. Dirt road access to the barn in the central parcel and the structure in the south parcels was from Winchester Road. A short dirt road was also noted in the northwest corner of the property. By 1989 increased vehicle and small structure activity was observed near the barn in the center parcel. Also in 1989, an offsite building was depicted at the southeast corner of Newport Road and Winchester Road. By 1996 this offsite building was relocated to the south. Sometime after 2006 and before 2009, structures in the center parcel appeared to have been removed. Sometime between 2009 and 2012, the offsite property to the west cleared a large area of vegetation, with what appeared equipment storage and pipeline storage. A well-traveled and wide dirt road connecting the offsite property to improvements along the west edge of Newport Road (south of Newport Road) suggested use of the offsite property as an equipment and storage yard. Also by 2012, the remaining structure within the south parcel appeared to have been removed. By 2016, at least half of the south parcel was cleared of vegetation. What appeared to be undisturbed native vegetation was observed throughout the north portion of the south parcel as well as the center and north parcels. Historical information reviewed during this assessment includes aerial photographs (dating back to 1938), USGS topographical maps (dating back to 1901), and interviews. It should be noted that EDR reports that fire insurance maps covering the target property were not found.

PREVIOUS REPORTS

No previous environmental reports for the subject site were provided to Petra for review during this assessment.

ENVIRONMENTAL SETTING

The following section provides an overview of the regional and local geologic setting and includes information pertaining to groundwater conditions in the vicinity of the subject site. Geotechnical hazard information (faults, landslides, liquefaction, etc.) is not part of this assessment. This section does not constitute a geotechnical investigation of the subject site and should not be taken as such.



Highway 79 and Newport Road / Riverside County

April 23, 2019 J.N. 19-142

Page 5

Geology

Geologically, the site lies within the northern portion of the Peninsular Ranges Geomorphic Province (CGS,

2002). The Peninsular Range Province extends from the tip of Baja California north to the Transverse

Ranges Geomorphic Province and is characterized by northwest trending mountain ranges separated by

subparallel fault zones. The San Bernardino Mountains, located north of the site, provides the boundary

between the Peninsula Range Province and the Transverse Ranges Province. In general, the province is

underlain primarily of plutonic rock of the Southern California Batholith. The Peninsular Range

Geomorphic Province is generally characterized by alluviated basins and elevated erosion surfaces.

More specifically, the subject site lies within the central portion of the Perris Block. The Perris Block is an

internally unfaulted, eroded mass of Cretaceous age and older granitic rocks of the Southern California

Batholith and metasedimentary basement rocks bounded by the San Jacinto Fault Zone to the northeast, the

Elsinore Fault Zone to the southwest, the Cucamonga Fault Zone to the northwest, and the Temecula Basin

to the southeast. The interior of the Perris Block has various low bedrock mountains, hills and bedrock

plains with intervening sediment-filled valleys, that make up six erosional surfaces sculpted by the effects

of the vertical oscillation of the block during the Plio-Pleistocene era. According to the Digital Preliminary

Geologic Map of the Winchester 7.5' Quadrangle, Riverside County, California, Version 1.0, compiled by

Morton, the site is underlain by Cretaceous age granitic bedrock of Domenigoni Valley which is overlain

by late to middle Pleistocene age old alluvial fan deposits.

Surface Water

No indication of surface water was observed on the site at the time of this environmental assessment.

The subject property is situated within Flood Insurance Maps (FIRM) 06065C2090G (Not Printed), is

mapped within Zone X, defined as areas of 0.2 percent annual chance flood; areas of 1 percent chance flood

with average depths of less than 1 foot or with drainage areas less than 1 square mile; and areas protected

by levees from 1 percent annual chance flood. The FIRMette map is provided in Appendix C.

Groundwater

The site is located within the San Jacinto Groundwater Basin (8-005) (California Department of Water

Resources, [CDWR], 2019). The granitic bedrock underlying the site is generally devoid of groundwater at

shallow depths. No groundwater wells were listed within the subject site on the CDWR Water Data Library

(CDWR, 2019). Groundwater depth varies within the area and the nearest mapped well located northwest

of the site and at a lower elevation indicates that groundwater existed in 1993 at approximately 22 feet

PETRA

SOLID AS A ROCK

below the ground surface within that area. A second historical well located southwest of the subject property, and at a similar elevation to the southern property, reported groundwater in 1968 at a depth of 20 feet. Though flow direction specifically beneath the subject property is unknown, it is not unreasonable to estimate flow to follow regional topography in a southerly direction (USGS, 2012). The memorandum documenting this inquiry is included in Appendix B.

RESULTS OF ASSESSMENT

The results of our site reconnaissance and assessment of adjacent sites, agency database review, and historical land use study are presented in the following sections.

Site Observation

Petra conducted a reconnaissance of the subject site on March 14, 2019. Site photographs are included in Appendix A. Our site observations are summarized below.

SITE DESCRIPTION AND GENERAL INFORMATION

- The subject site is a vacant, rectangular-shaped property comprising approximately 6(±)-acres situated at the southwest corner of E. Newport Road and Winchester Road (State Highway 79) in the community of Winchester, Riverside County, California. The site consists of three parcels identified as Riverside County Assessor Parcel Numbers (APN's) 466-050-019, -020 and -21. Based upon a Riverside County Parcel Report for the site (RCIT, 2019), the north parcel, APN 466-050-019, consists of 1.77 acres. The center parcel, APN 466-050-020, consists of 1.99 acres. The south parcel, APN 466-050-021, consists of 2.04 acres. A site location map is included as Figure 1.
- The site generally ascends in an overall easterly direction and at a gentle gradient in the north parcel. The south parcel has a moderate to steep gradient to the east. Elevations within the site ranging from approximately 1500 feet above mean sea level (msl) in the northeast portion of the site to approximately 1560 feet above msl in the southwest portion of the site; however, what appears to be a slight drainage swale or depression is noted in the northern parcel. The site currently consists of a large open field with well-developed weeds and grasses. Trees are located along E. Newport Road and near the western site boundary. Fencing is visible along the west boundary with the Highway 79 easement as well as locally within the site. Tubular fencing in the central portion of the property suggest animal pens. Surface rocks are scattered at various locations. Remnants of former structures are visible within the property, consisting predominantly of old walls, foundations and slabs. Wooden pole near the remnants suggest overhead lines were present.
- Minor dumped trash and debris was observed throughout the site. Most of the debris encountered onsite was located in the area of former onsite structures and consisted of concrete slabs and rubble, lumber, downed wooden power poles, a rubber tire, and other limited debris along with minor amounts of windblown trash. Several piles of dumped mulch were observed west of the stand of trees in the southwestern area of the site. It is recommended that the debris be removed and disposed, in accordance with current regulations.



- One rusted 55-gallon steel drum was observed within the west-central portion of the site, the contents of which are unknown but appear to be waste oil. Dark staining of the soils was observed around the 55-gallon steel drum.
- Based on historic aerial photo information obtained during this assessment, the properly appeared to be actively utilized for dry farming from at least 1938 to sometime after 1989 and before 1996. What appeared to be one farm-related structure (barn?) along the west edge of the center parcel was first visible onsite in 1978. A small square structure with driveway access to Newport Road was also noted near the north central edge of the north parcel. Dirt roads connected the two buildings. By 1985 the structure at the north edge of the north parcels was not visible; however, a second structure was visible in the center parcel north of the barn. A third onsite structure (residence?) was noted in the western portion of the south parcel at this time. Dirt road access to the barn in the central parcel and the structure in the south parcels was from Winchester Road. A short dirt road was also noted in the northwest corner of the property. By 1989 increased vehicle and small structure activity was observed near the barn in the center parcel. Also, in 1989, an offsite building was depicted at the southeast corner of Newport Road and Winchester Road. By 1996 this offsite building was relocated to the south. Sometime after 2006 and before 2009, structures in the center parcel appeared to have been removed. Sometime between 2009 and 2012, the offsite property to the west cleared a large area of vegetation, with what appeared equipment storage and pipeline storage. A well-traveled and wide dirt road connecting the offsite property to improvements along the west edge of Newport Road (south of Newport Road) suggested use of the offsite property as an equipment and storage yard. Also, by 2012, the remaining structure within the south parcel appeared to have been removed. By 2016, at least half of the south parcel was cleared of vegetation. What appeared to be undisturbed native vegetation was observed throughout the north portion of the south parcel as well as the center and north parcels. Historical information reviewed during this assessment includes aerial photographs (dating back to 1938), USGS topographical maps (dating back to 1901), and interviews. It should be noted that EDR reports that fire insurance maps covering the target property were not found.
- There was no evidence of sumps, pits, pools, or lagoons identified onsite during our site assessment. An aerial photograph from 1938 suggested a low-lying drainage area trending northwest-southeast through the north parcel, south of Newport Road and west of Winchester Road, extending offsite to the west.
- No vicinity sites were identified in our search of various government agency database records, which appear to have impacted the soils or groundwater beneath the subject site.

Adjacent Site and Vicinity Observations

The site is situated in a residential use area. Our specific observations are noted below:

North To the north of the subject site is Newport Road alignment with vacant land beyond.

East To the east of the subject site is Highway 79 with vacant land and Diamond Valley Reservoir

beyond.

South To the south of the subject site is vacant land, with agricultural fields and rural residential

beyond.

<u>West</u> To the west of the subject site is rural residential development with vacant land beyond.



Government Agency Database Research

A search of federal, state, and local government listings was performed by Environmental Data Resources,

Inc. (EDR) for the purposes of this report. The search radius used for all government databases meets or

exceeds the standard search distance adopted by ASTM and AAI.

Results of Agency Records Search

A data search of the various government agency records listed in Appendix B revealed no listings for the

subject site. The EDR report shows no surrounding sites located within the requested search radii. No

orphan sites (sites with inadequate address information to be mapped by EDR) were identified during the

agency database search. Refer to the EDR Report in Appendix C for the search radii completed for this

assessment.

Orphan Sites

Orphan sites are unable to be located or categorized due to lack of complete address and/or environmental

information. Two orphan sites were listed in the EDR report reported on the U.S. Drug Enforcement

Administration Clandestine Drug Labs database. One of the listing is reported in Hemet, California 92545.

The other listing does not have sufficient information to locate the site. As such, it is unlikely that these two

Orphan sites represent a recognized environmental condition to the subject property at this time.

Local Agencies

Petra reviewed information held by the agencies listed below during the course of this assessment.

Riverside County

The Riverside County Department of Public Health maintains records related to underground storage tanks and tank cleanup sites in the County of Riverside. Records held by this agency were accessed by EDR

during the government database search. No listing for the subject site was reported by EDR.

California Regional Water Quality Control Board

The California Regional Water Quality Control Board-Santa Ana Region (RWQCB) maintains records of leaking underground storage tank sites and groundwater cleanups for sites in the Santa Ana Region. Records

held by the RWOCB were accessed by EDR during the government database search. No listings for the

subject site were reported by EDR.

GeoTracker

The GeoTracker website maintains a record of environmental data for regulated facilities in California. No database listings for the subject site were reported on GeoTracker. The memorandum documenting this

inquiry is included in Appendix B.

SOLID AS A ROCK

Highway 79 and Newport Road / Riverside County

California Division of Oil, Gas, and Geothermal Resources

According to California Division of Oil, Gas, and Geothermal Resources (DOGGR), there are no active or abandoned oil, or gas wells located on the subject site. Further, there were no indications of any such wells found during our reconnaissance of the subject site. A copy of this map is included in Appendix B.

Department of Toxic Substances Control

The online database EnviroStor (DTSC, 2019), which provides records on LUSTs, SLICs, Priority cleanup sites and states sites, is maintained by the Department of Toxic Substances Control (DTSC). No database listings for the subject site were reported on EnviroStor. The memorandum documenting this inquiry is included in Appendix B.

National Pipeline Mapping System

Petra reviewed the National Pipeline Mapping System (NPMS, 2019) public viewer website for gas transmission pipelines and hazardous liquid trunk lines on or close to the subject property. Due to security purposes, close-up map views are not available. According to the information reviewed, no pipelines appear to be located on the subject property or immediately adjacent. A copy of this map is included in Appendix B.

Vapor Migration

Recent standard revisions presented in ASTM E1527-13, considers the assessment of vapor migration similar to that of groundwater contamination. As a result, Petra reviewed documentation regarding surrounding sites near the subject property with known soil and groundwater contamination to preliminarily evaluate potential areas of concern for vapor migration/encroachment onto the subject property. An area of concern typically includes active or abandoned gas stations and dry cleaners, industrial facilities, and hazardous waste disposal and landfill facilities with known or suspected soil and/or groundwater contamination.

For vapor encroachment to represent a potential for vapor intrusion to structures within the subject property, vapors must have a pathway to create an indoor air quality condition (i.e., Recognized Environmental Condition). As a result, vapor encroachment from an offsite release onto the subject property does not immediately equate to vapor intrusion into existing or proposed structures within the subject property and cannot be ascertained without additional field work.

In the absence of specific criteria within ASTM Standard E1527-13, Petra considered the linear distance and groundwater gradient guidelines provided in ASTM E2600-15 (Tier 1 Areas of Concern) as a reasonable screening tool for vapor migration to identify a recognized environmental condition (REC) associated with the subject site (ASTM, 2010; Buonicore, 2014). No surrounding sites have been identified during this assessment which would represent a concern in regard to vapor encroachment on to the subject site at this time.



Evaluation of Records Search Results

In summary, no sites were identified in our search of various government agency database records, which appear to have impacted the soils or groundwater beneath the subject site, at this time.

Results of Aerial Photo Analysis

Although aerial photographs can often be a valuable source of information in the assessment of historical land usage, it should be understood that information extrapolated from photographic images is strictly interpretation and not necessarily fact. For this reason, it may not be appropriate to draw conclusions regarding previous site activities based solely upon aerial photograph analysis.

In order to provide a complete assessment of historical land usage on and in the vicinity of the subject site, aerial photographs with coverage of the subject site and vicinity were obtained from EDR and viewed by a representative of this firm. Photographs from the years 1938, 1949, 1953, 1961, 1967, 1978, 1985, 1989, 1996, 2002, 2006, 2009, 2012 and 2016 were provided by EDR. A summary of the information obtained during the aerial photograph review follows. Copies of the aerial photographs obtained from EDR are included in Appendix C.

1938, 1949, 1953, 1961 and 1967 Photographs

In the 1938, 1949, 1953, 1961 and 1967 photographs, the subject site appears as vacant land and possibly utilized for dry farming. The surrounding level areas also appears as vacant land and/or possibly utilized for dry farming. Native vegetation is visible on hillside areas to the southwest and south. What appears to be a natural drainage is noted in the north parcel, trending in a northwest-southeast direction. In the 1967 photo, this drainage appears as an oval depression offsite to the west. Highway 79 and Newport Road appear as one lane roads.

1978 Photograph

In the 1978 photograph, the subject site appears generally the same as in the prior photograph with the exception of a square-shaped building near the northwest edge of the north parcel and a rectangular building near the west edge of the center parcel. Multiple vehicles and small out-buildings are present near rectangular (barn?) structure. Dirt roads provide access from Newport Road and Winchester Road. These buildings appear to be related the agricultural activity onsite.

1985, 1989, 1996 and 2002 Photographs

In the 1985, 1989, 1996 and 2002 photographs, the surrounding area appears generally the same as in the prior photograph. In the 1985 photo, what appears to be a residential structure is visible on the western



portion of the south parcel, with access from Winchester Road. Increased activity is noted around the building in the center parcel, including a small structure near the southern boundary of the north parcel. Addition to the small structure is visible in 1989. Access to the center parcel appears to be from Winchester Road. No dry-farming activity noted on the property. Also in 1989, an offsite building is present at the southwest corner of Winchester Road and Newport Road. By 1996, a rectangular structure is visible in the along the northeasterly edge of the north parcel, directly south of the offsite structure. By 2002, the small structure north of the building compound area in the center parcels appears to have been removed.

2006 and 2009 Photographs

In the 2006 photograph, the site appears generally the same as in previous photographs with the exception of vegetation clearing in the northwest portion of the north parcel and increased activity around the farm compound in the center parcel. A small structure is observed in the cleared area. In the 2009 color photo, structures associated with the compound in the center parcel appears to have been removed. The residence in the south parcel remains.

2012 Photographs

In the 2012 photograph, the site appears generally abandoned with remnants of the former buildings consisting of slabs. Earthwork associated with improvements to Winchester Road (Highway 79) is visible along the western edge of the subject property. The property directly west of the site is cleared of vegetation. Dirt road access from the earthwork area to the property to the west is through the south parcel, suggesting the offsite land is being used as an equipment storage yard. Native vegetation is observed throughout the remained of the subject site with the exception of dirt roads.

2016 Photographs

In the 2016 photograph, the site appears generally the same as in the previous photograph except for vegetation removal within a majority of the south parcel and the southwestern portion of the center parcel. This clearing appears to be related to ongoing activity o the offsite property to the west, including what appears to be a relatively large soil stockpile west of the north parcel.

Historical USGS Topographic Maps

Petra reviewed the historical USGS topographic maps of the site and vicinity provided by EDR dated 1901, 1942 1943, 1947, 1953, 1973, 1979 and 2012. No land use is shown for the subject site on the Historical Topographic Maps. These maps generally support observations made from our reconnaissance of the site and the aerial photographs reviewed. Copies of the maps reviewed are provided in Appendix C.



Environmental Liens & Activity and Use Limitations

Environmental Liens and Activity and Use Limitations (AUL) indicate restrictions on a property, which may represent a recognized environmental condition for the subject site. A search for Environmental Liens and AULs was conducted by EDR as part of this assessment. The Assessor Parcel Number used for this search was APN 466-050-020. The results from this search indicated that recorded Environmental Liens or AULs were not found for this APN number. The Grant Deed provided with this lien search shows the title

is vested in CAS Development LLC, recorded on June 16, 2006. A copy of the lien and AUL search report

is provided in Appendix C.

EDR Property Tax Map Report

The EDR Property Tax Map Reports the Assessor Parcel Numbers for the site are APN's 466-050-019;

-020; and -021. A copy of the EDR report is provided in Appendix C.

Fire Insurance Maps

Fire Insurance Maps provide information on structure locations and operations, which were present at the time of the survey. These maps were completed for most major cities and metropolitan areas, dating from 1867, and provide information into past usage of buildings and how commercial and industrial zoning has changed over time. SanbornTM Fire Insurance maps were requested for this assessment. EDR reports that fire insurance maps covering the target property were not found. The memorandum documenting this

inquiry is included in Appendix C.

City Directory

City Directories provide information for a specific address at a specific time. A search of city directories, dating back to 1975 was conducted by EDR for this assessment. The search was conducted for the target property street and cross streets. No listings, which would indicate a potential concern for the subject site based on the name of the listing, was included in the EDR city directory image report. A copy of this search

is presented in Appendix C.

Building Permits

Building Permit data provides information to identify current and/or former operations and structures/features which may represent a recognized environmental condition for the subject site. A search of building permits of Riverside County Building and Safety dating back to 1963 was conducted by EDR for this assessment. There were no permits found for the target property and no listings found for the

PETRA GEOSCIENCES NC.

Highway 79 and Newport Road / Riverside County

April 23, 2019 J.N. 19-142

Page 13

adjoining properties would indicate a potential concern for the subject site. A copy of this search is

presented in Appendix C.

Interviews

Petra provided both an owner interview and client questionnaire forms to Mr. Wayne Dollarhide, with

Cambridge Homes. Mr. Dollarhide responded via email "We had sent the attached with the RFP. This

should give you all the info you need. Only difference is the property is currently being transferred from

CAS to Diamond Valley Partners, LLC and the APN have been updated since the last report." As of the

date of this report Petra has not received the completed questionnaire forms. Therefore, an interview with

someone knowledgeable of past usage of the site has not been completed at the time this report was

prepared. If any information changes our conclusions or recommendations for the subject site, Petra will

provide this information within an amendment.

Data Failures and Data Gaps

In the event that data gaps are identified, the Environmental Professional (EP) will endeavor to comment

on the significance of those data gaps. However, the EP cannot, and does not warrant or guarantee that no

significant events, releases, or conditions arose, during periods such as data gaps.

Petra reviewed several sources for historical information regarding the subject site. These sources included

a government agency database search, a city directory search, a review of historical aerial photographs and

historical USGS topographic maps, fire insurance maps and interviews with people knowledgeable about

the site. Some of the gaps between aerial photographs and historical topographic maps exceeded 10 years

and fire insurance maps covering the target property were not found and an interview with someone

knowledgeable of past usage of the site has not been completed at the time this report was prepared.

Data gaps exist in the historic information reviewed. These gaps are due to the limited records and resources

available, which are reasonably ascertainable and practically reviewable in the local area. However, it is

our opinion that if additional historic information were to become available, it is not likely to change the

conclusions or recommendations of this assessment.

DISCUSSION OF POTENTIAL ENVIRONMENTAL CONCERNS

The following discussions of potential environmental concerns are presented to inform the client as to the

existence, or lack thereof, of recognized environmental conditions present on the subject site.

PETRA GEOSCIENCES NO.

SOLID AS A ROCK

Highway 79 and Newport Road / Riverside County

April 23, 2019 J.N. 19-142

Page 14

Regulatory Actions

Based upon a thorough search of available federal, state, and local records, no known current regulatory

action is pending with respect to the subject site.

Adjacent and Nearby Properties

No information has been obtained during this assessment which would indicate the presence of recognized

environmental conditions adjacent to the subject site that are considered likely to pose a significant impact

to soils or groundwater beneath the subject site.

Polychlorinated Biphenyls (PCB's)

Polychlorinated biphenyls (PCB's) are historically linked to electrical equipment, such as capacitors and

transformers, due to their physical and chemical characteristics. PCB's, persistent in the environment, are

known to accumulate in organisms and the food chain.

Any electrical equipment (i.e., transformers, capacitors, and fluorescent light fittings) containing dielectric

insulating fluids or coolants, manufactured prior to 1976, should be considered to potentially contain PCB's.

PCB's may also be found in older lubricating oils, cutting oils, hydraulic fluids, paints, sealants, and flame

retardants (UNEP, 2002).

No structures currently exist within the subject property, and information has been obtained during this

assessment which would indicate existing or past presence of Polychlorinated Biphenyls (PCB's) at the

site. A PCB survey, however, was not conducted at the subject property as part of this assessment.

Underground Storage Tanks

No information has been obtained during this assessment, which would indicate fuel underground storage

tanks (UST's) are located on the subject site currently nor are USTs reported to have been located on the

site in the past. Further, no surface indications of USTs were observed on the subject site during the site

reconnaissance.

Above Ground Storage Tanks

No information has been obtained during this assessment, which would indicate above ground fuel storage

tanks (AST's) are located on the subject site currently, nor are ASTs reported to have been located on the

site in the past.



SOLID AS A ROCK

Highway 79 and Newport Road / Riverside County

April 23, 2019 J.N. 19-142

Page 15

Storm Water/Waste Water Discharge

At this time, storm water/waste water discharge from the site appears to be limited to surface water runoff.

Pesticide and Herbicide Residues

Based on information obtained during this assessment, the relatively level field portions of the property appeared to be undeveloped land and/or utilized for dry farming from at least 1938 to the present. Typically, there is limited or an absence of pesticide and herbicide usage in dry farming activities. As such, it is unlikely that elevated levels of these agricultural chemicals would be detected in soil residues throughout the property. Additionally, we understand that the proposed commercial land use for the site consists of a gasoline station in the north parcel and a self-storage facility or RV storage facility to the south. It is considered very unlikely, therefore, that detectable levels of pesticide and/or herbicide residues in near-

surface soils onsite represent a recognized environmental condition at this time.

Asbestos-Containing Materials

No structures are currently present on the subject property, but remnants of concrete foundations and slabs remain. No potential asbestos-containing materials were observed on the site and no information was found which indicated the use, storage, or disposal of asbestos-containing materials on the site. An asbestos survey, however, was not conducted at the subject property as part of this assessment.

Lead-Based Paints

No structures are currently present on the subject property, but remnants of concrete foundations and slabs remain. No potential lead-based materials were observed on the site and no information was found which indicated the use, storage, or disposal of lead-based materials on the site. A lead-based paint survey, however, was not conducted at the subject property as part of this assessment.

Landfills

The EDR report does not list any known landfills within the subject site, or nearby the site; therefore, landfills do not represent a recognized environmental condition with regards to the subject site.

Water Supplies

No water wells were observed on the site at the time of our reconnaissance.



Waste Generation and Storage

No waste generation or storage was observed within the subject property limits. Minor dumped trash and debris was observed throughout the site. Most of the debris encountered onsite was located in the area of former onsite structures and consisted of concrete slabs and rubble, lumber, downed wooden power poles, a rubber tire, and other limited debris along with minor amounts of windblown trash. Several piles of dumped mulch were observed west of the stand of trees in the southwestern area of the site. One rusted 55-gallon steel drum was observed within the west-central portion of the site, the contents of which are unknown but appear to be waste oil. Dark staining of the soils was observed around the 55-gallon steel drum. It is recommended that the debris be removed and disposed, in accordance with current regulations.

FINDINGS

General Site Information

- 1. The subject site is a vacant, rectangular-shaped property comprising approximately 6(±)-acres situated at the southwest corner of E. Newport Road and Winchester Road (State Highway 79) in the community of Winchester, Riverside County, California. The site consists of three parcels identified as Riverside County Assessor Parcel Numbers (APN's) 466-050-019, -020 and -21. Based upon a Riverside County Parcel Report for the site (RCIT, 2019), the north parcel, APN 466-050-019, consists of 1.77 acres. The center parcel, APN 466-050-020, consists of 1.99 acres. The south parcel, APN 466-050-021, consists of 2.04 acres. A site location map is included as Figure 1.
- 2. The site generally ascends in an overall easterly direction and at a gentle gradient in the north parcel. The south parcel has a moderate to steep gradient to the east. Elevations within the site ranging from approximately 1500 feet above mean sea level (msl) in the northeast portion of the site to approximately 1560 feet above msl in the southwest portion of the site; however, what appears to be a slight drainage swale or depression is noted in the northern parcel. The site currently consists of a large open field with well-developed weeds and grasses. Trees are located along E. Newport Road and near the western site boundary. Fencing is visible along the west boundary with the Highway 79 easement as well as locally within the site. Tubular fencing in the central portion of the property suggest animal pens. Surface rocks are scattered at various locations. Remnants of former structures are visible within the property, consisting predominantly of old walls, foundations and slabs. Wooden pole near the remnants suggest overhead lines were present.
- 3. Minor dumped trash and debris was observed throughout the site. Most of the debris encountered onsite was located in the area of former onsite structures and consisted of concrete slabs and rubble, lumber, downed wooden power poles, a rubber tire, and other limited debris along with minor amounts of windblown trash. Several piles of dumped mulch were observed west of the stand of trees in the southwestern area of the site. It is recommended that the debris be removed and disposed, in accordance with current regulations.
- 4. One rusted 55-gallon steel drum was observed within the west-central portion of the site, the contents of which are unknown but appear to be waste oil. Dark staining of the soils was observed around the 55-gallon steel drum.



- 5. Based on historic aerial photo information obtained during this assessment, the properly appeared to be actively utilized for dry farming from at least 1938 to sometime after 1989 and before 1996. What appeared to be one farm-related structure (barn?) along the west edge of the center parcel was first visible onsite in 1978. A small square structure with driveway access to Newport Road was also noted near the north central edge of the north parcel. Dirt roads connected the two buildings. By 1985 the structure at the north edge of the north parcels was not visible; however, a second structure was visible in the center parcel north of the barn. A third onsite structure (residence?) was noted in the western portion of the south parcel at this time. Dirt road access to the barn in the central parcel and the structure in the south parcels was from Winchester Road. A short dirt road was also noted in the northwest corner of the property. By 1989 increased vehicle and small structure activity was observed near the barn in the center parcel. Also, in 1989, an offsite building was depicted at the southeast corner of Newport Road and Winchester Road. By 1996 this offsite building was relocated to the south. Sometime after 2006 and before 2009, structures in the center parcel appeared to have been removed. Sometime between 2009 and 2012, the offsite property to the west cleared a large area of vegetation, with what appeared equipment storage and pipeline storage. A well-traveled and wide dirt road connecting the offsite property to improvements along the west edge of Newport Road (south of Newport Road) suggested use of the offsite property as an equipment and storage yard. Also, by 2012, the remaining structure within the south parcel appeared to have been removed. By 2016, at least half of the south parcel was cleared of vegetation. What appeared to be undisturbed native vegetation was observed throughout the north portion of the south parcel as well as the center and north parcels. Historical information reviewed during this assessment includes aerial photographs (dating back to 1938), USGS topographical maps (dating back to 1901), and interviews. It should be noted that EDR reports that fire insurance maps covering the target property were not found.
- 6. There was no evidence of sumps, pits, pools, or lagoons identified onsite during our site assessment. An aerial photograph from 1938 suggested a low-lying drainage area trending northwest-southeast through the north parcel, south of Newport Road and west of Winchester Road, extending offsite to the west.
- 7. No vicinity sites were identified in our search of various government agency database records, which appear to have impacted the soils or groundwater beneath the subject site.

RECOGNIZED ENVIRONMENTAL CONDITIONS

Recognized environmental conditions are defined by the American Society of Testing and Materials (ASTM) as any hazardous substance or petroleum product under conditions that indicate an existing, past, or material threat of release into the structures, ground, groundwater, or surface water at the subject site. If the presences of recognized environmental conditions are identified on a subject site, it may warrant additional research, site investigation, and/or action.

Controlled recognized environmental conditions (CREC'S) are defined by the American Society of Testing and Materials (ASTM) Practice E 1527-13 as a recognized environmental condition resulting from the past *release* of *hazardous substances* or *petroleum products* that has been addressed to the satisfaction of the applicable regulatory authority (i.e., as evidenced by the issuance of a no further action letter or equivalent, or meeting risk-based criteria established by regulatory authority), with *hazardous substances* or *petroleum*



products allowed to remain in place subject to the implementation of required controls. For example, if a leaking underground storage tank has been cleaned up to a commercial use standard but does not meet unrestricted residential cleanup criteria; this would be considered a controlled recognized environmental condition. The "control" is represented by the (inferred) restriction that the property remains commercial.

Historical recognized environmental conditions (HREC'S) are defined by the American Society of Testing and Materials (ASTM) Practice E 1527-13 as a past release of any *hazardous substances or petroleum products* that has occurred in connection with the *property* and has been addressed to the satisfaction of the applicable regulatory authority or meeting unrestricted use criteria established by a regulatory, without subjecting the *property* to any required controls (i.e., *property* use restrictions, *activity and use limitations*, *institutional controls* or *engineering controls*).

CONCLUSIONS

We have performed a Phase I Environmental Site Assessment in general conformance with the scope and limitations of ASTM Practice E 1527 for the approximately 6(±)-acres site, Assessor Parcel Numbers (APN's) 466-050-019; -020; and -021, Located Adjacent the Southwest Corner of Highway 79 and Newport Road, Riverside County, California. Any exceptions to, or deletions from, this practice are described in section titled data gaps of this report. This assessment has revealed no evidence of recognized environmental conditions in connection with the property except for the following:

• One rusted 55-gallon steel drum was observed within the west-central portion of the site, the contents of which are unknown but appear to be waste oil. Dark staining of the soils was observed around the 55-gallon steel drum which is a potential hydrocarbon spill. It is recommended that the 55-gallon steel drum be removed from the site in accordance with current regulations. Testing of the surrounding soils should then be completed to determine the limits of soil that has been contaminated.

SITE CONSIDERATIONS

The items presented below are not considered recognized environmental conditions in accordance with ASTM E 1527-13. Although these items may warrant consideration in conjunction with any planned development activities, they are not recognized environmental conditions. The information regarding possible actions relative to these items has been provided as guidance.

• Due to the age of the former structures and the absence of known sewer lines in the area, it is likely that the former onsite structures used onsite sewage disposal systems. Rural residential septic systems and those associated with small agricultural plots do not typically represent a potential environmental concern. Septic systems encountered onsite during demolition and grading should



be removed and abandoned in accordance with County of Riverside Health Department guidelines. In the event unusual noxious odors or staining is encountered during removal, the area should remain undisturbed until an experienced environmental professional has had an opportunity to observe the area and make appropriate findings and recommendations if needed.

- It is recommended that all vegetation, fencing, demolition debris and trash encountered on the site be removed and disposed in accordance with current local regulations.
- With redevelopment of any historically developed agricultural property, a certain amount of unknown conditions in the subsurface should be anticipated (i.e., buried debris and foundations, tree stumps, utility conduits, etc.). Any discolored soils or unanticipated buried objects should be left in place until an experienced environmental professional has had the opportunity to evaluate the conditions and provide recommendations if needed.

LIMITATIONS

This assessment is based upon the project as described and the environmental data obtained from the field reconnaissance and research performed as outlined in this report. This report has not been prepared for use by parties or projects other than those named or described in this report, additional studies may be required.

Since our assessment is based upon a review of available data and visual assessment of the site, without any invasive investigation, the conclusions presented herein are professional opinions. These opinions have been derived in accordance with current standards of practice, and no warranty is expressed or implied.

This firm's evaluation of previous reports and/or subconsultant reports focuses on the completeness of the information presented in the document, in accordance with applicable rules and regulations, and does not include the establishment of data sufficiency or accuracy.



QUALIFICATIONS

Resumes for the staff who contributed to this report are presented in Appendix E.

"We the undersigned declare that, to the best of our professional knowledge and belief, we meet the definition of Environmental Professional as defined in § 312.10 of 40 CFR 312. We have the specific qualification based on education, training, and experience to assess a property of the nature, history, and setting of the subject site. We have developed and performed the all appropriate inquiries in conformance with the standards and practices set forth in 40 CFR Part 312".

Respectfully submitted,

PETRA GEOSCIENCES, INC.

Jonathan Cain

Senior Associate Geologist

Siamak Jafroudi, PhD Senior Principal Engineer

GE 2024

JC/SJ/lv

Distribution: Addressee (electronic)



Highway 79 and Newport Road / Riverside County

REFERENCES

- American Society of Testing and Materials (ASTM), 2013, Standard Practice for Environmental Site Assessments: Phase I Environmental Site Assessment Process, ASTM International, West Conshohocken, PA, www.astm.org. , Standard E2600-15, 2015, Standard Guide for Vapor Encroachment Screening on Property Involved in Real Estate Transactions, ASTM International, West Conshohocken, PA, www.astm.org. Buonicore, Anthony J., 2014, Vapor Migration Screening for Property Transactions Using Tier 1 in ASTM E2600-10, presented in Vapor Intrusion Conference, Cary, North Carolina, January 23 and 24. California Department of Conservation, Division of Oil, Gas, and Geothermal Resources, 2019, DOGGR Online Mapping System (DOMS), http://maps.conservation.ca.gov/doms/index.html. California Department of Water Resources, 2004, California Groundwater - Bulletin 118. , 2019, Water Data Library, http://www.water.ca.gov/waterdatalibrary/. Department of Toxic Substances Control (DTSC), Website (http://www.envirostor.dtsc.ca.gov/public/), EnviroStor database, accessed March 2019. Environmental Data Resources, Inc., 2019a, The EDR Radius Map Report with GeoCheck, 6-Acre Site, SW Corner of Highway 79 and Newport Road, Winchester, CA., 92596 (Inquiry No. 05583793.2r), dated March 07. , 2019b, Certified Sanborn Map Report, 6-Acre Site, SW Corner of Highway 79 and Newport Road, Winchester, CA., 92596 (Inquiry No. 05583793.3), dated March 07. 2019c, EDR Historical Topo Map Report, 6-Acre Site, SW Corner of Highway 79 and Newport Road, Winchester, CA., 92596 (Inquiry No. 05583793.4), dated March 07. , 2019d, The EDR-City Directory Image Report, 6-Acre Site, SW Corner of Highway 79 and Newport Road, Winchester, CA., 92596 (Inquiry No. 05583793.5), dated March 11. 2019e, The EDR Property Tax Map Report, 6-Acre Site, SW Corner of Highway 79 and Newport Road, Winchester, CA., 92596 (Inquiry No. 05583793.6), dated March 11. , 2019f, EDR Environmental Lien and AUL Search, 6-Acre Site, SW Corner of Highway 79 and Newport Road, Winchester, CA., 92596 (Inquiry No. 05583793.7), dated March 08. , 2019g, EDR Building Permit Report, 6-Acre Site, SW Corner of Highway 79 and Newport Road, Winchester, CA., 92596 (Inquiry No. 05583793.8), dated March 08. , 2019h, The EDR Aerial Photo Decade Package, 6-Acre Site, SW Corner of Highway 79 and Newport Road, Winchester, CA., 92596 (Inquiry No. 05583793.11), dated March 08.
- GeoTracker, 2019, http://geotracker.waterboards.ca.gov/.
- Morton, Douglas M, 1996, Preliminary Geologic Map of the Perris 7.5' Quadrangle. Riverside County, California, US Geological Survey Department of Earth Sciences.
- National Pipeline Mapping System (NPMS), Public Map Viewer, 2019, Website (http://www.npms.phmsa.dot.gov/PublicViewer/).



FIGURES





SITE LOCATION MAP

Highway 79 and Newport Road Project Riverside County, California



DATE: April, 2019

J.N.: 19-142

Figure 1



Base Map Reference: Google Earth (2019) Map



EXPLANATION



Approximate Site Boundary



PETRA GEOSCIENCES, INC.

40880 County Center Drive, Suite R
Temecula, California 92591
PHONE: (951) 600-9271
COSTA MESA TEMECULA VALENCIA PALM DESERT CORONA

SITE BOUNDARY MAP

Highway 79 and Newport Road Project Riverside County, California



DATE: April, 2019

J.N.: 19-142

Figure 2

APPENDIX A

SITE PHOTOGRAPHS





View from the northeast side of the property looking northwest



View from east side within the central portion of the site looking west along property and ascending slope of adjacent property



View from the southeast side of property looking south along property line barb wired fence



View of an old block retaining wall along the east side of the site



View from the northeast side of the site looking west along property



View form the west side of the center portion of the site looking northwest



View from the west side of site looking south at large pieces of concrete, remnants from a structure and stockpiles of mulch



55-gallon steel drum observed within the west side of the central portion of the site



Large tire observed on the west side of property



Concrete pad within southwest portion of the site



View north along the east side of the site and Winchester Road




View from southeast portion of the site looking west



Mulch stockpile and one wooden pallet located on the south side of the property



Traffic control barrier located under a shrub on the southwest side of the site



Remnants of an old structure located on the southwest side of the site



View of cattle gate located on the northwest side of the site



View from the northwest corner of the property looking south along property line

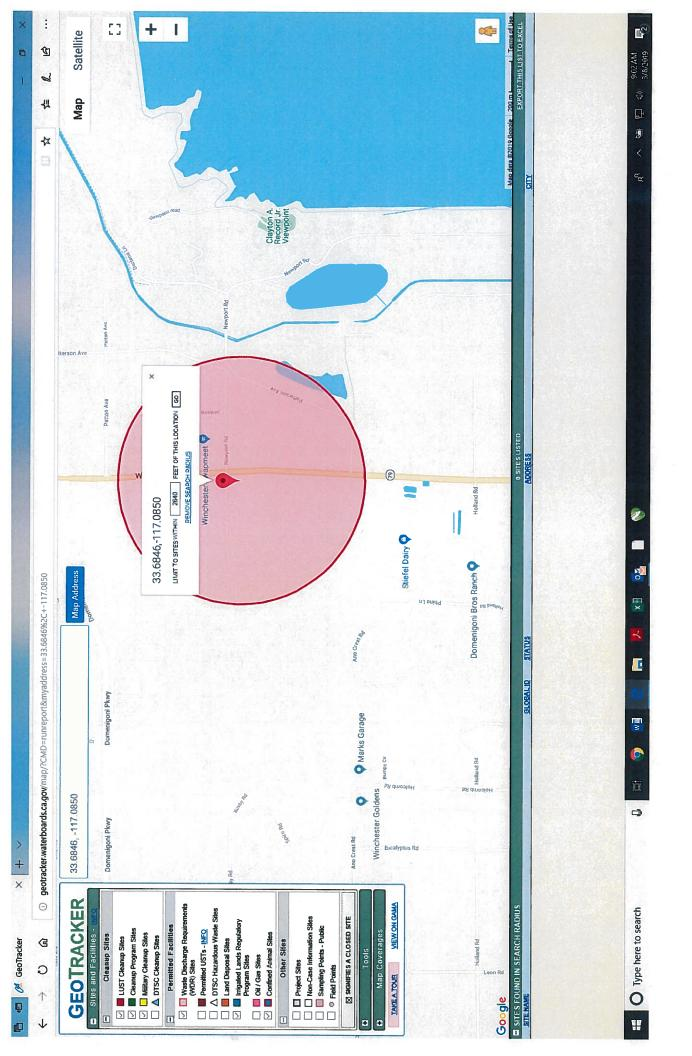


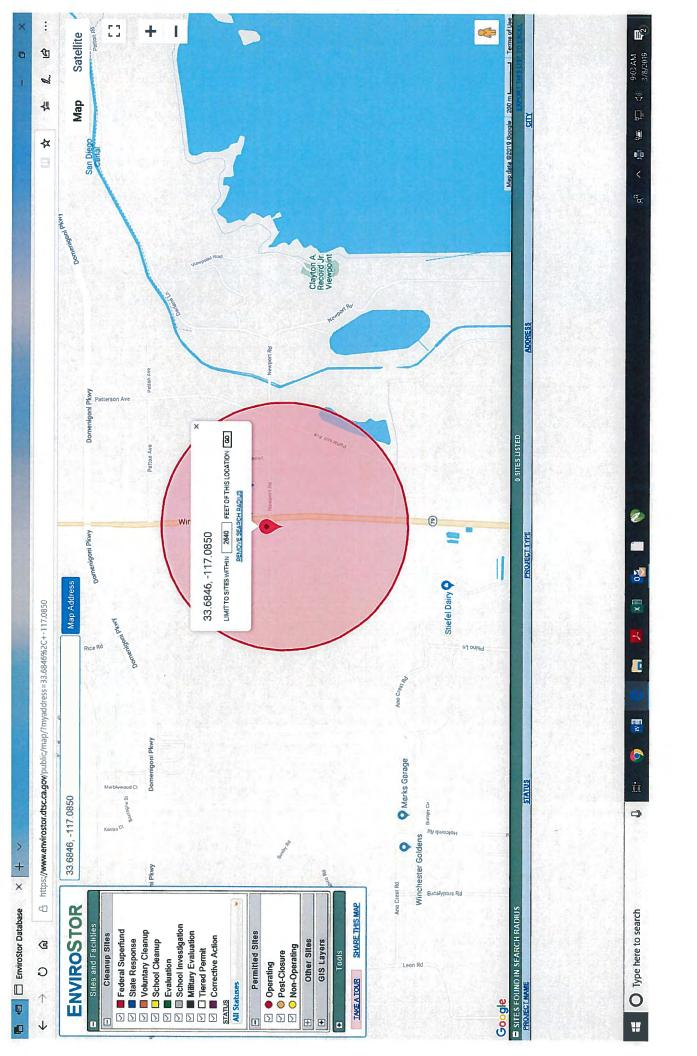
View from northwest side of property looking northeast

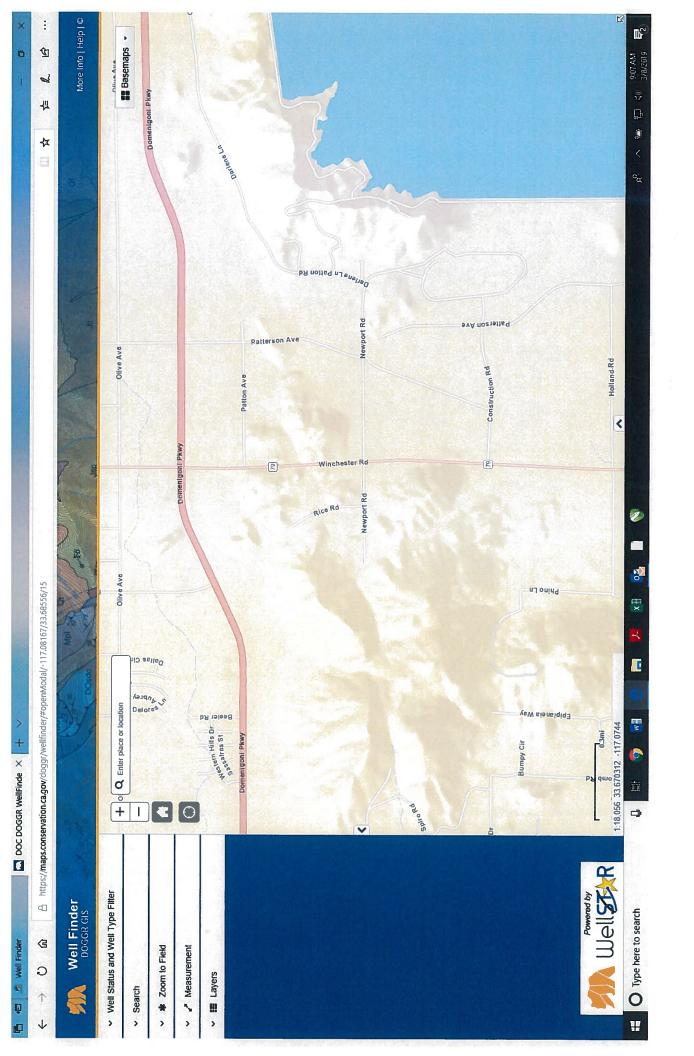
APPENDIX B

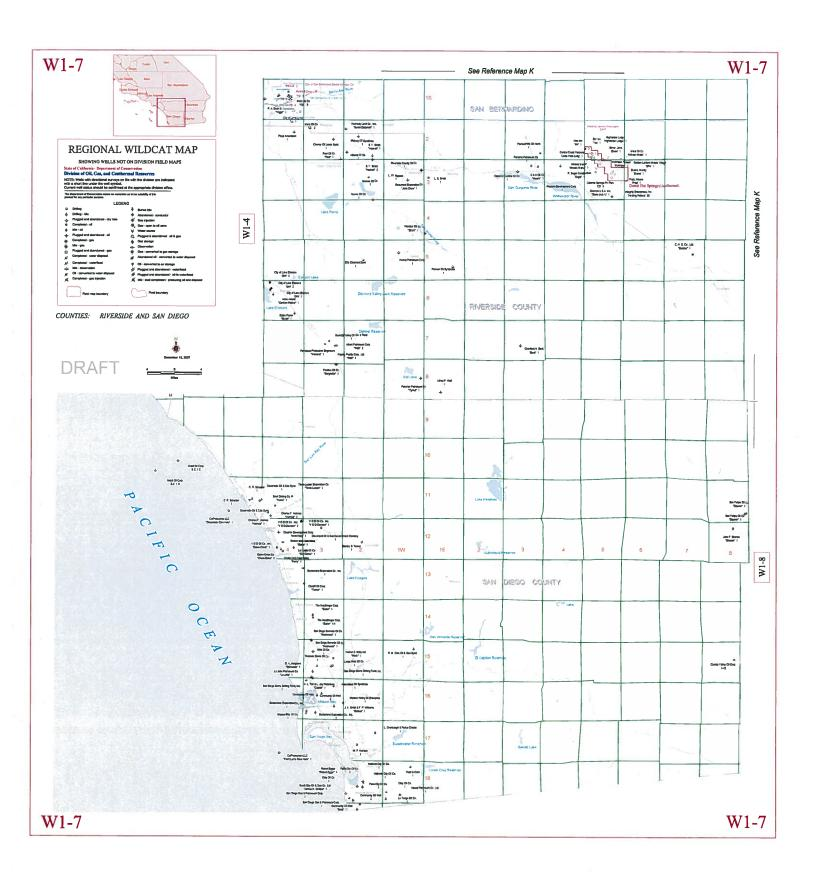
AGENCY SEARCH RESULTS





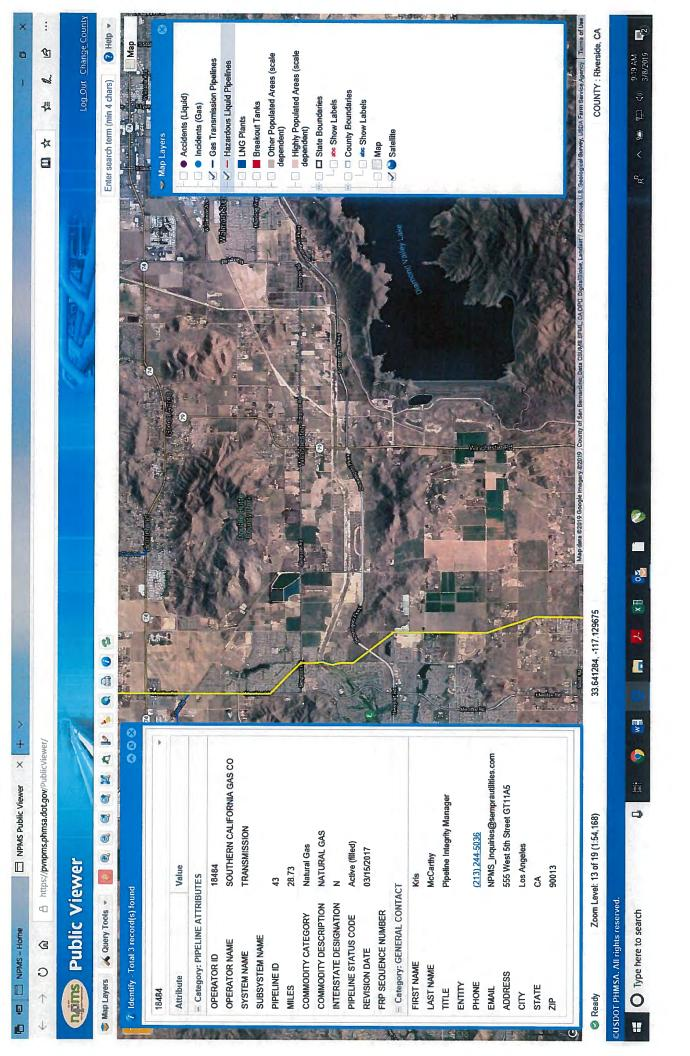


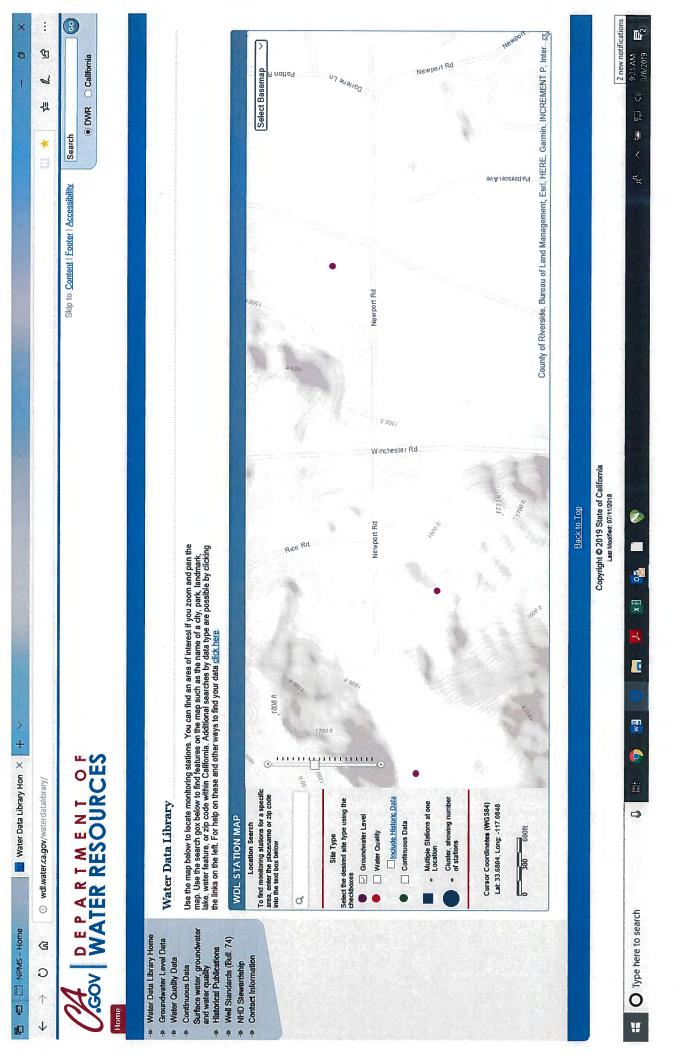


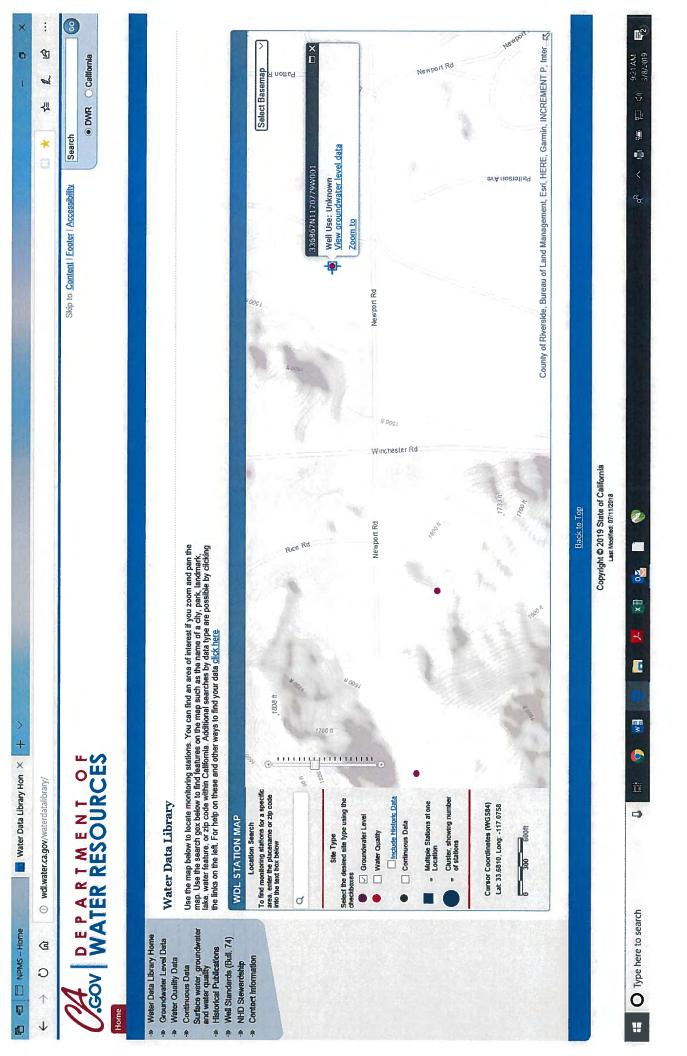












Groundwater Levels for Station 336867N1170779W001

Data for your selected well is shown in the tabbed interface below. To view data managed in the updated WDL tables, including data collected under the CASGEM program, click the "Recent Groundwater Level Data" tab. To view data stored in the former WDL tables, click the "Historical Groundwater Level Data" tab. To download the data in CSV format, click the "Download CSV File" button on the respective tab. Please note that the vertical datum for "recent" measurements is NAVD88, while the vertical datum for "historical" measurements is NGVD29. To change your well selection criteria, click the "Perform a New Well Search" button.

Station Data

Recent Groundwater Level Data

Historical Groundwater Level Data

State Well Number: 05S02W34P002S

Local Well ID:

Site Code: 336867N1170779W001

Latitude (NAD83): 33.686700 **Longitude (NAD83):** -117.0779

Groundwater Basin (code): San Jacinto (8-005)

Well Use: Unknown

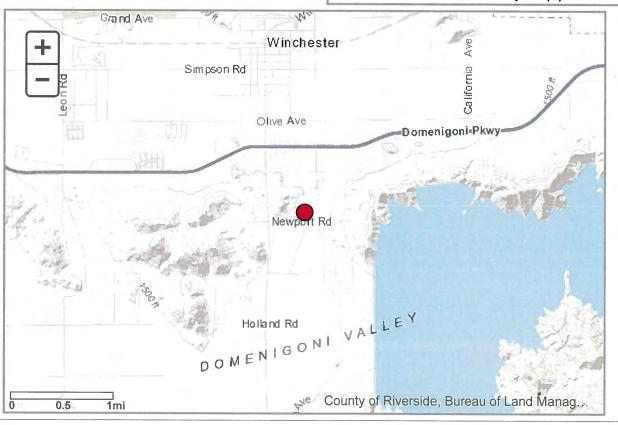
Well Status: Active

Well Completion Report Number:

Reference Point Elevation (NAVD88 ft): 1480.470 Ground Surface Elevation (NAVD88 ft): 1480.470

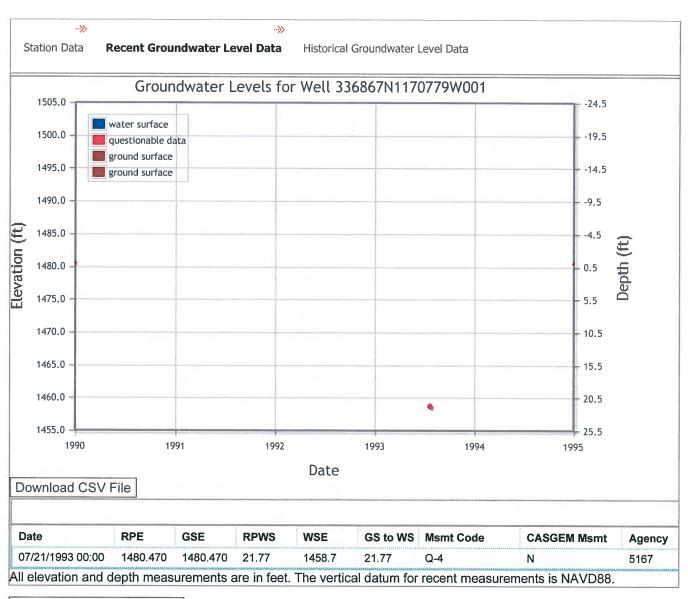
Total Depth (ft):

Perforated Interval Depths (ft):



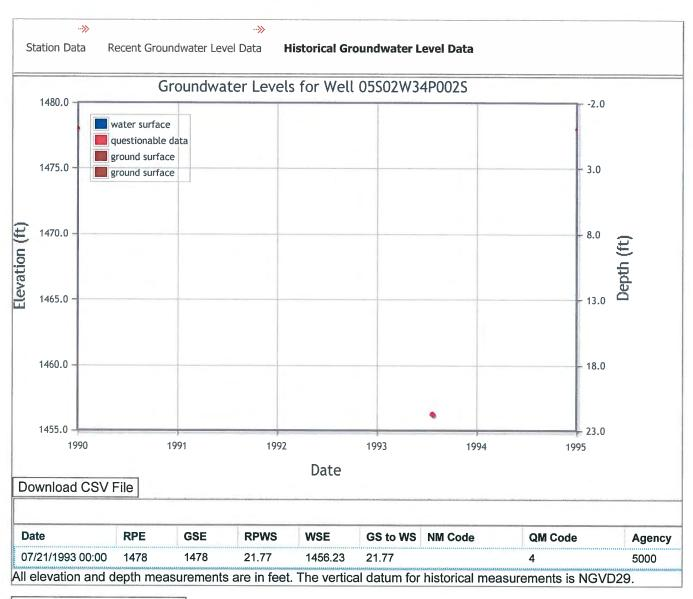
Groundwater Levels for Station 336867N1170779W001

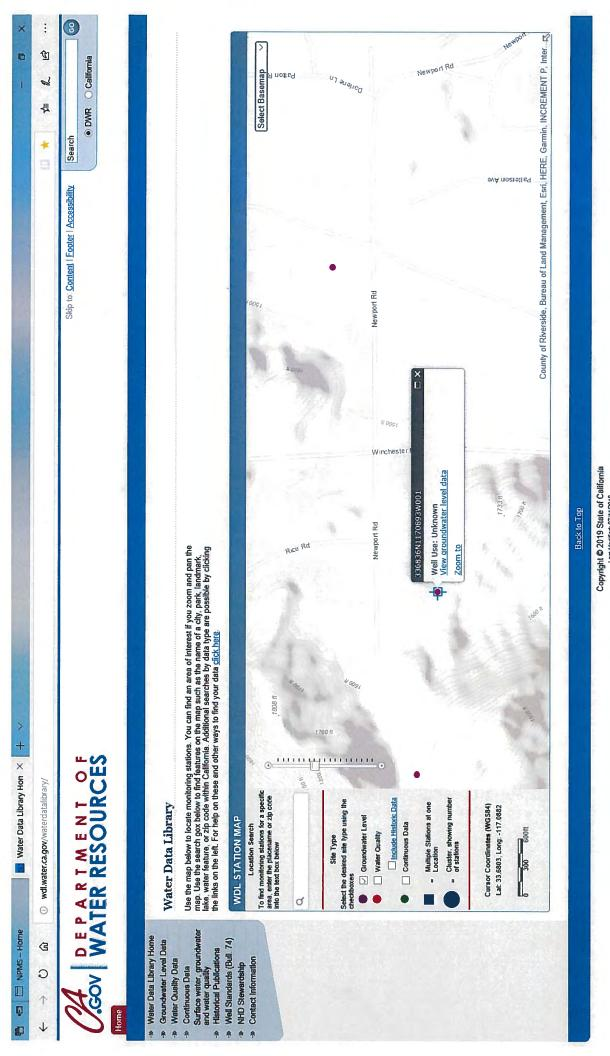
Data for your selected well is shown in the tabbed interface below. To view data managed in the updated WDL tables, including data collected under the CASGEM program, click the "Recent Groundwater Level Data" tab. To view data stored in the former WDL tables, click the "Historical Groundwater Level Data" tab. To download the data in CSV format, click the "Download CSV File" button on the respective tab. Please note that the vertical datum for "recent" measurements is NAVD88, while the vertical datum for "historical" measurements is NGVD29. To change your well selection criteria, click the "Perform a New Well Search" button.



Groundwater Levels for Station 336867N1170779W001

Data for your selected well is shown in the tabbed interface below. To view data managed in the updated WDL tables, including data collected under the CASGEM program, click the "Recent Groundwater Level Data" tab. To view data stored in the former WDL tables, click the "Historical Groundwater Level Data" tab. To download the data in CSV format, click the "Download CSV File" button on the respective tab. Please note that the vertical datum for "recent" measurements is NAVD88, while the vertical datum for "historical" measurements is NGVD29. To change your well selection criteria, click the "Perform a New Well Search" button.





12

S

×

E

⊕ O Type here to search

Groundwater Levels for Station 336836N1170893W001

Data for your selected well is shown in the tabbed interface below. To view data managed in the updated WDL tables, including data collected under the CASGEM program, click the "Recent Groundwater Level Data" tab. To view data stored in the former WDL tables, click the "Historical Groundwater Level Data" tab. To download the data in CSV format, click the "Download CSV File" button on the respective tab. Please note that the vertical datum for "recent" measurements is NAVD88, while the vertical datum for "historical" measurements is NGVD29. To change your well selection criteria, click the "Perform a New Well Search" button.



Recent Groundwater Level Data

Historical Groundwater Level Data

State Well Number: 06S02W04A001S

Local Well ID:

Site Code: 336836N1170893W001

Latitude (NAD83): 33.683600 Longitude (NAD83): -117.0893

Groundwater Basin (code): ()

Well Use:

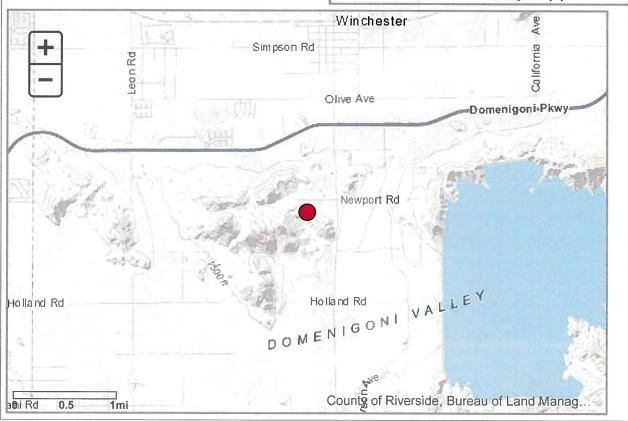
Well Status: Inactive

Well Completion Report Number:

Reference Point Elevation (NAVD88 ft): 1572.470 Ground Surface Elevation (NAVD88 ft): 1572.470

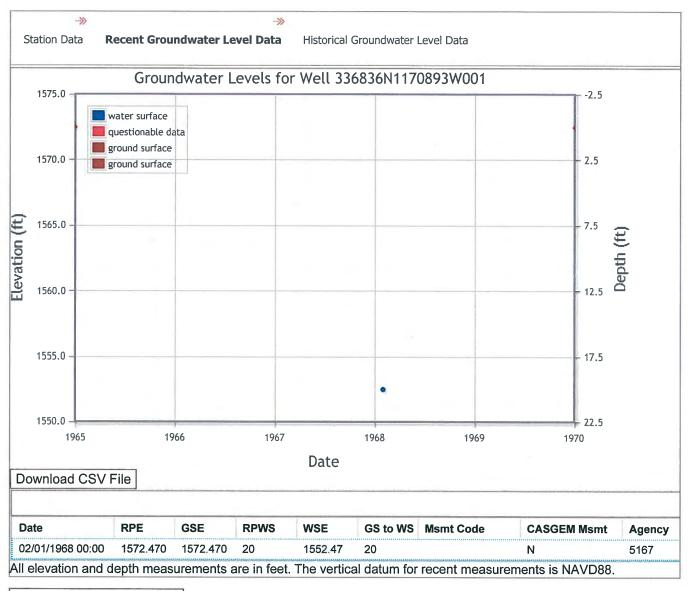
Total Depth (ft):

Perforated Interval Depths (ft):



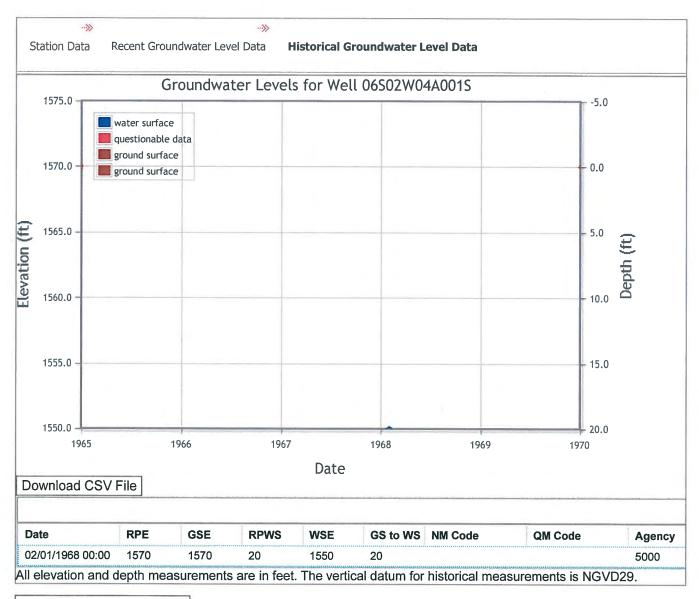
Groundwater Levels for Station 336836N1170893W001

Data for your selected well is shown in the tabbed interface below. To view data managed in the updated WDL tables, including data collected under the CASGEM program, click the "Recent Groundwater Level Data" tab. To view data stored in the former WDL tables, click the "Historical Groundwater Level Data" tab. To download the data in CSV format, click the "Download CSV File" button on the respective tab. Please note that the vertical datum for "recent" measurements is NAVD88, while the vertical datum for "historical" measurements is NGVD29. To change your well selection criteria, click the "Perform a New Well Search" button.



Groundwater Levels for Station 336836N1170893W001

Data for your selected well is shown in the tabbed interface below. To view data managed in the updated WDL tables, including data collected under the CASGEM program, click the "Recent Groundwater Level Data" tab. To view data stored in the former WDL tables, click the "Historical Groundwater Level Data" tab. To download the data in CSV format, click the "Download CSV File" button on the respective tab. Please note that the vertical datum for "recent" measurements is NAVD88, while the vertical datum for "historical" measurements is NGVD29. To change your well selection criteria, click the "Perform a New Well Search" button.



Groundwater Levels for Station 336842N1170957W001

Data for your selected well is shown in the tabbed interface below. To view data managed in the updated WDL tables, including data collected under the CASGEM program, click the "Recent Groundwater Level Data" tab. To view data stored in the former WDL tables, click the "Historical Groundwater Level Data" tab. To download the data in CSV format, click the "Download CSV File" button on the respective tab. Please note that the vertical datum for "recent" measurements is NAVD88, while the vertical datum for "historical" measurements is NGVD29. To change your well selection criteria, click the "Perform a New Well Search" button.



Recent Groundwater Level Data

Historical Groundwater Level Data

State Well Number: 06S02W04C001S

Local Well ID:

Site Code: 336842N1170957W001

Latitude (NAD83): 33.684200 Longitude (NAD83): -117.0957

Groundwater Basin (code): ()

Well Use:

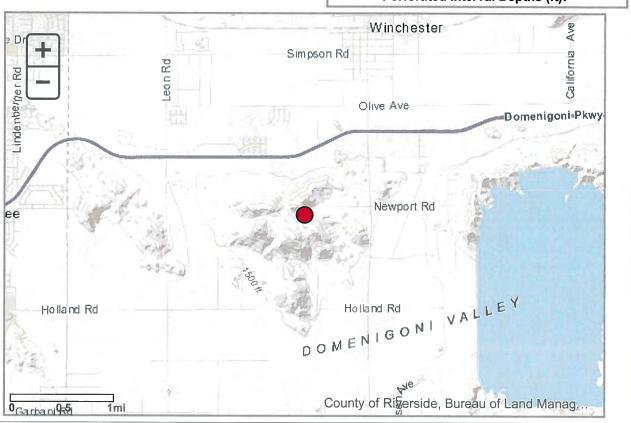
Well Status: inactive

Well Completion Report Number:

Reference Point Elevation (NAVD88 ft): 1752.470 Ground Surface Elevation (NAVD88 ft): 1752.470

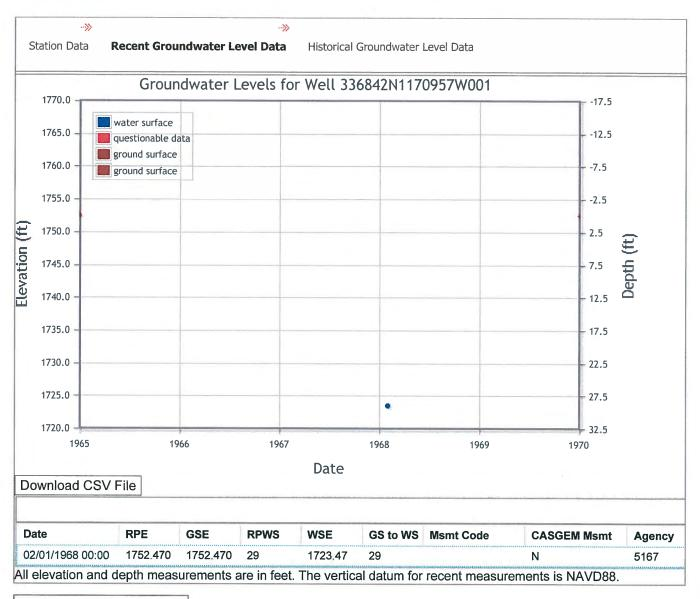
Total Depth (ft):

Perforated Interval Depths (ft):



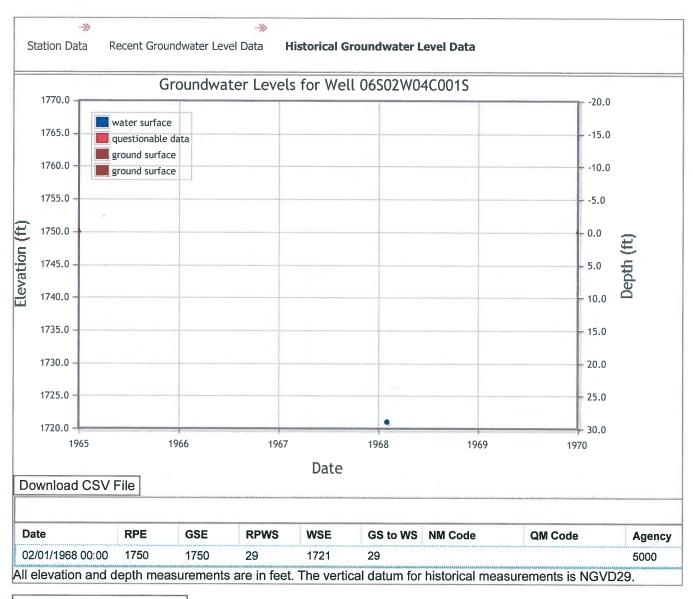
Groundwater Levels for Station 336842N1170957W001

Data for your selected well is shown in the tabbed interface below. To view data managed in the updated WDL tables, including data collected under the CASGEM program, click the "Recent Groundwater Level Data" tab. To view data stored in the former WDL tables, click the "Historical Groundwater Level Data" tab. To download the data in CSV format, click the "Download CSV File" button on the respective tab. Please note that the vertical datum for "recent" measurements is NAVD88, while the vertical datum for "historical" measurements is NGVD29. To change your well selection criteria, click the "Perform a New Well Search" button.



Groundwater Levels for Station 336842N1170957W001

Data for your selected well is shown in the tabbed interface below. To view data managed in the updated WDL tables, including data collected under the CASGEM program, click the "Recent Groundwater Level Data" tab. To view data stored in the former WDL tables, click the "Historical Groundwater Level Data" tab. To download the data in CSV format, click the "Download CSV File" button on the respective tab. Please note that the vertical datum for "recent" measurements is NAVD88, while the vertical datum for "historical" measurements is NGVD29. To change your well selection criteria, click the "Perform a New Well Search" button.



National Flood Hazard Layer FIRMette



OTHER AREAS OF FLOOD HAZARD OTHER FEATURES OTHER AREAS MAP PANELS 117°4'47.27"W USGS The Nettonal Map: Ortholimageny. Data refreshed Ostober, 2017. T055 R02W S34 T06S R02WS3 15SR2WS34 1:6,000 Riverside County/Unincorporated/Areas AREA OF MINIMAL FLOOD HAZARD 16065C2080H off. 4/19/2017 16065 C2000 Vot. Printe 6666/6/6 TOGS ROZW S4 T05S R02W S33 TES RZW S38 117°5'24.73"W

Legend

SEE FIS REPORT FOR DETAILED LEGEND AND INDEX MAP FOR FIRM PANEL LAYOUT

With BFE or Depth Zone AE, AO, AH, VE, AR Without Base Flood Elevation (BFE) Regulatory Floodway SPECIAL FLOOD HAZARD AREAS

0.2% Annual Chance Flood Hazard, Areas depth less than one foot or with drainage areas of less than one square mile zone X

of 1% annual chance flood with average

Future Conditions 1% Annual Chance Flood Hazard Zone X

Area with Reduced Flood Risk due to Levee. See Notes. Zone X

Area with Flood Risk due to Levee Zone D

NO SCREEN

Area of Minimal Flood Hazard Zone X **Effective LOMRs**

Area of Undetermined Flood Hazard Zone [

Channel, Culvert, or Storm Sewer

Cross Sections with 1% Annual Chance Water Surface Elevation 17.5

Base Flood Elevation Line (BFE) Coastal Transect

Jurisdiction Boundary Limit of Study

Coastal Transect Baseline

Profile Baseline

Hydrographic Feature

No Digital Data Available Digital Data Available

Unmapped

The pin displayed on the map is an approximate point selected by the user and does not represent an authoritative property location.

This map compiles with FEMA's standards for the use of digital flood maps if it is not void as described below. The basemap shown compiles with FEMA's basemap

authoritative NFHL web services provided by FEMA. This map reflect changes or amendments subsequent to this date and was exported on 3/8/2019 at 1:03:15 PM and does not time. The NFHL and effective information may change or The flood hazard information is derived directly from the become superseded by new data over time. This map image is void if the one or more of the following map elements do not appear: basemap imagery, flood zone labels, FIRM panel number, and FIRM effective date. Map images for egend, scale bar, map creation date, community identifiers, unmapped and unmodernized areas cannot be used for regulatory purposes.

1,500

1,000

200

250

APPENDIX C

EDR HISTORICAL REPORTS



6-Acre Site

SW Corner of Highway 79 and Newport Road Winchester, CA 92596

Inquiry Number: 05583793.2r

March 07, 2019

The EDR Radius Map™ Report with GeoCheck®



6 Armstrong Road, 4th floor Shelton, CT 06484 Toll Free: 800.352.0050 www.edrnet.com

TABLE OF CONTENTS

SECTION	PAGE
Executive Summary	ES1
Overview Map.	2
Detail Map	3
Map Findings Summary.	4
Map Findings	8
Orphan Summary	 9
Government Records Searched/Data Currency Tracking	GR-1
GEOCHECK ADDENDUM	
Physical Setting Source Addendum	A-1
Physical Setting Source Summary	A-2
Physical Setting SSURGO Soil Map.	A-5
Physical Setting Source Map.	A-16
Physical Setting Source Map Findings.	A-18
Physical Setting Source Records Searched	PSGR-1

Thank you for your business. Please contact EDR at 1-800-352-0050 with any questions or comments.

Disclaimer - Copyright and Trademark Notice

This Report contains certain information obtained from a variety of public and other sources reasonably available to Environmental Data Resources, Inc. It cannot be concluded from this Report that coverage information for the target and surrounding properties does not exist from other sources. NO WARRANTY EXPRESSED OR IMPLIED, IS MADE WHATSOEVER IN CONNECTION WITH THIS REPORT. ENVIRONMENTAL DATA RESOURCES, INC. SPECIFICALLY DISCLAIMS THE MAKING OF ANY SUCH WARRANTIES, INCLUDING WITHOUT LIMITATION, MERCHANTABILITY OR FITNESS FOR A PARTICULAR USE OR PURPOSE. ALL RISK IS ASSUMED BY THE USER. IN NO EVENT SHALL ENVIRONMENTAL DATA RESOURCES, INC. BE LIABLE TO ANYONE, WHETHER ARISING OUT OF ERRORS OR OMISSIONS, NEGLIGENCE, ACCIDENT OR ANY OTHER CAUSE, FOR ANY LOSS OF DAMAGE, INCLUDING, WITHOUT LIMITATION, SPECIAL, INCIDENTAL, CONSEQUENTIAL, OR EXEMPLARY DAMAGES. ANY LIABILITY ON THE PART OF ENVIRONMENTAL DATA RESOURCES, INC. IS STRICTLY LIMITED TO A REFUND OF THE AMOUNT PAID FOR THIS REPORT. Purchaser accepts this Report "AS IS". Any analyses, estimates, ratings, environmental risk levels or risk codes provided in this Report are provided for illustrative purposes only, and are not intended to provide, nor should they be interpreted as providing any facts regarding, or prediction or forecast of, any environmental risk for any property. Only a Phase I Environmental Site Assessment performed by an environmental professional can provide information regarding the environmental risk for any property. Additionally, the information provided in this Report is not to be construed as legal advice.

Copyright 2019 by Environmental Data Resources, Inc. All rights reserved. Reproduction in any media or format, in whole or in part, of any report or map of Environmental Data Resources, Inc., or its affiliates, is prohibited without prior written permission.

EDR and its logos (including Sanborn and Sanborn Map) are trademarks of Environmental Data Resources, Inc. or its affiliates. All other trademarks used herein are the property of their respective owners.

A search of available environmental records was conducted by Environmental Data Resources, Inc (EDR). The report was designed to assist parties seeking to meet the search requirements of EPA's Standards and Practices for All Appropriate Inquiries (40 CFR Part 312), the ASTM Standard Practice for Environmental Site Assessments (E 1527-13), the ASTM Standard Practice for Environmental Site Assessments for Forestland or Rural Property (E 2247-16), the ASTM Standard Practice for Limited Environmental Due Diligence: Transaction Screen Process (E 1528-14) or custom requirements developed for the evaluation of environmental risk associated with a parcel of real estate.

TARGET PROPERTY INFORMATION

ADDRESS

SW CORNER OF HIGHWAY 79 AND NEWPORT ROAD WINCHESTER, CA 92596

COORDINATES

Latitude (North): 33.6841220 - 33° 41' 2.83" Longitude (West): 117.0849840 - 117° 5' 5.94"

Universal Tranverse Mercator: Zone 11 UTM X (Meters): 492122.8 UTM Y (Meters): 3726942.8

Elevation: 1516 ft. above sea level

USGS TOPOGRAPHIC MAP ASSOCIATED WITH TARGET PROPERTY

Target Property Map: 5640944 WINCHESTER, CA

Version Date: 2012

AERIAL PHOTOGRAPHY IN THIS REPORT

Portions of Photo from: 20140530 Source: USDA

MAPPED SITES SUMMARY

Target Property Address: SW CORNER OF HIGHWAY 79 AND NEWPORT ROAD WINCHESTER, CA 92596

Click on Map ID to see full detail.

MAP RELATIVE DIST (ft. & mi.)

ID SITE NAME ADDRESS DATABASE ACRONYMS ELEVATION DIRECTION

NO MAPPED SITES FOUND

TARGET PROPERTY SEARCH RESULTS

The target property was not listed in any of the databases searched by EDR.

DATABASES WITH NO MAPPED SITES

No mapped sites were found in EDR's search of available ("reasonably ascertainable ") government records either on the target property or within the search radius around the target property for the following databases:

STANDARD ENVIRONMENTAL RECORDS

Federal I	NPL site	e list
-----------	----------	--------

NPL	National Priority List
Proposed NPL	Proposed National Priority List Sites
NPL LIENS	Federal Superfund Liens

Federal Delisted NPL site list

Delisted NPL...... National Priority List Deletions

Federal CERCLIS list

FEDERAL FACILITY	Federal Facility Site Information listing
SEMS	Superfund Enterprise Management System

Federal CERCLIS NFRAP site list

SEMS-ARCHIVE...... Superfund Enterprise Management System Archive

Federal RCRA CORRACTS facilities list

CORRACTS..... Corrective Action Report

Federal RCRA non-CORRACTS TSD facilities list

RCRA-TSDF...... RCRA - Treatment, Storage and Disposal

Federal RCRA generators list

RCRA-LQG	RCRA - Large Quantity Generators
RCRA-SQG	RCRA - Small Quantity Generators
RCRA-CESQG	RCRA - Conditionally Exempt Small Quantity Generator

Federal institutional controls / engineering controls registries

LUCIS	Land Use Control Information System
US ENG CONTROLS	Engineering Controls Sites List

US INST CONTROL..... Sites with Institutional Controls

Federal ERNS list

ERNS..... Emergency Response Notification System

State- and tribal - equivalent NPL

RESPONSE...... State Response Sites

State- and tribal - equivalent CERCLIS

ENVIROSTOR..... EnviroStor Database

State and tribal landfill and/or solid waste disposal site lists

SWF/LF..... Solid Waste Information System

State and tribal leaking storage tank lists

LUST...... Geotracker's Leaking Underground Fuel Tank Report INDIAN LUST..... Leaking Underground Storage Tanks on Indian Land

CPS-SLIC Statewide SLIC Cases

State and tribal registered storage tank lists

FEMA UST..... Underground Storage Tank Listing

UST..... Active UST Facilities

AST..... Aboveground Petroleum Storage Tank Facilities INDIAN UST...... Underground Storage Tanks on Indian Land

State and tribal voluntary cleanup sites

INDIAN VCP..... Voluntary Cleanup Priority Listing VCP...... Voluntary Cleanup Program Properties

State and tribal Brownfields sites

BROWNFIELDS..... Considered Brownfieds Sites Listing

ADDITIONAL ENVIRONMENTAL RECORDS

Local Brownfield lists

US BROWNFIELDS..... A Listing of Brownfields Sites

Local Lists of Landfill / Solid Waste Disposal Sites

WMUDS/SWAT..... Waste Management Unit Database

SWRCY..... Recycler Database

HAULERS..... Registered Waste Tire Haulers Listing

INDIAN ODI...... Report on the Status of Open Dumps on Indian Lands

ODI______Open Dump Inventory
DEBRIS REGION 9______Torres Martinez Reservation Illegal Dump Site Locations

IHS OPEN DUMPS..... Open Dumps on Indian Land

Local Lists of Hazardous waste / Contaminated Sites

US HIST CDL..... Delisted National Clandestine Laboratory Register

HIST Cal-Sites_____ Historical Calsites Database

SCH......School Property Evaluation Program

CDL...... Clandestine Drug Labs
Toxic Pits...... Toxic Pits Cleanup Act Sites

CERS HAZ WASTE..... CERS HAZ WASTE

US CDL..... National Clandestine Laboratory Register

Local Lists of Registered Storage Tanks

SWEEPS UST..... SWEEPS UST Listing

HIST UST...... Hazardous Substance Storage Container Database CERS TANKS...... California Environmental Reporting System (CERS) Tanks

CA FID UST..... Facility Inventory Database

Local Land Records

LIENS...... Environmental Liens Listing
LIENS 2...... CERCLA Lien Information
DEED...... Deed Restriction Listing

Records of Emergency Release Reports

HMIRS..... Hazardous Materials Information Reporting System CHMIRS..... California Hazardous Material Incident Report System

LDS______ Land Disposal Sites Listing

MCS_____ Military Cleanup Sites Listing

SPILLS 90_____ SPILLS 90 data from FirstSearch

Other Ascertainable Records

RCRA NonGen / NLR........ RCRA - Non Generators / No Longer Regulated

FUDS...... Formerly Used Defense Sites DOD...... Department of Defense Sites

SCRD DRYCLEANERS...... State Coalition for Remediation of Drycleaners Listing

US FIN ASSUR..... Financial Assurance Information

EPA WATCH LIST..... EPA WATCH LIST

TRIS...... Toxic Chemical Release Inventory System

RAATS_____RCRA Administrative Action Tracking System

ICIS...... Integrated Compliance Information System

Act)/TSCA (Toxic Substances Control Act)

COAL ASH EPA..... Coal Combustion Residues Surface Impoundments List

PCB TRANSFORMER...... PCB Transformer Registration Database

RADINFO...... Radiation Information Database

HIST FTTS...... FIFRA/TSCA Tracking System Administrative Case Listing

DOT OPS..... Incident and Accident Data

CONSENT..... Superfund (CERCLA) Consent Decrees

INDIAN RESERV..... Indian Reservations

FUSRAP..... Formerly Utilized Sites Remedial Action Program

UMTRA..... Uranium Mill Tailings Sites

LEAD SMELTERS..... Lead Smelter Sites

US AIRS...... Aerometric Information Retrieval System Facility Subsystem

US MINES..... Mines Master Index File

ABANDONED MINES..... Abandoned Mines

FINDS....... Facility Index System/Facility Registry System DOCKET HWC...... Hazardous Waste Compliance Docket Listing

UXO...... Unexploded Ordnance Sites

ECHO..... Enforcement & Compliance History Information

FUELS PROGRAM..... EPA Fuels Program Registered Listing

CA BOND EXP. PLAN..... Bond Expenditure Plan

Cortese "Cortese" Hazardous Waste & Substances Sites List CUPA Listings CUPA Resources List

ENF..... Enforcement Action Listing

Financial Assurance Information Listing

HAZNET..... Facility and Manifest Data

ICE.....ICE

HIST CORTESE...... Hazardous Waste & Substance Site List HWP..... EnviroStor Permitted Facilities Listing

HWT...... Registered Hazardous Waste Transporter Database

MINES...... Mines Site Location Listing

MWMP..... Medical Waste Management Program Listing

NPDES Permits Listing

PEST LIC..... Pesticide Regulation Licenses Listing

PROC..... Certified Processors Database

Notify 65..... Proposition 65 Records

UIC Listing

MILITARY PRIV SITES..... MILITARY PRIV SITES (GEOTRACKER)

PROJECT (GEOTRACKER)

WDR_____ Waste Discharge Requirements Listing CIWQS_____ California Integrated Water Quality System

CERS..... CERS

WELL STIM PROJ...... Well Stimulation Project (GEOTRACKER)

EDR HIGH RISK HISTORICAL RECORDS

EDR Exclusive Records

EDR MGP..... EDR Proprietary Manufactured Gas Plants

EXECUTIVE SUMMARY

EDR Hist Auto_____ EDR Exclusive Historical Auto Stations EDR Hist Cleaners EDR Exclusive Historical Cleaners

EDR RECOVERED GOVERNMENT ARCHIVES

Exclusive Recovered Govt. Archives

SURROUNDING SITES: SEARCH RESULTS

Surrounding sites were not identified.

Unmappable (orphan) sites are not considered in the foregoing analysis.

EXECUTIVE SUMMARY

Due to poor or inadequate address information, the following sites were not mappe	ed. Count: 2 records.
Site Name	Database(s)
	CDL CDL

OVERVIEW MAP - 05583793.2R



This report includes Interactive Map Layers to display and/or hide map information. The legend includes only those icons for the default map view.

SITE NAME: 6-Acre Site

LAT/LONG:

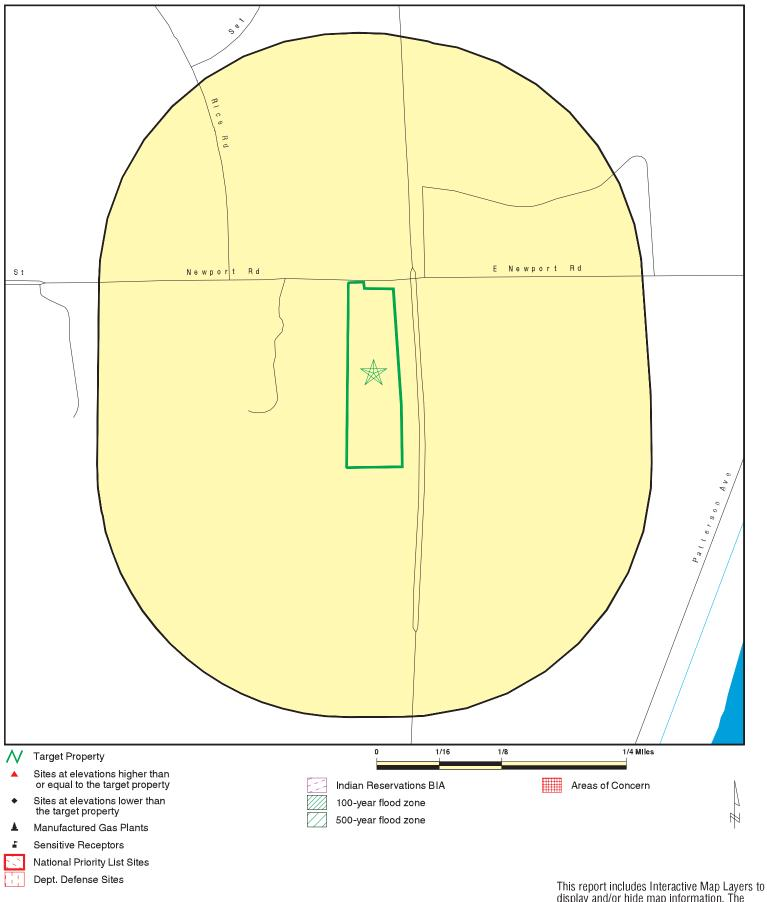
ADDRESS: SW Corner of Highway 79 and Newport Road

Winchester CA 92596 33.684122 / 117.084984 CLIENT: Petra Geotechnical Inc CONTACT: Jon Cain

INQUIRY #: 05583793.2r

DATE: March 07, 2019 7:35 pm

DETAIL MAP - 05583793.2R



SITE NAME: 6-Acre Site CLIENT: Petra Geotechnical Inc CONTACT: Jon Cain ADDRESS: SW Corner of Highway 79 and Newport Road

Winchester CA 92596 INQUIRY #: 05583793.2r LAT/LONG: 33.684122 / 117.084984 DATE: March 07, 2019 7:36 pm

Copyright © 2019 EDR, Inc. © 2015 TomTom Rel. 2015.

display and/or hide map information. The legend includes only those icons for the default map view.

Database	Search Distance (Miles)	Target Property	< 1/8	1/8 - 1/4	1/4 - 1/2	1/2 - 1	> 1	Total Plotted
STANDARD ENVIRONMEN	TAL RECORDS							
Federal NPL site list								
NPL Proposed NPL NPL LIENS	1.000 1.000 0.001		0 0 0	0 0 NR	0 0 NR	0 0 NR	NR NR NR	0 0 0
Federal Delisted NPL sit	e list							
Delisted NPL	1.000		0	0	0	0	NR	0
Federal CERCLIS list								
FEDERAL FACILITY SEMS	0.500 0.500		0 0	0 0	0 0	NR NR	NR NR	0 0
Federal CERCLIS NFRA	P site list							
SEMS-ARCHIVE	0.500		0	0	0	NR	NR	0
Federal RCRA CORRAC	TS facilities li	st						
CORRACTS	1.000		0	0	0	0	NR	0
Federal RCRA non-COR	RACTS TSD f	acilities list						
RCRA-TSDF	0.500		0	0	0	NR	NR	0
Federal RCRA generator	rs list							
RCRA-LQG RCRA-SQG RCRA-CESQG	0.250 0.250 0.250		0 0 0	0 0 0	NR NR NR	NR NR NR	NR NR NR	0 0 0
Federal institutional con engineering controls reg								
LUCIS US ENG CONTROLS US INST CONTROL	0.500 0.500 0.500		0 0 0	0 0 0	0 0 0	NR NR NR	NR NR NR	0 0 0
Federal ERNS list								
ERNS	0.001		0	NR	NR	NR	NR	0
State- and tribal - equiva	alent NPL							
RESPONSE	1.000		0	0	0	0	NR	0
State- and tribal - equiva	alent CERCLIS	3						
ENVIROSTOR	1.000		0	0	0	0	NR	0
State and tribal landfill a solid waste disposal site								
SWF/LF	0.500		0	0	0	NR	NR	0
State and tribal leaking	storage tank l	ists						
LUST	0.500		0	0	0	NR	NR	0

Database	Search Distance (Miles)	Target Property	< 1/8	1/8 - 1/4	1/4 - 1/2	1/2 - 1	> 1	Total Plotted
	(<u> </u>	
INDIAN LUST CPS-SLIC	0.500 0.500		0 0	0 0	0 0	NR NR	NR NR	0 0
State and tribal registere	d storage tar	ık lists						
FEMA UST UST AST INDIAN UST	0.250 0.250 0.250 0.250		0 0 0 0	0 0 0 0	NR NR NR NR	NR NR NR NR	NR NR NR NR	0 0 0 0
State and tribal voluntary	cleanup site	es						
INDIAN VCP VCP	0.500 0.500		0	0 0	0 0	NR NR	NR NR	0 0
State and tribal Brownfie	lds sites							
BROWNFIELDS	0.500		0	0	0	NR	NR	0
ADDITIONAL ENVIRONMEN	TAL RECORDS	<u>s</u>						
Local Brownfield lists								
US BROWNFIELDS	0.500		0	0	0	NR	NR	0
Local Lists of Landfill / S Waste Disposal Sites	olid							
WMUDS/SWAT SWRCY HAULERS INDIAN ODI ODI DEBRIS REGION 9 IHS OPEN DUMPS	0.500 0.500 0.001 0.500 0.500 0.500 0.500		0 0 0 0 0 0	0 0 NR 0 0 0	0 0 NR 0 0 0	NR NR NR NR NR NR	NR NR NR NR NR NR	0 0 0 0 0 0
Local Lists of Hazardous Contaminated Sites	waste /							
US HIST CDL HIST Cal-Sites SCH CDL Toxic Pits CERS HAZ WASTE US CDL	0.001 1.000 0.250 0.001 1.000 0.250 0.001		0 0 0 0 0	NR 0 0 NR 0 0 NR	NR 0 NR NR 0 NR	NR 0 NR NR 0 NR	NR NR NR NR NR NR	0 0 0 0 0 0
Local Lists of Registered	l Storage Tar	iks						
SWEEPS UST HIST UST CERS TANKS CA FID UST	0.250 0.250 0.250 0.250		0 0 0 0	0 0 0 0	NR NR NR NR	NR NR NR NR	NR NR NR NR	0 0 0 0
Local Land Records								
LIENS LIENS 2	0.001 0.001		0 0	NR NR	NR NR	NR NR	NR NR	0 0

Database	Search Distance (Miles)	Target Property	< 1/8	1/8 - 1/4	1/4 - 1/2	1/2 - 1	> 1	Total Plotted
DEED	0.500		0	0	0	NR	NR	0
Records of Emergency R	Release Repo	rts						
HMIRS CHMIRS LDS MCS SPILLS 90	0.001 0.001 0.001 0.001 0.001		0 0 0 0	NR NR NR NR NR	NR NR NR NR NR	NR NR NR NR NR	NR NR NR NR NR	0 0 0 0
Other Ascertainable Rec	ords							
RCRA NonGen / NLR FUDS DOD SCRD DRYCLEANERS US FIN ASSUR EPA WATCH LIST 2020 COR ACTION TSCA TRIS SSTS ROD RMP RAATS PRP PADS ICIS FTTS MLTS COAL ASH DOE COAL ASH EPA PCB TRANSFORMER RADINFO HIST FTTS DOT OPS CONSENT INDIAN RESERV FUSRAP UMTRA LEAD SMELTERS US AIRS US MINES ABANDONED MINES FINDS DOCKET HWC UXO ECHO FUELS PROGRAM	0.250 1.000 1.000 0.500 0.001 0.250 0.001 0.001 0.001		0 0 0 0 0 0 0 0 0 0 0 0 0 0 0 0 0 0 0 0	0 0 0 0 0 R R O R R R O R R R R R R R R	NOOORRRRRORRRRRRRRORROROORRRRRRRRRROROORR	N O O N N N N N N N O N N N N N N N N N	N N N N N N N N N N N N N N N N N N N	
CA BOND EXP. PLAN Cortese CUPA Listings DRYCLEANERS	1.000 0.500 0.250 0.250		0 0 0 0	0 0 0 0	0 0 NR NR	0 NR NR NR	NR NR NR NR	0 0 0 0

Database	Search Distance (Miles)	Target Property	< 1/8	1/8 - 1/4	1/4 - 1/2	1/2 - 1	> 1	Total Plotted
EMI	0.001		0	NR	NR	NR	NR	0
ENF	0.001		Ö	NR	NR	NR	NR	Ö
Financial Assurance	0.001		0	NR	NR	NR	NR	0
HAZNET	0.001		0	NR	NR	NR	NR	0
ICE	0.001		0	NR	NR	NR	NR	0
HIST CORTESE	0.500		0	0	0	NR	NR	0
HWP	1.000		0	0	0	0	NR	0
HWT	0.250		0	0	NR	NR	NR	0
MINES	0.001		0	NR	NR	NR	NR	0
MWMP	0.250		0	0	NR	NR	NR	0
NPDES	0.001		0 0	NR	NR	NR	NR	0 0
PEST LIC PROC	0.001 0.500		0	NR 0	NR 0	NR NR	NR NR	0
Notify 65	1.000		0	0	0	0	NR	0
UIC	0.001		0	NR	NR	NR	NR	0
UIC GEO	0.001		0	NR	NR	NR	NR	0
WASTEWATER PITS	0.500		Õ	0	0	NR	NR	Õ
WDS	0.001		Ō	NR	NR	NR	NR	Ō
MILITARY PRIV SITES	0.001		0	NR	NR	NR	NR	0
PROJECT	0.001		0	NR	NR	NR	NR	0
WDR	0.001		0	NR	NR	NR	NR	0
CIWQS	0.001		0	NR	NR	NR	NR	0
CERS	0.001		0	NR	NR	NR	NR	0
WIP	0.250		0	0	NR	NR	NR	0
NON-CASE INFO	0.001		0	NR	NR	NR	NR	0
OTHER OIL GAS	0.001		0	NR	NR	NR	NR	0
PROD WATER PONDS	0.001		0	NR	NR	NR	NR	0
SAMPLING POINT WELL STIM PROJ	0.001 0.001		0 0	NR NR	NR NR	NR NR	NR NR	0 0
			U	INIX	INIX	INIX	INIX	U
EDR HIGH RISK HISTORICA	IL RECORDS							
EDR Exclusive Records								
EDR MGP	1.000		0	0	0	0	NR	0
EDR Hist Auto	0.125		Ō	NR	NR	NR	NR	Ō
EDR Hist Cleaner	0.125		0	NR	NR	NR	NR	0
EDR RECOVERED GOVERN	IMENT ARCHIV	/FS						
EDIT REGOVERED GOVERN	INILITY AROTH	120						
Exclusive Recovered Go	vt. Archives							
RGA LF	0.001		0	NR	NR	NR	NR	0
RGA LUST	0.001		0	NR	NR	NR	NR	0
Totala		0	0	0	0	0	0	0
- Totals		0	0	0	0	0	0	0

NOTES:

TP = Target Property

NR = Not Requested at this Search Distance

Sites may be listed in more than one database

Map ID		MAP FINDINGS		
Direction			ı	EDD 10 11 1
Distance				EDR ID Number
Elevation	Site		Database(s)	EPA ID Number

NO SITES FOUND

Count: 2 records. ORPHAN SUMMARY

City	EDR ID Site Name	Site Address	Zip Database(s)
HEMET	S107540908	TRUELSON AVE & BETHEL (NORTH W	92545 CDL
RIVERSIDE COUNTY	S107541240	WINEVILLE, SW CORNER OF GAGELE	CDL

To maintain currency of the following federal and state databases, EDR contacts the appropriate governmental agency on a monthly or quarterly basis, as required.

Number of Days to Update: Provides confirmation that EDR is reporting records that have been updated within 90 days from the date the government agency made the information available to the public.

STANDARD ENVIRONMENTAL RECORDS

Federal NPL site list

NPL: National Priority List

National Priorities List (Superfund). The NPL is a subset of CERCLIS and identifies over 1,200 sites for priority cleanup under the Superfund Program. NPL sites may encompass relatively large areas. As such, EDR provides polygon coverage for over 1,000 NPL site boundaries produced by EPA's Environmental Photographic Interpretation Center (EPIC) and regional EPA offices.

Date of Government Version: 12/12/2018 Source: EPA
Date Data Arrived at EDR: 12/28/2018 Telephone: N/A

Date Made Active in Reports: 01/11/2019 Last EDR Contact: 02/15/2019

Number of Days to Update: 14 Next Scheduled EDR Contact: 04/15/2019
Data Release Frequency: Quarterly

NPL Site Boundaries

Sources

EPA's Environmental Photographic Interpretation Center (EPIC)

Telephone: 202-564-7333

EPA Region 1 EPA Region 6

Telephone 617-918-1143 Telephone: 214-655-6659

EPA Region 3 EPA Region 7

Telephone 215-814-5418 Telephone: 913-551-7247

EPA Region 4 EPA Region 8

Telephone 404-562-8033 Telephone: 303-312-6774

EPA Region 5 EPA Region 9

Telephone 312-886-6686 Telephone: 415-947-4246

EPA Region 10

Telephone 206-553-8665

Proposed NPL: Proposed National Priority List Sites

A site that has been proposed for listing on the National Priorities List through the issuance of a proposed rule in the Federal Register. EPA then accepts public comments on the site, responds to the comments, and places on the NPL those sites that continue to meet the requirements for listing.

Date of Government Version: 12/12/2018 Source: EPA
Date Data Arrived at EDR: 12/28/2018 Telephone: N/A

Number of Days to Update: 14 Next Scheduled EDR Contact: 04/15/2019
Data Release Frequency: Quarterly

NPL LIENS: Federal Superfund Liens

Federal Superfund Liens. Under the authority granted the USEPA by CERCLA of 1980, the USEPA has the authority to file liens against real property in order to recover remedial action expenditures or when the property owner received notification of potential liability. USEPA compiles a listing of filed notices of Superfund Liens.

Date of Government Version: 10/15/1991 Date Data Arrived at EDR: 02/02/1994 Date Made Active in Reports: 03/30/1994

Number of Days to Update: 56

Source: EPA

Telephone: 202-564-4267 Last EDR Contact: 08/15/2011

Next Scheduled EDR Contact: 11/28/2011 Data Release Frequency: No Update Planned

Federal Delisted NPL site list

Delisted NPL: National Priority List Deletions

The National Oil and Hazardous Substances Pollution Contingency Plan (NCP) establishes the criteria that the EPA uses to delete sites from the NPL. In accordance with 40 CFR 300.425.(e), sites may be deleted from the NPL where no further response is appropriate.

Date of Government Version: 12/12/2018 Date Data Arrived at EDR: 12/28/2018 Date Made Active in Reports: 01/11/2019

Number of Days to Update: 14

Source: EPA Telephone: N/A

Last EDR Contact: 02/15/2019

Next Scheduled EDR Contact: 04/15/2019 Data Release Frequency: Quarterly

Federal CERCLIS list

FEDERAL FACILITY: Federal Facility Site Information listing

A listing of National Priority List (NPL) and Base Realignment and Closure (BRAC) sites found in the Comprehensive Environmental Response, Compensation and Liability Information System (CERCLIS) Database where EPA Federal Facilities Restoration and Reuse Office is involved in cleanup activities.

Date of Government Version: 11/07/2016 Date Data Arrived at EDR: 01/05/2017 Date Made Active in Reports: 04/07/2017

Number of Days to Update: 92

Source: Environmental Protection Agency Telephone: 703-603-8704

Last EDR Contact: 01/04/2019

Next Scheduled EDR Contact: 04/15/2019 Data Release Frequency: Varies

SEMS: Superfund Enterprise Management System

SEMS (Superfund Enterprise Management System) tracks hazardous waste sites, potentially hazardous waste sites, and remedial activities performed in support of EPA's Superfund Program across the United States. The list was formerly know as CERCLIS, renamed to SEMS by the EPA in 2015. The list contains data on potentially hazardous waste sites that have been reported to the USEPA by states, municipalities, private companies and private persons, pursuant to Section 103 of the Comprehensive Environmental Response, Compensation, and Liability Act (CERCLA). This dataset also contains sites which are either proposed to or on the National Priorities List (NPL) and the sites which are in the screening and assessment phase for possible inclusion on the NPL.

Date of Government Version: 12/12/2018 Date Data Arrived at EDR: 12/28/2018 Date Made Active in Reports: 01/11/2019

Number of Days to Update: 14

Source: EPA Telephone: 800-424-9346 Last EDR Contact: 02/15/2019

Next Scheduled EDR Contact: 04/29/2019 Data Release Frequency: Quarterly

Federal CERCLIS NFRAP site list

SEMS-ARCHIVE: Superfund Enterprise Management System Archive

SEMS-ARCHIVE (Superfund Enterprise Management System Archive) tracks sites that have no further interest under the Federal Superfund Program based on available information. The list was formerly known as the CERCLIS-NFRAP, renamed to SEMS ARCHIVE by the EPA in 2015. EPA may perform a minimal level of assessment work at a site while it is archived if site conditions change and/or new information becomes available. Archived sites have been removed and archived from the inventory of SEMS sites. Archived status indicates that, to the best of EPA's knowledge, assessment at a site has been completed and that EPA has determined no further steps will be taken to list the site on the National Priorities List (NPL), unless information indicates this decision was not appropriate or other considerations require a recommendation for listing at a later time. The decision does not necessarily mean that there is no hazard associated with a given site; it only means that based upon available information, the location is not judged to be potential NPL site.

Date of Government Version: 12/13/2018
Date Data Arrived at EDR: 12/28/2018
Date Made Active in Reports: 01/11/2019

Number of Days to Update: 14

Source: EPA

Telephone: 800-424-9346 Last EDR Contact: 02/15/2019

Next Scheduled EDR Contact: 04/29/2019 Data Release Frequency: Quarterly

Federal RCRA CORRACTS facilities list

CORRACTS: Corrective Action Report

CORRACTS identifies hazardous waste handlers with RCRA corrective action activity.

Date of Government Version: 03/01/2018 Date Data Arrived at EDR: 03/28/2018 Date Made Active in Reports: 06/22/2018

Number of Days to Update: 86

Source: EPA

Telephone: 800-424-9346 Last EDR Contact: 12/03/2018

Next Scheduled EDR Contact: 04/08/2019 Data Release Frequency: Quarterly

Federal RCRA non-CORRACTS TSD facilities list

RCRA-TSDF: RCRA - Treatment, Storage and Disposal

RCRAInfo is EPA's comprehensive information system, providing access to data supporting the Resource Conservation and Recovery Act (RCRA) of 1976 and the Hazardous and Solid Waste Amendments (HSWA) of 1984. The database includes selective information on sites which generate, transport, store, treat and/or dispose of hazardous waste as defined by the Resource Conservation and Recovery Act (RCRA). Transporters are individuals or entities that move hazardous waste from the generator offsite to a facility that can recycle, treat, store, or dispose of the waste. TSDFs treat, store, or dispose of the waste.

Date of Government Version: 03/01/2018 Date Data Arrived at EDR: 03/28/2018 Date Made Active in Reports: 06/22/2018

Number of Days to Update: 86

Source: Environmental Protection Agency

Telephone: (415) 495-8895 Last EDR Contact: 12/03/2018

Next Scheduled EDR Contact: 04/08/2019 Data Release Frequency: Quarterly

Federal RCRA generators list

RCRA-LQG: RCRA - Large Quantity Generators

RCRAInfo is EPA's comprehensive information system, providing access to data supporting the Resource Conservation and Recovery Act (RCRA) of 1976 and the Hazardous and Solid Waste Amendments (HSWA) of 1984. The database includes selective information on sites which generate, transport, store, treat and/or dispose of hazardous waste as defined by the Resource Conservation and Recovery Act (RCRA). Large quantity generators (LQGs) generate over 1,000 kilograms (kg) of hazardous waste, or over 1 kg of acutely hazardous waste per month.

Date of Government Version: 03/01/2018 Date Data Arrived at EDR: 03/28/2018 Date Made Active in Reports: 06/22/2018

Number of Days to Update: 86

Source: Environmental Protection Agency

Telephone: (415) 495-8895 Last EDR Contact: 12/03/2018

Next Scheduled EDR Contact: 04/08/2019 Data Release Frequency: Quarterly

RCRA-SQG: RCRA - Small Quantity Generators

RCRAInfo is EPA's comprehensive information system, providing access to data supporting the Resource Conservation and Recovery Act (RCRA) of 1976 and the Hazardous and Solid Waste Amendments (HSWA) of 1984. The database includes selective information on sites which generate, transport, store, treat and/or dispose of hazardous waste as defined by the Resource Conservation and Recovery Act (RCRA). Small quantity generators (SQGs) generate between 100 kg and 1,000 kg of hazardous waste per month.

Date of Government Version: 03/01/2018 Date Data Arrived at EDR: 03/28/2018 Date Made Active in Reports: 06/22/2018

Number of Days to Update: 86

Source: Environmental Protection Agency

Telephone: (415) 495-8895 Last EDR Contact: 12/03/2018

Next Scheduled EDR Contact: 04/08/2019
Data Release Frequency: Quarterly

RCRA-CESQG: RCRA - Conditionally Exempt Small Quantity Generators

RCRAInfo is EPA's comprehensive information system, providing access to data supporting the Resource Conservation and Recovery Act (RCRA) of 1976 and the Hazardous and Solid Waste Amendments (HSWA) of 1984. The database includes selective information on sites which generate, transport, store, treat and/or dispose of hazardous waste as defined by the Resource Conservation and Recovery Act (RCRA). Conditionally exempt small quantity generators (CESQGs) generate less than 100 kg of hazardous waste, or less than 1 kg of acutely hazardous waste per month.

Date of Government Version: 03/01/2018 Date Data Arrived at EDR: 03/28/2018 Date Made Active in Reports: 06/22/2018

Number of Days to Update: 86

Source: Environmental Protection Agency

Telephone: (415) 495-8895 Last EDR Contact: 12/03/2018

Next Scheduled EDR Contact: 04/08/2019 Data Release Frequency: Quarterly

Federal institutional controls / engineering controls registries

LUCIS: Land Use Control Information System

LUCIS contains records of land use control information pertaining to the former Navy Base Realignment and Closure properties.

Date of Government Version: 10/17/2018 Date Data Arrived at EDR: 10/25/2018 Date Made Active in Reports: 12/07/2018

Number of Days to Update: 43

Source: Department of the Navy Telephone: 843-820-7326 Last EDR Contact: 02/07/2019

Next Scheduled EDR Contact: 05/27/2019 Data Release Frequency: Varies

US ENG CONTROLS: Engineering Controls Sites List

A listing of sites with engineering controls in place. Engineering controls include various forms of caps, building foundations, liners, and treatment methods to create pathway elimination for regulated substances to enter environmental media or effect human health.

Date of Government Version: 07/31/2018 Date Data Arrived at EDR: 08/28/2018 Date Made Active in Reports: 09/14/2018

Number of Days to Update: 17

Source: Environmental Protection Agency

Telephone: 703-603-0695 Last EDR Contact: 02/04/2019

Next Scheduled EDR Contact: 06/10/2019 Data Release Frequency: Varies

US INST CONTROL: Sites with Institutional Controls

A listing of sites with institutional controls in place. Institutional controls include administrative measures, such as groundwater use restrictions, construction restrictions, property use restrictions, and post remediation care requirements intended to prevent exposure to contaminants remaining on site. Deed restrictions are generally required as part of the institutional controls.

Date of Government Version: 07/31/2018 Date Data Arrived at EDR: 08/28/2018 Date Made Active in Reports: 09/14/2018

Number of Days to Update: 17

Source: Environmental Protection Agency

Telephone: 703-603-0695 Last EDR Contact: 02/04/2019

Next Scheduled EDR Contact: 06/10/2019 Data Release Frequency: Varies

Federal ERNS list

ERNS: Emergency Response Notification System

Emergency Response Notification System. ERNS records and stores information on reported releases of oil and hazardous substances.

Date of Government Version: 09/24/2018 Date Data Arrived at EDR: 09/25/2018 Date Made Active in Reports: 11/09/2018

Number of Days to Update: 45

Source: National Response Center, United States Coast Guard

Telephone: 202-267-2180 Last EDR Contact: 02/08/2019

Next Scheduled EDR Contact: 04/08/2019 Data Release Frequency: Quarterly

State- and tribal - equivalent NPL

RESPONSE: State Response Sites

Identifies confirmed release sites where DTSC is involved in remediation, either in a lead or oversight capacity. These confirmed release sites are generally high-priority and high potential risk.

Date of Government Version: 01/28/2019
Date Data Arrived at EDR: 01/29/2019
Date Made Active in Reports: 03/05/2019

Number of Days to Update: 35

Source: Department of Toxic Substances Control

Telephone: 916-323-3400 Last EDR Contact: 01/29/2019

Next Scheduled EDR Contact: 05/11/2019 Data Release Frequency: Quarterly

State- and tribal - equivalent CERCLIS

ENVIROSTOR: EnviroStor Database

The Department of Toxic Substances Control's (DTSC's) Site Mitigation and Brownfields Reuse Program's (SMBRP's) EnviroStor database identifes sites that have known contamination or sites for which there may be reasons to investigate further. The database includes the following site types: Federal Superfund sites (National Priorities List (NPL)); State Response, including Military Facilities and State Superfund; Voluntary Cleanup; and School sites. EnviroStor provides similar information to the information that was available in CalSites, and provides additional site information, including, but not limited to, identification of formerly-contaminated properties that have been released for reuse, properties where environmental deed restrictions have been recorded to prevent inappropriate land uses, and risk characterization information that is used to assess potential impacts to public health and the environment at contaminated sites.

Date of Government Version: 01/28/2019 Date Data Arrived at EDR: 01/29/2019 Date Made Active in Reports: 03/05/2019

Number of Days to Update: 35

Source: Department of Toxic Substances Control

Telephone: 916-323-3400 Last EDR Contact: 01/29/2019

Next Scheduled EDR Contact: 05/11/2019 Data Release Frequency: Quarterly

State and tribal landfill and/or solid waste disposal site lists

SWF/LF (SWIS): Solid Waste Information System

Active, Closed and Inactive Landfills. SWF/LF records typically contain an inventory of solid waste disposal facilities or landfills. These may be active or inactive facilities or open dumps that failed to meet RCRA Section 4004 criteria for solid waste landfills or disposal sites.

Date of Government Version: 02/11/2019 Date Data Arrived at EDR: 02/12/2019 Date Made Active in Reports: 03/05/2019

Number of Days to Update: 21

Source: Department of Resources Recycling and Recovery

Telephone: 916-341-6320 Last EDR Contact: 02/12/2019

Next Scheduled EDR Contact: 05/27/2019 Data Release Frequency: Quarterly

State and tribal leaking storage tank lists

LUST REG 3: Leaking Underground Storage Tank Database

Leaking Underground Storage Tank locations. Monterey, San Benito, San Luis Obispo, Santa Barbara, Santa Cruz counties.

Date of Government Version: 05/19/2003 Date Data Arrived at EDR: 05/19/2003 Date Made Active in Reports: 06/02/2003

Number of Days to Update: 14

Source: California Regional Water Quality Control Board Central Coast Region (3)

Telephone: 805-542-4786 Last EDR Contact: 07/18/2011

Next Scheduled EDR Contact: 10/31/2011 Data Release Frequency: No Update Planned

LUST REG 8: Leaking Underground Storage Tanks

California Regional Water Quality Control Board Santa Ana Region (8). For more current information, please refer to the State Water Resources Control Board's LUST database.

Date of Government Version: 02/14/2005 Date Data Arrived at EDR: 02/15/2005 Date Made Active in Reports: 03/28/2005

Number of Days to Update: 41

Source: California Regional Water Quality Control Board Santa Ana Region (8)

Telephone: 909-782-4496 Last EDR Contact: 08/15/2011

Next Scheduled EDR Contact: 11/28/2011 Data Release Frequency: Varies

LUST REG 7: Leaking Underground Storage Tank Case Listing

Leaking Underground Storage Tank locations. Imperial, Riverside, San Diego, Santa Barbara counties.

Date of Government Version: 02/26/2004 Date Data Arrived at EDR: 02/26/2004 Date Made Active in Reports: 03/24/2004

Number of Days to Update: 27

Source: California Regional Water Quality Control Board Colorado River Basin Region (7)

Telephone: 760-776-8943 Last EDR Contact: 08/01/2011

Next Scheduled EDR Contact: 11/14/2011 Data Release Frequency: No Update Planned

LUST REG 6V: Leaking Underground Storage Tank Case Listing

Leaking Underground Storage Tank locations. Inyo, Kern, Los Angeles, Mono, San Bernardino counties.

Date of Government Version: 06/07/2005 Date Data Arrived at EDR: 06/07/2005 Date Made Active in Reports: 06/29/2005

Number of Days to Update: 22

Source: California Regional Water Quality Control Board Victorville Branch Office (6)

Telephone: 760-241-7365 Last EDR Contact: 09/12/2011

Next Scheduled EDR Contact: 12/26/2011 Data Release Frequency: No Update Planned

LUST REG 6L: Leaking Underground Storage Tank Case Listing

For more current information, please refer to the State Water Resources Control Board's LUST database.

Date of Government Version: 09/09/2003 Date Data Arrived at EDR: 09/10/2003 Date Made Active in Reports: 10/07/2003

Number of Days to Update: 27

Source: California Regional Water Quality Control Board Lahontan Region (6)

Telephone: 530-542-5572 Last EDR Contact: 09/12/2011

Next Scheduled EDR Contact: 12/26/2011 Data Release Frequency: No Update Planned

LUST REG 5: Leaking Underground Storage Tank Database

Leaking Underground Storage Tank locations. Alameda, Alpine, Amador, Butte, Colusa, Contra Costa, Calveras, El Dorado, Fresno, Glenn, Kern, Kings, Lake, Lassen, Madera, Mariposa, Merced, Modoc, Napa, Nevada, Placer, Plumas, Sacramento, San Joaquin, Shasta, Solano, Stanislaus, Sutter, Tehama, Tulare, Tuolumne, Yolo, Yuba counties.

Date of Government Version: 07/01/2008 Date Data Arrived at EDR: 07/22/2008 Date Made Active in Reports: 07/31/2008

Number of Days to Update: 9

Source: California Regional Water Quality Control Board Central Valley Region (5)

Telephone: 916-464-4834 Last EDR Contact: 07/01/2011

Next Scheduled EDR Contact: 10/17/2011 Data Release Frequency: No Update Planned

LUST REG 4: Underground Storage Tank Leak List

Los Angeles, Ventura counties. For more current information, please refer to the State Water Resources Control Board's LUST database.

Date of Government Version: 09/07/2004 Date Data Arrived at EDR: 09/07/2004 Date Made Active in Reports: 10/12/2004

Number of Days to Update: 35

Source: California Regional Water Quality Control Board Los Angeles Region (4)

Telephone: 213-576-6710 Last EDR Contact: 09/06/2011

Next Scheduled EDR Contact: 12/19/2011 Data Release Frequency: No Update Planned

LUST REG 9: Leaking Underground Storage Tank Report

Orange, Riverside, San Diego counties. For more current information, please refer to the State Water Resources

Control Board's LUST database.

Date of Government Version: 03/01/2001 Date Data Arrived at EDR: 04/23/2001 Date Made Active in Reports: 05/21/2001

Number of Days to Update: 28

Source: California Regional Water Quality Control Board San Diego Region (9)

Telephone: 858-637-5595 Last EDR Contact: 09/26/2011

Next Scheduled EDR Contact: 01/09/2012
Data Release Frequency: No Update Planned

LUST REG 2: Fuel Leak List

Leaking Underground Storage Tank locations. Alameda, Contra Costa, Marin, Napa, San Francisco, San Mateo, Santa

Clara, Solano, Sonoma counties.

Date of Government Version: 09/30/2004 Date Data Arrived at EDR: 10/20/2004 Date Made Active in Reports: 11/19/2004

Number of Days to Update: 30

Source: California Regional Water Quality Control Board San Francisco Bay Region (2)

Telephone: 510-622-2433 Last EDR Contact: 09/19/2011

Next Scheduled EDR Contact: 01/02/2012 Data Release Frequency: Quarterly

LUST REG 1: Active Toxic Site Investigation

Del Norte, Humboldt, Lake, Mendocino, Modoc, Siskiyou, Sonoma, Trinity counties. For more current information,

please refer to the State Water Resources Control Board's LUST database.

Date of Government Version: 02/01/2001 Date Data Arrived at EDR: 02/28/2001 Date Made Active in Reports: 03/29/2001

Number of Days to Update: 29

Source: California Regional Water Quality Control Board North Coast (1)

Telephone: 707-570-3769 Last EDR Contact: 08/01/2011

Next Scheduled EDR Contact: 11/14/2011
Data Release Frequency: No Update Planned

LUST: Leaking Underground Fuel Tank Report (GEOTRACKER)

Leaking Underground Storage Tank (LUST) Sites included in GeoTracker. GeoTracker is the Water Boards data management system for sites that impact, or have the potential to impact, water quality in California, with emphasis on groundwater.

Date of Government Version: 12/10/2018 Date Data Arrived at EDR: 12/11/2018 Date Made Active in Reports: 01/15/2019

Number of Days to Update: 35

Source: State Water Resources Control Board

Telephone: see region list Last EDR Contact: 12/11/2018

Next Scheduled EDR Contact: 03/25/2019 Data Release Frequency: Quarterly

INDIAN LUST R9: Leaking Underground Storage Tanks on Indian Land LUSTs on Indian land in Arizona, California, New Mexico and Nevada

Date of Government Version: 04/10/2018 Date Data Arrived at EDR: 05/18/2018 Date Made Active in Reports: 07/20/2018

Number of Days to Update: 63

Source: Environmental Protection Agency

Telephone: 415-972-3372 Last EDR Contact: 01/25/2019

Next Scheduled EDR Contact: 05/06/2019 Data Release Frequency: Varies

INDIAN LUST R10: Leaking Underground Storage Tanks on Indian Land LUSTs on Indian land in Alaska, Idaho, Oregon and Washington.

Date of Government Version: 04/12/2018 Date Data Arrived at EDR: 05/18/2018 Date Made Active in Reports: 07/20/2018

Number of Days to Update: 63

Source: EPA Region 10 Telephone: 206-553-2857 Last EDR Contact: 01/25/2019

Next Scheduled EDR Contact: 05/06/2019 Data Release Frequency: Varies

INDIAN LUST R1: Leaking Underground Storage Tanks on Indian Land
A listing of leaking underground storage tank locations on Indian Land.

Date of Government Version: 04/13/2018 Date Data Arrived at EDR: 05/18/2018 Date Made Active in Reports: 07/20/2018

Number of Days to Update: 63

Source: EPA Region 1 Telephone: 617-918-1313 Last EDR Contact: 01/25/2019

Next Scheduled EDR Contact: 05/06/2019 Data Release Frequency: Varies

INDIAN LUST R8: Leaking Underground Storage Tanks on Indian Land

LUSTs on Indian land in Colorado, Montana, North Dakota, South Dakota, Utah and Wyoming.

Date of Government Version: 04/25/2018 Date Data Arrived at EDR: 05/18/2018 Date Made Active in Reports: 07/20/2018

Number of Days to Update: 63

Source: EPA Region 8 Telephone: 303-312-6271 Last EDR Contact: 01/25/2019

Next Scheduled EDR Contact: 05/06/2019 Data Release Frequency: Varies

INDIAN LUST R5: Leaking Underground Storage Tanks on Indian Land

Leaking underground storage tanks located on Indian Land in Michigan, Minnesota and Wisconsin.

Date of Government Version: 04/12/2018 Date Data Arrived at EDR: 05/18/2018 Date Made Active in Reports: 07/20/2018

Number of Days to Update: 63

Source: EPA, Region 5 Telephone: 312-886-7439 Last EDR Contact: 01/25/2019

Next Scheduled EDR Contact: 05/06/2019 Data Release Frequency: Varies

INDIAN LUST R4: Leaking Underground Storage Tanks on Indian Land LUSTs on Indian land in Florida, Mississippi and North Carolina.

Date of Government Version: 05/08/2018 Date Data Arrived at EDR: 05/18/2018 Date Made Active in Reports: 07/20/2018

Number of Days to Update: 63

Source: EPA Region 4 Telephone: 404-562-8677 Last EDR Contact: 03/05/2019

Next Scheduled EDR Contact: 05/06/2019 Data Release Frequency: Varies

INDIAN LUST R6: Leaking Underground Storage Tanks on Indian Land

LUSTs on Indian land in New Mexico and Oklahoma.

Date of Government Version: 04/01/2018 Date Data Arrived at EDR: 05/18/2018 Date Made Active in Reports: 07/20/2018

Number of Days to Update: 63

Source: EPA Region 6 Telephone: 214-665-6597 Last EDR Contact: 01/25/2019

Next Scheduled EDR Contact: 05/06/2019 Data Release Frequency: Varies

INDIAN LUST R7: Leaking Underground Storage Tanks on Indian Land

LUSTs on Indian land in Iowa, Kansas, and Nebraska

Date of Government Version: 04/24/2018 Date Data Arrived at EDR: 05/18/2018 Date Made Active in Reports: 07/20/2018

Number of Days to Update: 63

Source: EPA Region 7 Telephone: 913-551-7003 Last EDR Contact: 01/25/2019

Next Scheduled EDR Contact: 05/06/2019 Data Release Frequency: Varies

CPS-SLIC: Statewide SLIC Cases (GEOTRACKER)

Cleanup Program Sites (CPS; also known as Site Cleanups [SC] and formerly known as Spills, Leaks, Investigations, and Cleanups [SLIC] sites) included in GeoTracker. GeoTracker is the Water Boards data management system for sites that impact, or have the potential to impact, water quality in California, with emphasis on groundwater.

Date of Government Version: 12/10/2018 Date Data Arrived at EDR: 12/11/2018 Date Made Active in Reports: 01/15/2019

Number of Days to Update: 35

Source: State Water Resources Control Board Telephone: 866-480-1028

Last EDR Contact: 12/12/2018

Next Scheduled EDR Contact: 03/25/2019

Data Release Frequency: Varies

SLIC REG 1: Active Toxic Site Investigations

The SLIC (Spills, Leaks, Investigations and Cleanup) program is designed to protect and restore water quality

from spills, leaks, and similar discharges.

Date of Government Version: 04/03/2003 Date Data Arrived at EDR: 04/07/2003 Date Made Active in Reports: 04/25/2003

Number of Days to Update: 18

Source: California Regional Water Quality Control Board, North Coast Region (1)

Telephone: 707-576-2220 Last EDR Contact: 08/01/2011

Next Scheduled EDR Contact: 11/14/2011 Data Release Frequency: No Update Planned

SLIC REG 2: Spills, Leaks, Investigation & Cleanup Cost Recovery Listing

The SLIC (Spills, Leaks, Investigations and Cleanup) program is designed to protect and restore water quality

from spills, leaks, and similar discharges.

Date of Government Version: 09/30/2004 Date Data Arrived at EDR: 10/20/2004 Date Made Active in Reports: 11/19/2004

Number of Days to Update: 30

Source: Regional Water Quality Control Board San Francisco Bay Region (2)

Telephone: 510-286-0457 Last EDR Contact: 09/19/2011

Next Scheduled EDR Contact: 01/02/2012 Data Release Frequency: Quarterly

SLIC REG 3: Spills, Leaks, Investigation & Cleanup Cost Recovery Listing

The SLIC (Spills, Leaks, Investigations and Cleanup) program is designed to protect and restore water quality

from spills, leaks, and similar discharges.

Date of Government Version: 05/18/2006 Date Data Arrived at EDR: 05/18/2006 Date Made Active in Reports: 06/15/2006

Number of Days to Update: 28

Source: California Regional Water Quality Control Board Central Coast Region (3)

Telephone: 805-549-3147 Last EDR Contact: 07/18/2011

Next Scheduled EDR Contact: 10/31/2011 Data Release Frequency: Semi-Annually

SLIC REG 4: Spills, Leaks, Investigation & Cleanup Cost Recovery Listing

The SLIC (Spills, Leaks, Investigations and Cleanup) program is designed to protect and restore water quality

from spills, leaks, and similar discharges.

Date of Government Version: 11/17/2004 Date Data Arrived at EDR: 11/18/2004 Date Made Active in Reports: 01/04/2005

Number of Days to Update: 47

Source: Region Water Quality Control Board Los Angeles Region (4)

Telephone: 213-576-6600 Last EDR Contact: 07/01/2011

Next Scheduled EDR Contact: 10/17/2011

Data Release Frequency: Varies

SLIC REG 5: Spills, Leaks, Investigation & Cleanup Cost Recovery Listing

The SLIC (Spills, Leaks, Investigations and Cleanup) program is designed to protect and restore water quality

from spills, leaks, and similar discharges.

Date of Government Version: 04/01/2005 Date Data Arrived at EDR: 04/05/2005 Date Made Active in Reports: 04/21/2005

Number of Days to Update: 16

Source: Regional Water Quality Control Board Central Valley Region (5)

Telephone: 916-464-3291 Last EDR Contact: 09/12/2011

Next Scheduled EDR Contact: 12/26/2011 Data Release Frequency: Semi-Annually

SLIC REG 6V: Spills, Leaks, Investigation & Cleanup Cost Recovery Listing

The SLIC (Spills, Leaks, Investigations and Cleanup) program is designed to protect and restore water quality

from spills, leaks, and similar discharges.

Date of Government Version: 05/24/2005 Date Data Arrived at EDR: 05/25/2005 Date Made Active in Reports: 06/16/2005

Number of Days to Update: 22

Source: Regional Water Quality Control Board, Victorville Branch

Telephone: 619-241-6583 Last EDR Contact: 08/15/2011

Next Scheduled EDR Contact: 11/28/2011 Data Release Frequency: Semi-Annually

SLIC REG 6L: SLIC Sites

The SLIC (Spills, Leaks, Investigations and Cleanup) program is designed to protect and restore water quality

from spills, leaks, and similar discharges.

Date of Government Version: 09/07/2004 Date Data Arrived at EDR: 09/07/2004 Date Made Active in Reports: 10/12/2004

Number of Days to Update: 35

Source: California Regional Water Quality Control Board, Lahontan Region

Telephone: 530-542-5574 Last EDR Contact: 08/15/2011

Next Scheduled EDR Contact: 11/28/2011 Data Release Frequency: No Update Planned

SLIC REG 7: SLIC List

The SLIC (Spills, Leaks, Investigations and Cleanup) program is designed to protect and restore water quality

from spills, leaks, and similar discharges.

Date of Government Version: 11/24/2004 Date Data Arrived at EDR: 11/29/2004 Date Made Active in Reports: 01/04/2005

Number of Days to Update: 36

Source: California Regional Quality Control Board, Colorado River Basin Region

Telephone: 760-346-7491 Last EDR Contact: 08/01/2011

Next Scheduled EDR Contact: 11/14/2011 Data Release Frequency: No Update Planned

SLIC REG 8: Spills, Leaks, Investigation & Cleanup Cost Recovery Listing

The SLIC (Spills, Leaks, Investigations and Cleanup) program is designed to protect and restore water quality

from spills, leaks, and similar discharges.

Date of Government Version: 04/03/2008 Date Data Arrived at EDR: 04/03/2008 Date Made Active in Reports: 04/14/2008

Number of Days to Update: 11

Source: California Region Water Quality Control Board Santa Ana Region (8)

Telephone: 951-782-3298 Last EDR Contact: 09/12/2011

Next Scheduled EDR Contact: 12/26/2011 Data Release Frequency: Semi-Annually

SLIC REG 9: Spills, Leaks, Investigation & Cleanup Cost Recovery Listing

The SLIC (Spills, Leaks, Investigations and Cleanup) program is designed to protect and restore water quality

from spills, leaks, and similar discharges.

Date of Government Version: 09/10/2007 Date Data Arrived at EDR: 09/11/2007 Date Made Active in Reports: 09/28/2007

Number of Days to Update: 17

Source: California Regional Water Quality Control Board San Diego Region (9)

Telephone: 858-467-2980 Last EDR Contact: 08/08/2011

Next Scheduled EDR Contact: 11/21/2011 Data Release Frequency: Annually

State and tribal registered storage tank lists

FEMA UST: Underground Storage Tank Listing

A listing of all FEMA owned underground storage tanks.

Date of Government Version: 05/15/2017 Date Data Arrived at EDR: 05/30/2017 Date Made Active in Reports: 10/13/2017

Number of Days to Update: 136

Source: FEMA

Telephone: 202-646-5797 Last EDR Contact: 01/08/2019

Next Scheduled EDR Contact: 04/22/2019 Data Release Frequency: Varies

UST CLOSURE: Proposed Closure of Underground Storage Tank (UST) Cases

UST cases that are being considered for closure by either the State Water Resources Control Board or the Executive Director have been posted for a 60-day public comment period. UST Case Closures being proposed for consideration by the State Water Resources Control Board. These are primarily UST cases that meet closure criteria under the decisional framework in State Water Board Resolution No. 92-49 and other Board orders. UST Case Closures proposed for consideration by the Executive Director pursuant to State Water Board Resolution No. 2012-0061. These are cases that meet the criteria of the Low-Threat UST Case Closure Policy. UST Case Closure Review Denials and Approved Orders.

Date of Government Version: 12/10/2018 Date Data Arrived at EDR: 12/12/2018 Date Made Active in Reports: 01/16/2019

Number of Days to Update: 35

Source: State Water Resources Control Board

Telephone: 916-327-7844 Last EDR Contact: 12/12/2018

Next Scheduled EDR Contact: 03/25/2019 Data Release Frequency: Varies

UST: Active UST Facilities

Active UST facilities gathered from the local regulatory agencies

Date of Government Version: 12/10/2018 Date Data Arrived at EDR: 12/11/2018 Date Made Active in Reports: 01/15/2019

Number of Days to Update: 35

Source: SWRCB Telephone: 916-341-5851 Last EDR Contact: 12/11/2018

Next Scheduled EDR Contact: 03/25/2019 Data Release Frequency: Semi-Annually

MILITARY UST SITES: Military UST Sites (GEOTRACKER)

Military ust sites

Date of Government Version: 12/10/2018 Date Data Arrived at EDR: 12/11/2018 Date Made Active in Reports: 01/15/2019

Number of Days to Update: 35

Source: State Water Resources Control Board

Telephone: 866-480-1028 Last EDR Contact: 12/12/2018

Next Scheduled EDR Contact: 03/25/2019 Data Release Frequency: Varies

AST: Aboveground Petroleum Storage Tank Facilities

A listing of aboveground storage tank petroleum storage tank locations.

Date of Government Version: 07/06/2016 Date Data Arrived at EDR: 07/12/2016 Date Made Active in Reports: 09/19/2016

Number of Days to Update: 69

Source: California Environmental Protection Agency

Telephone: 916-327-5092 Last EDR Contact: 12/12/2018

Next Scheduled EDR Contact: 04/01/2019 Data Release Frequency: Quarterly

INDIAN UST R1: Underground Storage Tanks on Indian Land

The Indian Underground Storage Tank (UST) database provides information about underground storage tanks on Indian land in EPA Region 1 (Connecticut, Maine, Massachusetts, New Hampshire, Rhode Island, Vermont and ten Tribal Nations).

Date of Government Version: 04/13/2018 Date Data Arrived at EDR: 05/18/2018 Date Made Active in Reports: 07/20/2018

Number of Days to Update: 63

Source: EPA, Region 1 Telephone: 617-918-1313 Last EDR Contact: 01/25/2019

Next Scheduled EDR Contact: 05/06/2019 Data Release Frequency: Varies

INDIAN UST R4: Underground Storage Tanks on Indian Land

The Indian Underground Storage Tank (UST) database provides information about underground storage tanks on Indian land in EPA Region 4 (Alabama, Florida, Georgia, Kentucky, Mississippi, North Carolina, South Carolina, Tennessee and Tribal Nations)

Date of Government Version: 05/08/2018 Date Data Arrived at EDR: 05/18/2018 Date Made Active in Reports: 07/20/2018

Number of Days to Update: 63

Source: EPA Region 4 Telephone: 404-562-9424 Last EDR Contact: 03/05/2019

Next Scheduled EDR Contact: 05/06/2019 Data Release Frequency: Varies

INDIAN UST R5: Underground Storage Tanks on Indian Land

The Indian Underground Storage Tank (UST) database provides information about underground storage tanks on Indian land in EPA Region 5 (Michigan, Minnesota and Wisconsin and Tribal Nations).

Date of Government Version: 04/12/2018 Date Data Arrived at EDR: 05/18/2018 Date Made Active in Reports: 07/20/2018

Number of Days to Update: 63

Source: EPA Region 5 Telephone: 312-886-6136 Last EDR Contact: 01/25/2019

Next Scheduled EDR Contact: 05/06/2019 Data Release Frequency: Varies

INDIAN UST R6: Underground Storage Tanks on Indian Land

The Indian Underground Storage Tank (UST) database provides information about underground storage tanks on Indian land in EPA Region 6 (Louisiana, Arkansas, Oklahoma, New Mexico, Texas and 65 Tribes).

Date of Government Version: 04/01/2018 Date Data Arrived at EDR: 05/18/2018 Date Made Active in Reports: 07/20/2018

Number of Days to Update: 63

Source: EPA Region 6 Telephone: 214-665-7591 Last EDR Contact: 01/25/2019

Next Scheduled EDR Contact: 05/06/2019

Data Release Frequency: Varies

INDIAN UST R7: Underground Storage Tanks on Indian Land

The Indian Underground Storage Tank (UST) database provides information about underground storage tanks on Indian land in EPA Region 7 (Iowa, Kansas, Missouri, Nebraska, and 9 Tribal Nations).

Date of Government Version: 04/24/2018 Date Data Arrived at EDR: 05/18/2018 Date Made Active in Reports: 07/20/2018

Number of Days to Update: 63

Source: EPA Region 7 Telephone: 913-551-7003 Last EDR Contact: 01/25/2019

Next Scheduled EDR Contact: 05/06/2019 Data Release Frequency: Varies

INDIAN UST R8: Underground Storage Tanks on Indian Land

The Indian Underground Storage Tank (UST) database provides information about underground storage tanks on Indian land in EPA Region 8 (Colorado, Montana, North Dakota, South Dakota, Utah, Wyoming and 27 Tribal Nations).

Date of Government Version: 04/25/2018 Date Data Arrived at EDR: 05/18/2018 Date Made Active in Reports: 07/20/2018

Number of Days to Update: 63

Source: EPA Region 8 Telephone: 303-312-6137 Last EDR Contact: 01/25/2019

Next Scheduled EDR Contact: 05/06/2019 Data Release Frequency: Varies

INDIAN UST R9: Underground Storage Tanks on Indian Land

The Indian Underground Storage Tank (UST) database provides information about underground storage tanks on Indian land in EPA Region 9 (Arizona, California, Hawaii, Nevada, the Pacific Islands, and Tribal Nations).

Date of Government Version: 04/10/2018 Date Data Arrived at EDR: 05/18/2018 Date Made Active in Reports: 07/20/2018

Number of Days to Update: 63

Source: EPA Region 9 Telephone: 415-972-3368 Last EDR Contact: 01/25/2019

Next Scheduled EDR Contact: 05/06/2019 Data Release Frequency: Varies

INDIAN UST R10: Underground Storage Tanks on Indian Land

The Indian Underground Storage Tank (UST) database provides information about underground storage tanks on Indian land in EPA Region 10 (Alaska, Idaho, Oregon, Washington, and Tribal Nations).

Date of Government Version: 04/12/2018 Date Data Arrived at EDR: 05/18/2018 Date Made Active in Reports: 07/20/2018

Number of Days to Update: 63

Source: EPA Region 10 Telephone: 206-553-2857 Last EDR Contact: 01/25/2019

Next Scheduled EDR Contact: 05/06/2019 Data Release Frequency: Varies

State and tribal voluntary cleanup sites

INDIAN VCP R1: Voluntary Cleanup Priority Listing

A listing of voluntary cleanup priority sites located on Indian Land located in Region 1.

Date of Government Version: 07/27/2015 Date Data Arrived at EDR: 09/29/2015 Date Made Active in Reports: 02/18/2016

Number of Days to Update: 142

Source: EPA, Region 1 Telephone: 617-918-1102 Last EDR Contact: 12/19/2018

Next Scheduled EDR Contact: 04/08/2019 Data Release Frequency: Varies

VCP: Voluntary Cleanup Program Properties

Contains low threat level properties with either confirmed or unconfirmed releases and the project proponents have request that DTSC oversee investigation and/or cleanup activities and have agreed to provide coverage for DTSC's costs.

Date of Government Version: 01/28/2019 Date Data Arrived at EDR: 01/29/2019 Date Made Active in Reports: 03/05/2019

Number of Days to Update: 35

Source: Department of Toxic Substances Control

Telephone: 916-323-3400 Last EDR Contact: 01/29/2019

Next Scheduled EDR Contact: 05/11/2019 Data Release Frequency: Quarterly

INDIAN VCP R7: Voluntary Cleanup Priority Lisitng

A listing of voluntary cleanup priority sites located on Indian Land located in Region 7.

Date of Government Version: 03/20/2008 Date Data Arrived at EDR: 04/22/2008 Date Made Active in Reports: 05/19/2008

Number of Days to Update: 27

Source: EPA, Region 7 Telephone: 913-551-7365 Last EDR Contact: 04/20/2009

Next Scheduled EDR Contact: 07/20/2009 Data Release Frequency: Varies

State and tribal Brownfields sites

BROWNFIELDS: Considered Brownfieds Sites Listing

A listing of sites the SWRCB considers to be Brownfields since these are sites have come to them through the MOA Process.

Date of Government Version: 12/20/2018 Date Data Arrived at EDR: 12/21/2018 Date Made Active in Reports: 02/28/2019

Number of Days to Update: 69

Source: State Water Resources Control Board Telephone: 916-323-7905

Last EDR Contact: 12/21/2018

Next Scheduled EDR Contact: 04/08/2019 Data Release Frequency: Quarterly

ADDITIONAL ENVIRONMENTAL RECORDS

Local Brownfield lists

US BROWNFIELDS: A Listing of Brownfields Sites

Brownfields are real property, the expansion, redevelopment, or reuse of which may be complicated by the presence or potential presence of a hazardous substance, pollutant, or contaminant. Cleaning up and reinvesting in these properties takes development pressures off of undeveloped, open land, and both improves and protects the environment. Assessment, Cleanup and Redevelopment Exchange System (ACRES) stores information reported by EPA Brownfields grant recipients on brownfields properties assessed or cleaned up with grant funding as well as information on Targeted Brownfields Assessments performed by EPA Regions. A listing of ACRES Brownfield sites is obtained from Cleanups in My Community. Cleanups in My Community provides information on Brownfields properties for which information is reported back to EPA, as well as areas served by Brownfields grant programs.

Date of Government Version: 12/17/2018 Date Data Arrived at EDR: 12/18/2018 Date Made Active in Reports: 01/11/2019

Number of Days to Update: 24

Source: Environmental Protection Agency Telephone: 202-566-2777

Last EDR Contact: 12/18/2018

Next Scheduled EDR Contact: 04/01/2019 Data Release Frequency: Semi-Annually

Local Lists of Landfill / Solid Waste Disposal Sites

WMUDS/SWAT: Waste Management Unit Database

Waste Management Unit Database System. WMUDS is used by the State Water Resources Control Board staff and the Regional Water Quality Control Boards for program tracking and inventory of waste management units. WMUDS is composed of the following databases: Facility Information, Scheduled Inspections Information, Waste Management Unit Information, SWAT Program Information, SWAT Report Summary Information, SWAT Report Summary Data, Chapter 15 (formerly Subchapter 15) Information, Chapter 15 Monitoring Parameters, TPCA Program Information, RCRA Program Information, Closure Information, and Interested Parties Information.

Date of Government Version: 04/01/2000 Date Data Arrived at EDR: 04/10/2000 Date Made Active in Reports: 05/10/2000

Number of Days to Update: 30

Source: State Water Resources Control Board

Telephone: 916-227-4448 Last EDR Contact: 01/28/2019

Next Scheduled EDR Contact: 05/11/2019
Data Release Frequency: No Update Planned

SWRCY: Recycler Database

A listing of recycling facilities in California.

Date of Government Version: 12/10/2018 Date Data Arrived at EDR: 12/12/2018 Date Made Active in Reports: 01/15/2019

Number of Days to Update: 34

Source: Department of Conservation

Telephone: 916-323-3836 Last EDR Contact: 12/12/2018

Next Scheduled EDR Contact: 03/25/2019 Data Release Frequency: Quarterly

HAULERS: Registered Waste Tire Haulers Listing A listing of registered waste tire haulers.

Date of Government Version: 09/26/2018 Date Data Arrived at EDR: 09/28/2018 Date Made Active in Reports: 11/01/2018

Number of Days to Update: 34

Source: Integrated Waste Management Board

Telephone: 916-341-6422 Last EDR Contact: 02/12/2019

Next Scheduled EDR Contact: 05/27/2019 Data Release Frequency: Varies

INDIAN ODI: Report on the Status of Open Dumps on Indian Lands

Location of open dumps on Indian land.

Date of Government Version: 12/31/1998 Date Data Arrived at EDR: 12/03/2007 Date Made Active in Reports: 01/24/2008

Number of Days to Update: 52

Source: Environmental Protection Agency

Telephone: 703-308-8245 Last EDR Contact: 01/29/2019

Next Scheduled EDR Contact: 05/13/2019 Data Release Frequency: Varies

DEBRIS REGION 9: Torres Martinez Reservation Illegal Dump Site Locations

A listing of illegal dump sites location on the Torres Martinez Indian Reservation located in eastern Riverside County and northern Imperial County, California.

Date of Government Version: 01/12/2009 Date Data Arrived at EDR: 05/07/2009 Date Made Active in Reports: 09/21/2009

Number of Days to Update: 137

Source: EPA, Region 9 Telephone: 415-947-4219 Last EDR Contact: 01/17/2019

Next Scheduled EDR Contact: 05/06/2019
Data Release Frequency: No Update Planned

ODI: Open Dump Inventory

An open dump is defined as a disposal facility that does not comply with one or more of the Part 257 or Part 258 Subtitle D Criteria.

Date of Government Version: 06/30/1985 Date Data Arrived at EDR: 08/09/2004 Date Made Active in Reports: 09/17/2004

Number of Days to Update: 39

Source: Environmental Protection Agency Telephone: 800-424-9346

Last EDR Contact: 06/09/2004 Next Scheduled EDR Contact: N/A

Data Release Frequency: No Update Planned

Telephone: 301-443-1452

IHS OPEN DUMPS: Open Dumps on Indian Land

A listing of all open dumps located on Indian Land in the United States

Date of Government Version: 04/01/2014 Date Data Arrived at EDR: 08/06/2014 Date Made Active in Reports: 01/29/2015

Last EDR Contact: 02/01/2019

Number of Days to Update: 176

Next Scheduled EDR Contact: 05/13/2019 Data Release Frequency: Varies

Source: Department of Health & Human Serivces, Indian Health Service

Local Lists of Hazardous waste / Contaminated Sites

US HIST CDL: National Clandestine Laboratory Register

A listing of clandestine drug lab locations that have been removed from the DEAs National Clandestine Laboratory Register.

Date of Government Version: 09/21/2018 Date Data Arrived at EDR: 09/21/2018 Date Made Active in Reports: 11/09/2018

Number of Days to Update: 49

Source: Drug Enforcement Administration

Telephone: 202-307-1000 Last EDR Contact: 02/21/2019

Next Scheduled EDR Contact: 06/10/2019 Data Release Frequency: No Update Planned

HIST CAL-SITES: Calsites Database

The Calsites database contains potential or confirmed hazardous substance release properties. In 1996, California EPA reevaluated and significantly reduced the number of sites in the Calsites database. No longer updated by the state agency. It has been replaced by ENVIROSTOR.

Date of Government Version: 08/08/2005 Date Data Arrived at EDR: 08/03/2006 Date Made Active in Reports: 08/24/2006

Number of Days to Update: 21

Source: Department of Toxic Substance Control

Telephone: 916-323-3400 Last EDR Contact: 02/23/2009

Next Scheduled EDR Contact: 05/25/2009 Data Release Frequency: No Update Planned

SCH: School Property Evaluation Program

This category contains proposed and existing school sites that are being evaluated by DTSC for possible hazardous materials contamination. In some cases, these properties may be listed in the CalSites category depending on the level of threat to public health and safety or the environment they pose.

Date of Government Version: 01/28/2019 Date Data Arrived at EDR: 01/29/2019 Date Made Active in Reports: 03/05/2019

Number of Days to Update: 35

Source: Department of Toxic Substances Control

Telephone: 916-323-3400 Last EDR Contact: 01/29/2019

Next Scheduled EDR Contact: 05/11/2019 Data Release Frequency: Quarterly

CDL: Clandestine Drug Labs

A listing of drug lab locations. Listing of a location in this database does not indicate that any illegal drug lab materials were or were not present there, and does not constitute a determination that the location either requires or does not require additional cleanup work.

Date of Government Version: 12/31/2017 Date Data Arrived at EDR: 06/12/2018 Date Made Active in Reports: 08/06/2018

Number of Days to Update: 55

Source: Department of Toxic Substances Control

Telephone: 916-255-6504 Last EDR Contact: 01/25/2019

Next Scheduled EDR Contact: 04/22/2019 Data Release Frequency: Varies

CERS HAZ WASTE: CERS HAZ WASTE

List of sites in the California Environmental Protection Agency (CalEPA) Regulated Site Portal which fall under the Hazardous Chemical Management, Hazardous Waste Onsite Treatment, Household Hazardous Waste Collection, Hazardous Waste Generator, and RCRA LQ HW Generator programs.

Date of Government Version: 10/22/2018 Date Data Arrived at EDR: 10/23/2018 Date Made Active in Reports: 11/30/2018

Number of Days to Update: 38

Source: CalEPA

Telephone: 916-323-2514 Last EDR Contact: 01/24/2019

Next Scheduled EDR Contact: 05/06/2019 Data Release Frequency: Quarterly

TOXIC PITS: Toxic Pits Cleanup Act Sites

Toxic PITS Cleanup Act Sites. TOXIC PITS identifies sites suspected of containing hazardous substances where cleanup

has not yet been completed.

Date of Government Version: 07/01/1995 Date Data Arrived at EDR: 08/30/1995 Date Made Active in Reports: 09/26/1995

Number of Days to Update: 27

Source: State Water Resources Control Board

Telephone: 916-227-4364 Last EDR Contact: 01/26/2009

Next Scheduled EDR Contact: 04/27/2009

Data Release Frequency: No Update Planned

US CDL: Clandestine Drug Labs

A listing of clandestine drug lab locations. The U.S. Department of Justice ("the Department") provides this web site as a public service. It contains addresses of some locations where law enforcement agencies reported they found chemicals or other items that indicated the presence of either clandestine drug laboratories or dumpsites. In most cases, the source of the entries is not the Department, and the Department has not verified the entry and does not guarantee its accuracy. Members of the public must verify the accuracy of all entries by, for example, contacting local law enforcement and local health departments.

Date of Government Version: 09/21/2018 Date Data Arrived at EDR: 09/21/2018 Date Made Active in Reports: 11/09/2018

Number of Days to Update: 49

Source: Drug Enforcement Administration

Telephone: 202-307-1000 Last EDR Contact: 02/21/2019

Next Scheduled EDR Contact: 06/10/2019 Data Release Frequency: Quarterly

Local Lists of Registered Storage Tanks

SWEEPS UST: SWEEPS UST Listing

Statewide Environmental Evaluation and Planning System. This underground storage tank listing was updated and maintained by a company contacted by the SWRCB in the early 1990's. The listing is no longer updated or maintained.

The local agency is the contact for more information on a site on the SWEEPS list.

Date of Government Version: 06/01/1994 Date Data Arrived at EDR: 07/07/2005 Date Made Active in Reports: 08/11/2005

Number of Days to Update: 35

Source: State Water Resources Control Board

Telephone: N/A

Last EDR Contact: 06/03/2005 Next Scheduled EDR Contact: N/A

Data Release Frequency: No Update Planned

UST MENDOCINO: Mendocino County UST Database

A listing of underground storage tank locations in Mendocino County.

Date of Government Version: 12/04/2018 Date Data Arrived at EDR: 12/06/2018 Date Made Active in Reports: 12/14/2018

Number of Days to Update: 8

Source: Department of Public Health

Telephone: 707-463-4466 Last EDR Contact: 02/21/2019

Next Scheduled EDR Contact: 06/10/2019 Data Release Frequency: Annually

HIST UST: Hazardous Substance Storage Container Database

The Hazardous Substance Storage Container Database is a historical listing of UST sites. Refer to local/county source for current data.

Date of Government Version: 10/15/1990 Date Data Arrived at EDR: 01/25/1991 Date Made Active in Reports: 02/12/1991

Number of Days to Update: 18

Source: State Water Resources Control Board

Telephone: 916-341-5851 Last EDR Contact: 07/26/2001 Next Scheduled EDR Contact: N/A

Data Release Frequency: No Update Planned

SAN FRANCISCO AST: Aboveground Storage Tank Site Listing

Aboveground storage tank sites

Date of Government Version: 09/11/2018 Date Data Arrived at EDR: 09/12/2018 Date Made Active in Reports: 10/11/2018

Number of Days to Update: 29

Source: San Francisco County Department of Public Health

Telephone: 415-252-3896 Last EDR Contact: 01/31/2019

Next Scheduled EDR Contact: 05/20/2019 Data Release Frequency: Varies

CA FID UST: Facility Inventory Database

The Facility Inventory Database (FID) contains a historical listing of active and inactive underground storage tank locations from the State Water Resource Control Board. Refer to local/county source for current data.

Date of Government Version: 10/31/1994 Date Data Arrived at EDR: 09/05/1995 Date Made Active in Reports: 09/29/1995

Number of Days to Update: 24

Source: California Environmental Protection Agency

Telephone: 916-341-5851 Last EDR Contact: 12/28/1998 Next Scheduled EDR Contact: N/A

Data Release Frequency: No Update Planned

CERS TANKS: California Environmental Reporting System (CERS) Tanks

List of sites in the California Environmental Protection Agency (CalEPA) Regulated Site Portal which fall under the Aboveground Petroleum Storage and Underground Storage Tank regulatory programs.

Date of Government Version: 10/22/2018 Date Data Arrived at EDR: 10/23/2018 Date Made Active in Reports: 11/30/2018

Number of Days to Update: 38

Source: California Environmental Protection Agency

Telephone: 916-323-2514 Last EDR Contact: 01/24/2019

Next Scheduled EDR Contact: 05/06/2019 Data Release Frequency: Quarterly

Local Land Records

LIENS: Environmental Liens Listing

A listing of property locations with environmental liens for California where DTSC is a lien holder.

Date of Government Version: 11/29/2018 Date Data Arrived at EDR: 12/04/2018 Date Made Active in Reports: 01/11/2019

Number of Days to Update: 38

Source: Department of Toxic Substances Control

Telephone: 916-323-3400 Last EDR Contact: 02/27/2019

Next Scheduled EDR Contact: 06/17/2019

Data Release Frequency: Varies

LIENS 2: CERCLA Lien Information

A Federal CERCLA ('Superfund') lien can exist by operation of law at any site or property at which EPA has spent Superfund monies. These monies are spent to investigate and address releases and threatened releases of contamination. CERCLIS provides information as to the identity of these sites and properties.

Date of Government Version: 12/12/2018 Date Data Arrived at EDR: 12/28/2018 Date Made Active in Reports: 01/11/2019

Number of Days to Update: 14

Source: Environmental Protection Agency

Telephone: 202-564-6023 Last EDR Contact: 02/15/2019

Next Scheduled EDR Contact: 05/06/2019 Data Release Frequency: Semi-Annually

DEED: Deed Restriction Listing

Site Mitigation and Brownfields Reuse Program Facility Sites with Deed Restrictions & Hazardous Waste Management Program Facility Sites with Deed / Land Use Restriction. The DTSC Site Mitigation and Brownfields Reuse Program (SMBRP) list includes sites cleaned up under the program's oversight and generally does not include current or former hazardous waste facilities that required a hazardous waste facility permit. The list represents deed restrictions that are active. Some sites have multiple deed restrictions. The DTSC Hazardous Waste Management Program (HWMP) has developed a list of current or former hazardous waste facilities that have a recorded land use restriction at the local county recorder's office. The land use restrictions on this list were required by the DTSC HWMP as a result of the presence of hazardous substances that remain on site after the facility (or part of the facility) has been closed or cleaned up. The types of land use restriction include deed notice, deed restriction, or a land use restriction that binds current and future owners.

Date of Government Version: 12/03/2018 Date Data Arrived at EDR: 12/05/2018 Date Made Active in Reports: 01/11/2019

Number of Days to Update: 37

Source: DTSC and SWRCB Telephone: 916-323-3400 Last EDR Contact: 03/05/2019

Next Scheduled EDR Contact: 06/17/2019 Data Release Frequency: Semi-Annually

Records of Emergency Release Reports

HMIRS: Hazardous Materials Information Reporting System

Hazardous Materials Incident Report System. HMIRS contains hazardous material spill incidents reported to DOT.

Date of Government Version: 03/26/2018 Date Data Arrived at EDR: 03/27/2018 Date Made Active in Reports: 06/08/2018

Number of Days to Update: 73

Source: U.S. Department of Transportation

Telephone: 202-366-4555 Last EDR Contact: 02/08/2019

Next Scheduled EDR Contact: 04/08/2019 Data Release Frequency: Quarterly

CHMIRS: California Hazardous Material Incident Report System

California Hazardous Material Incident Reporting System. CHMIRS contains information on reported hazardous material incidents (accidental releases or spills).

Date of Government Version: 10/24/2018 Date Data Arrived at EDR: 01/24/2019 Date Made Active in Reports: 03/05/2019

Number of Days to Update: 40

Source: Office of Emergency Services

Telephone: 916-845-8400 Last EDR Contact: 01/24/2019

Next Scheduled EDR Contact: 05/06/2019 Data Release Frequency: Semi-Annually

LDS: Land Disposal Sites Listing (GEOTRACKER)

Land Disposal sites (Landfills) included in GeoTracker. GeoTracker is the Water Boards data management system for sites that impact, or have the potential to impact, water quality in California, with emphasis on groundwater.

Date of Government Version: 12/10/2018 Date Data Arrived at EDR: 12/11/2018 Date Made Active in Reports: 01/15/2019

Number of Days to Update: 35

Source: State Water Qualilty Control Board

Telephone: 866-480-1028 Last EDR Contact: 12/12/2018

Next Scheduled EDR Contact: 03/25/2019 Data Release Frequency: Quarterly

MCS: Military Cleanup Sites Listing (GEOTRACKER)

Military sites (consisting of: Military UST sites; Military Privatized sites; and Military Cleanup sites [formerly known as DoD non UST]) included in GeoTracker. GeoTracker is the Water Boards data management system for sites that impact, or have the potential to impact, water quality in California, with emphasis on groundwater.

Date of Government Version: 12/10/2018 Date Data Arrived at EDR: 12/11/2018 Date Made Active in Reports: 01/15/2019

Number of Days to Update: 35

Source: State Water Resources Control Board

Telephone: 866-480-1028 Last EDR Contact: 12/12/2018

Next Scheduled EDR Contact: 03/25/2019 Data Release Frequency: Quarterly

SPILLS 90: SPILLS90 data from FirstSearch

Spills 90 includes those spill and release records available exclusively from FirstSearch databases. Typically, they may include chemical, oil and/or hazardous substance spills recorded after 1990. Duplicate records that are already included in EDR incident and release records are not included in Spills 90.

Date of Government Version: 06/06/2012 Date Data Arrived at EDR: 01/03/2013 Date Made Active in Reports: 02/22/2013

Number of Days to Update: 50

Source: FirstSearch Telephone: N/A

Last EDR Contact: 01/03/2013 Next Scheduled EDR Contact: N/A

Data Release Frequency: No Update Planned

Other Ascertainable Records

RCRA NonGen / NLR: RCRA - Non Generators / No Longer Regulated

RCRAInfo is EPA's comprehensive information system, providing access to data supporting the Resource Conservation and Recovery Act (RCRA) of 1976 and the Hazardous and Solid Waste Amendments (HSWA) of 1984. The database includes selective information on sites which generate, transport, store, treat and/or dispose of hazardous waste as defined by the Resource Conservation and Recovery Act (RCRA). Non-Generators do not presently generate hazardous waste.

Date of Government Version: 03/01/2018 Date Data Arrived at EDR: 03/28/2018 Date Made Active in Reports: 06/22/2018

Number of Days to Update: 86

Source: Environmental Protection Agency

Telephone: (415) 495-8895 Last EDR Contact: 12/03/2018

Next Scheduled EDR Contact: 04/08/2019 Data Release Frequency: Quarterly

FUDS: Formerly Used Defense Sites

The listing includes locations of Formerly Used Defense Sites properties where the US Army Corps of Engineers is actively working or will take necessary cleanup actions.

Date of Government Version: 01/31/2015 Date Data Arrived at EDR: 07/08/2015 Date Made Active in Reports: 10/13/2015

Number of Days to Update: 97

Source: U.S. Army Corps of Engineers

Telephone: 202-528-4285 Last EDR Contact: 02/22/2019

Next Scheduled EDR Contact: 06/03/2019 Data Release Frequency: Varies

DOD: Department of Defense Sites

This data set consists of federally owned or administered lands, administered by the Department of Defense, that have any area equal to or greater than 640 acres of the United States, Puerto Rico, and the U.S. Virgin Islands.

Date of Government Version: 12/31/2005 Date Data Arrived at EDR: 11/10/2006 Date Made Active in Reports: 01/11/2007

Number of Days to Update: 62

Source: USGS

Telephone: 888-275-8747 Last EDR Contact: 01/11/2019

Next Scheduled EDR Contact: 04/22/2019 Data Release Frequency: Semi-Annually

FEDLAND: Federal and Indian Lands

Federally and Indian administrated lands of the United States. Lands included are administrated by: Army Corps of Engineers, Bureau of Reclamation, National Wild and Scenic River, National Wildlife Refuge, Public Domain Land, Wilderness, Wilderness Study Area, Wildlife Management Area, Bureau of Indian Affairs, Bureau of Land Management, Department of Justice, Forest Service, Fish and Wildlife Service, National Park Service.

Date of Government Version: 12/31/2005 Date Data Arrived at EDR: 02/06/2006 Date Made Active in Reports: 01/11/2007

Number of Days to Update: 339

Source: U.S. Geological Survey Telephone: 888-275-8747 Last EDR Contact: 01/11/2019

Next Scheduled EDR Contact: 04/22/2019

Data Release Frequency: N/A

SCRD DRYCLEANERS: State Coalition for Remediation of Drycleaners Listing

The State Coalition for Remediation of Drycleaners was established in 1998, with support from the U.S. EPA Office of Superfund Remediation and Technology Innovation. It is comprised of representatives of states with established drycleaner remediation programs. Currently the member states are Alabama, Connecticut, Florida, Illinois, Kansas, Minnesota, Missouri, North Carolina, Oregon, South Carolina, Tennessee, Texas, and Wisconsin.

Date of Government Version: 01/01/2017 Date Data Arrived at EDR: 02/03/2017 Date Made Active in Reports: 04/07/2017

Number of Days to Update: 63

Source: Environmental Protection Agency

Telephone: 615-532-8599 Last EDR Contact: 02/15/2019

Next Scheduled EDR Contact: 05/27/2019 Data Release Frequency: Varies

US FIN ASSUR: Financial Assurance Information

All owners and operators of facilities that treat, store, or dispose of hazardous waste are required to provide proof that they will have sufficient funds to pay for the clean up, closure, and post-closure care of their facilities.

Date of Government Version: 08/31/2018 Date Data Arrived at EDR: 09/25/2018 Date Made Active in Reports: 11/09/2018

Number of Days to Update: 45

Source: Environmental Protection Agency

Telephone: 202-566-1917 Last EDR Contact: 02/04/2019

Next Scheduled EDR Contact: 04/08/2019 Data Release Frequency: Quarterly

EPA WATCH LIST: EPA WATCH LIST

EPA maintains a "Watch List" to facilitate dialogue between EPA, state and local environmental agencies on enforcement matters relating to facilities with alleged violations identified as either significant or high priority. Being on the Watch List does not mean that the facility has actually violated the law only that an investigation by EPA or a state or local environmental agency has led those organizations to allege that an unproven violation has in fact occurred. Being on the Watch List does not represent a higher level of concern regarding the alleged violations that were detected, but instead indicates cases requiring additional dialogue between EPA, state and local agencies - primarily because of the length of time the alleged violation has gone unaddressed or unresolved.

Date of Government Version: 08/30/2013
Date Data Arrived at EDR: 03/21/2014
Date Made Active in Reports: 06/17/2014

Number of Days to Update: 88

Source: Environmental Protection Agency

Telephone: 617-520-3000 Last EDR Contact: 02/08/2019

Next Scheduled EDR Contact: 05/20/2019
Data Release Frequency: Quarterly

2020 COR ACTION: 2020 Corrective Action Program List

The EPA has set ambitious goals for the RCRA Corrective Action program by creating the 2020 Corrective Action Universe. This RCRA cleanup baseline includes facilities expected to need corrective action. The 2020 universe contains a wide variety of sites. Some properties are heavily contaminated while others were contaminated but have since been cleaned up. Still others have not been fully investigated yet, and may require little or no remediation. Inclusion in the 2020 Universe does not necessarily imply failure on the part of a facility to meet its RCRA obligations.

Date of Government Version: 09/30/2017 Date Data Arrived at EDR: 05/08/2018 Date Made Active in Reports: 07/20/2018

Number of Days to Update: 73

Source: Environmental Protection Agency

Telephone: 703-308-4044 Last EDR Contact: 02/08/2019

Next Scheduled EDR Contact: 05/20/2019 Data Release Frequency: Varies

TSCA: Toxic Substances Control Act

Toxic Substances Control Act. TSCA identifies manufacturers and importers of chemical substances included on the TSCA Chemical Substance Inventory list. It includes data on the production volume of these substances by plant site.

Date of Government Version: 12/31/2016
Date Data Arrived at EDR: 06/21/2017
Date Made Active in Reports: 01/05/2018

Number of Days to Update: 198

Source: EPA

Telephone: 202-260-5521 Last EDR Contact: 12/21/2018

Next Scheduled EDR Contact: 04/01/2019 Data Release Frequency: Every 4 Years

TRIS: Toxic Chemical Release Inventory System

Toxic Release Inventory System. TRIS identifies facilities which release toxic chemicals to the air, water and land in reportable quantities under SARA Title III Section 313.

Date of Government Version: 12/31/2016 Date Data Arrived at EDR: 01/10/2018 Date Made Active in Reports: 01/12/2018

Number of Days to Update: 2

Source: EPA

Telephone: 202-566-0250 Last EDR Contact: 02/20/2019

Next Scheduled EDR Contact: 06/03/2019 Data Release Frequency: Annually

SSTS: Section 7 Tracking Systems

Section 7 of the Federal Insecticide, Fungicide and Rodenticide Act, as amended (92 Stat. 829) requires all registered pesticide-producing establishments to submit a report to the Environmental Protection Agency by March 1st each year. Each establishment must report the types and amounts of pesticides, active ingredients and devices being produced, and those having been produced and sold or distributed in the past year.

Date of Government Version: 12/31/2009 Date Data Arrived at EDR: 12/10/2010 Date Made Active in Reports: 02/25/2011

Number of Days to Update: 77

Source: EPA Telephone: 202-564-4203

Last EDR Contact: 01/25/2019

Next Scheduled EDR Contact: 05/06/2019 Data Release Frequency: Annually

ROD: Records Of Decision

Record of Decision. ROD documents mandate a permanent remedy at an NPL (Superfund) site containing technical and health information to aid in the cleanup.

Date of Government Version: 12/12/2018 Date Data Arrived at EDR: 12/28/2018 Date Made Active in Reports: 01/11/2019

Number of Days to Update: 14

Source: EPA

Telephone: 703-416-0223 Last EDR Contact: 02/15/2019

Next Scheduled EDR Contact: 03/18/2019 Data Release Frequency: Annually

RMP: Risk Management Plans

When Congress passed the Clean Air Act Amendments of 1990, it required EPA to publish regulations and guidance for chemical accident prevention at facilities using extremely hazardous substances. The Risk Management Program Rule (RMP Rule) was written to implement Section 112(r) of these amendments. The rule, which built upon existing industry codes and standards, requires companies of all sizes that use certain flammable and toxic substances to develop a Risk Management Program, which includes a(n): Hazard assessment that details the potential effects of an accidental release, an accident history of the last five years, and an evaluation of worst-case and alternative accidental releases; Prevention program that includes safety precautions and maintenance, monitoring, and employee training measures; and Emergency response program that spells out emergency health care, employee training measures and procedures for informing the public and response agencies (e.g the fire department) should an accident occur.

Date of Government Version: 10/26/2018 Date Data Arrived at EDR: 11/06/2018 Date Made Active in Reports: 01/11/2019

Number of Days to Update: 66

Source: Environmental Protection Agency

Telephone: 202-564-8600 Last EDR Contact: 01/22/2019

Next Scheduled EDR Contact: 05/06/2019 Data Release Frequency: Varies

RAATS: RCRA Administrative Action Tracking System

RCRA Administration Action Tracking System. RAATS contains records based on enforcement actions issued under RCRA pertaining to major violators and includes administrative and civil actions brought by the EPA. For administration actions after September 30, 1995, data entry in the RAATS database was discontinued. EPA will retain a copy of the database for historical records. It was necessary to terminate RAATS because a decrease in agency resources made it impossible to continue to update the information contained in the database.

Date of Government Version: 04/17/1995 Date Data Arrived at EDR: 07/03/1995 Date Made Active in Reports: 08/07/1995

Number of Days to Update: 35

Source: EPA

Telephone: 202-564-4104 Last EDR Contact: 06/02/2008

Next Scheduled EDR Contact: 09/01/2008 Data Release Frequency: No Update Planned

PRP: Potentially Responsible Parties

A listing of verified Potentially Responsible Parties

Date of Government Version: 08/13/2018 Date Data Arrived at EDR: 10/04/2018 Date Made Active in Reports: 11/09/2018

Number of Days to Update: 36

Source: EPA

Telephone: 202-564-6023 Last EDR Contact: 02/15/2019

Next Scheduled EDR Contact: 05/20/2019 Data Release Frequency: Quarterly

PADS: PCB Activity Database System

PCB Activity Database. PADS Identifies generators, transporters, commercial storers and/or brokers and disposers of PCB's who are required to notify the EPA of such activities.

Date of Government Version: 09/14/2018 Date Data Arrived at EDR: 10/11/2018 Date Made Active in Reports: 12/07/2018

Number of Days to Update: 57

Source: EPA Telephone: 2

Telephone: 202-566-0500 Last EDR Contact: 01/11/2019

Next Scheduled EDR Contact: 04/22/2019 Data Release Frequency: Annually

ICIS: Integrated Compliance Information System

The Integrated Compliance Information System (ICIS) supports the information needs of the national enforcement and compliance program as well as the unique needs of the National Pollutant Discharge Elimination System (NPDES) program.

Date of Government Version: 11/18/2016 Date Data Arrived at EDR: 11/23/2016 Date Made Active in Reports: 02/10/2017

Number of Days to Update: 79

Source: Environmental Protection Agency

Telephone: 202-564-2501 Last EDR Contact: 01/07/2019

Next Scheduled EDR Contact: 04/22/2019 Data Release Frequency: Quarterly

FTTS: FIFRA/ TSCA Tracking System - FIFRA (Federal Insecticide, Fungicide, & Rodenticide Act)/TSCA (Toxic Substances Control Act)

FTTS tracks administrative cases and pesticide enforcement actions and compliance activities related to FIFRA, TSCA and EPCRA (Emergency Planning and Community Right-to-Know Act). To maintain currency, EDR contacts the Agency on a quarterly basis.

Date of Government Version: 04/09/2009 Date Data Arrived at EDR: 04/16/2009 Date Made Active in Reports: 05/11/2009

Number of Days to Update: 25

Source: EPA/Office of Prevention, Pesticides and Toxic Substances

Telephone: 202-566-1667 Last EDR Contact: 08/18/2017

Next Scheduled EDR Contact: 12/04/2017 Data Release Frequency: Quarterly

FTTS INSP: FIFRA/ TSCA Tracking System - FIFRA (Federal Insecticide, Fungicide, & Rodenticide Act)/TSCA (Toxic Substances Control Act) A listing of FIFRA/TSCA Tracking System (FTTS) inspections and enforcements.

Date of Government Version: 04/09/2009 Date Data Arrived at EDR: 04/16/2009 Date Made Active in Reports: 05/11/2009

Number of Days to Update: 25

Source: EPA

Telephone: 202-566-1667 Last EDR Contact: 08/18/2017

Next Scheduled EDR Contact: 12/04/2017 Data Release Frequency: Quarterly

MLTS: Material Licensing Tracking System

MLTS is maintained by the Nuclear Regulatory Commission and contains a list of approximately 8,100 sites which possess or use radioactive materials and which are subject to NRC licensing requirements. To maintain currency, EDR contacts the Agency on a quarterly basis.

Date of Government Version: 08/30/2016 Date Data Arrived at EDR: 09/08/2016 Date Made Active in Reports: 10/21/2016

Number of Days to Update: 43

Source: Nuclear Regulatory Commission Telephone: 301-415-7169

Last EDR Contact: 01/22/2019
Next Scheduled EDR Contact:

Next Scheduled EDR Contact: 05/06/2019 Data Release Frequency: Quarterly

COAL ASH DOE: Steam-Electric Plant Operation Data
A listing of power plants that store ash in surface ponds.

Date of Government Version: 12/31/2005 Date Data Arrived at EDR: 08/07/2009 Date Made Active in Reports: 10/22/2009

Number of Days to Update: 76

Source: Department of Energy Telephone: 202-586-8719 Last EDR Contact: 12/05/2018

Next Scheduled EDR Contact: 03/18/2019 Data Release Frequency: Varies

COAL ASH EPA: Coal Combustion Residues Surface Impoundments List

A listing of coal combustion residues surface impoundments with high hazard potential ratings.

Date of Government Version: 07/01/2014 Date Data Arrived at EDR: 09/10/2014 Date Made Active in Reports: 10/20/2014

Number of Days to Update: 40

Source: Environmental Protection Agency

Telephone: N/A

Last EDR Contact: 03/05/2019

Next Scheduled EDR Contact: 06/17/2019 Data Release Frequency: Varies

PCB TRANSFORMER: PCB Transformer Registration Database

The database of PCB transformer registrations that includes all PCB registration submittals.

Date of Government Version: 05/24/2017 Date Data Arrived at EDR: 11/30/2017 Date Made Active in Reports: 12/15/2017

Number of Days to Update: 15

Source: Environmental Protection Agency

Telephone: 202-566-0517 Last EDR Contact: 01/25/2019

Next Scheduled EDR Contact: 05/06/2019

Data Release Frequency: Varies

RADINFO: Radiation Information Database

The Radiation Information Database (RADINFO) contains information about facilities that are regulated by U.S. Environmental Protection Agency (EPA) regulations for radiation and radioactivity.

Date of Government Version: 10/02/2018 Date Data Arrived at EDR: 10/03/2018 Date Made Active in Reports: 11/09/2018

Number of Days to Update: 37

Source: Environmental Protection Agency

Telephone: 202-343-9775 Last EDR Contact: 01/03/2019

Next Scheduled EDR Contact: 04/15/2019 Data Release Frequency: Quarterly

HIST FTTS: FIFRA/TSCA Tracking System Administrative Case Listing

A complete administrative case listing from the FIFRA/TSCA Tracking System (FTTS) for all ten EPA regions. The information was obtained from the National Compliance Database (NCDB). NCDB supports the implementation of FIFRA (Federal Insecticide, Fungicide, and Rodenticide Act) and TSCA (Toxic Substances Control Act). Some EPA regions are now closing out records. Because of that, and the fact that some EPA regions are not providing EPA Headquarters with updated records, it was decided to create a HIST FTTS database. It included records that may not be included in the newer FTTS database updates. This database is no longer updated.

Date of Government Version: 10/19/2006 Date Data Arrived at EDR: 03/01/2007 Date Made Active in Reports: 04/10/2007

Number of Days to Update: 40

Source: Environmental Protection Agency

Telephone: 202-564-2501 Last EDR Contact: 12/17/2007

Next Scheduled EDR Contact: 03/17/2008

Data Release Frequency: No Update Planned

HIST FTTS INSP: FIFRA/TSCA Tracking System Inspection & Enforcement Case Listing

A complete inspection and enforcement case listing from the FIFRA/TSCA Tracking System (FTTS) for all ten EPA regions. The information was obtained from the National Compliance Database (NCDB). NCDB supports the implementation of FIFRA (Federal Insecticide, Fungicide, and Rodenticide Act) and TSCA (Toxic Substances Control Act). Some EPA regions are now closing out records. Because of that, and the fact that some EPA regions are not providing EPA Headquarters with updated records, it was decided to create a HIST FTTS database. It included records that may not be included in the newer FTTS database updates. This database is no longer updated.

Date of Government Version: 10/19/2006 Date Data Arrived at EDR: 03/01/2007 Date Made Active in Reports: 04/10/2007

Number of Days to Update: 40

Source: Environmental Protection Agency

Telephone: 202-564-2501 Last EDR Contact: 12/17/2008

Next Scheduled EDR Contact: 03/17/2008 Data Release Frequency: No Update Planned

DOT OPS: Incident and Accident Data

Department of Transporation, Office of Pipeline Safety Incident and Accident data.

Date of Government Version: 10/01/2018 Date Data Arrived at EDR: 10/30/2018 Date Made Active in Reports: 01/18/2019

Number of Days to Update: 80

Source: Department of Transporation, Office of Pipeline Safety

Telephone: 202-366-4595 Last EDR Contact: 01/29/2019

Next Scheduled EDR Contact: 05/11/2019 Data Release Frequency: Quarterly

CONSENT: Superfund (CERCLA) Consent Decrees

Major legal settlements that establish responsibility and standards for cleanup at NPL (Superfund) sites. Released periodically by United States District Courts after settlement by parties to litigation matters.

Date of Government Version: 09/30/2018 Date Data Arrived at EDR: 10/12/2018 Date Made Active in Reports: 12/07/2018

Number of Days to Update: 56

Source: Department of Justice, Consent Decree Library

Telephone: Varies

Last EDR Contact: 01/07/2019

Next Scheduled EDR Contact: 04/22/2019

Data Release Frequency: Varies

BRS: Biennial Reporting System

The Biennial Reporting System is a national system administered by the EPA that collects data on the generation and management of hazardous waste. BRS captures detailed data from two groups: Large Quantity Generators (LQG) and Treatment, Storage, and Disposal Facilities.

Date of Government Version: 12/31/2015 Date Data Arrived at EDR: 02/22/2017 Date Made Active in Reports: 09/28/2017

Number of Days to Update: 218

Source: EPA/NTIS Telephone: 800-424-9346 Last EDR Contact: 02/13/2019

Next Scheduled EDR Contact: 06/03/2019 Data Release Frequency: Biennially

INDIAN RESERV: Indian Reservations

This map layer portrays Indian administered lands of the United States that have any area equal to or greater than 640 acres.

Date of Government Version: 12/31/2014 Date Data Arrived at EDR: 07/14/2015 Date Made Active in Reports: 01/10/2017

Number of Days to Update: 546

Source: USGS

Telephone: 202-208-3710 Last EDR Contact: 01/07/2019

Next Scheduled EDR Contact: 04/22/2019 Data Release Frequency: Semi-Annually

FUSRAP: Formerly Utilized Sites Remedial Action Program

DOE established the Formerly Utilized Sites Remedial Action Program (FUSRAP) in 1974 to remediate sites where radioactive contamination remained from Manhattan Project and early U.S. Atomic Energy Commission (AEC) operations.

Date of Government Version: 08/08/2017 Date Data Arrived at EDR: 09/11/2018 Date Made Active in Reports: 09/14/2018

Number of Days to Update: 3

Source: Department of Energy Telephone: 202-586-3559 Last EDR Contact: 01/31/2019

Next Scheduled EDR Contact: 05/20/2019 Data Release Frequency: Varies

UMTRA: Uranium Mill Tailings Sites

Uranium ore was mined by private companies for federal government use in national defense programs. When the mills shut down, large piles of the sand-like material (mill tailings) remain after uranium has been extracted from the ore. Levels of human exposure to radioactive materials from the piles are low; however, in some cases tailings were used as construction materials before the potential health hazards of the tailings were recognized.

Date of Government Version: 06/23/2017 Date Data Arrived at EDR: 10/11/2017 Date Made Active in Reports: 11/03/2017

Number of Days to Update: 23

Source: Department of Energy Telephone: 505-845-0011 Last EDR Contact: 02/22/2019

Next Scheduled EDR Contact: 06/03/2019 Data Release Frequency: Varies

LEAD SMELTER 1: Lead Smelter Sites

A listing of former lead smelter site locations.

Date of Government Version: 12/12/2018 Date Data Arrived at EDR: 12/28/2018 Date Made Active in Reports: 01/11/2019

Number of Days to Update: 14

Source: Environmental Protection Agency

Telephone: 703-603-8787 Last EDR Contact: 02/15/2019

Next Scheduled EDR Contact: 04/15/2019 Data Release Frequency: Varies

LEAD SMELTER 2: Lead Smelter Sites

A list of several hundred sites in the U.S. where secondary lead smelting was done from 1931and 1964. These sites may pose a threat to public health through ingestion or inhalation of contaminated soil or dust

Date of Government Version: 04/05/2001 Date Data Arrived at EDR: 10/27/2010 Date Made Active in Reports: 12/02/2010

Number of Days to Update: 36

Source: American Journal of Public Health

Telephone: 703-305-6451 Last EDR Contact: 12/02/2009 Next Scheduled EDR Contact: N/A

Data Release Frequency: No Update Planned

US AIRS (AFS): Aerometric Information Retrieval System Facility Subsystem (AFS)

The database is a sub-system of Aerometric Information Retrieval System (AIRS). AFS contains compliance data on air pollution point sources regulated by the U.S. EPA and/or state and local air regulatory agencies. This information comes from source reports by various stationary sources of air pollution, such as electric power plants, steel mills, factories, and universities, and provides information about the air pollutants they produce. Action, air program, air program pollutant, and general level plant data. It is used to track emissions and compliance data from industrial plants.

Date of Government Version: 10/12/2016 Date Data Arrived at EDR: 10/26/2016 Date Made Active in Reports: 02/03/2017

Number of Days to Update: 100

Source: EPA

Telephone: 202-564-2496 Last EDR Contact: 09/26/2017

Next Scheduled EDR Contact: 01/08/2018 Data Release Frequency: Annually

US AIRS MINOR: Air Facility System Data A listing of minor source facilities.

> Date of Government Version: 10/12/2016 Date Data Arrived at EDR: 10/26/2016 Date Made Active in Reports: 02/03/2017

Number of Days to Update: 100

Source: EPA

Telephone: 202-564-2496 Last EDR Contact: 09/26/2017

Next Scheduled EDR Contact: 01/08/2018 Data Release Frequency: Annually

US MINES: Mines Master Index File

Contains all mine identification numbers issued for mines active or opened since 1971. The data also includes violation information.

Date of Government Version: 08/01/2018 Date Data Arrived at EDR: 08/29/2018 Date Made Active in Reports: 10/05/2018

Number of Days to Update: 37

Source: Department of Labor, Mine Safety and Health Administration

Telephone: 303-231-5959 Last EDR Contact: 02/27/2019

Next Scheduled EDR Contact: 06/10/2019 Data Release Frequency: Semi-Annually

US MINES 2: Ferrous and Nonferrous Metal Mines Database Listing

This map layer includes ferrous (ferrous metal mines are facilities that extract ferrous metals, such as iron ore or molybdenum) and nonferrous (Nonferrous metal mines are facilities that extract nonferrous metals, such as gold, silver, copper, zinc, and lead) metal mines in the United States.

Date of Government Version: 12/05/2005 Date Data Arrived at EDR: 02/29/2008 Date Made Active in Reports: 04/18/2008

Number of Days to Update: 49

Source: USGS

Telephone: 703-648-7709 Last EDR Contact: 03/01/2019

Next Scheduled EDR Contact: 06/10/2019 Data Release Frequency: Varies

US MINES 3: Active Mines & Mineral Plants Database Listing

Active Mines and Mineral Processing Plant operations for commodities monitored by the Minerals Information Team of the USGS.

Date of Government Version: 04/14/2011 Date Data Arrived at EDR: 06/08/2011 Date Made Active in Reports: 09/13/2011

Number of Days to Update: 97

Source: USGS

Telephone: 703-648-7709 Last EDR Contact: 03/01/2019

Next Scheduled EDR Contact: 06/10/2019 Data Release Frequency: Varies

ABANDONED MINES: Abandoned Mines

An inventory of land and water impacted by past mining (primarily coal mining) is maintained by OSMRE to provide information needed to implement the Surface Mining Control and Reclamation Act of 1977 (SMCRA). The inventory contains information on the location, type, and extent of AML impacts, as well as, information on the cost associated with the reclamation of those problems. The inventory is based upon field surveys by State, Tribal, and OSMRE program officials. It is dynamic to the extent that it is modified as new problems are identified and existing problems are reclaimed.

Date of Government Version: 09/10/2018 Date Data Arrived at EDR: 09/11/2018 Date Made Active in Reports: 09/14/2018

Number of Days to Update: 3

Source: Department of Interior Telephone: 202-208-2609 Last EDR Contact: 12/19/2018

Next Scheduled EDR Contact: 03/25/2019 Data Release Frequency: Quarterly

FINDS: Facility Index System/Facility Registry System

Facility Index System. FINDS contains both facility information and 'pointers' to other sources that contain more detail. EDR includes the following FINDS databases in this report: PCS (Permit Compliance System), AIRS (Aerometric Information Retrieval System), DOCKET (Enforcement Docket used to manage and track information on civil judicial enforcement cases for all environmental statutes), FURS (Federal Underground Injection Control), C-DOCKET (Criminal Docket System used to track criminal enforcement actions for all environmental statutes), FFIS (Federal Facilities Information System), STATE (State Environmental Laws and Statutes), and PADS (PCB Activity Data System).

Date of Government Version: 11/15/2018 Date Data Arrived at EDR: 12/05/2018 Date Made Active in Reports: 01/11/2019

Number of Days to Update: 37

Source: EPA

Telephone: (415) 947-8000 Last EDR Contact: 03/05/2019

Next Scheduled EDR Contact: 06/17/2019 Data Release Frequency: Quarterly

UXO: Unexploded Ordnance Sites

A listing of unexploded ordnance site locations

Date of Government Version: 09/30/2017 Date Data Arrived at EDR: 06/19/2018 Date Made Active in Reports: 09/14/2018

Number of Days to Update: 87

Source: Department of Defense Telephone: 703-704-1564 Last EDR Contact: 01/14/2019

Next Scheduled EDR Contact: 04/29/2019 Data Release Frequency: Varies

ECHO: Enforcement & Compliance History Information

ECHO provides integrated compliance and enforcement information for about 800,000 regulated facilities nationwide.

Date of Government Version: 09/02/2018 Date Data Arrived at EDR: 09/05/2018 Date Made Active in Reports: 09/14/2018

Number of Days to Update: 9

Source: Environmental Protection Agency

Telephone: 202-564-2280 Last EDR Contact: 03/05/2019

Next Scheduled EDR Contact: 06/17/2019 Data Release Frequency: Quarterly

DOCKET HWC: Hazardous Waste Compliance Docket Listing

A complete list of the Federal Agency Hazardous Waste Compliance Docket Facilities.

Date of Government Version: 05/31/2018 Date Data Arrived at EDR: 07/26/2018 Date Made Active in Reports: 10/05/2018

Number of Days to Update: 71

Source: Environmental Protection Agency

Telephone: 202-564-0527 Last EDR Contact: 03/01/2019

Next Scheduled EDR Contact: 06/10/2019 Data Release Frequency: Varies

FUELS PROGRAM: EPA Fuels Program Registered Listing

This listing includes facilities that are registered under the Part 80 (Code of Federal Regulations) EPA Fuels

Source: EPA

Programs. All companies now are required to submit new and updated registrations.

Date of Government Version: 08/22/2018 Date Data Arrived at EDR: 08/22/2018 Date Made Active in Reports: 10/05/2018

Number of Days to Update: 44

8

Telephone: 800-385-6164 Last EDR Contact: 02/21/2019

Next Scheduled EDR Contact: 06/03/2019 Data Release Frequency: Quarterly

CA BOND EXP. PLAN: Bond Expenditure Plan

Department of Health Services developed a site-specific expenditure plan as the basis for an appropriation of

Hazardous Substance Cleanup Bond Act funds. It is not updated.

Date of Government Version: 01/01/1989 Date Data Arrived at EDR: 07/27/1994 Date Made Active in Reports: 08/02/1994

Number of Days to Update: 6

Source: Department of Health Services

Telephone: 916-255-2118 Last EDR Contact: 05/31/1994 Next Scheduled EDR Contact: N/A

Data Release Frequency: No Update Planned

CORTESE: "Cortese" Hazardous Waste & Substances Sites List

The sites for the list are designated by the State Water Resource Control Board (LUST), the Integrated Waste

Board (SWF/LS), and the Department of Toxic Substances Control (Cal-Sites).

Date of Government Version: 12/20/2018 Date Data Arrived at EDR: 12/21/2018 Date Made Active in Reports: 02/28/2019

Number of Days to Update: 69

Source: CAL EPA/Office of Emergency Information

Telephone: 916-323-3400 Last EDR Contact: 12/21/2018

Next Scheduled EDR Contact: 04/08/2019 Data Release Frequency: Quarterly

CUPA LIVERMORE-PLEASANTON: CUPA Facility Listing

list of facilities associated with the various CUPA programs in Livermore-Pleasanton

Date of Government Version: 08/28/2018 Date Data Arrived at EDR: 08/30/2018 Date Made Active in Reports: 11/01/2018

Number of Days to Update: 63

Source: Livermore-Pleasanton Fire Department

Telephone: 925-454-2361 Last EDR Contact: 02/26/2019

Next Scheduled EDR Contact: 05/27/2019 Data Release Frequency: Varies

CUPA SAN FRANCISCO CO: CUPA Facility Listing

Cupa facilities

Date of Government Version: 09/11/2018 Date Data Arrived at EDR: 09/12/2018 Date Made Active in Reports: 09/19/2018

Number of Days to Update: 7

Source: San Francisco County Department of Environmental Health

Telephone: 415-252-3896 Last EDR Contact: 01/31/2019

Next Scheduled EDR Contact: 05/20/2019 Data Release Frequency: Varies

DRYCLEAN SOUTH COAST: South Coast Air Quality Management District Drycleaner Listing

A listing of dry cleaners in the South Coast Air Quality Management District

Date of Government Version: 10/04/2018 Date Data Arrived at EDR: 10/05/2018 Date Made Active in Reports: 11/01/2018

Number of Days to Update: 27

Source: South Coast Air Quality Management District

Telephone: 909-396-3211 Last EDR Contact: 02/07/2019

Next Scheduled EDR Contact: 06/10/2019 Data Release Frequency: Varies

DRYCLEANERS: Cleaner Facilities

A list of drycleaner related facilities that have EPA ID numbers. These are facilities with certain SIC codes: power laundries, family and commercial; garment pressing and cleaner's agents; linen supply; coin-operated laundries and cleaning; drycleaning plants, except rugs; carpet and upholster cleaning; industrial launderers; laundry and garment services.

Date of Government Version: 12/13/2018 Date Data Arrived at EDR: 01/17/2019 Date Made Active in Reports: 03/05/2019

Number of Days to Update: 47

Source: Department of Toxic Substance Control

Telephone: 916-327-4498 Last EDR Contact: 02/27/2019

Next Scheduled EDR Contact: 06/17/2019 Data Release Frequency: Annually

DRYCLEAN AVAQMD: Antelope Valley Air Quality Management District Drycleaner Listing A listing of dry cleaners in the Antelope Valley Air Quality Management District.

Date of Government Version: 11/13/2018 Date Data Arrived at EDR: 12/04/2018 Date Made Active in Reports: 01/15/2019

Number of Days to Update: 42

Source: Antelope Valley Air Quality Management District

Telephone: 661-723-8070 Last EDR Contact: 02/27/2019

Next Scheduled EDR Contact: 06/17/2019 Data Release Frequency: Varies

EMI: Emissions Inventory Data

Toxics and criteria pollutant emissions data collected by the ARB and local air pollution agencies.

Date of Government Version: 12/31/2017 Date Data Arrived at EDR: 06/20/2018 Date Made Active in Reports: 08/06/2018

Number of Days to Update: 47

Source: California Air Resources Board

Telephone: 916-322-2990 Last EDR Contact: 12/21/2018

Next Scheduled EDR Contact: 04/01/2019 Data Release Frequency: Varies

ENF: Enforcement Action Listing

A listing of Water Board Enforcement Actions. Formal is everything except Oral/Verbal Communication, Notice of Violation, Expedited Payment Letter, and Staff Enforcement Letter.

Date of Government Version: 11/01/2018 Date Data Arrived at EDR: 11/02/2018 Date Made Active in Reports: 12/13/2018

Number of Days to Update: 41

Source: State Water Resoruces Control Board

Telephone: 916-445-9379 Last EDR Contact: 02/27/2019

Next Scheduled EDR Contact: 05/06/2019 Data Release Frequency: Varies

Financial Assurance 1: Financial Assurance Information Listing

Financial Assurance information

Date of Government Version: 01/10/2019 Date Data Arrived at EDR: 01/23/2019 Date Made Active in Reports: 03/05/2019

Number of Days to Update: 41

Source: Department of Toxic Substances Control

Telephone: 916-255-3628 Last EDR Contact: 01/17/2019

Next Scheduled EDR Contact: 05/06/2019 Data Release Frequency: Varies

Financial Assurance 2: Financial Assurance Information Listing

A listing of financial assurance information for solid waste facilities. Financial assurance is intended to ensure that resources are available to pay for the cost of closure, post-closure care, and corrective measures if the owner or operator of a regulated facility is unable or unwilling to pay.

Date of Government Version: 02/15/2019 Date Data Arrived at EDR: 02/19/2019 Date Made Active in Reports: 03/05/2019

Number of Days to Update: 14

Source: California Integrated Waste Management Board

Telephone: 916-341-6066 Last EDR Contact: 02/11/2019

Next Scheduled EDR Contact: 05/27/2019 Data Release Frequency: Varies

HAZNET: Facility and Manifest Data

Facility and Manifest Data. The data is extracted from the copies of hazardous waste manifests received each year by the DTSC. The annual volume of manifests is typically 700,000 - 1,000,000 annually, representing approximately 350,000 - 500,000 shipments. Data are from the manifests submitted without correction, and therefore many contain some invalid values for data elements such as generator ID, TSD ID, waste category, and disposal method. This database begins with calendar year 1993.

Date of Government Version: 12/31/2017 Date Data Arrived at EDR: 10/10/2018 Date Made Active in Reports: 11/16/2018

Number of Days to Update: 37

Source: California Environmental Protection Agency

Telephone: 916-255-1136 Last EDR Contact: 01/07/2019

Next Scheduled EDR Contact: 04/22/2019 Data Release Frequency: Annually

ICE: ICE

Contains data pertaining to the Permitted Facilities with Inspections / Enforcements sites tracked in Envirostor.

Date of Government Version: 02/19/2019 Date Data Arrived at EDR: 02/20/2019 Date Made Active in Reports: 03/05/2019

Number of Days to Update: 13

Source: Department of Toxic Subsances Control

Telephone: 877-786-9427 Last EDR Contact: 02/20/2019

Next Scheduled EDR Contact: 06/03/2019 Data Release Frequency: Quarterly

HIST CORTESE: Hazardous Waste & Substance Site List

The sites for the list are designated by the State Water Resource Control Board [LUST], the Integrated Waste Board [SWF/LS], and the Department of Toxic Substances Control [CALSITES]. This listing is no longer updated by the state agency.

Date of Government Version: 04/01/2001 Date Data Arrived at EDR: 01/22/2009 Date Made Active in Reports: 04/08/2009

Number of Days to Update: 76

Source: Department of Toxic Substances Control

Telephone: 916-323-3400 Last EDR Contact: 01/22/2009 Next Scheduled EDR Contact: N/A

Data Release Frequency: No Update Planned

HWP: EnviroStor Permitted Facilities Listing

Detailed information on permitted hazardous waste facilities and corrective action ("cleanups") tracked in EnviroStor.

Date of Government Version: 02/19/2019 Date Data Arrived at EDR: 02/20/2019 Date Made Active in Reports: 03/05/2019

Number of Days to Update: 13

Source: Department of Toxic Substances Control

Telephone: 916-323-3400 Last EDR Contact: 02/20/2019

Next Scheduled EDR Contact: 06/03/2019 Data Release Frequency: Quarterly

HWT: Registered Hazardous Waste Transporter Database

A listing of hazardous waste transporters. In California, unless specifically exempted, it is unlawful for any person to transport hazardous wastes unless the person holds a valid registration issued by DTSC. A hazardous waste transporter registration is valid for one year and is assigned a unique registration number.

Date of Government Version: 01/07/2019 Date Data Arrived at EDR: 01/08/2019 Date Made Active in Reports: 03/05/2019

Number of Days to Update: 56

Source: Department of Toxic Substances Control

Telephone: 916-440-7145 Last EDR Contact: 01/08/2019

Next Scheduled EDR Contact: 04/22/2019 Data Release Frequency: Quarterly

MINES: Mines Site Location Listing

A listing of mine site locations from the Office of Mine Reclamation.

Date of Government Version: 12/10/2018 Date Data Arrived at EDR: 12/12/2018 Date Made Active in Reports: 01/15/2019

Number of Days to Update: 34

Source: Department of Conservation Telephone: 916-322-1080

Last EDR Contact: 12/12/2018

Next Scheduled EDR Contact: 03/25/2019 Data Release Frequency: Quarterly

MWMP: Medical Waste Management Program Listing

The Medical Waste Management Program (MWMP) ensures the proper handling and disposal of medical waste by permitting and inspecting medical waste Offsite Treatment Facilities (PDF) and Transfer Stations (PDF) throughout the

state. MWMP also oversees all Medical Waste Transporters.

Date of Government Version: 11/09/2018 Date Data Arrived at EDR: 12/05/2018 Date Made Active in Reports: 01/11/2019

Number of Days to Update: 37

Source: Department of Public Health

Telephone: 916-558-1784 Last EDR Contact: 03/05/2019

Next Scheduled EDR Contact: 06/17/2019 Data Release Frequency: Varies

NPDES: NPDES Permits Listing

A listing of NPDES permits, including stormwater.

Date of Government Version: 11/12/2018 Date Data Arrived at EDR: 11/14/2018 Date Made Active in Reports: 12/13/2018

Number of Days to Update: 29

Source: State Water Resources Control Board

Telephone: 916-445-9379 Last EDR Contact: 02/12/2019

Next Scheduled EDR Contact: 05/27/2019 Data Release Frequency: Quarterly

PEST LIC: Pesticide Regulation Licenses Listing

A listing of licenses and certificates issued by the Department of Pesticide Regulation. The DPR issues licenses and/or certificates to: Persons and businesses that apply or sell pesticides; Pest control dealers and brokers; Persons who advise on agricultural pesticide applications.

Date of Government Version: 12/03/2018 Date Data Arrived at EDR: 12/05/2018 Date Made Active in Reports: 01/11/2019

Number of Days to Update: 37

Source: Department of Pesticide Regulation

Telephone: 916-445-4038 Last EDR Contact: 03/05/2019

Next Scheduled EDR Contact: 06/17/2019 Data Release Frequency: Quarterly

PROC: Certified Processors Database A listing of certified processors.

> Date of Government Version: 12/10/2018 Date Data Arrived at EDR: 12/12/2018 Date Made Active in Reports: 01/15/2019

Number of Days to Update: 34

Source: Department of Conservation

Telephone: 916-323-3836 Last EDR Contact: 12/12/2018

Next Scheduled EDR Contact: 03/25/2019 Data Release Frequency: Quarterly

NOTIFY 65: Proposition 65 Records

Listings of all Proposition 65 incidents reported to counties by the State Water Resources Control Board and the Regional Water Quality Control Board. This database is no longer updated by the reporting agency.

Date of Government Version: 09/19/2018 Date Data Arrived at EDR: 09/20/2018 Date Made Active in Reports: 10/19/2018

Number of Days to Update: 29

Source: State Water Resources Control Board

Telephone: 916-445-3846 Last EDR Contact: 12/12/2018

Next Scheduled EDR Contact: 04/01/2019
Data Release Frequency: No Update Planned

UIC: UIC Listing

A listing of wells identified as underground injection wells, in the California Oil and Gas Wells database.

Date of Government Version: 04/27/2018 Date Data Arrived at EDR: 06/13/2018 Date Made Active in Reports: 07/17/2018

Number of Days to Update: 34

Source: Deaprtment of Conservation

Telephone: 916-445-2408 Last EDR Contact: 01/25/2019

Next Scheduled EDR Contact: 03/25/2019 Data Release Frequency: Varies

UIC GEO: Underground Injection Control Sites (GEOTRACKER)

Underground control injection sites

Date of Government Version: 12/10/2018 Date Data Arrived at EDR: 12/11/2018 Date Made Active in Reports: 01/15/2019

Number of Days to Update: 35

Source: State Water Resource Control Board

Telephone: 866-480-1028 Last EDR Contact: 12/12/2018

Next Scheduled EDR Contact: 03/25/2019 Data Release Frequency: Varies

WASTEWATER PITS: Oil Wastewater Pits Listing

Water officials discovered that oil producers have been dumping chemical-laden wastewater into hundreds of unlined pits that are operating without proper permits. Inspections completed by the Central Valley Regional Water Quality Control Board revealed the existence of previously unidentified waste sites. The water boards review found that more than one-third of the region's active disposal pits are operating without permission.

Date of Government Version: 05/08/2018 Date Data Arrived at EDR: 07/11/2018 Date Made Active in Reports: 09/13/2018

Number of Days to Update: 64

Source: RWQCB, Central Valley Region

Telephone: 559-445-5577 Last EDR Contact: 01/11/2019

Next Scheduled EDR Contact: 04/22/2019

Data Release Frequency: Varies

WDS: Waste Discharge System

Sites which have been issued waste discharge requirements.

Date of Government Version: 06/19/2007 Date Data Arrived at EDR: 06/20/2007 Date Made Active in Reports: 06/29/2007

Number of Days to Update: 9

Source: State Water Resources Control Board

Telephone: 916-341-5227 Last EDR Contact: 02/13/2019

Next Scheduled EDR Contact: 06/03/2019 Data Release Frequency: Quarterly

MILITARY PRIV SITES: Military Privatized Sites (GEOTRACKER)

Military privatized sites

Date of Government Version: 12/10/2018 Date Data Arrived at EDR: 12/11/2018 Date Made Active in Reports: 01/15/2019

Number of Days to Update: 35

Source: State Water Resources Control Board

Telephone: 866-480-1028 Last EDR Contact: 12/12/2018

Next Scheduled EDR Contact: 03/25/2019 Data Release Frequency: Varies

PROJECT: Project Sites (GEOTRACKER)

Projects sites

Date of Government Version: 12/10/2018 Date Data Arrived at EDR: 12/11/2018 Date Made Active in Reports: 01/15/2019

Number of Days to Update: 35

Source: State Water Resources Control Board

Telephone: 866-480-1028 Last EDR Contact: 12/12/2018

Next Scheduled EDR Contact: 03/25/2019 Data Release Frequency: Varies

WDR: Waste Discharge Requirements Listing

In general, the Waste Discharge Requirements (WDRs) Program (sometimes also referred to as the "Non Chapter 15 (Non 15) Program") regulates point discharges that are exempt pursuant to Subsection 20090 of Title 27 and not subject to the Federal Water Pollution Control Act. Exemptions from Title 27 may be granted for nine categories of discharges (e.g., sewage, wastewater, etc.) that meet, and continue to meet, the preconditions listed for each specific exemption. The scope of the WDRs Program also includes the discharge of wastes classified as inert, pursuant to section 20230 of Title 27.

Date of Government Version: 12/10/2018 Date Data Arrived at EDR: 12/12/2018 Date Made Active in Reports: 01/18/2019

Number of Days to Update: 37

Source: State Water Resources Control Board

Telephone: 916-341-5810 Last EDR Contact: 12/12/2018

Next Scheduled EDR Contact: 03/25/2019 Data Release Frequency: Quarterly

CIWQS: California Integrated Water Quality System

The California Integrated Water Quality System (CIWQS) is a computer system used by the State and Regional Water Quality Control Boards to track information about places of environmental interest, manage permits and other orders,

track inspections, and manage violations and enforcement activities.

Date of Government Version: 12/03/2018 Date Data Arrived at EDR: 12/04/2018 Date Made Active in Reports: 01/11/2019

Number of Days to Update: 38

Source: State Water Resources Control Board

Telephone: 866-794-4977 Last EDR Contact: 03/05/2019

Next Scheduled EDR Contact: 06/17/2019

Data Release Frequency: Varies

CERS: CalEPA Regulated Site Portal Data

The CalEPA Regulated Site Portal database combines data about environmentally regulated sites and facilities in California into a single database. It combines data from a variety of state and federal databases, and provides an overview of regulated activities across the spectrum of environmental programs for any given location in California. These activities include hazardous materials and waste, state and federal cleanups, impacted ground and surface waters, and toxic materials

Date of Government Version: 10/22/2018 Date Data Arrived at EDR: 10/23/2018

Date Made Active in Reports: 11/30/2018 Number of Days to Update: 38 Source: California Environmental Protection Agency

Telephone: 916-323-2514 Last EDR Contact: 01/24/2019

Next Scheduled EDR Contact: 05/06/2019
Data Release Frequency: Varies

WIP: Well Investigation Program Case List

Well Investigation Program case in the San Gabriel and San Fernando Valley area.

Date of Government Version: 07/03/2009 Date Data Arrived at EDR: 07/21/2009 Date Made Active in Reports: 08/03/2009

Number of Days to Update: 13

Source: Los Angeles Water Quality Control Board

Telephone: 213-576-6726 Last EDR Contact: 12/19/2018

Next Scheduled EDR Contact: 04/08/2019 Data Release Frequency: Varies

NON-CASE INFO: Non-Case Information Sites (GEOTRACKER)

Non-Case Information sites

Date of Government Version: 12/10/2018 Date Data Arrived at EDR: 12/11/2018 Date Made Active in Reports: 01/15/2019

Number of Days to Update: 35

Source: State Water Resources Control Board

Telephone: 866-480-1028 Last EDR Contact: 12/12/2018

Next Scheduled EDR Contact: 03/25/2019 Data Release Frequency: Varies

OTHER OIL GAS: Other Oil & Gas Projects Sites (GEOTRACKER)

Other Oil & Gas Projects sites

Date of Government Version: 12/10/2018 Date Data Arrived at EDR: 12/11/2018 Date Made Active in Reports: 01/15/2019

Number of Days to Update: 35

Source: State Water Resources Control Board

Telephone: 866-480-1028 Last EDR Contact: 12/12/2018

Next Scheduled EDR Contact: 03/25/2019

Data Release Frequency: Varies

PROD WATER PONDS: Produced Water Ponds Sites (GEOTRACKER)

Produced water ponds sites

Date of Government Version: 12/10/2018 Date Data Arrived at EDR: 12/11/2018 Date Made Active in Reports: 01/15/2019

Number of Days to Update: 35

Source: State Water Resources Control Board

Telephone: 866-480-1028 Last EDR Contact: 12/12/2018

Next Scheduled EDR Contact: 03/25/2019 Data Release Frequency: Varies

SAMPLING POINT: Sampling Point? Public Sites (GEOTRACKER)

Sampling point - public sites

Date of Government Version: 12/10/2018 Date Data Arrived at EDR: 12/11/2018 Date Made Active in Reports: 01/15/2019

Number of Days to Update: 35

Source: State Water Resources Control Board

Telephone: 866-480-1028 Last EDR Contact: 12/12/2018

Next Scheduled EDR Contact: 03/25/2019 Data Release Frequency: Varies

WELL STIM PROJ: Well Stimulation Project (GEOTRACKER)

Includes areas of groundwater monitoring plans, a depiction of the monitoring network, and the facilities, boundaries, and subsurface characteristics of the oilfield and the features (oil and gas wells, produced water ponds, UIC wells, water supply wells, etc?) being monitored

Date of Government Version: 12/10/2018 Date Data Arrived at EDR: 12/11/2018 Date Made Active in Reports: 01/15/2019

Number of Days to Update: 35

Source: State Water Resources Control Board

Telephone: 866-480-1028 Last EDR Contact: 12/12/2018

Next Scheduled EDR Contact: 03/25/2019

Data Release Frequency: Varies

EDR HIGH RISK HISTORICAL RECORDS

EDR Exclusive Records

EDR MGP: EDR Proprietary Manufactured Gas Plants

The EDR Proprietary Manufactured Gas Plant Database includes records of coal gas plants (manufactured gas plants) compiled by EDR's researchers. Manufactured gas sites were used in the United States from the 1800's to 1950's to produce a gas that could be distributed and used as fuel. These plants used whale oil, rosin, coal, or a mixture of coal, oil, and water that also produced a significant amount of waste. Many of the byproducts of the gas production, such as coal tar (oily waste containing volatile and non-volatile chemicals), sludges, oils and other compounds are potentially hazardous to human health and the environment. The byproduct from this process was frequently disposed of directly at the plant site and can remain or spread slowly, serving as a continuous source of soil and groundwater contamination.

Date of Government Version: N/A Date Data Arrived at EDR: N/A Date Made Active in Reports: N/A Number of Days to Update: N/A

Source: EDR, Inc. Telephone: N/A Last EDR Contact: N/A

Next Scheduled EDR Contact: N/A

Data Release Frequency: No Update Planned

EDR Hist Auto: EDR Exclusive Historical Auto Stations

EDR has searched selected national collections of business directories and has collected listings of potential gas station/filling station/service station sites that were available to EDR researchers. EDR's review was limited to those categories of sources that might, in EDR's opinion, include gas station/filling station/service station establishments. The categories reviewed included, but were not limited to gas, gas station, gasoline station, filling station, auto, automobile repair, auto service station, service station, etc. This database falls within a category of information EDR classifies as "High Risk Historical Records", or HRHR. EDR's HRHR effort presents unique and sometimes proprietary data about past sites and operations that typically create environmental concerns, but may not show up in current government records searches.

Date of Government Version: N/A Date Data Arrived at EDR: N/A Date Made Active in Reports: N/A Number of Days to Update: N/A

Source: EDR, Inc. Telephone: N/A Last EDR Contact: N/A

Next Scheduled EDR Contact: N/A Data Release Frequency: Varies

EDR Hist Cleaner: EDR Exclusive Historical Cleaners

EDR has searched selected national collections of business directories and has collected listings of potential dry cleaner sites that were available to EDR researchers. EDR's review was limited to those categories of sources that might, in EDR's opinion, include dry cleaning establishments. The categories reviewed included, but were not limited to dry cleaners, cleaners, laundry, laundromat, cleaning/laundry, wash & dry etc. This database falls within a category of information EDR classifies as "High Risk Historical Records", or HRHR. EDR's HRHR effort presents unique and sometimes proprietary data about past sites and operations that typically create environmental concerns, but may not show up in current government records searches.

Date of Government Version: N/A Source: EDR, Inc. Date Data Arrived at EDR: N/A Telephone: N/A Date Made Active in Reports: N/A Last EDR Contact: N/A

Next Scheduled EDR Contact: N/A Number of Days to Update: N/A Data Release Frequency: Varies

EDR RECOVERED GOVERNMENT ARCHIVES

Exclusive Recovered Govt. Archives

RGA LF: Recovered Government Archive Solid Waste Facilities List

The EDR Recovered Government Archive Landfill database provides a list of landfills derived from historical databases and includes many records that no longer appear in current government lists. Compiled from Records formerly available from the Department of Resources Recycling and Recovery in California.

Date of Government Version: N/A Date Data Arrived at EDR: 07/01/2013 Date Made Active in Reports: 01/13/2014

Number of Days to Update: 196

Source: Department of Resources Recycling and Recovery

Telephone: N/A

Last EDR Contact: 06/01/2012 Next Scheduled EDR Contact: N/A Data Release Frequency: Varies

RGA LUST: Recovered Government Archive Leaking Underground Storage Tank

The EDR Recovered Government Archive Leaking Underground Storage Tank database provides a list of LUST incidents derived from historical databases and includes many records that no longer appear in current government lists. Compiled from Records formerly available from the State Water Resources Control Board in California.

Date of Government Version: N/A Date Data Arrived at EDR: 07/01/2013 Date Made Active in Reports: 12/30/2013

Number of Days to Update: 182

Source: State Water Resources Control Board

Telephone: N/A

Last EDR Contact: 06/01/2012 Next Scheduled EDR Contact: N/A Data Release Frequency: Varies

COUNTY RECORDS

ALAMEDA COUNTY:

CS ALAMEDA: Contaminated Sites

A listing of contaminated sites overseen by the Toxic Release Program (oil and groundwater contamination from chemical releases and spills) and the Leaking Underground Storage Tank Program (soil and ground water contamination from leaking petroleum USTs).

Date of Government Version: 01/09/2019 Date Data Arrived at EDR: 01/11/2019 Date Made Active in Reports: 03/05/2019

Number of Days to Update: 53

Source: Alameda County Environmental Health Services

Telephone: 510-567-6700 Last EDR Contact: 01/07/2019

Next Scheduled EDR Contact: 04/22/2019 Data Release Frequency: Semi-Annually

UST ALAMEDA: Underground Tanks

Underground storage tank sites located in Alameda county.

Date of Government Version: 10/05/2018 Date Data Arrived at EDR: 10/10/2018 Date Made Active in Reports: 11/02/2018

Number of Days to Update: 23

Source: Alameda County Environmental Health Services

Telephone: 510-567-6700 Last EDR Contact: 01/07/2019

Next Scheduled EDR Contact: 04/24/2047 Data Release Frequency: Semi-Annually

AMADOR COUNTY:

CUPA AMADOR: CUPA Facility List

Cupa Facility List

Date of Government Version: 07/01/2018 Date Data Arrived at EDR: 07/24/2018 Date Made Active in Reports: 08/20/2018

Number of Days to Update: 27

Source: Amador County Environmental Health

Telephone: 209-223-6439 Last EDR Contact: 02/27/2019

Next Scheduled EDR Contact: 06/17/2019

Data Release Frequency: Varies

BUTTE COUNTY:

CUPA BUTTE: CUPA Facility Listing

Cupa facility list.

Date of Government Version: 04/21/2017 Date Data Arrived at EDR: 04/25/2017 Date Made Active in Reports: 08/09/2017

Number of Days to Update: 106

Source: Public Health Department Telephone: 530-538-7149 Last EDR Contact: 01/07/2019

Next Scheduled EDR Contact: 04/22/2019
Data Release Frequency: No Update Planned

CALVERAS COUNTY:

CUPA CALVERAS: CUPA Facility Listing

Cupa Facility Listing

Date of Government Version: 01/24/2019 Date Data Arrived at EDR: 01/25/2019 Date Made Active in Reports: 03/05/2019

Number of Days to Update: 39

Source: Calveras County Environmental Health

Telephone: 209-754-6399 Last EDR Contact: 12/21/2018

Next Scheduled EDR Contact: 04/08/2019 Data Release Frequency: Quarterly

COLUSA COUNTY:

CUPA COLUSA: CUPA Facility List

Cupa facility list.

Date of Government Version: 05/23/2018 Date Data Arrived at EDR: 05/24/2018 Date Made Active in Reports: 07/13/2018

Number of Days to Update: 50

Source: Health & Human Services Telephone: 530-458-0396 Last EDR Contact: 02/27/2019

Next Scheduled EDR Contact: 05/20/2019 Data Release Frequency: Semi-Annually

CONTRA COSTA COUNTY:

SL CONTRA COSTA: Site List

List includes sites from the underground tank, hazardous waste generator and business plan/2185 programs.

Date of Government Version: 11/26/2018 Date Data Arrived at EDR: 11/30/2018 Date Made Active in Reports: 01/15/2019

Number of Days to Update: 46

Source: Contra Costa Health Services Department

Telephone: 925-646-2286 Last EDR Contact: 01/28/2019

Next Scheduled EDR Contact: 05/11/2019 Data Release Frequency: Semi-Annually

DEL NORTE COUNTY:

CUPA DEL NORTE: CUPA Facility List

Cupa Facility list

Date of Government Version: 01/16/2019 Date Data Arrived at EDR: 02/05/2019 Date Made Active in Reports: 03/05/2019

Number of Days to Update: 28

Source: Del Norte County Environmental Health Division

Telephone: 707-465-0426 Last EDR Contact: 01/28/2019

Next Scheduled EDR Contact: 05/11/2019

Data Release Frequency: Varies

EL DORADO COUNTY:

CUPA EL DORADO: CUPA Facility List

CUPA facility list.

Date of Government Version: 12/13/2018 Date Data Arrived at EDR: 12/18/2018 Date Made Active in Reports: 01/15/2019

Number of Days to Update: 28

Source: El Dorado County Environmental Management Department

Telephone: 530-621-6623 Last EDR Contact: 01/28/2019

Next Scheduled EDR Contact: 05/11/2019

Data Release Frequency: Varies

FRESNO COUNTY:

CUPA FRESNO: CUPA Resources List

Certified Unified Program Agency. CUPA's are responsible for implementing a unified hazardous materials and hazardous waste management regulatory program. The agency provides oversight of businesses that deal with hazardous materials, operate underground storage tanks or aboveground storage tanks.

Date of Government Version: 10/16/2018 Date Data Arrived at EDR: 10/18/2018 Date Made Active in Reports: 11/14/2018

Number of Days to Update: 27

Source: Dept. of Community Health Telephone: 559-445-3271 Last EDR Contact: 12/26/2018

Next Scheduled EDR Contact: 04/15/2019 Data Release Frequency: Semi-Annually

GLENN COUNTY:

CUPA GLENN: CUPA Facility List

Cupa facility list

Date of Government Version: 01/22/2018 Date Data Arrived at EDR: 01/24/2018 Date Made Active in Reports: 03/14/2018

Number of Days to Update: 49

Source: Glenn County Air Pollution Control District

Telephone: 830-934-6500 Last EDR Contact: 01/17/2019

Next Scheduled EDR Contact: 05/06/2019

Data Release Frequency: Varies

HUMBOLDT COUNTY:

CUPA HUMBOLDT: CUPA Facility List

CUPA facility list.

Date of Government Version: 12/11/2018 Date Data Arrived at EDR: 12/13/2018 Date Made Active in Reports: 01/15/2019

Number of Days to Update: 33

Source: Humboldt County Environmental Health

Telephone: N/A

Last EDR Contact: 11/19/2018

Next Scheduled EDR Contact: 03/04/2019 Data Release Frequency: Semi-Annually

IMPERIAL COUNTY:

CUPA IMPERIAL: CUPA Facility List

Cupa facility list.

Date of Government Version: 01/18/2019 Date Data Arrived at EDR: 01/23/2019 Date Made Active in Reports: 03/05/2019

Number of Days to Update: 41

Source: San Diego Border Field Office

Telephone: 760-339-2777 Last EDR Contact: 01/17/2019

Next Scheduled EDR Contact: 05/06/2019 Data Release Frequency: Varies

INYO COUNTY:

CUPA INYO: CUPA Facility List

Cupa facility list.

Date of Government Version: 04/02/2018 Date Data Arrived at EDR: 04/03/2018 Date Made Active in Reports: 06/14/2018

Number of Days to Update: 72

Source: Inyo County Environmental Health Services

Telephone: 760-878-0238 Last EDR Contact: 02/13/2019

Next Scheduled EDR Contact: 06/03/2019

Data Release Frequency: Varies

KERN COUNTY:

UST KERN: Underground Storage Tank Sites & Tank Listing

Kern County Sites and Tanks Listing.

Date of Government Version: 11/02/2018 Date Data Arrived at EDR: 11/07/2018 Date Made Active in Reports: 12/14/2018

Number of Days to Update: 37

Source: Kern County Environment Health Services Department

Telephone: 661-862-8700 Last EDR Contact: 01/31/2019

Next Scheduled EDR Contact: 05/20/2019 Data Release Frequency: Quarterly

KINGS COUNTY:

CUPA KINGS: CUPA Facility List

A listing of sites included in the county's Certified Unified Program Agency database. California's Secretary for Environmental Protection established the unified hazardous materials and hazardous waste regulatory program as required by chapter 6.11 of the California Health and Safety Code. The Unified Program consolidates the administration, permits, inspections, and enforcement activities.

Date of Government Version: 02/14/2019 Date Data Arrived at EDR: 02/19/2019 Date Made Active in Reports: 03/05/2019

Number of Days to Update: 14

Source: Kings County Department of Public Health

Telephone: 559-584-1411 Last EDR Contact: 02/13/2019

Next Scheduled EDR Contact: 06/03/2019 Data Release Frequency: Varies

LAKE COUNTY:

CUPA LAKE: CUPA Facility List

Cupa facility list

Date of Government Version: 11/07/2018 Date Data Arrived at EDR: 11/08/2018 Date Made Active in Reports: 11/14/2018

Number of Days to Update: 6

Source: Lake County Environmental Health

Telephone: 707-263-1164 Last EDR Contact: 01/14/2019

Next Scheduled EDR Contact: 04/29/2019

Data Release Frequency: Varies

LASSEN COUNTY:

CUPA LASSEN: CUPA Facility List

Cupa facility list

Date of Government Version: 01/17/2019 Date Data Arrived at EDR: 01/18/2019 Date Made Active in Reports: 03/05/2019

Number of Days to Update: 46

Source: Lassen County Environmental Health

Telephone: 530-251-8528 Last EDR Contact: 01/17/2019

Next Scheduled EDR Contact: 05/06/2019 Data Release Frequency: Varies

LOS ANGELES COUNTY:

AOCONCERN: Key Areas of Concerns in Los Angeles County

San Gabriel Valley areas where VOC contamination is at or above the MCL as designated by region 9 EPA office. Date of Government Version: 3/30/2009 Exide Site area is a cleanup plan of lead-impacted soil surrounding the former

Exide Facility as designated by the DTSC. Date of Government Version: 7/17/2017

Date of Government Version: 03/30/2009 Date Data Arrived at EDR: 03/31/2009 Date Made Active in Reports: 10/23/2009

Number of Days to Update: 206

Source: N/A Telephone: N/A

Last EDR Contact: 12/12/2018

Next Scheduled EDR Contact: 04/01/2019 Data Release Frequency: No Update Planned

HMS LOS ANGELES: HMS: Street Number List

Industrial Waste and Underground Storage Tank Sites.

Date of Government Version: 09/20/2018 Date Data Arrived at EDR: 10/12/2018 Date Made Active in Reports: 11/16/2018

Number of Days to Update: 35

Source: Department of Public Works

Telephone: 626-458-3517 Last EDR Contact: 01/07/2019

Next Scheduled EDR Contact: 04/22/2019 Data Release Frequency: Semi-Annually

LF LOS ANGELES: List of Solid Waste Facilities Solid Waste Facilities in Los Angeles County.

> Date of Government Version: 10/15/2018 Date Data Arrived at EDR: 10/16/2018 Date Made Active in Reports: 11/16/2018

Number of Days to Update: 31

Source: La County Department of Public Works

Telephone: 818-458-5185 Last EDR Contact: 01/15/2019

Next Scheduled EDR Contact: 04/29/2019

Data Release Frequency: Varies

LF LOS ANGELES CITY: City of Los Angeles Landfills

Landfills owned and maintained by the City of Los Angeles.

Date of Government Version: 01/01/2018 Date Data Arrived at EDR: 05/01/2018 Date Made Active in Reports: 05/14/2018

Number of Days to Update: 13

Source: Engineering & Construction Division

Telephone: 213-473-7869 Last EDR Contact: 01/15/2019

Next Scheduled EDR Contact: 04/29/2019 Data Release Frequency: Varies

SITE MIT LOS ANGELES: Site Mitigation List

Industrial sites that have had some sort of spill or complaint.

Date of Government Version: 07/01/2018 Date Data Arrived at EDR: 10/16/2018 Date Made Active in Reports: 11/16/2018

Number of Days to Update: 31

Source: Community Health Services Telephone: 323-890-7806 Last EDR Contact: 02/01/2019

Next Scheduled EDR Contact: 04/29/2019 Data Release Frequency: Annually

UST EL SEGUNDO: City of El Segundo Underground Storage Tank Underground storage tank sites located in El Segundo city.

Date of Government Version: 01/21/2017 Date Data Arrived at EDR: 04/19/2017 Date Made Active in Reports: 05/10/2017

Number of Days to Update: 21

Source: City of El Segundo Fire Department

Telephone: 310-524-2236 Last EDR Contact: 01/14/2019

Next Scheduled EDR Contact: 04/29/2019 Data Release Frequency: Semi-Annually

UST LONG BEACH: City of Long Beach Underground Storage Tank
Underground storage tank sites located in the city of Long Beach.

Date of Government Version: 03/09/2017 Date Data Arrived at EDR: 03/10/2017 Date Made Active in Reports: 05/03/2017

Number of Days to Update: 54

Source: City of Long Beach Fire Department

Telephone: 562-570-2563 Last EDR Contact: 01/17/2019

Next Scheduled EDR Contact: 05/06/2019 Data Release Frequency: Annually

UST TORRANCE: City of Torrance Underground Storage Tank
Underground storage tank sites located in the city of Torrance.

Date of Government Version: 10/02/2018 Date Data Arrived at EDR: 10/05/2018 Date Made Active in Reports: 11/02/2018

Number of Days to Update: 28

Source: City of Torrance Fire Department

Telephone: 310-618-2973 Last EDR Contact: 01/17/2019

Next Scheduled EDR Contact: 05/06/2019 Data Release Frequency: Semi-Annually

MADERA COUNTY:

CUPA MADERA: CUPA Facility List

A listing of sites included in the county's Certified Unified Program Agency database. California's Secretary for Environmental Protection established the unified hazardous materials and hazardous waste regulatory program as required by chapter 6.11 of the California Health and Safety Code. The Unified Program consolidates the administration, permits, inspections, and enforcement activities.

Date of Government Version: 11/26/2018 Date Data Arrived at EDR: 11/27/2018 Date Made Active in Reports: 12/12/2018

Number of Days to Update: 15

Source: Madera County Environmental Health

Telephone: 559-675-7823 Last EDR Contact: 02/15/2019

Next Scheduled EDR Contact: 06/03/2019 Data Release Frequency: Varies

MARIN COUNTY:

UST MARIN: Underground Storage Tank Sites Currently permitted USTs in Marin County.

> Date of Government Version: 09/26/2018 Date Data Arrived at EDR: 10/04/2018 Date Made Active in Reports: 11/02/2018

Number of Days to Update: 29

Source: Public Works Department Waste Management

Telephone: 415-473-6647 Last EDR Contact: 01/14/2019

Next Scheduled EDR Contact: 04/15/2019 Data Release Frequency: Semi-Annually

MERCED COUNTY:

CUPA MERCED: CUPA Facility List CUPA facility list.

Date of Government Version: 08/29/2018 Date Data Arrived at EDR: 08/31/2018 Date Made Active in Reports: 09/19/2018

Number of Days to Update: 19

Source: Merced County Environmental Health

Telephone: 209-381-1094 Last EDR Contact: 02/27/2019

Next Scheduled EDR Contact: 06/03/2019

Data Release Frequency: Varies

MONO COUNTY:

CUPA MONO: CUPA Facility List CUPA Facility List

> Date of Government Version: 12/07/2018 Date Data Arrived at EDR: 12/11/2018 Date Made Active in Reports: 01/24/2019

Number of Days to Update: 44

Source: Mono County Health Department

Telephone: 760-932-5580 Last EDR Contact: 02/21/2019

Next Scheduled EDR Contact: 06/10/2019

Data Release Frequency: Varies

MONTEREY COUNTY:

CUPA MONTEREY: CUPA Facility Listing

CUPA Program listing from the Environmental Health Division.

Date of Government Version: 02/05/2019 Date Data Arrived at EDR: 02/07/2019 Date Made Active in Reports: 03/05/2019

Number of Days to Update: 26

Source: Monterey County Health Department

Telephone: 831-796-1297 Last EDR Contact: 12/27/2018

Next Scheduled EDR Contact: 04/15/2019

Data Release Frequency: Varies

NAPA COUNTY:

LUST NAPA: Sites With Reported Contamination

A listing of leaking underground storage tank sites located in Napa county.

Date of Government Version: 01/09/2017 Date Data Arrived at EDR: 01/11/2017 Date Made Active in Reports: 03/02/2017

Number of Days to Update: 50

Source: Napa County Department of Environmental Management

Telephone: 707-253-4269 Last EDR Contact: 02/21/2019

Next Scheduled EDR Contact: 06/10/2019
Data Release Frequency: No Update Planned

UST NAPA: Closed and Operating Underground Storage Tank Sites Underground storage tank sites located in Napa county.

Date of Government Version: 11/28/2018 Date Data Arrived at EDR: 11/30/2018 Date Made Active in Reports: 12/14/2018

Number of Days to Update: 14

Source: Napa County Department of Environmental Management

Telephone: 707-253-4269 Last EDR Contact: 02/21/2019

Next Scheduled EDR Contact: 06/10/2019 Data Release Frequency: No Update Planned

NEVADA COUNTY:

CUPA NEVADA: CUPA Facility List

CUPA facility list.

Date of Government Version: 01/25/2019 Date Data Arrived at EDR: 01/29/2019 Date Made Active in Reports: 03/05/2019

Number of Days to Update: 35

Source: Community Development Agency

Telephone: 530-265-1467 Last EDR Contact: 01/28/2019

Next Scheduled EDR Contact: 05/11/2019 Data Release Frequency: Varies

ORANGE COUNTY:

IND_SITE ORANGE: List of Industrial Site Cleanups

Petroleum and non-petroleum spills.

Date of Government Version: 01/02/2019 Date Data Arrived at EDR: 02/07/2019 Date Made Active in Reports: 03/05/2019

Number of Days to Update: 26

Source: Health Care Agency Telephone: 714-834-3446 Last EDR Contact: 02/04/2019

Next Scheduled EDR Contact: 05/20/2019 Data Release Frequency: Annually

LUST ORANGE: List of Underground Storage Tank Cleanups Orange County Underground Storage Tank Cleanups (LUST).

Date of Government Version: 01/02/2019 Date Data Arrived at EDR: 02/08/2019 Date Made Active in Reports: 03/06/2019

Number of Days to Update: 26

Source: Health Care Agency Telephone: 714-834-3446 Last EDR Contact: 02/04/2019

Next Scheduled EDR Contact: 05/20/2019 Data Release Frequency: Quarterly

UST ORANGE: List of Underground Storage Tank Facilities
Orange County Underground Storage Tank Facilities (UST).

Date of Government Version: 10/04/2018 Date Data Arrived at EDR: 11/06/2018 Date Made Active in Reports: 12/14/2018

Number of Days to Update: 38

Source: Health Care Agency Telephone: 714-834-3446 Last EDR Contact: 02/05/2019

Next Scheduled EDR Contact: 05/20/2019 Data Release Frequency: Quarterly

PLACER COUNTY:

MS PLACER: Master List of Facilities

List includes aboveground tanks, underground tanks and cleanup sites.

Date of Government Version: 11/29/2018 Date Data Arrived at EDR: 12/04/2018 Date Made Active in Reports: 01/11/2019

Number of Days to Update: 38

Source: Placer County Health and Human Services

Telephone: 530-745-2363 Last EDR Contact: 02/27/2019

Next Scheduled EDR Contact: 06/17/2019 Data Release Frequency: Semi-Annually

PLUMAS COUNTY:

CUPA PLUMAS: CUPA Facility List

Plumas County CUPA Program facilities.

Date of Government Version: 01/14/2019 Date Data Arrived at EDR: 01/18/2019 Date Made Active in Reports: 03/05/2019

Number of Days to Update: 46

Source: Plumas County Environmental Health

Telephone: 530-283-6355 Last EDR Contact: 01/17/2019

Next Scheduled EDR Contact: 05/06/2019 Data Release Frequency: Varies

RIVERSIDE COUNTY:

LUST RIVERSIDE: Listing of Underground Tank Cleanup Sites

Riverside County Underground Storage Tank Cleanup Sites (LUST).

Date of Government Version: 01/29/2019 Date Data Arrived at EDR: 01/31/2019 Date Made Active in Reports: 03/06/2019

Number of Days to Update: 34

Source: Department of Environmental Health

Telephone: 951-358-5055 Last EDR Contact: 12/17/2018

Next Scheduled EDR Contact: 04/01/2019 Data Release Frequency: Quarterly

UST RIVERSIDE: Underground Storage Tank Tank List

Underground storage tank sites located in Riverside county.

Date of Government Version: 10/10/2018 Date Data Arrived at EDR: 10/12/2018 Date Made Active in Reports: 11/05/2018

Number of Days to Update: 24

Source: Department of Environmental Health

Telephone: 951-358-5055 Last EDR Contact: 12/17/2018

Next Scheduled EDR Contact: 04/01/2019 Data Release Frequency: Quarterly

SACRAMENTO COUNTY:

CS SACRAMENTO: Toxic Site Clean-Up List

List of sites where unauthorized releases of potentially hazardous materials have occurred.

Date of Government Version: 11/07/2018 Date Data Arrived at EDR: 01/04/2019 Date Made Active in Reports: 03/05/2019

Number of Days to Update: 60

Source: Sacramento County Environmental Management

Telephone: 916-875-8406 Last EDR Contact: 01/04/2019

Next Scheduled EDR Contact: 04/15/2019 Data Release Frequency: Quarterly

ML SACRAMENTO: Master Hazardous Materials Facility List

Any business that has hazardous materials on site - hazardous material storage sites, underground storage tanks,

waste generators.

Date of Government Version: 11/07/2018 Date Data Arrived at EDR: 12/28/2018 Date Made Active in Reports: 03/05/2019

Number of Days to Update: 67

Source: Sacramento County Environmental Management

Telephone: 916-875-8406 Last EDR Contact: 12/28/2018

Next Scheduled EDR Contact: 04/15/2019 Data Release Frequency: Quarterly

SAN BENITO COUNTY:

CUPA SAN BENITO: CUPA Facility List

Cupa facility list

Date of Government Version: 11/15/2018 Date Data Arrived at EDR: 11/16/2018 Date Made Active in Reports: 12/13/2018

Number of Days to Update: 27

Source: San Benito County Environmental Health

Telephone: N/A

Last EDR Contact: 02/27/2019

Next Scheduled EDR Contact: 05/20/2019 Data Release Frequency: Varies

SAN BERNARDINO COUNTY:

PERMITS SAN BERNARDINO: Hazardous Material Permits

This listing includes underground storage tanks, medical waste handlers/generators, hazardous materials handlers, hazardous waste generators, and waste oil generators/handlers.

Date of Government Version: 11/28/2018 Date Data Arrived at EDR: 11/30/2018 Date Made Active in Reports: 01/11/2019

Number of Days to Update: 42

Source: San Bernardino County Fire Department Hazardous Materials Division

Telephone: 909-387-3041 Last EDR Contact: 02/19/2019

Next Scheduled EDR Contact: 05/20/2019 Data Release Frequency: Quarterly

SAN DIEGO COUNTY:

HMMD SAN DIEGO: Hazardous Materials Management Division Database

The database includes: HE58 - This report contains the business name, site address, business phone number, establishment 'H' permit number, type of permit, and the business status. HE17 - In addition to providing the same information provided in the HE58 listing, HE17 provides inspection dates, violations received by the establishment, hazardous waste generated, the quantity, method of storage, treatment/disposal of waste and the hauler, and information on underground storage tanks. Unauthorized Release List - Includes a summary of environmental contamination cases in San Diego County (underground tank cases, non-tank cases, groundwater contamination, and soil contamination are included.)

Date of Government Version: 12/03/2018 Date Data Arrived at EDR: 12/05/2018 Date Made Active in Reports: 01/11/2019

Number of Days to Update: 37

Source: Hazardous Materials Management Division

Telephone: 619-338-2268 Last EDR Contact: 03/05/2019

Next Scheduled EDR Contact: 06/17/2019 Data Release Frequency: Quarterly

LF SAN DIEGO: Solid Waste Facilities

San Diego County Solid Waste Facilities.

Date of Government Version: 04/18/2018 Date Data Arrived at EDR: 04/24/2018 Date Made Active in Reports: 06/19/2018

Number of Days to Update: 56

Source: Department of Health Services

Telephone: 619-338-2209 Last EDR Contact: 01/17/2019

Next Scheduled EDR Contact: 05/06/2019 Data Release Frequency: Varies

SAN DIEGO CO LOP: Local Oversight Program Listing

A listing of all LOP release sites that are or were under the County of San Diego's jurisdiction. Included are closed or transferred cases, open cases, and cases that did not have a case type indicated. The cases without a case type are mostly complaints; however, some of them could be LOP cases.

Date of Government Version: 10/22/2018 Date Data Arrived at EDR: 10/23/2018 Date Made Active in Reports: 11/30/2018

Number of Days to Update: 38

Source: Department of Environmental Health

Telephone: 858-505-6874 Last EDR Contact: 03/06/2019

Next Scheduled EDR Contact: 05/06/2019 Data Release Frequency: Varies

SAN DIEGO CO. SAM: Environmental Case Listing

The listing contains all underground tank release cases and projects pertaining to properties contaminated with hazardous substances that are actively under review by the Site Assessment and Mitigation Program.

Date of Government Version: 03/23/2010 Date Data Arrived at EDR: 06/15/2010 Date Made Active in Reports: 07/09/2010

Number of Days to Update: 24

Source: San Diego County Department of Environmental Health

Telephone: 619-338-2371 Last EDR Contact: 02/27/2019

Next Scheduled EDR Contact: 06/17/2019
Data Release Frequency: No Update Planned

SAN FRANCISCO COUNTY:

LUST SAN FRANCISCO: Local Oversite Facilities

A listing of leaking underground storage tank sites located in San Francisco county.

Date of Government Version: 09/19/2008 Date Data Arrived at EDR: 09/19/2008 Date Made Active in Reports: 09/29/2008

Number of Days to Update: 10

Source: Department Of Public Health San Francisco County

Telephone: 415-252-3920 Last EDR Contact: 01/31/2019

Next Scheduled EDR Contact: 05/20/2019 Data Release Frequency: Quarterly

UST SAN FRANCISCO: Underground Storage Tank Information

Underground storage tank sites located in San Francisco county.

Date of Government Version: 11/05/2018 Date Data Arrived at EDR: 11/06/2018 Date Made Active in Reports: 12/14/2018

Number of Days to Update: 38

Source: Department of Public Health Telephone: 415-252-3920 Last EDR Contact: 01/31/2019

Next Scheduled EDR Contact: 05/20/2019 Data Release Frequency: Quarterly

SAN JOAQUIN COUNTY:

UST SAN JOAQUIN: San Joaquin Co. UST

A listing of underground storage tank locations in San Joaquin county.

Date of Government Version: 06/22/2018 Date Data Arrived at EDR: 06/26/2018 Date Made Active in Reports: 07/11/2018

Number of Days to Update: 15

Last EDR Contact: 12/12/2018

Next Scheduled EDR Contact: 04/01/2019 Data Release Frequency: Semi-Annually

Source: Environmental Health Department

SAN LUIS OBISPO COUNTY:

CUPA SAN LUIS OBISPO: CUPA Facility List Cupa Facility List.

> Date of Government Version: 11/14/2018 Date Data Arrived at EDR: 11/15/2018 Date Made Active in Reports: 12/13/2018

Number of Days to Update: 28

Source: San Luis Obispo County Public Health Department

Telephone: 805-781-5596 Last EDR Contact: 02/13/2019

Next Scheduled EDR Contact: 06/03/2019 Data Release Frequency: Varies

SAN MATEO COUNTY:

BI SAN MATEO: Business Inventory

List includes Hazardous Materials Business Plan, hazardous waste generators, and underground storage tanks.

Telephone: N/A

Date of Government Version: 12/03/2018 Date Data Arrived at EDR: 12/12/2018 Date Made Active in Reports: 01/15/2019

Number of Days to Update: 34

Source: San Mateo County Environmental Health Services Division

Telephone: 650-363-1921 Last EDR Contact: 12/12/2018

Next Scheduled EDR Contact: 03/25/2019 Data Release Frequency: Annually

LUST SAN MATEO: Fuel Leak List

A listing of leaking underground storage tank sites located in San Mateo county.

Date of Government Version: 12/13/2018 Date Data Arrived at EDR: 12/18/2018 Date Made Active in Reports: 01/23/2019

Number of Days to Update: 36

Source: San Mateo County Environmental Health Services Division

Telephone: 650-363-1921 Last EDR Contact: 09/10/2018

Next Scheduled EDR Contact: 12/24/2018 Data Release Frequency: Semi-Annually

SANTA BARBARA COUNTY:

CUPA SANTA BARBARA: CUPA Facility Listing

CUPA Program Listing from the Environmental Health Services division.

Date of Government Version: 09/08/2011 Date Data Arrived at EDR: 09/09/2011 Date Made Active in Reports: 10/07/2011

Number of Days to Update: 28

Source: Santa Barbara County Public Health Department

Telephone: 805-686-8167 Last EDR Contact: 02/13/2019

Next Scheduled EDR Contact: 06/03/2019

Data Release Frequency: Varies

SANTA CLARA COUNTY:

CUPA SANTA CLARA: Cupa Facility List

Cupa facility list

Date of Government Version: 02/13/2019 Date Data Arrived at EDR: 02/19/2019 Date Made Active in Reports: 03/06/2019

Number of Days to Update: 15

Source: Department of Environmental Health

Telephone: 408-918-1973 Last EDR Contact: 02/13/2019

Next Scheduled EDR Contact: 06/03/2019 Data Release Frequency: Varies

HIST LUST SANTA CLARA: HIST LUST - Fuel Leak Site Activity Report

A listing of open and closed leaking underground storage tanks. This listing is no longer updated by the county.

Leaking underground storage tanks are now handled by the Department of Environmental Health.

Date of Government Version: 03/29/2005 Date Data Arrived at EDR: 03/30/2005 Date Made Active in Reports: 04/21/2005

Number of Days to Update: 22

Source: Santa Clara Valley Water District Telephone: 408-265-2600

Telephone: 408-265-2600 Last EDR Contact: 03/23/2009

Next Scheduled EDR Contact: 06/22/2009 Data Release Frequency: No Update Planned

LUST SANTA CLARA: LOP Listing

A listing of leaking underground storage tanks located in Santa Clara county.

Date of Government Version: 03/03/2014 Date Data Arrived at EDR: 03/05/2014 Date Made Active in Reports: 03/18/2014

Number of Days to Update: 13

Source: Department of Environmental Health

Telephone: 408-918-3417 Last EDR Contact: 02/21/2019

Next Scheduled EDR Contact: 06/10/2019 Data Release Frequency: Annually

SAN JOSE HAZMAT: Hazardous Material Facilities

Hazardous material facilities, including underground storage tank sites.

Date of Government Version: 11/01/2018 Date Data Arrived at EDR: 11/06/2018 Date Made Active in Reports: 12/14/2018

Number of Days to Update: 38

Source: City of San Jose Fire Department

Telephone: 408-535-7694 Last EDR Contact: 01/31/2019

Next Scheduled EDR Contact: 05/20/2019 Data Release Frequency: Annually

SANTA CRUZ COUNTY:

CUPA SANTA CRUZ: CUPA Facility List

CUPA facility listing.

Date of Government Version: 01/21/2017 Date Data Arrived at EDR: 02/22/2017 Date Made Active in Reports: 05/23/2017

Number of Days to Update: 90

Source: Santa Cruz County Environmental Health

Telephone: 831-464-2761 Last EDR Contact: 02/13/2019

Next Scheduled EDR Contact: 06/03/2019

Data Release Frequency: Varies

SHASTA COUNTY:

CUPA SHASTA: CUPA Facility List

Cupa Facility List.

Date of Government Version: 06/15/2017 Date Data Arrived at EDR: 06/19/2017 Date Made Active in Reports: 08/09/2017

Number of Days to Update: 51

Source: Shasta County Department of Resource Management

Telephone: 530-225-5789 Last EDR Contact: 02/13/2019

Next Scheduled EDR Contact: 06/03/2019

Data Release Frequency: Varies

SOLANO COUNTY:

LUST SOLANO: Leaking Underground Storage Tanks

A listing of leaking underground storage tank sites located in Solano county.

Date of Government Version: 11/29/2018 Date Data Arrived at EDR: 12/04/2018 Date Made Active in Reports: 01/11/2019

Number of Days to Update: 38

Source: Solano County Department of Environmental Management

Telephone: 707-784-6770 Last EDR Contact: 02/27/2019

Next Scheduled EDR Contact: 06/17/2019 Data Release Frequency: Quarterly

UST SOLANO: Underground Storage Tanks

Underground storage tank sites located in Solano county.

Date of Government Version: 11/29/2018 Date Data Arrived at EDR: 12/04/2018 Date Made Active in Reports: 12/14/2018

Number of Days to Update: 10

Source: Solano County Department of Environmental Management

Telephone: 707-784-6770 Last EDR Contact: 02/27/2019

Next Scheduled EDR Contact: 06/17/2019 Data Release Frequency: Quarterly

SONOMA COUNTY:

CUPA SONOMA: Cupa Facility List

Cupa Facility list

Date of Government Version: 12/21/2018 Date Data Arrived at EDR: 12/27/2018 Date Made Active in Reports: 01/15/2019

Number of Days to Update: 19

Source: County of Sonoma Fire & Emergency Services Department

Telephone: 707-565-1174 Last EDR Contact: 12/19/2018

Next Scheduled EDR Contact: 04/08/2019 Data Release Frequency: Varies

LUST SONOMA: Leaking Underground Storage Tank Sites

A listing of leaking underground storage tank sites located in Sonoma county.

Date of Government Version: 01/08/2019 Date Data Arrived at EDR: 01/10/2019 Date Made Active in Reports: 03/06/2019

Number of Days to Update: 55

Source: Department of Health Services

Telephone: 707-565-6565 Last EDR Contact: 01/07/2019

Next Scheduled EDR Contact: 04/08/2019 Data Release Frequency: Quarterly

STANISLAUS COUNTY:

CUPA STANISLAUS: CUPA Facility List

Cupa facility list

Date of Government Version: 12/11/2018 Date Data Arrived at EDR: 12/13/2018 Date Made Active in Reports: 01/15/2019

Number of Days to Update: 33

Source: Stanislaus County Department of Ennvironmental Protection

Telephone: 209-525-6751 Last EDR Contact: 12/13/2018

Next Scheduled EDR Contact: 04/29/2019 Data Release Frequency: Varies

SUTTER COUNTY:

UST SUTTER: Underground Storage Tanks

Underground storage tank sites located in Sutter county.

Date of Government Version: 09/18/2018 Date Data Arrived at EDR: 09/20/2018 Date Made Active in Reports: 10/25/2018

Number of Days to Update: 35

Source: Sutter County Environmental Health Services

Telephone: 530-822-7500 Last EDR Contact: 02/27/2019

Next Scheduled EDR Contact: 06/17/2019 Data Release Frequency: Semi-Annually

TEHAMA COUNTY:

CUPA TEHAMA: CUPA Facility List

Cupa facilities

Date of Government Version: 12/13/2018 Date Data Arrived at EDR: 12/18/2018 Date Made Active in Reports: 01/15/2019

Number of Days to Update: 28

Source: Tehama County Department of Environmental Health

Telephone: 530-527-8020 Last EDR Contact: 01/31/2019

Next Scheduled EDR Contact: 05/20/2019 Data Release Frequency: Varies

TRINITY COUNTY:

CUPA TRINITY: CUPA Facility List

Cupa facility list

Date of Government Version: 01/18/2019 Date Data Arrived at EDR: 01/23/2019 Date Made Active in Reports: 03/06/2019

Number of Days to Update: 42

Source: Department of Toxic Substances Control

Telephone: 760-352-0381 Last EDR Contact: 01/17/2019

Next Scheduled EDR Contact: 05/06/2019

Data Release Frequency: Varies

TULARE COUNTY:

CUPA TULARE: CUPA Facility List Cupa program facilities

> Date of Government Version: 12/26/2018 Date Data Arrived at EDR: 12/27/2018 Date Made Active in Reports: 01/15/2019

Number of Days to Update: 19

Source: Tulare County Environmental Health Services Division

Telephone: 559-624-7400 Last EDR Contact: 01/31/2019

Next Scheduled EDR Contact: 05/20/2019

Data Release Frequency: Varies

TUOLUMNE COUNTY:

CUPA TUOLUMNE: CUPA Facility List

Cupa facility list

Date of Government Version: 04/23/2018 Date Data Arrived at EDR: 04/25/2018 Date Made Active in Reports: 06/25/2018

Number of Days to Update: 61

Source: Divison of Environmental Health

Telephone: 209-533-5633 Last EDR Contact: 02/27/2019

Next Scheduled EDR Contact: 05/06/2019 Data Release Frequency: Varies

VENTURA COUNTY:

BWT VENTURA: Business Plan, Hazardous Waste Producers, and Operating Underground Tanks

The BWT list indicates by site address whether the Environmental Health Division has Business Plan (B), Waste Producer (W), and/or Underground Tank (T) information.

Date of Government Version: 12/26/2018 Date Data Arrived at EDR: 01/24/2019 Date Made Active in Reports: 02/28/2019

Number of Days to Update: 35

Source: Ventura County Environmental Health Division

Telephone: 805-654-2813 Last EDR Contact: 01/22/2019

Next Scheduled EDR Contact: 05/06/2019 Data Release Frequency: Quarterly

LF VENTURA: Inventory of Illegal Abandoned and Inactive Sites

Ventura County Inventory of Closed, Illegal Abandoned, and Inactive Sites.

Date of Government Version: 12/01/2011 Date Data Arrived at EDR: 12/01/2011 Date Made Active in Reports: 01/19/2012

Number of Days to Update: 49

Source: Environmental Health Division Telephone: 805-654-2813

Last EDR Contact: 12/26/2018

Next Scheduled EDR Contact: 04/15/2019 Data Release Frequency: Annually

LUST VENTURA: Listing of Underground Tank Cleanup Sites

Ventura County Underground Storage Tank Cleanup Sites (LUST).

Date of Government Version: 05/29/2008 Date Data Arrived at EDR: 06/24/2008 Date Made Active in Reports: 07/31/2008

Number of Days to Update: 37

Source: Environmental Health Division

Telephone: 805-654-2813 Last EDR Contact: 02/07/2019

Next Scheduled EDR Contact: 05/27/2019 Data Release Frequency: Quarterly

MED WASTE VENTURA: Medical Waste Program List

To protect public health and safety and the environment from potential exposure to disease causing agents, the Environmental Health Division Medical Waste Program regulates the generation, handling, storage, treatment and

disposal of medical waste throughout the County.

Date of Government Version: 09/25/2018 Date Data Arrived at EDR: 10/25/2018 Date Made Active in Reports: 11/30/2018

Number of Days to Update: 36

Source: Ventura County Resource Management Agency

Telephone: 805-654-2813 Last EDR Contact: 01/22/2019

Next Scheduled EDR Contact: 05/06/2019 Data Release Frequency: Quarterly

UST VENTURA: Underground Tank Closed Sites List

Ventura County Operating Underground Storage Tank Sites (UST)/Underground Tank Closed Sites List.

Date of Government Version: 11/26/2018 Date Data Arrived at EDR: 12/12/2018 Date Made Active in Reports: 01/16/2019

Number of Days to Update: 35

Source: Environmental Health Division

Telephone: 805-654-2813 Last EDR Contact: 12/12/2018

Next Scheduled EDR Contact: 03/25/2019
Data Release Frequency: Quarterly

YOLO COUNTY:

UST YOLO: Underground Storage Tank Comprehensive Facility Report Underground storage tank sites located in Yolo county.

Date of Government Version: 12/26/2018 Date Data Arrived at EDR: 01/03/2019 Date Made Active in Reports: 01/16/2019

Number of Days to Update: 13

Source: Yolo County Department of Health

Telephone: 530-666-8646 Last EDR Contact: 12/26/2018

Next Scheduled EDR Contact: 04/15/2019 Data Release Frequency: Annually

YUBA COUNTY:

CUPA YUBA: CUPA Facility List

CUPA facility listing for Yuba County.

Date of Government Version: 02/08/2019 Date Data Arrived at EDR: 02/12/2019 Date Made Active in Reports: 03/06/2019

Number of Days to Update: 22

Source: Yuba County Environmental Health Department

Telephone: 530-749-7523 Last EDR Contact: 01/28/2019

Next Scheduled EDR Contact: 05/11/2019

Data Release Frequency: Varies

OTHER DATABASE(S)

Depending on the geographic area covered by this report, the data provided in these specialty databases may or may not be complete. For example, the existence of wetlands information data in a specific report does not mean that all wetlands in the area covered by the report are included. Moreover, the absence of any reported wetlands information does not necessarily mean that wetlands do not exist in the area covered by the report.

CT MANIFEST: Hazardous Waste Manifest Data

Facility and manifest data. Manifest is a document that lists and tracks hazardous waste from the generator through transporters to a tsd facility.

Date of Government Version: 02/11/2019 Date Data Arrived at EDR: 02/12/2019 Date Made Active in Reports: 03/04/2019

Number of Days to Update: 20

Source: Department of Energy & Environmental Protection

Telephone: 860-424-3375 Last EDR Contact: 02/12/2019

Next Scheduled EDR Contact: 05/27/2019
Data Release Frequency: No Update Planned

NJ MANIFEST: Manifest Information

Hazardous waste manifest information.

Date of Government Version: 12/31/2017 Date Data Arrived at EDR: 07/13/2018 Date Made Active in Reports: 08/01/2018

Number of Days to Update: 19

Source: Department of Environmental Protection

Telephone: N/A

Last EDR Contact: 01/07/2019

Next Scheduled EDR Contact: 04/22/2019 Data Release Frequency: Annually

NY MANIFEST: Facility and Manifest Data

Manifest is a document that lists and tracks hazardous waste from the generator through transporters to a TSD

facility.

Date of Government Version: 01/01/2019 Date Data Arrived at EDR: 01/30/2019 Date Made Active in Reports: 02/14/2019

Number of Days to Update: 15

Source: Department of Environmental Conservation

Telephone: 518-402-8651 Last EDR Contact: 01/30/2019

Next Scheduled EDR Contact: 05/11/2019 Data Release Frequency: Quarterly

PA MANIFEST: Manifest Information
Hazardous waste manifest information.

Date of Government Version: 12/31/2017 Date Data Arrived at EDR: 10/23/2018 Date Made Active in Reports: 11/27/2018

Number of Days to Update: 35

Source: Department of Environmental Protection

Telephone: 717-783-8990 Last EDR Contact: 01/11/2019

Next Scheduled EDR Contact: 04/29/2019 Data Release Frequency: Annually

RI MANIFEST: Manifest information
Hazardous waste manifest information

Date of Government Version: 12/31/2017 Date Data Arrived at EDR: 02/23/2018 Date Made Active in Reports: 04/09/2018

Number of Days to Update: 45

Source: Department of Environmental Management

Telephone: 401-222-2797 Last EDR Contact: 02/19/2019

Next Scheduled EDR Contact: 06/03/2019 Data Release Frequency: Annually

WI MANIFEST: Manifest Information

Hazardous waste manifest information.

Date of Government Version: 12/31/2017 Date Data Arrived at EDR: 06/15/2018 Date Made Active in Reports: 07/09/2018

Number of Days to Update: 24

Source: Department of Natural Resources

Telephone: N/A

Last EDR Contact: 12/07/2018

Next Scheduled EDR Contact: 03/25/2019 Data Release Frequency: Annually

Oil/Gas Pipelines

Source: PennWell Corporation

Petroleum Bundle (Crude Oil, Refined Products, Petrochemicals, Gas Liquids (LPG/NGL), and Specialty Gases (Miscellaneous)) N = Natural Gas Bundle (Natural Gas, Gas Liquids (LPG/NGL), and Specialty Gases (Miscellaneous)). This map includes information copyrighted by PennWell Corporation. This information is provided on a best effort basis and PennWell Corporation does not guarantee its accuracy nor warrant its fitness for any particular purpose. Such information has been reprinted with the permission of PennWell.

Electric Power Transmission Line Data

Source: PennWell Corporation

This map includes information copyrighted by PennWell Corporation. This information is provided on a best effort basis and PennWell Corporation does not guarantee its accuracy nor warrant its fitness for any particular purpose. Such information has been reprinted with the permission of PennWell.

Sensitive Receptors: There are individuals deemed sensitive receptors due to their fragile immune systems and special sensitivity to environmental discharges. These sensitive receptors typically include the elderly, the sick, and children. While the location of all sensitive receptors cannot be determined, EDR indicates those buildings and facilities - schools, daycares, hospitals, medical centers, and nursing homes - where individuals who are sensitive receptors are likely to be located.

AHA Hospitals:

Source: American Hospital Association, Inc.

Telephone: 312-280-5991

The database includes a listing of hospitals based on the American Hospital Association's annual survey of hospitals.

Medical Centers: Provider of Services Listing

Source: Centers for Medicare & Medicaid Services

Telephone: 410-786-3000

A listing of hospitals with Medicare provider number, produced by Centers of Medicare & Medicaid Services,

a federal agency within the U.S. Department of Health and Human Services.

Nursing Homes

Source: National Institutes of Health

Telephone: 301-594-6248

Information on Medicare and Medicaid certified nursing homes in the United States.

Public Schools

Source: National Center for Education Statistics

Telephone: 202-502-7300

The National Center for Education Statistics' primary database on elementary

and secondary public education in the United States. It is a comprehensive, annual, national statistical database of all public elementary and secondary schools and school districts, which contains data that are comparable across all states.

Private Schools

Source: National Center for Education Statistics

Telephone: 202-502-7300

The National Center for Education Statistics' primary database on private school locations in the United States.

Daycare Centers: Licensed Facilities Source: Department of Social Services

Telephone: 916-657-4041

Flood Zone Data: This data was obtained from the Federal Emergency Management Agency (FEMA). It depicts 100-year and 500-year flood zones as defined by FEMA. It includes the National Flood Hazard Layer (NFHL) which incorporates Flood Insurance Rate Map (FIRM) data and Q3 data from FEMA in areas not covered by NFHL.

Source: FEMA

Telephone: 877-336-2627

Date of Government Version: 2003, 2015

NWI: National Wetlands Inventory. This data, available in select counties across the country, was obtained by EDR in 2002, 2005 and 2010 from the U.S. Fish and Wildlife Service.

State Wetlands Data: Wetland Inventory Source: Department of Fish and Wildlife

Telephone: 916-445-0411

Current USGS 7.5 Minute Topographic Map Source: U.S. Geological Survey

STREET AND ADDRESS INFORMATION

© 2015 TomTom North America, Inc. All rights reserved. This material is proprietary and the subject of copyright protection and other intellectual property rights owned by or licensed to Tele Atlas North America, Inc. The use of this material is subject to the terms of a license agreement. You will be held liable for any unauthorized copying or disclosure of this material.

GEOCHECK®-PHYSICAL SETTING SOURCE ADDENDUM

TARGET PROPERTY ADDRESS

6-ACRE SITE SW CORNER OF HIGHWAY 79 AND NEWPORT ROAD WINCHESTER, CA 92596

TARGET PROPERTY COORDINATES

Latitude (North): 33.684122 - 33° 41' 2.84" Longitude (West): 117.084984 - 117° 5' 5.94"

Universal Tranverse Mercator: Zone 11 UTM X (Meters): 492122.8 UTM Y (Meters): 3726942.8

Elevation: 1516 ft. above sea level

USGS TOPOGRAPHIC MAP

Target Property Map: 5640944 WINCHESTER, CA

Version Date: 2012

EDR's GeoCheck Physical Setting Source Addendum is provided to assist the environmental professional in forming an opinion about the impact of potential contaminant migration.

Assessment of the impact of contaminant migration generally has two principle investigative components:

- 1. Groundwater flow direction, and
- 2. Groundwater flow velocity.

Groundwater flow direction may be impacted by surface topography, hydrology, hydrogeology, characteristics of the soil, and nearby wells. Groundwater flow velocity is generally impacted by the nature of the geologic strata.

GROUNDWATER FLOW DIRECTION INFORMATION

Groundwater flow direction for a particular site is best determined by a qualified environmental professional using site-specific well data. If such data is not reasonably ascertainable, it may be necessary to rely on other sources of information, such as surface topographic information, hydrologic information, hydrogeologic data collected on nearby properties, and regional groundwater flow information (from deep aquifers).

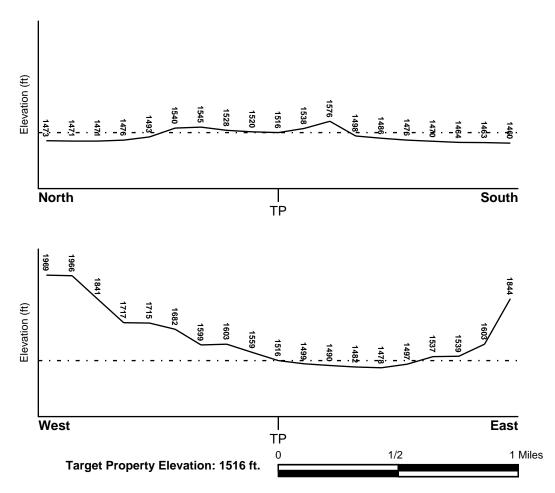
TOPOGRAPHIC INFORMATION

Surface topography may be indicative of the direction of surficial groundwater flow. This information can be used to assist the environmental professional in forming an opinion about the impact of nearby contaminated properties or, should contamination exist on the target property, what downgradient sites might be impacted.

TARGET PROPERTY TOPOGRAPHY

General Topographic Gradient: General East

SURROUNDING TOPOGRAPHY: ELEVATION PROFILES



Source: Topography has been determined from the USGS 7.5' Digital Elevation Model and should be evaluated on a relative (not an absolute) basis. Relative elevation information between sites of close proximity should be field verified.

HYDROLOGIC INFORMATION

Surface water can act as a hydrologic barrier to groundwater flow. Such hydrologic information can be used to assist the environmental professional in forming an opinion about the impact of nearby contaminated properties or, should contamination exist on the target property, what downgradient sites might be impacted.

Refer to the Physical Setting Source Map following this summary for hydrologic information (major waterways and bodies of water).

FEMA FLOOD ZONE

Flood Plain Panel at Target Property FEMA Source Type

0602452125B FEMA Q3 Flood data

Additional Panels in search area: FEMA Source Type

06065C2080G FEMA FIRM Flood data

NATIONAL WETLAND INVENTORY

NWI Quad at Target Property Data Coverage

NOT AVAILABLE YES - refer to the Overview Map and Detail Map

HYDROGEOLOGIC INFORMATION

Hydrogeologic information obtained by installation of wells on a specific site can often be an indicator of groundwater flow direction in the immediate area. Such hydrogeologic information can be used to assist the environmental professional in forming an opinion about the impact of nearby contaminated properties or, should contamination exist on the target property, what downgradient sites might be impacted.

Site-Specific Hydrogeological Data*:

Search Radius: 1.25 miles Status: Not found

AQUIFLOW®

Search Radius: 1.000 Mile.

EDR has developed the AQUIFLOW Information System to provide data on the general direction of groundwater flow at specific points. EDR has reviewed reports submitted by environmental professionals to regulatory authorities at select sites and has extracted the date of the report, groundwater flow direction as determined hydrogeologically, and the depth to water table.

LOCATION GENERAL DIRECTION
MAP ID FROM TP GROUNDWATER FLOW
Not Reported

GROUNDWATER FLOW VELOCITY INFORMATION

Groundwater flow velocity information for a particular site is best determined by a qualified environmental professional using site specific geologic and soil strata data. If such data are not reasonably ascertainable, it may be necessary to rely on other sources of information, including geologic age identification, rock stratigraphic unit and soil characteristics data collected on nearby properties and regional soil information. In general, contaminant plumes move more quickly through sandy-gravelly types of soils than silty-clayey types of soils.

GEOLOGIC INFORMATION IN GENERAL AREA OF TARGET PROPERTY

Geologic information can be used by the environmental professional in forming an opinion about the relative speed at which contaminant migration may be occurring.

ROCK STRATIGRAPHIC UNIT

GEOLOGIC AGE IDENTIFICATION

Era: Mesozoic Category: Eugeosynclinal Deposits

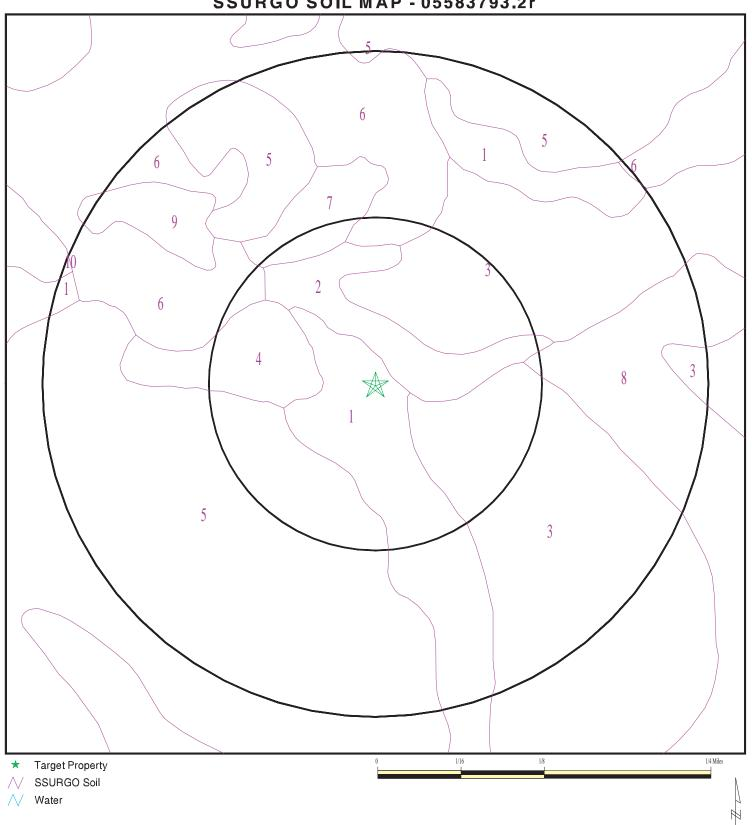
System: Lower Jurassic and Upper Triassic

Series: Lower Mesozoic

Code: IMze (decoded above as Era, System & Series)

Geologic Age and Rock Stratigraphic Unit Source: P.G. Schruben, R.E. Arndt and W.J. Bawiec, Geology of the Conterminous U.S. at 1:2,500,000 Scale - a digital representation of the 1974 P.B. King and H.M. Beikman Map, USGS Digital Data Series DDS - 11 (1994).

SSURGO SOIL MAP - 05583793.2r



SITE NAME: 6-Acre Site

SW Corner of Highway 79 and Newport Road ADDRESS:

Winchester CA 92596 33.684122 / 117.084984 LAT/LONG:

CLIENT: Petra Geotechnical Inc CONTACT: Jon Cain

INQUIRY#: 05583793.2r DATE: March 07, 2019 7:36 pm

DOMINANT SOIL COMPOSITION IN GENERAL AREA OF TARGET PROPERTY

The U.S. Department of Agriculture's (USDA) Soil Conservation Service (SCS) leads the National Cooperative Soil Survey (NCSS) and is responsible for collecting, storing, maintaining and distributing soil survey information for privately owned lands in the United States. A soil map in a soil survey is a representation of soil patterns in a landscape. The following information is based on Soil Conservation Service SSURGO data.

Soil Map ID: 1

Soil Component Name: HANFORD

Soil Surface Texture: coarse sandy loam

Hydrologic Group: Class B - Moderate infiltration rates. Deep and moderately deep,

moderately well and well drained soils with moderately coarse

textures.

Soil Drainage Class: Somewhat excessively drained

Hydric Status: Not hydric

Corrosion Potential - Uncoated Steel: Low

Depth to Bedrock Min: > 0 inches

Depth to Watertable Min: > 0 inches

Soil Layer Information									
Layer	Boundary			Classification		Saturated hydraulic			
	Upper	Lower	Soil Texture Class	AASHTO Group	Unified Soil	conductivity micro m/sec	Oon Roudin		
1	0 inches	7 inches	coarse sandy loam	Silt-Clay Materials (more than 35 pct. passing No. 200), Silty Soils.	COARSE-GRAINED SOILS, Sands, Sands with fines, Silty Sand.	Max: 141 Min: 42	Max: 7.8 Min: 5.6		
2	7 inches	40 inches	fine sandy loam	Silt-Clay Materials (more than 35 pct. passing No. 200), Silty Soils.	COARSE-GRAINED SOILS, Sands, Sands with fines, Silty Sand.	Max: 141 Min: 42	Max: 7.8 Min: 5.6		
3	40 inches	59 inches	stratified loamy sand to coarse sandy loam	Silt-Clay Materials (more than 35 pct. passing No. 200), Silty Soils.	COARSE-GRAINED SOILS, Sands, Sands with fines, Silty Sand.	Max: 141 Min: 42	Max: 7.8 Min: 5.6		

Soil Map ID: 2

Soil Component Name: GREENFIELD

Soil Surface Texture: sandy loam

Hydrologic Group: Class B - Moderate infiltration rates. Deep and moderately deep,

moderately well and well drained soils with moderately coarse

textures.

Soil Drainage Class: Well drained

Hydric Status: Not hydric

Corrosion Potential - Uncoated Steel: Low

Depth to Bedrock Min: > 0 inches

Depth to Watertable Min: > 0 inches

Layer	Boundary			Classification		Saturated	
	Upper	Lower	Soil Texture Class	AASHTO Group	Unified Soil	hydraulic conductivity micro m/sec	Soil Reaction (pH)
1	0 inches	25 inches	sandy loam	Granular materials (35 pct. or less passing No. 200), Silty, or Clayey Gravel and Sand.	COARSE-GRAINED SOILS, Sands, Sands with fines, Silty Sand.	Max: 42 Min: 14	Max: 8.4 Min: 6.6
2	25 inches	42 inches	fine sandy loam	Granular materials (35 pct. or less passing No. 200), Silty, or Clayey Gravel and Sand.	COARSE-GRAINED SOILS, Sands, Sands with fines, Silty Sand.	Max: 42 Min: 14	Max: 8.4 Min: 6.6
3	42 inches	59 inches	loam	Granular materials (35 pct. or less passing No. 200), Silty, or Clayey Gravel and Sand.	COARSE-GRAINED SOILS, Sands, Sands with fines, Silty Sand.	Max: 42 Min: 14	Max: 8.4 Min: 6.6
4	59 inches	72 inches	stratified loamy sand to sandy loam	Granular materials (35 pct. or less passing No. 200), Silty, or Clayey Gravel and Sand.	COARSE-GRAINED SOILS, Sands, Sands with fines, Silty Sand.	Max: 42 Min: 14	Max: 8.4 Min: 6.6

Soil Map ID: 3

Soil Component Name: MADERA

Soil Surface Texture: fine sandy loam

Hydrologic Group: Class D - Very slow infiltration rates. Soils are clayey, have a high

water table, or are shallow to an impervious layer.

Soil Drainage Class: Moderately well drained

Hydric Status: Partially hydric

Corrosion Potential - Uncoated Steel: Low

Depth to Bedrock Min: > 0 inches

Depth to Watertable Min: > 0 inches

Soil Layer Information Saturated **Boundary** Classification hydraulic conductivity **Unified Soil** Layer Upper Lower Soil Texture Class **AASHTO Group Soil Reaction** micro m/sec (pH) 1 0 inches 11 inches fine sandy loam Silt-Clay COARSE-GRAINED Max: 1.4 Max: 8.4 Materials (more SOILS, Sands, Min: 0.42 Min: 7.4 than 35 pct. Sands with fines, passing No. Clayey sand. 200), Silty COARSE-GRAINED Soils. SOILS, Sands, Sands with fines, Silty Sand. 2 COARSE-GRAINED Max: 8.4 11 inches 20 inches clay Silt-Clay Max: 1.4 Materials (more SOILS, Sands, Min: 0.42 Min: 7.4 than 35 pct. Sands with fines, passing No. Clayey sand. 200), Silty **COARSE-GRAINED** SOILS, Sands, Soils. Sands with fines, Silty Sand. 3 Silt-Clay COARSE-GRAINED Max: 1.4 20 inches 31 inches indurated Max: 8.4 Min: 0.42 Materials (more SOILS, Sands, Min: 7.4 than 35 pct. Sands with fines. passing No. Clayey sand. COARSE-GRAINED 200), Silty Soils. SOILS, Sands, Sands with fines, Silty Sand. COARSE-GRAINED 4 31 inches 59 inches stratified Silt-Clav Max: 1.4 Max: 8.4 coarse sandy Materials (more SOILS, Sands, Min: 0.42 Min: 7.4 loam to clay than 35 pct. Sands with fines, loam passing No. Clayey sand. 200), Silty **COARSE-GRAINED** Soils. SOILS, Sands, Sands with fines, Silty Sand.

Soil Map ID: 4

Soil Component Name: **VISTA**

Soil Surface Texture: coarse sandy loam

Class C - Slow infiltration rates. Soils with layers impeding downward movement of water, or soils with moderately fine or fine textures. Hydrologic Group:

Soil Drainage Class: Well drained

Hydric Status: Not hydric

Corrosion Potential - Uncoated Steel: Low

Depth to Bedrock Min: > 0 inches Depth to Watertable Min: > 0 inches

	Soil Layer Information								
Layer	Boundary			Classification		Saturated hydraulic			
	Upper	Lower	Soil Texture Class	AASHTO Group	Unified Soil	conductivity micro m/sec	Soil Reaction (pH)		
1	0 inches	14 inches	coarse sandy loam	Granular materials (35 pct. or less passing No. 200), Stone Fragments, Gravel and Sand.	Not reported	Max: 0.42 Min: 0	Max: Min:		
2	14 inches	24 inches	coarse sandy loam	Granular materials (35 pct. or less passing No. 200), Stone Fragments, Gravel and Sand.	Not reported	Max: 0.42 Min: 0	Max: Min:		
3	24 inches	27 inches	weathered bedrock	Granular materials (35 pct. or less passing No. 200), Stone Fragments, Gravel and Sand.	Not reported	Max: 0.42 Min: 0	Max: Min:		

Soil Map ID: 5

Soil Component Name: Cieneba

Soil Surface Texture: sandy loam

Hydrologic Group: Class C - Slow infiltration rates. Soils with layers impeding downward

movement of water, or soils with moderately fine or fine textures.

Soil Drainage Class: Somewhat excessively drained

Hydric Status: Not hydric

Corrosion Potential - Uncoated Steel: Low

Depth to Bedrock Min: > 0 inches

Depth to Watertable Min: > 0 inches

Soil Layer Information									
Layer	Boundary			Classification		Saturated hydraulic			
	Upper	Lower	Soil Texture Class	AASHTO Group	Unified Soil	conductivity micro m/sec	Soil Reaction (pH)		
1	0 inches	14 inches	sandy loam	Granular materials (35 pct. or less passing No. 200), Silty, or Clayey Gravel and Sand.	Not reported	Max: 0.42 Min: 0	Max: Min:		
2	14 inches	22 inches	weathered bedrock	Granular materials (35 pct. or less passing No. 200), Silty, or Clayey Gravel and Sand.	Not reported	Max: 0.42 Min: 0	Max: Min:		

Soil Map ID: 6

Soil Component Name: HANFORD

Soil Surface Texture: coarse sandy loam

Hydrologic Group: Class B - Moderate infiltration rates. Deep and moderately deep,

moderately well and well drained soils with moderately coarse

textures.

Soil Drainage Class: Well drained

Hydric Status: Not hydric

Corrosion Potential - Uncoated Steel: Low

Depth to Bedrock Min: > 0 inches

Depth to Watertable Min: > 0 inches

Soil Layer Information								
Layer	Boundary			Classification		Saturated hydraulic		
	Upper	Lower	Soil Texture Class	AASHTO Group	Unified Soil	conductivity micro m/sec	Soil Reaction (pH)	
1	0 inches	7 inches	coarse sandy loam	Silt-Clay Materials (more than 35 pct. passing No. 200), Silty Soils.	COARSE-GRAINED SOILS, Sands, Sands with fines, Silty Sand.	Max: 141 Min: 42	Max: 7.8 Min: 5.6	
2	7 inches	40 inches	fine sandy loam	Silt-Clay Materials (more than 35 pct. passing No. 200), Silty Soils.	COARSE-GRAINED SOILS, Sands, Sands with fines, Silty Sand.	Max: 141 Min: 42	Max: 7.8 Min: 5.6	
3	40 inches	59 inches	stratified loamy sand to coarse sandy loam	Silt-Clay Materials (more than 35 pct. passing No. 200), Silty Soils.	COARSE-GRAINED SOILS, Sands, Sands with fines, Silty Sand.	Max: 141 Min: 42	Max: 7.8 Min: 5.6	

Soil Map ID: 7

Soil Component Name: VISTA

Soil Surface Texture: coarse sandy loam

Hydrologic Group: Class C - Slow infiltration rates. Soils with layers impeding downward

movement of water, or soils with moderately fine or fine textures.

Soil Drainage Class: Well drained

Hydric Status: Not hydric

Corrosion Potential - Uncoated Steel: Low

Depth to Bedrock Min: > 0 inches

Depth to Watertable Min: > 0 inches

	Soil Layer Information						
	Воц	ındary		Classification		Saturated hydraulic	
Layer	Upper	Lower	Soil Texture Class	AASHTO Group	Unified Soil	conductivity micro m/sec	
1	0 inches	14 inches	coarse sandy loam	Granular materials (35 pct. or less passing No. 200), Stone Fragments, Gravel and Sand.	Not reported	Max: 0.42 Min: 0	Max: Min:
2	14 inches	24 inches	coarse sandy loam	Granular materials (35 pct. or less passing No. 200), Stone Fragments, Gravel and Sand.	Not reported	Max: 0.42 Min: 0	Max: Min:
3	24 inches	27 inches	weathered bedrock	Granular materials (35 pct. or less passing No. 200), Stone Fragments, Gravel and Sand.	Not reported	Max: 0.42 Min: 0	Max: Min:

Soil Map ID: 8

Soil Component Name: RAMONA

Soil Surface Texture: sandy loam

Hydrologic Group: Class B - Moderate infiltration rates. Deep and moderately deep,

moderately well and well drained soils with moderately coarse

textures.

Soil Drainage Class: Well drained

Hydric Status: Not hydric

Corrosion Potential - Uncoated Steel: Moderate

Depth to Bedrock Min: > 0 inches

Depth to Watertable Min: > 0 inches

Soil Layer Information							
Boundary			Classification		Saturated hydraulic		
Layer	Upper	Lower	Soil Texture Class	AASHTO Group	Unified Soil	conductivity micro m/sec	Soil Reaction (pH)
1	0 inches	14 inches	sandy loam	Granular materials (35 pct. or less passing No. 200), Silty, or Clayey Gravel and Sand.	COARSE-GRAINED SOILS, Sands, Sands with fines, Clayey sand. COARSE-GRAINED SOILS, Sands, Sands with fines, Silty Sand.	Max: 4 Min: 1.4	Max: 8.4 Min: 6.6
2	14 inches	22 inches	fine sandy loam	Granular materials (35 pct. or less passing No. 200), Silty, or Clayey Gravel and Sand.	COARSE-GRAINED SOILS, Sands, Sands with fines, Clayey sand. COARSE-GRAINED SOILS, Sands, Sands with fines, Silty Sand.	Max: 4 Min: 1.4	Max: 8.4 Min: 6.6
3	22 inches	68 inches	sandy clay loam	Granular materials (35 pct. or less passing No. 200), Silty, or Clayey Gravel and Sand.	COARSE-GRAINED SOILS, Sands, Sands with fines, Clayey sand. COARSE-GRAINED SOILS, Sands, Sands with fines, Silty Sand.	Max: 4 Min: 1.4	Max: 8.4 Min: 6.6
4	68 inches	74 inches	gravelly sandy loam	Granular materials (35 pct. or less passing No. 200), Silty, or Clayey Gravel and Sand.	COARSE-GRAINED SOILS, Sands, Sands with fines, Clayey sand. COARSE-GRAINED SOILS, Sands, Sands with fines, Silty Sand.	Max: 4 Min: 1.4	Max: 8.4 Min: 6.6

Soil Map ID: 9

Soil Component Name: MONSERATE Soil Surface Texture: sandy loam

Class C - Slow infiltration rates. Soils with layers impeding downward movement of water, or soils with moderately fine or fine textures. Hydrologic Group:

Soil Drainage Class: Well drained

Hydric Status: Not hydric

Corrosion Potential - Uncoated Steel: Low

Depth to Bedrock Min: > 0 inches

Depth to Watertable Min: > 0 inches

			Soil Layer	Information		<u>, </u>	
Boundary				Classi	Classification		
Layer	Upper	Lower	Soil Texture Class	AASHTO Group	Unified Soil	hydraulic conductivity micro m/sec	Soil Reaction (pH)
1	0 inches	9 inches	sandy loam	Silt-Clay Materials (more than 35 pct. passing No. 200), Silty Soils.	COARSE-GRAINED SOILS, Sands, Sands with fines, Silty Sand.	Max: 14 Min: 4	Max: 8.4 Min: 6.6
2	9 inches	27 inches	sandy clay loam	Silt-Clay Materials (more than 35 pct. passing No. 200), Silty Soils.	COARSE-GRAINED SOILS, Sands, Sands with fines, Silty Sand.	Max: 14 Min: 4	Max: 8.4 Min: 6.6
3	27 inches	44 inches	indurated	Silt-Clay Materials (more than 35 pct. passing No. 200), Silty Soils.	COARSE-GRAINED SOILS, Sands, Sands with fines, Silty Sand.	Max: 14 Min: 4	Max: 8.4 Min: 6.6
4	44 inches	57 inches	cemented	Silt-Clay Materials (more than 35 pct. passing No. 200), Silty Soils.	COARSE-GRAINED SOILS, Sands, Sands with fines, Silty Sand.	Max: 14 Min: 4	Max: 8.4 Min: 6.6
5	57 inches	70 inches	loamy coarse sand	Silt-Clay Materials (more than 35 pct. passing No. 200), Silty Soils.	COARSE-GRAINED SOILS, Sands, Sands with fines, Silty Sand.	Max: 14 Min: 4	Max: 8.4 Min: 6.6

Soil Map ID: 10

Soil Component Name: **CIENEBA**

Soil Surface Texture: sandy loam

Class C - Slow infiltration rates. Soils with layers impeding downward movement of water, or soils with moderately fine or fine textures. Hydrologic Group:

Soil Drainage Class: Somewhat excessively drained

Hydric Status: Not hydric

Corrosion Potential - Uncoated Steel: Low

Depth to Bedrock Min: > 0 inches

Depth to Watertable Min: > 0 inches

			Soil Layer	Information			
	Boundary		Boundary	(laceitication		Saturated hydraulic	
Layer	Upper	Lower	Soil Texture Class	AASHTO Group	SHTO Group Unified Soil conductivity	conductivity micro m/sec	
1	0 inches	14 inches	sandy loam	Granular materials (35 pct. or less passing No. 200), Silty, or Clayey Gravel and Sand.	Not reported	Max: 0.42 Min: 0	Max: Min:
2	14 inches	22 inches	weathered bedrock	Granular materials (35 pct. or less passing No. 200), Silty, or Clayey Gravel and Sand.	Not reported	Max: 0.42 Min: 0	Max: Min:

LOCAL / REGIONAL WATER AGENCY RECORDS

EDR Local/Regional Water Agency records provide water well information to assist the environmental professional in assessing sources that may impact ground water flow direction, and in forming an opinion about the impact of contaminant migration on nearby drinking water wells.

WELL SEARCH DISTANCE INFORMATION

DATABASE SEARCH DISTANCE (miles)

Federal USGS 1.000

Federal FRDS PWS Nearest PWS within 0.001 miles

State Database 1.000

FEDERAL USGS WELL INFORMATION

MAP ID WELL ID LOCATION FROM TP

GEOCHECK[®] - PHYSICAL SETTING SOURCE SUMMARY

FEDERAL USGS WELL INFORMATION

MAP ID	WELL ID	LOCATION FROM TP
	USGS40000136748	1/4 - 1/2 Mile ENE
A4	USGS40000136760	1/2 - 1 Mile ENE
5	USGS40000136717	1/2 - 1 Mile West
6	USGS40000136569	1/2 - 1 Mile SW
7	USGS40000136615	1/2 - 1 Mile SW
8	USGS40000136534	1/2 - 1 Mile South
B10	USGS40000136531	1/2 - 1 Mile South
B11	USGS40000136530	1/2 - 1 Mile South
B13	USGS40000136522	1/2 - 1 Mile South

FEDERAL FRDS PUBLIC WATER SUPPLY SYSTEM INFORMATION

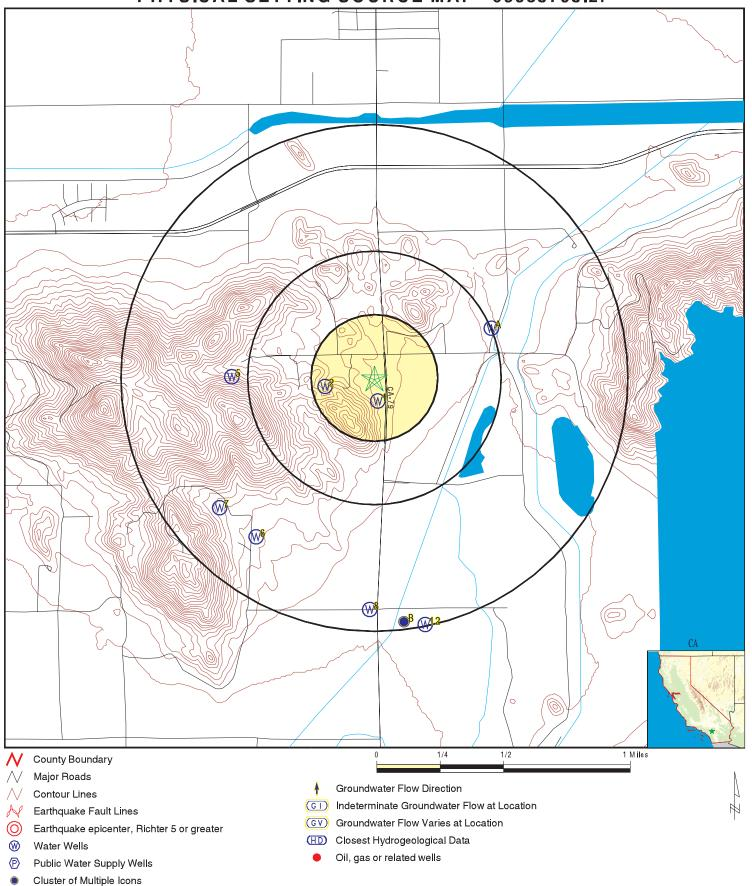
MAP ID	WELL ID	LOCATION FROM TP
No PWS System Found		

Note: PWS System location is not always the same as well location.

STATE DATABASE WELL INFORMATION

MAP ID	WELL ID	LOCATION FROM TP
B9	CADW60000021872 CADW60000021873	1/2 - 1 Mile South 1/2 - 1 Mile SSE

PHYSICAL SETTING SOURCE MAP - 05583793.2r



SITE NAME: 6-Acre Site

ADDRESS: SW Corner of Highway 79 and Newport Road

Winchester CA 92596 LAT/LONG: 33.684122 / 117.084984 CLIENT: Petra Geo CONTACT: Jon Cain Petra Geotechnical Inc

INQUIRY #: 05583793.2r

DATE: March 07, 2019 7:36 pm

Map ID Direction Distance

Elevation Database EDR ID Number

South 0 - 1/8 Mile

FED USGS USGS40000136699

0 - 1/8 Mile Higher

Higher

Organization ID: USGS-CA

Organization Name: USGS California Water Science Center 006S002W04A002S Monitor Location: Well Type: 18070202 Description: Not Reported HUC: Drainage Area: Not Reported **Drainage Area Units:** Not Reported Contrib Drainage Area: Not Reported Contrib Drainage Area Unts: Not Reported Aquifer: Other aquifers Formation Type: Not Reported Construction Date: Aquifer Type: Not Reported Not Reported

Well Depth: 168 Well Depth Units: ft

Well Hole Depth: Not Reported Well Hole Depth Units: Not Reported

2 West FED USGS USGS40000136709 1/8 - 1/4 Mile

Organization ID: USGS-CA

Organization Name: USGS California Water Science Center

Monitor Location: 006S002W04A001S Well Type: Description: Not Reported HUC: 18070302 Drainage Area: Not Reported Drainage Area Units: Not Reported Contrib Drainage Area: Not Reported Contrib Drainage Area Unts: Not Reported Aquifer: Other aquifers Formation Type: Not Reported Aquifer Type: Construction Date: 19130101 Not Reported

Well Depth: 44 Well Depth Units: ft

Well Hole Depth: Not Reported Well Hole Depth Units: Not Reported

Ground water levels, Number of Measurements: 1 Level reading date: 1968-02-01 Feet below surface: 20.00 Feet to sea level: Not Reported

Note: Not Reported

ENE 1/4 - 1/2 Mile Lower

Organization ID: USGS-CA

USGS California Water Science Center Organization Name: Monitor Location: 005S002W34P002S Type: Well 18070202 Description: Not Reported HUC: Drainage Area: Not Reported Not Reported **Drainage Area Units:** Contrib Drainage Area: Not Reported Contrib Drainage Area Unts: Not Reported Formation Type: Aquifer: Other aquifers Not Reported

Aquifer Type: Not Reported Construction Date: Not Reported Well Depth: 200 Well Depth Units: Not Reported ft

Well Hole Depth: Not Reported Well Hole Depth Units: Not Reported

Ground water levels, Number of Measurements: 1 Level reading date: 1993-07-21 Feet below surface: 21.77 Feet to sea level: Not Reported

Note: The site had been pumped recently.

Map ID Direction Distance

Elevation Database EDR ID Number

A4 ENE 1/2 - 1 Mile

FED USGS USGS40000136760

USGS40000136717

FED USGS

1/2 - 1 Mile Lower

Organization ID: USGS-CA

Organization Name: USGS California Water Science Center Monitor Location: 005S002W34P001S Well Type: 18070202 Description: Not Reported HUC: Drainage Area: Not Reported **Drainage Area Units:** Not Reported Contrib Drainage Area: Not Reported Contrib Drainage Area Unts: Not Reported Aquifer: Other aquifers Formation Type: Not Reported Construction Date: Aquifer Type: Not Reported Not Reported Well Depth: Well Depth Units: 10 ft

Well Hole Depth: Not Reported Well Hole Depth Units: Not Reported

West 1/2 - 1 Mile Higher

Organization ID: USGS-CA

Organization Name: USGS California Water Science Center

Monitor Location: 006S002W04C001S Well Type: Description: Not Reported HUC: 18070202 Drainage Area: Not Reported Drainage Area Units: Not Reported Contrib Drainage Area: Not Reported Contrib Drainage Area Unts: Not Reported Aquifer: Other aquifers Formation Type: Not Reported Aquifer Type: Construction Date: 19630101 Not Reported

Well Depth: 137 Well Depth Units: ft

Well Hole Depth: Not Reported Well Hole Depth Units: Not Reported

Ground water levels, Number of Measurements: 1 Level reading date: 1968-02-01 Feet below surface: 29.00 Feet to sea level: Not Reported

Note: Not Reported

6

SW FED USGS USGS40000136569

1/2 - 1 Mile Higher

Organization ID: USGS-CA

Organization Name: USGS California Water Science Center Monitor Location: 006S002W04K001S Type:

Well 18070302 Description: Not Reported HUC: Drainage Area: Not Reported Not Reported Drainage Area Units: Contrib Drainage Area: Not Reported Contrib Drainage Area Unts: Not Reported Formation Type: Aquifer: Other aquifers Not Reported Aquifer Type: Not Reported Construction Date: Not Reported

Well Depth: 18 Well Depth Units:

Well Hole Depth: Not Reported Well Hole Depth Units: Not Reported

ft

Map ID Direction Distance

Elevation Database EDR ID Number

7 SW 1/2 - 1 Mile

FED USGS USGS40000136615

1/2 - 1 Mile Higher

Organization ID: USGS-CA

Organization Name: USGS California Water Science Center

Monitor Location: 006S002W04L001S Well Type: 18070302 Description: Not Reported HUC: Drainage Area: Not Reported Drainage Area Units: Not Reported Contrib Drainage Area: Not Reported Contrib Drainage Area Unts: Not Reported Aquifer: Other aquifers Formation Type: Not Reported Construction Date: Aquifer Type: Not Reported 19510101

Well Depth Units: ft

Well Hole Depth: Not Reported Well Hole Depth Units: Not Reported

Ground water levels, Number of Measurements: 1 Level reading date: 1968-02-01 Feet below surface: 9.00 Feet to sea level: Not Reported

Note: Not Reported

8 South FED USGS USGS40000136534

1/2 - 1 Mile Lower

Organization ID: USGS-CA

Organization Name: USGS California Water Science Center Monitor Location: 006S002W04R001S Type: Well HUC: 18070302 Description: Not Reported Drainage Area: Not Reported Drainage Area Units: Not Reported Contrib Drainage Area: Not Reported Contrib Drainage Area Unts: Not Reported Aquifer: Other aquifers Formation Type: Not Reported Aquifer Type: Not Reported Construction Date: Not Reported Well Depth: Well Depth Units: Not Reported Not Reported Well Hole Depth: Not Reported Well Hole Depth Units: Not Reported

Objectid: 21872 Latitude: 33.6703

Longitude: -117.0834 Site code: 336703N1170834W001

State well numbe: 06S02W10D001S Local well name: "

Well use id:6Well use descrip:UnknownCounty id:33County name:RiversideBasin code:'8-5'Basin desc:San Jacinto

Dwr region id: 80238 Dwr region: Southern Region Office

Site id: CADW60000021872

Map ID Direction Distance

Elevation Database EDR ID Number

B10 South

FED USGS USGS40000136531

USGS40000136530

CADW60000021873

FED USGS

CA WELLS

1/2 - 1 Mile Lower

Organization ID: USGS-CA

Organization Name: USGS California Water Science Center Monitor Location: 006S002W10D003S Well Type: 18070302 Description: Not Reported HUC: Drainage Area: Not Reported Drainage Area Units: Not Reported Contrib Drainage Area: Not Reported Contrib Drainage Area Unts: Not Reported Aquifer: Other aquifers Formation Type: Not Reported Construction Date: Aquifer Type: Not Reported Not Reported Well Depth: Well Depth Units: Not Reported Not Reported Well Hole Depth: Not Reported Well Hole Depth Units: Not Reported

B11 South 1/2 - 1 Mile Lower

Mile

Organization ID: USGS-CA

Organization Name: USGS California Water Science Center

Monitor Location: 006S002W10D001S Well Type: Description: Not Reported HUC: 18070302 Drainage Area: Not Reported Drainage Area Units: Not Reported Contrib Drainage Area: Not Reported Contrib Drainage Area Unts: Not Reported Aquifer: Other aquifers Formation Type: Not Reported Aquifer Type: Construction Date: 19510101 Not Reported

Well Depth: 110 Well Depth Units: ft

Well Hole Depth: Not Reported Well Hole Depth Units: Not Reported

Ground water levels, Number of Measurements: 1 Level reading date: 1968-01-01 Feet below surface: 44.00 Feet to sea level: Not Reported

Note: Not Reported

12 SSE 1/2 - 1 Mile Lower

Objectid: 21873 Latitude: 33.67

Longitude: -117.0815 Site code: 336700N1170815W001

State well numbe: 06S02W10D002S Local well name: "

Well use id:6Well use descrip:UnknownCounty id:33County name:RiversideBasin code:'8-5'Basin desc:San Jacinto

Dwr region id: 80238 Dwr region: Southern Region Office

Site id: CADW60000021873

Map ID Direction Distance

Elevation Database EDR ID Number

B13 South FED USGS USGS40000136522 1/2 - 1 Mile

Lower

Organization ID: USGS-CA

USGS California Water Science Center Organization Name: Monitor Location: 006S002W10Z001S Well Type: Description: Not Reported HÜC: 18070302 Drainage Area: Not Reported Drainage Area Units: Not Reported Contrib Drainage Area: Not Reported Contrib Drainage Area Unts: Not Reported Aquifer: Other aquifers Formation Type: Not Reported Aquifer Type: Not Reported Construction Date: Not Reported Well Depth: Not Reported Well Depth Units: Not Reported Well Hole Depth: Not Reported Well Hole Depth Units: Not Reported

AREA RADON INFORMATION

Federal EPA Radon Zone for RIVERSIDE County: 2

Note: Zone 1 indoor average level > 4 pCi/L.

: Zone 2 indoor average level >= 2 pCi/L and <= 4 pCi/L.

: Zone 3 indoor average level < 2 pCi/L.

Federal Area Radon Information for RIVERSIDE COUNTY, CA

Number of sites tested: 12

Area	Average Activity	% <4 pCi/L	% 4-20 pCi/L	% >20 pCi/L
Living Area - 1st Floor	0.117 pCi/L	100%	0%	0%
Living Area - 2nd Floor	0.450 pCi/L	100%	0%	0%
Basement	1.700 pCi/L	100%	0%	0%

PHYSICAL SETTING SOURCE RECORDS SEARCHED

TOPOGRAPHIC INFORMATION

USGS 7.5' Digital Elevation Model (DEM)

Source: United States Geologic Survey

EDR acquired the USGS 7.5' Digital Elevation Model in 2002 and updated it in 2006. The 7.5 minute DEM corresponds to the USGS 1:24,000- and 1:25,000-scale topographic quadrangle maps. The DEM provides elevation data with consistent elevation units and projection.

Current USGS 7.5 Minute Topographic Map Source: U.S. Geological Survey

HYDROLOGIC INFORMATION

Flood Zone Data: This data was obtained from the Federal Emergency Management Agency (FEMA). It depicts 100-year and 500-year flood zones as defined by FEMA. It includes the National Flood Hazard Layer (NFHL) which incorporates Flood Insurance Rate Map (FIRM) data and Q3 data from FEMA in areas not covered by NFHL.

Source: FEMA

Telephone: 877-336-2627

Date of Government Version: 2003, 2015

NWI: National Wetlands Inventory. This data, available in select counties across the country, was obtained by EDR in 2002, 2005 and 2010 from the U.S. Fish and Wildlife Service.

State Wetlands Data: Wetland Inventory Source: Department of Fish and Wildlife

Telephone: 916-445-0411

HYDROGEOLOGIC INFORMATION

AQUIFLOW^R Information System

Source: EDR proprietary database of groundwater flow information

EDR has developed the AQUIFLOW Information System (AIS) to provide data on the general direction of groundwater flow at specific points. EDR has reviewed reports submitted to regulatory authorities at select sites and has extracted the date of the report, hydrogeologically determined groundwater flow direction and depth to water table information.

GEOLOGIC INFORMATION

Geologic Age and Rock Stratigraphic Unit

Source: P.G. Schruben, R.E. Arndt and W.J. Bawiec, Geology of the Conterminous U.S. at 1:2,500,000 Scale - A digital representation of the 1974 P.B. King and H.M. Beikman Map, USGS Digital Data Series DDS - 11 (1994).

STATSGO: State Soil Geographic Database

Source: Department of Agriculture, Natural Resources Conservation Service (NRCS)

The U.S. Department of Agriculture's (USDA) Natural Resources Conservation Service (NRCS) leads the national Conservation Soil Survey (NCSS) and is responsible for collecting, storing, maintaining and distributing soil survey information for privately owned lands in the United States. A soil map in a soil survey is a representation of soil patterns in a landscape. Soil maps for STATSGO are compiled by generalizing more detailed (SSURGO) soil survey maps.

SSURGO: Soil Survey Geographic Database

Source: Department of Agriculture, Natural Resources Conservation Service (NRCS)

Telephone: 800-672-5559

SSURGO is the most detailed level of mapping done by the Natural Resources Conservation Service, mapping scales generally range from 1:12,000 to 1:63,360. Field mapping methods using national standards are used to construct the soil maps in the Soil Survey Geographic (SSURGO) database. SSURGO digitizing duplicates the original soil survey maps. This level of mapping is designed for use by landowners, townships and county natural resource planning and management.

PHYSICAL SETTING SOURCE RECORDS SEARCHED

LOCAL / REGIONAL WATER AGENCY RECORDS

FEDERAL WATER WELLS

PWS: Public Water Systems

Source: EPA/Office of Drinking Water

Telephone: 202-564-3750

Public Water System data from the Federal Reporting Data System. A PWS is any water system which provides water to at least 25 people for at least 60 days annually. PWSs provide water from wells, rivers and other sources.

PWS ENF: Public Water Systems Violation and Enforcement Data

Source: EPA/Office of Drinking Water

Telephone: 202-564-3750

Violation and Enforcement data for Public Water Systems from the Safe Drinking Water Information System (SDWIS) after August 1995. Prior to August 1995, the data came from the Federal Reporting Data System (FRDS).

USGS Water Wells: USGS National Water Inventory System (NWIS)

This database contains descriptive information on sites where the USGS collects or has collected data on surface water and/or groundwater. The groundwater data includes information on wells, springs, and other sources of groundwater.

STATE RECORDS

Water Well Database

Source: Department of Water Resources

Telephone: 916-651-9648

California Drinking Water Quality Database Source: Department of Public Health

Telephone: 916-324-2319

The database includes all drinking water compliance and special studies monitoring for the state of California since 1984. It consists of over 3,200,000 individual analyses along with well and water system information.

OTHER STATE DATABASE INFORMATION

California Oil and Gas Well Locations Source: Department of Conservation

Telephone: 916-323-1779

Oil and Gas well locations in the state.

California Earthquake Fault Lines

Source: California Division of Mines and Geology

The fault lines displayed on EDR's Topographic map are digitized quaternary fault lines prepared in 1975 by the United State Geological Survey. Additional information (also from 1975) regarding activity at specific fault lines comes from California's Preliminary Fault Activity Map prepared by the California Division of Mines and Geology.

RADON

State Database: CA Radon

Source: Department of Public Health

Telephone: 916-210-8558 Radon Database for California

Area Radon Information

Source: USGS

Telephone: 703-356-4020

The National Radon Database has been developed by the U.S. Environmental Protection Agency

(USEPA) and is a compilation of the EPA/State Residential Radon Survey and the National Residential Radon Survey. The study covers the years 1986 - 1992. Where necessary data has been supplemented by information collected at

private sources such as universities and research institutions.

PHYSICAL SETTING SOURCE RECORDS SEARCHED

EPA Radon Zones Source: EPA

Telephone: 703-356-4020

Sections 307 & 309 of IRAA directed EPA to list and identify areas of U.S. with the potential for elevated indoor

radon levels.

OTHER

Airport Landing Facilities: Private and public use landing facilities

Source: Federal Aviation Administration, 800-457-6656

Epicenters: World earthquake epicenters, Richter 5 or greater

Source: Department of Commerce, National Oceanic and Atmospheric Administration

California Earthquake Fault Lines: The fault lines displayed on EDR's Topographic map are digitized quaternary fault lines, prepared in 1975 by the United State Geological Survey. Additional information (also from 1975) regarding activity at specific fault lines comes from California's Preliminary Fault Activity Map prepared by the California Division of Mines and Geology.

STREET AND ADDRESS INFORMATION

© 2015 TomTom North America, Inc. All rights reserved. This material is proprietary and the subject of copyright protection and other intellectual property rights owned by or licensed to Tele Atlas North America, Inc. The use of this material is subject to the terms of a license agreement. You will be held liable for any unauthorized copying or disclosure of this material.

6-Acre Site SW Corner of Highway 79 and Newport Road Winchester, CA 92596

Inquiry Number: 5583793.3

March 07, 2019

Certified Sanborn® Map Report



6 Armstrong Road, 4th floor Shelton, CT 06484 Toll Free: 800.352.0050 www.edrnet.com

Certified Sanborn® Map Report

03/07/19

Site Name: Client Name:

6-Acre Site Petra Geotechnical Inc
SW Corner of Highway 79 and 3186 Airway Avenue, Suite K
Winchester, CA 92596 Costa Mesa, CA 92626
EDR Inquiry # 5583793.3 Contact: Jon Cain



The Sanborn Library has been searched by EDR and maps covering the target property location as provided by Petra Geotechnical Inc were identified for the years listed below. The Sanborn Library is the largest, most complete collection of fire insurance maps. The collection includes maps from Sanborn, Bromley, Perris & Browne, Hopkins, Barlow, and others. Only Environmental Data Resources Inc. (EDR) is authorized to grant rights for commercial reproduction of maps by the Sanborn Library LLC, the copyright holder for the collection. Results can be authenticated by visiting www.edrnet.com/sanborn.

The Sanborn Library is continually enhanced with newly identified map archives. This report accesses all maps in the collection as of the day this report was generated.

Certified Sanborn Results:

Certification # EB3A-462C-98E3

PO# 19-142

Project 6-Acre Site

UNMAPPED PROPERTY

This report certifies that the complete holdings of the Sanborn Library, LLC collection have been searched based on client supplied target property information, and fire insurance maps covering the target property were not found.



Sanborn® Library search results

Certification #: EB3A-462C-98E3

The Sanborn Library includes more than 1.2 million fire insurance maps from Sanborn, Bromley, Perris & Browne, Hopkins, Barlow and others which track historical property usage in approximately 12,000 American cities and towns. Collections searched:

✓ Library of Congress

University Publications of America

▼ EDR Private Collection

The Sanborn Library LLC Since 1866™

Limited Permission To Make Copies

Petra Geotechnical Inc (the client) is permitted to make up to FIVE photocopies of this Sanborn Map transmittal and each fire insurance map accompanying this report solely for the limited use of its customer. No one other than the client is authorized to make copies. Upon request made directly to an EDR Account Executive, the client may be permitted to make a limited number of additional photocopies. This permission is conditioned upon compliance by the client, its customer and their agents with EDR's copyright policy; a copy of which is available upon request.

Disclaimer - Copyright and Trademark Notice

This Report contains certain information obtained from a variety of public and other sources reasonably available to Environmental Data Resources, Inc. It cannot be concluded from this Report that coverage information for the target and surrounding properties does not exist from other sources. NO WARRANTY EXPRESSED OR IMPLIED, IS MADE WHATSOEVER IN CONNECTION WITH THIS REPORT. ENVIRONMENTAL DATA RESOURCES, INC. SPECIFICALLY DISCLAIMS THE MAKING OF ANY SUCH WARRANTIES, INCLUDING WITHOUT LIMITATION, MERCHANTABILITY OR FITNESS FOR A PARTICULAR USE OR PURPOSE. ALL RISK IS ASSUMED BY THE USER. IN NO EVENT SHALL ENVIRONMENTAL DATA RESOURCES, INC. BE LIABLE TO ANYONE, WHETHER ARISING OUT OF ERRORS OR OMISSIONS, NEGLIGENCE, ACCIDENT OR ANY OTHER CAUSE, FOR ANY LOSS OF DAMAGE, INCLUDING, WITHOUT LIMITATION, SPECIAL, INCIDENTAL, CONSEQUENTIAL, OR EXEMPLARY DAMAGES. ANY LIABILITY ON THE PART OF ENVIRONMENTAL DATA RESOURCES, INC. IS STRICTLY LIMITED TO A REFUND OF THE AMOUNT PAID FOR THIS REPORT. Purchaser accepts this Report "AS IS". Any analyses, estimates, ratings, environmental risk levels or risk codes provided in this Report are provided for illustrative purposes only, and are not intended to provide, nor should they be interpreted as providing any facts regarding, or prediction or forecast of, any environmental risk for any property. Only a Phase I Environmental Site Assessment performed by an environmental professional can provide information regarding the environmental risk for any property. Additionally, the information provided in this Report is not to be construed as legal advice.

Copyright 2019 by Environmental Data Resources, Inc. All rights reserved. Reproduction in any media or format, in whole or in part, of any report or map of Environmental Data Resources, Inc., or its affiliates, is prohibited without prior written permission.

EDR and its logos (including Sanborn and Sanborn Map) are trademarks of Environmental Data Resources, Inc. or its affiliates. All other trademarks used herein are the property of their respective owners.

page 2

6-Acre Site SW Corner of Highway 79 and Newport Road Winchester, CA 92596

Inquiry Number: 5583793.4

March 07, 2019

EDR Historical Topo Map Report

with QuadMatch™



EDR Historical Topo Map Report

03/07/19

Site Name: Client Name:

6-Acre Site SW Corner of Highway 79 and Winchester, CA 92596

EDR Inquiry # 5583793.4

Petra Geotechnical Inc 3186 Airway Avenue, Suite K Costa Mesa, CA 92626 Contact: Jon Cain



EDR Topographic Map Library has been searched by EDR and maps covering the target property location as provided by Petra Geotechnical Inc were identified for the years listed below. EDR's Historical Topo Map Report is designed to assist professionals in evaluating potential liability on a target property resulting from past activities. EDRs Historical Topo Map Report includes a search of a collection of public and private color historical topographic maps, dating back to the late 1800s.

Search Results:		Coordinates:	Coordinates:		
P.O.#	19-142	Latitude:	33.684122 33° 41' 3" North		
Project:	6-Acre Site	Longitude:	-117.084984 -117° 5' 6" West		
		UTM Zone:	Zone 11 North		
		UTM X Meters: UTM Y Meters:	492122.98		
			3727136.19		
		Elevation:	1517.31' above sea level		

Maps Provided:

2012

1979

1973

1953

1947

1943

1942 1901

Disclaimer - Copyright and Trademark Notice

This Report contains certain information obtained from a variety of public and other sources reasonably available to Environmental Data Resources, Inc. It cannot be concluded from this Report that coverage information for the target and surrounding properties does not exist from other sources. NO WARRANTY EXPRESSED OR IMPLIED, IS MADE WHATSOEVER IN CONNECTION WITH THIS REPORT. ENVIRONMENTAL DATA RESOURCES, INC. SPECIFICALLY DISCLAIMS THE MAKING OF ANY SUCH WARRANTIES, INCLUDING WITHOUT LIMITATION, MERCHANTABILITY OR FITNESS FOR A PARTICULAR USE OR PURPOSE. ALL RISK IS ASSUMED BY THE USER. IN NO EVENT SHALL ENVIRONMENTAL DATA RESOURCES, INC. BE LIABLE TO ANYONE, WHETHER ARISING OUT OF ERRORS OR OMISSIONS, NEGLIGENCE, ACCIDENT OR ANY OTHER CAUSE, FOR ANY LOSS OF DAMAGE, INCLUDING, WITHOUT LIMITATION, SPECIAL, INCIDENTAL, CONSEQUENTIAL, OR EXEMPLARY DAMAGES. ANY LIABILITY ON THE PART OF ENVIRONMENTAL DATA RESOURCES, INC. IS STRICTLY LIMITED TO A REFUND OF THE AMOUNT PAID FOR THIS REPORT. Purchaser accepts this Report "AS IS". Any analyses, estimates, ratings, environmental risk levels or risk codes provided in this Report are provided for illustrative purposes only, and are not intended to provide, nor should they be interpreted as providing any facts regarding, or prediction or forecast of, any environmental risk for any property. Only a Phase I Environmental Site Assessment performed by an environmental professional can provide information regarding the environmental risk for any property. Additionally, the information provided in this Report is not to be construed as legal advice.

Copyright 2019 by Environmental Data Resources, Inc. All rights reserved. Reproduction in any media or format, in whole or in part, of any report or map of Environmental Data Resources, Inc., or its affiliates, is prohibited without prior written permission.

EDR and its logos (including Sanborn and Sanborn Map) are trademarks of Environmental Data Resources, Inc. or its affiliates. All other trademarks used herein are the property of their respective owners.

Topo Sheet Key

This EDR Topo Map Report is based upon the following USGS topographic map sheets.

2012 Source Sheets



Winchester 2012 7.5-minute, 24000

1979 Source Sheets



Winchester 1979 7.5-minute, 24000 Aerial Photo Revised 1976

1973 Source Sheets



Winchester 1973 7.5-minute, 24000 Aerial Photo Revised 1973

1953 Source Sheets



Winchester 1953 7.5-minute, 24000 Aerial Photo Revised 1951

Topo Sheet Key

This EDR Topo Map Report is based upon the following USGS topographic map sheets.

1947 Source Sheets



MURRIETA 1947 15-minute, 50000

1943 Source Sheets



Murrieta 1943 15-minute, 62500 Aerial Photo Revised 1939

1942 Source Sheets

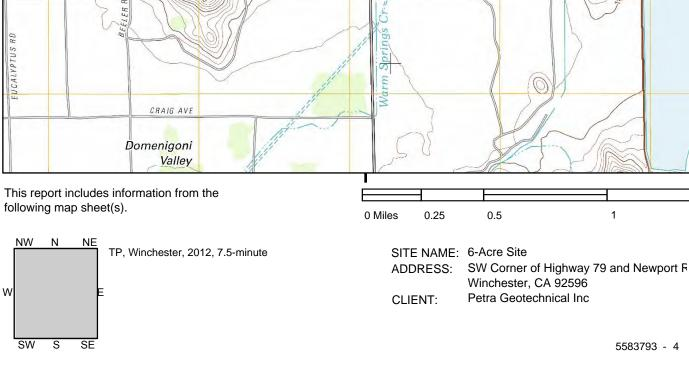


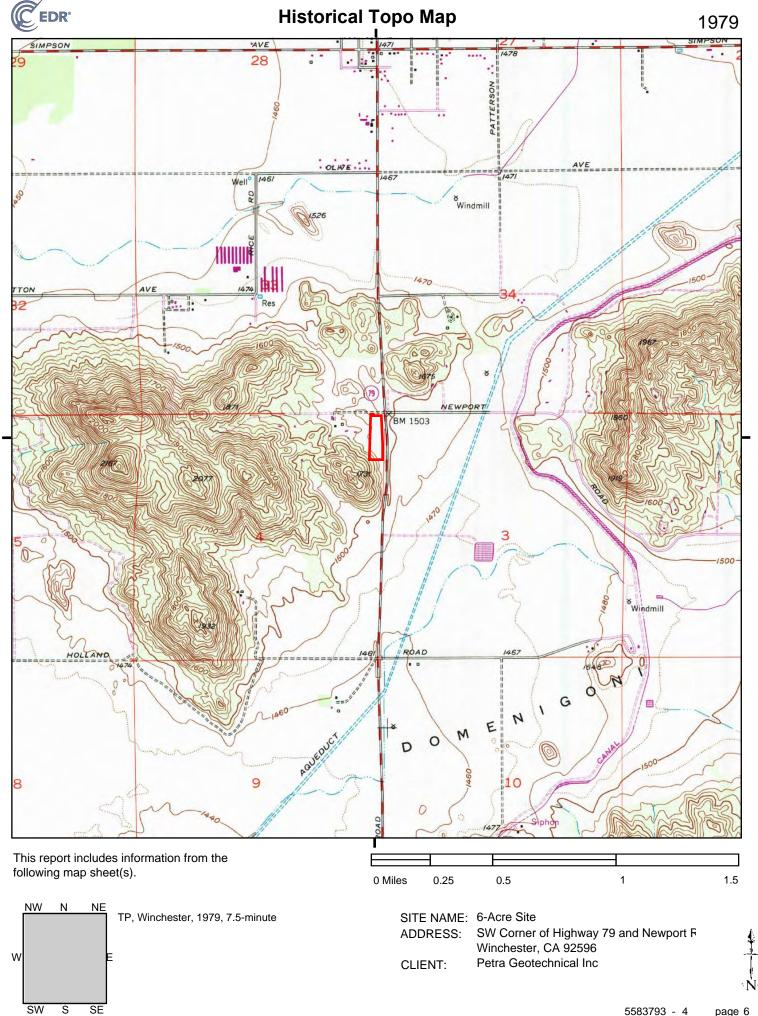
Murrieta 1942 15-minute, 62500 Aerial Photo Revised 1939

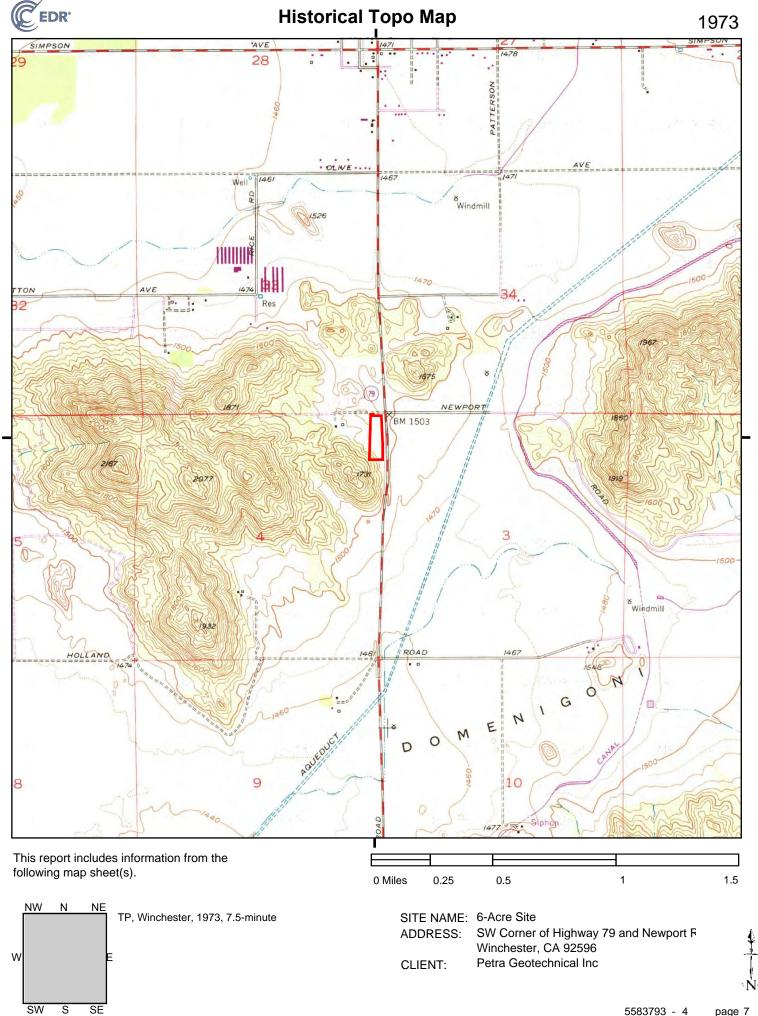
1901 Source Sheets

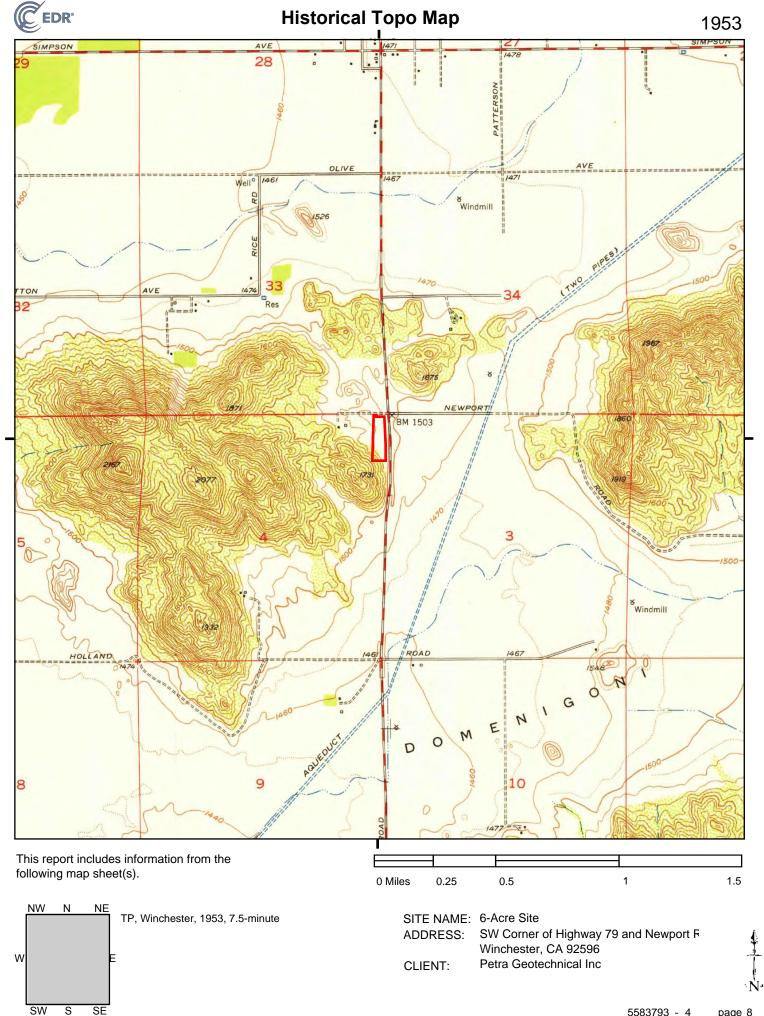


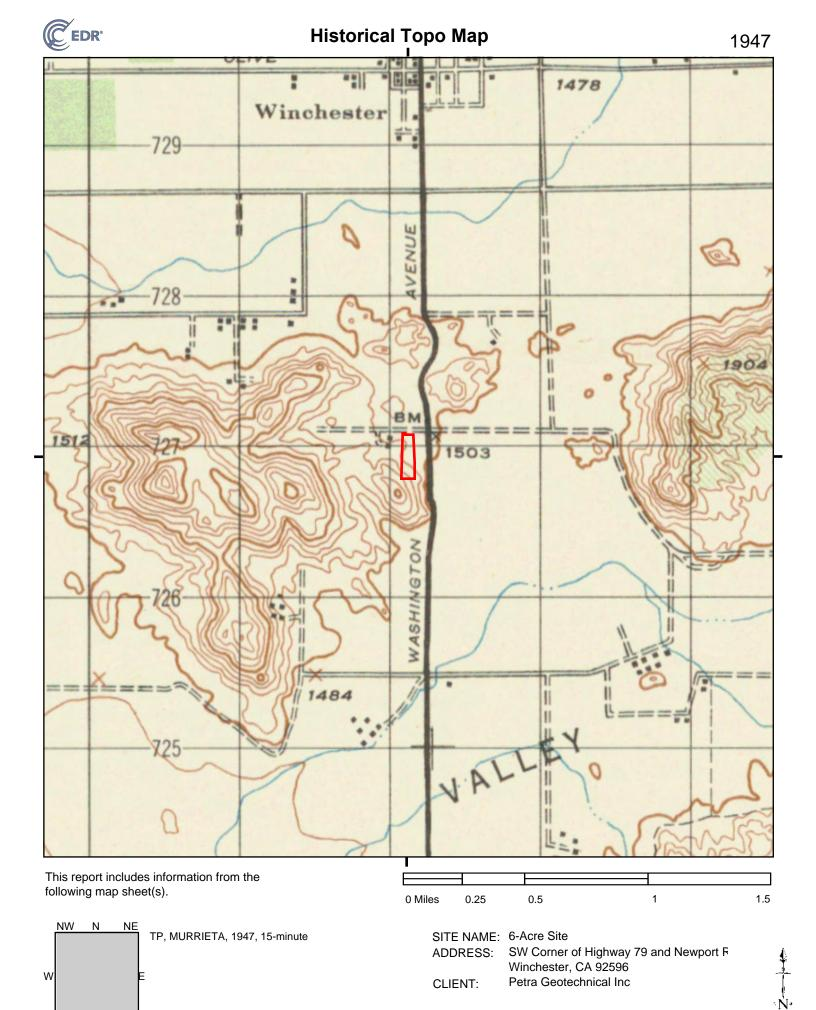
Elsinore 1901 30-minute, 125000





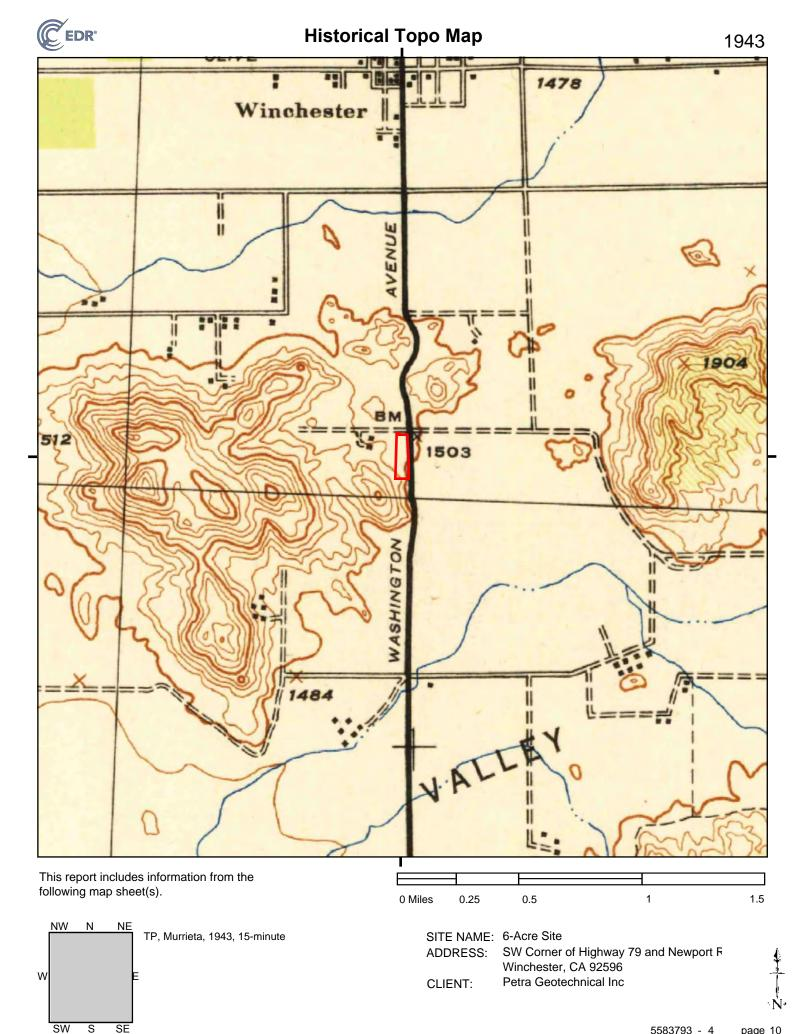


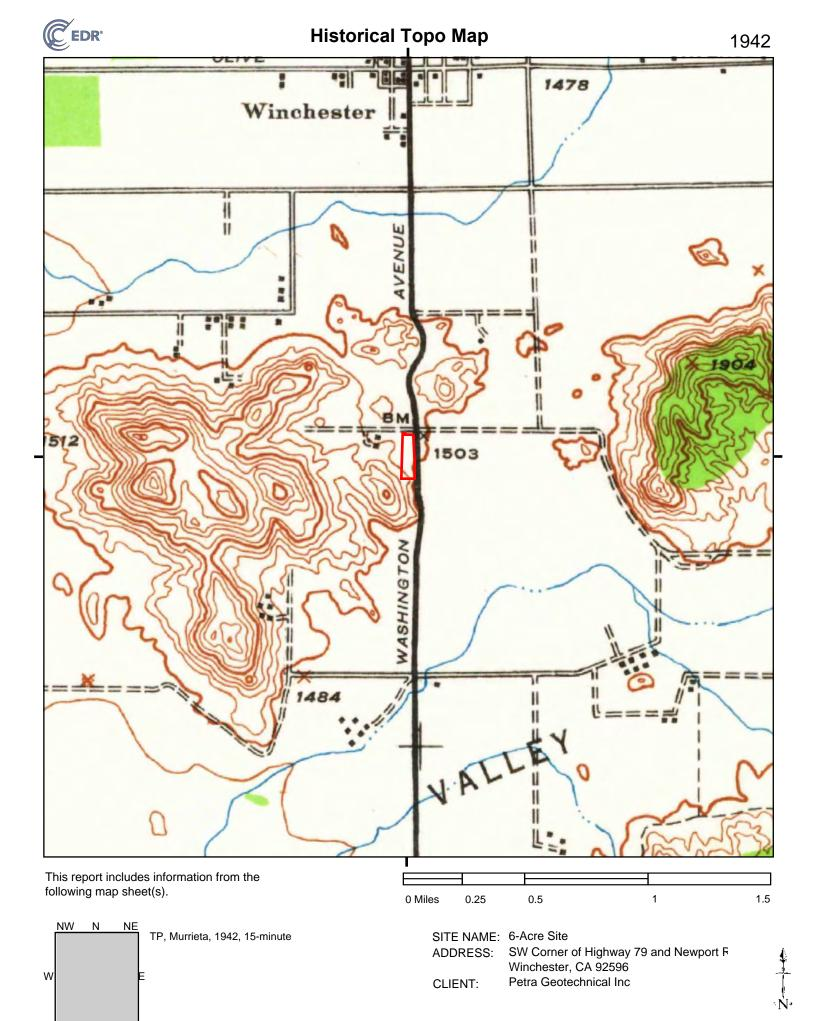




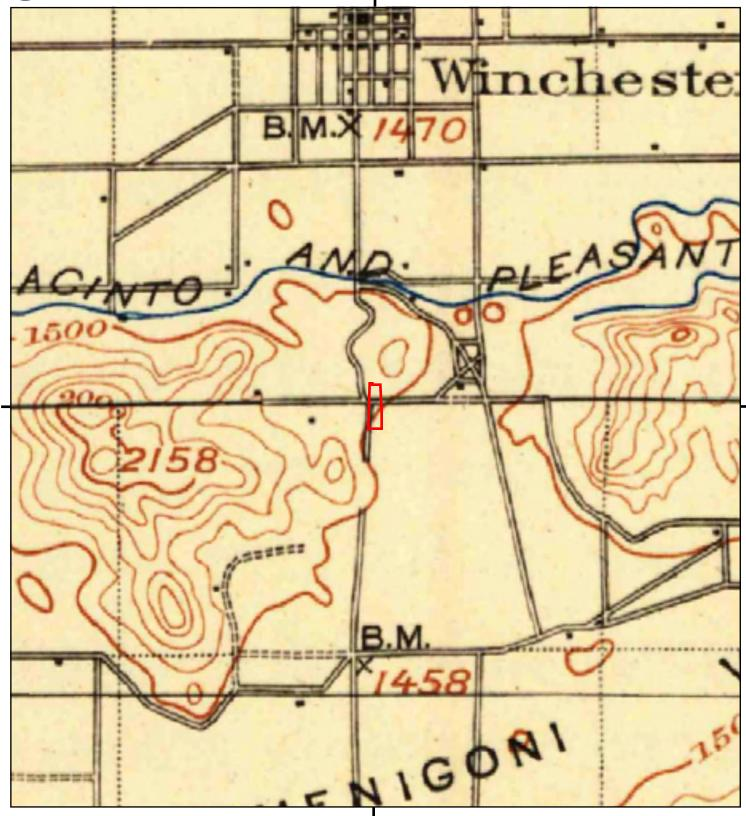
SW

S

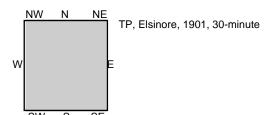




SW



This report includes information from the following map sheet(s).



SITE NAME: 6-Acre Site

0.25

0 Miles

ADDRESS: SW Corner of Highway 79 and Newport F

Winchester, CA 92596

CLIENT: Petra Geotechnical Inc

0.5



1.5

6-Acre Site

SW Corner of Highway 79 and Newport Road Winchester, CA 92596

Inquiry Number: 5583793.5

March 11, 2019

The EDR-City Directory Image Report



TABLE OF CONTENTS

SECTION

Executive Summary

Findings

City Directory Images

Thank you for your business.Please contact EDR at 1-800-352-0050 with any questions or comments.

Disclaimer - Copyright and Trademark Notice

This Report contains certain information obtained from a variety of public and other sources reasonably available to Environmental Data Resources, Inc. It cannot be concluded from this Report that coverage information for the target and surrounding properties does not exist from other sources. NO WARRANTY EXPRESSED OR IMPLIED, IS MADE WHATSOEVER IN CONNECTION WITH THIS REPORT. ENVIRONMENTAL DATA RESOURCES, INC. SPECIFICALLY DISCLAIMS THE MAKING OF ANY SUCH WARRANTIES, INCLUDING WITHOUT LIMITATION, MERCHANTABILITY OR FITNESS FOR A PARTICULAR USE OR PURPOSE. ALL RISK IS ASSUMED BY THE USER. IN NO EVENT SHALL ENVIRONMENTAL DATA RESOURCES, INC. BE LIABLE TO ANYONE, WHETHER ARISING OUT OF ERRORS OR OMISSIONS, NEGLIGENCE, ACCIDENT OR ANY OTHER CAUSE, FOR ANY LOSS OR DAMAGE, INCLUDING. WITHOUT LIMITATION, SPECIAL, INCIDENTAL, CONSEQUENTIAL, OR EXEMPLARY DAMAGES. ANY LIABILITY ON THE PART OF ENVIRONMENTAL DATA RESOURCES, INC. IS STRICTLY LIMITED TO A REFUND OF THE AMOUNT PAID FOR THIS REPORT. Purchaser accepts this Report "AS IS". Any analyses, estimates, ratings, environmental risk levels or risk codes provided in this Report are provided for illustrative purposes only, and are not intended to provide, nor should they be interpreted as providing any facts regarding, or prediction orforecast of, any environmental risk for any property. Only a Phase I Environmental Site Assessment performed by an environmental professional can provide information regarding the environmental risk for any property. Additionally, the information provided in this Report is not to be construed as legal advice.

Copyright 2017 by Environmental Data Resources, Inc. All rights reserved. Reproduction in any media or format, in whole or in part, of any report or map of Environmental Data Resources, Inc. or its affiliates is prohibited without prior written permission.

EDR and its logos (including Sanborn and Sanborn Map) are trademarks of Environmental Data Resources, Inc. or its affiliates. All other trademarks used herein are the property of their respective owners.

EXECUTIVE SUMMARY

DESCRIPTION

Environmental Data Resources, Inc.'s (EDR) City Directory Report is a screening tool designed to assist environmental professionals in evaluating potential liability on a target property resulting from past activities. EDR's City Directory Report includes a search of available city directory data at 5 year intervals.

RECORD SOURCES

EDR's Digital Archive combines historical directory listings from sources such as Cole Information and Dun & Bradstreet. These standard sources of property information complement and enhance each other to provide a more comprehensive report.

EDR is licensed to reproduce certain City Directory works by the copyright holders of those works. The purchaser of this EDR City Directory Report may include it in report(s) delivered to a customer. Reproduction of City Directories without permission of the publisher or licensed vendor may be a violation of copyright.



RESEARCH SUMMARY

The following research sources were consulted in the preparation of this report. A check mark indicates where information was identified in the source and provided in this report.

<u>Year</u>	Target Street	Cross Street	<u>Source</u>
2014			EDR Digital Archive
2010			EDR Digital Archive
2005	\square		EDR Digital Archive
2000			EDR Digital Archive
1995	\square		EDR Digital Archive
			Haines Criss-Cross Directory
1992	\square		EDR Digital Archive
1985			Haines Criss-Cross Directory
1980	\square		Haines Criss-Cross Directory
1975			Haines Criss-Cross Directory

FINDINGS

TARGET PROPERTY STREET

SW Corner of Highway 79 and Newport Road Winchester, CA 92596

ive
ive
ive
ive
ss Directory
ive
ss Directory
oss Directory
oss Directory
oss Directory
oss Directory
ive
ss Directory
oss Directory
oss Directory
o o i i i i

5583793-5 Page 2

FINDINGS

CROSS STREETS

No Cross Streets Identified

5583793-5 Page 3



Target Street Cross Street Source

→ EDR Digital Archive

NEWPORT RD 2014

32595 OCCUPANT UNKNOWN, 32655 GIARDINA, JARROD 32775 PEREZ, GIL 32901 OCCUPANT UNKNOWN,

Target Street	Cross Street	<u>Source</u>
✓	-	EDR Digital Archive

30093	VANHORN, WAYNE A

NEWPORT RD 2010

32595 LEHEW, ELAINE A 32775 PEREZ, RAMON G 32901 NARES, TORI

	WINTO TEXT NO 201	
30093 30163	WESSELINK, LEO F	
30193	RAMIREZ, ROSA	

NEWPORT RD 2005

32595 LEHEW, ELAINE A 32655 GIARDINA, JARROD 32775 GIL, RAMON G

30163	VAN HORNS MACHINE WORKS VANHORN, WAYNE A WESSELINK, LEO F
30193	RAMIREZ, ROSA

32655 32775	RUSTIN, TERRY E PEREZ, RAMON G

		VAN HORNS MACHINE WORKS VANHORN, WAYNE RAMIREZ, ROSA
001	00	

Target Street

Cross Street

<u>Source</u>

- Haines Criss-Cross Directory

	VPORT RD 9259 ICHESTER	,,,	
	WEALTH CODE 2.8		
32550		926-4921	6
32655		00	
32775	The state of the s	926-9469	-
	MEZA Jesus	926-5100	3
	VARGAS Hilda	926-2649	
	VARGAS Rafael	926-2649	+5
32855	OVERBY Janine J	926-2841	6
32901	XXXX	00	
33280	SEIBERT Chris	926-3851	+5
33580	XXXX	00	
33600	MACLEISH Karen	926-1465	- 6
3000	MACLEISH Robt G	926-3312	
33640	SHOWALTER BILL K	926-4061	0
33720	*RODEMOYERS ORNAMNTL	926-8502	+5
33752	XXXX	00	
34190	XXXX	00	
34240	XXXX	00	
34300	DARLING Joyce	926-2104	
	DARLING Richard	926-2104	
34688	*EMBLY RANCH	926-2211	1
34744	XXXX	00	
34950	*H&C POULTRY RANCH	926-2789	2
35900	CASTILLO Celso	926-5307	3
	3 BUS 20 RES	4 NEW	

30093	VAN HORNS MACHINE WORKS

32775	FRANCO, LOUISA
2225	LOPEZ, MANUEL
32855	OVERBY, JANINE J

30093	SANCHEZ, JUAN VAN HORNS MACHINE WORKS VANHORN, WAYNE
	NUNEZ, S RAMIREZ, ROSA

Target Street

Cross Street

<u>Source</u>

Haines Criss-Cross Directory

	CHESTER	
32595	LOH EDW	926-9537 +5
32855	MILLER B J	926-2841 (
	RANCHO DEBOJANA	926-2841
33280	LEGRANDE RAY	926-3241 8
33350	EAKIN JAS O	926-3746 0
33580A	SHAFFER KENNETH	926-4107 1
33600	MACLEISH ROBT G	926-3312 9
33640	WEBB ROBT	926-9791 +5
33752	GUNTER K GEN CONTR	926-1644+5
	GUNTER KENNETH	926-3892 0
	HUSS JOSEPHINE	926-3063 0
34080	MACMILLAN WM	926-3823 0
34150	SOUDANI HANI	926-4393 +5
34190	KURLICK MICHAEL	926-2147 9
34240	LABENNE LARRY J	926-3847 2
34300	DARLING RICHARD	926-2104 1
34360	XXXX	00
34688	HIDDEN VALLEY FARMS	926-2211 4
34744	BRYAN DANL	926-9447 +5
34950	HAC POULTRY RANCH	926-2789 2
35900	ABALOS LUZ Y	926-1027 +5
	4 BUS 17 RES	6 NEW




Target Street

Cross Street

<u>Source</u>

Haines Criss-Cross Directory



Target Street

Cross Street

<u>Source</u>

Haines Criss-Cross Directory

NEWPO	HIRD	92396 CONT.
33280	LEGRANDE RAY	926-3241 8
33350	EAKIN JAS O	926-3746+0
33580A	SHAFFER KENNETH	926-2033+0
33600	MACLEISH ROBT G	926-3312 9
33640	WEBB ROBT	926-2784+0
33752	CORONADO ANTHONY R	926-3010+0
	GUNTER KENNETH	926-3892+0
	HUSS BERT	926-3063+0
34080	MACMILLAN WM	926-3823+0
34150	SIMONS GEO WM	926-1201 7
34190	KURLICK MICHAEL	926-2147 9
34240	LABENNE LARRY J	928-3847+0
34360	CRAVEN JOHN D	926-3563 9
35900	HERNANDEZ MARSELINA	926-2018+0
NO #*	HIDDEN VALLEY FARMS	926-2211 5
	4 BUS 15 RES	12 NEW

<u>Target Street</u> <u>Cross Street</u> <u>Source</u>

✓ - Haines Criss-Cross Directory

WINCHESTER RD 1980




5583793.5 Page: A17

Target Street

Cross Street

<u>Source</u>

Haines Criss-Cross Directory




Target Street

Cross Street

<u>Source</u>

Haines Criss-Cross Directory



<u>Source</u>

Haines Criss-Cross Directory

WINC	HESTER	RD 92396	WINCHESTER
28275	ANZA A	G CHEM INC	926-2619 4
28314	WINCHE	STER INN	926-9958
28316	LARKIN	VINCENT J	R 926-1011
28349		JOHN K	926-2369 4
28401	TOBIN	M C	926-1048
28453	XXXX		00
28481	BIDART	A	926-2384
28532	XXXX		00
285354	STEVEN	S MKT	926-1682
28599	DORAN	JESS E	926-1995
28604	HELMAN	JAS R	926-2746+5
33890	DASHNE	R C TRUCKI	NG 926-2172
NO #4	DAIRY		CTS926-1415 4
	5 B	US 8 RE	

6-Acre Site

SW Corner of Highway 79 and Newport Road Winchester, CA 92596

Inquiry Number: 5583793.6

March 11, 2019

The EDR Property Tax Map Report



EDR Property Tax Map Report

Environmental Data Resources, Inc.'s EDR Property Tax Map Report is designed to assist environmental professionals in evaluating potential environmental conditions on a target property by understanding property boundaries and other characteristics. The report includes a search of available property tax maps, which include information on boundaries for the target property and neighboring properties, addresses, parcel identification numbers, as well as other data typically used in property location and identification.

Thank you for your business.

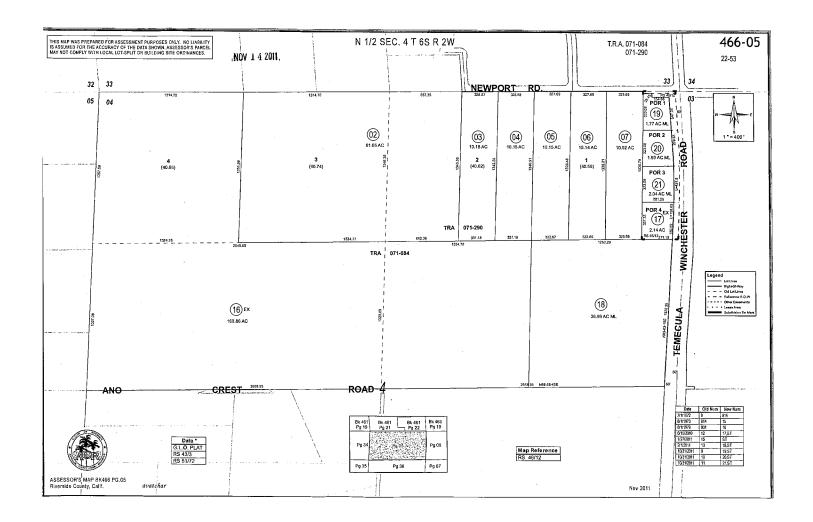
Please contact EDR at 1-800-352-0050 with any questions or comments.

Disclaimer - Copyright and Trademark Notice

This Report contains certain information obtained from a variety of public and other sources reasonably available to Environmental Data Resources, Inc. It cannot be concluded from this Report that coverage information for the target and surrounding properties does not exist from other sources. NO WARRANTY EXPRESSED OR IMPLIED, IS MADE WHATSOEVER IN CONNECTION WITH THIS REPORT. ENVIRONMENTAL DATA RESOURCES, INC. SPECIFICALLY DISCLAIMS THE MAKING OF ANY SUCH WARRANTIES, INCLUDING WITHOUT LIMITATION, MERCHANTABILITY OR FITNESS FOR A PARTICULAR USE OR PURPOSE. ALL RISK IS ASSUMED BY THE USER. IN NO EVENT SHALL ENVIRONMENTAL DATA RESOURCES, INC. BE LIABLE TO ANYONE, WHETHER ARISING OUT OF ERRORS OR OMISSIONS, NEGLIGENCE, ACCIDENT OR ANY OTHER CAUSE, FOR ANY LOSS OR DAMAGE, INCLUDING, WITHOUT LIMITATION, SPECIAL, INCIDENTAL, CONSEQUENTIAL, OR EXEMPLARY DAMAGES. ANY LIABILITY ON THE PART OF ENVIRONMENTAL DATA RESOURCES, INC. IS STRICTLY LIMITED TO A REFUND OF THE AMOUNT PAID FOR THIS REPORT. Purchaser accepts this Report "AS IS". Any analyses, estimates, ratings, environmental risk levels or risk codes provided in this Report are provided for illustrative purposes only, and are not intended to provide, nor should they be interpreted as providing any facts regarding, or prediction orforecast of, any environmental risk for any property. Only a Phase I Environmental Site Assessment performed by an environmental professional can provide information regarding the environmental risk for any property. Additionally, the information provided in this Report is not to be construed as legal advice.

Copyright 2017 by Environmental Data Resources, Inc. All rights reserved. Reproduction in any media or format, in whole or in part, of any report or map of Environmental Data Resources, Inc. or its affiliates is prohibited without prior written permission.

EDR and its logos (including Sanborn and Sanborn Map) are trademarks of Environmental Data Resources, Inc. or its affiliates. All other trademarks used herein are the property of their respective owners.



6-Acre Site

SW Corner of Highway 79 and Newport Road Winchester, CA 92596

Inquiry Number: 5583793.7

March 08, 2019

EDR Environmental Lien and AUL Search



EDR Environmental Lien and AUL Search

The EDR Environmental Lien and AUL Search Report provides results from a search of available current land title records for environmental cleanup liens and other activity and use limitations, such as engineering controls and institutional controls.

A network of professional, trained researchers, following established procedures, uses client supplied address information to:

- · search for parcel information and/or legal description;
- search for ownership information;
- research official land title documents recorded at jurisdictional agencies such as recorders' offices, registries of deeds, county clerks' offices, etc.;
- access a copy of the deed;
- search for environmental encumbering instrument(s) associated with the deed;
- provide a copy of any environmental encumbrance(s) based upon a review of key words in the instrument(s) (title, parties involved, and description); and
- provide a copy of the deed or cite documents reviewed.

Thank you for your business.

Please contact EDR at 1-800-352-0050 with any questions or comments.

Disclaimer - Copyright and Trademark Notice

This Report contains certain information obtained from a variety of public and other sources reasonably available to Environmental Data Resources, Inc. It cannot be concluded from this Report that coverage information for the target and surrounding properties does not exist from other sources. NO WARRANTY EXPRESSED OR IMPLIED, IS MADE WHATSOEVER IN CONNECTION WITH THIS REPORT. ENVIRONMENTAL DATA RESOURCES, INC. SPECIFICALLY DISCLAIMS THE MAKING OF ANY SUCH WARRANTIES, INCLUDING WITHOUT LIMITATION, MERCHANTABILITY OR FITNESS FOR A PARTICULAR USE OR PURPOSE. ALL RISK IS ASSUMED BY THE USER. IN NO EVENT SHALL ENVIRONMENTAL DATA RESOURCES, INC. BE LIABLE TO ANYONE, WHETHER ARISING OUT OF ERRORS OR OMISSIONS, NEGLIGENCE, ACCIDENT OR ANY OTHER CAUSE, FOR ANY LOSS OR DAMAGE, INCLUDING, WITHOUT LIMITATION, SPECIAL, INCIDENTAL, CONSEQUENTIAL, OR EXEMPLARY DAMAGES. ANY LIABILITY ON THE PART OF ENVIRONMENTAL DATA RESOURCES, INC. IS STRICTLY LIMITED TO A REFUND OF THE AMOUNT PAID FOR THIS REPORT. Purchaser accepts this Report "AS IS". Any analyses, estimates, ratings, environmental risk levels or risk codes provided in this Report are provided for illustrative purposes only, and are not intended to provide, nor should they be interpreted as providing any facts regarding, or prediction orforecast of, any environmental risk for any property. Only a Phase I Environmental Site Assessment performed by an environmental professional can provide information regarding the environmental risk for any property. Additionally, the information provided in this Report is not to be construed as legal advice.

Copyright 2017 by Environmental Data Resources, Inc. All rights reserved. Reproduction in any media or format, in whole or in part, of any report or map of Environmental Data Resources, Inc. or its affiliates is prohibited without prior written permission.

EDR and its logos (including Sanborn and Sanborn Map) are trademarks of Environmental Data Resources, Inc. or its affiliates. All other trademarks used herein are the property of their respective owners.

EDR Environmental Lien and AUL Search

TARGET PROPERTY INFORMATION

ADDRESS

SW Corner of Highway 79 and Newport Road 6-Acre Site Winchester, CA 92596

ENVIRONMENTAL LIEN									
Environmental Lien:	Found	Not Found	×						
OTHER ACTIVITY AND USE LIMITATIONS (AULs)									
AULs:	Found	Not Found	×						

RESEARCH SOURCE

Source 1:

Riverside Recorder Riverside, CA

PROPERTY INFORMATION

Deed 1:

Type of Deed: deed

Title is vested in: CAS Development LLC

Title received from: Wayne A & Katherine G Van Horn

Deed Dated 4/6/2006

Deed Recorded: 6/16/2006

Book: NA
Page: na
Volume: na
Instrument: na
Docket: NA


Land Record Comments:
Miscellaneous Comments:

Legal Description: See Exhibit

Legal Current Owner: CAS Development LLC

Parcel # / Property Identifier: 466-050-020

Comments: See Exhibit



RECORDING REQUESTED BY:

TransUnion Title & Escrow of California, Inc.

ORDER NO.: M53116976-24 ESCROW NO.: 25060434-LJ

AND WHEN RECORDED MAIL TO:

BY: Christine A. Snyder, manager CAS DEVELOPMENT, LLC 15 Camelpoint Drive Laguna, Beach, CA 92631

M5316976-24

A.P.N. 466-050-009-8 and 010

DOC # 2006-0438097 06/16/2006 08:00A Fee:26.00 Page 1 of 4 Doc T Tax Paid Recorded in Official Records County of Riverside Larry W. Ward

Assessor. County Clerk & Recorder

М	s	U	PAGE	SIZE	DA	PCOR	NOCOR	SMF _	MISC.
	1		_/					,	M
A	R	L			COPY	LONG	REFUND	NCHG	EXAM

GRANT DEED

UNDERSIGNED GRANTOR(S) DECLARE(S) that documentary transfer tax is \$2,697.75 (County) \$.00 (City)

(X) computed on full value of property conveyed, or

) computed on full value less liens or encumbrances remaining at time of sale

(X) Unincorporated Area

FOR A VALUABLE CONSIDERATION, receipt of which is hereby acknowledged, Wayne A. Van Horn and Katherine G. Van Horn, husband and wife

hereby GRANT(S) to CAS Ventures, LLC, a Limited Liability Company

Development

the following described real property in the Unincorporated Area, County of Riverside, State of California:

Parcels 1 and 2 as shown by Map on file in Book 46 page 12 of Records of Survey, Riverside County Records

and commonly known as: 30093 Winchester Road, Winchester, CA 92596

Dated: ~April 6, 2006

A Notary Public

personally appeared personally known to me (proved to me on the basis of satisfactory evidence) to be the person(s) whose name(s) is/are subscribed to the within instrument and acknowledged to me that he/she/they executed the same in his/her/their authorized capacity(ies), and that by his/her/their signature(s) on the instrument the person(s) or the entity upon behalf of which the person(s) acted, executed the instrument.

WITNESS my Mand and official seal

Signature

LINDA JONES COMM, #1511408 tary Public-California RIVERSIDE COUNTY Comm. Exp. Sept 4, 2008

(This area for official notary seal)

TRANSUNION TITLE & ESCROW OF CALIFORNIA, INC.

Order Number: M5316976-24

Exhibit "A"

PARCELS 1 AND 2 IN THE COUNTY OF RIVERSIDE, STATE OF CALIFORNIA, AS SHOWN BY MAP ON FILE IN BOOK 46, PAGE 12 OF RECORDS OF SURVEY, RIVERSIDE COUNTY RECORDS.

Government Code 27361.7

I Certify Under Penalty of Perjury That The Notary Seal On The Document To Which This Statement Is Attached Reads As Follows:
Name of Notary: Linda Jones
Commission No: 1511408
Date Commission Expires: Sept 4,08
County: LIVERIDE
Ву:
10 11 ma

CERTIFICATION

Under the provisions of Government Code 27361.7 I certify under the penalty of perjury that the following is a true copy of illegible wording found in the attached document.

(Print or Type the page number(s) and Wording below):

" See Attached Document For Clarity "

Wayne A Van Horn and Katherine G Van Horn

DATE:

SIGNATURE:

6-Acre Site

SW Corner of Highway 79 and Newport Road Winchester, CA 92596

Inquiry Number: 5583793.8

March 08, 2019

EDR Building Permit Report

Target Property and Adjoining Properties



TABLE OF CONTENTS

SECTION

Glossary

About This Report
Executive Summary
Findings

Thank you for your business.Please contact EDR at 1-800-352-0050 with any questions or comments.

Disclaimer - Copyright and Trademark Notice

This Report contains certain information obtained from a variety of public and other sources reasonably available to Environmental Data Resources, Inc. It cannot be concluded from this Report that coverage information for the target and surrounding properties does not exist from other sources. NO WARRANTY EXPRESSED OR IMPLIED, IS MADE WHATSOEVER IN CONNECTION WITH THIS REPORT. ENVIRONMENTAL DATA RESO URCES, INC. SPECIFICALLY DISCLAIMS THE MAKING OF ANY SUCH WARRANTIES, INCLUDING WITHOUT LIM ITATION, MERCHANTABILITY OR FITNESS FOR A PARTICULAR USE OR PURPOSE. ALL RISK IS ASSUMED BY THE USER. IN NO EVENT SHALL ENVIRONMENTAL DATA RESOURCES, INC. BE LIABLE TO ANYONE, WHETHER AR ISING OUT OF ERRORS OR OMISSIONS, NEGLIGENCE, ACCIDENT OR ANY OTHER CAUSE, FOR ANY LOSS O R DAMAGE, INCLUDING, WITHOUT LIMITATION, SPECIAL, INCIDENTAL, CONSEQUENTIAL, OR EXEMPLA RY DAMAGES. ANY LIABILITY ON THE PART OF ENVIRONMENTAL DATA RESOURCES, INC. IS STRICTLY LIMITED TO A REFUND OF THE AMOUNT PAID FOR THIS REPORT. Purchaser accepts this Report "AS IS". Any analyses, estimates, ra tings, environmental risk levels or risk codes provided in this Report are provided for illu strative purposes only, and are not intended to provide, nor should they be interpreted as providing any facts regarding, or pr ediction orforecast of, any environmental risk for any property. Only a Phase I Environmental Site Assessment performed by an environmental professional can provide information regarding the environmental risk for any property. Add itionally, the information provided in this Report is not to be construed as legal advice.

Copyright 2017 by Environmental Data Resources, Inc. All rights reserved. Reproduction in any media or format, in whole or in part, of any report or map of Environmental Data Resources, Inc. or its affiliates is prohibited without prior written permission.

EDR and its logos (including Sanborn and Sanborn Map) are trademarks of Environmental Data Resources, Inc. or its affiliates. All other trademarks used herein are the property of their respective owners.

EDR BUILDING PERMIT REPORT

About This Report

The EDR Building Permit Report provides a practical and efficient method to search building department records for indications of environmental conditions. Generated via a search of municipal building permit records gathered from more than 1,600 cities nationwide, this report will assist you in meeting the search requirements of EPA's Standards and Practices for All Appropriate Inquiries (40 CFR Part 312), the ASTM Standard Practice for Environmental Site Assessments (E 1527-13), or custom requirements developed for the evaluation of environmental risk associated with a parcel of real estate.

Building permit data can be used to identify current and/or former operations and structures/features of environmental concern. The data can provide information on a target property and adjoining properties such as the presence of underground storage tanks, pump islands, sumps, drywells, etc., as well as information regarding water, sewer, natural gas, electrical connection dates, and current/former septic tanks.

ASTM and EPA Requirements

ASTM E 1527-13 lists building department records as a "standard historical source," as detailed in § 8.3.4.7: "Building Department Records - The term building department records means those records of the local government in which the property is located indicating permission of the local government to construct, alter, or demolish improvements on the property." ASTM also states that "Uses in the area surrounding the property shall be identified in the report, but this task is required only to the extent that this information is revealed in the course of researching the property itself."

EPA's Standards and Practices for All Appropriate Inquires (AAI) states: "§312.24: Reviews of historical sources of information. (a) Historical documents and records must be reviewed for the purposes of achieving the objectives and performance factors of §312.20(e) and (f). Historical documents and records may include, but are not limited to, aerial photographs, fire insurance maps, building department records, chain of title documents, and land use records."

Methodology

EDR has developed the EDR Building Permit Report through our partnership with BuildFax, the nation's largest repository of building department records. BuildFax collects, updates, and manages building department records from local municipal governments. The database now includes 30 million permits, on more than 10 million properties across 1,600 cities in the United States.

The EDR Building Permit Report comprises local municipal building permit records, gathered directly from local jurisdictions, including both target property and adjoining properties. Years of coverage vary by municipality. Data reported includes (where available): date of permit, permit type, permit number, status, valuation, contractor company, contractor name, and description.

Incoming permit data is checked at seven stages in a regimented quality control process, from initial data source interview, to data preparation, through final auditing. To ensure the building department is accurate, each of the seven quality control stages contains, on average, 15 additional quality checks, resulting in a process of approximately 105 quality control "touch points."

For more information about the EDR Building Permit Report, please contact your EDR Account Executive at (800) 352-0050.





EXECUTIVE SUMMARY: SEARCH DOCUMENTATION

A search of building department records was conducted by Environmental Data Resources, Inc (EDR) on behalf of Petra Geotechnical Inc on Mar 08, 2019.

TARGET PROPERTY

SW Corner of Highway 79 and Newport Road Winchester, CA 92596

SEARCH METHODS

EDR searches available lists for both the Target Property and Surrounding Properties.

RESEARCH SUMMARY

Building permits identified: YES

The following research sources were consulted in the preparation of this report. An "X" indicates where information was identified in the source and provided in this report.

Riverside County

<u>Year</u>	<u>Source</u>	<u>TP</u>	<u>Adjoining</u>
2017	Riverside County, Building and Safety		
2016	Riverside County, Building and Safety		
2015	Riverside County, Building and Safety		
2014	Riverside County, Building and Safety		
2013	Riverside County, Building and Safety		
2012	Riverside County, Building and Safety		Χ
2011	Riverside County, Building and Safety		
2010	Riverside County, Building and Safety		
2009	Riverside County, Building and Safety		
2008	Riverside County, Building and Safety		
2007	Riverside County, Building and Safety		
2006	Riverside County, Building and Safety		
2005	Riverside County, Building and Safety		
2004	Riverside County, Building and Safety		
2003	Riverside County, Building and Safety		
2002	Riverside County, Building and Safety		
2001	Riverside County, Building and Safety		
2000	Riverside County, Building and Safety		
1999	Riverside County, Building and Safety		
1998	Riverside County, Building and Safety		
1997	Riverside County, Building and Safety		
1996	Riverside County, Building and Safety		
1995	Riverside County, Building and Safety		
1994	Riverside County, Building and Safety		
1993	Riverside County, Building and Safety		
1992	Riverside County, Building and Safety		
1991	Riverside County, Building and Safety		Χ
1990	Riverside County, Building and Safety		Х

EXECUTIVE SUMMARY: SEARCH DOCUMENTATION

1989 Riverside County, Building and Safety	
1988 Riverside County, Building and Safety	
1987 Riverside County, Building and Safety	
1986 Riverside County, Building and Safety	
1985 Riverside County, Building and Safety X	
1984 Riverside County, Building and Safety	
1983 Riverside County, Building and Safety	
1982 Riverside County, Building and Safety	
1981 Riverside County, Building and Safety	
1980 Riverside County, Building and Safety	
1979 Riverside County, Building and Safety X	
1978 Riverside County, Building and Safety	
1977 Riverside County, Building and Safety	
1976 Riverside County, Building and Safety	
1975 Riverside County, Building and Safety	
1974 Riverside County, Building and Safety	
1973 Riverside County, Building and Safety	
1972 Riverside County, Building and Safety	
1971 Riverside County, Building and Safety	
1970 Riverside County, Building and Safety	
1969 Riverside County, Building and Safety	
1968 Riverside County, Building and Safety	
1967 Riverside County, Building and Safety	
1966 Riverside County, Building and Safety	
1965 Riverside County, Building and Safety	
1964 Riverside County, Building and Safety	
1963 Riverside County, Building and Safety	

Name: JurisdictionName

Years: Years Source: Source Phone: Phone

BUILDING DEPARTMENT RECORDS SEARCHED

Name: Riverside County

Years: 1963-2017
Source: Riverside County, Building and Safety, WINCHESTER, CA

Phone: (951) 955-6742

TARGET PROPERTY FINDINGS

TARGET PROPERTY DETAIL

SW Corner of Highway 79 and Newport Road Winchester, CA 92596

No Permits Found

ADJOINING PROPERTY DETAIL

The following Adjoining Property addresses were researched for this report. Detailed findings are provided for each address.

NEWPORT RD

32901 NEWPORT RD

Date: 2012-09-24
Permit Type: BGR

Description: ENGINEERED FILL-HWY 79 WIDENING PROJECT

Permit Description: Grading Permit

Work Class:

Proposed Use: GRADING: GOLF CRSE/FLOOD ETC

Permit Number: BGR120080 Status: ISSUED Valuation: \$0.00

Contractor Company: Contractor Name:

Date: 2012-09-24 Permit Type: BMP

Description: CONST NPDES INSP-HWY 79 WIDENING PROJECT-BGR120080

Permit Description: Work Class:

Proposed Use: CONSTRUCTION NPDES

Permit Number: BMP120059 Status: ISSUED Valuation: \$0.00

Contractor Company: Contractor Name:

Date: 2012-05-09

Permit Type: **BEL**

Description: UPGRADE SERVICE TO MH 200 AMPS

Permit Description: Electrical Permit

Work Class:

Proposed Use: SERVICE UPGRADE RESIDENTIAL

Permit Number: BEL120413
Status: FINAL
Valuation: \$0.00

Contractor Company: Contractor Name:

WINCHESTER RD

30093 WINCHESTER RD

Date: 1979-04-23

Permit Type:

Description: WATER SOFTENER

Permit Description: Work Class: Proposed Use:

Permit Number: BZ362977
Status: CANCELED
Valuation: \$0.00

Contractor Company:

Contractor Name:

30193 WINCHESTER RD

Date: 1991-02-04

Permit Type: ****

Description: MH LOW PROFILE (1664 SF) CTY STD

Permit Description: HISTORICAL PERMIT

Work Class: Proposed Use:

Permit Number: 309194 Status: FINALED Valuation: \$0.00

Contractor Company: Contractor Name:

Date: 1990-07-09

Permit Type: ****

Description: AS-GRADED RES GRDG (350 CUT/FILL)

Permit Description: HISTORICAL PERMIT

Work Class:

Proposed Use: Permit Number:

Permit Number: 290083 Status: FINALED Valuation: \$0.00

Contractor Company: Contractor Name:

Date: 1990-05-09
Permit Type: NMH

Description: MH INSTALL PIERS&PADS 1664SF(267786)

Permit Description: **NEW MOBILE HOME**

Work Class: Proposed Use:

Permit Number: 283047 Status: FINALED Valuation: \$0.00

Contractor Company: Contractor Name:

Date: 1990-05-03

Permit Type: ****

Description: ELECTRIC TO WELL

Permit Description: HISTORICAL PERMIT

Work Class: Proposed Use:

Permit Number: 282873 Status: FINALED Valuation: \$0.00

Contractor Company: Contractor Name:

Date: 1990-05-01

Permit Type: ****

Description: M H SITE PREP

Permit Description: HISTORICAL PERMIT

Work Class: Proposed Use:

Permit Number: 267786 Status: FINALED Valuation: \$0.00

Contractor Company: Contractor Name:

Date: 1985-10-15

Permit Type: ****

Description: **ELECT TO WELL**

Permit Description: HISTORICAL PERMIT

Work Class: Proposed Use:

Permit Number: 116518 Status: FINALED Valuation: \$0.00

Contractor Company: Contractor Name:

GLOSSARY

General Building Department concepts

- ICC: The International Code Council. The governing body for the buildin g/development codes used by all jurisdictions who've adopted the ICC guidelines. MOST of the US has done this. Canada, Mexico, and other countries use ICC codes books and guides as well. There are a few states who have added guidelines to the ICC codes to better fit their needs. For example, California has a dded seismic retrofit requirements for most commercial structures.
- Building Department (Permitting Authority, Building Codes, Inspections Department, Building and Inspections): This is the department in a jurisdiction where an owner or contract or goes to obtain permits and inspections for building, tearing down, remodeling, adding to, re-roofing, moving or otherwise making changes to any structure, Residential or Commercial.
- Jurisdiction: This is the geographic area representing the properties over which a Permitting Authority has responsibility.
- GC: General Contractor. Usually the primary contractor hired for any R esidential or Commercial construction work.
- **Sub:** Subordinate contracting companies or subcontractors. Usually a "tr ades" contractor working for the GC. These contractors generally have an area of expertise in which the y are licensed like Plumbing, Electrical, Heating and Air systems, Gas Systems, Pools etc. (called "trades").
- Journeymen: Sub contractors who have their own personal licenses in one or mor e trades and work for different contracting companies, wherever they are needed or there is work.
- HVAC (Mechanical, Heating & Air companies): HVAC = Heating, Ventilation, and Air Conditioning.
- ELEC (Electrical, TempPole, TPole, TPower, Temporary Power, Panel, AMP Change, Power Release):
 Electrical permits can be pulled for many reasons. The most common reason is to increase the AMPs of
 power in an electrical power panel. This requires a permit in almo st every jurisdiction. Other commons reason
 for Electrical permits is to insert a temporary power pole at a ne w construction site. Construction requires
 electricity, and in a new development, power has yet to be run to the lot. The temporary power pole is usually
 the very first permit pulled for new development. The power is rel eased to the home owner when construction
 is complete and this sometimes takes the form of a Power Release p ermit or inspection.
- "Pull" a permit: To obtain and pay for a building permit.
- CBO: Chief Building Official
- Planning Department: The department in the development process where the building /stru ctural plans are reviewed for their completeness and compliance with building codes
- **Zoning Department:** The department in the development process where the site plans are reviewed for their compliance with the regulations associated with the zoning district in which they are situated.
- Zoning District: A pre-determined geographic boundary within a jurisdiction where certain types of structures are permitted / prohibited. Examples are Residential structure, Co mmercial/Retail structures, Industrial/Manufacturing structures etc. Each zoning district has regulations associated with it like the sizes of the lots, the density of the structures on the lots, the number of parking spaces required for certain types of structures on the lots etc.
- PIN (TMS, GIS ID, Parcel#): Property Identification Number and Tax Map System number.
- State Card (Business license): A license card issued to a contractor to conduct business.
- Building Inspector (Inspector): The inspector is a building department employee that inspects building construction for compliance to codes.
- C.O.: Certificate of Occupancy. This is the end of the construction proc ess and designates that the owners now have permission to occupy a structure after its building is complete. Sometimes also referred to as a Certificate of Compliance.

GLOSSARY

Permit Content Definitions

- Permit Number: The alphanumerical designation assigned to a permit for tracking within the building department system. Sometimes the permit number gives clues to its role, e.g. a "PL" prefix may designate a plumbing permit.
- Description: A field on the permit form that allows the building d epartment to give a brief description of the work being done. More often than not, this is the most important field for EP's to find clues to the prior use(s) of the property.
- Permit Type: Generally a brief designation of the type of job bein g done. For example BLDG-RES, BLDG-COM, ELEC, MECH etc.

Sample Building Permit Data

Date: Nov 09, 2000 Permit Type: Bldg -

New Permit Number: 101000000405 Status: Valuation: \$1,000,000.00 Contractor Company: OWNER-BUILDER

Contractor Name:

Description: New one store retail (SAV-ON) with drive-thru pharmacy. Certificate of Occupancy.

6-Acre Site

SW Corner of Highway 79 and Newport Road Winchester, CA 92596

Inquiry Number: 5583793.11

March 08, 2019

The EDR Aerial Photo Decade Package



EDR Aerial Photo Decade Package

03/08/19

Site Name: Client Name:

6-Acre Site SW Corner of Highway 79 and Winchester, CA 92596 EDR Inquiry # 5583793.11 Petra Geotechnical Inc 3186 Airway Avenue, Suite K Costa Mesa, CA 92626 Contact: Jon Cain



Environmental Data Resources, Inc. (EDR) Aerial Photo Decade Package is a screening tool designed to assist environmental professionals in evaluating potential liability on a target property resulting from past activities. EDR's professional researchers provide digitally reproduced historical aerial photographs, and when available, provide one photo per decade.

Search Results:

<u>Year</u>	<u>Scale</u>	<u>Details</u>	Source
2016	1"=500'	Flight Year: 2016	USDA/NAIP
2012	1"=500'	Flight Year: 2012	USDA/NAIP
2009	1"=500'	Flight Year: 2009	USDA/NAIP
2006	1"=500'	Flight Year: 2006	USDA/NAIP
2002	1"=500'	Acquisition Date: May 22, 2002	USGS/DOQQ
1996	1"=500'	Flight Date: September 30, 1996	USGS
1989	1"=500'	Flight Date: August 15, 1989	USDA
1985	1"=500'	Flight Date: February 24, 1985	USDA
1978	1"=500'	Flight Date: September 20, 1978	USDA
1967	1"=500'	Flight Date: May 09, 1967	USDA
1961	1"=500'	Flight Date: July 08, 1961	USDA
1953	1"=500'	Flight Date: October 20, 1953	USDA
1949	1"=500'	Flight Date: May 23, 1949	USDA
1938	1"=500'	Flight Date: June 14, 1938	USDA


When delivered electronically by EDR, the aerial photo images included with this report are for ONE TIME USE ONLY. Further reproduction of these aerial photo images is prohibited without permission from EDR. For more information contact your EDR Account Executive.

Disclaimer - Copyright and Trademark Notice

This Report contains certain information obtained from a variety of public and other sources reasonably available to Environmental Data Resources, Inc. It cannot be concluded from this Report that coverage information for the target and surrounding properties does not exist from other sources. NO WARRANTY EXPRESSED OR IMPLIED, IS MADE WHATSOEVER IN CONNECTION WITH THIS REPORT. ENVIRONMENTAL DATA RESOURCES, INC. SPECIFICALLY DISCLAIMS THE MAKING OF ANY SUCH WARRANTIES, INCLUDING WITHOUT LIMITATION, MERCHANTABILITY OR FITNESS FOR A PARTICULAR USE OR PURPOSE. ALL RISK IS ASSUMED BY THE USER. IN NO EVENT SHALL ENVIRONMENTAL DATA RESOURCES, INC. BE LIABLE TO ANYONE, WHETHER ARISING OUT OF ERRORS OR OMISSIONS, NEGLIGENCE, ACCIDENT OR ANY OTHER CAUSE, FOR ANY LOSS OF DAMAGE, INCLUDING, WITHOUT LIMITATION, SPECIAL, INCIDENTAL, CONSEQUENTIAL, OR EXEMPLARY DAMAGES. ANY LIABILITY ON THE PART OF ENVIRONMENTAL DATA RESOURCES, INC. IS STRICTLY LIMITED TO A REFUND OF THE AMOUNT PAID FOR THIS REPORT. Purchaser accepts this Report "AS IS". Any analyses, estimates, ratings, environmental risk levels or risk codes provided in this Report are provided for illustrative purposes only, and are not intended to provide, nor should they be interpreted as providing any facts regarding, or prediction or forecast of, any environmental risk for any property. Only a Phase I Environmental Site Assessment performed by an environmental professional can provide information regarding the environmental risk for any property. Additionally, the information provided in this Report is not to be construed as legal advice.

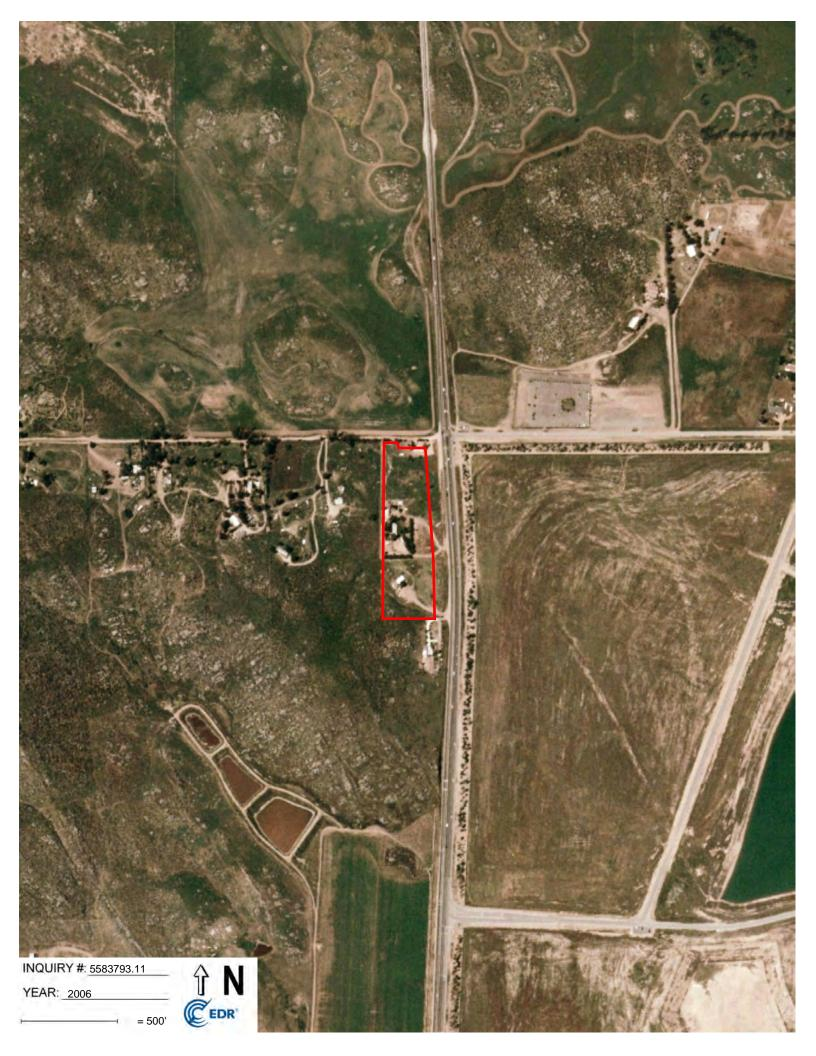
Copyright 2019 by Environmental Data Resources, Inc. All rights reserved. Reproduction in any media or format, in whole or in part, of any report or map of Environmental Data Resources, Inc., or its affiliates, is prohibited without prior written permission.

EDR and its logos (including Sanborn and Sanborn Map) are trademarks of Environmental Data Resources, Inc. or its affiliates. All other trademarks used herein are the property of their respective owners.



















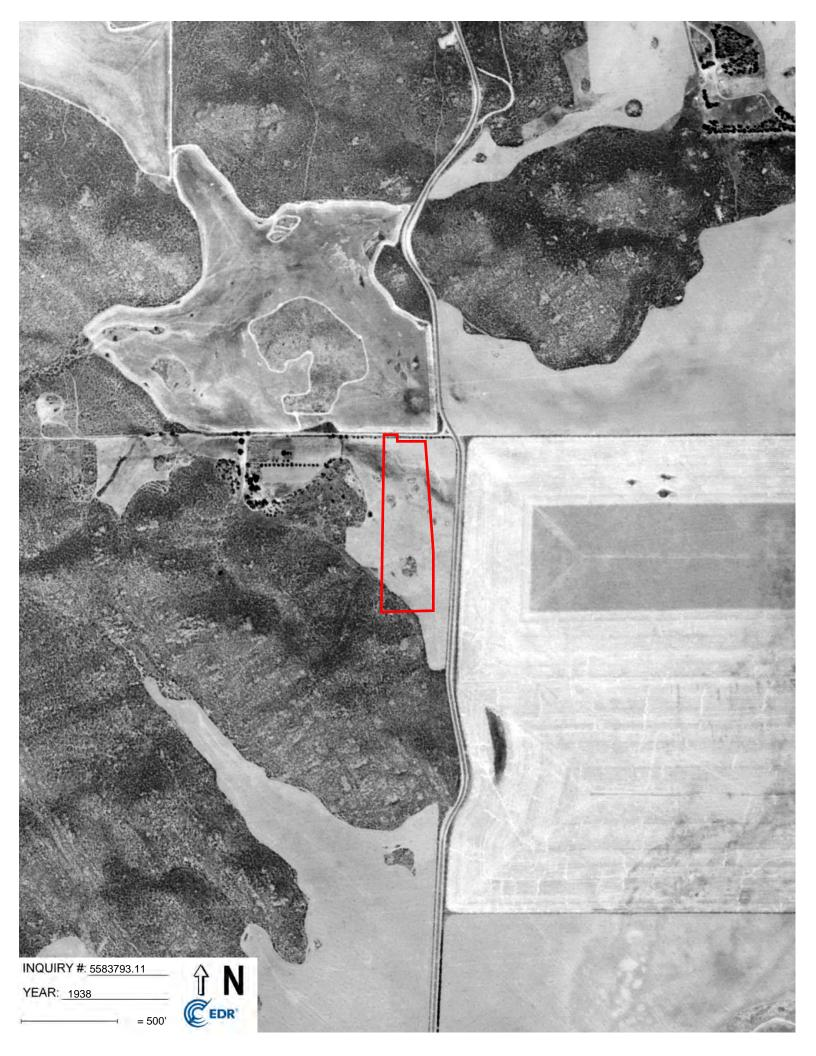












APPENDIX D

INTERVIEWS



APPENDIX E

RESUMES





ENGINEERS + GEOLOGISTS + ENVIRONMENTAL SCIENTISTS

JONATHAN CAIN

MR. JONATHAN CAIN
Title: Senior Project Geologist

EDUCATION

BS, Geology, Radford University, Radford, Virginia

Mr. Cain has been in the field of Engineering G eology since 1984. As a project manager he has supervised field personnel and coor dinated outside services for im plementing geologic and geotechnical investigations for num erous new and/or forensic (distress) site evaluations. His projects have included geotechnical evaluations of hillside and flatland sites, landslide and fault evaluations along with evaluation of damages caused by consolidation or expansive soil conditions and moisture emissions through concrete slabs. Mr. Cain has also managed and conducted numerous environmental projects with special emphasis on Phase I Environmental Site Assessments and Phase II Soil and Groundwater Assessments for vacant, residential and commercial properties.

SELECT PROJECT EXPERIENCE

Environmental Investigations

- Phase I and Limited Phase II investigation, Marc h 2012, KB Ho mes, Hollywood Beverly Christian Church, Hollywood
- Phase I and Phase II Investigation, January 2012, Meridian Land Development, Casa Blanca Ranch, Yucaipa
- Limited Phase II near-surface soil investigation, District, Newcomb Academy, Long Beach
 September 2011, Long Beach Unifi ed School
- Limited Phase II near-surface soil investigation, District, Roosevelt Elementary School, Long Beach
- Phase I site assessment, July 2011, Castle & Cooke, Lake Elsinore Outlet Mall, Lake Elsinore
- Phase I site assessment, November 2010, Carlsbad Volvo Dealership, Carlsbad
- Phase I site assessment, August 2010; TRS Consultants, Shadow Run Project, Pauma Valley
- Phase I site assessment and report preparation, August 2010; Ryland Homes, Alberhill Ranch Project, City of Lake Elsinore
- Phase I site assessment and report preparation, August 2010; KB Home, Paradiso Project, Indio
- Phase I site assessment, July 2010; Meritage Homes, Rancho 23 Project, Rancho Cucamonga
- Limited Phase II site assessment, July 2010; TRS Consultants, Brisa Del Mar Project, Bonsall

Forensic Distress Investigations

- Big Rock Mesa Landslide, Malibu
- Via Allegre Landslide, San Clemente
- Leighton Street Landslide, Oahu, Hawaii
- Temple Hills Landslide, Laguna Beach
- Crown Cove Landslide, Laguna Beach
- Avenida de Santiago Landslide, Anaheim Hills





ENGINEERS + GEOLOGISTS + ENVIRONMENTAL SCIENTISTS

JONATHAN CAIN

Public Agency

Ocean Beach Bikeway Extension, City of San Diego, San Diego

Educational Facility

Extensive Fault Investigations, Mt. San Jacinto College Community College District, Menifee

Entertainment/Hospitality

 Design of Soldier-Pile Retaining Wall for Proposed Casino/Resort/Hotel, Jam ul Band of Indians, Jamul

Transportation

- Geotechnical Investigation, Mariposa Avenue Bridge and Corrine Way Bridge, Tract 22 100, KB Home Costal, Inc., Mockingbird Canyon Area, Riverside County
- Geotechnical Investigation, Nordahl Road Bridge, City of Escondido, San Diego County
- Ocean Beach Bikeway Extension, City of San Diego, San Diego County

Mass Grading

- Sweetwater Ranch Development, Classic Pacific Homes, French Valley Area, Riverside County
- Centex Hemet Development, Centex Homes, City of Hemet, Riverside County
- Bridle Creek Development, William Lyon Homes, Inc., Mockingbird Canyon Area, Riverside County
- Alicante Development, KB Home Costal, Inc., Mockingbird Canyon Area, Riverside County
- Nandina Limited Edition Estate Homes, Flatir on Land Company, Inc., Mockingbir d Canyon Area, Riverside County
- Artisan San Jacinto, Artisan Communities, City of San Jacinto, Riverside County

Residential

- Geotechnical Investigation, Approximately 9.5-Acre Site, Darling Development Group, Mockingbird Canyon Area, Riverside County
- Geotechnical Investigation, Approximately 45.6-Acre Site, Pelican Homes, Cajalco Road, Lake Mathews Area, Riverside County
- Geotechnical Investigation, Approxi mately 40. 5-Acre Site, Vista Ranch Develop ment LLC, Woodcrest Area, Riverside County
- Geotechnical Investigation, Proposed Borrow Area Adjacent Tr act 31118, Classic Pacific Homes, French Valley Area, Riverside County California
- Geotechnical Investigation, Gavalin Hills, Bake r & Baker, Lake Mathews Area, Riversid e County





ENGINEERS + GEOLOGISTS + ENVIRONMENTAL SCIENTISTS

SIAMAK JAFROUDI

DR. SIAMAK JAFROUDI President Principal-in-Charge

EDUCATION

PhD, Geotechnical Engineering, 1983, UC Davis MS, Civil Engineering, 1978, UC Davis

REGISTRATIONS

Civil Engineering, California, PE 36641 Geotechnical Engineer, California, GE 2024 Environmental Assessor, REA 01655

PROFESSIONAL SUMMARY

Dr. Jafroudi has over 34 years of professional experience in geotechnical engineering. His area of specialization is "mat erial characterization" in relation to slope stability evaluation, liquefaction analysis, pavement design, collapse potential, earth retaining structures and earthquake engineering. Dr. Jafrou di's experience encompasses the design and supervision of a multitude of soil mechanics laboratory tests and drilling programs. With a broad range of project experience, he has served as a Principal Engineer on several key projects for such clients as school, university and college districts, public agencies; transportation agencies; residential and commercial developers, as well as private sector clients.

Acquiring a doctorate degree in Geotechnical Engineering as well as a Master of Sci ence degree in Civil Engineering, Dr. Jafroudi maintains extensive work ing knowledge and ex perience with respect to these challenging fields. Dr. Jafroudi is a R egistered Geot echnical Engineer (GE), a Registered Envir onmental Assessor (REA), and is registered in Civil Engineering (PE), all in the state of California. Additionally, he is an active member of the American Society of Civil Engineers, the Earthquake Engineering Research Institute and California Geotechnical Engineering Association.

SELECTED PROJECT EXPERIENCE

Environmental Site Assessments

- KB Homes, Hollywood Beverly Christian Church, Hollywood
- Castle & Cooke, Lake Elsinore Outlet Mall, Lake Elsinore
- Covina Transit Plaza, Foothill Transit, Covina
- First Street Bridge Widening, Los Angeles County
- Overland Street Bridge Improvements, Los Angeles County
- 801 Office Tower, Mani Brothers, Los Angeles
- Harmony Grove Site Acquisition, New Urban West, San Diego County
- Site Acquisitions, County of Los Angeles Office of Education, Los Angeles
- Eleven Projects, City of Mission Viejo, Mission Viejo
- Site Acquisitions, Paramount USD, Paramount
- Site Acquisitions, Santa Ana USD, Santa Ana
- Site Acquisition, Nevis Construction, Chino Hills
- Site Acquisitions, Moreno Valley USD, Moreno Valley
- Corona Farms, Confidential Client, Corona
- Amusement Park, Confidential Client, Orange County
- Nursery Site, Confidential Client, Sylmar

