David Defanti, Director Department of Community Development



County Executive
Ann Edwards

# **Mitigated Negative Declaration**

Pursuant to Title 14, Division 6, Chapter 3, Article 6, Sections 15070 and 15071 of the California Code of Regulations and pursuant to the Procedures for Preparation and Processing of Environmental Documents adopted by the County of Sacramento pursuant to Sacramento County Ordinance No. SCC-116, the Environmental Coordinator of Sacramento County, State of California, does prepare, make, declare, publish, and cause to be filed with the County Clerk of Sacramento County, State of California, this Negative Declaration re: The Project described as follows:

Control Number: PLNP2021-00040

2. Title and Short Description of Project: Oliveto Subdivision

A **Tentative Subdivision Map** to divide approximately 9.24 gross acres into 16 single-family residential lots in the RD-2 zoning district.

A Special Development Permit to allow:

Reductions in the required minimum lot area of 20,000 net square feet for proposed Lots 5 (17,475 net square feet), 6 (19,663 net square feet), and 7 (17,732 net square feet);

16 lots to be served by a private drive; and

Fencing up to 8 feet in height located along the perimeter of the subject parcel, exceeding the maximum permitted height of 7 feet.

A **Design Review** to comply with the Countywide Design Guidelines.

- 3. Assessor's Parcel Number: Tower Development Corp
- **4. Location of Project:** The project site is located at 8572 Sunset Avenue, approximately 650 feet east of the Sunset Avenue and Kenneth Avenue intersection, in the Fair Oaks community.
- 5. Project Applicant: Tower Development Corp
- **6.** Said project will not have a significant effect on the environment for the following reasons:
  - a. It will not have the potential to degrade the quality of the environment, substantially reduce the habitat of a fish or wildlife species, cause a fish or wildlife population to drop below self-sustaining levels, threaten to eliminate a plant or animal community, reduce the number or restrict the range of a rare or endangered plant or animal or eliminate important examples of the major periods of California history or prehistory.
  - b. It will not have the potential to achieve short-term, to the disadvantage of long-term, environmental goals.
  - c. It will not have impacts, which are individually limited, but cumulatively considerable.
  - d. It will not have environmental effects, which will cause substantial adverse effects on human beings, either directly or indirectly.
- 7. As a result thereof, the preparation of an environmental impact report pursuant to the Environmental Quality Act (Division 13 of the Public Resources Code of the State of California) is not required.
- 8. The attached Initial Study has been prepared by the Sacramento County Office of Planning and Environmental Review in support of this Negative Declaration. Further information may be obtained by contacting the Office of Planning and Environmental Review at 827 Seventh Street, Room 225, Sacramento, California, 95814, or phone (916) 874-6141.

[Original Signature on File] Joelle Inman

Environmental Coordinator County of Sacramento, State of California

# COUNTY OF SACRAMENTO PLANNING AND ENVIRONMENTAL REVIEW INITIAL STUDY

## **PROJECT INFORMATION**

CONTROL NUMBER: PLNP2021-00040

NAME: Oliveto Subdivision

**LOCATION:** The project site is located at 8572 Sunset Avenue, approximately 650 feet east of the Sunset Avenue and Kenneth Avenue intersection, in the Fair Oaks community.

**ASSESSOR'S PARCEL NUMBER: 246-0080-007-0000** 

OWNER: Daniel Benvenuti, Jr.

**APPLICANT:** Tower Development Corp

9940 Business Park Drive. Suite 135

Sacramento, CA 95827

Attention: Tim Lee

## **PROJECT DESCRIPTION**

- 1. A **Tentative Subdivision Map** to divide approximately 9.24 gross acres into 16 single-family residential lots in the RD-2 zoning district.
- 2. A Special Development Permit to allow:
  - a. Reductions in the required minimum lot area of 20,000 net square feet for proposed Lots 5 (17,475 net square feet), 6 (19,663 net square feet), and 7 (17,732 net square feet);
  - b. 16 lots to be served by a private drive; and
  - c. Fencing up to 8 feet in height located along the perimeter of the subject parcel, exceeding the maximum permitted height of 7 feet.
- 3. A **Design Review** to comply with the Countywide Design Guidelines.

# **ENVIRONMENTAL SETTING**

The proposed project site is located within a suburban residential area in the northeastern portion of unincorporated Sacramento County (Plate IS-1). The proposed project site is located on the south side of Sunset Avenue, just east side of Kenneth Avenue, in the

Oliveto Subdivision

community of Fair Oaks. The subject parcel is located approximately 0.2 miles east of Miller Park. Historically, the property was a working orchard. However, according to the project applicant, the site has not been used as an orchard for over 15 years. A single-family home is located on the property along with several accessory buildings/structures that were at one-time part of the working orchard.

The property is zoned RD-2 (Residential Density 2 acres). Surrounding land uses consist of single-family residential uses. Zoning of parcels to the north, east, and west of the site are also RD-2. Parcels to the south are zoned RD-3 (Residential Density 3 acres). Miller Park, to the west of the site is zoned O (Recreation) and a neighborhood further south of the site is zoned AR-1 (Agricultural-Residential 1 acre). See Plate IS-2 and Plate IS-3 to review project location and zoning maps. The proposed project will divide the property into sixteen (16) single-family residential lots, constructed in two phases. Access to the project site will be provided by a circular private drive off of Sunset Avenue. See Plate IS-4 for the Tentative Subdivision Map and Plate IS-5 for the Conceptual Site Plan of the proposed project.

Existing access to the property is by a paved driveway off of Sunset Avenue, leading to the former orchard buildings on the property. The project site is relatively flat, ranging in elevation from 240 feet above sea level at the middle and front of the parcel to 230 feet along the parcel boundaries. Being a former orchard, the project site has over 550 trees, the majority of which are non-native trees associated with the orchard. The entire property is covered with trees, with the exception of the southeast corner portion of the property that is covered with annual grasses. A large berm runs north-south at this location.

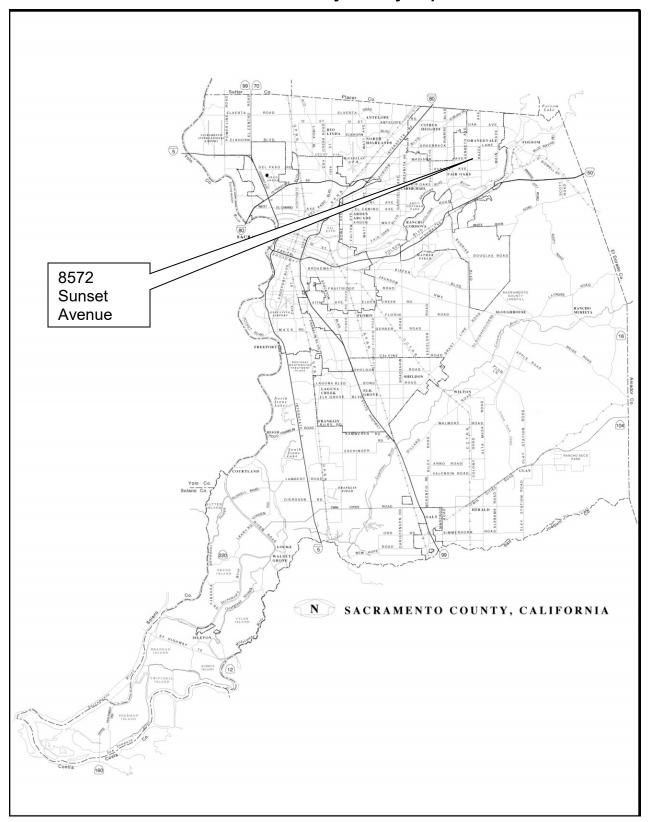


Plate IS-1: County Vicinity Map

Plate IS-2: Location Map



RD-2 ACKERMAN WAY WISON CREEK LN KENNETH AVE SUNSET AVE RD-2 0 CREEKWOOD WAY ANNETTE ENGEL WAY RD-3 HANS ENGEL WAY RANCHWOOD CT Project Site (APN 246-0080-007) AR-1 AGRICULTURAL-RESIDENTIAL - 1 ACRE O RECREATION 125 250 500 Feet **RD-2 RESIDENTIAL RD-3 RESIDENTIAL** Estl, Maxar, GeoEye, Earthstar Geographics, CNES/Airbus DS, USDA, eroGRID, IGN, and the GIS User Community

Plate IS-3: Zoning Map

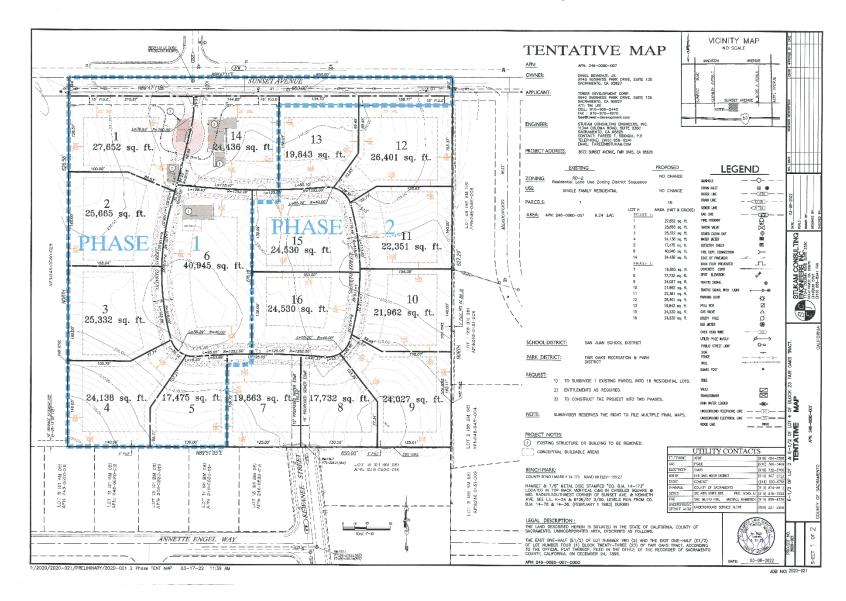


Plate IS-4: Tentative Subdivision Map

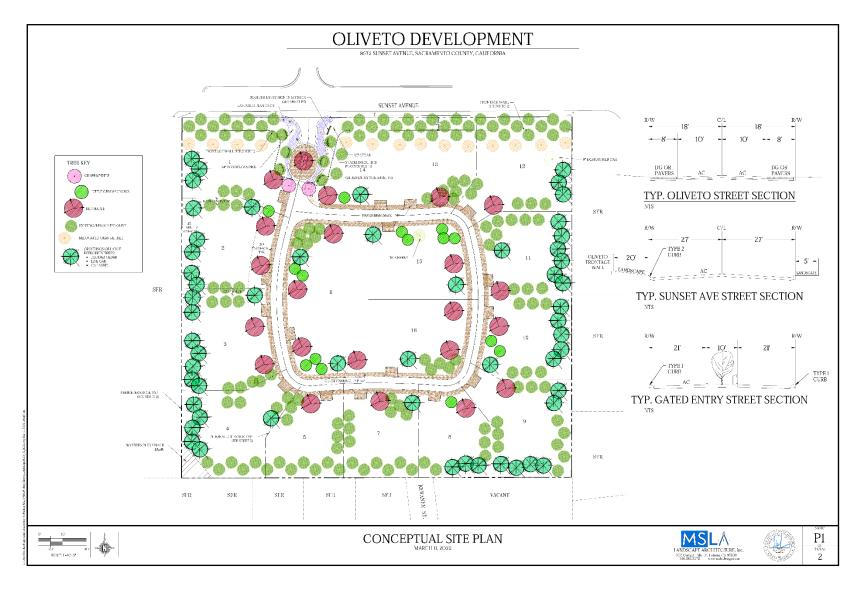


Plate IS-5: Conceptual Site Plan

## **ENVIRONMENTAL EFFECTS**

Appendix G of the California Environmental Quality Act (CEQA) provides guidance for assessing the significance of potential environmental impacts. Based on this guidance, Sacramento County has developed an Initial Study Checklist (located at the end of this report). The Checklist identifies a range of potential significant effects by topical area. The topical discussions that follow are provided only when additional analysis beyond the Checklist is warranted.

#### TRANSPORTATION/TRAFFIC

This section supplements the Initial Study Checklist by analyzing if the proposed project would:

 Conflict with or be inconsistent with CEQA Guidelines Section 15064.3, subdivision (b) – measuring transportation impacts individually or cumulatively, using a vehicles miles traveled standard established by the County.

#### VMT ANALYSIS

The passage of Senate Bill 743 (SB 743) in the Fall of 2013 led to a change in the way that transportation impacts are measured under CEQA. Starting on July 1, 2020, automobile delay and Level of Service (LOS) may no longer be used as the performance measure to determine the transportation impacts of land development projects under CEQA. Instead, an alternative metric that supports the goals of the SB 743 legislation will be required. Although there is no requirement to use any particular metric, the use of VMT has been recommended by the Governor's Office of Planning and Research. This requirement does not modify the discretion lead agencies have to develop their own methodologies or guidelines, or to analyze impacts to other components of the transportation system, such as walking, bicycling, transit, and safety. SB 743 also applies to transportation projects, although agencies were given flexibility in the determination of the performance measure for these types of projects.

The intent of SB 743 is to bring CEQA transportation analyses into closer alignment with other statewide policies regarding greenhouse gases, complete streets, and smart growth. Using VMT as a performance measure instead of LOS is intended to discourage suburban sprawl, reduce greenhouse gas emissions, and encourage the development of smart growth, complete streets, and multimodal transportation networks.

Sacramento County Department of Transportation (SacDOT) has updated the Sacramento County Transportation Analysis Guidelines to reflect the new analysis requirements. The updated guidelines can be viewed at:

https://sacdot.saccounty.net/Documents/A%20to%20Z%20Folder/Traffic%20Analysis/Transportation%20Analysis%20Guidelines%2009.10.20.pdf#search=transportation%20guidelines

SacDOT has developed screening criteria for development projects. The screening criteria for VMT thresholds of significance are summarized in Table IS-1.

**Table IS-1: Screening Criteria for CEQA Transportation Analysis** 

Туре	Screening Criteria
Small Projects	Projects generating less than 237 average daily traffic (ADT)
Local-Serving Retail <sup>1</sup>	<ul> <li>100,000 square feet of total gross floor area or less; <u>OR</u> if supported by a market study with a capture area of 3 miles or less; AND</li> <li>Local Serving: Project does not have regional-serving characteristics.</li> </ul>
Local-Serving Public Facilities/Services	<ul> <li>Transit centers</li> <li>Day care center</li> <li>Public K-12 schools</li> <li>Neighborhood park (developed or undeveloped)</li> <li>Community center</li> <li>Post offices</li> <li>Police and fire facilities</li> <li>Branch libraries</li> <li>Government offices (primarily serving customers in-person)</li> <li>Utility, communications, and similar facilities</li> <li>Water sanitation, waste management, and similar facilities</li> </ul>
Projects Near Transit Stations	<ul> <li>High-Quality Transit: Located within ½ a mile of an existing major transit stop<sup>2</sup> or an existing stop along a high-quality transit corridor<sup>3</sup>; AND</li> <li>Minimum Gross Floor Area Ratio (FAR) of 0.75 for office projects or components; AND</li> <li>Parking: Provides no more than the minimum number of parking spaces required<sup>4</sup>; AND</li> <li>Sustainable Communities Strategy (SCS): Project is not inconsistent with the adopted SCS; AND</li> <li>Affordable Housing: Does not replace affordable residential units with a smaller number of moderate- or high-income residential units; AND</li> <li>Active Transportation: Project does not negatively impact transit, bike or pedestrian infrastructure.</li> </ul>

Restricted
Affordable
Residential
Projects

- Affordability: Screening criteria only apply to the restricted affordable units; AND
- Restrictions: Units must be deed-restricted for a minimum of 55 years;
   AND
- Parking: Provides no more than the minimum number of parking spaces required4; AND
- Transit Access: Project has access to transit within a ½ mile walking distance; AND
- Active Transportation: Project does not negatively impact transit, bike or pedestrian infrastructure.

### VMT: DISCUSSION OF IMPACTS

The Department of Transportation (DOT) reviewed the proposed project to determine whether the project would require a VMT analysis. DOT staff, Gary Gasperi, prepared a Trip Generation Table (Table IS-2) comparing the existing use and zoning to the proposed use. As shown in Table IS-2, the proposed project would result in 161 new daily trips. Per the screening criteria listed in Table IS-1, because the project generates less than 237 new daily trips, a VMT analysis is not warranted. Further, the addition of 161 new daily trips does not result in a substantial increase in VMT and impacts are *less than significant*.

See Appendix A for land use types considered to be retail.

<sup>&</sup>lt;sup>2</sup> Defined in the Pub. Resources Code § 21064.3 ("Major transit stop' means a site containing an existing rail transit station, a ferry terminal served by either a bus or rail transit service, or the intersection of two or more major bus routes with a frequency of service interval of 15 minutes or less during the morning and afternoon peak commute periods").

<sup>&</sup>lt;sup>3</sup> Defined in the Pub. Resources Code § 21155 ("For purposes of this section, a high-quality transit corridor means a corridor with fixed route bus service with service intervals no longer than 15 minutes during peak commute hours").

<sup>&</sup>lt;sup>4</sup> Sacramento County Zoning Code Chapter 5: Development Standards

Table IS-2: Trip Generation Table

Condition	Zoning or Use	Source	Daily Trip Rate	Daily Trips	AM Peak Hour Trip Rate	AM Peak Trips	PM Peak Hour Trip Rate	PM Peak Trips	Data Used
Existing Use	Single Family 1 DU	ITE (210)	9.44 VTE/DU	9	0.74 VTW/DU	1	0.99 VTE/DU	1	Avg Rate
Existing Zoning	RD-2/ 18 DU	ITE (210)	9.44 VTE/DU	170	0.74 VTW/DU	13	0.99 VTE/DU	18	Avg Rate
Proposed Use	Single Family 18 DU	ITE (210)	9.44 VTE/DU	170	0.74 VTW/DU	13	0.99 VTE/DU	18	Avg Rate
Proposed Use Total				170		13		18	
Increase in Trips from Existing to Proposed Use						12		17	

#### NOTES:

VTE = Vehicle Trip Ends / DU = Dwelling Unit / kvast = per 1000 vehicles of adjacent street traffic

ITE = Institute of Transportation Engineers, Trip Generation, 10th Edition (Land Use No.)

## **AIR QUALITY**

This section supplements the Initial Study Checklist by analyzing if the proposed project would:

 Result in a cumulatively considerable net increase of any criteria pollutant for which the project region is in non-attainment under an applicable federal or state ambient air quality standard.

The proposed project site is located in the Sacramento Valley Air Basin (SVAB). The SVAB's frequent temperature inversions result in a relatively stable atmosphere that increases the potential for pollution. Within the SVAB, the Sacramento Metropolitan Air Quality Management District (SMAQMD) is responsible for ensuring that emission standards are not violated. Project related air emissions would have a significant effect if they would result in concentrations that either violate an ambient air quality standard or contribute to an existing air quality violation (Table IS-3). Moreover, SMAQMD has

established significance thresholds to determine if a proposed project's emission contribution significantly contributes to regional air quality impacts (Table IS-4).

Table IS-3: Air Quality Standards Attainment Status

Pollutant	Attainment with State Standards	Attainment with Federal Standards
Ozone	Non-Attainment (1 hour Standard¹ and 8 hour standard)	Non-Attainment, Classification = Severe -15* (8 hour³ Standards) Attainment (1 hour standard²)
Particulate Matter 10 Micron	Non-Attainment (24 hour Standard and Annual Mean)	Attainment (24 hour standard)
Particulate Matter 2.5 Micron	Attainment (Annual Standard)	Non-Attainment (24 hour Standard) and Attainment (Annual)
Carbon Monoxide	Attainment (1 hour and 8 hour Standards)	Attainment (1 hour and 8 hour Standards)
Nitrogen Dioxide	Attainment (1 hour Standard and Annual)	Unclassified/Attainment (1 hour and Annual)
Sulfur Dioxide <sup>4</sup>	Attainment (1 hour and 24 hour Standards)	Attainment/unclassifiable <sup>5</sup>
Lead	Attainment (30 Day Standard)	Attainment (3-month rolling average)
Visibility Reducing Particles	Unclassified (8 hour Standard)	No Federal Standard
Sulfates	Attainment (24 hour Standard)	No Federal Standard
Hydrogen Sulfide	Unclassified (1 hour Standard)	No Federal Standard

<sup>1.</sup> Per Health and Safety Code (HSC) § 40921.59(c), the classification is based on 1989-1001 data, and therefore does not change.

<sup>2.</sup> Air Quality meets Federal 1-hour Ozone standard (77 FR 64036). EPA revoked this standard, but some associated requirements still apply. The SMAQMD attained the standard in 2009.

<sup>3.</sup> For the 1997, 2008 and the 2015 Standard.

<sup>4.</sup> Cannot be classified

<sup>5.</sup> Designation was made as part of EPA's designations for the 2010 SO<sub>2</sub> Primary National Ambient Air Quality Standard – Round 3 Designation in December 2017

<sup>\*</sup> Designations based on information from <a href="http://www.arb.ca.gov/desig/changes.htm#reports">http://www.arb.ca.gov/desig/changes.htm#reports</a>
Source: SMAQMD. "Air Quality Pollutants and Standards". Web. Accessed: December 3, 2018. <a href="http://airquality.org/air-quality-health/air-quality-pollutants-and-standards">http://airquality-pollutants-and-standards</a>

Table IS-4: SMAQMD Significance Thresholds

	ROG¹ (lbs/day)	NO <sub>x</sub> (lbs/day)	CO (µg/m³)	PM <sub>10</sub> (lbs/day)	PM <sub>2.5</sub> (lbs/day)
Construction (short-term)	None	85	CAAQS <sup>2</sup>	80 <sup>3*</sup>	82 <sup>3*</sup>
Operational (long-term)	65	65	CAAQS	80 <sup>3*</sup>	82 <sup>3*</sup>

<sup>1.</sup> Reactive Organic Gas

#### CONSTRUCTION EMISSIONS/SHORT-TERM IMPACTS

Short-term air quality impacts are mostly due to dust ( $PM_{10}$  and  $PM_{2.5}$ ) generated by construction and development activities, and emissions from equipment and vehicle engines ( $NO_x$ ) operated during these activities. Dust generation is dependent on soil type and soil moisture, as well as the amount of total acreage actually involved in clearing, grubbing and grading activities. Clearing and earthmoving activities comprise the major source of construction dust generation, but traffic and general disturbance of the soil also contribute to the problem. Sand, lime or other fine particulate materials may be used during construction, and stored on-site. If not stored properly, such materials could become airborne during periods of high winds. The effects of construction activities include increased dust fall and locally elevated levels of suspended particulates.  $PM_{10}$  and  $PM_{2.5}$  are considered unhealthy because the particles are small enough to inhale and damage lung tissue, which can lead to respiratory problems.

# **CONSTRUCTION PARTICULATE MATTER EMISSIONS**

The SMAQMD Guide includes screening criteria for construction-related particulate matter. Projects that are 35 acres or less in size will generally not exceed the SMAQMD's construction PM<sub>10</sub> or PM<sub>2.5</sub> thresholds of significance provided that the project does not:

- Include buildings more than 4 stories tall;
- Include demolition activities;
- Include significant trenching activities;
- Have a construction schedule that is unusually compact, fast-paced, or involves more than 2 phases (i.e., grading, paving, building construction, and architectural coatings) occurring simultaneously;
- Involve cut-and-fill operations (moving earth with haul trucks and/or flattening or terracing hills); or,
- Require import or export of soil materials that will require a considerable amount of haul truck activity.

Some  $PM_{10}$  and  $PM_{2.5}$  emissions during project construction can be reduced through compliance with institutional requirements for dust abatement and erosion control. These institutional measures include the SMAQMD "District Rule 403-Fugitive Dust" and

<sup>2.</sup> California Ambient Air Quality Standards

<sup>3\*.</sup> Only applies to projects for which all feasible best available control technology (BACT) and best management practices (BMPs) have been applied. Projects that fail to apply all feasible BACT/BMPs must meet a significance threshold of 0 lbs/day.

Oliveto Subdivision

measures in the Sacramento County Code relating to land grading and erosion control [Title 16, Chapter 16.44, Section 16.44.090(K)].

The project site is less than 35 acres (9.24 gross acres) and does not involve buildings more than 4 stories tall; significant trenching activities; an unusually compact construction schedule; cut-and-fill operations; or, import or export of soil materials requiring a considerable amount of haul truck activity. A limited amount of demolition actives will occur on-site with the removal of five structures totaling in the range of 3,000 square feet. Therefore, the project falls below the SMAQMD Guide screening criteria for PM<sub>10</sub> and PM<sub>2.5</sub>. The SMAQMD Guide includes a list of Basic Construction Emissions Control Practices that should be implemented on all projects, regardless of size. Dust abatement practices are required pursuant to SMAQMD Rule 403 and California Code of Regulations, Title 13, Sections 2449(d)(3) and 2485; the SMAQMD Guide simply lays out the basic practices needed to comply. These requirements are already required by existing rules and regulations, and have also been included as mitigation.

# CONSTRUCTION OZONE PRECURSOR EMISSIONS (Nox)

The SMAQMD Guide currently provides screening criteria for construction-related ozone precursor emissions ( $NO_x$ ) similar to those which will be implemented for particulate matter. Projects that are 35 acres or less in size will generally not exceed the SMAQMD's construction  $NO_x$  thresholds of significance provided that the project does not:

- Include buildings more than 4 stories tall;
- Include demolition activities;
- Include significant trenching activities;
- Have a construction schedule that is unusually compact, fast-paced, or involves more than 2 phases (i.e., grading, paving, building construction, and architectural coatings) occurring simultaneously;
- Involve cut-and-fill operations (moving earth with haul trucks and/or flattening or terracing hills);
- Require import or export of soil materials that will require a considerable amount of haul truck activity; or,
- Require soil disturbance (i.e., grading) that exceeds 15 acres per day.
   Note that 15 acres is a screening level and shall not be used as a mitigation measure.

#### **CONSTRUCTION EMISSIONS CONCLUSION**

The screening criteria for construction emissions related to both particulate matter and ozone precursors are almost identical, as shown above. As noted, the Oliveto Subdivision project site is less than 35 acres (9.24 gross acres) and does not involve buildings more than 4 stories tall, significant trenching activities; an unusually compact construction schedule; or, import or export of soil materials requiring a considerable amount of haul truck activity. Therefore, the project falls below the SMAQMD Guide

screening criteria for construction emissions related to both Particulate Matter and Ozone precursors and impacts are *less than significant*.

#### **OPERATIONAL EMISSIONS/LONG-TERM IMPACTS**

Once a project is completed, additional pollutants are emitted through the use, or operation, of the site. Land use development projects typically involve the following sources of emissions: motor vehicle trips generated by the land use; fuel combustion from landscape maintenance equipment; natural gas combustion emissions used for space and water heating; evaporative emissions of ROG associated with the use of consumer products; and, evaporative emissions of ROG resulting from the application of architectural coatings.

Typically, a project must be comprised of large acreages or intense uses in order to result in significant operational air quality impacts. For ozone precursor emissions, the screening table in the SMAQMD Guide allows users to screen out projects that include up to 485 new single family dwelling units for residential projects. For particulate matter emissions, the screening table allows users to screen out projects that include up to 1,000 new single family dwelling units for residential projects. The proposed project consists of sixteen (16) new single-family dwelling units, and therefore falls below these screening thresholds. Impacts related to operational emissions are *less than significant*.

## CRITERIA POLLUTANT HEALTH RISKS

All criteria air pollutants can have human health effects at certain concentrations. Air Districts develop region-specific CEQA thresholds of significance in consideration of existing air quality concentrations and attainment designations under the national ambient air quality standards (NAAQS) and California Ambient Air Quality Standards (CAAQS). The NAAQS and CAAQS are informed by a wide range of scientific evidence, which demonstrates that there are known safe concentrations of criteria air pollutants. Because the NAAQS and CAAQS are based on maximum pollutant levels in outdoor air that would not harm the public's health, and air district thresholds pertain to attainment of these standards, the thresholds established by air districts are also protective of human health. Sacramento County is currently in nonattainment of the NAAQS and CAAQS for ozone. Projects that emit criteria air pollutants in exceedance of SMAQMD's thresholds would contribute to the regional degradation of air quality that could result in adverse human health impacts.

Acute health effects of ozone exposure include increased respiratory and pulmonary resistance, cough, pain, shortness of breath, and lung inflammation. Chronic health effects include permeability of respiratory epithelia and the possibility of permanent lung impairment (EPA 2016).

# **HEALTH EFFECTS SCREENING**

In order to estimate the potential health risks that could result from the operational emissions of ROG, NO<sub>X</sub>, and PM<sub>2.5</sub>, PER staff implemented the procedures within SMAQMD's Instructions for Sac Metro Air District Minor Project and Strategic Area Project Health Effects Screening Tools (SMAQMD's Instructions). To date, SMAQMD

has published three options for analyzing projects: small projects may use the Minor Project Health Screening Tool, while larger projects may use the Strategic Area Project Health Screening Tool, and practitioners have the option to conduct project-specific modeling.

Both the Minor Project Health Screening Tool and Strategic Area Project Health Screening Tool are based on the maximum thresholds of significance adopted within the five air district regions contemplated within SMAQMD's Guidance to Address the Friant Ranch Ruling for CEQA Projects in the Sac Metro Air District (SMAQMD's Friant Guidance; October 2020). The air district thresholds considered in SMAQMD's Friant Guidance included thresholds from SMAQMD as well as the El Dorado County Air Quality Management District, the Feather River Air Quality Management District, the Placer County Air Pollution Control District, and the Yolo Solano Air Quality Management District. The highest allowable emission rates of NO<sub>X</sub>, ROG, PM<sub>10</sub>, and PM<sub>2.5</sub> from the five air districts is 82 pounds per day (lbs/day) for all four pollutants. Thus, the Minor Project Health Screening Tool is intended for use by projects that would result in emissions at or below 82 lbs/day, while the Strategic Area Project Health Screening Tool is intended for use by projects that would result in emissions between two and eight times greater than 82 lbs/day. The Strategic Area Project Screening Model was prepared by SMAQMD for five locations throughout the Sacramento region for two scenarios: two times and eight times the threshold of significance level (2xTOS and 8xTOS). The corresponding emissions levels included in the model for 2xTOS were 164 lb/day for ROG and NOx, and 656 lb/day under the 8xTOS for ROG and NO<sub>X</sub> (SMAQMD 2020).

As noted in SMAQMD's Friant Guidance, "each model generates conservative estimates of health effects, for two reasons: The tools' outputs are based on the simulation of a full year of exposure at the maximum daily average of the increases in air pollution concentration... [and] [t]he health effects are calculated for emissions levels that are very high" (SMAQMD 2020).

The model derives the estimated health risk associated with operation of the project based on increases in concentrations of ozone and PM<sub>2.5</sub> that were estimated using a photochemical grid model (PGM). The concentration estimates of the PGM are then applied to the U.S. Environmental Protection Agency's Benefits Mapping and Analysis Program (BenMAP) to estimate the resulting health effects from concentration increases. PGMs and BenMAP were developed to assess air pollution and human health impacts over large areas and populations that far exceed the area of an average land use development project. These models were never designed to determine whether emissions generated by an individual development project would affect community health or the date an air basin would attain an ambient air quality standard. Rather, they are used to help inform regional planning strategies based on cumulative changes in emissions within an air basin or larger geography.

It must be cautioned that within the typical project-level scope of CEQA analyses, PGMs are unable to provide precise, spatially defined pollutant data at a local scale. In addition, as noted in SMAQMD's Friant Guidance, "BenMAP estimates potential health effects from a change in air pollutant concentrations, but does not fully account for other factors

affecting health such as access to medical care, genetics, income levels, behavior choices such as diet and exercise, and underlying health conditions" (2020). Thus, the modeling conducted for the health risk analysis is based on imprecise mapping and only takes into account one of the main public health determinants (i.e., environmental influences).

# DISCUSSION OF PROJECT IMPACTS: CRITERIA POLLUTANT HEALTH RISKS

Since the project was below the daily operational thresholds for criteria air pollutants, the Minor Project Health Screening Tool was used to estimate health risks. The results are shown in Table IS-5 and Table IS-6.

Oliveto Subdivision

Table IS-5: PM<sub>2.5</sub> Health Risk Estimates

PM <sub>2.5</sub> Health Endpoint	Age Range <sup>1</sup>	Incidences Across the Reduced Sacramento 4-km Modeling Domain Resulting from Project Emissions (per year) <sup>2,5</sup>	Incidences Across the 5-Air-District Region Resulting from Project Emissions (per year) <sup>2</sup>	Percent of Background Health Incidences Across the 5- Air-District Region <sup>3</sup>	Total Number of Health Incidences Across the 5- Air-District Region (per year) <sup>4</sup>
Respiratory		(Mean)	(Mean)		
Emergency Room Visits, Asthma	0 - 99	0.83	0.76	0.0041%	18419
Hospital Admissions, Asthma	0 - 64	0.052	0.048	0.0026%	1846
Hospital Admissions, All Respiratory	65 - 99	0.36	0.32	0.0016%	19644
Cardiovascular					
Hospital Admissions, All Cardiovascular (less Myocardial Infarctions)	65 - 99	0.19	0.18	0.00074%	24037
Acute Myocardial Infarction, Nonfatal	18 - 24	0.000068	0.000061	0.0016%	4
Acute Myocardial Infarction, Nonfatal	25 - 44	0.0059	0.0055	0.0018%	308
Acute Myocardial Infarction, Nonfatal	45 - 54	0.016	0.015	0.0020%	741
Acute Myocardial Infarction, Nonfatal	55 - 64	0.026	0.025	0.0020%	1239
Acute Myocardial Infarction, Nonfatal	65 - 99	0.12	0.11	0.0022%	5052
Mortality					
Mortality, All Cause	30 - 99	2.4	2.2	0.0048%	44766

#### Notes:

- 1. Affected age ranges are shown. Other age ranges are available, but the endpoints and age ranges shown here are the ones used by the USEPA in their health assessments. The age ranges are consistent with the epidemiological study that is the basis of the health function.
- 2. Health effects are shown in terms of incidences of each health endpoint and how it compares to the base (2035 base year health effect incidences, or "background health incidence") values. Health effects are shown for the Reduced Sacramento 4-km Modeling Domain and the 5-Air-District Region.
- 3. The percent of background health incidence uses the mean incidence. The background health incidence is an estimate of the average number of people that are affected by the health endpoint in a given population over a given period of time. In this case, the background incidence rates cover the 5-Air-District Region (estimated 2035 population of 3,271,451 persons). Health incidence rates and other health data are typically collected by the government as well as the World Health Organization. The background incidence rates used here are obtained from BenMAP.
- 4. The total number of health incidences across the 5-Air-District Region is calculated based on the modeling data. The information is presented to assist in providing overall health context.

5. The technical specifications and map for the Reduced Sacramento 4-km Modeling Domain are included in Appendix A, Table A-1 and Appendix B, Figure B-2 of the *Guidance to Address the Friant Ranch Ruling for CEQA Projects in the Sac Metro Air District.* 

Table IS-6: Ozone Health Risk Estimates

Ozone Health Endpoint	Age Range <sup>1</sup>	Incidences Across the Reduced Sacramento 4-km Modeling Domain Resulting from Project Emissions (per year) <sup>2,5</sup>	Incidences Across the 5-Air- District Region Resulting from Project Emissions (per year) <sup>2</sup>	Percent of Background Health Incidences Across the 5- Air-District Region <sup>3</sup>	Total Number of Health Incidences Across the 5-Air-District Region (per year) <sup>4</sup>
		(Mean)	(Mean)		
Respiratory					
Hospital Admissions, All Respiratory	65 - 99	0.085	0.069	0.00035%	19644
Emergency Room Visits, Asthma	0 - 17	0.31	0.25	0.0043%	5859
Emergency Room Visits, Asthma	18 - 99	0.54	0.45	0.0036%	12560
Mortality					
Mortality, Non-Accidental	0 - 99	0.054	0.046	0.00015%	30386

#### Notes:

- 1. Affected age ranges are shown. Other age ranges are available, but the endpoints and age ranges shown here are the ones used by the USEPA in their health assessments. The age ranges are consistent with the epidemiological study that is the basis of the health function.
- 2. Health effects are shown in terms of incidences of each health endpoint and how it compares to the base (2035 base year health effect incidences, or "background health incidence") values. Health effects are shown for the Reduced Sacramento 4-km Modeling Domain and the 5-Air-District Region.
- 3. The percent of background health incidence uses the mean incidence. The background health incidence is an estimate of the average number of people that are affected by the health endpoint in a given population over a given period of time. In this case, the background incidence rates cover the 5-Air-District Region (estimated 2035 population of 3,271,451 persons). Health incidence rates and other health data are typically collected by the government as well as the World Health Organization. The background incidence rates used here are obtained from BenMAP.
- 4. The total number of health incidences across the 5-Air-District Region is calculated based on the modeling data. The information is presented to assist in providing overall health context.
- 5. The technical specifications and map for the Reduced Sacramento 4-km Modeling Domain are included in Appendix A, Table A-1 and Appendix B, Figure B-2 of the *Guidance to Address the Friant Ranch Ruling for CEQA Projects in the Sac Metro Air District.*

Again, it is important to note that the "model outputs are derived from the numbers of people who would be affected by [the] project due to their geographic proximity and based on average population through the Five-District-Region. The models do not take into account population subgroups with greater vulnerabilities to air pollution, except for ages for certain endpoints" (SMAQMD 2020). Therefore, it would be misleading to correlate the levels of criteria air pollutant and precursor emissions associated with project implementation to specific health outcomes. While the effects noted above could manifest in individuals, actual effects depend on factors specific to each individual, including life stage (e.g., older adults are more sensitive), preexisting cardiovascular or respiratory diseases, and genetic polymorphisms. Even if this specific medical information was known about each individual, there are wide ranges of potential outcomes from exposure to ozone precursors and particulates, from no effect to the effects listed in the tables. Ultimately, the health effects associated with the project, using the SMAQMD guidance "are conservatively estimated, and the actual effects may be zero" (SMAQMD 2020).

### CONCLUSION: CRITERIA POLLUTANT HEALTH RISKS

Neither SMAQMD nor the County of Sacramento have adopted thresholds of significance for the assessment of health risks related to the emission of criteria pollutants. Furthermore, an industry standard level of significance has not been adopted or proposed. Due to the lack of adopted thresholds of significance for health risks, this data is presented for informational purposes and does not represent an attempt to arrive at any level-of-significance conclusions.

#### **HYDROLOGY AND WATER QUALITY**

This section supplements the Initial Study Checklist by analyzing if the proposed project would:

- Alter the existing drainage patterns in such a way that it causes flooding;
- Contribute runoff that would exceed the capacity of existing or planned stormwater infrastructure
- Place housing within the 100-year floodplain;
- Place structures in a 100-year floodplain that would cause substantial impacts as a result of impeding or redirecting flood flows;
- Develop in an area that is subject to 200 year urban levels of flood protection (ULOP), or;
- Expose people or structures to substantial loss of life, health, or property as a result of flooding.

The project site is located within an area identified on the FEMA FIRM Panel Number 060262-06067C0113H as "Zone X," 500-year floodplain. Flood Zone X is defined as an

"area determined to be outside the 500-year floodplain," which indicates there is a less than 0.2 percent chance of a flood event occurring on the site for any given year. The project site is also located within the Fair Oaks Stream Group watershed. The project site is not located in the local flood hazard zone, but the adjacent property to the west of the site is located within this zone designation. A preliminary drainage study was prepared for the proposed project by Stukam Consulting Engineers. Incorporated (see Appendix A). Plate IS-6 is the Preliminary Grading Plan Exhibit included with the drainage study. The project site has no on-site storm drain system and storm water on the property either infiltrates into the ground or travels off-site in three different directions, east, northwest, and southwest. The preliminary drainage study concluded that due to the site's geography storm water flows in three different directions through natural drainage swales and an existing storm drain line. The proposed project intends to recreate the existing watersheds and discharge storm water according to the site's natural flows. Onsite detention ponds, bioretention ponds, interceptor trees, pervious paver driveways, vegetative swales, roadside swales, decomposed granite walkways, and disconnected roof drains are the proposed stormwater quality and LID features that will be constructed as part of the project to address drainage flows on-site. Additionally, the location of the above features, specifically detention ponds and vegetative swales, will be placed along the site's periphery to block discharge onto neighboring properties. Many of the site's trees will also remain or be relocated along the site's boundaries to further assist with drainage from the project. See Plate IS-5: Conceptual Site Plan for the layout of the proposed project, including trees that will be retained or relocated on-site.

The proposed project and associated drainage study were reviewed by the County Department of Water Resources (DWR) for issues related to drainage on the project site and onto neighboring properties. DWR staff (Durkee) determined that the preliminary drainage study meets County requirements; however conditions of approval for the project include a request for a more detailed (Level 4) drainage study for review and approval by DWR prior to submission of improvement and grading plans. The project will also be subject to the County Improvement Standards and the Floodplain Management Ordinance. The project's drainage improvements may be phased if demonstrated that the phased improvements will provide adequate flood protection to the project and will not increase flood risks in downstream, upstream, and adjacent areas. With DWR's review and conditions, project impacts related to drainage are *less than significant*.

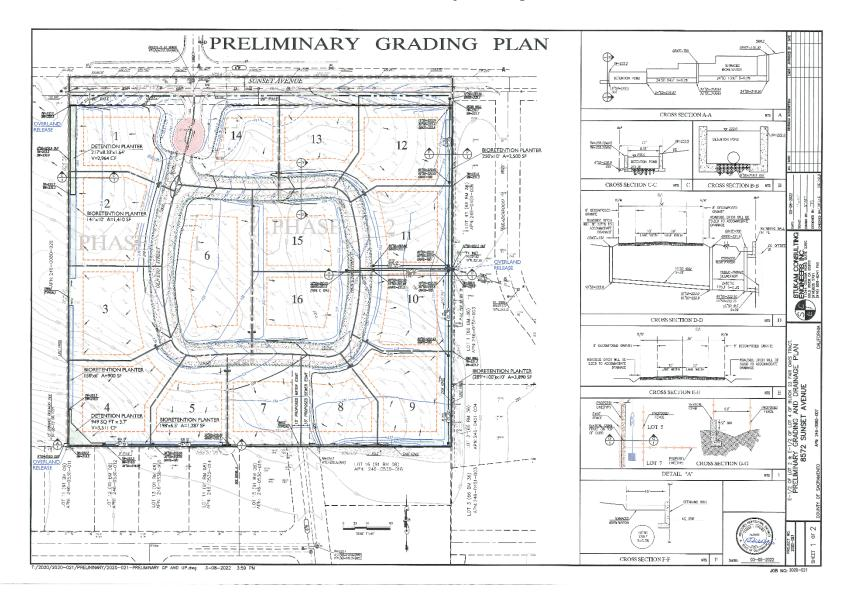


Plate IS-6: Preliminary Grading Plan

#### WATER QUALITY

# CONSTRUCTION WATER QUALITY: EROSION AND GRADING

Construction on undeveloped land exposes bare soil, which can be mobilized by rain or wind and displaced into waterways or become an air pollutant. Construction equipment can also track mud and dirt onto roadways, where rains will wash the sediment into storm drains and thence into surface waters. After construction is complete, various other pollutants generated by site use can also be washed into local waterways. These pollutants include, but are not limited to, vehicle fluids, heavy metals deposited by vehicles, and pesticides or fertilizers used in landscaping.

Sacramento County has a National Pollutant Discharge Elimination System (NPDES) Municipal Stormwater Permit issued by the Regional Water Board. The Municipal Stormwater Permit requires the County to reduce pollutants in stormwater discharges to the maximum extent practicable and to effectively prohibit non-stormwater discharges. The County complies with this permit in part by developing and enforcing ordinances and requirements to reduce the discharge of sediments and other pollutants in runoff from newly developing and redeveloping areas of the County.

The Stormwater Ordinance prohibits the discharge of unauthorized non-stormwater to the County's stormwater conveyance system and local creeks. It applies to all private and public projects in the County, regardless of size or land use type. In addition, Sacramento County Code 16.44 (Land Grading and Erosion Control) requires private construction sites disturbing one or more acres or moving 350 cubic yards or more of earthen material to obtain a grading permit. To obtain a grading permit, project proponents must prepare and submit for approval an Erosion and Sediment Control (ESC) Plan describing erosion and sediment control best management practices (BMPs) that will be implemented during construction to prevent sediment from leaving the site and entering the County's storm drain system or local receiving waters. Construction projects not subject to SCC 16.44 are subject to the Stormwater Ordinance (SCC 15.12) described above.

In addition to complying with the County's ordinances and requirements, construction sites disturbing one or more acres are required to comply with the State's General Stormwater Permit for Construction Activities (CGP). CGP coverage is issued by the State Water Resources Control Board (State Board) http://www.waterboards.ca.gov/water issues/programs/stormwater/construction.shtml and enforced by the Regional Water Board. Coverage is obtained by submitting a Notice of Intent (NOI) to the State Board prior to construction and verified by receiving a WDID#. The CGP requires preparation and implementation of a site-specific Stormwater Pollution Prevention Plan (SWPPP) that must be kept on-site at all times for review by the State inspector.

Applicable projects applying for a County grading permit must show proof that a WDID# has been obtained and must submit a copy of the SWPPP. Although the County has no enforcement authority related to the CGP, the County does have the authority to ensure

sediment/pollutants are not discharged and is required by its Municipal Stormwater Permit to verify that SWPPPs include the minimum components. The project must include an effective combination of erosion, sediment and other pollution control BMPs in compliance with the County ordinances and the State's CGP.

Erosion controls should always be the *first line of defense*, to keep soil from being mobilized in wind and water. Examples include stabilized construction entrances, tackified mulch, 3-step hydroseeding, spray-on soil stabilizers, and anchored blankets. Sediment controls are the *second line of defense*; they help to filter sediment out of runoff before it reaches the storm drains and local waterways. Examples include rock bags to protect storm drain inlets, staked or weighted straw wattles/fiber rolls, and silt fences.

In addition to erosion and sediment controls, the project must have BMPs in place to keep other construction-related wastes and pollutants out of the storm drains. Such practices include, but are not limited to: filtering water from dewatering operations, providing proper washout areas for concrete trucks and stucco/paint contractors, containing wastes, managing portable toilets properly, and dry sweeping instead of washing down dirty pavement.

It is the responsibility of the project proponent to verify that the proposed BMPs for the project are appropriate for the unique site conditions, including topography, soil type and anticipated volumes of water entering and leaving the site during the construction phase. In particular, the project proponent should check for the presence of colloidal clay soils on the site. Experience has shown that these soils do not settle out with conventional sedimentation and filtration BMPs. The project proponent may wish to conduct settling column tests in addition to other soils testing on the site, to ascertain whether conventional BMPs will work for the project.

If sediment-laden or otherwise polluted runoff discharges from the construction site are found to impact the County's storm drain system and/or Waters of the State, the property owner will be subject to enforcement action and possible fines by the County and the Regional Water Board. Project compliance with requirements outlined above, as administered by the County and the Regional Water Board will ensure that project-related erosion and pollution impacts are *less than significant*.

## **OPERATION: STORMWATER RUNOFF**

Development and urbanization can increase pollutant loads, temperature, volume and discharge velocity of runoff over the predevelopment condition. The increased volume, increased velocity, and discharge duration of stormwater runoff from developed areas has the potential to greatly accelerate downstream erosion and impair stream habitat in natural drainage systems. Studies have demonstrated a direct correlation between the degree of imperviousness of an area and the degradation of its receiving waters. These impacts must be mitigated by requiring appropriate runoff reduction and pollution prevention controls to minimize runoff and keep runoff clean for the life of the project.

The County requires that projects include source and/or treatment control measures on selected new development and redevelopment projects. Source control BMPs are

intended to keep pollutants from contacting site runoff. Examples include "No Dumping-Drains to Creek/River" stencils/stamps on storm drain inlets to educate the public, and providing roofs over areas likely to contain pollutants, so that rainfall does not contact the pollutants. Treatment control measures are intended to remove pollutants that have already been mobilized in runoff. Examples include vegetated swales and water quality detention basins. These facilities slow water down and allow sediments and pollutants to settle out prior to discharge to receiving waters. Additionally, vegetated facilities provide filtration and pollutant uptake/adsorption. The project proponent should consider the use of "low impact development" techniques to reduce the amount of imperviousness on the site, since this will reduce the volume of runoff and therefore will reduce the size/cost of stormwater quality treatment required. Examples of low impact development techniques include pervious pavement and bioretention facilities.

The County requires developers to utilize the *Stormwater Quality Design Manual for the Sacramento Region*, 2018 (Design Manual) in selecting and designing post-construction facilities to treat runoff from the project. Regardless of project type or size, developers are required to implement the minimum source control measures (Chapter 4 of the Design Manual). Low impact development measures and Treatment Control Measures are required of all projects exceeding the impervious surface threshold defined in Table 3-2 and 3-3 of the Design Manual. Further, depending on project size and location, hydromodification control measures may be required (Chapter 5 of the Design Manual).

Updates and background on the County's requirements for post-construction stormwater quality treatment controls, along with several downloadable publications, can be found at the following websites:

http://www.waterresources.saccounty.net/stormwater/Pages/default.aspx

http://www.beriverfriendly.net/Newdevelopment/

The final selection and design of post-construction stormwater quality control measures is subject to the approval of the County Department of Water Resources; therefore, they should be contacted as early as possible in the design process for guidance. Project compliance with the requirements outlined above will ensure that project-related stormwater pollution impacts are **less than significant**.

#### **BIOLOGICAL RESOURCES**

This section supplements the Initial Study Checklist by analyzing if the proposed project would

- Have a substantial effect on a special status species, sensitive habitat, or protected wetland;
- If it would interfere substantially with the movement of wildlife; or
- If it would conflict with applicable ordinances, policies, or conservation plans.

#### **NATIVE TREES**

Over the years, a significant number of trees have been removed throughout Sacramento County to facilitate urban development, to accommodate agriculture, to provide fuel wood, or to be milled into building materials. It is clear that with continued urban and rural development, the County's woodlands and the variety of species they support will disappear unless concerted efforts are pursued to protect this valuable resource.

Sacramento County has identified the value of its native and landmark trees and has adopted measures for their preservation. The Tree Ordinance (Chapter 19.04 and 19.12 of the County Code) provides protections for landmark trees and heritage trees. The County Code defines a landmark tree as "an especially prominent or stately tree on any land in Sacramento County, including privately owned land" and a heritage tree as "native oak trees that are at or over 19" diameter at breast height (dbh)." Chapter 19.12 of the County Code, titled Tree Preservation and Protection, defines native oak trees as valley oak (*Quercus lobata*), interior live oak (*Quercus wislizenii*), blue oak (*Quercus douglasii*), or oracle oak (*Quercus morehus*) and states that "it shall be the policy of the County to preserve all trees possible through its development review process." It should be noted that to be considered a tree, as opposed to a seedling or sapling, the tree must have a diameter at breast height (dbh) of at least 6 inches or, if it has multiple trunks of less than 6 inches each, a combined dbh of 10 inches.

The Sacramento County General Plan Conservation Element policies CO-138 and CO-139 also provide protections for native trees. The major goal outlined in the Conservation Element of the General Plan is for the management and protection of natural resources for the use and enjoyment of present and future generations, while maintaining the long-term ecological health and balance of the environment.

CO-138. Protect and preserve non-oak native trees along riparian areas if used by Swainson's Hawk, as well as landmark and native oak trees measuring a minimum of 6 inches in diameter or 10 inches aggregate for multi-trunk trees at 4.5 feet above ground.

CO-139. Native trees other than oaks, which cannot be protected through development, shall be replaced with in-kind species in accordance with established tree planting specifications, the combined diameter of which shall equal the combined diameter of the trees removed.

Native trees other than oaks include Fremont cottonwood (Populus fremontii), California sycamore (*Platanus racemosa*), California black walnut (*Juglans californica*), Oregon ash (*Fraxinus latifolia*), western redbud (*Cercis occidentalis*), gray pine (*Pinus sabiniana*), California white alder (*Alnus rhombifolia*), boxelder (*Acer negundo*), California buckeye (*Aesculus californica*), narrowleaf willow (*Salix exigua*), Gooding's willow (*Salix gooddingii*), red willow (*Salix laevigata*), arroyo willow (*Salix lasiolepis*), shining willow (*Salix lucida*), Pacific willow (*Salix lasiandra*), and dusky willow (*Salix melanopsis*).

### **Project Tree Setting**

An arborist report was prepared for the project site by True North Treecare (Appendix B). The arborist report information included the tree species, diameter at breast height (dbh), number of stems, average canopy (dripline) radius, health and structure rating condition, and field notes for specific trees observed. Since the project site was historically used as an orchard, a total of 569 trees were included in the report, 37 of which are native oaks and the remaining of which are non-native. Native oak tree species consist of Valley Oak (*Quercus lobata*) and Interior Live Oak (*Quercus wislizenii*). Non-native tree species consist of Orange, Olive, Mulberry, Ponderosa Pine, Deodar Cedar, Persimmon, Cherry, Pin Oak, Apple, Apricot, Wild Plum, Red Oak, Cottonwood, Canyon Live Oak, and Walnut. Plate IS-7 is a tree exhibit indicating the location of each tree identified in the arborist report and whether the tree will be staying in place, relocated, or removed due to the proposed project.

# **Native Oak Trees**

The arborist report identified a total of 37 native oak trees on-site that are located as part of the former orchard. The project proposes to remove a majority of the native oak trees identified in the report due to construction associated with the proposed project's preliminary lots, building envelopes, and access road. The trees proposed for removal are either Valley Oaks or Interior Live Oaks ranging in size from less than 6-inches dbh to 14.5-inches dbh. Many of the native oak trees are multi-stemmed and growing with non-native orchard trees in a cluster pattern. See Table IS-7 for a listing of all on-site native oak trees identified in the arborist report.

All native oak trees proposed for removal were identified in the arborist report either in poor or dangerous condition, with the exception of Tree No. 119, which was identified in fair condition. The trees in poor or dangerous condition were mainly identified as root bound or with basal decay. A site visit conducted by PER Staff in August 2021 confirmed that some trees exhibited poor health and structure; however, the majority of the native oak trees on-site were structurally intact and appeared healthy. A PER staff arborist reviewed photos of the native oak trees from the site visit and concurred with this observation. Table IS-7 includes mitigation for trees PER identified as both healthy and identifies trees that will not require mitigation due to their size (less than 6-inches dbh), severe health condition (dead/dying/decay in main stem), or deteriorating environment (located within a cluster of dead orchard trees).

Mitigation is required to compensate for the full removal of 89.6-inches dbh of native oak trees on-site. Off-site native oak trees overhanging or adjacent to the project site may be impacted by construction equipment during project construction. Mitigation has been included to protect trees during construction, including removal of debris. Standard mitigation for native tree removal and protection is included to ensure impacts related to native oak trees from the proposed project are **less than significant with mitigation**.

Table IS-7: Native Oak Trees On-Site

Tree #	Common Oak Name	Dripline	dbh	Health/Structure Condition	Action	Encroachment	Mitigation
44	Interior Live (Multi- Stemmed)	5 ft.	6.2"	1 (Dangerous); Basal Decay	Remains On- site	N/A	No mitigation required.
61	Valley	5 ft.	5"	1 (Dangerous); Root Bound	Proposed for Removal	N/A	No mitigation required due to size of tree.
119	Interior Live (Multi- Stemmed)	7 ft.	7.2"	3 (Fair)	Remains On- site	N/A	No mitigation required.
150	Interior Live (Multi- Stemmed)	7 ft.	6.4"	1 (Dangerous); Basal Decay and Root Bound	Remains On- site	N/A	No mitigation required.
169	Interior Live	3 ft.	5.8"	2 (Poor); Basal Decay and Root Bound	Proposed for Removal	N/A	No mitigation required due to size of tree.
177	Valley	3 ft.	4"	1 (Dangerous); Basal Decay	Proposed for Removal	N/A	No mitigation required due to size of tree.
274	Interior Live	3 ft.	5.5"	1 (Dangerous); Basal Decay	Proposed for Removal	N/A	No mitigation required due to size of tree.
289	Interior Live with Olive Tree	3 ft.	5"	1 (Dangerous); Basal Decay and Root Bound	Proposed for Removal	N/A	No mitigation required due to size of tree.
380	Interior Live (Multi- Stemmed)	9 ft.	8.4"	1 (Dangerous); Basal Decay	Proposed for Removal	N/A	No mitigation required; tree is considered a sapling.
387	Valley (Multi- Stemmed)	6.5 ft.	8.5"	1 (Dangerous); Root Bound	Proposed for Removal	N/A	8.5"
394	Interior Live (Multi- Stemmed)	8 ft.	8.7"	1 (Dangerous); Root Bound	Proposed for Removal	N/A	8.7"
396	Interior Live and Orange Tree Cluster			1 (Dangerous)	Proposed for Removal	N/A	No mitigation required due to size and condition of tree.
398	Interior Live (Multi- Stemmed)	7 ft.	9.4"	1 (Dangerous); Basal Decay	Proposed for Removal	N/A	No mitigation required; tree is considered a sapling.

Tree #	Common Oak Name	Dripline	dbh	Health/Structure Condition	Action	Encroachment	Mitigation
402	Interior Live with Multi- Stemmed Orange Tree	12 ft.		1 (Dangerous); Root Bound	Proposed for Removal	N/A	No mitigation required due to size and condition of tree.
403	Interior Live with Orange Tree (Multi- Stemmed)	9 ft.	13.4"	1 (Dangerous); Basal Decay	Proposed for Removal	N/A	13.4"
404	Interior Live with Orange Tree (Multi- Stemmed)	4 ft.	6.4"	1 (Dangerous); Basal Decay	Proposed for Removal	N/A	6.4"
405	Interior Live	6 ft.	7"	1 (Dangerous); Central Decay in main stem; Root Bound	Proposed for Removal	N/A	No mitigation required due to condition of tree.
411	Interior Live		14"	Within Cluster of Walnut and Orange Trees - Dead	Proposed for Removal	N/A	No mitigation required due to condition of tree.
428	Interior Live	4 ft.	4.5"	1 (Dangerous); Root Bound	Proposed for Removal	N/A	No mitigation required due to size of tree.
436	Interior Live	4.5 ft.	5.5"	1 (Dangerous); Root Bound	Proposed for Removal	N/A	No mitigation required due to size of tree.
438	Interior Live		4"	1 (Dangerous); Basal Decay	Proposed for Removal	N/A	No mitigation required due to size of tree.
450	Interior Live	6 ft.	5.5"	1 (Dangerous); Basal Decay and Root Bound	Proposed for Removal	N/A	No mitigation required due to size of tree.
461	Interior Live Cluster	9 ft.	5.5"	1 (Dangerous); Root Bound	Proposed for Removal	N/A	No mitigation required due to size of tree.
463	Interior Live with Multi- Stemmed Orange Tree Cluster	5 or 6 ft.		1 (Dangerous); Root Bound	Proposed for Removal	N/A	No mitigation required due to size and condition of tree.

Tree #	Common Oak Name	Dripline	dbh	Health/Structure Condition	Action	Encroachment	Mitigation
465	Interior Live	13 ft.	10.5"	2 (Poor); Codominant Stems with Included Bark	Proposed for Removal	N/A	10.5"
472	Interior Live with Multi- Stemmed Olive Tree	6 ft.	4.5"	2/3 (Poor/Fair)	Proposed for Removal	N/A	No mitigation required due to size of tree.
481	Valley	12 ft.	14.2"	2 (Poor); Codominant Stems with Included Bark 4.5 ft. up from root collar	Proposed for Removal	N/A	14.2"
483	Interior Live with Multi- Stemmed Orange Tree	6 ft.	3.6"	1 (Dangerous); Root Bound with lean	Proposed for Removal	N/A	No mitigation required due to size of tree.
485	Interior Live with Mult- Stemmed Orange Tree	7 ft.	5.0"	1 (Dangerous); Root Bound	Proposed for Removal	N/A	No mitigation required due to size of tree.
515	Interior Live Cluster	4.5 ft.	4.5"	1 (Dangerous); Root Bound and Dying	Proposed for Removal	N/A	No mitigation required due to size of tree.
516	Interior Live with Walnut and Orange Tree Cluster	6 ft.	6.5"	1 (Dangerous); Root Bound	Proposed for Removal	N/A	No mitigation required due to condition of tree.
518	Interior Live	6 ft.	6.4"	2 (Poor); Root Bound with dead orange tree	Proposed for Removal	N/A	6.4"
525	Valley	11 ft.	14.5"	2 (Poor); Significant Lean; Root Bound with orange tree	Proposed for Removal	N/A	14.5"
548	Interior Live		5.5"	2 (Poor)	Recommend Removal by Arborist; Proposed for Removal	N/A	No mitigation required due to size of tree.
549	Interior Live	7 ft.	4.5"	2 (Poor); Leaning and Root Bound	Proposed for Removal	N/A	No mitigation required due to size of tree.

Tree #	Common Oak Name	Dripline	dbh	Health/Structure Condition	Action	Encroachment	Mitigation
555	Interior Live	2 ft.		0 (Dead); Growing through dead orange tree	Proposed for Removal	N/A	No mitigation required due to condition of tree.
557	Interior Live with Multi- Stemmed Orange Tree	6 ft.	7"	2 (Poor)	Proposed for Removal	N/A	7"
Total				1			89.6 inches

# Non-Native Trees and Tree Canopy

The Sacramento County General Plan Conservation Element contains several policies aimed at preserving tree canopy within the County. These are:

CO-145. Removal of non-native tree canopy for development shall be mitigated by creation of new tree canopy equivalent to the acreage of non-native tree canopy removed. New tree canopy acreage shall be calculated using the 15-year shade cover values for tree species.

CO-146. If new tree canopy cannot be created onsite to mitigate for the non-native tree canopy removed for new development, project proponents (including public agencies) shall contribute to the Greenprint funding in an amount proportional to the tree canopy of the specific project.

CO-147. Increase the number of trees planted within residential lots and within new and existing parking lots.

CO-149. Trees planted within new or existing parking lots should utilize pervious cement and structured soils in a radius from the base of the tree necessary to maximize water infiltration sufficient to sustain the tree at full growth.

The 15-year shade cover values for tree species referenced in policy CO-145 are also referenced by the Sacramento County Zoning Code, Chapter 30, Article 4, and the list is maintained by the Sacramento County Department of Transportation, Landscape Planning and Design Division. The list includes more than seventy trees. Policy CO-146 references the Greenprint program, which is run by the Sacramento Tree Foundation and has a goal of planting five million trees in the Sacramento region.

The project site contains approximately 532 non-native trees, the majority of which are trees from the former orchard. See Table IS-8 identifies the total number of each non-native tree species type located on the project site. A total of 186 non-native trees will remain on the project site: 16 non-native trees will remain in place and 170 will be relocated within the project site. The 170 non-native trees that will be relocated on the

project site include 156 Olive trees and 14 Orange trees. See Appendix D for a complete list of non-native trees to be relocated on-site from the Arborist Report.

A total of 369 non-native trees are proposed for removal due to the proposed project. The majority of these trees consist of either orange or olive trees, but also include several large non-native trees fronting the property such as Mulberry, Deodor Cedar, and Canyon Live Oak. Of the 369 non-native trees identified in the arborist report that are proposed for removal, approximately 43 trees are dead with a rating of 0; thus, mitigation is only required for the 322 living trees. See Appendix E for a complete list of non-native trees to be removed on-site from the Arborist Report.

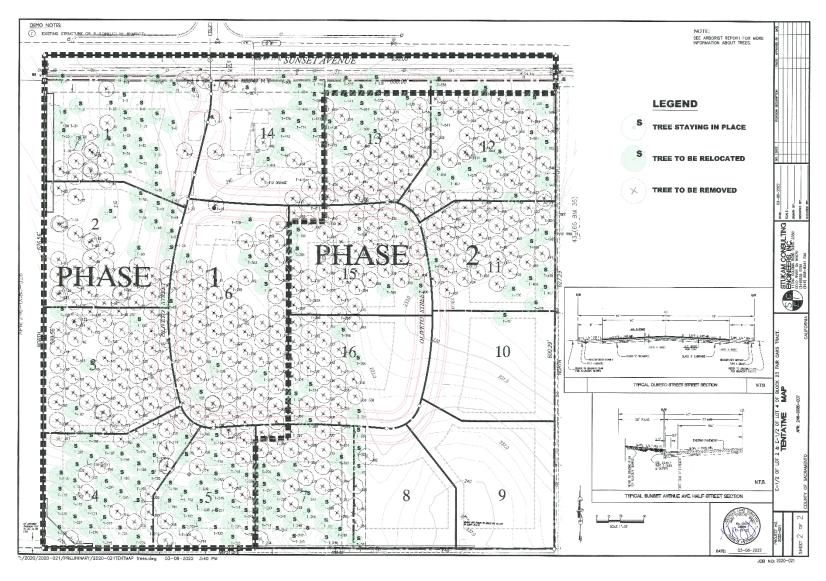
The majority of non-native trees proposed for removal were identified in the arborist report as in either hazardous or poor condition, likely due to the fact that the former orchard has not been operating for many years and is not irrigated regularly. Nonetheless, a site visit conducted by PER Staff in August 2021 confirmed that the majority of the orchard trees were viable enough to require mitigation for non-native tree canopy loss.

County PER staff calculated the tree canopy from the circle area radius formula  $(A=\pi r^2)$  using the average tree dripline of 322 non-native trees proposed for removal to determine the amount that will be removed on-site due to the project. Total non-native tree canopy loss on-site due to the proposed removal of 322 non-native trees will be approximately 16,100 square feet. To compensate for the loss of non-native tree canopy, tree plantings consistent with General Plan policy CO-145 will be required. This will be accomplished by planting enough trees from the County's approved landscape tree list so that planted trees yield an equivalent amount of canopy utilizing the 15 year shade values. Mitigation will require either on-site replanting of non-native trees to the greatest extent feasible, or payment into the Greenprint program. With mitigation, impacts associated with non-native tree canopy removal are *less than significant with mitigation*.

**Table IS-8: Non Native Project Site Tree Species Count** 

Common Name	Scientific Name	Count
Olive	Olea europaea	222
Orange	Citrus X sinensis	297
Ponderosa Pine	Pinus ponderosa	1
Deodar cedar	Cedrus deodara	3
Canyon Live Oak	Quercus chrysolepis	1
Mulberry	Morus alba	4
Walnut	Juglans nigra	19
Apple	Malus domestica	2
Apricot	Prunus armeniaca	2
Red Oak	Quercus rubra	4
Cherry	Not provided	1
Wild Plum	Prunus americana	1
Persimmon	Diospyros kaki 'fuyu'	2
Pin Oak	Quercus palustris	1

Plate IS-7: Tree Exhibit



#### MIGRATORY NESTING BIRDS

The Migratory Bird Treaty Act of 1918, which states "unless and except as permitted by regulations, it shall be unlawful at any time, by any means or in any manner, to pursue, hunt, take, capture, kill, attempt to take, capture, or kill" a migratory bird. Section 3(19) of the Federal Endangered Species Act defines the term "take" means to harass, harm, pursue, hunt, shoot, wound, kill, trap, capture, or collect, or to attempt to engage in any such conduct. Causing a bird to abandon an active nest may cause harm to egg(s) or chick(s) and is therefore considered "take." To avoid take of nesting migratory birds, mitigation has been included to require that activities either occur outside of the nesting season, or to require that nests be buffered from construction activities until the nesting season is concluded.

Large trees fronting the property and within the project vicinity provide potential nesting habitat for migratory birds. To avoid take of nesting migratory birds, mitigation has been included either to require that activities occur outside of the nesting season, or to require that nests be buffered from construction activities until the nesting season is concluded. Impacts to migratory birds are *less than significant*.

#### **NESTING BIRDS OF PREY**

This section addresses raptors which are not listed as endangered, threatened, or of special concern, but are nonetheless afforded general protections by the Fish and Game Code. Raptors and their active nests are protected by the California Fish and Game Code Section 3503.5, which states: It is unlawful to take, possess, or destroy any birds in the orders Falconiformes or Strigiformes (birds of prey, or raptors) or to take, possess, or destroy the nest or eggs of any such bird except as otherwise provided by this code or any regulation adopted pursuant thereto. Section 3(19) of the Federal Endangered Species Act defines the term "take" means to harass, harm, pursue, hunt, shoot, wound, kill, trap, capture, or collect, or to attempt to engage in any such conduct. Causing a bird to abandon an active nest may cause harm to egg(s) or chick(s) and is therefore considered "take." Thus, take may occur both as a result of cutting down a tree or as a result of activities nearby an active nest which cause nest abandonment.

Raptors within the Sacramento region include tree-nesting species such as the red-tailed hawk and red-shouldered hawk, as well as ground-nesting species such as the northern harrier. The following raptor species are identified as "special animals" due to concerns over nest disturbance: Cooper's hawk, sharp-shinned hawk, golden eagle, northern harrier, and white-tailed kite. Due to the project site being a former orchard, with over 500 trees on-site and located adjacent to the property boundaries, suitable tree and/or ground-nesting habitat is located on the subject property.

To avoid impacts to nesting raptors, mitigation involves pre-construction nesting surveys to identify any active nests and to implement avoidance measures if nests are found – if construction will occur during the nesting season of March 1 to September 15. The purpose of the survey requirement is to ensure that construction activities do not agitate or harm nesting raptors, potentially resulting in nest abandonment or other harm to nesting success. If nests are found, the developer is required to contact California Fish

and Wildlife to determine what measures need to be implemented in order to ensure that nesting raptors remain undisturbed. The measures selected will depend on many variables, including the distance of activities from the nest, the types of activities, and whether the landform between the nest and activities provides any kind of natural screening. If no active nests are found during the focused survey, no further mitigation will be required. Mitigation will ensure that impacts to nesting raptors will be *less than significant*.

# **CULTURAL RESOURCES**

This section supplements the Initial Study Checklist by analyzing if the proposed project would:

- Cause a substantial adverse change in the significance of a historical resource;
- Have a substantial adverse effect on an archaeological resource;
- Disturb any human remains, including those interred outside of formal cemeteries.

Under CEQA, lead agencies must consider the effects of projects on historical resources and archaeological resources. A "historical resource" is defined as a resource listed in, or determined to be eligible for listing in, the California Register of Historical Resources (CRHR), a resource included in a local register of historical resources, and any object, building, structure, site, area, place, record, or manuscript which a lead agency determines to be historically significant (Section 15064.5[a] of the Guidelines). Public Resources Code (PRC) Section 5042.1 requires that any properties that can be expected to be directly or indirectly affected by a proposed project be evaluated for CRHR eligibility. Impacts to historical resources that materially impair those characteristics that convey its historical significance and justify its inclusion or eligibility for the NRHP or CRHR are considered a significant effect on the environment (CEQA Guidelines 15064.5)).

In addition to historically significant resources, an archeological site may meet the definition of a "unique archeological resource" as defined in PRC Section 21083.2(g). If unique archaeological resources cannot be preserved in place or left in an undisturbed state, mitigation measures shall be required (PRC Section 21083.2 (c)). CEQA Guidelines Section 15064.5 (e) outlines the steps the lead agency shall take in the event of an accidental discovery of human remains in any location other than a dedicated cemetery.

### **CULTURAL SETTING**

A Cultural Resource Assessment was prepared for the project by Peak & Associates, Incorporated dated April 14, 2021. The following information and analysis is based on this report.

The project site was historically the property of the Arase family, a Japanese immigrant family that purchased the site around 1918. The project site was in production as an olive orchard. Unfortunately, due to the internment of Japanese families during World War II,

Oliveto Subdivision

the Arase family were relocated from their orchard between 1942 thru 1945. Neighboring families maintained the orchard while the family was in internment, sold the orchard's olives, and saved the money for the family's return. The Arase family, being well-respected in the Fair Oaks community, returned to their property, and continued with the production of both olives and oranges. The project site remained owned by the family until May 2021 and has not operated as a working orchard in over fifteen years.

A search of records and historical information on file at the North Central Information Center (NCIC) of the California Historical Resources Information System (CHRIS) was conducted on April 6, 2021 for the project area and a one-quarter-mile radius. No sites have been recorded within the project area, and the project site has never been subject to a survey for cultural resources. There are two historic period resources recorded within a 0.125-mile radius of the project area (P-34-1506) and (P-34-5242). The two areas containing these sites are now developed with new residences and the recorded resources are removed. Besides the two positive surveys, five other surveys have been completed within the search radius of the project area, with negative results.

On April 9, 2021, Peak & Associates, Incorporated conducted a field survey of the project site. The archaeologists surveyed the site using complete coverage with transects no wider than 5 meters. The bullet-point list below summarizes the findings of the built environment from the Cultural Resource Assessment. No prehistoric period sites were found within the project site boundaries. The property contains a complex of five buildings, likely all more 50 years in age, and a complete recordation of the complex was prepared.

- Building A is a one and a half story wood frame structure that is in very poor condition. There has been a lot of sinking of the foundation, which is only timber on uncut rock piles. The siding, where original, is wood false bevel, but it has been replaced with shiplap on the rear addition and areas of repairs. Other areas needing repair have been covered by fiberglass sheeting. The extension on the rear is in even worse repair and was clearly cobbled together in the first place. There was once a rear entry (south facing) at the SE corner of the house, but this was boarded up when the extension was installed. The extension is a shallow one-story addition that now contains the back door and a small landing for steps leading to it. Roofing is composite shingle. Windows are the original one over one double hung sash. It appears to be a Gable-front National folk style house, perhaps with Craftsman influences, such as the exposed rafter ends (McAlester 2013:134-138).
- Building B, an unoccupied residence, dates to 1955 according to County Assessor Records and looks very typical of the era. The residence is approximately 1,618 square feet. It is a one-story hipped roof structure with a small cross-gabled extension to the east from the far northern end of the main bulk of the house. Roofing is composite shingle, walls are concrete block and windows are aluminum framed, mostly sliders. There is a chimney, also concrete block, near the NW corner. There are no architectural embellishments and it is best described as a minimal traditional house.

- Building C is the largest outbuilding of the complex and is south of the other structures. It appears to be processing area from when the property was a producing olive orchard. The building is a large side gabled structure (50 x 15 feet) with a large roof, open on three sides projecting to the south. The main roof has a raised central section, allowing for ventilation. The walls are concrete block except for the gable ends, which are wood. Windows are six paned fixed with metal frames. The main access is two top-hung sliding doors on the front (north) side. There are also plain hinged doors for personnel. The building is entirely plain and utilitarian. The date of construction is unknown.
- Building D looks to be coeval, or nearly so, with Building A. It appears to have been used as a garage, as well as for storage. The building is approximately 600 square feet. The only access is via a tip-up garage door. The once was a top-hung slider. The siding is even the same with three sides of false bevel and the north side of shiplap. Windows are few and they are four paned fixed. It has exposed rafter ends on the side gabled roof.
- Building E is a small storage shed just south of Building B. It has been cobbled together and added to when needed using expedient materials and with no consideration of style. The date of construction is unknown.

The above resources were evaluated for eligibility for the CRHR, and determined to not be eligible. Overall, the buildings have been significantly modified overtime and do not retain historic integrity. Both Buildings A and D are also in very poor condition. The site being an orchard is not unique, as this was a common agricultural pattern in this portion of Sacramento County and throughout the settlement of the west. The family does not stand out as persons important to local, state, or national history.

#### **PROJECT IMPACTS**

No cultural resources were identified within the project area as a result of the pedestrian survey. If previously unidentified cultural resources are encountered during project implementation, a qualified professional archeologist should be contacted to evaluate the resource. Prehistoric resources include, but are not limited to, chert or obsidian flakes, projectile points, mortars, pestles, and dark friable soil containing shell and bone dietary debris, heat-affected rock or human burials. Historic resources include stone or abode foundations or walls; structures and remains with square nails; and refuse deposits or bottle dumps, often located in old wells or privies.

The project is unlikely to impact human remains buried outside of formal cemeteries; however, if human remains are encountered during construction, mitigation is included specifying how to comply with CEQA Guidelines Section 15064.5 (e), Sections 5097.97 and 5097.98 of the State Public Resources Code, and Section 7050.5 of the State Health and Safety Code.

There are no known cultural or archeological resources on the project site, but mitigation has been included to ensure that if any are found during groundbreaking activities, all construction is to be halted and Planning and Environmental Review (PER) is to be contacted immediately. Impacts related to cultural resources from the project are *less than significant*.

#### **TRIBAL CULTURAL RESOURCES**

This section supplements the Initial Study Checklist by analyzing if the proposed project would:

- Cause a substantial adverse change in the significance of a tribal cultural resource, defined in Public Resources Code Section 21074 as either a site, feature, place, cultural landscape that is geographically defined in terms of the size and scope of the landscape, sacred place, or object with a cultural value to a California Native American tribe, that is:
  - a. Listed or eligible for listing in the California Register of Historical Resources, or in a local register of historical resources as defined in Public Resources Code Section 5020.1(k), or
  - b. A resource determined by the lead agency, in its discretion and supported by substantial evidence, to be significant pursuant to criteria set forth in subdivision (c) of Public Resources Section 5024.1. In applying the criteria set forth in subdivision (c) of Public Resources Code Section 5024.1, the lead agency shall consider the significance of the resource to a California Native American tribe.

Under PRC Section 21084.3, public agencies shall, when feasible, avoid damaging effects to any tribal cultural resource. California Native American tribes traditionally and culturally affiliated with a geographic area may have expertise concerning their tribal cultural resources (21080.3.1(a)).

# TRIBAL CULTURAL RESOURCE SETTING

In accordance with Assembly Bill (AB) 52, codified as Section 21080.3.1 of CEQA, formal notification letters were sent to those tribes who had previously requested to be notified of Sacramento County projects on May 27, 2021. No requests for consultation were received. E-mail correspondence from the United Auburn Indian Community of the Auburn Rancheria (UAIC) tribe representatives dated June 3, 2021 stated that their records do not illustrate any known tribal cultural resources in or near the project area, and requested a copy of the Cultural Report prepared for the project. PER Staff provided the report, and follow-up e-mail correspondence was received from UAIC tribe representatives on June 16, 2021 indicating no further comments, with the exception of requested mitigation for the unanticipated discoveries of tribal cultural resources.

The Native American Heritage Commission (NAHC) was contacted by Peak & Associates, Incorporated to request a review of the Sacred Lands File (SLF) for information on Native American cultural resources in the project area. In the NAHC

Oliveto Subdivision

response dated May 3, 2021, it was indicated that a search of the SLF returned a negative result.

# <u>DISCUSSION OF PROJECT IMPACTS – TRIBAL CULTURAL RESOURCES</u>

Through consultation under CEQA, tribes confirmed that the project area does not contain tribal cultural resources of significance. Mitigation is required for the inadvertent discovery of cultural resources, including tribal cultural resources, during ground disturbance and project construction. With this mitigation in place, project impacts to tribal cultural resources will be **less than significant with mitigation**.

#### **GREENHOUSE GAS EMISSIONS**

This section supplements the Initial Study Checklist by analyzing if the proposed project would:

• Generate greenhouse gas emissions, either directly or indirectly, that may have a significant impact on the environment.

#### REGULATORY BACKGROUND

California has adopted statewide legislation addressing various aspects of climate change and GHG emissions mitigation. Much of this establishes a broad framework for the State's long-term GHG reduction and climate change adaptation program. Of particular importance is AB 32, which establishes a statewide goal to reduce GHG emissions back to 1990 levels by 2020, and Senate Bill (SB) 375 supports AB 32 through coordinated transportation and land use planning with the goal of more sustainable communities. SB 32 extends the State's GHG policies and establishes a near-term GHG reduction goal of 40% below 1990 emissions levels by 2030. Executive Order (EO) S-03-05 identifies a longer-term goal for 2050.

#### COUNTY OF SACRAMENTO CLIMATE ACTION PLANNING

In November of 2011, Sacramento County approved the Phase 1 Climate Action Plan Strategy and Framework document (Phase 1 CAP), which is the first phase of developing a community-level Climate Action Plan. The Phase 1 CAP provides a framework and overall policy strategy for reducing greenhouse gas emissions and managing our resources in order to comply with AB 32. It also highlights actions already taken to become more efficient, and targets future mitigation and adaptation strategies. This document is available at <a href="http://www.green.saccounty.net/Documents/sac 030843.pdf">http://www.green.saccounty.net/Documents/sac 030843.pdf</a>. The CAP contains policies/goals related to agriculture, energy, transportation/land use, waste, and water.

Goals in the section on agriculture focus on promoting the consumption of locally-grown produce, protection of local farmlands, educating the community about the intersection of

<sup>&</sup>lt;sup>1</sup> EO S-03-05 has set forth a reduction target to reduce GHG emissions by 80 percent below 1990 levels by 2050. This target has not been legislatively adopted.

agriculture and climate change, educating the community about the importance of open space, pursuing sequestration opportunities, and promoting water conservation in agriculture. Actions related to these goals cover topics related to urban forest management, water conservation programs, open space planning, and sustainable agriculture programs.

Goals in the section on energy focus on increasing energy efficiency and increasing the usage of renewable sources. Actions include implementing green building ordinances and programs, community outreach, renewable energy policies, and partnerships with local energy producers.

Goals in the section on transportation/land use cover a wide range of topics but are principally related to reductions in vehicle miles traveled, usage of alternative fuel types, and increases in vehicle efficiency. Actions include programs to increase the efficiency of the County vehicle fleet, and an emphasis on mixed use and higher density development, implementation of technologies, and planning strategies that improve non-vehicular mobility.

Goals in the section on waste include reductions in waste generation, maximizing waste diversion, and reducing methane emissions at Kiefer landfill. Actions include solid waste reduction and recycling programs, a regional composting facility, changes in the waste vehicle fleet to use non-petroleum fuels, carbon sequestration at the landfill, and methane capture at the landfill.

Goals in the section on water include reducing water consumption, emphasizing water efficiency, reducing uncertainties in water supply by increasing the flexibility of the water allocation/distribution system, and emphasizing the importance of floodplain and open space protection as a means of providing groundwater recharge. Actions include metering, water recycling programs, water use efficiency policy, water efficiency audits, greywater programs/policies, river-friendly landscape demonstration gardens, participation in the water forum, and many other related measures.

The Phase 1 CAP is a strategy and framework document. The County adopted the Phase 2A CAP (Government Operations) on September 11, 2012. Neither the Phase 1 CAP nor the Phase 2A CAP are "qualified" plans through which subsequent projects may receive CEQA streamlining benefits. The County is currently developing a Communitywide CAP, which will flesh out the strategies involved in the strategy and framework CAP, and will include economic analysis, intensive vetting with all internal departments, community outreach/information sharing, timelines, and detailed performance measures. The Communitywide CAP is targeted for adoption in summer 2022.

The commitment to a Communitywide CAP is identified in General Plan Policy LU-115 and associated Implementation Measures F through J on page 117 of the General Plan Land Use Element. This commitment was made in part due to the County's General Plan Update process and potential expansion of the Urban Policy Area to accommodate new growth areas. General Plan Policies LU-119 and LU-120 were developed with SACOG

to be consistent with smart growth policies in the SACOG Blueprint, which are intended to reduce VMT and GHG emissions. This second phase CAP is intended to flesh out the strategies involved in the strategy and framework CAP, and will include economic analysis, intensive vetting with all internal departments, community outreach/information sharing, timelines, and detailed performance measures.

#### THRESHOLDS OF SIGNIFICANCE

Addressing GHG generation impacts requires an agency to make a determination as to what constitutes a significant impact. The Governor's Office of Planning and Research's (OPR's) Guidance does not include a quantitative threshold of significance to use for assessing a proposed development's GHG emissions under CEQA. Moreover, CARB has not established such a threshold or recommended a method for setting a threshold for proposed development-level analysis.

In April 2020, SMAQMD adopted an update to their land development project operational GHG threshold, which requires a project to demonstrate consistency with CARB's 2017 Climate Change Scoping Plan. The Sacramento County Board of Supervisors adopted the updated GHG threshold in December 2020. SMAQMD's technical support document, "Greenhouse Gas Thresholds for Sacramento County", identifies operational measures that should be applied to a project to demonstrate consistency.

All projects must implement Tier 1 Best Management Practices to demonstrate consistency with the Climate Change Scoping Plan. After implementation of Tier 1 Best Management Practices, project emissions are compared to the operational land use screening levels table (equivalent to 1,100 metric tons of CO<sub>2</sub>e per year). If a project's operational emissions are less than or equal to 1,100 metric tons of CO<sub>2</sub>e per year after implementation of Tier 1 Best Management Practices, the project will result in a less than cumulatively considerable contribution and has no further action. Tier 1 Best Management Practices include:

- BMP 1 no natural gas: projects shall be designed and constructed without natural gas infrastructure.
- BMP 2 electric vehicle (EV) Ready: projects shall meet the current CalGreen Tier
   2 standards
  - EV Capable requires the installation of "raceway" (the enclosed conduit that forms the physical pathway for electrical wiring to protect it from damage) and adequate panel capacity to accommodate future installation of a dedicated branch circuit and charging station(s)
  - EV Ready requires all EV Capable improvements plus installation of dedicated branch circuit(s) (electrical pre-wiring), circuit breakers, and other electrical components, including a receptacle (240-volt outlet) or blank cover needed to support future installation of one or more charging stations

Projects that implement BMP 1 and BMP 2 can utilize the screening criteria for operation emissions outlined in Table IS-9. Projects that do not exceed 1,100 metric tons per year are then screened out of further requirements. For projects that exceed 1,100 metric tons per year, then compliance with BMP 3 is also required:

 BMP 3 – Reduce applicable project VMT by 15% residential and 15% worker relative to Sacramento County targets, and no net increase in retail VMT. In areas with above-average existing VMT, commit to provide electrical capacity for 100% electric vehicles.

SMAQMD's GHG construction and operational emissions thresholds for Sacramento County are shown in Table IS-4.

Table IS-9: SMAQMD Thresholds of Significance for Greenhouse Gases

Land Development and Construction Projects									
	Construction Phase	Operational Phase							
Greenhouse Gas as CO <sub>2</sub> e	1,100 metric tons per year	1,100 metric tons per year							
Stationary Source Only									
	Construction Phase	Operational Phase							
Greenhouse Gas as CO2e	1,100 metric tons per year	10,000 metric tons per year							

# **PROJECT IMPACTS**

# **CONSTRUCTION-GENERATED GREENHOUSE GAS EMISSIONS**

GHG emissions associated with the project would occur over the short term from construction activities, consisting primarily of emissions from equipment exhaust. The project is within the screening criteria for construction related impacts related to air quality. Therefore, construction-related GHG impacts are considered *less than significant*.

# **OPERATIONAL PHASE GREENHOUSE GAS EMISSIONS**

The project will implement BPM 1 and BMP 2 in its entirety. As such, the project can be compared to the operational screening table. The operational emissions associated with the project are less than 1,100 MT of CO<sub>2</sub>e per year. Mitigation has been included such that the project will implement BMP 1 and BMP 2. The impacts from GHG emissions are **less than significant with mitigation**.

Oliveto Subdivision

# **ENVIRONMENTAL MITIGATION MEASURES**

Mitigation Measures A through H are critical to ensure that identified significant impacts of the project are reduced to a level of less than significant. Pursuant to Section 15074.1(b) of the CEQA Guidelines, each of these measures must be adopted exactly as written unless both of the following occur: (1) A public hearing is held on the proposed changes; (2) The hearing body adopts a written finding that the new measure is equivalent or more effective in mitigating or avoiding potential significant effects and that it in itself will not cause any potentially significant effect on the environment.

As the applicant, or applicant's representative, for this project, I acknowledge that project development creates the potential for significant environmental impact and if I proceed with the project I agree to implement the mitigation measures listed below, which are intended to reduce potential impacts to a less than significant level.

Applicant [(	Original Signature on File]	Date:	
--------------	-----------------------------	-------	--

# MITIGATION MEASURE A: BASIC CONSTRUCTION EMISSIONS CONTROL PRACTICES

The following Basic Construction Emissions Control Practices are considered feasible for controlling fugitive dust from a construction site. The practices also serve as best management practices (BMPs), allowing the use of the non-zero particulate matter significance thresholds. Control of fugitive dust is required by District Rule 403 and enforced by District staff.

- Water all exposed surfaces two times daily. Exposed surfaces include, but are not limited to soil piles, graded areas, unpaved parking areas, staging areas, and access roads.
- Cover or maintain at least two feet of free board space on haul trucks transporting soil, sand, or other loose material on the site. Any haul trucks that would be traveling along freeways or major roadways should be covered.
- Use wet power vacuum street sweepers to remove any visible trackout mud or dirt onto adjacent public roads at least once a day. Use of dry power sweeping is prohibited.
- Limit vehicle speeds on unpaved roads to 15 miles per hour (mph).
- All roadways, driveways, sidewalks, parking lots to be paved should be completed
  as soon as possible. In addition, building pads should be laid as soon as possible
  after grading unless seeding or soil binders are used.

The following practices describe exhaust emission control from diesel powered fleets working at a construction site. California regulations limit idling from both on-road and

off-road diesel-powered equipment. The California Air Resources Board (CARB) enforces idling limitations and compliance with diesel fleet regulations.

- Minimize idling time either by shutting equipment off when not in use or reducing the time of idling to 5 minutes [California Code of Regulations, Title 13, sections 2449(d)(3) and 2485]. Provide clear signage that posts this requirement for workers at the entrances to the site.
- Provide current certificate(s) of compliance for CARB's In-Use Off-Road Diesel-Fueled Fleets Regulation [California Code of Regulations, Title 13, sections 2449 and 2449.1]. For more information contact CARB at 877-593-6677, doors@arb.ca.gov, or www.arb.ca.gov/doors/compliance\_cert1.html.

Maintain all construction equipment in proper working condition according to manufacturer's specifications. The equipment must be checked by a certified mechanic.

#### MITIGATION MEASURE B: NATIVE OAK TREE REMOVAL

The removal of 89.6 inches dbh of oak trees (see Table IS-7 in the Initial Study for specific trees) shall be compensated for by planting in-kind native trees equivalent to the dbh inches lost, based on the ratios listed below, at locations that are authorized by the Environmental Coordinator. On-site preservation of native trees that are less than 6 inches (<6 inches) dbh, may also be used to meet this compensation requirement. Native trees include: valley oak (*Quercus lobata*), interior live oak (*Quercus wislizenii*), blue oak (*Quercus douglasii*), or oracle oak (*Quercus morehus*), California sycamore (*Platanus racemosa*), California black walnut (*Juglans californica*, which is also a List 1B plant), Oregon ash (*Fraxinus latifolia*), western redbud (*Cercis occidentalis*), gray pine (*Pinus sabiniana*), California white alder (*Alnus rhombifolia*), boxelder (*Acer negundo*), California buckeye (*Aesculus californica*), narrowleaf willow (*Salix exigua*), Gooding's willow (*Salix gooddingii*), red willow (*Salix laevigata*), arroyo willow (*Salix lasiolepis*), shining willow (*Salix lucida*), Pacific willow (*Salix lasiandra*), and dusky willow (*Salix melanopsis*).

Replacement tree planting shall be completed prior to approval of grading or improvement plans, whichever comes first. A total of <u>89.6</u> inches will require compensation.

Equivalent compensation based on the following ratio is required:

- one preserved native tree < 6 inches dbh on-site = 1 inch dbh</li>
- one D-pot seedling (40 cubic inches or larger) = 1 inch dbh
- one 15-gallon tree = 1 inch dbh
- one 24-inch box tree = 2 inches dbh
- one 36-inch box tree = 3 inches dbh

Prior to the approval of Improvement Plans or Building Permits, whichever occurs first, a Replacement Tree Planting Plan shall be prepared by a certified arborist or licensed landscape architect and shall be submitted to the Environmental Coordinator for approval. The Replacement Tree Planting Plan(s) shall include the following minimum elements:

- 1. Species, size and locations of all replacement plantings and < 6-inch dbh trees to be preserved;
- 2. Method of irrigation;
- 3. If planting in soils with a hardpan/duripan or claypan layer, include the Sacramento County Standard Tree Planting Detail L-1, including the 10-foot deep boring hole to provide for adequate drainage;
- 4. Planting, irrigation, and maintenance schedules;
- 5. Identification of the maintenance entity and a written agreement with that entity to provide care and irrigation of the trees for a 3-year establishment period, and to replace any of the replacement trees which do not survive during that period.
- 6. Designation of 20-foot root zone radius and landscaping to occur within the radius of trees < 6 inches dbh to be preserved on-site.

No replacement tree shall be planted within 15 feet of the driplines of existing oak trees or landmark size trees that are retained on-site, or within 15 feet of a building foundation or swimming pool excavation. The minimum spacing for replacement oak trees shall be 20 feet on-center. Examples of acceptable planting locations are publicly owned lands, common areas, and landscaped frontages (with adequate spacing). Generally unacceptable locations are utility easements (PUE, sewer, storm drains), under overhead utility lines, private yards of single-family lots (including front yards), and roadway medians.

Oak trees <6 inches dbh to be retained on-site shall have at least a 20-foot radius suitable root zone. The suitable root zone shall not have impermeable surfaces, turf/lawn, dense plantings, soil compaction, drainage conditions that create ponding (in the case of oak trees), utility easements, or other overstory tree(s) within 20 feet of the tree to be preserved. Trees to be retained shall be determined to be healthy and structurally sound for future growth, by an ISA Certified Arborist subject to Environmental Coordinator approval.

If tree replacement plantings are demonstrated to the satisfaction of the Environmental Coordinator to be infeasible for any or all trees removed, then compensation shall be through payment into the County Tree Preservation Fund. Payment shall be made at a rate of \$325.00 per dbh inch removed but not otherwise compensated, or at the prevailing rate at the time payment into the fund is made.

#### MITIGATION MEASURE C: NATIVE OAK TREE CONSTRUCTION PROTECTION

For the purpose of this mitigation measure, a native tree is defined as a valley oak (*Quercus lobata*), interior live oak (*Quercus wislizenii*), or blue oak (*Quercus douglasii*) having a diameter at breast height (dbh) of at least 6 inches, or if it has multiple trunks of less than 6 inches each, a combined dbh of at least 10 inches.

With the exception of the trees removed and compensated for through Mitigation Measure B, above, all portions of adjacent off-site native oak trees which have driplines that extend onto the project site, and all off-site native oak trees which may be impacted by utility installation and/or improvements associated with this project, shall be preserved and protected as follows:

- 1. A circle with a radius measurement from the trunk of the tree to the tip of its longest limb shall constitute the dripline protection area of the tree. Limbs must not be cut back in order to change the dripline. The area beneath the dripline is a critical portion of the root zone and defines the minimum protected area of the tree. Removing limbs which make up the dripline does not change the protected area.
- Chain link fencing or a similar protective barrier shall be installed one foot outside the driplines of the native oak trees prior to initiating project construction, in order to avoid damage to the trees and their root system.
- 3. No signs, ropes, cables (except cables which may be installed by a certified arborist to provide limb support) or any other items shall be attached to the native oak trees.
- 4. No vehicles, construction equipment, mobile home/office, supplies, materials or facilities shall be driven, parked, stockpiled or located within the driplines of the native oak trees.
- 5. Any soil disturbance (scraping, grading, trenching, and excavation) is to be avoided within the driplines of the native trees. Where this is necessary, an ISA Certified Arborist will provide specifications for this work, including methods for root pruning, backfill specifications and irrigation management guidelines.
- 6. All underground utilities and drain or irrigation lines shall be routed outside the driplines of native oak trees. Trenching within protected tree driplines is not permitted. If utility or irrigation lines must encroach upon the dripline, they should be tunneled or bored under the tree under the supervision of an ISA Certified Arborist.
- 7. If temporary haul or access roads must pass within the driplines of native oak trees, a roadbed of six inches of mulch or gravel shall be created to protect the root zone. The roadbed shall be installed from outside of the dripline and while the soil is in a dry condition, if possible. The roadbed material shall be replenished as necessary to maintain a six-inch depth.

- 8. Drainage patterns on the site shall not be modified so that water collects or stands within, or is diverted across, the dripline of native oak trees.
- 9. No sprinkler or irrigation system shall be installed in such a manner that it sprays water within the driplines of the native oak trees.
- 10. Tree pruning that may be required for clearance during construction must be performed by an ISA Certified Arborist or Tree Worker and in accordance with the American National Standards Institute (ANSI) A300 pruning standards and the International Society of Arboriculture (ISA) "Tree Pruning Guidelines".
- 11. Landscaping beneath the native oak trees may include non-plant materials such as boulders, decorative rock, wood chips, organic mulch, non-compacted decomposed granite, etc. Landscape materials shall be kept two (2) feet away from the base of the trunk. The only plant species which shall be planted within the driplines of the native oak trees are those which are tolerant of the natural semi-arid environs of the trees. Limited drip irrigation approximately twice per summer is recommended for the understory plants.
- 12. Any fence/wall that will encroach into the dripline protection area of any protected tree shall be constructed using grade beam wall panels and posts or piers set no closer than 10 feet on-center. Posts or piers shall be spaced in such a manner as to maximize the separation between the tree trunks and the posts or piers in order to reduce impacts to the trees.
- 13. For a project constructing during the months of June, July, August, and September, deep water trees by using a soaker hose (or a garden hose set to a trickle) that slowly applies water to the soil until water has penetrated at least one foot in depth. Sprinklers may be used to water deeply by watering until water begins to run off, then waiting at least an hour or two to resume watering (provided that the sprinkler is not wetting the tree's trunk). Deep water every 2 weeks and suspend watering 2 weeks between rain events of 1 inch or more.

#### MITIGATION MEASURE D: NON-NATIVE TREE CANOPY AND REPLACEMENT

Removal of non-native tree canopy for development shall be mitigated by creation of new tree canopy equivalent to the acreage of non-native tree canopy removed. New tree canopy acreage shall be calculated using the Sacramento County Department of Transportation 15-year shade cover values for tree species. Preference is given to onsite mitigation, but if this is infeasible, then funding shall be contributed to the Sacramento Tree Foundation's Greenprint program in an amount proportional to the tree canopy lost (as determined by the 15-year shade cover calculations for the tree species to be planted through the funding, with the cost to be determined by the Sacramento County Tree Foundation). In order to compensate for the substantial loss of non-native urban tree canopy, approximately 16,100 square feet of tree canopy shall be provided on-site or through funding into the Greenprint program. The non-native trees remaining in place or

relocated on-site shall not be included as credit towards the tree canopy replacement amount.

# MITIGATION MEASURE E: MIGRATORY BIRD NEST PROTECTION

To avoid impacts to nesting migratory birds the following shall apply:

- 1. If construction activity (which includes clearing, grubbing, or grading) is to commence within 50 feet of nesting habitat between February 1 and August 31, a survey for active migratory bird nests shall be conducted no more than 14 days prior to construction by a qualified biologist.
- Trees slated for removal shall be removed during the period of September through January, in order to avoid the nesting season. Any trees that are to be removed during the nesting season, which is February through August, shall be surveyed by a qualified biologist and will only be removed if no nesting migratory birds are found.
- 3. If active nest(s) are found in the survey area, a non-disturbance buffer, the size of which has been determined by a qualified biologist, shall be established and maintained around the nest to prevent nest failure. All construction activities shall be avoided within this buffer area until a qualified biologist determines that nestlings have fledged, or until September 1.

## **MITIGATION MEASURE F: RAPTOR NEST PROTECTION**

If construction activity (which includes clearing, grubbing, or grading) is to commence within 500 feet of suitable nesting habitat between March 1 and September 15, a survey for raptor nests shall be conducted by a qualified biologist. The survey shall cover all potential tree and ground nesting habitat on-site and off-site up to a distance of 500 feet from the project boundary. The survey shall occur within 30 days of the date that construction will encroach within 500 feet of suitable habitat. The biologist shall supply a brief written report (including date, time of survey, survey method, name of surveyor and survey results) to the Environmental Coordinator prior to ground disturbing activity. If no active nests are found during the survey, no further mitigation will be required. If any active nests are found, the Environmental Coordinator and California Fish and Wildlife shall be contacted to determine appropriate avoidance/protective measures. The avoidance/protective measures shall be implemented prior to the commencement of construction within 500 feet of an identified nest.

# MITIGATION MEASURE G: INADVERTENT DISCOVERY OF CULTURAL RESOURCES OR TRIBAL CULTURAL RESOURCES

In the event that human remains are discovered in any location other than a dedicated cemetery, work shall be halted and the County Coroner contacted. For all other potential tribal cultural resources [TCRs], archaeological, or cultural resources discovered during project's ground disturbing activities, work shall be halted until a qualified archaeologist and/or tribal representative may evaluate the resource.

- 1. Unanticipated human remains. Pursuant to Sections 5097.97 and 5097.98 of the State Public Resources Code, and Section 7050.5 of the State Health and Safety Code, if a human bone or bone of unknown origin is found during construction, all work is to stop and the County Coroner and the Planning and Environmental Review shall be immediately notified. If the remains are determined to be Native American, the coroner shall notify the Native American Heritage Commission within 24 hours, and the Native American Heritage Commission shall identify the person or persons it believes to be the most likely descendent from the deceased Native American. The most likely descendent may make recommendations to the landowner or the person responsible for the excavation work, for means of treating or disposition of, with appropriate dignity, the human remains and any associated grave goods.
- 2. Unanticipated cultural resources. In the event of an inadvertent discovery of cultural resources (excluding human remains) during construction, all work must halt within a 100-foot radius of the discovery. A qualified professional archaeologist, meeting the Secretary of the Interior's Professional Qualification Standards for prehistoric and historic archaeology, shall be retained at the Applicant's expense to evaluate the significance of the find. If it is determined due to the types of deposits discovered that a Native American monitor is required, the Guidelines for Monitors/Consultants of Native American Cultural, Religious, and Burial Sites as established by the Native American Heritage Commission shall be followed, and the monitor shall be retained at the Applicant's expense.
  - a. Work cannot continue within the 100-foot radius of the discovery site until the archaeologist and/or tribal monitor conducts sufficient research and data collection to make a determination that the resource is either 1) not cultural in origin; or 2) not potentially eligible for listing on the National Register of Historic Places or California Register of Historical Resources.
  - b. If a potentially-eligible resource is encountered, then the archaeologist and/or tribal monitor, Planning and Environmental Review staff, and project proponent shall arrange for either 1) total avoidance of the resource, if possible; or 2) test excavations or total data recovery as mitigation. The determination shall be formally documented in writing and submitted to the County Environmental Coordinator as verification that the provisions of CEQA for managing unanticipated discoveries have been met.

# **MITIGATION MEASURE H: GREENHOUSE GASES**

The project is required to incorporate the Tier 1 Best Management Practices or propose Alternatives that demonstrate the same level of GHG reductions as BMPs 1 and 2, listed below. At a minimum, the project must mitigate natural gas emissions and provide necessary wiring for an all-electric retrofit to accommodate future installation of electric space heating, water heating, drying, and cooking appliances.

Tier 1: Best Management Practices (BMP) Required for all Projects

• BMP 1: No natural gas: Projects shall be designed and constructed without natural gas infrastructure.

- BMP 2: Electric vehicle ready: Projects shall meet the current CalGreen Tier 2 standards, except all EV Capable spaces shall instead be EV Ready.
  - EV Capable requires the installation of "raceway" (the enclosed conduit that forms the physical pathway for electrical wiring to protect it from damage) and adequate panel capacity to accommodate future installation of a dedicated branch circuit and charging station(s).
  - EV Ready requires all EV Capable improvements plus installation of dedicated branch circuit(s) (electrical pre-wiring), circuit breakers, and other electrical components, including a receptacle (240-volt outlet) or blank cover needed to support future installation of one or more charging stations.

## **MITIGATION MEASURE COMPLIANCE**

Comply with the Mitigation Monitoring and Reporting Program (MMRP) for this project as follows:

- 1. The proponent shall comply with the MMRP for this project, including the payment of a fee to cover Planning and Environmental Review staff costs incurred during implementation of the MMRP. The MMRP fee for this project is \$ 7,200.00. This fee includes administrative costs of \$948.00.
- 2. Until the MMRP has been recorded and the administrative portion of the MMRP fee has been paid, no final parcel map or final subdivision map for the subject property shall be approved. Until the balance of the MMRP fee has been paid, no encroachment, grading, building, sewer connection, water connection or occupancy permit from Sacramento County shall be approved.

# **INITIAL STUDY CHECKLIST**

Appendix G of the California Environmental Quality Act (CEQA) provides guidance for assessing the significance of potential environmental impacts. Based on this guidance, Sacramento County has developed the following Initial Study Checklist. The Checklist identifies a range of potential significant effects by topical area. The words "significant" and "significance" used throughout the following checklist are related to impacts as defined by the California Environmental Quality Act as follows:

- 1 Potentially Significant indicates there is substantial evidence that an effect MAY be significant. If there are one or more "Potentially Significant" entries an Environmental Impact Report (EIR) is required. Further research of a potentially significant impact may reveal that the impact is actually less than significant or less than significant with mitigation.
- 2 Less than Significant with Mitigation applies where an impact could be significant but specific mitigation has been identified that reduces the impact to a less than significant level.
- 3 Less than Significant or No Impact indicates that either a project will have an impact but the impact is considered minor or that a project does not impact the particular resource.

	Potentially Significant	Less Than Significant with Mitigation	Less Than Significant	No Impact	Comments						
1. LAND USE - Would the project:	1. LAND USE - Would the project:										
a. Cause a significant environmental impact due to a conflict with any applicable land use plan, policy, or regulation adopted for the purpose of avoiding or mitigating an environmental effect?			X		The project is consistent with environmental policies of the Sacramento County General Plan, Fair Oaks Community Plan, and Sacramento County Zoning Code.						
b. Physically disrupt or divide an established community?			Х		The project will not create physical barriers that substantially limit movement within or through the community.						
2. POPULATION/HOUSING - Would the project:											
Induce substantial unplanned population growth in an area either directly (e.g., by proposing new homes and businesses) or indirectly (e.g., through extension of infrastructure)?			Х		The project is consistent with existing land use designations. Development of the site and the associated extension of public infrastructure to serve the site would not result in substantial unplanned population growth. A less than significant impact will result.						
b. Displace substantial amounts of existing people or housing, necessitating the construction of replacement housing elsewhere?			Х		The project will result in the removal of one existing dwelling, but includes the creation of 16 total dwellings, resulting in a net increase in housing stock.						
3. AGRICULTURAL RESOURCES - Would the pro	oject:										
Convert Prime Farmland, Unique Farmland, Farmland of Statewide Importance or areas containing prime soils to uses not conducive to agricultural production?				X	The project site is not designated as Prime Farmland, Unique Farmland, or Farmland of Statewide Importance on the current Sacramento County Important Farmland Map published by the California Department of Conservation. The site does not contain prime soils. No impact will occur.						
b. Conflict with any existing Williamson Act contract?				Х	No Williamson Act contracts apply to the project site. No impact will occur.						

		Potentially Significant	Less Than Significant with Mitigation	Less Than Significant	No Impact	Comments
C.	Introduce incompatible uses in the vicinity of existing agricultural uses?			Х		Though the project site is a former orchard, the 9-acreparcel is currently zone RD-2 and does not occur in an area of agricultural production. A less than significant impact will result.
4.	AESTHETICS - Would the project:					
a.	Substantially alter existing viewsheds such as scenic highways, corridors or vistas?			Х		The project does not occur in the vicinity of any scenic highways, corridors, or vistas. A less than significant impact will result.
b.	In non-urbanized area, substantially degrade the existing visual character or quality of public views of the site and its surroundings?				Х	The project is not located in a non-urbanized area. No impact will occur.
C.	If the project is in an urbanized area, would the project conflict with applicable zoning and other regulations governing scenic quality?			Х		It is acknowledged that aesthetic impacts are subjective and may be perceived differently by various affected individuals. Nonetheless, given the urbanized environment in which the project is proposed, it is concluded that the project would not substantially degrade the visual character or quality of the project site or vicinity. A less than significant impact will result.
d.	Create a new source of substantial light, glare, or shadow that would result in safety hazards or adversely affect day or nighttime views in the area?			Х		The project will result in a new source of lighting, but will not result in safety hazards or adversely affect day or nighttime views in the area. A less than significant impact will result.
5.	AIRPORTS - Would the project:					
a.	Result in a safety hazard for people residing or working in the vicinity of an airport/airstrip?				X	The project occurs outside of any identified public or private airport/airstrip safety zones. No impact will occur.
b.	Expose people residing or working in the project area to aircraft noise levels in excess of applicable standards?				Х	The project occurs outside of any identified public or private airport/airstrip noise zones or contours. No impact will occur.

		Potentially Significant	Less Than Significant with Mitigation	Less Than Significant	No Impact	Comments
C.	Result in a substantial adverse effect upon the safe and efficient use of navigable airspace by aircraft?			Х		The project does not affect navigable airspace. A less than significant impact will result.
d.	Result in a change in air traffic patterns, including either an increase in traffic levels or a change in location that results in substantial safety risks?			Х		The project does not involve or affect air traffic movement. A less than significant impact will result.
6.	PUBLIC SERVICES - Would the project:					
a.	Have an adequate water supply for full buildout of the project?			Х		The water service provider (Fair Oaks Water District) has adequate capacity to serve the water needs of the proposed project. A less than significant impact will result.
b.	Have adequate wastewater treatment and disposal facilities for full buildout of the project?			Х		The Sacramento Regional County Sanitation District has adequate wastewater treatment and disposal capacity to service the proposed project. A less than significant impact will result.
C.	Be served by a landfill with sufficient permitted capacity to accommodate the project's solid waste disposal needs?			Х		The Kiefer Landfill has capacity to accommodate solid waste until the year 2050. A less than significant impact will result.
d.	Result in substantial adverse physical impacts associated with the construction of new water supply or wastewater treatment and disposal facilities or expansion of existing facilities?			Х		Minor extension of infrastructure would be necessary to serve the proposed project. Existing service lines are located within existing roadways and other developed areas, and the extension of lines would take place within areas already proposed for development as part of the project. No significant new impacts would result from service line extension.

		Potentially Significant	Less Than Significant with Mitigation	Less Than Significant	No Impact	Comments
e.	Result in substantial adverse physical impacts associated with the provision of storm water drainage facilities?			Х		Minor extension of infrastructure would be necessary to serve the proposed project. Existing storm water drainage facilities are located within existing roadways and other developed areas, and the extension of facilities would take place within areas already proposed for development as part of the project. No significant new impacts would result from storm water facility extension.
f.	Result in substantial adverse physical impacts associated with the provision of electric or natural gas service?			Х		Minor extension of utility lines would be necessary to serve the proposed project. Existing utility lines are located along existing roadways and other developed areas, and the extension of lines would take place within areas already proposed for development as part of the project. No significant new impacts would result from utility extension.
g.	Result in substantial adverse physical impacts associated with the provision of emergency services?			Х		The project would incrementally increase demand for emergency services, but would not cause substantial adverse physical impacts as a result of providing adequate service. A less than significant impact will result.
h.	Result in substantial adverse physical impacts associated with the provision of public school services?			Х		The project would result in minor increases to student population; however, the increase would not require the construction/expansion of new unplanned school facilities. Established case law, <i>Goleta Union School District v. The Regents of the University of California</i> (36 Cal-App. 4 <sup>th</sup> 1121, 1995), indicates that school overcrowding, standing alone, is not a change in the physical conditions, and cannot be treated as an impact on the environment. A less than significant impact will result.
i.	Result in substantial adverse physical impacts associated with the provision of park and recreation services?			Х		The project will result in increased demand for park and recreation services, but meeting this demand will not result in any substantial physical impacts. A less than significant impact will result.

		Potentially Significant	Less Than Significant with Mitigation	Less Than Significant	No Impact	Comments
7.	TRANSPORTATION - Would the project:		_	_		
a.	Conflict with or be inconsistent with CEQA Guidelines section 15064.3, subdivision (b) – measuring transportation impacts individually or cumulatively, using a vehicles miles traveled standard established by the County?			Х		The proposed project will have a less than significant impact on vehicle miles traveled. Refer to the Transportation/Circulation discussion in the Environmental Effects section above.
b.	Result in a substantial adverse impact to access and/or circulation?			Х		The project will be required to comply with applicable access and circulation requirements of the County Improvement Standards and the Uniform Fire Code. Upon compliance, impacts are less than significant.
C.	Result in a substantial adverse impact to public safety on area roadways?			Х		The project will be required to comply with applicable access and circulation requirements of the County Improvement Standards and the Uniform Fire Code. Upon compliance, impacts are less than significant.
d.	Conflict with adopted policies, plans, or programs supporting alternative transportation (e.g., bus turnouts, bicycle racks)?			Х		The project does not conflict with alternative transportation policies of the Sacramento County General Plan, with the Sacramento Regional Transit Master Plan, or other adopted policies, plans or programs supporting alternative transportation. A less than significant impact will result.
8.	AIR QUALITY - Would the project:					
a.	Result in a cumulatively considerable net increase of any criteria pollutant for which the project region is in non-attainment under an applicable federal or state ambient air quality standard?			X		The project does not exceed the screening thresholds established by the Sacramento Metropolitan Air Quality Management District and will not result in a cumulatively considerable net increase of any criteria pollutant for which the project region is in non-attainment. A less than significant impact will result.
b.	Expose sensitive receptors to pollutant concentrations in excess of standards?			Х		There are no sensitive receptors (i.e., schools, nursing homes, hospitals, daycare centers, etc.) adjacent to the project site.  See Response 8.a.

	Potentially Significant	Less Than Significant with Mitigation	Less Than Significant	No Impact	Comments
c. Create objectionable odors affecting a substantial number of people?			Х		The project will not generate objectionable odors. A less than significant impact will result.
9. NOISE - Would the project:					
a. Result in generation of a temporary or permanent increase in ambient noise levels in the vicinity of the project in excess of standards established by the local general plan, noise ordinance or applicable standards of other agencies?			X		The project is not in the vicinity of any uses that generate substantial noise, nor will the completed project generate substantial noise. The project will not result in exposure of persons to, or generation of, noise levels in excess of applicable standards. A less than significant impact will result.
b. Result in a substantial temporary increase in ambient noise levels in the project vicinity?			X		Project construction will result in a temporary increase in ambient noise levels in the project vicinity. This impact is less than significant due to the temporary nature of the these activities, limits on the duration of noise, and evening and nighttime restrictions imposed by the County Noise Ordinance (Chapter 6.68 of the County Code).
c. Generate excessive groundborne vibration or groundborne noise levels.			Х		The project will not involve the use of pile driving or other methods that would produce excessive groundborne vibration or noise levels at the property boundary. A less than significant impact will result.
10. HYDROLOGY AND WATER QUALITY - Would	the project:				
Substantially deplete groundwater supplies or substantially interfere with groundwater recharge?			х		The project will incrementally add to groundwater consumption; however, the singular and cumulative impacts of the proposed project upon the groundwater decline in the project area are minor. A less than significant impact will result.
b. Substantially alter the existing drainage pattern of the project area and/or increase the rate or amount of surface runoff in a manner that would result in flooding on- or off-site?			Х		Compliance with applicable requirements of the Sacramento County Floodplain Management Ordinance, Sacramento County Water Agency Code, and Sacramento County Improvement Standards will ensure that impacts are less than significant.

		Potentially Significant	Less Than Significant with Mitigation	Less Than Significant	No Impact	Comments
C.	Develop within a 100-year floodplain as mapped on a federal Flood Insurance Rate Map or within a local flood hazard area?			Х		The project is not within a 100-year floodplain as mapped on a federal Flood Insurance Rate Map, nor is the project within a local flood hazard area. Refer to the Hydrology discussion in the Environmental Effects section above.
d.	Place structures that would impede or redirect flood flows within a 100-year floodplain?				Х	The project site is not within a 100-year floodplain. No impact will occur.
e.	Develop in an area that is subject to 200 year urban levels of flood protection (ULOP)?				Х	The project is not located in an area subject to 200-year urban levels of flood protection (ULOP). No impact will occur.
f.	Expose people or structures to a substantial risk of loss, injury or death involving flooding, including flooding as a result of the failure of a levee or dam?			Х		The project will not expose people or structures to a substantial risk of loss, injury, or death involving flooding, including flooding as a result of the failure of a levee or dam. A less than significant impact will result.
g.	Create or contribute runoff that would exceed the capacity of existing or planned stormwater drainage systems?			Х		Adequate on- and/or off-site drainage improvements will be required pursuant to the Sacramento County Floodplain Management Ordinance and Improvement Standards. A less than significant impact will result.
h.	Create substantial sources of polluted runoff or otherwise substantially degrade ground or surface water quality?			Х		Compliance with the Stormwater Ordinance and Land Grading and Erosion Control Ordinance (Chapters 15.12 and 14.44 of the County Code respectively) will ensure that the project will not create substantial sources of polluted runoff or otherwise substantially degrade ground or surface water quality. A less than significant impact will result.

	Potentially Significant	Less Than Significant with Mitigation	Less Than Significant	No Impact	Comments						
11. <b>GEOLOGY AND SOILS</b> - Would the project:	11. GEOLOGY AND SOILS - Would the project:										
a. Directly or indirectly cause potential substantial adverse effects, including risk of loss, injury or death involving rupture of a known earthquake fault, as delineated on the most recent Alquist-Priolo Earthquake Fault Zoning Map issued by the State Geologist for the area or based on other substantial evidence of a known fault?			Х		Sacramento County is not within an Alquist-Priolo Earthquake Fault Zone. Although there are no known active earthquake faults in the project area, the site could be subject to some ground shaking from regional faults. The Uniform Building Code contains applicable construction regulations for earthquake safety that will ensure less than significant impacts.						
b. Result in substantial soil erosion, siltation or loss of topsoil?			Х		Compliance with the County's Land Grading and Erosion Control Ordinance will reduce the amount of construction site erosion and minimize water quality degradation by providing stabilization and protection of disturbed areas, and by controlling the runoff of sediment and other pollutants during the course of construction. A less than significant impact will result.						
c. Be located on a geologic unit or soil that is unstable, or that would become unstable as a result of the project, and potentially result in onor off-site landslide, lateral spreading, subsidence, soil expansion, liquefaction or collapse?			Х		The project is not located on an unstable geologic or soil unit. A less than significant impact will result.						
d. Have soils incapable of adequately supporting the use of septic tanks or alternative wastewater disposal systems where sewers are not available?			Х		A public sewer system is available to serve the project. A less than significant impact will result.						
e. Result in a substantial loss of an important mineral resource?				Х	The project is not located within an Aggregate Resource Area as identified by the Sacramento County General Plan Land Use Diagram, nor are any important mineral resources known to be located on the project site. No impact will occur.						

	Potentially Significant	Less Than Significant with Mitigation	Less Than Significant	No Impact	Comments
f. Directly or indirectly destroy a unique paleontological resource or site or unique geologic feature?			Х		No known paleontological resources (e.g. fossil remains) or sites occur at the project location. A less than significant impact will result.
12. BIOLOGICAL RESOURCES - Would the project	t:				
Have a substantial adverse effect on any special status species, substantially reduce the habitat of a fish or wildlife species, cause a fish or wildlife population to drop below self-sustaining levels, or threaten to eliminate a plant or animal community?			X		No special status species are known to exist on or utilize the project site, nor would the project substantially reduce wildlife habitat or species populations. A less than significant impact will result.
b. Have a substantial adverse effect on riparian habitat or other sensitive natural communities?			Х		No sensitive natural communities occur on the project site, nor is the project expected to affect natural communities off-site. A less than significant impact will result.
c. Have a substantial adverse effect on streams, wetlands, or other surface waters that are protected by federal, state, or local regulations and policies?			Х		No protected surface waters are located on or adjacent to the project site. A less than significant impact will result.
d. Have a substantial adverse effect on the movement of any native resident or migratory fish or wildlife species?		X			Resident and/or migratory wildlife may be displaced by project construction; however, impacts are not anticipated to result in significant, long-term effects upon the movement of resident or migratory fish or wildlife species, and no major wildlife corridors would be affected.  Mitigation is included to ensure impacts are less than significant. Refer to the Biological Resources discussion in the Environmental Effects section above.
e. Adversely affect or result in the removal of native or landmark trees?		Х			Native and/or landmark trees occur on the project site and/or may be affected by on and/or off-site construction. Mitigation is included to ensure impacts are less than significant. Refer to the Biological Resources discussion in the Environmental Effects section above.

	Potentially Significant	Less Than Significant with Mitigation	Less Than Significant	No Impact	Comments
f. Conflict with any local policies or ordinances protecting biological resources?			Х		The project is consistent with local policies/ordinances protecting biological resources. A less than significant impact will result.
g. Conflict with the provisions of an adopted Habitat Conservation Plan or other approved local, regional, state or federal plan for the conservation of habitat?			Х		There are no known conflicts with any approved plan for the conservation of habitat. A less than significant impact will result.
13. CULTURAL RESOURCES - Would the project:					
a. Cause a substantial adverse change in the significance of a historical resource?			Х		Buildings were identified and evaluated on the project site, but not considered historic for CEQA purposes. Refer to the Cultural Resources discussion in the Environmental Effects section above.
b. Have a substantial adverse effect on an archaeological resource?			Х		An archaeological survey was conducted on the project site. Refer to the Cultural Resources discussion in the Environmental Effects section above.
c. Disturb any human remains, including those interred outside of formal cemeteries?			Х		No known human remains exist on the project site.  Nonetheless, standard mitigation has been included to ensure appropriate treatment should remains be uncovered during project implementation. A less than significant impact will result.
14. TRIBAL CULTURAL RESOURCES - Would the	project:				
Would the project cause a substantial adverse change in the significance of a tribal cultural resource as defined in Public Resources Code 21074?			X		Notification pursuant to Public Resources Code 21080.3.1(b) was provided to the tribes and request for consultation was not received. Tribal cultural resources have not been identified in the project area. Refer to the Cultural Resources discussion in the Environmental Effects section above. Standard unanticipated discovery mitigation is included so that a less than significant impact will result.

		Potentially Significant	Less Than Significant with Mitigation	Less Than Significant	No Impact	Comments			
15. HAZARDS AND HAZARDOUS MATERIALS - Would the project:									
е	Create a substantial hazard to the public or the environment through the routine transport, use, or disposal of hazardous materials?			Х		The project does not involve the transport, use, and/or disposal of hazardous material. A less than significant impact will result.			
s fo	expose the public or the environment to a substantial hazard through reasonably oreseeable upset conditions involving the elease of hazardous materials?			Х		The project does not involve the transport, use, and/or disposal of hazardous material. A less than significant impact will result.			
0 W	mit hazardous emissions or handle hazardous or acutely hazardous materials, substances or waste within one-quarter mile of an existing or proposed school?			Х		The project does not involve the use or handling of hazardous material. A less than significant impact will result.			
h G a	Be located on a site that is included on a list of pazardous materials sites compiled pursuant to a Bovernment Code Section 65962.5, resulting in a substantial hazard to the public or the environment?			Х		The project is not located on a known hazardous materials site. A less than significant impact will result.			
W	mpair implementation of or physically interfere vith an adopted emergency response or emergency evacuation plan?			Х		The project would not interfere with any known emergency response or evacuation plan. A less than significant impact will result.			
o ir	Expose people or structures to a significant risk of loss, injury or death involving wildland fires, including where wildlands are adjacent to or intermixed with urbanized areas?			Х		The project is within the urbanized area of the unincorporated County. There is no significant risk of loss, injury, or death to people or structures associated with wildland fires. A less than significant impact will result.			
16. ENERGY – Would the project:									
ir u	Result in potentially significant environmental mpacts due to wasteful, inefficient, or innecessary consumption of energy resources luring project construction or operation?			Х		While the project will introduce sixteen single-family residential lots and increase energy consumption, compliance with Title 24, Green Building Code, will ensure that all project energy efficiency requirements are net resulting in less than significant impacts.			

	Potentially Significant	Less Than Significant with Mitigation	Less Than Significant	No Impact	Comments		
b. Conflict with or obstruct a state or local plan for renewable energy or energy efficiency?			Х		The project will comply with Title 24, Green Building Code, for all project efficiency requirements. A less than significant impact will result.		
17. GREENHOUSE GAS EMISSIONS – Would the project:							
Generate greenhouse gas emissions, either directly or indirectly, that may have a significant impact on the environment?		X			The project will not have the potential to interfere with the County meeting the goals of AB 32 (reducing greenhouse gas emissions to 1990 levels by 2020); therefore, the climate change impact of the project is considered less than significant. Compliance with best management practices will ensure impacts are less than significant.		
b. Conflict with an applicable plan, policy or regulation for the purpose of reducing the emission of greenhouse gases?			Х		The project is consistent with County policies adopted for the purpose or reducing the emission of greenhouse gases. A less than significant impact will result.		

# **SUPPLEMENTAL INFORMATION**

LAND USE CONSISTENCY	Current Land Use Designation	Consistent	Not Consistent	Comments
General Plan	LDR (Low Density Residential)	Х		
Community Plan	RD-2 (Residential Density 2)	Х		
Land Use Zone	RD-2 (Residential Density 2)	X		

# **INITIAL STUDY PREPARERS**

Environmental Coordinator: Joelle Inman

Senior Environmental Planner: Julie Newton and Meg De Courcy

Associate Environmental Planner: Carol Gregory

Office Manager: Belinda Wekesa-Batts

Administrative Support: Justin Maulit