### NOTICE OF INTENT TO ADOPT A NEGATIVE DECLARATION

**Notice** is hereby given that, as Lead Agency, the City of Roseville, Development Services Department, Planning Division has prepared an Initial Study leading to a Negative Declaration for the project referenced below. This Negative Declaration is available for public review and comment.

Project Title/File#: WRSP PCL W-60B – Westbrook Storage; File #PL22-0019

Project Address: 2300 Westbrook Boulevard, Roseville, CA, 95747 (APN 496-020-034-000)

Project Applicant: Ron Smith, Sundance Development Group

Project Owner: West Roseville, LLC

Project Planner: Kinarik Shallow, Associate Planner

**Project Description:** The project is a self-storage facility with Recreational Vehicle (RV) storage on approximately 10 acres in the West Roseville Specific Plan. The project includes two phases. Phase 1 includes a 1,241-square-foot office, a 1,813-square-foot caretaker's unit, six (6) self-storage buildings totaling 131,972 square feet, and 279 RV storage spaces. Phase 2 of the project would eliminate some of the RV storage spaces in order to accommodate a seventh self-storage building for a total of 202,601 square feet and 173 RV spaces. The project entitlements include a Design Review Permit to review the site design and a Specific Plan Amendment to allow an on-site caretaker's unit with approval of an Administrative Permit.

**Document Review and Availability:** The public review and comment period begins on **April 8, 2022** and ends on **April 28, 2022**. The Mitigated Negative Declaration may be reviewed online at: <a href="https://www.roseville.ca.us/environmentaldocuments">https://www.roseville.ca.us/environmentaldocuments</a> under Private Development Projects.

Written comments on the adequacy of the Negative Declaration may be submitted to Kinarik Shallow, Associate Planner at <a href="mailto:kshallow@roseville.ca.us">kshallow@roseville.ca.us</a> or in person at 311 Vernon Street, Roseville, CA 95678 (Monday—Friday, 8 a.m. to 4 p.m.), and must be received no later than 5:00 pm on April 28, 2022.

This project will be scheduled for a public hearing before the City's Planning Commission. At this hearing, the Planning Commission will consider the Negative Declaration and associated project entitlements. Separate notices will be published when the hearing is scheduled.

Mike Isom Development Services Director

Dated: April 5, 2022 Publish: April 7, 2022

## **DEVELOPMENT SERVICES DEPARTMENT - PLANNING DIVISION**

ROSEVILLE C A L F O R N L A

311 Vernon Street, Roseville, CA 95678 (916) 774-5276

## **NEGATIVE DECLARATION**

**Project Title/File Number:** WRSP PCL W-60B – Westbrook Storage; File # PL22-0019

**Project Location:** 2300 Westbrook Boulevard, Roseville, Placer County, CA 95747;

APN 496-020-034-000

**Project Applicant:** Ron Smith, Sundance Development Group; (916) 257-0802; 5701

Lonetree Boulevard, Rocklin, CA 95765

Property Owner: West Roseville, LLC; 1420 Rocky Ridge Drive #265, Roseville, CA

95661

Lead Agency Contact Person: Kinarik Shallow, Associate Planner - City of Roseville; (916) 746-

1309

**Date:** April 5, 2022

## **Project Description:**

The project is a self-storage facility with Recreational Vehicle (RV) storage on approximately 10 acres in the West Roseville Specific Plan. The project includes two phases. Phase 1 includes a 1,241-square-foot office, a 1,813-square-foot caretaker's unit, six (6) self-storage buildings totaling 131,972 square feet, and 279 RV storage spaces. Phase 2 of the project would eliminate some of the RV storage spaces in order to accommodate a seventh self-storage building for a total of 202,601 square feet and 173 RV spaces. The project entitlements include a Design Review Permit to review the site design and a Specific Plan Amendment to allow an on-site caretaker's unit with approval of an Administrative Permit.

#### **DECLARATION**

The Planning Manager has determined that the above project will not have significant effects on the environment and therefore does not require preparation of an Environmental Impact Report. The determination is based on the attached initial study and the following findings:

- A. The project will not have the potential to degrade the quality of the environment, substantially reduce the habitat of fish or wildlife species, cause a fish or wildlife population to drop below self sustaining levels, threaten to eliminate a plant or animal community, substantially reduce the number or restrict the range of an endangered, rare or threatened species, reduce the number or restrict the range of rare or endangered plants or animals or eliminate important examples of the major periods of California history or prehistory.
- B. The project will not have the potential to achieve short-term, to the disadvantage of long-term, environmental goals.
- C. The project will not have impacts, which are individually limited, but cumulatively considerable.
- D. The project will not have environmental effects, which will cause substantial adverse effects on human beings, either directly or indirectly.
- E. No substantial evidence exists that the project may have a significant effect on the environment.
- F. This Negative Declaration reflects the independent judgment of the lead agency.



## **DEVELOPMENT SERVICES DEPARTMENT-PLANNING DIVISION**

311 Vernon St, Roseville, CA 95678 (916) 774-5276

## INITIAL STUDY & ENVIRONMENTAL CHECKLIST

**Project Title/File Number:** WRSP PCL W-60B – Westbrook Storage; File #PL22-0019

**Project Location:** 2300 Westbrook Boulevard, Roseville, Placer County, CA

95747; APN 496-020-034-000

**Project Description:** The project is a self-storage facility with Recreational Vehicle

(RV) storage on approximately 10 acres in the West Roseville Specific Plan. The project includes two phases. Phase 1 includes a 1,241-square-foot office, a 1,813-square-foot caretaker's unit, six (6) self-storage buildings totaling 131,972 square feet, and 279 RV storage spaces. Phase 2 of the project would eliminate some of the RV storage spaces in order to accommodate a seventh self-storage building for a total of 202,601 square feet and 173 RV spaces. The project entitlements include a Design Review Permit to review the site design and a Specific Plan Amendment to allow an on-site caretaker's unit with approval of an Administrative Permit.

Project Applicant: Ron Smith, Sundance Development Group

Property Owner: West Roseville LLC

**Lead Agency Contact:** Kinarik Shallow, Associate Planner; Phone (916) 746-1309

This initial study has been prepared to identify and assess the anticipated environmental impacts of the above described project application. The document relies on site-specific studies prepared to address in detail the effects or impacts associated with the project. Where documents were submitted by consultants working for the applicant, City staff reviewed such documents in order to determine whether, based on their own professional judgment and expertise, staff found such documents to be credible and persuasive. Staff has only relied on documents that reflect their independent judgment, and has not accepted at face value representations made by consultants for the applicant.

This document has been prepared to satisfy the California Environmental Quality Act (CEQA), (Public Resources Code, Section 21000 et seq.) and the State CEQA Guidelines (14 CCR 15000 et seq.). CEQA requires that all state and local government agencies consider the environmental consequences of projects over which they have discretionary authority before acting on those projects.

The initial study is a public document used by the decision-making lead agency to determine whether a project may have a significant effect on the environment. If the lead agency finds substantial evidence that any aspect of the project, either individually or cumulatively, may have a significant effect on the environment, regardless of whether the overall effect of the project is adverse or beneficial, the lead agency is required to prepare an EIR. If the agency finds no substantial evidence that the project or any of its aspects may cause a significant effect on the environment, a negative declaration shall be prepared. If in the course of analysis, the agency recognizes that the project may have a significant impact on the environment, but that by incorporating specific mitigation measures to which the applicant agrees, the impact will be reduced to a less than significant effect, a mitigated negative declaration shall be prepared.

# **Table of Contents**

Project Description			3
City of Roseville Mitigation Ordin	nances, (	Guidelines, and Standards	6
Other Environmental Documents	Relied U	Jpon	7
Explanation of Initial Study Chec	klist		7
Initial Study Checklist			
	l.	Aesthetics	8
	II.	Agricultural & Forestry Resources	9
	III.	Air Quality	11
	IV.	Biological Resources	13
	V.	Cultural Resources	17
	VI.	Energy	18
	VII.	Geology and Soils	19
	VIII.	Greenhouse Gases	22
	IX.	Hazards and Hazardous Materials	24
	Χ.	Hydrology and Water Quality	27
	XI.	Land Use and Planning	30
	XII.	Mineral Resources	31
	XIII.	Noise	31
	XIV.	Population and Housing	33
	XV.	Public Services	34
	XVI.	Recreation	35
	XVII.	Transportation	36
	XVIII.	Tribal Cultural Resources	38
	XIX.	Utilities and Service Systems	39
	XX.	Wildfire	42
	XXI.	Mandatory Findings of Significance	43
Environmental Determination			45
Attachments			45

### PROJECT DESCRIPTION

### **Project Location**

The project site is located on an approximate 10-acre portion of Parcel W-60B in the West Roseville Specific Plan (WRSP). The site has an address of 2300 Westbrook Boulevard.

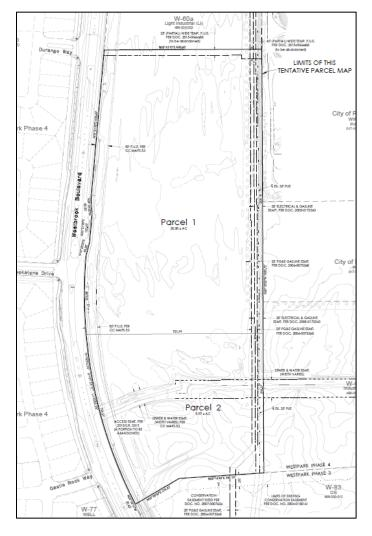


Figure 1: Project Site

## **Background**

The WRSP was approved by City Council in February 2004. The WRSP area includes 3,162 acres in the northwest portion of the City, west of Fiddyment Road and generally north of Pleasant Grove Boulevard. An Environmental Impact Report (EIR) was certified with the WRSP (State Clearinghouse #2002082057), which examined the impacts of Specific Plan buildout. This addressed the major cumulative impacts of developing the Specific Plan as a whole, including the subject property (Parcel W-60B).

The Planning Division approved a Tentative Parcel Map in March 2022 to subdivide Parcel W-60B into two (2) parcels. The northern half of the parcel (Parcel 1) is 20 acres and was purchased by the City to be developed as part of the future sports complex planned on the City-owned Parcel W-60A to the north. The southern half of the parcel (Parcel 2) is approximately 9.97 acres and is the site of the proposed project. The Tentative Parcel Map is included in Figure 2 below.



**Figure 2: Tentative Parcel Map** 

Table 1: Site and Surrounding Zoning/Land Use

Location	Zoning	General Plan Land Use	Actual Use of Property
Site	Light Industrial/Special Area (M1/SA)	Light Industrial (LI)	Vacant
North	Park and Recreation (PR)	Park and Recreation (PR)	Vacant
South	Open Space (OS)	Open Space (OS)	Curry Creek Open Space
East	General Industrial/Special Area (M2/SA)	General Industrial (IND)	Vacant
West	Small Lot Residential/Development Standards (RS/DS) across Westbrook Bl.	Low Density Residential (LDR-5.5)	Single-Family Residential

## **Environmental Setting**

The project site is located in the West Roseville Specific Plan and has a land use designation of Light Industrial (IND). The site is zoned Light Industrial/Special Area (M1/SA). Surrounding land uses include a vacant Park and Recreation parcel to the north, a vacant General Industrial (IND) parcel to the east, Curry Creek open space to the south, and Low Density Residential uses to the west across Westbrook Boulevard. In addition, the project site is located in the vicinity of the Pleasant Grove Wastewater Treatment Plan and the Roseville Energy Park, which are both located to the northwest of the property. Several utility and access easements are located on the project site. These include existing overhead power lines that traverse the property in a north to south direction along the eastern property line, resulting in a 35-foot overhead utility easement. The project will construct access gates in the location of these easements or maintain access for the utility providers.

### **Proposed Project**

The project is a self-storage facility with Recreational Vehicle (RV) storage on approximately 10 acres in the West Roseville Specific Plan. The project includes two phases. Phase 1 includes a 1,241-square-foot office, a 1,813-square-foot caretaker's unit, six (6) self-storage buildings totaling 131,972 square feet, and 279 RV storage spaces. Phase 2 of the project would eliminate some of the RV storage spaces in order to accommodate a seventh self-storage building for a total of 202,601 square feet and 173 RV spaces. The Phase 1 and Phase 2 site plans are included as Attachment 1. The Phase 2 site plan is also shown in Figure 3. The project entitlements include a Design Review Permit to review the site design and a Specific Plan Amendment to allow an on-site caretaker's unit with approval of an Administrative Permit. Six of the seven self-storage buildings will be 1-story and one will be 2-story. The office building will have the caretaker's unit above and the garage below. Construction will also include seven (7) parking spaces, and associated landscaping, lighting, and drive aisles. The project entitlements include a Design Review Permit to review the site design and a Specific Plan Amendment to allow an on-site caretaker's unit with approval of an Administrative Permit.

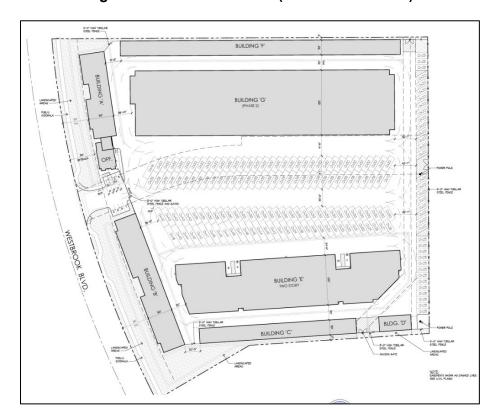


Figure 3: Phase 2 Site Plan (Ultimate Build-out)

## CITY OF ROSEVILLE MITIGATION ORDINANCES, GUIDELINES, AND STANDARDS

For projects that are consistent with the development density established by existing zoning, community plan, or general plan policies for which an EIR was certified, CEQA Guidelines section 15183(f) allows a lead agency to rely on previously adopted development policies or standards as mitigation for the environmental effects, when the standards have been adopted by the City, with findings based on substantial evidence, that the policies or standards will substantially mitigate environmental effects, unless substantial new information shows otherwise (CEQA Guidelines §15183(f)). The City of Roseville adopted CEQA Implementing Procedures (Implementing Procedures) which are consistent with this CEQA Guidelines section. The current version of the Implementing Procedures were adopted in April 2008 (Resolution 08-172), along with Findings of Fact, and were updated in January 2021 (Resolution 21-018). The below regulations and ordinances were found to provide uniform mitigating policies and standards, and are applicable to development projects. The City's Mitigating Policies and Standards are referenced, where applicable, in the Initial Study Checklist.

- Noise Regulation (RMC Ch.9.24)
- Flood Damage Prevention Ordinance (RMC Ch.9.80)
- Traffic Mitigation Fee (RMC Ch.4.44)
- Drainage Fees (Dry Creek [RMC Ch.4.49] and Pleasant Grove Creek [RMC Ch.4.48])
- City of Roseville Improvement Standards (Resolution 02-37 and as further amended)
- City of Roseville Design and Construction Standards (Resolution 01-208 and as further amended)
- Tree Preservation Ordinance (RMC Ch.19.66)
- Internal Guidance for Management of Tribal Cultural Resources and Consultation (Tribal Consultation Policy) (Resolution 20-294)
- Subdivision Ordinance (RMC Title 18)
- Community Design Guidelines
- Specific Plan Design Guidelines:
  - Development Guidelines Del Webb Specific Plan
  - Landscape Design Guidelines for North Central Roseville Specific Plan
  - North Roseville Specific Plan and Design Guidelines
  - Northeast Roseville Specific Plan (Olympus Pointe) Signage Guidelines
  - North Roseville Area Design Guidelines
  - Northeast Roseville Specific Plan Landscape Design Guidelines
  - Southeast Roseville Specific Plan Landscape Design Guidelines
  - Stoneridge Specific Plan and Design Guidelines
  - Highland Reserve North Specific Plan and Design Guidelines
  - West Roseville Specific Plan and Design Guidelines
  - Sierra Vista Specific Plan and Design Guidelines
  - o Creekview Specific Plan and Design Guidelines
  - Amoruso Ranch Specific Plan and Design Guidelines
- City of Roseville 2035 General Plan

### OTHER ENVIRONMENTAL DOCUMENTS RELIED UPON

- 2035 General Plan Update Final Environmental Impact Report, certified August 5, 2020; located online at: <a href="https://roseville.ca.us/cms/one.aspx?portalId=7964922&pageId=8774544">https://roseville.ca.us/cms/one.aspx?portalId=7964922&pageId=8774544</a>
- West Roseville Specific Plan Environmental Impact Report (SCH #2002082057), certified February 2004; located online at: <a href="http://roseville.ca.us/cms/One.aspx?portalld=7964922&pageId=8775152">http://roseville.ca.us/cms/One.aspx?portalld=7964922&pageId=8775152</a>

Pursuant to CEQA Guidelines Section 15183, any project which is consistent with the development densities established by zoning, a Community Plan, or a General Plan for which an EIR was certified shall not require additional environmental review, except as may be necessary to examine whether there are project-specific significant effects which are peculiar to the project or its site. The 2035 General Plan Update EIR (General Plan EIR) updated all Citywide analyses, including for vehicle miles traveled, greenhouse gas emissions, water supply, water treatment, wastewater treatment, and waste disposal. The proposed project is consistent with the adopted land use designations examined within the environmental documents listed above, and thus this Initial Study focuses on effects particular to the specific project site, impacts which were not analyzed within the EIR, and impacts which may require revisiting due to substantial new information. When applicable, the topical sections within the Initial Study summarize the findings within the environmental documents listed above. The analysis, supporting technical materials, and findings of the environmental document are incorporated by reference, and are available for review at the Civic Center, 311 Vernon Street, Roseville, CA.

### **EXPLANATION OF INITIAL STUDY CHECKLIST**

The California Environmental Quality Act (CEQA) Guidelines recommend that lead agencies use an Initial Study Checklist to determine potential impacts of the proposed project on the physical environment. The Initial Study Checklist provides a list of questions concerning a comprehensive array of environmental issue areas potentially affected by this project. This section of the Initial Study incorporates a portion of Appendix G Environmental Checklist Form, contained in the CEQA Guidelines. Within each topical section (e.g. Air Quality) a description of the setting is provided, followed by the checklist responses, thresholds used, and finally a discussion of each checklist answer.

There are four (4) possible answers to the Environmental Impacts Checklist on the following pages. Each possible answer is explained below:

- 1) A "Potentially Significant Impact" is appropriate if there is enough relevant information and reasonable inferences from the information that a fair argument based on substantial evidence can be made to support a conclusion that a substantial, or potentially substantial, adverse change may occur to any of the physical conditions within the area affected by the project. When one or more "Potentially significant Impact" entries are made, an EIR is required.
- 2) A "Less Than Significant With Mitigation" answer is appropriate when the lead agency incorporates mitigation measures to reduce an impact from "Potentially Significant" to "Less than Significant." For example, floodwater impacts could be reduced from a potentially-significant level to a less-than-significant level by relocating a building to an area outside of the floodway. The lead agency must describe the mitigation measures, and briefly explain how they reduce the effect to a less-than-significant level. Mitigation measures are identified as MM followed by a number.
- 3) A "Less Than significant Impact" answer is appropriate if there is evidence that one or more environmental impacts may occur, but the impacts are determined to be less than significant, or the application of development policies and standards to the project will reduce the impact(s) to a less-than-significant level. For instance, the application of the City's Improvement Standards reduces potential erosion impacts to a less-than-significant level.

4) A "No Impact" answer is appropriate where it can be demonstrated that the impact does not have the potential to adversely affect the environment. For instance, a project in the center of an urbanized area with no agricultural lands on or adjacent to the project area clearly would not have an adverse effect on agricultural resources or operations. A brief explanation is required for all answers except "No Impact" answers that are adequately supported by the information sources cited in the Initial Study. Where a "No Impact" answer is adequately supported by the information sources cited in the Initial Study, further narrative explanation is not required. A "No Impact" answer is explained when it is based on project-specific factors as well as generous standards.

All answers must take account of the whole action involved, including off- and on-site, indirect, direct, construction, and operation impacts, except as provided for under State CEQA Guidelines.

#### INITIAL STUDY CHECKLIST

### I. Aesthetics

The project site is undeveloped and is primarily populated by annual grasses. A vacant Park and Recreation parcel, which is planned for a City sports complex, is located to the north, a vacant Light Industrial parcel is located to the east, Curry Creek open space is located to the south, and existing single-family residential uses are located to the west across Westbrook Boulevard. The public view of the site and its visual setting is from Westbrook Boulevard and its adjacent sidewalks to the west. The view includes no distinct topography or other visual elements. The background of the view includes a portion of the Pleasant Grove Wastewater Treatment Plant and overhead power lines that traverse the property in a north to south direction.

### Would the project:

	Environmental Issue	Potentially Significant Impact	Less Than Significant With Mitigation	Less Than Significant Impact	No Impact
a)	Have a substantial adverse effect on a scenic vista?			X	
b)	Substantially damage scenic resources, including, but not limited to, trees, rock outcroppings, and historic buildings within a state scenic highway?			X	
с)	In non-urbanized area, substantially degrade the existing visual character or quality of public views of the site and its surroundings? (Public views are those that are experienced from a publicly accessible vantage point.) If the project is in an urbanized area, would the project conflict with applicable zoning and other regulations governing scenic quality?			X	

	Environmental Issue	Potentially Significant Impact	Less Than Significant With Mitigation	Less Than Significant Impact	No Impact
d)	Create a new source of substantial light or glare, which would adversely affect day or nighttime views in the area?			X	

## **Thresholds of Significance and Regulatory Setting:**

The significance of an environmental impact cannot always be determined through the use of a specific, quantifiable threshold. CEQA Guidelines Section 15064(b) affirms this by the statement "an ironclad definition of significant effect is not always possible because the significance of an activity may vary with the setting." This is particularly true of aesthetic impacts. As an example, a proposed parking lot in a dense urban center would have markedly different visual effects than a parking lot in an open space area. For the purpose of this study, the significance thresholds are as stated in CEQA Guidelines Appendix G, as shown in a–d of the checklist below. The Findings of the Implementing Procedures indicate that compliance with the Zoning Ordinance (e.g. building height, setbacks, etc), Subdivision Ordinance (RMC Ch. 18), Community Design Guidelines (Resolution 95-347), and applicable Specific Plan Policies and/or Specific Plan Design Guidelines will prevent significant impacts in urban settings as it relates to items a, b, and c, below.

#### **Discussion of Checklist Answers:**

- a-b) There are no designated or eligible scenic vistas or scenic highways within or adjacent to the City of Roseville.
- c) The project site is in an urban setting, and as a result lacks any prominent or high-quality natural features which could be negatively impacted by development. The City of Roseville has adopted Community Design Guidelines (CDG) for the purpose of creating building and community designs which are a visual asset to the community. The CDG includes guidelines for building design, site design and landscape design, which will result in a project that enhances the existing urban visual environment. Accordingly, the aesthetic impacts of the project are less than significant.
- d) The project involves nighttime lighting to provide for the security and safety of project users. However, the project is already located within an urbanized setting with many existing lighting sources. Lighting is conditioned to comply with City standards (i.e. CDG) to limit the height of light standards and to require cut-off lenses and glare shields to minimize light and glare impacts. The project will not create a new source of substantial light. None of the project elements are highly reflective, and thus the project will not contribute to an increased source of glare.

## II. Agricultural & Forestry Resources

The State Department of Conservation oversees the Farmland Mapping and Monitoring Program, which was established to document the location, quality, and quantity of agricultural lands, and the conversion of those lands over time. The primary land use classifications on the maps generated through this program are: Urban and Built Up Land, Grazing Land, Farmland of Local Importance, Unique Farmland, Farmland of Statewide Importance, and Prime Farmland. According to the current California Department of Conservation Placer County Important Farmland Map (2012), the majority of the City of Roseville is designated as Urban and Built Up Land and most of the open space areas of the City are designated as Grazing Land. There are a few areas designated as Farmland of Local Importance and two small areas designated as Unique Farmland located on the western side of the City along Baseline Road. The current Williamson Act Contract map (2013/2014) produced by the Department of Conservation shows that there are no Williamson Act contracts within the City, and only one (on

PFE Road) that is adjacent to the City. None of the land within the City is considered forest land by the Board of Forestry and Fire Protection.

## Would the project:

	Environmental Issue	Potentially Significant Impact	Less Than Significant With Mitigation	Less Than Significant Impact	No Impact
a)	Convert Prime Farmland, Unique Farmland, or Farmland of Statewide Importance (Farmland), as shown on the maps prepared pursuant to the Farmland Mapping and Monitoring Program of the California Resources Agency, to non-agricultural use?				×
b)	Conflict with existing zoning for agricultural use, or a Williamson Act contract?				Х
c)	Conflict with existing zoning for, or cause rezoning of, forest land (as defined in Public Resources Code section 12220(g)), timberland (as defined by Public Resources Code section 4526), or timberland zoned Timberland Production (as defined by Government Code section 51104(g))?				X
d)	Result in the loss of forest land or conversion of forest land to non-forest use?				Х
e)	Involve other changes in the existing environment which, due to their location or nature, could result in conversion of Farmland, to non-agricultural use or conversion of forest land to non-forest use?				х

## Thresholds of Significance and Regulatory Setting:

Unique Farmland, Farmland of Statewide Importance, and Prime Farmland are called out as protected farmland categories within CEQA Guidelines Appendix G. Neither the City nor the State has adopted quantified significance thresholds related to impacts to protected farmland categories or to agricultural and forestry

resources. For the purpose of this study, the significance thresholds are as stated in CEQA Guidelines Appendix G, as shown in a—e of the checklist above.

#### **Discussion of Checklist Answers:**

a—e) The project site is not used for agricultural purposes, does not include agricultural zoning, is not within or adjacent to one of the areas of the City designated as a protected farmland category on the Placer County Important Farmland map, is not within or adjacent to land within a Williamson Act Contract, and is not considered forest land. Given the foregoing, the proposed project will have no impact on agricultural resources.

## III. Air Quality

The City of Roseville, along with the south Placer County area, is located in the Sacramento Valley Air Basin (SVAB). The SVAB is within the Sacramento Federal Ozone Non-Attainment Area. Under the Clean Air Act, Placer County has been designated a "serious non-attainment" area for the federal 8-hour ozone standard, "non-attainment" for the state ozone standard, and a "non-attainment" area for the federal and state PM<sub>10</sub> standard (particulate matter less than 10 microns in diameter). Within Placer County, the Placer County Air Pollution Control District (PCAPCD) is responsible for ensuring that emission standards are not violated. Would the project:

	Environmental Issue	Potentially Significant Impact	Less Than Significant With Mitigation	Less Than Significant Impact	No Impact
a)	Conflict with or obstruct implementation of the applicable air quality plan?			X	
b)	Result in a cumulatively considerable net increase of any criteria for which the project region is nonattainment under an applicable federal or state ambient air quality standard?			X	
c)	Expose sensitive receptors to substantial pollutant concentrations?			X	
d)	Result in other emissions (such as those leading to odors) adversely affecting a substantial number of people?			X	

## Thresholds of Significance and Regulatory Setting:

In responding to checklist items a–c, project-related air emissions would have a significant effect if they would result in concentrations that either violate an ambient air quality standard or contribute to an existing air quality violation. To assist in making this determination, the PCAPCD adopted thresholds of significance, which were developed by considering both the health-based ambient air quality standards and the attainment strategies outlined in the State Implementation Plan. The PCAPCD-recommended significance threshold for reactive organic gases (ROG) and nitrogen oxides (NO<sub>x</sub>) is 82 pounds daily during construction and 55 pounds daily during operation, and for particulate matter (PM) is 82 pounds per day during both construction and operation.

File #PL22-0077 Page **12** of **45** 

For all other constituents, significance is determined based on the concentration-based limits in the Federal and State Ambient Air Quality Standards. Toxic Air Contaminants (TAC) are also of public health concern, but no thresholds or standards are provided because they are considered to have no safe level of exposure. Analysis of TAC is based on the *Air Quality and Land Use Handbook – A Community Health Perspective* (April 2005, California Air Resources Board), which lists TAC sources and recommended buffer distances from sensitive uses. For checklist item c, the PCAPCD's *CEQA Air Quality Handbook* (*Handbook*) recommends that the same thresholds used for the project analysis be used for the cumulative impact analysis.

With regard to checklist item d, there are no quantified significance thresholds for exposure to objectionable odors or other emissions. Significance is determined after taking into account multiple factors, including screening distances from odor sources (as found in the PCAPCD CEQA Handbook), the direction and frequency of prevailing winds, the time of day when emissions are detectable/present, and the nature and intensity of the emission source.

### **Discussion of Checklist Answers:**

a–c) Analyses are not included for sulfur dioxide, lead, and other constituents because there are no mass emission thresholds; these are concentration-based limits in the Federal and State Ambient Air Quality Standards which require substantial, point-source emissions (e.g. refineries, concrete plants, etc) before exceedance will occur, and the SVAB is in attainment for these constituents. Likewise, carbon monoxide is not analyzed because the SVAB is in attainment for this constituent, and it requires high localized concentrations (called carbon monoxide "hot spots") before the ambient air quality standard would be exceeded. "Hot spots" are typically associated with heavy traffic congestion occurring at high-volume roadway intersections. The General Plan EIR analysis of Citywide traffic indicated that more than 70% of signalized intersections would operate at level of service C or better—that is, they will not experience heavy traffic congestion. It further indicated that analyses of existing CO concentrations at the most congested intersections in Roseville show that CO levels are well below federal and state ambient air quality standards. The discussions below focus on emissions of ROG, NO<sub>x</sub>, or PM.

PCAPCD recommends that lead agencies use the California Emissions Estimator Model (CalEEMod) to quantify a project's construction and operational emissions for criterial air pollutants (NO<sub>x</sub>, ROG, and PM). The results are then compared to the significance thresholds established by the district, as detailed above. However, according to PCAPCD's published screening table, a general commercial project must involve at least 249,099 square feet of building area, and a general industrial project must involve at least 894,262 square feet of building area, before the project will result in NO<sub>x</sub> emissions that exceed 55 lbs/day and exceed the PCAPCD significance thresholds for criteria pollutants. The project proposes construction of a 202,601 square feet self-storage facility at full build out of the site, consisting of an office building with a caretaker's residence on top, and 173 RV storage spaces. The project's combined square footage is below PCAPCD's modeled example and therefore modeling is not required. Typically, NO<sub>x</sub> emissions are substantially higher than ROG and PM10; therefore, it can be assumed that projects that do not exceed the NO<sub>x</sub> threshold will not exceed the ROG and PM10 thresholds, and will not result in a significant impact related to operational emissions. Thus, the project is not expected to result in construction or operational emissions that would exceed the district's thresholds for significance.

The proposed project would not exceed the applicable thresholds of significance for air pollutant emissions during construction or operation. As such, the project would not conflict with or obstruct implementation of the Sacramento Regional 8-Hour Ozone Attainment and Reasonable Further Progress Plan (which is the SIP) or contribute substantially to the PCAPCD's nonattainment status for ozone. In addition, because the proposed project would not produce substantial emissions of criteria air pollutants, CO, or TACs, adjacent residents would not be exposed to significant levels of pollutant concentrations during construction or operation. Therefore, implementation of the proposed project would result in less than significant impacts, and consistent with the analysis methodology outlined in the Significance Thresholds and Regulatory Setting section, cumulative impacts are less than significant.

With regard to TAC, there are hundreds of constituents which are considered toxic, but they are typically generated by stationary sources like gas stations, facilities using solvents, and heavy industrial operations. The proposed project is not a TAC-generating use, nor is it within the specified buffer area of a TAC-generating use, as established in the *Air Quality and Land Use Handbook – A Community Health Perspective*. Impacts due to substantial pollutant concentrations are less than significant.

The project is subject to the WRSP Mitigation Monitoring and Reporting Program (MMRP). The applicable Air Quality Mitigation Measures (MM 4.4-1 and 4.4-3) can be found in the Table of Applicable Mitigation Measures, which is included as Attachment 2 to this document. As this is a requirement of the specific plan, no mitigation is required.

e) Diesel fumes from construction equipment and delivery trucks are often found to be objectionable; however, construction is temporary and diesel emissions are minimal and regulated. Typical urban projects such as residences and retail businesses generally do not result in substantial objectionable odors when operated in compliance with City Ordinances (e.g. proper trash disposal and storage). The Project is a typical urban development that lacks any characteristics that would cause the generation of substantial unpleasant odors. Thus, construction and operation of the proposed project would not result in the creation of objectionable odors affecting a substantial number of people. A review of the project surroundings indicates that there are no substantial odor-generating uses near the project site; the project location meets the recommended screening distances from odor-generators provided by the PCAPCD. Impacts related to odors are less than significant.

## IV. Biological Resources

The project site is relatively flat with vegetation consisting of non-native annual grassland. No protected trees are on or immediately surrounding the subject property. In addition, there are no wetlands or other regulated waters on the site. The site has evidence of previous ground disturbance due to an existing access road on the site. The site is adjacent to Curry Creek (Parcel W-83) to the south, which is located within the 100-year floodplain and consists of wetland features.

Would the project:

	Environmental Issue	Potentially	Less Than Significant	Less Than	No
-\		Significant Impact	With Mitigation	Significant Impact	Impact
a)	Have a substantial adverse effect, either directly or through habitat modifications, on any species identified as a candidate, sensitive, or special status species in local or regional plans, policies or regulations, or by the California Department of Fish and Game or U.S. Fish and Wildlife Service?			X	
b)	Have a substantial adverse effect on any riparian habitat or other sensitive natural community identified in local or regional plans, policies or regulations or by the California Department of Fish and Wildlife or U.S. Fish and Wildlife Service?			X	
c)	Have a substantial adverse effect on state or federally protected wetlands (including, but not limited to, marsh, vernal pool, coastal, etc.) through direct removal, filling, hydrological interruption, or other means?				Х
d)	Interfere substantially with the movement of any native resident or migratory fish or wildlife species or with established native resident or migratory wildlife corridors, or impede the use of native wildlife nursery sites?				X
e)	Conflict with any local policies or ordinances protecting biological resources, such as a tree preservation policy or ordinance?				х

	Environmental Issue	Potentially Significant Impact	Less Than Significant With Mitigation	Less Than Significant Impact	No Impact
f)	Conflict with the provisions of an adopted Habitat Conservation Plan, Natural Community Conservation Plan, or other approved local, regional, or state habitat conservation plan?				X

## **Thresholds of Significance and Regulatory Setting:**

There is no ironclad definition of significance as it relates to biological resources. Thus, the significance of impacts to biological resources is defined by the use of expert judgment supported by facts, and relies on the policies, codes, and regulations adopted by the City and by regulatory agencies which relate to biological resources (as cited and described in the Discussion of Checklist Answers section). Thresholds for assessing the significance of environmental impacts are based on the CEQA Guidelines checklist items a–f, above. Consistent with CEQA Guidelines Section 15065, a project may have a significant effect on the environment if:

The project has the potential to substantially degrade the quality of the environment; substantially reduce the habitat of a fish or wildlife species; cause a fish or wildlife population to drop below self-sustaining levels; threaten to eliminate a plant or animal community; [or] substantially reduce the number or restrict the range of an endangered, rare or threatened species . . .

Various agencies regulate impacts to the habitats and animals addressed by the CEQA Guidelines checklist. These include the United States Fish and Wildlife Service, National Oceanic and Atmospheric Administration—Fisheries, United States Army Corps of Engineers, Central Valley Regional Water Quality Control Board, and California Department of Fish and Wildlife. The primary regulations affecting biological resources are described in the sections below.

Checklist item a addresses impacts to special status species. A "special status" species is one which has been identified as having relative scarcity and/or declining populations. Special status species include those formally listed as threatened or endangered, those proposed for formal listing, candidates for federal listing, and those classified as species of special concern. Also included are those species considered to be "fully protected" by the California Department of Fish and Wildlife (California Fish and Wildlife), those granted "special animal" status for tracking and monitoring purposes, and those plant species considered to be rare, threatened, or endangered in California by the California Native Plant Society (CNPS). The primary regulatory protections for special status species are within the Federal Endangered Species Act, California Endangered Species Act, California Fish and Game Code, and the Federal Migratory Bird Treaty Act.

Checklist item b addresses all "sensitive natural communities" and riparian (creekside) habitat that may be affected by local, state, or federal regulations/policies while checklist item c focuses specifically on one type of such a community: protected wetlands. Focusing first on wetlands, the 1987 Army Corps Wetlands Delineation Manual is used to determine whether an area meets the technical criteria for a wetland. A delineation verification by the Army Corps verifies the size and condition of the wetlands and other waters in question, and determines the extent of government jurisdiction as it relates to Section 404 of the Federal Clean Water Act and Section 401 of the State Clean Water Act.

The Clean Water Act protects all "navigable waters", which are defined as traditional navigable waters that are or were used for commerce, or may be used for interstate commerce; tributaries of covered waters; and wetlands adjacent to covered waters, including tributaries. Non-navigable waters are called isolated wetlands, and are

not subject to either the Federal or State Clean Water Act. Thus, isolated wetlands are not subject to federal wetland protection regulations. However, in addition to the Clean Water Act, the State also has jurisdiction over impacts to surface waters through the Porter-Cologne Water Quality Control Act (Porter-Cologne), which does not require that waters be "navigable". For this reason, isolated wetlands are regulated by the State of California pursuant to Porter-Cologne. The City of Roseville General Plan also provides protection for wetlands, including isolated wetlands, pursuant to the General Plan Open Space and Conservation Element. Federal, State and City regulations/policies all seek to achieve no net loss of wetland acreage, values, or function.

Aside from wetlands, checklist item b also addresses other "sensitive natural communities" and riparian habitat, which includes any habitats protected by local or regional plans, policies, or regulations, or by the California Department of Fish and Wildlife or U.S. Fish and Wildlife Service. The City of Roseville General Plan Open Space and Conservation Element includes policies for the protection of riparian areas and floodplain areas; these are Vegetation and Wildlife section Policies 2 and 3. Policy 4 also directs preservation of additional area around stream corridors and floodplain if there is sensitive woodland, grassland, or other habitat which could be made part of a contiguous open space area. Other than wetlands, which were already discussed, US Fish and Wildlife and California Department of Fish and Wildlife habitat protections generally result from species protections, and are thus addressed via checklist item a.

For checklist item d, there are no regulations specific to the protection of migratory corridors. This item is addressed by an analysis of the habitats present in the vicinity and analyzing the probable effects on access to those habitats which will result from a project.

The City of Roseville Tree Preservation ordinance (RMC Ch.19.66) requires protection of native oak trees, and compensation for oak tree removal. The Findings of the Implementing Procedures indicate that compliance with the City of Roseville Tree Preservation ordinance (RMC Ch.19.66) will prevent significant impacts related to loss of native oak trees, referenced by item e, above.

Regarding checklist item f, there are no adopted Habitat Conservation Plans within the City of Roseville.

#### **Discussion of Checklist Answers:**

- The Biological Resources section of the WRSP EIR identified that the project site contains potential habitat for raptors, including Swainson's hawk, migratory birds and burrowing owls. Pursuant to the WRSP Mitigation Measure 4.7-6, preconstruction surveys for active burrows will be required prior to issuance of a grading permit. In addition, the WRSP EIR identified the site to have potential foraging habitat for Swainson's hawk. Strategies for preserving on-site grasslands as raptor and migratory bird foraging habitat were addressed in the Operations & Maintenance Plan prepared pursuant to the Clean Water Act Section 404 Permit obtained for the WRSP. Mitigation for Swainson's hawk foraging habitat would concurrently mitigate for loss of habitat for a number of other wildlife species in the region such as burrowing owl, red-tailed hawk, white-tailed kite, northern harrier, and loggerhead shrike among many others. The WRSP EIR included a Swainson's hawk Grassland Habitat Mitigation Plan that was developed based upon consultation with California Department of Fish and Wildlife (CDFW), to mitigate for the loss of grassland foraging habitat. Pursuant to the WRSP EIR Mitigation Measure 4.7-8, the Swainson's hawk Grassland Habitat Mitigation Program shall be implemented by the project applicants prior to approval of grading permits. As both mitigation measures are a requirement of the specific plan, no mitigation is required. The applicable WRSP mitigation measures are included as Attachment 2. The measures will ensure that no special status species are impacted during grading and ground disturbing activities. Impacts are less than significant.
- c) No potential wetlands have been identified or observed on the site. Since the site does not contain wetlands, there is no impact with regard to this criterion.

- d) The City includes an interconnected network of open space corridors and preserves located throughout the City, to ensure that the movement of wildlife is not substantially impeded as the City develops. The development of the project site will not negatively impact these existing and planned open space corridors, nor is the project site located in an area that has been designated by the City, United States Fish and Wildlife, or California Department of Fish and Wildlife as vital or important for the movement of wildlife or the use of native wildlife nursery sites.
- e) There are no protected trees or unprotected trees located on the subject property.
- f) There are no Habitat Conservation Plans; Natural Community Conservation Plans; or other approved local, regional, or state habitat conservation plans that apply to the project site.

#### V. Cultural Resources

As described within the Open Space and Conservation Element of the City of Roseville General Plan, the Roseville region was within the territory of the Nisenan (also Southern Maidu or Valley Maidu). Two large permanent Nisenan habitation sites have been identified and protected within the City's open space (in Maidu Park). Numerous smaller cultural resources, such as midden deposits and bedrock mortars, have also been recorded in the City. The gold rush which began in 1848 marked another settlement period, and evidence of Roseville's ranching and mining past are still found today. Historic features include rock walls, ditches, low terraces, and other remnants of settlement and activity. A majority of documented sites within the City are located in areas designated for open space uses.

### Would the project:

	Environmental Issue	Potentially Significant Impact	Less Than Significant With Mitigation	Less Than Significant Impact	No Impact
a)	Cause a substantial adverse change in the significance of an historic resource pursuant to in Section 15064.5?			X	
b)	Cause a substantial adverse change in the significance of an archaeological resource pursuant to Section 15064.5?			X	
c)	Disturb any human remains, including those interred outside of dedicated cemeteries?			Х	

## **Thresholds of Significance and Regulatory Setting:**

The significance of impacts to cultural resources is based directly on the CEQA Guidelines checklist items a—e listed above. The Archaeological, Historic, and Cultural Resources section of the City of Roseville General Plan also directs the proper evaluation of and, when feasible, protection of significant resources (Policies 1 and 2). There are also various federal and State regulations regarding the treatment and protection of cultural resources, including the National Historic Preservation Act and the Antiquities Act (which regulate items of significance in history), Section 7050.5 of the California Health and Safety Code, Section 5097.9 of the California Public Resources Code (which regulates the treatment of human remains) and Section 21073 et seq. of the California

Public Resources Code (regarding Tribal Cultural Resources). The CEQA Guidelines also contains specific sections, other than the checklist items, related to the treatment of effects on historic resources.

Pursuant to the CEQA Guidelines, if it can be demonstrated that a project will cause damage to a unique archaeological resource, the lead agency may require reasonable efforts to be made to permit any or all of these resources to be preserved in place or left in an undisturbed state. To the extent that they cannot be left undisturbed, mitigation measures are required (Section 21083.2 (a), (b), and (c)). A historical resource is a resource listed, or determined to be eligible for listing, in the California Register of Historical Resources (CRHR) (Section 21084.1); a resource included in a local register of historical resources (Section 15064.5(a)(2)); or any object, building, structure, site, area, place, record, or manuscript which a lead agency determines to be historically significant (Section 15064.5 (a)(3)). Public Resources Code Section 5024.1 requires evaluation of historical resources to determine their eligibility for listing on the CRHR.

#### **Discussion of Checklist Answers:**

a—b and d) No cultural resources are known to exist on the project site per the West Roseville Specific Plan EIR; however, standard mitigation measures apply which are designed to reduce impacts to cultural resources, should any be found on-site. The measure requires an immediate cessation of work, and contact with the appropriate agencies to address the resource before work can resume. The project will not result in any new impacts beyond those already discussed and disclosed in the West Roseville Specific Plan EIR; project-specific impacts are less than significant.

c) No paleontological resources are known to exist on the project site per the West Roseville Specific Plan EIR; however, standard mitigation measures apply which are designed to reduce impacts to such resources, should any be found on-site. The measure requires an immediate cessation of work, and contact with the appropriate agencies to address the resource before work can resume. The project will not result in any new impacts beyond those already discussed and disclosed in the West Roseville Specific Plan EIR; project-specific impacts are less than significant.

## VI. Energy

Would the project:

	Environmental Issue	Potentially Significant Impact	Less Than Significant With Mitigation	Less Than Significant Impact	No Impact
a)	Result in potentially significant environmental impact due to wasteful, inefficient, or unnecessary consumption of energy resources, during project construction or operation?			X	
b)	Conflict with or obstruct a state or local plan for renewable energy or energy inefficiency?			X	

#### Thresholds of Significance and Regulatory Setting:

Established in 2002, California's Renewable Portfolio Standard (RPS) currently requires that 33 percent of electricity retail sales by served by renewable energy resources by 2020, and 50 percent by 2030. The City published a Renewables Portfolio Standard Procurement Plan in June 2018, and continues to comply with the

Page **19** of **45** 

RPS reporting and requirements and standards. There are no numeric significance thresholds to define "wasteful, inefficient, or unnecessary" energy consumption, and therefore significance is based on CEQA Guidelines checklist items a and b, above, and by the use of expert judgment supported by facts, relying on the policies, codes, and regulations adopted by the City and by regulatory agencies which relate to energy. The analysis considers compliance with regulations and standards, project design as it relates to energy use (including transportation energy), whether the project will result in a substantial unplanned demand on the City's energy resources, and whether the project will impede the ability of the City to meet the RPS standards.

#### **Discussion of Checklist Answers:**

a & b) The project would consume energy both during project construction and during project operation. During construction, fossil fuels, electricity, and natural gas would be used by construction vehicles and equipment. However, the energy consumed during construction would be temporary, and would not represent a significant demand on available resources. There are no unusual project characteristics that would necessitate the use of construction equipment or methods that would be less energy-efficient or which would be wasteful.

The completed project would consume energy related to building operation, exterior lighting, landscape irrigation and maintenance, and vehicle trips to and from the use. In accordance with California Energy Code Title 24, the project would be required to meet the Building Energy Efficiency Standards. This includes standards for water and space heating and cooling equipment; insulation for doors, pipes, walls, and ceilings; and appliances, to name a few. The project would also be eligible for rebates and other financial incentives from both the electric and gas providers for the purchase of energy-efficient appliances and systems, which would further reduce the operational energy demand of the project. The project was distributed to both PG&E and Roseville Electric for comments, and was found to conform to the standards of both providers; energy supplies are available to serve the project.

The project is consistent with the existing land use designation in the West Roseville Specific Plan. The Environmental Impact Report (EIR) for the West Roseville Specific Plan included an assessment of energy impacts for the entire plan area. The analysis included consideration of transportation energy, and evaluated walkability, alternative transportation modes, and the degree to which the mix and location of uses would reduce vehicle miles traveled in the plan area. The EIR also included a citywide assessment of energy demand based on the existing and proposed land uses within the City and Specific Plan. Impacts related to energy consumption were found to be less than significant. The project is consistent with the existing land use designation, and therefore is consistent with the current citywide assessment of energy demand, and will not result in substantial unplanned, inefficient, wasteful, or unnecessary consumption of energy; impacts are less than significant.

## VII. Geology and Soils

As described in the Safety Element of the City of Roseville General Plan, there are three inactive faults (Volcano Hill, Linda Creek, and an unnamed fault) in the vicinity, but there are no known active seismic faults within Placer County. The last seismic event recorded in the South Placer area occurred in 1908, and is estimated to have been at least a 4.0 on the Richter Scale. Due to the geographic location and soil characteristics within the City, the General Plan indicates that soil liquefaction, landslides, and subsidence are not a significant risk in the area.

## Would the project:

Environmental Iss	sue s	Potentially Significant Impact	Less Than Significant With Mitigation	Less Than Significant Impact	No Impact
a) Directly or indirectly potential substantial adverse effects, incl the risk of loss, injur death involving:	uding			X	
i) Ruptures of a knot earthquake fault, delineated on the recent Alquist-Pri Earthquake Fault Map issued by th Geologist for the based on other substantial evidel known fault? (Ref Division of Mines at Geology Special Pt	as most olo Zoning e State area or nce of a er to			X	
ii) Strong seismic gr shaking?	ound			×	
iii) Seismic-related g failure, including liquefaction?	round			Х	
iv) Landslides?				X	
b) Result in substantia erosion or the loss of topsoil?				Х	
c) Be located in a geol unit or soil that is un or that would become unstable as a result project, and potential result in on or off-sit landslide, lateral spreading, subsider liquefaction or collap	estable, one of the ally e				X
d) Be located on expansoil, as defined in Ta 18-1-B of the Unifor Building Code (1994 creating substantial or indirect risks to lift property?	able m 4), direct				х

	Environmental Issue	Potentially Significant Impact	Less Than Significant With Mitigation	Less Than Significant Impact	No Impact
e)	Have soils incapable of adequately supporting the use of septic tanks or alternative wastewater disposal systems where sewers are not available for the disposal of wastewater?				Х
f)	Directly or indirectly destroy a unique paleontological resource or site or unique geological feature?			X	

### Thresholds of Significance and Regulatory Setting:

The significance of impacts related to geology and soils is based directly on the CEQA Guidelines checklist items a—f listed above. Regulations applicable to this topic include the Alquist-Priolo Act, which addresses earthquake safety in building permits, and the Seismic Hazards Mapping Act, which requires the state to gather and publish data on the location and risk of seismic faults. The Archaeological, Historic, and Cultural Resources section of the City of Roseville General Plan also directs the proper evaluation of and, when feasible, protection of significant archeological resources, which for this evaluation will include paleontological resources (Policies 1 and 2). Section 50987.5 of the California Public Code Section is only applicable to public land; this section prohibits the excavation, removal, destruction, or defacement/injury to any vertebrate paleontological site, including fossilized footprints or other paleontological feature.

The Findings of the Implementing Procedures indicate that compliance with the Flood Damage Prevention Ordinance (RMC Ch.9.80) and Design/Construction Standards (Resolution 07-107) will prevent significant impacts related to checklist item b. The Ordinance and standards include permit requirements for construction and development in erosion-prone areas and ensure that grading activities will not result in significant soil erosion or loss of topsoil. The use of septic tanks or alternative waste systems is not permitted in the City of Roseville, and therefore no analysis of criterion e is necessary.

### **Discussion of Checklist Answers:**

a) The project will not expose people or structures to potential substantial adverse effects involving seismic shaking, ground failure or landslides.

i–iii) According to United States Geological Service mapping and literature, active faults are largely considered to be those which have had movement within the last 10,000 years (within the Holocene or Historic time periods)¹ and there are no major active faults in Placer County. The California Geological Survey has prepared a map of the state which shows the earthquake shaking potential of areas throughout California based primarily on an area's distance from known active faults. The map shows that the City lies in a relatively low-intensity ground-shaking zone. Commercial, institutional, and residential buildings as well as all related infrastructure are required, in conformance with Chapter 16, *Structural Design Requirements*, Division IV, *Earthquake Design* of the California Building Code, to lessen the exposure to potentially damaging vibrations

<sup>&</sup>lt;sup>1</sup> United States Geological Survey, <a href="http://earthquake.usgs.gov/learn/glossary/?term=active%20fault">http://earthquake.usgs.gov/learn/glossary/?term=active%20fault</a>, Accessed January 2016

through seismic-resistant design. In compliance with the Code, all structures in the Project area would be well-built to withstand ground shaking from possible earthquakes in the region; impacts are less than significant.

- iv) Landslides typically occur where soils on steep slopes become saturated or where natural or manmade conditions have taken away supporting structures and vegetation. The existing and proposed slopes of the project site are not steep enough to present a hazard during development or upon completion of the project. In addition, measures would be incorporated during construction to shore minor slopes and prevent potential earth movement. Therefore, impacts associated with landslides are less than significant.
- b) Grading activities will result in the disruption, displacement, compaction and over-covering of soils associated with site preparation (grading and trenching for utilities). Grading activities for the project will be limited to the project site. Grading activities require a grading permit from the Engineering Division. The grading permit is reviewed for compliance with the City's Improvement Standards, including the provision of proper drainage, appropriate dust control, and erosion control measures. Grading and erosion control measures will be incorporated into the required grading plans and improvement plans. Therefore, the impacts associated with disruption, displacement, and compaction of soils associated with the project are less than significant.
- c, d) A review of the Natural Resources Conservation Service Soil Survey for Placer County, accessed via the Web Soil Survey (<a href="http://websoilsurvey.nrcs.usda.gov/app/">http://websoilsurvey.nrcs.usda.gov/app/</a>), indicates that the soils on the site are Cometa-Fiddyment complex, 1 to 5 percent slopes, which are not listed as geologically unstable or sensitive.
- f) No paleontological resources are known to exist on the project site per the West Roseville Specific Plan EIR; however, standard mitigation measures apply which are designed to reduce impacts to such resources, should any be found on-site. The measure requires an immediate cessation of work, and contact with the appropriate agencies to address the resource before work can resume. The project will not result in any new impacts beyond those already discussed and disclosed in the West Roseville Specific Plan EIR; project-specific impacts are less than significant.

### VIII. Greenhouse Gases

Greenhouse gases trap heat in the earth's atmosphere. The principal greenhouse gases (GHGs) that enter the atmosphere because of human activities are carbon dioxide ( $CO_2$ ), methane ( $CH_4$ ), nitrous oxide ( $N_2O$ ), and fluorinated gases. As explained by the United States Environmental Protection Agency<sup>2</sup>, global average temperature has increased by more than 1.5 degrees Fahrenheit since the late 1800s, and most of the warming of the past half century has been caused by human emissions. The City has taken proactive steps to reduce greenhouse gas emissions, which include the introduction of General Plan policies to reduce emissions, changes to City operations, and climate action initiatives.

### Would the project:

Environmental Issue

Potentially Significant Impact

Less Than Significant Mith Mitigation

Cenerate greenhouse gas emissions, either directly or indirectly, that may have a significant impact on the environment?

Less Than Significant Mith Mitigation

X

X

<sup>&</sup>lt;sup>2</sup> http://www3.epa.gov/climatechange/science/overview.html, Accessed January 2016

	Environmental Issue	Potentially Significant Impact	Less Than Significant With Mitigation	Less Than Significant Impact	No Impact
b)	Conflict with an applicable plan, policy, or regulation adopted for the purpose of reducing the emissions of greenhouse gases?			X	

## Thresholds of Significance and Regulatory Setting:

In Assembly Bill 32 (the California Global Warming Solutions Act), signed by Governor Schwarzenegger of California in September 2006, the legislature found that climate change resulting from global warming was a threat to California, and directed that "the State Air Resources Board design emissions reduction measures to meet the statewide emissions limits for greenhouse gases . . .". The target established in AB 32 was to reduce emissions to 1990 levels by the year 2020. CARB subsequently prepared the *Climate Change Scoping Plan* (Scoping Plan) for California, which was approved in 2008. The Scoping Plan provides the outline for actions to reduce California's GHG emissions, and has been updated twice.

The current 2017 Scoping Plan updated the target year from 2020 to 2030, based on the targets established in Senate Bill 32 (SB 32). SB 32 was signed by the Governor on September 8, 2016, to establish a reduction target of 40 percent below 1990 levels by 2030. Critically, the 2017 Scoping Plan also sets the path toward compliance with the 2050 target embodied within Executive Order S-3-05 as well. According to the 2017 Scoping Plan the statewide 2030 target is 260 million metric tons. The Scoping Plan recommends an efficiency target approach for local governments for 2030 and 2050 target years.

The Placer County Air Pollution Control District (PCAPCD) recommends that thresholds of significance for GHG be related to statewide reduction goals and has adopted thresholds of significance which take into account the 2030 reduction target. The thresholds include a de minimis and a bright-line maximum threshold, as well as residential and non-residential efficiency thresholds. However, the City developed its own thresholds as part of the 2035 General Plan Update project approved in July 2020. The justification for the City's thresholds is contained within the General Plan EIR. The thresholds were developed based on statewide emissions data adjusted for relevant local conditions and land uses. The significance thresholds are shown in Table 1 below.

**Table 1: GHG Significance Thresholds** 

	2020	2030	2035	2050
Per Capita Emissions Efficiency Targets (MT CO <sub>2</sub> e/capita/yr)	7.21	4.00	3.22	1.19
Per Service Population Emissions Efficiency Targets (MT CO <sub>2</sub> e/SP/yr)	5.07	2.79	2.25	0.83

Projects which use these thresholds for environmental analysis should include a brief justification of the type of efficiency target and the target year selected. Per capita is most applicable to projects which only include residential uses, or in cases where reliable data to generate a service population estimate is unavailable. Projects should generally use the 2035 target year. Note that future projects consistent with the General Plan will not require further analysis, per the tiering provisions of CEQA.

Note: MMT CO₂e = million metric tons of carbon dioxide equivalent; Service Population (SP) = population + employment

Page **24** of **45** 

#### **Discussion of Checklist Answers:**

a–b) Greenhouse gases are primarily emitted as a result of vehicle operation associated with trips to and from a project, and energy consumption from operation of the buildings. Greenhouse gases from vehicles is assessed based on the vehicle miles traveled (VMT) resulting from a project, on a Citywide basis. Residential projects, destination centers (such as a regional mall), and major employers tend to increase VMT in a study area, either by adding new residents traveling in an area, or by encouraging longer trip lengths and drawing in trips from a broader regional area. However, non-residential projects and neighborhood-serving uses (e.g. neighborhood parks) tend to lower VMT in a study area because they do not generate new trips within the study area, they divert existing trips. These trips are diverted because the new use location is closer to home, on their way to another destination (e.g. work), or is otherwise more convenient.

The project proposes construction of a 202,601 square feet self-storage facility across seven (7) buildings at full build out of the site, consisting of an office building with a caretaker's residence on top, and 173 RV storage spaces. As discussed in the Transportation section of this Initial Study, the project is consistent with the City's General Plan and will not create additional trips that have not already been evaluated in the General Plan EIR.

The City's General Plan Update (GPU) EIR included an analysis of GHG emissions, which would result from buildout of the City's General Plan. The EIR concluded that General Plan build out would exceed the City's threshold of 2.25 MT CO<sub>2e</sub> per service population and that the affect was cumulatively considerable. Although mitigation measures were adopted as part of the General Plan, those measures would not reduce impacts to less-than-significant levels and impacts were considered significant and unavoidable. The proposed project is consistent with the land use assumptions in the GPU EIR and does not require further analysis per the tiering provisions of CEQA. The project includes reasonable and feasible design measures to reduce emissions, including implementation of the latest Cal-Green and energy efficiency code requirements. The buildings will incorporate several alternative transportation measures like bike storage or racks. The project complies with General Plan policy related to GHG and the project does not result in any new GHG impacts not previously analyzed in the GPU EIR; therefore, impacts are less than significant.

Based on the foregoing, project-generated GHG emissions would not conflict with and are consistent with statewide goals for greenhouse gas emissions reduction. This impact is considered less than significant.

### IX. Hazards and Hazardous Materials

There are no hazardous cleanup sites of record within 1,000 feet of the site according to both the State Water Resources Control Envirostor database (<a href="http://geotracker.waterboards.ca.gov/">http://geotracker.waterboards.ca.gov/</a>) and the Department of Toxic Substances Control Envirostor database (<a href="http://www.envirostor.dtsc.ca.gov/public/">http://www.envirostor.dtsc.ca.gov/public/</a>). The project is not located on a site where existing hazardous materials have been identified, and the project does not have the potential to expose individuals to hazardous materials. Asbestos and lead, which can be present in older buildings, are not onsite as the site is currently undeveloped.

April 5, 2022 WRSP PCL W-60B – Westbrook Storage; 2300 Westbrook Bl. File #PL22-0077 Page 25 of 45

## Would the project:

	Environmental Issue	Potentially Significant Impact	Less Than Significant With Mitigation	Less Than Significant Impact	No Impact
a)	Create a significant hazard to the public or the environment through the routine transport, use, or disposal of hazardous materials?			X	
b)	Create a significant hazard to the public or the environment though reasonably foreseeable upset and accident conditions involving the release of hazardous materials into the environment?			X	
c)	Emit hazardous emissions or handle hazardous or acutely hazardous materials, substances, or waste within one-quarter mile of an existing or proposed school?			X	
d)	Be located on a site which is included on a list of hazardous materials sites compiled pursuant to Government Code Section 65962.5 and, as a result, would it create a significant hazard to the public or the environment?				Х
e)	For a project located within an airport land use plan or, where such a plan has not been adopted, within two miles of a public airport or public use airport, would the project result in a safety hazard or excessive noise for people residing or working in the project area?				X
f)	Impair implementation of or physically interfere with an adopted emergency response plan or emergency evacuation plan?				х

	Environmental Issue	Potentially Significant Impact	Less Than Significant With Mitigation	Less Than Significant Impact	No Impact
g)	Expose people or structures either directly or indirectly to a significant risk of loss, injury or death involving wildland fires?				

## **Thresholds of Significance and Regulatory Setting:**

The significance of impacts related to hazardous materials is based directly on the CEQA Guidelines checklist items a–g listed above. A material is defined as hazardous if it appears on a list of hazardous materials prepared by a federal, state or local regulatory agency, or if it has characteristics defined as hazardous by such an agency. The determination of significance based on the above criteria depends on the probable frequency and severity of consequences to people who might be exposed to the health hazard, and the degree to which Project design or existing regulations would reduce the frequency of or severity of exposure. As an example, products commonly used for household cleaning are classified as hazardous when transported in large quantities, but one would not conclude that the presence of small quantities of household cleaners at a home would pose a risk to a school located within ½-mile.

Many federal and State agencies regulate hazards and hazardous substances, including the United States Environmental Protection Agency (US EPA), California Department of Toxic Substances Control (DTSC), Central Valley Regional Water Quality Control Board (Regional Water Board), and the California Occupational Safety and Health Administration (CalOSHA). The state has been granted primacy (primary responsibility for oversight) by the US EPA to administer and enforce hazardous waste management programs. State regulations also have detailed planning and management requirements to ensure that hazardous materials are handled, stored, and disposed of properly to reduce human health risks. California regulations pertaining to hazardous waste management are published in the California Code of Regulations (see 8 CCR, 22 CCR, and 23 CCR).

The project is not within an airport land use plan or within two miles of a public or private use airport. Therefore, no further discussion is provided for item e.

#### **Discussion of Checklist Answers:**

- a, b) Standard construction activities would require the use of hazardous materials such as fuels, oils, lubricants, glues, paints and paint thinners, soaps, bleach, and solvents. These are common household and commercial materials routinely used by both businesses and average members of the public. The materials only pose a hazard if they are improperly used, stored, or transported either through upset conditions (e.g. a vehicle accident) or mishandling. In addition to construction use, the operational project would result in the use of common hazardous materials as well, including bleach, solvents, and herbicides. Regulations pertaining to the transport of materials are codified in 49 Code of Federal Regulations 171–180, and transport regulations are enforced and monitored by the California Department of Transportation and by the California Highway Patrol. Specifications for storage on a construction site are contained in various regulations and codes, including the California Code of Regulations, the Uniform Fire Code, and the California Health and Safety Code. These same codes require that all hazardous materials be used and stored in the manner specified on the material packaging. Existing regulations and programs are sufficient to ensure that potential impacts as a result of the use or storage of hazardous materials are reduced to less than significant levels.
- c) See response to Items (a) and (b) above. While development of the site will result in the use, handling, and transport of materials deemed to be hazardous, the materials in question are commonly used in both residential and commercial applications, and include materials such as bleach and herbicides. The project will

not result in the use of any acutely hazardous materials, substances, or waste. In addition, the site is not located within  $\frac{1}{4}$ -mile of an existing or proposed school.

- d) The project is not located on a site that is included on a list of hazardous materials sites compiled pursuant to Government Code Section 65962.5<sup>3</sup>; therefore, no impact will occur.
- e) This project is located within an area currently receiving City emergency services and development of the site has been anticipated and incorporated into emergency response plans. As such, the project will cause a less than significant impact to the City's Emergency Response or Management Plans. Furthermore, the project will be required to comply with all local, State and federal requirements for the handling of hazardous materials, which will ensure less-than-significant impacts. These will require the following programs:
  - A Risk Management and Prevention Program (RMPP) is required of uses that handle toxic and/or hazardous materials in quantities regulated by the California Health and Safety Code and/or the City.
  - Businesses that handle toxic or hazardous materials are required to complete a Hazardous Materials Management Program (HMMP) pursuant to local, State, or federal requirements.
- g) The California Department of Forestry and Fire Protection (CAL FIRE) is the state agency responsible for wildland fire protection and management. As part of that task, CAL FIRE maintains maps designating Wildland Fire Hazard Severity zones. The City is not located within a Very High Fire Hazard Severity Zone, and is not in a CAL FIRE responsibility area; fire suppression is entirely within local responsibility. The project site is in an urban area, and therefore would not expose people to any risk from wildland fire. There would be no impact with regard to this criterion.

## X. Hydrology and Water Quality

As described in the Open Space and Conservation Element of the City of Roseville General Plan, the City is located within the Pleasant Grove Creek Basin and the Dry Creek Basin. Pleasant Grove Creek and its tributaries drain most of the western and central areas of the City and Dry Creek and its tributaries drain the remainder of the City. Most major stream areas in the City are located within designated open space.

Would the project:

	Environmental Issue	Potentially Significant Impact	Less Than Significant With Mitigation	Less Than Significant Impact	No Impact
a)	Violate any water quality standards or waste discharge requirements or otherwise substantially degrade surface or ground water quality?			X	
b)	Substantially decrease groundwater supplies or interfere substantially with groundwater recharge such that the project may impede sustainable groundwater management of the basin?			X	

<sup>&</sup>lt;sup>3</sup> http://www.calepa.ca.gov/SiteCleanup/CorteseList/SectionA.htm

	Environmental Issue	Potentially Significant Impact	Less Than Significant With Mitigation	Less Than Significant Impact	No Impact
c)	Substantially alter the existing drainage pattern of the site or area, including through the alteration of the course of a stream or river or through the addition of impervious surfaces, in a manner which would:	Organicant impact	With Mitigation	X	impact
	result in substantial erosion or siltation on or off-site;			Х	
	ii) substantially increase the rate or amount of surface runoff in a manner which would result in flooding on- or off-site;			X	
	iii) create or contribute runoff water which would exceed the capacity of existing or planned stormwater systems or provide substantial additional sources of polluted runoff; or			X	
	iv) impede or redirect flood flows?			X	
d)	Conflict with or obstruct implementation of a water quality control plan or sustainable groundwater management plan?			X	
e)	In flood hazard, tsunami, or seiches zones, risk release of pollutants due to project innundation?				Х

## **Thresholds of Significance and Regulatory Setting:**

The significance of impacts related to hydrology and water quality is based directly on the CEQA Guidelines checklist items a—e listed above. For checklist item a, c (i), d, and e, the Findings of the Implementing Procedures indicate that compliance with the City of Roseville Design/Construction Standards (Resolution 07-107), Urban Stormwater Quality Management and Discharge Control Ordinance (RMC Ch. 14.20), and Stormwater Quality Design Manual (Resolution 16-152) will prevent significant impacts related to water quality or erosion. The standards require preparation of an erosion and sediment control plan for construction activities and includes designs to control pollutants within post-construction urban water runoff. Likewise, it is indicated that the Drainage Fees for the Dry Creek and Pleasant Grove Watersheds (RMC Ch.4.48) and City of Roseville

Design/Construction Standards (Resolution 07-107) will prevent significant impacts related to checklist items c (ii) and c (iii). The ordinance and standards require the collection of drainage fees to fund improvements that mitigate potential flooding impacts, and require the design of a water drainage system that will adequately convey anticipated stormwater flows without increasing the rate or amount of surface runoff. These same ordinances and standards prevent impacts related to groundwater (items a and d), because developers are required to treat and detain all stormwater onsite using stormwater swales and other methods which slow flows and preserve infiltration. Finally, it is indicated that compliance with the Flood Damage Prevention Ordinance (RMC Ch. 9.80) will prevent significant impacts related to items c (iv) and e. The Ordinance includes standard requirements for all new construction, including regulation of development with the potential to impede or redirect flood flows, and prohibits development within flood hazard areas. Impacts from tsunamis and seiches were screened out of the analysis (item e) because the project is not located near a water body or other feature that would pose a risk of such an event.

#### **Discussion of Checklist Answers:**

- a,c (i),d, e) The project will involve the disturbance of on-site soils and the construction of impervious surfaces, such as asphalt paving and buildings. Disturbing the soil can allow sediment to be mobilized by rain or wind, and cause displacement into waterways. To address this and other issues, the developer is required to receive approval of a grading permit and/or improvement plants prior to the start of construction. The permit or plans are required to incorporate mitigation measures for dust and erosion control. In addition, the City has a National Pollutant Discharge Elimination System (NPDES) Municipal Stormwater Permit issued by the Central Valley Regional Water Quality Control Board which requires the City to reduce pollutants in stormwater to the maximum extent practicable. The City does this, in part, by means of the City's 2016 Design/Construction Standards, which require preparation and implementation of a Stormwater Pollution Prevention Plan. All permanent stormwater quality control measures must be designed to comply with the City's Manual for Stormwater Quality Control Standards for New Development, the City's 2016 Design/Construction Standards, Urban Stormwater Quality Management and Discharge Control Ordinance, and Stormwater Quality Design Manual. For these reasons, impacts related to water quality are less than significant.
- b, d) The project does not involve the installation of groundwater wells. The City maintains wells to supplement surface water supplies during multiple dry years, but the effect of groundwater extraction on the aquifer was addressed in the City's Urban Water Master Plan and evaluated in the General Plan EIR. The proposed project is consistent with the General Plan land use designation, and is thus consistent with the citywide evaluation of water supply. Project impacts related to groundwater extraction are less than significant. Furthermore, all permanent stormwater quality control measures must be designed to comply with the Stormwater Quality Design Manual, which requires the use of bioswales and other onsite detention and infiltration methods. These standards ensure that stormwater will continue to infiltrate into the groundwater aquifer.
- c (ii and iii)) The project has been reviewed by City Engineering staff for conformance with City ordinances and standards. The project includes adequate and appropriate facilities to ensure no net increase in the amount or rate of stormwater runoff from the site, and which will adequately convey stormwater flows.
- c (iv) and e) The project has been reviewed by City Engineering staff for conformance with City ordinances and standards. The project is not located within either the Federal Emergency Management Agency floodplain or the City's Regulatory Floodplain (defined as the floodplain which will result from full buildout of the City). Therefore, the project will not impede or redirect flood flows, nor will it be inundated. The proposed project is located within an area of flat topography and is not near a waterbody or other feature which could cause a seiche or tsunami. There would be no impact with regard to these criterion.

## XI. Land Use and Planning

The project site is located in the West Roseville Specific Plan and has a land use designation of Light Industrial (IND). The site is zoned Light Industrial/Special Area (M1/SA). Surrounding land uses include a vacant Park and Recreation parcel to the north, a vacant General Industrial (IND) parcel, Open Space to the south, and Low Density Residential uses to the west across Westbrook Boulevard.

Would the project:

	Environmental Issue	Potentially Significant Impact	Less Than Significant With Mitigation	Less Than Significant Impact	No Impact
a)	Physically divide an established community?				X
b)	Cause a significant environmental impact due to a conflict with any land use plan, policy, or regulation of an agency adopted for the purpose of avoiding or mitigating an environmental effect?				X

## Thresholds of Significance and Regulatory Setting:

The significance of impacts related to land use is based directly on the CEQA Guidelines checklist items a and b listed above. Consistency with applicable City General Plan policies, Improvement Standards, and design standards is already required and part of the City's processing of permits and plans, so these requirements do not appear as mitigation measures.

#### **Discussion of Checklist Answers:**

- a) The project area has been master planned for development, including adequate roads, pedestrian paths, and bicycle paths to provide connections within the community. The project will not physically divide an established community.
- b) As part of project review, staff considered consistency with all City policies and regulations, including those which are intended to avoid an environmental effect, and found the project to be consistent. The project includes amending the WRSP to allow an on-site caretaker's unit with approval of an Administrative Permit, which is consistent with the Zoning Ordinance requirements. The proposed self-storage and RV parking use is a principally permitted use in the M1/SA zone and is consistent with the Light Industrial land use designation of the site. Given the project will consist of a caretaker's unit, WRSP EIR Mitigation Measure 4.1-1 will be applicable to the project because of its proximity to the Pleasant Grove Wastewater Treatment Plant (PGWWTP) and Roseville Energy Park. The measure requires developers provide through a deed disclosure or other similar notice approved by the City Attorney notification of the temporary truck route to the PGWWTP and Roseville Energy Park, use of recycled water, proximity to the PGWWTP, proximity to the potential Roseville Energy Park, proximity to parks and schools that may generate noise and light, and proximity to overhead power lines. As the mitigation measure is a requirement of the specific plan, no mitigation is required. Impacts are less than significant.

### XII. Mineral Resources

The Surface Mining and Reclamation Act (SMARA) of 1975 requires the State Geologist to classify land into Mineral Resource Zones (MRZ's) based on the known or inferred mineral resource potential of that land. The California Division of Mines and Geology (CDMG) was historically responsible for the classification and designation of areas containing—or potentially containing—significant mineral resources, though that responsibility now lies with the California Geological Survey (CGS). CDMG published Open File Report 95-10, which provides the mineral classification map for Placer County. A detailed evaluation of mineral resources has not been conducted within the City limits, but MRZ's have been identified. There are four broad MRZ categories (MRZ-1 through MRZ-4), and only MRZ-2 represents an area of known significant mineral resources. The City of Roseville General Plan EIR included Exhibit 4.1-3, depicting the location of MRZ's in the City limits. There is only one small MRZ-2 designation area, located at the far eastern edge of the City.

## Would the project:

	Environmental Issue	Potentially Significant Impact	Less Than Significant With Mitigation	Less Than Significant Impact	No Impact
a)	Result in the loss of availability of a known mineral resource that would be of value to the region and the residents of the state?				
b)	Result in the loss of availability of a locally-important mineral resource recovery site delineated on a local general plan, specific plan or other land use plan?				

## Thresholds of Significance and Regulatory Setting:

The significance of impacts related to mineral resources is based directly on the CEQA Guidelines checklist items a and b listed above.

## **Discussion of Checklist Answers:**

a—b) The project site is not in the area of the City known to include any mineral resources that would be of local, regional, or statewide importance; therefore, the project has no impacts on mineral resources.

#### XIII. Noise

The project is a self-storage facility with RV storage, a manager's office and caretaker's unit. Potential sources of noise at a self-storage facility include people talking, people moving items into/out of storage, and vehicles driving. These are typical noises which occur in any non-residential development, and typically do not generate substantial noise volumes. According to the City's General Plan Noise Element, Westbrook Boulevard is not identified as a transportation noise source in the existing conditions, but is identified as a future transportation noise source in the 65 dB L<sub>dn</sub> noise contour line (City of Roseville General Plan 2035 Noise Element, Figure IX-1 and Figure IX-2). The project site is not located immediately adjacent to any sensitive receptors. The nearest sensitive receptors are the existing residents of the Low Density Residential subdivision located across Westbrook Boulevard to the west, and the nearest home is more than 150 feet west of the site. These residential

uses are also located within the same roadway noise contour lines as the project site. A six-foot tall masonry wall is located along the western side of Westbrook Boulevard, behind the landscaping area and sidewalk, for the protection of the residential neighborhood from roadway and other noise.

Would the project result in:

	Environmental Issue	Potentially Significant Impact	Less Than Significant With Mitigation	Less Than Significant Impact	No Impact
a)	Generation of a substantial temporary or permanent increase in ambient noise levels in the vicinity of the project in excess of standards established in the local general plan or noise ordinance, or applicable standards of other agencies?			X	
b)	Generation of excessive ground borne vibration of ground borne noise levels?			X	
с)	For a project located within the vicinity of a private airstrip or an airport land use plan or, where such a plan has not been adopted, within two miles of a public airport or public use airport, would the project expose people residing or working in the project area to excessive noise levels?				X

### Thresholds of Significance and Regulatory Setting:

Standards for transportation noise and non-transportation noise affecting existing or proposed land uses are established within the City of Roseville General Plan Noise Element, and these standards are used as the thresholds to determine the significance of impacts related to items a and c. The significance of other noise impacts is based directly on the CEQA Guidelines checklist items b and c listed above. The Findings of the Implementing Procedures indicate that compliance with the City Noise Regulation (RMC Ch. 9.24) will prevent significant non-transportation noise as it relates to items a and b. The Ordinance establishes noise exposure standards that protect noise-sensitive receptors from a variety of noise sources, including non-transportation/fixed noise, amplified sound, industrial noise, and events on public property. The project is not within an airport land use plan, within two miles of a public or public use airport and there are also no private airstrips in the vicinity of the project area. Therefore, item c has been ruled out from further analysis.

### **Discussion of Checklist Answers:**

a) The proposed project includes construction of a self-storage facility. Self-storage facilities produce very low noise levels including people talking, people moving items into/out of storage, and vehicles driving. Overall, the proposed use is not considered to be a substantial noise-generating source. The project will not generate a

substantial temporary or permanent increase in ambient noise levels in the vicinity of the project in excess of City standards; thus, impacts are less than significant.

b) Surrounding uses may experience short-term increases in groundborne vibration, groundborne noise, and airborne noise levels during construction. However, these increases would only occur for a short period of time. When conducted during daytime hours, construction activities are exempt from Noise Ordinance standards, but the standards do apply to construction occurring during nighttime hours. While the noise generated may be a minor nuisance, the City Noise Regulation standards are designed to ensure that impacts are not unduly intrusive. Based on this, the impact is less than significant.

## XIV. Population and Housing

The project site is located within the West Roseville Specific Plan and has a land use designation of Light Industrial. The City of Roseville General Plan Table II-4 identifies the total number of residential units and population anticipated as a result of buildout of the City, and the Specific Plan likewise includes unit allocations and population projections for the Plan Area. Would the project:

	Environmental Issue	Potentially Significant Impact	Less Than Significant With Mitigation	Less Than Significant Impact	No Impact
a)	Induce substantial unplanned population growth in an area, either directly (for example, by proposing new homes and businesses) or indirectly (for example, though extension of roads or other infrastructure)?			X	
b)	Displace substantial numbers of existing people or housing, necessitating the construction of replacement housing elsewhere?			X	

### Thresholds of Significance and Regulatory Setting:

The significance of impacts related to population and housing is based directly on the CEQA Guidelines checklist items a and b listed above.

#### **Discussion of Checklist Answers:**

a) The CEQA Guidelines identify several ways in which a project could have growth-inducing impacts (Public Resources Code Section 15126.2), either directly or indirectly. Growth-inducement may be the result of fostering economic growth, fostering population growth, providing new housing, or removing barriers to growth. Growth inducement may be detrimental, beneficial, or of no impact or significance under CEQA. An impact is only deemed to occur when it directly or indirectly affects the ability of agencies to provide needed public services, or if it can be shown that the growth will significantly affect the environment in some other way. The project is consistent with the land use designation of the site. Therefore, while the project in question will induce some level of growth, this growth was already identified and its effects disclosed and mitigated within the West Roseville Specific Plan EIR. Therefore, the impact of the project is less than significant.

Page **34** of **45** 

b) The project site is vacant. No housing exists on the project site, and there would be no impact with respect to these criteria.

### XV. Public Services

Fire protection, police protection, park services, and library services are provided by the City. The project is located within the Roseville Elementary School District and the Roseville Joint Union High School District. Would the project result in substantial adverse physical impacts associated with the provision of new or physically altered governmental facilities, need for new or physically altered government facilities, the construction of which could cause significant environmental impacts, in order to maintain acceptable service ratios, response times or other performance objectives for any of the following public services:

	Environmental Issue	Potentially Significant Impact	Less Than Significant With Mitigation	Less Than Significant Impact	No Impact
a)	Fire protection?			X	
b)	Police protection?			X	
c)	Schools?				Х
d)	Parks?				Х
e)	Other public facilities?				Х

## Thresholds of Significance and Regulatory Setting:

The significance of impacts related to public services is based directly on the CEQA Guidelines checklist items a—e listed above. The EIR for the Specific Plan addressed the level of public services which would need to be provided in order to serve planned growth in the community. Development Agreements and other conditions have been adopted in all proposed growth areas of the City which identify the physical facilities needed to serve growth, and the funding needed to provide for the construction and operation of those facilities and services; the project is consistent with the Specific Plan. In addition, the project has been routed to the various public service agencies, both internal and external, to ensure that the project meets the agencies' design standards (where applicable) and to provide an opportunity to recommend appropriate conditions of approval.

#### **Discussion of Checklist Answers:**

- a) Existing City codes and regulations require adequate water pressure in the water lines, and construction must comply with the Uniform Fire and Building Codes used by the City of Roseville. Additionally, the applicant is required to pay a fire service construction tax, which is used for purchasing capital facilities for the Fire Department. Existing codes, regulations, funding agreements, and facilities plans are sufficient to ensure less than significant impacts.
- b) Pursuant to the Development Agreement for the project area, the developer is required to pay fees into a Community Facilities District, which provides funding for police services. Sales taxes and property taxes resulting from the development will add revenue to the General Fund, which also serves to fund police services. Existing codes, regulations, funding agreements, and facilities plans are sufficient to ensure less than significant impacts.
- c) The applicant for this project is required to pay school impact fees at a rate determined by the local school districts. School fees will be collected prior to the issuance of building permits, consistent with City requirements. School sites have already been designated as part of the Specific Plan process. Existing codes, regulations, funding agreements, and facilities plans are sufficient to ensure less than significant impacts.

- d) Pursuant to the Development Agreement for the project area, the developer will be required to pay fees into a Community Facilities District, which provides funding for park services. Future park and recreation sites and facilities have already been identified as part of the Specific Plan process. Existing codes, regulations, funding agreements, and facilities plans are sufficient to ensure less than significant impacts.
- e) Pursuant to the Development Agreement for the project area, the developer will be required to pay fees into a Community Facilities District, which provides funding for the library system and other such facilities and services. In addition, the City charges fees to end-users for other services, such as garbage and greenwaste collection, in order to fund those services. Existing codes, regulations, funding agreements, and facilities plans are sufficient to ensure less than significant impacts.

#### XVI. Recreation

There are no existing or planned parks or other recreation facilities immediately adjacent to the site. The nearest recreation area is Astill Family Park, located less than 0.5-mile west of the site across Westbrook Boulevard.

Would the project:

	Environmental Issue	Potentially Significant Impact	Less Than Significant With Mitigation	Less Than Significant Impact	No Impact
a)	Would the project increase the use of existing neighborhood and regional parks or other recreational facilities such that physical deterioration of the facility would occur or be accelerated?				X
b)	Does the project include recreational facilities or require the construction or expansion of recreational facilities which might have an adverse physical effect on the environment?				x

#### Thresholds of Significance and Regulatory Setting:

The significance of impacts related to recreation services is based directly on the CEQA Guidelines checklist items a-b listed above.

#### **Discussion of Checklist Answers:**

a) The EIR for the Specific Plan addressed the level of park services—including new construction, maintenance, and operations—which would need to be provided in order to serve planned growth in the community. Given that the project is consistent with the General Plan and Specific Plan, the project would not cause any unforeseen or new impacts related to the use of existing or proposed parks and recreational facilities. Existing codes, regulations, funding agreements, and facilities plans are sufficient to ensure less than significant impacts.

b) Park sites and other recreational facilities were identified within the Specific Plan, and the plan-level impacts of developing those facilities were addressed within the Final EIR for the Specific Plan. The project will not cause any unforeseen or new impacts related to the construction or expansion of recreational facilities.

#### XVII. Transportation

The project site has frontage on Westbrook Boulevard to the west, which is a six-lane arterial roadway with a center turning median and transit facilities. The west side of Westbrook Boulevard has fully constructed frontage improvements with on-street, striped bicycle lanes and sidewalks. The east side of Westbrook Boulevard (adjacent to the project site) also has on-street, striped bicycle lanes but does not currently have fully constructed sidewalks. Ingress and egress for the site will be provided by a new 40-foot wide driveway on Westbrook Boulevard.

#### Would the project:

	Environmental Issue	Potentially Significant Impact	Less Than Significant With Mitigation	Less Than Significant Impact	No Impact
a)	Conflict with a program, plan, ordinance or policy addressing the circulation system, including transit, roadway, bicycle, and pedestrian facilities?			X	
b)	Conflict or be inconsistent with CEQA Guidelines Section 15064.3, subdivision (b)?			X	
с)	Substantially increase hazards due to a geometric design feature(s) (e.g., sharp curves or dangerous intersections) or incompatible uses (e.g., farm equipment)?			X	
d)	Result in inadequate emergency access?			Х	

#### Thresholds of Significance and Regulatory Setting:

The City has adopted the following plans, ordinances, or policies applicable to checklist item a: Pedestrian Master Plan, Bicycle Master Plan, and Short-Range Transit Plan, and General Plan Circulation Element. The project is evaluated for consistency with these plans and the policies contained within them. For checklist item b, the CEQA Guidelines Section 15064.3 establishes a detailed process for evaluating the significance of transportation impacts. In accordance with this section, the analysis must focus on the generation of vehicle miles traveled (VMT); effects on automobile delay cannot be considered a significant impact. The City developed analysis guidance and thresholds as part of the 2035 General Plan Update project approved in July 2020. The detailed evaluation and justification is contained within the General Plan EIR.

Future projects consistent with the General Plan will not require further VMT analysis, pursuant to the tiering provisions of CEQA. For projects which are inconsistent, CEQA Guidelines Section 15064.3(b) allows lead

agencies discretion to determine, in the context of a particular project, whether to rely on a qualitative analysis or performance-based standards. CEQA Guidelines Section 15064.7(b) allows lead agencies the discretion to select their own thresholds and allow for differences in thresholds based on context.

Quantitative analysis would not be required if it can be demonstrated that the project would generate VMT which is equivalent to or less than what was assumed in the General Plan EIR. Examples of such projects include:

- Local-serving retail and other local-serving development, which generally reduces existing trip distances by providing services in closer proximity to residential areas, and therefore reduce VMT.
- Multi-family residences, which generally have fewer trips per household than single-family residences, and therefore also produce less VMT per unit.
- Infill projects in developed areas generally have shorter trips, reduced vehicle trips, and therefore less VMT.
- Pedestrian, bicycle, transit, and electric vehicle transportation projects.
- Residential projects in low per-capita household VMT areas and office projects in low per-worker VMT
  areas (85 percent or less than the regional average) as shown on maps maintained by SACOG or within
  low VMT areas as shown within Table 4.3-8 of the General Plan EIR.

When quantitative analysis is required, the threshold of 12.8 VMT/capita may be used for projects not within the scope of the General Plan EIR, provided the cumulative context of the 2035 General Plan has not changed substantially. Since approval of the 2035 General Plan, the City has not annexed new land, substantially changed roadway network assumptions, or made any other changes to the 2035 assumptions which would require an update to the City's VMT thresholds contained within the General Plan EIR. Therefore, the threshold of 12.8 VMT/capita remains appropriate.

Given the project is consistent with the General Plan, further VMT analysis is not required pursuant to the tiering provisions of CEQA.

Impacts with regard to items c and d are assessed based on the expert judgment of the City Engineer and City Fire Department, as based upon facts and consistency with the City's Design and Construction Standards.

#### **Discussion of Checklist Answers:**

- a) The City of Roseville has adopted a Pedestrian Master Plan, Bicycle Master Plan, and Short-Range Transit Plan. The project was reviewed for consistency with these documents. Bicycle facilities have already been constructed adjacent to Westbrook Boulevard, and the project will not decrease the performance or safety of those facilities. The project design includes installation of sidewalks adjacent to Westbrook Boulevard, which would complete the pedestrian circulation system in the project vicinity. The project is consistent with the policies of the Pedestrian Master Plan, Bicycle Master Plan, and Short-Range Transit Plan. In addition, the proposed project is consistent with the underlying land use designations, and does not contribute new, unanticipated trips; a cumulative conditions traffic model is not required. After review by City Engineering, it was also determined that an access and circulation analysis was not needed, as there are no peculiar or challenging characteristics to either the project or the existing circulation system. The project is consistent with the most recent Citywide traffic analysis within the General Plan Plan EIR, and will not result in any new or unanticipated impacts with respect to the City's Level of Service policy.
- b) Traffic analyses focus on the number of trips traveling in specified areas during peak periods, in order to quantify impacts as specific intersections. However, there is no direct relationship between the number of trips

and the amount of VMT generated by a use. Projects which substantially increase trips to a specific area may in fact decrease VMT in the City. As an example, if a new grocery store is added to an area, customers who go to that store were already going to a grocery store elsewhere, and are most likely to choose the new store because it is closer to home or on their way to another location (e.g. work). So while the store would generate substantial new trips, it would lower Citywide VMT. Unless a project includes unique characteristics, nonresidential projects do not increase VMT; they divert existing trips into a similar or more efficient pathway.

The proposed project is a non-residential development of an infill property, surrounded by existing development. The project does not include any unique characteristics which would draw in regional traffic, or which would prompt longer trips. The project would locate services and employment in proximity to existing developed areas, and would therefore have a neutral or positive impact on vehicle miles traveled; impacts are less than significant.

c, d) The project has been reviewed by the City Engineering and City Fire Department staff, and has been found to be consistent with the City's Design Standards. Furthermore, standard conditions of approval added to all City project require compliance with Fire Codes and other design standards. Compliance with existing regulations ensure that impacts are less than significant.

#### XVIII. Tribal Cultural Resources

As described within the Open Space and Conservation Element of the City of Roseville General Plan, the Roseville region was within the territory of the Nisenan (also Southern Maidu or Valley Maidu). Two large permanent Nisenan habitation sites have been identified and protected within the City's open space (in Maidu Park). Numerous smaller cultural resources, such as midden deposits and bedrock mortars, have also been recorded in the City. A majority of documented sites within the City are located in areas designated for open space uses.

Would the project cause a substantial adverse change in the significance of a Tribal Cultural Resource as defined in Public Resources Code Section 21074 as either a site, feature, place, cultural landscape that is geographically defined in terms of the size and scope of the landscape, sacred place, or object with cultural value to a California Native American tribe, and that is:

Env	ironmental Issue	Potentially Significant Impact	Less Than Significant With Mitigation	Less Than Significant Impact	No Impact
the Ca Histor local I resou Public	or eligible for listing in alifornia Register of ical Resources, or in a register of historical rces as defined in Resources Code n 5020.1(k)?			X	

Environmental Issue	Potentially Significant Impact	Less Than Significant With Mitigation	Less Than Significant Impact	No Impact
b) A resource determined by the lead agency, in its discretion and supported by substantial evidence, to be significant pursuant to criteria set forth in subdivision (c) of Public Resources Code Section 5024.1? In applying the criteria set forth in subdivision (c) of Public Resources Code Section 5024.1 the lead agency shall consider the significance of the resource to a California Native American tribe.			X	

#### Thresholds of Significance and Regulatory Setting:

In addition to archeological resources, tribal cultural resources are also given particular treatment. Tribal cultural resources are defined in Public Resources Code Section 21074, as either 1) a site, feature, place, geographically-defined cultural landscape, sacred place, or object with cultural value to a California Native American Tribe, that is listed or eligible for listing on the California Register or Historical Resources, or on a local register of historical resources or as 2) a resource determined by the lead agency, supported by substantial evidence, to be significant according to the historical register criteria in Public Resources Code section 5024.1(c), and considering the significance of the resource to a California Native American Tribe.

#### **Discussion of Checklist Answers:**

- a) The West Roseville Specific Plan EIR included historic and cultural resources study, which included research on whether any listed or eligible sites had been documented in the project area. No such sites were found. However, standard mitigation measures apply which are designed to reduce impacts to any previously undiscovered resources, should any be found on-site. The measure requires an immediate cessation of work, and contact with the appropriate agencies to address the resource before work can resume. The project will not result in any new impacts beyond those already discussed and disclosed in the West Roseville Specific Plan EIR; project-specific impacts are less than significant.
- b) Notice of the proposed project was mailed to tribes which had requested such notice pursuant to AB 52. A request for consultation was not received. As discussed in item a, above, no resources are known to occur in the area. However, standard mitigation measures apply which are designed to reduce impacts to resources, should any be found on-site. The measure requires an immediate cessation of work, and contact with the appropriate agencies to address the resource before work can resume. The project will not result in any new impacts beyond those already discussed and disclosed in the West Roseville Specific Plan EIR; project-specific impacts are less than significant.

#### XIX. Utilities and Service Systems

Water and sewer services will be provided by the City of Roseville. The developer will be responsible for extending new lines onto the site in order to serve the project. Storm water will be collected on-site and transferred via the existing storm drain system into an off-site storm drain system. The project includes a

vegetated swale on the southern boundary that will convey flows to an on-site bioretention basin. Solid waste will be collected by the City of Roseville's Refuse Department. The City of Roseville will provide electric service to the site, while natural gas will be provided by PG&E. Comcast will provide cable. The project has been reviewed by the City's Engineering Division, Environmental Utilities, Roseville Electric and PG&E. Adequate services are available for the project.

#### Would the project:

	Environmental Issue	Potentially Significant Impact	Less Than Significant With Mitigation	Less Than Significant Impact	No Impact
a)	Require or result in the relocation or construction of new or expanded water, wastewater treatment or storm water drainage, electric power, natural gas, or telecommunications facilities, the construction or relocation of which could cause significant environmental effects?			X	
b)	Have sufficient water supplies available to serve the project and reasonably foreseeable future development during normal, dry, and multiple dry years?			X	
c)	Result in a determination by the wastewater treatment provider which serves the project that it has adequate capacity to serve the project's projected demand in addition of the provider's existing commitments?			X	
d)	Generate solid waste in excess of State or local standards, or in excess of the capacity of local infrastructure, or otherwise impair the attainment of solid waste reduction goals?			X	
e)	Comply with federal, state, and local management and reduction statutes and regulations related to solid waste?			Х	

#### Thresholds of Significance and Regulatory Setting:

The significance of impacts related to utilities and service systems is based directly on the CEQA Guidelines checklist items a—e listed above.

#### **Discussion of Checklist Answers:**

- a) The project is consistent with the West Roseville Specific Plan, and will be required to construct any utilities infrastructure necessary to serve the project, as well as pay fees which fund the operation of the facilities and the construction of major infrastructure. The construction impacts related to building the major infrastructure were disclosed in the WRSP EIR, and appropriate mitigation was adopted. Minor additional infrastructure will be constructed within the project site to tie the project into the major systems, but these facilities will be constructed in locations where site development is already occurring as part of the overall project; there are no additional substantial impacts specific or particular to the minor infrastructure improvements.
- b) The City of Roseville 2015 Urban Water Management Plan (UWMP), adopted May 2016, estimates water demand and supply for the City through the year 2040, based on existing land use designations and population projections. In addition, the General Plan EIR estimates water demand and supply for ultimate General Plan buildout. The project is consistent with existing land use designations, and is therefore consistent with the assumptions of the UWMP and General Plan EIR. The UWMP indicates that existing water supply sources are sufficient to meet all near term needs, estimating an annual water demand of 48,762 acre-feet per year (AFY) by the year 2035 and existing surface and recycled water supplies in the amount of 60,400 AFY in normal years. The UWMP establishes some water supply deficit during dry year scenarios, but establishes that mandatory water conservation measures and the use of groundwater to offset reductions in surface water supplies are sufficient to offset the deficit. The project, which is consistent with existing land use designations, would not require new or expanded water supply entitlements.
- c) The proposed project would be served by the Pleasant Grove Wastewater Treatment Plant (PGWWTP). The Central Valley Regional Water Quality Control Board (RWQCB) regulates water quality and quantity of effluent discharged from the City's wastewater treatment facilities. The Pleasant Grove WWTP has the capacity<sup>4</sup> to treat 12 million gallons per day (mgd) and is currently treating 7.0<sup>5</sup> mgd. The project is consistent with existing land use designations, which is how infrastructure capacity is planned. Therefore, the volume of wastewater generated by the proposed project could be accommodated by the facility; the proposed project will not contribute to an exceedance of applicable wastewater treatment requirements. The impact would be less than significant.
- d, e) The Western Placer Waste Management Authority is the regional agency handling recycling and waste disposal for Roseville and surrounding areas. The regional waste facilities include a Material Recovery Facility (MRF) and the Western Regional Sanitary Landfill (WRSL). Currently, the WRSL is permitted to accept up to 1,900 tons of municipal solid waste per day. According to the solid waste analysis of the General Plan EIR, under current projected development conditions the WRSL has a projected lifespan extending through 2058. There is sufficient existing capacity to serve the proposed project. Though the project will contribute incrementally to an eventual need to find other means of waste disposal, this impact of City buildout has already been disclosed and mitigation applied as part of each Specific Plan the City has approved. All residences and business in the City pay fees for solid waste collection, a portion of which is collected to fund eventual solid waste disposal expansion. The project will not result in any new impacts associated with major infrastructure. Environmental Utilities staff has reviewed the project for consistency with policies, codes, and regulations related to waste disposal and waste reduction regulations and policies and has found that the project design is in compliance.

Waste Discharge Requirements/Monitoring & Reporting Program/NPDES Permit No. CA0079502, Adopted on 28 March 2014

<sup>&</sup>lt;sup>5</sup> Dave Samuelson, City of Roseville Environmental Utilities, Personal communication, July 6, 2016.

#### XX. Wildfire

If located in or near state responsibility areas or lands classified as very high fire hazard severity zones, would the project:

	Environmental Issue	Potentially Significant Impact	Less Than Significant With Mitigation	Less Than Significant Impact	No Impact
a)	Substantially impair an adopted emergency response plan or emergency evacuation plan?				X
b)	Due to slope, prevailing winds, and other factors, exacerbate wildfire risks, and thereby expose project occupants to pollutant concentrations from a wildfire or the uncontrolled spread of a wildfire?				X
c)	Require the installation or maintenance of associated infrastructure (such as roads, fuel breaks, emergency water sources, power lines or other utilities) that may exacerbate fire risk or that may result in temporary or ongoing impacts to the environment?				X
d)	Expose people or structures to significant risks, including downslope or downstream flooding or landslides, as a result of runoff, post-fire slope instability, or drainage changes?				X

#### Thresholds of Significance and Regulatory Setting:

The significance of impacts related to wildfire is based directly on the CEQA Guidelines checklist items a–d listed above. The California Department of Forestry and Fire Protection (CAL FIRE) is the state agency responsible for wildland fire protection and management. As part of that task, CAL FIRE maintains maps designating Wildland Fire Hazard Severity zones. The City is not located within a Very High Fire Hazard Severity Zone, and is not in a CAL FIRE responsibility area; fire suppression is entirely within local responsibility.

#### **Discussion of Checklist Answers:**

a–d) Checklist questions a–d above do not apply, because the project site is not within a Very High Fire Hazard Severity Zone and is not in a CAL FIRE responsibility area.

#### XXI. Mandatory Findings of Significance

	Environmental Issue	Potentially Significant Impact	Less Than Significant With Mitigation	Less Than Significant Impact	No Impact
a)	Does the project have the potential to degrade the quality of the environment, substantially reduce the habitat of a fish or wildlife species, cause a fish or wildlife population to drop below self-sustaining levels, threaten to eliminate a plant or animal community, substantially reduce the number or restrict the range of an endangered, threatened or rare species, or eliminate important examples of the major periods of California history or prehistory?			X	
b)	Does the project have impacts which are individually limited, but cumulatively considerable? ("Cumulatively considerable" means that the incremental effects of a project are considerable when viewed in connection with the effects of past projects, the effects of other current projects, and the effects of probable future projects.)			X	
c)	Does the project have environmental effects which will cause substantial adverse effects on human beings, either directly or indirectly?			X	

WRSP PCL W-60B – Westbrook Storage; 2300 Westbrook Bl. File #PL22-0077

Page **44** of **45** 

#### Significance Criteria and Regulatory Setting:

The significance of impacts related to mandatory findings of significance is based directly on the CEQA Guidelines checklist items a–c listed above.

#### **Discussion of Checklist Answers:**

a–c) Long term environmental goals are not impacted by the proposed project. The cumulative impacts do not deviate beyond what was contemplated in the West Roseville Specific Plan EIR, and mitigation measures have already been incorporated via the West Roseville Specific Plan EIR. With implementation of the City's Mitigating Ordinances, Guidelines, and Standards and best management practices, mitigation measures described in this chapter, and permit conditions, the proposed project will not have a significant impact on the habitat of any plant or animal species. Based on the foregoing, the proposed project does not have the potential to degrade the quality of the environment, substantially reduce the habitat of any wildlife species, or create adverse effects on human beings.

#### **ENVIRONMENTAL DETERMINATION:**

In reviewing the site specific information provided for this project and acting as Lead Agency, the City of Roseville, Development Services Department, Planning Division has analyzed the potential environmental impacts created by this project and determined that the impacts are less than significant. As demonstrated in the initial study checklist, there are no "project specific significant effects which are peculiar to the project or site" that cannot be reduced to less than significant effects through mitigation (CEQA Section 15183) and therefore an EIR is not required. Therefore, on the basis of the foregoing initial study:

[ X ] I find that the proposed project WILL NOT have a significant effect on the environment and a NEGATIVE DECLARATION has been prepared.

Initial Study Prepared by:

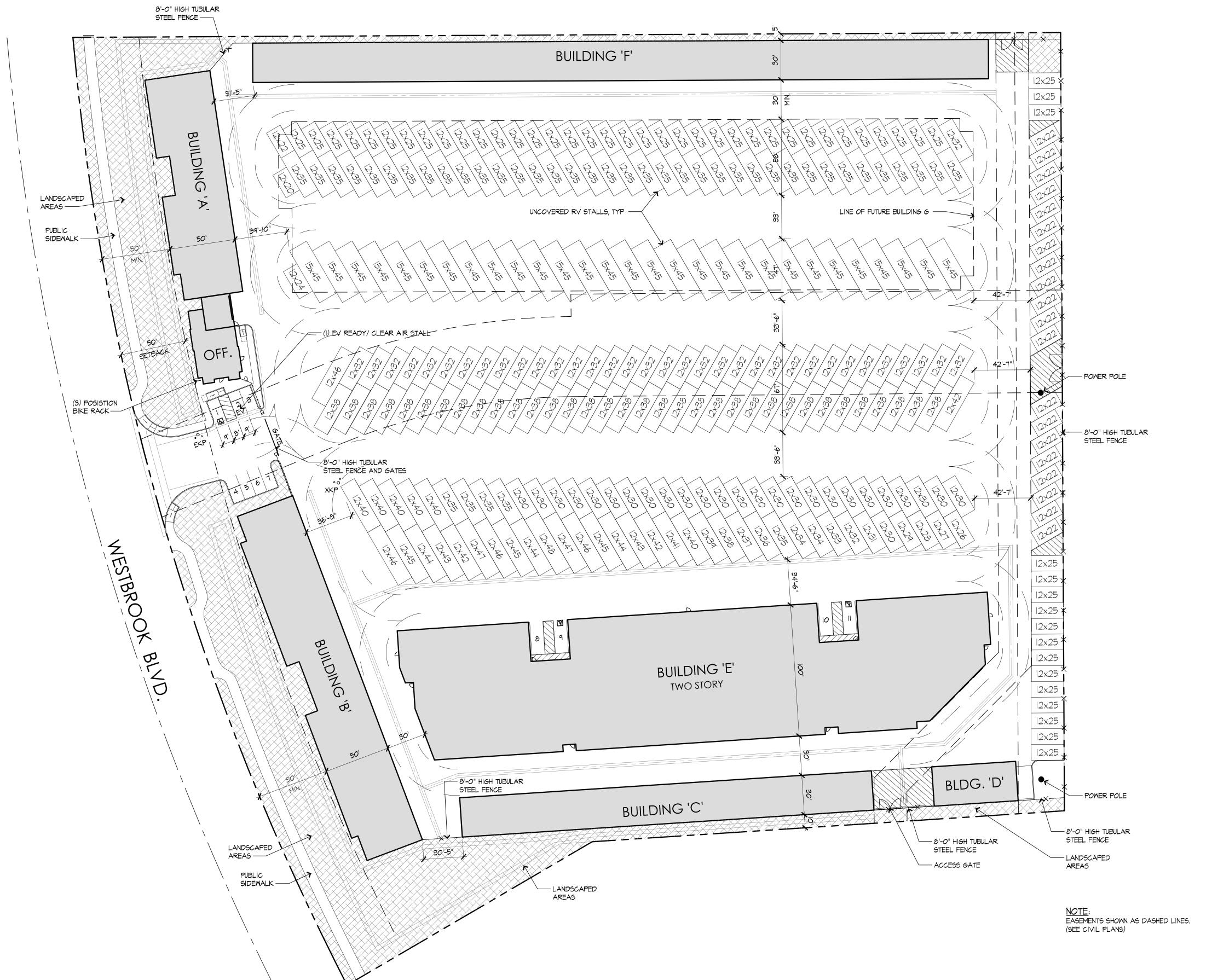
Kinarik Shallow

Kinarik Shallow, Associate Planner City of Roseville, Development Services – Planning Division

#### **Attachments:**

- 1. Preliminary Site Plan (Phase 1 and Phase 2)
- 2. Table of Applicable Mitigation Measures

# IS/ND ATTACHMENT 1



### SITE DATA

LOT SIZE

434,467 s.f. 9.974 ACRES

### PARKING CALCULATIONS

(PER ORDINANCE #19.26.030)

PARKING REQUIRED 4 SPACES FOR STORAGE USE 2 SPACES FOR FUTURE SPACE

6 TOTAL REQUIRED

PARKING PROVIDED 9 STANDARD SPACES
1 ADA ACCESSIBLE SPACES

1 EV READY/ CLEAR AIR STALL

2 GARAGE SPACES FOR FUTURE SPACE

13 TOTAL PROVIDED

BICYCLE PARKING 3 SPACES

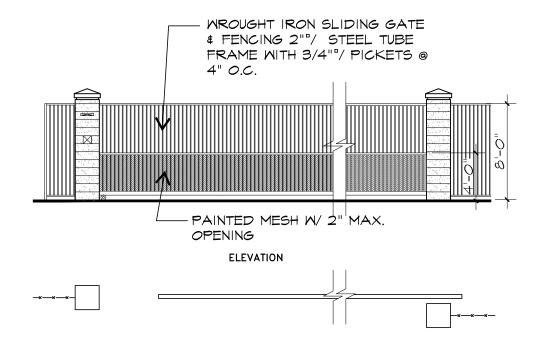
### SITE COVERAGE

 BUILDING FOOTPRINTS
 92,221 21.2%

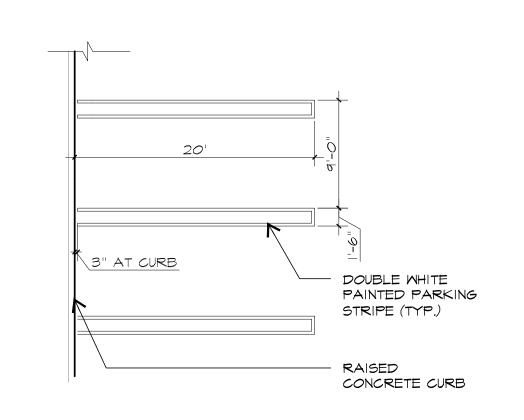
 DRIVEWAYS & WALKWAYS
 296,446 68.3%

 LANDSCAPED AREAS
 45,800 10.5%

 TOTAL
 434,467 100%



# ENTRY GATE DETAIL 2 SCALE: 1/8" = 1'-0"



TYPICAL PARKING STALL 1

SCALE: 1/8" = 1'-0"

### OWNER / DEVELOPER

RYAN O'KEEFE WEST ROSEVILLE, LLC 1420 ROCKY RIDGE DRIVE - SUITE 265 ROSEVILLE, CA 95661

PHONE: 916-990-1071 E-MAIL: ryan@wpcommunities.com

### ARCHITECT

ARIEL L. VALLI
VALLI ARCHITECTURAL GROUP
924-D NORTH ART VILLAGE WAY
IVINS, UT 84738
PHONE: 949-813-4191
E-MAIL: ariel@valliarch.com

CIVIL ENGINEER

BRITTANY BAIR
B2 ENGINEERING, INC.
1350 DESMOND LANE
NEWCASTLE, CA 95658
PHONE: 949-656-0995

E-MAIL: brittany@b2engineering.com

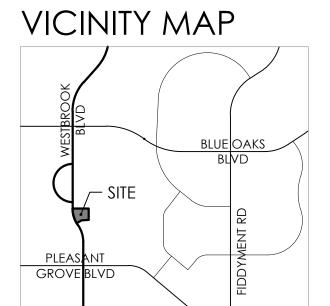
### BUILDING AREAS

BLDG. 'B'	(1 STORY)	13,400	s.f
BLDG. 'C'	(1 STORY)	9,420	s.f
BLDG. 'D'	(1 STORY)	1,920	s.f
BLDG. 'E'	(2 STORY)	81,566	s.f
BLDG. 'F'	(1 STORY)	16,800	s.f
S.S. SUBTO	TAL	131,206	s.f
OFFICE		1,241	s.f
FUTURE		1,813	s.f
GARAGE		557	s.f
S.S. TOTAL		134,817	s.f

### R.V. TABULATION

K.V. I	ADULAII	
RV - 12x20	1	SPACE
RV - 12x22	21	SPACE
RV - 12x24	1	SPACE
RV - 12x25	52	SPACE
RV - 12x26	1	SPACE
RV - 12x27	1	SPACE
RV - 12x28	1	SPACE
RV - 12x29	1	SPACE
RV - 12x30	26	SPACE
RV - 12x31	1	SPACE
RV - 12x32	36	
RV - 12x33	1	SPACE
RV - 12x34	2	SPACE
RV - 12x35	42	
RV - 12x36	1	SPACE
RV - 12x37	1	SPACE
RV - 12x38	35	
RV - 12x39	1	SPACE
RV - 12x40	6	SPACE
RV - 12x41	1	SPACE
RV - 12x42	3	SPACE
RV - 12x43	2	SPACE
RV - 12x44	3	
RV - 12x45	3	
RV - 12x46	4	
RV - 12x47	2	
RV - 12x48	1	SPACE
RV - 15x45	29	SPACE

RV - TOTAL



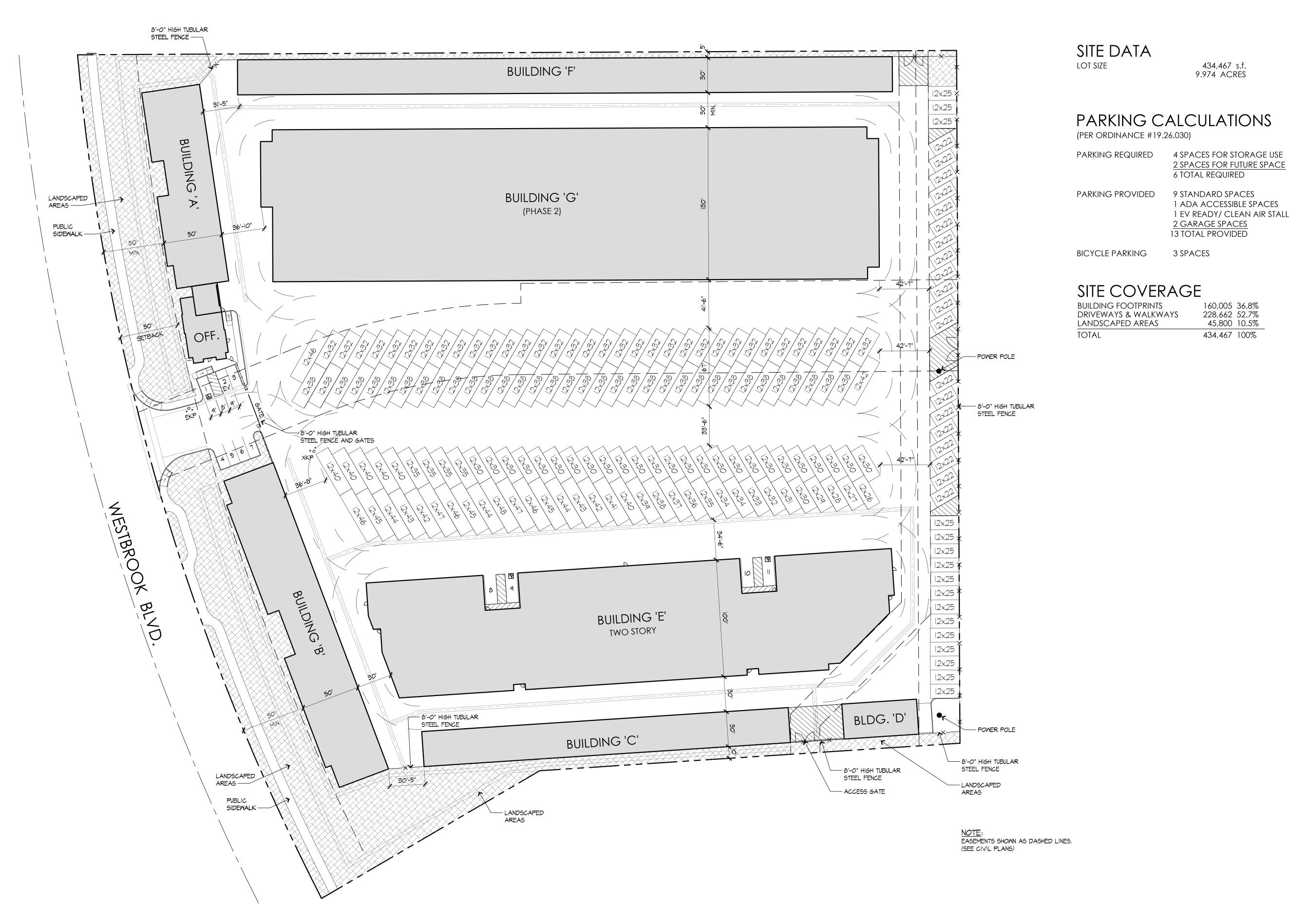
279 SPACES







# IS/ND ATTACHMENT 1



### OWNER / DEVELOPER

RYAN O'KEEFE WEST ROSEVILLE, LLC 1420 ROCKY RIDGE DRIVE - SUITE 265 ROSEVILLE, CA 95661 PHONE: 916-990-1071

E-MAIL: ryan@wpcommunities.com

### **ARCHITECT**

ARIEL L. VALLI
VALLI ARCHITECTURAL GROUP
924-D NORTH ART VILLAGE WAY
IVINS, UT 84738
PHONE: 949-813-4191
E-MAIL: ariel@valliarch.com

### CIVIL ENGINEER

BRITTANY BAIR
B2 ENGINEERING, INC.
1350 DESMOND LANE
NEWCASTLE, CA 95658
PHONE: 949-656-0995
E-MAIL: brittany@b2engineering.com

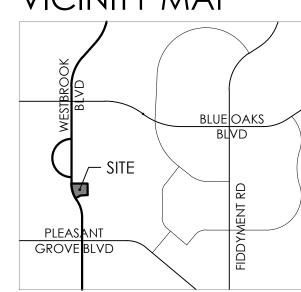
### BUILDING AREAS

BLDG. 'A'	(1 STORY)	8,100	s.f.
BLDG. 'B'	(1 STORY)	13,400	s.f.
BLDG. 'C'	(1 STORY)	9,420	s.f.
BLDG. 'D'	(1 STORY)	1,920	s.f.
BLDG. 'E'	(2 STORY)	81,566	s.f.
BLDG. 'F'	(1 STORY)	16,800	s.f.
S.S. SUBTOT	AL	131,206	s.f.
OFFICE		1,241	s.f.
OFFICE FUTURE		1,241 1,813	
		•	s.f.
FUTURE		1,813	s.f. s.f.
FUTURE GARAGE	(1 STORY)	1,813 557	s.f. s.f. s.f.

### R.V. TABULATION

RV - 12x22 RV - 12x25 RV - 12x26 RV - 12x27 RV - 12x28 RV - 12x30 RV - 12x31 RV - 12x32 RV - 12x33 RV - 12x34 RV - 12x35 RV - 12x35 RV - 12x36 RV - 12x37 RV - 12x37 RV - 12x37 RV - 12x39 RV - 12x40	16 1 1 26 1 35 1 2 5 1 1 35	SPACES
	6	SPACES
RV - 12x41	1	SPACES
RV - 12x42	3	SPACES
RV - 12x43		SPACES
RV - 12x44	3	SPACES
RV - 12x45	3	SPACES
RV - 12x46		SPACES
RV - 12x47		SPACES
RV - 12x48	1	SPACES
RV - TOTAL	173	SPACES





3.4.2022





West Roseville Specific Plan

#### TABLE OF APPLICABLE MITIGATION MEASURES

TABLE OF APPLICABLE MITIGATION MEASURES					
Mitigation Measure	Implementation	Timing	Reviewing Party	Documents to be Submitted to City	Staff Use Only
In order to reduce conflicting issues between sensitive receptors and agricultural uses, residential units within 500 feet of the orchard or any other active agricultural use shall be provided with a deed disclosure or similar notice approved by the City Attorney regarding the proximity and nature of neighboring agricultural uses. This disclosure shall be applied at the tentative map stage to the affected properties. A written disclosure shall be supplied to the property purchaser or renter by the vendor prior to the completion of the purchase or rental agreement. The text of the disclosure language shall be approved by the City Attorney.  To ensure that residents are made aware of other land uses in proximity to their respective neighborhoods, the developers shall also provide through deed disclosure or other similar notice approved by the City Attorney; the temporary truck route to the PGWWTP and Roseville Energy Park, use of recycled water, proximity to the PGWWTP, proximity to the potential Roseville Energy Park, proximity to parks and schools that may generate noise and light, and proximity to overhead power lines.	Comply with the measure.	Entitlements: Include as Condition of Approval.  Final Map: Include on face of final map.	Planning and Engineering	Deed disclosure	
MM 4.4-1: Dust Control  After review and approval by the PCAPCD, the developer, if required, shall apply approved chemical soil stabilizers according to manufacturer's specifications, to all inactive construction areas (previously graded areas which remain inactive for 96 hours).  Reduce traffic speeds on all unpaved surfaces to 15 miles per hour or less.  Creation of a dust control plan.  No open burning of vegetation during project construction.  Reestablishment of ground cover as soon as possible after construction.  Suspension of grading activities when winds exceed 25 mph.	The applicants shall submit construction management plans as part of the Grading Permit application. Engineering will review plans for inclusion of these measures prior to issuance of permits or approval of plans.	Pre-Construction: Prior to issuance of Grading Permits or Improvement Plans.  Add as note on Improvement Plans.	Engineering	Dust Control Plan and proof of submittal to PCAPCD	
MM 4.4-3: Reduction of Construction Emissions  The prime contractor shall submit to the PCAPCD a comprehensive inventory (i.e., make, model, year, emission rating) of all the heavy-duty off-road equipment (50 horsepower or greater) that will be used an aggregate of 40 or more hours for the construction project. District personnel, with assistance from the California Air Resources Board, will conduct initial Visible Emission Evaluations of all heavy-duty equipment on the inventory list.  An enforcement plan shall be established by the contractor in conjunction with the air district to weekly evaluate project-related on-and-off- road heavy-duty vehicle engine emission opacities, using standards as defined in California Code of Regulations, Title 13, Sections 2180–2194. An Environmental Coordinator, CARB-certified to perform Visible Emissions Evaluations (VEE), shall routinely evaluate project related off-road and heavy-duty on-road equipment emissions for compliance with this requirement. Operators of vehicles and equipment found to exceed opacity limits will be notified and the equipment must be repaired within 72 hours.  Contractors shall provide a plan for approval by the PCAPCD demonstrating that the heavy-duty (>50 horsepower) off-road vehicles to be used in the construction project, including owned, leased and subcontractor vehicles, will achieve a project-wide fleet average 30 percent NOx reduction and 45 percent particulate reduction compared to the most recent CARB fleet average. Acceptable options for reducing emissions may include use of late model engines, low-emission diesel products, alternative fuels, engine retrofit technology, after-treatment products, and/or other options as they become available.  Minimize idling time to 10 minutes.	The applicants shall submit the required plans as part of the Grading Permit or Improvement Plan application.  Engineering will review plans for inclusion of these measures prior to issuance of permits or approval of plans.	Pre-Construction: Prior to issuance of Grading Permits or Improvement Plans.  Add as note on Improvement Plans.	Engineering	Required plans and proof of submittal to PCAPCD	

Use low sulfur fuel for stationary construction equipment, if feasible.					
Utilize existing power sources (e.g., power poles) or clean fuel generators rather than temporary power generators.					
☐ Use low emission on-site stationary equipment.					
MM 4.5-1: Construction noise reduction		Pre-Construction: Prior to issuance of Improvement Plans and/or Building Permits.  Add as note on Improvement Plans and Building Plans	Engineering and Building	None	
As discussed under Impact 4.5-1, compliance with the City's Noise Ordinance would result in a less-than-significant impact for construction noise. However, the following measures are recommended to further reduce the effects of construction noise on residents.					
Equipment warm-up areas, water tanks, and equipment storage areas shall be located a minimum of 150 feet from occupied residences, where feasible.					
Flexible sound control curtains shall be placed around drilling apparatus and drill rigs, if sensitive receptors are located nearby.					
These measures would reduce the amount of noise at residences by placing stationary sources of noise far enough from residences that the noise generated would not be disturbing, particularly during the daytime, when construction activities would occur. In addition, they would assist in reducing the potential for noise disturbances and potential noise-related complaints.					
MM 4.7-6: Avoid nesting sites	Results of preconstruction surveys shall be submitted prior to the	Pre-Construction and Construction: Surveys required prior to	Engineering	Nesting bird surveys	
To ensure that fully protected bird and raptor species are not injured or disturbed by construction in the vicinity of nesting habitat, the project applicant shall implement the following measures:  (a) When feasible, all tree removal shall occur between August 30 and February 15 to avoid the breeding season of any raptor species that could be using the area, and to discourage hawks from nesting in the vicinity of an upcoming construction area. This period may be modified with the authorization of the DFG; or  (b) Prior to the beginning of mass grading, including grading for major infrastructure improvements, during the period between February 15 and August 30, all trees and potential burrowing owl habitat within 350 feet of any grading or earthmoving activity shall be surveyed for active raptor nests or burrows by a qualified biologist no more than 30 days prior to disturbance. If active raptor nests or burrows are found, and the site is within 350 feet of potential construction activity, a fence shall be erected around the tree or burrow(s) at a distance of up to 350 feet, depending on the species, from the edge of the canopy to prevent construction disturbance and intrusions on the nest area. The appropriate buffer shall be determined by the City in consultation with CDFG.  (c) No construction vehicles shall be permitted within restricted areas (i.e., raptor protection zones), unless directly related to the management or protection of the legally protected species.  (d) In the event that a nest is abandoned, despite efforts to minimize disturbance, and if the nestlings are still alive, the developer shall contact CDFG and, subject to CDFG approval, fund the recovery and hacking (controlled release of captive reared young) of the nestling(s).  (e) If a legally protected species nest is located in a tree designated for removal, the removal shall be deferred until after August 30th, or until the adults and young of the pear are no longer dependent on the nest site as determined by a qualified biologist.  (f) Th	issuance of a grading permit or Improvement Plans. Applicable construction restrictions shall be reflected within plans. The applicants shall prepare annual reports on the status and success of mitigation and shall submit these reports to USFWS and CDFG. The applicants shall coordinate with USFWS and CDFG to modify as necessary any mitigation plans in an effort to attain mitigation success.	construction. If surveys are positive for birds, then remainder of mitigation steps are required prior to construction.  Add as note on Improvement Plans.			
(g) The applicant shall avoid all potential burrowing owl burrows that may be disturbed by project construction during the breeding season between February 15 and August 30 (the period when nest burrows are typically occupied by adults with eggs or young). Avoidance shall include the establishment of a 350-foot diameter non-disturbance buffer zone around					

any occupied burrows. The buffer zone shall be delineated by highly visible temporary construction fencing. Disturbance of any occupied burrows shall only occur outside of the breeding season (August 30 through February 15).  Based on approval by the CDFG, preconstruction and nonbreeding season exclusion measures may be implemented to preclude burrowing owl occupation of the project site prior to project-related disturbance (such as grading). Burrowing owls may be passively excluded from burrows in the construction area by placing one-way doors in the burrows according to current CDFG protocol. The one-way doors must be in place for a minimum of three days. All burrows that may be occupied by burrowing owls, regardless of whether they exhibit signs of occupation, must be cleared. Burrows that have been cleared through the use of the one-way doors shall then be closed or backfilled to prevent owls from entering the burrow. The one-way doors shall not be used more than two weeks before construction to ensure that owls do not recolonize the area of construction.					
MM 4.8-1: Cease Work and Consult with Qualified Archaeologist  Should any cultural resources, such as structural features, any amount of bone or shell, artifacts, human remains, or architectural remains be encountered during any subsurface development activities, work shall be suspended within 100 feet of the find, and the City of Roseville shall be immediately notified. At that time, the City shall coordinate any necessary investigation of the site with qualified archaeologists as needed to assess the resource and provide proper management recommendations. Possible management recommendations for important resources could include resource avoidance or data recovery excavations. The contractor shall implement any measures deemed necessary for the protection of the cultural resources. In addition, pursuant to section 5097.98 of the State Public Resources Code, and section 7050.5 of the State Health and Safety Code, in the event of the discovery of human remains, the County Coroner shall be immediately notified. If the remains are determined to be Native American, guidelines of the Native American Heritage Commission shall be adhered to in the treatment and disposition of the remains.	This condition shall be reflected in all construction and building plans, and construction site workers shall be advised by the site manager of this measure.	Construction: Measure applies if resources are discovered during construction.  Add as note on Improvement Plans and Building Plans.	Engineering and Building	None	
MM 4.8-10: Cease Work Until Review Conducted by Qualified Paleontologist and Recommendations Implemented  Should any evidence of paleontological resources (e.g., fossils) be encountered during grading or excavation, work shall be suspended within 100 feet of the find, and the City of Roseville shall be immediately notified. At that time, the City shall coordinate any necessary investigation of the site with a qualified paleontologist to assess the resource and provide proper management recommendations. Possible management recommendations for important resources could include resource avoidance or data recovery excavations. The contractor shall implement any measures deemed necessary by the paleontologist for the protection of the paleontological resources.	This condition shall be reflected in all construction and building plans, and construction site workers shall be advised by the site manager of this measure.	Construction: Measure applies if resources are discovered during construction.  Add as note on Improvement Plans and Building Plans.	Engineering and Building	None	
MM 4.12 -2: Pay fair-share of Roseville regional stormwater retention facility improvements (Impact 4.12-2 – WRSP)  The City shall collect the Pleasant Grove Drainage fee from the applicants prior to the approval of each building permit, which would cover the cost of retention for that development's portion of the Roseville regional retention basin at Reason Farms.	The City shall collect the Pleasant Grove Drainage fee from applicants	Prior to Building Permit Issuance	The Public Works Director shall monitor and ensure that the Pleasant Grove drainage fee is collected (Engineering)		
MM 4.13-1(c): Use Low-Glare Materials for New Development  In order to reduce the effects of daytime glare from development of commercial, office, and industrial uses within the WRSP, building developers shall make use, when feasible, of low-glare materials.	Comply with the measure	Pre-Construction: Ensure fixtures shown on Building Plans comply with the measure.  Add as note on Building Plans	Building	None	
MM 4.13-1(d): Avoid Light Spill Over Into Riparian Habitat  Outdoor lighting shall be placed, designed, and directed so as to avoid light spill over into the riparian habitat of Pleasant Grove or Curry Creek and Open Space Preserve Areas.	Comply with the measure	Pre-Construction: Ensure fixtures shown on Improvement Plans comply with the measure.  Add as note on Improvement Plans	Engineering	None	

NOTE: This table is provided as a courtesy to the developer, to highlight the text of measures which are required to be placed on Improvement Plans and/or Building Plans. Refer to the applicable environmental document (e.g. Environmental Impact Report) for a full list of measures, and for context. Other measures may be applicable, but are not included here because they have already been completed or they are addressed via other mechanisms (e.g. development fees).