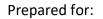


UP 20-92 Bar X Farms, LLC APN's 014-250-05, 07, 10 and 14 18655, 19395, 20103, and 20333 S Hwy 29, Middletown





Lake County Community Development Department 255 N Forbes Street Lakeport, CA 95453



NorthPoint Consulting Group. Inc 1117 Samoa Blvd Arcata, California 95521 (707)798-6438

Revised March 10, 2022 Supersedes Project Descriptions prior to March 10, 2022

Environmental Setting and Existing Conditions

The Bar X Ranch (Ranch) is located at 18655 and 20333 S State Highway 29 approximately 1.8 miles northeast of Middletown and approximately 2.3 miles southwest of the Hidden Valley Lake community (Township 11N, Range 6W, 7W, Unsectioned Guenoc, in the Middletown 1993 USGS quadrangle). The cumulative parcel acreage of the Bar X Ranch is 1594.6 acres. The proposed project is located in the Middletown Planning Area.

Bar X Ranch is an existing cattle ranch that has been actively farmed for over 100-years for cattle grazing and hay production. The Ranch is bounded by Putah Creek to the west and State Highway 29 to the east. The surrounding land uses are rural land, residential, and agriculture with existing ranches and vineyards to the north and west and an existing heavy industrial area adjacent to the Ranch to the northeast. The topography of the Ranch is rolling and consists of mountain ridges and valleys ranging from 1,000 feet to 1,500 feet above sea level. The Ranch is located within the Upper Putah Creek watershed (HUC-1802016203). Putah Creek, a Class I watercourse, bounds the western edge of the property and flows in the northerly direction and then turns east approximately 1.7 miles north of the Ranch. Crazy Creek, a Class II watercourse that is tributary to Putah Creek, flows east towards its confluence with Putah Creek located approximately 3.5 miles east of Bar X Ranch. Several Class III watercourses are located throughout Bar X Ranch, draining to Putah Creek or Crazy Creek (Figure 1). The climate of the site is characterized by a Mediterranean-type climate, with distinct seasons of hot, dry summers and wet, moderately cold winters. The wet season is typically October through May.

The Ranch's vegetation is comprised of annual grasses and weeds, with scattered oak trees, shrubs, star thistle, and blackberry brambles. Much of the vegetation and trees were burned during the 2015 Valley Fire.

Existing conditions on the Ranch include an existing reservoir ("lake" in Figure 1) for storage of 245 acre-feet from an existing appropriative water right (Division of Water Rights Permit for Diversion and Use of Water #20993), a number of internal compacted dirt and gravel roads, fenced and cross fenced pastures, a trenched irrigation system, an approximately 16,250 sq. ft. (65 ft x 250 ft) pole barn, two groundwater wells (one for domestic, one for irrigation), and a residential area with several houses, barns, garages, shops, storage buildings, and septic systems. The residential area would not be utilized by the proposed project and would remain as is. The Ranch is currently accessed off of State Highway 29 via three (3) existing driveways (north, center, and south [Figure 2]. The center driveway is the main driveway used to access the residential area.

The existing appropriative water right allows the Ranch to divert (directly from Putah Creek) and store water up to 245 acre-feet per annum to be collected from December 1 to April 15 of each year at a rate not to exceed 5 cubic feet per second. This right would continue to be used annually to divert and store water for the purpose of irrigation on the Ranch. The water rights permit requires, for the protection of fish and wildlife, that the permittee bypass a minimum of 100 cfs in Putah Creek. The Ranch is required to maintain records of the amount of water diverted.

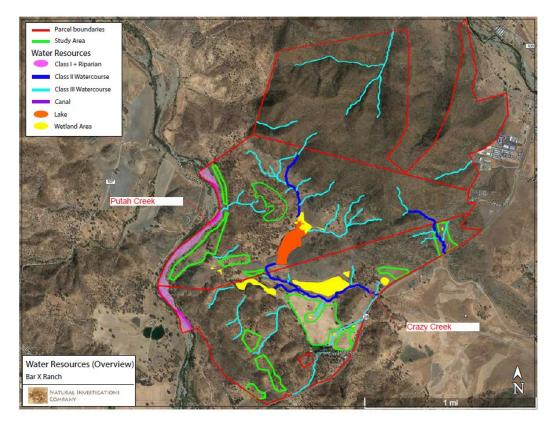


Figure 1. Bar X Ranch Water Resources (Source: Biological Resources Assessment, dated February 1, 2021)

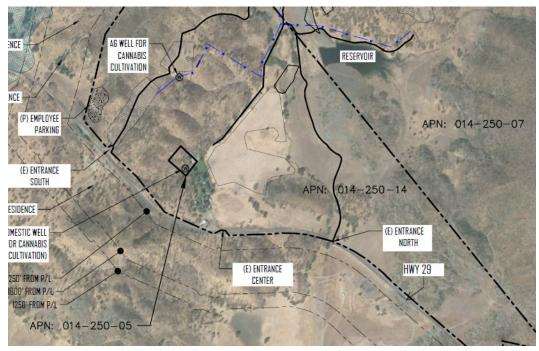


Figure 2. North, Center, and South Entrances off of State Highway 29

Proposed Project

Bar X Farms LLC, is seeking discretionary approval from Lake County for a Major Use Permit, UP 20-92, for commercial cannabis operations at 18655 and 20333 S State Highway 29, Middletown (APNs 014-250-07 and 14, respectively), as follows:

Sixty-Three (63) A-Type 3: "Outdoor" licenses: Outdoor cultivation for adult-use cannabis without the use of light deprivation and/or artificial lighting in the canopy area at any point in time. The applicant proposes 1,545,000 sq. ft. (35.5 acres) of commercial cannabis canopy area on APN 014-250-07 and 1,160,000 sq. ft. (26.6 acres) of commercial cannabis canopy area on APN 014-250-14, for a total of 62.1 acres of canopy within a cultivation area of approximately 75.6 acres (3,293,136 sq. ft.). The proposed project would include retrofitting an existing 16,250 sq. ft. (65 ft x 250 ft) barn for drying and curing of cannabis grown onsite.

A-Type 13 Self Distribution license

The proposed project would include the retrofitted 16,250 sq. ft. pole barn for drying and curing. Retrofitting of the existing barn would not occur until the appropriate grading and building permits have been obtained from Lake County.

At full buildout, the proposed cannabis operation would utilize approximately 80 acres (5%) of the 1594.6-acre Ranch. The remainder of the Ranch would continue to operate as it has operated in the past, including cattle ranching and hay production.

A Biological Resources Assessment for the Ranch, updated September 30, 2021, and Botanical Survey Report, dated April 16, 2021, were prepared by Natural Investigations Co. (Natural Investigations Co., 2021). Natural Investigations Co. identified 87.6-acres, represented by ten (10) distinct sites, that are suited for the proposed project. These sites, referred to as "gardens", were selected to occur within active agricultural areas and to avoid all wetlands and channels, setbacks from watercourses and other natural resources, sensitive terrestrial habitats (serpentine soils, riparian, chaparral habitats), sensitive plant areas, steep slopes, and dense oak stands. The proposed cannabis cultivation would be setback a minimum 150 ft. from Class I watercourses and a minimum of 100 ft. from wetlands and from the top of bank of all Class II, and Class III watercourses. The project would consist of development of outdoor cannabis gardens for cultivation of 62.1 acres of outdoor canopy at eight (8) of the garden areas. The proposed cannabis activities are to be co-located on the subject parcels in compliance with Lake County regulations. Details are summarized in Table 1 and Figure 3.

7 014-250-07 Center Garden Outdoor 60,000 1.2 7 014-250-07 West Center Garden Outdoor 110,000 3.4 8 014-250-07 Riverside Garden Outdoor 835,000 20.1	ite Plan Sheet #	APN	Name	Cultivation Type	Canopy Area (sq. ft.)	Cultivation Area (acres)
7 014-250-07 West Center Garden Outdoor 110,000 3.4	 7	014-250-07	Center Garden	Outdoor		
	 7				,	
8 014-230-07 Riverside Galdeli Guidobi 855,000 20.1	/				,	
9 014-250-07 Northwest Garden Outdoor 85,000 2.9	9				,	

Table 1. Summary of cannabis cultivation canopy areas for each garden

Project Description - Bar X Farms, LLC	
5 of 10	

11	014-250-07	East Center Garden	Outdoor	455,000	11.4
10	014-250-14	Pasture Garden	Outdoor	845,000	25.8
10	014-250-14	Employee Parking (East Garden)	N/A	N/A	N/A
5	014-250-14	Southwest Garden #1	Outdoor	150,000	5.7
6	014-250-14	Southwest Garden #2	Outdoor	165,000	5.1
			Total	2,705,000	75.6

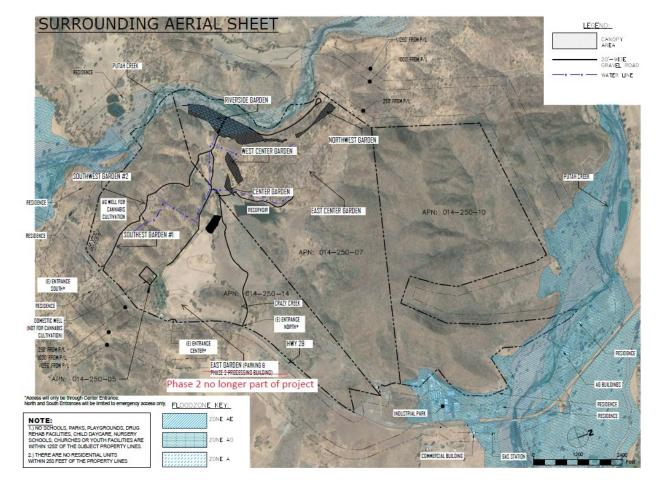


Figure 3. Proposed project garden areas and surrounding area (Site Plan Sheet 2)

Outdoor cultivation would occur in full sun, with imported soil and amendments, in planter boxes or smart pots (grow bags) placed on top of the existing grade utilizing natural contours in open areas. During preparation of the cultivation areas, some vegetation clearing and minor grading (clearing and grubbing) is proposed for the outdoor cultivation activities to create level areas, on contour, for the planter boxes or smart pots, the cultivation employee parking area, and a flat for the water tanks near the Southwest Garden #2. No removal of living trees is proposed. An existing 16,250 sq. ft. barn would be retrofitted and used for storage, drying, and curing of cannabis; no cultivation would occur in this building. Employees would use the parking area located at the East Garden and the existing onsite access roads for parking and staging and accessing cultivation areas.

Employees would have access to portable chemical toilets located at the employee parking area and at each of the cultivation areas.

Since grading is proposed to prepare the cultivation areas and parking area, the applicant has submitted, to Lake County, an application for a Grading Permit. The application includes a Grading Plan that depicts the areas of vegetation removal and grading, including earthwork quantities. No grading or building would occur until the appropriate grading and building permits have been obtained from the County.

Power Source and Generator Use: Power for security cameras, security lights, and the dry barn would be powered using small, localized solar power at each cultivation area and on/or adjacent to the barn.

Water from the irrigation well would be pumped to approximately 27, 5,000 gallon water storage tanks using a 75 HP pump. The tanks are located at a high point on the property so that water from the tanks would gravity feed through an above ground pipe system (aka, irrigation lines) to each cultivation area. The pump would be powered by a 120 kilowatt diesel generator that would be housed in a sound dampening enclosure.

Article 27, Section (at)1.iii lists prohibited activities associated with commercial cannabis cultivation and does not prohibit the use of generators for irrigation or outdoor cultivation, specifically, the section states, for electrical generators, that, "*The indoor or mixed-light cultivation of cannabis shall not rely on a personal gasoline, diesel, propane, or similar fuels, powered generator as a primary source of power and shall only allow properly permitted (when applicable) generators for temporary use in the event of a power outage or emergency that is beyond the permittee's control".*

The generator use proposed here is solely to operate the 75 HP well pump. The cultivation of cannabis would not rely on the use of a generator.

Water Use: Plants would be watered using an above ground, drip-irrigation system. Water for cultivation activities would be supplied from an existing groundwater well on APN 014-250-14 (a Well Completion Report was submitted to Lake County Department of Environmental Health on January 15, 2021). The well, which was drilled in January 2021, is approximately 215 feet in depth, and has an approximate yield of 800 gallons per minute (GPM). Water would be pumped from the well, using an existing 75 HP variable speed pump, to approximately twenty-seven (27), 5,000-gallon water tanks adjacent to Southwest Garden #2 on APN 014-250-14, where it would gravity feed through, new, above ground irrigation lines to each of the proposed garden areas. Fertigation (addition of liquid fertilizers and other amendments to the irrigation water) at each garden would be done using a mobile mixing tank and injected directly into the drip-irrigation system.

A Groundwater Availability Analysis was prepared for the project by Chico Environmental on April 21, 2021 and an Hydrology Report was prepared for the project by NorthPoint Consulting Group on September 8, 2021 (revised November 2, 2021). The purpose of the Hydrology Report is to meet the requirement of Urgency Ordinance 3106 passed on July 27, 2021 by the Lake County Board of Supervisors. The expected annual water use would be 3,000 gallons per day per acre. This would equate to approximately between 22,356,000 and 33,534,000 gallons (68.6 and 102.9 acre-feet) for 62.1 acres of outdoor canopy over an approximately 120 to 180 day cultivation season. The daily demand would be approximately 186,300 gallons. The total water storage would be approximately 135,000 gallons. The well yield is approximately 800 gallons per minute (GPM).

The well pump is a variable speed pump that can pump from 350 to 750 GPM; which would have the capacity to supply 190,000 gallons of water in less than 5 hours; meeting the average daily irrigation demand.

To confirm the well capacity and assess the drawdown, a 4-hour well pump test was conducted on October 19 and 20, 2021 by Pollack and Sons Pump. The existing 75 HP well pump was used to conduct the test. The static water level at the beginning of the test was 34 feet below ground surface (bgs). During the test, the water level dropped to 140 feet bgs and remained at that level the duration of the pump test, which was conducted at 625 GPM during the entire 4-hours. After 24-hours, the water level returned to 34 feet bgs. Pollack and Sons Pump reported that the well could produce more water with a larger pump installed.

Number of Employees: The approximate number of employees for the proposed project, which are based on employee numbers from similar operations, are summarized in Table 3. Seasonal employees would be contracted through a local company during planting, harvesting, and processing.

Activity	# of Employees
Fulltime Cultivation	10
Seasonal Cultivation	120

Table 2. Employee counts for the proposed project

Access, Parking, and Traffic: A Focused Transportation Analysis (FTA) for the Bar X Ranch Cultivation Project was prepared by W-Trans on October 6, 2021. The purpose of the FTA was to address the comments from Caltrans dated July 2, 2021 and September 1, 2021. The FTA determined that a left-turn lane would be warranted during the p.m. peak hour (occurs weekdays between 4 p.m. and 6 p.m.) traffic under existing conditions and would continue to be warranted with the proposed project and recommended that a single left-turn lane be constructed at the center driveway. The FTA recommended that internal access connections be provided on-site so that the proposed cultivation areas could be reached from the center driveway and that the north and south driveways should facilitate emergency access only. These features have been incorporated into the proposed project. (Refer to the Site Plans, Sheets C0 through C2 of the Bar X Farms On-Site Parking and Traffic Circulation Plan, and Left Turn Channelization Concepts Sheets C0 through C4)

The Ranch is currently accessed off State Highway 29 via three (3) existing driveways (north, center, and south [Figure 2]). The center driveway is proposed to be the access entrance for the proposed project. The northern and southern driveways would be used for emergency access only. The gates at these two driveways would be locked and include signage stating, "Emergency Access Only" (Refer to Sheets C0 through C2 of the Bar X Farms On-Site Parking and Traffic Circulation Plan).

The project proposes constructing a left-turn lane for access to the center driveway. Preliminary design concepts have been developed and incorporated into the proposed project. The left-turn lane and any associated roadway improvements, including possible culvert replacement at the northern entrance, will be designed and constructed to Caltrans' Design Standards. Design parameters for the left turn lane were provided in the FTA. Construction of the left-turn lane will not begin until all permits related to the roadway construction have been obtained, including full approval from Caltrans through the State of California Encroachment Permit Process. Prior to construction of the

left-turn lane, left-turn access to the site via the center driveway will be controlled using temporary traffic control measures. A Temporary Traffic Control Plan to accommodate left turns will be prepared and submitted to Caltrans for approval prior to project activities (including both construction and operation of the project).

Seasonal laborers would be contracted through a company that specializes in seasonal labor for cultivation and harvesting. Seasonal laborers would be required to vanpool to the site. Parking for full time employees and vans used by the seasonal laborers would be provided at the East Garden. Seasonal laborers would be transported to the cultivation areas using golfcart type utility vehicles (or similar) via existing internal ranch roads. The employee parking area would have approximately ten (10) regular parking spaces and sixteen (16) van parking spaces, including one (1) ADA space.

Trip generation rates during operation were provided in the FTA for a larger project, thus, the trips presented here are conservative (high). The project is expected to result in an average of 63 trips per day at buildout during typical operation by fulltime, permanent employees. During peak harvest, with required vanpooling for seasonal laborers, the project is expected to result in an average of 115 trips per day during the peak harvesting period. The FTA assumed that vans would have an occupancy of eight (8) seasonal laborers each, which equates to fifteen (15) vans needed to transport seasonal laborers to and from the site at buildout. Fulltime employees not living onsite will be encouraged to carpool.

Construction traffic would occur over approximately 4 to 8 weeks. Larger equipment would be mobilized once at the beginning of the construction season, and out and the end of the construction season. During construction, it is expected that there would be approximately 10 to 15 construction employees, with up to approximately 30 round trips per day. Assuming an average of one (1) delivery per day, the total construction trips would be approximately 31 trips per day.

Operation Details: Operations would occur up to seven (7) days per week with cultivation operations occurring approximately from April to November every year.

During the peak harvest, onsite food service catering or an onsite food catering truck would be offered to all employees.

Hours of operation for the proposed activities would typically be between approximately 6 a.m. and 8 p.m. daily. The Lake County Zoning Ordinance restricts deliveries and pickups for cannabis cultivation operations from 9 a.m. to 7 p.m. Monday through Saturday and Sunday from 12 p.m. to 5 p.m. Prior to construction of the left-turn lane, temporary left-turn traffic control would be provided during the weekday p.m. peak period to control left-turns into the Ranch.

Fertilizers, pesticides, and petroleum products would be stored with compatible chemicals and outside of riparian setbacks in the existing barn or stormproof sheds or, as needed, storage containers installed at each cultivation area. All waste would be kept in secured areas, located at each cultivation site, and regularly hauled off-site to be disposed of properly at an appropriate waste disposal facility. Any plant waste would be chipped/mulched and spread around the cultivation areas. A trash enclosure, soil stockpile, and compost pile would be established at each cultivation area.

Each cultivation area would be fully secured with 8-foot wire deer fencing and a minimum 14-foot wide locked gate that is wide enough to allow access for emergency vehicles.

The following erosion control measures would be followed:

- Preserve existing vegetation where required and when feasible;
- Apply temporary erosion control to exposed areas. Reapply as necessary to maintain effectiveness;
- Implement temporary erosion control measures at regular intervals throughout the defined rainy season to achieve and maintain stability. Implement erosion control prior to the defined rainy season; and
- Control erosion in concentrated flow paths by applying erosion control devices.

Bar X Ranch is enrolled with the State Water Resources Control Board (SWRCB) for Tier 2, Low Risk coverage under Order No. WQ 2019-001-DWQ (Cannabis Cultivation General Order). The Cannabis Cultivation General Order implements Cannabis Policy requirements with the purpose of ensuring that the diversion of water and discharge of waste associated with cannabis cultivation does not have a negative impact on water quality, aquatic habitat, riparian habitat, wetlands, or springs. The site was assigned WDID No. 5S17CC429135. The Cannabis Cultivation General Order requires the preparation of a Site Management Plan (SMP), a Nitrogen Management Plan (NMP), and the submittal of annual technical and monitoring reports demonstrating compliance. The purpose of the SMP is to identify Best Practicable Treatment or Control (BPTC) measures that the site intends to follow for erosion control purposes and to prevent stormwater pollution. The purpose of the NMP is to identify how nitrogen is stored, used, and applied to crops in a way that is protective to water quality. The SMP and NMP are required prior to commencing cultivation activities and were submitted with the application materials.

Construction: Proposed grading activities would include vegetation removal and minor grading (clearing and grubbing) to prepare the outdoor cultivation areas and grading of the cultivation employee parking area. A grading permit application, Grading Plan and Dust Mitigation Plan have been submitted to Lake County. No grading would occur until an approved grading permit has been obtained from the County. Normal means and methods would be used to retrofit the barn and proposed left-turn lane.

Construction is expected to begin in the spring of 2022, with the exact start date dependent on permits, dry weather, and suitable soil conditions. Construction would include building fences, preparing the cultivation areas, installing the above ground irrigation system, retrofitting the existing barn, developing the employee parking area, preparing flats for the water tanks, and constructing the proposed left-turn lane. Activities would include some vegetation clearing and minor grading to create level areas, on contour, for the planter boxes or smart pots, to develop the cultivation employee parking area, and the water tank area. No removal of living trees is proposed. The existing 16,250 sq. ft. barn would be retrofitted and used for storage, drying, and curing of cannabis; no cultivation would occur in this building. A building permit is required and would be obtained from Lake County prior to retrofitting the barn. Construction is expected to take approximately 4 to 8 weeks. During construction, there would be approximately 15 to 30 workers. Truck deliveries would be expected to occur, on average, every two days throughout the

construction season. Construction staging would occur in the proposed employee parking area and existing onsite access roads.

During construction, Best Management Practices (BMPs) would be used to minimize erosion and control dust: within a cultivation area of approximately 75.6 acres (3,293,136 sq. ft.). These are detailed in the Property Management Plan, Erosion Control Plan, and Dust Management Plan prepared for the proposed project. BMPs for erosion control during construction include preserving natural vegetation whenever possible, stabilize loose soil. Sediment control BMPs include vegetated swales, buffer strips, sediment traps, straw wattles, silt fences, or fiber rolls.

Dust control measures include installing weed barriers, maintaining existing vegetation outside cultivation areas, watering exposed surfaces (e.g. parking areas, staging areas, soil piles, graded areas, and unpaved access roads), and restrict onsite speeds to 15 mph or less.

Since, the project would disturb more than one acre in preparing the cultivation areas, constructing the parking area and left-turn lane, the project would be subject to the requirements State Water Resources Control Board (SWRCB) Construction General Permit (CGP, 2009-009-DWQ). The SWRCB CGP would require the preparation of a Stormwater Pollution Prevention Plan (SWPPP) and Erosion Control Plan which documents the stormwater dynamics at the site, the, and water quality protection measures that are used, and the frequency of inspections. BMPs are activities or measures determined to be practicable, acceptable to the public, and cost effective in preventing water pollution or reducing the amount of pollution generated by non-point sources. Obtainment of a CGP is also a BPTC Measure for compliance with the SWRCB General Order. The Construction General Permit does not cover disturbances of land surfaces solely related to agricultural operations such as disking, harrowing, terracing and leveling, and soil preparation.