

BUILDING CODE APPLICABLE BUILDING CODES BUILDING CODE: MECHANICAL CODE: PLUMBING CODE: ELECTRICAL CODE: ENERGY CODE:

FIRE CODE: GREEN BUILDING CODE: EXISTING AND PROPOSED BU BUILDING CLASSIFICATION: OCCUPANCY GROUP: ACCESSORY:

CONSTRUCTION TYPE FIRE SPRINKLERS: ROOFING CLASSIFICATIO ALLOWABLE HEIGHT ALLOWABLE HEIGHT =

BUILDING 1 BUILDING H BUILDING 2 PROPOSED ALLOWABLE # OF STORI ABOVE GRADE P

PROPOSED # OF STORIE PROPOSED # OF STORIE

ALLOWABLE BUILDING AREA: ALLOWABLE BUILDING A

BLDG 1 BUILDING FOOTPRINT = 26,029 S.F. < 52,500 S.F.



A DEVELOPMENT FOR PALATINE CAPITAL PARTNERS

ΔΝΔ	LYSIS	
ANA	LIJJ	

<u>s</u>		
	2019 CALIFORNIA 2019 CALIFORNIA 2019 CALIFORNIA 2019 CALIFORNIA 2019 CALIFORNIA	MECHANICAL CODE PLUMBING CODE ELECTRICAL CODE
	2019 GREEN BUILD	ING STANDARDS CODE
UILDINGS		
10N:	S-1 M - MERCANTILE II-B YES CLASS A	
HEIGHT = DHEIGHT =	75' (TABLE 504.3)" 26' TO REMAIN 44'-5"	
RIES PLANE = IES BLDG 1 = IES BLDG 2 =		(TABLE 504.4)
<u>:</u> 5 AREA =	52,500 S.F. (TABLE STORIES ABOVE AN	506.2, SM = 2 OR MORE ID FULLY SPRINKLERED)
TPRINT = 26.0)29 S.F. < 52,500 S.F	

BLDG 2 BUILDING FOOTPRINT = 15,452 S.F. < 52,500 S.F.

DEVELOPER

PALATINE CAPITAL PARTNERS MANAGEMENT, LLC 1901 AVENUE OF THE STARS SUITE 1005 LOS ANGELES, CA 90067 CONTACT: GLAUCO LOLLI-GHETTI TEL: (424) 387-4422

ARCHITECT **KSP STUDIO** 23 ORCHARD ROAD SUITE 200 LAKE FOREST, CA 92630 CONTACT: SHABNAM VAKILI

LANDSCAPE ARCHITECT EMERALD DESIGN

- 305 N. HARBOR BLVD SUITE 222 FULLERTON, CA 92832
- CONTACT: RYAN MARTIN TEL: (714) 680-0417

TEL: (949) 380-3970

SHEET INDEX

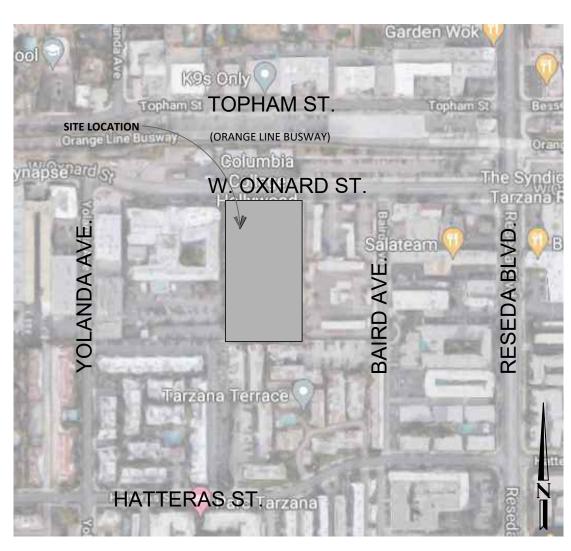
- ARCHITECTURAL 1) COVER SHEET
- 1.1) ALTA SURVEY (SHEET 1 OF 1) 2) PLOT PLAN
- 3) BUILDING 1 CONCEPT FIRST FLOOR PLAN 3.1) BUILDING 1 CONCEPT SECOND FLOOR PLAN
- 3.2) BUILDING 1 CONCEPT ROOF PLAN 4) BUILDING 2 CONCEPT FIRST FLOOR PLAN
- 4.1) BUILDING 2 CONCEPT FIRST FLOOR LOCKER PLAN 4.2) BUILDING 2 CONCEPT SECOND FLOOR PLAN
- 4.3) BUILDING 2 CONCEPT THIRD FLOOR PLAN 4.4) BUILDING 2 CONCEPT ROOF PLAN
- 5) PERSPECTIVE SECTION CONCEPT ELEVATIONS
- CONCEPT VIEWS 8) TREE INVENTORY REPORT
- 9) PRELIMINARY PLANTING PLAN 10) PRELIMINARY PLANTING IMAGE BOARD

COVER SHEET

02.17.22

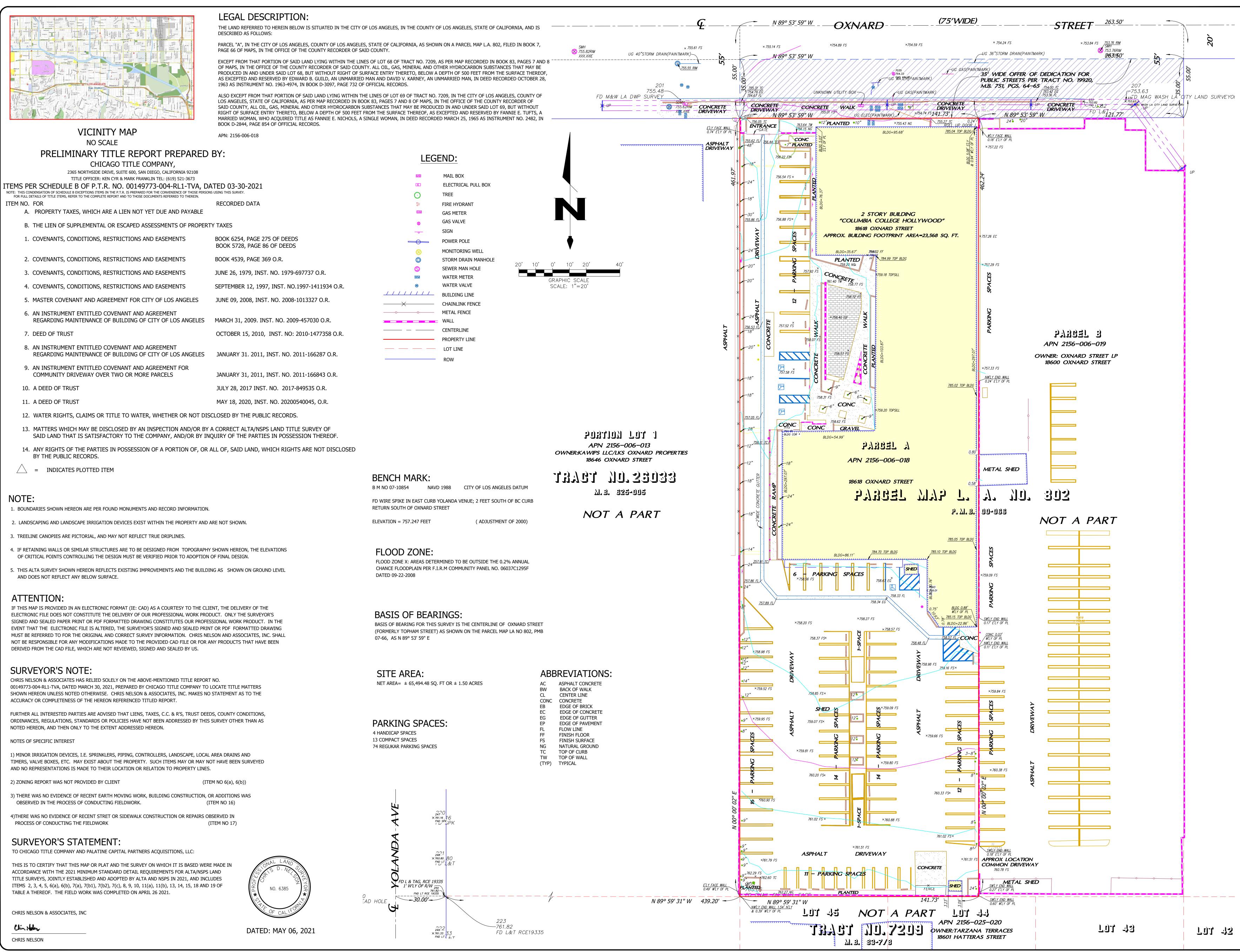


VICINITY MAP

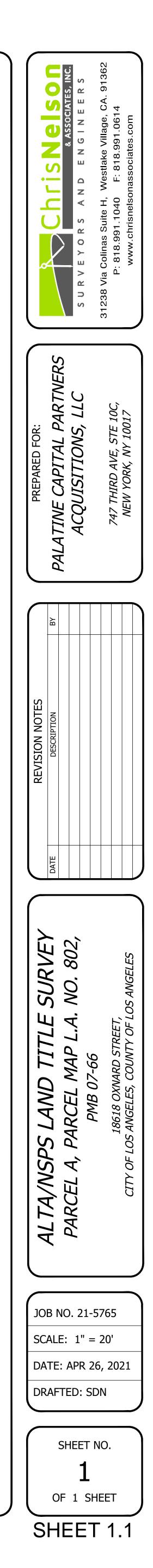


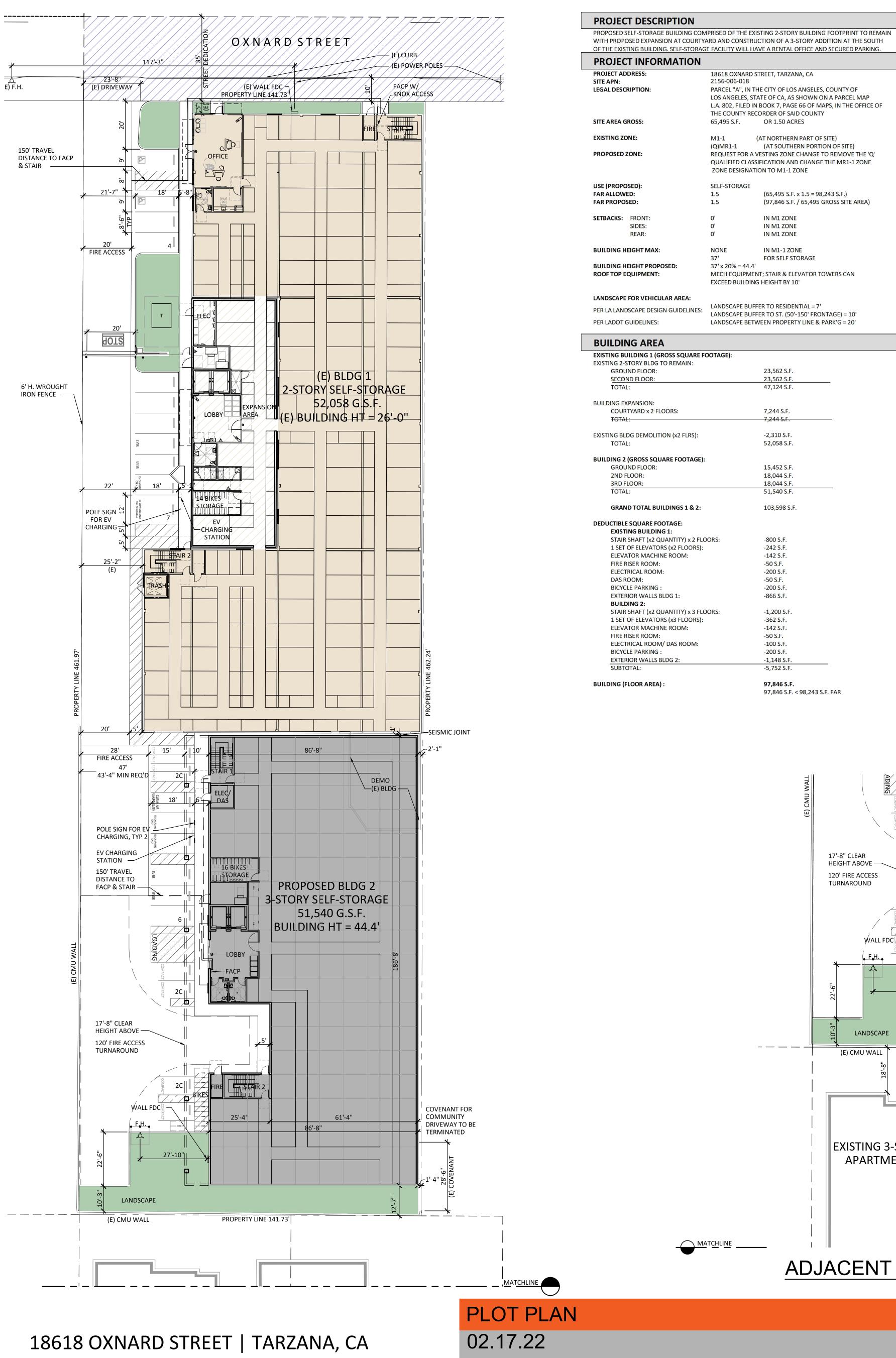
NOT TO SCALE



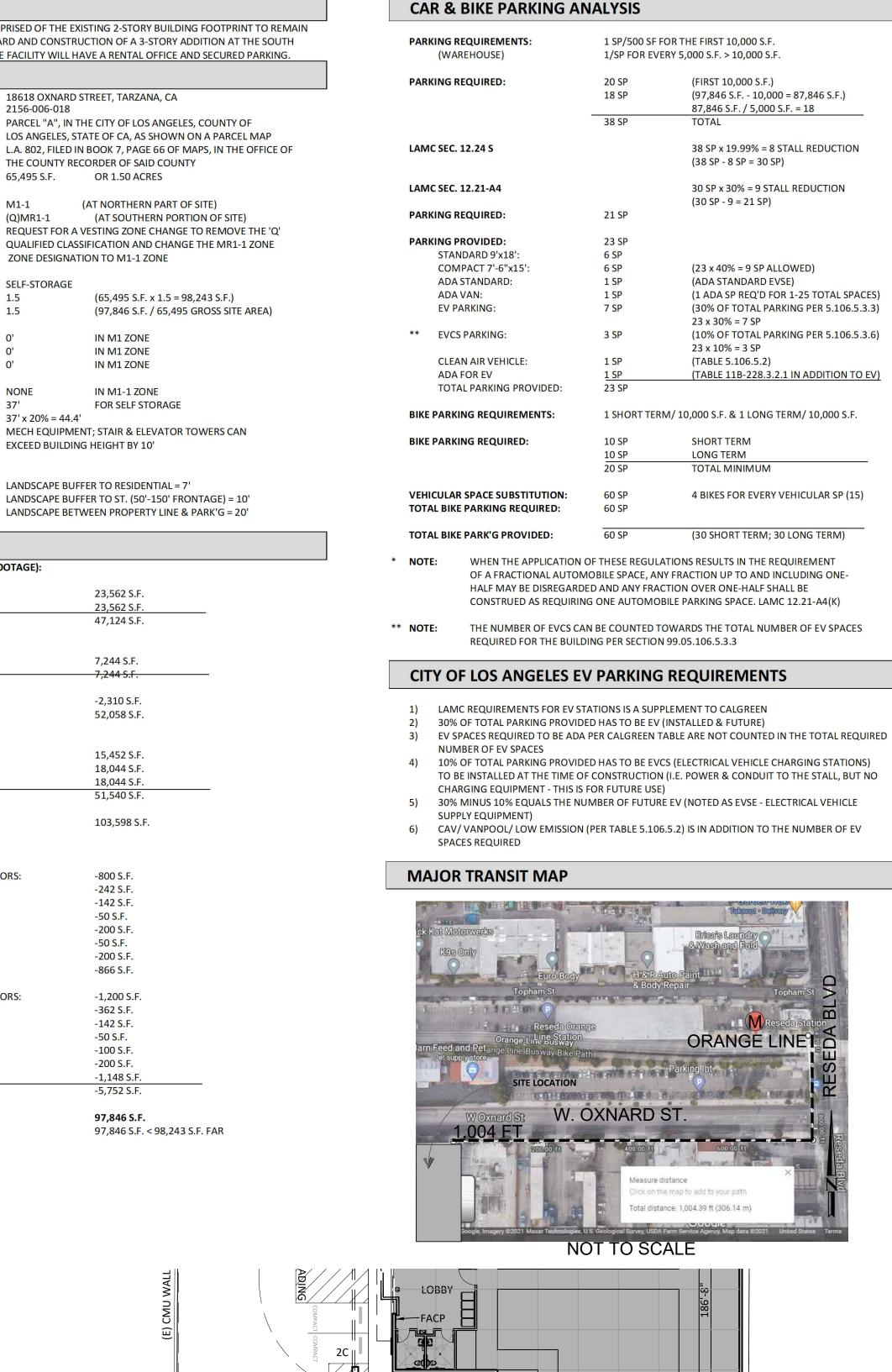








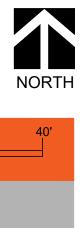




17'-8" CLEAR HEIGHT ABOVE — 120' FIRE ACCESS TURNAROUND WALL FDC COVENANT FOR COMMUNITY 61'-4" 25'-4" DRIVEWAY TO BE <mark>, F,</mark>H., 86'-8" TERMINATED 27'-10"|| . ∽1'-4" % LANDSCAPE _ __ __ __ PROPERTY LINE 141.73' (E) CMU WALL 15'-5" EXISTING 3-STORY EXISTING 3-STORY APARTMENTS APARTMENTS 22'-1"

ADJACENT RESIDENTIAL TO SOUTH





		1_	 						 	 				 		 	 -			 	 			
 5x15	.0x10 1	Ox10	10x10	10x10	10x10	Γ 7 Γ / / / / T≭A\$H RM / \ / \ ∠ ∠ _			 	 				 	 	 	 	 	 	 				
 5x5	5x5	5x10	5x10	5x10	5x10	5x5	STAIR 2			 														
5x10	5x10 1	0x10	10x10	10x10	10x10	5x10	DA\$ RM		LONG TERM				BBY 01 24.75 0'-0"		EMR 01			5x10 10	x10 10x1	0 5x10				
 5x10	5x5	5x10	5x10	5x10	5x10	5x5	5x10 5x10	10x20		UNISEX SHOWER 01			24.75 0'-0'' 	ELEV 01				5x5 5	(10 5x10	5x5	BREAK ROOM		OFFICE	
 5x10		5x10	5x10	5x10		5x5 5x5	5x10	5x	(10 5x5	5x5	10x15	5x5	5x10	5x5	10x10	10x15	10x15		x10 5x10		5x10	5x5		5x10
 5x5	5x5	5x10	5x10	5x10	5x10	° 5x10	1 5x10	5x10	4x10	4x10	4x10	5x5	4x10	4x10	4x10	4x10	4x10	5	(10 5x10	5x10	5x10	5x10	5x5	5x5 5x10
 5x5	5x5			·							•	5x5	10x7.5										5x5	5x10
5x10	5x10	Ox15	10x15	10x15	10x15	10x15	10x15	10x20	10x15	10x15	10x15	5x10	10x7.5	10x15	10x15	10x15	10x15	5x15 10	x15 10x1	5 10x15	10x15	10x15	5x10	10x10
5x10	5x5											5x5	10x7.5										5x5	10x10
 5x10		Ox15	10x15	10x15	10x15	10x15	10x15	10x20	10x15	10x15	10x15	5x10	10x7.5	10x15	10x15	10x15	10x15	5x15 <u>k</u> 0	x15, 10x1	5 10x15	10x15	10x15	5x10	10x10
 5x5	5x5	5x10	5x10	5x10	5x10	5x10	5x10	5x15	5x10	5x10	5x10	5x5		5x10	5x10	5x10	5x10	5x5 5	:10 5x10			5x10	5x5	FIRE RM
5x15 1	.0x14	0x14	10x14	10x14	10x14	10x14	10x14	10x20	10x14	10x14	10x14	10x14	10x14	10x14	10x14	10x14	10x14	5x15 10	x14 10x1	4 10x14	10x14	10x14	10x14	



BUILDING 1 - CONCEPT FIRST FLOOR PLAN 02.17.22







10x10			10x10	 	10x10																		
5x15								 			 	 		-	 				- -		 		
5x10	10x10	<u>10x10</u> -	10x10	10x10	5x5 5x5	STAIR 2							ELEV									5x5	d
10×10	<u>10x10</u>	<u>10x10</u> -	10x10	10x10	5x5	10x10	10x10 5x15	5x15 5x15	5x15 5x15	5x15 5x15	5x15 5x15][ELEV	10x15	5x15 5x15	5 10x15	5x15 5x15 5x15	5x15 5x15	5x15 5x15	5x15 5x15	5x15 5x15		10x10
10x10					5x5	5x10																	10x10
10x10	5x15 5x15	5x15 5x15	5x15 5x15	5x15 5x15	5x15 5x15	5x15 5x15	10x10 5x15	10x14	10x14	10x14	10x14	5x15	10x14	10x14	10x14	10x14	5x15 5x15 5x15	5x15 5x15	5x15 5x15	5x15 5x15	5x15 5x15	5x5 5x5	10x10
10x10																						5x5	10x10
	10x10	<u>10x10</u> -	10x10	10x10	10x10	10x10	5x10 10x10	10x10	10x10	- <u>10x10</u>	- 10x10 -	5x10	10x10	10x10	10x10	10x10	5x10 10x10	10x10	10x10	10x10	10x10	5x5 5x5	
10x10	_																						10x10
10×10	5x10 5x10	5x10 5x10	5x10 5x10	5x10 5x10	5x10 5x10	5x10 5x10	5x15 5x15	5x10 5x10	5x10 5x10	5x10 5x10	5x10 5x10	5x5 5x5	5x10 5x10	5x10 5x10	5x10 5x10	5x10 5x10	5x15	5x10 5x10	5x10 5x10	5x10 5x10	5x10 5x10	5x5 5x5	10x10
10×10	5x10	5y10	5x10	5v10	5x10	5x10	5x15	5x10	5x10	5v10	5×10		5v10	5x10	5x10	5×10	5v15	5x10	5x10	5x10	5x10		10x10
5x10	5x10	5x10 5x10	5x10	5x10 5x10	5x10 5x10	5x10 5x10	5x15	5x10	5x10 5x10	5x10 5x10	5x10 5x10	5x5 5x5	5x10 5x10	5x10 5x10	5x10 5x10	5x10 5x10	5x15 5x15	5x10 5x10	5x10	5x10	5x10 5x10	5x5 5x5	5x10
																							STAIR 1
5x15 10x14	10x14	10x14	10x14	10x14	10x14	10x14	5x15 5x15 5x15	10x14	10x14	10x14	10x14	10x14	10x14	10x14	10x14	10x14	5x15 10x14	10x14	10x14	10x14	10x14	10x14	

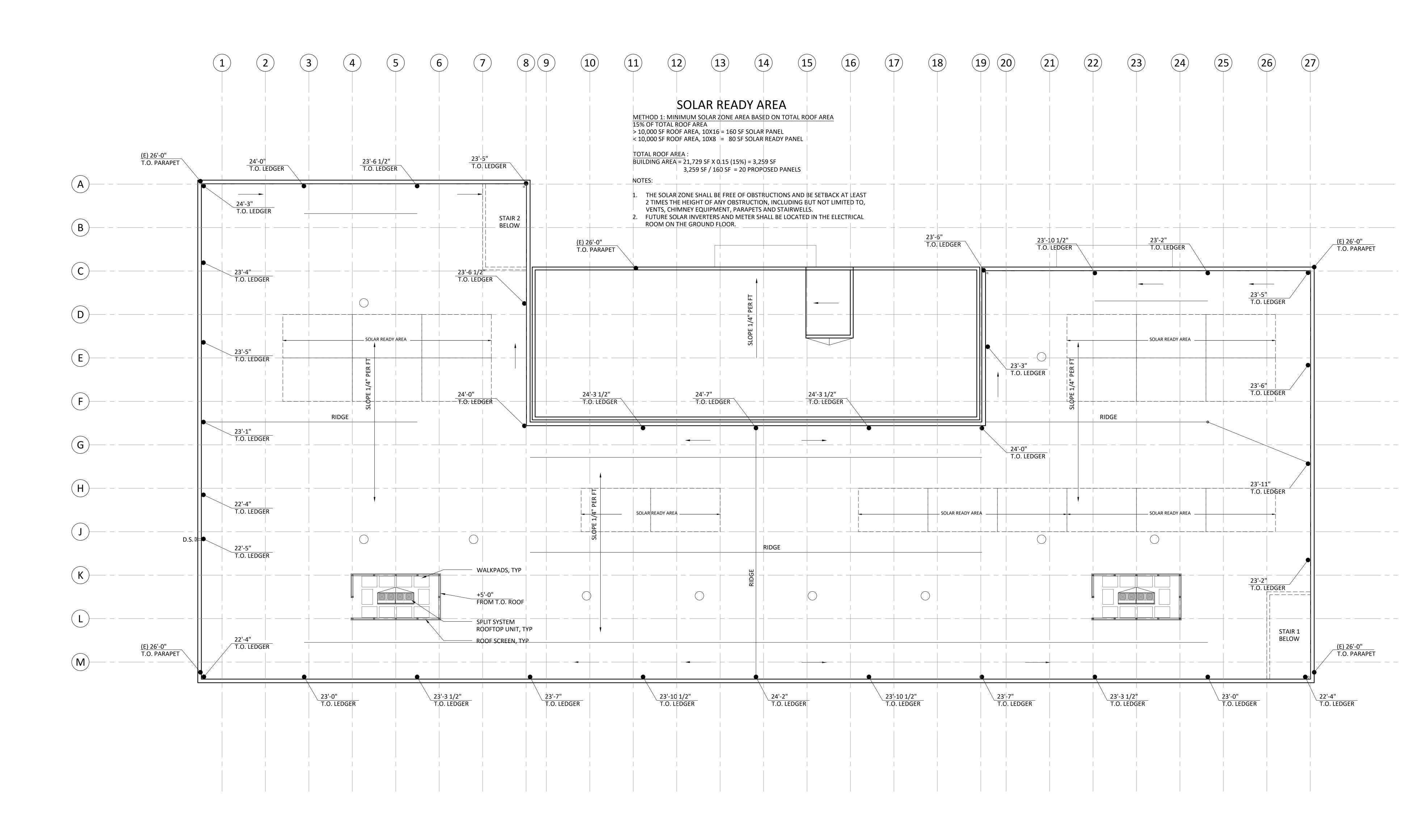


BUILDING 1 - CONCEPT SECOND FLOOR PLAN 02.28.21








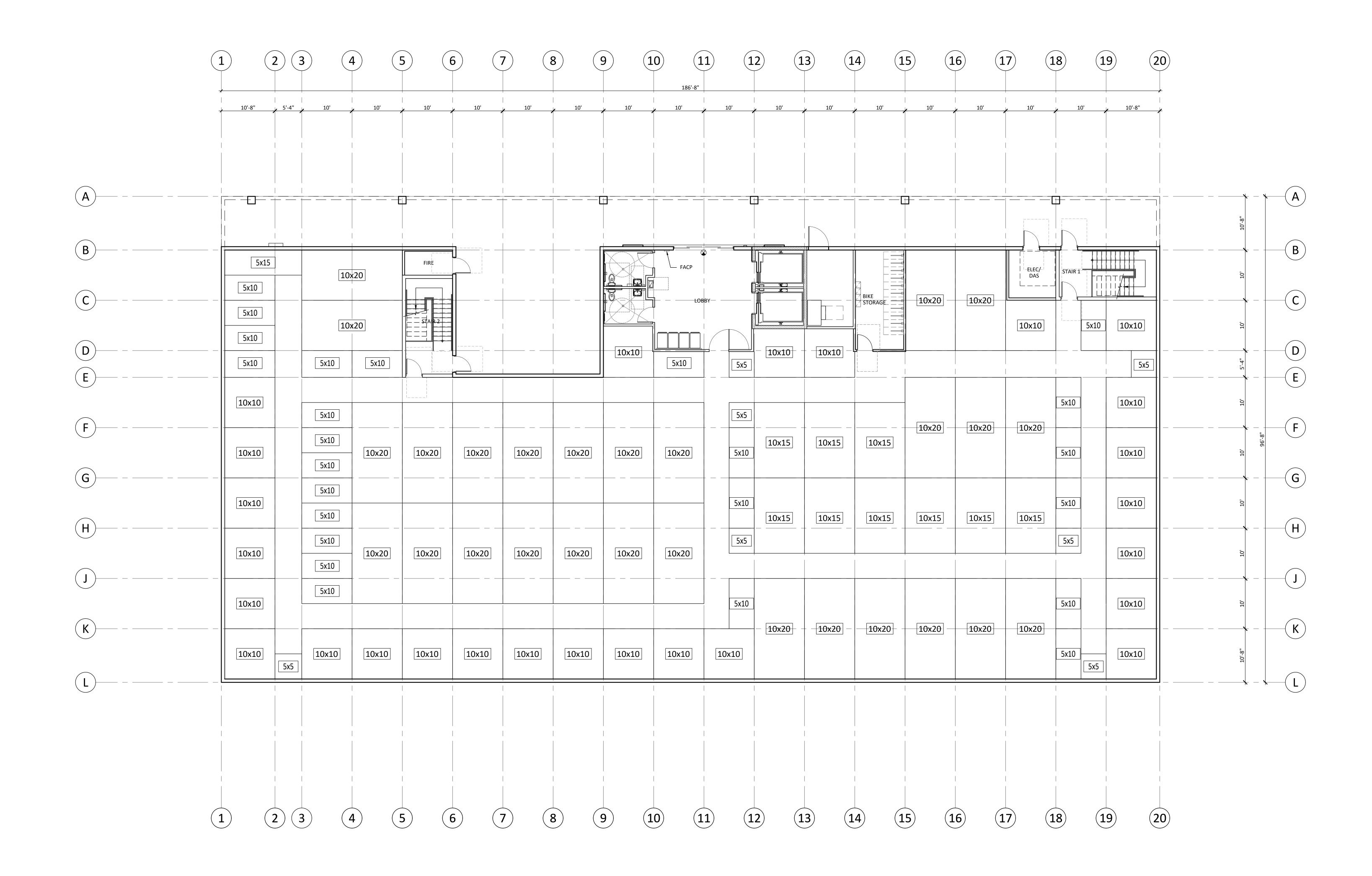




BUILDING 1 - CONCEPT ROOF PLAN 02.28.22



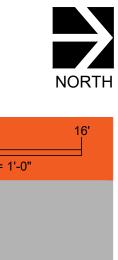


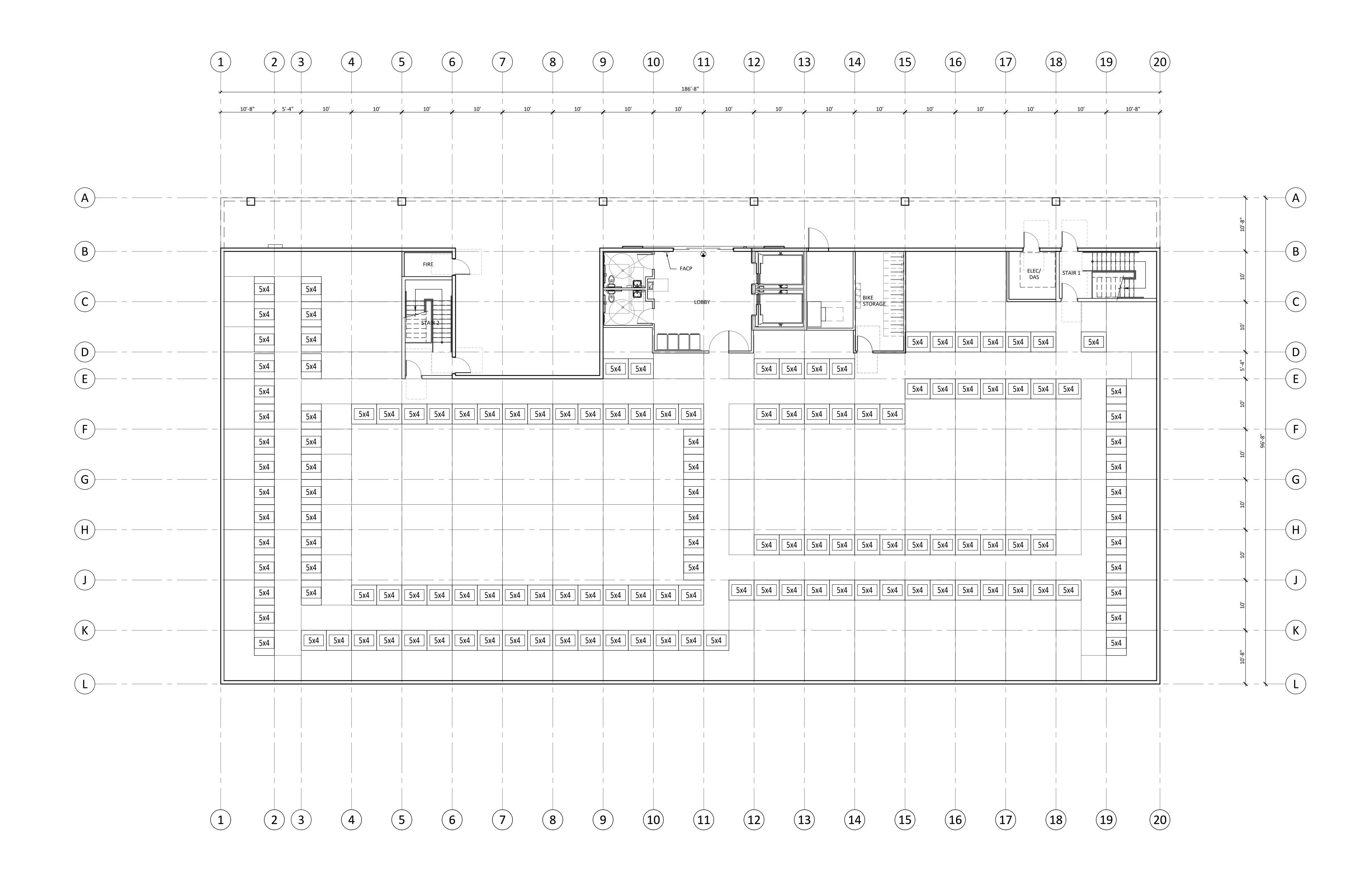




BUILDING 2 - CONCEPT FIRST FLOOR PLAN 07.02.21







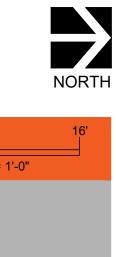


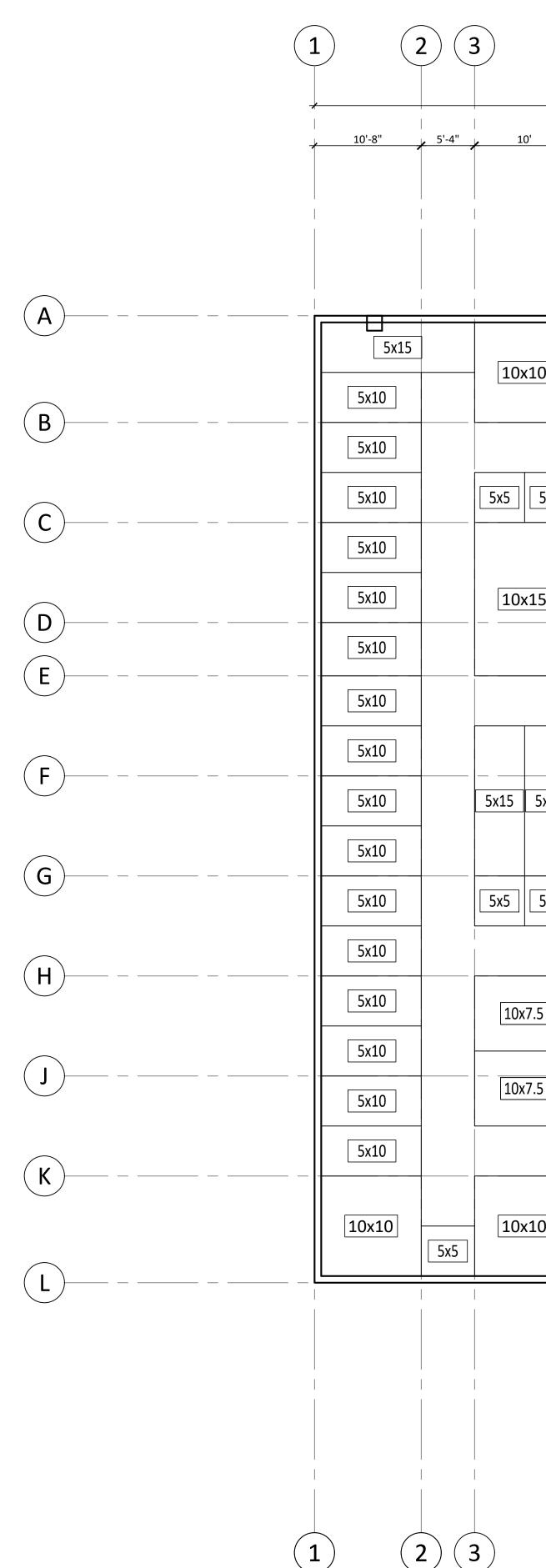
BUILDING 2 - CONCEPT F 07.02.21

BUILDING 2 - CONCEPT FIRST FLOOR LOCKER PLAN

0 2' 4' 8' scale: 1/8" = 1'-0"








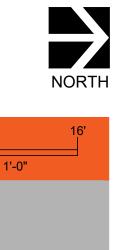


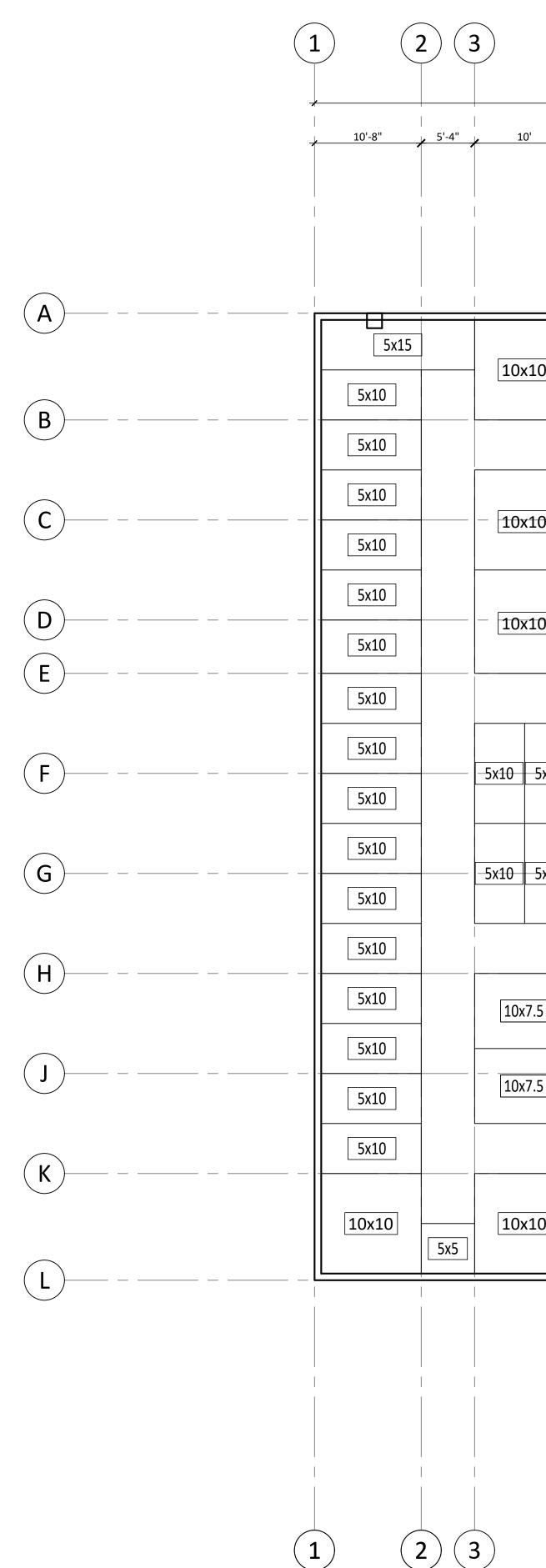
	4) (5	6	7)	8)	9) (1	186'-8"	1 (12)		3
)'	 10'	10'	 	10'	10'	10'	10'		10'	, 10'
10	10x10	10x10	10x10	10x10	10x10	10x10	10x10	10×20		10x10
5x5	5x5 5x5	5 5 5 5 5 5 5 5 5 5 5 5 5 5	5x5 5x5 10x15	5x5 5x5 10x15	5x5 5x5	5x5 5x5 10x15	5x5 5x5	5x5 5x5	x x 10x10	5x5 5
5x15	5x15 5x1		5x15 5x15 5x5 5x5	5x5 5x10 5x5 5	10x15 5x5 5x5	 				
7.5	10x7.5 10x7.5	10x7.5 	10x7.5 10x7.5	10x7.5 10x7.5	10x7.5 10x7.5	10x7.5 10x7.5	10x7.5 10x7.5	5x7.5 5x7.5	10x7.5 10x7.5	10x7.5
:10	10x10	10x10	10x10	10x10	10x10	10x10	10x10	10x10	10x10	10x10
		5	6) (7) (s	8) (9	9) (1				3)

BUILDING 2 - CONCEPT SECOND FLOOR PLAN 07.02.21







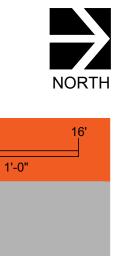


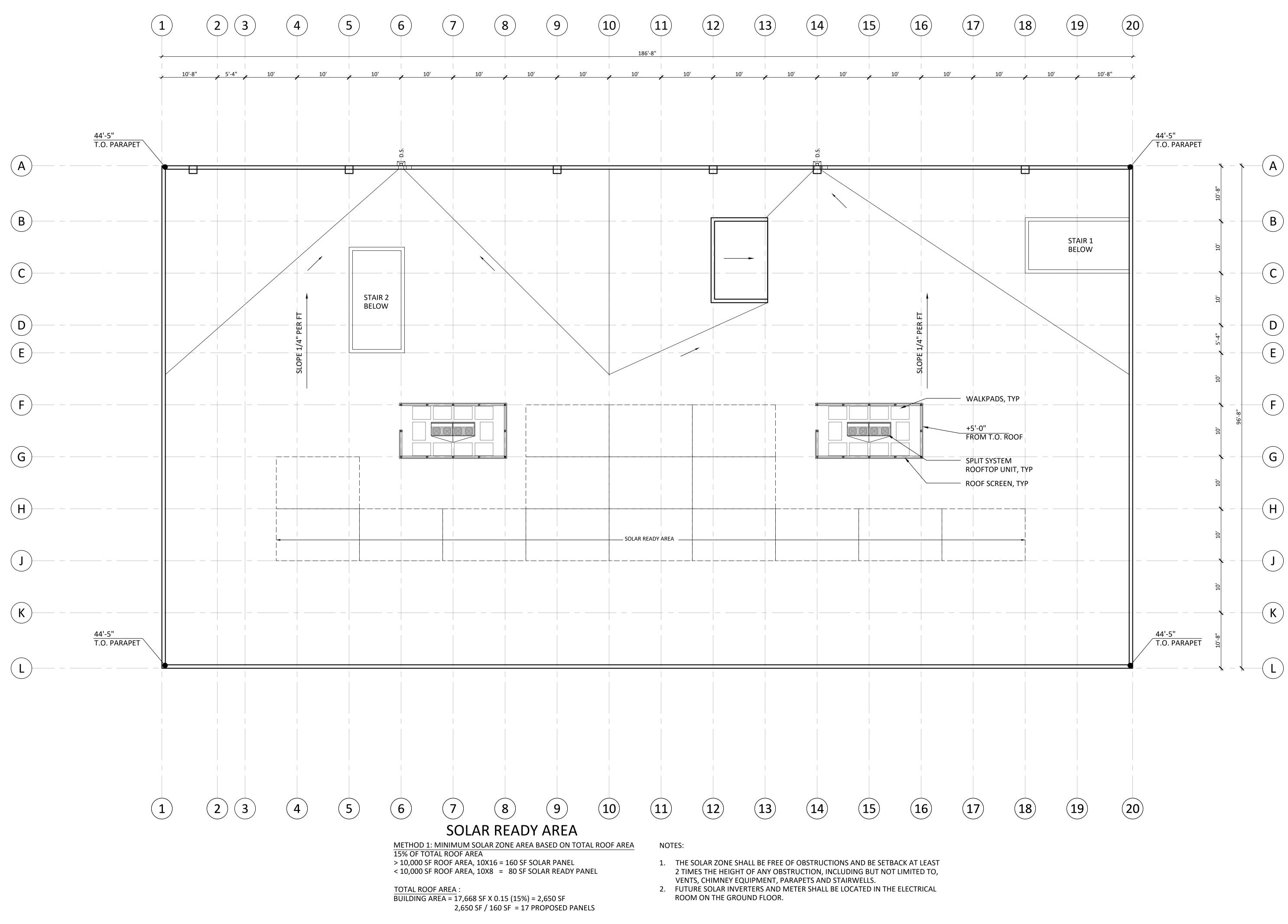


10x10	10x10	10x10	10x10	10x10	10x10	10x10	L 	20	10x10	10x10	10x10	10x10	5x10	(5	10x20	10'-8"	-
10x10		10x10	10x10	10x10	10x10	10x10	[5x5 5x5	5x5 5x5	5x5 5x5	5x5 5x5	5x5			10 ⁻	-
10x10		10x10	10x10	10x10	10x10	10x10	5x5 5x5	10x10	10x15	10x15	10x15	10x15	+	(5 5x5 (5 5x5	5x10 5x10		
x10 5x10	<u>-5x10</u> 5x10	5x10 5x10	10x15		10x15	10x15	5x5 5x5				10x15	10x15	10x15	5x5 5x5	5x10 5x10 5x10		96'-8"
x10 5x10	<u>-5x10</u> 5x10	5x10 5x10	5x10	5x10	5x10	5x10	5x5 5x5	5x10	5x10	5x10	5x10	5x10	5x10	5x5 5x5	5x10 5x10 5x10	10'	_
10x7.5	10x7.5	10x7.5	10x7.5	10x7.5	10x7.5	10x7.5	5x5 5x5	10x7.5	10x7.5	10x7.5	10x7.5	10x7.5	10x7.5	5x5 5x5	5x10	10'	_
10x7.5	10x7.5	10x7.5	10x7.5	10x7.5	10x7.5	10x7.5	5x5	10x7.5	10x7.5	10x7.5	10x7.5	10x7.5	10x7.5	5x5	5x10 5x10		_
10x10	10x10	10x10	10x10	10x10	10x10	10x10	10x10	10x10	10x10	10x10	10x10	10x10	10x10	·	10x10 5x5		_

BUILDING 2 - CONCEPT THIRD FLOOR PLAN 07.02.21



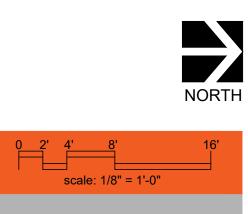


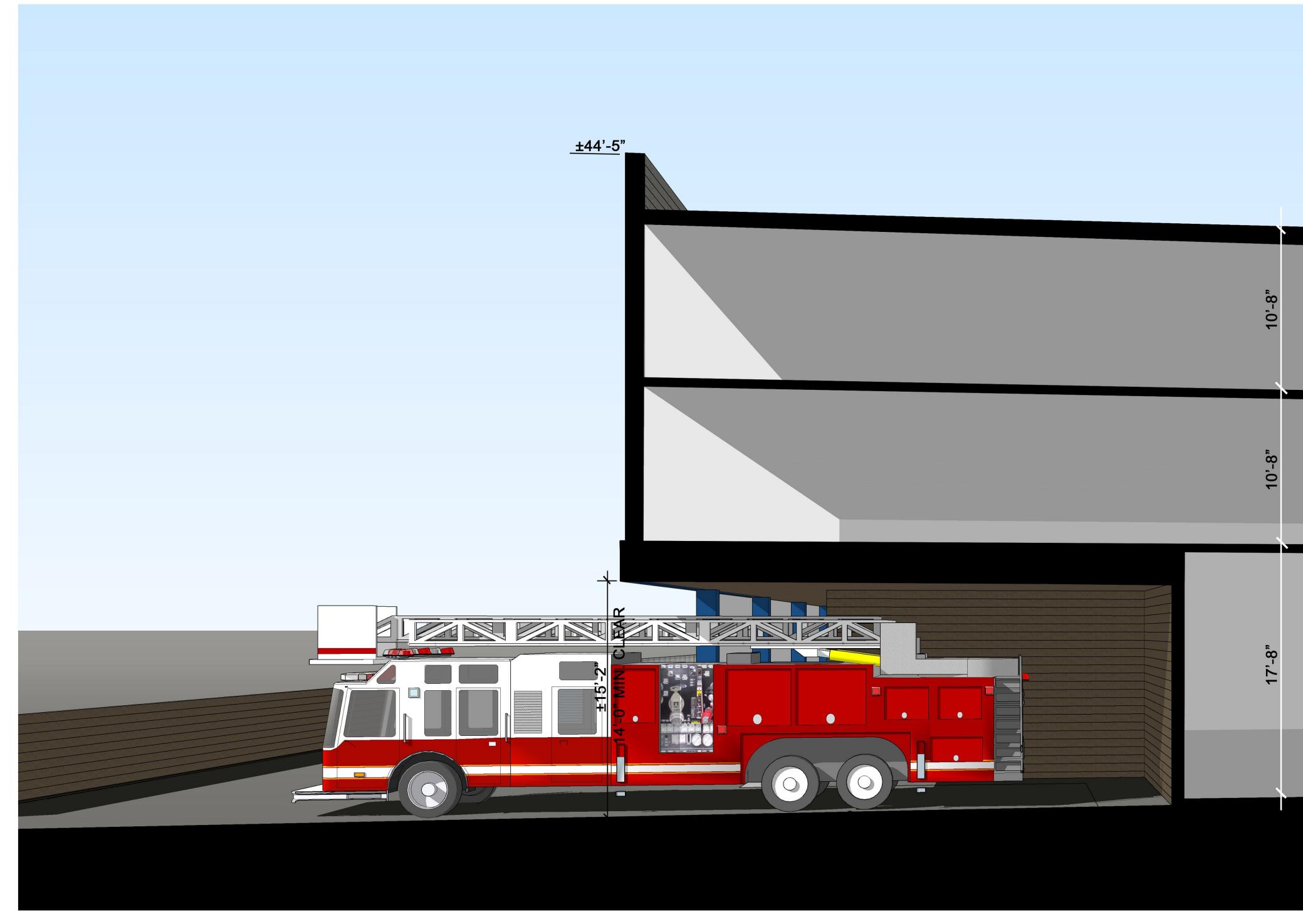




BUILDING 2 - CONCEPT ROOF PLAN 07.26.21









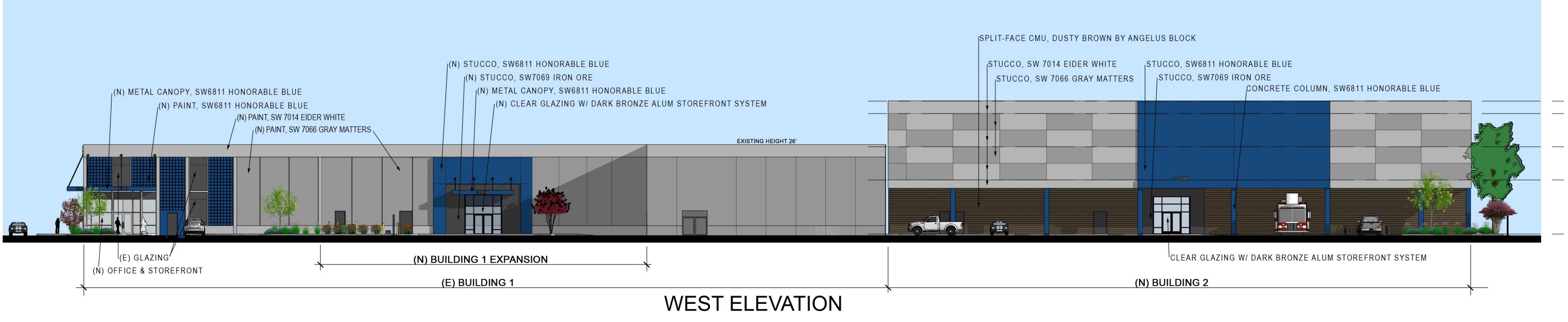
1

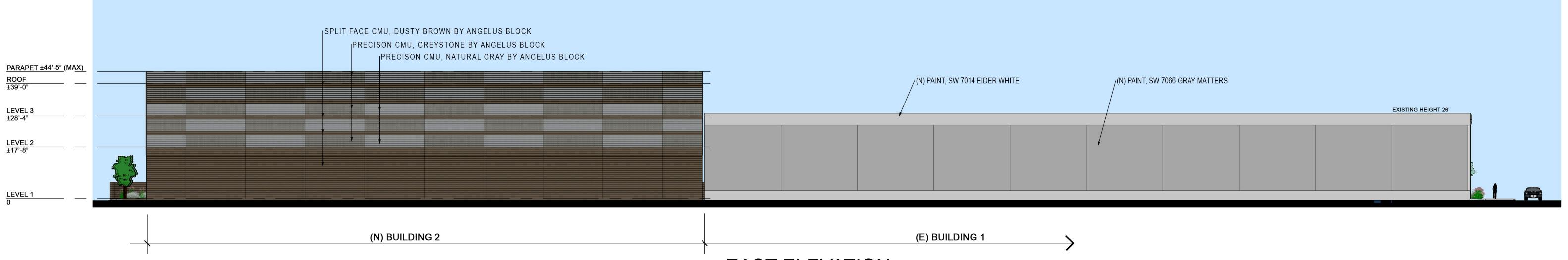
PERSPECTIVE SECTION 06.17.21

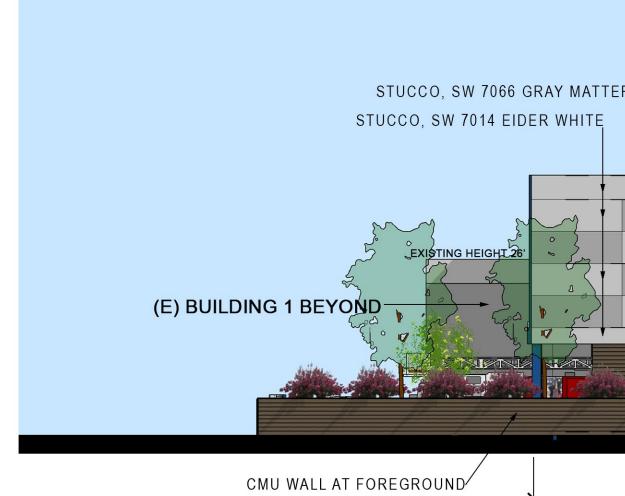
LEVEL 2		
LEVEL 2		
	LEVEL 3	
LEVEL 1	LEVEL 2	
LEVEL 1		
	LEVEL 1	














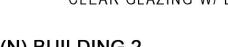
CONCEPT ELEVATIONS 02.28.22

SOUTH ELEVATION

	EAST E	LEVATIO	N
ERS, SPLIT-FACE CMU, DUSTY BROWN BY ANGELUS BI PRECISON CMU, GREYSTONE BY ANGELU PRECISON CMU, NATURAL GRAY	JS BLOCK	PA <u>RAP</u> ET_ <u>±44'-5" (MAX)</u> ROOF	(N) PAINT, SW 7066 (N) PAINT, SW 7014
		LEVEL 10	INFILL OPENING
(N) BUILDING 2	_		

NORTH ELEVATION







<u>PARAPET ±44'-5" (MAX)</u> ROOF ±39'-0" LEVEL 3 ±28'-4" LEVEL 2 ±17'-8"

LEVEL 1







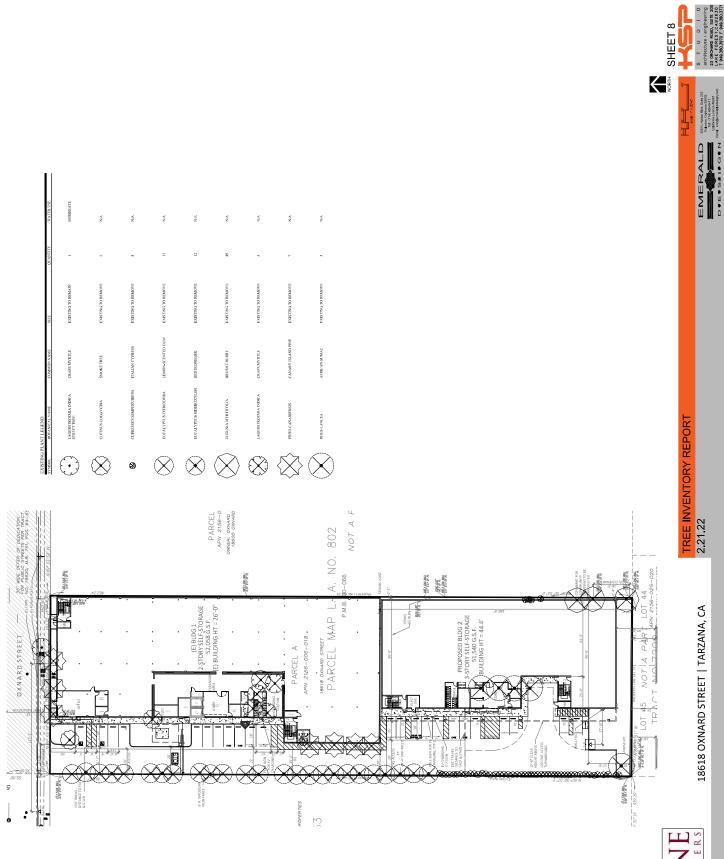


1

CONCEPT VIEW 02.21.22

E.









PALATINE CAPITAL PARTNERS

SHEET 9

NORTH

S T U D architecture + engli 23 ORCHARD ROAD, S LAKE FOREST.CA

