

## Phase I Environmental Site Assessment BUSINESS CENTER APARTMENTS PROPERTY

Business Center Drive Fairfield, California WKA No. 13081.01 March 16, 2021

Prepared for:
Mr. Nicolas Ruhl
The Spanos Corporation
10100 Trinity Parkway, 5th Floor
Stockton, California 95219



#### CORPORATE OFFICE

3050 Industrial Boulevard West Sacramento, CA 95691 916.372.1434 phone 916.372.2565 fax

#### STOCKTON OFFICE

3422 West Hammer Lane, Suite D Stockton, CA 95219 209.234.7722 phone 209.234.7727 fax

## Phase I Environmental Site Assessment BUSINESS CENTER APARTMENTS PROPERTY

Business Center Drive Fairfield, California WKA No. 13081.01 March 16, 2021

Wallace-Kuhl & Associates (WKA), on behalf of The Spanos Corporation, prepared this Phase I Environmental Site Assessment for the Business Center Apartments Property located along Business Center Drive in Fairfield, California. We declare that, to the best of our professional knowledge and belief, the report preparer and reviewer meet the definition of *Environmental Professional* as defined in §312.10 of 40 CFR 312 and have the specific qualifications based on education, training, and experience to assess a *property* of the nature, history, and setting of the subject *property*. We have developed and performed the all appropriate inquiries in general conformance with the standards and practices set forth in 40 CFR Part 312 et seq. Resumes of the key staff who prepared this report are included in Appendix A.

WALLACE-KUHL & ASSOCIATES

Nancy M. Malaret

**Project Environmental Scientist** 

Dennis B. Nakamoto, P.G., C.E.G., C.HG.

Senior Hydrogeologist

GEOLOG.

ONAL

DENNIS B.
NAKAMOTO
No. HG260
CERTIFIED
HYDRO
GEOLOGIST

## **BUSINESS CENTER APARTMENTS PROPERTY**

WKA No. 13081.01

## **TABLE OF CONTENTS**

EXECUTIVE	= SUIVIIVIART	ı
1.0 INTRO	DDUCTION	1
1.1 Pur	pose	1
1.2 Scc	ppe of Services	1
1.3 Spe	ecial Terms and Conditions	2
1.4 Use	er Provided Information	3
2.0 SITE D	DESCRIPTION	4
2.1 Site	and Vicinity General Characteristics	4
2.2 Site	Reconnaissance	4
2.2.1	Municipal Infrastructure and Utilities	4
2.3 Adj	oining Properties	4
3.0 INTER	VIEWS	5
3.1 Ow	ner or Key Site Manager	5
3.2 Occ	cupants (Multi-family or Major)	5
3.3 Pas	st Owners, Operators, and/or Occupants	5
3.4 Stat	te and/or Local Government Officials	5
3.5 Aba	andoned Properties	6
4.0 RECO	RDS REVIEW	7
4.1 Phy	sical Setting Source(s)	7
4.1.1	Regional and Local Geology	7
4.1.2	Radon Gas	8
4.1.3	Soil Survey	8
4.1.4	Regional and Local Groundwater	8
4.2 Hist	torical Use Information	9
4.2.1	Sanborn® Maps	9
4.2.2	Topographic Maps	9
4.2.3	Oil and Gas Well Maps	11
4.2.4	Aerial Photographs	11
4.2.5	Ownership Records	12
	Building Department Records	
	Local Street Directories	
4.2.8	Zoning and Land Use Records	13
4.2.9	Other Historical Sources	13
4.2.10	Prior Assessments	13

### **BUSINESS CENTER APARTMENTS PROPERTY**

WKA No. 13081.01

## **TABLE OF CONTENTS (Continued)**

4.	4.3.1	nvironmental Record Sources
		Environmental Lien Search
5.0 5. 5. 5. 5.	1 Da 2 Co 3 Re 4 Ex	CLUSIONS AND RECOMMENDATIONS
6.0		TATIONS
7.0		ERENCES
FIG	URES	
1	Vic	inity Map
2	Top	pographic Map
3	Par	rcel Map
4	Aeı	rial Site Map
5	Col	lor Photographs
APF	ENDI	CES
Α	Res	sumes

- ASTM E 1527-13 User Questionnaire and Helpful Documents Checklist В
- С Supporting Documents\*
- С EDR® Radius Map Report with GeoCheck
- D Preliminary Screen for Vapor Encroachment Conditions Matrix



<sup>\*</sup>Supporting Documents Appendix contains: Custom Soil Resource Report, EDR® Reports: Sanborn Map Search, Historical Topographic Maps, Aerial Photographic Decade Package, and City Directory Report; FEMA Flood Map, and Environmental Lien Search Report.

## **BUSINESS CENTER APARTMENTS PROPERTY**

WKA No. 13081.01

#### **EXECUTIVE SUMMARY**

The purpose of this Phase I Environmental Site Assessment (ESA) was to assess the Business Center Apartments Property (herein referred to as Site) for evidence of Recognized Environmental Conditions (RECs) resulting from current and/or former Site activities. The Site is located along Business Center Drive in Fairfield, California (Figures 1, 2, 3, and 4) and is comprised of 5.78 acres of vacant land. The Site is identified by Solano County Assessor's Parcel Number (APN): 0148-540-350 (Figure 3). The following presents a list of observations and findings identified during the preparation of this report:

- The historical land use research dating back to the late 1800s revealed that the Site has been vacant, grass-covered since at least 1896. Around 2011, some earthwork activities were conducted at the Site including initial grading to construct a previously proposed driveway and the construction of commercial building pads.
- According to an environmental lien search, no environmental liens are associated with the Site.
- Given the documentation reviewed concerning the agency listings for neighboring facilities, none of the facilities reviewed is likely to have a negative impact on the Site.
- Based on the completion of the vapor encroachment condition (VEC) screening matrix,
   WKA concludes a VEC can be ruled out because a VEC does not or is not likely to exist.

WKA has performed this ESA in conformance with the scope and limitations of ASTM Standard Practice E 1527-13 for the Business Center Apartments Property. This ESA has revealed no evidence of RECs in connection with the Site.



### **BUSINESS CENTER APARTMENTS PROPERTY**

WKA No. 13081.01

#### 1.0 INTRODUCTION

## 1.1 Purpose

The purpose of this Phase I Environmental Site Assessment (ESA) was to evaluate the Business Center Apartments Property (herein referred to as Site) for evidence of potential Recognized Environmental Conditions (RECs) resulting from current and/or former site activities as defined by the American Society of Testing and Materials (ASTM) Standard E 1527-13 (ASTM, 2013).

According to the ASTM, "this practice is intended to permit a *user* to satisfy one of the requirements to qualify for the *innocent landowner*, *contiguous property owner*, or *bona fide prospective purchaser* limitations under CERCLA [Comprehensive Environmental Response, Compensation and Liability Act] liability (hereinafter, the "*landowner liability protections*," or "*LLPs*"): that is, the practice that constitutes "*all appropriate inquiry* into the previous ownership and uses of the *property* consistent with good commercial or customary practice" as defined at 42 U.S.C. §9601(35)(B)."

This ESA has been performed in general conformance with the ASTM Standard E 1527-13 and the scope and limitations defined in Wallace-Kuhl & Associates (WKA) proposal, 3PR21033, dated February 23, 2021.

## 1.2 Scope of Services

WKA has completed this ESA for the Site shown on Figures 1 through 4. Mr. Jeff Morgan with The Spanos Corporation authorized WKA to proceed with this assessment on February 26, 2021, through a signed The Spanos Corporation Agreement for Consultant Services.

The scope of this assessment included the following:

- Conduct a site reconnaissance for visual evidence of surface contamination and potential sources of subsurface contamination;
- Conduct a visual inspection of the adjoining properties for evidence of RECs;
- Conduct interviews with the following, as available:
  - Key site manager,
  - Major occupants,



- Past and present owners, operators,
- Government and/or agency personnel, and,
- Inquiries conducted at abandoned sites may include interviews with owners or occupants of neighboring or nearby properties;
- Conduct a records review, which included the following:
  - Physical setting documents to determine regional geology, general soil information, and local and regional groundwater conditions,
  - Historical information, including but not limited to, Sanborn maps, topographic maps, aerial photographs, ownership records, building department records, local street directories, zoning and land use records, and prior assessments, as available.
  - Environmental records, including federal, state, tribal, and county regulatory agency lists that will help identify RECs on the Site and the adjoining properties, and,
  - Based on the outcome of the database search, review of specific regulatory agency files for identified contaminated facilities in order to evaluate whether the listed facilities are hazardous materials threats to the Site;
- Conduct a preliminary screen for vapor encroachment conditions on the Site per ASTM E2600-15;
- Review of the completed ASTM E 1527-13 User Questionnaire (Questionnaire)
  regarding Recorded Environmental Liens, activity and use limitations (AULs),
  relationship of the purchase price to the fair market value of the Site, and any
  specialized knowledge of the Site;
- Review of environmental liens and Activity and Use Limitations (AULs) reports, as provided; and
- Prepare a final report of the results of the ESA.

## 1.3 Special Terms and Conditions

No special terms or conditions to the WKA Environmental Site Assessment Consulting Agreement or the WKA scope of services were requested or performed during the preparation of this report. The Spanos Corporation authorized WKA to perform a search for recorded environmental liens and Activity and Use Limitations (AULs) for the Site. Discussion regarding the search is included in Section 4.3.3 of this report.



## 1.4 User Provided Information

WKA provided The Spanos Corporation a copy of the User Questionnaire and the Helpful Documents checklist. Mr. Nicolas Ruhl, The Spanos Corporation, completed and returned the documents to WKA. Discussion regarding his responses is provided in the following section. A copy of the completed questionnaire is included in Appendix B.

In summary, Mr. Ruhl was not aware of any records of environmental liens or AULs currently recorded against the Site. Mr. Ruhl stated he does not possess specialized knowledge or experience related to the Site. Mr. Ruhl stated that he is not aware of any obvious indicators that point to the presence or likely presence of contamination at the Site.

Mr. Ruhl was not aware of existing "Helpful Documents" as defined in Section 10.8.1 of the ASTM Standard as noted on the "Helpful Documents Checklist" included in Appendix B.



## 2.0 SITE DESCRIPTION

## 2.1 Site and Vicinity General Characteristics

The Site is located along Business Center Drive in Fairfield, California (Figures 1 and 2). The Site is comprised of Solano County Assessor's Parcel Number (APN): 0148-540-350, totaling 5.78 acres of vacant land (Figure 3). Surrounding land use consisted of office buildings and residences (Figure 4).

#### 2.2 Site Reconnaissance

A visual site reconnaissance was conducted by WKA on March 4, 2021. Figure 5 provides color photographs of the Site taken during the site reconnaissance.

On the day of site reconnaissance, the Site was vacant, grass-covered land. WKA observed that some earthwork had previously been conducted including the cutting-in of a previously planned driveway and construction of commercial building pads. WKA observed two stormwater manholes on the western portion of the Site.

#### 2.2.1 Municipal Infrastructure and Utilities

Pacific Gas and Electric (PG&E) provides electricity and natural gas to the Site vicinity. The City of Fairfield provides potable water and sanitary sewer service to the Site vicinity.

## 2.3 Adjoining Properties

The Site is bounded to the north by residences. A Sutter Health medical office building is located to the northeast of the Site. A parking lot and office building is located east of the Site. Business Center Drive followed by vacant land and Neitsel Road is located to the south of the Site. A wooded Area followed by Green Valley Road is located to the west of the Site.



### 3.0 INTERVIEWS

Interviews with various persons familiar with the site vicinity, including representatives of public agencies, were conducted for the purpose of identifying past and present uses, which may have contributed to RECs on the Site. Results of those interviews are discussed in the following sections.

## 3.1 Owner or Key Site Manager

Mr. Harvey Shein, Green Valley Land, LLC, completed a questionnaire regarding the Site. Mr. Shein stated Green Valley Land, LLC acquired the Site from the City of Fairfield Redevelopment Agency in 2001. He stated that the historical use of the Site was farming and that it is currently vacant land. Mr. Shein does not know if soil has been imported to the Site. He stated that is not aware of any underground or aboveground, wells, or septic tanks having been located at the Site. According to Mr. Shein, over 10 years ago some earthwork was conducted including the cutting in of a driveway and the construction of commercial building pads. He stated that, to the best of his knowledge, no environmental liens have been recorded for the Site.

## 3.2 Occupants (Multi-family or Major)

The Site is not occupied; therefore, no occupants were interviewed.

### 3.3 Past Owners, Operators, and/or Occupants

No information regarding past owners, operators, and/or occupants was received by WKA during completion of this report.

#### 3.4 State and/or Local Government Officials

WKA contacted the Solano County Environmental Health Services (SCEHS), regarding any regulatory files available for the surrounding facilities. WKA visited the SCEHS office to review electronic files available for the facilities within the vicinity of the Site. Information reviewed on the SCEMD NextRequest website is provided in Section 4.3.

The State Water Resources Control Board (SWRCB) publishes their records on their GeoTracker website. When records are unavailable on GeoTracker, WKA makes direct contact to request unpublished documents from the SWRCB. WKA reviewed information for facilities within the vicinity of the Site on the GeoTracker website and a summary is provided in Section 4.3.



The Department of Toxic Substances Control (DTSC) publishes their records on their EnviroStor website. When records are unavailable on EnviroStor, WKA makes direct contact to request unpublished documents from the DTSC. WKA reviewed information for facilities within the vicinity of the Site on the DTSC EnviroStor website and a summary is provided in Section 4.3.

## 3.5 Abandoned Properties

As referenced in 40 CFR Part 312, in the case of inquiries conducted at "abandoned properties," as defined in §312.23(d), "where there is evidence of potential unauthorized uses of the Site or evidence of uncontrolled access to the Site, the environmental professional's inquiry must include interviewing one or more (as necessary) owners or occupants of neighboring or nearby properties from which it appears possible to have observed uses of, or releases at, such abandoned properties…" No evidence of potential unauthorized uses, or evidence of uncontrolled access to the Site was observed. The Site is not considered an abandoned property and therefore, WKA did not interview owners or occupants of neighboring properties.



## 4.0 RECORDS REVIEW

The purpose of the records review is to obtain and review information concerning the current and historical use of the Site and adjoining properties that would help identify the presence of RECs in connection with the Site. The records review included review and discussion of the following, as available:

- Physical Setting Source(s);
- Historical Use Information; and,
- Environmental Record Sources.

## 4.1 Physical Setting Source(s)

The Site is depicted on the 1980 United States Geological Survey (USGS) 7.5 Minute topographic map of the *Cordelia, California Quadrangle* as undeveloped land. The Site is located within Section 1, Township 4 North, Range 3 West, Mount Diablo Base and Meridian, at an elevation of approximately +20 feet relative to mean sea level (msl).

## 4.1.1 Regional and Local Geology

The Site is located in the Great Valley geomorphic province of California, a 500-mile, northwest-trending structural trough, generally constrained to the west by the Coast Ranges and to the east by the foothills of the Sierra Nevada Range (Norris and Webb, 1990). The Great Valley consists of two valleys lying end-to-end, with the Sacramento Valley to the north and the San Joaquin Valley to the south.

The Sacramento and San Joaquin Valleys have been filled to their present elevations with thick sequences of sediment derived from both marine and terrestrial sources. The sedimentary deposits range in thickness from relatively thin deposits along the eastern valley edge to more than 25,000 feet in the south-central portion of the Great Valley (Norris and Webb, 1990). The sedimentary geologic formations of the Great Valley province vary in age from Jurassic to Quaternary, with the older deposits being primarily marine in origin. Younger sediments are continentally derived and were typically deposited in lacustrine, fluvial, and alluvial environments with their primary source being the Sierra Nevada Range.

The 1982 USGS Geologic Map of the Santa Rosa Quadrangle, California, shows the Site to be underlain by the Alluvium consisting alluvial fan, stream terrace, basin, and channel deposits. Alluvial deposits in the Sacramento Valley typically occur in areas where topography is gently



rolling with little or no original alluvial surfaces preserved and can occur as moderately to deeply dissected.

#### 4.1.2 Radon Gas

Radon is a naturally occurring gas that is formed from the radioactive breakdown of radium in soil, rock, and water. Radon can move up through the ground and into living spaces through pathways and penetrations in a structure's foundation. Radon's potential presence in indoor air can only be assessed within existing buildings, as there are no currently available real time methods to assess Radon's presence over undeveloped properties.

The United States Environmental Protection Agency (EPA) has developed the EPA Map of Radon Zones to assist organizations in implementing radon-resistant building codes. The map assigns each county in the United States to one of three zones based on radon potential. The EPA uses a continuous exposure level of 4.0 picoCuries per liter (pCi/L) as an action level at which additional action is recommended.

The EPA Radon Zones are defined as:

- Zone 1 (Highest Potential) Average indoor radon screening level greater than 4 pCi/L.
- Zone 2 (Moderate Potential) Average indoor radon screening level between 2 and 4 pCi/L.
- Zone 3 (Lowest Potential) Average indoor radon screening less than 2 pCi/L.

According to information provided by Environmental Data Resources in the Radius Map Report, the Site is located in Zone 3 (EDR, 2021a).

#### 4.1.3 Soil Survey

The United States Department of Agriculture (USDA), Natural Resources Conservation Service (NRCS) has created a web-based service for accessing soil information. According to the NRCS Web Soil Survey (WSS) the majority of the near-surface soils on the Site consist of Clear Lake clay, 0 to 2 percent slopes, MLRA 17; and, Yolo loam, clay substratum (USDA, 2021). A copy of the Custom Soil Resource Report for the Site is provided in Appendix C.

### 4.1.4 Regional and Local Groundwater

The Site is located within the California Department of Water Resources (DWR) defined Suisun-Fairfield Valley Groundwater Basin of the San Francisco Bay Hydrologic Region.



WKA searched data on the DWR website and found no DWR monitored groundwater wells within one-half mile of the Site (DWR, 2021).

WKA also searched the State Water Resources Control Board's (SWRCB) GeoTracker website for quarterly groundwater monitoring reports completed for facilities in the immediate vicinity of the Site. No facilities are located within one-half mile of the Site (SWRCB, 2021).

#### 4.2 Historical Use Information

WKA reviewed historical information to develop a history of the previous uses of the Site and surrounding area, in order to evaluate the Site and adjoining properties for evidence of RECs. Standard historical sources reviewed during the preparation of this report included the following, as available:

- Sanborn<sup>®</sup> Maps;
- Topographic Maps;
- Oil and Gas Well Maps;
- Aerial Photographs;
- Ownership Records;
- Building Department Records;
- Local Street Directories:
- Zoning and Land Use Records;
- Other Historical Sources; and,
- Prior Assessments.

Discussion of these historical sources is provided in the following sections.

## 4.2.1 Sanborn® Maps

Sanborn® Maps are obtained through Environmental Data Resources, Inc. (EDR®). EDR® is a national commercial provider of environmental database information. Sanborn® Maps are detailed drawings of site development, and were typically used by fire insurance companies to determine site fire insurability. According to EDR®, Sanborn® Map coverage of the Site is not available (EDR®, 2021b). The EDR® Sanborn® Map is provided in Appendix C.

## 4.2.2 Topographic Maps

Historical USGS topographic maps with coverage of the Site and outlying land areas were reviewed. Topographic maps with coverage of the Site dated 1896, 1898, 1901, 1902, 1940, 1942,

1947, 1950/1951, 1968, 1980, and 2012 were available for review (EDR $^{\otimes}$ , 2021c). Copies of the topographic maps compiled by EDR $^{\otimes}$  with coverage of the Site are included in Appendix C. Table 1 notes the changes in the vicinity of the Site.

Table 1			
Year	Scale	Observations	
1896	1:62,500	Site: Vacant land. North: Vacant land. East: Vacant land. South: Vacant land. West: Vacant land followed by a road in the location of Green Valley Road.	
1898	1:62,500	No significant changes noted for the Site or the vicinity.	
1901	1:62,500	No significant changes noted for the Site or the vicinity.	
1902	1:125,000	No significant changes noted for the Site or the vicinity.	
1940	1:62,500	Site: No significant changes noted. North: No significant changes noted. East: No significant changes noted. South: A trail road and structure are depicted. West: No significant changes noted.	
1942	1:62,500	Site: No significant changes noted. North: No significant changes noted. East: No significant changes noted. South: A second structure is depicted. West: No significant changes noted.	
1947	1:50,000	No significant changes noted for the Site or the vicinity.	
1950/ 1951	1:24,000	Site: No significant changes noted. North: No significant changes noted. East: No significant changes noted. South: No significant changes noted. West: A structure is depicted adjacent to the northwest of the Site.	
1968	1: 24,000	No significant changes noted for the Site or the vicinity.	
1980	1:24,000	No significant changes noted for the Site or the vicinity.	
2012	1:24,000	Site: No significant changes noted. North: The existing residential subdivision roads are visible. East: No significant changes noted. South: The previously noted trail road and structures are no longer depicted. Business Center Drive is depicted. West: The previously noted structure is no longer depicted.	

## 4.2.3 Oil and Gas Well Maps

Review of California Department of Conservation, Division of Oil, Gas, and Geothermal Resources (DOGGR) website showed that the Site is not located in a designated natural gas field. No DOGGR wells are located on or within at least one mile of the Site (DOGGR, 2021).

## 4.2.4 Aerial Photographs

Historical aerial photographs of the Site and general vicinity were compiled by EDR®. Photographs covering the years 1937, 1947, 1952, 1968, 1974, 1982, 1993, 2006, 2009, 2012, and 2016 were available for review (EDR®, 2021d). Copies of the aerial photographs compiled by EDR® with coverage of the Site are included in Appendix C. Table 2 notes the changes on the property and in the vicinity.

	Table 2		
Year	Scale	Observations	
August 1937	1" = 500'	Site: Grass-covered land. North: Grass-covered land. East: Grass-covered land. South: Grass-covered land followed by a trail road and rural residence. West: A road followed by an orchard.	
March 1947	1" = 500'	Site: No significant changes noted. North: No significant changes noted. East: No significant changes noted. South: No significant changes noted. West: No significant changes noted.	
August 1952	1" = 500'	Site: No significant changes noted. North: No significant changes noted. East: No significant changes noted. South: No significant changes noted. West: A rural residence is visible.	
April 1968	1" = 500'	No significant changes noted for the Site or the vicinity, except that the orchard to the west is no longer visible.	
January 1974	1" = 500'	No significant changes noted for the Site or the vicinity.	
July 1982	1" = 500'	No significant changes noted for the Site or the vicinity.	



	Table 2		
Year	Scale	Observations	
June 1993	1" = 500'	Site: Fallow land. North: Fallow land followed by a road. East: Fallow land. South: The previously noted structures are no longer visible. West: The previously noted rural residence is no longer visible. Green Valley Road has been expanded.	
2006	1" = 500'	Site: Vacant land. North: The existing residential subdivision is visible. East: The existing parking lot and the existing eastern-most office building is visible. South: Business Center Drive followed by vacant land is visible. West: No significant changes noted.	
2009	1" = 500'	Site: No significant changes noted. North: No significant changes noted. East: The second office building is visible. South: No significant changes noted. West: No significant changes noted.	
2012	1" = 500'	No significant changes noted for the Site or the vicinity.	
2016	1" = 500'	No significant changes noted for the Site or the vicinity.	

## 4.2.5 Ownership Records

Ownership information was obtained through ParcelQuest<sup>®</sup>, an on-line distributor of "Assessor-Direct property information throughout the State of California." The ownership entity for the Site was listed as "Green Valley Land LLC" (ParcelQuest<sup>®</sup>, 2021).

## 4.2.6 Building Department Records

WKA contacted the City of Fairfield Building Department regarding any permits that have been issued for the Site. Our correspondence was not returned prior to the completion of this report.

4.2.7 Local Street Directories

Local street directories with coverage of the Site and adjoining properties were obtained from EDR® (EDR®, 2021e). These documents contain business listings based on street number identifiers. The Site address of 4840 Business Center Drive was not listed in the city directories reviewed. A copy of the EDR® City Directory (EDR®, 2021e) is provided in Appendix C.



## 4.2.8 Zoning and Land Use Records

The Site use is listed as vacant (ParcelQuest, 2021).

The Site is located within a 500-year regulatory floodplain, as designated by the Federal Emergency Management Agency (FEMA). The floodplain map is provided in Appendix C.

WKA reviewed data provided on the National Pipeline Mapping System website and located two pipelines located within one-half miles of the Site. Two PG&E pipelines are located 0.2 miles northwest and 0.3 miles southwest, respectively, of the Site. The pipelines reportedly are used for the transmission of natural gas (NPMS, 2021).

#### 4.2.9 Other Historical Sources

Review of additional historical sources was not warranted in order for the Environmental Professional to make a determination as to evidence of potential RECs on the Site.

#### 4.2.10 Prior Assessments

No previous assessments were provided to WKA prior to the completion of this report.

#### 4.3 Environmental Record Sources

### 4.3.1 Regulatory Agency Databases

EDR® was contacted to provide a summary of facilities listed on regulatory agency databases (EDR®, 2021a). Table 3 summarizes the researched ASTM required *Standard Environmental Record Sources*, as well as several *Additional Environmental Record Sources*, as defined in Sections 8.2.1 and 8.2.2 of the ASTM Standard. For additional reference, the EDR® Radius Map Report with GeoCheck is included in Appendix D.



Table 3			
	EDR Listed Database	ASTM E 1527-13 Search Distance	No. of Facilities Listed (within Search Radius)
Federal			
Federal NPL Site List	NPL	1-mile	0
Federal Delisted NPL Site List	Delisted NPL	½-mile	0
Federal CERCLIS List	CERCLIS	½-mile	0
Federal CERCLIS NFRAP Site List	CERCLIS NFRAP	½-mile	0
Federal RCRA CORRACTS Facilities List	CORRACTS	1-mile	0
Federal RCRA Generators List:			
Small Quantity and Large Quantity Generators	RCRA SQG	Site & adjoining	0
Small Quartity and Large Quartity Generators	RCRA LQG	Site & adjoining	0
Landfills and Solid Waste Management Units	RCRA TSDF	½-mile	0
Federal Institutional Control / Engineering	US ENG Controls	Sito only	0
Control Registries	US INST Controls	Site only	0
Federal ERNS List	ERNS	Site only	0
State			
State-equivalent NPL (Hist. Cal-Sites)	Hist. Cal-Sites	1-mile	1
State-equivalent CERCLIS	RESPONSE	½-mile	1
04-4-1	SWF/LF (SWIS)	17!!-	0
State Landfill and/or Solid Waste Disposal Site	WMUDS/SWAT	½-mile	0
State Leaking Underground Storage Tanks	LUST- Reg 5 Geotracker	½-mile	7
Tribal Leaking Underground Storage Tanks	Indian LUST	½-mile	0
State Registered Underground Storage Tanks	UST	Site & adjoining	0
Tribal Registered Underground Storage Tanks	Indian UST	Site & adjoining	0
State Registered Aboveground Storage Tanks	AST	Site & adjoining	0
State Institutional Control Registries	DEED	Site only	0
State Voluntary Cleanup Sites	VCP	½-mile	0
State Brownfield Sites	US Brownfields	½-mile	0
California Environmental Reporting System Hazardous Waste	CERS Haz Waste	1/ <sub>4</sub> -mile	3
Additional Environmental Record Sources			
Hazardous Waste & Substances Sites List	CORTESE	½-mile	0
DTSC EnviroStor (includes Cal-Sites)	EnviroStor	1-mile	2
SLIC	SLIC - Reg 5	½-mile	1
Cleaner Facilities	Drycleaners	1⁄₄-mile	0
HAZNET	HAZNET	½-mile	13



Review of the EDR® report indicates the Site is not listed on any of the EDR® databases. Regulatory information reviewed concerning the adjoining properties, and the nearest facility in each cardinal direction identified within its respective ASTM search distance is detailed below.

The EDR Radius Report identified 13 Department of Toxic Substances Control (DTSC) Haznet listings within 0.25 miles of the Site. The DTSC Haznet database is a list of all facilities that have submitted manifests for the disposal of hazardous waste at a landfill. Three listings were identified on the California Environmental Protection Agency's California Environmental Reporting System Hazardous Waste System (CERS Haz Waste). The CERS Haz Waste database lists all facilities categorized as Hazardous Chemical Management, Hazardous Waste On-site Treatment, Household Hazardous Waste Collection, Hazardous Waste Generator, and RCRA Large Quantity Hazardous Waste Generator Program. A listing on these databases is not considered to be indicative of a release of a hazardous material or petroleum product at a property.

The Ohara Property was located at 3732 Green Valley Road in Fairfield. The property was listed on the State Water Resources Control Board's Underground Storage Tank Database. According to the EDR report, two 550-gallon underground storage tanks were installed at the property. The address 3732 Green Valley Road no longer exists. WKA spoke with a representative with Solano County to request information for the property. The Solano County representative stated that she was unable to locate the address in their system and that no additional information regarding the underground storage tanks was available. The Site has not been developed; therefore, the address is not related to the Site. Historically, a rural residence was located adjacent to the northwest; however, WKA was unable to locate an address for the property. No information is available that would indicate a release of petroleum product has been reported for the property. Based on the information reviewed, this property has not impacted the Site.

The Green Valley & Hennessey Creek property, Green Valley Road @ Neitzel Road, was reportedly located 0.07 miles south of the Site. The property is listed on the State Water Resources Control Board's Spills, Leaks, Investigation, and Cleanup database. WKA reviewed information for the property on GeoTracker, which indicates that the cleanup status is "informational item as of January 1, 1996." No information regarding the property was located by Solano County Environmental Health Services or the San Francisco Bay Regional Water Quality Control Board. WKA was unable to locate any additional information for the property and did not identify any impacts to the Site.

The Customer Company property, 3683 Green Valley Road, was located 0.08 miles southwest of the Site across Green Valley Road. According to information provided on the State Water Resources Control Board's GeoTracker website, the property was awarded a "completed – case."

closed" status on September 10, 1998. Based on the information reviewed, this property has not impacted the Site.

## 4.3.2 Preliminary Screen for Vapor Encroachment Conditions

WKA conducted a preliminary screening for VEC beneath the Site using the Tier 1 vapor encroachment screening evaluation<sup>1</sup>. The Tier I screening included performing a *Search Distance Test* to identify if there are any known or suspect contaminated properties surrounding or upgradient of the Site within specific search radii, and a *Chemicals of Concern (COC) Test* (for those known or suspect contaminated properties identified within the *Search Distance Test*) to evaluate whether or not COC are likely to be present. The Vapor Encroachment Screening Matrix is included in Appendix E.

Based on the completion of the VEC-screening matrix, a VEC can be ruled out because a VEC does not or is not likely to exist.

#### 4.3.3 Environmental Lien Search

According to a March 13, 2021, Environmental Lien Search Report prepared by Security First Title Resource, no environmental liens or activity or use limitations (AULs) were recorded for the Site (SFTR 2021). A copy of the Environmental Lien Search Report is included in Appendix C.

<sup>&</sup>lt;sup>1</sup> The Preliminary Screen for Vapor Encroachment Conditions was based on the guidelines presented in the ASTM *E 2600-15 Standard Guide for Vapor Encroachment Screening on Property Involved in Real Estate Transactions*.



## 5.0 CONCLUSIONS AND RECOMMENDATIONS

## 5.1 Data Gaps

The time intervals between the Standard Historical Sources (i.e., topographic maps, aerial photographs, other historical sources) exceeded the ASTM minimum five-year period. However, the use of the Site appears unchanged within the time gaps, and therefore, research of the Site use during the time gaps is not required by the ASTM Standard (Refer to *Section* 8.3.2.1 – *Intervals* of the ASTM E 1527-13 standard).

It is the opinion of WKA that no significant data gaps were identified during the preparation of this report that affects the ability of the Environmental Professional to identify RECs on the Site.

#### 5.2 Conclusions

- The historical land use research dating back to the late 1800s revealed that the Site has been vacant, grass-covered since at least 1896. Around 2011, some earthwork activities were conducted at the Site including initial grading to construct a previously proposed driveway and the construction of commercial building pads.
- According to an environmental lien search, no environmental liens are associated with the Site.
- Given the documentation reviewed concerning the agency listings for neighboring facilities, none of the facilities reviewed is likely to have a negative impact on the Site.
- Based on the completion of the vapor encroachment condition (VEC) screening matrix,
   WKA concludes a VEC can be ruled out because a VEC does not or is not likely to exist.

We have performed a Phase I ESA in conformance with the scope and limitations of ASTM Practice E 1527-13 for the Business Center Apartments Property. Any exceptions to, or deletions from, this practice are described in Section 5.4 of this report. This assessment has revealed no evidence of RECs in connection with the Site.

#### 5.3 Recommendations

Based on the conclusions presented and the documentation contained herein, no further assessment is warranted at this time.



## 5.4 Exceptions and/or Deletions

No exceptions or deletions from the ASTM E 1527-13 standard were made during the performance of this ESA.

#### 5.5 Additional Services

Non-scope considerations, such as assessment for naturally occurring asbestos (NOA), wetlands evaluation, indoor air quality, laboratory testing of the soils and groundwater beneath the Site for environmental contaminants (such as agricultural-related pesticides, termiticides, polychlorinated biphenyls [PCBs], or arsenic and lead), and assessments for asbestos containing materials and lead-based paint were not included or requested as part of this ESA. Additionally, this ESA included conducting a Tier 1 vapor encroachment screening in accordance with the ASTM *E 2600-15 Vapor Encroachment Screening on Property Involved in Real Estate Transactions*.



## 6.0 LIMITATIONS

The statements and conclusions in this report are based upon the scope of work described above and on observations made only on the date of the field reconnaissance, March 4, 2021. Work was performed using a degree of skill consistent with that of competent environmental consulting firms performing similar work in the area. Information regarding the Site that is *publicly available* and *practically reviewable*, as described in the ASTM standard, was obtained. The conclusions in this report should be reevaluated if site conditions change or new information becomes available. No recommendation is made as to the suitability of the Site for any purpose. The results of this assessment do not preclude the possibility that materials currently or in the future defined as hazardous are present on the Site, nor do the results of this work guarantee the potability of groundwater beneath the Site. This report is applicable only to the investigated Site and should not be used for any other property. No warranty is expressed or implied.

This report is viable for one year from the publication date of the report provided the following components are updated within 180 days of the date of purchase or (for transactions not involving an acquisition) the date of the intended transaction:

- Interviews with current owners/occupants and/or in order to identify changes in Site conditions or uses since the publication date of this report
- Searches for recorded environmental cleanup liens
- Visual inspection of the Site and of adjoining properties with emphasis on changes in conditions or uses since the publication date of this report
- A current review of federal, state, tribal and county databases
- The declaration by the environmental professional responsible for the assessment.

Environmental Site Assessments completed more than one year prior to the date of purchase must be reviewed and updated in order for the Environmental Site Assessment to be considered valid per Section 4.6 (Continued Viability of Environmental Site Assessment), and Sections 4.7 and 8.4 (Prior Assessment Usage) of the ASTM E 1527-13 Standard.

NMM:DBN:mr

H:/dept3/13081.01 - Phase I ESA Business Center Apartments Property



## 7.0 REFERENCES

- ASTM International. 2013. American Society for Testing and Materials, ASTM Standard E 1527-13, Standard Practice for Environmental Site Assessments: Phase I Environmental Site Assessment Process, 100 Barr Harbor Drive, P.O. Box C700, West Conshohocken, Pennsylvania (November 2013).
- ASTM International. 2015. American Society for Testing and Materials, ASTM Standard E 2600-15, Standard Guide for Vapor Encroachment Screening on Property Involved in Real Estate Transactions, 100 Barr Harbor Drive, P.O. Box C700, West Conshohocken, Pennsylvania (December 2015).
- Department of Water Resources (DWR), Water Data Library, <a href="http://www.water.ca.gov/waterdatalibrary/">http://www.water.ca.gov/waterdatalibrary/</a> (March 2021).
- Department of Toxic Substances Control (DTSC), EnviroStor, <a href="https://www.envirostor.dtsc.ca.gov/public/">https://www.envirostor.dtsc.ca.gov/public/</a> (March 2021).
- Environmental Data Resources, Inc. (EDR®):
  - -2021a. The EDR Radius Map Report with GeoCheck, Business Center Apartments Property, Business Center Drive, Fairfield, California, Inquiry Number 6382902.2s, Shelton, Connecticut, (February 25, 2021).
  - -2021b. Certified Sanborn Map Report, Business Center Apartments Property, Business Center Drive, Fairfield, California, Inquiry Number 638290263829026382902.3, Shelton, Connecticut, (February 25, 2021).
  - -2021c. The EDR Historical Topographic Map Report, Business Center Apartments Property, Business Center Drive, Fairfield, California, Inquiry Number 6382902.4, Shelton, Connecticut, (February 25, 2021).
  - -2021d. The EDR Aerial Photo Decade Package Report Business Center Apartments Property, Business Center Drive, Fairfield, California, Inquiry Number 6382902.5, Shelton, Connecticut, (March 2, 2021).
  - -2021e. The EDR City Directory Abstract Business Center Apartments Property, Business Center Drive, Fairfield, California, Inquiry Number 6382902.6, Shelton, Connecticut, (March 1, 2021).
- National Pipeline Mapping System, 2021, (NPMS), https://www.npms.phmsa.dot.gov/ (March 2021)
- Norris, R. M., Webb, R. W., 1990, *Geology of California* Second Edition, John Wiley and Sons, Inc. New York.

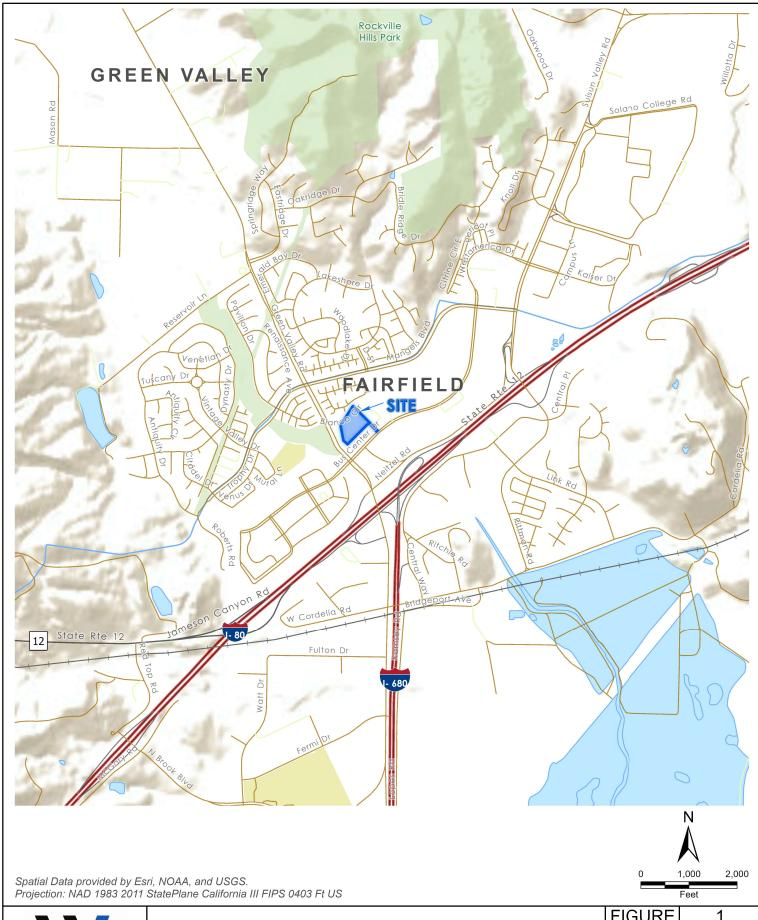


- ParcelQuest, 2021, Detail Report Property Address: 4840 Business Center Drive, Fairfield, CA, Retrieved [March 2021] from the World Wide Web: <a href="http://www.parcelquest.com/">http://www.parcelquest.com/</a>>.
- Security First Title Resource (SFTR) 2021. *Environmental Lien Search Report*, Business Center Apartment Property (March 13, 2021).
- State Water Resources Control Board (SWRCB), GeoTracker, <a href="http://geotracker.waterboards.ca.gov/">http://geotracker.waterboards.ca.gov/</a> (March 2021).
- State of California, Department of Conservation, Division of Oil, Gas, and Geothermal Resources (DOGGR), *DOGGR On-line Mapping System (DOMS), District 6, Northern California* <a href="http://maps.conservation.ca.gov/doms/index.html">http://maps.conservation.ca.gov/doms/index.html</a> (March 2021).
- United States Department of Agriculture, Natural Resources Conservation Service, *Web Soil Survey*, <a href="http://soils.usda.gov/technical/classification/osd/index.html">http://soils.usda.gov/technical/classification/osd/index.html</a> (March 2021).
- Wagner, D.L., et al, State of California Department of Mines and Geology, 1982, *Geologic Map of the Santa Rosa Quadrangle, California* [map]. 1:250,000, Regional Geologic Map Series, Map No. 2A (Geology). Capitol Heights, MD: William Heintz Map Corporation.



## **FIGURES**



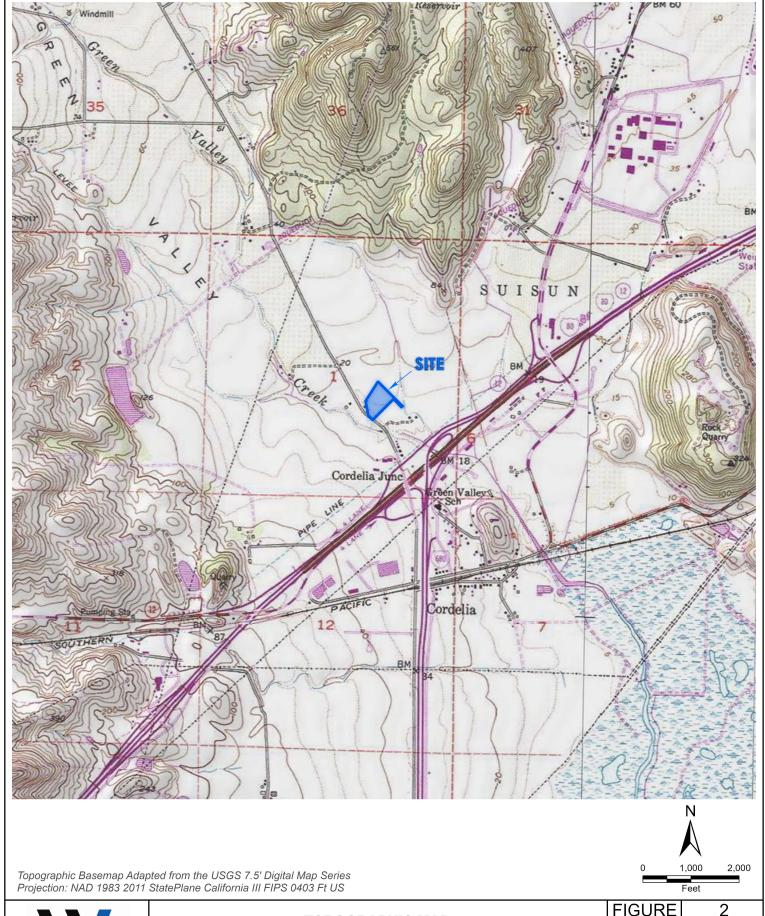




## **VICINITY MAP**

BUSINESS CENTER APARTMENTS PROPERTY Fairfield, California

FIGURE	1
DRAWN BY	RWO
CHECKED BY	NMM
PROJECT MGR	KMB
DATE	03/2021
WKA NO.	13081.01

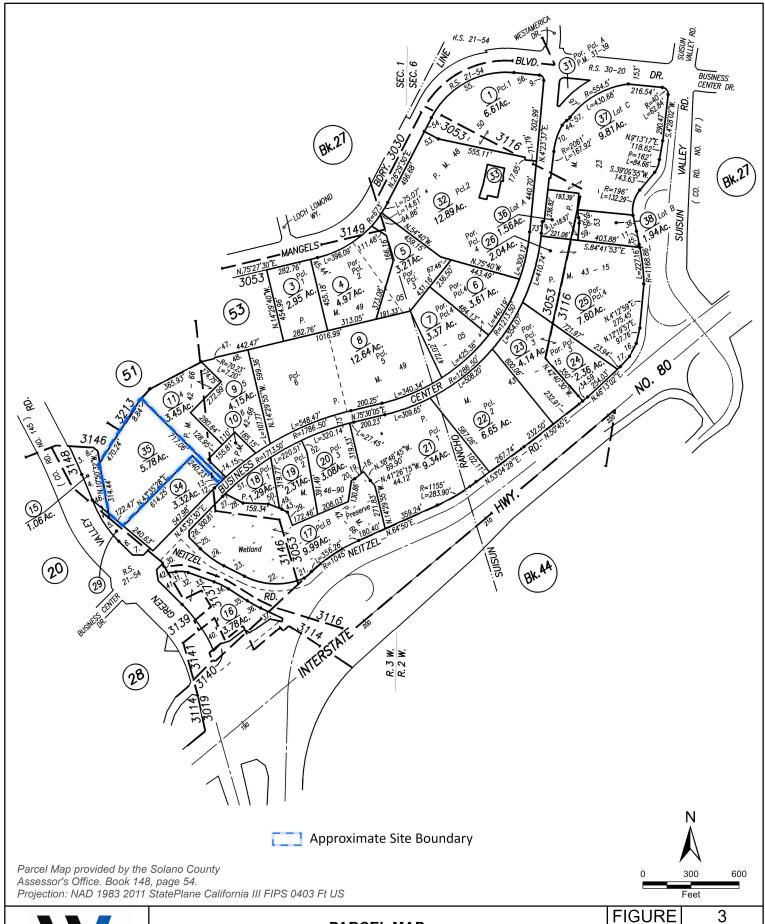




## **TOPOGRAPHIC MAP**

BUSINESS CENTER APARTMENTS PROPERTY
Fairfield, California

FIGURE	2
DRAWN BY	RWO
CHECKED BY	NMM
PROJECT MGR	KMB
DATE	03/2021
WKA NO.	13081.01





## **PARCEL MAP**

BUSINESS CENTER APARTMENTS PROPERTY
Fairfield, California

FIGURE	3	
DRAWN BY	RWO	
CHECKED BY	NMM	
PROJECT MGR	KMB	
DATE	03/2021	
WKA NO.	13081.01	



Aerial imagery provided by Esri. Projection: NAD 1983 2011 StatePlane California III FIPS 0403 Ft US



## **AERIAL SITE MAP**

BUSINESS CENTER APARTMENTS PROPERTY
Fairfield, California

FIGURE	4
DRAWN BY	RWO
CHECKED BY	NMM
PROJECT MGR	KMB
DATE	03/2021
WKA NO.	13081.01

Feet

200



Looking north-northwest at the general view of the Site.



Looking at a stormwater manhole on the northwestern portion of the Site.



Looking south at one of the building pads located on the Site.



Looking north-northeast at a cut-in driveway between building pads on the central portion of the Site.



### **COLOR PHOTOGRAPHS**

BUSINESS CENTER APARTMENTS PROPERTY
Fairfield, California

FIGURE	5	
DRAWN BY	NMM	
CHECKED BY	DBN	
PROJECT MGR	DBN	
DATE	3/21	
WKA NO. 13081.01		

# **APPENDIX A**RESUMES





## NANCY M. MALARET PROJECT ENVIRONMENTAL SCIENTIST

Ms. Malaret has been employed in the environmental field since 2003. She graduated from University of California, Davis with a degree in Hydrologic Science.

Ms. Malaret worked for the Florida Department of Health for four years. She assisted with the coordination of sampling potable water wells throughout the state of Florida. Ms. Malaret used GIS mapping techniques to identify private potable wells located near commercial and industrial facilities that may have contaminated the groundwater. She coordinated the sampling of the wells and the analysis of water samples collected. She worked with the Florida Department of Environmental Protection to place filters on the private wells with contaminated water. Ms. Malaret also worked with the Health Assessment Team at the Florida Department of Health. She conducted human health risk assessments based on groundwater and soil data collected during contamination assessments of industrial facilities. Ms. Malaret used the Agency for Toxic Substances and Disease Registry's Public Health Assessment Guidelines to evaluate resident's risk of illness from exposure to contaminated groundwater and surface soils. Ms. Malaret used Risk Assistant software to determine dose estimates and compared the results with toxicological studies. Ms. Malaret's human health risk assessments focused on sites with Volatile Organic Compounds, Semi-volatile Organic Compounds, and metals contamination.

Ms. Malaret has six years of experience in due diligence. Her Phase I Environmental Site Assessment experience includes wooded, rural, and urban properties. Her investigations have involved multiple parcel sites with extensive history, large-scale residential subdivisions, office buildings, gasoline stations, dry cleaners, and heavy equipment manufacturing and repair facilities. Ms. Malaret has conducted multiple corridor assessments along roadways being prepared for expansion or improvements. She also conducted a Hazardous, Toxic, and Radioactive Waste Assessment for the United States Army Corps of Engineers on a 20-mile stretch of the St. Johns River in Jacksonville, Florida. Ms. Malaret conducted soil and groundwater sampling associated with Phase II Environmental Site Assessments. Ms. Malaret coordinated long-term groundwater sampling events for sites with residual petroleum contamination.

Ms. Malaret has worked with communities impacted by contamination, local, state, and federal government agencies, banks and developers.

Moody Property, Vacaville, CA: Ms. Malaret managed the Phase I Environmental Site Assessment of a 38.5-acre property of undeveloped land located in Vacaville to support the redevelopment of the property into a residential development.

Woodmere Property, Folsom, CA: Ms. Malaret managed the Phase I Environmental Site Assessment of a 2.5-acre property developed with an office building. Historical research of the property included evaluating former mining operations at the site.

## **HIGHER EDUCATION:**

University of California, Davis Bachelor of Science, Hydrologic Science (1999) Mercantile Property, Rancho Cordova, CA: Ms. Malaret managed the Phase I Environmental Site Assessment of a 4.1-acre property developed with a commercial building. Evaluation of regulatory facilities within the site vicinity included the former Aerojet Facility.



## DENNIS B. NAKAMOTO SENIOR HYDROGEOLOGIST

Mr. Nakamoto manages Wallace-Kuhl & Associates' Environmental Department. He has over 35 years of experience in completing chemical contaminant and groundwater studies. Mr. Nakamoto's experience began with underground mapping, open pit mining and milling operations at sites in California, Nevada and Idaho. Mr. Nakamoto monitored the third environmental boring in connection with investigating soil, soil vapor and groundwater contamination at the Aerojet General Corporation rocket facility in Rancho Cordova, California (Aerojet). Mr. Nakamoto, over an eight-year period at Aerojet, was responsible for interpreting geologic samples and geophysical data in support of designing over 1,000 wells, comprised of extraction, recharge and monitoring wells, including nested, multiple completion monitoring wells.

Mr. Nakamoto was responsible for environmental studies at railyards operated by the former Southern Pacific Transportation Company and the Union Pacific Railroad. Mr. Nakamoto's was the Environmental Oversight Authority (EOA) during construction of the Robert Matsui Federal Courthouse and the 7<sup>th</sup> Street Extension, both projects on land formerly designated as part of the Union Pacific Sacramento Locomotive Works Superfund site, Sacramento, California. The EOA had authority to act on behalf of the Department of Toxic Substances Control, Central Valley Regional Water Quality Control Board, Sacramento County Environmental Health Department and the City of Sacramento on chemical discoveries during construction.

Mr. Nakamoto's experience with groundwater exploration began in 1978 with a successful mapping and interpreting of hydrogeologic conditions that resulting in finding of viable groundwater resources in the Spanish Springs area north of Reno, Nevada. His more recent experience includes the hydrogeologic study at the Elk Grove Unified School District's Cosumnes River Elementary School. He has lead studies to verify that aquifer resources were sufficient to support proposed developments; to interpret hydrogeologic interactions between surface water bodies, chemicals arising from sources such as discharges to the environment and septic disposal facilities; and, impacts of land development on groundwater resources. He has completed hydrogeologic studies in support of permitting surface mining activities, designing new production wells, modeling proposed contaminant capture systems, and developing groundwater resources.

Mr. Nakamoto studies volatile and semi-volatile organic chemicals, polynuclear aromatic hydrocarbons, metals (including hexavalent chromium and arsenic), asbestos, pH, agricultural chemicals and petroleum hydrocarbons in soil, soil vapor or groundwater arising from activities at facilities ranging from railyards, military, dry cleaning, wood treating, agricultural, and manufacturing. He interprets geophysical data from electrical resistivity, spontaneous potential, background radiation, source radiation (when approved for use), ground penetrating radar, magnetic and gravity surveys, using downhole and surface arrays. His studies are completed under oversight by either the United States Environmental Protection Agency, Department of Toxic Substances Control, one of the nine Regional Water Quality Control Boards, County Agencies or one of the several local oversight program agencies. He has investigated facilities such as: surface impoundments, former and active landfills, grit blasting, solvent cleaning, asbestos application and removal, lead acid battery maintenance, smelting activities, and petroleum hydrocarbon fuel refining, storage and dispensing, and agriculture operations throughout California.

Mr. Nakamoto prepares Human Health Risk Assessments based on statistical evaluations of data to advocate for the most efficient strategy for mitigating chemical concentrations at a site. Mr. Nakamoto has successfully defended Human Health Risk Assessments, including Trespasser Scenarios to Department of Toxic Substances Control Office of Human and Ecological Risk Division (HERD) and Human Health Risk (HERO) staff and Local Oversight Agencies. He has completed studies and prepared Asbestos Dust Mitigation Plans at numerous sites impacted by Naturally Occurring Asbestos. He is responsible for Phase I Environmental Site Assessment Reports.



## DENNIS B. NAKAMOTO

### SENIOR HYDROGEOLOGIST

#### **SELECTED PROJECT EXPERIENCE:**

- Lead and Petroleum Hydrocarbon Fuels, Former Crystal Cream and Butter Facility, Risk to Residential land use, Sacramento, California
- Arsenic Trespasser Risk Scenario, Fox Hill Lane Estates, Risk to Residential land use, Newcastle, California
- Hydrogeologic Study, Cosumnes River Elementary School, Surface Water to Groundwater impacts, Rancho Murrieta, California
- Dieldrin, Chlordane and Lead, Risk-Based Cleanup Determination, Sacred Heart Elementary School, Sacramento, California
- Environmental Oversight Authority, 7<sup>th</sup> Street Extension and Federal Courthouse, Development following Certified RAP, Sacramento, CA

#### **Preliminary Endangerment Assessments**

- Eureka School, Granite Bay
- Thermalito Union School District, Oroville
- Shubin Property, Vacaville
- Pan Pacific Property, Woodland

#### Railroad Transportation Facilities

- Oroville Railyard
- Stockton Railyard
- Sacramento Locomotive Works

- Imlay Locomotive Refueling Yard
- Portola Railyard
- Curtis Park Railyard

#### **HIGHER EDUCATION:**

University of California, Davis, California B.S. Geology (1977)

## PROFESSIONAL REGISTRATIONS:

## California

Professional Geologist No. 3863 Certified Engineering Geologist No.1353

Certified Hydrogeologist No. 260

Oregon

Professional Geologist and an Engineering

Geologist No. E 1535

**Wyoming** 

Professional Geologist No. PG 2157

Louisiana

Professional Geoscientist No. To be assigned.

## **APPENDIX B**

ASTM E 1527-13 User Questionnaire and Helpful Documents Checklist



# HELPFUL DOCUMENTS BUSINESS CENTER APARTMENTS PROPERTY

Are you aware of any of the below-listed reports, as they relate specifically to the property?
Yes No (if yes, please check all that apply):
<ul> <li>□ Environmental Site Assessment reports (Phase I ESA, Asbestos sampling reports, etc.</li> <li>□ Environmental Compliance Audit reports</li> <li>□ Geotechnical Reports</li> </ul>
<ul> <li>Environmental permits (for example, solid waste disposal permits, hazardous waste disposal permits, wastewater permits, NPDES permits, underground injection permits)</li> <li>Registrations for underground or above ground storage tanks</li> </ul>
<ul> <li>□ Registrations for underground injection systems</li> <li>□ Material Safety Data Sheets</li> <li>□ Community Right-to-Know plan</li> </ul>
<ul> <li>Safety Plan</li> <li>Reports regarding Hydrogeologic conditions on the property or surrounding area</li> <li>Notices or other correspondence from any government agency relating to past or curre violations of environmental laws with respect to the property or relating to environmental liens encumbering the property</li> </ul>
<ul> <li>Hazardous waste generator notices, or reports</li> <li>Environmental Impact Reports (draft and/or final)</li> <li>Risk assessments</li> <li>Recorded AULs</li> </ul>
f any of the above listed documents are available, will copies be provided to WKA for review?
Yes No
Completed by
Date:
Title: <u>Development Manager</u>
Signature:



#### E 1527-13 USER QUESTIONNAIRE BUSINESS CENTER APARTMENTS PROPERTY

In order to qualify for one of the *Landowner Liability Protections (LLPs)* offered by the Small Business Liability Relief and Brownfields Revitalization Act of 2001 (the "*Brownfields Amendments*"), the *user*<sup>2</sup> must provide the following information (if available) to the *environmental professional*. Failure to provide this information could result in a determination that "*all appropriate inquiry*" is not complete.

**(1.)** Have you performed a search for environmental cleanup liens and AULs, as described under *User Obligations* in the attached proposal, for the *property?* 

No. Need WKA to perform

(2.) Are you aware of any environmental cleanup liens against the *property* that are filed or recorded under federal, tribal, state or local law?

NO

(3.) Are you aware of any AULs, such as *engineering controls*, land use restrictions or *institutional controls* that are in place at the site and/or have been filed or recorded in a registry under federal, tribal, state or local law?

NO

**(4.)** As the *user* of the report, do you have any specialized knowledge or experience related to the *property* or nearby properties? For example, are you involved in the same line of business as the current or former occupants of the property or an adjoining property so that you would have specialized knowledge of the chemicals and processes used by this type of business?

No. property is unused, in only offices to east

**(5.)** Does the purchase price being paid for this *property* reasonably reflect the fair market value of the *property*? If you conclude that there is a difference, have you considered whether the lower purchase price is because contamination is known or believed to be present on the *property*?

yes, price is fair

- **(6.)** Are you aware of commonly known or reasonably ascertainable information about the *property* that would help the environmental professional to identify conditions indicative of releases or threatened releases? For example, as user,
  - (a.) Do you know the past uses of the property?

If so, what were they?

cow pasture

(b.) What, if any, specific chemicals are present or once were present at the property?

NA

<sup>&</sup>lt;sup>2</sup> User, as defined in the ASTM Standard is "the party seeking to use Practice E 1527 to complete an environmental site assessment of the property. A user may include, without limitation, a potential purchaser of property, a potential tenant of property, an owner of property, a lender, or a property manager. The user has specific obligations for completing a successful application of this practice as outline in Section 6 [of the ASTM Standard]."



# E 1527-13 USER QUESTIONNAIRE (cont.) BUSINESS CENTER APARTMENTS PROPERTY

#### **Questions 6 continued:**

(c.) What, if any, spills or other chemical releases have taken place at the property?
N/A
(d.) What, if any, environmental cleanups have taken place at the property?
N/A. Don't know
(7.) As the <i>user</i> of this ESA, based on your knowledge and experience related to the <i>property</i> are there any obvious indicators that point to the presence or likely presence of contamination at the <i>property</i> ?
No
COMPLETION:
have completed this User Questionnaire to the best of my knowledge and provided all information to the environmental professional as of the following date:
Completed by: Nicolas Ruhl
Date:
Title: <u>Jeve lopment Manager</u>
Signature:
Phone Number:
Relationship to the Site (i.e., owner, lender, property manager):



# **APPENDIX C**Supporting Documents





**NRCS** 

Natural Resources Conservation Service A product of the National Cooperative Soil Survey, a joint effort of the United States Department of Agriculture and other Federal agencies, State agencies including the Agricultural Experiment Stations, and local participants

# Custom Soil Resource Report for Solano County, California



# **Preface**

Soil surveys contain information that affects land use planning in survey areas. They highlight soil limitations that affect various land uses and provide information about the properties of the soils in the survey areas. Soil surveys are designed for many different users, including farmers, ranchers, foresters, agronomists, urban planners, community officials, engineers, developers, builders, and home buyers. Also, conservationists, teachers, students, and specialists in recreation, waste disposal, and pollution control can use the surveys to help them understand, protect, or enhance the environment.

Various land use regulations of Federal, State, and local governments may impose special restrictions on land use or land treatment. Soil surveys identify soil properties that are used in making various land use or land treatment decisions. The information is intended to help the land users identify and reduce the effects of soil limitations on various land uses. The landowner or user is responsible for identifying and complying with existing laws and regulations.

Although soil survey information can be used for general farm, local, and wider area planning, onsite investigation is needed to supplement this information in some cases. Examples include soil quality assessments (http://www.nrcs.usda.gov/wps/portal/nrcs/main/soils/health/) and certain conservation and engineering applications. For more detailed information, contact your local USDA Service Center (https://offices.sc.egov.usda.gov/locator/app?agency=nrcs) or your NRCS State Soil Scientist (http://www.nrcs.usda.gov/wps/portal/nrcs/detail/soils/contactus/?cid=nrcs142p2 053951).

Great differences in soil properties can occur within short distances. Some soils are seasonally wet or subject to flooding. Some are too unstable to be used as a foundation for buildings or roads. Clayey or wet soils are poorly suited to use as septic tank absorption fields. A high water table makes a soil poorly suited to basements or underground installations.

The National Cooperative Soil Survey is a joint effort of the United States Department of Agriculture and other Federal agencies, State agencies including the Agricultural Experiment Stations, and local agencies. The Natural Resources Conservation Service (NRCS) has leadership for the Federal part of the National Cooperative Soil Survey.

Information about soils is updated periodically. Updated information is available through the NRCS Web Soil Survey, the site for official soil survey information.

The U.S. Department of Agriculture (USDA) prohibits discrimination in all its programs and activities on the basis of race, color, national origin, age, disability, and where applicable, sex, marital status, familial status, parental status, religion, sexual orientation, genetic information, political beliefs, reprisal, or because all or a part of an individual's income is derived from any public assistance program. (Not all prohibited bases apply to all programs.) Persons with disabilities who require

alternative means for communication of program information (Braille, large print, audiotape, etc.) should contact USDA's TARGET Center at (202) 720-2600 (voice and TDD). To file a complaint of discrimination, write to USDA, Director, Office of Civil Rights, 1400 Independence Avenue, S.W., Washington, D.C. 20250-9410 or call (800) 795-3272 (voice) or (202) 720-6382 (TDD). USDA is an equal opportunity provider and employer.

# **Contents**

Preface	2
How Soil Surveys Are Made	5
Soil Map	8
Soil Map	9
Legend	10
Map Unit Legend	11
Map Unit Descriptions	11
Solano County, California	13
CeA—Clear Lake clay, 0 to 2 percent slopes, MLRA 17	13
Yr—Yolo loam, clay substratum	14
References	16

# **How Soil Surveys Are Made**

Soil surveys are made to provide information about the soils and miscellaneous areas in a specific area. They include a description of the soils and miscellaneous areas and their location on the landscape and tables that show soil properties and limitations affecting various uses. Soil scientists observed the steepness, length, and shape of the slopes; the general pattern of drainage; the kinds of crops and native plants; and the kinds of bedrock. They observed and described many soil profiles. A soil profile is the sequence of natural layers, or horizons, in a soil. The profile extends from the surface down into the unconsolidated material in which the soil formed or from the surface down to bedrock. The unconsolidated material is devoid of roots and other living organisms and has not been changed by other biological activity.

Currently, soils are mapped according to the boundaries of major land resource areas (MLRAs). MLRAs are geographically associated land resource units that share common characteristics related to physiography, geology, climate, water resources, soils, biological resources, and land uses (USDA, 2006). Soil survey areas typically consist of parts of one or more MLRA.

The soils and miscellaneous areas in a survey area occur in an orderly pattern that is related to the geology, landforms, relief, climate, and natural vegetation of the area. Each kind of soil and miscellaneous area is associated with a particular kind of landform or with a segment of the landform. By observing the soils and miscellaneous areas in the survey area and relating their position to specific segments of the landform, a soil scientist develops a concept, or model, of how they were formed. Thus, during mapping, this model enables the soil scientist to predict with a considerable degree of accuracy the kind of soil or miscellaneous area at a specific location on the landscape.

Commonly, individual soils on the landscape merge into one another as their characteristics gradually change. To construct an accurate soil map, however, soil scientists must determine the boundaries between the soils. They can observe only a limited number of soil profiles. Nevertheless, these observations, supplemented by an understanding of the soil-vegetation-landscape relationship, are sufficient to verify predictions of the kinds of soil in an area and to determine the boundaries.

Soil scientists recorded the characteristics of the soil profiles that they studied. They noted soil color, texture, size and shape of soil aggregates, kind and amount of rock fragments, distribution of plant roots, reaction, and other features that enable them to identify soils. After describing the soils in the survey area and determining their properties, the soil scientists assigned the soils to taxonomic classes (units). Taxonomic classes are concepts. Each taxonomic class has a set of soil characteristics with precisely defined limits. The classes are used as a basis for comparison to classify soils systematically. Soil taxonomy, the system of taxonomic classification used in the United States, is based mainly on the kind and character of soil properties and the arrangement of horizons within the profile. After the soil

#### Custom Soil Resource Report

scientists classified and named the soils in the survey area, they compared the individual soils with similar soils in the same taxonomic class in other areas so that they could confirm data and assemble additional data based on experience and research.

The objective of soil mapping is not to delineate pure map unit components; the objective is to separate the landscape into landforms or landform segments that have similar use and management requirements. Each map unit is defined by a unique combination of soil components and/or miscellaneous areas in predictable proportions. Some components may be highly contrasting to the other components of the map unit. The presence of minor components in a map unit in no way diminishes the usefulness or accuracy of the data. The delineation of such landforms and landform segments on the map provides sufficient information for the development of resource plans. If intensive use of small areas is planned, onsite investigation is needed to define and locate the soils and miscellaneous areas.

Soil scientists make many field observations in the process of producing a soil map. The frequency of observation is dependent upon several factors, including scale of mapping, intensity of mapping, design of map units, complexity of the landscape, and experience of the soil scientist. Observations are made to test and refine the soil-landscape model and predictions and to verify the classification of the soils at specific locations. Once the soil-landscape model is refined, a significantly smaller number of measurements of individual soil properties are made and recorded. These measurements may include field measurements, such as those for color, depth to bedrock, and texture, and laboratory measurements, such as those for content of sand, silt, clay, salt, and other components. Properties of each soil typically vary from one point to another across the landscape.

Observations for map unit components are aggregated to develop ranges of characteristics for the components. The aggregated values are presented. Direct measurements do not exist for every property presented for every map unit component. Values for some properties are estimated from combinations of other properties.

While a soil survey is in progress, samples of some of the soils in the area generally are collected for laboratory analyses and for engineering tests. Soil scientists interpret the data from these analyses and tests as well as the field-observed characteristics and the soil properties to determine the expected behavior of the soils under different uses. Interpretations for all of the soils are field tested through observation of the soils in different uses and under different levels of management. Some interpretations are modified to fit local conditions, and some new interpretations are developed to meet local needs. Data are assembled from other sources, such as research information, production records, and field experience of specialists. For example, data on crop yields under defined levels of management are assembled from farm records and from field or plot experiments on the same kinds of soil.

Predictions about soil behavior are based not only on soil properties but also on such variables as climate and biological activity. Soil conditions are predictable over long periods of time, but they are not predictable from year to year. For example, soil scientists can predict with a fairly high degree of accuracy that a given soil will have a high water table within certain depths in most years, but they cannot predict that a high water table will always be at a specific level in the soil on a specific date.

After soil scientists located and identified the significant natural bodies of soil in the survey area, they drew the boundaries of these bodies on aerial photographs and

## Custom Soil Resource Report

identified each as a specific map unit. Aerial photographs show trees, buildings, fields, roads, and rivers, all of which help in locating boundaries accurately.

# Soil Map

The soil map section includes the soil map for the defined area of interest, a list of soil map units on the map and extent of each map unit, and cartographic symbols displayed on the map. Also presented are various metadata about data used to produce the map, and a description of each soil map unit.



#### MAP LEGEND

#### Area of Interest (AOI)

Area of Interest (AOI)

#### Soils

Soil Map Unit Polygons

-

Soil Map Unit Lines



Soil Map Unit Points

#### **Special Point Features**

(<u>o</u>)

Blowout

 $\boxtimes$ 

Borrow Pit

Ж

Clay Spot

 $\Diamond$ 

Closed Depression

×

Gravel Pit

.

Gravelly Spot

0

Landfill Lava Flow

٨

Marsh or swamp

2

Mine or Quarry

0

Miscellaneous Water
Perennial Water

0

Rock Outcrop

+

Saline Spot

...

Sandy Spot

Severely Eroded Spot

۸

Sinkhole

Ø

Sodic Spot

Slide or Slip

#### CLITE

۵

Stony Spot

Spoil Area



Very Stony Spot



Wet Spot Other



Special Line Features

#### Water Features

\_

Streams and Canals

#### Transportation

ransp

Rails

~

Interstate Highways

US Routes

 $\sim$ 

Major Roads Local Roads

# Background

10

Aerial Photography

#### MAP INFORMATION

The soil surveys that comprise your AOI were mapped at 1:24.000.

Warning: Soil Map may not be valid at this scale.

Enlargement of maps beyond the scale of mapping can cause misunderstanding of the detail of mapping and accuracy of soil line placement. The maps do not show the small areas of contrasting soils that could have been shown at a more detailed scale.

Please rely on the bar scale on each map sheet for map measurements.

Source of Map: Natural Resources Conservation Service Web Soil Survey URL:

Coordinate System: Web Mercator (EPSG:3857)

Maps from the Web Soil Survey are based on the Web Mercator projection, which preserves direction and shape but distorts distance and area. A projection that preserves area, such as the Albers equal-area conic projection, should be used if more accurate calculations of distance or area are required.

This product is generated from the USDA-NRCS certified data as of the version date(s) listed below.

Soil Survey Area: Solano County, California Survey Area Data: Version 14, May 29, 2020

Soil map units are labeled (as space allows) for map scales 1:50.000 or larger.

Date(s) aerial images were photographed: Mar 30, 2019—Apr 17, 2019

The orthophoto or other base map on which the soil lines were compiled and digitized probably differs from the background imagery displayed on these maps. As a result, some minor shifting of map unit boundaries may be evident.

## **Map Unit Legend**

Map Unit Symbol	Map Unit Name	Acres in AOI	Percent of AOI
CeA	Clear Lake clay, 0 to 2 percent slopes, MLRA 17	3.9	69.2%
Yr	Yolo loam, clay substratum	1.8	30.8%
Totals for Area of Interest		5.7	100.0%

## **Map Unit Descriptions**

The map units delineated on the detailed soil maps in a soil survey represent the soils or miscellaneous areas in the survey area. The map unit descriptions, along with the maps, can be used to determine the composition and properties of a unit.

A map unit delineation on a soil map represents an area dominated by one or more major kinds of soil or miscellaneous areas. A map unit is identified and named according to the taxonomic classification of the dominant soils. Within a taxonomic class there are precisely defined limits for the properties of the soils. On the landscape, however, the soils are natural phenomena, and they have the characteristic variability of all natural phenomena. Thus, the range of some observed properties may extend beyond the limits defined for a taxonomic class. Areas of soils of a single taxonomic class rarely, if ever, can be mapped without including areas of other taxonomic classes. Consequently, every map unit is made up of the soils or miscellaneous areas for which it is named and some minor components that belong to taxonomic classes other than those of the major soils.

Most minor soils have properties similar to those of the dominant soil or soils in the map unit, and thus they do not affect use and management. These are called noncontrasting, or similar, components. They may or may not be mentioned in a particular map unit description. Other minor components, however, have properties and behavioral characteristics divergent enough to affect use or to require different management. These are called contrasting, or dissimilar, components. They generally are in small areas and could not be mapped separately because of the scale used. Some small areas of strongly contrasting soils or miscellaneous areas are identified by a special symbol on the maps. If included in the database for a given area, the contrasting minor components are identified in the map unit descriptions along with some characteristics of each. A few areas of minor components may not have been observed, and consequently they are not mentioned in the descriptions, especially where the pattern was so complex that it was impractical to make enough observations to identify all the soils and miscellaneous areas on the landscape.

The presence of minor components in a map unit in no way diminishes the usefulness or accuracy of the data. The objective of mapping is not to delineate pure taxonomic classes but rather to separate the landscape into landforms or landform segments that have similar use and management requirements. The delineation of such segments on the map provides sufficient information for the development of resource plans. If intensive use of small areas is planned, however,

#### Custom Soil Resource Report

onsite investigation is needed to define and locate the soils and miscellaneous areas.

An identifying symbol precedes the map unit name in the map unit descriptions. Each description includes general facts about the unit and gives important soil properties and qualities.

Soils that have profiles that are almost alike make up a *soil series*. Except for differences in texture of the surface layer, all the soils of a series have major horizons that are similar in composition, thickness, and arrangement.

Soils of one series can differ in texture of the surface layer, slope, stoniness, salinity, degree of erosion, and other characteristics that affect their use. On the basis of such differences, a soil series is divided into *soil phases*. Most of the areas shown on the detailed soil maps are phases of soil series. The name of a soil phase commonly indicates a feature that affects use or management. For example, Alpha silt loam, 0 to 2 percent slopes, is a phase of the Alpha series.

Some map units are made up of two or more major soils or miscellaneous areas. These map units are complexes, associations, or undifferentiated groups.

A *complex* consists of two or more soils or miscellaneous areas in such an intricate pattern or in such small areas that they cannot be shown separately on the maps. The pattern and proportion of the soils or miscellaneous areas are somewhat similar in all areas. Alpha-Beta complex, 0 to 6 percent slopes, is an example.

An association is made up of two or more geographically associated soils or miscellaneous areas that are shown as one unit on the maps. Because of present or anticipated uses of the map units in the survey area, it was not considered practical or necessary to map the soils or miscellaneous areas separately. The pattern and relative proportion of the soils or miscellaneous areas are somewhat similar. Alpha-Beta association, 0 to 2 percent slopes, is an example.

An *undifferentiated group* is made up of two or more soils or miscellaneous areas that could be mapped individually but are mapped as one unit because similar interpretations can be made for use and management. The pattern and proportion of the soils or miscellaneous areas in a mapped area are not uniform. An area can be made up of only one of the major soils or miscellaneous areas, or it can be made up of all of them. Alpha and Beta soils, 0 to 2 percent slopes, is an example.

Some surveys include *miscellaneous areas*. Such areas have little or no soil material and support little or no vegetation. Rock outcrop is an example.

## **Solano County, California**

#### CeA—Clear Lake clay, 0 to 2 percent slopes, MLRA 17

#### **Map Unit Setting**

National map unit symbol: 2vbt0

Elevation: 10 to 260 feet

Mean annual precipitation: 15 to 23 inches
Mean annual air temperature: 57 to 61 degrees F

Frost-free period: 260 to 290 days

Farmland classification: Prime farmland if irrigated

#### **Map Unit Composition**

Clear lake and similar soils: 85 percent

Minor components: 15 percent

Estimates are based on observations, descriptions, and transects of the mapunit.

#### **Description of Clear Lake**

#### Setting

Landform: Basin floors

Landform position (three-dimensional): Tread

Down-slope shape: Linear Across-slope shape: Linear

Parent material: Basin alluvium derived from igneous, metamorphic and

sedimentary rock

#### Typical profile

Ag - 0 to 13 inches: clay Bssg1 - 13 to 19 inches: clay Bssg2 - 19 to 45 inches: clay Bkss - 45 to 60 inches: clay

#### **Properties and qualities**

Slope: 0 to 2 percent

Depth to restrictive feature: More than 80 inches

Drainage class: Poorly drained

Runoff class: High

Capacity of the most limiting layer to transmit water (Ksat): Moderately low to

moderately high (0.06 to 0.20 in/hr)

Depth to water table: About 0 to 48 inches

Frequency of flooding: Rare Frequency of ponding: Frequent

Calcium carbonate, maximum content: 4 percent

Maximum salinity: Nonsaline to moderately saline (1.0 to 15.0 mmhos/cm)

Sodium adsorption ratio, maximum: 10.0

Available water capacity: Moderate (about 8.4 inches)

#### Interpretive groups

Land capability classification (irrigated): 2s Land capability classification (nonirrigated): 4s

Hydrologic Soil Group: C/D Hydric soil rating: Yes

#### **Minor Components**

#### Capay

Percent of map unit: 5 percent Hydric soil rating: No

#### Sacramento

Percent of map unit: 4 percent Landform: Basin floors Hydric soil rating: Yes

#### Omni

Percent of map unit: 4 percent Landform: Basin floors Hydric soil rating: Yes

#### Unnamed

Percent of map unit: 2 percent Hydric soil rating: No

## Yr-Yolo loam, clay substratum

#### **Map Unit Setting**

National map unit symbol: h9n4

Elevation: 20 to 150 feet

Mean annual precipitation: 18 to 25 inches Mean annual air temperature: 61 to 63 degrees F

Frost-free period: 240 to 260 days

Farmland classification: Prime farmland if irrigated

#### **Map Unit Composition**

Yolo and similar soils: 85 percent Minor components: 15 percent

Estimates are based on observations, descriptions, and transects of the mapunit.

#### **Description of Yolo**

#### Setting

Landform: Alluvial fans

Landform position (two-dimensional): Toeslope Landform position (three-dimensional): Base slope

Down-slope shape: Linear Across-slope shape: Linear

Parent material: Alluvium derived from sedimentary rock

#### Typical profile

H1 - 0 to 28 inches: loam H2 - 28 to 45 inches: loam H3 - 45 to 60 inches: clay

#### Custom Soil Resource Report

#### **Properties and qualities**

Slope: 0 to 2 percent

Depth to restrictive feature: 40 to 60 inches to strongly contrasting textural

stratification

Drainage class: Well drained

Runoff class: Low

Capacity of the most limiting layer to transmit water (Ksat): Moderately low to

moderately high (0.06 to 0.20 in/hr)

Depth to water table: More than 80 inches

Frequency of flooding: None Frequency of ponding: None

Maximum salinity: Nonsaline to very slightly saline (0.0 to 2.0 mmhos/cm)

Available water capacity: Moderate (about 7.6 inches)

#### Interpretive groups

Land capability classification (irrigated): 2s Land capability classification (nonirrigated): 4e

Hydrologic Soil Group: B Hydric soil rating: No

#### **Minor Components**

#### Reiff

Percent of map unit: 5 percent

Hydric soil rating: No

#### Yolo

Percent of map unit: 4 percent

Hydric soil rating: No

#### **Brentwood**

Percent of map unit: 3 percent

Hydric soil rating: No

#### **Sycamore**

Percent of map unit: 3 percent

Hydric soil rating: No

# References

American Association of State Highway and Transportation Officials (AASHTO). 2004. Standard specifications for transportation materials and methods of sampling and testing. 24th edition.

American Society for Testing and Materials (ASTM). 2005. Standard classification of soils for engineering purposes. ASTM Standard D2487-00.

Cowardin, L.M., V. Carter, F.C. Golet, and E.T. LaRoe. 1979. Classification of wetlands and deep-water habitats of the United States. U.S. Fish and Wildlife Service FWS/OBS-79/31.

Federal Register. July 13, 1994. Changes in hydric soils of the United States.

Federal Register. September 18, 2002. Hydric soils of the United States.

Hurt, G.W., and L.M. Vasilas, editors. Version 6.0, 2006. Field indicators of hydric soils in the United States.

National Research Council. 1995. Wetlands: Characteristics and boundaries.

Soil Survey Division Staff. 1993. Soil survey manual. Soil Conservation Service. U.S. Department of Agriculture Handbook 18. http://www.nrcs.usda.gov/wps/portal/nrcs/detail/national/soils/?cid=nrcs142p2\_054262

Soil Survey Staff. 1999. Soil taxonomy: A basic system of soil classification for making and interpreting soil surveys. 2nd edition. Natural Resources Conservation Service, U.S. Department of Agriculture Handbook 436. http://www.nrcs.usda.gov/wps/portal/nrcs/detail/national/soils/?cid=nrcs142p2 053577

Soil Survey Staff. 2010. Keys to soil taxonomy. 11th edition. U.S. Department of Agriculture, Natural Resources Conservation Service. http://www.nrcs.usda.gov/wps/portal/nrcs/detail/national/soils/?cid=nrcs142p2 053580

Tiner, R.W., Jr. 1985. Wetlands of Delaware. U.S. Fish and Wildlife Service and Delaware Department of Natural Resources and Environmental Control, Wetlands Section.

United States Army Corps of Engineers, Environmental Laboratory. 1987. Corps of Engineers wetlands delineation manual. Waterways Experiment Station Technical Report Y-87-1.

United States Department of Agriculture, Natural Resources Conservation Service. National forestry manual. http://www.nrcs.usda.gov/wps/portal/nrcs/detail/soils/home/?cid=nrcs142p2 053374

United States Department of Agriculture, Natural Resources Conservation Service. National range and pasture handbook. http://www.nrcs.usda.gov/wps/portal/nrcs/detail/national/landuse/rangepasture/?cid=stelprdb1043084

#### Custom Soil Resource Report

United States Department of Agriculture, Natural Resources Conservation Service. National soil survey handbook, title 430-VI. http://www.nrcs.usda.gov/wps/portal/nrcs/detail/soils/scientists/?cid=nrcs142p2\_054242

United States Department of Agriculture, Natural Resources Conservation Service. 2006. Land resource regions and major land resource areas of the United States, the Caribbean, and the Pacific Basin. U.S. Department of Agriculture Handbook 296. http://www.nrcs.usda.gov/wps/portal/nrcs/detail/national/soils/?cid=nrcs142p2\_053624

United States Department of Agriculture, Soil Conservation Service. 1961. Land capability classification. U.S. Department of Agriculture Handbook 210. http://www.nrcs.usda.gov/Internet/FSE\_DOCUMENTS/nrcs142p2\_052290.pdf

Business Center Apartments Property Business Center Drive Fairfield, CA 94534

Inquiry Number: 6382902.3

February 25, 2021

# **Certified Sanborn® Map Report**



## Certified Sanborn® Map Report

02/25/21

Site Name:

Client Name:

**Business Center Apartments P Business Center Drive** Fairfield, CA 94534 EDR Inquiry # 6382902.3

Wallace - Kuhl & Associates 3050 Industrial Boulevard West Sacramento, CA 95691 Contact: Nancy Malaret



The Sanborn Library has been searched by EDR and maps covering the target property location as provided by Wallace - Kuhl & Associates were identified for the years listed below. The Sanborn Library is the largest, most complete collection of fire insurance maps. The collection includes maps from Sanborn, Bromley, Perris & Browne, Hopkins, Barlow, and others. Only Environmental Data Resources Inc. (EDR) is authorized to grant rights for commercial reproduction of maps by the Sanborn Library LLC, the copyright holder for the collection. Results can be authenticated by visiting www.edrnet.com/sanborn.

The Sanborn Library is continually enhanced with newly identified map archives. This report accesses all maps in the collection as of the day this report was generated.

#### Certified Sanborn Results:

Certification # 53E6-4B8A-8E8B

PO# NA

13081.01 **Project** 

#### **UNMAPPED PROPERTY**

This report certifies that the complete holdings of the Sanborn Library, LLC collection have been searched based on client supplied target property information, and fire insurance maps covering the target property were not found.



Sanborn® Library search results

Certification #: 53E6-4B8A-8E8B

The Sanborn Library includes more than 1.2 million fire insurance maps from Sanborn, Bromley, Perris & Browne, Hopkins, Barlow and others which track historical property usage in approximately 12,000 American cities and towns. Collections searched:

Library of Congress



✓ University Publications of America



▼ EDR Private Collection

The Sanborn Library LLC Since 1866™

#### **Limited Permission To Make Copies**

Wallace - Kuhl & Associates (the client) is permitted to make up to FIVE photocopies of this Sanborn Map transmittal and each fire insurance map accompanying this report solely for the limited use of its customer. No one other than the client is authorized to make copies. Upon request made directly to an EDR Account Executive, the client may be permitted to make a limited number of additional photocopies. This permission is conditioned upon compliance by the client, its customer and their agents with EDR's copyright policy; a copy of which is available upon request.

#### **Disclaimer - Copyright and Trademark Notice**

This Report contains certain information obtained from a variety of public and other sources reasonably available to Environmental Data Resources, Inc. It cannot be concluded from this Report that coverage information for the target and surrounding properties does not exist from other sources. NO WARRANTY EXPRESSED OR IMPLIED, IS MADE WHATSOEVER IN CONNECTION WITH THIS REPORT. ENVIRONMENTAL DATA RESOURCES, INC. SPECIFICALLY DISCLAIMS THE MAKING OF ANY SUCH WARRANTIES, INCLUDING WITHOUT LIMITATION, MERCHANTABILITY OR FITNESS FOR A PARTICULAR USE OR PURPOSE. ALL RISK IS ASSUMED BY THE USER. IN NO EVENT SHALL ENVIRONMENTAL DATA RESOURCES, INC. BE LIABLE TO ANYONE, WHETHER ARISING OUT OF ERRORS OR OMISSIONS, NEGLIGENCE, ACCIDENT OR ANY OTHER CAUSE, FOR ANY LOSS OF DAMAGE, INCLUDING, WITHOUT LIMITATION, SPECIAL, INCIDENTAL, CONSEQUENTIAL, OR EXEMPLARY DAMAGES. ANY LIABILITY ON THE PART OF ENVIRONMENTAL DATA RESOURCES, INC. IS STRICTLY LIMITED TO A REFUND OF THE AMOUNT PAID FOR THIS REPORT. Purchaser accepts this Report "AS IS". Any analyses, estimates, ratings, environmental risk levels or risk codes provided in this Report are provided for illustrative purposes only, and are not intended to provide, nor should they be interpreted as providing any facts regarding, or prediction or forecast of, any environmental risk for any property. Only a Phase I Environmental Site Assessment performed by an environmental professional can provide information regarding the environmental risk for any property. Additionally, the information provided in this Report is not to be construed as legal advice.

Copyright 2021 by Environmental Data Resources, Inc. All rights reserved. Reproduction in any media or format, in whole or in part, of any report or map of Environmental Data Resources, Inc., or its affiliates, is prohibited without prior written permission.

EDR and its logos (including Sanborn and Sanborn Map) are trademarks of Environmental Data Resources, Inc. or its affiliates. All other trademarks used herein are the property of their respective owners.

page 2

Business Center Apartments Property Business Center Drive Fairfield, CA 94534

Inquiry Number: 6382902.4

February 25, 2021

# **EDR Historical Topo Map Report**

with QuadMatch™



## **EDR Historical Topo Map Report**

02/25/21

Site Name: Client Name:

Business Center Apartments P Business Center Drive Fairfield, CA 94534 EDR Inquiry # 6382902.4 Wallace - Kuhl & Associates 3050 Industrial Boulevard West Sacramento, CA 95691 Contact: Nancy Malaret



EDR Topographic Map Library has been searched by EDR and maps covering the target property location as provided by Wallace - Kuhl & Associates were identified for the years listed below. EDR's Historical Topo Map Report is designed to assist professionals in evaluating potential liability on a target property resulting from past activities. EDRs Historical Topo Map Report includes a search of a collection of public and private color historical topographic maps, dating back to the late 1800s.

Search Res	ults:	Coordinates:	
P.O.#	NA	Latitude:	38.220688 38° 13' 14" North
Project:	13081.01	Longitude:	-122.141066 -122° 8' 28" West
-		UTM Zone:	Zone 10 North
		UTM X Meters:	575186.22
		UTM Y Meters:	4230649.96
		Elevation:	18.00' above sea level

#### **Maps Provided:**

2012 1901 1980 1898 1968 1896 1950, 1951 1947 1942 1940

#### **Disclaimer - Copyright and Trademark Notice**

This Report contains certain information obtained from a variety of public and other sources reasonably available to Environmental Data Resources, Inc. It cannot be concluded from this Report that coverage information for the target and surrounding properties does not exist from other sources. NO WARRANTY EXPRESSED OR IMPLIED, IS MADE WHATSOEVER IN CONNECTION WITH THIS REPORT. ENVIRONMENTAL DATA RESOURCES, INC. SPECIFICALLY DISCLAIMS THE MAKING OF ANY SUCH WARRANTIES, INCLUDING WITHOUT LIMITATION, MERCHANTABILITY OR FITNESS FOR A PARTICULAR USE OR PURPOSE. ALL RISK IS ASSUMED BY THE USER. IN NO EVENT SHALL ENVIRONMENTAL DATA RESOURCES, INC. BE LIABLE TO ANYONE, WHETHER ARISING OUT OF ERRORS OR OMISSIONS, NEGLIGENCE, ACCIDENT OR ANY OTHER CAUSE, FOR ANY LOSS OF DAMAGE, INCLUDING, WITHOUT LIMITATION, SPECIAL, INCIDENTAL, CONSEQUENTIAL, OR EXEMPLARY DAMAGES. ANY LIABILITY ON THE PART OF ENVIRONMENTAL DATA RESOURCES, INC. IS STRICTLY LIMITED TO A REFUND OF THE AMOUNT PAID FOR THIS REPORT. Purchaser accepts this Report "AS IS". Any analyses, estimates, ratings, environmental risk levels or risk codes provided in this Report are provided for illustrative purposes only, and are not intended to provide, nor should they be interpreted as providing any facts regarding, or prediction or forecast of, any environmental risk for any property. Only a Phase I Environmental Site Assessment performed by an environmental professional can provide information regarding the environmental risk for any property. Additionally, the information provided in this Report is not to be construed as legal advice.

Copyright 2021 by Environmental Data Resources, Inc. All rights reserved. Reproduction in any media or format, in whole or in part, of any report or map of Environmental Data Resources, Inc., or its affiliates, is prohibited without prior written permission.

EDR and its logos (including Sanborn and Sanborn Map) are trademarks of Environmental Data Resources, Inc. or its affiliates. All other trademarks used herein are the property of their respective owners.

#### Topo Sheet Key

This EDR Topo Map Report is based upon the following USGS topographic map sheets.

#### 2012 Source Sheets




Fairfield South 2012 7.5-minute, 24000



Cordelia 2012 7.5-minute, 24000

#### 1980 Source Sheets



Fairfield South 1980 7.5-minute, 24000 Aerial Photo Revised 1978



Cordelia 1980 7.5-minute, 24000 Aerial Photo Revised 1978

#### 1968 Source Sheets



Fairfield South 1968 7.5-minute, 24000 Aerial Photo Revised 1968



Cordelia 1968 7.5-minute, 24000 Aerial Photo Revised 1968

#### 1950, 1951 Source Sheets



FAIRFIELD SOUTH 1950 7.5-minute, 24000



Fairfield 1950 7.5-minute, 24000 Aerial Photo Revised 1948



Cordelia 1951 7.5-minute, 24000 Aerial Photo Revised 1948

## Topo Sheet Key

This EDR Topo Map Report is based upon the following USGS topographic map sheets.

#### 1947 Source Sheets



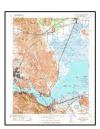
PORT CHICAGO 1947 15-minute, 50000

#### 1942 Source Sheets



Carquinez 1942 15-minute, 62500 Aerial Photo Revised 1937

#### 1940 Source Sheets



Carquinez Strait 1940 15-minute, 62500

#### 1902 Source Sheets



Napa 1902 30-minute, 125000

## Topo Sheet Key

This EDR Topo Map Report is based upon the following USGS topographic map sheets.

#### 1901 Source Sheets



Carquinez 1901 15-minute, 62500



Karquines 1901 15-minute, 62500

#### 1898 Source Sheets



Karquines 1898 15-minute, 62500

#### 1896 Source Sheets



Carquinez Strait 1896 15-minute, 62500

0 Miles

0.25

NW N NE
TP, Cordelia, 2012, 7.5-minute
SE, Fairfield South, 2012, 7.5-minute

following map sheet(s).

SITE NAME: Business Center Apartments Property

ADDRESS: Business Center Drive

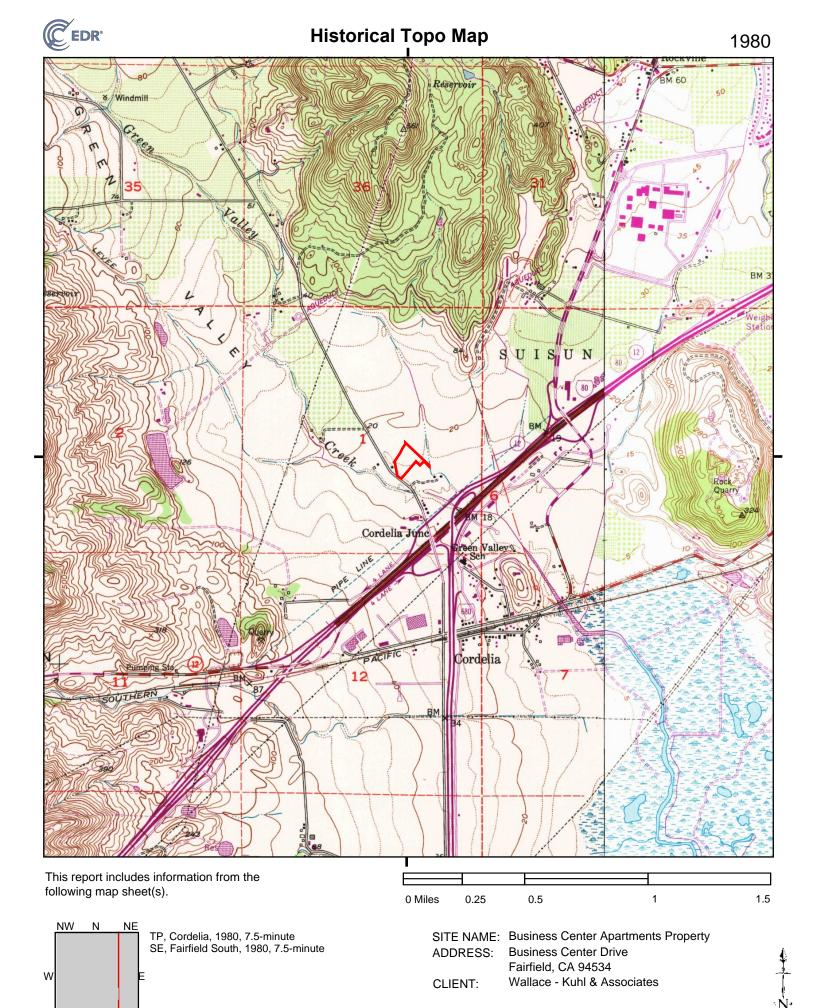
0.5

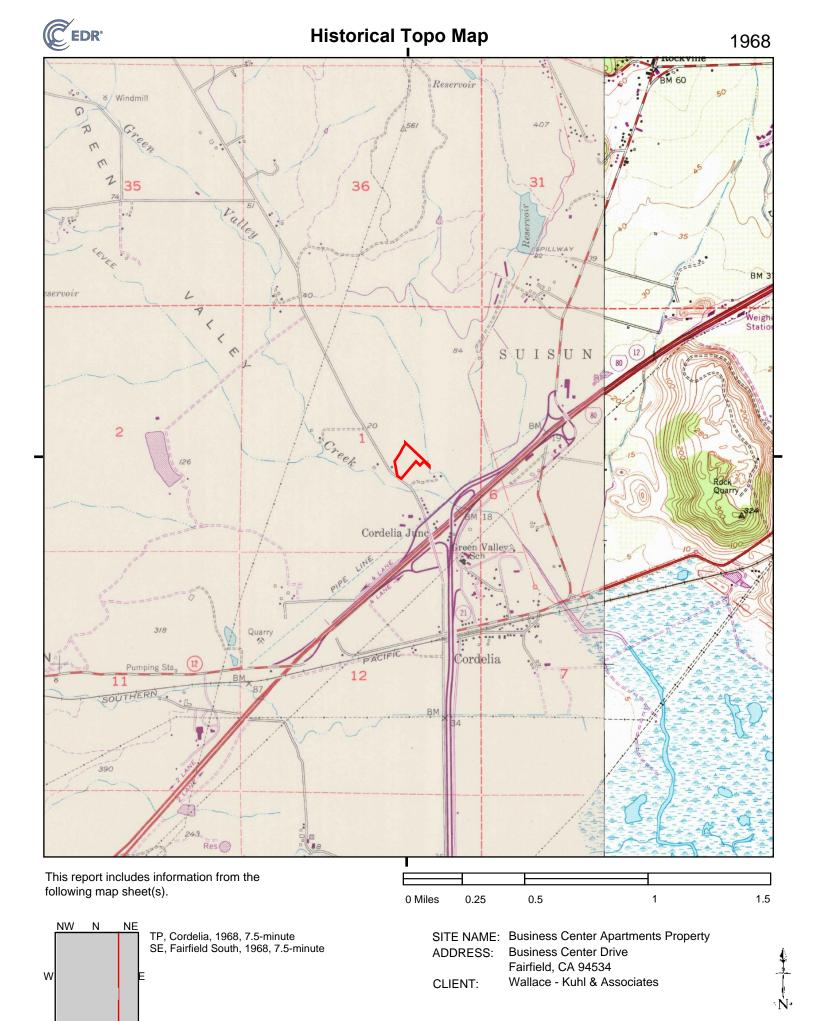
Fairfield, CA 94534

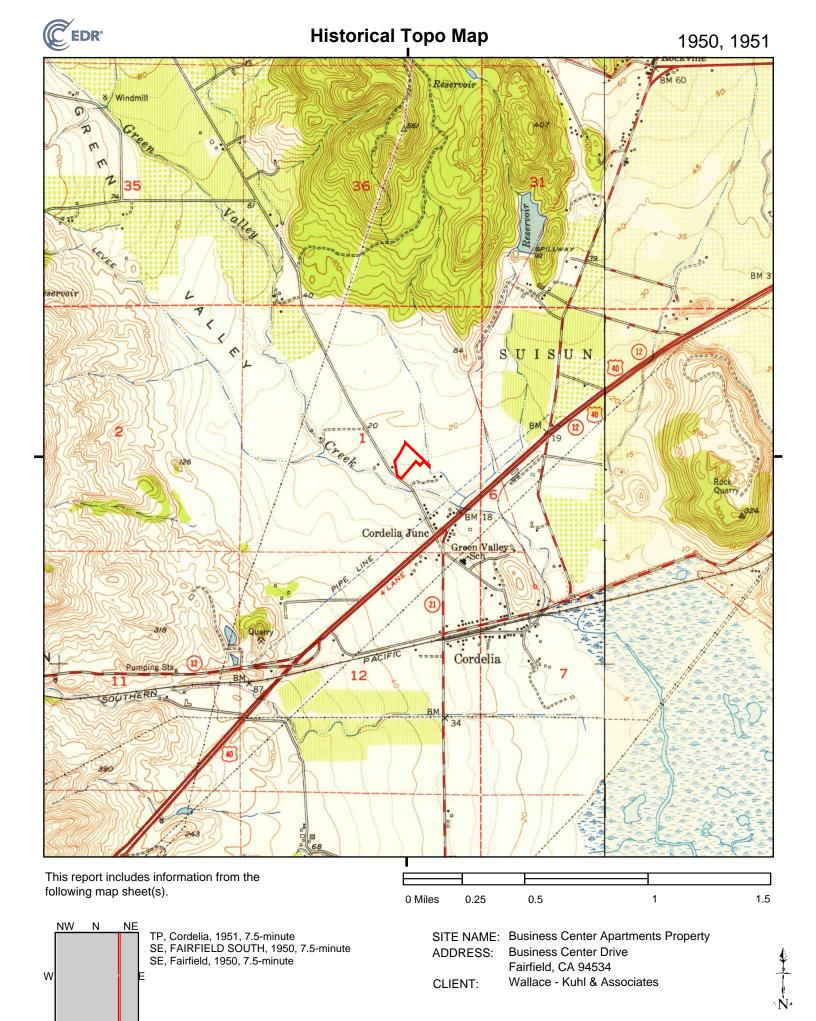
CLIENT: Wallace - Kuhl & Associates

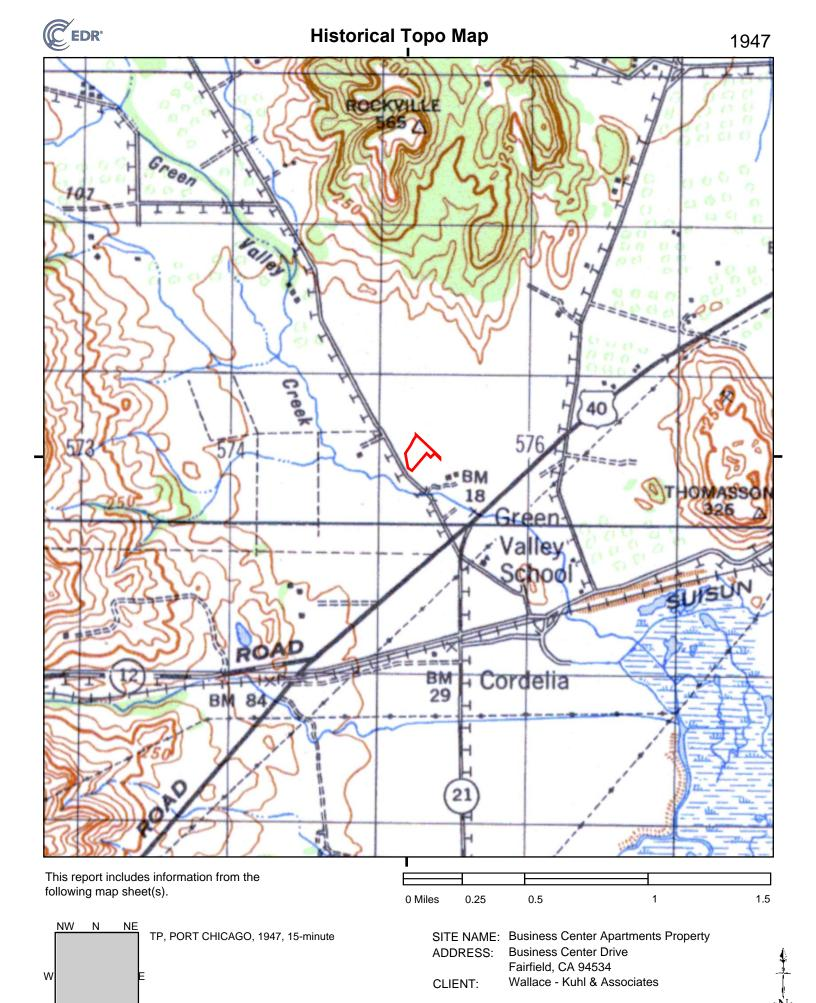


1.5









0 Miles

0.25

NW N NE TP, Carquinez, 1942, 15-minute
W

following map sheet(s).

SITE NAME: Business Center Apartments Property

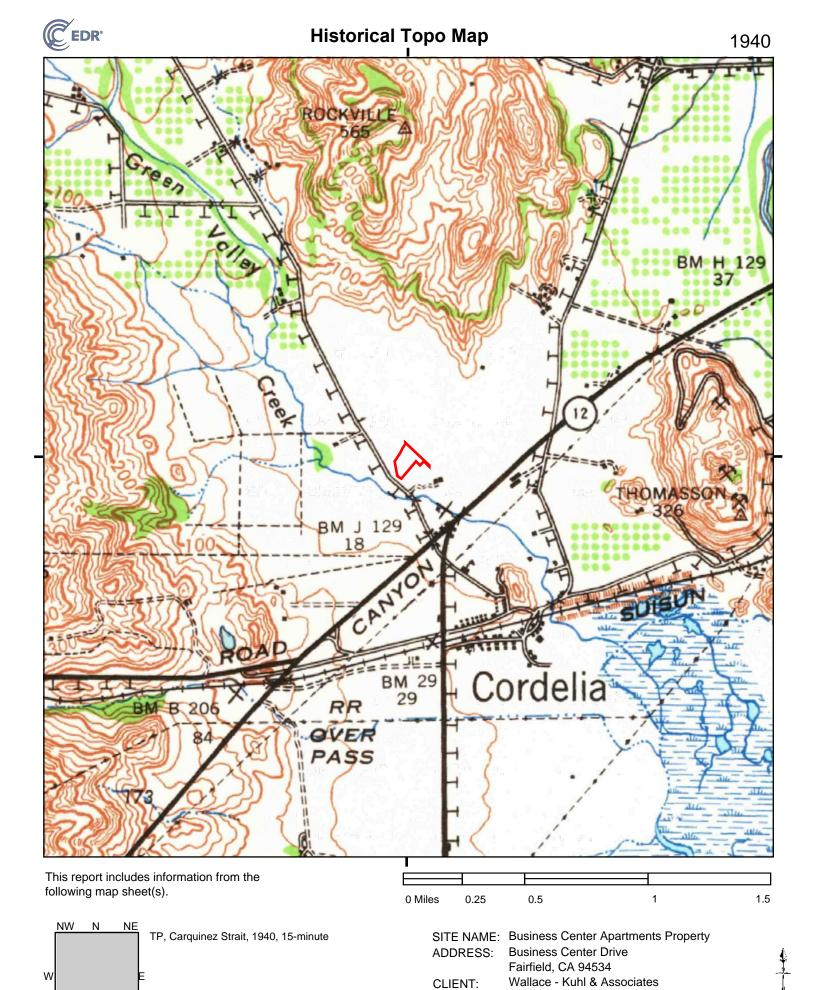
ADDRESS: Business Center Drive

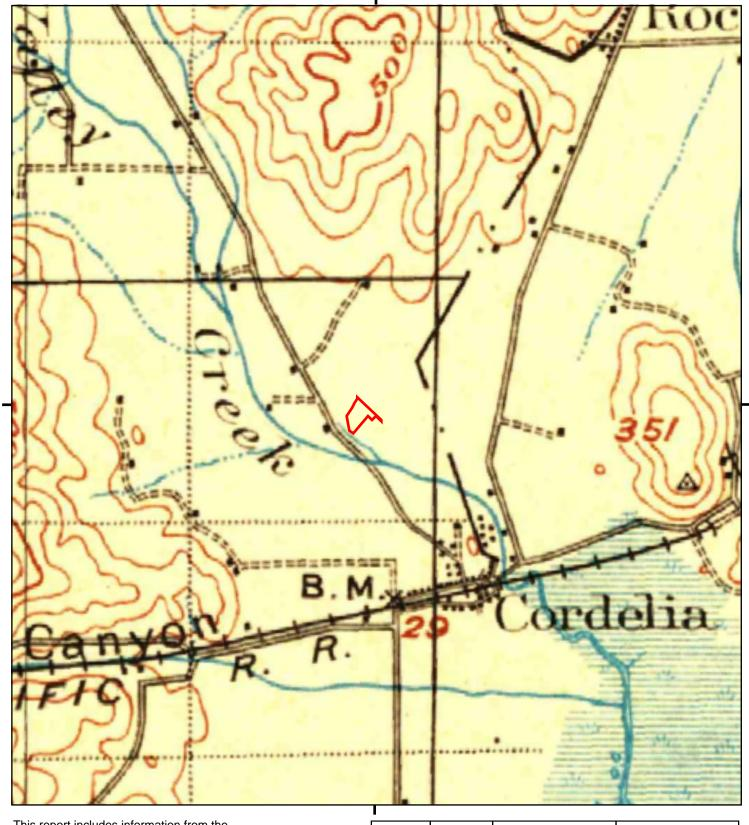
0.5

Fairfield, CA 94534

CLIENT: Wallace - Kuhl & Associates

1.5

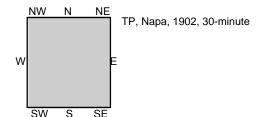




0 Miles

0.25

This report includes information from the following map sheet(s).



SITE NAME: Business Center Apartments Property

ADDRESS: Business Center Drive

0.5

Fairfield, CA 94534

CLIENT: Wallace - Kuhl & Associates

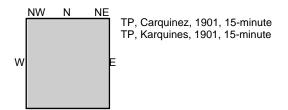


page 13

1.5

0 Miles

0.25



following map sheet(s).

SITE NAME: Business Center Apartments Property

ADDRESS: Business Center Drive

0.5

Fairfield, CA 94534

CLIENT: Wallace - Kuhl & Associates

1.5

NW N NE TP, Karquines, 1898, 15-minute
W

This report includes information from the

following map sheet(s).

0 Miles 0.25 0.5 1 1.5

SITE NAME: Business Center Apartments Property

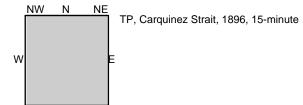
ADDRESS: Business Center Drive

Fairfield, CA 94534

CLIENT: Wallace - Kuhl & Associates

0 Miles

0.25



SITE NAME: Business Center Apartments Property

ADDRESS: **Business Center Drive** 

0.5

Fairfield, CA 94534

Wallace - Kuhl & Associates CLIENT:



page 16

1.5

### **Business Center Apartments Property**

Business Center Drive Fairfield, CA 94534

Inquiry Number: 6382902.8

March 02, 2021

# The EDR Aerial Photo Decade Package



#### **EDR Aerial Photo Decade Package**

03/02/21

Site Name: Client Name:

Business Center Apartments P Business Center Drive Fairfield, CA 94534 EDR Inquiry # 6382902.8 Wallace - Kuhl & Associates 3050 Industrial Boulevard West Sacramento, CA 95691 Contact: Nancy Malaret



Environmental Data Resources, Inc. (EDR) Aerial Photo Decade Package is a screening tool designed to assist environmental professionals in evaluating potential liability on a target property resulting from past activities. EDR's professional researchers provide digitally reproduced historical aerial photographs, and when available, provide one photo per decade.

#### Search Results:

<u>Year</u>	<u>Scale</u>	<u>Details</u>	Source
2016	1"=500'	Flight Year: 2016	USDA/NAIP
2012	1"=500'	Flight Year: 2012	USDA/NAIP
2009	1"=500'	Flight Year: 2009	USDA/NAIP
2006	1"=500'	Flight Year: 2006	USDA/NAIP
1993	1"=500'	Acquisition Date: June 16, 1993	USGS/DOQQ
1982	1"=500'	Flight Date: July 05, 1982	USDA
1974	1"=500'	Flight Date: January 01, 1974	USGS
1968	1"=500'	Flight Date: April 22, 1968	USGS
1952	1"=500'	Flight Date: August 03, 1952	USDA
1947	1"=500'	Flight Date: March 01, 1947	USGS
1937	1"=500'	Flight Date: August 20, 1937	USDA

When delivered electronically by EDR, the aerial photo images included with this report are for ONE TIME USE ONLY. Further reproduction of these aerial photo images is prohibited without permission from EDR. For more information contact your EDR Account Executive.

#### **Disclaimer - Copyright and Trademark Notice**

This Report contains certain information obtained from a variety of public and other sources reasonably available to Environmental Data Resources, Inc. It cannot be concluded from this Report that coverage information for the target and surrounding properties does not exist from other sources. NO WARRANTY EXPRESSED OR IMPLIED, IS MADE WHATSOEVER IN CONNECTION WITH THIS REPORT. ENVIRONMENTAL DATA RESOURCES, INC. SPECIFICALLY DISCLAIMS THE MAKING OF ANY SUCH WARRANTIES, INCLUDING WITHOUT LIMITATION, MERCHANTABILITY OR FITNESS FOR A PARTICULAR USE OR PURPOSE. ALL RISK IS ASSUMED BY THE USER. IN NO EVENT SHALL ENVIRONMENTAL DATA RESOURCES, INC. BE LIABLE TO ANYONE, WHETHER ARISING OUT OF ERRORS OR OMISSIONS, NEGLIGENCE, ACCIDENT OR ANY OTHER CAUSE, FOR ANY LOSS OF DAMAGE, INCLUDING, WITHOUT LIMITATION, SPECIAL, INCIDENTAL, CONSEQUENTIAL, OR EXEMPLARY DAMAGES. ANY LIABILITY ON THE PART OF ENVIRONMENTAL DATA RESOURCES, INC. IS STRICTLY LIMITED TO A REFUND OF THE AMOUNT PAID FOR THIS REPORT. Purchaser accepts this Report "AS IS". Any analyses, estimates, ratings, environmental risk levels or risk codes provided in this Report are provided for illustrative purposes only, and are not intended to provide, nor should they be interpreted as providing any facts regarding, or prediction or forecast of, any environmental risk for any property. Only a Phase I Environmental Site Assessment performed by an environmental professional can provide information regarding the environmental risk for any property. Additionally, the information provided in this Report is not to be construed as legal advice.

Copyright 2021 by Environmental Data Resources, Inc. All rights reserved. Reproduction in any media or format, in whole or in part, of any report or map of Environmental Data Resources, Inc., or its affiliates, is prohibited without prior written permission.


EDR and its logos (including Sanborn and Sanborn Map) are trademarks of Environmental Data Resources, Inc. or its affiliates. All other trademarks used herein are the property of their respective owners.























#### **Business Center Apartments Property**

Business Center Drive Fairfield, CA 94534

Inquiry Number: 6382902.5

March 01, 2021

# The EDR-City Directory Image Report



#### **TABLE OF CONTENTS**

#### **SECTION**

**Executive Summary** 

**Findings** 

**City Directory Images** 

**Thank you for your business.**Please contact EDR at 1-800-352-0050 with any questions or comments.

#### **Disclaimer - Copyright and Trademark Notice**

This Report contains certain information obtained from a variety of public and other sources reasonably available to Environmental Data Resources, Inc. It cannot be concluded from this Report that coverage information for the target and surrounding properties does not exist from other sources. NO WARRANTY EXPRESSED OR IMPLIED, IS MADE WHATSOEVER IN CONNECTION WITH THIS REPORT. ENVIRONMENTAL DATA RESOURCES, INC. SPECIFICALLY DISCLAIMS THE MAKING OF ANY SUCH WARRANTIES, INCLUDING WITHOUT LIMITATION, MERCHANTABILITY OR FITNESS FOR A PARTICULAR USE OR PURPOSE. ALL RISK IS ASSUMED BY THE USER. IN NO EVENT SHALL ENVIRONMENTAL DATA RESOURCES, INC. BE LIABLE TO ANYONE, WHETHER ARISING OUT OF ERRORS OR OMISSIONS, NEGLIGENCE, ACCIDENT OR ANY OTHER CAUSE, FOR ANY LOSS OR DAMAGE, INCLUDING. WITHOUT LIMITATION, SPECIAL, INCIDENTAL, CONSEQUENTIAL, OR EXEMPLARY DAMAGES. ANY LIABILITY ON THE PART OF ENVIRONMENTAL DATA RESOURCES, INC. IS STRICTLY LIMITED TO A REFUND OF THE AMOUNT PAID FOR THIS REPORT. Purchaser accepts this Report "AS IS". Any analyses, estimates, ratings, environmental risk levels or risk codes provided in this Report are provided for illustrative purposes only, and are not intended to provide, nor should they be interpreted as providing any facts regarding, or prediction orforecast of, any environmental risk for any property. Only a Phase I Environmental Site Assessment performed by an environmental professional can provide information regarding the environmental risk for any property. Additionally, the information provided in this Report is not to be construed as legal advice.

Copyright 2020 by Environmental Data Resources, Inc. All rights reserved. Reproduction in any media or format, in whole or in part, of any report or map of Environmental Data Resources, Inc. or its affiliates is prohibited without prior written permission.

EDR and its logos (including Sanborn and Sanborn Map) are trademarks of Environmental Data Resources, Inc. or its affiliates. All other trademarks used herein are the property of their respective owners.

#### **EXECUTIVE SUMMARY**

#### **DESCRIPTION**

Environmental Data Resources, Inc.'s (EDR) City Directory Report is a screening tool designed to assist environmental professionals in evaluating potential liability on a target property resulting from past activities. EDR's City Directory Report includes a search of available city directory data at 5 year intervals.

#### **RECORD SOURCES**

EDR's Digital Archive combines historical directory listings from sources such as Cole Information and Dun & Bradstreet. These standard sources of property information complement and enhance each other to provide a more comprehensive report.

EDR is licensed to reproduce certain City Directory works by the copyright holders of those works. The purchaser of this EDR City Directory Report may include it in report(s) delivered to a customer. Reproduction of City Directories without permission of the publisher or licensed vendor may be a violation of copyright.



#### **RESEARCH SUMMARY**

The following research sources were consulted in the preparation of this report. A check mark indicates where information was identified in the source and provided in this report.

<u>Year</u>	Target Street	Cross Street	<u>Source</u>
2017	$\overline{\checkmark}$		<b>EDR Digital Archive</b>
2014	$\overline{\checkmark}$		<b>EDR Digital Archive</b>
2010	$\overline{\checkmark}$		<b>EDR Digital Archive</b>
2005	$\overline{\checkmark}$		<b>EDR Digital Archive</b>
2000	$\overline{\mathbf{V}}$		<b>EDR Digital Archive</b>
1995			<b>EDR Digital Archive</b>
1992			<b>EDR Digital Archive</b>
1987			Polk's City Directory
1982			Polk's City Directory
1977			Polk's City Directory
1972			Polk's City Directory
1968			Polk's City Directory
1963			Polk's City Directory

#### **FINDINGS**

#### TARGET PROPERTY STREET

Business Center Drive Fairfield, CA 94534

<u>Year</u>	CD Image	<u>Source</u>		
BUSINESS	BUSINESS CENTER DR			
2017	pg A1	EDR Digital Archive		
2014	pg A2	EDR Digital Archive		
2010	pg A3	EDR Digital Archive		
2005	pg A4	EDR Digital Archive		
2000	pg A5	EDR Digital Archive		
1995	-	EDR Digital Archive	Target and Adjoining not listed in Source	
1992	-	EDR Digital Archive	Target and Adjoining not listed in Source	
1987	-	Polk's City Directory	Street not listed in Source	
1982	-	Polk's City Directory	Street not listed in Source	
1977	-	Polk's City Directory	Street not listed in Source	
1972	-	Polk's City Directory	Street not listed in Source	
1968	-	Polk's City Directory	Street not listed in Source	
1963	-	Polk's City Directory	Street not listed in Source	

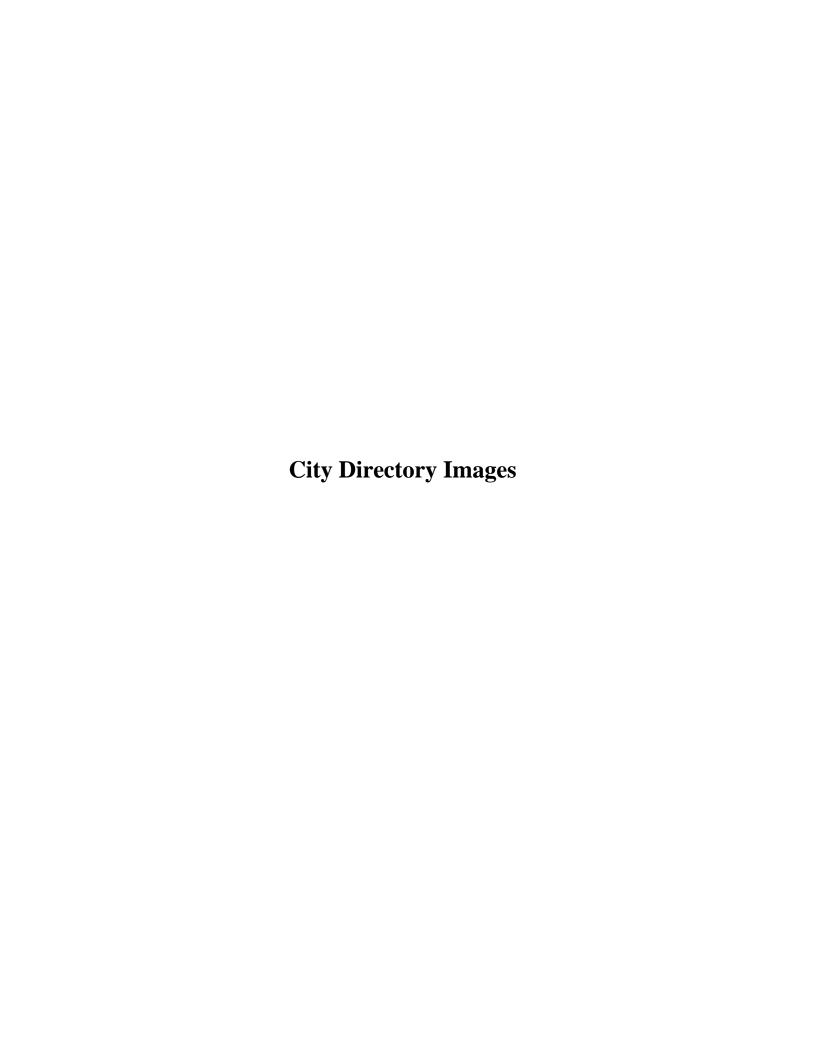
6382902-5 Page 3

#### **FINDINGS**

#### **CROSS STREETS**

No Cross Streets Identified

6382902-5 Page 4



<u>Target Street</u> <u>Cross Street</u> <u>Source</u>

✓ - EDR Digital Archive

#### **BUSINESS CENTER DR 2017**

4775 STAYBRIDGE SUITES

STAYBRIDGE SUITES FAIRFIELD NAPA VAL

4820 BRANDMAN UNIVERSITY

**BROADBENT & ASSOCIATION** 

**GEOVERA HOLDINGS** 

GREEN VALLEY CORPORATE PARK

**NELSON STAFFING** 

PARTNERSHIP HEALTHPLAN

PEARSON PROFESSIONAL CENTERS

**PRIMERICA** 

**RE MAX** 

5030 AMERIPRISE FINANCIAL

**BOOBLES ROCK INC** 

**BRONICO INC** 

CHOC

**EXPRESS EMPLOYMENT PROFESSIONALS** 

**FARMERS INSURANCE** 

**GREEN VALLEY ORTHOPAEDICS** 

**GREEN VALLEY ORTHOPEDIC** 

HOMESTREET BANK

**HUBBAROO HUBBAROO** 

METLIFE

MK2 ENGINEERS

PEDIATRIC CARDIOLOGY MEDICAL GROUP E

PIPE SHIELDS INC

**RAVNEET DHUGGA DDS** 

**RE MAX** 

**ROSINAS DAY SPA** 

STICKY RICE BISTRO & BAR

SUMMIT WEALTH GROUP

T J X COMPANIES INC

THE WISEMAN COMPANY

TRADE FLOOR TECHNOLOGY LLC

VAN PELT CONSTRUCTION

WATERVIEW DENTAL CARE

**WELLS FARGO ATM** 

<u>Target Street</u> <u>Cross Street</u> <u>Source</u>

✓ - EDR Digital Archive

#### **BUSINESS CENTER DR 2014**

4775 STAYBRIDGE SUITES
4820 BRANDMAN UNIVERSITY

CLP RESOURCES INC CT DIAMOND LLC

**CUSHMAN & WAKEFIELD** 

GREEN VALLEY CORPORATE PARK

LLC CT DIAMOND NELSON STAFFING

PEARSON PROFESSIONAL CENTERS

5030 AMERIPRISE FINANCIAL

BOSE ALOK MD BRONICO INC

**BURTON JOHN T MD PHD** 

CHOC

**DHUGGA RAVNEET DDS** 

EMBRAER EXECUTIVE JETS SALES GREEN VALLEY ORTHOPAEDICS

METLIFE HOME LOANS

MK2 ENGINEERS

PEDIATRIC CARDIOLOGY MEDICAL GROUP

PIPE SHIELDS INC

**RE MAX** 

**ROSINAS DAY SPA** 

SERV VAN PELT CONSTRUCTION

STICKY RICE BISTRO & BAR

SUMMIT WEALTH GROUP

VAN PELT CONSTRUCTION SERV

WATERVIEW DENTAL CARE WISEMAN COMPANY THE LLC <u>Target Street</u> <u>Cross Street</u> <u>Source</u>

✓ - EDR Digital Archive

#### **BUSINESS CENTER DR 2010**

4775 STAYBRIDGE SUITES4820 CHAPMAN UNIVERSITY

CLP RESOURCES

DIAMOND, L

GREEN VALLEY CORPORATE PARK NELSON STAFFING SOLUTIONS

**REMAX GOLD** 

5030 ACCOUNTEMPS

**ARROWPOINT** 

CESSNA CITATION CESSNA, CITATION EXPRESS EMPLOYMENT

MARSHALL ZONE OFFICE

OFFICE TEAM

PEDIATRIC CARDIOLOGY MEDICAL

SKY TECHNICAL SVC

**SNAP FITNESS** 

STICKY RICE BISTRO & BAR VAN PELT CONSTRUCTION SVC WATERVIEW DENTAL CARE

**WISEMAN CO** 

Target Street Cross Street Source

→ EDR Digital Archive

#### **BUSINESS CENTER DR 2005**

	DOGINEOU OLIVIEN DIN	2005
4820	CHAPMAN UNIVERSITY GEOVERA INSURANCE PACIFIC SELECT INS CO QUADRANGLE LLC SOLANO MORTGAGE USF & G SPECIALTY INSURANCE SERVICES	

Target Street Cross Street Source

→ EDR Digital Archive

### **BUSINESS CENTER DR 2000**


5100	SOLANO COUNTY SUPERINTENDENT OF SCHOOLS
5101	COSTCO COSTCO OPTICAL DEPARTMENT EXTENTION 242
	SULTAN CRAIG OD
5111	ETHAN ALLEN HOME FURNISHINGS
3111	ETHAN ALLEN HOME I ONNIONINGS

## National Flood Hazard Layer FIRMette



### Legend

SEE FIS REPORT FOR DETAILED LEGEND AND INDEX MAP FOR FIRM PANEL LAYOUT



This map complies with FEMA's standards for the use of digital flood maps if it is not void as described below. The basemap shown complies with FEMA's basemap accuracy standards

The flood hazard information is derived directly from the authoritative NFHL web services provided by FEMA. This map was exported on 3/2/2021 at 5:33 PM and does not reflect changes or amendments subsequent to this date and time. The NFHL and effective information may change or become superseded by new data over time.

This map image is void if the one or more of the following map elements do not appear: basemap imagery, flood zone labels, legend, scale bar, map creation date, community identifiers, FIRM panel number, and FIRM effective date. Map images for unmapped and unmodernized areas cannot be used for regulatory purposes.







#### Prepared For Wallace – Kuhl & Associates 3050 Industrial Boulevard, West Sacramento, CA 95691

**Project Name**Business Center Apartment Property



14115 Lincoln Avenue N.E., #500 – Minneapolis, MN 55304
Tel.: (866) 288-0829 – Fax (866) 343-2388
Info@SecurityFirstTitleResource.com – www.securityfirsttitleresource.net
Celebrating 33 years in business.

The Environmental Lien Search Report (ELS) provides results from a search of available current land title records for environmental cleanup liens and other activity and use limitations, such as engineering control and institutional controls.

Our in house professional abstractors / title examiners, following established procedure, use client supplied property data, such as property address, map, parcel number etc. to search for:

- · parcel information and / or legal description
- · search for ownership information
- · research official recorded land title documents
- · provide a copy of the deed
- · search for environmental encumbering instrument (s) associated with the deed
- provide a copy of any environmental encumbrance (s) based upon a review of key words in the Instrument (s) (title, parties involved, and description).

Below is the property data information and Environmental Lien Search report of the subject property for a period ending February 24, 2021.

A copy of the current vesting deed is attached hereto and made a part hereof.

CLIENT PROJECT NO.: 13081.01 REPORT DATE: March 13, 2021

SUBJECT PROPERTY: Business Center Apartment Property

COUNTY / Solano JURISDICTION California

PROPERTY IDENTIFIER: 0148-540-350

#### **CURRENT OWNER INFORMATION (Vesting)**

Type of Deed: Grant Deed

Title Vested in: Green Valley Land, LLC, a Delaware limited liability company

Deed dated: 5-31-2001
Deed Recorded: 6-04-2001
Instrument # 2001-00057987

LEGAL DESCRIPTION: New Lot 2 in that certain Minor Lot Line Adjustment, as recorded in Document #201900045595.

#### Disclaimer

This report is neither a guarantee of title, a commitment to insure, nor a policy of title insurance. NO WARRANTY, EXPRESSED OR IMPLIED, IS MADE WHAT SOEVER IN CONNECTION WITH THIS REPORT. Security First Title Resource, specifically disclaims the making of any such warranties, including without limitation, merchantability or fitness for a particular use or purpose. The information contained in this report is retrieved as it is recorded from the various agencies that make it available. Therefore, the company's liability to this report extends only to the fee charged thereof. Copyright 2012 -2017 by Security First Title Resource. All Rights Reserved. Reproduction in any media or format, in whole or in part, of any report, or its affiliates, is prohibited without prior written permission.

# Environmental Lien Search

ENVIRONMENTA	L LIE	1		
Environmental Lien:	П	Found	$\boxtimes$	Not Found
If found:				
1st Party:				
2 <sup>nd</sup> Party:				
Dated:				
Recorded:				
Book:				
Page:				
Instrument:				
Comments:				
OTHER ACTIVITY		NCD I DAY	E A PEXO	NG /ATT
OTHER ACTIVITY	1 AND	USE LIMI	IATIO	NS (AULS)
Other AUL's:		Б		
		Found	$\boxtimes$	Not Found
If found:		Found	$\boxtimes$	Not Found
If found:		Found	$\boxtimes$	Not Found
		Found		Not Found
1st Party:		Found		Not Found
1 <sup>st</sup> Party: 2 <sup>nd</sup> Party:	Ц	Found		Not Found
1 <sup>st</sup> Party: 2 <sup>nd</sup> Party: Dated:	Ц	Found		Not Found
1 <sup>st</sup> Party: 2 <sup>nd</sup> Party: Dated: Recorded:		Found		Not Found
1st Party: 2nd Party: Dated: Recorded: Book:		Found		Not Found

2001-00057987

14:36

28,00 06 RecFee Recorded By: SurMon FRONTIER NoPCOR Incree Official Records DTTax County of Solano \$ 28.00 Robert Blechschmidt PL

OvrSht Assessor/Recorder PRS 04-JUN-01 AR54

After Recordation, Mail to:

Recording Requested by:

Redevelopment Agency

of the City of Fairfield

GREEN VALLEY LAND, LLC 6875 ENTERPRISE ROAD GLEN ELLEN, CA 95442

The undersigned grantor declares: AFTER RECEDING

Computed on full value of property conveyes, or

Computed on full value less value of lens and encumbrances remaining at time of sale.

#### **GRANT DEED**

For valuable consideration, the receipt of which is hereby acknowledged,

THE REDEVELOPMENT AGENCY OF THE CITY OF FAIRFIELD, a public body, corporate and politic, of the State of California (herein called "Grantor"), acting to carry out the Redevelopment Plan (herein called "Redevelopment Plan") for the Cordelia Redevelopment Project, under the Community Redevelopment Law of the State of California, hereby grants to GREEN VALLEY LAND, LLC, a Delaware limited liability company (herein called "Grantee"), the real property (the "Site") legally described in the document attached hereto, labeled Exhibit A, and incorporated herein by this reference.

Grantor and H.J. Shein, Inc. ("Shein") did heretofore enter into a Disposition and Development Agreement, dated as of December 15, 1999, as amended by a First Amendment to Disposition and Development Agreement, dated as of November 20, 2000 and a Second Amendment to Disposition and Development Agreement, dated as of May 30, 2001 (referred to collectively herein as the "DDA"), pursuant to which Shein agreed to, among other things, acquire, in phases, certain real property located within the boundaries of the Cordelia Redevelopment Project (the "Site") from Grantor and develop and construct an office complex referred to as the Green Valley Corporate Park (the "Office Park"). The Site described in Exhibit A hereto constitutes a portion of the larger Site which is the subject of the DDA. Pursuant to an Assignment and Assumption Agreement between Grantor, Shein and Grantee, the DDA has been assigned to Grantee, and Grantee has assumed all obligations of Shein under the DDA, with respect to the Site described in Exhibit A hereto.

The Site is conveyed subject to the Redevelopment Plan and pursuant to the DDA described above. The Site is also conveyed subject to the provisions of a Reimbursement Agreement entered into between Grantor and Grantee, recorded

1 FFL/SheinGrantDavid 5/31/01 against the Site concurrently herewith. The Site is also conveyed subject to the provisions of that certain declaration of covenants, conditions and restrictions ("CC&Rs") recorded against the Site, and other easements and matters of record.

- 2. The Grantee hereby covenants and agrees, for itself and its successors and assigns, that during construction and thereafter, the Grantee shall not use the Site for other than the uses specified in the City's General Plan and zoning ordinances, and the CC&Rs.
- 3. Prior to issuance of a Certificate of Completion by the Grantor as provided in the DDA, the Grantee shall not, except as permitted by the DDA, attempt to or subdivide the Site or sell, transfer, convey, assign or lease the whole or any part of the Site without the prior written approval of the Grantor. This prohibition shall not apply subsequent to the issuance of the Certificate of Completion with respect to the improvements upon the Site, provided the Site shall continue to be subject to the continuous use covenants contained in Section 2 hereof for the period of time specified therein. This prohibition shall not be deemed to prevent, prior to the issuance of a Certificate of Completion, the granting of easements or permits to facilitate the development of the Site or to prohibit or restrict the sale or leasing of any part or parts of a building or structure when said improvements are completed.
- 4. Option To Repurchase. Grantee hereby grants to Grantor the option to repurchase the Site hereby conveyed and all improvements subsequently constructed thereon upon the terms and provisions more fully set forth in Section 512 of the DDA, which provisions are incorporated herein by this reference thereto. As more fully provided in such Section 512:
  - a. The term of the option shall commence upon the recordation of this Deed and shall continue until the date a Certificate of Completion of construction upon the Site has been issued.
  - b. The option shall be exercisable by Grantor in each and every one of the following circumstances:
    - (1) Grantee's failure to commence construction of approved improvements on the Site within the time set forth in the Schedule of Performance (Attachment No. 3 to the DDA) (subject to any extensions of time provided for under the DDA), where such failure has not been cured within three (3) months after written notice thereof from the Grantor. For purposes of this provision, Grantee shall be deemed to "commence construction" when and only when Grantee has commenced rough grading on the Site, or portion thereof, pursuant to a building permit issued by the City for the construction of the improvements provided for under the DDA, the final plans and specifications for which had been approved by Grantor pursuant to the process described in the DDA.

- (2) Once construction has been commenced in accordance with Subparagraph 4(b)(1) above, the abandonment or substantial suspension of construction by Grantee, or Grantee's failure to diligently prosecute construction of the improvements through completion, as required by the DDA, where such abandonment, suspension or failure has not been cured within three (3) months after written notice thereof from the Grantor.
- (3) If, at any time, Grantee shall, without the prior written consent of Grantor, directly or indirectly, voluntarily or involuntarily sell, assign, transfer, dispose of or further encumber or agree to sell, assign, transfer, dispose of or further encumber or suffer to exist any other lien against all or any portion of or any interest in the Site, except for those transfers expressly permitted under Section 107 of the DDA. For the purpose of this paragraph, the terms "sell" and "transfer" shall include, in addition to the common and ordinary meaning of those terms and without limiting their generality, transfers made to subsidiary or affiliated entities, and any "change in ownership" as that term is used from time to time in California real property taxation law, irrespective of the fact that the Site may be exempt from such transaction during the period when owned by Grantee.
- Grantor's option shall be subordinate and subject to and be limited by and shall not defeat, render invalid or limit:
  - (1) Any mortgage, deed of trust or other security instrument permitted by the DDA, all of which debts shall, with the consent of the lender, be assumed by the Agency; or
  - (2) Any rights or interests provided in the DDA for the protection of the holder of such mortgages, deeds of trust or other security instruments; or
  - (3) Any leases and other agreements between Grantee and other third-party tenants and purchasers of the Site, or applicable portions thereof, all of which shall be assumed by the Agency.
- 5. The Grantee covenants by and for itself and any successors in interest that there shall be no discrimination against or segregation of any person or group of persons on account of race, color, creed, religion, sex, marital status, national origin or ancestry in the sale, lease, sublease, transfer, use, occupancy, tenure or enjoyment of the Site, nor shall the Grantee itself or any person claiming under or through it establish or permit any such practice or practices of discrimination or segregation with reference to

the selection, location, number, use or occupancy of tenants, lessees, subtenants, sublessees or vendees in the Site.

All deeds, leases or contracts made relative to the Site, the improvements thereon or any part thereof, shall contain or be subject to substantially the following nondiscrimination clauses:

- a. In deeds: "The grantee herein covenants by and for himself or herself, his or her heirs, executors, administrators, and assigns, and all persons claiming under or through them, that there shall be no discrimination against or segregation of any person or group of persons on account of race, color, creed, religion, sex, marital status, national origin or ancestry in the sale, lease, sublease, transfer, use, occupancy, tenure or enjoyment of the land herein conveyed, nor shall the grantee himself or herself, or any person claiming under or through him or her, establish or permit any such practice or practices of discrimination or segregation with reference to the selection, location, number, use or occupancy of tenants, lessees, subtenants, sublessees or vendees in the land herein conveyed. The foregoing covenants shall run with the land."
- b. In leases: "The lessee herein covenants by and for himself or herself, his or her heirs, executors, administrators and assigns, and all persons claiming under or through him or her, and this lease is made and accepted upon and subject to the following conditions:

"That there shall be no discrimination against or segregation of any person or group of persons on account of race, color, creed, religion, sex, marital status, national origin or ancestry in the leasing, subleasing, transferring, use, occupancy, tenure or enjoyment of the land herein leased, nor shall the lessee himself or herself, or any person claiming under or through him or her, establish or permit any such practice or practices of discrimination or segregation with reference to the selection, location, number, use or occupancy of tenants, lessees, sublessees, subtenants or vendees in the land herein leased."

c. In contracts: "There shall be no discrimination against or segregation of any person or group of persons on account of race, color, creed, religion, sex, marital status, national origin or ancestry in the sale, lease, sublease, transfer, use, occupancy, tenure or enjoyment of the land, nor shall the transferee himself or herself, or any person claiming under or through him or her, establish or permit any such practice or practices of discrimination or segregation with reference to the selection, location, number, use or occupancy of tenants, lessees, sublessees, subtenants or vendees in the land,"

FFL/SheinGrantDoed 4 5/31/01

- 6. No violation or breach of the covenants, conditions, restrictions, provisions or limitations contained in this Grant Deed shall defeat or render invalid or in any way impair the lien or charge of any mortgage, deed of trust or other financing or security instrument permitted by the DDA; provided, however, that any successor of Grantee to the Site shall be bound by such remaining covenants, conditions, restrictions, limitations and provisions, whether such successor's title was acquired by foreclosure, deed in lieu of foreclosure, trustee's sale or otherwise.
- 7. Except as otherwise provided, the covenants contained in paragraph 2 of this Grant Deed shall remain in effect until July 19, 2023 (the termination date of the Redevelopment Plan). The covenants against discrimination contained in paragraph 5 of this Grant Deed shall remain in perpetuity. Except as provided, the covenants contained in paragraph 3 shall remain in effect until the issuance of a Certificate of Completion pursuant to Section 323 of the DDA. The covenants contained in paragraph 4 shall remain in effect until issuance of a Certificate of Completion pursuant to Section 323 of the DDA.
- 8. The covenants contained in paragraphs 2, 3, 4, and 5 of this Grant Deed shall be binding for the benefit of the Grantor, its successors and assigns, the City of Fairfield and any successor in interest to the Site or any part thereof, and such covenants shall run in favor of the Grantor and such aforementioned parties for the entire period during which such covenants shall be in force and effect, without regard to whether the Grantor is or remains an owner of any land or interest therein to which such covenants relate. The Grantor and such aforementioned parties, in the event of any breach of any such covenants, shall have the right to exercise all of the rights and remedies, and to maintain any actions at law or suits in equity or other proper proceedings to enforce the curing of such breach. The covenants contained in this Grant Deed shall be for the benefit of and shall be enforceable only by the Grantor, its successors and such aforementioned parties.
- 9. In the event of any express conflict between this Grant Deed or the DDA, the provisions of this Grant Deed shall control.
- 10. Any amendments to the Redevelopment Plan which change the uses or development permitted on the Site or change the restrictions or controls that apply to the Site or otherwise affect the Site shall require the prior written consent of the Grantee. Amendments to the Redevelopment Plan applying to other property in the Project Area shall not require the consent of the Grantee.

IN WITNESS WHEREOF, the Grantor and Grantee have caused this instrument to be executed on their behalf by their respective officers thereunto duly authorized, this 3/5° day of 70000, 2001.

GRANTOR:

REDEVELOPMENT AGENCY OF THE CITY OF FAIRFIELD

By Its

ATTEST:

By Mincy Addlar Assistant
Secretary

APPROVED AS TO FORM:

By Course for Grantor

The provisions of this Grant Deed are hereby approved and accepted.

GRANTEE:

GREEN VALLEY LAND, LLC, a Delaware limited liability company

By: \_ Its: \_

2001

STATE OF CALIFORNIA ) COUNTY OF Social )
On before methe undersigned notary public, personally appeared record to me on the basis of satisfactory evidence  to be the person whose name is subscribed to the within instrument and acknowledged to me that he/she executed the same in his/her authorized capacity, and that by his/her signature on the instrument the person, or the entity upon behalf of which the person acted, executed the instrument.
WITNESS my hand and official seal.  UNDAS. CALBERT Commission # 1219370 Notory Public - Coffernice Solono County My Corrent Better May 14, 2003
Type of Document:
STATE OF CALIFORNIA ) COUNTY OF
On MAY 31, 3CO1 before me, the undersigned notary public, personally appeared HARVEY SHEW  [ ] personally known to me; or [ ] proved to me on the basis of satisfactory evidence to be the person whose name is subscribed to the within instrument and acknowledged to me that he / she executed the same in his / her authorized capacity, and that by his / her signature on the instrument the person, or the entity upon behalf of which the person acted, executed the instrument.
WITNESS my hand and official seal.  Signature  Type of Document:  LAURA CARNEY Commission # 11/0512 Noticy Public Cardiopid Social Cheenly My Commission and April 2 2 year

FFI /SheinGrantDeed

5/31/01

Job No. 99051.0 May 30, 2001

#### EXHIBIT A

#### LEGAL DESCRIPTION

LOTS 1, 2, 3, 6, 7, 8 and 9 A PORTION OF THE LANDS OF THE REDEVELOPMENT AGENCY OF THE CITY OF FAIRFIELD "OREEN VALLEY CORPORATE PARK" AND

TRANFERRED PARCEL FROM THE LANDS OF CENTURY PACIFIC CORPORATION TO

THE REDEVELOPMENT AGENCY OF THE CITY OF FAIRFIELD

Those certain portions of land as shown on the Parcel Map of The Lands of the Redevelopment Agency of the City of Fairfield "Green Valley Corporate Park as recorded on June 4 . 2001 in Book 4.2 of Parcel Maps at Page 44, to 74. Solano County Records, containing an area of 38.83 acres of land, more or less.

TOGETHER WITH that certain portion of land as shown on the Percel Map recorded in Book 31 of Parcel Maps at Page 39 to 41, Solano County Records, and described as follows: Commencing at the monumented cemertine intersection of the existing Sulsun Valley Road and Neitzel Road, as above on said Parcel Map; thence southwesterly along the centerline of Neitzel Road South 79" 23' 20" West 68.39 feet to the beginning of a curve concave to the southeast having a radius of 140.00 fact; thence southerly 219.31 feet along said curve through a central angle of 29° 45' 08"; thence leaving said centerline South 79\* 38' 12" West 56.00 feet; thence South 13\* 47' 32" East 100.19 feet; thence South 12° 16' 05" East 83.34 fact to the beginning of curve concave to the couthwest having a radius of 1168.86 fact, thence southerly 19.27 fact along said curve through a central angle of 00° 56' 40" to the TRUE POINT OF BEGINNING; thence North 84" 45" 41" West 437.92 feet; thence South 11" 19" 30" West 754.25 feet; thence South 42° 40° 30" Bast 350.00 feet; thence North 50° 45' 00" East 34.59 feet; thence North 46° 13' 02" East 277.97 feet; thence North 41° 37' 18" Bast 89.77 feet; thence North 27" 24' 18" East 89.85 feet; thence North 12" 19' 57" Bast 97.76 feet thence North 04" 11' 00" East 275.35 feet to the beginning of a non-tangent curve concave to the southwest having a radius of 1168.86 feet and to which beginning a radial line bears North 89° 53' 11" East; thence northeasterly 227.16 feet along said curve through a central angle of 11° 08' 07" to the TRUE POINT OF BEGINNING, containing an area of 10.00 acres of land, more or less.

CONTAINING a total area of 48.83 acres of land, more or less.

APN's: 45-280-100, 270-280, 290, 300, 310, 320 \$ 330 (portions)



Documents provided by DataTree LLC via it's proprietary imaging and delivery system. Copyright 2003, All rights reserved.

Electronically Recorded in Official Record's officiand County

Marc C. Tonnesen Assessor/Recorder

E04A E-Old Republic EPN

Doc # 201900045595

7/15/2019 1:46:18 PM AR21 38

Titles: 1	Pages: 11
Fees	\$279.00
Taxes	\$0.00
SB2 Fee	\$75.00
Other	\$0.00
Paid	<b>\$</b> 354.00

City of Fairfield **Public Works Department** 1000 Webster Street

Fairfield CA 94533

Recording Requested By

When Recorded Mail To

**Old Republic Title** 

## NOTICE OF MINOR LOT LINE ADJUSTMENT

NOTICE IS HEREBY GIVEN that on April 26, 2019 the City of Fairfield approved the following minor lot line adjustment, which affects property owned by GREEN VALLEY LAND, LLC, a Delaware limited liability company.

The property affected is described and set forth in Exhibits 'A' and 'B' attached hereto and made a part hereof. This lot line adjustment is recorded in conjunction with the deed recorded concurrently herewith.

The consent in writing of the property owner affected by this minor lot line adjustment was given at the time application was made to the City of Fairfield and said consent is on file with the application in the office of the Department of Community Development.

**Notice** Green Valley Land LLC Page -2-

This notice of minor lot line adjustment has been prepared and executed pursuant to Section 66412(d) of the Government Code of the State of California.

# **GREEN VALLEY LAND, LLC,** A Delaware limited liability company

By: Harvey Shein Name:

Manager Title:

## **BANK:**

CIBC BANK USA, an Illinois state chartered bank, formerly known as The PrivateBank and Trust Company, as Trustee under Deed of Trust recorded 11/7/2003, Doc. No. 20030,0194234, Solano County Records

Name: Eloise Whitlock

Title: Managing Director

> This document is executed in counterpart, and is considered one document.

Ryan N. Panganiban, RCE 74795 **Interim City Engineer** 

**Public Works** 

City of Fairfield

David M. Feinstein

Planning Division Manager Community Development

City of Fairfield

Notice Green Valley Land LLC Page -2-

This notice of minor lot line adjustment has been prepared and executed pursuant to Section 66412(d) of the Government Code of the State of California.

# **GREEN VALLEY LAND, LLC, A Delaware limited liability company**

Ву:	_		-	*	<b>₼</b> ¬	-
Name:		ec				xecuted in nsidered one
Title:			uncer	7.0	document	

CIBC BANK USA, an Illinois state chartered bank, formerly known as The PrivateBank and Trust Company, as Trustee under Deed of Trust recorded 11/7/2003, Doc. No. 200300194234, Solano County Records

By:	
Name:	This document is executed in counterpart, and is considered one
Title:	document.

Ryan N. Panganiban, RCE 74795 Interim City Engineer

Public Works City of Fairfield David M. Feinstein

Planning Division Manager Community Development

City of Fairfield

A Notary Public or other officer completing this certificate verifies only the identity of the individual who signed the document to which this certificate is attached, and not the truthfulness, accuracy, or validity of that document.

# California All-Purpose Acknowledgement

State of California

SS. SS.
County of Sonoma
on June 25, 2019 before me Michal Marie Ostrow, Notary Public personally appeared Sher Name(s) of Signer(s) who proved to me on the basis of satisfactory evidence to be the person(s) whose name(s) are subscribed to the within instrument and acknowledged to me that he/she/they executed the same in his/her/their authorized capacity(jes), and that by his/her/their signature(s) on the instrument the person(s), or the entity upon behalf of which the person(s) acted, executed the instrument.
I certify under PENALTY OF PERJURY under the laws of the State of California that the foregoing paragraph is true and correct.
WITNESS my hand and official seal.
Signature (Seal)  MICHAL MARIE OSTROW  COMM. #2155152 III  NOTARY PUBLIC - CALIFORNIA PONDA COUNTY  My Comm. Expires MAY 29, 2020 P
Optional
Though the information below is not required by law, it may prove valuable to persons relying on the document and could prevent fraudulent removal and reattachment of this form to another document.
Description of the Attached Document:
Title of Type of Document: Notice of Hinor Lot line Adjistment
Document Date: June 35, 2019 Number of Pages: 2
Signer(s) Other Than Named Above:

CITA		AT	TTT	TAT	ATC	*
STA	I H.	1 11	11.1	JIN	( )   7	٠,

COUNTY OF COOK

On this 13 day of 3uv, 2019, before me, the undersigned notary public, personally appeared 865000, 4500, who proved to me through satisfactory evidence of identification to be the person whose name is signed on the preceding or attached document, and acknowledged to me that he signed it voluntarily for its stated purpose.

"OFFICIAL SEAL"

LORI PRESCOTT

Notary Public, State of Illinois

My Commission Expires 07/25/22

(Official signature and seal of notary)

MY COMMISSION EXPIRES:

## CALIFORNIA ALL-PURPOSE ACKNOWLEDGMENT

CIVIL CODE § 1189

A notary public or other officer completing this cert document to which this certificate is attached, and no	tificate verifies only the identity of the individual who signed the ot the truthfulness, accuracy, or validity of that document.
State of California  County of <u>Sola no</u> On <u>Tune 19,2019</u> before me,  Date  personally appeared <u>David M. Fein</u>	Hucia Moreles, Notary Publicer  Here Insert Name and Title of the Officer  Stein  Name(s) of Signer(s)
subscribed to the within instrument and acknowledge	ory evidence to be the person(s) whose name(s) is/are owledged to me that he/she/they executed the same is his/her/their signature(s) on the instrument the person(s) acted, executed the instrument.  I certify under PENALTY OF PERJURY under the laws of the State of California that the foregoing paragraph is true and correct.  WITNESS my hand and official seal.  Signature  Signature of Notary Public
Place Notary Seal Above	
Though this section is optional, completing this	PTIONAL is information can deter afteration of the document or his form to an unintended document.
escription of Attached Document	
tle or Type of Document.	Document Date:
umber of Pages: Signer(s) Other Th	an Named Above:
apacity(ies) Claimed by Signer(s) gner's Name: Corporate Officer — Title(s): Partner — Limited General Individual Attorney in Fact Trustee Guardian or Conservator Other:	Signer's Name:  Corporate Officer — Title(s);  Partner — Limited General  Individual Attorney in Fact  Trustee Guardian or Conservator  Other: Signer Is Representing:

# CALIFORNIA ALL-PURPOSE-ACKNOWLEDGMENT

A notary public or other officer completing this who signed the document, to which this accuracy, or validity of that document.	certificate verifies only the identity of the individual certificate is attached, and not the trustfulness,
State of California )	
County of Solans	)
On June 24 2019 before me,	Kelly M. Ballaze Notary Public, Here Insert Name and Title of the Officer
Personally appearedNar	me(s) of Signer(s)
Who proved to me on the basis of satisfactory esubscribed to the within instrument and acknown same in his/her/their authorized capacity(iest instrument the person(s), or the entity upon be instrument.  KELLY M. BALLARD Notary Public - California	evidence to be the person(s) whose name(s) is/are owledgment to me that he/she/they executed the s), and that by his/her/their signature(s) on the behalf of which the person(s) acted, executed the I certify under PENALTY OF PERJURY under the laws of the State of California that the foregoing paragraph is true and correct.
Solano County Commission # 2170210 My Comm. Expires Oct 31, 2020  Place Notary Seal Above	Signature of Notary Public
Though this section is optional, completing this	IONAL— information can deter alteration of the document is form to an unintended document.
Description of Attached Document  Title or Type of Document:  Number of Pages: Signer(s) Other Th	Document Date:an Named Above:
Capacity(ies) Claimed by Signer(s) Signer's Name:	Signer's Name:
☐ Corporate Officer – title(s):	☐ Corporate Officer – Title(s):
☐ Partner – ☐ Limited ☐ General	☐ Partner – ☐ Limited ☐ General
☐ Individual ☐ Attorney in Fact	☐ Individual ☐ Attorney in Fact
☐ Trustee ☐ Guardian or Conservator	☐ Trustee ☐ Guardian or Conservator
☐ Other:	☐ Other:
Signer Is Representing:	Signer Is Representing:

# EXHIBIT A Legal Description Lot Line Adjustment

Real property situate in the City of Fairfield, County of Solano, State of California described as follows:

Being portions of Lots 1, 2 and 3 as shown on Parcel Map entitled "Green Valley Corporate Park" filed for record on June 4, 2001, in Book 42 of Parcel Maps, at Page 66, Solano County Records, and more particularly described as follows:

## New Lot 1

Beginning at the most southerly corner of said Lot 2; thence along the southwesterly line of said Lot 2, North 51°32'34" West a distance of 240.63 feet; thence leaving last said line and across said Lots 2 and 3, North 43°35'28" East a distance of 614.25 feet to the northwesterly prolongation of the northeasterly line of said Lot 1; thence along said prolongation and said northeasterly line, South 46°24'32" East a distance of 240.23 feet to the most easterly corner of said Lot 1; thence along the southeasterly lines of said Lots 1 and 2, the following two (2) courses: 1.) along the arc of a non-tangent curve to the left, to which beginning a radial line bears North 44°58'23" West, having a radius of 1,786.50 feet, a central angle of 1°26'07" and an arc length of 44.75 feet, and 2) South 43°35'30" West a distance of 547.98 feet to the Point of Beginning.

Containing an area of 144,641 square feet, more or less.

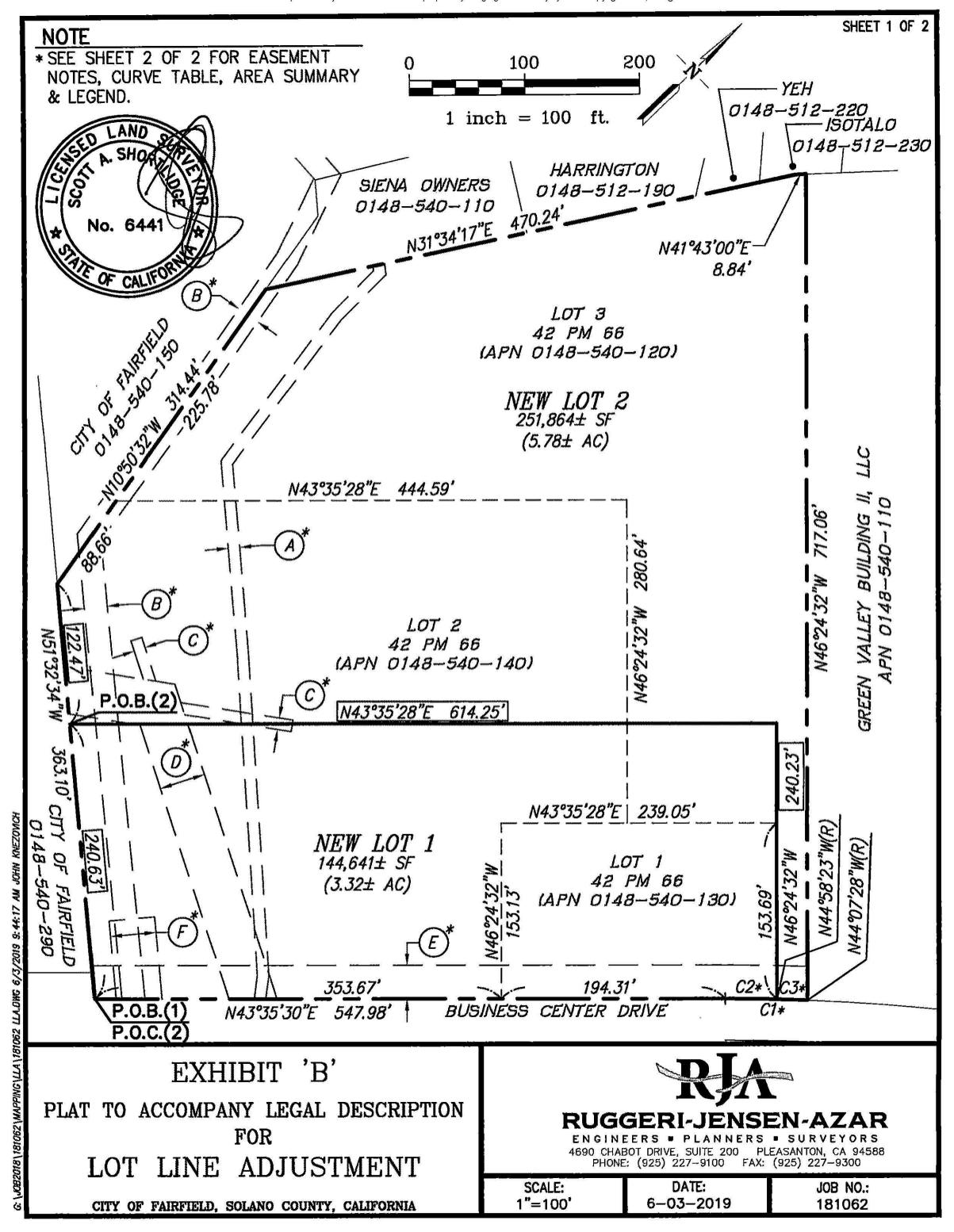
## New Lot 2

Commencing at the most southerly corner of said Lot 2; thence along the southwesterly line of said Lot 2, North 51°32'34" West a distance of 240.63 feet to the Point of Beginning; thence continuing along the boundary lines of said Lots 2 and 3, the following six (6) courses: 1.) North 51°32'34" West a distance of 122.47 feet, 2.) North 10°50'32" West a distance of 314.44 feet, 3.) North 31°34'17" East a distance of 470.24 feet, 4.) North 41°43'00" East a distance of 8.84 feet, 5.) South 46°24'32" East a distance of 717.06 feet, and 6.) along the arc of a non-tangent curve to the left, to which beginning a radial line bears North 44°07'28" West, having a radius of 1,786.50 feet, a central angle of 0°50'55" and an arc length of 26.46 feet to the most easterly corner of said Lot 1; thence along the northeasterly line of said Lot 1 and its northwesterly prolongation, North 46°24'32" West a distance of 240.23 feet; thence across said Lots 3 and 2, South 43°35'28" West a distance of 614.25 feet to the Point of Beginning.

Containing an area of 251,864 square feet, more or less.

See Exhibit B Plat to Adcompany Legal Description which is attached hereto and made a part hereof.

| Control | Cont



# **LEGEND**

BOUNDARY OF LOT LINE ADJUSTMENT

**NEW LOT LINE** 

EXISTING LOT LINE BEING DELETED

ADJACENT LOT LINES

EXISTING EASEMENT (AS NOTED)

AC

**ACRES** 

EX. (R) **EXISTING** RADIAL

5.00

**NEW DATA** 

SF

SQUARE FEET

P.O.B.

POINT OF BEGINNING

P.O.C.

POINT OF COMMENCEMENT

# **EASEMENT NOTES**

10' PRIVATE STORM DRAIN EASEMENT PER 2007-00074934 O.R.

20' AT&T AND PT&T EASEMENT PER 1628 O.R. 120

10' PG&E POLE LINE EASEMENT PER 2014-00072328 O.R.

40' PG&E POLE LINE EASEMENT PER 1997-00007749 O.R.

29.5' LANDSCAPE AND PUBLIC SERVICE EASEMENT PER 42 PM 66

40' STORM DRAIN EASEMENT PER 42 PM 66

mus sistemic incontoni	CURV	E TABLE	
CURVE	RADIUS	DELTA	LENGTH
C1	1786.50'	2°17'02"	71.21'
C2	1786.50'	1°26'07"	44.75'
С3	1786.50'	0°50'55"	26.46'

	AREA S	UMMARY	
LOT NO.	OLD AREA	TRANSFER	NEW AREA
1	36,613 SF±	+108,028 SF±	144,641 SF±
2	190,638 SF±	+61,226 SF±	251,864 SF±
3	169,254 SF±	-	_

EXHIBIT 'B'

G: \JOBZ018\181062\MAPPING\LLA\181062 LLA.DWG 6/3/2019

PLAT TO ACCOMPANY LEGAL DESCRIPTION FOR

LOT LINE ADJUSTMENT

CITY OF FAIRFIELD, SOLANO COUNTY, CALIFORNIA



ENGINEERS . PLANNERS . SURVEYORS 4690 CHABOT DRIVE, SUITE 200 PLEASANTON, CA 94588 PHONE: (925) 227-9100 FAX: (925) 227-9300

SCALE: NONE

DATE: 6-03-2019

JOB NO.: 181062

## TAX COLLECTOR'S CERTIFICATE

RE:

# LOT LINE ADJUSTMENT PAYMENT OF REAL PROPERTY TAXES (GOV. CODE §§ 66412, 66492 & 66493)

ASSESSOR'S PARCEL NUMBERS :	0148-540-120 0148-540-130 0148-540-140
ADDRESSES:	4840 Business Center Drive, Fairfield 4860 Business Center Drive, Fairfield 4850 Business Center Drive, Fairfield
PARCEL OWNERS:	Green Valley Land LLC 4820 Business Center Dr Ste 170 Fairfield CA 94534
records of this office, there are no liens	urer-Tax Collector-County Clerk, certify that according to the against these parcels or any part of them for unpaid state, cial assessments collected as taxes, except taxes or special
office in the sum of \$\\\ 34,558.26\$ as being a lien, but not yet payable for	ent bond to the benefit of Solano County has been filed with this which is the amount estimated by the Solano County Assessor taxes, and special assessments against these parcels; and that evisions of Government Code sections 66492 and 66493 have
This certificate is void after	12/31/2018 FILE # <u>LLA-16</u>
CHARLES LOMELI Solano County Treasurer Tax Collector	-County Clerk
By:	
I, <u>Charles Lomeli</u> , certify un	der penalty of perjury that the forgoing is true and correct.
Executed at Fairfield, California on July	<u>12, 2019.</u>

### **APPENDIX D**

EDR® Radius Map Report with Geocheck



### **Business Center Apartments Property**

Business Center Drive Fairfield, CA 94534

Inquiry Number: 6382902.2s

February 25, 2021

# The EDR Radius Map™ Report with GeoCheck®



6 Armstrong Road, 4th floor Shelton, CT 06484 Toll Free: 800.352.0050 www.edrnet.com

#### **TABLE OF CONTENTS**

SECTION	PAGE
Executive Summary	ES1
Overview Map.	2
Detail Map.	
Map Findings Summary.	<b>4</b>
Map Findings	8
Orphan Summary	185
Government Records Searched/Data Currency Tracking.	GR-1
GEOCHECK ADDENDUM	
Physical Setting Source Addendum	<b>A-1</b>
Physical Setting Source Summary	A-2
Physical Setting SSURGO Soil Map.	A-6
Physical Setting Source Map	<b>A-11</b>
Physical Setting Source Map Findings.	A-13
Physical Setting Source Records Searched	PSGR-1

**Thank you for your business.**Please contact EDR at 1-800-352-0050 with any questions or comments.

#### **Disclaimer - Copyright and Trademark Notice**

This Report contains certain information obtained from a variety of public and other sources reasonably available to Environmental Data Resources, Inc. It cannot be concluded from this Report that coverage information for the target and surrounding properties does not exist from other sources. NO WARRANTY EXPRESSED OR IMPLIED, IS MADE WHATSOEVER IN CONNECTION WITH THIS REPORT. ENVIRONMENTAL DATA RESOURCES, INC. SPECIFICALLY DISCLAIMS THE MAKING OF ANY SUCH WARRANTIES, INCLUDING WITHOUT LIMITATION, MERCHANTABILITY OR FITNESS FOR A PARTICULAR USE OR PURPOSE. ALL RISK IS ASSUMED BY THE USER. IN NO EVENT SHALL ENVIRONMENTAL DATA RESOURCES, INC. BE LIABLE TO ANYONE, WHETHER ARISING OUT OF ERRORS OR OMISSIONS, NEGLIGENCE, ACCIDENT OR ANY OTHER CAUSE, FOR ANY LOSS OF DAMAGE, INCLUDING, WITHOUT LIMITATION, SPECIAL, INCIDENTAL, CONSEQUENTIAL, OR EXEMPLARY DAMAGES. ANY LIABILITY ON THE PART OF ENVIRONMENTAL DATA RESOURCES, INC. IS STRICTLY LIMITED TO A REFUND OF THE AMOUNT PAID FOR THIS REPORT. Purchaser accepts this Report "AS IS". Any analyses, estimates, ratings, environmental risk levels or risk codes provided in this Report are provided for illustrative purposes only, and are not intended to provide, nor should they be interpreted as providing any facts regarding, or prediction or forecast of, any environmental risk for any property. Only a Phase I Environmental Site Assessment performed by an environmental professional can provide information regarding the environmental risk for any property. Additionally, the information provided in this Report is not to be construed as legal advice.

Copyright 2020 by Environmental Data Resources, Inc. All rights reserved. Reproduction in any media or format, in whole or in part, of any report or map of Environmental Data Resources, Inc., or its affiliates, is prohibited without prior written permission.

EDR and its logos (including Sanborn and Sanborn Map) are trademarks of Environmental Data Resources, Inc. or its affiliates. All other trademarks used herein are the property of their respective owners.

A search of available environmental records was conducted by Environmental Data Resources, Inc (EDR). The report was designed to assist parties seeking to meet the search requirements of EPA's Standards and Practices for All Appropriate Inquiries (40 CFR Part 312), the ASTM Standard Practice for Environmental Site Assessments (E 1527-13), the ASTM Standard Practice for Environmental Site Assessments for Forestland or Rural Property (E 2247-16), the ASTM Standard Practice for Limited Environmental Due Diligence: Transaction Screen Process (E 1528-14) or custom requirements developed for the evaluation of environmental risk associated with a parcel of real estate.

#### TARGET PROPERTY INFORMATION

#### **ADDRESS**

BUSINESS CENTER DRIVE FAIRFIELD, CA 94534

#### **COORDINATES**

Latitude (North): 38.2206880 - 38° 13' 14.47" Longitude (West): 122.1410660 - 122° 8' 27.83"

Universal Tranverse Mercator: Zone 10 UTM X (Meters): 575188.1 UTM Y (Meters): 4230444.0

Elevation: 18 ft. above sea level

#### USGS TOPOGRAPHIC MAP ASSOCIATED WITH TARGET PROPERTY

Target Property Map: 5602186 CORDELIA, CA

Version Date: 2012

Southeast Map: 5602114 FAIRFIELD SOUTH, CA

Version Date: 2012

#### **AERIAL PHOTOGRAPHY IN THIS REPORT**

Portions of Photo from: 20140608 Source: USDA

#### MAPPED SITES SUMMARY

Target Property Address: BUSINESS CENTER DRIVE FAIRFIELD, CA 94534

Click on Map ID to see full detail.

MAP ID	SITE NAME	ADDRESS	DATABASE ACRONYMS	RELATIVE ELEVATION	DIST (ft. & mi.) DIRECTION
A1	OHARA PROPERTY	3732 GREEN VALLEY RD	SWEEPS UST	Higher	218, 0.041, WSW
A2	OHARA PROPERTY	3732 GREEN VALLEY RD	UST	Higher	218, 0.041, WSW
B3	GREEN VALLEY & HENNE	GREEN VALLEY RD @ NE	CPS-SLIC, NON-CASE INFO	Lower	388, 0.073, South
B4	CUSTOMER COMPANY THE	3683 GREEN VALLEY RD	LUST, Cortese, CERS	Higher	424, 0.080, South
B5	CUSTOMER COMPANY THE	3683 GREEN VALLEY	HIST CORTESE	Higher	424, 0.080, South
6	STAYBRIDGE SUITES	4775 BUSINESS CENTER	HAZNET, HWTS	Higher	431, 0.082, East
B7	JOHNSON-HERMAN SUPPL	3675 GREEN VALLEY RD	SWEEPS UST	Higher	478, 0.091, South
B8	CORDELIA TRUCK SERVI	3675 GREEN VALLEY RD	RCRA-SQG, FINDS, ECHO	Higher	478, 0.091, South
C9	PRICE COMPANY	UNKNOWN GREEN VALLEY	LUST, Cortese, HIST CORTESE, CERS	Higher	655, 0.124, NW
C10	1X CITY OF FAIRFIELD	3755 GREEN VALLEY RO	HAZNET, HWTS	Higher	656, 0.124, WNW
D11	CHEAPER #56	3683 GREEN VALLEY RD	UST	Higher	769, 0.146, South
D12	FOOD & LIQUOR #56	3683 GREEN VALLEY RD	LUST, SWEEPS UST, CA FID UST	Higher	769, 0.146, South
E13	SAFEWAY 1722	5051 BUSINESS CENTER	HAZNET, HWTS	Higher	914, 0.173, South
E14	WATT FAIRFIELD ASSOC	5051 BUSINESS CENTER	HAZNET, HWTS	Higher	914, 0.173, South
E15	SAFEWAY 1722	5051 BUSINESS CENTER	CERS HAZ WASTE, CERS	Higher	914, 0.173, South
E16	SAFEWAY 1722	5051 BUSINESS CENTER	RCRA-VSQG, FINDS, ECHO	Higher	914, 0.173, South
E17	SAFEWAY STORE # 1722	5051 BUSINESS CENTER	HAZNET, HWTS	Higher	914, 0.173, South
D18	JOHNSON-HERMAN SUPPL	3675 GREEN VALLEY RD	UST	Higher	992, 0.188, SSE
D19	JOHNSON-HERMAN SUPPL	3675 GREEN VALLEY RD	LUST, HIST UST	Higher	992, 0.188, SSE
20	KB HOMES	502 VINTAGE SPRINGS	HAZNET, HWTS	Higher	1005, 0.190, North
21	SOLANO COUNTY OFFICE	5100 BUSINESS CENTER	HAZNET, PEST LIC, HWTS	Higher	1064, 0.202, SSW
E22	GREEN VALLEY CLEANER	5055 BUSINESS CENTER	CERS HAZ WASTE, CERS	Higher	1160, 0.220, South
E23	BOGOPA INC DBA GREEN	5055 BUSINESS CENTER	DRYCLEANERS, HAZNET, HWTS	Higher	1160, 0.220, South
E24	GREEN VALLEY CLEANER	5055 BUSINESS CENTER	HAZNET, HWTS	Higher	1160, 0.220, South
E25	GREEN VALLEY CLEANER	5055 BUSINESS CENTER	DRYCLEANERS	Higher	1160, 0.220, South
E26	BOGOPA INC DBA GREEN	5055 BUISNESS CENTER	DRYCLEANERS, HWTS	Higher	1160, 0.220, South
E27	GREEN VALLEY CLEANER	5055 BUSINESS CENTER	HAZNET, HWTS	Higher	1160, 0.220, South
E28	GREEN VALLEY CLEANER	5055 BUSINESS CENTER	DRYCLEANERS	Higher	1160, 0.220, South
F29	CVS PHARMACY #3075	5059 BUSINESS CENTER	CERS HAZ WASTE	Higher	1302, 0.247, South
F30	CVS PHARMACY # 3075	5059 BUSINESS CENTER	HAZNET, HWTS	Higher	1302, 0.247, South
F31	CVS PHARMACY # 3075	5059 BUSINESS CENTER	HAZNET, HWTS	Higher	1302, 0.247, South
F32	LONGS DRUG STORE #54	5059 BUISNESS CENTER	HAZNET, HWTS	Higher	1302, 0.247, South
F33	CVS PHARMACY # 3075	5059 BUSINESS CENTER	RCRA-LQG	Higher	1302, 0.247, South
34	NELDA MUNDY ELEMENTA	570 VINTAGE VALLEY D	ENVIROSTOR, SCH	Higher	1520, 0.288, WSW
G35	CAMPBELL'S CARPET	4731 CENTRAL WY	LUST	Higher	1681, 0.318, SE
G36	CAMPBELL'S CARPET	4731 CENTRAL WY	LUST, Cortese	Higher	1681, 0.318, SE
G37	CAMBELL'S CARPETS(FO	4731 CENTRAL WAY	UST	Higher	1681, 0.318, SE
G38	CAMPBELL'S CARPET	4731 CENTRAL WY	RGA LUST	Higher	1681, 0.318, SE
G39	WASHINGTON PETROLEUM	4450 CENTRAL WAY	LUST, HIST UST, CERS	Higher	1923, 0.364, SE

#### MAPPED SITES SUMMARY

Target Property Address: BUSINESS CENTER DRIVE FAIRFIELD, CA 94534

Click on Map ID to see full detail.

MAP				RELATIVE	DIST (ft. & mi.)
ID	SITE NAME	ADDRESS	DATABASE ACRONYMS	<b>ELEVATION</b>	DIRECTION
40	COSTCO WHOLESALE #45	5101 BUSINESS CENTER	UST	Higher	2070, 0.392, SSW
41	ARCO AM/PM #83060	105 LOPES RD	UST	Higher	2502, 0.474, SSE
H42	MANGELS RANCH	287 SUISUN VALLEY RD	HIST Cal-Sites	Higher	3045, 0.577, ENE
H43	MANGELS RANCH	287 SUISUN VALLEY RD	RESPONSE, ENVIROSTOR, LUST, Cortese, HIST CORT	ESE,Higher	3045, 0.577, ENE

#### TARGET PROPERTY SEARCH RESULTS

The target property was not listed in any of the databases searched by EDR.

#### **DATABASES WITH NO MAPPED SITES**

No mapped sites were found in EDR's search of available ("reasonably ascertainable ") government records either on the target property or within the search radius around the target property for the following databases:

#### STANDARD ENVIRONMENTAL RECORDS

Federal NPL site list	
NPL Proposed NPL NPL LIENS	Proposed National Priority List Sites
Federal Delisted NPL site lis	-4
Delisted NPL	National Priority List Deletions
Federal CERCLIS list	
FEDERAL FACILITY	Federal Facility Site Information listing
	Superfund Enterprise Management System
Federal CERCLIS NFRAP si	te list
	Superfund Enterprise Management System Archive
SLIVIS-ARGITIVE	Superfulla Enterprise Management System Archive
Federal RCRA CORRACTS	facilities list
CORRACTS	Corrective Action Report
Fodoval BCBA non COBBA	CTC TCD facilities list
Federal RCRA non-CORRA	
RCRA-TSDF	RCRA - Treatment, Storage and Disposal
Federal institutional control	ls / engineering controls registries
LUCIS	Land Use Control Information System
	Engineering Controls Sites List
US INST CONTROLS	Institutional Controls Sites List
Federal ERNS list	
ERNS	Emergency Response Notification System
Ctate and wihal landfill and	lar colid waste disposal site lists
	or solid waste disposal site lists
SWF/LF	Solid Waste Information System

State and tri	ibal leaking	storage	tank lists
---------------	--------------	---------	------------

INDIAN LUST..... Leaking Underground Storage Tanks on Indian Land

#### State and tribal registered storage tank lists

#### State and tribal voluntary cleanup sites

VCP....... Voluntary Cleanup Program Properties INDIAN VCP....... Voluntary Cleanup Priority Listing

#### State and tribal Brownfields sites

BROWNFIELDS..... Considered Brownfieds Sites Listing

#### ADDITIONAL ENVIRONMENTAL RECORDS

#### Local Brownfield lists

US BROWNFIELDS..... A Listing of Brownfields Sites

#### Local Lists of Landfill / Solid Waste Disposal Sites

DEBRIS REGION 9....... Torres Martinez Reservation Illegal Dump Site Locations

ODI...... Open Dump Inventory IHS OPEN DUMPS...... Open Dumps on Indian Land

#### Local Lists of Hazardous waste / Contaminated Sites

US HIST CDL..... Delisted National Clandestine Laboratory Register

SCH\_\_\_\_\_School Property Evaluation Program

CDL\_\_\_\_\_ Clandestine Drug Labs
Toxic Pits\_\_\_\_\_ Toxic Pits Cleanup Act Sites

#### Local Lists of Registered Storage Tanks

CERS TANKS..... California Environmental Reporting System (CERS) Tanks

#### Local Land Records

LIENS...... Environmental Liens Listing
LIENS 2...... CERCLA Lien Information
DEED...... Deed Restriction Listing

#### Records of Emergency Release Reports

HMIRS..... Hazardous Materials Information Reporting System CHMIRS..... California Hazardous Material Incident Report System

LDS..... Land Disposal Sites Listing MCS..... Military Cleanup Sites Listing

#### Other Ascertainable Records

RCRA NonGen / NLR...... RCRA - Non Generators / No Longer Regulated

FUDS..... Formerly Used Defense Sites DOD...... Department of Defense Sites

SCRD DRYCLEANERS...... State Coalition for Remediation of Drycleaners Listing

US FIN ASSUR\_\_\_\_\_ Financial Assurance Information

EPA WATCH LIST..... EPA WATCH LIST

2020 COR ACTION........... 2020 Corrective Action Program List TSCA..... Toxic Substances Control Act

TRIS...... Toxic Chemical Release Inventory System

SSTS..... Section 7 Tracking Systems ROD...... Records Of Decision RMP..... Risk Management Plans

RAATS...... RCRA Administrative Action Tracking System

PRP...... Potentially Responsible Parties PADS...... PCB Activity Database System

ICIS...... Integrated Compliance Information System

Act)/TSCA (Toxic Substances Control Act)

..... Material Licensing Tracking System COAL ASH DOE..... Steam-Electric Plant Operation Data

COAL ASH EPA..... Coal Combustion Residues Surface Impoundments List

PCB TRANSFORMER...... PCB Transformer Registration Database

RADINFO...... Radiation Information Database

HIST FTTS..... FIFRA/TSCA Tracking System Administrative Case Listing

DOT OPS..... Incident and Accident Data

CONSENT..... Superfund (CERCLA) Consent Decrees

INDIAN RESERV..... Indian Reservations

FUSRAP..... Formerly Utilized Sites Remedial Action Program

UMTRA..... Uranium Mill Tailings Sites

LEAD SMELTERS..... Lead Smelter Sites

US AIRS...... Aerometric Information Retrieval System Facility Subsystem

US MINES..... Mines Master Index File ABANDONED MINES..... Abandoned Mines

FINDS\_\_\_\_\_Facility Index System/Facility Registry System ECHO\_\_\_\_\_ Enforcement & Compliance History Information

UXO...... Unexploded Ordnance Sites

DOCKET HWC....... Hazardous Waste Compliance Docket Listing FUELS PROGRAM...... EPA Fuels Program Registered Listing

CA BOND EXP. PLAN..... Bond Expenditure Plan CUPA Listings..... CUPA Resources List EMI..... Emissions Inventory Data ENF..... Enforcement Action Listing

Financial Assurance Information Listing

ICE.....ICE

HWP..... EnviroStor Permitted Facilities Listing

HWT...... Registered Hazardous Waste Transporter Database

MINES..... Mines Site Location Listing

MWMP..... Medical Waste Management Program Listing

NPDES Permits Listing

PEST LIC...... Pesticide Regulation Licenses Listing

PROC Certified Processors Database

Notify 65..... Proposition 65 Records

UIC Listing

UIC GEO\_\_\_\_\_\_UIC GEO (GEOTRACKER)
WASTEWATER PITS\_\_\_\_\_\_Oil Wastewater Pits Listing
WDS\_\_\_\_\_\_Waste Discharge System

WIP..... Well Investigation Program Case List MILITARY PRIV SITES..... MILITARY PRIV SITES (GEOTRACKER)

PROJECT.....PROJECT (GEOTRACKER)

WDR....... Waste Discharge Requirements Listing CIWQS...... California Integrated Water Quality System

CERS..... CERS

MINES MRDS..... Mineral Resources Data System HWTS..... Hazardous Waste Tracking System

#### **EDR HIGH RISK HISTORICAL RECORDS**

#### **EDR Exclusive Records**

EDR MGP	EDR Proprietary Manufactured Gas Plants
EDR Hist Auto	EDR Exclusive Historical Auto Stations
EDR Hist Cleaner	EDR Exclusive Historical Cleaners

#### **EDR RECOVERED GOVERNMENT ARCHIVES**

#### Exclusive Recovered Govt. Archives

RGA LF...... Recovered Government Archive Solid Waste Facilities List

#### **SURROUNDING SITES: SEARCH RESULTS**

Surrounding sites were identified in the following databases.

Elevations have been determined from the USGS Digital Elevation Model and should be evaluated on a relative (not an absolute) basis. Relative elevation information between sites of close proximity should be field verified. Sites with an elevation equal to or higher than the target property have been differentiated below from sites with an elevation lower than the target property.

Page numbers and map identification numbers refer to the EDR Radius Map report where detailed data on individual sites can be reviewed.

Sites listed in **bold italics** are in multiple databases.

Unmappable (orphan) sites are not considered in the foregoing analysis.

#### STANDARD ENVIRONMENTAL RECORDS

#### Federal RCRA generators list

RCRA-LQG: RCRAInfo is EPA's comprehensive information system, providing access to data supporting the Resource Conservation and Recovery Act (RCRA) of 1976 and the Hazardous and Solid Waste Amendments (HSWA) of 1984. The database includes selective information on sites which generate, transport, store, treat and/or dispose of hazardous waste as defined by the Resource Conservation and Recovery Act (RCRA). Large quantity generators (LQGs) generate over 1,000 kilograms (kg) of hazardous waste, or over 1 kg of acutely hazardous waste per month.

A review of the RCRA-LQG list, as provided by EDR, and dated 12/14/2020 has revealed that there is 1 RCRA-LQG site within approximately 0.25 miles of the target property.

Equal/Higher Elevation	Address	Direction / Distance	Map ID	Page
CVS PHARMACY # 3075 EPA ID:: CAR000232439	5059 BUSINESS CENTER	S 1/8 - 1/4 (0.247 mi.)	F33	153

RCRA-SQG: RCRAInfo is EPA's comprehensive information system, providing access to data supporting the Resource Conservation and Recovery Act (RCRA) of 1976 and the Hazardous and Solid Waste Amendments (HSWA) of 1984. The database includes selective information on sites which generate, transport, store, treat and/or dispose of hazardous waste as defined by the Resource Conservation and Recovery Act (RCRA). Small quantity generators (SQGs) generate between 100 kg and 1,000 kg of hazardous waste per month.

A review of the RCRA-SQG list, as provided by EDR, and dated 12/14/2020 has revealed that there is 1 RCRA-SQG site within approximately 0.25 miles of the target property.

Equal/Higher Elevation	Address	Direction / Distance	Map ID	Page
CORDELIA TRUCK SERVI	3675 GREEN VALLEY RD	S 0 - 1/8 (0.091 mi.)	B8	14
EPA ID:: CAD981438336				

RCRA-VSQG: RCRAInfo is EPA's comprehensive information system, providing access to data supporting the Resource Conservation and Recovery Act (RCRA) of 1976 and the Hazardous and Solid Waste Amendments (HSWA) of 1984. The database includes selective information on sites which generate, transport, store, treat and/or dispose of hazardous waste as defined by the Resource Conservation and Recovery Act (RCRA). Very small quantity generators (VSQGs) generate less than 100 kg of hazardous waste, or less than 1 kg of acutely hazardous waste per month.

A review of the RCRA-VSQG list, as provided by EDR, and dated 12/14/2020 has revealed that there is 1 RCRA-VSQG site within approximately 0.25 miles of the target property.

Equal/Higher Elevation	Address	Direction / Distance	Map ID	Page
SAFEWAY 1722	5051 BUSINESS CENTER	S 1/8 - 1/4 (0.173 mi.)	E16	52
EPA ID:: CAR000240051				

#### State- and tribal - equivalent NPL

RESPONSE: Identifies confirmed release sites where DTSC is involved in remediation, either in a lead or oversight capacity. These confirmed release sites are generally high-priority and high potential risk.

A review of the RESPONSE list, as provided by EDR, has revealed that there is 1 RESPONSE site within approximately 1 mile of the target property.

Equal/Higher Elevation	Address	Direction / Distance	Map ID	Page
MANGELS RANCH	287 SUISUN VALLEY RD	ENE 1/2 - 1 (0.577 mi.)	H43	176
Database: RESPONSE, Date of Gove	ernment Version: 10/26/2020			
2				

Status: Certified Facility Id: 48020001

#### State- and tribal - equivalent CERCLIS

ENVIROSTOR: The Department of Toxic Substances Control's (DTSC's) Site Mitigation and Brownfields Reuse Program's (SMBRP's) EnviroStor database identifies sites that have known contamination or sites for which there may be reasons to investigate further. The database includes the following site types: Federal Superfund sites (National Priorities List (NPL)); State Response, including Military Facilities and State Superfund; Voluntary Cleanup; and School sites. EnviroStor provides similar information to the information that was available in CalSites, and provides additional site information, including, but not limited to, identification of formerly-contaminated properties that have been released for reuse, properties where environmental deed restrictions have been recorded to prevent inappropriate land uses, and risk characterization information that is used to assess potential impacts to public health and the environment at contaminated sites.

A review of the ENVIROSTOR list, as provided by EDR, and dated 10/26/2020 has revealed that there are 2 ENVIROSTOR sites within approximately 1 mile of the target property.

Equal/Higher Elevation	Address	Direction / Distance	Map ID	Page
NELDA MUNDY ELEMENTA Facility Id: 48000001 Status: No Action Required	570 VINTAGE VALLEY D	WSW 1/4 - 1/2 (0.288 mi.)	34	160
MANGELS RANCH Facility Id: 48020001 Status: Certified	287 SUISUN VALLEY RD	ENE 1/2 - 1 (0.577 mi.)	H43	176

#### State and tribal leaking storage tank lists

LUST: Leaking Underground Storage Tank (LUST) Sites included in GeoTracker. GeoTracker is the Water Boards data management system for sites that impact, or have the potential to impact, water quality in California, with emphasis on groundwater.

A review of the LUST list, as provided by EDR, has revealed that there are 7 LUST sites within approximately 0.5 miles of the target property.

Equal/Higher Elevation	Address	Direction / Distance	Map ID	Page
CUSTOMER COMPANY THE	3683 GREEN VALLEY RD	S 0 - 1/8 (0.080 mi.)	B4	10
Database: LUST REG 2. Date of Govern	ment Version: 09/30/2004			

Database: LUST, Date of Government Version: 12/04/2020

Status: Completed - Case Closed

Facility Id: 48-0052

Facility Status: Case Closed Global Id: T0609500050 date9: 9/10/1998

PRICE COMPANY UNKNOWN GREEN VALLEY NW 0 - 1/8 (0.124 mi.)

Database: LUST REG 2, Date of Government Version: 09/30/2004 Database: LUST, Date of Government Version: 12/04/2020

Status: Completed - Case Closed

Facility Id: 48-0126

Facility Status: Case Closed Global Id: T0609500118 date9: 4/13/2000

FOOD & LIQUOR #56 3683 GREEN VALLEY RD

D12 S 1/8 - 1/4 (0.146 mi.) 23

Database: SOLANO CO. LUST, Date of Government Version: 06/04/2019

Facility Id: 80026 Facility Status: I

JOHNSON-HERMAN SUPPL 3675 GREEN VALLEY RD SSE 1/8 - 1/4 (0.188 mi.) D19 66

Database: SOLANO CO. LUST, Date of Government Version: 06/04/2019

Facility Id: 80029 Facility Status: I

CAMPBELL'S CARPET 4731 CENTRAL WY SE 1/4 - 1/2 (0.318 mi.) G35 163

Database: SOLANO CO. LUST, Date of Government Version: 06/04/2019

Database: LUST, Date of Government Version: 12/04/2020

Status: Completed - Case Closed

Facility Id: 30160 Global Id: T0609500299

Facility Status: I

**CAMPBELL'S CARPET** 4731 CENTRAL WY SE 1/4 - 1/2 (0.318 mi.) G36 164

Database: LUST REG 2, Date of Government Version: 09/30/2004

Facility Id: 48-0327

Facility Status: Case Closed

date9: 9/14/1998

**WASHINGTON PETROLEUM** 4450 CENTRAL WAY SE 1/4 - 1/2 (0.364 mi.) G39 167

Database: LUST, Date of Government Version: 12/04/2020

Status: Completed - Case Closed

Global Id: T0609500136

CPS-SLIC: Cleanup Program Sites (CPS; also known as Site Cleanups [SC] and formerly known as Spills, Leaks, Investigations, and Cleanups [SLIC] sites) included in GeoTracker. GeoTracker is the Water Boards data management system for sites that impact, or have the potential to impact, water quality in California, with emphasis on groundwater.

A review of the CPS-SLIC list, as provided by EDR, has revealed that there is 1 CPS-SLIC site within approximately 0.5 miles of the target property.

Lower Elevation	Address	Direction / Distance	Map ID	Page
GREEN VALLEY & HENNE	GREEN VALLEY RD @ NE	S 0 - 1/8 (0.073 mi.)	В3	9
Database: SLIC REG 2, Date of Govern	ment Version: 09/30/2004			

Facility Id: SL18308728

C9

17

#### State and tribal registered storage tank lists

UST: The Underground Storage Tank database contains registered USTs. USTs are regulated under Subtitle I of the Resource Conservation and Recovery Act (RCRA). The data come from the State Water Resources Control Board's Hazardous Substance Storage Container Database.

A review of the UST list, as provided by EDR, has revealed that there are 6 UST sites within approximately 0.5 miles of the target property.

Equal/Higher Elevation	Address	Direction / Distance	Map ID	Page
OHARA PROPERTY Database: SOLANO CO. UST, Date Facility Id: 80137 Facility Status: I	3732 GREEN VALLEY RD of Government Version: 12/03/2020	WSW 0 - 1/8 (0.041 mi.)	A2	8
CHEAPER #56 Database: SOLANO CO. UST, Date Facility Id: 80026 Facility Status: I	3683 GREEN VALLEY RD of Government Version: 12/03/2020	S 1/8 - 1/4 (0.146 mi.)	D11	21
JOHNSON-HERMAN SUPPL Database: SOLANO CO. UST, Date Facility Id: 80029 Facility Status: I	3675 GREEN VALLEY RD of Government Version: 12/03/2020	SSE 1/8 - 1/4 (0.188 mi.)	D18	66
CAMBELL'S CARPETS(FO Database: SOLANO CO. UST, Date Facility Id: 30160 Facility Status: I	4731 CENTRAL WAY of Government Version: 12/03/2020	SE 1/4 - 1/2 (0.318 mi.)	G37	165
COSTCO WHOLESALE #45 Database: SOLANO CO. UST, Date Database: UST, Date of Governmen Facility Id: 30936 Facility Status: A Facility Id: 48-000-030936	5101 BUSINESS CENTER of Government Version: 12/03/2020 t Version: 12/04/2020	SSW 1/4 - 1/2 (0.392 mi.)	40	169
ARCO AM/PM #83060 Database: SOLANO CO. UST, Date Database: UST, Date of Governmen Facility Id: 301367 Facility Status: A Facility Id: 48-000-301367	105 LOPES RD of Government Version: 12/03/2020 t Version: 12/04/2020	SSE 1/4 - 1/2 (0.474 mi.)	41	170

#### ADDITIONAL ENVIRONMENTAL RECORDS

#### Local Lists of Hazardous waste / Contaminated Sites

HIST Cal-Sites: Formerly known as ASPIS, this database contains both known and potential hazardous substance sites. The source is the California Department of Toxic Substance Control. No longer updated by the state agency. It has been replaced by ENVIROSTOR.

A review of the HIST Cal-Sites list, as provided by EDR, and dated 08/08/2005 has revealed that there

is 1 HIST Cal-Sites site within approximately 1 mile of the target property.

Equal/Higher Elevation	Address	Direction / Distance	Map ID	Page
MANGELS RANCH	287 SUISUN VALLEY RD	ENE 1/2 - 1 (0.577 mi.)	H42	171

CERS HAZ WASTE: List of sites in the California Environmental Protection Agency (CalEPA) Regulated Site Portal which fall under the Hazardous Chemical Management, Hazardous Waste Onsite Treatment, Household Hazardous Waste Collection, Hazardous Waste Generator, and RCRA LQ HW Generator programs.

A review of the CERS HAZ WASTE list, as provided by EDR, and dated 10/19/2020 has revealed that there are 3 CERS HAZ WASTE sites within approximately 0.25 miles of the target property.

Equal/Higher Elevation	Address	Direction / Distance	Map ID	Page
SAFEWAY 1722	5051 BUSINESS CENTER	S 1/8 - 1/4 (0.173 mi.)	E15	49
GREEN VALLEY CLEANER	5055 BUSINESS CENTER	S 1/8 - 1/4 (0.220 mi.)	E22	77
CVS PHARMACY #3075	5059 BUSINESS CENTER	S 1/8 - 1/4 (0.247 mi.)	F29	111

#### Local Lists of Registered Storage Tanks

SWEEPS UST: Statewide Environmental Evaluation and Planning System. This underground storage tank listing was updated and maintained by a company contacted by the SWRCB in the early 1990's. The listing is no longer updated or maintained. The local agency is the contact for more information on a site on the SWEEPS list.

A review of the SWEEPS UST list, as provided by EDR, and dated 06/01/1994 has revealed that there are 3 SWEEPS UST sites within approximately 0.25 miles of the target property.

<b>Equal/Higher Elevation</b>	Address	Direction / Distance	Map ID	Page
OHARA PROPERTY Comp Number: 80137	3732 GREEN VALLEY RD	WSW 0 - 1/8 (0.041 mi.)	A1	8
JOHNSON-HERMAN SUPPL Comp Number: 80029	3675 GREEN VALLEY RD	S 0 - 1/8 (0.091 mi.)	B7	13
FOOD & LIQUOR #56 Comp Number: 80026	3683 GREEN VALLEY RD	S 1/8 - 1/4 (0.146 mi.)	D12	23

HIST UST: Historical UST Registered Database.

A review of the HIST UST list, as provided by EDR, and dated 10/15/1990 has revealed that there is 1 HIST UST site within approximately 0.25 miles of the target property.

Equal/Higher Elevation	Address	Direction / Distance	Map ID	Page
JOHNSON-HERMAN SUPPL	3675 GREEN VALLEY RD	SSE 1/8 - 1/4 (0.188 mi.)	D19	66
Facility Id: 00000046391				

CA FID UST: The Facility Inventory Database contains active and inactive underground storage tank locations. The source is the State Water Resource Control Board.

A review of the CA FID UST list, as provided by EDR, and dated 10/31/1994 has revealed that there is 1 CA FID UST site within approximately 0.25 miles of the target property.

Equal/Higher Elevation	Address	Direction / Distance	Map ID	Page
FOOD & LIQUOR #56	3683 GREEN VALLEY RD	S 1/8 - 1/4 (0.146 mi.)	D12	23
Facility Id: 48000070 Status: I				

#### Other Ascertainable Records

Cortese: The sites for the list are designated by the State Water Resource Control Board (LUST), the Integrated Waste Board (SWF/LS), and the Department of Toxic Substances Control (Cal-Sites).

A review of the Cortese list, as provided by EDR, and dated 06/22/2020 has revealed that there are 3 Cortese sites within approximately 0.5 miles of the target property.

Equal/Higher Elevation	Address	Direction / Distance	Map ID	Page
CUSTOMER COMPANY THE Cleanup Status: COMPLETED - CASE C	3683 GREEN VALLEY RD CLOSED	S 0 - 1/8 (0.080 mi.)	B4	10
PRICE COMPANY Cleanup Status: COMPLETED - CASE C	UNKNOWN GREEN VALLEY CLOSED	NW 0 - 1/8 (0.124 mi.)	C9	17
CAMPBELL'S CARPET Cleanup Status: COMPLETED - CASE C	4731 CENTRAL WY CLOSED	SE 1/4 - 1/2 (0.318 mi.)	G36	164

DRYCLEANERS: A list of drycleaner related facilities that have EPA ID numbers. These are facilities with certain SIC codes: power laundries, family and commercial; garment pressing and cleaners' agents; linen supply; coin-operated laundries and cleaning; drycleaning plants except rugs; carpet and upholster cleaning; industrial launderers; laundry and garment services.

A review of the DRYCLEANERS list, as provided by EDR, has revealed that there are 4 DRYCLEANERS sites within approximately 0.25 miles of the target property.

Equal/Higher Elevation	Address	Direction / Distance	Map ID	Page
BOGOPA INC DBA GREEN Database: DRYCLEANERS, Date of EPA Id: CAL000425033	5055 BUSINESS CENTER Government Version: 11/23/2020	S 1/8 - 1/4 (0.220 mi.)	E23	81
GREEN VALLEY CLEANER Database: DRYCLEANERS, Date of EPA Id: CAL000341173	5055 BUSINESS CENTER Government Version: 11/23/2020	S 1/8 - 1/4 (0.220 mi.)	E25	99
BOGOPA INC DBA GREEN Database: DRYCLEANERS, Date of EPA Id: CAL000424323	5055 BUISNESS CENTER Government Version: 11/23/2020	S 1/8 - 1/4 (0.220 mi.)	E26	99
GREEN VALLEY CLEANER Database: DRYCLEANERS, Date of EPA Id: CAL000254117	5055 BUSINESS CENTER Government Version: 11/23/2020	S 1/8 - 1/4 (0.220 mi.)	E28	111

HAZNET: The data is extracted from the copies of hazardous waste manifests received each year by the DTSC. The annual volume of manifests is typically 700,000-1,000,000 annually, representing approximately 350,000-500,000 shipments. Data from non-California manifests & continuation sheets are not included at the present time. Data are from the manifests submitted without correction, and therefore many contain some invalid values for data elements such as generator ID, TSD ID, waste category, & disposal method. The source is the Department of Toxic Substance Control is the agency. This database begins with calendar year 1993.

A review of the HAZNET list, as provided by EDR, and dated 12/31/2019 has revealed that there are 13 HAZNET sites within approximately 0.25 miles of the target property.

<b>Equal/Higher Elevation</b>	Address	Direction / Distance	Map ID	Page
STAYBRIDGE SUITES GEPAID: CAC002888345	4775 BUSINESS CENTER	E 0 - 1/8 (0.082 mi.)	6	12
1X CITY OF FAIRFIELD GEPAID: CAC000501640	3755 GREEN VALLEY RO	WNW 0 - 1/8 (0.124 mi.)	C10	20
<b>SAFEWAY 1722</b> GEPAID: CAR000240051	5051 BUSINESS CENTER	S 1/8 - 1/4 (0.173 mi.)	E13	24
WATT FAIRFIELD ASSOC GEPAID: CAC002647497	5051 BUSINESS CENTER	S 1/8 - 1/4 (0.173 mi.)	E14	47
<b>SAFEWAY STORE # 1722</b> GEPAID: CAL000310258	5051 BUSINESS CENTER	S 1/8 - 1/4 (0.173 mi.)	E17	57
KB HOMES GEPAID: CAC002557827	502 VINTAGE SPRINGS	N 1/8 - 1/4 (0.190 mi.)	20	67
SOLANO COUNTY OFFICE GEPAID: CAC001429048	5100 BUSINESS CENTER	SSW 1/8 - 1/4 (0.202 mi.)	21	69
BOGOPA INC DBA GREEN GEPAID: CAL000425033	5055 BUSINESS CENTER	S 1/8 - 1/4 (0.220 mi.)	E23	81
GREEN VALLEY CLEANER GEPAID: CAL000254117	5055 BUSINESS CENTER	S 1/8 - 1/4 (0.220 mi.)	E24	83
GREEN VALLEY CLEANER GEPAID: CAL000341173	5055 BUSINESS CENTER	S 1/8 - 1/4 (0.220 mi.)	E27	101
CVS PHARMACY # 3075 GEPAID: CAL000357492	5059 BUSINESS CENTER	S 1/8 - 1/4 (0.247 mi.)	F30	115
CVS PHARMACY # 3075 GEPAID: CAR000232439	5059 BUSINESS CENTER	S 1/8 - 1/4 (0.247 mi.)	F31	126
LONGS DRUG STORE #54 GEPAID: CAL000219559	5059 BUISNESS CENTER	S 1/8 - 1/4 (0.247 mi.)	F32	150

HIST CORTESE: The sites for the list are designated by the State Water Resource Control Board [LUST], the Integrated Waste Board [SWF/LS], and the Department of Toxic Substances Control [CALSITES]. This listing is no longer updated by the state agency.

A review of the HIST CORTESE list, as provided by EDR, and dated 04/01/2001 has revealed that there are 2 HIST CORTESE sites within approximately 0.5 miles of the target property.

Equal/Higher Elevation	Address	Direction / Distance	Map ID	Page
CUSTOMER COMPANY THE Reg Id: 48-0052	3683 GREEN VALLEY	S 0 - 1/8 (0.080 mi.)	B5	12
PRICE COMPANY	UNKNOWN GREEN VALLEY	NW 0 - 1/8 (0.124 mi.)	C9	17

Reg Id: 48-0126

#### **EDR RECOVERED GOVERNMENT ARCHIVES**

#### Exclusive Recovered Govt. Archives

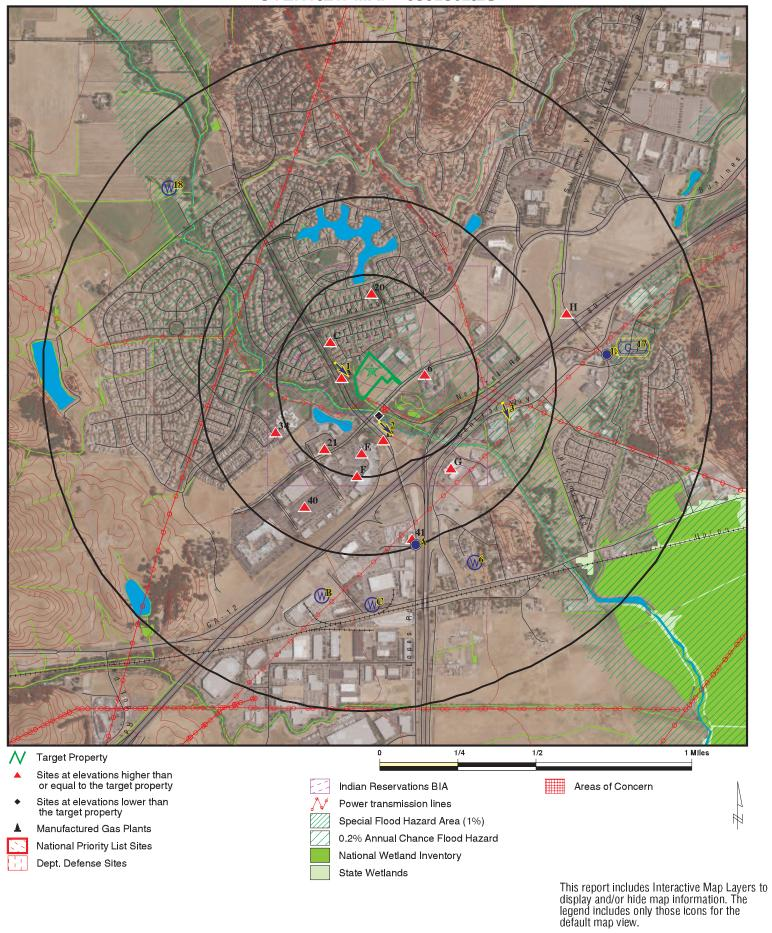
RGA LUST: The EDR Recovered Government Archive Leaking Underground Storage Tank database provides a list of LUST incidents derived from historical databases and includes many records that no longer appear in current government lists. Compiled from Records formerly available from the State Water Resources Control Board in California.

A review of the RGA LUST list, as provided by EDR, has revealed that there is 1 RGA LUST site within approximately 0.5 miles of the target property.

Equal/Higher Elevation	Address	Direction / Distance	Map ID	Page
CAMPBELL'S CARPET	4731 CENTRAL WY	SE 1/4 - 1/2 (0.318 mi.)	G38	166

There were no unmapped sites in this report.

#### **OVERVIEW MAP - 6382902.2S**



SITE NAME: Business Center Apartments Property ADDRESS: Business Center Drive CLIENT: CONTACT:

Fairfield CA 94534 LAT/LONG: 38.220688 / 122.141066

Wallace - Kuhl & Associates Nancy Malaret

INQUIRY#: 6382902.2s February 25, 2021 8:08 pm DATE:

### **DETAIL MAP - 6382902.2S**



Business Center Apartments Property Business Center Drive SITE NAME:

ADDRESS:

Fairfield CA 94534 LAT/LONG: 38.220688 / 122.141066 CLIENT: CONTACT: Wallace - Kuhl & Associates

Nancy Malaret

INQUIRY#: 6382902.2s

February 25, 2021 8:10 pm DATE:

Database	Search Distance (Miles)	Target Property	< 1/8	1/8 - 1/4	1/4 - 1/2	1/2 - 1	> 1	Total Plotted	
STANDARD ENVIRONMENT	TAL RECORDS								
Federal NPL site list									
NPL Proposed NPL NPL LIENS	1.000 1.000 TP		0 0 NR	0 0 NR	0 0 NR	0 0 NR	NR NR NR	0 0 0	
Federal Delisted NPL sit	e list								
Delisted NPL	1.000		0	0	0	0	NR	0	
Federal CERCLIS list									
FEDERAL FACILITY SEMS	1.000 0.500		0 0	0 0	0 0	0 NR	NR NR	0 0	
Federal CERCLIS NFRA	P site list								
SEMS-ARCHIVE	0.250		0	0	NR	NR	NR	0	
Federal RCRA CORRACTS facilities list									
CORRACTS	1.000		0	0	0	0	NR	0	
Federal RCRA non-COR	RACTS TSD fa	acilities list							
RCRA-TSDF	0.500		0	0	0	NR	NR	0	
Federal RCRA generator	rs list								
RCRA-LQG RCRA-SQG RCRA-VSQG	0.250 0.250 0.250		0 1 0	1 0 1	NR NR NR	NR NR NR	NR NR NR	1 1 1	
Federal institutional controls / engineering controls registries									
LUCIS US ENG CONTROLS US INST CONTROLS	0.500 0.500 0.500		0 0 0	0 0 0	0 0 0	NR NR NR	NR NR NR	0 0 0	
Federal ERNS list									
ERNS	TP		NR	NR	NR	NR	NR	0	
State- and tribal - equiva	lent NPL								
RESPONSE	1.000		0	0	0	1	NR	1	
State- and tribal - equivalent CERCLIS									
ENVIROSTOR	1.000		0	0	1	1	NR	2	
State and tribal landfill and/or solid waste disposal site lists									
SWF/LF	0.500		0	0	0	NR	NR	0	
State and tribal leaking	storage tank l	ists							
LUST	0.500		2	2	3	NR	NR	7	

Database	Search Distance (Miles)	Target Property	< 1/8	1/8 - 1/4	1/4 - 1/2	1/2 - 1	> 1	Total Plotted	
INDIAN LUST CPS-SLIC	0.500 0.500		0 1	0 0	0 0	NR NR	NR NR	0 1	
State and tribal registere	d storage tar	ık lists							
FEMA UST UST AST INDIAN UST	0.250 0.500 TP 0.250		0 1 NR 0	0 2 NR 0	NR 3 NR NR	NR NR NR NR	NR NR NR NR	0 6 0 0	
State and tribal voluntary	/ cleanup site	es							
VCP INDIAN VCP	0.500 0.500		0 0	0 0	0 0	NR NR	NR NR	0 0	
State and tribal Brownfie	lds sites								
BROWNFIELDS	0.500		0	0	0	NR	NR	0	
ADDITIONAL ENVIRONMENTAL RECORDS									
Local Brownfield lists									
US BROWNFIELDS	0.500		0	0	0	NR	NR	0	
Local Lists of Landfill / S Waste Disposal Sites	olid								
WMUDS/SWAT SWRCY HAULERS INDIAN ODI DEBRIS REGION 9 ODI IHS OPEN DUMPS	0.500 0.500 TP 0.500 0.500 TP 0.500		0 0 NR 0 0 NR 0	0 0 NR 0 0 NR	0 0 NR 0 0 NR 0	NR NR NR NR NR NR	NR NR NR NR NR NR	0 0 0 0 0 0	
Local Lists of Hazardous waste / Contaminated Sites									
US HIST CDL HIST Cal-Sites SCH CDL CERS HAZ WASTE Toxic Pits US CDL PFAS	TP 1.000 0.250 TP 0.250 1.000 TP 0.500		NR 0 0 NR 0 0 NR 0	NR 0 0 NR 3 0 NR 0	NR 0 NR NR NR 0 NR 0	NR 1 NR NR NR 0 NR NR	NR NR NR NR NR NR NR	0 1 0 0 3 0 0	
Local Lists of Registered		ıks							
SWEEPS UST HIST UST CA FID UST CERS TANKS	0.250 0.250 0.250 0.250		2 0 0 0	1 1 1 0	NR NR NR NR	NR NR NR NR	NR NR NR NR	3 1 1 0	
Local Land Records									
LIENS	TP		NR	NR	NR	NR	NR	0	

Database	Search Distance (Miles)	Target Property	< 1/8	1/8 - 1/4	1/4 - 1/2	1/2 - 1	> 1	Total Plotted
LIENS 2 DEED	TP TP		NR NR	NR NR	NR NR	NR NR	NR NR	0 0
Records of Emergency F	Release Repo	rts						
HMIRS CHMIRS LDS MCS	TP TP TP TP		NR NR NR NR	NR NR NR NR	NR NR NR NR	NR NR NR NR	NR NR NR NR	0 0 0
Other Ascertainable Rec	ords							
RCRA NonGen / NLR FUDS DOD SCRD DRYCLEANERS US FIN ASSUR EPA WATCH LIST 2020 COR ACTION TSCA TRIS SSTS ROD RMP RAATS PRP PADS ICIS FTTS MLTS COAL ASH DOE COAL ASH EPA PCB TRANSFORMER RADINFO HIST FTTS DOT OPS CONSENT INDIAN RESERV FUSRAP UMTRA LEAD SMELTERS US AIRS US MINES ABANDONED MINES FINDS ECHO UXO DOCKET HWC FUELS PROGRAM CA BOND EXP. PLAN	TP 1.000 1.000 0.500 TP TP 0.250 TP TP TP 1.000 TP		NOOORRORRRRRRRRRRRRRRROROOORRORRROROOO	N O O O R R O R R R R R R R R R R R R R	$N \circ \circ \circ RRRRRR \circ RRRRRRRRR \circ RRRR \circ \circ \circ \circ \circ RRRRRR$	NOORRARA ORRARA KARAKA KARAKA OOORRAKA KAA OKAA KAA OKAA KAA OKAA KAA KAA K	N N N N N N N N N N N N N N N N N N N	
Cortese CUPA Listings DRYCLEANERS	0.500 0.250 0.250		2 0 0	0 0 4	1 NR NR	NR NR NR	NR NR NR	3 0 4

Database	Search Distance (Miles)	Target Property	< 1/8	1/8 - 1/4	1/4 - 1/2	1/2 - 1	> 1	Total Plotted
EMI	TP		NR	NR	NR	NR	NR	0
ENF	TP		NR	NR	NR	NR	NR	Ö
Financial Assurance	TP		NR	NR	NR	NR	NR	0
HAZNET	0.250		2	11	NR	NR	NR	13
ICE	TP		NR	NR	NR	NR	NR	0
HIST CORTESE	0.500		2	0	0	NR	NR	2
HWP	1.000		0	0	0	0	NR	0
HWT	0.250		0	0	NR	NR	NR	0
MINES	TP		NR	NR	NR	NR	NR	0
MWMP NPDES	0.250 TP		0 NR	0 NR	NR NR	NR NR	NR NR	0 0
PEST LIC	TP		NR	NR	NR	NR	NR	0
PROC	0.500		0	0	0	NR	NR	0
Notify 65	1.000		0	ő	ő	0	NR	0
UIC	TP		NR	NR	NR	NR	NR	Ö
UIC GEO	TP		NR	NR	NR	NR	NR	Ō
WASTEWATER PITS	0.500		0	0	0	NR	NR	0
WDS	TP		NR	NR	NR	NR	NR	0
WIP	0.250		0	0	NR	NR	NR	0
MILITARY PRIV SITES	TP		NR	NR	NR	NR	NR	0
PROJECT	TP		NR	NR	NR	NR	NR	0
WDR	TP		NR	NR	NR	NR	NR	0
CIWQS CERS	TP		NR	NR	NR	NR	NR	0
NON-CASE INFO	TP TP		NR NR	NR NR	NR NR	NR NR	NR NR	0 0
OTHER OIL GAS	TP		NR	NR	NR NR	NR	NR	0
PROD WATER PONDS	TP		NR	NR	NR	NR	NR	0
SAMPLING POINT	TP		NR	NR	NR	NR	NR	Ő
WELL STIM PROJ	TP		NR	NR	NR	NR	NR	Ő
MINES MRDS	TP		NR	NR	NR	NR	NR	0
HWTS	TP		NR	NR	NR	NR	NR	0
EDR HIGH RISK HISTORICA	L RECORDS							
EDR Exclusive Records								
EDR MGP	1.000		0	0	0	0	NR	0
EDR Hist Auto	0.250		0	0	NR	NR	NR	0
EDR Hist Cleaner	0.250		0	0	NR	NR	NR	0
EDR RECOVERED GOVERN	IMENT ARCHI	/ES						
Exclusive Recovered Go	vt. Archives							
RGA LF	0.500		0	0	0	NR	NR	0
RGA LUST	0.500		0	0	1	NR	NR	1
NON LOOT	0.000		U	3	•	1417	1417	ı
- Totals		0	13	27	9	3	0	52

#### NOTES:

TP = Target Property

NR = Not Requested at this Search Distance

Sites may be listed in more than one database

Direction Distance

Distance Elevation Site EDR ID Number

EDR ID Number

EPA ID Number

A1 OHARA PROPERTY SWEEPS UST S106930102 WSW 3732 GREEN VALLEY RD N/A

WSW 3732 GREEN VALLEY RD < 1/8 FAIRFIELD, CA 94533

0.041 mi.

218 ft. Site 1 of 2 in cluster A

Relative: SWEEPS UST: Higher Name:

HigherName:OHARA PROPERTYActual:Address:3732 GREEN VALLEY RD18 ft.City:FAIRFIELD

City: Status: Not reported Comp Number: 80137 Not reported Number: Not reported Board Of Equalization: Not reported Referral Date: Action Date: Not reported Created Date: Not reported Not reported Owner Tank Id:

SWRCB Tank ld: 48-000-080137-000001

Tank Status: Not reported

Capacity: 550

Active Date: Not reported Tank Use: M.V. FUEL STG: PRODUCT Content: LEADED

Number Of Tanks: 2

Name: OHARA PROPERTY
Address: 3732 GREEN VALLEY RD

City: **FAIRFIELD** Status: Not reported Comp Number: 80137 Not reported Number: Board Of Equalization: Not reported Referral Date: Not reported Action Date: Not reported Not reported Created Date: Not reported Owner Tank Id:

SWRCB Tank Id: 48-000-080137-000002

Tank Status: Not reported

Capacity: 550

Active Date: Not reported
Tank Use: M.V. FUEL
STG: PRODUCT
Content: REG UNLEADED
Number Of Tanks: Not reported

OHARA PROPERTY UST U004014016

A2 OHARA PROPERTY WSW 3732 GREEN VALLEY RD < 1/8 FAIRFIELD, CA 94533

0.041 mi. 218 ft.

218 ft. Site 2 of 2 in cluster A

Relative: SOLANO CO. UST:

HigherName:OHARA PROPERTYActual:Address:3732 GREEN VALLEY RD18 ft.City,State,Zip:FAIRFIELD, CA 94533

Facility Id: 80137
Facility Status: Inactive
Decode for Facility Status: Closed

N/A

Direction Distance

**EDR ID Number** Elevation Site Database(s) **EPA ID Number** 

**OHARA PROPERTY (Continued)** 

U004014016

S106235164

N/A

**NON-CASE INFO** 

Facility Phone: 707-446-6504

Inventory Number:

Inventory Type: Underground Storage Tank (1)

Inventory Description: Not reported Permit Expire/Last Service: Not reported Not reported Last Service Date: SUP-DIST NO 3030 District:

Inspector: Clark, Max

**OHARA PROPERTY** Name: Address: 3732 GREEN VALLEY RD City, State, Zip: FAIRFIELD, CA 94533

Inventory Number:

Inventory Type: Underground Storage Tank (1)

Inventory Description: Not reported Permit Expire/Last Service: Not reported Last Service Date: Not reported SUP-DIST NO 3030 District:

Clark, Max Inspector:

CPS-SLIC

В3 **GREEN VALLEY & HENNESSEY CREEK** South **GREEN VALLEY RD @ NEITEEL RD** < 1/8

FAIRFIELD, CA 94534

0.073 mi.

388 ft. Site 1 of 5 in cluster B

SLIC REG 2: Relative: Lower Region:

Facility ID: SL18308728 Actual: Facility Status: Not reported 17 ft. Date Closed: Not reported

Local Case #: Not reported How Discovered: Not reported Leak Cause: Not reported Leak Source: Not reported Date Confirmed: Not reported

Date Prelim Site Assmnt Workplan Submitted: Not reported Date Preliminary Site Assessment Began: Not reported Date Pollution Characterization Began: Not reported Date Remediation Plan Submitted: Not reported Date Remedial Action Underway: Not reported Date Post Remedial Action Monitoring Began: Not reported

NON-CASE INFO:

Name: **GREEN VALLEY & HENNESSEY CREEK** Address: GREEN VALLEY RD @ NEITEEL RD

City,State,Zip: FAIRFIELD, CA 94534

Global ID: SL18308728 Non-Case Information Case Type: Status: Informational Item Status Date: 01/01/1996

SAN FRANCISCO BAY RWQCB (REGION 2) Lead Agency:

Case Worker: UUU Local Agency: Not reported **RB Case Number:** SL18308728

Direction Distance

**EDR ID Number** Elevation Site Database(s) **EPA ID Number** 

#### **GREEN VALLEY & HENNESSEY CREEK (Continued)**

S106235164

**CERS** 

Loc Case Number: Not reported File Location: Not reported Not reported Potential Contaminants of Concern: Potential Media Affected: Not reported Site History: Not reported Begin Date: 1996-01-01 00:00:00 Not reported How Discovered: How Discovered Description: Not reported Stop Method: Not reported Stop Description: Not reported 38.2186183092921 Latitude: Longitude: -122.140642812164

Geotracker: http://geotracker.waterboards.ca.gov/profile\_report.asp?global\_id=SL18308728

В4 **CUSTOMER COMPANY THE** LUST S103177437 South **3683 GREEN VALLEY RD** Cortese N/A

< 1/8 **SUISUN, CA 94585** 

0.080 mi.

424 ft. Site 2 of 5 in cluster B

Relative: LUST REG 2: Higher Region: Facility Id: 48-0052 Actual: Facility Status: Case Closed

Case Number: 80026 How Discovered: Tank Closure Leak Cause: Structure Failure

Leak Source: Tank Date Leak Confirmed: Not reported Oversight Program: LUST

Prelim. Site Assesment Wokplan Submitted: Not reported Preliminary Site Assesment Began: Not reported Pollution Characterization Began: Not reported Pollution Remediation Plan Submitted: Not reported Date Remediation Action Underway: Not reported Date Post Remedial Action Monitoring Began: Not reported

LUST:

CUSTOMER COMPANY THE Name: Address: 3683 GREEN VALLEY RD SUISUN, CA 94585 City, State, Zip: SOLANO COUNTY LOP Lead Agency: Case Type: LUST Cleanup Site

Geo Track: http://geotracker.waterboards.ca.gov/profile\_report.asp?global\_id=T0609500050

Global Id: T0609500050 Latitude: 38.2186 Longitude: -122.1394

Completed - Case Closed Status:

Status Date: 09/10/1998 Case Worker: Not reported 48-0052 RB Case Number:

Local Agency: SOLANO COUNTY File Location: Not reported Local Case Number: 80026

Potential Media Affect: Other Groundwater (uses other than drinking water)

Potential Contaminants of Concern: Gasoline Not reported Site History:

Direction Distance

**EDR ID Number** Elevation Site Database(s) **EPA ID Number** 

#### **CUSTOMER COMPANY THE (Continued)**

S103177437

LUST:

Global Id: T0609500050

Contact Type: Local Agency Caseworker Contact Name: **SOLANO COUNTY** Organization Name: **SOLANO COUNTY** 

675 TEXAS STREET, SUITE 2500 Address:

**FAIRFIELD** City: Not reported Email: Phone Number: Not reported

LUST:

Global Id: T0609500050 Action Type: Other Date: 12/18/1986 Action: Leak Discovery

Global Id: T0609500050 Action Type: Other 12/18/1986 Date: Action: Leak Stopped

Global Id: T0609500050 Action Type: Other 12/18/1986 Date: Action: Leak Reported

LUST:

Global Id: T0609500050

Open - Case Begin Date Status:

Status Date: 12/18/1986

T0609500050 Global Id:

Completed - Case Closed Status:

Status Date: 09/10/1998

CORTESE:

CUSTOMER COMPANY THE Name: 3683 GREEN VALLEY RD Address: City,State,Zip: **SUISUN, CA 94585** 

Region: CORTESE Not reported Envirostor Id: T0609500050 Global ID:

Site/Facility Type: LUST CLEANUP SITE

Cleanup Status: **COMPLETED - CASE CLOSED** 

Status Date: Not reported Site Code: Not reported Latitude: Not reported Not reported Longitude: Owner: Not reported Enf Type: Not reported Swat R: Not reported Flag: active Order No: Not reported Waste Discharge System No: Not reported

Direction Distance

**EDR ID Number** Elevation Site Database(s) **EPA ID Number** 

**CUSTOMER COMPANY THE (Continued)** 

S103177437

Effective Date: Not reported Not reported Region 2: WID Id: Not reported Solid Waste Id No: Not reported Waste Management Uit Name: Not reported Active Open File Name:

CERS:

Name: CUSTOMER COMPANY THE Address: 3683 GREEN VALLEY RD City,State,Zip: **SUISUN, CA 94585** 

Site ID: 197943 T0609500050 CERS ID:

**CERS** Description: Leaking Underground Storage Tank Cleanup Site

Affiliation:

Local Agency Caseworker Affiliation Type Desc:

Entity Name: SOLANO COUNTY - SOLANO COUNTY

Entity Title: Not reported

675 TEXAS STREET, SUITE 2500 Affiliation Address:

**FAIRFIELD** Affiliation City: Affiliation State: CA

Affiliation Country: Not reported Affiliation Zip: Not reported Affiliation Phone: Not reported

HIST CORTESE \$104493313 **B5 CUSTOMER COMPANY THE** 

N/A

South **3683 GREEN VALLEY** < 1/8 SUISUN CITY, CA

0.080 mi.

Site 3 of 5 in cluster B 424 ft.

Relative: HIST CORTESE: Higher edr\_fname:

CUSTOMER COMPANY THE 3683 GREEN VALLEY edr fadd1: Actual: 18 ft. City, State, Zip: SUISUN CITY, CA Region: CORTESE

Facility County Code: 48 Reg By: **LTNKA** Reg Id: 48-0052

STAYBRIDGE SUITES **HAZNET** S121016796 6 **4775 BUSINESS CENTER DRIVE East HWTS** N/A

STAYBRIDGE SUITES

FAIRFIELD, CA 94534 < 1/8

0.082 mi. 431 ft.

Relative: HAZNET: Higher Name:

Address: 4775 BUSINESS CENTER DRIVE Actual:

Address 2: Not reported 18 ft.

City, State, Zip: FAIRFIELD, CA 94534 Contact: **BRIAN MORGAN** 4078080545 Telephone: Mailing Name: Not reported

Direction Distance

**EDR ID Number** Elevation Site Database(s) **EPA ID Number** 

STAYBRIDGE SUITES (Continued)

S121016796

Mailing Address: 2000 HIGH WICKHAM PLACE SUITE 300

2016 Year:

Gepaid: CAC002888345 TSD EPA ID: CAD982444481

CA Waste Code: 223 - Unspecified oil-containing waste

Disposal Method: H141 - Storage, Bulking, And/Or Transfer Off Site--No

Treatment/Reovery (H010-H129) Or (H131-H135)

2.2935 Tons:

HWTS:

STAYBRIDGE SUITES Name:

Address: 4775 BUSINESS CENTER DRIVE

Address 2: Not reported

FAIRFIELD, CA 94534 City,State,Zip: CAC002888345 EPA ID: Inactive Date: 03/07/2017 Create Date: 12/05/2016 03/07/2017 Last Act Date: Mailing Name: Not reported

Mailing Address: 2000 HIGH WICKHAM PLACE SUITE 300

Mailing Address 2: Not reported

Mailing City, State, Zip: LOUISVILLE, KY 40245

SCHULTE HOSPITALITY GROUP Owner Name: 2000 HIGH WICKHAM PLACE SUITE 300 Owner Address:

Owner Address 2: Not reported

Owner City, State, Zip: LOUISVILLE, KY 40245 Contact Name: **BRIAN MORGAN** 

4775 BUSINESS CENTER DRIVE Contact Address:

Contact Address 2: Not reported

City, State, Zip: FAIRFIELD, CA 94534

В7 JOHNSON-HERMAN SUPPLY South **3675 GREEN VALLEY RD** 

< 1/8 0.091 mi.

478 ft. Site 4 of 5 in cluster B

**SUISUN, CA 94585** 

Relative: SWEEPS UST:

Higher Name: JOHNSON-HERMAN SUPPLY 3675 GREEN VALLEY RD Address: Actual:

City: SUISUN 18 ft. Not reported Status: Comp Number: 80029

Number: Not reported Board Of Equalization: Not reported Referral Date: Not reported Not reported Action Date: Created Date: Not reported Not reported Owner Tank Id:

SWRCB Tank Id: 48-000-080029-000001

Tank Status: Not reported 1000 Capacity: Active Date: Not reported Tank Use: M.V. FUEL STG: **PRODUCT** 

SWEEPS UST

S106114424

N/A

Direction Distance

**EDR ID Number** Elevation Site **EPA ID Number** Database(s)

**JOHNSON-HERMAN SUPPLY (Continued)** 

Content: **REG UNLEADED** 

Number Of Tanks: 1

**CORDELIA TRUCK SERVICE INC.** RCRA-SQG 1000186008 **B8** South 3675 GREEN VALLEY RD. **FINDS** CAD981438336

< 1/8 SUISUN CITY, CA 94585 **ECHO** 

0.091 mi.

478 ft. Site 5 of 5 in cluster B

Relative: RCRA-SQG:

Higher 1986-08-21 00:00:00.0 Date Form Received by Agency:

Handler Name: CORDELIA TRUCK SERVICE INC. Actual:

Handler Address: 3675 GREEN VALLEY RD. 18 ft. Handler City, State, Zip: SUISUN CITY, CA 94585

EPA ID: CAD981438336

Contact Name: **ENVIRONMENTAL MANAGER** Contact Address: 3675 GREEN VALLEY RD. Contact City, State, Zip: SUISUN CITY, CA 94585

Contact Telephone: 707-864-2184 Contact Fax: Not reported Contact Email: Not reported Contact Title: Not reported EPA Region: 09 Land Type: Other

Federal Waste Generator Description: Small Quantity Generator

Non-Notifier: Not reported Biennial Report Cycle: Not reported Accessibility: Not reported Active Site Indicator: Handler Activities

State District Owner: CA State District: 2

Mailing Address: **PO BOX 430** 

Mailing City, State, Zip: FAIRFIELD, CA 94533 Owner Name: STEVE RUBLE Owner Type: Private

Operator Name: **NOT REQUIRED** 

Operator Type: Private Short-Term Generator Activity: No Importer Activity: No Mixed Waste Generator: No Transporter Activity: No Transfer Facility Activity: No Recycler Activity with Storage: No Small Quantity On-Site Burner Exemption: Nο Smelting Melting and Refining Furnace Exemption: No **Underground Injection Control:** No Off-Site Waste Receipt: No Universal Waste Indicator:

Federal Universal Waste: No Active Site Fed-Reg Treatment Storage and Disposal Facility: Not reported Active Site Converter Treatment storage and Disposal Facility: Not reported Active Site State-Reg Treatment Storage and Disposal Facility: Not reported

No

No

Active Site State-Reg Handler:

Universal Waste Destination Facility:

Federal Facility Indicator: Not reported

Hazardous Secondary Material Indicator: NN

Sub-Part K Indicator: Not reported

Commercial TSD Indicator: No S106114424

Distance EDR ID Number
Elevation Site EDR ID Number
Database(s) EPA ID Number

CORDELIA TRUCK SERVICE INC. (Continued)

1000186008

Treatment Storage and Disposal Type: Not reported 2018 GPRA Permit Baseline: Not on the Baseline 2018 GPRA Renewals Baseline: Not on the Baseline Permit Renewals Workload Universe: Not reported Permit Workload Universe: Not reported Permit Progress Universe: Not reported Post-Closure Workload Universe: Not reported Closure Workload Universe: Not reported

202 GPRA Corrective Action Baseline:

Corrective Action Workload Universe:

No Subject to Corrective Action Universe:

No Non-TSDFs Where RCRA CA has Been Imposed Universe:

TSDFs Potentially Subject to CA Under 3004 (u)/(v) Universe:

No TSDFs Only Subject to CA under Discretionary Auth Universe:

No

Corrective Action Priority Ranking: No NCAPS ranking

Environmental Control Indicator:

No
Institutional Control Indicator:

No
Human Exposure Controls Indicator:

N/A
Groundwater Controls Indicator:

N/A

Operating TSDF Universe:

Full Enforcement Universe:

Not reported

Not reported

Significant Non-Complier Universe: No Unaddressed Significant Non-Complier Universe: No Addressed Significant Non-Complier Universe: No Significant Non-Complier With a Compliance Schedule Universe: No

Financial Assurance Required: Not reported

Handler Date of Last Change: 2002-06-27 03:25:08.0

Recognized Trader-Importer:

Recognized Trader-Exporter:

No
Importer of Spent Lead Acid Batteries:

No
Exporter of Spent Lead Acid Batteries:

No

Recycler Activity Without Storage:

Manifest Broker:

Sub-Part P Indicator:

Not reported

Not reported

Not reported

Handler - Owner Operator:

Owner/Operator Indicator:
Owner/Operator Name:
STEVE RUBLE
Legal Status:
Private
Date Became Current:
Not reported
Owner/Operator Address:
NOT REQUIRED

Owner/Operator City, State, Zip: NOT REQUIRED, ME 99999

Owner/Operator Telephone: 415-555-1212
Owner/Operator Telephone Ext: Not reported
Owner/Operator Fax: Not reported
Owner/Operator Email: Not reported

Owner/Operator Indicator: Operator
Owner/Operator Name: NOT REQUIRED

Legal Status: Private
Date Became Current: Not reported
Date Ended Current: Not reported
Owner/Operator Address: NOT REQUIRED

Owner/Operator City, State, Zip: NOT REQUIRED, ME 99999

Owner/Operator Telephone: 415-555-1212

Distance Elevation Si

Site Database(s) EPA ID Number

CORDELIA TRUCK SERVICE INC. (Continued)

1000186008

**EDR ID Number** 

Owner/Operator Telephone Ext:

Owner/Operator Fax:

Owner/Operator Email:

Not reported

Not reported

Historic Generators:

Receive Date: 1986-08-21 00:00:00.0

Handler Name: CORDELIA TRUCK SERVICE INC.

Federal Waste Generator Description: Small Quantity Generator

State District Owner:

CA

Large Quantity Handler of Universal Waste:

No

Recognized Trader Importer:

No

Recognized Trader Exporter:

No

Spent Lead Acid Battery Importer:

No

Spent Lead Acid Battery Exporter:

No

Current Record:

Yes

Non Storage Recycler Activity: Not reported Electronic Manifest Broker: Not reported

List of NAICS Codes and Descriptions:

NAICS Codes: No NAICS Codes Found

Facility Has Received Notices of Violations:

Violations: No Violations Found

**Evaluation Action Summary:** 

Evaluations: No Evaluations Found

FINDS:

Registry ID: 110002705127

Click Here:

Environmental Interest/Information System:

RCRAInfo is a national information system that supports the Resource Conservation and Recovery Act (RCRA) program through the tracking of events and activities related to facilities that generate, transport, and treat, store, or dispose of hazardous waste. RCRAInfo allows RCRA program staff to track the notification, permit, compliance, and corrective action activities required under RCRA.

<u>Click this hyperlink</u> while viewing on your computer to access additional FINDS: detail in the EDR Site Report.

ECHO:

Envid: 1000186008 Registry ID: 110002705127

DFR URL: http://echo.epa.gov/detailed-facility-report?fid=110002705127

Name: CORDELIA TRUCK SERVICE INC.

Address: 3675 GREEN VALLEY RD. City, State, Zip: SUISUN CITY, CA 94585

Direction Distance

Elevation Site Database(s) EPA ID Number

C9 PRICE COMPANY LUST \$105023727

NW UNKNOWN GREEN VALLEY RD Cortese N/A

< 1/8 FAIRFIELD, CA 94533 HIST CORTESE 0.124 mi. CERS

655 ft. Site 1 of 2 in cluster C

Relative: LUST REG 2:

Higher Region: 2

Actual: Facility Id: 48-0126

21 ft. Facility Status: Case Closed
Case Number: 80029

Law Discovered: Task Closure

How Discovered: Tank Closure
Leak Cause: Structure Failure
Leak Source: Tank

Leak Source: Tank
Date Leak Confirmed: 9/4/1991
Oversight Program: LUST

Prelim. Site Assesment Wokplan Submitted: 1/20/2000
Preliminary Site Assesment Began: Not reported
Pollution Characterization Began: Not reported
Pollution Remediation Plan Submitted: Not reported
Date Remediation Action Underway: Not reported
Date Post Remedial Action Monitoring Began: Not reported

LUST:

Name: PRICE COMPANY

Address: UNKNOWN GREEN VALLEY RD City, State, Zip: FAIRFIELD, CA 94533-4883

Lead Agency: SAN FRANCISCO BAY RWQCB (REGION 2)

Case Type: LUST Cleanup Site

Geo Track: http://geotracker.waterboards.ca.gov/profile\_report.asp?global\_id=T0609500118

Global Id: T0609500118
Latitude: 38.222059
Longitude: -122.143509

Status: Completed - Case Closed

 Status Date:
 04/13/2000

 Case Worker:
 UUU

 RB Case Number:
 48-0126

Local Agency: SOLANO COUNTY
File Location: Not reported
Local Case Number: 80029

Potential Media Affect: Other Groundwater (uses other than drinking water)

Potential Contaminants of Concern: Gasoline Site History: Not reported

LUST:

Global Id: T0609500118

Contact Type: Regional Board Caseworker Contact Name: Regional Water Board

Organization Name: SAN FRANCISCO BAY RWQCB (REGION 2)

Address: 1515 CLAY ST SUITE 1400

City: OAKLAND
Email: Not reported
Phone Number: Not reported

Global Id: T0609500118

Contact Type: Local Agency Caseworker
Contact Name: SOLANO COUNTY
Organization Name: SOLANO COUNTY

Address: 675 TEXAS STREET, SUITE 2500

**EDR ID Number** 

Direction Distance Elevation

ance EDR ID Number vation Site Database(s) EPA ID Number

#### PRICE COMPANY (Continued)

S105023727

City: FAIRFIELD
Email: Not reported
Phone Number: Not reported

LUST:

 Global Id:
 T0609500118

 Action Type:
 ENFORCEMENT

 Date:
 01/20/2000

 Action:
 Notice of Violation

 Global Id:
 T0609500118

 Action Type:
 ENFORCEMENT

 Date:
 04/13/2000

Action: Closure/No Further Action Letter

 Global Id:
 T0609500118

 Action Type:
 ENFORCEMENT

 Date:
 04/22/1999

Action: 13267 Requirement

 Global Id:
 T0609500118

 Action Type:
 RESPONSE

 Date:
 03/31/2000

 Action:
 Correspondence

 Global Id:
 T0609500118

 Action Type:
 Other

 Date:
 09/04/1991

 Action:
 Leak Discovery

 Global Id:
 T0609500118

 Action Type:
 Other

 Date:
 09/04/1991

 Action:
 Leak Stopped

 Global Id:
 T0609500118

 Action Type:
 Other

 Date:
 09/04/1991

 Action:
 Leak Reported

 Global Id:
 T0609500118

 Action Type:
 RESPONSE

 Date:
 02/17/2000

Action: Request for Closure

 Global Id:
 T0609500118

 Action Type:
 ENFORCEMENT

 Date:
 04/22/1999

Action: \* Historical Enforcement

LUST:

Global Id: T0609500118

Status: Open - Case Begin Date

Status Date: 09/04/1991

Global Id: T0609500118

Direction Distance

Elevation Site Database(s) EPA ID Number

PRICE COMPANY (Continued)

S105023727

**EDR ID Number** 

Status: Open - Site Assessment

Status Date: 09/04/1991

Global Id: T0609500118

Status: Open - Site Assessment

Status Date: 01/20/2000

Global Id: T0609500118

Status: Completed - Case Closed

Status Date: 04/13/2000

CORTESE:

Name: PRICE COMPANY

Address: UNKNOWN GREEN VALLEY RD

City,State,Zip: FAIRFIELD, CA
Region: CORTESE
Envirostor Id: Not reported
Global ID: T0609500118

Site/Facility Type: LUST CLEANUP SITE

Cleanup Status: COMPLETED - CASE CLOSED

Status Date: Not reported Site Code: Not reported Not reported Latitude: Not reported Longitude: Owner: Not reported Enf Type: Not reported Swat R: Not reported Flag: active Not reported Order No: Waste Discharge System No: Not reported Effective Date: Not reported Region 2: Not reported WID Id: Not reported Solid Waste Id No: Not reported Waste Management Uit Name: Not reported File Name: Active Open

HIST CORTESE:

edr\_fname: PRICE COMPANY

edr\_fadd1: UNKNOWN GREEN VALLEY & NI

City, State, Zip: FAIRFIELD, CA 94533

Region: CORTESE
Facility County Code: 48
Reg By: LTNKA
Reg Id: 48-0126

CERS:

Name: PRICE COMPANY

Address: UNKNOWN GREEN VALLEY RD City, State, Zip: FAIRFIELD, CA 94533-4883

 Site ID:
 258141

 CERS ID:
 T0609500118

CERS Description: Leaking Underground Storage Tank Cleanup Site

Affiliation:

Direction Distance

**EDR ID Number** Elevation Site Database(s) **EPA ID Number** 

PRICE COMPANY (Continued) S105023727

Affiliation Type Desc: Local Agency Caseworker

SOLANO COUNTY - SOLANO COUNTY **Entity Name:** 

Entity Title: Not reported

Affiliation Address: 675 TEXAS STREET, SUITE 2500

**FAIRFIELD** Affiliation City:

Affiliation State: CA

Affiliation Country: Not reported Affiliation Zip: Not reported Affiliation Phone: Not reported

Affiliation Type Desc: Regional Board Caseworker

Entity Name: Regional Water Board - SAN FRANCISCO BAY RWQCB (REGION 2)

Entity Title: Not reported

1515 CLAY ST SUITE 1400 Affiliation Address:

Affiliation City: OAKLAND Affiliation State: CA

Affiliation Country: Not reported Affiliation Zip: Not reported Affiliation Phone: Not reported

1X CITY OF FAIRFIELD/PUBLIC WORKS S123729021 C10 **HAZNET** WNW **3755 GREEN VALLEY ROAD HWTS** N/A

< 1/8

FAIRFIELD, CA 94533

0.124 mi.

656 ft. Site 2 of 2 in cluster C

Relative: HAZNET:

Higher 1X CITY OF FAIRFIELD/PUBLIC WORKS Name:

Address: 3755 GREEN VALLEY ROAD Actual: Address 2: Not reported

21 ft.

City, State, Zip: FAIRFIELD, CA 945334833

Contact: LEE THOMPSON, CONTRACTOR

Telephone: 7077466699 Mailing Name: Not reported

Mailing Address:

Year: 1990

Gepaid: CAC000501640 TSD EPA ID: CAT080014079

CA Waste Code: 134 - Aqueous solution with total organic residues less than 10

percent

H01 - Transfer Station Disposal Method:

Tons: 0.2293

HWTS:

Name: 1X CITY OF FAIRFIELD/PUBLIC WORKS

Address: 3755 GREEN VALLEY ROAD

Address 2: Not reported

FAIRFIELD, CA 945334833 City, State, Zip:

EPA ID: CAC000501640 Inactive Date: 10/25/2000 Create Date: 07/26/1990 Last Act Date: 10/25/2000 Mailing Name: Not reported

Mailing Address:

Direction Distance

Elevation Site Database(s) EPA ID Number

1X CITY OF FAIRFIELD/PUBLIC WORKS (Continued)

S123729021

**EDR ID Number** 

Mailing Address 2: Not reported

Mailing City, State, Zip: FAIRFIELD, CA 945334833
Owner Name: CITY OF FAIRFIELD

Owner Address:

Owner Address 2: Not reported Owner City, State, Zip: --, 99 --

Contact Name: LEE THOMPSON, CONTRACTOR

Contact Address:

Contact Address 2: Not reported City, State, Zip: --, 99 --

 D11
 CHEAPER #56
 UST
 U003641603

 South
 3683 GREEN VALLEY RD
 N/A

South 3683 GREEN VALLEY RD 1/8-1/4 FAIRFIELD, CA 94534 0.146 mi.

769 ft. Site 1 of 4 in cluster D

Relative: SOLANO CO. UST:

**Higher** Name: CHEAPER #56

Actual:Address:3683 GREEN VALLEY RD21 ft.City,State,Zip:FAIRFIELD, CA 94534

Facility Id: 80026
Facility Status: Inactive
Decode for Facility Status: Closed
Facility Phone: Not reported

Inventory Number: 1

Inventory Type: Underground Storage Tank (1)

Inventory Description: Not reported
Permit Expire/Last Service: Not reported
Last Service Date: Not reported
District: SUP-DIST NO 3030

Inspector: Clark, Max

Name: CHEAPER #56

Address: 3683 GREEN VALLEY RD City,State,Zip: FAIRFIELD, CA 94534

Inventory Number: 2

Inventory Type: Underground Storage Tank (1)

Inventory Description:
Permit Expire/Last Service:
Last Service Date:
District:
Not reported
Not reported
SUP-DIST NO 3030

Inspector: Clark, Max

Name: CHEAPER #56

Address: 3683 GREEN VALLEY RD City, State, Zip: FAIRFIELD, CA 94534

Inventory Number: 3

Inventory Type: Underground Storage Tank (1)

Inventory Description: Not reported
Permit Expire/Last Service: Not reported
Last Service Date: Not reported
District: SUP-DIST NO 3030

Inspector: Clark, Max

Distance

Elevation Site Database(s) EPA ID Number

CHEAPER #56 (Continued) U003641603

Name: CHEAPER #56

Address: 3683 GREEN VALLEY RD City, State, Zip: FAIRFIELD, CA 94534

Inventory Number: 4

Inventory Type: Underground Storage Tank (1)

Inventory Description:
Permit Expire/Last Service:
Last Service Date:
District:
Not reported
Not reported
SUP-DIST NO 3030

Inspector: Clark, Max

Name: CHEAPER #56

Address: 3683 GREEN VALLEY RD City,State,Zip: FAIRFIELD, CA 94534

Inventory Number: 5

Inventory Type: Underground Storage Tank (1)

Inventory Description: Not reported
Permit Expire/Last Service: Not reported
Last Service Date: Not reported
District: SUP-DIST NO 3030

Inspector: Clark, Max

Name: CHEAPER #56

Address: 3683 GREEN VALLEY RD City,State,Zip: FAIRFIELD, CA 94534

Inventory Number: 6

Inventory Type: Underground Storage Tank (1)

Inventory Description: Not reported
Permit Expire/Last Service: Not reported
Last Service Date: Not reported
District: SUP-DIST NO 3030

Inspector: Clark, Max

Name: CHEAPER #56

Address: 3683 GREEN VALLEY RD City, State, Zip: FAIRFIELD, CA 94534

Inventory Number: 7

Inventory Type: Underground Storage Tank (1)

Inventory Description: Not reported
Permit Expire/Last Service: Not reported
Last Service Date: Not reported
District: SUP-DIST NO 3030

Inspector: Clark, Max

**EDR ID Number** 

Direction Distance

Elevation Site Database(s) EPA ID Number

 D12
 FOOD & LIQUOR #56
 LUST
 S101594942

 South
 3683 GREEN VALLEY RD
 SWEEPS UST
 N/A

1/8-1/4 FAIRFIELD, CA 94533

0.146 mi.

769 ft. Site 2 of 4 in cluster D

Relative: SOLANO CO. LUST: Higher Name: CHEAPER #56

Actual: Address: 3683 GREEN VALLEY RD 21 ft. City,State,Zip: FAIRFIELD, CA 94534

Region: SOLANO
Facility ID: 80026
Facility Status: I

Facility Status Desc: Inactive Facility Phone: Not reported

Program: 29S Inventory Number: 1

Inventory Type: LOP - Closed Site (128)

Inventory Description: Not reported

Last service/permit exp: CONSULTATION - PHONE/COUNTER

Last service date: 12/30/2002
District: SUP-DIST NO 3037
Inspector: Kaltreider, Misty
Call Back: Not reported

SWEEPS UST:

Name: FOOD & LIQUOR #56 Address: 3683 GREEN VALLEY RD

**FAIRFIELD** City: Status: Not reported Comp Number: 80026 Not reported Number: Board Of Equalization: Not reported Referral Date: Not reported Action Date: Not reported Created Date: Not reported Not reported Owner Tank Id: SWRCB Tank Id: Not reported Tank Status: Not reported Capacity: Not reported Not reported Active Date: Not reported Tank Use: Not reported STG: Content: Not reported

Number Of Tanks: 0

CA FID UST:

Facility ID: 48000070 UTNKI Regulated By: Regulated ID: Not reported Cortese Code: Not reported SIC Code: Not reported Facility Phone: Not reported Not reported Mail To: P.O. BOX 886 Mailing Address: Mailing Address 2: Not reported Mailing City, St, Zip: FAIRFIELD 94533 Contact: Not reported

**EDR ID Number** 

**CA FID UST** 

Direction Distance

**EDR ID Number** Elevation Site **EPA ID Number** Database(s)

FOOD & LIQUOR #56 (Continued) S101594942

Contact Phone: Not reported DUNs Number: Not reported Not reported NPDES Number: Not reported EPA ID: Comments: Not reported Status: Inactive

E13 **SAFEWAY 1722 HAZNET** S123638676 South **5051 BUSINESS CENTER DR HWTS** N/A

1/8-1/4 FAIRFIELD, CA 94534

0.173 mi.

914 ft. Site 1 of 12 in cluster E

Relative: HAZNET: Higher Name: SAFEWAY 1722

Address: 5051 BUSINESS CENTER DR Actual:

Address 2: Not reported 24 ft.

> City, State, Zip: FAIRFIELD, CA 84706 Contact: SHARON SANGER 2083956150 Telephone: Mailing Name: Not reported

Mailing Address: 250 E PARKCENTER BLVD

2019 Year:

Gepaid: CAR000240051 TSD EPA ID: OKD000402396

CA Waste Code: 343 - Unspecified organic liquid mixture

Disposal Method: H141 - Storage, Bulking, And/Or Transfer Off Site--No

Treatment/Reovery (H010-H129) Or (H131-H135)

Tons: 0.01350

Year: 2019

CAR000240051 Gepaid: TSD EPA ID: OKD000402396

CA Waste Code: 181 - Other inorganic solid waste

Disposal Method: H141 - Storage, Bulking, And/Or Transfer Off Site--No Treatment/Reovery (H010-H129) Or (H131-H135)

Tons: 0.00200 2019 Year:

Gepaid: CAR000240051 TSD EPA ID: OKD000402396

CA Waste Code: 141 - Off-specification, aged or surplus inorganics

Disposal Method: H110 -Tons: 0.01950

2019 Year:

Gepaid: CAR000240051 TSD EPA ID: IDD073114654

CA Waste Code: 513 - Empty containers less than 30 gallons

Disposal Method: H132 - Landfill Or Surface Impoundment That Will Be Closed As

Landfill( To Include On-Site Treatment And/Or Stabilization)

0.00700 Tons:

Year: 2019

Gepaid: CAR000240051 TSD EPA ID: OKD000402396

CA Waste Code: 122 - Alkaline solution without metals pH >= 12.5

Direction Distance

**EDR ID Number** Elevation Site Database(s) **EPA ID Number** 

SAFEWAY 1722 (Continued) S123638676

Disposal Method: H110 -0.00850 Tons:

Year: 2019

Gepaid: CAR000240051 TSD EPA ID: IDD073114654

CA Waste Code: 331 - Off-specification, aged or surplus organics

Disposal Method: H110 -Tons: 0.00400

Year: 2019

CAR000240051 Gepaid: TSD EPA ID: IDD073114654

CA Waste Code: 331 - Off-specification, aged or surplus organics

Disposal Method: H132 - Landfill Or Surface Impoundment That Will Be Closed As

Landfill( To Include On-Site Treatment And/Or Stabilization)

Tons: 0.04450

Year: 2019

CAR000240051 Gepaid: TSD EPA ID: IDD073114654

CA Waste Code: 791 - Liquids with pH <= 2

Disposal Method: H141 - Storage, Bulking, And/Or Transfer Off Site--No

Treatment/Reovery (H010-H129) Or (H131-H135)

Tons: 0.00200

Year: 2019

Gepaid: CAR000240051 TSD EPA ID: IDD073114654

CA Waste Code: 141 - Off-specification, aged or surplus inorganics

Disposal Method: H132 - Landfill Or Surface Impoundment That Will Be Closed As

Landfill( To Include On-Site Treatment And/Or Stabilization)

Tons: 0.00950

2019 Year:

Gepaid: CAR000240051 TSD EPA ID: IDD073114654

CA Waste Code: 331 - Off-specification, aged or surplus organics H141 - Storage, Bulking, And/Or Transfer Off Site--No Disposal Method:

Treatment/Reovery (H010-H129) Or (H131-H135)

Tons: 0.03000

> Click this hyperlink while viewing on your computer to access 41 additional CA HAZNET: record(s) in the EDR Site Report.

Additional Info:

2017 Year:

Gen EPA ID: CAR000240051

Shipment Date: 20171114

Creation Date: 10/16/2018 18:31:51 Receipt Date: 20171206

Manifest ID: 010176798FLE Trans EPA ID: MNS000110924

Trans Name: STERICYCLE SPECIALTY WASTE SOLUTIONS INC

Trans 2 EPA ID: NED986382133

Direction Distance

**EDR ID Number** Elevation Site Database(s) **EPA ID Number** 

SAFEWAY 1722 (Continued)

SMITH SYSTEMS

Trans 2 Name: TSDF EPA ID: NVD980895338

21ST CENTURY EMN LLC Trans Name:

TSDF Alt EPA ID: Not reported TSDF Alt Name: Not reported

214 - Unspecified solvent mixture Waste Code Description:

RCRA Code: D035

Meth Code: H141 - Storage, Bulking, And/Or Transfer Off Site--No

Treatment/Reovery (H010-H129) Or (H131-H135)

Quantity Tons: 0.0045 Waste Quantity: 9 Quantity Unit: Р D001 Additional Code 1: Additional Code 2: Not reported Additional Code 3: Not reported Additional Code 4: Not reported Additional Code 5: Not reported

Shipment Date: 20171114

Creation Date: 10/16/2018 18:31:51

Receipt Date: 20171206 Manifest ID: 010176798FLE Trans EPA ID: MNS000110924

Trans Name: STERICYCLE SPECIALTY WASTE SOLUTIONS INC

Trans 2 EPA ID: NED986382133 Trans 2 Name: SMITH SYSTEMS TSDF EPA ID: NVD980895338

Trans Name: 21ST CENTURY EMN LLC

TSDF Alt EPA ID: Not reported TSDF Alt Name: Not reported

122 - Alkaline solution without metals (pH > 12.5 Waste Code Description:

RCRA Code: D002

Meth Code: H121 - Neutralization Only

**Quantity Tons:** 0.0025 Waste Quantity: Quantity Unit:

Additional Code 1: Not reported Additional Code 2: Not reported Additional Code 3: Not reported Additional Code 4: Not reported Additional Code 5: Not reported

Shipment Date: 20171114

Creation Date: 6/13/2018 18:31:31

Receipt Date: 20171129 Manifest ID: 010176797FLE Trans EPA ID: MNS000110924

Trans Name: STERICYCLE SPECIALTY WASTE SOLUTIONS INC

Trans 2 EPA ID: Not reported Trans 2 Name: Not reported CAD980884183 TSDF EPA ID:

Trans Name: GENERAL ENVIRONMENTAL MGT LLC

TSDF Alt EPA ID: Not reported TSDF Alt Name: Not reported

Waste Code Description: 331 - Off-specification, aged, or surplus organics

RCRA Code: Not reported

Meth Code: H141 - Storage, Bulking, And/Or Transfer Off Site--No S123638676

Direction Distance Elevation

tance EDR ID Number vation Site Database(s) EPA ID Number

SAFEWAY 1722 (Continued)

S123638676

Treatment/Reovery (H010-H129) Or (H131-H135)

Quantity Tons:0.027Waste Quantity:54Quantity Unit:P

Additional Code 1: Not reported Additional Code 2: Not reported Additional Code 3: Not reported Additional Code 4: Not reported Additional Code 5: Not reported

 Shipment Date:
 20171114

 Creation Date:
 6/13/2018 18:31:31

 Receipt Date:
 20171129

 Manifest ID:
 010176797FLE

 Trans EPA ID:
 MNS000110924

Trans Name: STERICYCLE SPECIALTY WASTE SOLUTIONS INC

Trans 2 EPA ID: Not reported
Trans 2 Name: Not reported
TSDF EPA ID: CAD980884183

Trans Name: GENERAL ENVIRONMENTAL MGT LLC

TSDF Alt EPA ID: Not reported TSDF Alt Name: Not reported

Waste Code Description: 331 - Off-specification, aged, or surplus organics

RCRA Code: Not reported

Meth Code: H141 - Storage, Bulking, And/Or Transfer Off Site--No Treatment/Reovery (H010-H129) Or (H131-H135)

Quantity Tons:0.018Waste Quantity:36Quantity Unit:P

Additional Code 1: Not reported Additional Code 2: Not reported Additional Code 3: Not reported Additional Code 4: Not reported Additional Code 5: Not reported

Shipment Date: 20171114

Creation Date: 10/16/2018 18:31:51

 Receipt Date:
 20171206

 Manifest ID:
 010176798FLE

 Trans EPA ID:
 MNS000110924

Trans Name: STERICYCLE SPECIALTY WASTE SOLUTIONS INC

 Trans 2 EPA ID:
 NED986382133

 Trans 2 Name:
 SMITH SYSTEMS

 TSDF EPA ID:
 NVD980895338

Trans Name: 21ST CENTURY EMN LLC

TSDF Alt EPA ID: Not reported TSDF Alt Name: Not reported

Waste Code Description: 214 - Unspecified solvent mixture

RCRA Code: D001

Meth Code: H141 - Storage, Bulking, And/Or Transfer Off Site--No Treatment/Reovery (H010-H129) Or (H131-H135)

Quantity Tons:0.001Waste Quantity:2Quantity Unit:P

Additional Code 1: Not reported Additional Code 2: Not reported Additional Code 3: Not reported

Direction Distance

**EDR ID Number** Elevation Site Database(s) **EPA ID Number** 

SAFEWAY 1722 (Continued)

Additional Code 4: Not reported Additional Code 5: Not reported

Shipment Date: 20170829

Creation Date: 10/5/2018 18:30:23 Receipt Date: 20170919

Manifest ID: 010176996FLE Trans EPA ID: MNS000110924

Trans Name: STERICYCLE SPECIALTY WASTE SOLUTIONS INC

Trans 2 EPA ID: NED986382133 Trans 2 Name: SMITH SYSTEMS TSDF EPA ID: NVD980895338

21ST CENTURY EMN LLC Trans Name:

TSDF Alt EPA ID: Not reported TSDF Alt Name: Not reported

214 - Unspecified solvent mixture Waste Code Description:

RCRA Code: D035

H141 - Storage, Bulking, And/Or Transfer Off Site--No Meth Code:

Treatment/Reovery (H010-H129) Or (H131-H135)

Quantity Tons: 0.005 Waste Quantity: 10 Quantity Unit: Ρ Additional Code 1: D001 Additional Code 2: Not reported Additional Code 3: Not reported Additional Code 4: Not reported Additional Code 5: Not reported

Shipment Date: 20170829

Creation Date: 10/5/2018 18:30:23

Receipt Date: 20170919 Manifest ID: 010176996FLE Trans EPA ID: MNS000110924

Trans Name: STERICYCLE SPECIALTY WASTE SOLUTIONS INC

NED986382133 Trans 2 EPA ID: Trans 2 Name: SMITH SYSTEMS TSDF EPA ID: NVD980895338

Trans Name: 21ST CENTURY EMN LLC

TSDF Alt EPA ID: Not reported TSDF Alt Name: Not reported

Waste Code Description: 214 - Unspecified solvent mixture

RCRA Code:

Meth Code: H141 - Storage, Bulking, And/Or Transfer Off Site--No

Treatment/Reovery (H010-H129) Or (H131-H135)

0.0105 Quantity Tons: Waste Quantity: 21 Quantity Unit: Ρ

Additional Code 1: Not reported Additional Code 2: Not reported Additional Code 3: Not reported Additional Code 4: Not reported Additional Code 5: Not reported

Shipment Date: 20170829

Creation Date: 10/5/2018 18:30:23

Receipt Date: 20170919 Manifest ID: 010176996FLE S123638676

Direction Distance

**EDR ID Number** Elevation Site Database(s) **EPA ID Number** 

SAFEWAY 1722 (Continued)

S123638676

Trans EPA ID: MNS000110924

STERICYCLE SPECIALTY WASTE SOLUTIONS INC Trans Name:

Trans 2 EPA ID: NED986382133 Trans 2 Name: SMITH SYSTEMS TSDF EPA ID: NVD980895338

21ST CENTURY EMN LLC Trans Name:

TSDF Alt EPA ID: Not reported TSDF Alt Name: Not reported

Waste Code Description: 122 - Alkaline solution without metals (pH > 12.5

RCRA Code: D002

Meth Code: H121 - Neutralization Only

Quantity Tons: 0.0185 Waste Quantity: 37 Quantity Unit:

Additional Code 1: Not reported Additional Code 2: Not reported Additional Code 3: Not reported Additional Code 4: Not reported Additional Code 5: Not reported

Shipment Date: 20170829

Creation Date: 10/5/2018 18:30:23 Receipt Date: 20170919

Manifest ID: 010176996FLE Trans EPA ID: MNS000110924

Trans Name: STERICYCLE SPECIALTY WASTE SOLUTIONS INC

NED986382133 Trans 2 EPA ID: Trans 2 Name: SMITH SYSTEMS TSDF EPA ID: NVD980895338

Trans Name: 21ST CENTURY EMN LLC

TSDF Alt EPA ID: Not reported TSDF Alt Name: Not reported

Waste Code Description: 791 - Liquids with pH < 2 792 Liquids with pH < 2 with metals

RCRA Code: D002

Meth Code: H121 - Neutralization Only

0.011 Quantity Tons: Waste Quantity: 22 Quantity Unit: Р

Additional Code 1: Not reported Additional Code 2: Not reported Additional Code 3: Not reported Additional Code 4: Not reported Additional Code 5: Not reported

20170829 Shipment Date: Creation Date: Not reported Receipt Date: Not reported Manifest ID: 010176996FLE Trans EPA ID: MNS000110924

Trans Name: STERICYCLE SPECIALTY WASTE SOLUTIONS INC

Trans 2 EPA ID: NED986382133 Trans 2 Name: SMITH SYSTEMS NVD980895338 TSDF EPA ID:

Trans Name: 21ST CENTURY EMN LLC

Not reported TSDF Alt EPA ID: TSDF Alt Name: Not reported

Waste Code Description: 331 - Off-specification, aged, or surplus organics

Direction Distance Elevation

**EDR ID Number** Site Database(s) **EPA ID Number** 

SAFEWAY 1722 (Continued) S123638676

RCRA Code: D001

Meth Code: H141 - Storage, Bulking, And/Or Transfer Off Site--No

Treatment/Reovery (H010-H129) Or (H131-H135)

**Quantity Tons:** 0.0005 Waste Quantity: Quantity Unit: Р

Additional Code 1: Not reported Additional Code 2: Not reported Additional Code 3: Not reported Additional Code 4: Not reported Additional Code 5: Not reported

Additional Info:

Year: 2016

Gen EPA ID: CAR000240051

Shipment Date: 20151022 Creation Date: Not reported Receipt Date: Not reported Manifest ID: 008598276FLE Trans EPA ID: MNS000110924

Trans Name: STERICYCLE SPECIALTY WASTE SOLUTIONS INC

Trans 2 EPA ID: Not reported Trans 2 Name: Not reported CAD980884183 TSDF EPA ID:

Trans Name: GENERAL ENVIRONMENTAL MGT LLC

TSDF Alt EPA ID: Not reported TSDF Alt Name: Not reported

Waste Code Description: 791 - Liquids with pH < 2 792 Liquids with pH < 2 with metals

D002 RCRA Code:

Meth Code: H141 - Storage, Bulking, And/Or Transfer Off Site--No

Treatment/Reovery (H010-H129) Or (H131-H135)

Quantity Tons: 0.0165 Waste Quantity: 33 Quantity Unit: Р

Additional Code 1: Not reported Additional Code 2: Not reported Additional Code 3: Not reported Additional Code 4: Not reported Additional Code 5: Not reported

Shipment Date: 20151022 Creation Date: Not reported Receipt Date: Not reported Manifest ID: 008598276FLE Trans EPA ID: MNS000110924

Trans Name: STERICYCLE SPECIALTY WASTE SOLUTIONS INC

Trans 2 EPA ID: Not reported Not reported Trans 2 Name: CAD980884183 TSDF EPA ID:

Trans Name: GENERAL ENVIRONMENTAL MGT LLC

TSDF Alt EPA ID: Not reported TSDF Alt Name: Not reported

135 - Unspecified aqueous solution Waste Code Description:

RCRA Code:

Meth Code: H141 - Storage, Bulking, And/Or Transfer Off Site--No

Treatment/Reovery (H010-H129) Or (H131-H135)

Direction Distance Elevation

stance EDR ID Number evation Site Database(s) EPA ID Number

SAFEWAY 1722 (Continued)

S123638676

Quantity Tons:0.0145Waste Quantity:29Quantity Unit:P

Additional Code 1:

Additional Code 2:

Additional Code 3:

Additional Code 4:

Additional Code 4:

Additional Code 5:

Not reported

Not reported

Not reported

 Shipment Date:
 20151022

 Creation Date:
 Not reported

 Receipt Date:
 Not reported

 Manifest ID:
 008598276FLE

 Trans EPA ID:
 MNS000110924

Trans Name: STERICYCLE SPECIALTY WASTE SOLUTIONS INC

Trans 2 EPA ID: Not reported
Trans 2 Name: Not reported
TSDF EPA ID: CAD980884183

Trans Name: GENERAL ENVIRONMENTAL MGT LLC

TSDF Alt EPA ID: Not reported TSDF Alt Name: Not reported

Waste Code Description: 122 - Alkaline solution without metals (pH > 12.5

RCRA Code: D002

Meth Code: H141 - Storage, Bulking, And/Or Transfer Off Site--No

Treatment/Reovery (H010-H129) Or (H131-H135)

Quantity Tons:0.018Waste Quantity:36Quantity Unit:P

Additional Code 1: Not reported Additional Code 2: Not reported Additional Code 3: Not reported Additional Code 4: Not reported Additional Code 5: Not reported

 Shipment Date:
 20151022

 Creation Date:
 Not reported

 Receipt Date:
 Not reported

 Manifest ID:
 008598276FLE

 Trans EPA ID:
 MNS000110924

Trans Name: STERICYCLE SPECIALTY WASTE SOLUTIONS INC

Trans 2 EPA ID: Not reported
Trans 2 Name: Not reported
TSDF EPA ID: CAD980884183

Trans Name: GENERAL ENVIRONMENTAL MGT LLC

TSDF Alt EPA ID: Not reported TSDF Alt Name: Not reported

Waste Code Description: 181 - Other inorganic solid waste Organics

RCRA Code: Not reported

Meth Code: H141 - Storage, Bulking, And/Or Transfer Off Site--No Treatment/Reovery (H010-H129) Or (H131-H135)

Quantity Tons:0.0005Waste Quantity:1Quantity Unit:P

Additional Code 1: Not reported Additional Code 2: Not reported Additional Code 3: Not reported Additional Code 4: Not reported Not reported

Direction Distance

**EDR ID Number** Elevation Site Database(s) **EPA ID Number** 

SAFEWAY 1722 (Continued)

S123638676

Additional Code 5: Not reported

20151022 Shipment Date: Creation Date: Not reported Receipt Date: Not reported Manifest ID: 008598276FLE Trans EPA ID: MNS000110924

STERICYCLE SPECIALTY WASTE SOLUTIONS INC Trans Name:

Trans 2 EPA ID: Not reported Trans 2 Name: Not reported TSDF EPA ID: CAD980884183

GENERAL ENVIRONMENTAL MGT LLC Trans Name:

TSDF Alt EPA ID: Not reported TSDF Alt Name: Not reported

181 - Other inorganic solid waste Organics Waste Code Description:

RCRA Code: Not reported

Meth Code: H141 - Storage, Bulking, And/Or Transfer Off Site--No

Treatment/Reovery (H010-H129) Or (H131-H135)

Quantity Tons: 0.0005 Waste Quantity: Quantity Unit: P

Additional Code 1: Not reported Additional Code 2: Not reported Additional Code 3: Not reported Additional Code 4: Not reported Additional Code 5: Not reported

Shipment Date: 20151022 Creation Date: Not reported Receipt Date: Not reported Manifest ID: 008598276FLE Trans EPA ID: MNS000110924

Trans Name: STERICYCLE SPECIALTY WASTE SOLUTIONS INC

Trans 2 EPA ID: Not reported Not reported Trans 2 Name: TSDF EPA ID: CAD980884183

GENERAL ENVIRONMENTAL MGT LLC Trans Name:

TSDF Alt EPA ID: Not reported TSDF Alt Name: Not reported

Waste Code Description: 331 - Off-specification, aged, or surplus organics

RCRA Code: Not reported

Meth Code: H141 - Storage, Bulking, And/Or Transfer Off Site--No

Treatment/Reovery (H010-H129) Or (H131-H135)

Quantity Tons: 0.344 688 Waste Quantity: Quantity Unit:

Additional Code 1: Not reported Additional Code 2: Not reported Additional Code 3: Not reported Additional Code 4: Not reported Additional Code 5: Not reported

Shipment Date: 20151022 Creation Date: 1/7/2016 22:15:09 Receipt Date: 20151023 008598276FLE Manifest ID: Trans EPA ID: MNS000110924

Direction Distance

**EDR ID Number** Elevation Site Database(s) **EPA ID Number** 

SAFEWAY 1722 (Continued)

S123638676

Trans Name: STERICYCLE SPECIALTY WASTE SOLUTIONS INC

Trans 2 EPA ID: Not reported Trans 2 Name: Not reported TSDF EPA ID: CAD980884183

Trans Name: GENERAL ENVIRONMENTAL MGT LLC

TSDF Alt EPA ID: Not reported TSDF Alt Name: Not reported

181 - Other inorganic solid waste Organics Waste Code Description:

RCRA Code:

Meth Code: H141 - Storage, Bulking, And/Or Transfer Off Site--No

Treatment/Reovery (H010-H129) Or (H131-H135)

Quantity Tons: 0.0005 Waste Quantity: Quantity Unit: Ρ

Additional Code 1: Not reported Additional Code 2: Not reported Additional Code 3: Not reported Additional Code 4: Not reported Additional Code 5: Not reported

Shipment Date: 20151022

Creation Date: 1/7/2016 22:15:09 Receipt Date: 20151023 Manifest ID: 008598276FLE Trans EPA ID: MNS000110924

STERICYCLE SPECIALTY WASTE SOLUTIONS INC Trans Name:

Trans 2 EPA ID: Not reported Trans 2 Name: Not reported TSDF EPA ID: CAD980884183

GENERAL ENVIRONMENTAL MGT LLC Trans Name:

TSDF Alt EPA ID: Not reported TSDF Alt Name: Not reported

Waste Code Description: 214 - Unspecified solvent mixture

RCRA Code: D001

Meth Code: H141 - Storage, Bulking, And/Or Transfer Off Site--No

Treatment/Reovery (H010-H129) Or (H131-H135)

**Quantity Tons:** 0.0005 Waste Quantity: Quantity Unit: Р

Trans EPA ID:

Additional Code 1: Not reported Additional Code 2: Not reported Additional Code 3: Not reported Additional Code 4: Not reported Additional Code 5: Not reported

Shipment Date: 20151022 Creation Date: 1/7/2016 22:15:09 Receipt Date: 20151023 Manifest ID: 008598276FLE

STERICYCLE SPECIALTY WASTE SOLUTIONS INC Trans Name:

MNS000110924

Trans 2 EPA ID: Not reported Not reported Trans 2 Name: CAD980884183 TSDF EPA ID:

Trans Name: GENERAL ENVIRONMENTAL MGT LLC

TSDF Alt EPA ID: Not reported TSDF Alt Name: Not reported

Direction Distance

**EDR ID Number** Elevation Site Database(s) **EPA ID Number** 

SAFEWAY 1722 (Continued)

S123638676

Waste Code Description: 214 - Unspecified solvent mixture

RCRA Code: D001

Meth Code: H141 - Storage, Bulking, And/Or Transfer Off Site--No

Treatment/Reovery (H010-H129) Or (H131-H135)

Quantity Tons: 0.0225 Waste Quantity: 45 Quantity Unit: Р

Additional Code 1: Not reported Additional Code 2: Not reported Additional Code 3: Not reported Additional Code 4: Not reported Additional Code 5: Not reported

Shipment Date: 20151022 Creation Date: 1/7/2016 22:15:09 Receipt Date: 20151023 Manifest ID: 008598276FLE Trans EPA ID: MNS000110924

Trans Name: STERICYCLE SPECIALTY WASTE SOLUTIONS INC

Trans 2 EPA ID: Not reported Trans 2 Name: Not reported CAD980884183 TSDF EPA ID:

Trans Name: GENERAL ENVIRONMENTAL MGT LLC

TSDF Alt EPA ID: Not reported TSDF Alt Name: Not reported

Waste Code Description: 214 - Unspecified solvent mixture

RCRA Code: D035

Meth Code: H141 - Storage, Bulking, And/Or Transfer Off Site--No

Treatment/Reovery (H010-H129) Or (H131-H135)

Quantity Tons: 0.0045 Waste Quantity: 9 Quantity Unit: Additional Code 1: D001 Additional Code 2: Not reported Additional Code 3: Not reported Additional Code 4: Not reported Additional Code 5: Not reported

Additional Info:

Year: 2015

Gen EPA ID: CAR000240051

Shipment Date: 20151022 Creation Date: 1/7/2016 22:15:09 Receipt Date: 20151023 Manifest ID: 008598276FLE Trans EPA ID: MNS000110924

STERICYCLE SPECIALTY WASTE SOLUTIONS INC Trans Name:

Trans 2 EPA ID: Not reported Trans 2 Name: Not reported TSDF EPA ID: CAD980884183

Trans Name: GENERAL ENVIRONMENTAL MGT LLC

TSDF Alt EPA ID: Not reported TSDF Alt Name: Not reported

214 - Unspecified solvent mixture Waste Code Description:

RCRA Code:

Meth Code: H141 - Storage, Bulking, And/Or Transfer Off Site--No

Direction Distance

**EDR ID Number** Elevation Site Database(s) **EPA ID Number** 

SAFEWAY 1722 (Continued) S123638676

Treatment/Reovery (H010-H129) Or (H131-H135)

Quantity Tons: 0.0005 Waste Quantity: 1 Quantity Unit: Р

Additional Code 1: Not reported Additional Code 2: Not reported Additional Code 3: Not reported Additional Code 4: Not reported Additional Code 5: Not reported

Shipment Date: 20151022 Creation Date: 1/7/2016 22:15:09 Receipt Date: 20151023 Manifest ID: 008598276FLE Trans EPA ID: MNS000110924

Trans Name: STERICYCLE SPECIALTY WASTE SOLUTIONS INC

Trans 2 EPA ID: Not reported Trans 2 Name: Not reported TSDF EPA ID: CAD980884183

GENERAL ENVIRONMENTAL MGT LLC Trans Name:

TSDF Alt EPA ID: Not reported TSDF Alt Name: Not reported

Waste Code Description: 214 - Unspecified solvent mixture

RCRA Code: D001

Meth Code: H141 - Storage, Bulking, And/Or Transfer Off Site--No Treatment/Reovery (H010-H129) Or (H131-H135)

Quantity Tons: 0.0225 Waste Quantity: 45 Р Quantity Unit:

Additional Code 1: Not reported Additional Code 2: Not reported Additional Code 3: Not reported Additional Code 4: Not reported Additional Code 5: Not reported

20151022 Shipment Date: Creation Date: 1/7/2016 22:15:09 Receipt Date: 20151023 008598276FLE Manifest ID: Trans EPA ID: MNS000110924

Trans Name: STERICYCLE SPECIALTY WASTE SOLUTIONS INC

Trans 2 EPA ID: Not reported Trans 2 Name: Not reported TSDF EPA ID: CAD980884183

GENERAL ENVIRONMENTAL MGT LLC Trans Name:

TSDF Alt EPA ID: Not reported TSDF Alt Name: Not reported

Waste Code Description: 214 - Unspecified solvent mixture

RCRA Code: D035

Meth Code: H141 - Storage, Bulking, And/Or Transfer Off Site--No Treatment/Reovery (H010-H129) Or (H131-H135)

Quantity Tons: 0.0045 Waste Quantity: 9 Quantity Unit: Additional Code 1: D001 Additional Code 2: Not reported Additional Code 3: Not reported

Direction Distance Elevation

stance EDR ID Number evation Site Database(s) EPA ID Number

SAFEWAY 1722 (Continued)

Additional Code 4: Not reported Additional Code 5: Not reported

 Shipment Date:
 20151022

 Creation Date:
 Not reported

 Receipt Date:
 Not reported

 Manifest ID:
 008598276FLE

 Trans EPA ID:
 MNS000110924

Trans Name: STERICYCLE SPECIALTY WASTE SOLUTIONS INC

Trans 2 EPA ID: Not reported
Trans 2 Name: Not reported
TSDF EPA ID: CAD980884183

Trans Name: GENERAL ENVIRONMENTAL MGT LLC

TSDF Alt EPA ID: Not reported TSDF Alt Name: Not reported

Waste Code Description: 122 - Alkaline solution without metals (pH > 12.5

RCRA Code: D002

Meth Code: H141 - Storage, Bulking, And/Or Transfer Off Site--No

Treatment/Reovery (H010-H129) Or (H131-H135)

Quantity Tons:0.018Waste Quantity:36Quantity Unit:P

Additional Code 1: Not reported Additional Code 2: Not reported Additional Code 3: Not reported Additional Code 4: Not reported Additional Code 5: Not reported

 Shipment Date:
 20151022

 Creation Date:
 Not reported

 Receipt Date:
 Not reported

 Manifest ID:
 008598276FLE

 Trans EPA ID:
 MNS000110924

Trans Name: STERICYCLE SPECIALTY WASTE SOLUTIONS INC

Trans 2 EPA ID: Not reported
Trans 2 Name: Not reported
TSDF EPA ID: CAD980884183

Trans Name: GENERAL ENVIRONMENTAL MGT LLC

TSDF Alt EPA ID: Not reported TSDF Alt Name: Not reported

Waste Code Description: 135 - Unspecified aqueous solution

RCRA Code: D001

Meth Code: H141 - Storage, Bulking, And/Or Transfer Off Site--No

Treatment/Reovery (H010-H129) Or (H131-H135)

Quantity Tons:0.0145Waste Quantity:29Quantity Unit:P

Additional Code 1: Not reported Additional Code 2: Not reported Additional Code 3: Not reported Additional Code 4: Not reported Additional Code 5: Not reported Not reported

Shipment Date: 20151022
Creation Date: Not reported
Receipt Date: Not reported
Manifest ID: 008598276FLE

S123638676

Direction Distance

Elevation Site Database(s) EPA ID Number

SAFEWAY 1722 (Continued)

S123638676

**EDR ID Number** 

Trans EPA ID: MNS000110924

Trans Name: STERICYCLE SPECIALTY WASTE SOLUTIONS INC

Trans 2 EPA ID: Not reported
Trans 2 Name: Not reported
TSDF EPA ID: CAD980884183

Trans Name: GENERAL ENVIRONMENTAL MGT LLC

TSDF Alt EPA ID: Not reported TSDF Alt Name: Not reported

Waste Code Description: 181 - Other inorganic solid waste Organics

RCRA Code: Not reported

Meth Code: H141 - Storage, Bulking, And/Or Transfer Off Site--No

Treatment/Reovery (H010-H129) Or (H131-H135)

Quantity Tons:0.0005Waste Quantity:1Quantity Unit:P

Additional Code 1: Not reported
Additional Code 2: Not reported
Additional Code 3: Not reported
Additional Code 4: Not reported
Additional Code 5: Not reported

 Shipment Date:
 20151022

 Creation Date:
 Not reported

 Receipt Date:
 Not reported

 Manifest ID:
 008598276FLE

 Trans EPA ID:
 MNS000110924

Trans Name: STERICYCLE SPECIALTY WASTE SOLUTIONS INC

Trans 2 EPA ID: Not reported
Trans 2 Name: Not reported
TSDF EPA ID: CAD980884183

Trans Name: GENERAL ENVIRONMENTAL MGT LLC

TSDF Alt EPA ID: Not reported TSDF Alt Name: Not reported

Waste Code Description: 181 - Other inorganic solid waste Organics

RCRA Code: Not reported

Meth Code: H141 - Storage, Bulking, And/Or Transfer Off Site--No

Treatment/Reovery (H010-H129) Or (H131-H135)

Quantity Tons:0.0005Waste Quantity:1Quantity Unit:P

Additional Code 1: Not reported
Additional Code 2: Not reported
Additional Code 3: Not reported
Additional Code 4: Not reported
Additional Code 5: Not reported

 Shipment Date:
 20151022

 Creation Date:
 Not reported

 Receipt Date:
 Not reported

 Manifest ID:
 008598276FLE

 Trans EPA ID:
 MNS000110924

Trans Name: STERICYCLE SPECIALTY WASTE SOLUTIONS INC

Trans 2 EPA ID: Not reported
Trans 2 Name: Not reported
TSDF EPA ID: CAD980884183

Trans Name: GENERAL ENVIRONMENTAL MGT LLC

TSDF Alt EPA ID: Not reported

Direction Distance Elevation

Site Database(s) **EPA ID Number** 

SAFEWAY 1722 (Continued)

TSDF Alt Name:

Not reported 331 - Off-specification, aged, or surplus organics Waste Code Description:

RCRA Code: Not reported

Meth Code: H141 - Storage, Bulking, And/Or Transfer Off Site--No

Treatment/Reovery (H010-H129) Or (H131-H135)

0.344 **Quantity Tons:** 688 Waste Quantity: Quantity Unit:

Additional Code 1: Not reported Additional Code 2: Not reported Additional Code 3: Not reported Additional Code 4: Not reported Additional Code 5: Not reported

Shipment Date: 20151022 Creation Date: 1/7/2016 22:15:09 Receipt Date: 20151023 Manifest ID: 008598276FLE Trans EPA ID: MNS000110924

STERICYCLE SPECIALTY WASTE SOLUTIONS INC Trans Name:

Trans 2 EPA ID: Not reported Trans 2 Name: Not reported TSDF EPA ID: CAD980884183

Trans Name: GENERAL ENVIRONMENTAL MGT LLC

TSDF Alt EPA ID: Not reported TSDF Alt Name: Not reported

Waste Code Description: 181 - Other inorganic solid waste Organics

RCRA Code:

H141 - Storage, Bulking, And/Or Transfer Off Site--No Meth Code:

Treatment/Reovery (H010-H129) Or (H131-H135)

Quantity Tons: 0.0005 Waste Quantity: Quantity Unit:

Additional Code 1: Not reported Additional Code 2: Not reported Additional Code 3: Not reported Additional Code 4: Not reported Additional Code 5: Not reported

Shipment Date: 20151022 Creation Date: Not reported Receipt Date: Not reported 008598276FLE Manifest ID: Trans EPA ID: MNS000110924

Trans Name: STERICYCLE SPECIALTY WASTE SOLUTIONS INC

Trans 2 EPA ID: Not reported Trans 2 Name: Not reported CAD980884183 TSDF EPA ID:

Trans Name: GENERAL ENVIRONMENTAL MGT LLC

TSDF Alt EPA ID: Not reported TSDF Alt Name: Not reported

Waste Code Description: 791 - Liquids with pH < 2 792 Liquids with pH < 2 with metals

RCRA Code:

Meth Code: H141 - Storage, Bulking, And/Or Transfer Off Site--No

Treatment/Reovery (H010-H129) Or (H131-H135)

Quantity Tons: 0.0165 Waste Quantity: 33

**EDR ID Number** 

S123638676

Direction Distance

Elevation Site Database(s) EPA ID Number

SAFEWAY 1722 (Continued) \$123638676

Quantity Unit: F

Additional Code 1:

Additional Code 2:

Additional Code 3:

Additional Code 4:

Additional Code 4:

Additional Code 5:

Not reported

Not reported

Additional Info:

Trans EPA ID:

Year: 2013

Gen EPA ID: CAR000240051

Shipment Date: 20131115

 Creation Date:
 4/24/2014 22:15:08

 Receipt Date:
 20131203

 Manifest ID:
 006225373FLE

Trans Name: STERICYCLE SPECIALTY WASTE SOLUTIONS INC

MNS000110924

Trans 2 EPA ID: NED986382133

Trans 2 Name: SMITH SYSTEMS TRANSPORTATION INC

TSDF EPA ID: INR000110197
Trans Name: STERICYCLE INC
TSDF Alt EPA ID: Not reported
TSDF Alt Name: Not reported

Waste Code Description: 311 - Pharmaceutical waste

RCRA Code: P075

Meth Code: H141 - Storage, Bulking, And/Or Transfer Off Site--No

Treatment/Reovery (H010-H129) Or (H131-H135)

Quantity Tons:0.0005Waste Quantity:1Quantity Unit:P

Additional Code 1: Not reported Additional Code 2: Not reported Additional Code 3: Not reported Additional Code 4: Not reported Additional Code 5: Not reported Not reported

 Shipment Date:
 20131115

 Creation Date:
 4/24/2014 22:15:08

 Receipt Date:
 20131203

 Manifest ID:
 006225373FLE

 Trans EPA ID:
 MNS000110924

Trans Name: STERICYCLE SPECIALTY WASTE SOLUTIONS INC

Trans 2 EPA ID: NED986382133

Trans 2 Name: SMITH SYSTEMS TRANSPORTATION INC

TSDF EPA ID: INR000110197
Trans Name: STERICYCLE INC
TSDF Alt EPA ID: Not reported
TSDF Alt Name: Not reported

Waste Code Description: 122 - Alkaline solution without metals (pH > 12.5

RCRA Code: D002

Meth Code: H141 - Storage, Bulking, And/Or Transfer Off Site--No

Treatment/Reovery (H010-H129) Or (H131-H135)

Quantity Tons: 0.015
Waste Quantity: 30
Quantity Unit: P

Additional Code 1: Not reported Additional Code 2: Not reported

**EDR ID Number** 

Direction Distance

**EDR ID Number** Elevation Site Database(s) **EPA ID Number** 

SAFEWAY 1722 (Continued)

S123638676

Additional Code 3: Not reported Additional Code 4: Not reported Additional Code 5: Not reported

Shipment Date: 20131115

4/24/2014 22:15:08 Creation Date: Receipt Date: 20131203 Manifest ID: 006225373FLE Trans EPA ID: MNS000110924

Trans Name: STERICYCLE SPECIALTY WASTE SOLUTIONS INC

Trans 2 EPA ID: NED986382133

Trans 2 Name: SMITH SYSTEMS TRANSPORTATION INC

TSDF EPA ID: INR000110197 Trans Name: STERICYCLE INC TSDF Alt EPA ID: Not reported TSDF Alt Name: Not reported

214 - Unspecified solvent mixture Waste Code Description:

RCRA Code: D001

Meth Code: H141 - Storage, Bulking, And/Or Transfer Off Site--No

Treatment/Reovery (H010-H129) Or (H131-H135)

Quantity Tons: 0.012 Waste Quantity: 24 Quantity Unit:

Additional Code 1: Not reported Additional Code 2: Not reported Additional Code 3: Not reported Additional Code 4: Not reported Additional Code 5: Not reported

Shipment Date: 20130605 Creation Date: 3/18/2014 8:43:24 Receipt Date: 20130619 Manifest ID: 005969469FLE Trans EPA ID: MNS000110924

STERICYCLE SPECIALTY WASTE SOLUTIONS INC Trans Name:

Trans 2 EPA ID: NED986382133

Trans 2 Name: SMITH SYSTEMS TRANSPORTATION INC

TSDF EPA ID: INR000110197 Trans Name: STERICYCLE INC TSDF Alt EPA ID: Not reported TSDF Alt Name: Not reported Waste Code Description: 561 - Not reported RCRA Code: Not reported Meth Code: - Not reported 0.0275 Quantity Tons: Waste Quantity: 55 Quantity Unit:

Additional Code 1: Not reported Additional Code 2: Not reported Additional Code 3: Not reported Additional Code 4: Not reported Additional Code 5: Not reported

Shipment Date: 20130605 Creation Date: 3/18/2014 8:43:24 Receipt Date: 20130619 Manifest ID: 005969469FLE

Direction Distance

**EDR ID Number** Elevation Site Database(s) **EPA ID Number** 

SAFEWAY 1722 (Continued) S123638676

Trans EPA ID: MNS000110924

STERICYCLE SPECIALTY WASTE SOLUTIONS INC Trans Name:

Trans 2 EPA ID: NED986382133

Trans 2 Name: SMITH SYSTEMS TRANSPORTATION INC

TSDF EPA ID: INR000110197 Trans Name: STERICYCLE INC TSDF Alt EPA ID: Not reported TSDF Alt Name: Not reported

Waste Code Description: 214 - Unspecified solvent mixture

RCRA Code: D001

H141 - Storage, Bulking, And/Or Transfer Off Site--No Meth Code:

Treatment/Reovery (H010-H129) Or (H131-H135)

Quantity Tons: 0.007 Waste Quantity: 14 Quantity Unit:

Additional Code 1: Not reported Additional Code 2: Not reported Additional Code 3: Not reported Additional Code 4: Not reported Additional Code 5: Not reported

Shipment Date: 20130605 Creation Date: 3/18/2014 8:43:24 Receipt Date: 20130619 Manifest ID: 005969469FLE Trans EPA ID: MNS000110924

Trans Name: STERICYCLE SPECIALTY WASTE SOLUTIONS INC

Trans 2 EPA ID: NED986382133

Trans 2 Name: SMITH SYSTEMS TRANSPORTATION INC

TSDF EPA ID: INR000110197 STERICYCLE INC Trans Name: TSDF Alt EPA ID: Not reported TSDF Alt Name: Not reported

Waste Code Description: 232 - Pesticides and other waste associated with pesticide production

RCRA Code: Not reported

H141 - Storage, Bulking, And/Or Transfer Off Site--No Meth Code:

Treatment/Reovery (H010-H129) Or (H131-H135)

Quantity Tons: 0.018 Waste Quantity: 36 Quantity Unit:

Additional Code 1: Not reported Additional Code 2: Not reported Additional Code 3: Not reported Additional Code 4: Not reported Additional Code 5: Not reported

Shipment Date: 20130605 Creation Date: Not reported Receipt Date: Not reported Manifest ID: 005969469FLE Trans EPA ID: MNS000110924

Trans Name: STERICYCLE SPECIALTY WASTE SOLUTIONS INC

Trans 2 EPA ID: NED986382133

Trans 2 Name: SMITH SYSTEMS TRANSPORTATION INC

TSDF EPA ID: INR000110197 STERICYCLE INC Trans Name: TSDF Alt EPA ID: Not reported

Direction Distance

**EDR ID Number** Elevation Site Database(s) **EPA ID Number** 

SAFEWAY 1722 (Continued)

S123638676

TSDF Alt Name: Not reported

311 - Pharmaceutical waste Waste Code Description:

RCRA Code: Not reported Meth Code: - Not reported Quantity Tons: 0.0065 Waste Quantity: 13 Quantity Unit:

Additional Code 1: Not reported Additional Code 2: Not reported Additional Code 3: Not reported Additional Code 4: Not reported Additional Code 5: Not reported

Shipment Date: 20130605 3/18/2014 8:43:24 Creation Date: Receipt Date: 20130619 Manifest ID: 005969469FLE Trans EPA ID: MNS000110924

Trans Name: STERICYCLE SPECIALTY WASTE SOLUTIONS INC

Trans 2 EPA ID: NED986382133

Trans 2 Name: SMITH SYSTEMS TRANSPORTATION INC

TSDF EPA ID: INR000110197 Trans Name: STERICYCLE INC TSDF Alt EPA ID: Not reported TSDF Alt Name: Not reported

311 - Pharmaceutical waste Waste Code Description:

RCRA Code: P075

Meth Code: H141 - Storage, Bulking, And/Or Transfer Off Site--No

Treatment/Reovery (H010-H129) Or (H131-H135)

Quantity Tons: 0.003 Waste Quantity: Quantity Unit:

Additional Code 1: Not reported Additional Code 2: Not reported Additional Code 3: Not reported Additional Code 4: Not reported Additional Code 5: Not reported

Additional Info:

Year: 2014

Gen EPA ID: CAR000240051

Shipment Date: 20141028

Creation Date: 1/14/2015 22:14:51 Receipt Date: 20141031

Manifest ID: 006239887FLE Trans EPA ID: MNS000110924

STERICYCLE SPECIALTY WASTE SOLUTIONS INC Trans Name:

Trans 2 EPA ID: Not reported Trans 2 Name: Not reported TSDF EPA ID: CAD980884183

Trans Name: GENERAL ENVIRONMENTAL MGT LLC

TSDF Alt EPA ID: Not reported TSDF Alt Name: Not reported

214 - Unspecified solvent mixture Waste Code Description:

RCRA Code:

H141 - Storage, Bulking, And/Or Transfer Off Site--No Meth Code:

Direction Distance Elevation

evation Site Database(s) EPA ID Number

SAFEWAY 1722 (Continued) \$123638676

Treatment/Reovery (H010-H129) Or (H131-H135)

Quantity Tons:0.0055Waste Quantity:11Quantity Unit:P

Additional Code 1: Not reported Additional Code 2: Not reported Additional Code 3: Not reported Additional Code 4: Not reported Additional Code 5: Not reported

 Shipment Date:
 20141028

 Creation Date:
 Not reported

 Receipt Date:
 Not reported

 Manifest ID:
 006239887FLE

 Trans EPA ID:
 MNS000110924

Trans Name: STERICYCLE SPECIALTY WASTE SOLUTIONS INC

Trans 2 EPA ID: Not reported
Trans 2 Name: Not reported
TSDF EPA ID: CAD980884183

Trans Name: GENERAL ENVIRONMENTAL MGT LLC

TSDF Alt EPA ID: Not reported
TSDF Alt Name: Not reported
Waste Code Description: - Not reported
RCRA Code: Not reported

Meth Code: H141 - Storage, Bulking, And/Or Transfer Off Site--No

Treatment/Reovery (H010-H129) Or (H131-H135) 0.0005

Quantity Tons:0.0005Waste Quantity:1Quantity Unit:PAdditional Code 1:Not rep

Additional Code 1: Not reported Additional Code 2: Not reported Additional Code 3: Not reported Additional Code 4: Not reported Additional Code 5: Not reported

 Shipment Date:
 20141028

 Creation Date:
 Not reported

 Receipt Date:
 Not reported

 Manifest ID:
 006239887FLE

 Trans EPA ID:
 MNS000110924

Trans Name: STERICYCLE SPECIALTY WASTE SOLUTIONS INC

Trans 2 EPA ID: Not reported
Trans 2 Name: Not reported
TSDF EPA ID: CAD980884183

Trans Name: GENERAL ENVIRONMENTAL MGT LLC

TSDF Alt EPA ID: Not reported TSDF Alt Name: Not reported

Waste Code Description: 141 - Off-specification, aged, or surplus inorganics

RCRA Code: Not reported

Meth Code: H141 - Storage, Bulking, And/Or Transfer Off Site--No Treatment/Reovery (H010-H129) Or (H131-H135)

Quantity Tons:0.005Waste Quantity:10Quantity Unit:P

Additional Code 1: Not reported Additional Code 2: Not reported Additional Code 3: Not reported

**EDR ID Number** 

Direction Distance

**EDR ID Number** Elevation Site Database(s) **EPA ID Number** 

SAFEWAY 1722 (Continued) S123638676

Additional Code 4: Not reported Additional Code 5: Not reported

Shipment Date: 20141028 Creation Date: 1/14/2015 22:14:51

Receipt Date: 20141031 Manifest ID: 006239887FLE Trans EPA ID: MNS000110924

Trans Name: STERICYCLE SPECIALTY WASTE SOLUTIONS INC

Trans 2 EPA ID: Not reported Trans 2 Name: Not reported TSDF EPA ID: CAD980884183

GENERAL ENVIRONMENTAL MGT LLC Trans Name:

TSDF Alt EPA ID: Not reported TSDF Alt Name: Not reported

 $\dot{1}$ 22 - Alkaline solution without metals (pH > 12.5 Waste Code Description:

RCRA Code: D002

Meth Code: H141 - Storage, Bulking, And/Or Transfer Off Site--No

Treatment/Reovery (H010-H129) Or (H131-H135)

Quantity Tons: 0.0355 Waste Quantity: 71 Quantity Unit: Р

Additional Code 1: Not reported Additional Code 2: Not reported Additional Code 3: Not reported Additional Code 4: Not reported Additional Code 5: Not reported

Shipment Date: 20141028

Creation Date: 1/14/2015 22:14:51 Receipt Date: 20141031

Manifest ID: 006239887FLE Trans EPA ID: MNS000110924

Trans Name: STERICYCLE SPECIALTY WASTE SOLUTIONS INC

Trans 2 EPA ID: Not reported Not reported Trans 2 Name: TSDF EPA ID: CAD980884183

GENERAL ENVIRONMENTAL MGT LLC Trans Name:

TSDF Alt EPA ID: Not reported TSDF Alt Name: Not reported

Waste Code Description: 122 - Alkaline solution without metals (pH > 12.5

RCRA Code:

Meth Code: H141 - Storage, Bulking, And/Or Transfer Off Site--No

Treatment/Reovery (H010-H129) Or (H131-H135)

Quantity Tons: 0.0015 Waste Quantity: 3 Quantity Unit: Ρ

Additional Code 1: Not reported Additional Code 2: Not reported Additional Code 3: Not reported Additional Code 4: Not reported Additional Code 5: Not reported

Shipment Date: 20141028 Creation Date: Not reported Receipt Date: Not reported Manifest ID: 006239887FLE

Direction Distance

**EDR ID Number** Elevation Site Database(s) **EPA ID Number** 

SAFEWAY 1722 (Continued)

S123638676

Trans EPA ID: MNS000110924

STERICYCLE SPECIALTY WASTE SOLUTIONS INC Trans Name:

Trans 2 EPA ID: Not reported Trans 2 Name: Not reported CAD980884183 TSDF EPA ID:

GENERAL ENVIRONMENTAL MGT LLC Trans Name:

TSDF Alt EPA ID: Not reported TSDF Alt Name: Not reported

Waste Code Description: 141 - Off-specification, aged, or surplus inorganics

RCRA Code: Not reported

H141 - Storage, Bulking, And/Or Transfer Off Site--No Meth Code:

Treatment/Reovery (H010-H129) Or (H131-H135)

Quantity Tons: 0.062 Waste Quantity: 124 Quantity Unit:

Additional Code 1: Not reported Additional Code 2: Not reported Additional Code 3: Not reported Additional Code 4: Not reported Additional Code 5: Not reported

Shipment Date: 20141028

Creation Date: 1/14/2015 22:14:51

Receipt Date: 20141031 Manifest ID: 006239887FLE Trans EPA ID: MNS000110924

Trans Name: STERICYCLE SPECIALTY WASTE SOLUTIONS INC

Trans 2 EPA ID: Not reported Trans 2 Name: Not reported CAD980884183 TSDF EPA ID:

GENERAL ENVIRONMENTAL MGT LLC Trans Name:

TSDF Alt EPA ID: Not reported TSDF Alt Name: Not reported

Waste Code Description: 214 - Unspecified solvent mixture

D035 RCRA Code:

Meth Code: H141 - Storage, Bulking, And/Or Transfer Off Site--No

Treatment/Reovery (H010-H129) Or (H131-H135)

Quantity Tons: 0.003 Waste Quantity: 6 Quantity Unit: Р Additional Code 1: D001 Additional Code 2: Not reported Additional Code 3: Not reported Additional Code 4: Not reported Additional Code 5: Not reported

Shipment Date: 20140808 Creation Date: 2/6/2015 22:15:05 Receipt Date: 20140814 Manifest ID: 007245745FLE Trans EPA ID: MNS000110924

Trans Name: STERICYCLE SPECIALTY WASTE SOLUTIONS INC

Trans 2 EPA ID: NED986382133

Trans 2 Name: SMITH SYSTEMS TRANSPORTATION INC

TSDF EPA ID: NVD980895338

21ST CENTURY EMN LLC Trans Name:

TSDF Alt EPA ID: Not reported

Direction Distance

**EDR ID Number** Elevation Site Database(s) **EPA ID Number** 

SAFEWAY 1722 (Continued)

S123638676

TSDF Alt Name: Not reported

Waste Code Description: 141 - Off-specification, aged, or surplus inorganics

RCRA Code: Not reported

Meth Code: H141 - Storage, Bulking, And/Or Transfer Off Site--No

Treatment/Reovery (H010-H129) Or (H131-H135)

**Quantity Tons:** 0.0785 Waste Quantity: 157 Quantity Unit:

Additional Code 1: Not reported Additional Code 2: Not reported Additional Code 3: Not reported Additional Code 4: Not reported Additional Code 5: Not reported

Shipment Date: 20140808 Creation Date: 2/6/2015 22:15:05 Receipt Date: 20140814 Manifest ID: 007245745FLE Trans EPA ID: MNS000110924

Trans Name: STERICYCLE SPECIALTY WASTE SOLUTIONS INC

Trans 2 EPA ID: NED986382133

Trans 2 Name: SMITH SYSTEMS TRANSPORTATION INC

TSDF EPA ID: NVD980895338

Trans Name: 21ST CENTURY EMN LLC

TSDF Alt EPA ID: Not reported TSDF Alt Name: Not reported

Waste Code Description: 141 - Off-specification, aged, or surplus inorganics

RCRA Code:

H141 - Storage, Bulking, And/Or Transfer Off Site--No Meth Code:

Treatment/Reovery (H010-H129) Or (H131-H135)

0.0005 Quantity Tons: Waste Quantity: Quantity Unit:

Additional Code 1: Not reported Additional Code 2: Not reported Additional Code 3: Not reported Additional Code 4: Not reported Additional Code 5: Not reported

Shipment Date: 20140808 Creation Date: 2/6/2015 22:15:05 Receipt Date: 20140814 Manifest ID: 007245745FLE Trans EPA ID: MNS000110924

Trans Name: STERICYCLE SPECIALTY WASTE SOLUTIONS INC

Trans 2 EPA ID: NED986382133

Trans 2 Name: SMITH SYSTEMS TRANSPORTATION INC

TSDF EPA ID: NVD980895338

Trans Name: 21ST CENTURY EMN LLC

TSDF Alt EPA ID: Not reported TSDF Alt Name: Not reported

Waste Code Description: 214 - Unspecified solvent mixture

RCRA Code:

Meth Code: H141 - Storage, Bulking, And/Or Transfer Off Site--No

Treatment/Reovery (H010-H129) Or (H131-H135)

Quantity Tons: 0.0125 Waste Quantity: 25

Direction Distance

**EDR ID Number** Elevation Site Database(s) **EPA ID Number** 

SAFEWAY 1722 (Continued) S123638676

Quantity Unit:

Not reported Additional Code 1: Additional Code 2: Not reported Additional Code 3: Not reported Additional Code 4: Not reported Additional Code 5: Not reported

HWTS:

Name: SAFEWAY 1722

Address: 5051 BUSINESS CENTER DR

Address 2: Not reported

City,State,Zip: FAIRFIELD, CA 945340000

CAR000240051 EPA ID: Inactive Date: Not reported 09/09/2013 Create Date: Last Act Date: 07/22/2020

**ENVIRONMENTAL AFFAIRS** Mailing Name: Mailing Address: 250 E PARKCENTER BLVD

Mailing Address 2: Not reported Mailing City, State, Zip: BOISE, ID 84706 Owner Name: SAFEWAY INC

Owner Address: 250 E PARKCENTER BLVD Owner Address 2: **ENVIRONMENTAL AFFAIRS** Owner City, State, Zip: BOISE, ID 837060000 Contact Name: SHARON SANGER Contact Address: 250 E PARKCENTER BLVD Contact Address 2: **ENVIRONMENTAL AFFAIRS** 

City,State,Zip: **BOISE, ID 83706** 

NAICS:

EPA ID: CAR000240051

Create Date: 2019-05-23 12:09:36.447

NAICS Code:

NAICS Description: Supermarkets and Other Grocery (except Convenience) Stores

Issued EPA ID Date: 2013-09-09 08:34:44 Not reported Inactive Date: Facility Name: SAFEWAY 1722

5051 BUSINESS CENTER DR Facility Address:

Facility Address 2: Not reported Facility City: **FAIRFIELD** Facility County: Not reported

Facility State: CA

Facility Zip: 945340000

WATT FAIRFIELD ASSOCIATE LP E14 **HAZNET** S123584749 **5051 BUSINESS CENTER DR** South **HWTS** N/A

1/8-1/4 FAIRFIELD, CA 94534

0.173 mi.

914 ft. Site 2 of 12 in cluster E

Relative: HAZNET:

Higher WATT FAIRFIELD ASSOCIATE LP Name: Address: 5051 BUSINESS CENTER DR Actual: Address 2: Not reported 24 ft.

> FAIRFIELD, CA 945341631 City,State,Zip:

Contact: MICHAEL ENG Telephone: 3106154500

Direction Distance

Elevation Site Database(s) EPA ID Number

# WATT FAIRFIELD ASSOCIATE LP (Continued)

S123584749

**EDR ID Number** 

Mailing Name: Not reported

Mailing Address: 2716 OCEAN PARK BLVD STE 3040

Year: 2009

 Gepaid:
 CAC002647497

 TSD EPA ID:
 CAD097030993

CA Waste Code: 352 - Other organic solids

Disposal Method: H141 - Storage, Bulking, And/Or Transfer Off Site--No

Treatment/Reovery (H010-H129) Or (H131-H135)

Tons: 0.3

Additional Info:

Year: 2009

Gen EPA ID: CAC002647497

 Shipment Date:
 20091022

 Creation Date:
 2/3/2010 18:30:08

 Receipt Date:
 20091123

 Manifest ID:
 004449615JJK

 Trans EPA ID:
 CAL000317320

 Trans Name:
 UNI WASTE

 Trans 2 EPA ID:
 CAD028277036

Trans 2 Name: ASBURY ENVIRONMENTAL SERVICES

TSDF EPA ID: CAD097030993

Trans Name: SIEMENS WATER TECHNOLOGIES CORP

TSDF Alt EPA ID: Not reported TSDF Alt Name: Not reported

Waste Code Description: 352 - Other organic solids

RCRA Code: Not reported

Meth Code: H141 - Storage, Bulking, And/Or Transfer Off Site--No

Treatment/Reovery (H010-H129) Or (H131-H135)

Quantity Tons:0.3Waste Quantity:600Quantity Unit:PAdditional Code 1:Not

Additional Code 1: Not reported Additional Code 2: Not reported Additional Code 3: Not reported Additional Code 4: Not reported Additional Code 5: Not reported

HWTS:

Name: WATT FAIRFIELD ASSOCIATE LP Address: 5051 BUSINESS CENTER DR

Address 2: Not reported

City, State, Zip: FAIRFIELD, CA 945341631

EPA ID: CAC002647497
Inactive Date: 04/18/2010
Create Date: 10/19/2009
Last Act Date: 05/06/2010
Mailing Name: Not reported

Mailing Address: 2716 OCEAN PARK BLVD STE 3040

Mailing Address 2: Not reported

Mailing City, State, Zip: SANTA MONICA, CA 904055232

Owner Name: WATT FAIRFIELD ASSOCIATE LP

Owner Address: 2716 OCEAN PARK BLVD STE 3040

Direction Distance

**EDR ID Number** Elevation Site Database(s) **EPA ID Number** 

# WATT FAIRFIELD ASSOCIATE LP (Continued)

S123584749

Owner Address 2: Not reported

SANTA MONICA, CA 904055232 Owner City, State, Zip:

Contact Name: MICHAEL ENG

Contact Address: 2716 OCEAN PARK BLVD STE 3040

Contact Address 2: Not reported

City, State, Zip: SANTA MONICA, CA 904055232

E15 **SAFEWAY 1722** CERS HAZ WASTE \$121789594 South **5051 BUSINESS CENTER DR** CERS N/A

1/8-1/4 FAIRFIELD, CA 94533

0.173 mi.

Site 3 of 12 in cluster E 914 ft.

Relative: CERS HAZ WASTE:

Higher Name: SAFEWAY 1722

Address: 5051 BUSINESS CENTER DR Actual: City,State,Zip: FAIRFIELD, CA 94533 24 ft.

Site ID: 63975 CERS ID: 10156369

> **CERS** Description: Hazardous Waste Generator

CERS:

Name: SAFEWAY 1722

5051 BUSINESS CENTER DR Address:

City,State,Zip: FAIRFIELD, CA 94533 Site ID: 63975

CERS ID: 10156369

Chemical Storage Facilities CERS Description:

Violations:

Violation Notes:

Site ID: 63975 Site Name: Safeway 1722 01-10-2014 Violation Date:

Citation: HSC 6.95 25504(a) - California Health and Safety Code, Chapter 6.95,

Section(s) 25504(a)

Violation Description: Failure to complete and/or submit hazardous material inventory forms

for all reportable hazardous materials on site. Returned to compliance on 02/05/2016. Solano County Environmental Health

Violation Division: **HMRRP** Violation Program: Violation Source: **CERS** 

Site ID: 63975 Site Name: Safeway 1722 01-19-2016 Violation Date:

Citation: HSC 6.95 25508(a)(3) - California Health and Safety Code, Chapter

6.95, Section(s) 25508(a)(3)

Failure to complete and electronically submit hazardous material Violation Description:

inventory information for all reportable hazardous materials on site

at or above reportable quantities.

Violation Notes: Returned to compliance on 02/05/2016. Violation Division: Solano County Environmental Health

**HMRRP** Violation Program: Violation Source: **CERS** 

Site ID: 63975 Safeway 1722 Site Name: Violation Date: 01-10-2014

Distance EDR ID Number
Elevation Site EDR ID Number
Database(s) EPA ID Number

SAFEWAY 1722 (Continued) S121789594

Citation: 19 CCR 4 2729.2(a)(3) - California Code of Regulations, Title 19,

Chapter 4, Section(s) 2729.2(a)(3)

Violation Description: Failure to complete and/or submit an annotated site map if required by

CUPA.

Violation Notes: Returned to compliance on 02/05/2016.
Violation Division: Solano County Environmental Health

Violation Program: HMRRP Violation Source: CERS

Evaluation:

Eval General Type: Compliance Evaluation Inspection

Eval Date: 01-10-2014

Violations Found: No

Eval Type: Routine done by local agency

Eval Notes: Not reported

Eval Division: Solano County Environmental Health

Eval Program: HW
Eval Source: CERS

Eval General Type: Compliance Evaluation Inspection

Eval Date: 01-10-2014 Violations Found: Yes

Eval Type: Routine done by local agency

Eval Notes: Not reported

Eval Division: Solano County Environmental Health

Eval Program: HMRRP Eval Source: CERS

Eval General Type: Compliance Evaluation Inspection

Eval Date: 01-19-2016

Violations Found: No

Eval Type: Routine done by local agency Eval Notes: No violations observed.

Eval Division: Solano County Environmental Health

Eval Program: HW
Eval Source: CERS

Eval General Type: Compliance Evaluation Inspection

Eval Date: 01-19-2016 Violations Found: Yes

Eval Type: Routine done by local agency

Eval Notes: Not reported

Eval Division: Solano County Environmental Health

Eval Program: HMRRP Eval Source: CERS

Eval General Type: Compliance Evaluation Inspection

Eval Date: 02-16-2018

Violations Found: No

Eval Type: Routine done by local agency

Eval Notes: Not reported

Eval Division: Solano County Environmental Health

Eval Program: HMRRP Eval Source: CERS

Eval General Type: Compliance Evaluation Inspection

Eval Date: 02-16-2018

Direction Distance

Elevation Site Database(s) EPA ID Number

SAFEWAY 1722 (Continued)

S121789594

**EDR ID Number** 

Violations Found: No

Eval Type: Routine done by local agency

Eval Notes: Not reported

Eval Division: Solano County Environmental Health

Eval Program: HW
Eval Source: CERS

Affiliation:

Affiliation Type Desc: Facility Mailing Address
Entity Name: Mailing Address
Entity Title: Not reported

Affiliation Address: PO Box 29096, MS 6516

Affiliation City: Phoenix
Affiliation State: AZ
Affiliation Country: Not reported
Affiliation Zip: 85038
Affiliation Phone: Not reported

Affiliation Type Desc: Environmental Contact

Entity Name: Ron Lee
Entity Title: Not reported

Affiliation Address: 5918 Stoneridge Mall Rd.

Affiliation City: Pleasanton

Affiliation State: CA

Affiliation Country: Not reported Affiliation Zip: 94588
Affiliation Phone: Not reported

Affiliation Type Desc: Identification Signer

Entity Name: Ron Lee

Entity Title: Environmental Manager

Affiliation Address: Not reported
Affiliation City: Not reported
Affiliation State: Not reported
Affiliation Country: Not reported
Affiliation Zip: Not reported
Affiliation Phone: Not reported

Affiliation Type Desc: Operator Entity Name: Safeway, Inc. Entity Title: Not reported Affiliation Address: Not reported Affiliation City: Not reported Not reported Affiliation State: Affiliation Country: Not reported Affiliation Zip: Not reported Affiliation Phone: (925) 469-7000

Affiliation Type Desc: Parent Corporation Entity Name: Safeway, Inc. **Entity Title:** Not reported Affiliation Address: Not reported Affiliation City: Not reported Not reported Affiliation State: Affiliation Country: Not reported Affiliation Zip: Not reported Affiliation Phone: Not reported

Direction Distance

**EDR ID Number** Elevation Site Database(s) **EPA ID Number** 

SAFEWAY 1722 (Continued) S121789594

Affiliation Type Desc: Property Owner

WATT FAIRFIELD ASSOCIATES **Entity Name:** 

Entity Title: Not reported Affiliation Address: PO BOX 401 Affiliation City: Rodeo Affiliation State: CA

Affiliation Country: **United States** Affiliation Zip: 94547

Affiliation Phone: (310) 450-9069

Affiliation Type Desc: **CUPA District** 

Entity Name: Solano County Env Health

Entity Title: Not reported

Affiliation Address: 675 Texas Street, Suite 5500

Affiliation City: Fairfield Affiliation State: CA Affiliation Country: Not reported Affiliation Zip: 94533

Affiliation Phone: (707) 784-6765

Affiliation Type Desc: **Document Preparer** 

Entity Name: Ron Lee **Entity Title:** Not reported Affiliation Address: Not reported Affiliation City: Not reported Not reported Affiliation State: Affiliation Country: Not reported Affiliation Zip: Not reported Affiliation Phone: Not reported

Legal Owner Affiliation Type Desc: Entity Name: Safeway, Inc. **Entity Title:** Not reported

Affiliation Address: 5918 Stoneridge Mall Rd.

Affiliation City: Pleasanton

Affiliation State: CA

Affiliation Country: **United States** Affiliation Zip: 94588

(925) 469-7000 Affiliation Phone:

RCRA-VSQG 1016168106 E16 **SAFEWAY 1722 5051 BUSINESS CENTER DR FINDS** CAR000240051 South

1/8-1/4 FAIRFIELD, CA 94534 0.173 mi.

914 ft. Site 4 of 12 in cluster E

Relative: RCRA-VSQG:

24 ft.

Higher Date Form Received by Agency: 2019-05-22 00:00:00.0

Handler Name: SAFEWAY 1722 Actual:

Handler Address: 5051 BUSINESS CENTER DR Handler City, State, Zip: FAIRFIELD, CA 94534 EPA ID: CAR000240051 Contact Name: SHARON SANGER Contact Address: E PARKCENTER BLVD Contact City, State, Zip: BOISE, ID 83706 Contact Telephone: 208-395-6150

Contact Fax: Not reported **ECHO** 

MAP FINDINGS Map ID Direction

Distance Elevation

Site Database(s) **EPA ID Number** 

SAFEWAY 1722 (Continued)

1016168106

**EDR ID Number** 

Contact Email: SHARON.SANGER@ALBERTSONS.COM

Contact Title: Not reported EPA Region: 09 Private Land Type:

Federal Waste Generator Description: Conditionally Exempt Small Quantity Generator

Non-Notifier: Not reported Biennial Report Cycle: Not reported Accessibility: Not reported Active Site Indicator: Handler Activities State District Owner: Not reported State District: Not reported

E PARKCENTER BLVD Mailing Address: Mailing City, State, Zip: **BOISE, ID 83706** Owner Name: SAFEWAY INC Owner Type: Private Operator Name: SAFEWAY INC Private Operator Type:

Short-Term Generator Activity: No Importer Activity: No Mixed Waste Generator: No Transporter Activity: No Transfer Facility Activity: No Recycler Activity with Storage: No Small Quantity On-Site Burner Exemption: No Smelting Melting and Refining Furnace Exemption: No **Underground Injection Control:** Nο Off-Site Waste Receipt: Nο Universal Waste Indicator: No Universal Waste Destination Facility: No Federal Universal Waste: No

Active Site Fed-Reg Treatment Storage and Disposal Facility: Not reported Active Site Converter Treatment storage and Disposal Facility: Not reported Active Site State-Reg Treatment Storage and Disposal Facility: Not reported

Active Site State-Reg Handler:

Federal Facility Indicator: Not reported

Hazardous Secondary Material Indicator: NN Sub-Part K Indicator: Not reported

Commercial TSD Indicator: No

Treatment Storage and Disposal Type: Not reported 2018 GPRA Permit Baseline: Not on the Baseline 2018 GPRA Renewals Baseline: Not on the Baseline Permit Renewals Workload Universe: Not reported Permit Workload Universe: Not reported

Permit Progress Universe: Not reported Post-Closure Workload Universe: Not reported Closure Workload Universe: Not reported

202 GPRA Corrective Action Baseline: No Corrective Action Workload Universe: No Subject to Corrective Action Universe: No Non-TSDFs Where RCRA CA has Been Imposed Universe: Nο TSDFs Potentially Subject to CA Under 3004 (u)/(v) Universe: No TSDFs Only Subject to CA under Discretionary Auth Universe: No

Corrective Action Priority Ranking: No NCAPS ranking

**Environmental Control Indicator:** No Institutional Control Indicator: No N/A Human Exposure Controls Indicator: Groundwater Controls Indicator: N/A

Direction Distance

**EDR ID Number** Elevation Site Database(s) **EPA ID Number** 

SAFEWAY 1722 (Continued) 1016168106

Not reported

Operating TSDF Universe: Not reported Full Enforcement Universe: Not reported

Significant Non-Complier Universe: No Unaddressed Significant Non-Complier Universe: No Addressed Significant Non-Complier Universe: No Significant Non-Complier With a Compliance Schedule Universe: No

Financial Assurance Required: Not reported

Handler Date of Last Change: 2019-05-23 15:09:31.0

Recognized Trader-Importer: No Recognized Trader-Exporter: No Importer of Spent Lead Acid Batteries: No Exporter of Spent Lead Acid Batteries: No Recycler Activity Without Storage: Not reported Manifest Broker: Not reported

Biennial: List of Years

Sub-Part P Indicator:

Year: 2013

Click Here for Biennial Reporting System Data:

Hazardous Waste Summary:

Waste Code: D001

**IGNITABLE WASTE** Waste Description:

Waste Code:

Waste Description: **CORROSIVE WASTE** 

Waste Code: D007 Waste Description: **CHROMIUM** 

Waste Code: D009 Waste Description: **MERCURY** 

Waste Code: D010 Waste Description: **SELENIUM** 

Waste Code: D011 Waste Description: **SILVER** 

D018 Waste Code: Waste Description: BENZENE

Waste Code: D035

METHYL ETHYL KETONE Waste Description:

Waste Code: P075

NICOTINE, & SALTS (OR) PYRIDINE, 3-(1-METHYL-2-PYRROLIDINYL)-,(S)-, & Waste Description:

**SALTS** 

Waste Code: U002

2-PROPANONE (I) (OR) ACETONE (I) Waste Description:

Waste Code:

Waste Description: METHANOL (I) (OR) METHYL ALCOHOL (I)

Direction Distance Elevation

Site Database(s) EPA ID Number

SAFEWAY 1722 (Continued) 1016168106

Handler - Owner Operator:

Owner/Operator Indicator: Owner

Owner/Operator Name: SAFEWAY INC

Legal Status: Private

Date Became Current: 2001-01-01 00:00:00.

Date Ended Current: Not reported

Owner/Operator Address: 5918 STONERIDGE MALL RD Owner/Operator City, State, Zip: PLEASANTON, CA 94588

Owner/Operator Telephone: 925-467-3000
Owner/Operator Telephone Ext: Not reported
Owner/Operator Fax: Not reported
Owner/Operator Email: Not reported

Owner/Operator Indicator:
Owner/Operator Name:
SAFEWAY
Legal Status:
Private

Date Became Current: 2001-02-21 00:00:00.

Date Ended Current:

Owner/Operator Address:

Owner/Operator City, State, Zip:

Owner/Operator Telephone:

Owner/Operator Telephone Ext:

Owner/Operator Telephone Ext:

Owner/Operator Fax:

Owner/Operator Fax:

Owner/Operator Email:

Not reported

Not reported

Owner/Operator Indicator:
Owner/Operator Name:
SAFEWAY
Legal Status:
Private

Date Became Current: 2001-02-21 00:00:00.

Date Ended Current:

Owner/Operator Address:

Owner/Operator City, State, Zip:

Owner/Operator Telephone:

Owner/Operator Telephone Ext:

Owner/Operator Telephone Ext:

Owner/Operator Fax:

Owner/Operator Fax:

Owner/Operator Email:

Not reported

Not reported

Owner/Operator Indicator:
Owner/Operator Name:
SAFEWAY INC

Legal Status: Private

Date Became Current: 2001-02-21 00:00:00.

Date Ended Current: Not reported

Owner/Operator Address: 250 E PARKCENTER BLVD

Owner/Operator City,State,Zip:
Owner/Operator Telephone:
Owner/Operator Telephone Ext:
Owner/Operator Fax:
Owner/Operator Fax:
Owner/Operator Email:

BOISE, ID 83706
Not reported
Not reported
Not reported

Owner/Operator Indicator: Owner

Owner/Operator Name: SAFEWAY INC

Legal Status: Private

Date Became Current: 2001-01-01 00:00:00.

Date Ended Current: Not reported

Owner/Operator Address: 250 E PARKCENTER BLVD

Owner/Operator City,State,Zip: BOISE, ID 83706
Owner/Operator Telephone: Not reported

**EDR ID Number** 

Direction Distance

**EDR ID Number** Elevation Site Database(s) **EPA ID Number** 

SAFEWAY 1722 (Continued) 1016168106

Owner/Operator Telephone Ext: Not reported Not reported Owner/Operator Fax: Owner/Operator Email: Not reported

Owner/Operator Indicator: Owner

Owner/Operator Name: SAFEWAY INC

Legal Status: Private

Date Became Current: 2001-01-01 00:00:00.

Date Ended Current: Not reported

Owner/Operator Address: 5918 STONERIDGE MALL RD Owner/Operator City, State, Zip: PLEASANTON, CA 94588

Owner/Operator Telephone: 925-467-3000 Owner/Operator Telephone Ext: Not reported Owner/Operator Fax: Not reported Owner/Operator Email: Not reported

Historic Generators:

Receive Date: 2014-02-28 00:00:00.0

Handler Name: SAFEWAY STORE #1722

Federal Waste Generator Description: Conditionally Exempt Small Quantity Generator

State District Owner: Not reported

Large Quantity Handler of Universal Waste: No Recognized Trader Importer: No Recognized Trader Exporter: No Spent Lead Acid Battery Importer: No Spent Lead Acid Battery Exporter: Nο Current Record: No

Non Storage Recycler Activity: Not reported Electronic Manifest Broker: Not reported

Receive Date: 2013-06-19 00:00:00.0

Handler Name: SAFEWAY STORE NO 1722

Federal Waste Generator Description: Large Quantity Generator

State District Owner: Not reported

Large Quantity Handler of Universal Waste: No Recognized Trader Importer: No Recognized Trader Exporter: No Spent Lead Acid Battery Importer: No Spent Lead Acid Battery Exporter: No Current Record: No

Non Storage Recycler Activity: Not reported Electronic Manifest Broker: Not reported

Receive Date: 2019-05-22 00:00:00.0

Handler Name: SAFEWAY 1722

Federal Waste Generator Description: Conditionally Exempt Small Quantity Generator

State District Owner: Not reported

Large Quantity Handler of Universal Waste: No Recognized Trader Importer: No Recognized Trader Exporter: No Spent Lead Acid Battery Importer: No Spent Lead Acid Battery Exporter: No Current Record: Yes Non Storage Recycler Activity: No Electronic Manifest Broker: No

Direction Distance

**EDR ID Number** Elevation Site Database(s) **EPA ID Number** 

SAFEWAY 1722 (Continued) 1016168106

List of NAICS Codes and Descriptions:

NAICS Code: 44511

SUPERMARKETS AND OTHER GROCERY (EXCEPT CONVENIENCE) STORES NAICS Description:

Facility Has Received Notices of Violations:

Violations: No Violations Found

**Evaluation Action Summary:** 

Evaluations: No Evaluations Found

FINDS:

Registry ID: 110055522705

Click Here:

Environmental Interest/Information System:

RCRAInfo is a national information system that supports the Resource Conservation and Recovery Act (RCRA) program through the tracking of events and activities related to facilities that generate, transport,

and treat, store, or dispose of hazardous waste. RCRAInfo allows RCRA

program staff to track the notification, permit, compliance, and

corrective action activities required under RCRA. HAZARDOUS WASTE BIENNIAL REPORTER

STATE MASTER

Click this hyperlink while viewing on your computer to access additional FINDS: detail in the EDR Site Report.

ECHO:

Envid: 1016168106 Registry ID: 110055522705

DFR URL: http://echo.epa.gov/detailed-facility-report?fid=110055522705

Name: SAFEWAY 1722

5051 BUSINESS CENTER DR Address: FAIRFIELD, CA 94534 City,State,Zip:

S113797462 E17 **SAFEWAY STORE #1722** HAZNET South **5051 BUSINESS CENTER DR HWTS** N/A 1/8-1/4 FAIRFIELD, CA 94534

0.173 mi.

914 ft. Site 5 of 12 in cluster E

HAZNET: Relative: Higher Name:

SAFEWAY STORE # 1722 5051 BUSINESS CENTER DR Address: Actual: 24 ft.

Not reported Address 2:

City,State,Zip: FAIRFIELD, CA 945341631 Contact: SHARON PLOUFFE Telephone: 9252265097

Mailing Name: Not reported

Mailing Address: 5918 STONERIDGE MALL RD

Year: 2012

Gepaid: CAL000310258 TSD EPA ID: INR000110197

CA Waste Code: 214 - Unspecified solvent mixture

Direction Distance

**EDR ID Number** Elevation Site Database(s) **EPA ID Number** 

#### SAFEWAY STORE # 1722 (Continued)

S113797462

Disposal Method: H141 - Storage, Bulking, And/Or Transfer Off Site--No

Treatment/Reovery (H010-H129) Or (H131-H135)

0.0085 Tons:

Year: 2012

CAL000310258 Gepaid: TSD EPA ID: INR000110197

CA Waste Code: 561 - Detergent waste chemicals

Disposal Method:

Tons: 0.025

2012 Year:

CAL000310258 Gepaid: TSD EPA ID: INR000110197

CA Waste Code: 122 - Alkaline solution without metals pH >= 12.5 Disposal Method: H141 - Storage, Bulking, And/Or Transfer Off Site--No

Treatment/Reovery (H010-H129) Or (H131-H135)

Tons: 0.0215

2012 Year:

Gepaid: CAL000310258 TSD EPA ID: INR000110197

CA Waste Code: Disposal Method: 0.004 Tons:

Year: 2011

Gepaid: CAL000310258 TSD EPA ID: INR000110197

CA Waste Code: 311 - Pharmaceutical waste

Disposal Method: Tons: 0.001

Year: 2011

CAL000310258 Gepaid: TSD EPA ID: OHD083377010

CA Waste Code: 122 - Alkaline solution without metals pH >= 12.5

Disposal Method: H121 - Neutralization Only

Tons: 0.0035

Year: 2011

Gepaid: CAL000310258 TSD EPA ID: OHD083377010

CA Waste Code: 141 - Off-specification, aged or surplus inorganics Disposal Method: H141 - Storage, Bulking, And/Or Transfer Off Site--No Treatment/Reovery (H010-H129) Or (H131-H135)

Tons: 0.01

Year: 2011

Gepaid: CAL000310258 TSD EPA ID: OHD083377010

CA Waste Code: 131 - Aqueous solution (2 < pH < 12.5) containing reactive anions ...

H071 - Chemical Reduction With Or Without Precipitation Disposal Method:

Tons: 0.0005

Year: 2011

Gepaid: CAL000310258

Direction Distance

**EDR ID Number** Elevation Site Database(s) **EPA ID Number** 

# SAFEWAY STORE # 1722 (Continued)

S113797462

TSD EPA ID: OHD083377010

CA Waste Code: 232 - Pesticides and other waste associated with pesticide production

Disposal Method: Tons:

Year:

2011 Gepaid:

CAL000310258 TSD EPA ID: INR000110197

CA Waste Code: 135 - Unspecified aqueous solution

Disposal Method:

0.0345 Tons:

> Click this hyperlink while viewing on your computer to access additional CA HAZNET: detail in the EDR Site Report.

0.001

Additional Info:

Year: 2012

Gen EPA ID: CAL000310258

Shipment Date: 20120604

Creation Date: 5/31/2013 22:15:05

Receipt Date: 20120709 Manifest ID: 005067696FLE Trans EPA ID: MNS000110924

Trans Name: STERICYCLE SPECIALTY WASTE SOLUTIONS INC

Trans 2 EPA ID: NED986382133 Trans 2 Name: SMITH SYSTEMS TSDF EPA ID: INR000110197 Trans Name: STERICYCLE INC TSDF Alt EPA ID: Not reported TSDF Alt Name: Not reported

Waste Code Description: 122 - Alkaline solution without metals (pH > 12.5

RCRA Code: D002

Meth Code: H141 - Storage, Bulking, And/Or Transfer Off Site--No

Treatment/Reovery (H010-H129) Or (H131-H135)

**Quantity Tons:** 0.0215 Waste Quantity: 43 Quantity Unit: Р

Additional Code 1: Not reported Additional Code 2: Not reported Additional Code 3: Not reported Additional Code 4: Not reported Additional Code 5: Not reported

Shipment Date: 20120604 Creation Date: 5/31/2013 22:15:05

Receipt Date: 20120709 Manifest ID: 005067696FLE Trans EPA ID: MNS000110924

Trans Name: STERICYCLE SPECIALTY WASTE SOLUTIONS INC

Trans 2 EPA ID: NED986382133 Trans 2 Name: SMITH SYSTEMS TSDF EPA ID: INR000110197 Trans Name: STERICYCLE INC TSDF Alt EPA ID: Not reported TSDF Alt Name: Not reported

Direction Distance Elevation

ance EDR ID Number ation Site Database(s) EPA ID Number

# SAFEWAY STORE # 1722 (Continued)

S113797462

Waste Code Description: 561 - Not reported RCRA Code: Not reported Meth Code: - Not reported Quantity Tons: 0.025

Quantity Tons:0.00Waste Quantity:50Quantity Unit:P

Additional Code 1: Not reported Additional Code 2: Not reported Additional Code 3: Not reported Additional Code 4: Not reported Additional Code 5: Not reported Not reported

Shipment Date: 20120604

Creation Date: 5/31/2013 22:15:05

 Receipt Date:
 20120709

 Manifest ID:
 005067696FLE

 Trans EPA ID:
 MNS000110924

Trans Name: STERICYCLE SPECIALTY WASTE SOLUTIONS INC

Trans 2 EPA ID: NED986382133 Trans 2 Name: SMITH SYSTEMS TSDF EPA ID: INR000110197 Trans Name: STERICYCLE INC TSDF Alt EPA ID: Not reported TSDF Alt Name: Not reported Waste Code Description: - Not reported RCRA Code: Not reported Meth Code: - Not reported 0.004

Quantity Tons:0.0Waste Quantity:8Quantity Unit:P

Additional Code 1:

Additional Code 2:

Additional Code 3:

Additional Code 4:

Additional Code 4:

Additional Code 5:

Not reported

Not reported

Not reported

Not reported

 Shipment Date:
 20120604

 Creation Date:
 5/31/2013 22:15:05

 Receipt Date:
 20120709

 Manifest ID:
 005067696FLE

 Trans EPA ID:
 MNS000110924

Trans Name: STERICYCLE SPECIALTY WASTE SOLUTIONS INC

Trans 2 EPA ID:

NED986382133
Trans 2 Name:
SMITH SYSTEMS
TSDF EPA ID:
INR000110197
Trans Name:
STERICYCLE INC
TSDF Alt EPA ID:
Not reported
TSDF Alt Name:
Not reported

Waste Code Description: 214 - Unspecified solvent mixture

RCRA Code: D001

Meth Code: H141 - Storage, Bulking, And/Or Transfer Off Site--No Treatment/Reovery (H010-H129) Or (H131-H135)

Quantity Tons: 0.0085
Waste Quantity: 17
Quantity Unit: P

Additional Code 1: Not reported Additional Code 2: Not reported

Direction Distance

Elevation Site Database(s) EPA ID Number

SAFEWAY STORE # 1722 (Continued)

S113797462

**EDR ID Number** 

Additional Code 3: Not reported Additional Code 4: Not reported Additional Code 5: Not reported

Additional Info:

Year: 2011

Gen EPA ID: CAL000310258

Shipment Date: 20110607

 Creation Date:
 11/15/2012 22:16:03

 Receipt Date:
 20110630

 Manifest ID:
 004507572FLE

 Trans EPA ID:
 MNS000110924

Trans Name: STERICYCLE SPECIALTY WASTE SOLUTIONS INC

Trans 2 EPA ID: Not reported
Trans 2 Name: Not reported
TSDF EPA ID: OHD083377010

Trans Name: ENVIRONMENTAL ENTERPRISES INC

TSDF Alt EPA ID: Not reported TSDF Alt Name: Not reported

Waste Code Description: 141 - Off-specification, aged, or surplus inorganics

RCRA Code: Not reported

Meth Code: H141 - Storage, Bulking, And/Or Transfer Off Site--No

Treatment/Reovery (H010-H129) Or (H131-H135)

Quantity Tons:0.01Waste Quantity:20Quantity Unit:P

Additional Code 1: Not reported Additional Code 2: Not reported Additional Code 3: Not reported Additional Code 4: Not reported Additional Code 5: Not reported

Shipment Date: 20110607

 Creation Date:
 11/15/2012 22:16:03

 Receipt Date:
 20110630

 Manifest ID:
 004507572FLE

 Trans EPA ID:
 MNS000110924

Trans Name: STERICYCLE SPECIALTY WASTE SOLUTIONS INC

Trans 2 EPA ID: Not reported
Trans 2 Name: Not reported
TSDF EPA ID: OHD083377010

Trans Name: ENVIRONMENTAL ENTERPRISES INC

TSDF Alt EPA ID: Not reported TSDF Alt Name: Not reported

Waste Code Description: 122 - Alkaline solution without metals (pH > 12.5

RCRA Code: D002

Meth Code: H121 - Neutralization Only

Quantity Tons:0.0035Waste Quantity:7Quantity Unit:P

Additional Code 1: Not reported Additional Code 2: Not reported Additional Code 3: Not reported Additional Code 4: Not reported Additional Code 5: Not reported

Direction Distance

Elevation Site Database(s) EPA ID Number

# SAFEWAY STORE # 1722 (Continued)

S113797462

**EDR ID Number** 

Shipment Date: 20110607

 Creation Date:
 11/15/2012 22:16:03

 Receipt Date:
 20110630

 Manifest ID:
 004507572FLE

 Trans EPA ID:
 MNS000110924

Trans Name: STERICYCLE SPECIALTY WASTE SOLUTIONS INC

Trans 2 EPA ID: Not reported
Trans 2 Name: Not reported
TSDF EPA ID: OHD083377010

Trans Name: ENVIRONMENTAL ENTERPRISES INC

TSDF Alt EPA ID: Not reported TSDF Alt Name: Not reported

Waste Code Description: 131 - Aqueous solution (2 < pH < 12.5) containing reactive anions

(azide, bromate, chlorate, cyanide, fluoride, hypochlorite, nitrite,

perchlorate, and sulfide anions

RCRA Code: D001

Meth Code: H071 - Chemical Reduction With Or Without Precipitation

Quantity Tons:0.0005Waste Quantity:1Quantity Unit:P

Additional Code 1: Not reported Additional Code 2: Not reported Additional Code 3: Not reported Additional Code 4: Not reported Additional Code 5: Not reported

Shipment Date: 20110607

Creation Date: 11/15/2012 22:16:03

 Receipt Date:
 20110630

 Manifest ID:
 004507572FLE

 Trans EPA ID:
 MNS000110924

Trans Name: STERICYCLE SPECIALTY WASTE SOLUTIONS INC

Trans 2 EPA ID: Not reported
Trans 2 Name: Not reported
TSDF EPA ID: OHD083377010

Trans Name: ENVIRONMENTAL ENTERPRISES INC

TSDF Alt EPA ID: Not reported TSDF Alt Name: Not reported

Waste Code Description: 232 - Pesticides and other waste associated with pesticide production

RCRA Code: Not reported
Meth Code: - Not reported
Quantity Tons: 0.001

 Quantity Tons:
 0.0

 Waste Quantity:
 2

 Quantity Unit:
 P

Additional Code 1: Not reported
Additional Code 2: Not reported
Additional Code 3: Not reported
Additional Code 4: Not reported
Additional Code 5: Not reported

 Shipment Date:
 20110607

 Creation Date:
 Not reported

 Receipt Date:
 Not reported

 Manifest ID:
 004507572FLE

 Trans EPA ID:
 MNS000110924

Trans Name: STERICYCLE SPECIALTY WASTE SOLUTIONS INC

Trans 2 EPA ID: Not reported

Direction Distance

**EDR ID Number** Elevation Site Database(s) **EPA ID Number** 

# SAFEWAY STORE # 1722 (Continued)

S113797462

Trans 2 Name: Not reported OHD083377010 TSDF EPA ID:

Trans Name: **ENVIRONMENTAL ENTERPRISES INC** 

TSDF Alt EPA ID: Not reported TSDF Alt Name: Not reported

214 - Unspecified solvent mixture Waste Code Description:

RCRA Code: D001

Meth Code: H050 - Energy Recovery At This Site--Use As Fuel(Includes On-Site Fuel

Blending)

Quantity Tons: 0.002 Waste Quantity: 4 Quantity Unit: Р

Additional Code 1: Not reported Additional Code 2: Not reported Additional Code 3: Not reported Additional Code 4: Not reported Additional Code 5: Not reported

Shipment Date: 20110607

11/15/2012 22:16:03 Creation Date: Receipt Date: 20110622 Manifest ID: 004507573FLE Trans EPA ID: MNS000110924

Trans Name: STERICYCLE SPECIALTY WASTE SOLUTIONS INC

Trans 2 EPA ID: Not reported Trans 2 Name: Not reported INR000110197 TSDF EPA ID: Trans Name: STERICYCLE INC TSDF Alt EPA ID: Not reported TSDF Alt Name: Not reported

311 - Pharmaceutical waste Waste Code Description:

RCRA Code: Not reported Meth Code: - Not reported **Quantity Tons:** 0.001

Waste Quantity: Quantity Unit:

Additional Code 1: Not reported Additional Code 2: Not reported Not reported Additional Code 3: Additional Code 4: Not reported Additional Code 5: Not reported

Shipment Date: 20110607 Creation Date: Not reported Receipt Date: Not reported Manifest ID: 004507572FLE Trans EPA ID: MNS000110924

Trans Name: STERICYCLE SPECIALTY WASTE SOLUTIONS INC

Trans 2 EPA ID: Not reported Trans 2 Name: Not reported TSDF EPA ID: OHD083377010

Trans Name: **ENVIRONMENTAL ENTERPRISES INC** 

TSDF Alt EPA ID: Not reported TSDF Alt Name: Not reported Waste Code Description: - Not reported RCRA Code: Not reported Meth Code: - Not reported

Direction Distance Elevation

stance EDR ID Number evation Site Database(s) EPA ID Number

# SAFEWAY STORE # 1722 (Continued)

S113797462

Quantity Tons:0.001Waste Quantity:2Quantity Unit:P

Additional Code 1:

Additional Code 2:

Additional Code 3:

Additional Code 4:

Additional Code 4:

Additional Code 5:

Not reported

Not reported

Not reported

 Shipment Date:
 20110607

 Creation Date:
 Not reported

 Receipt Date:
 Not reported

 Manifest ID:
 004507572FLE

 Trans EPA ID:
 MNS000110924

Trans Name: STERICYCLE SPECIALTY WASTE SOLUTIONS INC

Trans 2 EPA ID: Not reported
Trans 2 Name: Not reported
TSDF EPA ID: OHD083377010

Trans Name: ENVIRONMENTAL ENTERPRISES INC

TSDF Alt EPA ID: Not reported TSDF Alt Name: Not reported

Waste Code Description: 214 - Unspecified solvent mixture

RCRA Code: D00°

Quantity Tons:

Waste Quantity: Quantity Unit:

Meth Code: H050 - Energy Recovery At This Site--Use As Fuel(Includes On-Site Fuel

Blending) 0.002 4

Additional Code 1: Not reported Additional Code 2: Not reported Additional Code 3: Not reported Additional Code 4: Not reported Additional Code 5: Not reported Not reported

 Shipment Date:
 20110607

 Creation Date:
 Not reported

 Receipt Date:
 Not reported

 Manifest ID:
 004507572FLE

 Trans EPA ID:
 MNS000110924

Trans Name: STERICYCLE SPECIALTY WASTE SOLUTIONS INC

Trans 2 EPA ID: Not reported
Trans 2 Name: Not reported
TSDF EPA ID: OHD083377010

Trans Name: ENVIRONMENTAL ENTERPRISES INC

TSDF Alt EPA ID:
TSDF Alt Name:
Not reported
Not reported
Waste Code Description:
RCRA Code:
Not reported
Meth Code:
- Not reported

Quantity Tons:0.001Waste Quantity:2Quantity Unit:P

Additional Code 1: Not reported Additional Code 2: Not reported Additional Code 3: Not reported Additional Code 4: Not reported Additional Code 5: Not reported

Direction Distance

Elevation Site Database(s) EPA ID Number

# SAFEWAY STORE # 1722 (Continued)

S113797462

**EDR ID Number** 

Shipment Date: 20110607

Creation Date: 11/15/2012 22:16:03

 Receipt Date:
 20110622

 Manifest ID:
 004507573FLE

 Trans EPA ID:
 MNS000110924

Trans Name: STERICYCLE SPECIALTY WASTE SOLUTIONS INC

Trans 2 EPA ID:

Not reported

Trans 2 Name:

Not reported

INR000110197

Trans Name:

STERICYCLE INC

TSDF Alt EPA ID:

Not reported

TSDF Alt Name:

Not reported

Waste Code Description: 135 - Unspecified aqueous solution

RCRA Code:

Meth Code:

Quantity Tons:

Waste Quantity:

Quantity Unit:

Not reported

0.0345

69

P

Additional Code 1: Not reported Additional Code 2: Not reported Additional Code 3: Not reported Additional Code 4: Not reported Additional Code 5: Not reported

HWTS:

Name: SAFEWAY STORE # 1722 Address: 5051 BUSINESS CENTER DR

Address 2: Not reported

City,State,Zip: FAIRFIELD, CA 945341631

 EPA ID:
 CAL000310258

 Inactive Date:
 03/04/2014

 Create Date:
 08/11/2006

 Last Act Date:
 03/04/2014

 Mailing Name:
 Not reported

Mailing Address: 5918 STONERIDGE MALL RD

Mailing Address 2: Not reported

Mailing City, State, Zip: PLEASANTON, CA 945883229

Owner Name: SAFEWAY INC

Owner Address: 5918 STONERIDGE MALL RD

Owner Address 2: Not reported

Owner City, State, Zip: PLEASANTON, CA 945883229

Contact Name: SHARON PLOUFFE

Contact Address: 5918 STONERIDGE MALL ROAD

Contact Address 2: Not reported

City,State,Zip: PLEASANTON, CA 94588

NAICS:

EPA ID: CAL000310258

Create Date: 2006-08-11 09:25:42.937

NAICS Code: 45291

NAICS Description: Warehouse Clubs and Superstores

 Issued EPA ID Date:
 2006-08-11 09:25:42.93700

 Inactive Date:
 2014-03-04 00:00:00

 Facility Name:
 SAFEWAY STORE # 1722

 Facility Address:
 5051 BUSINESS CENTER DR

Facility Address 2: Not reported Facility City: FAIRFIELD

Direction Distance

**EDR ID Number** Elevation Site Database(s) **EPA ID Number** 

SAFEWAY STORE # 1722 (Continued) S113797462

Facility County: Not reported Facility State: CA Facility Zip: 945341631

D18 U004136838 JOHNSON-HERMAN SUPPLY N/A

SSE 3675 GREEN VALLEY RD # B 1/8-1/4 FAIRFIELD, CA 94585

0.188 mi.

992 ft. Site 3 of 4 in cluster D SOLANO CO. UST: Relative:

Higher Name: JOHNSON-HERMAN SUPPLY 3675 GREEN VALLEY RD # B Address: Actual: City,State,Zip: FAIRFIELD, CA 94585 22 ft.

80029 Facility Id: Facility Status: Inactive Decode for Facility Status: Closed Facility Phone: Not reported

Inventory Number:

Inventory Type: Underground Storage Tank (1)

Inventory Description: Not reported Permit Expire/Last Service: 3/31/1992 Last Service Date: Not reported SUP-DIST NO 3030 District:

Clark, Max Inspector:

D19 JOHNSON-HERMAN SUPPLY LUST U001598654 SSE 3675 GREEN VALLEY RD # B **HIST UST** N/A

1/8-1/4 0.188 mi.

Relative:

22 ft.

992 ft. Site 4 of 4 in cluster D

FAIRFIELD, CA 94585

SOLANO CO. LUST:

Inventory Number:

Higher JOHNSON-HERMAN SUPPLY Name: 3675 GREEN VALLEY RD # B Address: Actual:

City,State,Zip: FAIRFIELD, CA 94585 **SOLANO** Region: Facility ID: 80029 Facility Status:

Facility Status Desc: Inactive Facility Phone: Not reported Program: 29S

Inventory Type:

LOP - DTSC / RB Closed (132)

Inventory Description: Not reported

Last service/permit exp: REVIEW REPORTS / POST REM MONIT

Last service date: 08/19/2015 SUP-DIST NO 3036 District: Inspector: Bernardo, Josuwa Call Back: Not reported

HIST UST:

JOHNSON-HERMAN SUPPLY Name: Address: 3675 GREEN VALLEY ROAD

Direction Distance

**EDR ID Number** Elevation Site Database(s) **EPA ID Number** 

# **JOHNSON-HERMAN SUPPLY (Continued)**

U001598654

City, State, Zip: **SUISUN, CA 94585** 

File Number: 00021389

URL: http://geotracker.waterboards.ca.gov/ustpdfs/pdf/00021389.pdf

Region: STATE Facility ID: 00000046391 Facility Type: Other Other Type: Not reported Contact Name: Not reported Telephone: 7078640600

Owner Name: S.V. MANAGEMENT CO. 125-B GROBRIC CT. Owner Address: **SUISUN, CA 94585** Owner City, St, Zip:

Total Tanks: 0001

Tank Num: 001 Container Num:

Year Installed: Not reported 00001000 Tank Capacity: Tank Used for: **PRODUCT UNLEADED** Type of Fuel: Container Construction Thickness: Not reported Leak Detection: None

Click here for Geo Tracker PDF:

20 **KB HOMES HAZNET** S112925592 **502 VINTAGE SPRINGS CT** North **HWTS** N/A

1/8-1/4 0.190 mi. 1005 ft.

Relative: HAZNET: Higher **KB HOMES** Name:

FAIRFIELD, CA 94533

502 VINTAGE SPRINGS CT Address: Actual:

Address 2: Not reported 24 ft.

City,State,Zip: FAIRFIELD, CA 94533 Contact: **KEVIN KNIGHT** 5107194308 Telephone: Mailing Name: Not reported

Mailing Address: 6700 COLE CENTER PKWY STE 200

Year: 2002

CAC002557827 Gepaid: TSD EPA ID: CAD028409019

CA Waste Code: 352 - Other organic solids

Disposal Method:

0.8428 Tons:

2002 Year:

Gepaid: CAC002557827 TSD EPA ID: CAD028409019

CA Waste Code: 551 - Laboratory waste chemicals

Disposal Method:

Tons: 1.251

Additional Info:

MAP FINDINGS Map ID Direction

Distance

**EDR ID Number** Elevation Site Database(s) **EPA ID Number** 

**KB HOMES (Continued)** S112925592

Year: 2002

Gen EPA ID: CAC002557827

Shipment Date: 20021030

Creation Date: 3/24/2003 13:34:35 Receipt Date: Not reported Manifest ID: 99251054 CAD982504979 Trans EPA ID: Trans Name: Not reported Trans 2 EPA ID: Not reported Trans 2 Name: Not reported TSDF EPA ID: CAD028409019 Trans Name: Not reported TSDF Alt EPA ID: Not reported TSDF Alt Name: Not reported

352 - Other organic solids Waste Code Description:

Not reported RCRA Code: Meth Code: - Not reported Quantity Tons: 0.8428 Waste Quantity: Quantity Unit:

Additional Code 1: Not reported Additional Code 2: Not reported Additional Code 3: Not reported Additional Code 4: Not reported Additional Code 5: Not reported

Shipment Date: 20021030

Creation Date: 3/24/2003 13:34:35 Receipt Date: Not reported Manifest ID: 99251054 Trans EPA ID: CAD982504979 Trans Name: Not reported Trans 2 EPA ID: Not reported Not reported Trans 2 Name: TSDF EPA ID: CAD028409019 Trans Name: Not reported TSDF Alt EPA ID: Not reported TSDF Alt Name: Not reported

Waste Code Description: 551 - Laboratory waste chemicals 561 Detergent and soap

Not reported RCRA Code: Meth Code: - Not reported **Quantity Tons:** 1.251 300 Waste Quantity: **Quantity Unit:** G

Additional Code 1: Not reported Additional Code 2: Not reported Additional Code 3: Not reported Additional Code 4: Not reported Additional Code 5: Not reported

HWTS:

Name: **KB HOMES** 

Address: 502 VINTAGE SPRINGS CT

Address 2: Not reported

City,State,Zip: FAIRFIELD, CA 94533 CAC002557827 EPA ID:

Direction Distance

**EDR ID Number** Elevation Site Database(s) **EPA ID Number** 

**KB HOMES (Continued)** S112925592

Inactive Date: 08/19/2003 10/22/2002 Create Date: 08/19/2003 Last Act Date: Not reported Mailing Name:

Mailing Address: 6700 COLE CENTER PKWY STE 200

Mailing Address 2: Not reported

Mailing City, State, Zip: PLEASANTON, CA 94566

Owner Name: **KB HOMES** 

Owner Address: 6700 COLE CENTER PKWY STE 200

Owner Address 2: Not reported

Owner City, State, Zip: PLEASANTON, CA 94566

**KEVIN KNIGHT** Contact Name:

6700 COLE CENTER PKWY STE 200 Contact Address:

Contact Address 2: Not reported

City, State, Zip: PLEASANTON, CA 94566

SOLANO COUNTY OFFICE OF EDUCATION 21 **HAZNET** S112890794 **5100 BUSINESS CENTER DR** 

SSW 1/8-1/4 0.202 mi. 1064 ft.

Relative:

HAZNET:

Higher SOLANO COUNTY OFFICE OF EDUCATION Name: Address: 5100 BUSINESS CENTER DR Actual:

Address 2: Not reported 26 ft.

FAIRFIELD, CA 94585

City, State, Zip: FAIRFIELD, CA 945850000 Contact: TIGE NELSON/SINA ENVIRO

9255560660 Telephone: Mailing Name: Not reported

Mailing Address: 5100 BUSINESS CENTER DR

2003 Year:

CAC001429048 Gepaid: TSD EPA ID: CAD982042475

CA Waste Code: 151 - Asbestos containing waste

Disposal Method:

Tons: 0.8428 2000 Year:

Gepaid: CAC001429048 TSD EPA ID: CAD981382732

CA Waste Code: 151 - Asbestos containing waste Disposal Method: D80 - Disposal, Land Fill

Tons: 0.2107

1999 Year:

Gepaid: CAC001429048 TSD EPA ID: CAD000088252

331 - Off-specification, aged or surplus organics CA Waste Code:

Disposal Method: H01 - Transfer Station

Tons: 0.165

Year: 1999

Gepaid: CAC001429048 TSD EPA ID: CAD000088252

CA Waste Code: 141 - Off-specification, aged or surplus inorganics

Disposal Method: H01 - Transfer Station **PEST LIC** 

**HWTS** 

N/A

Direction Distance

**EDR ID Number** Elevation Site Database(s) **EPA ID Number** 

#### **SOLANO COUNTY OFFICE OF EDUCATION (Continued)**

S112890794

Tons: 0.0291

1999 Year:

Gepaid: CAC001429048 TSD EPA ID: CAD000088252

CA Waste Code: 212 - Oxygenated solvents (acetone, butanol, ethyl acetate, etc.)

Disposal Method: H01 - Transfer Station

Tons: 0.033

Year: 1999

Gepaid: CAC001429048 TSD EPA ID: CAT080022148

CA Waste Code: 551 - Laboratory waste chemicals

Disposal Method: H01 - Transfer Station

Tons: 0.003

Additional Info:

Year: 1999

Gen EPA ID: CAC001429048

Shipment Date: 19990625 Creation Date: Not reported Receipt Date: Not reported Manifest ID: 98422148 Trans EPA ID: CAR000002774 Trans Name: Not reported Trans 2 EPA ID: CAD076548635 Trans 2 Name: Not reported CAD000088252 TSDF EPA ID: Trans Name: Not reported TSDF Alt EPA ID: Not reported TSDF Alt Name: Not reported

Waste Code Description: 551 - Laboratory waste chemicals 561 Detergent and soap

RCRA Code: D002

Meth Code: H01 - Transfer Station

**Quantity Tons:** 0.0041 Waste Quantity: **Quantity Unit:** G

Additional Code 1: Not reported Additional Code 2: Not reported Additional Code 3: Not reported Additional Code 4: Not reported Additional Code 5: Not reported

19990625 Shipment Date: Creation Date: Not reported Receipt Date: Not reported Manifest ID: 98422148 Trans EPA ID: CAR000002774 Trans Name: Not reported Trans 2 EPA ID: CAD076548635 Trans 2 Name: Not reported TSDF EPA ID: CAD000088252 Trans Name: Not reported TSDF Alt EPA ID: Not reported TSDF Alt Name: Not reported

Direction Distance

**EDR ID Number** Elevation Site Database(s) **EPA ID Number** 

# **SOLANO COUNTY OFFICE OF EDUCATION (Continued)**

S112890794

Waste Code Description: 141 - Off-specification, aged, or surplus inorganics

RCRA Code: D002

H01 - Transfer Station Meth Code:

**Quantity Tons:** 0.1125 Waste Quantity: 27 **Quantity Unit:** G

Additional Code 1: Not reported Additional Code 2: Not reported Additional Code 3: Not reported Additional Code 4: Not reported Additional Code 5: Not reported

19990625 Shipment Date: Creation Date: Not reported Receipt Date: Not reported 98422148 Manifest ID: Trans EPA ID: CAR000002774 Trans Name: Not reported Trans 2 EPA ID: CAD076548635 Trans 2 Name: Not reported TSDF EPA ID: CAD000088252 Trans Name: Not reported TSDF Alt EPA ID: Not reported TSDF Alt Name: Not reported

331 - Off-specification, aged, or surplus organics Waste Code Description:

RCRA Code: D001

Meth Code: H01 - Transfer Station

**Quantity Tons:** 0.0033 Waste Quantity: Quantity Unit: G

Additional Code 1: Not reported Additional Code 2: Not reported Additional Code 3: Not reported Additional Code 4: Not reported Additional Code 5: Not reported

Shipment Date: 19990625 Creation Date: Not reported Receipt Date: Not reported Manifest ID: 98422148 Trans EPA ID: CAR000002774 Trans Name: Not reported Trans 2 EPA ID: CAD076548635 Trans 2 Name: Not reported TSDF EPA ID: CAD000088252 Trans Name: Not reported TSDF Alt EPA ID: Not reported TSDF Alt Name: Not reported

Waste Code Description: 331 - Off-specification, aged, or surplus organics

RCRA Code: Not reported H01 - Transfer Station Meth Code:

Quantity Tons: 0.3795 Waste Quantity: 115 Quantity Unit:

Not reported Additional Code 1: Additional Code 2: Not reported Additional Code 3: Not reported

Direction Distance

**EDR ID Number** Elevation Site Database(s) **EPA ID Number** 

# **SOLANO COUNTY OFFICE OF EDUCATION (Continued)**

S112890794

Additional Code 4: Not reported Additional Code 5: Not reported

Shipment Date: 19990625 Creation Date: Not reported Receipt Date: Not reported Manifest ID: 98422148 CAR000002774 Trans EPA ID: Trans Name: Not reported Trans 2 EPA ID: CAD076548635 Trans 2 Name: Not reported TSDF EPA ID: CAD000088252 Trans Name: Not reported TSDF Alt EPA ID: Not reported TSDF Alt Name: Not reported

352 - Other organic solids Waste Code Description:

Not reported RCRA Code:

H01 - Transfer Station Meth Code:

Quantity Tons: 0.043 Waste Quantity: 86 Quantity Unit:

Additional Code 1: Not reported Additional Code 2: Not reported Additional Code 3: Not reported Additional Code 4: Not reported Additional Code 5: Not reported

Shipment Date: 19990625 Creation Date: Not reported Receipt Date: Not reported Manifest ID: 98422148 Trans EPA ID: CAR000002774 Trans Name: Not reported CAD076548635 Trans 2 EPA ID: Not reported Trans 2 Name: TSDF EPA ID: CAD000088252 Not reported Trans Name: TSDF Alt EPA ID: Not reported TSDF Alt Name: Not reported

Waste Code Description: 141 - Off-specification, aged, or surplus inorganics

RCRA Code: Not reported

Meth Code: H01 - Transfer Station

**Quantity Tons:** 0.0041 Waste Quantity: Quantity Unit: G

Additional Code 1: Not reported Additional Code 2: Not reported Additional Code 3: Not reported Additional Code 4: Not reported Additional Code 5: Not reported

Shipment Date: 19990625 8/19/1999 0:00:00 Creation Date: Receipt Date: 19990702 Manifest ID: 98422149 Trans EPA ID: CAR000002774 Trans Name: Not reported

Direction Distance

Elevation Site Database(s) EPA ID Number

#### **SOLANO COUNTY OFFICE OF EDUCATION (Continued)**

S112890794

**EDR ID Number** 

Trans 2 EPA ID:

CAD076548635
Trans 2 Name:

Not reported
TSDF EPA ID:

CAT080022148
Trans Name:

Not reported
TSDF Alt EPA ID:

Not reported
TSDF Alt Name:

Not reported

Waste Code Description: 551 - Laboratory waste chemicals 561 Detergent and soap

RCRA Code: D009

Meth Code: H01 - Transfer Station

Quantity Tons:0.003Waste Quantity:6Quantity Unit:P

Additional Code 1: Not reported Additional Code 2: Not reported Additional Code 3: Not reported Additional Code 4: Not reported Additional Code 5: Not reported

Shipment Date: 19990625 Creation Date: Not reported Receipt Date: Not reported Manifest ID: 98422148 Trans EPA ID: CAR000002774 Trans Name: Not reported Trans 2 EPA ID: CAD076548635 Trans 2 Name: Not reported TSDF EPA ID: CAD000088252 Trans Name: Not reported TSDF Alt EPA ID: Not reported TSDF Alt Name: Not reported

Waste Code Description: 141 - Off-specification, aged, or surplus inorganics

RCRA Code: D002

Meth Code: H01 - Transfer Station

Quantity Tons:0.2293Waste Quantity:55Quantity Unit:G

Additional Code 1: Not reported Additional Code 2: Not reported Additional Code 3: Not reported Additional Code 4: Not reported Additional Code 5: Not reported

Shipment Date: 19990625 Creation Date: Not reported Not reported Receipt Date: Manifest ID: 98422148 Trans EPA ID: CAR000002774 Trans Name: Not reported Trans 2 EPA ID: CAD076548635 Trans 2 Name: Not reported CAD000088252 TSDF EPA ID: Trans Name: Not reported TSDF Alt EPA ID: Not reported TSDF Alt Name: Not reported

Waste Code Description: 141 - Off-specification, aged, or surplus inorganics

RCRA Code: D002

Meth Code: H01 - Transfer Station

Direction Distance

**EDR ID Number** Elevation Site Database(s) **EPA ID Number** 

# **SOLANO COUNTY OFFICE OF EDUCATION (Continued)**

S112890794

**Quantity Tons:** 0.4587 Waste Quantity: 110 Quantity Unit: G

Additional Code 1: Not reported Additional Code 2: Not reported Additional Code 3: Not reported Additional Code 4: Not reported Additional Code 5: Not reported

Shipment Date: 19990625

Creation Date: 10/28/1999 0:00:00

Receipt Date: 19990701 Manifest ID: 98422148 Trans EPA ID: CAR000002774 Trans Name: Not reported Trans 2 EPA ID: CAD076548635 Trans 2 Name: Not reported TSDF EPA ID: CAD000088252 Trans Name: Not reported TSDF Alt EPA ID: Not reported TSDF Alt Name: Not reported

Waste Code Description: 331 - Off-specification, aged, or surplus organics

RCRA Code: D001

Meth Code: H01 - Transfer Station

Quantity Tons: 0.165 Waste Quantity: 50 Quantity Unit: G

Additional Code 1: Not reported Additional Code 2: Not reported Additional Code 3: Not reported Additional Code 4: Not reported Additional Code 5: Not reported

Additional Info:

2003 Year:

Gen EPA ID: CAC001429048

Shipment Date: 20030623 Creation Date: 7/22/2004 7:51:02 Receipt Date: 20030623 Manifest ID: 21859591 Trans EPA ID: CA0000896019 Trans Name: Not reported Trans 2 EPA ID: Not reported Trans 2 Name: Not reported TSDF EPA ID: CAD982042475 Trans Name: Not reported TSDF Alt EPA ID: Not reported Not reported TSDF Alt Name:

Waste Code Description: 151 - Asbestos-containing waste

Not reported RCRA Code: Meth Code: - Not reported Quantity Tons: 0.8428 Waste Quantity: Quantity Unit:

Additional Code 1: Not reported Additional Code 2: Not reported

Direction Distance

**EDR ID Number** Elevation Site Database(s) **EPA ID Number** 

#### SOLANO COUNTY OFFICE OF EDUCATION (Continued)

S112890794

Additional Code 3: Not reported Additional Code 4: Not reported Additional Code 5: Not reported

Additional Info:

2000 Year:

Gen EPA ID: CAC001429048

Shipment Date: 20000803

Creation Date: 10/30/2000 0:00:00

Receipt Date: 20000814 Manifest ID: 20078869 Trans EPA ID: CAL000122391 Trans Name: Not reported Trans 2 EPA ID: CAR000017657 Trans 2 Name: Not reported TSDF EPA ID: CAD981382732 Trans Name: Not reported TSDF Alt EPA ID: CAD981382732 TSDF Alt Name: Not reported

151 - Asbestos-containing waste Waste Code Description:

RCRA Code: Not reported

Meth Code: D80 - Disposal, Land Fill

Quantity Tons: 0.2107 Waste Quantity: 0.25 Quantity Unit:

Additional Code 1: Not reported Additional Code 2: Not reported Additional Code 3: Not reported Additional Code 4: Not reported Additional Code 5: Not reported

PEST LIC:

**GERONIMO S NUNEZ** Name: 5100 BUSINESS CENTER DR Address:

City,State,Zip: FAIRFIELD, CA 94534

Facility Type: QAC Categories: AB 93233 License No: Issued or Renewed Date: 01/01/2020 **Expiration Date:** 12/31/2021

HWTS:

SOLANO COUNTY OFFICE OF EDUCATION Name:

Address: 5100 BUSINESS CENTER DR

Address 2: Not reported

City,State,Zip: FAIRFIELD, CA 945850000

EPA ID: CAC001429048 Inactive Date: 10/25/2000 Create Date: 06/09/1999 Last Act Date: 10/25/2000 Mailing Name: MARK LIEB

Mailing Address: 5100 BUSINESS CENTER DR

Mailing Address 2: Not reported

Mailing City, State, Zip: FAIRFIELD, CA 945850000

Owner Name: SOLANO COUNTY OFFICE OF ED

Direction Distance

Elevation Site Database(s) EPA ID Number

## SOLANO COUNTY OFFICE OF EDUCATION (Continued)

S112890794

**EDR ID Number** 

Owner Address: 5100 BUSINESS CENTER DR

Owner Address 2: Not reported

Owner City,State,Zip: FAIRFIELD, CA 945850000
Contact Name: TIGE NELSON/SINA ENVIRO
Contact Address: 11875 DUBLIN BLVD

Contact Address 2: Not reported

City, State, Zip: DUBLIN, CA 945680000

Name: SOLANO COUNTY OFFICE OF EDUCATION

Address: 5100 BUSINESS CENTER DR

Address 2: Not reported

 City,State,Zip:
 FAIRFIELD, CA 94534

 EPA ID:
 CAC002660027

 Inactive Date:
 05/18/2011

 Create Date:
 11/18/2010

 Last Act Date:
 11/18/2010

 Mailing Name:
 Not reported

Mailing Address: 5100 BUSINESS CENTER DR

Mailing Address 2: Not reported

Mailing City, State, Zip: FAIRFIELD, CA 94534

Owner Name: SOLANO COUNTY OFFICE OF ED Owner Address: 5100 BUSINESS CENTER DR

Owner Address 2: Not reported
Owner City,State,Zip: FAIRFIELD, CA 94534
Contact Name: PEGGY ROSSELLI

Contact Address: 5100 BUSINESS CENTER DR

Contact Address 2: Not reported

City, State, Zip: FAIRFIELD, CA 94534

Name: SOLANO COUNTY OFFICE OF EDUCATION

Address: 5100 BUSINESS CENTER DR

Address 2: Not reported

 City, State, Zip:
 FAIRFIELD, CA 94534

 EPA ID:
 CAL000445607

 Inactive Date:
 06/30/2020

 Create Date:
 04/26/2019

 Last Act Date:
 07/27/2020

 Mailing Name:
 PEGGY ROSSELLI

Mailing Address: 5100 BUSINESS CENTER DRIVE

Mailing Address 2: Not reported

Mailing City, State, Zip: FAIRFIELD, CA 94534

Owner Name: SOLANO COUNTY OFFICE OF ED Owner Address: 5100 BUSINESS CENTER DR

Owner Address 2: Not reported

Owner City,State,Zip: FAIRFIELD, CA 94534
Contact Name: PEGGY ROSSELLI

Contact Address: 5100 BUSINESS CENTER DRIVE

Contact Address 2: Not reported

City, State, Zip: FAIRFIELD, CA 94534

NAICS:

EPA ID: CAL000445607

Create Date: 2019-04-26 14:51:57.720

NAICS Code: 99999

NAICS Description:

Issued EPA ID Date:

Inactive Date:

Not Otherwise Specified
2019-04-26 14:51:57.70700
2020-06-30 00:00:00

Facility Name: SOLANO COUNTY OFFICE OF EDUCATION

Direction Distance

**EDR ID Number** Elevation Site Database(s) **EPA ID Number** 

SOLANO COUNTY OFFICE OF EDUCATION (Continued)

S112890794

Facility Address: 5100 BUSINESS CENTER DR

Not reported Facility Address 2: Facility City: **FAIRFIELD** Facility County: Not reported Facility State: CA Facility Zip: 94534

CERS HAZ WASTE \$121765163 E22 **GREEN VALLEY CLEANERS, INC. 5055 BUSINESS CENTER DR STE 110** South **CERS** N/A

FAIRFIELD, CA 94534 1/8-1/4

0.220 mi.

1160 ft. Site 6 of 12 in cluster E Relative: **CERS HAZ WASTE:** 

Higher GREEN VALLEY CLEANERS, INC. Name: Address: 5055 BUSINESS CENTER DR STE 110 Actual: 28 ft.

City,State,Zip: FAIRFIELD, CA 94534

Site ID: 355108 CERS ID: 10637191

CERS Description: Hazardous Waste Generator

CERS:

GREEN VALLEY CLEANERS, INC. Name: Address: 5055 BUSINESS CENTER DR STE 110

City, State, Zip: FAIRFIELD, CA 94534

Site ID: 355108 CERS ID: 10637191

CERS Description: Chemical Storage Facilities

Violations:

Site ID: 355108

Site Name: Green Valley Cleaners, Inc.

Violation Date: 11-05-2018

22 CCR 12 66262.40(a) - California Code of Regulations, Title 22, Citation:

Chapter 12, Section(s) 66262.40(a)

Violation Description: Failure to keep a copy of each properly signed manifest for at least

> three years from the date the waste was accepted by the initial transporter. The manifest signed at the time the waste was accepted for transport shall be kept until receiving a signed copy from the

designated facility which received the waste.

Violation Notes: Not reported

Violation Division: Solano County Environmental Health

Violation Program: HW Violation Source: **CERS** 

Site ID: 355108

Site Name: Green Valley Cleaners, Inc.

Violation Date: 07-08-2014

HSC 6.95 25508(d) - California Health and Safety Code, Chapter 6.95, Citation:

Section(s) 25508(d)

Failure to complete and/or electronically submit a business plan when Violation Description:

storing/handling a hazardous material at or above reportable

quantities.

Violation Notes: Returned to compliance on 07/29/2015. Violation Division: Solano County Environmental Health

Violation Program: **HMRRP** Violation Source: **CERS** 

Direction Distance

Elevation Site Database(s) EPA ID Number

# **GREEN VALLEY CLEANERS, INC. (Continued)**

S121765163

**EDR ID Number** 

Site ID: 355108

Site Name: Green Valley Cleaners, Inc.

Violation Date: 07-08-2014

Citation: HSC 6.95 25508(a)(3) - California Health and Safety Code, Chapter

6.95, Section(s) 25508(a)(3)

Violation Description: Failure to establish and electronically submit an adequate emergency

response plan and procedures for a release or threatened release of a

hazardous material.

Violation Notes: Returned to compliance on 07/29/2015.
Violation Division: Solano County Environmental Health

Violation Program: HMRRP Violation Source: CERS

Site ID: 355108

Site Name: Green Valley Cleaners, Inc.

Violation Date: 07-06-2016

Citation: HSC 6.95 25508(a)(1) - California Health and Safety Code, Chapter

6.95, Section(s) 25508(a)(1)

Violation Description: Failure to establish and electronically submit an adequate training

program in safety procedures in the event of a release or threatened

release of a hazardous material.

Violation Notes: Returned to compliance on 07/06/2016.
Violation Division: Solano County Environmental Health

Violation Program: HMRRP Violation Source: CERS

Site ID: 355108

Site Name: Green Valley Cleaners, Inc.

Violation Date: 11-05-2018

Citation: HSC 6.95 25508(a)(3) - California Health and Safety Code, Chapter

6.95, Section(s) 25508(a)(3)

Violation Description: Failure to establish and electronically submit an adequate training

program in safety procedures in the event of a release or threatened

release of a hazardous material.

Violation Notes: Returned to compliance on 12/07/2018.
Violation Division: Solano County Environmental Health

Violation Program: HMRRP
Violation Source: CERS

Site ID: 355108

Site Name: Green Valley Cleaners, Inc.

Violation Date: 07-06-2016

Citation: HSC 6.95 25508(a)(3) - California Health and Safety Code, Chapter

6.95, Section(s) 25508(a)(3)

Violation Description: Failure to complete and electronically submit hazardous material

inventory information for all reportable hazardous materials on site

at or above reportable quantities.

Violation Notes: Returned to compliance on 07/06/2016.
Violation Division: Solano County Environmental Health

Violation Program: HMRRP
Violation Source: CERS

Site ID: 355108

Site Name: Green Valley Cleaners, Inc.

Violation Date: 07-08-2014

Citation: HSC 6.95 25508(a)(1) - California Health and Safety Code, Chapter

6.95, Section(s) 25508(a)(1)

Direction Distance

Elevation Site Database(s) **EPA ID Number** 

## **GREEN VALLEY CLEANERS, INC. (Continued)**

S121765163

**EDR ID Number** 

Violation Description: Failure to establish and electronically submit an adequate training

program in safety procedures in the event of a release or threatened

release of a hazardous material.

Returned to compliance on 07/29/2015. Violation Notes: Violation Division: Solano County Environmental Health

**HMRRP** Violation Program: Violation Source: **CERS** 

Evaluation:

Eval General Type: Compliance Evaluation Inspection

Eval Date: 07-06-2016

Violations Found: No

Eval Type: Routine done by local agency

**Eval Notes:** Not reported

**Eval Division:** Solano County Environmental Health

Eval Program: HW Eval Source: **CERS** 

Eval General Type: Compliance Evaluation Inspection

Eval Date: 07-06-2016

Violations Found: Yes

Routine done by local agency Eval Type:

**Eval Notes:** Not reported

Solano County Environmental Health Eval Division:

Eval Program: **HMRRP** Eval Source: **CERS** 

Eval General Type: Compliance Evaluation Inspection

Eval Date: 07-08-2014

Violations Found: No

Eval Type: Routine done by local agency

**Eval Notes:** Not reported

**Eval Division:** Solano County Environmental Health

Eval Program: HW Eval Source: **CERS** 

Eval General Type: Compliance Evaluation Inspection

**Eval Date:** 07-08-2014 Violations Found: Yes

Eval Type: Routine done by local agency

Eval Notes: Not reported

**Eval Division:** Solano County Environmental Health

Eval Program: **HMRRP** Eval Source: CERS

Eval General Type: Compliance Evaluation Inspection

Eval Date: 11-05-2018 Violations Found: Yes

Eval Type: Routine done by local agency

**Eval Notes:** Not reported

**Eval Division:** Solano County Environmental Health

Eval Program: **HMRRP** Eval Source: CERS

Eval General Type: Compliance Evaluation Inspection

Eval Date: 11-05-2018 Violations Found: Yes

Direction Distance

Elevation Site Database(s) EPA ID Number

#### **GREEN VALLEY CLEANERS, INC. (Continued)**

S121765163

**EDR ID Number** 

Eval Type: Routine done by local agency

Eval Notes: Not reported

Eval Division: Solano County Environmental Health

Eval Program: HW
Eval Source: CERS

Affiliation:

Affiliation Type Desc: Identification Signer Entity Name: Chongkyu Kim

Entity Title: CEO

Affiliation Address:
Affiliation City:
Affiliation State:
Affiliation Country:
Affiliation Country:
Affiliation Zip:
Affiliation Phone:
Not reported
Not reported
Not reported

Affiliation Type Desc: Operator Entity Name: Chongkyu Kim Entity Title: Not reported Affiliation Address: Not reported Affiliation City: Not reported Affiliation State: Not reported Affiliation Country: Not reported Not reported Affiliation Zip: (213) 944-9495 Affiliation Phone:

Affiliation Type Desc: Parent Corporation
Entity Name: Green Valley Cleaners, Inc.

Entity Title: Not reported Affiliation Address: Not reported Affiliation City: Not reported Affiliation State: Not reported Affiliation Country: Not reported Affiliation Zip: Not reported Affiliation Phone: Not reported

Affiliation Type Desc: Environmental Contact Entity Name: Chongkyu Kim

Entity Title: Not reported

Affiliation Address: 5055 Business Center Dr Ste 110

Affiliation City: Fairfield
Affiliation State: CA

Affiliation Country: Not reported Affiliation Zip: 94534
Affiliation Phone: Not reported

Affiliation Type Desc: Facility Mailing Address

Entity Name: Mailing Address
Entity Title: Not reported

Affiliation Address: 5055 Business Center Dr Ste 110

Affiliation City: Fairfield Affiliation State: CA

Affiliation Country: Not reported
Affiliation Zip: 94534
Affiliation Phone: Not reported

Direction Distance

**EDR ID Number** Elevation Site Database(s) **EPA ID Number** 

# **GREEN VALLEY CLEANERS, INC. (Continued)**

S121765163

Affiliation Type Desc: Legal Owner BOGOPA, INC **Entity Name:** Entity Title: Not reported

Affiliation Address: 5055 Business Center Dr Ste 110

Affiliation City: Fairfield Affiliation State: CA

Affiliation Country: **United States** Affiliation Zip: 94534

Affiliation Phone: (707) 863-8588

Affiliation Type Desc: **CUPA District** 

Entity Name: Solano County Env Health

Entity Title: Not reported

Affiliation Address: 675 Texas Street, Suite 5500

Affiliation City: Fairfield Affiliation State: CA Affiliation Country: Not reported Affiliation Zip: 94533

Affiliation Phone: (707) 784-6765

Affiliation Type Desc: **Document Preparer** Entity Name: Chongkyu Kim Not reported Entity Title: Affiliation Address: Not reported Affiliation City: Not reported Not reported Affiliation State: Affiliation Country: Not reported Affiliation Zip: Not reported Affiliation Phone: Not reported

E23 **BOGOPA INC DBA GREEN VALLEY CLEANERS**  **DRYCLEANERS** S121700943 **HAZNET** N/A **HWTS** 

**5055 BUSINESS CENTER DR STE 110** 

1/8-1/4 0.220 mi.

South

FAIRFIELD, CA 94534

1160 ft. Site 7 of 12 in cluster E

DRYCLEANERS: Relative: Higher Name:

5055 BUSINESS CENTER DR STE 110 Address: Actual:

City, State, Zip: FAIRFIELD, CA 94534

28 ft. EPA Id: CAL000425033

> NAICS Code: 81232

NAICS Description: Drycleaning and Laundry Services (except Coin-Operated)

BOGOPA INC DBA GREEN VALLEY CLEANERS

SIC Code: 7211

SIC Description: Power Laundries, Family and Commercial

02/16/2017 Create Date: Facility Active: Yes Inactive Date: Not reported Facility Addr2: Not reported Owner Name: CHONGKYU KIM

Owner Address: 5055 BUSINESS CENTER DR SUIT #110

Owner Address 2: Not reported 2139449495 Owner Telephone: Contact Name: **CHONGKYU KIM** 

5055 BUSINESS CENTER DR SUIT #110 Contact Address:

Contact Address 2: Not reported Contact Telephone: 2139449495

Direction Distance

**EDR ID Number** Elevation Site Database(s) **EPA ID Number** 

### **BOGOPA INC DBA GREEN VALLEY CLEANERS (Continued)**

S121700943

Mailing Name: Not reported

5055 BUSINESS CENTER DR STE 110 Mailing Address 1:

Mailing Address 2: Not reported Mailing City: FAIRFIELD Mailing State: CA Mailing Zip: 94534 Owner Fax: Not reported

Region Code:

HAZNET:

BOGOPA INC DBA GREEN VALLEY CLEANERS Name:

Address: 5055 BUSINESS CENTER DR STE 110

Address 2: Not reported

FAIRFIELD, CA 94534 City,State,Zip: Contact: **CHONGKYU KIM** Telephone: 2139449495 Mailing Name: Not reported

Mailing Address: 5055 BUSINESS CENTER DR STE 110

Year: 2018

Gepaid: CAL000425033 TSD EPA ID: NED981723513

CA Waste Code: 751 - Solids or sludges with halogenated organic compounds >= 1,000

H141 - Storage, Bulking, And/Or Transfer Off Site--No Disposal Method:

Treatment/Reovery (H010-H129) Or (H131-H135)

0.07500 Tons:

Year: 2018

Gepaid: CAL000425033 TSD EPA ID: NED981723513

CA Waste Code: 751 - Solids or sludges with halogenated organic compounds >= 1,000

Disposal Method: H040 - Incineration--Thermal Destruction Other Than Use As A Fuel

0.07500 Tons:

HWTS:

BOGOPA INC DBA GREEN VALLEY CLEANERS Name:

5055 BUSINESS CENTER DR STE 110 Address:

Address 2: Not reported

City,State,Zip: FAIRFIELD, CA 94534 CAL000425033 EPA ID: Not reported Inactive Date: 02/16/2017 Create Date: Last Act Date: 07/22/2020 Mailing Name: Not reported

Mailing Address: 5055 BUSINESS CENTER DR STE 110

Mailing Address 2: Not reported Mailing City, State, Zip: FAIRFIELD, CA 94534 Owner Name: CHONGKYU KIM

5055 BUSINESS CENTER DR SUIT #110 Owner Address:

Owner Address 2: Not reported

FAIRFIELD, CA 945340000 Owner City, State, Zip:

Contact Name: CHONGKYU KIM

Contact Address: 5055 BUSINESS CENTER DR SUIT #110

Direction Distance

**EDR ID Number** Elevation Site Database(s) **EPA ID Number** 

**BOGOPA INC DBA GREEN VALLEY CLEANERS (Continued)** 

S121700943

Contact Address 2: Not reported

FAIRFIELD, CA 945340000 City,State,Zip:

NAICS:

EPA ID: CAL000425033

Create Date: 2017-02-16 13:36:23.573

NAICS Code: 81232

NAICS Description: Drycleaning and Laundry Services (except Coin-Operated)

Issued EPA ID Date: 2017-02-16 13:36:23.50700

Inactive Date: Not reported

Facility Name: BOGOPA INC DBA GREEN VALLEY CLEANERS

5055 BUSINESS CENTER DR STE 110 Facility Address:

Facility Address 2: Not reported Facility City: **FAIRFIELD** Facility County: Not reported Facility State: CA

Facility Zip: 94534

HAZNET S113120212 **GREEN VALLEY CLEANERS 5055 BUSINESS CENTER DR** South **HWTS** N/A

**GREEN VALLEY CLEANERS** 

5055 BUSINESS CENTER DR

1/8-1/4 0.220 mi.

E24

28 ft.

1160 ft. Site 8 of 12 in cluster E

FAIRFIELD, CA 94534

Relative: HAZNET: Higher Name: Address: Actual:

Address 2: Not reported City,State,Zip: FAIRFIELD, CA 945341643 JAMES LEE/MANAGER

Contact: Telephone: 7078638588 Mailing Name: Not reported

Mailing Address: 5055 BUSINESS CENTER DR #110

2009 Year:

Gepaid: CAL000254117 TSD EPA ID: CAD982444481

CA Waste Code: 134 - Aqueous solution with total organic residues less than 10

percent

Disposal Method: H141 - Storage, Bulking, And/Or Transfer Off Site--No

Treatment/Reovery (H010-H129) Or (H131-H135)

Tons: 0.462

2008 Year:

Gepaid: CAL000254117 TSD EPA ID: TXD077603371

CA Waste Code: 343 - Unspecified organic liquid mixture

Disposal Method: H061 - Fuel Blending Prior To Energy Recovery At Another Site

Tons: 0.4

2008 Year:

CAL000254117 Gepaid: TSD EPA ID: CAD028409019

CA Waste Code: 343 - Unspecified organic liquid mixture

Disposal Method: H061 - Fuel Blending Prior To Energy Recovery At Another Site

Tons: 0.425

MAP FINDINGS Map ID Direction

Distance

**EDR ID Number** Elevation Site **EPA ID Number** Database(s)

## **GREEN VALLEY CLEANERS (Continued)**

S113120212

Year: 2007

Gepaid: CAL000254117 TSD EPA ID: TXD077603371

CA Waste Code:

Disposal Method: H141 - Storage, Bulking, And/Or Transfer Off Site--No

Treatment/Reovery (H010-H129) Or (H131-H135)

Tons: 0.08

2007 Year:

Gepaid: CAL000254117 TSD EPA ID: TXD077603371

CA Waste Code: 343 - Unspecified organic liquid mixture

H061 - Fuel Blending Prior To Energy Recovery At Another Site Disposal Method:

Tons:

Year: 2007

Gepaid: CAL000254117 TSD EPA ID: TXD077603371

CA Waste Code: 741 - Liquids with halogenated organic compounds >= 1,000 Mg./L

Disposal Method: H141 - Storage, Bulking, And/Or Transfer Off Site--No

Treatment/Reovery (H010-H129) Or (H131-H135)

Tons: 0.4185

Year: 2006

CAL000254117 Gepaid: TSD EPA ID: TXD077603371

CA Waste Code: 741 - Liquids with halogenated organic compounds >= 1,000 Mg./L

Disposal Method: H141 - Storage, Bulking, And/Or Transfer Off Site--No

Treatment/Reovery (H010-H129) Or (H131-H135)

0.2955 Tons:

Year: 2005

Gepaid: CAL000254117 TSD EPA ID: CA0000084517

CA Waste Code: 741 - Liquids with halogenated organic compounds >= 1,000 Mg./L

H01 - Transfer Station Disposal Method:

0.2925 Tons:

2004 Year:

Gepaid: CAL000254117 TSD EPA ID: CA0000084517

CA Waste Code: 741 - Liquids with halogenated organic compounds >= 1,000 Mg./L

Disposal Method: H01 - Transfer Station

Tons: 1.0725

Year: 2003

Gepaid: CAL000254117 TSD EPA ID: CAT080014079

CA Waste Code: 751 - Solids or sludges with halogenated organic compounds >= 1,000

Mg./L

Disposal Method:

Tons: Not reported

> Click this hyperlink while viewing on your computer to access 6 additional CA HAZNET: record(s) in the EDR Site Report.

Direction Distance

Elevation Site Database(s) EPA ID Number

## **GREEN VALLEY CLEANERS (Continued)**

S113120212

**EDR ID Number** 

Additional Info:

Year: 2006

Gen EPA ID: CAL000254117

Shipment Date: 20061129

 Creation Date:
 7/13/2007 18:30:28

 Receipt Date:
 20061208

 Manifest ID:
 000172499CEX

 Trans EPA ID:
 TXR000050930

Trans Name: SAFETY-KLEEN SYSTEMS INC

Trans 2 EPA ID: OKD981588791

Trans 2 Name: TRIAD TRANSPORT INC

TSDF EPA ID: TXD077603371

Trans Name: SAFETY-KLEEN SYSTEMS INC

TSDF Alt EPA ID: Not reported TSDF Alt Name: Not reported

Waste Code Description: 741 - Liquids with halogenated organic compounds > 1000 mg/l

RCRA Code: D039

Meth Code: H141 - Storage, Bulking, And/Or Transfer Off Site--No

Treatment/Reovery (H010-H129) Or (H131-H135)

Quantity Tons:0.2955Waste Quantity:591Quantity Unit:P

Additional Code 1: Not reported Additional Code 2: Not reported Additional Code 3: Not reported Additional Code 4: Not reported Additional Code 5: Not reported

Additional Info:

Year: 2008

Gen EPA ID: CAL000254117

Shipment Date: 20080919

Creation Date: 11/14/2008 18:30:08

 Receipt Date:
 20080925

 Manifest ID:
 003716293JJK

 Trans EPA ID:
 CAL000326328

Trans Name: MONUMENTAL WASTE ORGANRATION INC

Trans 2 EPA ID: CAD983608258

Trans 2 Name: OCEAN BLUE ENVIRONMENTAL

TSDF EPA ID: CAD028409019

Trans Name: CROSBY AND OVERTON INC

TSDF Alt EPA ID: Not reported TSDF Alt Name: Not reported

Waste Code Description: 343 - Unspecified organic liquid mixture

RCRA Code: Not reported

Meth Code: H061 - Fuel Blending Prior To Energy Recovery At Another Site

Quantity Tons:0.25Waste Quantity:500Quantity Unit:P

Additional Code 1: Not reported Additional Code 2: Not reported Additional Code 3: Not reported Additional Code 4: Not reported Additional Code 5: Not reported

Direction Distance

Elevation Site Database(s) EPA ID Number

# **GREEN VALLEY CLEANERS (Continued)**

S113120212

**EDR ID Number** 

 Shipment Date:
 20080520

 Creation Date:
 9/4/2008 18:30:30

 Receipt Date:
 20080522

 Manifest ID:
 000241635JJK

 Trans EPA ID:
 CAL000254117

Trans Name: MONUMENTAL WASTE ORGANIZATION INC

Trans 2 EPA ID: CAR000172478

Trans 2 Name: ENVIRONMENTAL LOGISTICS INC

TSDF EPA ID: CAD028409019

Trans Name: CROSBY AND OVERTON

TSDF Alt EPA ID: Not reported TSDF Alt Name: Not reported

Waste Code Description: 343 - Unspecified organic liquid mixture

RCRA Code: Not reported

Meth Code: H061 - Fuel Blending Prior To Energy Recovery At Another Site

Quantity Tons: 0.175
Waste Quantity: 350
Quantity Unit: P

Additional Code 1: Not reported
Additional Code 2: Not reported
Additional Code 3: Not reported
Additional Code 4: Not reported
Additional Code 5: Not reported

Shipment Date: 20080215

 Creation Date:
 7/22/2008 18:30:30

 Receipt Date:
 20080225

 Manifest ID:
 001006470SKS

 Trans EPA ID:
 TXR000050930

Trans Name: SAFETY-KLEEN SYSTEMS INC

 Trans 2 EPA ID:
 OKD981588791

 Trans 2 Name:
 TRIAD TRANSPORT

 TSDF EPA ID:
 TXD077603371

Trans Name: SAFETY-KLEEN SYSTEMS INC

TSDF Alt EPA ID: Not reported TSDF Alt Name: Not reported

Waste Code Description: 343 - Unspecified organic liquid mixture

RCRA Code: Not reported

Meth Code: H061 - Fuel Blending Prior To Energy Recovery At Another Site

Quantity Tons:0.3Waste Quantity:600Quantity Unit:P

Additional Code 1: Not reported
Additional Code 2: Not reported
Additional Code 3: Not reported
Additional Code 4: Not reported
Additional Code 5: Not reported

Shipment Date: 20080215

 Creation Date:
 7/22/2008 18:30:30

 Receipt Date:
 20080225

 Manifest ID:
 001006470SKS

 Trans EPA ID:
 TXR000050930

Trans Name: SAFETY-KLEEN SYSTEMS INC

 Trans 2 EPA ID:
 OKD981588791

 Trans 2 Name:
 TRIAD TRANSPORT

 TSDF EPA ID:
 TXD077603371

Direction Distance

**EDR ID Number** Elevation Site Database(s) **EPA ID Number** 

## **GREEN VALLEY CLEANERS (Continued)**

S113120212

Trans Name: SAFETY-KLEEN SYSTEMS INC

TSDF Alt EPA ID: Not reported Not reported TSDF Alt Name:

Waste Code Description: 343 - Unspecified organic liquid mixture

RCRA Code: Not reported

H061 - Fuel Blending Prior To Energy Recovery At Another Site Meth Code:

Quantity Tons: 0.1 Waste Quantity: 200 Quantity Unit:

Additional Code 1: Not reported Additional Code 2: Not reported Additional Code 3: Not reported Additional Code 4: Not reported Additional Code 5: Not reported

Additional Info:

Year: 2005

Gen EPA ID: CAL000254117

Shipment Date: 20050412

7/21/2005 18:31:13 Creation Date:

Receipt Date: 20050413 Manifest ID: 23669250 TXR000050930 Trans EPA ID:

Trans Name: SAFETY-KLEEN SYSTEMS INC

Trans 2 EPA ID: Not reported Trans 2 Name: Not reported TSDF EPA ID: CA0000084517

Trans Name: SAFETY-KLEEN SYSTEMS INC

TSDF Alt EPA ID: CA0000084517 TSDF Alt Name: Not reported

Waste Code Description: 741 - Liquids with halogenated organic compounds > 1000 mg/l

RCRA Code: F002

Meth Code: H01 - Transfer Station

Quantity Tons: 0.195 Waste Quantity: 390 Quantity Unit:

Additional Code 1: Not reported Additional Code 2: Not reported Additional Code 3: Not reported Additional Code 4: Not reported Additional Code 5: Not reported

Shipment Date: 20050217 Creation Date: 4/29/2005 8:38:49 Receipt Date: 20050218 Manifest ID: 23661023 TXR000050930 Trans EPA ID:

SAFETY-KLEEN SYSTEMS INC Trans Name:

Trans 2 EPA ID: Not reported Trans 2 Name: Not reported TSDF EPA ID: CA0000084517

SAFETY-KLEEN SYSTEMS INC Trans Name:

TSDF Alt EPA ID: CA0000084517 TSDF Alt Name: Not reported

Waste Code Description: 741 - Liquids with halogenated organic compounds > 1000 mg/l

RCRA Code: F002

Direction Distance

Elevation Site Database(s) EPA ID Number

## **GREEN VALLEY CLEANERS (Continued)**

S113120212

**EDR ID Number** 

Meth Code: H01 - Transfer Station

Quantity Tons:0.0975Waste Quantity:195Quantity Unit:P

Additional Code 1: Not reported Additional Code 2: Not reported Additional Code 3: Not reported Additional Code 4: Not reported Additional Code 5: Not reported

Additional Info:

Year: 2004

Gen EPA ID: CAL000254117

Shipment Date: 20041221

Creation Date: 3/13/2007 18:30:13

 Receipt Date:
 20041222

 Manifest ID:
 23653004

 Trans EPA ID:
 TXR000050930

Trans Name: SAFETY-KLEEN SYSTEMS INC

Trans 2 EPA ID:

Trans 2 Name:

TSDF EPA ID:

Not reported

Not reported

CA0000084517

Trans Name: SAFETY-KLEEN SYSTEMS INC

TSDF Alt EPA ID: CA0000084517
TSDF Alt Name: Not reported

Waste Code Description: 741 - Liquids with halogenated organic compounds > 1000 mg/l

RCRA Code: F002

Meth Code: H01 - Transfer Station

Quantity Tons:0.2925Waste Quantity:585Quantity Unit:P

Additional Code 1:

Additional Code 2:

Additional Code 3:

Additional Code 4:

Additional Code 5:

Not reported

Not reported

Not reported

Shipment Date: 20040901

Creation Date: 12/28/2004 14:46:39

 Receipt Date:
 20040902

 Manifest ID:
 23709409

 Trans EPA ID:
 TXR000050930

Trans Name: SAFETY-KLEEN SYSTEMS INC

Trans 2 EPA ID: Not reported
Trans 2 Name: Not reported
TSDF EPA ID: CA0000084517

Trans Name: SAFETY-KLEEN SYSTEMS INC

TSDF Alt EPA ID: CA0000084517
TSDF Alt Name: Not reported

Waste Code Description: 741 - Liquids with halogenated organic compounds > 1000 mg/l

RCRA Code: F002

Meth Code: H01 - Transfer Station

Quantity Tons:0.195Waste Quantity:390Quantity Unit:P

Additional Code 1: Not reported

Direction Distance

**EDR ID Number** Elevation Site Database(s) **EPA ID Number** 

### **GREEN VALLEY CLEANERS (Continued)**

S113120212

Additional Code 2: Not reported Additional Code 3: Not reported Additional Code 4: Not reported Additional Code 5: Not reported

Shipment Date: 20040708 Creation Date: 11/1/2004 12:36:11 Receipt Date: 20040709

Manifest ID: 23511657 Trans EPA ID: TXR000050930

Trans Name: SAFETY-KLEEN SYSTEMS INC

Trans 2 EPA ID: Not reported Trans 2 Name: Not reported TSDF EPA ID: CA0000084517

Trans Name: SAFETY-KLEEN SYSTEMS INC

TSDF Alt EPA ID: CA0000084517 TSDF Alt Name: Not reported

Waste Code Description: 741 - Liquids with halogenated organic compounds > 1000 mg/l

RCRA Code: F002

H01 - Transfer Station Meth Code:

Quantity Tons: 0.0975 Waste Quantity: 195 Quantity Unit:

Additional Code 1: Not reported Additional Code 2: Not reported Additional Code 3: Not reported Additional Code 4: Not reported Additional Code 5: Not reported

Shipment Date: 20040512

Creation Date: 10/15/2004 8:41:08

Receipt Date: 20040513 Manifest ID: 23474453 Trans EPA ID: TXR000050930

SAFETY-KLEEN SYSTEMS INC Trans Name:

Trans 2 EPA ID: Not reported Trans 2 Name: Not reported TSDF EPA ID: CA0000084517

SAFETY-KLEEN SYSTEMS INC Trans Name:

TSDF Alt EPA ID: CA0000084517 TSDF Alt Name: Not reported

Waste Code Description: 741 - Liquids with halogenated organic compounds > 1000 mg/l

RCRA Code: F002

Meth Code: H01 - Transfer Station

Quantity Tons: 0.2925 Waste Quantity: 585 Quantity Unit:

Additional Code 1: Not reported Additional Code 2: Not reported Additional Code 3: Not reported Additional Code 4: Not reported Additional Code 5: Not reported

Shipment Date: 20040121

Creation Date: 8/19/2004 11:23:00

Receipt Date: 20040122 Manifest ID: 22575355

Direction Distance

**EDR ID Number** Elevation Site Database(s) **EPA ID Number** 

## **GREEN VALLEY CLEANERS (Continued)**

S113120212

Trans EPA ID: TXR000050930

SAFETY-KLEEN SYSTEMS INC Trans Name:

Trans 2 EPA ID: Not reported Trans 2 Name: Not reported CA0000084517 TSDF EPA ID:

SAFETY-KLEEN SYSTEMS INC Trans Name:

TSDF Alt EPA ID: CA0000084517 TSDF Alt Name: Not reported

Waste Code Description: 741 - Liquids with halogenated organic compounds > 1000 mg/l

RCRA Code: F002

Meth Code: H01 - Transfer Station

Quantity Tons: 0.195 Waste Quantity: 390 Quantity Unit:

Additional Code 1: Not reported Additional Code 2: Not reported Additional Code 3: Not reported Additional Code 4: Not reported Additional Code 5: Not reported

Additional Info:

Year: 2009

Gen EPA ID: CAL000254117

Shipment Date: 20090713 Creation Date: 9/9/2009 18:30:09 Receipt Date: 20090716 Manifest ID: 006061018JJK Trans EPA ID: CAR000172478

**ENVIRONMENTAL LOGISTICS INC** Trans Name:

Trans 2 EPA ID: Not reported Trans 2 Name: Not reported CAD982444481 TSDF EPA ID:

Trans Name: FILTER RECYCLING SERVICES INC

TSDF Alt EPA ID: Not reported TSDF Alt Name: Not reported

Waste Code Description: 134 - Aqueous solution with <10% total organic residues

RCRA Code: Not reported

Meth Code: H141 - Storage, Bulking, And/Or Transfer Off Site--No

Treatment/Reovery (H010-H129) Or (H131-H135)

Quantity Tons: 0.231 Waste Quantity: 55 Quantity Unit: G

Additional Code 1: Not reported Additional Code 2: Not reported Additional Code 3: Not reported Additional Code 4: Not reported Additional Code 5: Not reported

Shipment Date: 20090319 Creation Date: 5/11/2009 18:30:47 Receipt Date: 20090324 Manifest ID: 005049860JJK

Trans EPA ID: CAR000172478

Trans Name: **ENVIRONMENTAL LOGISTICS INC** 

Trans 2 EPA ID: Not reported Trans 2 Name: Not reported

Direction Distance

Elevation Site Database(s) EPA ID Number

## **GREEN VALLEY CLEANERS (Continued)**

S113120212

**EDR ID Number** 

TSDF EPA ID: CAD982444481

Trans Name: FILTER RECYCLING SERVICES INC

TSDF Alt EPA ID: Not reported TSDF Alt Name: Not reported

Waste Code Description: 134 - Aqueous solution with <10% total organic residues

RCRA Code: Not reported

Meth Code: H141 - Storage, Bulking, And/Or Transfer Off Site--No

Treatment/Reovery (H010-H129) Or (H131-H135)

Quantity Tons:0.231Waste Quantity:55Quantity Unit:G

Additional Code 1: Not reported Additional Code 2: Not reported Additional Code 3: Not reported Additional Code 4: Not reported Additional Code 5: Not reported Not reported

Additional Info:

Year: 2002

Gen EPA ID: CAL000254117

Shipment Date: 20021029

Creation Date: 2/10/2003 18:31:16

Receipt Date: 20021104 Manifest ID: 21817561 Trans EPA ID: CAR000086777 Trans Name: Not reported Trans 2 EPA ID: Not reported Trans 2 Name: Not reported TSDF EPA ID: CAT080014079 Trans Name: Not reported TSDF Alt EPA ID: Not reported TSDF Alt Name: Not reported

Waste Code Description: 741 - Liquids with halogenated organic compounds > 1000 mg/l

RCRA Code: F002

Meth Code:

Quantity Tons:

Waste Quantity:

Not reported
Not reported
Not reported

Quantity Unit:

Additional Code 1:

Additional Code 2:

Additional Code 3:

Additional Code 4:

Additional Code 4:

Additional Code 5:

Not reported

Not reported

Not reported

Shipment Date: 20021029

Creation Date: 2/10/2003 18:31:16

Receipt Date: 20021104 Manifest ID: 21817561 Trans EPA ID: CAR000086777 Trans Name: Not reported Trans 2 EPA ID: Not reported Not reported Trans 2 Name: TSDF EPA ID: CAT080014079 Trans Name: Not reported TSDF Alt EPA ID: Not reported TSDF Alt Name: Not reported

Direction Distance

**EDR ID Number** Elevation Site Database(s) **EPA ID Number** 

### **GREEN VALLEY CLEANERS (Continued)**

S113120212

Waste Code Description: 751 - Solids or sludge with halogenated organic comp. > 1000 mg/kg

RCRA Code: F002 Meth Code: - Not reported Quantity Tons: Not reported Waste Quantity: Not reported

Quantity Unit:

Additional Code 1: Not reported Additional Code 2: Not reported Additional Code 3: Not reported Additional Code 4: Not reported Additional Code 5: Not reported

Shipment Date: 20021029

Creation Date: 2/10/2003 18:31:16

Receipt Date: 20021104 Manifest ID: 21817561 Trans EPA ID: CAR000086777 Trans Name: Not reported Trans 2 EPA ID: Not reported Trans 2 Name: Not reported TSDF EPA ID: CAT080014079 Trans Name: Not reported TSDF Alt EPA ID: Not reported TSDF Alt Name: Not reported

331 - Off-specification, aged, or surplus organics Waste Code Description:

RCRA Code: D001

Meth Code: H01 - Transfer Station

Quantity Tons: 0.2805 Waste Quantity: 85 Quantity Unit: G

Additional Code 1: Not reported Additional Code 2: Not reported Additional Code 3: Not reported Additional Code 4: Not reported Additional Code 5: Not reported

Shipment Date: 20020617

Creation Date: 8/29/2002 18:31:16

Receipt Date: 20020619 21817254 Manifest ID: Trans EPA ID: CAR000086777 Trans Name: Not reported Trans 2 EPA ID: Not reported Trans 2 Name: Not reported TSDF EPA ID: CAT080014079 Trans Name: Not reported TSDF Alt EPA ID: Not reported TSDF Alt Name: Not reported

Waste Code Description: 741 - Liquids with halogenated organic compounds > 1000 mg/l

RCRA Code: F002

Meth Code: - Not reported Quantity Tons: Not reported Not reported Waste Quantity:

Quantity Unit:

Additional Code 1: Not reported Additional Code 2: Not reported Additional Code 3: Not reported

Direction Distance

**EDR ID Number** Elevation Site Database(s) **EPA ID Number** 

## **GREEN VALLEY CLEANERS (Continued)**

S113120212

Additional Code 4: Not reported Additional Code 5: Not reported

Shipment Date: 20020617

Creation Date: 8/29/2002 18:31:16

Receipt Date: 20020619 Manifest ID: 21817254 Trans EPA ID: CAR000086777 Trans Name: Not reported Trans 2 EPA ID: Not reported Trans 2 Name: Not reported TSDF EPA ID: CAT080014079 Trans Name: Not reported TSDF Alt EPA ID: Not reported TSDF Alt Name: Not reported

741 - Liquids with halogenated organic compounds > 1000 mg/l Waste Code Description:

F002 RCRA Code:

Meth Code: - Not reported Quantity Tons: Not reported Not reported Waste Quantity:

Quantity Unit:

Additional Code 1: Not reported Additional Code 2: Not reported Additional Code 3: Not reported Additional Code 4: Not reported Additional Code 5: Not reported

Shipment Date: 20020617

Creation Date: 8/29/2002 18:31:16

Receipt Date: 20020619 Manifest ID: 21817254 Trans EPA ID: CAR000086777 Trans Name: Not reported Trans 2 EPA ID: Not reported Not reported Trans 2 Name: TSDF EPA ID: CAT080014079 Trans Name: Not reported TSDF Alt EPA ID: Not reported TSDF Alt Name: Not reported

331 - Off-specification, aged, or surplus organics Waste Code Description:

RCRA Code: Not reported

Meth Code: H01 - Transfer Station

**Quantity Tons:** 0.099 Waste Quantity: 30 Quantity Unit: G

Additional Code 1: Not reported Additional Code 2: Not reported Additional Code 3: Not reported Additional Code 4: Not reported Additional Code 5: Not reported

Additional Info:

2007 Year:

Gen EPA ID: CAL000254117

Shipment Date: 20071121

Creation Date: 4/22/2008 18:30:43

Direction Distance

**EDR ID Number** Elevation Site Database(s) **EPA ID Number** 

### **GREEN VALLEY CLEANERS (Continued)**

S113120212

Receipt Date: 20071203 Manifest ID: 000681863SKS Trans EPA ID: TXR000050930

Trans Name: SAFETY-KLEEN SYSTEMS INC

Trans 2 EPA ID: OKD981588791

Trans 2 Name: **TRAID** 

TSDF EPA ID: TXD077603371

Trans Name: SAFETY-KLEEN SYSTEMS INC

TSDF Alt EPA ID: Not reported TSDF Alt Name: Not reported

Waste Code Description: 343 - Unspecified organic liquid mixture

RCRA Code: Not reported

H061 - Fuel Blending Prior To Energy Recovery At Another Site Meth Code:

Quantity Tons: 0.225 Waste Quantity: 450 Quantity Unit:

Additional Code 1: Not reported Additional Code 2: Not reported Additional Code 3: Not reported Additional Code 4: Not reported Additional Code 5: Not reported

Shipment Date: 20070906 Creation Date: 3/4/2008 18:30:55 Receipt Date: 20070914 Manifest ID: 000606201SKS Trans EPA ID: TXR000050930

Trans Name: SAFETY-KLEEN SYSTEMS INC

Trans 2 EPA ID: OKD981588791

Trans 2 Name: **TRIAD** 

TSDF EPA ID: TXD077603371

Trans Name: SAFETY-KLEEN SYSTEMS INC

TSDF Alt EPA ID: Not reported TSDF Alt Name: Not reported

343 - Unspecified organic liquid mixture Waste Code Description:

RCRA Code: Not reported

Meth Code: H061 - Fuel Blending Prior To Energy Recovery At Another Site

Quantity Tons: 0.1785 Waste Quantity: 357 Quantity Unit:

Additional Code 1: Not reported Additional Code 2: Not reported Additional Code 3: Not reported Additional Code 4: Not reported Additional Code 5: Not reported

Shipment Date: 20070614 Creation Date: 1/8/2008 18:31:12 Receipt Date: 20070628 Manifest ID: 000060752SKS Trans EPA ID: TXR000050930

Trans Name: SAFETY-KLEEN SYSTEMS INC

OKD981588791 Trans 2 EPA ID:

Trans 2 Name: **TRIAD** TSDF EPA ID: TXD077603371

SAFETY-KLEEN SYSTEMS INC Trans Name:

TSDF Alt EPA ID: Not reported

Direction Distance

**EDR ID Number** Elevation Site Database(s) **EPA ID Number** 

## **GREEN VALLEY CLEANERS (Continued)**

S113120212

TSDF Alt Name: Not reported

741 - Liquids with halogenated organic compounds > 1000 mg/l Waste Code Description:

D040 RCRA Code:

Meth Code: H141 - Storage, Bulking, And/Or Transfer Off Site--No

Treatment/Reovery (H010-H129) Or (H131-H135)

**Quantity Tons:** 0.24 480 Waste Quantity: Quantity Unit: Additional Code 1: D039 Additional Code 2: D007 Additional Code 3: Not reported Additional Code 4: Not reported Additional Code 5: Not reported

Shipment Date: 20070614 Creation Date: 1/8/2008 18:31:12 Receipt Date: 20070628 Manifest ID: 000060752SKS Trans EPA ID: TXR000050930

SAFETY-KLEEN SYSTEMS INC Trans Name:

Trans 2 EPA ID: OKD981588791

Trans 2 Name: **TRIAD** 

TSDF EPA ID: TXD077603371

Trans Name: SAFETY-KLEEN SYSTEMS INC

TSDF Alt EPA ID: Not reported TSDF Alt Name: Not reported Waste Code Description: - Not reported

RCRA Code: D040

Meth Code: H141 - Storage, Bulking, And/Or Transfer Off Site--No

Treatment/Reovery (H010-H129) Or (H131-H135)

Quantity Tons: 0.08 Waste Quantity: 160 Quantity Unit: Additional Code 1: D039 Additional Code 2: D007 Additional Code 3: Not reported Additional Code 4: Not reported Additional Code 5: Not reported

Shipment Date: 20070308

Creation Date: 9/20/2007 18:30:16

Receipt Date: 20070319 Manifest ID: 000024972SKS Trans EPA ID: TXR000050930

Trans Name: SAFETY-KLEEN SYSTEMS INC

Trans 2 EPA ID: Not reported Trans 2 Name: Not reported TSDF EPA ID: TXD077603371

Trans Name: SAFETY-KLEEN SYSTEMS INC

TSDF Alt EPA ID: Not reported TSDF Alt Name: Not reported

Waste Code Description: 741 - Liquids with halogenated organic compounds > 1000 mg/l

RCRA Code:

H141 - Storage, Bulking, And/Or Transfer Off Site--No Meth Code:

Treatment/Reovery (H010-H129) Or (H131-H135)

Quantity Tons: 0.1785 Waste Quantity: 357

Direction Distance

Elevation Site Database(s) EPA ID Number

# **GREEN VALLEY CLEANERS (Continued)**

S113120212

**EDR ID Number** 

Quantity Unit:

Additional Code 1:

Additional Code 2:

Additional Code 3:

Additional Code 4:

Additional Code 5:

Not reported

Not reported

Additional Info:

Year: 2003

Gen EPA ID: CAL000254117

 Shipment Date:
 20031001

 Creation Date:
 8/20/2004 8:27:39

 Receipt Date:
 20031002

 Manifest ID:
 22328869

 Trans EPA ID:
 TXR000050930

Trans Name: SAFETY-KLEEN SYSTEMS INC

Trans 2 EPA ID: Not reported
Trans 2 Name: Not reported
TSDF EPA ID: CA0000084517

Trans Name: SAFETY-KLEEN SYSTEMS INC

TSDF Alt EPA ID: CA0000084517
TSDF Alt Name: Not reported

Waste Code Description: 741 - Liquids with halogenated organic compounds > 1000 mg/l

RCRA Code: F002

Meth Code: H01 - Transfer Station

Quantity Tons:0.2925Waste Quantity:585Quantity Unit:P

Additional Code 1: Not reported Additional Code 2: Not reported Additional Code 3: Not reported Additional Code 4: Not reported Additional Code 5: Not reported

 Shipment Date:
 20031001

 Creation Date:
 8/20/2004 8:27:39

 Receipt Date:
 20031002

 Manifest ID:
 22328869

 Trans EPA ID:
 TXR000050930

Trans Name: SAFETY-KLEEN SYSTEMS INC

Trans 2 EPA ID:
Not reported
Trans 2 Name:
Not reported
CA0000084517

Trans Name: SAFETY-KLEEN SYSTEMS INC

TSDF Alt EPA ID: CA0000084517
TSDF Alt Name: Not reported

Waste Code Description: 741 - Liquids with halogenated organic compounds > 1000 mg/l

RCRA Code: F002

Meth Code: H01 - Transfer Station

Quantity Tons: 0.195
Waste Quantity: 390
Quantity Unit: P

Additional Code 1: Not reported
Additional Code 2: Not reported
Additional Code 3: Not reported
Additional Code 4: Not reported

Direction Distance

**EDR ID Number** Elevation Site Database(s) **EPA ID Number** 

## **GREEN VALLEY CLEANERS (Continued)**

TSDF Alt Name:

S113120212

Additional Code 5: Not reported

Shipment Date: 20030311 Creation Date: 1/5/2007 18:30:36 Receipt Date: 20030317 Manifest ID: 22007790 Trans EPA ID: CAR000086777 Trans Name: Not reported Trans 2 EPA ID: Not reported Trans 2 Name: Not reported TSDF EPA ID: CAT080014079 Trans Name: Not reported TSDF Alt EPA ID: CAT080014079

741 - Liquids with halogenated organic compounds > 1000 mg/l Waste Code Description:

Not reported

RCRA Code: F002

Meth Code: - Not reported Quantity Tons: Not reported Waste Quantity: Not reported

**Quantity Unit:** G

Additional Code 1: Not reported Additional Code 2: Not reported Additional Code 3: Not reported Additional Code 4: Not reported Additional Code 5: Not reported

Shipment Date: 20030311

Creation Date: 1/5/2007 18:30:36 Receipt Date: 20030317 Manifest ID: 22007790 Trans EPA ID: CAR000086777 Trans Name: Not reported Trans 2 EPA ID: Not reported Trans 2 Name: Not reported TSDF EPA ID: CAT080014079 Not reported Trans Name: TSDF Alt EPA ID: CAT080014079 TSDF Alt Name: Not reported

331 - Off-specification, aged, or surplus organics Waste Code Description:

RCRA Code: D001

Meth Code: H01 - Transfer Station

**Quantity Tons:** 0.1815 Waste Quantity: 55 Quantity Unit: G

Additional Code 1: Not reported Additional Code 2: Not reported Additional Code 3: Not reported Additional Code 4: Not reported Additional Code 5: Not reported

Shipment Date: 20030311 Creation Date:

1/5/2007 18:30:36 Receipt Date: 20030317 Manifest ID: 22007790 Trans EPA ID: CAR000086777 Trans Name: Not reported Trans 2 EPA ID: Not reported

Direction Distance

Elevation Site Database(s) EPA ID Number

## **GREEN VALLEY CLEANERS (Continued)**

S113120212

**EDR ID Number** 

Trans 2 Name:

TSDF EPA ID:

CAT080014079

Trans Name:

Not reported

Not reported

CAT080014079

TSDF Alt EPA ID:

CAT080014079

TSDF Alt Name:

Not reported

Waste Code Description: 751 - Solids or sludge with halogenated organic comp. > 1000 mg/kg

RCRA Code: F002

Meth Code: - Not reported
Quantity Tons: Not reported
Waste Quantity: Not reported

Quantity Unit: P

Additional Code 1: Not reported Additional Code 2: Not reported Additional Code 3: Not reported Additional Code 4: Not reported Additional Code 5: Not reported

HWTS:

Name: GREEN VALLEY CLEANERS
Address: 5055 BUSINESS CENTER DR

Address 2: Not reported

City, State, Zip: FAIRFIELD, CA 945341643

 EPA ID:
 CAL000254117

 Inactive Date:
 06/30/2008

 Create Date:
 06/19/2002

 Last Act Date:
 04/12/2011

 Mailing Name:
 Not reported

Mailing Address: 5055 BUSINESS CENTER DR #110

Mailing Address 2: Not reported

Mailing City, State, Zip: FAIRFIELD, CA 945340000

Owner Name: SANG D LEE

Owner Address: 5055 BUSINESS CENTER DR #110

Owner Address 2: Not reported

Owner City, State, Zip: FAIRFIELD, CA 945340000
Contact Name: JAMES LEE/MANAGER
Contact Address: 5055 BUSINESS CENTER DR

Contact Address 2: Not reported

City,State,Zip: FAIRFIELD, CA 945340000

NAICS:

EPA ID: CAL000254117

Create Date: 2002-06-19 08:48:53.437

NAICS Code: 81232

NAICS Description: Drycleaning and Laundry Services (except Coin-Operated)

Issued EPA ID Date: 2002-06-19 08:48:53.42000 Inactive Date: 2008-06-30 00:00:00

Facility Name: GREEN VALLEY CLEANERS
Facility Address: 5055 BUSINESS CENTER DR

Facility Address 2: Not reported Facility City: FAIRFIELD Facility County: Not reported Facility State: CA

Facility Zip: 945341643

Direction Distance

Distance Elevation Site EDR ID Number Database(s) EPA ID Number

E25 GREEN VALLEY CLEANERS DRYCLEANERS S121700933
South 5055 BUSINESS CENTER DR STE 110 N/A

5055 BUSINESS CENTER DR STE 110 FAIRFIELD, CA 94534

1/8-1/4 0.220 mi.

1160 ft. Site 9 of 12 in cluster E

Relative: DRYCLEANERS:

Higher Name: GREEN VALLEY CLEANERS

Actual:Address:5055 BUSINESS CENTER DR STE 11028 ft.City,State,Zip:FAIRFIELD, CA 945341643

EPA Id: CAL000341173 NAICS Code: 81232

NAICS Description: Drycleaning and Laundry Services (except Coin-Operated)

SIC Code: 7211

SIC Description: Power Laundries, Family and Commercial

Create Date: 03/10/2009
Facility Active: No
Inactive Date: 06/30/2017
Facility Addr2: Not reported
Owner Name: MIMI WOODBURY

Owner Address: 5055 BUSINESS CTR DR #110

Owner Address 2: Not reported
Owner Telephone: 7078638588
Contact Name: MIMI WOODBURY

Contact Address: 5055 BUSINESS CTR DR STE 110

Contact Address 2: Not reported Contact Telephone: 7078638588 Mailing Name: Not reported

Mailing Address 1: 5055 BUSINESS CTR DR STE 110

Mailing Address 2: Not reported Mailing City: FAIRFIELD Mailing State: CA

Mailing Zip: 945341643

Owner Fax: 943341043 7078638557

Region Code: 1

E26 BOGOPA INC DBA GREEN VALLEY CLEANERS DRYCLEANERS \$121700942

South 5055 BUISNESS CENTER DR STE 110 1/8-1/4 FAIRFIELD, CA 94534

0.220 mi.

1160 ft. Site 10 of 12 in cluster E

Relative: DRYCLEANERS:

HigherName:BOGOPA INC DBA GREEN VALLEY CLEANERSActual:Address:5055 BUISNESS CENTER DR STE 110

28 ft. City,State,Zip: FAIRFIELD, CA 94534

EPA Id: FAIRFIELD, CA 94534

EPA Id: CAL000424323

NAICS Code: 81232

NAICS Description: Drycleaning and Laundry Services (except Coin-Operated)

SIC Code: 7211

SIC Description: Power Laundries, Family and Commercial

Create Date: 01/23/2017
Facility Active: No
Inactive Date: 06/30/2017
Facility Addr2: Not reported
Owner Name: CHONGKYU KIM

Owner Address: 250 SANTA FE TER APT 122

Owner Address 2: Not reported
Owner Telephone: 2139449495
Contact Name: CHONGKYU KIM

**HWTS** 

N/A

Direction Distance

Elevation Site Database(s) EPA ID Number

## **BOGOPA INC DBA GREEN VALLEY CLEANERS (Continued)**

S121700942

**EDR ID Number** 

Contact Address: 250 SANTA FE TER APT 122

Contact Address 2: Not reported Contact Telephone: 2139449495 Mailing Name: Not reported

Mailing Address 1: 5055 BUISNESS CENTER DR STE 110

Mailing Address 2: Not reported Mailing City: FAIRFIELD Mailing State: CA Mailing Zip: 94534 Owner Fax: 7078638557

Region Code:

HWTS:

Name: BOGOPA INC DBA GREEN VALLEY CLEANERS

Address: 5055 BUISNESS CENTER DR STE 110

Address 2: Not reported

 City, State, Zip:
 FAIRFIELD, CA 94534

 EPA ID:
 CAL000424323

 Inactive Date:
 06/30/2017

 Create Date:
 01/23/2017

 Last Act Date:
 01/23/2017

 Mailing Name:
 Not reported

Mailing Address: 5055 BUISNESS CENTER DR STE 110

Mailing Address 2: Not reported

Mailing City,State,Zip: FAIRFIELD, CA 94534
Owner Name: CHONGKYU KIM

Owner Address: 250 SANTA FE TER APT 122

Owner Address 2: Not reported

Owner City, State, Zip: SUNNYVALLE, CA 94085 Contact Name: CHONGKYU KIM

Contact Address: 250 SANTA FE TER APT 122

Contact Address 2: Not reported

City, State, Zip: SUNNYVALE, CA 94085

NAICS:

EPA ID: CAL000424323

Create Date: 2017-01-23 09:50:53.113

NAICS Code: 81232

NAICS Description: Drycleaning and Laundry Services (except Coin-Operated)

Issued EPA ID Date: 2017-01-23 09:50:53.03000 Inactive Date: 2017-06-30 00:00:00

Facility Name: BOGOPA INC DBA GREEN VALLEY CLEANERS

Facility Address: 5055 BUISNESS CENTER DR STE 110

Facility Address 2: Not reported Facility City: FAIRFIELD Facility County: Not reported

Facility State: CA Facility Zip: 94534

Direction Distance

Elevation Site Database(s) EPA ID Number

E27 GREEN VALLEY CLEANERS HAZNET S113155518
South 5055 BUSINESS CENTER DR STE 110 HWTS N/A

1/8-1/4 FAIRFIELD, CA 94534

0.220 mi.

1160 ft. Site 11 of 12 in cluster E

Relative: HAZNET:
Higher Name: GREEN VALLEY CLEANERS

Actual: Address: 5055 BUSINESS CENTER DR STE 110

28 ft. Address 2: Not reported

City,State,Zip: FAIRFIELD, CA 945341643

Contact: MIMI WOODBURY
Telephone: 7078638588
Mailing Name: Not reported

Mailing Address: 5055 BUSINESS CTR DR STE 110

Year: 2016

 Gepaid:
 CAL000341173

 TSD EPA ID:
 NED981723513

CA Waste Code: 751 - Solids or sludges with halogenated organic compounds >= 1,000

Mg./L

Disposal Method: H040 - Incineration--Thermal Destruction Other Than Use As A Fuel

Tons: 0.2

Year: 2015

 Gepaid:
 CAL000341173

 TSD EPA ID:
 NED981723513

CA Waste Code: 751 - Solids or sludges with halogenated organic compounds >= 1,000

Mg./L

Disposal Method: H040 - Incineration--Thermal Destruction Other Than Use As A Fuel

Tons: 0.075

Year: 2015

 Gepaid:
 CAL000341173

 TSD EPA ID:
 NED981723513

CA Waste Code: 741 - Liquids with halogenated organic compounds >= 1,000 Mg./L

Disposal Method: H141 - Storage, Bulking, And/Or Transfer Off Site--No

Treatment/Reovery (H010-H129) Or (H131-H135)

Tons: 0.

Year: 2014

 Gepaid:
 CAL000341173

 TSD EPA ID:
 TXD077603371

CA Waste Code: 741 - Liquids with halogenated organic compounds >= 1,000 Mg./L

Disposal Method: H141 - Storage, Bulking, And/Or Transfer Off Site--No

Treatment/Reovery (H010-H129) Or (H131-H135)

Tons: 0.2

Year: 2014

 Gepaid:
 CAL000341173

 TSD EPA ID:
 TXD077603371

CA Waste Code: 751 - Solids or sludges with halogenated organic compounds >= 1,000

Mg./L

Disposal Method: H141 - Storage, Bulking, And/Or Transfer Off Site--No

Treatment/Reovery (H010-H129) Or (H131-H135)

Tons: 0.

Year: 2013

Gepaid: CAL000341173

**EDR ID Number** 

Direction Distance

**EDR ID Number** Elevation Site Database(s) **EPA ID Number** 

## **GREEN VALLEY CLEANERS (Continued)**

S113155518

TSD EPA ID: CAD980887418

CA Waste Code: 223 - Unspecified oil-containing waste

H141 - Storage, Bulking, And/Or Transfer Off Site--No Disposal Method:

Treatment/Reovery (H010-H129) Or (H131-H135)

Tons: 0.125

2012 Year:

CAL000341173 Gepaid: TSD EPA ID: CAD980887418

CA Waste Code: 223 - Unspecified oil-containing waste

Disposal Method: H141 - Storage, Bulking, And/Or Transfer Off Site--No

Treatment/Reovery (H010-H129) Or (H131-H135)

Tons: 0.1

Year: 2011

CAL000341173 Gepaid: TSD EPA ID: CAD980887418

CA Waste Code: 223 - Unspecified oil-containing waste

Disposal Method: H141 - Storage, Bulking, And/Or Transfer Off Site--No

Treatment/Reovery (H010-H129) Or (H131-H135)

Tons: 0.275

Year: 2010

Gepaid: CAL000341173 TSD EPA ID: CAD980887418

CA Waste Code: 221 - Waste oil and mixed oil

Disposal Method: H141 - Storage, Bulking, And/Or Transfer Off Site--No

Treatment/Reovery (H010-H129) Or (H131-H135)

Tons: 0.209

2010 Year:

Gepaid: CAL000341173 TSD EPA ID: CAD980887418

CA Waste Code: 223 - Unspecified oil-containing waste

Disposal Method: H141 - Storage, Bulking, And/Or Transfer Off Site--No

Treatment/Reovery (H010-H129) Or (H131-H135)

Tons:

Click this hyperlink while viewing on your computer to access 2 additional CA HAZNET: record(s) in the EDR Site Report.

Additional Info:

Year: 2015

Gen EPA ID: CAL000341173

Shipment Date: 20150916 Creation Date: 4/7/2016 22:15:27 Receipt Date: 20151003 Manifest ID: 005063888SKS Trans EPA ID: TXR000081205

Trans Name: SAFETY-KLEEN SYSTEMS INC

Trans 2 EPA ID: AZR000513770

Trans 2 Name: SLT

TSDF EPA ID: NED981723513

Trans Name: CLEAN HARBORS ENVIRONMENTAL SERVICES IN

TSDF Alt EPA ID: Not reported

Direction Distance

**EDR ID Number** Elevation Site Database(s) **EPA ID Number** 

### **GREEN VALLEY CLEANERS (Continued)**

S113155518

TSDF Alt Name: Not reported

751 - Solids or sludge with halogenated organic comp. > 1000 mg/kg Waste Code Description:

RCRA Code: D040

Meth Code: H040 - Incineration--Thermal Destruction Other Than Use As A Fuel

Quantity Tons: 0.075 Waste Quantity: 150 Quantity Unit: Р Additional Code 1: D039 Additional Code 2: D007 Additional Code 3: D001 Additional Code 4: Not reported Additional Code 5: Not reported

Shipment Date: 20150115

Creation Date: 10/5/2015 22:15:16

Receipt Date: 20150131 Manifest ID: 004689480SKS Trans EPA ID: TXR000081205

Trans Name: SAFETY-KLEEN SYSTEMS INC

Trans 2 EPA ID: AZR000513770 Trans 2 Name: SLT EXPRESSWAY TSDF EPA ID: NED981723513

Trans Name: CLEAN HARBORS ENVIRONMENTAL SERVICES IN

TSDF Alt EPA ID: Not reported TSDF Alt Name: Not reported

741 - Liquids with halogenated organic compounds > 1000 mg/l Waste Code Description:

RCRA Code:

Meth Code: H141 - Storage, Bulking, And/Or Transfer Off Site--No

Treatment/Reovery (H010-H129) Or (H131-H135)

Quantity Tons: 0.1 Waste Quantity: 200 Quantity Unit: Additional Code 1: D039 Additional Code 2: D007 Additional Code 3: D001 Additional Code 4: Not reported Additional Code 5: Not reported

Additional Info:

Year: 2010

Gen EPA ID: CAL000341173

Shipment Date: 20100430 Creation Date: 8/3/2010 18:30:27 Receipt Date: 20100505 Manifest ID: 006661578JJK Trans EPA ID: CAD982413262

**EVERGREEN ENVIRONMENTAL SERVICES** Trans Name:

Trans 2 EPA ID: Not reported Trans 2 Name: Not reported TSDF EPA ID: CAD980887418 Trans Name: **EVERGREEN OIL INC** 

TSDF Alt EPA ID: Not reported Not reported TSDF Alt Name:

223 - Unspecified oil-containing waste Waste Code Description:

RCRA Code:

Meth Code: H141 - Storage, Bulking, And/Or Transfer Off Site--No

Direction Distance

**EDR ID Number** Elevation Site Database(s) **EPA ID Number** 

## **GREEN VALLEY CLEANERS (Continued)**

S113155518

Treatment/Reovery (H010-H129) Or (H131-H135)

Quantity Tons: 0.2 Waste Quantity: 400 Quantity Unit:

Additional Code 1: Not reported Additional Code 2: Not reported Additional Code 3: Not reported Additional Code 4: Not reported Additional Code 5: Not reported

Shipment Date: 20100112 Creation Date: 3/5/2010 18:31:23 Receipt Date: 20100113 Manifest ID: 004906441JJK Trans EPA ID: CAD982413262

Trans Name: **EVERGREEN ENVIRONMENTAL SERVICES** 

Trans 2 EPA ID: Not reported Trans 2 Name: Not reported TSDF EPA ID: CAD980887418 **EVERGREEN OIL INC** Trans Name:

TSDF Alt EPA ID: Not reported TSDF Alt Name: Not reported

Waste Code Description: 221 - Waste oil and mixed oil

RCRA Code: Not reported

Meth Code: H141 - Storage, Bulking, And/Or Transfer Off Site--No Treatment/Reovery (H010-H129) Or (H131-H135)

Quantity Tons: 0.209 Waste Quantity: 55 G Quantity Unit:

Additional Code 1: Not reported Additional Code 2: Not reported Additional Code 3: Not reported Additional Code 4: Not reported Additional Code 5: Not reported

Additional Info:

Year: 2012

Gen EPA ID: CAL000341173

Shipment Date: 20120906

Creation Date: 11/9/2012 22:15:09

Receipt Date: 20120911 Manifest ID: 007040447JJK Trans EPA ID: CAD982413262

Trans Name: **EVERGREEN ENVIRONMENTAL SERVICES** 

Trans 2 EPA ID: Not reported Trans 2 Name: Not reported CAD980887418 TSDF EPA ID: **EVERGREEN OIL INC** Trans Name:

TSDF Alt EPA ID: Not reported TSDF Alt Name: Not reported

Waste Code Description: 223 - Unspecified oil-containing waste

RCRA Code: Not reported

Meth Code: H141 - Storage, Bulking, And/Or Transfer Off Site--No

Treatment/Reovery (H010-H129) Or (H131-H135)

Quantity Tons: 0.05 Waste Quantity: 100

Direction Distance

**EDR ID Number** Elevation Site Database(s) **EPA ID Number** 

## **GREEN VALLEY CLEANERS (Continued)**

S113155518

Quantity Unit:

Additional Code 1: Not reported Additional Code 2: Not reported Additional Code 3: Not reported Additional Code 4: Not reported Additional Code 5: Not reported

Shipment Date: 20120802

Creation Date: 9/27/2012 22:15:12

Receipt Date: 20120807 Manifest ID: 007040404JJK CAD982413262 Trans EPA ID:

**EVERGREEN ENVIRONMENTAL SERVICES** Trans Name:

Trans 2 EPA ID: Not reported Trans 2 Name: Not reported CAD980887418 TSDF EPA ID: **EVERGREEN OIL INC** Trans Name:

TSDF Alt EPA ID: Not reported TSDF Alt Name: Not reported

223 - Unspecified oil-containing waste Waste Code Description:

RCRA Code: Not reported

Meth Code: H141 - Storage, Bulking, And/Or Transfer Off Site--No

Treatment/Reovery (H010-H129) Or (H131-H135)

Quantity Tons: 0.05 Waste Quantity: 100 Quantity Unit: Р

Additional Code 1: Not reported Additional Code 2: Not reported Additional Code 3: Not reported Additional Code 4: Not reported Additional Code 5: Not reported

Additional Info:

2013 Year:

Gen EPA ID: CAL000341173

Shipment Date: 20130430 Creation Date: 7/6/2013 22:15:05 20130507 Receipt Date: Manifest ID: 007038726JJK Trans EPA ID: CAD982413262

Trans Name: **EVERGREEN ENVIRONMENTAL SERVICES** 

Trans 2 EPA ID: Not reported Trans 2 Name: Not reported TSDF EPA ID: CAD980887418 Trans Name: EVERGREEN OIL, INC.

TSDF Alt EPA ID: Not reported TSDF Alt Name: Not reported

223 - Unspecified oil-containing waste Waste Code Description:

RCRA Code: Not reported

Meth Code: H141 - Storage, Bulking, And/Or Transfer Off Site--No

Treatment/Reovery (H010-H129) Or (H131-H135)

Quantity Tons: 0.05 Waste Quantity: 100 Quantity Unit:

Additional Code 1: Not reported Additional Code 2: Not reported

MAP FINDINGS Map ID Direction

Distance

**EDR ID Number** Elevation Site Database(s) **EPA ID Number** 

## **GREEN VALLEY CLEANERS (Continued)**

S113155518

Additional Code 3: Not reported Additional Code 4: Not reported Additional Code 5: Not reported

Shipment Date: 20130220

Creation Date: 4/17/2013 22:15:43 Receipt Date: 20130226 Manifest ID: 007040101JJK Trans EPA ID: CAD982413262

Trans Name: **EVERGREEN ENVIRONMENTAL SERVICES** 

Trans 2 EPA ID: Not reported Not reported Trans 2 Name: TSDF EPA ID: CAD980887418 Trans Name: **EVERGREEN OIL INC** 

TSDF Alt EPA ID: Not reported TSDF Alt Name: Not reported

223 - Unspecified oil-containing waste Waste Code Description:

RCRA Code: Not reported

Meth Code: H141 - Storage, Bulking, And/Or Transfer Off Site--No

Treatment/Reovery (H010-H129) Or (H131-H135)

Quantity Tons: 0.075 Waste Quantity: 150 Quantity Unit:

Additional Code 1: Not reported Additional Code 2: Not reported Additional Code 3: Not reported Additional Code 4: Not reported Additional Code 5: Not reported

Additional Info:

Year: 2011

Gen EPA ID: CAL000341173

Shipment Date: 20110809

Creation Date: 10/19/2011 18:30:11

Receipt Date: 20110816 Manifest ID: 007035898JJK Trans EPA ID: CAD982413262

**EVERGREEN ENVIRONMENTAL SERVICES** Trans Name:

Trans 2 EPA ID: Not reported Not reported Trans 2 Name: TSDF EPA ID: CAD980887418 Trans Name: **EVERGREEN OIL INC** 

TSDF Alt EPA ID: Not reported TSDF Alt Name: Not reported

223 - Unspecified oil-containing waste Waste Code Description:

RCRA Code: Not reported

Meth Code: H141 - Storage, Bulking, And/Or Transfer Off Site--No

Treatment/Reovery (H010-H129) Or (H131-H135)

Quantity Tons: 0.075 Waste Quantity: 150 Quantity Unit:

Additional Code 1: Not reported Additional Code 2: Not reported Additional Code 3: Not reported Additional Code 4: Not reported Additional Code 5: Not reported

Direction Distance

**EDR ID Number** Elevation Site Database(s) **EPA ID Number** 

### **GREEN VALLEY CLEANERS (Continued)**

S113155518

Shipment Date: 20110620

7/27/2011 18:30:24 Creation Date: Receipt Date: 20110622 Manifest ID: 007035756JJK Trans EPA ID: CAD982413262

Trans Name: **EVERGREEN ENVIRONMENTAL SERVICES** 

Trans 2 EPA ID: Not reported Trans 2 Name: Not reported TSDF EPA ID: CAD980887418 Trans Name: **EVERGREEN OIL INC** 

TSDF Alt EPA ID: Not reported TSDF Alt Name: Not reported

223 - Unspecified oil-containing waste Waste Code Description:

RCRA Code: Not reported

Meth Code: H141 - Storage, Bulking, And/Or Transfer Off Site--No

Treatment/Reovery (H010-H129) Or (H131-H135)

Quantity Tons: 0.2 Waste Quantity: 400 Quantity Unit: Р

Additional Code 1: Not reported Additional Code 2: Not reported Additional Code 3: Not reported Additional Code 4: Not reported Additional Code 5: Not reported

Additional Info:

2016 Year:

Gen EPA ID: CAL000341173

Shipment Date: 20150916 Creation Date: 4/7/2016 22:15:27 Receipt Date: 20151003 Manifest ID: 005063888SKS Trans EPA ID:

SAFETY-KLEEN SYSTEMS INC Trans Name:

Trans 2 EPA ID: AZR000513770 Trans 2 Name: SLT TSDF EPA ID: NED981723513

CLEAN HARBORS ENVIRONMENTAL SERVICES IN Trans Name:

TXR000081205

TSDF Alt EPA ID: Not reported TSDF Alt Name: Not reported

Waste Code Description: 751 - Solids or sludge with halogenated organic comp. > 1000 mg/kg

RCRA Code: D040

Meth Code: H040 - Incineration--Thermal Destruction Other Than Use As A Fuel

Quantity Tons: 0.075 Waste Quantity: 150 Quantity Unit: Р Additional Code 1: D039 Additional Code 2: D007 Additional Code 3: D001 Additional Code 4: Not reported Additional Code 5: Not reported

20150115 Shipment Date:

Creation Date: 10/5/2015 22:15:16

Receipt Date: 20150131 Manifest ID: 004689480SKS

Direction Distance

Elevation Site Database(s) EPA ID Number

## **GREEN VALLEY CLEANERS (Continued)**

S113155518

**EDR ID Number** 

Trans EPA ID: TXR000081205

Trans Name: SAFETY-KLEEN SYSTEMS INC

 Trans 2 EPA ID:
 AZR000513770

 Trans 2 Name:
 SLT EXPRESSWAY

 TSDF EPA ID:
 NED981723513

Trans Name: CLEAN HARBORS ENVIRONMENTAL SERVICES IN

TSDF Alt EPA ID: Not reported TSDF Alt Name: Not reported

Waste Code Description: 741 - Liquids with halogenated organic compounds > 1000 mg/l

RCRA Code: D040

Meth Code: H141 - Storage, Bulking, And/Or Transfer Off Site--No

Treatment/Reovery (H010-H129) Or (H131-H135)

Quantity Tons:0.1Waste Quantity:200Quantity Unit:PAdditional Code 1:D039Additional Code 2:D007Additional Code 3:D001Additional Code 4:Not reportedAdditional Code 5:Not reported

Additional Info:

Year: 2009

Gen EPA ID: CAL000341173

Shipment Date: 20090807

Creation Date: 10/13/2009 18:30:10

 Receipt Date:
 20090810

 Manifest ID:
 006063395JJK

 Trans EPA ID:
 MAD039322250

Trans Name: CLEAN HARBORS ENVIRONMENTAL SERVICES INC

Trans 2 EPA ID: Not reported
Trans 2 Name: Not reported
TSDF EPA ID: CAD044429835

Trans Name: CLEAN HARBORS WILMINGTON LLC

TSDF Alt EPA ID: Not reported TSDF Alt Name: Not reported

Waste Code Description: 213 - Hydrocarbon solvents (benzene, hexane, Stoddard, etc.

RCRA Code: D001

Meth Code: H141 - Storage, Bulking, And/Or Transfer Off Site--No

Treatment/Reovery (H010-H129) Or (H131-H135)

Quantity Tons:0.2085Waste Quantity:50Quantity Unit:G

Additional Code 1: Not reported Additional Code 2: Not reported Additional Code 3: Not reported Additional Code 4: Not reported Additional Code 5: Not reported Not reported

Shipment Date: 20090721

 Creation Date:
 9/25/2009 18:30:28

 Receipt Date:
 20090728

 Manifest ID:
 006061079JJK

Trans EPA ID: CAR000172478

Trans Name: ENVIRONMENTAL LOGISTICS INC

Trans 2 EPA ID: Not reported

Direction Distance

Elevation Site Database(s) EPA ID Number

# **GREEN VALLEY CLEANERS (Continued)**

S113155518

**EDR ID Number** 

Trans 2 Name: Not reported TSDF EPA ID: CAD982444481

Trans Name: FILTER RECYCLING SERVICES INC

TSDF Alt EPA ID: 006063395JJK
TSDF Alt Name: Not reported

Waste Code Description: 134 - Aqueous solution with <10% total organic residues

RCRA Code: Not reported

Meth Code: H141 - Storage, Bulking, And/Or Transfer Off Site--No

Treatment/Reovery (H010-H129) Or (H131-H135)

Quantity Tons:0.21Waste Quantity:50Quantity Unit:G

Additional Code 1: Not reported
Additional Code 2: Not reported
Additional Code 3: Not reported
Additional Code 4: Not reported
Additional Code 5: Not reported

Additional Info:

Year: 2014

Gen EPA ID: CAL000341173

Shipment Date: 20140311

 Creation Date:
 10/2/2014 22:15:00

 Receipt Date:
 20140416

 Manifest ID:
 004224072SKS

 Manifest ID:
 004224072SKS

 Trans EPA ID:
 TXR000081205

Trans Name: SAFETY-KLEEN SYSTEMS INC

Trans 2 EPA ID: AZR000508515

Trans 2 Name: SLT

TSDF EPA ID: TXD077603371

Trans Name: SAFETY-KLEEN SYSTEMS INC

TSDF Alt EPA ID: Not reported TSDF Alt Name: Not reported

Waste Code Description: 751 - Solids or sludge with halogenated organic comp. > 1000 mg/kg

RCRA Code: D040

Meth Code: H141 - Storage, Bulking, And/Or Transfer Off Site--No Treatment/Reovery (H010-H129) Or (H131-H135)

TXR000081205

Quantity Tons:0.1Waste Quantity:200Quantity Unit:PAdditional Code 1:D039Additional Code 2:D007Additional Code 3:D001Additional Code 4:Not reportedAdditional Code 5:Not reported

Shipment Date: 20140211

 Creation Date:
 8/10/2014 22:15:13

 Receipt Date:
 20140318

 Manifest ID:
 004103172SKS

Trans Name: SAFETY-KLEEN SYSTEMS INC

Trans 2 EPA ID: AZR000508515

Trans 2 Name: SLT

Trans EPA ID:

TSDF EPA ID: TXD077603371

Trans Name: SAFETY-KLEEN SYSTEMS INC

Direction Distance

**EDR ID Number** Elevation Site Database(s) **EPA ID Number** 

# **GREEN VALLEY CLEANERS (Continued)**

S113155518

TSDF Alt EPA ID: Not reported TSDF Alt Name: Not reported

741 - Liquids with halogenated organic compounds > 1000 mg/l Waste Code Description:

RCRA Code:

H141 - Storage, Bulking, And/Or Transfer Off Site--No Meth Code:

Treatment/Reovery (H010-H129) Or (H131-H135)

Quantity Tons: 0.2 Waste Quantity: 400 Quantity Unit: Additional Code 1: D039 Additional Code 2: D007 Additional Code 3: D001 Additional Code 4: Not reported Additional Code 5: Not reported

HWTS:

**GREEN VALLEY CLEANERS** Name:

Address: 5055 BUSINESS CENTER DR STE 110

Address 2: Not reported

FAIRFIELD, CA 945341643 City,State,Zip:

EPA ID: CAL000341173 Inactive Date: 06/30/2017 Create Date: 03/10/2009 Last Act Date: 10/28/2016 Mailing Name: Not reported

5055 BUSINESS CTR DR STE 110 Mailing Address:

Mailing Address 2: Not reported

Mailing City, State, Zip: FAIRFIELD, CA 945341643

Owner Name: MIMI WOODBURY

5055 BUSINESS CTR DR #110 Owner Address:

Owner Address 2: Not reported

Owner City, State, Zip: FAIRFIELD, CA 945340000

Contact Name: MIMI WOODBURY

Contact Address: 5055 BUSINESS CTR DR STE 110

Contact Address 2: Not reported

FAIRFIELD, CA 94534 City,State,Zip:

NAICS:

EPA ID: CAL000341173

Create Date: 2009-03-10 15:53:05.097

NAICS Code: 81232

NAICS Description: Drycleaning and Laundry Services (except Coin-Operated)

Issued EPA ID Date: 2009-03-10 15:53:05.08000 2017-06-30 00:00:00 Inactive Date:

Facility Name: **GREEN VALLEY CLEANERS** 

Facility Address: 5055 BUSINESS CENTER DR STE 110

Facility Address 2: Not reported Facility City: **FAIRFIELD** Facility County: Not reported Facility State: CA

945341643 Facility Zip:

Direction Distance

**EDR ID Number** Elevation Site Database(s) **EPA ID Number** 

E28 **GREEN VALLEY CLEANERS DRYCLEANERS** S121700909 South

**5055 BUSINESS CENTER DR** N/A

1/8-1/4 FAIRFIELD, CA 94534

0.220 mi.

1160 ft. Site 12 of 12 in cluster E

Relative: DRYCLEANERS:

Higher **GREEN VALLEY CLEANERS** Name: 5055 BUSINESS CENTER DR Address: Actual: City,State,Zip: FAIRFIELD, CA 945341643 28 ft.

EPA Id: CAL000254117

NAICS Code: 81232

NAICS Description: Drycleaning and Laundry Services (except Coin-Operated)

SIC Code: 7211

SIC Description: Power Laundries, Family and Commercial

Create Date: 06/19/2002 Facility Active: No Inactive Date: 06/30/2008 Facility Addr2: Not reported SANG D LEE Owner Name:

5055 BUSINESS CENTER DR #110 Owner Address:

Owner Address 2: Not reported Owner Telephone: 7078638588

Contact Name: JAMES LEE/MANAGER Contact Address: 5055 BUSINESS CENTER DR

Contact Address 2: Not reported 7078638588 Contact Telephone: Mailing Name: Not reported

Mailing Address 1: 5055 BUSINESS CENTER DR #110

Mailing Address 2: Not reported Mailing City: **FAIRFIELD** Mailing State: CA

Mailing Zip: 945340000 Owner Fax: Not reported

Region Code:

F29 **CVS PHARMACY #3075 CERS HAZ WASTE** S113160044

> CVS PHARMACY #3075 5059 BUSINESS CENTER DR

South **5059 BUSINESS CENTER DR** FAIRFIELD, CA 94534 1/8-1/4

0.247 mi.

Site 1 of 5 in cluster F 1302 ft.

Relative: CERS HAZ WASTE: Higher Name:

Actual: City, State, Zip: FAIRFIELD, CA 94534 29 ft. Site ID: 23040

CERS ID: 10464898

**CERS** Description: RCRA LQ HW Generator

Coordinates:

Address:

Site ID: 23040

Facility Name: CVS Pharmacy #3075

Env Int Type Code: **HWG** 10464898 Program ID: Coord Name: Not reported

Ref Point Type Desc: Center of a facility or station.

Latitude: 38.216260 Longitude: -122.142760 N/A

Direction Distance

Elevation Site Database(s) EPA ID Number

# CVS PHARMACY #3075 (Continued)

S113160044

**EDR ID Number** 

Affiliation:

Affiliation Type Desc: Legal Owner

Entity Name: Longs Drug Stores California, L.L.C

Entity Title: Not reported
Affiliation Address: One CVS Drive
Affiliation City: Woonsocket
Affiliation State: RI

Affiliation Country: United States
Affiliation Zip: 02895

Affiliation Phone: (401) 765-1500

Affiliation Type Desc: Document Preparer

Entity Name: Erin Baltazar, Agent for Longs Drug Stores California, L.L.C.

Entity Title: Not reported
Affiliation Address: Not reported
Affiliation City: Not reported
Affiliation State: Not reported
Affiliation Country: Not reported
Affiliation Zip: Not reported
Affiliation Phone: Not reported

Affiliation Type Desc: Property Owner

Entity Name: Longs Drug Stores California, L.L.C.

Entity Title: Not reported
Affiliation Address: One CVS Drive
Affiliation City: Woonsocket

Affiliation State: RI

Affiliation Country: United States
Affiliation Zip: 02895

Affiliation Phone: (401) 765-1500

Affiliation Type Desc: Environmental Contact

Entity Name: Verisk 3E, Regulatory Services/CVS

Entity Title: Not reported

Affiliation Address: 3207 Grey Hawk Ct., Ste. 200

Affiliation City: Carlsbad
Affiliation State: CA

Affiliation Country: Not reported
Affiliation Zip: 92010
Affiliation Phone: Not reported

Affiliation Type Desc: Parent Corporation Entity Name: **CVS Health** Entity Title: Not reported Affiliation Address: Not reported Affiliation City: Not reported Affiliation State: Not reported Affiliation Country: Not reported Not reported Affiliation Zip: Affiliation Phone: Not reported

Affiliation Type Desc: CUPA District

Entity Name: Solano County Env Health

Entity Title: Not reported

Affiliation Address: 675 Texas Street, Suite 5500

Affiliation City: Fairfield
Affiliation State: CA

Direction Distance

**EDR ID Number** Elevation Site Database(s) **EPA ID Number** 

# CVS PHARMACY #3075 (Continued)

S113160044

Affiliation Country: Not reported Affiliation Zip: 94533 Affiliation Phone: (707) 784-6765

Facility Mailing Address Affiliation Type Desc: Entity Name: Mailing Address Entity Title: Not reported

Affiliation Address: CVS Health, Attn: Dianne E. Durand, Licensing, One CVS Dr. - MC1160

Affiliation City: Woonsocket

Affiliation State: RI

Affiliation Country: Not reported Affiliation Zip: 02895 Affiliation Phone: Not reported

Affiliation Type Desc: Identification Signer

Entity Name: Erin Baltazar, Agent for Longs Drug Stores California, L.L.C.

Entity Title: Regulatory Compliance Specialist, Verisk 3E

Affiliation Address: Not reported Affiliation City: Not reported Not reported Affiliation State: Affiliation Country: Not reported Affiliation Zip: Not reported Affiliation Phone: Not reported

Affiliation Type Desc: Operator

Entity Name: Longs Drug Stores California, L.L.C

Entity Title: Not reported Affiliation Address: Not reported Affiliation City: Not reported Affiliation State: Not reported Affiliation Country: Not reported Affiliation Zip: Not reported Affiliation Phone: (401) 765-1500

CVS PHARMACY #3075 Name: Address: 5059 BUSINESS CENTER DR City, State, Zip: FAIRFIELD, CA 94534

Site ID: 23040 CERS ID: 10464898

CERS Description: Hazardous Waste Generator

Coordinates:

Site ID: 23040

CVS Pharmacy #3075 Facility Name:

Env Int Type Code: **HWG** Program ID: 10464898 Coord Name: Not reported

Ref Point Type Desc: Center of a facility or station.

Latitude: 38.216260 Longitude: -122.142760

Affiliation:

Affiliation Type Desc: Legal Owner

Longs Drug Stores California, L.L.C **Entity Name:** 

Entity Title: Not reported Affiliation Address: One CVS Drive

Direction Distance

**EDR ID Number** Elevation Site Database(s) **EPA ID Number** 

# CVS PHARMACY #3075 (Continued)

S113160044

Affiliation City: Woonsocket Affiliation State: RΙ

Affiliation Country: **United States** Affiliation Zip: 02895

(401) 765-1500 Affiliation Phone:

Affiliation Type Desc: **Document Preparer** 

**Entity Name:** Erin Baltazar, Agent for Longs Drug Stores California, L.L.C.

Entity Title: Not reported Affiliation Address: Not reported Affiliation City: Not reported Affiliation State: Not reported Affiliation Country: Not reported Affiliation Zip: Not reported Affiliation Phone: Not reported

Affiliation Type Desc: Property Owner

Longs Drug Stores California, L.L.C. **Entity Name:** 

**Entity Title:** Not reported Affiliation Address: One CVS Drive Affiliation City: Woonsocket Affiliation State: RΙ

Affiliation Country: **United States** Affiliation Zip: 02895 Affiliation Phone: (401) 765-1500

Affiliation Type Desc: **Environmental Contact** 

**Entity Name:** Verisk 3E, Regulatory Services/CVS

Not reported

Entity Title: Not reported

Affiliation Address: 3207 Grey Hawk Ct., Ste. 200

Affiliation City: Carlsbad Affiliation State: CA Affiliation Country: Not reported Affiliation Zip: 92010 Affiliation Phone:

Affiliation Type Desc: Parent Corporation **Entity Name: CVS Health Entity Title:** Not reported Affiliation Address: Not reported Not reported Affiliation City: Affiliation State: Not reported Affiliation Country: Not reported Not reported Affiliation Zip: Affiliation Phone: Not reported

Affiliation Type Desc: **CUPA District** 

Entity Name: Solano County Env Health

**Entity Title:** Not reported

Affiliation Address: 675 Texas Street, Suite 5500

Affiliation City: Fairfield Affiliation State: Affiliation Country: Not reported Affiliation Zip: 94533 Affiliation Phone: (707) 784-6765

Affiliation Type Desc: Facility Mailing Address

Direction Distance

**EDR ID Number** Elevation Site Database(s) **EPA ID Number** 

# CVS PHARMACY #3075 (Continued)

S113160044

**Entity Name:** Mailing Address Entity Title: Not reported

Affiliation Address: CVS Health, Attn: Dianne E. Durand, Licensing, One CVS Dr. - MC1160

Affiliation City: Woonsocket

Affiliation State: RΙ

Affiliation Country: Not reported Affiliation Zip: 02895 Affiliation Phone: Not reported

Affiliation Type Desc: Identification Signer

**Entity Name:** Erin Baltazar, Agent for Longs Drug Stores California, L.L.C.

Entity Title: Regulatory Compliance Specialist, Verisk 3E

Affiliation Address: Not reported Affiliation City: Not reported Affiliation State: Not reported Affiliation Country: Not reported Not reported Affiliation Zip: Affiliation Phone: Not reported

Affiliation Type Desc: Operator

**Entity Name:** Longs Drug Stores California, L.L.C

Entity Title: Not reported Affiliation Address: Not reported Affiliation City: Not reported Not reported Affiliation State: Not reported Affiliation Country: Affiliation Zip: Not reported Affiliation Phone:

(401) 765-1500

F30 **CVS PHARMACY #3075 HAZNET** 

FAIRFIELD, CA 94534 1/8-1/4 0.247 mi.

South

Site 2 of 5 in cluster F

**5059 BUSINESS CENTER DR** 

1302 ft.

Relative: HAZNET: Higher CVS PHARMACY # 3075 Name: Address: 5059 BUSINESS CENTER DR Actual:

Address 2: Not reported 29 ft.

City, State, Zip: FAIRFIELD, CA 94534

Contact: Wendy Brant Telephone: 4017651500 Mailing Name: Not reported Mailing Address: 1 CVS DR

2012 Year:

Gepaid: CAL000357492 TSD EPA ID: INR000110197

CA Waste Code: 214 - Unspecified solvent mixture

Disposal Method: H141 - Storage, Bulking, And/Or Transfer Off Site--No

Treatment/Reovery (H010-H129) Or (H131-H135)

0.0155 Tons:

Year: 2012

Gepaid: CAL000357492 TSD EPA ID: INR000110197

331 - Off-specification, aged or surplus organics CA Waste Code:

S123627538

N/A

**HWTS** 

Direction Distance

Elevation Site Database(s) **EPA ID Number** 

CVS PHARMACY # 3075 (Continued)

S123627538

**EDR ID Number** 

Disposal Method: H141 - Storage, Bulking, And/Or Transfer Off Site--No

Treatment/Reovery (H010-H129) Or (H131-H135)

0.001 Tons:

Year: 2012

CAL000357492 Gepaid: TSD EPA ID: INR000110197

CA Waste Code: 561 - Detergent waste chemicals

Disposal Method:

Tons: 0.021

2012 Year:

CAL000357492 Gepaid: TSD EPA ID: INR000110197

CA Waste Code: 311 - Pharmaceutical waste

H141 - Storage, Bulking, And/Or Transfer Off Site--No Disposal Method:

Treatment/Reovery (H010-H129) Or (H131-H135)

Tons: 0.003

2012 Year:

Gepaid: CAL000357492 TSD EPA ID: INR000110197

CA Waste Code: 181 - Other inorganic solid waste

Disposal Method: H141 - Storage, Bulking, And/Or Transfer Off Site--No

Treatment/Reovery (H010-H129) Or (H131-H135)

Tons: 0.002

Year: 2012

CAL000357492 Gepaid: TSD EPA ID: INR000110197

CA Waste Code: 311 - Pharmaceutical waste

Disposal Method: Tons: 0.003

Year: 2012

Gepaid: CAL000357492 TSD EPA ID: INR000110197

CA Waste Code: Disposal Method:

0.0015 Tons:

Year: 2011

CAL000357492 Gepaid: TSD EPA ID: OHD083377010

CA Waste Code: 214 - Unspecified solvent mixture

Disposal Method: H063 -Tons: 0.007

Year:

Gepaid: CAL000357492 TSD EPA ID: OHD083377010

CA Waste Code:

311 - Pharmaceutical waste Disposal Method: H141 - Storage, Bulking, And/Or Transfer Off Site--No

2011

Treatment/Reovery (H010-H129) Or (H131-H135)

Tons: 0.0015

Year: 2011

Direction Distance

**EDR ID Number** Elevation Site Database(s) **EPA ID Number** 

#### CVS PHARMACY # 3075 (Continued)

S123627538

Gepaid: CAL000357492 TSD EPA ID: INR000110197

CA Waste Code: 135 - Unspecified aqueous solution

Disposal Method:

Tons: 0.0295

> Click this hyperlink while viewing on your computer to access 4 additional CA HAZNET: record(s) in the EDR Site Report.

Additional Info:

Year: 2012

Gen EPA ID: CAL000357492

Shipment Date: 20121218

Creation Date: 5/11/2013 22:15:06

Receipt Date: 20130114 Manifest ID: 005969131FLE Trans EPA ID: MNS000110924

Trans Name: STERICYCLE SPECIALTY WASTE SOLUTIONS INC

Trans 2 EPA ID: NED986382133

Trans 2 Name: SMITH SYSTEMS TRANSPORTATION INC

TSDF EPA ID: INR000110197 Trans Name: STERICYCLE INC TSDF Alt EPA ID: Not reported Not reported TSDF Alt Name:

331 - Off-specification, aged, or surplus organics Waste Code Description:

RCRA Code:

Meth Code: H141 - Storage, Bulking, And/Or Transfer Off Site--No

Treatment/Reovery (H010-H129) Or (H131-H135)

Quantity Tons: 0.0005 Waste Quantity: 1 Ρ Quantity Unit:

Additional Code 1: Not reported Additional Code 2: Not reported Additional Code 3: Not reported Additional Code 4: Not reported Additional Code 5: Not reported

Shipment Date: 20121218

Creation Date: 5/11/2013 22:15:06

Receipt Date: 20130114 Manifest ID: 005969131FLE Trans EPA ID: MNS000110924

Trans Name: STERICYCLE SPECIALTY WASTE SOLUTIONS INC

Trans 2 EPA ID: NED986382133

Trans 2 Name: SMITH SYSTEMS TRANSPORTATION INC

TSDF EPA ID: INR000110197 Trans Name: STERICYCLE INC TSDF Alt EPA ID: Not reported TSDF Alt Name: Not reported

Waste Code Description: 311 - Pharmaceutical waste

RCRA Code: P001

Meth Code: H141 - Storage, Bulking, And/Or Transfer Off Site--No

Treatment/Reovery (H010-H129) Or (H131-H135)

Quantity Tons: 0.0005 Waste Quantity: 1

Direction Distance Flevation

Elevation Site Database(s) EPA ID Number

# CVS PHARMACY # 3075 (Continued)

S123627538

**EDR ID Number** 

Quantity Unit: F

Additional Code 1:

Additional Code 2:

Additional Code 3:

Additional Code 4:

Additional Code 5:

Not reported

Not reported

Not reported

Shipment Date: 20121218

Creation Date: 5/11/2013 22:15:06

 Receipt Date:
 20130114

 Manifest ID:
 005969131FLE

 Trans EPA ID:
 MNS000110924

Trans Name: STERICYCLE SPECIALTY WASTE SOLUTIONS INC

Trans 2 EPA ID: NED986382133

Trans 2 Name: SMITH SYSTEMS TRANSPORTATION INC

TSDF EPA ID: INR000110197
Trans Name: STERICYCLE INC
TSDF Alt EPA ID: Not reported
TSDF Alt Name: Not reported

Waste Code Description: 311 - Pharmaceutical waste

RCRA Code:

Meth Code:

Quantity Tons:

Waste Quantity:

Quantity Unit:

Not reported

0.001

2

P

Additional Code 1: Not reported Additional Code 2: Not reported Additional Code 3: Not reported Additional Code 4: Not reported Additional Code 5: Not reported

Shipment Date: 20121218

Creation Date: 5/11/2013 22:15:06

 Receipt Date:
 20130114

 Manifest ID:
 005969131FLE

 Trans EPA ID:
 MNS000110924

Trans Name: STERICYCLE SPECIALTY WASTE SOLUTIONS INC

Trans 2 EPA ID: NED986382133

Trans 2 Name: SMITH SYSTEMS TRANSPORTATION INC

INR000110197 TSDF EPA ID: Trans Name: STERICYCLE INC TSDF Alt EPA ID: Not reported TSDF Alt Name: Not reported 561 - Not reported Waste Code Description: Not reported RCRA Code: - Not reported Meth Code: Quantity Tons: 0.0025 Waste Quantity: Quantity Unit:

Additional Code 1:

Additional Code 2:

Additional Code 3:

Additional Code 4:

Additional Code 4:

Additional Code 5:

Not reported

Not reported

Not reported

Shipment Date: 20121218
Creation Date: Not reported

Direction Distance

**EDR ID Number** Elevation Site Database(s) **EPA ID Number** 

#### CVS PHARMACY # 3075 (Continued)

S123627538

Receipt Date: Not reported 005969131FLE Manifest ID: Trans EPA ID: MNS000110924

Trans Name: STERICYCLE SPECIALTY WASTE SOLUTIONS INC

Trans 2 EPA ID: NED986382133

SMITH SYSTEMS TRANSPORTATION INC Trans 2 Name:

TSDF EPA ID: INR000110197 Trans Name: STERICYCLE INC TSDF Alt EPA ID: Not reported TSDF Alt Name: Not reported Waste Code Description: - Not reported RCRA Code: Not reported Meth Code: - Not reported Quantity Tons: 0.009 Waste Quantity: 18 Quantity Unit:

Additional Code 1: Not reported Additional Code 2: Not reported Additional Code 3: Not reported Additional Code 4: Not reported Additional Code 5: Not reported

Shipment Date: 20121004 Creation Date: Not reported Receipt Date: Not reported Manifest ID: 004508222FLE Trans EPA ID: MNS000110924

Trans Name: STERICYCLE SPECIALTY WASTE SOLUTIONS INC

Trans 2 EPA ID: NED986382133

Trans 2 Name: SMITH SYSTEMS TRANSPORTATION INC

TSDF EPA ID: INR000110197 Trans Name: STERICYCLE INC TSDF Alt EPA ID: Not reported TSDF Alt Name: Not reported 561 - Not reported Waste Code Description: Not reported RCRA Code: Meth Code: - Not reported Quantity Tons: 0.003

Waste Quantity: 6 Quantity Unit:

Additional Code 1: Not reported Additional Code 2: Not reported Additional Code 3: Not reported Additional Code 4: Not reported Additional Code 5: Not reported

Shipment Date: 20121004 Creation Date: 4/4/2013 22:15:21 Receipt Date: 20121025 Manifest ID: 004508222FLE Trans EPA ID: MNS000110924

Trans Name: STERICYCLE SPECIALTY WASTE SOLUTIONS INC

Trans 2 EPA ID: NED986382133

Trans 2 Name: SMITH SYSTEMS TRANSPORTATION INC

TSDF EPA ID: INR000110197 STERICYCLE INC Trans Name: TSDF Alt EPA ID: Not reported

Direction Distance Elevation

stance EDR ID Number evation Site Database(s) EPA ID Number

#### CVS PHARMACY # 3075 (Continued)

S123627538

TSDF Alt Name:

Waste Code Description:

RCRA Code:

Meth Code:

Quantity Tons:

Waste Quantity:

Quantity Unit:

Not reported

Not reported

0.0015

Additional Code 1: Not reported Additional Code 2: Not reported Additional Code 3: Not reported Additional Code 4: Not reported Additional Code 5: Not reported

 Shipment Date:
 20121004

 Creation Date:
 4/4/2013 22:15:21

 Receipt Date:
 20121025

 Manifest ID:
 004508222FLE

 Trans EPA ID:
 MNS000110924

Trans Name: STERICYCLE SPECIALTY WASTE SOLUTIONS INC

Trans 2 EPA ID: NED986382133

Trans 2 Name: SMITH SYSTEMS TRANSPORTATION INC

TSDF EPA ID: INR000110197
Trans Name: STERICYCLE INC
TSDF Alt EPA ID: Not reported
TSDF Alt Name: Not reported

Waste Code Description: 311 - Pharmaceutical waste

RCRA Code:

Meth Code:

Quantity Tons:

Waste Quantity:

Quantity Unit:

Not reported

0.002

4

P

Additional Code 1: Not reported
Additional Code 2: Not reported
Additional Code 3: Not reported
Additional Code 4: Not reported
Additional Code 5: Not reported

 Shipment Date:
 20121004

 Creation Date:
 4/4/2013 22:15:21

 Receipt Date:
 20121025

 Manifest ID:
 004508222FLE

 Trans EPA ID:
 MNS000110924

Trans Name: STERICYCLE SPECIALTY WASTE SOLUTIONS INC

Trans 2 EPA ID: NED986382133

Trans 2 Name: SMITH SYSTEMS TRANSPORTATION INC

TSDF EPA ID: INR000110197
Trans Name: STERICYCLE INC
TSDF Alt EPA ID: Not reported
TSDF Alt Name: Not reported

Waste Code Description: 331 - Off-specification, aged, or surplus organics

RCRA Code: D010

Meth Code: H141 - Storage, Bulking, And/Or Transfer Off Site--No

Treatment/Reovery (H010-H129) Or (H131-H135)

Quantity Tons:0.0005Waste Quantity:1Quantity Unit:P

Additional Code 1: Not reported

Direction Distance

Elevation Site Database(s) EPA ID Number

# CVS PHARMACY # 3075 (Continued)

S123627538

**EDR ID Number** 

Additional Code 2: Not reported Additional Code 3: Not reported Additional Code 4: Not reported Additional Code 5: Not reported

 Shipment Date:
 20121004

 Creation Date:
 4/4/2013 22:15:21

 Receipt Date:
 20121025

 Manifest ID:
 004508222FLE

 Trans EPA ID:
 MNS000110924

Trans Name: STERICYCLE SPECIALTY WASTE SOLUTIONS INC

Trans 2 EPA ID: NED986382133

Trans 2 Name: SMITH SYSTEMS TRANSPORTATION INC

TSDF EPA ID: INR000110197
Trans Name: STERICYCLE INC
TSDF Alt EPA ID: Not reported
TSDF Alt Name: Not reported

Waste Code Description: 311 - Pharmaceutical waste

RCRA Code: P001

Meth Code: H141 - Storage, Bulking, And/Or Transfer Off Site--No

Treatment/Reovery (H010-H129) Or (H131-H135)

Quantity Tons:0.0005Waste Quantity:1Quantity Unit:P

Additional Code 1: Not reported Additional Code 2: Not reported Additional Code 3: Not reported Additional Code 4: Not reported Additional Code 5: Not reported Not reported

Additional Info:

Year: 2011

Gen EPA ID: CAL000357492

Shipment Date: 20111107

Creation Date: 11/28/2012 22:15:25

 Receipt Date:
 20111122

 Manifest ID:
 004700183FLE

 Trans EPA ID:
 MNS000110924

Trans Name: STERICYCLE SPECIALTY WASTE SOLUTIONS INC

Trans 2 EPA ID: CAD982492399

Trans 2 Name: ALL CHEMICAL DISPOSAL INC

TSDF EPA ID: INR000110197
Trans Name: STERICYCLE INC
TSDF Alt EPA ID: Not reported
TSDF Alt Name: Not reported

Waste Code Description: 311 - Pharmaceutical waste

RCRA Code: P001

Meth Code: H141 - Storage, Bulking, And/Or Transfer Off Site--No

Treatment/Reovery (H010-H129) Or (H131-H135)

Quantity Tons:0.0005Waste Quantity:1Quantity Unit:P

Additional Code 1: Not reported Additional Code 2: Not reported Additional Code 3: Not reported Additional Code 4: Not reported

MAP FINDINGS Map ID Direction

Distance

**EDR ID Number** Elevation Site Database(s) **EPA ID Number** 

#### CVS PHARMACY # 3075 (Continued)

S123627538

Additional Code 5: Not reported

Shipment Date: 20111107

Creation Date: 11/28/2012 22:15:25

Receipt Date: 20111122 Manifest ID: 004700183FLE Trans EPA ID: MNS000110924

Trans Name: STERICYCLE SPECIALTY WASTE SOLUTIONS INC

Trans 2 EPA ID: CAD982492399

Trans 2 Name: ALL CHEMICAL DISPOSAL INC

TSDF EPA ID: INR000110197 STERICYCLE INC Trans Name: TSDF Alt EPA ID: Not reported TSDF Alt Name: Not reported

Waste Code Description: 311 - Pharmaceutical waste

RCRA Code: D011

Meth Code: H141 - Storage, Bulking, And/Or Transfer Off Site--No

Treatment/Reovery (H010-H129) Or (H131-H135)

Quantity Tons: 0.0005 Waste Quantity: Quantity Unit: P Additional Code 1: D010 Additional Code 2: D009 Additional Code 3: D007 Additional Code 4: D006 Additional Code 5: Not reported

Shipment Date: 20111107

Creation Date: 11/28/2012 22:15:25

Receipt Date: 20111122 Manifest ID: 004700183FLE Trans EPA ID: MNS000110924

Trans Name: STERICYCLE SPECIALTY WASTE SOLUTIONS INC

Trans 2 EPA ID: CAD982492399

ALL CHEMICAL DISPOSAL INC Trans 2 Name:

TSDF EPA ID: INR000110197 STERICYCLE INC Trans Name: TSDF Alt EPA ID: Not reported TSDF Alt Name: Not reported

Waste Code Description: 214 - Unspecified solvent mixture

RCRA Code: D001

Meth Code: H141 - Storage, Bulking, And/Or Transfer Off Site--No

Treatment/Reovery (H010-H129) Or (H131-H135) 0.0005

Quantity Tons: Waste Quantity: 1 Quantity Unit:

Additional Code 1: Not reported Additional Code 2: Not reported Additional Code 3: Not reported Additional Code 4: Not reported Additional Code 5: Not reported

Shipment Date: 20111107

Creation Date: 11/28/2012 22:15:25

Receipt Date: 20111122 004700183FLE Manifest ID: Trans EPA ID: MNS000110924

Direction Distance

**EDR ID Number** Elevation Site Database(s) **EPA ID Number** 

# CVS PHARMACY # 3075 (Continued)

S123627538

Trans Name: STERICYCLE SPECIALTY WASTE SOLUTIONS INC

Trans 2 EPA ID: CAD982492399

Trans 2 Name: ALL CHEMICAL DISPOSAL INC

TSDF EPA ID: INR000110197 Trans Name: STERICYCLE INC TSDF Alt EPA ID: Not reported TSDF Alt Name: Not reported

311 - Pharmaceutical waste Waste Code Description:

RCRA Code: Not reported Meth Code: - Not reported 0.001 Quantity Tons: Waste Quantity: Quantity Unit:

Additional Code 1: Not reported Not reported Additional Code 2: Additional Code 3: Not reported Additional Code 4: Not reported Additional Code 5: Not reported

Shipment Date: 20110812

Creation Date: 11/20/2012 22:15:16

Receipt Date: 20110907 Manifest ID: 004509937FLE Trans EPA ID: MNS000110924

Trans Name: STERICYCLE SPECIALTY WASTE SOLUTIONS INC

Trans 2 EPA ID: CAD982492399

Trans 2 Name: ALL CHEMICAL DISPOSAL INC

TSDF EPA ID: OHD083377010

Trans Name: **ENVIRONMENTAL ENTERPRISES INC** 

TSDF Alt EPA ID: Not reported TSDF Alt Name: Not reported

Waste Code Description: 311 - Pharmaceutical waste

RCRA Code:

Meth Code: H141 - Storage, Bulking, And/Or Transfer Off Site--No

Treatment/Reovery (H010-H129) Or (H131-H135)

0.0005 Quantity Tons: Waste Quantity: Quantity Unit: Р Additional Code 1: P001 Additional Code 2: Not reported Additional Code 3: Not reported Additional Code 4: Not reported Additional Code 5: Not reported

Shipment Date: 20110812

Creation Date: 11/20/2012 22:15:16

Receipt Date: 20110829 Manifest ID: 004509938FLE MNS000110924 Trans EPA ID:

Trans Name: STERICYCLE SPECIALTY WASTE SOLUTIONS INC

Trans 2 EPA ID: CAD982492399

Trans 2 Name: ALL CHEMICAL DISPOSAL INC

TSDF EPA ID: INR000110197 Trans Name: STERICYCLE INC TSDF Alt EPA ID: Not reported TSDF Alt Name: Not reported

Waste Code Description: 311 - Pharmaceutical waste

Direction Distance

**EDR ID Number** Elevation Site Database(s) **EPA ID Number** 

#### CVS PHARMACY # 3075 (Continued)

S123627538

RCRA Code: Not reported Meth Code: - Not reported Quantity Tons: 0.008 Waste Quantity: 16 Quantity Unit:

Additional Code 1: Not reported Additional Code 2: Not reported Additional Code 3: Not reported Additional Code 4: Not reported Additional Code 5: Not reported

Shipment Date: 20110812

11/20/2012 22:15:16 Creation Date:

Receipt Date: 20110829 Manifest ID: 004509938FLE Trans EPA ID: MNS000110924

Trans Name: STERICYCLE SPECIALTY WASTE SOLUTIONS INC

Trans 2 EPA ID: CAD982492399

Trans 2 Name: ALL CHEMICAL DISPOSAL INC

INR000110197 TSDF EPA ID: Trans Name: STERICYCLE INC TSDF Alt EPA ID: Not reported TSDF Alt Name: Not reported 561 - Not reported Waste Code Description: RCRA Code: Not reported - Not reported Meth Code: 0.001 Quantity Tons:

Waste Quantity: 2 Ρ Quantity Unit:

Additional Code 1: Not reported Additional Code 2: Not reported Additional Code 3: Not reported Additional Code 4: Not reported Additional Code 5: Not reported

20110511 Shipment Date:

Creation Date: 10/22/2011 18:30:13

Receipt Date: 20110601 004699463FLE Manifest ID: Trans EPA ID: MNS000110924

Trans Name: STERICYCLE SPECIALTY WASTE SOLUTIONS INC

Trans 2 EPA ID: CAD982492399

Trans 2 Name: ALL CHEMICAL DISPOSAL INC

TSDF EPA ID: INR000110197 Trans Name: STERICYCLE INC TSDF Alt EPA ID: Not reported TSDF Alt Name: Not reported

Waste Code Description: 135 - Unspecified aqueous solution

RCRA Code: Not reported Meth Code: - Not reported Quantity Tons: 0.0295 Waste Quantity: 59 Quantity Unit:

Additional Code 1: Not reported Additional Code 2: Not reported Additional Code 3: Not reported Additional Code 4: Not reported

Direction Distance

**EDR ID Number** Elevation Site Database(s) **EPA ID Number** 

#### CVS PHARMACY # 3075 (Continued)

S123627538

Additional Code 5: Not reported

Shipment Date: 20110511

Creation Date: 10/22/2011 18:30:13 Receipt Date: 20110606 Manifest ID: 004699462FLE Trans EPA ID: MNS000110924

Trans Name: STERICYCLE SPECIALTY WASTE SOLUTIONS INC

Trans 2 EPA ID: CAD982492399

Trans 2 Name: ALL CHEMICAL DISPOSAL INC

TSDF EPA ID: OHD083377010

Trans Name: **ENVIRONMENTAL ENTERPRISES INC** 

TSDF Alt EPA ID: Not reported TSDF Alt Name: Not reported

214 - Unspecified solvent mixture Waste Code Description:

RCRA Code: D001

Meth Code: H063 - Not reported

Quantity Tons: 0.007 Waste Quantity: 14 Р **Quantity Unit:** 

Additional Code 1: Not reported Additional Code 2: Not reported Additional Code 3: Not reported Additional Code 4: Not reported Additional Code 5: Not reported

Shipment Date: 20110511

Creation Date: 10/22/2011 18:30:13

Receipt Date: 20110606 Manifest ID: 004699462FLE Trans EPA ID: MNS000110924

Trans Name: STERICYCLE SPECIALTY WASTE SOLUTIONS INC

Trans 2 EPA ID: CAD982492399

Trans 2 Name: ALL CHEMICAL DISPOSAL INC

TSDF EPA ID: OHD083377010

**ENVIRONMENTAL ENTERPRISES INC** Trans Name:

TSDF Alt EPA ID: Not reported TSDF Alt Name: Not reported

311 - Pharmaceutical waste Waste Code Description:

RCRA Code: P075

Meth Code: H141 - Storage, Bulking, And/Or Transfer Off Site--No

Treatment/Reovery (H010-H129) Or (H131-H135)

Quantity Tons: 0.001 Waste Quantity: 2 Quantity Unit: Р P001 Additional Code 1:

Additional Code 2: Not reported Additional Code 3: Not reported Additional Code 4: Not reported Additional Code 5: Not reported

HWTS:

CVS PHARMACY # 3075 Name: Address: 5059 BUSINESS CENTER DR

Address 2: Not reported

City,State,Zip: FAIRFIELD, CA 94534 EPA ID: CAL000357492

Direction Distance

**EDR ID Number** Elevation Site Database(s) **EPA ID Number** 

#### CVS PHARMACY # 3075 (Continued)

S123627538

Inactive Date: 01/04/2013 10/04/2010 Create Date: 06/28/2013 Last Act Date: Mailing Name: Not reported Mailing Address: 1 CVS DR Mailing Address 2: Not reported

Mailing City, State, Zip: WOONSOCKET, RI 02895

Owner Name: LONGS DRUG STORES CALIFORNIA LLC

Owner Address: 1 CVS DR Owner Address 2: Not reported

WOONSOCKET, RI 02895 Owner City, State, Zip:

Contact Name: Wendy Brant Contact Address:

1 CVS Drive - 02362A Contact Address 2: Not reported

City, State, Zip: Woonsocket, RI 028956146

NAICS:

EPA ID: CAL000357492

Create Date: 2010-10-04 13:19:10.567

NAICS Code: 44611

NAICS Description: Pharmacies and Drug Stores Issued EPA ID Date: 2010-10-04 13:19:10.56700 2013-01-04 00:00:00 Inactive Date: Facility Name: CVS PHARMACY # 3075 5059 BUSINESS CENTER DR Facility Address:

Facility Address 2: Not reported Facility City: **FAIRFIELD** Facility County: Not reported Facility State: CA

Facility Zip: 94534

**CVS PHARMACY #3075** South **5059 BUSINESS CENTER DR** FAIRFIELD, CA 94534 1/8-1/4

Address:

0.247 mi.

F31

1302 ft. Site 3 of 5 in cluster F

HAZNET: Relative: Higher Name:

Actual: 29 ft. Address 2:

FAIRFIELD, CA 02895 City,State,Zip: Contact: NICOLE WILKINSON

Telephone: 4017707132 Mailing Name: Not reported

Mailing Address: 1 CVS DR - MC 1160

2019 Year:

CAR000232439 Gepaid: TSD EPA ID: INR000110197

311 - Pharmaceutical waste CA Waste Code:

Disposal Method: H141 - Storage, Bulking, And/Or Transfer Off Site--No

Not reported

CVS PHARMACY # 3075

5059 BUSINESS CENTER DR

Treatment/Reovery (H010-H129) Or (H131-H135)

Tons: 0.00250

2019 Year:

CAR000232439 Gepaid:

S123638289

N/A

**HAZNET** 

**HWTS** 

MAP FINDINGS Map ID Direction

Distance

**EDR ID Number** Elevation Site **EPA ID Number** Database(s)

# CVS PHARMACY # 3075 (Continued)

S123638289

TSD EPA ID: CAD008364432

CA Waste Code: 311 - Pharmaceutical waste

H141 - Storage, Bulking, And/Or Transfer Off Site--No Disposal Method:

Treatment/Reovery (H010-H129) Or (H131-H135)

Tons: 0.01550

2019 Year:

Gepaid: CAR000232439 TSD EPA ID: CAD008364432

CA Waste Code: 122 - Alkaline solution without metals pH >= 12.5 Disposal Method: H141 - Storage, Bulking, And/Or Transfer Off Site--No

Treatment/Reovery (H010-H129) Or (H131-H135)

Tons: 0.00150

Year: 2019

CAR000232439 Gepaid: TSD EPA ID: NVD980895338

CA Waste Code: 214 - Unspecified solvent mixture

Disposal Method: H141 - Storage, Bulking, And/Or Transfer Off Site--No

Treatment/Reovery (H010-H129) Or (H131-H135)

Tons: 0.03900

Year: 2019

Gepaid: CAR000232439 TSD EPA ID: CAD008364432

CA Waste Code: 331 - Off-specification, aged or surplus organics Disposal Method: H141 - Storage, Bulking, And/Or Transfer Off Site--No

Treatment/Reovery (H010-H129) Or (H131-H135)

Tons: 0.14200

2018 Year:

Gepaid: CAR000232439 TSD EPA ID: NVD980895338

CA Waste Code: 122 - Alkaline solution without metals pH >= 12.5

H121 - Neutralization Only Disposal Method:

Tons: 0.00500

Year: 2018

CAR000232439 Gepaid: TSD EPA ID: NVD980895338

CA Waste Code: 331 - Off-specification, aged or surplus organics

Disposal Method: H050 - Energy Recovery At This Site--Use As Fuel(Includes On-Site Fuel

Blending)

Tons: 0.13950

Year: 2018

Gepaid: CAR000232439 TSD EPA ID: INR000110197

CA Waste Code: 311 - Pharmaceutical waste

Disposal Method: H141 - Storage, Bulking, And/Or Transfer Off Site--No

Treatment/Reovery (H010-H129) Or (H131-H135)

Tons: 0.00200

Year: 2018

Gepaid: CAR000232439 TSD EPA ID: NVD980895338

CA Waste Code: 214 - Unspecified solvent mixture

Direction Distance

Elevation Site Database(s) EPA ID Number

CVS PHARMACY # 3075 (Continued)

S123638289

**EDR ID Number** 

Disposal Method: H141 - Storage, Bulking, And/Or Transfer Off Site--No

Treatment/Reovery (H010-H129) Or (H131-H135)

Tons: 0.07650

Year: 2018

 Gepaid:
 CAR000232439

 TSD EPA ID:
 NVD980895338

CA Waste Code: 311 - Pharmaceutical waste

Disposal Method: H141 - Storage, Bulking, And/Or Transfer Off Site--No

Treatment/Reovery (H010-H129) Or (H131-H135)

Tons: 0.00350

<u>Click this hyperlink</u> while viewing on your computer to access 34 additional CA HAZNET: record(s) in the EDR Site Report.

Additional Info:

Year: 2014

Gen EPA ID: CAR000232439

Shipment Date: 20141231

Creation Date: 6/25/2015 22:15:19

 Receipt Date:
 20150122

 Manifest ID:
 005436458FLE

 Trans EPA ID:
 MNS000110924

Trans Name: STERICYCLE SPECIALTY WASTE SOLUTIONS INC

Trans 2 EPA ID: NED986382133

Trans 2 Name: SMITH SYSTEMS TRANSPORTATION

TSDF EPA ID: INR000110197
Trans Name: STERICYCLE INC
TSDF Alt EPA ID: Not reported
TSDF Alt Name: Not reported

Waste Code Description: 311 - Pharmaceutical waste

RCRA Code:

Meth Code:

Quantity Tons:

Waste Quantity:

Quantity Unit:

Not reported
0.0005

1
P

Additional Code 1: Not reported Additional Code 2: Not reported Additional Code 3: Not reported Additional Code 4: Not reported Additional Code 5: Not reported Not reported

Shipment Date: 20141231

Creation Date: 6/25/2015 22:15:19

 Receipt Date:
 20150122

 Manifest ID:
 005436458FLE

 Trans EPA ID:
 MNS000110924

Trans Name: STERICYCLE SPECIALTY WASTE SOLUTIONS INC

Trans 2 EPA ID: NED986382133

Trans 2 Name: SMITH SYSTEMS TRANSPORTATION

TSDF EPA ID: INR000110197
Trans Name: STERICYCLE INC
TSDF Alt EPA ID: Not reported
TSDF Alt Name: Not reported

Waste Code Description: 311 - Pharmaceutical waste

Direction Distance

**EDR ID Number** Elevation Site Database(s) **EPA ID Number** 

# CVS PHARMACY # 3075 (Continued)

S123638289

RCRA Code: U205

Meth Code: H141 - Storage, Bulking, And/Or Transfer Off Site--No

Treatment/Reovery (H010-H129) Or (H131-H135)

**Quantity Tons:** 0.0005 Waste Quantity: Quantity Unit: Ρ Additional Code 1: U129 Additional Code 2: D024 Additional Code 3: D009 Additional Code 4: Not reported Additional Code 5: Not reported

Shipment Date: 20141231

Creation Date: 6/25/2015 22:15:19

Receipt Date: 20150122 Manifest ID: 005436458FLE Trans EPA ID: MNS000110924

Trans Name: STERICYCLE SPECIALTY WASTE SOLUTIONS INC

Trans 2 EPA ID: NED986382133

SMITH SYSTEMS TRANSPORTATION Trans 2 Name:

INR000110197 TSDF EPA ID: Trans Name: STERICYCLE INC TSDF Alt EPA ID: Not reported TSDF Alt Name: Not reported

311 - Pharmaceutical waste Waste Code Description:

RCRA Code: D010

Meth Code: H141 - Storage, Bulking, And/Or Transfer Off Site--No

Treatment/Reovery (H010-H129) Or (H131-H135)

Quantity Tons: 0.001 Waste Quantity: 2 Quantity Unit: Р Additional Code 1: D007 Additional Code 2: Not reported Additional Code 3: Not reported Additional Code 4: Not reported Additional Code 5: Not reported

Shipment Date: 20141231

Creation Date: 6/25/2015 22:15:19

Receipt Date: 20150122 Manifest ID: 005436458FLE Trans EPA ID: MNS000110924

Trans Name: STERICYCLE SPECIALTY WASTE SOLUTIONS INC

Trans 2 EPA ID: NED986382133

Trans 2 Name: SMITH SYSTEMS TRANSPORTATION

TSDF EPA ID: INR000110197 Trans Name: STERICYCLE INC TSDF Alt EPA ID: Not reported TSDF Alt Name: Not reported

311 - Pharmaceutical waste Waste Code Description:

RCRA Code:

Meth Code: H141 - Storage, Bulking, And/Or Transfer Off Site--No

Treatment/Reovery (H010-H129) Or (H131-H135)

Quantity Tons: 0.0005 Waste Quantity: Quantity Unit: Ρ

Additional Code 1: Not reported

Direction Distance

Elevation Site Database(s) EPA ID Number

CVS PHARMACY # 3075 (Continued)

S123638289

**EDR ID Number** 

Additional Code 2: Not reported Additional Code 3: Not reported Additional Code 4: Not reported Additional Code 5: Not reported

Shipment Date: 20141231

 Creation Date:
 6/25/2015 22:16:11

 Receipt Date:
 20150112

 Manifest ID:
 005436457FLE

 Trans EPA ID:
 MNS000110924

Trans Name: STERICYCLE SPECIALTY WASTE SOLUTIONS INC

Trans 2 EPA ID: NED986382133

Trans 2 Name: SMITH SYSTEMS TRANSPORTATION

TSDF EPA ID: CAD980884183

Trans Name: GENERAL ENVIRONMENTAL MGT LLC

TSDF Alt EPA ID: NVD980895338

TSDF Alt Name: 21ST CENTURY ENVIRONMENTAL MANAGEMENT OF NEVADA LLC

Waste Code Description: 331 - Off-specification, aged, or surplus organics

RCRA Code: Not reported

Meth Code: H141 - Storage, Bulking, And/Or Transfer Off Site--No

Treatment/Reovery (H010-H129) Or (H131-H135)

Quantity Tons:0.002Waste Quantity:4Quantity Unit:P

Additional Code 1: Not reported Additional Code 2: Not reported Additional Code 3: Not reported Additional Code 4: Not reported Additional Code 5: Not reported

Shipment Date: 20141231

 Creation Date:
 6/25/2015 22:16:11

 Receipt Date:
 20150112

 Manifest ID:
 005436457FLE

 Trans EPA ID:
 MNS000110924

Trans Name: STERICYCLE SPECIALTY WASTE SOLUTIONS INC

Trans 2 EPA ID: NED986382133

Trans 2 Name: SMITH SYSTEMS TRANSPORTATION

TSDF EPA ID: CAD980884183

Trans Name: GENERAL ENVIRONMENTAL MGT LLC

TSDF Alt EPA ID: NVD980895338

TSDF Alt Name: 21ST CENTURY ENVIRONMENTAL MANAGEMENT OF NEVADA LLC

Waste Code Description: 331 - Off-specification, aged, or surplus organics

RCRA Code: Not reported

Meth Code: H141 - Storage, Bulking, And/Or Transfer Off Site--No

Treatment/Reovery (H010-H129) Or (H131-H135)

Quantity Tons:0.011Waste Quantity:22Quantity Unit:P

Additional Code 1: Not reported Additional Code 2: Not reported Additional Code 3: Not reported Additional Code 4: Not reported Additional Code 5: Not reported

Shipment Date: 20141231

Creation Date: 6/25/2015 22:16:11

Direction Distance

**EDR ID Number** Elevation Site Database(s) **EPA ID Number** 

#### CVS PHARMACY # 3075 (Continued)

S123638289

Receipt Date: 20150112 Manifest ID: 005436457FLE Trans EPA ID: MNS000110924

Trans Name: STERICYCLE SPECIALTY WASTE SOLUTIONS INC

Trans 2 EPA ID: NED986382133

SMITH SYSTEMS TRANSPORTATION Trans 2 Name:

TSDF EPA ID: CAD980884183

Trans Name: GENERAL ENVIRONMENTAL MGT LLC

TSDF Alt EPA ID: NVD980895338

TSDF Alt Name: 21ST CENTURY ENVIRONMENTAL MANAGEMENT OF NEVADA LLC

Waste Code Description: 791 - Liquids with pH < 2 792 Liquids with pH < 2 with metals

RCRA Code: D002

Meth Code: H121 - Neutralization Only

Quantity Tons: 0.008 Waste Quantity: 16 Quantity Unit:

Additional Code 1: Not reported Additional Code 2: Not reported Additional Code 3: Not reported Additional Code 4: Not reported Additional Code 5: Not reported

Shipment Date: 20141009 Creation Date: Not reported Not reported Receipt Date: Manifest ID: 006239824FLE Trans EPA ID: MNS000110924

Trans Name: STERICYCLE SPECIALTY WASTE SOLUTIONS INC

Trans 2 EPA ID: Not reported Trans 2 Name: Not reported CAD980884183 TSDF EPA ID:

Trans Name: GENERAL ENVIRONMENTAL MGT LLC

TSDF Alt EPA ID: Not reported TSDF Alt Name: Not reported - Not reported Waste Code Description: RCRA Code: Not reported

Meth Code: H141 - Storage, Bulking, And/Or Transfer Off Site--No

Treatment/Reovery (H010-H129) Or (H131-H135)

Quantity Tons: 0.0005 Waste Quantity: 1 Ρ Quantity Unit:

Additional Code 1: Not reported Additional Code 2: Not reported Additional Code 3: Not reported Additional Code 4: Not reported Additional Code 5: Not reported

20141009 Shipment Date: Creation Date: Not reported Receipt Date: Not reported Manifest ID: 006239824FLE Trans EPA ID: MNS000110924

STERICYCLE SPECIALTY WASTE SOLUTIONS INC Trans Name:

Trans 2 EPA ID: Not reported Trans 2 Name: Not reported TSDF EPA ID: CAD980884183

Trans Name: GENERAL ENVIRONMENTAL MGT LLC

Direction Distance

Elevation Site Database(s) EPA ID Number

# CVS PHARMACY # 3075 (Continued)

S123638289

**EDR ID Number** 

TSDF Alt EPA ID: Not reported
TSDF Alt Name: Not reported
Waste Code Description: - Not reported
RCRA Code: Not reported

Meth Code: H141 - Storage, Bulking, And/Or Transfer Off Site--No

Treatment/Reovery (H010-H129) Or (H131-H135)

Quantity Tons:0.003Waste Quantity:6Quantity Unit:P

Additional Code 1: Not reported Additional Code 2: Not reported Additional Code 3: Not reported Additional Code 4: Not reported Additional Code 5: Not reported

 Shipment Date:
 20141009

 Creation Date:
 Not reported

 Receipt Date:
 Not reported

 Manifest ID:
 006239824FLE

 Trans EPA ID:
 MNS000110924

Trans Name: STERICYCLE SPECIALTY WASTE SOLUTIONS INC

Trans 2 EPA ID:

Trans 2 Name:

TSDF EPA ID:

Not reported

Not reported

CAD980884183

Trans Name: GENERAL ENVIRONMENTAL MGT LLC

TSDF Alt EPA ID:

TSDF Alt Name:

Waste Code Description:

RCRA Code:

Not reported

Not reported

Meth Code: H141 - Storage, Bulking, And/Or Transfer Off Site--No

Treatment/Reovery (H010-H129) Or (H131-H135)

Quantity Tons:0.003Waste Quantity:6Quantity Unit:P

Additional Code 1:

Additional Code 2:

Additional Code 3:

Additional Code 4:

Additional Code 4:

Additional Code 5:

Not reported

Not reported

Additional Info:

Year: 2013

Gen EPA ID: CAR000232439

Shipment Date: 20131105

 Creation Date:
 4/15/2014 22:15:05

 Receipt Date:
 20131120

 Manifest ID:
 006225337FLE

Trans EPA ID: MNS000110924
Trans Name: STERICYCLE SPECIALTY WASTE SOLUTIONS INC

Tanas Name.

Trans 2 EPA ID: NED986382133

Trans 2 Name: SMITH SYSTEMS TRANSPORTATION INC

TSDF EPA ID: INR000110197
Trans Name: STERICYCLE INC
TSDF Alt EPA ID: Not reported
TSDF Alt Name: Not reported

Waste Code Description: 214 - Unspecified solvent mixture

Direction Distance

**EDR ID Number** Elevation Site Database(s) **EPA ID Number** 

# CVS PHARMACY # 3075 (Continued)

S123638289

RCRA Code: D001

Meth Code: H141 - Storage, Bulking, And/Or Transfer Off Site--No

Treatment/Reovery (H010-H129) Or (H131-H135)

**Quantity Tons:** 0.013 Waste Quantity: 26 Quantity Unit: Р

Additional Code 1: Not reported Additional Code 2: Not reported Additional Code 3: Not reported Additional Code 4: Not reported Additional Code 5: Not reported

Shipment Date: 20131105

Creation Date: 4/15/2014 22:15:05

Receipt Date: 20131120 Manifest ID: 006225337FLE Trans EPA ID: MNS000110924

Trans Name: STERICYCLE SPECIALTY WASTE SOLUTIONS INC

Trans 2 EPA ID: NED986382133

SMITH SYSTEMS TRANSPORTATION INC Trans 2 Name:

TSDF EPA ID: INR000110197 Trans Name: STERICYCLE INC TSDF Alt EPA ID: Not reported TSDF Alt Name: Not reported

311 - Pharmaceutical waste Waste Code Description:

RCRA Code: P001

Meth Code: H141 - Storage, Bulking, And/Or Transfer Off Site--No

Treatment/Reovery (H010-H129) Or (H131-H135)

Quantity Tons: 0.0005 Waste Quantity: Quantity Unit: Р

Additional Code 1: Not reported Additional Code 2: Not reported Additional Code 3: Not reported Additional Code 4: Not reported Additional Code 5: Not reported

Shipment Date: 20131105

Creation Date: 4/15/2014 22:15:05

Receipt Date: 20131120 Manifest ID: 006225337FLE Trans EPA ID: MNS000110924

Trans Name: STERICYCLE SPECIALTY WASTE SOLUTIONS INC

Trans 2 EPA ID: NED986382133

Trans 2 Name: SMITH SYSTEMS TRANSPORTATION INC

TSDF EPA ID: INR000110197 Trans Name: STERICYCLE INC TSDF Alt EPA ID: Not reported TSDF Alt Name: Not reported 561 - Not reported Waste Code Description: RCRA Code: Not reported Meth Code: - Not reported

0.015 Quantity Tons: Waste Quantity: 30 Quantity Unit:

Additional Code 1: Not reported Additional Code 2: Not reported

Direction Distance

**EDR ID Number** Elevation Site Database(s) **EPA ID Number** 

#### CVS PHARMACY # 3075 (Continued)

S123638289

Additional Code 3: Not reported Additional Code 4: Not reported Additional Code 5: Not reported

Shipment Date: 20131105

Creation Date: 4/15/2014 22:15:05 Receipt Date: 20131120 Manifest ID: 006225337FLE Trans EPA ID: MNS000110924

Trans Name: STERICYCLE SPECIALTY WASTE SOLUTIONS INC

Trans 2 EPA ID: NED986382133

Trans 2 Name: SMITH SYSTEMS TRANSPORTATION INC

TSDF EPA ID: INR000110197 Trans Name: STERICYCLE INC TSDF Alt EPA ID: Not reported TSDF Alt Name: Not reported

Waste Code Description: 311 - Pharmaceutical waste

RCRA Code: Not reported Meth Code: - Not reported 0.0005 Quantity Tons: Waste Quantity: Quantity Unit: Ρ

Additional Code 1: Not reported Additional Code 2: Not reported Additional Code 3: Not reported Additional Code 4: Not reported Additional Code 5: Not reported

Shipment Date: 20131105 Creation Date: Not reported Receipt Date: Not reported Manifest ID: 006225337FLE Trans EPA ID: MNS000110924

Trans Name: STERICYCLE SPECIALTY WASTE SOLUTIONS INC

Trans 2 EPA ID: NED986382133

SMITH SYSTEMS TRANSPORTATION INC Trans 2 Name:

TSDF EPA ID: INR000110197 Trans Name: STERICYCLE INC TSDF Alt EPA ID: Not reported TSDF Alt Name: Not reported

311 - Pharmaceutical waste Waste Code Description:

RCRA Code: Not reported Meth Code: - Not reported 0.0005 Quantity Tons: Waste Quantity: 1 Quantity Unit:

Additional Code 1: Not reported Additional Code 2: Not reported Additional Code 3: Not reported Additional Code 4: Not reported Additional Code 5: Not reported

Shipment Date: 20130828 Creation Date: Not reported Receipt Date: Not reported Manifest ID: 006237297FLE Trans EPA ID: MNS000110924

Direction Distance

**EDR ID Number** Elevation Site Database(s) **EPA ID Number** 

# CVS PHARMACY # 3075 (Continued)

S123638289

Trans Name: STERICYCLE SPECIALTY WASTE SOLUTIONS INC

Trans 2 EPA ID: NED986382133

Trans 2 Name: SMITH SYSTEMS TRANSPORTATION INC

TSDF EPA ID: INR000110197 Trans Name: STERICYCLE INC TSDF Alt EPA ID: Not reported TSDF Alt Name: Not reported

311 - Pharmaceutical waste Waste Code Description:

RCRA Code: Not reported Meth Code: - Not reported 0.0005 Quantity Tons: Waste Quantity: Quantity Unit:

Additional Code 1: Not reported Not reported Additional Code 2: Additional Code 3: Not reported Additional Code 4: Not reported Additional Code 5: Not reported

Shipment Date: 20130828 Creation Date: Not reported Receipt Date: Not reported Manifest ID: 006237297FLE Trans EPA ID: MNS000110924

STERICYCLE SPECIALTY WASTE SOLUTIONS INC Trans Name:

Trans 2 EPA ID: NED986382133

Trans 2 Name: SMITH SYSTEMS TRANSPORTATION INC

TSDF EPA ID: INR000110197 Trans Name: STERICYCLE INC TSDF Alt EPA ID: Not reported Not reported TSDF Alt Name:

Waste Code Description: 311 - Pharmaceutical waste

RCRA Code: Not reported Meth Code: - Not reported 0.0005 Quantity Tons: Waste Quantity: Quantity Unit:

Additional Code 1: Not reported Not reported Additional Code 2: Additional Code 3: Not reported Additional Code 4: Not reported Additional Code 5: Not reported

20130828 Shipment Date: Creation Date: Not reported Receipt Date: Not reported Manifest ID: 006237297FLE Trans EPA ID: MNS000110924

Trans Name: STERICYCLE SPECIALTY WASTE SOLUTIONS INC

Trans 2 EPA ID: NED986382133

Trans 2 Name: SMITH SYSTEMS TRANSPORTATION INC

TSDF EPA ID: INR000110197 STERICYCLE INC Trans Name: TSDF Alt EPA ID: Not reported TSDF Alt Name: Not reported

Waste Code Description: 311 - Pharmaceutical waste

RCRA Code: Not reported

Direction Distance

**EDR ID Number** Elevation Site Database(s) **EPA ID Number** 

# CVS PHARMACY # 3075 (Continued)

S123638289

Meth Code: - Not reported

Quantity Tons: 0.01 Waste Quantity: 20 Quantity Unit:

Additional Code 1: Not reported Additional Code 2: Not reported Not reported Additional Code 3: Additional Code 4: Not reported Additional Code 5: Not reported

20130828 Shipment Date: Creation Date: Not reported Receipt Date: Not reported Manifest ID: 006237297FLE Trans EPA ID: MNS000110924

Trans Name: STERICYCLE SPECIALTY WASTE SOLUTIONS INC

Trans 2 EPA ID: NED986382133

SMITH SYSTEMS TRANSPORTATION INC Trans 2 Name:

TSDF EPA ID: INR000110197 STERICYCLE INC Trans Name: TSDF Alt EPA ID: Not reported TSDF Alt Name: Not reported Waste Code Description: 561 - Not reported RCRA Code: Not reported Meth Code: - Not reported Quantity Tons: 0.0135 Waste Quantity: 27 Quantity Unit:

Additional Code 1: Not reported Additional Code 2: Not reported Additional Code 3: Not reported Additional Code 4: Not reported Additional Code 5: Not reported

Shipment Date: 20130828 Creation Date: 1/7/2014 22:15:14 Receipt Date: 20130912 Manifest ID: 006237297FLE Trans EPA ID: MNS000110924

Trans Name: STERICYCLE SPECIALTY WASTE SOLUTIONS INC

Trans 2 EPA ID: NED986382133

Trans 2 Name: SMITH SYSTEMS TRANSPORTATION INC

TSDF EPA ID: INR000110197 Trans Name: STERICYCLE INC TSDF Alt EPA ID: Not reported TSDF Alt Name: Not reported

Waste Code Description: 311 - Pharmaceutical waste

RCRA Code:

Meth Code: H141 - Storage, Bulking, And/Or Transfer Off Site--No

Treatment/Reovery (H010-H129) Or (H131-H135)

Quantity Tons: 0.0005 Waste Quantity: **Quantity Unit:** 

Additional Code 1: Not reported Additional Code 2: Not reported Additional Code 3: Not reported Additional Code 4: Not reported

Direction Distance

**EDR ID Number** Elevation Site Database(s) **EPA ID Number** 

# CVS PHARMACY # 3075 (Continued)

S123638289

Additional Code 5: Not reported

Additional Info:

Year: 2015

Gen EPA ID: CAR000232439

Shipment Date: 20151119

Creation Date: 10/3/2016 18:30:34 Receipt Date: 20151222 Manifest ID: 008654247FLE MNS000110924 Trans EPA ID:

Trans Name: STERICYCLE SPECIALTY WASTE SOLUTIONS INC

Trans 2 EPA ID: CAR000210617

Trans 2 Name: 21ST CENTURY ENVIRONMENTAL OF CALIFORNIA

TSDF EPA ID: INR000110197 Trans Name: STERICYCLE INC TSDF Alt EPA ID: Not reported TSDF Alt Name: Not reported

Waste Code Description: 311 - Pharmaceutical waste

RCRA Code: P075

H141 - Storage, Bulking, And/Or Transfer Off Site--No Meth Code:

Treatment/Reovery (H010-H129) Or (H131-H135)

Quantity Tons: 0.0025 Waste Quantity: 5 Quantity Unit: Additional Code 1: P001 Additional Code 2: Not reported Additional Code 3: Not reported Additional Code 4: Not reported Additional Code 5: Not reported

Shipment Date: 20151119

Creation Date: 10/3/2016 18:30:34 Receipt Date: 20151222 Manifest ID: 008654247FLE Trans EPA ID: MNS000110924

Trans Name: STERICYCLE SPECIALTY WASTE SOLUTIONS INC

Trans 2 EPA ID: CAR000210617

21ST CENTURY ENVIRONMENTAL OF CALIFORNIA Trans 2 Name:

TSDF EPA ID: INR000110197 STERICYCLE INC Trans Name: TSDF Alt EPA ID: Not reported TSDF Alt Name: Not reported

311 - Pharmaceutical waste Waste Code Description:

RCRA Code: P001

H141 - Storage, Bulking, And/Or Transfer Off Site--No Meth Code:

Treatment/Reovery (H010-H129) Or (H131-H135)

Quantity Tons: 0.0005 Waste Quantity: 1 Quantity Unit:

Not reported Additional Code 1: Additional Code 2: Not reported Additional Code 3: Not reported Additional Code 4: Not reported Additional Code 5: Not reported

Shipment Date: 20151119

Direction Distance

Elevation Site Database(s) EPA ID Number

#### CVS PHARMACY # 3075 (Continued)

S123638289

**EDR ID Number** 

 Creation Date:
 2/5/2016 22:15:30

 Receipt Date:
 20151123

 Manifest ID:
 008654248FLE

 Trans EPA ID:
 MNS000110924

Trans Name: STERICYCLE SPECIALTY WASTE SOLUTIONS INC

Trans 2 EPA ID: Not reported
Trans 2 Name: Not reported
TSDF EPA ID: CAD980884183

Trans Name: GENERAL ENVIRONMENTAL MGT LLC

TSDF Alt EPA ID: Not reported TSDF Alt Name: Not reported

Waste Code Description: 331 - Off-specification, aged, or surplus organics

RCRA Code: D001

Meth Code: H141 - Storage, Bulking, And/Or Transfer Off Site--No

Treatment/Reovery (H010-H129) Or (H131-H135)

Quantity Tons:0.0125Waste Quantity:25Quantity Unit:P

Additional Code 1: Not reported
Additional Code 2: Not reported
Additional Code 3: Not reported
Additional Code 4: Not reported
Additional Code 5: Not reported

 Shipment Date:
 20151119

 Creation Date:
 2/5/2016 22:15:30

 Receipt Date:
 20151123

 Manifest ID:
 008654248FLE

 Trans EPA ID:
 MNS000110924

Trans Name: STERICYCLE SPECIALTY WASTE SOLUTIONS INC

Trans 2 EPA ID: Not reported
Trans 2 Name: Not reported
TSDF EPA ID: CAD980884183

Trans Name: GENERAL ENVIRONMENTAL MGT LLC

TSDF Alt EPA ID: Not reported TSDF Alt Name: Not reported

Waste Code Description: 214 - Unspecified solvent mixture

RCRA Code: U002

Meth Code: H141 - Storage, Bulking, And/Or Transfer Off Site--No

Treatment/Reovery (H010-H129) Or (H131-H135) 0.0435

Quantity Tons:0.0435Waste Quantity:87Quantity Unit:PAdditional Code 1:D001Additional Code 2:Not reportedAdditional Code 3:Not reportedAdditional Code 4:Not reportedAdditional Code 5:Not reported

 Shipment Date:
 20151119

 Creation Date:
 2/5/2016 22:15:30

 Receipt Date:
 20151123

 Manifest ID:
 008654248FLE

 Trans EPA ID:
 MNS000110924

Trans Name: STERICYCLE SPECIALTY WASTE SOLUTIONS INC

Trans 2 EPA ID: Not reported Trans 2 Name: Not reported

Direction Distance

**EDR ID Number** Elevation Site Database(s) **EPA ID Number** 

#### CVS PHARMACY # 3075 (Continued)

S123638289

TSDF EPA ID: CAD980884183

GENERAL ENVIRONMENTAL MGT LLC Trans Name:

TSDF Alt EPA ID: Not reported TSDF Alt Name: Not reported

Waste Code Description: 311 - Pharmaceutical waste

RCRA Code: U205

Meth Code: H141 - Storage, Bulking, And/Or Transfer Off Site--No

Treatment/Reovery (H010-H129) Or (H131-H135)

**Quantity Tons:** 0.0005 Waste Quantity: Quantity Unit: Р Additional Code 1: U129 Additional Code 2: D024 Additional Code 3: D009 Additional Code 4: Not reported Additional Code 5: Not reported

Shipment Date: 20151119 Creation Date: Not reported Not reported Receipt Date: Manifest ID: 008654248FLE Trans EPA ID: MNS000110924

Trans Name: STERICYCLE SPECIALTY WASTE SOLUTIONS INC

Trans 2 EPA ID: Not reported Trans 2 Name: Not reported CAD980884183 TSDF EPA ID:

Trans Name: GENERAL ENVIRONMENTAL MGT LLC

TSDF Alt EPA ID: Not reported TSDF Alt Name: Not reported

181 - Other inorganic solid waste Organics Waste Code Description:

RCRA Code: Not reported

Meth Code: H141 - Storage, Bulking, And/Or Transfer Off Site--No

Treatment/Reovery (H010-H129) Or (H131-H135)

**Quantity Tons:** 0.023 Waste Quantity: 46 Quantity Unit:

Additional Code 1: Not reported Additional Code 2: Not reported Additional Code 3: Not reported Additional Code 4: Not reported Additional Code 5: Not reported

Shipment Date: 20151119 Creation Date: Not reported Receipt Date: Not reported 008654248FLE Manifest ID: Trans EPA ID: MNS000110924

Trans Name: STERICYCLE SPECIALTY WASTE SOLUTIONS INC

Trans 2 EPA ID: Not reported Trans 2 Name: Not reported CAD980884183 TSDF EPA ID:

Trans Name: GENERAL ENVIRONMENTAL MGT LLC

TSDF Alt EPA ID: Not reported TSDF Alt Name: Not reported

Waste Code Description: 331 - Off-specification, aged, or surplus organics

RCRA Code: Not reported

Meth Code: H141 - Storage, Bulking, And/Or Transfer Off Site--No

Direction Distance

**EDR ID Number** Elevation Site Database(s) **EPA ID Number** 

# CVS PHARMACY # 3075 (Continued)

S123638289

Treatment/Reovery (H010-H129) Or (H131-H135)

Quantity Tons: 0.0325 Waste Quantity: 65 Quantity Unit:

Additional Code 1: Not reported Additional Code 2: Not reported Additional Code 3: Not reported Additional Code 4: Not reported Additional Code 5: Not reported

Shipment Date: 20151119 Creation Date: Not reported Receipt Date: Not reported Manifest ID: 008654248FLE MNS000110924 Trans EPA ID:

Trans Name: STERICYCLE SPECIALTY WASTE SOLUTIONS INC

Trans 2 EPA ID: Not reported Trans 2 Name: Not reported TSDF EPA ID: CAD980884183

GENERAL ENVIRONMENTAL MGT LLC Trans Name:

TSDF Alt EPA ID: Not reported TSDF Alt Name: Not reported

Waste Code Description: 331 - Off-specification, aged, or surplus organics

RCRA Code: Not reported

Meth Code: H141 - Storage, Bulking, And/Or Transfer Off Site--No Treatment/Reovery (H010-H129) Or (H131-H135)

Quantity Tons: 0.0595 Waste Quantity: 119 Ρ Quantity Unit:

Additional Code 1: Not reported Additional Code 2: Not reported Additional Code 3: Not reported Additional Code 4: Not reported Additional Code 5: Not reported

20151119 Shipment Date: Creation Date: Not reported Receipt Date: Not reported 008654248FLE Manifest ID: Trans EPA ID: MNS000110924

Trans Name: STERICYCLE SPECIALTY WASTE SOLUTIONS INC

Trans 2 EPA ID: Not reported Trans 2 Name: Not reported TSDF EPA ID: CAD980884183

GENERAL ENVIRONMENTAL MGT LLC Trans Name:

TSDF Alt EPA ID: Not reported TSDF Alt Name: Not reported Waste Code Description: - Not reported RCRA Code: Not reported

Meth Code: H141 - Storage, Bulking, And/Or Transfer Off Site--No Treatment/Reovery (H010-H129) Or (H131-H135)

Quantity Tons: Waste Quantity: Quantity Unit: P

Not reported Additional Code 1: Additional Code 2: Not reported Additional Code 3: Not reported

Direction Distance

**EDR ID Number** Elevation Site Database(s) **EPA ID Number** 

#### CVS PHARMACY # 3075 (Continued)

S123638289

Additional Code 4: Not reported Additional Code 5: Not reported

Shipment Date: 20151119 Creation Date: 2/5/2016 22:15:30 Receipt Date: 20151123 Manifest ID: 008654248FLE Trans EPA ID: MNS000110924

Trans Name: STERICYCLE SPECIALTY WASTE SOLUTIONS INC

Trans 2 EPA ID: Not reported Trans 2 Name: Not reported TSDF EPA ID: CAD980884183

GENERAL ENVIRONMENTAL MGT LLC Trans Name:

TSDF Alt EPA ID: Not reported TSDF Alt Name: Not reported

311 - Pharmaceutical waste Waste Code Description:

RCRA Code: D010

H141 - Storage, Bulking, And/Or Transfer Off Site--No Meth Code:

Treatment/Reovery (H010-H129) Or (H131-H135)

Quantity Tons: 0.0005 Waste Quantity: Quantity Unit: Ρ Additional Code 1: D007 Additional Code 2: Not reported Additional Code 3: Not reported Additional Code 4: Not reported Additional Code 5: Not reported

Additional Info:

2016 Year:

Gen EPA ID: CAR000232439

Shipment Date: 20151119 Creation Date: Not reported Receipt Date: Not reported Manifest ID: 008654248FLE Trans EPA ID: MNS000110924

Trans Name: STERICYCLE SPECIALTY WASTE SOLUTIONS INC

Trans 2 EPA ID: Not reported Trans 2 Name: Not reported CAD980884183 TSDF EPA ID:

Trans Name: GENERAL ENVIRONMENTAL MGT LLC

TSDF Alt EPA ID: Not reported TSDF Alt Name: Not reported

331 - Off-specification, aged, or surplus organics Waste Code Description:

RCRA Code: Not reported

Meth Code: H141 - Storage, Bulking, And/Or Transfer Off Site--No

Treatment/Reovery (H010-H129) Or (H131-H135)

Quantity Tons: 0.0595 Waste Quantity: 119 Quantity Unit:

Additional Code 1: Not reported Additional Code 2: Not reported Additional Code 3: Not reported Additional Code 4: Not reported Additional Code 5: Not reported

Direction Distance

Elevation Site Database(s) EPA ID Number

# CVS PHARMACY # 3075 (Continued)

S123638289

**EDR ID Number** 

 Shipment Date:
 20151119

 Creation Date:
 Not reported

 Receipt Date:
 Not reported

 Manifest ID:
 008654248FLE

 Trans EPA ID:
 MNS000110924

Trans Name: STERICYCLE SPECIALTY WASTE SOLUTIONS INC

Trans 2 EPA ID: Not reported
Trans 2 Name: Not reported
TSDF EPA ID: CAD980884183

Trans Name: GENERAL ENVIRONMENTAL MGT LLC

TSDF Alt EPA ID: Not reported TSDF Alt Name: Not reported

Waste Code Description: 181 - Other inorganic solid waste Organics

RCRA Code: Not reported

Meth Code: H141 - Storage, Bulking, And/Or Transfer Off Site--No

Treatment/Reovery (H010-H129) Or (H131-H135)

Quantity Tons:0.023Waste Quantity:46Quantity Unit:P

Additional Code 1: Not reported Additional Code 2: Not reported Additional Code 3: Not reported Additional Code 4: Not reported Additional Code 5: Not reported

 Shipment Date:
 20151119

 Creation Date:
 Not reported

 Receipt Date:
 Not reported

 Manifest ID:
 008654248FLE

 Trans EPA ID:
 MNS000110924

Trans Name: STERICYCLE SPECIALTY WASTE SOLUTIONS INC

Trans 2 EPA ID: Not reported
Trans 2 Name: Not reported
TSDF EPA ID: CAD980884183

Trans Name: GENERAL ENVIRONMENTAL MGT LLC

TSDF Alt EPA ID: Not reported TSDF Alt Name: Not reported

Waste Code Description: 331 - Off-specification, aged, or surplus organics

RCRA Code: Not reported

Meth Code: H141 - Storage, Bulking, And/Or Transfer Off Site--No

Treatment/Reovery (H010-H129) Or (H131-H135)

Quantity Tons:0.0325Waste Quantity:65Quantity Unit:P

Additional Code 1: Not reported
Additional Code 2: Not reported
Additional Code 3: Not reported
Additional Code 4: Not reported
Additional Code 5: Not reported

Shipment Date: 20151119

 Creation Date:
 10/3/2016 18:30:34

 Receipt Date:
 20151222

 Manifest ID:
 008654247FLE

 Trans EPA ID:
 MNS000110924

Trans Name: STERICYCLE SPECIALTY WASTE SOLUTIONS INC

Trans 2 EPA ID: CAR000210617

Direction Distance

**EDR ID Number** Elevation Site Database(s) **EPA ID Number** 

# CVS PHARMACY # 3075 (Continued)

S123638289

21ST CENTURY ENVIRONMENTAL OF CALIFORNIA Trans 2 Name:

TSDF EPA ID: INR000110197 Trans Name: STERICYCLE INC TSDF Alt EPA ID: Not reported TSDF Alt Name: Not reported

311 - Pharmaceutical waste Waste Code Description:

RCRA Code: P075

Meth Code: H141 - Storage, Bulking, And/Or Transfer Off Site--No

0.0025

Treatment/Reovery (H010-H129) Or (H131-H135)

Quantity Tons: Waste Quantity: 5 Quantity Unit: Р Additional Code 1: P001 Additional Code 2: Not reported Additional Code 3: Not reported Additional Code 4: Not reported Additional Code 5: Not reported

Shipment Date: 20151119 Creation Date: 2/5/2016 22:15:30 Receipt Date: 20151123 Manifest ID: 008654248FLE Trans EPA ID: MNS000110924

Trans Name: STERICYCLE SPECIALTY WASTE SOLUTIONS INC

Trans 2 EPA ID: Not reported Trans 2 Name: Not reported CAD980884183 TSDF EPA ID:

Trans Name: GENERAL ENVIRONMENTAL MGT LLC

TSDF Alt EPA ID: Not reported TSDF Alt Name: Not reported

311 - Pharmaceutical waste Waste Code Description:

RCRA Code: U205

Meth Code: H141 - Storage, Bulking, And/Or Transfer Off Site--No

Treatment/Reovery (H010-H129) Or (H131-H135)

0.0005 Quantity Tons: Waste Quantity: Quantity Unit: Additional Code 1: U129 D024 Additional Code 2: Additional Code 3: D009 Additional Code 4: Not reported Additional Code 5: Not reported

20151119 Shipment Date: Creation Date: Not reported Not reported Receipt Date: Manifest ID: 008654248FLE MNS000110924 Trans EPA ID:

Trans Name: STERICYCLE SPECIALTY WASTE SOLUTIONS INC

Trans 2 EPA ID: Not reported Not reported Trans 2 Name: TSDF EPA ID: CAD980884183

GENERAL ENVIRONMENTAL MGT LLC Trans Name:

TSDF Alt EPA ID: Not reported TSDF Alt Name: Not reported Waste Code Description: - Not reported RCRA Code: Not reported

Direction Distance

**EDR ID Number** Elevation Site Database(s) **EPA ID Number** 

# CVS PHARMACY # 3075 (Continued)

S123638289

Meth Code: H141 - Storage, Bulking, And/Or Transfer Off Site--No

Treatment/Reovery (H010-H129) Or (H131-H135)

Quantity Tons: 0.0005 Waste Quantity: Quantity Unit: Р

Additional Code 1: Not reported Additional Code 2: Not reported Additional Code 3: Not reported Additional Code 4: Not reported Additional Code 5: Not reported

Shipment Date: 20151119 Creation Date: 2/5/2016 22:15:30 Receipt Date: 20151123 Manifest ID: 008654248FLE Trans EPA ID: MNS000110924

Trans Name: STERICYCLE SPECIALTY WASTE SOLUTIONS INC

Trans 2 EPA ID: Not reported Trans 2 Name: Not reported CAD980884183 TSDF EPA ID:

Trans Name: GENERAL ENVIRONMENTAL MGT LLC

TSDF Alt EPA ID: Not reported TSDF Alt Name: Not reported

Waste Code Description: 331 - Off-specification, aged, or surplus organics

RCRA Code: D001

Meth Code: H141 - Storage, Bulking, And/Or Transfer Off Site--No

Treatment/Reovery (H010-H129) Or (H131-H135)

Quantity Tons: 0.0125 Waste Quantity: 25 Quantity Unit:

Additional Code 1: Not reported Additional Code 2: Not reported Additional Code 3: Not reported Additional Code 4: Not reported Additional Code 5: Not reported

Shipment Date: 20151119 Creation Date: 2/5/2016 22:15:30 Receipt Date: 20151123 Manifest ID: 008654248FLE Trans EPA ID: MNS000110924

Trans Name: STERICYCLE SPECIALTY WASTE SOLUTIONS INC

Trans 2 EPA ID: Not reported Trans 2 Name: Not reported TSDF EPA ID: CAD980884183

GENERAL ENVIRONMENTAL MGT LLC Trans Name:

TSDF Alt EPA ID: Not reported TSDF Alt Name: Not reported

Waste Code Description: 214 - Unspecified solvent mixture

U002 RCRA Code:

H141 - Storage, Bulking, And/Or Transfer Off Site--No Meth Code:

Treatment/Reovery (H010-H129) Or (H131-H135)

Quantity Tons: 0.0435 Waste Quantity: 87 Quantity Unit: Additional Code 1: D001 Additional Code 2: Not reported

Direction Distance

**EDR ID Number** Elevation Site Database(s) **EPA ID Number** 

#### CVS PHARMACY # 3075 (Continued)

S123638289

Additional Code 3: Not reported Additional Code 4: Not reported Additional Code 5: Not reported

Shipment Date: 20151119 Creation Date: 2/5/2016 22:15:30 Receipt Date: 20151123 Manifest ID: 008654248FLE Trans EPA ID: MNS000110924

Trans Name: STERICYCLE SPECIALTY WASTE SOLUTIONS INC

Trans 2 EPA ID: Not reported Not reported Trans 2 Name: TSDF EPA ID: CAD980884183

Trans Name: GENERAL ENVIRONMENTAL MGT LLC

TSDF Alt EPA ID: Not reported TSDF Alt Name: Not reported

311 - Pharmaceutical waste Waste Code Description:

RCRA Code: D010

Meth Code: H141 - Storage, Bulking, And/Or Transfer Off Site--No

Treatment/Reovery (H010-H129) Or (H131-H135)

Quantity Tons: 0.0005 Waste Quantity: Quantity Unit: Ρ Additional Code 1: D007 Additional Code 2: Not reported Additional Code 3: Not reported Additional Code 4: Not reported Additional Code 5: Not reported

Shipment Date: 20151119

Creation Date: 10/3/2016 18:30:34

Receipt Date: 20151222 Manifest ID: 008654247FLE Trans EPA ID: MNS000110924

STERICYCLE SPECIALTY WASTE SOLUTIONS INC Trans Name:

Trans 2 EPA ID: CAR000210617

Trans 2 Name: 21ST CENTURY ENVIRONMENTAL OF CALIFORNIA

TSDF EPA ID: INR000110197 Trans Name: STERICYCLE INC TSDF Alt EPA ID: Not reported TSDF Alt Name: Not reported

Waste Code Description: 311 - Pharmaceutical waste

RCRA Code: P001

Meth Code: H141 - Storage, Bulking, And/Or Transfer Off Site--No

Treatment/Reovery (H010-H129) Or (H131-H135)

Quantity Tons: 0.0005 Waste Quantity: 1 Quantity Unit: Ρ Additional Code 1:

Not reported Additional Code 2: Not reported Additional Code 3: Not reported Additional Code 4: Not reported Additional Code 5: Not reported

Additional Info:

Year: 2017

Gen EPA ID: CAR000232439

Direction Distance

**EDR ID Number** Elevation Site Database(s) **EPA ID Number** 

#### CVS PHARMACY # 3075 (Continued)

S123638289

Shipment Date: 20171116 Creation Date: Not reported Receipt Date: Not reported Manifest ID: 008665527FLE Trans EPA ID: MNS000110924

STERICYCLE SPECIALTY WASTE SOLUTIONS INC Trans Name:

Trans 2 EPA ID: NED986382133 Trans 2 Name: SMITH SYSTEMS TSDF EPA ID: NVD980895338

Trans Name: 21ST CENTURY EMN LLC

TSDF Alt EPA ID: Not reported TSDF Alt Name: Not reported

Waste Code Description: 122 - Alkaline solution without metals (pH > 12.5

RCRA Code:

Meth Code: H121 - Neutralization Only

Quantity Tons: 0.001 Waste Quantity: 2 Quantity Unit:

Additional Code 1: Not reported Additional Code 2: Not reported Additional Code 3: Not reported Additional Code 4: Not reported Additional Code 5: Not reported

20171116 Shipment Date: Creation Date: Not reported Receipt Date: Not reported Manifest ID: 008665527FLE Trans EPA ID: MNS000110924

Trans Name: STERICYCLE SPECIALTY WASTE SOLUTIONS INC

Trans 2 EPA ID: NED986382133 Trans 2 Name: SMITH SYSTEMS TSDF EPA ID: NVD980895338

Trans Name: 21ST CENTURY EMN LLC

TSDF Alt EPA ID: Not reported TSDF Alt Name: Not reported

Waste Code Description: 214 - Unspecified solvent mixture

RCRA Code:

H141 - Storage, Bulking, And/Or Transfer Off Site--No Meth Code:

Treatment/Reovery (H010-H129) Or (H131-H135)

Quantity Tons: 0.003 Waste Quantity: 6 Quantity Unit: Р Additional Code 1: D001 Additional Code 2: Not reported Additional Code 3: Not reported Additional Code 4: Not reported Additional Code 5: Not reported

Shipment Date: 20171116 Creation Date: Not reported Receipt Date: Not reported 008665527FLE Manifest ID: Trans EPA ID: MNS000110924

STERICYCLE SPECIALTY WASTE SOLUTIONS INC Trans Name:

Trans 2 EPA ID: NED986382133 Trans 2 Name: SMITH SYSTEMS

Direction Distance

**EDR ID Number** Elevation Site Database(s) **EPA ID Number** 

## CVS PHARMACY # 3075 (Continued)

S123638289

TSDF EPA ID: NVD980895338

21ST CENTURY EMN LLC Trans Name:

TSDF Alt EPA ID: Not reported TSDF Alt Name: Not reported

Waste Code Description: 214 - Unspecified solvent mixture

RCRA Code: D001

Meth Code: H141 - Storage, Bulking, And/Or Transfer Off Site--No

Treatment/Reovery (H010-H129) Or (H131-H135)

Quantity Tons: 0.004 Waste Quantity: 8 Quantity Unit: Ρ

Additional Code 1: Not reported Additional Code 2: Not reported Additional Code 3: Not reported Additional Code 4: Not reported Additional Code 5: Not reported

Shipment Date: 20171116 Creation Date: Not reported Not reported Receipt Date: Manifest ID: 008665527FLE Trans EPA ID: MNS000110924

Trans Name: STERICYCLE SPECIALTY WASTE SOLUTIONS INC

Trans 2 EPA ID: NED986382133 Trans 2 Name: SMITH SYSTEMS TSDF EPA ID: NVD980895338

Trans Name: 21ST CENTURY EMN LLC

TSDF Alt EPA ID: Not reported TSDF Alt Name: Not reported

311 - Pharmaceutical waste Waste Code Description:

RCRA Code: P075

Meth Code: H141 - Storage, Bulking, And/Or Transfer Off Site--No

Treatment/Reovery (H010-H129) Or (H131-H135)

**Quantity Tons:** 0.001 Waste Quantity: 2 Quantity Unit: Р Additional Code 1: P001 Additional Code 2: Not reported Additional Code 3: Not reported Additional Code 4: Not reported Additional Code 5: Not reported

Shipment Date: 20171116

Creation Date: 10/16/2018 18:30:37

Receipt Date: 20171206 Manifest ID: 008665527FLE Trans EPA ID: MNS000110924

Trans Name: STERICYCLE SPECIALTY WASTE SOLUTIONS INC

Trans 2 EPA ID: NED986382133 Trans 2 Name: SMITH SYSTEMS TSDF EPA ID: NVD980895338

Trans Name: 21ST CENTURY EMN LLC

TSDF Alt EPA ID: Not reported TSDF Alt Name: Not reported

Waste Code Description: 214 - Unspecified solvent mixture

RCRA Code: D001

Meth Code: H141 - Storage, Bulking, And/Or Transfer Off Site--No

Direction Distance

**EDR ID Number** Elevation Site Database(s) **EPA ID Number** 

## CVS PHARMACY # 3075 (Continued)

S123638289

Treatment/Reovery (H010-H129) Or (H131-H135)

Quantity Tons: 0.0155 Waste Quantity: 31 Quantity Unit:

Additional Code 1: Not reported Additional Code 2: Not reported Additional Code 3: Not reported Additional Code 4: Not reported Additional Code 5: Not reported

Shipment Date: 20171116

10/16/2018 18:30:37 Creation Date:

Receipt Date: 20171220 Manifest ID: 008665525FLE Trans EPA ID: MNS000110924

Trans Name: STERICYCLE SPECIALTY WASTE SOLUTIONS INC

Trans 2 EPA ID: NED986382133 Trans 2 Name: SMITH SYSTEMS TSDF EPA ID: INR000110197 Trans Name: STERICYCLE INC TSDF Alt EPA ID: Not reported TSDF Alt Name: Not reported

Waste Code Description: 311 - Pharmaceutical waste

RCRA Code: D001

Meth Code: H141 - Storage, Bulking, And/Or Transfer Off Site--No Treatment/Reovery (H010-H129) Or (H131-H135)

Quantity Tons: 0.0005 Waste Quantity: Ρ Quantity Unit:

Additional Code 1: Not reported Additional Code 2: Not reported Additional Code 3: Not reported Additional Code 4: Not reported Additional Code 5: Not reported

Shipment Date: 20171116

Creation Date: 10/16/2018 18:30:37

Receipt Date: 20171206 008665527FLE Manifest ID: Trans EPA ID: MNS000110924

Trans Name: STERICYCLE SPECIALTY WASTE SOLUTIONS INC

Trans 2 EPA ID: NED986382133 Trans 2 Name: SMITH SYSTEMS TSDF EPA ID: NVD980895338

Trans Name: 21ST CENTURY EMN LLC

TSDF Alt EPA ID: Not reported TSDF Alt Name: Not reported

Waste Code Description: 311 - Pharmaceutical waste

RCRA Code: D010

Meth Code: H141 - Storage, Bulking, And/Or Transfer Off Site--No Treatment/Reovery (H010-H129) Or (H131-H135)

Quantity Tons: 0.0005 Waste Quantity: Quantity Unit: P Additional Code 1: D007 Additional Code 2: Not reported Additional Code 3: Not reported

Direction Distance

Elevation Site Database(s) EPA ID Number

## CVS PHARMACY # 3075 (Continued)

S123638289

**EDR ID Number** 

Additional Code 4: Not reported Additional Code 5: Not reported

Shipment Date: 20171116

Creation Date: 10/16/2018 18:30:37

 Receipt Date:
 20171206

 Manifest ID:
 008665527FLE

 Trans EPA ID:
 MNS000110924

Trans Name: STERICYCLE SPECIALTY WASTE SOLUTIONS INC

 Trans 2 EPA ID:
 NED986382133

 Trans 2 Name:
 SMITH SYSTEMS

 TSDF EPA ID:
 NVD980895338

Trans Name: 21ST CENTURY EMN LLC

TSDF Alt EPA ID: Not reported TSDF Alt Name: Not reported

Waste Code Description: 311 - Pharmaceutical waste

RCRA Code: P001

Meth Code: H141 - Storage, Bulking, And/Or Transfer Off Site--No

Treatment/Reovery (H010-H129) Or (H131-H135)

Quantity Tons:0.0005Waste Quantity:1Quantity Unit:P

Additional Code 1:

Additional Code 2:

Additional Code 3:

Additional Code 4:

Additional Code 5:

Not reported

Not reported

Not reported

Not reported

Shipment Date: 20171116

 Creation Date:
 6/13/2018 18:31:31

 Receipt Date:
 20171129

 Manifest ID:
 008665526FLE

 Trans EPA ID:
 MNS000110924

Trans Name: STERICYCLE SPECIALTY WASTE SOLUTIONS INC

Trans 2 EPA ID: Not reported
Trans 2 Name: Not reported
TSDF EPA ID: CAD980884183

Trans Name: GENERAL ENVIRONMENTAL MGT LLC

TSDF Alt EPA ID: Not reported TSDF Alt Name: Not reported

Waste Code Description: 331 - Off-specification, aged, or surplus organics

RCRA Code: Not reported

Meth Code: H141 - Storage, Bulking, And/Or Transfer Off Site--No

Treatment/Reovery (H010-H129) Or (H131-H135)

Quantity Tons:0.0345Waste Quantity:69Quantity Unit:P

Additional Code 1: Not reported Additional Code 2: Not reported Additional Code 3: Not reported Additional Code 4: Not reported Additional Code 5: Not reported Not reported

Shipment Date: 20171116

Creation Date: 6/13/2018 18:31:31 Receipt Date: 20171129

Receipt Date: 20171129

Manifest ID: 008665526FLE

Direction Distance

**EDR ID Number** Elevation Site Database(s) **EPA ID Number** 

CVS PHARMACY # 3075 (Continued)

S123638289

Trans EPA ID: MNS000110924

Trans Name: STERICYCLE SPECIALTY WASTE SOLUTIONS INC

Trans 2 EPA ID: Not reported Trans 2 Name: Not reported CAD980884183 TSDF EPA ID:

GENERAL ENVIRONMENTAL MGT LLC Trans Name:

TSDF Alt EPA ID: Not reported TSDF Alt Name: Not reported

Waste Code Description: 331 - Off-specification, aged, or surplus organics

RCRA Code: Not reported

H141 - Storage, Bulking, And/Or Transfer Off Site--No Meth Code:

Treatment/Reovery (H010-H129) Or (H131-H135)

Quantity Tons: 0.0655 Waste Quantity: 131 Quantity Unit:

Additional Code 1: Not reported Additional Code 2: Not reported Additional Code 3: Not reported Additional Code 4: Not reported Additional Code 5: Not reported

HWTS:

Name: CVS PHARMACY # 3075 5059 BUSINESS CENTER DR Address:

Address 2: Not reported

City,State,Zip: FAIRFIELD, CA 945340000

EPA ID: CAR000232439 Inactive Date: Not reported Create Date: 12/10/2012 07/30/2020 Last Act Date: Mailing Name: Not reported

Mailing Address: 1 CVS DR - MC 1160

Mailing Address 2: Not reported

Mailing City, State, Zip: WOONSOCKET, RI 02895

Owner Name: LONGS DRUG STORES CALIFORNIA LLC

Owner Address: 1 CVS DR Owner Address 2: Not reported

WOONSOCKET, RI 02895 Owner City, State, Zip: Contact Name: NICOLE WILKINSON Contact Address: 1 CVS DRIVE Contact Address 2: MAIL CODE 2340

City, State, Zip: WOONSOCKET, RI 028956146

**LONGS DRUG STORE #540 HAZNET** S113110627

F32 South **5059 BUISNESS CENTER DR** FAIRFIELD, CA 94533 1/8-1/4

0.247 mi.

29 ft.

Site 4 of 5 in cluster F 1302 ft.

Relative: HAZNET:

Higher LONGS DRUG STORE #540 Name: Address: 5059 BUISNESS CENTER DR Actual:

Address 2: Not reported

City,State,Zip: FAIRFIELD. CA 945330000 Contact: Raquel Karnes/ENV Coord

Telephone: 7077451654 Mailing Name: Not reported N/A

**HWTS** 

Direction Distance

Elevation Site Database(s) EPA ID Number

## LONGS DRUG STORE #540 (Continued)

S113110627

**EDR ID Number** 

Mailing Address: 141 N CIVIC DR

Year: 2007

 Gepaid:
 CAL000219559

 TSD EPA ID:
 NVD980895338

CA Waste Code: 343 - Unspecified organic liquid mixture

Disposal Method: H010 - Metals Recovery Including Retoring, Smelting, Chemicals, Ect

Tons: 0.102

Year: 2007

 Gepaid:
 CAL000219559

 TSD EPA ID:
 NVD980895338

CA Waste Code: 181 - Other inorganic solid waste

Disposal Method: H141 - Storage, Bulking, And/Or Transfer Off Site--No

Treatment/Reovery (H010-H129) Or (H131-H135)

Tons: 0.0175

Additional Info:

Year: 2007

Gen EPA ID: CAL000219559

Shipment Date: 20070412

Creation Date: 12/10/2007 18:30:41

 Receipt Date:
 20070418

 Manifest ID:
 001951521JJK

 Trans EPA ID:
 CAR000164012

 Trans Name:
 21ST CENTURY EMI

 Trans 2 EPA ID:
 UTR000007708

Trans 2 Name: SLT EXPRESS WAY INC

TSDF EPA ID: NVD980895338
Trans Name: 21ST CENTURY EMI
TSDF Alt EPA ID: Not reported

TSDF Alt Name: Not reported Not reported

Waste Code Description: 343 - Unspecified organic liquid mixture

RCRA Code: D01

Meth Code: H010 - Metals Recovery Including Retoring, Smelting, Chemicals, Ect

Quantity Tons:0.102Waste Quantity:30Quantity Unit:G

Additional Code 1:

Additional Code 2:

Additional Code 3:

Additional Code 4:

Additional Code 4:

Additional Code 5:

Not reported

Not reported

Not reported

Shipment Date: 20070412

Creation Date: 12/10/2007 18:30:41

 Receipt Date:
 20070418

 Manifest ID:
 001951521JJK

 Trans EPA ID:
 CAR000164012

 Trans Name:
 21ST CENTURY EMI

 Trans 2 EPA ID:
 UTR000007708

Trans 2 Name: SLT EXPRESS WAY INC

TSDF EPA ID: NVD980895338
Trans Name: 21ST CENTURY EMI

TSDF Alt EPA ID: Not reported

Direction Distance

**EDR ID Number** Elevation Site Database(s) **EPA ID Number** 

## LONGS DRUG STORE #540 (Continued)

S113110627

TSDF Alt Name: Not reported

181 - Other inorganic solid waste Organics Waste Code Description:

RCRA Code: D011

Meth Code: H141 - Storage, Bulking, And/Or Transfer Off Site--No

Treatment/Reovery (H010-H129) Or (H131-H135)

Quantity Tons: 0.0175 Waste Quantity: 35 Quantity Unit: Р

Additional Code 1: Not reported Additional Code 2: Not reported Not reported Additional Code 3: Not reported Additional Code 4: Not reported Additional Code 5:

HWTS:

LONGS DRUG STORE #540 Name: 5059 BUISNESS CENTER DR Address:

Address 2: Not reported

City, State, Zip: FAIRFIELD, CA 945330000

CAL000219559 EPA ID: 06/30/2004 Inactive Date: Create Date: 08/15/2001 Last Act Date: 03/28/2005

KEITH LANDES/ENVIRON COORD Mailing Name:

Mailing Address: 141 N CIVIC DR Mailing Address 2: Not reported

Mailing City, State, Zip: WALNUT CREEK, CA 945960000

Owner Name: LONGS DRUGS Owner Address: 141 N CIVIC DR Not reported Owner Address 2:

Owner City, State, Zip: WALNUT CREEK, CA 945960000 Contact Name: Raquel Karnes/ENV Coord

Contact Address: 141 N CIVIC DR Contact Address 2: Not reported

WALNUT CREEK, CA 945960000 City,State,Zip:

NAICS:

EPA ID: CAL000219559

Create Date: 2002-03-14 16:36:29.000

NAICS Code: 44611

NAICS Description: Pharmacies and Drug Stores Issued EPA ID Date: 2001-08-15 00:00:00

Inactive Date: 2004-06-30 15:01:00 LONGS DRUG STORE #540 Facility Name: Facility Address: 5059 BUISNESS CENTER DR

Facility Address 2: Not reported Facility City: **FAIRFIELD** Facility County: Not reported

Facility State: CA

Facility Zip: 945330000

Direction Distance

Elevation Site Database(s) EPA ID Number

F33 CVS PHARMACY # 3075 RCRA-LQG 1015740522
South 5059 BUSINESS CENTER DRIVE CAR000232439

1/8-1/4 FAIRFIELD, CA 94534

0.247 mi.

1302 ft. Site 5 of 5 in cluster F

Relative: RCRA-LQG:

Higher Date Form Received by Agency: 2018-03-01 00:00:00.0

Actual: Handler Name: CVS PHARMACY # 3075

29 ft. Handler Address:

Handler City, State, Zip: FAIRFIELD, CA 94534-0000
EPA ID: CAR000232439
Contact Name: NICOLE WILKINSON

Contact Name: NICOLE WIL

Contact City, State, Zip: WOONSOCKET, RI 02895

Contact Telephone: 401-770-7132
Contact Fax: Not reported

Contact Email: NICOLE.WILKINSON@CVSHEALTH.COM
Contact Title: DIRECTOR CORPORATE ENVIRONMENTAL

5059 BUSINESS CENTER DRIVE

EPA Region: 09
Land Type: Private

Federal Waste Generator Description: Large Quantity Generator

Non-Notifier:

Biennial Report Cycle:

Accessibility:

Active Site Indicator:

State District Owner:

State District:

Not reported

Handler Activities

Not reported

Not reported

Not reported

Mailing Address: CVS DRIVE MC2340
Mailing City, State, Zip: WOONSOCKET, RI 02895

Owner Name: LONGS DRUG STORES CALIFORNIA, L.L.C

Owner Type: Private

Operator Name: LONGS DRUG STORES CALIFORNIA, L.L.C

No

Operator Type: Private Short-Term Generator Activity: No Importer Activity: No Mixed Waste Generator: No Transporter Activity: No Transfer Facility Activity: No Recycler Activity with Storage: No Small Quantity On-Site Burner Exemption: No Smelting Melting and Refining Furnace Exemption: No **Underground Injection Control:** No Off-Site Waste Receipt: No Universal Waste Indicator: No

Federal Universal Waste:

Active Site Fed-Reg Treatment Storage and Disposal Facility:

Active Site Converter Treatment storage and Disposal Facility:

Active Site State-Reg Treatment Storage and Disposal Facility:

Not reported

Not reported

Active Site State-Reg Handler:

Universal Waste Destination Facility:

Federal Facility Indicator:
Hazardous Secondary Material Indicator:
Sub-Part K Indicator:
Not reported
Not reported

Commercial TSD Indicator:

Treatment Storage and Disposal Type:

2018 GPRA Permit Baseline:

2018 GPRA Renewals Baseline:

Not on the Baseline

Permit Renewals Workload Universe:

Not reported

**EDR ID Number** 

Direction Distance Elevation

stance EDR ID Number evation Site Database(s) EPA ID Number

CVS PHARMACY # 3075 (Continued)

1015740522

Permit Workload Universe:

Permit Progress Universe:

Post-Closure Workload Universe:

Closure Workload Universe:

Not reported
Not reported
Not reported

202 GPRA Corrective Action Baseline:

Corrective Action Workload Universe:

No Subject to Corrective Action Universe:

No Non-TSDFs Where RCRA CA has Been Imposed Universe:

TSDFs Potentially Subject to CA Under 3004 (u)/(v) Universe:

No TSDFs Only Subject to CA under Discretionary Auth Universe:

No

Corrective Action Priority Ranking: No NCAPS ranking

Environmental Control Indicator:

Institutional Control Indicator:

Human Exposure Controls Indicator:

Groundwater Controls Indicator:

N/A

No
Notation TSPE Universe:

Operating TSDF Universe:

Full Enforcement Universe:

Significant Non-Complier Universe:

Not reported

No

Unaddressed Significant Non-Complier Universe:

Addressed Significant Non-Complier Universe:

No Significant Non-Complier With a Compliance Schedule Universe:

No

Financial Assurance Required: Not reported

Handler Date of Last Change: 2018-11-26 18:57:03.0

Recognized Trader-Importer:

Recognized Trader-Exporter:

Importer of Spent Lead Acid Batteries:

Exporter of Spent Lead Acid Batteries:

No
Recycler Activity Without Storage:

No
Manifest Broker:

No

Sub-Part P Indicator: Not reported

Biennial: List of Years

Year: 2017

Click Here for Biennial Reporting System Data: Year: 2015

Click Here for Biennial Reporting System Data: Year: 2013

Click Here for Biennial Reporting System Data:

Hazardous Waste Summary:

Waste Code: D001

Waste Description: IGNITABLE WASTE

Waste Code: D002

Waste Description: CORROSIVE WASTE

Waste Code: D004
Waste Description: ARSENIC

Waste Code: D005
Waste Description: BARIUM

Waste Code: D006

Direction Distance Elevation

tion Site Database(s) EPA ID Number

CVS PHARMACY # 3075 (Continued)

1015740522

**EDR ID Number** 

Waste Description: CADMIUM

Waste Code: D007 Waste Description: CHROMIUM

Waste Code: D008 Waste Description: LEAD

Waste Code: D009
Waste Description: MERCURY

Waste Code: D010
Waste Description: SELENIUM

Waste Code: D011
Waste Description: SILVER

Waste Code: D016

Waste Description: 2,4-D (2,4-DICHLOROPHENOXYACETIC ACID)

Waste Code: D018
Waste Description: BENZENE

Waste Code: D024
Waste Description: M-CRESOL

Waste Code: D027

Waste Description: 1,4-DICHLOROBENZENE

Waste Code: D035

Waste Description: METHYL ETHYL KETONE

Waste Code: D039

Waste Description: TETRACHLOROETHYLENE

Waste Code: P001

Waste Description: 2H-1-BENZOPYRAN-2-ONE, 4-HYDROXY-3-(3-OXO-1-PHENYLBUTYL)-, & SALTS,

WHEN PRESENT AT CONCENTRATIONS GREATER THAN 0.3% (OR) WARFARIN, &

SALTS, WHEN PRESENT AT CONCENTRATIONS GREATER THAN 0.3%

Waste Code: P012

Waste Description: ARSENIC OXIDE AS203 (OR) ARSENIC TRIOXIDE

Waste Code: P042

Waste Description: 1,2-BENZENEDIOL, 4-[1-HYDROXY-2-(METHYLAMINO)ETHYL]-, (R)- (OR)

**EPINEPHRINE** 

Waste Code: P075

Waste Description: NICOTINE, & SALTS (OR) PYRIDINE, 3-(1-METHYL-2-PYRROLIDINYL)-,(S)-, &

SALTS

Waste Code: P081

Waste Description: 1,2,3-PROPANETRIOL, TRINITRATE (R) (OR) NITROGLYCERINE (R)

Waste Code: P188

Waste Description: BENZOIC ACID, 2-HYDROXY-, COMPD. WITH

(3AS-CIS)-1,2,3,3A,8,8A-HEXAHYDRO-1,3A,8-TRIMETHYLPYRROLO[2,3-B]INDOL-

Direction Distance

Elevation Site Database(s) EPA ID Number

## CVS PHARMACY # 3075 (Continued)

1015740522

**EDR ID Number** 

5-YL METHYLCARBAMATE ESTER (1:1) (OR) PHYSOSTIGMINE SALICYLATE

Waste Code: U002

Waste Description: 2-PROPANONE (I) (OR) ACETONE (I)

Waste Code: U010

Waste Description: AZIRINO [2',3':3,4]PYRROLO[1,2-A]INDOLE-4,7-DIONE,

6-AMINO-8-[[(AMINOCARBONYL)OXY]METHYL]-1,1A,2,8,8A,8B-HEXAHYDRO-8A-MET

HOXY-5-METHYL-, [1AS-(1AALPHA, 8BETA, 8AALPHA, 8BALPHA)]- (OR)

MITOMYCIN C

Waste Code: U031

Waste Description: 1-BUTANOL (I) (OR) N-BUTYL ALCOHOL (I)

Waste Code: U034

Waste Description: ACETALDEHYDE, TRICHLORO- (OR) CHLORAL

Waste Code: U035

Waste Description: BENZENEBUTANOIC ACID, 4-[BIS(2-CHLOROETHYL)AMINO]- (OR) CHLORAMBUCIL

Waste Code: U044

Waste Description: CHLOROFORM (OR) METHANE, TRICHLORO-

Waste Code: U058

Waste Description: 2H-1,3,2-OXAZAPHOSPHORIN-2-AMINE, N,N-BIS(2-CHLOROETHYL)TETRAHYDRO-,

2-OXIDE (OR) CYCLOPHOSPHAMIDE

Waste Code: U059

Waste Description: 5,12-NAPHTHACENEDIONE,

8-ACETYL-10-[(3-AMINO-2,3,6-TRIDEOXY)-ALPHA-L-LYXO-HEXOPYRANOSYL)OXY]-

7,8,9,10-TETRAHYDRO-6,8,11-TRIHYDROXY-1-METHOXY-, (8S-CIS)- (OR)

DAUNOMYCIN

Waste Code: U070

Waste Description: BENZENE, 1,2-DICHLORO- (OR) O-DICHLOROBENZENE

Waste Code: U072

Waste Description: BENZENE, 1,4-DICHLORO- (OR) P-DICHLOROBENZENE

Waste Code: U089

Waste Description: DIETHYLSTILBESTEROL (OR) PHENOL, 4,4'-(1,2-DIETHYL-1,2-ETHENEDIYL)BIS,

(E)-

Waste Code: U122

Waste Description: FORMALDEHYDE

Waste Code: U129

Waste Description: CYCLOHEXANE, 1,2,3,4,5,6-HEXACHLORO-, (1ALPHA, 2ALPHA, 3BETA, 4ALPHA,

5ALPHA, 6BETA)- (OR) LINDANE

Waste Code: U132

Waste Description: HEXACHLOROPHENE (OR) PHENOL, 2,2'-METHYLENEBIS[3,4,6-TRICHLORO-

Waste Code: U150

Waste Description: L-PHENYLALANINE, 4-[BIS(2-CHLOROETHYL)AMINO]- (OR) MELPHALAN

Waste Code: U151

Direction Distance

**EDR ID Number** Elevation Site Database(s) **EPA ID Number** 

#### CVS PHARMACY # 3075 (Continued)

1015740522

Waste Description: **MERCURY** 

Waste Code: U154

Waste Description: METHANOL (I) (OR) METHYL ALCOHOL (I)

Waste Code:

NAPHTHALENE Waste Description:

Waste Code: U188 Waste Description: **PHENOL** 

Waste Code: U200

RESERPINE (OR) YOHIMBAN-16-CARBOXYLIC ACID, Waste Description:

11,17-DIMETHOXY-18-[(3,4,5-TRIMETHOXYBENZOYL)OXY]-, METHYL ESTER,

(3BETA, 16BETA, 17ALPHA, 18BETA, 20ALPHA)-

Waste Code:

Waste Description: 1,3-BENZENEDIOL (OR) RESORCINOL

Waste Code: U204

Waste Description: SELENIOUS ACID (OR) SELENIUM DIOXIDE

Waste Code:

Waste Description: SELENIUM SULFIDE (OR) SELENIUM SULFIDE SES2 (R,T)

Waste Code: U206

Waste Description: D-GLUCOSE, 2-DEOXY-2-[[(METHYLNITROSOAMINO)-CARBONYL]AMINO]- (OR)

GLUCOPYRANOSE, 2-DEOXY-2-(3-METHYL-3-NITROSOUREIDO)-,D-(OR)

**STREPTOZOTOCIN** 

Waste Code: 11210

Waste Description: ETHENE, TETRACHLORO- (OR) TETRACHLOROETHYLENE

Waste Code: U279 Waste Description: U279

Waste Code: U411 Waste Description: U411

Handler - Owner Operator:

Owner/Operator Indicator: Operator

Owner/Operator Name: LONGS DRUG STORES CALIFORNIA LLC

Legal Status: Private

Date Became Current: 2008-10-22 00:00:00.

Date Ended Current: Not reported Owner/Operator Address: Not reported Owner/Operator City, State, Zip: Not reported Owner/Operator Telephone: Not reported Owner/Operator Telephone Ext: Not reported Owner/Operator Fax: Not reported Owner/Operator Email: Not reported

Owner/Operator Indicator: Owner

Owner/Operator Name: LONGS DRUG STORES CALIFORNIA, L.L.C

Legal Status: Private

Date Became Current: 2008-10-22 00:00:00. Date Ended Current: Not reported

MAP FINDINGS Map ID Direction

Distance

**EDR ID Number** Elevation Site Database(s) **EPA ID Number** 

CVS PHARMACY # 3075 (Continued)

1015740522

Owner/Operator Address: ONE CVS DR

WOONSOCKET, RI 02895 Owner/Operator City, State, Zip:

Owner/Operator Telephone: 401-765-1500 Owner/Operator Telephone Ext: Not reported Owner/Operator Fax: Not reported

Owner/Operator Email: NICOLE.WILKINSON@CVSHEALTH.COM

Owner/Operator Indicator: Operator

Owner/Operator Name: LONGS DRUG STORES CALIFORNIA LLC

Legal Status: Private

2008-10-22 00:00:00. Date Became Current:

Date Ended Current: Not reported Owner/Operator Address: Not reported Owner/Operator City, State, Zip: Not reported Owner/Operator Telephone: Not reported Owner/Operator Telephone Ext: Not reported Owner/Operator Fax: Not reported Owner/Operator Email: Not reported

Owner/Operator Indicator: Owner

Owner/Operator Name: LONGS DRUG STORES CALIFORNIA LLC

Legal Status: Private

Date Became Current: 2008-10-22 00:00:00. Date Ended Current: Not reported ONE CVS DR Owner/Operator Address:

Owner/Operator City, State, Zip: WOONSOCKET, RI 02895

Owner/Operator Telephone: 401-765-1500 Owner/Operator Telephone Ext: Not reported Owner/Operator Fax: Not reported Owner/Operator Email: Not reported

Owner/Operator Indicator: Owner

Owner/Operator Name: LONGS DRUG STORES CALIFORNIA LLC

Legal Status: Private

Date Became Current: 2008-10-22 00:00:00.

Date Ended Current: Not reported

ONE CVS DR-23062A Owner/Operator Address: Owner/Operator City, State, Zip: WOONSOCKET, RI 02895

Owner/Operator Telephone: 401-765-1500 Owner/Operator Telephone Ext: Not reported Owner/Operator Fax: Not reported Owner/Operator Email: Not reported

Owner/Operator Indicator: Operator

Owner/Operator Name: LONGS DRUG STORES CALIFORNIA, L.L.C

Legal Status: Private

Date Became Current: 2008-10-22 00:00:00.

Date Ended Current: Not reported Owner/Operator Address: Not reported Owner/Operator City, State, Zip: Not reported Owner/Operator Telephone: Not reported Owner/Operator Telephone Ext: Not reported Not reported Owner/Operator Fax: Owner/Operator Email: Not reported

Owner/Operator Indicator: Operator

Owner/Operator Name: LONGS DRUG STORES CALIFORNIA, L.L.C

Distance

Elevation Site Database(s) EPA ID Number

CVS PHARMACY # 3075 (Continued)

1015740522

**EDR ID Number** 

Legal Status: Private

Date Became Current: 2008-10-22 00:00:00.

Date Ended Current: Not reported
Owner/Operator Address: 1 CVS DRIVE

Owner/Operator City, State, Zip: WOONSOCKET, RI 02895

Owner/Operator Telephone: 401-765-1500
Owner/Operator Telephone Ext: Not reported
Owner/Operator Fax: Not reported

Owner/Operator Email: CORPORATEENVIRONMENTALTEAM@CVSHEALTH.COM

2016-08-26 00:00:00.0

Owner/Operator Indicator: Owner

Owner/Operator Name: LONGS DRUG STORES CALIFORNIA, L.L.C

Legal Status: Private

Date Became Current: 2008-10-22 00:00:00.

Date Ended Current: Not reported

Date Ended Current: Not reported Owner/Operator Address: 1 CVS DR

Owner/Operator City, State, Zip: WOONSOCKET, RI 02895

Owner/Operator Telephone:

Owner/Operator Telephone Ext:

Owner/Operator Fax:

Owner/Operator Email:

Not reported

Not reported

Not reported

Historic Generators:

Receive Date: 2014-03-01 00:00:00.0

Handler Name: CVS PHARMACY #3075

Federal Waste Generator Description: Large Quantity Generator

State District Owner: Not reported

Large Quantity Handler of Universal Waste:

Recognized Trader Importer:

No
Recognized Trader Exporter:

No
Spent Lead Acid Battery Importer:

No
Spent Lead Acid Battery Exporter:

No
Current Record:

No

Non Storage Recycler Activity: Not reported Electronic Manifest Broker: Not reported

Receive Date:

Handler Name: CVS PHARMACY #3075

Federal Waste Generator Description: Large Quantity Generator

State District Owner: Not reported

Large Quantity Handler of Universal Waste: No Recognized Trader Importer: No Recognized Trader Exporter: No Spent Lead Acid Battery Importer: No Spent Lead Acid Battery Exporter: No Current Record: No

Non Storage Recycler Activity: Not reported Electronic Manifest Broker: Not reported

Receive Date: 2018-03-01 00:00:00.0

Handler Name: CVS PHARMACY # 3075

Federal Waste Generator Description: Large Quantity Generator

State District Owner: Not reported

Large Quantity Handler of Universal Waste: No Recognized Trader Importer: No Recognized Trader Exporter: No Spent Lead Acid Battery Importer: No

Direction Distance

Elevation Site Database(s) **EPA ID Number** 

CVS PHARMACY # 3075 (Continued)

1015740522

**EDR ID Number** 

Spent Lead Acid Battery Exporter: No Current Record: Yes Non Storage Recycler Activity: No Electronic Manifest Broker: No

Receive Date: 2012-10-25 00:00:00.0

CVS PHARMACY NO 3075 Handler Name:

Federal Waste Generator Description: Large Quantity Generator

State District Owner: Not reported

Large Quantity Handler of Universal Waste: No Recognized Trader Importer: No Recognized Trader Exporter: No Spent Lead Acid Battery Importer: No Spent Lead Acid Battery Exporter: No Current Record: No

Non Storage Recycler Activity: Not reported Electronic Manifest Broker: Not reported

List of NAICS Codes and Descriptions:

NAICS Code: 44611

NAICS Description: PHARMACIES AND DRUG STORES

NAICS Code:

PHARMACIES AND DRUG STORES NAICS Description:

Facility Has Received Notices of Violations:

Violations: No Violations Found

**Evaluation Action Summary:** 

Evaluations: No Evaluations Found

**NELDA MUNDY ELEMENTARY SCHOOL** 34

**570 VINTAGE VALLEY DRIVE WSW** 1/4-1/2 FAIRFIELD, CA 94585

0.288 mi. 1520 ft.

Relative: **ENVIROSTOR:** 

Higher Name: NELDA MUNDY ELEMENTARY SCHOOL

570 VINTAGE VALLEY DRIVE Address: Actual: FAIRFIELD, CA 94585-1416 City, State, Zip: 29 ft.

Facility ID: 48000001

Status: No Action Required Status Date: 09/01/2000

Site Code: 104160

Site Type: School Investigation

Site Type Detailed: School Acres: NPL: NO Regulatory Agencies: DTSC Lead Agency: DTSC Program Manager: Not reported Supervisor: Charles Ridenour

Division Branch: Northern California Schools & Santa Susana

Assembly: 11 **ENVIROSTOR** 

**SCH** 

S118756975

N/A

Direction Distance

**EDR ID Number** Elevation Site Database(s) **EPA ID Number** 

#### **NELDA MUNDY ELEMENTARY SCHOOL (Continued)**

S118756975

Senate: 03

Special Program: Not reported

Restricted Use: NO

Site Mgmt Req: NONE SPECIFIED Funding: School District Latitude: 38.21844 Longitude: -122.1457 APN: NONE SPECIFIED

Past Use: NONE

Potential COC: NONE SPECIFIED No Contaminants found

Confirmed COC: NONE SPECIFIED

Potential Description: NMA

FAIRFIELD-SUISUN USD-NELDA MUNDY ELM SCH Alias Name:

Alias Type: Alternate Name

Alias Name: NELDA MUNDY ELEMENTARY SCHOOL

Alias Type: Alternate Name

Alias Name: NELDA MUNDY ELEMENTARY SCHOOL - PROPOSED

Alias Type: Alternate Name

Alias Name: 104160

Project Code (Site Code) Alias Type:

Alias Name: 48000001

Alias Type: **Envirostor ID Number** 

Completed Info:

PROJECT WIDE Completed Area Name: Completed Sub Area Name: Not reported

Completed Document Type: Site Inspections/Visit (Non LUR)

Completed Date: 09/23/2000 Comments: Not reported

Completed Area Name: PROJECT WIDE Completed Sub Area Name: Not reported

Completed Document Type: Cost Recovery Closeout Memo

Completed Date: 01/29/2002 Comments: Not reported

PROJECT WIDE Completed Area Name: Completed Sub Area Name: Not reported Completed Document Type: Phase 1 09/28/2000 Completed Date: Comments: Not reported

Future Area Name: Not reported Future Sub Area Name: Not reported Future Document Type: Not reported Not reported Future Due Date: Schedule Area Name: Not reported Schedule Sub Area Name: Not reported Schedule Document Type: Not reported Not reported Schedule Due Date: Schedule Revised Date: Not reported

## SCH:

Name: NELDA MUNDY ELEMENTARY SCHOOL

570 VINTAGE VALLEY DRIVE Address: City, State, Zip: FAIRFIELD, CA 94585-1416

Direction Distance

Elevation Site Database(s) EPA ID Number

## **NELDA MUNDY ELEMENTARY SCHOOL (Continued)**

S118756975

**EDR ID Number** 

Facility ID: 48000001

Site Type: School Investigation

Site Type Detail: School

Site Mgmt. Req.: NONE SPECIFIED

Acres: 7
National Priorities List: NO
Cleanup Oversight Agencies: DTSC
Lead Agency: DTSC
Lead Agency Description: \* DTSC
Project Manager: Not reported
Supervisor: Charles Ridenour

Division Branch: Northern California Schools & Santa Susana

 Site Code:
 104160

 Assembly:
 11

 Senate:
 03

Special Program Status: Not reported
Status: No Action Required

Status Date: 09/01/2000

Restricted Use: NO

Funding: School District
Latitude: 38.21844
Longitude: -122.1457

APN: NONE SPECIFIED

Past Use: NONE

Potential COC: NONE SPECIFIED, No Contaminants found

Confirmed COC: NONE SPECIFIED

Potential Description: NMA

Alias Name: FAIRFIELD-SUISUN USD-NELDA MUNDY ELM SCH

Alias Type: Alternate Name

Alias Name: NELDA MUNDY ELEMENTARY SCHOOL

Alias Type: Alternate Name

Alias Name: NELDA MUNDY ELEMENTARY SCHOOL - PROPOSED

Alias Type: Alternate Name
Alias Name: 104160

Alias Type: Project Code (Site Code)

Alias Name: 48000001

Alias Type: Envirostor ID Number

Completed Info:

Completed Area Name: PROJECT WIDE Completed Sub Area Name: Not reported

Completed Document Type: Site Inspections/Visit (Non LUR)

Completed Date: 09/23/2000 Comments: Not reported

Completed Area Name: PROJECT WIDE Completed Sub Area Name: Not reported

Completed Document Type: Cost Recovery Closeout Memo

Completed Date: 01/29/2002 Comments: Not reported

Completed Area Name: PROJECT WIDE
Completed Sub Area Name: Not reported
Completed Date: 09/28/2000
Comments: Not reported

Future Area Name: Not reported

Direction Distance

**EDR ID Number** Elevation Site Database(s) **EPA ID Number** 

#### **NELDA MUNDY ELEMENTARY SCHOOL (Continued)**

S118756975

Future Sub Area Name: Not reported Future Document Type: Not reported Not reported Future Due Date: Schedule Area Name: Not reported Schedule Sub Area Name: Not reported Not reported Schedule Document Type: Schedule Due Date: Not reported Schedule Revised Date: Not reported

G35 **CAMPBELL'S CARPET** LUST S106114284 SE **4731 CENTRAL WY** N/A

1/4-1/2 FAIRFIELD, CA 94533

0.318 mi.

1681 ft. Site 1 of 5 in cluster G Relative: SOLANO CO. LUST:

Higher CAMBELL'S CARPETS(FORMER) Name:

Address: 4731 CENTRAL WAY Actual: 18 ft. City,State,Zip: FAIRFIELD, CA 94533

Region: **SOLANO** Facility ID: 30160 Facility Status:

Facility Status Desc: Inactive Facility Phone: Not reported

Program: 29S Inventory Number:

Inventory Type: LOP - Closed Site (128)

Inventory Description: Not reported

Last service/permit exp: ISSUANCE OF A CLOSURE DOCUMENT

Last service date: 09/14/1998 District: SUP-DIST NO 3036 Inspector: Bernardo, Josuwa Call Back: Not reported

LUST:

Name: CAMPBELL'S CARPET Address: 4731 CENTRAL WY City, State, Zip: FAIRFIELD, CA 94533 Lead Agency: SOLANO COUNTY LOP Case Type: **LUST Cleanup Site** 

Geo Track: http://geotracker.waterboards.ca.gov/profile\_report.asp?global\_id=T0609500299

Global Id: T0609500299 38.216185 Latitude: Longitude: -122.136393

Status: Completed - Case Closed

Status Date: 09/14/1998 Case Worker: Not reported RB Case Number: 48-0327

SOLANO COUNTY Local Agency: File Location: Not reported Local Case Number: 30160

Potential Media Affect: Other Groundwater (uses other than drinking water)

Gasoline Potential Contaminants of Concern: Not reported Site History:

LUST:

Global Id: T0609500299

Contact Type: Local Agency Caseworker

Direction Distance

Elevation Site Database(s) EPA ID Number

CAMPBELL'S CARPET (Continued)

S106114284

**EDR ID Number** 

Contact Name: SOLANO COUNTY
Organization Name: SOLANO COUNTY

Address: 675 TEXAS STREET, SUITE 2500

City: FAIRFIELD
Email: Not reported
Phone Number: Not reported

LUST:

 Global Id:
 T0609500299

 Action Type:
 Other

 Date:
 01/01/1989

 Action:
 Leak Discovery

 Global Id:
 T0609500299

 Action Type:
 Other

 Date:
 01/01/1989

 Action:
 Leak Stopped

 Global Id:
 T0609500299

 Action Type:
 Other

 Date:
 01/01/1989

 Action:
 Leak Reported

LUST:

Global Id: T0609500299

Status: Open - Case Begin Date

Status Date: 01/01/1989

Global Id: T0609500299

Status: Open - Site Assessment

Status Date: 07/21/1998

Global Id: T0609500299

Status: Completed - Case Closed

Status Date: 09/14/1998

 G36
 CAMPBELL'S CARPET
 LUST
 \$103396363

 SE
 4731 CENTRAL WY
 Cortese
 N/A

1/4-1/2 0.318 mi.

1681 ft. Site 2 of 5 in cluster G

Relative: LUST REG 2: Higher Region:

Actual: Facility Id: 48-0327

18 ft. Facility Status: Case Closed
Case Number: 30160
How Discovered: Tank Closure

FAIRFIELD, CA 94533

Leak Cause: UNK
Leak Source: UNK
Date Leak Confirmed: 7/21/1998
Oversight Program: LUST

Prelim. Site Assesment Wokplan Submitted:
Preliminary Site Assesment Began:
Pollution Characterization Began:
Pollution Remediation Plan Submitted:
Not reported
Not reported
Not reported

Direction Distance

Elevation Site Database(s) EPA ID Number

## CAMPBELL'S CARPET (Continued)

S103396363

**EDR ID Number** 

Date Remediation Action Underway: Not reported Date Post Remedial Action Monitoring Began: Not reported

CORTESE:

Name: CAMPBELL'S CARPET
Address: 4731 CENTRAL WY
City,State,Zip: FAIRFIELD, CA 94533

Region: CORTESE
Envirostor Id: Not reported
Global ID: T0609500299

Site/Facility Type: LUST CLEANUP SITE

Cleanup Status: COMPLETED - CASE CLOSED

Status Date: Not reported Site Code: Not reported Latitude: Not reported Not reported Longitude: Owner: Not reported Enf Type: Not reported Swat R: Not reported Flag: active Order No: Not reported Not reported Waste Discharge System No: Effective Date: Not reported Not reported Region 2: WID Id: Not reported Solid Waste Id No: Not reported Not reported Waste Management Uit Name:

\_\_\_\_\_

Active Open

G37 CAMBELL'S CARPETS(FORMER)

File Name:

SE 4731 CENTRAL WAY 1/4-1/2 FAIRFIELD, CA 94533

0.318 mi.

1681 ft. Site 3 of 5 in cluster G

Relative: SOLANO CO. UST:

Higher Name: CAMBELL'S CARPETS(FORMER)

Actual: Address: 4731 CENTRAL WAY 18 ft. City, State, Zip: FAIRFIELD, CA 94533

Facility Id: 30160
Facility Status: Inactive
Decode for Facility Status: Closed
Facility Phone: Not reported

Inventory Number: 1

Inventory Type: Underground Storage Tank (1)

Inventory Description:
Permit Expire/Last Service:
Last Service Date:
District:
Inspector:
Not reported
Not reported
SUP-DIST NO 3036
Seay, Alisha R

UST

U003975744

N/A

Direction Distance

Distance Elevation Site EDR ID Number

EDR ID Number

EPA ID Number

1/4-1/2 FAIRFIELD, CA 0.318 mi.

1681 ft. Site 4 of 5 in cluster G

Relative: RGA LUST:

Higher Name: CAMPBELL'S CARPET
Actual: Address: 4731 CENTRAL WY
18 ft. City: FAIRFIELD
State: FAIRFIELD

2012 CAMPBELL'S CARPET 4731 CENTRAL WY

Name: CAMPBELL'S CARPET Address: 4731 CENTRAL WY

City: FAIRFIELD State: FAIRFIELD

2011 CAMPBELL'S CARPET 4731 CENTRAL WY

Name: CAMPBELL'S CARPET Address: 4731 CENTRAL WY

City: FAIRFIELD State: FAIRFIELD

2010 CAMPBELL'S CARPET 4731 CENTRAL WY

Name: CAMPBELL'S CARPET
Address: 4731 CENTRAL WY
City: FAIRFIELD
State: FAIRFIELD

2009 CAMPBELL'S CARPET 4731 CENTRAL WY

Name: CAMPBELL'S CARPET
Address: 4731 CENTRAL WY
City: FAIRFIELD
State: FAIRFIELD

2008 CAMPBELL'S CARPET 4731 CENTRAL WY

Name: CAMPBELL'S CARPET Address: 4731 CENTRAL WY City: FAIRFIELD

City: FAIRFIELD State: FAIRFIELD

2007 CAMPBELL'S CARPET 4731 CENTRAL WY

Name: CAMPBELL'S CARPET Address: 4731 CENTRAL WY

City: FAIRFIELD State: FAIRFIELD

2006 CAMPBELL'S CARPET 4731 CENTRAL WY

Name: CAMPBELL'S CARPET Address: 4731 CENTRAL WY City: FAIRFIELD

State: FAIRFIELD

2005 CAMPBELL'S CARPET 4731 CENTRAL WY

Name: CAMPBELL'S CARPET
Address: 4731 CENTRAL WY
City: FAIRFIELD
State: FAIRFIELD

2003 CAMPBELL'S CARPET 4731 CENTRAL WY

Name: CAMPBELL'S CARPET
Address: 4731 CENTRAL WY
City: FAIRFIELD
State: FAIRFIELD

2002 CAMPBELL'S CARPET 4731 CENTRAL WY

Name: CAMPBELL'S CARPET Address: 4731 CENTRAL WY

Direction Distance

**EDR ID Number** Elevation Site Database(s) **EPA ID Number** 

**CAMPBELL'S CARPET (Continued)** 

S114592036

City: **FAIRFIELD FAIRFIELD** State:

CAMPBELL'S CARPET 4731 CENTRAL WY 2001

CAMPBELL'S CARPET Name: Address: 4731 CENTRAL WY

**FAIRFIELD** City: **FAIRFIELD** State:

> 2000 CAMPBELL'S CARPET 4731 CENTRAL WY

G39 **WASHINGTON PETROLEUM CO 67** LUST U001598680

**4450 CENTRAL WAY** SE **HIST UST** N/A

1/4-1/2 **SUISUN, CA 94585 CERS** 

0.364 mi.

1923 ft. Site 5 of 5 in cluster G

LUST: Relative: Higher Name: SHELL

Address: 4450 CENTRAL WY Actual: **SUISUN, CA 94585** 18 ft. City,State,Zip: Lead Agency:

SOLANO COUNTY LOP Case Type: **LUST Cleanup Site** 

Geo Track: http://geotracker.waterboards.ca.gov/profile\_report.asp?global\_id=T0609500136

T0609500136 Global Id: Latitude: 38.2157 Longitude: -122.1358

Status: Completed - Case Closed

Status Date: 04/11/1996 Case Worker: Not reported RB Case Number: 48-0145

Local Agency: **SOLANO COUNTY** File Location: Not reported Local Case Number: 30064

Other Groundwater (uses other than drinking water) Potential Media Affect:

Potential Contaminants of Concern: Gasoline Site History: Not reported

LUST:

T0609500136 Global Id:

Local Agency Caseworker Contact Type: Contact Name: **SOLANO COUNTY** Organization Name: **SOLANO COUNTY** 

Address: 675 TEXAS STREET, SUITE 2500

**FAIRFIELD** City: Email: Not reported Phone Number: Not reported

LUST:

T0609500136 Global Id: Action Type: **ENFORCEMENT** Date: 04/15/1996

Action: Closure/No Further Action Letter

Global Id: T0609500136 Action Type: Other Date: 11/07/1986 Action: Leak Discovery

Global Id: T0609500136

Direction Distance

Elevation Site Database(s) EPA ID Number

WASHINGTON PETROLEUM CO 67 (Continued)

U001598680

**EDR ID Number** 

Action Type: Other
Date: 11/07/1986
Action: Leak Stopped

 Global Id:
 T0609500136

 Action Type:
 Other

 Date:
 11/07/1986

 Action:
 Leak Reported

LUST:

Global Id: T0609500136

Status: Open - Case Begin Date

Status Date: 11/07/1986

Global Id: T0609500136

Status: Open - Site Assessment

Status Date: 04/22/1987

Global Id: T0609500136

Status: Open - Site Assessment

Status Date: 07/13/1992

Global Id: T0609500136

Status: Completed - Case Closed

Status Date: 04/11/1996

HIST UST:

Name: WASHINGTON PETROLEUM CO 67

Address: 4450 CENTRAL WAY City, State, Zip: SUISUN, CA 94585

File Number: 00021434

URL: http://geotracker.waterboards.ca.gov/ustpdfs/pdf/00021434.pdf

Region: STATE
Facility ID: 00000013722
Facility Type: Gas Station
Other Type: Not reported
Contact Name: RON COLEMAN
Telephone: 2135608801

Owner Name: WASHINGTON PETROLEUM COMPANY

Owner Address: 9302 S. GARFIELD AVENUE
Owner City,St,Zip: SOUTH GATE, CA 90280

Total Tanks: 0004

Tank Num: 001 Container Num: 6701 Year Installed: Not reported 00012000 Tank Capacity: Tank Used for: **PRODUCT** Type of Fuel: **REGULAR** Container Construction Thickness: Not reported Leak Detection: Stock Inventor

Tank Num: 002
Container Num: 6702
Year Installed: Not reported

Direction Distance

Elevation Site Database(s) EPA ID Number

## WASHINGTON PETROLEUM CO 67 (Continued)

U001598680

**EDR ID Number** 

Tank Capacity: 00012000
Tank Used for: PRODUCT
Type of Fuel: REGULAR
Container Construction Thickness: Not reported
Leak Detection: Stock Inventor

003 Tank Num: 6703 Container Num: Year Installed: Not reported Tank Capacity: 00012000 **PRODUCT** Tank Used for: UNLEADED Type of Fuel: Container Construction Thickness: Not reported Leak Detection: Stock Inventor

Tank Num: 004
Container Num: 6704
Year Installed: Not reported
Tank Capacity: 00012000
Tank Used for: PRODUCT
Type of Fuel: 06

Container Construction Thickness: Not reported Leak Detection: Stock Inventor

#### Click here for Geo Tracker PDF:

CERS:

Name: SHELL

Address: 4450 CENTRAL WY
City,State,Zip: SUISUN, CA 94585

Site ID: 253394 CERS ID: T0609500136

CERS Description: Leaking Underground Storage Tank Cleanup Site

Affiliation:

Affiliation Type Desc: Local Agency Caseworker

Entity Name: SOLANO COUNTY - SOLANO COUNTY

Entity Title: Not reported

Affiliation Address: 675 TEXAS STREET, SUITE 2500

Affiliation City: FAIRFIELD

Affiliation State: CA

Affiliation Country: Not reported
Affiliation Zip: Not reported
Affiliation Phone: Not reported

40 COSTCO WHOLESALE #453 UST U003996036 SSW 5101 BUSINESS CENTER DR N/A

1/4-1/2 0.392 mi. 2070 ft.

Relative: SOLANO CO. UST:

FAIRFIELD, CA 94534

HigherName:COSTCO WHOLESALE #453Actual:Address:5101 BUSINESS CENTER DR36 ft.City,State,Zip:FAIRFIELD, CA 94534

Facility Id: 30936 Facility Status: Active

Direction Distance

Elevation Site Database(s) **EPA ID Number** 

COSTCO WHOLESALE #453 (Continued)

U003996036

**EDR ID Number** 

Decode for Facility Status: Operating 707-864-4222 Facility Phone:

Inventory Number:

Inventory Type: Gas Station - Retail (111)

Inventory Description: Not reported

Permit Expire/Last Service: PLAN / MAP CHECK - INITIAL 03/31/21, 03/31/21

Last Service Date: 10/12/2020 SUP-DIST NO 3030 District: Inspector: Clark, Max

**COSTCO WHOLESALE #453** Name: 5101 BUSINESS CENTER DR Address:

City,State,Zip: FAIRFIELD, CA 94534

Inventory Number: 2

Inventory Type: Gas Station - Retail (111)

Inventory Description: Not reported

Permit Expire/Last Service: LETTER/REPORT REVIEW 03/31/21, 03/31/21

Last Service Date: 4/30/2020

District: SUP-DIST NO 3030

Inspector: Clark, Max

Name: COSTCO WHOLESALE #453 Address: 5101 BUSINESS CENTER DR City,State,Zip: FAIRFIELD, CA 94534

Inventory Number:

Inventory Type: Gas Station - Retail (111)

Inventory Description: Not reported

Permit Expire/Last Service: LETTER/REPORT REVIEW 03/31/21, 03/31/21

Last Service Date: 4/30/2020

District: SUP-DIST NO 3030

Inspector: Clark, Max

UST:

Name: **COSTCO WHOLESALE #453** Address: 5101 BUSINESS CENTER DR

City,State,Zip: FAIRFIELD, CA 94534 48-000-030936

Facility ID:

Permitting Agency: Solano County Environmental Health

Latitude: 38.2144 Longitude: -122.14503

UST U004013992 41 ARCO AM/PM #83060 SSE 105 LOPES RD N/A

FAIRFIELD, CA 94534 1/4-1/2

0.474 mi. 2502 ft.

Relative: SOLANO CO. UST:

Higher Name: ARCO AM/PM #83060 Address: 105 LOPES RD Actual: City, State, Zip: FAIRFIELD, CA 94534 30 ft.

Facility Id: 301367 Facility Status: Active Decode for Facility Status: Operating

Direction Distance

Elevation Site Database(s) EPA ID Number

ARCO AM/PM #83060 (Continued)

U004013992

**EDR ID Number** 

Facility Phone: Not reported

Inventory Number:

Inventory Type: General Underground Tank (110)

Inventory Description: Not reported

Permit Expire/Last Service: PLAN CHECK CONSULTATION 07/31/21, 07/31/21

Last Service Date: 5/29/2020

District: SUP-DIST NO 3030

Inspector: Clark, Max

Name: ARCO AM/PM #83060 Address: 105 LOPES RD City,State,Zip: FAIRFIELD, CA 94534

Inventory Number: 2

Inventory Type: General Underground Tank (110)

Inventory Description: Not reported

Permit Expire/Last Service: PLAN CHECK CONSULTATION 07/31/21, 07/31/21

Last Service Date: 5/29/2020

District: SUP-DIST NO 3030

Inspector: Clark, Max

Name: ARCO AM/PM #83060 Address: 105 LOPES RD City,State,Zip: FAIRFIELD, CA 94534

Inventory Number:

Inventory Type: General Underground Tank (110)

Inventory Description: Not reported

Permit Expire/Last Service: PLAN CHECK CONSULTATION 07/31/21, 07/31/21

Last Service Date: 5/29/2020

District: SUP-DIST NO 3030

Inspector: Clark, Max

UST:

 Name:
 ARCO AM PM

 Address:
 105 LOPES RD

 City,State,Zip:
 FAIRFIELD, CA 94534

 Facility ID:
 48-000-301367

Permitting Agency: Solano County Environmental Health

Latitude: 38.2129 Longitude: -122.13902

H42 MANGELS RANCH HIST Cal-Sites S103934438 ENE 287 SUISUN VALLEY RD N/A

ENE 287 SUISUN VALLEY RD 1/2-1 FAIRFIELD, CA 94534

0.577 mi.

3045 ft. Site 1 of 2 in cluster H

Relative: Calsite:

HigherName:MANGELS RANCHActual:Address:287 SUISUN VALLEY RD23 ft.City:FAIRFIELD

City: FAIRFIELD
Region: BERKELEY
Facility ID: 48020001
Facility Type: STATE

Type: STATE FUNDED SITE

Direction Distance

Elevation Site Database(s) EPA ID Number

#### **MANGELS RANCH (Continued)**

S103934438

**EDR ID Number** 

Branch: NC

Branch Name: NORTH COAST File Name: MANGLES RANCH

State Senate District: 11142003

Status: CERTIFIED AS HAVING BEEN REMEDIED SATISFACTORILY UNDER DTSC OVERSIGHT

Status Name: CERTIFIED

Lead Agency: DEPT OF TOXIC SUBSTANCES CONTROL

NPL: Not Listed

SIC Code: 02

SIC Name: AGRICULTURAL PRODUCTION - LIVESTOCK

Access: Controlled Cortese: Not reported

Hazardous Ranking Score:

Date Site Hazard Ranked:

Groundwater Contamination:

Staff Member Responsible for Site:

Supervisor Responsible for Site:

Not reported

Confirmed

JSOTO

Not reported

Region Water Control Board: SF

Region Water Control Board Name: SAN FRANCISCO BAY

Lat/Long Direction:Not reportedLat/Long (dms):0 0 0 / 0 0 0Lat/long Method:Not reportedLat/Long Description:Not reported

State Assembly District Code: 08
State Senate District Code: 05
Facility ID: 48020001
Activity: ORDER

Activity Name: I/SE, IORSE, FFA, FFSRA, VCA, EA

AWP Code: VCA Proposed Budget: 0

AWP Completion Date:

Revised Due Date:

Comments Date:

Est Person-Yrs to complete:

Not reported

Not reported

09241998

09241998

Estimated Size: Not reported Request to Delete Activity: Not reported Activity Status: CERT Definition of Status: CERTIFIED

Liquids Removed (Gals): 0 Liquids Treated (Gals): 0

Action Included Capping:

Well Decommissioned:

Action Included Fencing:

Removal Action Certification:

Activity Comments:

Not reported

Not reported

Not reported

Not reported

 For Commercial Reuse:
 0

 For Industrial Reuse:
 0

 For Residential Reuse:
 0

 Unknown Type:
 0

 Facility ID:
 48020001

 Activity:
 CERT

Activity Name: CERTIFICATION AWP Code: Not reported

Proposed Budget:

AWP Completion Date: Not reported Revised Due Date: Not reported Comments Date: 11142003

Distance Elevation Site

ation Site Database(s) EPA ID Number

## MANGELS RANCH (Continued)

S103934438

**EDR ID Number** 

Est Person-Yrs to complete: 0

Estimated Size: Not reported Request to Delete Activity: Not reported Activity Status: CERT Definition of Status: CERTIFIED

Liquids Removed (Gals): 0 Liquids Treated (Gals): 0

Action Included Capping:
Well Decommissioned:
Action Included Fencing:
Removal Action Certification:
Activity Comments:
Not reported
Not reported
Not reported
Not reported

For Commercial Reuse: 0
For Industrial Reuse: 0
For Residential Reuse: 0
Unknown Type: 0

Facility ID: 48020001 Activity: ORDER

Activity Name: I/SE, IORSE, FFA, FFSRA, VCA, EA

Not reported

AWP Code: ISE Proposed Budget: 0

AWP Completion Date:

Revised Due Date:

Comments Date:

Est Person-Yrs to complete:

Estimated Size:

Request to Delete Activity:

Activity Status:

Definition of Status:

Not reported

CERT

CERT

CERTIFIED

Liquids Removed (Gals): 0 Liquids Treated (Gals): 0

Action Included Capping:

Well Decommissioned:

Action Included Fencing:

Removal Action Certification:

Activity Comments:

Not reported

Not reported

Not reported

For Commercial Reuse: 0
For Industrial Reuse: 0
For Residential Reuse: 0
Unknown Type: 0

Facility ID: 48020001 Activity: RAW

Activity Name: REMOVAL ACTION WORKPLAN

AWP Code: Not reported

Proposed Budget: 0

AWP Completion Date: Not reported Revised Due Date: Not reported Comments Date: 06192002 Est Person-Yrs to complete: 0 Estimated Size: Not reported Request to Delete Activity: Not reported Activity Status: CERT **CERTIFIED** Definition of Status:

Liquids Removed (Gals): 0 Liquids Treated (Gals): 0

Action Included Capping: Not reported Well Decommissioned: Not reported

MAP FINDINGS Map ID Direction

Distance Elevation

Site Database(s) **EPA ID Number** 

**MANGELS RANCH (Continued)** 

S103934438

**EDR ID Number** 

Action Included Fencing: Not reported Removal Action Certification: Not reported **Activity Comments:** Not reported

For Commercial Reuse: For Industrial Reuse: 0 For Residential Reuse: 0 Unknown Type: 0 Facility ID: 48020001 Activity: RA

Activity Name: REMOVAL ACTION

AWP Code: Not reported

Proposed Budget:

AWP Completion Date: Not reported Revised Due Date: Not reported 11142003 Comments Date:

Est Person-Yrs to complete:

Not reported Estimated Size: Request to Delete Activity: Not reported Activity Status: CERT Definition of Status: CERTIFIED Liquids Removed (Gals): 3500 Liquids Treated (Gals): 0

Action Included Capping: Not reported Well Decommissioned: Not reported Action Included Fencing: Not reported

Removal Action Certification:

**Activity Comments:** Not reported

For Commercial Reuse: For Industrial Reuse: 0 For Residential Reuse: 0 Unknown Type: 0 Facility ID: 48020001 Activity: **FDNC** 

FINAL DETERMINATION OF NON-COMPLIANCE Activity Name:

Ν

AWP Code: Not reported

Proposed Budget:

AWP Completion Date: Not reported Revised Due Date: Not reported 03262002 Comments Date: Est Person-Yrs to complete:

0

Estimated Size: Not reported Request to Delete Activity: Not reported Activity Status: CERT **CERTIFIED Definition of Status:** 

Liquids Removed (Gals): 0 Liquids Treated (Gals): 0

Action Included Capping: Not reported Well Decommissioned: Not reported Action Included Fencing: Not reported Removal Action Certification: Not reported **Activity Comments:** Not reported

For Commercial Reuse: For Industrial Reuse: 0 For Residential Reuse: 0 Unknown Type: 0 Facility ID:

48020001 Activity: **CEQA** 

Direction Distance

**EDR ID Number** Elevation Site **EPA ID Number** Database(s)

#### **MANGELS RANCH (Continued)**

S103934438

**Activity Name:** CEQA INCLUDING NEGATIVE DECS

AWP Code: NOE Proposed Budget: n

AWP Completion Date: Not reported Revised Due Date: Not reported 06192002 Comments Date: Est Person-Yrs to complete: n

Estimated Size: Not reported Not reported Request to Delete Activity: Activity Status: CERT **CERTIFIED Definition of Status:** 

Liquids Removed (Gals): 0 Liquids Treated (Gals): 0

Action Included Capping: Not reported Well Decommissioned: Not reported Not reported Action Included Fencing: Not reported Removal Action Certification: **Activity Comments:** Not reported

For Commercial Reuse: For Industrial Reuse: 0 For Residential Reuse: 0 Unknown Type: 0

287 SUISUN VALLEY ROAD Alternate Address: Alternate City, St, Zip: FAIRFIELD, CA 94585 Alternate Address: 287 SUISUN VALLEY RD Alternate City, St, Zip: FAIRFIELD, CA 94534

Background Info: The Site is a vacant ranch formerly occupied by a homestead where both vineyard and orchard crops were historically cultivated. Two former shop buildings, a chicken house and two former aboveground tank pedestals currently occupy the north central portion of the site. Various other small outbuildings and open fields occupy the remainder of the site. Three

underground storage tanks were removed from the site in March 1987 under Solano County Environmental Health oversight, who issued a remedial action completion certification for the tank removal. In June 1998, soil samples were collected at the site. Based on analytical results, significant concentrations of toxaphene were reported in the former cattle handling area

located near the center of the property.

Comments Date: 03262002

FDNC - DTSC issued a Final Determination of Non-Compliance with Comments:

Comments Date: 03262002

Comments: the order on March 26, 2002 for failure to submit documents

03262002 Comments Date:

required under the I&SE Order. Comments:

Comments Date: 04072000

ORDER - ISE - In April 2000, an Imminent and Substantial Comments:

Comments Date: 04072000

Comments: Endangerment Determination and Order and Remedial Action Order

04072000 Comments Date:

Comments: was issued to G & H Properties by DTSC.

Comments Date:

RAW - Final Removal Action Workplan (RAW) approved. The RAW Comments:

06192002 Comments Date:

Comments: requires that approximately 1,800 cubic yards of soil

Comments Date: 06192002

contaminated with toxaphene above the residential cleanup level Comments:

Direction Distance

Elevation Site **EPA ID Number** Database(s)

**MANGELS RANCH (Continued)** 

S103934438

**EDR ID Number** 

Comments Date: 06192002

of 360 micrograms per kilogram be excavatyed and disposed Comments:

Comments Date: 06192002

offsite. CEQA - NOE - A Notice of Exemption was also approved. Comments:

Comments Date:

Comments: ORDER - VCA - G & H entered into a Voluntary Cleanup Agreement

Comments Date: 09241998

Comments: (VCA) with the Department of Toxic Substances Control (DTSC).

Comments Date: 10182004

Comments: COST - SETTL - DTSC settled with the current property owner and

10182004 Comments Date:

Comments: the trustees of the estate which were the previous owners.

Comments Date: 11142003

RA - Removal Action approved. Approximately 3,500 cubic yards of Comments:

Comments Date:

Comments: toxaphene-contaminated soil were disposed of offsite. Also,

Comments Date: 11142003

approximately 30,000 gallons of contaminated storm water were Comments:

Comments Date: 11142003

Comments: disposed of off-site as part of the site remediation activities.

11142003 Comments Date:

Comments: CERT - The site was certified as cleaned to residential

Comments Date: 11142003

Comments: standards requiring no further remedial action.

Comments Date: 11231999

G & H failed to meet the terms of the VCA causing its Comments:

11231999 Comments Date:

Comments: termination by DTSC on November 23, 1999.

ID Name: CALSTARS CODE

ID Value: 201141

MANGELS RANCH Alternate Name: Alternate Name: MANGLES RANCH Alternate Name: Not reported Special Programs Code: Not reported Special Programs Name: Not reported

RESPONSE S103396371 **MANGELS RANCH 287 SUISUN VALLEY RD ENVIROSTOR** N/A

FAIRFIELD, CA 94534 0.577 mi.

H43

**ENE** 

1/2-1

3045 ft. Site 2 of 2 in cluster H

LUST Cortese **HIST CORTESE CERS** 

Relative:

Higher RESPONSE:

Name: MANGELS RANCH Actual: Address: 287 SUISUN VALLEY RD 23 ft. FAIRFIELD, CA 94534 City,State,Zip:

> Facility ID: 48020001 Site Type: State Response Site Type Detail: State Response or NPL

Acres: 5.4 NO National Priorities List: Cleanup Oversight Agencies: SMBRP

Lead Agency Description: DTSC - Site Cleanup Program

Project Manager: Not reported Supervisor: Karen Toth Division Branch: Cleanup Berkeley

Site Code: 201141

Direction Distance

Elevation Site Database(s) EPA ID Number

## MANGELS RANCH (Continued)

S103396371

**EDR ID Number** 

Site Mgmt. Req.: NONE SPECIFIED

Assembly: 11 Senate: 03

Special Program Status: Not reported Status: Certified Status Date: 11/14/2003 Restricted Use: NO

 Funding:
 Orphan Funds

 Latitude:
 38.23027

 Longitude:
 -122.1319

 APN:
 27-370-230

Past Use: AGRICULTURAL - ORCHARD

Potential COC: Toxaphene
Confirmed COC: Toxaphene
Potential Description: SOIL

Alias Name: MANGLES RANCH
Alias Type: Alternate Name
Alias Name: 27-370-230
Alias Type: APN

Alias Name: 110033608576 Alias Type: EPA (FRS #) Alias Name: 201141

Alias Type: Project Code (Site Code)

Alias Name: 48020001

Alias Type: Envirostor ID Number

Completed Info:

Completed Area Name: PROJECT WIDE Completed Sub Area Name: Not reported

Completed Document Type: CEQA - Notice of Exemption

Completed Date: 06/19/2002

Comments: NOE approved along with the Final Removal Action Workplan.

Completed Area Name: PROJECT WIDE Completed Sub Area Name: Not reported

Completed Document Type: Final Determination of Non-Compliance

Completed Date: 03/26/2002

Comments: FDNC - DTSC issued a Final Determination of Non-Compliance with the

order on March 26, 2002 for failure to submit documents required

under the I&SE Order.

Completed Area Name: PROJECT WIDE Completed Sub Area Name: Not reported

Completed Document Type: Unilateral Order (I/SE, RAO, CAO, EPA AO)

Completed Date: 04/07/2000

Comments: ORDER - ISE - In April 2000, an Imminent and Substantial Endangerment

Determination and Order and Remedial Action Order was issued to G &~H

Properties by DTSC.

Completed Area Name: PROJECT WIDE
Completed Sub Area Name: Not reported
Completed Document Type: Certification
Completed Date: 11/14/2003

Comments: CERTIFICATION - The site was certified as cleaned to residential

standards requiring no further remedial action.

Completed Area Name: PROJECT WIDE Completed Sub Area Name: Not reported

Direction Distance

Elevation Site Database(s) EPA ID Number

MANGELS RANCH (Continued)

S103396371

**EDR ID Number** 

Completed Document Type:

Standard Voluntary Agreement

Completed Date:

09/24/1998

Comments:

VCA - G & H entered into a Voluntary Cleanup Agreement (VCA) with the

Department of Toxic Substances Control (DTSC).

Completed Area Name: PROJECT WIDE Completed Sub Area Name: Not reported

Completed Document Type: Removal Action Workplan

Completed Date: 06/19/2002

Comments: RAW - Final Removal Action Workplan (RAW) approved. The RAW requires

that soil contaminated with toxaphene above the residential cleanup level of 360 micrograms per kilogram be excavated and disposed

offsite.

Completed Area Name: PROJECT WIDE
Completed Sub Area Name: Not reported
Completed Document Type: Fact Sheets
Completed Date: 05/15/2002

Comments: Mangels Ranch Removal Action Workplan Fact Sheet

Completed Area Name: PROJECT WIDE
Completed Sub Area Name: Not reported
Completed Document Type: Public Notice
Completed Date: 05/15/2002

Comments: Notice of Public Comment Period, Draft Removal Action Workplan

Completed Area Name: PROJECT WIDE Completed Sub Area Name: Not reported

Completed Document Type: Remedial Action Completion Report

Completed Date: 11/14/2003

Comments: Approval of Removal Action Completion Report. RA - Removal Action

approved. Approximately 3,500 cubic yards of contaminated soil were

disposed of offsite.

Completed Area Name: PROJECT WIDE Completed Sub Area Name: Not reported

Completed Document Type: Site Characterization Report

Completed Date: 06/24/2002

Comments: Sampling to determine the extent of Toxaphene at the site

Completed Area Name: PROJECT WIDE Completed Sub Area Name: Not reported

Completed Document Type: Remedial Action Implementation Workplan

Completed Date: 11/06/2002

Comments: Impementation Plan for Removal Action

Completed Area Name: PROJECT WIDE Completed Sub Area Name: Not reported

Completed Document Type: Consent Settlement - Administrative

Completed Date: 10/18/2004

Comments: COST - SETTL - DTSC settled with the current property owner and the

trustees of the estate which were the previous owners.

Future Area Name: Not reported Future Sub Area Name: Not reported Future Document Type: Not reported Future Due Date: Not reported

Direction Distance

Elevation Site Database(s) EPA ID Number

## MANGELS RANCH (Continued)

S103396371

**EDR ID Number** 

Schedule Area Name:
Schedule Sub Area Name:
Schedule Document Type:
Schedule Due Date:
Schedule Revised Date:
Not reported
Not reported
Not reported
Not reported
Not reported

**ENVIROSTOR:** 

Name: MANGELS RANCH
Address: 287 SUISUN VALLEY RD
City,State,Zip: FAIRFIELD, CA 94534

Facility ID: 48020001
Status: Certified
Status Date: 11/14/2003
Site Code: 201141
Site Type: State Response
Site Type Detailed: State Response or NPL

Acres: 5.4

NPL: NO

Regulatory Agencies: SMBRP

Lead Agency: SMBRP

Program Manager: Not reported

Supervisor: Karen Toth

Division Branch: Cleanup Berkeley

Assembly: 11 Senate: 03

Special Program: Not reported

Restricted Use: NO

Site Mgmt Req: NONE SPECIFIED Funding: Orphan Funds
Latitude: 38.23027
Longitude: -122.1319
APN: 27-370-230

Past Use: AGRICULTURAL - ORCHARD

Potential COC: Toxaphene
Confirmed COC: Toxaphene
Potential Description: SOIL

Alias Name: MANGLES RANCH
Alias Type: Alternate Name
Alias Name: 27-370-230
Alias Type: APN
Alias Name: 110033608576

Alias Name: 110033608570
Alias Type: EPA (FRS #)
Alias Name: 201141

Alias Type: Project Code (Site Code)

Alias Name: 48020001

Alias Type: Envirostor ID Number

Completed Info:

Completed Area Name: PROJECT WIDE Completed Sub Area Name: Not reported

Completed Document Type: CEQA - Notice of Exemption

Completed Date: 06/19/2002

Comments: NOE approved along with the Final Removal Action Workplan.

Completed Area Name: PROJECT WIDE Completed Sub Area Name: Not reported

Completed Document Type: Final Determination of Non-Compliance

Direction Distance

Elevation Site Database(s) EPA ID Number

MANGELS RANCH (Continued)

S103396371

**EDR ID Number** 

Completed Date: 03/26/2002

Comments: FDNC - DTSC issued a Final Determination of Non-Compliance with the

order on March 26, 2002 for failure to submit documents required

under the I&SE Order.

Completed Area Name: PROJECT WIDE Completed Sub Area Name: Not reported

Completed Document Type: Unilateral Order (I/SE, RAO, CAO, EPA AO)

Completed Date: 04/07/2000

Comments: ORDER - ISE - In April 2000, an Imminent and Substantial Endangerment

Determination and Order and Remedial Action Order was issued to G & H

Properties by DTSC.

Completed Area Name: PROJECT WIDE
Completed Sub Area Name: Not reported
Completed Document Type: Certification
Completed Date: 11/14/2003

Comments: CERTIFICATION - The site was certified as cleaned to residential

standards requiring no further remedial action.

Completed Area Name: PROJECT WIDE Completed Sub Area Name: Not reported

Completed Document Type: Standard Voluntary Agreement

Completed Date: 09/24/1998

Comments: VCA - G & H entered into a Voluntary Cleanup Agreement (VCA) with the

Department of Toxic Substances Control (DTSC).

Completed Area Name: PROJECT WIDE Completed Sub Area Name: Not reported

Completed Document Type: Removal Action Workplan

Completed Date: 06/19/2002

Comments: RAW - Final Removal Action Workplan (RAW) approved. The RAW requires

that soil contaminated with toxaphene above the residential cleanup level of 360 micrograms per kilogram be excavated and disposed

offsite.

Completed Area Name: PROJECT WIDE
Completed Sub Area Name: Not reported
Completed Document Type: Fact Sheets
Completed Date: 05/15/2002

Comments: Mangels Ranch Removal Action Workplan Fact Sheet

Completed Area Name: PROJECT WIDE
Completed Sub Area Name: Not reported
Completed Document Type: Public Notice
Completed Date: 05/15/2002

Comments: Notice of Public Comment Period, Draft Removal Action Workplan

Completed Area Name: PROJECT WIDE Completed Sub Area Name: Not reported

Completed Document Type: Remedial Action Completion Report

Completed Date: 11/14/2003

Comments: Approval of Removal Action Completion Report. RA - Removal Action

approved. Approximately 3,500 cubic yards of contaminated soil were

disposed of offsite.

Completed Area Name: PROJECT WIDE

Direction Distance

Elevation Site Database(s) EPA ID Number

## MANGELS RANCH (Continued)

S103396371

**EDR ID Number** 

Completed Sub Area Name: Not reported

Completed Document Type: Site Characterization Report

Completed Date: 06/24/2002

Comments: Sampling to determine the extent of Toxaphene at the site

Completed Area Name: PROJECT WIDE Completed Sub Area Name: Not reported

Completed Document Type: Remedial Action Implementation Workplan

Completed Date: 11/06/2002

Comments: Impementation Plan for Removal Action

Completed Area Name: PROJECT WIDE Completed Sub Area Name: Not reported

Completed Document Type: Consent Settlement - Administrative

Completed Date: 10/18/2004

Comments: COST - SETTL - DTSC settled with the current property owner and the

trustees of the estate which were the previous owners.

Future Area Name: Not reported Future Sub Area Name: Not reported Future Document Type: Not reported Future Due Date: Not reported Not reported Schedule Area Name: Schedule Sub Area Name: Not reported Schedule Document Type: Not reported Not reported Schedule Due Date: Schedule Revised Date: Not reported

#### LUST REG 2:

Region: 2

Facility Id: 48-0346 Facility Status: Case Closed Case Number: 80093 Tank Closure How Discovered: UNK Leak Cause: UNK Leak Source: Date Leak Confirmed: Not reported Oversight Program: LUST

Prelim. Site Assesment Wokplan Submitted:
Preliminary Site Assesment Began:
Pollution Characterization Began:
Pollution Remediation Plan Submitted:
Not reported
Not reported
Not reported
Not reported
Not reported
Polte Remediation Action Underway:
Not reported
Not reported
Not reported
Not reported

# LUST:

Name: MANGELS RANCH PROPERTY
Address: 287 SUISUN VALLEY RD
City, State, Zip: FAIRFIELD, CA 94533
Lead Agency: SOLANO COUNTY LOP
Case Type: LUST Cleanup Site

Geo Track: http://geotracker.waterboards.ca.gov/profile\_report.asp?global\_id=T0609500315

Global Id: T0609500315
Latitude: 38.2301897
Longitude: -122.1283751

Status: Completed - Case Closed

Direction Distance

Elevation Site Database(s) EPA ID Number

## MANGELS RANCH (Continued)

S103396371

**EDR ID Number** 

Status Date: 07/22/1998
Case Worker: Not reported
RB Case Number: 48-0346

Local Agency: SOLANO COUNTY
File Location: Not reported
Local Case Number: 80093
Potential Media Affect: Soil
Potential Contaminants of Concern: Gasoline
Site History: Not reported

LUST:

Global Id: T0609500315

Contact Type: Local Agency Caseworker
Contact Name: SOLANO COUNTY
Organization Name: SOLANO COUNTY

Address: 675 TEXAS STREET, SUITE 2500

City: FAIRFIELD
Email: Not reported
Phone Number: Not reported

LUST:

 Global Id:
 T0609500315

 Action Type:
 Other

 Date:
 08/14/1998

 Action:
 Leak Discovery

 Global Id:
 T0609500315

 Action Type:
 Other

 Date:
 08/14/1998

 Action:
 Leak Stopped

 Global Id:
 T0609500315

 Action Type:
 Other

 Date:
 08/14/1998

 Action:
 Leak Reported

LUST:

Global Id: T0609500315

Status: Completed - Case Closed

Status Date: 07/22/1998

Global Id: T0609500315

Status: Open - Case Begin Date

Status Date: 07/22/1998

CORTESE:

Name: MANGELS RANCH PROPERTY
Address: 287 SUISUN VALLEY RD
City,State,Zip: FAIRFIELD, CA 94533

Region: CORTESE
Envirostor Id: Not reported
Global ID: T0609500315

Site/Facility Type: LUST CLEANUP SITE
Cleanup Status: COMPLETED - CASE CLOSED

Status Date: Not reported

MAP FINDINGS Map ID

Direction Distance

**EDR ID Number** Elevation Site Database(s) **EPA ID Number** 

## **MANGELS RANCH (Continued)**

S103396371

Site Code: Not reported Not reported Latitude: Longitude: Not reported Owner: Not reported Enf Type: Not reported Swat R: Not reported Flag: active Order No: Not reported Waste Discharge System No: Not reported Effective Date: Not reported Not reported Region 2: WID Id: Not reported Not reported Solid Waste Id No: Waste Management Uit Name: Not reported File Name: Active Open

HIST CORTESE:

edr\_fname: MANGELS RANCH PROPERTY

edr\_fadd1: 287 SUISUN VALLEY City,State,Zip: FAIRFIELD, CA 94585

Region: CORTESE Facility County Code: 48 Reg By: **LTNKA** 48-0346 Reg Id:

CERS:

Name: MANGELS RANCH PROPERTY Address: 287 SUISUN VALLEY RD FAIRFIELD, CA 94533 City,State,Zip:

Site ID: 196690 CERS ID: T0609500315

CERS Description: Leaking Underground Storage Tank Cleanup Site

Affiliation:

Affiliation Type Desc: Local Agency Caseworker

Entity Name: SOLANO COUNTY - SOLANO COUNTY

**Entity Title:** Not reported

Affiliation Address: 675 TEXAS STREET, SUITE 2500

FAIRFIELD Affiliation City:

Affiliation State: CA

Affiliation Country: Not reported Affiliation Zip: Not reported Affiliation Phone: Not reported

MANGELS RANCH Name: Address: 287 SUISUN VALLEY RD City,State,Zip: FAIRFIELD, CA 94534

339654 Site ID: CERS ID: 48020001 CERS Description: State Response

Affiliation:

Affiliation Type Desc: Supervisor Entity Name: Karen Toth Entity Title: Not reported Affiliation Address: Not reported Map ID MAP FINDINGS Direction

Distance
Elevation Site Database

EDR ID Number
Database(s) EPA ID Number

MANGELS RANCH (Continued)

S103396371

Affiliation City:

Affiliation State:

Affiliation Country:

Affiliation Zip:

Affiliation Phone:

Not reported

Not reported

Not reported

Not reported

Count: 0 records. ORPHAN SUMMARY

City EDR ID Site Name Site Address Zip Database(s)

NO SITES FOUND

To maintain currency of the following federal and state databases, EDR contacts the appropriate governmental agency on a monthly or quarterly basis, as required.

**Number of Days to Update:** Provides confirmation that EDR is reporting records that have been updated within 90 days from the date the government agency made the information available to the public.

## STANDARD ENVIRONMENTAL RECORDS

#### Federal NPL site list

NPL: National Priority List

National Priorities List (Superfund). The NPL is a subset of CERCLIS and identifies over 1,200 sites for priority cleanup under the Superfund Program. NPL sites may encompass relatively large areas. As such, EDR provides polygon coverage for over 1,000 NPL site boundaries produced by EPA's Environmental Photographic Interpretation Center (EPIC) and regional EPA offices.

Date of Government Version: 12/30/2020 Source: EPA
Date Data Arrived at EDR: 01/14/2021 Telephone: N/A

Number of Days to Update: 26 Next Scheduled EDR Contact: 04/12/2021
Data Release Frequency: Quarterly

**NPL Site Boundaries** 

Sources

EPA's Environmental Photographic Interpretation Center (EPIC)

Telephone: 202-564-7333

EPA Region 1 EPA Region 6

Telephone 617-918-1143 Telephone: 214-655-6659

EPA Region 3 EPA Region 7

Telephone 215-814-5418 Telephone: 913-551-7247

EPA Region 4 EPA Region 8

Telephone 404-562-8033 Telephone: 303-312-6774

EPA Region 5 EPA Region 9

Telephone 312-886-6686 Telephone: 415-947-4246

EPA Region 10

Telephone 206-553-8665

Proposed NPL: Proposed National Priority List Sites

A site that has been proposed for listing on the National Priorities List through the issuance of a proposed rule in the Federal Register. EPA then accepts public comments on the site, responds to the comments, and places on the NPL those sites that continue to meet the requirements for listing.

Date of Government Version: 12/30/2020 Source: EPA
Date Data Arrived at EDR: 01/14/2021 Telephone: N/A

Next Scheduled EDR Contact: 04/12/2021
Data Release Frequency: Quarterly

NPL LIENS: Federal Superfund Liens

Federal Superfund Liens. Under the authority granted the USEPA by CERCLA of 1980, the USEPA has the authority to file liens against real property in order to recover remedial action expenditures or when the property owner received notification of potential liability. USEPA compiles a listing of filed notices of Superfund Liens.

Date of Government Version: 10/15/1991 Date Data Arrived at EDR: 02/02/1994 Date Made Active in Reports: 03/30/1994

Number of Days to Update: 56

Source: EPA

Telephone: 202-564-4267 Last EDR Contact: 08/15/2011

Next Scheduled EDR Contact: 11/28/2011 Data Release Frequency: No Update Planned

### Federal Delisted NPL site list

Delisted NPL: National Priority List Deletions

The National Oil and Hazardous Substances Pollution Contingency Plan (NCP) establishes the criteria that the EPA uses to delete sites from the NPL. In accordance with 40 CFR 300.425.(e), sites may be deleted from the NPL where no further response is appropriate.

Date of Government Version: 12/30/2020 Date Data Arrived at EDR: 01/14/2021 Date Made Active in Reports: 02/09/2021

Number of Days to Update: 26

Source: EPA Telephone: N/A

Last EDR Contact: 01/14/2021

Next Scheduled EDR Contact: 04/12/2021 Data Release Frequency: Quarterly

### Federal CERCLIS list

FEDERAL FACILITY: Federal Facility Site Information listing

A listing of National Priority List (NPL) and Base Realignment and Closure (BRAC) sites found in the Comprehensive Environmental Response, Compensation and Liability Information System (CERCLIS) Database where EPA Federal Facilities Restoration and Reuse Office is involved in cleanup activities.

Date of Government Version: 04/03/2019 Date Data Arrived at EDR: 04/05/2019 Date Made Active in Reports: 05/14/2019

Number of Days to Update: 39

Source: Environmental Protection Agency Telephone: 703-603-8704

Last EDR Contact: 12/23/2020

Next Scheduled EDR Contact: 04/12/2021 Data Release Frequency: Varies

### SEMS: Superfund Enterprise Management System

SEMS (Superfund Enterprise Management System) tracks hazardous waste sites, potentially hazardous waste sites, and remedial activities performed in support of EPA's Superfund Program across the United States. The list was formerly know as CERCLIS, renamed to SEMS by the EPA in 2015. The list contains data on potentially hazardous waste sites that have been reported to the USEPA by states, municipalities, private companies and private persons, pursuant to Section 103 of the Comprehensive Environmental Response, Compensation, and Liability Act (CERCLA). This dataset also contains sites which are either proposed to or on the National Priorities List (NPL) and the sites which are in the screening and assessment phase for possible inclusion on the NPL.

Date of Government Version: 12/30/2020 Date Data Arrived at EDR: 01/14/2021 Date Made Active in Reports: 02/18/2021

Number of Days to Update: 35

Source: EPA Telephone: 800-424-9346 Last EDR Contact: 01/14/2021

Next Scheduled EDR Contact: 04/26/2021 Data Release Frequency: Quarterly

#### Federal CERCLIS NFRAP site list

SEMS-ARCHIVE: Superfund Enterprise Management System Archive

SEMS-ARCHIVE (Superfund Enterprise Management System Archive) tracks sites that have no further interest under the Federal Superfund Program based on available information. The list was formerly known as the CERCLIS-NFRAP, renamed to SEMS ARCHIVE by the EPA in 2015. EPA may perform a minimal level of assessment work at a site while it is archived if site conditions change and/or new information becomes available. Archived sites have been removed and archived from the inventory of SEMS sites. Archived status indicates that, to the best of EPA's knowledge, assessment at a site has been completed and that EPA has determined no further steps will be taken to list the site on the National Priorities List (NPL), unless information indicates this decision was not appropriate or other considerations require a recommendation for listing at a later time. The decision does not necessarily mean that there is no hazard associated with a given site; it only means that based upon available information, the location is not judged to be potential NPL site.

Date of Government Version: 12/30/2020 Date Data Arrived at EDR: 01/14/2021 Date Made Active in Reports: 02/18/2021

Number of Days to Update: 35

Source: EPA

Telephone: 800-424-9346 Last EDR Contact: 01/14/2021

Next Scheduled EDR Contact: 04/26/2021 Data Release Frequency: Quarterly

### Federal RCRA CORRACTS facilities list

CORRACTS: Corrective Action Report

CORRACTS identifies hazardous waste handlers with RCRA corrective action activity.

Date of Government Version: 12/14/2020 Date Data Arrived at EDR: 12/17/2020 Date Made Active in Reports: 12/22/2020

Number of Days to Update: 5

Source: EPA

Telephone: 800-424-9346 Last EDR Contact: 12/17/2020

Next Scheduled EDR Contact: 04/05/2021 Data Release Frequency: Quarterly

#### Federal RCRA non-CORRACTS TSD facilities list

RCRA-TSDF: RCRA - Treatment, Storage and Disposal

RCRAInfo is EPA's comprehensive information system, providing access to data supporting the Resource Conservation and Recovery Act (RCRA) of 1976 and the Hazardous and Solid Waste Amendments (HSWA) of 1984. The database includes selective information on sites which generate, transport, store, treat and/or dispose of hazardous waste as defined by the Resource Conservation and Recovery Act (RCRA). Transporters are individuals or entities that move hazardous waste from the generator offsite to a facility that can recycle, treat, store, or dispose of the waste. TSDFs treat, store, or dispose of the waste.

Date of Government Version: 12/14/2020 Date Data Arrived at EDR: 12/17/2020 Date Made Active in Reports: 12/22/2020

Number of Days to Update: 5

Source: Environmental Protection Agency

Telephone: (415) 495-8895 Last EDR Contact: 12/17/2020

Next Scheduled EDR Contact: 04/05/2021 Data Release Frequency: Quarterly

## Federal RCRA generators list

RCRA-LQG: RCRA - Large Quantity Generators

RCRAInfo is EPA's comprehensive information system, providing access to data supporting the Resource Conservation and Recovery Act (RCRA) of 1976 and the Hazardous and Solid Waste Amendments (HSWA) of 1984. The database includes selective information on sites which generate, transport, store, treat and/or dispose of hazardous waste as defined by the Resource Conservation and Recovery Act (RCRA). Large quantity generators (LQGs) generate over 1,000 kilograms (kg) of hazardous waste, or over 1 kg of acutely hazardous waste per month.

Date of Government Version: 12/14/2020 Date Data Arrived at EDR: 12/17/2020 Date Made Active in Reports: 12/22/2020

Number of Days to Update: 5

Source: Environmental Protection Agency

Telephone: (415) 495-8895 Last EDR Contact: 12/17/2020

Next Scheduled EDR Contact: 04/05/2021 Data Release Frequency: Quarterly

#### RCRA-SQG: RCRA - Small Quantity Generators

RCRAInfo is EPA's comprehensive information system, providing access to data supporting the Resource Conservation and Recovery Act (RCRA) of 1976 and the Hazardous and Solid Waste Amendments (HSWA) of 1984. The database includes selective information on sites which generate, transport, store, treat and/or dispose of hazardous waste as defined by the Resource Conservation and Recovery Act (RCRA). Small quantity generators (SQGs) generate between 100 kg and 1,000 kg of hazardous waste per month.

Date of Government Version: 12/14/2020 Date Data Arrived at EDR: 12/17/2020 Date Made Active in Reports: 12/22/2020

Number of Days to Update: 5

Source: Environmental Protection Agency

Telephone: (415) 495-8895 Last EDR Contact: 12/17/2020

Next Scheduled EDR Contact: 04/05/2021 Data Release Frequency: Quarterly

RCRA-VSQG: RCRA - Very Small Quantity Generators (Formerly Conditionally Exempt Small Quantity Generators)
RCRAInfo is EPA's comprehensive information system, providing access to data supporting the Resource Conservation
and Recovery Act (RCRA) of 1976 and the Hazardous and Solid Waste Amendments (HSWA) of 1984. The database
includes selective information on sites which generate, transport, store, treat and/or dispose of hazardous waste
as defined by the Resource Conservation and Recovery Act (RCRA). Very small quantity generators (VSQGs) generate
less than 100 kg of hazardous waste, or less than 1 kg of acutely hazardous waste per month.

Date of Government Version: 12/14/2020 Date Data Arrived at EDR: 12/17/2020 Date Made Active in Reports: 12/22/2020

Number of Days to Update: 5

Source: Environmental Protection Agency

Telephone: (415) 495-8895 Last EDR Contact: 12/17/2020

Next Scheduled EDR Contact: 04/05/2021 Data Release Frequency: Quarterly

### Federal institutional controls / engineering controls registries

#### LUCIS: Land Use Control Information System

LUCIS contains records of land use control information pertaining to the former Navy Base Realignment and Closure properties.

Date of Government Version: 11/11/2020 Date Data Arrived at EDR: 11/17/2020 Date Made Active in Reports: 02/09/2021

Number of Days to Update: 84

Source: Department of the Navy Telephone: 843-820-7326 Last EDR Contact: 02/08/2021

Next Scheduled EDR Contact: 05/24/2021 Data Release Frequency: Varies

### US ENG CONTROLS: Engineering Controls Sites List

A listing of sites with engineering controls in place. Engineering controls include various forms of caps, building foundations, liners, and treatment methods to create pathway elimination for regulated substances to enter environmental media or effect human health.

Date of Government Version: 10/28/2020 Date Data Arrived at EDR: 11/05/2020 Date Made Active in Reports: 11/18/2020

Number of Days to Update: 13

Source: Environmental Protection Agency

Telephone: 703-603-0695 Last EDR Contact: 02/23/2021

Next Scheduled EDR Contact: 06/06/2021 Data Release Frequency: Varies

### US INST CONTROLS: Institutional Controls Sites List

A listing of sites with institutional controls in place. Institutional controls include administrative measures, such as groundwater use restrictions, construction restrictions, property use restrictions, and post remediation care requirements intended to prevent exposure to contaminants remaining on site. Deed restrictions are generally required as part of the institutional controls.

Date of Government Version: 10/28/2020 Date Data Arrived at EDR: 11/05/2020 Date Made Active in Reports: 11/18/2020

Number of Days to Update: 13

Source: Environmental Protection Agency

Telephone: 703-603-0695 Last EDR Contact: 02/23/2021

Next Scheduled EDR Contact: 06/06/2021

Data Release Frequency: Varies

#### Federal ERNS list

ERNS: Emergency Response Notification System

Emergency Response Notification System. ERNS records and stores information on reported releases of oil and hazardous

substances.

Date of Government Version: 12/14/2020 Date Data Arrived at EDR: 12/15/2020 Date Made Active in Reports: 12/22/2020

Number of Days to Update: 7

Source: National Response Center, United States Coast Guard

Telephone: 202-267-2180 Last EDR Contact: 12/15/2020

Next Scheduled EDR Contact: 04/05/2021 Data Release Frequency: Quarterly

### State- and tribal - equivalent NPL

RESPONSE: State Response Sites

Identifies confirmed release sites where DTSC is involved in remediation, either in a lead or oversight capacity.

These confirmed release sites are generally high-priority and high potential risk.

Date of Government Version: 10/26/2020 Date Data Arrived at EDR: 10/26/2020 Date Made Active in Reports: 01/13/2021

Number of Days to Update: 79

Source: Department of Toxic Substances Control

Telephone: 916-323-3400 Last EDR Contact: 01/26/2021

Next Scheduled EDR Contact: 05/10/2021 Data Release Frequency: Quarterly

### State- and tribal - equivalent CERCLIS

**ENVIROSTOR:** EnviroStor Database

The Department of Toxic Substances Control's (DTSC's) Site Mitigation and Brownfields Reuse Program's (SMBRP's) EnviroStor database identifes sites that have known contamination or sites for which there may be reasons to investigate further. The database includes the following site types: Federal Superfund sites (National Priorities List (NPL)); State Response, including Military Facilities and State Superfund; Voluntary Cleanup; and School sites. EnviroStor provides similar information to the information that was available in CalSites, and provides additional site information, including, but not limited to, identification of formerly-contaminated properties that have been released for reuse, properties where environmental deed restrictions have been recorded to prevent inappropriate land uses, and risk characterization information that is used to assess potential impacts to public health and the environment at contaminated sites.

Date of Government Version: 10/26/2020 Date Data Arrived at EDR: 10/26/2020 Date Made Active in Reports: 01/13/2021

Number of Days to Update: 79

Source: Department of Toxic Substances Control

Telephone: 916-323-3400 Last EDR Contact: 01/26/2021

Next Scheduled EDR Contact: 05/10/2021 Data Release Frequency: Quarterly

### State and tribal landfill and/or solid waste disposal site lists

SWF/LF (SWIS): Solid Waste Information System

Active, Closed and Inactive Landfills. SWF/LF records typically contain an inventory of solid waste disposal facilities or landfills. These may be active or inactive facilities or open dumps that failed to meet RCRA Section 4004 criteria for solid waste landfills or disposal sites.

Date of Government Version: 11/09/2020 Date Data Arrived at EDR: 11/10/2020 Date Made Active in Reports: 01/14/2021

Number of Days to Update: 65

Source: Department of Resources Recycling and Recovery

Telephone: 916-341-6320 Last EDR Contact: 02/09/2021

Next Scheduled EDR Contact: 05/24/2021 Data Release Frequency: Quarterly

## State and tribal leaking storage tank lists

### LUST REG 8: Leaking Underground Storage Tanks

California Regional Water Quality Control Board Santa Ana Region (8). For more current information, please refer to the State Water Resources Control Board's LUST database.

Date of Government Version: 02/14/2005 Date Data Arrived at EDR: 02/15/2005 Date Made Active in Reports: 03/28/2005

Number of Days to Update: 41

Source: California Regional Water Quality Control Board Santa Ana Region (8)

Telephone: 909-782-4496 Last EDR Contact: 08/15/2011

Next Scheduled EDR Contact: 11/28/2011 Data Release Frequency: No Update Planned

#### LUST REG 6L: Leaking Underground Storage Tank Case Listing

For more current information, please refer to the State Water Resources Control Board's LUST database.

Date of Government Version: 09/09/2003 Date Data Arrived at EDR: 09/10/2003 Date Made Active in Reports: 10/07/2003

Number of Days to Update: 27

Source: California Regional Water Quality Control Board Lahontan Region (6)

Telephone: 530-542-5572 Last EDR Contact: 09/12/2011

Next Scheduled EDR Contact: 12/26/2011 Data Release Frequency: No Update Planned

## LUST REG 1: Active Toxic Site Investigation

Del Norte, Humboldt, Lake, Mendocino, Modoc, Siskiyou, Sonoma, Trinity counties. For more current information, please refer to the State Water Resources Control Board's LUST database.

Date of Government Version: 02/01/2001 Date Data Arrived at EDR: 02/28/2001 Date Made Active in Reports: 03/29/2001

Number of Days to Update: 29

Source: California Regional Water Quality Control Board North Coast (1)

Telephone: 707-570-3769 Last EDR Contact: 08/01/2011

Next Scheduled EDR Contact: 11/14/2011 Data Release Frequency: No Update Planned

### LUST REG 2: Fuel Leak List

Leaking Underground Storage Tank locations. Alameda, Contra Costa, Marin, Napa, San Francisco, San Mateo, Santa Clara, Solano, Sonoma counties.

Date of Government Version: 09/30/2004 Date Data Arrived at EDR: 10/20/2004 Date Made Active in Reports: 11/19/2004

Number of Days to Update: 30

Source: California Regional Water Quality Control Board San Francisco Bay Region (2)

Telephone: 510-622-2433 Last EDR Contact: 09/19/2011

Next Scheduled EDR Contact: 01/02/2012 Data Release Frequency: No Update Planned

## LUST REG 3: Leaking Underground Storage Tank Database

Leaking Underground Storage Tank locations. Monterey, San Benito, San Luis Obispo, Santa Barbara, Santa Cruz counties.

Date of Government Version: 05/19/2003 Date Data Arrived at EDR: 05/19/2003 Date Made Active in Reports: 06/02/2003

Number of Days to Update: 14

Source: California Regional Water Quality Control Board Central Coast Region (3)

Telephone: 805-542-4786 Last EDR Contact: 07/18/2011

Next Scheduled EDR Contact: 10/31/2011 Data Release Frequency: No Update Planned

## LUST REG 4: Underground Storage Tank Leak List

Los Angeles, Ventura counties. For more current information, please refer to the State Water Resources Control Board's LUST database.

Date of Government Version: 09/07/2004 Date Data Arrived at EDR: 09/07/2004 Date Made Active in Reports: 10/12/2004

Number of Days to Update: 35

Source: California Regional Water Quality Control Board Los Angeles Region (4)

Telephone: 213-576-6710 Last EDR Contact: 09/06/2011

Next Scheduled EDR Contact: 12/19/2011 Data Release Frequency: No Update Planned

## LUST REG 5: Leaking Underground Storage Tank Database

Leaking Underground Storage Tank locations. Alameda, Alpine, Amador, Butte, Colusa, Contra Costa, Calveras, El Dorado, Fresno, Glenn, Kern, Kings, Lake, Lassen, Madera, Mariposa, Merced, Modoc, Napa, Nevada, Placer, Plumas, Sacramento, San Joaquin, Shasta, Solano, Stanislaus, Sutter, Tehama, Tulare, Tuolumne, Yolo, Yuba counties.

Date of Government Version: 07/01/2008 Date Data Arrived at EDR: 07/22/2008 Date Made Active in Reports: 07/31/2008

Number of Days to Update: 9

Source: California Regional Water Quality Control Board Central Valley Region (5)

Telephone: 916-464-4834 Last EDR Contact: 07/01/2011

Next Scheduled EDR Contact: 10/17/2011 Data Release Frequency: No Update Planned

LUST REG 7: Leaking Underground Storage Tank Case Listing

Leaking Underground Storage Tank locations. Imperial, Riverside, San Diego, Santa Barbara counties.

Date of Government Version: 02/26/2004 Date Data Arrived at EDR: 02/26/2004 Date Made Active in Reports: 03/24/2004

Number of Days to Update: 27

Source: California Regional Water Quality Control Board Colorado River Basin Region (7)

Telephone: 760-776-8943 Last EDR Contact: 08/01/2011

Next Scheduled EDR Contact: 11/14/2011 Data Release Frequency: No Update Planned

LUST REG 6V: Leaking Underground Storage Tank Case Listing

Leaking Underground Storage Tank locations. Inyo, Kern, Los Angeles, Mono, San Bernardino counties.

Date of Government Version: 06/07/2005 Date Data Arrived at EDR: 06/07/2005 Date Made Active in Reports: 06/29/2005

Number of Days to Update: 22

Source: California Regional Water Quality Control Board Victorville Branch Office (6)

Telephone: 760-241-7365 Last EDR Contact: 09/12/2011

Next Scheduled EDR Contact: 12/26/2011 Data Release Frequency: No Update Planned

LUST: Leaking Underground Fuel Tank Report (GEOTRACKER)

Leaking Underground Storage Tank (LUST) Sites included in GeoTracker. GeoTracker is the Water Boards data management system for sites that impact, or have the potential to impact, water quality in California, with emphasis on groundwater.

Date of Government Version: 12/04/2020 Date Data Arrived at EDR: 12/04/2020 Date Made Active in Reports: 02/18/2021

Number of Days to Update: 76

Source: State Water Resources Control Board

Telephone: see region list Last EDR Contact: 12/04/2020

Next Scheduled EDR Contact: 03/22/2021 Data Release Frequency: Quarterly

LUST REG 9: Leaking Underground Storage Tank Report

Orange, Riverside, San Diego counties. For more current information, please refer to the State Water Resources Control Board's LUST database.

Date of Government Version: 03/01/2001 Date Data Arrived at EDR: 04/23/2001 Date Made Active in Reports: 05/21/2001

Number of Days to Update: 28

Source: California Regional Water Quality Control Board San Diego Region (9)

Telephone: 858-637-5595 Last EDR Contact: 09/26/2011

Next Scheduled EDR Contact: 01/09/2012 Data Release Frequency: No Update Planned

INDIAN LUST R9: Leaking Underground Storage Tanks on Indian Land LUSTs on Indian land in Arizona, California, New Mexico and Nevada

Date of Government Version: 04/08/2020 Date Data Arrived at EDR: 05/20/2020 Date Made Active in Reports: 08/12/2020

Number of Days to Update: 84

Source: Environmental Protection Agency

Telephone: 415-972-3372 Last EDR Contact: 12/16/2020

Next Scheduled EDR Contact: 05/03/2021 Data Release Frequency: Varies

INDIAN LUST R10: Leaking Underground Storage Tanks on Indian Land LUSTs on Indian land in Alaska, Idaho, Oregon and Washington.

Date of Government Version: 04/14/2020 Date Data Arrived at EDR: 05/20/2020 Date Made Active in Reports: 08/12/2020

Number of Days to Update: 84

Source: EPA Region 10 Telephone: 206-553-2857 Last EDR Contact: 12/16/2020

Next Scheduled EDR Contact: 05/03/2021 Data Release Frequency: Varies

INDIAN LUST R1: Leaking Underground Storage Tanks on Indian Land A listing of leaking underground storage tank locations on Indian Land.

Date of Government Version: 04/29/2020 Date Data Arrived at EDR: 05/20/2020 Date Made Active in Reports: 08/12/2020

Number of Days to Update: 84

Source: EPA Region 1 Telephone: 617-918-1313 Last EDR Contact: 12/16/2020

Next Scheduled EDR Contact: 05/03/2021 Data Release Frequency: Varies

INDIAN LUST R8: Leaking Underground Storage Tanks on Indian Land

LUSTs on Indian land in Colorado, Montana, North Dakota, South Dakota, Utah and Wyoming.

Date of Government Version: 04/14/2020 Date Data Arrived at EDR: 05/20/2020 Date Made Active in Reports: 08/12/2020

Number of Days to Update: 84

Source: EPA Region 8 Telephone: 303-312-6271 Last EDR Contact: 12/16/2020

Next Scheduled EDR Contact: 05/03/2021 Data Release Frequency: Varies

INDIAN LUST R4: Leaking Underground Storage Tanks on Indian Land LUSTs on Indian land in Florida, Mississippi and North Carolina.

Date of Government Version: 04/14/2020 Date Data Arrived at EDR: 05/26/2020 Date Made Active in Reports: 08/12/2020

Number of Days to Update: 78

Source: EPA Region 4 Telephone: 404-562-8677 Last EDR Contact: 12/16/2020

Next Scheduled EDR Contact: 05/03/2021 Data Release Frequency: Varies

INDIAN LUST R7: Leaking Underground Storage Tanks on Indian Land

LUSTs on Indian land in Iowa, Kansas, and Nebraska

Date of Government Version: 04/15/2020 Date Data Arrived at EDR: 05/20/2020 Date Made Active in Reports: 08/12/2020

Number of Days to Update: 84

Source: EPA Region 7 Telephone: 913-551-7003 Last EDR Contact: 12/16/2020

Next Scheduled EDR Contact: 05/03/2021 Data Release Frequency: Varies

INDIAN LUST R6: Leaking Underground Storage Tanks on Indian Land LUSTs on Indian land in New Mexico and Oklahoma.

Date of Government Version: 04/08/2020 Date Data Arrived at EDR: 05/20/2020 Date Made Active in Reports: 08/12/2020

Number of Days to Update: 84

Source: EPA Region 6 Telephone: 214-665-6597 Last EDR Contact: 12/16/2020

Next Scheduled EDR Contact: 05/03/2021 Data Release Frequency: Varies

INDIAN LUST R5: Leaking Underground Storage Tanks on Indian Land

Leaking underground storage tanks located on Indian Land in Michigan, Minnesota and Wisconsin.

Date of Government Version: 04/14/2020 Date Data Arrived at EDR: 05/20/2020 Date Made Active in Reports: 08/12/2020

Number of Days to Update: 84

Source: EPA, Region 5 Telephone: 312-886-7439 Last EDR Contact: 12/16/2020

Next Scheduled EDR Contact: 05/03/2021 Data Release Frequency: Varies

CPS-SLIC: Statewide SLIC Cases (GEOTRACKER)

Cleanup Program Sites (CPS; also known as Site Cleanups [SC] and formerly known as Spills, Leaks, Investigations, and Cleanups [SLIC] sites) included in GeoTracker. GeoTracker is the Water Boards data management system for sites that impact, or have the potential to impact, water quality in California, with emphasis on groundwater.

Date of Government Version: 12/04/2020 Date Data Arrived at EDR: 12/04/2020 Date Made Active in Reports: 02/18/2021

Number of Days to Update: 76

Source: State Water Resources Control Board Telephone: 866-480-1028

Last EDR Contact: 12/04/2020

Next Scheduled EDR Contact: 03/22/2021

Data Release Frequency: Varies

SLIC REG 1: Active Toxic Site Investigations

The SLIC (Spills, Leaks, Investigations and Cleanup) program is designed to protect and restore water quality

from spills, leaks, and similar discharges.

Date of Government Version: 04/03/2003 Date Data Arrived at EDR: 04/07/2003 Date Made Active in Reports: 04/25/2003

Number of Days to Update: 18

Source: California Regional Water Quality Control Board, North Coast Region (1)

Telephone: 707-576-2220 Last EDR Contact: 08/01/2011

Next Scheduled EDR Contact: 11/14/2011 Data Release Frequency: No Update Planned

SLIC REG 2: Spills, Leaks, Investigation & Cleanup Cost Recovery Listing

The SLIC (Spills, Leaks, Investigations and Cleanup) program is designed to protect and restore water quality

from spills, leaks, and similar discharges.

Date of Government Version: 09/30/2004 Date Data Arrived at EDR: 10/20/2004 Date Made Active in Reports: 11/19/2004

Number of Days to Update: 30

Source: Regional Water Quality Control Board San Francisco Bay Region (2)

Telephone: 510-286-0457 Last EDR Contact: 09/19/2011

Next Scheduled EDR Contact: 01/02/2012 Data Release Frequency: No Update Planned

SLIC REG 3: Spills, Leaks, Investigation & Cleanup Cost Recovery Listing

The SLIC (Spills, Leaks, Investigations and Cleanup) program is designed to protect and restore water quality

from spills, leaks, and similar discharges.

Date of Government Version: 05/18/2006 Date Data Arrived at EDR: 05/18/2006 Date Made Active in Reports: 06/15/2006

Number of Days to Update: 28

Source: California Regional Water Quality Control Board Central Coast Region (3)

Telephone: 805-549-3147 Last EDR Contact: 07/18/2011

Next Scheduled EDR Contact: 10/31/2011 Data Release Frequency: No Update Planned

SLIC REG 4: Spills, Leaks, Investigation & Cleanup Cost Recovery Listing

The SLIC (Spills, Leaks, Investigations and Cleanup) program is designed to protect and restore water quality

from spills, leaks, and similar discharges.

Date of Government Version: 11/17/2004 Date Data Arrived at EDR: 11/18/2004 Date Made Active in Reports: 01/04/2005

Number of Days to Update: 47

Source: Region Water Quality Control Board Los Angeles Region (4)

Telephone: 213-576-6600 Last EDR Contact: 07/01/2011

Next Scheduled EDR Contact: 10/17/2011
Data Release Frequency: No Update Planned

SLIC REG 5: Spills, Leaks, Investigation & Cleanup Cost Recovery Listing

The SLIC (Spills, Leaks, Investigations and Cleanup) program is designed to protect and restore water quality

from spills, leaks, and similar discharges.

Date of Government Version: 04/01/2005 Date Data Arrived at EDR: 04/05/2005 Date Made Active in Reports: 04/21/2005

Number of Days to Update: 16

Source: Regional Water Quality Control Board Central Valley Region (5)

Telephone: 916-464-3291 Last EDR Contact: 09/12/2011

Next Scheduled EDR Contact: 12/26/2011 Data Release Frequency: No Update Planned

SLIC REG 6V: Spills, Leaks, Investigation & Cleanup Cost Recovery Listing

The SLIC (Spills, Leaks, Investigations and Cleanup) program is designed to protect and restore water quality

from spills, leaks, and similar discharges.

Date of Government Version: 05/24/2005 Date Data Arrived at EDR: 05/25/2005 Date Made Active in Reports: 06/16/2005

Number of Days to Update: 22

Source: Regional Water Quality Control Board, Victorville Branch

Telephone: 619-241-6583 Last EDR Contact: 08/15/2011

Next Scheduled EDR Contact: 11/28/2011 Data Release Frequency: No Update Planned

SLIC REG 6L: SLIC Sites

The SLIC (Spills, Leaks, Investigations and Cleanup) program is designed to protect and restore water quality

from spills, leaks, and similar discharges.

Date of Government Version: 09/07/2004 Date Data Arrived at EDR: 09/07/2004 Date Made Active in Reports: 10/12/2004

Number of Days to Update: 35

Source: California Regional Water Quality Control Board, Lahontan Region

Telephone: 530-542-5574 Last EDR Contact: 08/15/2011

Next Scheduled EDR Contact: 11/28/2011 Data Release Frequency: No Update Planned

SLIC REG 7: SLIC List

The SLIC (Spills, Leaks, Investigations and Cleanup) program is designed to protect and restore water quality

from spills, leaks, and similar discharges.

Date of Government Version: 11/24/2004 Date Data Arrived at EDR: 11/29/2004 Date Made Active in Reports: 01/04/2005

Number of Days to Update: 36

Source: California Regional Quality Control Board, Colorado River Basin Region

Telephone: 760-346-7491 Last EDR Contact: 08/01/2011

Next Scheduled EDR Contact: 11/14/2011 Data Release Frequency: No Update Planned

SLIC REG 8: Spills, Leaks, Investigation & Cleanup Cost Recovery Listing

The SLIC (Spills, Leaks, Investigations and Cleanup) program is designed to protect and restore water quality

from spills, leaks, and similar discharges.

Date of Government Version: 04/03/2008 Date Data Arrived at EDR: 04/03/2008 Date Made Active in Reports: 04/14/2008

Number of Days to Update: 11

Source: California Region Water Quality Control Board Santa Ana Region (8)

Telephone: 951-782-3298 Last EDR Contact: 09/12/2011

Next Scheduled EDR Contact: 12/26/2011 Data Release Frequency: No Update Planned

SLIC REG 9: Spills, Leaks, Investigation & Cleanup Cost Recovery Listing

The SLIC (Spills, Leaks, Investigations and Cleanup) program is designed to protect and restore water quality

from spills, leaks, and similar discharges.

Date of Government Version: 09/10/2007 Date Data Arrived at EDR: 09/11/2007 Date Made Active in Reports: 09/28/2007

Number of Days to Update: 17

Source: California Regional Water Quality Control Board San Diego Region (9)

Telephone: 858-467-2980 Last EDR Contact: 08/08/2011

Next Scheduled EDR Contact: 11/21/2011
Data Release Frequency: No Update Planned

### State and tribal registered storage tank lists

FEMA UST: Underground Storage Tank Listing

A listing of all FEMA owned underground storage tanks.

Date of Government Version: 07/21/2020 Date Data Arrived at EDR: 09/03/2020 Date Made Active in Reports: 11/25/2020

Number of Days to Update: 83

Source: FEMA

Telephone: 202-646-5797 Last EDR Contact: 01/04/2021

Next Scheduled EDR Contact: 04/19/2021 Data Release Frequency: Varies

UST CLOSURE: Proposed Closure of Underground Storage Tank (UST) Cases

UST cases that are being considered for closure by either the State Water Resources Control Board or the Executive Director have been posted for a 60-day public comment period. UST Case Closures being proposed for consideration by the State Water Resources Control Board. These are primarily UST cases that meet closure criteria under the decisional framework in State Water Board Resolution No. 92-49 and other Board orders. UST Case Closures proposed for consideration by the Executive Director pursuant to State Water Board Resolution No. 2012-0061. These are cases that meet the criteria of the Low-Threat UST Case Closure Policy. UST Case Closure Review Denials and Approved Orders.

Date of Government Version: 12/02/2020 Date Data Arrived at EDR: 12/08/2020 Date Made Active in Reports: 02/23/2021

Number of Days to Update: 77

Source: State Water Resources Control Board

Telephone: 916-327-7844 Last EDR Contact: 12/08/2020

Next Scheduled EDR Contact: 03/22/2021 Data Release Frequency: Varies

MILITARY UST SITES: Military UST Sites (GEOTRACKER)

Military ust sites

Date of Government Version: 12/04/2020 Date Data Arrived at EDR: 12/04/2020 Date Made Active in Reports: 02/18/2021

Number of Days to Update: 76

Source: State Water Resources Control Board

Telephone: 866-480-1028 Last EDR Contact: 12/04/2020

Next Scheduled EDR Contact: 03/22/2021 Data Release Frequency: Varies

UST: Active UST Facilities

Active UST facilities gathered from the local regulatory agencies

Date of Government Version: 12/04/2020 Date Data Arrived at EDR: 12/04/2020 Date Made Active in Reports: 02/18/2021

Number of Days to Update: 76

Source: SWRCB Telephone: 916-341-5851 Last EDR Contact: 12/04/2020

Next Scheduled EDR Contact: 03/22/2021 Data Release Frequency: Semi-Annually

AST: Aboveground Petroleum Storage Tank Facilities

A listing of aboveground storage tank petroleum storage tank locations.

Date of Government Version: 07/06/2016 Date Data Arrived at EDR: 07/12/2016 Date Made Active in Reports: 09/19/2016

Number of Days to Update: 69

Source: California Environmental Protection Agency

Telephone: 916-327-5092 Last EDR Contact: 12/09/2020

Next Scheduled EDR Contact: 03/29/2021 Data Release Frequency: Varies

INDIAN UST R7: Underground Storage Tanks on Indian Land

The Indian Underground Storage Tank (UST) database provides information about underground storage tanks on Indian land in EPA Region 7 (Iowa, Kansas, Missouri, Nebraska, and 9 Tribal Nations).

Date of Government Version: 04/03/2020 Date Data Arrived at EDR: 05/20/2020 Date Made Active in Reports: 08/12/2020

Number of Days to Update: 84

Source: EPA Region 7 Telephone: 913-551-7003 Last EDR Contact: 12/16/2020

Next Scheduled EDR Contact: 05/03/2021 Data Release Frequency: Varies

INDIAN UST R9: Underground Storage Tanks on Indian Land

The Indian Underground Storage Tank (UST) database provides information about underground storage tanks on Indian land in EPA Region 9 (Arizona, California, Hawaii, Nevada, the Pacific Islands, and Tribal Nations).

Date of Government Version: 04/08/2020 Date Data Arrived at EDR: 05/20/2020 Date Made Active in Reports: 08/12/2020

Number of Days to Update: 84

Source: EPA Region 9 Telephone: 415-972-3368 Last EDR Contact: 12/16/2020

Next Scheduled EDR Contact: 05/03/2021 Data Release Frequency: Varies

INDIAN UST R10: Underground Storage Tanks on Indian Land

The Indian Underground Storage Tank (UST) database provides information about underground storage tanks on Indian land in EPA Region 10 (Alaska, Idaho, Oregon, Washington, and Tribal Nations).

Date of Government Version: 04/14/2020 Date Data Arrived at EDR: 05/20/2020 Date Made Active in Reports: 08/12/2020

Number of Days to Update: 84

Source: EPA Region 10 Telephone: 206-553-2857 Last EDR Contact: 12/15/2020

Next Scheduled EDR Contact: 05/03/2021 Data Release Frequency: Varies

INDIAN UST R1: Underground Storage Tanks on Indian Land

The Indian Underground Storage Tank (UST) database provides information about underground storage tanks on Indian land in EPA Region 1 (Connecticut, Maine, Massachusetts, New Hampshire, Rhode Island, Vermont and ten Tribal Nations).

Date of Government Version: 04/29/2020 Date Data Arrived at EDR: 05/20/2020 Date Made Active in Reports: 08/12/2020

Number of Days to Update: 84

Source: EPA, Region 1 Telephone: 617-918-1313 Last EDR Contact: 12/16/2020

Next Scheduled EDR Contact: 05/03/2021 Data Release Frequency: Varies

INDIAN UST R8: Underground Storage Tanks on Indian Land

The Indian Underground Storage Tank (UST) database provides information about underground storage tanks on Indian land in EPA Region 8 (Colorado, Montana, North Dakota, South Dakota, Utah, Wyoming and 27 Tribal Nations).

Date of Government Version: 04/14/2020 Date Data Arrived at EDR: 05/20/2020 Date Made Active in Reports: 08/13/2020

Number of Days to Update: 85

Source: EPA Region 8 Telephone: 303-312-6137 Last EDR Contact: 12/16/2020

Next Scheduled EDR Contact: 05/03/2021 Data Release Frequency: Varies

INDIAN UST R4: Underground Storage Tanks on Indian Land

The Indian Underground Storage Tank (UST) database provides information about underground storage tanks on Indian land in EPA Region 4 (Alabama, Florida, Georgia, Kentucky, Mississippi, North Carolina, South Carolina, Tennessee and Tribal Nations)

Date of Government Version: 04/14/2020 Date Data Arrived at EDR: 05/26/2020 Date Made Active in Reports: 08/12/2020

Number of Days to Update: 78

Source: EPA Region 4 Telephone: 404-562-9424 Last EDR Contact: 12/16/2020

Next Scheduled EDR Contact: 05/03/2021 Data Release Frequency: Varies

INDIAN UST R6: Underground Storage Tanks on Indian Land

The Indian Underground Storage Tank (UST) database provides information about underground storage tanks on Indian land in EPA Region 6 (Louisiana, Arkansas, Oklahoma, New Mexico, Texas and 65 Tribes).

Date of Government Version: 04/08/2020 Date Data Arrived at EDR: 05/20/2020 Date Made Active in Reports: 08/12/2020

Number of Days to Update: 84

Source: EPA Region 6 Telephone: 214-665-7591 Last EDR Contact: 12/16/2020

Next Scheduled EDR Contact: 05/03/2021 Data Release Frequency: Varies

INDIAN UST R5: Underground Storage Tanks on Indian Land

The Indian Underground Storage Tank (UST) database provides information about underground storage tanks on Indian land in EPA Region 5 (Michigan, Minnesota and Wisconsin and Tribal Nations).

Date of Government Version: 04/14/2020 Date Data Arrived at EDR: 05/20/2020 Date Made Active in Reports: 08/12/2020

Number of Days to Update: 84

Source: EPA Region 5 Telephone: 312-886-6136 Last EDR Contact: 12/16/2020

Next Scheduled EDR Contact: 05/03/2021 Data Release Frequency: Varies

State and tribal voluntary cleanup sites

INDIAN VCP R1: Voluntary Cleanup Priority Listing

A listing of voluntary cleanup priority sites located on Indian Land located in Region 1.

Date of Government Version: 07/27/2015 Date Data Arrived at EDR: 09/29/2015 Date Made Active in Reports: 02/18/2016

Number of Days to Update: 142

Source: EPA, Region 1 Telephone: 617-918-1102 Last EDR Contact: 12/15/2020

Next Scheduled EDR Contact: 04/05/2021 Data Release Frequency: Varies

INDIAN VCP R7: Voluntary Cleanup Priority Lisitng

A listing of voluntary cleanup priority sites located on Indian Land located in Region 7.

Date of Government Version: 03/20/2008 Date Data Arrived at EDR: 04/22/2008 Date Made Active in Reports: 05/19/2008

Number of Days to Update: 27

Source: EPA, Region 7 Telephone: 913-551-7365 Last EDR Contact: 04/20/2009

Next Scheduled EDR Contact: 07/20/2009 Data Release Frequency: Varies

VCP: Voluntary Cleanup Program Properties

Contains low threat level properties with either confirmed or unconfirmed releases and the project proponents have request that DTSC oversee investigation and/or cleanup activities and have agreed to provide coverage for DTSC's costs.

Date of Government Version: 10/26/2020 Date Data Arrived at EDR: 10/26/2020 Date Made Active in Reports: 01/13/2021

Number of Days to Update: 79

Source: Department of Toxic Substances Control

Telephone: 916-323-3400 Last EDR Contact: 01/26/2021

Next Scheduled EDR Contact: 05/10/2021 Data Release Frequency: Quarterly

### State and tribal Brownfields sites

BROWNFIELDS: Considered Brownfieds Sites Listing

A listing of sites the SWRCB considers to be Brownfields since these are sites have come to them through the MOA

Date of Government Version: 09/21/2020 Date Data Arrived at EDR: 09/22/2020 Date Made Active in Reports: 12/11/2020

Number of Days to Update: 80

Source: State Water Resources Control Board

Telephone: 916-323-7905 Last EDR Contact: 12/17/2020

Next Scheduled EDR Contact: 04/05/2021 Data Release Frequency: Quarterly

### ADDITIONAL ENVIRONMENTAL RECORDS

### Local Brownfield lists

US BROWNFIELDS: A Listing of Brownfields Sites

Brownfields are real property, the expansion, redevelopment, or reuse of which may be complicated by the presence or potential presence of a hazardous substance, pollutant, or contaminant. Cleaning up and reinvesting in these properties takes development pressures off of undeveloped, open land, and both improves and protects the environment. Assessment, Cleanup and Redevelopment Exchange System (ACRES) stores information reported by EPA Brownfields grant recipients on brownfields properties assessed or cleaned up with grant funding as well as information on Targeted Brownfields Assessments performed by EPA Regions. A listing of ACRES Brownfield sites is obtained from Cleanups in My Community. Cleanups in My Community provides information on Brownfields properties for which information is reported back to EPA, as well as areas served by Brownfields grant programs.

Date of Government Version: 09/14/2020 Date Data Arrived at EDR: 09/15/2020 Date Made Active in Reports: 12/10/2020

Number of Days to Update: 86

Source: Environmental Protection Agency

Telephone: 202-566-2777 Last EDR Contact: 12/11/2020

Next Scheduled EDR Contact: 03/29/2021 Data Release Frequency: Semi-Annually

## Local Lists of Landfill / Solid Waste Disposal Sites

WMUDS/SWAT: Waste Management Unit Database

Waste Management Unit Database System. WMUDS is used by the State Water Resources Control Board staff and the Regional Water Quality Control Boards for program tracking and inventory of waste management units. WMUDS is composed of the following databases: Facility Information, Scheduled Inspections Information, Waste Management Unit Information, SWAT Program Information, SWAT Report Summary Information, SWAT Report Summary Data, Chapter 15 (formerly Subchapter 15) Information, Chapter 15 Monitoring Parameters, TPCA Program Information, RCRA Program Information, Closure Information, and Interested Parties Information.

Date of Government Version: 04/01/2000 Date Data Arrived at EDR: 04/10/2000 Date Made Active in Reports: 05/10/2000

Number of Days to Update: 30

Source: State Water Resources Control Board

Telephone: 916-227-4448 Last EDR Contact: 01/25/2021

Next Scheduled EDR Contact: 05/10/2021 Data Release Frequency: No Update Planned

SWRCY: Recycler Database

A listing of recycling facilities in California.

Date of Government Version: 12/07/2020 Date Data Arrived at EDR: 12/08/2020 Date Made Active in Reports: 02/22/2021

Number of Days to Update: 76

Source: Department of Conservation

Telephone: 916-323-3836 Last EDR Contact: 12/08/2020

Next Scheduled EDR Contact: 03/22/2021 Data Release Frequency: Quarterly

HAULERS: Registered Waste Tire Haulers Listing A listing of registered waste tire haulers.

Date of Government Version: 11/23/2020 Date Data Arrived at EDR: 11/23/2020 Date Made Active in Reports: 02/08/2021

Number of Days to Update: 77

Source: Integrated Waste Management Board

Telephone: 916-341-6422 Last EDR Contact: 02/08/2021

Next Scheduled EDR Contact: 05/24/2021 Data Release Frequency: Varies

INDIAN ODI: Report on the Status of Open Dumps on Indian Lands

Location of open dumps on Indian land.

Date of Government Version: 12/31/1998 Date Data Arrived at EDR: 12/03/2007 Date Made Active in Reports: 01/24/2008

Number of Days to Update: 52

Source: Environmental Protection Agency

Telephone: 703-308-8245 Last EDR Contact: 01/25/2021

Next Scheduled EDR Contact: 05/10/2021 Data Release Frequency: Varies

ODI: Open Dump Inventory

An open dump is defined as a disposal facility that does not comply with one or more of the Part 257 or Part 258

Subtitle D Criteria.

Date of Government Version: 06/30/1985 Date Data Arrived at EDR: 08/09/2004 Date Made Active in Reports: 09/17/2004

Number of Days to Update: 39

Source: Environmental Protection Agency

Telephone: 800-424-9346 Last EDR Contact: 06/09/2004 Next Scheduled EDR Contact: N/A

Data Release Frequency: No Update Planned

DEBRIS REGION 9: Torres Martinez Reservation Illegal Dump Site Locations

A listing of illegal dump sites location on the Torres Martinez Indian Reservation located in eastern Riverside County and northern Imperial County, California.

Date of Government Version: 01/12/2009 Date Data Arrived at EDR: 05/07/2009 Date Made Active in Reports: 09/21/2009

Number of Days to Update: 137

Source: EPA, Region 9 Telephone: 415-947-4219 Last EDR Contact: 01/19/2021

Next Scheduled EDR Contact: 05/03/2021 Data Release Frequency: No Update Planned

IHS OPEN DUMPS: Open Dumps on Indian Land

A listing of all open dumps located on Indian Land in the United States.

Date of Government Version: 04/01/2014 Date Data Arrived at EDR: 08/06/2014 Date Made Active in Reports: 01/29/2015

Number of Days to Update: 176

Source: Department of Health & Human Serivces, Indian Health Service

Telephone: 301-443-1452 Last EDR Contact: 01/29/2021

Next Scheduled EDR Contact: 05/10/2021
Data Release Frequency: Varies

#### Local Lists of Hazardous waste / Contaminated Sites

US HIST CDL: National Clandestine Laboratory Register

A listing of clandestine drug lab locations that have been removed from the DEAs National Clandestine Laboratory Register.

Date of Government Version: 03/18/2020 Date Data Arrived at EDR: 03/19/2020 Date Made Active in Reports: 06/09/2020

Number of Days to Update: 82

Source: Drug Enforcement Administration

Telephone: 202-307-1000 Last EDR Contact: 02/22/2021

Next Scheduled EDR Contact: 06/06/2021 Data Release Frequency: No Update Planned

HIST CAL-SITES: Calsites Database

The Calsites database contains potential or confirmed hazardous substance release properties. In 1996, California EPA reevaluated and significantly reduced the number of sites in the Calsites database. No longer updated by the state agency. It has been replaced by ENVIROSTOR.

Date of Government Version: 08/08/2005 Date Data Arrived at EDR: 08/03/2006 Date Made Active in Reports: 08/24/2006

Number of Days to Update: 21

Source: Department of Toxic Substance Control

Telephone: 916-323-3400 Last EDR Contact: 02/23/2009

Next Scheduled EDR Contact: 05/25/2009 Data Release Frequency: No Update Planned

SCH: School Property Evaluation Program

This category contains proposed and existing school sites that are being evaluated by DTSC for possible hazardous materials contamination. In some cases, these properties may be listed in the CalSites category depending on the level of threat to public health and safety or the environment they pose.

Date of Government Version: 10/26/2020 Date Data Arrived at EDR: 10/26/2020 Date Made Active in Reports: 01/13/2021

Number of Days to Update: 79

Source: Department of Toxic Substances Control

Telephone: 916-323-3400 Last EDR Contact: 01/26/2021

Next Scheduled EDR Contact: 05/10/2021 Data Release Frequency: Quarterly

CDL: Clandestine Drug Labs

A listing of drug lab locations. Listing of a location in this database does not indicate that any illegal drug lab materials were or were not present there, and does not constitute a determination that the location either requires or does not require additional cleanup work.

Date of Government Version: 06/30/2019 Date Data Arrived at EDR: 05/28/2020 Date Made Active in Reports: 08/12/2020

Number of Days to Update: 76

Source: Department of Toxic Substances Control

Telephone: 916-255-6504 Last EDR Contact: 01/19/2021

Next Scheduled EDR Contact: 04/19/2021 Data Release Frequency: Varies

TOXIC PITS: Toxic Pits Cleanup Act Sites

Toxic PITS Cleanup Act Sites. TOXIC PITS identifies sites suspected of containing hazardous substances where cleanup has not yet been completed.

Date of Government Version: 07/01/1995 Date Data Arrived at EDR: 08/30/1995 Date Made Active in Reports: 09/26/1995

Number of Days to Update: 27

Source: State Water Resources Control Board

Telephone: 916-227-4364 Last EDR Contact: 01/26/2009

Next Scheduled EDR Contact: 04/27/2009 Data Release Frequency: No Update Planned

CERS HAZ WASTE: CERS HAZ WASTE

List of sites in the California Environmental Protection Agency (CalEPA) Regulated Site Portal which fall under the Hazardous Chemical Management, Hazardous Waste Onsite Treatment, Household Hazardous Waste Collection, Hazardous Waste Generator, and RCRA LQ HW Generator programs.

Date of Government Version: 10/19/2020 Date Data Arrived at EDR: 10/19/2020 Date Made Active in Reports: 01/07/2021

Number of Days to Update: 80

Source: CalEPA

Telephone: 916-323-2514 Last EDR Contact: 01/20/2021

Next Scheduled EDR Contact: 05/03/2021 Data Release Frequency: Quarterly

US CDL: Clandestine Drug Labs

A listing of clandestine drug lab locations. The U.S. Department of Justice ("the Department") provides this web site as a public service. It contains addresses of some locations where law enforcement agencies reported they found chemicals or other items that indicated the presence of either clandestine drug laboratories or dumpsites. In most cases, the source of the entries is not the Department, and the Department has not verified the entry and does not guarantee its accuracy. Members of the public must verify the accuracy of all entries by, for example, contacting local law enforcement and local health departments.

Date of Government Version: 03/18/2020 Date Data Arrived at EDR: 03/19/2020 Date Made Active in Reports: 06/09/2020

Number of Days to Update: 82

Source: Drug Enforcement Administration

Telephone: 202-307-1000 Last EDR Contact: 02/22/2021

Next Scheduled EDR Contact: 06/06/2021 Data Release Frequency: Quarterly

PFAS: PFAS Contamination Site Location Listing

A listing of PFAS contaminated sites included in the GeoTracker database.

Date of Government Version: 12/07/2020 Date Data Arrived at EDR: 12/08/2020 Date Made Active in Reports: 02/22/2021

Number of Days to Update: 76

Source: State Water Resources Control Board

Telephone: 866-480-1028 Last EDR Contact: 02/24/2021

Next Scheduled EDR Contact: 03/22/2021

Data Release Frequency: Varies

## Local Lists of Registered Storage Tanks

SWEEPS UST: SWEEPS UST Listing

Statewide Environmental Evaluation and Planning System. This underground storage tank listing was updated and maintained by a company contacted by the SWRCB in the early 1990's. The listing is no longer updated or maintained. The local agency is the contact for more information on a site on the SWEEPS list.

Date of Government Version: 06/01/1994 Date Data Arrived at EDR: 07/07/2005 Date Made Active in Reports: 08/11/2005

Number of Days to Update: 35

Source: State Water Resources Control Board

Telephone: N/A

Last EDR Contact: 06/03/2005 Next Scheduled EDR Contact: N/A

Data Release Frequency: No Update Planned

UST MENDOCINO: Mendocino County UST Database

A listing of underground storage tank locations in Mendocino County.

Date of Government Version: 05/20/2020 Date Data Arrived at EDR: 05/20/2020 Date Made Active in Reports: 08/06/2020

Number of Days to Update: 78

Source: Department of Public Health

Telephone: 707-463-4466 Last EDR Contact: 02/22/2021

Next Scheduled EDR Contact: 06/06/2021 Data Release Frequency: Annually

HIST UST: Hazardous Substance Storage Container Database

The Hazardous Substance Storage Container Database is a historical listing of UST sites. Refer to local/county source for current data.

Date of Government Version: 10/15/1990 Date Data Arrived at EDR: 01/25/1991 Date Made Active in Reports: 02/12/1991

Number of Days to Update: 18

Source: State Water Resources Control Board

Telephone: 916-341-5851 Last EDR Contact: 07/26/2001 Next Scheduled EDR Contact: N/A

Data Release Frequency: No Update Planned

SAN FRANCISCO AST: Aboveground Storage Tank Site Listing

Aboveground storage tank sites

Date of Government Version: 11/05/2020 Date Data Arrived at EDR: 11/06/2020 Date Made Active in Reports: 01/26/2021

Number of Days to Update: 81

Source: San Francisco County Department of Public Health

Telephone: 415-252-3896 Last EDR Contact: 02/01/2021

Next Scheduled EDR Contact: 05/17/2021 Data Release Frequency: Varies

CERS TANKS: California Environmental Reporting System (CERS) Tanks

List of sites in the California Environmental Protection Agency (CalEPA) Regulated Site Portal which fall under the Aboveground Petroleum Storage and Underground Storage Tank regulatory programs.

Date of Government Version: 10/19/2020 Date Data Arrived at EDR: 10/19/2020

Number of Days to Update: 80

Date Made Active in Reports: 01/07/2021

Telephone: 916-323-2514 Last EDR Contact: 01/20/2021

Next Scheduled EDR Contact: 05/03/2021 Data Release Frequency: Quarterly

CA FID UST: Facility Inventory Database

The Facility Inventory Database (FID) contains a historical listing of active and inactive underground storage tank locations from the State Water Resource Control Board. Refer to local/county source for current data.

Date of Government Version: 10/31/1994 Date Data Arrived at EDR: 09/05/1995 Date Made Active in Reports: 09/29/1995

Number of Days to Update: 24

Source: California Environmental Protection Agency

Source: California Environmental Protection Agency

Telephone: 916-341-5851 Last EDR Contact: 12/28/1998 Next Scheduled EDR Contact: N/A

Data Release Frequency: No Update Planned

### Local Land Records

LIENS: Environmental Liens Listing

A listing of property locations with environmental liens for California where DTSC is a lien holder.

Date of Government Version: 11/24/2020 Date Data Arrived at EDR: 11/30/2020 Date Made Active in Reports: 02/10/2021

Number of Days to Update: 72

Source: Department of Toxic Substances Control

Telephone: 916-323-3400 Last EDR Contact: 11/23/2020

Next Scheduled EDR Contact: 03/15/2021 Data Release Frequency: Varies

LIENS 2: CERCLA Lien Information

A Federal CERCLA ('Superfund') lien can exist by operation of law at any site or property at which EPA has spent Superfund monies. These monies are spent to investigate and address releases and threatened releases of contamination. CERCLIS provides information as to the identity of these sites and properties.

Date of Government Version: 12/30/2020 Date Data Arrived at EDR: 01/14/2021 Date Made Active in Reports: 02/18/2021

Number of Days to Update: 35

Source: Environmental Protection Agency

Telephone: 202-564-6023 Last EDR Contact: 01/14/2021

Next Scheduled EDR Contact: 04/12/2021 Data Release Frequency: Semi-Annually

**DEED: Deed Restriction Listing** 

Site Mitigation and Brownfields Reuse Program Facility Sites with Deed Restrictions & Hazardous Waste Management Program Facility Sites with Deed / Land Use Restriction. The DTSC Site Mitigation and Brownfields Reuse Program (SMBRP) list includes sites cleaned up under the program's oversight and generally does not include current or former hazardous waste facilities that required a hazardous waste facility permit. The list represents deed restrictions that are active. Some sites have multiple deed restrictions. The DTSC Hazardous Waste Management Program (HWMP) has developed a list of current or former hazardous waste facilities that have a recorded land use restriction at the local county recorder's office. The land use restrictions on this list were required by the DTSC HWMP as a result of the presence of hazardous substances that remain on site after the facility (or part of the facility) has been closed or cleaned up. The types of land use restriction include deed notice, deed restriction, or a land use restriction that binds current and future owners.

Date of Government Version: 11/30/2020 Date Data Arrived at EDR: 12/01/2020 Date Made Active in Reports: 02/12/2021

Number of Days to Update: 73

Source: DTSC and SWRCB Telephone: 916-323-3400 Last EDR Contact: 12/01/2020

Next Scheduled EDR Contact: 03/15/2021 Data Release Frequency: Semi-Annually

### Records of Emergency Release Reports

HMIRS: Hazardous Materials Information Reporting System

Hazardous Materials Incident Report System. HMIRS contains hazardous material spill incidents reported to DOT.

Date of Government Version: 09/20/2020 Date Data Arrived at EDR: 09/22/2020 Date Made Active in Reports: 12/14/2020

Number of Days to Update: 83

Source: U.S. Department of Transportation

Telephone: 202-366-4555 Last EDR Contact: 12/17/2020

Next Scheduled EDR Contact: 04/05/2021 Data Release Frequency: Quarterly

CHMIRS: California Hazardous Material Incident Report System

California Hazardous Material Incident Reporting System. CHMIRS contains information on reported hazardous material incidents (accidental releases or spills).

Date of Government Version: 09/30/2020 Date Data Arrived at EDR: 10/19/2020 Date Made Active in Reports: 01/07/2021

Number of Days to Update: 80

Source: Office of Emergency Services

Telephone: 916-845-8400 Last EDR Contact: 01/20/2021

Next Scheduled EDR Contact: 05/03/2021 Data Release Frequency: Semi-Annually

LDS: Land Disposal Sites Listing (GEOTRACKER)

Land Disposal sites (Landfills) included in GeoTracker. GeoTracker is the Water Boards data management system for sites that impact, or have the potential to impact, water quality in California, with emphasis on groundwater.

Date of Government Version: 12/04/2020 Date Data Arrived at EDR: 12/04/2020 Date Made Active in Reports: 02/18/2021

Number of Days to Update: 76

Source: State Water Qualilty Control Board

Telephone: 866-480-1028 Last EDR Contact: 12/04/2020

Next Scheduled EDR Contact: 03/22/2021 Data Release Frequency: Quarterly

MCS: Military Cleanup Sites Listing (GEOTRACKER)

Military sites (consisting of: Military UST sites; Military Privatized sites; and Military Cleanup sites [formerly known as DoD non UST]) included in GeoTracker. GeoTracker is the Water Boards data management system for sites that impact, or have the potential to impact, water quality in California, with emphasis on groundwater.

Date of Government Version: 12/04/2020 Date Data Arrived at EDR: 12/04/2020 Date Made Active in Reports: 02/18/2021

Number of Days to Update: 76

Source: State Water Resources Control Board

Telephone: 866-480-1028 Last EDR Contact: 12/04/2020

Next Scheduled EDR Contact: 03/22/2021 Data Release Frequency: Quarterly

Other Ascertainable Records

### RCRA NonGen / NLR: RCRA - Non Generators / No Longer Regulated

RCRAInfo is EPA's comprehensive information system, providing access to data supporting the Resource Conservation and Recovery Act (RCRA) of 1976 and the Hazardous and Solid Waste Amendments (HSWA) of 1984. The database includes selective information on sites which generate, transport, store, treat and/or dispose of hazardous waste as defined by the Resource Conservation and Recovery Act (RCRA). Non-Generators do not presently generate hazardous waste.

Date of Government Version: 12/14/2020 Date Data Arrived at EDR: 12/17/2020 Date Made Active in Reports: 12/22/2020

Number of Days to Update: 5

Source: Environmental Protection Agency

Telephone: (415) 495-8895 Last EDR Contact: 12/17/2020

Next Scheduled EDR Contact: 04/05/2021 Data Release Frequency: Quarterly

#### FUDS: Formerly Used Defense Sites

The listing includes locations of Formerly Used Defense Sites properties where the US Army Corps of Engineers is actively working or will take necessary cleanup actions.

Date of Government Version: 09/29/2020 Date Data Arrived at EDR: 11/17/2020 Date Made Active in Reports: 01/25/2021

Number of Days to Update: 69

Source: U.S. Army Corps of Engineers

Telephone: 202-528-4285 Last EDR Contact: 02/17/2021

Next Scheduled EDR Contact: 05/31/2021 Data Release Frequency: Varies

### DOD: Department of Defense Sites

This data set consists of federally owned or administered lands, administered by the Department of Defense, that have any area equal to or greater than 640 acres of the United States, Puerto Rico, and the U.S. Virgin Islands.

Date of Government Version: 12/31/2005 Date Data Arrived at EDR: 11/10/2006 Date Made Active in Reports: 01/11/2007

Number of Days to Update: 62

Source: USGS

Telephone: 888-275-8747 Last EDR Contact: 01/15/2021

Next Scheduled EDR Contact: 04/26/2021 Data Release Frequency: Semi-Annually

### FEDLAND: Federal and Indian Lands

Federally and Indian administrated lands of the United States. Lands included are administrated by: Army Corps of Engineers, Bureau of Reclamation, National Wild and Scenic River, National Wildlife Refuge, Public Domain Land, Wilderness, Wilderness Study Area, Wildlife Management Area, Bureau of Indian Affairs, Bureau of Land Management, Department of Justice, Forest Service, Fish and Wildlife Service, National Park Service.

Date of Government Version: 04/02/2018 Date Data Arrived at EDR: 04/11/2018 Date Made Active in Reports: 11/06/2019

Number of Days to Update: 574

Source: U.S. Geological Survey Telephone: 888-275-8747 Last EDR Contact: 01/07/2021

Next Scheduled EDR Contact: 04/19/2021

Data Release Frequency: N/A

### SCRD DRYCLEANERS: State Coalition for Remediation of Drycleaners Listing

The State Coalition for Remediation of Drycleaners was established in 1998, with support from the U.S. EPA Office of Superfund Remediation and Technology Innovation. It is comprised of representatives of states with established drycleaner remediation programs. Currently the member states are Alabama, Connecticut, Florida, Illinois, Kansas, Minnesota, Missouri, North Carolina, Oregon, South Carolina, Tennessee, Texas, and Wisconsin.

Date of Government Version: 01/01/2017 Date Data Arrived at EDR: 02/03/2017 Date Made Active in Reports: 04/07/2017

Number of Days to Update: 63

Source: Environmental Protection Agency

Telephone: 615-532-8599 Last EDR Contact: 02/09/2021

Next Scheduled EDR Contact: 05/24/2021

Data Release Frequency: Varies

#### US FIN ASSUR: Financial Assurance Information

All owners and operators of facilities that treat, store, or dispose of hazardous waste are required to provide proof that they will have sufficient funds to pay for the clean up, closure, and post-closure care of their facilities.

Date of Government Version: 09/21/2020 Date Data Arrived at EDR: 09/22/2020 Date Made Active in Reports: 12/14/2020

Number of Days to Update: 83

Source: Environmental Protection Agency

Telephone: 202-566-1917 Last EDR Contact: 12/17/2020

Next Scheduled EDR Contact: 04/05/2021 Data Release Frequency: Quarterly

### EPA WATCH LIST: EPA WATCH LIST

EPA maintains a "Watch List" to facilitate dialogue between EPA, state and local environmental agencies on enforcement matters relating to facilities with alleged violations identified as either significant or high priority. Being on the Watch List does not mean that the facility has actually violated the law only that an investigation by EPA or a state or local environmental agency has led those organizations to allege that an unproven violation has in fact occurred. Being on the Watch List does not represent a higher level of concern regarding the alleged violations that were detected, but instead indicates cases requiring additional dialogue between EPA, state and local agencies - primarily because of the length of time the alleged violation has gone unaddressed or unresolved.

Date of Government Version: 08/30/2013 Date Data Arrived at EDR: 03/21/2014 Date Made Active in Reports: 06/17/2014

Number of Days to Update: 88

Source: Environmental Protection Agency

Telephone: 617-520-3000 Last EDR Contact: 02/02/2021

Next Scheduled EDR Contact: 05/17/2021 Data Release Frequency: Quarterly

#### 2020 COR ACTION: 2020 Corrective Action Program List

The EPA has set ambitious goals for the RCRA Corrective Action program by creating the 2020 Corrective Action Universe. This RCRA cleanup baseline includes facilities expected to need corrective action. The 2020 universe contains a wide variety of sites. Some properties are heavily contaminated while others were contaminated but have since been cleaned up. Still others have not been fully investigated yet, and may require little or no remediation. Inclusion in the 2020 Universe does not necessarily imply failure on the part of a facility to meet its RCRA obligations.

Date of Government Version: 09/30/2017 Date Data Arrived at EDR: 05/08/2018 Date Made Active in Reports: 07/20/2018

Number of Days to Update: 73

Source: Environmental Protection Agency

Telephone: 703-308-4044 Last EDR Contact: 02/05/2021

Next Scheduled EDR Contact: 05/17/2021 Data Release Frequency: Varies

## TSCA: Toxic Substances Control Act

Toxic Substances Control Act. TSCA identifies manufacturers and importers of chemical substances included on the TSCA Chemical Substance Inventory list. It includes data on the production volume of these substances by plant site.

Date of Government Version: 12/31/2016
Date Data Arrived at EDR: 06/17/2020
Date Made Active in Reports: 09/10/2020

Number of Days to Update: 85

Source: EPA

Telephone: 202-260-5521 Last EDR Contact: 12/18/2020

Next Scheduled EDR Contact: 03/29/2021 Data Release Frequency: Every 4 Years

#### TRIS: Toxic Chemical Release Inventory System

Toxic Release Inventory System. TRIS identifies facilities which release toxic chemicals to the air, water and land in reportable quantities under SARA Title III Section 313.

Date of Government Version: 12/31/2018 Date Data Arrived at EDR: 08/14/2020 Date Made Active in Reports: 11/04/2020

Number of Days to Update: 82

Source: EPA

Telephone: 202-566-0250 Last EDR Contact: 02/02/2021

Next Scheduled EDR Contact: 05/31/2021 Data Release Frequency: Annually

## SSTS: Section 7 Tracking Systems

Section 7 of the Federal Insecticide, Fungicide and Rodenticide Act, as amended (92 Stat. 829) requires all registered pesticide-producing establishments to submit a report to the Environmental Protection Agency by March 1st each year. Each establishment must report the types and amounts of pesticides, active ingredients and devices being produced, and those having been produced and sold or distributed in the past year.

Date of Government Version: 10/19/2020 Date Data Arrived at EDR: 10/19/2020 Date Made Active in Reports: 01/04/2021

Number of Days to Update: 77

Source: EPA

Telephone: 202-564-4203 Last EDR Contact: 01/21/2021

Next Scheduled EDR Contact: 05/03/2021 Data Release Frequency: Annually

ROD: Records Of Decision

Record of Decision. ROD documents mandate a permanent remedy at an NPL (Superfund) site containing technical

and health information to aid in the cleanup.

Date of Government Version: 12/30/2020 Date Data Arrived at EDR: 01/14/2021 Date Made Active in Reports: 02/18/2021

Number of Days to Update: 35

Source: EPA

Telephone: 703-416-0223 Last EDR Contact: 01/14/2021

Next Scheduled EDR Contact: 03/15/2021 Data Release Frequency: Annually

RMP: Risk Management Plans

When Congress passed the Clean Air Act Amendments of 1990, it required EPA to publish regulations and guidance for chemical accident prevention at facilities using extremely hazardous substances. The Risk Management Program Rule (RMP Rule) was written to implement Section 112(r) of these amendments. The rule, which built upon existing industry codes and standards, requires companies of all sizes that use certain flammable and toxic substances to develop a Risk Management Program, which includes a(n): Hazard assessment that details the potential effects of an accidental release, an accident history of the last five years, and an evaluation of worst-case and alternative accidental releases; Prevention program that includes safety precautions and maintenance, monitoring, and employee training measures; and Emergency response program that spells out emergency health care, employee training measures and procedures for informing the public and response agencies (e.g the fire department) should an accident occur.

Date of Government Version: 11/02/2020
Date Data Arrived at EDR: 11/12/2020
Date Made Active in Reports: 01/25/2021

Number of Days to Update: 74

Source: Environmental Protection Agency

Telephone: 202-564-8600 Last EDR Contact: 01/19/2021

Next Scheduled EDR Contact: 05/03/2021

Data Release Frequency: Varies

RAATS: RCRA Administrative Action Tracking System

RCRA Administration Action Tracking System. RAATS contains records based on enforcement actions issued under RCRA pertaining to major violators and includes administrative and civil actions brought by the EPA. For administration actions after September 30, 1995, data entry in the RAATS database was discontinued. EPA will retain a copy of the database for historical records. It was necessary to terminate RAATS because a decrease in agency resources made it impossible to continue to update the information contained in the database.

Date of Government Version: 04/17/1995 Date Data Arrived at EDR: 07/03/1995 Date Made Active in Reports: 08/07/1995

Number of Days to Update: 35

Source: EPA

Telephone: 202-564-4104 Last EDR Contact: 06/02/2008

Next Scheduled EDR Contact: 09/01/2008 Data Release Frequency: No Update Planned

PRP: Potentially Responsible Parties

A listing of verified Potentially Responsible Parties

Date of Government Version: 04/27/2020 Date Data Arrived at EDR: 05/06/2020 Date Made Active in Reports: 06/09/2020

Number of Days to Update: 34

Source: EPA

Telephone: 202-564-6023 Last EDR Contact: 01/14/2021

Next Scheduled EDR Contact: 05/17/2021 Data Release Frequency: Quarterly

PADS: PCB Activity Database System

PCB Activity Database. PADS Identifies generators, transporters, commercial storers and/or brokers and disposers of PCB's who are required to notify the EPA of such activities.

Date of Government Version: 10/09/2019 Date Data Arrived at EDR: 10/11/2019 Date Made Active in Reports: 12/20/2019

Number of Days to Update: 70

Source: EPA

Telephone: 202-566-0500 Last EDR Contact: 01/08/2021

Next Scheduled EDR Contact: 04/19/2021 Data Release Frequency: Annually

ICIS: Integrated Compliance Information System

The Integrated Compliance Information System (ICIS) supports the information needs of the national enforcement and compliance program as well as the unique needs of the National Pollutant Discharge Elimination System (NPDES) program.

Date of Government Version: 11/18/2016 Date Data Arrived at EDR: 11/23/2016 Date Made Active in Reports: 02/10/2017

Number of Days to Update: 79

Source: Environmental Protection Agency

Telephone: 202-564-2501 Last EDR Contact: 12/30/2020

Next Scheduled EDR Contact: 04/19/2021 Data Release Frequency: Quarterly

FTTS: FIFRA/ TSCA Tracking System - FIFRA (Federal Insecticide, Fungicide, & Rodenticide Act)/TSCA (Toxic Substances Control Act)

FTTS tracks administrative cases and pesticide enforcement actions and compliance activities related to FIFRA, TSCA and EPCRA (Emergency Planning and Community Right-to-Know Act). To maintain currency, EDR contacts the Agency on a quarterly basis.

Date of Government Version: 04/09/2009 Date Data Arrived at EDR: 04/16/2009 Date Made Active in Reports: 05/11/2009

Number of Days to Update: 25

Source: EPA/Office of Prevention, Pesticides and Toxic Substances

Telephone: 202-566-1667 Last EDR Contact: 08/18/2017

Next Scheduled EDR Contact: 12/04/2017
Data Release Frequency: No Update Planned

FTTS INSP: FIFRA/ TSCA Tracking System - FIFRA (Federal Insecticide, Fungicide, & Rodenticide Act)/TSCA (Toxic Substances Control Act)
A listing of FIFRA/TSCA Tracking System (FTTS) inspections and enforcements.

Date of Government Version: 04/09/2009 Date Data Arrived at EDR: 04/16/2009 Date Made Active in Reports: 05/11/2009

Number of Days to Update: 25

Source: EPA

Telephone: 202-566-1667 Last EDR Contact: 08/18/2017

Next Scheduled EDR Contact: 12/04/2017 Data Release Frequency: No Update Planned

MLTS: Material Licensing Tracking System

MLTS is maintained by the Nuclear Regulatory Commission and contains a list of approximately 8,100 sites which possess or use radioactive materials and which are subject to NRC licensing requirements. To maintain currency, EDR contacts the Agency on a quarterly basis.

Date of Government Version: 08/05/2020 Date Data Arrived at EDR: 08/10/2020 Date Made Active in Reports: 10/08/2020

Number of Days to Update: 59

Source: Nuclear Regulatory Commission

Telephone: 301-415-7169 Last EDR Contact: 01/19/2021

Next Scheduled EDR Contact: 05/03/2021 Data Release Frequency: Quarterly

COAL ASH DOE: Steam-Electric Plant Operation Data

A listing of power plants that store ash in surface ponds.

Date of Government Version: 12/31/2019
Date Data Arrived at EDR: 12/01/2020
Date Made Active in Reports: 02/09/2021

Number of Days to Update: 70

Source: Department of Energy Telephone: 202-586-8719 Last EDR Contact: 12/01/2020

Next Scheduled EDR Contact: 03/15/2021 Data Release Frequency: Varies

COAL ASH EPA: Coal Combustion Residues Surface Impoundments List

A listing of coal combustion residues surface impoundments with high hazard potential ratings.

Date of Government Version: 01/12/2017 Date Data Arrived at EDR: 03/05/2019 Date Made Active in Reports: 11/11/2019

Number of Days to Update: 251

Source: Environmental Protection Agency

Telephone: N/A

Last EDR Contact: 11/30/2020

Next Scheduled EDR Contact: 03/15/2021 Data Release Frequency: Varies

PCB TRANSFORMER: PCB Transformer Registration Database

The database of PCB transformer registrations that includes all PCB registration submittals.

Date of Government Version: 09/13/2019 Date Data Arrived at EDR: 11/06/2019 Date Made Active in Reports: 02/10/2020

Number of Days to Update: 96

Source: Environmental Protection Agency

Telephone: 202-566-0517 Last EDR Contact: 02/05/2021

Next Scheduled EDR Contact: 05/17/2021 Data Release Frequency: Varies

**RADINFO: Radiation Information Database** 

The Radiation Information Database (RADINFO) contains information about facilities that are regulated by U.S.

Environmental Protection Agency (EPA) regulations for radiation and radioactivity.

Date of Government Version: 07/01/2019 Date Data Arrived at EDR: 07/01/2019 Date Made Active in Reports: 09/23/2019

Number of Days to Update: 84

Source: Environmental Protection Agency

Telephone: 202-343-9775 Last EDR Contact: 01/08/2021

Next Scheduled EDR Contact: 04/12/2021 Data Release Frequency: Quarterly

HIST FTTS: FIFRA/TSCA Tracking System Administrative Case Listing

A complete administrative case listing from the FIFRA/TSCA Tracking System (FTTS) for all ten EPA regions. The information was obtained from the National Compliance Database (NCDB). NCDB supports the implementation of FIFRA (Federal Insecticide, Fungicide, and Rodenticide Act) and TSCA (Toxic Substances Control Act). Some EPA regions are now closing out records. Because of that, and the fact that some EPA regions are not providing EPA Headquarters with updated records, it was decided to create a HIST FTTS database. It included records that may not be included in the newer FTTS database updates. This database is no longer updated.

Date of Government Version: 10/19/2006 Date Data Arrived at EDR: 03/01/2007 Date Made Active in Reports: 04/10/2007

Number of Days to Update: 40

Source: Environmental Protection Agency

Telephone: 202-564-2501 Last EDR Contact: 12/17/2007

Next Scheduled EDR Contact: 03/17/2008 Data Release Frequency: No Update Planned

HIST FTTS INSP: FIFRA/TSCA Tracking System Inspection & Enforcement Case Listing

A complete inspection and enforcement case listing from the FIFRA/TSCA Tracking System (FTTS) for all ten EPA regions. The information was obtained from the National Compliance Database (NCDB). NCDB supports the implementation of FIFRA (Federal Insecticide, Fungicide, and Rodenticide Act) and TSCA (Toxic Substances Control Act). Some EPA regions are now closing out records. Because of that, and the fact that some EPA regions are not providing EPA Headquarters with updated records, it was decided to create a HIST FTTS database. It included records that may not be included in the newer FTTS database updates. This database is no longer updated.

Date of Government Version: 10/19/2006 Date Data Arrived at EDR: 03/01/2007 Date Made Active in Reports: 04/10/2007

Number of Days to Update: 40

Source: Environmental Protection Agency

Telephone: 202-564-2501 Last EDR Contact: 12/17/2008

Next Scheduled EDR Contact: 03/17/2008 Data Release Frequency: No Update Planned

DOT OPS: Incident and Accident Data

Department of Transporation, Office of Pipeline Safety Incident and Accident data.

Date of Government Version: 01/02/2020 Date Data Arrived at EDR: 01/28/2020 Date Made Active in Reports: 04/17/2020

Number of Days to Update: 80

Source: Department of Transporation, Office of Pipeline Safety

Telephone: 202-366-4595 Last EDR Contact: 01/27/2021

Next Scheduled EDR Contact: 05/10/2021 Data Release Frequency: Quarterly

CONSENT: Superfund (CERCLA) Consent Decrees

Major legal settlements that establish responsibility and standards for cleanup at NPL (Superfund) sites. Released periodically by United States District Courts after settlement by parties to litigation matters.

Date of Government Version: 09/30/2020 Date Data Arrived at EDR: 10/08/2020 Date Made Active in Reports: 01/04/2021

Number of Days to Update: 88

Telephone: Varies Last EDR Contact: 01/04/2021

Next Scheduled EDR Contact: 04/19/2021 Data Release Frequency: Varies

Source: Department of Justice, Consent Decree Library

**BRS: Biennial Reporting System** 

The Biennial Reporting System is a national system administered by the EPA that collects data on the generation and management of hazardous waste. BRS captures detailed data from two groups: Large Quantity Generators (LQG) and Treatment, Storage, and Disposal Facilities.

Date of Government Version: 12/31/2017 Date Data Arrived at EDR: 06/22/2020 Date Made Active in Reports: 11/20/2020

Number of Days to Update: 151

Source: EPA/NTIS Telephone: 800-424-9346 Last EDR Contact: 12/23/2020

Next Scheduled EDR Contact: 04/05/2021 Data Release Frequency: Biennially

INDIAN RESERV: Indian Reservations

This map layer portrays Indian administered lands of the United States that have any area equal to or greater

than 640 acres.

Date of Government Version: 12/31/2014
Date Data Arrived at EDR: 07/14/2015
Date Made Active in Reports: 01/10/2017

Number of Days to Update: 546

Source: USGS

Telephone: 202-208-3710 Last EDR Contact: 01/08/2021

Next Scheduled EDR Contact: 04/19/2021 Data Release Frequency: Semi-Annually

FUSRAP: Formerly Utilized Sites Remedial Action Program

DOE established the Formerly Utilized Sites Remedial Action Program (FUSRAP) in 1974 to remediate sites where radioactive contamination remained from Manhattan Project and early U.S. Atomic Energy Commission (AEC) operations.

Date of Government Version: 08/08/2017 Date Data Arrived at EDR: 09/11/2018 Date Made Active in Reports: 09/14/2018

Number of Days to Update: 3

Source: Department of Energy Telephone: 202-586-3559 Last EDR Contact: 02/02/2021

Next Scheduled EDR Contact: 05/17/2021 Data Release Frequency: Varies

UMTRA: Uranium Mill Tailings Sites

Uranium ore was mined by private companies for federal government use in national defense programs. When the mills shut down, large piles of the sand-like material (mill tailings) remain after uranium has been extracted from the ore. Levels of human exposure to radioactive materials from the piles are low; however, in some cases tailings were used as construction materials before the potential health hazards of the tailings were recognized.

Date of Government Version: 08/30/2019 Date Data Arrived at EDR: 11/15/2019 Date Made Active in Reports: 01/28/2020

Number of Days to Update: 74

Source: Department of Energy Telephone: 505-845-0011 Last EDR Contact: 02/18/2021

Next Scheduled EDR Contact: 05/31/2021 Data Release Frequency: Varies

LEAD SMELTER 1: Lead Smelter Sites

A listing of former lead smelter site locations.

Date of Government Version: 12/30/2020 Date Data Arrived at EDR: 01/14/2021 Date Made Active in Reports: 02/09/2021

Number of Days to Update: 26

Source: Environmental Protection Agency

Telephone: 703-603-8787 Last EDR Contact: 01/14/2021

Next Scheduled EDR Contact: 04/12/2021 Data Release Frequency: Varies

### LEAD SMELTER 2: Lead Smelter Sites

A list of several hundred sites in the U.S. where secondary lead smelting was done from 1931and 1964. These sites may pose a threat to public health through ingestion or inhalation of contaminated soil or dust

Date of Government Version: 04/05/2001 Date Data Arrived at EDR: 10/27/2010 Date Made Active in Reports: 12/02/2010

Number of Days to Update: 36

Source: American Journal of Public Health

Telephone: 703-305-6451 Last EDR Contact: 12/02/2009 Next Scheduled EDR Contact: N/A

Data Release Frequency: No Update Planned

#### US AIRS (AFS): Aerometric Information Retrieval System Facility Subsystem (AFS)

The database is a sub-system of Aerometric Information Retrieval System (AIRS). AFS contains compliance data on air pollution point sources regulated by the U.S. EPA and/or state and local air regulatory agencies. This information comes from source reports by various stationary sources of air pollution, such as electric power plants, steel mills, factories, and universities, and provides information about the air pollutants they produce. Action, air program, air program pollutant, and general level plant data. It is used to track emissions and compliance data from industrial plants.

Date of Government Version: 10/12/2016 Date Data Arrived at EDR: 10/26/2016 Date Made Active in Reports: 02/03/2017

Number of Days to Update: 100

Source: EPA

Telephone: 202-564-2496 Last EDR Contact: 09/26/2017

Next Scheduled EDR Contact: 01/08/2018 Data Release Frequency: Annually

US AIRS MINOR: Air Facility System Data A listing of minor source facilities.

Date of Government Version: 10/12/2016 Date Data Arrived at EDR: 10/26/2016 Date Made Active in Reports: 02/03/2017

Number of Days to Update: 100

Source: EPA

Telephone: 202-564-2496 Last EDR Contact: 09/26/2017

Next Scheduled EDR Contact: 01/08/2018 Data Release Frequency: Annually

### MINES VIOLATIONS: MSHA Violation Assessment Data

Mines violation and assessment information. Department of Labor, Mine Safety & Health Administration.

Date of Government Version: 11/24/2020 Date Data Arrived at EDR: 11/30/2020 Date Made Active in Reports: 01/25/2021

Number of Days to Update: 56

Source: DOL, Mine Safety & Health Admi

Telephone: 202-693-9424 Last EDR Contact: 11/24/2020

Next Scheduled EDR Contact: 03/15/2021 Data Release Frequency: Quarterly

### US MINES: Mines Master Index File

Contains all mine identification numbers issued for mines active or opened since 1971. The data also includes violation information.

Date of Government Version: 11/03/2020 Date Data Arrived at EDR: 11/23/2020 Date Made Active in Reports: 01/25/2021

Number of Days to Update: 63

Source: Department of Labor, Mine Safety and Health Administration

Telephone: 303-231-5959 Last EDR Contact: 02/24/2021

Next Scheduled EDR Contact: 06/06/2021 Data Release Frequency: Semi-Annually

#### US MINES 2: Ferrous and Nonferrous Metal Mines Database Listing

This map layer includes ferrous (ferrous metal mines are facilities that extract ferrous metals, such as iron ore or molybdenum) and nonferrous (Nonferrous metal mines are facilities that extract nonferrous metals, such as gold, silver, copper, zinc, and lead) metal mines in the United States.

Date of Government Version: 05/06/2020 Date Data Arrived at EDR: 05/27/2020 Date Made Active in Reports: 08/13/2020

Number of Days to Update: 78

Source: USGS Telephone: 703-648-7709

Last EDR Contact: 11/25/2020

Next Scheduled EDR Contact: 03/08/2021 Data Release Frequency: Varies

#### US MINES 3: Active Mines & Mineral Plants Database Listing

Active Mines and Mineral Processing Plant operations for commodities monitored by the Minerals Information Team of the USGS.

Date of Government Version: 04/14/2011 Date Data Arrived at EDR: 06/08/2011 Date Made Active in Reports: 09/13/2011

Number of Days to Update: 97

Source: USGS

Telephone: 703-648-7709 Last EDR Contact: 11/25/2020

Next Scheduled EDR Contact: 03/08/2021 Data Release Frequency: Varies

#### ABANDONED MINES: Abandoned Mines

An inventory of land and water impacted by past mining (primarily coal mining) is maintained by OSMRE to provide information needed to implement the Surface Mining Control and Reclamation Act of 1977 (SMCRA). The inventory contains information on the location, type, and extent of AML impacts, as well as, information on the cost associated with the reclamation of those problems. The inventory is based upon field surveys by State, Tribal, and OSMRE program officials. It is dynamic to the extent that it is modified as new problems are identified and existing problems are reclaimed.

Date of Government Version: 09/16/2020 Date Data Arrived at EDR: 09/17/2020 Date Made Active in Reports: 12/10/2020

Number of Days to Update: 84

Source: Department of Interior Telephone: 202-208-2609 Last EDR Contact: 12/10/2020

Next Scheduled EDR Contact: 03/22/2021 Data Release Frequency: Quarterly

### FINDS: Facility Index System/Facility Registry System

Facility Index System. FINDS contains both facility information and 'pointers' to other sources that contain more detail. EDR includes the following FINDS databases in this report: PCS (Permit Compliance System), AIRS (Aerometric Information Retrieval System), DOCKET (Enforcement Docket used to manage and track information on civil judicial enforcement cases for all environmental statutes), FURS (Federal Underground Injection Control), C-DOCKET (Criminal Docket System used to track criminal enforcement actions for all environmental statutes), FFIS (Federal Facilities Information System), STATE (State Environmental Laws and Statutes), and PADS (PCB Activity Data System).

Date of Government Version: 11/04/2020 Date Data Arrived at EDR: 12/01/2020 Date Made Active in Reports: 01/25/2021

Number of Days to Update: 55

Source: EPA

Telephone: (415) 947-8000 Last EDR Contact: 12/01/2020

Next Scheduled EDR Contact: 03/15/2021 Data Release Frequency: Quarterly

#### DOCKET HWC: Hazardous Waste Compliance Docket Listing

A complete list of the Federal Agency Hazardous Waste Compliance Docket Facilities.

Date of Government Version: 11/03/2020 Date Data Arrived at EDR: 11/17/2020 Date Made Active in Reports: 02/09/2021

Number of Days to Update: 84

Source: Environmental Protection Agency

Telephone: 202-564-0527 Last EDR Contact: 11/17/2020

Next Scheduled EDR Contact: 03/08/2021 Data Release Frequency: Varies

## ECHO: Enforcement & Compliance History Information

ECHO provides integrated compliance and enforcement information for about 800,000 regulated facilities nationwide.

Date of Government Version: 10/03/2020 Date Data Arrived at EDR: 10/06/2020 Date Made Active in Reports: 01/04/2021

Number of Days to Update: 90

Source: Environmental Protection Agency

Telephone: 202-564-2280 Last EDR Contact: 01/08/2021

Next Scheduled EDR Contact: 04/19/2021 Data Release Frequency: Quarterly

**UXO: Unexploded Ordnance Sites** 

A listing of unexploded ordnance site locations

Date of Government Version: 12/31/2018 Date Data Arrived at EDR: 07/02/2020 Date Made Active in Reports: 09/17/2020

Number of Days to Update: 77

Source: Department of Defense Telephone: 703-704-1564 Last EDR Contact: 01/15/2021

Next Scheduled EDR Contact: 04/26/2021 Data Release Frequency: Varies

FUELS PROGRAM: EPA Fuels Program Registered Listing

This listing includes facilities that are registered under the Part 80 (Code of Federal Regulations) EPA Fuels Programs. All companies now are required to submit new and updated registrations.

Date of Government Version: 11/13/2020 Date Data Arrived at EDR: 11/13/2020 Date Made Active in Reports: 01/25/2021

Number of Days to Update: 73

Source: EPA

Telephone: 800-385-6164 Last EDR Contact: 02/17/2021

Next Scheduled EDR Contact: 05/31/2021 Data Release Frequency: Quarterly

CA BOND EXP. PLAN: Bond Expenditure Plan

Department of Health Services developed a site-specific expenditure plan as the basis for an appropriation of Hazardous Substance Cleanup Bond Act funds. It is not updated.

Date of Government Version: 01/01/1989

Date Data Arrived at EDR: 07/27/1994 Date Made Active in Reports: 08/02/1994

Number of Days to Update: 6

Source: Department of Health Services

Telephone: 916-255-2118 Last EDR Contact: 05/31/1994 Next Scheduled EDR Contact: N/A

Data Release Frequency: No Update Planned

CORTESE: "Cortese" Hazardous Waste & Substances Sites List

The sites for the list are designated by the State Water Resource Control Board (LUST), the Integrated Waste Board (SWF/LS), and the Department of Toxic Substances Control (Cal-Sites).

Date of Government Version: 06/22/2020 Date Data Arrived at EDR: 06/22/2020 Date Made Active in Reports: 09/04/2020

Number of Days to Update: 74

Source: CAL EPA/Office of Emergency Information

Telephone: 916-323-3400 Last EDR Contact: 12/17/2020

Next Scheduled EDR Contact: 04/05/2021 Data Release Frequency: Quarterly

CUPA LIVERMORE-PLEASANTON: CUPA Facility Listing

list of facilities associated with the various CUPA programs in Livermore-Pleasanton

Date of Government Version: 05/01/2019 Date Data Arrived at EDR: 05/14/2019 Date Made Active in Reports: 07/17/2019

Number of Days to Update: 64

Source: Livermore-Pleasanton Fire Department

Telephone: 925-454-2361 Last EDR Contact: 02/12/2021

Next Scheduled EDR Contact: 05/24/2021 Data Release Frequency: Varies

DRYCLEAN AVAQMD: Antelope Valley Air Quality Management District Drycleaner Listing A listing of dry cleaners in the Antelope Valley Air Quality Management District.

Date of Government Version: 11/23/2020 Date Data Arrived at EDR: 11/24/2020 Date Made Active in Reports: 02/10/2021

Number of Days to Update: 78

Source: Antelope Valley Air Quality Management District

Telephone: 661-723-8070 Last EDR Contact: 11/23/2020

Next Scheduled EDR Contact: 03/15/2021 Data Release Frequency: Varies

DRYCLEANERS: Cleaner Facilities

A list of drycleaner related facilities that have EPA ID numbers. These are facilities with certain SIC codes: power laundries, family and commercial; garment pressing and cleaner's agents; linen supply; coin-operated laundries and cleaning; drycleaning plants, except rugs; carpet and upholster cleaning; industrial launderers; laundry and garment services.

Date of Government Version: 11/23/2020 Date Data Arrived at EDR: 11/25/2020 Date Made Active in Reports: 02/10/2021

Number of Days to Update: 77

Source: Department of Toxic Substance Control

Telephone: 916-327-4498 Last EDR Contact: 11/23/2020

Next Scheduled EDR Contact: 03/15/2021 Data Release Frequency: Annually

DRYCLEAN SOUTH COAST: South Coast Air Quality Management District Drycleaner Listing

A listing of dry cleaners in the South Coast Air Quality Management District

Date of Government Version: 11/17/2020 Date Data Arrived at EDR: 11/18/2020 Date Made Active in Reports: 02/04/2021

Number of Days to Update: 78

Source: South Coast Air Quality Management District

Telephone: 909-396-3211 Last EDR Contact: 02/22/2021

Next Scheduled EDR Contact: 06/06/2021 Data Release Frequency: Varies

EMI: Emissions Inventory Data

Toxics and criteria pollutant emissions data collected by the ARB and local air pollution agencies.

Date of Government Version: 12/31/2018 Date Data Arrived at EDR: 06/16/2020 Date Made Active in Reports: 08/28/2020

Number of Days to Update: 73

Source: California Air Resources Board

Telephone: 916-322-2990 Last EDR Contact: 12/18/2020

Next Scheduled EDR Contact: 03/29/2021 Data Release Frequency: Varies

ENF: Enforcement Action Listing

A listing of Water Board Enforcement Actions. Formal is everything except Oral/Verbal Communication, Notice of Violation, Expedited Payment Letter, and Staff Enforcement Letter.

Date of Government Version: 10/16/2020 Date Data Arrived at EDR: 10/19/2020 Date Made Active in Reports: 01/07/2021

Number of Days to Update: 80

Source: State Water Resoruces Control Board

Telephone: 916-445-9379 Last EDR Contact: 01/20/2021

Next Scheduled EDR Contact: 05/03/2021 Data Release Frequency: Varies

Financial Assurance 1: Financial Assurance Information Listing

Financial Assurance information

Date of Government Version: 10/13/2020 Date Data Arrived at EDR: 10/14/2020 Date Made Active in Reports: 01/04/2021

Number of Days to Update: 82

Source: Department of Toxic Substances Control

Telephone: 916-255-3628 Last EDR Contact: 01/22/2021

Next Scheduled EDR Contact: 05/03/2021 Data Release Frequency: Varies

Financial Assurance 2: Financial Assurance Information Listing

A listing of financial assurance information for solid waste facilities. Financial assurance is intended to ensure that resources are available to pay for the cost of closure, post-closure care, and corrective measures if the owner or operator of a regulated facility is unable or unwilling to pay.

Date of Government Version: 11/12/2020 Date Data Arrived at EDR: 11/13/2020 Date Made Active in Reports: 01/29/2021

Number of Days to Update: 77

Source: California Integrated Waste Management Board

Telephone: 916-341-6066 Last EDR Contact: 02/08/2021

Next Scheduled EDR Contact: 05/24/2021 Data Release Frequency: Varies

HAZNET: Facility and Manifest Data

Facility and Manifest Data. The data is extracted from the copies of hazardous waste manifests received each year by the DTSC. The annual volume of manifests is typically 700,000 - 1,000,000 annually, representing approximately 350,000 - 500,000 shipments. Data are from the manifests submitted without correction, and therefore many contain some invalid values for data elements such as generator ID, TSD ID, waste category, and disposal method. This database begins with calendar year 1993.

Date of Government Version: 12/31/2019 Date Data Arrived at EDR: 04/15/2020 Date Made Active in Reports: 07/02/2020

Number of Days to Update: 78

Source: California Environmental Protection Agency

Telephone: 916-255-1136 Last EDR Contact: 01/05/2021

Next Scheduled EDR Contact: 04/19/2021 Data Release Frequency: Annually

ICE: ICE

Contains data pertaining to the Permitted Facilities with Inspections / Enforcements sites tracked in Envirostor.

Date of Government Version: 11/13/2020 Date Data Arrived at EDR: 11/13/2020 Date Made Active in Reports: 02/01/2021

Number of Days to Update: 80

Source: Department of Toxic Subsances Control

Telephone: 877-786-9427 Last EDR Contact: 02/17/2021

Next Scheduled EDR Contact: 05/31/2021 Data Release Frequency: Quarterly

HIST CORTESE: Hazardous Waste & Substance Site List

The sites for the list are designated by the State Water Resource Control Board [LUST], the Integrated Waste Board [SWF/LS], and the Department of Toxic Substances Control [CALSITES]. This listing is no longer updated by the

state agency.

Date of Government Version: 04/01/2001 Date Data Arrived at EDR: 01/22/2009 Date Made Active in Reports: 04/08/2009

Number of Days to Update: 76

Source: Department of Toxic Substances Control

Telephone: 916-323-3400 Last EDR Contact: 01/22/2009 Next Scheduled EDR Contact: N/A

Data Release Frequency: No Update Planned

HWP: EnviroStor Permitted Facilities Listing

Detailed information on permitted hazardous waste facilities and corrective action ("cleanups") tracked in EnviroStor.

Date of Government Version: 11/13/2020 Date Data Arrived at EDR: 11/13/2020 Date Made Active in Reports: 02/01/2021

Number of Days to Update: 80

Source: Department of Toxic Substances Control

Telephone: 916-323-3400 Last EDR Contact: 02/17/2021

Next Scheduled EDR Contact: 05/31/2021 Data Release Frequency: Quarterly

HWT: Registered Hazardous Waste Transporter Database

A listing of hazardous waste transporters. In California, unless specifically exempted, it is unlawful for any person to transport hazardous wastes unless the person holds a valid registration issued by DTSC. A hazardous waste transporter registration is valid for one year and is assigned a unique registration number.

Date of Government Version: 10/05/2020 Date Data Arrived at EDR: 10/06/2020 Date Made Active in Reports: 12/23/2020

Number of Days to Update: 78

Source: Department of Toxic Substances Control

Telephone: 916-440-7145 Last EDR Contact: 01/05/2021

Next Scheduled EDR Contact: 04/19/2021 Data Release Frequency: Quarterly

MINES: Mines Site Location Listing

A listing of mine site locations from the Office of Mine Reclamation.

Date of Government Version: 12/07/2020 Date Data Arrived at EDR: 12/08/2020 Date Made Active in Reports: 02/22/2021

Number of Days to Update: 76

Source: Department of Conservation

Telephone: 916-322-1080 Last EDR Contact: 12/08/2020

Next Scheduled EDR Contact: 03/22/2021 Data Release Frequency: Quarterly

MWMP: Medical Waste Management Program Listing

The Medical Waste Management Program (MWMP) ensures the proper handling and disposal of medical waste by permitting and inspecting medical waste Offsite Treatment Facilities (PDF) and Transfer Stations (PDF) throughout the state. MWMP also oversees all Medical Waste Transporters.

state. Wivinir also oversees all Medical Waste Transporters

Date of Government Version: 10/30/2020 Date Data Arrived at EDR: 12/01/2020 Date Made Active in Reports: 02/12/2021

Number of Days to Update: 73

Source: Department of Public Health Telephone: 916-558-1784

Last EDR Contact: 12/01/2020 Next Scheduled EDR Contact: 03/15/2021

Data Release Frequency: Varies

NPDES: NPDES Permits Listing

A listing of NPDES permits, including stormwater.

Date of Government Version: 11/09/2020 Date Data Arrived at EDR: 11/10/2020 Date Made Active in Reports: 01/27/2021

Number of Days to Update: 78

Source: State Water Resources Control Board

Telephone: 916-445-9379 Last EDR Contact: 02/09/2021

Next Scheduled EDR Contact: 05/24/2021 Data Release Frequency: Quarterly

PEST LIC: Pesticide Regulation Licenses Listing

A listing of licenses and certificates issued by the Department of Pesticide Regulation. The DPR issues licenses and/or certificates to: Persons and businesses that apply or sell pesticides; Pest control dealers and brokers; Persons who advise on agricultural pesticide applications.

Date of Government Version: 11/30/2020 Date Data Arrived at EDR: 12/01/2020 Date Made Active in Reports: 02/12/2021

Number of Days to Update: 73

Source: Department of Pesticide Regulation

Telephone: 916-445-4038 Last EDR Contact: 12/01/2020

Next Scheduled EDR Contact: 03/15/2021 Data Release Frequency: Quarterly

PROC: Certified Processors Database A listing of certified processors.

Date of Government Version: 12/07/2020 Date Data Arrived at EDR: 12/08/2020 Date Made Active in Reports: 02/22/2021

Number of Days to Update: 76

Source: Department of Conservation

Telephone: 916-323-3836 Last EDR Contact: 12/08/2020

Next Scheduled EDR Contact: 03/22/2021 Data Release Frequency: Quarterly

NOTIFY 65: Proposition 65 Records

Listings of all Proposition 65 incidents reported to counties by the State Water Resources Control Board and the Regional Water Quality Control Board. This database is no longer updated by the reporting agency.

Date of Government Version: 12/07/2020 Date Data Arrived at EDR: 12/09/2020 Date Made Active in Reports: 12/10/2020

Number of Days to Update: 1

Source: State Water Resources Control Board

Telephone: 916-445-3846 Last EDR Contact: 12/07/2020

Next Scheduled EDR Contact: 03/29/2021 Data Release Frequency: No Update Planned

UIC: UIC Listing

A listing of wells identified as underground injection wells, in the California Oil and Gas Wells database.

Date of Government Version: 02/01/2021 Date Data Arrived at EDR: 02/19/2021 Date Made Active in Reports: 02/22/2021

Number of Days to Update: 3

Source: Deaprtment of Conservation Telephone: 916-445-2408

Last EDR Contact: 02/18/2021

Next Scheduled EDR Contact: 03/22/2021 Data Release Frequency: Varies

UIC GEO: Underground Injection Control Sites (GEOTRACKER)

Underground control injection sites

Date of Government Version: 12/04/2020 Date Data Arrived at EDR: 12/04/2020 Date Made Active in Reports: 02/18/2021

Number of Days to Update: 76

Source: State Water Resource Control Board

Telephone: 866-480-1028 Last EDR Contact: 12/04/2020

Next Scheduled EDR Contact: 03/22/2021 Data Release Frequency: Varies

### WASTEWATER PITS: Oil Wastewater Pits Listing

Water officials discovered that oil producers have been dumping chemical-laden wastewater into hundreds of unlined pits that are operating without proper permits. Inspections completed by the Central Valley Regional Water Quality Control Board revealed the existence of previously unidentified waste sites. The water boards review found that more than one-third of the region's active disposal pits are operating without permission.

Date of Government Version: 11/19/2019 Date Data Arrived at EDR: 01/07/2020 Date Made Active in Reports: 03/09/2020

Number of Days to Update: 62

Source: RWQCB, Central Valley Region

Telephone: 559-445-5577 Last EDR Contact: 01/08/2021

Next Scheduled EDR Contact: 04/19/2021 Data Release Frequency: Varies

WDS: Waste Discharge System

Sites which have been issued waste discharge requirements.

Date of Government Version: 06/19/2007 Date Data Arrived at EDR: 06/20/2007 Date Made Active in Reports: 06/29/2007

Number of Days to Update: 9

Source: State Water Resources Control Board

Telephone: 916-341-5227 Last EDR Contact: 02/16/2021

Next Scheduled EDR Contact: 05/31/2021 Data Release Frequency: No Update Planned

WIP: Well Investigation Program Case List

Well Investigation Program case in the San Gabriel and San Fernando Valley area.

Date of Government Version: 07/03/2009 Date Data Arrived at EDR: 07/21/2009 Date Made Active in Reports: 08/03/2009

Number of Days to Update: 13

Source: Los Angeles Water Quality Control Board

Telephone: 213-576-6726 Last EDR Contact: 12/15/2020

Next Scheduled EDR Contact: 04/05/2021 Data Release Frequency: No Update Planned

MILITARY PRIV SITES: Military Privatized Sites (GEOTRACKER)

Military privatized sites

Date of Government Version: 12/04/2020 Date Data Arrived at EDR: 12/04/2020 Date Made Active in Reports: 02/18/2021

Number of Days to Update: 76

Source: State Water Resources Control Board

Telephone: 866-480-1028 Last EDR Contact: 12/04/2020

Next Scheduled EDR Contact: 03/22/2021 Data Release Frequency: Varies

PROJECT: Project Sites (GEOTRACKER)

Projects sites

Date of Government Version: 12/04/2020 Date Data Arrived at EDR: 12/04/2020 Date Made Active in Reports: 02/18/2021

Number of Days to Update: 76

Source: State Water Resources Control Board

Telephone: 866-480-1028 Last EDR Contact: 12/04/2020

Next Scheduled EDR Contact: 03/22/2021 Data Release Frequency: Varies

WDR: Waste Discharge Requirements Listing

In general, the Waste Discharge Requirements (WDRs) Program (sometimes also referred to as the "Non Chapter 15 (Non 15) Program") regulates point discharges that are exempt pursuant to Subsection 20090 of Title 27 and not subject to the Federal Water Pollution Control Act. Exemptions from Title 27 may be granted for nine categories of discharges (e.g., sewage, wastewater, etc.) that meet, and continue to meet, the preconditions listed for each specific exemption. The scope of the WDRs Program also includes the discharge of wastes classified as inert, pursuant to section 20230 of Title 27.

Date of Government Version: 12/07/2020 Date Data Arrived at EDR: 12/08/2020 Date Made Active in Reports: 02/22/2021

Number of Days to Update: 76

Source: State Water Resources Control Board

Telephone: 916-341-5810 Last EDR Contact: 12/08/2020

Next Scheduled EDR Contact: 03/22/2021 Data Release Frequency: Quarterly

CIWQS: California Integrated Water Quality System

The California Integrated Water Quality System (CIWQS) is a computer system used by the State and Regional Water Quality Control Boards to track information about places of environmental interest, manage permits and other orders, track inspections, and manage violations and enforcement activities.

Date of Government Version: 11/30/2020 Date Data Arrived at EDR: 12/01/2020 Date Made Active in Reports: 02/12/2021

Number of Days to Update: 73

Source: State Water Resources Control Board

Telephone: 866-794-4977 Last EDR Contact: 12/01/2020

Next Scheduled EDR Contact: 03/01/2021 Data Release Frequency: Varies

CERS: CalEPA Regulated Site Portal Data

The CalEPA Regulated Site Portal database combines data about environmentally regulated sites and facilities in California into a single database. It combines data from a variety of state and federal databases, and provides an overview of regulated activities across the spectrum of environmental programs for any given location in California. These activities include hazardous materials and waste, state and federal cleanups, impacted ground and surface waters, and toxic materials

Date of Government Version: 10/19/2020 Date Data Arrived at EDR: 10/19/2020 Date Made Active in Reports: 01/07/2021

Number of Days to Update: 80

Source: California Environmental Protection Agency

Telephone: 916-323-2514 Last EDR Contact: 01/20/2021

Next Scheduled EDR Contact: 05/03/2021 Data Release Frequency: Varies

NON-CASE INFO: Non-Case Information Sites (GEOTRACKER)

Non-Case Information sites

Date of Government Version: 12/04/2020 Date Data Arrived at EDR: 12/04/2020 Date Made Active in Reports: 02/18/2021

Number of Days to Update: 76

Source: State Water Resources Control Board

Telephone: 866-480-1028 Last EDR Contact: 12/04/2020

Next Scheduled EDR Contact: 03/22/2021 Data Release Frequency: Varies

OTHER OIL GAS: Other Oil & Gas Projects Sites (GEOTRACKER)

Other Oil & Gas Projects sites

Date of Government Version: 12/04/2020 Date Data Arrived at EDR: 12/04/2020 Date Made Active in Reports: 02/18/2021

Number of Days to Update: 76

Source: State Water Resources Control Board

Telephone: 866-480-1028 Last EDR Contact: 12/04/2020

Next Scheduled EDR Contact: 03/22/2021 Data Release Frequency: Varies

PROD WATER PONDS: Produced Water Ponds Sites (GEOTRACKER)

Produced water ponds sites

Date of Government Version: 12/04/2020 Date Data Arrived at EDR: 12/04/2020 Date Made Active in Reports: 02/18/2021

Number of Days to Update: 76

Source: State Water Resources Control Board

Telephone: 866-480-1028 Last EDR Contact: 12/04/2020

Next Scheduled EDR Contact: 03/22/2021 Data Release Frequency: Varies

SAMPLING POINT: Sampling Point? Public Sites (GEOTRACKER)

Sampling point - public sites

Date of Government Version: 12/04/2020 Date Data Arrived at EDR: 12/04/2020 Date Made Active in Reports: 02/18/2021

Number of Days to Update: 76

Source: State Water Resources Control Board

Telephone: 866-480-1028 Last EDR Contact: 12/04/2020

Next Scheduled EDR Contact: 03/22/2021

Data Release Frequency: Varies

WELL STIM PROJ: Well Stimulation Project (GEOTRACKER)

Includes areas of groundwater monitoring plans, a depiction of the monitoring network, and the facilities, boundaries, and subsurface characteristics of the oilfield and the features (oil and gas wells, produced water ponds, UIC wells, water supply wells, etc?) being monitored

Date of Government Version: 12/04/2020 Date Data Arrived at EDR: 12/04/2020 Date Made Active in Reports: 02/18/2021

Number of Days to Update: 76

Source: State Water Resources Control Board

Telephone: 866-480-1028 Last EDR Contact: 12/04/2020

Next Scheduled EDR Contact: 03/22/2021 Data Release Frequency: Varies

PCS INACTIVE: Listing of Inactive PCS Permits

An inactive permit is a facility that has shut down or is no longer discharging.

Date of Government Version: 11/05/2014 Date Data Arrived at EDR: 01/06/2015 Date Made Active in Reports: 05/06/2015

Number of Days to Update: 120

Source: EPA

Telephone: 202-564-2496 Last EDR Contact: 01/04/2021

Next Scheduled EDR Contact: 04/19/2021 Data Release Frequency: Semi-Annually

HWTS: Hazardous Waste Tracking System

DTSC maintains the Hazardous Waste Tracking System that stores ID number information since the early 1980s and manifest data since 1993. The system collects both manifest copies from the generator and destination facility.

Date of Government Version: 10/13/2020 Date Data Arrived at EDR: 10/14/2020 Date Made Active in Reports: 11/03/2020

Number of Days to Update: 20

Source: Department of Toxic Substances Control

Telephone: 916-324-2444 Last EDR Contact: 01/19/2021

Next Scheduled EDR Contact: 04/19/2021

Data Release Frequency: Varies

PCS ENF: Enforcement data

No description is available for this data

Date of Government Version: 12/31/2014 Date Data Arrived at EDR: 02/05/2015 Date Made Active in Reports: 03/06/2015

Number of Days to Update: 29

Source: FPA

Telephone: 202-564-2497 Last EDR Contact: 12/30/2020

Next Scheduled EDR Contact: 04/19/2021 Data Release Frequency: Varies

MINES MRDS: Mineral Resources Data System

Mineral Resources Data System

Date of Government Version: 04/06/2018 Date Data Arrived at EDR: 10/21/2019 Date Made Active in Reports: 10/24/2019

Number of Days to Update: 3

Source: USGS

Telephone: 703-648-6533 Last EDR Contact: 11/25/2020

Next Scheduled EDR Contact: 03/08/2021 Data Release Frequency: Varies

PCS: Permit Compliance System

PCS is a computerized management information system that contains data on National Pollutant Discharge Elimination System (NPDES) permit holding facilities. PCS tracks the permit, compliance, and enforcement status of NPDES facilities.

Date of Government Version: 07/14/2011 Date Data Arrived at EDR: 08/05/2011 Date Made Active in Reports: 09/29/2011

Number of Days to Update: 55

Source: EPA, Office of Water Telephone: 202-564-2496 Last EDR Contact: 01/04/2021

Next Scheduled EDR Contact: 04/19/2021 Data Release Frequency: Semi-Annually

#### **EDR HIGH RISK HISTORICAL RECORDS**

#### **EDR Exclusive Records**

EDR MGP: EDR Proprietary Manufactured Gas Plants

The EDR Proprietary Manufactured Gas Plant Database includes records of coal gas plants (manufactured gas plants) compiled by EDR's researchers. Manufactured gas sites were used in the United States from the 1800's to 1950's to produce a gas that could be distributed and used as fuel. These plants used whale oil, rosin, coal, or a mixture of coal, oil, and water that also produced a significant amount of waste. Many of the byproducts of the gas production, such as coal tar (oily waste containing volatile and non-volatile chemicals), sludges, oils and other compounds are potentially hazardous to human health and the environment. The byproduct from this process was frequently disposed of directly at the plant site and can remain or spread slowly, serving as a continuous source of soil and groundwater contamination.

Date of Government Version: N/A Source: EDR, Inc.
Date Data Arrived at EDR: N/A Telephone: N/A
Date Made Active in Reports: N/A Last EDR Contact: N/A

Number of Days to Update: N/A Next Scheduled EDR Contact: N/A

Data Release Frequency: No Update Planned

#### EDR Hist Auto: EDR Exclusive Historical Auto Stations

EDR has searched selected national collections of business directories and has collected listings of potential gas station/filling station/service station sites that were available to EDR researchers. EDR's review was limited to those categories of sources that might, in EDR's opinion, include gas station/filling station/service station establishments. The categories reviewed included, but were not limited to gas, gas station, gasoline station, filling station, auto, automobile repair, auto service station, service station, etc. This database falls within a category of information EDR classifies as "High Risk Historical Records", or HRHR. EDR's HRHR effort presents unique and sometimes proprietary data about past sites and operations that typically create environmental concerns, but may not show up in current government records searches.

Date of Government Version: N/A Source: EDR, Inc.
Date Data Arrived at EDR: N/A Telephone: N/A
Date Made Active in Reports: N/A Last EDR Contact: N/A

Number of Days to Update: N/A Next Scheduled EDR Contact: N/A

Data Release Frequency: Varies

#### EDR Hist Cleaner: EDR Exclusive Historical Cleaners

EDR has searched selected national collections of business directories and has collected listings of potential dry cleaner sites that were available to EDR researchers. EDR's review was limited to those categories of sources that might, in EDR's opinion, include dry cleaning establishments. The categories reviewed included, but were not limited to dry cleaners, cleaners, laundry, laundromat, cleaning/laundry, wash & dry etc. This database falls within a category of information EDR classifies as "High Risk Historical Records", or HRHR. EDR's HRHR effort presents unique and sometimes proprietary data about past sites and operations that typically create environmental concerns, but may not show up in current government records searches.

Date of Government Version: N/A Source: EDR, Inc.
Date Data Arrived at EDR: N/A Telephone: N/A
Date Made Active in Reports: N/A Last EDR Contact: N/A

Number of Days to Update: N/A Next Scheduled EDR Contact: N/A Data Release Frequency: Varies

#### **EDR RECOVERED GOVERNMENT ARCHIVES**

#### Exclusive Recovered Govt. Archives

RGA LF: Recovered Government Archive Solid Waste Facilities List

The EDR Recovered Government Archive Landfill database provides a list of landfills derived from historical databases and includes many records that no longer appear in current government lists. Compiled from Records formerly available from the Department of Resources Recycling and Recovery in California.

Date of Government Version: N/A Date Data Arrived at EDR: 07/01/2013 Date Made Active in Reports: 01/13/2014

Number of Days to Update: 196

Source: Department of Resources Recycling and Recovery

Telephone: N/A

Last EDR Contact: 06/01/2012 Next Scheduled EDR Contact: N/A Data Release Frequency: Varies

RGA LUST: Recovered Government Archive Leaking Underground Storage Tank

The EDR Recovered Government Archive Leaking Underground Storage Tank database provides a list of LUST incidents derived from historical databases and includes many records that no longer appear in current government lists.

Compiled from Records formerly available from the State Water Resources Control Board in California.

Date of Government Version: N/A Date Data Arrived at EDR: 07/01/2013 Date Made Active in Reports: 12/30/2013

Number of Days to Update: 182

Source: State Water Resources Control Board

Telephone: N/A

Last EDR Contact: 06/01/2012 Next Scheduled EDR Contact: N/A Data Release Frequency: Varies

#### **COUNTY RECORDS**

#### ALAMEDA COUNTY:

CS ALAMEDA: Contaminated Sites

A listing of contaminated sites overseen by the Toxic Release Program (oil and groundwater contamination from chemical releases and spills) and the Leaking Underground Storage Tank Program (soil and ground water contamination from leaking petroleum USTs).

Date of Government Version: 01/09/2019 Date Data Arrived at EDR: 01/11/2019 Date Made Active in Reports: 03/05/2019

Number of Days to Update: 53

Source: Alameda County Environmental Health Services

Telephone: 510-567-6700 Last EDR Contact: 01/04/2021

Next Scheduled EDR Contact: 04/19/2021 Data Release Frequency: Semi-Annually

UST ALAMEDA: Underground Tanks

Underground storage tank sites located in Alameda county.

Date of Government Version: 10/01/2020 Date Data Arrived at EDR: 10/06/2020 Date Made Active in Reports: 12/23/2020

Number of Days to Update: 78

Source: Alameda County Environmental Health Services

Telephone: 510-567-6700 Last EDR Contact: 01/04/2021

Next Scheduled EDR Contact: 04/19/2021 Data Release Frequency: Semi-Annually

#### AMADOR COUNTY:

CUPA AMADOR: CUPA Facility List

Cupa Facility List

Date of Government Version: 10/19/2020 Date Data Arrived at EDR: 10/22/2020 Date Made Active in Reports: 01/12/2021

Number of Days to Update: 82

Source: Amador County Environmental Health

Telephone: 209-223-6439 Last EDR Contact: 02/01/2021

Next Scheduled EDR Contact: 05/17/2021

Data Release Frequency: Varies

#### **BUTTE COUNTY:**

CUPA BUTTE: CUPA Facility Listing

Cupa facility list.

Date of Government Version: 04/21/2017 Date Data Arrived at EDR: 04/25/2017 Date Made Active in Reports: 08/09/2017

Number of Days to Update: 106

Source: Public Health Department Telephone: 530-538-7149 Last EDR Contact: 12/30/2020

Next Scheduled EDR Contact: 04/19/2021
Data Release Frequency: No Update Planned

#### CALVERAS COUNTY:

CUPA CALVERAS: CUPA Facility Listing

**Cupa Facility Listing** 

Date of Government Version: 12/15/2020 Date Data Arrived at EDR: 12/16/2020 Date Made Active in Reports: 12/24/2020

Number of Days to Update: 8

Source: Calveras County Environmental Health

Telephone: 209-754-6399 Last EDR Contact: 12/15/2020

Next Scheduled EDR Contact: 04/05/2021 Data Release Frequency: Quarterly

#### COLUSA COUNTY:

CUPA COLUSA: CUPA Facility List

Cupa facility list.

Date of Government Version: 04/06/2020 Date Data Arrived at EDR: 04/23/2020 Date Made Active in Reports: 07/10/2020

Number of Days to Update: 78

Source: Health & Human Services Telephone: 530-458-0396 Last EDR Contact: 02/16/2021

Next Scheduled EDR Contact: 05/17/2021 Data Release Frequency: Semi-Annually

#### CONTRA COSTA COUNTY:

SL CONTRA COSTA: Site List

List includes sites from the underground tank, hazardous waste generator and business plan/2185 programs.

Date of Government Version: 10/19/2020 Date Data Arrived at EDR: 10/22/2020 Date Made Active in Reports: 01/13/2021

Number of Days to Update: 83

Source: Contra Costa Health Services Department

Telephone: 925-646-2286 Last EDR Contact: 01/25/2021

Next Scheduled EDR Contact: 05/10/2021 Data Release Frequency: Semi-Annually

#### **DEL NORTE COUNTY:**

CUPA DEL NORTE: CUPA Facility List

Cupa Facility list

Date of Government Version: 06/08/2020 Date Data Arrived at EDR: 08/13/2020 Date Made Active in Reports: 10/22/2020

Number of Days to Update: 70

Source: Del Norte County Environmental Health Division

Telephone: 707-465-0426 Last EDR Contact: 01/25/2021

Next Scheduled EDR Contact: 05/10/2021

Data Release Frequency: Varies

#### EL DORADO COUNTY:

CUPA EL DORADO: CUPA Facility List

CUPA facility list.

Date of Government Version: 10/22/2020 Date Data Arrived at EDR: 11/03/2020 Date Made Active in Reports: 01/20/2021

Number of Days to Update: 78

Source: El Dorado County Environmental Management Department

Telephone: 530-621-6623 Last EDR Contact: 02/08/2021

Next Scheduled EDR Contact: 05/10/2021 Data Release Frequency: Varies

#### FRESNO COUNTY:

CUPA FRESNO: CUPA Resources List

Certified Unified Program Agency. CUPA's are responsible for implementing a unified hazardous materials and hazardous waste management regulatory program. The agency provides oversight of businesses that deal with hazardous materials, operate underground storage tanks or aboveground storage tanks.

Date of Government Version: 10/02/2020 Date Data Arrived at EDR: 10/06/2020 Date Made Active in Reports: 12/22/2020

Number of Days to Update: 77

Source: Dept. of Community Health Telephone: 559-445-3271 Last EDR Contact: 01/15/2021

Next Scheduled EDR Contact: 04/12/2021 Data Release Frequency: Semi-Annually

#### GLENN COUNTY:

CUPA GLENN: CUPA Facility List

Cupa facility list

Date of Government Version: 01/22/2018 Date Data Arrived at EDR: 01/24/2018 Date Made Active in Reports: 03/14/2018

Number of Days to Update: 49

Source: Glenn County Air Pollution Control District

Telephone: 830-934-6500 Last EDR Contact: 01/19/2021

Next Scheduled EDR Contact: 05/03/2021 Data Release Frequency: No Update Planned

# **HUMBOLDT COUNTY:**

CUPA HUMBOLDT: CUPA Facility List

CUPA facility list.

Date of Government Version: 11/18/2020 Date Data Arrived at EDR: 11/19/2020 Date Made Active in Reports: 02/04/2021

Number of Days to Update: 77

Source: Humboldt County Environmental Health

Telephone: N/A

Last EDR Contact: 02/16/2021

Next Scheduled EDR Contact: 05/31/2021 Data Release Frequency: Semi-Annually

#### IMPERIAL COUNTY:

CUPA IMPERIAL: CUPA Facility List

Cupa facility list.

Date of Government Version: 10/14/2020 Date Data Arrived at EDR: 10/15/2020 Date Made Active in Reports: 01/05/2021

Number of Days to Update: 82

Source: San Diego Border Field Office

Telephone: 760-339-2777 Last EDR Contact: 01/19/2021

Next Scheduled EDR Contact: 05/03/2021

Data Release Frequency: Varies

#### INYO COUNTY:

CUPA INYO: CUPA Facility List

Cupa facility list.

Date of Government Version: 04/02/2018 Date Data Arrived at EDR: 04/03/2018 Date Made Active in Reports: 06/14/2018

Number of Days to Update: 72

Source: Inyo County Environmental Health Services

Telephone: 760-878-0238 Last EDR Contact: 02/16/2021

Next Scheduled EDR Contact: 05/31/2021 Data Release Frequency: Varies

KERN COUNTY:

CUPA KERN: CUPA Facility List

A listing of sites included in the Kern County Hazardous Material Business Plan.

Date of Government Version: 10/29/2020 Date Data Arrived at EDR: 10/30/2020 Date Made Active in Reports: 01/15/2021

Number of Days to Update: 77

Source: Kern County Public Health Telephone: 661-321-3000 Last EDR Contact: 02/01/2021

Next Scheduled EDR Contact: 05/17/2021

Data Release Frequency: Varies

UST KERN: Underground Storage Tank Sites & Tank Listing

Kern County Sites and Tanks Listing.

Date of Government Version: 01/19/2021 Date Data Arrived at EDR: 01/21/2021 Date Made Active in Reports: 01/28/2021

Number of Days to Update: 7

Source: Kern County Environment Health Services Department

Telephone: 661-862-8700 Last EDR Contact: 02/01/2021

Next Scheduled EDR Contact: 05/17/2021 Data Release Frequency: Quarterly

KINGS COUNTY:

CUPA KINGS: CUPA Facility List

A listing of sites included in the county's Certified Unified Program Agency database. California's Secretary for Environmental Protection established the unified hazardous materials and hazardous waste regulatory program as required by chapter 6.11 of the California Health and Safety Code. The Unified Program consolidates the administration, permits, inspections, and enforcement activities.

Date of Government Version: 05/11/2020 Date Data Arrived at EDR: 05/12/2020 Date Made Active in Reports: 07/27/2020

Number of Days to Update: 76

Source: Kings County Department of Public Health

Telephone: 559-584-1411 Last EDR Contact: 02/16/2021

Next Scheduled EDR Contact: 05/31/2021 Data Release Frequency: Varies

LAKE COUNTY:

CUPA LAKE: CUPA Facility List

Cupa facility list

Date of Government Version: 08/13/2020 Date Data Arrived at EDR: 08/13/2020 Date Made Active in Reports: 10/23/2020

Number of Days to Update: 71

Source: Lake County Environmental Health

Telephone: 707-263-1164 Last EDR Contact: 01/11/2021

Next Scheduled EDR Contact: 04/26/2021 Data Release Frequency: Varies

LASSEN COUNTY:

CUPA LASSEN: CUPA Facility List

Cupa facility list

Date of Government Version: 07/31/2020 Date Data Arrived at EDR: 08/21/2020 Date Made Active in Reports: 11/09/2020

Number of Days to Update: 80

Source: Lassen County Environmental Health

Telephone: 530-251-8528 Last EDR Contact: 02/16/2021

Next Scheduled EDR Contact: 05/03/2021 Data Release Frequency: Varies

#### LOS ANGELES COUNTY:

AOCONCERN: Key Areas of Concerns in Los Angeles County

San Gabriel Valley areas where VOC contamination is at or above the MCL as designated by region 9 EPA office. Date of Government Version: 3/30/2009 Exide Site area is a cleanup plan of lead-impacted soil surrounding the former

Exide Facility as designated by the DTSC. Date of Government Version: 7/17/2017

Date of Government Version: 03/30/2009 Date Data Arrived at EDR: 03/31/2009 Date Made Active in Reports: 10/23/2009

Number of Days to Update: 206

Source: N/A Telephone: N/A

Last EDR Contact: 12/09/2020

Next Scheduled EDR Contact: 03/29/2021 Data Release Frequency: No Update Planned

HMS LOS ANGELES: HMS: Street Number List

Industrial Waste and Underground Storage Tank Sites.

Date of Government Version: 10/19/2020 Date Data Arrived at EDR: 10/20/2020 Date Made Active in Reports: 01/12/2021

Number of Days to Update: 84

Source: Department of Public Works

Telephone: 626-458-3517 Last EDR Contact: 01/04/2021

Next Scheduled EDR Contact: 04/19/2021 Data Release Frequency: Semi-Annually

LF LOS ANGELES: List of Solid Waste Facilities Solid Waste Facilities in Los Angeles County.

> Date of Government Version: 10/09/2020 Date Data Arrived at EDR: 10/09/2020 Date Made Active in Reports: 12/29/2020

Number of Days to Update: 81

Source: La County Department of Public Works

Telephone: 818-458-5185 Last EDR Contact: 01/12/2021

Next Scheduled EDR Contact: 04/26/2021 Data Release Frequency: Varies

LF LOS ANGELES CITY: City of Los Angeles Landfills

Landfills owned and maintained by the City of Los Angeles.

Date of Government Version: 12/31/2019 Date Data Arrived at EDR: 08/17/2020 Date Made Active in Reports: 11/05/2020

Number of Days to Update: 80

Source: Engineering & Construction Division

Telephone: 213-473-7869 Last EDR Contact: 01/11/2021

Next Scheduled EDR Contact: 04/26/2021 Data Release Frequency: Varies

LOS ANGELES AST: Active & Inactive AST Inventory

A listing of active & inactive above ground petroleum storage tank site locations, located in the City of Los Angeles.

Date of Government Version: 06/01/2019 Date Data Arrived at EDR: 06/25/2019 Date Made Active in Reports: 08/22/2019

Number of Days to Update: 58

Source: Los Angeles Fire Department

Telephone: 213-978-3800 Last EDR Contact: 12/18/2020

Next Scheduled EDR Contact: 04/05/2021

Data Release Frequency: Varies

#### LOS ANGELES CO LF METHANE: Methane Producing Landfills

This data was created on April 30, 2012 to represent known disposal sites in Los Angeles County that may produce and emanate methane gas. The shapefile contains disposal sites within Los Angeles County that once accepted degradable refuse material. Information used to create this data was extracted from a landfill survey performed by County Engineers (Major Waste System Map, 1973) as well as historical records from CalRecycle, Regional Water Quality Control Board, and Los Angeles County Department of Public Health

Telephone: 626-458-6973

Date of Government Version: 04/30/2012 Date Data Arrived at EDR: 04/17/2019 Date Made Active in Reports: 05/29/2019

Date Made Active in Reports: 05/29/2019 Last EDR Contact: 01/15/2021 Number of Days to Update: 42 Next Scheduled EDR Contact:

Next Scheduled EDR Contact: 04/26/2021 Data Release Frequency: No Update Planned

Source: Los Angeles County Department of Public Works

LOS ANGELES HM: Active & Inactive Hazardous Materials Inventory

A listing of active & inactive hazardous materials facility locations, located in the City of Los Angeles.

Date of Government Version: 06/01/2019
Date Data Arrived at EDR: 06/25/2019
Date Made Active in Reports: 08/22/2019

Number of Days to Update: 58

Source: Los Angeles Fire Department

Telephone: 213-978-3800 Last EDR Contact: 12/18/2020

Next Scheduled EDR Contact: 04/05/2021

Data Release Frequency: Varies

LOS ANGELES UST: Active & Inactive UST Inventory

A listing of active & inactive underground storage tank site locations and underground storage tank historical sites, located in the City of Los Angeles.

Date of Government Version: 06/01/2019 Date Data Arrived at EDR: 06/25/2019 Date Made Active in Reports: 08/22/2019

Number of Days to Update: 58

Source: Los Angeles Fire Department

Telephone: 213-978-3800 Last EDR Contact: 12/18/2020

Next Scheduled EDR Contact: 04/05/2021

Data Release Frequency: Varies

SITE MIT LOS ANGELES: Site Mitigation List

Industrial sites that have had some sort of spill or complaint.

Date of Government Version: 07/20/2020 Date Data Arrived at EDR: 10/09/2020 Date Made Active in Reports: 12/29/2020

Number of Days to Update: 81

Source: Community Health Services Telephone: 323-890-7806 Last EDR Contact: 01/12/2021

Next Scheduled EDR Contact: 04/26/2021 Data Release Frequency: Annually

UST EL SEGUNDO: City of El Segundo Underground Storage Tank

Underground storage tank sites located in El Segundo city.

Date of Government Version: 01/21/2017 Date Data Arrived at EDR: 04/19/2017 Date Made Active in Reports: 05/10/2017

Number of Days to Update: 21

Source: City of El Segundo Fire Department

Telephone: 310-524-2236 Last EDR Contact: 10/07/2020

Next Scheduled EDR Contact: 01/25/2021 Data Release Frequency: No Update Planned

UST LONG BEACH: City of Long Beach Underground Storage Tank
Underground storage tank sites located in the city of Long Beach.

Date of Government Version: 04/22/2019 Date Data Arrived at EDR: 04/23/2019 Date Made Active in Reports: 06/27/2019

Number of Days to Update: 65

Source: City of Long Beach Fire Department

Telephone: 562-570-2563 Last EDR Contact: 01/19/2021

Next Scheduled EDR Contact: 05/03/2021 Data Release Frequency: Varies

UST TORRANCE: City of Torrance Underground Storage Tank
Underground storage tank sites located in the city of Torrance.

Date of Government Version: 09/11/2020 Date Data Arrived at EDR: 10/07/2020 Date Made Active in Reports: 12/23/2020

Number of Days to Update: 77

Source: City of Torrance Fire Department

Telephone: 310-618-2973 Last EDR Contact: 01/19/2021

Next Scheduled EDR Contact: 05/03/2021 Data Release Frequency: Semi-Annually

#### MADERA COUNTY:

CUPA MADERA: CUPA Facility List

A listing of sites included in the county's Certified Unified Program Agency database. California's Secretary for Environmental Protection established the unified hazardous materials and hazardous waste regulatory program as required by chapter 6.11 of the California Health and Safety Code. The Unified Program consolidates the administration, permits, inspections, and enforcement activities.

Date of Government Version: 08/10/2020 Date Data Arrived at EDR: 08/12/2020 Date Made Active in Reports: 10/23/2020

Number of Days to Update: 72

Source: Madera County Environmental Health

Telephone: 559-675-7823 Last EDR Contact: 02/16/2021

Next Scheduled EDR Contact: 05/31/2021 Data Release Frequency: Varies

#### MARIN COUNTY:

UST MARIN: Underground Storage Tank Sites Currently permitted USTs in Marin County.

> Date of Government Version: 09/26/2018 Date Data Arrived at EDR: 10/04/2018 Date Made Active in Reports: 11/02/2018

Number of Days to Update: 29

Source: Public Works Department Waste Management

Telephone: 415-473-6647 Last EDR Contact: 12/21/2020

Next Scheduled EDR Contact: 04/12/2021 Data Release Frequency: Semi-Annually

#### MERCED COUNTY:

CUPA MERCED: CUPA Facility List CUPA facility list.

Date of Government Version: 02/04/2021 Date Data Arrived at EDR: 02/09/2021 Date Made Active in Reports: 02/18/2021

Number of Days to Update: 9

Source: Merced County Environmental Health

Telephone: 209-381-1094 Last EDR Contact: 01/29/2021

Next Scheduled EDR Contact: 05/31/2021 Data Release Frequency: Varies

#### MONO COUNTY:

CUPA MONO: CUPA Facility List CUPA Facility List

> Date of Government Version: 11/16/2020 Date Data Arrived at EDR: 11/23/2020 Date Made Active in Reports: 02/08/2021

Number of Days to Update: 77

Source: Mono County Health Department

Telephone: 760-932-5580 Last EDR Contact: 02/22/2021

Next Scheduled EDR Contact: 06/06/3021 Data Release Frequency: Varies

#### MONTEREY COUNTY:

CUPA MONTEREY: CUPA Facility Listing

CUPA Program listing from the Environmental Health Division.

Date of Government Version: 07/13/2020 Date Data Arrived at EDR: 07/15/2020 Date Made Active in Reports: 07/31/2020

Number of Days to Update: 16

Source: Monterey County Health Department

Telephone: 831-796-1297 Last EDR Contact: 12/21/2020

Next Scheduled EDR Contact: 04/12/2021 Data Release Frequency: Varies

#### NAPA COUNTY:

LUST NAPA: Sites With Reported Contamination

A listing of leaking underground storage tank sites located in Napa county.

Date of Government Version: 01/09/2017 Date Data Arrived at EDR: 01/11/2017 Date Made Active in Reports: 03/02/2017

Number of Days to Update: 50

Source: Napa County Department of Environmental Management

Telephone: 707-253-4269 Last EDR Contact: 02/22/2021

Next Scheduled EDR Contact: 06/06/2021 Data Release Frequency: No Update Planned

UST NAPA: Closed and Operating Underground Storage Tank Sites Underground storage tank sites located in Napa county.

Date of Government Version: 09/05/2019 Date Data Arrived at EDR: 09/09/2019 Date Made Active in Reports: 10/31/2019

Number of Days to Update: 52

Source: Napa County Department of Environmental Management

Telephone: 707-253-4269 Last EDR Contact: 02/22/2021

Next Scheduled EDR Contact: 06/06/2021 Data Release Frequency: No Update Planned

#### **NEVADA COUNTY:**

CUPA NEVADA: CUPA Facility List

CUPA facility list.

Date of Government Version: 10/26/2020 Date Data Arrived at EDR: 10/28/2020 Date Made Active in Reports: 01/15/2021

Number of Days to Update: 79

Source: Community Development Agency

Telephone: 530-265-1467 Last EDR Contact: 01/25/2021

Next Scheduled EDR Contact: 05/10/2021 Data Release Frequency: Varies

#### ORANGE COUNTY:

IND\_SITE ORANGE: List of Industrial Site Cleanups

Petroleum and non-petroleum spills.

Date of Government Version: 09/01/2020 Date Data Arrived at EDR: 11/05/2020 Date Made Active in Reports: 01/26/2021

Number of Days to Update: 82

Source: Health Care Agency Telephone: 714-834-3446 Last EDR Contact: 02/01/2021

Next Scheduled EDR Contact: 05/17/2021 Data Release Frequency: Annually

LUST ORANGE: List of Underground Storage Tank Cleanups Orange County Underground Storage Tank Cleanups (LUST).

Date of Government Version: 09/01/2020 Date Data Arrived at EDR: 11/06/2020 Date Made Active in Reports: 01/26/2021

Number of Days to Update: 81

Source: Health Care Agency Telephone: 714-834-3446 Last EDR Contact: 02/05/2021

Next Scheduled EDR Contact: 05/17/2021 Data Release Frequency: Quarterly

UST ORANGE: List of Underground Storage Tank Facilities
Orange County Underground Storage Tank Facilities (UST).

Date of Government Version: 09/01/2020 Date Data Arrived at EDR: 11/03/2020 Date Made Active in Reports: 01/21/2021

Number of Days to Update: 79

Source: Health Care Agency Telephone: 714-834-3446 Last EDR Contact: 02/02/2021

Next Scheduled EDR Contact: 05/17/2021 Data Release Frequency: Quarterly

#### PLACER COUNTY:

MS PLACER: Master List of Facilities

List includes aboveground tanks, underground tanks and cleanup sites.

Date of Government Version: 11/24/2020 Date Data Arrived at EDR: 11/24/2020 Date Made Active in Reports: 11/25/2020

Number of Days to Update: 1

Source: Placer County Health and Human Services

Telephone: 530-745-2363 Last EDR Contact: 11/23/2020

Next Scheduled EDR Contact: 03/15/2021 Data Release Frequency: Semi-Annually

#### PLUMAS COUNTY:

CUPA PLUMAS: CUPA Facility List

Plumas County CUPA Program facilities.

Date of Government Version: 03/31/2019 Date Data Arrived at EDR: 04/23/2019 Date Made Active in Reports: 06/26/2019

Number of Days to Update: 64

Source: Plumas County Environmental Health

Telephone: 530-283-6355 Last EDR Contact: 01/19/2021

Next Scheduled EDR Contact: 05/03/2021

Data Release Frequency: Varies

#### RIVERSIDE COUNTY:

LUST RIVERSIDE: Listing of Underground Tank Cleanup Sites

Riverside County Underground Storage Tank Cleanup Sites (LUST).

Date of Government Version: 10/06/2020 Date Data Arrived at EDR: 10/07/2020 Date Made Active in Reports: 11/03/2020

Number of Days to Update: 27

Source: Department of Environmental Health

Telephone: 951-358-5055 Last EDR Contact: 12/09/2020

Next Scheduled EDR Contact: 03/29/2021 Data Release Frequency: Quarterly

UST RIVERSIDE: Underground Storage Tank Tank List

Underground storage tank sites located in Riverside county.

Date of Government Version: 10/06/2020 Date Data Arrived at EDR: 10/07/2020 Date Made Active in Reports: 11/03/2020

Number of Days to Update: 27

Source: Department of Environmental Health

Telephone: 951-358-5055 Last EDR Contact: 12/09/2020

Next Scheduled EDR Contact: 03/29/2021 Data Release Frequency: Quarterly

#### SACRAMENTO COUNTY:

CS SACRAMENTO: Toxic Site Clean-Up List

List of sites where unauthorized releases of potentially hazardous materials have occurred.

Date of Government Version: 02/18/2020 Date Data Arrived at EDR: 03/31/2020 Date Made Active in Reports: 06/15/2020

Number of Days to Update: 76

Source: Sacramento County Environmental Management

Telephone: 916-875-8406 Last EDR Contact: 12/30/2020

Next Scheduled EDR Contact: 04/12/2021 Data Release Frequency: Quarterly

#### ML SACRAMENTO: Master Hazardous Materials Facility List

Any business that has hazardous materials on site - hazardous material storage sites, underground storage tanks, waste generators.

Date of Government Version: 02/24/2020 Date Data Arrived at EDR: 03/31/2020 Date Made Active in Reports: 06/17/2020

Number of Days to Update: 78

Source: Sacramento County Environmental Management

Telephone: 916-875-8406 Last EDR Contact: 12/30/2020

Next Scheduled EDR Contact: 04/12/2021 Data Release Frequency: Quarterly

#### SAN BENITO COUNTY:

CUPA SAN BENITO: CUPA Facility List

Cupa facility list

Date of Government Version: 10/28/2020 Date Data Arrived at EDR: 10/30/2020 Date Made Active in Reports: 01/15/2021

Number of Days to Update: 77

Source: San Benito County Environmental Health

Telephone: N/A

Last EDR Contact: 02/01/2021

Next Scheduled EDR Contact: 05/17/2021

Data Release Frequency: Varies

#### SAN BERNARDINO COUNTY:

#### PERMITS SAN BERNARDINO: Hazardous Material Permits

This listing includes underground storage tanks, medical waste handlers/generators, hazardous materials handlers, hazardous waste generators, and waste oil generators/handlers.

Date of Government Version: 11/16/2020 Date Data Arrived at EDR: 11/18/2020 Date Made Active in Reports: 02/04/2021

Number of Days to Update: 78

Source: San Bernardino County Fire Department Hazardous Materials Division

Telephone: 909-387-3041 Last EDR Contact: 02/01/2021

Next Scheduled EDR Contact: 05/17/2021 Data Release Frequency: Quarterly

#### SAN DIEGO COUNTY:

#### HMMD SAN DIEGO: Hazardous Materials Management Division Database

The database includes: HE58 - This report contains the business name, site address, business phone number, establishment 'H' permit number, type of permit, and the business status. HE17 - In addition to providing the same information provided in the HE58 listing, HE17 provides inspection dates, violations received by the establishment, hazardous waste generated, the quantity, method of storage, treatment/disposal of waste and the hauler, and information on underground storage tanks. Unauthorized Release List - Includes a summary of environmental contamination cases in San Diego County (underground tank cases, non-tank cases, groundwater contamination, and soil contamination are included.)

Date of Government Version: 11/30/2020 Date Data Arrived at EDR: 12/01/2020 Date Made Active in Reports: 02/16/2021

Number of Days to Update: 77

Source: Hazardous Materials Management Division

Telephone: 619-338-2268 Last EDR Contact: 12/01/2020

Next Scheduled EDR Contact: 03/15/2021 Data Release Frequency: Quarterly

LF SAN DIEGO: Solid Waste Facilities

San Diego County Solid Waste Facilities.

Date of Government Version: 10/01/2020 Date Data Arrived at EDR: 11/23/2020 Date Made Active in Reports: 02/08/2021

Number of Days to Update: 77

Source: Department of Health Services

Telephone: 619-338-2209 Last EDR Contact: 01/19/2021

Next Scheduled EDR Contact: 05/03/2021 Data Release Frequency: Varies

SAN DIEGO CO LOP: Local Oversight Program Listing

A listing of all LOP release sites that are or were under the County of San Diego's jurisdiction. Included are closed or transferred cases, open cases, and cases that did not have a case type indicated. The cases without a case type are mostly complaints; however, some of them could be LOP cases.

Date of Government Version: 07/14/2020 Date Data Arrived at EDR: 07/16/2020 Date Made Active in Reports: 09/29/2020

Number of Days to Update: 75

Source: Department of Environmental Health

Telephone: 858-505-6874 Last EDR Contact: 02/01/2021

Next Scheduled EDR Contact: 05/03/2021 Data Release Frequency: Varies

SAN DIEGO CO SAM: Environmental Case Listing

The listing contains all underground tank release cases and projects pertaining to properties contaminated with hazardous substances that are actively under review by the Site Assessment and Mitigation Program.

Date of Government Version: 03/23/2010 Date Data Arrived at EDR: 06/15/2010 Date Made Active in Reports: 07/09/2010

Number of Days to Update: 24

Source: San Diego County Department of Environmental Health

Telephone: 619-338-2371 Last EDR Contact: 11/23/2020

Next Scheduled EDR Contact: 03/15/2021 Data Release Frequency: No Update Planned

SAN FRANCISCO COUNTY:

CUPA SAN FRANCISCO CO: CUPA Facility Listing

Cupa facilities

Date of Government Version: 11/05/2020 Date Data Arrived at EDR: 11/06/2020 Date Made Active in Reports: 01/27/2021

Number of Days to Update: 82

Source: San Francisco County Department of Environmental Health

Telephone: 415-252-3896 Last EDR Contact: 02/01/2021

Next Scheduled EDR Contact: 05/17/2021 Data Release Frequency: Varies

LUST SAN FRANCISCO: Local Oversite Facilities

A listing of leaking underground storage tank sites located in San Francisco county.

Date of Government Version: 09/19/2008 Date Data Arrived at EDR: 09/19/2008 Date Made Active in Reports: 09/29/2008

Number of Days to Update: 10

Source: Department Of Public Health San Francisco County

Telephone: 415-252-3920 Last EDR Contact: 02/01/2021

Next Scheduled EDR Contact: 05/17/2021 Data Release Frequency: No Update Planned

UST SAN FRANCISCO: Underground Storage Tank Information

Underground storage tank sites located in San Francisco county.

Date of Government Version: 11/05/2020 Date Data Arrived at EDR: 11/06/2020 Date Made Active in Reports: 01/26/2021

Number of Days to Update: 81

Source: Department of Public Health Telephone: 415-252-3920 Last EDR Contact: 02/01/2021

Next Scheduled EDR Contact: 05/17/2021 Data Release Frequency: Quarterly

SAN JOAQUIN COUNTY:

UST SAN JOAQUIN: San Joaquin Co. UST

A listing of underground storage tank locations in San Joaquin county.

Date of Government Version: 06/22/2018 Date Data Arrived at EDR: 06/26/2018 Date Made Active in Reports: 07/11/2018

Number of Days to Update: 15

Source: Environmental Health Department

Telephone: N/A

Last EDR Contact: 12/09/2020

Next Scheduled EDR Contact: 03/29/2021 Data Release Frequency: Semi-Annually

#### SAN LUIS OBISPO COUNTY:

CUPA SAN LUIS OBISPO: CUPA Facility List

Cupa Facility List.

Date of Government Version: 11/12/2020 Date Data Arrived at EDR: 11/13/2020 Date Made Active in Reports: 02/01/2021

Number of Days to Update: 80

Source: San Luis Obispo County Public Health Department

Telephone: 805-781-5596 Last EDR Contact: 02/16/2021

Next Scheduled EDR Contact: 05/31/2021

Data Release Frequency: Varies

#### SAN MATEO COUNTY:

BI SAN MATEO: Business Inventory

List includes Hazardous Materials Business Plan, hazardous waste generators, and underground storage tanks.

Date of Government Version: 02/20/2020 Date Data Arrived at EDR: 02/20/2020 Date Made Active in Reports: 04/24/2020

Number of Days to Update: 64

Source: San Mateo County Environmental Health Services Division

Telephone: 650-363-1921 Last EDR Contact: 12/11/2020

Next Scheduled EDR Contact: 03/22/2021 Data Release Frequency: Annually

LUST SAN MATEO: Fuel Leak List

A listing of leaking underground storage tank sites located in San Mateo county.

Date of Government Version: 03/29/2019 Date Data Arrived at EDR: 03/29/2019 Date Made Active in Reports: 05/29/2019

Number of Days to Update: 61

Source: San Mateo County Environmental Health Services Division

Telephone: 650-363-1921 Last EDR Contact: 12/01/2020

Next Scheduled EDR Contact: 03/22/2021 Data Release Frequency: Semi-Annually

#### SANTA BARBARA COUNTY:

CUPA SANTA BARBARA: CUPA Facility Listing

CUPA Program Listing from the Environmental Health Services division.

Date of Government Version: 09/08/2011 Date Data Arrived at EDR: 09/09/2011 Date Made Active in Reports: 10/07/2011

Number of Days to Update: 28

Source: Santa Barbara County Public Health Department

Telephone: 805-686-8167 Last EDR Contact: 02/16/2021

Next Scheduled EDR Contact: 05/31/2021 Data Release Frequency: No Update Planned

#### SANTA CLARA COUNTY:

CUPA SANTA CLARA: Cupa Facility List

Cupa facility list

Date of Government Version: 11/20/2020 Date Data Arrived at EDR: 11/23/2020 Date Made Active in Reports: 02/05/2021

Number of Days to Update: 74

Source: Department of Environmental Health

Telephone: 408-918-1973 Last EDR Contact: 02/16/2021

Next Scheduled EDR Contact: 05/31/2021 Data Release Frequency: Varies

HIST LUST SANTA CLARA: HIST LUST - Fuel Leak Site Activity Report

A listing of open and closed leaking underground storage tanks. This listing is no longer updated by the county. Leaking underground storage tanks are now handled by the Department of Environmental Health.

Date of Government Version: 03/29/2005

Date Data Arrived at EDR: 03/30/2005 Date Made Active in Reports: 04/21/2005

Number of Days to Update: 22

Source: Santa Clara Valley Water District

Telephone: 408-265-2600 Last EDR Contact: 03/23/2009

Next Scheduled EDR Contact: 06/22/2009 Data Release Frequency: No Update Planned

LUST SANTA CLARA: LOP Listing

A listing of leaking underground storage tanks located in Santa Clara county.

Date of Government Version: 03/03/2014 Date Data Arrived at EDR: 03/05/2014 Date Made Active in Reports: 03/18/2014

Number of Days to Update: 13

Source: Department of Environmental Health

Telephone: 408-918-3417 Last EDR Contact: 02/22/2021

Next Scheduled EDR Contact: 06/06/2021 Data Release Frequency: No Update Planned

SAN JOSE HAZMAT: Hazardous Material Facilities

Hazardous material facilities, including underground storage tank sites.

Date of Government Version: 11/03/2020 Date Data Arrived at EDR: 11/05/2020 Date Made Active in Reports: 01/26/2021

Number of Days to Update: 82

Source: City of San Jose Fire Department

Telephone: 408-535-7694 Last EDR Contact: 02/15/2021

Next Scheduled EDR Contact: 05/16/2021 Data Release Frequency: Annually

SANTA CRUZ COUNTY:

CUPA SANTA CRUZ: CUPA Facility List CUPA facility listing.

> Date of Government Version: 01/21/2017 Date Data Arrived at EDR: 02/22/2017 Date Made Active in Reports: 05/23/2017

Number of Days to Update: 90

Source: Santa Cruz County Environmental Health

Telephone: 831-464-2761 Last EDR Contact: 02/16/2021

Next Scheduled EDR Contact: 05/31/2021

Data Release Frequency: Varies

SHASTA COUNTY:

CUPA SHASTA: CUPA Facility List

Cupa Facility List.

Date of Government Version: 06/15/2017 Date Data Arrived at EDR: 06/19/2017 Date Made Active in Reports: 08/09/2017

Number of Days to Update: 51

Source: Shasta County Department of Resource Management

Telephone: 530-225-5789 Last EDR Contact: 02/16/2021

Next Scheduled EDR Contact: 05/31/2021

Data Release Frequency: Varies

SOLANO COUNTY:

LUST SOLANO: Leaking Underground Storage Tanks

A listing of leaking underground storage tank sites located in Solano county.

Date of Government Version: 06/04/2019 Date Data Arrived at EDR: 06/06/2019 Date Made Active in Reports: 08/13/2019

Number of Days to Update: 68

Source: Solano County Department of Environmental Management

Telephone: 707-784-6770 Last EDR Contact: 06/03/2019

Next Scheduled EDR Contact: 03/15/2021 Data Release Frequency: Quarterly

UST SOLANO: Underground Storage Tanks

Underground storage tank sites located in Solano county.

Date of Government Version: 12/03/2020 Date Data Arrived at EDR: 12/03/2020 Date Made Active in Reports: 02/18/2021

Number of Days to Update: 77

Source: Solano County Department of Environmental Management

Telephone: 707-784-6770 Last EDR Contact: 12/03/2020

Next Scheduled EDR Contact: 03/15/2021 Data Release Frequency: Quarterly

SONOMA COUNTY:

CUPA SONOMA: Cupa Facility List

Cupa Facility list

Date of Government Version: 12/15/2020 Date Data Arrived at EDR: 12/16/2020 Date Made Active in Reports: 12/23/2020

Number of Days to Update: 7

Source: County of Sonoma Fire & Emergency Services Department

Telephone: 707-565-1174 Last EDR Contact: 12/15/2020

Next Scheduled EDR Contact: 04/05/2021 Data Release Frequency: Varies

LUST SONOMA: Leaking Underground Storage Tank Sites

A listing of leaking underground storage tank sites located in Sonoma county.

Date of Government Version: 09/18/2020 Date Data Arrived at EDR: 09/22/2020 Date Made Active in Reports: 12/14/2020

Number of Days to Update: 83

Source: Department of Health Services

Telephone: 707-565-6565 Last EDR Contact: 12/15/2020

Next Scheduled EDR Contact: 04/05/2021 Data Release Frequency: Quarterly

STANISLAUS COUNTY:

CUPA STANISLAUS: CUPA Facility List

Cupa facility list

Date of Government Version: 10/01/2020 Date Data Arrived at EDR: 10/06/2020 Date Made Active in Reports: 12/22/2020

Number of Days to Update: 77

Source: Stanislaus County Department of Ennvironmental Protection

Telephone: 209-525-6751 Last EDR Contact: 01/11/2021

Next Scheduled EDR Contact: 04/26/2021 Data Release Frequency: Varies

SUTTER COUNTY:

UST SUTTER: Underground Storage Tanks

Underground storage tank sites located in Sutter county.

Date of Government Version: 11/23/2020 Date Data Arrived at EDR: 11/24/2020 Date Made Active in Reports: 02/10/2021

Number of Days to Update: 78

Source: Sutter County Environmental Health Services

Telephone: 530-822-7500 Last EDR Contact: 11/23/2020

Next Scheduled EDR Contact: 03/15/2021 Data Release Frequency: Semi-Annually

TEHAMA COUNTY:

CUPA TEHAMA: CUPA Facility List

Cupa facilities

Date of Government Version: 08/11/2020 Date Data Arrived at EDR: 08/12/2020 Date Made Active in Reports: 10/26/2020

Number of Days to Update: 75

Source: Tehama County Department of Environmental Health

Telephone: 530-527-8020 Last EDR Contact: 02/01/2021

Next Scheduled EDR Contact: 05/17/2021

Data Release Frequency: Varies

#### TRINITY COUNTY:

CUPA TRINITY: CUPA Facility List

Cupa facility list

Date of Government Version: 10/14/2020 Date Data Arrived at EDR: 10/15/2020 Date Made Active in Reports: 01/05/2021

Number of Days to Update: 82

Source: Department of Toxic Substances Control

Telephone: 760-352-0381 Last EDR Contact: 01/19/2021

Next Scheduled EDR Contact: 05/03/2021

Data Release Frequency: Varies

#### TULARE COUNTY:

CUPA TULARE: CUPA Facility List Cupa program facilities

> Date of Government Version: 10/30/2020 Date Data Arrived at EDR: 11/03/2020 Date Made Active in Reports: 01/20/2021

Number of Days to Update: 78

Source: Tulare County Environmental Health Services Division

Telephone: 559-624-7400 Last EDR Contact: 02/01/2021

Next Scheduled EDR Contact: 05/17/2021

Data Release Frequency: Varies

#### TUOLUMNE COUNTY:

CUPA TUOLUMNE: CUPA Facility List

Cupa facility list

Date of Government Version: 04/23/2018 Date Data Arrived at EDR: 04/25/2018 Date Made Active in Reports: 06/25/2018

Number of Days to Update: 61

Source: Divison of Environmental Health

Telephone: 209-533-5633 Last EDR Contact: 01/19/2021

Next Scheduled EDR Contact: 05/03/2021 Data Release Frequency: Varies

#### VENTURA COUNTY:

BWT VENTURA: Business Plan, Hazardous Waste Producers, and Operating Underground Tanks

The BWT list indicates by site address whether the Environmental Health Division has Business Plan (B), Waste Producer (W), and/or Underground Tank (T) information.

Date of Government Version: 09/28/2020 Date Data Arrived at EDR: 10/22/2020 Date Made Active in Reports: 01/12/2021

Number of Days to Update: 82

Source: Ventura County Environmental Health Division

Telephone: 805-654-2813 Last EDR Contact: 01/19/2021

Next Scheduled EDR Contact: 05/02/2021 Data Release Frequency: Quarterly

LF VENTURA: Inventory of Illegal Abandoned and Inactive Sites

Ventura County Inventory of Closed, Illegal Abandoned, and Inactive Sites.

Date of Government Version: 12/01/2011 Date Data Arrived at EDR: 12/01/2011 Date Made Active in Reports: 01/19/2012

Number of Days to Update: 49

Source: Environmental Health Division Telephone: 805-654-2813

Last EDR Contact: 12/21/2020

Next Scheduled EDR Contact: 04/12/2021 Data Release Frequency: No Update Planned

LUST VENTURA: Listing of Underground Tank Cleanup Sites

Ventura County Underground Storage Tank Cleanup Sites (LUST).

Date of Government Version: 05/29/2008 Date Data Arrived at EDR: 06/24/2008 Date Made Active in Reports: 07/31/2008

Number of Days to Update: 37

Source: Environmental Health Division

Telephone: 805-654-2813 Last EDR Contact: 02/08/2021

Next Scheduled EDR Contact: 05/24/2021 Data Release Frequency: No Update Planned

MED WASTE VENTURA: Medical Waste Program List

To protect public health and safety and the environment from potential exposure to disease causing agents, the Environmental Health Division Medical Waste Program regulates the generation, handling, storage, treatment and disposal of medical waste throughout the County.

Date of Government Version: 09/28/2020 Date Data Arrived at EDR: 10/22/2020 Date Made Active in Reports: 01/12/2021

Number of Days to Update: 82

Source: Ventura County Resource Management Agency

Telephone: 805-654-2813 Last EDR Contact: 01/20/2021

Next Scheduled EDR Contact: 05/03/2021 Data Release Frequency: Quarterly

UST VENTURA: Underground Tank Closed Sites List

Ventura County Operating Underground Storage Tank Sites (UST)/Underground Tank Closed Sites List.

Date of Government Version: 12/01/2020 Date Data Arrived at EDR: 12/08/2020 Date Made Active in Reports: 02/22/2021

Number of Days to Update: 76

Source: Environmental Health Division

Telephone: 805-654-2813 Last EDR Contact: 12/08/2020

Next Scheduled EDR Contact: 03/22/2021 Data Release Frequency: Quarterly

# YOLO COUNTY:

UST YOLO: Underground Storage Tank Comprehensive Facility Report Underground storage tank sites located in Yolo county.

Date of Government Version: 12/21/2020 Date Data Arrived at EDR: 12/23/2020 Date Made Active in Reports: 01/04/2021

Number of Days to Update: 12

Source: Yolo County Department of Health

Telephone: 530-666-8646 Last EDR Contact: 12/20/2020

Next Scheduled EDR Contact: 04/11/2021 Data Release Frequency: Annually

#### YUBA COUNTY:

CUPA YUBA: CUPA Facility List

CUPA facility listing for Yuba County.

Date of Government Version: 01/26/2021 Date Data Arrived at EDR: 01/28/2021 Date Made Active in Reports: 02/03/2021

Number of Days to Update: 6

Source: Yuba County Environmental Health Department

Telephone: 530-749-7523 Last EDR Contact: 02/23/2021

Next Scheduled EDR Contact: 05/10/2021

Data Release Frequency: Varies

#### OTHER DATABASE(S)

Depending on the geographic area covered by this report, the data provided in these specialty databases may or may not be complete. For example, the existence of wetlands information data in a specific report does not mean that all wetlands in the area covered by the report are included. Moreover, the absence of any reported wetlands information does not necessarily mean that wetlands do not exist in the area covered by the report.

CT MANIFEST: Hazardous Waste Manifest Data

Facility and manifest data. Manifest is a document that lists and tracks hazardous waste from the generator through transporters to a tsd facility.

Date of Government Version: 08/10/2020 Date Data Arrived at EDR: 10/20/2020 Date Made Active in Reports: 11/02/2020

Number of Days to Update: 13

Source: Department of Energy & Environmental Protection

Telephone: 860-424-3375 Last EDR Contact: 02/12/2021

Next Scheduled EDR Contact: 05/24/2021 Data Release Frequency: No Update Planned

NJ MANIFEST: Manifest Information

 $\label{thm:maximum} \mbox{Hazardous waste manifest information.}$ 

Date of Government Version: 12/31/2018 Date Data Arrived at EDR: 04/10/2019 Date Made Active in Reports: 05/16/2019

Number of Days to Update: 36

Source: Department of Environmental Protection

Telephone: N/A

Last EDR Contact: 01/08/2021

Next Scheduled EDR Contact: 04/19/2021 Data Release Frequency: Annually

NY MANIFEST: Facility and Manifest Data

Manifest is a document that lists and tracks hazardous waste from the generator through transporters to a TSD

facility.

Date of Government Version: 01/01/2019 Date Data Arrived at EDR: 04/29/2020 Date Made Active in Reports: 07/10/2020

Number of Days to Update: 72

Source: Department of Environmental Conservation

Telephone: 518-402-8651 Last EDR Contact: 01/29/2021

Next Scheduled EDR Contact: 05/10/2021 Data Release Frequency: Quarterly

PA MANIFEST: Manifest Information

Hazardous waste manifest information.

Date of Government Version: 06/30/2018 Date Data Arrived at EDR: 07/19/2019 Date Made Active in Reports: 09/10/2019

Number of Days to Update: 53

Source: Department of Environmental Protection

Telephone: 717-783-8990 Last EDR Contact: 01/11/2021

Next Scheduled EDR Contact: 04/26/2021 Data Release Frequency: Annually

RI MANIFEST: Manifest information

Hazardous waste manifest information

Date of Government Version: 12/31/2019 Date Data Arrived at EDR: 02/11/2021 Date Made Active in Reports: 02/24/2021

Number of Days to Update: 13

Source: Department of Environmental Management

Telephone: 401-222-2797 Last EDR Contact: 02/09/2021

Next Scheduled EDR Contact: 05/31/2021 Data Release Frequency: Annually

WI MANIFEST: Manifest Information

Hazardous waste manifest information.

Date of Government Version: 05/31/2018 Date Data Arrived at EDR: 06/19/2019 Date Made Active in Reports: 09/03/2019

Number of Days to Update: 76

Source: Department of Natural Resources

Telephone: N/A

Last EDR Contact: 12/03/2020

Next Scheduled EDR Contact: 03/22/2021 Data Release Frequency: Annually

#### Oil/Gas Pipelines

Source: Endeavor Business Media

Petroleum Bundle (Crude Oil, Refined Products, Petrochemicals, Gas Liquids (LPG/NGL), and Specialty Gases (Miscellaneous)) N = Natural Gas Bundle (Natural Gas, Gas Liquids (LPG/NGL), and Specialty Gases (Miscellaneous)). This map includes information copyrighted by Endeavor Business Media. This information is provided on a best effort basis and Endeavor Business Media does not guarantee its accuracy nor warrant its fitness for any particular purpose. Such information has been reprinted with the permission of Endeavor Business Media.

Electric Power Transmission Line Data

Source: Endeavor Business Media

This map includes information copyrighted by Endeavor Business Media. This information is provided on a best effort basis and Endeavor Business Media does not guarantee its accuracy nor warrant its fitness for any particular purpose. Such information has been reprinted with the permission of Endeavor Business Media.

Sensitive Receptors: There are individuals deemed sensitive receptors due to their fragile immune systems and special sensitivity to environmental discharges. These sensitive receptors typically include the elderly, the sick, and children. While the location of all sensitive receptors cannot be determined, EDR indicates those buildings and facilities - schools, daycares, hospitals, medical centers, and nursing homes - where individuals who are sensitive receptors are likely to be located.

#### AHA Hospitals:

Source: American Hospital Association, Inc.

Telephone: 312-280-5991

The database includes a listing of hospitals based on the American Hospital Association's annual survey of hospitals.

Medical Centers: Provider of Services Listing

Source: Centers for Medicare & Medicaid Services

Telephone: 410-786-3000

A listing of hospitals with Medicare provider number, produced by Centers of Medicare & Medicaid Services,

a federal agency within the U.S. Department of Health and Human Services.

#### **Nursing Homes**

Source: National Institutes of Health

Telephone: 301-594-6248

Information on Medicare and Medicaid certified nursing homes in the United States.

#### Public Schools

Source: National Center for Education Statistics

Telephone: 202-502-7300

The National Center for Education Statistics' primary database on elementary

and secondary public education in the United States. It is a comprehensive, annual, national statistical database of all public elementary and secondary schools and school districts, which contains data that are comparable across all states.

Private Schools

Source: National Center for Education Statistics

Telephone: 202-502-7300

The National Center for Education Statistics' primary database on private school locations in the United States.

Daycare Centers: Licensed Facilities
Source: Department of Social Services

Telephone: 916-657-4041

Flood Zone Data: This data was obtained from the Federal Emergency Management Agency (FEMA). It depicts 100-year and 500-year flood zones as defined by FEMA. It includes the National Flood Hazard Layer (NFHL) which incorporates Flood Insurance Rate Map (FIRM) data and Q3 data from FEMA in areas not covered by NFHL.

Source: FEMA

Telephone: 877-336-2627

Date of Government Version: 2003, 2015

NWI: National Wetlands Inventory. This data, available in select counties across the country, was obtained by EDR in 2002, 2005 and 2010 from the U.S. Fish and Wildlife Service.

State Wetlands Data: Wetland Inventory
Source: Department of Fish and Wildlife

Telephone: 916-445-0411

Current USGS 7.5 Minute Topographic Map Source: U.S. Geological Survey

# STREET AND ADDRESS INFORMATION

© 2015 TomTom North America, Inc. All rights reserved. This material is proprietary and the subject of copyright protection and other intellectual property rights owned by or licensed to Tele Atlas North America, Inc. The use of this material is subject to the terms of a license agreement. You will be held liable for any unauthorized copying or disclosure of this material.

# **GEOCHECK®-PHYSICAL SETTING SOURCE ADDENDUM**

#### **TARGET PROPERTY ADDRESS**

BUSINESS CENTER APARTMENTS PROPERTY BUSINESS CENTER DRIVE FAIRFIELD, CA 94534

# TARGET PROPERTY COORDINATES

Latitude (North): 38.220688 - 38° 13' 14.48" Longitude (West): 122.141066 - 122° 8' 27.84"

Universal Tranverse Mercator: Zone 10 UTM X (Meters): 575188.1 UTM Y (Meters): 4230444.0

Elevation: 18 ft. above sea level

#### **USGS TOPOGRAPHIC MAP**

Target Property Map: 5602186 CORDELIA, CA

Version Date: 2012

Southeast Map: 5602114 FAIRFIELD SOUTH, CA

Version Date: 2012

EDR's GeoCheck Physical Setting Source Addendum is provided to assist the environmental professional in forming an opinion about the impact of potential contaminant migration.

Assessment of the impact of contaminant migration generally has two principle investigative components:

- 1. Groundwater flow direction, and
- 2. Groundwater flow velocity.

Groundwater flow direction may be impacted by surface topography, hydrology, hydrogeology, characteristics of the soil, and nearby wells. Groundwater flow velocity is generally impacted by the nature of the geologic strata.

# **GROUNDWATER FLOW DIRECTION INFORMATION**

Groundwater flow direction for a particular site is best determined by a qualified environmental professional using site-specific well data. If such data is not reasonably ascertainable, it may be necessary to rely on other sources of information, such as surface topographic information, hydrologic information, hydrogeologic data collected on nearby properties, and regional groundwater flow information (from deep aquifers).

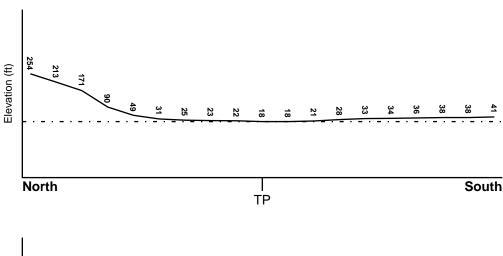
#### **TOPOGRAPHIC INFORMATION**

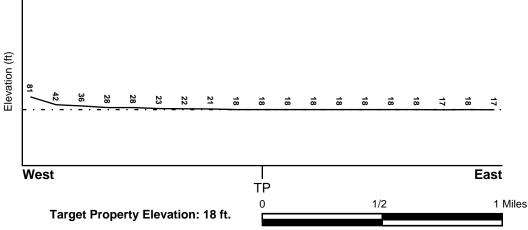
Surface topography may be indicative of the direction of surficial groundwater flow. This information can be used to assist the environmental professional in forming an opinion about the impact of nearby contaminated properties or, should contamination exist on the target property, what downgradient sites might be impacted.

#### TARGET PROPERTY TOPOGRAPHY

General Topographic Gradient: General ESE

#### **SURROUNDING TOPOGRAPHY: ELEVATION PROFILES**





Source: Topography has been determined from the USGS 7.5' Digital Elevation Model and should be evaluated on a relative (not an absolute) basis. Relative elevation information between sites of close proximity should be field verified.

#### HYDROLOGIC INFORMATION

Surface water can act as a hydrologic barrier to groundwater flow. Such hydrologic information can be used to assist the environmental professional in forming an opinion about the impact of nearby contaminated properties or, should contamination exist on the target property, what downgradient sites might be impacted.

Refer to the Physical Setting Source Map following this summary for hydrologic information (major waterways and bodies of water).

#### **FEMA FLOOD ZONE**

Flood Plain Panel at Target Property FEMA Source Type

06055C0650E FEMA FIRM Flood data

Additional Panels in search area: FEMA Source Type

 06095C0431E
 FEMA FIRM Flood data

 06095C0451E
 FEMA FIRM Flood data

 06095C0453E
 FEMA FIRM Flood data

**NATIONAL WETLAND INVENTORY** 

NWI Electronic

NWI Quad at Target Property

Data Coverage

CORDELIA YES - refer to the Overview Map and Detail Map

# HYDROGEOLOGIC INFORMATION

Hydrogeologic information obtained by installation of wells on a specific site can often be an indicator of groundwater flow direction in the immediate area. Such hydrogeologic information can be used to assist the environmental professional in forming an opinion about the impact of nearby contaminated properties or, should contamination exist on the target property, what downgradient sites might be impacted.

# Site-Specific Hydrogeological Data\*:

Search Radius: 1.25 miles Status: Not found

# **AQUIFLOW**®

Search Radius: 1.000 Mile.

EDR has developed the AQUIFLOW Information System to provide data on the general direction of groundwater flow at specific points. EDR has reviewed reports submitted by environmental professionals to regulatory authorities at select sites and has extracted the date of the report, groundwater flow direction as determined hydrogeologically, and the depth to water table.

	LOCATION	GENERAL DIRECTION
MAP ID	FROM TP	GROUNDWATER FLOW
1	0 - 1/8 Mile West	SE
2	1/8 - 1/4 Mile SSE	SE
3	1/4 - 1/2 Mile ESE	SSE
A4	1/2 - 1 Mile SSE	S
A5	1/2 - 1 Mile SSE	E
D9	1/2 - 1 Mile East	Varies

# **GEOCHECK<sup>®</sup> - PHYSICAL SETTING SOURCE SUMMARY**

	LOCATION	GENERAL DIRECTION
MAP ID	FROM TP	GROUNDWATER FLOW
17	1/2 - 1 Mile East	Not Reported
1G	1/2 - 1 Mile East	Not Reported
2G	1/2 - 1 Mile East	Varies
3G	0 - 1/8 Mile West	SE
4G	1/4 - 1/2 Mile ESE	SSE
5G	1/8 - 1/4 Mile SSE	SE
6G	1/2 - 1 Mile SSE	S
7G	1/2 - 1 Mile SSE	E

For additional site information, refer to Physical Setting Source Map Findings.

# **GROUNDWATER FLOW VELOCITY INFORMATION**

Groundwater flow velocity information for a particular site is best determined by a qualified environmental professional using site specific geologic and soil strata data. If such data are not reasonably ascertainable, it may be necessary to rely on other sources of information, including geologic age identification, rock stratigraphic unit and soil characteristics data collected on nearby properties and regional soil information. In general, contaminant plumes move more quickly through sandy-gravelly types of soils than silty-clayey types of soils.

# GEOLOGIC INFORMATION IN GENERAL AREA OF TARGET PROPERTY

Geologic information can be used by the environmental professional in forming an opinion about the relative speed at which contaminant migration may be occurring.

#### **ROCK STRATIGRAPHIC UNIT**

# **GEOLOGIC AGE IDENTIFICATION**

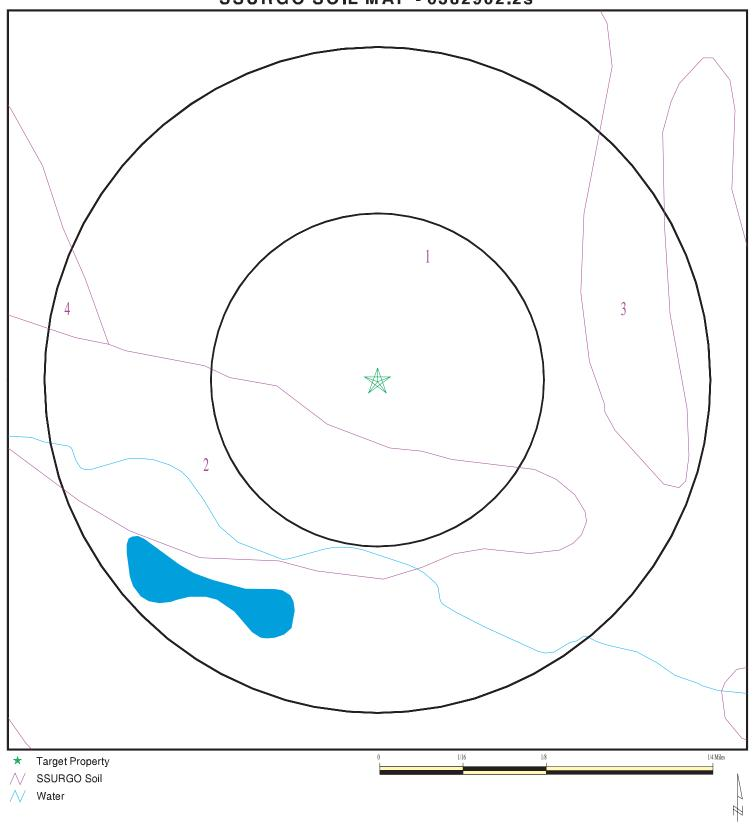
Era: Cenozoic Category: Stratifed Sequence

System: Quaternary Series: Quaternary

Code: Q (decoded above as Era, System & Series)

Geologic Age and Rock Stratigraphic Unit Source: P.G. Schruben, R.E. Arndt and W.J. Bawiec, Geology of the Conterminous U.S. at 1:2,500,000 Scale - a digital representation of the 1974 P.B. King and H.M. Beikman Map, USGS Digital Data Series DDS - 11 (1994).

# **SSURGO SOIL MAP - 6382902.2s**



SITE NAME: Business Center Apartments Property
ADDRESS: Business Center Drive
Fairfield CA 94534
LAT/LONG: 38.220688 / 122.141066

CLIENT: Wallace - Kuhl & Associates
CONTACT: Nancy Malaret
INQUIRY#: 6382902.2s
DATE: February 25, 2021 8:11 pm

# DOMINANT SOIL COMPOSITION IN GENERAL AREA OF TARGET PROPERTY

The U.S. Department of Agriculture's (USDA) Soil Conservation Service (SCS) leads the National Cooperative Soil Survey (NCSS) and is responsible for collecting, storing, maintaining and distributing soil survey information for privately owned lands in the United States. A soil map in a soil survey is a representation of soil patterns in a landscape. The following information is based on Soil Conservation Service SSURGO data.

Soil Map ID: 1

Soil Component Name: Clear Lake

Soil Surface Texture: clay

Hydrologic Group: Class D - Very slow infiltration rates. Soils are clayey, have a high

water table, or are shallow to an impervious layer.

Soil Drainage Class: Poorly drained

Hydric Status: Partially hydric

Corrosion Potential - Uncoated Steel: High

Depth to Bedrock Min: > 0 inches

Depth to Watertable Min: > 138 inches

Soil Layer Information							
	Boundary			Classification		Saturated hydraulic	
Layer	Upper	Lower	Soil Texture Class	AASHTO Group	Unified Soil	conductivity micro m/sec	Oon Roadion
1	0 inches	44 inches	clay	Silt-Clay Materials (more than 35 pct. passing No. 200), Clayey Soils.	FINE-GRAINED SOILS, Silts and Clays (liquid limit 50% or more), Fat Clay.	Max: 1.4 Min: 0.42	Max: 8.4 Min: 7.4
2	44 inches	59 inches	clay	Silt-Clay Materials (more than 35 pct. passing No. 200), Clayey Soils.	FINE-GRAINED SOILS, Silts and Clays (liquid limit 50% or more), Fat Clay.	Max: 1.4 Min: 0.42	Max: 8.4 Min: 7.4

# Soil Map ID: 2

Soil Component Name: Yolo
Soil Surface Texture: loam

Hydrologic Group: Class B - Moderate infiltration rates. Deep and moderately deep,

moderately well and well drained soils with moderately coarse

textures.

Soil Drainage Class: Well drained

Hydric Status: Not hydric

Corrosion Potential - Uncoated Steel: High

Depth to Bedrock Min: > 0 inches

Depth to Watertable Min: > 0 inches

			Soil Layer	r Information			
	Boundary			Classification		Saturated hydraulic	
Layer	Upper	Lower	Soil Texture Class	AASHTO Group	Unified Soil	conductivity micro m/sec	Soil Reaction (pH)
1	0 inches	27 inches	loam	Silt-Clay Materials (more than 35 pct. passing No. 200), Silty Soils.	FINE-GRAINED SOILS, Silts and Clays (liquid limit 50% or more), Fat Clay.	Max: 1.4 Min: 0.42	Max: 8.4 Min: 6.6
2	27 inches	44 inches	loam	Silt-Clay Materials (more than 35 pct. passing No. 200), Silty Soils.	FINE-GRAINED SOILS, Silts and Clays (liquid limit 50% or more), Fat Clay.	Max: 1.4 Min: 0.42	Max: 8.4 Min: 6.6
3	44 inches	59 inches	clay	Silt-Clay Materials (more than 35 pct. passing No. 200), Silty Soils.	FINE-GRAINED SOILS, Silts and Clays (liquid limit 50% or more), Fat Clay.	Max: 1.4 Min: 0.42	Max: 8.4 Min: 6.6

# Soil Map ID: 3

Soil Component Name: Antioch
Soil Surface Texture: loam

Hydrologic Group: Class D - Very slow infiltration rates. Soils are clayey, have a high

water table, or are shallow to an impervious layer.

Soil Drainage Class: Moderately well drained

Hydric Status: Not hydric

Corrosion Potential - Uncoated Steel: High

Depth to Bedrock Min: > 0 inches

Depth to Watertable Min: > 0 inches

	Soil Layer Information						
	Boundary			Classification		Saturated hydraulic	
Layer	Upper	Lower	Soil Texture Class	AASHTO Group	Unified Soil	conductivity	Soil Reaction (pH)
1	0 inches	25 inches	loam	Silt-Clay Materials (more than 35 pct. passing No. 200), Silty Soils.	FINE-GRAINED SOILS, Silts and Clays (liquid limit less than 50%), Lean Clay	Max: 4 Min: 1.4	Max: 9 Min: 7.9
2	25 inches	59 inches	clay	Silt-Clay Materials (more than 35 pct. passing No. 200), Silty Soils.	FINE-GRAINED SOILS, Silts and Clays (liquid limit less than 50%), Lean Clay	Max: 4 Min: 1.4	Max: 9 Min: 7.9
3	59 inches	72 inches	loam	Silt-Clay Materials (more than 35 pct. passing No. 200), Silty Soils.	FINE-GRAINED SOILS, Silts and Clays (liquid limit less than 50%), Lean Clay	Max: 4 Min: 1.4	Max: 9 Min: 7.9

# Soil Map ID: 4

Soil Component Name: Conejo

Soil Surface Texture: clay loam

Class B - Moderate infiltration rates. Deep and moderately deep, moderately well and well drained soils with moderately coarse Hydrologic Group:

textures.

Soil Drainage Class: Well drained

Hydric Status: Not hydric

Corrosion Potential - Uncoated Steel: High

Depth to Bedrock Min: > 0 inches

Depth to Watertable Min: > 0 inches

	Soil Layer Information						
	Boundary			Classification		Saturated hydraulic	
Layer	Upper	Lower	Soil Texture Class	AASHTO Group	Unified Soil	conductivity micro m/sec	
1	0 inches	25 inches	clay loam	Silt-Clay Materials (more than 35 pct. passing No. 200), Clayey Soils.	FINE-GRAINED SOILS, Silts and Clays (liquid limit less than 50%), Lean Clay	Max: 4 Min: 1.4	Max: 7.8 Min: 6.1
2	25 inches	59 inches	clay loam	Silt-Clay Materials (more than 35 pct. passing No. 200), Clayey Soils.	FINE-GRAINED SOILS, Silts and Clays (liquid limit less than 50%), Lean Clay	Max: 4 Min: 1.4	Max: 7.8 Min: 6.1

# **LOCAL / REGIONAL WATER AGENCY RECORDS**

EDR Local/Regional Water Agency records provide water well information to assist the environmental professional in assessing sources that may impact ground water flow direction, and in forming an opinion about the impact of contaminant migration on nearby drinking water wells.

#### WELL SEARCH DISTANCE INFORMATION

**DATABASE** 

Federal USGS

No Wells Found

State Database 1.000			
FEDERAL USGS WEL	L INFORMATION		
MAP ID	WELL ID	LOCATION FROM TP	

SEARCH DISTANCE (miles)

#### FEDERAL FRDS PUBLIC WATER SUPPLY SYSTEM INFORMATION

1.000

MAP ID WELL ID FROM TP

No PWS System Found

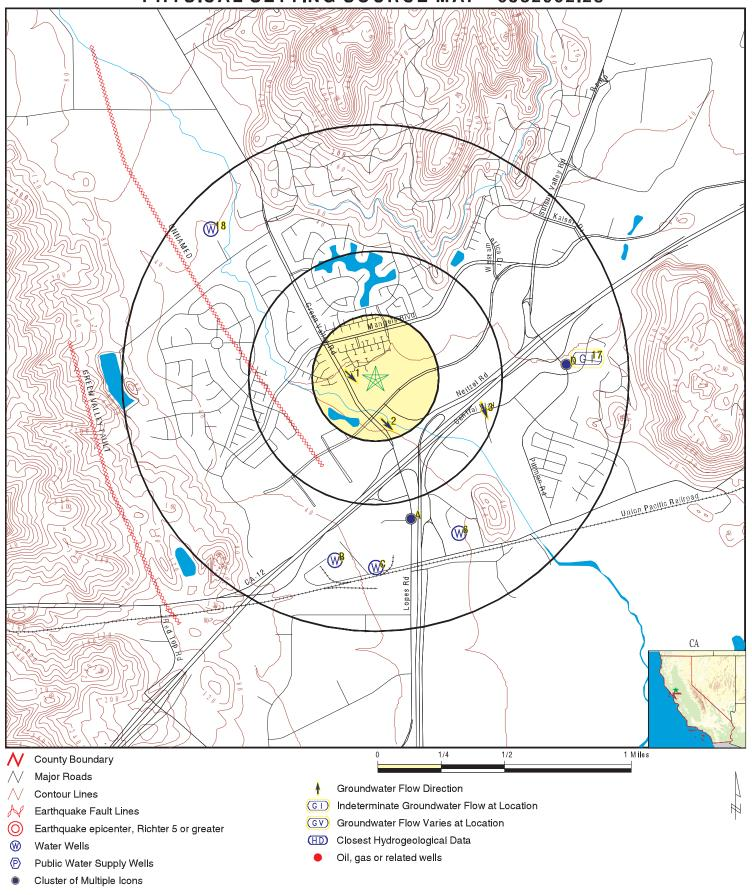
Note: PWS System location is not always the same as well location.

# **GEOCHECK<sup>®</sup> - PHYSICAL SETTING SOURCE SUMMARY**

# STATE DATABASE WELL INFORMATION

MAP ID	WELL ID	LOCATION FROM TP
6	CADWR8000037323	1/2 - 1 Mile SSE
B7	CADWR8000037316	1/2 - 1 Mile SSW
C8	CAEDF0000051513	1/2 - 1 Mile South
B10	CADWR0000022085	1/2 - 1 Mile SSW
C11	CAEDF0000070044	1/2 - 1 Mile South
D12	CAEDF0000073199	1/2 - 1 Mile East
C13	CAEDF0000068898	1/2 - 1 Mile South
D14	CAEDF0000097807	1/2 - 1 Mile East
D15	CAEDF0000140915	1/2 - 1 Mile East
D16	CAEDF0000095007	1/2 - 1 Mile East
18	CADWR8000037368	1/2 - 1 Mile NW

# PHYSICAL SETTING SOURCE MAP - 6382902.2s



SITE NAME: Business Center Apartments Property
ADDRESS: Business Center Drive
Fairfield CA 94534

LAT/LONG: 38.220688 / 122.141066 Wallace - Kuhl & Associates

CLIENT: Wallace - Kuhl CONTACT: Nancy Malaret

INQUIRY#: 6382902.2s

February 25, 2021 8:11 pm DATE:

Map ID Direction Distance Elevation

Site ID: Not Reported

EDR ID Number

53113

53112

52234

53145

Database

**AQUIFLOW** 

**AQUIFLOW** 

**AQUIFLOW** 

**AQUIFLOW** 

 
 1
 Site ID:
 Not

 West 0 - 1/8 Mile Higher
 Groundwater Flow:
 SE

 Shallow Water Depth:
 7

 Deep Water Depth:
 13

Average Water Depth: Not Reported Date: 09/01/1998

2 Site ID: Not Reported SSE Groundwater Flow: SE Shellow Water Depth: 7

Higher Shallow Water Depth: 7
Deep Water Depth: 13

Average Water Depth: Not Reported Date: 09/01/1998

3 Site ID: Not Reported ESE Groundwater Flow: SSF

ESE 1/4 - 1/2 Mile Higher Groundwater Flow: SSE Shallow Water Depth: 11 Deep Water Depth: 20

Average Water Depth: Not Reported Date: 11/25/1997

Date: 11/25/1997

A4 Site ID: Not Reported

SSE Groundwater Flow: S

1/2 - 1 Mile Shallow Water Depth: Not Reported

1/2 - 1 Mile<br/>HigherShallow Water Depth:Not ReportedDeep Water Depth:Not Reported

Average Water Depth: 8

Date: 09/22/1995

A5 Site ID: Not Reported
SSE Groundwater Flow: E AQUIFLOW 52212

1/2 - 1 Mile
Higher
Shallow Water Depth:
Deep Water Depth:
Not Reported
Not Reported

Average Water Depth: 10
Date: 05/21/1999

6 SSE CA WELLS CADWR8000037323

1/2 - 1 Mile Higher

 State Well #:
 04N02W07D001M
 Station ID:
 3788

 Well Name:
 Not Reported
 Well Use:
 Residential

Well Type: Unknown Well Depth: 30

Basin Name: Suisun-Fairfield Valley Well Completion Rpt #: Not Reported

SSW 1/2 - 1 Mile Higher

State Well #: 04N03W12G001M Station ID: 2583
Well Name: Not Reported Well Use: Residential

TC6382902.2s Page A-13

**CA WELLS** 

CADWR8000037316

Well Type: Unknown Well Depth: 167
Basin Name: Suisun-Fairfield Valley Well Completion Rpt #: 20628

C8 South CA WELLS CAEDF0000051513

1/2 - 1 Mile Higher

Well ID: T0609551863-MW-1 Well Type: MONITORING

Source: EDF Other Name: MW-1

GAMA PFAS Testing: Not Reported

Groundwater Quality Data: https://gamagroundwater.waterboards.ca.gov/gama/gamamap/public/GamaDataDisplay.asp?dataset=EDF&samp\_

 $date = \&global\_id = T0609551863\&assigned\_name = MW-1\&store\_num =$ 

GeoTracker Data: https://geotracker.waterboards.ca.gov/profile\_report.asp?cmd=MWEDFResults&global\_id=T0609551863&assi

gned\_name=MW-1

D9 Site ID: Not Reported

East Groundwater Flow: Varies AQUIFLOW 53110

East Groundwater Flow: Varies
1/2 - 1 Mile
Higher Shallow Water Depth: 2.88
Deep Water Depth: 8.91

Average Water Depth: Not Reported Date: 03/13/1996

SSW CA WELLS CADWR000022085

1/2 - 1 Mile Higher

Well ID: 04N03W12G001M Well Type: UNK

Source: Department of Water Resources

Other Name: 04N03W12G001M GAMA PFAS Testing: Not Reported

Groundwater Quality Data: https://gamagroundwater.waterboards.ca.gov/gama/gamamap/public/GamaDataDisplay.asp?dataset=DWR&samp\_

date=&global\_id=&assigned\_name=04N03W12G001M&store\_num=

GeoTracker Data: Not Reported

1/2 - 1 Mile Higher

 Well ID:
 T0609551863-MW-2
 Well Type:
 MONITORING

 Source:
 EDF
 Other Name:
 MW-2

GAMA PFAS Testing: Not Reported

Groundwater Quality Data: https://gamagroundwater.waterboards.ca.gov/gama/gamamap/public/GamaDataDisplay.asp?dataset=EDF&samp\_

date=&global\_id=T0609551863&assigned\_name=MW-2&store\_num=

gned\_name=MW-2

Map ID Direction Distance

EDR ID Number Elevation Database

D12 **East** 

**CA WELLS** CAEDF0000073199

CAEDF0000068898

**CA WELLS** 

1/2 - 1 Mile Higher

> Well ID: T0609573191-MW7 Well Type: MONITORING

**EDF** Other Name: Source: MW7

**GAMA PFAS Testing:** Not Reported

Groundwater Quality Data: https://gamagroundwater.waterboards.ca.gov/gama/gamamap/public/GamaDataDisplay.asp?dataset=EDF&samp\_

date=&global\_id=T0609573191&assigned\_name=MW7&store\_num=

GeoTracker Data: https://geotracker.waterboards.ca.gov/profile\_report.asp?cmd=MWEDFResults&global\_id=T0609573191&assi

gned\_name=MW7

C13

South 1/2 - 1 Mile Higher

> Well ID: T0609551863-MW-3 Well Type: MONITORING Source: **FDF** MW-3

Other Name:

**GAMA PFAS Testing:** Not Reported

Groundwater Quality Data: https://gamagroundwater.waterboards.ca.gov/gama/gamamap/public/GamaDataDisplay.asp?dataset=EDF&samp\_

date=&global\_id=T0609551863&assigned\_name=MW-3&store\_num=

https://geotracker.waterboards.ca.gov/profile\_report.asp?cmd=MWEDFResults&global\_id=T0609551863&assi GeoTracker Data:

gned\_name=MW-3

D14 **CA WELLS** CAEDF0000097807 East

1/2 - 1 Mile Higher

> **MONITORING** Well ID: T0609573191-MW8 Well Type:

Source: **EDF** Other Name: MW8

**GAMA PFAS Testing:** Not Reported

Groundwater Quality Data: https://gamagroundwater.waterboards.ca.gov/gama/gamamap/public/GamaDataDisplay.asp?dataset=EDF&samp\_

date=&global\_id=T0609573191&assigned\_name=MW8&store\_num=

GeoTracker Data: https://geotracker.waterboards.ca.gov/profile\_report.asp?cmd=MWEDFResults&global\_id=T0609573191&assi

gned\_name=MW8

D15 CAEDF0000140915 **CA WELLS** East 1/2 - 1 Mile

Higher

Well Type: Well ID: T0609573191-MW9 **MONITORING** 

**EDF** Other Name: MW9 Source:

GAMA PFAS Testing:

Groundwater Quality Data: https://gamagroundwater.waterboards.ca.gov/gama/gamamap/public/GamaDataDisplay.asp?dataset=EDF&samp\_

date=&global\_id=T0609573191&assigned\_name=MW9&store\_num=

GeoTracker Data: https://geotracker.waterboards.ca.gov/profile\_report.asp?cmd=MWEDFResults&global\_id=T0609573191&assi

gned\_name=MW9

Map ID Direction Distance

EDR ID Number Elevation Database

D16 **East** 

**CA WELLS** CAEDF0000095007

1/2 - 1 Mile Higher

> Well ID: T0609573191-MW5 Well Type: MONITORING

**EDF** Other Name: MW5 Source:

GAMA PFAS Testing: Not Reported

Groundwater Quality Data: https://gamagroundwater.waterboards.ca.gov/gama/gamamap/public/GamaDataDisplay.asp?dataset=EDF&samp\_

date=&global\_id=T0609573191&assigned\_name=MW5&store\_num=

GeoTracker Data: https://geotracker.waterboards.ca.gov/profile\_report.asp?cmd=MWEDFResults&global\_id=T0609573191&assi

gned\_name=MW5

East 1/2 - 1 Mile Higher

Site ID: Not Reported Groundwater Flow: Not Reported

Shallow Water Depth: Not Reported Deep Water Depth: Not Reported

Average Water Depth:

04/28/1999 Date:

NW 1/2 - 1 Mile Higher

CADWR8000037368 **CA WELLS** 

52204

52204

**AQUIFLOW** 

State Well #: 04N03W01D001M Station ID: 26306 Well Name: **GV FARM** Well Use: Residential

Single Well Well Depth: Well Type: 67

Basin Name: Suisun-Fairfield Valley Well Completion Rpt #: Not Reported

1G East 1/2 - 1 Mile Lower

Site ID: Not Reported Groundwater Flow: Not Reported

Shallow Water Depth: Not Reported Not Reported Deep Water Depth:

Average Water Depth:

Date:

04/28/1999

2G **East** 1/2 - 1 Mile Lower

Site ID:

Not Reported Varies Groundwater Flow: Shallow Water Depth: 2.88 Deep Water Depth: 8.91

Average Water Depth: Not Reported 03/13/1996

Date:

Site ID: Not Reported

West Groundwater Flow: SE 0 - 1/8 Mile Shallow Water Depth: 7 Lower Deep Water Depth: 13

> Average Water Depth: Not Reported 09/01/1998 Date:

**AQUIFLOW** 53110

**AQUIFLOW** 

**AQUIFLOW** 53113

Map ID Direction Distance Elevation Database EDR ID Number 4G ESE 1/4 - 1/2 Mile Site ID: Not Reported Groundwater Flow: **AQUIFLOW** 52234 SSE Shallow Water Depth: 11 Lower Deep Water Depth: 20 Average Water Depth: Not Reported 11/25/1997 Date: 5G SSE Site ID: Not Reported **AQUIFLOW** 53112 Groundwater Flow: SE 1/8 - 1/4 Mile Shallow Water Depth: 7 Lower Deep Water Depth: 13 Average Water Depth: Not Reported Date: 09/01/1998 6G Site ID: Not Reported SSE 1/2 - 1 Mile **AQUIFLOW** 53145 Groundwater Flow: Shallow Water Depth: Not Reported Lower Deep Water Depth: Not Reported Average Water Depth: Date: 09/22/1995 7G SSE 1/2 - 1 Mile Site ID: Not Reported **AQUIFLOW** 52212 Groundwater Flow: Shallow Water Depth: Not Reported Lower Deep Water Depth: Not Reported Average Water Depth: 10 Date: 05/21/1999

# AREA RADON INFORMATION

State Database: CA Radon

Radon Test Results

Zipcode	Num Tests	> 4 pCi/L
94534	11	0

# Federal EPA Radon Zone for SOLANO County: 3

Note: Zone 1 indoor average level > 4 pCi/L.

: Zone 2 indoor average level >= 2 pCi/L and <= 4 pCi/L.

: Zone 3 indoor average level < 2 pCi/L.

Federal Area Radon Information for SOLANO COUNTY, CA

Number of sites tested: 41

Area	Average Activity	% <4 pCi/L	% 4-20 pCi/L	% >20 pCi/L
Living Area - 1st Floor Living Area - 2nd Floor	0.993 pCi/L Not Reported	95% Not Reported	5% Not Reported	0% Not Reported
Basement	-0.433 pCi/L	100%	0%	0%

# PHYSICAL SETTING SOURCE RECORDS SEARCHED

#### **TOPOGRAPHIC INFORMATION**

USGS 7.5' Digital Elevation Model (DEM)

Source: United States Geologic Survey

EDR acquired the USGS 7.5' Digital Elevation Model in 2002 and updated it in 2006. The 7.5 minute DEM corresponds to the USGS 1:24,000- and 1:25,000-scale topographic quadrangle maps. The DEM provides elevation data with consistent elevation units and projection.

Current USGS 7.5 Minute Topographic Map Source: U.S. Geological Survey

#### HYDROLOGIC INFORMATION

Flood Zone Data: This data was obtained from the Federal Emergency Management Agency (FEMA). It depicts 100-year and 500-year flood zones as defined by FEMA. It includes the National Flood Hazard Layer (NFHL) which incorporates Flood Insurance Rate Map (FIRM) data and Q3 data from FEMA in areas not covered by NFHL.

Source: FEMA

Telephone: 877-336-2627

Date of Government Version: 2003, 2015

NWI: National Wetlands Inventory. This data, available in select counties across the country, was obtained by EDR in 2002, 2005 and 2010 from the U.S. Fish and Wildlife Service.

State Wetlands Data: Wetland Inventory Source: Department of Fish and Wildlife

Telephone: 916-445-0411

#### HYDROGEOLOGIC INFORMATION

AQUIFLOW<sup>R</sup> Information System

Source: EDR proprietary database of groundwater flow information

EDR has developed the AQUIFLOW Information System (AIS) to provide data on the general direction of groundwater flow at specific points. EDR has reviewed reports submitted to regulatory authorities at select sites and has extracted the date of the report, hydrogeologically determined groundwater flow direction and depth to water table information.

#### **GEOLOGIC INFORMATION**

Geologic Age and Rock Stratigraphic Unit

Source: P.G. Schruben, R.E. Arndt and W.J. Bawiec, Geology of the Conterminous U.S. at 1:2,500,000 Scale - A digital representation of the 1974 P.B. King and H.M. Beikman Map, USGS Digital Data Series DDS - 11 (1994).

STATSGO: State Soil Geographic Database

Source: Department of Agriculture, Natural Resources Conservation Service (NRCS)

The U.S. Department of Agriculture's (USDA) Natural Resources Conservation Service (NRCS) leads the national Conservation Soil Survey (NCSS) and is responsible for collecting, storing, maintaining and distributing soil survey information for privately owned lands in the United States. A soil map in a soil survey is a representation of soil patterns in a landscape. Soil maps for STATSGO are compiled by generalizing more detailed (SSURGO) soil survey maps.

SSURGO: Soil Survey Geographic Database

Source: Department of Agriculture, Natural Resources Conservation Service (NRCS)

Telephone: 800-672-5559

SSURGO is the most detailed level of mapping done by the Natural Resources Conservation Service, mapping scales generally range from 1:12,000 to 1:63,360. Field mapping methods using national standards are used to construct the soil maps in the Soil Survey Geographic (SSURGO) database. SSURGO digitizing duplicates the original soil survey maps. This level of mapping is designed for use by landowners, townships and county natural resource planning and management.

# PHYSICAL SETTING SOURCE RECORDS SEARCHED

#### LOCAL / REGIONAL WATER AGENCY RECORDS

FEDERAL WATER WELLS

PWS: Public Water Systems

Source: EPA/Office of Drinking Water

Telephone: 202-564-3750

Public Water System data from the Federal Reporting Data System. A PWS is any water system which provides water to at least 25 people for at least 60 days annually. PWSs provide water from wells, rivers and other sources.

PWS ENF: Public Water Systems Violation and Enforcement Data

Source: EPA/Office of Drinking Water

Telephone: 202-564-3750

Violation and Enforcement data for Public Water Systems from the Safe Drinking Water Information System (SDWIS) after August 1995. Prior to August 1995, the data came from the Federal Reporting Data System (FRDS).

USGS Water Wells: USGS National Water Inventory System (NWIS)

This database contains descriptive information on sites where the USGS collects or has collected data on surface water and/or groundwater. The groundwater data includes information on wells, springs, and other sources of groundwater.

#### OTHER STATE DATABASE INFORMATION

Groundwater Ambient Monitoring & Assessment Program

State Water Resources Control Board

Telephone: 916-341-5577

The GAMA Program is Californias comprehensive groundwater quality monitoring program. GAMA collects data by testing the untreated, raw water in different types of wells for naturally-occurring and man-made chemicals. The GAMA data includes Domestic, Monitoring and Municipal well types from the following sources, Department of Water Resources, Department of Heath Services, EDF, Agricultural Lands, Lawrence Livermore National Laboratory, Department of Pesticide Regulation, United States Geological Survey, Groundwater Ambient Monitoring and Assessment Program and Local Groundwater Projects.

Water Well Database

Source: Department of Water Resources

Telephone: 916-651-9648

California Drinking Water Quality Database Source: Department of Public Health

Telephone: 916-324-2319

The database includes all drinking water compliance and special studies monitoring for the state of California since 1984. It consists of over 3,200,000 individual analyses along with well and water system information.

California Oil and Gas Well Locations

Source: Dept of Conservation, Geologic Energy Management Division

Telephone: 916-323-1779

Oil and Gas well locations in the state.

California Earthquake Fault Lines

Source: California Division of Mines and Geology

The fault lines displayed on EDR's Topographic map are digitized quaternary fault lines prepared in 1975 by the United State Geological Survey. Additional information (also from 1975) regarding activity at specific fault lines comes from California's Preliminary Fault Activity Map prepared by the California Division of Mines and Geology.

**RADON** 

State Database: CA Radon

Source: Department of Public Health

Telephone: 916-210-8558 Radon Database for California

# PHYSICAL SETTING SOURCE RECORDS SEARCHED

Area Radon Information

Source: USGS

Telephone: 703-356-4020

The National Radon Database has been developed by the U.S. Environmental Protection Agency

(USEPA) and is a compilation of the EPA/State Residential Radon Survey and the National Residential Radon Survey. The study covers the years 1986 - 1992. Where necessary data has been supplemented by information collected at

private sources such as universities and research institutions.

EPA Radon Zones Source: EPA

Telephone: 703-356-4020

Sections 307 & 309 of IRAA directed EPA to list and identify areas of U.S. with the potential for elevated indoor

radon levels.

#### **OTHER**

Airport Landing Facilities: Private and public use landing facilities

Source: Federal Aviation Administration, 800-457-6656

Epicenters: World earthquake epicenters, Richter 5 or greater

Source: Department of Commerce, National Oceanic and Atmospheric Administration

California Earthquake Fault Lines: The fault lines displayed on EDR's Topographic map are digitized quaternary fault lines, prepared in 1975 by the United State Geological Survey. Additional information (also from 1975) regarding activity at specific fault lines comes from California's Preliminary Fault Activity Map prepared by the California Division of Mines and Geology.

#### STREET AND ADDRESS INFORMATION

© 2015 TomTom North America, Inc. All rights reserved. This material is proprietary and the subject of copyright protection and other intellectual property rights owned by or licensed to Tele Atlas North America, Inc. The use of this material is subject to the terms of a license agreement. You will be held liable for any unauthorized copying or disclosure of this material.

# **APPENDIX E**

Preliminary Screen for Vapor Encroachment Conditions Matrix



#### Screen for Vapor Encroachment Conditions Matrix BUSINESS CENTER APARTMENTS PROPERTY WKA No. 13081.01

Phase I ESA Screen for Vapor Encroachment Conditions (VEC) matrix includes a (1) **Search Radius Test**, (2) **Chemicals of Concern Test (COC)**, and (3) a **Critical Distance Test**<sup>[1]</sup>.

(1) **Search Radius Test:** Are there any known or suspect contaminated sites in the primary area of concern within the corresponding search radii? (if yes, see attached Table A).

Yes No

If No, then screening for a VEC is complete and no VEC currently exists, go to #4. If Yes, then:

(2) **Chemicals of Concern**<sup>[2]</sup> **Test**: Are COC likely to be present within the area of concern for those known or suspect contaminated sites identified based on the Search Distance Test?

Yes No If No, then screening for a VEC is complete and no VEC *currently* exists, go to #4. If Yes, then:

If Yes, check all COC that apply on attached Table B.

- (3) Critical Distance Test: A plume test to determine whether or not COC in the contaminated plume(s) may be within the critical distance.
  - (3a) Is information related to the contaminated(s) plume available (i.e. isoconcentration maps, site drawings, etc.)? Yes No
  - (3b) If No, then screening for a VEC is complete and no VEC currently exists, go to #4. If Yes, then:
  - (3c) Is the site less than 100 feet to the nearest edge of a contaminated [non-petroleum hydrocarbon] plume(s)? Yes No
  - (3d) Is the site less than 30 feet to the nearest edge of a dissolved petroleum hydrocarbon plume(s)? Yes No

If the distance from the nearest edge of a contaminated plume to the nearest existing or planned structure on the site is less than 100 feet for non-petroleum hydrocarbon COC, or less than 30 feet for dissolved petroleum hydrocarbons, then it is presumed that a VEC *currently* exists beneath the site. If the distance from the nearest edge of the contaminated plume is greater than or equal to 100 feet for non-petroleum hydrocarbons, or 30 feet for dissolved petroleum hydrocarbon chemicals of concern, then it is presumed unlikely that a VEC *currently* exists beneath the site.

(4) Is it likely that a VEC currently exists beneath the site?

Yes No

If Yes, then recommend performing a full scope VEC assessment according to ASTM E 2600-15.

<sup>[1]</sup> Based on guidance presented in the ASTM E 2600-15 Standard.

<sup>[2]</sup> Chemical(s) of concern (COC): See attached table for typical chemicals of concern (as presented in Appendix X6.1 of the ASTM E 2600-15 Standard).