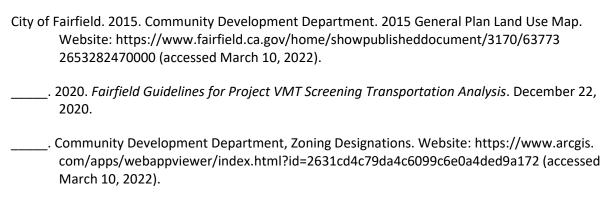
8.0 REFERENCES

CHAPTER 2.0: SUMMARY

City of Fairfield Community Development Department. 2015 General Plan Land Use Map. Website: https://www.fairfield.ca.gov/home/showpublisheddocument/3170/637732653282470000 (accessed March 10, 2022).

CHAPTER 3.0: PROJECT DESCRIPTION



Fairfield-Suisun Sewer District (FSSD). 2022 Sewer Rate and Capacity Charge Study. Website: https://www.fssd.com/wp-content/uploads/2022/02/Fairfield-Suisun-2022-Sewer-Rate-Study-1.24.22-Final.pdf (accessed March 22, 2022).

United States Census Bureau, American Community Survey 2012-2016 Five-Year Estimates.

SECTION 4.1: AESTHETICS

- California Department of Transportation (Caltrans). 2015, last modified July 2019. List of Eligible and Officially Designated State Scenic Highways. Website: https://caltrans.maps.arcgis.com/apps/webappviewer/index.html?id=465dfd3d807c46cc8e8057116f1aacaa (accessed March 1, 2022).
- City of Fairfield. 1999. Department of Planning and Development. *Scenic Vistas and Roadways Plan.*Adopted by the Fairfield City County on June 15, 1999 (Resolution 99-175).
- United States Census Bureau. Fairfield, CA Urbanized Area No. 28657. Website: https://www.arcgis.com/home/webmap/viewer.html?url=https%3A%2F%2Ftigerweb.geo.census.gov%2Farcgis%2Frest%2Fservices%2FTIGERweb%2FUrban%2FMapServer&source=sd (accessed March 1, 2022).

SECTION 4.2: AIR QUALITY

Bay Area Air Quality Management District (BAAQMD). 2014. Community Air Risk Evaluation Program. August 20. Website: https://www.baaqmd.gov/community-health/community-health-protection-program/community-air-risk-evaluation-care-program (accessed Februar 2022).	У
2015. Toxic Air Contaminant Control Program Annual Report, Volume 1. May. Website: www.baaqmd.gov/research-and-data/air-toxics/annual-report (accessed February 2022).	
2017a. Bay Area Attainment Status.	
2017b. California Environmental Quality Act, Air Quality Guidelines. May.	
2017c. Final 2017 Clean Air Plan. April 19, 2017. Website: www.baaqmd.gov/~/media/files/planning-and-research/plans/2017-clean-air-plan/attachment-aproposed-final-cap-vol-1-pdf.pdf?la=en (accessed February 2022).	
2019. Climate and Air Quality in San Mateo County. February 14, 2019. Website: https://www.baaqmd.gov/about-the-air-district/in-your-community/solano-county (accessed February 2022).	
California Air Resources Board (CARB). 2016. Ambient Air Quality Standards.	
2000. Fact Sheet – California's Plan to Reduce Diesel Particulate Matter Emissions. October. Available online at: www.arb.ca.gov/diesel/factsheets/rrpfactsheet.pdf (accessed February 2022).	
2020. Inhalable Particulate Matter and Health (PM _{2.5} and PM ₁₀). Website: ww2.arb.ca.gov/resources/inhalable-particulate-matter-and-health (accessed February 2022).	
California Environmental Protection Agency and California Air Resources Board. 2005. <i>Air Quality and Land Use Handbook: A Community Health Perspective</i> . April. Website: www.arb.ca.gov, ch/handbook.pdf (accessed February 2022).	,
Propper, Ralph, Patrick Wong, Son Bui, Jeff Austin, William Vance, Álvaro Alvarado, Bart Croes, and Dongmin Luo. 2015. Ambient and Emission Trends of Toxic Air Contaminants in California. American Chemical Society: Environmental Science & Technology. Website: pubs.acs.org/doi/full/10.1021/acs.est.5b02766 (accessed February 2022).	
United States Environmental Protection Agency (USEPA). 2017. Criteria Air Pollutants. October. Website: www.epa.gov/criteria-air-pollutants (accessed February 2022).	

SECTION 4.3: BIOLOGICAL RESOURCES

- Bulger, J.B., Scott, N.J., and Seymour, R.B. 2003. Terrestrial activity and conservation of adult California red-legged frogs Rana aurora draytonii in coastal forests and grasslands. Biological Conservation 110:85–95.
- Calflora. 2022. Calflora Database Web Application *Asclepias fascicularis* (narrow leaf milkweed). Website: https://www.calflora.org/ (accessed on May 10, 2022).
- California Department of Fish and Wildlife (CDFW). 2022. California Natural Diversity Database. Wildlife and Habitat Data Analysis Branch, Sacramento, CA. Website: https://wildlife.ca.gov/Data/CNDDB (accessed March 2022).
- California Native Plant Society (CNPS). 2022. Inventory of Rare and Endangered Plants of California. California Native Plant Society, Sacramento, CA. Website: https://www.rareplants.cnps.org (accessed March 2022).
- City of Fairfield. 2013. *City of Fairfield General Plan*, Open Space, Conservation, and Recreation Element. August.
- eBird. 2022. Explore Data, eBird Records. Website: https://ebird.org/ebird/explore. Most recently accessed: March 2022.
- Ernst, C.H. and Lovich, J.E. 2009. *Turtles of the United States and Canada*. Johns Hopkins University Press, Baltimore, MD.
- Leidy, R.A., G.S. Becker, B.N. Harvey. 2005. Historical distribution and current status of steelhead/rainbow trout (*Oncorhynchus mykiss*) in streams of the San Francisco Estuary, California. Center for Ecosystem Management and Restoration, Oakland, California.
- State Water Resources Control Board (SWRCB). 2020, Adopted May 28, 2020. State Wetland Definition and Procedures for the Discharge of Dredged or Fill Material to Waters of the State.
- Thomson, Robert C., Amber N. Wright, and H. Bradley Shaffer. 2016. *California Amphibian and Reptile Species of Special Concern*.
- United States Fish and Wildlife Service (USFWS). 2020. Endangered and Threatened Wildlife and Plants; 12-Month Finding for the Monarch Butterfly. 85 FR 81813, Pages 81813-81822.
- Western Monarch and Milkweed Occurrence Database. 2022. Western Monarch Milkweed Mapper, a project by the Xerces Society, United States Fish and Wildlife Service, Idaho Department of Fish and Game, and Washington Department of Fish and Wildlife. Website: https://www.monarchmilkweedmapper.org/ (accessed May 2022).
- WRA Environmental Consultants (WRA). 2022. *Green Valley III Apartments Property Biological Due Diligence Assessment*. March 22, 2022.

SECTION 4.4: CULTURAL RESOURCES AND TRIBAL CULTURAL RESOURCES

- Alshuth, Tyler, and Tom Origer. 2022. *Cultural Resources Study for the Business Center Apartments Project, 4840 Business Center Drive, Fairfield, Solano County, California*. Prepared March 30, 2021, revised February 18, 2022.
- California Association of Local Agency Formation Commissions (CALAFCO). 2014. California Cities by Incorporation Date. CALAFCO. Sacramento, California.
- California Office of Historic Preservation (OHP). 2001. California Office of Historic Preservation

 Technical Assistance Series #7, How to Nominate a Resource to the California Register of

 Historical Resources. Published September 4, 2001.
- City of Fairfield. 2022. "History of Downtown Fairfield | Visit Fairfield Media Resources". Website: https://visitfairfield.com/media/destination-background/fairfield-history/ (accessed October 24, 2022).
- Governor's Office of Planning and Research (OPR). 2005. Tribal Consultation Guidelines. Published November 14, 2005.
- Hoover, Mildred Brooke, Hero Eugene Rensch, Ethel Rensch, and William N. Abeloe. 2002. *Historic Spots in California*. Fourth edition, revised by Douglas E. Kyle. Stanford Univ Press, Stanford, California.
- Robertson, Donald B. 1998. *Encyclopedia of Western Railroad History: Volume 4, California*. Self-published by Donald B. Robertson and bound by The Caxton Printers, Ltd., Caldwell Idaho.
- Solano County. 2008. Solano County General Plan. Adopted August 5, 2008.
- Wallace-Kuhl & Associates. 2021. Phase I Environmental Site Assessment Business Center Apartments Property. March 16, 2021.
- Williams, James, C. 1997. *Energy and the Making of Modern California*. University of Akron Press, Akron, Ohio.
- WRA Environmental Consultants (WRA). 2022. *Green Valley III Apartments Property Biological Due Diligence Assessment*. March 22, 2022.

SECTION 4.5: ENERGY

- California Energy Commission (CEC). 2021a. 2020 Total System Electric Generation. Website: https://www.energy.ca.gov/data-reports/energy-almanac/california-electricity-data/2020-total-system-electric-generation (accessed March 2022).
- _____. 2021b. Electricity Consumption by Entity. Website: ecdms.energy.ca.gov/elecbyutil.aspx (accessed March 2022).

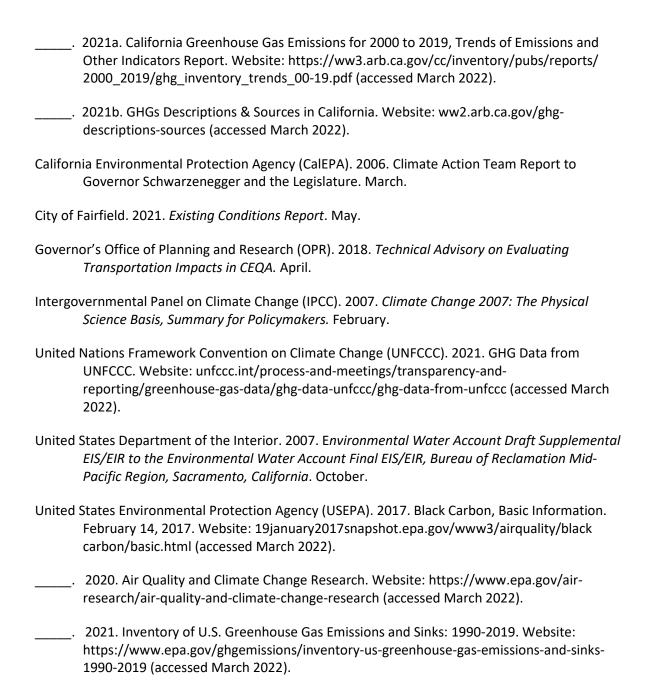
2021c. Electricity Consumption by County. Website: ecdms.energy.ca.gov/elecbycounty.aspx (accessed March 2022).
2021d. Supply and Demand of Natural Gas in California. Website: https://www.energy.ca.gov/data-reports/energy-almanac/californias-natural-gas-market/supply-and-demand-natural-gas-california_(accessed March 2022).
2021e. Gas Consumption by Entity. Website: ecdms.energy.ca.gov/gasbyutil.aspx (accessed March 2022).
2021f Gas Consumption by County. Website: ecdms.energy.ca.gov/gasbycounty.aspx (accessed March 2022).
2021g. 2021 Integrated Energy Policy Report. Docket No. 21-IEPR-01.
2022. 2020 Integrated Energy Policy Report Update. California Energy Commission. Docket Number: 22-IEPR-01.
California Public Utilities Commission (CPUC). 2008. California Long-Term Energy Efficiency Strategic Plan. September. Website: cpuc.ca.gov/General.aspx?id=4125 (accessed March 2022).
2019. Renewables Portfolio Standard Program. Website: cpuc.ca.gov/rps (accessed March 2022).
Pacific Gas & Electric (PG&E). 2020. Exploring Clean Energy Solutions. June. Website: https://www.pge.com/en_US/about-pge/environment/what-we-are-doing/clean-energy-solutions/clean energy-solutions.page?WT.mc_id=Vanity_cleanenergy (accessed March 2022).
United States Department of Energy. 2007. "Energy Independence & Security Act of 2007." Website https://www.afdc.energy.gov/laws/eisa (accessed March 2022).
United States Department of Energy, Energy Information Administration (EIA). 2021. California State Profile and Energy Estimates. Table F3: Motor gasoline consumption, price, and expenditure estimates, 2020. Website: eia.gov/state/seds/data.php?incfile=/state/seds/sep_fuel/html/fuel_mg.html&sid=CA (accessed March 2022).
United States Department of Transportation (USDOT). "Table 4-23: Average Fuel Efficiency of U.S. Light Duty Vehicles." Website: https://www.bts.gov/content/average-fuel-efficiency-us-light-duty-vehicles (accessed March 2022).
SECTION 4.6: GEOLOGY AND SOILS
California Department of Conservation, California Geological Survey (CGS). 2002. Note 36, California Geomorphic Provinces.
Landslide Inventory. Website: https://maps.conservation.ca.gov/cgs/lsi/app/ (accessed February 16, 2022).

- Jones & Stokes, Draft Program Environmental Impact Report Comprehensive Amendment to the City of Fairfield General Plan, Chapter 7 Health and Safety, Figure 7-1 Soil Associations of the Planning Area, August 2001.
- United States Department of Agriculture Natural Resources Conservation Service, WebSoil Survey. Website: https://websoilsurvey.sc.egov.usda.gov/App/HomePage.htm (accessed May 4-5, 2022).
- United States Geological Survey, California Geologic Map Data. Website: https://mrdata.usgs.gov/geology/state/state.php?state=CA (accessed April 6, 2022).
- _____. Earthquake Outlook for the San Francisco Bay Region 2014-2043. Fact Sheet 2016-3020. Revised August 2016.
- University of California Berkeley, University of California Museum of Paleontology Specimens.

 Website: https://ucmp.berkeley.edu/collections/databases/ (accessed April and May 2022).
- Wallace Kuhl & Associates. 2021. *Geotechnical Engineering Report. Green Valley 3 Apartments*. May 4 (Revised February 16, 2022).

SECTION 4.7: GREENHOUSE GAS EMISSIONS

Bay Are	ea Air Quality Management District (BAAQMD). 2015. Source Inventory of Bay Area Greenhouse Gas Emissions. January.
·	2017a. CEQA Air Quality Guidelines. May.
	2017b. Final 2017 Clean Air Plan. April 19, 2017. Available online at: www.baaqmd.gov/~/media/files/planning-and-research/plans/2017-clean-air-plan/attachment-aproposed-final-cap-vol-1-pdf.pdf?la=en (accessed March 2022).
·	2022. Justification Report: CEQA Thresholds for Evaluating the Significance of Climate Impacts from Land Use Projects and Plans. April.
Califorr	nia Air Resources Board (CARB). 2007a. "ARB approves tripling of early action measures required under AB 32" News Release 07-46. October 25.
·	2007b. Expanded List of Early Action Measures to Reduce Greenhouse Gas Emissions in California Recommended for Board Consideration. October.
·	2014. Cap-and-Trade Program. Website: www.arb.ca.gov/cc/capandtrade/capandtrade.htm (accessed March 2022).
	2017. California 2017 Climate Change Scoping Plan, November.



SECTION 4.8: HYDROLOGY AND WATER QUALITY

- California Department of Conservation (DOC). 2021. Website: http://conservation.ca.gov/cgs/tsunami/maps (accessed March 29, 2022).
- California Department of Natural Resources. 2021. *Groundwater Basin Boundary Description*. September 2021. Website: https://data.cnra.ca.gov/dataset/bbd2/resource/8a156704-8fbd-4eeb-aaa1-fa5cbc555ed3 (accessed March 7, 2022).

California Department of Water Resources (DWR). 2014. <i>California's Groundwater Basin Bulletin</i> 118: Suisun-Fairfield Valley Groundwater Basin. June 30, 2014.
SGMA Basin Prioritization Dashboard, Groundwater Basins 2016. Website: https://gis.water.ca.gov/app/bp-dashboard/p2/ (accessed May 2, 2022).
California Governor's Office of Emergency Services. 2021. Website: http://myhazards.caloes.ca.gov (accessed March 29, 2022).
Fairfield-Suisun Sewer District. 2017. Fairfield-Suisun Sewer District Wastewater Discharge Ordinance. Website: https://www.fssd.com/wp-content/uploads/2020/07/Ord-1701-1.pdf (accessed March 23, 2022).
. 2022. Website: https://www.fssd.com/stormwater-management/ (accessed April 28, 2022).
Federal Emergency Management Agency (FEMA). Federal Emergency Management Act, May 4, 2009. FEMA Flood Map Service Center: Search by Address. Website: https://msc.fema.gov/portal/search (accessed October 2022).
San Francisco Bay Regional Water Quality Control Board (RWQCB). 2017. Water Quality Control Plan for the San Francisco Bay Basin.
2022. Basin Plan. Website: https://www.waterboards.ca.gov/sanfranciscobay/water_issues/programs/#basinplan (accessed May 2, 2022).
Solano Water Authority. 1999–2002. <i>Groundwater Conditions in Solano County</i> . Website: https://www.scwa2.com/wp-content/uploads/2020/02/Ground-water-Annual-Report-1999-to-2002-ID-105148.pdf (accessed October 2022).
TDS Engineering Inc. 2022. <i>Preliminary Stormwater Control Plan Green Valley 3 Apartments.</i> February.
Wallace Kuhl & Associates. 2021. Revised 2022. <i>Geotechnical Engineering Report. Green Valley 3</i> Apartments. May 4, 2021 (Revised February 16, 2022).
2022. Geotechnical Evaluation of Green Valley 3 Apartments. February 16, 2022.
SECTION 4.9: LAND USE AND PLANNING
City of Fairfield. 2013. General Plan Open Space Element. August.
2014. General Plan Housing Element. June.
. 2015. Community Development Department. General Plan Land Use Map. Website: https://www.fairfield.ca.gov/home/showpublisheddocument/3170/637732653282470000 (accessed March 10, 2022).

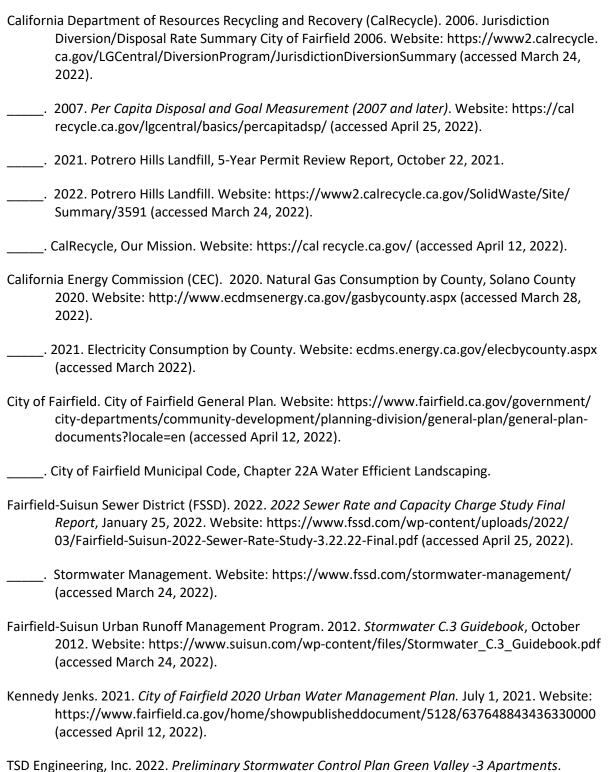
2016. General Plan Land Use Element. October.
Community Development Department, Zoning Designations. Website: https://www.arcgis.com/apps/webappviewer/index.html?id=2631cd4c79da4c6099c6e0a4ded9a172 (accessed March 10, 2022).
County of Solano Department of Resource Management. 2015. <i>Travis Air Force Base Land Use Compatibility Plan</i> . Adopted October 8, 2015.
Encyclopedia Britannica, Fairfield California. Last updated October 20, 2021. Website: https://www.britannica.com/place/Fairfield-California (accessed March 15, 2022).
SECTION 4.10: NOISE
California Building Industry Association v. Bay Area Air Quality Management District. 2015. 62 Cal.4th 369, 386.
City of Fairfield. 2004. City of Fairfield General Plan Health and Safety Element. October.
2019. Mitigated Negative Declaration for the Residence Inn. February 13.
2022. City of Fairfield Municipal Code.
Federal Highway Administration (FHWA). 2006. <i>Highway Construction Noise Handbook</i> . Roadway Construction Noise Model, FHWA-HEP-06-015. DOT-VNTSC-FHWA-06-02. NTIS No. PB2006-109012. August.
Federal Transit Administration (FTA). 2018. <i>Transit Noise and Vibration Impact Assessment Manual.</i> FTA Report 0123. September.
Fehr & Peers. 2022. Green Valley 3 Apartment Complex Traffic Volumes. April.
Harris, Cyril M., editor. 1991. <i>Handbook of Acoustical Measurements and Noise Control</i> , Third Edition.
Napa County. 2008. Napa County General Plan. June 3.
SECTION 4.11: PUBLIC SERVICES AND RECREATION
California Department of Finance, E-5 Population and Housing Estimates for Cities, Counties, and the State, 2022 Data for the City of Fairfield. Website: https://dof.ca.gov/forecasting/demographics/estimates/estimates-e5-2010-2021/ (accessed May 6, 2022).
City of Fairfield. 2013. General Plan Open Space, Conservation, and Recreation Element, August 2013.
2018. Department of Public Works. Parks & Trails. Website: https://www.fairfield.ca. gov/gov/depts/public_works_/parks/default.asp (accessed August 6, 2018).

	2020. Fire Department, 2020 Annual Report. Website: https://www.fairfield.ca.gov/home/showpublisheddocument/2790/637533185257270000 (accessed February 16, 2022).
	2022. Fairfield Guidelines for Project VMT Screening Transportation Analysis. December 22, 2022.
	Suisun Unified School District (FSUSD). 2021/22 Demographics and Enrollment Projections, November 2021.
ŀ	2021. School Facility Needs Analysis and Justification Study, Table 1-1, page 6. Website: https://drive.google.com/file/d/1NIRgpTvtFKsk-WunTz6NN8N43qjRptYl/view (accessed February 17, 2022).
	Current Development Impact Fee Rates as of August 13, 2021. Website: https://www.fsusd.org/Page/16533 (accessed February 17, 2022).
F	Facilities Master Plan. Website: https://www.fsusd.org/Page/16519 (accessed May 5, 2022).
F	SUSD School Sites. Website: https://www.fsusd.org/schools (accessed February 17, 2022).
ŀ	county Library Facilities Master Plan, Section 5 Library System Strategies, page 22. Website: https://solanolibrary.com/wp-content/uploads/2021/03/Solano-County-Library-Facilities-Waster-Plan-2021.pdf (accessed April 7, 2022).
United S	tates Census Bureau. American Community Survey 2012–2016 Five-Year Estimates.
SECTIO	N 4.12: TRANSPORTATION
City of Fa	airfield. 2002. City of Fairfield General Plan, Circulation Element.
Citizens J	for Positive Growth & Preservation v. City of Sacramento. 2019. 43 Cal. App. 5th 609, 626.
Fehr & P	eers. 2022. Green Valley III Residential Project – CEQA Assessment. October 19.
(r's Office of Planning and Research (OPR). 2016. Revised Proposal on Updates to the CEQA Guidelines on Evaluating Transportation Impacts in CEQA, Implementing Senate Bill 743 (Steinberg, 2013). January 20.
· ·	018. <i>Technical Advisory on Evaluating Transportation Impacts in CEQA</i> . December 18. Website: https://opr.ca.gov/docs/20190122-743_Technical_Advisory.pdf (accessed April 26, 2022).

United States Census Bureau. 2020. American Community Survey 5-Year Estimates. Website:

https://data.census.gov/cedsci/profile?g=1600000US0623182 (accessed May 2022).

SECTION 4.13: UTILITIES AND SERVICE SYSTEMS



February 25, 2022.

Yolo County Planning and Public Works Department, Division of Integrated Waste Management, 2012. Countywide Siting Element of the Yolo County Integrated Waste Management Plan, August 2012.

SECTION 4.14: WILDFIRE

- California Department of Forestry and Fire Protection (CAL FIRE). 2020 Incident Archive. Website: https://www.fire.ca.gov/incidents/2020/ (accessed April 27, 2022).
- _____. Fire Hazard Severity Zones Maps, Solano County. Website: https://osfm.fire.ca.gov/divisions/community-wildfire-preparedness-and-mitigation/wildland-hazards-building-codes/fire-hazard-severity-zones-maps/ (accessed April 27, 2022).
- California Inter-Utility Coordinating Committee. 2018. *California Temporary Traffic Control Handbook*.
- City of Fairfield. 2021. City of Fairfield General Plan Environmental Impact Report. August 2001.
- County of Orange & Orange County Fire Authority (OCFA). 2015. *Local Hazard Mitigation Plan*. November. Website: http://cams.ocgov.com/Web_Publisher/Agenda07_12_2016_files/images/O00216-000668A.PDF (accessed April 27, 2022).
- Federal Emergency Management Agency (FEMA). FEMA Flood Map Service Center, Panel 06055C0650E (effective 9/26/2009). Website: https://msc.fema.gov/portal/home (accessed April 28, 2022).
- Jones & Stokes, Draft Program Environmental Impact Report for the Comprehensive Amendment to the City of Fairfield General Plan, Figure 7-4 Fire Hazards, Page 7-17, August 2001.
- Meteoblue. Simulated Historical Climate and Weather Data for Fairfield, Windrose. Website: https://www.meteoblue.com/en/weather/historyclimate/climatemodelled/fairfield_united-states_5347335 (accessed May 9, 2022).
- Solano County Office of Emergency Services. 2017. *Emergency Operation Plan* (EOP). January 2017. Website: https://www.solanocounty.com/civicax/filebank/blobdload.aspx?BlobID=13271 (accessed April 2022).
- Solano County Office of Emergency Services and Department of Resource Management. 2012. Solano County Local Multi-Hazard Mitigation Plan, March 2012. Website: https://www.solanocounty.com/documents/Depts/OES/SolanoCountyMHMP-March2012-FINAL.pdf (accessed April 2022).
- ______. 2021. Solano County Multi-Jurisdictional Hazard Mitigation Plan, Public Draft, July 28, 2021. Website: https://www.solanocounty.com/civicax/filebank/blobdload.aspx?BlobID=36381 (accessed April 2022).

CHAPTER 5.0: OTHER CEQA CONSIDERATIONS

- California Department of Conservation. 2018. Farmland Mapping and Monitoring Program, Solano County. Website: https://gis.conservation.ca.gov/portal/home/group.html?id=b1494c 705cb34d01acf78f4927 a75b8f#overview (accessed April 10, 2022).
- California Department of Finance, E-5 Population and Housing Estimates for Cities, Counties, and the State, 2022 Data for the City of Fairfield. Website: https://dof.ca.gov/forecasting/demographics/estimates/estimates-e5-2010-2021/ (accessed May 6, 2022).
- California Employment Development Department. 2022. Labor Market Information Division,
 Monthly Labor Force Data for Cities and Census Designated Places, March 2022. Website:
 http://www.labormarketinfo.edd.ca.gov (accessed May 6, 2022).
- California Geological Survey (CGS). CGS Information Warehouse: Mineral Land Classification, Special Report 156 Mineral Land Classification: Portland Cement Concrete Grade Aggregate in the Sacramento-Fairfield Production Consumption Region, 1988, Plate 35. Website: https://maps.conservation.ca.gov/ cgs/informationwarehouse/index.html?map=mlc (accessed February 16, 2022).
- California Office of the State Fire Marshal, Fire Hazard Severity Zones Maps, Solano County. Website: https://osfm.fire.ca.gov/divisions/community-wildfire-preparedness-and-mitigation/wildland-hazards-building-codes/fire-hazard-severity-zones-maps/ (accessed February 18, 2022).

City of Fairfield. 2016. City of Fairfield General Plan Land Use Element, October 2016.

City of Fairfield Zoning Map. Website: https://fairfield.maps.arcgis.com/apps/webap	р
viewer/index.html?id=2631cd4c79da4c6099c6e0a4ded9a172 (accessed February 1	5, 2022)

Solano County. 2008. Solano County General Plan, November 2008.

CHAPTER 6.0: ALTERNATIVES

- City of Fairfield Community Development Department. 2015 General Plan Land Use Map. Website: https://www.fairfield.ca.gov/home/showpublisheddocument/3170/637732653282470000 (accessed March 10, 2022).
- City of Fairfield. 2022. Fairfield Guidelines for Project VMT Screening Transportation Analysis, December 22, 2022.
- LoopNet. 2022. LoopNet Online Real Estate Marketplace. Website: https://www.loopnet.com (accessed May 19, 2022).

United States Census Bureau. American Community Survey 2012–2016 Five-Year Estimates.

Zillow. 2022. Zillow Online Real Estate Search. Website: https://www.zillow.com (accessed May 19, 2022).