



PHASE I ENVIRONMENTAL SITE ASSESSMENT REPORT

10201 Slater Avenue

10201 Slater Avenue Fountain Valley, California 92708

Report Date: February 28, 2018 Partner Project No. 17-200195.1



Prepared for:

Slater Investments, LLC

190 Newport Center Drive, Suite 100 Newport Beach, California 92660



February 28, 2018

Peggy Tabas Slater Investments, LLC 190 Newport Center Drive, Suite 100 Newport Beach, California 92660

Subject: Phase I Environmental Site Assessment

10201 Slater Avenue

Fountain Valley, California 92708 Partner Project No. 17-200195.1

Dear Peggy Tabas:

Partner Engineering and Science, Inc. (Partner) is pleased to provide the results of the *Phase I Environmental Site Assessment* (Phase I ESA) report of the abovementioned address (the "subject property"). This assessment was performed in conformance with the scope and limitations as detailed in the ASTM Practice E1527-13 Standard Practice for Environmental Site Assessments: Phase I Environmental Site Assessment Process.

This assessment included a site reconnaissance as well as research and interviews with representatives of the public, property ownership, site manager, and regulatory agencies. An assessment was made, conclusions stated, and recommendations outlined.

We appreciate the opportunity to provide environmental services to you. If you have any questions concerning this report, or if we can assist you in any other matter, please contact me at (310) 765-7242.

Sincerely,

Arcie Propster

Relationship Manager

rcie Propotes

EXECUTIVE SUMMARY

Partner Engineering and Science, Inc. (Partner) has performed a Phase I Environmental Site Assessment (ESA) in accordance with the scope of work and limitations of ASTM Standard Practice E1527-13, the Environmental Protection Agency Standards and Practices for All Appropriate Inquiries (AAI) (40 CFR Part 312) and set forth by Slater Investments, LLC for the property located at 10201 Slater Avenue in the City of Fountain Valley, Orange County, California (the "subject property"). The Phase I Environmental Site Assessment is designed to provide Slater Investments, LLC with an assessment concerning environmental conditions (limited to those issues identified in the report) as they exist at the subject property.

Property Description

The subject property is located on the north side of Slater Avenue and the east side of San Mateo Street within a commercial area of Orange County. Please refer to the table below for further description of the subject property:

Subject Property Data

Address(es): 10201 Slater Avenue, Fountain Valley, California

Property Use: Restaura
Land Acreage (Ac): 0.68
Number of Buildings: One

Number of Floors: One plus mezzanine

Gross Building Area (SF): 7,725 SF (per online information)

Net Rentable Area (SF): Not Provided

Date of Construction:1967Assessor's Parcel Number (APN):169-122-02Type of Construction:Wood-Framed

Current Tenants: Silky Sullivan's Restaurant
Site Assessment Performed By: Emilie Moore of Partner
Site Assessment Conducted On: February 22, 2018

The subject property is currently occupied by Silky Sullivan's restaurant for commercial use. Onsite operations consist of typical food and drink preparation, dining activities, as well as general administrative tasks. In addition to the current structure, the subject property is also improved with an outdoor dining patio, asphalt-paved parking, drainage area, and limited landscaping.

According to available historical sources, the subject property was developed for agricultural use from at least 1938 to 1963 prior to the development of the current improvements in 1967. Tenants on the subject property have included the United States Post Office (1967-1983) and Silky Sullivan's restaurant (1984-Present). In addition, City Directory listings identified various other administrative businesses may have occupied office space(s) within the subject property building including Seaside graphics and Printing (Circa 1985-Present); Paul M. Abrahams (Circa 1992-2003); and Residential and Commercial Property Management (Circa 1992-Circa 2008).



The immediately surrounding properties consist of commercial office buildings to the north and east; the Fountain Valley City Hall and Police Department to the south across Slater Avenue; and a commercial office building across San Mateo Street to the west.

According to the California State GeoTracker website (Case# T0605900524 at 10200 Slater Avenue), the depth and direction of groundwater in the vicinity of the subject property is inferred to be approximately 7 to 10 feet below ground surface (bgs) and flow toward the northwest.

Findings

A recognized environmental condition (REC) refers to the presence or likely presence of any hazardous substances or petroleum products in, on, or at a property: due to release to the environment; under conditions indicative of a release to the environment; or under conditions that pose a material threat of a future release to the environment. The following was identified during the course of this assessment:

 Partner did not identify any recognized environmental conditions during the course of this assessment.

A controlled recognized environmental condition (CREC) refers to a REC resulting from a past release of hazardous substances or petroleum products that has been addressed to the satisfaction of the applicable regulatory authority, with hazardous substances or petroleum products allowed to remain in place subject to the implementation of required controls. The following was identified during the course of this assessment:

 Partner did not identify any controlled recognized environmental conditions during the course of this assessment.

A historical recognized environmental condition (HREC) refers to a past release of any hazardous substances or petroleum products that has occurred in connection with the property and has been addressed to the satisfaction of the applicable regulatory authority or meeting unrestricted use criteria established by a regulatory authority, without subjecting the property to any required controls. The following was identified during the course of this assessment:

• Partner did not identify any historical recognized environmental conditions during the course of this assessment.

An *environmental issue* refers to environmental concerns identified by Partner, which do not qualify as RECs; however, warrant further discussion. The following was identified during the course of this assessment:

• Due to the age of the subject property building, there is a potential that asbestos-containing material (ACM) and/or lead-based paint (LBP) are present. Overall, all suspect ACMs and painted surfaces were observed in good condition and do not pose a health and safety concern to the occupants of the subject property at this time. Should these materials be replaced, the identified suspect ACMs would need to be sampled to confirm the presence or absence of asbestos prior to



any renovation or demolition activities to prevent potential exposure to workers and/or building occupants.

Conclusions, Opinions and Recommendations

Partner has performed a Phase I Environmental Site Assessment in conformance with the scope and limitations of ASTM Practice E1527-13 of 10201 Slater Avenue in the City of Fountain Valley, Orange County, California (the "subject property"). Any exceptions to, or deletions from, this practice are described in Section 1.5 of this report.

This assessment has revealed no evidence of recognized environmental conditions in connection with the subject property; however, environmental issues were identified. Based on the conclusions of this assessment, Partner recommends no further investigation of the subject property at this time.



TABLE OF CONTENTS

| 1.0 | INTRODUCTION | 1 |
|-----|---|----|
| 1.1 | Purpose | 1 |
| 1.2 | Scope of Work | |
| 1.3 | Limitations | 2 |
| 1.4 | User Reliance | 2 |
| 1.5 | Limiting Conditions | 3 |
| 2.0 | SITE DESCRIPTION | 4 |
| 2.1 | Site Location and Legal Description | 4 |
| 2.2 | Current Property Use | 4 |
| 2.3 | Current Use of Adjacent Properties | 4 |
| 2.4 | Physical Setting Sources | 5 |
| | 2.4.1 Topography | 5 |
| 2. | 2.4.2 Hydrology | |
| | 2.4.3 Geology/Soils | |
| 2. | 2.4.4 Flood Zone Information | |
| 3.0 | HISTORICAL INFORMATION | |
| 3.1 | Aerial Photograph Review | 7 |
| 3.2 | Fire Insurance Maps | |
| 3.3 | City Directories | |
| 3.4 | Historical Topographic Maps | 10 |
| 4.0 | REGULATORY RECORDS REVIEW | 12 |
| 4.1 | Regulatory Agencies | 12 |
| | l.1.1 Health Department | |
| | I.1.2 Fire Department | |
| | I.1.3 South Coast Air Quality Management District | |
| | I.1.4 Regional Water Quality Agency | |
| | 1.1.5 Department of Toxic Substances Control | |
| | I.1.6 Building Department | |
| | I.1.7 Planning Department | |
| | I.1.8 Oil & Gas Exploration | |
| 4.2 | I.1.9 Assessor's Office | |
| | I.2.1 Regulatory Database Summary | |
| | I.2.2 Subject Property Listings | |
| | I.2.3 Adjacent Property Listings | |
| | 1.2.4 Sites of Concern Listings | |
| | l.2.5 Orphan Listings | |
| 5.0 | USER PROVIDED INFORMATION AND INTERVIEWS | |
| 5.1 | Interviews | |
| | 5.1.1 Interview with Owner | |
| | 5.1.2 Interview with Report User | |
| | 5.1.3 Interview with Key Site Manager | |



| 5.1.4 | Interviews with Past Owners, Operators and Occupants | 19 |
|----------|--|---------------|
| 5.1.5 | Interview with Others | 19 |
| 5.2 Us | er Provided Information | 19 |
| 5.2.1 | Title Records, Environmental Liens, and AULs | 19 |
| 5.2.2 | Specialized Knowledge | 19 |
| 5.2.3 | Actual Knowledge of the User | 19 |
| 5.2.4 | Valuation Reduction for Environmental Issues | |
| 5.2.5 | Commonly Known or Reasonably Ascertainable Information | |
| 5.2.6 | Previous Reports and Other Provided Documentation | 20 |
| 6.0 SITE | RECONNAISSANCE | 21 |
| 6.1 Ge | neral Site Characteristics | 21 |
| 6.1.1 | Solid Waste Disposal | 21 |
| 6.1.2 | Sewage Discharge and Disposal | 21 |
| 6.1.3 | Surface Water Drainage | |
| 6.1.4 | Source of Heating and Cooling | 22 |
| 6.1.5 | Wells and Cisterns | 22 |
| 6.1.6 | Wastewater | 22 |
| 6.1.7 | Septic Systems | 22 |
| 6.1.8 | Additional Site Observations | 22 |
| 6.2 Po | tential Environmental Hazards | 22 |
| 6.2.1 | Hazardous Substances and Petroleum Products Used or Stored at the Site | 22 |
| 6.2.2 | Aboveground & Underground Hazardous Substance or Petroleum Product S | Storage Tanks |
| (ASTs/L | STs) | 22 |
| 6.2.3 | Evidence of Releases | 22 |
| 6.2.4 | Polychlorinated Biphenyls (PCBs) | 22 |
| 6.2.5 | Strong, Pungent or Noxious Odors | 23 |
| 6.2.6 | Pools of Liquid | |
| 6.2.7 | Drains, Sumps and Clarifiers | |
| 6.2.8 | Pits, Ponds and Lagoons | |
| 6.2.9 | Stressed Vegetation | |
| 6.2.10 | Additional Potential Environmental Hazards | |
| 6.3 No | n-ASTM Services | |
| 6.3.1 | Asbestos-Containing Materials (ACMs) | |
| | Lead-Based Paint (LBP) | 24 |
| 6.3.3 | Radon | |
| 6.3.4 | Lead in Drinking Water | |
| 6.3.5 | Mold | |
| 6.4 Ad | jacent Property Reconnaissance | 25 |
| 7.0 FINI | DINGS AND CONCLUSIONS | 26 |
| 8.0 SIGN | NATURES OF ENVIRONMENTAL PROFESSIONALS | 28 |
| O O DEEL | EDENCES | 20 |



<u>Figures</u>

Figure 1 Site Location Map

Figure 2 Site Plan

Figure 3 Topographic Map

Appendices

Appendix A Site Photographs

Appendix B Historical/Regulatory Documentation

Appendix C Regulatory Database Report

Appendix D Qualifications



1.0 INTRODUCTION

Partner Engineering and Science, Inc. (Partner) has performed a Phase I Environmental Site Assessment (ESA) in conformance with the scope and limitations of ASTM Standard Practice E1527-13 and the Environmental Protection Agency Standards and Practices for All Appropriate Inquiries (AAI) (40 CFR Part 312) for the property located at 10201 Slater Avenue in the City of Fountain Valley, Orange County, California (the "subject property"). Any exceptions to, or deletions from, this scope of work are described in the report.

1.1 Purpose

The purpose of this ESA is to identify existing or potential Recognized Environmental Conditions (as defined by ASTM Standard E1527-13) affecting the subject property that: 1) constitute or result in a material violation or a potential material violation of any applicable environmental law; 2) impose any material constraints on the operation of the subject property or require a material change in the use thereof; 3) require clean-up, remedial action or other response with respect to Hazardous Substances or Petroleum Products on or affecting the subject property under any applicable environmental law; 4) may affect the value of the subject property; and 5) may require specific actions to be performed with regard to such conditions and circumstances. The information contained in the ESA Report will be used by Client to: 1) evaluate its legal and financial liabilities for transactions related to foreclosure, purchase, sale, loan origination, loan workout or seller financing; 2) evaluate the subject property's overall development potential, the associated market value and the impact of applicable laws that restrict financial and other types of assistance for the future development of the subject property; and/or 3) determine whether specific actions are required to be performed prior to the foreclosure, purchase, sale, loan origination, loan workout or seller financing of the subject property.

This ESA was performed to permit the *User* to satisfy one of the requirements to qualify for the innocent landowner, contiguous property owner, or bona fide prospective purchaser limitations on scope of Comprehensive Environmental Response, Compensation and Liability Act (CERCLA) (42 U.S.C. §9601) liability (hereinafter, the "landowner liability protections," or "LLPs"). ASTM Standard E1527-13 constitutes "all appropriate inquiry into the previous ownership and uses of the property consistent with good commercial or customary practice" as defined at 42 U.S.C. §9601(35)(B).

1.2 Scope of Work

The scope of work for this ESA is in accordance with the requirements of ASTM Standard E1527-13. This assessment included: 1) a property and adjacent site reconnaissance; 2) interviews with key personnel; 3) a review of historical sources; 4) a review of regulatory agency records; and 5) a review of a regulatory database report provided by a third-party vendor. Partner contacted local agencies, such as environmental health departments, fire departments and building departments in order to determine any current and/or former hazardous substances usage, storage and/or releases of hazardous substances on the subject property. Additionally, Partner researched information on the presence of activity and use limitations (AULs) at these agencies. As defined by ASTM E1527-13, AULs are the legal or physical restrictions or limitations on the use of, or access to, a site or facility: 1) to reduce or eliminate potential



exposure to hazardous substances or petroleum products in the soil or groundwater on the subject property; or 2) to prevent activities that could interfere with the effectiveness of a response action, in order to ensure maintenance of a condition of no significant risk to public health or the environment. These legal or physical restrictions, which may include institutional and/or engineering controls (IC/ECs), are intended to prevent adverse impacts to individuals or populations that may be exposed to hazardous substances and petroleum products in the soil or groundwater on the property.

If requested by Client, this report may also include the identification, discussion of, and/or limited sampling of asbestos-containing materials (ACMs), lead-based paint (LBP), mold, and/or radon.

1.3 Limitations

Partner warrants that the findings and conclusions contained herein were accomplished in accordance with the methodologies set forth in the Scope of Work. These methodologies are described as representing good commercial and customary practice for conducting an ESA of a property for the purpose of identifying recognized environmental conditions. There is a possibility that even with the proper application of these methodologies there may exist on the subject property conditions that could not be identified within the scope of the assessment or which were not reasonably identifiable from the available information. Partner believes that the information obtained from the record review and the interviews concerning the subject property is reliable. However, Partner cannot and does not warrant or guarantee that the information provided by these other sources is accurate or complete. The conclusions and findings set forth in this report are strictly limited in time and scope to the date of the evaluations. The conclusions presented in the report are based solely on the services described therein, and not on scientific tasks or procedures beyond the scope of agreed-upon services or the time and budgeting restraints imposed by the Client. No other warranties are implied or expressed.

Some of the information provided in this report is based upon personal interviews, and research of available documents, records, and maps held by the appropriate government and private agencies. This report is subject to the limitations of historical documentation, availability, and accuracy of pertinent records, and the personal recollections of those persons contacted.

This practice does not address requirements of any state or local laws or of any federal laws other than the all appropriate inquiry provisions of the LLPs. Further, this report does not intend to address all of the safety concerns, if any, associated with the subject property.

Environmental concerns, which are beyond the scope of a Phase I ESA as defined by ASTM include the following: ACMs, LBP, radon, and lead in drinking water. These issues may affect environmental risk at the subject property and may warrant discussion and/or assessment; however, are considered non-scope issues. If specifically requested by the Client, these non-scope issues are discussed in Section 6.3.

1.4 User Reliance

Slater Investments, LLC engaged Partner to perform this assessment in accordance with an agreement governing the nature, scope and purpose of the work as well as other matters critical to the engagement. All reports, both verbal and written, are for the sole use and benefit of Slater Investments, LLC. Either



verbally or in writing, third parties may come into possession of this report or all or part of the information generated as a result of this work. In the absence of a written agreement with Partner granting such rights, no third parties shall have rights of recourse or recovery whatsoever under any course of action against Partner, its officers, employees, vendors, successors or assigns. Any such unauthorized user shall be responsible to protect, indemnify and hold Partner, Client and their respective officers, employees, vendors, successors and assigns harmless from any and all claims, damages, losses, liabilities, expenses (including reasonable attorneys' fees) and costs attributable to such Use. Unauthorized use of this report shall constitute acceptance of and commitment to these responsibilities, which shall be irrevocable and shall apply regardless of the cause of action or legal theory pled or asserted. Additional legal penalties may apply.

This report has been completed under specific Terms and Conditions relating to scope, relying parties, limitations of liability, indemnification, dispute resolution, and other factors relevant to any reliance on this report. Any parties relying on this report do so having accepted the Terms and Conditions for which this report was completed. A copy of Partner's standard Terms and Conditions can be found at http://www.partneresi.com/terms-and-conditions.php.

1.5 Limiting Conditions

The findings and conclusions contain all of the limitations inherent in these methodologies that are referred to in ASTM E1527-13.

Specific limitations and exceptions to this ESA are more specifically set forth below:

- Interviews with past owners, operators and occupants were not reasonably ascertainable and thus constitute a data gap. Based on information obtained from other historical sources (as discussed in Section 3.0), this data gap is not expected to alter the findings of this assessment.
- Partner requested information relative to deed restrictions and environmental liens, a title search, and completion of a pre-survey questionnaire from the Report User. This information was not provided at the time of the assessment.
- Partner submitted Freedom of Information Act (FOIA) requests to the Orange County Health Care
 Agency (OCHCA) and the Orange County Fire Authority (OCFA) for information pertaining to
 hazardous substances, underground storage tanks, releases, inspection records, etc. for the
 subject property and/or adjacent properties. As of this writing, these agencies have not
 responded to Partner's request. Based on information obtained from other historical sources, this
 limitation is not expected to alter the overall findings of this assessment.

Due to time constraints associated with this report, the Client has requested the report despite the above-listed limitations.



2.0 SITE DESCRIPTION

2.1 Site Location and Legal Description

The subject property at 10201 Slater Avenue in Fountain Valley, California is located on the north side of Slater Avenue and the east side of San Mateo Street. According to the Orange County Assessor, the subject property is identified as parcel number 169-122-02 with ownership currently vested in 10201 SLATER AVE LLC.

Please refer to Figure 1: Site Location Map, Figure 2: Site Plan, Figure 3: Topographic Map, and Appendix A: Site Photographs for the location and site characteristics of the subject property.

2.2 Current Property Use

The subject property is currently occupied by Silky Sullivan's restaurant for commercial use. Onsite operations consist of typical food and drink preparation, dining activities as well as general administrative tasks. The subject property is developed with a one-story plus mezzanine level structure situated along the southern perimeter of the parcel. In addition to the current structure, the subject property is also improved with an outdoor dining patio, asphalt-paved parking, drainage area and limited landscaping.

The subject property is designated for commercial development by the City of Fountain Valley.

The subject property was identified as an Emissions Management Inventory (EMI) site in the regulatory database report, as further discussed in Section 4.2.

2.3 Current Use of Adjacent Properties

The subject property is located within a commercial area of Orange County. During the vicinity reconnaissance, Partner observed the following land use on properties in the immediate vicinity of the subject property:

Immediately Surrounding Properties

North: Commercial Office Building (10231 Slater Avenue)

South: Slater Avenue beyond which is the City of Fountain Valley City Hall and Police Department

(10200 Slater Avenue)

East: Commercial Office Building (10221 Slater Avenue)

West: San Mateo Street beyond which is a commercial office building (10175 Slater Avenue)

The adjacent property to the east (10221 Slater Avenue) was identified as a Resource Conservation and Recovery Act Non-Generator (RCRA-NonGen), Facility and Manifest Data (HAZNET), Facility Index System (FINDS), and Enforcement and Compliance History Online (ECHO) site.

Additionally, the adjacent property to the south (10200 Slater Avenue) was identified as a Historic Underground Storage Tank (Hist UST), a Leaking Underground Storage Tank (LUST), a Facility and Manifest Data (HAZNET), a National Pollutant Discharge and Elimination System (NPDES), and a Waste Discharge System (WDS) site in the regulatory database report of Section 4.2.



2.4 Physical Setting Sources

2.4.1 Topography

The United States Geological Survey (USGS) Newport Beach, California Quadrangle 7.5-minute series topographic map was reviewed for this ESA. According to the contour lines on the topographic map, the subject property is located at approximately 33 feet above mean sea level (MSL). The contour lines in the vicinity of the subject property indicate the area is sloping moderately toward the southwest. A review of the 2012 topographic map depicts the subject property as undeveloped, however, individual structures are not displayed.

A copy of the most recent topographic map is included as Figure 3 of this report.

2.4.2 Hydrology

According to topographic map interpretation, the direction of groundwater in the vicinity of the subject property is inferred to flow toward the southwest. However, according to a groundwater investigation for a site immediately south across Slater Avenue, groundwater appears to flow to the northwest. The nearest surface water in the vicinity of the subject property is the Santa Ana River located approximately 1.5 miles southwest of the subject property. No settling ponds, lagoons, surface impoundments, wetlands or natural catch basins were observed at the subject property during this assessment.

According to available information, a public water system operated by the Fountain Valley Water Division serves the subject property vicinity. According to a representative of the City, shallow groundwater beneath the subject property is not utilized for domestic purposes. The sources of public water for the City of Fountain Valley are surface water from Colorado River and public wells within the vicinity.

The subject property is located in the eastern portion of the Santa Ana Pressure Subarea of the Orange County Groundwater Basin. Being located in a Pressure area means that groundwater is generally confined and the water depth measured in wells may not correspond to the actual groundwater level, unless perched water zones are present or encountered. Three semi confined to confined aquifers exist beneath the Site vicinity, the Bolsa Aquifer at an average depth of 80 feet, the Alpha Aquifer at a depth of approximately 300 feet, and the Beta Aquifer at a depth of approximately 400 feet bgs. Each of the above water-bearing zones (Bolsa, Alpha and Beta Aquifers) has historically yielded potable groundwater to local wells, whereas the "Semi-perched Zone" contains generally non-potable, perched groundwater.

According to a previous subsurface investigation conducted on the property south of the subject property (10200 Slater Avenue), the depth of groundwater in the vicinity of the subject property is inferred to be approximately 10 feet below ground surface (bgs) and flows to the northwest.

2.4.3 Geology/Soils

According to the Soil Survey of Orange County and Western Part of Riverside County, California, the soil within the site vicinity has been mapped as belonging to the Mocho series. The Mocho series soils consist of well-drained loam formed on nearly flat (0 to 2 percent slope) alluvial fans and flood plains. Typically, the surface layer is brown and grayish brown loam about 31 inches thick, underlain by another 30 inches or more of light brownish gray, brown, and pale brown stratified fine sandy loam, silty clay loam, and loam. This soil is



moderately alkaline and calcareous throughout, moderately permeable, with slow runoff and a slight erosion hazard.

The subject property lies within the Orange County Coastal Plain area of the Los Angeles Basin which is underlain by more than 20,000 feet of middle Miocene and younger sediments. These sediments reflect both marine and non-marine deposition with marine sediments dominating the older, deeper strata, while the younger, shallower strata are mixed marine and non-marine which are topped with recent non-marine alluvium (California Department of Water Resources, 1967). The surficial geology consists of predominantly alluvial sediments deposited by low-to-moderate sinuosity tributaries of the Santa Ana River system including gravel, sand, silty sand and clayey silt with an average thickness of 140 feet. This Recent alluvium is typically underlain by the non-marine upper Pleistocene Lakewood Formation, which averages 500 feet in thickness and consists of alternating stratigraphic zones of well-graded coarse-grained sand and clayey silt.

2.4.4 Flood Zone Information

Partner performed a review of the Flood Insurance Rate Map, published by the Federal Emergency Management Agency. According to Community Panel Number 06059C 0254J, dated December 3, 2009, the subject property appears to be located in Zone X, an area located outside of the 100-year and 500-year flood plains.

A copy of the reviewed flood map is not included in Appendix B of this report.



3.0 HISTORICAL INFORMATION

Partner obtained historical use information about the subject property from a variety of sources. A chronological listing of the historical data found is summarized in the table below:

| Historical Use Information | | | | | |
|----------------------------|--|---------------------------------------|--|--|--|
| Period/Date | Source | Description/Use | | | |
| 1901-1935 | Topographic Maps | Undeveloped Land | | | |
| 1938-1963 | Aerial Photographs | Agricultural Land | | | |
| 1967-Present | Topographic Maps, Aerial Photographs, City | Developed with the current commercial | | | |
| | Directories, Assessor's Records, Building | structure | | | |
| | Permits, Regulatory Databases | | | | |

Tenants on the subject property have included the United States Post Office (1967-1983) and Silky Sullivan's restaurant (1984-Present). In addition, City Directory listings indicate various other administrative businesses may have occupied office space(s) within the subject property building including Seaside graphics and Printing (Circa 1985-Present); Paul M. Abrahams (Circa 1992-2003); and Residential and Commercial Property Management (Circa 1992-Circa 2008).

The subject property parcel was historically used for agricultural purposes. There is a potential that agricultural related chemicals such as pesticides, herbicides, and fertilizers, may have been used and stored onsite. The subject property is either paved over or covered by building structures that minimize direct contact to any potential remaining concentrations in the soil. Additionally, during previous site development activities, near surface soils (where residual agricultural chemical concentrations would have most likely been present, if at all) were generally mixed with fill material or disturbed during grading. Also, it is common that engineered fill material is placed over underlying soils as part of the development activities. Furthermore, it is likely that residual agricultural chemicals (if any) would have likely degraded since the site was last utilized for agricultural purposes. These additional variables serve to further reduce the potential for exposure to residual agricultural chemicals (if any). Based on these reasons, Partner concludes that the possible former use of agricultural chemicals is not expected to represent a significant environmental concern at this time.

No other potential environmental concerns were identified in association with the current or former use of the subject property.

3.1 Aerial Photograph Review

Partner obtained available aerial photographs of the subject property and surrounding area from Environmental Data Resources (EDR) on February 16, 2018. The following observations were noted to be visible on the subject property and adjacent properties during the aerial photograph review:

| Date: 1938, 19 | 953 | Scale: | 1"=500' |
|--------------------------|-----------------------------------|--------|---------|
| Subject Property: | Agricultural | | |
| North: | Agricultural | | |
| South: | Agricultural across Slater Avenue | | |
| East: | Agricultural | | |
| West: | Agricultural | | |



Date: 1963 Scale: 1"=500'

Subject Property: Agricultural **North:** Agricultural

South: Agricultural across Slater Avenue

East: Appears to be developed with a residential structure

West: Agricultural

Date: 1972 Scale: 1"=500'

Subject Property: Appears to be developed with a commercial structure **North:** Appears to be residential use across a vacant lot

South: Appears to be developed with commercial buildings (City Hall) across Slater

Avenue

East: No significant changes visible with the exception of an apartment complex further

to the east

West: San Mateo Street beyond which is undeveloped land

Date: 1977 Scale: 1"=500'

Subject Property: Appears to be developed with the current structure

North: Appears to be developed with the current commercial building

South: No significant changes visible

East: Appears to be developed with the current commercial building

West: No significant changes visible

Date: 1987, 1990, 1994, 2005, 2009, 2010, 2012 Scale: 1"=500'

Subject Property: Appears to be developed with the current structure

North: Appears to be developed with the current commercial building

South: Commercial buildings (City Hall) across Slater Avenue; Police department building

noted by 1994

East: Appears to be developed with the current commercial building

West: Appears to be developed with the current structure across San Mateo Street

Copies of select aerial photographs are included in Appendix B of this report.

3.2 Fire Insurance Maps

Partner reviewed the collection of Sanborn Fire insurance maps from Environmental Data Resources (EDR) on February 16, 2018. Sanborn map coverage was not available for the subject property.

3.3 City Directories

Partner reviewed historical city directories obtained from Environmental Data Resources (EDR) on February 16, 2018 for past names and businesses that were listed for the subject property and adjacent properties. The findings are presented in the following table:

City Directory Search for 10201 Slater Avenue (Subject Property)

Year(s) Occupant Listed

1972 US Post Office (10201 Slater Avenue)



City Directory Search for 10201 Slater Avenue (Subject Property) Year(s) **Occupant Listed** 1975 US Post Office (10201 Slater Avenue) 1980 US Post Office (10201 Slater Avenue) 1985 Silky Sullivans, Seaside Graphics (10201 Slater Avenue) 1992 Abrahams Paul M, Residential and Commercial Property Management, Seaside Graphcics, Silky Sullivans (10201 Slater Avenue) 1995 Abrahams Paul M, Residential and Commercial Property Management, Seaside Graphcics, Silky Sullivans (10201 Slater Avenue) 1999 Abrahams Paul M, Residential and Commercial Property Management, Seaside Graphcics, Silky Sullivans (10201 Slater Avenue) 2003 Paul M Abrahams (10201 Slater Avenue) 2008 Coastwest Investments & Environmental, Nicholas Joseph Dicredic Jr., Residential and Commercial Property Management, Seaside Graphics & Printing, Silky Sullivans, William James Printing (10201 Slater Avenue)

Based on the city directory review, no environmentally sensitive listings were identified for the subject property address.

Coast West, Silky Sullivans (10201 Slater Avenue)

City Directory Search for Adjacent Properties

Occupant Listed

| | o companie ziocom |
|------|--|
| 1972 | No Listings (10175 Slater Avenue), City Hall of Fountain Valley (10200 Slater Avenue), |
| | XXXX (10221 Slater Avenue), No Listings (10231 Slater Avenue) |
| 1975 | No Listings (10175 Slater Avenue), City Hall of Fountain Valley and Community Services |
| | Center (10200 Slater Avenue), Multi-Tenant Commercial Building (10221 Slater Avenue), |
| | Multi-Tenant Commercial Building (10231 Slater Avenue) |
| 1980 | No Listings (10175 Slater Avenue), City Hall of Fountain Valley and Community Services |
| | Center (10200 Slater Avenue), Multi-Tenant Commercial Building (10221 Slater Avenue), |
| | Multi-Tenant Commercial Building (10231 Slater Avenue) |
| 1985 | Friendly Insurance Agency, Laguna Federal Division (10175 Slater Avenue), City Hall of |
| | Fountain Valley and Community Services Center (10200 Slater Avenue), Multi-Tenant |
| | Commercial Building (10221 Slater Avenue), Multi-Tenant Commercial Building (10231 |
| | Slater Avenue) |
| 1992 | Great American Bank (10175 Slater Avenue), City Hall of Fountain Valley and Community |
| | Services Center (10200 Slater Avenue), Multi-Tenant Commercial Building (10221 Slater |
| | Avenue), Multi-Tenant Commercial Building (10231 Slater Avenue) |
| 1995 | C U Service Center (10175 Slater Avenue), City Hall of Fountain Valley and Community |
| | Services Center (10200 Slater Avenue), Multi-Tenant Commercial Building (10221 Slater |

Avenue), Multi-Tenant Commercial Building (10231 Slater Avenue)

Multi-Tenant Commercial Listings (10175 Slater Avenue), City Hall of Fountain Valley and Community Services Center (10200 Slater Avenue), Multi-Tenant Commercial Building

Multi-Tenant Commercial Listings (10175 Slater Avenue), City Hall of Fountain Valley and Community Services Center (10200 Slater Avenue), Multi-Tenant Commercial Building

Multi-Tenant Commercial Listings (10175 Slater Avenue), City Hall of Fountain Valley and

(10221 Slater Avenue), Multi-Tenant Commercial Building (10231 Slater Avenue)

(10221 Slater Avenue), Multi-Tenant Commercial Building (10231 Slater Avenue)



2013

Year(s)

1999

2003

2008

City Directory Search for Adjacent Properties

Year(s) Occupant Listed

Community Services Center (10200 Slater Avenue), Multi-Tenant Commercial Building

(10221 Slater Avenue), Multi-Tenant Commercial Building (10231 Slater Avenue)

2013 Multi-Tenant Commercial Listings (10175 Slater Avenue), City Hall of Fountain Valley and

Community Services Center (10200 Slater Avenue), Multi-Tenant Commercial Building

(10221 Slater Avenue), Multi-Tenant Commercial Building (10231 Slater Avenue)

Partner reviewed city directories for indications of potentially hazardous tenant operations within the multi-tenant commercial buildings which are located to the north, east, and west of the subject property. Based on the city directory review, no environmentally sensitive listings were identified for the adjacent property addresses.

However, adjacent addresses to the east (10221 Slater Avenue) and to the south (10200 Slater Avenue) were referenced in the environmental regulatory database report, as further discussed in Section 4.2.

Copies of reviewed city directories are included in Appendix B of this report.

3.4 Historical Topographic Maps

Partner reviewed historical topographic maps obtained from EDR on June 23, 2017. The following observations were noted to be depicted on the subject property and adjacent properties during the topographic map review:

Date: 1901, 1935, 1947, 1951

Subject Property: Undeveloped **North:** Undeveloped

South: Undeveloped across a road

East: Undeveloped **West:** Undeveloped

Date: 1963/1965

Subject Property: Undeveloped **North:** Undeveloped

South: City Hall depicted across Slater Avenue

East: Depicted with one structure

West: Undeveloped

Date: 1972

Subject Property: Depicted with a commercial structure

North: Depicted as undeveloped beyond which is red/pink shading indicative urban

development

South: City Hall depicted across Slater Avenue

Rosignificant changes depicted

West: Depicted as undeveloped land across a road



^{*} XXXX= A phone number is present but is not registered to a tenant or is disconnected.

Date: 1981

Subject Property: Depicted with a commercial structure

North: Depicted with a commercial structure with a shaded area further to the north

South: City Hall and additional structures are depicted across Slater Avenue

East: Depicted with a commercial structure and a shaded area further to the east

West: Depicted with undeveloped land across a road

Copies of reviewed topographic maps are included in Appendix B of this report.



4.0 REGULATORY RECORDS REVIEW

4.1 Regulatory Agencies

4.1.1 Health Department

Regulatory Agency Data

Name of Agency: Orange County Health Care Agency (OCHCA)

Point of Contact: Records

Agency Address: 1241 Dyer Road, Santa Ana, CA

Agency Phone Number: 714-433-6000 **Date of Contact:** February 15, 2018

Method of Communication: Email

Summary of Communication: As of the date of this report, Partner has not received a response

from the OCHCA for inclusion in this report.

4.1.2 Fire Department

Regulatory Agency Data

Name of Agency: Orange County Fire Authority (OCFA)

Point of Contact: Robin Nelson

Agency Address: 1 Fire Authority Road, Irvine, CA

Agency Phone Number: (714) 573-6180 **Date of Contact:** February 15, 2018

Method of Communication: Email

Summary of Communication: OCFA referred Partner to OCHCA for information pertaining to

hazardous substances and USTs/ASTs.

4.1.3 South Coast Air Quality Management District

Regulatory Agency Data

Name of Agency: Air Quality Management District (AQMD)

Point of Contact: On-Line

Agency Address: 21865 Copley Drive, Diamond Bar, CA

Agency Phone Number: 909-396-2000 **Date of Contact:** February 15, 2018

Method of Communication: On/Line

Summary of Communication: No Permits to Operate (PTO), Notices of Violation (NOV), or Notices

to Comply (NTC) or the presence of AULs, dry cleaning machines, or USTs were on file for the subject property with the AQMD. According to two PTOs, the subject property currently operates a natural gas-fired unit which was deemed complete as of September 17, 1990. No NOVs, NTCs, or AULs pertaining to the furnace unit were included within the regulatory database report or the FINDS

database.



4.1.4 Regional Water Quality Agency

Regulatory Agency Data

Name of Agency: Regional Water Quality Control Board (RWQCB)

Point of Contact: Records

Agency Address: 3737 Main Street, Riverside, CA

Agency Phone Number: 951-782-4130 **Date of Contact:** February 15, 2018

Method of Communication: On-Line

Summary of Communication: No records regarding hazardous substance use, storage or releases,

or the presence of USTs and AULs on the subject property were on

file with the SWRCB.

4.1.5 Department of Toxic Substances Control

Regulatory Agency Data

Name of Agency:California Department of Toxic Substances Control (DTSC)Point of Contact:Hazardous Waste Tracking System (HWTS) and EnviroStor

Agency Address: 5796 Corporate Ave., Cypress, CA

Agency Phone Number: 714-484-5300 **Date of Contact:** February 15, 2018

Method of Communication: On-Line

http://www.envirostor.dtsc.gov/Public/ http://hwts.dtsc.ca.gov/report_list.cfm

Summary of Communication: No records pertaining to the subject property address were

identified within the DTSC online databases.

4.1.6 Building Department

Regulatory Agency Data

Name of Agency: City of Fountain Valley Building Department

Point of Contact: Records

Agency Address: 10200 Slater Ave., Fountain Valley, CA

Agency Phone Number: 714-593-4400 **Date of Contact:** February 22, 2018

Method of Communication: In Person

Summary of Communication: Records were available for review, as further discussed in the

following table.

Building Records Reviewed for 10201 Slater Avenue (Subject Property)

| Year(s) | Owner/Applicant | Description | |
|---------|-------------------|--|--|
| 1967 | DJ Davenport MD | Application for a building permit for a post office | |
| 1967 | DJ Davenport MD | Application for a building permit for a sewer connection for a post office | |
| 1984 | William Boettcher | Certificate of Occupancy for a restaurant | |
| 2984 | William Madden | OCHCA permit to operate a restaurant known as "Silky | |



Building Records Reviewed for 10201 Slater Avenue (Subject Property)

Year(s) Owner/Applicant Description

Sullivan's"

4.1.7 Planning Department

Regulatory Agency Data

Name of Agency: City of Fountain Valley Planning Department

Point of Contact: Planner

Agency Address: 10200 Slater Ave., Fountain Valley, CA

Agency Phone Number: 714-593-4400 **Date of Contact:** February 22, 2018

Method of Communication: In Person

Summary of Communication: The subject property is zoned Commercial, C1 by the Fountain

Valley Planning Department.

4.1.8 Oil & Gas Exploration

Regulatory Agency Data

Name of Agency: California Division of Oil, Gas and Geothermal Resources (DOGGR)

Point of Contact: On-Line

Agency Address: 801 K Street, Sacramento, CA

Agency Phone Number: 916-322-1080 **Date of Contact:** February 15, 2018

Method of Communication: On-Line

Summary of Communication: According to DOGGR, no oil or gas wells are located on or adjacent

to the subject property.

4.1.9 Assessor's Office

Regulatory Agency Data

Name of Agency: Orange County Assessor (OCA)

Point of Contact: Records

Agency Address: 625 N. Ross Street, Santa Ana, CA

Agency Phone Number: 714-834-5400 **Date of Contact:** February 16, 2018

Method of Communication: Telephone

Summary of Communication: According to records reviewed, the subject property is identified by

Assessor Parcel Number (APN) 169-122-02. The current building

was reportedly constructed in 1967 on a 0.68 acre lot.

Copies of pertinent documents are included in Appendix B of this report.



4.2 Mapped Database Records Search

Information from standard federal, state, county, and city environmental record sources was provided by Environmental Data Resources, Inc. (EDR). Data from governmental agency lists are updated and integrated into one database, which is updated as these data are released. The information contained in this report was compiled from publicly available sources and the locations of the sites are plotted utilizing a geographic information system, which geocodes the site addresses. The accuracy of the geocoded locations is approximately +/-300 feet.

Using the ASTM definition of migration, Partner considers the migration of hazardous substances or petroleum products in any form onto the subject property during the evaluation of each site listed on the radius report, which includes solid, liquid, and vapor.

4.2.1 Regulatory Database Summary

| Radius Report Data | | | | |
|--|-------------------------|---------------------|------------------------|---------------------|
| Database | Search Radius (mile) | Subject Property | Adjacent Properties | Sites of Concern |
| Federal NPL or Delisted NPL Site | 1.00 | N | N | Ν |
| Federal CERCLIS Site | 0.50 | N | N | N |
| Federal CERCLIS-NFRAP Site | 0.50 | N | N | N |
| Federal RCRA CORRACTS Facility | 1.00 | Ν | N | N |
| Federal RCRA TSDF Facility | 0.50 | Ν | N | N |
| Federal RCRA Generators Site (LQG, SQG, CESQG) | 0.25 | N | Y | N |
| Federal IC/EC Registries | 0.50 | Ν | Ν | N |
| Federal ERNS Site | Subject | Ν | N/A | N/A |
| | Property | | | |
| State/Tribal Equivalent NPL | 1.00 | Ν | N | N |
| State/Tribal Equivalent CERCLIS | 1.00 | Ν | N | N |
| State/Tribal Landfill/Solid Waste Disposal Site | 0.50 | Ν | N | N |
| State/Tribal Leaking Storage Tank Site | 0.50 | Ν | Y | N |
| State/Tribal Registered Storage Tank Sites (UST/AST) | 0.25 | N | Y | N |
| State/Tribal Voluntary Cleanup Sites (VCP) | 0.50 | N | N | N |
| State/Tribal Spills | 0.50 | Ν | Ν | N |
| Federal Brownfield Sites | 0.50 | N | N | N |
| State Brownfield Sites | 0.50 | N | N | N |
| EDR MGP | Varies | N | N | N |
| EDR US Hist Auto Station | Varies | Ν | N | N |
| EDR US Hist Cleaners | Varies | Ν | N | N |
| Facility Index System (FINDS) | Varies | N | Υ | Ν |
| Enforcement and Compliance History (ECHO) | Varies | Ν | Y | N |
| Waste Discharge System (WDS) | Varies | Ν | Y | Ν |
| Facility and Manifest Data (HAZNET) | Varies | Ν | Y | N |
| Emissions Management Inventory (EMI) | Varies | Y | N | Ν |
| National Pollutant Discharge Elimination System | Varies | N | Υ | N |



| Radius Report Data | | | | |
|--------------------|-------------------------|-----|------------------------|---------------------|
| Database | Search Radius (mile) | • | Adjacent Properties | Sites of Concern |
| (NPDES) | , , | . , | • | |

4.2.2 Subject Property Listings

The subject property is identified as an EMI site in the regulatory database report, as discussed below:

• The subject property, identified as Silky Sullivan's Irish Pub at 10201 Slater Avenue was identified in the EMI and SCAQMD FINDS databases due to the operation of a natural gas-fired charbroiling furnace unit within the structure. According to the regulatory database report, the charbroiler unit (facility identification number 72070) was permitted as of 1990. No evidence indicating the use of hazardous materials has been identified within the regulatory database report or within the online SCAQMD FINDS database. Based on the information provided and the lack of any reported open violations associated with onsite furnace unit at the subject property address, this listing is not expected to represent a significant environmental concern.

4.2.3 Adjacent Property Listings

The adjacent property to the east is identified as a RCRA-SQG, HAZNET, FINDS and an ECHO site. In addition, the adjacent property to the south is identified as a LUST, UST, Hist UST, WDS and an NPDES site in the regulatory database report, as discussed below:

- The east adjacent property, identified as Alpha Environmental at 10221 Slater Avenue, Suite 205, is listed as a RCRA Non-Gen site, which implies it does not presently generate hazardous wastes. According to the regulatory database report, unregulated wastes including unspecified oil containing waste and waste oil/ mixed oil were generated in 2002 and 2003. Three violations were issued in 2003 under the area of Transporters General. The violations were reportedly abated and the facility was reported to be in compliance as of July 18, 2003. The responsible contact for this listing was identified as Katherine Schneider at 10221 Slater Avenue Suite 102, and the property is listed within the Hazardous Waste Tracking System (HWTS) database under EPA ID No. CAL000009841. No open or current hazardous waste manifests were reported within the HWTS database and this facility was identified as an inactive site as of May 24, 2004 and again on June 30, 2005. Based on the office related nature of the operations, the verified non-generator status, and the lack of releases or open violations, these listings are not expected to represent a significant environmental concern for the subject property at this time.
- The adjacent property, identified as City of Fountain Valley and Storm MS4, the City of Fountain Valley Public Works Department, Police Department, and Olson-Fountain Balley at 10200 Slater Avenue is located south and hydrologically cross to up-gradient from the subject property. This facility reported an unauthorized release of gasoline in 1987 which impacted the soil and perched groundwater table (which reportedly lies between seven (7) and ten (10) feet bgs). This property was formerly equipped with one 10,000-gallon gasoline UST which was removed in August 1987. The release was identified during tank removal activities and was reported to Santa Ana RWQCB.



A groundwater sampling program was initiated in 1992. Additional remedial actions included excavation of contaminated soil in 2005 and soil vapor extraction conducted between February 2005 and September 2005. According to the groundwater monitoring report, dated April 18, 2013, the remaining contaminants in groundwater were total petroleum hydrocarbons as gasoline (6,700 micrograms per Liter [μ g/L]), benzene (270 μ g/L), toluene (1,800 μ g/L), ethyl benzene (310 μ g/L), xylene (1,400 μ g/L), methyl tert-butyl ether (MTBE) (3.9 μ g/L), and trichloroethene (TCA) (3.6 μ g/L). As a condition of closure, a conditional use deed notification indicating vapor barriers would be installed and protected during redevelopment was required to be placed on the property. The responsible party is identified as Fountain Valley 2, LLC, and regulatory closure was obtained on January 13, 2014. Based on the regulatory closure, the establishment of a conditional use deed notification, and the identification of a responsible party, these listings are not expected to represent a significant environmental concern to the subject property at this time and it unlikely that a file review would alter the findings of the assessment.

Based on the findings, vapor migration is not expected to represent a significant environmental concern at this time.

4.2.4 Sites of Concern Listings

No sites of concern are identified in the regulatory database report.

Based on the findings, vapor migration is not expected to represent a significant environmental concern at this time.

4.2.5 Orphan Listings

No orphan listings are identified in the regulatory database report.

A copy of the regulatory database report is included in Appendix C of this report.



5.0 USER PROVIDED INFORMATION AND INTERVIEWS

In order to qualify for one of the *Landowner Liability Protections (LLPs)* offered by the Small Business Liability Relief and Brownfields Revitalization Act of 2001 (the *Brownfields Amendments*), the *User* must conduct the following inquiries required by 40 CFR 312.25, 312.28, 312.29, 312.30, and 312.31. The *User* should provide the following information to the *environmental professional*. Failure to provide this information could result in a determination that *all appropriate inquiries* is not complete. The *User* is asked to provide information or knowledge of the following:

- Review Title and Judicial Records for Environmental Liens and AULs
- Specialized Knowledge or Experience of the User
- Actual Knowledge of the User
- Reason for Significantly Lower Purchase Price
- Commonly Known or *Reasonably Ascertainable* information
- Degree of Obviousness
- Reason for Preparation of this Phase I ESA

Fulfillment of these user responsibilities is key to qualification for the identified defenses to CERCLA liability. Partner requested our Client to provide information to satisfy User Responsibilities as identified in Section 6 of the ASTM guidance.

Pursuant to ASTM E1527-13, Partner requested the following site information from Slater Investments, LLC (User of this report).

| User Responsibilities | | | | |
|--|---------------------|-------------------------|--------------------|-------------------|
| Item | Provided By User | Not Provided By User | Discussed Below | Does Not Apply |
| Environmental Pre-Survey Questionnaire | | - | X | |
| Title Records, Environmental Liens, and AULs | | | X | |
| Specialized Knowledge | | | X | |
| Actual Knowledge | | | X | |
| Valuation Reduction for Environmental Issues | | | X | |
| Identification of Key Site Manager | Section 5.1.3 | | | |
| Reason for Performing Phase I ESA | Section 1.1 | | | |
| Prior Environmental Reports | | X | | |
| Other | | | | X |

5.1 Interviews

5.1.1 Interview with Owner

The owner of the subject property was not available to be interviewed at the time of the assessment.



5.1.2 Interview with Report User

Please refer to Section 5.2 below for information requested from the Report User.

5.1.3 Interview with Key Site Manager

Ms. Joanna Maliksetian, Silky Sullivan's general manager, indicated that she had no information pertaining to any pending, threatened, or past litigation relevant to hazardous substances or petroleum products in, on, or from the subject property; any pending, threatened, or past administrative proceedings relevant to hazardous substances or petroleum products in, on, or from the subject property; or any notices from a governmental entity regarding any possible violation of environmental laws or possible liability relating to hazardous substances or petroleum products.

According to Ms. Maliksetian, the subject property was developed in "the 1960s" as a post office and was converted for use as Silky Sullivan's Restaurant in 1984. Ms. Maliksetian further stated that there are no USTs, ASTs, clarifiers, oil/water separators, groundwater monitoring wells, or hazardous substance use/storage/generation on the subject property to the best of her knowledge. Ms. Maliksetian clarified that all used cooking grease is collected monthly by Green Source Renewables.

5.1.4 Interviews with Past Owners, Operators and Occupants

Interviews with past owners, operators and occupants were not reasonably ascertainable and thus constitute a data gap.

5.1.5 Interview with Others

As the subject property is not an abandoned property as defined in ASTM 1527-13, interview with others were not performed.

5.2 User Provided Information

5.2.1 Title Records, Environmental Liens, and AULs

Partner was not provided with title records or environmental lien and AUL information for review as part of this assessment.

5.2.2 Specialized Knowledge

No specialized knowledge of environmental conditions associated with the subject property was provided by the User at the time of the assessment.

5.2.3 Actual Knowledge of the User

No actual knowledge of any environmental lien or AULs encumbering the subject property or in connection with the subject property was provided by the User at the time of the assessment.

5.2.4 Valuation Reduction for Environmental Issues

No knowledge of valuation reductions associated with the subject property was provided by the User at the time of the assessment.



5.2.5 Commonly Known or Reasonably Ascertainable Information

The User did not provide information that is commonly known or *reasonably ascertainable* within the local community about the subject property at the time of the assessment.

5.2.6 Previous Reports and Other Provided Documentation

No previous reports or other pertinent documentation was provided to Partner for review during the course of this assessment.



6.0 SITE RECONNAISSANCE

The weather at the time of the site visit was sunny and clear. Refer to Section 1.5 for limitations encountered during the field reconnaissance and Sections 2.1 and 2.2 for subject property operations. The table below provides the site assessment details:

Site Assessment Data

Site Assessment Performed By: Emilie Moore
Site Assessment Conducted On: February 22, 2018

The table below provides the subject property personnel interviewed during the field reconnaissance:

| Site Visit Personnel for 10201 Slater Avenue (Subject Property) | | | | |
|---|--------------------------|----------------|----------------------|--|
| Name | Title/Role | Contact Number | Site Walk* Yes/No | |
| Ms. Joanna Maliksetian | Silky Sullivan's general | (714) 932-3554 | Yes* | |

^{*} Accompanied Partner during the field reconnaissance activities and provided information pertaining to the current operations and maintenance of the subject property

No potential environmental concerns were identified during the onsite reconnaissance.

6.1 General Site Characteristics

6.1.1 Solid Waste Disposal

Solid waste generated at the subject property is disposed of in a commercial dumpster located along the eastern elevation of the subject property. An independent solid waste disposal contractor, Republic Services, removes solid waste from the subject property. According to property personnel, only household trash and food waste is collected in the on-site solid waste dumpster. Ms. Maliksetian, general manager, indicated that all used cooking grease is collected monthly by Green Source Renewables.

No evidence of illegal dumping of solid waste was observed during the Partner site reconnaissance.

6.1.2 Sewage Discharge and Disposal

Sanitary discharges on the subject property are directed into the municipal sanitary sewer system. The City of Fountain Valley services the subject property vicinity. No wastewater treatment facilities or septic systems are observed or reported on the subject property.

6.1.3 Surface Water Drainage

Storm water is removed from the subject property primarily by sheet flow action across the paved surfaces towards storm water drains located throughout the subject property and in the public right-of-way. Site storm water from roofs, landscaped areas, and paved areas is directed to on-site concrete swales, which drain to the public right-of-way, and to on-site storm water drains. The subject property is connected to a municipal owned and maintained sewer system.



The subject property does not appear to be a designated wetland area, based on information obtained from the United States Department of Agriculture; however, a comprehensive wetlands survey would be required in order to formally determine actual wetlands on the subject property. No surface impoundments, wetlands, natural catch basins, settling ponds, or lagoons are located on the subject property. No drywells were identified on the subject property.

6.1.4 Source of Heating and Cooling

Heating and cooling systems as well as domestic hot water equipment are fueled by electricity and natural gas. Hot water is provided by multiple natural gas hot water heaters.

6.1.5 Wells and Cisterns

No aboveground evidence of wells or cisterns was observed during the site reconnaissance.

6.1.6 Wastewater

Domestic wastewater generated at the subject property is disposed by means of the sanitary sewer system. No industrial process is currently performed at the subject property.

6.1.7 Septic Systems

No septic systems were observed or reported on the subject property.

6.1.8 Additional Site Observations

No additional general site characteristics were observed during the site reconnaissance.

6.2 Potential Environmental Hazards

6.2.1 Hazardous Substances and Petroleum Products Used or Stored at the Site

No evidence of the use of reportable quantities of hazardous substances was observed on the subject property. Small quantities of general maintenance supplies were found to be properly labeled and stored at the time of the assessment with no signs of leaks, stains, or spills. The storage and use of maintenance supplies does not appear to pose a significant threat to the environmental integrity of the subject property at this time.

6.2.2 Aboveground & Underground Hazardous Substance or Petroleum Product Storage Tanks (ASTs/USTs)

No evidence of current or former ASTs or USTs was observed during the site reconnaissance.

6.2.3 Evidence of Releases

No spills, stains or other indications that a surficial release has occurred at the subject property were observed.

6.2.4 Polychlorinated Biphenyls (PCBs)

No potential PCB-containing equipment (transformers, oil-filled switches, hoists, lifts, dock levelers, hydraulic elevators, etc) was observed on the subject property during Partner's reconnaissance.



6.2.5 Strong, Pungent or Noxious Odors

No strong, pungent or noxious odors were evident during the site reconnaissance.

6.2.6 Pools of Liquid

No pools of liquid were observed on the subject property during the site reconnaissance.

6.2.7 Drains, Sumps and Clarifiers

No drains, sumps, or clarifiers, other than those associated with storm water removal, were observed on the subject property during the site reconnaissance.

6.2.8 Pits, Ponds and Lagoons

No pits, ponds or lagoons were observed on the subject property.

6.2.9 Stressed Vegetation

No stressed vegetation was observed on the subject property.

6.2.10 Additional Potential Environmental Hazards

No additional environmental hazards, including landfill activities or radiological hazards, were observed.

6.3 Non-ASTM Services

6.3.1 Asbestos-Containing Materials (ACMs)

Asbestos is the name given to a number of naturally occurring, fibrous silicate minerals mined for their useful properties such as thermal insulation, chemical and thermal stability, and high tensile strength. The Occupational Safety and Health Administration (OSHA) regulation 29 CFR 1926.1101 requires certain construction materials to be *presumed* to contain asbestos, for purposes of this regulation. All thermal system insulation (TSI), surfacing material, and asphalt/vinyl flooring that are present in a building constructed prior to 1981 and have not been appropriately tested are "presumed asbestos-containing material" (PACM).

The subject property building was constructed in 1967. Partner has conducted a limited, visual evaluation of accessible areas for the presence of suspect ACMs at the subject property. The objective of this visual survey was to note the presence and condition of suspect ACM observed. Please refer to the table below for identified suspect ACMs:

| Suspect ACMs | | | |
|-------------------|------------------------------|-------------------|--------------------|
| Suspect ACM | Location | Friable Yes/No | Physical Condition |
| Drywall Systems | Throughout Building Interior | No | Good |
| Floor Tiles | Throughout Building Interior | No | Good |
| Floor Tile Mastic | Throughout Building Interior | No | Good |
| Stucco | Throughout Building Exterior | Yes | Good |

The limited visual survey consisted of noting observable materials (materials which were readily accessible and visible during the course of the site reconnaissance) that are commonly known to potentially contain



asbestos. This activity was not designed to discover all sources of suspect ACM, PACM, or asbestos at the site; or to comply with any regulations and/or laws relative to planned disturbance of building materials such as renovation or demolition, or any other regulatory purpose. Rather, it is intended to give the User an indication if significant (significant due to quantity, accessibility, or condition) potential sources of ACM or PACM are present at the subject property. Additional sampling, assessment, and evaluation will be warranted for any other use.

Partner was not provided building plans or specifications for review, which may have been useful in determining areas likely to have used ACM.

According to the US EPA, ACM and PACM that is intact and in good condition can, in general, be managed safely in-place under an Operations and Maintenance (O&M) Program until removal is dictated by renovation, demolition, or deteriorating material condition. Prior to any disturbance of the construction materials within this facility, a comprehensive ACM survey is recommended.

6.3.2 Lead-Based Paint (LBP)

Lead is a highly toxic metal that affects virtually every system of the body. LBP is defined as any paint, varnish, stain, or other applied coating that has 1 mg/cm² (or 5,000 ug/g or 0.5% by weight) or more of lead. Congress passed the Residential Lead-Based Paint Hazard Reduction Act of 1992, also known as "Title X", to protect families from exposure to lead from paint, dust, and soil. Under Section 1017 of Title X, intact LBP on most walls and ceilings is not considered a "hazard," although the condition of the paint should be monitored and maintained to ensure that it does not become deteriorated. Further, Section 1018 of this law directed the Housing and Urban Development (HUD) and the US EPA to require the disclosure of known information on LBP and LBP hazards before the sale or lease of most housing built before 1978.

Based on the age of the subject property building (pre-1978), there is a potential that LBP is present. Interior and exterior painted surfaces were observed in good condition and therefore not expected to represent a "hazard," although the condition of the paint should be monitored and maintained to ensure that it does not become deteriorated.

6.3.3 Radon

Radon is a colorless, odorless, naturally occurring, radioactive, inert, gaseous element formed by radioactive decay of radium (Ra) atoms. The US EPA has prepared a map to assist National, State, and local organizations to target their resources and to implement radon-resistant building codes. The map divides the country into three Radon Zones, according to the table below:

| EPA Radon Zones | | | | |
|------------------|--------------------------------|-----------|--|--|
| EPA Zones | Average Predicted Radon Levels | Potential | | |
| Zone 1 | Exceed 4.0 pCi/L | Highest | | |
| Zone 2 | Between 2.0 and 4.0 pCi/L | Moderate | | |
| Zone 3 | Less than 2.0 pCi/L | Low | | |



It is important to note that the EPA has found homes with elevated levels of radon in all three zones, and the US EPA recommends site-specific testing in order to determine radon levels at a specific location. However, the map does give a valuable indication of the propensity of radon gas accumulation in structures.

Radon sampling was not conducted as part of this assessment. Review of the US EPA Map of Radon Zones places the subject property in Zone 3. Based upon the radon zone classification, radon is not considered to be a significant environmental concern.

6.3.4 Lead in Drinking Water

According to available information, a public water system operated by the Fountain Valley Water Division serves the subject property vicinity. According to a representative of the City, shallow groundwater beneath the subject property is not utilized for domestic purposes. The sources of public water for the City of Fountain Valley are surface water from Colorado River and public wells within the vicinity. According to the City of Fountain Valley and the 2016 Annual Water Quality Report, water supplied to the subject property is in compliance with all State and Federal regulations pertaining to drinking water standards, including lead and copper. Water sampling was not conducted to verify water quality.

6.3.5 Mold

Molds are microscopic organisms found virtually everywhere, indoors and outdoors. Mold will grow and multiply under the right conditions, needing only sufficient moisture (e.g.in the form of very high humidity, condensation, or water from a leaking pipe, etc.) and organic material (e.g., ceiling tile, drywall, paper, or natural fiber carpet padding).

Partner observed accessible, interior areas for the subject property building for significant evidence of mold growth with the exceptions detailed in Section 1.5 of this report; however, this ESA should not be used as a mold survey or inspection. Additionally, this limited assessment was not designed to assess all areas of potential mold growth that may be affected by mold growth on the subject property. Rather, it is intended to give the client an indication as to whether or not conspicuous (based on observed areas) mold growth is present at the subject property. This evaluation did not include a review of pipe chases, mechanical systems, or areas behind enclosed walls and ceilings.

No obvious indications of water damage or mold growth were observed during Partner's visual assessment.

6.4 Adjacent Property Reconnaissance

The adjacent property reconnaissance consisted of observing the adjacent properties from the subject property premises. No items of environmental concern were identified on the adjacent properties during the site assessment, including hazardous substances, petroleum products, ASTs, USTs, evidence of releases, PCBs, strong or noxious odors, pools of liquids, sumps or clarifiers, pits or lagoons, stressed vegetation, or any other potential environmental hazards.



7.0 FINDINGS AND CONCLUSIONS

Findings

A recognized environmental condition (REC) refers to the presence or likely presence of any hazardous substances or petroleum products in, on, or at a property: due to release to the environment; under conditions indicative of a release to the environment; or under conditions that pose a material threat of a future release to the environment. The following was identified during the course of this assessment:

 Partner did not identify any recognized environmental conditions during the course of this assessment.

A controlled recognized environmental condition (CREC) refers to a REC resulting from a past release of hazardous substances or petroleum products that has been addressed to the satisfaction of the applicable regulatory authority, with hazardous substances or petroleum products allowed to remain in place subject to the implementation of required controls. The following was identified during the course of this assessment:

 Partner did not identify any controlled recognized environmental conditions during the course of this assessment.

A historical recognized environmental condition (HREC) refers to a past release of any hazardous substances or petroleum products that has occurred in connection with the property and has been addressed to the satisfaction of the applicable regulatory authority or meeting unrestricted use criteria established by a regulatory authority, without subjecting the property to any required controls. The following was identified during the course of this assessment:

• Partner did not identify any historical recognized environmental conditions during the course of this assessment.

An *environmental issue* refers to environmental concerns identified by Partner, which do not qualify as RECs; however, warrant further discussion. The following was identified during the course of this assessment:

• Due to the age of the subject property building, there is a potential that asbestos-containing material (ACM) and/or lead-based paint (LBP) are present. Overall, all suspect ACMs and painted surfaces were observed in good condition and do not pose a health and safety concern to the occupants of the subject property at this time. Should these materials be replaced, the identified suspect ACMs would need to be sampled to confirm the presence or absence of asbestos prior to any renovation or demolition activities to prevent potential exposure to workers and/or building occupants.

Conclusions, Opinions and Recommendations

Partner has performed a Phase I Environmental Site Assessment in conformance with the scope and limitations of ASTM Practice E1527-13 of 10201 Slater Avenue in the City of Fountain Valley, Orange



County, California (the "subject property"). Any exceptions to, or deletions from, this practice are described in Section 1.5 of this report.

This assessment has revealed no evidence of recognized environmental conditions in connection with the subject property; however, environmental issues were identified. Based on the conclusions of this assessment, Partner recommends no further investigation of the subject property at this time.



8.0 SIGNATURES OF ENVIRONMENTAL PROFESSIONALS

Partner has performed a Phase I Environmental Site Assessment of the property located at 10201 Slater Avenue in the City of Fountain Valley, Orange County, California in conformance with the scope and limitations of the protocol and the limitations stated earlier in this report. Exceptions to or deletions from this protocol are discussed earlier in this report.

By signing below, Partner declares that, to the best of our professional knowledge and belief, we meet the definition of *Environmental Professional* as defined in §312.10 of 40 CFR §312. Partner has the specific qualifications based on education, training, and experience to assess a *property* of the nature, history, and setting of the subject *property*. Partner has developed and performed the all appropriate inquiries in conformance with the standards and practices set forth in 40 CFR Part 312.

Prepared By:

Emilie Moore

Environmental Professional

Emilie Mooro

Reviewed By:

Kimberly Clayton Senior Author

9.0 REFERENCES

Reference Documents

American Society for Testing and Materials, Standard Practice for Environmental Site Assessments: Phase I Environmental Site Assessment Process, ASTM Designation: E1527-13.

Environmental Data Resources (EDR), Radius Report, February 2018

Federal Emergency Management Agency, Federal Insurance Administration, National Flood Insurance Program, Flood Insurance Map, accessed via internet, February 2018

United States Department of Agriculture, Natural Resources Conservation Service, accessed via internet, February 2018

United States Department of Agriculture, Natural Resources Conservation Service, Web Soil Survey, accessed via the internet, February 2018

United States Environmental Protection Agency, EPA Map of Radon Zones (Document EPA-402-R-93-071), accessed via the internet, February 2018

United States Geological Survey, accessed via the Internet, February 2018

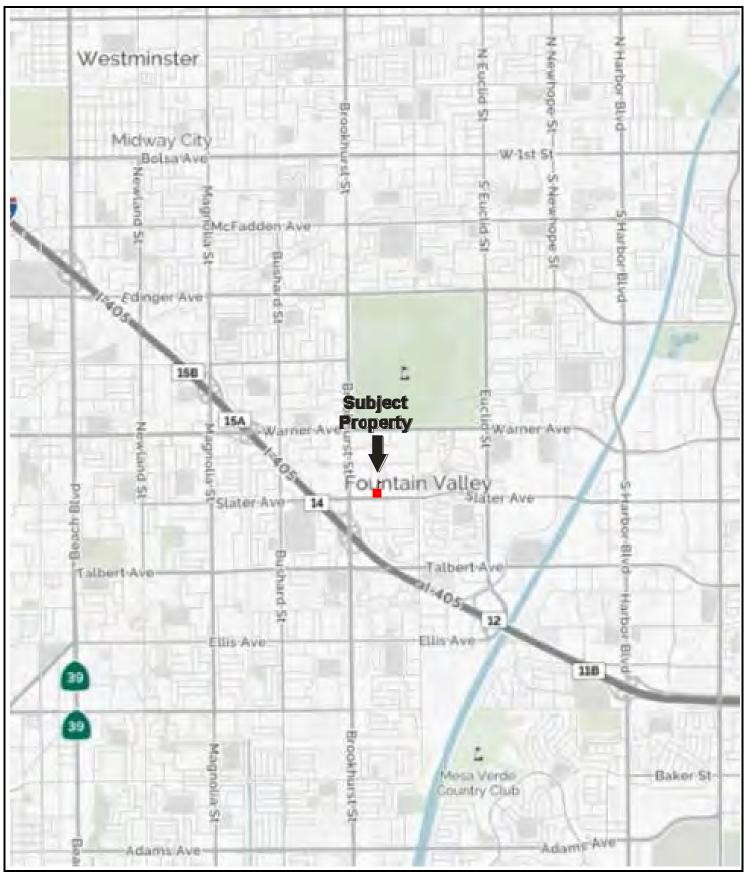
United States Geological Survey Topographic Map 1995, 7.5 minute series, accessed via internet, February 2018



FIGURES

- 1 SITE LOCATION MAP
- 2 SITE PLAN
- 3 TOPOGRAPHIC MAP







Drawing Not To Scale

KEY: Subject Property









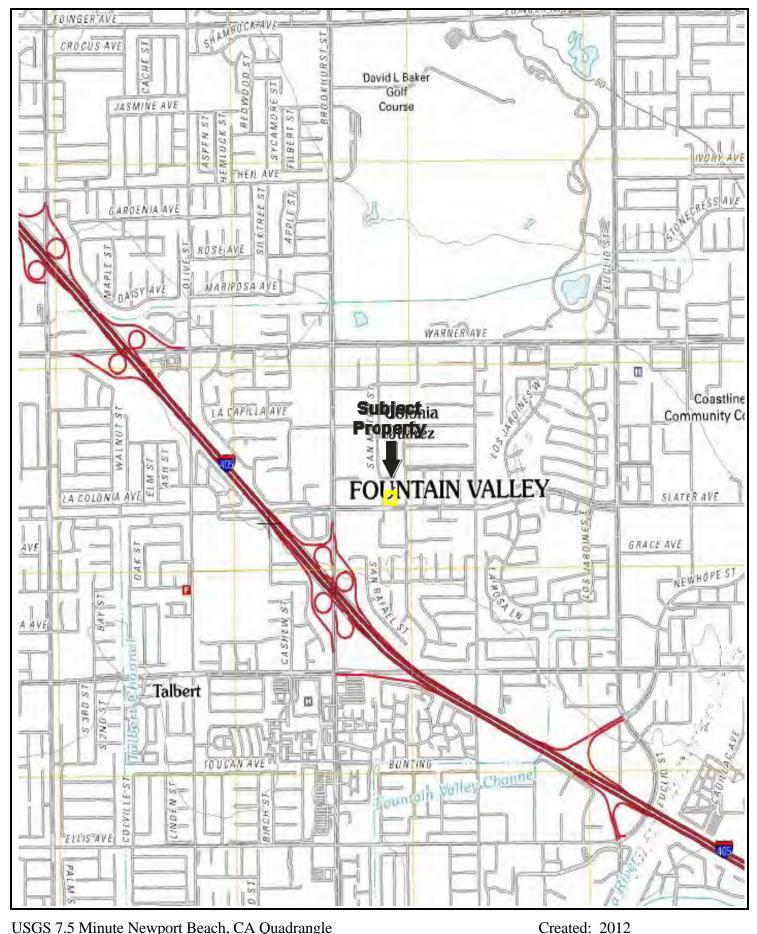
GROUNDWATER FLOW

KEY:

Subject Site







USGS 7.5 Minute Newport Beach, CA Quadrangle

PARTNER

APPENDIX A: SITE PHOTOGRAPHS





1. View of the south elevation and southwest corner of the subject property



2. View of the west and north elevations



3. View of the west elevation and main entrance



4. View of the north elevation and loading area



5. View of the subject property parking lot



6. View of the restaurant interior



7. View of the restaurant interior



8. View of the restaurant patio



9. View of the restaurant's mezzanine office area



10. View of one of the main level office areas



11. View of the cleaning supply storage area



12. View of the kitchen interior



13. View of the grease collection bin



14. View of the trash dumpster



15. View of a typical floor drain



16. View of a hallway within the office portion of the subject property building



17. View of the south adjacent city hall



18. View of the eastern perimeter wall and adjacent office building



19. View of the north adjacent office building



20. View of the southwest adjacent police department building across the intersection of Slater Avenue and San Mateo Street

Project No. 18-200195.1




APPENDIX B: HISTORICAL/REGULATORY DOCUMENTATION






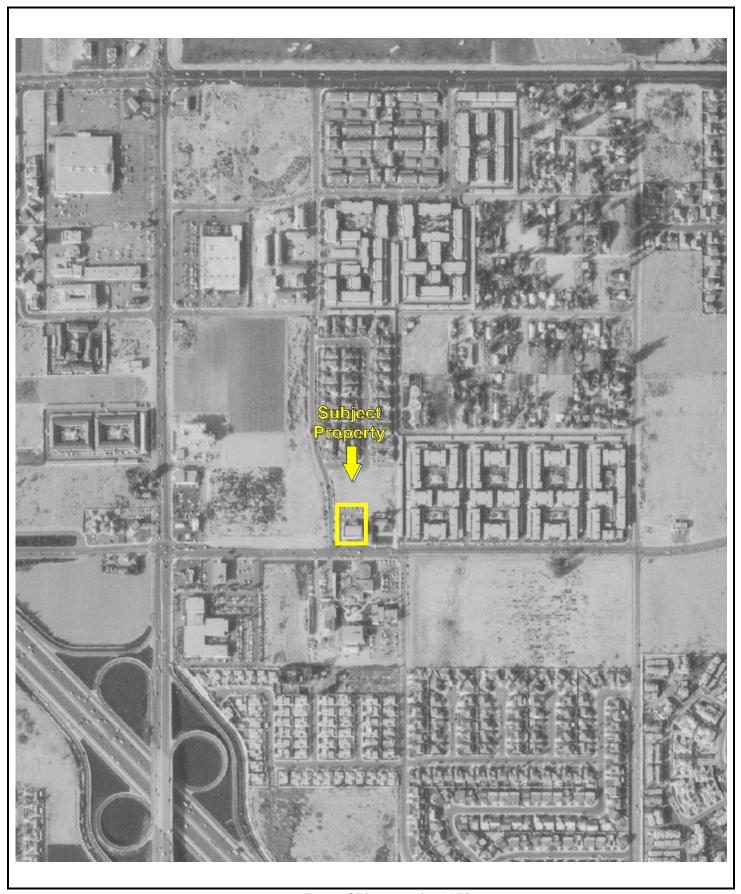













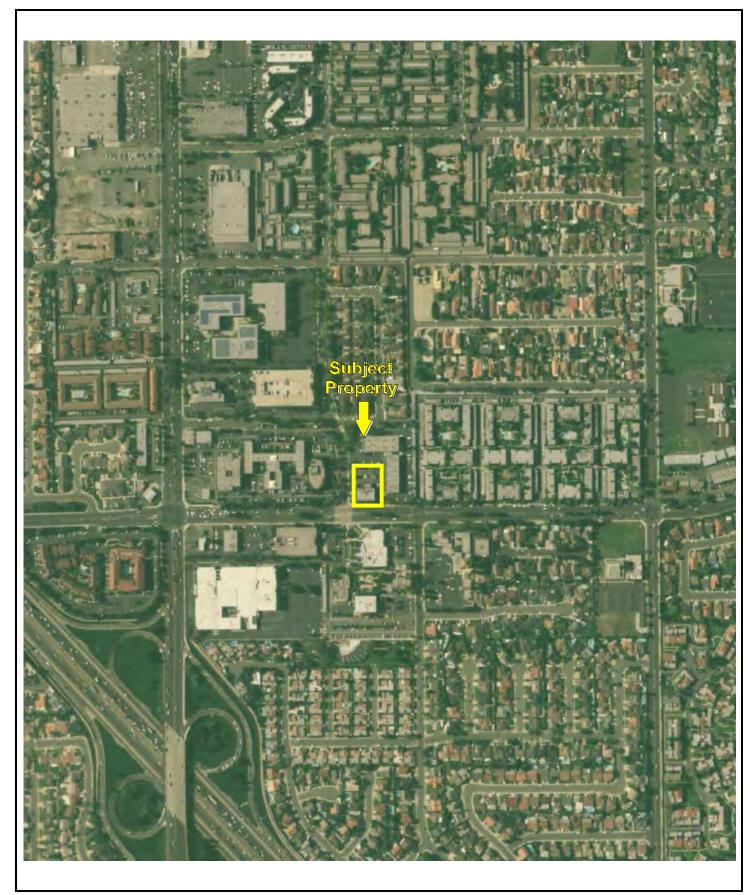


















10221 Slater Avenue

10221, 10231 Slater Avenue Fountain Valley, CA 92708

Inquiry Number: 4972590.5

June 22, 2017

The EDR-City Directory Image Report



TABLE OF CONTENTS

SECTION

Executive Summary

Findings

City Directory Images

Thank you for your business.Please contact EDR at 1-800-352-0050 with any questions or comments.

Disclaimer - Copyright and Trademark Notice

This Report contains certain information obtained from a variety of public and other sources reasonably available to Environmental Data Resources, Inc. It cannot be concluded from this Report that coverage information for the target and surrounding properties does not exist from other sources. NO WARRANTY EXPRESSED OR IMPLIED, IS MADE WHATSOEVER IN CONNECTION WITH THIS REPORT. ENVIRONMENTAL DATA RESOURCES, INC. SPECIFICALLY DISCLAIMS THE MAKING OF ANY SUCH WARRANTIES, INCLUDING WITHOUT LIMITATION, MERCHANTABILITY OR FITNESS FOR A PARTICULAR USE OR PURPOSE. ALL RISK IS ASSUMED BY THE USER. IN NO EVENT SHALL ENVIRONMENTAL DATA RESOURCES, INC. BE LIABLE TO ANYONE, WHETHER ARISING OUT OF ERRORS OR OMISSIONS, NEGLIGENCE, ACCIDENT OR ANY OTHER CAUSE, FOR ANY LOSS OR DAMAGE, INCLUDING. WITHOUT LIMITATION, SPECIAL, INCIDENTAL, CONSEQUENTIAL, OR EXEMPLARY DAMAGES. ANY LIABILITY ON THE PART OF ENVIRONMENTAL DATA RESOURCES, INC. IS STRICTLY LIMITED TO A REFUND OF THE AMOUNT PAID FOR THIS REPORT. Purchaser accepts this Report "AS IS". Any analyses, estimates, ratings, environmental risk levels or risk codes provided in this Report are provided for illustrative purposes only, and are not intended to provide, nor should they be interpreted as providing any facts regarding, or prediction orforecast of, any environmental risk for any property. Only a Phase I Environmental Site Assessment performed by an environmental professional can provide information regarding the environmental risk for any property. Additionally, the information provided in this Report is not to be construed as legal advice.

Copyright 2017 by Environmental Data Resources, Inc. All rights reserved. Reproduction in any media or format, in whole or in part, of any report or map of Environmental Data Resources, Inc. or its affiliates is prohibited without prior written permission.

EDR and its logos (including Sanborn and Sanborn Map) are trademarks of Environmental Data Resources, Inc. or its affiliates. All other trademarks used herein are the property of their respective owners.

EXECUTIVE SUMMARY

DESCRIPTION

Environmental Data Resources, Inc.'s (EDR) City Directory Report is a screening tool designed to assist environmental professionals in evaluating potential liability on a target property resulting from past activities. EDR's City Directory Report includes a search of available city directory data at 5 year intervals.

RESEARCH SUMMARY

The following research sources were consulted in the preparation of this report. A check mark indicates where information was identified in the source and provided in this report.

| <u>Year</u> | Target Street | Cross Street | <u>Source</u> |
|-------------|-------------------------|--------------|------------------------------|
| 2013 | $\overline{\checkmark}$ | | Cole Information Services |
| 2008 | $\overline{\checkmark}$ | | Cole Information Services |
| 2003 | $\overline{\checkmark}$ | | Cole Information Services |
| 1999 | $\overline{\checkmark}$ | | Cole Information Services |
| 1995 | $\overline{\checkmark}$ | | Cole Information Services |
| 1992 | $\overline{\checkmark}$ | | Cole Information Services |
| 1985 | $\overline{\checkmark}$ | | Haines Criss-Cross Directory |
| 1980 | $\overline{\checkmark}$ | | Haines Criss-Cross Directory |
| 1975 | $\overline{\checkmark}$ | | Haines Criss-Cross Directory |
| 1972 | | | Haines Criss-Cross Directory |

RECORD SOURCES

EDR is licensed to reproduce certain City Directory works by the copyright holders of those works. The purchaser of this EDR City Directory Report may include it in report(s) delivered to a customer. Reproduction of City Directories without permission of the publisher or licensed vendor may be a violation of copyright.

FINDINGS

TARGET PROPERTY STREET

10221, 10231 Slater Avenue Fountain Valley, CA 92708

| <u>Year</u> | <u>CD Image</u> | <u>Source</u> |
|-------------|-----------------|------------------------------|
| SLATER AVE | | |
| | | |
| 2013 | pg A2 | Cole Information Services |
| 2008 | pg A7 | Cole Information Services |
| 2003 | pg A13 | Cole Information Services |
| 1999 | pg A19 | Cole Information Services |
| 1995 | pg A25 | Cole Information Services |
| 1992 | pg A30 | Cole Information Services |
| 1985 | pg A33 | Haines Criss-Cross Directory |
| 1985 | pg A34 | Haines Criss-Cross Directory |
| 1980 | pg A35 | Haines Criss-Cross Directory |
| 1980 | pg A36 | Haines Criss-Cross Directory |
| 1975 | pg A37 | Haines Criss-Cross Directory |
| 1975 | pg A38 | Haines Criss-Cross Directory |
| 1972 | pg A39 | Haines Criss-Cross Directory |

4972590-5 Page 2

FINDINGS

CROSS STREETS

No Cross Streets Identified

4972590-5 Page 3



Target Street Cross Street Source

✓ - Cole Information Services

SLATER AVE 2013

9531 CHEN JIAQI **ERNESTO MURALLA FOFI CHARNAW** JIAQI CHEN KELLY HADDOCK MICHELLE TARABAS NICOLE LINDERMAN RICKY ESTRADA TRANG BUI **VALERIE SANCHEZ** 9565 AMELIA ESTRADA BRUCE PANACCIONE **BRYAN TRUONG GOO KANG** JONATHAN LOYOLA MARIA GARCIA **MATTHEW JAMES** PERLA URQUIZA **RALPH MCKINNON** RANDALL HUGHES RICARDO LEONARDO RODNEY DAVIS 9930 RESIDENCE INN 9945 FOUNTAIN VALLEY KINDERCARE COURTYARD BY MARRIOTT 9950 COURTYARD BY MARRIOTT HUNTINGTON BEA 10047 DOMAIN GARAGE DOORS REPAIR FOUNTAIN 10055 **BOARDWALK FINANCIAL GROUP** FOUNTAIN VALLEY CHAMBER FOUNTAIN VALLEY SCHOOL INTERNATIONAL SOURCING SOLUTIONS STAR REAL ESTATE GROUP TRANSTAR COMMUNICATIONS INC WESCO AIRCRAFT HARDWARE CORP VIP GARAGE DOOR FOUNTAIN VALLEY 10056 10060 **WELLS FARGO** 10101 1ST CHOICE FINANCIAL NETWORK ACREATIVE PROPERTY MANAGEMENT ACS HEALTHCARE SERVICES INC ARISTOCARE HONE HEALTH SERVICES CAPITAL FUNDING DIRECT COLE C J CAROL PSYD CONSOLIDATED BUSINESS SERVICES **DORSHING USA** FARMERS INSURANCE GROUP FIRST AMERICAN MORTGAGE & REALTY FIRST INTERNATIONAL REALTY

FISCHER TOM INSURANCE

GERY MARK MFT HALLSTEAD EUGENE L

4972590.5 Page: A2

SLATER AVE 2013 (Cont'd)

10101 INTEGRITY ESCROW

INTEGRITY FINANCIAL ADVISORY KEY FINANCIAL STRATEGIES

LEMONT DIANE PHD

LION REALTY

MILLERALBAN LYNN LCSW MOBILE AUTO GLASS PROS

NAMUS GROUP INC

NEUMANN JOSEPH D INS AGENCY OSWALD VICTOR M LAW OFFICE OF

RE MAX GHR RE MAX PACIFICA

RIVERLAND INVESTMENTS LLC

SENIOR HELPERS

ST CLAIR INVESTMENTS

STATE FARM INSURANCE

SUSAN GARLAND PSYD

TAUB JEAN CPCU INSURANCE

TERRAP ORANGE COUNTY

THE LAW FIRM OF TOBY TRAN

THE MENTOR NETWORK

TONYA SCHNEIDER STATE FARM INSURAN

VERITRUST FINANCIAL LLC

VIRTUOSOS RUSSIAN MUSIC ACADEMY

WALLSTREET FINANCIAL
WEST GROUP MORTGAGE

WESTERN YOUTH SERVICES

10175 CASH JOHNSON

MANULKIN GLASER & BENNETT

MANULKIN GLASER & BENNETT LAW OFFICE

MEYER CHRISTIAN & ASSOCIATES INC

OMNIUS CO

S P E C SERVICES

SOUTHERN CALIFORNIA INDIA CENTER

WAZZU CORPORATION

10200 BOYS & GIRLS HUNTINGTON VLY

CITY OF FOUNTAIN VALLEY

FOUNTAIN VALLEY CREDIT UNION

FOUNTAIN VALLEY POLICE GENERAL INFOR

PUBLIC CABLE TELEVISION

10201 COAST WEST

SILKY SULLIVANS

10221 ARGY VINCENT P CPA

ATSOURCE

AYJAZ MOHAMMED ALLSTATE AGENT

BEACH BROKERS

CHAPMAN GARAGE DOOR REPAIR FOUNTAIN

DAVIS COMMUNITY

DIAMOND QUALITY ESCROW
ESCAPE BAREFOOT TRAVEL INC

SLATER AVE 2013 (Cont'd)

10221 EUROPRINT

FACES ETC

FBA INC

HOPPY DAN REALTY

JOSEPH S YUNG & CO CPA

LAW OFFICE OF FERNANDO ROMO & ASSOCI

LEMMONS PHILLIP C ATTY LOTUS INSURANCE SERVICE MARALETOS INSURANCE

MAUGHAN MARK G CPA

ONSITE INSPECTION SERVICE

ORANGE COUNTY CENTER FOR SPIRITUAL R

PREFERRED REALTY

PULMCARE SLEEP ASSOCIATES INC

RESPITORY CARE SERVICE NETWORK

ROSELL SURVEYING & MAPPING

SAT COMPUTER

SO FRANK H C CPA

STORM BECK

TAYLOR ACCOUNTING

TRUONG HOA P ATTORNEY

UNITED CALIFORNIA LENDING

WESTERN BUILDING CLEANING CO

YOU & I LOGISTICS INC

10231 ACCESS ONE HEALTH SUPPLY

BLUE CARPET MANUFACTURED HOMES

BRUNNER MICHAEL INS

COAST ENGINEERING

COMPUTER APPLICATIONS SERVICES INC

CONTINENTAL INSURANCE ADJUSTERS

ET TRUCKING TRANSPORTATION

EXPRESS IMAGING SERVICES

FOCUS REALTY

JOHNNY SALAS INSURANCE

MAXHAM JIM

NECK & BACK PAIN SPECIALISTS

SALSTAR ENTERPRISES

SANDERS PAUL CPA

WILBURN & DUNCAN CPAS

YAP & LITTLE INC CERTIFIED PUBLIC AC

10257 GABRIEL AMARILLO

JOSH DOANE

LIBIA FERNANDEZ

MUNTAQAB MOHIUDDIN

PETER COST

PETER PHAM

PHILILIP HODGE

STEVEN MERK

TIFFANY TORREZ

ZACHARY BEAVER

SLATER AVE 2013 (Cont'd)

10263 ANTHONY CHAN

CONNIE LEBLANC GREGORY HESS NORMA SCHISSLER RANIA TADROUS

SUMMER BAITHWAITE

10269 BRITNEY LE

FARHAN KHAN JAMES ARTHUR JEFF MORSE

KENNETH SHITARA LANCE BOYCE LOLLY MILLER

LORRAINE ROMERO MELISSA ROUSSEL

REI LUMBAD ROBERT DINOVO ROSA PHILLIPS

TARUN CHADHA 10275 CHERYL CHAPMAN

GILBERT SABALA
GOLDEN LOCKSMITH

JENELLE CORDOVA JULIE YANG

KARICIA MATOTT KATHI RAMSEY RHONDA HOUGARD ROBERT QUIGGLE

TONY CHOO

VICTORIA GOMEZ

10280 KING OF GLORY LUTHERAN CHURCH ELCA

10281 DAVIN MCBRIDE

DONALD WILSON
EMILIA RECENDEZ
HOLLY ORTIZ
IRENE HOFMAN

JOHN MCDONALD KAITLYN MCDONALD

R WILLIAMS
RHODA DALIT
SERGIO MATA
SHARON MANKER
TED NGUYEN
WENDY DELGADO

10287 BREANNA NEAL

BRIAN NICOLAI GABRIEL BEAS GRANT SUMMERS JENNIFER TATE JERICHO WAGGONER

SLATER AVE 2013 (Cont'd)

10287 JURGEN SCHRAHE

MEI ZHANG

STEPHENY MCWHORTER

VINCE RODDY

10293 ANNA DEARCOS

ASHRAF SAAD BEARUS CORP

HEATHER REYNOLDS

MOE SLAGLE ROBERT DAILITKA SABRINA GUTHREY

THANH LY

10299 ASHLEY SUMNER

DANA HODGES
DEBBIE ROGERS
EUTIMIO CORTES
JANET STANKOVICS
JORGE CARDOZA
LISA BROWN
MAGDY KHALIL

NATALIE DELANEY

10316 SLATER MONTESSORI ACADEMY

4972590.5 Page: A6

Target Street Cross Street Source

✓ - Cole Information Services

SLATER AVE 2008

9531 **ART RIKER CAROL COY CHARLES REYZER ELIAN BRECEDA FOFI CHARNAW** KRISTI SOSSAMAN L ORTIZ **LENIN AVILES** MARIA SARMIENTO **PEGGY WHITE** RICHARD MORALES SIRINETRA OLEARY STEPHEN RIGGS VICKI HUTCHINSON Y CHOI 9565 AMANDA CONNELY **BARBARA PEREZ BRYAN TRUONG CARL LENTZ CHUNG BANG** DANIEL CHAVEZ **GARY GICK** HAEWON DANG **J JONES** JOHN COY KAREN GIVANT KHANH TRAN MICHAEL LARKIN MITCH ORTEGA NANCY JOHNSON **TERI BUI** TIFFANY SCHUMACHER 9930 MARRIOTT INTERNATIONAL INC 9950 COURTYARD BY MARRIOTT II L P 9999 **GARY TUCKER** 10055 BAME JEROME M ATTORNEY FOUNTAIN VALLEY SCHOOL DISTRICT MANHATTAN WEIGHT CONTROL 10060 WELLS FARGO BANK N A WELLS FOUNTAIN VALLEY A CREATIVE PROPERTY MANAGEMENT INC 10101 **ACS ENTERPRISE ALLEN JUDITH MFCC BLEVANS & ASSOCIATES INC** BANK OF ORANGE COUNTY

B L EVANS & ASSOCIATES INC
BANK OF ORANGE COUNTY
CAPITAL FUNDING DIRECT COM
COLONIAL DRIVE MINI STORAGE
CONSOLIDATED BUSINESS SERVICES
COOPER FELLOWSHIP

COOPER FELLOWSHIP DIANE LEMONT PHD

SLATER AVE 2008 (Cont'd)

10101 DOR SHING USA

DUDDEY CHIROPRACTIC INC EAGLE SAM ATTORNEY AT LAW

EUGENE HLLSTEAD ESQ FARMERS INSURANCE

FIRST AMERICAN REALTY & FINANCIAL

FIRST INTERNATIONAL REALTY

FMG INSURANCE AGENCY

FONG CHIROPRACTIC MEDICAL CENTER

FRIENDSHIP KITCHEN INC GARLAND SUSAN MFT

GOLDEN STATE FUNDING REALTY

INNER CALL TRANSPERSONAL HEALING

INTEGRITY ESCROW

INTEGRITY FINANCIAL ADVISORY

INTER PACIFIC CAPITAL PARTNERS

INTERBANK MORTGAGE CORP

INTERNATIONAL CARGO LOSS PREVENTION

JACQUELINE K SORENSON MC DANIEL MFT

JUDITH MILBURN PH

KEY FINANCIAL STRATEGIES

KNOBBE CHIROPRACTIC

LAVA MARKETING GROUP INC

LAW OFFICE OF L EUGENE HALLSTEAD

LION PROPERTIES

LOCKWOOD ACCOUNTANCY CORP

LUTES JOS ATTORNEY

MARINE MANAGEMENT INSURANCE BROKERS

MILLER ALBAN LYNN LCSW

NEUMANN JOSEPH

NY APARTMENTS

OSWALD VICTOR M LAW OFFICE OF

PACIFIC ESCROW

PLUS ONE PARALEGAL SERVICES

RELATIONSHIP THERAPY CENTER

RICHARDS & ASSOCIATES

RUDOLPH RICHARD

SHARON GERSTENZANG PHD

STATE FARM INSURANCE

STATEWIDE FINANCIAL FUNDING

TAUB JEAN CPCU INSURANCE

THE DIAMOND JACK CORP

VIRTUOSOS RUSSIAN MUSIC ACADEMY

W KEYES CURTIS & ASSOCIATES INC

WEST GROUP MORTGAGE

WESTERN YOUTH SERVICES INC

10107 MARY HURST

10143 JOHN HALL

10175 C SOUTHERN

GARY H MANULKIN

Target Street Cross Street Source

✓ - Cole Information Services

SLATER AVE 2008 (Cont'd)

10175 MANULKIN & GLASER

OMNIUS CO

S P E C SERVICES

SOUTHERN CALIFORNIA INDIAN CENTER

10200 CALIFORNIA PUBLIC CBL TLVSN

FOUNTAIN VALLEY CHAMBER

FOUNTAIN VALLEY POLICE DEPARTMENT

NEIGHBORHOOD WATCH

PUBLIC CBLE TV ATHRT CA STT

WATER POLLUTION HOT LINE

10201 COASTWEST INVESTMENTS & ENVIRONMENTA

NICHOLAS JOSEPH DICREDIC JR RESIDENTIAL COML PROPRT MGMT SEASIDE GRAPHICS & PRINTING

SILKY SULLIVANS

WILLIAM JAMES PRINTING

10221 ATSOURCE PROFESSIONAL SERVICES INC

CHARLES J BRAKER INC DAN HOPPY REALTY

DIAMOND QUALITY ESCROW DIEGO RIVERA ENTERPRISES

DIMITRI MARALETOS
DRUG EMPORIUM INC

ECO MART ENTERPRISES INC

EDWIN FAHLEN ATTORNEY AT LAW

EMOTIONS ON FILM

EUROPRINT INC

EXXL REAL ESTATE

FSD INTERNATIONAL INC

HOLLY & ASSOCIATES APPRAISALS

HORIZON ACADEMIC SERVICES

J & D PROPERTIES

JERRY KLEIN STUDIOS

JOSEPH S YUNG

KIM GUNN CORP

LAM L ANDRE

LAW OFFICE PHILLIP C LEMMONS

LOTUS INSURANCE SERVICE INC

MARALETOS INSURANCE AGENCY

MARK MAUGHAN AN ACCOUNTANCY CORP

NATIONWIDE TEAM REALTY

ON SITE INSPECTION SERVICE

PACIFIC CITY PROPERTIES INC

PACIFIC SUNRISE BUILDERS INC

PRIME REAL ESTATE

PROFESSIONAL MORTGAGE & REAL ESTATE

PULMCARE SLEEP ASSOCIATES INC

R C S N INC

RESIDENTIAL REALTY & INVESTMENT CO

RESPIRATORY CARE SERVICE NETWORK

SLATER AVE 2008 (Cont'd)

10221 STORM BECK

TAYLOR ACCOUNTING TELCOM SERVICE

TRUONG & ASSOCIATES

WESTERN BUILDING CLEANING CO

YOUNG KIM

10227 SMITH DETAILING

10231 AMERICAN CONTRACTORS INDEMNITY

APOREY INC

BROWN MGHAN AN ACCOUNTANCY CORP

CASI

COMPUTER APPLICATION SERVICES INC

FAVORITE HEALTHCARE STAFFING INC

FOUNTAIN VALLEY EDUCATION TEACHERS A

GLENDALE & MANHATTAN MOTEL LLC

GREAT WESTERN CAPITAL

HCC SURETY GROUP

JIM MAXHAM

MEHDI MARDANY

MICHAEL BRUNNER INSURANCE AGENCY INC

PALADIN LEGAL DEFENDERS A CORP

PREFERRED REALTY

SANDERS PAUL CPA

SEAN DAUGHERTY

TRINITY ONE INSURANCE SERVICES

YAP & LITTLE INC CERTIFIED PUBLIC AC

10257 ANGELICA RIVERA

DAMIEN DENNIS

DESERIE ROWLEY

MAXIMO MAGARU

MICHAEL MINTY

PATRICK JORDAN

PHILLIP NAPOLES

REX STRINZ

TIFFANY TORREZ

VICENT TUNG

10263 BEN DOBSON

CONNIE LEBLANC

DALE DOTY

JIM SANDERSON

JODY JOHNSTON

JOEL BELLE

NANCY TANNER

NEIL LARSEN

NEIL LARSON

ROBERT SEBRASKY

THOMAS WILSON

10269 ARNOLD RAMIREZ-PINEDA

CHRIS RINEARSON

I HOFMAN

SLATER AVE 2008 (Cont'd)

10269 JAMES ARTHUR

JEFF MORSE

JIM CHAN

KIET PHAN

LINDA YARBOUGH MATTHEW CAMP ROBERT DINOVO SHERRY CROWDER TARUN CHADHA

TARUNS TRAVEL SERVICES

TC IMPORTS

10275 DONALD MOHR

ELVIA CASTRO

FENIKA GAOA

HOAN VU

JIHAN HANASY

JOSE ESCOBAR

JOSE GONZALEZ

MEGAN CATE

PHILIP IRVIN

RENE NARDI

RENEE HOLT

S MOVVA

TERESA GODICH

YEON YANG

10280 EVANGELICAL LUTHRN CH IN AMR

KING OF GLORY LUTHERAN CHURCH

10281 ALAN COLEMAN

BIGGTYME AUDIO & MORE

CHRISTOPHER LESCHKE

DANIEL LYNEM

DAVID CARRILLO

JAEQUUELIN MANSOUR

JAMES NAVARRO

JAVIER BRAVO

SARAH SALLER

SHARON MANKER

TRACY CONAWAY

TRUNG TRAN

WENDY HUANG

10287 CARDENAS JOSE

JEREMY SCHAMP

KRISTI CALE

LIANA WATSON

MARY HENDRIX

MICHELLE STANISH

REGAN LAMBERT

SHEKIR AHMAD

10293 FRANK PERONE

HOA TRAN

SLATER AVE 2008 (Cont'd)

10293 HUY NGUYEN

IKHEE KIM JUNK CHOE

JUSTIN CAVENDER

KIM RODDY

LUCKY DOG ENTERPRISES

NICOLE ROMA

RELAXFULTHINGS COM

SUSAN DO

SUZANNE JONES

YUNG YANG

10296 CYNTHIA GOMEZ

10299 ANH NGUYEN

DEBBIE ROGERS
DONNA JOHNSON
JANET STANKOVICS
KAREN MCQUADE
LEAH CARTER
ROGER KIM

SHERYL LONG WANDA PHILLIPS

10316 SLATER MONTESSORI ACADEMY

4972590.5 Page: A12

SLATER AVE 2003

9531 **AMY NGUYEN CAROL COY** CAROLYN HUNT **IBRAHIM ALAYYAN** MALEEN PUTNAM **RUTHE WALLACE** SIRINETRA OLEARY STEPHEN COLLINS VICKI HUTCHISON 9565 ALVA MENDIZABAL AMELIA ESTRADA GG BARBER SHOP JASON DIMBERG JEONG KIM JONG PARK JOSE TOVAR MARSHALL KOSBERG MICHAEL CARR MICHAEL LARKIN MIODRAG FILIPOVIC SALLY ELIZABETH THU ROJAS 9930 JENNIFER FERRELL KATHY PORTILLO RESIDENCE INN BY MARRIOTT 9945 KINDERCARE LEARNING CENTERS OCCUPANT UNKNOWN 9950 **COURTYARD BY MARRIOTT** FOUNTAIN VALLEY COURTYARD 10055 AMC INC ANNA SELLEY BENEDICTA ALEGRIA **BRADLEY PEDERSEN** BRIAN H TON & ASSOCS PRESNL

DELTA INTERNET SOLUTIONS INC

IRMA DEFLORES **JOSE GALLEGOS JOSE GALLEGOS** LAURIE COFFIN-REED MANUEL MONTERO OCE MORTGAGE CORP

PAUL LANDSMAN

PRELUDE PROPERTIES

SAMUEL CARLISI SCOTT MONIKA BUS

SOLSTICE CAPITAL GROUP INC

STAR REAL ESTATE

STAR REAL ESTT TONY TUAN NGYN

TIMOTHY OLIVADOTI TIMOTHY OLIVADOTI

SLATER AVE 2003 (Cont'd)

10055 TON BRIAN H & ASSOCS

WILLIAM CARMER

10060 NORWEST MORTGAGE MCHL HULBE

OCCUPANT UNKNOWN

10101 ALBAN L MILLER

ARAGON FINANCIAL SERVICE INC

CHIU & ASSOCS

DISCOUNT CAPITAL CORP EAGLE SAM ATTY AT LAW

EARL WILLIAMS MRG FMLY THRPST

ERNEST SMITH

EUGENE HALLSTEAD

EXFIRI INC

FIRST AMERICAN CAPITAL FUNDING

FIRST CAPITAL & INVSTMNT GROUP

FIRST TEAM REAL ESTATE INC

GEORGE ROSS

GERSTENZANG SHARON DR PHD

GO GO WORLD WIDE VACATION

HALLMARK ESCROW INC

HEALTHCARE ACS

INTERPACIFIC CAPITAL PARTNERS

JOHN EDWARDS

JOS D NEUMANN INS AGENCY

JOSEPH LUTES

KEITH ONEILL

KENNETH THOMPSON

KNOBBE CHIROPRACTIC

L EUGENE HALLSTED ATTY

LEMONT DIANE PHD

LIBERTAD PRODUCCIONES

LION REALTY

LOCKWOOD & JAEGER

LOCKWOOD ACCOUNTANCY CORP

LOCKWOOD RICHARD CPA

LUTES JOS ATTY

MILBURN JUDITH ANNETTE & ASC

MITCHELL KEIL

NEAL JAMES E ATTYS

ONEILL KEITH PHD

ORANGE COAST FINANCIAL

OUR SCHOOL ONLINE

OUTDOOR LIGHTING PERSPECTIVES

PLUS ONE PARALEGAL SERVICES

RELATIONSHIP THERAPY CTR

RICHARD GARMAN

RICHARD JUNGBLUTH

RICHARDS & ASSOCS INC

RODINO JOHN P PHD

RUBEN LOPEZ

SLATER AVE 2003 (Cont'd)

10101 STATEWIDE FINANCIAL SERVICES

SUSAN GARLAND

SUSAN GARLAND MFCC

THE BANK OF ORANGE COUNTY

THOMAS POWELL

TIM ALLEN

TONYA SCHNEIDER INSURANCE

TOWER PETROLEUM

VICTOR ORTIZ

VIRTUOSOS RUSSIAN MUSIC ACDMY

VOTA & ASSOCS WEBWAREHOUSE

WESTERN YOUTH SERVICES

10107 MARY HURST

10143 JOHN HALL

10175 ACTION CONTRACTORS INC

C SOUTHERN

FIRST FNNCL FDRL CRDT UNION MEYER CHRISTIAN & ASSOC

NCSR INC

SOUTHERN CALIFORNIA INDN CTR INC

VICTORIA SMITH

10200 CITY OF FOUNTAINNITY SERVICE DIV

FOUNTAIN VALLEY CITY OF BLDNG

FRED HALLER & ASSOC OCCUPANT UNKNOWN

PUBLIC CABLE TV AUTHORITY

PUBLIC CBLE TV ATHRTY CA STATE

10201 PAUL M ABRAHAMS

10221 AAA PCS EXPRESS

ADVOCATE REAL ESTATE

AEGIS INTELLIGENCE & SECURITY

ARGY CO

BOLT DELIVERY EXPRESS

CALCO ELECTRONICS SERVICE CTR

CALIFORNIA VICTORY CHURCH

CHARLES J BRAKER INC

COASTLINE TRAVEL

CTD

CTD REALTY

DAVID CHUNG

DAVIS COMMUNITY

DEL MAR SEAFOOD

EDWIN FAHLEN ATTY

EUROPRINT

FAHLEN EDWIN ATTY AT LAW

HOLLY & ASSOCS

HOPPY DAN REALTY

JS PACIFIC AUTO SALES INC

LEMMONS PHILLIP C ATTY

SLATER AVE 2003 (Cont'd)

10221 MARALETOS INSURANCE AGENCY

PATRICK THOMAS

REHABILITATION FINANCIAL CORP RESIDENTIAL REALTY & INVSTMNT CO

SAT COMPUTER

SCHENK & ASSOCS INC

SHU YANG

STORM BECK

TAYLOR ACCOUNTING

THOMAS INSURANCE & FNNCL SRVC

TOP ZONE INTERNATIONAL INC

TRINITY LOAN CTR

TRUONG HOA P ATTY

US FURONG INTERNATIONAL INC

VINCENT ARGY

WESTERN BUILDING CLEANING CO

10231 ACCESS FINANCIAL

AMERICAN CONTRACTORS INDEMNITY CO AUTOMOTIVE OFFICE STAFFING CORP

CASI

CITY FUNDING

COMPUTER APPLICATIONS SERVICES INC

ELSIE P PICHON CPA

ELSIE PICHON

FAVORITE NURSES

HOI THANH VICTORY VIET NAM

IMP FINANCIAL SERVICES

JIM MAXHAM

JIM MAXHAM

KAMPS INC

LAW OFFICES OF JV THATCHER

MICHAEL BRUNNER INSURANCE

PAUL SANDERS

PEGGYS BEAUTY SHOP

PICHON ELSIE P CPA

SANDERS PAUL

TUCKER & ROGERS

WESTMINSTER TEACHERS ASCTN

WHOLESALE LIGHTING INC

WILBURN & DUNCAN CPAS

YAP & LITTLE INC

YOUNG SQUARE INC

10257 ANGELICA RIVERA

CHRIS ROWLEY

GRACE NAPOLES

HEATHER TAYLOR

HUE LE

JOE ROCHA

JOSEPH DEFILIPPO

KEVIN BROWN

SLATER AVE 2003 (Cont'd)

10257 MICHAEL HUGHES

MIKE MORRIS REESE BARBA

SCOTT GRAHAM

WALT MCKENZIE

10263 EUGENIO CAMPUZANO

JASEUNG KOO

JENNIE MILES

JONATHAN WALTERS

JOY CRIPPEN KUNG CHENG PAULA LUCIDO

RUSSELL NORDSTROM

WENDY KUNG WILLIAM BECK

10269 B SHAY

CHERYL LUKE

DANIEL SKOCZEN

JIM CHAN

JOHN NGUYEN

KATHY GIANNETTI

KATRINA MESEKE

KELLY CLARK

RYAN BRANNAN

SHERRY CROWDER

THONHYOM HANNA

VICKI TAYLOR

10275 ALAN ROSS

ELIZABETH GONZALEZ

JEFFREY GOLDMUNTZ

KIM YOUNG

MATTHEW NATHANSON

MICHAEL HALLBERG

NELLY KATO

NIBUKO KAKEHASHI

NICOLE NG

PASQUALE FERAZZOLI

PHILIP IRVIN RENE NARDI

SATYASUNDAR MOVVA

TOMOKO TANAKO

TRISHA EAST

10280 KING OF GLORY LTHRN CHRCH PRSC

OCCUPANT UNKNOWN

VIED LUTHERAN CHURCH

10281 DANIEL LYNEM

EYEE TSANG

GREGORY DIDONATO JEFFREY OLSZEWSKI MARIA QUINONES

SLATER AVE 2003 (Cont'd)

10281 SHARON MANKER

SPIROS KARATZIS

SUZANNE FERNALD

10287 ARACELI CALDERON

BELINDA MENDOZA

JURGEN SCHRAHE

M DELMAESTRO

MARIA MILLIAN

NAM KIM

SCOTT MAIER

10293 DANIEL JEFFERS

DRAGO KESIC

HENRY LIAO

JACKI MOORE

JACQUELINE JAHR

KAMPEE KAMPEERAYANNON

MICHAEL MOVAL

MIRIAM MORENO

ROBERT MARTINEZ

SHANT MINASSIANS

TRACY FORNEY

10296 CYNTHIA GOMEZ

10299 CARRIE BROWN

CHRISTINA GOLDBERG

DEBBIE BUSSIERE

JANET STANKOVICS

KRISTINE LEE

MAKOTO MINUNO

MAKOTO MIZUNO

MARIANNE BURKHART

RENEE DALTON

10316 OCCUPANT UNKNOWN

10331 COVERT OPS

4972590.5 Page: A18

SLATER AVE 1999

9531 BETSY INSULAR

ERNESTO MARTIN JAMES CASSIDY KRISTI SOSSAMAN

L ORTIZ

LENIN AVILES

STEPHEN RIGGS

9565 AMANDA CONNELY

BRIAN NIES

BRYAN TRUONG

CARL LENTZ

CORTE BELLA APARTMENTS

DIANA KATOANGA FLENA PEREZ HAEWON DANG HEIDI SELLECK

JOHN COY

JOHN MARTIN

KAREN GIVANT

MICHAEL LARKIN PERLA URQUIZA

ROLANDO MILAN

THOMAS & BETTS

TIEP NGUYEN

9930 INN BY MARRIOTT FOUNTAIN VALLEY

RESIDENCE INN BY MARRIOTT FOUNTAIN VALLEY

9945 KINDERCARE LEARNING CENTERS

9950 COURTYARD BY MARRIOTT

10055 A M C INCORPORATED

ALLIANT TECHNOLOGY SYSTEMS

AMC INCORPORATED PROPERTY MANAGEMENT

ANDREWS THOMAS E ATTORNEYS ARIL INVESTMENTS INCORPORATED

BAME JEROME M ATTORNEY BUTCHER JAMES INVESTMNTS EAGLE SAM ATTORNEY AT LAW

GALLEGOS JOSE

HALLSTEAD L EUGENE ATTORNEY AT LAW

HEALTHOBJECTS CORPORATION
HUTCHINSON STAN ATTORNEYS
JONES EDWARD INVESTMNTS

LILLEY J DAN ATTORNEYS NEAL JAMES E ATTORNEYS ORANGE COAST EQUITIES PRELUDE PROPERTIES

SCOTT MONIKA BUS

SOLSTICE CAPITAL GROUP

STAR REAL ESTATE

STAR REAL ESTATE TONY TUAN NGUYEN

WEBBER BARB

SLATER AVE 1999 (Cont'd)

10060 NORWEST MORTGAGE

WELLS FARGO BANK

WELLS FARGO BANK BRANCH OFFICES

10101 ACS HEALTHCARE SERVICES INCORPORATED

AERO JET PROPULSION COMPANY ANNS CROSSROADS TRAVEL CENTER

C A INTERNATIONAL

CALIFORNIA HOTELS INTERNATIONAL

CARNAHAN & ASSOCIATES

CHIU & ASSOCIATES

DIANA INDUSTRIES INTERNATL

DYNAMIC CLAIMS SERVICES

EDWARDS JOHN LCSW

FARMERS AGENCY FOUNTAIN VALLEY SALES OFFICE

FARMERS INSURANCE GROUP AGENTS

FISCHER TOM INS

FOUNTAIN OFFICE PLAZA

GERSTENZANG SHARON DR PHD

GO GO WORLD WIDE VACATION

HALLMARK ESCROW INCORPORATED

HEALTH HORIZONS

INFINITY CENTER

INTERNATIONAL CARGO LOSS PREVENTION INCORPORATED

JAEGER GEORGE H CPA

KEY FINANCIAL STRATEGIES

KEYNET CORPORATION

KNOBBE CHIROPRACTIC

LEMONT DIANE PHD

LIBERTY FINANCIAL

LION REALTY

LOCKWOOD & JAEGER CERTIFIED PUBLIC ACCOUNTANTS

LPL FINANCIAL SERVICES

LUTES JOSEPH ATTORNEY

METRO CITI MORTGAGE

NATIONAL HEALTHTECH CORPORATION

NEUMANN JOSEPH D INS AGENCY

OCONNELL INSURANCE ADJUSTERS

PJS ENTERPRISES

RELATIONSHIP THERAPY CENTER

RF SOLUTIONS

ROSS GEO INSURANCE

SCHNEIDER TONYA INS

STATE FARM INSURANCE COMPANIES AGENTS

STATE FUNDING

STATEWIDE FINANCIAL SERVICE

TAUB CPCU JEAN INSURANCE

TERRAP ORANGE COUNTY

THE BANK OF ORANGE COUNTY

VALLEY WEST FINANCIAL INSURANCE SERVICE

VALLEY WEST FINANCIAL INSURANCE SERVICES CORPORATION

SLATER AVE 1999 (Cont'd)

10101 WESTERN YOUTH SERVICES

10107 MARY HURST

10143 JOHN HALL

10175 ASG

ACTION CONTRACTORS INCORPORATED

ENERSOURCE ENGINEERING

FIRST FINANCIAL FEDERAL CREDIT UNION

GROUP ADVANTAGE PROVIDERS

MEYER CHRISTIAN AND ASSOCIATES INCORPORATED

NATIONAL CENTER FOR SEARCH AND RECOVERY

NCSR

NCSR INCORPORATED

NORTH AMERICA INDUSTRY

PROVIDIAN GROUP L L C

10200 FOUNTAIN VALLEY CREDIT UNION

FOUNTAIN VALLEY FIRE DEPARTMENT FOUNTAIN VALLEY POLICE DEPARTMENT PUBLIC CABLE TELEVISION AUTHORITY

10201 ABRAHAMS PAUL M

RESIDENTIAL & COMMERCIAL PROPERTY MANAGEMENT

SEASIDE GRAPHICS SILKY SULLIVANS

10221 A A A PCS EXPRESS

AEGIS INTELLINGENCE AND SECURITY

ALLSTATE INSURANCE COMPANIES SALES OFFICES

AMERICAN PROTECTIVE SERVICES INCORPORATED

BRAKER CHARLES J INCORPORATED

C P SYSTEMS INCORPORATED

CAMPEANO FLORIN C ATTORNEY AT LAW

CHUNG DAVID INS

CTD

D & G INDUSTRIAL SALES INCORPORATED

DPCS

DATA PROCESSING

DATRIA GEO

DAVIS COMMUNITY

DELFIN B R CPA

DIAMOND BIRCH NGOC ATTORNEY AT LAW

EXECUDATA CMI

FVEAWTA

FOUNTAIN VALLEY EDUCATION ASSOCIATION

FRITCH ROGER A ATTORNEYS

GOLDEN COAST FINANCIAL GROUP

HN & ASSOCIATES

HOLLY & ASSOCIATES

HOPPY DAN REALTY

INFORMATION SEARCHING COMPANY

KJFASSOCIATES

LAM L ANDRE ATTORNEY AT LAW

MARALETOS INSURANCE AGENCY

SLATER AVE 1999 (Cont'd)

10221 MAY FINANCIAL SYSTEMS OFFICE

NATIONAL COMMUNICATIONS INCORPORATED

OASIS FUNDING

PACIFIC CITY PROPERTIES

PCS EXPRESS
POST BOX PLUS

PROGRESSIVE FUNDERS GROUP

RESIDENTIAL REALTY & INVESTMENT COMPANY

SAT COMPUTER

SCHENK & ASSOCIATES INCORPORATED

SCHNEIDER KATHERINE DR CHIRPRCTC

SKYLINE MORTGAGE

SMITH DETAILING

STORM BECK

TAYLOR ACCOUNTING

THOMAS INSURANCE AND FINANCIAL SERVICES

TRAN JOLINE NGUYEN REAL ESTATE

TRUONG HOA P ATTORNEY

WTA

WESTERN BUILDING CLEANING COMPANY

WESTERN ENGINEERING & PLASTICS EQUIPMENT CORPORATION

WESTERN UNION

WESTMINSTER TEACHERS ASSOCIATION

YUNG JOSEPH S CPA

10231 AMERICAN CONTRACTORS INDEMNITY COMPANY

BROWN & MAUGHAN CPAS AN ACCOUNTANCY CORPORATION

BRUNNER MICHAEL INS

CALIFORNIA COAST HOME CARE

EAGLE MAILING SYSTEMS

JIM MAXHAM

KUMAMOTO ELAINE M CPA

MAXHAM CONSTRUCTION

MCDONALD ROY ASSOCIATES

PICHON ELSIE P CPA

PODIATRIC RESIDENCY FOUNDATION INCORPORATED

PREMIERE FINANCIAL SERVICES

ROGERS DARRELL M CPA

ROSELL SURVEYING & MAPPING

SANDERS PAUL

SEAN DAUGHERTY

SLATER AVENUE TWO A CALIFORNIA LIMITED PARTNERSHIP

TUCKER & ROGERS

WILBURN & DUNCAN CPAS YAP & LITTLE INCORPORATED CERTIFIED PU

WORLD MARKETING ALLIANCE

YAP & LITTLE INCORPORATED CERTIFIED PUBLIC ACCOUNTANTS

10257 ANGELICA RIVERA

JASON SWITZER

MICHAEL BERINTI PATRICK JORDAN

RAKESH DASH

SLATER AVE 1999 (Cont'd)

10257 TIFFANY TORREZ

10263 BEN DOBSON

JODY JOHNSTON MANDY HAEBERLE NEIL LARSON

NICOLE JONES THOMAS WILSON

10269 ARNOLD RAMIREZ-PINEDA

I HOFMAN

JAMES ARTHUR JEFF VANBOERUM MCCOMB JAMES

ROBERT DINOVO

10275 DANA HAWKINSON

EBRAHIM GEHAN
JIHAN HANASY
JOSE ESCOBAR
JOSE GONZALEZ
JULIE YANG
PHILIP IRVIN

TERESA GODICH

RENE NARDI

10280 KING OF GLORY LUTHERAN CHURCH ELCA

KING OF GLORY LUTHERAN CHURCH PRESCHOOL

10281 CHRISTOPHER LESCHKE

EMILIA RECENDEZ JAVIER BRAVO

JESSICA FREISLEBEN

NATHAN DANG

STEPHANIE NICOLAI TRACY CONAWAY

TRUNG TRAN

10287 APRIL CLEMONS

CARDENAS JOSE ERICA STONER LIANA WATSON REGAN LAMBERT SHEKIR AHMAD VASNA NEANG

VICTORIA GOMEZ

10293 AMARJEET DADIALA

CHIANG HSING JUNG

CHRIS MARINO

FRANCISCO VALLADARES

HOA TRAN

NICOLE SMOCK

SUSAN DO

SUZANNE JONES

10299 ANH NGUYEN

SLATER AVE 1999 (Cont'd)

10299 DAMIEN DENNIS

DARIAN AISTRICH DONNA JOHNSON JANET STANKOVICS KAREN MCQUADE REX STRINZ

SHERYL LONG

10316 MONTESSORI SCHOOLHOUSE ROSTON

4972590.5 Page: A24

Target Street Source Cross Street Cole Information Services

SLATER AVE 1995

9531 DAVIS, RONALD L ROLLINS, CHRIS 9565 FERNANDEZ, CHARLIE

GAERTNER, KATRINA

HENKEL, CARRIE

KIM, TAE Y

KORN, JERROLD MARTIN, JOHN PHAM, LEONARD

RYAN, RAY

SOLIMAN, AYMAN TEDESCHI, ROSE

9930 ACOSTA, ROY

> BAALKE, PAULINE BROUWER, DEAN W BRZOSTOWSKI, STEPHEN

MANION, JOEL

PARKINSON, THOMAS W

LARRABEE, DEIDRE A

POLOCIOS, F F JR RESIDENCE INN SCHAEFER, MARK VANROEKEL, LOREN

WU, SHIH

YADLIN, YORAM YOUNG, TERRY E ZAHNER, DANIEL

9945 KINDER CARE LEARNING CTR INC

9950 COURTYARD BY MARRIOTT

10021 **NOON & PRATT**

10055 AMC INC

ANDREWS HUTCHINSON & NEAL

ANDREWS, THOMAS E BAME, JEROME M BAUGHMAN, LAURA **BERRY BUSSIERE** BUSSIERE, BERRY **CHUCK HADDAD** EAGLE, SAM GALLEGOS, JOSE GRAVES, DIANA E H J HEINZ CO

HADDAD, CHUCK HUTCHINSON, STAN

JAMES E NEAL JEROME M BAME **JOSE GALLEGOS** LIDO MORTGAGE CO

LILLEY, J D

LORINE A HOSKINS

SLATER AVE 1995 (Cont'd)

10055 LYONS, JACK M

MARJORIE E REED

NAILLING, MIKE

NEAL, JAMES E

OLIVADOTI, TIMOTHY

ORANGE COAST EQUITIES

PEDERSEN, DALE

RICHARD LESTER LAW OFFICES

SAFFORD, V SCOTT, MONIKA

STANLEY A HUTCHINSON LAW OFCS

STAR REAL ESTATE

10060 WELLS FARGO BANK

10101 ANNS CROSSROADS TRAVEL CTR

BHESANIA, YEZDI M BYERS, CHARLES B CARNAHAN, KENNETH R

EL ORADOR

ELSIE P PICHON CPA

FARMERS INSURANCE GROUP

FISCHER, TOM

FOUNTAIN OFFICE PLAZA

HALLMARK ESCROW INC

INTEGRATED HEALTH SYSTEMS

JAEGER, GEORGE H

JOSEPH LUTES

KEY FINANCIAL STRATEGY

LEE & PICHON

LEE, CAROL A

LOCKWOOD & JAEGER

LOCKWOOD, RICHARD

LUTES, JOSEPH

MICHAEL ESKAROS

MONTEREY GROUP

MONTGOMERY RYLAND INC

ORANGE BANCORP

ORANGE INSURANCE SVC INC

PACIFIC SUBURBAN MORTGAGE

PEEPLES, MATTHEW D

PICHON, ELSIE P

RESIDENTIAL MORTGAGE SVC

RICHARD J LOCKWOOD

RIZZO, GEORGE

SCHNEIDER, TONYA

SIMPSONS MOBILEHOME PARKS

SOSA, GINNY

TAUB, JEAN

VALLEY WEST FINANCIAL INS SVC

WEISENBERG & NELSON

10175 C U SVC CTR

SLATER AVE 1995 (Cont'd)

10200 FOUNTAIN VALLEY ADMINISTRATIVE

FOUNTAIN VALLEY BUILDING DEPT

FOUNTAIN VALLEY BUSINESS

FOUNTAIN VALLEY CITY CLERK

FOUNTAIN VALLEY CITY COUNCIL

FOUNTAIN VALLEY CITY FIELD SVC

FOUNTAIN VALLEY CITY MANAGER

FOUNTAIN VALLEY CREDIT UNION

FOUNTAIN VALLEY FINANCE

FOUNTAIN VALLEY FIRE ADMIN

FOUNTAIN VALLEY HOUSING & DEV

FOUNTAIN VALLEY PLANNING DEPT

FOUNTAIN VALLEY POLICE DEPT

FOUNTAIN VALLEY PUBLIC WORKS

FOUNTAIN VALLEY WATER SVC

PUBLIC CABLE TELEVISION AUTH

10201 PAUL M ABRAHAMS

RESIDENTIAL & COMMERCIAL MGMT

SEASIDE GRAPHICS

10221 ACCENT MOBILE HOMES

ACI INSTITUTE

ALLSTATE INSURANCE

AMERICAN PROTECTIVE SVC

ARNETT, S

B&BAMUSEMENTS

BOOKS FOR PROFESSIONALS

BRADLEY, ELAINE M

BROWN & MAUGHAN CORP

CAS DEVELOPMENT CORP

CASTILLE, ROBERT L

CHARLES J BRAKER INC

CHIARELLO, DEAN

COAST MEDICAL CREDIT INC

COMER, JAMES B

CONTINENTAL INSURANCE ADJUSTER

D & G IND SALES INC

DAN HOPPY REALTY

DATRIA, GEORGE

DAVIS COMMUNITY

ELAINE M BRADLEY

FAST ACCESS DISTRIBUTION

FIRST AMERICA IMPORT & EXPORT

FRITCH, ROGER A

GOCKE, JUDY

GOLDEN COAST FINANCIAL GROUP

HIRT, F D

HOA P TRUONG

INCOME TAX MAN

INFORMATION SEARCHING CO

KATHERINE SCHNEIDER DC

4972590.5 Page: A27

SLATER AVE 1995 (Cont'd)

10221 L ANDRE LAM

LAM, LA

LINCOLN COMPUTER & TECHNOLOGY

LIPP, CLAUDIA

MODULAR COMMAND SYSTEMS

MUELLER, BARBARA

NGUYEN, HA

OAKRIDGE FINANCIAL

POST BOX PLUS

RESIDENTIAL REALTY CO

RHYME REALTY

ROGER A FRITCH

ROGERS, BETTE A

SCHNEIDER, K

SHEPPHIRD, FH

SMITH, TERRY W

SURETY ESCROW INC

TRAN, B

TRUONG, HOA P

UNIGLOBE ADVENTURE TRAVEL

WEIGELE, MICHAEL

WESTERN UNION

10231 ASSURANCE SERVICES CO

BRUNNER, MICHAEL

CARLSBERG MANAGEMENT CO

CNA INSURANCE

DRUG EMPORIUM REGIONAL OFFICE

EAGLE MAILING SYSTEMS

FPL & ASSOC INC

JAMES MAXHAM

LAM, CHAU

MAXHAM, JAMES

MICHAEL BRUNNER INSURANCE

PACIFIC COAST DEPOSITION SVC

PACIFIC NATIONAL FUNDING

ROGERS, DARRELL M

RONG HWA INC

TUCKER & ROGERS

TUCKER, GARY

WEST COAST INSTRUMENT CO

YM&ASSOC

10239 YOO, C

10257 AROESTY, ALBERT S

ESKANDARI, HOVIK

HA, TUAN

HIGGINS, BRETT

HOWARD, SHELLY

JESSUP, RONALD K

QUAAS, TINA

10261 OCCUPANT UNKNOWNN

SLATER AVE 1995 (Cont'd)

10263 AZIZADAH, HAMED

GEREMIA, DANIEL K

HOANG, THANH LODGE, SHERRIE MITTS, NINA M

SZABO, J

THEURET, MARIANN

10269 GORDON, SANFORD L

LAMBERGER, GINA

RUBEN, MARLENE

SCHOENBORN, ROBERT

10275 FISZER, JOANNA

HANNON, JAMES

MULLIS, R

SALVATORE, MICHAEL

SPILAK, GARY YOUNG, KIM

10280 KING OF GLORY LUTHERAN CHURCH

10281 CHASE, K

CURATOLA, TESSIE

ERWIN, DANA

FOSTER, ROBERT

NEWLAND, APRIL

PLASTER, BARBARA

SEMANIE, MARK

STRONG, LEROY

YEON, HANNAH

10287 COLLATO, JOSEPH

EMERY, ROBIN

HOLLAND, M L

HOLTZMAN, BENNETT

LITTLE, JAMES K

SZILAGYI, JOYCE

VU, THUY

10289 OCCUPANT UNKNOWNN

10293 GARCIA, GABRIEL B

HOLT, WYNONA L

KESIC, DRAGO M

PRICKETT, ROBERT

SIMMS, SUSAN

VERWEY, STEVEN

WUN, LONNIE C

10299 COORDES, KEVIN

CRANDALL, JODI

ESKANDARI, HOVIK

MARSH, BRAD

PICKENS, JILL

STIER, YVONNE

10335 OCCUPANT UNKNOWNN

| 0504 | DALIOE D |
|-------|---------------------|
| 9531 | • |
| 9565 | SLICK, TRACY |
| | THURBER, MIKE |
| 9930 | RESIDENCE INN |
| 9945 | |
| 9950 | |
| 10021 | |
| 10055 | A M C INC |
| | ANDREWS THOS E ATTY |
| | BAME JEROME M ATTY |
| | BUSSIERE, BERRY |
| | HEINZ CO H J |
| | JOHNSON, JOANNA |
| | LESTER R LAW OFCS |
| | LIDO MORTGAGE CO |
| | NAILLING, MIKE |
| | OLIVADOTI, TIMOTHY |
| | ORANGE CST EQUITIES |
| | PRELUDE PROPERTIES |
| | SCOTT, MONIKA |
| | STAR REAL ESTATE |
| | TRANSAM FNCL SERV |
| | VANEK, LIDIA |
| 10101 | AERO JET PROPULSION |
| 10101 | ALRAD PARTNERS |
| | ANNS CROSSROADS TRV |
| | EL ORADOR |
| | ESKAROS MICHAEL |
| | ESKAROS, MICHAEL |
| | FARMERS AG FOUNTAIN |
| | FOUNTN VLY C OF C |
| | GENL AMER FINANCIAL |
| | |
| | HALLMARK ESCROW INC |
| | JAEGER, GEORGE H |
| | KEY FNCL STRATEGIES |
| | LEE CAROL A CPA |
| | LOCKWOOD RICHD CPA |
| | LOCKWOOD, RICHARD J |
| | LUTES JOS ATTY |
| | MIDTHUN LORELEE CPA |
| | MIDTHUN, LORELEE M |
| | MONTEREY GROUP |
| | NEW DIMENSNS PROPRT |
| | ORANGE INSURANCE SV |
| | PAC SBRBN MORTGAGE |
| | RESIDENTIAL MRTG SV |
| | RYLAND&COMPANY |
| | SIMPSONS MBLHM PRKS |
| | SPETH CROWLEY DSGN |
| | STATE FARM INS AGNT |
| | |

SLATER AVE 1992 (Cont'd)

TAUB, JEAN 10101 THE BANK ORANGE CO VALLEY WEST INS SRV 10175 **GREAT AMER BK** 10200 FNTN VLY CTY CMNTY POLICE DEPARTMENT PUBLIC CBLE TV AUTH 10201 ABRAHAMS PAUL M RESIDENTIAL MANGMNT SEASIDE GRAPHICS SILKY SULLIVANS 10221 A C I INSTITUTE ACCENT MOBILE HOMES ALLSTATE INS SALES AMER PROTECTIVE SRV **B&B AMUSEMENTS BOOKS FOR PRFSNLS BRADLEY ELAINE CPA** BRADLEY, ELAINE M **BRAKER CHARLES INC BROWN&MAUGHAN CORP** C A S DEVLP CORP COAST MEDICAL CRDT **D&G INDUSTRIAL SLS**

DAVIS COMMUNITY

F P L&ASSOC INC

FAST ACCESS DISTBN

FRITCH ROGER A ATTY

GOCKE JUDY

GOCKE, JUDY

HOME OWNERS CONCEPT

HOPPY DAN RLTY

INCOME TAX MAN THE

INFO SEARCHING CO

JOHNSON COURT REPRT

LINCOLN CMPTR&TECH

MDS

MARAMAR DNTL SPLY

MAY FINANCIAL SYSTM

NATL REAL ESTATE SV

NORCOM ELECTRONICS

PRIORITY CONNECTOR

RESIDENTIAL REALTY

RHYME REALTY

SCHENK&ASSOCIATES

SCHNEIDER K DR

SCHNEIDER, K

SURETY ESCROW INC

T M S ASSOCIATES

TECHNOLOGY GLASS

SLATER AVE 1992 (Cont'd)

| 10221 | UNIGLOBE ADVENTURE |
|-------|---------------------|
| | WESTRN UN CONSMR SV |
| | YUNG JOS S&CO |
| 10231 | ASSURANCE SERVICES |
| | BRUNNER MICHAEL |
| | BRUNNER, MICHAEL |
| | CARLSBERG MNG CO |
| | DRUG EMPORIUM |
| | MAXHAM JAMES |
| | MCDONALD ROY ASCTS |
| | SECRET SCENTS |
| | SOFTWARE REALITY |
| | VISION IMAGING |
| 10257 | MORCOS, NASSER |
| | THEURET, M |
| 10263 | |
| 10269 | DUBON, RUDY |
| | TUCKER, THERESA |
| 10275 | BENNETT, BRIAN |
| | GOLDSTEIN, S |
| | YOUNG, KIM |
| 10280 | KING OF GLORY CH |
| 10287 | |
| 10293 | HUTTER, WILLIAM |
| | NEWMAN, HOWARD K |
| 40000 | SIM, WOO J |
| 10299 | CORNELISON, K |
| 40040 | MARSH, BRAD |
| 10316 | |
| 10335 | CASTILLO, ANITA |

SLATER AVE 1985

| | IER AVE | 1903 |
|-------|--|----------------------------|
| 10101 | BUILDING | 963-6748 2 |
| | ANNS CROSSROADS TRY AVCO FNCL SERVICES | 963-3131 2 |
| | BANK OF ORNG CNTY | 964-6607 1 |
| | BAYCO FINANCIAL CRP | 962-7438 2 |
| | BRADLEY ELAINE CPA BUSINESS PLNNG INST | 964-5411 2 964-8577 4 |
| | CAL ASIA DSGNAMRKTG | 963-1882 +5 |
| | CAPITAL WOODS INTL | 964-9887+5 |
| | CASAS DE LAVENIA | 964-0098+5 |
| | COMMERCE COMPTR SYS | 964-7454 4 963-7555+5 |
| | CRANDALLAOCHSNER | 964-7854 2 |
| | E R A RAFFRTYALLOYD | 963-5568 +5 |
| | EMERALD THREE MRKT | 963-2739 1 |
| | GREATER SUBN MRTG | 964-9090 4 |
| | HEINZ H J CO HEINZ H J CO FD SLS | 963-2296+5 963-5749 1 |
| | HEINZ H J CO GRC SL | 964-5004 1 |
| | HOPKINS&ASSOCIATES | 964-5665 2 |
| | KAISER ENGINEERS | 964-8051 3 |
| | KEYSTONE NATIONAL KILLEBREW NANCY CPA | 963-1132 2 963-7006+5 |
| | LEE CAROL A CPA | 963-5001 4 |
| | LUTES JOS G | 964-0770 4 |
| | MARINA MORTGAGE | 963-1063 1 |
| | MIDTHUN LORELEE CPA NELSON JOHN W | 964-1350+5 964-0770 4 |
| | NEW DIMENSINS PROPRT | 963-8000 3 |
| | NEW PATHWAYS | 964-2267+5 |
| | PHILADELPHIA MFRS | 964-4088 2 |
| | PRIVATE LOGR FNCL | 963-7555 4 964-7854 2 |
| | RAFFERTYALLOYD | 963-5568 1 |
| | RESIDENTIAL MRTG SV | 964-9090 2 |
| | RETAIL EXPRESS | 964-1166+5 |
| | S P E C SERVICES SECOND TIME SFT WRE | 963-8077 964-7454 4 |
| | SPEC SERVICES | 963-8077 4 |
| | STANDARD REGISTER | 962-9361 2 |
| | STRAIT GATE RL EST | 964-1220 4 |
| | SUNSHINE ASSOC RLTR | 964-1674 |
| | SUNSHINE FINANCIAL SUNSHINE MANAGEMENT | 964-1674 2 963-8187 2 |
| | SUNSHINE REALTORS | 964-1674 |
| | TALBERT FINANCIAL | 963-1063 2 |
| | THE BANK OF ORNG CO | 964-6607 1 |
| | TRI FOCAL INVSTMNTS VIEFHAUS ROBT M | 964-1674 2 |
| | WEISENBERG LOUIS | 964-0770 4 |
| | WEISENBERG NELSON V | 964-0770 |
| | WELCHACOMPANY | 964-4505 4 |
| 0101 | WESTMISTR RESEARCH | 963-3575 1 |
| 149 | XXXX | 00 |
| 175 | FRIENDLY INS AGCY | 964-6956 1 |
| | LAGUNA FEDERAL DIV | 963-7736+5 |
| 181 | FNTN VLY CTY HALL | 963-8321 3 |
| - | FNTH VLY CTY WATCH | 968-9493 4 |
| | FNTN VLY CTY WATER | 963-3462 3 |
| | FNTN VLY POL BSNS | 963-9725+5 |
| | FOUNTN VLY CRDT UN J A STEWART | 968-3080 +5 962-1653 +5 |
| | ORANGE CO FMLY CNSL | 557-1000 4 |
| 201 | SEASIDE GRAPHICS | 964-3272+5 |
| | SILKY SULLIVANS | 963-2718+5 |
| 21 | ADDAHAMS DALII M | 963-0772 0 |
| 11 | ABRAHAMS PAUL M BEN T C CHEN MNGMNT | 963-0773 9 963-5639 9 |
| | BRAKER CHARLES INC | 962-9347+5 |
| | BRANZAK ENTERPRISES | 962-8939+5 |
| | BYRON EPP INC | 963-0166 3 |
| | CARNAHANAASSOCS | 964-4344 1 957-0477+5 |
| | CHOUGH GARY CPA | 957-0477+5 964-3883 1 |
| | DATRIA GEORGE | 963-8343 0 |
| | DYNAMICS TECHNOLOGY | 963-3930 2 |
| 216 | EKIZIAN HENRY INS | 963-7825 8 |
| | FARMERS INS AGENT | 963-7825 4 |
| 118 | FICK JACKAASSOCTS FRITCH ROGER A | 963-0926 3 968-6444 9 |
| - | GENERAL DYNAMICS | 546-8500 9 |
| | GENL DYNAMICS | 964-2555+5 |
| 100 | GEORGE CO | 963-7007 3 |
| 102 | HOPPE H DUANE DR HOPPY DAN RLTY | 962-2247 963-9895 3 |
| | JOHNSON COURT REPRT | 963-5805 4 |
| | M S DATA PERSONNEL | 964-0740 4 |
| | M S DATA SERV CORP | 962-8863 7 |
| | MUSCULAR DYSTROPHY | 964-7478 4 |
| | NORTH AMER BREEDING PICADILLY | 540-3043 4 963-5859 4 |
| | POST BOX PLUS | 964-7788 2 |
| | PROCESSOR UNLIMITED | 964-4403 4 |
| | REMCO | 968-6626+5 |
| 203 | RESIDENTIAL REALTY | 963-8343 0 |
| 203 | RESIDENTLACMRCL MNG RHYME REALTY | 962-6609 9 963-9950+5 |
| | ROGERS TERMITEAPEST | 963-8906 4 |
| | SCHENKAASSOCIATES | 963-3688+5 |
| | TCI | 968-6600 4 |
| | T M S ASSOCIATES | 964-6065+5 |
| | THE PERSON OF TH | 900-9544 I |
| | TOWN REALTY DIV | 968-3244 1 |

4972590.5 Page: A33

<u>Source</u>

Haines Criss-Cross Directory

| SLATER | The state of the s | 92708 CONT. | |
|---------|--|---|-----|
| | WESTERN UNION | 964-7788 | 3 |
| 10221 | | 7-1176 | |
| 10231 | C M C INS AGNCY THE | 963-1424 | + 5 |
| | C P T CA INC | 963-4544 | + 5 |
| 10257 | SAFECO CREDIT CO | 964-0319 | - 5 |
| , or or | AROESTY ALBERT S | 963-8316 | ı |
| | BLACK M L | 964-5771 | ı |
| | CASCIANO JOE M | 968-4233 | |
| | MENDILLO SHERYL A | | ı |
| | NAM DAVID | 963-8492 | |
| | WAINWRIGHT RICHARD | | |
| 10257 | HAINHINGHT NICHAND | 304-4000 | |
| 10263 | LEIMBACH MARGARET | 962-5739 | - |
| 10203 | SALERNO JOSEPH | 968-6124 | |
| 10269 | BRIGHT L | | 4 |
| 10203 | KRAISINGER RANDY | 962-2580 | |
| | THE RESIDENCE OF THE PARTY OF T | 964-1764 | |
| | LEE HAE D | | |
| ***** | SIMMONS JOS | 445 1-65 | 1 |
| | XXXX | 00 | |
| 10275 | | | |
| | BUSSOM E D | 963-9429 | |
| | CONNOR WESLEY N | 968-2373 | 1 |
| 106 | EDWARDS SAM | 963-5527 | 1 |
| | GARFIELD B | 963-9466 4 | + 5 |
| | GILES GEORGE | 968-0117 | 1 |
| | GREEN G W SR LTCDR | 964-2215 | 1 |
| | HOLDEN DAVE | 968-1778 + | |
| 107 | KESSEL A C | 963-9429 | E |
| | KURZON JOEL | 963-6237 | 4 |
| | LOVERING MARTHA | 968-8495 | 1 |
| | RICHARDSON JAS | 968-4330 4 | - 5 |
| | SPILAK GARY | 964-3684 | 4 |
| 10275 | | PROPERTY AND ADDRESS OF THE PARTY AND ADDRESS | |
| 10280 | KING OF GLORY CHRCH | 963-5649 | E |

Target Street Cross Street Source

→ Haines Criss-Cross Directory

| J | LAIER AVE | 1900 |
|-------|-------------------------------------|--|
| 0001 | ADADTMENTS | |
| 9565 | APARTMENTS | 004 5000 10 |
| | BACHE JOHN F | 964-5283+0 964-1839+0 |
| | BRADBURY C L | The second secon |
| | BROOKS GREGORY M | 968-7401+0 |
| | BROWN M | 968-7401+0 964-3153+0 |
| | CORCORAN BRIAN FITZPATRICK BRUCE | 964-4518+0 |
| | FOLMAR MARY E | 968-7770+0 |
| | HAND WM B | 964-4518+0 |
| | HARDEN S | 963-7610 8 |
| | KAIN V | 963-5322 +0 |
| | KORST C | 964-5966 +0 |
| | LOEWENHERZ RONALD | 968-5824 +0 |
| | MASELLA R | 964-6361+0 |
| | ROMINECK MEREDITH | 962-2677 8 |
| 24 | ROSENBAUM JULES L | 963-3813 6 |
| 19 | STRICKLAND L K | 963-3867 6 |
| 19 | THORPE ROBT G | 962-9941 8 |
| | TUSTIN WM | 962-8724+0 |
| | WOOD VERNON M JR | 964-4859+0 |
| 565 | HOOD VEHNOR M JR | 001-1008 +0 |
| 9945 | MINI SKOOL | 968-4451 5 |
| 10060 | CROCKER NTL BK FVLY | 963-5511 9 |
| 10149 | XXXX | 00 |
| 10200 | FNTN VLY CTY FIRE | 963-8321+0 |
| 10200 | FNTN VLY CTY POLICE | 963-9725+0 |
| | FNTN VLY CTY TLETYP | 842-7878+0 |
| | FNTN VLY CTY WATER | 963-3462 8 |
| | FOUNTAIN VLY CITY | 963-8321 8 |
| | FOUNTAIN VLY CR UN | 968-3080 9 |
| | ORANGE CO RECREMNT | 963-8321+0 |
| | TEEN HELP YOURH SV | 557-1000 7 |
| 10201 | US PSTL F VLY | 963-6755 9 |
| 10221 | BUILDING | 400 0100 0 |
| | ABRAHAMS PAUL M | 963-0773 9 |
| | BEN T C CHEN MNGMNT | 963-5639 9 |
| | BENDIX CORP ELCTRCL | 964-2591+0 |
| | BENDIX CORP ENVRMNT | 528-1576+0 |
| | BRITTON TAX SERV | 962-3375+0 |
| | BRITTON TAX SERV | 751-6526+0 |
| | C P T CALIFORNIA | 963-4544 7 |
| | CHEN BEN T MNGMNT | 963-5639 9 |
| | COVENEY JOHN J | 962-0024 9 |
| | CZECH WM | 964-6115+0 |
| | DATRIA GEORGE | 963-8343+0 |
| | EDUCATNL CNSLTNT | 962-0102 8 |
| | EKIZIAN HENRY INS | 963-7825 8 |
| | FAN OUT CO LTD | 963-7864 9 |
| | FIREMANS FND AM INS | 962-5074+0 |
| | FOURNIER LIMITED | 963-6728 9 |
| | FRITCH ROGER A | 968-6444 9 |
| | GENERAL DYNAMICS | 546-8500 9 |
| | GILLINGS GEO F | 968-0600 9 |
| | | 964-3888+0 |
| | GREAT WSTRN SYSTEMS | |
| | GREAT WSTRN SYSTEMS | 542-5553+0 |
| 102 | HOPPE H DUANE DR | 962-2247 5 |
| - | INVESTOR APPRSL ASC | 962-0024+0 |
| | JORGENSEN JACK W MD | 842-7060+0 |
| | JORGENSEN WM K | 842-7060+0 |
| | KLINE HOWARD F | 963-9064+0 |
| | KOPP CRISTINE K | 962-6671 9 |
| | LAW OFC H W KLINE | 964-6115+0 |
| | LONDON WEST EXCESS | 964-5711+0 |
| | LUFKIN INDUSTRIES | 963-0859 7 |
| | M D A INC | 964-3334+0 |
| | M S DATA SERV CORP | |
| | NATL WOOD STV&FRPLC | |
| | PEGASUS MDL PROD | |
| | FEURAUS MUL PRUU | 963-9195+0 |
| | RESIDENTIAL MNG CO | 962-6609 9 |

Target Street Cross Street Source

→ Haines Criss-Cross Directory

| | DLAIER AVE | 1900 |
|--------|--|-----------------|
| SLATE | RAV | 92708 CONT |
| | RESIDENTIAL REALTY | 963-8343+0 |
| 109 | | |
| 109 | SCHOEN RICHARD DDS | 962-2461 |
| | SPECIALTY MNG SYS | 963-5639 |
| | STATE FRM INS F VLY | 962-6671+0 |
| | TEVIS WM K | 962-0024 |
| | YAMI PRODUCTS INC | 962-2021+0 |
| 10221. | THOSE TRANSPORTED TO THE PARTY OF THE PARTY | |
| 10231 | COASTLINE CMNTY CLG | 963-0811 |
| | DAY CO THE | 963-0971 8 |
| | DEVILLE INTERIORS | 962-4261 |
| | FICK JACK&ASSOCS | |
| | | 963-0926+0 |
| | HOPPY DAN REALTY | 963-9895 |
| | N G A INS AGENCY | 556-0733 |
| | PHOENIX GLASS CO | 968-6030 7 |
| | R B INTERIORS | 962-4261 5 |
| | WESTERN COLLGTE ATH | 964-4167+0 |
| 10257 | APARTMENTS | |
| 10201 | ANDRUSKO M K | 962-1654+0 |
| | A STATE OF THE STA | 7 7 7 7 7 7 7 7 |
| | BOCK C | 964-5886+0 |
| | CALLOWAY RICK | 962-8063 9 |
| | CASCIANO JOE M | 968-4233 7 |
| | GOLESTANI MAHIN | 968-5748 8 |
| | HERON W L | 962-6982 3 |
| | KIRKHAM PAT | 962-7493+0 |
| | POPLAWSKI S | 964-2236+0 |
| | STORY BRIAN | 964-5552+0 |
| | TERRY LINDA L | 962-4368 9 |
| | 1,000,000 | |
| | ZINE KENNETH | 962-4203 8 |
| 10257 | | |
| 10263 | SHAKEWOOD APTS | |
| | MEYER JOHN C | 963-5485 6 |
| | SIMMONS K F | 964-1145 9 |
| | WITHERSPOON GARY | 963-5041 8 |
| 10263 | The state of the s | |
| 10269 | APARTMENTS | |
| 10503 | BENNER LARRY | 964-6176+0 |
| | | |
| | BULLOCK RICHARD | 964-4424+0 |
| | CLINTON WM | 964-6039+0 |
| | DAVIS KEITH A | 962-8140+0 |
| | GREEN G W SA | 964-2215 8 |
| | HASHIMOTO AKIRA | 968-9069 9 |
| | MACEWAN W | 963-4903 |
| | MURRAY WM J | 962-2855 |
| | | |
| | PODLEWSKI NANCY | 964-5435+0 |
| | SMITH ALFRED B | 968-2487 9 |
| | SULLIVAN B | 963-0021 +0 |
| 10269 | | |
| 10273 | XXXX | 00 |
| 10275 | APARTMENTS | |
| | AUMOND THOSE | 968-7617+0 |
| | BABB JEFFREY S | 964-3188 9 |
| | | |
| | BERRY C A | 964-1734+0 |
| | BUSSOM E D | 963-9429 8 |
| 106 | EDWARDS SAM | 963-5527 7 |
| | KESSEL A C | 963-9429 8 |
| | LISLE PHIL | 963-9328+0 |
| | MCAVOY J R | 968-4927 8 |
| | | 963-3459+0 |
| | MICHAEL G | |
| | RICHARDSON JOE | 964-4842+0 |
| | SMITH PHYLLIS | 968-0076+0 |
| | WILCOX DWAIN D | 963-5691+0 |
| 10275 | HARLE SHIP THE PARTY OF THE PAR | - |
| | | |
| 10280 | KING OF GLORY CHRCH | 963-5649 8 |

<u>Target Street</u> <u>Cross Street</u> <u>Source</u>

✓ - Haines Criss-Cross Directory

SLATER AVE 1975

| SLAT | ER AV 92 | 708 FOUNT | AIN VALLEY |
|-------|-----------|--|-------------|
| | | | |
| | APARTM | | Marin St. |
| 3 | BENDEL S | | 962-4896 |
| | CROUCH TI | | 963-1316+ |
| 8-54 | *GRAPHIC | | 963-2680+5 |
| 9 | GREEN PAI | UL | 963-3512 |
| 6 | HOGUE RO | | 963-4358 |
| | LAMB N S | | 962-3622+ |
| 170= | LASISTER | The second secon | 968-7201+5 |
| 22 | LIEVSAY | | 962-9530 |
| 13 | | | 963-6045 |
| 15 | | | 963-2920 |
| | MORELL SA | | 963-1316+ |
| | ROSE HOW | | 963-6645+5 |
| 20 | SWONDER ! | | 963-4122 |
| 19 | WALLINGFO | | 962-2618 |
| | WILLIAMS | | 962-0186+ |
| | | | |
| 9565. | APARTME | | 13H 3MA 101 |
| | BERTHOLD | | 963-6563+5 |
| 30 | BUCHER RE | | 963-4056 |
| 1 | BURDEN ET | | 968-1411+5 |
| 17 | CARLSON | | 963-4677 |
| | DOBSON D | | 962-0239+ |
| | DONEFF RO | | 968-4763+5 |
| - | GILBERT E | | 963-3852 |
| 15 | GRUMLEY (| DANL | 968-8288 |
| 27 | HAWKINS H | HAZEL C | 963-6106 4 |
| | HINES BER | | 968-9920+5 |
| 7 | HODELL VI | | 963-4069 3 |
| 4 | JACOBSEN | | 968-0830 2 |
| | JOHNSON (| | 963-5229+5 |
| | LOHMEYER | | 962-0239+5 |
| | MARINO R | | 962-4154+5 |
| 3 | MEMLEY BE | | 968-3525 4 |
| | MURDOCK . | JACQUE | 962-2702+5 |
| | NEE JON | | 963-3135+5 |
| 20 | ROMINECK | | 962-2677 4 |
| | TIGHE THO | IS J JR | 968-7236+5 |
| | TRESSLER | | 968-0092+5 |
| | VERDUZCO | ARTHUR | 968-7898+5 |
| | WELLS B A | | 962-1290 2 |
| 9565. | | | |
| | MINI SKO | | 968-4451+5 |
| | | | K962-4411 3 |
| | | | 1963-4501 4 |
| | FOUNTAIN | VLY CR UN | 968-3080 4 |
| | FOUNTAIN | VLY PROJET | 1963-4501 4 |
| | | | 962-2424 |
| | | | 1963-4501 4 |
| 10201 | US POSTAL | SERVICE | 963-6755+5 |
| 10221 | CHEN FINA | NCIAL SV | 963-5639+5 |
| | | | 962-2247+5 |
| | | | 963-5639+5 |
| | | | 963-7841+5 |
| | | | 962-8871+5 |
| | | EYARRINGTH | |

4972590.5 Page: A37

<u>Target Street</u> <u>Cross Street</u> <u>Source</u>

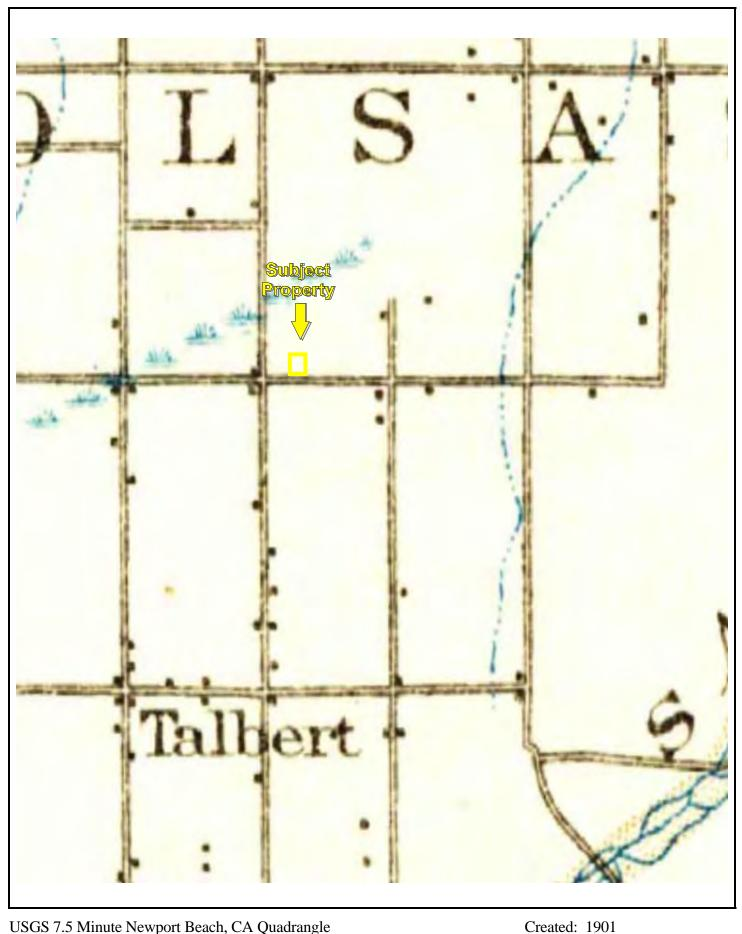
✓ - Haines Criss-Cross Directory

| SLATER AV | 92708 CONT |
|-------------------------------------|----------------------------------|
| THANKINS H K | EALTORS 963-6757+5 |
| PINISHADI OC | RS 962-4261+5 BT L 963-7862+5 |
| | D ASSOC 963-7868+5 |
| | D 963-7862+5 |
| STORE ITMMI | E L 963-7862+5 |
| | DOUGHRTY962-8871+5 |
| 10257 APARTMENT | |
| | RD H 963-5083 4 |
| | K A 968-8693+5 |
| GALLAND LEE | A JR 962-7231+5 |
| | 962-6982 |
| | 963-6942+5 |
| | Y W 963-4997 4 |
| | |
| MILLER RENE | 968-6584 4 968-8913+5 |
| RICHARDSON | E 963-5241+5 |
| | 962-2190 3 |
| TARR CHAS R | JR 963-6295+5 |
| WILBUR BESS | IE 968-2519+5 |
| 10257 | |
| 10263 SHAKEWOOD | APTS |
| 102 ADAM GERALD HERR C HILL S | 963-5961 |
| HERR C | 968-7698+ |
| | |
| | ERTA L 962-1624+5 |
| | VARD 962-3028 |
| 101 PASELK MAX | |
| RAY K | 963-6594+5 |
| 106 RUSSELL WM | R 968-9770 4 |
| ZANDER GARY | |
| 10263 10269APARTMENT | |
| BAHNER L S | |
| 107 CANN ROBT E | |
| DOUGAL J M | 968-0362+5 |
| DOUGAN E L | 962-8735+5 |
| | NEY R 968-2837+5 |
| 205 KITCHEN R M | |
| | CHAS JR968-3962+5 |
| | NER 963-7079+5 |
| 105 SMITH ANNA | |
| 10269 | |
| 10273 XXXX | 00 |
| 10275 APARTMENT | |
| BRUKER DONN | A C 968-5434+5 |
| FURNACE E | 963-6051 |
| 109 GARDNER JEA | N L 968-8728 |
| 205 GROSSMAN RO | |
| MCNULTY CAR | |
| SCOTT E A | |
| SMITH ANNA | |
| 107 THOMPSON RO | |
| 10275 | |
| 10281APARTMENT | |
| BORZICK EUG | |
| BRENDING BR | |
| | BBIE 962-0481+5 |
| | USSELL 968-7622 4 |
| GULICK D | 962-5346+5 |
| MCINTOSH RO | |
| MONGE T G | 968-9009 2 963-3024+5 |
| SCHOEPPE R | |
| | 968-9568+5 |
| | G 962-0617+5 |
| | |
| 10281 | |

<u>Target Street</u> <u>Cross Street</u> <u>Source</u>

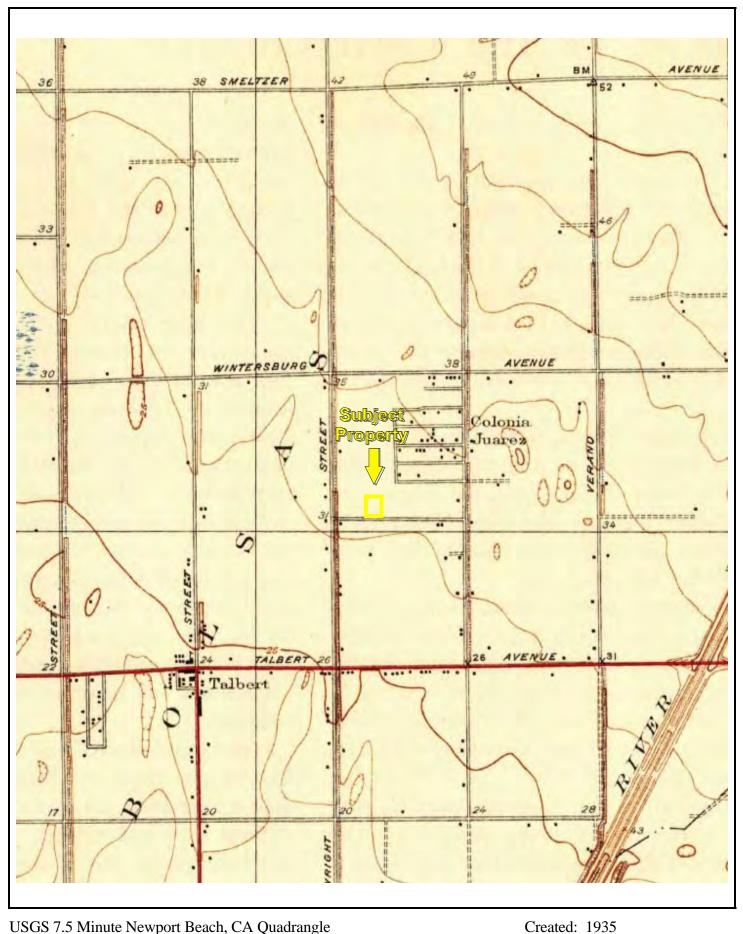
✓ - Haines Criss-Cross Directory

| SLATER AV 92708 FOUNTA | AIN VALLEY |
|---|---|
| 9531APARTMENTS | |
| DEMELT EDW C | 968-4659+ |
| DEVLIN VIOLET | 968-9431+ |
| EWAN E | 968-9926+ |
| 16 HOFFMAN WM J KELLY MICHAEL T | 968-0308 |
| MCFARLAND CHAS D | 968-8736+ |
| MISSICK NICK G | 968-1883+ |
| 6 OBRIEN D TERRENCE | 968-8632 |
| 4 ONEILL PATRICK J | 962-7359 |
| PACKER MELVIN L | 962-8282+ |
| 13 PATRIE DONALD L 22 POND GREGORY M | 962-7081 |
| 5 STANGENBERG DENNIS | 962-2125 |
| VINCENT JOHN W | 968-0517+2 |
| 9531 | |
| 9565APARTMENTS | OF LABOUR SHOP |
| AABERG RONALD D | 962-5111+2 |
| AULT MILTON | 962-4368+2 |
| BIGELOW JOHN C | 968-0590+2 |
| 30 BLAYLOCK JEANETTE | 962-3404 |
| CAREY DENNIS P | 962-8784+2 |
| GAST RONALD | 968-0442+2 |
| GOLEBIEWSKI R J HARTSOUGH HENRY | 962-2651+2 |
| HILDEBRAND RICHARD | 962-4659+2 |
| JACOBSEN ROBT A | 968-0830+2 |
| MILLS WM R | 968-2350+2 |
| PARRY BRIAN W | 962-6256+2 |
| 24 RYDINGSWORD JOHN | 968-3998 |
| SHEAR LYNN SHEPHERD WM JAS | 968-8579+2 |
| 6 SHORE LEON | 968-0998+2 962-7833 |
| TAYLOR STEPHEN A | 557-7894+2 |
| THOMAS WM C | 968-8094+2 |
| WELLS B A | 962-1290+2 |
| 9565 | |
| 9945*FOUNTN VLY SULLIVA *SULLIVAN ELEM SCHL | N962-1322+2 |
| *SULLIVAN PRE SC CT | 5962-1322+2 |
| | RQ68-4451+2 |
| 10060*CROCKR CTZN NTL BN | R968-4451+2 K962-4411 |
| 10060*CROCKR CTZN NTL BN 10200*FOUNTAIN VLY C OF | K962-4411 C968-2013 |
| 10060*CROCKR CTZN NTL BN 10200*FOUNTAIN VLY C OF *FOUNTN VLY CTY HAL | K962-4411 C968-2013 L962-2424 |
| 10060*CROCKR CTZN NTL BN 10200*FDUNTAIN VLY C OF *FOUNTN VLY CTY HAL 10201*US POST OFFICE | K962-4411 C968-2013 L962-2424 962-0211 |
| 10060*CROCKR CTZN NTL BN 10200*FDUNTAIN VLY C OF *FDUNTN VLY CTY HAL 10201*US POST OFFICE 10221 XXXX | K962-4411 C968-2013 L962-2424 962-0211 |
| 10060*CROCKR CTZN NTL BN 10200*FOUNTAIN VLY C OF *FOUNTN VLY CTY HAL 10201*US POST OFFICE 10221 XXXX 10257 MANCINI JOHN B A | K962-4411 C968-2013 L962-2424 962-0211 00 968-8505+2 |
| 10060*CROCKR CTZN NTL BN 10200*FDUNTAIN VLY C OF *FDUNTN VLY CTY HAL 10201*US POST OFFICE 10221 XXXX | K962-4411 C968-2013 L962-2424 962-0211 00 968-8505+2 962-3221+2 |
| 10060*CROCKR CTZN NTL BN 10200*FOUNTAIN VLY C OF *FOUNTN VLY CTY HAL 10201*US POST OFFICE 10221 XXXX 10257 MANCINI JOHN B A PENDLETON LYNN | K962-4411 C968-2013 L962-2424 962-0211 00 968-8505+2 962-3221+2 |
| 10060*CROCKR CTZN NTL BN 10200*FOUNTAIN VLY C OF *FOUNTN VLY CTY HAL 10201*US POST OFFICE 10221 XXXX 10257 MANCINI JOHN B A PENDLETON LYNN POST LUCILE A QUIROS GEO ROBINSON JAS H | K962-4411 C968-2013 L962-2424 962-0211 00 968-8505+2 962-3221+2 962-3221+2 |
| 10060*CROCKR CTZN NTL BN 10200*FOUNTAIN VLY C OF *FOUNTN VLY CTY HAL 10201*US POST OFFICE 10221 XXXX 10257 MANCINI JOHN B A PENDLETON LYNN POST LUCILE A QUIROS GEO ROBINSON JAS H 10263SHAKEWOOD APTS | K962-4411 C968-2013 L962-2424 962-0211 00 968-8505+2 962-3221+2 962-3221+2 968-5759+2 968-0538+2 |
| 10060*CROCKR CTZN NTL BN 10200*FOUNTAIN VLY C OF *FOUNTN VLY CTY HAL 10201*US POST OFFICE 10221 XXXX 10257 MANCINI JOHN B A PENDLETON LYNN POST LUCILE A QUIROS GEO ROBINSON JAS H 10263*SHAKEWOOD APTS ANTHONY ROBT D | K962-4411 C968-2013 L962-2424 962-0211 00 968-8505+2 962-3221+2 962-3221+2 968-5759+2 968-0538+2 |
| 10060*CROCKR CTZN NTL BN 10200*FOUNTAIN VLY C OF *FOUNTN VLY CTY HAL 10201*US POST OFFICE 10221 XXXX 10257 MANCINI JOHN B A PENDLETON LYNN POST LUCILE A QUIROS GEO ROBINSON JAS H 10263SHAKEWOOD APTS ANTHONY ROBT D DEPRIEST JOE | K962-4411 C968-2013 L962-2424 962-0211 00 968-8505+2 962-3221+2 968-5759+2 968-0538+2 968-0128+2 968-0082+2 |
| 10060*CROCKR CTZN NTL BN 10200*FOUNTAIN VLY C OF *FOUNTN VLY CTY HAL 10201*US POST OFFICE 10221 XXXX 10257 MANCINI JOHN B A PENDLETON LYNN POST LUCILE A QUIROS GEO ROBINSON JAS H 10263SHAKEWOOD APTS ANTHONY ROBT D DEPRIEST JOE LANE SUSAN | K962-4411 C968-2013 L962-2424 962-0211 00 968-8505+2 962-3221+2 968-5759+2 968-0538+2 968-9128+2 968-9128+2 968-4983+2 |
| 10060*CROCKR CTZN NTL BN 10200*FOUNTAIN VLY C OF *FOUNTN VLY CTY HAL 10201*US POST OFFICE 10221 XXXX 10257 MANCĮNI JOHN B A PENDLETON LYNN POST LUCILE A QUIROS GEO ROBINSON JAS H 10263SHAKEWOOD APTS ANTHONY ROBT D DEPRIEST JOE LANE SUSAN 206 MICHAEL RALPH R MITCHELL ROBT C | K962-4411 C968-2013 L962-2424 962-0211 00 968-8505+2 962-3221+2 968-5759+2 968-0538+2 968-9128+2 968-9082+2 968-998-998-998-998-998-998-998-998-998- |
| 10060*CROCKR CTZN NTL BN 10200*FOUNTAIN VLY C OF *FOUNTN VLY CTY HAL 10201*US POST OFFICE 10221 XXXX 10257 MANCINI JOHN B A PENDLETON LYNN POST LUCILE A QUIROS GED ROBINSON JAS H 10263SHAKEWOOD APTS ANTHONY ROBT D DEPRIEST JOE LANE SUSAN 206 MICHAEL RALPH R MITCHELL ROBT C *SHAKEWOOD APARTMNT | K962-4411 C968-2013 L962-2424 962-0211 00 968-8505+2 962-3221+2 968-5759+2 968-0538+2 968-0128+2 968-0982+2 968-4983+2 968-8086+2 968-8086+2 |
| 10060*CROCKR CTZN NTL BN 10200*FOUNTAIN VLY C OF *FOUNTN VLY CTY HAL 10201*US POST OFFICE 10221 XXXX 10257 MANCINI JOHN B A PENDLETON LYNN POST LUCILE A QUIROS GEO ROBINSON JAS H 10263SHAKEWOOD APTS ANTHONY ROBT D DEPRIEST JOE LANE SUSAN 206 MICHAEL RALPH R MITCHELL ROBT C *SHAKEWOOD APARTMNT 10263 | K962-4411 C968-2013 L962-2424 962-0211 00 968-8505+2 962-3221+2 968-5759+2 968-0538+2 968-0128+2 968-0982+2 968-4983+2 968-8086+2 968-8086+2 |
| 10060*CROCKR CTZN NTL BN 10200*FOUNTAIN VLY C OF *FOUNTN VLY CTY HAL 10201*US POST OFFICE 10221 XXXX 10257 MANCINI JOHN B A PENDLETON LYNN POST LUCILE A QUIROS GEO ROBINSON JAS H 10263SHAKEHOOD APTS ANTHONY ROBT D DEPRIEST JOE LANE SUSAN 206 MICHAEL RALPH R MITCHELL ROBT C *SHAKEWOOD APARTMNT 10263APARTMENTS | K962-4411 C968-2013 L962-2424 962-0211 00 968-8505+2 962-3221+2 962-3221+2 968-5759+2 968-9128+2 968-9128+2 968-99128+2 968-99128+2 968-99128+2 968-99128+2 968-99128+2 968-99128+2 968-99128+2 968-99128+2 968-99128+2 968-99128+2 968-99128+2 968-99128+2 968-99128+2 968-99128+2 |
| 10060*CROCKR CTZN NTL BN 10200*FOUNTAIN VLY C OF *FOUNTN VLY CTY HAL 10201*US POST OFFICE 10221 XXXX 10257 MANCINI JOHN B A PENDLETON LYNN POST LUCILE A QUIROS GEO ROBINSON JAS H 10263SHAKEHOOD APTS ANTHONY ROBT D DEPRIEST JOE LANE SUSAN 206 MICHAEL RALPH R MITCHELL ROBT C *SHAKEWOOD APARTMENT 10263APARTMENTS 108 BARNARD JACK R | K962-4411 C968-2013 L962-2424 962-0211 00 968-8505+2 962-3221+2 968-5759+2 968-0538+2 968-9128+2 968-9128+2 968-983+2 968-9082+2 968-8086+2 S962-4481 *** |
| 10060*CROCKR CTZN NTL BN 10200*FOUNTAIN VLY C OF *FOUNTN VLY CTY HAL 10201*US POST OFFICE 10221 XXXX 10257 MANCINI JOHN B A PENDLETON LYNN POST LUCILE A QUIROS GEO ROBINSON JAS H 10263SHAKEWOOD APTS ANTHONY ROBT D DEPRIEST JOE LANE SUSAN 206 MICHAEL RALPH R MITCHELL ROBT C *SHAKEWOOD APARTMNT 10263 | K962-4411 C968-2013 L962-2424 962-0211 00 968-8505+2 962-3221+2 968-5759+2 968-0538+2 968-9128+2 968-9128+2 968-9082+2 968-983+2 968-983+2 968-972 968-8086+2 S962-4481 |
| 10060*CROCKR CTZN NTL BN 10200*FOUNTAIN VLY C OF *FOUNTN VLY CTY HAL 10201*US POST OFFICE 10221 XXXX 10257 MANCINI JOHN B A PENDLETON LYNN POST LUCILE A QUIROS GEO ROBINSON JAS H 10263***SHAKEWOOD APTS ANTHONY ROBT D DEPRIEST JOE LANE SUSAN 206 MICHAEL RALPH R MITCHELL ROBT C *SHAKEWOOD APARTMNT 10263***SHAKEWOOD APARTMNT 10263***SHAKEWOOD APARTMNT 10263****SHAKEWOOD APARTMNT 10269***SHAKEWOOD APARTMNT 10269***SHAKEWOOD APARTMNT 10269***SHAKEWOOD APARTMNT 10269***SHAKEWOOD APARTMNT 108 BARNARD JACK R CANN ROBT E SMITH ANNA | K962-4411 C968-2013 L962-2424 962-0211 00 968-8505+2 962-3221+2 968-5759+2 968-0538+2 968-9128+2 968-9128+2 968-9928-968-082+2 968-998-8086+2 S968-4481 968-9026 962-6385+2 968-9026 |
| 10060*CROCKR CTZN NTL BN 10200*FOUNTAIN VLY C OF *FOUNTN VLY CTY HAL 10201*US POST OFFICE 10221 XXXX 10257 MANCINI JOHN B A PENDLETON LYNN POST LUCILE A QUIROS GEO ROBINSON JAS H 10263SHAKEWOOD APTS ANTHONY ROBT D DEPRIEST JOE LANE SUSAN 206 MICHAEL RALPH R MITCHELL ROBT C *SHAKEWOOD APARTMNT 10263 | K962-4411 C968-2013 L962-2424 962-0211 00 968-8505+2 962-3221+2 968-5759+2 968-0538+2 968-9128+2 968-9128+2 968-99128+2 968-99128+2 968-9082+2 968-8086+2 S962-4481 |
| 10060*CROCKR CTZN NTL BN 10200*FOUNTAIN VLY C OF *FOUNTN VLY CTY HAL 10201*US POST OFFICE 10221 XXXX 10257 MANCINI JOHN B A PENDLETON LYNN POST LUCILE A QUIROS GEO ROBINSON JAS H 10263SHAKEWOOD APTS ANTHONY ROBT D DEPRIEST JOE LANE SUSAN 206 MICHAEL RALPH R MITCHELL ROBT C *SHAKEWOOD APARTMNT 10263APARTMENTS 108 BARNARD JACK R CANN ROBT E SMITH ANNA 205 MILLIAMS ROBT W JR 10269APARTMENTS 10269APARTMENTS | K962-4411 C968-2013 L962-2424 962-0211 00 968-8505+2 962-3221+2 968-5759+2 968-0538+2 968-9128+2 968-9128+2 968-99128+2 968-99128+2 968-9082+2 968-8086+2 S962-4481 |
| 10060*CROCKR CTZN NTL BN 10200*FOUNTAIN VLY C OF *FOUNTN VLY CTY HAL 10201*US POST OFFICE 10221 XXXX 10257 MANCINI JOHN B A PENDLETON LYNN POST LUCILE A QUIROS GEO ROBINSON JAS H 10263SHAKEWOOD APTS ANTHONY ROBT D DEPRIEST JOE LANE SUSAN 206 MICHAEL RALPH R MITCHELL ROBT C *SHAKEWOOD APARTMNT 10263 | K962-4411 C968-2013 L962-2424 962-0211 00 968-8505+2 962-3221+2 968-5759+2 968-5759+2 968-0538+2 968-0128+2 968-082+2 968-4983+2 968-9972 968-8086+2 S962-4481 968-9026 962-6385+2 968-0529+2 968-8178 |
| 10060*CROCKR CTZN NTL BN 10200*FOUNTAIN VLY C OF *FOUNTN VLY CTY HAL 10201*US POST OFFICE 10221 XXXX 10257 MANCINI JOHN B A PENDLETON LYNN POST LUCILE A QUIROS GEO ROBINSON JAS H 10263*SHAKEWOOD APTS ANTHONY ROBT D DEPRIEST JOE LANE SUSAN 206 MICHAEL RALPH R MITCHELL ROBT C *SHAKEWOOD APARTMNT 10263*APARTMENTS 108 BARNARD JACK R CANN ROBT E SMITH ANNA 205 WILLIAMS ROBT W JR 10269*APARTMENTS 10269*APARTMENTS 10273 XXXX 10275*APARTMENTS ANDERSON CHAS P | K962-4411 C968-2013 L962-2424 962-0211 00 968-8505+2 962-3221+2 968-5759+2 968-0538+2 968-0538+2 968-9128+2 968-9128+2 968-98-4983+2 968-9972 968-8086+2 S962-4481 968-9026 962-6385+2 968-8178 |
| 10060*CROCKR CTZN NTL BN 10200*FOUNTAIN VLY C OF *FOUNTN VLY CTY HAL 10201*US POST OFFICE 10221 XXXX 10257 MANCINI JOHN B A PENDLETON LYNN POST LUCILE A QUIROS GEO ROBINSON JAS H 10263SHAKEWOOD APTS ANTHONY ROBT D DEPRIEST JOE LANE SUSAN 206 MICHAEL RALPH R MITCHELL ROBT C *SHAKEWOOD APARTMNT 10263APARTMENTS 108 BARNARD JACK R CANN ROBT E SMITH ANNA 205 WILLIAMS ROBT W JR 10269APARTMENTS 10269APARTMENTS 10275APARTMENTS ANDERSON CHAS P BARBER WESTLEY R | K962-4411 C968-2013 L962-2424 962-0211 00 968-8505+2 962-3221+2 968-5759+2 968-5759+2 968-9128+2 968-9128+2 968-9128+2 968-9082+2 968-9086+2 968-9086+2 968-9086+2 968-9086+2 968-9086+2 968-9086+2 968-9086+2 968-9086+2 968-9086+2 968-9086+2 968-9086+2 968-9086+2 968-9086+2 968-9086+2 968-9086+3 00 962-8296+2 968-0736+2 |
| 10060*CROCKR CTZN NTL BN 10200*FOUNTAIN VLY C OF *FOUNTN VLY CTY HAL 10201*US POST OFFICE 10221 XXXX 10257 MANCINI JOHN B A PENDLETON LYNN POST LUCILE A QUIROS GEO ROBINSON JAS H 10263SHAKEWOOD APTS ANTHONY ROBT D DEPRIEST JOE LANE SUSAN 206 MICHAEL RALPH R MITCHELL ROBT C *SHAKEWOOD APARTMENTS 108 BARNARD JACK R CANN ROBT E SMITH ANNA 205 MILLIAMS ROBT W JR 10269APARTMENTS 10269APARTMENTS 10273 XXXX 10275APARTMENTS ANDERSON CHAS P BARBER WESTLEY R DARLING TONI | K962-4411 C968-2013 L962-2424 962-0211 00 968-8505+2 962-3221+2 962-3221+2 968-5759+2 968-9128+2 968-9128+2 968-9128+2 968-9082+2 968-9082+2 968-9082+2 968-5972 968-908-5972 968-908-8086+2 S962-4481 968-9026 962-6385+2 968-9178 00 962-8296+2 968-0736+2 968-8083+2 |
| 10060*CROCKR CTZN NTL BN 10200*FOUNTAIN VLY C OF *FOUNTN VLY CTY HAL 10201*US POST OFFICE 10221 XXXX 10257 MANCINI JOHN B A PENDLETON LYNN POST LUCILE A QUIROS GEO ROBINSON JAS H 10263SHAKEWOOD APTS ANTHONY ROBT D DEPRIEST JOE LANE SUSAN 206 MICHAEL RALPH R MITCHELL ROBT C *SHAKEWOOD APARTMNT 10263APARTMENTS 108 BARNARD JACK R CANN ROBT E SMITH ANNA 205 WILLIAMS ROBT W JR 10269APARTMENTS 10269APARTMENTS 10275APARTMENTS ANDERSON CHAS P BARBER WESTLEY R | K962-4411 C968-2013 L962-2424 962-0211 00 968-8505+2 962-3221+2 962-3221+2 968-5759+2 968-9128+2 968-9128+2 968-9128+2 968-9082+2 968-9082+2 968-9082+2 968-5972 968-908-5972 968-908-8086+2 S962-4481 968-9026 962-6385+2 968-9178 00 962-8296+2 968-0736+2 968-8083+2 |
| 10060*CROCKR CTZN NTL BN 10200*FOUNTAIN VLY C OF *FOUNTN VLY CTY HAL 10201*US POST OFFICE 10221 XXXX 10257 MANCINI JOHN B A PENDLETON LYNN POST LUCILE A QUIROS GEO ROBINSON JAS H 10263*SHAKEWOOD APTS ANTHONY ROBT D DEPRIEST JOE LANE SUSAN 206 MICHAEL RALPH R MITCHELL ROBT C *SHAKEWOOD APARTMNT 10263*APARTMENTS 108 BARNARD JACK R CANN ROBT E SMITH ANNA 205 WILLIAMS ROBT W JR 10269*APARTMENTS 10269*APARTMENTS 10269*APARTMENTS 10275*APARTMENTS ANDERSON CHAS P BARBER WESTLEY R DARLING TONI GARDNER JEAN L 102 GWINNETT PATRICIA JOHNSON ALBERT D | K962-4411 C968-2013 L962-2424 962-0211 00 968-8505+2 962-3221+2 968-5759+2 968-5759+2 968-0538+2 968-9128+2 968-9128+2 968-98-4983+2 968-98-8086+2 S962-4481 968-9026 962-6385+2 968-8178 00 962-8296+2 968-0736+2 968-0736+2 968-8083+2 968-8728 968-8738 |
| 10060*CROCKR CTZN NTL BN 10200*FOUNTAIN VLY C OF *FOUNTN VLY CTY HAL 10201*US POST OFFICE 10221 XXXX 10257 MANCINI JOHN B A PENDLETON LYNN POST LUCILE A QUIROS GEO ROBINSON JAS H 10263SHAKEHOOD APTS ANTHONY ROBT D DEPRIEST JOE LANE SUSAN 206 MICHAEL RALPH R MITCHELL ROBT C *SHAKEHOOD APARTMENTS 10269APARTMENTS 108 BARNARD JACK R CANN ROBT E SMITH ANNA 205 MILLIAMS ROBT W JR 10269APARTMENTS 10273 XXXX 10275APARTMENTS ANDERSON CHAS P BARBER WESTLEY R DARLING TONI GARDNER JEAN L 102 GWINNETT PATRICIA JOHNSON ALBERT D KALAHAR MACK J | K962-4411 C968-2013 L962-2424 962-0211 00 968-8505+2 962-3221+2 962-3221+2 968-5759+2 968-9128+2 968-9128+2 968-9128+2 968-988-5759+2 968-9082+2 968-9082+2 968-9082+2 968-5972 968-5972 968-8086+2 968-962-4481 968-9026 962-6385+2 968-9178 00 962-8296+2 968-8178 968-8083+2 968-8083+2 968-8083+2 968-8083+2 968-853+2 968-5620+2 |
| 10060*CROCKR CTZN NTL BN 10200*FOUNTAIN VLY C OF *FOUNTN VLY CTY HAL 10201*US POST OFFICE 10221 XXXX 10257 MANCINI JOHN B A PENDLETON LYNN POST LUCILE A QUIROS GEO ROBINSON JAS H 10263SHAKEWOOD APTS ANTHONY ROBT D DEPRIEST JOE LANE SUSAN 206 MICHAEL RALPH R MITCHELL ROBT C *SHAKEWOOD APARTMNT 10263 | K962-4411 C968-2013 L962-2424 962-0211 00 968-8505+2 962-3221+2 968-5759+2 968-5759+2 968-0538+2 968-9128+2 968-9128+2 968-9082+2 968-988-5759+2 968-9082+2 968-9082+2 968-9128+2 968-9138+2 968 |
| 10060*CROCKR CTZN NTL BN 10200*FOUNTAIN VLY C OP *FOUNTN VLY CT OP 10201*US POST OFFICE 10221 XXXX 10257 MANCINI JOHN B A PENDLETON LYNN POST LUCILE A QUIROS GEO ROBINSON JAS H 10263SHAKEWOOD APTS ANTHONY ROBT D DEPRIEST JOE LANE SUSAN 206 MICHAEL RALPH R MITCHELL ROBT C *SHAKEWOOD APARTMNT 10263 | K962-4411 C968-2013 L962-2424 962-0211 00 968-8505+2 962-3221+2 968-5759+2 968-0538+2 968-0538+2 968-09128+2 968-69138+2 968-69138+2 968-69138 962-6914+2 968-5961+2 968-6961+2 968-6961+2 |
| 10060*CROCKR CTZN NTL BN 10200*FOUNTAIN VLY C OF *FOUNTN VLY CTY HAL 10201*US POST OFFICE 10221 XXXX 10257 MANCINI JOHN B A PENDLETON LYNN POST LUCILE A QUIROS GEO ROBINSON JAS H 10263***SHAKEWOOD APTS ANTHONY ROBT D DEPRIEST JOE LANE SUSAN 206 MICHAEL RALPH R MITCHELL ROBT C *SHAKEWOOD APARTMNT 10263***SHAKEWOOD APARTMNT 10269***SHAKEWOOD APARTMNT 10269***SHAKEWOOD APARTMNT 10269***SHAKEWOOD APARTMNT 10269***SHAKEWOOD APARTMNT 10269***SHAKEWOOD APARTMNT 10275 ***APARTMENTS ANDERSON CHAS P BARBER WESTLEY R DARLING TONI GARDNER JEAN L 102 GWINNETT PATRICIA JOHNSON ALBERT D KALAHAR MACK J MCGRATH ELEANOR MILNER MICHAEL J SMITH ANNA M | K962-4411 C968-2013 L962-2424 962-0211 00 968-8505+2 962-3221+2 968-5759+2 968-0538+2 968-0538+2 968-9128+2 968-9128+2 968-98-4983+2 968-698-4 968-698-8 968-9026 962-6385+2 968-0736+2 968-0736+2 968-8083+2 968-8728 968-8738 968-8738 968-8738 968-8738 968-55373 968-8553+2 968-55373 |
| 10060*CROCKR CTZN NTL BN 10200*FOUNTAIN VLY C OF *FOUNTN VLY CTY HAL 10201*US POST OFFICE 10221 XXXX 10257 MANCINI JOHN B A PENDLETON LYNN POST LUCILE A QUIROS GEO ROBINSON JAS H 10263SHAKEWOOD APTS ANTHONY ROBT D DEPRIEST JOE LANE SUSAN 206 MICHAEL RALPH R MITCHELL ROBT C *SHAKEWOOD APARTMNT 10263 | K962-4411 C968-2013 L962-2424 962-0211 00 968-8505+2 962-3221+2 968-5759+2 968-5759+2 968-9128+2 968-9128+2 968-9928-2 968-9928-3859-2 968-9026 962-6385+2 968-9529+2 968-9736+2 968-9736+2 968-8178 00 962-8296+2 968-8738 968-8738 968-8738 968-8738 968-8738 968-8738 968-8738 968-8738 968-8738 968-8738 968-8738 968-8738 968-8738 968-8738 |
| 10060*CROCKR CTZN NTL BN 10200*FOUNTAIN VLY C OF *FOUNTN VLY CTY HAL 10201*US POST OFFICE 10221 XXXX 10257 MANCINI JOHN B A PENDLETON LYNN POST LUCILE A QUIROS GEO ROBINSON JAS H 10263***SHAKEWOOD APTS ANTHONY ROBT D DEPRIEST JOE LANE SUSAN 206 MICHAEL RALPH R MITCHELL ROBT C *SHAKEWOOD APARTMNT 10263***SHAKEWOOD APARTMNT 10269***SHAKEWOOD APARTMNT 10269***SHAKEWOOD APARTMNT 10269***SHAKEWOOD APARTMNT 10269***SHAKEWOOD APARTMNT 10269***SHAKEWOOD APARTMNT 10275 ***APARTMENTS ANDERSON CHAS P BARBER WESTLEY R DARLING TONI GARDNER JEAN L 102 GWINNETT PATRICIA JOHNSON ALBERT D KALAHAR MACK J MCGRATH ELEANOR MILNER MICHAEL J SMITH ANNA M | K962-4411 C968-2013 L962-2424 962-0211 00 968-8505+2 962-3221+2 968-5759+2 968-5759+2 968-0538+2 968-0538+2 968-9128+2 968-9082+2 968-988-4983+2 968-9926 962-6385+2 968-9026 962-6385+2 968-8178 00 962-8296+2 968-8178 968-9036 968-9036 968-9036 968-9036 968-9036 968-9036 968-9036 968-9036 968-9036 968-9036 968-9036 968-9036 968-9036 968-9036 968-9044 968-904 968-9 |



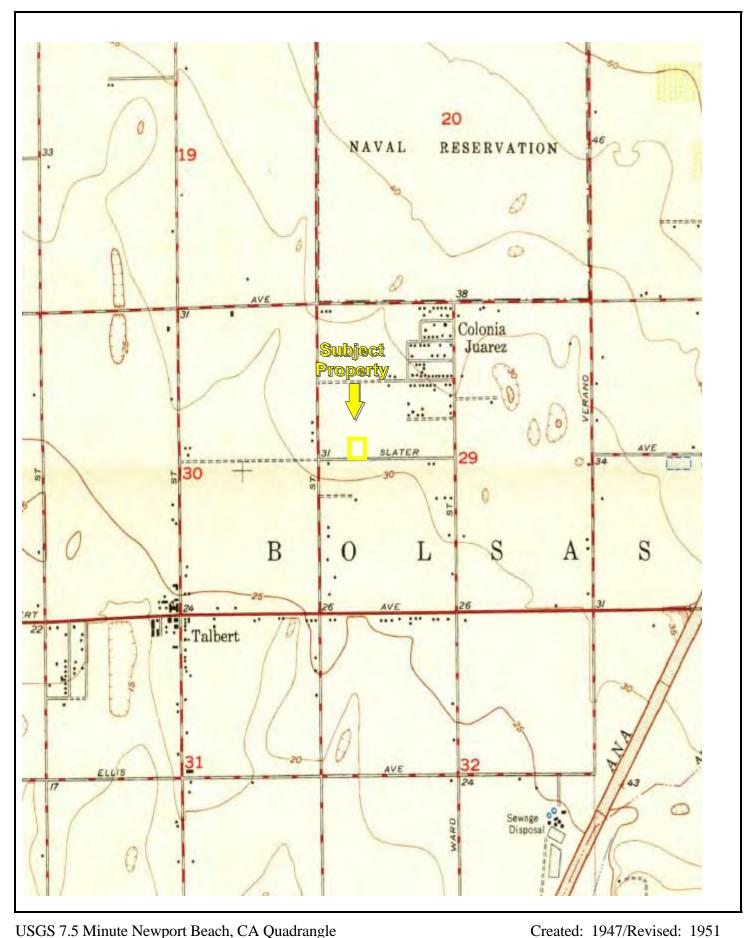
USGS 7.5 Minute Newport Beach, CA Quadrangle





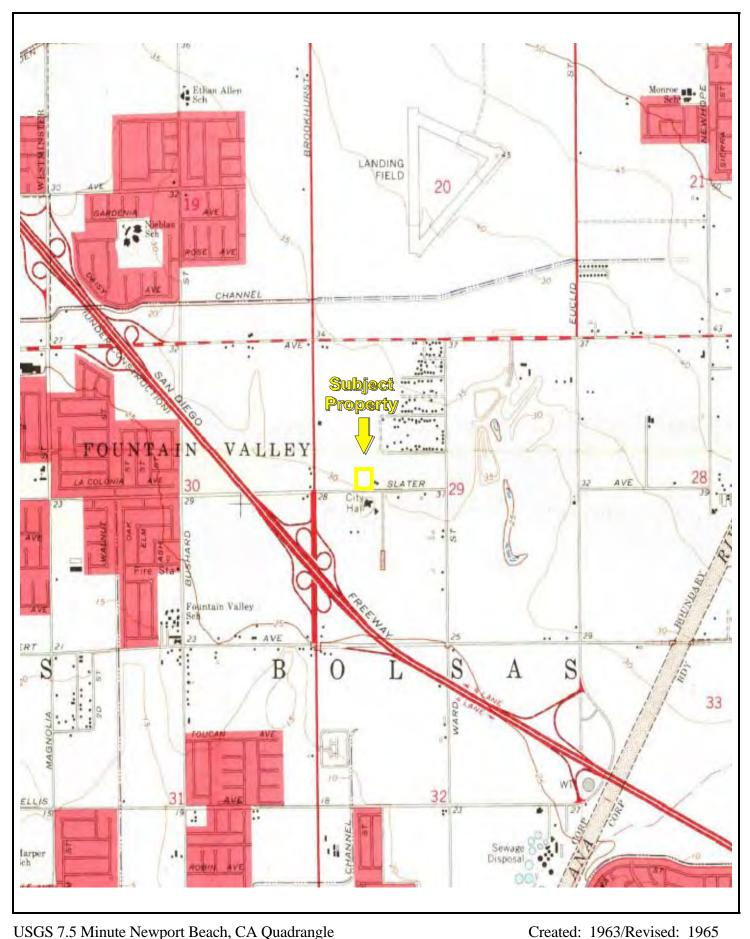
USGS 7.5 Minute Newport Beach, CA Quadrangle





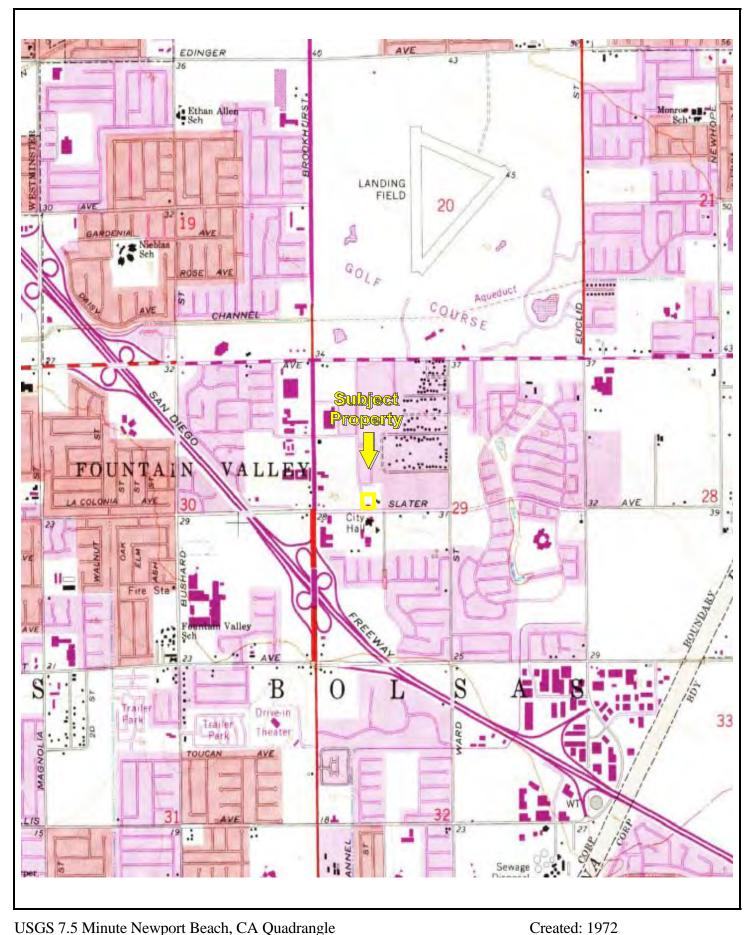
USGS 7.5 Minute Newport Beach, CA Quadrangle





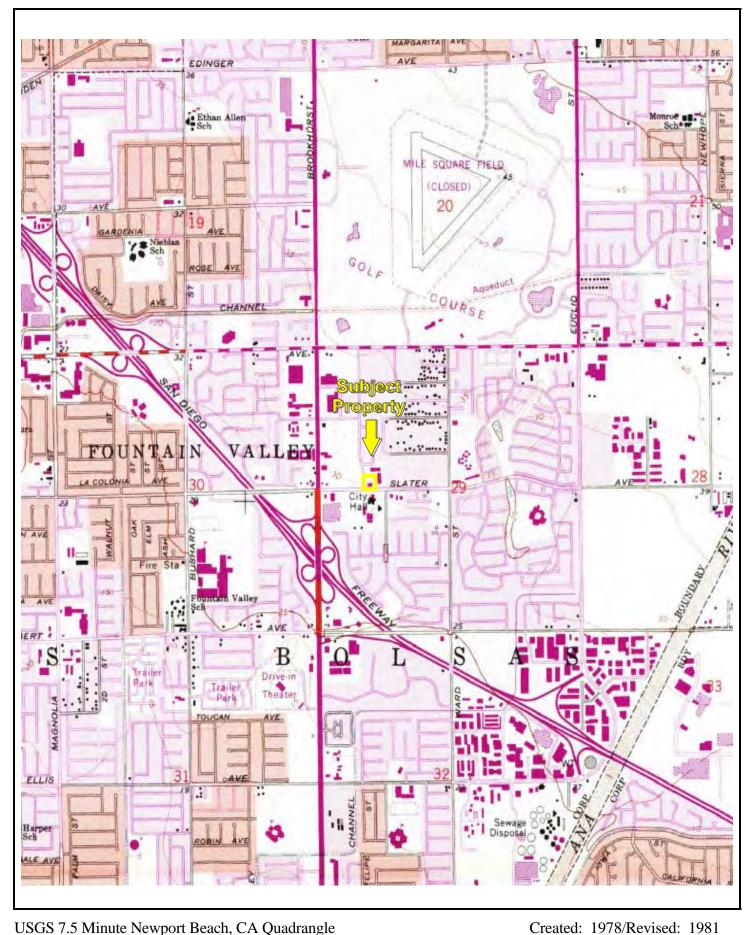
USGS 7.5 Minute Newport Beach, CA Quadrangle





USGS 7.5 Minute Newport Beach, CA Quadrangle





USGS 7.5 Minute Newport Beach, CA Quadrangle



OFFICE

CATION FOR BUILDING PERMIT

| | NEAPEST Breekshurst At |
|------------------------------------|--|
| TUILDING AND SAFETY | GROUP TYPE PROCESSED BY |
| HAR APPLICANT TO FILL IN | STATISTICAL CLASSIFICATION SEWER MAP |
| | CLASS, NODWELL, UNITS |
| state Ave, | MAP NUMBER HWY. |
| BLOCK | USE ZONE SPECIAL Fire Jon 2 |
| my Segel Citached | C-1 PP 24 Ru 66-9 |
| 150x200 NO. OF BLOGS. C | BUILDING YARD HWY. STREET NAME EXIST. |
| il cities expa | FRONT 20 |
| some D. J. Davenport M.D. | SIDE 5.4" |
| Tobach 4201 Long Beach Bluis | INSPECTION RECORD |
| - Long Beach 15. 427-745 | 2-2H2 Come block to fin fl. |
| Miller NOGA48979 | Stub steel + Grout RTH |
| 403E, Wardlow Rd, LB | 3/23/67 Slab Arep - 004 reper |
| CONTRACTOR POLICE TO TELL 19 71745 | burier accepted che to 2-6" |
| monno 420, for hack plade | rock face under the room for |
| STATE LIGHT 88550 CITY LICA TRACTE | 5/10kg 0 7 00 00 00 |
| DESCRIPTION OF WORK 3722 | 5-17-12 D 1 Cl Hi. VE |
| HEWX AND ALTER REPAIR DEMOLISH | 413-67 Care block wolls sateol RTH |
| 6780 NO. OF STORIES / NO. OF | There against also I II II |
| USE OF STRUCTURE POST Office | APPROVALS |
| 0 00 00 | FOUNDATION: LOCATION 223-67 17 |
| Sugar Line St. S. Miller | BRACING BOLTS |
| 103h Wardow Rd L.B. | FURNACE: L'OCATION. GAS VENT. DUCTS |
| 67,800 P.C. | LATH. INT. & DRYWALL 6-30-67 PTV |
| PEE 85, 25 | LATH. EXT. 6-27-67 1814 |
| PEE \$170.50 | PLASTER BR. COAT. 7-17-47 211 |
| | |
| | |

CERTIFICATE OF OCCUPANCY

CITY OF FOUNTAIN VALLEY - BUILDING DEPARTMENT

| | Date 9/11/84 |
|---|--|
| Use of Building Restaurant | |
| Address 10201 Slater Avenue | |
| Lot No. Trac | t No. |
| has been inspected and found to comply with | the provisions of all City of Fountain Valley |
| Ordinances applicable thereto for a Group | B2 |
| MAXIMUM OCCUPANT LOAD TYP | E OF CONSTRUCTION VN |
| William Boettcher | The state of the s |
| This Certificate of Occupancy HALL 68 posted in a conspicuous place on the premises and shall not be removed except to Building Official. | CLINTON E. SHERROD Planning & Building Director |

ICATION FOR PERMIT

SEWER SEWAGE DISPOSAU

| FOR APPLICANT TO FILL IN #29/Township #5 South Range 10 West 50" x200" *** **** on Lot 1 | LOCALITY NEAREST CROSS ST. OWNER Donald J. Davenport, M.D. MAIL ADDRESS 4201 Long Beach Blvd. #226 CITY Long Beach TEL. No. 427-7458 |
|---|---|
| Donald J. Davenport, M.D. 4201 Long Beach Blvd. #226 Long Beach, Calif. THE. NO. 427-7458 | CONNECTION DATA STATION DEPTH MANHOLE REFERENCE |
| CITY LIC. # 4// C PRECEDENCE - IST 1007 SACH AND MOP SETTIC TARK SETIC | TYPE OF CONNECTION Y. CURB P.L. LENGTH FROM M.L. TO P.L. P. C. NG. JOB. NO. TRUNK PERMIT NO. STATE ENGROACHMENT PERMIT NO. IMPLICATIONAL |
| TOTAL FEE | CHARGES CONNECTION CHARGE FEE REIMBURGEMENT FEE APPROVALS HOUSE SEWER—IST 100" EACH ADD 100" SEPTIG TANK SEPTIG TANK OR DRY WELL LEACHING FIELD TEST HOLE |



PUBLIC HEALTH AND MEDICAL SERVICES ENVIRONMENTAL HEALTH

January 5, 1984

William Madden 10201 Slater Avenue Fountain Valley, CA 92708

RE: Plan #83-754, Silky Sullivan's, 10201 Slater Ave., Fountain Valley, CA

Dear Mr. Madden:

Your plans have been reviewed for the above food establishment. The plans now approved, subject to the following conditions:

- Submit a detailed description of the partition in the storeroom prior construction.
- Install a minimum 6 feet high partition between the pot and janitor at sinks. The partition must be supported on a 6-inch coved base or result metal legs.
 - The maximum openings between the salad bar and the sneeded in the

APPENDIX C: REGULATORY DATABASE REPORT



10201 Slater Avenue 10201 Slater Avenue Fountain Valley, CA 92708

Inquiry Number: 5192104.2s

February 16, 2018

The EDR Radius Map™ Report



6 Armstrong Road, 4th floor Shelton, CT 06484 Toll Free: 800.352.0050 www.edrnet.com

TABLE OF CONTENTS

| SECTION | PAGE |
|--|--------|
| Executive Summary | ES1 |
| Overview Map | _ 2 |
| Detail Map. | _ 3 |
| Map Findings Summary | 4 |
| Map Findings. | 8 |
| Orphan Summary | 111 |
| Government Records Searched/Data Currency Tracking | _ GR-1 |
| GEOCHECK ADDENDUM | • |

GeoCheck - Not Requested

Thank you for your business.Please contact EDR at 1-800-352-0050 with any questions or comments.

Disclaimer - Copyright and Trademark Notice

This Report contains certain information obtained from a variety of public and other sources reasonably available to Environmental Data Resources, Inc. It cannot be concluded from this Report that coverage information for the target and surrounding properties does not exist from other sources. NO WARRANTY EXPRESSED OR IMPLIED, IS MADE WHATSOEVER IN CONNECTION WITH THIS REPORT. ENVIRONMENTAL DATA RESOURCES, INC. SPECIFICALLY DISCLAIMS THE MAKING OF ANY SUCH WARRANTIES, INCLUDING WITHOUT LIMITATION, MERCHANTABILITY OR FITNESS FOR A PARTICULAR USE OR PURPOSE. ALL RISK IS ASSUMED BY THE USER. IN NO EVENT SHALL ENVIRONMENTAL DATA RESOURCES, INC. BE LIABLE TO ANYONE, WHETHER ARISING OUT OF ERRORS OR OMISSIONS, NEGLIGENCE, ACCIDENT OR ANY OTHER CAUSE, FOR ANY LOSS OF DAMAGE, INCLUDING, WITHOUT LIMITATION, SPECIAL, INCIDENTAL, CONSEQUENTIAL, OR EXEMPLARY DAMAGES. ANY LIABILITY ON THE PART OF ENVIRONMENTAL DATA RESOURCES, INC. IS STRICTLY LIMITED TO A REFUND OF THE AMOUNT PAID FOR THIS REPORT. Purchaser accepts this Report "AS IS". Any analyses, estimates, ratings, environmental risk levels or risk codes provided in this Report are provided for illustrative purposes only, and are not intended to provide, nor should they be interpreted as providing any facts regarding, or prediction or forecast of, any environmental risk for any property. Only a Phase I Environmental Site Assessment performed by an environmental professional can provide information regarding the environmental risk for any property. Additionally, the information provided in this Report is not to be construed as legal advice.

Copyright 2018 by Environmental Data Resources, Inc. All rights reserved. Reproduction in any media or format, in whole or in part, of any report or map of Environmental Data Resources, Inc., or its affiliates, is prohibited without prior written permission.

EDR and its logos (including Sanborn and Sanborn Map) are trademarks of Environmental Data Resources, Inc. or its affiliates. All other trademarks used herein are the property of their respective owners.

A search of available environmental records was conducted by Environmental Data Resources, Inc (EDR). The report was designed to assist parties seeking to meet the search requirements of EPA's Standards and Practices for All Appropriate Inquiries (40 CFR Part 312), the ASTM Standard Practice for Environmental Site Assessments (E 1527-13), the ASTM Standard Practice for Environmental Site Assessments for Forestland or Rural Property (E 2247-16), the ASTM Standard Practice for Limited Environmental Due Diligence: Transaction Screen Process (E 1528-14) or custom requirements developed for the evaluation of environmental risk associated with a parcel of real estate.

TARGET PROPERTY INFORMATION

ADDRESS

10201 SLATER AVENUE FOUNTAIN VALLEY, CA 92708

COORDINATES

Latitude (North): 33.7094470 - 33° 42' 34.00" Longitude (West): 117.9509620 - 117° 57' 3.46"

Universal Tranverse Mercator: Zone 11 UTM X (Meters): 411879.3 UTM Y (Meters): 3730153.2

Elevation: 32 ft. above sea level

USGS TOPOGRAPHIC MAP ASSOCIATED WITH TARGET PROPERTY

Target Property Map: 5640950 NEWPORT BEACH, CA

Version Date: 2012

AERIAL PHOTOGRAPHY IN THIS REPORT

Portions of Photo from: 20140514, 20140513

Source: USDA

MAPPED SITES SUMMARY

Target Property Address: 10201 SLATER AVENUE FOUNTAIN VALLEY, CA 92708

Click on Map ID to see full detail.

| MAP ID | SITE NAME | ADDRESS | | ELATIVE LEVATION | DIST (ft. & mi.) DIRECTION |
|-----------|----------------------|----------------------|---|---------------------|-------------------------------|
| A1 | SILKY SULLIVAN'S | 10201 SLATER | EMI | | TP |
| A2 | ALPHA ENVIRONMENTAL | 10221 SLATER AVE STE | RCRA NonGen / NLR, FINDS, ECHO, HAZNET | Higher | 97, 0.018, NNE |
| A3 | STORM MS4 | 10200 SLATER AVE | LUST, WDS | Higher | 102, 0.019, SSW |
| A4 | FOUNTAIN VALLEY CITY | 10200 SLATER AVE | UST | Higher | 102, 0.019, SSW |
| A5 | POLICE DEPT | 10200 SLATER AVE | LUST, HIST UST | Higher | 102, 0.019, SSW |
| A6 | CITY OF FOUNTAIN VAL | 10200 SLATER AVE | LUST, HAZNET, NPDES | Higher | 102, 0.019, SSW |
| B7 | DAVIDS EXXON SERVICE | 17474 BROOKHURST ST | RCRA-SQG, FINDS, ECHO | Higher | 835, 0.158, West |
| B8 | EXXON #7-3738 | 17474 BROOKHURST ST | UST, SWEEPS UST | Higher | 835, 0.158, West |
| B9 | EXXON #7-3738 | 17474 BROOKHURST ST | LUST, CA FID UST, HIST CORTESE | Higher | 835, 0.158, West |
| B10 | EXXON SERVICE STATIO | 17474 BROOKHURST | HIST UST | Higher | 835, 0.158, West |
| B11 | ARCO #6116 | 17520 BROOKHURST ST | UST | Lower | 904, 0.171, WSW |
| B12 | ARCO #6116 | 17520 BROOKHURST | LUST, SWEEPS UST, CA FID UST, HIST CORTESE | Lower | 904, 0.171, WSW |
| B13 | BIG DADDYS OIL 21 IN | 17520 BROOKHURST ST | HIST UST, HAZNET | Lower | 904, 0.171, WSW |
| B14 | HAROUT ADESSIAN | 17520 S BROOKHURST S | HIST UST | Lower | 904, 0.171, WSW |
| B15 | CHIC CLEANER | 17431 BROOKHURST | RCRA-SQG, FINDS, ECHO, DRYCLEANERS, EMI, HAZNE | Γ Higher | 1091, 0.207, West |
| B16 | GW CLEANUP-F.V. BROO | 17475 BROOKHURST | LUST, SWEEPS UST, CA FID UST, EMI, ENF, HAZNET, | Lower | 1108, 0.210, West |
| B17 | THRIFTY OIL STN 085 | 17475 BROOKHURST | HIST UST | Lower | 1108, 0.210, West |
| B18 | ARCO 42098 | 17475 BROOKHURST ST | UST | Lower | 1108, 0.210, West |
| 19 | CARRIAGE TRADE | 17209 BROOKHURST | SLIC, DRYCLEANERS | Higher | 1674, 0.317, NW |
| 20 | ROYALTY CLEANERS | 10585 SLATER AVENUE, | ENVIROSTOR | Higher | 2146, 0.406, East |
| 21 | CHEVRON #4360 | 10020 WARNER | LUST, CA FID UST, CHMIRS, HIST CORTESE | Higher | 2374, 0.450, NNW |
| C22 | MOBIL | 17025 BROOKHURST | LUST | Higher | 2512, 0.476, NNW |
| C23 | MOBIL (18-KAV) | 17025 BROOKHURST ST | LUST, SWEEPS UST, CHMIRS, Orange Co. Industrial | Higher | 2512, 0.476, NNW |
| C24 | MOBIL | 17025 W BROOKHURST S | LUST | Higher | 2512, 0.476, NNW |
| 25 | FOUNTAIN VALLEY HIGH | 17816 BUSHARD ST | ENVIROSTOR, LUST, UST, SCH | Lower | 3031, 0.574, WSW |
| D26 | CIBA-GEIGY CORP COMP | 10910 TALBERT AVE | HWP | Lower | 4684, 0.887, SE |
| D27 | CIBA-GEIGY CORP | 10910 TALBERT AVE | SEMS-ARCHIVE, RCRA-TSDF, ENVIROSTOR, RCRA NonC | Gen Lawer | 4684, 0.887, SE |
| 28 | A AND G ELECTROPOLIS | 18330 WARD ST | RCRA-SQG, ENVIROSTOR, FINDS, ECHO, HAZNET | Lower | 4745, 0.899, SSE |
| 29 | PRO-TECH | 11164 YOUNG RIVER AV | ENVIROSTOR | Higher | 5097, 0.965, East |
| 30 | RIGID FLEX INTERNATI | 17282 MT WYNNE CIRCL | ENVIROSTOR, FINDS, ECHO | Higher | 5230, 0.991, ENE |

TARGET PROPERTY SEARCH RESULTS

The target property was identified in the following records. For more information on this property see page 8 of the attached EDR Radius Map report:

Site Database(s) EPA ID

SILKY SULLIVAN'S 10201 SLATER FOUNTAIN VALLEY, CA 92708 EMI Facility Id: 72070 N/A

DATABASES WITH NO MAPPED SITES

No mapped sites were found in EDR's search of available ("reasonably ascertainable ") government records either on the target property or within the search radius around the target property for the following databases:

STANDARD ENVIRONMENTAL RECORDS

Federal NPL site list

NPL...... National Priority List

Proposed NPL..... Proposed National Priority List Sites

NPL LIENS..... Federal Superfund Liens

Federal Delisted NPL site list

Delisted NPL..... National Priority List Deletions

Federal CERCLIS list

FEDERAL FACILITY...... Federal Facility Site Information listing SEMS...... Superfund Enterprise Management System

Federal CERCLIS NFRAP site list

SEMS-ARCHIVE...... Superfund Enterprise Management System Archive

Federal RCRA CORRACTS facilities list

CORRACTS..... Corrective Action Report

Federal RCRA non-CORRACTS TSD facilities list

RCRA-TSDF...... RCRA - Treatment, Storage and Disposal

Federal RCRA generators list

RCRA-LQG..... RCRA - Large Quantity Generators

RCRA-CESQG...... RCRA - Conditionally Exempt Small Quantity Generator

Federal institutional controls / engineering controls registries

LUCIS....... Land Use Control Information System US ENG CONTROLS...... Engineering Controls Sites List US INST CONTROL...... Sites with Institutional Controls

Federal ERNS list

ERNS..... Emergency Response Notification System

State- and tribal - equivalent NPL

RESPONSE...... State Response Sites

State and tribal landfill and/or solid waste disposal site lists

SWF/LF..... Solid Waste Information System

State and tribal leaking storage tank lists

INDIAN LUST..... Leaking Underground Storage Tanks on Indian Land

State and tribal registered storage tank lists

FEMA UST...... Underground Storage Tank Listing
AST...... Aboveground Petroleum Storage Tank Facilities

INDIAN UST...... Underground Storage Tanks on Indian Land

State and tribal voluntary cleanup sites

INDIAN VCP......Voluntary Cleanup Priority Listing VCP.....Voluntary Cleanup Program Properties

State and tribal Brownfields sites

BROWNFIELDS..... Considered Brownfieds Sites Listing

ADDITIONAL ENVIRONMENTAL RECORDS

Local Brownfield lists

US BROWNFIELDS..... A Listing of Brownfields Sites

Local Lists of Landfill / Solid Waste Disposal Sites

WMUDS/SWAT......Waste Management Unit Database

SWRCY..... Recycler Database

HAULERS...... Registered Waste Tire Haulers Listing

INDIAN ODI...... Report on the Status of Open Dumps on Indian Lands

ODI..... Open Dump Inventory

DEBRIS REGION 9..... Torres Martinez Reservation Illegal Dump Site Locations

IHS OPEN DUMPS..... Open Dumps on Indian Land

Local Lists of Hazardous waste / Contaminated Sites

US HIST CDL..... Delisted National Clandestine Laboratory Register

HIST Cal-Sites Database

SCH...... School Property Evaluation Program

US CDL...... National Clandestine Laboratory Register

Local Land Records

LIENS 2...... Environmental Liens Listing
LIENS 2..... CERCLA Lien Information
DEED...... Deed Restriction Listing

Records of Emergency Release Reports

HMIRS...... Hazardous Materials Information Reporting System CHMIRS..... California Hazardous Material Incident Report System

LDS......Land Disposal Sites Listing
MCS.....Military Cleanup Sites Listing
Orange Co. Industrial Site...List of Industrial Site Cleanups
SPILLS 90.....SPILLS 90 data from FirstSearch

Other Ascertainable Records

SCRD DRYCLEANERS...... State Coalition for Remediation of Drycleaners Listing

US FIN ASSUR..... Financial Assurance Information

EPA WATCH LIST..... EPA WATCH LIST

2020 COR ACTION...... 2020 Corrective Action Program List

TSCA...... Toxic Substances Control Act

TRIS...... Toxic Chemical Release Inventory System

RAATS....... RCRA Administrative Action Tracking System

ICIS...... Integrated Compliance Information System

FTTS......FIFRA/ TSCA Tracking System - FIFRA (Federal Insecticide, Fungicide, & Rodenticide

Act)/TSCA (Toxic Substances Control Act)

COAL ASH EPA..... Coal Combustion Residues Surface Impoundments List

PCB TRANSFORMER_____ PCB Transformer Registration Database

RADINFO...... Radiation Information Database

HIST FTTS..... FIFRA/TSCA Tracking System Administrative Case Listing

DOT OPS..... Incident and Accident Data

CONSENT..... Superfund (CERCLA) Consent Decrees

INDIAN RESERV..... Indian Reservations

FUSRAP..... Formerly Utilized Sites Remedial Action Program

UMTRA..... Uranium Mill Tailings Sites

LEAD SMELTERS..... Lead Smelter Sites

US AIRS...... Aerometric Information Retrieval System Facility Subsystem

US MINES..... Mines Master Index File ABANDONED MINES..... Abandoned Mines

FINDS..... Facility Index System/Facility Registry System

UXO...... Unexploded Ordnance Sites

DOCKET HWC..... Hazardous Waste Compliance Docket Listing Enforcement & Compliance History Information ECHO....

FUELS PROGRAM...... EPA Fuels Program Registered Listing CA BOND EXP. PLAN...... Bond Expenditure Plan

Cortese "Cortese" Hazardous Waste & Substances Sites List

CUPA Listings..... CUPA Resources List ENF..... Enforcement Action Listing

Financial Assurance Information Listing

HAZNET Facility and Manifest Data

ICE.....ICE

HWT...... Registered Hazardous Waste Transporter Database

MINES..... Mines Site Location Listing

MWMP..... Medical Waste Management Program Listing

NPDES Permits Listing

PEST LIC...... Pesticide Regulation Licenses Listing

PROC..... Certified Processors Database Notify 65..... Proposition 65 Records

UIC_____UIC Listing

WASTEWATER PITS..... Oil Wastewater Pits Listing WDS..... Waste Discharge System

WIP..... Well Investigation Program Case List

EDR HIGH RISK HISTORICAL RECORDS

EDR Exclusive Records

| EDR MGP | EDR Proprietary Manufactured Gas Plants |
|------------------|---|
| EDR Hist Auto | EDR Exclusive Historical Auto Stations |
| EDR Hist Cleaner | EDR Exclusive Historical Cleaners |

EDR RECOVERED GOVERNMENT ARCHIVES

Exclusive Recovered Govt. Archives

| RGA LF | Recovered | Government A | \rchive \ | Solid Was | te Facilities L | ist |
|----------|-----------|--------------|-----------|-----------|-----------------|--------------|
| RGA LUST | Recovered | Government A | Archive I | Leaking U | nderground S | Storage Tank |

SURROUNDING SITES: SEARCH RESULTS

Surrounding sites were identified in the following databases.

Elevations have been determined from the USGS Digital Elevation Model and should be evaluated on a relative (not an absolute) basis. Relative elevation information between sites of close proximity should be field verified. Sites with an elevation equal to or higher than the target property have been differentiated below from sites with an elevation lower than the target property.

Page numbers and map identification numbers refer to the EDR Radius Map report where detailed data on individual sites can be reviewed.

Sites listed in **bold italics** are in multiple databases.

Unmappable (orphan) sites are not considered in the foregoing analysis.

STANDARD ENVIRONMENTAL RECORDS

Federal RCRA generators list

RCRA-SQG: RCRAInfo is EPA's comprehensive information system, providing access to data supporting the Resource Conservation and Recovery Act (RCRA) of 1976 and the Hazardous and Solid Waste Amendments (HSWA) of 1984. The database includes selective information on sites which generate, transport, store, treat and/or dispose of hazardous waste as defined by the Resource Conservation and Recovery Act (RCRA). Small quantity generators (SQGs) generate between 100 kg and 1,000 kg of hazardous waste per month.

A review of the RCRA-SQG list, as provided by EDR, and dated 12/11/2017 has revealed that there are 2 RCRA-SQG sites within approximately 0.25 miles of the target property.

| Equal/Higher Elevation | Address | Direction / Distance | Map ID | Page |
|------------------------|---------------------|-------------------------|--------|------|
| DAVIDS EXXON SERVICE | 17474 BROOKHURST ST | W 1/8 - 1/4 (0.158 mi.) | B7 | 23 |
| CHIC CLEANER | 17431 BROOKHURST | W 1/8 - 1/4 (0.207 mi.) | B15 | 44 |

State- and tribal - equivalent CERCLIS

ENVIROSTOR: The Department of Toxic Substances Control's (DTSC's) Site Mitigation and Brownfields Reuse Program's (SMBRP's) EnviroStor database identifies sites that have known contamination or sites for which there may be reasons to investigate further. The database includes the following site types: Federal Superfund sites (National Priorities List (NPL)); State Response, including Military Facilities and State Superfund; Voluntary Cleanup; and School sites. EnviroStor provides similar information to the information that was available in CalSites, and provides additional site information, including, but not limited to, identification of formerly-contaminated properties that have been released for reuse, properties where environmental deed restrictions have been recorded to prevent inappropriate land uses, and risk characterization information that is used to assess potential impacts to public health and the environment at contaminated sites.

A review of the ENVIROSTOR list, as provided by EDR, and dated 10/30/2017 has revealed that there are 6 ENVIROSTOR sites within approximately 1 mile of the target property.

| Equal/Higher Elevation | Address | Direction / Distance | Map ID | Page |
|--|----------------------|-------------------------|--------|------|
| ROYALTY CLEANERS Facility Id: 30720009 Status: Refer: 1248 Local Agency | 10585 SLATER AVENUE, | E 1/4 - 1/2 (0.406 mi.) | 20 | 67 |
| PRO-TECH Facility Id: 71003056 Status: No Action Required | 11164 YOUNG RIVER AV | E 1/2 - 1 (0.965 mi.) | 29 | 108 |
| RIGID FLEX INTERNATI Facility Id: 71004104 Status: Inactive - Needs Evaluation | 17282 MT WYNNE CIRCL | ENE 1/2 - 1 (0.991 mi.) | 30 | 109 |
| Lower Elevation | Address | Direction / Distance | Map ID | Page |
| FOUNTAIN VALLEY HIGH Facility Id: 30820025 Facility Id: 30820026 Status: No Further Action | 17816 BUSHARD ST | WSW 1/2 - 1 (0.574 mi.) | 25 | 84 |
| CIBA-GEIGY CORP | 10910 TALBERT AVE | SE 1/2 - 1 (0.887 mi.) | D27 | 96 |

Facility Id: 30280057 Status: No Further Action

A AND G ELECTROPOLIS 18330 WARD ST SSE 1/2 - 1 (0.899 mi.) 28 103

Facility Id: 71003582 Status: No Further Action

Global ID: T0605913280

State and tribal leaking storage tank lists

LUST: Leaking Underground Storage Tank (LUST) Sites included in GeoTracker. GeoTracker is the Water Boards data management system for sites that impact, or have the potential to impact, water quality in California, with emphasis on groundwater.

A review of the LUST list, as provided by EDR, has revealed that there are 10 LUST sites within approximately 0.5 miles of the target property.

| Equal/Higher Elevation | Address | Direction / Distance | Map ID | Page |
|--|---|---------------------------|--------|------|
| STORM MS4 Database: LUST REG 8, Date of Gove Facility Status: Pollution Characterizating Global ID: T0605900524 | | SSW 0 - 1/8 (0.019 mi.) | А3 | 12 |
| POLICE DEPT Database: LUST, Date of Government Status: Completed - Case Closed Global Id: T0605900524 | 10200 SLATER AVE Version: 12/11/2017 | SSW 0 - 1/8 (0.019 mi.) | A5 | 14 |
| CITY OF FOUNTAIN VAL Database: ORANGE CO. LUST, Date of Facility Id: 87UT174 | 10200 SLATER AVE of Government Version: 11/02/2017 | SSW 0 - 1/8 (0.019 mi.) | A6 | 18 |
| EXXON #7-3738 Database: ORANGE CO. LUST, Date of Database: LUST REG 8, Date of Government Status: Completed - Case Closed Facility Id: 92UT044 Facility Status: Remedial action (cleaned Global Id: T0605901523 Global ID: T0605901523 | rnment Version: 02/14/2005 Version: 12/11/2017 | W 1/8 - 1/4 (0.158 mi.) | B9 | 25 |
| CHEVRON #4360 Database: ORANGE CO. LUST, Date of Database: LUST REG 8, Date of Gove Database: LUST, Date of Government Status: Completed - Case Closed Facility Id: 98UT084 Facility Id: 94UT062 Facility Id: 92UT011 Facility Status: Case Closed Global Id: T0605901477 Global Id: T0605913280 Global Id: T0605901477 | rnment Version: 02/14/2005 | NNW 1/4 - 1/2 (0.450 mi.) | 21 | 68 |

Global ID: T0605930283

MOBIL 17025 BROOKHURST NNW 1/4 - 1/2 (0.476 mi.) C22 78

Database: LUST REG 8, Date of Government Version: 02/14/2005

Facility Status: Case Closed Global ID: T0605900856

MOBIL (18-KAV) 17025 BROOKHURST ST NNW 1/4 - 1/2 (0.476 mi.) C23 79

Database: LUST, Date of Government Version: 12/11/2017

Status: Completed - Case Closed

Global Id: T0605900856

MOBIL 17025 W BROOKHURST S NNW 1/4 - 1/2 (0.476 mi.) C24 84

Database: ORANGE CO. LUST, Date of Government Version: 11/02/2017

Facility Id: 88UT186

 Lower Elevation
 Address
 Direction / Distance
 Map ID
 Page

 ARCO #6116
 17520 BROOKHURST
 WSW 1/8 - 1/4 (0.171 mi.)
 B12
 34

ARCO #6116 17520 BROOKHURST WSW 1/8 - 1/4 (0.171 mi.) B12
Database: ORANGE CO. LUST, Date of Government Version: 11/02/2017

Database: LUST REG 8, Date of Government Version: 02/14/2005

Database: LUST, Date of Government Version: 12/11/2017

Status: Completed - Case Closed

Facility Id: 88UT034

Facility Status: Remediation Plan

Global Id: T0605900632 Global ID: T0605900632

GW CLEANUP-F.V. BROO 17475 BROOKHURST W 1/8 - 1/4 (0.210 mi.) B16 49

Database: ORANGE CO. LUST, Date of Government Version: 11/02/2017 Database: LUST REG 8, Date of Government Version: 02/14/2005

Database: LUST, Date of Government Version: 12/11/2017 Status: Completed - Case Closed

Facility Id: 87UT001

Facility Status: Remedial action (cleanup) Underway

Global Id: T0605900328 Global ID: T0605900328

SLIC: Cleanup Program Sites (CPS; also known as Site Cleanups [SC] and formerly known as Spills, Leaks, Investigations, and Cleanups [SLIC] sites) included in GeoTracker. GeoTracker is the Water Boards data management system for sites that impact, or have the potential to impact, water quality in California, with emphasis on groundwater.

A review of the SLIC list, as provided by EDR, has revealed that there is 1 SLIC site within approximately 0.5 miles of the target property.

Equal/Higher Elevation Address Direction / Distance Map ID Page

CARRIAGE TRADE 17209 BROOKHURST NW 1/4 - 1/2 (0.317 mi.) 19 65

Database: SLIC REG 8, Date of Government Version: 04/03/2008 Database: SLIC, Date of Government Version: 12/11/2017

Facility Status: Completed - Case Closed

Global Id: SL0605937550

State and tribal registered storage tank lists

UST: The Underground Storage Tank database contains registered USTs. USTs are regulated under Subtitle I of the Resource Conservation and Recovery Act (RCRA). The data come from the State Water Resources Control Board's Hazardous Substance Storage Container Database.

A review of the UST list, as provided by EDR, has revealed that there are 4 UST sites within approximately 0.25 miles of the target property.

| Equal/Higher Elevation | Address | Direction / Distance | Map ID | Page |
|--|---|---------------------------|--------|------|
| FOUNTAIN VALLEY CITY Database: UST, Date of Government V Facility Id: 6356 | 10200 SLATER AVE ersion: 12/11/2017 | SSW 0 - 1/8 (0.019 mi.) | A4 | 14 |
| EXXON #7-3738 Database: UST, Date of Government V Facility Id: 7965 | 17474 BROOKHURST ST ersion: 12/11/2017 | W 1/8 - 1/4 (0.158 mi.) | B8 | 24 |
| Lower Elevation | Address | Direction / Distance | Map ID | Page |
| ARCO #6116 Database: UST, Date of Government V Database: ORANGE CO. UST, Date of Facility Id: FA0059644 Facility Id: 2378 | | WSW 1/8 - 1/4 (0.171 mi.) | B11 | 34 |
| ARCO 42098 Database: UST, Date of Government V Database: ORANGE CO. UST, Date of Facility Id: FA0062894 Facility Id: 5087 | | W 1/8 - 1/4 (0.210 mi.) | B18 | 65 |

ADDITIONAL ENVIRONMENTAL RECORDS

Local Lists of Registered Storage Tanks

SWEEPS UST: Statewide Environmental Evaluation and Planning System. This underground storage tank listing was updated and maintained by a company contacted by the SWRCB in the early 1990's. The listing is no longer updated or maintained. The local agency is the contact for more information on a site on the SWEEPS list.

A review of the SWEEPS UST list, as provided by EDR, and dated 06/01/1994 has revealed that there are 3 SWEEPS UST sites within approximately 0.25 miles of the target property.

| Equal/Higher Elevation | Address | Direction / Distance | Map ID | Page |
|--|---------------------|-----------------------------|--------|------|
| EXXON #7-3738 Status: A Tank Status: A Comp Number: 7965 | 17474 BROOKHURST ST | W 1/8 - 1/4 (0.158 mi.) | B8 | 24 |
| Lower Elevation | Address | Direction / Distance | Map ID | Page |
| ARCO #6116 | 17520 BROOKHURST | WSW 1/8 - 1/4 (0.171 mi.) | B12 | 34 |

Status: A Tank Status: A Comp Number: 2378

GW CLEANUP-F.V. BROO 17475 BROOKHURST W 1/8 - 1/4 (0.210 mi.) B16 49

Status: A Tank Status: A Comp Number: 5087

HIST UST: Historical UST Registered Database.

A review of the HIST UST list, as provided by EDR, and dated 10/15/1990 has revealed that there are 5 HIST UST sites within approximately 0.25 miles of the target property.

| Equal/Higher Elevation | Address | Direction / Distance | Map ID | Page |
|--|----------------------|-----------------------------|--------|------|
| POLICE DEPT Facility Id: 00000057896 | 10200 SLATER AVE | SSW 0 - 1/8 (0.019 mi.) | A5 | 14 |
| EXXON SERVICE STATIO Facility Id: 00000024078 | 17474 BROOKHURST | W 1/8 - 1/4 (0.158 mi.) | B10 | 33 |
| Lower Elevation | Address | Direction / Distance | Map ID | Page |
| BIG DADDYS OIL 21 IN Facility Id: 00000026856 | 17520 BROOKHURST ST | WSW 1/8 - 1/4 (0.171 mi.) | B13 | 42 |
| HAROUT ADESSIAN | 17520 S BROOKHURST S | WSW 1/8 - 1/4 (0.171 mi.) | B14 | 44 |

CA FID UST: The Facility Inventory Database contains active and inactive underground storage tank locations. The source is the State Water Resource Control Board.

A review of the CA FID UST list, as provided by EDR, and dated 10/31/1994 has revealed that there are 3 CA FID UST sites within approximately 0.25 miles of the target property.

| Equal/Higher Elevation | Address | Direction / Distance | Map ID | Page |
|--|---------------------|---------------------------|--------|------|
| EXXON #7-3738 Facility Id: 30001278 Status: A | 17474 BROOKHURST ST | W 1/8 - 1/4 (0.158 mi.) | В9 | 25 |
| Lower Elevation | Address | Direction / Distance | Map ID | Page |
| ARCO #6116 Facility Id: 30000763 Status: A | 17520 BROOKHURST | WSW 1/8 - 1/4 (0.171 mi.) | B12 | 34 |
| GW CLEANUP-F.V. BROO Facility Id: 30000440 Status: A | 17475 BROOKHURST | W 1/8 - 1/4 (0.210 mi.) | B16 | 49 |

Other Ascertainable Records

RCRA NonGen / NLR: RCRAInfo is EPA's comprehensive information system, providing access to data supporting the Resource Conservation and Recovery Act (RCRA) of 1976 and the Hazardous and Solid Waste Amendments (HSWA) of 1984. The database includes selective information on sites which generate, transport, store, treat and/or dispose of hazardous waste as defined by the Resource Conservation and Recovery Act (RCRA). Non-Generators do not presently generate hazardous waste.

A review of the RCRA NonGen / NLR list, as provided by EDR, and dated 12/11/2017 has revealed that there is 1 RCRA NonGen / NLR site within approximately 0.25 miles of the target property.

| Equal/Higher Elevation | Address | Direction / Distance | Map ID | Page |
|------------------------|----------------------|-------------------------|--------|------|
| ALPHA ENVIRONMENTAL | 10221 SLATER AVE STE | NNE 0 - 1/8 (0.018 mi.) | A2 | 8 |

DRYCLEANERS: A list of drycleaner related facilities that have EPA ID numbers. These are facilities with certain SIC codes: power laundries, family and commercial; garment pressing and cleaners' agents; linen supply; coin-operated laundries and cleaning; drycleaning plants except rugs; carpet and upholster cleaning; industrial launderers; laundry and garment services.

A review of the DRYCLEANERS list, as provided by EDR, and dated 08/02/2017 has revealed that there is 1 DRYCLEANERS site within approximately 0.25 miles of the target property.

| Equal/Higher Elevation | Address | Direction / Distance | Map ID | Page | |
|------------------------|------------------|-------------------------|--------|------|--|
| CHIC CLEANER | 17431 BROOKHURST | W 1/8 - 1/4 (0.207 mi.) | B15 | 44 | |
| EPA Id: CAL000305721 | | | | | |

HIST CORTESE: The sites for the list are designated by the State Water Resource Control Board [LUST], the Integrated Waste Board [SWF/LS], and the Department of Toxic Substances Control [CALSITES]. This listing is no longer updated by the state agency.

A review of the HIST CORTESE list, as provided by EDR, and dated 04/01/2001 has revealed that there are 5 HIST CORTESE sites within approximately 0.5 miles of the target property.

| Equal/Higher Elevation | Address | Direction / Distance | Map ID | Page |
|---|---------------------|---------------------------|--------|------|
| EXXON #7-3738 Reg ld: 083002047T | 17474 BROOKHURST ST | W 1/8 - 1/4 (0.158 mi.) | В9 | 25 |
| CHEVRON #4360 Reg ld: 083001976T | 10020 WARNER | NNW 1/4 - 1/2 (0.450 mi.) | 21 | 68 |
| MOBIL (18-KAV) Reg ld: 083001084T | 17025 BROOKHURST ST | NNW 1/4 - 1/2 (0.476 mi.) | C23 | 79 |
| Lower Elevation | Address | Direction / Distance | Map ID | Page |
| ARCO #6116 Reg ld: 083000801T | 17520 BROOKHURST | WSW 1/8 - 1/4 (0.171 mi.) | B12 | 34 |
| GW CLEANUP-F.V. BROO Reg ld: 083000410T | 17475 BROOKHURST | W 1/8 - 1/4 (0.210 mi.) | B16 | 49 |

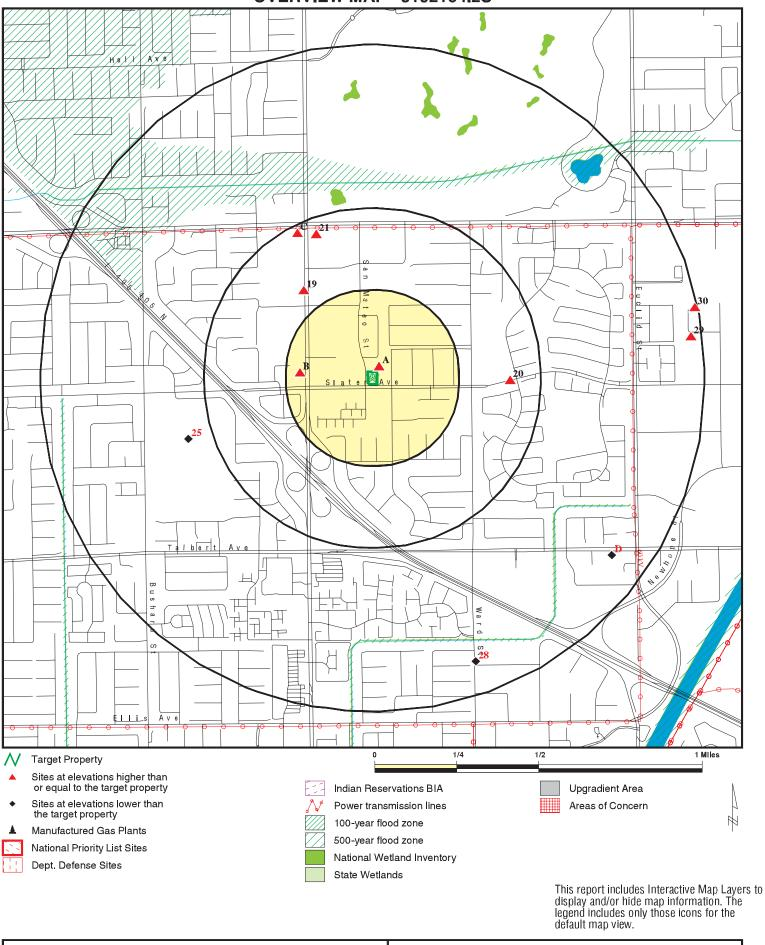
 $\label{thm:hwp:def} \mbox{HWP: Detailed information on permitted hazardous waste facilities and corrective action ("cleanups") tracked in EnviroStor. \end{substitute}$

A review of the HWP list, as provided by EDR, and dated 11/20/2017 has revealed that there is 1 HWP site within approximately 1 mile of the target property.

| Lower Elevation | Address | Direction / Distance | Map ID | Page |
|--|-------------------|------------------------|--------|------|
| CIBA-GEIGY CORP COMP EPA Id: CAD000089722 Cleanup Status: PROTECTIVE FILER | 10910 TALBERT AVE | SE 1/2 - 1 (0.887 mi.) | D26 | 96 |

There were no unmapped sites in this report.

OVERVIEW MAP - 5192104.2S



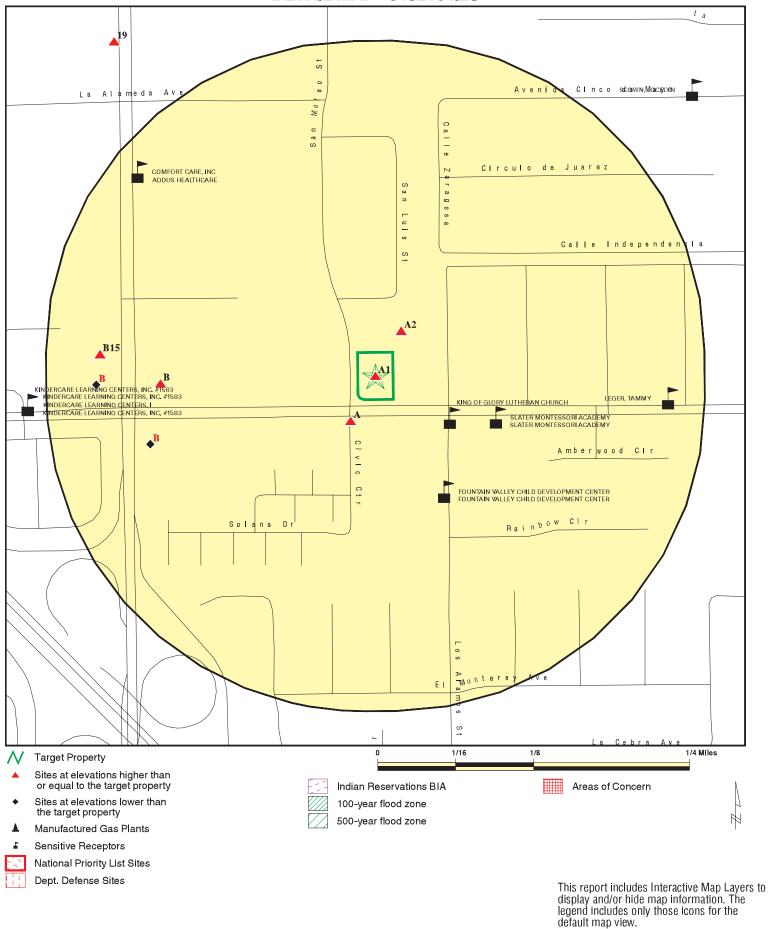
SITE NAME: 10201 Slater Avenue

ADDRESS: 10201 Slater Avenue
Fountain Valley CA 92708

LAT/LONG: 33.709447 / 117.950962

CLIENT: Partner Engineering and Science, Inc.
CONTACT: Cynthia Washman
INQUIRY #: 5192104.2s
DATE: February 16, 2018 3:55 pm

DETAIL MAP - 5192104.2S



SITE NAME: 10201 Slater Avenue

ADDRESS: 10201 Slater Avenue
Fountain Valley CA 92708
LAT/LONG: 33.709447 / 117.950962

CLIENT: Partner Engineering and Science, Inc.
CONTACT: Cynthia Washman
INQUIRY #: 5192104.2s
DATE: February 16, 2018 3:59 pm

| Database | Search Distance (Miles) | Target Property | < 1/8 | 1/8 - 1/4 | 1/4 - 1/2 | 1/2 - 1 | > 1 | Total Plotted |
|---|-------------------------------|--------------------|--------------|--------------|----------------|----------------|----------------|------------------|
| STANDARD ENVIRONMEN | TAL RECORDS | | | | | | | |
| Federal NPL site list | | | | | | | | |
| NPL Proposed NPL NPL LIENS | 1.000 1.000 TP | | 0 0 NR | 0 0 NR | 0 0 NR | 0 0 NR | NR NR NR | 0 0 0 |
| Federal Delisted NPL sit | e list | | | | | | | |
| Delisted NPL | 1.000 | | 0 | 0 | 0 | 0 | NR | 0 |
| Federal CERCLIS list | | | | | | | | |
| FEDERAL FACILITY SEMS | 0.500 0.500 | | 0 0 | 0 0 | 0 0 | NR NR | NR NR | 0 0 |
| Federal CERCLIS NFRA | P site list | | | | | | | |
| SEMS-ARCHIVE | 0.500 | | 0 | 0 | 0 | NR | NR | 0 |
| Federal RCRA CORRAC | TS facilities li | st | | | | | | |
| CORRACTS | 1.000 | | 0 | 0 | 0 | 0 | NR | 0 |
| Federal RCRA non-COR | RACTS TSD f | acilities list | | | | | | |
| RCRA-TSDF | 0.500 | | 0 | 0 | 0 | NR | NR | 0 |
| Federal RCRA generator | rs list | | | | | | | |
| RCRA-LQG RCRA-SQG RCRA-CESQG | 0.250 0.250 0.250 | | 0 0 0 | 0 2 0 | NR NR NR | NR NR NR | NR NR NR | 0 2 0 |
| Federal institutional con engineering controls reg | | | | | | | | |
| LUCIS US ENG CONTROLS US INST CONTROL | 0.500 0.500 0.500 | | 0 0 0 | 0 0 0 | 0 0 0 | NR NR NR | NR NR NR | 0 0 0 |
| Federal ERNS list | | | | | | | | |
| ERNS | TP | | NR | NR | NR | NR | NR | 0 |
| State- and tribal - equiva | alent NPL | | | | | | | |
| RESPONSE | 1.000 | | 0 | 0 | 0 | 0 | NR | 0 |
| State- and tribal - equiva | alent CERCLIS | 3 | | | | | | |
| ENVIROSTOR | 1.000 | | 0 | 0 | 1 | 5 | NR | 6 |
| State and tribal landfill a solid waste disposal site | | | | | | | | |
| SWF/LF | 0.500 | | 0 | 0 | 0 | NR | NR | 0 |
| State and tribal leaking | storage tank l | ists | | | | | | |
| LUST | 0.500 | | 3 | 3 | 4 | NR | NR | 10 |

| Database | Search Distance (Miles) | Target Property | < 1/8 | 1/8 - 1/4 | 1/4 - 1/2 | <u>1/2 - 1</u> | <u>> 1</u> | Total Plotted |
|--|---|--------------------|-------------------------------|-------------------------------|--------------------------------|----------------------------------|----------------------------------|----------------------------|
| INDIAN LUST SLIC | 0.500 0.500 | | 0 | 0 0 | 0 1 | NR NR | NR NR | 0 1 |
| State and tribal registere | d storage tai | nk lists | | | | | | |
| FEMA UST UST AST INDIAN UST | 0.250 0.250 0.250 0.250 | | 0 1 0 0 | 0 3 0 0 | NR NR NR NR | NR NR NR NR | NR NR NR NR | 0 4 0 0 |
| State and tribal voluntary | / cleanup site | es | | | | | | |
| INDIAN VCP VCP | 0.500 0.500 | | 0 | 0 0 | 0 0 | NR NR | NR NR | 0 0 |
| State and tribal Brownfie | lds sites | | | | | | | |
| BROWNFIELDS | 0.500 | | 0 | 0 | 0 | NR | NR | 0 |
| ADDITIONAL ENVIRONMEN | TAL RECORD | <u>s</u> | | | | | | |
| Local Brownfield lists | | | | | | | | |
| US BROWNFIELDS | 0.500 | | 0 | 0 | 0 | NR | NR | 0 |
| Local Lists of Landfill / S Waste Disposal Sites | Colid | | | | | | | |
| WMUDS/SWAT SWRCY HAULERS INDIAN ODI ODI DEBRIS REGION 9 IHS OPEN DUMPS | 0.500 0.500 TP 0.500 0.500 0.500 | | 0 0 NR 0 0 0 | 0 0 NR 0 0 0 | 0 0 NR 0 0 0 | NR NR NR NR NR NR | NR NR NR NR NR NR | 0 0 0 0 0 0 |
| Local Lists of Hazardous Contaminated Sites | s waste / | | | | | | | |
| US HIST CDL HIST Cal-Sites SCH CDL Toxic Pits US CDL | TP 1.000 0.250 TP 1.000 TP | | NR 0 0 NR 0 NR | NR 0 0 NR 0 NR | NR 0 NR NR 0 NR | NR 0 NR NR 0 NR | NR NR NR NR NR | 0 0 0 0 0 |
| Local Lists of Registered | l Storage Tar | nks | | | | | | |
| SWEEPS UST HIST UST CA FID UST | 0.250 0.250 0.250 | | 0 1 0 | 3 4 3 | NR NR NR | NR NR NR | NR NR NR | 3 5 3 |
| Local Land Records | | | | | | | | |
| LIENS LIENS 2 DEED | TP TP 0.500 | | NR NR 0 | NR NR 0 | NR NR 0 | NR NR NR | NR NR NR | 0 0 0 |
| Records of Emergency R | Release Repo | rts | | | | | | |
| HMIRS | TP | | NR | NR | NR | NR | NR | 0 |

| Database | Search Distance (Miles) | Target Property | < 1/8 | 1/8 - 1/4 | 1/4 - 1/2 | 1/2 - 1 | > 1 | Total Plotted |
|--|---|--------------------|--|--|--|---|--|---|
| CHMIRS LDS MCS Orange Co. Industrial Site SPILLS 90 | TP TP TP TP TP | | NR NR NR NR NR | NR NR NR NR NR | NR NR NR NR NR | NR NR NR NR NR | NR NR NR NR NR | 0 0 0 0 |
| Other Ascertainable Reco | ords | | | | | | | |
| RCRA NonGen / NLR FUDS DOD SCRD DRYCLEANERS US FIN ASSUR EPA WATCH LIST 2020 COR ACTION TSCA TRIS SSTS ROD RMP RAATS PRP PADS ICIS FTTS MLTS COAL ASH DOE COAL ASH EPA PCB TRANSFORMER RADINFO HIST FTTS DOT OPS CONSENT INDIAN RESERV FUSRAP UMTRA LEAD SMELTERS US AIRS US MINES ABANDONED MINES FINDS UXO | 0.250 1.000 1.000 1.000 0.500 TP TP TP 0.250 TP TP 1.000 TP | | 1 0 0 0 R R 0 R R R O R R R R R R R R R R | 0000RR0RRRNRRRRRRRRR00000RR000R | NOOORRRRRORRRRRRRNNNOOOORRRRRROG | R O O R R R R R R O R R R R R R R R R R | \text{R} \te | 100000000000000000000000000000000000000 |
| DOCKET HWC ECHO FUELS PROGRAM CA BOND EXP. PLAN Cortese CUPA Listings DRYCLEANERS EMI ENF Financial Assurance | TP TP 0.250 1.000 0.500 0.250 0.250 TP TP TP | 1 | NR NR 0 0 0 0 NR NR NR | NR NR 0 0 0 1 NR NR NR | NR NR NR 0 0 NR NR NR NR | NR NR NR O NR NR NR NR NR | NR NR NR NR NR NR NR NR | 0 0 0 0 0 1 1 0 |

| Database | Search Distance (Miles) | Target Property | < 1/8 | 1/8 - 1/4 | 1/4 - 1/2 | 1/2 - 1 | > 1 | Total Plotted |
|-----------------------------------|-------------------------------|--------------------|--------|-----------|-----------|---------|----------|------------------|
| HAZNET | TP | | NR | NR | NR | NR | NR | 0 |
| ICE | TP | | NR | NR | NR | NR | NR | 0 |
| HIST CORTESE | 0.500 | | 0 | 3 | 2 | NR | NR | 5 |
| HWP HWT | 1.000 0.250 | | 0 0 | 0 0 | 0 NR | 1 NR | NR NR | 1 0 |
| MINES | 0.250 | | 0 | 0 | NR | NR | NR | 0 |
| MWMP | 0.250 | | 0 | 0 | NR | NR | NR | 0 |
| NPDES | TP | | NR | NR | NR | NR | NR | 0 |
| PEST LIC | TP | | NR | NR | NR | NR | NR | Ö |
| PROC | 0.500 | | 0 | 0 | 0 | NR | NR | 0 |
| Notify 65 | 1.000 | | 0 | 0 | 0 | 0 | NR | 0 |
| UIC | TP | | NR | NR | NR | NR | NR | 0 |
| WASTEWATER PITS | 0.500 | | 0 | 0 | 0 | NR | NR | 0 |
| WDS | TP | | NR | NR | NR | NR | NR | 0 |
| WIP | 0.250 | | 0 | 0 | NR | NR | NR | 0 |
| EDR HIGH RISK HISTORICA | L RECORDS | | | | | | | |
| EDR Exclusive Records | | | | | | | | |
| EDR MGP | 1.000 | | 0 | 0 | 0 | 0 | NR | 0 |
| EDR Hist Auto | 0.125 | | 0 | NR | NR | NR | NR | 0 |
| EDR Hist Cleaner | 0.125 | | 0 | NR | NR | NR | NR | 0 |
| EDR RECOVERED GOVERNMENT ARCHIVES | | | | | | | | |
| Exclusive Recovered Go | vt. Archives | | | | | | | |
| RGA LF | TP | | NR | NR | NR | NR | NR | 0 |
| RGA LUST | TP | | NR | NR | NR | NR | NR | 0 |
| | | | | | | | | |
| - Totals | | 1 | 6 | 22 | 8 | 6 | 0 | 43 |

NOTES:

TP = Target Property

NR = Not Requested at this Search Distance

Sites may be listed in more than one database

Direction Distance

EDR ID Number Elevation Site Database(s) **EPA ID Number**

Α1 SILKY SULLIVAN'S EMI S106839420 **Target 10201 SLATER** N/A

FOUNTAIN VALLEY, CA 92708 Property

Site 1 of 6 in cluster A

EMI: Actual: 32 ft.

1990 Year: County Code: 30 Air Basin: SC Facility ID: 72070 Air District Name: SC SIC Code: 5812

SOUTH COAST AQMD Air District Name:

Community Health Air Pollution Info System: Not reported Consolidated Emission Reporting Rule: Not reported

Total Organic Hydrocarbon Gases Tons/Yr: Reactive Organic Gases Tons/Yr: 0 Carbon Monoxide Emissions Tons/Yr: 0 NOX - Oxides of Nitrogen Tons/Yr: 0 SOX - Oxides of Sulphur Tons/Yr: 0 Particulate Matter Tons/Yr: 0 Part. Matter 10 Micrometers and Smllr Tons/Yr:0

ALPHA ENVIRONMENTAL A2 10221 SLATER AVE STE 205 NNE

< 1/8 **FOUNTAIN VALLEY, CA 92708** 0.018 mi.

97 ft. Site 2 of 6 in cluster A

RCRA NonGen / NLR: Relative:

Date form received by agency: 01/22/2001 Higher

Facility name: ALPHA ENVIRONMENTAL Actual: Facility address: 10221 SLATER AVE STE 205 33 ft.

FOUNTAIN VALLEY, CA 92708

EPA ID: CAR000090381

> Contact: CRISTINA CORATINOS Contact address: 10221 SLATER AVE STE 205

FOUNTAIN VALLEY, CA 92708

Contact country: US

Contact telephone: 714-962-9397 Contact email: Not reported EPA Region: 09 Land type: Private

Classification: Non-Generator

Description: Handler: Non-Generators do not presently generate hazardous waste

Owner/Operator Summary:

Owner/operator name: SHEPIS DEVELOPMENT CORP Owner/operator address: 10221 SLATER AVE STE 205 FOUNTAIN VALLEY, CA 92708

Owner/operator country: Not reported Owner/operator telephone: 714-962-9397 Owner/operator email: Not reported Owner/operator fax: Not reported Owner/operator extension: Not reported Legal status: Private Owner/Operator Type: Owner Owner/Op start date: Not reported

RCRA NonGen / NLR 1004676857

FINDS

ECHO

HAZNET

CAR000090381

Direction Distance Elevation

evation Site Database(s) EPA ID Number

ALPHA ENVIRONMENTAL (Continued)

1004676857

EDR ID Number

Owner/Op end date: Not reported

Handler Activities Summary:

U.S. importer of hazardous waste: No Mixed waste (haz. and radioactive): No Recycler of hazardous waste: No Transporter of hazardous waste: Yes Treater, storer or disposer of HW: No Underground injection activity: No On-site burner exemption: No Furnace exemption: No Used oil fuel burner: Nο Used oil processor: No User oil refiner: No Used oil fuel marketer to burner: No Used oil Specification marketer: No Used oil transfer facility: No Used oil transporter: No

Facility Has Received Notices of Violations:

Regulation violated: Not reported

Area of violation: Transporters - General

Date violation determined: 05/20/2003
Date achieved compliance: 07/18/2003
Violation lead agency: State

Enforcement action: WRITTEN INFORMAL

Enforcement action date: 07/22/2003
Enf. disposition status: Not reported
Enf. disp. status date: Not reported
Enforcement lead agency: State
Proposed penalty amount: Not reported
Final panelty amount: Not reported

Final penalty amount: Not reported Not reported

Regulation violated: Not reported

Area of violation: Transporters - General Date violation determined: 05/20/2003

Date achieved compliance: 07/18/2003
Violation lead agency: State
Enforcement action: Not reported
Enforcement action date: 07/18/2003
Enf. disposition status: Not reported
Enf. disp. status date: Not reported

Enforcement lead agency: State

Proposed penalty amount: Not reported Final penalty amount: Not reported Paid penalty amount: Not reported

Regulation violated: Not reported

Area of violation: Transporters - General

Date violation determined: 05/20/2003
Date achieved compliance: 07/18/2003
Violation lead agency: State
Enforcement action: Not reported
Enforcement action date: 07/22/2003
Enf. disposition status: Not reported

Direction Distance

Elevation Site Database(s) EPA ID Number

ALPHA ENVIRONMENTAL (Continued)

1004676857

EDR ID Number

Enf. disp. status date: Not reported Enforcement lead agency: State
Proposed penalty amount: Not reported Final penalty amount: Not reported Paid penalty amount: Not reported

Evaluation Action Summary:

Evaluation date: 07/18/2003

Evaluation: NOT A SIGNIFICANT NON-COMPLIER

Area of violation:

Date achieved compliance:

Evaluation lead agency:

Not reported

Not reported

State

Evaluation date: 05/20/2003

Evaluation: SIGNIFICANT NON-COMPLIER

Area of violation:

Date achieved compliance:

Evaluation lead agency:

Not reported

Not reported

State

Evaluation date: 05/20/2003

Evaluation: NON-FINANCIAL RECORD REVIEW

Area of violation: Transporters - General

Date achieved compliance: 07/18/2003 Evaluation lead agency: State

FINDS:

Registry ID: 110012211800

Environmental Interest/Information System

California Hazardous Waste Tracking System - Datamart (HWTS-DATAMART) provides California with information on hazardous waste shipments for generators, transporters, and treatment, storage, and disposal facilities.

RCRAInfo is a national information system that supports the Resource Conservation and Recovery Act (RCRA) program through the tracking of events and activities related to facilities that generate, transport, and treat, store, or dispose of hazardous waste. RCRAInfo allows RCRA program staff to track the notification, permit, compliance, and corrective action activities required under RCRA.

<u>Click this hyperlink</u> while viewing on your computer to access additional FINDS: detail in the EDR Site Report.

ECHO:

Envid: 1004676857 Registry ID: 110012211800

DFR URL: http://echo.epa.gov/detailed-facility-report?fid=110012211800

HAZNET:

envid: 1004676857 Year: 2003

GEPAID: CAR000090381

Contact: NICHOLAS SHEPIS PRESIDENT

Direction Distance

Elevation Site Database(s) EPA ID Number

ALPHA ENVIRONMENTAL (Continued)

1004676857

EDR ID Number

Telephone: 7149629397 Mailing Name: Not reported

Mailing Address: 18352 ENTERPRISE LANE

Mailing City, St, Zip: HUNTINGTON BEACH, CA 926480000

Gen County: Not reported
TSD EPA ID: CAT080013352
TSD County: Not reported

Waste Category: Unspecified oil-containing waste

Disposal Method: Recycler
Tons: 0.68
Cat Decode: Not reported
Method Decode: Not reported
Facility County: Orange

envid: 1004676857 Year: 2002

GEPAID: CAR000090381

Contact: NICHOLAS SHEPIS PRESIDENT

Telephone: 7149629397 Mailing Name: Not reported

Mailing Address: 18352 ENTERPRISE LANE

Mailing City, St, Zip: HUNTINGTON BEACH, CA 926480000

Gen County: Not reported
TSD EPA ID: CAD099452708
TSD County: Not reported

Waste Category: Waste oil and mixed oil

Disposal Method: Recycler
Tons: 0.31
Cat Decode: Not reported
Method Decode: Not reported
Facility County: Orange

envid: 1004676857 Year: 2002

GEPAID: CAR000090381

Contact: NICHOLAS SHEPIS PRESIDENT

Telephone: 7149629397 Mailing Name: Not reported

Mailing Address: 18352 ENTERPRISE LANE

Mailing City, St, Zip: HUNTINGTON BEACH, CA 926480000

Gen County: Not reported TSD EPA ID: CAT080013352 TSD County: Not reported

Waste Category: Waste oil and mixed oil

Disposal Method: Recycler Tons: 0.22

Cat Decode: Not reported Method Decode: Not reported Facility County: Orange

Direction Distance

Elevation Site Database(s) **EPA ID Number**

A3 STORM MS4 LUST S103444550 SSW 10200 SLATER AVE **WDS** N/A

FOUNTAIN VALLEY, CA 92708 < 1/8

Funding:

0.019 mi.

102 ft. Site 3 of 6 in cluster A

LUST REG 8: Relative: Higher Region:

County: Orange

Actual: Santa Ana Region Regional Board: 32 ft. Facility Status: Pollution Characterization

> Case Number: 083000658T Local Case Num: 87UT174 Case Type: Aquifer affected Substance: Gasoline Qty Leaked: Not reported

Abate Method: Excavate and Treat - remove contaminated soil and treat (includes

spreading or land farming)

Cross Street: **BROOKHURST**

Enf Type: Warning/notice of violation to uncooperative responsible parties Not reported

(includes CDO and CAO)

How Discovered: Not reported How Stopped: Not reported Leak Cause: Not reported Leak Source: Not reported T0605900524 Global ID: How Stopped Date: Not reported Enter Date: 10/15/1987 Date Confirmation of Leak Began: Not reported 8/5/1987 Date Preliminary Assessment Began: 8/11/1987 Discover Date: **Enforcement Date:** Not reported Close Date: Not reported Date Prelim Assessment Workplan Submitted: Not reported Date Pollution Characterization Began: 10/15/1987 Date Remediation Plan Submitted: Not reported Date Remedial Action Underway: 8/19/1987 Date Post Remedial Action Monitoring: Not reported Enter Date: 10/15/1987

GW Qualifies:

Soil Qualifies: Not reported Operator: Not reported Facility Contact: Not reported Interim: Not reported Oversite Program: LUST Latitude: 33.7088631 -117.9506379 Longitude: MTBE Date: 10/29/1996

Max MTBE GW: 6.5 MTBE Concentration: 2

Max MTBE Soil: Not reported

MTBE Fuel:

MTBE Tested: MTBE Detected. Site tested for MTBE & MTBE detected

MTBE Class: С Staff: TME Staff Initials: JK

Regional Board Lead Agency: Local Agency: 30000L

EDR ID Number

Direction Distance

Elevation Site Database(s) EPA ID Number

STORM MS4 (Continued) S103444550

Hydr Basin #: COASTAL PLAIN OF ORA

Beneficial: Not reported Priority: 1A

Cleanup Fund Id: Not reported Work Suspended: Not reported

Summary: Not reported

WDS:

Facility ID: Santa Ana River 30SM00006

Facility Type: Municipal/Domestic - Facility that treats sewage or a mixture of

predominantly sewage and other waste from districts, municipalities, communities, hospitals, schools, and publicly or privately owned systems (excluding individual subsurface leaching systems disposing of

less than 1,000 gallons per day).

Facility Status: Active - Any facility with a continuous or seasonal discharge that is

under Waste Discharge Requirements.

NPDES Number: CAS618030 The 1st 2 characters designate the state. The remaining 7

are assigned by the Regional Board

Subregion: 8

Facility Telephone: Not reported
Facility Contact: WILLIAM R. AULT

Agency Name: FOUNTAIN VALLEY CITY OF
Agency Address: 10200 SLATER AVENUE
Agency City, St, Zip: FOUNTAIN VALLEY 92708

Agency Contact: RAY H. KROMER CITY MANAGER

Agency Telephone: Not reported

Agency Type: City SIC Code: 0

SIC Code 2: Not reported Primary Waste Type: Not reported Primary Waste: Not reported Waste Type2: Not reported Waste2: Not reported Primary Waste Type: Not reported Secondary Waste: Not reported Secondary Waste Type: Not reported Design Flow:

Baseline Flow: 0

Reclamation: Not reported POTW: Not reported

Treat To Water: Major Threat to Water Quality. A violation could render unusable a

ground water or surface water resource used as a significant drink water supply, require closure of an area used for contact recreation, result in long-term deleterious effects on shell fish spawning or growth areas of aquatic resources, or directly expose the public to

toxic substances.

Complexity: Category A - Any major NPDES facility, any non-NPDES facility

(particularly those with toxic wastes) that would be a major if discharge was made to surface or ground waters, or any Class I disposal site. Includes any small-volume complex facility

(particularly those with toxicwastes) with numerous discharge points,

leak detection systems or ground water monitoring wells.

EDR ID Number

Direction Distance

EDR ID Number Elevation Site Database(s) **EPA ID Number**

Α4 FOUNTAIN VALLEY CITY HALL(YARD UST U003783791

SSW 10200 SLATER AVE

FOUNTAIN VALLEY, CA 92708 < 1/8

0.019 mi.

102 ft. Site 4 of 6 in cluster A

UST: Relative:

Facility ID: 6356 Higher

ORANGE COUNTY Permitting Agency: Actual: Latitude: 33.7098164 32 ft. -117.9493531 Longitude:

Α5 **POLICE DEPT** U001578378 LUST SSW **10200 SLATER AVE HIST UST** N/A

< 1/8 **FOUNTAIN VALLEY, CA 92708**

0.019 mi.

102 ft. Site 5 of 6 in cluster A

Relative:

LUST: Higher

SANTA ANA RWQCB (REGION 8) Lead Agency:

Case Type: LUST Cleanup Site

Actual: Geo Track: http://geotracker.waterboards.ca.gov/profile_report.asp?global_id=T0605900524 32 ft.

T0605900524 Global Id: Latitude: 33.7088631 -117.9506379

Longitude: Status: Completed - Case Closed

Status Date: 01/13/2014

Case Worker: TME RB Case Number: 083000658T Local Agency: Not reported Not reported File Location: Local Case Number: 87UT174

Potential Media Affect: Aquifer used for drinking water supply

Potential Contaminants of Concern: Gasoline Site History: Not reported

LUST:

Global Id: T0605900524

Contact Type: Regional Board Caseworker TOM E. MBEKE-EKANEM Contact Name: Organization Name: SANTA ANA RWQCB (REGION 8) Address: 3737 MAIN STREET, SUITE 500

RIVERSIDE City:

Email: tmbeke-ekanem@waterboards.ca.gov

Phone Number: 9513202007

LUST:

Global Id: T0605900524 Action Type: **ENFORCEMENT** Date: 04/18/2010

Action: Technical Correspondence / Assistance / Other

Global Id: T0605900524 **RESPONSE** Action Type: Date: 08/20/2014

Action: Request for Closure - Regulator Responded

T0605900524 Global Id: **RESPONSE** Action Type: Date: 10/30/2006

N/A

Direction Distance

Elevation Site Database(s) EPA ID Number

POLICE DEPT (Continued) U001578378

Action: Monitoring Report - Quarterly

Global Id: T0605900524
Action Type: ENFORCEMENT
Date: 08/21/2008

Action: Technical Correspondence / Assistance / Other

 Global Id:
 T0605900524

 Action Type:
 ENFORCEMENT

 Date:
 01/13/2014

Action: Closure/No Further Action Letter

 Global Id:
 T0605900524

 Action Type:
 ENFORCEMENT

 Date:
 10/22/2010

Action: Technical Correspondence / Assistance / Other

 Global Id:
 T0605900524

 Action Type:
 RESPONSE

 Date:
 01/30/2007

Action: Monitoring Report - Quarterly

Global Id: T0605900524
Action Type: RESPONSE
Date: 03/30/2011

Action: Clean Up Fund - 5-Year Review Summary

 Global Id:
 T0605900524

 Action Type:
 ENFORCEMENT

 Date:
 05/29/2012

Action: Technical Correspondence / Assistance / Other

 Global Id:
 T0605900524

 Action Type:
 ENFORCEMENT

 Date:
 02/27/2007

 Action:
 Staff Letter

 Global Id:
 T0605900524

 Action Type:
 ENFORCEMENT

 Date:
 02/14/2006

Action: 13267 Monitoring Program

 Global Id:
 T0605900524

 Action Type:
 ENFORCEMENT

 Date:
 01/02/2007

 Action:
 Staff Letter

 Global Id:
 T0605900524

 Action Type:
 ENFORCEMENT

 Date:
 10/16/2006

 Action:
 Staff Letter

 Global Id:
 T0605900524

 Action Type:
 ENFORCEMENT

 Date:
 12/30/2010

Action: Technical Correspondence / Assistance / Other

EDR ID Number

Direction Distance

Elevation Site Database(s) EPA ID Number

POLICE DEPT (Continued) U001578378

Global Id: T0605900524
Action Type: ENFORCEMENT
Date: 10/27/2011

Action: Technical Correspondence / Assistance / Other

 Global Id:
 T0605900524

 Action Type:
 RESPONSE

 Date:
 04/30/2007

Action: Monitoring Report - Quarterly

 Global Id:
 T0605900524

 Action Type:
 RESPONSE

 Date:
 01/31/2007

Action: Soil and Water Investigation Workplan

 Global Id:
 T0605900524

 Action Type:
 Other

 Date:
 08/21/1987

 Action:
 Leak Reported

 Global Id:
 T0605900524

 Action Type:
 RESPONSE

 Date:
 04/27/2007

Action: CAP/RAP - Other Report

Global Id: T0605900524
Action Type: ENFORCEMENT
Date: 04/20/2009

Action: Technical Correspondence / Assistance / Other

 Global Id:
 T0605900524

 Action Type:
 RESPONSE

 Date:
 08/31/2009

Action: Clean Up Fund - 5-Year Review Summary

 Global Id:
 T0605900524

 Action Type:
 ENFORCEMENT

 Date:
 10/23/2008

Action: Technical Correspondence / Assistance / Other

 Global Id:
 T0605900524

 Action Type:
 ENFORCEMENT

 Date:
 10/13/2008

Action: Technical Correspondence / Assistance / Other

Global Id: T0605900524
Action Type: RESPONSE
Date: 01/31/2007

Action: Monitoring Report - Quarterly

Global Id: T0605900524
Action Type: RESPONSE
Date: 11/22/2007

Action: Monitoring Report - Quarterly

Global Id: T0605900524
Action Type: ENFORCEMENT

EDR ID Number

Direction Distance

EDR ID Number Elevation Site Database(s) **EPA ID Number**

POLICE DEPT (Continued) U001578378

Date: 02/23/2012

Action: Technical Correspondence / Assistance / Other

Global Id: T0605900524 Action Type: Other 08/11/1987 Date: Action: Leak Discovery

Global Id: T0605900524 Action Type: **RESPONSE** Date: 08/30/2007

Monitoring Report - Quarterly Action:

Global Id: T0605900524 Action Type: **RESPONSE** Date: 04/30/2008

Action: Monitoring Report - Quarterly

LUST:

T0605900524 Global Id:

Status: Open - Case Begin Date

08/05/1987 Status Date:

Global Id: T0605900524

Open - Site Assessment Status:

08/05/1987 Status Date:

Global Id: T0605900524 Status: Open - Remediation

08/19/1987 Status Date:

Global Id: T0605900524

Open - Site Assessment Status:

10/15/1987 Status Date:

Global Id: T0605900524

Status: Open - Site Assessment

Status Date: 01/28/2007

T0605900524 Global Id: Status: Open - Remediation Status Date: 06/08/2007

Open - Eligible for Closure Status:

T0605900524

Status Date: 07/25/2013

Global Id: T0605900524

Completed - Case Closed Status:

01/13/2014 Status Date:

HIST UST:

Global Id:

File Number: 0002E78C

URL: http://geotracker.waterboards.ca.gov/ustpdfs/pdf/0002E78C.pdf

Region: STATE

Direction Distance

EDR ID Number Elevation Site Database(s) **EPA ID Number**

POLICE DEPT (Continued) U001578378

Facility ID: 00000057896 Facility Type: Other POLICE DEPT. Other Type: Contact Name: CHIEF FORTIN

Telephone: 7149638321

Owner Name: CITY OF FOUNTAIN VALLEY

10200 SLATER AVE. Owner Address:

Owner City,St,Zip: FOUNTAIN VALLEY, CA 92708

Total Tanks: 0000

001 Tank Num: Container Num: 1984 Year Installed: Tank Capacity: 00001000 Tank Used for: **PRODUCT** Type of Fuel: DIESEL Not reported Container Construction Thickness: Leak Detection: Sensor Instrument

Click here for Geo Tracker PDF:

Α6 **CITY OF FOUNTAIN VALLEY** LUST S113020596

SSW 10200 SLATER AVE **HAZNET** N/A **FOUNTAIN VALLEY, CA 92708 NPDES**

< 1/8 0.019 mi.

102 ft. Site 6 of 6 in cluster A

ORANGE CO. LUST: Relative: Region:

ORANGE Higher Facility Id: 87UT174

Actual: Released Substance: Gasoline-Automotive (motor gasoline and additives), leaded & unleaded

32 ft. Date Closed: 02/03/2004

Record ID: RO0002798

HAZNET:

envid: S113020596 Year: 2014

GEPAID: CAH111001263 Contact: STEVE HAUERWAAS

Telephone: 7145934441 Mailing Name: Not reported Mailing Address: 10200 SLATER AVE

Mailing City, St, Zip: FOUNTAIN VALLEY, CA 92708

Gen County: Orange

TSD EPA ID: CAT080013352 TSD County: Los Angeles

Waste Category: Aqueous solution with total organic residues less than 10 percent Disposal Method: Other Recovery Of Reclamation For Reuse Including Acid Regeneration,

Organics Recovery Ect

Tons: 0.315 Cat Decode: Not reported Method Decode: Not reported Facility County: Orange

envid: S113020596 Year: 2014

GEPAID: CAH111001263

Direction Distance

EDR ID Number Elevation Site Database(s) **EPA ID Number**

CITY OF FOUNTAIN VALLEY (Continued)

S113020596

Contact: STEVE HAUERWAAS

Telephone: 7145934441 Mailing Name: Not reported Mailing Address: 10200 SLATER AVE

Mailing City, St, Zip: **FOUNTAIN VALLEY, CA 92708**

Gen County: Orange TSD EPA ID: CAD099452708 TSD County: Los Angeles

Disposal Method: Other Recovery Of Reclamation For Reuse Including Acid Regeneration,

Organics Recovery Ect

Household waste

0.01251 Tons: Cat Decode: Not reported Method Decode: Not reported Facility County: Orange

Waste Category:

S113020596 envid: Year: 2013

GEPAID: CAH111001263 STEVE HAUERWAAS Contact:

Telephone: 7145934441 Mailing Name: Not reported

Mailing Address: 10200 SLATER AVE

Mailing City, St, Zip: FOUNTAIN VALLEY, CA 92708

Gen County: Orange TSD EPA ID: CAD099452708 TSD County: Los Angeles Waste Category: Not reported

Disposal Method: Other Recovery Of Reclamation For Reuse Including Acid Regeneration,

Organics Recovery Ect

0.10842 Tons: Cat Decode: Not reported Method Decode: Not reported Facility County: Not reported

S113020596 envid: Year: 2013

GEPAID: CAH111001263 Contact: STEVE HAUERWAAS

Telephone: 7145934441 Mailing Name: Not reported Mailing Address: 10200 SLATER AVE

Mailing City, St, Zip: FOUNTAIN VALLEY, CA 92708

Gen County: Orange TSD EPA ID: CAD028409019 Los Angeles TSD County: Waste Category: Not reported

Disposal Method: Storage, Bulking, And/Or Transfer Off Site--No Treatment/Reovery

(H010-H129) Or (H131-H135)

0.0874 Tons:

Cat Decode: Not reported Method Decode: Not reported Facility County: Not reported

envid: S113020596 2013 Year:

GEPAID: CAH111001263

Direction Distance

Elevation Site Database(s) EPA ID Number

CITY OF FOUNTAIN VALLEY (Continued)

S113020596

EDR ID Number

Contact: STEVE HAUERWAAS

Telephone: 7145934441
Mailing Name: Not reported
Mailing Address: 10200 SLATER AVE

Mailing City, St, Zip: FOUNTAIN VALLEY, CA 92708

Gen County: Orange
TSD EPA ID: CAD099452708
TSD County: Los Angeles
Waste Category: Not reported

Disposal Method: Other Recovery Of Reclamation For Reuse Including Acid Regeneration,

Organics Recovery Ect

Tons: 0.2812
Cat Decode: Not reported
Method Decode: Not reported
Facility County: Not reported

FACILITY CONTACT TITLE:

OPERATOR ZIP:

FACILITY CONTACT PHONE:

<u>Click this hyperlink</u> while viewing on your computer to access 4 additional CA_HAZNET: record(s) in the EDR Site Report.

Not reported

Not reported

92708

NPDES:

Npdes Number:Not reportedFacility Status:Not reportedAgency Id:Not reported

Region: Regulatory Measure Id: 488770 Order No: Not reported Phase I MS4 Regulatory Measure Type: Place Id: Not reported WDID: 8 30M1000228 Program Type: Not reported Adoption Date Of Regulatory Measure: Not reported Effective Date Of Regulatory Measure: Not reported **Expiration Date Of Regulatory Measure:** Not reported Termination Date Of Regulatory Measure: Not reported Not reported Discharge Name: Discharge Address: Not reported Discharge City: Not reported Discharge State: Not reported Discharge Zip: Not reported RECEIVED DATE: Not reported 01/18/2002 PROCESSED DATE: STATUS CODE NAME: Active STATUS DATE: 07/11/2017 PLACE SIZE: Not reported PLACE SIZE UNIT: Not reported **FACILITY CONTACT NAME:** Not reported

FACILITY CONTACT PHONE EXT:

FACILITY CONTACT EMAIL:

OPERATOR NAME:

OPERATOR ADDRESS:

OPERATOR CITY:

OPERATOR STATE:

Not reported

Not reported

Not reported

Not reported

Not reported

Not reported

Fountain Valley

City of Fountain Valley

Fountain Valley

California

OPERATOR CONTACT NAME: Steve Hauerwaas
OPERATOR CONTACT TITLE: Not reported

Map ID MAP FINDINGS
Direction

Distance
Elevation Site Database(s)

CITY OF FOUNTAIN VALLEY (Continued)

S113020596

EDR ID Number

EPA ID Number

OPERATOR CONTACT PHONE: 714-593-4441
OPERATOR CONTACT PHONE EXT: Not reported

OPERATOR CONTACT EMAIL: steve.haurwaas@fountainvalley.org

OPERATOR TYPE: City/Town Agency **DEVELOPER NAME** Not reported **DEVELOPER ADDRESS:** Not reported **DEVELOPER CITY:** Not reported **DEVELOPER STATE:** California **DEVELOPER ZIP:** Not reported **DEVELOPER CONTACT NAME:** Not reported **DEVELOPER CONTACT TITLE:** Not reported CONSTYPE LINEAR UTILITY IND: Not reported **EMERGENCY PHONE NO:** Not reported **EMERGENCY PHONE EXT:** Not reported CONSTYPE ABOVE GROUND IND: Not reported CONSTYPE BELOW GROUND IND: Not reported CONSTYPE CABLE LINE IND: Not reported CONSTYPE COMM LINE IND: Not reported CONSTYPE COMMERTIAL IND: Not reported CONSTYPE ELECTRICAL LINE IND: Not reported CONSTYPE GAS LINE IND: Not reported Not reported CONSTYPE INDUSTRIAL IND: Not reported CONSTYPE OTHER DESRIPTION: CONSTYPE OTHER IND: Not reported CONSTYPE RECONS IND: Not reported Not reported CONSTYPE RESIDENTIAL IND: CONSTYPE TRANSPORT IND: Not reported CONSTYPE UTILITY DESCRIPTION: Not reported CONSTYPE UTILITY IND: Not reported CONSTYPE WATER SEWER IND: Not reported DIR DISCHARGE USWATER IND: Not reported RECEIVING WATER NAME: Not reported **CERTIFIER NAME:** Not reported **CERTIFIER TITLE:** Not reported **CERTIFICATION DATE:** Not reported PRIMARY SIC: Not reported SECONDARY SIC: Not reported

Facility Status: Active Agency Id: 0 Region: 8 488770 Regulatory Measure Id: Order No: Not reported Regulatory Measure Type: Enrollee Place Id: Not reported WDID: 8 30M1000228 Program Type: Phase I MS4 Adoption Date Of Regulatory Measure: Not reported Effective Date Of Regulatory Measure: 01/18/2002 Expiration Date Of Regulatory Measure: Not reported Termination Date Of Regulatory Measure: Not reported

Not reported

Not reported

TERTIARY SIC:

Npdes Number:

Discharge Name:

Discharge Address:

Discharge City:

Discharge City:

Discharge State:

City of Fountain Valley
10200 Slater Ave
Fountain Valley
California

Map ID MAP FINDINGS
Direction

Distance Elevation

EDR ID Number

n Site Database(s) EPA ID Number

CITY OF FOUNTAIN VALLEY (Continued)

S113020596

Discharge Zip: 92708 RECEIVED DATE: Not reported PROCESSED DATE: Not reported STATUS CODE NAME: Not reported STATUS DATE: Not reported PLACE SIZE: Not reported Not reported PLACE SIZE UNIT: **FACILITY CONTACT NAME:** Not reported **FACILITY CONTACT TITLE:** Not reported **FACILITY CONTACT PHONE:** Not reported FACILITY CONTACT PHONE EXT: Not reported **FACILITY CONTACT EMAIL:** Not reported **OPERATOR NAME:** Not reported **OPERATOR ADDRESS:** Not reported **OPERATOR CITY:** Not reported **OPERATOR STATE:** Not reported OPERATOR ZIP: Not reported **OPERATOR CONTACT NAME:** Not reported **OPERATOR CONTACT TITLE:** Not reported **OPERATOR CONTACT PHONE:** Not reported OPERATOR CONTACT PHONE EXT: Not reported Not reported **OPERATOR CONTACT EMAIL: OPERATOR TYPE:** Not reported **DEVELOPER NAME** Not reported **DEVELOPER ADDRESS:** Not reported **DEVELOPER CITY:** Not reported **DEVELOPER STATE:** Not reported **DEVELOPER ZIP:** Not reported **DEVELOPER CONTACT NAME:** Not reported **DEVELOPER CONTACT TITLE:** Not reported CONSTYPE LINEAR UTILITY IND: Not reported **EMERGENCY PHONE NO:** Not reported **EMERGENCY PHONE EXT:** Not reported CONSTYPE ABOVE GROUND IND: Not reported CONSTYPE BELOW GROUND IND: Not reported CONSTYPE CABLE LINE IND: Not reported CONSTYPE COMM LINE IND: Not reported CONSTYPE COMMERTIAL IND: Not reported CONSTYPE ELECTRICAL LINE IND: Not reported CONSTYPE GAS LINE IND: Not reported CONSTYPE INDUSTRIAL IND: Not reported Not reported CONSTYPE OTHER DESRIPTION: CONSTYPE OTHER IND: Not reported CONSTYPE RECONS IND: Not reported CONSTYPE RESIDENTIAL IND: Not reported CONSTYPE TRANSPORT IND: Not reported CONSTYPE UTILITY DESCRIPTION: Not reported CONSTYPE UTILITY IND: Not reported CONSTYPE WATER SEWER IND: Not reported DIR DISCHARGE USWATER IND: Not reported RECEIVING WATER NAME: Not reported **CERTIFIER NAME:** Not reported **CERTIFIER TITLE:** Not reported **CERTIFICATION DATE:** Not reported PRIMARY SIC: Not reported SECONDARY SIC: Not reported TERTIARY SIC: Not reported

Direction Distance

Elevation Site Database(s) EPA ID Number

B7 DAVIDS EXXON SERVICE NO 73738 RCRA-SQG 1000596208
West 17474 BROOKHURST ST FINDS CAD983601717

1/8-1/4 FOUNTAIN VALLEY, CA 92708

0.158 mi.

835 ft. Site 1 of 12 in cluster B

Relative: RCRA-SQG:

Higher Date form received by agency: 08/13/1991

Facility name: DAVIDS EXXON SERVICE NO 73738

Actual: Facility address: 17474 BROOKHURST ST 32 ft. FOUNTAIN VALLEY CASE

FOUNTAIN VALLEY, CA 92708

EPA ID: CAD983601717

Mailing address: BROOKHURST ST

FOUNTAIN VALLEY, CA 92708

Contact: DAVID C MIN

Contact address: 17474 BROOKHURST ST

FOUNTAIN VALLEY, CA 92708

Contact country: US

Contact telephone: 714-557-8245 Contact email: Not reported

EPA Region: 09

Classification: Small Small Quantity Generator

Description: Handler: generates more than 100 and less than 1000 kg of hazardous

waste during any calendar month and accumulates less than 6000 kg of hazardous waste at any time; or generates 100 kg or less of hazardous waste during any calendar month, and accumulates more than 1000 kg of

hazardous waste at any time

Owner/Operator Summary:

Owner/operator name: EXXON COMPANY USA

Owner/operator address: PO BOX 2180

HOUSTON, TX 77252

Not reported Owner/operator country: Owner/operator telephone: 714-832-2310 Owner/operator email: Not reported Owner/operator fax: Not reported Owner/operator extension: Not reported Legal status: Private Owner/Operator Type: Owner Owner/Op start date: Not reported Owner/Op end date: Not reported

Handler Activities Summary:

U.S. importer of hazardous waste: No Mixed waste (haz. and radioactive): No Recycler of hazardous waste: No Transporter of hazardous waste: No Treater, storer or disposer of HW: No Underground injection activity: No On-site burner exemption: No Furnace exemption: No Used oil fuel burner: No Used oil processor: No User oil refiner: No Used oil fuel marketer to burner: No Used oil Specification marketer: No Used oil transfer facility: No Used oil transporter: No **EDR ID Number**

ECHO

Direction Distance

EDR ID Number Elevation Site Database(s) **EPA ID Number**

DAVIDS EXXON SERVICE NO 73738 (Continued)

1000596208

TC5192104.2s Page 24

Violation Status: No violations found

FINDS:

Registry ID: 110002858060

Environmental Interest/Information System

RCRAInfo is a national information system that supports the Resource Conservation and Recovery Act (RCRA) program through the tracking of events and activities related to facilities that generate, transport, and treat, store, or dispose of hazardous waste. RCRAInfo allows RCRA program staff to track the notification, permit, compliance, and corrective action activities required under RCRA.

Click this hyperlink while viewing on your computer to access additional FINDS: detail in the EDR Site Report.

ECHO:

1000596208 Envid: Registry ID: 110002858060

DFR URL: http://echo.epa.gov/detailed-facility-report?fid=110002858060

EXXON #7-3738 B8 UST U003948888 **SWEEPS UST** N/A

West 17474 BROOKHURST ST 1/8-1/4 **FOUNTAIN VALLEY, CA 92708**

0.158 mi.

Site 2 of 12 in cluster B 835 ft.

UST: Relative:

Higher Facility ID: 7965

ORANGE COUNTY Permitting Agency: Actual: Latitude: 33.7106968 32 ft. Longitude: -117.9524812

SWEEPS UST:

Status: Active Comp Number: 7965 Number: 9

Board Of Equalization: 44-000285 Referral Date: 09-30-92 Action Date: 09-15-92 02-29-88 Created Date: Owner Tank Id: Not reported

SWRCB Tank Id: 30-000-007965-000001

Tank Status:

Capacity: 550

Active Date: Not reported **PETROLEUM** Tank Use:

STG:

Content: Not reported

Number Of Tanks:

Active Status: Comp Number: 7965 Number: Board Of Equalization: 44-000285

Direction Distance

EDR ID Number Elevation Site Database(s) **EPA ID Number**

EXXON #7-3738 (Continued)

U003948888

Referral Date: 09-30-92 09-15-92 Action Date: Created Date: 02-29-88 Owner Tank Id: Not reported

SWRCB Tank Id: 30-000-007965-000003

Tank Status: 8000 Capacity: Active Date: Not reported Tank Use: M.V. FUEL

STG:

REG UNLEADED Content: Number Of Tanks: Not reported

Status: Active Comp Number: 7965 Number:

Board Of Equalization: 44-000285 09-30-92 Referral Date: Action Date: 09-15-92 02-29-88 Created Date: Owner Tank Id: Not reported

30-000-007965-000004 SWRCB Tank Id: Α

Tank Status:

Capacity: 8000 Active Date: Not reported Tank Use: M.V. FUEL

STG:

Content: **REG UNLEADED** Number Of Tanks: Not reported

Status: Active Comp Number: 7965 Number:

Board Of Equalization: 44-000285 09-30-92 Referral Date: 09-15-92 Action Date: Created Date: 02-29-88 Owner Tank Id: Not reported

30-000-007965-000005 SWRCB Tank Id:

Tank Status: Α Capacity: 8000 Active Date: Not reported Tank Use: M.V. FUEL STG:

LEADED Content:

Number Of Tanks: Not reported

LUST В9 **EXXON #7-3738** S101589088 17474 BROOKHURST ST **CA FID UST** West N/A

1/8-1/4 0.158 mi.

835 ft. Site 3 of 12 in cluster B

LUST: Relative:

Lead Agency: **ORANGE COUNTY LOP** Higher Case Type: LUST Cleanup Site

Actual: Geo Track: http://geotracker.waterboards.ca.gov/profile_report.asp?global_id=T0605901523

32 ft. Global Id: T0605901523

FOUNTAIN VALLEY, CA 92708

HIST CORTESE

Direction Distance

Elevation Site Database(s) EPA ID Number

EXXON #7-3738 (Continued)

Latitude: 33.709268602 Longitude: -117.954229

Status: Completed - Case Closed

Status Date: 03/10/2015 Case Worker: SR

RB Case Number: 083002047T

Local Agency: ORANGE COUNTY LOP
File Location: Local Agency Warehouse

Local Case Number: 92UT044

Potential Media Affect: Other Groundwater (uses other than drinking water)
Potential Contaminants of Concern: Gasoline, MTBE / TBA / Other Fuel Oxygenates

Site History: Please refer to recent Site Documents or Monitoring Reports in

GeoTracker for site history. Orange County is not responsible for the accuracy of any professional interpretations provided in reports

submitted by consultants for the responsible party.

LUST:

Global Id: T0605901523

Contact Type: Regional Board Caseworker
Contact Name: CARL BERNHARDT

Organization Name: SANTA ANA RWQCB (REGION 8)
Address: 3737 MAIN STREET, SUITE 500

City: RIVERSIDE

Email: cbernhardt@waterboards.ca.gov

Phone Number: 9517824495

Global Id: T0605901523

Contact Type: Local Agency Caseworker
Contact Name: SHYAMALA RAJAGOPAL
Organization Name: ORANGE COUNTY LOP

Address: 1241 E. DYER ROAD SUITE 120

City: SANTA ANA

Email: srajagopal@ochca.com

Phone Number: 7144336262

LUST:

 Global Id:
 T0605901523

 Action Type:
 ENFORCEMENT

 Date:
 09/12/2014

 Action:
 Staff Letter

Global Id: T0605901523
Action Type: ENFORCEMENT
Date: 09/12/2014

Action: Notification - Public Notice of Case Closure

 Global Id:
 T0605901523

 Action Type:
 REMEDIATION

 Date:
 12/19/1996

Action: In Situ Physical/Chemical Treatment (other than SVE)

 Global Id:
 T0605901523

 Action Type:
 REMEDIATION

 Date:
 09/12/2002

Action: In Situ Physical/Chemical Treatment (other than SVE)

Global Id: T0605901523

EDR ID Number

S101589088

Direction Distance

EDR ID Number Elevation Site Database(s) **EPA ID Number**

EXXON #7-3738 (Continued)

S101589088

Action Type: **ENFORCEMENT** Date: 11/13/2012 Action: File review

Global Id: T0605901523 Action Type: REMEDIATION Date: 04/23/2007

Pump & Treat (P&T) Groundwater Action:

Global Id: T0605901523 Action Type: REMEDIATION Date: 04/01/1992

Action: Free Product Removal

Global Id: T0605901523 Action Type: REMEDIATION Date: 10/25/1999

Action: Pump & Treat (P&T) Groundwater

Global Id: T0605901523 Action Type: REMEDIATION Date: 11/28/2011

Action: In Situ Physical/Chemical Treatment (other than SVE)

Global Id: T0605901523 Action Type: **ENFORCEMENT** Date: 12/28/2012 Action: Staff Letter

Global Id: T0605901523 Action Type: **ENFORCEMENT** Date: 06/10/2014 Action: File review

Global Id: T0605901523 **ENFORCEMENT** Action Type: Date: 11/29/2006 Action: Staff Letter

T0605901523 Global Id: Action Type: **ENFORCEMENT** Date: 05/28/2013 Action: File review

Global Id: T0605901523 **ENFORCEMENT** Action Type: Date: 03/02/2015

Action: File Review - Closure

Global Id: T0605901523 **ENFORCEMENT** Action Type: Date: 09/12/2014

Notification - Public Participation Document Action:

Global Id: T0605901523 Action Type: **ENFORCEMENT** Date: 11/19/2010

Direction Distance

EDR ID Number Elevation Site Database(s) **EPA ID Number**

EXXON #7-3738 (Continued)

S101589088

Action: File review

T0605901523 Global Id: Action Type: **ENFORCEMENT** Date: 03/10/2015

Closure/No Further Action Letter Action:

Global Id: T0605901523 Action Type: **ENFORCEMENT** Date: 03/09/2015

Action: File Review - Closure

Global Id: T0605901523 Action Type: **ENFORCEMENT** Date: 02/20/2015

Action: File Review - Closure

T0605901523 Global Id: Action Type: **ENFORCEMENT** Date: 11/22/2013

Action: File Review - Closure

Global Id: T0605901523 Action Type: **ENFORCEMENT** Date: 02/27/2007 Action: Staff Letter

Global Id: T0605901523 Action Type: **ENFORCEMENT** Date: 11/21/2013

File Review - Closure Action:

Global Id: T0605901523 Action Type: **ENFORCEMENT** Date: 11/17/2014

Notification - Preclosure Action:

Global Id: T0605901523 **ENFORCEMENT** Action Type: Date: 09/12/2014 Action: Staff Letter

Global Id: T0605901523 Action Type: **ENFORCEMENT** Date: 09/12/2014 Staff Letter Action:

Global Id: T0605901523 Action Type: **ENFORCEMENT** 03/10/2015 Date:

Action: File Review - Closure

Global Id: T0605901523 Action Type: Other 03/19/2002 Date: Action: Leak Discovery

Distance Elevation

on Site Database(s) EPA ID Number

EXXON #7-3738 (Continued)

S101589088

EDR ID Number

 Global Id:
 T0605901523

 Action Type:
 ENFORCEMENT

 Date:
 07/13/2009

 Action:
 Staff Letter

 Global Id:
 T0605901523

 Action Type:
 ENFORCEMENT

 Date:
 11/25/2013

Action: File Review - Closure

 Global Id:
 T0605901523

 Action Type:
 ENFORCEMENT

 Date:
 04/01/1992

Action: Notice of Responsibility

 Global Id:
 T0605901523

 Action Type:
 ENFORCEMENT

 Date:
 06/12/2003

 Action:
 Staff Letter

 Global Id:
 T0605901523

 Action Type:
 ENFORCEMENT

 Date:
 06/23/2005

 Action:
 Staff Letter

 Global Id:
 T0605901523

 Action Type:
 ENFORCEMENT

 Date:
 06/14/2004

 Action:
 Staff Letter

 Global Id:
 T0605901523

 Action Type:
 ENFORCEMENT

 Date:
 04/26/2005

 Action:
 Staff Letter

 Global Id:
 T0605901523

 Action Type:
 ENFORCEMENT

 Date:
 05/31/2007

 Action:
 Staff Letter

 Global Id:
 T0605901523

 Action Type:
 ENFORCEMENT

 Date:
 01/10/2008

 Action:
 Staff Letter

 Global Id:
 T0605901523

 Action Type:
 ENFORCEMENT

 Date:
 10/16/2007

 Action:
 Staff Letter

 Global Id:
 T0605901523

 Action Type:
 ENFORCEMENT

 Date:
 10/05/2012

 Action:
 File review

Global Id: T0605901523
Action Type: ENFORCEMENT

Direction Distance

EDR ID Number Elevation Site Database(s) **EPA ID Number**

EXXON #7-3738 (Continued)

S101589088

Date: 10/04/2012 Action: File review

Global Id: T0605901523 Action Type: **ENFORCEMENT** Date: 02/11/2013 Action: File review

Global Id: T0605901523 Action Type: **ENFORCEMENT** Date: 05/28/2013 Staff Letter Action:

Global Id: T0605901523 Action Type: **ENFORCEMENT** Date: 06/10/2014 Action: Staff Letter

Global Id: T0605901523 Action Type: Other Date: 03/30/1992 Action: Leak Reported

Global Id: T0605901523 Action Type: **ENFORCEMENT** Date: 02/28/2015

Action: File Review - Closure

T0605901523 Global Id: Action Type: **RESPONSE** 07/01/1992 Date:

Action: Soil and Water Investigation Report

Global Id: T0605901523 **ENFORCEMENT** Action Type: 10/18/2011 Date: Action: Staff Letter

T0605901523 Global Id: Action Type: **ENFORCEMENT** Date: 05/22/2011 Action: File review

Global Id: T0605901523 Action Type: REMEDIATION Date: 02/22/1999

Action: Pump & Treat (P&T) Groundwater

Global Id: T0605901523 Action Type: REMEDIATION Date: 12/21/2009 Action: Excavation

Global Id: T0605901523 Action Type: REMEDIATION Date: 07/07/2004

Action: Pump & Treat (P&T) Groundwater

Direction Distance

Elevation Site Database(s) EPA ID Number

EXXON #7-3738 (Continued)

S101589088

EDR ID Number

 Global Id:
 T0605901523

 Action Type:
 REMEDIATION

 Date:
 09/02/1992

 Action:
 Excavation

LUST:

Global Id: T0605901523

Status: Open - Case Begin Date

Status Date: 03/30/1992

Global Id: T0605901523

Status: Open - Assessment & Interim Remedial Action

Status Date: 04/01/1992

Global Id: T0605901523

Status: Open - Site Assessment

Status Date: 04/06/1992

Global Id: T0605901523
Status: Open - Remediation

Status Date: 12/19/1996

Global Id: T0605901523

Status: Open - Assessment & Interim Remedial Action

Status Date: 09/12/2002

Global Id: T0605901523
Status: Open - Remediation

Status Date: 07/07/2004

Global Id: T0605901523

Status: Open - Verification Monitoring

Status Date: 06/11/2012

Global Id: T0605901523

Status: Open - Eligible for Closure

Status Date: 05/28/2013

Global Id: T0605901523

Status: Completed - Case Closed

Status Date: 03/10/2015

ORANGE CO. LUST:

Region: ORANGE Facility Id: 92UT044

Released Substance: Gasoline-Automotive (motor gasoline and additives), leaded & unleaded

Date Closed: 03/10/2015 Record ID: RO0002000

LUST REG 8:

Region: 8
County: Orange

Regional Board: Santa Ana Region

Facility Status: Remedial action (cleanup) Underway

Case Number: 083002047T

Direction Distance

EDR ID Number Elevation Site Database(s) **EPA ID Number**

EXXON #7-3738 (Continued)

S101589088

92UT044 Local Case Num:

Other ground water affected Case Type:

Substance: Gasoline Qty Leaked:

Abate Method: Not reported Cross Street: Not reported NOR Enf Type: Funding: Not reported

How Discovered: SA How Stopped: Close Tank Leak Cause: Unknown Leak Source: Tank

T0605901523 Global ID: How Stopped Date: 9/9/9999 Enter Date: Not reported Date Confirmation of Leak Began: Not reported Date Preliminary Assessment Began: Not reported Discover Date: 3/19/2002 **Enforcement Date:** Not reported Close Date: Not reported Date Prelim Assessment Workplan Submitted: Not reported Date Pollution Characterization Began: Not reported

Date Remediation Plan Submitted: Not reported Date Remedial Action Underway: 4/8/1996 Date Post Remedial Action Monitoring: Not reported Enter Date: Not reported

GW Qualifies: Soil Qualifies:

Operator: Not reported Facility Contact: Not reported Not reported Interim: Oversite Program: LUST Latitude: 33.709218 Longitude: -117.954454 MTBE Date: 8/22/2002 Max MTBE GW: 3440 MTBE Concentration: 0 Max MTBE Soil: 404 MTBE Fuel:

MTBE Tested: MTBE Detected. Site tested for MTBE & MTBE detected

MTBE Class: CAB Staff: Staff Initials: JK

Lead Agency: Local Agency Local Agency: 30000L Hydr Basin #: Not reported MUN Beneficial: Priority: Not reported

Cleanup Fund Id: Not reported Work Suspended: Not reported

Summary: Not reported

CA FID UST:

Facility ID: 30001278 UTNKA Regulated By: Regulated ID: Not reported Cortese Code: Not reported

Direction Distance

Distance Elevation Site EDR ID Number

Database(s) EPA ID Number

EXXON #7-3738 (Continued)

S101589088

SIC Code: Not reported Facility Phone: 7145578245 Mail To: Not reported

Mailing Address: CONSTRUCTION & MAINT

Mailing Address 2: Not reported

Mailing City, St, Zip: FOUNTAIN VALLEY 92708

Contact: Not reported
Contact Phone: Not reported
DUNs Number: Not reported
NPDES Number: Not reported
EPA ID: Not reported
Comments: Not reported
Status: Active

HIST CORTESE:

Region: CORTESE
Facility County Code: 30
Reg By: LTNKA
Reg Id: 083002047T

B10 EXXON SERVICE STATION HIST UST U001578361
West 17474 BROOKHURST N/A

1/8-1/4 FOUNTAIN VALLEY, CA 92708

0.158 mi.

835 ft. Site 4 of 12 in cluster B

HIST UST:

Relative:

Higher

File Number: 0002E8E7

URL: http://geotracker.waterboards.ca.gov/ustpdfs/pdf/0002E8E7.pdf

Actual: 32 ft.

Region: STATE
Facility ID: 00000024078
Facility Type: Gas Station
Other Type: Not reported
Contact Name: JAMES MORTON
Telephone: 7145578245

Owner Name: EXXON COMPANY U.S.A.

Owner Address: 16945 NORTHCHASE BLVD./P.O. BO

Owner City, St, Zip: HOUSTON, TX 77210

Total Tanks: 0004

Tank Num: 001
Container Num: 1
Year Installed: 1967
Tank Capacity: 00008000
Tank Used for: PRODUCT
Type of Fuel: PREMIUM
Container Construction Thickness: Not reported
Leak Detection: Stock Inventor

Tank Num: 002 2 Container Num: Year Installed: 1967 Tank Capacity: 0008000 Tank Used for: **PRODUCT** Type of Fuel: UNLEADED Container Construction Thickness: Not reported Leak Detection: Stock Inventor

Direction Distance

EDR ID Number Elevation Site Database(s) **EPA ID Number**

EXXON SERVICE STATION (Continued)

U001578361

Tank Num: 003 Container Num: 3 1967 Year Installed: Tank Capacity: 0008000 Tank Used for: **PRODUCT** Type of Fuel: **REGULAR** Container Construction Thickness: Not reported Leak Detection: Stock Inventor

Tank Num: 004 Container Num: 4 1967 Year Installed: Tank Capacity: 00000550 Tank Used for: WASTE Type of Fuel: WASTE OIL Container Construction Thickness: Not reported Leak Detection: Stock Inventor

Click here for Geo Tracker PDF:

B11 ARCO #6116 UST U003432761 N/A

WSW 17520 BROOKHURST ST 1/8-1/4 **FOUNTAIN VALLEY, CA 92708**

0.171 mi.

904 ft. Site 5 of 12 in cluster B

UST: Relative:

Facility ID: Not reported Lower

Permitting Agency: Orange County Environmental Health

Actual: Latitude: 33.70865 31 ft. Longitude: -117.95393

> Facility ID: 2378

ORANGE COUNTY Permitting Agency: Latitude: 33.7099947 Longitude: -117.9525249

ORANGE CO. UST:

Facility ID: FA0059644

B12 ARCO #6116 LUST U002095907 wsw 17520 BROOKHURST **SWEEPS UST** N/A

1/8-1/4 **FOUNTAIN VALLEY, CA 92708 CA FID UST** 0.171 mi. **HIST CORTESE**

904 ft. Site 6 of 12 in cluster B

LUST: Relative:

Lead Agency: ORANGE COUNTY LOP Lower

Case Type: LUST Cleanup Site

Actual: Geo Track: http://geotracker.waterboards.ca.gov/profile_report.asp?global_id=T0605900632 31 ft.

Global Id: T0605900632 Latitude: 33.7084731 Longitude: -117.954463

Status: Completed - Case Closed

Status Date: 06/12/2015 Case Worker: SR

Direction Distance

Elevation Site Database(s) EPA ID Number

ARCO #6116 (Continued) U002095907

RB Case Number: 083000801T

Local Agency: ORANGE COUNTY LOP

File Location: Local Agency Local Case Number: 88UT034

Potential Media Affect: Other Groundwater (uses other than drinking water)

Potential Contaminants of Concern: Gasoline, MTBE / TBA / Other Fuel Oxygenates, Waste Oil / Motor / Hydraulic / Lubricating

Site History: Please refer to recent Site Documents or Monitoring Reports in GeoTracker for site history. Orange County is not responsible for the

GeoTracker for site history. Orange County is not responsible for the accuracy of any professional interpretations provided in reports

submitted by consultants for the responsible party.

LUST:

Global Id: T0605900632

Contact Type: Local Agency Caseworker
Contact Name: SHYAMALA RAJAGOPAL
Organization Name: ORANGE COUNTY LOP

Address: 1241 E. DYER ROAD SUITE 120

City: SANTA ANA

Email: srajagopal@ochca.com

Phone Number: 7144336262

Global Id: T0605900632

Contact Type: Regional Board Caseworker Contact Name: VALERIE JAHN-BULL

Organization Name: SANTA ANA RWQCB (REGION 8)
Address: 3737 MAIN STREET, SUITE 500

City: RIVERSIDE

Email: valerie.jahn-bull@waterboards.ca.gov

Phone Number: 9517824903

LUST:

 Global Id:
 T0605900632

 Action Type:
 ENFORCEMENT

 Date:
 06/01/2011

 Action:
 Staff Letter

 Global Id:
 T0605900632

 Action Type:
 Other

 Date:
 02/03/1988

 Action:
 Leak Discovery

 Global Id:
 T0605900632

 Action Type:
 ENFORCEMENT

 Date:
 05/22/2012

 Action:
 Staff Letter

 Global Id:
 T0605900632

 Action Type:
 ENFORCEMENT

 Date:
 05/19/2014

 Action:
 File review

Global Id: T0605900632
Action Type: ENFORCEMENT
Date: 09/05/2014

Action: Notification - Public Notice of Case Closure

Global Id: T0605900632

EDR ID Number

Distance Elevation Site

tion Site Database(s) EPA ID Number

ARCO #6116 (Continued) U002095907

Action Type: ENFORCEMENT Date: 07/16/2013

Action: Notice of Responsibility

 Global Id:
 T0605900632

 Action Type:
 ENFORCEMENT

 Date:
 05/20/2011

 Action:
 File review

 Global Id:
 T0605900632

 Action Type:
 ENFORCEMENT

 Date:
 11/14/2012

 Action:
 File review

 Global Id:
 T0605900632

 Action Type:
 REMEDIATION

 Date:
 01/24/1994

Action: Soil Vapor Extraction (SVE)

 Global Id:
 T0605900632

 Action Type:
 REMEDIATION

 Date:
 11/29/2004

Action: Soil Vapor Extraction (SVE)

 Global Id:
 T0605900632

 Action Type:
 ENFORCEMENT

 Date:
 11/01/2012

 Action:
 File review

 Global Id:
 T0605900632

 Action Type:
 ENFORCEMENT

 Date:
 09/05/2014

 Action:
 Staff Letter

 Global Id:
 T0605900632

 Action Type:
 ENFORCEMENT

 Date:
 09/05/2014

 Action:
 Staff Letter

 Global Id:
 T0605900632

 Action Type:
 ENFORCEMENT

 Date:
 06/04/2015

Action: File Review - Closure

 Global Id:
 T0605900632

 Action Type:
 ENFORCEMENT

 Date:
 12/28/2012

 Action:
 Staff Letter

 Global Id:
 T0605900632

 Action Type:
 Other

 Date:
 02/03/1988

 Action:
 Leak Reported

 Global Id:
 T0605900632

 Action Type:
 ENFORCEMENT

 Date:
 10/21/2013

EDR ID Number

Direction Distance

EDR ID Number Elevation Site Database(s) **EPA ID Number**

ARCO #6116 (Continued) U002095907

Action: File review

T0605900632 Global Id: Action Type: **ENFORCEMENT** Date: 09/05/2014

Notification - Public Participation Document Action:

Global Id: T0605900632 Action Type: **ENFORCEMENT** Date: 07/02/2009 Action: Staff Letter

Global Id: T0605900632 Action Type: **ENFORCEMENT** Date: 06/05/2015

Action: File Review - Closure

T0605900632 Global Id: Action Type: **ENFORCEMENT** Date: 06/12/2015

Action: Closure/No Further Action Letter

Global Id: T0605900632 Action Type: **ENFORCEMENT** Date: 06/05/2014 Action: Staff Letter

Global Id: T0605900632 Action Type: **ENFORCEMENT** Date: 11/01/2013 Action: File review

Global Id: T0605900632 Action Type: **ENFORCEMENT** Date: 04/25/2012 Staff Letter Action:

Global Id: T0605900632 **ENFORCEMENT** Action Type: Date: 05/22/2013 Action: File review

Global Id: T0605900632 Action Type: **ENFORCEMENT** Date: 06/11/2015

File Review - Closure Action:

Global Id: T0605900632 Action Type: **ENFORCEMENT** 11/17/2014 Date:

Action: Notification - Preclosure

Global Id: T0605900632 Action Type: **ENFORCEMENT** Date: 06/10/2015

Action: File Review - Closure

Direction Distance Elevation

stance EDR ID Number evation Site Database(s) EPA ID Number

ARCO #6116 (Continued) U002095907

 Global Id:
 T0605900632

 Action Type:
 ENFORCEMENT

 Date:
 06/12/2015

Action: File Review - Closure

 Global Id:
 T0605900632

 Action Type:
 ENFORCEMENT

 Date:
 09/05/2014

 Action:
 Staff Letter

 Global Id:
 T0605900632

 Action Type:
 ENFORCEMENT

 Date:
 02/23/2009

 Action:
 Staff Letter

Global Id: T0605900632
Action Type: ENFORCEMENT
Date: 09/29/1999

Action: * Historical Enforcement

 Global Id:
 T0605900632

 Action Type:
 ENFORCEMENT

 Date:
 10/20/2010

 Action:
 File review

 Global Id:
 T0605900632

 Action Type:
 REMEDIATION

 Date:
 07/26/1988

 Action:
 Excavation

 Global Id:
 T0605900632

 Action Type:
 REMEDIATION

 Date:
 07/19/1988

 Action:
 Excavation

 Global Id:
 T0605900632

 Action Type:
 REMEDIATION

 Date:
 03/05/2001

Action: In Situ Physical/Chemical Treatment (other than SVE)

 Global Id:
 T0605900632

 Action Type:
 REMEDIATION

 Date:
 09/10/2001

Action: Soil Vapor Extraction (SVE)

 Global Id:
 T0605900632

 Action Type:
 REMEDIATION

 Date:
 05/08/2001

Action: Pump & Treat (P&T) Groundwater

LUST:

Global Id: T0605900632

Status: Open - Case Begin Date

Status Date: 02/03/1988

Global Id: T0605900632

Status: Open - Site Assessment

Direction Distance

EDR ID Number Elevation Site Database(s) **EPA ID Number**

ARCO #6116 (Continued) U002095907

Status Date: 03/22/1988

T0605900632 Global Id:

Status: Open - Assessment & Interim Remedial Action

Status Date: 10/12/1992

T0605900632 Global Id: Status: Open - Remediation

Status Date: 01/24/1994

Global Id: T0605900632

Open - Assessment & Interim Remedial Action Status:

09/19/2000 Status Date:

T0605900632 Global Id: Status: Open - Remediation

05/08/2001 Status Date:

Global Id: T0605900632

Open - Verification Monitoring Status:

Status Date: 09/18/2012

Global Id: T0605900632

Status: Open - Eligible for Closure

05/22/2013 Status Date:

Global Id: T0605900632

Status: Completed - Case Closed

Status Date: 06/12/2015

ORANGE CO. LUST:

ORANGE Region: Facility Id: 88UT034

Released Substance: Waste oil/Used oil; Gasoline-Automotive (motor gasoline and

additives), leaded & unleaded

Date Closed: 06/12/2015 Record ID: RO0001629

LUST REG 8:

Region: County: Orange

Santa Ana Region Regional Board: Facility Status: Remediation Plan Case Number: 083000801T Local Case Num: 88UT034

Case Type: Other ground water affected

Substance: 12035,800661

Qty Leaked:

Abate Method: Not reported Cross Street: Not reported **LFOR** Enf Type: Funding: Not reported How Discovered: **Nuisance Conditions**

How Stopped: **New Tank** Leak Cause: Unknown

Direction Distance

EDR ID Number Elevation Site Database(s) **EPA ID Number**

ARCO #6116 (Continued) U002095907

Not reported

Leak Source: Tank T0605900632 Global ID: How Stopped Date: 9/9/9999 Enter Date: Not reported Date Confirmation of Leak Began: Not reported Date Preliminary Assessment Began: Not reported Discover Date: 2/3/1988 **Enforcement Date:** Not reported Close Date: Not reported Date Prelim Assessment Workplan Submitted: Not reported Date Pollution Characterization Began: Not reported Date Remediation Plan Submitted: 2/27/2004 Date Remedial Action Underway: Not reported Date Post Remedial Action Monitoring: Not reported

GW Qualifies: Soil Qualifies:

Operator: Not reported Facility Contact: Not reported Interim: Not reported Oversite Program: LUST Latitude: 33.7084731 Longitude: -117.954463 MTBE Date: 2/26/2002 Max MTBE GW: 14000 MTBE Concentration: 0 Max MTBE Soil: 1.1 MTBE Fuel:

MTBE Detected. Site tested for MTBE & MTBE detected MTBE Tested:

MTBE Class: VJJ Staff: Staff Initials: JK

Lead Agency: Local Agency Local Agency: 30000L Hydr Basin #: Not reported Beneficial: MUN Priority: Not reported Cleanup Fund Id: Not reported Work Suspended: Not reported

Summary: Not reported

SWEEPS UST:

Enter Date:

Status: Active Comp Number: 2378 Number:

Board Of Equalization: Not reported Referral Date: 09-30-92 09-15-92 Action Date: Created Date: 02-29-88 Owner Tank Id: Not reported

SWRCB Tank Id: 30-000-002378-000001

Tank Status: Capacity: 550

Active Date: Not reported Tank Use: **PETROLEUM**

STG:

Content: Not reported

Direction Distance

EDR ID Number Elevation Site Database(s) **EPA ID Number**

ARCO #6116 (Continued)

U002095907

Number Of Tanks: 4

Status: Active Comp Number: 2378 Number:

Board Of Equalization: Not reported Referral Date: 09-30-92 09-15-92 Action Date: Created Date: 02-29-88 Owner Tank Id: Not reported

30-000-002378-000006 SWRCB Tank Id:

Tank Status: Capacity: 12000 Active Date: Not reported M.V. FUEL Tank Use:

STG:

REG UNLEADED Content: Number Of Tanks: Not reported

Active Status: Comp Number: 2378 9

Number:

Board Of Equalization: Not reported Referral Date: 09-30-92 09-15-92 Action Date: Created Date: 02-29-88 Owner Tank Id: Not reported

SWRCB Tank Id: 30-000-002378-000007

Tank Status: Capacity: 12000 Active Date: Not reported Tank Use: M.V. FUEL

STG:

REG UNLEADED Content: Number Of Tanks: Not reported

Status: Active Comp Number: 2378 Number: 9

Board Of Equalization: Not reported 09-30-92 Referral Date: Action Date: 09-15-92 Created Date: 02-29-88 Owner Tank Id: Not reported

SWRCB Tank Id: 30-000-002378-000008

Tank Status: Α Capacity: 12000 Active Date: Not reported Tank Use: M.V. FUEL STG: LEADED Content: Number Of Tanks: Not reported

CA FID UST:

30000763 Facility ID: Regulated By: **UTNKA** Regulated ID: Not reported

Direction Distance

Elevation Site Database(s) EPA ID Number

ARCO #6116 (Continued) U002095907

Cortese Code: Not reported SIC Code: Not reported Facility Phone: 7145551212 Mail To: Not reported

Mailing Address: 17315 STUDEBAKER RD

Mailing Address 2: Not reported

Mailing City, St, Zip: FOUNTAIN VALLEY 92708

Contact: Not reported
Contact Phone: Not reported
DUNs Number: Not reported
NPDES Number: Not reported
EPA ID: Not reported
Comments: Not reported
Status: Active

HIST CORTESE:

Region: CORTESE
Facility County Code: 30
Reg By: LTNKA
Reg Id: 083000801T

B13 BIG DADDYS OIL 21 INC DBA BROOKHURST ARCO
WSW 17520 BROOKHURST ST HAZNET

WSW 17520 BROOKHURST ST 1/8-1/4 FOUNTAIN VALLEY, CA 92708

0.171 mi.

904 ft. Site 7 of 12 in cluster B

Relative:

Lower

Actual:

31 ft.

HIST UST:

File Number:

URL:

Region:

Facility ID:

Not reported

Not reported

Not reported

00000026856

Facility ID: 00000026856
Facility Type: Gas Station
Other Type: Not reported
Contact Name: Not reported
Telephone: 0000000000

Owner Name: ARCO PETROLEUM PRODUCTS CO.
Owner Address: 515 SOUTH FLOWER STREET
Owner City, St, Zip: LOS ANGELES, CA 90071

Total Tanks: 0005

Tank Num: 001

Container Num: 0000000001
Year Installed: 1969
Tank Capacity: 00006000
Tank Used for: PRODUCT
Type of Fuel: REGULAR
Container Construction Thickness: 0000240

Leak Detection: Stock Inventor, 10

Tank Num: 002

Container Num: 0000000002
Year Installed: 1969
Tank Capacity: 00006000
Tank Used for: PRODUCT
Type of Fuel: UNLEADED
Container Construction Thickness: 0000240

EDR ID Number

U001578369

N/A

Direction Distance

Elevation Site Database(s) EPA ID Number

BIG DADDYS OIL 21 INC DBA BROOKHURST ARCO (Continued)

U001578369

EDR ID Number

Leak Detection: Stock Inventor, 10

Tank Num: 003

 Container Num:
 0000000003

 Year Installed:
 1969

 Tank Capacity:
 00006000

 Tank Used for:
 PRODUCT

 Type of Fuel:
 UNLEADED

 Container Construction Thickness:
 0000240

Leak Detection: Stock Inventor, 10

Tank Num: 004

Container Num: 0000000004
Year Installed: 1969
Tank Capacity: 00006000
Tank Used for: PRODUCT
Type of Fuel: PREMIUM
Container Construction Thickness: 0000240

Leak Detection: Stock Inventor, 10

Tank Num: 005

Container Num: 0000000005
Year Installed: 1969
Tank Capacity: 00000550
Tank Used for: PRODUCT
Type of Fuel: WASTE OIL
Container Construction Thickness: 0000093
Leak Detection: Stock Inventor

HAZNET:

envid: U001578369

Year: 2016

GEPAID: CAL000357463
Contact: ROBERT ALVANDI
Telephone: 7146550760
Mailing Name: Not reported

Mailing Address: 17520 BROOKHURST ST

Mailing City, St, Zip: FOUNTAIN VALLEY, CA 927084747

Gen County: Orange
TSD EPA ID: CAD028409019
TSD County: Los Angeles
Waste Category: Tank bottom waste

Disposal Method: Discharge To Sewer/Potw Or Npdes(With Prior Storage--With Or Without

Treatment)

Tons: 0.2919

Cat Decode: Tank bottom waste

Method Decode: Discharge To Sewer/Potw Or Npdes(With Prior Storage--With Or Without

Treatment)

Facility County: Orange

Direction Distance

Distance EDR ID Number
Database(s) EPA ID Number

B14 HAROUT ADESSIAN HIST UST S118410951
WSW 17520 S BROOKHURST ST N/A

17520 S BROOKHURST ST FOUNTAIN VALLEY, CA 92708

1/8-1/4 0.171 mi.

904 ft. Site 8 of 12 in cluster B

Relative: HIST UST: Lower File Num

File Number: 0002E538

URL: http://geotracker.waterboards.ca.gov/ustpdfs/pdf/0002E538.pdf

Actual: Region: Not reported 31 ft. Region: Not reported Not reported

Facility Type: Not reported Other Type: Not reported Contact Name: Not reported Not reported Telephone: Owner Name: Not reported Owner Address: Not reported Owner City, St, Zip: Not reported Total Tanks: Not reported

Tank Num: Not reported Container Num: Not reported Year Installed: Not reported Tank Capacity: Not reported Tank Used for: Not reported Type of Fuel: Not reported Container Construction Thickness: Not reported Leak Detection: Not reported

Click here for Geo Tracker PDF:

B15 CHIC CLEANER RCRA-SQG 1000165672
West 17431 BROOKHURST FINDS CAD981670607

1/8-1/4 FOUNTAIN VALLEY, CA 92708 ECHO
0.207 mi. DRYCLEANERS
4004 ft Site 9 of 43 in pluster B

1091 ft. Site 9 of 12 in cluster B EMI HAZNET

Relative:

Higher RCRA-SQG:
Date form received by agency: 09/01/1996

Actual: Facility name: CHIC CLEANER
32 ft. Facility address: 17431 BROOKHURST

FOUNTAIN VALLEY, CA 92708

EPA ID: CAD981670607
Contact: Not reported
Contact address: Not reported

Not reported US

Contact country: US
Contact telephone: Not re

Contact telephone: Not reported Contact email: Not reported EPA Region: 09

Classification: Small Small Quantity Generator

Description: Handler: generates more than 100 and less than 1000 kg of hazardous

waste during any calendar month and accumulates less than 6000 kg of hazardous waste at any time; or generates 100 kg or less of hazardous waste during any calendar month, and accumulates more than 1000 kg of

hazardous waste at any time

Owner/Operator Summary:

Direction Distance Elevation

n Site Database(s) EPA ID Number

CHIC CLEANER (Continued)

1000165672

EDR ID Number

Owner/operator name: JIM W CHOY
Owner/operator address: NOT REQUIRED

NOT REQUIRED, ME 99999

Owner/operator country: Not reported Owner/operator telephone: 415-555-1212 Owner/operator email: Not reported Owner/operator fax: Not reported Owner/operator extension: Not reported Legal status: Private Owner/Operator Type: Owner Owner/Op start date: Not reported Owner/Op end date: Not reported

Owner/operator name: NOT REQUIRED Owner/operator address: NOT REQUIRED

NOT REQUIRED, ME 99999

Not reported Owner/operator country: Owner/operator telephone: 415-555-1212 Owner/operator email: Not reported Owner/operator fax: Not reported Owner/operator extension: Not reported Legal status: Private Owner/Operator Type: Operator Owner/Op start date: Not reported Owner/Op end date: Not reported

Handler Activities Summary:

U.S. importer of hazardous waste: No Mixed waste (haz. and radioactive): No Recycler of hazardous waste: No Transporter of hazardous waste: No Treater, storer or disposer of HW: No Underground injection activity: No On-site burner exemption: No Furnace exemption: No Used oil fuel burner: No Used oil processor: No User oil refiner: No Used oil fuel marketer to burner: No Used oil Specification marketer: No Used oil transfer facility: No Used oil transporter: No

Historical Generators:

Date form received by agency: 11/18/1986
Site name: CHIC CLEANER
Classification: Large Quantity Generator

Violation Status: No violations found

FINDS:

Registry ID: 110002744674

Environmental Interest/Information System

RCRAInfo is a national information system that supports the Resource Conservation and Recovery Act (RCRA) program through the tracking of

Direction Distance

EDR ID Number Elevation Site Database(s) **EPA ID Number**

CHIC CLEANER (Continued)

1000165672

events and activities related to facilities that generate, transport, and treat, store, or dispose of hazardous waste. RCRAInfo allows RCRA program staff to track the notification, permit, compliance, and corrective action activities required under RCRA.

Click this hyperlink while viewing on your computer to access additional FINDS: detail in the EDR Site Report.

ECHO:

Envid: 1000165672 Registry ID: 110002744674

DFR URL: http://echo.epa.gov/detailed-facility-report?fid=110002744674

DRYCLEANERS:

EPA Id: CAL000305721

NAICS Code: 81232

NAICS Description: Drycleaning and Laundry Services (except Coin-Operated)

SIC Code:

SIC Description: Power Laundries, Family and Commercial

Create Date: 04/19/2006 Facility Active: No

Inactive Date: 06/30/2008 Facility Addr2: Not reported Owner Name: JUAN MARTINEZ

Owner Address: 17431 BROOKHURST ST

Owner Address 2: Not reported Owner Telephone: 7149684430 Contact Name: JUAN MARTINEZ Contact Address: 17431 BROOKHURST ST

Contact Address 2: Not reported Contact Telephone: 7149684430 Mailing Name: Not reported

Mailing Address 1: 15552 PASADENA AVE APT D

Mailing Address 2: Not reported Mailing City: TUSTIN Mailing State: CA Mailing Zip: 927800000 Owner Fax: Not reported

Region Code:

EMI:

Year: 1987 County Code: 30 Air Basin: SC Facility ID: 56295 Air District Name: SC SIC Code: 7216

SOUTH COAST AQMD Air District Name:

Community Health Air Pollution Info System: Not reported Consolidated Emission Reporting Rule: Not reported

Total Organic Hydrocarbon Gases Tons/Yr: Reactive Organic Gases Tons/Yr: 0 Carbon Monoxide Emissions Tons/Yr: 0 NOX - Oxides of Nitrogen Tons/Yr: 0 SOX - Oxides of Sulphur Tons/Yr: 0

Direction Distance

EDR ID Number Elevation Site Database(s) **EPA ID Number**

CHIC CLEANER (Continued) 1000165672

Particulate Matter Tons/Yr: Part. Matter 10 Micrometers and Smllr Tons/Yr:0

1990 County Code: 30 Air Basin: SC Facility ID: 56295 Air District Name: SC SIC Code: 7216

Air District Name: SOUTH COAST AQMD

Community Health Air Pollution Info System: Not reported Consolidated Emission Reporting Rule: Not reported

Total Organic Hydrocarbon Gases Tons/Yr: Reactive Organic Gases Tons/Yr: 0 Carbon Monoxide Emissions Tons/Yr: 0 NOX - Oxides of Nitrogen Tons/Yr: 0 SOX - Oxides of Sulphur Tons/Yr: 0 Particulate Matter Tons/Yr: 0 Part. Matter 10 Micrometers and Smllr Tons/Yr:0

Year: 1993 County Code: 30 Air Basin: SC Facility ID: 56295 Air District Name: SC SIC Code: 7216

Air District Name: SOUTH COAST AQMD

Community Health Air Pollution Info System: Not reported Consolidated Emission Reporting Rule: Not reported

Total Organic Hydrocarbon Gases Tons/Yr: 2 Reactive Organic Gases Tons/Yr: 0 Carbon Monoxide Emissions Tons/Yr: 0 NOX - Oxides of Nitrogen Tons/Yr: 0 SOX - Oxides of Sulphur Tons/Yr: 0 Particulate Matter Tons/Yr: 0 Part. Matter 10 Micrometers and Smllr Tons/Yr:0

Year: 1995 County Code: 30 Air Basin: SC Facility ID: 56295 Air District Name: SC SIC Code: 7216

SOUTH COAST AQMD Air District Name:

Community Health Air Pollution Info System: Not reported Consolidated Emission Reporting Rule: Not reported

Total Organic Hydrocarbon Gases Tons/Yr: 2 Reactive Organic Gases Tons/Yr: 0 Carbon Monoxide Emissions Tons/Yr: 0 NOX - Oxides of Nitrogen Tons/Yr: 0 SOX - Oxides of Sulphur Tons/Yr: 0 Particulate Matter Tons/Yr: Part. Matter 10 Micrometers and Smllr Tons/Yr:0

HAZNET:

envid: 1000165672 Year: 2003

Direction Distance

Elevation Site Database(s) EPA ID Number

CHIC CLEANER (Continued)

1000165672

EDR ID Number

GEPAID: CAD981670607 Contact: RAY PATEL

Telephone: -

Mailing Name: Not reported

Mailing Address: 17431 BROOKHURST

Mailing City, St, Zip: FOUNTAIN VALLEY, CA 927080000

Gen County: Not reported
TSD EPA ID: CAD008252405
TSD County: Not reported

Waste Category: Liquids with halogenated organic compounds >= 1,000 Mg./L

Disposal Method: Recycler
Tons: 0.22
Cat Decode: Not reported
Method Decode: Not reported
Facility County: Orange

envid: 1000165672 Year: 2002

GEPAID: CAD981670607
Contact: RAY PATEL
Telephone: --

Mailing Name: Not reported

Mailing Address: 17431 BROOKHURST

Mailing City, St, Zip: FOUNTAIN VALLEY, CA 927080000

Gen County:
TSD EPA ID:
CAD008252405
TSD County:
Waste Category:
Disposal Method:
Tons:
Cat Decode:
Not reported
Recycler
0.08
Not reported

Cat Decode: Not reported Method Decode: Not reported Facility County: Orange

envid: 1000165672 Year: 2002

GEPAID: CAD981670607 Contact: RAY PATEL

Telephone: --

Mailing Name: Not reported

Mailing Address: 17431 BROOKHURST

Mailing City, St, Zip: FOUNTAIN VALLEY, CA 927080000

Gen County: Not reported
TSD EPA ID: CAD008252405
TSD County: Not reported

Waste Category: Liquids with halogenated organic compounds >= 1,000 Mg./L

Disposal Method: Recycler Tons: 0.22

Cat Decode: Not reported Method Decode: Not reported Facility County: Orange

envid: 1000165672 Year: 1999

GEPAID: CAD981670607 Contact: Not reported Telephone: 000000000

Direction Distance

EDR ID Number Elevation Site **EPA ID Number** Database(s)

CHIC CLEANER (Continued) 1000165672

Mailing Name: Not reported

17431 BROOKHURST Mailing Address:

Mailing City, St, Zip: FOUNTAIN VALLEY, CA 927080000

Gen County: Not reported TSD EPA ID: CAD981397417 TSD County: Not reported

Waste Category: Halogenated solvents (chloroforms, methyl chloride, perchloroethylene,

etc)

Disposal Method: Recycler Tons: .2293 Cat Decode: Not reported Method Decode: Not reported Facility County: Orange

envid: 1000165672 Year: 1999

GEPAID: CAD981670607 Contact: Not reported Telephone: 000000000 Mailing Name: Not reported

Mailing Address: 17431 BROOKHURST

Mailing City, St, Zip: FOUNTAIN VALLEY, CA 927080000

Gen County: Not reported TSD EPA ID: CAD981397417 TSD County: Not reported

Waste Category: Halogenated solvents (chloroforms, methyl chloride, perchloroethylene,

etc)

Disposal Method: Not reported .2710 Tons: Cat Decode: Not reported Method Decode: Not reported Facility County: Orange

> Click this hyperlink while viewing on your computer to access 9 additional CA_HAZNET: record(s) in the EDR Site Report.

GW CLEANUP-F.V. BROOKHURST #85 S101609623 **B16** LUST **SWEEPS UST** West 17475 BROOKHURST N/A

1/8-1/4 **FOUNTAIN VALLEY, CA 92700** 0.210 mi.

EMI 1108 ft. Site 10 of 12 in cluster B **ENF HAZNET** Relative: **HIST CORTESE**

Lower **NPDES**

Actual: LUST: 31 ft.

ORANGE COUNTY LOP Lead Agency: Case Type: **LUST Cleanup Site**

Geo Track: http://geotracker.waterboards.ca.gov/profile_report.asp?global_id=T0605900328

Global Id: T0605900328 Latitude: 33.70922 Longitude: -117.954718

Completed - Case Closed Status:

Status Date: 08/21/2015 Case Worker:

RB Case Number: 083000410T

ORANGE COUNTY LOP Local Agency: File Location: Local Agency Warehouse **CA FID UST**

Direction Distance

Elevation Site Database(s) EPA ID Number

GW CLEANUP-F.V. BROOKHURST #85 (Continued)

S101609623

EDR ID Number

Local Case Number: 87UT001

Potential Media Affect: Other Groundwater (uses other than drinking water)

Potential Contaminants of Concern: Benzene, Ethylbenzene, Gasoline, MTBE / TBA / Other Fuel Oxygenates, Toluene, Total Petroleum

Site History:

Please refer to recent Site Documents or Monitoring Reports in GeoTracker for site history. Orange County is not responsible for the accuracy of any professional interpretations provided in reports

submitted by consultants for the responsible party.

LUST:

Global Id: T0605900328

Contact Type: Local Agency Caseworker
Contact Name: SHYAMALA RAJAGOPAL
Organization Name: ORANGE COUNTY LOP

Address: 1241 E. DYER ROAD SUITE 120

City: SANTA ANA

Email: srajagopal@ochca.com

Phone Number: 7144336262

Global Id: T0605900328

Contact Type: Regional Board Caseworker Contact Name: VALERIE JAHN-BULL

Organization Name: SANTA ANA RWQCB (REGION 8)
Address: 3737 MAIN STREET, SUITE 500

City: RIVERSIDE

Email: valerie.jahn-bull@waterboards.ca.gov

Phone Number: 9517824903

LUST:

 Global Id:
 T0605900328

 Action Type:
 ENFORCEMENT

 Date:
 04/01/2011

 Action:
 Staff Letter

 Global Id:
 T0605900328

 Action Type:
 ENFORCEMENT

 Date:
 05/11/2015

Action: File Review - Closure

 Global Id:
 T0605900328

 Action Type:
 ENFORCEMENT

 Date:
 08/18/2015

Action: File Review - Closure

 Global Id:
 T0605900328

 Action Type:
 ENFORCEMENT

 Date:
 08/20/2015

Action: File Review - Closure

 Global Id:
 T0605900328

 Action Type:
 RESPONSE

 Date:
 07/30/2014

Action: Request for Closure - Regulator Responded

 Global Id:
 T0605900328

 Action Type:
 ENFORCEMENT

 Date:
 12/18/2013

 Action:
 Staff Letter

Direction Distance

Elevation Site Database(s) EPA ID Number

GW CLEANUP-F.V. BROOKHURST #85 (Continued)

S101609623

EDR ID Number

 Global Id:
 T0605900328

 Action Type:
 ENFORCEMENT

 Date:
 12/17/2013

 Action:
 File review

 Global Id:
 T0605900328

 Action Type:
 ENFORCEMENT

 Date:
 06/09/2011

 Action:
 Staff Letter

 Global Id:
 T0605900328

 Action Type:
 REMEDIATION

 Date:
 10/17/2007

Action: Pump & Treat (P&T) Groundwater

 Global Id:
 T0605900328

 Action Type:
 REMEDIATION

 Date:
 02/01/1990

Action: Pump & Treat (P&T) Groundwater

 Global Id:
 T0605900328

 Action Type:
 REMEDIATION

 Date:
 02/18/2004

Action: In Situ Physical/Chemical Treatment (other than SVE)

 Global Id:
 T0605900328

 Action Type:
 REMEDIATION

 Date:
 05/23/2005

Action: In Situ Physical/Chemical Treatment (other than SVE)

 Global Id:
 T0605900328

 Action Type:
 REMEDIATION

 Date:
 05/06/1988

Action: Free Product Removal

 Global Id:
 T0605900328

 Action Type:
 REMEDIATION

 Date:
 01/08/1999

Action: In Situ Physical/Chemical Treatment (other than SVE)

 Global Id:
 T0605900328

 Action Type:
 REMEDIATION

 Date:
 05/01/1989

Action: Soil Vapor Extraction (SVE)

 Global Id:
 T0605900328

 Action Type:
 RESPONSE

 Date:
 11/07/2013

Action: Request for Closure - Regulator Responded

 Global Id:
 T0605900328

 Action Type:
 REMEDIATION

 Date:
 10/30/2002

Action: In Situ Physical/Chemical Treatment (other than SVE)

Global Id: T0605900328 Action Type: REMEDIATION

Direction Distance

Elevation Site Database(s) EPA ID Number

GW CLEANUP-F.V. BROOKHURST #85 (Continued)

S101609623

EDR ID Number

Date: 12/21/2007

Action: Soil Vapor Extraction (SVE)

 Global Id:
 T0605900328

 Action Type:
 ENFORCEMENT

 Date:
 05/31/2013

 Action:
 Staff Letter

 Global Id:
 T0605900328

 Action Type:
 ENFORCEMENT

 Date:
 02/03/2014

 Action:
 File review

 Global Id:
 T0605900328

 Action Type:
 ENFORCEMENT

 Date:
 08/14/2015

Action: File Review - Closure

 Global Id:
 T0605900328

 Action Type:
 RESPONSE

 Date:
 05/17/2012

Action: Clean Up Fund - 5-Year Review Summary

 Global Id:
 T0605900328

 Action Type:
 ENFORCEMENT

 Date:
 01/28/2013

 Action:
 File review

 Global Id:
 T0605900328

 Action Type:
 ENFORCEMENT

 Date:
 07/07/2009

 Action:
 Staff Letter

 Global Id:
 T0605900328

 Action Type:
 ENFORCEMENT

 Date:
 02/19/2014

Action: Technical Correspondence / Assistance / Other

 Global Id:
 T0605900328

 Action Type:
 ENFORCEMENT

 Date:
 03/03/2015

 Action:
 Staff Letter

Global Id: T0605900328
Action Type: ENFORCEMENT
Date: 03/03/2015

Action: Notification - Public Notice of Case Closure

 Global Id:
 T0605900328

 Action Type:
 ENFORCEMENT

 Date:
 03/03/2015

Action: Notification - Public Participation Document

 Global Id:
 T0605900328

 Action Type:
 ENFORCEMENT

 Date:
 07/23/2015

Action: File Review - Closure

Direction Distance

Elevation Site Database(s) EPA ID Number

GW CLEANUP-F.V. BROOKHURST #85 (Continued)

S101609623

EDR ID Number

 Global Id:
 T0605900328

 Action Type:
 ENFORCEMENT

 Date:
 08/21/2015

Action: Closure/No Further Action Letter

 Global Id:
 T0605900328

 Action Type:
 ENFORCEMENT

 Date:
 12/26/2012

 Action:
 Staff Letter

 Global Id:
 T0605900328

 Action Type:
 ENFORCEMENT

 Date:
 02/26/2015

Action: File Review - Closure

Global Id: T0605900328
Action Type: ENFORCEMENT
Date: 12/03/1996

Action: * Historical Enforcement

 Global Id:
 T0605900328

 Action Type:
 ENFORCEMENT

 Date:
 02/15/2005

 Action:
 Staff Letter

 Global Id:
 T0605900328

 Action Type:
 ENFORCEMENT

 Date:
 09/28/2004

 Action:
 Staff Letter

 Global Id:
 T0605900328

 Action Type:
 ENFORCEMENT

 Date:
 01/30/2003

 Action:
 Staff Letter

 Global Id:
 T0605900328

 Action Type:
 RESPONSE

 Date:
 01/15/2013

Action: Request for Closure - Regulator Responded

 Global Id:
 T0605900328

 Action Type:
 ENFORCEMENT

 Date:
 11/29/2012

 Action:
 File review

 Global Id:
 T0605900328

 Action Type:
 ENFORCEMENT

 Date:
 05/08/2015

Action: Notification - Preclosure

 Global Id:
 T0605900328

 Action Type:
 ENFORCEMENT

 Date:
 04/01/2014

 Action:
 File review

Global Id: T0605900328
Action Type: ENFORCEMENT

Direction Distance

EDR ID Number Elevation Site Database(s) **EPA ID Number**

GW CLEANUP-F.V. BROOKHURST #85 (Continued)

S101609623

Date: 09/26/2014 Staff Letter Action:

Global Id: T0605900328 Action Type: **ENFORCEMENT** Date: 07/23/2015

Action: Site Visit / Inspection / Sampling

Global Id: T0605900328 Action Type: **ENFORCEMENT** Date: 04/26/2010 Staff Letter Action:

Global Id: T0605900328 Action Type: Other 01/06/1987 Date: Action: Leak Reported

Global Id: T0605900328 **ENFORCEMENT** Action Type: Date: 09/11/2013 Action: File review

Global Id: T0605900328 Action Type: **ENFORCEMENT** Date: 07/03/2015 Action: File review

Global Id: T0605900328 Action Type: **ENFORCEMENT** 12/03/2014 Date: Action: Staff Letter

Global Id: T0605900328 **RESPONSE** Action Type: Date: 10/16/2014

Action: Request for Closure - Regulator Responded

T0605900328 Global Id: Action Type: **ENFORCEMENT** Date: 10/24/2013 Action: File review

Global Id: T0605900328 Action Type: **ENFORCEMENT** Date: 08/19/2009 Action: Staff Letter

Global Id: T0605900328 Action Type: **ENFORCEMENT** 04/12/2013 Date: Action: Staff Letter

Global Id: T0605900328 Action Type: **ENFORCEMENT** Date: 08/17/2015

Action: File Review - Closure

Direction Distance

EDR ID Number Elevation Site Database(s) **EPA ID Number**

GW CLEANUP-F.V. BROOKHURST #85 (Continued)

S101609623

Global Id: T0605900328 **ENFORCEMENT** Action Type: Date: 04/21/2015

Action: File Review - Closure

Global Id: T0605900328 Action Type: **ENFORCEMENT** Date: 12/04/2014

Action: Notice of Termination

Global Id: T0605900328 Action Type: **ENFORCEMENT** Date: 02/13/2015

Action: File Review - Closure

Global Id: T0605900328 **RESPONSE** Action Type: Date: 02/26/2015

Action: Request for Closure - Regulator Responded

Global Id: T0605900328 **ENFORCEMENT** Action Type: Date: 02/10/2011 Action: Staff Letter

Global Id: T0605900328 Action Type: **ENFORCEMENT** Date: 01/28/2004 Action: Staff Letter

Global Id: T0605900328 Action Type: **ENFORCEMENT** Date: 09/12/2012 Action: Staff Letter

Global Id: T0605900328 Action Type: Other Date: 12/31/1986 Action: Leak Discovery

Global Id: T0605900328 Action Type: **ENFORCEMENT** Date: 04/12/2013 Action: File review

Global Id: T0605900328 Action Type: **ENFORCEMENT** Date: 11/30/2012 Action: File review

T0605900328 Global Id: Action Type: **ENFORCEMENT** 03/03/2015 Date: Action: Staff Letter

Global Id: T0605900328 Action Type: **RESPONSE**

Direction Distance

Elevation Site Database(s) EPA ID Number

GW CLEANUP-F.V. BROOKHURST #85 (Continued)

S101609623

EDR ID Number

Date: 02/14/2013

Action: Remedial Investigation Workplan - Regulator Responded

 Global Id:
 T0605900328

 Action Type:
 RESPONSE

 Date:
 04/02/2013

Action: Request for Closure - Regulator Responded

LUST:

Global Id: T0605900328

Status: Open - Case Begin Date

Status Date: 12/31/1986

Global Id: T0605900328

Status: Open - Site Assessment

Status Date: 02/04/1987

Global Id: T0605900328

Status: Open - Assessment & Interim Remedial Action

Status Date: 05/06/1988

Global Id: T0605900328
Status: Open - Remediation

Status Date: 05/01/1989

Global Id: T0605900328

Status: Open - Verification Monitoring

Status Date: 12/31/2013

Global Id: T0605900328

Status: Open - Eligible for Closure

Status Date: 12/03/2014

Global Id: T0605900328

Status: Completed - Case Closed

Status Date: 08/21/2015

ORANGE CO. LUST:

Region: ORANGE Facility Id: 87UT001

Released Substance: Gasoline-Automotive (motor gasoline and additives), leaded & unleaded

Date Closed: 08/21/2015 Record ID: RO0000876

LUST REG 8:

Region: 8
County: Orange

Regional Board: Santa Ana Region

Facility Status: Remedial action (cleanup) Underway

 Case Number:
 083000410T

 Local Case Num:
 87UT001

Case Type: Other ground water affected

Substance: Gasoline Qty Leaked: 0

Abate Method: Not reported

Direction Distance

EDR ID Number Elevation Site Database(s) **EPA ID Number**

GW CLEANUP-F.V. BROOKHURST #85 (Continued)

S101609623

Cross Street: Not reported **LFOR** Enf Type: Funding: Not reported How Discovered: SA

How Stopped: Other Means Leak Cause: Unknown Leak Source: Tank T0605900328 Global ID:

How Stopped Date: 9/9/9999 Enter Date: Not reported Not reported Date Confirmation of Leak Began: Date Preliminary Assessment Began: Not reported Discover Date: 12/31/1986 **Enforcement Date:** Not reported Close Date: Not reported Date Prelim Assessment Workplan Submitted: Not reported Date Pollution Characterization Began: Not reported Date Remediation Plan Submitted: Not reported Date Remedial Action Underway: 9/29/1988 Date Post Remedial Action Monitoring: Not reported Enter Date: Not reported

GW Qualifies:

Soil Qualifies: Not reported Operator: Not reported Facility Contact: Not reported Interim: Not reported Oversite Program: LUST Latitude: 33.70922 Longitude: -117.954718 MTBE Date: 8/1/2002 Max MTBE GW: 1210 MTBE Concentration: 0

Max MTBE Soil: Not reported

MTBE Fuel:

MTBE Tested: MTBE Detected. Site tested for MTBE & MTBE detected

MTBE Class: Staff: VJJ Staff Initials: JK

Local Agency Lead Agency: 30000L Local Agency: Hydr Basin #: Not reported Beneficial: MUN Priority: Not reported Cleanup Fund Id: Not reported Work Suspended: Not reported

Summary: Not reported

SWEEPS UST:

Status: Active Comp Number: 5087 Number:

Board Of Equalization: 44-016330 Referral Date: 09-30-92 Action Date: 09-15-92 Created Date: 02-29-88 Owner Tank Id: Not reported

30-000-005087-000001 SWRCB Tank Id:

Direction Distance

Elevation Site Database(s) EPA ID Number

GW CLEANUP-F.V. BROOKHURST #85 (Continued)

S101609623

EDR ID Number

Tank Status: A
Capacity: 10000
Active Date: Not reported
Tank Use: M.V. FUEL
STG: P
Content: DIESEL

Status: Active
Comp Number: 5087
Number: 9

Number Of Tanks:

Board Of Equalization: 44-016330
Referral Date: 09-30-92
Action Date: 09-15-92
Created Date: 02-29-88
Owner Tank Id: Not reported

SWRCB Tank Id: 30-000-005087-000002

3

Tank Status: A
Capacity: 10000
Active Date: Not reported
Tank Use: M.V. FUEL
STG: P
Content: LEADED

Content: LEADED
Number Of Tanks: Not reported

Status: Active Comp Number: 5087 Number: 9

Board Of Equalization: 44-016330
Referral Date: 09-30-92
Action Date: 09-15-92
Created Date: 02-29-88
Owner Tank Id: Not reported

SWRCB Tank Id: 30-000-005087-000003

Tank Status: A
Capacity: 10000
Active Date: Not reported
Tank Use: M.V. FUEL

STG: P

Content: REG UNLEADED Number Of Tanks: Not reported

CA FID UST:

Facility ID: 30000440
Regulated By: UTNKA
Regulated ID: Not reported
Cortese Code: Not reported
SIC Code: Not reported
Facility Phone: 7149629157
Mail To: Not reported

Mailing Address: 10000 LAKEWOOD BLVD ATTN:

Mailing Address 2: Not reported

Mailing City, St, Zip: FOUNTAIN VALLEY 92708

Contact: Not reported
Contact Phone: Not reported
DUNs Number: Not reported
NPDES Number: Not reported

Direction Distance

EDR ID Number Elevation Site Database(s) **EPA ID Number**

GW CLEANUP-F.V. BROOKHURST #85 (Continued)

S101609623

EPA ID: Not reported Comments: Not reported Active Status:

EMI:

1990 Year: County Code: 30 Air Basin: SC Facility ID: 63177 Air District Name: SC SIC Code: 9999

SOUTH COAST AQMD Air District Name:

Community Health Air Pollution Info System: Not reported Consolidated Emission Reporting Rule: Not reported

Total Organic Hydrocarbon Gases Tons/Yr: Reactive Organic Gases Tons/Yr: Carbon Monoxide Emissions Tons/Yr: 0 NOX - Oxides of Nitrogen Tons/Yr: 0 SOX - Oxides of Sulphur Tons/Yr: 0 Particulate Matter Tons/Yr: 0 Part. Matter 10 Micrometers and Smllr Tons/Yr:0

ENF:

Region: 8 Facility Id: 228254

Agency Name: Thrifty Oil Company Place Type: Service/Commercial

Place Subtype: Service/Commercial Site, NEC

Facility Type: Industrial

Agency Type: Privately-Owned Business

Of Agencies:

Place Latitude: Not reported Place Longitude: Not reported 4959 SIC Code 1:

SIC Desc 1: Sanitary Services, NEC

SIC Code 2: Not reported SIC Desc 2: Not reported Not reported SIC Code 3: SIC Desc 3: Not reported NAICS Code 1: Not reported NAICS Desc 1: Not reported NAICS Code 2: Not reported NAICS Desc 2: Not reported NAICS Code 3: Not reported NAICS Desc 3: Not reported

Of Places:

Source Of Facility: Reg Meas 0.0144 Design Flow: Threat To Water Quality: Complexity:

Pretreatment: X - Facility is not a POTW Facility Waste Type: Contaminated ground water

Facility Waste Type 2: Not reported Facility Waste Type 3: Not reported Facility Waste Type 4: Not reported

NPDNONMUNIPRCS Program:

Direction Distance Flevation

Elevation Site Database(s) EPA ID Number

GW CLEANUP-F.V. BROOKHURST #85 (Continued)

S101609623

EDR ID Number

Program Category1: NPDESWW Program Category2: NPDESWW

Of Programs:

 WDID:
 8 302596001

 Reg Measure Id:
 205937

 Reg Measure Type:
 Enrollee

 Region:
 8

Order #: R8-2012-0027 Npdes# CA#: CAG918001 Major-Minor: Minor Npdes Type: Not reported Reclamation: N - No Dredge Fill Fee: Not reported 301H: Not reported Application Fee Amt Received: Not reported Status: Historical Status Date: 12/04/2014 07/14/1989 Effective Date: Expiration/Review Date: 07/01/2017 Termination Date: 12/04/2014 WDR Review - Amend: Not reported WDR Review - Revise/Renew: Not reported Not reported WDR Review - Rescind: WDR Review - No Action Required: Not reported WDR Review - Pending: Not reported WDR Review - Planned: Not reported

Status Enrollee: Y
Individual/General: I

Fee Code: 62 - Treatment system to meet priority pollutant limit Category 1

Direction/Voice: Passive
Enforcement Id(EID): 239934
Region: 8

Order / Resolution Number: R8-2002-0023
Enforcement Action Type: Admin Civil Liability

Effective Date: 02/14/2002
Adoption/Issuance Date: Not reported
Achieve Date: Not reported
Termination Date: 03/18/2002
ACL Issuance Date: 02/14/2002
EPL Issuance Date: Not reported
Status: Historical

Title: ACLC R8-2002-0023 for Thrifty Oil Company

Description: 6/19/01 - effluent benzene violation

Program: NPDNONMUNIPRCS

Latest Milestone Completion Date: 2002-03-18
Of Programs1: 1
Total Assessment Amount: 3000
Initial Assessed Amount: 3000
Liability \$ Amount: 3000
Project \$ Amount: 0
Liability \$ Paid: 3000

Project \$ Completed: 0
Total \$ Paid/Completed Amount: 3000

HAZNET:

envid: \$101609623 Year: 2016

Direction Distance

Elevation Site Database(s) EPA ID Number

GW CLEANUP-F.V. BROOKHURST #85 (Continued)

S101609623

EDR ID Number

GEPAID: CAL000385678
Contact: JAMES BECK
Telephone: 5624956814
Mailing Name: Not reported

Mailing Address: 19100 RIDGEWOOD PKWY
Mailing City,St,Zip: SAN ANTONIO, TX 782590000

Gen County: Orange TSD EPA ID: NVT330010000

TSD County: 99

Waste Category: Other organic solids

Disposal Method: Landfill Or Surface Impoundment That Will Be Closed As Landfill (To

Include On-Site Treatment And/Or Stabilization)

Tons: 0.025

Cat Decode: Other organic solids

Method Decode: Landfill Or Surface Impoundment That Will Be Closed As Landfill(To

Include On-Site Treatment And/Or Stabilization)

Facility County: Orange

envid: \$101609623

Year: 2016

GEPAID: CAL000385678
Contact: JAMES BECK
Telephone: 5624956814
Mailing Name: Not reported

Mailing Address: 19100 RIDGEWOOD PKWY
Mailing City,St,Zip: SAN ANTONIO, TX 782590000

Gen County: Orange
TSD EPA ID: CAT080013352
TSD County: Los Angeles

Waste Category: Aqueous solution with total organic residues less than 10 percent
Disposal Method: Other Recovery Of Reclamation For Reuse Including Acid Regeneration,

Organics Recovery Ect

Tons: 0.126

Cat Decode: Aqueous solution with total organic residues less than 10 percent

Method Decode: Other Recovery Of Reclamation For Reuse Including Acid Regeneration,

Organics Recovery Ect

Facility County: Orange

envid: \$101609623 Year: 2015

GEPAID: CAL000385678
Contact: ROSIE RANGEL
Telephone: 2106266564
Mailing Name: Not reported

Mailing Address: 19100 RIDGEWOOD PKWY
Mailing City,St,Zip: SAN ANTONIO, TX 782590000

Gen County: Orange
TSD EPA ID: CAT080013352
TSD County: Los Angeles

Waste Category: Aqueous solution with total organic residues less than 10 percent
Disposal Method: Other Recovery Of Reclamation For Reuse Including Acid Regeneration,

Organics Recovery Ect

Tons: 0.105
Cat Decode: Not reported
Method Decode: Not reported
Facility County: Orange

Direction Distance

EDR ID Number Elevation Site Database(s) **EPA ID Number**

GW CLEANUP-F.V. BROOKHURST #85 (Continued)

S101609623

envid: S101609623 Year: 2015 GEPAID: CAL000385678 Contact: **ROSIE RANGEL** Telephone: 2106266564 Mailing Name: Not reported

19100 RIDGEWOOD PKWY Mailing Address: Mailing City,St,Zip: SAN ANTONIO, TX 782590000

Gen County: Orange TSD EPA ID: NVT330010000

TSD County: 99

Other organic solids Waste Category:

Disposal Method: Landfill Or Surface Impoundment That Will Be Closed As Landfill (To

Include On-Site Treatment And/Or Stabilization)

Tons: Cat Decode: Not reported Method Decode: Not reported Facility County: Orange

S101609623 envid: Year: 2014 GEPAID: CAL000385678

Contact: **ROSIE RANGEL** Telephone: 2106266564 Mailing Name: Not reported

19100 RIDGEWOOD PKWY Mailing Address: Mailing City,St,Zip: SAN ANTONIO, TX 782590000

Gen County: Orange TSD EPA ID: CAT080013352 Los Angeles TSD County:

Waste Category: Aqueous solution with total organic residues less than 10 percent Disposal Method: Other Recovery Of Reclamation For Reuse Including Acid Regeneration,

Organics Recovery Ect

Tons: 1.638 Not reported Cat Decode: Not reported Method Decode: Facility County: Orange

> Click this hyperlink while viewing on your computer to access 2 additional CA_HAZNET: record(s) in the EDR Site Report.

HIST CORTESE:

Region: CORTESE Facility County Code: 30 LTNKA Reg By: 083000410T Reg Id:

NPDES:

Npdes Number: CAG918001 Facility Status: Historical Agency Id: 493038 Region: Regulatory Measure Id: 205937 Order No: Not reported Regulatory Measure Type: Enrollee Place Id: 228254

Direction Distance Elevation

ration Site Database(s) EPA ID Number

GW CLEANUP-F.V. BROOKHURST #85 (Continued)

S101609623

EDR ID Number

WDID: 8 302596001

Program Type: NPDNONMUNIPRCS

Adoption Date Of Regulatory Measure: Not reported Effective Date Of Regulatory Measure: 07/14/1989 Expiration Date Of Regulatory Measure: 07/01/2017 Termination Date Of Regulatory Measure: 12/04/2014

Discharge Name: Thrifty Oil Company
Discharge Address: 13116 Imperial Highway
Discharge City: Santa Fe Springs

Discharge State: CA 90670 Discharge Zip: RECEIVED DATE: Not reported PROCESSED DATE: Not reported STATUS CODE NAME: Not reported STATUS DATE: Not reported PLACE SIZE: Not reported PLACE SIZE UNIT: Not reported **FACILITY CONTACT NAME:** Not reported **FACILITY CONTACT TITLE:** Not reported **FACILITY CONTACT PHONE:** Not reported FACILITY CONTACT PHONE EXT: Not reported Not reported **FACILITY CONTACT EMAIL:** OPERATOR NAME: Not reported **OPERATOR ADDRESS:** Not reported **OPERATOR CITY:** Not reported **OPERATOR STATE:** Not reported OPERATOR ZIP: Not reported **OPERATOR CONTACT NAME:** Not reported **OPERATOR CONTACT TITLE:** Not reported **OPERATOR CONTACT PHONE:** Not reported OPERATOR CONTACT PHONE EXT: Not reported OPERATOR CONTACT EMAIL: Not reported **OPERATOR TYPE:** Not reported **DEVELOPER NAME:** Not reported **DEVELOPER ADDRESS:** Not reported DEVELOPER CITY: Not reported **DEVELOPER STATE:** Not reported **DEVELOPER ZIP:** Not reported **DEVELOPER CONTACT NAME:** Not reported **DEVELOPER CONTACT TITLE:** Not reported CONSTYPE LINEAR UTILITY IND: Not reported Not reported **EMERGENCY PHONE NO: EMERGENCY PHONE EXT:** Not reported CONSTYPE ABOVE GROUND IND: Not reported CONSTYPE BELOW GROUND IND: Not reported CONSTYPE CABLE LINE IND: Not reported CONSTYPE COMM LINE IND: Not reported CONSTYPE COMMERTIAL IND: Not reported CONSTYPE ELECTRICAL LINE IND: Not reported CONSTYPE GAS LINE IND: Not reported CONSTYPE INDUSTRIAL IND: Not reported CONSTYPE OTHER DESRIPTION: Not reported CONSTYPE OTHER IND: Not reported CONSTYPE RECONS IND: Not reported CONSTYPE RESIDENTIAL IND: Not reported CONSTYPE TRANSPORT IND: Not reported CONSTYPE UTILITY DESCRIPTION: Not reported

Direction Distance

Distance Elevation Site EDR ID Number

EDR ID Number

EPA ID Number

GW CLEANUP-F.V. BROOKHURST #85 (Continued)

S101609623

CONSTYPE UTILITY IND: Not reported CONSTYPE WATER SEWER IND: Not reported DIR DISCHARGE USWATER IND: Not reported RECEIVING WATER NAME: Not reported **CERTIFIER NAME:** Not reported Not reported **CERTIFIER TITLE:** Not reported **CERTIFICATION DATE:** PRIMARY SIC: Not reported SECONDARY SIC: Not reported TERTIARY SIC: Not reported

B17 THRIFTY OIL STN 085 HIST UST U001578062
West 17475 BROOKHURST N/A

1/8-1/4 FOUNTAIN VALLEY, CA 92700

0.210 mi.

1108 ft. Site 11 of 12 in cluster B

Relative: HIST UST: Lower File Number: 0002EF21

URL: http://geotracker.waterboards.ca.gov/ustpdfs/pdf/0002EF21.pdf

 Actual:
 Region:
 STATE

 31 ft.
 Facility ID:
 00000002138

Facility Type: Gas Station
Other Type: Not reported
Contact Name: Not reported
Telephone: 2139239876
Owner Name: THRIFTY OIL CO.

Owner Address: 10000 LAKEWOOD BLVD.
Owner City,St,Zip: DOWNEY, CA 90240

Total Tanks: 0005

Tank Num: 001
Container Num: 085-3
Year Installed: 1972
Tank Capacity: 00012000
Tank Used for: PRODUCT
Type of Fuel: PREMIUM
Container Construction Thickness: 1/4

Leak Detection: Stock Inventor

Tank Num: 002
Container Num: 085-6
Year Installed: Not reported
Tank Capacity: 00006000
Tank Used for: PRODUCT
Type of Fuel: REGULAR

Container Construction Thickness: 1/4

Leak Detection: Stock Inventor

Tank Num: 003
Container Num: 085-7
Year Installed: Not reported
Tank Capacity: 00006000
Tank Used for: PRODUCT
Type of Fuel: UNLEADED

Container Construction Thickness: 1/4

Leak Detection: Stock Inventor

Direction Distance

EDR ID Number Elevation Site Database(s) **EPA ID Number**

THRIFTY OIL STN 085 (Continued)

U001578062

Tank Num: 004 085-1 Container Num: Not reported Year Installed: Tank Capacity: 00010000 Tank Used for: **PRODUCT** REGULAR Type of Fuel:

Container Construction Thickness: 1/4

Leak Detection: Stock Inventor

Tank Num: 005 Container Num: 085-2 Year Installed: 1978 00012000 Tank Capacity: Tank Used for: **PRODUCT** Type of Fuel: UNLEADED

Container Construction Thickness: 1/4

Leak Detection: Stock Inventor

Click here for Geo Tracker PDF:

B18 **ARCO 42098** UST U003913337 N/A

West 17475 BROOKHURST ST 1/8-1/4 **FOUNTAIN VALLEY, CA 92708**

0.210 mi.

1108 ft. Site 12 of 12 in cluster B

UST: Relative:

Facility ID: Not reported Lower

Permitting Agency: Orange County Environmental Health

Actual: Latitude: 33.70934 31 ft. Longitude: -117.95486

> Facility ID: 5087

ORANGE COUNTY Permitting Agency: Latitude: 33.7107844 Longitude: -117.95364

ORANGE CO. UST:

Facility ID: FA0062894

CARRIAGE TRADE SLIC S107504398 19 NW 17209 BROOKHURST **DRYCLEANERS** N/A

1/4-1/2 0.317 mi. 1674 ft.

SLIC: Relative: Region: STATE Higher

FOUNTAIN VALLEY, CA 92708

Facility Status: Completed - Case Closed

Actual: Status Date: 12/15/2009 34 ft. SL0605937550 Global Id:

> SANTA ANA RWQCB (REGION 8) Lead Agency:

Lead Agency Case Number: Not reported Latitude: 33.7131646446134 -117.955063283443 Longitude: Case Type: Cleanup Program Site

Direction Distance Elevation

EPA ID Number Site Database(s)

CARRIAGE TRADE (Continued)

S107504398

EDR ID Number

Case Worker: ANA Local Agency: Not reported RB Case Number: Not reported File Location: Regional Board Potential Media Affected: Under Investigation Tetrachloroethylene (PCE) Potential Contaminants of Concern:

Site History:

Tetrachloroethylene (PCE) was present in soil and groundwater at the Site, as a result of past activities at the Carriage Trade Cleaners. The responsible party conducted soil excavation at the Site in March and April 2004, after the strip mall had been demolished. Soil excavation was conducted according to a soil cleanup goal of 50 a%g/kg. The remedial excavation was backfilled, and a Sams Club store

was constructed on the property. PCE concentrations in the

groundwater at the Site had recently decreased to below the detection

limits for PCE. The results from the first quarter of 2009 groundwater monitoring showed no detection of any VOCs in the groundwater in wells MW-1 and MW-2. Monitoring wells MW-1, MW-2, and MW-4 were sampled on July 16, 2009. Groundwater analytical results did not show detection of chlorinated VOCs in any of the wells. A soil vapor sample was also collected from the vapor probe installed next to well MW-4 on July 16, 2009. No detection of VOCs was shown in the analytical results. Based on the groundwater monitoring results, and the fact that the downgradient area has no detection of

chlorinated VOCs in the groundwater, it appears that the Site does not represent a threat to the beneficial uses of groundwater in the Orange County Groundwater Management Zone of the Santa Ana River Watershed. Additionally, based on the results from the confirmation soil sampling, a significant amount of the contaminant mass has been removed from the soil at the Site. The remaining mass of PCE in the south excavation wall does not appear to be a threat to the quality of the shallow groundwater. Also, based on the results from the recent and previous soil vapor sampling at the Site, PCE is not present at concentrations that would present any threat to human health. Therefore, no further action is required with respect to soil and groundwater at the former Carriage Trade Cleaners Brookhurst Plaza at 17209 Brookhurst Street in Fountain Valley, California. This NFA determination is based on available information, with the provision that the information that was submitted to Board staff was accurate and representative of Site conditions.

Click here to access the California GeoTracker records for this facility:

SLIC REG 8:

Soil and Groundwater Type:

Facility Status: Staff: **WDM** Substance: PCE

Regional Board Lead Agency: Location Code: Not reported Thomas Bros Code: Not reported

DRYCLEANERS:

EPA Id: CAD981969835

NAICS Code: 81232

NAICS Description: Drycleaning and Laundry Services (except Coin-Operated)

SIC Code: 7211

Direction Distance

EDR ID Number Elevation Site Database(s) **EPA ID Number**

CARRIAGE TRADE (Continued)

S107504398

S106797628

N/A

SIC Description: Power Laundries, Family and Commercial

06/17/1988 Create Date:

Facility Active: No

Inactive Date: 01/13/2004 Facility Addr2: Not reported Owner Name: Chang Joon Kim Owner Address: 17209 BROOKHURST

Owner Address 2: Not reported Owner Telephone: 7149626395 Contact Name: Chang Joon Kim 17209 BROOKHURST Contact Address:

Contact Address 2: Not reported 7149626395 Contact Telephone: Mailing Name: Not reported

Mailing Address 1: 17209 BROOKHURST

Mailing Address 2: Not reported Mailing City: FOUNTAIN VALLEY

Mailing State: CA 927080000 Mailing Zip: Owner Fax: Not reported

Region Code: 4

ENVIROSTOR

20 **ROYALTY CLEANERS** East 10585 SLATER AVENUE, # A & B 1/4-1/2 **FOUNTAIN VALLEY, CA 92708**

0.406 mi. 2146 ft.

ENVIROSTOR: Relative:

Facility ID: 30720009 Higher

Status: Refer: 1248 Local Agency

Actual: Status Date: 03/19/2001 32 ft. Not reported Site Code: Evaluation Site Type: Site Type Detailed: Evaluation

Acres: Not reported NPL: NO

NONE SPECIFIED Regulatory Agencies: NONE SPECIFIED Lead Agency: Program Manager: Not reported

Supervisor: Referred - Not Assigned Division Branch: Cleanup Cypress

Assembly: 68

Senate: Not reported Special Program: Not reported

Restricted Use: NO

Site Mgmt Req: NONE SPECIFIED Funding: Not Applicable

Latitude: 0 Longitude:

APN: NONE SPECIFIED Past Use: NONE SPECIFIED Potential COC: NONE SPECIFIED Confirmed COC: NONE SPECIFIED Potential Description: NONE SPECIFIED Alias Name: 30720009

Envirostor ID Number Alias Type:

Direction Distance

Distance Elevation Site EDR ID Number

Database(s) EPA ID Number

ROYALTY CLEANERS (Continued)

S106797628

Completed Info:

Completed Area Name: PROJECT WIDE
Completed Sub Area Name: Not reported
Completed Document Type: SB 1248 Notification

Completed Date: 03/19/2001

Comments: SB 1248 Orange County

Future Area Name: Not reported Future Sub Area Name: Not reported Future Document Type: Not reported Future Due Date: Not reported Schedule Area Name: Not reported Not reported Schedule Sub Area Name: Schedule Document Type: Not reported Not reported Schedule Due Date: Not reported Schedule Revised Date:

21 CHEVRON #4360 LUST S101631321 NNW 10020 WARNER CA FID UST N/A

1/4-1/2 FOUNTAIN VALLEY, CA 92708 CHMIRS 0.450 mi.

2374 ft.

Relative: LUST:

Higher Lead Agency: ORANGE COUNTY LOP
Case Type: LUST Cleanup Site

Actual: Geo Track: http://geotracker.waterboards.ca.gov/profile_report.asp?global_id=T0605901477

Global Id: T0605901477
Latitude: 33.7160178
Longitude: -117.954155

Status: Completed - Case Closed

Status Date: 12/31/1997 Case Worker: TE

RB Case Number: 083001976T

Local Agency: ORANGE COUNTY LOP

File Location:

Local Agency
Local Case Number:

Potential Media Affect:

Potential Contaminants of Concern:

Site History:

Local Agency
94UT062
Soil
Potential Contaminants of Concern:
Gasoline
Not reported

LUST:

Global Id: T0605901477

Contact Type: Regional Board Caseworker

Contact Name: ROSE SCOTT

Organization Name: SANTA ANA RWQCB (REGION 8)
Address: 3737 MAIN STREET, SUITE 500

City: RIVERSIDE

Email: rose.scott@waterboards.ca.gov

Phone Number: 9513206375

Global Id: T0605901477

Contact Type: Local Agency Caseworker
Contact Name: TAMARA ESCOBEDO
Organization Name: ORANGE COUNTY LOP

Address: 1241 EAST DYER ROAD SUITE 120

City: SANTA ANA

Email: tescobedo@ochca.com

Direction Distance

Elevation Site Database(s) EPA ID Number

CHEVRON #4360 (Continued)

S101631321

EDR ID Number

Phone Number: 7144336251

LUST:

 Global Id:
 T0605901477

 Action Type:
 Other

 Date:
 11/30/1994

 Action:
 Leak Discovery

Global Id: T0605901477
Action Type: Other
Date: 11/30/1994
Action: Leak Reported

Global Id: T0605901477
Action Type: ENFORCEMENT
Date: 12/04/1997

Action: LOP Case Closure Summary to RB

LUST:

Global Id: T0605901477

Status: Open - Case Begin Date

Status Date: 11/30/1994

Global Id: T0605901477

Status: Completed - Case Closed

Status Date: 12/31/1997

Lead Agency: ORANGE COUNTY LOP
Case Type: LUST Cleanup Site

Geo Track: http://geotracker.waterboards.ca.gov/profile_report.asp?global_id=T0605913280

Global Id: T0605913280
Latitude: 33.715865
Longitude: -117.954047

Status: Completed - Case Closed

Status Date: 12/05/2002

Case Worker: TE

RB Case Number: Not reported

Local Agency: ORANGE COUNTY LOP

File Location: Local Agency Local Case Number: 98UT084

Potential Media Affect: Other Groundwater (uses other than drinking water)

Potential Contaminants of Concern: Gasoline Site History: Not reported

LUST:

Global Id: T0605913280

Contact Type: Local Agency Caseworker
Contact Name: TAMARA ESCOBEDO
Organization Name: ORANGE COUNTY LOP

Address: 1241 EAST DYER ROAD SUITE 120

City: SANTA ANA

Email: tescobedo@ochca.com

Phone Number: 7144336251

Global Id: T0605913280

Contact Type: Regional Board Caseworker

Direction Distance

Elevation Site Database(s) EPA ID Number

CHEVRON #4360 (Continued)

S101631321

EDR ID Number

Contact Name: TOM E. MBEKE-EKANEM
Organization Name: SANTA ANA RWQCB (REGION 8)
Address: 3737 MAIN STREET, SUITE 500

City: RIVERSIDE

Email: tmbeke-ekanem@waterboards.ca.gov

Phone Number: 9513202007

LUST:

 Global Id:
 T0605913280

 Action Type:
 REMEDIATION

 Date:
 10/27/1998

 Action:
 Excavation

 Global Id:
 T0605913280

 Action Type:
 Other

 Date:
 10/20/1998

 Action:
 Leak Discovery

 Global Id:
 T0605913280

 Action Type:
 ENFORCEMENT

 Date:
 01/14/2003

Action: Closure/No Further Action Letter

 Global Id:
 T0605913280

 Action Type:
 Other

 Date:
 10/20/1998

 Action:
 Leak Reported

LUST:

Global Id: T0605913280

Status: Open - Case Begin Date

Status Date: 10/20/1998

Global Id: T0605913280

Status: Completed - Case Closed

Status Date: 12/05/2002

Lead Agency: ORANGE COUNTY LOP
Case Type: LUST Cleanup Site

Geo Track: http://geotracker.waterboards.ca.gov/profile_report.asp?global_id=T0605930283

 Global Id:
 T0605930283

 Latitude:
 33.715865

 Longitude:
 -117.954047

Status: Completed - Case Closed

Status Date: 03/15/1993 Case Worker: TE

RB Case Number: Not reported

Local Agency: ORANGE COUNTY LOP

File Location:
Local Agency
Local Case Number:
Potential Media Affect:
Potential Contaminants of Concern:
Site History:

Local Agency
92UT011
Soil
Potential Contaminants of Concern:
Gasoline
Not reported

LUST:

Global Id: T0605930283

Direction Distance

Elevation Site Database(s) EPA ID Number

CHEVRON #4360 (Continued)

S101631321

EDR ID Number

Contact Type: Local Agency Caseworker
Contact Name: TAMARA ESCOBEDO
Organization Name: ORANGE COUNTY LOP

Address: 1241 EAST DYER ROAD SUITE 120

City: SANTA ANA

Email: tescobedo@ochca.com

Phone Number: 7144336251

Global Id: T0605930283

Contact Type: Regional Board Caseworker
Contact Name: TOM E. MBEKE-EKANEM
Organization Name: SANTA ANA RWQCB (REGION 8)
Address: 3737 MAIN STREET, SUITE 500

City: RIVERSIDE

Email: tmbeke-ekanem@waterboards.ca.gov

Phone Number: 9513202007

LUST:

 Global Id:
 T0605930283

 Action Type:
 Other

 Date:
 01/29/1992

 Action:
 Leak Discovery

 Global Id:
 T0605930283

 Action Type:
 Other

 Date:
 01/29/1992

 Action:
 Leak Reported

LUST:

Global Id: T0605930283

Status: Open - Case Begin Date

Status Date: 01/29/1992

Global Id: T0605930283

Status: Completed - Case Closed

Status Date: 03/15/1993

ORANGE CO. LUST:

Region: ORANGE Facility Id: 98UT084

Released Substance: Gasoline-Automotive (motor gasoline and additives), leaded & unleaded

Date Closed: 01/14/2003 Record ID: RO0000756

Region: ORANGE Facility Id: 94UT062

Released Substance: Gasoline-Automotive (motor gasoline and additives), leaded & unleaded

Date Closed: 12/31/1997 Record ID: RO0002503

Region: ORANGE Facility Id: 92UT011

Released Substance: Gasoline-Automotive (motor gasoline and additives), leaded & unleaded

Date Closed: 03/15/1993 Record ID: RO0001127

MAP FINDINGS Map ID Direction

Distance

Elevation Site Database(s) **EPA ID Number**

CHEVRON #4360 (Continued)

S101631321

EDR ID Number

LUST REG 8:

Region: 8 County: Orange

Santa Ana Region Regional Board: Facility Status: Case Closed 083001976T Case Number: 94UT062 Local Case Num: Soil only Case Type: Substance: Gasoline Qty Leaked: 0

Abate Method: Not reported Cross Street: Not reported Not reported Enf Type: Funding: Not reported How Discovered: Tank Closure How Stopped: Close Tank Leak Cause: Unknown Leak Source: Unknown Global ID: T0605901477 9/9/9999 How Stopped Date: Not reported Enter Date: Not reported Date Confirmation of Leak Began: Date Preliminary Assessment Began: Not reported 11/30/1994 Discover Date: **Enforcement Date:** Not reported Close Date: 12/31/1997 Date Prelim Assessment Workplan Submitted: Not reported Date Pollution Characterization Began: Not reported Date Remediation Plan Submitted: Not reported Not reported Date Remedial Action Underway:

GW Qualifies:

Date Post Remedial Action Monitoring:

Enter Date:

Soil Qualifies: Not reported Not reported Operator: Facility Contact: Not reported Not reported Interim: Oversite Program: LUST 33.7160178 Latitude: -117.954155 Longitude: MTBE Date: 12/20/2001 Max MTBE GW: 52

MTBE Concentration: 0

Max MTBE Soil: Not reported

MTBE Fuel:

MTBE Tested: MTBE Detected. Site tested for MTBE & MTBE detected

Not reported

Not reported

MTBE Class: RS Staff: Staff Initials: JK

Lead Agency: Local Agency Local Agency: 30000L Hydr Basin #: Not reported Beneficial: MUN Priority: Not reported Cleanup Fund Id: Not reported Work Suspended: Not reported

Summary: Not reported

Direction Distance

Elevation Site Database(s) EPA ID Number

CHEVRON #4360 (Continued)

S101631321

EDR ID Number

Region: 8
County: Orange

Regional Board: Santa Ana Region
Facility Status: Case Closed
Case Number: Not reported
Local Case Num: 98UT084

Case Type: Other ground water affected

Substance: Gasoline Qty Leaked: 0

Abate Method: Not reported Cross Street: Not reported Enf Type: Not reported Funding: Not reported How Discovered: Tank Closure How Stopped: Close Tank Leak Cause: Unknown Leak Source: Unknown Global ID: T0605913280 How Stopped Date: 9/9/9999 Enter Date: Not reported Date Confirmation of Leak Began: Not reported Date Preliminary Assessment Began: Not reported 10/20/1998 Discover Date: **Enforcement Date:** Not reported Close Date: 12/5/2002 Date Prelim Assessment Workplan Submitted: Not reported Date Pollution Characterization Began: Not reported Date Remediation Plan Submitted: Not reported Date Remedial Action Underway: Not reported Not reported Date Post Remedial Action Monitoring: Not reported Enter Date: **GW Qualifies:** Not reported Soil Qualifies: Not reported Operator: Not reported Facility Contact: Not reported

Facility Contact:

Interim:

Oversite Program:

LUST

Latitude:

Longitude:

Mot reported

Not reported

Not reported

Not reported

Not reported

MTBE Date:

Not reported

MTBE Concentration: 0
Max MTBE Soil: Not reported

MTBE Fuel:

MTBE Tested: Site NOT Tested for MTBE.Includes Unknown and Not Analyzed.

MTBE Class:

Staff: TME Staff Initials: JK

Lead Agency:
Local Agency:
30000L
Hydr Basin #:
Not reported
Beneficial:
MUN
Priority:
Not reported
Cleanup Fund Id:
Work Suspended:
Not reported
Not reported

Summary: Not reported

MAP FINDINGS Map ID Direction

Distance

EDR ID Number Elevation Site Database(s) **EPA ID Number**

CHEVRON #4360 (Continued)

S101631321

Region: 8 County: Orange

Regional Board: Santa Ana Region Facility Status: Case Closed Case Number: Not reported 92UT011 Local Case Num: Case Type: Soil only Substance: Gasoline Qty Leaked: Abate Method: Not reported

Cross Street: Not reported Enf Type: Not reported Funding: Not reported How Discovered: Tank Closure How Stopped: Close Tank Leak Cause: Unknown Leak Source: Unknown Global ID: T0605930283 How Stopped Date: 9/9/9999 Enter Date: Not reported Date Confirmation of Leak Began: Not reported Date Preliminary Assessment Began: Not reported 1/29/1992 Discover Date: **Enforcement Date:** Not reported 3/15/1993 Close Date: Date Prelim Assessment Workplan Submitted: Not reported Date Pollution Characterization Began: Not reported Date Remediation Plan Submitted: Not reported Date Remedial Action Underway: Not reported Date Post Remedial Action Monitoring: Not reported Not reported Enter Date: **GW Qualifies:** Not reported Soil Qualifies: Not reported Operator: Not reported Facility Contact: Not reported Not reported Interim: Oversite Program: LUST Latitude: Not reported Longitude: Not reported MTBE Date: Not reported Max MTBE GW: Not reported

MTBE Concentration: 0

Max MTBE Soil: Not reported

MTBE Fuel:

MTBE Tested: Site NOT Tested for MTBE.Includes Unknown and Not Analyzed.

MTBE Class:

Staff: TME Staff Initials: JK

Lead Agency: Local Agency Local Agency: 30000L Hydr Basin #: Not reported Beneficial: MUN Not reported Priority: Cleanup Fund Id: Not reported Work Suspended: Not reported

Summary: Not reported

Direction Distance Elevation

Site Database(s) EPA ID Number

CHEVRON #4360 (Continued)

S101631321

EDR ID Number

CA FID UST:

Facility ID: 30013048
Regulated By: UTNKA
Regulated ID: Not reported
Cortese Code: Not reported
SIC Code: Not reported
Facility Phone: 7149633995
Mail To: Not reported

Mailing Address: P O BOX 2833 1300 S

Mailing Address 2: Not reported

Mailing City, St, Zip: FOUNTAIN VALLEY 92708

Contact: Not reported
Contact Phone: Not reported
DUNs Number: Not reported
NPDES Number: Not reported
EPA ID: Not reported
Comments: Not reported
Status: Active

CHMIRS:

OES Incident Number: 1-0651 OES notification: 02/01/2011 OES Date: Not reported Not reported **OES Time: Date Completed:** Not reported Property Use: Not reported Agency Id Number: Not reported Agency Incident Number: Not reported Time Notified: Not reported Time Completed: Not reported Surrounding Area: Not reported **Estimated Temperature:** Not reported **Property Management:** Not reported More Than Two Substances Involved?: Not reported Resp Agncy Personel # Of Decontaminated: Not reported Responding Agency Personel # Of Injuries: Not reported Responding Agency Personel # Of Fatalities: Not reported Others Number Of Decontaminated: Not reported Others Number Of Injuries: Not reported Not reported Others Number Of Fatalities: Vehicle Make/year: Not reported Vehicle License Number: Not reported Not reported Vehicle State: Not reported Vehicle Id Number: CA DOT PUC/ICC Number: Not reported Company Name: Not reported Reporting Officer Name/ID: Not reported Report Date: Not reported Facility Telephone: Not reported Waterway Involved: No

Waterway:
Spill Site:
Service Station
Cleanup By:
Containment:
What Happened:
Type:
Not reported
Not reported
Not reported
Not reported
Not reported

Distance Elevation Site

Site Database(s) EPA ID Number

CHEVRON #4360 (Continued)

S101631321

EDR ID Number

 Measure:
 Gal(s)

 Other:
 Not reported

 Date/Time:
 1620

 Year:
 2011

 Agency:
 Chevron

 Incident Date:
 2/1/2011

Admin Agency: Orange County Emergency Management Division

Amount: Not reported Contained: Yes

Site Type:

E Date:

Substance:

Quantity Released:

Unknown:

Not reported

Gasoline

10

Not reported

Substance #2: Not reported Substance #3: Not reported Not reported Evacuations: Number of Injuries: Not reported Number of Fatalities: Not reported #1 Pipeline: Not reported #2 Pipeline: Not reported #3 Pipeline: Not reported #1 Vessel >= 300 Tons: Not reported #2 Vessel >= 300 Tons: Not reported Not reported #3 Vessel >= 300 Tons: Evacs: Not reported Injuries: Not reported Fatals: Not reported Comments: Not reported

Description: Caller states that a customer had a hole in the

gas tank and it spilled onto the ground.

OES Incident Number: 15-1898 OES notification: 04/07/2015 OES Date: Not reported **OES Time:** Not reported **Date Completed:** Not reported Property Use: Not reported Agency Id Number: Not reported Agency Incident Number: Not reported Not reported Time Notified: Time Completed: Not reported Surrounding Area: Not reported **Estimated Temperature:** Not reported **Property Management:** Not reported More Than Two Substances Involved?: Not reported Resp Agncy Personel # Of Decontaminated: Not reported Responding Agency Personel # Of Injuries: Not reported Responding Agency Personel # Of Fatalities: Not reported Others Number Of Decontaminated: Not reported Others Number Of Injuries: Not reported Others Number Of Fatalities: Not reported Vehicle Make/year: Not reported Vehicle License Number: Not reported Vehicle State: Not reported Vehicle Id Number: Not reported CA DOT PUC/ICC Number: Not reported

Direction Distance

EDR ID Number Elevation Site Database(s) **EPA ID Number**

CHEVRON #4360 (Continued)

S101631321

Company Name: Not reported Reporting Officer Name/ID: Not reported Report Date: Not reported Facility Telephone: Not reported Waterway Involved: No

Waterway: Not reported Spill Site: Service Station Cleanup By: Reporting Party Containment: Not reported What Happened: Not reported Type: Not reported Not reported Measure: Other: Not reported Type: **PETROLEUM** Measure: Gal(s) Not reported Other: Date/Time: 515 2015 Year: Agency: NRC 04/07/2015 Incident Date:

Admin Agency: Orange County Emergency Management Division

Amount: Not reported Contained: Yes Site Type: Not reported

Not reported E Date: Substance: Oil: Diesel Quantity Released:

Unknown: Not reported Substance #2: Not reported Substance #3: Not reported Not reported Evacuations: Number of Injuries: Not reported Number of Fatalities: Not reported

#1 Pipeline: No #2 Pipeline: No #3 Pipeline: No #1 Vessel >= 300 Tons: No #2 Vessel >= 300 Tons: No #3 Vessel >= 300 Tons: No Evacs: No Injuries: No Fatals: No

Comments: Not reported

Description: Per NRC: "CALLER IS REPORTING THAT DIESEL FUEL RELEASED FROM A FUEL TANK ON THE BACK OF A PICK

UP TRUCK DUE TO A VOLUNTARY RELEASE BY THE CUSTOMER. REMEDIAL ACTIONS: PERSONNEL CLEANED UP

MATERIAL AND DISPOSED MATERIAL INTO HAZARDOUS

WASTE BARRELS.

HIST CORTESE:

CORTESE Region: Facility County Code: 30 Reg By: **LTNKA** Reg Id: 083001976T

Direction Distance

Distance Elevation Site EDR ID Number

EDR ID Number

EPA ID Number

C22 MOBIL LUST S104576566
NNW 17025 BROOKHURST N/A

1/4-1/2 FOUNTAIN VALLEY, CA 92708

0.476 mi.

2512 ft. Site 1 of 3 in cluster C

Relative: LUST REG 8: Higher Region:

Gounty: 8
County: 0range

Actual: Regional Board: Santa Ana Region
34 ft. Facility Status: Case Closed
Case Number: 083001084T
Local Case Num: 88UT186

Case Type: Other ground water affected

Substance: 12035,800661

Qty Leaked: 0

Abate Method: Not reported Cross Street: Not reported Not reported Enf Type: Funding: Not reported How Discovered: Tank Closure How Stopped: Close Tank Leak Cause: Unknown Leak Source: Unknown Global ID: T0605900856 How Stopped Date: 9/9/9999 Enter Date: Not reported Date Confirmation of Leak Began: Not reported

Date Preliminary Assessment Began: Not reported Discover Date: 11/15/1988 **Enforcement Date:** Not reported Close Date: 9/15/1992 Date Prelim Assessment Workplan Submitted: Not reported Date Pollution Characterization Began: Not reported Date Remediation Plan Submitted: Not reported Date Remedial Action Underway: Not reported Date Post Remedial Action Monitoring: Not reported Enter Date: Not reported **GW Qualifies:** Not reported Soil Qualifies: Not reported Operator: Not reported Facility Contact: Not reported Interim: Not reported

Oversite Program:
LUST
Latitude:
33.7156598
Longitude:
-117.954712
MTBE Date:
Not reported
Max MTBE GW:
MTBE Concentration:
0
Max MTBE Soil:
Not reported

MTBE Fuel:

MTBE Tested: Not Required to be Tested.

MTBE Class:

Staff: RS Staff Initials: JK

Lead Agency:
Local Agency
Local Agency:
30000L
Hydr Basin #:
Not reported
Beneficial:
MUN

Direction Distance

34 ft.

EDR ID Number Elevation Site Database(s) **EPA ID Number**

MOBIL (Continued) S104576566

Priority: Not reported Not reported Cleanup Fund Id: Work Suspended: Not reported

Summary: Not reported

C23 MOBIL (18-KAV) LUST U003433215

NNW 17025 BROOKHURST ST **SWEEPS UST** N/A

1/4-1/2 **FOUNTAIN VALLEY, CA 92708 CHMIRS**

0.476 mi. Orange Co. Industrial Site **HIST CORTESE** 2512 ft. Site 2 of 3 in cluster C

LUST: Relative: ORANGE COUNTY LOP Higher Lead Agency: Case Type: **LUST Cleanup Site**

Actual: Geo Track: http://geotracker.waterboards.ca.gov/profile_report.asp?global_id=T0605900856

Global Id: T0605900856 Latitude: 33.715883 Longitude: -117.954926

Status: Completed - Case Closed

09/15/1992 Status Date: Case Worker: TE

RB Case Number: 083001084T

ORANGE COUNTY LOP Local Agency:

File Location: Local Agency Local Case Number: 88UT186

Other Groundwater (uses other than drinking water) Potential Media Affect: Potential Contaminants of Concern: Waste Oil / Motor / Hydraulic / Lubricating, Gasoline

Site History: Not reported

LUST:

Global Id: T0605900856

Contact Type: Regional Board Caseworker

Contact Name: **ROSE SCOTT**

SANTA ANA RWQCB (REGION 8) Organization Name: Address: 3737 MAIN STREET, SUITE 500

City: **RIVERSIDE**

Email: rose.scott@waterboards.ca.gov

Phone Number: 9513206375

Global Id: T0605900856

Contact Type: Local Agency Caseworker Contact Name: TAMARA ESCOBEDO ORANGE COUNTY LOP Organization Name:

Address: 1241 EAST DYER ROAD SUITE 120

City: SANTA ANA

Email: tescobedo@ochca.com

Phone Number: 7144336251

LUST:

Global Id: T0605900856 Action Type: Other 11/15/1988 Date: Action: Leak Discovery

Global Id: T0605900856 Action Type: Other 11/15/1988 Date: Action: Leak Reported

Direction Distance

Elevation Site Database(s) EPA ID Number

MOBIL (18-KAV) (Continued)

U003433215

EDR ID Number

LUST:

Global Id: T0605900856

Status: Open - Case Begin Date

Status Date: 11/15/1988

Global Id: T0605900856

Status: Completed - Case Closed

Status Date: 09/15/1992

SWEEPS UST:

Status: Not reported
Comp Number: 3362
Number: Not reported
Board Of Equalization: 44-000400
Referral Date: Not reported
Action Date: Not reported
Created Date: Not reported
Owner Tank Id: Not reported

SWRCB Tank Id: 30-000-003362-000001

Tank Status: Not reported
Capacity: 280
Active Date: Not reported
Tank Use: UNKNOWN
STG: PRODUCT
Content: Not reported

Number Of Tanks: 4

Not reported Status: Comp Number: 3362 Number: Not reported Board Of Equalization: 44-000400 Referral Date: Not reported Not reported Action Date: Not reported Created Date: Owner Tank Id: Not reported

SWRCB Tank ld: 30-000-003362-000003

Tank Status: Not reported
Capacity: 6000
Active Date: Not reported
Tank Use: UNKNOWN
STG: PRODUCT
Content: Not reported
Number Of Tanks: Not reported

Status: Not reported

Comp Number: 3362

Number: Not reported Board Of Equalization: 44-000400 Referral Date: Not reported Action Date: Not reported Created Date: Not reported Owner Tank Id: Not reported

SWRCB Tank ld: 30-000-003362-000004

Tank Status: Not reported Capacity: 8000

Direction Distance Elevation

n Site Database(s) EPA ID Number

MOBIL (18-KAV) (Continued)

U003433215

EDR ID Number

Active Date: Not reported Tank Use: UNKNOWN STG: PRODUCT Content: Not reported Number Of Tanks: Not reported

Status: Not reported 3362 Comp Number: Number: Not reported Board Of Equalization: 44-000400 Referral Date: Not reported Not reported Action Date: Not reported Created Date: Owner Tank Id: Not reported

SWRCB Tank Id: 30-000-003362-000005

Tank Status: Not reported Capacity: 10000
Active Date: Not reported Tank Use: UNKNOWN STG: PRODUCT Content: Not reported Number Of Tanks: Not reported

Status: Active
Comp Number: 3362
Number: 9

Board Of Equalization: 44-000400
Referral Date: 09-30-92
Action Date: 09-15-92
Created Date: 02-29-88
Owner Tank Id: Not reported

SWRCB Tank Id: 30-000-003362-000008

Tank Status: A
Capacity: 12000
Active Date: Not reported
Tank Use: M.V. FUEL

STG: P

Content: REG UNLEADED

Number Of Tanks: 4

Status: Active
Comp Number: 3362
Number: 9

Board Of Equalization: 44-000400
Referral Date: 09-30-92
Action Date: 09-15-92
Created Date: 02-29-88
Owner Tank Id: Not reported

SWRCB Tank Id: 30-000-003362-000009

Tank Status: A
Capacity: 10000
Active Date: Not reported
Tank Use: M.V. FUEL
STG: P

Content: REG UNLEADED Number Of Tanks: Not reported

Direction Distance Elevation

ration Site Database(s) EPA ID Number

MOBIL (18-KAV) (Continued)

U003433215

EDR ID Number

Status: Active
Comp Number: 3362
Number: 9

Board Of Equalization: 44-000400
Referral Date: 09-30-92
Action Date: 09-15-92
Created Date: 02-29-88
Owner Tank Id: Not reported

SWRCB Tank Id: 30-000-003362-000010

Tank Status: A
Capacity: 10000
Active Date: Not reported
Tank Use: M.V. FUEL
STG: P

Content: LEADED
Number Of Tanks: Not reported

Status: Active
Comp Number: 3362
Number: 9
Board Of Equalization: 44-000400

 Referral Date:
 09-30-92

 Action Date:
 09-15-92

 Created Date:
 02-29-88

 Owner Tank Id:
 Not reported

SWRCB Tank Id: 30-000-003362-000011

Tank Status: A Capacity: 550

Active Date: Not reported Tank Use: PETROLEUM

STG: P

Content: Not reported Number Of Tanks: Not reported

CHMIRS:

10-1537 **OES Incident Number:** OES notification: 03/03/2010 **OES Date:** Not reported **OES Time:** Not reported **Date Completed:** Not reported Property Use: Not reported Agency Id Number: Not reported Agency Incident Number: Not reported Time Notified: Not reported Not reported Time Completed: Surrounding Area: Not reported **Estimated Temperature:** Not reported **Property Management:** Not reported More Than Two Substances Involved?: Not reported Resp Agncy Personel # Of Decontaminated: Not reported Responding Agency Personel # Of Injuries: Not reported Responding Agency Personel # Of Fatalities: Not reported Others Number Of Decontaminated: Not reported Others Number Of Injuries: Not reported Others Number Of Fatalities: Not reported Vehicle Make/year: Not reported Vehicle License Number: Not reported

Direction Distance

EDR ID Number Elevation Site Database(s) **EPA ID Number**

MOBIL (18-KAV) (Continued) U003433215

Vehicle State: Not reported Not reported Vehicle Id Number: CA DOT PUC/ICC Number: Not reported Not reported Company Name: Reporting Officer Name/ID: Not reported Report Date: Not reported Not reported Facility Telephone: Waterway Involved: Unknown Waterway: Not reported Spill Site: Service Station Cleanup By: Unknown Containment: Not reported What Happened: Not reported Type: Not reported Measure: Unknown Other: Not reported Date/Time: 1645 Year: 2010

Agency: Veeder Root Incident Date: 3/3/2010

Admin Agency: Orange County Emergency Management Division

Not reported Amount: Contained: Unknown Site Type: Not reported E Date: Not reported Substance: Gasoline Unknown: Not reported Substance #2: Not reported Substance #3: Not reported Not reported Evacuations: Not reported Number of Injuries: Number of Fatalities: Not reported #1 Pipeline: Not reported #2 Pipeline: Not reported #3 Pipeline: Not reported #1 Vessel >= 300 Tons: Not reported #2 Vessel >= 300 Tons: Not reported #3 Vessel >= 300 Tons: Not reported Evacs: Not reported

Injuries: Not reported Fatals: Not reported Comments: Not reported

Description: The caller is reporting results from a soil

> sample at a service station . PPHG - 9 micro grams per liter, PRPH - 25 micro grams per kilogram. Ground water sample, TPH Gas - 90 micro grams per liter, Benzine - 2.8 micro grams per

liter.

Orange Co. Industrial Site:

Case ID: 91IC015 Record ID: RO0000300 CLOSED 2/18/1992 **Current Status:**

Closed pre 1994, file review required to determine closure type Closure Type:

WASTE (OR SLOP) OIL Released Chemical:

Direction Distance

Elevation Site Database(s) EPA ID Number

MOBIL (18-KAV) (Continued) U003433215

HIST CORTESE:

Region: CORTESE
Facility County Code: 30
Reg By: LTNKA
Reg Id: 083001084T

C24 MOBIL LUST S120834766

NNW 17025 W BROOKHURST ST 1/4-1/2 FOUNTAIN VALLEY, CA 92708

0.476 mi.

2512 ft. Site 3 of 3 in cluster C

Relative: ORANGE CO. LUST:

Relative: ORANGE CO. LUST:
Higher Region: ORANGE

Facility Id: 88UT186

Actual: Released Substance: Waste oil/Used oil: Gasoline-Automotive (motor gasoline and

34 ft. additives), leaded & unleaded

Date Closed: 09/15/1992

Record ID: RO0000941

25 FOUNTAIN VALLEY HIGH SCHOOL ENVIROSTOR U003783899

WSW 17816 BUSHARD ST LUST N/A
1/2-1 FOUNTAIN VALLEY, CA 92708 UST
0.574 mi. SCH

3031 ft.

Relative: ENVIROSTOR:

Lower Facility ID: 30820025
Status: No Further Action

Actual: Status Date: 12/16/2005 29 ft. Site Code: 404579

Site Type: School Investigation

Site Type Detailed: School
Acres: 1
NPL: NO
Regulatory Agencies: DTSC
Lead Agency: DTSC
Program Manager: Not reported
Supervisor: Yolanda Garza

Division Branch: Southern California Schools & Brownfields Outreach

Assembly: 72 Senate: 34

Special Program: Not reported

Restricted Use: NO

Site Mgmt Req: NONE SPECIFIED Funding: School District Latitude: 33.70435 Longitude: -117.9597 APN: NONE SPECIFIED

Past Use: * EDUCATIONAL SERVICES, AGRICULTURAL - ORCHARD

Potential COC: Arsenic Chlordane DDD DDE DDT

Confirmed COC: 30001-NO 30004-NO 30006-NO 30007-NO 30008-NO

Potential Description: SOIL

Alias Name: HUNTINGTON BEACH UNION HIGH SCHOOL DISTR

Alias Type: Alternate Name

Alias Name: HUNTINGTON BEACH USD-FNTN VLY HS NON UST

EDR ID Number

N/A

Direction Distance

Elevation Site Database(s) EPA ID Number

FOUNTAIN VALLEY HIGH SCHOOL (Continued)

U003783899

EDR ID Number

Alias Type: Alternate Name

Alias Name: 404579

Alias Type: Project Code (Site Code)

Alias Name: 30820025

Alias Type: Envirostor ID Number

Completed Info:

Completed Area Name: PROJECT WIDE
Completed Sub Area Name: Not reported
Completed Document Type: * Workplan
Completed Date: 04/18/2005
Comments: Not reported

Completed Area Name: PROJECT WIDE Completed Sub Area Name: Not reported

Completed Document Type: Preliminary Endangerment Assessment Report

Completed Date: 12/15/2005

Comments: No Further Action determination.

Completed Area Name: PROJECT WIDE Completed Sub Area Name: Not reported

Completed Document Type: Cost Recovery Closeout Memo

Completed Date: 12/16/2005 Comments: Not reported

Completed Area Name: PROJECT WIDE Completed Sub Area Name: Not reported

Completed Document Type: Environmental Oversight Agreement

Completed Date: 11/29/2004 Comments: Not reported

Future Area Name: Not reported Future Sub Area Name: Not reported Future Document Type: Not reported Not reported Future Due Date: Not reported Schedule Area Name: Schedule Sub Area Name: Not reported Schedule Document Type: Not reported Schedule Due Date: Not reported Schedule Revised Date: Not reported

 Facility ID:
 30820026

 Status:
 No Further Action

 Status Date:
 06/01/2013

 Site Code:
 404581

Site Type: School Investigation

Site Type Detailed: School
Acres: 2
NPL: NO
Regulatory Agencies: SMBRP
Lead Agency: SMBRP
Program Manager: Greg Sweel
Supervisor: Thomas Cota

Division Branch: Southern California Schools & Brownfields Outreach

Assembly: 72 Senate: 34

Special Program: Not reported

Restricted Use: NO

Direction Distance

Elevation Site Database(s) EPA ID Number

FOUNTAIN VALLEY HIGH SCHOOL (Continued)

U003783899

EDR ID Number

Site Mgmt Req: NONE SPECIFIED Funding: School District Latitude: 33.70559
Longitude: -117.9600
APN: NONE SPECIFIED

APN: NONE SPECIFIED
Past Use: * EDUCATIONAL SE

Past Use: * EDUCATIONAL SERVICES
Potential COC: Benzene TPH-gas Toluene Xylenes
Confirmed COC: Toluene TPH-gas Benzene Xylenes

Potential Description: SOIL, SV, SURFW

Alias Name: HUNTINGTON BEACH UNION HIGH SCHOOL DISTR

Alias Type: Alternate Name

Alias Name: HUNTINGTON BEACH USD-FNTN VLY HS-UST ARE

Alias Type: Alternate Name
Alias Name: 110033614783
Alias Type: EPA (FRS #)
Alias Name: T0605900786
Alias Type: GeoTracker Global ID

Alias Name: 404581

Alias Type: Project Code (Site Code)

Alias Name: 30820026

Alias Type: Envirostor ID Number

Completed Info:

Completed Area Name: PROJECT WIDE Completed Sub Area Name: Not reported

Completed Document Type: Voluntary Cleanup Agreement

Completed Date: 11/29/2004 Comments: Not reported

Completed Area Name: PROJECT WIDE Completed Sub Area Name: Not reported

Completed Document Type: Preliminary Endangerment Assessment Workplan

Completed Date: 03/24/2005 Comments: Not reported

Completed Area Name: PROJECT WIDE Completed Sub Area Name: Not reported

Completed Document Type: Preliminary Endangerment Assessment Report

Completed Date: 02/23/2006

Comments: DTSC issued Further Action determination for VOCs (benzene) in

groundwater and soil gas.

Completed Area Name: PROJECT WIDE Completed Sub Area Name: Not reported

Completed Document Type: Supplemental Site Investigation Tech Memo

Completed Date: 04/20/2006

Comments: DTSC approved the IAQ TM for implementation.

Completed Area Name: PROJECT WIDE
Completed Sub Area Name: Not reported
Completed Document Type: Fieldwork
Completed Date: 12/03/2006

Comments: Second round of Indoor Air Sampling completed.

Completed Area Name: PROJECT WIDE Completed Sub Area Name: Not reported

Completed Document Type: Pilot Study/Treatability Workplan

Completed Date: 12/20/2007

Direction Distance

Elevation Site Database(s) EPA ID Number

FOUNTAIN VALLEY HIGH SCHOOL (Continued)

U003783899

EDR ID Number

Comments: DTSC approved the Pilot Study Workplan for implementation

Completed Area Name: PROJECT WIDE Completed Sub Area Name: Not reported

Completed Document Type: Supplemental Site Investigation Report

Completed Date: 03/21/2007

Comments: DTSC concurs that no further investigation with respect to indoor air

inside the Maintenance Office is required at this time.

Completed Area Name: PROJECT WIDE
Completed Sub Area Name: Not reported
Completed Document Type: Other Report
Completed Date: 03/20/2007

Comments: DTSC accepts monitoring report.

Completed Area Name: PROJECT WIDE
Completed Sub Area Name: Not reported
Completed Document Type: Other Report
Completed Date: 01/13/2006

Comments: DTSC accepts groundwater monitoring report.

Completed Area Name: PROJECT WIDE Completed Sub Area Name: Not reported

Completed Document Type: Pilot/Treatability Study Report Completed Date: 02/15/2012

Comments: Report conditionally approved.

Completed Area Name: PROJECT WIDE
Completed Sub Area Name: Not reported
Completed Document Type: Other Report
Completed Date: 03/03/2009

Comments: DTSC accepts monitoring report.

Completed Area Name: PROJECT WIDE
Completed Sub Area Name: Not reported
Completed Document Type: Other Report
Completed Date: 04/22/2010

Comments: DTSC approves Groundwater Monitoring Report as Final.

Completed Area Name: PROJECT WIDE
Completed Sub Area Name: Not reported
Completed Document Type: Other Report
Completed Date: 05/05/2011

Comments: Report is considered final; DTSC requests preparation of RAW to

address VOC-contaminated GW at the site.

Completed Area Name: PROJECT WIDE
Completed Sub Area Name: Not reported
Completed Document Type: Other Report
Completed Date: 06/12/2012

Comments: Document approved.

Completed Area Name: PROJECT WIDE
Completed Sub Area Name: Not reported
Completed Document Type: Other Report
Completed Date: 06/12/2012

Comments: Document approved.

Direction Distance

Elevation Site Database(s) EPA ID Number

FOUNTAIN VALLEY HIGH SCHOOL (Continued)

U003783899

EDR ID Number

Completed Area Name: PROJECT WIDE
Completed Sub Area Name: Not reported
Completed Document Type: Other Report
Completed Date: 12/11/2012

Comments: Document approved without comment.

Completed Area Name: PROJECT WIDE Completed Sub Area Name: Not reported

Completed Document Type: Supplemental Site Investigation Report

Completed Date: 02/28/2013

Comments: Approved for no further action.

Completed Area Name: PROJECT WIDE Completed Sub Area Name: Not reported

Completed Document Type: Cost Recovery Closeout Memo

Completed Date: 04/08/2013 Comments: Completed

Completed Area Name: PROJECT WIDE Completed Sub Area Name: Not reported

Completed Document Type: No Further Action Letter

Completed Date: 02/28/2013
Comments: Not reported

Completed Area Name: PROJECT WIDE
Completed Sub Area Name: Not reported
Completed Document Type: Correspondence
Completed Date: 06/06/2011
Comments: Not reported

Future Area Name: Not reported Future Sub Area Name: Not reported Future Document Type: Not reported Future Due Date: Not reported Not reported Schedule Area Name: Not reported Schedule Sub Area Name: Schedule Document Type: Not reported Schedule Due Date: Not reported Schedule Revised Date: Not reported

LUST:

Lead Agency: DEPARTMENT OF TOXIC SUBSTANCES CONTROL

Case Type: LUST Cleanup Site

Geo Track: http://geotracker.waterboards.ca.gov/profile_report.asp?global_id=T0605900786

Global Id: T0605900786
Latitude: 33.7042131
Longitude: -117.9629482

Status: Completed - Case Closed

 Status Date:
 06/01/2013

 Case Worker:
 JO

 RB Case Number:
 083000992T

Local Agency: DEPARTMENT OF TOXIC SUBSTANCES CONTROL

File Location:

Not reported
Local Case Number:

88UT123

Potential Media Affect: Aquifer used for drinking water supply

Potential Contaminants of Concern: Gasoline

Site History: Case refered to DTSC for information go to

Direction Distance

Elevation Site Database(s) EPA ID Number

FOUNTAIN VALLEY HIGH SCHOOL (Continued)

U003783899

EDR ID Number

http://www.envirostor.dtsc.ca.gov/public

LUST:

Global Id: T0605900786

Contact Type: Regional Board Caseworker
Contact Name: CARL BERNHARDT

Organization Name: SANTA ANA RWQCB (REGION 8)
Address: 3737 MAIN STREET, SUITE 500

City: RIVERSIDE

Email: cbernhardt@waterboards.ca.gov

Phone Number: 9517824495

LUST:

 Global Id:
 T0605900786

 Action Type:
 ENFORCEMENT

 Date:
 07/21/1988

 Action:
 Staff Letter

 Global Id:
 T0605900786

 Action Type:
 ENFORCEMENT

 Date:
 04/29/2004

 Action:
 Staff Letter

 Global Id:
 T0605900786

 Action Type:
 ENFORCEMENT

 Date:
 03/12/2004

Action: * Verbal Communication

Global Id: T0605900786
Action Type: ENFORCEMENT
Date: 12/23/2003

Action: * Referral to Regional Board or Another State Agency

 Global Id:
 T0605900786

 Action Type:
 Other

 Date:
 07/07/1988

 Action:
 Leak Discovery

 Global Id:
 T0605900786

 Action Type:
 Other

 Date:
 07/21/1988

 Action:
 Leak Reported

Global Id: T0605900786
Action Type: ENFORCEMENT
Date: 08/31/2004

Action: Referral to Other State Agency

 Global Id:
 T0605900786

 Action Type:
 RESPONSE

 Date:
 07/30/2004

Action: Monitoring Report - Quarterly

LUST:

Global Id: T0605900786

Status: Open - Case Begin Date

Status Date: 07/07/1988

Direction Distance

Elevation Site Database(s) EPA ID Number

FOUNTAIN VALLEY HIGH SCHOOL (Continued)

U003783899

EDR ID Number

Global Id: T0605900786

Status: Open - Site Assessment

Status Date: 07/07/1988

Global Id: T0605900786

Status: Open - Site Assessment

Status Date: 08/24/1988

 Global Id:
 T0605900786

 Status:
 Open - Referred

 Status Date:
 08/31/2004

Global Id: T0605900786

Status: Open - Site Assessment

Status Date: 08/31/2004

Global Id: T0605900786

Status: Open - Site Assessment

Status Date: 10/28/2010

Global Id: T0605900786

Status: Completed - Case Closed

Status Date: 06/01/2013

ORANGE CO. LUST:

Region: ORANGE Facility Id: 88UT123

Released Substance: Gasoline-Automotive (motor gasoline and additives), leaded & unleaded

Date Closed: 02/03/2004 Record ID: RO0001816

LUST REG 8:

Region: 8
County: Orange

Regional Board: Santa Ana Region
Facility Status: Pollution Characterization

083000992T Case Number: Local Case Num: 88UT123 Case Type: Aquifer affected Substance: Gasoline Qty Leaked: Not reported Abate Method: Not reported Cross Street: SLATER Enf Type: ROT Funding: Not reported

How Discovered: Not reported How Stopped: Not reported Leak Cause: Not reported Not reported Leak Source: Global ID: T0605900786 How Stopped Date: Not reported Enter Date: 8/24/1988 Date Confirmation of Leak Began: Not reported Date Preliminary Assessment Began: 7/7/1988 Discover Date: 7/7/1988

Direction Distance

EDR ID Number Elevation Site Database(s) **EPA ID Number**

FOUNTAIN VALLEY HIGH SCHOOL (Continued)

U003783899

Enforcement Date: Not reported Close Date: Not reported Date Prelim Assessment Workplan Submitted: Not reported Date Pollution Characterization Began: 8/24/1988 Date Remediation Plan Submitted: Not reported Date Remedial Action Underway: Not reported Date Post Remedial Action Monitoring: Not reported Enter Date: 8/24/1988 **GW Qualifies:**

Soil Qualifies: Operator: Not reported Not reported Facility Contact: Not reported Interim:

Oversite Program: LUST 33.7042131 Latitude: Longitude: -117.9629482 MTBE Date: 6/19/2004 Max MTBE GW: 25 MTBE Concentration: 3 20.1 Max MTBE Soil:

MTBE Fuel:

MTBE Tested: MTBE Detected. Site tested for MTBE & MTBE detected

MTBE Class: С Staff: CAB Staff Initials: JK

Lead Agency: Regional Board

30000L Local Agency:

Hydr Basin #: COASTAL PLAIN OF ORA

Beneficial: Not reported Priority: 1A

Cleanup Fund Id: Not reported Work Suspended: Not reported

Summary: Not reported

UST:

6816 Facility ID:

Permitting Agency: **ORANGE COUNTY** Latitude: 33.705519 Longitude: -117.96038

SCH:

30820025 Facility ID:

Site Type: School Investigation

Site Type Detail: School

Site Mgmt. Req.: NONE SPECIFIED

Acres:

National Priorities List: NO Cleanup Oversight Agencies: DTSC Lead Agency: DTSC Lead Agency Description: * DTSC Not reported Project Manager: Supervisor: Yolanda Garza

Division Branch: Southern California Schools & Brownfields Outreach

Site Code: 404579 Assembly: 72

Direction Distance

Elevation Site Database(s) **EPA ID Number**

FOUNTAIN VALLEY HIGH SCHOOL (Continued)

U003783899

EDR ID Number

Senate: 34

Special Program Status: Not reported No Further Action Status: Status Date: 12/16/2005 Restricted Use: NO

Funding: School District Latitude: 33.70435 Longitude: -117.9597 APN:

NONE SPECIFIED

Past Use: * EDUCATIONAL SERVICES, AGRICULTURAL - ORCHARD

Potential COC: Arsenic, Chlordane, DDD, DDE, DDT

Confirmed COC: 30001-NO, 30004-NO, 30006-NO, 30007-NO, 30008-NO

Potential Description: SOIL

Alias Name: HUNTINGTON BEACH UNION HIGH SCHOOL DISTR

Alias Type: Alternate Name

HUNTINGTON BEACH USD-FNTN VLY HS NON UST Alias Name:

Alternate Name Alias Type:

Alias Name: 404579

Alias Type: Project Code (Site Code)

Alias Name: 30820025

Alias Type: **Envirostor ID Number**

Completed Info:

Completed Area Name: PROJECT WIDE Completed Sub Area Name: Not reported Completed Document Type: * Workplan Completed Date: 04/18/2005 Comments: Not reported

Completed Area Name: PROJECT WIDE Completed Sub Area Name: Not reported

Completed Document Type: Preliminary Endangerment Assessment Report

Completed Date: 12/15/2005

Comments: No Further Action determination.

PROJECT WIDE Completed Area Name: Completed Sub Area Name: Not reported

Completed Document Type: Cost Recovery Closeout Memo

Completed Date: 12/16/2005 Comments: Not reported

PROJECT WIDE Completed Area Name: Completed Sub Area Name: Not reported

Completed Document Type: **Environmental Oversight Agreement**

Completed Date: 11/29/2004 Comments: Not reported

Future Area Name: Not reported Future Sub Area Name: Not reported Not reported Future Document Type: Future Due Date: Not reported Schedule Area Name: Not reported Schedule Sub Area Name: Not reported Schedule Document Type: Not reported Not reported Schedule Due Date: Schedule Revised Date: Not reported

Direction Distance

Elevation Site Database(s) EPA ID Number

FOUNTAIN VALLEY HIGH SCHOOL (Continued)

U003783899

EDR ID Number

Facility ID: 30820026

Site Type: School Investigation

Site Type Detail: School

Site Mgmt. Req.: NONE SPECIFIED

Acres: 2
National Priorities List: NO
Cleanup Oversight Agencies: SMBRP
Lead Agency: SMBRP

Lead Agency Description: DTSC - Site Cleanup Program

Project Manager: Greg Sweel Supervisor: Thomas Cota

Division Branch: Southern California Schools & Brownfields Outreach

 Site Code:
 404581

 Assembly:
 72

 Senate:
 34

Special Program Status: Not reported
Status: No Further Action
Status Date: 06/01/2013

Restricted Use: NO

Funding: School District
Latitude: 33.70559
Longitude: -117.9600

APN: NONE SPECIFIED

Past Use: * EDUCATIONAL SERVICES
Potential COC: Benzene, TPH-gas, Toluene, Xylenes
Confirmed COC: Toluene, TPH-gas, Benzene, Xylenes

Potential Description: SOIL, SV, SURFW

Alias Name: HUNTINGTON BEACH UNION HIGH SCHOOL DISTR

Alias Type: Alternate Name

Alias Name: HUNTINGTON BEACH USD-FNTN VLY HS-UST ARE

 Alias Type:
 Alternate Name

 Alias Name:
 110033614783

 Alias Type:
 EPA (FRS #)

 Alias Name:
 T0605900786

 Alias Type:
 GeoTracker Global ID

Alias Name: 404581

Alias Type: Project Code (Site Code)

Alias Name: 30820026

Alias Type: Envirostor ID Number

Completed Info:

Completed Area Name: PROJECT WIDE Completed Sub Area Name: Not reported

Completed Document Type: Voluntary Cleanup Agreement

Completed Date: 11/29/2004 Comments: Not reported

Completed Area Name: PROJECT WIDE Completed Sub Area Name: Not reported

Completed Document Type: Preliminary Endangerment Assessment Workplan

Completed Date: 03/24/2005 Comments: Not reported

Completed Area Name: PROJECT WIDE Completed Sub Area Name: Not reported

Completed Document Type: Preliminary Endangerment Assessment Report

Completed Date: 02/23/2006

Comments: DTSC issued Further Action determination for VOCs (benzene) in

Distance

Elevation Site Database(s) EPA ID Number

FOUNTAIN VALLEY HIGH SCHOOL (Continued)

U003783899

EDR ID Number

groundwater and soil gas.

Completed Area Name: PROJECT WIDE Completed Sub Area Name: Not reported

Completed Document Type: Supplemental Site Investigation Tech Memo

Completed Date: 04/20/2006

Comments: DTSC approved the IAQ TM for implementation.

Completed Area Name: PROJECT WIDE
Completed Sub Area Name: Not reported
Completed Document Type: Fieldwork
Completed Date: 12/03/2006

Comments: Second round of Indoor Air Sampling completed.

Completed Area Name: PROJECT WIDE Completed Sub Area Name: Not reported

Completed Document Type: Pilot Study/Treatability Workplan

Completed Date: 12/20/2007

Comments: DTSC approved the Pilot Study Workplan for implementation

Completed Area Name: PROJECT WIDE Completed Sub Area Name: Not reported

Completed Document Type: Supplemental Site Investigation Report

Completed Date: 03/21/2007

Comments: DTSC concurs that no further investigation with respect to indoor air

inside the Maintenance Office is required at this time.

Completed Area Name: PROJECT WIDE
Completed Sub Area Name: Not reported
Completed Document Type: Other Report
Completed Date: 03/20/2007

Comments: DTSC accepts monitoring report.

Completed Area Name: PROJECT WIDE
Completed Sub Area Name: Not reported
Completed Document Type: Other Report
Completed Date: 01/13/2006

Comments: DTSC accepts groundwater monitoring report.

Completed Area Name: PROJECT WIDE Completed Sub Area Name: Not reported

Completed Document Type: Pilot/Treatability Study Report

Completed Date: 02/15/2012

Comments: Report conditionally approved.

Completed Area Name: PROJECT WIDE
Completed Sub Area Name: Not reported
Completed Document Type: Other Report
Completed Date: 03/03/2009

Comments: DTSC accepts monitoring report.

Completed Area Name: PROJECT WIDE
Completed Sub Area Name: Not reported
Completed Document Type: Other Report
Completed Date: 04/22/2010

Comments: DTSC approves Groundwater Monitoring Report as Final.

Direction Distance

Elevation Site Database(s) EPA ID Number

FOUNTAIN VALLEY HIGH SCHOOL (Continued)

U003783899

EDR ID Number

Completed Area Name: PROJECT WIDE
Completed Sub Area Name: Not reported
Completed Document Type: Other Report
Completed Date: 05/05/2011

Comments: Report is considered final; DTSC requests preparation of RAW to

address VOC-contaminated GW at the site.

Completed Area Name: PROJECT WIDE
Completed Sub Area Name: Not reported
Completed Document Type: Other Report
Completed Date: 06/12/2012

Comments: Document approved.

Completed Area Name: PROJECT WIDE
Completed Sub Area Name: Not reported
Completed Document Type: Other Report
Completed Date: 06/12/2012

Comments: Document approved.

Completed Area Name: PROJECT WIDE
Completed Sub Area Name: Not reported
Completed Document Type: Other Report
Completed Date: 12/11/2012

Comments: Document approved without comment.

Completed Area Name: PROJECT WIDE Completed Sub Area Name: Not reported

Completed Document Type: Supplemental Site Investigation Report

Completed Date: 02/28/2013

Comments: Approved for no further action.

Completed Area Name: PROJECT WIDE Completed Sub Area Name: Not reported

Completed Document Type: Cost Recovery Closeout Memo

Completed Date: 04/08/2013 Comments: Completed

Completed Area Name: PROJECT WIDE Completed Sub Area Name: Not reported

Completed Document Type: No Further Action Letter

Completed Date: 02/28/2013
Comments: Not reported

Completed Area Name: PROJECT WIDE
Completed Sub Area Name: Not reported
Completed Document Type: Completed Date: 06/06/2011
Comments: Not reported

Future Area Name: Not reported Future Sub Area Name: Not reported Future Document Type: Not reported Future Due Date: Not reported Schedule Area Name: Not reported Schedule Sub Area Name: Not reported Schedule Document Type: Not reported Schedule Due Date: Not reported

Direction Distance

Distance Elevation Site EDR ID Number

EDR ID Number

EPA ID Number

FOUNTAIN VALLEY HIGH SCHOOL (Continued)

Schedule Revised Date: Not reported

D26 CIBA-GEIGY CORP COMPOSITE MATLS DEPT

SE 10910 TALBERT AVE

1/2-1 FOUNTAIN VALLEY, CA 92708

0.887 mi.

4684 ft. Site 1 of 2 in cluster D

Relative: HWP: Lower EP

EPA Id: CAD000089722
Cleanup Status: PROTECTIVE FILER

 Actual:
 Latitude:
 33.70213

 31 ft.
 Longitude:
 -117.9389

Facility Type: Historical - Non-Operating

Facility Size: Not reported Team: Not reported Supervisor: Not reported Site Code: Not reported

Assembly District: 72 Senate District: 34

Public Information Officer: Not reported Public Information Officer: Not reported

Activities:

EPA Id: CAD000089722

Facility Type: Historical - Non-Operating

Unit Names: CONTAIN1

Event Description: Protective Filer Status - PROTECTIVE FILER (APPROVED)

Actual Date: 11/01/1990

EPA ld: CAD000089722

Facility Type: Historical - Non-Operating

Unit Names: CONTAIN1

Event Description: Protective Filer Status - PROTECTIVE FILER (RECEIVED)

Actual Date: 09/20/1990

Alias:

EPA ld: CAD000089722

Facility Type: Historical - Non-Operating

Alias Type: FRS

Alias: 110002145090

 D27
 CIBA-GEIGY CORP
 SEMS-ARCHIVE
 1000143657

 SE
 10910 TALBERT AVE
 RCRA-TSDF
 CAD000089722

1/2-1 FOUNTAIN VALLEY, CA 92708 ENVIROSTOR

0.887 mi.

4684 ft. Site 2 of 2 in cluster D

FINDS

ECHO

Relative: Lower

SEMS Archive:

 Actual:
 Site ID:
 900372

 31 ft.
 EPA ID:
 CAD000089722

Cong District: 40 FIPS Code: 6059 **EMI**

U003783899

S109467256

N/A

HWP

Direction Distance

EDR ID Number Elevation Site Database(s) **EPA ID Number**

CIBA-GEIGY CORP (Continued)

1000143657

FF: Ν

NPL: Not on the NPL

Non NPL Status: NFRAP-Site does not qualify for the NPL based on existing information

SEMS Archive Detail:

Region: 9 Site ID:

900372

EPA ID: CAD000089722 Site Name: CIBA - GEIGY CORP

NPL: FF: Ν OU: 0 Action Code: VS

Action Name: ARCH SITE

SEQ:

Start Date: Not reported Finish Date: 1991-08-26 00:00:00 Not reported Qual: **Current Action Lead:** EPA Perf In-Hse

Region: Site ID: 900372 EPA ID: CAD000089722 Site Name: CIBA - GEIGY CORP

NPL: FF: Ν OU: 0 Action Code: DS Action Name: **DISCVRY**

SEQ:

1991-01-01 00:00:00 Start Date: Finish Date: 1991-01-01 00:00:00 Qual: Not reported **Current Action Lead: EPA Perf**

Region: 9 Site ID: 900372 EPA ID: CAD000089722 Site Name: CIBA - GEIGY CORP

NPL: Ν FF: Ν OU: 0 Action Code: PΑ Action Name: PΑ SEQ:

Start Date: Not reported Finish Date: 1991-08-26 00:00:00

Qual: **Current Action Lead: EPA Perf**

RCRA-TSDF:

Date form received by agency: 08/20/1993 CIBA-GEIGY CORP Facility name: 10910 TALBERT AVE Facility address:

FOUNTAIN VALLEY, CA 92708

EPA ID: CAD000089722

Direction Distance Elevation

evation Site Database(s) EPA ID Number

CIBA-GEIGY CORP (Continued)

1000143657

EDR ID Number

Mailing address: 10910 TALBERT AVE.

FOUNTAIN VALLEY, CA 92708

Contact: Not reported
Contact address: Not reported
Not reported

Not reported

Contact country: US

Contact telephone: Not reported Contact email: Not reported

EPA Region: 09

Land type: Facility is not located on Indian land. Additional information is not known.

Classification: TSDF

Description: Handler is engaged in the treatment, storage or disposal of hazardous

waste

Classification: Non-Generator

Description: Handler: Non-Generators do not presently generate hazardous waste

Owner/Operator Summary:

Owner/operator name: CIBA-GEIGY CORP.
Owner/operator address: 10910 TALBERT AVE.

CITY NOT REPORTED, CA 99999

Owner/operator country: Not reported Owner/operator telephone: 714-964-2731 Owner/operator email: Not reported Owner/operator fax: Not reported Owner/operator extension: Not reported Legal status: Private Owner/Operator Type: Operator Owner/Op start date: Not reported Owner/Op end date: Not reported

Owner/operator name: CIBA-GEIGY CORP.
Owner/operator address: 10910 TALBERT AVE.

FOUNTAIN VALLEY, CA 92708

Owner/operator country: Not reported 714-964-2731 Owner/operator telephone: Owner/operator email: Not reported Not reported Owner/operator fax: Owner/operator extension: Not reported Legal status: Private Owner Owner/Operator Type: Owner/Op start date: Not reported Owner/Op end date: Not reported

Handler Activities Summary:

U.S. importer of hazardous waste: No Mixed waste (haz. and radioactive): No Recycler of hazardous waste: No Transporter of hazardous waste: No Treater, storer or disposer of HW: No Underground injection activity: No On-site burner exemption: No Furnace exemption: No Used oil fuel burner: No Used oil processor: No User oil refiner: No Used oil fuel marketer to burner: No

MAP FINDINGS Map ID Direction

Distance

Elevation Site Database(s) **EPA ID Number**

CIBA-GEIGY CORP (Continued)

1000143657

EDR ID Number

Used oil Specification marketer: No Used oil transfer facility: No Used oil transporter: No

Historical Generators:

Date form received by agency: 08/18/1980

CIBA-GEIGY CORP Site name: Classification: Large Quantity Generator

Facility Has Received Notices of Violations: Regulation violated: F - 263

Area of violation: Transporters - General

Date violation determined: 02/24/1988 Date achieved compliance: 05/02/1988 Violation lead agency: State

WRITTEN INFORMAL Enforcement action:

Enforcement action date: 04/01/1988 Enf. disposition status: Not reported Enf. disp. status date: Not reported Enforcement lead agency: State

Proposed penalty amount: Not reported Final penalty amount: Not reported Paid penalty amount: Not reported

FR - 268.7 Regulation violated: LDR - General Area of violation: Date violation determined: 02/24/1988 Date achieved compliance: 08/22/1988 Violation lead agency: State

WRITTEN INFORMAL Enforcement action:

Enforcement action date: 07/05/1988 Enf. disposition status: Not reported Enf. disp. status date: Not reported Enforcement lead agency: **EPA** Proposed penalty amount: Not reported Final penalty amount: Not reported

Paid penalty amount: Not reported

Regulation violated: F - 264.110-120.G

Area of violation: TSD - Closure/Post-Closure

02/24/1988 Date violation determined: Date achieved compliance: 05/02/1988 Violation lead agency: State

WRITTEN INFORMAL Enforcement action:

Enforcement action date: 04/01/1988 Enf. disposition status: Not reported Enf. disp. status date: Not reported Enforcement lead agency: State Proposed penalty amount: Not reported Final penalty amount: Not reported Paid penalty amount: Not reported

Regulation violated: F - 262.50-60 Area of violation: Generators - General

02/24/1988 Date violation determined: Date achieved compliance: 05/02/1988

Direction Distance

Elevation Site Database(s) EPA ID Number

CIBA-GEIGY CORP (Continued)

1000143657

EDR ID Number

Violation lead agency: State

Enforcement action: WRITTEN INFORMAL

Enforcement action date: 04/01/1988
Enf. disposition status: Not reported
Enf. disp. status date: Not reported
Enforcement lead agency: State
Proposed penalty amount: Not reported
Final penalty amount: Not reported
Paid penalty amount: Not reported

Regulation violated: FR - 264.140-150.H

Area of violation: TSD - Financial Requirements

Date violation determined: 02/08/1988
Date achieved compliance: 02/11/1988
Violation lead agency: State

Enforcement action: WRITTEN INFORMAL

Enforcement action date: 02/11/1988
Enf. disposition status: Not reported
Enf. disp. status date: Not reported
Enforcement lead agency: State

Proposed penalty amount: Not reported Final penalty amount: Not reported Paid penalty amount: Not reported

Regulation violated: FR - 262.10-12.A
Area of violation: Generators - General

Date violation determined: 10/30/1984
Date achieved compliance: 12/05/1984
Violation lead agency: State

Enforcement action: WRITTEN INFORMAL

Enforcement action date: 10/30/1984
Enf. disposition status: Not reported
Enf. disp. status date: Not reported
Enforcement lead agency: State
Proposed penalty amount: Not reported
Final penalty amount: Not reported
Paid penalty amount: Not reported

Evaluation Action Summary:

Evaluation date: 02/24/1988

Evaluation: COMPLIANCE EVALUATION INSPECTION ON-SITE

Area of violation: Transporters - General

Date achieved compliance: 05/02/1988 Evaluation lead agency: State

Evaluation date: 02/24/1988

Evaluation: COMPLIANCE EVALUATION INSPECTION ON-SITE

Area of violation: LDR - General Date achieved compliance: 08/22/1988 Evaluation lead agency: State

Evaluation date: 02/24/1988

Evaluation: COMPLIANCE EVALUATION INSPECTION ON-SITE

Area of violation: TSD - Closure/Post-Closure

Date achieved compliance: 05/02/1988
Evaluation lead agency: State

Direction Distance

Elevation Site Database(s) EPA ID Number

CIBA-GEIGY CORP (Continued)

1000143657

EDR ID Number

Evaluation date: 02/24/1988

Evaluation: COMPLIANCE EVALUATION INSPECTION ON-SITE

Area of violation: Generators - General

Date achieved compliance: 05/02/1988 Evaluation lead agency: State

Evaluation date: 02/08/1988

Evaluation: FINANCIAL RECORD REVIEW
Area of violation: TSD - Financial Requirements

Date achieved compliance: 02/11/1988 Evaluation lead agency: State

Evaluation date: 12/12/1985

Evaluation: COMPLIANCE EVALUATION INSPECTION ON-SITE

Area of violation:
Date achieved compliance:
Evaluation lead agency:

Not reported
Not reported
State

Evaluation date: 12/12/1985

Evaluation: NON-FINANCIAL RECORD REVIEW

Area of violation:

Date achieved compliance:

Evaluation lead agency:

Not reported

Not reported

State

Evaluation date: 12/05/1984

Evaluation: FINANCIAL RECORD REVIEW

Area of violation:

Date achieved compliance:

Evaluation lead agency:

Not reported

Not reported

State

Evaluation date: 10/30/1984

Evaluation: FINANCIAL RECORD REVIEW

Area of violation: Generators - General

Date achieved compliance: 12/05/1984 Evaluation lead agency: State

ENVIROSTOR:

Facility ID: 30280057 Status: No Further Action 03/22/1982 Status Date: Site Code: 400352 Site Type: Historical Site Type Detailed: * Historical Acres: Not reported NPL: NO

Regulatory Agencies: NONE SPECIFIED
Lead Agency: NONE SPECIFIED
Program Manager: Not reported
Supervisor: Not reported
Division Branch: Cleanup Cypress

Assembly: 72 Senate: 34

Special Program: Not reported

Restricted Use: NO

Site Mgmt Req: NONE SPECIFIED Funding: Not reported 33.70141 Longitude: -117.9382

Direction Distance Elevation

vation Site Database(s) EPA ID Number

CIBA-GEIGY CORP (Continued)

1000143657

EDR ID Number

APN: NONE SPECIFIED

Past Use: LABORATORIES- CHEMICAL, MANUFACTURING - CHEMICALS

Potential COC: * Laboratory Waste Chemicals * OTHER ORGANIC SOLIDS Asbestos
Containing Materials (ACM * UNSPECIFIED ORGANIC LIQUID MIXTURE

Confirmed COC: NONE SPECIFIED Potential Description: NONE SPECIFIED NONE SPECIFIED 400352

Alias Type: Project Code (Site Code)

Alias Name: 30280057

Alias Type: Envirostor ID Number

Completed Info:

Completed Area Name: PROJECT WIDE
Completed Sub Area Name: Not reported
Completed Document Type: Site Screening
Completed Date: 12/04/1991

Comments: The PA Report was reviewed by Region 4 staff. Although EPA calls this

a PA, there are sample results that shows 14ppm Chlorobenzene in the soil. Staff recommends HRS computation be done to determine if a

hazard exists that DTSC should consider.

Future Area Name: Not reported Future Sub Area Name: Not reported Future Document Type: Not reported Future Due Date: Not reported Not reported Schedule Area Name: Schedule Sub Area Name: Not reported Schedule Document Type: Not reported Schedule Due Date: Not reported Schedule Revised Date: Not reported

FINDS:

Registry ID: 110002145090

Environmental Interest/Information System

US EPA TRIS (Toxics Release Inventory System) contains information from facilities on the amounts of over 300 listed toxic chemicals that these facilities release directly to air, water, land, or that are transported off-site.

RCRAInfo is a national information system that supports the Resource Conservation and Recovery Act (RCRA) program through the tracking of events and activities related to facilities that generate, transport, and treat, store, or dispose of hazardous waste. RCRAInfo allows RCRA program staff to track the notification, permit, compliance, and corrective action activities required under RCRA.

<u>Click this hyperlink</u> while viewing on your computer to access additional FINDS: detail in the EDR Site Report.

ECHO:

Envid: 1000143657 Registry ID: 110002145090

DFR URL: http://echo.epa.gov/detailed-facility-report?fid=110002145090

Direction Distance

EDR ID Number Elevation Site Database(s) **EPA ID Number**

CIBA-GEIGY CORP (Continued)

1000143657

RCRA-SQG 1000905600

CA0000883322

ENVIROSTOR

EMI:

1987 Year: County Code: 30 Air Basin: SC Facility ID: 18356 Air District Name: SC 3079 SIC Code:

SOUTH COAST AQMD Air District Name:

Community Health Air Pollution Info System: Not reported Consolidated Emission Reporting Rule: Not reported

Total Organic Hydrocarbon Gases Tons/Yr: 8 Reactive Organic Gases Tons/Yr: 8 Carbon Monoxide Emissions Tons/Yr: 0 NOX - Oxides of Nitrogen Tons/Yr: 0 SOX - Oxides of Sulphur Tons/Yr: 0 Particulate Matter Tons/Yr: n Part. Matter 10 Micrometers and Smllr Tons/Yr:0

A AND G ELECTROPOLISH 28 SSE **18330 WARD ST**

1/2-1 **FOUNTAIN VALLEY, CA 92708**

FINDS ECHO 0.899 mi. 4745 ft. **HAZNET**

RCRA-SQG: Relative:

Date form received by agency: 12/08/2004 Lower

Facility name: A AND G ELECTROPOLISH

Actual: 18330 WARD ST Facility address:

25 ft. FOUNTAIN VALLEY, CA 92708

EPA ID: CA0000883322 CARLOS A PACHECO Contact: Contact address: 18330 WARD ST

FOUNTAIN VALLEY, CA 92708

Contact country: US

714-968-6438 Contact telephone: Contact email: Not reported EPA Region: 09

Land type: Private

Classification: Small Small Quantity Generator

Handler: generates more than 100 and less than 1000 kg of hazardous Description:

> waste during any calendar month and accumulates less than 6000 kg of hazardous waste at any time; or generates 100 kg or less of hazardous waste during any calendar month, and accumulates more than 1000 kg of

hazardous waste at any time

Owner/Operator Summary:

GARY W LAKIN Owner/operator name: Owner/operator address: 18330 WARD ST

FOUNTAIN VALLEY, CA 92708

Owner/operator country: Not reported 714-968-6438 Owner/operator telephone: Owner/operator email: Not reported Owner/operator fax: Not reported Owner/operator extension: Not reported Legal status: Municipal Owner/Operator Type: Owner Owner/Op start date: Not reported

Direction Distance Elevation

n Site Database(s) EPA ID Number

A AND G ELECTROPOLISH (Continued)

1000905600

EDR ID Number

Owner/Op end date: Not reported

Owner/operator name: CARLOS PACHECO Owner/operator address: Not reported

Not reported

1101 10001

Owner/operator country: US

Owner/operator telephone: Not reported Owner/operator email: Not reported Owner/operator fax: Not reported Owner/operator extension: Not reported Legal status: Private Operator Owner/Operator Type: Owner/Op start date: 08/13/2004 Owner/Op end date: Not reported

Owner/operator name: CARLOS PACHECO

Owner/operator address: Not reported

Not reported

Owner/operator country: US

Not reported Owner/operator telephone: Owner/operator email: Not reported Owner/operator fax: Not reported Owner/operator extension: Not reported Legal status: Private Owner/Operator Type: Owner Owner/Op start date: 08/13/2004 Owner/Op end date: Not reported

Handler Activities Summary:

U.S. importer of hazardous waste: No Mixed waste (haz. and radioactive): No Recycler of hazardous waste: No Transporter of hazardous waste: No Treater, storer or disposer of HW: Yes Underground injection activity: No On-site burner exemption: No Furnace exemption: No Used oil fuel burner: No Used oil processor: No User oil refiner: No Used oil fuel marketer to burner: No Used oil Specification marketer: No Used oil transfer facility: No Used oil transporter: No

Historical Generators:

Date form received by agency: 12/08/2004

Site name: A AND G ELECTROPOLISH
Classification: Large Quantity Generator

. Waste code: F006

. Waste name: WASTEWATER TREATMENT SLUDGES FROM ELECTROPLATING OPERATIONS, EXCEPT

FROM THE FOLLOWING PROCESSES: (1) SULFURIC ACID ANODIZING OF ALUMINUM;

(2) TIN PLATING ON CARBON STEEL; (3) ZINC PLATING (SEGREGATED BASIS) ON CARBON STEEL; (4) ALUMINUM OR ZINC-ALUMINUM PLATING ON CARBON STEEL; (5) CLEANING/STRIPPING ASSOCIATED WITH TIN, ZINC, AND ALUMINUM

Direction Distance

Elevation Site Database(s) EPA ID Number

A AND G ELECTROPOLISH (Continued)

1000905600

EDR ID Number

PLATING ON CARBON STEEL; AND (6) CHEMICAL ETCHING AND MILLING OF ALUMINUM.

Date form received by agency: 10/13/1994

Site name: A AND G ELECTROPOLISH Classification: Small Quantity Generator

Violation Status: No violations found

Evaluation Action Summary:

Evaluation date: 09/18/2006

Evaluation: COMPLIANCE EVALUATION INSPECTION ON-SITE

Area of violation:
Date achieved compliance:
Evaluation lead agency:
Not reported
Local

Evaluation date: 08/25/2004

Evaluation: COMPLIANCE EVALUATION INSPECTION ON-SITE

Area of violation: Not reported Date achieved compliance: Not reported

Evaluation lead agency: State Contractor/Grantee

ENVIROSTOR:

Facility ID: 71003582
Status: No Further Action
Status Date: 05/07/2015
Site Code: Not reported
Site Type: Tiered Permit
Site Type Detailed: Tiered Permit

Acres: 1
NPL: NO

Regulatory Agencies: NONE SPECIFIED
Lead Agency: NONE SPECIFIED
Program Manager: Not reported
Supervisor: Robert Senga
Division Branch: Cleanup Cypress

Assembly: 72 Senate: 34

Special Program: Not reported

Restricted Use: NO

Site Mgmt Req: NONE SPECIFIED Funding: Not reported
Latitude: 33.69659
Longitude: -117.9454

APN: NONE SPECIFIED
Past Use: NONE SPECIFIED
Potential COC: NONE SPECIFIED
Confirmed COC: NONE SPECIFIED
Potential Description: NONE SPECIFIED
Alias Name: CA0000883322

Alias Type: EPA Identification Number

Alias Name: 110002620744
Alias Type: EPA (FRS #)
Alias Name: 71003582

Alias Type: Envirostor ID Number

Completed Info:

Completed Area Name: Not reported

Direction
Distance

Elevation Site Database(s) EPA ID Number

A AND G ELECTROPOLISH (Continued)

1000905600

EDR ID Number

Completed Sub Area Name: Not reported Completed Document Type: Not reported Completed Date: Not reported Comments: Not reported

Future Area Name: Not reported Not reported Future Sub Area Name: Future Document Type: Not reported Not reported Future Due Date: Schedule Area Name: Not reported Not reported Schedule Sub Area Name: Not reported Schedule Document Type: Schedule Due Date: Not reported Schedule Revised Date: Not reported

FINDS:

Registry ID: 110002620744

Environmental Interest/Information System

California Hazardous Waste Tracking System - Datamart (HWTS-DATAMART) provides California with information on hazardous waste shipments for generators, transporters, and treatment, storage, and disposal facilities.

RCRAInfo is a national information system that supports the Resource Conservation and Recovery Act (RCRA) program through the tracking of events and activities related to facilities that generate, transport, and treat, store, or dispose of hazardous waste. RCRAInfo allows RCRA program staff to track the notification, permit, compliance, and corrective action activities required under RCRA.

<u>Click this hyperlink</u> while viewing on your computer to access additional FINDS: detail in the EDR Site Report.

ECHO:

Envid: 1000905600 Registry ID: 110002620744

DFR URL: http://echo.epa.gov/detailed-facility-report?fid=110002620744

HAZNET:

envid: 1000905600 Year: 2016

GEPAID: CA0000883322
Contact: GARY W LAKIN
Telephone: 7149686438
Mailing Name: Not reported
Mailing Address: 18330 WARD ST

Mailing City, St, Zip: FOUNTAIN VALLEY, CA 927080000

Gen County: Orange
TSD EPA ID: CAT000646117

TSD County: Kings

Waste Category: Other inorganic solid waste

Disposal Method: Landfill Or Surface Impoundment That Will Be Closed As Landfill(To

Include On-Site Treatment And/Or Stabilization)

Direction Distance

EDR ID Number Elevation Site Database(s) **EPA ID Number**

A AND G ELECTROPOLISH (Continued)

1000905600

Tons: 0.075

Cat Decode: Other inorganic solid waste

Landfill Or Surface Impoundment That Will Be Closed As Landfill(To Method Decode:

Include On-Site Treatment And/Or Stabilization)

Facility County: Orange

1000905600 envid: Year: 2016

GEPAID: CA0000883322 Contact: **GARY W LAKIN** 7149686438 Telephone: Not reported Mailing Name: 18330 WARD ST Mailing Address:

Mailing City, St, Zip: FOUNTAIN VALLEY, CA 927080000

Gen County: Orange TSD EPA ID: CAT080013352 Los Angeles TSD County:

Waste Category: Waste oil and mixed oil

Disposal Method: Other Recovery Of Reclamation For Reuse Including Acid Regeneration,

Organics Recovery Ect

0.038 Tons:

Cat Decode: Waste oil and mixed oil

Other Recovery Of Reclamation For Reuse Including Acid Regeneration, Method Decode:

Organics Recovery Ect

Facility County: Orange

envid: 1000905600 Year: 2016

GEPAID: CA0000883322 **GARY W LAKIN** Contact: 7149686438 Telephone: Mailing Name: Not reported Mailing Address: 18330 WARD ST

Mailing City, St, Zip: FOUNTAIN VALLEY, CA 927080000

Gen County: Orange TSD EPA ID: NVT330010000

TSD County: 99

Waste Category: Other inorganic solid waste

Disposal Method: Landfill Or Surface Impoundment That Will Be Closed As Landfill (To

Include On-Site Treatment And/Or Stabilization)

Tons: 0.9

Cat Decode: Other inorganic solid waste

Method Decode: Landfill Or Surface Impoundment That Will Be Closed As Landfill(To

Include On-Site Treatment And/Or Stabilization)

Facility County: Orange

envid: 1000905600

Year: 2015

GEPAID: CA0000883322 **GARY W LAKIN** Contact: 7149686438 Telephone: Mailing Name: Not reported 18330 WARD ST Mailing Address:

Mailing City, St, Zip: FOUNTAIN VALLEY, CA 927080000

Gen County: Orange TSD EPA ID: NVT330010000

TSD County:

Direction Distance

EDR ID Number Elevation Site Database(s) **EPA ID Number**

A AND G ELECTROPOLISH (Continued)

1000905600

Waste Category: Other inorganic solid waste

Disposal Method: Landfill Or Surface Impoundment That Will Be Closed As Landfill (To

Include On-Site Treatment And/Or Stabilization)

Tons: 0.5

Cat Decode: Not reported Method Decode: Not reported Facility County: Orange

1000905600 envid: Year: 2015

CA0000883322 GEPAID: Contact: **GARY W LAKIN** 7149686438 Telephone: Mailing Name: Not reported 18330 WARD ST Mailing Address:

Mailing City, St, Zip: FOUNTAIN VALLEY, CA 927080000

Gen County: Orange CAT080013352 TSD EPA ID: TSD County: Los Angeles

Waste Category: Waste oil and mixed oil

Disposal Method: Other Recovery Of Reclamation For Reuse Including Acid Regeneration,

Organics Recovery Ect

Tons: 0.019 Cat Decode: Not reported Method Decode:

Not reported Facility County: Orange

> Click this hyperlink while viewing on your computer to access 18 additional CA_HAZNET: record(s) in the EDR Site Report.

29 **PRO-TECH ENVIROSTOR** S118757439 N/A

11164 YOUNG RIVER AVENUE **East FOUNTAIN VALLEY, CA 92708** 1/2-1

0.965 mi. 5097 ft.

ENVIROSTOR: Relative:

71003056 Facility ID: Higher No Action Required Status: Actual: 08/07/2006 Status Date:

37 ft. Site Code: Not reported Site Type: **Tiered Permit** Site Type Detailed: **Tiered Permit** Not reported Acres:

> NPL: NO

NONE SPECIFIED Regulatory Agencies: NONE SPECIFIED Lead Agency: Not reported Program Manager: Supervisor: Not reported Division Branch: Cleanup Cypress

Assembly: 72 Senate: 34

Special Program: Not reported

Restricted Use: NO

Site Mgmt Req: NONE SPECIFIED Funding: Not reported Latitude: 33.71116 Longitude: -117.9340

Direction Distance

EDR ID Number Elevation Site Database(s) **EPA ID Number**

PRO-TECH (Continued) S118757439

APN: NONE SPECIFIED NONE SPECIFIED Past Use: Potential COC: NONE SPECIFIED Confirmed COC: NONE SPECIFIED Potential Description: NONE SPECIFIED Alias Name: CAD982467318

Alias Type: **EPA Identification Number**

Alias Name: 110000480685 Alias Type: EPA (FRS #) Alias Name: 71003056

Alias Type: **Envirostor ID Number**

Completed Info:

Completed Area Name: PROJECT WIDE Completed Sub Area Name: Not reported Completed Document Type: Phase I Verification 08/07/2006 Completed Date: Comments: Not reported

PROJECT WIDE Completed Area Name: Completed Sub Area Name: Not reported Completed Document Type: Phase 1 Completed Date: 09/30/2006 Comments: Not reported

Future Area Name: Not reported Future Sub Area Name: Not reported Not reported Future Document Type: Future Due Date: Not reported Schedule Area Name: Not reported Not reported Schedule Sub Area Name: Schedule Document Type: Not reported Schedule Due Date: Not reported Schedule Revised Date: Not reported

RIGID FLEX INTERNATIONAL ENVIROSTOR 17282 MT WYNNE CIRCLE

1/2-1 0.991 mi. 5230 ft.

30

ENE

ENVIROSTOR: Relative:

Facility ID: 71004104 Higher

Inactive - Needs Evaluation Status:

Actual: Status Date: Not reported 38 ft. Site Code: Not reported Site Type: Tiered Permit Site Type Detailed: **Tiered Permit**

FOUNTAIN VALLEY, CA 92708

Acres: NPL: NO

Regulatory Agencies: NONE SPECIFIED NONE SPECIFIED Lead Agency: Program Manager: Not reported Supervisor: Not reported Division Branch: Cleanup Cypress

Assembly: 72 Senate: 34

Special Program: Not reported 1008160069

N/A

FINDS

ECHO

Direction Distance Elevation

evation Site Database(s) EPA ID Number

RIGID FLEX INTERNATIONAL (Continued)

1008160069

EDR ID Number

Restricted Use: NO

Site Mgmt Req: NONE SPECIFIED
Funding: Not reported
Latitude: 33.71257
Longitude: -117.9338

APN: NONE SPECIFIED
Past Use: NONE SPECIFIED
Potential COC: NONE SPECIFIED
Confirmed COC: NONE SPECIFIED
Potential Description: NONE SPECIFIED
Alias Name: CAR000158980

Alias Type: EPA Identification Number

Alias Name: 110020574207 Alias Type: EPA (FRS #) Alias Name: 71004104

Alias Type: Envirostor ID Number

Completed Info:

Completed Area Name: Not reported
Completed Sub Area Name: Not reported
Completed Document Type: Not reported
Completed Date: Not reported
Comments: Not reported

Future Area Name: Not reported Not reported Future Sub Area Name: Future Document Type: Not reported Not reported Future Due Date: Schedule Area Name: Not reported Schedule Sub Area Name: Not reported Not reported Schedule Document Type: Not reported Schedule Due Date: Schedule Revised Date: Not reported

FINDS:

Registry ID: 110020574207

Environmental Interest/Information System

RCRAInfo is a national information system that supports the Resource Conservation and Recovery Act (RCRA) program through the tracking of events and activities related to facilities that generate, transport, and treat, store, or dispose of hazardous waste. RCRAInfo allows RCRA program staff to track the notification, permit, compliance, and corrective action activities required under RCRA.

HAZARDOUS WASTE BIENNIAL REPORTER

<u>Click this hyperlink</u> while viewing on your computer to access additional FINDS: detail in the EDR Site Report.

ECHO:

Envid: 1008160069 Registry ID: 110020574207

DFR URL: http://echo.epa.gov/detailed-facility-report?fid=110020574207

Count: 0 records. ORPHAN SUMMARY

City EDR ID Site Name Site Address Zip Database(s)

NO SITES FOUND

To maintain currency of the following federal and state databases, EDR contacts the appropriate governmental agency on a monthly or quarterly basis, as required.

Number of Days to Update: Provides confirmation that EDR is reporting records that have been updated within 90 days from the date the government agency made the information available to the public.

STANDARD ENVIRONMENTAL RECORDS

Federal NPL site list

NPL: National Priority List

National Priorities List (Superfund). The NPL is a subset of CERCLIS and identifies over 1,200 sites for priority cleanup under the Superfund Program. NPL sites may encompass relatively large areas. As such, EDR provides polygon coverage for over 1,000 NPL site boundaries produced by EPA's Environmental Photographic Interpretation Center (EPIC) and regional EPA offices.

Date of Government Version: 12/11/2017 Source: EPA
Date Data Arrived at EDR: 12/22/2017 Telephone: N/A

Number of Days to Update: 14 Next Scheduled EDR Contact: 04/16/2018
Data Release Frequency: Quarterly

NPL Site Boundaries

Sources:

EPA's Environmental Photographic Interpretation Center (EPIC)

Telephone: 202-564-7333

EPA Region 1 EPA Region 6

Telephone 617-918-1143 Telephone: 214-655-6659

EPA Region 3 EPA Region 7

Telephone 215-814-5418 Telephone: 913-551-7247

EPA Region 4 EPA Region 8

Telephone 404-562-8033 Telephone: 303-312-6774

EPA Region 5 EPA Region 9

Telephone 312-886-6686 Telephone: 415-947-4246

EPA Region 10

Telephone 206-553-8665

Proposed NPL: Proposed National Priority List Sites

A site that has been proposed for listing on the National Priorities List through the issuance of a proposed rule in the Federal Register. EPA then accepts public comments on the site, responds to the comments, and places on the NPL those sites that continue to meet the requirements for listing.

Date of Government Version: 12/11/2017 Source: EPA
Date Data Arrived at EDR: 12/22/2017 Telephone: N/A

Number of Days to Update: 14 Next Scheduled EDR Contact: 05/21/2018
Data Release Frequency: Quarterly

NPL LIENS: Federal Superfund Liens

Federal Superfund Liens. Under the authority granted the USEPA by CERCLA of 1980, the USEPA has the authority to file liens against real property in order to recover remedial action expenditures or when the property owner received notification of potential liability. USEPA compiles a listing of filed notices of Superfund Liens.

Date of Government Version: 10/15/1991 Date Data Arrived at EDR: 02/02/1994 Date Made Active in Reports: 03/30/1994

Number of Days to Update: 56

Source: EPA Telephone: 202-564-4267 Last EDR Contact: 08/15/2011

Next Scheduled EDR Contact: 11/28/2011 Data Release Frequency: No Update Planned

Federal Delisted NPL site list

Delisted NPL: National Priority List Deletions

The National Oil and Hazardous Substances Pollution Contingency Plan (NCP) establishes the criteria that the EPA uses to delete sites from the NPL. In accordance with 40 CFR 300.425.(e), sites may be deleted from the NPL where no further response is appropriate.

Source: EPA

Date of Government Version: 12/11/2017 Date Data Arrived at EDR: 12/22/2017 Date Made Active in Reports: 01/05/2018

Number of Days to Update: 14

Telephone: N/A

Last EDR Contact: 02/06/2018

Next Scheduled EDR Contact: 04/16/2018 Data Release Frequency: Quarterly

Federal CERCLIS list

FEDERAL FACILITY: Federal Facility Site Information listing

A listing of National Priority List (NPL) and Base Realignment and Closure (BRAC) sites found in the Comprehensive Environmental Response, Compensation and Liability Information System (CERCLIS) Database where EPA Federal Facilities Restoration and Reuse Office is involved in cleanup activities.

Date of Government Version: 11/07/2016 Date Data Arrived at EDR: 01/05/2017 Date Made Active in Reports: 04/07/2017

Number of Days to Update: 92

Source: Environmental Protection Agency

Telephone: 703-603-8704 Last EDR Contact: 01/05/2018

Next Scheduled EDR Contact: 04/16/2018 Data Release Frequency: Varies

SEMS: Superfund Enterprise Management System

SEMS (Superfund Enterprise Management System) tracks hazardous waste sites, potentially hazardous waste sites, and remedial activities performed in support of EPA's Superfund Program across the United States. The list was formerly know as CERCLIS, renamed to SEMS by the EPA in 2015. The list contains data on potentially hazardous waste sites that have been reported to the USEPA by states, municipalities, private companies and private persons, pursuant to Section 103 of the Comprehensive Environmental Response, Compensation, and Liability Act (CERCLA). This dataset also contains sites which are either proposed to or on the National Priorities List (NPL) and the sites which are in the screening and assessment phase for possible inclusion on the NPL.

Date of Government Version: 12/11/2017 Date Data Arrived at EDR: 12/22/2017 Date Made Active in Reports: 01/12/2018

Number of Days to Update: 21

Source: EPA

Telephone: 800-424-9346 Last EDR Contact: 02/06/2018

Next Scheduled EDR Contact: 04/30/2018 Data Release Frequency: Quarterly

Federal CERCLIS NFRAP site list

SEMS-ARCHIVE: Superfund Enterprise Management System Archive

SEMS-ARCHIVE (Superfund Enterprise Management System Archive) tracks sites that have no further interest under the Federal Superfund Program based on available information. The list was formerly known as the CERCLIS-NFRAP, renamed to SEMS ARCHIVE by the EPA in 2015. EPA may perform a minimal level of assessment work at a site while it is archived if site conditions change and/or new information becomes available. Archived sites have been removed and archived from the inventory of SEMS sites. Archived status indicates that, to the best of EPA's knowledge, assessment at a site has been completed and that EPA has determined no further steps will be taken to list the site on the National Priorities List (NPL), unless information indicates this decision was not appropriate or other considerations require a recommendation for listing at a later time. The decision does not necessarily mean that there is no hazard associated with a given site; it only means that based upon available information, the location is not judged to be potential NPL site.

Date of Government Version: 12/11/2017 Date Data Arrived at EDR: 12/22/2017 Date Made Active in Reports: 01/12/2018

Number of Days to Update: 21

Source: EPA

Telephone: 800-424-9346 Last EDR Contact: 02/06/2018

Next Scheduled EDR Contact: 04/30/2018 Data Release Frequency: Quarterly

Federal RCRA CORRACTS facilities list

CORRACTS: Corrective Action Report

CORRACTS identifies hazardous waste handlers with RCRA corrective action activity.

Date of Government Version: 12/11/2017
Date Data Arrived at EDR: 12/26/2017
Date Made Active in Reports: 02/09/2018

Number of Days to Update: 45

Source: EPA

Telephone: 800-424-9346 Last EDR Contact: 01/19/2018

Next Scheduled EDR Contact: 04/09/2018 Data Release Frequency: Quarterly

Federal RCRA non-CORRACTS TSD facilities list

RCRA-TSDF: RCRA - Treatment, Storage and Disposal

RCRAInfo is EPA's comprehensive information system, providing access to data supporting the Resource Conservation and Recovery Act (RCRA) of 1976 and the Hazardous and Solid Waste Amendments (HSWA) of 1984. The database includes selective information on sites which generate, transport, store, treat and/or dispose of hazardous waste as defined by the Resource Conservation and Recovery Act (RCRA). Transporters are individuals or entities that move hazardous waste from the generator offsite to a facility that can recycle, treat, store, or dispose of the waste. TSDFs treat, store, or dispose of the waste.

Date of Government Version: 12/11/2017 Date Data Arrived at EDR: 12/26/2017 Date Made Active in Reports: 02/09/2018

Number of Days to Update: 45

Source: Environmental Protection Agency

Telephone: (415) 495-8895 Last EDR Contact: 01/19/2018

Next Scheduled EDR Contact: 04/09/2018
Data Release Frequency: Quarterly

Federal RCRA generators list

RCRA-LQG: RCRA - Large Quantity Generators

RCRAInfo is EPA's comprehensive information system, providing access to data supporting the Resource Conservation and Recovery Act (RCRA) of 1976 and the Hazardous and Solid Waste Amendments (HSWA) of 1984. The database includes selective information on sites which generate, transport, store, treat and/or dispose of hazardous waste as defined by the Resource Conservation and Recovery Act (RCRA). Large quantity generators (LQGs) generate over 1,000 kilograms (kg) of hazardous waste, or over 1 kg of acutely hazardous waste per month.

Date of Government Version: 12/11/2017 Date Data Arrived at EDR: 12/26/2017 Date Made Active in Reports: 02/09/2018

Number of Days to Update: 45

Source: Environmental Protection Agency Telephone: (415) 495-8895

Last EDR Contact: 01/19/2018

Next Scheduled EDR Contact: 04/09/2018 Data Release Frequency: Quarterly

RCRA-SQG: RCRA - Small Quantity Generators

RCRAInfo is EPA's comprehensive information system, providing access to data supporting the Resource Conservation and Recovery Act (RCRA) of 1976 and the Hazardous and Solid Waste Amendments (HSWA) of 1984. The database includes selective information on sites which generate, transport, store, treat and/or dispose of hazardous waste as defined by the Resource Conservation and Recovery Act (RCRA). Small quantity generators (SQGs) generate between 100 kg and 1,000 kg of hazardous waste per month.

Date of Government Version: 12/11/2017 Date Data Arrived at EDR: 12/26/2017 Date Made Active in Reports: 02/09/2018

Number of Days to Update: 45

Source: Environmental Protection Agency

Telephone: (415) 495-8895 Last EDR Contact: 01/19/2018

Next Scheduled EDR Contact: 04/09/2018
Data Release Frequency: Quarterly

RCRA-CESQG: RCRA - Conditionally Exempt Small Quantity Generators

RCRAInfo is EPA's comprehensive information system, providing access to data supporting the Resource Conservation and Recovery Act (RCRA) of 1976 and the Hazardous and Solid Waste Amendments (HSWA) of 1984. The database includes selective information on sites which generate, transport, store, treat and/or dispose of hazardous waste as defined by the Resource Conservation and Recovery Act (RCRA). Conditionally exempt small quantity generators (CESQGs) generate less than 100 kg of hazardous waste, or less than 1 kg of acutely hazardous waste per month.

Date of Government Version: 12/11/2017 Date Data Arrived at EDR: 12/26/2017 Date Made Active in Reports: 02/09/2018

Number of Days to Update: 45

Source: Environmental Protection Agency

Telephone: (415) 495-8895 Last EDR Contact: 01/19/2018

Next Scheduled EDR Contact: 04/09/2018 Data Release Frequency: Quarterly

Federal institutional controls / engineering controls registries

LUCIS: Land Use Control Information System

LUCIS contains records of land use control information pertaining to the former Navy Base Realignment and Closure properties.

Date of Government Version: 05/22/2017 Date Data Arrived at EDR: 06/13/2017 Date Made Active in Reports: 09/15/2017

Number of Days to Update: 94

Source: Department of the Navy Telephone: 843-820-7326 Last EDR Contact: 02/09/2018

Next Scheduled EDR Contact: 05/28/2018 Data Release Frequency: Varies

US ENG CONTROLS: Engineering Controls Sites List

A listing of sites with engineering controls in place. Engineering controls include various forms of caps, building foundations, liners, and treatment methods to create pathway elimination for regulated substances to enter environmental media or effect human health.

Date of Government Version: 11/13/2017 Date Data Arrived at EDR: 11/27/2017 Date Made Active in Reports: 02/09/2018

Number of Days to Update: 74

Source: Environmental Protection Agency

Telephone: 703-603-0695 Last EDR Contact: 01/19/2018

Next Scheduled EDR Contact: 03/12/2018 Data Release Frequency: Varies

US INST CONTROL: Sites with Institutional Controls

A listing of sites with institutional controls in place. Institutional controls include administrative measures, such as groundwater use restrictions, construction restrictions, property use restrictions, and post remediation care requirements intended to prevent exposure to contaminants remaining on site. Deed restrictions are generally required as part of the institutional controls.

Date of Government Version: 11/13/2017 Date Data Arrived at EDR: 11/27/2017 Date Made Active in Reports: 02/09/2018

Number of Days to Update: 74

Source: Environmental Protection Agency

Telephone: 703-603-0695 Last EDR Contact: 01/19/2018

Next Scheduled EDR Contact: 03/12/2018

Data Release Frequency: Varies

Federal ERNS list

ERNS: Emergency Response Notification System

Emergency Response Notification System. ERNS records and stores information on reported releases of oil and hazardous substances.

Date of Government Version: 09/18/2017 Date Data Arrived at EDR: 09/21/2017 Date Made Active in Reports: 10/13/2017

Number of Days to Update: 22

Source: National Response Center, United States Coast Guard

Telephone: 202-267-2180 Last EDR Contact: 01/19/2018

Next Scheduled EDR Contact: 04/09/2018 Data Release Frequency: Quarterly

State- and tribal - equivalent NPL

RESPONSE: State Response Sites

Identifies confirmed release sites where DTSC is involved in remediation, either in a lead or oversight capacity. These confirmed release sites are generally high-priority and high potential risk.

Date of Government Version: 10/30/2017 Date Data Arrived at EDR: 10/31/2017 Date Made Active in Reports: 12/15/2017

Number of Days to Update: 45

Source: Department of Toxic Substances Control

Telephone: 916-323-3400 Last EDR Contact: 01/31/2018

Next Scheduled EDR Contact: 05/14/2018
Data Release Frequency: Quarterly

State- and tribal - equivalent CERCLIS

ENVIROSTOR: EnviroStor Database

The Department of Toxic Substances Control's (DTSC's) Site Mitigation and Brownfields Reuse Program's (SMBRP's) EnviroStor database identifes sites that have known contamination or sites for which there may be reasons to investigate further. The database includes the following site types: Federal Superfund sites (National Priorities List (NPL)); State Response, including Military Facilities and State Superfund; Voluntary Cleanup; and School sites. EnviroStor provides similar information to the information that was available in CalSites, and provides additional site information, including, but not limited to, identification of formerly-contaminated properties that have been released for reuse, properties where environmental deed restrictions have been recorded to prevent inappropriate land uses, and risk characterization information that is used to assess potential impacts to public health and the environment at contaminated sites.

Date of Government Version: 10/30/2017 Date Data Arrived at EDR: 10/31/2017 Date Made Active in Reports: 12/15/2017

Number of Days to Update: 45

Source: Department of Toxic Substances Control

Telephone: 916-323-3400 Last EDR Contact: 01/31/2018

Next Scheduled EDR Contact: 05/14/2018 Data Release Frequency: Quarterly

State and tribal landfill and/or solid waste disposal site lists

SWF/LF (SWIS): Solid Waste Information System

Active, Closed and Inactive Landfills. SWF/LF records typically contain an inventory of solid waste disposal facilities or landfills. These may be active or inactive facilities or open dumps that failed to meet RCRA Section 4004 criteria for solid waste landfills or disposal sites.

Date of Government Version: 11/13/2017 Date Data Arrived at EDR: 11/14/2017 Date Made Active in Reports: 12/07/2017

Number of Days to Update: 23

Source: Department of Resources Recycling and Recovery

Telephone: 916-341-6320 Last EDR Contact: 02/14/2018

Next Scheduled EDR Contact: 05/28/2018 Data Release Frequency: Quarterly

State and tribal leaking storage tank lists

LUST REG 6L: Leaking Underground Storage Tank Case Listing

For more current information, please refer to the State Water Resources Control Board's LUST database.

Date of Government Version: 09/09/2003 Date Data Arrived at EDR: 09/10/2003 Date Made Active in Reports: 10/07/2003

Number of Days to Update: 27

Source: California Regional Water Quality Control Board Lahontan Region (6)

Telephone: 530-542-5572 Last EDR Contact: 09/12/2011

Next Scheduled EDR Contact: 12/26/2011 Data Release Frequency: No Update Planned

LUST REG 9: Leaking Underground Storage Tank Report

Orange, Riverside, San Diego counties. For more current information, please refer to the State Water Resources

Control Board's LUST database.

Date of Government Version: 03/01/2001 Date Data Arrived at EDR: 04/23/2001 Date Made Active in Reports: 05/21/2001

Number of Days to Update: 28

Source: California Regional Water Quality Control Board San Diego Region (9)

Telephone: 858-637-5595 Last EDR Contact: 09/26/2011

Next Scheduled EDR Contact: 01/09/2012
Data Release Frequency: No Update Planned

LUST: Leaking Underground Fuel Tank Report (GEOTRACKER)

Leaking Underground Storage Tank (LUST) Sites included in GeoTracker. GeoTracker is the Water Boards data management system for sites that impact, or have the potential to impact, water quality in California, with emphasis on groundwater.

Date of Government Version: 12/11/2017 Date Data Arrived at EDR: 12/12/2017 Date Made Active in Reports: 01/11/2018

Number of Days to Update: 30

Source: State Water Resources Control Board

Telephone: see region list Last EDR Contact: 12/12/2018

Next Scheduled EDR Contact: 03/26/2018 Data Release Frequency: Quarterly

LUST REG 7: Leaking Underground Storage Tank Case Listing

Leaking Underground Storage Tank locations. Imperial, Riverside, San Diego, Santa Barbara counties.

Date of Government Version: 02/26/2004 Date Data Arrived at EDR: 02/26/2004 Date Made Active in Reports: 03/24/2004

Number of Days to Update: 27

Source: California Regional Water Quality Control Board Colorado River Basin Region (7)

Telephone: 760-776-8943 Last EDR Contact: 08/01/2011

Next Scheduled EDR Contact: 11/14/2011 Data Release Frequency: No Update Planned

LUST REG 6V: Leaking Underground Storage Tank Case Listing

Leaking Underground Storage Tank locations. Inyo, Kern, Los Angeles, Mono, San Bernardino counties.

Date of Government Version: 06/07/2005 Date Data Arrived at EDR: 06/07/2005 Date Made Active in Reports: 06/29/2005

Number of Days to Update: 22

Source: California Regional Water Quality Control Board Victorville Branch Office (6)

Telephone: 760-241-7365 Last EDR Contact: 09/12/2011

Next Scheduled EDR Contact: 12/26/2011 Data Release Frequency: No Update Planned

LUST REG 8: Leaking Underground Storage Tanks

California Regional Water Quality Control Board Santa Ana Region (8). For more current information, please refer to the State Water Resources Control Board's LUST database.

Date of Government Version: 02/14/2005 Date Data Arrived at EDR: 02/15/2005 Date Made Active in Reports: 03/28/2005

Number of Days to Update: 41

Source: California Regional Water Quality Control Board Santa Ana Region (8)

Telephone: 909-782-4496 Last EDR Contact: 08/15/2011

Next Scheduled EDR Contact: 11/28/2011 Data Release Frequency: Varies

LUST REG 5: Leaking Underground Storage Tank Database

Leaking Underground Storage Tank locations. Alameda, Alpine, Amador, Butte, Colusa, Contra Costa, Calveras, El Dorado, Fresno, Glenn, Kern, Kings, Lake, Lassen, Madera, Mariposa, Merced, Modoc, Napa, Nevada, Placer, Plumas, Sacramento, San Joaquin, Shasta, Solano, Stanislaus, Sutter, Tehama, Tulare, Tuolumne, Yolo, Yuba counties.

Date of Government Version: 07/01/2008 Date Data Arrived at EDR: 07/22/2008 Date Made Active in Reports: 07/31/2008

Number of Days to Update: 9

Source: California Regional Water Quality Control Board Central Valley Region (5)

Telephone: 916-464-4834 Last EDR Contact: 07/01/2011

Next Scheduled EDR Contact: 10/17/2011 Data Release Frequency: No Update Planned

LUST REG 4: Underground Storage Tank Leak List

Los Angeles, Ventura counties. For more current information, please refer to the State Water Resources Control

Board's LUST database.

Date of Government Version: 09/07/2004 Date Data Arrived at EDR: 09/07/2004 Date Made Active in Reports: 10/12/2004

Number of Days to Update: 35

Source: California Regional Water Quality Control Board Los Angeles Region (4)

Telephone: 213-576-6710 Last EDR Contact: 09/06/2011

Next Scheduled EDR Contact: 12/19/2011
Data Release Frequency: No Update Planned

LUST REG 3: Leaking Underground Storage Tank Database

Leaking Underground Storage Tank locations. Monterey, San Benito, San Luis Obispo, Santa Barbara, Santa Cruz counties.

Date of Government Version: 05/19/2003 Date Data Arrived at EDR: 05/19/2003 Date Made Active in Reports: 06/02/2003

Number of Days to Update: 14

Source: California Regional Water Quality Control Board Central Coast Region (3)

Telephone: 805-542-4786 Last EDR Contact: 07/18/2011

Next Scheduled EDR Contact: 10/31/2011
Data Release Frequency: No Update Planned

LUST REG 2: Fuel Leak List

Leaking Underground Storage Tank locations. Alameda, Contra Costa, Marin, Napa, San Francisco, San Mateo, Santa Clara, Solano, Sonoma counties.

Date of Government Version: 09/30/2004 Date Data Arrived at EDR: 10/20/2004

Date Made Active in Reports: 11/19/2004

Number of Days to Update: 30

Source: California Regional Water Quality Control Board San Francisco Bay Region (2)

Telephone: 510-622-2433 Last EDR Contact: 09/19/2011

Next Scheduled EDR Contact: 01/02/2012 Data Release Frequency: Quarterly

LUST REG 1: Active Toxic Site Investigation

Del Norte, Humboldt, Lake, Mendocino, Modoc, Siskiyou, Sonoma, Trinity counties. For more current information, please refer to the State Water Resources Control Board's LUST database.

Date of Government Version: 02/01/2001 Date Data Arrived at EDR: 02/28/2001 Date Made Active in Reports: 03/29/2001

Number of Days to Update: 29

Source: California Regional Water Quality Control Board North Coast (1)

Telephone: 707-570-3769 Last EDR Contact: 08/01/2011

Next Scheduled EDR Contact: 11/14/2011 Data Release Frequency: No Update Planned

INDIAN LUST R1: Leaking Underground Storage Tanks on Indian Land

A listing of leaking underground storage tank locations on Indian Land.

Date of Government Version: 04/14/2017 Date Data Arrived at EDR: 07/27/2017 Date Made Active in Reports: 10/06/2017

Number of Days to Update: 71

Source: EPA Region 1 Telephone: 617-918-1313 Last EDR Contact: 01/23/2018

Next Scheduled EDR Contact: 05/07/2018 Data Release Frequency: Varies

INDIAN LUST R7: Leaking Underground Storage Tanks on Indian Land

LUSTs on Indian land in Iowa, Kansas, and Nebraska

Date of Government Version: 04/14/2017 Date Data Arrived at EDR: 07/27/2017 Date Made Active in Reports: 10/06/2017

Number of Days to Update: 71

Source: EPA Region 7 Telephone: 913-551-7003 Last EDR Contact: 01/23/2018

Next Scheduled EDR Contact: 05/07/2018 Data Release Frequency: Varies

INDIAN LUST R8: Leaking Underground Storage Tanks on Indian Land

LUSTs on Indian land in Colorado, Montana, North Dakota, South Dakota, Utah and Wyoming.

Date of Government Version: 05/01/2017 Date Data Arrived at EDR: 07/27/2017 Date Made Active in Reports: 10/13/2017

Number of Days to Update: 78

Source: EPA Region 8 Telephone: 303-312-6271 Last EDR Contact: 01/23/2018

Next Scheduled EDR Contact: 05/07/2018 Data Release Frequency: Varies

INDIAN LUST R9: Leaking Underground Storage Tanks on Indian Land LUSTs on Indian land in Arizona, California, New Mexico and Nevada

Date of Government Version: 04/13/2017 Date Data Arrived at EDR: 07/27/2017 Date Made Active in Reports: 10/13/2017

Number of Days to Update: 78

Source: Environmental Protection Agency

Telephone: 415-972-3372 Last EDR Contact: 01/23/2018

Next Scheduled EDR Contact: 05/07/2018 Data Release Frequency: Varies

INDIAN LUST R10: Leaking Underground Storage Tanks on Indian Land LUSTs on Indian land in Alaska, Idaho, Oregon and Washington.

Date of Government Version: 04/25/2017 Date Data Arrived at EDR: 11/07/2017 Date Made Active in Reports: 12/08/2017

Number of Days to Update: 31

Source: EPA Region 10 Telephone: 206-553-2857 Last EDR Contact: 01/23/2018

Next Scheduled EDR Contact: 05/07/2018 Data Release Frequency: Varies

INDIAN LUST R5: Leaking Underground Storage Tanks on Indian Land

Leaking underground storage tanks located on Indian Land in Michigan, Minnesota and Wisconsin.

Date of Government Version: 04/26/2017 Date Data Arrived at EDR: 07/27/2017 Date Made Active in Reports: 10/13/2017

Number of Days to Update: 78

Source: EPA, Region 5 Telephone: 312-886-7439 Last EDR Contact: 01/23/2018

Next Scheduled EDR Contact: 05/07/2018 Data Release Frequency: Varies

INDIAN LUST R4: Leaking Underground Storage Tanks on Indian Land LUSTs on Indian land in Florida, Mississippi and North Carolina.

Date of Government Version: 10/14/2016 Date Data Arrived at EDR: 01/27/2017 Date Made Active in Reports: 05/05/2017

Number of Days to Update: 98

Source: EPA Region 4 Telephone: 404-562-8677 Last EDR Contact: 01/19/2018

Next Scheduled EDR Contact: 05/07/2018 Data Release Frequency: Semi-Annually

INDIAN LUST R6: Leaking Underground Storage Tanks on Indian Land

LUSTs on Indian land in New Mexico and Oklahoma.

Date of Government Version: 04/24/2017 Date Data Arrived at EDR: 07/27/2017 Date Made Active in Reports: 10/06/2017

Number of Days to Update: 71

Source: EPA Region 6 Telephone: 214-665-6597 Last EDR Contact: 01/23/2018

Next Scheduled EDR Contact: 05/07/2018 Data Release Frequency: Varies

SLIC: Statewide SLIC Cases (GEOTRACKER)

Cleanup Program Sites (CPS; also known as Site Cleanups [SC] and formerly known as Spills, Leaks, Investigations, and Cleanups [SLIC] sites) included in GeoTracker. GeoTracker is the Water Boards data management system for sites that impact, or have the potential to impact, water quality in California, with emphasis on groundwater.

Date of Government Version: 12/11/2017 Date Data Arrived at EDR: 12/12/2017 Date Made Active in Reports: 01/12/2018

Number of Days to Update: 31

Source: State Water Resources Control Board Telephone: 866-480-1028

Last EDR Contact: 12/12/2018

Next Scheduled EDR Contact: 03/26/2018

Data Release Frequency: Varies

SLIC REG 1: Active Toxic Site Investigations

The SLIC (Spills, Leaks, Investigations and Cleanup) program is designed to protect and restore water quality

from spills, leaks, and similar discharges.

Date of Government Version: 04/03/2003 Date Data Arrived at EDR: 04/07/2003 Date Made Active in Reports: 04/25/2003

Number of Days to Update: 18

Source: California Regional Water Quality Control Board, North Coast Region (1)

Telephone: 707-576-2220 Last EDR Contact: 08/01/2011

Next Scheduled EDR Contact: 11/14/2011 Data Release Frequency: No Update Planned

SLIC REG 2: Spills, Leaks, Investigation & Cleanup Cost Recovery Listing

The SLIC (Spills, Leaks, Investigations and Cleanup) program is designed to protect and restore water quality

from spills, leaks, and similar discharges.

Date of Government Version: 09/30/2004 Date Data Arrived at EDR: 10/20/2004 Date Made Active in Reports: 11/19/2004

Number of Days to Update: 30

Source: Regional Water Quality Control Board San Francisco Bay Region (2)

Telephone: 510-286-0457 Last EDR Contact: 09/19/2011

Next Scheduled EDR Contact: 01/02/2012 Data Release Frequency: Quarterly

SLIC REG 3: Spills, Leaks, Investigation & Cleanup Cost Recovery Listing

The SLIC (Spills, Leaks, Investigations and Cleanup) program is designed to protect and restore water quality

from spills, leaks, and similar discharges.

Date of Government Version: 05/18/2006 Date Data Arrived at EDR: 05/18/2006 Date Made Active in Reports: 06/15/2006

Number of Days to Update: 28

Source: California Regional Water Quality Control Board Central Coast Region (3)

Telephone: 805-549-3147 Last EDR Contact: 07/18/2011

Next Scheduled EDR Contact: 10/31/2011 Data Release Frequency: Semi-Annually

SLIC REG 4: Spills, Leaks, Investigation & Cleanup Cost Recovery Listing

The SLIC (Spills, Leaks, Investigations and Cleanup) program is designed to protect and restore water quality

from spills, leaks, and similar discharges.

Date of Government Version: 11/17/2004 Date Data Arrived at EDR: 11/18/2004 Date Made Active in Reports: 01/04/2005

Number of Days to Update: 47

Source: Region Water Quality Control Board Los Angeles Region (4)

Telephone: 213-576-6600 Last EDR Contact: 07/01/2011

Next Scheduled EDR Contact: 10/17/2011

Data Release Frequency: Varies

SLIC REG 5: Spills, Leaks, Investigation & Cleanup Cost Recovery Listing

The SLIC (Spills, Leaks, Investigations and Cleanup) program is designed to protect and restore water quality

from spills, leaks, and similar discharges.

Date of Government Version: 04/01/2005 Date Data Arrived at EDR: 04/05/2005 Date Made Active in Reports: 04/21/2005

Number of Days to Update: 16

Source: Regional Water Quality Control Board Central Valley Region (5)

Telephone: 916-464-3291 Last EDR Contact: 09/12/2011

Next Scheduled EDR Contact: 12/26/2011 Data Release Frequency: Semi-Annually

SLIC REG 6V: Spills, Leaks, Investigation & Cleanup Cost Recovery Listing

The SLIC (Spills, Leaks, Investigations and Cleanup) program is designed to protect and restore water quality

from spills, leaks, and similar discharges.

Date of Government Version: 05/24/2005 Date Data Arrived at EDR: 05/25/2005 Date Made Active in Reports: 06/16/2005

Number of Days to Update: 22

Source: Regional Water Quality Control Board, Victorville Branch

Telephone: 619-241-6583 Last EDR Contact: 08/15/2011

Next Scheduled EDR Contact: 11/28/2011 Data Release Frequency: Semi-Annually

SLIC REG 6L: SLIC Sites

The SLIC (Spills, Leaks, Investigations and Cleanup) program is designed to protect and restore water quality

from spills, leaks, and similar discharges.

Date of Government Version: 09/07/2004 Date Data Arrived at EDR: 09/07/2004 Date Made Active in Reports: 10/12/2004

Number of Days to Update: 35

Source: California Regional Water Quality Control Board, Lahontan Region

Telephone: 530-542-5574 Last EDR Contact: 08/15/2011

Next Scheduled EDR Contact: 11/28/2011 Data Release Frequency: No Update Planned

SLIC REG 7: SLIC List

The SLIC (Spills, Leaks, Investigations and Cleanup) program is designed to protect and restore water quality

from spills, leaks, and similar discharges.

Date of Government Version: 11/24/2004 Date Data Arrived at EDR: 11/29/2004 Date Made Active in Reports: 01/04/2005

Number of Days to Update: 36

Source: California Regional Quality Control Board, Colorado River Basin Region

Telephone: 760-346-7491 Last EDR Contact: 08/01/2011

Next Scheduled EDR Contact: 11/14/2011 Data Release Frequency: No Update Planned

SLIC REG 8: Spills, Leaks, Investigation & Cleanup Cost Recovery Listing

The SLIC (Spills, Leaks, Investigations and Cleanup) program is designed to protect and restore water quality

from spills, leaks, and similar discharges.

Date of Government Version: 04/03/2008 Date Data Arrived at EDR: 04/03/2008 Date Made Active in Reports: 04/14/2008

Number of Days to Update: 11

Source: California Region Water Quality Control Board Santa Ana Region (8)

Telephone: 951-782-3298 Last EDR Contact: 09/12/2011

Next Scheduled EDR Contact: 12/26/2011 Data Release Frequency: Semi-Annually

SLIC REG 9: Spills, Leaks, Investigation & Cleanup Cost Recovery Listing

The SLIC (Spills, Leaks, Investigations and Cleanup) program is designed to protect and restore water quality

from spills, leaks, and similar discharges.

Date of Government Version: 09/10/2007 Date Data Arrived at EDR: 09/11/2007 Date Made Active in Reports: 09/28/2007

Number of Days to Update: 17

Source: California Regional Water Quality Control Board San Diego Region (9)

Telephone: 858-467-2980 Last EDR Contact: 08/08/2011

Next Scheduled EDR Contact: 11/21/2011 Data Release Frequency: Annually

State and tribal registered storage tank lists

FEMA UST: Underground Storage Tank Listing

A listing of all FEMA owned underground storage tanks.

Date of Government Version: 05/15/2017 Date Data Arrived at EDR: 05/30/2017 Date Made Active in Reports: 10/13/2017

Number of Days to Update: 136

Source: FEMA

Telephone: 202-646-5797 Last EDR Contact: 01/09/2018

Next Scheduled EDR Contact: 04/23/2018 Data Release Frequency: Varies

UST: Active UST Facilities

Active UST facilities gathered from the local regulatory agencies

Date of Government Version: 12/11/2017 Date Data Arrived at EDR: 12/12/2017 Date Made Active in Reports: 01/17/2018

Number of Days to Update: 36

Source: SWRCB Telephone: 916-341-5851 Last EDR Contact: 12/12/2017

Next Scheduled EDR Contact: 03/26/2018 Data Release Frequency: Semi-Annually

AST: Aboveground Petroleum Storage Tank Facilities

A listing of aboveground storage tank petroleum storage tank locations.

Date of Government Version: 07/06/2016 Date Data Arrived at EDR: 07/12/2016 Date Made Active in Reports: 09/19/2016

Number of Days to Update: 69

Source: California Environmental Protection Agency

Telephone: 916-327-5092 Last EDR Contact: 12/26/2017

Next Scheduled EDR Contact: 04/09/2018 Data Release Frequency: Quarterly

INDIAN UST R1: Underground Storage Tanks on Indian Land

The Indian Underground Storage Tank (UST) database provides information about underground storage tanks on Indian land in EPA Region 1 (Connecticut, Maine, Massachusetts, New Hampshire, Rhode Island, Vermont and ten Tribal Nations).

Date of Government Version: 04/14/2017 Date Data Arrived at EDR: 07/27/2017 Date Made Active in Reports: 10/06/2017

Number of Days to Update: 71

Source: EPA, Region 1 Telephone: 617-918-1313 Last EDR Contact: 01/23/2018

Next Scheduled EDR Contact: 05/07/2018 Data Release Frequency: Varies

INDIAN UST R6: Underground Storage Tanks on Indian Land

The Indian Underground Storage Tank (UST) database provides information about underground storage tanks on Indian land in EPA Region 6 (Louisiana, Arkansas, Oklahoma, New Mexico, Texas and 65 Tribes).

Date of Government Version: 04/24/2017 Date Data Arrived at EDR: 07/27/2017 Date Made Active in Reports: 12/08/2017

Number of Days to Update: 134

Source: EPA Region 6 Telephone: 214-665-7591 Last EDR Contact: 01/23/2018

Next Scheduled EDR Contact: 05/07/2018 Data Release Frequency: Varies

INDIAN UST R7: Underground Storage Tanks on Indian Land

The Indian Underground Storage Tank (UST) database provides information about underground storage tanks on Indian land in EPA Region 7 (Iowa, Kansas, Missouri, Nebraska, and 9 Tribal Nations).

Date of Government Version: 05/02/2017 Date Data Arrived at EDR: 07/27/2017 Date Made Active in Reports: 10/06/2017

Number of Days to Update: 71

Source: EPA Region 7 Telephone: 913-551-7003 Last EDR Contact: 01/23/2018

Next Scheduled EDR Contact: 05/07/2018 Data Release Frequency: Varies

INDIAN UST R4: Underground Storage Tanks on Indian Land

The Indian Underground Storage Tank (UST) database provides information about underground storage tanks on Indian land in EPA Region 4 (Alabama, Florida, Georgia, Kentucky, Mississippi, North Carolina, South Carolina, Tennessee and Tribal Nations)

Date of Government Version: 10/14/2016 Date Data Arrived at EDR: 01/27/2017 Date Made Active in Reports: 05/05/2017

Number of Days to Update: 98

Source: EPA Region 4 Telephone: 404-562-9424 Last EDR Contact: 01/19/2018

Next Scheduled EDR Contact: 05/07/2018 Data Release Frequency: Semi-Annually

INDIAN UST R5: Underground Storage Tanks on Indian Land

The Indian Underground Storage Tank (UST) database provides information about underground storage tanks on Indian land in EPA Region 5 (Michigan, Minnesota and Wisconsin and Tribal Nations).

Date of Government Version: 04/26/2017 Date Data Arrived at EDR: 07/27/2017 Date Made Active in Reports: 10/06/2017

Number of Days to Update: 71

Source: EPA Region 5 Telephone: 312-886-6136 Last EDR Contact: 01/23/2018

Next Scheduled EDR Contact: 05/07/2018 Data Release Frequency: Varies

INDIAN UST R9: Underground Storage Tanks on Indian Land

The Indian Underground Storage Tank (UST) database provides information about underground storage tanks on Indian land in EPA Region 9 (Arizona, California, Hawaii, Nevada, the Pacific Islands, and Tribal Nations).

Date of Government Version: 04/13/2017 Date Data Arrived at EDR: 07/27/2017 Date Made Active in Reports: 10/13/2017

Number of Days to Update: 78

Source: EPA Region 9 Telephone: 415-972-3368 Last EDR Contact: 01/23/2018

Next Scheduled EDR Contact: 05/07/2018 Data Release Frequency: Varies

INDIAN UST R10: Underground Storage Tanks on Indian Land

The Indian Underground Storage Tank (UST) database provides information about underground storage tanks on Indian land in EPA Region 10 (Alaska, Idaho, Oregon, Washington, and Tribal Nations).

Date of Government Version: 04/25/2017 Date Data Arrived at EDR: 07/27/2017 Date Made Active in Reports: 10/13/2017

Number of Days to Update: 78

Source: EPA Region 10 Telephone: 206-553-2857 Last EDR Contact: 01/23/2018

Next Scheduled EDR Contact: 05/07/2018 Data Release Frequency: Varies

INDIAN UST R8: Underground Storage Tanks on Indian Land

The Indian Underground Storage Tank (UST) database provides information about underground storage tanks on Indian land in EPA Region 8 (Colorado, Montana, North Dakota, South Dakota, Utah, Wyoming and 27 Tribal Nations).

Date of Government Version: 05/01/2017 Date Data Arrived at EDR: 07/27/2017 Date Made Active in Reports: 10/13/2017

Number of Days to Update: 78

Source: EPA Region 8 Telephone: 303-312-6137 Last EDR Contact: 01/23/2018

Next Scheduled EDR Contact: 05/07/2018 Data Release Frequency: Varies

State and tribal voluntary cleanup sites

INDIAN VCP R7: Voluntary Cleanup Priority Lisitng

A listing of voluntary cleanup priority sites located on Indian Land located in Region 7.

Date of Government Version: 03/20/2008 Date Data Arrived at EDR: 04/22/2008 Date Made Active in Reports: 05/19/2008

Number of Days to Update: 27

Source: EPA, Region 7 Telephone: 913-551-7365 Last EDR Contact: 04/20/2009

Next Scheduled EDR Contact: 07/20/2009

Data Release Frequency: Varies

INDIAN VCP R1: Voluntary Cleanup Priority Listing

A listing of voluntary cleanup priority sites located on Indian Land located in Region 1.

Date of Government Version: 07/27/2015 Date Data Arrived at EDR: 09/29/2015 Date Made Active in Reports: 02/18/2016

Number of Days to Update: 142

Source: EPA, Region 1 Telephone: 617-918-1102 Last EDR Contact: 12/20/2017

Next Scheduled EDR Contact: 04/09/2018 Data Release Frequency: Varies

VCP: Voluntary Cleanup Program Properties

Contains low threat level properties with either confirmed or unconfirmed releases and the project proponents have request that DTSC oversee investigation and/or cleanup activities and have agreed to provide coverage for DTSC's costs.

Date of Government Version: 10/30/2017 Date Data Arrived at EDR: 10/31/2017 Date Made Active in Reports: 12/15/2017

Number of Days to Update: 45

Source: Department of Toxic Substances Control

Telephone: 916-323-3400 Last EDR Contact: 01/31/2018

Next Scheduled EDR Contact: 05/14/2018 Data Release Frequency: Quarterly

State and tribal Brownfields sites

BROWNFIELDS: Considered Brownfieds Sites Listing

A listing of sites the SWRCB considers to be Brownfields since these are sites have come to them through the MOA

Date of Government Version: 12/22/2017 Date Data Arrived at EDR: 12/26/2017 Date Made Active in Reports: 01/31/2018

Number of Days to Update: 36

Source: State Water Resources Control Board

Telephone: 916-323-7905 Last EDR Contact: 12/26/2017

Next Scheduled EDR Contact: 04/09/2018 Data Release Frequency: Quarterly

ADDITIONAL ENVIRONMENTAL RECORDS

Local Brownfield lists

US BROWNFIELDS: A Listing of Brownfields Sites

Brownfields are real property, the expansion, redevelopment, or reuse of which may be complicated by the presence or potential presence of a hazardous substance, pollutant, or contaminant. Cleaning up and reinvesting in these properties takes development pressures off of undeveloped, open land, and both improves and protects the environment. Assessment, Cleanup and Redevelopment Exchange System (ACRES) stores information reported by EPA Brownfields grant recipients on brownfields properties assessed or cleaned up with grant funding as well as information on Targeted Brownfields Assessments performed by EPA Regions. A listing of ACRES Brownfield sites is obtained from Cleanups in My Community. Cleanups in My Community provides information on Brownfields properties for which information is reported back to EPA, as well as areas served by Brownfields grant programs.

Date of Government Version: 01/19/2018 Date Data Arrived at EDR: 01/19/2018 Date Made Active in Reports: 02/09/2018

Number of Days to Update: 21

Source: Environmental Protection Agency Telephone: 202-566-2777

Last EDR Contact: 01/19/2018

Next Scheduled EDR Contact: 04/02/2018 Data Release Frequency: Semi-Annually

Local Lists of Landfill / Solid Waste Disposal Sites

WMUDS/SWAT: Waste Management Unit Database

Waste Management Unit Database System. WMUDS is used by the State Water Resources Control Board staff and the Regional Water Quality Control Boards for program tracking and inventory of waste management units. WMUDS is composed of the following databases: Facility Information, Scheduled Inspections Information, Waste Management Unit Information, SWAT Program Information, SWAT Report Summary Information, SWAT Report Summary Data, Chapter 15 (formerly Subchapter 15) Information, Chapter 15 Monitoring Parameters, TPCA Program Information, RCRA Program Information, Closure Information, and Interested Parties Information.

Date of Government Version: 04/01/2000 Date Data Arrived at EDR: 04/10/2000 Date Made Active in Reports: 05/10/2000

Number of Days to Update: 30

Source: State Water Resources Control Board

Telephone: 916-227-4448 Last EDR Contact: 01/31/2018

Next Scheduled EDR Contact: 05/21/2018 Data Release Frequency: No Update Planned

SWRCY: Recycler Database

A listing of recycling facilities in California.

Date of Government Version: 12/11/2017 Date Data Arrived at EDR: 12/12/2017 Date Made Active in Reports: 01/17/2018

Number of Days to Update: 36

Source: Department of Conservation Telephone: 916-323-3836 Last EDR Contact: 12/12/2017

Next Scheduled EDR Contact: 03/26/2018 Data Release Frequency: Quarterly

HAULERS: Registered Waste Tire Haulers Listing A listing of registered waste tire haulers.

Date of Government Version: 05/30/2017 Date Data Arrived at EDR: 05/31/2017 Date Made Active in Reports: 08/15/2017

Number of Days to Update: 76

Source: Integrated Waste Management Board

Telephone: 916-341-6422 Last EDR Contact: 02/09/2018

Next Scheduled EDR Contact: 02/26/2018 Data Release Frequency: Varies

INDIAN ODI: Report on the Status of Open Dumps on Indian Lands

Location of open dumps on Indian land.

Date of Government Version: 12/31/1998 Date Data Arrived at EDR: 12/03/2007 Date Made Active in Reports: 01/24/2008

Number of Days to Update: 52

Source: Environmental Protection Agency

Telephone: 703-308-8245 Last EDR Contact: 01/30/2018

Next Scheduled EDR Contact: 05/14/2018 Data Release Frequency: Varies

ODI: Open Dump Inventory

An open dump is defined as a disposal facility that does not comply with one or more of the Part 257 or Part 258

Subtitle D Criteria.

Date of Government Version: 06/30/1985 Date Data Arrived at EDR: 08/09/2004 Date Made Active in Reports: 09/17/2004

Number of Days to Update: 39

Source: Environmental Protection Agency

Telephone: 800-424-9346 Last EDR Contact: 06/09/2004 Next Scheduled EDR Contact: N/A

Data Release Frequency: No Update Planned

DEBRIS REGION 9: Torres Martinez Reservation Illegal Dump Site Locations

A listing of illegal dump sites location on the Torres Martinez Indian Reservation located in eastern Riverside

County and northern Imperial County, California.

Date of Government Version: 01/12/2009 Date Data Arrived at EDR: 05/07/2009 Date Made Active in Reports: 09/21/2009

Number of Days to Update: 137

Source: EPA, Region 9 Telephone: 415-947-4219 Last EDR Contact: 01/22/2018

Next Scheduled EDR Contact: 05/07/2018

Data Release Frequency: No Update Planned

IHS OPEN DUMPS: Open Dumps on Indian Land

A listing of all open dumps located on Indian Land in the United States.

Date of Government Version: 04/01/2014 Date Data Arrived at EDR: 08/06/2014 Date Made Active in Reports: 01/29/2015

Number of Days to Update: 176

Source: Department of Health & Human Serivces, Indian Health Service

Telephone: 301-443-1452 Last EDR Contact: 02/02/2018

Next Scheduled EDR Contact: 05/14/2018 Data Release Frequency: Varies

Local Lists of Hazardous waste / Contaminated Sites

US HIST CDL: National Clandestine Laboratory Register

A listing of clandestine drug lab locations that have been removed from the DEAs National Clandestine Laboratory Register.

Date of Government Version: 01/19/2018 Date Data Arrived at EDR: 01/24/2018 Date Made Active in Reports: 02/09/2018

Number of Days to Update: 16

Source: Drug Enforcement Administration

Telephone: 202-307-1000 Last EDR Contact: 01/19/2018

Next Scheduled EDR Contact: 03/12/2018
Data Release Frequency: No Update Planned

HIST CAL-SITES: Calsites Database

The Calsites database contains potential or confirmed hazardous substance release properties. In 1996, California EPA reevaluated and significantly reduced the number of sites in the Calsites database. No longer updated by the state agency. It has been replaced by ENVIROSTOR.

Date of Government Version: 08/08/2005 Date Data Arrived at EDR: 08/03/2006 Date Made Active in Reports: 08/24/2006

Number of Days to Update: 21

Source: Department of Toxic Substance Control

Telephone: 916-323-3400 Last EDR Contact: 02/23/2009

Next Scheduled EDR Contact: 05/25/2009 Data Release Frequency: No Update Planned

SCH: School Property Evaluation Program

This category contains proposed and existing school sites that are being evaluated by DTSC for possible hazardous materials contamination. In some cases, these properties may be listed in the CalSites category depending on the level of threat to public health and safety or the environment they pose.

Date of Government Version: 10/30/2017 Date Data Arrived at EDR: 10/31/2017 Date Made Active in Reports: 12/15/2017

Number of Days to Update: 45

Source: Department of Toxic Substances Control

Telephone: 916-323-3400 Last EDR Contact: 01/31/2018

Next Scheduled EDR Contact: 05/14/2018 Data Release Frequency: Quarterly

CDL: Clandestine Drug Labs

A listing of drug lab locations. Listing of a location in this database does not indicate that any illegal drug lab materials were or were not present there, and does not constitute a determination that the location either requires or does not require additional cleanup work.

Date of Government Version: 06/30/2017 Date Data Arrived at EDR: 08/18/2017 Date Made Active in Reports: 09/21/2017

Number of Days to Update: 34

Source: Department of Toxic Substances Control

Telephone: 916-255-6504 Last EDR Contact: 01/08/2018

Next Scheduled EDR Contact: 04/23/2018 Data Release Frequency: Varies

TOXIC PITS: Toxic Pits Cleanup Act Sites

Toxic PITS Cleanup Act Sites. TOXIC PITS identifies sites suspected of containing hazardous substances where cleanup has not yet been completed.

Date of Government Version: 07/01/1995 Date Data Arrived at EDR: 08/30/1995 Date Made Active in Reports: 09/26/1995

Number of Days to Update: 27

Source: State Water Resources Control Board

Telephone: 916-227-4364 Last EDR Contact: 01/26/2009

Next Scheduled EDR Contact: 04/27/2009 Data Release Frequency: No Update Planned

US CDL: Clandestine Drug Labs

A listing of clandestine drug lab locations. The U.S. Department of Justice ("the Department") provides this web site as a public service. It contains addresses of some locations where law enforcement agencies reported they found chemicals or other items that indicated the presence of either clandestine drug laboratories or dumpsites. In most cases, the source of the entries is not the Department, and the Department has not verified the entry and does not guarantee its accuracy. Members of the public must verify the accuracy of all entries by, for example, contacting local law enforcement and local health departments.

Date of Government Version: 01/09/2018 Date Data Arrived at EDR: 01/24/2018 Date Made Active in Reports: 02/09/2018

Number of Days to Update: 16

Source: Drug Enforcement Administration

Telephone: 202-307-1000 Last EDR Contact: 01/19/2018

Next Scheduled EDR Contact: 03/12/2018
Data Release Frequency: Quarterly

Local Lists of Registered Storage Tanks

SWEEPS UST: SWEEPS UST Listing

Statewide Environmental Evaluation and Planning System. This underground storage tank listing was updated and maintained by a company contacted by the SWRCB in the early 1990's. The listing is no longer updated or maintained. The local agency is the contact for more information on a site on the SWEEPS list.

Date of Government Version: 06/01/1994 Date Data Arrived at EDR: 07/07/2005 Date Made Active in Reports: 08/11/2005

Number of Days to Update: 35

Source: State Water Resources Control Board

Telephone: N/A

Last EDR Contact: 06/03/2005 Next Scheduled EDR Contact: N/A

Data Release Frequency: No Update Planned

UST MENDOCINO: Mendocino County UST Database

A listing of underground storage tank locations in Mendocino County.

Date of Government Version: 11/27/2017 Date Data Arrived at EDR: 11/29/2017 Date Made Active in Reports: 12/18/2017

Number of Days to Update: 19

Source: Department of Public Health

Telephone: 707-463-4466 Last EDR Contact: 11/28/2017

Next Scheduled EDR Contact: 03/12/2018 Data Release Frequency: Annually

HIST UST: Hazardous Substance Storage Container Database

The Hazardous Substance Storage Container Database is a historical listing of UST sites. Refer to local/county source for current data.

Date of Government Version: 10/15/1990 Date Data Arrived at EDR: 01/25/1991 Date Made Active in Reports: 02/12/1991

Number of Days to Update: 18

Source: State Water Resources Control Board

Telephone: 916-341-5851 Last EDR Contact: 07/26/2001 Next Scheduled EDR Contact: N/A

Data Release Frequency: No Update Planned

CA FID UST: Facility Inventory Database

The Facility Inventory Database (FID) contains a historical listing of active and inactive underground storage tank locations from the State Water Resource Control Board. Refer to local/county source for current data.

Date of Government Version: 10/31/1994 Date Data Arrived at EDR: 09/05/1995 Date Made Active in Reports: 09/29/1995

Number of Days to Update: 24

Source: California Environmental Protection Agency

Telephone: 916-341-5851 Last EDR Contact: 12/28/1998 Next Scheduled EDR Contact: N/A

Data Release Frequency: No Update Planned

Local Land Records

LIENS: Environmental Liens Listing

A listing of property locations with environmental liens for California where DTSC is a lien holder.

Date of Government Version: 11/30/2017 Date Data Arrived at EDR: 12/01/2017 Date Made Active in Reports: 01/11/2018

Number of Days to Update: 41

Source: Department of Toxic Substances Control

Telephone: 916-323-3400 Last EDR Contact: 11/30/2017

Next Scheduled EDR Contact: 03/19/2018 Data Release Frequency: Varies

LIENS 2: CERCLA Lien Information

A Federal CERCLA ('Superfund') lien can exist by operation of law at any site or property at which EPA has spent Superfund monies. These monies are spent to investigate and address releases and threatened releases of contamination. CERCLIS provides information as to the identity of these sites and properties.

Date of Government Version: 12/11/2017 Date Data Arrived at EDR: 12/22/2017 Date Made Active in Reports: 01/12/2018

Number of Days to Update: 21

Source: Environmental Protection Agency

Telephone: 202-564-6023 Last EDR Contact: 02/06/2018

Next Scheduled EDR Contact: 05/21/2018 Data Release Frequency: Semi-Annually

DEED: Deed Restriction Listing

Site Mitigation and Brownfields Reuse Program Facility Sites with Deed Restrictions & Hazardous Waste Management Program Facility Sites with Deed / Land Use Restriction. The DTSC Site Mitigation and Brownfields Reuse Program (SMBRP) list includes sites cleaned up under the program's oversight and generally does not include current or former hazardous waste facilities that required a hazardous waste facility permit. The list represents deed restrictions that are active. Some sites have multiple deed restrictions. The DTSC Hazardous Waste Management Program (HWMP) has developed a list of current or former hazardous waste facilities that have a recorded land use restriction at the local county recorder's office. The land use restrictions on this list were required by the DTSC HWMP as a result of the presence of hazardous substances that remain on site after the facility (or part of the facility) has been closed or cleaned up. The types of land use restriction include deed notice, deed restriction, or a land use restriction that binds current and future owners.

Date of Government Version: 02/08/2018 Date Data Arrived at EDR: 02/08/2018 Date Made Active in Reports: 02/08/2018

Number of Days to Update: 0

Source: DTSC and SWRCB Telephone: 916-323-3400 Last EDR Contact: 02/08/2018

Next Scheduled EDR Contact: 03/19/2018 Data Release Frequency: Semi-Annually

Records of Emergency Release Reports

HMIRS: Hazardous Materials Information Reporting System

Hazardous Materials Incident Report System. HMIRS contains hazardous material spill incidents reported to DOT.

Date of Government Version: 09/21/2017 Date Data Arrived at EDR: 09/21/2017 Date Made Active in Reports: 10/13/2017

Number of Days to Update: 22

Source: U.S. Department of Transportation

Telephone: 202-366-4555 Last EDR Contact: 01/19/2018

Next Scheduled EDR Contact: 04/09/2018 Data Release Frequency: Quarterly

CHMIRS: California Hazardous Material Incident Report System

California Hazardous Material Incident Reporting System. CHMIRS contains information on reported hazardous material incidents (accidental releases or spills).

Date of Government Version: 05/09/2017 Date Data Arrived at EDR: 07/26/2017 Date Made Active in Reports: 09/21/2017

Number of Days to Update: 57

Source: Office of Emergency Services

Telephone: 916-845-8400 Last EDR Contact: 01/26/2018

Next Scheduled EDR Contact: 05/07/2018 Data Release Frequency: Varies

LDS: Land Disposal Sites Listing (GEOTRACKER)

Land Disposal sites (Landfills) included in GeoTracker. GeoTracker is the Water Boards data management system for sites that impact, or have the potential to impact, water quality in California, with emphasis on groundwater.

Date of Government Version: 12/11/2017 Date Data Arrived at EDR: 12/12/2017 Date Made Active in Reports: 01/11/2018

Number of Days to Update: 30

Source: State Water Qualilty Control Board

Telephone: 866-480-1028 Last EDR Contact: 12/12/2018

Next Scheduled EDR Contact: 03/26/2018 Data Release Frequency: Quarterly

MCS: Military Cleanup Sites Listing (GEOTRACKER)

Military sites (consisting of: Military UST sites; Military Privatized sites; and Military Cleanup sites [formerly known as DoD non UST]) included in GeoTracker. GeoTracker is the Water Boards data management system for sites that impact, or have the potential to impact, water quality in California, with emphasis on groundwater.

Date of Government Version: 12/11/2017 Date Data Arrived at EDR: 12/12/2017 Date Made Active in Reports: 01/12/2018

Number of Days to Update: 31

Source: State Water Resources Control Board

Telephone: 866-480-1028 Last EDR Contact: 12/12/2018

Next Scheduled EDR Contact: 03/26/2018 Data Release Frequency: Quarterly

SPILLS 90: SPILLS90 data from FirstSearch

Spills 90 includes those spill and release records available exclusively from FirstSearch databases. Typically, they may include chemical, oil and/or hazardous substance spills recorded after 1990. Duplicate records that are already included in EDR incident and release records are not included in Spills 90.

Date of Government Version: 06/06/2012 Date Data Arrived at EDR: 01/03/2013 Date Made Active in Reports: 02/22/2013

Number of Days to Update: 50

Source: FirstSearch Telephone: N/A

Last EDR Contact: 01/03/2013 Next Scheduled EDR Contact: N/A

Data Release Frequency: No Update Planned

Other Ascertainable Records

RCRA NonGen / NLR: RCRA - Non Generators / No Longer Regulated

RCRAInfo is EPA's comprehensive information system, providing access to data supporting the Resource Conservation and Recovery Act (RCRA) of 1976 and the Hazardous and Solid Waste Amendments (HSWA) of 1984. The database includes selective information on sites which generate, transport, store, treat and/or dispose of hazardous waste as defined by the Resource Conservation and Recovery Act (RCRA). Non-Generators do not presently generate hazardous waste.

Date of Government Version: 12/11/2017 Date Data Arrived at EDR: 12/26/2017 Date Made Active in Reports: 02/09/2018

Number of Days to Update: 45

Source: Environmental Protection Agency

Telephone: (415) 495-8895 Last EDR Contact: 01/19/2018

Next Scheduled EDR Contact: 04/09/2018 Data Release Frequency: Quarterly

FUDS: Formerly Used Defense Sites

The listing includes locations of Formerly Used Defense Sites properties where the US Army Corps of Engineers is actively working or will take necessary cleanup actions.

Date of Government Version: 01/31/2015 Date Data Arrived at EDR: 07/08/2015 Date Made Active in Reports: 10/13/2015

Number of Days to Update: 97

Source: U.S. Army Corps of Engineers

Telephone: 202-528-4285 Last EDR Contact: 11/22/2017

Next Scheduled EDR Contact: 03/05/2018 Data Release Frequency: Varies

DOD: Department of Defense Sites

This data set consists of federally owned or administered lands, administered by the Department of Defense, that have any area equal to or greater than 640 acres of the United States, Puerto Rico, and the U.S. Virgin Islands.

Date of Government Version: 12/31/2005 Date Data Arrived at EDR: 11/10/2006 Date Made Active in Reports: 01/11/2007

Number of Days to Update: 62

Source: USGS

Telephone: 888-275-8747 Last EDR Contact: 10/13/2017

Next Scheduled EDR Contact: 01/22/2018 Data Release Frequency: Semi-Annually

FEDLAND: Federal and Indian Lands

Federally and Indian administrated lands of the United States. Lands included are administrated by: Army Corps of Engineers, Bureau of Reclamation, National Wild and Scenic River, National Wildlife Refuge, Public Domain Land, Wilderness, Wilderness Study Area, Wildlife Management Area, Bureau of Indian Affairs, Bureau of Land Management, Department of Justice, Forest Service, Fish and Wildlife Service, National Park Service.

Date of Government Version: 12/31/2005 Date Data Arrived at EDR: 02/06/2006 Date Made Active in Reports: 01/11/2007

Number of Days to Update: 339

Source: U.S. Geological Survey Telephone: 888-275-8747 Last EDR Contact: 10/11/2017

Next Scheduled EDR Contact: 01/22/2018

Data Release Frequency: N/A

SCRD DRYCLEANERS: State Coalition for Remediation of Drycleaners Listing

The State Coalition for Remediation of Drycleaners was established in 1998, with support from the U.S. EPA Office of Superfund Remediation and Technology Innovation. It is comprised of representatives of states with established drycleaner remediation programs. Currently the member states are Alabama, Connecticut, Florida, Illinois, Kansas, Minnesota, Missouri, North Carolina, Oregon, South Carolina, Tennessee, Texas, and Wisconsin.

Date of Government Version: 01/01/2017 Date Data Arrived at EDR: 02/03/2017 Date Made Active in Reports: 04/07/2017

Number of Days to Update: 63

Source: Environmental Protection Agency

Telephone: 615-532-8599 Last EDR Contact: 11/17/2017

Next Scheduled EDR Contact: 02/26/2018 Data Release Frequency: Varies

US FIN ASSUR: Financial Assurance Information

All owners and operators of facilities that treat, store, or dispose of hazardous waste are required to provide proof that they will have sufficient funds to pay for the clean up, closure, and post-closure care of their facilities.

Date of Government Version: 10/17/2017 Date Data Arrived at EDR: 11/01/2017 Date Made Active in Reports: 12/08/2017

Number of Days to Update: 37

Source: Environmental Protection Agency

Telephone: 202-566-1917 Last EDR Contact: 01/19/2018

Next Scheduled EDR Contact: 04/09/2018 Data Release Frequency: Quarterly

EPA WATCH LIST: EPA WATCH LIST

EPA maintains a "Watch List" to facilitate dialogue between EPA, state and local environmental agencies on enforcement matters relating to facilities with alleged violations identified as either significant or high priority. Being on the Watch List does not mean that the facility has actually violated the law only that an investigation by EPA or a state or local environmental agency has led those organizations to allege that an unproven violation has in fact occurred. Being on the Watch List does not represent a higher level of concern regarding the alleged violations that were detected, but instead indicates cases requiring additional dialogue between EPA, state and local agencies - primarily because of the length of time the alleged violation has gone unaddressed or unresolved.

Date of Government Version: 08/30/2013 Date Data Arrived at EDR: 03/21/2014 Date Made Active in Reports: 06/17/2014

Number of Days to Update: 88

Source: Environmental Protection Agency

Telephone: 617-520-3000 Last EDR Contact: 01/31/2018

Next Scheduled EDR Contact: 05/21/2018
Data Release Frequency: Quarterly

2020 COR ACTION: 2020 Corrective Action Program List

The EPA has set ambitious goals for the RCRA Corrective Action program by creating the 2020 Corrective Action Universe. This RCRA cleanup baseline includes facilities expected to need corrective action. The 2020 universe contains a wide variety of sites. Some properties are heavily contaminated while others were contaminated but have since been cleaned up. Still others have not been fully investigated yet, and may require little or no remediation. Inclusion in the 2020 Universe does not necessarily imply failure on the part of a facility to meet its RCRA obligations.

Date of Government Version: 04/22/2013 Date Data Arrived at EDR: 03/03/2015 Date Made Active in Reports: 03/09/2015

Number of Days to Update: 6

Source: Environmental Protection Agency

Telephone: 703-308-4044 Last EDR Contact: 02/08/2018

Next Scheduled EDR Contact: 05/21/2018

Data Release Frequency: Varies

TSCA: Toxic Substances Control Act

Toxic Substances Control Act. TSCA identifies manufacturers and importers of chemical substances included on the TSCA Chemical Substance Inventory list. It includes data on the production volume of these substances by plant site.

Date of Government Version: 12/31/2016 Date Data Arrived at EDR: 06/21/2017 Date Made Active in Reports: 01/05/2018

Number of Days to Update: 198

Source: EPA

Telephone: 202-260-5521 Last EDR Contact: 12/22/2017

Next Scheduled EDR Contact: 04/02/2018 Data Release Frequency: Every 4 Years

TRIS: Toxic Chemical Release Inventory System

Toxic Release Inventory System. TRIS identifies facilities which release toxic chemicals to the air, water and land in reportable quantities under SARA Title III Section 313.

Date of Government Version: 12/31/2016 Date Data Arrived at EDR: 01/10/2018 Date Made Active in Reports: 01/12/2018

Number of Days to Update: 2

Source: EPA

Telephone: 202-566-0250 Last EDR Contact: 01/10/2018

Next Scheduled EDR Contact: 03/05/2018 Data Release Frequency: Annually

SSTS: Section 7 Tracking Systems

Section 7 of the Federal Insecticide, Fungicide and Rodenticide Act, as amended (92 Stat. 829) requires all registered pesticide-producing establishments to submit a report to the Environmental Protection Agency by March 1st each year. Each establishment must report the types and amounts of pesticides, active ingredients and devices being produced, and those having been produced and sold or distributed in the past year.

Date of Government Version: 12/31/2009 Date Data Arrived at EDR: 12/10/2010 Date Made Active in Reports: 02/25/2011

Number of Days to Update: 77

Source: EPA Telephone: 202-564-4203 Last EDR Contact: 01/25/2018

Next Scheduled EDR Contact: 05/07/2018 Data Release Frequency: Annually

ROD: Records Of Decision

Record of Decision. ROD documents mandate a permanent remedy at an NPL (Superfund) site containing technical and health information to aid in the cleanup.

Date of Government Version: 12/11/2017 Date Data Arrived at EDR: 12/22/2017 Date Made Active in Reports: 01/12/2018

Number of Days to Update: 21

Source: EPA

Telephone: 703-416-0223 Last EDR Contact: 02/06/2018

Next Scheduled EDR Contact: 03/19/2018 Data Release Frequency: Annually

RMP: Risk Management Plans

When Congress passed the Clean Air Act Amendments of 1990, it required EPA to publish regulations and guidance for chemical accident prevention at facilities using extremely hazardous substances. The Risk Management Program Rule (RMP Rule) was written to implement Section 112(r) of these amendments. The rule, which built upon existing industry codes and standards, requires companies of all sizes that use certain flammable and toxic substances to develop a Risk Management Program, which includes a(n): Hazard assessment that details the potential effects of an accidental release, an accident history of the last five years, and an evaluation of worst-case and alternative accidental releases; Prevention program that includes safety precautions and maintenance, monitoring, and employee training measures; and Emergency response program that spells out emergency health care, employee training measures and procedures for informing the public and response agencies (e.g the fire department) should an accident occur.

Date of Government Version: 11/02/2017 Date Data Arrived at EDR: 11/17/2017 Date Made Active in Reports: 12/08/2017

Number of Days to Update: 21

Source: Environmental Protection Agency

Telephone: 202-564-8600 Last EDR Contact: 01/19/2018

Next Scheduled EDR Contact: 05/07/2018 Data Release Frequency: Varies

RAATS: RCRA Administrative Action Tracking System

RCRA Administration Action Tracking System. RAATS contains records based on enforcement actions issued under RCRA pertaining to major violators and includes administrative and civil actions brought by the EPA. For administration actions after September 30, 1995, data entry in the RAATS database was discontinued. EPA will retain a copy of the database for historical records. It was necessary to terminate RAATS because a decrease in agency resources made it impossible to continue to update the information contained in the database.

Date of Government Version: 04/17/1995 Date Data Arrived at EDR: 07/03/1995 Date Made Active in Reports: 08/07/1995

Number of Days to Update: 35

Source: EPA

Telephone: 202-564-4104 Last EDR Contact: 06/02/2008

Next Scheduled EDR Contact: 09/01/2008 Data Release Frequency: No Update Planned

PRP: Potentially Responsible Parties

A listing of verified Potentially Responsible Parties

Date of Government Version: 10/25/2013 Date Data Arrived at EDR: 10/17/2014 Date Made Active in Reports: 10/20/2014

Number of Days to Update: 3

Source: EPA

Telephone: 202-564-6023 Last EDR Contact: 02/06/2018

Next Scheduled EDR Contact: 05/21/2018 Data Release Frequency: Quarterly

PADS: PCB Activity Database System

PCB Activity Database. PADS Identifies generators, transporters, commercial storers and/or brokers and disposers of PCB's who are required to notify the EPA of such activities.

Date of Government Version: 06/01/2017 Date Data Arrived at EDR: 06/09/2017 Date Made Active in Reports: 10/13/2017

Number of Days to Update: 126

Source: EPA

Telephone: 202-566-0500 Last EDR Contact: 01/12/2018

Next Scheduled EDR Contact: 04/23/2018 Data Release Frequency: Annually

ICIS: Integrated Compliance Information System

The Integrated Compliance Information System (ICIS) supports the information needs of the national enforcement and compliance program as well as the unique needs of the National Pollutant Discharge Elimination System (NPDES) program.

Date of Government Version: 11/18/2016 Date Data Arrived at EDR: 11/23/2016 Date Made Active in Reports: 02/10/2017

Number of Days to Update: 79

Source: Environmental Protection Agency

Telephone: 202-564-2501 Last EDR Contact: 01/09/2018

Next Scheduled EDR Contact: 04/23/2018 Data Release Frequency: Quarterly

FTTS: FIFRA/ TSCA Tracking System - FIFRA (Federal Insecticide, Fungicide, & Rodenticide Act)/TSCA (Toxic Substances Control Act)

FTTS tracks administrative cases and pesticide enforcement actions and compliance activities related to FIFRA, TSCA and EPCRA (Emergency Planning and Community Right-to-Know Act). To maintain currency, EDR contacts the Agency on a quarterly basis.

Date of Government Version: 04/09/2009 Date Data Arrived at EDR: 04/16/2009 Date Made Active in Reports: 05/11/2009

Number of Days to Update: 25

Source: EPA/Office of Prevention, Pesticides and Toxic Substances

Telephone: 202-566-1667 Last EDR Contact: 08/18/2017

Next Scheduled EDR Contact: 12/04/2017 Data Release Frequency: Quarterly

FTTS INSP: FIFRA/ TSCA Tracking System - FIFRA (Federal Insecticide, Fungicide, & Rodenticide Act)/TSCA (Toxic Substances Control Act) A listing of FIFRA/TSCA Tracking System (FTTS) inspections and enforcements.

Date of Government Version: 04/09/2009 Date Data Arrived at EDR: 04/16/2009 Date Made Active in Reports: 05/11/2009

Number of Days to Update: 25

Source: EPA

Telephone: 202-566-1667 Last EDR Contact: 08/18/2017

Next Scheduled EDR Contact: 12/04/2017 Data Release Frequency: Quarterly

MLTS: Material Licensing Tracking System

MLTS is maintained by the Nuclear Regulatory Commission and contains a list of approximately 8,100 sites which possess or use radioactive materials and which are subject to NRC licensing requirements. To maintain currency, EDR contacts the Agency on a quarterly basis.

Date of Government Version: 08/30/2016 Date Data Arrived at EDR: 09/08/2016 Date Made Active in Reports: 10/21/2016

Number of Days to Update: 43

Source: Nuclear Regulatory Commission Telephone: 301-415-7169

Last EDR Contact: 01/19/2018 Next Scheduled EDR Contact: 05/21/2018

Data Release Frequency: Quarterly

TC5192104.2s Page GR-21

COAL ASH DOE: Steam-Electric Plant Operation Data
A listing of power plants that store ash in surface ponds.

Date of Government Version: 12/31/2005 Date Data Arrived at EDR: 08/07/2009 Date Made Active in Reports: 10/22/2009

Number of Days to Update: 76

Source: Department of Energy Telephone: 202-586-8719 Last EDR Contact: 12/05/2017

Next Scheduled EDR Contact: 03/19/2018 Data Release Frequency: Varies

COAL ASH EPA: Coal Combustion Residues Surface Impoundments List

A listing of coal combustion residues surface impoundments with high hazard potential ratings.

Date of Government Version: 07/01/2014 Date Data Arrived at EDR: 09/10/2014 Date Made Active in Reports: 10/20/2014

Number of Days to Update: 40

Last EDR Contact: 12/08/2017

Telephone: N/A

Next Scheduled EDR Contact: 03/19/2018

Source: Environmental Protection Agency

Data Release Frequency: Varies

PCB TRANSFORMER: PCB Transformer Registration Database

The database of PCB transformer registrations that includes all PCB registration submittals.

Date of Government Version: 05/24/2017 Date Data Arrived at EDR: 11/30/2017 Date Made Active in Reports: 12/15/2017

Number of Days to Update: 15

Source: Environmental Protection Agency

Telephone: 202-566-0517 Last EDR Contact: 01/26/2018

Next Scheduled EDR Contact: 05/07/2018

Data Release Frequency: Varies

RADINFO: Radiation Information Database

The Radiation Information Database (RADINFO) contains information about facilities that are regulated by U.S. Environmental Protection Agency (EPA) regulations for radiation and radioactivity.

Date of Government Version: 10/02/2017 Date Data Arrived at EDR: 10/05/2017 Date Made Active in Reports: 10/13/2017

Number of Days to Update: 8

Source: Environmental Protection Agency

Telephone: 202-343-9775 Last EDR Contact: 01/04/2018

Next Scheduled EDR Contact: 04/16/2018 Data Release Frequency: Quarterly

HIST FTTS: FIFRA/TSCA Tracking System Administrative Case Listing

A complete administrative case listing from the FIFRA/TSCA Tracking System (FTTS) for all ten EPA regions. The information was obtained from the National Compliance Database (NCDB). NCDB supports the implementation of FIFRA (Federal Insecticide, Fungicide, and Rodenticide Act) and TSCA (Toxic Substances Control Act). Some EPA regions are now closing out records. Because of that, and the fact that some EPA regions are not providing EPA Headquarters with updated records, it was decided to create a HIST FTTS database. It included records that may not be included in the newer FTTS database updates. This database is no longer updated.

Date of Government Version: 10/19/2006 Date Data Arrived at EDR: 03/01/2007 Date Made Active in Reports: 04/10/2007

Number of Days to Update: 40

Source: Environmental Protection Agency

Telephone: 202-564-2501 Last EDR Contact: 12/17/2007

Next Scheduled EDR Contact: 03/17/2008

Data Release Frequency: No Update Planned

HIST FTTS INSP: FIFRA/TSCA Tracking System Inspection & Enforcement Case Listing

A complete inspection and enforcement case listing from the FIFRA/TSCA Tracking System (FTTS) for all ten EPA regions. The information was obtained from the National Compliance Database (NCDB). NCDB supports the implementation of FIFRA (Federal Insecticide, Fungicide, and Rodenticide Act) and TSCA (Toxic Substances Control Act). Some EPA regions are now closing out records. Because of that, and the fact that some EPA regions are not providing EPA Headquarters with updated records, it was decided to create a HIST FTTS database. It included records that may not be included in the newer FTTS database updates. This database is no longer updated.

Date of Government Version: 10/19/2006 Date Data Arrived at EDR: 03/01/2007 Date Made Active in Reports: 04/10/2007

Number of Days to Update: 40

Source: Environmental Protection Agency

Telephone: 202-564-2501 Last EDR Contact: 12/17/2008

Next Scheduled EDR Contact: 03/17/2008 Data Release Frequency: No Update Planned

DOT OPS: Incident and Accident Data

Department of Transporation, Office of Pipeline Safety Incident and Accident data.

Date of Government Version: 07/31/2012 Date Data Arrived at EDR: 08/07/2012 Date Made Active in Reports: 09/18/2012

Number of Days to Update: 42

Source: Department of Transporation, Office of Pipeline Safety

Telephone: 202-366-4595 Last EDR Contact: 01/19/2018

Next Scheduled EDR Contact: 05/14/2018 Data Release Frequency: Varies

CONSENT: Superfund (CERCLA) Consent Decrees

Major legal settlements that establish responsibility and standards for cleanup at NPL (Superfund) sites. Released periodically by United States District Courts after settlement by parties to litigation matters.

Date of Government Version: 09/30/2017 Date Data Arrived at EDR: 11/10/2017 Date Made Active in Reports: 01/12/2018

Number of Days to Update: 63

Source: Department of Justice, Consent Decree Library

Telephone: Varies

Last EDR Contact: 01/04/2018

Next Scheduled EDR Contact: 04/02/2018

Data Release Frequency: Varies

BRS: Biennial Reporting System

The Biennial Reporting System is a national system administered by the EPA that collects data on the generation and management of hazardous waste. BRS captures detailed data from two groups: Large Quantity Generators (LQG) and Treatment, Storage, and Disposal Facilities.

Date of Government Version: 12/31/2015 Date Data Arrived at EDR: 02/22/2017 Date Made Active in Reports: 09/28/2017

Number of Days to Update: 218

Source: EPA/NTIS Telephone: 800-424-9346 Last EDR Contact: 11/20/2017

Next Scheduled EDR Contact: 03/05/2018 Data Release Frequency: Biennially

INDIAN RESERV: Indian Reservations

This map layer portrays Indian administered lands of the United States that have any area equal to or greater than 640 acres.

Date of Government Version: 12/31/2014 Date Data Arrived at EDR: 07/14/2015 Date Made Active in Reports: 01/10/2017

Number of Days to Update: 546

Source: USGS

Telephone: 202-208-3710 Last EDR Contact: 01/09/2018

Next Scheduled EDR Contact: 04/23/2018 Data Release Frequency: Semi-Annually

FUSRAP: Formerly Utilized Sites Remedial Action Program

DOE established the Formerly Utilized Sites Remedial Action Program (FUSRAP) in 1974 to remediate sites where radioactive contamination remained from Manhattan Project and early U.S. Atomic Energy Commission (AEC) operations.

Date of Government Version: 12/23/2016 Date Data Arrived at EDR: 12/27/2016 Date Made Active in Reports: 02/17/2017

Number of Days to Update: 52

Source: Department of Energy Telephone: 202-586-3559 Last EDR Contact: 01/19/2018

Next Scheduled EDR Contact: 05/21/2018 Data Release Frequency: Varies

UMTRA: Uranium Mill Tailings Sites

Uranium ore was mined by private companies for federal government use in national defense programs. When the mills shut down, large piles of the sand-like material (mill tailings) remain after uranium has been extracted from the ore. Levels of human exposure to radioactive materials from the piles are low; however, in some cases tailings were used as construction materials before the potential health hazards of the tailings were recognized.

Date of Government Version: 06/23/2017 Date Data Arrived at EDR: 10/11/2017 Date Made Active in Reports: 11/03/2017

Number of Days to Update: 23

Source: Department of Energy Telephone: 505-845-0011 Last EDR Contact: 11/22/2017

Next Scheduled EDR Contact: 03/05/2018 Data Release Frequency: Varies

LEAD SMELTER 1: Lead Smelter Sites

A listing of former lead smelter site locations.

Date of Government Version: 10/10/2017 Date Data Arrived at EDR: 11/03/2017 Date Made Active in Reports: 12/15/2017

Number of Days to Update: 42

Source: Environmental Protection Agency

Telephone: 703-603-8787 Last EDR Contact: 02/06/2018

Next Scheduled EDR Contact: 05/21/2018 Data Release Frequency: Varies

LEAD SMELTER 2: Lead Smelter Sites

A list of several hundred sites in the U.S. where secondary lead smelting was done from 1931and 1964. These sites may pose a threat to public health through ingestion or inhalation of contaminated soil or dust

Date of Government Version: 04/05/2001 Source: American Journal of Public Health

Date Data Arrived at EDR: 10/27/2010 Date Made Active in Reports: 12/02/2010

Number of Days to Update: 36

Telephone: 703-305-6451
Last EDR Contact: 12/02/2009

Next Scheduled EDR Contact: N/A
Data Release Frequency: No Update Planned

US AIRS (AFS): Aerometric Information Retrieval System Facility Subsystem (AFS)

The database is a sub-system of Aerometric Information Retrieval System (AIRS). AFS contains compliance data on air pollution point sources regulated by the U.S. EPA and/or state and local air regulatory agencies. This information comes from source reports by various stationary sources of air pollution, such as electric power plants, steel mills, factories, and universities, and provides information about the air pollutants they produce. Action, air program, air program pollutant, and general level plant data. It is used to track emissions and compliance data from industrial plants.

Date of Government Version: 10/12/2016 Date Data Arrived at EDR: 10/26/2016 Date Made Active in Reports: 02/03/2017

Number of Days to Update: 100

Source: EPA

Telephone: 202-564-2496 Last EDR Contact: 09/26/2017

Next Scheduled EDR Contact: 01/08/2018 Data Release Frequency: Annually

US AIRS MINOR: Air Facility System Data A listing of minor source facilities.

Date of Government Version: 10/12/2016 Date Data Arrived at EDR: 10/26/2016 Date Made Active in Reports: 02/03/2017

Number of Days to Update: 100

Source: EPA

Telephone: 202-564-2496 Last EDR Contact: 09/26/2017

Next Scheduled EDR Contact: 01/08/2018 Data Release Frequency: Annually

US MINES: Mines Master Index File

Contains all mine identification numbers issued for mines active or opened since 1971. The data also includes violation information.

Date of Government Version: 10/29/2017 Date Data Arrived at EDR: 11/28/2017 Date Made Active in Reports: 01/12/2018

Number of Days to Update: 45

Source: Department of Labor, Mine Safety and Health Administration

Telephone: 303-231-5959 Last EDR Contact: 11/28/2017

Next Scheduled EDR Contact: 03/12/2018 Data Release Frequency: Semi-Annually

US MINES 2: Ferrous and Nonferrous Metal Mines Database Listing

This map layer includes ferrous (ferrous metal mines are facilities that extract ferrous metals, such as iron ore or molybdenum) and nonferrous (Nonferrous metal mines are facilities that extract nonferrous metals, such as gold, silver, copper, zinc, and lead) metal mines in the United States.

Date of Government Version: 12/05/2005 Date Data Arrived at EDR: 02/29/2008 Date Made Active in Reports: 04/18/2008

Number of Days to Update: 49

Source: USGS

Telephone: 703-648-7709 Last EDR Contact: 12/01/2017

Next Scheduled EDR Contact: 03/12/2018 Data Release Frequency: Varies

US MINES 3: Active Mines & Mineral Plants Database Listing

Active Mines and Mineral Processing Plant operations for commodities monitored by the Minerals Information Team of the USGS.

Date of Government Version: 04/14/2011 Date Data Arrived at EDR: 06/08/2011 Date Made Active in Reports: 09/13/2011

Number of Days to Update: 97

Source: USGS

Telephone: 703-648-7709 Last EDR Contact: 12/01/2017

Next Scheduled EDR Contact: 03/12/2018 Data Release Frequency: Varies

ABANDONED MINES: Abandoned Mines

An inventory of land and water impacted by past mining (primarily coal mining) is maintained by OSMRE to provide information needed to implement the Surface Mining Control and Reclamation Act of 1977 (SMCRA). The inventory contains information on the location, type, and extent of AML impacts, as well as, information on the cost associated with the reclamation of those problems. The inventory is based upon field surveys by State, Tribal, and OSMRE program officials. It is dynamic to the extent that it is modified as new problems are identified and existing problems are reclaimed.

Date of Government Version: 09/25/2017 Date Data Arrived at EDR: 09/26/2017 Date Made Active in Reports: 10/20/2017

Number of Days to Update: 24

Source: Department of Interior Telephone: 202-208-2609 Last EDR Contact: 12/19/2017

Next Scheduled EDR Contact: 03/26/2018 Data Release Frequency: Quarterly

FINDS: Facility Index System/Facility Registry System

Facility Index System. FINDS contains both facility information and 'pointers' to other sources that contain more detail. EDR includes the following FINDS databases in this report: PCS (Permit Compliance System), AIRS (Aerometric Information Retrieval System), DOCKET (Enforcement Docket used to manage and track information on civil judicial enforcement cases for all environmental statutes), FURS (Federal Underground Injection Control), C-DOCKET (Criminal Docket System used to track criminal enforcement actions for all environmental statutes), FFIS (Federal Facilities Information System), STATE (State Environmental Laws and Statutes), and PADS (PCB Activity Data System).

Date of Government Version: 07/23/2017 Date Data Arrived at EDR: 09/06/2017 Date Made Active in Reports: 09/15/2017

Number of Days to Update: 9

Source: EPA

Telephone: (415) 947-8000 Last EDR Contact: 01/19/2018

Next Scheduled EDR Contact: 03/19/2018 Data Release Frequency: Quarterly

ECHO: Enforcement & Compliance History Information

ECHO provides integrated compliance and enforcement information for about 800,000 regulated facilities nationwide.

Date of Government Version: 09/02/2017 Date Data Arrived at EDR: 09/06/2017 Date Made Active in Reports: 10/20/2017

Number of Days to Update: 44

Source: Environmental Protection Agency

Telephone: 202-564-2280 Last EDR Contact: 01/19/2018

Next Scheduled EDR Contact: 03/19/2018 Data Release Frequency: Quarterly

UXO: Unexploded Ordnance Sites

A listing of unexploded ordnance site locations

Date of Government Version: 09/30/2016 Date Data Arrived at EDR: 10/31/2017 Date Made Active in Reports: 01/12/2018

Number of Days to Update: 73

Source: Department of Defense Telephone: 703-704-1564 Last EDR Contact: 01/02/2018

Next Scheduled EDR Contact: 04/30/2018 Data Release Frequency: Varies

DOCKET HWC: Hazardous Waste Compliance Docket Listing

A complete list of the Federal Agency Hazardous Waste Compliance Docket Facilities.

Date of Government Version: 06/27/2017 Date Data Arrived at EDR: 11/21/2017 Date Made Active in Reports: 01/12/2018

Number of Days to Update: 52

Source: Environmental Protection Agency

Telephone: 202-564-0527 Last EDR Contact: 01/19/2018

Next Scheduled EDR Contact: 03/12/2018 Data Release Frequency: Varies

FUELS PROGRAM: EPA Fuels Program Registered Listing

This listing includes facilities that are registered under the Part 80 (Code of Federal Regulations) EPA Fuels

Programs. All companies now are required to submit new and updated registrations.

Date of Government Version: 11/20/2017 Date Data Arrived at EDR: 11/20/2017 Date Made Active in Reports: 01/12/2018

Number of Days to Update: 53

Source: EPA

Telephone: 800-385-6164 Last EDR Contact: 01/19/2018

Next Scheduled EDR Contact: 03/05/2018 Data Release Frequency: Quarterly

CA BOND EXP. PLAN: Bond Expenditure Plan

Department of Health Services developed a site-specific expenditure plan as the basis for an appropriation of

Hazardous Substance Cleanup Bond Act funds. It is not updated.

Date of Government Version: 01/01/1989 Date Data Arrived at EDR: 07/27/1994 Date Made Active in Reports: 08/02/1994

Number of Days to Update: 6

Source: Department of Health Services

Telephone: 916-255-2118 Last EDR Contact: 05/31/1994 Next Scheduled EDR Contact: N/A

Data Release Frequency: No Update Planned

CORTESE: "Cortese" Hazardous Waste & Substances Sites List

The sites for the list are designated by the State Water Resource Control Board (LUST), the Integrated Waste

Board (SWF/LS), and the Department of Toxic Substances Control (Cal-Sites).

Date of Government Version: 02/08/2018 Date Data Arrived at EDR: 02/08/2018 Date Made Active in Reports: 02/08/2018

Number of Days to Update: 0

Source: CAL EPA/Office of Emergency Information

Telephone: 916-323-3400 Last EDR Contact: 02/08/2018

Next Scheduled EDR Contact: 04/09/2018 Data Release Frequency: Quarterly

DRYCLEANERS: Cleaner Facilities

A list of drycleaner related facilities that have EPA ID numbers. These are facilities with certain SIC codes: power laundries, family and commercial; garment pressing and cleaner's agents; linen supply; coin-operated laundries and cleaning; drycleaning plants, except rugs; carpet and upholster cleaning; industrial launderers; laundry and garment services.

Date of Government Version: 08/02/2017 Date Data Arrived at EDR: 08/08/2017 Date Made Active in Reports: 10/16/2017

Number of Days to Update: 69

Source: Department of Toxic Substance Control

Telephone: 916-327-4498 Last EDR Contact: 11/30/2017

Next Scheduled EDR Contact: 03/19/2018 Data Release Frequency: Annually

EMI: Emissions Inventory Data

Toxics and criteria pollutant emissions data collected by the ARB and local air pollution agencies.

Date of Government Version: 12/31/2015 Date Data Arrived at EDR: 03/21/2017 Date Made Active in Reports: 08/15/2017

Number of Days to Update: 147

Source: California Air Resources Board

Telephone: 916-322-2990 Last EDR Contact: 12/22/2017

Next Scheduled EDR Contact: 04/02/2018

Data Release Frequency: Varies

ENF: Enforcement Action Listing

A listing of Water Board Enforcement Actions. Formal is everything except Oral/Verbal Communication, Notice of Violation, Expedited Payment Letter, and Staff Enforcement Letter.

Date of Government Version: 11/01/2017 Date Data Arrived at EDR: 11/03/2017 Date Made Active in Reports: 12/07/2017

Number of Days to Update: 34

Source: State Water Resoruces Control Board

Telephone: 916-445-9379 Last EDR Contact: 01/22/2018

Next Scheduled EDR Contact: 05/07/2018 Data Release Frequency: Varies

Financial Assurance 1: Financial Assurance Information Listing

Financial Assurance information

Date of Government Version: 10/23/2017 Date Data Arrived at EDR: 10/24/2017 Date Made Active in Reports: 12/15/2017

Number of Days to Update: 52

Source: Department of Toxic Substances Control

Telephone: 916-255-3628 Last EDR Contact: 01/22/2018

Next Scheduled EDR Contact: 05/07/2018 Data Release Frequency: Varies

Financial Assurance 2: Financial Assurance Information Listing

A listing of financial assurance information for solid waste facilities. Financial assurance is intended to ensure that resources are available to pay for the cost of closure, post-closure care, and corrective measures if the owner or operator of a regulated facility is unable or unwilling to pay.

Date of Government Version: 11/14/2017 Date Data Arrived at EDR: 11/17/2017 Date Made Active in Reports: 12/18/2017

Number of Days to Update: 31

Source: California Integrated Waste Management Board

Telephone: 916-341-6066 Last EDR Contact: 02/08/2018

Next Scheduled EDR Contact: 05/28/2018 Data Release Frequency: Varies

HAZNET: Facility and Manifest Data

Facility and Manifest Data. The data is extracted from the copies of hazardous waste manifests received each year by the DTSC. The annual volume of manifests is typically 700,000 - 1,000,000 annually, representing approximately 350,000 - 500,000 shipments. Data are from the manifests submitted without correction, and therefore many contain some invalid values for data elements such as generator ID, TSD ID, waste category, and disposal method. This database begins with calendar year 1993.

Date of Government Version: 12/31/2016 Date Data Arrived at EDR: 07/12/2017 Date Made Active in Reports: 10/17/2017

Number of Days to Update: 97

Source: California Environmental Protection Agency

Telephone: 916-255-1136 Last EDR Contact: 01/08/2018

Next Scheduled EDR Contact: 04/23/2018 Data Release Frequency: Annually

ICE: ICE

Contains data pertaining to the Permitted Facilities with Inspections / Enforcements sites tracked in Envirostor.

Date of Government Version: 11/20/2017 Date Data Arrived at EDR: 11/20/2017 Date Made Active in Reports: 12/27/2017

Number of Days to Update: 37

Source: Department of Toxic Subsances Control

Telephone: 877-786-9427 Last EDR Contact: 11/20/2017

Next Scheduled EDR Contact: 03/05/2018 Data Release Frequency: Quarterly

HIST CORTESE: Hazardous Waste & Substance Site List

The sites for the list are designated by the State Water Resource Control Board [LUST], the Integrated Waste Board [SWF/LS], and the Department of Toxic Substances Control [CALSITES]. This listing is no longer updated by the state agency.

Date of Government Version: 04/01/2001 Date Data Arrived at EDR: 01/22/2009 Date Made Active in Reports: 04/08/2009

Number of Days to Update: 76

Source: Department of Toxic Substances Control

Telephone: 916-323-3400 Last EDR Contact: 01/22/2009 Next Scheduled EDR Contact: N/A

Data Release Frequency: No Update Planned

HWP: EnviroStor Permitted Facilities Listing

Detailed information on permitted hazardous waste facilities and corrective action ("cleanups") tracked in EnviroStor.

Date of Government Version: 11/20/2017 Date Data Arrived at EDR: 11/20/2017 Date Made Active in Reports: 12/27/2017

Number of Days to Update: 37

Source: Department of Toxic Substances Control

Telephone: 916-323-3400 Last EDR Contact: 11/20/2017

Next Scheduled EDR Contact: 03/05/2018 Data Release Frequency: Quarterly

HWT: Registered Hazardous Waste Transporter Database

A listing of hazardous waste transporters. In California, unless specifically exempted, it is unlawful for any person to transport hazardous wastes unless the person holds a valid registration issued by DTSC. A hazardous waste transporter registration is valid for one year and is assigned a unique registration number.

Date of Government Version: 01/08/2018 Date Data Arrived at EDR: 01/09/2018 Date Made Active in Reports: 02/06/2018

Number of Days to Update: 28

Source: Department of Toxic Substances Control

Telephone: 916-440-7145 Last EDR Contact: 01/09/2018

Next Scheduled EDR Contact: 04/23/2018 Data Release Frequency: Quarterly

MINES: Mines Site Location Listing

A listing of mine site locations from the Office of Mine Reclamation.

Date of Government Version: 12/11/2017 Date Data Arrived at EDR: 12/12/2017 Date Made Active in Reports: 01/12/2018

Number of Days to Update: 31

Source: Department of Conservation Telephone: 916-322-1080 Last EDR Contact: 12/12/2017

Next Scheduled EDR Contact: 03/26/2018 Data Release Frequency: Quarterly

MWMP: Medical Waste Management Program Listing

The Medical Waste Management Program (MWMP) ensures the proper handling and disposal of medical waste by permitting and inspecting medical waste Offsite Treatment Facilities (PDF) and Transfer Stations (PDF) throughout the state. MWMP also oversees all Medical Waste Transporters.

Date of Government Version: 11/29/2017 Date Data Arrived at EDR: 12/05/2017 Date Made Active in Reports: 01/16/2018

Number of Days to Update: 42

Source: Department of Public Health Telephone: 916-558-1784 Last EDR Contact: 12/05/2017

Next Scheduled EDR Contact: 03/19/2018 Data Release Frequency: Varies

NPDES: NPDES Permits Listing

A listing of NPDES permits, including stormwater.

Date of Government Version: 11/13/2017 Date Data Arrived at EDR: 11/14/2017 Date Made Active in Reports: 12/07/2017

Number of Days to Update: 23

Source: State Water Resources Control Board

Telephone: 916-445-9379 Last EDR Contact: 02/14/2018

Next Scheduled EDR Contact: 05/28/2018 Data Release Frequency: Quarterly

PEST LIC: Pesticide Regulation Licenses Listing

A listing of licenses and certificates issued by the Department of Pesticide Regulation. The DPR issues licenses and/or certificates to: Persons and businesses that apply or sell pesticides; Pest control dealers and brokers; Persons who advise on agricultural pesticide applications.

Date of Government Version: 12/04/2017 Date Data Arrived at EDR: 12/05/2017 Date Made Active in Reports: 01/16/2018

Number of Days to Update: 42

Source: Department of Pesticide Regulation

Telephone: 916-445-4038 Last EDR Contact: 12/05/2017

Next Scheduled EDR Contact: 03/19/2018 Data Release Frequency: Quarterly

PROC: Certified Processors Database A listing of certified processors.

> Date of Government Version: 12/11/2017 Date Data Arrived at EDR: 12/12/2017 Date Made Active in Reports: 01/16/2018

Number of Days to Update: 35

Source: Department of Conservation

Telephone: 916-323-3836 Last EDR Contact: 12/12/2017

Next Scheduled EDR Contact: 03/26/2018 Data Release Frequency: Quarterly

NOTIFY 65: Proposition 65 Records

Listings of all Proposition 65 incidents reported to counties by the State Water Resources Control Board and the Regional Water Quality Control Board. This database is no longer updated by the reporting agency.

Date of Government Version: 12/14/2017 Date Data Arrived at EDR: 12/15/2017 Date Made Active in Reports: 01/16/2018

Number of Days to Update: 32

Source: State Water Resources Control Board

Telephone: 916-445-3846 Last EDR Contact: 12/13/2017

Next Scheduled EDR Contact: 04/02/2018 Data Release Frequency: No Update Planned

UIC: UIC Listing

A listing of wells identified as underground injection wells, in the California Oil and Gas Wells database.

Date of Government Version: 12/11/2017 Date Data Arrived at EDR: 12/12/2017 Date Made Active in Reports: 01/17/2018

Number of Days to Update: 36

Source: Deaprtment of Conservation Telephone: 916-445-2408 Last EDR Contact: 12/12/2017

Next Scheduled EDR Contact: 03/26/2018

Data Release Frequency: Varies

WASTEWATER PITS: Oil Wastewater Pits Listing

Water officials discovered that oil producers have been dumping chemical-laden wastewater into hundreds of unlined pits that are operating without proper permits. Inspections completed by the Central Valley Regional Water Quality Control Board revealed the existence of previously unidentified waste sites. The water board?s review found that more than one-third of the region?s active disposal pits are operating without permission.

Date of Government Version: 04/15/2015 Date Data Arrived at EDR: 04/17/2015 Date Made Active in Reports: 06/23/2015

Number of Days to Update: 67

Source: RWQCB, Central Valley Region

Telephone: 559-445-5577 Last EDR Contact: 01/12/2018

Next Scheduled EDR Contact: 04/23/2018 Data Release Frequency: Varies

WDS: Waste Discharge System

Sites which have been issued waste discharge requirements.

Date of Government Version: 06/19/2007 Date Data Arrived at EDR: 06/20/2007 Date Made Active in Reports: 06/29/2007

Number of Days to Update: 9

Source: State Water Resources Control Board

Telephone: 916-341-5227 Last EDR Contact: 02/15/2018

Next Scheduled EDR Contact: 06/04/2018 Data Release Frequency: Quarterly

WIP: Well Investigation Program Case List

Well Investigation Program case in the San Gabriel and San Fernando Valley area.

Date of Government Version: 07/03/2009 Date Data Arrived at EDR: 07/21/2009 Date Made Active in Reports: 08/03/2009

Number of Days to Update: 13

Source: Los Angeles Water Quality Control Board

Telephone: 213-576-6726 Last EDR Contact: 12/19/2017

Next Scheduled EDR Contact: 04/09/2018

Data Release Frequency: Varies

EDR HIGH RISK HISTORICAL RECORDS

EDR Exclusive Records

EDR MGP: EDR Proprietary Manufactured Gas Plants

The EDR Proprietary Manufactured Gas Plant Database includes records of coal gas plants (manufactured gas plants) compiled by EDR's researchers. Manufactured gas sites were used in the United States from the 1800's to 1950's to produce a gas that could be distributed and used as fuel. These plants used whale oil, rosin, coal, or a mixture of coal, oil, and water that also produced a significant amount of waste. Many of the byproducts of the gas production, such as coal tar (oily waste containing volatile and non-volatile chemicals), sludges, oils and other compounds are potentially hazardous to human health and the environment. The byproduct from this process was frequently disposed of directly at the plant site and can remain or spread slowly, serving as a continuous source of soil and groundwater contamination.

Date of Government Version: N/A Source: EDR, Inc.
Date Data Arrived at EDR: N/A Telephone: N/A
Date Made Active in Reports: N/A Last EDR Contact: N/A

Number of Days to Update: N/A Next Scheduled EDR Contact: N/A

Data Release Frequency: No Update Planned

EDR Hist Auto: EDR Exclusive Historical Auto Stations

EDR has searched selected national collections of business directories and has collected listings of potential gas station/filling station/service station sites that were available to EDR researchers. EDR's review was limited to those categories of sources that might, in EDR's opinion, include gas station/filling station/service station establishments. The categories reviewed included, but were not limited to gas, gas station, gasoline station, filling station, auto, automobile repair, auto service station, service station, etc. This database falls within a category of information EDR classifies as "High Risk Historical Records", or HRHR. EDR's HRHR effort presents unique and sometimes proprietary data about past sites and operations that typically create environmental concerns, but may not show up in current government records searches.

Date of Government Version: N/A Source: EDR, Inc.
Date Data Arrived at EDR: N/A Telephone: N/A
Date Made Active in Reports: N/A Last EDR Contact: N/A

Number of Days to Update: N/A Next Scheduled EDR Contact: N/A

Data Release Frequency: Varies

EDR Hist Cleaner: EDR Exclusive Historical Cleaners

EDR has searched selected national collections of business directories and has collected listings of potential dry cleaner sites that were available to EDR researchers. EDR's review was limited to those categories of sources that might, in EDR's opinion, include dry cleaning establishments. The categories reviewed included, but were not limited to dry cleaners, cleaners, laundry, laundromat, cleaning/laundry, wash & dry etc. This database falls within a category of information EDR classifies as "High Risk Historical Records", or HRHR. EDR's HRHR effort presents unique and sometimes proprietary data about past sites and operations that typically create environmental concerns, but may not show up in current government records searches.

Date of Government Version: N/A Source: EDR, Inc.
Date Data Arrived at EDR: N/A Telephone: N/A
Date Made Active in Reports: N/A Last EDR Contact: N/A

Number of Days to Update: N/A Next Scheduled EDR Contact: N/A Data Release Frequency: Varies

EDR RECOVERED GOVERNMENT ARCHIVES

Exclusive Recovered Govt. Archives

RGA LF: Recovered Government Archive Solid Waste Facilities List

The EDR Recovered Government Archive Landfill database provides a list of landfills derived from historical databases and includes many records that no longer appear in current government lists. Compiled from Records formerly available from the Department of Resources Recycling and Recovery in California.

Date of Government Version: N/A Date Data Arrived at EDR: 07/01/2013 Date Made Active in Reports: 01/13/2014

Number of Days to Update: 196

Source: Department of Resources Recycling and Recovery

Telephone: N/A

Last EDR Contact: 06/01/2012 Next Scheduled EDR Contact: N/A Data Release Frequency: Varies

RGA LUST: Recovered Government Archive Leaking Underground Storage Tank

The EDR Recovered Government Archive Leaking Underground Storage Tank database provides a list of LUST incidents derived from historical databases and includes many records that no longer appear in current government lists. Compiled from Records formerly available from the State Water Resources Control Board in California.

Date of Government Version: N/A Date Data Arrived at EDR: 07/01/2013 Date Made Active in Reports: 12/30/2013

Number of Days to Update: 182

Source: State Water Resources Control Board

Telephone: N/A

Last EDR Contact: 06/01/2012 Next Scheduled EDR Contact: N/A Data Release Frequency: Varies

COUNTY RECORDS

ALAMEDA COUNTY:

Contaminated Sites

A listing of contaminated sites overseen by the Toxic Release Program (oil and groundwater contamination from chemical releases and spills) and the Leaking Underground Storage Tank Program (soil and ground water contamination from leaking petroleum USTs).

Date of Government Version: 09/22/2017 Date Data Arrived at EDR: 09/22/2017 Date Made Active in Reports: 10/10/2017

Number of Days to Update: 18

Source: Alameda County Environmental Health Services

Telephone: 510-567-6700 Last EDR Contact: 01/04/2018

Next Scheduled EDR Contact: 04/23/2018 Data Release Frequency: Semi-Annually

Underground Tanks

Underground storage tank sites located in Alameda county.

Date of Government Version: 10/11/2017 Date Data Arrived at EDR: 10/12/2017 Date Made Active in Reports: 11/08/2017

Number of Days to Update: 27

Source: Alameda County Environmental Health Services

Telephone: 510-567-6700 Last EDR Contact: 01/22/2018

Next Scheduled EDR Contact: 04/24/2047 Data Release Frequency: Semi-Annually

AMADOR COUNTY:

CUPA Facility List Cupa Facility List

> Date of Government Version: 12/08/2017 Date Data Arrived at EDR: 12/12/2017 Date Made Active in Reports: 12/27/2017

Number of Days to Update: 15

Source: Amador County Environmental Health

Telephone: 209-223-6439 Last EDR Contact: 11/30/2017

Next Scheduled EDR Contact: 03/19/2018 Data Release Frequency: Varies

BUTTE COUNTY:

CUPA Facility Listing Cupa facility list.

Date of Government Version: 04/21/2017 Date Data Arrived at EDR: 04/25/2017 Date Made Active in Reports: 08/09/2017

Number of Days to Update: 106

Source: Public Health Department Telephone: 530-538-7149 Last EDR Contact: 01/04/2018

Next Scheduled EDR Contact: 04/23/2018

Data Release Frequency: No Update Planned

CALVERAS COUNTY:

CUPA Facility Listing
Cupa Facility Listing

Date of Government Version: 08/31/2017 Date Data Arrived at EDR: 09/05/2017 Date Made Active in Reports: 11/08/2017

Number of Days to Update: 64

Source: Calveras County Environmental Health

Telephone: 209-754-6399 Last EDR Contact: 12/20/2017

Next Scheduled EDR Contact: 10/09/2017 Data Release Frequency: Quarterly

COLUSA COUNTY:

CUPA Facility List

Cupa facility list.

Date of Government Version: 08/07/2017 Date Data Arrived at EDR: 08/08/2017 Date Made Active in Reports: 10/16/2017

Number of Days to Update: 69

Source: Health & Human Services Telephone: 530-458-0396 Last EDR Contact: 02/14/2018

Next Scheduled EDR Contact: 05/21/2018 Data Release Frequency: Semi-Annually

CONTRA COSTA COUNTY:

Site List

List includes sites from the underground tank, hazardous waste generator and business plan/2185 programs.

Date of Government Version: 11/20/2017 Date Data Arrived at EDR: 11/29/2017 Date Made Active in Reports: 01/19/2018

Number of Days to Update: 51

Source: Contra Costa Health Services Department

Telephone: 925-646-2286 Last EDR Contact: 01/29/2018

Next Scheduled EDR Contact: 05/14/2018 Data Release Frequency: Semi-Annually

DEL NORTE COUNTY:

CUPA Facility List Cupa Facility list

> Date of Government Version: 10/31/2017 Date Data Arrived at EDR: 11/01/2017 Date Made Active in Reports: 11/14/2017

Number of Days to Update: 13

Source: Del Norte County Environmental Health Division

Telephone: 707-465-0426 Last EDR Contact: 01/29/2018

Next Scheduled EDR Contact: 05/14/2018

Data Release Frequency: Varies

EL DORADO COUNTY:

CUPA Facility List CUPA facility list.

Date of Government Version: 12/04/2017 Date Data Arrived at EDR: 12/06/2017 Date Made Active in Reports: 12/27/2017

Number of Days to Update: 21

Source: El Dorado County Environmental Management Department

Telephone: 530-621-6623 Last EDR Contact: 01/29/2018

Next Scheduled EDR Contact: 05/14/2018 Data Release Frequency: Varies

FRESNO COUNTY:

CUPA Resources List

Certified Unified Program Agency. CUPA's are responsible for implementing a unified hazardous materials and hazardous waste management regulatory program. The agency provides oversight of businesses that deal with hazardous materials, operate underground storage tanks or aboveground storage tanks.

Date of Government Version: 10/03/2017 Date Data Arrived at EDR: 10/06/2017 Date Made Active in Reports: 11/15/2017

Number of Days to Update: 40

Source: Dept. of Community Health Telephone: 559-445-3271 Last EDR Contact: 02/09/2018

Next Scheduled EDR Contact: 04/16/2018 Data Release Frequency: Semi-Annually

GLENN COUNTY:

CUPA Facility List Cupa facility list

> Date of Government Version: 10/25/2017 Date Data Arrived at EDR: 10/27/2017 Date Made Active in Reports: 11/15/2017

Number of Days to Update: 19

Source: Glenn County Air Pollution Control District

Telephone: 830-934-6500 Last EDR Contact: 01/22/2018

Next Scheduled EDR Contact: 05/07/2018 Data Release Frequency: Varies

HUMBOLDT COUNTY:

CUPA Facility List CUPA facility list.

> Date of Government Version: 08/03/2017 Date Data Arrived at EDR: 08/08/2017 Date Made Active in Reports: 10/16/2017

Number of Days to Update: 69

Source: Humboldt County Environmental Health

Telephone: N/A

Last EDR Contact: 02/05/2018

Next Scheduled EDR Contact: 06/04/2018 Data Release Frequency: Semi-Annually

IMPERIAL COUNTY:

CUPA Facility List

Cupa facility list.

Date of Government Version: 10/23/2017 Date Data Arrived at EDR: 10/24/2017 Date Made Active in Reports: 11/15/2017

Number of Days to Update: 22

Source: San Diego Border Field Office Telephone: 760-339-2777 Last EDR Contact: 01/22/2018

Next Scheduled EDR Contact: 05/07/2018 Data Release Frequency: Varies

INYO COUNTY:

CUPA Facility List

Cupa facility list.

Date of Government Version: 06/08/2017 Date Data Arrived at EDR: 06/09/2017 Date Made Active in Reports: 08/04/2017

Number of Days to Update: 56

Source: Inyo County Environmental Health Services

Telephone: 760-878-0238 Last EDR Contact: 02/14/2018

Next Scheduled EDR Contact: 06/04/2018 Data Release Frequency: Varies

KERN COUNTY:

Underground Storage Tank Sites & Tank Listing Kern County Sites and Tanks Listing.

Date of Government Version: 11/02/2017 Date Data Arrived at EDR: 11/07/2017 Date Made Active in Reports: 12/20/2017

Number of Days to Update: 43

Source: Kern County Environment Health Services Department

Telephone: 661-862-8700 Last EDR Contact: 02/01/2018

Next Scheduled EDR Contact: 05/21/2018 Data Release Frequency: Quarterly

KINGS COUNTY:

CUPA Facility List

A listing of sites included in the county's Certified Unified Program Agency database. California's Secretary for Environmental Protection established the unified hazardous materials and hazardous waste regulatory program as required by chapter 6.11 of the California Health and Safety Code. The Unified Program consolidates the administration, permits, inspections, and enforcement activities.

Date of Government Version: 11/14/2017 Date Data Arrived at EDR: 11/17/2017 Date Made Active in Reports: 12/15/2017

Number of Days to Update: 28

Source: Kings County Department of Public Health

Telephone: 559-584-1411 Last EDR Contact: 02/14/2018

Next Scheduled EDR Contact: 06/04/2018
Data Release Frequency: Varies

LAKE COUNTY:

CUPA Facility List Cupa facility list

> Date of Government Version: 11/09/2017 Date Data Arrived at EDR: 11/10/2017 Date Made Active in Reports: 11/15/2017

Number of Days to Update: 5

Source: Lake County Environmental Health

Telephone: 707-263-1164 Last EDR Contact: 01/16/2018

Next Scheduled EDR Contact: 04/30/2018 Data Release Frequency: Varies

LASSEN COUNTY:

CUPA Facility List Cupa facility list

> Date of Government Version: 07/24/2017 Date Data Arrived at EDR: 07/26/2017 Date Made Active in Reports: 10/16/2017

Number of Days to Update: 82

Source: Lassen County Environmental Health

Telephone: 530-251-8528 Last EDR Contact: 01/22/2018

Next Scheduled EDR Contact: 05/07/2018

Data Release Frequency: Varies

LOS ANGELES COUNTY:

San Gabriel Valley Areas of Concern

San Gabriel Valley areas where VOC contamination is at or above the MCL as designated by region 9 EPA office.

Date of Government Version: 03/30/2009 Date Data Arrived at EDR: 03/31/2009 Date Made Active in Reports: 10/23/2009

Number of Days to Update: 206

Source: EPA Region 9 Telephone: 415-972-3178 Last EDR Contact: 12/13/2017

Next Scheduled EDR Contact: 04/02/2018 Data Release Frequency: No Update Planned

HMS: Street Number List

Industrial Waste and Underground Storage Tank Sites.

Date of Government Version: 10/11/2017 Date Data Arrived at EDR: 10/12/2017 Date Made Active in Reports: 10/17/2017

Number of Days to Update: 5

Source: Department of Public Works

Telephone: 626-458-3517 Last EDR Contact: 01/04/2018

Next Scheduled EDR Contact: 04/23/2018 Data Release Frequency: Semi-Annually

List of Solid Waste Facilities

Solid Waste Facilities in Los Angeles County.

Date of Government Version: 01/16/2018 Date Data Arrived at EDR: 01/16/2018 Date Made Active in Reports: 02/14/2018

Number of Days to Update: 29

Source: La County Department of Public Works

Telephone: 818-458-5185 Last EDR Contact: 01/16/2018

Next Scheduled EDR Contact: 04/30/2018

Data Release Frequency: Varies

City of Los Angeles Landfills

Landfills owned and maintained by the City of Los Angeles.

Date of Government Version: 01/01/2017 Date Data Arrived at EDR: 04/21/2017 Date Made Active in Reports: 10/09/2017

Number of Days to Update: 171

Source: Engineering & Construction Division

Telephone: 213-473-7869 Last EDR Contact: 01/10/2018

Next Scheduled EDR Contact: 04/30/2018 Data Release Frequency: Varies

Site Mitigation List

Industrial sites that have had some sort of spill or complaint.

Date of Government Version: 01/01/2018 Date Data Arrived at EDR: 01/17/2018 Date Made Active in Reports: 02/14/2018

Number of Days to Update: 28

Source: Community Health Services Telephone: 323-890-7806 Last EDR Contact: 01/17/2018

Next Scheduled EDR Contact: 04/30/2018 Data Release Frequency: Annually

City of El Segundo Underground Storage Tank

Underground storage tank sites located in El Segundo city.

Date of Government Version: 01/21/2017 Date Data Arrived at EDR: 04/19/2017 Date Made Active in Reports: 05/10/2017

Number of Days to Update: 21

Source: City of El Segundo Fire Department

Telephone: 310-524-2236 Last EDR Contact: 01/10/2018

Next Scheduled EDR Contact: 04/30/2018 Data Release Frequency: Semi-Annually

City of Long Beach Underground Storage Tank

Underground storage tank sites located in the city of Long Beach.

Date of Government Version: 03/09/2017 Date Data Arrived at EDR: 03/10/2017 Date Made Active in Reports: 05/03/2017

Number of Days to Update: 54

Source: City of Long Beach Fire Department

Telephone: 562-570-2563 Last EDR Contact: 01/22/2018

Next Scheduled EDR Contact: 05/07/2018 Data Release Frequency: Annually

City of Torrance Underground Storage Tank

Underground storage tank sites located in the city of Torrance.

Date of Government Version: 01/04/2018 Date Data Arrived at EDR: 01/05/2018 Date Made Active in Reports: 01/18/2018

Number of Days to Update: 13

Source: City of Torrance Fire Department

Telephone: 310-618-2973 Last EDR Contact: 01/04/2018

Next Scheduled EDR Contact: 04/23/2018 Data Release Frequency: Semi-Annually

MADERA COUNTY:

CUPA Facility List

A listing of sites included in the county's Certified Unified Program Agency database. California's Secretary for Environmental Protection established the unified hazardous materials and hazardous waste regulatory program as required by chapter 6.11 of the California Health and Safety Code. The Unified Program consolidates the administration, permits, inspections, and enforcement activities.

Date of Government Version: 10/26/2017 Date Data Arrived at EDR: 10/27/2017 Date Made Active in Reports: 11/06/2017

Number of Days to Update: 10

Source: Madera County Environmental Health

Telephone: 559-675-7823 Last EDR Contact: 02/14/2018

Next Scheduled EDR Contact: 06/04/2018 Data Release Frequency: Varies

MARIN COUNTY:

Underground Storage Tank Sites

Currently permitted USTs in Marin County.

Date of Government Version: 01/02/2018 Date Data Arrived at EDR: 01/05/2018 Date Made Active in Reports: 01/17/2018

Number of Days to Update: 12

Source: Public Works Department Waste Management

Telephone: 415-473-6647 Last EDR Contact: 01/02/2018

Next Scheduled EDR Contact: 04/16/2018 Data Release Frequency: Semi-Annually

MERCED COUNTY:

CUPA Facility List CUPA facility list.

> Date of Government Version: 01/11/2018 Date Data Arrived at EDR: 01/12/2018 Date Made Active in Reports: 02/08/2018

Number of Days to Update: 27

Source: Merced County Environmental Health

Telephone: 209-381-1094 Last EDR Contact: 02/14/2018

Next Scheduled EDR Contact: 06/04/2018 Data Release Frequency: Varies

MONO COUNTY:

CUPA Facility List CUPA Facility List

> Date of Government Version: 11/21/2017 Date Data Arrived at EDR: 11/27/2017 Date Made Active in Reports: 12/27/2017

Number of Days to Update: 30

Source: Mono County Health Department

Telephone: 760-932-5580 Last EDR Contact: 11/21/2017

Next Scheduled EDR Contact: 03/12/2018 Data Release Frequency: Varies

MONTEREY COUNTY:

CUPA Facility Listing

CUPA Program listing from the Environmental Health Division.

Date of Government Version: 01/09/2018 Date Data Arrived at EDR: 01/11/2018 Date Made Active in Reports: 01/31/2018

Number of Days to Update: 20

Source: Monterey County Health Department

Telephone: 831-796-1297 Last EDR Contact: 11/20/2017

Next Scheduled EDR Contact: 03/05/2018 Data Release Frequency: Varies

NAPA COUNTY:

Sites With Reported Contamination

A listing of leaking underground storage tank sites located in Napa county.

Date of Government Version: 01/09/2017 Date Data Arrived at EDR: 01/11/2017 Date Made Active in Reports: 03/02/2017

Number of Days to Update: 50

Source: Napa County Department of Environmental Management

Telephone: 707-253-4269 Last EDR Contact: 11/21/2017

Next Scheduled EDR Contact: 03/12/2018 Data Release Frequency: No Update Planned

Closed and Operating Underground Storage Tank Sites

Underground storage tank sites located in Napa county.

Date of Government Version: 11/22/2017 Date Data Arrived at EDR: 11/27/2017 Date Made Active in Reports: 12/19/2017

Number of Days to Update: 22

Source: Napa County Department of Environmental Management

Telephone: 707-253-4269 Last EDR Contact: 11/21/2017

Next Scheduled EDR Contact: 03/12/2018 Data Release Frequency: No Update Planned

NEVADA COUNTY:

CUPA Facility List

CUPA facility list.

Date of Government Version: 11/02/2017 Date Data Arrived at EDR: 11/07/2017 Date Made Active in Reports: 11/15/2017

Number of Days to Update: 8

Source: Community Development Agency

Telephone: 530-265-1467 Last EDR Contact: 01/29/2018

Next Scheduled EDR Contact: 05/14/2018 Data Release Frequency: Varies

ORANGE COUNTY:

List of Industrial Site Cleanups

Petroleum and non-petroleum spills.

Date of Government Version: 11/02/2017 Date Data Arrived at EDR: 11/09/2017 Date Made Active in Reports: 12/07/2017

Number of Days to Update: 28

Source: Health Care Agency Telephone: 714-834-3446 Last EDR Contact: 02/05/2018

Next Scheduled EDR Contact: 05/21/2018 Data Release Frequency: Annually

List of Underground Storage Tank Cleanups

Orange County Underground Storage Tank Cleanups (LUST).

Date of Government Version: 11/02/2017 Date Data Arrived at EDR: 11/09/2017 Date Made Active in Reports: 12/15/2017

Number of Days to Update: 36

Source: Health Care Agency Telephone: 714-834-3446 Last EDR Contact: 02/05/2018

Next Scheduled EDR Contact: 05/21/2018 Data Release Frequency: Quarterly

List of Underground Storage Tank Facilities

Orange County Underground Storage Tank Facilities (UST).

Date of Government Version: 11/02/2017 Date Data Arrived at EDR: 11/07/2017 Date Made Active in Reports: 12/19/2017

Number of Days to Update: 42

Source: Health Care Agency Telephone: 714-834-3446 Last EDR Contact: 02/07/2018

Next Scheduled EDR Contact: 05/21/2018 Data Release Frequency: Quarterly

PLACER COUNTY:

Master List of Facilities

List includes aboveground tanks, underground tanks and cleanup sites.

Date of Government Version: 12/08/2017 Date Data Arrived at EDR: 12/12/2017 Date Made Active in Reports: 01/31/2018

Number of Days to Update: 50

Source: Placer County Health and Human Services

Telephone: 530-745-2363 Last EDR Contact: 11/30/2017

Next Scheduled EDR Contact: 03/19/2018 Data Release Frequency: Semi-Annually

PLUMAS COUNTY:

CUPA Facility List

Plumas County CUPA Program facilities.

Date of Government Version: 10/23/2017 Date Data Arrived at EDR: 11/03/2017 Date Made Active in Reports: 11/15/2017

Number of Days to Update: 12

Source: Plumas County Environmental Health

Telephone: 530-283-6355 Last EDR Contact: 01/22/2018

Next Scheduled EDR Contact: 05/07/2018

Data Release Frequency: Varies

RIVERSIDE COUNTY:

Listing of Underground Tank Cleanup Sites

Riverside County Underground Storage Tank Cleanup Sites (LUST).

Date of Government Version: 10/11/2017 Date Data Arrived at EDR: 10/12/2017 Date Made Active in Reports: 11/09/2017

Number of Days to Update: 28

Source: Department of Environmental Health

Telephone: 951-358-5055 Last EDR Contact: 12/15/2017

Next Scheduled EDR Contact: 04/02/2018 Data Release Frequency: Quarterly

Underground Storage Tank Tank List

Underground storage tank sites located in Riverside county.

Date of Government Version: 10/12/2017 Date Data Arrived at EDR: 10/12/2017 Date Made Active in Reports: 11/08/2017

Number of Days to Update: 27

Source: Department of Environmental Health

Telephone: 951-358-5055 Last EDR Contact: 12/15/2017

Next Scheduled EDR Contact: 04/02/2018 Data Release Frequency: Quarterly

SACRAMENTO COUNTY:

Toxic Site Clean-Up List

List of sites where unauthorized releases of potentially hazardous materials have occurred.

Date of Government Version: 11/02/2017 Date Data Arrived at EDR: 01/03/2018 Date Made Active in Reports: 02/05/2018

Number of Days to Update: 33

Source: Sacramento County Environmental Management

Telephone: 916-875-8406 Last EDR Contact: 01/03/2018

Next Scheduled EDR Contact: 04/16/2018 Data Release Frequency: Quarterly

Master Hazardous Materials Facility List

Any business that has hazardous materials on site - hazardous material storage sites, underground storage tanks, waste generators.

Date of Government Version: 11/02/2017 Date Data Arrived at EDR: 01/03/2018 Date Made Active in Reports: 02/14/2018

Number of Days to Update: 42

Source: Sacramento County Environmental Management

Telephone: 916-875-8406 Last EDR Contact: 01/03/2018

Next Scheduled EDR Contact: 04/16/2018 Data Release Frequency: Quarterly

SAN BENITO COUNTY:

CUPA Facility List Cupa facility list

> Date of Government Version: 11/01/2017 Date Data Arrived at EDR: 11/03/2017 Date Made Active in Reports: 11/17/2017

Number of Days to Update: 14

Source: San Benito County Environmental Health

Telephone: N/A

Last EDR Contact: 02/15/2018

Next Scheduled EDR Contact: 05/21/2018

Data Release Frequency: Varies

SAN BERNARDINO COUNTY:

Hazardous Material Permits

This listing includes underground storage tanks, medical waste handlers/generators, hazardous materials handlers, hazardous waste generators, and waste oil generators/handlers.

Date of Government Version: 11/30/2017 Date Data Arrived at EDR: 12/01/2017 Date Made Active in Reports: 01/16/2018

Number of Days to Update: 46

Source: San Bernardino County Fire Department Hazardous Materials Division

Telephone: 909-387-3041 Last EDR Contact: 02/05/2018

Next Scheduled EDR Contact: 05/21/2018 Data Release Frequency: Quarterly

SAN DIEGO COUNTY:

Hazardous Materials Management Division Database

The database includes: HE58 - This report contains the business name, site address, business phone number, establishment 'H' permit number, type of permit, and the business status. HE17 - In addition to providing the same information provided in the HE58 listing, HE17 provides inspection dates, violations received by the establishment, hazardous waste generated, the quantity, method of storage, treatment/disposal of waste and the hauler, and information on underground storage tanks. Unauthorized Release List - Includes a summary of environmental contamination cases in San Diego County (underground tank cases, non-tank cases, groundwater contamination, and soil contamination are included.)

Date of Government Version: 12/04/2017 Date Data Arrived at EDR: 12/05/2017 Date Made Active in Reports: 01/11/2018

Number of Days to Update: 37

Source: Hazardous Materials Management Division

Telephone: 619-338-2268 Last EDR Contact: 12/05/2017

Next Scheduled EDR Contact: 03/19/2018 Data Release Frequency: Quarterly

Solid Waste Facilities

San Diego County Solid Waste Facilities.

Date of Government Version: 10/31/2015 Date Data Arrived at EDR: 11/07/2015 Date Made Active in Reports: 01/04/2016

Number of Days to Update: 58

Source: Department of Health Services

Telephone: 619-338-2209 Last EDR Contact: 02/01/2018

Next Scheduled EDR Contact: 05/07/2018 Data Release Frequency: Varies

Environmental Case Listing

The listing contains all underground tank release cases and projects pertaining to properties contaminated with hazardous substances that are actively under review by the Site Assessment and Mitigation Program.

Date of Government Version: 03/23/2010 Date Data Arrived at EDR: 06/15/2010 Date Made Active in Reports: 07/09/2010

Number of Days to Update: 24

Source: San Diego County Department of Environmental Health

Telephone: 619-338-2371 Last EDR Contact: 11/29/2017

Next Scheduled EDR Contact: 03/19/2018 Data Release Frequency: No Update Planned

SAN FRANCISCO COUNTY:

Local Oversite Facilities

A listing of leaking underground storage tank sites located in San Francisco county.

Date of Government Version: 09/19/2008 Date Data Arrived at EDR: 09/19/2008 Date Made Active in Reports: 09/29/2008

Number of Days to Update: 10

Source: Department Of Public Health San Francisco County

Telephone: 415-252-3920 Last EDR Contact: 02/01/2018

Next Scheduled EDR Contact: 05/21/2018 Data Release Frequency: Quarterly

Underground Storage Tank Information

Underground storage tank sites located in San Francisco county.

Date of Government Version: 11/02/2017 Date Data Arrived at EDR: 11/07/2017 Date Made Active in Reports: 12/19/2017

Number of Days to Update: 42

Source: Department of Public Health Telephone: 415-252-3920 Last EDR Contact: 02/15/2018

Next Scheduled EDR Contact: 05/21/2018 Data Release Frequency: Quarterly

SAN JOAQUIN COUNTY:

San Joaquin Co. UST

A listing of underground storage tank locations in San Joaquin county.

Date of Government Version: 12/20/2017 Date Data Arrived at EDR: 12/21/2017 Date Made Active in Reports: 02/01/2018

Number of Days to Update: 42

Source: Environmental Health Department

Telephone: N/A

Last EDR Contact: 12/13/2017

Next Scheduled EDR Contact: 04/02/2018 Data Release Frequency: Semi-Annually

SAN LUIS OBISPO COUNTY:

CUPA Facility List

Cupa Facility List.

Date of Government Version: 11/16/2017 Date Data Arrived at EDR: 11/17/2017 Date Made Active in Reports: 12/18/2017

Number of Days to Update: 31

Source: San Luis Obispo County Public Health Department

Telephone: 805-781-5596 Last EDR Contact: 02/15/2018

Next Scheduled EDR Contact: 06/04/2018 Data Release Frequency: Varies

SAN MATEO COUNTY:

Business Inventory

List includes Hazardous Materials Business Plan, hazardous waste generators, and underground storage tanks.

Date of Government Version: 12/12/2017 Date Data Arrived at EDR: 12/14/2017 Date Made Active in Reports: 01/11/2018

Number of Days to Update: 28

Source: San Mateo County Environmental Health Services Division

Telephone: 650-363-1921 Last EDR Contact: 12/06/2017

Next Scheduled EDR Contact: 03/26/2018 Data Release Frequency: Annually

Fuel Leak List

A listing of leaking underground storage tank sites located in San Mateo county.

Date of Government Version: 12/12/2017 Date Data Arrived at EDR: 12/14/2017 Date Made Active in Reports: 01/12/2018

Number of Days to Update: 29

Source: San Mateo County Environmental Health Services Division

Telephone: 650-363-1921 Last EDR Contact: 01/22/2018

Next Scheduled EDR Contact: 03/26/2018 Data Release Frequency: Semi-Annually

SANTA BARBARA COUNTY:

CUPA Facility Listing

CUPA Program Listing from the Environmental Health Services division.

Date of Government Version: 09/08/2011 Date Data Arrived at EDR: 09/09/2011 Date Made Active in Reports: 10/07/2011

Number of Days to Update: 28

Source: Santa Barbara County Public Health Department

Telephone: 805-686-8167 Last EDR Contact: 02/15/2018

Next Scheduled EDR Contact: 06/04/2018 Data Release Frequency: Varies

SANTA CLARA COUNTY:

Cupa Facility List

Cupa facility list

Date of Government Version: 11/14/2017 Date Data Arrived at EDR: 11/16/2017 Date Made Active in Reports: 01/04/2018

Number of Days to Update: 49

Source: Department of Environmental Health

Telephone: 408-918-1973 Last EDR Contact: 02/15/2018

Next Scheduled EDR Contact: 06/04/2018 Data Release Frequency: Varies

HIST LUST - Fuel Leak Site Activity Report

A listing of open and closed leaking underground storage tanks. This listing is no longer updated by the county. Leaking underground storage tanks are now handled by the Department of Environmental Health.

Date of Government Version: 03/29/2005 Date Data Arrived at EDR: 03/30/2005 Date Made Active in Reports: 04/21/2005

Number of Days to Update: 22

Source: Santa Clara Valley Water District

Telephone: 408-265-2600 Last EDR Contact: 03/23/2009

Next Scheduled EDR Contact: 06/22/2009 Data Release Frequency: No Update Planned

LOP Listing

A listing of leaking underground storage tanks located in Santa Clara county.

Date of Government Version: 03/03/2014 Date Data Arrived at EDR: 03/05/2014 Date Made Active in Reports: 03/18/2014

Number of Days to Update: 13

Source: Department of Environmental Health

Telephone: 408-918-3417 Last EDR Contact: 11/21/2017

Next Scheduled EDR Contact: 03/12/2018 Data Release Frequency: Annually

Hazardous Material Facilities

Hazardous material facilities, including underground storage tank sites.

Date of Government Version: 11/01/2017 Date Data Arrived at EDR: 11/03/2017 Date Made Active in Reports: 12/07/2017

Number of Days to Update: 34

Source: City of San Jose Fire Department

Telephone: 408-535-7694 Last EDR Contact: 02/01/2018

Next Scheduled EDR Contact: 05/21/2018 Data Release Frequency: Annually

SANTA CRUZ COUNTY:

CUPA Facility List

CUPA facility listing.

Date of Government Version: 01/21/2017 Date Data Arrived at EDR: 02/22/2017 Date Made Active in Reports: 05/23/2017

Number of Days to Update: 90

Source: Santa Cruz County Environmental Health

Telephone: 831-464-2761 Last EDR Contact: 02/15/2018

Next Scheduled EDR Contact: 06/04/2018

Data Release Frequency: Varies

SHASTA COUNTY:

CUPA Facility List

Cupa Facility List.

Date of Government Version: 06/15/2017 Date Data Arrived at EDR: 06/19/2017 Date Made Active in Reports: 08/09/2017

Number of Days to Update: 51

Source: Shasta County Department of Resource Management

Telephone: 530-225-5789 Last EDR Contact: 02/15/2018

Next Scheduled EDR Contact: 06/04/2018

Data Release Frequency: Varies

SOLANO COUNTY:

Leaking Underground Storage Tanks

A listing of leaking underground storage tank sites located in Solano county.

Date of Government Version: 12/14/2017 Date Data Arrived at EDR: 12/15/2017 Date Made Active in Reports: 01/12/2018

Number of Days to Update: 28

Source: Solano County Department of Environmental Management

Telephone: 707-784-6770 Last EDR Contact: 12/08/2017

Next Scheduled EDR Contact: 03/19/2018 Data Release Frequency: Quarterly

Underground Storage Tanks

Underground storage tank sites located in Solano county.

Date of Government Version: 12/14/2017 Date Data Arrived at EDR: 12/15/2017 Date Made Active in Reports: 01/18/2018

Number of Days to Update: 34

Source: Solano County Department of Environmental Management

Telephone: 707-784-6770 Last EDR Contact: 12/08/2017

Next Scheduled EDR Contact: 03/19/2018 Data Release Frequency: Quarterly

SONOMA COUNTY:

Cupa Facility List Cupa Facility list

Date of Government Version: 12/20/2017 Date Data Arrived at EDR: 12/21/2017 Date Made Active in Reports: 01/31/2018

Number of Days to Update: 41

Source: County of Sonoma Fire & Emergency Services Department

Telephone: 707-565-1174 Last EDR Contact: 12/19/2017

Next Scheduled EDR Contact: 04/09/2018 Data Release Frequency: Varies

Leaking Underground Storage Tank Sites

A listing of leaking underground storage tank sites located in Sonoma county.

Date of Government Version: 01/04/2018 Date Data Arrived at EDR: 01/09/2018 Date Made Active in Reports: 02/06/2018

Number of Days to Update: 28

Source: Department of Health Services

Telephone: 707-565-6565 Last EDR Contact: 01/04/2018

Next Scheduled EDR Contact: 04/09/2018 Data Release Frequency: Quarterly

STANISLAUS COUNTY:

CUPA Facility List Cupa facility list

> Date of Government Version: 11/01/2017 Date Data Arrived at EDR: 11/10/2017 Date Made Active in Reports: 11/16/2017

Number of Days to Update: 6

Source: Stanislaus County Department of Ennvironmental Protection

Telephone: 209-525-6751 Last EDR Contact: 01/16/2018

Next Scheduled EDR Contact: 04/30/2018

Data Release Frequency: Varies

SUTTER COUNTY:

Underground Storage Tanks

Underground storage tank sites located in Sutter county.

Date of Government Version: 12/01/2017 Date Data Arrived at EDR: 12/04/2017 Date Made Active in Reports: 12/19/2017

Number of Days to Update: 15

Source: Sutter County Department of Agriculture

Telephone: 530-822-7500 Last EDR Contact: 12/01/2017

Next Scheduled EDR Contact: 03/19/2018 Data Release Frequency: Semi-Annually

TEHAMA COUNTY:

CUPA Facility List
Cupa facilities

Date of Government Version: 11/16/2017 Date Data Arrived at EDR: 11/17/2017 Date Made Active in Reports: 12/18/2017

Number of Days to Update: 31

Source: Tehama County Department of Environmental Health

Telephone: 530-527-8020 Last EDR Contact: 02/01/2018

Next Scheduled EDR Contact: 05/21/2018 Data Release Frequency: Varies

TRINITY COUNTY:

CUPA Facility List Cupa facility list

> Date of Government Version: 10/23/2017 Date Data Arrived at EDR: 10/24/2017 Date Made Active in Reports: 11/16/2017

Number of Days to Update: 23

Source: Department of Toxic Substances Control

Telephone: 760-352-0381 Last EDR Contact: 01/22/2018

Next Scheduled EDR Contact: 05/07/2018

Data Release Frequency: Varies

TULARE COUNTY:

CUPA Facility List

Cupa program facilities

Date of Government Version: 09/27/2017 Date Data Arrived at EDR: 09/28/2017 Date Made Active in Reports: 10/16/2017

Number of Days to Update: 18

Source: Tulare County Environmental Health Services Division

Telephone: 559-624-7400 Last EDR Contact: 02/15/2018

Next Scheduled EDR Contact: 05/21/2018 Data Release Frequency: Varies

TUOLUMNE COUNTY:

CUPA Facility List Cupa facility list

> Date of Government Version: 10/24/2017 Date Data Arrived at EDR: 10/25/2017 Date Made Active in Reports: 11/16/2017

Number of Days to Update: 22

Source: Divison of Environmental Health

Telephone: 209-533-5633 Last EDR Contact: 01/22/2018

Next Scheduled EDR Contact: 05/07/2018 Data Release Frequency: Varies

VENTURA COUNTY:

Business Plan, Hazardous Waste Producers, and Operating Underground Tanks

The BWT list indicates by site address whether the Environmental Health Division has Business Plan (B), Waste Producer (W), and/or Underground Tank (T) information.

Date of Government Version: 09/26/2017 Date Data Arrived at EDR: 10/25/2017 Date Made Active in Reports: 12/07/2017

Number of Days to Update: 43

Source: Ventura County Environmental Health Division

Telephone: 805-654-2813 Last EDR Contact: 01/22/2018

Next Scheduled EDR Contact: 05/07/2018 Data Release Frequency: Quarterly

Inventory of Illegal Abandoned and Inactive Sites

Ventura County Inventory of Closed, Illegal Abandoned, and Inactive Sites.

Date of Government Version: 12/01/2011 Date Data Arrived at EDR: 12/01/2011 Date Made Active in Reports: 01/19/2012

Number of Days to Update: 49

Source: Environmental Health Division

Telephone: 805-654-2813 Last EDR Contact: 12/26/2017

Next Scheduled EDR Contact: 04/16/2018 Data Release Frequency: Annually

Listing of Underground Tank Cleanup Sites

Ventura County Underground Storage Tank Cleanup Sites (LUST).

Date of Government Version: 05/29/2008 Date Data Arrived at EDR: 06/24/2008 Date Made Active in Reports: 07/31/2008

Number of Days to Update: 37

Source: Environmental Health Division

Telephone: 805-654-2813 Last EDR Contact: 02/08/2018

Next Scheduled EDR Contact: 05/28/2018 Data Release Frequency: Quarterly

Medical Waste Program List

To protect public health and safety and the environment from potential exposure to disease causing agents, the Environmental Health Division Medical Waste Program regulates the generation, handling, storage, treatment and disposal of medical waste throughout the County.

Date of Government Version: 09/26/2017 Date Data Arrived at EDR: 10/25/2017 Date Made Active in Reports: 12/07/2017

Number of Days to Update: 43

Source: Ventura County Resource Management Agency

Telephone: 805-654-2813 Last EDR Contact: 01/22/2018

Next Scheduled EDR Contact: 05/07/2018 Data Release Frequency: Quarterly

Underground Tank Closed Sites List

Ventura County Operating Underground Storage Tank Sites (UST)/Underground Tank Closed Sites List.

Date of Government Version: 11/27/2017 Date Data Arrived at EDR: 12/13/2017 Date Made Active in Reports: 01/19/2018

Number of Days to Update: 37

Source: Environmental Health Division

Telephone: 805-654-2813 Last EDR Contact: 12/11/2017

Next Scheduled EDR Contact: 03/26/2018 Data Release Frequency: Quarterly

YOLO COUNTY:

Underground Storage Tank Comprehensive Facility Report Underground storage tank sites located in Yolo county.

Date of Government Version: 01/02/2018 Date Data Arrived at EDR: 01/09/2018 Date Made Active in Reports: 01/19/2018

Number of Days to Update: 10

Source: Yolo County Department of Health

Telephone: 530-666-8646 Last EDR Contact: 01/02/2018

Next Scheduled EDR Contact: 04/16/2018 Data Release Frequency: Annually

YUBA COUNTY:

CUPA Facility List

CUPA facility listing for Yuba County.

Date of Government Version: 11/08/2017 Date Data Arrived at EDR: 11/10/2017 Date Made Active in Reports: 11/16/2017

Number of Days to Update: 6

Source: Yuba County Environmental Health Department

Telephone: 530-749-7523 Last EDR Contact: 01/29/2018

Next Scheduled EDR Contact: 05/14/2018

Data Release Frequency: Varies

OTHER DATABASE(S)

Depending on the geographic area covered by this report, the data provided in these specialty databases may or may not be complete. For example, the existence of wetlands information data in a specific report does not mean that all wetlands in the area covered by the report are included. Moreover, the absence of any reported wetlands information does not necessarily mean that wetlands do not exist in the area covered by the report.

CT MANIFEST: Hazardous Waste Manifest Data

Facility and manifest data. Manifest is a document that lists and tracks hazardous waste from the generator through transporters to a tsd facility.

Date of Government Version: 11/11/2017 Date Data Arrived at EDR: 11/14/2017 Date Made Active in Reports: 12/18/2017

Number of Days to Update: 34

Source: Department of Energy & Environmental Protection

Telephone: 860-424-3375 Last EDR Contact: 02/14/2018

Next Scheduled EDR Contact: 05/28/2018
Data Release Frequency: No Update Planned

NJ MANIFEST: Manifest Information

Hazardous waste manifest information.

Date of Government Version: 12/31/2016 Date Data Arrived at EDR: 04/11/2017 Date Made Active in Reports: 07/27/2017

Number of Days to Update: 107

Source: Department of Environmental Protection

Telephone: N/A

Last EDR Contact: 01/05/2018

Next Scheduled EDR Contact: 04/23/2018 Data Release Frequency: Annually

NY MANIFEST: Facility and Manifest Data

Manifest is a document that lists and tracks hazardous waste from the generator through transporters to a TSD

acility.

Date of Government Version: 10/01/2017 Date Data Arrived at EDR: 11/01/2017 Date Made Active in Reports: 11/13/2017

Number of Days to Update: 12

Source: Department of Environmental Conservation

Telephone: 518-402-8651 Last EDR Contact: 01/31/2018

Next Scheduled EDR Contact: 05/14/2018 Data Release Frequency: Quarterly

PA MANIFEST: Manifest Information
Hazardous waste manifest information.

Date of Government Version: 12/31/2016 Date Data Arrived at EDR: 07/25/2017 Date Made Active in Reports: 09/25/2017

Number of Days to Update: 62

Source: Department of Environmental Protection

Telephone: 717-783-8990 Last EDR Contact: 01/16/2018

Next Scheduled EDR Contact: 04/30/2018 Data Release Frequency: Annually

RI MANIFEST: Manifest information Hazardous waste manifest information

> Date of Government Version: 12/31/2013 Date Data Arrived at EDR: 06/19/2015 Date Made Active in Reports: 07/15/2015

Number of Days to Update: 26

Source: Department of Environmental Management

Telephone: 401-222-2797 Last EDR Contact: 11/16/2017

Next Scheduled EDR Contact: 03/05/2018 Data Release Frequency: Annually

WI MANIFEST: Manifest Information
Hazardous waste manifest information.

Date of Government Version: 12/31/2016 Date Data Arrived at EDR: 04/13/2017 Date Made Active in Reports: 07/14/2017

Number of Days to Update: 92

Source: Department of Natural Resources

Telephone: N/A

Last EDR Contact: 12/11/2017

Next Scheduled EDR Contact: 03/26/2018 Data Release Frequency: Annually

Oil/Gas Pipelines

Source: PennWell Corporation

Petroleum Bundle (Crude Oil, Refined Products, Petrochemicals, Gas Liquids (LPG/NGL), and Specialty Gases (Miscellaneous)) N = Natural Gas Bundle (Natural Gas, Gas Liquids (LPG/NGL), and Specialty Gases (Miscellaneous)). This map includes information copyrighted by PennWell Corporation. This information is provided on a best effort basis and PennWell Corporation does not guarantee its accuracy nor warrant its fitness for any particular purpose. Such information has been reprinted with the permission of PennWell.

Electric Power Transmission Line Data

Source: PennWell Corporation

This map includes information copyrighted by PennWell Corporation. This information is provided on a best effort basis and PennWell Corporation does not guarantee its accuracy nor warrant its fitness for any particular purpose. Such information has been reprinted with the permission of PennWell.

Sensitive Receptors: There are individuals deemed sensitive receptors due to their fragile immune systems and special sensitivity to environmental discharges. These sensitive receptors typically include the elderly, the sick, and children. While the location of all sensitive receptors cannot be determined, EDR indicates those buildings and facilities - schools, daycares, hospitals, medical centers, and nursing homes - where individuals who are sensitive receptors are likely to be located.

AHA Hospitals:

Source: American Hospital Association, Inc.

Telephone: 312-280-5991

The database includes a listing of hospitals based on the American Hospital Association's annual survey of hospitals.

Medical Centers: Provider of Services Listing

Source: Centers for Medicare & Medicaid Services

Telephone: 410-786-3000

A listing of hospitals with Medicare provider number, produced by Centers of Medicare & Medicaid Services,

a federal agency within the U.S. Department of Health and Human Services.

Nursing Homes

Source: National Institutes of Health

Telephone: 301-594-6248

Information on Medicare and Medicaid certified nursing homes in the United States.

Public Schools

Source: National Center for Education Statistics

Telephone: 202-502-7300

The National Center for Education Statistics' primary database on elementary

and secondary public education in the United States. It is a comprehensive, annual, national statistical database of all public elementary and secondary schools and school districts, which contains data that are

comparable across all states.

Private Schools

Source: National Center for Education Statistics

Telephone: 202-502-7300

The National Center for Education Statistics' primary database on private school locations in the United States.

Daycare Centers: Licensed Facilities Source: Department of Social Services

Telephone: 916-657-4041

Flood Zone Data: This data was obtained from the Federal Emergency Management Agency (FEMA). It depicts 100-year and 500-year flood zones as defined by FEMA. It includes the National Flood Hazard Layer (NFHL) which incorporates Flood Insurance Rate Map (FIRM) data and Q3 data from FEMA in areas not covered by NFHL.

Source: FEMA

Telephone: 877-336-2627

Date of Government Version: 2003, 2015

NWI: National Wetlands Inventory. This data, available in select counties across the country, was obtained by EDR in 2002, 2005 and 2010 from the U.S. Fish and Wildlife Service.

State Wetlands Data: Wetland Inventory Source: Department of Fish & Game

Telephone: 916-445-0411

Current USGS 7.5 Minute Topographic Map Source: U.S. Geological Survey

STREET AND ADDRESS INFORMATION

© 2015 TomTom North America, Inc. All rights reserved. This material is proprietary and the subject of copyright protection and other intellectual property rights owned by or licensed to Tele Atlas North America, Inc. The use of this material is subject to the terms of a license agreement. You will be held liable for any unauthorized copying or disclosure of this material.

APPENDIX D: QUALIFICATIONS





Education

B.A., Environmental Studies, Concentration in Sustainability, Energy and Society
University of Southern California, departmental honors, USC S.U.R.F. research fund recipient

Highlights

9 years in the environmental industry including environmental law and due diligence

4 years of experience performing CEQA/NEPA research and legal assistance

5 years of experience performing due diligence assessments including Phase I and Phase II Environmental Site Assessments, Transaction Screen Assessments, and Environmental Desktop Reports

3 years of specific experience with Freddie Mac and Fannie Mae as well as US Department of Housing and Urban Development (HUD) and US Small Business Association (SBA) assessments

AHERA-Certified Asbestos Building Inspector #ABII0601160006N11623

Experience Summary

Ms. Moore currently holds the role of Environmental Professional and her responsibilities include thorough site assessment and technical report writing in line with the American Society of Testing and Materials (ASTM) standard and US Environmental Protection Agency's All Appropriate Inquiry (AAI) as well as customized client formats. In addition, Ms. Moore performs limited asbestos surveys, lead-based paint surveys and radon testing as required per scope of work.

Ms. Moore has worked on numerous large scope projects including gas stations, dry cleaners, manufacturing sites, upscale residential developments, high-rise hotels, retail shopping centers, machine shops, auto repair facilities, cell phone data towers and associated land, recycling facilities, oil drilling sites, multi-use commercial/residential buildings, and original construction buildings located in Downtown Los Angeles with known historical significance.

Additional field experience for Ms. Moore includes ground and well water testing for lead, volatile organic compounds of concern, pH, alkalinity, total suspended solids, chlorides, and conductivity, extensive soil sampling, characterization, and testing as related to contamination and remediation near Southern California Superfund sites, experience drafting corrective action plans for these sites when contamination is found, and Environmental Impact Report (EIR) production and associated revisions

Ms. Moore works closely with state and local regulatory agencies to obtain environmentally significant documents regarding tank removal and subsurface investigations performed onsite. Ms. Moore is an effective communicator and thrives under pressure and on a deadline. Ms. Moore has worked for the federal government, private investors, as well as large financial institutions including, but not limited to, Bank of America, Citibank, N.A., KeyBank, N.A., JPMorgan Chase Bank, BBVA Compass Bank, East West Bank, US Bank, Union Bank, Comerica Bank, HUD, 1st Enterprise Bank, Morgan Stanley, Bank of the West, California Republic Bank, Freddie Mac/Fannie Mae, SBA, CDC Small Business Finance, and Wells Fargo.

Project Experience

Ms. Moore has five years of experience performing due diligence assessments for a variety of property types, as detailed above. For each assessment, she reviews the condition of the building structure and systems and develops a thorough report. Project highlights include:

800-419-4923 www.PARTNEResi.com

Gas Stations, Los Angeles, California. Ms. Moore performed a series of four Phase I Environmental Assessments as part of a larger portfolio concerning name-brand gasoline stations throughout the Greater Los Angeles area. Potentially leaking underground storage tanks were identified at two of these four locations necessitating subsequent soil and groundwater assessments.

Six Grocery Stores, San Fernando Valley, California. Ms. Moore performed a series of six Phase I Environmental Assessments as part of a larger portfolio assisting a well-known grocery store chain as they were acquired by another chain.

Dairy Farm/Agricultural Land, Ontario, California. Ms. Moore performed a Phase I Environmental Assessment on a complex plot of land featuring active dairy and farming operations.

Multi-Use, Santa Monica, California. Ms. Moore performed a Phase I Environmental Assessment on five acres of formerly industrial land which was used commercially, but was being sold for future high-density residential development.

Golf Courses, Nipomo and Huntington Beach, California. Ms. Moore performed Phase I Environmental Assessments on formerly industrial/landfill land which had been redeveloped as golf courses.

Recycling Center/Waste Disposal Site, North Los Angeles, California. Ms. Moore performed a Phase I Environmental Assessment on a former landfill which had been redeveloped as a recycling facility.

Multi-family apartment complex on a 14 acre lot, Bakersfield, California. Ms. Moore performed a Phase I Environmental Assessment for a multi-family apartment complex. This assessment included lead and asbestos sampling.

Hotel, Beverly Hills, California. Ms. Moore performed a Phase I Environmental Assessment for a well-known, five-star, full service hotel with 285 guest rooms, onsite dry cleaning, and previous onsite gas station operations.

Oil-Drilling/Active Oil Wells, Lost Hills, California. Ms. Moore performed a Phase I Environmental Assessment for a 60-acre parcel of land featuring active oil drilling operations and drilling equipment storage.

Publications

Moore, Emilie N., Last Child in the Reef, Scientific American online journal, 2011. Discussion of the impacts and benefits of outdoor/environmental immersion as related to children.

Contact

emoore@partneresi.com





Education

Salisbury University (formerly Salisbury State University) – Salisbury, Maryland Bachelor of Science in Environmental Health, Spring 1999

Registrations

NJDEP Certified Sub Surface Evaluator

Training

OSHA 40-Hour Hazardous Waste Site Personnel Training

Highlights

15 years of experience in the environmental service industry.

Experience Summary

Ms. Clayton has 15 years of experience in the environmental service industry consisting of due diligence assessments for a variety of property types and the needs and requirements of varied number of reporting standards including ASTM standards, Environmental Protection Agency (EPA)'s All Appropriate Inquiry (AAI), New Jersey Department of Environmental (NJDEP) Technical Regulations and customized client formats. Specifically, Ms. Clayton has performed Phase I Environmental Site Assessment, Preliminary Assessments, Phase II and Phase III Subsurface Investigations and Remediation (excavation oversight) activities.

Specifically, Ms. Clayton has served as a Project Assessor performing such tasks as soil and groundwater characterization and sampling, oversight of underground storage tank (UST) removal activities and excavation of contaminated soils. Additionally, Ms. Clayton has conducted site reconnaissance surveys for the purpose of identifying potential areas of concern (AOCs)/recognized environmental concerns (RECs) in accordance with ASTM Standards and NJDEP Technical Regulations. Duties also included informing the public about what actions are taking place at the various sites as well as technical management during the assessment, remediation design, and remedial implementation activities at the sites.

Ms. Clayton has conducted various soil investigation activities throughout the State of New Jersey. This involves the collection of soil samples at discrete intervals, vertically and horizontally to delineate the extent of impacted subsurface soils. These activities include oversight of licensed drillers advancing sampling equipment into subsurface soils at predetermined locations, and the interpretation of soil cores that have been extracted. Soil investigations also consist of identification and removal of USTs with appropriate post-excavation sampling per applicable regulations.

She has also provided oversight installation of temporary and permanent monitoring wells by a licensed driller in locations that indicate contamination has reached groundwater. Long term monitoring of groundwater to determine if natural attenuation is occurring or if more active measures, such chemical and microbial injections need to take place.

800-419-4923 www.PARTNEResi.com

Project Experience

Rowan College At Gloucester County, 2003-Present. Aided in on-going support to the College after 2003 ethylene glycol release from chiller piping. Investigation activities included post-excavation sampling subsequent to initial discharge, soil delineation sampling, installation of temporary and permanent groundwater monitoring wells, and quarterly groundwater sampling events. Also oversight of product via vacuum extraction and completion of receptor evaluations and public notification.

Boundbrook Board of Education, 2014-2015. Conducted a site reconnaissance survey of two schools associated with churches. The schools were intended to be subdivided from the church structures. The site inspections identified potential AOCs and a NJDEP Preliminary Assessment Report was prepared with recommendations/findings. Specifically observations from the site reconnaissance survey indicated the presence of a UST. Subsequently a geophysical survey was conducted to identify the size and orientation of the tank and a licensed driller advanced soil borings around the indicated location of the tank to identify if subsurface soils were impacted by the tank contents. All laboratory results came back below the applicable NJDEP Soil Remediation Standards. Based on the proposed redevelopment, removal of the UST was recommended.

Fiorilli Brothers Transfer Facility, Lyndhurst, 2014. Conducted a site reconnaissance survey of the transfer facility and reviewed files regarding previous environmental investigations for the property. Historic groundwater and soil contamination was identified, however current groundwater sampling indicated concentrations below the NJDEP Groundwater Quality Criteria and a No Further Action was recommended for previous soil impacts. Based on the site reconnaissance survey, one potential AOC (former railroad right of way) required surficial soil sampling. Soil impacts were identified after sampling was conducted and a deed notice was established with an asphalt cap for closure of this property.

Various Clients, Various Properties throughout New Jersey, 2012-Present. Since being hired by Partner, Ms. Clayton has conducted Preliminary Assessments for the following clients per NJDEP Technical Regulations in an attempt to identify potential AOCs:

- St. Peter's University
- Stolz Brothers
- Wind River Environmental
- HAP Investments, LLC
- Ener-G Rudox
- SSSP Acquistions
- West Orange Board of Education
- Hornrock Properties, LLC

Contact

kclayton@partneresi.com

