



# PHASE I ENVIRONMENTAL SITE ASSESSMENT REPORT

## **Tentative Tract Map 62484**

SEC of 25th Street East and Nugent Street Lancaster, California 93535

Report Date: October 2, 2020 Partner Project No. 20-292877.1



Prepared for:

**Royal Investors Group, LLC** 9595 Wilshire Boulevard, Suite 708 Beverly Hills, California 90212



October 2, 2020

Ms. Kris Pinero Royal Investors Group, LLC 9595 Wilshire Boulevard, Suite 708 Beverly Hills, California 90212

Subject: Phase I Environmental Site Assessment

Tentative Tract Map 62484

SEC of 25th Street East and Nugent Street

Lancaster, California 93535 Partner Project No. 20-292877.1

Dear Ms. Pinero:

Partner Engineering and Science, Inc. (Partner) is pleased to provide the results of the *Phase I Environmental Site Assessment* (Phase I ESA) report of the abovementioned address (the "subject property"). This assessment was performed in conformance with the scope and limitations as detailed in the ASTM Practice E1527-13 Standard Practice for Environmental Site Assessments: Phase I Environmental Site Assessment Process.

This assessment included a site reconnaissance as well as research and interviews with representatives of the public, property ownership, site manager, and regulatory agencies. An assessment was made, conclusions stated, and recommendations outlined.

We appreciate the opportunity to provide environmental services to you. If you have any questions concerning this report, or if we can assist you in any other matter, please contact me at (310) 615-4500 or CTaylor@partneresi.com.

Sincerely,

Cody Taylor

National Client Manager

#### **EXECUTIVE SUMMARY**

Partner Engineering and Science, Inc. (Partner) has performed a Phase I Environmental Site Assessment (ESA) in accordance with the scope of work and limitations of ASTM Standard Practice E1527-13, the Environmental Protection Agency Standards and Practices for All Appropriate Inquiries (AAI) (40 CFR Part 312) and set forth by Royal Investors Group, LLC, for the property located at the southeastern corner of 25<sup>th</sup> Street East and Nugent Street in Lancaster, Los Angeles County, California (the "subject property"). The Phase I Environmental Site Assessment is designed to provide Royal Investors Group, LLC, with an assessment concerning environmental conditions (limited to those issues identified in the report) as they exist at the subject property.

#### **Property Description**

The subject property is located on the southern side of East Nugent Street and the eastern side of 25<sup>th</sup> Street East within a residential area of Lancaster, California. Please refer to the table below for further description of the subject property:

#### Subject Property Data

Address: SEC of 25th Street East and Nugent Street, Lancaster, California

Property Use: Vacant Land Land Acreage (Ac): 9.29 Ac Number of Buildings: None

Assessor's Parcel Number (APN): 3150-027-022 and -026

**Current Tenants:** None

**Site Assessment Performed By:** Nathaniel Grondin of Partner

Site Assessment Conducted On: September 24, 2020

The subject property is currently vacant land. No operations are currently performed on-site.

According to available historical sources, the subject property was formerly undeveloped land as early as 1915 until circa 1933; was developed as agricultural land from at least 1940 until circa 1989; and has been vacant land since at least 1994.

The immediately surrounding properties consist of single-family residences to the north across East Nugent Street; vacant land to the south; single-family residences to the east across a drainage channel; and single-family residences to the west across 25<sup>th</sup> Street East.

According to a previous subsurface investigation conducted on a nearby property (2802 East Avenue I, Case No. 6B1901035T), groundwater in the vicinity of the subject property is inferred to be approximately 270 feet below ground surface (bgs). Based on topographic map interpretation, groundwater is inferred to flow to the north-northwest.

#### **Findings**

A recognized environmental condition (REC) refers to the presence or likely presence of any hazardous substances or petroleum products in, on, or at a property: due to release to the environment; under conditions indicative of a release to the environment; or under conditions that pose a material threat of a future release to the environment. The following was identified during the course of this assessment:



Partner did not identify evidence of RECs during the course of this assessment.

A controlled recognized environmental condition (CREC) refers to a REC resulting from a past release of hazardous substances or petroleum products that has been addressed to the satisfaction of the applicable regulatory authority, with hazardous substances or petroleum products allowed to remain in place subject to the implementation of required controls. The following was identified during the course of this assessment:

• Partner did not identify evidence of CRECs during the course of this assessment.

A historical recognized environmental condition (HREC) refers to a past release of any hazardous substances or petroleum products that has occurred in connection with the property and has been addressed to the satisfaction of the applicable regulatory authority or meeting unrestricted use criteria established by a regulatory authority, without subjecting the property to any required controls. The following was identified during the course of this assessment:

• Partner did not identify evidence of HRECs during the course of this assessment.

An *environmental issue* refers to environmental concerns identified by Partner, which do not qualify as RECs; however, warrant further discussion. The following was identified during the course of this assessment:

The subject property was utilized for agricultural purposes from at least 1940 until circa 1989. It is unknown if environmentally persistent pesticides and/or herbicides were historically applied to the crops grown on the subject property. It has been Partner's experience with similar agricultural properties that there is a low potential for soil contamination at concentrations in excess of regulatory thresholds as a result of the past use of persistent pesticides/herbicides from normal crop application. Partner's experience further indicates that the accumulation of persistent pesticides/herbicides in soils at concentrations in excess of regulatory thresholds is more commonly associated with the cultivation of orchards over long periods of time; or in areas where repeated mixing and rinsing of chemical application equipment may have occurred. No specific areas of concern related to on-site agricultural chemical storage and usage (spills, releases, etc.) have been identified during the course of this assessment. Based on these reasons, the potential for elevated concentrations of environmentally persistent pesticides/herbicides to exist in the near-surface soils of the subject property, which would require regulatory action, appears to be low. However, given the proposed residential use of the subject property, soil sampling and analysis may be prudent to assess the presence or absence of elevated concentrations of agricultural chemicals in near surface soils at the subject property.

#### **Conclusions, Opinions, and Recommendations**

Partner has performed a Phase I Environmental Site Assessment in conformance with the scope and limitations of ASTM Practice E1527-13 of SEC of the property located at the southeastern corner of 25<sup>th</sup> Street East and Nugent Street in Lancaster, Los Angeles County, California (the "subject property"). Any exceptions to, or deletions from, this practice are described in Section 1.5 of this report.



This assessment has revealed no evidence of RECs in connection with the subject property; however, environmental issues were identified. Based on the conclusions of this assessment, Partner recommends the following:

• If the User desires a higher level of due diligence, a Phase II investigation could be conducted to assess the presence or absence of elevated concentrations of agricultural chemicals in near surface soils due to the historical agricultural use of the subject property.



## **TABLE OF CONTENTS**

1.0	INTR	ODUCTION	1
1.1	Pur	pose	1
1.2		pe of Work	
1.3		itations	
1.4	Use	r Reliance	3
1.5	Lim	iting Conditions	3
2.0	SITE	DESCRIPTION	4
2.1	Site	Location and Legal Description	4
2.2	Cur	rent Property Use	4
2.3	Cur	rent Use of Adjacent Properties	4
2.4	•	sical Setting Sources	
	.4.1	Topography	
	.4.2	Hydrology	
	.4.3	Geology/Soils	
	.4.4	Flood Zone Information	
3.0		ORICAL INFORMATION	
3.1	Aer	ial Photograph Review	6
3.2		Insurance Maps	
3.3	,	Directories	
3.4		orical Topographic Maps	
4.0	REGU	ILATORY RECORDS REVIEW	9
4.1	Reg	ulatory Agencies	
	.1.1	State Department	
	.1.2	Health Department	
	.1.3	Los Angeles County Fire Department	
	.1.4	Air Pollution Control Agency	
	.1.5	Regional Water Quality Agency	
	.1.6	Department of Toxic Substances Control	
	.1.7 .1.8	Building DepartmentPlanning Department	
	.1.0	Oil & Gas Exploration	
	.1.10	Assessor's Office	
4.2		pped Database Records Search	
	.2.1	Regulatory Database Summary	
4	.2.2	Subject Property Listings	
4	.2.3	Adjacent Property Listings	
4	.2.4	Sites of Concern Listings	13
4	.2.5	Orphan Listings	13
5.0	USER	PROVIDED INFORMATION AND INTERVIEWS	14
5.1	Inte	rviews	14
5	.1.1	Interview with Owner	14
5	.1.2	Interview with Report User	15
	.1.3	Interview with Key Site Manager	
5	.1.4	Interviews with Past Owners, Operators, and Occupants	15



5	5.1.5	Interview with Others	15
5.2	User	Provided Information	15
5	5.2.1	Title Records, Environmental Liens, and AULs	15
5	5.2.2	Specialized Knowledge	15
5	5.2.3	Actual Knowledge of the User	
5	5.2.4	Valuation Reduction for Environmental Issues	15
5	5.2.5	Commonly Known or Reasonably Ascertainable Information	
5	5.2.6	Previous Reports and Other Provided Documentation	15
6.0	SITE R	ECONNAISSANCE	16
6.1	Gen	eral Site Characteristics	16
6.2	Pote	ntial Environmental Hazards	17
6.3	Non	-ASTM Services	18
6	5.3.1	Asbestos-Containing Materials (ACMs)	18
6	5.3.2	Lead-Based Paint (LBP)	18
6	5.3.3	Radon	
6	5.3.4	Lead in Drinking Water	19
6	5.3.5	Mold	
6.4	Adja	cent Property Reconnaissance	19
7.0	FINDI	NGS AND CONCLUSIONS	20
8.0	SIGNA	ATURES OF ENVIRONMENTAL PROFESSIONALS	22
9 N	RFFFR	FNCFS	23

## <u>Figures</u>

Figure 1 Site Location Map

Figure 2 Site Plan

Figure 3 Topographic Map

## **Appendices**

**Appendix A** Site Photographs

**Appendix B** Historical/Regulatory Documentation

**Appendix C** Regulatory Database Report

**Appendix D** Qualifications



#### 1.0 INTRODUCTION

Partner Engineering and Science, Inc. (Partner) has performed a Phase I Environmental Site Assessment (ESA) in conformance with the scope and limitations of ASTM Standard Practice E1527-13 and the Environmental Protection Agency Standards and Practices for All Appropriate Inquiries (AAI) (40 CFR Part 312) for the property located at the southeastern corner of 25<sup>th</sup> Street East and Nugent Street in Lancaster, Los Angeles County, California (the "subject property"). Any exceptions to, or deletions from, this scope of work are described in the report.

#### 1.1 Purpose

The purpose of this ESA is to identify existing or potential Recognized Environmental Conditions (as defined by ASTM Standard E1527-13) affecting the subject property that: 1) constitute or result in a material violation or a potential material violation of any applicable environmental law; 2) impose any material constraints on the operation of the subject property or require a material change in the use thereof; 3) require clean-up, remedial action or other response with respect to Hazardous Substances or Petroleum Products on or affecting the subject property under any applicable environmental law; 4) may affect the value of the subject property; and 5) may require specific actions to be performed with regard to such conditions and circumstances. The information contained in the ESA Report will be used by Client to: 1) evaluate its legal and financial liabilities for transactions related to foreclosure, purchase, sale, loan origination, loan workout or seller financing; 2) evaluate the subject property's overall development potential, the associated market value and the impact of applicable laws that restrict financial and other types of assistance for the future development of the subject property; and/or 3) determine whether specific actions are required to be performed prior to the foreclosure, purchase, sale, loan origination, loan workout or seller financing of the subject property.

This ESA was performed to permit the *User* to satisfy one of the requirements to qualify for the innocent landowner, contiguous property owner, or bona fide prospective purchaser limitations on scope of Comprehensive Environmental Response, Compensation and Liability Act (CERCLA) (42 U.S.C. §9601) liability (hereinafter, the "landowner liability protections," or "*LLPs*"). ASTM Standard E1527-13 constitutes "all appropriate inquiry into the previous ownership and uses of the property consistent with good commercial or customary practice" as defined at 42 U.S.C. §9601(35)(B).

#### 1.2 Scope of Work

The scope of work for this ESA is in accordance with the requirements of ASTM Standard E1527-13. This assessment included: 1) a property and adjacent site reconnaissance; 2) interviews with key personnel; 3) a review of historical sources; 4) a review of regulatory agency records; and 5) a review of a regulatory database report provided by a third-party vendor. Partner contacted local agencies, such as environmental health departments, fire departments and building departments in order to determine any current and/or former hazardous substances usage, storage and/or releases of hazardous substances on the subject property.



Additionally, Partner researched information on the presence of activity and use limitations (AULs) at these agencies. As defined by ASTM E1527-13, AULs are the legal or physical restrictions or limitations on the use of, or access to, a site or facility: 1) to reduce or eliminate potential exposure to hazardous substances or petroleum products in the soil or groundwater on the subject property; or 2) to prevent activities that could interfere with the effectiveness of a response action, in order to ensure maintenance of a condition of no significant risk to public health or the environment. These legal or physical restrictions, which may include institutional and/or engineering controls (IC/ECs), are intended to prevent adverse impacts to individuals or populations that may be exposed to hazardous substances and petroleum products in the soil or groundwater on the property.

If requested by Client, this report may also include the identification, discussion of, and/or limited sampling of asbestos-containing materials (ACMs), lead-based paint (LBP), mold, and/or radon.

#### 1.3 Limitations

Partner warrants that the findings and conclusions contained herein were accomplished in accordance with the methodologies set forth in the Scope of Work. These methodologies are described as representing good commercial and customary practice for conducting an ESA of a property for the purpose of identifying recognized environmental conditions. There is a possibility that even with the proper application of these methodologies there may exist on the subject property conditions that could not be identified within the scope of the assessment or which were not reasonably identifiable from the available information. Partner believes that the information obtained from the record review and the interviews concerning the subject property is reliable. However, Partner cannot and does not warrant or guarantee that the information provided by these other sources is accurate or complete. The conclusions and findings set forth in this report are strictly limited in time and scope to the date of the evaluations. The conclusions presented in the report are based solely on the services described therein, and not on scientific tasks or procedures beyond the scope of agreed-upon services or the time and budgeting restraints imposed by the Client. No other warranties are implied or expressed.

Some of the information provided in this report is based upon personal interviews, and research of available documents, records, and maps held by the appropriate government and private agencies. This report is subject to the limitations of historical documentation, availability, and accuracy of pertinent records, and the personal recollections of those persons contacted.

This practice does not address requirements of any state or local laws or of any federal laws other than the all appropriate inquiry provisions of the LLPs. Further, this report does not intend to address all of the safety concerns, if any, associated with the subject property.

Environmental concerns, which are beyond the scope of a Phase I ESA as defined by ASTM include the following: ACMs, LBP, radon, and lead in drinking water. These issues may affect environmental risk at the subject property and may warrant discussion and/or assessment; however, are considered non-scope issues. If specifically requested by the Client, these non-scope issues are discussed in Section 6.3.



#### 1.4 User Reliance

Royal Investors Group, LLC, engaged Partner to perform this assessment in accordance with an agreement governing the nature, scope and purpose of the work as well as other matters critical to the engagement. All reports, both verbal and written, are for the sole use and benefit of Royal Investors Group, LLC. Either verbally or in writing, third parties may come into possession of this report or all or part of the information generated as a result of this work. In the absence of a written agreement with Partner granting such rights, no third parties shall have rights of recourse or recovery whatsoever under any course of action against Partner, its officers, employees, vendors, successors or assigns. Any such unauthorized user shall be responsible to protect, indemnify and hold Partner, Client and their respective officers, employees, vendors, successors and assigns harmless from any and all claims, damages, losses, liabilities, expenses (including reasonable attorneys' fees) and costs attributable to such Use. Unauthorized use of this report shall constitute acceptance of and commitment to these responsibilities, which shall be irrevocable and shall apply regardless of the cause of action or legal theory pled or asserted. Additional legal penalties may apply.

### 1.5 Limiting Conditions

The findings and conclusions contain all of the limitations inherent in these methodologies that are referred to in ASTM E1527-13. Specific limitations and exceptions to this ESA are more specifically set forth below:

- Partner was unable to determine the property use at five-year intervals, which constitutes a data gap. Except for property tax files and recorded land title records, which were not considered to be sufficiently useful, Partner reviewed all standard historical sources and conducted appropriate interviews.
- Interviews with past or current owners, operators, and occupants were not reasonably ascertainable and thus constitute a data gap. Based on information obtained from other historical sources (as discussed in Section 3.0), this data gap is not expected to alter the findings of this assessment.
- Partner requested information relative to deed restrictions and environmental liens, a title search, and completion of the AAI User Questionnaire from the Report User. This information was not provided at the time of the assessment.



#### 2.0 SITE DESCRIPTION

#### 2.1 Site Location and Legal Description

The subject property is located on the southern side of East Nugent Street and the eastern side of 25th Street East in Lancaster, California. According to information obtained from the Los Angeles County Assessor, the subject property is legally described as N 1/2 OF NW 1/4 OF SW 1/4 OF SE 1/4 EX OF STS OF SEC 18 T7N R11W and S 1/2 OF NW 1/4 OF SW 1/4 OF SE 1/4 <EX OF ST> OF SEC 18 T7N R11W, and ownership has been vested in Pacific Sierra Associates, LLC, since 2005.

Please refer to Figure 1: Site Location Map, Figure 2: Site Plan, Figure 3: Topographic Map, and Appendix A: Site Photographs for the location and site characteristics of the subject property.

#### 2.2 **Current Property Use**

The subject property is currently vacant land. No operations are currently performed on-site.

The subject property is designated for residential development by the City of Lancaster.

The subject property is not identified in the regulatory database report, discussed in Section 4.2.

#### 2.3 **Current Use of Adjacent Properties**

The subject property is located within a residential area of Los Angeles County. During the vicinity reconnaissance, Partner observed the following land use on properties in the immediate vicinity of the subject property:

#### Immediately Surrounding Properties

**North:** East Nugent Street, beyond which are single-family residences

South: Vacant land

A drainage channel, beyond which are single-family residences East: West:

25<sup>th</sup> Street East, beyond which are single-family residences

No adjacent properties are identified in the regulatory database report, discussed in Section 4.2.

#### 2.4 **Physical Setting Sources**

#### 2.4.1 **Topography**

The United States Geological Survey (USGS) Lancaster East, California Quadrangle 7.5-minute series topographic map was reviewed for this ESA. According to the contour lines on the topographic map, the subject property is located at approximately 2,400 feet above mean sea level (MSL). The contour lines on the map indicate the area is sloping gently toward the north-northwest. Site-specific improvements are not depicted on the 2012 topographic map.

A copy of the topographic map is included as Figure 3 of this report.

#### 2.4.2 Hydrology

According to topographic map interpretation, groundwater in the vicinity of the subject property is inferred to flow toward the north-northwest. No settling ponds, lagoons, surface impoundments, wetlands, or natural catch basins were observed at the subject property during this assessment.



The subject property is not currently serviced by a public water system. According to available information, a public water system operated by the Los Angeles County Waterworks Division (LACWD) serves the subject property vicinity. The sources of public water for the LACWD are groundwater from public wells. No municipal supply wells were identified in the vicinity of the subject property.

According to a previous subsurface investigation conducted on a nearby property (2802 East Avenue I, Case No. 6B1901035T), groundwater in the vicinity of the subject property is inferred to be approximately 270 feet bgs.

#### 2.4.3 Geology/Soils

The subject property is located in the Antelope Valley which is situated within the western portion of the Mojave Desert Geomorphic Province of California. The Antelope Valley is bounded on the southwest by the Portal Ridge, on the east by the Mojave Desert, and on the north by the Rosamond Hills. The San Andreas Fault trends northwest-southeast along Portal Ridge and through Palmdale Lake, forming the southern boundary of the valley (USGS, 1984). The Antelope Valley is a relatively flat alluvial plain surrounded by low residual bedrock peaks, ridges, and rounded domes reduced by erosion. The valley is underlain by unconsolidated alluvial fill, up to 2,000 feet thick (Sharp, 1975).

Based on information obtained from the United States Department of Agriculture (USDA) Natural Resources Conservation Service (NRCS) Web Soil Survey online database, the subject property is mapped as Adelanto coarse sandy loam, 2 to 5 percent slopes. The Adelanto series consists of very deep, well-drained soils that formed in granitic parent material on alluvial fans and plains. Slopes range from 0 to 5 percent.

#### 2.4.4 Flood Zone Information

Partner performed a review of the Flood Insurance Rate Map, published by the Federal Emergency Management Agency. According to Community Panel Number 06037C0450F, dated September 26, 2008, the subject property appears to be located in Zone X (shaded), defined as areas of 0.2% annual chance flood; areas of 1% annual chance flood with average depths of less than 1 foot or with drainage areas less than 1 square mile; and areas protected by levees from 1% annual chance flood.

A copy of the reviewed flood map is included in Appendix B of this report.



#### 3.0 HISTORICAL INFORMATION

Partner obtained historical use information about the subject property from a variety of sources. A chronological listing of the historical data found is summarized in the table below:

Historical Use Information				
Period/Date	Source	Description/Use		
1915-1933	Aerial Photographs, Topographic Maps	Undeveloped Land		
1940-1989	Aerial Photographs, Topographic Maps	Agricultural Land		
1994-Present	Aerial Photographs, Site Observations	Vacant Land		

The subject property was utilized for agricultural purposes from at least 1940 until circa 1989. It is unknown if environmentally persistent pesticides and/or herbicides were historically applied to the crops grown on the subject property. It has been Partner's experience with similar agricultural properties that there is a low potential for soil contamination at concentrations in excess of regulatory thresholds as a result of the past use of persistent pesticides/herbicides from normal crop application. Partner's experience further indicates that the accumulation of persistent pesticides/herbicides in soils at concentrations in excess of regulatory thresholds is more commonly associated with the cultivation of orchards over long periods of time; or in areas where repeated mixing and rinsing of chemical application equipment may have occurred. No specific areas of concern related to on-site agricultural chemical storage and usage (spills, releases, etc.) have been identified during the course of this assessment. Based on these reasons, the potential for elevated concentrations of environmentally persistent pesticides/herbicides to exist in the near-surface soils of the subject property, which would require regulatory action, appears to be low. However, given the proposed residential use of the subject property, soil sampling and analysis may be prudent to assess the presence or absence of elevated concentrations of agricultural chemicals in near surface soils at the subject property.

## 3.1 Aerial Photograph Review

Partner obtained available aerial photographs of the subject property and surrounding area from Environmental Data Resources, Inc. (EDR) on September 17, 2020. The following was observed on the subject property and adjacent properties during the aerial photograph review:

Date: 1928		Scale:	1"=500'
Subject Property:	Appears to be undeveloped land		
North:	Appears to be undeveloped land		
South:	Appears to be undeveloped land		
East:	Appears to be undeveloped land		
West:	Appears to be undeveloped land		

Date: 1940 Scale: 1"=500'

**Subject Property:** Appears to be developed as agricultural land

**North:** No significant changes visible

**South:** Appears to be developed as agricultural land **East:** Appears to be developed as agricultural land

**West:** No significant changes visible



1948, 1953, 1968, 1977, 1979, 1981 Scale: 1"=500'

**Subject Property:** No significant changes visible North: No significant changes visible South: No significant changes visible East: No significant changes visible

Appears to be developed as agricultural land West:

Date: 1989 Scale: 1"=500'

**Subject Property:** No significant changes visible North: Appears to be vacant graded land South: No significant changes visible East: Appears to be vacant graded land

West: Appears to be developed with the current residences across 25<sup>th</sup> Street East

Date: 1994, 2002 1"=500' Scale:

**Subject Property:** Appears to be vacant land North: No significant changes visible South: Appears to be vacant land

East: Appears to be developed with the current single-family residences

West: No significant changes visible

Date: 2005, 2009, 2012, 2016 1"=500' Scale:

**Subject Property:** No significant changes visible

North: Appears to be developed with the current single-family residences across East

Nugent Street

South: No significant changes visible East: No significant changes visible West: No significant changes visible

Copies of reviewed aerial photographs are included in Appendix B of this report.

#### 3.2 **Fire Insurance Maps**

Partner contracted with EDR to search for Sanborn fire insurance map coverage of the subject property and surrounding area on September 17, 2020. EDR's Sanborn map search revealed no coverage for the subject property or adjacent properties.

A copy of the EDR, Certified Sanborn Map Report is included in Appendix B of this report.

#### 3.3 City Directories

Partner reviewed historical city directories obtained from EDR on September 21, 2020 for past names and businesses that were listed for the subject property and adjacent properties. The subject property was not listed in the city directories. The adjacent property findings are presented in the following table:



#### City Directory Search for Adjacent Properties

Year(s)	Occupant Listed
1970	Residential Listings
1976	Residential Listings
1982	Residential Listings
1987	Residential Listings
1992	Residential Listings
1995	Residential Listings
2000	Residential Listings
2005	Residential Listings
2010	Residential Listings
2014	Residential Listings

Based on the city directory review, no environmentally sensitive listings were identified for the adjacent property addresses.

Copies of reviewed city directories are included in Appendix B of this report.

#### 3.4 Historical Topographic Maps

Partner reviewed historical topographic maps obtained from EDR on September 17, 2020. The following was observed on the subject property and adjacent properties during the topographic map review:

Date:	1915.	1917

Subject Property:Depicted as undeveloped landNorth:Depicted as undeveloped landSouth:Depicted as undeveloped landEast:Depicted as undeveloped land

**West:** Depicted as undeveloped land across an unpaved roadway

#### Date: 1930, 1933, 1958, 1974

Subject Property:No significant changes depictedNorth:No significant changes depictedSouth:No significant changes depictedEast:No significant changes depictedWest:Depicted as undeveloped land

Copies of reviewed topographic maps are included in Appendix B of this report.



## 4.0 REGULATORY RECORDS REVIEW

### 4.1 Regulatory Agencies

#### 4.1.1 State Department

**Regulatory Agency Data** 

Name of Agency: California Environmental Protection Agency (CalEPA)

**Point of Contact:** Regulated Sites Portal

**Agency Address:** https://siteportal.calepa.ca.gov/nsite/

Date of Contact:September 22, 2020Method of Communication:Online Research

Summary of Communication: No records regarding hazardous substance use, storage, or

releases, or the presence of USTs and AULs on the subject property

were on file with the CalEPA.

#### 4.1.2 Health Department

Regulatory Agency Data

Name of Agency: Los Angeles County Public Health Investigation (LACPHI)

**Point of Contact** Administrative Personnel

**Agency Address:** 5555 Ferguson Drive, Suite 120-04, Commerce, California

**Agency Phone Number:** (323) 890-7801 **Date of Contact:** Not Applicable

**Method of Communication:** Prior Telephone Conversation

Summary of Communication: According to LACPHI personnel, all records pertaining to current and

historical hazardous materials-related records have been transferred to and are maintained by the Los Angeles County Fire Department.

#### 4.1.3 Los Angeles County Fire Department

**Regulatory Agency Data** 

Name of Agency: Los Angeles County Fire Department-Health Hazardous Materials

Division (LACFD-HMMD)

**Agency Address:** 5825 Rickenbacker Road, Commerce, California

Agency Phone Number: (323) 890-4045

Date of Contact: September 22, 2020

Method of Communication: Online Request

**Summary of Communication:** No records regarding hazardous substance use, storage, or releases,

or the presence of USTs and AULs on the subject property were on

file with the LACFD-HMMD.

#### 4.1.4 Air Pollution Control Agency

**Regulatory Agency Data** 

Name of Agency: Antelope Valley Air Quality Management District (AVAQMD)

**Point of Contact:** Ms. Barbara Lods

**Agency Address:** 43301 Division Street, Suite 206, Lancaster, California 93535

**Agency Phone Number:** (661) 723-8070 **Date of Contact:** August 5, 2020

**Method of Communication:** Email



#### **Regulatory Agency Data**

**Summary of Communication:** As of the date of this report, Partner has not received a response

from the AVAQMD for inclusion in this report.

#### 4.1.5 Regional Water Quality Agency

#### **Regulatory Agency Data**

Name of Agency: State Water Resources Control Board (SWRCB)

**Point of Contact:** GeoTracker Database

**Agency Address:** http://geotracker.waterboards.ca.gov/

Date of Contact:September 22, 2020Method of Communication:Online Research

Summary of Communication: No records regarding hazardous substance use, storage, or releases,

or the presence of USTs and AULs on the subject property were on

file on the GeoTracker online database.

#### 4.1.6 Department of Toxic Substances Control

## Regulatory Agency Data

Name of Agency: California Department of Toxic Substances Control (DTSC)

Point of Contact: EnviroStor and Hazardous Waste Tracking System (HWTS) Databases

**Agency Address:** http://www.envirostor.dtsc.ca.gov/public/

http://hwts.dtsc.ca.gov/report\_search.cfm?id=5

**Date of Contact:** September 22, 2020 **Method of Communication:** Online Research

**Summary of Communication:** No records regarding hazardous substance use, storage, or releases,

or the presence of USTs and AULs on the subject property were on

file on the EnviroStor or HWTS online databases.

#### 4.1.7 Building Department

#### **Regulatory Agency Data**

Name of Agency: Lancaster Building Department (LBD)

**Point of Contact:** City Clerk

**Agency Address:** 44933 Fern Avenue, Lancaster, California

**Agency Phone Number:** (661) 723-6144 **Date of Contact:** September 22, 2020

**Method of Communication:** Email

**Summary of Communication:** No records were available for review according to the LBD.

#### 4.1.8 Planning Department

#### **Regulatory Agency Data**

Name of Agency: Lancaster Planning Department – City Clerk

**Agency Website:** Online Zoning Map

**Agency Address:** https://www.cityoflancasterca.org/home/showdocument?id=12653

Date of Contact:September 22, 2020Method of Communication:Online Research

Summary of Communication: According to records reviewed, the subject property is zoned R-

7000 for single-family residential development by the City of

Lancaster.



#### 4.1.9 Oil & Gas Exploration

#### **Regulatory Agency Data**

Name of Agency: California Geologic Energy Management Division (CalGEM)

**Point of Contact:** Well Finder Database

**Agency Address:** https://www.conservation.ca.gov/calgem/Pages/WellFinder.aspx

**Date of Contact:** September 22, 2020 **Method of Communication:** Online Research

Summary of Communication: According to the Well Finder database, no oil or gas wells are

located on or adjacent to the subject property.

#### 4.1.10 Assessor's Office

#### **Regulatory Agency Data**

Name of Agency: Los Angeles County Assessor (LACA)

**Point of Contact:** GIS Website

**Agency Address:** http://planning.lacounty.gov/gisnet

Date of Contact:September 29, 2020Method of Communication:Online Research

**Summary of Communication:** According to records reviewed, the subject property is identified by

APN 3150-027-022 and -026 and is currently owned by Pacific Sierra Associates, LLC. The subject property is situated on a 9.29-acre lot.

Copies of pertinent documents obtained from the above-referenced regulatory agencies, if available, are included in Appendix B of this report.



#### 4.2 **Mapped Database Records Search**

Information from standard federal, state, county, and city environmental record sources was provided by EDR. Data from governmental agency lists are updated and integrated into one database, which is updated as these data are released. The information contained in this report was compiled from publicly available sources and the locations of the sites are plotted utilizing a geographic information system, which geocodes the site addresses. The accuracy of the geocoded locations is approximately +/-300 feet.

Using the ASTM definition of migration, Partner considers the migration of hazardous substances or petroleum products in any form onto the subject property during the evaluation of each site listed on the radius report, which includes solid, liquid, and vapor.

#### 4.2.1 Regulatory Database Summary

Radius Report Data				
Database	Search Radius	Subject	Adjacent	Sites of
Dutubusc	(mile)	Property	<b>Properties</b>	Concern
Federal NPL or Delisted NPL Site	1.00	No	No	No
Federal SEMS Site	0.50	No	No	No
Federal SEMS-Archive Site	0.50	No	No	No
Federal RCRA CORRACTS Facility	1.00	No	No	No
Federal RCRA TSDF Facility	0.50	No	No	No
Federal RCRA Generators Site	0.25	No	No	N/A
Federal IC/EC Registries	0.50	No	No	No
Federal ERNS Site	Subject Property	No	N/A	N/A
State/Tribal Equivalent NPL	1.00	No	No	No
State/Tribal Equivalent CERCLIS	1.00	No	No	No
State/Tribal Landfill/Solid Waste Disposal Site	0.50	No	No	No
State/Tribal Leaking Storage Tank Site	0.50	No	No	No
State/Tribal Registered Storage Tank Sites	0.25	No	No	N/A
State/Tribal Voluntary Cleanup Sites (VCP)	0.50	No	No	No
State/Tribal Spills	0.50	No	No	No
Federal Brownfield Sites	0.50	No	No	No
State Brownfield Sites	0.50	No	No	No
Miscellaneous Databases	Varies	No	No	No
EDR MGP	1.00	No	No	No
EDR Hist Auto	0.125	No	No	N/A
EDR Hist Cleaner	0.125	No	No	N/A

#### 4.2.2 Subject Property Listings

The subject property is not identified in the regulatory database report.

#### 4.2.3 Adjacent Property Listings

The adjacent properties are not identified in the regulatory database report.



Based on the findings, vapor migration from the adjacent properties is not expected to represent a significant environmental concern at this time.

## 4.2.4 Sites of Concern Listings

No vicinity sites of potential environmental concern to the subject property are identified in the regulatory database report. Based on various mitigating factors including relative distance from the subject property, inferred direction of groundwater flow, media affected, and/or regulatory status, the sites listed within the specified search radius of the subject property which appeared on local, State, or Federally published databases that report releases of hazardous substances, are not expected to represent an environmental concern.

Based on the findings, vapor migration from the surrounding properties is not expected to represent an environmental concern at this time.

### 4.2.5 Orphan Listings

No orphan listings of potential environmental concern to the subject property are identified in the regulatory database report.

A copy of the regulatory database report is included in Appendix C of this report.



### 5.0 USER PROVIDED INFORMATION AND INTERVIEWS

In order to qualify for one of the *Landowner Liability Protections (LLPs)* offered by the Small Business Liability Relief and Brownfields Revitalization Act of 2001 (the *Brownfields Amendments*), the *User* must conduct the following inquiries required by 40 CFR 312.25, 312.28, 312.29, 312.30, and 312.31. The *User* should provide the following information to the *environmental professional*. Failure to provide this information could result in a determination that *all appropriate inquiries* is not complete. The *User* is asked to provide information or knowledge of the following:

- Review Title and Judicial Records for Environmental Liens and AULs
- Specialized Knowledge or Experience of the User
- Actual Knowledge of the User
- Reason for Significantly Lower Purchase Price
- Commonly Known or *Reasonably Ascertainable* information
- Degree of Obviousness
- Reason for Preparation of this Phase I ESA

Fulfillment of these user responsibilities is key to qualification for the identified defenses to CERCLA liability. Partner requested our Client to provide information to satisfy User Responsibilities as identified in Section 6 of the ASTM guidance.

Pursuant to ASTM E1527-13, Partner requested the following site information from Royal Investors Group, LLC (User of this report).

User Responsibilities				
Item	Provided By User	Not Provided By User	Discussed Below	Does Not Apply
AAI User Questionnaire		-	X	
Title Records, Environmental Liens, and AULs			X	
Specialized Knowledge			X	
Actual Knowledge			X	
Valuation Reduction for Environmental Issues			X	
Identification of Key Site Manager	Section 5.1.3			
Reason for Performing Phase I ESA	Section 1.1			
Prior Environmental Reports		X		
Other				X

#### 5.1 Interviews

#### 5.1.1 Interview with Owner

The owner of the subject property since 2005, identified as Pacific Sierra Associates, LLC, was not available to be interviewed at the time of the assessment.



#### 5.1.2 Interview with Report User

Please refer to Section 5.2 below for information requested from the Report User. The information requested was not received prior to the issuance of this report.

#### 5.1.3 Interview with Key Site Manager

A key site manager was not available to be interviewed at the time of this assessment.

#### 5.1.4 Interviews with Past Owners, Operators, and Occupants

Interviews with past owners, operators, and occupants were not reasonably ascertainable and thus constitute a data gap.

#### 5.1.5 Interviews with Others

As the subject property is not an abandoned property as defined in ASTM 1527-13, interviews with others were not performed.

#### 5.2 User Provided Information

#### 5.2.1 Title Records, Environmental Liens, and AULs

Partner was not provided with title records or environmental lien and AUL information for review as part of this assessment.

#### 5.2.2 Specialized Knowledge

No specialized knowledge of environmental conditions associated with the subject property was provided by the User at the time of the assessment.

#### 5.2.3 Actual Knowledge of the User

No actual knowledge of any environmental lien or AULs encumbering the subject property or in connection with the subject property was provided by the User at the time of the assessment.

#### 5.2.4 Valuation Reduction for Environmental Issues

No knowledge of valuation reductions associated with the subject property was provided by the User at the time of the assessment.

#### 5.2.5 Commonly Known or Reasonably Ascertainable Information

The User did not provide information that is commonly known or *reasonably ascertainable* within the local community about the subject property at the time of the assessment.

#### 5.2.6 Previous Reports and Other Provided Documentation

No previous reports or other pertinent documentation was provided to Partner for review during the course of this assessment.



#### 6.0 SITE RECONNAISSANCE

The weather at the time of the site visit was sunny and clear. Refer to Section 1.5 for a discussion of limitations encountered during the site reconnaissance and Sections 2.1 and 2.2 for a discussion of subject property operations. The table below provides the site assessment details:

#### Site Assessment Data

Site Assessment Performed By: Nathaniel Grondin
Site Assessment Conducted On: September 24, 2020

Partner was unaccompanied during the site reconnaissance. No potential environmental concerns were identified during the site reconnaissance.

#### 6.1 General Site Characteristics

#### 6.1.1 Solid Waste Disposal

Solid waste is not currently generated at the subject property. No evidence of illegal dumping of solid waste was observed during the site reconnaissance.

#### 6.1.2 Sewage Discharge and Disposal

The subject property is not currently serviced by a sanitary sewer system. No wastewater treatment facilities or septic systems were observed or reported on the subject property.

#### 6.1.3 Surface Water Drainage

No paved surfaces are present on the subject property. Stormwater directly infiltrates on-site soils.

The subject property does not appear to be a designated wetland area, based on information obtained from the United States Fish & Wildlife Service; however, a comprehensive wetlands survey would be required in order to formally determine actual wetlands on the subject property. No surface impoundments, wetlands, natural catch basins, settling ponds, or lagoons are located on the subject property. No drywells were identified on the subject property.

#### 6.1.4 Source of Heating and Cooling

No heating or cooling equipment was observed on the subject property.

#### 6.1.5 Wells and Cisterns

No aboveground evidence of wells or cisterns was observed during the site reconnaissance.

#### 6.1.6 Wastewater

Domestic wastewater is not currently generated at the subject property. No industrial wastewater streams were identified at the subject property.

#### 6.1.7 Septic Systems

No septic systems were observed or reported on the subject property.



#### 6.1.8 Additional Site Observations

No additional general site characteristics were observed during the site reconnaissance.

#### 6.2 Potential Environmental Hazards

#### 6.2.1 Hazardous Substances and Petroleum Products Used or Stored at the Site

No hazardous substances or petroleum products were observed on the subject property during the site reconnaissance.

# 6.2.2 Aboveground & Underground Hazardous Substance or Petroleum Product Storage Tanks (ASTs/USTs)

No evidence of current or former ASTs or USTs was observed during the site reconnaissance.

#### 6.2.3 Evidence of Releases

No spills, stains, or other indications that a surficial release has occurred at the subject property were observed.

#### 6.2.4 Polychlorinated Biphenyls (PCBs)

No potential PCB-containing equipment (transformers, oil-filled switches, hoists, lifts, dock levelers, hydraulic elevators, etc.) was observed on the subject property during the site reconnaissance.

#### 6.2.5 Strong, Pungent, or Noxious Odors

No strong, pungent, or noxious odors were evident during the site reconnaissance.

#### 6.2.6 Pools of Liquid

No pools of liquid were observed on the subject property during the site reconnaissance.

#### 6.2.7 Drains, Sumps, and Clarifiers

No drains, sumps, or clarifiers were observed on the subject property during the site reconnaissance.

## 6.2.8 Pits, Ponds, and Lagoons

No pits, ponds, or lagoons were observed on the subject property.

#### 6.2.9 Stressed Vegetation

No stressed vegetation was observed on the subject property.

#### 6.2.10 Additional Potential Environmental Hazards

No additional environmental hazards, including landfill activities or radiological hazards, were observed.



#### 6.3 Non-ASTM Services

#### 6.3.1 Asbestos-Containing Materials (ACMs)

Asbestos is the name given to a number of naturally occurring, fibrous silicate minerals mined for their useful properties such as thermal insulation, chemical and thermal stability, and high tensile strength. The Occupational Safety and Health Administration (OSHA) regulation 29 CFR 1926.1101 requires certain construction materials to be *presumed* to contain asbestos, for purposes of this regulation. All thermal system insulation (TSI), surfacing material, and asphalt/vinyl flooring that are present in a building constructed prior to 1981 and have not been appropriately tested are "presumed asbestos-containing material" (PACM).

No structures are located on the subject property. As such, an asbestos evaluation was not considered within the scope of this assessment.

## 6.3.2 Lead-Based Paint (LBP)

Lead is a highly toxic metal that affects virtually every system of the body. LBP is defined as any paint, varnish, stain, or other applied coating that has 1 mg/cm² (or 5,000 ug/g or 0.5% by weight) or more of lead. Congress passed the Residential Lead-Based Paint Hazard Reduction Act of 1992, also known as "Title X", to protect families from exposure to lead from paint, dust, and soil. Under Section 1017 of Title X, intact LBP on most walls and ceilings is not considered a "hazard," although the condition of the paint should be monitored and maintained to ensure that it does not become deteriorated. Further, Section 1018 of this law directed the Housing and Urban Development (HUD) and the US EPA to require the disclosure of known information on LBP and LBP hazards before the sale or lease of most housing built before 1978.

No structures are located on the subject property. As such, a LBP evaluation was not considered within the scope of this assessment.

#### 6.3.3 Radon

Radon is a colorless, odorless, naturally occurring, radioactive, inert, gaseous element formed by radioactive decay of radium (Ra) atoms. The US EPA has prepared a map to assist National, State, and local organizations to target their resources and to implement radon-resistant building codes. The map divides the country into three Radon Zones, according to the table below:

EPA Radon Zones				
<b>EPA Zones</b>	Average Predicted Radon Levels	Potential		
Zone 1	Exceed 4.0 pCi/L	Highest		
Zone 2	Between 2.0 and 4.0 pCi/L	Moderate		
Zone 3	Less than 2.0 pCi/L	Low		

It is important to note that the EPA has found homes with elevated levels of radon in all three zones, and the US EPA recommends site-specific testing in order to determine radon levels at a specific location. However, the map does give a valuable indication of the propensity of radon gas accumulation in structures.



Radon sampling was not conducted as part of this assessment. Review of the US EPA Map of Radon Zones places the subject property in Zone 2. Based upon the radon zone classification, radon is not considered to be an environmental concern.

#### 6.3.4 Lead in Drinking Water

The subject property is not currently serviced by a public water system. According to available information, a public water system operated by the LACWD serves the subject property vicinity. The sources of public water for the LACWD are groundwater from public wells. According to the 2019 Annual Water Quality Report, water supplied by the LACWD is in compliance with State and Federal regulations pertaining to drinking water standards, including lead and copper.

#### 6.3.5 Mold

Molds are microscopic organisms found virtually everywhere, indoors and outdoors. Mold will grow and multiply under the right conditions, needing only sufficient moisture (e.g.in the form of very high humidity, condensation, or water from a leaking pipe, etc.) and organic material (e.g., ceiling tile, drywall, paper, or natural fiber carpet padding).

No structures are located on the subject property. As such, a mold evaluation was not considered within the scope of this assessment.

#### 6.4 Adjacent Property Reconnaissance

The adjacent property reconnaissance consisted of observing the adjacent properties from the subject property premises. No items of environmental concern were identified on the adjacent properties during the site assessment, including hazardous substances, petroleum products, ASTs, USTs, evidence of releases, PCBs, strong or noxious odors, pools of liquids, sumps or clarifiers, pits or lagoons, stressed vegetation, or any other potential environmental hazards.



#### 7.0 FINDINGS AND CONCLUSIONS

#### **Findings**

A *REC* refers to the presence or likely presence of any hazardous substances or petroleum products in, on, or at a property: due to release to the environment; under conditions indicative of a release to the environment; or under conditions that pose a material threat of a future release to the environment. The following was identified during the course of this assessment:

Partner did not identify evidence of RECs during the course of this assessment.

A CREC refers to a REC resulting from a past release of hazardous substances or petroleum products that has been addressed to the satisfaction of the applicable regulatory authority, with hazardous substances or petroleum products allowed to remain in place subject to the implementation of required controls. The following was identified during the course of this assessment:

• Partner did not identify evidence of CRECs during the course of this assessment.

A HREC refers to a past release of any hazardous substances or petroleum products that has occurred in connection with the property and has been addressed to the satisfaction of the applicable regulatory authority or meeting unrestricted use criteria established by a regulatory authority, without subjecting the property to any required controls. The following was identified during the course of this assessment:

Partner did not identify evidence of HRECs during the course of this assessment.

An *environmental issue* refers to environmental concerns identified by Partner, which do not qualify as RECs; however, warrant further discussion. The following was identified during the course of this assessment:

The subject property was utilized for agricultural purposes from at least 1940 until circa 1989. It is unknown if environmentally persistent pesticides and/or herbicides were historically applied to the crops grown on the subject property. It has been Partner's experience with similar agricultural properties that there is a low potential for soil contamination at concentrations in excess of regulatory thresholds as a result of the past use of persistent pesticides/herbicides from normal crop application. Partner's experience further indicates that the accumulation of persistent pesticides/herbicides in soils at concentrations in excess of regulatory thresholds is more commonly associated with the cultivation of orchards over long periods of time; or in areas where repeated mixing and rinsing of chemical application equipment may have occurred. No specific areas of concern related to on-site agricultural chemical storage and usage (spills, releases, etc.) have been identified during the course of this assessment. Based on these reasons, the potential for elevated concentrations of environmentally persistent pesticides/herbicides to exist in the near-surface soils of the subject property, which would require regulatory action, appears to be low. However, given the proposed residential use of the subject property, soil sampling and analysis may be prudent to assess the presence or absence of elevated concentrations of agricultural chemicals in near surface soils at the subject property.



#### **Conclusions, Opinions, and Recommendations**

Partner has performed a Phase I Environmental Site Assessment in conformance with the scope and limitations of ASTM Practice E1527-13 of SEC of the property located at the southeastern corner of 25<sup>th</sup> Street East and Nugent Street in Lancaster, Los Angeles County, California (the "subject property"). Any exceptions to, or deletions from, this practice are described in Section 1.5 of this report.

This assessment has revealed no evidence of RECs in connection with the subject property; however, environmental issues were identified. Based on the conclusions of this assessment, Partner recommends the following:

• If the User desires a higher level of due diligence, a Phase II investigation could be conducted to assess the presence or absence of elevated concentrations of agricultural chemicals in near surface soils due to the historical agricultural use of the subject property.



### 8.0 SIGNATURES OF ENVIRONMENTAL PROFESSIONALS

Partner has performed a Phase I Environmental Site Assessment of the property located at the southeastern corner of 25<sup>th</sup> Street East and Nugent Street in Lancaster, Los Angeles County, California in conformance with the scope and limitations of the protocol and the limitations stated earlier in this report. Exceptions to or deletions from this protocol are discussed earlier in this report.

By signing below, Partner declares that, to the best of our professional knowledge and belief, we meet the definition of *Environmental Professional* as defined in §312.10 of 40 CFR §312. Partner has the specific qualifications based on education, training, and experience to assess a *property* of the nature, history, and setting of the subject *property*. Partner has developed and performed the all appropriate inquiries in conformance with the standards and practices set forth in 40 CFR Part 312.

Prepared By:

Nathaniel Grondin Environmental Scientist

Reviewed By:

Joel Redding

Environmental Professional Senior Project Manager

#### 9.0 REFERENCES

#### **Reference Documents**

American Society for Testing and Materials, Standard Practice for Environmental Site Assessments: Phase I Environmental Site Assessment Process, ASTM Designation: E1527-13.

Environmental Data Resources, Inc. (EDR), 6 Armstrong Road, 4th Floor, Shelton, Connecticut 06484

EDR, Aerial Photo Decade Package, September 2020

EDR, Certified Sanborn Map Report, September 2020

EDR, City Directory Image Report, September 2020

EDR, Historical Topo Map Report, September 2020

EDR, Radius Map Report, September 2020

Federal Emergency Management Agency, Federal Insurance Administration, National Flood Insurance Program, Flood Insurance Map, accessed via the internet, September 2020

United States Department of Agriculture, Natural Resources Conservation Service, Web Soil Survey, accessed via the internet, September 2020

United States Environmental Protection Agency, EPA Map of Radon Zones (Document EPA-402-R-93-071), accessed via the internet, September 2020

United States Geological Survey (USGS), accessed via the Internet, September 2020

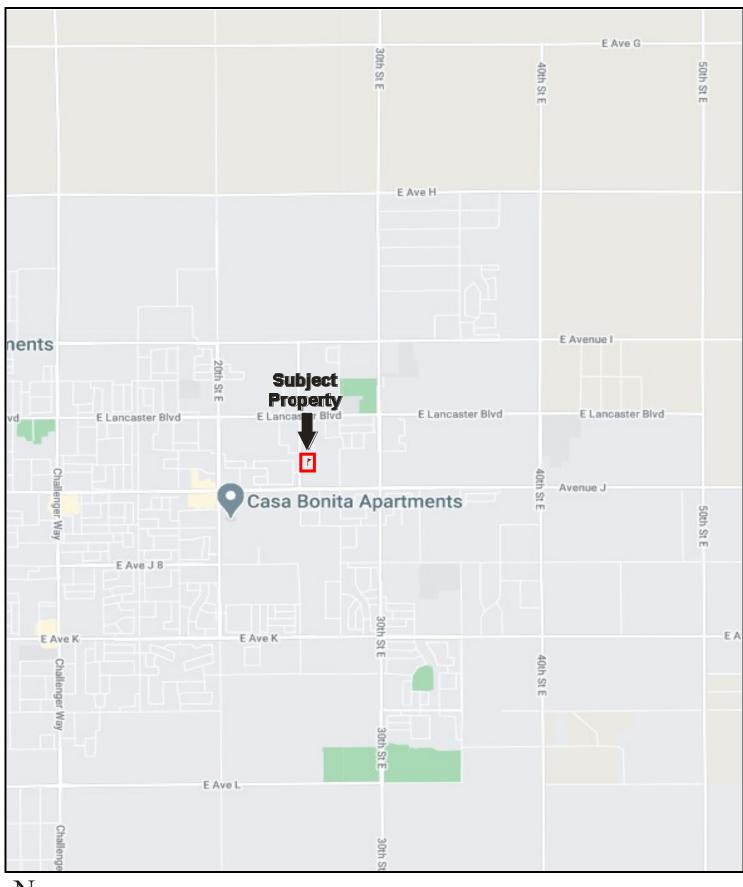
USGS Topographic Map 2012, 7.5-minute series, accessed via the internet, September 2020



# **FIGURES**

- 1 SITE LOCATION MAP
- 2 SITE PLAN
- 3 TOPOGRAPHIC MAP







Drawing Not To Scale

Subject Property

KEY:





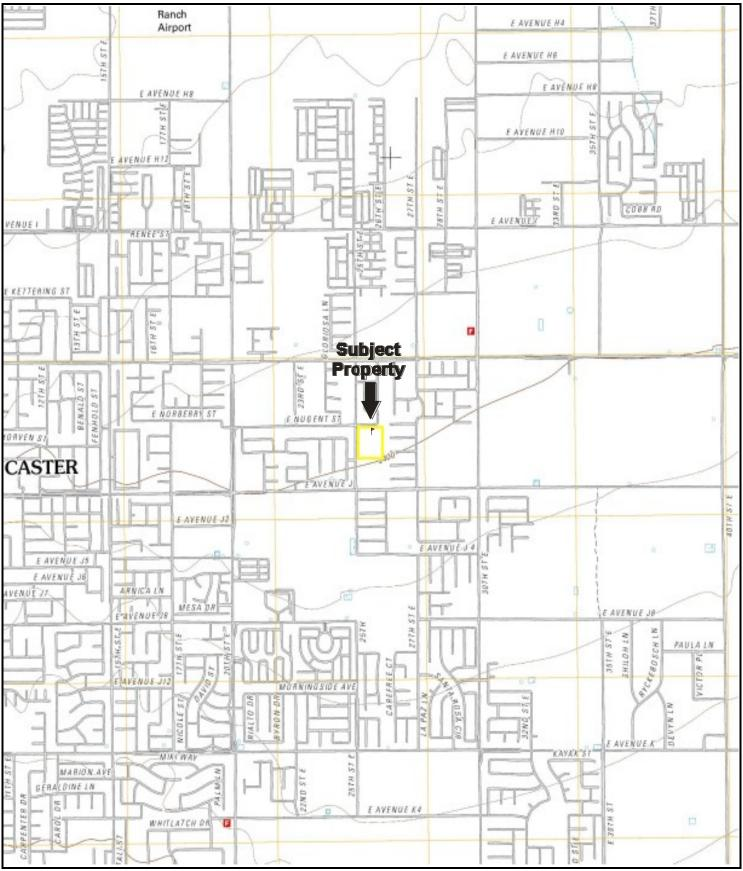






KEY:
Subject Property





USGS 7.5-Minute Lancaster East, California Quadrangle Created: 2012

KEY: Subject Property







# **APPENDIX A: SITE PHOTOGRAPHS**





1. Centralern portion of the subject property. View to the northeast



2. Western boundary of the subject property



3. Northern portion of the subject property. View to the west



4. Eastern portion of the subject property. View to the east



5. Additional view of the subject property. View to the southwest



6. Northeastern corner of the subject property.



7. Adjacent properties to the north of the subject property



8. Drainage channel and adjacent properties to the east of the subject property



9. Adjacent property to the south of the subject property




10. Adjacent properties to the west of the subject property.

## **APPENDIX B: HISTORICAL/REGULATORY DOCUMENTATION**







Key: Subject Property




2000

**APPENDIX B: AERIAL PHOTOGRAPHS** 







1000

2000


Key: Subject Property



APPENDIX B: AERIAL PHOTOGRAPHS







1000

2000


Key: Subject Property



APPENDIX B: AERIAL PHOTOGRAPHS







1000

2000


Key: Subject Property



APPENDIX B: AERIAL PHOTOGRAPHS







1000

2000


Key: Subject Property



APPENDIX B: AERIAL PHOTOGRAPHS







1000

2000

Key: Subject Property




N

APPENDIX B: AERIAL PHOTOGRAPHS







1000

2000

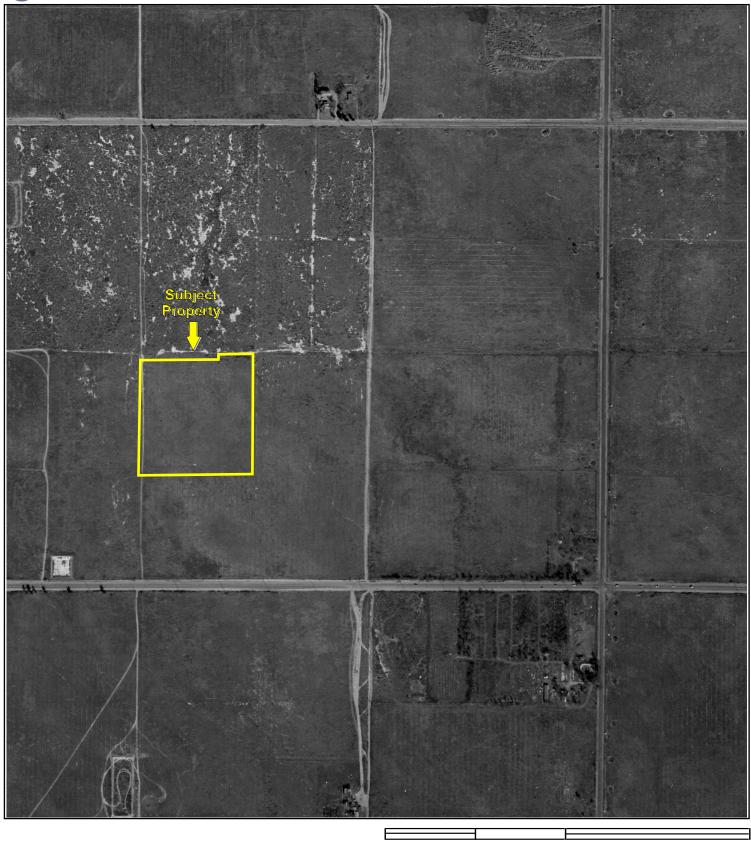
Key: Subject Property



APPENDIX B: AERIAL PHOTOGRAPHS







1000

2000

Key: Subject Property



APPENDIX B: AERIAL PHOTOGRAPHS







1000

2000

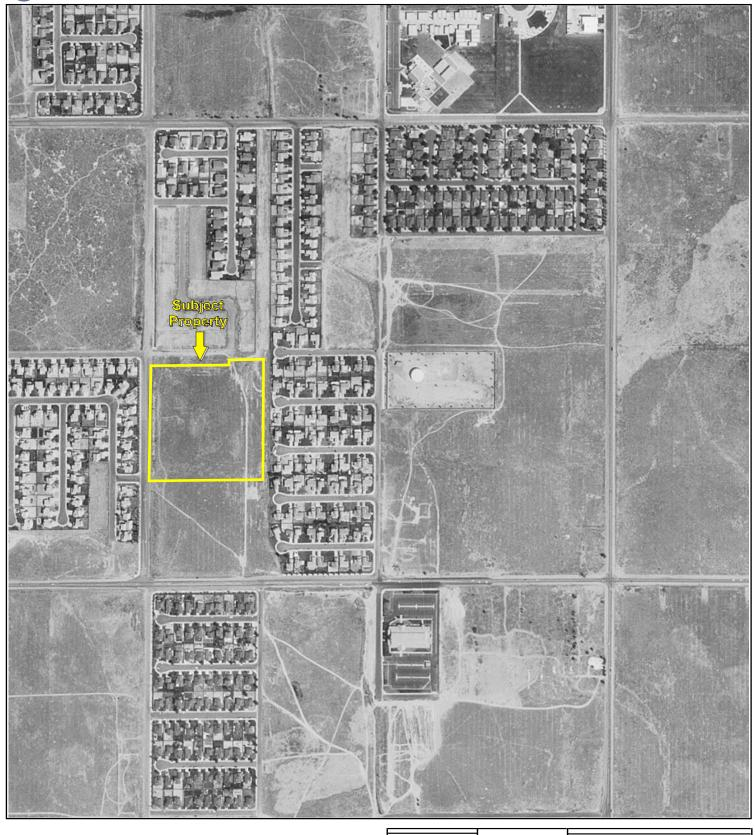
Key: Subject Property











1000

2000

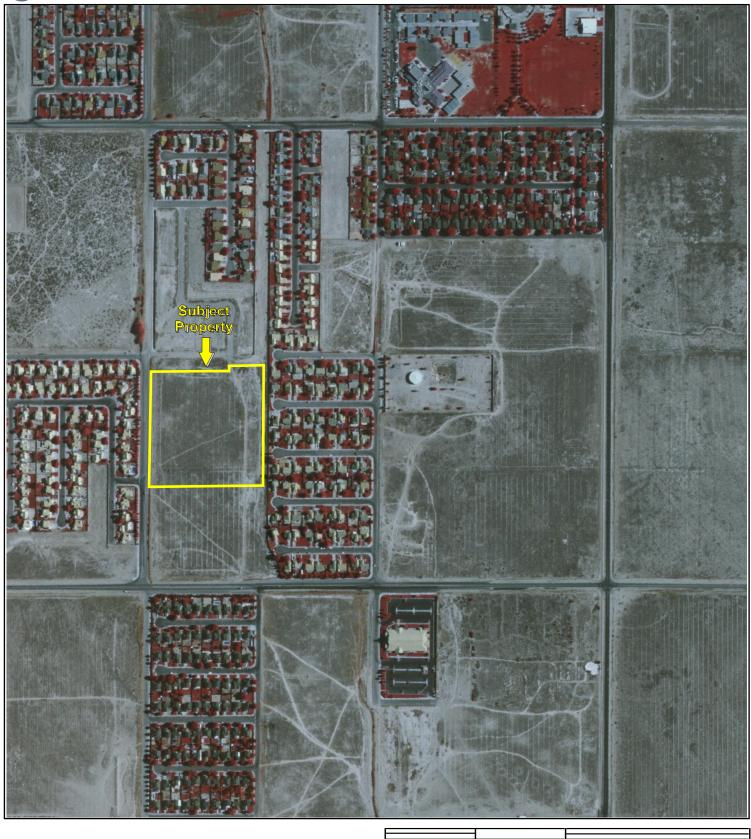
Key: Subject Property











1000

2000

Key: Subject Property

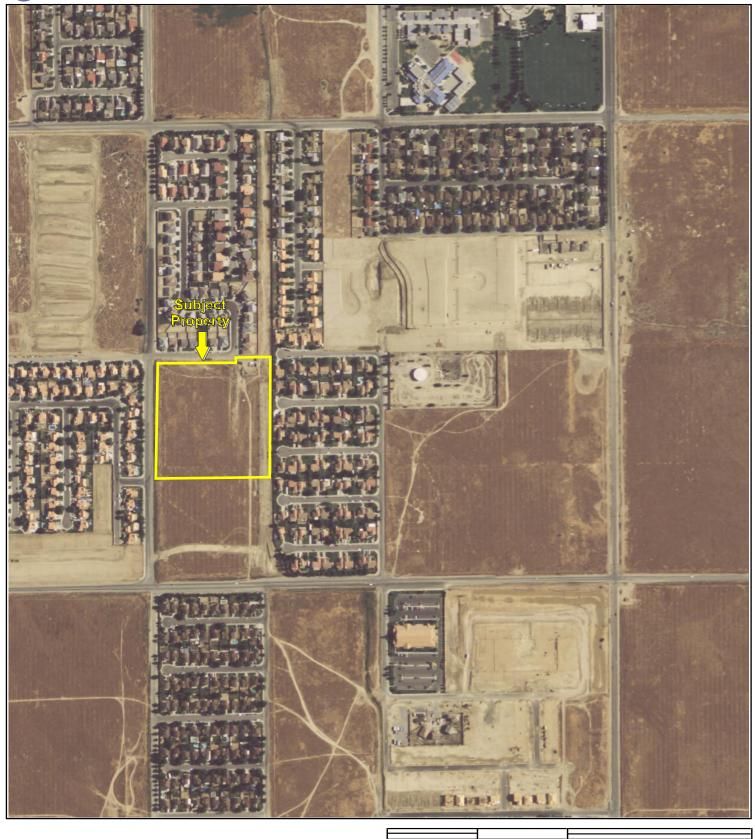




APPENDIX B: AERIAL PHOTOGRAPHS







1000

2000

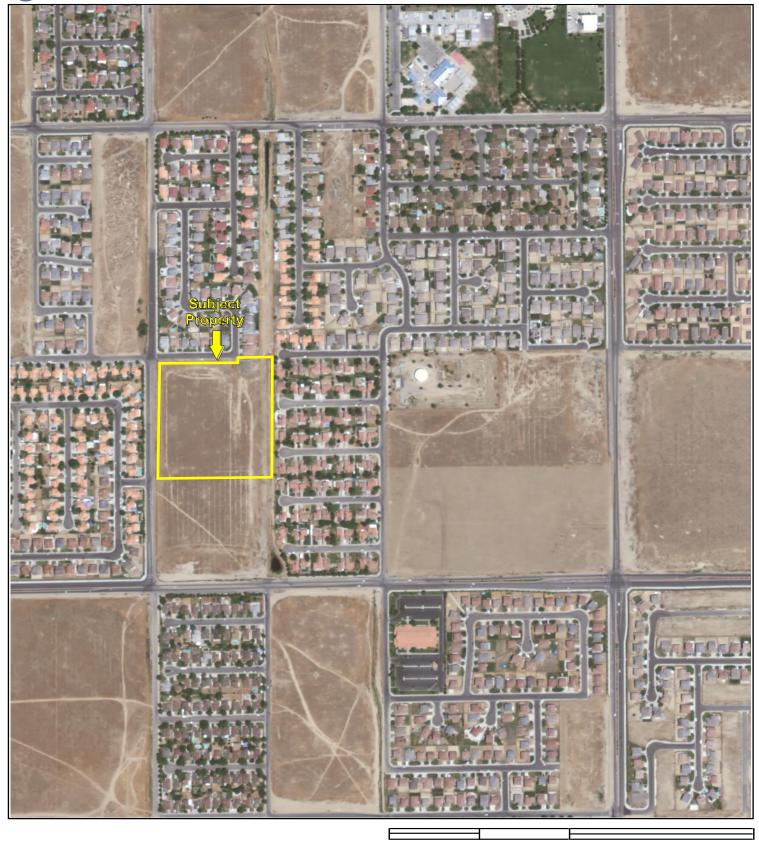
Key: Subject Property



APPENDIX B: AERIAL PHOTOGRAPHS







1000

2000

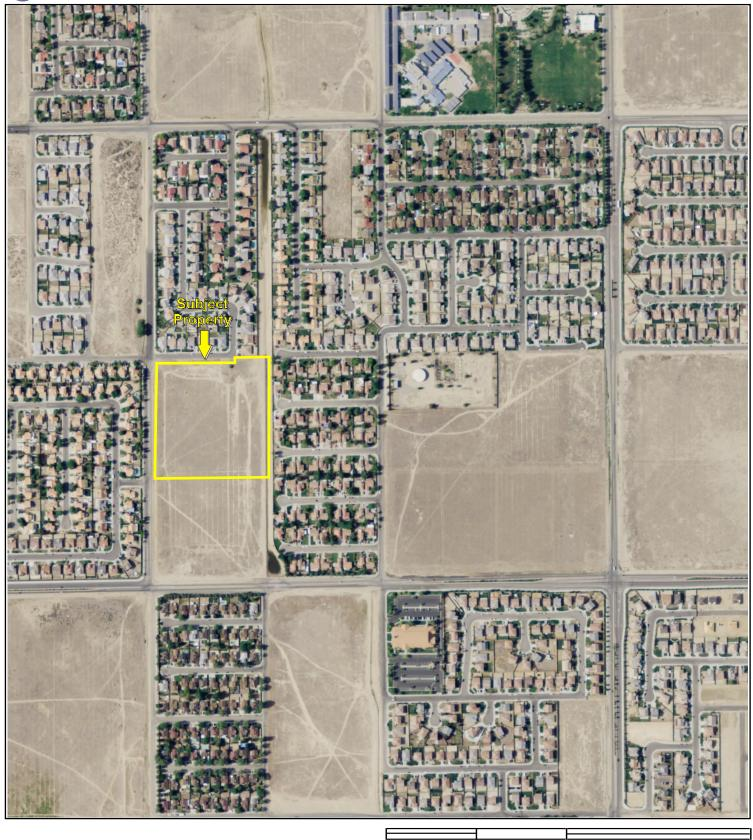
Key: Subject Property











1000

2000

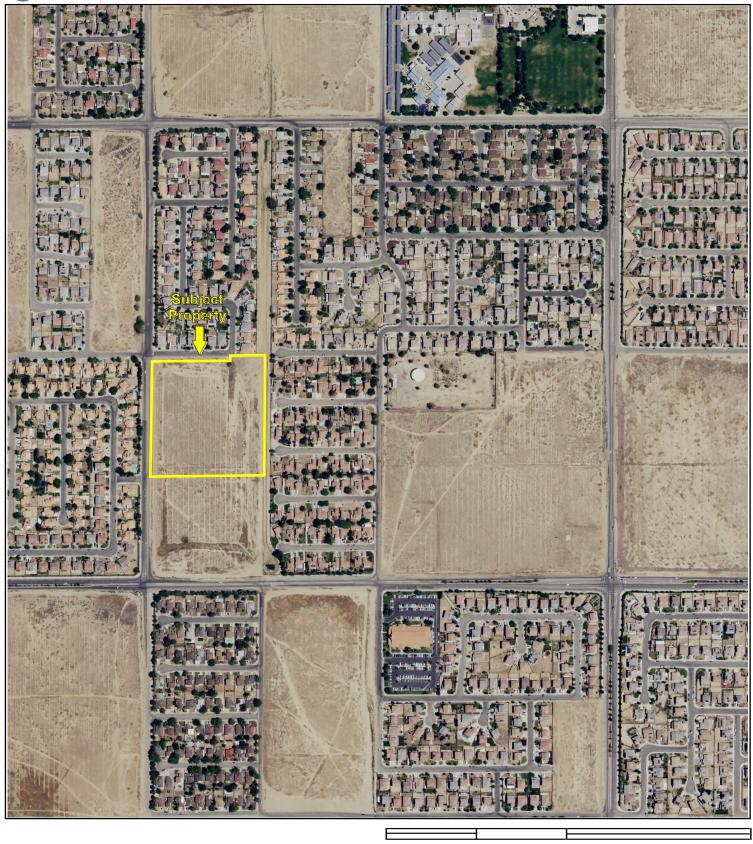
Key: Subject Property



**APPENDIX B: AERIAL PHOTOGRAPHS** 







1000

2000

Key: Subject Property





APPENDIX B: AERIAL PHOTOGRAPHS



Tentatitive Tract Map 62484 SWC of 25th Street East and Nugent Street Lancaster, CA 93535

Inquiry Number: 6194478.3

September 16, 2020

# **Certified Sanborn® Map Report**



## **Certified Sanborn® Map Report**

09/16/20

Site Name:

Client Name:

Tentatitive Tract Map 62484 SWC of 25th Street East and N Lancaster, CA 93535 EDR Inquiry # 6194478.3 Partner Engineering and Science, Inc. 2154 Torrance Blvd, Suite 200 Torrance, CA 90501-0000 Contact: Cristina Scott



The Sanborn Library has been searched by EDR and maps covering the target property location as provided by Partner Engineering and Science, Inc. were identified for the years listed below. The Sanborn Library is the largest, most complete collection of fire insurance maps. The collection includes maps from Sanborn, Bromley, Perris & Browne, Hopkins, Barlow, and others. Only Environmental Data Resources Inc. (EDR) is authorized to grant rights for commercial reproduction of maps by the Sanborn Library LLC, the copyright holder for the collection. Results can be authenticated by visiting www.edrnet.com/sanborn.

The Sanborn Library is continually enhanced with newly identified map archives. This report accesses all maps in the collection as of the day this report was generated.

#### Certified Sanborn Results:

Certification # 500D-4B8E-B11A

PO # 20-292877.1 Project 20-292877.1

#### **UNMAPPED PROPERTY**

This report certifies that the complete holdings of the Sanborn Library, LLC collection have been searched based on client supplied target property information, and fire insurance maps covering the target property were not found.



Sanborn® Library search results

Certification #: 500D-4B8E-B11A

The Sanborn Library includes more than 1.2 million fire insurance maps from Sanborn, Bromley, Perris & Browne, Hopkins, Barlow and others which track historical property usage in approximately 12,000 American cities and towns. Collections searched:

✓ Library of Congress

University Publications of America

▼ EDR Private Collection

The Sanborn Library LLC Since 1866™

#### **Limited Permission To Make Copies**

Partner Engineering and Science, Inc. (the client) is permitted to make up to FIVE photocopies of this Sanborn Map transmittal and each fire insurance map accompanying this report solely for the limited use of its customer. No one other than the client is authorized to make copies. Upon request made directly to an EDR Account Executive, the client may be permitted to make a limited number of additional photocopies. This permission is conditioned upon compliance by the client, its customer and their agents with EDR's copyright policy; a copy of which is available upon request.

#### **Disclaimer - Copyright and Trademark Notice**

This Report contains certain information obtained from a variety of public and other sources reasonably available to Environmental Data Resources, Inc. It cannot be concluded from this Report that coverage information for the target and surrounding properties does not exist from other sources. NO WARRANTY EXPRESSED OR IMPLIED, IS MADE WHATSOEVER IN CONNECTION WITH THIS REPORT. ENVIRONMENTAL DATA RESOURCES, INC. SPECIFICALLY DISCLAIMS THE MAKING OF ANY SUCH WARRANTIES, INCLUDING WITHOUT LIMITATION, MERCHANTABILITY OR FITNESS FOR A PARTICULAR USE OR PURPOSE. ALL RISK IS ASSUMED BY THE USER. IN NO EVENT SHALL ENVIRONMENTAL DATA RESOURCES, INC. BE LIABLE TO ANYONE, WHETHER ARISING OUT OF ERRORS OR OMISSIONS, NEGLIGENCE, ACCIDENT OR ANY OTHER CAUSE, FOR ANY LOSS OF DAMAGE, INCLUDING, WITHOUT LIMITATION, SPECIAL, INCIDENTAL, CONSEQUENTIAL, OR EXEMPLARY DAMAGES. ANY LIABILITY ON THE PART OF ENVIRONMENTAL DATA RESOURCES, INC. IS STRICTLY LIMITED TO A REFUND OF THE AMOUNT PAID FOR THIS REPORT. Purchaser accepts this Report "AS IS". Any analyses, estimates, ratings, environmental risk levels or risk codes provided in this Report are provided for illustrative purposes only, and are not intended to provide, nor should they be interpreted as providing any facts regarding, or prediction or forecast of, any environmental risk for any property. Only a Phase I Environmental Site Assessment performed by an environmental professional can provide information regarding the environmental risk for any property. Additionally, the information provided in this Report is not to be construed as legal advice.

Copyright 2020 by Environmental Data Resources, Inc. All rights reserved. Reproduction in any media or format, in whole or in part, of any report or map of Environmental Data Resources, Inc., or its affiliates, is prohibited without prior written permission.

EDR and its logos (including Sanborn and Sanborn Map) are trademarks of Environmental Data Resources, Inc. or its affiliates. All other trademarks used herein are the property of their respective owners.

### **Tentatitive Tract Map 62484**

SWC of 25th Street East and Nugent Street Lancaster, CA 93535

Inquiry Number: 6194478.5

September 24, 2020

# The EDR-City Directory Image Report



#### **TABLE OF CONTENTS**

#### **SECTION**

**Executive Summary** 

**Findings** 

**City Directory Images** 

**Thank you for your business.**Please contact EDR at 1-800-352-0050 with any questions or comments.

#### **Disclaimer - Copyright and Trademark Notice**

This Report contains certain information obtained from a variety of public and other sources reasonably available to Environmental Data Resources, Inc. It cannot be concluded from this Report that coverage information for the target and surrounding properties does not exist from other sources. NO WARRANTY EXPRESSED OR IMPLIED, IS MADE WHATSOEVER IN CONNECTION WITH THIS REPORT. ENVIRONMENTAL DATA RESOURCES, INC. SPECIFICALLY DISCLAIMS THE MAKING OF ANY SUCH WARRANTIES, INCLUDING WITHOUT LIMITATION, MERCHANTABILITY OR FITNESS FOR A PARTICULAR USE OR PURPOSE. ALL RISK IS ASSUMED BY THE USER. IN NO EVENT SHALL ENVIRONMENTAL DATA RESOURCES, INC. BE LIABLE TO ANYONE, WHETHER ARISING OUT OF ERRORS OR OMISSIONS, NEGLIGENCE, ACCIDENT OR ANY OTHER CAUSE, FOR ANY LOSS OR DAMAGE, INCLUDING. WITHOUT LIMITATION, SPECIAL, INCIDENTAL, CONSEQUENTIAL, OR EXEMPLARY DAMAGES. ANY LIABILITY ON THE PART OF ENVIRONMENTAL DATA RESOURCES, INC. IS STRICTLY LIMITED TO A REFUND OF THE AMOUNT PAID FOR THIS REPORT. Purchaser accepts this Report "AS IS". Any analyses, estimates, ratings, environmental risk levels or risk codes provided in this Report are provided for illustrative purposes only, and are not intended to provide, nor should they be interpreted as providing any facts regarding, or prediction orforecast of, any environmental risk for any property. Only a Phase I Environmental Site Assessment performed by an environmental professional can provide information regarding the environmental risk for any property. Additionally, the information provided in this Report is not to be construed as legal advice.

Copyright 2020 by Environmental Data Resources, Inc. All rights reserved. Reproduction in any media or format, in whole or in part, of any report or map of Environmental Data Resources, Inc. or its affiliates is prohibited without prior written permission.

EDR and its logos (including Sanborn and Sanborn Map) are trademarks of Environmental Data Resources, Inc. or its affiliates. All other trademarks used herein are the property of their respective owners.

#### **EXECUTIVE SUMMARY**

#### **DESCRIPTION**

Environmental Data Resources, Inc.'s (EDR) City Directory Report is a screening tool designed to assist environmental professionals in evaluating potential liability on a target property resulting from past activities. EDR's City Directory Report includes a search of available city directory data at 5 year intervals.

#### **RECORD SOURCES**

EDR's Digital Archive combines historical directory listings from sources such as Cole Information and Dun & Bradstreet. These standard sources of property information complement and enhance each other to provide a more comprehensive report.

EDR is licensed to reproduce certain City Directory works by the copyright holders of those works. The purchaser of this EDR City Directory Report may include it in report(s) delivered to a customer. Reproduction of City Directories without permission of the publisher or licensed vendor may be a violation of copyright.



#### **RESEARCH SUMMARY**

The following research sources were consulted in the preparation of this report. A check mark indicates where information was identified in the source and provided in this report.

<u>Year</u>	Target Street	Cross Street	<u>Source</u>
2014	$\overline{\mathbf{V}}$	$\overline{\checkmark}$	EDR Digital Archive
2010	$\overline{\checkmark}$	$\overline{\checkmark}$	EDR Digital Archive
2005	$\overline{\mathbf{V}}$	$\overline{\checkmark}$	EDR Digital Archive
2000		$\overline{\checkmark}$	EDR Digital Archive
1995	$\overline{\mathbf{V}}$	$\overline{\checkmark}$	EDR Digital Archive
1992	$\overline{\checkmark}$	$\overline{\checkmark}$	EDR Digital Archive
1987	$\overline{\mathbf{V}}$	$\overline{\checkmark}$	Haines Criss-Cross Directory
1982	$\overline{\checkmark}$	$\overline{\checkmark}$	Haines Criss-Cross Directory
1976	$\overline{\mathbf{V}}$	$\overline{\checkmark}$	Haines Criss-Cross Directory
1970		$\overline{\checkmark}$	B & G City Directory

## **FINDINGS**

#### TARGET PROPERTY STREET

SWC of 25th Street East and Nugent Street Lancaster, CA 93535

<u>Year</u>	CD Image	<u>Source</u>	
25TH ST E			
2014	pg A2	EDR Digital Archive	
2010	pg A12	EDR Digital Archive	
2005	pg A22	EDR Digital Archive	
2000	-	EDR Digital Archive	Target and Adjoining not listed in Source
1995	pg A32	EDR Digital Archive	
1992	pg A37	EDR Digital Archive	
1987	pg A39	Haines Criss-Cross Directory	
1982	pg A42	Haines Criss-Cross Directory	
1976	pg A45	Haines Criss-Cross Directory	
1970	-	B & G City Directory	Target and Adjoining not listed in Source

6194478-5 Page 2

## **FINDINGS**

#### **CROSS STREETS**

<u>Year</u>	CD Image	<u>Source</u>
E NUGENT ST		
2014	pg. A8	EDR Digital Archive
2010	pg. A18	EDR Digital Archive
2005	pg. A27	EDR Digital Archive
2000	pg. A30	EDR Digital Archive
1995	pg. A34	EDR Digital Archive
1992	pg. A38	EDR Digital Archive
1987	pg. A40	Haines Criss-Cross Directory
1987	pg. A41	Haines Criss-Cross Directory
1982	pg. A43	Haines Criss-Cross Directory
1982	pg. A44	Haines Criss-Cross Directory
1976	pg. A46	Haines Criss-Cross Directory
1976	pg. A47	Haines Criss-Cross Directory
1970	pg. A48	B & G City Directory
1970	pg. A49	B & G City Directory

6194478-5 Page 3



#### 25TH ST E 2014

45111 ALBERT, RONALD

ALVAREZ, WOLFORD

ANDERSON, SHANNON

BARNES, CLAUDE

BEVINGTON, RACHELLE

BOJORQUES, JESUS

BOSQUEZ, REBECCA G

BRIZUELA, DELMI

CABANLIT, NEIL C

CAMPOS, VICTORIANO R

CANTERA, EDGAR

CASTRO, KRYZIA

CHEEK, MICHAEL A

CLEVELAND, ANGELA C

COVEY, MELODY L

ENRIQUEZ, JOSE G

EVANS, ADRIAN D

FIELD, MERRITT M

FONSECA, RICARDO G

FOREMAN, RAY

GARDNER, VIRGINIA

GARGAC, MARY M

GONDER, JOSEPHINE G

GONZALES, MARIA

GONZALEZ, ERIKA

GREER, LORETTA D

HANEGAN, MICHAEL W

HENSON, MICHAEL D

HERNANDEZ, GUADALUPE L

HOLDER, NICOLE

HOLMAN, JEFFERY G

HOVANEC, SHERRI L

HUESER, JOSHUA M

HUFFMAN, DANNY L

HUTSLER, DANIEL B

IRAETA, FLOR

JACOBO, ABEL P

JOHNSON, LIONEL S

JONES, MILDRED F

KELLY, RONALD

KENT, PAMELA J

LAHOSKI, JOE

LANG, MARK S

LARK, THEOLA F

LAU, SIMON S

LIGGETT, DUSTIN

LOPEZ, ARNOLDO A

MADDOX, LORETTA

MARRUFFO, ELOISE

MARTIN, W

25TH ST E 2014 (Cont'd)

45111 MCCARTHY, DICKIE R

MEJIA, MARTIN J MILLER, GUY E

MONEY, PAUL

MORALES, ALEJANDRO

OLIVAS, SANDRA

OSEGUEDA, JORGE

PASSOT, NATALIE

PENA, JOHN P

PRASAD, NARENDRA D

PRATT, PATRICIA R

PRICE, PATRICIA D

QUINTERO, ENRIQUE

RAMIREZ, LORENZO

RINCON, CHRIS

RING, SHERRY

RIVAS, FERNANDO

RIVERA, JOSE

RUTH, JAMES L

SALCIDO, ELSA

SCHWARTZ, COREY

SELLERS, SUSAN

SMITH, WALLACE

TAYLOR, CHRISTINA

THOMAS, SHYSHIN S

THOMPSON, LEONA F

VENEGAS, DAWN

VILLALOBOS, RANDY

VIORATO, PATRICIA

WALKER, ESTER J

WEST, TINA

WESTON, DANNY R

WILLIAMS, LARRIE L

ZUNIGA, NATALIE R

45455 LOPEZ, SANTIAGO

45456 WALTON, JO E

45465 ALEXANDER, TIMOTHY D

ALLEN, ROGER M

ALLGOOD, TIMOTY J

ALVAREZ, VICTORIA

ANDERSON, RICHARD T

ARIAS, ATANACIO P

AVILES, EMILIO

BABBITT, JARED

BAHLMAN, RYAN P

BAKER, KIMBERLY

BANGS, CLAUDE B

BARAJAS, ANGELICA P

BATIKH, AZIZ

BECKETT, CLIFFORD E

25TH ST E 2014 (Cont'd)

45465 BEECROFT, LYNNE

BELTRAN, JOSE

BENSON, STEPHANIE E

BLASSINGAME, ROMAYNE D

BOGGS, NORMA J

BOZLEY, SEAN C

BRINK, ROBERT J

BROWN, TRAVIS S

BULLOCK, MICHAEL W

BURTON, BARBARA A

CALLAHAN, PATSY R

CAMERON, BERNICE M

CANNADY, DIANN L

CARDENAS, GUADALUPE

CARTER, KENNETH D

CARTWRIGHT, CINDY

CASS, JEAN

CASTELLANOS, IRIS J

CASTO, RAYMOND T

CASTRO, HUMBERTO E

CLARKSON, PETER S

CLOUSE, LINDA S

COBARRUBIAZ, FRANCISCO J

COLBETH, MAGARET

COLLETT, GEORGE F

COOLEY, STEVEN

CORTAZAR, ROBERT J

CRAWFORD, ANDREW S

CROSBY, JAMES F

CROW, LARRY W

CRUZ, ALFREDO

DAGOSTINO, MIKE H

DAVIS, DOUGLAS D

DEARHOUSE, JAY

DELCASTILLO, LUCY A

DERUBEIS, RITA D

DEXHEIMER, THELMA J

DIAZ, GREGORY C

DORAME, DANNY

DOUGLASS, TRISHA

DUCKWORTH, TED

EDMINSTER, LAQUITA F

ESCOBAR, GUSTAVO S

FELKINS, SHIRLEE D

FIOLA, BERNARD R

FISH, GENE M

FOUDA, FLUNICIA

FREDERICKSON, JOHN

FREY, SHARON E

FRISAN, PATRICIA

25TH ST E 2014 (Cont'd)

45465 GARCIA, PEDRO R

GEWIRTZ, WENDY A

GIRALDO, MIRIAM

GOLD, ALLAN M

GOMEZ, DEANNA

GOSS, JIM J

GUERRERO, ELISA

GUEVARA, MARGARITA

GUTIERREZ, ERICA D

GUZMAN, MARIA

HAHN, DALE A

HALLIBURTON, B

HARING, GILBERT J

HARTFIELD, JOSEPH

HASKINS, JOSEPH A

HEINING, MILISSA

HERNANDEZ, DIANA

HERRMANN, BRANDIE

HOLDEN, BRIAN K

HOPKINS, LARRY D

HOPSTER, BONITA L

HOWE, JOE E

HUGHES, BARBARA A

JANUARY, LAURA L

JENKINS, DJ

JOHNSON, JOHN R

JONES, PATRICIA D

JOST, ANTON

KNOLL, BONNIE

KOEPCKE, ASHLIE

KRANK, DAVID E

LANCASTER ESTATES MOBILE

LEVINE, ELLIOTT I

LIJEN, CHIEN

LOCKARD, JULIAN M

LOPEZ, NELSON

MAHER, PHILLIP E

MALDONADO, DANIEL P

MANNING, LESLIE W

MARTINEAU, LAYNE C

MARTINEZ, JOSE A

MCALISTER, JASON R

MCGHEE, JAMES E

MCPEEK, KEITH D

MELGAR, RUTH L

MENEGAZZO, MARIA E

MILLER, LINDA M

MONDRAGON, JOSE L

MOORE, LESTER R

MORALES, JUAN A

25TH ST E 2014 (Cont'd)

45465 MORAN, LIANG Y

MORENO, JOSE

MUNDELL, JERRY L

MUNOZ, JOSE

MURILLO, LUIS A

NAREZ, JOSE

NARVAEZ, LUIS H

NAVARRO, ALFREDO

NEUHAUS, ROBBIE J

NORRIS, DARCY I

ORTIZ, J

OTTO, SCOTT D

PADILLA, VICTOR V

PEREZ, ARNULFO

PIEDRASANTA, DEIVYS

PINA, JORGE

POHL, GARRET T

POINDEXTER, DIAN E

PONCE, CARLOS A

PORTER, DAVID M

PRATT, SHIRLEY

PULIDO, HUGO H

RAMIREZ, ANTHONY R

RAMOS, RUBEN R

RATNER, JON

REDMON, GARY D

REVELS, BARBARA A

REYES, PERLA

REYNOLDS, JACK L

RICHHART, CYNTHIA J

RICO, RICKIE S

RIOS, VICTOR

ROBINSON, ROBBIE L

ROBLYER, JUDY A

RODRIGUEZ, JESUS

ROSS, SYLVIA

RUELAS, LAWRENCE

SALINAS, DANIEL J

SANCHEZ, RODRIGO M

SCHRADER, DAN K

SCHWAKE, MICHAEL L

SCOTT, BEVERLY J

SLOCUM, GENE R

SOTO, JUAN

SOTO, RAUL

SOWELL, SAVANNAH L

STANLEY, CHRISTOPHER

STARKEY, ROBERT C

STEVENS, SAMUEL N

STEWART, WILLIAM R

25TH ST E 2014 (Cont'd)

45465 TANCAYO, GLENN D

TERVORT, KEVIN N THOMASON, SHONYA THOMPSON, DEAN C TORRES, EDUARDO TROISI, FRANK J TRUITT, DENNIS R

VALENCIA, ENRIQUE M VALENTINO, FREDERICK J

VERA, JASON N
VISTA TERMITE
WARNER, CHEREE
WATSON, LINDA
WHITE, WARREN R
WHITEHEAD, SAREYEA
WILIN, KENNETH K
WILSON, DAN

WINDHAM, JUSTIN WRIGHT, CHUCK E YARNELL, NERITH I YOUNG, JACQUELINE L

ZUBIRIA, MARIA E

47828 GREEN, JOSEPH C 47967 PETTY, DAVID R

## **EDR** Digital Archive

## E NUGENT ST 2014

,	24.4	CAY VALEDIE A
	214	GAY, VALERIE A
	233	OCCUPANT UNKNOWN,
	241	CASTANEDA, IRMA A
	314	ESTRELLA, CRAIG S
	319	BROWNFIELD, DIANA
	330	HUNT, ELIZABETH
	331	CONTRERAS, ESPERANZA
	336	BOLANOS, RONALD A
	342	ESTRADA, MIGUEL A
	350	OCCUPANT UNKNOWN,
	402	MARTINEZ, GABRIEL
	408	OCCUPANT UNKNOWN,
	414	ROSS, ROBERT M
	417	MONFARED, ADAM N
	420	BRANCH, VIRGINIA M
	428	ALVAREZ, CHRISTIAN J
	433	WEISSENBACH, MARK
	434	RIOS, CHARLES E
	440	REINECKE, STEVEN T
	446	HERNANDEZ, ALEX
	452	ARELLANO, REFUGIO
	458	CREVISON, CASSIE
4	459	SCHWEITZER, JUSTIN A
		WATSON, RODNEY
	466	RODRIGUEZ, HECTOR
	471	OCCUPANT UNKNOWN,
	506	MURRAY, WILLIAM J
	507	SANCHEZ, OLEGARIO
	513	OCCUPANT UNKNOWN,
	514	WOOLLEY, L J
	519	HICKMAN, RICHARD W
	520	GOMEZ, MARTHA A
	525	NICKOLS, STEVEN E
	526	REVIES, MILDRED
	531	OCCUPANT UNKNOWN,
	532	HOGAINS, MARKIA
	537	BRYANT, CHRISTOPHER L
	540	CLARK, MICHAEL A
	543	IRIZARRY, CINA
	546	BOGAN, GERALD
	552	RAFAEL, SUSANA L
	558	SATTERFIELD, JEFF W
	602	PADILLA, SHANTEL
	808	WILLIAMS, SOFIA
	614	CUMBLIDGE, DONALD
	620	OCCUPANT UNKNOWN,
	626	HICKS, EARL L
	634	ARROYO, THERESA M
	640	SOTO, EFRAIN I
(	646	CORTES, JOSEPHINE A

E NUGENT ST 2014 (Cont'd)

		E NUGENT ST	2014	(Cont'd)	
1001	LEWIS, RHEVA				
1007	OCCUPANT UNKN				
1011	SEGREST, VICTOR				
1017	KANYER, KRISTEN				
1020	GUILLORY, ANGEL	.IC			
1023	LACY, WENDY R				
1026	MORA, FAUSTO A				
1027	BRUISTER, LATRIC	CE			
1032	VACA, LOUIS H	01401			
1038	OCCUPANT UNKN	OWN,			
1044	BRIM, LUKE A	^			
1050	VARGAS, JOSHUA				
1051	CASSELMAN, JOH	N			
1056 1057	KLUTZ, JACOB L OCCUPANT UNKN	OWN			
1062	ANAYA, ALYSSA	OVVIN,			
1102	RIDDICK, LISA D				
1102	HASKINS, ROGER	۸			
1103	ZICK, AUDRA	^			
1109	MATTHEWS, CHUC	יא ר			
1114	EVANS, AARON M				
1120	COMPTON, VALER	IF I			
1123	WATKINS, XAVIER				
1126	SHIPP, JAMES E				
1129	SMITH, CLAY A				
1132	BOYCE, ALLEN E				
1135	OCCUPANT UNKN	OWN,			
1138	MCFARLAND, LOR	·			
1144	OCCUPANT UNKN				
1147	LARA, TERESITA				
1157	RODRIGUEZ, MAN	UEL E			
2020	CORONA, NALON				
2026	BOB, MEYACCA C				
2032	CUNNINGHAM, EU	LA			
2038	JOHNSON, ARTHU	RL			
2044	JOHNSON, ANGEL	L			
2052	BAJNATH, SURESI				
2058	GUTIERREZ, RAMO	ON C			
2062	VONIER, CINDY L				
2106	CABALLERO, ALFO				
2110	OCCUPANT UNKN	·			
2116	YOUNG, JOHNNY I	₹			
2122	BOKSAR, BORIS				
2128	RODRIGUEZ, OSM	IN A			
2134	BAUTISA, JOSE M	CLIDICTAL			
2135	FEATHERSTONE,				
2141	OCCUPANT UNKN	·			
2144	BROUILLETTE, CH				
2147 2150	OCCUPANT UNKN	OVVIN,			
2100	LIIVI, JESUS				

E NUGENT ST 2014 (Cont'd)

2202	ESIN, NAZIRE L
2206	ARNOLD, TODD S
2214	COOK, PANDORA
2220	COVELL, KASEY
2226	NANCE, ANTRON
2234	HICKSON, DONALD N
2242	PETROSS, EZZAT
2248	LOVATO, LAWRENCE A
2254	KAHLER, TOM D
2260	BUTLER, CLEMENT G
2300	HARDISON, GARY
2301	NUNEZ, SERGIO A
2307	OCCUPANT UNKNOWN,
2308	AGUILAR, JOSE A
2313	CHISM, DAVIONSHANTE E
2314	DELEON, CLARA
2317	NORIEGA, LUIS
2320	DANIELS, REGINALD W
2323	FOSTER, JERMAINE
2326	SLATTERY, SCOTT C
2334	RIVERA, PAZ
2340	BERMUDEZ, SERGIO
2352	HAQ, SHIMA O
2360	FERNANDO, SUBASH
2501	RAPKO, JILL N
2507	RICHMOND, DEBORAH L
2511	JOHNSON, LAVELL
2519	HERNANDEZ, FERNANDO C
2525	OCCUPANT UNKNOWN,
2531	SANCHEZ, ORLANDO
2535	LOPEZ, LIDIA
2603	INIGUEZ, FRANCISCO
2604	SEVILLANO, DANIEL G
2609	HYDER, RONALD W
2612	CASTANEDA, GLORIA M
2617	BUNCH, MISTY M
2618	CORONADO, LIDIA
2624	MARSHALL, MARTINA G
2625	MARTINEZ, CRISTINA A
2630	OCCUPANT UNKNOWN,
2633	PACE, RHASHEDA S
2638	HOULET, ANGELA P
2639	AGUILAR, JACOB
2644	OCCUPANT UNKNOWN,
2645	OCCUPANT UNKNOWN,
2650	ROGEL, PEDRO
2651	OCCUPANT UNKNOWN,
2656	MCDANIELS, P
2657	ILLIS, JULES R
2817	PARKS, RONALD S

Target Street Cross Street Source
- Source EDR Digital Archive

E NUGENT ST 2014 (Cont'd)

2823	GOMEZ, JORGE
2830	MARROQUIN, MIRNA N
2831	GONZALEZ, EVA
2835	DELEON, EDGAR G
2841	OCCUPANT UNKNOWN,
2847	GARCIA, JOSE D
3005	SANCHEZ, JOSEPH D
3011	SANCHEZ, JUAN
3017	FORREST, KOLBIE
3023	CLAYBON, RHONDA T
3029	HERNANDEZ, NESTOR
3035	THOMPSON, LARRY
3041	MUNOZ, ERIC R
3047	ARNOLD, ROGER L
3053	STROHMER-VU, LENORE M
3059	PATTERSON, TIFFANEY K
3103	DALUMPHINES, JAY S
8525	LONGTIN, CHRIS
8531	HOPKINS, SHEE

## 25TH ST E 2010

45111 ARRIBA, NEIL

ARRIERO, JUAN

BARNES, CLAUDE L

BARRAGAN, MARIA D

BENUTO, HILARIA R

BRADLEY, GREGORY H

BRIZUELA, VERONICA

BRODA, SHONDA A

CANELO, EUDITH

CARRILLO, ARLENE A

CARSON, JACQUELINE

CHAVES, VALERIE E

CHEEK, MICHAEL A

CLEVELAND, ANGELA C

CONTRERAS, RAQUEL

CORBIN, DEBORAH A

COVEY, MELODY L DAY, DEANDRE D

ELLIOTT, MARGARET

ERWING, DEBBIE

FOREMAN, RAY

FREDERICK, MARY B

FULTON, SHANE

GALARZA, GILBERTO

GALLEGOS, MARY

GARGAC, MARY M

GOMEZ, MIA

GOTOY, ELOY

HEARD, TERECIA

HERNANDEZ, TINA M

HOLLAND, JOHN

HUESER, JOSHUA M

HULSE, SHEILA

HUTSLER, JOHN

J W PLUMBING & DRAIN REPAIR

JARVIS, JOAN M

KENT, PAMELA

LAMARCHE, FRANK S

LANG, MICHAEL J

LARK, JEANETTE E

LAU, SIMON S

MARTINEZ, JUSTIN

MAWHORTER, SHELLY L

MCCARTHY, BOBBY

MCCASLIN, WILLIAM

MCGOWAN, AGNES L

MEJIA, DARCY L

MOJICA, MARIA

MOLINA, HEIDY S

MONEY, PAUL

25TH ST E 2010 (Cont'd)

45111 MORENO, GUILLERMINA

MORENO, SYLVIA

NUNEZ, REYNA

OLIVAS, VICTORIO

OLSON, KAROLIN

OSEGUEDA, JORGE

PACKER, ROSE

PRICE, LEONA R

QUESADA, ANDREW M

QUINTERO, ENRIQUE

RING, SHERRY

RIVERA, JULIAN

ROBERTS, DOMENICA

RODRIGUEZ, GILBERT S

RODRIGUEZ, MARISOL

ROWLAND, TIFFANY

SCHWARTZ, ERICA

SELLERS, SUSAN

SMITH, WALLNEE

SOULE, JONATHAN E

SOUTHERLAND, JAMIE

SPENCER, LYNN

TALLEY, LUCINDA E

THOMAS, LAVERNE

THOMPSON, LEONA F

VANZITTEREN, CALVIN A

WALKER, ESTER J

WESTON, PENNY

WILLSON, TINA L

ZUNIGA, NATALIE R

45453 DODSON, VICKI D

45455 LOPEZ, SANTIAGO

45465 ACUNA, ESTHER V

ALGER, DON O

ALLGOOD, TIMOTY J

ALVAREZ, MARIA L

ANDERSON, RICHARD

ARCHER, DEBORAH A

ARIAS, ATANACIO P

AVILES, EMILIO

BAIN, VICKIE L

BANAGA, SUSANA

BANGS, CLAUDE B

BARACCO, ITALO

BAUDER, RUSSELL W

BEECROFT, LYNNE

BELCHER, CHRISTOPHER

BENAVIDEZ, BOB D

BERMUDEZ, HOLLIE J

BERNAL, VANESSA

25TH ST E 2010 (Cont'd)

45465 BOGGS, DONALD E

**BOLANOS, MARLON** 

BOWDER, DAVID G

BOZLEY, GARY L

BRINK, ROBERT J

BROWN, BARBISHA

BRUNETTO, ROSARIO

BULLOCK, MICHAEL W

BUNDY, RICHARD A

CANNADY, DIANN

CARLSEN, MARLA A

CARTER, CHARLES K

CARTER, MARY L

CASTO, RAYMOND T

CHAVEZ, MARICELA

COLBETH, MAGARET

COLE, JANICE F

COLLETT, GEORGE F

COPPAGE, NELLIE M

CORONA, JOSEPH J

COTA, EMILIA I

CRAWFORD, ANDREW S

CROSBY, CHARLES F

CROW, LARRY W

CULBERTSON, WILLIAM S

CURRY, DAN L

DECAUSSIN, RAYMOND

DIAZ, GREGORY

DODSON, THOMAS A

DUCKWORTH, NELVA J

EDMINSTER, LAQUITA F

EHN, RANDY L

FATZ ACCELERATED SYSTS TECHS

FELKINS, SHIRLEE D

FERGUSON, FRANK S

FERNANDEZ, JUAN J

FOLTZ, ANGELA

FRISBEE, MARILYN

GARNETT, DOROTHY E

GIRALDO, MIRIAM

GISEL, SERNA

GLEESON, STEVE J

GOLD, ALLAN M

GOMEZ, MARTHA

GONZALES, IRMA

GUERRERO, ELISA

GUEVARA, MARGARITA

GUTIERREZ, MICHAEL J

HAHN, JEFFER

HALLIBURTON, BARBARA W

25TH ST E 2010 (Cont'd)

45465 HAMMOCK, REGINA

HAMMOND, H L

HARPER, PERRY M

HASKINS, JOSEPH A

HENDRICKSON, JEFFERY D

HENSON, STEVEN

HERNANDEZ, SILVIA F

HILKE, DENISE L

HOBBS, CAROL P

HONEYCUTT, HEIDI

HOPKINS, WANDA L

HOPPER, WOODROW R

HOPSTER, BONITA L

HOWE, WILMA J

INESTROZA, FLOR

JACKSON, THOMAS M

JENKINS, DJ

JOHNSON, DEVONA A

JOLLEY, CURTIS D

JONES, LEILA

JUDEN, JAMES

KNOLL, BONNIE

KNOX, CELIA L

KOLOSICK, KATHLEEN

KRANK, DAVID E

LABRA, CYNTHIA

LANCASTER ESTATES

LEAHY, LESLIE A

LEFLER, BRENDA J

LEVINE, ELLIOTT I

LIJEN, CHIEN

LINDA LEES FAMILY OWNED

LINDSEY, DEBRA E

LOCKHART, JAMES E

LOHBERGER, LYNDEL L

LOPEZ, PATRICIA A

LOPEZ, VICTOR

MACKEN, C

MANNING, LESLIE W

MARTINEZ, CARMEN

MCCLAIN, STEPHEN J

MCGEE, CARL

MCLEOD, KAREN

MCPEEK, KEITH D

MENDOZA, STEPHANIE L

MERCADO, JENNY

MICHON, JOYCE S

MONDRAGON, ROGER

MONTANO, MICHAEL A

MOORE, A

**Target Street** Cross Street **Source EDR Digital Archive** 

> 25TH ST E 2010 (Cont'd)

45465 MOORE, KIM

MORALES, JUAN

MORENO, CARLOS

NAVARRO, ALFREDO

NIEVES, NILSA E

NUNEZ, PABLO

OLIVARES, DIANA C

OTTO, JASON C

PADRON, JUAN

PANFILO, ISELA

PEREZ, GLORIA L

PERKINS, PATRICK W

PIEDRASANTA, DEIVYS

POINDEXTER, DIAN E

PONCE, CARLOS A

PORTER, DAVID M

QUIROLA, MICHELLE

RAMIREZ, ANTHONY

REID, BENJAMIN A

REYNOLDS, JACK L

RICHHART, CYNTHIA J

RICO, RICKIE S

RIOS, ANGELA F

ROBBINS, SHAUNNA J

RODRIGUEZ, CARLOS

SALERNO, LAURA C

SANCHEZ, MAIDE

SAULTERS, NICK L

SCHWAKE, MICHAEL L

SIXBERRY, STACY

SOLANO, GERMAN

SPURR, RUBY A

STARKEY, ROBERT C

STEVENS, SAMUEL N

SWAFFIELD, SAMANTHA

THOMAS, KATHLEEN S

TODD, ROXANNE

TROTTER, EVELYN L

TUCKER, LINDA J

VALENTINO, FREDERICK J

VASQUEZ, ROBERT

VAZQUEZ, GABRIELA

VERMEERSCH, CHARLES L

VLACHOS, DINO J

WALKER, PAMELA

WALLACE, MICHAEL

WAMPLER, ELEANOR

WARNER, CHEREE

WELKER, JOHN W

WEST, KATHY L

Target Street Cross Street Source

→ EDR Digital Archive

25TH ST E 2010 (Cont'd)

45465 WHITBY, L

WHITE, BARBARA J WILDER, JENNIFER WILIN, KENNETH K WILLIAMS, CAROLYN C

WILSON, BRIAN WOOLBERT, JACK P WRIGHT, CHUCK E YEAGER, CARIE

YOUNG, JACQUELINE L

ZUBIRIA, MARIA E

45485 DEMICHAEL, ROBERT

47828 GREEN, JOSEPH C

47967 PETTY, DAVID R

48112 WEST, SARA

6194478.5 Page: A17

#### **EDR Digital Archive**

04.4	TERRAZAS MO C
214	TERRAZAS, MG G
233	HERRON, MILDRED O
241	CASTANEDA, IRMA A
314	ESTRELLA, KATHLEEN A OCCUPANT UNKNOWN,
319 330	OCCUPANT UNKNOWN,
331	LETUAN, HOANG
336	BOLANOS, ANA L
342	WALKER, SHARON A
350	CAVAZOS, VANESSA
402	ROSALES, MARCOS G
408	SIMPSON, ERIC D
414	CUNNINGHAM, DANIEL P
417	ATWELL, RUTH L
420	BRANCH, VIRGINIA M
428	SMITH, MIRANDA J
433	WEISSENBACH, ALBERT G
434	RIOS, CHARLES E
440	MARTIN, GRACE E
443	MCGRUDER, BILLY
446	PONCE, NOEMI
452	CROOMS, KEENYA
458	VILLA, MIGUEL J
459	CARTER, LOLA A
	WATSON, RODNEY
466	FORBES, AARON
471	VACA, DANIEL M
506	MURRAY, WILLIAM J
507	CERVANTES, RODIMIRO
513	FERREIRA, FRANK A
519	HICKMAN, JAMES E
520	GOMEZ, RICHARD
525	NICKOLS, STEVEN E
526	HOWELL, AARON B
532	ALI, PETRA J
537	BRYANT, CHRISTOPHER L
540	CLARK, MICHAEL A
543	RAMIREZ, JUAN
546	BOGAN, GARY L
552	GONZALEZ, NANCY
558	SATTERFIELD, H W
602	CLAYBORE, CHARLENE
608	BRIDGES, CINDY S
614	CUMBLIDGE, DONALD
620	OBRIEN, SHANNON
626 624	HICKS, EARL
634 640	SERVIN, ROBERT
640 646	IBARRA, JOSE B
	HILBLOM, RYAN W
1007	MAGANA, FRANCISCO I

Target Street Cross Street Source
- Source EDR Digital Archive

E NUGENT ST 2010 (Cont'd)

	E NUGENT 3	2010	(Cont a)	
1011	SEGREST, VICTOR M			
1017	KANYER, KRISTEN A			
1020	GUILLORY, JACQUELINE G			
1026	MORA, FAUSTO A			
1027	OCCUPANT UNKNOWN,			
1032	OCCUPANT UNKNOWN,			
1044	BRIM TRANSPORTATION			
	BRIM, LUKE A			
1050	TIZNADO, JESUS			
1051	CASSELMAN, TERRY J			
1056	KLUTZ, JACOB L			
1057	BELL, MICHAEL A			
1062	OCCUPANT UNKNOWN,			
1102	FIGUEROA, JULIO C			
1103	HASKINS, ROGER A			
1108	BEEBE, RANDALL L			
1109	MATTHEWS, CHUCK C			
1114	LEQUIN, RAY J			
1120	COMPTON, VALERIE L			
1123	WILSON, ROBERT A			
1126	SHIPP, JAMES E			
1129	SMITH, CLAY A			
1132	BOYCE, ALLEN E			
1138	MCFARLAND, JACK W			
1144	MEJIA, SERGIO			
1147	LARA, TERESITA			
1157	RODRIGUEZ, MANUEL E			
2020	GORDON, TERRYL			
2026	PIERCE, THOMAS			
2032	JUNEAU, JAMES			
2038	JOHNSON, ARTHUR L			
2044	CARRILLO, LORENA			
2052	BAJNATH, SURESH P			
2058	GUTIERREZ, RAMON C			
2062	MOORE, CYNTHIA L			
2106	CABALLERO, ALFONSO E			
2116	KING, TY E			
2122	URICE, ORUS			
2128	RODRIGUEZ, MARIA M			
2134	OCCUPANT UNKNOWN,			
2135	OCCUPANT UNKNOWN,			
2141	OCCUPANT UNKNOWN,			
2144	BROUILLETTE, JOHN E			
2147	OCCUPANT UNKNOWN,			
2150	LIM, JESUS			
2202	ESIN, NAZIRE			
2206	ARNOLD, TODD S			
2214	OCCUPANT UNKNOWN,			
2220	COVELL, KASEY			
2226	NANCE, ATRON G			

E NUGENT ST 2010 (Cont'd)

	ENUGENT
2224	Wellech Bonn B
2234	HICKSON, DONALD
2242	ROBERTS, PROMISE A
2248	LOVATO, LAWRENCE A
2254	KAHLER, TOM D
2260	BUTLER, CLEMENT G
2300	CAMPBELL, ERIKA
2301	ROQUEMORE, ANTONIO
2307	OCCUPANT UNKNOWN,
2308	DIAZ, JESICA
2313	COLLINS, ANTWION
2314	RIVAS, JESUS
2317	ALVAREZ, ZULEYMA
2320	ARIAS, MARIA
2323	MACK, LOUIS E
2326	SLATTERY, SCOTT C
2334	PEREZ, PAZ
2340	BROWN, JOANN F
2346	OCCUPANT UNKNOWN,
2352	NOORI, LUTFULLAH
2360	SANTILLAN, DANIEL D
2507	ROBERTA, RICHMOND
2511	GUILLORY, MICHELLE
2519	HERNANDEZ, CARLOS P
2525	WALDO, CARLOS
2531	PASCACIO, ANA
2535	GONZALEZ, JOSE L
2603	OCCUPANT UNKNOWN,
2604	REMY, RICHARD P
2609	HYDER, RONALD W
2612	CASTANEDA, GLORIA M
2617	BUNCH, MISTY M
2618	CORONADO, LIDIA
2624	CARPER, JOANNE
2625	MARTINEZ-HERNANDEZ, RICARDO
2630	PACE, PERRY
2633	HENRY, RHASHEDA
2638	HOULET, ANGELA P
2639	AGUILAR, JOHN G
2644	FALLS, DONALD M
2645	JONES, DENISE D
2650	ROGEL, PEDRO
2651	BE, C
2657	ILLIS, TONJA L
2817	PARKS, RONALD S
2823	GOMEZ, JORGE
2830	MARROQUIN, MIRNA N
2831	GONZALEZ, JOSE M
2835	DELEON, BRENDA A
2841	OCCUPANT UNKNOWN,
2017	CARCIA IOSE D

2847

GARCIA, JOSE D

Target Street Cross Street Source

- ✓ EDR Digital Archive

E NUGENT ST 2010 (Cont'd)

		L NOGENT ST	2010	(Cont a)	
3005	SANCHEZ, JOSE D				
3011	TRAVIS, TIMOTHY	D			
3017	OCCUPANT UNKNO	OWN,			
3023	CLAYBON, RHOND	A			
3029	HERNANDEZ, NES	TOR			
3035	THOMPSON, LARR	Υ			
3041	MUNOZ, ERIC R				
3047	ARNOLD, ROGER L	_			
3053	STROHMER, VU				
3059	PATTERSON, JAME	S			
3103	OCCUPANT UNKNO	OWN,			
8531	HOPKINS, SHEE				

#### 25TH ST E 2005

45111 AGUILAR, FRANCES

ALBERT, BRAD

BARNES, FLORA

**BILL ATTORNEY** 

BOLANOS, GOMEZ E

BRIZUELA, VERONICA

BRODA, SHONDA A

CARRILLO, ARLENE

CASTILLO, BRANDI N

OFLECTINI KARANDRA F

CELESTIN, KASANDRA D

CITY OF HOPE CMNTY HLNS CHUR

CITY OF HOPE COMMUNITY HLNS

CITY OF HOPE COMMUNITY HOLINESS

CLEVELAND, ANGELA C

COVEY, MELODY L

DAVIS, WANDA

DAY, DEANDRE D

DELGADO, YVONNE

DESERT SANDS ESTATE MOBILE HOME PARK

**ERWING, DEBBIE** 

FREEMAN, CRYSTAL

GONZALEZ, JACOBO

HALL, CHARLES

HERNANDEZ, TINA

JONES, V

KENT, PAMELA

LAMARCHE, STEVE F

LANG, MICHAEL J

LAPORTE, PEARLINA

LARK, JOHN E

LIGGINS, JONATHAN E

LOPEZ, PRUDENCIA

MCCASLIN, WILLIAM

MEJIA, DARCY

MILLER, GUY E

MIXON, FREDERICA

MOLINA, HEIDY

MONACO, MICHAEL A

NELLIS, CELESTE

PALMERIN, ABEL

PAXTON, MELISSA

PENNE, ANN

QUINTERO, ENRIQUE

REED, SHERRIE

RICO, GERALDINE

ROBINSON, JERAMY

RODRIGUEZ, MARTIN I

ROEN, LUETTA E

SCHWARTZ, SANDRA F

SCRUGGS, CHRISTINE

25TH ST E 2005 (Cont'd)

45111 SELLERS, SUSAN

SMITH, MYRTLE H

SOBERANES, JOSEFINA

SOULE, MICHELLE J

STERLING, WILLIAM R

STIERS, RUTH E

TAYLOR, JOSHUA A

THOMPSON, LEONA

VANZITTEREN, CALVIN A

WALLER, BILL

WESTON, DANNY

ZAAS, MICHOL

ZUNIGA, NATALIE R

45455 LOPEZ, SANTIAGO

45465 ALGER, DON M

ALLGOOD, TIMOTY J

ALVAREZ, VICTORIA

ARCHER, LOUIS D

ARRELLANO, JESUS

AUSTIN, GERALD W

BABBITT, GLENN H

BARACCO, FREDERICK I

BENAVIDEZ, BOB

BENNETT, DON D

BLACK, LEOLA J

BLEDSOE, DUANE J

BOGGS, DONALD E

BONDS, SANDRA E

BOWEN, BRANDON

BOZLEY, GARY L

BRINK, ROBERT J

BRUNETTO, MELODY

BULLET, EVAN

BULLOCK, MICHAEL W

BUNDY, RICHARD A

CAMARENA, SALATIEL

CAMPBELL, ELFREDA

CARTER, CHARLES R

CASS, CHARLES L

CASSERINO, PHILLIP A

CASTO, RAYMOND T

COLE, JANICE

COLLETT, GEORGE F

COMLEY, PATRICK L

CONDE, ROBERTO I

CORONA, JOSEPH J

COX, KEVIN M

CROSBY, CHARLES F

CROW, LARRY W

CULBERTSON, WILLIAM S

25TH ST E 2005 (Cont'd)

45465 DAVIS, MELANIE

DECAUSSIN, SANDRA E

DEMICHAEL, ROBERT A

DESCISCIOLO, TONY D

DIAZ, MARIA

DOUCET, MICHAEL R

DRUBE, ERNEST

DUCKWORTH, TED R

EHN, RANDY L

**EPETSTORE4U** 

FATZ ACCELERATED SYSTEMS TECH

FATZ, JOHN G

FERGUSON, FRANK

FEYH, CHRISTINA J

GARNETT, DOROTHY

GIRALDO, MIRIAM

GOLD, ALLAN M

GOMEZ, MARTHA

HAMMOCK, REGINA

HILKE, DENISE

HOOKLAND, BRIAN J

HOPKINS, LARRY D

HOPPER, WOODROW R

HOPSTER, BONITA L

HUGHES, BARBARA

IABICHELLA, MARIA T

JAMES, THOMAS L

JOHNSON, DEL M

JOLLEY, CURTIS D

JONES, HORACE L KAYAMORI, YOKO

KRANK, DAVID E

LABADIE, OLA

LANCASTER ESTATES

LANGHURST, PAUL A

LARTER, J

LEESON, TIMOTHY R

LIEBESPECK, WILLIAM J

LISS, BARRY P

LOCKHART, JAMES E

LOHBERGER, LYNDELL L

MANNING, LESLIE W

MARCHART, CAROL I

MARLIN, CHRIS K

MARTINEZ, CARMEN

MCALISTER, JASON R

MCCLAIN, ROBERT M

MCDANIEL CORP

MCGHEE, JAMES E

MCGRAW, TYRONE

25TH ST E 2005 (Cont'd)

45465 MCILVIAN, JOE

MCPEEK, KEITH D

MENAGE, CHARLOTE

MENDOZA, CESAR

MICHON, JOYCE S

MILLER, DAYLENE C

MIRANDA, YOBANA

MODULAR LIFESTYLES INC

MORAN, MARIA

MORENO, CARLOS

MURRAY, LAVADA

NAVARRO, ALFREDO

NUNEZ, ALEXANDRA

OSUNA, TAMMY E

PAGE, SYBIL L

PATTEN, JAMES A

PEASE, NANCY J

PEREZ, GLORIA

PERKINS, PATRICK W

PIEDRASANTA, DEIVYS

RAFFERTY, WENDI

RAMOS, DONETA J

RANEY, DWIGHT

REDMON, GARY D

REID, BENJAMIN A

RICHHART, CYNTHIA J

RICO, RICKIE S

RIOS, ANGELA F

ROBBINS, SHAUNNA J

RODRIGUEZ, MARIA R

RODRIGUEZ, VERONICA

SANCHEZ, MAURA

SIXBERRY, STACY

SMITH, ANDREW J

SOLANO, GERMAN

SPURR, RUBY A

STEINKE, DALE K

TANOEI, LYNN

TERVORT, LILLIAN R

THE COUNTRY ROAD

TIFFANY, BARBARA

TODD, PERRY A

TORRES, DIANNA R

TREESE, VALJEAN G

TREGLIA, MATTHEW

TROTTER, EVELYN L

TROTTER, WANTASHIA Y

TRUITT, CYNTHIA L

TUCKER, DAVID

URAKAWA, AKI

25TH ST E 2005 (Cont'd)

45465 VALENTINO FAMILY & FRIEND

VALENTINO, FREDERICK J

VARGAS, JUAN

VEGA, MIGUEL A

VERMEERSCH, CHARLES L

**VISTA TERMITE** 

VOLKMAN, MERLE M

WALKER, JOHN F

WARNER, GARY B

WATTS, CAROLYN C

WHITBY, L

WHITE, BARBARA J

WILLIAMS, LINDA

WILSON, DANNY

WOODERSON, JAMES

WOOLBERT, JACK P

WRIGHT, CHUCK

YOUNG, JACQUELINE L

ZUBIRIA, MARIA E

47828 GREEN, JOSEPH C

47967 PETTY, DAVID R

48040 COBIAN, BONIFACIO

48112 COX, H

MICHEL, STEVEN T

POINDEXTER, ROCKY J

WEST, SARA

6194478.5 Page: A26

#### **EDR** Digital Archive

214	PEREZ, GILBERT E
233	HERRON, MILDRED O
241	SALAZAR, GEORGE
314	ESTRELLA, RAYMOND E
319	BARRIENTOS, JORGE
330	KEPHART, GARY M
	·
331	GRASSMAN, DONALD M
336	BOLANOS, ANA L
342	FLORES, JOSE
350	OCCUPANT UNKNOWN,
414	CUNNINGHAM, DANIEL P
417	NICHOLS, ADAM
420	BRANCH, VIRGINIA M
428	RIOS, JOSEPH
433	WEISSENBACH, ALBERT G
434	RIOS, CHARLES E
440	MARTIN, GRACE E
443	GREENE, LEWTOSHA
446	COMPERINI, ROBERT G
452	MONSERRAT, SANDRA
458	ROMERO, RICHARD
459	CARTER, LOLA
466	FORBES, AARON
471	ROBERTSON, JOSH
506	MURRAY, WILLIAM J
507	SOTO, JAVIER A
513	FERREIRA, FRANK A
	HICKMAN, JAMES R
519 520	·
520	GOMEZ, MARTHA O
525	NICKOLS, STEVEN E
526	HOWELL, AARON B
531	MARKOWITZ, WILLIAM A
532	MARTINEZ, FREDDY
537	BRYANT, CHRISTOPHER
540	CLARK, MICHAEL A
543	HALE, S
552	BARAJAS, GUSTAVO
558	SINCLAIR, LESLEY A
602	PHILLIPS, KARL
608	BRIDGES, CINDY S
614	PAEZ, ESTHER R
620	FULLER, KENNETH J
626	HICKS, EARL
634	JOHNSON, CHRISTOPHER A
640	IBARRA, EFRAIN
646	MOUTON, DONNA M
1001	OCCUPANT UNKNOWN,
1007	MAGANA, FRANCISCO I
1011	EVANS, OTIS R
1017	VACA, LOUIE
1017	

	E NUGENT ST 2005 (Cont'd)
1023	MERCADO, CASSANDRA
1023	MORA, FAUSTO
1020	VACA, LOUIS H
1032	OCCUPANT UNKNOWN,
1050	CASSELMAN, TERRY J
1051	KLUTZ, JACOB L
1057	SEARCY, ROBERTA
1062	NEWELL, ROBERT W
1002	RUTH NEWELL CONSULTING
1102	FIGUEROA, XIOMARA
1103	HASKINS, ROGER A
1108	BEEBE, RANDALL L
1109	MATTHEWS, CHUCK C
1114	LEQUIN, RAY J
1120	LOPEZ, ROBERTO R
1123	HOUSER, JAMES L
1126	DELAO, XAVIER
1129	SMITH, CLAY A
1132	BOYCE, ALLEN E
1135	MARTIN, JON F
1138	MCFARLAND, JACK W
1144	BJORGE, IRVING J
1147	JOY, STEVEN D
1157	OCCUPANT UNKNOWN,
2020	FIELDS, CHARLES H
2026	PIERCE, THOMAS
2032	JUNEAU, JAMES
2038	JOHNSON, ARTHUR A
2044	HURTADO, SALVADOR
2052	BAJNATH, SURESH P
2058	GUTIERREZ, RAMON C
2106	LEYVA, ROSEMARIE
2110	AMADOR, AURORA
2116	KING, TY Y
2122	FULLER, ROBERT L
2128	ALEX, EVANGELIA S
2147	SAWADA, TOMOHIRO
2242	GOLLIDAY, WALLACE L
2254	KAHLER, TOM D
2260	BUTLER, CLEMENT G
2300	HARDISON, WALKER A
2308	AGUILAR, JOSE A
2314	MADE MEN RECORDING STUDIO AND DIST MAR, TINA
2326	SLATTERY, SCOTT C
2334	RIVERA, PAZ
2340	BROWN, JOANN F
2346	NOORI, ASSADULLAH
2352	NOORI, LUTFULLAH
2360	SANTILLAN, DANIEL D

Target Street Cross Street Source

- ✓ EDR Digital Archive

E NUGENT ST 2005 (Cont'd)

SMITH, DANIEL
REMY, JAMES B
HYDER, RONALD W
FOWLER, LLOYD V
BUNCH, MISTY M
CORONADO, LIDIA
LEFFALL, CINIQUA
MARIN, MERCEDES
HERNANDEZ, MICHAEL F
FALLS, DONALD M
CORTEZ, ALBERTO
PAULSON, ANDREW
EDWARDS, MICHAEL R
HOPKINS, DONNA J

#### Target Street

#### Cross Street

#### <u>Source</u>

**EDR Digital Archive** 

	ENUGENT	<b>3</b> 1	200
314	HAIR, JAMES E		
319	DAME, EDWARD L		
330	KEPHART, GARY		
331	ALTOM, MONIQUE		
336	OCCUPANT UNKNOWN,		
342	OCCUPANT UNKNOWN,		
350	OCCUPANT UNKNOWN,		
402	ELLIS, JOHN G		
408	OCCUPANT UNKNOWN,		
414	CUNNINGHAM, DANIEL P		
417	ATWELL, JOE M		
420	BRANCH, V		
433	WEISSENBACH, ALBERT G		
446	COMPERINI, ROBERT G		
466	PELARDE, IRENE		
471	OCCUPANT UNKNOWN,		
519	HICKMAN, JAMES E		
520	OCCUPANT UNKNOWN,		
525	NICKOLS, STEVEN E		
526	HOWELL, AARON		
531	MARKOWITZ, WILLIAM		
532	CRAYON, DON		
537	WARD, SHELIA L		
540	CLARK, ANN		
1011	OCCUPANT UNKNOWN,		
1020	GUILLORY, J		
1023	SEGURA, YVETTE F		
1026	MORA, FAUSTO		
1027	SEGURA, RACHEL		
1032	VACA, LOUIS H		
1038	MCHENRY, CHARLES D		
1050	DAVIS, A N		
1051	OCCUPANT UNKNOWN,		
1056	TRUJILLO, LISA M		
1057	MCLAUGHLIN, MICHAEL J		
1062	NEWELL, ROBERT		
1102	OCCUPANT UNKNOWN,		
1103	HASKINS, ROGER		
1108	OCCUPANT UNKNOWN,		
1109	OCCUPANT UNKNOWN,		
1114	LEQUIN, RAY		
1117	NESMITH, JERI L		
1120	OCCUPANT UNKNOWN,		
1123	OCCUPANT UNKNOWN,		
1126	BOUCLIN, LOUIS K		
1129	SMITH, CLAY A		
1132	OCCUPANT UNKNOWN,		
1138	MCFARLAND, JACK W		
1144	OCCUPANT UNKNOWN,		
1147	SIEWERT, TED R		

Target Street Cross Street Source
- Source EDR Digital Archive

E NUGENT ST 2000 (Cont'd)

1157	RODRIGUEZ, CARMEN
2020	FIELDS, CHARLES H
2026	PIERCE, M
2032	JUNEAU, JAMES
2038	OCCUPANT UNKNOWN,
2044	FLORES, NORMA A
2052	BAJNATH, SURESH
2062	MOORE, JANITH R
2106	OCCUPANT UNKNOWN,
2110	CABALLERO, ALFONSO E
2122	LAGUAN, DIDIO A
2128	ALEX, E S
2147	CORBISIER, SCOTT
2242	OCCUPANT UNKNOWN,
2248	HOOPES, JAMES M
2254	KAHLER, TOM
2260	BUTLER, CLEMENT G
2300	HARDISON, WALKER
2308	OCCUPANT UNKNOWN,
2314	OCCUPANT UNKNOWN,
2320	BARNES, B D
2326	OCCUPANT UNKNOWN,
2334	RIVERA, PASCUAL
2346	OCCUPANT UNKNOWN,
2352	ELBAKRI, HALIMA S
2360	OCCUPANT UNKNOWN,
2603	OCCUPANT UNKNOWN,
2604	REMY, JAMES B

25TH ST E 1995

45111 BARNES, MITZI J

BURCHETT, CINDY

CAL COAST MOBILE HOMES

CHIQUITO, BOFFIL

DEMOTT, SAMMIE

DESERT SAND ESTATE LTD

DOWELL, V

DUNN, ROBERT T

ELLS, CHARLES

FUENTES, E

GILLIAM, R

HART, DONALD

HOROWITZ, SAM

HUGHES, TINA R

IXTLAHUAC, ALFONSO

JOHNSON, MICHAEL

KRACHT, JOHN

PETERSON, BETH

PITTMAN, K J

POLWORT, KEVIN

PRINCE, ELAINE

RAFAEL, ROSA

SAVARINO, DAVID W

SHAFER, M

STUART, SCOTT

TORTELL, ALFREDE JR

WILLFORD, K

YBARRA, DEBORAH

45465 BAUER, GEORGE

BRAGG, JOHN J

BRINK, ROBERT

BUNDY, RICHARD

CHANDLER, TINA

CHAVERRIA, S

CHEREW, ALBERT A

COLLIER, GLEN

DAGOSTINO, CAROL L

DANDREA, FELIX

DUPUIS, ERIC

ESPARZA, VICENTE

FRISBIE, JOHN

GOODSON, P

HAMMOND, H L

HARRINGTON, SHARON

HILL, CELIA

HUGHES, BARBARA

JARAMILLO, VICTOR

JOHNSON, DELMAR D

JOLLEY, CURTIS D

KEARIN, P

25TH ST E 1995 (Cont'd)

45465 KING, NORA M

KNOTT, LARRY

L C HOMES

LAFFOON, TIM

LANCASTER ESTATES

MARSHALL, PAUL E

MARTIN, S

MAXEY, MARY

MCKIBBAN, RON

MELLEN, KAREN

MILLICAN, BILL

MORSE, AGNES F

MURRY, GRIEG

MYHAN, CLAY

NEO LIFE DISTRIBUTOR

ORBIN, JOHN

PEREZ, RUBEN

RENISON, JULIE

ROBINSON, JAMES

ROSENBERG, MELISSA

SANDVOSS, KENNETH

SARGENT, ROBT

SHORT, JOHN

STANZIONE, F

VARONA, REGINA

VERMEERSCH, C L

WALLER, MONA

WARLIC, LEWIS

WATSON, ROBERT D

WEDERTZ, RICH

WEST, DAVID

WHITE, BJ

WINKLER, ELLA

WRIGHT, HAROLD

47828 GREEN, JOSEPH C JR

47967 LULU, ALLEN

SUMMER, J

6194478.5 Page: A33

214	BYROD, P
215	OCCUPANT UNKNOWNN
233	HERRON, MILDRED
241	WHITSON, STEVEN
313	OCCUPANT UNKNOWNN
314	HAIR, JAMES E
319	DAME, EDWARD L
330	KEPHART, GARY
331	HOWELL, TAMIN
336	LEDSWORTH, WARD
350	RICHMOND, JAMES
402	SLOAN, BARBARA
408	OCCUPANT UNKNOWNN
414	CUNNINGHAM, DANIEL P
417	ATWELL, JOE M
420	OCCUPANT UNKNOWNN
428	OCCUPANT UNKNOWNN
433	AMS OIL DEALERS
	WEISSENBACH, ALBERT G
434	KAPKA, V L
440	OCCUPANT UNKNOWNN
446	COMPERINI, ROBERT G
452	DAVIS, EUGENE H
458	WOODY, CAROLYN
459	BELCHER, BOBBY
466	PELARDE, IRENE
471	OCCUPANT UNKNOWNN
506	MURRAY, ALICE M
507	ORTIZ, NUMAEL A
513	OCCUPANT UNKNOWNN
514	OCCUPANT UNKNOWNN
519	HICKMAN, JAMES E
520	GOMEZ, RICHARD
525	OCCUPANT UNKNOWNN
526	MURRAY, GINGER D
531	MARKOWITZ, WILLIAM
532	BEECH, K
537	WARD, SHELIA L
540	CLARK, ANN
546	MURPHY, LEAR
552	OCCUPANT UNKNOWNN
558	KIRK, HARRY L
602	OCCUPANT UNKNOWNN
608	BRIDGES, CINDY S
614	BELLOSO, DENISE
	GARVEN, D
	YOHE, MICHAEL
634	OCCUPANT UNKNOWNN
640	JOYNER, SHARON
646	OCCUPANT UNKNOWNN

E NUGENT ST

1995

(Cont'd)

	L 11	OOLINI OI	1333	(Cont a)	
1007					
1011	•				
1017	•				
1020					
1023	•				
1026					
1027	•				
1032	•				
1038	•				
1044	•				
1050					
105	,				
1056	,				
1057					
1062	•				
1102					
1103					
1108	•				
1109	•				
1114	•				
1117					
1120					
1123					
1126	,				
1129	•				
1132	•				
1135					
1138	•				
1144 1147	•				
1157					
2062	,				
2106					
2248	·				
2254					
2260					
2300					
2308	•				
2314	•				
2320	•				
2326					
2334					
2340					
2346					
2352	•				
2603					
2604	*				
2609					
2612	•				
2617	OCCUPANT UNKNOWNN				

Target Street Cross Street Source

- ✓ EDR Digital Archive

			_	
	E NUGENT ST	1995	(Cont'd)	
0040				
2618	OCCUPANT UNKNOWNN			
2624	ALLISON, JAMES F			
2625	OCCUPANT UNKNOWNN			
2630	OCCUPANT UNKNOWNN			
2638	MORALES, FIDEL E			
2644 2650	STANTON, MARK			
2656	MURPHY, MICHAEL COOPER, LEON			
2000	COOPER, LEON			

25TH ST E 1992

45111 CAL COAST MBL HOMES

COVINGTON, K

FUENTES, E

HOROWITZ, SAM

HUDDLESTON, T

JOHNSON, MICHALE

LOCKHART, JAMES

MCGEE, WILLIAM D

PRINCE, ELAINE

PURSLEY, R A

RIENDEAU, RAY

SHAFER, M

SINQUEFIELD, MELVIN H

SPEAKER, B G

TROMMLER, B J

45415 ISHAM, E

45465 BOYLE, DOUGLAS

COLLINS, RICHARD B

HILL, CELIA

JOHNSON, DELMAR D

JOHNSON, K

L C HOMES

LANCASTER ESTATES

LEE, GEORGIA V

LICCIARDI, GLORIA

MAXEY, MARY

MILLICAN, BILL

MITCHELL, ESTHER U

NEO LIFE DSTRBTR

PERALTA, M

SMITH, WILBUR W JR

VERMEERSCH, C L

WARLIC, LEWIS

WATSON, ROBERT D

WEST, DAVID

WHITE, B J

WHITE, JOHN

WIGE, DARCIE

47828 GREEN, JOSEPH C JR

48112 GIDEON, TOM

#### Target Street Cross Street

#### Source EDR Digital Archive

214	CHAPMAN, P
233	HERRON, CLEO R
314	HAIR, JAMES E
330	KEPHART, GARY
336	LEDSWORTH, WARD
350	RICHMOND, JAMES
414	CUNNINGHAM, DANIEL P
417	ATWELL, JOE M
420	BRANCH, JESSE
433	WEISSENBACH ALBERT
434	KAPKA, V L
440	MARTIN, HARRY E
458	WOODY, CAROLYN
459	WILLIAMS, MICHAEL
506	MURRAY, ALICE M
513	FERREIRA, FRANK
519	HICKMAN, JAMES E
525	NICKULS, S
526	MURRAY, PATRICK
531	MARKOWITZ, WILLIAM
540	CLARK, ANN
546	MURPHY, LEAR
552	SLY, KENNETH
558	KIRK, HARRY L
614	YOHE, MICHAEL
646	WETZSTEON, HARLAN
1011	HACK, RUSSELL B
1026	MAYNARD, LOYAL
1027	HAWK, DON
1051	CASSELMAN, TERRY
1057	MCLAUGHLIN, MICHAEL J
1062	AUSTIN SUPPLY
	MILLER, JAMES E
1102	BAILEY, FRANK E
1108	BEEBE, RANDALL L
1109	MATTHEWS, CHUCK
1126	BOUCLIN, LOUIS K
1132	BOYCE, ALLEN
1138	MCFARLAND, JACK W
1144	BJORGE, IRVING J
1157	ORTIZ, M
2242	PINEDA, MARIA O
2308	OCHOA, DINA
2334	FUNES, RONALD
2603	DIXON, DANIEL
2650	MURPHY, MICHAEL

Target Street

**Cross Street** 

<u>Source</u>

Haines Criss-Cross Directory

25TH ST E

1987

# 25TH E 93535 LANCASTER

47828	GREEN Jos	C Jr	946-2121	9
47967	WITTEN Ge	ne	946-1196	
	WITTEN Jas	3	946-1196	
48040	XXXX		00	
48112	MICHEL Na	ncy	946-2965	3
*	O BUS	5 RES	0 NEW	

	L NOGENT ST	1001	
NUG	ENT E 93535		
	N 1807 1805 10 1807 1809 18		
LAN	CASTER		00000
214	xxxx	00	
215		942-2623 8	3
233	HERRON Cleo B	942-4421	
241	HERRON Cleo R LAMBERT Albert H	942-7606	
314	HAIR Jaa E	942-7604	1
330		948-6470 +7	7
	KEPHART Gary	948-6470 +7	7
331	XXXX	00	
336	LEDSWORTH Grace	945-4806	
	LEDSWORTH Ward	945-4806 4	4
350		948-5309	
	RICHMOND Wendy	948-5309	
408	MILLER Philip	942-1363 2	2
414	CUNNINGHAM Denl P	942-9663	
417	ATWELL Joe M	948-1901 1	1
420	ATWELL Joe M BRANCH Jease	945-2490	)
428	ROBEN Rudy	948-5366 5	5
433			1
	*WEISSENBACH ALBERT	942-3482	
434	VANNORDHEIM V L	948-6333 3	3
440	MARTIN Harry E	942-8097	
443	KENNEDY Jeen	945-7685 5	5
446	XXXX	00	
452	GALVAN Richard	949-1060 5	
458	WOODY Carolyn	945-0513	ŝ
459	OAMBROSIO Dale	948-9802	
	DAMBROSIO Debbie	948-9802	
471	XXXX	00	253
506	MURRAY A M	948-3144 8	3
513	FERREIRA Frank	942-3523	
514	XXXX	00	
519	HICKMAN Jas E	942-2844	
520	XXXX	00	
525	XXXX	00	
526	MURRAY Ginger	942-1737	
	MURRAY Patrick F	942-1737	
531	MARKOWITZ Wm	948-3139	
532	STEPHAN Fredrick	945-9888 +7	1
537	STERLING Kenneth E	942-1919	Į
540	CLARK Ann	942-3920 9	
543	HINES Larry W	948-3610	ונ
546	DAVIS Connie	945-4947	,
	DAVIS Robt	945-4947	)
552	SLY Kanneth	948-0298	
	SLY Margie	948-0298	100
558	KIRK Harry L	948-4253	ŝ
602	LODWICK C H	942-6332	
608	GIESEN Chris	948-8228	9000
614	YOHE Michael	942-1560	
626	XXXX KIRCHER Dennia	00 942-3285 +7	,
634			٠,

NUGENT E 640			
640 XXXX 00 646 WETZSTEON Harlen 942-4331 WETZSTEON Yvonne 942-4331 1007 XXXX 00 1011 LOYD Berbara 948-6811 +7 LOYD Donaid 948-6811 +7 1017 WESTON Alen 942-6497 4 1020 XXXX 00 1023 WOODWARD Gary 945-5770 WOODWARD Susen 945-5770 XXXX 00 1026 XXXX 00 1027 HUBENER Michael E 948-2504 +7 1032 BYBEE Donald 948-2047 4 1038 HERREN Beverly 942-6541 +7 HERREN Randall 942-6541 +7 HERREN Randall 942-6541 +7 HERREN Randall 942-6541 +7 HERREN Randall 942-6541 +7 HERREN Gina 948-6339 6 WILMERING Gina 948-6339 6 WILMERING Timothy 948-6339 1056 LAWSON Denise 948-3640 +7 LAWSON Jas 948-3640 +7 LAWSON Jas 948-3640 +7 1057 MCLAUGHLIN Michael 948-4124 1062 HOPKINS Stephen J 948-4027 +7 1102 BAILEY Frank E 942-2941 1103 XXXX 00 1108 KOWAL Nency 948-5775 KOWAL Wm 948-5775 KOWAL Wm 948-5775 TRUDEAU Gary 949-9423 +7 1110 DELACH Francis M 942-9817 1121 XXXX 00 1126 BOUCLIN Louls K 942-305 1132 BOYCE Allen 948-1855 8 1135 NASAL Timothy P 948-0287 3 1138 MCFARLAND Jeck W 948-5375 1144 BJORGE Irving J 948-5375 1147 JANSON Cralg 948-3079 4 8525 OUIRING H 946-1283 +7	NUGEN	TE	93535 CONT
WETZSTEON Yvonne 1007 XXXX 1011 LOYD Berbara 948-6811 +7 LOYD Donald 948-6811 +7 1017 WESTON Alen 942-6497 4 1020 XXXX 1023 WOODWARD Gary 945-5770 WOODWARD Susen 945-5770 1026 XXXX 00 1027 HUBENER Michael E 948-2504 +7 1032 BYBEE Donald 948-2047 4 1038 HERREN Beverly 942-6541 +7 HERREN Randall 942-6541 +7 HERREN Randall 942-6541 +7 HERREN Randall 942-6541 +7 1044 AGUIRRE Ray G 945-4851 3 1050 TEMPLE Brian 949-0633 +7 1051 WILMERING Gina 948-6339 6 WILMERING Timothy 948-6339 1056 LAWSON Deniae 948-3640 +7 LAWSON Jas 948-3640 +7 LAWSON Jas 948-3640 +7 1057 MCLAUGHLIN Michael 948-4124 1062 HOPKINS Stephen J 948-4027 +7 1102 BAILEY Frank E 942-2941 1103 XXXX 00 1108 KOWAL Nency 948-5775 KOWAL Wm 948-5775 1109 MATTHEWS Ada 942-2172 1114 TRUDEAU Barbere 949-9423 +7 TRUDEAU Barbere 949-9423 +7 TRUDEAU Gary 949-9423 +7 TRUDEAU Barbere 949-9423 +7 1117 TURNER John 949-6995 +7 1120 DELACH Francis M 942-9817 1121 XXXX 00 1122 BOUCLIN Louls K 942-5305 1132 BOYCE Allen 948-1855 8 1135 NASAL Timothy P 948-0287 3 1136 MCFARLAND Jeck W 948-1352 1147 JANSON Cralg 948-3375 1147 JANSON Cralg 948-3079 4 1557 ORTIZ Margaret 948-3079 4 1555 OUIRING H 946-1263 +7	640	XXXX	
WETZSTEON Yvonne 1007 XXXX 1011 LOYD Berbara 948-6811 +7 LOYD Donald 948-6811 +7 1017 WESTON Alen 942-6497 4 1020 XXXX 1023 WOODWARD Gary 945-5770 WOODWARD Susen 945-5770 1026 XXXX 00 1027 HUBENER Michael E 948-2504 +7 1032 BYBEE Donald 948-2047 4 1038 HERREN Beverly 942-6541 +7 HERREN Randali 942-6541 +7 HERREN Randali 942-6541 +7 HERREN Randali 942-6541 +7 HERREN Randali 945-4851 3 1050 TEMPLE Brian 949-0633 +7 1051 WILMERING Gina 948-6339 6 WILMERING Timothy 948-6339 1056 LAWSON Deniae 948-3640 +7 LAWSON Jas 948-3640 +7 LAWSON Jas 948-3640 +7 1057 MCLAUGHLIN Michael 948-4124 1062 HOPKINS Stephen J 948-4027 +7 1102 BAILEY Frank E 942-2941 1103 XXXX 00 1108 KOWAL Nency 948-5775 KOWAL Wm 948-5775 1109 MATTHEWS Ada 942-2172 1114 TRUDEAU Barbere 949-9423 +7 TRUDEAU Barbere 949-9423 +7 TRUDEAU Barbere 949-9423 +7 TRUDEAU Barbere 949-9423 +7 1120 DELACH Francis M 942-9817 1121 XXXX 00 1122 BOUCLIN Louls K 942-5305 1129 FLURNOY Jos W 942-1339 6 1132 BOYCE Allen 948-1855 8 1135 NASAL Timothy P 948-0287 3 1136 MCFARLAND Jeck W 948-1352 1147 JANSON Cralg 948-3079 4 1157 ORTIZ Margaret 948-3079 4 1555 OUIRING H 946-1283 +7	646	WETZSTEON Harlen	942-4331
1007 XXXX 00 1011 LOYD Berbara 948-6811 +7 LOYD Donald 948-6811 +7 1017 WESTON Alen 942-6497 4 1020 XXXX 00 1023 WOODWARD Gary WOODWARD Susen 945-5770 1026 XXXX 00 1027 HUBENER Michael E 948-2504 +7 1032 BYBEE Donald 948-2047 4 1038 HERREN Beverly 942-6541 +7 HERREN Randall 942-6541 +7 HERREN Randall 942-6541 +7 HERREN Berberly 942-0551 9 RICHARDS Shannon 945-4851 3 1050 TEMPLE Brian 949-0633 +7 1051 WILMERING Gina 948-6339 6 WILMERING Timothy 948-6339 1056 LAWSON Deniae 948-3640 +7 LAWSON Jas 948-3640 +7 1057 MCLAUGHLIN Michael 948-4124 1062 HOPKINS Stephen J 948-4027 +7 1102 BAILEY Frank E 942-2941 1103 XXXX 00 1108 KOWAL Nency 948-5775 KOWAL Wm 948-5775 1109 MATTHEWS Ada 942-2172 1114 TRUDEAU Barbere 949-9423 +7 TRUDEAU Gary 949-9423 +7 TRUDEAU Gary 949-9423 +7 117 TURNER John 949-6995 +7 1120 DELACH Francis M 942-9817 1121 XXXX 00 1126 BOUCLIN Louis K 942-5305 1129 FLURNOY Jos W 942-1339 6 1132 BOYCE Allen 948-1855 8 1135 NASAL Timothy P 948-0287 3 1138 MCFARLAND Jeck W 948-1352 1144 BJORGE Irving J 948-0287 3 1157 ORTIZ Margaret 948-3079 4 8525 OUIRING H 946-1283 +7	0.00x10		1948 - 1948 - 1990 <del>- 19</del> 48 - 1948 -
1011 LOYD Berbara LOYD Donald 1017 WESTON Alen 1020 XXXX 00 1023 WOODWARD Gary WOODWARD Susen 1026 XXXX 00 1027 HUBENER Michael E 1032 BYBEE Donald 1038 HERREN Beverly HERREN Randall 1044 AGUIRRE Ray G RICHARDS Shannon 1050 TEMPLE Brian 1051 WILMERING Gina WILMERING Timothy 1056 LAWSON Denise LAWSON Denise LAWSON Jas 1057 MCLAUGHLIN Michael 1062 HOPKINS Stephen J 1058 KOWAL Nency KOWAL Wm 1108 KOWAL Nency MATTHEWS Ada MATTHEWS Chuck 1109 MATTHEWS Chuck 1100 DELACH Francis M 1120 DELACH Francis M 1121 DELACH Francis M 1122 SXXX 1126 BOUCLIN Louis K 1129 FLURNOY Jos W 1132 BOYCE Allen 1133 MASAL Timothy P 1148 JORGE Irving J 1157 ORTIZ Margaret 1158 OVA MARCARLA TIMOLA P42-20172 1157 ORTIZ Margaret 1157 ORTIZ Margaret 1157 ORTIZ Margaret 1158 OVA MARCARLA TIMOLA P42-20172 1157 ORTIZ Margaret 1158 OVA MARCARLA TIMOLA P44-1263 +7	1007	XXXX	70 1000 1000 10000000 50
LOYD Donald 948-6811 +7 1017 WESTON Alen 942-6497 4 1020 XXXX 00 1023 WOODWARD Gary 945-5770 WOODWARD Susen 945-5770 1026 XXXX 00 1027 HUBENER Michael E 948-2504 +7 1032 BYBEE Donald 948-2047 4 1038 HERREN Beverly 942-6541 +7 HERREN Randall 942-6541 +7 HERREN Randall 942-6541 +7 1044 AGUIRRE Ray G 942-0251 9 RICHARDS Shannon 945-4851 3 1050 TEMPLE Brian 949-0633 +7 1051 WILMERING Gina 948-6339 6 WILMERING Timothy 948-6339 6 WILMERING Timothy 948-6339 1056 LAWSON Deniae 948-3640 +7 LAWSON Jas 948-3640 +7 1057 MCLAUGHLIN Michael 948-4124 1062 HOPKINS Stephen J 948-4027 +7 1102 BAILEY Frank E 942-2941 1103 XXXX 00 1108 KOWAL Nency 948-5775 KOWAL Wm 948-5775 1109 MATTHEWS Ada 942-2172 MATTHEWS Chuck 942-2172 1114 TRU0EAU Barbere 949-9423 +7 TRUDEAU Gary 949-9423 +7 TRUDEAU Gary 949-9423 +7 117 TURNER John 949-6995 +7 1120 DELACH Francis M 942-9817 1123 XXXX 00 1126 BOUCLIN Louls K 942-5305 1129 FLURNOY Jos W 942-1339 6 1132 BOYCE Allen 948-1855 8 1135 NASAL Timothy P 948-0287 3 1136 MCFARLAND Jeck W 948-1352 1144 BJORGE Irving J 948-0287 3 1157 ORTIZ Margaret 948-3079 4 8525 OUIRING H 946-1263 +7	1011	LOYD Berbara	
1017 WESTON Alen 1020 XXXX 1023 WOODWARD Gary WOODWARD Susen 1026 XXXX 1027 HUBENER Michael E 1038 HERREN Beverly HERREN Randall 1044 AGUIRRE Ray G RICHARDS Shannon 1050 TEMPLE Brian 1051 WILMERING Gina WILMERING Timothy 1057 MCLAUGHLIN Michael 1062 HOPKINS Stephen J 1078 HOPKINS Stephen J 108 HERREN Beverly HEREN Beverly HERREN Beverly HEREN Beverle HEREN Beverly H		LOYD Donald	
1020 XXXX 00 1023 WOODWARD Gary 945-5770 WOODWARD Susen 945-5770 1026 XXXX 00 1027 HUBENER Michael E 948-2504 +7 1032 BYBEE Donald 948-2047 4 1038 HERREN Beverly 942-6541 +7 HERREN Randall 942-6541 +7 HERREN Randall 942-0551 9 RICHARDS Shannon 945-4851 3 1050 TEMPLE Brian 949-0633 +7 1051 WILMERING Gina 948-6339 6 WILMERING Timothy 948-6339 1056 LAWSON Deniae 948-3640 +7 LAWSON Jas 948-3640 +7 1057 MCLAUGHLIN Michael 948-4124 1062 HOPKINS Stephen J 948-4027 +7 1102 BAILEY Frank E 942-2941 103 XXXX 00 1108 KOWAL Nency 948-5775 1109 MATTHEWS Ada 942-2172 1114 TRU0EAU Barbere 949-9423 +7 TRUDEAU Gary 949-9423 +7 TRUDEAU Gary 949-9423 +7 117 TURNER John 949-6995 +7 1120 DELACH Francis M 942-5305 1126 BOUCLIN Louis K 942-5305 1129 FLURNOY Jos W 942-1339 6 1135 NASAL Timothy P 948-0287 3 1136 MCFARLAND Jeck W 948-1352 1144 BJORGE Irving J 948-5375 1147 JANSON Craig 948-4420 9 1157 ORTIZ Margaret 948-3079 4 8525 OUIRING H 946-1283 +7	1017	WESTON Alen	
WOODWARD Susen 1026 XXXX 1027 HUBENER Michael E 1032 BYBEE Donald 1038 HERREN Beverly HERREN Randall 1044 AGUIRRE Ray G RICHARDS Shannon 1050 TEMPLE Brian 1051 WILMERING Gina WILMERING Timothy 1057 MCLAUGHLIN Michael 1062 HOPKINS Stephen J 1103 XXXX 1108 KOWAL Nency KOWAL Wm 1109 MATTHEWS Ada MATTHEWS Ada MATTHEWS Chuck 1114 TRUOEAU Barbere 1120 DELACH Francis M 1120 DELACH Francis M 1121 XXXX 1126 BOUCLIN Louls K 1129 FLURNOY Jos W 1132 BOYCE Allen 1135 NASAL Timothy P 1146 BJORGE Irving J 1157 ORTIZ Margaret 1158 ORTIZ Margaret 1159 ORTIZ Margaret 1150 ORTIZ Margaret 1150 ORTIZ Margaret 1150 ORTIZ Margaret 1150 ORTIZ Margaret 1151 ORTIZ Margaret 1151 ORTIZ Margaret 1151 ORTIZ Margaret 1151 ORTIZ	1020	XXXX	00
1026 XXXX 00 1027 HUBENER Michael E 948-2504 +7 1032 BYBEE Donald 948-2047 4 1038 HERREN Beverly 942-6541 +7	1023	WOODWARD Gary	945-5770
1027 HUBENER Michael E 1032 BYBEE Donald 1038 HERREN Beverly HERREN Randali 1044 AGUIRRE Ray G RICHARDS Shannon 1050 TEMPLE Brian 1051 WILMERING Gina WILMERING Timothy 1056 LAWSON Deniae LAWSON Deniae 1062 HOPKINS Stephen J 107 MCLAUGHLIN Michael 108 HOPKINS Stephen J 109 BAILEY Frank E 1103 XXXX 100 1108 KOWAL Nency MATTHEWS Ada MATTHEWS Ada MATTHEWS Chuck 1107 MATTHEWS Ada MATTHEWS Chuck 1117 TURNER John 1120 DELACH Francis M 1121 XXXX 1126 BOUCLIN Louis K 1129 FLURNOY Jos W 1132 BOYCE Allen 1133 MCFARLAND Jeck W 1144 BJORGE Irving J 1157 ORTIZ Margaret 1158 OVER DATA TAREA TORTIZ Margaret 1159 PLURNOY JOS W 1150 P42-550 H 1151 ORTIZ Margaret 1151 ORTIZ Margaret 1151 ORTIZ Margaret 1152 OVER DATA TAREA TORTIZ Margaret 1154 OVER DATA TAREA TAREA TORTIZ Margaret 1155 OVER DATA TAREA TARE	10.00 po 10.00 p	WOODWARD Susen	945-5770
1032 BYBEE Donald 948-2047 4 1038 HERREN Beverly 942-6541 +7 HERREN Randall 942-6541 +7 1044 AGUIRRE Ray G 942-0251 9 RICHARDS Shannon 945-4851 3 1050 TEMPLE Brian 949-0633 +7 1051 WILMERING Gina 948-6339 6 WILMERING Timothy 948-6339 1056 LAWSON Deniae 948-3640 +7 LAWSON Jas 948-3640 +7 1057 MCLAUGHLIN Michael 948-4124 1062 HOPKINS Stephen J 948-4027 +7 1102 BAILEY Frank E 942-2941 1103 XXXX 00 1108 KOWAL Nency 948-5775 KOWAL Wm 948-5775 1109 MATTHEWS Ada 942-2172 MATTHEWS Chuck 942-2172 MATTHEWS Chuck 942-2172 1114 TRUDEAU Barbere 949-9423 +7 TRUDEAU Gary 949-9423 +7 TRUDEAU Gary 949-9423 +7 1120 DELACH Francis M 942-9817 1121 XXXX 00 1126 BOUCLIN Louls K 942-5305 1129 FLURNOY Jos W 942-1339 6 1132 BOYCE Allen 948-1855 8 1135 NASAL Timolhy P 948-0287 3 1136 MCFARLAND Jack W 948-1352 1147 JANSON Cralg 948-3420 9 1157 ORTIZ Margaret 948-3079 4 8525 OUIRING H 946-1283 +7	1026	XXXX	00
1038   HERREN Beverly	1027	HUBENER Michael E	948-2504 +7
HERREN Randali 942-6541 +7 1044 AGUIRRE Ray G 942-0251 9 RICHARDS Shannon 945-4851 3 1050 TEMPLE Brian 949-0633 +7 1051 WILMERING Gina 948-6339 6 WILMERING Timothy 948-6339 1056 LAWSON Deniae 948-3640 +7 LAWSON Jas 948-3640 +7 1057 MCLAUGHLIN Michael 948-4124 1062 HOPKINS Stephen J 948-4027 +7 1102 BAILEY Frank E 942-2941 1103 XXXX 00 1108 KOWAL Nency 948-5775 KOWAL Wm 948-5775 1109 MATTHEWS Ada 942-2172 MATTHEWS Chuck 942-2172 1114 TRUDEAU Barbere 949-9423 +7 TRUDEAU Gary 949-9423 +7 1120 DELACH Francis M 942-9817 1121 XXXX 00 1126 BOUCLIN Louls K 942-5305 1129 FLURNOY Jos W 942-1339 6 1132 BOYCE Allen 948-1855 8 1135 NASAL Timolhy P 948-0287 3 1136 MCFARLAND Jack W 948-1352 1144 BJORGE Irving J 948-5375 1147 JANSON Cralg 948-4420 9 1157 ORTIZ Margaret 948-3079 4 8525 OUIRING H 946-1283 +7	1032	BYBEE Donald	948-2047 4
1044 AGUIRRE Ray G RICHARDS Shannon 1050 TEMPLE Brian 1051 WILMERING Gina WILMERING Timothy 1056 LAWSON Deniae LAWSON Deniae LAWSON Jas 1057 MCLAUGHLIN Michael 1062 HOPKINS Stephen J 1103 XXXX 1108 KOWAL Nency KOWAL Wm 1108 KOWAL Nency MATTHEWS Ada MATTHEWS Chuck 1114 TRUOEAU Barbere 1107 TURNER John 1120 DELACH Francis M 1121 XXXX 1126 BOUCLIN Louis K 1129 FLURNOY Jos W 1132 BOYCE Allen 1132 MCFARLAND Jeck W 1134 BJORGE Irving J 1157 ORTIZ Margaret 1158 ORTIZ Margaret 1159 ORTIZ Margaret 1150 ORTIZ M	1038	HERREN Beverly	30 (3)
RICHARDS Shannon 945-4851 3 1050 TEMPLE Brian 949-0633 +7 1051 WILMERING Gina 948-6339 6 WILMERING Timothy 948-6339 6 WILMERING Timothy 948-6339 1056 LAWSON Deniae 948-3640 +7 LAWSON Jas 948-3640 +7 1057 MCLAUGHLIN Michael 948-4124 1062 HOPKINS Stephen J 948-4027 +7 1102 BAILEY Frank E 942-2941 1103 XXXX 00 1108 KOWAL Nency 948-5775 KOWAL Wm 948-5775 1109 MATTHEWS Ada 942-2172 1114 TRU0EAU Barbere 949-9423 +7 TRUDEAU Gary 949-9423 +7 TRUDEAU Gary 949-9423 +7 1117 TURNER John 949-6995 +7 1120 DELACH Francis M 942-9817 1123 XXXX 00 1126 BOUCLIN Louis K 942-5305 1129 FLURNOY Jos W 942-1339 6 1132 BOYCE Allen 948-1855 8 1135 NASAL Timothy P 948-0287 3 1138 MCFARLAND Jeck W 948-1352 1144 BJORGE Irving J 948-5375 1147 JANSON Cralg 948-4420 9 1157 ORTIZ Margaret 948-3079 4 8525 OUIRING H 946-1283 +7	NS 38	HERREN Randall	942-6541 +7
1050 TEMPLE Brian 949-0633 +7 1051 WILMERING Gina 948-6339 6 WILMERING Timothy 948-6339 6 WILMERING Timothy 948-6339 1056 LAWSON Deniae 948-3640 +7 LAWSON Jas 948-3640 +7 1057 MCLAUGHLIN Michael 948-4124 1062 HOPKINS Stephen J 948-4027 +7 1102 BAILEY Frank E 942-2941 1103 XXXX 00 1108 KOWAL Nency 948-5775 KOWAL Wm 948-5775 1109 MATTHEWS Ada 942-2172 MATTHEWS Chuck 942-2172 1114 TRU0EAU Barbere 949-9423 +7 TRUDEAU Gary 949-9423 +7 117 TURNER John 949-6995 +7 1120 DELACH Francis M 942-9817 1123 XXXX 00 1126 BOUCLIN Louis K 942-5305 1129 FLURNOY Jos W 942-1339 6 1132 BOYCE Allen 948-1855 8 1135 NASAL Timothy P 948-0287 3 1138 MCFARLAND Jeck W 948-1352 1144 BJORGE Irving J 948-5375 1147 JANSON Cralg 948-4420 9 1157 ORTIZ Margaret 948-3079 4 8525 OUIRING H 946-1283 +7	1044	AGUIRRE Ray G	942-0251 9
1051 WILMERING Gina WILMERING Timothy 1056 LAWSON Deniae LAWSON Jas 1057 MCLAUGHLIN Michael 1062 HOPKINS Stephen J 1103 BAILEY Frank E 1103 XXXX 1108 KOWAL Nency KOWAL Wm 1109 MATTHEWS Ada MATTHEWS Chuck 1114 TRUOEAU Barbere TRUDEAU Gary 117 TURNER John 118 BOUCLIN Louis K 119 FLURNOY Jos W 1132 BOYCE Allen 1135 NASAL Timothy P 114 BJORGE Irving J 1157 ORTIZ Margaret 1156 OURLING H 1157 ORTIZ Margaret 1158 MCFARLAND Jeck W 1159 ORTIZ Margaret 1150 ORTIZ Margaret		RICHARDS Shannon	945-4851 3
WILMERING Timothy 1056 LAWSON Deniae     LAWSON Jas 1057 MCLAUGHLIN Michael 1062 HOPKINS Stephen J 1102 BAILEY Frank E 1103 XXXX 1108 KOWAL Nency 1109 MATTHEWS Ada 1109 MATTHEWS Chuck 1114 TRU0EAU Barbere 117 TURNER John 117 TURNER John 118 XXXX 119 DELACH Francis M 1100 DELACH Francis M 1123 XXXX 1126 BOUCLIN Louis K 1129 FLURNOY Jos W 1132 BOYCE Allen 1132 BOYCE Allen 1133 MCFARLAND Jeck W 1144 BJORGE Irving J 1157 ORTIZ Margaret 1158 OVER MARSON Craft 1159 ORTIZ Margaret 1150 OR	1050		
1056 LAWSON Deniae 948-3640 +7 LAWSON Jas 948-3640 +7 1057 MCLAUGHLIN Michael 948-4124 1062 HOPKINS Stephen J 948-4027 +7 1102 BAILEY Frank E 942-2941 1103 XXXX 00 1108 KOWAL Nency 948-5775 KOWAL Wm 948-5775 1109 MATTHEWS Ada 942-2172 MATTHEWS Chuck 942-2172 I114 TRU0EAU Barbere 949-9423 +7 TRUDEAU Gary 949-9423 +7 1117 TURNER John 949-6995 +7 1120 DELACH Francis M 942-9817 1123 XXXX 00 1126 BOUCLIN Louis K 942-5305 1129 FLURNOY Jos W 942-1339 6 1132 BOYCE Allen 948-1855 8 1135 NASAL Timothy P 948-0287 3 1138 MCFARLAND Jeck W 948-1352 1144 BJORGE Irving J 948-5375 1147 JANSON Craig 948-4420 9 1157 ORTIZ Margaret 948-3079 4 8525 OUIRING H 946-1283 +7	1051	WILMERING Gina	948-6339 6
LAWSON Jas 948-3640 +7 1057 MCLAUGHLIN Michael 948-4124 1062 HOPKINS Stephen J 948-4027 +7 1102 BAILEY Frank E 942-2941 1103 XXXX 00 1108 KOWAL Nency 948-5775 KOWAL Wm 948-5775 1109 MATTHEWS Ada 942-2172 MATTHEWS Chuck 942-2172 1114 TRU0EAU Barbere 949-9423 +7 TRUDEAU Gary 949-9423 +7 1117 TURNER John 949-6995 +7 1120 DELACH Francis M 942-9817 1123 XXXX 00 1126 BOUCLIN Louis K 942-5305 1129 FLURNOY Jos W 942-1339 6 1132 BOYCE Allen 948-1855 8 1135 NASAL Timolhy P 948-0287 3 1138 MCFARLAND Jeck W 948-1352 1144 BJORGE Irving J 948-5375 1147 JANSON Craig 948-4420 9 1157 ORTIZ Margaret 948-3079 4 8525 OUIRING H 946-1283 +7		WILMERING Timothy	948-6339
1057 MCLAUGHLIN Michael 1062 HOPKINS Stephen J 1102 BAILEY Frank E 1103 XXXX 1108 KOWAL Nency 1109 KOWAL Wm 1109 MATTHEWS Ada 1109 MATTHEWS Chuck 1114 TRU0EAU Barbere 117 TURNER John 1180 DELACH Francis M 1190 DELACH Francis M 1191 FLURNOY Jos W 1191 FLURNOY Jos W 1192 BOYCE Allen 1193 MCFARLAND Jeck W 1194 BJORGE Irving J 1195 ORTIZ Margaret 1197 948-3079 4 1197 ORTIZ Margaret 1197 ORTIZ Margaret 1198 948-3079 4 1197 ORTIZ Margaret 1199 948-3079 4 1197 ORTIZ Margaret 1199 948-3079 4 1197 ORTIZ Margaret 1199 948-3079 4 1197 ORTIZ Margaret 1197 948-3079 4 1197 948-3079 4	1056	LAWSON Deniae	948-3640 +7
1062 HOPKINS Stephen J 948-4027 +7 1102 BAILEY Frank E 942-2941 1103 XXXX 00 1108 KOWAL Nency 948-5775 KOWAL Wm 948-5775 1109 MATTHEWS Ada 942-2172 MATTHEWS Chuck 942-2172 1114 TRU0EAU Barbere 949-9423 +7 TRUDEAU Gary 949-9423 +7 1117 TURNER John 949-6995 +7 1120 DELACH Francis M 942-9817 1123 XXXX 00 1126 BOUCLIN Louis K 942-5305 1129 FLURNOY Jos W 942-1339 6 1132 BOYCE Allen 948-1855 8 1135 NASAL Timothy P 948-0287 3 1138 MCFARLAND Jeck W 948-1352 1144 BJORGE Irving J 948-5375 1147 JANSON Craig 948-3079 4 8525 OUIRING H 946-1283 +7		LAWSON Jas	948-3640 +7
1102 BAILEY Frank E 942-2941 1103 XXXX 00 1108 KOWAL Nency 948-5775 KOWAL Wm 948-5775 1109 MATTHEWS Ada 942-2172 MATTHEWS Chuck 942-2172 I114 TRUOEAU Barbere 949-9423 +7 TRUDEAU Gary 949-9423 +7 1117 TURNER John 949-6995 +7 1120 DELACH Francis M 942-9817 1123 XXXX 00 1126 BOUCLIN Louis K 942-5305 1129 FLURNOY Jos W 942-1339 6 1132 BOYCE Allen 948-1855 8 1135 NASAL Timolhy P 948-0287 3 1138 MCFARLAND Jeck W 948-1352 1144 BJORGE Irving J 948-5375 1147 JANSON Craig 948-4420 9 1157 ORTIZ Margaret 948-3079 4 8525 OUIRING H 946-1283 +7	1057	MCLAUGHLIN Michael	948-4124
1103 XXXX 00 1108 KOWAL Nency 948-5775 KOWAL Wm 948-5775 1109 MATTHEWS Ada 942-2172 MATTHEWS Chuck 942-2172 1114 TRU0EAU Barbere 949-9423 +7 TRUDEAU Gary 949-9423 +7 1117 TURNER John 949-6995 +7 1120 DELACH Francis M 942-9817 1123 XXXX 00 1126 BOUCLIN Louis K 942-5305 1129 FLURNOY Jos W 942-1339 6 1132 BOYCE Ailen 948-1855 8 1135 NASAL Timothy P 948-0287 3 1138 MCFARLAND Jeck W 948-1352 1144 BJORGE Irving J 948-5375 1147 JANSON Craig 948-4420 9 1157 ORTIZ Margaret 948-3079 4 8525 OUIRING H 946-1283 +7	1062	HOPKINS Stephen J	948-4027 +7
1108 KOWAL Nency KOWAL Wm 948-5775 1109 MATTHEWS Ada 942-2172 MATTHEWS Chuck 942-2172 1114 TRU0EAU Barbere TRUDEAU Gary 949-9423 +7 1117 TURNER John 949-6995 +7 1120 DELACH Francis M 942-9817 1123 XXXX 00 1126 BOUCLIN Louis K 942-5305 1129 FLURNOY Jos W 942-1339 6 1132 BOYCE Allen 948-1855 8 1135 NASAL Timolhy P 948-0287 3 1138 MCFARLAND Jeck W 948-1352 1144 BJORGE Irving J 948-5375 1147 JANSON Craig 948-4420 9 1157 ORTIZ Margaret 948-3079 4 8525 OUIRING H	1102	BAILEY Frank E	942-2941
KOWAL Wm 948-5775  1109 MATTHEWS Ada 942-2172  MATTHEWS Chuck 942-2172  1114 TRU0EAU Barbere 949-9423 +7  TRUDEAU Gary 949-9423 +7  1117 TURNER John 949-6995 +7  1120 DELACH Francis M 942-9817  1123 XXXX 00  1126 BOUCLIN Louis K 942-5305  1129 FLURNOY Jos W 942-1339 6  1132 BOYCE Allen 948-1855 8  1135 NASAL Timothy P 948-0287 3  1138 MCFARLAND Jeck W 948-1352  1144 BJORGE Irving J 948-5375  1147 JANSON Craig 948-4420 9  1157 ORTIZ Margaret 948-3079 4  8525 OUIRING H 946-1283 +7	1103	xxxx	00
KOWAL Wm 948-5775  1109 MATTHEWS Ada 942-2172  MATTHEWS Chuck 942-2172  1114 TRU0EAU Barbere 949-9423 +7  TRUDEAU Gary 949-9423 +7  1117 TURNER John 949-6995 +7  1120 DELACH Francis M 942-9817  1123 XXXX 00  1126 BOUCLIN Louis K 942-5305  1129 FLURNOY Jos W 942-1339 6  1132 BOYCE Allen 948-1855 8  1135 NASAL Timothy P 948-0287 3  1138 MCFARLAND Jeck W 948-1352  1144 BJORGE Irving J 948-5375  1147 JANSON Craig 948-4420 9  1157 ORTIZ Margaret 948-3079 4  8525 OUIRING H 946-1283 +7	1108	KOWAL Nency	948-5775
MATTHEWS Chuck 942-2172  1114 TRU0EAU Barbere 949-9423 +7 TRUDEAU Gary 949-9423 +7 1117 TURNER John 949-6995 +7 1120 DELACH Francis M 942-9817 1123 XXXX 00 1126 BOUCLIN Louis K 942-5305 1129 FLURNOY Jos W 942-1339 6 1132 BOYCE Allen 948-1855 8 1135 NASAL Timothy P 948-0287 3 1138 MCFARLAND Jack W 948-1352 1144 BJORGE Irving J 948-5375 1147 JANSON Craig 948-4420 9 1157 ORTIZ Margaret 948-3079 4 8525 OUIRING H 946-1283 +7	N 100086		
MATTHEWS Chuck 942-2172  1114 TRU0EAU Barbere 949-9423 +7 TRUDEAU Gary 949-9423 +7 1117 TURNER John 949-6995 +7 1120 DELACH Francis M 942-9817 1123 XXXX 00 1126 BOUCLIN Louis K 942-5305 1129 FLURNOY Jos W 942-1339 6 1132 BOYCE Allen 948-1855 8 1135 NASAL Timothy P 948-0287 3 1138 MCFARLAND Jack W 948-1352 1144 BJORGE Irving J 948-5375 1147 JANSON Craig 948-4420 9 1157 ORTIZ Margaret 948-3079 4 8525 OUIRING H 946-1283 +7	1109	MATTHEWS Ada	942-2172
1114       TRUOEAU Barbere       949-9423 +7         TRUDEAU Gary       949-9423 +7         1117       TURNER John       949-6995 +7         1120       DELACH Francis M       942-9817         1123       XXXX       00         1126       BOUCLIN Louis K       942-5305         1129       FLURNOY Jos W       942-1339 6         1132       BOYCE Allen       948-1855 8         1135       NASAL Timothy P       948-0287 3         1138       MCFARLAND Jeck W       948-1352         1144       BJORGE Irving J       948-5375         1147       JANSON Craig       948-4420 9         1157       ORTIZ Margaret       948-3079 4         8525       OUIRING H       946-1283 +7	2	MATTHEWS Chuck	
TRUDEAU Gary 949-9423 +7 1117 TURNER John 949-6995 +7 1120 DELACH Francis M 942-9817 1123 XXXX 00 1126 BOUCLIN Louis K 942-5305 1129 FLURNOY Jos W 942-1339 6 1132 BOYCE Allen 948-1855 8 1135 NASAL Timolhy P 948-0287 3 1138 MCFARLAND Jack W 948-1352 1144 BJORGE Irving J 948-5375 1147 JANSON Craig 948-4420 9 1157 ORTIZ Margaret 948-3079 4 8525 OUIRING H 946-1283 +7	1114		
1117       TURNER John       949-6995 +7         1120       DELACH Francis M       942-9817         1123       XXXX       00         1126       BOUCLIN Louis K       942-5305         1129       FLURNOY Jos W       942-1339 6         1132       BOYCE Allen       948-1855 8         1135       NASAL Timothy P       948-0287 3         1138       MCFARLAND Jeck W       948-1352         1144       BJORGE Irving J       948-5375         1147       JANSON Craig       948-4420 9         1157       ORTIZ Margaret       948-3079 4         8525       OUIRING H       946-1283 +7			70-77
1120       DELACH Francis M       942-9817         1123       XXXX       00         1126       BOUCLIN Louis K       942-5305         1129       FLURNOY Jos W       942-1339 6         1132       BOYCE Allen       948-1855 8         1135       NASAL Timolhy P       948-0287 3         1138       MCFARLAND Jeck W       948-1352         1144       BJORGE Irving J       948-5375         1147       JANSON Craig       948-4420 9         1157       ORTIZ Margaret       948-3079 4         8525       OUIRING H       946-1283 +7	1117	마루 사용 사용 등 사용하는 생생 보여보다 기업을 바다 하다 모르다 보다	41000
1123       XXXX       00         1126       BOUCLIN Louis K       942-5305         1129       FLURNOY Jos W       942-1339 6         1132       BOYCE Allen       948-1855 8         1135       NASAL Timolhy P       948-0287 3         1138       MCFARLAND Jeck W       948-1352         1144       BJORGE Irving J       948-5375         1147       JANSON Craig       948-4420 9         1157       ORTIZ Margaret       948-3079 4         8525       OUIRING H       946-1283 +7	200.000.000		
1126       BOUCLIN Louis K       942-5305         1129       FLURNOY Jos W       942-1339 6         1132       BOYCE Allen       948-1855 8         1135       NASAL Timothy P       948-0287 3         1138       MCFARLAND Jeck W       948-1352         1144       BJORGE Irving J       948-5375         1147       JANSON Craig       948-4420 9         1157       ORTIZ Margaret       948-3079 4         8525       OUIRING H       946-1283 +7	22		1000 BA MONE B
1129       FLURNOY Jos W       942-1339 6         1132       BOYCE Allen       948-1855 8         1135       NASAL Timolhy P       948-0287 3         1138       MCFARLAND Jeck W       948-1352         1144       BJORGE Irving J       948-5375         1147       JANSON Craig       948-4420 9         1157       ORTIZ Margaret       948-3079 4         8525       OUIRING H       946-1283 +7		BOUCLIN Louis K	10.7 (10.7 (1) and a second property of the contract of the co
1132       BOYCE Allen       948-1855       8         1135       NASAL Timothy P       948-0287       3         1138       MCFARLAND Jeck W       948-1352         1144       BJORGE Irving J       948-5375         1147       JANSON Craig       948-4420       9         1157       ORTIZ Margaret       948-3079       4         8525       OUIRING H       946-1283       +7	3000 000 000 000 000 000 000 000 000 00		
1135       NASAL Timolhy P       948-0287       3         1138       MCFARLAND Jeck W       948-1352         1144       BJORGE Irving J       948-5375         1147       JANSON Craig       948-4420         1157       ORTIZ Margaret       948-3079         8525       OUIRING H       946-1283	2000E0 - 50		
1138       MCFARLAND Jeck W       948-1352         1144       BJORGE Irving J       948-5375         1147       JANSON Craig       948-4420       9         1157       ORTIZ Margaret       948-3079       4         8525       OUIRING H       946-1283       +7		(1) 10 (1) (1) (1) (1) (1) (1) (1) (1) (1) (1)	948-0287 3
1144       BJORGE Irving J       948-5375         1147       JANSON Craig       948-4420       9         1157       ORTIZ Margaret       948-3079       4         8525       OUIRING H       946-1283       +7	10.00		
1147 JANSON Craig 948-4420 9 1157 ORTIZ Margaret 948-3079 4 8525 OUIRING H 946-1283 +7	550000000000000000000000000000000000000	(1) (1) (1) (1) (1) (1) (1) (1) (1) (1)	
1157 ORTIZ Margaret 948-3079 4 8525 OUIRING H 946-1283 +7	50000000000		
8525 OUIRING H 946-1283 +7	200,727 133	[18] 보통하다 사람들이 발생하다.	기하면 그렇게
V27 507		- 1 1 1 1 1 1 1 1 1 1 1 1 1 1 1 1 1 1 1	946-1283 +7
same over postelumber parties operatorily. His specification	#		
	2224	1961 - TO 1965 1965 1965 1965 1965 1965 1965 1965	ATTEN 1928 T (1) 199

Target Street

**Cross Street** 

<u>Source</u>

Haines Criss-Cross Directory

25TH ST E

1982

25TH	I E 935	35 LAN	CASTER	}
47828	GREEN JOS	C JR	946-2121	9
47967	WITTEN GEI		946-1196	0
	WITTEN JAS	3	946-1196	0
48112	ALLTON RA	YMOND C	946-1673	0
	MICHEL STI		946 - 1685	
*	0 BUS	5 RES	0 NEW	

		. • • =
NUG	ENT E 93535	
	CASTER	
LAIN	ONOTEN	
214	PUGH MIKE	942-405D D
215		942-2623 8
233		942-4421
241		942-7606
314		942-76D4
330	XXXX	00
331	XXXX	00
350	NESSA ROBT	945-6152 +2
	WELLS KEVIN	948-4458 +2
408	MILLER PHILIP	942-1363 +2
414	CUNNINGHAM DANL P	
417	ATWELL JOE M	948-1901 1
420	BRANCH JESSE	945-2490 9
428	TRZYNA EDW A	948-9880 6
433	ALS MOBILE LUBE SY	942-34B2 1
	AMSOIL DEALERS	942-34B2 1
	WEISSENBACH ALBERT	
434		948-6333 1
0.345	MARTIN HARRY E	942-8097
	SHELTON WM T 20	942-1398 +2
446	XXXX	00
0.0000000	XXXX	00
	PARKS RAYMONO	945-3012 +2
	BELCHER 80B	948-1377 1
471	HARRISON TOMMY	948-4963 1
506		948-3144 8
513		942-3523 4
514	XXXX	00
519		942-2844
520	XXXX	00
525	PARENT ALBERT R	948-4981
526	MURRAY PATRICK F	942-1737 6
531	MARKOWITZ WM	948-3139 948-787S 7
632	THOMPSON M A	942-1919
537	STERLING KENNETH E	942-3920 9
543	CLARK ANN BILLS ROOER P	942-5021 7
662	XXXX	00
558		948-4253
602		942-6332
OUL	COUNTOR OT	3.00

Haines Criss-Cross Directory

NUGEN	T E	93535 CON	T.,
608		948-8228	- 6
614	YOHE MICHAEL	942-1560	3
626	XXXX	00	
646	XXXX	00	
1007	TRINKLEIN MARC	945-4714	+2
1020	WONG RICHARD H	942-2215	- 4
1023	WOODWARD GAR	y 945-5770	+2
1026	MAYNARD LOYAL	948-9863	8
1027	MEEKS CLIFFORD	945-5711	+2
1032	SWANN MICHAEL	948-5648	9
1038	XXXX	00	
1044	AGUIRRE RAY G	942-0251	9
1050	XXXX	00	
1051	SMITH MICHAEL A	942-4292	- 1
1056	HERRERA CHAS P		1
	HERRERA TODD	942-2265	+2
1057	MCLAUGHLIN MIC	HAEL 948-4124	- 4
1062	MOK PETER	945-6011	+2
1102	BAILEY FRANK E	942-2941	
1103	XXXX	00	
1109	MATTHEWS CHUC	K 942-2172	4
1114	CASTELLANOS RA		0
1117	MCIVER CHASE	942-0904	9
1120	DELACH FRANCIS	M 942-9817	6
1123	LOSCHKE PAUL	942-6793	0
1126	BOUCLIN LOUIS K	942-5305	
1129	RICE STEVEN W	948-4244	4
1132	BOYCE ALLEN	948-1855	- 8
1138	MCFAPLAND JACK	(W 948-1352	
1144	BJORGE INVING J	948-5375	
1147	JANSON CRAIG	948-4420	9
8525	OUIRING H	946-1283	- 4
*		RES 10 NEW	

**Target Street** 

Cross Street

**Source** 

Haines Criss-Cross Directory

25TH ST E 1976

25TH E 93534 LANCASTER

47828 RICH ROST L 946-2584 4 47967 XXXX 48112 MICHEL STEVEN T 946-1685 \* 0 8US 3 RES 0 NEW

00

Target Street Cross Street Source
- Haines Criss-Cross Directory

NUGENT E 93534 LANCASTER  214 ENNS PAUL REV 942-4050 4 215 SJOOIN LUCY 942-2623 233 HERRON CLEO R 942-7606 314 HAIR JAS E 942-7604 330 CAQUELIN T L 948-1452 331 VALOIVIA ALFREO 942-7770 5 350 PRIESSMAN RALPH 948-2243+6 408 SHINSON CYRUS 942-5336 3 414 CUNNINGHAM OANL P 942-9663 3 417 ATHELL JOE M 948-1901 420 BRANCH JESSE 942-7320 428 TRZYNA EOW A 948-980+6 433 STALEY TIMOTHY J 948-7483 3 434 MYERS WARREN 948-969 5 440 MARTIN HARRY E 942-8097 443 HOLST OONALO A 942-4151 446 HOUSEKEEPER R B 948-8021 452 LARSON RICHARO R 942-1024 458 SOMMERS MICHAEL R 942-3868+6 459 FOX GEO A 948-1089 506 MURRAY ALICE M 948-3139 506 MURRAY PATRICK F 942-1737+6 511 KREUSLER GREGORY 948-3530 4 525 PARENT ALBERT R 942-2844 520 SHERNOOO CHARLES C 948-3530 4 525 PARENT ALBERT R 942-1737+6 531 MARKOWITZ WM 948-3139 532 HARLOW VALERIE 942-1737+6 531 MARKOWITZ WM 948-3139 532 HARLOW VALERIE 942-1737+6 540 XXXX 543 MAY TRACY 942-2616 3 552 HANGSLEBEN PAUL 0 942-7672 4 558 KIRK HARRY L 948-3139 608 GIESEN CHRIS 948-2253 608 GIESEN CHRIS 948-2253 608 GIESEN CHRIS 948-25393+6 614 YOHE MICHAEL 942-1560 3 626 MARVIN H A 942-5393+6 614 YOHE MICHAEL 942-1560 3 626 MARVIN H A 942-5393+6 614 YOHE MICHAEL 942-1560 3 626 MARVIN H A 942-5393+6 614 YOHE MICHAEL 942-1560 3 626 MARVIN H A 942-5393+6 610 B CANZONERI VITO V 948-4225 5 1057 MCLAUGHLIN MICHAEL 942-2154 1020 BAILEY FRANK 942-2369 5 1056 PIZEL 942-2369 5 1057 MCLAUGHLIN MICHAEL 942-2172 4 1062 TOOOROV TOOOR 948-8852+6 1103 MILL LAWRENCE G 948-7357+6 1103 MALL LAWRENCE G 948-7357+6 1103 MALL LAWRENCE G 948-7357+6 1103 MALL LAWRENCE G 948-7357+6 1104 HOMS KENNETH 948-8154+6 1120 OELACH FRANCIS M 942-29817+6 1123 BALLARO FRANCIS M 942-6832 5					
215 SJOOIN LUCY 233 HERRON CLEO R 241 LAMBERT ALBERT H 314 HAIR JAS E 330 CAQUELIN T L 331 VALOIVIA ALFREO 350 PRIESSMAN RALPH 40B SWINSON CYRUS 417 ATWELL JOE M 417 ATWELL JOE M 420 BRANCH JESSE 428 TRZYNA EOH A 433 STALEY TIMOTHY J 434 MYERS WARREN 440 MARTIN HARRY E 443 HOLST OONALO A 452 LARSON RICHARO R 459 FOX GEO A 506 MURRAY ALICE M 513 FERREIRA FRANK 514 KREUSLER GREGORY 519 HICKMAN JAS E 520 SHERHOOO CHARLES C 531 MARKOWITZ WM 532 HARLOH VALERIE 531 MARKOWITZ WM 532 HARLOH VALERIE 533 MAY TRACY 543 MAY TRACY 543 MAY TRACY 552 HANGSLEBEN PAUL O 552 HANGSLEBEN PAUL O 553 MAY TRACY 554 MARY IN H A 602 LOOWICK C H 556 KIRK HARRY L 604 MARVIN H A 605 MONG RICHARO R 605 MONG RICHARO R 606 MARVIN H A 607 MONG RICHARO R 608 MONG RICHARO R 609 MONG R 6	NUGE	NT E	93534	LANCAS	TER
215 SJOOIN LUCY 233 HERRON CLEO R 241 LAMBERT ALBERT H 342-7606 314 HAIR JAS E 330 CAQUELIN T L 331 VALOIVIA ALFREO 350 PRIESSMAN RALPH 408 SWINSON CYRUS 417 ATHELL JOE M 417 ATHELL JOE M 420 BRANCH JESSE 428 TRZYNA EOH A 433 STALEY TIMOTHY J 434 MYERS HARREN 440 MARTIN HARRY E 443 HOLST OONALO A 452 LARSON RICHARO R 459 FOX GEO A 506 MURRAY ALICE M 513 FERREIRA FRANK 514 KREUSLER GREGORY 519 HICKMAN JAS E 520 SHERHOOO CHARLES C 531 MARKOWITZ WM 532 HARLOH VALERIE 531 MARKOWITZ WM 532 HARLOH VALERIE 533 STELING KENNETH E 534 MAY TRACY 543 MAY TRACY 543 MAY TRACY 543 MAY TRACY 552 HANGSLEBEN PAUL O 543 MAY TRACY 543 MAY TRACY 546 MURRAY HARRON 552 HARGSLEBEN PAUL O 552 HANGSLEBEN PAUL O 553 MAY TRACY 554 KIRK HARRY L 602 LOOWICK C H 542-5333 H 634 BRACKETT WM B 646 MARTIN H A 634 BRACKETT WM B 646 MARTIN H A 635 BRACKETT WM B 646 MARTIN H A 636 BRACKETT WM B 647-6563 BY 648-7576 BY 649-7502 BY 649-7504 BY	214	CNNC	DALII DI	EV	042-4050 4
233 HERRON CLEO R 241 LAMBERT ALBERT H 342-7606 314 HAIR JAS E 330 CAQUELIN T L 331 VALOIVIA ALFREO 350 PRIESSMAN RALPH 408 SWINSON CYRUS 414 CUNNINGHAM OANL P 420 BRANCH JESSE 421 TIMOTHY J 433 STALEY TIMOTHY J 434 MYERS WARREN 440 MARTIN HARRY E 441 HOUSEKEEPER R 452 LARSON RICHARO R 458 SOMMERS MICHARO R 459 FOX GEO A 506 MURRAY ALICE M 513 FERREIRA FRANK 513 FERREIRA FRANK 514 KREUSLER GREGORY 519 HICKMAN JAS E 520 SHERHOOO CHARLES C 548 FARENT ALBERT R 526 MURRAY PATRICK F 537 STERLING KENNETH E 526 MURRAY PATRICK F 537 STERLING KENNETH E 540 XXXX 543 MAY TRACY 552 HANGSLEBEN PAUL O 558 KIRK HARRY L 564 MARVIN H A 664 WETZSTEON HARLAN 674 BRACKETT WM B 666 MARVIN H A 674 BRACKETT WM B 666 MARVIN H A 674 BRACKETT WM B 674 BRACKETT WM B 674 BRACKETT WM B 674 BRACKETT WM B 675 BRACKETT WM B 676 MARVIN H A 677 BRACKETT WM B 677 BRACKETT WM B 678 BRACKETT WM B 678 BRACKETT WM B 678 BRACKETT WM B 679 BRACKETT WM B 670				_ 4	
241 LAMBERT ALBERT H 314 HAIR JAS E 330 CAQUELIN T L 331 VALOIVIA ALFREO 350 PRIESSMAN RALPH 408 SWINSON CYRUS 414 CUNNINGHAM OANL P 4276336 3 414 CUNNINGHAM OANL P 427636 3 414 CUNNINGHAM OANL P 420 BRANCH JESSE 428 TRZYNA EOW A 433 STALEY TIMOTHY J 434 MYERS WARREN 440 MARTIN HARRY E 440 MARTIN HARRY E 445 HOUSEKEEPER R 459 FOX GEO A 506 MURRAY ALICE M 513 FERREIRA FRANK 513 FERREIRA FRANK 514 KREUSLER GREGORY 519 HICKMAN JAS E 525 PARENT ALBERT R 526 MURRAY PATRICK F 531 MARKOWITZ WM 531 MARKOWITZ WM 548 HARRY E 547 TSTELLING KENNETH E 547 STERLING KENNETH E 548 TRZYNA 548 MAY TRACY 558 KIRK HARRY L 568 GIESEN CHRIS 608 GIESEN CHRIS 614 YOHE MICHAEL 614 YOHE MICHAEL 615 PHZEL 615 MARVIN H A 634 BRACKETT WM B 646 WETZSTEON HARLAN 61020 WONG RICHARO K 614 YOHE MICHAEL 614 YOHE MICHAEL 615 MARVIN H A 616 WARTIN HARRY L 617 MARVIN HA 618 P42-23894 619 MARVIN HA 61020 WONG RICHARO K 614 YOHE MICHAEL 615 MARVIN HA 616 WARTIN HARLAN 617 MARVIN HA 617 MARVIN HA 618 P42-23894 619 MARVIN HA 61020 WONG RICHARO K 614 YOHE MICHAEL 615 MARVIN HA 616 WARTIN HARLAN 617 MARVIN HA 617 MARVIN HA 618 P42-23895 619 MARVIN HA 619 MARTHEWS CLARRNCE 610 MARVIN HA 61020 WONG RICHARO K 612-2215 4 6103 MAXXX 6104 XXXX 6105 PUTZ RUBEN 6105 PUTZ RUBEN 6105 PUTZ RUBEN 6106 CANZONERI VITO V 6107 MACLAUGHLIN MICHAEL 6108 CANZONERI VITO V 6108 MARTHEWS CLARENCE 61108 CANZONERI VITO V 6108 MARTHEWS CLARENCE 61108 CANZONERI VITO V 6108 MARTHEWS CLARENCE 61108 CANZONERI VITO V 6109 MATTHEWS CLARENCE 61109 MATTHEWS CLARENCE 61108 CANZONERI VITO V 6109 MATTHEWS CLARENCE 61109 MATTHEWS CLARENCE 61109 MATTHEWS CLARENCE 61109 MATTHEMS CLARENC	3500			0	
314 HAIR JAS E 330 CAQUELIN T L 331 VALOIVIA ALFREO 350 PRIESSMAN RALPH 408 SWINSON CYRUS 414 CUNNINGHAM OANL P 420-9663 3 417 ATWELL JOE M 420 BRANCH JESSE 442-7320 428 TRZYNA EOW A 433 STALEY TIMOTHY J 440 MARTIN HARRY E 440 MARTIN HARRY E 440 MARTIN HARRY E 452 LARSON RICHARD R 458 SOMMERS MICHAEL R 459 FOX GEO A 506 MURRAY ALICE M 513 FERREIRA FRANK 514 KREUSLER GREGORY 519 HICKMAN JAS E 525 PARENT ALBERT R 526 MURRAY PATRICK F 537 STERLING KENNETH E 537 STERLING KENNETH E 540 XXXX 543 MAY TRACY 552 HANGSLEBEN PAUL O 558 KIRK HARRY L 604 MARVIN HA 634 BRACKETT W B 635 BROWN STEPHEN 1020 WONG RICHARO K 1020 WONG					
330 CAQUELIN T L 331 VALOIVIA ALFREO 350 PRIESSMAN RALPH 408 SWINSON CYRUS 414 CUNNINGHAM OANL P 422-9663 3 417 ATHELL JOE M 420 BRANCH JESSE 428 TRZYNA EOW A 433 STALEY TIMOTHY J 434 MYERS WARREN 440 MARTIN HARRY E 443 HOLST OONALO A 452 LARSON RICHARO R 458 SOMMERS MICHAEL R 459 FOX GEO A 506 MURRAY ALICE M 513 FERREIRA FRANK 514 KREUSLER GREGORY 519 HICKMAN JAS E 520 SHERWOOO CHARLES C 525 PARENT ALBERT R 526 MURRAY PATRICK F 531 MARKOWITZ WM 532 HARLOW VALERIE 537 STERLING KENNETH E 537 STERLING KENNETH E 540 XXXX 543 MAY TRACY 552 HANGSLEBEN PAUL O 552 HANGSLEBEN PAUL O 553 KIRK HARRY L 604 GIESEN CHRIS 605 LOOWICK C H 606 GIESEN CHRIS 606 GIESEN CHRIS 607 LOOWICK C H 608 GIESEN CHRIS 608 GIESEN CHRIS 609 LOOWICK C H 609 MONG RICHARO R 640 WETZSTEON HARLAN 651 BRACKETT WM B 664 MARVIN H A 654 BRACKETT WM B 665 MARVIN H A 666 MARVIN H A 674 SPECCORD 676 PUTZ RUBEN 1050 PUTZ RUBEN 1050 PUTZ RUBEN 1051 MCLAUGHLIN MICHAEL 1051 MCLAUGHLIN MICHAEL 1052 MONG RICHARO K 1054 PUZ RUBEN 1055 PIZEL L 1057 MCLAUGHLIN MICHAEL 1058 PARCH PHEN 1059 MATTHEWS CLARENCE 1103 HILL LAWRENCE G 1108 CANZONERI VITO V 1109 MATTHEWS CLARENCE 1103 HILL LAWRENCE G 1108 CANZONERI VITO V 1109 MATTHEWS CLARENCE 1107 MACLAUGHLIN MICHAEL 1107 SHACKELFORO ALLEN 1108 HAPPON ALLEN 1109 MATTHEWS CLARENCE 1109 MATTHEWS CLARENCE 1109 MATTHEWS CLARENCE 1107 MCLAUGHLIN MICHAEL 1107 SHACKELFORO ALLEN 1108 HAPPON ALLEN 1109 MATTHEWS CLARENCE 1109 MATTHEMS CLARENCE 1109 MATTHEMS CLARENC				EKIN	
331 VALOIVIA ALFREO 350 PRIESSMAN RALPH 408 SWINSON CYRUS 414 CUNNINGHAM OANL P 420 BRANCH JESSE 428 TRZYNA EOW A 433 STALEY TIMOTHY J 434 MYERS WARREN 440 MARTIN HARRY E 440 MARTIN HARRY E 441 HOUSEKEEPER R 452 LARSON RICHARO R 458 SOMMERS MICHAEL R 459 FOX GEO A 506 MURRAY ALICE M 513 FERREIRA FRANK 514 KREUSLER GREGORY 519 HICKMAN JAS E 520 SHERWOOO CHARLES C 525 PARENT ALBERT R 526 MURRAY PATRICK F 537 STERLING KENNETH E 537 STERLING KENNETH E 538 KIRK HARRY L 548 MAY TRACY 558 KIRK HARRY L 559 MAR STEPHEN 560 B GIESEN CHRIS 564 MARVIN H A 564 MARVIN H A 565 PIZEL L 560 BROWN STEPHEN 560 PUTZ RUBEN 561 PUTZ RUBEN 562 HANGSLEBEN PAUL O 564 BROWN STEPHEN 565 PUZEL L 566 BROWN STEPHEN 566 BROWN STEPHEN 567 MCLAUGHLIN MICHAEL 568 PUZEL L 568 CANZONERI VITO V 568 WAB-3537+6 574 MALEY FRANK E 575 MCLAUGHLIN MICHAEL 576 PUZEL L 577 MCLAUGHLIN MICHAEL 578 MARTHEWS CLARENCE 578 MARTHEWS CLARENCE 578 MARTHEWS CLARENCE 578 MARTHEWS CLARENCE 578 MAR SEPST-6 579 MCLAUGHLIN MICHAEL 579 MAB-4225 5 579 MCLAUGHLIN MICHAEL 579 MAB-4225 5 571 MCLAUGHLIN MICHAEL 579 MAB-4225 5 571 MCLAUGHLIN MICHAEL 570 MAB-4225 5 571 MCLAUGHLIN MICHAEL 570 MAB-4225 5 571 MCLAUGHLIN MICHAEL 570 MAB-4225 5 571 MCLAUGHLIN MICHAEL 571 MAB-4225 5 571 MCLAUGHLIN MICHAEL 571 MAB-4225 5 571 MCLAUGHLIN MICHAEL 571 MB-4225 5 571 MCLAUGHLIN MICHAEL 571 MB-4225 5 572 MB-7104 4 572 MB-7104 4 573 MB-7104 4 574 MB-7104 4 575 MCLAUGHLIN MICHAEL 577 MCLAUGHLIN MICHAEL 577 MCLAUGHLIN MICHAEL 577 MCLAUGHLIN MICHAEL 578 MB-7104 4 579 MB-7104 4 579 MB-7104 4 570 MB-7104 M					
350 PRIESSMAN RALPH 408 SHINSON CYRUS 414 CUNNINGHAM OANL P 4279663 3 417 ATHELL JOE M 420 BRANCH JESSE 428 TRZYNA EOH A 433 STALEY TIMOTHY J 448 HYERS HARREN 440 MARTIN HARRY E 440 MARTIN HARRY E 452 LARSON RICHARO R 459 FOX GEO A 458 SOMMERS MICHAEL R 459 FOX GEO A 4514 KREUSLER GREGORY 4514 KREUSLER GREGORY 4514 KREUSLER GREGORY 452 SHERHOOO CHARLES C 452 SHERHOOO CHARLES C 453 MARKOWITZ WM 454 HOLST 456 MURRAY PATRICK F 457 STERLING KENNETH E 457 STERLING KENNETH E 458 ARACKETT WH 468 BROWN STEPHEN 469 MORTHAN ALEN 460 BROWN STEPHEN 460 BALLEY FRANK E 461 WARTHEWS CLARENCE 461 BROWN STEPHEN 460					
408 SWINSON CYRUS 414 CUNNINGHAM OANL P 42-9663 3 417 ATWELL JOE M 420 BRANCH JESSE 428 TRZYNA EOW A 433 STALEY TIMOTHY J 448-4880+6 433 STALEY TIMOTHY J 448-4969 5 440 MARTIN HARRY E 446 HOUSEKEEPER R B 446 HOUSEKEEPER R B 452 LARSON RICHARO R 458 SOMMERS MICHAEL R 459 FOX GEO A 506 MURRAY ALICE M 514 KREUSLER GREGORY 514 KREUSLER GREGORY 519 HICKMAN JAS E 520 SHERHOOO CHARLES C 520 SHERHOOO CHARLES C 537 STERLING KENNETH E 537 STERLING KENNETH E 540 XXXX 543 MAY TRACY 552 HANGSLEBEN PAUL O 552 HANGSLEBEN PAUL O 553 MAY TRACY 554 MARY HARRY L 556 MICHAEL 557 STERLING KENNETH E 558 KIRK HARRY L 560 HOPE MICHAEL 560 HOPE MICHAEL 561 HOPE MICHAEL 563 MAY TRACY 564 MARVIN H A 565 MICHAEL 566 MORRAY HARRY L 576 MORRAY HARRY L 576 MORRAY HARRY L 577 STERLING KENNETH E 577 STERLING KENNETH E 578 STERLING KENNETH E 578 STERLING KENNETH E 578 MAY TRACY 578 MAY TRACY 579 MAY TRACY 579 MAR HARRY L 570 MORRAY HARRY L 571 MARCOMITZ WM 572 MARCOMITE W 573 MAY TRACY 574 MAY TRACY 575 MARCOMITE W 576 MORRAY HARRY L 577 MARCOMITE W 577 MARCOMITE W 578 MAY TRACY 578 MAY TRACY 578 MAY TRACY 578 MAY TRACY 579 MARCOMITE W 578 MAY TRACY 578 MARCOMITE W 578 MAY TRACY 578 MAY TRACY 578 MARCOMITE W 578 MARCOMITE W 578 MAY TRACY 578 MARCOMITE W 578 MARCOMITE W 578 MARCOMITE W 578 MAY TRACY 578 MARCOMITE W 578 MAY TRACY 578 MAY TA					
414 CUNNINGHAM OANL P 427-9663 3 417 ATHELL JOE M 420 BRANCH JESSE 428 TRZYNA EOM A 433 STALEY TIMOTHY J 448-9880+6 433 STALEY TIMOTHY J 448-7483 3 434 MYERS WARREN 440 MARTIN MARRY E 446 HOUSEKEEPER R B 452 LARSON RICHARO R 458 SOMMERS MICHAEL R 459 FOX GEO A 506 MURRAY ALICE M 513 FERREIRA FRANK 514 KREUSLER GREGORY 514 KREUSLER GREGORY 519 HICKMAN JAS E 520 SHERHOOO CHARLES C 521 PARENT ALBERT R 522 MURRAY PATRICK F 537 STERLING KENNETH E 537 STERLING KENNETH E 540 XXXX 543 MAY TRACY 552 HANGSLEBEN PAUL O 552 HANGSLEBEN PAUL O 552 HANGSLEBEN PAUL O 553 HARLOW VALERIE 554 HANGSLEBEN PAUL O 555 HANGSLEBEN PAUL O 556 MIRK HARRY L 608 GIESEN CHRIS 604 MARVIN H A 605 HARVIN H A 607-6032 608 GIESEN CHRIS 608 GIESEN CHRIS 609 HOPE MICHAEL 614 YOME MICHAEL 626 MARVIN H A 634 BRACKETT WM B 646 WETZSTEON HARLAN 657 MCLAUGHLIN MICHAEL 667 MOROR RICHARO K 674-5393+6 675 MCLAUGHLIN MICHAEL 674-5139+6 675 MCLAUGHLIN MICHAEL 674-6549 5 674-6549 5 674-6549 5 674-6549 5 674-6549 5 674-672 4 674-672 8 674-773 7 674-672 4 674-672 8 674-773 7 674-772 8 674-773 7 674-772 8 67					
417 ATWELL JOE M 420 BRANCH JESSE 428 TRZYNA EOW A 433 STALEY TIMOTHY J 446 HOUSEKEEPER R 446 HOUSEKEEPER R 459 FOX GEO A 506 MURRAY ALICE M 514 KREUSLER GREGORY 514 KREUSLER GREGORY 514 KREUSLER GREGORY 515 PARENT ALBERT R 526 MURRAY PATRICK F 531 MARKOWITZ WM 532 HARLOW VALERIE 537 STERLING KENNETH E 540 XXXX 552 HANGSLEBEN PAUL O 553 MAY TRACY 554 KIRK HARRY L 555 HANGSLEBEN PAUL O 556 MARYIN H A 557 HICHARD K 557 HANGSLEBEN PAUL O 558 KIRK HARRY L 558 KIRK HARRY L 559 MARYIN H A 564 WETZSTEON HARLAN 565 PUTZ RUBEN 565 POT C 57 MCLAUGHLIN MICHAEL 57 MCLAUGHLIN MICHAEL 58 MONG RICHARD K 59 HOX ON					
420 BRANCH JESSE 428 TRZYNA EOW A 433 STALEY TIMOTHY J 448-7483 3 434 MYERS WARREN 440 MARTIN MARRY E 440 MARTIN MARRY E 446 HOUSEKEEPER R B 4452 LARSON RICHARO R 458 SOMMERS MICHAEL R 459 FOX GEO A 459 FOX GEO A 4514 KREUSLER GREGORY 4514 KREUSLER GREGORY 4519 HICKMAN JAS E 4520 SHERWOOD CHARLES C 452 PARENT ALBERT R 453 MARKOWITZ WM 453 STERLING KENNETH E 454-1919 4552 HANGSLEBEN PAUL O 4553 MAY TRACY 456 MICHAEL 457 FOX GEO A 458 KIRK HARRY L 458 GREGORY 459 FOX GEO 450 MURRAY PATRICK F 4519 HICKMAN JAS E 452-2844 450 SHERWOOD CHARLES C 458-3530 4 4514 KREUSLER GREGORY 4556 MURRAY PATRICK F 452-1737+6 453 MARKOWITZ WM 453-3139 452-1737+6 454-4981 456-4981 457-47320 468-4981 472-2844 473-373-6 488-4981 4942-1560 4942-1560 4942-2616 4942-6332 4942-2616 4942-6332 4942-2616 4942-26332 4942-2616 4942-26332 4942-2616 4942-26332 4942-2616 4942-26332 4942-2616 4942-26332 4942-2616 4942-26332 4942-2616 4942-26332 4942-2616 4942-26332 4942-2616 4942-26332 4942-2616 4942-26332 4942-2616 4942-26332 4942-2616 4942-26332 4942-2616					
428 TRZYNA EOW A 433 STALEY TIMOTHY J 448 HYRRS WARREN 440 MARTIN HARRY E 443 HOLST OONALO A 458 SOMMERS MICHARO R 459 FOX GEO A 506 MURRAY ALICE M 513 FERREIRA FRANK 514 KREUSLER GREGORY 519 HICKMAN JAS E 520 SHERHOOO CHARLES C 521 PARENT ALBERT R 526 MURRAY PATRICK F 537 STERLING KENNETH E 537 STERLING KENNETH E 538 MAY TRACY 543 MAY TRACY 554 HANGSLEBEN PAUL O 555 HANGSLEBEN PAUL O 556 KIRK HARRY L 560 GIESEN CHRIS 560 MORR RICHARO R 561 WORD MICHAEL 562 HANGSLEBEN PAUL O 563 MAY TRACY 564 MARVIN H A 565 MARVIN H A 566 MARVIN H A 566 MARVIN H A 566 MARVIN H A 567 MORR RICHARO K 567 MORR RICHARO K 568 MORR RICHARO K 569 MORR RICHARO K 569 MORR RICHARO K 570 MORR RICHARO K 570 MORR RICHARO K 571 MORR MICHAEL 572 MORR MICHAEL 573 MAY TRACY 574 MAY TRACY 575 MARCHET MARV 575 MARCHET MARV 576 MORR MICHAEL 577 MORR MICHAEL 577 MORR MICHAEL 578 MORR MICHARO K					
433 STALEY TIMOTHY J 948-7483 3 434 MYERS WARREN 948-4969 5 440 MARTIN HARRY E 942-8097 443 HOLST OONALO A 942-4151 446 HOUSEKEEPER R B 948-8021 452 LARSON RICHARO R 942-1024 458 SOMMERS MICHAEL R 942-3868+6 459 FOX GEO A 948-1089 506 MURRAY ALICE M 948-3144 513 FERREIRA FRANK 942-3523 4 514 KREUSLER GREGORY 948-4363 4 519 HICKMAN JAS E 942-2844 520 SHERHOOO CHARLES C 948-3530 4 525 PARENT ALBERT R 948-4981 526 MURRAY PATRICK F 942-1737+6 531 MARKOWITZ WM 948-3139 532 HARLOW VALERIE 948-7875+6 537 STERLING KENNETH E 942-1919 540 XXXX 00 543 MAY TRACY 942-2616 3 552 HANGSLEBEN PAUL 0 942-7672 4 558 KIRK HARRY U 948-7875+6 614 YOHE MICHAEL 942-1560 3 608 GIESEN CHRIS 948-8228+6 614 YOHE MICHAEL 942-1560 3 608 GIESEN CHRIS 948-8228+6 614 YOHE MICHAEL 942-1560 3 608 GIESEN CHRIS 948-8228+6 614 YOHE MICHAEL 942-1560 3 608 GIESEN CHRIS 948-8228+6 614 YOHE MICHAEL 942-1560 3 608 GIESEN CHRIS 948-2215 4 1020 WONG RICHARO K 942-2215 4 1036 BROWN STEPHEN 942-5139+6 1038 XXXX 00 1040 XXXX 00 1050 PUTZ RUBEN 948-7104 4 1051 CLEARE ROBT W 942-2369 5 1056 PIZEL U 942-2369 5 1057 MCLAUGHLIN MICHAEL 948-7357+6 1058 CANZONERI VITO V 948-4124 4 1062 TOOOROV TOOOR 948-8852+6 1103 HILL LAWRENCE G 948-7357+6 1108 CANZONERI VITO V 948-4124 4 1062 TOOOROV TOOOR 948-8852+6 1109 MATTHEWS CLARENCE 942-2172 4 1109 MATTHEWS CLARENCE 942-2172 4 1107 MATTHEWS CLARENCE 942-2172 4 1109 MATTHEWS CLARENCE 942-2172 4 1117 SHACKELFORO ALLEN 948-9394+6					
434 MYERS WARREN 440 MARTIN HARRY E 443 HOLST OONALO A 446 HOUSEKEEPER R B 452 LARSON RICHARO R 458 SOMMERS MICHAEL R 459 FOX GEO A 506 MURRAY ALICE M 513 FERREIRA FRANK 514 KREUSLER GREGORY 519 HICKMAN JAS E 520 SHERWOOD CHARLES C 521 PARENT ALBERT R 531 MARKOWITZ WM 532 HARLOW VALERIE 537 STERLING KENNETH E 537 STERLING KENNETH E 540 XXXX 543 MAY TRACY 558 KIRK HARRY L 608 GIESEN CHRIS 604 GARVIN H 614 YOHE MICHAEL 626 MARVIN H 634 BRACKETT WM 646 WETZSTEON HARLAN 634 BRACKETT WM 646 WETZSTEON HARLAN 635 BROWN STEPHEN 646 WETZSTEON HARLAN 647 BROWN 648 BROWN STEPHEN 648 BROWN STEPHEN 659 FOX BROWN 650 FIZEL L 662 MARVIN H 651 CLEARE ROBT W 654 PYZEL L 655 MICHAEL 656 PIZEL L 657 MCLAUGHLIN MICHAEL 658 PIZEL L 667 PYZEL L 667 PYZEL L 667 PYZEL L 667 PYZEL L 67 PYZEL Z 6					
440 MARTIN HARRY E 443 HOLST OONALO A 446 HOUSEKEEPER R B 452 LARSON RICHARO R 458 SOMMERS MICHAEL R 459 FOX GEO A 506 MURRAY ALICE M 513 FERREIRA FRANK 514 KREUSLER GREGORY 519 HICKMAN JAS E 520 SHERHOOO CHARLES C 525 PARENT ALBERT R 526 MURRAY PATRICK F 531 MARKOWITZ WM 532 HARLOW VALERIE 537 STERLING KENNETH E 540 XXXX 543 MAY TRACY 552 HANGSLEBEN PAUL O 552 HANGSLEBEN PAUL O 553 KIRK HARRY L 608 GIESEN CHRIS 604 LOOWICK C H 605 GIESEN CHRIS 614 YOHE MICHAEL 614 YOHE MICHAEL 626 MARVIN H A 634 BRACKETT WM B 646 WETZSTEON HARLAN 634 BRACKETT WB 646 WETZSTEON HARLAN 647 WEZ-3393+6 648 WONG RICHARO K 648 POWN STEPHEN 659 FIZEL L 660 FIZEL L 662 TOOOROV TOOOR 664 FRANK E 664 TOOOROV TOOOR 665 FIZEL L 665 FIZEL L 666 TOOOROV TOOOR 676 FIZEL L 676 FIZEL L 676 FIZEL L 677 WCLAUGHLIN MICHAEL 678 FORD 678 FO					948-4969 5
446 HOUSEKEEPER R B 452 LARSON RICHARO R 458 SOMMERS MICHAEL R 459 FOX GEO A 506 MURRAY ALICE M 513 FERREIRA FRANK 514 KREUSLER GREGORY 519 HICKMAN JAS E 520 SHERHOOO CHARLES C 525 PARENT ALBERT R 526 MURRAY PATRICK F 531 MARKOWITZ WM 532 HARLOW VALERIE 537 STERLING KENNETH E 540 XXXX 543 MAY TRACY 558 KIRK HARRY L 602 LOOWICK C H 558 KIRK HARRY L 602 LOOWICK C H 604 GIESEN CHRIS 604 METZSTEON HARLAN 605 MARVIN H A 606 MARVIN H A 607 WONG RICHARO K 608 GIESEN CHRIS 609 WONG RICHARO K 609 WONG RICHARO K 600 WONG RICHARO K	* The state of the				942-8097
446 HOUSEKEEPER R B 452 LARSON RICHARO R 458 SOMMERS MICHAEL R 459 FOX GEO A 506 MURRAY ALICE M 513 FERREIRA FRANK 514 KREUSLER GREGORY 519 HICKMAN JAS E 520 SHERWOOD CHARLES C 525 PARENT ALBERT R 526 MURRAY PATRICK F 531 MARKOWITZ WM 532 HARLOH VALERIE 537 STERLING KENNETH E 540 XXXX 543 MAY TRACY 554 HANGSLEBEN PAUL O 558 KIRK HARRY L 608 GIESEN CHRIS 604 LOOWICK C H 558 KIRK HARRY L 608 GIESEN CHRIS 614 YOHE MICHAEL 614 YOHE MICHAEL 626 MARVIN H A 634 BRACKETT WM B 646 WETZSTEON HARLAN 1020 WONG RICHARO K 1020 WONG RI	1				942-4151
45B SOMMERS MICHAEL R 459 FOX GEO A 506 MURRAY ALICE M 513 FERREIRA FRANK 513 FERREIRA FRANK 514 KREUSLER GREGORY 519 HICKMAN JAS E 520 SHERWOOD CHARLES C 525 PARENT ALBERT R 526 MURRAY PATRICK F 531 MARKOWITZ WM 532 HARLOW VALERIE 537 STERLING KENNETH E 538 MAY TRACY 543 MAY TRACY 543 MAY TRACY 543 MAY TRACY 544 MARRY L 556 KIRK HARRY L 557 STERLING KENNETH E 558 KIRK HARRY L 560 GIESEN CHRIS 5614 YOHE MICHAEL 5614 YOHE MICHAEL 5626 MARVIN H A 5634 BRACKETT WM B 5646 HETZSTEON HARLAN 5646 HETZSTEON HARLAN 578 MAY TRACY 578 MAY		HOUSE	KEEPER	R B	
459 FOX GEO A 506 MURRAY ALICE M 513 FERREIRA FRANK 513 FERREIRA FRANK 514 KREUSLER GREGORY 519 HICKMAN JAS E 520 SHERHOOO CHARLES C 525 PARENT ALBERT R 526 MURRAY PATRICK F 531 MARKOWITZ WM 532 HARLOW VALERIE 537 STERLING KENNETH E 540 XXXX 543 MAY TRACY 543 MAY TRACY 558 KIRK HARRY L 602 LOOWICK C H 558 KIRK HARRY L 604 GIESEN CHRIS 605 GIESEN CHRIS 606 GIESEN CHRIS 607 MORG RICHARO K 608 GROWN STEPHEN 608 WAS AXX 609 WONG RICHARO K 600 WONG RI					
506 MURRAY ALICE M 513 FERREIRA FRANK 514 KREUSLER GREGORY 519 HICKMAN JAS E 520 SHERHOOO CHARLES C 525 PARENT ALBERT R 526 MURRAY PATRICK F 531 MARKOWITZ WM 532 HARLOW VALERIE 537 STERLING KENNETH E 537 STERLING KENNETH E 540 XXXX 543 MAY TRACY 552 HANGSLEBEN PAUL O 552 HANGSLEBEN PAUL O 553 KIRK HARRY L 602 LOOWICK C H 608 GIESEN CHRIS 604 MARVIN H A 605 MARVIN H A 606 MARVIN H A 607 MARVIN H A 608 GIESEN CHRIS 609 HEZEL L 609 HONG RICHARO K 609 HONG RICHARO K 609 HOTZ RUBEN 600 HONG RICHARO K 600 PUTZ RUBEN 601 CLEARE ROBT W 602 HONG RICHARO K 603 MAY TRACY 604 MARVIN HICHAEL 605 PUTZ RUBEN 606 HETZSTEON HARLAN 607 MONG RICHARO K 608 HETZSTEON HARLAN 609 HONG RICHARO K 609 HOTZ RUBEN 609 HOTZ RUBEN 609 HOTZ RUBEN 600 HONG RICHARO K 600 PUTZ RUBEN 600 HONG RICHARO K 600 PUTZ RUBEN 600 HONG RICHARO K 600 PUTZ RUBEN 600				HAEL R	
513 FERREIRA FRANK 514 KREUSLER GREGORY 519 HICKMAN JAS E 520 SHERHOOO CHARLES C 525 PARENT ALBERT R 526 MURRAY PATRICK F 531 MARKOWITZ WM 532 HARLOW VALERIE 537 STERLING KENNETH E 537 STERLING KENNETH E 540 XXXX 543 MAY TRACY 552 HANGSLEBEN PAUL O 558 KIRK HARRY L 602 LOOWICK C H 604 GIESEN CHRIS 604 MARVIN H A 634 BRACKETT WM B 646 WETZSTEON HARLAN 1020 WONG RICHARO K 1020 WONG RIC					
514 KREUSLER GREGORY 519 HICKMAN JAS E 520 SHERWOOD CHARLES C 525 PARENT ALBERT R 526 MURRAY PATRICK F 531 MARKOWITZ WM 532 HARLOW VALERIE 537 STERLING KENNETH E 537 STERLING KENNETH E 540 XXXX 543 MAY TRACY 552 HANGSLEBEN PAUL O 552 HANGSLEBEN PAUL O 553 KIRK HARRY L 602 LOOWICK C H 604 GIESEN CHRIS 604 MARVIN H A 634 BRACKETT WM B 646 WETZSTEON HARLAN 636 BROWN STEPHEN 61020 WONG RICHARO K 61020 WONG RI					
519 HICKMAN JAS E 520 SHERWOOD CHARLES C 525 PARENT ALBERT R 526 MURRAY PATRICK F 531 MARKOWITZ WM 532 HARLOW VALERIE 537 STERLING KENNETH E 537 STERLING KENNETH E 540 XXXX 543 MAY TRACY 552 HANGSLEBEN PAUL O 552 HANGSLEBEN PAUL O 553 KIRK HARRY L 602 LOOWICK C H 604 GIESEN CHRIS 626 MARVIN H A 634 BRACKETT WM B 646 WETZSTEON HARLAN 634 BRACKETT WM B 646 WETZSTEON HARLAN 636 BROWN STEPHEN 647 XXXX 648 XXXX 659 PUTZ RUBEN 650 PUTZ RUBEN 651 CLEARE ROBT W 651 CLEARE ROBT W 652 TOOOROV TOOOR 653 POTT WITO W 654 POTT RUBEN 655 PIZEL C 656 POTT WITO W 656 POTT WITO W 657 MCLAUGHLIN MICHAEL 657 MCLAUGHLIN MICHAEL 658 POTT W 659 POTT W 650 POTT P 650 POTT P 650 P					
520 SHERWOOD CHARLES C 948-3530 4 525 PARENT ALBERT R 948-4981 526 MURRAY PATRICK F 942-1737+6 531 MARKOWITZ WM 948-3139 532 HARLOW VALERIE 948-7875+6 537 STERLING KENNETH E 942-1919 540 XXXX 00 543 MAY TRACY 942-2616 3 552 HANGSLEBEN PAUL 0 942-7672 4 558 KIRK HARRY L 948-4253 602 LOOWICK C H 942-6332 608 GIESEN CHRIS 948-8228+6 614 YOHE MICHAEL 942-1560 3 626 MARVIN H A 942-5393+6 634 BRACKETT WM B 948-2078 3 646 WETZSTEON HARLAN 948-7800+6 1020 WONG RICHARO K 942-2215 4 1026 BROWN STEPHEN 942-5139+6 103B XXXX 00 1044 XXXX 00 1050 PUTZ RUBEN 948-7104 4 1051 CLEARE ROBT W 942-6549 5 1056 PIZEL L 942-2369 5 1057 MCLAUGHLIN MICHAEL 948-4124 4 1062 TOOOROV TOOOR 948-B852+6 1102 BAILEY FRANK E 942-2941 1103 HILL LAWRENCE G 948-7357+6 1108 CANZONERI VITO V 948-4225 5 1109 MATTHEWS CLARENCE 942-2172 4 1114 THOMAS KENNETH 948-9394+6 1117 SHACKELFORO ALLEN 948-8154+6 1120 OELACH FRANCIS M 942-9817+6					
525 PARENT ALBERT R 526 MURRAY PATRICK F 531 MARKOWITZ WM 532 HARLOW VALERIE 537 STERLING KENNETH E 540 XXXX 543 MAY TRACY 558 KIRK HARRY L 558 KIRK HARRY L 558 KIRK HARRY L 560 MARVIN H A 561 MARVIN H A 561 MARVIN H A 562 MARVIN H A 563 MAY TRACKETT WM B 564 METZSTEON HARLAN 565 BROWN STEPHEN 566 BROWN STEPHEN 577 MCLAUGHLIN MICHAEL 578 MCLA					
526 MURRAY PATRICK F 531 MARKOWITZ WM 532 MARLOW VALERIE 537 STERLING KENNETH E 540 XXXX 543 MAY TRACY 558 KIRK HARRY L 608 GIESEN CHRIS 602 LOOWICK C H 614 YOHE MICHAEL 634 BRACKETT WM B 634 BRACKETT WM B 646 WETZSTEON HARLAN 646 WETZSTEON HARLAN 646 WETZSTEON HARLAN 647 WONG RICHARO K 648 XXXX 659 PUTZ RUBEN 650 PUTZ RUBEN 651 CLEARE ROBT W 651 CLEARE ROBT W 652 TOOOROV TOOOR 654 TOOOROV TOOOR 655 PIZEL L 655 MURRAY PATRICK F 657 MCLAUGHLIN MICHAEL 658 MURRAY PATRICK F 658 MURRAY PATRICK F 659 PIZEL L 668 GIESEN CHRIS 674 P42-6332 675 P42-6332 676 P42-1560 776 P42-1560 776 P42-2215 776 P43-73976 776 P43-73976 776 P43-73976 776 P44-735776 776 P45-735776 776 P45-735776 776 P46-735776 777 MCLAUGHLIN MICHAEL 777 P48-735776 777 P48-73576 777 P48-735776 777 P48-73777 777 P48-7377 777 P48-7377 777 P48-7377 777 P48-7377 777 P48-737 77					
531 MARKOWITZ WM 948-3139 532 HARLOW VALERIE 948-7875+6 537 STERLING KENNETH E 942-1919 540 XXXX 00 543 MAY TRACY 942-2616 3 552 HANGSLEBEN PAUL 0 942-7672 4 558 KIRK HARRY L 948-4253 602 LOOWICK C H 942-6332 608 GIESEN CHRIS 948-8228+6 614 YOHE MICHAEL 942-1560 3 626 MARVIN H A 942-5393+6 634 BRACKETT WM B 948-2078 3 646 WETZSTEON HARLAN 948-7800+6 1020 WONG RICHARO K 942-2215 4 1026 BROWN STEPHEN 942-5139+6 1038 XXXX 00 1044 XXXX 00 1050 PUTZ RUBEN 948-7104 4 1051 CLEARE ROBT W 948-7104 4 1051 CLEARE ROBT W 948-7104 4 1051 CLEARE ROBT W 948-7104 4 1052 TOOOROV TOOOR 948-8852+6 1103 HILL LAWRENCE G 948-7357+6 1108 CANZONERI VITO V 948-4225 5 1109 MATTHEWS CLARENCE 942-2172 4 1114 THOMAS KENNETH 948-9394+6 1117 SHACKELFORO ALLEN 948-8154+6 1120 OELACH FRANCIS M 942-9817+6					
532 HARLOW VALERIE 537 STERLING KENNETH E 540 XXXX 543 MAY TRACY 543 MAY TRACY 558 KIRK HARRY L 602 LOOWICK C H 614 YOHE MICHAEL 626 MARVIN H A 634 BRACKETT WM B 646 WETZSTEON HARLAN 1020 WONG RICHARO K 1020 WONG RICHARO K 1026 BROWN STEPHEN 1038 XXXX 1044 XXXX 1050 PUTZ RUBEN 1051 CLEARE ROBT W 1052 TOOOROV TOOOR 1054 BAILEY FRANK E 1053 MAY TRACY 1054 PIZEL L 1055 MCLAUGHLIN MICHAEL 1062 TOOOROV TOOOR 1102 BAILEY FRANK E 1103 HILL LAWRENCE G 1106 CANZONERI VITO V 1107 MATTHEWS CLARENCE 1107 MATTHEWS CLARENCE 1108 MATTHEWS CLARENCE 1109 MATTHEWS CLARENCE 1114 THOMAS KENNETH 115 SHACKELFORO ALLEN 116 948-8154+6 117 SHACKELFORO ALLEN 117 SHACKELFORO ALLEN 118 948-8154+6 117 OBLACH FRANCIS M 942-9817+6					
537 STERLING KENNETH E 942-1919 540 XXXX 00 543 MAY TRACY 942-2616 3 552 HANGSLEBEN PAUL 0 942-7672 4 558 KIRK HARRY L 948-4253 602 LOOWICK C H 942-6332 608 GIESEN CHRIS 948-8228+6 614 YOHE MICHAEL 942-1560 3 626 MARVIN H A 942-5393+6 634 BRACKETT WM B 948-2078 3 646 WETZSTEON HARLAN 948-7800+6 1020 WONG RICHARO K 942-2215 4 1026 BROWN STEPHEN 942-5139+6 1038 XXXX 00 1044 XXXX 00 1050 PUTZ RUBEN 948-7104 4 1051 CLEARE ROBT W 948-7104 4 1051 CLEARE ROBT W 942-2369 5 1056 PIZEL L 942-2369 5 1057 MCLAUGHLIN MICHAEL 948-4124 4 1062 TOOOROV TOOOR 948-8852+6 1103 HILL LAWRENCE G 948-7357+6 1108 CANZONERI VITO V 948-4225 5 1109 MATTHEWS CLARENCE 942-2172 4 1114 THOMAS KENNETH 948-9394+6 1117 SHACKELFORO ALLEN 948-8154+6 1120 OELACH FRANCIS M 942-9817+6					
540 XXXX 00 543 MAY TRACY 942-2616 3 552 HANGSLEBEN PAUL 0 942-7672 4 558 KIRK HARRY L 948-4253 602 LOOWICK C H 942-6332 608 GIESEN CHRIS 948-8228+6 614 YOHE MICHAEL 942-1560 3 626 MARVIN H A 942-5393+6 634 BRACKETT WM B 948-2078 3 646 WETZSTEON HARLAN 948-7800+6 1020 WONG RICHARO K 942-2215 4 1026 BROWN STEPHEN 942-5139+6 1038 XXXX 00 1044 XXXX 00 1050 PUTZ RUBEN 948-7104 4 1051 CLEARE ROBT W 948-7104 4 1051 CLEARE ROBT W 942-2369 5 1056 PIZEL L 942-2369 5 1057 MCLAUGHLIN MICHAEL 948-4124 4 1062 TOOOROV TOOOR 948-8852+6 1103 HILL LAWRENCE G 948-7357+6 1108 CANZONERI VITO V 948-4225 5 1109 MATTHEWS CLARENCE 942-2172 4 1114 THOMAS KENNETH 948-9394+6 1117 SHACKELFORO ALLEN 948-8154+6 1120 OELACH FRANCIS M 942-9817+6					
543 MAY TRACY 552 HANGSLEBEN PAUL 0 558 KIRK HARRY L 602 LOOWICK C H 608 GIESEN CHRIS 614 YOHE MICHAEL 626 MARVIN H A 634 BRACKETT WM B 646 WETZSTEON HARLAN 1020 WONG RICHARO K 1020 WONG RICHARO K 1026 BROWN STEPHEN 1038 XXXX 1044 XXXX 1050 PUTZ RUBEN 1051 CLEARE ROBT W 1051 CLEARE ROBT W 1052 MOURD TOOR 1056 PIZEL L 1057 MCLAUGHLIN MICHAEL 1062 TOOOROV TOOR 1102 BAILEY FRANK E 1103 HILL LAWRENCE G 1108 CANZONERI VITO V 948-4225 5 1109 MATTHEWS CLARENCE 1109 MATTHEWS CLARENCE 1114 THOMAS KENNETH 117 SHACKELFORO ALLEN 1120 OELACH FRANCIS M 942-2817+6				MINE IN C	
552 HANGSLEBEN PAUL 0 942-7672 4 558 KIRK HARRY L 948-4253 602 LOOWICK C H 942-6332 608 GIESEN CHRIS 948-8228+6 614 YOHE MICHAEL 942-1560 3 626 MARVIN H A 942-5393+6 634 BRACKETT WM B 948-2078 3 646 WETZSTEON HARLAN 948-7800+6 1020 WONG RICHARO K 942-2215 4 1026 BROWN STEPHEN 942-5139+6 1038 XXXX 00 1050 PUTZ RUBEN 948-7104 4 1051 CLEARE ROBT W 942-2369 5 1056 PIZEL L 942-2369 5 1057 MCLAUGHLIN MICHAEL 948-4124 4 1062 TOOOROV TOOOR 948-8852+6 1103 HILL LAWRENCE G 948-7357+6 1108 CANZONERI VITO V 948-4225 5 1109 MATTHEWS CLARENCE 942-2172 4 1114 THOMAS KENNETH 948-9394+6 1117 SHACKELFORO ALLEN 948-8154+6 1120 OELACH FRANCIS M 942-9817+6					
558 KIRK HARRY L 602 LOOWICK C H 608 GIESEN CHRIS 614 YOHE MICHAEL 614 YOHE MICHAEL 626 MARVIN H A 634 BRACKETT WM B 646 WETZSTEON HARLAN 640 WONG RICHARO K 61020 WONG RICHARO H 61020 WONG RICHARO K 61020 WONG RICHARO H 61020 WONG R 6102				PALIL O	
602 LOOWICK C H 608 GIESEN CHRIS 614 YOHE MICHAEL 614 YOHE MICHAEL 626 MARVIN H A 634 BRACKETT WM B 646 WETZSTEON HARLAN 646 WETZSTEON HARLAN 647 BROWN STEPHEN 648 BROWN STEPHEN 649 BROWN STEPHEN 640 BROWN STEPHEN 640 BROWN STEPHEN 641026 BROWN STEPHEN 645 BROWN STEPHEN 646 BROWN STEPHEN 646 BROWN STEPHEN 647 BROWN STEPHEN 647 BROWN STEPHEN 648 BROWN S					
608 GIESEN CHRIS 614 YOHE MICHAEL 614 YOHE MICHAEL 626 MARVIN H A 634 BRACKETT WM B 646 WETZSTEON HARLAN 646 WETZSTEON HARLAN 647 BROWN STEPHEN 647 BROWN STEPHEN 648 BROWN STEPHEN 649 BROWN STEPHEN 649 BROWN STEPHEN 648 BROWN STEPHEN 649 BROWN STEPHEN 649 BROWN STEPHEN 649 BROWN STEPHEN 640 BROWN ST	The state of the s				
614 YOHE MICHAEL 626 MARVIN H A 626 MARVIN H A 634 BRACKETT WM B 646 WETZSTEON HARLAN 646 WETZSTEON HARLAN 647 WONG RICHARO K 647 WONG RICHARO K 647 WONG RICHARO K 648 WONG RICHARO K 649 WONG RICHARO K 649 WONG RICHARO K 640 WETZSTEON HARLAN 640 WETZ					
626 MARVIN H A 634 BRACKETT WM B 646 WETZSTEON HARLAN 1020 WONG RICHARO K 1020 WONG RICHARO K 1026 BROWN STEPHEN 1038 XXXX 1044 XXXX 1050 PUTZ RUBEN 1051 CLEARE ROBT W 1051 CLEARE ROBT W 1057 MCLAUGHLIN MICHAEL 1062 TOOOROV TOOOR 1102 BAILEY FRANK E 1103 HILL LAWRENCE G 1108 CANZONERI VITO V 1109 MATTHEWS CLARENCE 1117 SHACKELFORO ALLEN 1120 OELACH FRANCIS M 948-2078 3 948-78046 1942-2172 4 1114 THOMAS KENNETH 117 SHACKELFORO ALLEN 1948-8154+6 1120 OELACH FRANCIS M 942-9817+6					942-1560 3
634 BRACKETT WM B 646 WETZSTEON HARLAN 1020 WONG RICHARO K 1026 BROWN STEPHEN 1038 XXXX 1044 XXXX 1050 PUTZ RUBEN 1051 CLEARE ROBT W 1051 CLEARE ROBT W 1057 MCLAUGHLIN MICHAEL 1062 TOOOROV TOOOR 1102 BAILEY FRANK E 1103 HILL LAWRENCE G 1108 CANZONERI VITO V 1109 MATTHEWS CLARENCE 1117 SHACKELFORO ALLEN 1120 OELACH FRANCIS M 948-78046 1948-7357+6					942-5393+6
646 WETZSTEON HARLAN 948-7800+6 1020 WONG RICHARO K 942-2215 4 1026 BROWN STEPHEN 942-5139+6 1038 XXXX 00 1044 XXXX 00 1050 PUTZ RUBEN 948-7104 4 1051 CLEARE ROBT W 942-6549 5 1056 PIZEL L 942-2369 5 1057 MCLAUGHLIN MICHAEL 948-4124 4 1062 TOOOROV TOOOR 948-8852+6 1102 BAILEY FRANK E 942-2941 1103 HILL LAWRENCE G 948-7357+6 1108 CANZONERI VITO V 948-4225 5 1109 MATTHEWS CLARENCE 942-2172 4 1114 THOMAS KENNETH 948-9394+6 1117 SHACKELFORO ALLEN 948-8154+6 1120 OELACH FRANCIS M 942-9817+6				8	
1026 BROWN STEPHEN 942-5139+6 1038 XXXX 00 1044 XXXX 00 1050 PUTZ RUBEN 948-7104 4 1051 CLEARE ROBT W 942-6549 5 1056 PIZEL L 942-2369 5 1057 MCLAUGHLIN MICHAEL 948-4124 4 1062 TOOOROV TOOOR 948-B852+6 1102 BAILEY FRANK E 942-2941 1103 HILL LAWRENCE G 948-7357+6 1108 CANZONERI VITO V 948-4225 5 1109 MATTHEWS CLARENCE 942-2172 4 1114 THOMAS KENNETH 948-9394+6 1117 SHACKELFORO ALLEN 948-8154+6 1120 OELACH FRANCIS M 942-9817+6	646				
1038 XXXX 00 1044 XXXX 00 1050 PUTZ RUBEN 948-7104 4 1051 CLEARE ROBT W 942-6549 5 1056 PIZEL L 942-2369 5 1057 MCLAUGHLIN MICHAEL 948-4124 4 1062 TOOOROV TOOOR 948-8852+6 1102 BAILEY FRANK E 942-2941 1103 HILL LAWRENCE G 948-7357+6 1108 CANZONERI VITO V 948-4225 5 1109 MATTHEWS CLARENCE 942-2172 4 1114 THOMAS KENNETH 948-9394+6 1117 SHACKELFORO ALLEN 948-8154+6 1120 OELACH FRANCIS M 942-9817+6					
1044 XXXX 00 1050 PUTZ RUBEN 948-7104 4 1051 CLEARE ROBT W 942-6549 5 1056 PIZEL L 942-2369 5 1057 MCLAUGHLIN MICHAEL 948-4124 4 1062 TOOOROV TOOOR 948-8852+6 1102 BAILEY FRANK E 942-2941 1103 HILL LAWRENCE G 948-7357+6 1108 CANZONERI VITO V 948-4225 5 1109 MATTHEWS CLARENCE 942-2172 4 1114 THOMAS KENNETH 948-9394+6 1117 SHACKELFORO ALLEN 948-8154+6 1120 OELACH FRANCIS M 942-9817+6	1026	BROWN	N STEPH	EN	
1050 PUTZ RUBEN 948-7104 4 1051 CLEARE ROBT W 942-6549 5 1056 PIZEL L 942-2369 5 1057 MCLAUGHLIN MICHAEL 948-4124 4 1062 TOOOROV TOOOR 948-8852+6 1102 BAILEY FRANK E 942-2941 1103 HILL LAWRENCE G 948-7357+6 1108 CANZONERI VITO V 948-4225 5 1109 MATTHEWS CLARENCE 942-2172 4 1114 THOMAS KENNETH 948-9394+6 1117 SHACKELFORO ALLEN 948-8154+6 1120 OELACH FRANCIS M 942-9817+6					(CE1/C1/07)
1051 CLEARE ROBT W 942-6549 5 1056 PIZEL L 942-2369 5 1057 MCLAUGHLIN MICHAEL 948-4124 4 1062 TOOOROV TOOOR 948-8852+6 1102 BAILEY FRANK E 942-2941 1103 HILL LAWRENCE G 948-7357+6 1108 CANZONERI VITO V 948-4225 5 1109 MATTHEWS CLARENCE 942-2172 4 1114 THOMAS KENNETH 948-9394+6 1117 SHACKELFORO ALLEN 948-8154+6 1120 OELACH FRANCIS M 942-9817+6	100000000000000000000000000000000000000				
1056 PIZEL L 942-2369 5 1057 MCLAUGHLIN MICHAEL 948-4124 4 1062 TOOOROV TOOOR 948-8852+6 1102 BAILEY FRANK E 942-2941 1103 HILL LAWRENCE G 948-7357+6 1108 CANZONERI VITO V 948-4225 5 1109 MATTHEWS CLARENCE 942-2172 4 1114 THOMAS KENNETH 948-9394+6 1117 SHACKELFORO ALLEN 948-8154+6 1120 OELACH FRANCIS M 942-9817+6					
1057 MCLAUGHLIN MICHAEL 948-4124 4 1062 TOOOROV TOOOR 948-8852+6 1102 BAILEY FRANK E 942-2941 1103 HILL LAWRENCE G 948-7357+6 1108 CANZONERI VITO V 948-4225 5 1109 MATTHEWS CLARENCE 942-2172 4 1114 THOMAS KENNETH 948-9394+6 1117 SHACKELFORO ALLEN 948-8154+6 1120 OELACH FRANCIS M 942-9817+6				H	
1062 TOOOROV TOOOR 948-8852+6 1102 BAILEY FRANK E 942-2941 1103 HILL LAWRENCE G 948-7357+6 1108 CANZONERI VITO V 948-4225 5 1109 MATTHEWS CLARENCE 942-2172 4 1114 THOMAS KENNETH 948-9394+6 1117 SHACKELFORO ALLEN 948-8154+6 1120 OELACH FRANCIS M 942-9817+6				MICUACI	
1102 BAILEY FRANK E 942-2941 1103 HILL LAWRENCE G 948-7357+6 1108 CANZONERI VITO V 948-4225 5 1109 MATTHEWS CLARENCE 942-2172 4 1114 THOMAS KENNETH 948-9394+6 1117 SHACKELFORO ALLEN 948-8154+6 1120 OELACH FRANCIS M 942-9817+6					740-4124 4
1103 HILL LAWRENCE G 948-7357+6 1108 CANZONERI VITO V 948-4225 5 1109 MATTHEWS CLARENCE 942-2172 4 1114 THOMAS KENNETH 948-9394+6 1117 SHACKELFORO ALLEN 948-8154+6 1120 OELACH FRANCIS M 942-9817+6					
1108 CANZONERI VITO V 948-4225 5 1109 MATTHEWS CLARENCE 942-2172 4 1114 THOMAS KENNETH 948-9394+6 1117 SHACKELFORO ALLEN 948-8154+6 1120 OELACH FRANCIS M 942-9817+6	The state of the s				
1109 MATTHEWS CLARENCE 942-2172 4 1114 THOMAS KENNETH 948-9394+6 1117 SHACKELFORO ALLEN 948-8154+6 1120 OELACH FRANCIS M 942-9817+6					
1114 THOMAS KENNETH 948-9394+6 1117 SHACKELFORO ALLEN 948-8154+6 1120 OELACH FRANCIS M 942-9817+6					
1117 SHACKELFORO ALLEN 948-8154+6 1120 OELACH FRANCIS M 942-9817+6					
1120 OELACH FRANCIS M 942-9817+6					
		J			

Target Street

Cross Street

<u>Source</u> Haines Criss-Cross Directory

••NUGENT E	93534 CONT
1126 BOUCLIN LOUIS	K 942-5305
1129 RICE STEVEN W	948-4244 4
1132 COCHRAN CLIFFO	DRO L 948-7860
1138 MCFARLANO JACH	K W 948-1352
1144 BJORGE IRVING	J 948-5375
1147 XXXX	00
8525 QUIRING H	946-1283 4
8531 MANSEL C E	946-1965
* 0 BUS 66	RES 14 NEW

<u>Target Street</u> <u>Cross Street</u>

<u>Source</u>

B & G City Directory

100 002 20 <u>22</u> 00	(1.1.1) COFO(
	ENT AVE. EAST (LAN) 93534
	BRADLEY VERNON WH2-4050
215	SJODIN MELVIN WH2-2623
233	
241	LAMBERT A H WH2-7606
314	HAIR JAMES WH2-7604
330	CAQUELIN L WH8-1452
331	SCHAEFFER E WH2-4107
336	FRAZIER DON WH2-6803
342	DART KEITH WH8-7931
The Contract of the Contract o	CARLSON RUTH WH2-0018
\$77(\$1,500 Feb.	GILBERT KENNETH
	NO RETURN
- 10 miles	CUNNINGHAM D WH2-9663
417	
25 2050	BRANCH JESSE WH2-7320
	BURTON ROBT WH8-1584
433	
The Colonia Co	
	NO RETURN
17 AMAGE 1	MARTIN HARRY WH2-8097
100000000000000000000000000000000000000	HOLST DONALD WH2-4151
446	KELLOGG RAYM WH8-3744
200000	VACANT
458	
100 mm to 100	FOX GEORGE WH8-1089
466	
471	
506	
507	NO RETURN FERREIRA FRANK WH2 <b>-3523</b>
513	MUELLER JOHN WH8-1048
514	
519	HICKMAN JAS WH2-2844 SHERWOOD CHAS WH8-3530
520	MAC KELLAR J WH2-4321
525	
	PARENT ALBERT WH8-4981
526	SMELTZER L WH2-1737 MARKOWITZ WM WH8-3139
531	
532	SPENCER SAML WH8-2785
537	
540	
543	
546	
552	
558	KIRK HARRY WH8-4253

E NUGENT ST 1970

Ţ	602	LODWICK C WH2-6332
ı	608	SCHAUS RAYM WH8-1580
١	614	CHEW THOMAS WH2-0276
	620	BEASLEY EVAN WH2-8092
ı	626	DEEDS LARRY WH2-2354
	634	HOLMES JAMES WH2-2557
	640	RAY EDGAR WH2-6469
	646	KRAMER CHAS WH8-5349
	8525	QUIRING HAROLD WH6-1250
20	8531	MANSEL CHESTER WH6-1965
-		

Tentatitive Tract Map 62484 SWC of 25th Street East and Nugent Street Lancaster, CA 93535

Inquiry Number: 6194478.4

September 17, 2020

# **EDR Historical Topo Map Report**

with QuadMatch™



# **EDR Historical Topo Map Report**

09/17/20

Site Name:

**Client Name:** 

Tentatitive Tract Map 62484 SWC of 25th Street East and N Lancaster, CA 93535 EDR Inquiry # 6194478.4

Partner Engineering and Science, Inc. 2154 Torrance Blvd, Suite 200 Torrance, CA 90501-0000 Contact: Cristina Scott



EDR Topographic Map Library has been searched by EDR and maps covering the target property location as provided by Partner Engineering and Science, Inc. were identified for the years listed below. EDR's Historical Topo Map Report is designed to assist professionals in evaluating potential liability on a target property resulting from past activities. EDRs Historical Topo Map Report includes a search of a collection of public and private color historical topographic maps, dating back to the late 1800s.

Search Res	ults:	Coordinates:	
P.O.#	20-292877.1	Latitude:	34.692914 34° 41' 34" North
Project:	20-292877.1	Longitude:	-118.084657 -118° 5' 5" West
-		UTM Zone:	Zone 11 North
		UTM X Meters:	400652.80
		UTM Y Meters:	3839524.53
		Elevation:	2398.00' above sea level

#### **Maps Provided:**

1915 1917

1930

1933

1948

1958

1974 2012

#### **Disclaimer - Copyright and Trademark Notice**

This Report contains certain information obtained from a variety of public and other sources reasonably available to Environmental Data Resources, Inc. It cannot be concluded from this Report that coverage information for the target and surrounding properties does not exist from other sources. NO WARRANTY EXPRESSED OR IMPLIED, IS MADE WHATSOEVER IN CONNECTION WITH THIS REPORT. ENVIRONMENTAL DATA RESOURCES, INC. SPECIFICALLY DISCLAIMS THE MAKING OF ANY SUCH WARRANTIES, INCLUDING WITHOUT LIMITATION, MERCHANTABILITY OR FITNESS FOR A PARTICULAR USE OR PURPOSE. ALL RISK IS ASSUMED BY THE USER. IN NO EVENT SHALL ENVIRONMENTAL DATA RESOURCES, INC. BE LIABLE TO ANYONE, WHETHER ARISING OUT OF ERRORS OR OMISSIONS, NEGLIGENCE, ACCIDENT OR ANY OTHER CAUSE, FOR ANY LOSS OF DAMAGE, INCLUDING, WITHOUT LIMITATION, SPECIAL, INCIDENTAL, CONSEQUENTIAL, OR EXEMPLARY DAMAGES. ANY LIABILITY ON THE PART OF ENVIRONMENTAL DATA RESOURCES, INC. IS STRICTLY LIMITED TO A REFUND OF THE AMOUNT PAID FOR THIS REPORT. Purchaser accepts this Report "AS IS". Any analyses, estimates, ratings, environmental risk levels or risk codes provided in this Report are provided for illustrative purposes only, and are not intended to provide, nor should they be interpreted as providing any facts regarding, or prediction or forecast of, any environmental risk for any property. Only a Phase I Environmental Site Assessment performed by an environmental professional can provide information regarding the environmental risk for any property. Additionally, the information provided in this Report is not to be construed as legal advice.

Copyright 2020 by Environmental Data Resources, Inc. All rights reserved. Reproduction in any media or format, in whole or in part, of any report or map of Environmental Data Resources, Inc., or its affiliates, is prohibited without prior written permission.

EDR and its logos (including Sanborn and Sanborn Map) are trademarks of Environmental Data Resources, Inc. or its affiliates. All other trademarks used herein are the property of their respective owners.

# Topo Sheet Key

This EDR Topo Map Report is based upon the following USGS topographic map sheets.

## 1915 Source Sheets



Elizabeth Lake 1915 30-minute, 96000

# 1917 Source Sheets



Elizabeth Lake 1917 30-minute, 125000

# 1930 Source Sheets



Oban 1930 7.5-minute, 24000



Tierra Bonita 1930 7.5-minute, 24000



Lancaster 1930 7.5-minute, 24000



Roosevelt School 1930 7.5-minute, 24000

## 1933 Source Sheets



Lancaster 1933 7.5-minute, 24000



Tierra Bonita 1933 7.5-minute, 24000



Roosevelt School 1933 7.5-minute, 24000



Oban 1933 7.5-minute, 24000

# Topo Sheet Key

This EDR Topo Map Report is based upon the following USGS topographic map sheets.

# 1948 Source Sheets



Oban 1948 7.5-minute, 24000



Roosevelt School 1948 7.5-minute, 24000

# 1958 Source Sheets



Lancaster East 1958 7.5-minute, 24000 Aerial Photo Revised 1956

# 1974 Source Sheets



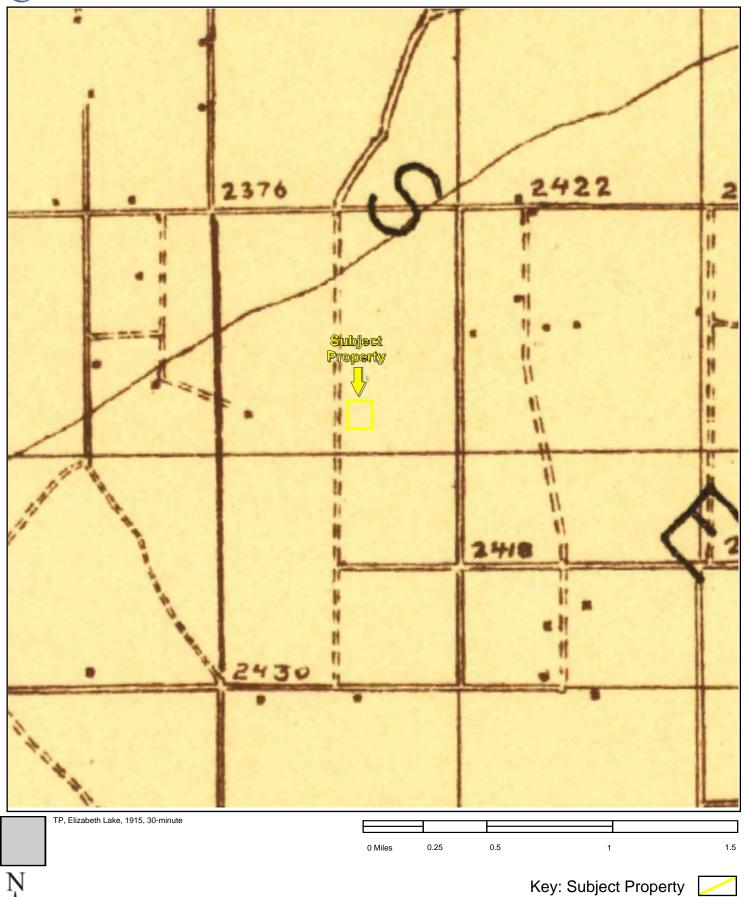
Lancaster East 1974 7.5-minute, 24000 Aerial Photo Revised 1974

## 2012 Source Sheets



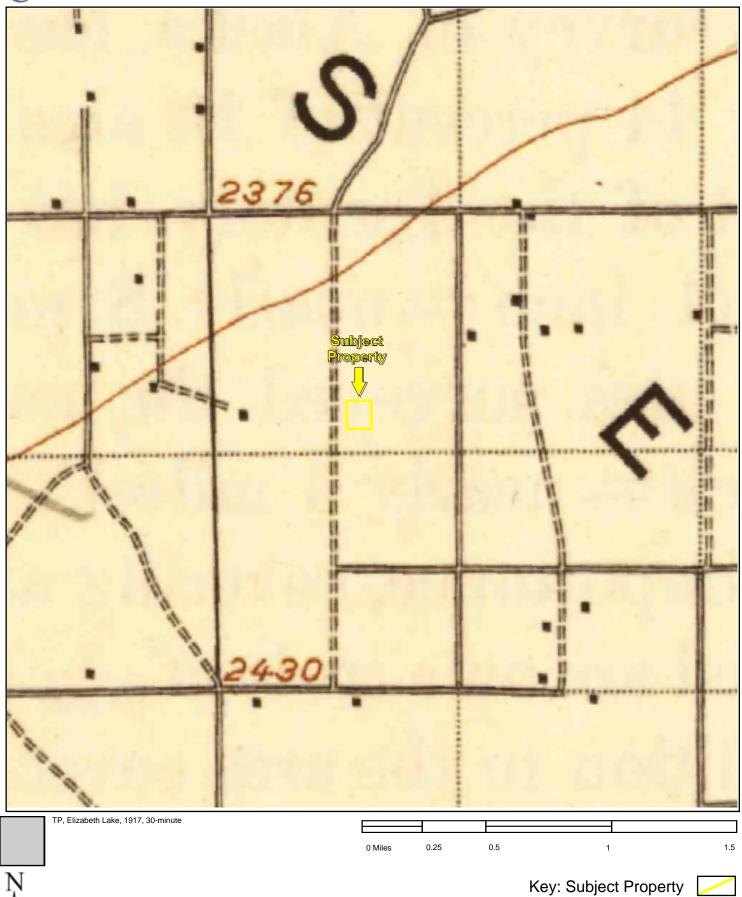
Lancaster East 2012 7.5-minute, 24000





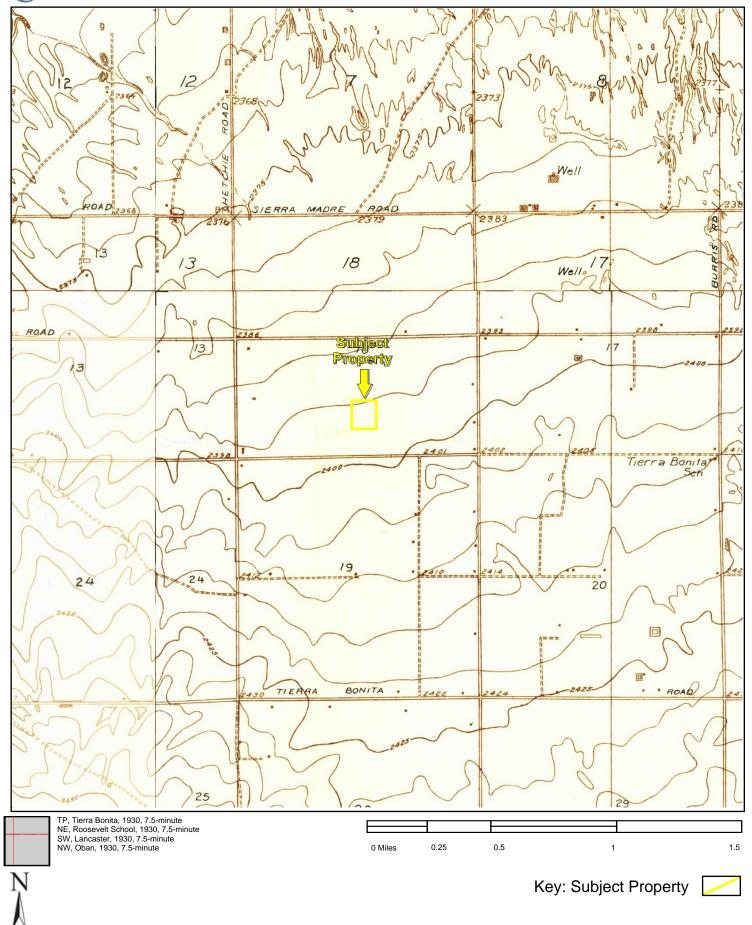






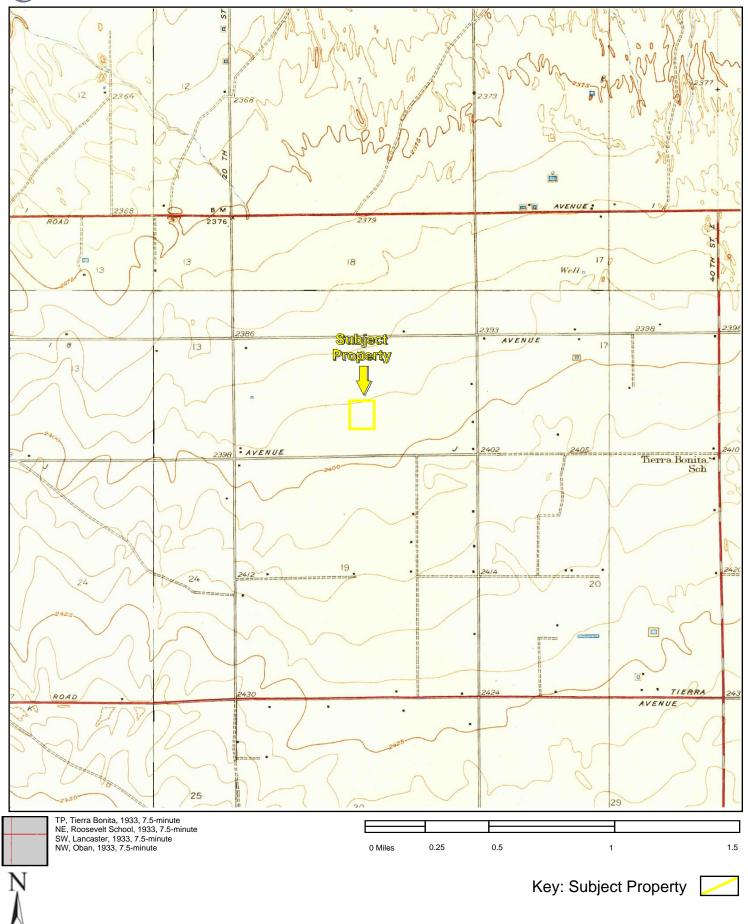






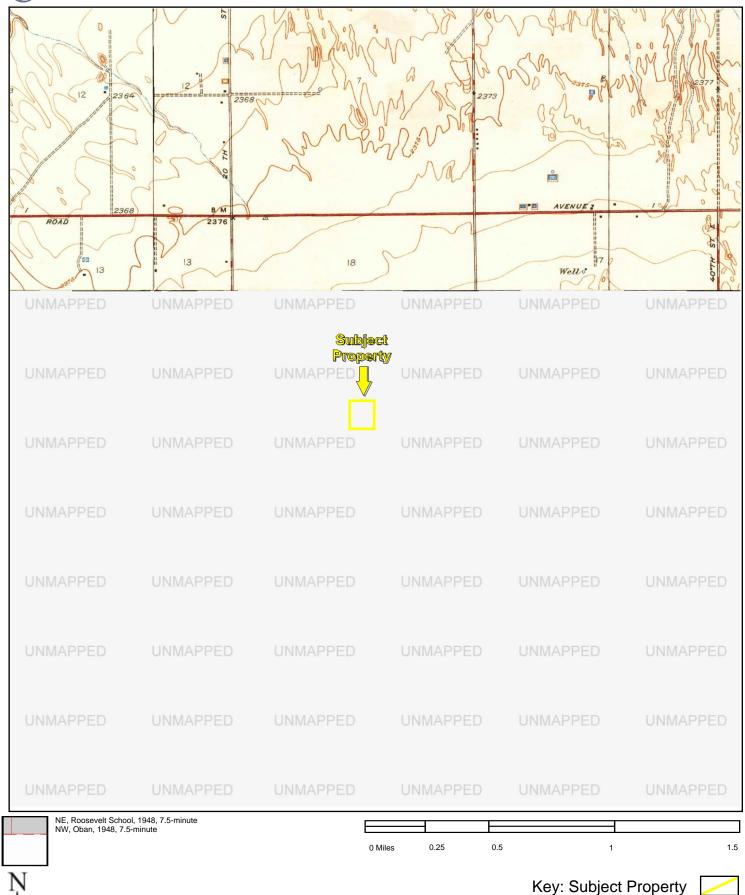










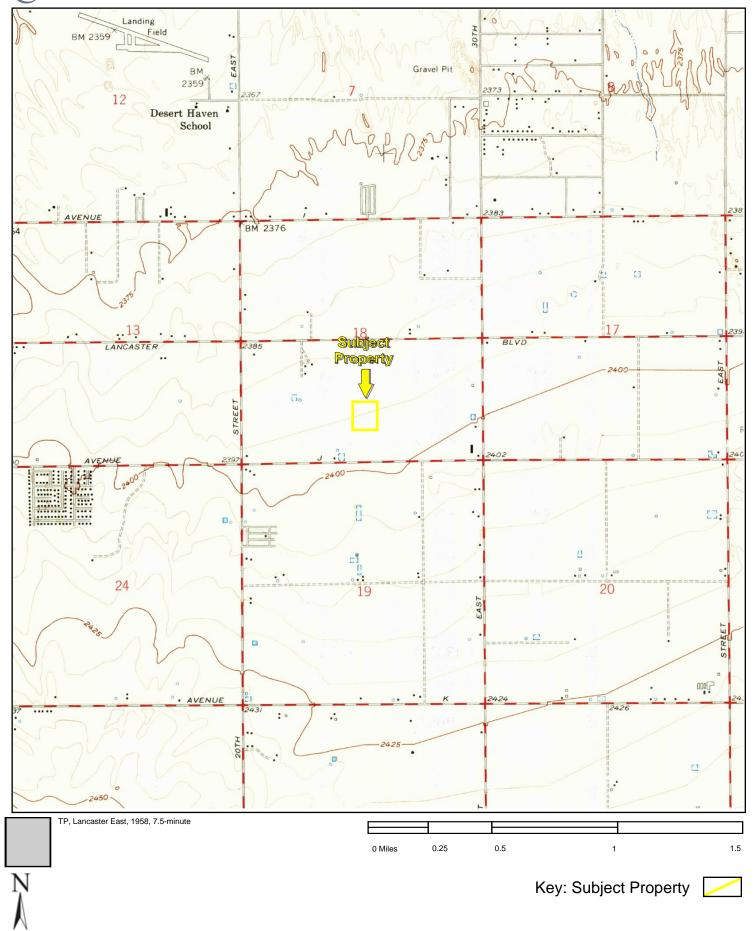


APPENDIX B: Topographic Maps

Project No.



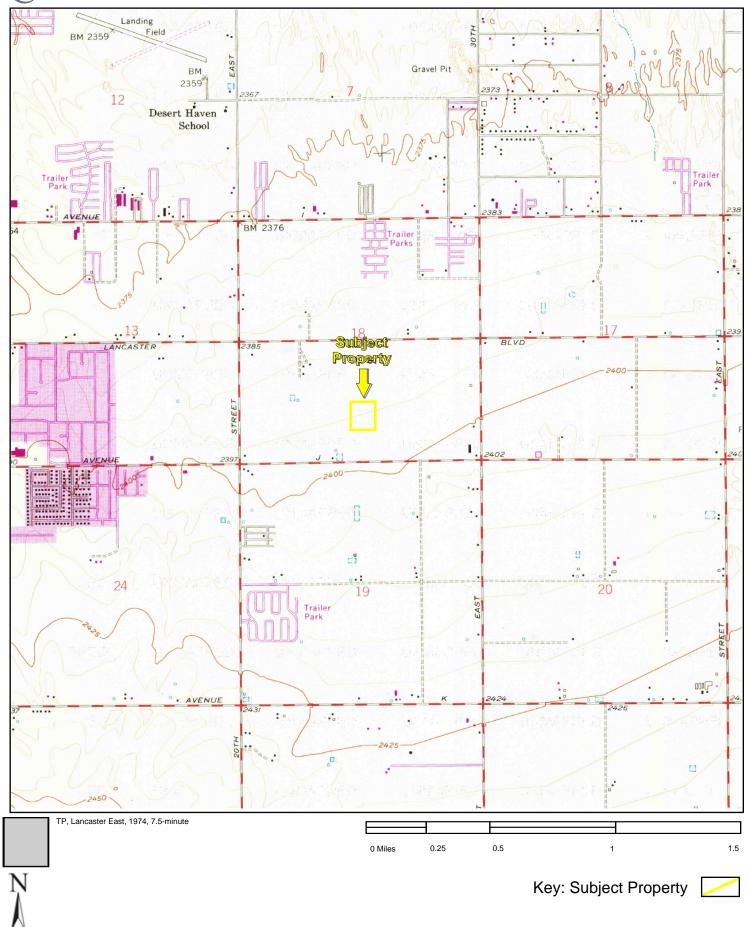






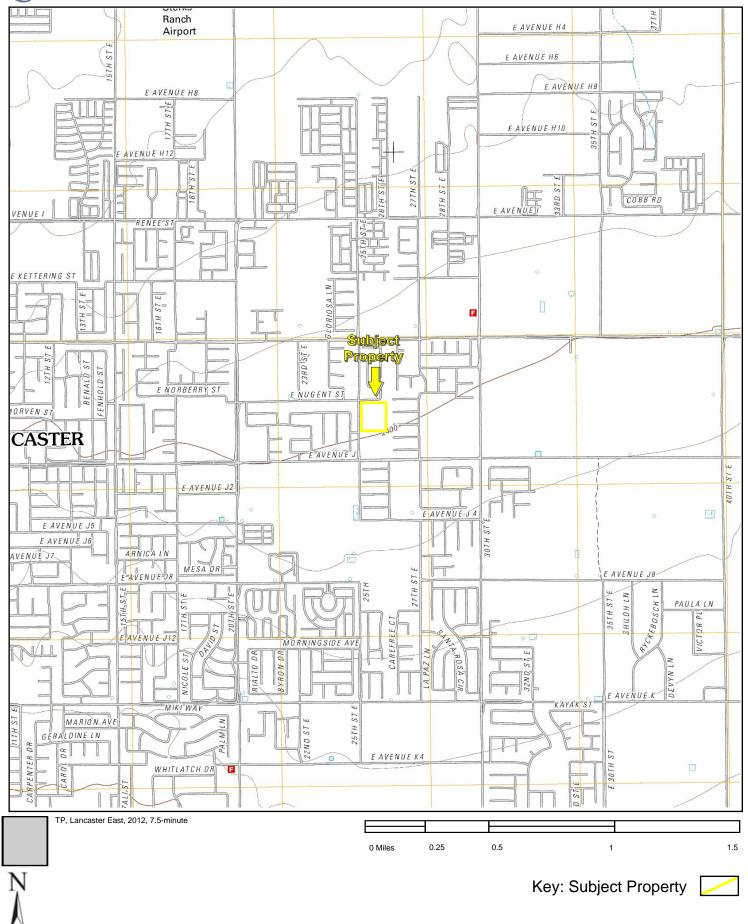














# Parcel Profile Report


Report date: 10/2/2020 9:19:06 AM



Address: VAC/25TH STE/VIC AVE DEL BRISA LANCASTER CA 93535







Lancasion

Address: VAC/25TH STE/VIC AVE DEL BRISA

City: LANCASTER CA

Owner:

**Mailing Address:** 

**Mailing City:** 

Lot Size Sq Ft: 214021

Lot Size Acres: 4.91

**Legal Description:** 

S 1/2 OF NW 1/4 OF SW 1/4 OF SE 1/4 <EX OF ST> OF SEC 18 T7N

R11W

Use Code: 580V

**Use Description:** Desert

Tax Rate Area: 05711

**Transfer Date:** 

**Last Sale Date:** 

**Last Sale Amount:** 

**Building 1** 

Design Type: Bedrooms:

**Quality Class Shape:** Baths:

Year Built: Bldg Sq Ft:

Units: Effective Yr:

APN: 3150-027-022

Address: VAC/25TH STE/VIC AVE DEL BRISA LANCASTER CA 93535

## General

Census Tract 2010

**TRACT:** 900605 **TOT\_POP:** 7100

City and Community

City Name: LANCASTER

Type:

**Community Name:** 

Jurisdiction: INCORPORATED CITY

Community Standards District

No Results Found

CSD Area Specific Boundary

No Results Found

**DRP Field Office Service Area** 

No Results Found

**DRP Service Area** 

Name: SERVICE AREA A (NORTH)

**Equestrian District** 

No Results Found

**Historic Resources** 

No Results Found

Leased Parcel (Marina del Rey)

No Results Found

LUP Community/Area Plan

No Results Found

LUP General Plan

No Results Found

Rural Outdoor Lighting District (Dark Skies)

No Results Found

Significant Ecological Area (SEA)

No Results Found

Significant Ridgeline

No Results Found

Supervisorial District

Name: 5TH SUP. DISTRICT

**Supervisor Name:** 5TH DISTRICT:

KATHRYN BARGER

**District:** 5

**Transit Oriented District** 

No Results Found

Watershed

Name: ANTELOPE VALLEY

**Zoned District** 

No Results Found

Zoning (Boundary)

No Results Found

Zoning Map Grid

No Results Found



PICTOMETRY © 2020

View Looking North





View Looking West View Looking East



# Parcel Profile Report

Report date: 10/2/2020 9:17:54 AM



Address: VAC/COR 25TH STE/NUGENT ST LANCASTER CA 93535







Lancasier

Address: VAC/COR 25TH STE/NUGENT ST

City: LANCASTER CA

Owner:

**Mailing Address:** 

**Mailing City:** 

Lot Size Sq Ft: 190864

Lot Size Acres: 4.38

**Legal Description:** 

N 1/2 OF NW 1/4 OF SW 1/4 OF SE 1/4 EX OF STS OF SEC 18 T7N

R11W

Use Code: 580V

**Use Description:** Desert

Tax Rate Area: 05711

**Transfer Date:** 

**Last Sale Date:** 

**Last Sale Amount:** 

**Building 1** 

Design Type: Bedrooms:

**Quality Class Shape:** Baths:

Year Built: Bldg Sq Ft:

Units: Effective Yr:

APN: 3150-027-026

Address: VAC/COR 25TH STE/NUGENT ST LANCASTER CA 93535

## General

Census Tract 2010

**TRACT:** 900605 **TOT\_POP:** 7100

City and Community

City Name: LANCASTER

Type:

**Community Name:** 

Jurisdiction: INCORPORATED CITY

**Community Standards District** 

No Results Found

CSD Area Specific Boundary

No Results Found

**DRP Field Office Service Area** 

No Results Found

**DRP Service Area** 

Name: SERVICE AREA A (NORTH)

**Equestrian District** 

No Results Found

Historic Resources

No Results Found

Leased Parcel (Marina del Rey)

No Results Found

LUP Community/Area Plan

No Results Found

LUP General Plan

No Results Found

Rural Outdoor Lighting District (Dark Skies)

No Results Found

Significant Ecological Area (SEA)

No Results Found

Significant Ridgeline

No Results Found

Supervisorial District

Name: 5TH SUP. DISTRICT

**Supervisor Name:** 5TH DISTRICT:

KATHRYN BARGER

**District:** 5

**Transit Oriented District** 

No Results Found

Watershed

Name: ANTELOPE VALLEY

**Zoned District** 

No Results Found

Zoning (Boundary)

No Results Found

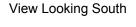
Zoning Map Grid

No Results Found



PICTOMETRY © 2020

View Looking North

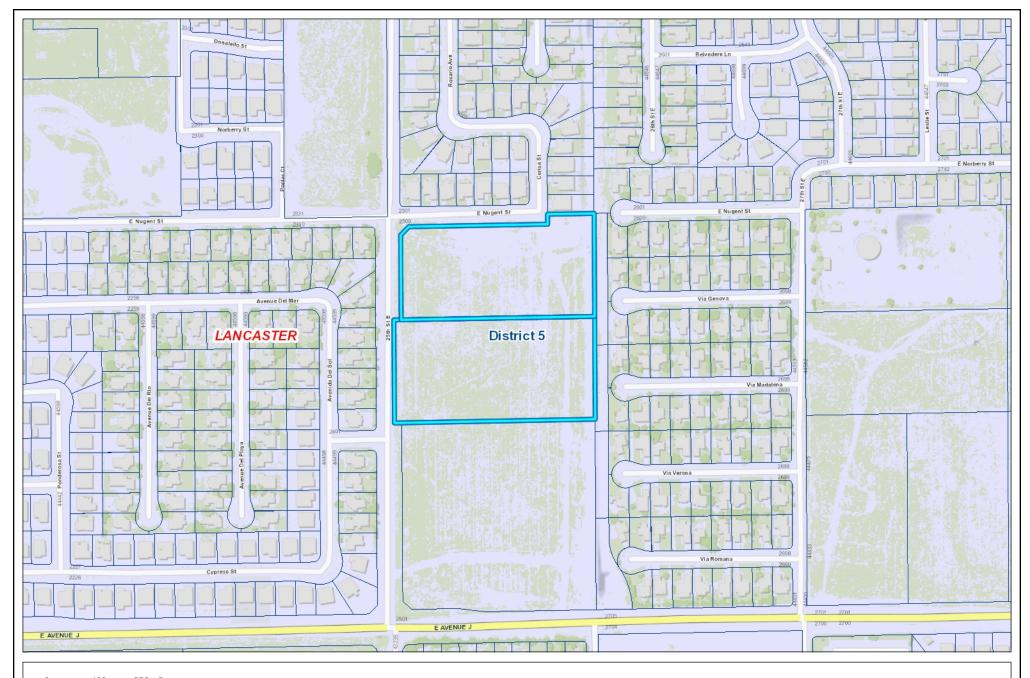




View Looking West



View Looking East

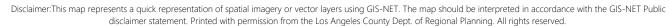




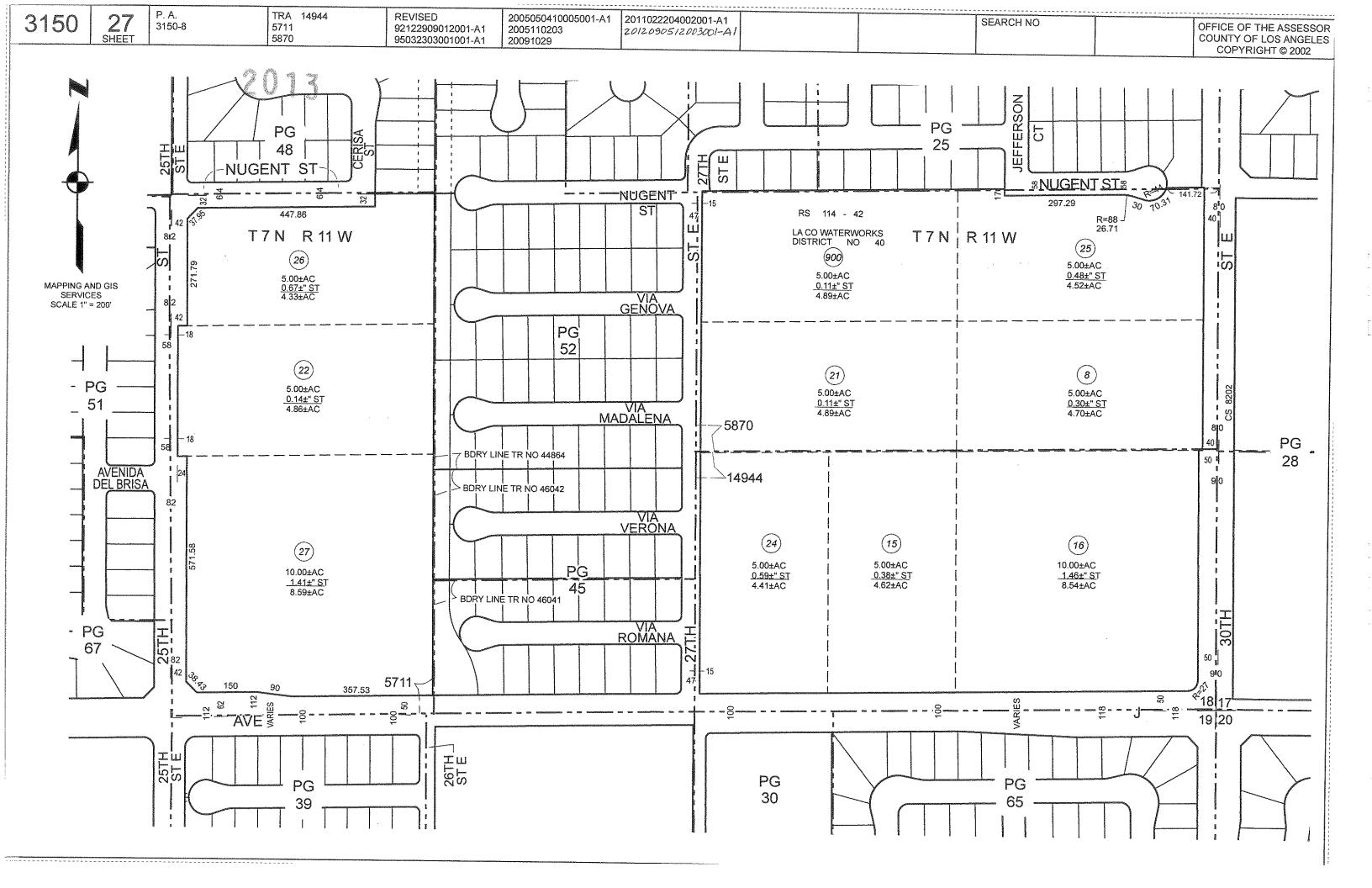
Printed: 9/16/20

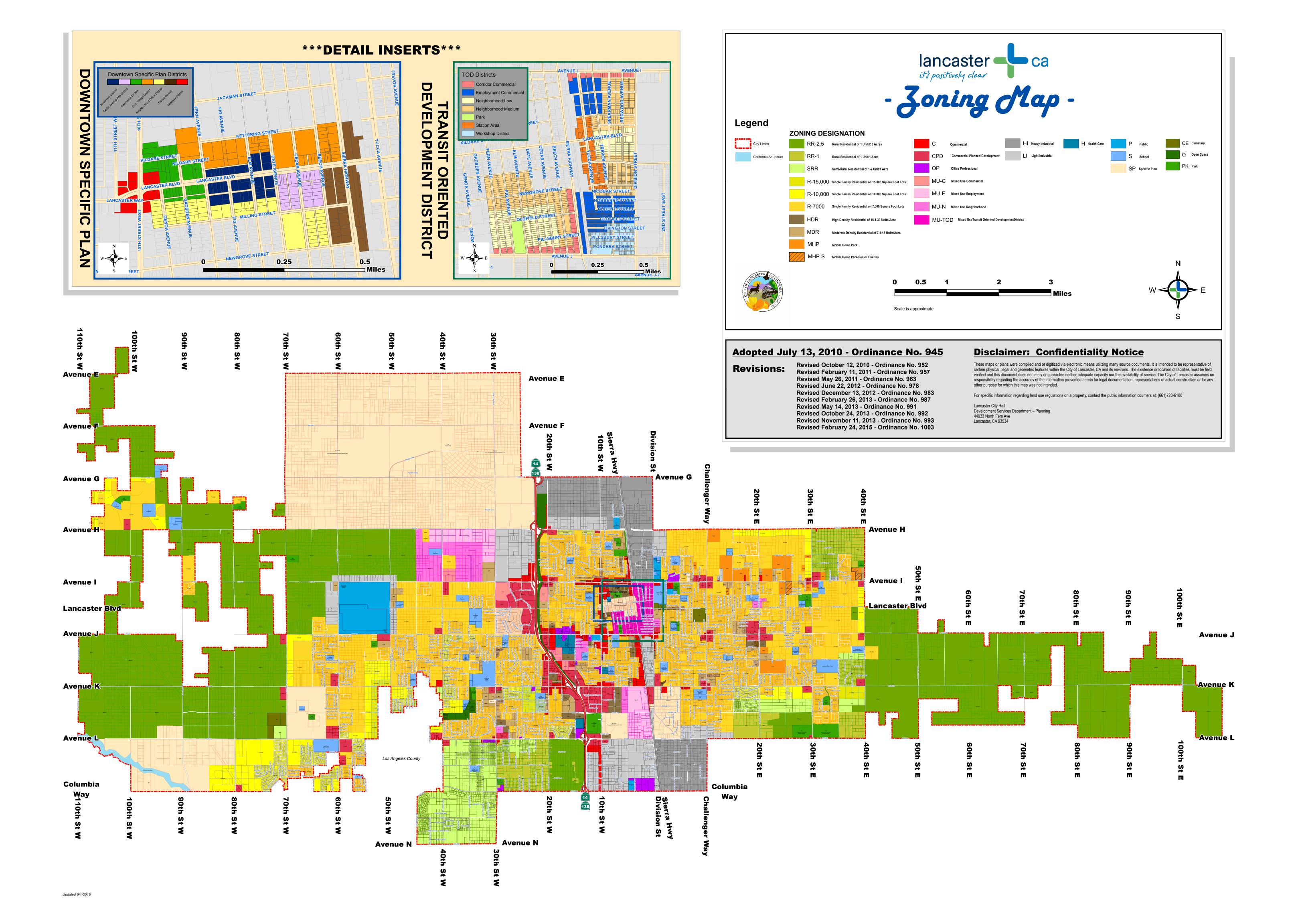


# Created in GIS-NET Public










# National Flood Hazard Layer FIRMette



# Legend

SEE FIS REPORT FOR DETAILED LEGEND AND INDEX MAP FOR FIRM PANEL LAYOUT



This map complies with FEMA's standards for the use of digital flood maps if it is not void as described below. The basemap shown complies with FEMA's basemap accuracy standards

The flood hazard information is derived directly from the authoritative NFHL web services provided by FEMA. This map was exported on 9/29/2020 at 3:21 PM and does not reflect changes or amendments subsequent to this date and time. The NFHL and effective information may change or become superseded by new data over time.

This map image is void if the one or more of the following map elements do not appear: basemap imagery, flood zone labels, legend, scale bar, map creation date, community identifiers, FIRM panel number, and FIRM effective date. Map images for unmapped and unmodernized areas cannot be used for regulatory purposes.



# **APPENDIX C: REGULATORY DATABASE REPORT**



**Tentatitive Tract Map 62484** 

SWC of 25th Street East and Nugent Street Lancaster, CA 93535

Inquiry Number: 6194989.1s

September 17, 2020

# The EDR Radius Map™ Report with GeoCheck®



6 Armstrong Road, 4th floor Shelton, CT 06484 Toll Free: 800.352.0050 www.edrnet.com

# **TABLE OF CONTENTS**

SECTION	PAGE
Executive Summary.	ES1
Overview Map.	<b>2</b>
Detail Map.	<b> 3</b>
Map Findings Summary	<b>4</b>
Map Findings.	<b></b> 9
Orphan Summary.	
Government Records Searched/Data Currency Tracking	GR-1
GEOCHECK ADDENDUM	·
Physical Setting Source Addendum	A-1
Physical Setting Source Summary	A-2
Physical Setting SSURGO Soil Map.	A-5
Physical Setting Source Map.	A-14
Physical Setting Source Map Findings.	<b>A-1</b> 6
Physical Setting Source Records Searched	PSGR-1

Thank you for your business.
Please contact EDR at 1-800-352-0050
with any questions or comments.

## **Disclaimer - Copyright and Trademark Notice**

This Report contains certain information obtained from a variety of public and other sources reasonably available to Environmental Data Resources, Inc. It cannot be concluded from this Report that coverage information for the target and surrounding properties does not exist from other sources. NO WARRANTY EXPRESSED OR IMPLIED, IS MADE WHATSOEVER IN CONNECTION WITH THIS REPORT. ENVIRONMENTAL DATA RESOURCES, INC. SPECIFICALLY DISCLAIMS THE MAKING OF ANY SUCH WARRANTIES, INCLUDING WITHOUT LIMITATION, MERCHANTABILITY OR FITNESS FOR A PARTICULAR USE OR PURPOSE. ALL RISK IS ASSUMED BY THE USER. IN NO EVENT SHALL ENVIRONMENTAL DATA RESOURCES, INC. BE LIABLE TO ANYONE, WHETHER ARISING OUT OF ERRORS OR OMISSIONS, NEGLIGENCE, ACCIDENT OR ANY OTHER CAUSE, FOR ANY LOSS OF DAMAGE, INCLUDING, WITHOUT LIMITATION, SPECIAL, INCIDENTAL, CONSEQUENTIAL, OR EXEMPLARY DAMAGES. ANY LIABILITY ON THE PART OF ENVIRONMENTAL DATA RESOURCES, INC. IS STRICTLY LIMITED TO A REFUND OF THE AMOUNT PAID FOR THIS REPORT. Purchaser accepts this Report "AS IS". Any analyses, estimates, ratings, environmental risk levels or risk codes provided in this Report are provided for illustrative purposes only, and are not intended to provide, nor should they be interpreted as providing any facts regarding, or prediction or forecast of, any environmental risk for any property. Only a Phase I Environmental Site Assessment performed by an environmental professional can provide information regarding the environmental risk for any property. Additionally, the information provided in this Report is not to be construed as legal advice.

Copyright 2020 by Environmental Data Resources, Inc. All rights reserved. Reproduction in any media or format, in whole or in part, of any report or map of Environmental Data Resources, Inc., or its affiliates, is prohibited without prior written permission.

EDR and its logos (including Sanborn and Sanborn Map) are trademarks of Environmental Data Resources, Inc. or its affiliates. All other trademarks used herein are the property of their respective owners.

A search of available environmental records was conducted by Environmental Data Resources, Inc (EDR). The report was designed to assist parties seeking to meet the search requirements of EPA's Standards and Practices for All Appropriate Inquiries (40 CFR Part 312), the ASTM Standard Practice for Environmental Site Assessments (E 1527-13), the ASTM Standard Practice for Environmental Site Assessments for Forestland or Rural Property (E 2247-16), the ASTM Standard Practice for Limited Environmental Due Diligence: Transaction Screen Process (E 1528-14) or custom requirements developed for the evaluation of environmental risk associated with a parcel of real estate.

#### TARGET PROPERTY INFORMATION

#### **ADDRESS**

SWC OF 25TH STREET EAST AND NUGENT STREET LANCASTER, CA 93535

#### **COORDINATES**

Latitude (North): 34.6929140 - 34° 41' 34.49" Longitude (West): 118.0846570 - 118° 5' 4.76"

Universal Tranverse Mercator: Zone 11 UTM X (Meters): 400650.5 UTM Y (Meters): 3839328.0

Elevation: 2398 ft. above sea level

#### USGS TOPOGRAPHIC MAP ASSOCIATED WITH TARGET PROPERTY

Target Property Map: 5630745 LANCASTER EAST, CA

Version Date: 2012

# AERIAL PHOTOGRAPHY IN THIS REPORT

Portions of Photo from: 20140515 Source: USDA

# MAPPED SITES SUMMARY

Target Property Address: SWC OF 25TH STREET EAST AND NUGENT STREET LANCASTER, CA 93535

Click on Map ID to see full detail.

MAP ID	SITE NAME	ADDRESS	DATABASE ACRONYMS	RELATIVE ELEVATION	DIST (ft. & mi.) DIRECTION
1	CLAY STREET PROPERTI	2033 AVE J	LUST, FINDS, Cortese, HIST CORTESE, CERS	Higher	2548, 0.483, WSW
2	TIERRA BONITA NORTH	27TH STREET EAST/AVE	ENVIROSTOR, SCH	Higher	2960, 0.561, SSE
3	PROPOSED COMMUNITY D	30TH STREET EAST & K	ENVIROSTOR, SCH	Lower	3342, 0.633, NE
4	ELEMENTARY SCHOOL NO	KETTERING STREET/20T	ENVIROSTOR, SCH	Lower	4082, 0.773, WNW
5	ELEMENTARY SCHOOL SI	KETTERING AND 17TH S	ENVIROSTOR, SCH	Lower	4885, 0.925, WNW

## TARGET PROPERTY SEARCH RESULTS

The target property was not listed in any of the databases searched by EDR.

#### **DATABASES WITH NO MAPPED SITES**

No mapped sites were found in EDR's search of available ("reasonably ascertainable ") government records either on the target property or within the search radius around the target property for the following databases:

#### STANDARD ENVIRONMENTAL RECORDS

Federal NPL site list	
NPLProposed NPLNPL LIENS	Proposed National Priority List Sites

#### Federal Delisted NPL site list

Delisted NPL...... National Priority List Deletions

# Federal CERCLIS list

FEDERAL FACILITY	Federal Facility Site Information listing
SEMS	Superfund Enterprise Management System

#### Federal CERCLIS NFRAP site list

SEMS-ARCHIVE...... Superfund Enterprise Management System Archive

## Federal RCRA CORRACTS facilities list

CORRACTS..... Corrective Action Report

#### Federal RCRA non-CORRACTS TSD facilities list

RCRA-TSDF...... RCRA - Treatment, Storage and Disposal

#### Federal RCRA generators list

0004100	BODA 1 0 1/2 0 1
RCRA-LQG	RCRA - Large Quantity Generators
RCRA-SQG	RCRA - Small Quantity Generators
RCRA-VSQG	RCRA - Very Small Quantity Generators (Formerly Conditionally Exempt Small Quantity
	Generators)

# Federal institutional controls / engineering controls registries

LUCIS.....Land Use Control Information System

US ENG CONTROLS..... Engineering Controls Sites List US INST CONTROLS...... Institutional Controls Sites List

Federal ERNS list

ERNS..... Emergency Response Notification System

State- and tribal - equivalent NPL

RESPONSE...... State Response Sites

State and tribal landfill and/or solid waste disposal site lists

SWF/LF..... Solid Waste Information System

State and tribal leaking storage tank lists

INDIAN LUST..... Leaking Underground Storage Tanks on Indian Land

CPS-SLIC Statewide SLIC Cases

State and tribal registered storage tank lists

FEMA UST..... Underground Storage Tank Listing

UST\_\_\_\_\_\_Active UST Facilities

AST..... Aboveground Petroleum Storage Tank Facilities INDIAN UST..... Underground Storage Tanks on Indian Land

State and tribal voluntary cleanup sites

INDIAN VCP..... Voluntary Cleanup Priority Listing

VCP......Voluntary Cleanup Program Properties

State and tribal Brownfields sites

BROWNFIELDS..... Considered Brownfieds Sites Listing

ADDITIONAL ENVIRONMENTAL RECORDS

Local Brownfield lists

US BROWNFIELDS..... A Listing of Brownfields Sites

Local Lists of Landfill / Solid Waste Disposal Sites

WMUDS/SWAT..... Waste Management Unit Database

SWRCY...... Recycler Database

HAULERS...... Registered Waste Tire Haulers Listing

INDIAN ODI...... Report on the Status of Open Dumps on Indian Lands

..... Open Dump Inventory

DEBRIS REGION 9..... Torres Martinez Reservation Illegal Dump Site Locations

IHS OPEN DUMPS..... Open Dumps on Indian Land

Local Lists of Hazardous waste / Contaminated Sites

AOCONCERN...... Key Areas of Concerns in Los Angeles County

US HIST CDL..... Delisted National Clandestine Laboratory Register

HIST Cal-Sites Database

SCH..... School Property Evaluation Program

CDL..... Clandestine Drug Labs CERS HAZ WASTE..... CERS HAZ WASTE Toxic Pits Cleanup Act Sites

US CDL...... National Clandestine Laboratory Register PFAS Contamination Site Location Listing

#### Local Lists of Registered Storage Tanks

SWEEPS UST \_\_\_\_\_ SWEEPS UST Listing

HIST UST..... Hazardous Substance Storage Container Database

CA FID UST..... Facility Inventory Database

CERS TANKS...... California Environmental Reporting System (CERS) Tanks

#### Local Land Records

LIENS..... Environmental Liens Listing LIENS 2..... CERCLA Lien Information DEED...... Deed Restriction Listing

#### Records of Emergency Release Reports

HMIRS..... Hazardous Materials Information Reporting System CHMIRS...... California Hazardous Material Incident Report System

LDS..... Land Disposal Sites Listing MCS..... Military Cleanup Sites Listing SPILLS 90...... SPILLS 90 data from FirstSearch

#### Other Ascertainable Records

RCRA NonGen / NLR\_\_\_\_\_\_ RCRA - Non Generators / No Longer Regulated

FUDS..... Formerly Used Defense Sites DOD...... Department of Defense Sites

SCRD DRYCLEANERS...... State Coalition for Remediation of Drycleaners Listing

US FIN ASSUR\_\_\_\_\_ Financial Assurance Information

EPA WATCH LIST..... EPA WATCH LIST

2020 COR ACTION...... 2020 Corrective Action Program List

TSCA..... Toxic Substances Control Act

TRIS...... Toxic Chemical Release Inventory System

SSTS..... Section 7 Tracking Systems ROD...... Records Of Decision RMP..... Risk Management Plans

RAATS......RCRA Administrative Action Tracking System

PRP..... Potentially Responsible Parties PADS...... PCB Activity Database System

ICIS...... Integrated Compliance Information System

FTTS......FIFŘA/ TSCA Tracking System - FIFŘA (Federal Insecticide, Fungicide, & Rodenticide

Act)/TSCA (Toxic Substances Control Act)

MLTS..... Material Licensing Tracking System COAL ASH DOE..... Steam-Electric Plant Operation Data

COAL ASH EPA..... Coal Combustion Residues Surface Impoundments List

PCB TRANSFORMER...... PCB Transformer Registration Database

RADINFO...... Radiation Information Database

HIST FTTS..... FIFRA/TSCA Tracking System Administrative Case Listing

DOT OPS..... Incident and Accident Data

CONSENT..... Superfund (CERCLA) Consent Decrees

INDIAN RESERV..... Indian Reservations

FUSRAP..... Formerly Utilized Sites Remedial Action Program

UMTRA...... Uranium Mill Tailings Sites

LEAD SMELTERS.....Lead Smelter Sites

US AIRS...... Aerometric Information Retrieval System Facility Subsystem

US MINES Mines Master Index File

ABANDONED MINES..... Abandoned Mines

UXO...... Unexploded Ordnance Sites

FUELS PROGRAM..... EPA Fuels Program Registered Listing

CA BOND EXP. PLAN Bond Expenditure Plan
CUPA Listings CUPA Resources List
DRYCLEANERS Cleaner Facilities
EMI Emissions Inventory Data
ENF Enforcement Action Listing

Financial Assurance Information Listing

HAZNET..... Facility and Manifest Data

ICE.....ICE

LOS ANGELES CO. HMS.... HMS: Street Number List

HWP..... EnviroStor Permitted Facilities Listing

HWT...... Registered Hazardous Waste Transporter Database

MINES..... Mines Site Location Listing

MWMP..... Medical Waste Management Program Listing

NPDES...... NPDES Permits Listing

PEST LIC....... Pesticide Regulation Licenses Listing PROC....... Certified Processors Database

UIC......UIC Listing

WIP..... Well Investigation Program Case List MILITARY PRIV SITES...... MILITARY PRIV SITES (GEOTRACKER)

PROJECT......PROJECT (GEOTRACKER)

WDR\_\_\_\_\_\_ Waste Discharge Requirements Listing CIWQS\_\_\_\_\_\_ California Integrated Water Quality System

CERS..... CERS

HWTS...... Hazardous Waste Tracking System LOS ANGELES CO LF METHAMBET hane Producing Landfills

MINES MRDS...... Mineral Resources Data System

## **EDR HIGH RISK HISTORICAL RECORDS**

#### **EDR Exclusive Records**

EDR MGP..... EDR Proprietary Manufactured Gas Plants

EDR Hist Auto\_\_\_\_\_\_ EDR Exclusive Historical Auto Stations EDR Hist Cleaner.\_\_\_\_ EDR Exclusive Historical Cleaners

#### **EDR RECOVERED GOVERNMENT ARCHIVES**

#### Exclusive Recovered Govt. Archives

RGA LF	Recovered Government Archive Solid Waste Facilities List
RGA LUST	Recovered Government Archive Leaking Underground Storage Tank

#### SURROUNDING SITES: SEARCH RESULTS

Surrounding sites were identified in the following databases.

Elevations have been determined from the USGS Digital Elevation Model and should be evaluated on a relative (not an absolute) basis. Relative elevation information between sites of close proximity should be field verified. Sites with an elevation equal to or higher than the target property have been differentiated below from sites with an elevation lower than the target property.

Page numbers and map identification numbers refer to the EDR Radius Map report where detailed data on individual sites can be reviewed.

Sites listed in **bold italics** are in multiple databases.

Unmappable (orphan) sites are not considered in the foregoing analysis.

#### STANDARD ENVIRONMENTAL RECORDS

#### State- and tribal - equivalent CERCLIS

ENVIROSTOR: The Department of Toxic Substances Control's (DTSC's) Site Mitigation and Brownfields Reuse Program's (SMBRP's) EnviroStor database identifies sites that have known contamination or sites for which there may be reasons to investigate further. The database includes the following site types: Federal Superfund sites (National Priorities List (NPL)); State Response, including Military Facilities and State Superfund; Voluntary Cleanup; and School sites. EnviroStor provides similar information to the information that was available in CalSites, and provides additional site information, including, but not limited to, identification of formerly-contaminated properties that have been released for reuse, properties where environmental deed restrictions have been recorded to prevent inappropriate land uses, and risk characterization information that is used to assess potential impacts to public health and the environment at contaminated sites.

A review of the ENVIROSTOR list, as provided by EDR, and dated 04/27/2020 has revealed that there are 4 ENVIROSTOR sites within approximately 1 mile of the target property.

Equal/Higher Elevation	Address	Direction / Distance	Map ID	Page
TIERRA BONITA NORTH Facility Id: 19010038 Status: No Further Action	27TH STREET EAST/AVE	SSE 1/2 - 1 (0.561 mi.)	2	17
Lower Elevation	Address	Direction / Distance	Map ID	Page
PROPOSED COMMUNITY D Facility Id: 60000773 Status: No Further Action	30TH STREET EAST & K	NE 1/2 - 1 (0.633 mi.)	3	20
ELEMENTARY SCHOOL NO	KETTERING STREET/20T	WNW 1/2 - 1 (0.773 mi.)	4	23

Facility Id: 19650036 Status: No Action Required

**ELEMENTARY SCHOOL SI** 

Facility Id: 60000976 Status: No Further Action **KETTERING AND 17TH S** 

WNW 1/2 - 1 (0.925 mi.) 5

26

# State and tribal leaking storage tank lists

LUST: Leaking Underground Storage Tank (LUST) Sites included in GeoTracker. GeoTracker is the Water Boards data management system for sites that impact, or have the potential to impact, water quality in California, with emphasis on groundwater.

A review of the LUST list, as provided by EDR, has revealed that there is 1 LUST site within approximately 0.5 miles of the target property.

Equal/Higher Elevation	Address	Direction / Distance	Map ID	Page
CLAY STREET PROPERTI	2033 AVE J	WSW 1/4 - 1/2 (0.483 mi.)	1	9

Database: LUST REG 6V, Date of Government Version: 06/07/2005

Database: LUST, Date of Government Version: 06/08/2020

Status: Completed - Case Closed Status: Post remedial action monitoring

Global Id: T0603700229

#### ADDITIONAL ENVIRONMENTAL RECORDS

#### Other Ascertainable Records

Cortese: The sites for the list are designated by the State Water Resource Control Board (LUST), the Integrated Waste Board (SWF/LS), and the Department of Toxic Substances Control (Cal-Sites).

A review of the Cortese list, as provided by EDR, and dated 06/22/2020 has revealed that there is 1 Cortese site within approximately 0.5 miles of the target property.

Equal/Higher Elevation	Address	Direction / Distance M	ap ID Page
CLAY STREET PROPERTI	2033 AVE J	WSW 1/4 - 1/2 (0.483 mi.) 1	9
Cleanup Status: COMPLETED - Ca	ASE CLOSED		

HIST CORTESE: The sites for the list are designated by the State Water Resource Control Board [LUST], the Integrated Waste Board [SWF/LS], and the Department of Toxic Substances Control [CALSITES]. This listing is no longer updated by the state agency.

A review of the HIST CORTESE list, as provided by EDR, and dated 04/01/2001 has revealed that there is 1 HIST CORTESE site within approximately 0.5 miles of the target property.

Equal/Higher Elevation	Address	Direction / Distance	Map ID	Page
CLAY STREET PROPERTI	2033 AVE J	WSW 1/4 - 1/2 (0.483 mi.)	1	9

Reg Id: 6B1900036T

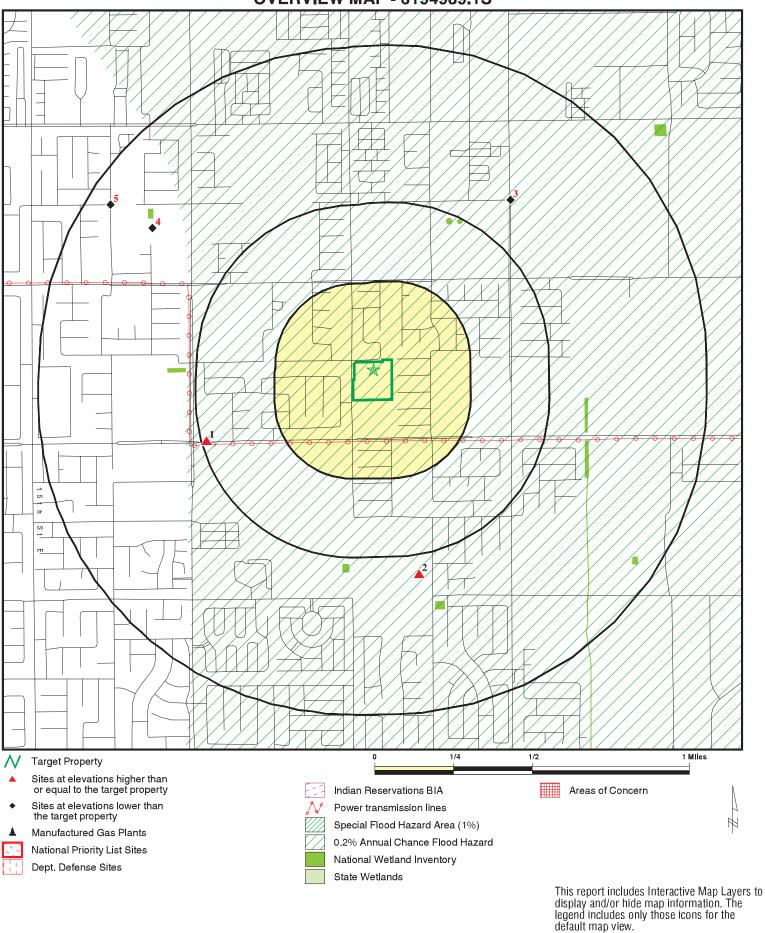
Due to poor or inadequate address information, the following sites were not mapped. Count: 2 records.

Site Name Database(s)

ALADDIN CLEANERS, R.K. NATHA & D P 30TH STREET EAST PIT

DRYCLEANERS SWF/LF

# **OVERVIEW MAP - 6194989.1S**



CLIENT: Partner Engineering and Science, Inc.

CONTACT: Cristina Scott

INQUIRY #: 6194989.1s DATE: September 17, 2020 12:01 pm

Lancaster CA 93535 INQUIRY #: 0 LAT/LONG: 34.692914 / 118.084657 DATE:

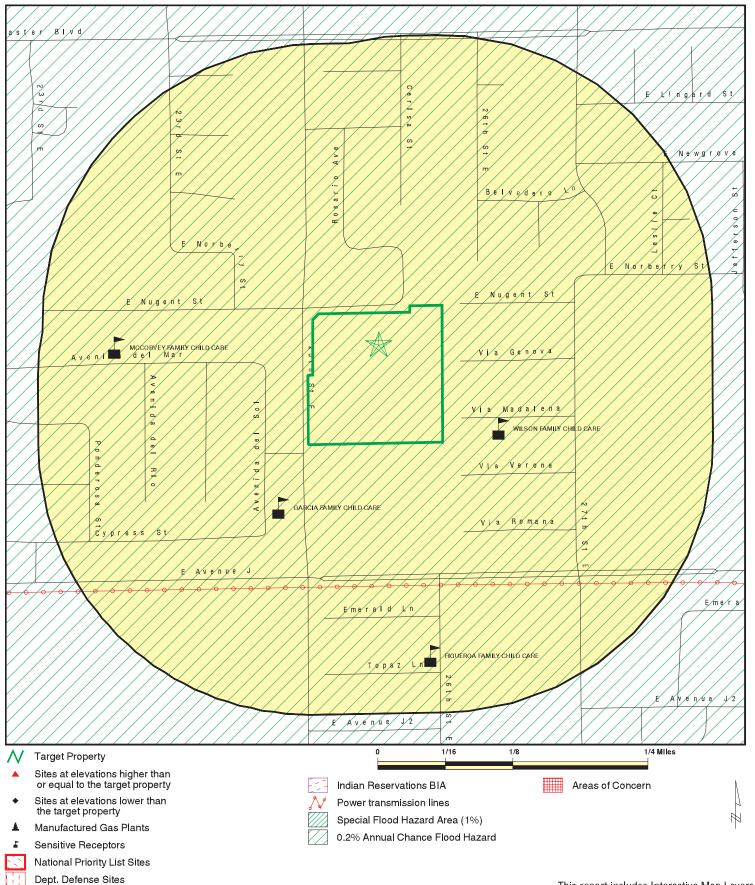
SWC of 25th Street East and Nugent Street

SITE NAME: Tentatitive Tract Map 62484

ADDRESS:

Copyright © 2020 EDR, Inc. © 2015 TomTom Rel. 2015.

# **DETAIL MAP - 6194989.1S**



This report includes Interactive Map Layers to display and/or hide map information. The legend includes only those icons for the default map view.

SITE NAME: Tentatitive Tract Map 62484

ADDRESS: SWC of 25th Street East and Nugent Street

Lancaster CA 93535 LAT/LONG: 34.692914 / 118.084657 CLIENT: Partner Engineering and Science, Inc. CONTACT: Cristina Scott

INQUIRY#: 6194989.1s

DATE: September 17, 2020 12:02 pm

Database	Search Distance (Miles)	Target Property	< 1/8	1/8 - 1/4	1/4 - 1/2	1/2 - 1	> 1	Total Plotted
STANDARD ENVIRONMENT	TAL RECORDS							
Federal NPL site list								
NPL Proposed NPL NPL LIENS	1.000 1.000 1.000		0 0 0	0 0 0	0 0 0	0 0 0	NR NR NR	0 0 0
Federal Delisted NPL sit	e list							
Delisted NPL	1.000		0	0	0	0	NR	0
Federal CERCLIS list								
FEDERAL FACILITY SEMS	0.500 0.500		0 0	0 0	0 0	NR NR	NR NR	0 0
Federal CERCLIS NFRA	P site list							
SEMS-ARCHIVE	0.500		0	0	0	NR	NR	0
Federal RCRA CORRAC	TS facilities li	st						
CORRACTS	1.000		0	0	0	0	NR	0
Federal RCRA non-COR	RACTS TSD fa	acilities list						
RCRA-TSDF	0.500		0	0	0	NR	NR	0
Federal RCRA generator	rs list							
RCRA-LQG RCRA-SQG RCRA-VSQG	0.250 0.250 0.250		0 0 0	0 0 0	NR NR NR	NR NR NR	NR NR NR	0 0 0
Federal institutional con engineering controls reg								
LUCIS US ENG CONTROLS US INST CONTROLS	0.500 0.500 0.500		0 0 0	0 0 0	0 0 0	NR NR NR	NR NR NR	0 0 0
Federal ERNS list								
ERNS	TP		NR	NR	NR	NR	NR	0
State- and tribal - equiva	lent NPL							
RESPONSE	1.000		0	0	0	0	NR	0
State- and tribal - equivalent CERCLIS								
ENVIROSTOR	1.000		0	0	0	4	NR	4
State and tribal landfill a solid waste disposal site								
SWF/LF	0.500		0	0	0	NR	NR	0
State and tribal leaking	storage tank l	ists						
LUST	0.500		0	0	1	NR	NR	1

Database	Search Distance (Miles)	Target Property	< 1/8	1/8 - 1/4	1/4 - 1/2	1/2 - 1	> 1	Total Plotted
INDIAN LUST CPS-SLIC	0.500 0.500		0	0 0	0 0	NR NR	NR NR	0 0
State and tribal registere	ed storage tai	nk lists						
FEMA UST UST AST INDIAN UST	0.250 0.250 0.250 0.250		0 0 0 0	0 0 0 0	NR NR NR NR	NR NR NR NR	NR NR NR NR	0 0 0 0
State and tribal voluntary	y cleanup site	es						
INDIAN VCP VCP	0.500 0.500		0	0 0	0 0	NR NR	NR NR	0 0
State and tribal Brownfie	elds sites							
BROWNFIELDS	0.500		0	0	0	NR	NR	0
ADDITIONAL ENVIRONMEN	ITAL RECORD	<u>s</u>						
Local Brownfield lists								
US BROWNFIELDS	0.500		0	0	0	NR	NR	0
Local Lists of Landfill / Solid Waste Disposal Sites								
WMUDS/SWAT SWRCY HAULERS INDIAN ODI ODI DEBRIS REGION 9 IHS OPEN DUMPS	0.500 0.500 TP 0.500 0.500 0.500 0.500		0 0 NR 0 0 0	0 0 NR 0 0 0	0 0 NR 0 0 0	NR NR NR NR NR NR	NR NR NR NR NR NR	0 0 0 0 0 0
Local Lists of Hazardous Contaminated Sites	s waste /							
AOCONCERN US HIST CDL HIST Cal-Sites SCH CDL CERS HAZ WASTE Toxic Pits US CDL PFAS	1.000 TP 1.000 0.250 TP 0.250 1.000 TP 0.500		0 NR 0 0 NR 0 0 NR	0 NR 0 0 NR 0 0 NR	0 NR 0 NR NR NR 0 NR	0 NR 0 NR NR NR 0 NR	NR NR NR NR NR NR NR	0 0 0 0 0 0 0
Local Lists of Registered	d Storage Tai	ıks						
SWEEPS UST HIST UST CA FID UST CERS TANKS	0.250 0.250 0.250 0.250		0 0 0 0	0 0 0 0	NR NR NR NR	NR NR NR NR	NR NR NR NR	0 0 0 0
Local Land Records								
LIENS	TP		NR	NR	NR	NR	NR	0

Database	Search Distance (Miles)	Target Property	< 1/8	1/8 - 1/4	1/4 - 1/2	1/2 - 1	> 1	Total Plotted
LIENS 2 DEED	TP 0.500		NR 0	NR 0	NR 0	NR NR	NR NR	0 0
Records of Emergency F	Release Repo	rts						
HMIRS CHMIRS LDS MCS SPILLS 90	TP TP TP TP TP		NR NR NR NR NR	NR NR NR NR NR	NR NR NR NR NR	NR NR NR NR NR	NR NR NR NR NR	0 0 0 0
Other Ascertainable Rec	ords							
RCRA NonGen / NLR FUDS DOD SCRD DRYCLEANERS US FIN ASSUR EPA WATCH LIST 2020 COR ACTION TSCA TRIS SSTS ROD RMP RAATS PRP PADS ICIS FTTS MLTS COAL ASH DOE COAL ASH EPA PCB TRANSFORMER RADINFO HIST FTTS DOT OPS CONSENT INDIAN RESERV FUSRAP UMTRA LEAD SMELTERS US AIRS US MINES ABANDONED MINES FINDS ECHO DOCKET HWC	0.250 1.000 1.000 0.500 TP TP TP 0.250 TP TP TP 1.000 TP		0 0 0 0 RR 0 RR R RR RR RR RR O RR RR O O O O	O O O O RR O RR R O R R R R R R R R R R	N O O O R R R R O R R R R R R R R R R R	N O O N N N N N N N N N N N N N N N N N	N	
DOCKET HWC UXO FUELS PROGRAM CA BOND EXP. PLAN Cortese CUPA Listings	TP 1.000 0.250 1.000 0.500 0.250		NR 0 0 0 0	NR 0 0 0 0	NR 0 NR 0 1 NR	NR 0 NR 0 NR NR	NR NR NR NR NR NR	0 0 0 0 1

Database	Search Distance (Miles)	Target Property	< 1/8	1/8 - 1/4	1/4 - 1/2	1/2 - 1	> 1	Total Plotted
DRYCLEANERS	0.250		0	0	NR	NR	NR	0
EMI	0.250 TP		NR	NR	NR	NR	NR	0
ENF	TP		NR	NR	NR	NR	NR	0
Financial Assurance	TP		NR	NR	NR	NR	NR	0
HAZNET	TP		NR	NR	NR	NR	NR	0
ICE	TP		NR	NR	NR	NR	NR	Ö
HIST CORTESE	0.500		0	0	1	NR	NR	1
LOS ANGELES CO. HMS	TP		NR	NR	NR	NR	NR	0
HWP	1.000		0	0	0	0	NR	0
HWT	0.250		0	0	NR	NR	NR	0
MINES	0.250		0	0	NR	NR	NR	0
MWMP	0.250		0	0	NR	NR	NR	0
NPDES	TP		NR	NR	NR	NR	NR	0
PEST LIC	TP		NR	NR	NR	NR	NR	0
PROC	0.500		0	0	0	NR	NR	0
Notify 65	1.000		0	0	0	0	NR	0
LA Co. Site Mitigation	TP		NR	NR	NR	NR	NR	0
UIC	TP		NR	NR	NR	NR	NR	0
UIC GEO	TP		NR	NR	NR	NR	NR	0
WASTEWATER PITS	0.500		0	0	0	NR	NR	0
WDS WIP	TP		NR	NR	NR NR	NR NR	NR	0
MILITARY PRIV SITES	0.250 TP		0 NR	0 NR	NR NR	NR NR	NR NR	0 0
PROJECT	TP		NR	NR	NR	NR	NR	0
WDR	TP		NR	NR	NR	NR	NR	0
CIWQS	TP		NR	NR	NR	NR	NR	0
CERS	TP		NR	NR	NR	NR	NR	0
NON-CASE INFO	TP		NR	NR	NR	NR	NR	Ö
OTHER OIL GAS	TP		NR	NR	NR	NR	NR	Ö
PROD WATER PONDS	TP		NR	NR	NR	NR	NR	0
SAMPLING POINT	TP		NR	NR	NR	NR	NR	0
WELL STIM PROJ	TP		NR	NR	NR	NR	NR	0
HWTS	TP		NR	NR	NR	NR	NR	0
LOS ANGELES CO LF ME			0	0	0	NR	NR	0
MINES MRDS	TP		NR	NR	NR	NR	NR	0
EDR HIGH RISK HISTORICAL	RECORDS							
EDR Exclusive Records								
EDR MGP	1.000		0	0	0	0	NR	0
EDR Hist Auto	0.125		0	NR	NR	NR	NR	0
EDR Hist Cleaner	0.125		Ő	NR	NR	NR	NR	Ö
EDR RECOVERED GOVERNM		'ES						
Exclusive Recovered Govt. Archives								
								-
RGA LUCT	TP		NR	NR	NR	NR	NR	0
RGA LUST	TP		NR	NR	NR	NR	NR	0
- Totals		0	0	0	3	4	0	7

Search

Distance (Miles)

Target Property

< 1/8 1/8 - 1/4

1/4 - 1/2

1/2 - 1

> 1

Total Plotted

NOTES:

Database

TP = Target Property

NR = Not Requested at this Search Distance

Sites may be listed in more than one database

MAP FINDINGS Map ID

Direction Distance

Elevation Site Database(s) **EPA ID Number** 

**CLAY STREET PROPERTIES** LUST 1023380751

**WSW** 2033 AVE J **FINDS** N/A

1/4-1/2 LANCASTER, CA 93535 Cortese 0.483 mi. **HIST CORTESE** 2548 ft. **CERS** 

Relative: LUST: Higher Name:

**CLAY STREET PROPERTIES** 2033 AVE J Address:

Actual:

LANCASTER, CA 93535 City,State,Zip: 2400 ft.

Lead Agency: LAHONTAN RWQCB (REGION 6T)

Case Type: LUST Cleanup Site

Geo Track: http://geotracker.waterboards.ca.gov/profile\_report.asp?global\_id=T0603700229

Global Id: T0603700229 34.689809852 Latitude: Longitude: -118.16613436

Status: Completed - Case Closed

Status Date: 11/30/2015 Case Worker: **TML** 

6B1900036T RB Case Number:

Local Agency: LOS ANGELES COUNTY

File Location: Not reported Local Case Number: Not reported

Potential Media Affect: Other Groundwater (uses other than drinking water)

Potential Contaminants of Concern: Gasoline Site History: Not reported

LUST:

Global Id: T0603700229

Contact Type: Local Agency Caseworker Contact Name: Manual Regalado LOS ANGELES COUNTY Organization Name:

Address: Not reported City: Palmdale

Email: mregalado@dpw.lacounty.gov

Phone Number: Not reported

Global Id: T0603700229

Contact Type: Regional Board Caseworker TAMMY LUNDQUIST Contact Name:

Organization Name: LAHONTAN RWQCB (REGION 6T)

Address: 2501 LAKE TAHOE BLVD. SOUTH LAKE TAHOE City:

tammy.lundquist@waterboards.ca.gov Email:

Phone Number: 5305425400

LUST:

Global Id: T0603700229 Action Type: **ENFORCEMENT** Date: 08/10/2015

Action: **Email Correspondence** 

T0603700229 Global Id: Action Type: **RESPONSE** 12/16/2002 Date:

Action: Monitoring Report - Quarterly

Global Id: T0603700229 Action Type: **RESPONSE** 

**EDR ID Number** 

Direction Distance

Elevation Site Database(s) EPA ID Number

# **CLAY STREET PROPERTIES (Continued)**

1023380751

**EDR ID Number** 

Date: 07/15/2014

Action: Monitoring Report - Semi-Annually

Global Id: T0603700229
Action Type: RESPONSE
Date: 07/14/2003

Action: Monitoring Report - Quarterly

 Global Id:
 T0603700229

 Action Type:
 RESPONSE

 Date:
 03/21/2003

Action: Corrective Action Plan / Remedial Action Plan

 Global Id:
 T0603700229

 Action Type:
 RESPONSE

 Date:
 03/06/2003

Action: Monitoring Report - Quarterly

 Global Id:
 T0603700229

 Action Type:
 ENFORCEMENT

 Date:
 09/15/2015

Action: Email Correspondence

Global Id: T0603700229
Action Type: ENFORCEMENT
Date: 11/30/2015

Action: Closure/No Further Action Letter

 Global Id:
 T0603700229

 Action Type:
 RESPONSE

 Date:
 07/14/2005

Action: Monitoring Report - Quarterly

Global Id: T0603700229
Action Type: RESPONSE
Date: 07/15/2014

Action: Monitoring Report - Semi-Annually - Regulator Responded

 Global Id:
 T0603700229

 Action Type:
 RESPONSE

 Date:
 07/28/2014

Action: Other Workplan - Regulator Responded

 Global Id:
 T0603700229

 Action Type:
 RESPONSE

 Date:
 03/05/2015

Action: Request for Closure - Regulator Responded

 Global Id:
 T0603700229

 Action Type:
 RESPONSE

 Date:
 10/02/2015

Action: Well Destruction Report - Regulator Responded

 Global Id:
 T0603700229

 Action Type:
 ENFORCEMENT

 Date:
 10/22/2008

 Action:
 Staff Letter

Direction Distance

Elevation Site Database(s) EPA ID Number

# **CLAY STREET PROPERTIES (Continued)**

1023380751

**EDR ID Number** 

 Global Id:
 T0603700229

 Action Type:
 RESPONSE

 Date:
 07/13/2007

Action: Monitoring Report - Quarterly

 Global Id:
 T0603700229

 Action Type:
 RESPONSE

 Date:
 01/14/2005

Action: Monitoring Report - Quarterly

 Global Id:
 T0603700229

 Action Type:
 RESPONSE

 Date:
 07/15/2011

Action: Monitoring Report - Semi-Annually

Global Id: T0603700229
Action Type: RESPONSE
Date: 01/30/2012

Action: Monitoring Report - Semi-Annually

 Global Id:
 T0603700229

 Action Type:
 REMEDIATION

 Date:
 10/09/2001

Action: Soil Vapor Extraction (SVE)

 Global Id:
 T0603700229

 Action Type:
 REMEDIATION

 Date:
 04/05/2000

Action: Soil Vapor Extraction (SVE)

 Global Id:
 T0603700229

 Action Type:
 REMEDIATION

 Date:
 01/01/2014

Action: Free Product Removal

 Global Id:
 T0603700229

 Action Type:
 REMEDIATION

 Date:
 01/01/1994

Action: Soil Vapor Extraction (SVE)

 Global Id:
 T0603700229

 Action Type:
 REMEDIATION

 Date:
 07/01/2012

Action: Free Product Removal

 Global Id:
 T0603700229

 Action Type:
 ENFORCEMENT

 Date:
 04/27/2012

Action: Verbal Enforcement

Global Id: T0603700229
Action Type: ENFORCEMENT
Date: 06/05/2012

Action: Site Visit / Inspection / Sampling

Global Id: T0603700229
Action Type: RESPONSE

Direction Distance

Elevation Site Database(s) EPA ID Number

# **CLAY STREET PROPERTIES (Continued)**

1023380751

**EDR ID Number** 

Date: 07/14/2004

Action: Monitoring Report - Quarterly

 Global Id:
 T0603700229

 Action Type:
 RESPONSE

 Date:
 01/10/2007

Action: Monitoring Report - Quarterly

 Global Id:
 T0603700229

 Action Type:
 RESPONSE

 Date:
 01/09/2006

Action: Monitoring Report - Quarterly

 Global Id:
 T0603700229

 Action Type:
 RESPONSE

 Date:
 07/30/2012

Action: Monitoring Report - Semi-Annually

 Global Id:
 T0603700229

 Action Type:
 Other

 Date:
 03/12/1987

 Action:
 Leak Reported

 Global Id:
 T0603700229

 Action Type:
 RESPONSE

 Date:
 07/13/2006

Action: Monitoring Report - Quarterly

 Global Id:
 T0603700229

 Action Type:
 RESPONSE

 Date:
 01/31/2013

Action: Monitoring Report - Semi-Annually

 Global Id:
 T0603700229

 Action Type:
 ENFORCEMENT

 Date:
 09/03/2008

 Action:
 Staff Letter

Global Id: T0603700229
Action Type: RESPONSE
Date: 08/15/2011

Action: Monitoring Report - Semi-Annually

 Global Id:
 T0603700229

 Action Type:
 RESPONSE

 Date:
 08/15/2013

Action: Monitoring Report - Semi-Annually

 Global Id:
 T0603700229

 Action Type:
 RESPONSE

 Date:
 01/15/2011

Action: Monitoring Report - Semi-Annually

 Global Id:
 T0603700229

 Action Type:
 ENFORCEMENT

 Date:
 06/08/2015

Action: Notification - Preclosure

Direction Distance

Elevation Site Database(s) EPA ID Number

# **CLAY STREET PROPERTIES (Continued)**

1023380751

**EDR ID Number** 

 Global Id:
 T0603700229

 Action Type:
 RESPONSE

 Date:
 01/14/2008

Action: Monitoring Report - Quarterly

 Global Id:
 T0603700229

 Action Type:
 RESPONSE

 Date:
 01/30/2014

Action: Monitoring Report - Semi-Annually

 Global Id:
 T0603700229

 Action Type:
 ENFORCEMENT

 Date:
 04/03/2002

 Action:
 Staff Letter

 Global Id:
 T0603700229

 Action Type:
 ENFORCEMENT

 Date:
 09/25/2002

Action: Site Visit / Inspection / Sampling

Global Id: T0603700229
Action Type: ENFORCEMENT
Date: 11/08/2001

Action: Site Visit / Inspection / Sampling

Global Id: T0603700229
Action Type: ENFORCEMENT
Date: 03/12/2003

Action: Site Visit / Inspection / Sampling

 Global Id:
 T0603700229

 Action Type:
 ENFORCEMENT

 Date:
 08/23/2001

 Action:
 Meeting

 Global Id:
 T0603700229

 Action Type:
 ENFORCEMENT

 Date:
 07/20/2009

 Action:
 Letter - Notice

 Global Id:
 T0603700229

 Action Type:
 RESPONSE

 Date:
 08/04/2014

Action: Email Correspondence

 Global Id:
 T0603700229

 Action Type:
 ENFORCEMENT

 Date:
 10/31/2014

Action: Email Correspondence

LUST:

Global Id: T0603700229

Status: Open - Case Begin Date

Status Date: 03/12/1987

Global Id: T0603700229
Status: Open - Remediation

Direction Distance

Elevation Site Database(s) EPA ID Number

# **CLAY STREET PROPERTIES (Continued)**

1023380751

**EDR ID Number** 

Status Date: 05/01/1994

Global Id: T0603700229
Status: Open - Remediation

Status Date: 09/26/2001

Global Id: T0603700229
Status: Open - Remediation

Status Date: 09/13/2002

Global Id: T0603700229

Status: Open - Verification Monitoring

Status Date: 07/14/2003

Global Id: T0603700229

Status: Open - Eligible for Closure

Status Date: 03/06/2015

Global Id: T0603700229

Status: Completed - Case Closed

Status Date: 11/30/2015

LUST Region 6V:

Name: CLAY STREET PROPERTIES

Address: 2033 AVE J City: LANCASTER

Region: 6V

Case Number: 6B1900036T Leak Record: 6/9/1987 Report Date: 3/12/1987 Reported By Address: Not reported

Responsible Party: HOPKINS DEVELOPMENT COMPANY

Operator: Not reported Cross Street: Not reported Local Agency: 19000 Regional Board: 6V Chemical: Gasoline

Case Type: Other ground water affected

Funding: Not reported

Enforce Type: SI

How Found: Not reported How Stopped: Not reported Cause of Leak: Not reported Not reported Leak Source: Global ID: T0603700229 Stop Date: Not reported Leak Confirm: Not reported Not reported Submit Workplan: Prelim Assess: Not reported Pollution Char: Not reported 9/13/2002 Remed Plan: 5/1/1994 Remed Action: Monitoring: 7/14/2003 Close Date: Not reported Discovered: Not reported Enforce Date: Not reported

MAP FINDINGS Map ID

Direction Distance

**EDR ID Number** Elevation Site Database(s) **EPA ID Number** 

# **CLAY STREET PROPERTIES (Continued)**

1023380751

Review Date: 12/19/2001

GW Qualifier:

Soil Qualifier: Not reported

MTBE class: В Max MTBE Grnd Wtr: 2000 Max MTBE Soil: Not reported

MTBE Counts: 2 MTBE Fuel: 1 MTBE Tested: YES Organization Name: Not reported

Status: Post remedial action monitoring

Not reported Contact:

Interim Action: Yes Pilot Program: LUST

34.6894602 / -118.1668779 Lat/Long:

DEF Staff Initials: Local Agency Staff: UNK

Lead Agency: Regional Board

PREAPPROVAL RECIEVED BY DVENTURA IN ERROR-FORWARDED TO STATECLEANUP Summary:

FUND.HISTORICAL SITE WITHOUT WATER QUALITY DATA.

Basin Number: ANTELOPE VALLEY (6-4

Not reported Beneficial: Priority: Not reported UST Cleanup Fund ID: Not reported Not reported Suspended: Local Case Number: Not reported Amount: Not reported Abate Method: Vapor Extraction Not reported Water System: Well Name: Not reported 2127.680832 Distance: Wst Disch Regrmnt Global ID: Not reported Wst Disch Regrmnt Name: Not reported

FINDS:

110066793688 Registry ID:

Click Here:

Environmental Interest/Information System:

STATE MASTER

Click this hyperlink while viewing on your computer to access additional FINDS: detail in the EDR Site Report.

CORTESE:

**CLAY STREET PROPERTIES** Name:

Address: 2033 AVE J

City,State,Zip: LANCASTER, CA 93535

Region: CORTESE Envirostor Id: Not reported Global ID: T0603700229 LUST CLEANUP SITE Site/Facility Type:

Cleanup Status: **COMPLETED - CASE CLOSED** 

Status Date: Not reported Site Code: Not reported

Latitude: Not reported Longitude: Not reported

Direction Distance

Elevation Site Database(s) EPA ID Number

# **CLAY STREET PROPERTIES (Continued)**

1023380751

**EDR ID Number** 

Owner: Not reported Not reported Enf Type: Swat R: Not reported Flag: active Order No: Not reported Not reported Waste Discharge System No: Effective Date: Not reported Region 2: Not reported WID Id: Not reported Solid Waste Id No: Not reported Not reported Waste Management Uit Name: File Name: Active Open

HIST CORTESE:

edr\_fname: CLAY STREET PROPERTIES

edr\_fadd1: 2033 J City,State,Zip: LANCASTER, CA

Region: CORTESE
Facility County Code: 19
Reg By: LTNKA
Reg Id: 6B1900036T

CERS:

Name: CLAY STREET PROPERTIES

Address: 2033 AVE J

City,State,Zip: LANCASTER, CA 93535

 Site ID:
 241156

 CERS ID:
 T0603700229

CERS Description: Leaking Underground Storage Tank Cleanup Site

Affiliation:

Affiliation Type Desc: Local Agency Caseworker

Entity Name: Manual Regalado - LOS ANGELES COUNTY

Entity Title: Not reported
Affiliation Address: Not reported
Affiliation City: Palmdale
Affiliation State: CA
Affiliation Country: Not reported

Affiliation Country: Not reported
Affiliation Zip: Not reported
Affiliation Phone: Not reported

Affiliation Type Desc: Regional Board Caseworker

Entity Name: TAMMY LUNDQUIST - LAHONTAN RWQCB (REGION 6T)

Entity Title: Not reported

Affiliation Address: 2501 LAKE TAHOE BLVD.
Affiliation City: SOUTH LAKE TAHOE

Affiliation State: CA

Affiliation Country: Not reported Affiliation Zip: Not reported Affiliation Phone: 5305425400

Direction Distance

Distance Elevation Site EDR ID Number Database(s) EPA ID Number

2 TIERRA BONITA NORTH SCHOOL ENVIROSTOR S106153036 SSE 27TH STREET EAST/AVENUE J-6 SCH N/A

1/2-1 LANCASTER, CA 93535

0.561 mi. 2960 ft.

Relative: ENVIROSTOR:

HigherName:TIERRA BONITA NORTH SCHOOLActual:Address:27TH STREET EAST/AVENUE J-6

2411 ft. City,State,Zip: LANCASTER, CA 93535

Facility ID: 19010038
Status: No Further Action
Status Date: 02/23/2005
Site Code: 304438

Site Type: School Investigation

Site Type Detailed: School
Acres: 12.5
NPL: NO
Regulatory Agencies: SMBRP
Lead Agency: SMBRP
Program Manager: Not reported
Supervisor: Javier Hinojosa

Division Branch: Southern California Schools & Brownfields Outreach

Assembly: 36 Senate: 21

Special Program: Not reported

Restricted Use: NO

Site Mgmt Req: NONE SPECIFIED Funding: School District Latitude: 34.68355 Longitude: -118.0821

APN: NONE SPECIFIED

Past Use: AGRICULTURAL - ROW CROPS
Potential COC: Dioxin (as 2,3,7,8-TCDD TEQ

Confirmed COC: NONE SPECIFIED

Potential Description: SOIL

Alias Name: EASTSIDE UNION SCHOOL DISTRICT

Alias Type: Alternate Name

Alias Name: EASTSIDE UNION SD-TIERRA BONITA NORTH

Alias Type: Alternate Name

Alias Name: TIERRA BONITA NORTH SCHOOL

Alias Type: Alternate Name

Alias Name: 304438

Alias Type: Project Code (Site Code)

Alias Name: 19010038

Alias Type: Envirostor ID Number

Completed Info:

Completed Area Name: PROJECT WIDE Completed Sub Area Name: Not reported

Completed Document Type: Preliminary Endangerment Assessment Report

Completed Date: 02/23/2005 Comments: Not reported

Completed Area Name: PROJECT WIDE
Completed Sub Area Name: Not reported
Completed Document Type: Phase 1
Completed Date: 11/03/2003
Comments: Not reported

Direction Distance

Elevation Site Database(s) EPA ID Number

# TIERRA BONITA NORTH SCHOOL (Continued)

S106153036

**EDR ID Number** 

Completed Area Name: PROJECT WIDE Completed Sub Area Name: Not reported

Completed Document Type: Preliminary Endangerment Assessment Workplan

Completed Date: 10/18/2004 Comments: Not reported

Completed Area Name: PROJECT WIDE Completed Sub Area Name: Not reported

Completed Document Type: Cost Recovery Closeout Memo

Completed Date: 02/23/2005 Comments: Not reported

Completed Area Name: PROJECT WIDE Completed Sub Area Name: Not reported

Completed Document Type: Site Inspections/Visit (Non LUR)

Completed Date: 02/02/2004 Comments: Not reported

Completed Area Name: PROJECT WIDE Completed Sub Area Name: Not reported

Completed Document Type: Environmental Oversight Agreement

Completed Date: 02/11/2004 Comments: Not reported

Completed Area Name: PROJECT WIDE Completed Sub Area Name: Not reported

Completed Document Type: Site Inspections/Visit (Non LUR)

Completed Date: 11/19/2004 Comments: Not reported

Future Area Name: Not reported Future Sub Area Name: Not reported Future Document Type: Not reported Future Due Date: Not reported Not reported Schedule Area Name: Not reported Schedule Sub Area Name: Schedule Document Type: Not reported Schedule Due Date: Not reported Schedule Revised Date: Not reported

### SCH:

Name: TIERRA BONITA NORTH SCHOOL Address: 27TH STREET EAST/AVENUE J-6

City, State, Zip: LANCASTER, CA 93535

Facility ID: 19010038

Site Type: School Investigation

Site Type Detail: School

Site Mgmt. Req.: NONE SPECIFIED

Acres: 12.5
National Priorities List: NO
Cleanup Oversight Agencies: SMBRP
Lead Agency: SMBRP

Lead Agency Description: DTSC - Site Cleanup Program

Project Manager: Not reported Supervisor: Javier Hinojosa

Division Branch: Southern California Schools & Brownfields Outreach

Direction Distance

Elevation Site Database(s) EPA ID Number

# TIERRA BONITA NORTH SCHOOL (Continued)

S106153036

**EDR ID Number** 

Site Code: 304438 Assembly: 36 Senate: 21

Special Program Status: Not reported
Status: No Further Action
Status Date: 02/23/2005

Restricted Use: NO
Funding: School District
Latitude: 34.68355
Longitude: -118.0821

APN: NONE SPECIFIED

Past Use: AGRICULTURAL - ROW CROPS
Potential COC: Dioxin (as 2,3,7,8-TCDD TEQ

Confirmed COC: NONE SPECIFIED

Potential Description: SOIL

Alias Name: EASTSIDE UNION SCHOOL DISTRICT

Alias Type: Alternate Name

Alias Name: EASTSIDE UNION SD-TIERRA BONITA NORTH

Alias Type: Alternate Name

Alias Name: TIERRA BONITA NORTH SCHOOL

Alias Type: Alternate Name

Alias Name: 304438

Alias Type: Project Code (Site Code)

Alias Name: 19010038

Alias Type: Envirostor ID Number

Completed Info:

Completed Area Name: PROJECT WIDE Completed Sub Area Name: Not reported

Completed Document Type: Preliminary Endangerment Assessment Report

Completed Date: 02/23/2005 Comments: Not reported

Completed Area Name: PROJECT WIDE
Completed Sub Area Name: Not reported
Completed Document Type: Phase 1
Completed Date: 11/03/2003
Comments: Not reported

Completed Area Name: PROJECT WIDE Completed Sub Area Name: Not reported

Completed Document Type: Preliminary Endangerment Assessment Workplan

Completed Date: 10/18/2004 Comments: Not reported

Completed Area Name: PROJECT WIDE Completed Sub Area Name: Not reported

Completed Document Type: Cost Recovery Closeout Memo

Completed Date: 02/23/2005 Comments: Not reported

Completed Area Name: PROJECT WIDE Completed Sub Area Name: Not reported

Completed Document Type: Site Inspections/Visit (Non LUR)

Completed Date: 02/02/2004 Comments: Not reported

Completed Area Name: PROJECT WIDE

Direction Distance

Elevation Site Database(s) EPA ID Number

# TIERRA BONITA NORTH SCHOOL (Continued)

S106153036

S108974331

N/A

**ENVIROSTOR** 

SCH

**EDR ID Number** 

Completed Sub Area Name: Not reported

Completed Document Type: Environmental Oversight Agreement

Completed Date: 02/11/2004 Comments: Not reported

Completed Area Name: PROJECT WIDE Completed Sub Area Name: Not reported

Completed Document Type: Site Inspections/Visit (Non LUR)

Completed Date: 11/19/2004 Comments: Not reported

Future Area Name: Not reported Future Sub Area Name: Not reported Future Document Type: Not reported Future Due Date: Not reported Schedule Area Name: Not reported Not reported Schedule Sub Area Name: Schedule Document Type: Not reported Schedule Due Date: Not reported Schedule Revised Date: Not reported

3 PROPOSED COMMUNITY DAY SCHOOL
NE 30TH STREET EAST & KETTERING AVENUE

LANCASTER, CA 93535

0.633 mi. 3342 ft.

1/2-1

Relative: ENVIROSTOR:

LowerName:PROPOSED COMMUNITY DAY SCHOOLActual:Address:30TH STREET EAST & KETTERING AVENUE

2392 ft. City, State, Zip: LANCASTER, CA 93535

 Facility ID:
 60000773

 Status:
 No Further Action

 Status Date:
 04/03/2008

 Site Code:
 304580

Site Type: School Investigation

Site Type Detailed: School
Acres: 4.66
NPL: NO
Regulatory Agencies: SMBRP
Lead Agency: SMBRP
Program Manager: Aslam Shareef
Supervisor: Shahir Haddad

Division Branch: Southern California Schools & Brownfields Outreach

Assembly: 36 Senate: 21

Special Program: Not reported

Restricted Use: NO

Site Mgmt Req: NONE SPECIFIED Funding: School District Latitude: 34.7008 Longitude: -118.0770 APN: NONE SPECIFIED

Past Use: AGRICULTURAL - ROW CROPS

Potential COC: Under Investigation Arsenic Chlordane DDD DDE DDT Dioxin (as

2,3,7,8-TCDD TEQ Endrin Toxaphene Aldrin Heptachlor Methoxychlor Mirex

Not reported

Confirmed COC: 30001-NO 30004-NO 30006-NO 30007-NO 30008-NO 30009-NO 30010-NO

Direction Distance

Elevation Site Database(s) EPA ID Number

### PROPOSED COMMUNITY DAY SCHOOL (Continued)

S108974331

**EDR ID Number** 

30367-NO 30400-NO 30023-NO Under Investigation 30043-NO 30308-NO

Potential Description: SOIL

Alias Name: 304580

Alias Type: Project Code (Site Code)

Alias Name: 60000773

Alias Type: Envirostor ID Number

Completed Info:

Completed Area Name: PROJECT WIDE
Completed Sub Area Name: Not reported

Completed Document Type: Environmental Oversight Agreement

Completed Date: 12/19/2007

Comments: Sent fully executed agreement to district.

Completed Area Name: PROJECT WIDE Completed Sub Area Name: Not reported

Completed Document Type: Cost Recovery Closeout Memo

Completed Date: 04/04/2008

Comments: Cost Recovery Closeout Memo .

Completed Area Name: PROJECT WIDE
Completed Sub Area Name: Not reported
Completed Document Type: Other Report
Completed Date: 01/16/2008

Comments: The PEA tech memo was approved by DTSC on 01/16/2008. Fieldwork is

scheduled for January 21, 2008.

Completed Area Name: PROJECT WIDE
Completed Sub Area Name: Not reported
Completed Document Type: Fieldwork
Completed Date: 01/21/2008

Comments: PEA fieldwork completed on January 21, 2008.

Completed Area Name: PROJECT WIDE Completed Sub Area Name: Not reported

Completed Document Type: Preliminary Endangerment Assessment Report

Completed Date: 04/03/2008

Comments: Approval of Final PEA Report letter

Future Area Name: Not reported Not reported Future Sub Area Name: Not reported Future Document Type: Future Due Date: Not reported Schedule Area Name: Not reported Schedule Sub Area Name: Not reported Schedule Document Type: Not reported Schedule Due Date: Not reported Schedule Revised Date: Not reported

SCH:

Name: PROPOSED COMMUNITY DAY SCHOOL
Address: 30TH STREET EAST & KETTERING AVENUE

City, State, Zip: LANCASTER, CA 93535

Facility ID: 60000773

Site Type: School Investigation

Site Type Detail: School

Direction Distance

Elevation Site Database(s) EPA ID Number

# PROPOSED COMMUNITY DAY SCHOOL (Continued)

Site Mgmt. Req.: NONE SPECIFIED

Acres: 4.66
National Priorities List: NO
Cleanup Oversight Agencies: SMBRP
Lead Agency: SMBRP

Lead Agency Description: DTSC - Site Cleanup Program

Project Manager: Aslam Shareef Supervisor: Shahir Haddad

Division Branch: Southern California Schools & Brownfields Outreach

 Site Code:
 304580

 Assembly:
 36

 Senate:
 21

Special Program Status: Not reported
Status: No Further Action
Status Date: 04/03/2008

Restricted Use: NO

Funding: School District
Latitude: 34.7008
Longitude: -118.0770

APN: NONE SPECIFIED

Past Use: AGRICULTURAL - ROW CROPS

Potential COC: Under Investigation, Arsenic, Chlordane, DDD, DDE, DDT, Dioxin (as

2,3,7,8-TCDD TEQ, Endrin, Toxaphene, Aldrin, Heptachlor,

Methoxychlor, Mirex

Confirmed COC: 30001-NO, 30004-NO, 30006-NO, 30007-NO, 30008-NO, 30009-NO,

30010-NO, 30367-NO, 30400-NO, 30023-NO, Under Investigation,

30043-NO, 30308-NO

Potential Description: SOIL Alias Name: 304580

Alias Type: Project Code (Site Code)

Alias Name: 60000773

Alias Type: Envirostor ID Number

Completed Info:

Completed Area Name: PROJECT WIDE Completed Sub Area Name: Not reported

Completed Document Type: Environmental Oversight Agreement

Completed Date: 12/19/2007

Comments: Sent fully executed agreement to district.

Completed Area Name: PROJECT WIDE Completed Sub Area Name: Not reported

Completed Document Type: Cost Recovery Closeout Memo

Completed Date: 04/04/2008

Comments: Cost Recovery Closeout Memo .

Completed Area Name: PROJECT WIDE
Completed Sub Area Name: Not reported
Completed Document Type: Other Report
Completed Date: 01/16/2008

Comments: The PEA tech memo was approved by DTSC on 01/16/2008. Fieldwork is

scheduled for January 21, 2008.

Completed Area Name: PROJECT WIDE
Completed Sub Area Name: Not reported
Completed Document Type: Fieldwork
Completed Date: 01/21/2008

Comments: PEA fieldwork completed on January 21, 2008.

**EDR ID Number** 

S108974331

MAP FINDINGS Map ID

Direction Distance

**EDR ID Number** Elevation Site Database(s) **EPA ID Number** 

# PROPOSED COMMUNITY DAY SCHOOL (Continued)

S108974331

Completed Area Name: PROJECT WIDE Completed Sub Area Name: Not reported

Completed Document Type: Preliminary Endangerment Assessment Report

Completed Date: 04/03/2008

Comments: Approval of Final PEA Report letter

Future Area Name: Not reported Future Sub Area Name: Not reported Not reported Future Document Type: Future Due Date: Not reported Not reported Schedule Area Name: Schedule Sub Area Name: Not reported Schedule Document Type: Not reported Schedule Due Date: Not reported Schedule Revised Date: Not reported

**ENVIROSTOR ELEMENTARY SCHOOL NO. 23** S118756542 WNW **KETTERING STREET/20TH STREET EAST** SCH N/A

1/2-1 LANCASTER, CA 93535

0.773 mi.

4082 ft.

**ENVIROSTOR:** Relative:

Lower **ELEMENTARY SCHOOL NO. 23** Name: Address: KETTERING STREET/20TH STREET EAST

Actual: LANCASTER, CA 93535 City, State, Zip: 2385 ft.

Facility ID: 19650036

> Status: No Action Required

Status Date: 01/26/2005 Site Code: 304461

Site Type: School Investigation

Site Type Detailed: School Acres: 15 NO NPL: **SMBRP** Regulatory Agencies: Lead Agency: **SMBRP** Program Manager: Not reported Supervisor: Javier Hinojosa

Division Branch: Southern California Schools & Brownfields Outreach

Assembly: 36 Senate: 21

Special Program: Not reported

Restricted Use: NO

Site Mgmt Req: NONE SPECIFIED Funding: School District Latitude: 34.69950 Longitude: -118.097

NONE SPECIFIED APN:

Past Use: NONE

Potential COC: NONE SPECIFIED No Contaminants found

Confirmed COC: NONE SPECIFIED

Potential Description: NMA

LANCASTER SD-PROPOSED ELEMENTARY SCL #23 Alias Name:

Alias Type: Alternate Name

Alias Name: 304461

Alias Type: Project Code (Site Code)

19650036 Alias Name:

**Envirostor ID Number** Alias Type:

Direction Distance Elevation

on Site Database(s) EPA ID Number

# **ELEMENTARY SCHOOL NO. 23 (Continued)**

S118756542

**EDR ID Number** 

Completed Info:

Completed Area Name: PROJECT WIDE
Completed Sub Area Name: Not reported
Completed Document Type: Phase 1
Completed Date: 08/12/2004
Comments: Not reported

Completed Area Name: PROJECT WIDE
Completed Sub Area Name: Not reported
Completed Document Type: Phase 1 Addendum
Onnelted Date: 01/19/2005
Comments: Not reported

Completed Area Name: PROJECT WIDE Completed Sub Area Name: Not reported

Completed Document Type: Site Inspections/Visit (Non LUR)

Completed Date: 08/06/2004 Comments: Not reported

Completed Area Name: PROJECT WIDE Completed Sub Area Name: Not reported

Completed Document Type: Cost Recovery Closeout Memo

Completed Date: 01/26/2005 Comments: Not reported

Future Area Name: Not reported Not reported Future Sub Area Name: Future Document Type: Not reported Future Due Date: Not reported Not reported Schedule Area Name: Schedule Sub Area Name: Not reported Schedule Document Type: Not reported Schedule Due Date: Not reported Not reported Schedule Revised Date:

### SCH:

Name: ELEMENTARY SCHOOL NO. 23

Address: KETTERING STREET/20TH STREET EAST

City, State, Zip: LANCASTER, CA 93535

Facility ID: 19650036

Site Type: School Investigation

Site Type Detail: School

Site Mgmt. Req.: NONE SPECIFIED

Acres: 15
National Priorities List: NO
Cleanup Oversight Agencies: SMBRP
Lead Agency: SMBRP

Lead Agency Description: DTSC - Site Cleanup Program

Project Manager: Not reported Supervisor: Javier Hinojosa

Division Branch: Southern California Schools & Brownfields Outreach

 Site Code:
 304461

 Assembly:
 36

 Senate:
 21

Special Program Status: Not reported

Direction Distance

Elevation Site Database(s) EPA ID Number

### **ELEMENTARY SCHOOL NO. 23 (Continued)**

S118756542

**EDR ID Number** 

Status: No Action Required

Status Date: 01/26/2005

Restricted Use: NO

Funding: School District
Latitude: 34.69950
Longitude: -118.097

APN: NONE SPECIFIED

Past Use: NONE

Potential COC: NONE SPECIFIED, No Contaminants found

Confirmed COC: NONE SPECIFIED

Potential Description: NMA

Alias Name: LANCASTER SD-PROPOSED ELEMENTARY SCL #23

Alias Type: Alternate Name

Alias Name: 304461

Alias Type: Project Code (Site Code)

Alias Name: 19650036

Alias Type: Envirostor ID Number

Completed Info:

Completed Area Name: PROJECT WIDE
Completed Sub Area Name: Not reported
Completed Document Type: Phase 1
Completed Date: 08/12/2004
Comments: Not reported

Completed Area Name: PROJECT WIDE
Completed Sub Area Name: Not reported
Completed Document Type: Phase 1 Addendum

Completed Date: 01/19/2005 Comments: Not reported

Completed Area Name: PROJECT WIDE Completed Sub Area Name: Not reported

Completed Document Type: Site Inspections/Visit (Non LUR)

Completed Date: 08/06/2004 Comments: Not reported

Completed Area Name: PROJECT WIDE Completed Sub Area Name: Not reported

Completed Document Type: Cost Recovery Closeout Memo

Completed Date: 01/26/2005 Comments: Not reported

Future Area Name: Not reported Future Sub Area Name: Not reported Not reported Future Document Type: Future Due Date: Not reported Schedule Area Name: Not reported Not reported Schedule Sub Area Name: Not reported Schedule Document Type: Schedule Due Date: Not reported Schedule Revised Date: Not reported

Direction Distance

Distance Elevation Site EDR ID Number

EDR ID Number

EPA ID Number

5 ELEMENTARY SCHOOL SITE #23 ADDITION ENVIROSTOR S109348585 WNW KETTERING AND 17TH STREET EAST SCH N/A

1/2-1 LANCASTER, CA 93535

0.925 mi. 4885 ft.

Relative: ENVIROSTOR:

Lower Name: ELEMENTARY SCHOOL SITE #23 ADDITION
Actual: Address: KETTERING AND 17TH STREET EAST

2383 ft. City, State, Zip: LANCASTER, CA 93535

 Facility ID:
 60000976

 Status:
 No Further Action

 Status Date:
 01/02/2009

 Site Code:
 304611

Site Type: School Investigation

Site Type Detailed: School
Acres: 5
NPL: NO
Regulatory Agencies: SMBRP
Lead Agency: SMBRP
Program Manager: Christine Chiu
Supervisor: Shahir Haddad

Division Branch: Southern California Schools & Brownfields Outreach

Assembly: 36 Senate: 21

Special Program: Not reported

Restricted Use: NO

Site Mgmt Req: NONE SPECIFIED Funding: School District Latitude: 34.69988 Longitude: -118.0987

APN: 3147-002-028, 3147-002-029, 3147002028, 3147002029

Past Use: NONE

Potential COC: NONE SPECIFIED No Contaminants found

Confirmed COC: No Contaminants found

Potential Description: NMA

Alias Name: Discovery School
Alias Type: Alternate Name
Alias Name: 3147-002-028

Alias Type: APN

 Alias Name:
 3147-002-029

 Alias Type:
 APN

 Alias Name:
 3147002028

 Alias Type:
 APN

Alias Name: 3147002029
Alias Type: APN
Alias Name: 304611

Alias Type: Project Code (Site Code)

Alias Name: 60000976

Alias Type: Envirostor ID Number

Completed Info:

Completed Area Name: PROJECT WIDE Completed Sub Area Name: Not reported

Completed Document Type: Cost Recovery Closeout Memo

Completed Date: 01/05/2009

Comments: DTSC prepared project close out Cost Recovery Unit Memorandum.

Completed Area Name: PROJECT WIDE Completed Sub Area Name: Not reported

MAP FINDINGS Map ID

Direction Distance

Elevation Site Database(s) **EPA ID Number** 

### **ELEMENTARY SCHOOL SITE #23 ADDITION (Continued)**

S109348585

**EDR ID Number** 

Site Inspections/Visit (Non LUR) Completed Document Type:

Completed Date: 12/24/2008

Comments: DTSC conducted a site visit on December 24, 2008.

Completed Area Name: PROJECT WIDE Completed Sub Area Name: Not reported Completed Document Type: Phase 1 Completed Date: 11/07/2008

Comments: DTSC issued a Phase I Addendum required determination based on the

Phase I report.

PROJECT WIDE Completed Area Name: Completed Sub Area Name: Not reported Completed Document Type: Phase 1 Addendum Completed Date: 01/02/2009

Comments: DTSC approved the Phase I report with a no further action

determination.

Future Area Name: Not reported Future Sub Area Name: Not reported Future Document Type: Not reported Future Due Date: Not reported Not reported Schedule Area Name: Schedule Sub Area Name: Not reported Schedule Document Type: Not reported Schedule Due Date: Not reported Schedule Revised Date: Not reported

### SCH:

Name: **ELEMENTARY SCHOOL SITE #23 ADDITION** Address: KETTERING AND 17TH STREET EAST

City, State, Zip: LANCASTER, CA 93535

Facility ID: 60000976

Site Type: School Investigation School

Site Type Detail:

Site Mgmt. Req.: NONE SPECIFIED

Acres: 5

NO National Priorities List: Cleanup Oversight Agencies: SMBRP SMBRP Lead Agency:

Lead Agency Description: DTSC - Site Cleanup Program

Project Manager: Christine Chiu Supervisor: Shahir Haddad

Division Branch: Southern California Schools & Brownfields Outreach

304611 Site Code: Assembly: 36 21 Senate:

Special Program Status: Not reported No Further Action Status: Status Date: 01/02/2009 Restricted Use: NO

Funding: School District 34.69988 Latitude: Longitude: -118.0987

APN: 3147-002-028, 3147-002-029, 3147002028, 3147002029

Past Use: NONE

Direction Distance

Elevation Site Database(s) EPA ID Number

### **ELEMENTARY SCHOOL SITE #23 ADDITION (Continued)**

S109348585

**EDR ID Number** 

Potential COC: NONE SPECIFIED, No Contaminants found

Confirmed COC: No Contaminants found

Potential Description: NMA

Alias Name: Discovery School
Alias Type: Alternate Name
Alias Name: 3147-002-028

Alias Type: APN

Alias Name: 3147-002-029 Alias Type: APN

Alias Name: 3147002028
Alias Type: APN
Alias Name: 3147002029
Alias Type: APN
Alias Name: APN
Alias Name: 304611

Alias Type: Project Code (Site Code)

Alias Name: 60000976

Alias Type: Envirostor ID Number

Completed Info:

Completed Area Name: PROJECT WIDE Completed Sub Area Name: Not reported

Completed Document Type: Cost Recovery Closeout Memo

Completed Date: 01/05/2009

Comments: DTSC prepared project close out Cost Recovery Unit Memorandum.

Completed Area Name: PROJECT WIDE Completed Sub Area Name: Not reported

Completed Document Type: Site Inspections/Visit (Non LUR)

Completed Date: 12/24/2008

Comments: DTSC conducted a site visit on December 24, 2008.

Completed Area Name: PROJECT WIDE
Completed Sub Area Name: Not reported
Completed Document Type: Phase 1
Completed Date: 11/07/2008

Comments: DTSC issued a Phase I Addendum required determination based on the

Phase I report.

Completed Area Name: PROJECT WIDE
Completed Sub Area Name: Not reported
Completed Document Type: Phase 1 Addendum
Completed Date: 01/02/2009

Comments: DTSC approved the Phase I report with a no further action

determination.

Future Area Name: Not reported Future Sub Area Name: Not reported Future Document Type: Not reported Future Due Date: Not reported Not reported Schedule Area Name: Schedule Sub Area Name: Not reported Schedule Document Type: Not reported Schedule Due Date: Not reported Schedule Revised Date: Not reported Count: 2 records. ORPHAN SUMMARY

City	EDR ID	Site Name	Site Address	Zip	Database(s)
LANCASTER	S111075737	30TH STREET EAST PIT	30TH STREET EAST AND AVENUE H-		SWF/LF
LANCASTER	S121693668	ALADDIN CLEANERS, R.K. NATHA & D P	;LUO8,LL W AVENUE J	93535	DRYCLEANERS

To maintain currency of the following federal and state databases, EDR contacts the appropriate governmental agency on a monthly or quarterly basis, as required.

**Number of Days to Update:** Provides confirmation that EDR is reporting records that have been updated within 90 days from the date the government agency made the information available to the public.

### STANDARD ENVIRONMENTAL RECORDS

#### Federal NPL site list

NPL: National Priority List

National Priorities List (Superfund). The NPL is a subset of CERCLIS and identifies over 1,200 sites for priority cleanup under the Superfund Program. NPL sites may encompass relatively large areas. As such, EDR provides polygon coverage for over 1,000 NPL site boundaries produced by EPA's Environmental Photographic Interpretation Center (EPIC) and regional EPA offices.

Date of Government Version: 07/29/2020 Source: EPA
Date Data Arrived at EDR: 08/03/2020 Telephone: N/A

Date Made Active in Reports: 08/25/2020 Last EDR Contact: 09/03/2020

Number of Days to Update: 22 Next Scheduled EDR Contact: 10/12/2020
Data Release Frequency: Quarterly

**NPL Site Boundaries** 

Sources

EPA's Environmental Photographic Interpretation Center (EPIC)

Telephone: 202-564-7333

EPA Region 1 EPA Region 6

Telephone 617-918-1143 Telephone: 214-655-6659

EPA Region 3 EPA Region 7

Telephone 215-814-5418 Telephone: 913-551-7247

EPA Region 4 EPA Region 8

Telephone 404-562-8033 Telephone: 303-312-6774

EPA Region 5 EPA Region 9

Telephone 312-886-6686 Telephone: 415-947-4246

EPA Region 10

Telephone 206-553-8665

Proposed NPL: Proposed National Priority List Sites

A site that has been proposed for listing on the National Priorities List through the issuance of a proposed rule in the Federal Register. EPA then accepts public comments on the site, responds to the comments, and places on the NPL those sites that continue to meet the requirements for listing.

Date of Government Version: 07/29/2020 Source: EPA
Date Data Arrived at EDR: 08/03/2020 Telephone: N/A

Date Made Active in Reports: 08/25/2020 Last EDR Contact: 09/03/2020 Number of Days to Update: 22 Next Scheduled EDR Contact:

Next Scheduled EDR Contact: 10/12/2020
Data Release Frequency: Quarterly

NPL LIENS: Federal Superfund Liens

Federal Superfund Liens. Under the authority granted the USEPA by CERCLA of 1980, the USEPA has the authority to file liens against real property in order to recover remedial action expenditures or when the property owner received notification of potential liability. USEPA compiles a listing of filed notices of Superfund Liens.

Date of Government Version: 10/15/1991 Date Data Arrived at EDR: 02/02/1994 Date Made Active in Reports: 03/30/1994

Number of Days to Update: 56

Source: EPA

Telephone: 202-564-4267 Last EDR Contact: 08/15/2011

Next Scheduled EDR Contact: 11/28/2011 Data Release Frequency: No Update Planned

#### Federal Delisted NPL site list

Delisted NPL: National Priority List Deletions

The National Oil and Hazardous Substances Pollution Contingency Plan (NCP) establishes the criteria that the EPA uses to delete sites from the NPL. In accordance with 40 CFR 300.425.(e), sites may be deleted from the NPL where no further response is appropriate.

Date of Government Version: 07/29/2020 Date Data Arrived at EDR: 08/03/2020 Date Made Active in Reports: 08/25/2020

Number of Days to Update: 22

Source: EPA Telephone: N/A

Last EDR Contact: 09/03/2020

Next Scheduled EDR Contact: 10/12/2020 Data Release Frequency: Quarterly

#### Federal CERCLIS list

FEDERAL FACILITY: Federal Facility Site Information listing

A listing of National Priority List (NPL) and Base Realignment and Closure (BRAC) sites found in the Comprehensive Environmental Response, Compensation and Liability Information System (CERCLIS) Database where EPA Federal Facilities Restoration and Reuse Office is involved in cleanup activities.

Date of Government Version: 04/03/2019 Date Data Arrived at EDR: 04/05/2019 Date Made Active in Reports: 05/14/2019

Number of Days to Update: 39

Source: Environmental Protection Agency Telephone: 703-603-8704

Last EDR Contact: 07/02/2020

Next Scheduled EDR Contact: 10/12/2020 Data Release Frequency: Varies

### SEMS: Superfund Enterprise Management System

SEMS (Superfund Enterprise Management System) tracks hazardous waste sites, potentially hazardous waste sites, and remedial activities performed in support of EPA's Superfund Program across the United States. The list was formerly know as CERCLIS, renamed to SEMS by the EPA in 2015. The list contains data on potentially hazardous waste sites that have been reported to the USEPA by states, municipalities, private companies and private persons, pursuant to Section 103 of the Comprehensive Environmental Response, Compensation, and Liability Act (CERCLA). This dataset also contains sites which are either proposed to or on the National Priorities List (NPL) and the sites which are in the screening and assessment phase for possible inclusion on the NPL.

Date of Government Version: 07/29/2020 Date Data Arrived at EDR: 08/03/2020 Date Made Active in Reports: 08/25/2020

Number of Days to Update: 22

Source: EPA Telephone: 800-424-9346 Last EDR Contact: 09/03/2020

Next Scheduled EDR Contact: 10/26/2020 Data Release Frequency: Quarterly

#### Federal CERCLIS NFRAP site list

SEMS-ARCHIVE: Superfund Enterprise Management System Archive

SEMS-ARCHIVE (Superfund Enterprise Management System Archive) tracks sites that have no further interest under the Federal Superfund Program based on available information. The list was formerly known as the CERCLIS-NFRAP, renamed to SEMS ARCHIVE by the EPA in 2015. EPA may perform a minimal level of assessment work at a site while it is archived if site conditions change and/or new information becomes available. Archived sites have been removed and archived from the inventory of SEMS sites. Archived status indicates that, to the best of EPA's knowledge, assessment at a site has been completed and that EPA has determined no further steps will be taken to list the site on the National Priorities List (NPL), unless information indicates this decision was not appropriate or other considerations require a recommendation for listing at a later time. The decision does not necessarily mean that there is no hazard associated with a given site; it only means that based upon available information, the location is not judged to be potential NPL site.

Date of Government Version: 07/29/2020 Date Data Arrived at EDR: 08/03/2020 Date Made Active in Reports: 08/25/2020

Number of Days to Update: 22

Source: EPA

Telephone: 800-424-9346 Last EDR Contact: 09/03/2020

Next Scheduled EDR Contact: 10/26/2020 Data Release Frequency: Quarterly

#### Federal RCRA CORRACTS facilities list

CORRACTS: Corrective Action Report

CORRACTS identifies hazardous waste handlers with RCRA corrective action activity.

Date of Government Version: 03/23/2020 Date Data Arrived at EDR: 03/25/2020 Date Made Active in Reports: 05/21/2020

Number of Days to Update: 57

Source: EPA

Telephone: 800-424-9346 Last EDR Contact: 06/22/2020

Next Scheduled EDR Contact: 10/05/2020 Data Release Frequency: Quarterly

#### Federal RCRA non-CORRACTS TSD facilities list

RCRA-TSDF: RCRA - Treatment, Storage and Disposal

RCRAInfo is EPA's comprehensive information system, providing access to data supporting the Resource Conservation and Recovery Act (RCRA) of 1976 and the Hazardous and Solid Waste Amendments (HSWA) of 1984. The database includes selective information on sites which generate, transport, store, treat and/or dispose of hazardous waste as defined by the Resource Conservation and Recovery Act (RCRA). Transporters are individuals or entities that move hazardous waste from the generator offsite to a facility that can recycle, treat, store, or dispose of the waste. TSDFs treat, store, or dispose of the waste.

Date of Government Version: 03/23/2020 Date Data Arrived at EDR: 03/25/2020 Date Made Active in Reports: 05/21/2020

Number of Days to Update: 57

Source: Environmental Protection Agency

Telephone: (415) 495-8895 Last EDR Contact: 06/22/2020

Next Scheduled EDR Contact: 10/05/2020 Data Release Frequency: Quarterly

## Federal RCRA generators list

RCRA-LQG: RCRA - Large Quantity Generators

RCRAInfo is EPA's comprehensive information system, providing access to data supporting the Resource Conservation and Recovery Act (RCRA) of 1976 and the Hazardous and Solid Waste Amendments (HSWA) of 1984. The database includes selective information on sites which generate, transport, store, treat and/or dispose of hazardous waste as defined by the Resource Conservation and Recovery Act (RCRA). Large quantity generators (LQGs) generate over 1,000 kilograms (kg) of hazardous waste, or over 1 kg of acutely hazardous waste per month.

Date of Government Version: 03/23/2020 Date Data Arrived at EDR: 03/25/2020 Date Made Active in Reports: 05/21/2020

Number of Days to Update: 57

Source: Environmental Protection Agency Telephone: (415) 495-8895

Last EDR Contact: 06/22/2020

Next Scheduled EDR Contact: 10/05/2020 Data Release Frequency: Quarterly

#### RCRA-SQG: RCRA - Small Quantity Generators

RCRAInfo is EPA's comprehensive information system, providing access to data supporting the Resource Conservation and Recovery Act (RCRA) of 1976 and the Hazardous and Solid Waste Amendments (HSWA) of 1984. The database includes selective information on sites which generate, transport, store, treat and/or dispose of hazardous waste as defined by the Resource Conservation and Recovery Act (RCRA). Small quantity generators (SQGs) generate between 100 kg and 1,000 kg of hazardous waste per month.

Date of Government Version: 03/23/2020 Date Data Arrived at EDR: 03/25/2020 Date Made Active in Reports: 05/21/2020

Number of Days to Update: 57

Source: Environmental Protection Agency

Telephone: (415) 495-8895 Last EDR Contact: 06/22/2020

Next Scheduled EDR Contact: 10/05/2020 Data Release Frequency: Quarterly

RCRA-VSQG: RCRA - Very Small Quantity Generators (Formerly Conditionally Exempt Small Quantity Generators)
RCRAInfo is EPA's comprehensive information system, providing access to data supporting the Resource Conservation
and Recovery Act (RCRA) of 1976 and the Hazardous and Solid Waste Amendments (HSWA) of 1984. The database
includes selective information on sites which generate, transport, store, treat and/or dispose of hazardous waste
as defined by the Resource Conservation and Recovery Act (RCRA). Very small quantity generators (VSQGs) generate
less than 100 kg of hazardous waste, or less than 1 kg of acutely hazardous waste per month.

Date of Government Version: 03/23/2020 Date Data Arrived at EDR: 03/25/2020 Date Made Active in Reports: 05/21/2020

Number of Days to Update: 57

Source: Environmental Protection Agency

Telephone: (415) 495-8895 Last EDR Contact: 06/22/2020

Next Scheduled EDR Contact: 10/05/2020 Data Release Frequency: Quarterly

#### Federal institutional controls / engineering controls registries

#### LUCIS: Land Use Control Information System

LUCIS contains records of land use control information pertaining to the former Navy Base Realignment and Closure properties.

Date of Government Version: 05/15/2020 Date Data Arrived at EDR: 05/19/2020 Date Made Active in Reports: 06/18/2020

Number of Days to Update: 30

Source: Department of the Navy Telephone: 843-820-7326 Last EDR Contact: 08/04/2020

Next Scheduled EDR Contact: 11/23/2020 Data Release Frequency: Varies

#### US ENG CONTROLS: Engineering Controls Sites List

A listing of sites with engineering controls in place. Engineering controls include various forms of caps, building foundations, liners, and treatment methods to create pathway elimination for regulated substances to enter environmental media or effect human health.

Date of Government Version: 02/13/2020 Date Data Arrived at EDR: 02/20/2020 Date Made Active in Reports: 05/15/2020

Number of Days to Update: 85

Source: Environmental Protection Agency

Telephone: 703-603-0695 Last EDR Contact: 08/24/2020

Next Scheduled EDR Contact: 12/07/2020 Data Release Frequency: Varies

#### US INST CONTROLS: Institutional Controls Sites List

A listing of sites with institutional controls in place. Institutional controls include administrative measures, such as groundwater use restrictions, construction restrictions, property use restrictions, and post remediation care requirements intended to prevent exposure to contaminants remaining on site. Deed restrictions are generally required as part of the institutional controls.

Date of Government Version: 02/13/2020 Date Data Arrived at EDR: 02/20/2020 Date Made Active in Reports: 05/15/2020

Number of Days to Update: 85

Source: Environmental Protection Agency

Telephone: 703-603-0695 Last EDR Contact: 08/24/2020

Next Scheduled EDR Contact: 12/07/2020

Data Release Frequency: Varies

#### Federal ERNS list

ERNS: Emergency Response Notification System

Emergency Response Notification System. ERNS records and stores information on reported releases of oil and hazardous substances.

Date of Government Version: 03/22/2020 Date Data Arrived at EDR: 03/24/2020 Date Made Active in Reports: 06/18/2020

Number of Days to Update: 86

Source: National Response Center, United States Coast Guard

Telephone: 202-267-2180 Last EDR Contact: 06/22/2020

Next Scheduled EDR Contact: 10/05/2020 Data Release Frequency: Quarterly

#### State- and tribal - equivalent NPL

RESPONSE: State Response Sites

Identifies confirmed release sites where DTSC is involved in remediation, either in a lead or oversight capacity.

These confirmed release sites are generally high-priority and high potential risk.

Date of Government Version: 04/27/2020 Date Data Arrived at EDR: 04/28/2020 Date Made Active in Reports: 07/13/2020

Number of Days to Update: 76

Source: Department of Toxic Substances Control

Telephone: 916-323-3400 Last EDR Contact: 07/27/2020

Next Scheduled EDR Contact: 11/09/2020 Data Release Frequency: Quarterly

## State- and tribal - equivalent CERCLIS

**ENVIROSTOR:** EnviroStor Database

The Department of Toxic Substances Control's (DTSC's) Site Mitigation and Brownfields Reuse Program's (SMBRP's) EnviroStor database identifes sites that have known contamination or sites for which there may be reasons to investigate further. The database includes the following site types: Federal Superfund sites (National Priorities List (NPL)); State Response, including Military Facilities and State Superfund; Voluntary Cleanup; and School sites. EnviroStor provides similar information to the information that was available in CalSites, and provides additional site information, including, but not limited to, identification of formerly-contaminated properties that have been released for reuse, properties where environmental deed restrictions have been recorded to prevent inappropriate land uses, and risk characterization information that is used to assess potential impacts to public health and the environment at contaminated sites.

Date of Government Version: 04/27/2020 Date Data Arrived at EDR: 04/28/2020 Date Made Active in Reports: 07/13/2020

Number of Days to Update: 76

Source: Department of Toxic Substances Control

Telephone: 916-323-3400 Last EDR Contact: 07/27/2020

Next Scheduled EDR Contact: 11/09/2020 Data Release Frequency: Quarterly

### State and tribal landfill and/or solid waste disposal site lists

SWF/LF (SWIS): Solid Waste Information System

Active, Closed and Inactive Landfills. SWF/LF records typically contain an inventory of solid waste disposal facilities or landfills. These may be active or inactive facilities or open dumps that failed to meet RCRA Section 4004 criteria for solid waste landfills or disposal sites.

Date of Government Version: 05/11/2020 Date Data Arrived at EDR: 05/12/2020 Date Made Active in Reports: 07/27/2020

Number of Days to Update: 76

Source: Department of Resources Recycling and Recovery

Telephone: 916-341-6320 Last EDR Contact: 08/10/2020

Next Scheduled EDR Contact: 11/23/2020 Data Release Frequency: Quarterly

### State and tribal leaking storage tank lists

LUST REG 2: Fuel Leak List

Leaking Underground Storage Tank locations. Alameda, Contra Costa, Marin, Napa, San Francisco, San Mateo, Santa Clara, Salana, Sanama counties

Clara, Solano, Sonoma counties.

Date of Government Version: 09/30/2004 Date Data Arrived at EDR: 10/20/2004 Date Made Active in Reports: 11/19/2004

Number of Days to Update: 30

Source: California Regional Water Quality Control Board San Francisco Bay Region (2)

Telephone: 510-622-2433 Last EDR Contact: 09/19/2011

Next Scheduled EDR Contact: 01/02/2012 Data Release Frequency: No Update Planned

LUST REG 3: Leaking Underground Storage Tank Database

Leaking Underground Storage Tank locations. Monterey, San Benito, San Luis Obispo, Santa Barbara, Santa Cruz counties.

Date of Government Version: 05/19/2003 Date Data Arrived at EDR: 05/19/2003 Date Made Active in Reports: 06/02/2003

Number of Days to Update: 14

Source: California Regional Water Quality Control Board Central Coast Region (3)

Telephone: 805-542-4786 Last EDR Contact: 07/18/2011

Next Scheduled EDR Contact: 10/31/2011
Data Release Frequency: No Update Planned

LUST REG 4: Underground Storage Tank Leak List

Los Angeles, Ventura counties. For more current information, please refer to the State Water Resources Control Board's LUST database.

Date of Government Version: 09/07/2004 Date Data Arrived at EDR: 09/07/2004 Date Made Active in Reports: 10/12/2004

Number of Days to Update: 35

Source: California Regional Water Quality Control Board Los Angeles Region (4)

Telephone: 213-576-6710 Last EDR Contact: 09/06/2011

Next Scheduled EDR Contact: 12/19/2011 Data Release Frequency: No Update Planned

LUST REG 9: Leaking Underground Storage Tank Report

Orange, Riverside, San Diego counties. For more current information, please refer to the State Water Resources Control Board's LUST database.

Date of Government Version: 03/01/2001 Date Data Arrived at EDR: 04/23/2001 Date Made Active in Reports: 05/21/2001

Number of Days to Update: 28

Source: California Regional Water Quality Control Board San Diego Region (9)

Telephone: 858-637-5595 Last EDR Contact: 09/26/2011

Next Scheduled EDR Contact: 01/09/2012 Data Release Frequency: No Update Planned

LUST: Leaking Underground Fuel Tank Report (GEOTRACKER)

Leaking Underground Storage Tank (LUST) Sites included in GeoTracker. GeoTracker is the Water Boards data management system for sites that impact, or have the potential to impact, water quality in California, with emphasis on groundwater.

Date of Government Version: 06/08/2020 Date Data Arrived at EDR: 06/09/2020 Date Made Active in Reports: 08/19/2020

Number of Days to Update: 71

Source: State Water Resources Control Board

Telephone: see region list Last EDR Contact: 09/08/2020

Next Scheduled EDR Contact: 12/21/2020 Data Release Frequency: Quarterly

LUST REG 5: Leaking Underground Storage Tank Database

Leaking Underground Storage Tank locations. Alameda, Alpine, Amador, Butte, Colusa, Contra Costa, Calveras, El Dorado, Fresno, Glenn, Kern, Kings, Lake, Lassen, Madera, Mariposa, Merced, Modoc, Napa, Nevada, Placer, Plumas, Sacramento, San Joaquin, Shasta, Solano, Stanislaus, Sutter, Tehama, Tulare, Tuolumne, Yolo, Yuba counties.

Date of Government Version: 07/01/2008 Date Data Arrived at EDR: 07/22/2008 Date Made Active in Reports: 07/31/2008

Number of Days to Update: 9

Source: California Regional Water Quality Control Board Central Valley Region (5)

Telephone: 916-464-4834 Last EDR Contact: 07/01/2011

Next Scheduled EDR Contact: 10/17/2011 Data Release Frequency: No Update Planned

LUST REG 6V: Leaking Underground Storage Tank Case Listing

Leaking Underground Storage Tank locations. Inyo, Kern, Los Angeles, Mono, San Bernardino counties.

Date of Government Version: 06/07/2005 Date Data Arrived at EDR: 06/07/2005 Date Made Active in Reports: 06/29/2005

Number of Days to Update: 22

Source: California Regional Water Quality Control Board Victorville Branch Office (6)

Telephone: 760-241-7365 Last EDR Contact: 09/12/2011

Next Scheduled EDR Contact: 12/26/2011 Data Release Frequency: No Update Planned

LUST REG 1: Active Toxic Site Investigation

Del Norte, Humboldt, Lake, Mendocino, Modoc, Siskiyou, Sonoma, Trinity counties. For more current information, please refer to the State Water Resources Control Board's LUST database.

Date of Government Version: 02/01/2001 Date Data Arrived at EDR: 02/28/2001 Date Made Active in Reports: 03/29/2001

Number of Days to Update: 29

Source: California Regional Water Quality Control Board North Coast (1)

Telephone: 707-570-3769 Last EDR Contact: 08/01/2011

Next Scheduled EDR Contact: 11/14/2011
Data Release Frequency: No Update Planned

LUST REG 8: Leaking Underground Storage Tanks

California Regional Water Quality Control Board Santa Ana Region (8). For more current information, please refer to the State Water Resources Control Board's LUST database.

Date of Government Version: 02/14/2005 Date Data Arrived at EDR: 02/15/2005 Date Made Active in Reports: 03/28/2005

Number of Days to Update: 41

Source: California Regional Water Quality Control Board Santa Ana Region (8)

Telephone: 909-782-4496 Last EDR Contact: 08/15/2011

Next Scheduled EDR Contact: 11/28/2011 Data Release Frequency: No Update Planned

LUST REG 7: Leaking Underground Storage Tank Case Listing

Leaking Underground Storage Tank locations. Imperial, Riverside, San Diego, Santa Barbara counties.

Date of Government Version: 02/26/2004 Date Data Arrived at EDR: 02/26/2004 Date Made Active in Reports: 03/24/2004

Number of Days to Update: 27

Source: California Regional Water Quality Control Board Colorado River Basin Region (7)

Telephone: 760-776-8943 Last EDR Contact: 08/01/2011

Next Scheduled EDR Contact: 11/14/2011 Data Release Frequency: No Update Planned

LUST REG 6L: Leaking Underground Storage Tank Case Listing

For more current information, please refer to the State Water Resources Control Board's LUST database.

Date of Government Version: 09/09/2003 Date Data Arrived at EDR: 09/10/2003 Date Made Active in Reports: 10/07/2003

Number of Days to Update: 27

Source: California Regional Water Quality Control Board Lahontan Region (6)

Telephone: 530-542-5572 Last EDR Contact: 09/12/2011

Next Scheduled EDR Contact: 12/26/2011 Data Release Frequency: No Update Planned

INDIAN LUST R10: Leaking Underground Storage Tanks on Indian Land LUSTs on Indian land in Alaska, Idaho, Oregon and Washington.

Date of Government Version: 04/14/2020 Date Data Arrived at EDR: 05/20/2020 Date Made Active in Reports: 08/12/2020

Number of Days to Update: 84

Source: EPA Region 10 Telephone: 206-553-2857 Last EDR Contact: 07/24/2020

Next Scheduled EDR Contact: 11/02/2020 Data Release Frequency: Varies

INDIAN LUST R4: Leaking Underground Storage Tanks on Indian Land LUSTs on Indian land in Florida, Mississippi and North Carolina.

Date of Government Version: 04/14/2020 Date Data Arrived at EDR: 05/26/2020 Date Made Active in Reports: 08/12/2020

Number of Days to Update: 78

Source: EPA Region 4 Telephone: 404-562-8677 Last EDR Contact: 07/24/2020

Next Scheduled EDR Contact: 11/02/2020

Data Release Frequency: Varies

INDIAN LUST R5: Leaking Underground Storage Tanks on Indian Land

Leaking underground storage tanks located on Indian Land in Michigan, Minnesota and Wisconsin.

Date of Government Version: 04/14/2020 Date Data Arrived at EDR: 05/20/2020 Date Made Active in Reports: 08/12/2020

Number of Days to Update: 84

Source: EPA, Region 5 Telephone: 312-886-7439 Last EDR Contact: 07/24/2020

Next Scheduled EDR Contact: 11/02/2020 Data Release Frequency: Varies

INDIAN LUST R1: Leaking Underground Storage Tanks on Indian Land
A listing of leaking underground storage tank locations on Indian Land.

Date of Government Version: 04/29/2020 Date Data Arrived at EDR: 05/20/2020 Date Made Active in Reports: 08/12/2020

Number of Days to Update: 84

Source: EPA Region 1 Telephone: 617-918-1313 Last EDR Contact: 07/24/2020

Next Scheduled EDR Contact: 11/02/2020 Data Release Frequency: Varies

INDIAN LUST R6: Leaking Underground Storage Tanks on Indian Land

LUSTs on Indian land in New Mexico and Oklahoma.

Date of Government Version: 04/08/2020 Date Data Arrived at EDR: 05/20/2020 Date Made Active in Reports: 08/12/2020

Number of Days to Update: 84

Source: EPA Region 6 Telephone: 214-665-6597 Last EDR Contact: 07/24/2020

Next Scheduled EDR Contact: 11/02/2020 Data Release Frequency: Varies

INDIAN LUST R7: Leaking Underground Storage Tanks on Indian Land

LUSTs on Indian land in Iowa, Kansas, and Nebraska

Date of Government Version: 04/15/2020 Date Data Arrived at EDR: 05/20/2020 Date Made Active in Reports: 08/12/2020

Number of Days to Update: 84

Source: EPA Region 7 Telephone: 913-551-7003 Last EDR Contact: 07/24/2020

Next Scheduled EDR Contact: 11/02/2020 Data Release Frequency: Varies

INDIAN LUST R8: Leaking Underground Storage Tanks on Indian Land

LUSTs on Indian land in Colorado, Montana, North Dakota, South Dakota, Utah and Wyoming.

Date of Government Version: 04/14/2020 Date Data Arrived at EDR: 05/20/2020 Date Made Active in Reports: 08/12/2020

Number of Days to Update: 84

Source: EPA Region 8 Telephone: 303-312-6271 Last EDR Contact: 07/24/2020

Next Scheduled EDR Contact: 11/02/2020 Data Release Frequency: Varies

INDIAN LUST R9: Leaking Underground Storage Tanks on Indian Land LUSTs on Indian land in Arizona, California, New Mexico and Nevada

Date of Government Version: 04/08/2020 Date Data Arrived at EDR: 05/20/2020 Date Made Active in Reports: 08/12/2020

Number of Days to Update: 84

Source: Environmental Protection Agency

Telephone: 415-972-3372 Last EDR Contact: 07/24/2020

Next Scheduled EDR Contact: 11/02/2020 Data Release Frequency: Varies

CPS-SLIC: Statewide SLIC Cases (GEOTRACKER)

Cleanup Program Sites (CPS; also known as Site Cleanups [SC] and formerly known as Spills, Leaks, Investigations, and Cleanups [SLIC] sites) included in GeoTracker. GeoTracker is the Water Boards data management system for sites that impact, or have the potential to impact, water quality in California, with emphasis on groundwater.

Date of Government Version: 06/08/2020 Date Data Arrived at EDR: 06/09/2020 Date Made Active in Reports: 08/19/2020

Number of Days to Update: 71

Source: State Water Resources Control Board Telephone: 866-480-1028

Last EDR Contact: 09/08/2020

Next Scheduled EDR Contact: 12/21/2020

Data Release Frequency: Varies

SLIC REG 1: Active Toxic Site Investigations

The SLIC (Spills, Leaks, Investigations and Cleanup) program is designed to protect and restore water quality

from spills, leaks, and similar discharges.

Date of Government Version: 04/03/2003 Date Data Arrived at EDR: 04/07/2003 Date Made Active in Reports: 04/25/2003

Number of Days to Update: 18

Source: California Regional Water Quality Control Board, North Coast Region (1)

Telephone: 707-576-2220 Last EDR Contact: 08/01/2011

Next Scheduled EDR Contact: 11/14/2011 Data Release Frequency: No Update Planned

SLIC REG 2: Spills, Leaks, Investigation & Cleanup Cost Recovery Listing

The SLIC (Spills, Leaks, Investigations and Cleanup) program is designed to protect and restore water quality

from spills, leaks, and similar discharges.

Date of Government Version: 09/30/2004 Date Data Arrived at EDR: 10/20/2004 Date Made Active in Reports: 11/19/2004

Number of Days to Update: 30

Source: Regional Water Quality Control Board San Francisco Bay Region (2)

Telephone: 510-286-0457 Last EDR Contact: 09/19/2011

Next Scheduled EDR Contact: 01/02/2012 Data Release Frequency: No Update Planned

SLIC REG 3: Spills, Leaks, Investigation & Cleanup Cost Recovery Listing

The SLIC (Spills, Leaks, Investigations and Cleanup) program is designed to protect and restore water quality

from spills, leaks, and similar discharges.

Date of Government Version: 05/18/2006 Date Data Arrived at EDR: 05/18/2006 Date Made Active in Reports: 06/15/2006

Number of Days to Update: 28

Source: California Regional Water Quality Control Board Central Coast Region (3)

Telephone: 805-549-3147 Last EDR Contact: 07/18/2011

Next Scheduled EDR Contact: 10/31/2011 Data Release Frequency: No Update Planned

SLIC REG 4: Spills, Leaks, Investigation & Cleanup Cost Recovery Listing

The SLIC (Spills, Leaks, Investigations and Cleanup) program is designed to protect and restore water quality

from spills, leaks, and similar discharges.

Date of Government Version: 11/17/2004 Date Data Arrived at EDR: 11/18/2004 Date Made Active in Reports: 01/04/2005

Number of Days to Update: 47

Source: Region Water Quality Control Board Los Angeles Region (4)

Telephone: 213-576-6600 Last EDR Contact: 07/01/2011

Next Scheduled EDR Contact: 10/17/2011 Data Release Frequency: No Update Planned

SLIC REG 5: Spills, Leaks, Investigation & Cleanup Cost Recovery Listing

The SLIC (Spills, Leaks, Investigations and Cleanup) program is designed to protect and restore water quality

from spills, leaks, and similar discharges.

Date of Government Version: 04/01/2005 Date Data Arrived at EDR: 04/05/2005 Date Made Active in Reports: 04/21/2005

Number of Days to Update: 16

Source: Regional Water Quality Control Board Central Valley Region (5)

Telephone: 916-464-3291 Last EDR Contact: 09/12/2011

Next Scheduled EDR Contact: 12/26/2011 Data Release Frequency: No Update Planned

SLIC REG 6V: Spills, Leaks, Investigation & Cleanup Cost Recovery Listing

The SLIC (Spills, Leaks, Investigations and Cleanup) program is designed to protect and restore water quality

from spills, leaks, and similar discharges.

Date of Government Version: 05/24/2005 Date Data Arrived at EDR: 05/25/2005 Date Made Active in Reports: 06/16/2005

Number of Days to Update: 22

Source: Regional Water Quality Control Board, Victorville Branch

Telephone: 619-241-6583 Last EDR Contact: 08/15/2011

Next Scheduled EDR Contact: 11/28/2011 Data Release Frequency: No Update Planned

SLIC REG 6L: SLIC Sites

The SLIC (Spills, Leaks, Investigations and Cleanup) program is designed to protect and restore water quality

from spills, leaks, and similar discharges.

Date of Government Version: 09/07/2004 Date Data Arrived at EDR: 09/07/2004 Date Made Active in Reports: 10/12/2004

Number of Days to Update: 35

Source: California Regional Water Quality Control Board, Lahontan Region

Telephone: 530-542-5574 Last EDR Contact: 08/15/2011

Next Scheduled EDR Contact: 11/28/2011 Data Release Frequency: No Update Planned

SLIC REG 7: SLIC List

The SLIC (Spills, Leaks, Investigations and Cleanup) program is designed to protect and restore water quality

from spills, leaks, and similar discharges.

Date of Government Version: 11/24/2004 Date Data Arrived at EDR: 11/29/2004 Date Made Active in Reports: 01/04/2005

Number of Days to Update: 36

Source: California Regional Quality Control Board, Colorado River Basin Region

Telephone: 760-346-7491 Last EDR Contact: 08/01/2011

Next Scheduled EDR Contact: 11/14/2011 Data Release Frequency: No Update Planned

SLIC REG 8: Spills, Leaks, Investigation & Cleanup Cost Recovery Listing

The SLIC (Spills, Leaks, Investigations and Cleanup) program is designed to protect and restore water quality

from spills, leaks, and similar discharges.

Date of Government Version: 04/03/2008 Date Data Arrived at EDR: 04/03/2008 Date Made Active in Reports: 04/14/2008

Number of Days to Update: 11

Source: California Region Water Quality Control Board Santa Ana Region (8)

Telephone: 951-782-3298 Last EDR Contact: 09/12/2011

Next Scheduled EDR Contact: 12/26/2011 Data Release Frequency: No Update Planned

SLIC REG 9: Spills, Leaks, Investigation & Cleanup Cost Recovery Listing

The SLIC (Spills, Leaks, Investigations and Cleanup) program is designed to protect and restore water quality

from spills, leaks, and similar discharges.

Date of Government Version: 09/10/2007 Date Data Arrived at EDR: 09/11/2007 Date Made Active in Reports: 09/28/2007

Number of Days to Update: 17

Source: California Regional Water Quality Control Board San Diego Region (9)

Telephone: 858-467-2980 Last EDR Contact: 08/08/2011

Next Scheduled EDR Contact: 11/21/2011 Data Release Frequency: No Update Planned

### State and tribal registered storage tank lists

FEMA UST: Underground Storage Tank Listing

A listing of all FEMA owned underground storage tanks.

Date of Government Version: 02/01/2020 Date Data Arrived at EDR: 03/19/2020 Date Made Active in Reports: 06/09/2020

Number of Days to Update: 82

Source: FEMA

Telephone: 202-646-5797 Last EDR Contact: 07/06/2020

Next Scheduled EDR Contact: 10/19/2020 Data Release Frequency: Varies

UST: Active UST Facilities

Active UST facilities gathered from the local regulatory agencies

Date of Government Version: 06/08/2020 Date Data Arrived at EDR: 06/09/2020 Date Made Active in Reports: 08/20/2020

Number of Days to Update: 72

Source: SWRCB Telephone: 916-341-5851 Last EDR Contact: 09/08/2020

Next Scheduled EDR Contact: 12/21/2020 Data Release Frequency: Semi-Annually

MILITARY UST SITES: Military UST Sites (GEOTRACKER)

Military ust sites

Date of Government Version: 06/08/2020 Date Data Arrived at EDR: 06/09/2020 Date Made Active in Reports: 08/19/2020

Number of Days to Update: 71

Source: State Water Resources Control Board

Telephone: 866-480-1028 Last EDR Contact: 09/08/2020

Next Scheduled EDR Contact: 12/21/2020 Data Release Frequency: Varies

UST CLOSURE: Proposed Closure of Underground Storage Tank (UST) Cases

UST cases that are being considered for closure by either the State Water Resources Control Board or the Executive Director have been posted for a 60-day public comment period. UST Case Closures being proposed for consideration by the State Water Resources Control Board. These are primarily UST cases that meet closure criteria under the decisional framework in State Water Board Resolution No. 92-49 and other Board orders. UST Case Closures proposed for consideration by the Executive Director pursuant to State Water Board Resolution No. 2012-0061. These are cases that meet the criteria of the Low-Threat UST Case Closure Policy. UST Case Closure Review Denials and Approved Orders.

Date of Government Version: 05/26/2020 Date Data Arrived at EDR: 06/09/2020 Date Made Active in Reports: 08/20/2020

Number of Days to Update: 72

Source: State Water Resources Control Board

Telephone: 916-327-7844 Last EDR Contact: 09/08/2020

Next Scheduled EDR Contact: 12/21/2020 Data Release Frequency: Varies

AST: Aboveground Petroleum Storage Tank Facilities

A listing of aboveground storage tank petroleum storage tank locations.

Date of Government Version: 07/06/2016 Date Data Arrived at EDR: 07/12/2016 Date Made Active in Reports: 09/19/2016

Number of Days to Update: 69

Source: California Environmental Protection Agency

Telephone: 916-327-5092 Last EDR Contact: 09/15/2020

Next Scheduled EDR Contact: 12/28/2020

Data Release Frequency: Varies

INDIAN UST R4: Underground Storage Tanks on Indian Land

The Indian Underground Storage Tank (UST) database provides information about underground storage tanks on Indian land in EPA Region 4 (Alabama, Florida, Georgia, Kentucky, Mississippi, North Carolina, South Carolina, Tennessee and Tribal Nations)

Date of Government Version: 04/14/2020 Date Data Arrived at EDR: 05/26/2020 Date Made Active in Reports: 08/12/2020

Number of Days to Update: 78

Source: EPA Region 4 Telephone: 404-562-9424 Last EDR Contact: 07/24/2020

Next Scheduled EDR Contact: 11/02/2020 Data Release Frequency: Varies

INDIAN UST R7: Underground Storage Tanks on Indian Land

The Indian Underground Storage Tank (UST) database provides information about underground storage tanks on Indian land in EPA Region 7 (Iowa, Kansas, Missouri, Nebraska, and 9 Tribal Nations).

Date of Government Version: 04/03/2020 Date Data Arrived at EDR: 05/20/2020 Date Made Active in Reports: 08/12/2020

Number of Days to Update: 84

Source: EPA Region 7 Telephone: 913-551-7003 Last EDR Contact: 07/24/2020

Next Scheduled EDR Contact: 11/02/2020 Data Release Frequency: Varies

INDIAN UST R10: Underground Storage Tanks on Indian Land

The Indian Underground Storage Tank (UST) database provides information about underground storage tanks on Indian land in EPA Region 10 (Alaska, Idaho, Oregon, Washington, and Tribal Nations).

Date of Government Version: 04/14/2020 Date Data Arrived at EDR: 05/20/2020 Date Made Active in Reports: 08/12/2020

Number of Days to Update: 84

Source: EPA Region 10 Telephone: 206-553-2857 Last EDR Contact: 07/24/2020

Next Scheduled EDR Contact: 11/02/2020 Data Release Frequency: Varies

INDIAN UST R9: Underground Storage Tanks on Indian Land

The Indian Underground Storage Tank (UST) database provides information about underground storage tanks on Indian land in EPA Region 9 (Arizona, California, Hawaii, Nevada, the Pacific Islands, and Tribal Nations).

Date of Government Version: 04/08/2020 Date Data Arrived at EDR: 05/20/2020 Date Made Active in Reports: 08/12/2020

Number of Days to Update: 84

Source: EPA Region 9 Telephone: 415-972-3368 Last EDR Contact: 07/23/2020

Next Scheduled EDR Contact: 11/01/2020 Data Release Frequency: Varies

INDIAN UST R6: Underground Storage Tanks on Indian Land

The Indian Underground Storage Tank (UST) database provides information about underground storage tanks on Indian land in EPA Region 6 (Louisiana, Arkansas, Oklahoma, New Mexico, Texas and 65 Tribes).

Date of Government Version: 04/08/2020 Date Data Arrived at EDR: 05/20/2020 Date Made Active in Reports: 08/12/2020

Number of Days to Update: 84

Source: EPA Region 6 Telephone: 214-665-7591 Last EDR Contact: 07/24/2020

Next Scheduled EDR Contact: 11/02/2020 Data Release Frequency: Varies

INDIAN UST R5: Underground Storage Tanks on Indian Land

The Indian Underground Storage Tank (UST) database provides information about underground storage tanks on Indian land in EPA Region 5 (Michigan, Minnesota and Wisconsin and Tribal Nations).

Date of Government Version: 04/14/2020 Date Data Arrived at EDR: 05/20/2020 Date Made Active in Reports: 08/12/2020

Number of Days to Update: 84

Source: EPA Region 5 Telephone: 312-886-6136 Last EDR Contact: 07/24/2020

Next Scheduled EDR Contact: 11/02/2020

Data Release Frequency: Varies

INDIAN UST R1: Underground Storage Tanks on Indian Land

The Indian Underground Storage Tank (UST) database provides information about underground storage tanks on Indian land in EPA Region 1 (Connecticut, Maine, Massachusetts, New Hampshire, Rhode Island, Vermont and ten Tribal Nations).

Date of Government Version: 04/29/2020 Date Data Arrived at EDR: 05/20/2020 Date Made Active in Reports: 08/12/2020

Number of Days to Update: 84

Source: EPA, Region 1 Telephone: 617-918-1313 Last EDR Contact: 07/24/2020

Next Scheduled EDR Contact: 11/02/2020

Data Release Frequency: Varies

INDIAN UST R8: Underground Storage Tanks on Indian Land

The Indian Underground Storage Tank (UST) database provides information about underground storage tanks on Indian land in EPA Region 8 (Colorado, Montana, North Dakota, South Dakota, Utah, Wyoming and 27 Tribal Nations).

Date of Government Version: 04/14/2020 Date Data Arrived at EDR: 05/20/2020 Date Made Active in Reports: 08/13/2020

Number of Days to Update: 85

Source: EPA Region 8 Telephone: 303-312-6137 Last EDR Contact: 07/24/2020

Next Scheduled EDR Contact: 11/02/2020 Data Release Frequency: Varies

#### State and tribal voluntary cleanup sites

VCP: Voluntary Cleanup Program Properties

Contains low threat level properties with either confirmed or unconfirmed releases and the project proponents have request that DTSC oversee investigation and/or cleanup activities and have agreed to provide coverage for DTSC's costs.

Date of Government Version: 04/27/2020 Date Data Arrived at EDR: 04/28/2020 Date Made Active in Reports: 07/13/2020

Number of Days to Update: 76

Source: Department of Toxic Substances Control

Telephone: 916-323-3400 Last EDR Contact: 07/27/2020

Next Scheduled EDR Contact: 11/09/2020 Data Release Frequency: Quarterly

INDIAN VCP R7: Voluntary Cleanup Priority Lisitng

A listing of voluntary cleanup priority sites located on Indian Land located in Region 7.

Date of Government Version: 03/20/2008 Date Data Arrived at EDR: 04/22/2008 Date Made Active in Reports: 05/19/2008

Number of Days to Update: 27

Source: EPA, Region 7 Telephone: 913-551-7365 Last EDR Contact: 04/20/2009

Next Scheduled EDR Contact: 07/20/2009 Data Release Frequency: Varies

INDIAN VCP R1: Voluntary Cleanup Priority Listing

A listing of voluntary cleanup priority sites located on Indian Land located in Region 1.

Date of Government Version: 07/27/2015 Date Data Arrived at EDR: 09/29/2015 Date Made Active in Reports: 02/18/2016

Number of Days to Update: 142

Source: EPA, Region 1 Telephone: 617-918-1102 Last EDR Contact: 09/16/2020

Next Scheduled EDR Contact: 01/04/2021 Data Release Frequency: Varies

#### State and tribal Brownfields sites

BROWNFIELDS: Considered Brownfieds Sites Listing

A listing of sites the SWRCB considers to be Brownfields since these are sites have come to them through the MOA Process.

Date of Government Version: 06/22/2020 Date Data Arrived at EDR: 06/22/2020 Date Made Active in Reports: 09/04/2020

Number of Days to Update: 74

Source: State Water Resources Control Board

Telephone: 916-323-7905 Last EDR Contact: 06/22/2020

Next Scheduled EDR Contact: 10/05/2020 Data Release Frequency: Quarterly

#### ADDITIONAL ENVIRONMENTAL RECORDS

#### Local Brownfield lists

US BROWNFIELDS: A Listing of Brownfields Sites

Brownfields are real property, the expansion, redevelopment, or reuse of which may be complicated by the presence or potential presence of a hazardous substance, pollutant, or contaminant. Cleaning up and reinvesting in these properties takes development pressures off of undeveloped, open land, and both improves and protects the environment. Assessment, Cleanup and Redevelopment Exchange System (ACRES) stores information reported by EPA Brownfields grant recipients on brownfields properties assessed or cleaned up with grant funding as well as information on Targeted Brownfields Assessments performed by EPA Regions. A listing of ACRES Brownfield sites is obtained from Cleanups in My Community. Cleanups in My Community provides information on Brownfields properties for which information is reported back to EPA, as well as areas served by Brownfields grant programs.

Date of Government Version: 06/01/2020 Date Data Arrived at EDR: 06/02/2020 Date Made Active in Reports: 06/09/2020

Number of Days to Update: 7

Source: Environmental Protection Agency

Telephone: 202-566-2777 Last EDR Contact: 09/15/2020

Next Scheduled EDR Contact: 12/28/2020 Data Release Frequency: Semi-Annually

### Local Lists of Landfill / Solid Waste Disposal Sites

WMUDS/SWAT: Waste Management Unit Database

Waste Management Unit Database System. WMUDS is used by the State Water Resources Control Board staff and the Regional Water Quality Control Boards for program tracking and inventory of waste management units. WMUDS is composed of the following databases: Facility Information, Scheduled Inspections Information, Waste Management Unit Information, SWAT Program Information, SWAT Report Summary Information, SWAT Report Summary Data, Chapter 15 (formerly Subchapter 15) Information, Chapter 15 Monitoring Parameters, TPCA Program Information, RCRA Program Information, Closure Information, and Interested Parties Information.

Date of Government Version: 04/01/2000 Date Data Arrived at EDR: 04/10/2000 Date Made Active in Reports: 05/10/2000

Number of Days to Update: 30

Source: State Water Resources Control Board

Telephone: 916-227-4448 Last EDR Contact: 07/21/2020

Next Scheduled EDR Contact: 11/09/2020 Data Release Frequency: No Update Planned

SWRCY: Recycler Database

A listing of recycling facilities in California.

Date of Government Version: 06/08/2020 Date Data Arrived at EDR: 06/09/2020 Date Made Active in Reports: 08/19/2020

Number of Days to Update: 71

Source: Department of Conservation

Telephone: 916-323-3836 Last EDR Contact: 09/08/2020

Next Scheduled EDR Contact: 12/21/2020 Data Release Frequency: Quarterly

HAULERS: Registered Waste Tire Haulers Listing A listing of registered waste tire haulers.

Date of Government Version: 05/28/2020 Date Data Arrived at EDR: 05/29/2020 Date Made Active in Reports: 08/12/2020

Number of Days to Update: 75

Source: Integrated Waste Management Board

Telephone: 916-341-6422 Last EDR Contact: 08/04/2020

Next Scheduled EDR Contact: 11/23/2020 Data Release Frequency: Varies

INDIAN ODI: Report on the Status of Open Dumps on Indian Lands

Location of open dumps on Indian land.

Date of Government Version: 12/31/1998 Date Data Arrived at EDR: 12/03/2007 Date Made Active in Reports: 01/24/2008

Number of Days to Update: 52

Source: Environmental Protection Agency

Telephone: 703-308-8245 Last EDR Contact: 07/21/2020

Next Scheduled EDR Contact: 11/09/2020

Data Release Frequency: Varies

ODI: Open Dump Inventory

An open dump is defined as a disposal facility that does not comply with one or more of the Part 257 or Part 258 Subtitle D Criteria.

Subtitle D Chiena.

Date of Government Version: 06/30/1985 Date Data Arrived at EDR: 08/09/2004 Date Made Active in Reports: 09/17/2004

Number of Days to Update: 39

Source: Environmental Protection Agency

Telephone: 800-424-9346 Last EDR Contact: 06/09/2004 Next Scheduled EDR Contact: N/A

Data Release Frequency: No Update Planned

DEBRIS REGION 9: Torres Martinez Reservation Illegal Dump Site Locations

A listing of illegal dump sites location on the Torres Martinez Indian Reservation located in eastern Riverside County and northern Imperial County, California.

Date of Government Version: 01/12/2009 Date Data Arrived at EDR: 05/07/2009 Date Made Active in Reports: 09/21/2009

Number of Days to Update: 137

Source: EPA, Region 9 Telephone: 415-947-4219 Last EDR Contact: 07/14/2020

Next Scheduled EDR Contact: 11/02/2020 Data Release Frequency: No Update Planned

IHS OPEN DUMPS: Open Dumps on Indian Land

A listing of all open dumps located on Indian Land in the United States.

Date of Government Version: 04/01/2014 Date Data Arrived at EDR: 08/06/2014 Date Made Active in Reports: 01/29/2015

Number of Days to Update: 176

Source: Department of Health & Human Serivces, Indian Health Service

Telephone: 301-443-1452 Last EDR Contact: 07/31/2020

Next Scheduled EDR Contact: 11/09/2020

Data Release Frequency: Varies

#### Local Lists of Hazardous waste / Contaminated Sites

US HIST CDL: National Clandestine Laboratory Register

A listing of clandestine drug lab locations that have been removed from the DEAs National Clandestine Laboratory Register.

Date of Government Version: 03/18/2020 Date Data Arrived at EDR: 03/19/2020 Date Made Active in Reports: 06/09/2020

Number of Days to Update: 82

Source: Drug Enforcement Administration

Telephone: 202-307-1000 Last EDR Contact: 08/19/2020

Next Scheduled EDR Contact: 12/07/2020 Data Release Frequency: No Update Planned

HIST CAL-SITES: Calsites Database

The Calsites database contains potential or confirmed hazardous substance release properties. In 1996, California EPA reevaluated and significantly reduced the number of sites in the Calsites database. No longer updated by the state agency. It has been replaced by ENVIROSTOR.

Date of Government Version: 08/08/2005 Date Data Arrived at EDR: 08/03/2006 Date Made Active in Reports: 08/24/2006

Number of Days to Update: 21

Source: Department of Toxic Substance Control

Telephone: 916-323-3400 Last EDR Contact: 02/23/2009

Next Scheduled EDR Contact: 05/25/2009 Data Release Frequency: No Update Planned

SCH: School Property Evaluation Program

This category contains proposed and existing school sites that are being evaluated by DTSC for possible hazardous materials contamination. In some cases, these properties may be listed in the CalSites category depending on the level of threat to public health and safety or the environment they pose.

Date of Government Version: 04/27/2020 Date Data Arrived at EDR: 04/28/2020 Date Made Active in Reports: 07/13/2020

Number of Days to Update: 76

Source: Department of Toxic Substances Control

Telephone: 916-323-3400 Last EDR Contact: 07/27/2020

Next Scheduled EDR Contact: 11/09/2020 Data Release Frequency: Quarterly

CDL: Clandestine Drug Labs

A listing of drug lab locations. Listing of a location in this database does not indicate that any illegal drug lab materials were or were not present there, and does not constitute a determination that the location either requires or does not require additional cleanup work.

Date of Government Version: 06/30/2019 Date Data Arrived at EDR: 05/28/2020 Date Made Active in Reports: 08/12/2020

Number of Days to Update: 76

Source: Department of Toxic Substances Control

Telephone: 916-255-6504 Last EDR Contact: 07/09/2020

Next Scheduled EDR Contact: 10/19/2020 Data Release Frequency: Varies

CERS HAZ WASTE: CERS HAZ WASTE

List of sites in the California Environmental Protection Agency (CalEPA) Regulated Site Portal which fall under the Hazardous Chemical Management, Hazardous Waste Onsite Treatment, Household Hazardous Waste Collection, Hazardous Waste Generator, and RCRA LQ HW Generator programs.

Date of Government Version: 04/20/2020 Date Data Arrived at EDR: 04/21/2020 Date Made Active in Reports: 07/13/2020

Number of Days to Update: 83

Source: CalEPA Telephone: 916-323-2514 Last EDR Contact: 07/21/2020

Next Scheduled EDR Contact: 11/02/2020 Data Release Frequency: Quarterly

TOXIC PITS: Toxic Pits Cleanup Act Sites

Toxic PITS Cleanup Act Sites. TOXIC PITS identifies sites suspected of containing hazardous substances where cleanup has not yet been completed.

Date of Government Version: 07/01/1995 Date Data Arrived at EDR: 08/30/1995 Date Made Active in Reports: 09/26/1995

Number of Days to Update: 27

Source: State Water Resources Control Board

Telephone: 916-227-4364 Last EDR Contact: 01/26/2009

Next Scheduled EDR Contact: 04/27/2009 Data Release Frequency: No Update Planned

### US CDL: Clandestine Drug Labs

A listing of clandestine drug lab locations. The U.S. Department of Justice ("the Department") provides this web site as a public service. It contains addresses of some locations where law enforcement agencies reported they found chemicals or other items that indicated the presence of either clandestine drug laboratories or dumpsites. In most cases, the source of the entries is not the Department, and the Department has not verified the entry and does not guarantee its accuracy. Members of the public must verify the accuracy of all entries by, for example, contacting local law enforcement and local health departments.

Date of Government Version: 03/18/2020 Date Data Arrived at EDR: 03/19/2020 Date Made Active in Reports: 06/09/2020

Number of Days to Update: 82

Source: Drug Enforcement Administration

Telephone: 202-307-1000 Last EDR Contact: 08/19/2020

Next Scheduled EDR Contact: 12/07/2020 Data Release Frequency: Quarterly

### PFAS: PFAS Contamination Site Location Listing

A listing of PFAS contaminated sites included in the GeoTracker database.

Date of Government Version: 06/08/2020 Date Data Arrived at EDR: 06/09/2020 Date Made Active in Reports: 08/19/2020

Number of Days to Update: 71

Source: State Water Resources Control Board

Telephone: 866-480-1028 Last EDR Contact: 09/08/2020

Next Scheduled EDR Contact: 12/21/2020

Data Release Frequency: Varies

### Local Lists of Registered Storage Tanks

### SWEEPS UST: SWEEPS UST Listing

Statewide Environmental Evaluation and Planning System. This underground storage tank listing was updated and maintained by a company contacted by the SWRCB in the early 1990's. The listing is no longer updated or maintained. The local agency is the contact for more information on a site on the SWEEPS list.

Date of Government Version: 06/01/1994 Date Data Arrived at EDR: 07/07/2005 Date Made Active in Reports: 08/11/2005

Number of Days to Update: 35

Source: State Water Resources Control Board

Telephone: N/A

Last EDR Contact: 06/03/2005 Next Scheduled EDR Contact: N/A

Data Release Frequency: No Update Planned

### UST MENDOCINO: Mendocino County UST Database

A listing of underground storage tank locations in Mendocino County.

Date of Government Version: 05/20/2020 Date Data Arrived at EDR: 05/20/2020 Date Made Active in Reports: 08/06/2020

Number of Days to Update: 78

Source: Department of Public Health Telephone: 707-463-4466

Last EDR Contact: 08/17/2020

Next Scheduled EDR Contact: 12/07/2020 Data Release Frequency: Annually

### HIST UST: Hazardous Substance Storage Container Database

The Hazardous Substance Storage Container Database is a historical listing of UST sites. Refer to local/county source for current data.

Date of Government Version: 10/15/1990 Date Data Arrived at EDR: 01/25/1991 Date Made Active in Reports: 02/12/1991

Number of Days to Update: 18

Source: State Water Resources Control Board

Telephone: 916-341-5851 Last EDR Contact: 07/26/2001 Next Scheduled EDR Contact: N/A

Data Release Frequency: No Update Planned

SAN FRANCISCO AST: Aboveground Storage Tank Site Listing

Aboveground storage tank sites

Date of Government Version: 05/04/2020 Date Data Arrived at EDR: 05/06/2020 Date Made Active in Reports: 07/17/2020

Number of Days to Update: 72

Source: San Francisco County Department of Public Health

Telephone: 415-252-3896 Last EDR Contact: 07/28/2020

Next Scheduled EDR Contact: 11/16/2020 Data Release Frequency: Varies

CERS TANKS: California Environmental Reporting System (CERS) Tanks

List of sites in the California Environmental Protection Agency (CalEPA) Regulated Site Portal which fall under the Aboveground Petroleum Storage and Underground Storage Tank regulatory programs.

Date of Government Version: 04/20/2020 Date Data Arrived at EDR: 04/21/2020 Date Made Active in Reports: 07/09/2020

Number of Days to Update: 79

Tele

Source: California Environmental Protection Agency

Telephone: 916-323-2514 Last EDR Contact: 07/21/2020

Next Scheduled EDR Contact: 11/02/2020 Data Release Frequency: Quarterly

CA FID UST: Facility Inventory Database

The Facility Inventory Database (FID) contains a historical listing of active and inactive underground storage tank locations from the State Water Resource Control Board. Refer to local/county source for current data.

Date of Government Version: 10/31/1994 Date Data Arrived at EDR: 09/05/1995 Date Made Active in Reports: 09/29/1995

Number of Days to Update: 24

Source: California Environmental Protection Agency

Telephone: 916-341-5851 Last EDR Contact: 12/28/1998 Next Scheduled EDR Contact: N/A

Data Release Frequency: No Update Planned

### Local Land Records

LIENS: Environmental Liens Listing

A listing of property locations with environmental liens for California where DTSC is a lien holder.

Date of Government Version: 05/28/2020 Date Data Arrived at EDR: 05/29/2020 Date Made Active in Reports: 08/12/2020

Number of Days to Update: 75

Source: Department of Toxic Substances Control

Telephone: 916-323-3400 Last EDR Contact: 08/25/2020

Next Scheduled EDR Contact: 12/14/2020

Data Release Frequency: Varies

LIENS 2: CERCLA Lien Information

A Federal CERCLA ('Superfund') lien can exist by operation of law at any site or property at which EPA has spent Superfund monies. These monies are spent to investigate and address releases and threatened releases of contamination. CERCLIS provides information as to the identity of these sites and properties.

Date of Government Version: 07/29/2020 Date Data Arrived at EDR: 08/03/2020 Date Made Active in Reports: 08/25/2020

Number of Days to Update: 22

Source: Environmental Protection Agency

Telephone: 202-564-6023 Last EDR Contact: 09/03/2020

Next Scheduled EDR Contact: 10/12/2020 Data Release Frequency: Semi-Annually

**DEED: Deed Restriction Listing** 

Site Mitigation and Brownfields Reuse Program Facility Sites with Deed Restrictions & Hazardous Waste Management Program Facility Sites with Deed / Land Use Restriction. The DTSC Site Mitigation and Brownfields Reuse Program (SMBRP) list includes sites cleaned up under the program's oversight and generally does not include current or former hazardous waste facilities that required a hazardous waste facility permit. The list represents deed restrictions that are active. Some sites have multiple deed restrictions. The DTSC Hazardous Waste Management Program (HWMP) has developed a list of current or former hazardous waste facilities that have a recorded land use restriction at the local county recorder's office. The land use restrictions on this list were required by the DTSC HWMP as a result of the presence of hazardous substances that remain on site after the facility (or part of the facility) has been closed or cleaned up. The types of land use restriction include deed notice, deed restriction, or a land use restriction that binds current and future owners.

Date of Government Version: 06/01/2020 Date Data Arrived at EDR: 06/02/2020 Date Made Active in Reports: 08/14/2020

Number of Days to Update: 73

Source: DTSC and SWRCB Telephone: 916-323-3400 Last EDR Contact: 08/31/2020

Next Scheduled EDR Contact: 12/14/2020 Data Release Frequency: Semi-Annually

### Records of Emergency Release Reports

HMIRS: Hazardous Materials Information Reporting System

Hazardous Materials Incident Report System. HMIRS contains hazardous material spill incidents reported to DOT.

Date of Government Version: 02/27/2020 Date Data Arrived at EDR: 03/24/2020 Date Made Active in Reports: 06/18/2020

Number of Days to Update: 86

Source: U.S. Department of Transportation

Telephone: 202-366-4555 Last EDR Contact: 06/23/2020

Next Scheduled EDR Contact: 10/05/2020 Data Release Frequency: Quarterly

CHMIRS: California Hazardous Material Incident Report System

California Hazardous Material Incident Reporting System. CHMIRS contains information on reported hazardous material incidents (accidental releases or spills).

Date of Government Version: 03/31/2020 Date Data Arrived at EDR: 04/21/2020 Date Made Active in Reports: 07/09/2020

Number of Days to Update: 79

Source: Office of Emergency Services

Telephone: 916-845-8400 Last EDR Contact: 07/21/2020

Next Scheduled EDR Contact: 11/02/2020 Data Release Frequency: Semi-Annually

LDS: Land Disposal Sites Listing (GEOTRACKER)

Land Disposal sites (Landfills) included in GeoTracker. GeoTracker is the Water Boards data management system for sites that impact, or have the potential to impact, water quality in California, with emphasis on groundwater.

Date of Government Version: 06/08/2020 Date Data Arrived at EDR: 06/09/2020 Date Made Active in Reports: 08/19/2020

Number of Days to Update: 71

Source: State Water Qualilty Control Board

Telephone: 866-480-1028 Last EDR Contact: 09/08/2020

Next Scheduled EDR Contact: 12/21/2020 Data Release Frequency: Quarterly

MCS: Military Cleanup Sites Listing (GEOTRACKER)

Military sites (consisting of: Military UST sites; Military Privatized sites; and Military Cleanup sites [formerly known as DoD non UST]) included in GeoTracker. GeoTracker is the Water Boards data management system for sites that impact, or have the potential to impact, water quality in California, with emphasis on groundwater.

Date of Government Version: 06/08/2020 Date Data Arrived at EDR: 06/09/2020 Date Made Active in Reports: 08/19/2020

Number of Days to Update: 71

Source: State Water Resources Control Board

Telephone: 866-480-1028 Last EDR Contact: 09/08/2020

Next Scheduled EDR Contact: 12/21/2020 Data Release Frequency: Quarterly

#### SPILLS 90: SPILLS90 data from FirstSearch

Spills 90 includes those spill and release records available exclusively from FirstSearch databases. Typically, they may include chemical, oil and/or hazardous substance spills recorded after 1990. Duplicate records that are already included in EDR incident and release records are not included in Spills 90.

Date of Government Version: 06/06/2012 Date Data Arrived at EDR: 01/03/2013 Date Made Active in Reports: 02/22/2013

Number of Days to Update: 50

Source: FirstSearch Telephone: N/A

Last EDR Contact: 01/03/2013 Next Scheduled EDR Contact: N/A

Data Release Frequency: No Update Planned

#### Other Ascertainable Records

### RCRA NonGen / NLR: RCRA - Non Generators / No Longer Regulated

RCRAInfo is EPA's comprehensive information system, providing access to data supporting the Resource Conservation and Recovery Act (RCRA) of 1976 and the Hazardous and Solid Waste Amendments (HSWA) of 1984. The database includes selective information on sites which generate, transport, store, treat and/or dispose of hazardous waste as defined by the Resource Conservation and Recovery Act (RCRA). Non-Generators do not presently generate hazardous waste.

Date of Government Version: 03/23/2020 Date Data Arrived at EDR: 03/25/2020 Date Made Active in Reports: 05/21/2020

Number of Days to Update: 57

Source: Environmental Protection Agency

Telephone: (415) 495-8895 Last EDR Contact: 06/22/2020

Next Scheduled EDR Contact: 10/05/2020 Data Release Frequency: Quarterly

### FUDS: Formerly Used Defense Sites

The listing includes locations of Formerly Used Defense Sites properties where the US Army Corps of Engineers is actively working or will take necessary cleanup actions.

Date of Government Version: 05/13/2020 Date Data Arrived at EDR: 05/18/2020 Date Made Active in Reports: 08/12/2020

Number of Days to Update: 86

Source: U.S. Army Corps of Engineers

Telephone: 202-528-4285 Last EDR Contact: 08/13/2020

Next Scheduled EDR Contact: 11/30/2020 Data Release Frequency: Varies

## DOD: Department of Defense Sites

This data set consists of federally owned or administered lands, administered by the Department of Defense, that have any area equal to or greater than 640 acres of the United States, Puerto Rico, and the U.S. Virgin Islands.

Date of Government Version: 12/31/2005 Date Data Arrived at EDR: 11/10/2006 Date Made Active in Reports: 01/11/2007

Number of Days to Update: 62

Source: USGS

Telephone: 888-275-8747 Last EDR Contact: 07/09/2020

Next Scheduled EDR Contact: 10/19/2020 Data Release Frequency: Semi-Annually

### FEDLAND: Federal and Indian Lands

Federally and Indian administrated lands of the United States. Lands included are administrated by: Army Corps of Engineers, Bureau of Reclamation, National Wild and Scenic River, National Wildlife Refuge, Public Domain Land, Wilderness, Wilderness Study Area, Wildlife Management Area, Bureau of Indian Affairs, Bureau of Land Management, Department of Justice, Forest Service, Fish and Wildlife Service, National Park Service.

Date of Government Version: 04/02/2018 Date Data Arrived at EDR: 04/11/2018 Date Made Active in Reports: 11/06/2019

Number of Days to Update: 574

Source: U.S. Geological Survey Telephone: 888-275-8747 Last EDR Contact: 07/06/2020

Next Scheduled EDR Contact: 10/19/2020

Data Release Frequency: N/A

## SCRD DRYCLEANERS: State Coalition for Remediation of Drycleaners Listing

The State Coalition for Remediation of Drycleaners was established in 1998, with support from the U.S. EPA Office of Superfund Remediation and Technology Innovation. It is comprised of representatives of states with established drycleaner remediation programs. Currently the member states are Alabama, Connecticut, Florida, Illinois, Kansas, Minnesota, Missouri, North Carolina, Oregon, South Carolina, Tennessee, Texas, and Wisconsin.

Date of Government Version: 01/01/2017 Date Data Arrived at EDR: 02/03/2017 Date Made Active in Reports: 04/07/2017

Number of Days to Update: 63

Source: Environmental Protection Agency

Telephone: 615-532-8599 Last EDR Contact: 08/05/2020

Next Scheduled EDR Contact: 11/23/2020 Data Release Frequency: Varies

### US FIN ASSUR: Financial Assurance Information

All owners and operators of facilities that treat, store, or dispose of hazardous waste are required to provide proof that they will have sufficient funds to pay for the clean up, closure, and post-closure care of their facilities.

Date of Government Version: 06/15/2020 Date Data Arrived at EDR: 06/22/2020 Date Made Active in Reports: 09/10/2020

Number of Days to Update: 80

Source: Environmental Protection Agency

Telephone: 202-566-1917 Last EDR Contact: 06/22/2020

Next Scheduled EDR Contact: 10/05/2020 Data Release Frequency: Quarterly

#### EPA WATCH LIST: EPA WATCH LIST

EPA maintains a "Watch List" to facilitate dialogue between EPA, state and local environmental agencies on enforcement matters relating to facilities with alleged violations identified as either significant or high priority. Being on the Watch List does not mean that the facility has actually violated the law only that an investigation by EPA or a state or local environmental agency has led those organizations to allege that an unproven violation has in fact occurred. Being on the Watch List does not represent a higher level of concern regarding the alleged violations that were detected, but instead indicates cases requiring additional dialogue between EPA, state and local agencies - primarily because of the length of time the alleged violation has gone unaddressed or unresolved.

Date of Government Version: 08/30/2013 Date Data Arrived at EDR: 03/21/2014 Date Made Active in Reports: 06/17/2014

Number of Days to Update: 88

Source: Environmental Protection Agency

Telephone: 617-520-3000 Last EDR Contact: 07/31/2020

Next Scheduled EDR Contact: 11/16/2020 Data Release Frequency: Quarterly

### 2020 COR ACTION: 2020 Corrective Action Program List

The EPA has set ambitious goals for the RCRA Corrective Action program by creating the 2020 Corrective Action Universe. This RCRA cleanup baseline includes facilities expected to need corrective action. The 2020 universe contains a wide variety of sites. Some properties are heavily contaminated while others were contaminated but have since been cleaned up. Still others have not been fully investigated yet, and may require little or no remediation. Inclusion in the 2020 Universe does not necessarily imply failure on the part of a facility to meet its RCRA obligations.

Date of Government Version: 09/30/2017 Date Data Arrived at EDR: 05/08/2018 Date Made Active in Reports: 07/20/2018

Number of Days to Update: 73

Source: Environmental Protection Agency

Telephone: 703-308-4044 Last EDR Contact: 08/06/2020

Next Scheduled EDR Contact: 11/16/2020

Data Release Frequency: Varies

### TSCA: Toxic Substances Control Act

Toxic Substances Control Act. TSCA identifies manufacturers and importers of chemical substances included on the TSCA Chemical Substance Inventory list. It includes data on the production volume of these substances by plant site.

Date of Government Version: 12/31/2016 Date Data Arrived at EDR: 06/17/2020 Date Made Active in Reports: 09/10/2020

Number of Days to Update: 85

Source: EPA

Telephone: 202-260-5521 Last EDR Contact: 06/17/2020

Next Scheduled EDR Contact: 09/28/2020 Data Release Frequency: Every 4 Years

### TRIS: Toxic Chemical Release Inventory System

Toxic Release Inventory System. TRIS identifies facilities which release toxic chemicals to the air, water and land in reportable quantities under SARA Title III Section 313.

Date of Government Version: 12/31/2018 Date Data Arrived at EDR: 02/05/2020 Date Made Active in Reports: 04/24/2020

Number of Days to Update: 79

Source: EPA

Telephone: 202-566-0250 Last EDR Contact: 08/14/2020

Next Scheduled EDR Contact: 11/30/2020 Data Release Frequency: Annually

### SSTS: Section 7 Tracking Systems

Section 7 of the Federal Insecticide, Fungicide and Rodenticide Act, as amended (92 Stat. 829) requires all registered pesticide-producing establishments to submit a report to the Environmental Protection Agency by March 1st each year. Each establishment must report the types and amounts of pesticides, active ingredients and devices being produced, and those having been produced and sold or distributed in the past year.

Date of Government Version: 03/01/2020 Date Data Arrived at EDR: 04/21/2020 Date Made Active in Reports: 07/15/2020

Number of Days to Update: 85

Source: EPA

Telephone: 202-564-4203 Last EDR Contact: 07/21/2020

Next Scheduled EDR Contact: 11/02/2020 Data Release Frequency: Annually

#### ROD: Records Of Decision

Record of Decision. ROD documents mandate a permanent remedy at an NPL (Superfund) site containing technical and health information to aid in the cleanup.

Date of Government Version: 07/29/2020 Date Data Arrived at EDR: 08/03/2020 Date Made Active in Reports: 08/25/2020

Number of Days to Update: 22

Source: EPA

Telephone: 703-416-0223 Last EDR Contact: 09/03/2020

Next Scheduled EDR Contact: 12/14/2020 Data Release Frequency: Annually

#### RMP: Risk Management Plans

When Congress passed the Clean Air Act Amendments of 1990, it required EPA to publish regulations and guidance for chemical accident prevention at facilities using extremely hazardous substances. The Risk Management Program Rule (RMP Rule) was written to implement Section 112(r) of these amendments. The rule, which built upon existing industry codes and standards, requires companies of all sizes that use certain flammable and toxic substances to develop a Risk Management Program, which includes a(n): Hazard assessment that details the potential effects of an accidental release, an accident history of the last five years, and an evaluation of worst-case and alternative accidental releases; Prevention program that includes safety precautions and maintenance, monitoring, and employee training measures; and Emergency response program that spells out emergency health care, employee training measures and procedures for informing the public and response agencies (e.g the fire department) should an accident occur.

Date of Government Version: 01/31/2020 Date Data Arrived at EDR: 05/13/2020 Date Made Active in Reports: 08/03/2020

Number of Days to Update: 82

Source: Environmental Protection Agency

Telephone: 202-564-8600 Last EDR Contact: 07/15/2020

Next Scheduled EDR Contact: 11/02/2020 Data Release Frequency: Varies

### RAATS: RCRA Administrative Action Tracking System

RCRA Administration Action Tracking System. RAATS contains records based on enforcement actions issued under RCRA pertaining to major violators and includes administrative and civil actions brought by the EPA. For administration actions after September 30, 1995, data entry in the RAATS database was discontinued. EPA will retain a copy of the database for historical records. It was necessary to terminate RAATS because a decrease in agency resources made it impossible to continue to update the information contained in the database.

Date of Government Version: 04/17/1995 Date Data Arrived at EDR: 07/03/1995 Date Made Active in Reports: 08/07/1995

Number of Days to Update: 35

Source: EPA

Telephone: 202-564-4104 Last EDR Contact: 06/02/2008

Next Scheduled EDR Contact: 09/01/2008 Data Release Frequency: No Update Planned

PRP: Potentially Responsible Parties

A listing of verified Potentially Responsible Parties

Date of Government Version: 04/27/2020 Date Data Arrived at EDR: 05/06/2020 Date Made Active in Reports: 06/09/2020

Number of Days to Update: 34

Source: EPA

Telephone: 202-564-6023 Last EDR Contact: 09/03/2020

Next Scheduled EDR Contact: 11/16/2020 Data Release Frequency: Quarterly

PADS: PCB Activity Database System

PCB Activity Database. PADS Identifies generators, transporters, commercial storers and/or brokers and disposers of PCB's who are required to notify the EPA of such activities.

Date of Government Version: 10/09/2019 Date Data Arrived at EDR: 10/11/2019 Date Made Active in Reports: 12/20/2019

Number of Days to Update: 70

Source: EPA

Telephone: 202-566-0500 Last EDR Contact: 07/13/2020

Next Scheduled EDR Contact: 10/19/2020 Data Release Frequency: Annually

ICIS: Integrated Compliance Information System

The Integrated Compliance Information System (ICIS) supports the information needs of the national enforcement and compliance program as well as the unique needs of the National Pollutant Discharge Elimination System (NPDES) program.

Date of Government Version: 11/18/2016 Date Data Arrived at EDR: 11/23/2016 Date Made Active in Reports: 02/10/2017

Number of Days to Update: 79

Source: Environmental Protection Agency

Telephone: 202-564-2501 Last EDR Contact: 06/30/2020

Next Scheduled EDR Contact: 10/19/2020 Data Release Frequency: Quarterly

FTTS: FIFRA/ TSCA Tracking System - FIFRA (Federal Insecticide, Fungicide, & Rodenticide Act)/TSCA (Toxic Substances Control Act)

FTTS tracks administrative cases and pesticide enforcement actions and compliance activities related to FIFRA, TSCA and EPCRA (Emergency Planning and Community Right-to-Know Act). To maintain currency, EDR contacts the Agency on a quarterly basis.

Date of Government Version: 04/09/2009 Date Data Arrived at EDR: 04/16/2009 Date Made Active in Reports: 05/11/2009

Number of Days to Update: 25

Source: EPA/Office of Prevention, Pesticides and Toxic Substances

Telephone: 202-566-1667 Last EDR Contact: 08/18/2017

Next Scheduled EDR Contact: 12/04/2017 Data Release Frequency: No Update Planned

FTTS INSP: FIFRA/ TSCA Tracking System - FIFRA (Federal Insecticide, Fungicide, & Rodenticide Act)/TSCA (Toxic Substances Control Act) A listing of FIFRA/TSCA Tracking System (FTTS) inspections and enforcements.

Date of Government Version: 04/09/2009 Date Data Arrived at EDR: 04/16/2009 Date Made Active in Reports: 05/11/2009

Number of Days to Update: 25

Source: EPA

Telephone: 202-566-1667 Last EDR Contact: 08/18/2017

Next Scheduled EDR Contact: 12/04/2017 Data Release Frequency: No Update Planned

MLTS: Material Licensing Tracking System

MLTS is maintained by the Nuclear Regulatory Commission and contains a list of approximately 8,100 sites which possess or use radioactive materials and which are subject to NRC licensing requirements. To maintain currency, EDR contacts the Agency on a quarterly basis.

Date of Government Version: 10/25/2019 Date Data Arrived at EDR: 10/25/2019 Date Made Active in Reports: 01/15/2020

Number of Days to Update: 82

Source: Nuclear Regulatory Commission Telephone: 301-415-7169

Last EDR Contact: 07/20/2020

Next Scheduled EDR Contact: 11/02/2020 Data Release Frequency: Quarterly

COAL ASH DOE: Steam-Electric Plant Operation Data
A listing of power plants that store ash in surface ponds.

Date of Government Version: 12/31/2018 Date Data Arrived at EDR: 12/04/2019 Date Made Active in Reports: 01/15/2020

Number of Days to Update: 42

Source: Department of Energy Telephone: 202-586-8719 Last EDR Contact: 09/04/2020

Next Scheduled EDR Contact: 12/14/2020 Data Release Frequency: Varies

COAL ASH EPA: Coal Combustion Residues Surface Impoundments List

A listing of coal combustion residues surface impoundments with high hazard potential ratings.

Date of Government Version: 01/12/2017 Date Data Arrived at EDR: 03/05/2019 Date Made Active in Reports: 11/11/2019

Number of Days to Update: 251

Source: Environmental Protection Agency

Telephone: N/A

Last EDR Contact: 08/31/2020

Next Scheduled EDR Contact: 12/14/2020 Data Release Frequency: Varies

PCB TRANSFORMER: PCB Transformer Registration Database

The database of PCB transformer registrations that includes all PCB registration submittals.

Date of Government Version: 09/13/2019
Date Data Arrived at EDR: 11/06/2019
Date Made Active in Reports: 02/10/2020

Number of Days to Update: 96

Source: Environmental Protection Agency

Telephone: 202-566-0517 Last EDR Contact: 08/06/2020

Next Scheduled EDR Contact: 11/16/2020

Data Release Frequency: Varies

RADINFO: Radiation Information Database

The Radiation Information Database (RADINFO) contains information about facilities that are regulated by U.S. Environmental Protection Agency (EPA) regulations for radiation and radioactivity.

Date of Government Version: 07/01/2019 Date Data Arrived at EDR: 07/01/2019 Date Made Active in Reports: 09/23/2019

Number of Days to Update: 84

Source: Environmental Protection Agency

Telephone: 202-343-9775 Last EDR Contact: 06/24/2020

Next Scheduled EDR Contact: 10/12/2020 Data Release Frequency: Quarterly

HIST FTTS: FIFRA/TSCA Tracking System Administrative Case Listing

A complete administrative case listing from the FIFRA/TSCA Tracking System (FTTS) for all ten EPA regions. The information was obtained from the National Compliance Database (NCDB). NCDB supports the implementation of FIFRA (Federal Insecticide, Fungicide, and Rodenticide Act) and TSCA (Toxic Substances Control Act). Some EPA regions are now closing out records. Because of that, and the fact that some EPA regions are not providing EPA Headquarters with updated records, it was decided to create a HIST FTTS database. It included records that may not be included in the newer FTTS database updates. This database is no longer updated.

Date of Government Version: 10/19/2006 Date Data Arrived at EDR: 03/01/2007 Date Made Active in Reports: 04/10/2007

Number of Days to Update: 40

Source: Environmental Protection Agency

Telephone: 202-564-2501 Last EDR Contact: 12/17/2007

Next Scheduled EDR Contact: 03/17/2008

Data Release Frequency: No Update Planned

HIST FTTS INSP: FIFRA/TSCA Tracking System Inspection & Enforcement Case Listing

A complete inspection and enforcement case listing from the FIFRA/TSCA Tracking System (FTTS) for all ten EPA regions. The information was obtained from the National Compliance Database (NCDB). NCDB supports the implementation of FIFRA (Federal Insecticide, Fungicide, and Rodenticide Act) and TSCA (Toxic Substances Control Act). Some EPA regions are now closing out records. Because of that, and the fact that some EPA regions are not providing EPA Headquarters with updated records, it was decided to create a HIST FTTS database. It included records that may not be included in the newer FTTS database updates. This database is no longer updated.

Date of Government Version: 10/19/2006 Date Data Arrived at EDR: 03/01/2007 Date Made Active in Reports: 04/10/2007

Number of Days to Update: 40

Source: Environmental Protection Agency

Telephone: 202-564-2501 Last EDR Contact: 12/17/2008

Next Scheduled EDR Contact: 03/17/2008 Data Release Frequency: No Update Planned

DOT OPS: Incident and Accident Data

Department of Transporation, Office of Pipeline Safety Incident and Accident data.

Date of Government Version: 01/02/2020 Date Data Arrived at EDR: 01/28/2020 Date Made Active in Reports: 04/17/2020

Number of Days to Update: 80

Source: Department of Transporation, Office of Pipeline Safety

Telephone: 202-366-4595 Last EDR Contact: 07/27/2020

Next Scheduled EDR Contact: 11/09/2020 Data Release Frequency: Quarterly

CONSENT: Superfund (CERCLA) Consent Decrees

Major legal settlements that establish responsibility and standards for cleanup at NPL (Superfund) sites. Released periodically by United States District Courts after settlement by parties to litigation matters.

Date of Government Version: 06/30/2020 Date Data Arrived at EDR: 07/15/2020 Date Made Active in Reports: 07/21/2020

Number of Days to Update: 6

Source: Department of Justice, Consent Decree Library

Telephone: Varies

Last EDR Contact: 07/06/2020

Next Scheduled EDR Contact: 10/19/2020

Data Release Frequency: Varies

**BRS: Biennial Reporting System** 

The Biennial Reporting System is a national system administered by the EPA that collects data on the generation and management of hazardous waste. BRS captures detailed data from two groups: Large Quantity Generators (LQG) and Treatment, Storage, and Disposal Facilities.

Date of Government Version: 12/31/2015 Date Data Arrived at EDR: 02/22/2017 Date Made Active in Reports: 09/28/2017

Number of Days to Update: 218

Source: EPA/NTIS Telephone: 800-424-9346 Last EDR Contact: 06/22/2020

Next Scheduled EDR Contact: 10/05/2020 Data Release Frequency: Biennially

INDIAN RESERV: Indian Reservations

This map layer portrays Indian administered lands of the United States that have any area equal to or greater than 640 acres.

Date of Government Version: 12/31/2014 Date Data Arrived at EDR: 07/14/2015 Date Made Active in Reports: 01/10/2017

Number of Days to Update: 546

Source: USGS

Telephone: 202-208-3710 Last EDR Contact: 07/07/2020

Next Scheduled EDR Contact: 10/19/2020 Data Release Frequency: Semi-Annually

FUSRAP: Formerly Utilized Sites Remedial Action Program

DOE established the Formerly Utilized Sites Remedial Action Program (FUSRAP) in 1974 to remediate sites where radioactive contamination remained from Manhattan Project and early U.S. Atomic Energy Commission (AEC) operations.

Date of Government Version: 08/08/2017 Date Data Arrived at EDR: 09/11/2018 Date Made Active in Reports: 09/14/2018

Number of Days to Update: 3

Source: Department of Energy Telephone: 202-586-3559 Last EDR Contact: 07/28/2020

Next Scheduled EDR Contact: 11/16/2020 Data Release Frequency: Varies

UMTRA: Uranium Mill Tailings Sites

Uranium ore was mined by private companies for federal government use in national defense programs. When the mills shut down, large piles of the sand-like material (mill tailings) remain after uranium has been extracted from the ore. Levels of human exposure to radioactive materials from the piles are low; however, in some cases tailings were used as construction materials before the potential health hazards of the tailings were recognized.

Date of Government Version: 08/30/2019 Date Data Arrived at EDR: 11/15/2019 Date Made Active in Reports: 01/28/2020

Number of Days to Update: 74

Source: Department of Energy Telephone: 505-845-0011 Last EDR Contact: 08/21/2020

Next Scheduled EDR Contact: 11/30/2020 Data Release Frequency: Varies

LEAD SMELTER 1: Lead Smelter Sites

A listing of former lead smelter site locations.

Date of Government Version: 07/29/2020 Date Data Arrived at EDR: 08/03/2020 Date Made Active in Reports: 08/25/2020

Number of Days to Update: 22

Source: Environmental Protection Agency

Telephone: 703-603-8787 Last EDR Contact: 09/03/2020

Next Scheduled EDR Contact: 10/12/2020 Data Release Frequency: Varies

LEAD SMELTER 2: Lead Smelter Sites

A list of several hundred sites in the U.S. where secondary lead smelting was done from 1931and 1964. These sites

may pose a threat to public health through ingestion or inhalation of contaminated soil or dust

Date of Government Version: 04/05/2001 Date Data Arrived at EDR: 10/27/2010 Date Made Active in Reports: 12/02/2010

Number of Days to Update: 36

Source: American Journal of Public Health

Telephone: 703-305-6451 Last EDR Contact: 12/02/2009 Next Scheduled EDR Contact: N/A

Data Release Frequency: No Update Planned

US AIRS (AFS): Aerometric Information Retrieval System Facility Subsystem (AFS)

The database is a sub-system of Aerometric Information Retrieval System (AIRS). AFS contains compliance data on air pollution point sources regulated by the U.S. EPA and/or state and local air regulatory agencies. This information comes from source reports by various stationary sources of air pollution, such as electric power plants, steel mills, factories, and universities, and provides information about the air pollutants they produce. Action, air program, air program pollutant, and general level plant data. It is used to track emissions and compliance data from industrial plants.

Date of Government Version: 10/12/2016 Date Data Arrived at EDR: 10/26/2016 Date Made Active in Reports: 02/03/2017

Number of Days to Update: 100

Source: EPA

Telephone: 202-564-2496 Last EDR Contact: 09/26/2017

Next Scheduled EDR Contact: 01/08/2018 Data Release Frequency: Annually

US AIRS MINOR: Air Facility System Data A listing of minor source facilities.

Date of Government Version: 10/12/2016 Date Data Arrived at EDR: 10/26/2016 Date Made Active in Reports: 02/03/2017

Number of Days to Update: 100

Source: EPA

Telephone: 202-564-2496 Last EDR Contact: 09/26/2017

Next Scheduled EDR Contact: 01/08/2018 Data Release Frequency: Annually

US MINES: Mines Master Index File

Contains all mine identification numbers issued for mines active or opened since 1971. The data also includes violation information.

Date of Government Version: 05/01/2020 Date Data Arrived at EDR: 05/21/2020 Date Made Active in Reports: 08/13/2020

Number of Days to Update: 84

Source: Department of Labor, Mine Safety and Health Administration

Telephone: 303-231-5959 Last EDR Contact: 08/25/2020

Next Scheduled EDR Contact: 12/07/2020 Data Release Frequency: Semi-Annually

MINES VIOLATIONS: MSHA Violation Assessment Data

Mines violation and assessment information. Department of Labor, Mine Safety & Health Administration.

Date of Government Version: 05/28/2020 Date Data Arrived at EDR: 05/28/2020 Date Made Active in Reports: 08/13/2020

Number of Days to Update: 77

Source: DOL, Mine Safety & Health Admi

Telephone: 202-693-9424 Last EDR Contact: 09/10/2020

Next Scheduled EDR Contact: 12/14/2020 Data Release Frequency: Quarterly

### US MINES 2: Ferrous and Nonferrous Metal Mines Database Listing

This map layer includes ferrous (ferrous metal mines are facilities that extract ferrous metals, such as iron ore or molybdenum) and nonferrous (Nonferrous metal mines are facilities that extract nonferrous metals, such as gold, silver, copper, zinc, and lead) metal mines in the United States.

Date of Government Version: 05/06/2020 Date Data Arrived at EDR: 05/27/2020 Date Made Active in Reports: 08/13/2020

Number of Days to Update: 78

Source: USGS

Telephone: 703-648-7709 Last EDR Contact: 08/28/2020

Next Scheduled EDR Contact: 12/07/2020 Data Release Frequency: Varies

### US MINES 3: Active Mines & Mineral Plants Database Listing

Active Mines and Mineral Processing Plant operations for commodities monitored by the Minerals Information Team of the USGS.

Date of Government Version: 04/14/2011 Date Data Arrived at EDR: 06/08/2011 Date Made Active in Reports: 09/13/2011

Number of Days to Update: 97

Source: USGS

Telephone: 703-648-7709 Last EDR Contact: 08/28/2020

Next Scheduled EDR Contact: 12/07/2020

Data Release Frequency: Varies

#### ABANDONED MINES: Abandoned Mines

An inventory of land and water impacted by past mining (primarily coal mining) is maintained by OSMRE to provide information needed to implement the Surface Mining Control and Reclamation Act of 1977 (SMCRA). The inventory contains information on the location, type, and extent of AML impacts, as well as, information on the cost associated with the reclamation of those problems. The inventory is based upon field surveys by State, Tribal, and OSMRE program officials. It is dynamic to the extent that it is modified as new problems are identified and existing problems are reclaimed.

Date of Government Version: 06/22/2020 Date Data Arrived at EDR: 06/22/2020 Date Made Active in Reports: 09/10/2020

Number of Days to Update: 80

Source: Department of Interior Telephone: 202-208-2609 Last EDR Contact: 09/16/2020

Next Scheduled EDR Contact: 12/21/2020 Data Release Frequency: Quarterly

## FINDS: Facility Index System/Facility Registry System

Facility Index System. FINDS contains both facility information and 'pointers' to other sources that contain more detail. EDR includes the following FINDS databases in this report: PCS (Permit Compliance System), AIRS (Aerometric Information Retrieval System), DOCKET (Enforcement Docket used to manage and track information on civil judicial enforcement cases for all environmental statutes), FURS (Federal Underground Injection Control), C-DOCKET (Criminal Docket System used to track criminal enforcement actions for all environmental statutes), FFIS (Federal Facilities Information System), STATE (State Environmental Laws and Statutes), and PADS (PCB Activity Data System).

Date of Government Version: 02/03/2020 Date Data Arrived at EDR: 03/03/2020 Date Made Active in Reports: 05/28/2020

Number of Days to Update: 86

Source: EPA

Telephone: (415) 947-8000 Last EDR Contact: 09/15/2020

Next Scheduled EDR Contact: 12/14/2020 Data Release Frequency: Quarterly

### ECHO: Enforcement & Compliance History Information

ECHO provides integrated compliance and enforcement information for about 800,000 regulated facilities nationwide.

Date of Government Version: 04/04/2020 Date Data Arrived at EDR: 04/07/2020 Date Made Active in Reports: 06/26/2020

Number of Days to Update: 80

Source: Environmental Protection Agency

Telephone: 202-564-2280 Last EDR Contact: 07/02/2020

Next Scheduled EDR Contact: 10/19/2020 Data Release Frequency: Quarterly

UXO: Unexploded Ordnance Sites

A listing of unexploded ordnance site locations

Date of Government Version: 12/31/2017 Date Data Arrived at EDR: 01/17/2019 Date Made Active in Reports: 04/01/2019

Number of Days to Update: 74

Source: Department of Defense Telephone: 703-704-1564 Last EDR Contact: 07/09/2020

Next Scheduled EDR Contact: 10/26/2020 Data Release Frequency: Varies

DOCKET HWC: Hazardous Waste Compliance Docket Listing

A complete list of the Federal Agency Hazardous Waste Compliance Docket Facilities.

Date of Government Version: 05/31/2018 Date Data Arrived at EDR: 07/26/2018 Date Made Active in Reports: 10/05/2018

Number of Days to Update: 71

Source: Environmental Protection Agency

Telephone: 202-564-0527 Last EDR Contact: 08/19/2020

Next Scheduled EDR Contact: 12/07/2020 Data Release Frequency: Varies

FUELS PROGRAM: EPA Fuels Program Registered Listing

This listing includes facilities that are registered under the Part 80 (Code of Federal Regulations) EPA Fuels

Programs. All companies now are required to submit new and updated registrations.

Date of Government Version: 05/18/2020 Date Data Arrived at EDR: 05/19/2020 Date Made Active in Reports: 08/03/2020

Number of Days to Update: 76

Source: EPA

Telephone: 800-385-6164 Last EDR Contact: 08/17/2020

Next Scheduled EDR Contact: 11/30/2020 Data Release Frequency: Quarterly

CA BOND EXP. PLAN: Bond Expenditure Plan

Department of Health Services developed a site-specific expenditure plan as the basis for an appropriation of

Hazardous Substance Cleanup Bond Act funds. It is not updated.

Date of Government Version: 01/01/1989 Date Data Arrived at EDR: 07/27/1994 Date Made Active in Reports: 08/02/1994

Number of Days to Update: 6

Source: Department of Health Services

Telephone: 916-255-2118 Last EDR Contact: 05/31/1994 Next Scheduled EDR Contact: N/A

Data Release Frequency: No Update Planned

CORTESE: "Cortese" Hazardous Waste & Substances Sites List

The sites for the list are designated by the State Water Resource Control Board (LUST), the Integrated Waste

Board (SWF/LS), and the Department of Toxic Substances Control (Cal-Sites).

Date of Government Version: 06/22/2020 Date Data Arrived at EDR: 06/22/2020 Date Made Active in Reports: 09/04/2020

Number of Days to Update: 74

Source: CAL EPA/Office of Emergency Information

Telephone: 916-323-3400 Last EDR Contact: 06/22/2020

Next Scheduled EDR Contact: 10/05/2020 Data Release Frequency: Quarterly

CUPA SAN FRANCISCO CO: CUPA Facility Listing

Cupa facilities

Date of Government Version: 05/04/2020 Date Data Arrived at EDR: 05/06/2020 Date Made Active in Reports: 07/17/2020

Number of Days to Update: 72

Source: San Francisco County Department of Environmental Health

Telephone: 415-252-3896 Last EDR Contact: 07/28/2020

Next Scheduled EDR Contact: 11/16/2020 Data Release Frequency: Varies

CUPA LIVERMORE-PLEASANTON: CUPA Facility Listing

list of facilities associated with the various CUPA programs in Livermore-Pleasanton

Date of Government Version: 05/01/2019 Date Data Arrived at EDR: 05/14/2019 Date Made Active in Reports: 07/17/2019

Number of Days to Update: 64

Source: Livermore-Pleasanton Fire Department

Telephone: 925-454-2361 Last EDR Contact: 08/14/2020

Next Scheduled EDR Contact: 11/23/2020 Data Release Frequency: Varies

DRYCLEAN AVAQMD: Antelope Valley Air Quality Management District Drycleaner Listing A listing of dry cleaners in the Antelope Valley Air Quality Management District.

Date of Government Version: 05/28/2020 Date Data Arrived at EDR: 05/29/2020 Date Made Active in Reports: 08/12/2020

Number of Days to Update: 75

Source: Antelope Valley Air Quality Management District

Telephone: 661-723-8070 Last EDR Contact: 08/25/2020

Next Scheduled EDR Contact: 12/14/2020 Data Release Frequency: Varies

DRYCLEANERS: Cleaner Facilities

A list of drycleaner related facilities that have EPA ID numbers. These are facilities with certain SIC codes: power laundries, family and commercial; garment pressing and cleaner's agents; linen supply; coin-operated laundries and cleaning; drycleaning plants, except rugs; carpet and upholster cleaning; industrial launderers; laundry and garment services.

Date of Government Version: 06/04/2020 Date Data Arrived at EDR: 06/05/2020 Date Made Active in Reports: 08/17/2020

Number of Days to Update: 73

Source: Department of Toxic Substance Control

Telephone: 916-327-4498 Last EDR Contact: 08/24/2020

Next Scheduled EDR Contact: 12/14/2020 Data Release Frequency: Annually

DRYCLEAN SOUTH COAST: South Coast Air Quality Management District Drycleaner Listing

A listing of dry cleaners in the South Coast Air Quality Management District

Date of Government Version: 08/19/2020 Date Data Arrived at EDR: 08/21/2020 Date Made Active in Reports: 09/04/2020

Number of Days to Update: 14

Source: South Coast Air Quality Management District

Telephone: 909-396-3211 Last EDR Contact: 08/17/2020

Next Scheduled EDR Contact: 12/07/2020 Data Release Frequency: Varies

EMI: Emissions Inventory Data

Toxics and criteria pollutant emissions data collected by the ARB and local air pollution agencies.

Date of Government Version: 12/31/2018 Date Data Arrived at EDR: 06/16/2020 Date Made Active in Reports: 08/28/2020

Number of Days to Update: 73

Source: California Air Resources Board

Telephone: 916-322-2990 Last EDR Contact: 06/16/2020

Next Scheduled EDR Contact: 09/28/2020 Data Release Frequency: Varies

**ENF: Enforcement Action Listing** 

A listing of Water Board Enforcement Actions. Formal is everything except Oral/Verbal Communication, Notice of Violation, Expedited Payment Letter, and Staff Enforcement Letter.

Date of Government Version: 04/03/2020 Date Data Arrived at EDR: 04/07/2020 Date Made Active in Reports: 04/15/2020

Number of Days to Update: 8

Source: State Water Resoruces Control Board

Telephone: 916-445-9379 Last EDR Contact: 07/21/2020

Next Scheduled EDR Contact: 11/02/2020

Data Release Frequency: Varies

Financial Assurance 1: Financial Assurance Information Listing

Financial Assurance information

Date of Government Version: 04/09/2020 Date Data Arrived at EDR: 04/10/2020 Date Made Active in Reports: 07/01/2020

Number of Days to Update: 82

Source: Department of Toxic Substances Control

Telephone: 916-255-3628 Last EDR Contact: 07/14/2020

Next Scheduled EDR Contact: 11/02/2020 Data Release Frequency: Varies

Financial Assurance 2: Financial Assurance Information Listing

A listing of financial assurance information for solid waste facilities. Financial assurance is intended to ensure that resources are available to pay for the cost of closure, post-closure care, and corrective measures if the owner or operator of a regulated facility is unable or unwilling to pay.

Date of Government Version: 05/14/2020 Date Data Arrived at EDR: 05/15/2020 Date Made Active in Reports: 07/27/2020

Number of Days to Update: 73

Source: California Integrated Waste Management Board

Telephone: 916-341-6066 Last EDR Contact: 08/04/2020

Next Scheduled EDR Contact: 11/23/2020 Data Release Frequency: Varies

HAZNET: Facility and Manifest Data

Facility and Manifest Data. The data is extracted from the copies of hazardous waste manifests received each year by the DTSC. The annual volume of manifests is typically 700,000 - 1,000,000 annually, representing approximately 350,000 - 500,000 shipments. Data are from the manifests submitted without correction, and therefore many contain some invalid values for data elements such as generator ID, TSD ID, waste category, and disposal method. This database begins with calendar year 1993.

Date of Government Version: 12/31/2019 Date Data Arrived at EDR: 04/15/2020 Date Made Active in Reports: 07/02/2020

Number of Days to Update: 78

Source: California Environmental Protection Agency

Telephone: 916-255-1136 Last EDR Contact: 07/06/2020

Next Scheduled EDR Contact: 10/19/2020 Data Release Frequency: Annually

ICE: ICE

Contains data pertaining to the Permitted Facilities with Inspections / Enforcements sites tracked in Envirostor.

Date of Government Version: 05/18/2020 Date Data Arrived at EDR: 05/19/2020 Date Made Active in Reports: 07/31/2020

Number of Days to Update: 73

Source: Department of Toxic Subsances Control

Telephone: 877-786-9427 Last EDR Contact: 08/17/2020

Next Scheduled EDR Contact: 11/30/2020 Data Release Frequency: Quarterly

HIST CORTESE: Hazardous Waste & Substance Site List

The sites for the list are designated by the State Water Resource Control Board [LUST], the Integrated Waste Board [SWF/LS], and the Department of Toxic Substances Control [CALSITES]. This listing is no longer updated by the state agency.

Date of Government Version: 04/01/2001 Date Data Arrived at EDR: 01/22/2009 Date Made Active in Reports: 04/08/2009

Number of Days to Update: 76

Source: Department of Toxic Substances Control

Telephone: 916-323-3400 Last EDR Contact: 01/22/2009 Next Scheduled EDR Contact: N/A

Data Release Frequency: No Update Planned

HWP: EnviroStor Permitted Facilities Listing

Detailed information on permitted hazardous waste facilities and corrective action ("cleanups") tracked in EnviroStor.

Date of Government Version: 05/18/2020 Date Data Arrived at EDR: 05/18/2020 Date Made Active in Reports: 07/31/2020

Number of Days to Update: 74

Source: Department of Toxic Substances Control

Telephone: 916-323-3400 Last EDR Contact: 08/17/2020

Next Scheduled EDR Contact: 11/30/2020 Data Release Frequency: Quarterly

HWT: Registered Hazardous Waste Transporter Database

A listing of hazardous waste transporters. In California, unless specifically exempted, it is unlawful for any person to transport hazardous wastes unless the person holds a valid registration issued by DTSC. A hazardous waste transporter registration is valid for one year and is assigned a unique registration number.

Date of Government Version: 04/06/2020 Date Data Arrived at EDR: 04/08/2020 Date Made Active in Reports: 06/26/2020

Number of Days to Update: 79

Source: Department of Toxic Substances Control

Telephone: 916-440-7145 Last EDR Contact: 07/07/2020

Next Scheduled EDR Contact: 10/19/2020 Data Release Frequency: Quarterly

MINES: Mines Site Location Listing

A listing of mine site locations from the Office of Mine Reclamation.

Date of Government Version: 06/08/2020 Date Data Arrived at EDR: 06/09/2020 Date Made Active in Reports: 08/19/2020

Number of Days to Update: 71

Source: Department of Conservation Telephone: 916-322-1080

Last EDR Contact: 09/08/2020

Next Scheduled EDR Contact: 12/21/2020 Data Release Frequency: Quarterly

MWMP: Medical Waste Management Program Listing

The Medical Waste Management Program (MWMP) ensures the proper handling and disposal of medical waste by permitting and inspecting medical waste Offsite Treatment Facilities (PDF) and Transfer Stations (PDF) throughout the

state. MWMP also oversees all Medical Waste Transporters.

Date of Government Version: 05/28/2020 Date Data Arrived at EDR: 06/02/2020 Date Made Active in Reports: 08/14/2020

Number of Days to Update: 73

Source: Department of Public Health

Telephone: 916-558-1784 Last EDR Contact: 08/31/2020

Next Scheduled EDR Contact: 12/14/2020

Data Release Frequency: Varies

NPDES: NPDES Permits Listing

A listing of NPDES permits, including stormwater.

Date of Government Version: 05/12/2020 Date Data Arrived at EDR: 05/12/2020 Date Made Active in Reports: 07/28/2020

Number of Days to Update: 77

Source: State Water Resources Control Board

Telephone: 916-445-9379 Last EDR Contact: 08/10/2020

Next Scheduled EDR Contact: 11/23/2020 Data Release Frequency: Quarterly

PEST LIC: Pesticide Regulation Licenses Listing

A listing of licenses and certificates issued by the Department of Pesticide Regulation. The DPR issues licenses and/or certificates to: Persons and businesses that apply or sell pesticides; Pest control dealers and brokers; Persons who advise on agricultural pesticide applications.

Date of Government Version: 06/01/2020 Date Data Arrived at EDR: 06/02/2020 Date Made Active in Reports: 08/14/2020

Number of Days to Update: 73

Source: Department of Pesticide Regulation

Telephone: 916-445-4038 Last EDR Contact: 08/31/2020

Next Scheduled EDR Contact: 12/14/2020 Data Release Frequency: Quarterly

PROC: Certified Processors Database A listing of certified processors.

> Date of Government Version: 06/08/2020 Date Data Arrived at EDR: 06/09/2020 Date Made Active in Reports: 08/19/2020

Number of Days to Update: 71

Source: Department of Conservation

Telephone: 916-323-3836 Last EDR Contact: 09/08/2020

Next Scheduled EDR Contact: 12/21/2020 Data Release Frequency: Quarterly

NOTIFY 65: Proposition 65 Records

Listings of all Proposition 65 incidents reported to counties by the State Water Resources Control Board and the Regional Water Quality Control Board. This database is no longer updated by the reporting agency.

Date of Government Version: 08/21/2020 Date Data Arrived at EDR: 08/21/2020 Date Made Active in Reports: 08/27/2020

Number of Days to Update: 6

Source: State Water Resources Control Board

Telephone: 916-445-3846 Last EDR Contact: 08/20/2020

Next Scheduled EDR Contact: 12/28/2020 Data Release Frequency: No Update Planned

UIC: UIC Listing

A listing of wells identified as underground injection wells, in the California Oil and Gas Wells database.

Date of Government Version: 06/06/2020 Date Data Arrived at EDR: 06/09/2020 Date Made Active in Reports: 08/20/2020

Number of Days to Update: 72

Source: Deaprtment of Conservation

Telephone: 916-445-2408 Last EDR Contact: 09/08/2020

Next Scheduled EDR Contact: 12/21/2020 Data Release Frequency: Varies

UIC GEO: Underground Injection Control Sites (GEOTRACKER)

Underground control injection sites

Date of Government Version: 06/08/2020 Date Data Arrived at EDR: 06/09/2020 Date Made Active in Reports: 08/19/2020

Number of Days to Update: 71

Source: State Water Resource Control Board

Telephone: 866-480-1028 Last EDR Contact: 09/08/2020

Next Scheduled EDR Contact: 12/21/2020

Data Release Frequency: Varies

WASTEWATER PITS: Oil Wastewater Pits Listing

Water officials discovered that oil producers have been dumping chemical-laden wastewater into hundreds of unlined pits that are operating without proper permits. Inspections completed by the Central Valley Regional Water Quality Control Board revealed the existence of previously unidentified waste sites. The water boards review found that more than one-third of the region's active disposal pits are operating without permission.

Date of Government Version: 11/19/2019 Date Data Arrived at EDR: 01/07/2020 Date Made Active in Reports: 03/09/2020

Number of Days to Update: 62

Source: RWQCB, Central Valley Region

Telephone: 559-445-5577 Last EDR Contact: 07/09/2020

Next Scheduled EDR Contact: 10/19/2020

Data Release Frequency: Varies

WDS: Waste Discharge System

Sites which have been issued waste discharge requirements.

Date of Government Version: 06/19/2007 Date Data Arrived at EDR: 06/20/2007 Date Made Active in Reports: 06/29/2007

Number of Days to Update: 9

Source: State Water Resources Control Board

Telephone: 916-341-5227 Last EDR Contact: 08/11/2020

Next Scheduled EDR Contact: 11/30/2020 Data Release Frequency: No Update Planned

WIP: Well Investigation Program Case List

Well Investigation Program case in the San Gabriel and San Fernando Valley area.

Date of Government Version: 07/03/2009 Date Data Arrived at EDR: 07/21/2009 Date Made Active in Reports: 08/03/2009

Number of Days to Update: 13

Source: Los Angeles Water Quality Control Board

Telephone: 213-576-6726 Last EDR Contact: 09/16/2020

Next Scheduled EDR Contact: 01/04/2021 Data Release Frequency: No Update Planned

MILITARY PRIV SITES: Military Privatized Sites (GEOTRACKER)

Military privatized sites

Date of Government Version: 06/08/2020 Date Data Arrived at EDR: 06/09/2020 Date Made Active in Reports: 08/19/2020

Number of Days to Update: 71

Source: State Water Resources Control Board

Telephone: 866-480-1028 Last EDR Contact: 09/08/2020

Next Scheduled EDR Contact: 12/21/2020

Data Release Frequency: Varies

PROJECT: Project Sites (GEOTRACKER)

Projects sites

Date of Government Version: 06/08/2020 Date Data Arrived at EDR: 06/09/2020 Date Made Active in Reports: 08/19/2020

Number of Days to Update: 71

Source: State Water Resources Control Board

Telephone: 866-480-1028 Last EDR Contact: 09/08/2020

Next Scheduled EDR Contact: 12/21/2020 Data Release Frequency: Varies

### WDR: Waste Discharge Requirements Listing

In general, the Waste Discharge Requirements (WDRs) Program (sometimes also referred to as the "Non Chapter 15 (Non 15) Program") regulates point discharges that are exempt pursuant to Subsection 20090 of Title 27 and not subject to the Federal Water Pollution Control Act. Exemptions from Title 27 may be granted for nine categories of discharges (e.g., sewage, wastewater, etc.) that meet, and continue to meet, the preconditions listed for each specific exemption. The scope of the WDRs Program also includes the discharge of wastes classified as inert, pursuant to section 20230 of Title 27.

Date of Government Version: 06/08/2020 Date Data Arrived at EDR: 06/09/2020 Date Made Active in Reports: 08/20/2020

Number of Days to Update: 72

Source: State Water Resources Control Board

Telephone: 916-341-5810 Last EDR Contact: 09/08/2020

Next Scheduled EDR Contact: 12/21/2020 Data Release Frequency: Quarterly

### CIWQS: California Integrated Water Quality System

The California Integrated Water Quality System (CIWQS) is a computer system used by the State and Regional Water Quality Control Boards to track information about places of environmental interest, manage permits and other orders, track inspections, and manage violations and enforcement activities.

Date of Government Version: 06/01/2020 Date Data Arrived at EDR: 06/02/2020 Date Made Active in Reports: 08/14/2020

Number of Days to Update: 73

Source: State Water Resources Control Board

Telephone: 866-794-4977 Last EDR Contact: 08/31/2020

Next Scheduled EDR Contact: 12/14/2020

Data Release Frequency: Varies

### CERS: CalEPA Regulated Site Portal Data

The CalEPA Regulated Site Portal database combines data about environmentally regulated sites and facilities in California into a single database. It combines data from a variety of state and federal databases, and provides an overview of regulated activities across the spectrum of environmental programs for any given location in California. These activities include hazardous materials and waste, state and federal cleanups, impacted ground and surface waters, and toxic materials

Date of Government Version: 04/20/2020 Date Data Arrived at EDR: 04/21/2020 Date Made Active in Reports: 07/13/2020

Number of Days to Update: 83

Source: California Environmental Protection Agency

Telephone: 916-323-2514 Last EDR Contact: 07/21/2020

Next Scheduled EDR Contact: 11/02/2020 Data Release Frequency: Varies

### NON-CASE INFO: Non-Case Information Sites (GEOTRACKER)

Non-Case Information sites

Date of Government Version: 06/08/2020 Date Data Arrived at EDR: 06/09/2020 Date Made Active in Reports: 08/19/2020

Number of Days to Update: 71

Source: State Water Resources Control Board

Telephone: 866-480-1028 Last EDR Contact: 09/08/2020

Next Scheduled EDR Contact: 12/21/2020 Data Release Frequency: Varies

### OTHER OIL GAS: Other Oil & Gas Projects Sites (GEOTRACKER)

Other Oil & Gas Projects sites

Date of Government Version: 06/08/2020 Date Data Arrived at EDR: 06/09/2020 Date Made Active in Reports: 08/19/2020

Number of Days to Update: 71

Source: State Water Resources Control Board

Telephone: 866-480-1028 Last EDR Contact: 09/08/2020

Next Scheduled EDR Contact: 12/21/2020

Data Release Frequency: Varies

PROD WATER PONDS: Produced Water Ponds Sites (GEOTRACKER)

Produced water ponds sites

Date of Government Version: 06/08/2020 Date Data Arrived at EDR: 06/09/2020 Date Made Active in Reports: 08/19/2020

Number of Days to Update: 71

Source: State Water Resources Control Board

Telephone: 866-480-1028 Last EDR Contact: 09/08/2020

Next Scheduled EDR Contact: 12/21/2020 Data Release Frequency: Varies

SAMPLING POINT: Sampling Point? Public Sites (GEOTRACKER)

Sampling point - public sites

Date of Government Version: 06/08/2020 Date Data Arrived at EDR: 06/09/2020 Date Made Active in Reports: 08/19/2020

Number of Days to Update: 71

Source: State Water Resources Control Board

Telephone: 866-480-1028 Last EDR Contact: 09/08/2020

Next Scheduled EDR Contact: 12/21/2020

Data Release Frequency: Varies

WELL STIM PROJ: Well Stimulation Project (GEOTRACKER)

Includes areas of groundwater monitoring plans, a depiction of the monitoring network, and the facilities, boundaries, and subsurface characteristics of the oilfield and the features (oil and gas wells, produced water ponds, UIC

wells, water supply wells, etc?) being monitored

Date of Government Version: 06/08/2020 Date Data Arrived at EDR: 06/09/2020 Date Made Active in Reports: 08/19/2020

Number of Days to Update: 71

Source: State Water Resources Control Board

Telephone: 866-480-1028 Last EDR Contact: 09/08/2020

Next Scheduled EDR Contact: 12/21/2020

Data Release Frequency: Varies

HWTS: Hazardous Waste Tracking System

DTSC maintains the Hazardous Waste Tracking System that stores ID number information since the early 1980s and manifest data since 1993. The system collects both manifest copies from the generator and destination facility.

Date of Government Version: 04/08/2020 Date Data Arrived at EDR: 04/09/2020 Date Made Active in Reports: 07/01/2020

Number of Days to Update: 83

Source: Department of Toxic Substances Control

Telephone: 916-324-2444 Last EDR Contact: 08/02/2020

Next Scheduled EDR Contact: 10/18/2020 Data Release Frequency: Varies

PCS ENF: Enforcement data

No description is available for this data

Date of Government Version: 12/31/2014 Date Data Arrived at EDR: 02/05/2015 Date Made Active in Reports: 03/06/2015

Number of Days to Update: 29

Source: EPA

Telephone: 202-564-2497 Last EDR Contact: 07/01/2020

Next Scheduled EDR Contact: 10/19/2020 Data Release Frequency: Varies

PCS: Permit Compliance System

PCS is a computerized management information system that contains data on National Pollutant Discharge Elimination System (NPDES) permit holding facilities. PCS tracks the permit, compliance, and enforcement status of NPDES facilities.

Date of Government Version: 07/14/2011 Date Data Arrived at EDR: 08/05/2011 Date Made Active in Reports: 09/29/2011

Number of Days to Update: 55

Source: EPA, Office of Water Telephone: 202-564-2496 Last EDR Contact: 09/11/2020

Next Scheduled EDR Contact: 12/21/2020 Data Release Frequency: Semi-Annually

MINES MRDS: Mineral Resources Data System

Mineral Resources Data System

Date of Government Version: 04/06/2018 Date Data Arrived at EDR: 10/21/2019 Date Made Active in Reports: 10/24/2019

Number of Days to Update: 3

Source: USGS

Telephone: 703-648-6533 Last EDR Contact: 08/28/2020

Next Scheduled EDR Contact: 12/07/2020 Data Release Frequency: Varies

PCS INACTIVE: Listing of Inactive PCS Permits

An inactive permit is a facility that has shut down or is no longer discharging.

Date of Government Version: 11/05/2014 Date Data Arrived at EDR: 01/06/2015 Date Made Active in Reports: 05/06/2015

Number of Days to Update: 120

Source: EPA

Telephone: 202-564-2496 Last EDR Contact: 07/09/2020

Next Scheduled EDR Contact: 10/19/2020 Data Release Frequency: Semi-Annually

### **EDR HIGH RISK HISTORICAL RECORDS**

### **EDR Exclusive Records**

EDR MGP: EDR Proprietary Manufactured Gas Plants

The EDR Proprietary Manufactured Gas Plant Database includes records of coal gas plants (manufactured gas plants) compiled by EDR's researchers. Manufactured gas sites were used in the United States from the 1800's to 1950's to produce a gas that could be distributed and used as fuel. These plants used whale oil, rosin, coal, or a mixture of coal, oil, and water that also produced a significant amount of waste. Many of the byproducts of the gas production, such as coal tar (oily waste containing volatile and non-volatile chemicals), sludges, oils and other compounds are potentially hazardous to human health and the environment. The byproduct from this process was frequently disposed of directly at the plant site and can remain or spread slowly, serving as a continuous source of soil and groundwater contamination.

Date of Government Version: N/A Source: EDR, Inc.
Date Data Arrived at EDR: N/A Telephone: N/A
Date Made Active in Reports: N/A Last EDR Contact: N/A

Number of Days to Update: N/A Next Scheduled EDR Contact: N/A

Data Release Frequency: No Update Planned

### EDR Hist Auto: EDR Exclusive Historical Auto Stations

EDR has searched selected national collections of business directories and has collected listings of potential gas station/filling station/service station sites that were available to EDR researchers. EDR's review was limited to those categories of sources that might, in EDR's opinion, include gas station/filling station/service station establishments. The categories reviewed included, but were not limited to gas, gas station, gasoline station, filling station, auto, automobile repair, auto service station, service station, etc. This database falls within a category of information EDR classifies as "High Risk Historical Records", or HRHR. EDR's HRHR effort presents unique and sometimes proprietary data about past sites and operations that typically create environmental concerns, but may not show up in current government records searches.

Date of Government Version: N/A Source: EDR, Inc.

Date Data Arrived at EDR: N/A Telephone: N/A

Date Made Active in Reports: N/A Last EDR Contact: N/A

Number of Days to Update: N/A Next Scheduled EDR Contact: N/A Data Release Frequency: Varies

# EDR Hist Cleaner: EDR Exclusive Historical Cleaners

EDR has searched selected national collections of business directories and has collected listings of potential dry cleaner sites that were available to EDR researchers. EDR's review was limited to those categories of sources that might, in EDR's opinion, include dry cleaning establishments. The categories reviewed included, but were not limited to dry cleaners, cleaners, laundry, laundromat, cleaning/laundry, wash & dry etc. This database falls within a category of information EDR classifies as "High Risk Historical Records", or HRHR. EDR's HRHR effort presents unique and sometimes proprietary data about past sites and operations that typically create environmental concerns, but may not show up in current government records searches.

Date of Government Version: N/A
Date Data Arrived at EDR: N/A
Date Made Active in Reports: N/A
Number of Days to Update: N/A

Source: EDR, Inc. Telephone: N/A Last EDR Contact: N/A

Next Scheduled EDR Contact: N/A Data Release Frequency: Varies

### **EDR RECOVERED GOVERNMENT ARCHIVES**

### Exclusive Recovered Govt. Archives

RGA LF: Recovered Government Archive Solid Waste Facilities List

The EDR Recovered Government Archive Landfill database provides a list of landfills derived from historical databases and includes many records that no longer appear in current government lists. Compiled from Records formerly available from the Department of Resources Recycling and Recovery in California.

Date of Government Version: N/A
Date Data Arrived at EDR: 07/01/2013
Date Made Active in Reports: 01/13/2014
Number of Days to Update: 196

Source: Department of Resources Recycling and Recovery Telephone: N/A

Last EDR Contact: 06/01/2012 Next Scheduled EDR Contact: N/A Data Release Frequency: Varies

RGA LUST: Recovered Government Archive Leaking Underground Storage Tank

The EDR Recovered Government Archive Leaking Underground Storage Tank database provides a list of LUST incidents derived from historical databases and includes many records that no longer appear in current government lists. Compiled from Records formerly available from the State Water Resources Control Board in California.

Date of Government Version: N/A
Date Data Arrived at EDR: 07/01/2013
Date Made Active in Reports: 12/30/2013
Number of Days to Update: 182

Source: State Water Resources Control Board

Telephone: N/A

Last EDR Contact: 06/01/2012 Next Scheduled EDR Contact: N/A Data Release Frequency: Varies

### **COUNTY RECORDS**

## ALAMEDA COUNTY:

CS ALAMEDA: Contaminated Sites

A listing of contaminated sites overseen by the Toxic Release Program (oil and groundwater contamination from chemical releases and spills) and the Leaking Underground Storage Tank Program (soil and ground water contamination from leaking petroleum USTs).

Date of Government Version: 01/09/2019 Date Data Arrived at EDR: 01/11/2019 Date Made Active in Reports: 03/05/2019

Source: Alameda County Environmental Health Services

Telephone: 510-567-6700 Last EDR Contact: 06/30/2020

Number of Days to Update: 53

Next Scheduled EDR Contact: 10/19/2020

Data Release Frequency: Semi-Annually

UST ALAMEDA: Underground Tanks

Underground storage tank sites located in Alameda county.

Date of Government Version: 06/30/2020 Date Data Arrived at EDR: 07/01/2020 Date Made Active in Reports: 07/17/2020 Number of Days to Update: 16 Source: Alameda County Environmental Health Services

Telephone: 510-567-6700 Last EDR Contact: 06/30/2020

Next Scheduled EDR Contact: 10/19/2020 Data Release Frequency: Semi-Annually

### AMADOR COUNTY:

CUPA AMADOR: CUPA Facility List

Cupa Facility List

Date of Government Version: 05/18/2020 Date Data Arrived at EDR: 05/19/2020 Date Made Active in Reports: 06/01/2020

Number of Days to Update: 13

Source: Amador County Environmental Health

Telephone: 209-223-6439 Last EDR Contact: 07/28/2020

Next Scheduled EDR Contact: 11/16/2020

Data Release Frequency: Varies

#### **BUTTE COUNTY:**

CUPA BUTTE: CUPA Facility Listing

Cupa facility list.

Date of Government Version: 04/21/2017 Date Data Arrived at EDR: 04/25/2017 Date Made Active in Reports: 08/09/2017

Number of Days to Update: 106

Source: Public Health Department Telephone: 530-538-7149 Last EDR Contact: 06/30/2020

Next Scheduled EDR Contact: 10/19/2020 Data Release Frequency: No Update Planned

#### CALVERAS COUNTY:

CUPA CALVERAS: CUPA Facility Listing

Cupa Facility Listing

Date of Government Version: 06/17/2020 Date Data Arrived at EDR: 06/18/2020 Date Made Active in Reports: 09/02/2020

Number of Days to Update: 76

Source: Calveras County Environmental Health

Telephone: 209-754-6399 Last EDR Contact: 09/16/2020

Next Scheduled EDR Contact: 01/04/2021 Data Release Frequency: Quarterly

#### COLUSA COUNTY:

CUPA COLUSA: CUPA Facility List

Cupa facility list.

Date of Government Version: 04/06/2020 Date Data Arrived at EDR: 04/23/2020 Date Made Active in Reports: 07/10/2020

Number of Days to Update: 78

Source: Health & Human Services Telephone: 530-458-0396 Last EDR Contact: 07/28/2020

Next Scheduled EDR Contact: 11/16/2020 Data Release Frequency: Semi-Annually

### CONTRA COSTA COUNTY:

SL CONTRA COSTA: Site List

List includes sites from the underground tank, hazardous waste generator and business plan/2185 programs.

Date of Government Version: 04/01/2020 Date Data Arrived at EDR: 04/20/2020 Date Made Active in Reports: 07/06/2020

Number of Days to Update: 77

Source: Contra Costa Health Services Department

Telephone: 925-646-2286 Last EDR Contact: 07/21/2020

Next Scheduled EDR Contact: 11/09/2020 Data Release Frequency: Semi-Annually

### **DEL NORTE COUNTY:**

CUPA DEL NORTE: CUPA Facility List

Cupa Facility list

Date of Government Version: 04/16/2020 Date Data Arrived at EDR: 04/20/2020 Date Made Active in Reports: 07/08/2020

Number of Days to Update: 79

Source: Del Norte County Environmental Health Division

Telephone: 707-465-0426 Last EDR Contact: 08/13/2020

Next Scheduled EDR Contact: 11/09/2020

Data Release Frequency: Varies

#### EL DORADO COUNTY:

CUPA EL DORADO: CUPA Facility List

CUPA facility list.

Date of Government Version: 05/07/2020 Date Data Arrived at EDR: 05/07/2020 Date Made Active in Reports: 07/23/2020

Number of Days to Update: 77

Source: El Dorado County Environmental Management Department Telephone: 530-621-6623

Telephone: 530-621-6623 Last EDR Contact: 08/13/2020

Next Scheduled EDR Contact: 11/09/2020

Data Release Frequency: Varies

#### FRESNO COUNTY:

CUPA FRESNO: CUPA Resources List

Certified Unified Program Agency. CUPA's are responsible for implementing a unified hazardous materials and hazardous waste management regulatory program. The agency provides oversight of businesses that deal with hazardous materials, operate underground storage tanks or aboveground storage tanks.

Date of Government Version: 01/10/2020 Date Data Arrived at EDR: 03/31/2020 Date Made Active in Reports: 06/15/2020

Number of Days to Update: 76

Source: Dept. of Community Health Telephone: 559-445-3271 Last EDR Contact: 06/30/2020

Next Scheduled EDR Contact: 10/12/2020 Data Release Frequency: Semi-Annually

## GLENN COUNTY:

CUPA GLENN: CUPA Facility List

Cupa facility list

Date of Government Version: 01/22/2018 Date Data Arrived at EDR: 01/24/2018 Date Made Active in Reports: 03/14/2018

Number of Days to Update: 49

Source: Glenn County Air Pollution Control District

Telephone: 830-934-6500 Last EDR Contact: 07/14/2020

Next Scheduled EDR Contact: 11/02/2020 Data Release Frequency: No Update Planned

### **HUMBOLDT COUNTY:**

CUPA HUMBOLDT: CUPA Facility List

CUPA facility list.

Date of Government Version: 05/19/2020 Date Data Arrived at EDR: 05/20/2020 Date Made Active in Reports: 06/15/2020

Number of Days to Update: 26

Source: Humboldt County Environmental Health

Telephone: N/A

Last EDR Contact: 08/11/2020

Next Scheduled EDR Contact: 11/30/2020 Data Release Frequency: Semi-Annually

### IMPERIAL COUNTY:

CUPA IMPERIAL: CUPA Facility List

Cupa facility list.

Date of Government Version: 04/09/2020 Date Data Arrived at EDR: 04/10/2020 Date Made Active in Reports: 07/01/2020

Number of Days to Update: 82

Source: San Diego Border Field Office

Telephone: 760-339-2777 Last EDR Contact: 07/14/2020

Next Scheduled EDR Contact: 11/02/2020

Data Release Frequency: Varies

#### INYO COUNTY:

CUPA INYO: CUPA Facility List

Cupa facility list.

Date of Government Version: 04/02/2018 Date Data Arrived at EDR: 04/03/2018 Date Made Active in Reports: 06/14/2018

Number of Days to Update: 72

Telephone: 760-878-0238

Source: Inyo County Environmental Health Services

Last EDR Contact: 08/11/2020

Next Scheduled EDR Contact: 11/30/2020

Data Release Frequency: Varies

#### KERN COUNTY:

CUPA KERN: CUPA Facility List

A listing of sites included in the Kern County Hazardous Material Business Plan.

Date of Government Version: 04/29/2020 Date Data Arrived at EDR: 05/05/2020 Date Made Active in Reports: 08/26/2020

Number of Days to Update: 113

Source: Kern County Public Health Telephone: 661-321-3000

Last EDR Contact: 07/28/2020

Next Scheduled EDR Contact: 11/16/2020

Data Release Frequency: Varies

UST KERN: Underground Storage Tank Sites & Tank Listing

Kern County Sites and Tanks Listing.

Date of Government Version: 04/29/2020 Date Data Arrived at EDR: 05/05/2020 Date Made Active in Reports: 07/17/2020

Number of Days to Update: 73

Source: Kern County Environment Health Services Department

Telephone: 661-862-8700 Last EDR Contact: 07/28/2020

Next Scheduled EDR Contact: 11/16/2020 Data Release Frequency: Quarterly

### KINGS COUNTY:

CUPA KINGS: CUPA Facility List

A listing of sites included in the county's Certified Unified Program Agency database. California's Secretary for Environmental Protection established the unified hazardous materials and hazardous waste regulatory program as required by chapter 6.11 of the California Health and Safety Code. The Unified Program consolidates the administration, permits, inspections, and enforcement activities.

Date of Government Version: 05/11/2020 Date Data Arrived at EDR: 05/12/2020 Date Made Active in Reports: 07/27/2020

Number of Days to Update: 76

Source: Kings County Department of Public Health

Telephone: 559-584-1411 Last EDR Contact: 08/21/2020

Next Scheduled EDR Contact: 11/30/2020

Data Release Frequency: Varies

### LAKE COUNTY:

CUPA LAKE: CUPA Facility List

Cupa facility list

Date of Government Version: 04/20/2020 Date Data Arrived at EDR: 04/28/2020 Date Made Active in Reports: 07/14/2020

Number of Days to Update: 77

Source: Lake County Environmental Health

Telephone: 707-263-1164 Last EDR Contact: 07/08/2020

Next Scheduled EDR Contact: 10/26/2020 Data Release Frequency: Varies

LASSEN COUNTY:

CUPA LASSEN: CUPA Facility List

Cupa facility list

Date of Government Version: 01/30/2020 Date Data Arrived at EDR: 01/31/2020 Date Made Active in Reports: 04/09/2020

Number of Days to Update: 69

Source: Lassen County Environmental Health

Telephone: 530-251-8528 Last EDR Contact: 08/11/2020

Next Scheduled EDR Contact: 11/02/2020

Data Release Frequency: Varies

LOS ANGELES COUNTY:

AOCONCERN: Key Areas of Concerns in Los Angeles County

San Gabriel Valley areas where VOC contamination is at or above the MCL as designated by region 9 EPA office. Date of Government Version: 3/30/2009 Exide Site area is a cleanup plan of lead-impacted soil surrounding the former

Exide Facility as designated by the DTSC. Date of Government Version: 7/17/2017

Date of Government Version: 03/30/2009 Date Data Arrived at EDR: 03/31/2009 Date Made Active in Reports: 10/23/2009

Number of Days to Update: 206

Source: N/A Telephone: N/A

Last EDR Contact: 09/10/2020

Next Scheduled EDR Contact: 12/28/2020 Data Release Frequency: No Update Planned

HMS LOS ANGELES: HMS: Street Number List

Industrial Waste and Underground Storage Tank Sites.

Date of Government Version: 03/26/2020 Date Data Arrived at EDR: 03/26/2020 Date Made Active in Reports: 06/15/2020

Number of Days to Update: 81

Source: Department of Public Works

Telephone: 626-458-3517 Last EDR Contact: 06/30/2020

Next Scheduled EDR Contact: 10/19/2020 Data Release Frequency: Semi-Annually

LF LOS ANGELES: List of Solid Waste Facilities Solid Waste Facilities in Los Angeles County.

> Date of Government Version: 04/13/2020 Date Data Arrived at EDR: 04/14/2020 Date Made Active in Reports: 07/01/2020

Number of Days to Update: 78

Source: La County Department of Public Works

Telephone: 818-458-5185 Last EDR Contact: 07/13/2020

Next Scheduled EDR Contact: 10/26/2020 Data Release Frequency: Varies

LF LOS ANGELES CITY: City of Los Angeles Landfills

Landfills owned and maintained by the City of Los Angeles.

Date of Government Version: 01/01/2019 Date Data Arrived at EDR: 01/15/2019 Date Made Active in Reports: 03/07/2019

Number of Days to Update: 51

Source: Engineering & Construction Division

Telephone: 213-473-7869 Last EDR Contact: 07/08/2020

Next Scheduled EDR Contact: 10/26/2020

Data Release Frequency: Varies

#### LOS ANGELES AST: Active & Inactive AST Inventory

A listing of active & inactive above ground petroleum storage tank site locations, located in the City of Los Angeles.

Date of Government Version: 06/01/2019 Date Data Arrived at EDR: 06/25/2019 Date Made Active in Reports: 08/22/2019

Number of Days to Update: 58

Source: Los Angeles Fire Department

Telephone: 213-978-3800 Last EDR Contact: 06/25/2020

Next Scheduled EDR Contact: 10/05/2020 Data Release Frequency: Varies

#### LOS ANGELES CO LF METHANE: Methane Producing Landfills

This data was created on April 30, 2012 to represent known disposal sites in Los Angeles County that may produce and emanate methane gas. The shapefile contains disposal sites within Los Angeles County that once accepted degradable refuse material. Information used to create this data was extracted from a landfill survey performed by County Engineers (Major Waste System Map, 1973) as well as historical records from CalRecycle, Regional Water Quality Control Board, and Los Angeles County Department of Public Health

Date of Government Version: 04/30/2012 Date Data Arrived at EDR: 04/17/2019 Date Made Active in Reports: 05/29/2019

Number of Days to Update: 42

Source: Los Angeles County Department of Public Works

Telephone: 626-458-6973 Last EDR Contact: 08/11/2020

Next Scheduled EDR Contact: 10/26/2020 Data Release Frequency: No Update Planned

### LOS ANGELES HM: Active & Inactive Hazardous Materials Inventory

A listing of active & inactive hazardous materials facility locations, located in the City of Los Angeles.

Date of Government Version: 06/01/2019 Date Data Arrived at EDR: 06/25/2019 Date Made Active in Reports: 08/22/2019

Number of Days to Update: 58

Source: Los Angeles Fire Department

Telephone: 213-978-3800 Last EDR Contact: 06/25/2020

Next Scheduled EDR Contact: 10/05/2020

Data Release Frequency: Varies

### LOS ANGELES UST: Active & Inactive UST Inventory

A listing of active & inactive underground storage tank site locations and underground storage tank historical sites, located in the City of Los Angeles.

Date of Government Version: 06/01/2019 Date Data Arrived at EDR: 06/25/2019 Date Made Active in Reports: 08/22/2019

Number of Days to Update: 58

Source: Los Angeles Fire Department

Telephone: 213-978-3800 Last EDR Contact: 06/25/2020

Next Scheduled EDR Contact: 10/05/2020

Data Release Frequency: Varies

## SITE MIT LOS ANGELES: Site Mitigation List

Industrial sites that have had some sort of spill or complaint.

Date of Government Version: 03/25/2020 Date Data Arrived at EDR: 04/14/2020 Date Made Active in Reports: 07/01/2020

Number of Days to Update: 78

Source: Community Health Services

Telephone: 323-890-7806 Last EDR Contact: 07/17/2020

Next Scheduled EDR Contact: 10/26/2020 Data Release Frequency: Annually

## UST EL SEGUNDO: City of El Segundo Underground Storage Tank

Underground storage tank sites located in El Segundo city.

Date of Government Version: 01/21/2017 Date Data Arrived at EDR: 04/19/2017 Date Made Active in Reports: 05/10/2017

Number of Days to Update: 21

Source: City of El Segundo Fire Department

Telephone: 310-524-2236 Last EDR Contact: 07/08/2020

Next Scheduled EDR Contact: 10/26/2020 Data Release Frequency: No Update Planned

UST LONG BEACH: City of Long Beach Underground Storage Tank
Underground storage tank sites located in the city of Long Beach.

Date of Government Version: 04/22/2019 Date Data Arrived at EDR: 04/23/2019 Date Made Active in Reports: 06/27/2019

Number of Days to Update: 65

Source: City of Long Beach Fire Department

Telephone: 562-570-2563 Last EDR Contact: 07/14/2020

Next Scheduled EDR Contact: 11/02/2020 Data Release Frequency: Varies

UST TORRANCE: City of Torrance Underground Storage Tank
Underground storage tank sites located in the city of Torrance.

Date of Government Version: 06/27/2019 Date Data Arrived at EDR: 07/30/2019 Date Made Active in Reports: 10/02/2019

Number of Days to Update: 64

Source: City of Torrance Fire Department

Telephone: 310-618-2973 Last EDR Contact: 07/14/2020

Next Scheduled EDR Contact: 11/02/2020 Data Release Frequency: Semi-Annually

### MADERA COUNTY:

CUPA MADERA: CUPA Facility List

A listing of sites included in the county's Certified Unified Program Agency database. California's Secretary for Environmental Protection established the unified hazardous materials and hazardous waste regulatory program as required by chapter 6.11 of the California Health and Safety Code. The Unified Program consolidates the administration, permits, inspections, and enforcement activities.

Date of Government Version: 02/24/2020 Date Data Arrived at EDR: 02/25/2020 Date Made Active in Reports: 05/07/2020

Number of Days to Update: 72

Source: Madera County Environmental Health

Telephone: 559-675-7823 Last EDR Contact: 08/04/2020

Next Scheduled EDR Contact: 11/30/2020

Data Release Frequency: Varies

#### MARIN COUNTY:

UST MARIN: Underground Storage Tank Sites Currently permitted USTs in Marin County.

> Date of Government Version: 09/26/2018 Date Data Arrived at EDR: 10/04/2018 Date Made Active in Reports: 11/02/2018

Number of Days to Update: 29

Source: Public Works Department Waste Management

Telephone: 415-473-6647 Last EDR Contact: 06/24/2020

Next Scheduled EDR Contact: 10/12/2020 Data Release Frequency: Semi-Annually

### MERCED COUNTY:

CUPA MERCED: CUPA Facility List CUPA facility list.

Date of Government Version: 07/28/2020 Date Data Arrived at EDR: 07/30/2020 Date Made Active in Reports: 07/31/2020

Number of Days to Update: 1

Source: Merced County Environmental Health

Telephone: 209-381-1094 Last EDR Contact: 07/24/2020

Next Scheduled EDR Contact: 11/30/2020

Data Release Frequency: Varies

### MONO COUNTY:

CUPA MONO: CUPA Facility List CUPA Facility List

> Date of Government Version: 05/15/2020 Date Data Arrived at EDR: 06/02/2020 Date Made Active in Reports: 08/14/2020

Number of Days to Update: 73

Source: Mono County Health Department

Telephone: 760-932-5580 Last EDR Contact: 08/19/2020

Next Scheduled EDR Contact: 12/07/2020 Data Release Frequency: Varies

#### MONTEREY COUNTY:

CUPA MONTEREY: CUPA Facility Listing

CUPA Program listing from the Environmental Health Division.

Date of Government Version: 07/13/2020 Date Data Arrived at EDR: 07/15/2020 Date Made Active in Reports: 07/31/2020

Number of Days to Update: 16

Source: Monterey County Health Department

Telephone: 831-796-1297 Last EDR Contact: 07/08/2020

Next Scheduled EDR Contact: 10/12/2020

Data Release Frequency: Varies

#### NAPA COUNTY:

LUST NAPA: Sites With Reported Contamination

A listing of leaking underground storage tank sites located in Napa county.

Date of Government Version: 01/09/2017 Date Data Arrived at EDR: 01/11/2017 Date Made Active in Reports: 03/02/2017

Number of Days to Update: 50

Source: Napa County Department of Environmental Management

Telephone: 707-253-4269 Last EDR Contact: 08/19/2020

Next Scheduled EDR Contact: 12/07/2020 Data Release Frequency: No Update Planned

UST NAPA: Closed and Operating Underground Storage Tank Sites Underground storage tank sites located in Napa county.

Date of Government Version: 09/05/2019

Date Data Arrived at EDR: 09/09/2019 Date Made Active in Reports: 10/31/2019

Number of Days to Update: 52

Source: Napa County Department of Environmental Management

Telephone: 707-253-4269 Last EDR Contact: 08/19/2020

Next Scheduled EDR Contact: 12/07/2020 Data Release Frequency: No Update Planned

### **NEVADA COUNTY:**

CUPA NEVADA: CUPA Facility List CUPA facility list.

Date of Government Version: 05/06/2020 Date Data Arrived at EDR: 05/07/2020 Date Made Active in Reports: 07/24/2020

Number of Days to Update: 78

Source: Community Development Agency

Telephone: 530-265-1467 Last EDR Contact: 07/21/2020

Next Scheduled EDR Contact: 11/09/2020 Data Release Frequency: Varies

### ORANGE COUNTY:

IND SITE ORANGE: List of Industrial Site Cleanups

Petroleum and non-petroleum spills.

Date of Government Version: 05/01/2020 Date Data Arrived at EDR: 05/08/2020 Date Made Active in Reports: 07/24/2020

Number of Days to Update: 77

Source: Health Care Agency Telephone: 714-834-3446 Last EDR Contact: 07/31/2020

Next Scheduled EDR Contact: 11/16/2020 Data Release Frequency: Annually

LUST ORANGE: List of Underground Storage Tank Cleanups Orange County Underground Storage Tank Cleanups (LUST).

Date of Government Version: 05/01/2020 Date Data Arrived at EDR: 05/08/2020 Date Made Active in Reports: 07/24/2020

Number of Days to Update: 77

Source: Health Care Agency Telephone: 714-834-3446 Last EDR Contact: 07/31/2020

Next Scheduled EDR Contact: 11/16/2020 Data Release Frequency: Quarterly

UST ORANGE: List of Underground Storage Tank Facilities
Orange County Underground Storage Tank Facilities (UST).

Date of Government Version: 05/01/2020 Date Data Arrived at EDR: 05/05/2020 Date Made Active in Reports: 07/17/2020

Number of Days to Update: 73

Source: Health Care Agency Telephone: 714-834-3446 Last EDR Contact: 08/03/2020

Next Scheduled EDR Contact: 11/16/2020 Data Release Frequency: Quarterly

### PLACER COUNTY:

MS PLACER: Master List of Facilities

List includes aboveground tanks, underground tanks and cleanup sites.

Date of Government Version: 06/08/2020 Date Data Arrived at EDR: 06/10/2020 Date Made Active in Reports: 08/24/2020

Number of Days to Update: 75

Source: Placer County Health and Human Services

Telephone: 530-745-2363 Last EDR Contact: 08/25/2020

Next Scheduled EDR Contact: 12/14/2020 Data Release Frequency: Semi-Annually

### PLUMAS COUNTY:

CUPA PLUMAS: CUPA Facility List

Plumas County CUPA Program facilities.

Date of Government Version: 03/31/2019 Date Data Arrived at EDR: 04/23/2019 Date Made Active in Reports: 06/26/2019

Number of Days to Update: 64

Source: Plumas County Environmental Health

Telephone: 530-283-6355 Last EDR Contact: 07/14/2020

Next Scheduled EDR Contact: 11/02/2020

Data Release Frequency: Varies

### RIVERSIDE COUNTY:

LUST RIVERSIDE: Listing of Underground Tank Cleanup Sites

Riverside County Underground Storage Tank Cleanup Sites (LUST).

Date of Government Version: 03/10/2020 Date Data Arrived at EDR: 03/11/2020 Date Made Active in Reports: 05/20/2020

Number of Days to Update: 70

Source: Department of Environmental Health

Telephone: 951-358-5055 Last EDR Contact: 09/15/2020

Next Scheduled EDR Contact: 12/28/2020 Data Release Frequency: Quarterly

UST RIVERSIDE: Underground Storage Tank Tank List

Underground storage tank sites located in Riverside county.

Date of Government Version: 03/10/2020 Date Data Arrived at EDR: 03/11/2020 Date Made Active in Reports: 05/20/2020

Number of Days to Update: 70

Source: Department of Environmental Health

Telephone: 951-358-5055 Last EDR Contact: 09/10/2020

Next Scheduled EDR Contact: 12/28/2020 Data Release Frequency: Quarterly

#### SACRAMENTO COUNTY:

CS SACRAMENTO: Toxic Site Clean-Up List

List of sites where unauthorized releases of potentially hazardous materials have occurred.

Date of Government Version: 02/18/2020 Date Data Arrived at EDR: 03/31/2020 Date Made Active in Reports: 06/15/2020

Number of Days to Update: 76

Source: Sacramento County Environmental Management

Telephone: 916-875-8406 Last EDR Contact: 07/02/2020

Next Scheduled EDR Contact: 10/12/2020 Data Release Frequency: Quarterly

ML SACRAMENTO: Master Hazardous Materials Facility List

Any business that has hazardous materials on site - hazardous material storage sites, underground storage tanks,

waste generators.

Date of Government Version: 02/24/2020 Date Data Arrived at EDR: 03/31/2020 Date Made Active in Reports: 06/17/2020

Number of Days to Update: 78

Source: Sacramento County Environmental Management

Telephone: 916-875-8406 Last EDR Contact: 07/02/2020

Next Scheduled EDR Contact: 10/12/2020 Data Release Frequency: Quarterly

#### SAN BENITO COUNTY:

CUPA SAN BENITO: CUPA Facility List

Cupa facility list

Date of Government Version: 04/24/2020 Date Data Arrived at EDR: 04/28/2020 Date Made Active in Reports: 07/13/2020

Number of Days to Update: 76

Source: San Benito County Environmental Health

Telephone: N/A

Last EDR Contact: 07/28/2020

Next Scheduled EDR Contact: 11/16/2020

Data Release Frequency: Varies

### SAN BERNARDINO COUNTY:

PERMITS SAN BERNARDINO: Hazardous Material Permits

This listing includes underground storage tanks, medical waste handlers/generators, hazardous materials handlers, hazardous waste generators, and waste oil generators/handlers.

Date of Government Version: 02/25/2020 Date Data Arrived at EDR: 02/26/2020 Date Made Active in Reports: 05/07/2020

Number of Days to Update: 71

Source: San Bernardino County Fire Department Hazardous Materials Division

Telephone: 909-387-3041 Last EDR Contact: 07/28/2020

Next Scheduled EDR Contact: 11/16/2020 Data Release Frequency: Quarterly

SAN DIEGO COUNTY:

#### HMMD SAN DIEGO: Hazardous Materials Management Division Database

The database includes: HE58 - This report contains the business name, site address, business phone number, establishment 'H' permit number, type of permit, and the business status. HE17 - In addition to providing the same information provided in the HE58 listing, HE17 provides inspection dates, violations received by the establishment, hazardous waste generated, the quantity, method of storage, treatment/disposal of waste and the hauler, and information on underground storage tanks. Unauthorized Release List - Includes a summary of environmental contamination cases in San Diego County (underground tank cases, non-tank cases, groundwater contamination, and soil contamination are included.)

Date of Government Version: 06/01/2020 Date Data Arrived at EDR: 06/02/2020 Date Made Active in Reports: 08/14/2020

Number of Days to Update: 73

Source: Hazardous Materials Management Division

Telephone: 619-338-2268 Last EDR Contact: 08/31/2020

Next Scheduled EDR Contact: 12/14/2020 Data Release Frequency: Quarterly

LF SAN DIEGO: Solid Waste Facilities
San Diego County Solid Waste Facilities.

Date of Government Version: 04/18/2018 Date Data Arrived at EDR: 04/24/2018 Date Made Active in Reports: 06/19/2018

Number of Days to Update: 56

Source: Department of Health Services

Telephone: 619-338-2209 Last EDR Contact: 07/14/2020

Next Scheduled EDR Contact: 11/02/2020 Data Release Frequency: Varies

#### SAN DIEGO CO LOP: Local Oversight Program Listing

A listing of all LOP release sites that are or were under the County of San Diego's jurisdiction. Included are closed or transferred cases, open cases, and cases that did not have a case type indicated. The cases without a case type are mostly complaints; however, some of them could be LOP cases.

Date of Government Version: 04/09/2020 Date Data Arrived at EDR: 04/10/2020 Date Made Active in Reports: 06/26/2020

Number of Days to Update: 77

Source: Department of Environmental Health

Telephone: 858-505-6874 Last EDR Contact: 07/14/2020

Next Scheduled EDR Contact: 11/02/2020 Data Release Frequency: Varies

### SAN DIEGO CO SAM: Environmental Case Listing

The listing contains all underground tank release cases and projects pertaining to properties contaminated with hazardous substances that are actively under review by the Site Assessment and Mitigation Program.

Date of Government Version: 03/23/2010 Date Data Arrived at EDR: 06/15/2010 Date Made Active in Reports: 07/09/2010

Number of Days to Update: 24

Source: San Diego County Department of Environmental Health

Telephone: 619-338-2371 Last EDR Contact: 08/25/2020

Next Scheduled EDR Contact: 12/14/2020 Data Release Frequency: No Update Planned

### SAN FRANCISCO COUNTY:

### LUST SAN FRANCISCO: Local Oversite Facilities

A listing of leaking underground storage tank sites located in San Francisco county.

Date of Government Version: 09/19/2008 Date Data Arrived at EDR: 09/19/2008 Date Made Active in Reports: 09/29/2008

Number of Days to Update: 10

Source: Department Of Public Health San Francisco County

Telephone: 415-252-3920 Last EDR Contact: 07/28/2020

Next Scheduled EDR Contact: 11/16/2020 Data Release Frequency: No Update Planned

#### UST SAN FRANCISCO: Underground Storage Tank Information

Underground storage tank sites located in San Francisco county.

Date of Government Version: 05/04/2020 Date Data Arrived at EDR: 05/06/2020 Date Made Active in Reports: 07/17/2020

Number of Days to Update: 72

Source: Department of Public Health Telephone: 415-252-3920 Last EDR Contact: 07/28/2020

Next Scheduled EDR Contact: 11/16/2020 Data Release Frequency: Quarterly

#### SAN JOAQUIN COUNTY:

UST SAN JOAQUIN: San Joaquin Co. UST

A listing of underground storage tank locations in San Joaquin county.

Date of Government Version: 06/22/2018 Date Data Arrived at EDR: 06/26/2018 Date Made Active in Reports: 07/11/2018

Number of Days to Update: 15

Source: Environmental Health Department

Telephone: N/A

Last EDR Contact: 09/10/2020

Next Scheduled EDR Contact: 12/28/2020 Data Release Frequency: Semi-Annually

#### SAN LUIS OBISPO COUNTY:

CUPA SAN LUIS OBISPO: CUPA Facility List Cupa Facility List.

> Date of Government Version: 05/08/2020 Date Data Arrived at EDR: 05/08/2020 Date Made Active in Reports: 08/03/2020

Number of Days to Update: 87

Source: San Luis Obispo County Public Health Department

Telephone: 805-781-5596 Last EDR Contact: 08/11/2020

Next Scheduled EDR Contact: 11/30/2020 Data Release Frequency: Varies

#### SAN MATEO COUNTY:

BI SAN MATEO: Business Inventory

List includes Hazardous Materials Business Plan, hazardous waste generators, and underground storage tanks.

Date of Government Version: 02/20/2020 Date Data Arrived at EDR: 02/20/2020 Date Made Active in Reports: 04/24/2020

Number of Days to Update: 64

Source: San Mateo County Environmental Health Services Division

Telephone: 650-363-1921 Last EDR Contact: 09/11/2020

Next Scheduled EDR Contact: 12/21/2020 Data Release Frequency: Annually

LUST SAN MATEO: Fuel Leak List

A listing of leaking underground storage tank sites located in San Mateo county.

Date of Government Version: 03/29/2019 Date Data Arrived at EDR: 03/29/2019 Date Made Active in Reports: 05/29/2019

Number of Days to Update: 61

Source: San Mateo County Environmental Health Services Division

Telephone: 650-363-1921 Last EDR Contact: 09/01/2020

Next Scheduled EDR Contact: 12/21/2020 Data Release Frequency: Semi-Annually

### SANTA BARBARA COUNTY:

CUPA SANTA BARBARA: CUPA Facility Listing

CUPA Program Listing from the Environmental Health Services division.

Date of Government Version: 09/08/2011 Date Data Arrived at EDR: 09/09/2011 Date Made Active in Reports: 10/07/2011

Number of Days to Update: 28

Source: Santa Barbara County Public Health Department

Telephone: 805-686-8167 Last EDR Contact: 08/11/2020

Next Scheduled EDR Contact: 11/30/2020 Data Release Frequency: No Update Planned

### SANTA CLARA COUNTY:

CUPA SANTA CLARA: Cupa Facility List

Cupa facility list

Date of Government Version: 05/08/2020 Date Data Arrived at EDR: 05/12/2020 Date Made Active in Reports: 07/27/2020

Number of Days to Update: 76

Source: Department of Environmental Health

Telephone: 408-918-1973 Last EDR Contact: 08/11/2020

Next Scheduled EDR Contact: 11/30/2020 Data Release Frequency: Varies

HIST LUST SANTA CLARA: HIST LUST - Fuel Leak Site Activity Report

A listing of open and closed leaking underground storage tanks. This listing is no longer updated by the county.

Leaking underground storage tanks are now handled by the Department of Environmental Health.

Date of Government Version: 03/29/2005 Date Data Arrived at EDR: 03/30/2005 Date Made Active in Reports: 04/21/2005

Number of Days to Update: 22

Source: Santa Clara Valley Water District

Telephone: 408-265-2600 Last EDR Contact: 03/23/2009

Next Scheduled EDR Contact: 06/22/2009 Data Release Frequency: No Update Planned

LUST SANTA CLARA: LOP Listing

A listing of leaking underground storage tanks located in Santa Clara county.

Date of Government Version: 03/03/2014 Date Data Arrived at EDR: 03/05/2014 Date Made Active in Reports: 03/18/2014

Number of Days to Update: 13

Source: Department of Environmental Health

Telephone: 408-918-3417 Last EDR Contact: 08/19/2020

Next Scheduled EDR Contact: 12/07/2020 Data Release Frequency: No Update Planned

SAN JOSE HAZMAT: Hazardous Material Facilities

Hazardous material facilities, including underground storage tank sites.

Date of Government Version: 04/22/2020 Date Data Arrived at EDR: 04/24/2020 Date Made Active in Reports: 05/07/2020

Number of Days to Update: 13

Source: City of San Jose Fire Department

Telephone: 408-535-7694 Last EDR Contact: 07/28/2020

Next Scheduled EDR Contact: 11/16/2020 Data Release Frequency: Annually

SANTA CRUZ COUNTY:

CUPA SANTA CRUZ: CUPA Facility List

CUPA facility listing.

Date of Government Version: 01/21/2017 Date Data Arrived at EDR: 02/22/2017 Date Made Active in Reports: 05/23/2017

Number of Days to Update: 90

Source: Santa Cruz County Environmental Health

Telephone: 831-464-2761 Last EDR Contact: 08/11/2020

Next Scheduled EDR Contact: 11/30/2020

Data Release Frequency: Varies

SHASTA COUNTY:

CUPA SHASTA: CUPA Facility List

Cupa Facility List.

Date of Government Version: 06/15/2017 Date Data Arrived at EDR: 06/19/2017 Date Made Active in Reports: 08/09/2017

Number of Days to Update: 51

Source: Shasta County Department of Resource Management

Telephone: 530-225-5789 Last EDR Contact: 08/11/2020

Next Scheduled EDR Contact: 11/30/2020

Data Release Frequency: Varies

SOLANO COUNTY:

LUST SOLANO: Leaking Underground Storage Tanks

A listing of leaking underground storage tank sites located in Solano county.

Date of Government Version: 06/04/2019 Date Data Arrived at EDR: 06/06/2019 Date Made Active in Reports: 08/13/2019

Number of Days to Update: 68

Source: Solano County Department of Environmental Management

Telephone: 707-784-6770 Last EDR Contact: 08/25/2020

Next Scheduled EDR Contact: 12/14/2020 Data Release Frequency: Quarterly

UST SOLANO: Underground Storage Tanks

Underground storage tank sites located in Solano county.

Date of Government Version: 08/25/2020 Date Data Arrived at EDR: 08/26/2020 Date Made Active in Reports: 09/16/2020

Number of Days to Update: 21

Source: Solano County Department of Environmental Management

Telephone: 707-784-6770 Last EDR Contact: 08/25/2020

Next Scheduled EDR Contact: 12/14/2020 Data Release Frequency: Quarterly

SONOMA COUNTY:

CUPA SONOMA: Cupa Facility List

Cupa Facility list

Date of Government Version: 02/25/2020 Date Data Arrived at EDR: 02/26/2020 Date Made Active in Reports: 03/11/2020

Number of Days to Update: 14

Source: County of Sonoma Fire & Emergency Services Department

Telephone: 707-565-1174 Last EDR Contact: 09/16/2020

Next Scheduled EDR Contact: 01/04/2021 Data Release Frequency: Varies

LUST SONOMA: Leaking Underground Storage Tank Sites

A listing of leaking underground storage tank sites located in Sonoma county.

Date of Government Version: 04/03/2020 Date Data Arrived at EDR: 04/08/2020 Date Made Active in Reports: 06/26/2020

Number of Days to Update: 79

Source: Department of Health Services

Telephone: 707-565-6565 Last EDR Contact: 09/16/2020

Next Scheduled EDR Contact: 01/04/2021 Data Release Frequency: Quarterly

STANISLAUS COUNTY:

CUPA STANISLAUS: CUPA Facility List

Cupa facility list

Date of Government Version: 02/04/2020 Date Data Arrived at EDR: 02/05/2020 Date Made Active in Reports: 04/15/2020

Number of Days to Update: 70

Source: Stanislaus County Department of Ennvironmental Protection

Telephone: 209-525-6751 Last EDR Contact: 07/06/2020

Next Scheduled EDR Contact: 10/26/2020 Data Release Frequency: Varies

SUTTER COUNTY:

UST SUTTER: Underground Storage Tanks

Underground storage tank sites located in Sutter county.

Date of Government Version: 05/26/2020 Date Data Arrived at EDR: 05/28/2020 Date Made Active in Reports: 08/13/2020

Number of Days to Update: 77

Source: Sutter County Environmental Health Services

Telephone: 530-822-7500 Last EDR Contact: 08/25/2020

Next Scheduled EDR Contact: 12/14/2020 Data Release Frequency: Semi-Annually

TEHAMA COUNTY:

CUPA TEHAMA: CUPA Facility List

Cupa facilities

Date of Government Version: 05/18/2020 Date Data Arrived at EDR: 05/19/2020 Date Made Active in Reports: 07/31/2020

Number of Days to Update: 73

Source: Tehama County Department of Environmental Health

Telephone: 530-527-8020 Last EDR Contact: 08/11/2020

Next Scheduled EDR Contact: 11/16/2020

Data Release Frequency: Varies

#### TRINITY COUNTY:

CUPA TRINITY: CUPA Facility List

Cupa facility list

Date of Government Version: 04/09/2020 Date Data Arrived at EDR: 04/10/2020 Date Made Active in Reports: 07/01/2020

Number of Days to Update: 82

Source: Department of Toxic Substances Control

Telephone: 760-352-0381 Last EDR Contact: 07/14/2020

Next Scheduled EDR Contact: 11/02/2020

Data Release Frequency: Varies

#### TULARE COUNTY:

CUPA TULARE: CUPA Facility List Cupa program facilities

> Date of Government Version: 05/14/2020 Date Data Arrived at EDR: 05/15/2020 Date Made Active in Reports: 07/27/2020

Number of Days to Update: 73

Source: Tulare County Environmental Health Services Division

Telephone: 559-624-7400 Last EDR Contact: 08/06/2020

Next Scheduled EDR Contact: 11/16/2020

Data Release Frequency: Varies

#### TUOLUMNE COUNTY:

CUPA TUOLUMNE: CUPA Facility List

Cupa facility list

Date of Government Version: 04/23/2018 Date Data Arrived at EDR: 04/25/2018 Date Made Active in Reports: 06/25/2018

Number of Days to Update: 61

Source: Divison of Environmental Health

Telephone: 209-533-5633 Last EDR Contact: 07/14/2020

Next Scheduled EDR Contact: 11/02/2020 Data Release Frequency: Varies

### VENTURA COUNTY:

BWT VENTURA: Business Plan, Hazardous Waste Producers, and Operating Underground Tanks

The BWT list indicates by site address whether the Environmental Health Division has Business Plan (B), Waste Producer (W), and/or Underground Tank (T) information.

Date of Government Version: 03/26/2020 Date Data Arrived at EDR: 04/23/2020 Date Made Active in Reports: 07/09/2020

Number of Days to Update: 77

Source: Ventura County Environmental Health Division

Telephone: 805-654-2813 Last EDR Contact: 07/20/2020

Next Scheduled EDR Contact: 11/02/2020 Data Release Frequency: Quarterly

LF VENTURA: Inventory of Illegal Abandoned and Inactive Sites

Ventura County Inventory of Closed, Illegal Abandoned, and Inactive Sites.

Date of Government Version: 12/01/2011 Date Data Arrived at EDR: 12/01/2011 Date Made Active in Reports: 01/19/2012

Number of Days to Update: 49

Source: Environmental Health Division Telephone: 805-654-2813 Last EDR Contact: 06/24/2020

Next Scheduled EDR Contact: 10/12/2020 Data Release Frequency: No Update Planned

LUST VENTURA: Listing of Underground Tank Cleanup Sites

Ventura County Underground Storage Tank Cleanup Sites (LUST).

Date of Government Version: 05/29/2008 Date Data Arrived at EDR: 06/24/2008 Date Made Active in Reports: 07/31/2008

Number of Days to Update: 37

Source: Environmental Health Division

Telephone: 805-654-2813 Last EDR Contact: 08/04/2020

Next Scheduled EDR Contact: 11/23/2020 Data Release Frequency: No Update Planned

MED WASTE VENTURA: Medical Waste Program List

To protect public health and safety and the environment from potential exposure to disease causing agents, the Environmental Health Division Medical Waste Program regulates the generation, handling, storage, treatment and disposal of medical waste throughout the County.

Date of Government Version: 03/26/2020 Date Data Arrived at EDR: 04/23/2020 Date Made Active in Reports: 07/09/2020

Number of Days to Update: 77

Source: Ventura County Resource Management Agency

Telephone: 805-654-2813 Last EDR Contact: 07/20/2020

Next Scheduled EDR Contact: 11/02/2020 Data Release Frequency: Quarterly

UST VENTURA: Underground Tank Closed Sites List

Ventura County Operating Underground Storage Tank Sites (UST)/Underground Tank Closed Sites List.

Date of Government Version: 05/26/2020 Date Data Arrived at EDR: 06/09/2020 Date Made Active in Reports: 08/20/2020

Number of Days to Update: 72

Source: Environmental Health Division

Telephone: 805-654-2813 Last EDR Contact: 09/08/2020

Next Scheduled EDR Contact: 12/21/2020 Data Release Frequency: Quarterly

## YOLO COUNTY:

UST YOLO: Underground Storage Tank Comprehensive Facility Report Underground storage tank sites located in Yolo county.

Date of Government Version: 06/23/2020 Date Data Arrived at EDR: 06/29/2020 Date Made Active in Reports: 09/15/2020

Number of Days to Update: 78

Source: Yolo County Department of Health

Telephone: 530-666-8646 Last EDR Contact: 06/24/2020

Next Scheduled EDR Contact: 10/12/2020 Data Release Frequency: Annually

### YUBA COUNTY:

CUPA YUBA: CUPA Facility List CUPA facility listing for Yuba County.

> Date of Government Version: 04/27/2020 Date Data Arrived at EDR: 04/29/2020 Date Made Active in Reports: 07/17/2020

Number of Days to Update: 79

Source: Yuba County Environmental Health Department

Telephone: 530-749-7523 Last EDR Contact: 08/04/2020

Next Scheduled EDR Contact: 11/09/2020

Data Release Frequency: Varies

#### OTHER DATABASE(S)

Depending on the geographic area covered by this report, the data provided in these specialty databases may or may not be complete. For example, the existence of wetlands information data in a specific report does not mean that all wetlands in the area covered by the report are included. Moreover, the absence of any reported wetlands information does not necessarily mean that wetlands do not exist in the area covered by the report.

CT MANIFEST: Hazardous Waste Manifest Data

Facility and manifest data. Manifest is a document that lists and tracks hazardous waste from the generator through transporters to a tsd facility.

Date of Government Version: 05/12/2020 Date Data Arrived at EDR: 05/12/2020 Date Made Active in Reports: 07/27/2020

Number of Days to Update: 76

Source: Department of Energy & Environmental Protection

Telephone: 860-424-3375 Last EDR Contact: 08/10/2020

Next Scheduled EDR Contact: 11/23/2020 Data Release Frequency: No Update Planned

NJ MANIFEST: Manifest Information

Hazardous waste manifest information.

Date of Government Version: 12/31/2018 Date Data Arrived at EDR: 04/10/2019 Date Made Active in Reports: 05/16/2019

Number of Days to Update: 36

Source: Department of Environmental Protection

Telephone: N/A

Last EDR Contact: 07/09/2020

Next Scheduled EDR Contact: 10/19/2020 Data Release Frequency: Annually

NY MANIFEST: Facility and Manifest Data

Manifest is a document that lists and tracks hazardous waste from the generator through transporters to a TSD

facility.

Date of Government Version: 01/01/2019 Date Data Arrived at EDR: 04/29/2020 Date Made Active in Reports: 07/10/2020

Number of Days to Update: 72

Source: Department of Environmental Conservation

Telephone: 518-402-8651 Last EDR Contact: 07/31/2020

Next Scheduled EDR Contact: 11/09/2020 Data Release Frequency: Quarterly

PA MANIFEST: Manifest Information

Hazardous waste manifest information.

Date of Government Version: 06/30/2018 Date Data Arrived at EDR: 07/19/2019 Date Made Active in Reports: 09/10/2019

Number of Days to Update: 53

Source: Department of Environmental Protection

Telephone: 717-783-8990 Last EDR Contact: 07/09/2020

Next Scheduled EDR Contact: 10/26/2020 Data Release Frequency: Annually

RI MANIFEST: Manifest information

Hazardous waste manifest information

Date of Government Version: 12/31/2018 Date Data Arrived at EDR: 10/02/2019 Date Made Active in Reports: 12/10/2019

Number of Days to Update: 69

Source: Department of Environmental Management

Telephone: 401-222-2797 Last EDR Contact: 08/11/2020

Next Scheduled EDR Contact: 11/30/2020 Data Release Frequency: Annually

WI MANIFEST: Manifest Information

Hazardous waste manifest information.

Date of Government Version: 05/31/2018 Date Data Arrived at EDR: 06/19/2019 Date Made Active in Reports: 09/03/2019

Number of Days to Update: 76

Source: Department of Natural Resources

Telephone: N/A

Last EDR Contact: 09/02/2020

Next Scheduled EDR Contact: 12/21/2020 Data Release Frequency: Annually

#### Oil/Gas Pipelines

Source: Endeavor Business Media

Petroleum Bundle (Crude Oil, Refined Products, Petrochemicals, Gas Liquids (LPG/NGL), and Specialty Gases (Miscellaneous)) N = Natural Gas Bundle (Natural Gas, Gas Liquids (LPG/NGL), and Specialty Gases (Miscellaneous)). This map includes information copyrighted by Endeavor Business Media. This information is provided on a best effort basis and Endeavor Business Media does not guarantee its accuracy nor warrant its fitness for any particular purpose. Such information has been reprinted with the permission of Endeavor Business Media.

Electric Power Transmission Line Data

Source: Endeavor Business Media

This map includes information copyrighted by Endeavor Business Media. This information is provided on a best effort basis and Endeavor Business Media does not guarantee its accuracy nor warrant its fitness for any particular purpose. Such information has been reprinted with the permission of Endeavor Business Media.

Sensitive Receptors: There are individuals deemed sensitive receptors due to their fragile immune systems and special sensitivity to environmental discharges. These sensitive receptors typically include the elderly, the sick, and children. While the location of all sensitive receptors cannot be determined, EDR indicates those buildings and facilities - schools, daycares, hospitals, medical centers, and nursing homes - where individuals who are sensitive receptors are likely to be located.

#### AHA Hospitals:

Source: American Hospital Association, Inc.

Telephone: 312-280-5991

The database includes a listing of hospitals based on the American Hospital Association's annual survey of hospitals.

Medical Centers: Provider of Services Listing

Source: Centers for Medicare & Medicaid Services

Telephone: 410-786-3000

A listing of hospitals with Medicare provider number, produced by Centers of Medicare & Medicaid Services,

a federal agency within the U.S. Department of Health and Human Services.

#### **Nursing Homes**

Source: National Institutes of Health

Telephone: 301-594-6248

Information on Medicare and Medicaid certified nursing homes in the United States.

#### Public Schools

Source: National Center for Education Statistics

Telephone: 202-502-7300

The National Center for Education Statistics' primary database on elementary

and secondary public education in the United States. It is a comprehensive, annual, national statistical database of all public elementary and secondary schools and school districts, which contains data that are comparable across all states.

Private Schools

Source: National Center for Education Statistics

Telephone: 202-502-7300

The National Center for Education Statistics' primary database on private school locations in the United States.

Daycare Centers: Licensed Facilities
Source: Department of Social Services

Telephone: 916-657-4041

Flood Zone Data: This data was obtained from the Federal Emergency Management Agency (FEMA). It depicts 100-year and 500-year flood zones as defined by FEMA. It includes the National Flood Hazard Layer (NFHL) which incorporates Flood Insurance Rate Map (FIRM) data and Q3 data from FEMA in areas not covered by NFHL.

Source: FEMA

Telephone: 877-336-2627

Date of Government Version: 2003, 2015

NWI: National Wetlands Inventory. This data, available in select counties across the country, was obtained by EDR in 2002, 2005 and 2010 from the U.S. Fish and Wildlife Service.

State Wetlands Data: Wetland Inventory
Source: Department of Fish and Wildlife

Telephone: 916-445-0411

Current USGS 7.5 Minute Topographic Map Source: U.S. Geological Survey

### STREET AND ADDRESS INFORMATION

© 2015 TomTom North America, Inc. All rights reserved. This material is proprietary and the subject of copyright protection and other intellectual property rights owned by or licensed to Tele Atlas North America, Inc. The use of this material is subject to the terms of a license agreement. You will be held liable for any unauthorized copying or disclosure of this material.

# **GEOCHECK®-PHYSICAL SETTING SOURCE ADDENDUM**

#### **TARGET PROPERTY ADDRESS**

TENTATITIVE TRACT MAP 62484 SWC OF 25TH STREET EAST AND NUGENT STREET LANCASTER, CA 93535

#### **TARGET PROPERTY COORDINATES**

Latitude (North): 34.692914 - 34° 41' 34.49" Longitude (West): 118.084657 - 118° 5' 4.77"

Universal Tranverse Mercator: Zone 11 UTM X (Meters): 400650.5 UTM Y (Meters): 3839328.0

Elevation: 2398 ft. above sea level

### **USGS TOPOGRAPHIC MAP**

Target Property Map: 5630745 LANCASTER EAST, CA

Version Date: 2012

EDR's GeoCheck Physical Setting Source Addendum is provided to assist the environmental professional in forming an opinion about the impact of potential contaminant migration.

Assessment of the impact of contaminant migration generally has two principle investigative components:

- 1. Groundwater flow direction, and
- 2. Groundwater flow velocity.

Groundwater flow direction may be impacted by surface topography, hydrology, hydrogeology, characteristics of the soil, and nearby wells. Groundwater flow velocity is generally impacted by the nature of the geologic strata.

### **GROUNDWATER FLOW DIRECTION INFORMATION**

Groundwater flow direction for a particular site is best determined by a qualified environmental professional using site-specific well data. If such data is not reasonably ascertainable, it may be necessary to rely on other sources of information, such as surface topographic information, hydrologic information, hydrogeologic data collected on nearby properties, and regional groundwater flow information (from deep aquifers).

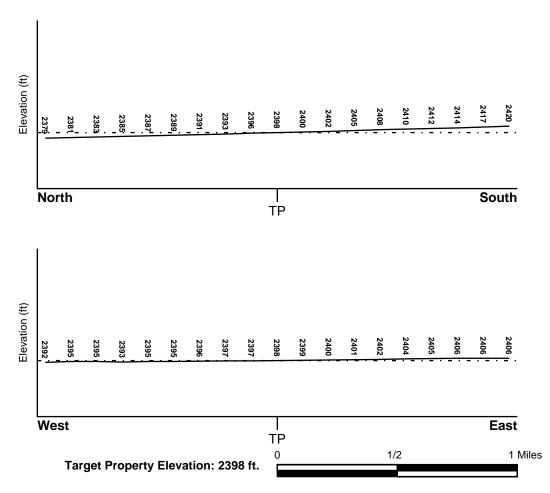
### **TOPOGRAPHIC INFORMATION**

Surface topography may be indicative of the direction of surficial groundwater flow. This information can be used to assist the environmental professional in forming an opinion about the impact of nearby contaminated properties or, should contamination exist on the target property, what downgradient sites might be impacted.

#### TARGET PROPERTY TOPOGRAPHY

General Topographic Gradient: General NNW

#### SURROUNDING TOPOGRAPHY: ELEVATION PROFILES



Source: Topography has been determined from the USGS 7.5' Digital Elevation Model and should be evaluated on a relative (not an absolute) basis. Relative elevation information between sites of close proximity should be field verified.

### HYDROLOGIC INFORMATION

Surface water can act as a hydrologic barrier to groundwater flow. Such hydrologic information can be used to assist the environmental professional in forming an opinion about the impact of nearby contaminated properties or, should contamination exist on the target property, what downgradient sites might be impacted.

Refer to the Physical Setting Source Map following this summary for hydrologic information (major waterways and bodies of water).

#### **FEMA FLOOD ZONE**

Flood Plain Panel at Target Property FEMA Source Type

06037C0450F FEMA FIRM Flood data

Additional Panels in search area: FEMA Source Type

Not Reported

**NATIONAL WETLAND INVENTORY** 

NWI Quad at Target Property Data Coverage

LANCASTER EAST YES - refer to the Overview Map and Detail Map

### HYDROGEOLOGIC INFORMATION

Hydrogeologic information obtained by installation of wells on a specific site can often be an indicator of groundwater flow direction in the immediate area. Such hydrogeologic information can be used to assist the environmental professional in forming an opinion about the impact of nearby contaminated properties or, should contamination exist on the target property, what downgradient sites might be impacted.

### Site-Specific Hydrogeological Data\*:

Search Radius: 1.25 miles Status: Not found

### **AQUIFLOW®**

Search Radius: 1.000 Mile.

EDR has developed the AQUIFLOW Information System to provide data on the general direction of groundwater flow at specific points. EDR has reviewed reports submitted by environmental professionals to regulatory authorities at select sites and has extracted the date of the report, groundwater flow direction as determined hydrogeologically, and the depth to water table.

LOCATION GENERAL DIRECTION

MAP ID FROM TP GROUNDWATER FLOW

Not Reported

### **GROUNDWATER FLOW VELOCITY INFORMATION**

Groundwater flow velocity information for a particular site is best determined by a qualified environmental professional using site specific geologic and soil strata data. If such data are not reasonably ascertainable, it may be necessary to rely on other sources of information, including geologic age identification, rock stratigraphic unit and soil characteristics data collected on nearby properties and regional soil information. In general, contaminant plumes move more quickly through sandy-gravelly types of soils than silty-clayey types of soils.

### GEOLOGIC INFORMATION IN GENERAL AREA OF TARGET PROPERTY

Geologic information can be used by the environmental professional in forming an opinion about the relative speed at which contaminant migration may be occurring.

#### **ROCK STRATIGRAPHIC UNIT**

## **GEOLOGIC AGE IDENTIFICATION**

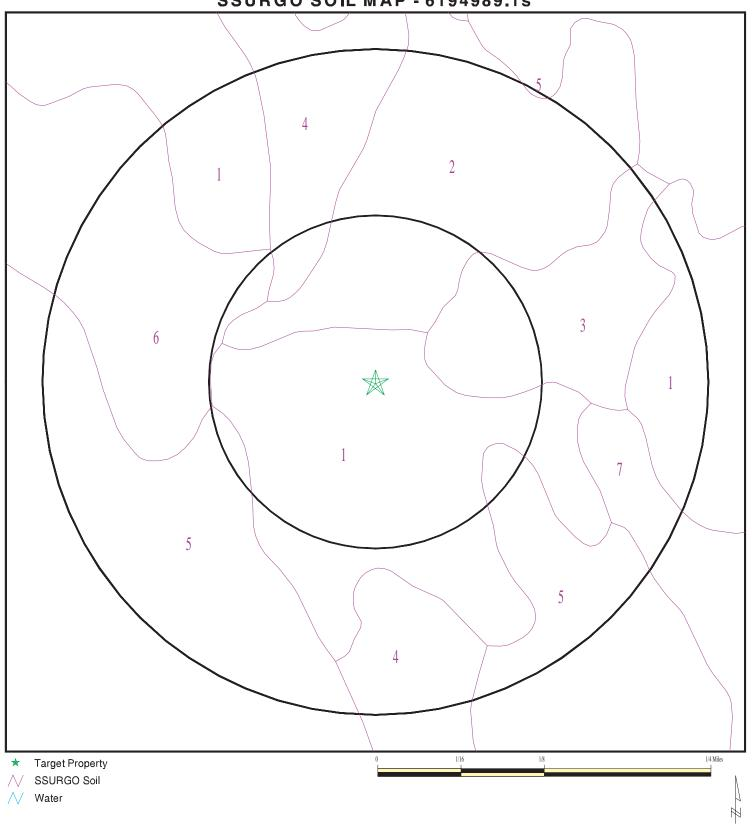
Era: Cenozoic Category: Stratifed Sequence

System: Quaternary Series: Quaternary

Code: Q (decoded above as Era, System & Series)

Geologic Age and Rock Stratigraphic Unit Source: P.G. Schruben, R.E. Arndt and W.J. Bawiec, Geology of the Conterminous U.S. at 1:2,500,000 Scale - a digital representation of the 1974 P.B. King and H.M. Beikman Map, USGS Digital Data Series DDS - 11 (1994).

# SSURGO SOIL MAP - 6194989.1s



SITE NAME: Tentatitive Tract Map 62484 ADDRESS: SWC of 25th Street East and Nugent Street

Lancaster CA 93535 34.692914 / 118.084657 LAT/LONG:

CLIENT: Partner Engineering and Science, Inc. CONTACT: Cristina Scott INQUIRY #: 6194989.1s

DATE: September 17, 2020 12:03 pm

### DOMINANT SOIL COMPOSITION IN GENERAL AREA OF TARGET PROPERTY

The U.S. Department of Agriculture's (USDA) Soil Conservation Service (SCS) leads the National Cooperative Soil Survey (NCSS) and is responsible for collecting, storing, maintaining and distributing soil survey information for privately owned lands in the United States. A soil map in a soil survey is a representation of soil patterns in a landscape. The following information is based on Soil Conservation Service SSURGO data.

Soil Map ID: 1

Soil Component Name: Rosamond

Soil Surface Texture: loam

Hydrologic Group: Class B - Moderate infiltration rates. Deep and moderately deep,

moderately well and well drained soils with moderately coarse

textures.

Soil Drainage Class: Well drained

Hydric Status: Partially hydric

Corrosion Potential - Uncoated Steel: High

Depth to Bedrock Min: > 0 inches

Depth to Watertable Min: > 0 inches

	Воц	ındary		Classi	fication	Saturated hydraulic	
Layer	Upper	Lower	Soil Texture Class	AASHTO Group	Unified Soil	conductivity micro m/sec	Soil Reaction (pH)
1	0 inches	7 inches	loam	Silt-Clay Materials (more than 35 pct. passing No. 200), Silty Soils.	FINE-GRAINED SOILS, Silts and Clays (liquid limit less than 50%), Lean Clay	Max: 14 Min: 4	Max: 8.4 Min: 7.9
2	7 inches	59 inches	stratified loam to silty clay loam	Silt-Clay Materials (more than 35 pct. passing No. 200), Silty Soils.	FINE-GRAINED SOILS, Silts and Clays (liquid limit less than 50%), Lean Clay	Max: 14 Min: 4	Max: 8.4 Min: 7.9

### Soil Map ID: 2

Soil Component Name: Rosamond

Soil Surface Texture: loam

Hydrologic Group: Class B - Moderate infiltration rates. Deep and moderately deep,

moderately well and well drained soils with moderately coarse

textures.

Soil Drainage Class: Well drained

Hydric Status: Partially hydric

Corrosion Potential - Uncoated Steel: High

Depth to Bedrock Min: > 0 inches

Depth to Watertable Min: > 0 inches

	Soil Layer Information							
	Воц	ındary		Classi	fication	Saturated hydraulic conductivity micro m/sec	Oon Roudin	
Layer	Upper	Lower	Soil Texture Class	AASHTO Group	Unified Soil			
1	0 inches	7 inches	loam	Silt-Clay Materials (more than 35 pct. passing No. 200), Silty Soils.	FINE-GRAINED SOILS, Silts and Clays (liquid limit less than 50%), Lean Clay	Max: 4 Min: 1.4	Max: 9 Min: 7.9	
2	7 inches	59 inches	stratified loam to silty clay loam	Silt-Clay Materials (more than 35 pct. passing No. 200), Silty Soils.	FINE-GRAINED SOILS, Silts and Clays (liquid limit less than 50%), Lean Clay	Max: 4 Min: 1.4	Max: 9 Min: 7.9	

### Soil Map ID: 3

Rosamond Soil Component Name:

Soil Surface Texture: silty clay loam

Class B - Moderate infiltration rates. Deep and moderately deep, moderately well and well drained soils with moderately coarse Hydrologic Group:

textures.

Soil Drainage Class: Well drained

Hydric Status: Partially hydric

Corrosion Potential - Uncoated Steel: High

Depth to Bedrock Min: > 0 inches

Depth to Watertable Min: > 0 inches

	Soil Layer Information							
	Воц	ındary			fication			
Layer	Upper	Lower	Soil Texture Class		conductivity micro m/sec			
1	0 inches	11 inches	silty clay loam	Silt-Clay Materials (more than 35 pct. passing No. 200), Clayey Soils.	Not reported	Max: 4 Min: 1.4	Max: 9 Min: 7.9	
2	11 inches	59 inches	stratified loam to silty clay loam	Silt-Clay Materials (more than 35 pct. passing No. 200), Clayey Soils.	Not reported	Max: 4 Min: 1.4	Max: 9 Min: 7.9	

## Soil Map ID: 4

Soil Component Name: Hesperia

Soil Surface Texture: fine sandy loam

Hydrologic Group: Class B - Moderate infiltration rates. Deep and moderately deep,

moderately well and well drained soils with moderately coarse

textures.

Soil Drainage Class: Well drained

Hydric Status: Partially hydric

Corrosion Potential - Uncoated Steel: High

Soil Layer Information							
	Воц	ındary		Classi	fication	Saturated hydraulic	Soil Reaction (pH)
Layer	Upper	Lower	Soil Texture Class	AASHTO Group	Unified Soil	conductivity	
1	0 inches	3 inches	fine sandy loam	Granular materials (35 pct. or less passing No. 200), Silty, or Clayey Gravel and Sand.	COARSE-GRAINED SOILS, Sands, Sands with fines, Silty Sand.	Max: 42 Min: 14	Max: 8.4 Min: 7.4

	Soil Layer Information							
	Вои	ındary		Classif	fication	Saturated hydraulic		
Layer	Upper	Lower	Soil Texture Class	AASHTO Group	Unified Soil	conductivity micro m/sec		
2	3 inches	53 inches	fine sandy loam	Granular materials (35 pct. or less passing No. 200), Silty, or Clayey Gravel and Sand.	COARSE-GRAINED SOILS, Sands, Sands with fines, Silty Sand.	Max: 42 Min: 14	Max: 8.4 Min: 7.4	
3	53 inches	77 inches	sandy loam	Granular materials (35 pct. or less passing No. 200), Silty, or Clayey Gravel and Sand.	COARSE-GRAINED SOILS, Sands, Sands with fines, Silty Sand.	Max: 42 Min: 14	Max: 8.4 Min: 7.4	

## Soil Map ID: 5

Soil Component Name: Rosamond

Soil Surface Texture: fine sandy loam

Hydrologic Group: Class B - Moderate infiltration rates. Deep and moderately deep,

moderately well and well drained soils with moderately coarse

textures.

Soil Drainage Class: Well drained

Hydric Status: Partially hydric

Corrosion Potential - Uncoated Steel: High

Soil Layer Information							
	Boundary			Classi	fication	Saturated hydraulic	
Layer	Upper	Lower	Soil Texture Class	AASHTO Group	Unified Soil		Soil Reaction (pH)
1	0 inches	7 inches	fine sandy loam	Silt-Clay Materials (more than 35 pct. passing No. 200), Silty Soils.	FINE-GRAINED SOILS, Silts and Clays (liquid limit less than 50%), Lean Clay	Max: 14 Min: 4	Max: 8.4 Min: 7.9

	Soil Layer Information								
	Bou	ındary		Classi	fication	Saturated hydraulic			
Layer	Upper	Lower	Soil Texture Class	AASHTO Group	Unified Soil	conductivity micro m/sec			
2	7 inches	59 inches	stratified loam to silty clay loam	Silt-Clay Materials (more than 35 pct. passing No. 200), Silty Soils.	FINE-GRAINED SOILS, Silts and Clays (liquid limit less than 50%), Lean Clay	Max: 14 Min: 4	Max: 8.4 Min: 7.9		

Soil Map ID: 6

Soil Component Name: Rosamond

Soil Surface Texture: loamy fine sand

Hydrologic Group: Class B - Moderate infiltration rates. Deep and moderately deep,

moderately well and well drained soils with moderately coarse

textures.

Soil Drainage Class: Well drained

Hydric Status: Partially hydric

Corrosion Potential - Uncoated Steel: High

Soil Layer Information							
	Воц	ındary	Classif	fication	Saturated hydraulic	Soil Reaction (pH)	
Layer	Upper	Lower	Soil Texture Class	Soil Texture Class   AASHTO Group   Unified Soil   conductivity	conductivity micro m/sec		
1	0 inches	14 inches	loamy fine sand	Granular materials (35 pct. or less passing No. 200), Silty, or Clayey Gravel and Sand.	FINE-GRAINED SOILS, Silts and Clays (liquid limit less than 50%), Lean Clay	Max: 14 Min: 4	Max: 8.4 Min: 7.9
2	14 inches	59 inches	stratified loam to silty clay loam	Granular materials (35 pct. or less passing No. 200), Silty, or Clayey Gravel and Sand.	FINE-GRAINED SOILS, Silts and Clays (liquid limit less than 50%), Lean Clay	Max: 14 Min: 4	Max: 8.4 Min: 7.9

Soil Map ID: 7

Soil Component Name: Hesperia

Soil Surface Texture: loamy fine sand

Hydrologic Group: Class B - Moderate infiltration rates. Deep and moderately deep,

moderately well and well drained soils with moderately coarse

textures.

Soil Drainage Class: Well drained

Hydric Status: Partially hydric

Corrosion Potential - Uncoated Steel: High

			Soil Layer	r Information			
	Bou	ındary		Classi	fication		
Layer	Upper	Lower	Soil Texture Class	AASHTO Group	Unified Soil		Soil Reaction (pH)
1	0 inches	7 inches	loamy fine sand	Granular materials (35 pct. or less passing No. 200), Silty, or Clayey Gravel and Sand.	COARSE-GRAINED SOILS, Sands, Sands with fines, Silty Sand.	Max: 42 Min: 14	Max: 8.4 Min: 7.4
2	7 inches	53 inches	fine sandy loam	Granular materials (35 pct. or less passing No. 200), Silty, or Clayey Gravel and Sand.	COARSE-GRAINED SOILS, Sands, Sands with fines, Silty Sand.	Max: 42 Min: 14	Max: 8.4 Min: 7.4
3	53 inches	77 inches	sandy loam	Granular materials (35 pct. or less passing No. 200), Silty, or Clayey Gravel and Sand.	COARSE-GRAINED SOILS, Sands, Sands with fines, Silty Sand.	Max: 42 Min: 14	Max: 8.4 Min: 7.4

## **LOCAL / REGIONAL WATER AGENCY RECORDS**

EDR Local/Regional Water Agency records provide water well information to assist the environmental professional in assessing sources that may impact ground water flow direction, and in forming an opinion about the impact of contaminant migration on nearby drinking water wells.

### WELL SEARCH DISTANCE INFORMATION

DATABASE SEARCH DISTANCE (miles)

Federal USGS 1.000

Federal FRDS PWS Nearest PWS within 1 mile

State Database 1.000

### FEDERAL USGS WELL INFORMATION

MAP ID	WELL ID	LOCATION FROM TP
1 A2 4 7 C8 C10 11 D12 15 E16 17 F18 F19 20 G21 26 G27 128 H29 30 31 J35 36 38 40 K41 M43 N44	USGS40000151702 USGS40000151648 USGS40000151700 USGS400001517100 USGS40000151782 USGS40000150992 USGS40000151716 USGS40000151848 USGS40000151752 USGS40000151772 USGS40000151772 USGS40000151620 USGS40000151621 USGS40000151857 USGS40000151487 USGS40000151487 USGS40000151488 USGS40000151458 USGS40000151458 USGS40000151458 USGS40000151458 USGS40000151794 USGS40000151639 USGS40000151794 USGS40000151793 USGS40000151793 USGS40000151793 USGS40000151881 USGS40000151386 USGS40000151386 USGS40000151386	FROM TP  1/8 - 1/4 Mile East 1/8 - 1/4 Mile SW 1/4 - 1/2 Mile East 1/4 - 1/2 Mile East 1/4 - 1/2 Mile NNW 1/4 - 1/2 Mile NW 1/4 - 1/2 Mile WST 1/4 - 1/2 Mile WST 1/4 - 1/2 Mile ESE 1/4 - 1/2 Mile SSE 1/2 - 1 Mile WSW 1/2 - 1 Mile WSW 1/2 - 1 Mile WSW 1/2 - 1 Mile WST 1/2 - 1 Mile SSE
M46	USGS40000151387	1/2 - 1 Mile South
L47 N51 52 Q55 Q56 57	USGS40000151385 USGS40000151474 USGS40000151619 USGS40000151434 USGS40000151435 USGS40000151897	1/2 - 1 Mile SSE 1/2 - 1 Mile SW 1/2 - 1 Mile ESE 1/2 - 1 Mile SW 1/2 - 1 Mile SW 1/2 - 1 Mile NW
58	USGS40000151475	1/2 - 1 Mile SW

# **GEOCHECK<sup>®</sup> - PHYSICAL SETTING SOURCE SUMMARY**

# FEDERAL USGS WELL INFORMATION

		LOCATION
MAP ID	WELL ID	FROM TP
R59	USGS40000151862	1/2 - 1 Mile ENE
60	USGS40000151405	1/2 - 1 Mile SSE
61	USGS40000151940	1/2 - 1 Mile NW
P62	USGS40000151666	1/2 - 1 Mile East
63	USGS40000151665	1/2 - 1 Mile East
R64	USGS40000151880	1/2 - 1 Mile ENE
66	USGS40000151364	1/2 - 1 Mile SSW
T67	USGS40000152062	1/2 - 1 Mile NNW
69	USGS40000151792	1/2 - 1 Mile ENE
U70	USGS40000151566	1/2 - 1 Mile WSW
71	USGS40000151313	1/2 - 1 Mile South
S73	USGS40000151939	1/2 - 1 Mile NE
V74	USGS40000151703	1/2 - 1 Mile West
W75	USGS40000151819	1/2 - 1 Mile WNW
T76	USGS40000152101	1/2 - 1 Mile NNW
X77	USGS40000152034	1/2 - 1 Mile NNW
W78	USGS40000151834	1/2 - 1 Mile WNW
79	USGS40000151882	1/2 - 1 Mile WNW
Y80	USGS40000152139	1/2 - 1 Mile North
88	USGS40000151817	1/2 - 1 Mile ENE
Z89	USGS40000151384	1/2 - 1 Mile SE
AA90	USGS40000152061	1/2 - 1 Mile NNE
AA91	USGS40000152060	1/2 - 1 Mile NNE
W92	USGS40000151849	1/2 - 1 Mile WNW
AB93	USGS40000152035	1/2 - 1 Mile NNW
94	USGS40000151591	1/2 - 1 Mile WSW
AA96	USGS40000152059	1/2 - 1 Mile NE
97	USGS40000152126	1/2 - 1 Mile NNW
AA98	USGS40000152125	1/2 - 1 Mile NNE

### FEDERAL FRDS PUBLIC WATER SUPPLY SYSTEM INFORMATION

MAP ID	WELL ID	LOCATION FROM TP
No PWS System Found		

Note: PWS System location is not always the same as well location.

## STATE DATABASE WELL INFORMATION

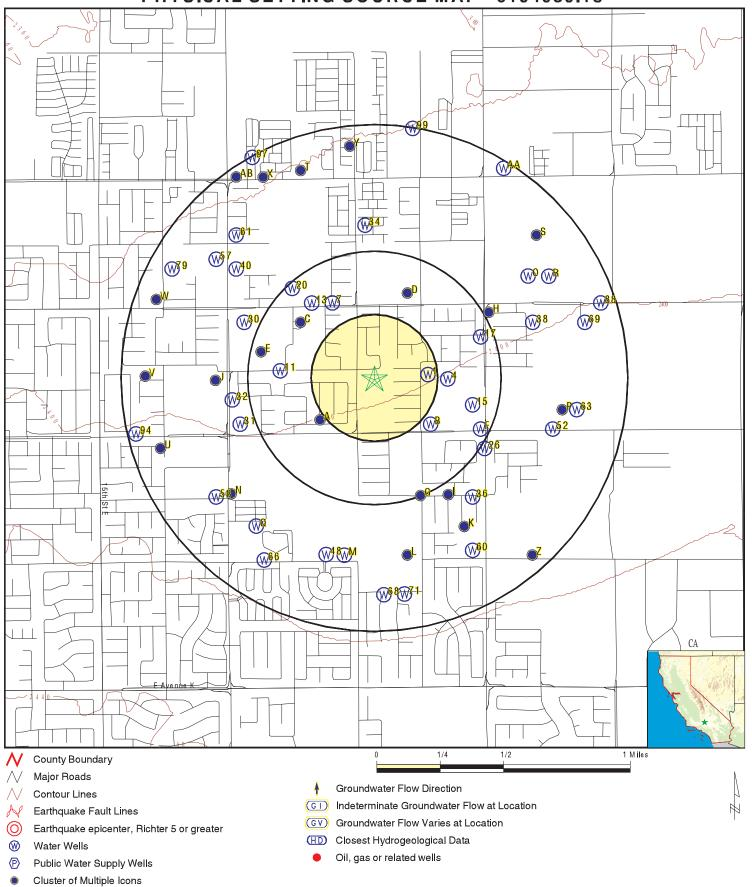
MAP ID	WELL ID	LOCATION FROM TP
B3	14284	1/4 - 1/2 Mile SE
B5	14283	1/4 - 1/2 Mile SE
A6	CADWR8000011679	1/4 - 1/2 Mile SW
D9	CADWR8000011741	1/4 - 1/2 Mile NNE
13	CADWR8000011732	1/4 - 1/2 Mile NW
C14	CADWR8000011725	1/4 - 1/2 Mile NW
E22	CADWR8000011715	1/4 - 1/2 Mile WNW
G23	CADWR8000011615	1/4 - 1/2 Mile SSE

# **GEOCHECK<sup>®</sup> - PHYSICAL SETTING SOURCE SUMMARY**

# STATE DATABASE WELL INFORMATION

WELL ID	LOCATION FROM TP
WELL ID  CADWR8000011606 CADWR8000011726 7498 CADWR8000011609 7497 CADWR8000011596 CADWR8000011582 CADWR8000011582 CADWR8000011583 CADWR8000011583 CADWR8000011686 CADWR8000011687 CADWR8000011616 CADWR8000011771 CADWR8000011771 CADWR8000011771 CADWR8000011855 CADWR8000011855 CADWR8000011733 CADWR8000011810	
CADWR8000011581 CADWR8000011698 7486 7485 CADWR8000011861	1/2 - 1 Mile SE 1/2 - 1 Mile West 1/2 - 1 Mile North 1/2 - 1 Mile NW 1/2 - 1 Mile North
	CADWR8000011606 CADWR8000011726 7498 CADWR8000011609 7497 CADWR8000011596 CADWR8000011582 CADWR8000011582 CADWR8000011583 CADWR8000011583 CADWR8000011686 CADWR8000011687 CADWR8000011616 CADWR8000011771 CADWR8000011771 CADWR8000011771 CADWR8000011855 CADWR8000011855 CADWR8000011855 CADWR8000011855 CADWR8000011810 CADWR8000011810 CADWR8000011581 CADWR8000011698 7486

# PHYSICAL SETTING SOURCE MAP - 6194989.1s



SITE NAME:

Tentatitive Tract Map 62484 SWC of 25th Street East and Nugent Street ADDRESS:

Lancaster CA 93535 LAT/LONG: 34.692914 / 118.084657 CLIENT: CONTACT: Partner Engineering and Science, Inc.

Cristina Scott

INQUIRY #: 6194989.1s

DATE: September 17, 2020 12:03 pm

Map ID Direction Distance

EDR ID Number Elevation Database

**FED USGS** USGS40000151702

1/8 - 1/4 Mile Higher

> Organization ID: **USGS-CA**

Organization Name: USGS California Water Science Center Monitor Location: 007N011W18R004S Well Type:

Description: Not Reported HUC: Not Reported Drainage Area: Not Reported Drainage Area Units: Not Reported

Contrib Drainage Area: Not Reported Contrib Drainage Area Unts: Not Reported

Aquifer: Basin and Range basin-fill aquifers

Formation Type: Not Reported Aquifer Type: Not Reported Construction Date: 19890810 Well Depth: 1240 Well Depth Units: ft Well Hole Depth: 1240

Well Hole Depth Units: ft

**FED USGS** USGS40000151648 SW 1/8 - 1/4 Mile

Higher

**USGS-CA** Organization ID:

USGS California Water Science Center Organization Name: Monitor Location: 007N011W18P001S Type: Well Description: Not Reported HUC: 18090206 Drainage Area: Not Reported Not Reported Drainage Area Units: Contrib Drainage Area: Not Reported Contrib Drainage Area Unts: Not Reported

Basin and Range basin-fill aquifers Aquifer:

Formation Type: Not Reported Not Reported Aquifer Type: Construction Date: Not Reported Well Depth: Not Reported Well Depth Units: Not Reported Well Hole Depth: Not Reported

Well Hole Depth Units: Not Reported

Ground water levels, Number of Measurements: 1 Level reading date: 1963-12-01 Feet below surface: 182.00 Feet to sea level: Not Reported

Not Reported Note:

**CA WELLS** 14284

1/4 - 1/2 Mile

Higher

Seq: 14284 Prim sta c: 1910070-071 1910070071 Frds no: County: 19 District: 15 User id: MET System no: 1910070 Water type: G WELL 59 WELL Source nam: Station ty: Latitude: 344125.0 Longitude: 1180448.0 Precision: 3 Status: ΑU

Comment 1: Not Reported Comment 2: Not Reported Not Reported Comment 4: Not Reported Comment 3: Comment 5: Not Reported Comment 6: Not Reported

Comment 7: Not Reported

System no: 1910070 System nam: Los Angeles Co Ww Dist 4 & 34-Lancaster

Hqname: LOS ANGELES CO WW DIST 4 & 34 Address: 900 S. FREMONT, 9TH FLOOR

City: ALHAMBRA State: CA

 Zip:
 91803
 Zip ext:
 Not Reported

 Pop serv:
 101728
 Connection:
 32197

Area serve: LANCASTER/WEST PALMDALE

Sample date: 28-FEB-18 Finding: 0.47 Chemical: NITRATE (AS N) Report units: MG/L

Dir: NITRATE (AS N) Report units: MG/

 Sample date:
 24-JUL-17
 Finding:
 0.53

 Chemical:
 NITRATE (AS N)
 Report units:
 MG/L

Dir: NITRATE (AS N) Report units: MG/L

Sample date: 13-SEP-16 Finding: 12.

Chemical: CHROMIUM (TOTAL) Report units: UG/L

Sample date: 23-MAY-16 Finding: 13.133

Chemical: CHROMIUM, HEXAVALENT Report units: UG/L DIr: 1.

Sample date: 10-FEB-16 Finding: 23.4 Chemical: SULFATE Report units: MG/L

Dir: 0.5

Sample date: 10-FEB-16 Finding: 10.2 Chemical: CHLORIDE Report units: MG/L

DIr: 0.

Sample date: 10-FEB-16 Finding: 1.13
Chemical: POTASSIUM Report units: MG/L

DIr: 0.

Sample date: 10-FEB-16 Finding: 13.
Chemical: CALCIUM Report units: MG/L

Dir: 0.

Sample date: 10-FEB-16 Finding: 38.
Chemical: HARDNESS (TOTAL) AS CACO3 Report units: MG/L

Dir: 0.

 Sample date:
 10-FEB-16
 Finding:
 0.481

 Chemical:
 NITRATE (AS N)
 Report units:
 MG/L

 DIr:
 0.4

Sample date: 10-FEB-16 Finding: 74.

Chemical: BICARBONATE ALKALINITY Report units: MG/L DIr: 0.

Sample date: 10-FEB-16 Finding: 74.

Chemical: ALKALINITY (TOTAL) AS CACO3 Report units: MG/L DIr: 0.

Sample date: 10-FEB-16 Finding: 8.14

Chemical: PH, LABORATORY Report units: Not Reported

Dir: 0.

Sample date: 10-FEB-16 Finding: 178. Chemical: SPECIFIC CONDUCTANCE Report units: US

Dir: 0.

Sample date: Chemical: Dlr:	10-FEB-16 FLUORIDE (F) (NATURAL-SOURCE) 0.1	Finding: Report units:	0.349 MG/L
Sample date: Chemical: Dlr:	10-FEB-16 ARSENIC 2.	Finding: Report units:	5.5 UG/L
Sample date: Chemical: Dlr:	10-FEB-16 TOTAL DISSOLVED SOLIDS 0.	Finding: Report units:	124. MG/L
Sample date: Chemical: Dlr:	10-FEB-16 TURBIDITY, LABORATORY 0.1	Finding: Report units:	0.13 NTU
Sample date: Chemical: Dlr:	10-FEB-16 SODIUM 0.	Finding: Report units:	27.9 MG/L
Sample date: Chemical: Dlr:	10-MAR-15 NITRATE (AS NO3) 2.	Finding: Report units:	2.12 MG/L
Sample date: Chemical: Dlr:	10-DEC-14 CHROMIUM, HEXAVALENT 1.	Finding: Report units:	10.1 UG/L
Sample date: Chemical: Dlr:	24-JUN-14 GROSS ALPHA COUNTING ERROR 0.	Finding: Report units:	1.03 PCI/L
Sample date: Chemical: Dlr:	24-JUN-14 RADIUM 226 COUNTING ERROR 0.	Finding: Report units:	9.8e-002 PCI/L
Sample date: Chemical: Dlr:	24-JUN-14 URANIUM COUNTING ERROR 0.	Finding: Report units:	0.336 PCI/L
Sample date: Chemical: Dlr:	24-JUN-14 RADIUM 228 COUNTING ERROR 0.	Finding: Report units:	0.45 PCI/L
Sample date: Chemical: Dlr:	28-MAY-14 GROSS ALPHA COUNTING ERROR 0.	Finding: Report units:	1.07 PCI/L
Sample date: Chemical: Dlr:	28-MAY-14 URANIUM COUNTING ERROR 0.	Finding: Report units:	0.276 PCI/L
Sample date: Chemical: Dlr:	28-MAY-14 RADIUM 226 COUNTING ERROR 0.	Finding: Report units:	0.149 PCI/L
Sample date: Chemical: Dlr:	28-MAY-14 RADIUM 228 COUNTING ERROR 0.	Finding: Report units:	0.503 PCI/L
Sample date:			

Dlr: 2. Sample date: 23-JUL-13 Finding: 158. Chemical: **IRON** Report units: UG/L DIr: 100. Sample date: 23-JUL-13 Finding: 24.9 Chemical: **SULFATE** Report units: MG/L DIr: 0.5 23-JUL-13 Sample date: Finding: 13.3 Chemical: **CHLORIDE** Report units: MG/L DIr: Sample date: 23-JUL-13 28. Finding: CALCIUM Chemical: Report units: MG/L 23-JUL-13 Sample date: Finding: 76. HARDNESS (TOTAL) AS CACO3 Chemical: Report units: MG/L DIr: 23-JUL-13 Finding: Sample date: 68. **BICARBONATE ALKALINITY** Chemical: Report units: MG/L DIr: 23-JUL-13 Sample date: Finding: 68. ALKALINITY (TOTAL) AS CACO3 Chemical: Report units: MG/L DIr: Sample date: 23-JUL-13 Finding: 7.18 Chemical: PH, LABORATORY Report units: Not Reported DIr: Sample date: 23-JUL-13 Finding: 76.3 Chemical: **MANGANESE** Report units: UG/L DIr: 20. Finding: 4.2e-002 Sample date: 23-JUL-13 FOAMING AGENTS (MBAS) Chemical: Report units: MG/L DIr: Sample date: 23-JUL-13 160. Finding: TOTAL DISSOLVED SOLIDS Report units: Chemical: MG/L DIr: Sample date: 23-JUL-13 Finding: 3.08 Chemical: NITRATE (AS NO3) Report units: MG/L DIr: 2. Sample date: 23-JUL-13 Finding: 0.39 TURBIDITY, LABORATORY Chemical: Report units: NTU DIr: 0.1 Sample date: 23-JUL-13 Finding: 0.167 FLUORIDE (F) (NATURAL-SOURCE) Chemical: Report units: MG/L DIr: 0.1 Sample date: 23-JUL-13 Finding: 259. SPECIFIC CONDUCTANCE Chemical: Report units: US DIr: 0.

Sample date: 07-MAR-12 2.19 Finding: Chemical: NITRATE (AS NO3) Report units: MG/L

DIr:

East **FED USGS** USGS40000151700

1/4 - 1/2 Mile Higher

> Organization ID: **USGS-CA**

Organization Name: USGS California Water Science Center Monitor Location: 007N011W18R005S Type:

Description: Not Reported HUC: Not Reported Drainage Area: Not Reported Drainage Area Units: Not Reported Contrib Drainage Area: Not Reported Contrib Drainage Area Unts: Not Reported

Aquifer: Basin and Range basin-fill aquifers

ft

Not Reported Not Reported Formation Type: Aquifer Type:

Construction Date: 19890907 Well Depth: 1240 Well Depth Units: ft Well Hole Depth: 1260 Well Hole Depth Units:

SE **CA WELLS** 14283

1/4 - 1/2 Mile Higher

1910070-070 14283 Prim sta c: Seq: Frds no: 1910070070 County: 19 District: 15 User id: MET 1910070 System no: Water type: G WELL 58 WELL Source nam: Station ty: Latitude: 344125.0 Longitude: 1180447.0 Precision: Status: ΑU

Comment 1: Not Reported Comment 2: Not Reported Comment 3: Not Reported Comment 4: Not Reported Not Reported Comment 5: Comment 6: Not Reported Comment 7: Not Reported

System no: 1910070 System nam: Los Angeles Co Ww Dist 4 & 34-Lancaster

LOS ANGELES CO WW DIST 4 & 34 900 S. FREMONT, 9TH FLOOR Address: Hqname: **ALHAMBRA** State: CA

City: 91803 Zip ext: Not Reported Zip:

Pop serv: 101728 Connection: 32197 LANCASTER/WEST PALMDALE Area serve:

Sample date: 24-JUL-17 0.61 Finding:

Chemical: NITRATE (AS N) Report units: MG/L

DIr: 0.4

Sample date: 13-SEP-16 Finding: 11.8

CHROMIUM (TOTAL) UG/L Chemical: Report units: 10.

Sample date: 23-MAY-16 Finding: 12.965

Chemical: CHROMIUM, HEXAVALENT Report units: UG/L DIr: 1.

Sample date: 09-FEB-16 Finding: 24.7 Report units: Chemical: **SULFATE** MG/L

Well

Dlr: 0.5

Sample date: 09-FEB-16 Finding: 9.67 Chemical: CHLORIDE Report units: MG/L

Dlr: 0.

Sample date: 09-FEB-16 Finding: 1.17 Chemical: POTASSIUM Report units: MG/L

Dlr: 0.

Sample date: 09-FEB-16 Finding: 19.7 Chemical: SODIUM Report units: MG/L

DIr: 0.

Sample date: 09-FEB-16 Finding: 57.

Chemical: HARDNESS (TOTAL) AS CACO3 Report units: MG/L DIr: 0.

Sample date: 09-FEB-16 Finding: 0.519
Chemical: NITRATE (AS N) Report units: MG/L

Chemical: NITRATE (AS N) Report units: DIr: 0.4

Sample date: 09-FEB-16 Finding: 69.

Chemical: BICARBONATE ALKALINITY Report units: MG/L

Dlr: 0.

Sample date: 09-FEB-16 Finding: 69.

Chemical: ALKALINITY (TOTAL) AS CACO3 Report units: MG/L DIr: 0.

Sample date: 09-FEB-16 Finding: 7.88

Chemical: PH, LABORATORY Report units: Not Reported

Dir: 0.

Sample date: 09-FEB-16 Finding: 211.
Chemical: SPECIFIC CONDUCTANCE Report units: US

Dir: 0.

Sample date: 09-FEB-16 Finding: 0.247

Chemical: FLUORIDE (F) (NATURAL-SOURCE) Report units: MG/L DIr: 0.1

Sample date: 09-FEB-16 Finding: 146.

Chemical: TOTAL DISSOLVED SOLIDS Report units: MG/L DIr: 0.

Sample date: 09-FEB-16 Finding: 0.13

Chemical: TURBIDITY, LABORATORY Report units: NTU DIr: 0.1

Sample date: 09-FEB-16 Finding: 23.

Chemical: CALCIUM Report units: MG/L DIr: 0.

Sample date: 01-APR-15 Finding: 2.22
Chemical: NITRATE (AS NO3) Report units: MG/I

Chemical: NITRATE (AS NO3) Report units: MG/L DIr: 2.

Sample date: 10-DEC-14 Finding: 9.42

Chemical: CHROMIUM, HEXAVALENT Report units: UG/L DIr: 1.

Sample date: Chemical: Dlr:	07-MAY-14 NITRATE (AS NO3) 2.	Finding: Report units:	2.44 MG/L
Sample date: Chemical: Dlr:	21-APR-14 NITRATE (AS NO3) 2.	Finding: Report units:	2.42 MG/L
Sample date: Chemical: Dlr:	19-FEB-14 GROSS ALPHA 3.	Finding: Report units:	3.34 PCI/L
Sample date: Chemical: Dlr:	19-FEB-14 GROSS ALPHA COUNTING ERROR 0.	Finding: Report units:	1.01 PCI/L
Sample date: Chemical: Dlr:	19-FEB-14 RADIUM 226 COUNTING ERROR 0.	Finding: Report units:	0.297 PCI/L
Sample date: Chemical: Dlr:	19-FEB-14 URANIUM COUNTING ERROR 0.	Finding: Report units:	0.409 PCI/L
Sample date: Chemical: Dlr:	19-FEB-14 RADIUM 228 COUNTING ERROR 0.	Finding: Report units:	0.474 PCI/L
Sample date: Chemical: Dlr:	09-APR-13 SULFATE 0.5	Finding: Report units:	23.1 MG/L
Sample date: Chemical: Dlr:	09-APR-13 CHLORIDE 0.	Finding: Report units:	8.91 MG/L
Sample date: Chemical: Dlr:	09-APR-13 CALCIUM 0.	Finding: Report units:	20. MG/L
Sample date: Chemical: Dlr:	09-APR-13 HARDNESS (TOTAL) AS CACO3 0.	Finding: Report units:	55. MG/L
Sample date: Chemical: Dlr:	09-APR-13 BICARBONATE ALKALINITY 0.	Finding: Report units:	62. MG/L
Sample date: Chemical: Dlr:	09-APR-13 ALKALINITY (TOTAL) AS CACO3 0.	Finding: Report units:	62. MG/L
Sample date: Chemical: Dlr:	09-APR-13 PH, LABORATORY 0.	Finding: Report units:	6.98 Not Reported
Sample date: Chemical: Dlr:	09-APR-13 SPECIFIC CONDUCTANCE 0.	Finding: Report units:	236. US
Sample date: Chemical:	09-APR-13 CHROMIUM (TOTAL)	Finding: Report units:	11. UG/L

DIr: 10.

Sample date: 09-APR-13 Finding: 2.e-002 Chemical: FOAMING AGENTS (MBAS) Report units: MG/L

Dlr: 0.

Sample date: 09-APR-13 Finding: 146. Chemical: TOTAL DISSOLVED SOLIDS Report units: MG/L

Dlr: 0.

Sample date: 09-APR-13 Finding: 2.28 Chemical: NITRATE (AS NO3) Report units: MG/L

Dlr: 2.

Sample date: 09-APR-13 Finding: 0.11

Chemical: TURBIDITY, LABORATORY Report units: NTU

DIr: 0.1

Sample date: 09-APR-13 Finding: 0.241

Chemical: FLUORIDE (F) (NATURAL-SOURCE) Report units: MG/L

Dlr: 0.1

Sample date: 07-MAR-12 Finding: 2.35 Chemical: NITRATE (AS NO3) Report units: MG/L

Dlr: 2

SW CA WELLS CADWR8000011679
1/4 - 1/2 Mile

Higher

State Well #: 07N11W18P001S Station ID: 7285
Well Name: Well Use: Unknown

Well Type: Unknown Well Depth: 0

Basin Name: Antelope Valley Well Completion Rpt #: Not Reported

7 NNW FED USGS USGS40000151818 1/4 - 1/2 Mile

Organization ID: USGS-CA

Organization Name: USGS California Water Science Center

Monitor Location: 007N011W18F001S Well Type: Description: Not Reported HUC: 18090206 Drainage Area: Not Reported Drainage Area Units: Not Reported Contrib Drainage Area: Not Reported Contrib Drainage Area Unts: Not Reported

Aquifer: Basin and Range basin-fill aquifers

Formation Type: Not Reported Aquifer Type: Not Reported Construction Date: Not Reported Well Depth: Not Reported Well Depth Units: Not Reported Well Hole Depth: Not Reported

Well Hole Depth Units: Not Reported

Ground water levels, Number of Measurements: 1 Level reading date: 1963-12-01 Feet below surface: 169.00 Feet to sea level: Not Reported

Note: Not Reported

Map ID Direction Distance

Elevation Database EDR ID Number

C8 WNW 1/4 - 1/2 Mile

**FED USGS** USGS40000151782

CADWR8000011741

**CA WELLS** 

Lower

Organization ID: **USGS-CA** 

Organization Name: USGS California Water Science Center Monitor Location: 007N011W18L001S Well Type: 18090206 Description: Not Reported HUC: Drainage Area: Not Reported Drainage Area Units: Not Reported Contrib Drainage Area Unts: Not Reported

Contrib Drainage Area: Not Reported

Aquifer: Basin and Range basin-fill aquifers

Formation Type: Not Reported Not Reported Aquifer Type: Construction Date: 19510101 Well Depth: 493

Well Hole Depth: Well Depth Units: ft 493

Well Hole Depth Units: ft

D9

NNE 1/4 - 1/2 Mile

Lower

07N11W18G001S 7283 State Well #: Station ID: Well Use: Unknown Well Name: Not Reported

Well Type: Unknown Well Depth:

Basin Name: Well Completion Rpt #: Not Reported Antelope Valley

C10 NW **FED USGS** USGS40000150992

1/4 - 1/2 Mile Lower

> Organization ID: USGS-CA

Organization Name: USGS California Water Science Center 007N011W18L002S

Monitor Location: Type: Well HUC: 18090206 Description: Not Reported Drainage Area: Not Reported Drainage Area Units: Not Reported Contrib Drainage Area Unts: Contrib Drainage Area: Not Reported Not Reported

Aquifer: Basin and Range basin-fill aquifers

Formation Type: Not Reported Aquifer Type: Not Reported

Construction Date: 19780612 Well Depth: 350 Well Depth Units: ft Well Hole Depth: 350

Well Hole Depth Units: ft

Ground water levels, Number of Measurements: 1 Level reading date: 1986-02-13 Feet below surface: 143 Feet to sea level: Not Reported

Note: Not Reported

Map ID Direction Distance

Elevation Database EDR ID Number

11 West 1/4 - 1/2 Mile

FED USGS USGS40000151716

Not Reported

Lower

Organization ID: USGS-CA

Organization Name: USGS California Water Science Center Monitor Location: 007N011W18M003S Well Type: 18090206 Description: Not Reported HUC: Drainage Area: Not Reported Drainage Area Units: Not Reported Contrib Drainage Area: Not Reported Contrib Drainage Area Unts: Not Reported

Aquifer: Basin and Range basin-fill aquifers

Formation Type: Not Reported Aquifer Type: Not Reported Construction Date: Not Reported Well Depth: Not Reported

Well Depth Units: Not Reported Well Hole Depth: 550

Well Hole Depth Units: ft

D12 NNE FED USGS USGS40000151848

1/4 - 1/2 Mile Lower

Organization ID: USGS-CA

 Organization Name:
 USGS California Water Science Center

 Monitor Location:
 007N011W18G001S
 Type:
 Well

 Description:
 Not Reported
 HUC:
 18090206

 Drainage Area:
 Not Reported
 Drainage Area Units:
 Not Reported

Contrib Drainage Area: Not Reported
Aquifer: Basin and Range basin-fill aquifers

Formation Type: Not Reported Aquifer Type: Not Reported

Contrib Drainage Area Unts:

Construction Date: 19490101 Well Depth: 508
Well Depth Units: ft Well Hole Depth: 508

Well Hole Depth Units: ft

Ground water levels, Number of Measurements: 1 Level reading date: 1963-12-01 Feet below surface: 181.00 Feet to sea level: Not Reported

Note: Not Reported

13 NW CA WELLS CADWR8000011732

1/4 - 1/2 Mile Lower

 State Well #:
 07N11W18F001S
 Station ID:
 28500

 Well Name:
 Not Reported
 Well Use:
 Unknown

Well Type: Unknown Well Depth: 0

Basin Name: Antelope Valley Well Completion Rpt #: Not Reported

Map ID Direction Distance

Database EDR ID Number Elevation

C14 ŇW

**CA WELLS** CADWR8000011725

1/4 - 1/2 Mile Lower

> State Well #: 07N11W18L002S Station ID: 28501 Well Use: Unknown Well Name: Not Reported

Well Type: Well Depth: Unknown

Basin Name: Antelope Valley Well Completion Rpt #: Not Reported

15 ESE 1/4 - 1/2 Mile

**FED USGS** USGS40000151672

Higher

Organization ID: **USGS-CA** 

Organization Name: USGS California Water Science Center

Monitor Location: 007N011W18R003S Well Type: HUC: Description: Not Reported 18090206 Not Reported Drainage Area: Not Reported Drainage Area Units: Contrib Drainage Area: Not Reported Contrib Drainage Area Unts: Not Reported

Aquifer: Basin and Range basin-fill aquifers

Formation Type: Not Reported Aquifer Type: Not Reported Construction Date: Not Reported Well Depth: Not Reported Well Depth Units: Not Reported Well Hole Depth: Not Reported

Well Hole Depth Units: Not Reported

E16 WNW **FED USGS** USGS40000151752

1/4 - 1/2 Mile Lower

> Organization ID: USGS-CA

Organization Name: USGS California Water Science Center Monitor Location: 007N011W18M001S Type: Description: Not Reported HUC:

Drainage Area: Not Reported Drainage Area Units: Contrib Drainage Area: Not Reported Contrib Drainage Area Unts:

Aquifer: Basin and Range basin-fill aquifers

Formation Type: Not Reported Aquifer Type: Not Reported Construction Date: Not Reported Well Depth: Not Reported

Well Depth Units: Not Reported Well Hole Depth: 141

Well Hole Depth Units: ft

Ground water levels, Number of Measurements: 1 Level reading date: 1963-12-01 Feet below surface: 134.00 Feet to sea level: Not Reported

Note: Not Reported Well

18090206

Not Reported

Not Reported

Map ID Direction Distance

17

Elevation Database EDR ID Number

**ENE** 

**FED USGS** USGS40000151772

1/4 - 1/2 Mile Higher

> Organization ID: **USGS-CA**

Organization Name: USGS California Water Science Center 007N011W18J001S Monitor Location: Well Type: 18090206 Description: Not Reported HUC: Drainage Area: Not Reported Drainage Area Units: Not Reported Contrib Drainage Area: Not Reported Contrib Drainage Area Unts: Not Reported

Basin and Range basin-fill aquifers Aquifer:

Formation Type: Not Reported Not Reported Aquifer Type: Construction Date: Well Depth: Not Reported Not Reported

Well Depth Units: Not Reported Well Hole Depth: 65

Well Hole Depth Units: ft

**FED USGS** USGS40000151620 **ESE** 

1/4 - 1/2 Mile Higher

> **USGS-CA** Organization ID:

Organization Name: USGS California Water Science Center Monitor Location: 007N011W18R001S Type: Well 18090206 Description: Not Reported HUC: Drainage Area: Not Reported **Drainage Area Units:** Not Reported Contrib Drainage Area: Not Reported Contrib Drainage Area Unts: Not Reported

Basin and Range basin-fill aquifers Aquifer:

ft

Formation Type: Not Reported Aquifer Type: Not Reported

Construction Date: 19240101 Well Depth: 390 Well Depth Units: ft Well Hole Depth: 391

Well Hole Depth Units: ft

**FED USGS** USGS40000151621 **ESE** 

1/4 - 1/2 Mile Higher

> Organization ID: **USGS-CA**

Organization Name: USGS California Water Science Center Monitor Location: 007N011W18R002S Well Type: Description: Not Reported HUC: 18090206 Drainage Area: Not Reported **Drainage Area Units:** Not Reported Contrib Drainage Area: Not Reported Contrib Drainage Area Unts: Not Reported

Aquifer:

Well Hole Depth Units:

Basin and Range basin-fill aquifers Formation Type: Not Reported Aquifer Type: Not Reported

Construction Date: 19440101 Well Depth: 618 Well Depth Units: ft Well Hole Depth: 618

Map ID Direction Distance

Elevation Database EDR ID Number

20 NW

**FED USGS** USGS40000151857

1/4 - 1/2 Mile Lower

> Organization ID: **USGS-CA**

Organization Name: USGS California Water Science Center Monitor Location: 007N011W18E001S Well Type: 18090206 Description: Not Reported HUC: Drainage Area: Not Reported Drainage Area Units: Not Reported Contrib Drainage Area: Not Reported Contrib Drainage Area Unts: Not Reported

Aquifer:

Basin and Range basin-fill aquifers Formation Type: Not Reported Not Reported Aquifer Type:

Construction Date: 19510101 Well Depth: 427 Well Hole Depth: Well Depth Units: ft 427

Well Hole Depth Units: ft

**FED USGS** USGS40000151487 SSE 1/4 - 1/2 Mile

Higher

**USGS-CA** Organization ID:

Organization Name: USGS California Water Science Center Monitor Location: 007N011W19B001S Type: Well 18090206 Description: Not Reported HUC: Drainage Area: Not Reported Drainage Area Units: Not Reported Contrib Drainage Area: Not Reported Contrib Drainage Area Unts: Not Reported

Aquifer:

Formation Type: Not Reported Aquifer Type: Not Reported

Construction Date: 19460101 Well Depth: 501 Well Hole Depth: Well Depth Units: ft 508

Basin and Range basin-fill aquifers

Well Hole Depth Units: ft

**E22** WNW **CA WELLS** CADWR8000011715

1/4 - 1/2 Mile Lower

> State Well #: 07N11W18M001S Station ID: 7284 Well Name: Not Reported Well Use: Unknown

Well Type: Unknown Well Depth:

Basin Name: Antelope Valley Well Completion Rpt #: Not Reported

**G23 CA WELLS** CADWR8000011615

1/4 - 1/2 Mile Higher

> State Well #: 07N11W19A001S Station ID: 28502 Well Name: Not Reported Well Use: Unknown

Well Type: Unknown Well Depth:

Basin Name: Well Completion Rpt #: Not Reported Antelope Valley

Map ID Direction Distance

EDR ID Number Elevation Database

**G24** SSE

**CA WELLS** CADWR8000011606 1/4 - 1/2 Mile

Higher

State Well #: 07N11W19G002S Station ID: 23885 Well Use: Unknown Well Name: Not Reported

Well Depth: Well Type: Unknown

Basin Name: Antelope Valley Well Completion Rpt #: Not Reported

H25

ENE **CA WELLS** CADWR8000011726

1/2 - 1 Mile Higher

> 07N11W17M002S State Well #: Station ID: 7280 Well Name: Not Reported Well Use: Unknown

Well Type: Unknown Well Depth:

Basin Name: Antelope Valley Well Completion Rpt #: Not Reported

**FED USGS** USGS40000151565 **ESE** 1/2 - 1 Mile Higher

Organization ID: **USGS-CA** 

Organization Name: USGS California Water Science Center Monitor Location: 007N011W19A002S

Well Type: Description: Not Reported HUC: 18090206 Drainage Area: Not Reported **Drainage Area Units:** Not Reported Contrib Drainage Area: Not Reported Contrib Drainage Area Unts: Not Reported

Aquifer: Basin and Range basin-fill aquifers

Formation Type: Not Reported Aquifer Type: Not Reported Construction Date: Not Reported Well Depth: Not Reported Well Depth Units: Not Reported Well Hole Depth: Not Reported

Well Hole Depth Units: Not Reported

**G27 FED USGS** USGS40000151458 SSE

1/2 - 1 Mile Higher

Organization ID:

Organization Name: USGS California Water Science Center Monitor Location: 007N011W19G002S

Type: Description: HUC: Not Reported Not Reported Drainage Area: Not Reported Drainage Area Units: Not Reported Contrib Drainage Area: Not Reported Contrib Drainage Area Unts: Not Reported

Aquifer: Basin and Range basin-fill aquifers

**USGS-CA** 

Formation Type: Not Reported Aquifer Type: Not Reported

Construction Date: 19870606 Well Depth: 400 Well Depth Units: ft Well Hole Depth: 400

Well Hole Depth Units: ft Well

Ground water levels, Number of Measurements: 6 Level reading date: 2004-03-31 Feet below surface: 247.10 Feet to sea level: Not Reported

Note: Not Reported

Level reading date: 2003-03-24 Feet below surface: 245.65 Feet to sea level: Not Reported Note: Not Reported

Level reading date: 2002-03-28 Feet below surface: 245.42

Feet to sea level: Not Reported Note: Not Reported

Level reading date: 2001-06-25 Feet below surface: 246.20

Feet to sea level: Not Reported Note: Not Reported

Level reading date: 1995-08-04 Feet below surface: 240.22 Feet to sea level: Not Reported Note: Not Reported

Level reading date: 1987-06-06 Feet below surface: 225

Feet to sea level: Not Reported Note: Not Reported

I28
SSE FED USGS USGS40000151486
1/2 - 1 Mile

Higher

pher

Organization ID: USGS-CA
Organization Name: USGS California Water Science Center

Monitor Location: 007N011W19A001S Well Type: Description: Not Reported HUC: 18090206 Drainage Area: Not Reported Drainage Area Units: Not Reported Contrib Drainage Area: Contrib Drainage Area Unts: Not Reported Not Reported

Aquifer: Basin and Range basin-fill aquifers

Formation Type: Not Reported Aquifer Type: Not Reported Construction Date: Not Reported Well Depth: Not Reported

Well Depth Units: Not Reported Well Hole Depth: 205

Well Hole Depth Units: ft

Ground water levels, Number of Measurements: 1 Level reading date: 1963-12-01 Feet below surface: 199.00 Feet to sea level: Not Reported

Note: Not Reported

H29
ENE FED USGS USGS40000151803

1/2 - 1 Mile Higher

Organization ID: USGS-CA

Organization Name: USGS California Water Science Center Monitor Location: 007N011W17M002S Type: Well Description: Not Reported HUC: 18090206 Drainage Area Units: Drainage Area: Not Reported Not Reported Contrib Drainage Area Unts: Contrib Drainage Area: Not Reported Not Reported

Aquifer: Basin and Range basin-fill aquifers

Formation Type: Not Reported Aquifer Type: Not Reported Construction Date: Not Reported Well Depth: Not Reported Well Depth Units: Not Reported Well Hole Depth: Not Reported

Well Hole Depth Units: Not Reported

Ground water levels, Number of Measurements: 1 Level reading date: 1963-12-01

Feet below surface: 89.00 Feet to sea level: Not Reported

Note: Not Reported

30 WNW FED USGS USGS40000151794 1/2 - 1 Mile

Lower

Organization ID: USGS-CA

Organization Name: USGS California Water Science Center Monitor Location: 007N011W18M002S Well Type: Description: Not Reported HUC: 18090206 Drainage Area: Not Reported **Drainage Area Units:** Not Reported Contrib Drainage Area: Contrib Drainage Area Unts: Not Reported Not Reported

Aquifer: Basin and Range basin-fill aquifers

Formation Type: Not Reported Aquifer Type: Not Reported Construction Date: Not Reported Well Depth: Not Reported

Well Depth Units: Not Reported Well Hole Depth: 46

Well Hole Depth Units: ft

31 WSW FED USGS USGS40000151639 1/2 - 1 Mile

Higher

Organization ID: USGS-CA

USGS California Water Science Center Organization Name: Monitor Location: 007N011W18N001S Well Type: Description: Not Reported HUC: 18090206 Not Reported Drainage Area: Not Reported Drainage Area Units: Contrib Drainage Area Unts: Contrib Drainage Area: Not Reported Not Reported

Aquifer: Basin and Range basin-fill aquifers

Formation Type: Not Reported Aquifer Type: Not Reported

Construction Date:1917Well Depth:290Well Depth Units:ftWell Hole Depth:300

Well Hole Depth Units: ft

32 West CA WELLS 7498

1/2 - 1 Mile Lower

Seq: 7498 Prim sta c: 07N/11W-19E02 S

 Frds no:
 1900636001
 County:
 19

 District:
 49
 User id:
 19C

 System no:
 1900636
 Water type:
 G

Source nam: WELL 01 Station ty: WELL/AMBNT/MUN/INTAKE

 Latitude:
 344130.0
 Longitude:
 1180537.0

 Precision:
 3
 Status:
 AR

Comment 1: 44100 20TH ST. EAST, LANCASTER. S/E CORNER OF LOT

Comment 2:Not ReportedComment 3:Not ReportedComment 4:Not ReportedComment 5:Not ReportedComment 6:Not ReportedComment 7:Not Reported

System no: 1900636 System nam: El Rancho Trailer Park

Hqname:Not ReportedAddress:Not ReportedCity:Not ReportedState:Not Reported

Zip: Pop serv: Area serve:	Not Reported 0 Not Reported	Zip ext: Connection:	Not Reported 0
Sample date: Chemical: Dlr:	30-OCT-17 ALKALINITY (TOTAL) AS CACO3 0.	Finding: Report units:	81. MG/L
Sample date: Chemical: Dlr:	30-OCT-17 TURBIDITY, LABORATORY 0.1	Finding: Report units:	0.31 NTU
Sample date: Chemical: Dlr:	30-OCT-17 SPECIFIC CONDUCTANCE 0.	Finding: Report units:	199. US
Sample date: Chemical: Dlr:	30-OCT-17 COLOR 0.	Finding: Report units:	1. UNITS
Sample date: Chemical: Dlr:	30-OCT-17 CHLORIDE 0.	Finding: Report units:	4.1 MG/L
Sample date: Chemical: Dlr:	30-OCT-17 SODIUM 0.	Finding: Report units:	24. MG/L
Sample date: Chemical: Dlr:	30-OCT-17 MAGNESIUM 0.	Finding: Report units:	0.84 MG/L
Sample date: Chemical: Dlr:	30-OCT-17 CALCIUM 0.	Finding: Report units:	19. MG/L
Sample date: Chemical: Dlr:	30-OCT-17 HARDNESS (TOTAL) AS CACO3 0.	Finding: Report units:	50. MG/L
Sample date: Chemical: Dlr:	30-OCT-17 BICARBONATE ALKALINITY 0.	Finding: Report units:	99. MG/L
Sample date: Chemical: Dlr:	30-OCT-17 TOTAL DISSOLVED SOLIDS 0.	Finding: Report units:	140. MG/L
Sample date: Chemical: Dlr:	30-OCT-17 CHROMIUM, HEXAVALENT 1.	Finding: Report units:	8.5 UG/L
Sample date: Chemical: Dlr:	30-OCT-17 BARIUM 100.	Finding: Report units:	27. UG/L
Sample date: Chemical: Dlr:	30-OCT-17 FLUORIDE (F) (NATURAL-SOURCE) 0.1	Finding: Report units:	0.17 MG/L
Sample date: Chemical:	30-OCT-17 SULFATE	Finding: Report units:	11. MG/L

DIr: 0.5

Sample date: 30-OCT-17 Finding: 7.96
Chemical: PH, LABORATORY Report units: Not Reported

Dlr: 0.

Sample date: 05-APR-17 Finding: 0.22 Chemical: GROSS ALPHA COUNTING ERROR Report units: PCI/L

DIr: 0.

Sample date: 05-APR-17 Finding: 0.34 Chemical: RADIUM 228 COUNTING ERROR Report units: PCI/L

Dlr: 0.

Sample date: 05-APR-17 Finding: 0.555

Chemical: RADIUM 226 COUNTING ERROR Report units: PCI/L

Sample date: 05-APR-17 Finding: 1.06

Chemical: GROSS ALPHA MDA95 Report units: PCI/L DIr: 0.

Sample date: 17-JAN-17 Finding: 0.39

Chemical: RADIUM 226 COUNTING ERROR Report units: PCI/L DIr: 0.

Sample date: 17-JAN-17 Finding: 0.507

Chemical: RADIUM 228 COUNTING ERROR Report units: PCI/L

Dir: 0.

DIr:

Sample date: 17-JAN-17 Finding: 0.191

Chemical: GROSS ALPHA COUNTING ERROR Report units: PCI/L

DIr: 0.

Sample date: 17-JAN-17 Finding: 0.747
Chemical: GROSS ALPHA MDA95 Report units: PCI/L

Dir: 0.

Sample date: 04-OCT-16 Finding: 0.526 Chemical: RADIUM 226 COUNTING ERROR Report units: PCI/L

Dir: 0.

Sample date: 04-OCT-16 Finding: 0.432 Chemical: RADIUM 228 COUNTING ERROR Report units: PCI/L

Chemical: RADIUM 228 COUNTING ERROR Report units: PCI/L

DIr: 0.

Sample date: 04-OCT-16 Finding: 2.11
Chemical: GROSS ALPHA MDA95 Report units: PCI/L

Chemical: GROSS ALPHA MDA95 Report units: PCI/L DIr: 0.

Sample date: 20-SEP-16 Finding: 8.32
Chemical: PH LABORATORY Papert units: Not Paperted

Chemical: PH, LABORATORY Report units: Not Reported DIr: 0.

0. 1.1.

Sample date: 20-SEP-16 Finding: 85. Chemical: ALKALINITY (TOTAL) AS CACO3 Report units: MG/L

Sample date: 20-SEP-16 Finding: 20.

Chemical: CALCIUM Report units: MG/L DIr: 0.

Sample date: Chemical: Dlr:	20-SEP-16 AGGRSSIVE INDEX (CORROSIVITY) 0.	Finding: Report units:	11.9 Not Reported
Sample date: Chemical: Dlr:	12-JUL-16 RADIUM 228 COUNTING ERROR 0.	Finding: Report units:	0.363 PCI/L
Sample date: Chemical: Dlr:	12-JUL-16 GROSS ALPHA COUNTING ERROR 0.	Finding: Report units:	0.156 PCI/L
Sample date: Chemical: Dlr:	12-JUL-16 GROSS ALPHA MDA95 0.	Finding: Report units:	0.747 PCI/L
Sample date: Chemical: Dlr:	12-JUL-16 RADIUM 226 COUNTING ERROR 0.	Finding: Report units:	0.418 PCI/L
Sample date: Chemical: Dlr:	22-SEP-15 GROSS ALPHA COUNTING ERROR 0.	Finding: Report units:	0.156 PCI/L
Sample date: Chemical: Dlr:	22-SEP-15 GROSS ALPHA MDA95 0.	Finding: Report units:	1.07 PCI/L
Sample date: Chemical: Dlr:	02-DEC-14 CHROMIUM, HEXAVALENT 1.	Finding: Report units:	8.6 UG/L
Sample date: Chemical: Dlr:	27-MAY-14 TURBIDITY, LABORATORY 0.1	Finding: Report units:	0.2 NTU
Sample date: Chemical: Dlr:	27-MAY-14 TOTAL DISSOLVED SOLIDS 0.	Finding: Report units:	130. MG/L
Sample date: Chemical: Dlr:	27-MAY-14 FLUORIDE (F) (NATURAL-SOURCE) 0.1	Finding: Report units:	0.21 MG/L
Sample date: Chemical: Dlr:	27-MAY-14 SULFATE 0.5	Finding: Report units:	14. MG/L
Sample date: Chemical: Dlr:	27-MAY-14 CHLORIDE 0.	Finding: Report units:	4.4 MG/L
Sample date: Chemical: Dlr:	27-MAY-14 SODIUM 0.	Finding: Report units:	22. MG/L
Sample date: Chemical: Dlr:	27-MAY-14 CALCIUM 0.	Finding: Report units:	19. MG/L
Sample date: Chemical:	27-MAY-14 HARDNESS (TOTAL) AS CACO3	Finding: Report units:	48. MG/L

Dlr: 0.

Sample date: 27-MAY-14 Finding: 100. **BICARBONATE ALKALINITY** Chemical: Report units: MG/L

DIr: 0.

Sample date: 27-MAY-14 Finding: 83. Chemical: ALKALINITY (TOTAL) AS CACO3 Report units: MG/L

DIr:

Sample date: 27-MAY-14 Finding: 8.1

Chemical: PH, LABORATORY Report units: Not Reported

DIr:

Sample date: 27-MAY-14 200. Finding: SPECIFIC CONDUCTANCE US Chemical: Report units:

DIr:

133

SE 1/2 - 1 Mile Higher

Lower

Station ID:

State Well #: 07N11W19A003S Well Name: Not Reported Well Use: Unknown

Well Type: Unknown Well Depth: Basin Name: Well Completion Rpt #: Antelope Valley Not Reported

34 North **CA WELLS** 7497 1/2 - 1 Mile

07N/11W-18B01 S Seq: 7497 Prim sta c:

1900843001 County: Frds no: 19 District: 49 User id: 19C Water type: System no: 1900843 G

Source nam: WELL 01 Station ty: WELL/AMBNT/MUN/INTAKE

344206.0 Latitude: Longitude: 1180504.0 Precision: Status: AR SOUTH CENTRAL BOUNDRY OF PARK 2550 EAST AVENUE I LANCASTER Comment 1: Comment 2: Not Reported Comment 3: Not Reported

Comment 4: Not Reported Comment 5: Not Reported Comment 6: Not Reported Comment 7: Not Reported

Californian Mobile Home Park System no: 1900843 System nam:

Hqname: Not Reported Address: Not Reported Not Reported City: Not Reported State: Zip: Not Reported Zip ext: Not Reported

Pop serv: 0 Connection: Not Reported Area serve:

Sample date: 16-AUG-17 Finding: 11.2

Chemical: CHROMIUM, HEXAVALENT Report units: UG/L

DIr: 1.

Sample date: 21-JUN-17 Finding: 11.5 Chemical: CHROMIUM, HEXAVALENT Report units: UG/L

DIr:

0

**CA WELLS** 

7286

CADWR8000011609

Sample date: Chemical: Dlr:	22-MAR-17 CHROMIUM, HEXAVALENT 1.	Finding: Report units:	11.2 UG/L
Sample date: Chemical: Dlr:	28-NOV-16 CHROMIUM, HEXAVALENT 1.	Finding: Report units:	10.6 UG/L
Sample date: Chemical: Dlr:	10-AUG-16 CHROMIUM, HEXAVALENT 1.	Finding: Report units:	10.6 UG/L
Sample date: Chemical: Dlr:	18-MAY-16 CHROMIUM, HEXAVALENT 1.	Finding: Report units:	11.1 UG/L
Sample date: Chemical: Dlr:	18-MAY-16 NITRATE (AS N) 0.4	Finding: Report units:	1.5 MG/L
Sample date: Chemical: Dlr:	17-FEB-16 CHROMIUM, HEXAVALENT 1.	Finding: Report units:	9.5 UG/L
Sample date: Chemical: Dlr:	18-NOV-15 CHROMIUM, HEXAVALENT 1.	Finding: Report units:	10.6 UG/L
Sample date: Chemical: Dlr:	19-AUG-15 CHROMIUM, HEXAVALENT 1.	Finding: Report units:	11. UG/L
Sample date: Chemical: Dlr:	20-MAY-15 CHROMIUM, HEXAVALENT 1.	Finding: Report units:	11.1 UG/L
Sample date: Chemical: Dlr:	02-DEC-14 CHROMIUM, HEXAVALENT 1.	Finding: Report units:	11. UG/L
Sample date: Chemical: Dlr:	27-MAY-14 TOTAL DISSOLVED SOLIDS 0.	Finding: Report units:	250. MG/L
Sample date: Chemical: Dlr:	27-MAY-14 NITRATE (AS NO3) 2.	Finding: Report units:	6.6 MG/L
Sample date: Chemical: Dlr:	27-MAY-14 TURBIDITY, LABORATORY 0.1	Finding: Report units:	0.2 NTU
Sample date: Chemical: Dlr:	27-MAY-14 NITRATE + NITRITE (AS N) 0.4	Finding: Report units:	1500. MG/L
Sample date: Chemical: Dlr:	27-MAY-14 FLUORIDE (F) (NATURAL-SOURCE) 0.1	Finding: Report units:	0.17 MG/L
Sample date: Chemical:	27-MAY-14 SULFATE	Finding: Report units:	51. MG/L

Dlr: 0.5

Sample date: 27-MAY-14 Finding: 26. Chemical: CHLORIDE Report units: MG/L

Dlr: 0.

Sample date: 27-MAY-14 Finding: 26. Chemical: SODIUM Report units: MG/L

Dlr: 0.

Sample date: 27-MAY-14 Finding: 2.7 Chemical: MAGNESIUM Report units: MG/L

DIr: 0.

Sample date: 27-MAY-14 Finding: 45. Chemical: CALCIUM Report units: MG/L

Dlr: 0

Sample date: 27-MAY-14 Finding: 120.

Chemical: HARDNESS (TOTAL) AS CACO3 Report units: MG/L

Dlr: 0

Sample date: 27-MAY-14 Finding: 100.

Chemical: BICARBONATE ALKALINITY Report units: MG/L

DIr: 0

Sample date: 27-MAY-14 Finding: 82.

Chemical: ALKALINITY (TOTAL) AS CACO3 Report units: MG/L

DIr: 0

Sample date: 27-MAY-14 Finding: 8.

Chemical: PH, LABORATORY Report units: Not Reported

DIr: 0.

Sample date: 27-MAY-14 Finding: 370. Chemical: SPECIFIC CONDUCTANCE Report units: US

Dlr: 0.

Well Hole Depth Units:

J35
West FED USGS USGS40000150850

1/2 - 1 Mile Lower

Organization ID: USGS-CA

 Organization Name:
 USGS California Water Science Center

 Monitor Location:
 007N012W13R001S
 Type:
 Well

 Description:
 Not Reported
 HUC:
 18090206

Drainage Area:

Not Reported

Drainage Area Units:

Not Reported

Contrib Drainage Area:

Not Reported

Contrib Drainage Area Units:

Not Reported

Not Reported

Aquifer: Basin and Range basin-fill aquifers

ft

Formation Type: Not Reported Aquifer Type: Not Reported

Construction Date: 198001 Well Depth: 360
Well Depth Units: ft Well Hole Depth: 360

Ground water levels, Number of Measurements: 1 Level reading date: 1986-02-13 Feet below surface: 162.32 Feet to sea level: Not Reported

Map ID Direction Distance

Elevation Database EDR ID Number

36 SE 1/2 - 1 Mile

FED USGS USGS40000151473

1/2 - 1 Mile Higher

Organization ID: USGS-CA

Organization Name: USGS California Water Science Center

007N011W19A003S Monitor Location: Well Type: 18090206 Description: Not Reported HUC: Drainage Area: Not Reported Drainage Area Units: Not Reported Contrib Drainage Area: Not Reported Contrib Drainage Area Unts: Not Reported

Aquifer: Basin and Range basin-fill aquifers

Formation Type: Not Reported Aquifer Type: Not Reported Construction Date: Not Reported Well Depth: Not Reported

Well Depth Units: Not Reported Well Hole Depth: 200

Well Hole Depth Units: ft

Ground water levels, Number of Measurements: 1 Level reading date: 1963-12-01 Feet below surface: 72.00 Feet to sea level: Not Reported

Note: Not Reported

J37
West CA WELLS CADWR8000011696

1/2 - 1 Mile Lower

 State Well #:
 07N12W13R001S
 Station ID:
 6056

 Well Name:
 Not Reported
 Well Use:
 Unknown

Well Type: Unknown Well Depth: 0

Basin Name: Antelope Valley Well Completion Rpt #: Not Reported

38 ENE FED USGS USGS40000151793

1/2 - 1 Mile Higher

Organization ID: USGS-CA

Organization Name: USGS California Water Science Center Monitor Location: 007N011W17M001S Well Type: Description: Not Reported HUC: 18090206 Drainage Area: Not Reported **Drainage Area Units:** Not Reported Contrib Drainage Area: Not Reported Contrib Drainage Area Unts: Not Reported

Aquifer: Basin and Range basin-fill aquifers

Formation Type: Not Reported Aquifer Type: Not Reported Construction Date: Not Reported Well Depth: Not Reported

Well Depth Units: Not Reported Well Hole Depth: 1

Well Hole Depth Units: ft

Map ID Direction Distance

Elevation Database EDR ID Number

K39 SSE

CA WELLS CADWR8000011596

1/2 - 1 Mile Higher

 State Well #:
 07N11W19H001S
 Station ID:
 7289

 Well Name:
 Not Reported
 Well Use:
 Unknown

Well Type: Unknown Well Depth: 0

Basin Name: Antelope Valley Well Completion Rpt #: Not Reported

40 NW 1/2 - 1 Mile

NW FED USGS USGS40000151881

Lower

Organization ID: USGS-CA

Organization Name: USGS California Water Science Center

Monitor Location: 007N011W18E002S Well Type: HUC: Description: Not Reported 18090206 Not Reported Drainage Area: Not Reported Drainage Area Units: Contrib Drainage Area: Not Reported Contrib Drainage Area Unts: Not Reported

Aquifer: Basin and Range basin-fill aquifers

Formation Type: Not Reported Aquifer Type: Not Reported Construction Date: Not Reported Well Depth: Not Reported

Well Depth Units: Not Reported Well Hole Depth: 200

Well Hole Depth Units: ft

K41
SSE FED USGS USGS40000151433

1/2 - 1 Mile Higher

Organization ID: USGS-CA

Organization Name: USGS California Water Science Center Monitor Location: 007N011W19H001S Type: Well Description: Not Reported HUC: 18090206 Drainage Area: Not Reported Not Reported Drainage Area Units: Contrib Drainage Area: Not Reported Contrib Drainage Area Unts: Not Reported

Aquifer: Basin and Range basin-fill aquifers

Formation Type: Not Reported Aquifer Type: Not Reported Construction Date: 19510101 Well Depth: Not Reported

Well Depth Units: Not Reported Well Hole Depth: 343

Well Hole Depth Units: ft

Ground water levels, Number of Measurements: 1 Level reading date: 1963-12-01 Feet below surface: 208.00 Feet to sea level: Not Reported

Map ID Direction Distance

Elevation Database EDR ID Number

South 1/2 - 1 Mile

L42

CA WELLS CADWR8000011582

Higher

State Well #: 07N11W19G001S Station ID: 28504
Well Name: Not Reported Well Use: Unknown

Well Type: Unknown Well Depth: 0

Basin Name: Antelope Valley Well Completion Rpt #: Not Reported

M43 South 1/2 - 1 Mile Higher

FED USGS USGS40000151386

Organization ID: USGS-CA

Organization Name: USGS California Water Science Center

Monitor Location: 007N011W19F002S Well Type: HUC: Description: Not Reported 18090206 Not Reported Drainage Area: Not Reported Drainage Area Units: Contrib Drainage Area: Not Reported Contrib Drainage Area Unts: Not Reported

Aquifer: Basin and Range basin-fill aquifers

Formation Type: Not Reported Aquifer Type: Not Reported Construction Date: Not Reported Well Depth: Not Reported Well Depth Units: Not Reported Well Hole Depth: Not Reported

Well Hole Depth Units: Not Reported

N44 SW FED USGS USGS40000151488

1/2 - 1 Mile Higher

Organization ID: USGS-CA

Organization Name: USGS California Water Science Center Monitor Location: 007N011W19D001S Type: Well Description: Not Reported HUC: 18090206 Drainage Area: Not Reported Not Reported Drainage Area Units: Contrib Drainage Area: Not Reported Contrib Drainage Area Unts: Not Reported

Aquifer: Basin and Range basin-fill aquifers

Formation Type: Not Reported Aquifer Type: Not Reported Construction Date: Not Reported Well Depth: Not Reported

Well Depth Units: Not Reported Well Hole Depth: 400

Well Hole Depth Units: ft

Ground water levels, Number of Measurements: 1 Level reading date: 1963-12-01 Feet below surface: 155.00 Feet to sea level: Not Reported

Map ID Direction Distance

Elevation Database EDR ID Number

O45 ENE

CA WELLS CADWR8000011746

1/2 - 1 Mile Lower

State Well #: 07N11W17E002S Station ID: 39330
Well Name: Not Reported Well Use: Unknown

Well Type: Unknown Well Depth: 0

Basin Name: Antelope Valley Well Completion Rpt #: Not Reported

M46 South FED USGS USGS40000151387

1/2 - 1 Mile Higher

Organization ID: USGS-CA

Organization Name: USGS California Water Science Center

Monitor Location: 007N011W19F001S Well Type: Description: Not Reported HUC: 18090206 Not Reported Drainage Area: Not Reported Drainage Area Units: Contrib Drainage Area: Not Reported Contrib Drainage Area Unts: Not Reported

Aquifer: Basin and Range basin-fill aquifers

Formation Type: Not Reported Aquifer Type: Not Reported Construction Date: Not Reported Well Depth: Not Reported Well Depth Units: Not Reported Well Hole Depth: Not Reported

Well Hole Depth Units: Not Reported

Ground water levels, Number of Measurements: 1 Level reading date: 1963-12-01 Feet below surface: 192.00 Feet to sea level: Not Reported

Note: Not Reported

L47
SSE FED USGS USGS40000151385

1/2 - 1 Mile Higher

Organization ID: USGS-CA

 Organization Name:
 USGS California Water Science Center

 Monitor Location:
 007N011W19G001S
 Type:
 Well

 Description:
 Not Reported
 HUC:
 18090206

 Drainage Area:
 Not Reported
 Drainage Area Units:
 Not Reported

Contrib Drainage Area: Not Reported Contrib Drainage Area Unts: Not Reported

Aquifer: Basin and Range basin-fill aquifers

Formation Type: Not Reported Aquifer Type: Not Reported Construction Date: Not Reported Well Depth: Not Reported Well Depth Units: Not Reported Well Hole Depth: Not Reported

Well Hole Depth Units: Not Reported

Ground water levels, Number of Measurements: 1 Level reading date: 1963-12-01 Feet below surface: 202.00 Feet to sea level: Not Reported

Map ID Direction Distance

Elevation Database EDR ID Number

48 SSW 1/2 - 1 Mile

**CA WELLS** CADWR8000011583

Higher

State Well #: 07N11W19F001S Station ID: 7288 Well Name: Not Reported Well Use: Unknown

Well Type: Unknown Well Depth:

Basin Name: Not Reported Antelope Valley Well Completion Rpt #:

P49

East **CA WELLS** CADWR8000011686

1/2 - 1 Mile Higher

> State Well #: 07N11W17P002S 28499 Station ID: Well Name: Not Reported Well Use: Unknown

Well Type: Unknown Well Depth:

Antelope Valley Basin Name: Well Completion Rpt #: Not Reported

P50 East 1/2 - 1 Mile

**CA WELLS** CADWR8000011687

Higher

State Well #: 07N11W17P001S Station ID: 7281 Well Name: Not Reported Well Use: Unknown Well Type: Well Depth: Unknown 0

Basin Name: Antelope Valley Well Completion Rpt #: Not Reported

SW 1/2 - 1 Mile

Higher

**USGS-CA** Organization ID:

Organization Name: USGS California Water Science Center Monitor Location: 007N011W19D002S Well Type: 18090206 Description: Not Reported HUC: Drainage Area: Not Reported Not Reported Drainage Area Units: Contrib Drainage Area: Not Reported Contrib Drainage Area Unts: Not Reported

Aquifer:

Basin and Range basin-fill aquifers Not Reported Formation Type: Not Reported Aquifer Type: Construction Date: Well Depth: Not Reported Not Reported

Well Hole Depth: Well Depth Units: Not Reported 300

Well Hole Depth Units:

**FED USGS** 

USGS40000151474

Map ID Direction Distance

Elevation Database EDR ID Number

52 ESE

**FED USGS** USGS40000151619

CADWR8000011616

USGS40000151434

**CA WELLS** 

1/2 - 1 Mile Higher

> Organization ID: **USGS-CA**

Organization Name: USGS California Water Science Center 007N011W17N001S Monitor Location: Well Type: 18090206 Description: Not Reported HUC: Drainage Area: Not Reported Drainage Area Units: Not Reported Contrib Drainage Area: Not Reported Contrib Drainage Area Unts: Not Reported

Aquifer:

Basin and Range basin-fill aquifers Formation Type: Not Reported Aquifer Type: Not Reported

Construction Date: 19440101 Well Depth: 589 Well Hole Depth: Well Depth Units: ft 618

Well Hole Depth Units: ft

N53

SW 1/2 - 1 Mile

Higher

07N11W19D001S 28503 State Well #: Station ID: Well Use: Unknown Well Name: Not Reported Well Type: Unknown Well Depth:

Basin Name: Well Completion Rpt #: Antelope Valley Not Reported

**O54** 

NE **CA WELLS** CADWR8000011749

1/2 - 1 Mile Lower

> State Well #: 07N11W17E001S Station ID: 7278 Well Use: Well Name: Not Reported Unknown Well Type: Unknown Well Depth:

Basin Name: Antelope Valley Well Completion Rpt #: Not Reported

Q55 SW 1/2 - 1 Mile Higher

Organization ID: **USGS-CA** 

Organization Name: USGS California Water Science Center Monitor Location: 007N011W19E001S Well Type: Description: Not Reported HUC: 18090206 Drainage Area: Not Reported Drainage Area Units: Not Reported Contrib Drainage Area: Not Reported Contrib Drainage Area Unts: Not Reported

Aquifer: Basin and Range basin-fill aquifers

Formation Type: Not Reported Aquifer Type: Not Reported

Construction Date: 19560310 Well Depth: 508 Well Depth Units: ft Well Hole Depth: 508

Well Hole Depth Units: ft **FED USGS** 

Map ID Direction Distance

EDR ID Number Elevation Database

Q56

**FED USGS** USGS40000151435

1/2 - 1 Mile Higher

> Organization ID: **USGS-CA**

Organization Name: USGS California Water Science Center 007N011W19E002S Monitor Location: Well Type: 18090206 Description: Not Reported HUC: Drainage Area: Not Reported Drainage Area Units: Not Reported Contrib Drainage Area: Not Reported Contrib Drainage Area Unts: Not Reported

Basin and Range basin-fill aquifers Aquifer:

Not Reported Formation Type: Not Reported Aquifer Type: Well Depth: Construction Date: Not Reported Not Reported Well Depth Units: Not Reported Well Hole Depth: Not Reported

Well Hole Depth Units: Not Reported

Ground water levels, Number of Measurements: Level reading date: 1963-12-01 1 Feet below surface: 166.00 Feet to sea level: Not Reported

Note: Not Reported

**FED USGS** USGS40000151897 NW

1/2 - 1 Mile Lower

> Organization ID: **USGS-CA**

Organization Name: USGS California Water Science Center Monitor Location: 007N012W13A001S Well Type: Description: 18090206 Not Reported HUC: Drainage Area: Not Reported Drainage Area Units: Not Reported Contrib Drainage Area: Not Reported Contrib Drainage Area Unts: Not Reported

Basin and Range basin-fill aquifers Aquifer:

Formation Type: Not Reported Aquifer Type: Not Reported Construction Date: Not Reported Well Depth: Not Reported

Well Depth Units: Not Reported Well Hole Depth:

Well Hole Depth Units: ft

**FED USGS** USGS40000151475

1/2 - 1 Mile Higher

> Organization ID: **USGS-CA**

USGS California Water Science Center Organization Name: Monitor Location: 007N012W24A002S Well Type: Description: Not Reported HUC: 18090206 Drainage Area: Not Reported Not Reported Drainage Area Units: Contrib Drainage Area: Not Reported Contrib Drainage Area Unts: Not Reported

Aquifer: Basin and Range basin-fill aquifers

Formation Type: Not Reported Aquifer Type: Not Reported Construction Date: Not Reported Well Depth: Not Reported Well Depth Units: Not Reported Well Hole Depth: Not Reported

Well Hole Depth Units: Not Reported

Map ID Direction Distance

Elevation Database EDR ID Number

R59
ENE FED USGS USGS40000151862

1/2 - 1 Mile Higher

Organization ID: USGS-CA

Organization Name: USGS California Water Science Center 007N011W17E002S Monitor Location: Well Type: 18090206 Description: Not Reported HUC: Drainage Area: Not Reported Drainage Area Units: Not Reported Contrib Drainage Area: Not Reported Contrib Drainage Area Unts: Not Reported

Aquifer: Basin and Range basin-fill aquifers

Formation Type: Not Reported Aquifer Type: Not Reported Construction Date: Not Reported Well Depth: Not Reported

Well Depth Units: Not Reported Well Hole Depth: 618

Well Hole Depth Units: ft

Ground water levels, Number of Measurements: 1 Level reading date: 1963-12-01 Feet below surface: 191.00 Feet to sea level: Not Reported

Note: Not Reported

60 SSE FED USGS USGS40000151405

1/2 - 1 Mile Higher

Organization ID: USGS-CA

Organization Name: USGS California Water Science Center Monitor Location: 007N011W19H002S Well Type: Description: 18090206 Not Reported HUC: Drainage Area: Not Reported Drainage Area Units: Not Reported Contrib Drainage Area: Not Reported Contrib Drainage Area Unts: Not Reported

Aquifer: Basin and Range basin-fill aquifers

Formation Type: Not Reported Aquifer Type: Not Reported Construction Date: Not Reported Well Depth: Not Reported

Well Depth Units: Not Reported Well Hole Depth: 11

Well Hole Depth Units: ft

NW 1/2 - 1 Mile Lower

Jwei

Organization ID: USGS-CA

USGS California Water Science Center Organization Name: Monitor Location: 007N011W18Z001S Well Type: Description: Not Reported HUC: 18090206 Drainage Area: Not Reported Not Reported Drainage Area Units: Contrib Drainage Area: Not Reported Contrib Drainage Area Unts: Not Reported

Aquifer: Basin and Range basin-fill aquifers

Formation Type: Not Reported Aquifer Type: Not Reported Construction Date: 19050101 Well Depth: Not Reported

Well Depth Units: Not Reported Well Hole Depth: 335

Well Hole Depth Units: ft

**FED USGS** 

USGS40000151940

Map ID Direction Distance

Elevation Database EDR ID Number

P62
East FED USGS USGS40000151666

1/2 - 1 Mile Higher

Organization ID: USGS-CA

 Organization Name:
 USGS California Water Science Center

 Monitor Location:
 007N011W17P001S
 Type:
 Well

 Description:
 Not Reported
 HUC:
 18090206

Drainage Area: Not Reported Drainage Area Units: Not Reported Contrib Drainage Area: Not Reported Contrib Drainage Area: Not Reported Contrib Drainage Area Units: Not Reported

Aquifer: Basin and Range basin-fill aquifers

Formation Type: Not Reported Aquifer Type: Not Reported Construction Date: Not Reported Well Depth: Not Reported

Well Depth Units: Not Reported Well Hole Depth: 106

Well Hole Depth Units: ft

Ground water levels, Number of Measurements: 1 Level reading date: 1963-12-01 Feet below surface: 87.00 Feet to sea level: Not Reported

Note: Not Reported

63 East FED USGS USGS40000151665

1/2 - 1 Mile Higher

Organization ID: USGS-CA

Organization Name: USGS California Water Science Center

Monitor Location: 007N011W17P002S Well Type: 18090206 Description: Not Reported HUC: Drainage Area: Not Reported Drainage Area Units: Not Reported Contrib Drainage Area: Not Reported Contrib Drainage Area Unts: Not Reported

Aquifer: Basin and Range basin-fill aquifers

Formation Type: Not Reported Aquifer Type: Not Reported Construction Date: Not Reported Well Depth: Not Reported

Well Depth Units: Not Reported Well Hole Depth: 250

Well Hole Depth Units: ft

Ground water levels, Number of Measurements: 1 Level reading date: 1963-12-01 Feet below surface: 90.00 Feet to sea level: Not Reported

Note: Not Reported

R64
ENE FED USGS USGS40000151880

1/2 - 1 Mile Higher

Organization ID: USGS-CA

Organization Name: USGS California Water Science Center

007N011W17E001S Well Monitor Location: Type: HUC: Description: Not Reported 18090206 Drainage Area Units: Drainage Area: Not Reported Not Reported Contrib Drainage Area: Not Reported Contrib Drainage Area Unts: Not Reported

Aquifer: Basin and Range basin-fill aquifers

Formation Type: Not Reported Aquifer Type: Not Reported Construction Date: 19320101 Well Depth: Not Reported

Well Depth Units: Not Reported Well Hole Depth: 510

Well Hole Depth Units: ft

Ground water levels, Number of Measurements: 1 Level reading date: 1963-12-01 Feet below surface: 199.00 Feet to sea level: Not Reported

Note: Not Reported

S65
NE CA WELLS CADWR8000011771
1/2 - 1 Mile

1/2 - 1 Mile Lower

 State Well #:
 07N11W17D001S
 Station ID:
 7277

 Well Name:
 Not Reported
 Well Use:
 Unknown

 Well Type:
 Unknown
 Well Depth:
 0

Basin Name: Antelope Valley Well Completion Rpt #: Not Reported

SSW 1/2 - 1 Mile Higher

gher

Organization ID: USGS-CA
Organization Name: USGS California Water Science Center

Monitor Location: 007N011W19E003S Type: Well 18090206 Description: Not Reported HUC: Drainage Area: Not Reported **Drainage Area Units:** Not Reported Contrib Drainage Area: Not Reported Contrib Drainage Area Unts: Not Reported

Aquifer: Basin and Range basin-fill aquifers

Formation Type: Not Reported Aquifer Type: Not Reported Construction Date: Not Reported Well Depth: Not Reported Well Depth Units: Not Reported Well Hole Depth: Not Reported

Well Hole Depth Units: Not Reported

T67
NNW FED USGS USGS40000152062

1/2 - 1 Mile Lower

Organization ID: USGS-CA

Organization Name: USGS California Water Science Center Monitor Location: 007N011W07P001S Well Type: Description: Not Reported HUC: 18090206 Drainage Area: Not Reported **Drainage Area Units:** Not Reported Contrib Drainage Area: Not Reported Contrib Drainage Area Unts: Not Reported

Aquifer: Basin and Range basin-fill aquifers

Formation Type: Not Reported Aquifer Type: Not Reported Construction Date: Not Reported Well Depth: Not Reported

Well Depth Units: Not Reported Well Hole Depth: 360

Well Hole Depth Units: ft

Ground water levels, Number of Measurements: 1 Level reading date: 1963-11-01 Feet below surface: 94.00 Feet to sea level: Not Reported

Note: Not Reported

**FED USGS** 

USGS40000151364

Map ID Direction Distance

Elevation Database EDR ID Number

South 1/2 - 1 Mile CA WELLS CADWR8000011559

USGS40000151792

**FED USGS** 

Higher

State Well #: 07N11W19K001S Station ID: 7290
Well Name: Not Reported Well Use: Unknown

Well Type: Unknown Well Depth: 0

Basin Name: Antelope Valley Well Completion Rpt #: Not Reported

69 ENE 1/2 - 1 Mile Higher

Higher

Organization ID:

gher

Organization Name: USGS California Water Science Center

**USGS-CA** 

Monitor Location: 007N011W17L001S Well Type: Description: Not Reported HUC: 18090206 Not Reported Drainage Area: Not Reported Drainage Area Units: Contrib Drainage Area: Contrib Drainage Area Unts: Not Reported Not Reported

Aquifer: Basin and Range basin-fill aquifers

Formation Type: Not Reported Aquifer Type: Not Reported Construction Date: Not Reported Well Depth: Not Reported Well Depth Units: Not Reported Well Hole Depth: Not Reported

Well Hole Depth Units: Not Reported

U70
WSW
FED USGS USGS40000151566
1/2 - 1 Mile

Organization ID: USGS-CA

Organization Name: USGS California Water Science Center

Monitor Location: 007N012W24A001S Type: Well HUC: Not Reported 18090206 Description: Drainage Area: Not Reported Drainage Area Units: Not Reported Contrib Drainage Area: Not Reported Contrib Drainage Area Unts: Not Reported

Aquifer: Basin and Range basin-fill aquifers

Formation Type: Not Reported Aquifer Type: Not Reported Construction Date: 19600101 Well Depth: 230.5
Well Depth Units: ft Well Hole Depth: 400

Well Hole Depth Units: ft

Ground water levels, Number of Measurements: 25 Level reading date: 2004-03-31

Feet below surface: 213.20 Feet to sea level: Not Reported

Note: Not Reported

Level reading date: 2003-03-25 Feet below surface: 220.35

Feet to sea level: Not Reported Note: Not Reported

Level reading date: 2002-03-25 Feet below surface: 219.92 Feet to sea level: Not Reported Note: Not Reported

Level reading date: 2001-03-14 Feet below surface: 220.66

Feet to sea level:	Not Reported	Note:	Not Reported
Level reading date:	2000-03-22	Feet below surface:	223.12
Feet to sea level:	Not Reported	Note:	Not Reported
Level reading date:	1999-07-21	Feet below surface:	224.5
Feet to sea level:	Not Reported	Note:	Not Reported
Level reading date:	1999-03-29	Feet below surface:	223.98
Feet to sea level:	Not Reported	Note:	Not Reported
Level reading date:	1998-03-16	Feet below surface:	224.33
Feet to sea level:	Not Reported	Note:	Not Reported
Level reading date:	1996-04-18	Feet below surface:	225.30
Feet to sea level:	Not Reported	Note:	Not Reported
Level reading date:	1995-07-10	Feet below surface:	224.53
Feet to sea level:	Not Reported	Note:	Not Reported
Level reading date:	1995-04-20	Feet below surface:	223.87
Feet to sea level:	Not Reported	Note:	Not Reported
Level reading date:	1994-04-13	Feet below surface:	223.51
Feet to sea level:	Not Reported	Note:	Not Reported
Level reading date:	1993-04-21	Feet below surface:	223.33
Feet to sea level:	Not Reported	Note:	Not Reported
Level reading date:	1992-04-14	Feet below surface:	222.28
Feet to sea level:	Not Reported	Note:	Not Reported
Level reading date:	1991-03-19	Feet below surface:	222.50
Feet to sea level:	Not Reported	Note:	Not Reported
Level reading date:	1990-03-13	Feet below surface:	221.60
Feet to sea level:	Not Reported	Note:	Not Reported
Level reading date:	1989-03-22	Feet below surface:	220.90
Feet to sea level:	Not Reported	Note:	Not Reported
Level reading date:	1988-03-31	Feet below surface:	223.50
Feet to sea level:	Not Reported	Note:	Not Reported
Level reading date:	1987-02-24	Feet below surface:	217.97
Feet to sea level:	Not Reported	Note:	Not Reported
Level reading date:	1986-03-20	Feet below surface:	217.04
Feet to sea level:	Not Reported	Note:	Not Reported
Level reading date:	1985-03-28	Feet below surface:	217.20
Feet to sea level:	Not Reported	Note:	Not Reported
Level reading date:	1984-03-08	Feet below surface:	216.50
Feet to sea level:	Not Reported	Note:	Not Reported
Level reading date:	1983-05-09	Feet below surface:	215.30
Feet to sea level:	Not Reported	Note:	Not Reported
Level reading date:	1982-10-07	Feet below surface:	215.47
Feet to sea level:	Not Reported	Note:	Not Reported

Level reading date: 1963-10-03 Feet below surface: 177.74
Feet to sea level: Not Reported Note: Not Reported

71 South FED USGS USGS40000151313

1/2 - 1 Mile Higher

Organization ID: USGS-CA

Organization Name: USGS California Water Science Center

Monitor Location: 007N011W19K001S Type: Well

Description: Not Reported HUC: 18090206

Drainage Area: Not Reported Drainage Area Units: Not Report

Drainage Area: Not Reported Drainage Area Units: Not Reported Contrib Drainage Area: Not Reported Contrib Drainage Area: Not Reported Contrib Drainage Area Units: Not Reported

Aquifer: Basin and Range basin-fill aquifers

Formation Type: Not Reported Aquifer Type: Not Reported Construction Date: Not Reported Well Depth: Not Reported Well Depth Units: Not Reported Well Hole Depth: Not Reported

Well Hole Depth Units: Not Reported

Ground water levels, Number of Measurements: 1 Level reading date: 1963-12-01 Feet below surface: 204.00 Feet to sea level: Not Reported

Note: Not Reported

T72
NNW
CA WELLS CADWR8000011822

1/2 - 1 Mile Lower

 State Well #:
 07N11W07P001S
 Station ID:
 9936

 Well Name:
 Not Reported
 Well Use:
 Unknown

Well Type: Unknown Well Depth: 0

Basin Name: Antelope Valley Well Completion Rpt #: Not Reported

\_\_\_\_

\$73 NE FED USGS USGS40000151939

1/2 - 1 Mile Lower

Organization ID: USGS-CA

Organization Name: USGS California Water Science Center Monitor Location: USGS California Water Science Center 007N011W17D001S Type

Monitor Location:007N011W17D001SType:WellDescription:Not ReportedHUC:18090206Drainage Area:Not ReportedDrainage Area Units:Not ReportedContrib Drainage Area:Not ReportedContrib Drainage Area Units:Not Reported

Aquifer: Basin and Range basin-fill aquifers

Formation Type: Not Reported Aquifer Type: Not Reported

Construction Date: 19540101 Well Depth: 500 Well Depth Units: ft Well Hole Depth: 500

Well Hole Depth Units: ft

Ground water levels, Number of Measurements: 1 Level reading date: 1963-12-01 Feet below surface: 190.00 Feet to sea level: Not Reported

Map ID Direction Distance

Elevation Database EDR ID Number

V74 West 1/2 - 1 Mile Lower

FED USGS USGS40000151703

USGS40000151819

**FED USGS** 

Organization ID: USGS-CA

Organization Name: USGS California Water Science Center

007N012W13K001S Monitor Location: Well Type: 18090206 Description: Not Reported HUC: Drainage Area: Not Reported Drainage Area Units: Not Reported Contrib Drainage Area: Not Reported Contrib Drainage Area Unts: Not Reported

Aquifer: Basin and Range basin-fill aquifers

Formation Type: Not Reported Aquifer Type: Not Reported

Construction Date:19200101Well Depth:352Well Depth Units:ftWell Hole Depth:352

Well Hole Depth Units: ft

Ground water levels, Number of Measurements: 1 Level reading date: 1963-08
Feet below surface: 145 Feet to sea level: Not Reported

Note: Other conditions existed that would affect the measured water level.

W75

WNW 1/2 - 1 Mile Lower

er

Organization ID: USGS-CA

Organization Name: USGS California Water Science Center

Monitor Location: 007N012W13H002S Well Type: Description: 18090206 Not Reported HUC: Drainage Area: Not Reported Drainage Area Units: Not Reported Contrib Drainage Area: Not Reported Contrib Drainage Area Unts: Not Reported

Aquifer: Basin and Range basin-fill aquifers

Formation Type: Not Reported Aquifer Type: Not Reported Construction Date: 19490101 Well Depth: Not Reported

Well Depth Units: Not Reported Well Hole Depth: 218

Well Hole Depth Units: ft

Ground water levels, Number of Measurements: 45 Level reading date: 1990-07-13
Feet below surface: Not Reported Feet to sea level: Not Reported

Note: The well was destroyed (no water level is recorded).

Level reading date: 1989-03-22 Feet below surface: 161.33
Feet to sea level: Not Reported Note: Not Reported

Level reading date: 1988-03-31 Feet below surface: 166.77

Feet to sea level: Not Reported Note: Not Reported

Level reading date: 1987-11-03 Feet below surface: 160.66
Feet to sea level: Not Reported Note: Not Reported

Level reading date: 1987-02-24 Feet below surface: 159.59
Feet to sea level: Not Reported Note: Not Reported

Level reading date: 1986-10-22 Feet below surface: 160.02

Level reading date: 1986-10-22 Feet below surface: 160.02

Feet to sea level: Not Reported Note: Not Reported

Level reading date: Feet to sea level:	1986-03-19 Not Reported	Feet below surface: Note:	159.36 Not Reported
Level reading date: Feet to sea level:	1985-10-30 Not Reported	Feet below surface: Note:	159.09 Not Reported
Level reading date: Feet to sea level:	1985-03-28 Not Reported	Feet below surface: Note:	157.99 Not Reported
Level reading date: Feet to sea level:	1984-10-30 Not Reported	Feet below surface: Note:	158.13 Not Reported
Level reading date: Feet to sea level:	1984-03-05 Not Reported	Feet below surface: Note:	157.03 Not Reported
Level reading date: Feet to sea level:	1983-10-26 Not Reported	Feet below surface: Note:	156.91 Not Reported
Level reading date: Feet to sea level:	1983-04-12 Not Reported	Feet below surface: Note:	155.30 Not Reported
Level reading date: Feet to sea level:	1982-10-06 Not Reported	Feet below surface: Note:	155.24 Not Reported
Level reading date: Feet to sea level:	1982-02-10 Not Reported	Feet below surface: Note:	152.73 Not Reported
Level reading date: Feet to sea level:	1981-11-18 Not Reported	Feet below surface: Note:	152.91 Not Reported
Loyal reading data:	1981-04-23	Feet below surface:	153.13
Level reading date: Feet to sea level:	Not Reported	Note:	The site had been pumped recently.
_			
Feet to sea level:  Level reading date:	Not Reported 1980-10-14	Note: Feet below surface:	The site had been pumped recently.  147.76
Feet to sea level:  Level reading date: Feet to sea level:  Level reading date:	Not Reported  1980-10-14  Not Reported  1980-03-13	Note:  Feet below surface:  Note:  Feet below surface:	The site had been pumped recently.  147.76  Not Reported  143.45
Feet to sea level:  Level reading date: Feet to sea level:  Level reading date: Feet to sea level:  Level reading date:	Not Reported  1980-10-14  Not Reported  1980-03-13  Not Reported  1979-10-23	Note:  Feet below surface: Note:  Feet below surface: Note:  Feet below surface:	The site had been pumped recently.  147.76 Not Reported  143.45 Not Reported  143.50
Feet to sea level:  Level reading date:	Not Reported  1980-10-14 Not Reported  1980-03-13 Not Reported  1979-10-23 Not Reported  1979-02-13	Note:  Feet below surface: Note:  Feet below surface: Note:  Feet below surface: Note: Feet below surface:	The site had been pumped recently.  147.76 Not Reported  143.45 Not Reported  143.50 Not Reported  141.86
Feet to sea level:  Level reading date:	Not Reported  1980-10-14 Not Reported  1980-03-13 Not Reported  1979-10-23 Not Reported  1979-02-13 Not Reported  1978-10-18	Note:  Feet below surface: Note:	The site had been pumped recently.  147.76 Not Reported  143.45 Not Reported  143.50 Not Reported  141.86 Not Reported  141.33
Feet to sea level:  Level reading date:	Not Reported  1980-10-14 Not Reported  1980-03-13 Not Reported  1979-10-23 Not Reported  1979-02-13 Not Reported  1978-03-18 Not Reported	Note: Feet below surface: Note:	The site had been pumped recently.  147.76 Not Reported  143.45 Not Reported  143.50 Not Reported  141.86 Not Reported  141.33 Not Reported  138.85
Feet to sea level:  Level reading date: Feet to sea level:	Not Reported  1980-10-14 Not Reported  1980-03-13 Not Reported  1979-10-23 Not Reported  1979-02-13 Not Reported  1978-10-18 Not Reported  1978-10-18 Not Reported  1978-10-18 Not Reported	Note: Feet below surface: Note:	The site had been pumped recently.  147.76 Not Reported  143.45 Not Reported  143.50 Not Reported  141.86 Not Reported  141.33 Not Reported  138.85 Not Reported
Feet to sea level:  Level reading date: Feet to sea level:	Not Reported  1980-10-14 Not Reported  1980-03-13 Not Reported  1979-10-23 Not Reported  1979-02-13 Not Reported  1978-10-18 Not Reported  1978-10-18 Not Reported  1978-03-30 Not Reported  1977-10-13 Not Reported	Note: Feet below surface: Note:	The site had been pumped recently.  147.76 Not Reported  143.45 Not Reported  143.50 Not Reported  141.86 Not Reported  141.33 Not Reported  138.85 Not Reported  139.01 Not Reported  137.47

Level reading date:	1975-10-16	Feet below surface:	135.25
Feet to sea level:	Not Reported	Note:	Not Reported
Level reading date:	1975-02-11	Feet below surface:	133.33
Feet to sea level:	Not Reported	Note:	Not Reported
Level reading date:	1974-10-21	Feet below surface:	132.92
Feet to sea level:	Not Reported	Note:	Not Reported
Level reading date:	1974-02-15	Feet below surface:	130.08
Feet to sea level:	Not Reported	Note:	Not Reported
Level reading date:	1973-10-03	Feet below surface:	131.10
Feet to sea level:	Not Reported	Note:	Not Reported
Level reading date:	1973-02-14	Feet below surface:	129.30
Feet to sea level:	Not Reported	Note:	Not Reported
Level reading date:	1972-10-11	Feet below surface:	129.49
Feet to sea level:	Not Reported	Note:	Not Reported
Level reading date:	1972-03-14	Feet below surface:	127.71
Feet to sea level:	Not Reported	Note:	Not Reported
Level reading date:	1971-10-28	Feet below surface:	127.49
Feet to sea level:	Not Reported	Note:	Not Reported
Level reading date:	1971-03-18	Feet below surface:	125.85
Feet to sea level:	Not Reported	Note:	Not Reported
Level reading date:	1970-10-23	Feet below surface:	124.93
Feet to sea level:	Not Reported	Note:	Not Reported
Level reading date:	1970-03-17	Feet below surface:	123.87
Feet to sea level:	Not Reported	Note:	Not Reported
Level reading date:	1969-04-15	Feet below surface:	122.28
Feet to sea level:	Not Reported	Note:	Not Reported
Level reading date:	1968-03-13	Feet below surface:	120.37
Feet to sea level:	Not Reported	Note:	Not Reported
Level reading date:	1967-11-03	Feet below surface:	120.60
Feet to sea level:	Not Reported	Note:	Not Reported
Level reading date:	1967-03-20	Feet below surface:	118.63
Feet to sea level:	Not Reported	Note:	Not Reported
Level reading date:	1963-09-25	Feet below surface:	113.95
Feet to sea level:	Not Reported	Note:	Not Reported
Level reading date:	1963-09-01	Feet below surface:	114.00
Feet to sea level:	Not Reported	Note:	Not Reported

T76 NNW 1/2 - 1 Mile Lower

FED USGS USGS40000152101

Organization ID: USGS-CA

Organization Name: USGS California Water Science Center

007N011W07P002S Monitor Location: Well Type: Description: Not Reported HUC: 18090206 Drainage Area: Not Reported **Drainage Area Units:** Not Reported Contrib Drainage Area: Not Reported Contrib Drainage Area Unts: Not Reported

Aquifer: Basin and Range basin-fill aquifers

Formation Type: Not Reported Aquifer Type: Not Reported Construction Date: Not Reported Well Depth: Not Reported Well Depth Units: Not Reported Well Hole Depth: Not Reported

Well Hole Depth Units: Not Reported

X77 NNW **FED USGS** USGS40000152034 1/2 - 1 Mile

Contrib Drainage Area Unts:

Not Reported

Lower

Contrib Drainage Area:

Organization ID: **USGS-CA** 

Organization Name: USGS California Water Science Center Monitor Location: 007N011W07N003S Well Type: Description: HUC: 18090206 Not Reported Drainage Area: Not Reported Drainage Area Units: Not Reported

Aquifer: Basin and Range basin-fill aquifers

Not Reported

Formation Type: Not Reported Aquifer Type: Not Reported Construction Date: Not Reported Well Depth: Not Reported Well Depth Units: Not Reported Well Hole Depth: Not Reported

Well Hole Depth Units: Not Reported

Ground water levels, Number of Measurements: Level reading date: 1963-11-01 1 Feet below surface: 97.00 Feet to sea level: Not Reported

Note: Not Reported

W78 WNW 1/2 - 1 Mile **FED USGS** USGS40000151834

Lower

Organization ID: **USGS-CA** 

Organization Name: USGS California Water Science Center Monitor Location: 007N012W13G001S Well Type: Description: Not Reported HUC: 18090206 Drainage Area: Not Reported Drainage Area Units: Not Reported Contrib Drainage Area: Not Reported Contrib Drainage Area Unts: Not Reported

Basin and Range basin-fill aquifers Aquifer:

Formation Type: Not Reported Aquifer Type: Not Reported Construction Date: Not Reported Well Depth: Not Reported Well Depth Units: Not Reported Well Hole Depth: Not Reported

Well Hole Depth Units: Not Reported

**FED USGS** USGS40000151882 WNW

1/2 - 1 Mile Lower

> Organization ID: **USGS-CA**

USGS California Water Science Center Organization Name: Monitor Location: 007N012W13H001S Well Type:

Description:Not ReportedHUC:18090206Drainage Area:Not ReportedDrainage Area Units:Not ReportedContrib Drainage Area:Not ReportedContrib Drainage Area Units:Not Reported

Aquifer: Basin and Range basin-fill aquifers

Formation Type: Not Reported Aquifer Type: Not Reported Construction Date: Not Reported Well Depth: Not Reported Well Depth Units: Not Reported Well Hole Depth: Not Reported

Well Hole Depth Units: Not Reported

Y80
North
FED USGS USGS40000152139
1/2 - 1 Mile

Lower

Organization ID: USGS-CA

Organization Name: USGS California Water Science Center Monitor Location: 007N011W07Q001S Well Type: Description: Not Reported HUC: 18090206 Drainage Area: Not Reported Not Reported Drainage Area Units: Contrib Drainage Area: Not Reported Contrib Drainage Area Unts: Not Reported

Aquifer: Basin and Range basin-fill aquifers

Formation Type: Not Reported Aquifer Type: Not Reported Construction Date: Not Reported Well Depth: Not Reported Well Depth Units: Not Reported Well Hole Depth: Not Reported

Well Hole Depth Units: Not Reported

Ground water levels, Number of Measurements: 1 Level reading date: 1963-11-01 Feet below surface: 167.00 Feet to sea level: Not Reported

Note: Not Reported

U81
WSW
CA WELLS CADWR8000011641

1/2 - 1 Mile Higher

Lower

 State Well #:
 07N12W24A001S
 Station ID:
 6078

 Well Name:
 344120118055301
 Well Use:
 Unknown

 Well Type:
 Single Well
 Well Depth:
 400

Basin Name: Antelope Valley Well Completion Rpt #: Not Reported

\_\_\_\_

Y82
North
CA WELLS CADWR8000011855
1/2 - 1 Mile

State Well #: 07N11W07Q001S Station ID: 9937
Well Name: Not Reported Well Use: Unknown
Well Type: Well Depth: 0

Well Type: Unknown Well Depth: 0

Basin Name: Antelope Valley Well Completion Rpt #: Not Reported

Map ID Direction Distance

Elevation Database EDR ID Number

W83
WNW CA WELLS CADWR8000011733
1/2 - 1 Mile

1/2 - 1 Mile Lower

 State Well #:
 07N12W13H002S
 Station ID:
 5918

 Well Name:
 Not Reported
 Well Use:
 Unknown

Well Type: Unknown Well Depth: 0

Basin Name: Antelope Valley Well Completion Rpt #: Not Reported

X84
NNW
CA WELLS CADWR8000011810

1/2 - 1 Mile Lower

 State Well #:
 07N11W07N003S
 Station ID:
 9935

 Well Name:
 Not Reported
 Well Use:
 Unknown

Well Type: Unknown Well Depth: 0

Basin Name: Antelope Valley Well Completion Rpt #: Not Reported

Z85
SE CA WELLS CADWR8000011581

1/2 - 1 Mile Higher

 State Well #:
 07N11W20E001S
 Station ID:
 7296

 Well Name:
 Not Reported
 Well Use:
 Unknown

Well Type: Unknown Well Depth: 0

Basin Name: Antelope Valley Well Completion Rpt #: Not Reported

V86
West CA WELLS CADWR8000011698
1/2 - 1 Mile
Lower

 State Well #:
 07N12W13K001S
 Station ID:
 27874

 Well Name:
 Not Reported
 Well Use:
 Unknown

Well Type: Unknown Well Depth: 0

Basin Name: Antelope Valley Well Completion Rpt #: Not Reported

Y87
North
1/2 - 1 Mile
Lower

Seq: 7486 Prim sta c: 07N/11W-07Q02 S

 Frds no:
 1900693001
 County:
 19

 District:
 49
 User id:
 19C

 System no:
 1900693
 Water type:
 G

Source nam: WELL 02 Station ty: WELL/AMBNT/MUN/INTAKE

 Latitude:
 344223.0
 Longitude:
 1180507.0

 Precision:
 3
 Status:
 AR

Comment 1: Not Reported Comment 2: Not Reported Comment 3: Not Reported Comment 4: Not Reported Comment 5: Not Reported Comment 6: Not Reported

Comment 7: Not Reported

Desert Palms Trailer Park System no: 1900693 System nam:

Hqname: Not Reported Address: Not Reported City: Not Reported State: Not Reported Zip: Not Reported Zip ext: Not Reported

Pop serv: Connection: Area serve: Not Reported

Sample date: 27-DEC-17 Finding:

2.5 Chemical: NITRATE (AS N) Report units: MG/L

DIr: 0.4

DIr:

Sample date: 28-JUN-17 Finding: 270. Chemical: **IRON** Report units: UG/L

DIr: 100.

Sample date: 27-SEP-16 100. Finding:

Chemical: ALKALINITY (TOTAL) AS CACO3 Report units: MG/L DIr:

Finding: Sample date: 27-SEP-16 72. Chemical: MG/L

**CALCIUM** Report units: DIr:

Sample date: 27-SEP-16 Finding: 12.3

Chemical: AGGRSSIVE INDEX (CORROSIVITY) Report units: Not Reported

DIr:

27-SEP-16 Sample date: Finding: 8.

PH, LABORATORY Report units: Not Reported Chemical:

DIr:

09-AUG-16 Sample date: Finding: 2.1 Chemical: NITRATE (AS N) Report units: MG/L

DIr: 0.4

23-DEC-15 Sample date: Finding: 2.4 Chemical: NITRATE (AS N) Report units: MG/L

DIr: 0.4

Sample date: 05-NOV-14 Finding: 56. Chemical: CHLORIDE Report units: MG/L

05-NOV-14 Sample date: 78.

Finding: Chemical: **SULFATE** Report units: MG/L

0.5 DIr:

Sample date: 05-NOV-14 Finding: 0.12 Chemical: FLUORIDE (F) (NATURAL-SOURCE) Report units: MG/L

0.1

05-NOV-14 Sample date: Finding: 130.

Chemical: **BARIUM** Report units: UG/L 100.

05-NOV-14 Sample date: Finding: 1200. Report units: Chemical: **IRON** UG/L

Dlr: 100. 05-NOV-14 Sample date: Finding: 24. UG/L Chemical: **MANGANESE** Report units: DIr: 20. Sample date: 05-NOV-14 Finding: 890. Chemical: **ALUMINUM** Report units: UG/L DIr: 50. 05-NOV-14 380. Sample date: Finding: Chemical: TOTAL DISSOLVED SOLIDS Report units: MG/L DIr: Sample date: 05-NOV-14 9.6 Finding: Chemical: NITRATE (AS NO3) Report units: MG/L DIr: 05-NOV-14 Sample date: Finding: 2.9 Chemical: TURBIDITY, LABORATORY Report units: NTU DIr: 0.1 05-NOV-14 Sample date: Finding: 3.86 **GROSS ALPHA** PCI/L Chemical: Report units: DIr: 05-NOV-14 Sample date: Finding: 0.311 Chemical: GROSS ALPHA COUNTING ERROR Report units: PCI/L DIr: Sample date: 05-NOV-14 Finding: 1.16 Chemical: **GROSS ALPHA MDA95** Report units: PCI/L DIr: Sample date: 05-NOV-14 Finding: 1.4 Chemical: **POTASSIUM** Report units: MG/L DIr: 0. 05-NOV-14 Finding: Sample date: 33. SODIUM Chemical: Report units: MG/L DIr: 0. 05-NOV-14 Sample date: 5.9 Finding: Report units: MG/L Chemical: MAGNESIUM DIr: Sample date: 05-NOV-14 Finding: 67. Chemical: **CALCIUM** Report units: MG/L DIr: Sample date: 05-NOV-14 Finding: 190. Chemical: HARDNESS (TOTAL) AS CACO3 Report units: MG/L DIr: Sample date: 05-NOV-14 Finding: 110. **BICARBONATE ALKALINITY** Chemical: Report units: MG/L DIr: Sample date: 05-NOV-14 Finding: 93. ALKALINITY (TOTAL) AS CACO3 Chemical: Report units: MG/L

DIr:

0.

Sample date: 05-NOV-14 Finding: 7.63

Chemical: PH, LABORATORY Report units: Not Reported

Dlr: 0.

Sample date: 05-NOV-14 Finding: 1.
Chemical: COLOR Report units: UNITS

Dlr: 0.

Sample date: 05-NOV-14 Finding: 555.
Chemical: SPECIFIC CONDUCTANCE Report units: US

Dlr: 0.

88 FED USGS USGS40000151817

1/2 - 1 Mile Higher

Organization ID: USGS-CA

Organization Name: USGS California Water Science Center

Monitor Location: 007N011W17F001S Well Type: Description: Not Reported HUC: 18090206 Drainage Area: Not Reported Drainage Area Units: Not Reported Contrib Drainage Area: Not Reported Contrib Drainage Area Unts: Not Reported

Aquifer: Basin and Range basin-fill aquifers

Formation Type: Not Reported Aquifer Type: Not Reported

 Construction Date:
 19250101
 Well Depth:
 401

 Well Depth Units:
 ft
 Well Hole Depth:
 401

Well Hole Depth Units: ft

Z89 FED USGS USGS40000151384

1/2 - 1 Mile Higher

Organization ID: USGS-CA

Organization Name: USGS California Water Science Center Monitor Location: 007N011W20E001S Type: Well Description: Not Reported HUC: 18090206 Drainage Area: Drainage Area Units: Not Reported Not Reported Contrib Drainage Area: Not Reported Contrib Drainage Area Unts: Not Reported

Aquifer: Basin and Range basin-fill aquifers

Formation Type: Not Reported Aquifer Type: Not Reported Construction Date: 19550101 Well Depth: Not Reported

Well Depth Units: Not Reported Well Hole Depth: 670

Well Hole Depth Units: ft

Ground water levels, Number of Measurements: 1 Level reading date: 1963-12-01 Feet below surface: 216.00 Feet to sea level: Not Reported

Note: Not Reported

1/2 - 1 Mile Lower

Organization ID: USGS-CA

Organization Name: USGS California Water Science Center

007N011W08Z003S Monitor Location: Well Type: Description: Not Reported HUC: 18090206 Drainage Area: Not Reported **Drainage Area Units:** Not Reported Contrib Drainage Area: Not Reported Contrib Drainage Area Unts: Not Reported

Aquifer: Basin and Range basin-fill aquifers

Formation Type: Not Reported Aquifer Type: Not Reported Construction Date: 19030101 Well Depth: Not Reported

Well Depth Units: Not Reported Well Hole Depth: 260

Well Hole Depth Units: ft

AA91
NNE
FED USGS USGS40000152060
1/2 - 1 Mile

Lower

Organization ID: USGS-CA

Organization Name: USGS California Water Science Center Monitor Location: 007N011W08Z002S Well Type: Description: Not Reported HUC: 18090206 Drainage Area: Not Reported Drainage Area Units: Not Reported Contrib Drainage Area: Not Reported Contrib Drainage Area Unts: Not Reported

Aquifer: Basin and Range basin-fill aquifers

Formation Type: Not Reported Aquifer Type: Not Reported Construction Date: 19030101 Well Depth: Not Reported

Well Depth Units: Not Reported Well Hole Depth: 370

Well Hole Depth Units: ft

W92
WNW
FED USGS USGS40000151849

1/2 - 1 Mile Lower

Organization ID: USGS-CA

USGS California Water Science Center Organization Name: Monitor Location: 007N012W13G002S Well Type: Description: Not Reported 18090206 Drainage Area: Not Reported **Drainage Area Units:** Not Reported Contrib Drainage Area: Not Reported Contrib Drainage Area Unts: Not Reported

Aquifer: Basin and Range basin-fill aquifers

Formation Type: Not Reported Aquifer Type: Not Reported Construction Date: Not Reported Well Depth: Not Reported Well Depth Units: Not Reported Well Hole Depth: Not Reported

Well Hole Depth Units: Not Reported

AB93
NNW
FED USGS USGS40000152035
1/2 - 1 Mile

Lower

Organization ID: USGS-CA

USGS California Water Science Center Organization Name: Monitor Location: 007N011W07N001S Well Type: Description: Not Reported 18090206 Drainage Area: Not Reported Drainage Area Units: Not Reported Contrib Drainage Area: Not Reported Contrib Drainage Area Unts: Not Reported

Aquifer: Basin and Range basin-fill aquifers

Formation Type: Not Reported Aquifer Type: Not Reported Construction Date: 19580101 Well Depth: Not Reported

Well Depth Units: Not Reported Well Hole Depth: 225

Well Hole Depth Units: ft

94 WSW FED USGS USGS40000151591

1/2 - 1 Mile Higher

Lower

Area serve:

Organization ID: USGS-CA

USGS California Water Science Center Organization Name: Monitor Location: 007N012W13Q001S Well Type: Description: Not Reported HUC: 18090206 Drainage Area: Not Reported **Drainage Area Units:** Not Reported Contrib Drainage Area: Not Reported Contrib Drainage Area Unts: Not Reported

Aquifer: Basin and Range basin-fill aquifers

Formation Type: Not Reported Aquifer Type: Not Reported Construction Date: Not Reported Well Depth: Not Reported Well Depth Units: Not Reported Well Hole Depth: Not Reported

Well Hole Depth Units: Not Reported

Ground water levels, Number of Measurements: 2 Level reading date: 1963-09-26 Feet below surface: 137.64 Feet to sea level: Not Reported

Note: Not Reported

Level reading date: 1963-09-01 Feet below surface: 138.00
Feet to sea level: Not Reported Note: Not Reported

\_\_\_\_\_

AB95 NW CA WELLS 7485 1/2 - 1 Mile

 Seq:
 7485
 Prim sta c:
 07N/11W-07N02 S

 Frds no:
 1900649001
 County:
 19

 Frds no:
 1900649001
 County:
 19

 District:
 49
 User id:
 19C

 System no:
 1900649
 Water type:
 G

Source nam: WELL 02 Station ty: WELL/AMBNT/MUN/INTAKE

Latitude: 344216.0 Longitude: 1180537.0 Precision: 3 Status: AR

Comment 1:Not ReportedComment 2:Not ReportedComment 3:Not ReportedComment 4:Not ReportedComment 5:Not ReportedComment 6:Not Reported

Comment 7: Not Reported

Golden Sands Mhp System no: 1900649 System nam: Hqname: Not Reported Address: Not Reported City: Not Reported State: Not Reported Not Reported Zip: Zip ext: Not Reported

Pop serv: 0 Connection:

Not Reported

Sample date: 15-FEB-17 Finding: 1.3

Chemical: NITRATE (AS N) Report units: MG/L DIr: 0.4

Sample date: 21-SEP-16 Finding: 0.47

RADIUM 226 MDA95 PCI/L Chemical: Report units: DIr: 21-SEP-16 Sample date: Finding: 0.3 Chemical: **URANIUM MDA95** Report units: PCI/L DIr: 21-SEP-16 Sample date: Finding: 0.663 **URANIUM COUNTING ERROR** Chemical: Report units: PCI/L DIr: Sample date: 21-SEP-16 Finding: 0.184 Chemical: **RADIUM 226 COUNTING ERROR** Report units: PCI/L DIr: 21-SEP-16 Sample date: Finding: 0.253 Chemical: RADIUM 228 MDA95 Report units: PCI/L DIr: 0. 21-SEP-16 Sample date: Finding: 0.402 Chemical: **RADIUM 228 COUNTING ERROR** Report units: PCI/L DIr: Sample date: 17-FEB-16 Finding: 1.5 Chemical: NITRATE (AS N) Report units: MG/L DIr: 0.4 Sample date: 02-FEB-15 Finding: 120. Chemical: HARDNESS (TOTAL) AS CACO3 Report units: MG/L DIr: Sample date: 02-FEB-15 Finding: 1300. Chemical: NITRATE + NITRITE (AS N) Report units: MG/L Dlr: 0.4 Sample date: 02-FEB-15 Finding: 11.6 AGGRSSIVE INDEX (CORROSIVITY) Chemical: Report units: Not Reported DIr: Sample date: 02-FEB-15 Finding: 0.4 Chemical: TURBIDITY, LABORATORY Report units: NTU DIr: 0.1 02-FEB-15 Sample date: Finding: 5.6 Chemical: NITRATE (AS NO3) Report units: MG/L Finding: Sample date: 02-FEB-15 240. TOTAL DISSOLVED SOLIDS Chemical: Report units: MG/L DIr: Sample date: 02-FEB-15 Finding: 60. Chemical: ZINC Report units: UG/L DIr: 50. 02-FEB-15 Sample date: Finding: 60. Chemical: Report units: **IRON** UG/L DIr: 100. Sample date: 02-FEB-15 Finding: 84.5 Chemical: **BARIUM** Report units: UG/L DIr: 100.

Sample date: Chemical: Dlr:	02-FEB-15 ARSENIC 2.	Finding: Report units:	6. UG/L
Sample date: Chemical: Dlr:	02-FEB-15 SULFATE 0.5	Finding: Report units:	52. MG/L
Sample date: Chemical: Dlr:	02-FEB-15 CHLORIDE 0.	Finding: Report units:	33. MG/L
Sample date: Chemical: Dlr:	02-FEB-15 POTASSIUM 0.	Finding: Report units:	1. MG/L
Sample date: Chemical: Dlr:	02-FEB-15 SODIUM ABSORPTION RATIO 0.	Finding: Report units:	1.2 Not Reported
Sample date: Chemical: Dlr:	02-FEB-15 SODIUM 0.	Finding: Report units:	29. MG/L
Sample date: Chemical: Dlr:	02-FEB-15 MAGNESIUM 0.	Finding: Report units:	3. MG/L
Sample date: Chemical: Dlr:	02-FEB-15 CALCIUM 0.	Finding: Report units:	43. MG/L
Sample date: Chemical: Dlr:	02-FEB-15 BICARBONATE ALKALINITY 0.	Finding: Report units:	90. MG/L
Sample date: Chemical: Dlr:	02-FEB-15 ALKALINITY (TOTAL) AS CACO3 0.	Finding: Report units:	80. MG/L
Sample date: Chemical: Dlr:	02-FEB-15 PH, LABORATORY 0.	Finding: Report units:	7.7 Not Reported
Sample date: Chemical: Dlr:	02-FEB-15 SPECIFIC CONDUCTANCE 0.	Finding: Report units:	393. US
Sample date: Chemical: Dlr:	15-DEC-14 CHROMIUM, HEXAVALENT 1.	Finding: Report units:	9.2 UG/L
Sample date: Chemical: Dlr:	25-FEB-14 NITRATE (AS NO3) 2.	Finding: Report units:	7.1 MG/L
Sample date: Chemical: Dlr:	19-FEB-13 NITRATE (AS NO3) 2.	Finding: Report units:	7.6 MG/L
Sample date: Chemical:	07-FEB-12 SODIUM	Finding: Report units:	30. MG/L

#### **GEOCHECK®-PHYSICAL SETTING SOURCE MAP FINDINGS**

Dlr: 0.

Sample date: 07-FEB-12 Finding:

SODIUM ABSORPTION RATIO Not Reported Chemical: Report units:

DIr:

Sample date: 07-FEB-12 Finding: 41. Chemical: **CHLORIDE** Report units: MG/L

DIr:

07-FEB-12 Sample date: Finding: 61. Chemical: **SULFATE** Report units: MG/L

DIr: 0.5

Sample date: 07-FEB-12 446. Finding:

SPECIFIC CONDUCTANCE Chemical: Report units: US

07-FEB-12 Sample date: Finding: 7.8

Chemical: PH, LABORATORY Report units: Not Reported

DIr:

07-FEB-12 Finding: Sample date: 80.

ALKALINITY (TOTAL) AS CACO3 MG/L Chemical: Report units:

DIr:

07-FEB-12 Sample date: Finding: 100.

Chemical: **BICARBONATE ALKALINITY** Report units: MG/L

DIr:

Sample date: 07-FEB-12 Finding: 1500.

Chemical: NITRATE + NITRITE (AS N) Report units: MG/L

DIr: 0.4

Sample date: 07-FEB-12 Finding: 11.8

Chemical: AGGRSSIVE INDEX (CORROSIVITY) Report units: Not Reported

DIr:

Finding: Sample date: 07-FEB-12 80.

Chemical: TOTAL TRIHALOMETHANES Report units: UG/L

DIr:

Sample date: 07-FEB-12 0.3 Finding:

TURBIDITY, LABORATORY NTU Chemical: Report units:

DIr: 0.1

Sample date: 07-FEB-12 Finding: 6.6

Chemical: NITRATE (AS NO3) Report units: MG/L

DIr: 2.

Sample date: 07-FEB-12 260. Finding:

Chemical: TOTAL DISSOLVED SOLIDS Report units: MG/L DIr:

Sample date: 07-FEB-12 Finding: 80. CHLOROFORM (THM) Chemical: UG/L

Report units: DIr: 1.

Sample date: 07-FEB-12 Finding: 40.

CARBON TETRACHLORIDE Chemical: Report units: UG/L

0.5 DIr:

#### **GEOCHECK®-PHYSICAL SETTING SOURCE MAP FINDINGS**

Sample date: 07-FEB-12 Finding:

Chemical: CHROMIUM (TOTAL) Report units: UG/L

Dlr: 10.

Sample date: 07-FEB-12 Finding: 4. Chemical: MAGNESIUM Report units: MG/L

Dlr: 0.

Sample date: 07-FEB-12 Finding: 87.2 Chemical: BARIUM Report units: UG/L

Dlr: 100.

Sample date: 07-FEB-12 Finding: 144.

Chemical: HARDNESS (TOTAL) AS CACO3 Report units: MG/L

DIr: 0.

Sample date: 07-FEB-12 Finding: 51.
Chemical: CALCIUM Report units: MG/L

Dlr: 0.

AA96
NE
1/2 - 1 Mile
FED USGS USGS40000152059

Contrib Drainage Area Unts:

Lower

Organization ID: USGS-CA

 Organization Name:
 USGS California Water Science Center

 Monitor Location:
 007N011W08Z001S
 Type:
 Well

 Description:
 Not Reported
 HUC:
 18090206

 Drainage Area:
 Not Reported
 Drainage Area Units:
 Not Reported

Contrib Drainage Area: Not Reported
Aquifer: Basin and Range basin-fill aquifers

Formation Type: Not Reported Aquifer Type: Not Reported Construction Date: 49020101 Well Depth: Not Reported Not Reported

Well Depth Units: Not Reported Well Hole Depth: 518

Well Hole Depth Units: ft

97 NNW FED USGS USGS40000152126

1/2 - 1 Mile Lower

Organization ID: USGS-CA

Organization Name: USGS California Water Science Center Monitor Location: 007N011W07N002S Well Type: Description: Not Reported HUC: 18090206 Drainage Area: Not Reported **Drainage Area Units:** Not Reported Contrib Drainage Area: Not Reported Contrib Drainage Area Unts: Not Reported

Aquifer: Basin and Range basin-fill aquifers

Formation Type: Not Reported Aquifer Type: Not Reported Construction Date: Not Reported Well Depth: Not Reported

Well Depth Units: Not Reported Well Hole Depth: 525

Well Hole Depth Units: ft

Ground water levels, Number of Measurements: 1 Level reading date: 1963-11-01 Feet below surface: 151.00 Feet to sea level: Not Reported

Note: Not Reported

Not Reported

## **GEOCHECK®-PHYSICAL SETTING SOURCE MAP FINDINGS**

Map ID Direction Distance

Elevation Database EDR ID Number

AA98 NNE 1/2 - 1 Mile

**FED USGS** USGS40000152125

Lower

Organization ID: **USGS-CA** 

Organization Name: USGS California Water Science Center Monitor Location: 007N011W08N001S Well Type: Description: Not Reported HUC: 18090206 Drainage Area: Not Reported Drainage Area Units: Not Reported Contrib Drainage Area: Not Reported Contrib Drainage Area Unts: Not Reported

Aquifer: Basin and Range basin-fill aquifers

Formation Type: Not Reported Aquifer Type: Not Reported Construction Date: 19540101 Well Depth: Not Reported

Well Depth Units: Well Hole Depth: Not Reported 588

Well Hole Depth Units: ft

99 North 1/2 - 1 Mile Lower

**CA WELLS** CADWR8000011861

State Well #: 07N11W06R001S Station ID: 29795 Well Name: Not Reported Well Use: Unknown

Well Type: Unknown Well Depth:

Basin Name: Antelope Valley Well Completion Rpt #: Not Reported

# GEOCHECK®- PHYSICAL SETTING SOURCE MAP FINDINGS RADON

## AREA RADON INFORMATION

State Database: CA Radon

Radon Test Results

Zipcode	Num Tests	> 4 pCi/L
	<del></del>	
93535	21	0

Federal EPA Radon Zone for LOS ANGELES County: 2

Note: Zone 1 indoor average level > 4 pCi/L.

: Zone 2 indoor average level >= 2 pCi/L and <= 4 pCi/L.

: Zone 3 indoor average level < 2 pCi/L.

Federal Area Radon Information for LOS ANGELES COUNTY, CA

Number of sites tested: 63

Area	Average Activity	% <4 pCi/L	% 4-20 pCi/L	% >20 pCi/L
Living Area - 1st Floor Living Area - 2nd Floor	0.711 pCi/L Not Reported	98% Not Reported	2% Not Reported	0% Not Reported
Basement	0.933 pCi/L	100%	0%	0%

## PHYSICAL SETTING SOURCE RECORDS SEARCHED

#### **TOPOGRAPHIC INFORMATION**

USGS 7.5' Digital Elevation Model (DEM)

Source: United States Geologic Survey

EDR acquired the USGS 7.5' Digital Elevation Model in 2002 and updated it in 2006. The 7.5 minute DEM corresponds to the USGS 1:24,000- and 1:25,000-scale topographic quadrangle maps. The DEM provides elevation data with consistent elevation units and projection.

Current USGS 7.5 Minute Topographic Map Source: U.S. Geological Survey

#### **HYDROLOGIC INFORMATION**

Flood Zone Data: This data was obtained from the Federal Emergency Management Agency (FEMA). It depicts 100-year and 500-year flood zones as defined by FEMA. It includes the National Flood Hazard Layer (NFHL) which incorporates Flood Insurance Rate Map (FIRM) data and Q3 data from FEMA in areas not covered by NFHL.

Source: FEMA

Telephone: 877-336-2627

Date of Government Version: 2003, 2015

NWI: National Wetlands Inventory. This data, available in select counties across the country, was obtained by EDR in 2002, 2005 and 2010 from the U.S. Fish and Wildlife Service.

State Wetlands Data: Wetland Inventory Source: Department of Fish and Wildlife

Telephone: 916-445-0411

#### HYDROGEOLOGIC INFORMATION

AQUIFLOW<sup>R</sup> Information System

Source: EDR proprietary database of groundwater flow information

EDR has developed the AQUIFLOW Information System (AIS) to provide data on the general direction of groundwater flow at specific points. EDR has reviewed reports submitted to regulatory authorities at select sites and has extracted the date of the report, hydrogeologically determined groundwater flow direction and depth to water table information.

#### **GEOLOGIC INFORMATION**

Geologic Age and Rock Stratigraphic Unit

Source: P.G. Schruben, R.E. Arndt and W.J. Bawiec, Geology of the Conterminous U.S. at 1:2,500,000 Scale - A digital representation of the 1974 P.B. King and H.M. Beikman Map, USGS Digital Data Series DDS - 11 (1994).

STATSGO: State Soil Geographic Database

Source: Department of Agriculture, Natural Resources Conservation Service (NRCS)

The U.S. Department of Agriculture's (USDA) Natural Resources Conservation Service (NRCS) leads the national Conservation Soil Survey (NCSS) and is responsible for collecting, storing, maintaining and distributing soil survey information for privately owned lands in the United States. A soil map in a soil survey is a representation of soil patterns in a landscape. Soil maps for STATSGO are compiled by generalizing more detailed (SSURGO) soil survey maps.

SSURGO: Soil Survey Geographic Database

Source: Department of Agriculture, Natural Resources Conservation Service (NRCS)

Telephone: 800-672-5559

SSURGO is the most detailed level of mapping done by the Natural Resources Conservation Service, mapping scales generally range from 1:12,000 to 1:63,360. Field mapping methods using national standards are used to construct the soil maps in the Soil Survey Geographic (SSURGO) database. SSURGO digitizing duplicates the original soil survey maps. This level of mapping is designed for use by landowners, townships and county natural resource planning and management.

## PHYSICAL SETTING SOURCE RECORDS SEARCHED

#### LOCAL / REGIONAL WATER AGENCY RECORDS

#### FEDERAL WATER WELLS

PWS: Public Water Systems

Source: EPA/Office of Drinking Water

Telephone: 202-564-3750

Public Water System data from the Federal Reporting Data System. A PWS is any water system which provides water to at least 25 people for at least 60 days annually. PWSs provide water from wells, rivers and other sources.

PWS ENF: Public Water Systems Violation and Enforcement Data

Source: EPA/Office of Drinking Water

Telephone: 202-564-3750

Violation and Enforcement data for Public Water Systems from the Safe Drinking Water Information System (SDWIS) after August 1995. Prior to August 1995, the data came from the Federal Reporting Data System (FRDS).

USGS Water Wells: USGS National Water Inventory System (NWIS)

This database contains descriptive information on sites where the USGS collects or has collected data on surface water and/or groundwater. The groundwater data includes information on wells, springs, and other sources of groundwater.

#### STATE RECORDS

Water Well Database

Source: Department of Water Resources

Telephone: 916-651-9648

California Drinking Water Quality Database Source: Department of Public Health

Telephone: 916-324-2319

The database includes all drinking water compliance and special studies monitoring for the state of California since 1984. It consists of over 3,200,000 individual analyses along with well and water system information.

#### OTHER STATE DATABASE INFORMATION

California Oil and Gas Well Locations

Source: Dept of Conservation, Geologic Energy Management Division

Telephone: 916-323-1779

Oil and Gas well locations in the state.

#### California Earthquake Fault Lines

Source: California Division of Mines and Geology

The fault lines displayed on EDR's Topographic map are digitized quaternary fault lines prepared in 1975 by the United State Geological Survey. Additional information (also from 1975) regarding activity at specific fault lines comes from California's Preliminary Fault Activity Map prepared by the California Division of Mines and Geology.

#### **RADON**

State Database: CA Radon

Source: Department of Public Health

Telephone: 916-210-8558 Radon Database for California

Area Radon Information

Source: USGS

Telephone: 703-356-4020

The National Radon Database has been developed by the U.S. Environmental Protection Agency

(USEPA) and is a compilation of the EPA/State Residential Radon Survey and the National Residential Radon Survey. The study covers the years 1986 - 1992. Where necessary data has been supplemented by information collected at

private sources such as universities and research institutions.

## PHYSICAL SETTING SOURCE RECORDS SEARCHED

EPA Radon Zones Source: EPA

Telephone: 703-356-4020

Sections 307 & 309 of IRAA directed EPA to list and identify areas of U.S. with the potential for elevated indoor

radon levels.

#### OTHER

Airport Landing Facilities: Private and public use landing facilities

Source: Federal Aviation Administration, 800-457-6656

Epicenters: World earthquake epicenters, Richter 5 or greater

Source: Department of Commerce, National Oceanic and Atmospheric Administration

California Earthquake Fault Lines: The fault lines displayed on EDR's Topographic map are digitized quaternary fault lines, prepared in 1975 by the United State Geological Survey. Additional information (also from 1975) regarding activity at specific fault lines comes from California's Preliminary Fault Activity Map prepared by the California Division of Mines and Geology.

## STREET AND ADDRESS INFORMATION

© 2015 TomTom North America, Inc. All rights reserved. This material is proprietary and the subject of copyright protection and other intellectual property rights owned by or licensed to Tele Atlas North America, Inc. The use of this material is subject to the terms of a license agreement. You will be held liable for any unauthorized copying or disclosure of this material.

## **APPENDIX D: QUALIFICATIONS/INSURANCE**





## **Education**

University of Massachusetts Boston 2014 Bachelor of Arts (B.A.), Environmental Science

### **Training**

OSHA 40 Hour HAZWOPER

### **Highlights**

5 years in the environmental industry
3.5 years performing Phase I Environmental Site Assessments
One year performing Property Condition Assessments

## **Experience Summary**

Mr. Grondin is a Staff Assessor at Partner Engineering and Science, Inc. with over three years of experience in the Environmental Due Diligence field. He has experience performing thorough site inspections of properties including gas stations, auto repair stations, historical dry cleaners, commercial and industrial properties and apartment complexes.

From November 2014 to June 2016, Mr. Grondin worked as an Environmental Specialist providing RCRA hazardous waste management services to various clients in Boston and New York City. He served as the lead onsite support specialist for New York Methodist Hospital and Stonybrook University and was responsible for maintaining all hazardous waste accumulation areas to ensure safety and compliance with applicable state and federal regulations.

In July 2016, Mr. Grondin began working on Phase I Environmental Site Assessments and has worked on over 150 assessments in ten states nationwide. His primary responsibilities have included coordinating site inspections, conducting local, state, and federal research, building site figures using Turbo Cad, collecting soil, groundwater, radon, and sub slab soil vapor samples, and preparing technical reports. He also has one year of experience completing Property Conditions Assessments for industrial and commercial properties in Southern California.

## **Project Experience**

Site Mitigation Plan/Dust Control Plan Oversight, San Francisco, CA. Served as the lead environmental consultant on a mixed-use commercial/residential redevelopment project in the Potrero neighborhood of San Francisco. His responsibilities included air monitoring, implementing dust control procedures, maintaining daily site logs, logging shipping manifests and ensuring the subcontractors abided by health and safety procedures laid out in the Site Mitigation Plan.

Sub Slab Soil Vapor Sampling, Culver City, CA. Organized and oversaw the drilling and sampling of sub-slab soil vapor probes at a commercial property in Culver City.

800-419-4923 www.PARTNEResi.com

*5900 Wilshire Boulevard,* Los Angeles, *CA*. Phase I ESA of a 31-floor office building located within a methane hazard zone.

*MAACO Auto Paint and Collision Repair*, Various. Completed Phase I ESAs and Limited Compliance Reviews for MAACO locations in California, Arizona, and Nevada.

## **Speaking**

*Environmental Scientist,* Triumvirate Environmental Inc, *Stonybrook University*. Mr. Grondin gave a 45-minute lecture to senior-level undergraduate students regarding hazardous waste characterization, the regulatory framework of the hazardous waste industry, and the hazardous waste determination process.

#### Contact

ngrondin@partneresi.com





#### **Education**

B.A. Geography, California State University Fresno

## **Training**

OSHA 24-Hour Health and Safety Training

## **Highlights**

16 years of experience in environmental consulting Phase I Environmental Site Assessments (ESAs) Environmental Transaction Screens Desktop Reviews

## **Experience Summary**

Mr. Redding serves as a Senior Project Manager for Partner Engineering and Science, Inc. (Partner), overseeing and managing all aspects of multi-scope projects including Phase I ESAs in accordance with EPA's All Appropriate Inquiry (AAI), Property Condition Assessments (PCAs), Zoning Reports, and Seismic Assessments.

Mr. Redding has over sixteen years of project experience in the environmental consulting industry. Mr. Redding is familiar with all aspects of Due Diligence Property Assessments and the needs and requirements of a varied number of reporting standards, including ASTM E1527-13, EPA's All Appropriate Inquiry (AAI), The U.S. Small Business Administration (SBA), and customized client formats and scopes. Mr. Redding has performed and supervised over 1,000 ESAs and customized environmental assessments of a variety of properties including multi-family residential, hospitality, commercial office buildings, shopping centers, multi-tenant commercial complexes, industrial warehouses, manufacturing facilities, dry cleaning plants, gasoline service stations, automotive repair and body shops, medical facilities, food processing facilities, and agricultural properties.

#### **Project Experience**

Junior College Campus and Historical Military and Medical Hospital, Modesto, CA. Mr. Redding prepared a Phase I ESA on a junior college campus in Modesto, the site of a historical World War II era military hospital and subsequent State-run hospital. Multiple recognized environmental conditions (RECs) were identified related to current and historical uses including vehicle and facilities maintenance, underground and aboveground fueling facilities, domestic wastewater treatment systems and septic systems, and asbestos and lead-based paint issues.

*2,500-Acre Agricultural Property, Maricopa, CA*. Mr. Redding prepared a Phase I ESA on a large agricultural property within an active oil and gas production area. Multiple RECs were identified related to oil and gas well development, oil and gas production, subsurface oil and gas pipelines, aboveground fuel storage, and agricultural chemical use, storage, and application.

*Printed Circuit Board Manufacturing Facility, Redwood City, CA.* Mr. Redding prepared a Phase I ESA on a printed circuit board manufacturing facility. Multiple RECs were identified related to electroplating, etching, silk screening, chemical storage, and hazardous waste generation, storage, and treatment operations.

800-419-4923 www.PARTNEResi.com

10-Site Residential Portfolio, Central CA. Managed a multi-million dollar acquisition project consisting of Phase ESAs of ten, large-acreage, rural agricultural properties throughout Central California for a residential developer. Duties included managing, performing, and reviewing Phase I ESAs.

25-Site Grocery Chain Portfolio, OR and CA. Managed a multi-million dollar rehabilitation financing project consisting of Phase I ESAs of 25 grocery store properties throughout the State of Oregon and Northern California. Duties included managing, performing, and reviewing Phase I ESAs.

50-Site Mobile Home Park Portfolio, MI, OH, IN, and AL. Managed a multi-million dollar acquisition project consisting of 50 mobile home parks in Michigan, Ohio, Indiana, and Alabama. Duties included managing and reviewing Phase I ESAs.

#### **Contact**

jredding@partneresi.com





#### **Education**

BA, Environmental Analysis and Criminal Justice, University of California Irvine, Irvine, CA

## **Trainings**

ASTM Technical and Professional Training Hazardous Materials Management Certificate Courses, University of California Irvine

### **Highlights**

25+ years of experience in Real Estate Due Diligence/Consulting and Site Development Engineering Prepared over 10,000 Phase I Environmental Site Assessments

Managed over 30,000 Phase I Environmental Site Assessments

Managed over 1,000 Phase II Subsurface Soil/Groundwater and Soil Gas Investigations, Asbestos, Lead, and Radon Screenings

Managed Class-A Equity Property Condition Assessments with Specialized Inspections, Seismic Evaluations, ALTA Surveys, Zoning, ADA Surveys and Pest Inspections

Managed Several Civil Engineering/Geotechnical Investigations of Commercial Development Projects, Construction Doc and Cost Reviews, Construction Progress Monitoring, and Energy Benchmarking

## **Experience Summary**

Mr. Taylor is a Principal and National Client Manager with extensive experience in commercial real estate due diligence and site development engineering throughout the United States. His responsibilities include full-phase site development and environmental consulting, national client management, multi-scope contract negotiation/execution, portfolio project management, and technical report quality control. Mr. Taylor's regional and national expertise compliments the wide variety of Partner projects and client types including national and local lending institutions, asset management/investment groups, commercial/retail developers, and commercial real estate professionals.

Mr. Taylor has 25 years of experience in national commercial real estate due diligence consulting including Phase I Environmental Site Assessments, Phase II Subsurface Soil/Soil Gas Investigations, Property Condition Assessments, Seismic Evaluations, Asbestos, Lead-Paint, and Radon Surveys, ALTA Surveys, Geotechnical Investigations, Civil Engineering, MEP Special Inspections, Energy Evaluations, and Construction Monitoring.

Mr. Taylor has assessed/managed over 30,000 commercial real estate transactions throughout his professional career including several multi-million dollar asset portfolios consisting of a 29-site commercial office property acquisition, two 1,200-site cellular tower transactions, a 215-site regional shopping center vacancy evaluation, a 25-site regional grocery-store chain environmental/survey evaluation, a 16-site multifamily apartment building acquisition, a 10-site residential development acquisition, and 5-site Class A multi-specialized-scope building acquisition inspection. These transactions have included some or all of Partner's core engineering due diligence services described above. Mr. Taylor routinely manages national asset/developer clients to evaluate the environmental and structural risks associated with commercial/industrial properties prior to acquisition. These risks may be associated with past hazardous materials use (i.e., gasoline stations, dry cleaners) which require historical research combined with subsurface evaluations to assess for contamination that could devaluate the property or create a human health concern to occupants or construction workers; evaluate for asbestos, lead-based paint, and radon to

800-419-4923 www.PARTNEResi.com

determine the need for abatement or venting systems; evaluate the structural integrity of the building and assess for seismic retrofit; evaluate the roof, mechanical, electrical, plumbing systems (i.e., elevators, HVAC systems, sewer); evaluate for American Disabilities Act (ADA) deficiencies (i.e., ramps, railings, access); survey the property boundaries (i.e., ALTA Surveys); evaluate the subsurface conditions for construction suitability (i.e., Geotechnical Investigations); Civil Engineering/Design, and energy studies of the site building to meet with current requirements and systems efficiencies.

## **Project Experience**

National Quick-Serve Restaurant Chains. Multiple National Quick-Serve Restaurant (QSR) Chain development projects which include Phase I Environmental Site Assessments, Asbestos Surveys, Geotechnical Investigations, ALTA Surveys, Plat Map Survey, and Special Inspections. Mr. Taylor manages the projects with attention to client needs/timelines and fieldwork/production in order to advocate the commercial development projects and maintain report efficiencies and construction budgets. These projects require multiple scope management and coordination with clients, technical staff, subcontractors, regulatory agencies, and construction design/contractor entities. Mr. Taylor's due diligence engineering experience as well as Partner's responsiveness and expertise in national commercial real estate development engineering create successful developments and client satisfaction on an ongoing basis.

National Dental Office Chain. Multiple ground-up dental office development projects which include Phase I Environmental Site Assessments, Geotechnical Investigations, and ALTA Surveys. Mr. Taylor manages the projects with attention to client needs/timelines and fieldwork/production in order to advocate the commercial development projects and maintain report efficiencies and construction budgets. These projects require multiple scope management and coordination with clients, technical staff, subcontractors, regulatory agencies, and construction design/contractor entities. Mr. Taylor's due diligence engineering experience as well as Partner's responsiveness and expertise in national commercial real estate development engineering create successful developments and client satisfaction on an ongoing basis.

Regional Gas Station/Convenience Store Chain. Multiple ground-up gas station/convenience store redevelopment projects in California which include Phase I Environmental Site Assessments, Phase II Subsurface Investigations/Characterization, Remedial Cost Estimates with Voluntary Cleanup Regulatory Programs, Asbestos Surveys, and Geotechnical Investigations. Mr. Taylor manages the projects with attention to client/agency interaction and fieldwork/production in order to advocate the commercial development projects and maintain report efficiencies and construction budgets. These projects require multiple scope management and coordination with clients, technical staff, subcontractors, regulatory agencies, and construction design/contractor entities. Mr. Taylor's due diligence engineering experience as well as Partner's responsiveness and expertise with commercial real estate development engineering create successful developments and client satisfaction on an ongoing basis.

Beverly Hills Country Club Renovation, Beverly Hills, CA. A \$12 million-dollar renovation project which included a Phase I Environmental Site Assessment, Property Condition Assessment, Seismic Evaluation, ADA Survey, ALTA Survey and a comprehensive roof assessment. Multiple engineering professionals were coordinated and dispatched to the project site to complete due diligence assessments and cost studies associated with the planned renovation of the historic facility. The renovation was successful and exemplified Mr. Taylor's due diligence engineering experience as well as Partner's responsiveness and expertise in commercial real estate evaluation.



Commercial Office Portfolio, Philadelphia, PA. A \$186 million dollar acquisition project consisting of 29, multi-story commercial office buildings and included Phase I Environmental Site Assessments and Property Condition Assessments with special inspections of HVAC systems, elevators, and roofing systems. Multiple inspectors were coordinated and dispatched to each site within a two-week report completion timeline. Special inspection findings and related repair costs were cross-calculated with generalist inspection reporting and incorporated into the Property Condition Assessment spreadsheets for client/lender review. The acquisition was successful and exemplified Mr. Taylor's project management and negotiation skills, coordination of several in-house engineering professionals and subcontracted elevator consultants as well as Partner's responsiveness and expertise of client/lender's expedited timeline.

National Cellular Tower Portfolios. Two multi-million dollar acquisition projects consisting of over 2,400 cellular towers located throughout the United States which included Phase I Environmental Site Assessments. Multiple national inspectors were dispatched to each mountain-top tower within each state. The inspections incorporated the use of guides and four-wheel drive vehicles (primarily Jeeps) to visually inspect each tower. The acquisition project was successful and exemplified Mr. Taylor's project management skills, coordination of dozens of national inspectors, quality control reviews, and responsiveness to client's timeline.

Grocery Chain Portfolio, various locations throughout OR. A multi-million-dollar rehabilitation financing project consisting of 25 grocery store properties included Phase I Environmental Site Assessments and ALTA Surveys. Multiple inspectors were dispatched to each site within a two-week turnaround. The financing project was successful and the project exemplified Mr. Taylor's negotiation/client management skills, coordination of inspections, quality control and completion of timely reports as well as the responsiveness and professional acumen of Partner's Engineering Team.

#### **Affiliations**

ASTM Member No. 000216930 Environmental Bankers Association Risk Management Association, Director, Fresno, CA Northwest Environmental Business Council

#### **Speaking**

"Commercial Due Diligence 101", Northwest Environmental Business Council, Northwest Environmental Conference and Tradeshow, Portland, OR. Commercial Real Estate Risks and Assessments

"Regulations in Lending", Risk Management Association, Fresno, CA. Risk Tolerance and Environmental Regulation for Commercial Bankers

"Water in the Central Valley", Risk Management Association, Fresno, CA. Contaminated Sites and Environmental Remediation of Commercial Properties

#### Contact

ctaylor@partneresi.com

