Summary Form for Electronic Document Submittal

Form F

Lead agencies may include 15 hardcopies of this document when submitting electronic copies of Environmental Impact Reports, Negative Declarations, Mitigated Negative Declarations, or Notices of Preparation to the State Clearinghouse (SCH). The SCH also accepts other summaries, such as EIR Executive Summaries prepared pursuant to CEQA Guidelines Section 15123. Please include one copy of the Notice of Completion Form (NOC) with your submission and attach the summary to each electronic copy of the document.

SCH #:		
Project Title:	Barbour RV Park and Taproom - General	Plan Amendment, Rezoning, and Use Permit
Lead Agency:	Del Norte County	
Contact Name	e: Cesar Angel	
Email: cesar.	angel@co.del-norte.ca.us	Phone Number: 707-464-7254
Proiect Locati	on: Klamath	Del Norte County
-,	City	County

Project Description (Proposed actions, location, and/or consequences).

Sara Barbour, owner of a 23.87 acre parcel, located on the north side of Highway 169 in the Klamath Glen and has applied for a General Plan Amendment, Rezone and Use Permit for a Recreational Vehicle (RV Park).. The purpose of the General Plan Amendment and Rezone is to have zoning and land use designations consistent with the ability to develop an RV Park and taproom on the parcel. The RV Park would add twelve RV's in pull-through spaces with full hook ups in the location of a former residence. The project area was previously cleared for the residence. This project would also include a 1,200 square-foot barn-style building serving up to 40 patrons and would include additional outdoor seating on a deck. Additionally, a single-occupancy restroom and parking lot with thirteen spaces would be added, including one van accessible space. The RV Park and Taproom would both be accessed from Highway 169. The project would be served by an individual onsite wastewater disposal system and a connection to the McBeth Water System that is owned and operated by the Yurok Tribe.

Identify the project's significant or potentially significant effects and briefly describe any proposed mitigation measures that would reduce or avoid that effect.

The project's potentially significant effects include those to cultural resources, transportation, cultural resources, and utilities. Mitigation measures are proposed to reduce all effects to less than significant levels. Air quality mitigation includes compliance with Air Quality Management District rules and regulations. Biological resources mitigation includes botanical surveys as well as avoiding construction during bird nesting season unless appropriate surveys have been completed. Cultural resources protection mitigation as well as the requirement to use best management practices and standard procedures in the event of an inadvertent discovery. Geology mitigation requires a paleontologist to examine inadvertent paleontological discoveries. Greenhouse gas emissions are mitigated through the air quality mitigation measures. Transportation mitigation includes the need for a traffic study for certain future applications on-site, preparation of improvement plans that offset VMT generation, and recording a notice against the properties that requires future VMT mitigation. The project is located within the State Responsibility Area and is designated as a Very High Fire Risk Area. The project will be required to be developed in substantial compliance with the County's Fire Safe Regulations and/or the State's Minimum Fire Regulations depending upon when the project is physically constructed. Standards for road widths, emergency water supply, setbacks for defensible space, gates, ingress/egress must be incorporated into final plans for the development.

I/A		
rovide a list of the responsible or trustee agencies for the	project.	
North Coast Unified Air Quality Management District California Highway Patrol Caltrans District 1		
California Department of Fish and Wildlife, Region 1 CAL FIRE		
Native American Heritage Commission North Coast Regional Water Quality Control Board		

Notice of Completion & Environmental Document Transmittal Mail to: State Clearinghouse P.O. Box 3044 Sacramento, CA 95812-3044 (916) 445-4

Project Title:	
Lead Agency:	
Mailing Address:	Phone:
City:	Zip: County:
Project Location: County:	
Cross Streets:	
	'" N /°'" W Total Acres:
Assessor's Parcel No.:	
Within 2 Miles: State Hwy #:	Waterways:
Airports:	
Document Type: CEQA: NOP Draft EIR Early Cons Supplement/Subsequent E Neg Dec (Prior SCH No.) Mit Neg Dec Other:	Draft EIS
Local Action Type: General Plan Update General Plan Amendment General Plan Element Community Plan Specific Plan Master Plan Planned Unit Developm Site Plan	Rezone
Development Type: ☐ Residential: Units Acres ☐ Office: Sq.ft. Acres ☐ Commercial: Sq.ft. Acres Employees Employees	s
Project Issues Discussed in Document:	
☐ Aesthetic/Visual ☐ Fiscal ☐ Agricultural Land ☐ Flood Plain/Flooding ☐ Air Quality ☐ Forest Land/Fire Hazard ☐ Archeological/Historical ☐ Geologic/Seismic ☐ Biological Resources ☐ Minerals ☐ Coastal Zone ☐ Noise ☐ Drainage/Absorption ☐ Population/Housing Bala ☐ Economic/Jobs ☐ Public Services/Facilities	Sewer Capacity Soil Erosion/Compaction/Grading Solid Waste Land Use llance Toxic/Hazardous Wetland/Riparian Growth Inducement Land Use Cumulative Effects
Present Land Use/Zoning/General Plan Designation: Project Description: (please use a separate page if near	200000201/)

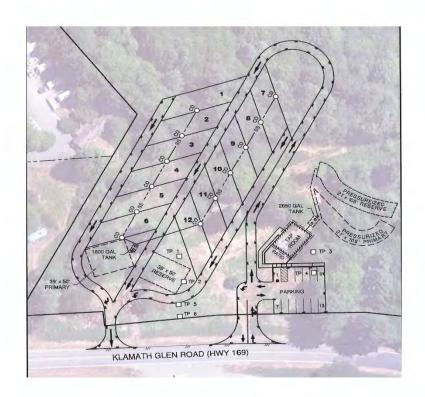
Reviewing Agencies Checklist	
Lead Agencies may recommend State Clearinghouse di f you have already sent your document to the agency p	
Air Resources Board	Office of Historic Preservation
Boating & Waterways, Department of	Office of Public School Construction
California Emergency Management Agency	Parks & Recreation, Department of
California Highway Patrol	Pesticide Regulation, Department of
X Caltrans District # 1	Public Utilities Commission
Caltrans Division of Aeronautics	X Regional WQCB # 1
Caltrans Planning	Resources Agency
Central Valley Flood Protection Board	Resources Recycling and Recovery, Department of
Coachella Valley Mtns. Conservancy	S.F. Bay Conservation & Development Comm.
Coastal Commission	San Gabriel & Lower L.A. Rivers & Mtns. Conservancy
Colorado River Board	San Joaquin River Conservancy
Conservation, Department of	Santa Monica Mtns. Conservancy
Corrections, Department of	State Lands Commission
Delta Protection Commission	SWRCB: Clean Water Grants
Education, Department of	SWRCB: Water Quality
Energy Commission	SWRCB: Water Rights
Fish & Game Region # 1	Tahoe Regional Planning Agency
Food & Agriculture, Department of	Toxic Substances Control, Department of
Forestry and Fire Protection, Department of	Water Resources, Department of
General Services, Department of	
Health Services, Department of	Other:
Housing & Community Development	Other:
Native American Heritage Commission	
ocal Public Review Period (to be filled in by lead a	gency)
Starting Date December 17, 2021	Ending Date January 17, 2022
Lead Ageпcy (Complete if applicable):	
Consulting Firm:	Applicant:
Address:	
City/State/Zip:	City/State/Zip:
Contact:	Phone:
Phone:	

Authority cited: Section 21083, Public Resources Code Reference: Section 21161, Public Resources Code.

Initial Study and Proposed Mitigated Negative Declaration

General Plan Amendment to Visitor – Serving Commercial (VSC), Rezone to Commercial Recreational, and Use Permit for Recreational Vehicle (RV) Park and Taproom

December 2021





Prepared By
Del Norte County
Community Development Department
Planning Division
981 H Street, Suite 110
Crescent City, California 95531

www.co.del-norte.ca.us

Project Information Summary

1. Project Title: Barbour Rezone, General Plan Amendment, and Use Permit for an RV

Park R2201 - GPA2201 - UP2204

2. Lead Agency Name and Address: Del Norte County

Community Development Department, Planning Division

981 H Street, Suite 110 Crescent City, CA 95531

3. Contact Person and Phone Number: Cesar Angel

(707) 464-7254

4. Project Location and APN: 4250 Highway 169, Klamath, CA

APN 141-140-013

5. Project Sponsor's Name and Address: Sara Barbour

P.O. Box 741

Klamath, CA 95548

6. County General Plan Land Use: RR (1/2)

7. County Zoning: Forest Recreation (FR-2), Rural Residential

8. Description of Project:

Sara Barbour, owner of a 23.87 acre parcel, located on the north side of Highway 169 in the Klamath Glen and has applied for a General Plan Amendment, Rezone and Use Permit for a Recreational Vehicle (RV Park). The parcel is developed with a single family residence and accessory structure. The zoning is currently Forest Recreation – 2 acre minimum lot size (FR-2), and the General Plan Land Use designation is Rural Residential - one dwelling per two acres (RR 1/2).

Ms. Barbour proposes to rezone approximately 4+ acres located along the highway frontage to the Commercial Recreational District (CR) as well as amend the General Plan Land Use designation to Visitor Serving Commercial (VSC). The purpose of the General Plan Amendment and Rezone is to have zoning and land use designations consistent with the ability to develop an RV Park and taproom on the parcel. The RV Park would add twelve RV's in pull-through spaces with full hook ups in the location of a former residence. The project area was previously cleared for the residence. This project would also include a 1,200 square-foot barn-style building serving up to 40 patrons and would include additional outdoor seating on a deck. Additionally, a single-occupancy restroom and parking lot with thirteen spaces would be added, including one van accessible space. The RV Park and Taproom would both be accessed from Highway 169.

The project would be served by an individual onsite wastewater disposal system and a connection to the McBeth Water System that is owned and operated by the Yurok Tribe.

A biological assessment was prepared for the project by Galea Biological Consulting. Biological resources include spotted owl territories which are located within 1.3 miles of the project area; however, there would be no habitat alteration or disturbance to these sites. Osprey sites are located within one mile of property; however, no disturbance is expected to occur. There are no other threatened or endangered wildlife or their habitats located at the proposed project site.

9. Surrounding Land Uses and Settings:

The property and the surrounding area to the north, east, and south are Forest Recreation - two acre minimum (FR-2). Parcels on the northern perimeter are developed with a vacant business, storage facility, mobilehome park, while property to the northeast, east, and south perimeter of the parcel are developed with residential uses. The eighteen acre parcel across Highway 169 to the West is zoned Agriculture (A) and is developed with a residence and is largely vacant. The closest cross street is Arrow Mill Road which is approximately 500 feet north of the project site. Arrow Mill Road serves approximately 30 single family residences and currently has no left turn lane from Highway 169.

10. Required Approvals: Rezone and General Plan Amendment – Del Norte County Board of

Supervisors

Use Permit – Del Norte County Planning Commission contingent upon

Approval of the Rezone and General Plan Amendment by the Del Norte

County Board of Supervisors

11. Other Approval (Public Agencies): Cal-Trans – Encroachment Permit (TBD)

12. Have California Native American tribes traditionally and culturally affiliated with the project area requested consultation pursuant to Public Resources Code section 21.080.3.1? If so, has consultation begun?

Native American tribes, traditionally and culturally affiliated with the project area have been notified of the project application completion and the beginning of the AB 52 consultation period pursuant to PRC §21.080.3.1. Notification of the beginning of the AB 52 consultation period was provided November 12, 2021. No requests for consultation pursuant to PRC §21080.3.1 were received.

Environmental Factors Potentially Affected

The environmental factors checked below would be potentially affected by this project, involving at least one impact that is a "Potentially Significant Impact" as indicated by the checklist on the following pages.

Aesthetics	Agriculture and Forestry Resources	Air Quality
Biological Resources	Cultural Resources	Energy
Geology/Soils	Greenhouse Gas Emissions	Hazards & Hazardous Materials
Hydrology / Water Quality	Land Use / Planning	Mineral Resources
Noise	Population / Housing	Public Services
Recreation	Transportation	Tribal Cultural Resources
Utilities / Service Systems	Wildfire	Mandatory Findings of Significance

Determination

On the basis of this initial evaluation:

	I find that the proposed project COULD NOT have a significant effect on the environment, and a NEGATIVE DECLARATION will be prepared.
⋈	I find that although the proposed project could have a significant effect on the environment, there will not be a significant effect in this case because revisions in the project have been made by or agreed to by the project proponent. A MITIGATED NEGATIVE DECLARATION will be prepared.
	I find that the proposed project MAY have a significant effect on the environment, and an ENVIRONMENTAL IMPACT REPORT is required.
	I find that the proposed project MAY have a "potentially significant impact" or "potentially significant unless mitigated" impact on the environment, but at least one effect 1) has been adequately analyzed in an earlier document pursuant to applicable legal standards, and 2) has been addressed by mitigation measures based on the earlier analysis as described on attached sheets. An ENVIRONMENTAL IMPACT REPORT is required, but it must analyze only the effects that remain to be addressed.
	I find that although the proposed project could have a significant effect on the environment, because all potentially significant effects (a) have been analyzed adequately in an earlier EIR or NEGATIVE DECLARATION pursuant to applicable standards, and (b) have been avoided or mitigated pursuant to that earlier EIR or NEGATIVE DECLARATION, including revisions or mitigation measures that are imposed upon the proposed project, nothing further is required.

Cesar Angel, Planner

Date

Dec 17,2021

Table of Contents

Project Information Summary	2
Environmental Factors Potentially Affected	3
<u>Determination</u>	4
1. Aesthetics	6
2. Agriculture and Forest Resources	6
3. Air Quality	7
4. Biological Resources	8
5. Cultural Resources	9
6. Geology and Soils	10
7. Greenhouse Gas Emissions	11
8. Hazards and Hazardous Materials	12
9. Hydrology and Water Quality	13
10. Land Use and Planning	14
11. Mineral Resources	14
<u>12. Noise</u>	15
13. Population and Housing	15
14. Public Services	16
15. Recreation	16
16. Transportation/Traffic	17
17. Tribal Cultural Resources	17
18. Utilities and Service Systems	19
19. Mandatory Findings of Significance	20

1. Aesthetics

Except as provided in Public Resources Code Section 21099, would the project:	Potentially Significant Impact	Less Than Significant Impact with Mitigation Incorporated	Less Than Significant Impact	No Impact
a) Have a substantial adverse effect on a scenic vista?				\boxtimes
b) Substantially damage scenic resources, including, but not limited to, trees, rock outcroppings, and historic buildings within a state scenic highway?				
c) In non-urbanized areas, substantially degrade the existing visual character or public views of the site and its surroundings? (Public views are those that are experienced from publically accessible vantage points). If the project is in an urbanized area, would the project conflict with applicable zoning and other regulations governing scenic quality?				
d) Create a new source of substantial light or glare which would adversely affect day or nighttime views in the area?			×	

Discussion of Impacts

- a. The project would have no impact on scenic vistas
- b. The project would not damage scenic resources on or near the site.
- c. The project would not degrade the existing visual character or public views of the site and its surroundings.
- d. The project does not propose any development which would create a new source of substantial light or glare which adversely affect views. Any lighting will be required to comply with Title 20 Zoning which requires that the lighting, including any permitted illuminated lighting shall be arranged so that there will be no annoying glare directed or reflected toward residences or residential districts.

2. Agriculture and Forest Resources

Would the project:	Potentially Significant Impact	Less Than Significant Impact with Mitigation Incorporated	Less Than Significant Impact	No Impact
a) Convert Prime Farmland, Unique Farmland, or Farmland of Statewide Importance (Farmland), as shown on the maps prepared pursuant to the Farmland Mapping and Monitoring Program of the California Resources Agency, to non-agricultural use?				
b) Conflict with existing zoning for agricultural use, or a Williamson Act contract?				\boxtimes
c) Conflict with existing zoning for, or cause rezoning of, forest land (as defined in Public Resources Code section 12220(g)), timberland (as defined by Public Resources Code section 4526), or timberland zoned Timberland Production (as defined by Government Code section 51104(g))?				
d) Result in the loss of forest land or conversion of forest land to non-forest use?				\boxtimes

e) Involve other changes in the existing environment which, due to their location or nature, could result in conversion of Farmland, to non-agricultural use or conversion of forest land to non-forest use?				
--	--	--	--	--

Discussion of Impacts

- **a.** No prime farmland exists on-site.
- **b.** No agricultural zoning exists on-site which would be impacted adversely by this project.
- c. Yes. The project will require the conversion of 1.5 acre forest land as defined by Public Resources Code section 12220(g)) in order to develop a portion of the site. Since the conversion area would be expected to be minimal in area, with low amounts of merchantable timber, the loss of the forest land would be considered less than significant. A condition of the project approval will be that the applicant must confirm with CAL FIRE prior to issuance of the Use Permit whether a Timber Conversion Permit is required.
- **d.** The project does not involve any other changes in the existing environment that could adversely affect farmland or timberlands.

3. Air Quality

Would the project:	Potentially Significant Impact	Less Than Significant Impact with Mitigation Incorporated	Less Than Significant Impact	No Impact
a) Conflict with or obstruct implementation of the applicable air quality plan?				\boxtimes
b) Result in a cumulatively considerable net increase of any criteria pollutant for which the project region is non-attainment under an applicable federal or state ambient air quality standard?				
c) Expose sensitive receptors to substantial pollutant concentrations?				\boxtimes
d) Result in other emissions (such as those leading to odors or dust) adversely affecting a substantial number of people?				

Discussion of Impacts

- a. This project would have no foreseeable impacts on the implementation of an air quality plan.
- b. During construction equipment used for the project would be the primary sources of air contaminants which would include engine emissions and escaped dust. Del Norte County is an attainment area for particulate matter and all other criteria pollutants designated by the state and federal standards (California Air Resources Board, 2016). The construction of twelve independent RV pull through spaces with hook-ups and 1200 square-foot taproom, would have some level of pollutant increase during construction activities. Nonetheless, this is considered to be insignificant in terms of impacts due to the attainment status of the local area.
- c. This project would involve a diminutive short-term emissions rise as a result of the small scale construction project but, would not be expected to expose sensitive receptors to substantial pollutant concentrations.
- d. This project involves the addition of twelve pull through RV spaces and taproom with a thirteen vehicle parking lot. During construction activities there are expected small-scale increases in dust and exhaust from equipment, and resulting emissions would not be significant enough to affect the surrounding properties. Average daily trips (ADT) generated by the project using 2003 San Diego Municipal Code Trip Generation Manual anticipate the RV park to generate 60 ADT. Del Norte County has determined that 110 ADT is the trigger for mitigation and due to the less than significant increase in traffic; the project is consistent with the air quality attainment plan.

4. Biological Resources

Would the project:	Potentially Significant Impact	Less Than Significant Impact with Mitigation Incorporated	Less Than Significant Impact	No Impact
a) Have a substantial adverse effect, either directly or through habitat modifications, on any species identified as a candidate, sensitive, or special status species in local or regional plans, policies, or regulations, or by the California Department of Fish and Game or U.S. Fish and Wildlife Service?				
b) Have a substantial adverse effect on any riparian habitat or other sensitive natural community identified in local or regional plans, policies, regulations or by the California Department of Fish and Game or US Fish and Wildlife Service?				
c) Have a substantial adverse effect on state or federally protected wetlands (including, but not limited to, marsh, vernal pool, coastal, etc.) through direct removal, filling, hydrological interruption, or other means?				
d) Interfere substantially with the movement of any native resident or migratory fish or wildlife species or with established native resident or migratory wildlife corridors, or impede the use of native wildlife nursery sites?				
e) Conflict with any local policies or ordinances protecting biological resources, such as a tree preservation policy or ordinance?				×
f) Conflict with the provisions of an adopted Habitat Conservation Plan, Natural Community Conservation Plan, or other approved local, regional or state habitat conservation plan?				

Discussion of Impacts

a. The Biological Assessment for Development, Barbour Property, Highway169, Del Norte County, APN 141-140-013, prepared by Galea Biological Consulting (GBC) identified no additional impacts to wildlife or any sensitive species from this project. According to GBC two northern spotted owl territories are located within 1.3 miles of the project but, there would be no habitat or disturbances to these sites. Additionally, Osprey nest sites occur within one mile of the property, however no disturbance to Osprey nest would occur at the project site. There were no other threatened or endangered wildlife species or their habitats found in, or near, the project site. Galea Biological Consulting stated the lack of wildlife impact on the project site was because the area was previously cleared for a single-family residence. Also, due to the location across a highway and pastureland, the area would not provide an appropriate habitat for wildlife and sensitive plant species.

- **b.** The *Biological Assessment for Development, Barbour Property, Highway169, Del Norte County, APN 141-140-013,* indicated there were no riparian habitat located on or near the area. No sensitive resources were located at or near the site. The project will have no impacts on sensitive resources.
- **c.** The *Biological Assessment for Development, Barbour Property, Highway169, Del Norte County, APN 141-140-013,* indicated there were no wetlands (including, but not limited to, marsh, vernal pool, coastal, etc.) habitat located on or near the area. No sensitive resources were located at or near the site. The project will have no impacts on sensitive resources.
- **d.** The *Biological Assessment for Development, Barbour Property, Highway169, Del Norte County, APN 141-140-013,* spotted owl territories are located 1.3 miles from the project are and therefore would not interfere with migration of wildlife. Migratory fish would likewise not be affected by this project, as the property is located .5 mile from the Klamath River, with a highway and open fields between the project site and river.
- **e.** The project would not conflict with any local policies or ordinances protecting biological resources.
- f. This project would not conflict with any Habitat Conservation Plans, etc.

5. Cultural Resources

Would the project:	Potentially Significant Impact	Less Than Significant Impact with Mitigation Incorporated	Less Than Significant Impact	No Impact
a) Cause a substantial adverse change in the significance of a historical resource pursuant to § 15064.5?				
b) Cause a substantial adverse change in the significance of an archaeological resource pursuant to § 15064.5?		\boxtimes		
c) Disturb any human remains, including those interred outside of dedicated cemeteries?		\boxtimes		

Discussion of Impacts

a-c. No cultural resources are known to exist on-site. The County records were searched for known cultural sites in the general project vicinity, and none were identified. The project is located on a previously disturbed site. Notice was provided to the one tribe traditionally culturally affiliated with the project area and no comment was given with regard to cultural resources. While resources are not known to exist on-site, the possibility of an inadvertent discovery is always possible during construction or other implementation activities associated with the project. In this case, mitigation measures included as CULT-1 assigned to the project will ensure that any resources located on-site will be properly treated as to not cause a significant impact.

Mitigation Measure CULT-1

An inadvertent discovery condition shall be added to the Use Permit stating that in the event of archeological or cultural resources are encountered during construction, work shall be temporarily halted and a qualified archaeologist, local tribes, and the County shall be immediately contacted. Workers shall avoid altering the materials and their context until a qualified professional archaeologist, in collaboration with the local tribes has evaluated the situation and provided appropriate recommendations. Project personnel shall not collect any resources.

Timing/Implementation: During any earthwork activities related to construction of RV spaces, taproom, and related utilities.

Enforcement: County Community Development Department

Monitoring: N/A

6. Energy

Would the project:	Potentially Significant Impact	Less Than Significant Impact with Mitigation Incorporated	Less Than Significant Impact	No Impact
a) Result in potentially significant environmental impact due to wasteful, inefficient, or unnecessary consumption of energy resources, during project construction or operation?				\boxtimes
b) Conflict with or obstruct a state or local plan for renewable energy or energy efficiency?				\boxtimes

Discussion of Impacts

- a. The project would have no foreseeable impacts on increasing wasteful, inefficient, or unnecessary energy use due to the relatively small size of the project. The project will use minimal amounts of fuel and energy.
- b. This project does not conflict with nor obstruct a state or local plan for renewable energy or energy efficiency.

7. Geology and Soils

Would the project:	Potentially Significant Impact	Less Than Significant Impact with Mitigation Incorporated	Less Than Significant Impact	No Impact
a) Directly or indirectly cause potential substantial adverse effects, including the risk of loss, injury, or death involving:				
i) Rupture of a known earthquake fault, as delineated on the most recent Alquist-Priolo Earthquake Fault Zoning Map issued by the State Geologist for the area or based on other substantial evidence of a known fault? Refer to Division of Mines and Geology Special Publication 42.				
ii) Strong seismic ground shaking?				\boxtimes
iii) Seismic-related ground failure, including liquefaction?				\boxtimes
iv) Landslides?				\boxtimes
b) Result in substantial soil erosion or the loss of topsoil?				\boxtimes
c) Be located on a geologic unit or soil that is unstable, or that would become unstable as a result of the project, and potentially result in on- or off-site landslide, lateral spreading, subsidence, liquefaction or collapse?				\boxtimes
d) Be located on expansive soil, as defined in Table 18-1-B of the Uniform Building Code (1994), creating substantial direct or indirect risks to life or property?				\boxtimes
e) Have soils incapable of adequately supporting the use of septic tanks or alternative wastewater disposal systems where sewers are not available for the disposal of wastewater?				\boxtimes
f) Directly or indirectly destroy a unique paleontological resource or site or unique geologic feature?				\boxtimes

Discussion of Impacts

- a. Del Norte County has not been mapped for Alquist-Priolo Earthquake Fault Zoning. The 23.87 acre parcel is largely comprised of gentler slopes. According to, Stover Engineering, the proposed project makes use of existing cleared areas that are relatively flat and level. Slopes at the project site are typically less than 10%. No construction is proposed on slopes steeper than 10%. The percentages of the slopes were not deemed to be enough to require the County's Hillside Development Criteria. The field visit conducted by the Environmental Review Committee did not identify any obvious risk for landslides related to the project development or any conditions that would result in substantial soil erosion or the loss of top soil. With respect to seismic impacts and possible risks, northern California is subject to seismic activity associated with the Cascadia Subduction Zone (CSZ).
- b. The Environmental Review Committee did not identify any site conditions or identify any concerns in the development proposal that would result in substantial soil erosion or the loss of the top soil. The proposed project makes use of existing cleared areas that are relatively flat and level.
- c. The project site has not has not been identified as being located with a geologic unit or soil that is unstable, or that would become unstable as a result of the project, and potentially result in, on, or off-site landslides, lateral spreading, subsidence, liquefaction or collapse.
- d. Standard and approved engineering practices shall be implemented during any excavation and construction activities. These measures will ensure that proposed buildings are structurally sound and future habitants are not exposed to geologic hazards.
- e. An On-Site Sewage Disposal Evaluation was compiled for the parcel by Stover Engineering. Wet weather testing was conducted in April 2021 and test pits were observed by the County's Environmental Health Division staff. Stover Engineering's evaluation concluded that the property was suitable for a conventional on-site sewage wastewater treatment system within specified limitations. Percolation test by Stover Engineering indicated good disposal characteristics in four of six test pit areas.
- f. The project area is not known to contain a unique paleontological resource or geologic feature.

8. Greenhouse Gas Emissions

Would the project:	Potentially Significant Impact	Less Than Significant Impact with Mitigation Incorporated	Less Than Significant Impact	No Impact
a) Generate greenhouse gas emissions, either directly or indirectly, that may have a significant impact on the environment?				
b) Conflict with an applicable plan, policy or regulation adopted for the purpose of reducing the emissions of greenhouse gases?				\boxtimes

Discussion of Impacts

a-b. In 2002, the California legislature declared that global climate change was a matter of increasing concern for the state's public health and environment, and enacted a law requiring the state Air Resource Board (ARB) to control GHG emission from motor vehicles (Health and Safety Code §32018.5 et seq.). CEQA Guidelines define GHG to include carbon dioxide (CO2), nitrous oxide (N2O), hydrofluorocarbons, perfluorocarbons, and sulfur hexafluoride. The California Global Warming Solutions Act of 2006 (AB 32) definitively established the state's climate change policy and set GHG reduction *Del Norte County – Barbour Rezone, General Plan Amendment, & Use Permit – R2201/ GPA 2201 &UP2204 – December 2021*

targets (Health and Safety Code §38500 et seq.). The state has set its target at reducing greenhouse gases to 1990 levels by the year 2020.

Construction of the project may generate GHG emissions as a result of combustion of fossil fuels used in construction equipment. Use of variety of construction materials would contribute indirectly to GHG emissions because of the emissions associated with their manufacture. The construction-related GHG emissions would be minor and short-term and would not constitute a significant impact based on established thresholds.

The project would result in the addition of twelve pass through RV hook-ups and taproom. After construction of the RV Park, it is estimated that it would generate 60 average daily trips (ADT). According to Stover Engineering, Trips generated by the taproom are local in nature and may actually reduce vehicle miles traveled in the area by providing amenities closer to Klamath Glen. Trips by the RV park do not exceed the threshold requiring mitigation.

9. Hazards and Hazardous Materials

Would the project:	Potentially Significant Impact	Less Than Significant Impact with Mitigation Incorporated	Less Than Significant Impact	No Impact
a) Create a significant hazard to the public or the environment through the routine transport, use, or disposal of hazardous materials?				\boxtimes
b) Create a significant hazard to the public or the environment through reasonably foreseeable upset and accident conditions involving the release of hazardous materials into the environment?				
c) Emit hazardous emissions or handle hazardous or acutely hazardous materials, substances, or waste within one-quarter mile of an existing or proposed school?				\boxtimes
d) Be located on a site which is included on a list of hazardous materials sites compiled pursuant to Government Code Section 65962.5 and, as a result, would it create a significant hazard to the public or the environment?				
e) For a project located within an airport land use plan or, where such a plan has not been adopted, within two miles of a public airport or public use airport, would the project result in a safety hazard or excessive noise for people residing or working in the project area?				
f) Impair implementation of or physically interfere with an adopted emergency response plan or emergency evacuation plan?				
g) Expose people or structures, either directly or indirectly to a significant risk of loss, injury or death involving wildland fires?			\boxtimes	

Discussion of Impacts

- a. The project would not cause a hazard to the public through the routine transport, use, or disposal of hazardous materials.
- b. The project would not cause a hazard to the public or environment through reasonably foreseeable accident conditions involving the release of hazardous materials into the environment.
- c. The project would not create hazardous emissions or require the handling of hazardous waste.

- d. This project is not located on a site which is included on any list of hazardous materials sites.
- e. The project is located within with in an Airport Land Use Plan for Andy McBeth Airport. The project would cause some noise during construction but, is not expected to be a safety hazard or cause excessive noise for the people residing or working in the project area. The project site is located outside the Area with Reduced Noise Levee- (FEMA).
- f. This project would not impair implementation of an emergency response plan.
- g. This project will be located in an area of surrounding vegetation; however, the RV Park and Taproom would comply with County Fire Safe Regulations with regard to road standards and ingress/egress as well as setbacks for defensible space. Additionally, new construction will comply with California Wildland Urban Interface (WUI) code and standards.

10. Hydrology and Water Quality

Would the project:	Potentially Significant Impact	Less Than Significant Impact with Mitigation Incorporated	Less Than Significant Impact	No Impact
a) Violate any water quality standards or waste discharge requirements or otherwise substantially degrade surface or ground water quality?				\boxtimes
b) Substantially decrease groundwater supplies or interfere substantially with groundwater recharge such that the project may impede sustainable groundwater management of the basin?				\boxtimes
c) Substantially alter the existing drainage pattern of the site or area, including through the alteration of the course of a stream or river or through the addition of impervious surfaces, in a manner which would:				
i) result in substantial erosion or siltation on-or off-site?				\boxtimes
ii) substantially increase the rate or amount of surface runoff in a manner which would result in flooding on- or off-site;				
iii) create or contribute runoff water which would exceed the capacity of existing or planned stormwater drainage systems or provide substantial additional source of polluted runoff; or				\boxtimes
iv) impede or redirect flood flows?				\boxtimes
d) In flood hazard, tsunami, or seiche zones, risk release of pollutants due to project inundation?				\boxtimes
e) Conflict with or obstruct implementation of a water quality control plan or sustainable ground water management plan?				\boxtimes

Discussion of Impacts

a. Project activity, on-site would not generate any significant runoff pollutants. Storm water runoff would be limited to rainfall onto graveled and/or paved areas and is not expected to violate water quality standards. It is the policy of the County to follow existing and future Federal and State water quality standards. An engineered grading and drainage plan would be required to prepared and reviewed by the County Engineer to assure that water quality and waste discharge requirements are not violated.

- b. The proposed project would not result in any net deficit of groundwater recharge. The applicant is proposing to connect to a public water system. The Community Development Department Environmental Health Division has not identified the area to be water deficient.
- c. The project, a commercial development of twelve RV pass-through spaces with hook-ups and taproom, would not exceed the capacity of any existing or proposed stormwater drainage systems or provide substantial additional sources of polluted runoff. An engineered grading and drainage would be required as a condition of the Permit to Construct required for the construction of new Special Occupancy Parks by the California Department of Housing and Community Development. . No alterations of any stream or river or other drainage pattern would occur that would cause substantial erosion or siltation. Also, there will be no change in site characteristics as a result of the project that would alter a course of a stream or river, or substantial increase the rate or amount of surface runoff in a manner that would result in flooding on- or off-site.
- d. The project is not located within a flood hazard zone, tsunami or seiche zone and would not result in the risk of pollutants due to project inundation. A review of the current Flood Insurance Rate Map was reviewed for this determination.
- e. The project would not conflict with or obstruct implementation of a water quality control plan or sustainable ground water management plan.

11. Land Use and Planning

Would the project:	Potentially Significant Impact	Less Than Significant Impact with Mitigation Incorporated	Less Than Significant Impact	No Impact
a) Physically divide an established community?				
b) Cause a significant environmental impact due to a conflict with any land use plan, policy, or regulation of an agency adopted for the purpose of avoiding or mitigating an environmental effect?				\boxtimes

Discussion of Impacts

The proposed project would not divide any community, designated planning area or surrounding area. The project site is located with the Klamath Planning Area and is designated as Rural Residential – one dwelling units per two acres in the Del Norte County General Plan (January 28, 2003). The applicant has applied for a General Amendment to Visitor Serving Commercial (VSC). The site is zoned FR-2 (Forest Recreation –2 acre minimum lot size) in the Del Norte County Zoning Ordinance; however, the applicant proposes the rezone to Commercial Recreational District for the 4+acres of the project site. The proposed project would not conflict with any regional land use or environmental plans. No environmental plans or policies of state or regional agencies are directly applicable or would be affected by the proposed project.

12. Mineral Resources

Would the project:	Potentially Significant Impact	Less Than Significant Impact with Mitigation Incorporated	Less Than Significant Impact	No Impact
a) Result in the loss of availability of a known mineral resource that would be of value to the region and the residents of the state?				\boxtimes

b) Result in the loss of availability of a locally important mineral		
resource recovery site delineated on a local general plan,		
specific plan or other land use plan?		

Discussion of Impacts

- a. The project site is not located in an area designated to have significant mineral resources, as defined by the California department of Conservation under the Surface Mining and Reclamation Act. The proposed project would not affect mineral resources in the area.
- b. The project site and the surrounding area are not subject to mineral resource recovery operations. Thus, the proposed project would not affect mining operations elsewhere in the County.

13. Noise

Would the project:	Potentially Significant Impact	Less Than Significant Impact with Mitigation Incorporated	Less Than Significant Impact	No Impact
a) Generation of a substantial temporary or permanent increase in ambient noise levels in the vicinity of the project in excess of standards established in the local general plan or noise ordinance, or applicable standards of other agencies?				×
b) Generation of excessive groundborne vibration or groundborned noise levels?				
c) For a project located within the vicinity of a private airstrip or an airport land use plan or, where such a plan has not been adopted, within two miles of a public airport or public use airport, would the project expose people residing or working in the project area to excessive noise levels?				×

Discussion of Impacts

- a. The project should not result in a significant level of noise beyond that which is already present. The project would result in the addition of twelve RV pull-through spaces with hook-ups, taproom, and parking lot on a 4+acre portion of the 23.87 acre parcel. Surrounding lands uses are primarily low intensity Forest Recreation and Agricultural with private residence with no proposed development.
- b. The project will not expose any persons to or generate excessive ground borne vibration or ground borne noise levels.
- c. The project is located within with in an Airport Land Use Plan for Andy McBeth Aiport. The project would cause some noise during construction but, is not expected to be a safety hazard or cause excessive noise for the people residing or working in the project area. The project site is located outside the Area with Reduced Noise Levee- (FEMA).

14. Population and Housing

Would the project:	Potentially Significant Impact	Less Than Significant Impact with Mitigation Incorporated	Less Than Significant Impact	No Impact	
--------------------	--------------------------------------	---	------------------------------------	-----------	--

a) Induce substantial unplanned population growth in an area, either directly (for example, by proposing new homes and businesses) or indirectly (for example, through extension of roads or other infrastructure)?		×
b) Displace substantial numbers of existing people or housing, necessitating the construction of replacement housing elsewhere?		

Discussion of Impacts

- a. The proposed project would result in an RV Park with twelve temporary use pull through spaces, 1,200 square foot taproom, and thirteen space parking lot. It would not result in substantial amount of population growth on-site nor would it affect population growth in the area.
- b. The proposed project would not displace any housing units located near the site. The project site was previously cleared of a residence and would not affect any other structures in or near the project site.

15. Public Services

Would the project:	Potentially Significant Impact	Less Than Significant Impact with Mitigation Incorporated	Less Than Significant Impact	No Impact
a) Would the project result in substantial adverse physical impacts associated with the provision of new or physically altered governmental facilities, need for new or physically altered governmental facilities, the construction of which could cause significant environmental impacts, in order to maintain acceptable service ratios, response times or other performance objectives for any of the public services:				
Fire protection?				\boxtimes
Police protection?				\boxtimes
Schools?				\boxtimes
Parks?				
Other public facilities?				

Discussion of Impacts

Fire Protection - The project must comply with the requirements of the County and State Fire Safe Regulations for fire safety and fire emergency response. The project is served by the Klamath Fire Protection District and CAL FIRE as it is located with the State Responsibility Area.

Police Protection - The project would not result in the need to alter or expand police service in the area and would not have an adverse effect on existing police service or response times. The area is served by the Yurok Tribal Police and the Del Norte County Sheriff's Office.

Schools - The project would not involve an increase in the number of school age children and as such no new schools would need to be constructed nor would additions be needed for existing schools. The Del Norte Unified School District collects a school mitigation fee on per square foot basis for new residential development. The fee goes toward the maintenance of the County school system to assure adequate classroom space is available for a growing population.

Parks - The project would allow for the development of twelve pull-through RV spaces, taproom, and parking lot. Thus would not directly nor indirectly place additional strain on existing parks.

Other Public Facilities - The project would allow for the development of twelve pull-through RV spaces, taproom, and parking lot. Thus would not directly nor indirectly place additional strain on public services or facilities.

16. Recreation

Would the project:	Potentially Significant Impact	Less Than Significant Impact with Mitigation Incorporated	Less Than Significant Impact	No Impact
a) Would the project increase the use of existing neighborhood and regional parks or other recreational facilities such that substantial physical deterioration of the facility would occur or be accelerated?				\boxtimes
b) Does the project include recreational facilities or require the construction or expansion of recreational facilities which might have an adverse physical effect on the environment?				\boxtimes

Discussion of Impacts

- a. The project would result in limited increase in the use of existing neighborhood and regional parks or other recreational facilities. The impact is not expected to be significant.
- b. The project would not result in a substantial increase in users of existing neighborhood and regional parks or other recreational facilities

17. Transportation

Would the project:	Potentially Significant Impact	Less Than Significant Impact with Mitigation Incorporated	Less Than Significant Impact	No Impact
a) Conflict with a program, plan, ordinance or policy addressing the circulation system, including transit, roadway, bicycle and pedestrian facilities?				\boxtimes
b) Would the project conflict or be inconsistent with CEQA Guidelines section 15064.3, subdivision(b)?				
c) Substantially increase hazards due to a design feature (e.g., sharp curves or dangerous intersections) or incompatible uses (e.g., farm equipment)?				
d) Result in inadequate emergency access?				

Discussion of Impacts

a. The project is not anticipated to conflict with a program, plan, ordinance, or policy addressing any circulation system.

b. The project is not expected to be inconsistent with CEQA Guidelines section 15.064.3, subdivision (b). According to the assessment performed by Stover Engineering, the project is anticipated to generate 60 Average Daily Trips (ADT) for the RV Park and 120 ADT for the Taproom. The taproom was determined to be local in nature and not included in the final calculation for determining the threshold that triggers the application of VMT mitigation. According to Stover Engineering, trips generated by the taproom may actually reduce vehicle miles traveled in the area by providing amenities closer to Klamath Glen.

According to the 2020 Del Norte Region SB 743 Implementation Plan, the Traffic Analysis Zone (TAZ 104) containing in the project area describes the average VMT to be approximately 30.13 daily per capita and 39.79 daily per employee. Further, the Plan provides for thresholds of significance that screen certain projects out of constituting a significant impact toward VMT generation. In this case, the project is expected to generate less than 110 trips per day, so it can be considered to have a less than significant impact as a 'Small Project' under Section 3.2.1 of the SB 743 Implementation Plan.

- c. The project does not increase hazards due to a design feature. The project would allow access to the property from an existing encroachment from U.S. Highway 169 to the parcel. Improvements to the encroachments may be a condition of the use permit. There are no dangerous features in the project area and this project would not require improvements that would introduce circulation or traffic safety hazards.
- d. The project would no impact on emergency access in the surrounding area.

18. Tribal Cultural Resources

Would the project:	Potentially Significant Impact	Less Than Significant Impact with Mitigation Incorporated	Less Than Significant Impact	No Impact
a) Cause a substantial adverse change in the significance of a tribal cultural resource, defined in Public Resources Code section 21074 as either a si feature, place, cultural landscape that is geographically defined in terms of the size and scope of the landscape, sacred place, or object with cultural value to a California Native American tribe, and that is:				
i) Listed or eligible for listing in the California Register of Historical Resources, or in a local register of historical resources as defined in Public Resources Code section 5020.1(k), or		\boxtimes		
ii) A resource determined by the lead agency, in its discretion and supported by substantial evidence, to be significant pursuant to criteria set forth in subdivision (c) of Public Resources Code Section 5024.1. In applying the criteria set forth in subdivision (c) of Public Resource Code Section 5024.1, the lead agency shall consider the significance of the resource to a California Native American tribe.		\boxtimes		

Discussion of Impacts

a. The project would have no foreseeable impacts on tribal cultural resources. A member of the Environmental Review Committee is a Native American representative and has not issued notice of any concern of resources on-site. Further, an AB 52 tribal consultation has been sent to local tribes associated with the project area and no requests for consultations have been received by the Lead Agency.

Mitigation Measure: TRIBAL CULTURAL: RESOURCES-1

a. An inadvertent discovery condition shall be added to the Use Permit stating that in the event of archeological or cultural resources are encountered during construction, work shall be temporarily halted and a qualified archaeologist, local tribes, and the County shall be immediately contacted. Workers shall avoid altering the materials and their context until a qualified professional archaeologist, in collaboration with the local tribes has evaluated the situation and provided appropriate recommendations. Project personnel shall not collect any resources.

Timing/Implementation: During any earthwork activities related to the construction of the RV pull through space, taproom, parking lot, and related utilities.

Enforcement: County Community Development Department

Monitoring: N/A

19. Utilities and Service Systems

Would the project:	Potentially Significant Impact	Less Than Significant Impact with Mitigation Incorporated	Less Than Significant Impact	No Impact
a) Require or result in the relocation or construction of new or expanded water, wastewater treatment, or stormwater drainage, electric power, natural gas, or telecommunications facilities, the construction or relocation of which could cause significant environmental effects?				\boxtimes
b) Have sufficient water supplies available to serve the project and reasonably foreseeable future development during normal, dry and multiple dry years?			\boxtimes	
c) Result in a determination by the wastewater treatment provider which serves or may serve the project that it has adequate capacity to serve the project's projected demand in addition to the providers existing commitments?				×
d) Generate solid waste in excess of State or local standards, or in excess of the capacity of local infrastructure, or otherwise impair the attainment of solid waste reduction goals?				
e) Comply with federal, state, and local management and reduction statutes and regulations related to solid waste?				

Discussion of Impacts

- a. The project will result in the addition of twelve pass-through RV spaces with full hook ups, 1,200 square foot taproom, and parking lot. The project will result in the construction of new expanded water and pressurized on-site wastewater treatment. A primary system measuring 21'x108' and a reserve area measuring 21'x108'.
- b. The project would not have a significant impact on water supplies available to the parcel. The project will be served by public water provided by the Yurok Tribe. The area has not been identified as being deficient in water.
- c. The project will be served by a private onsite wastewater treatment system. No burden will be placed on a public wastewater treatment provider.
- d. The solid waste generated by the RV Park and taproom would not significantly impact the capacity of service providers.
- e. No conflict with solid waste regulations is expected.

20. Wildfire

Would the project:	Potentially Significant Impact	Less Than Significant Impact with Mitigation Incorporated	Less Than Significant Impact	No Impact
a) Substantially impair an adopted emergency response plan or emergency evacuation plan?				\boxtimes
b) Due to slope, prevailing winds, and other factors, exacerbate wildfire risks, and thereby expose project occupants to pollutant concentrations from a wildfire or the uncontrolled spread of a wildfire?				\boxtimes
c) Require the installation or maintenance of associated infrastructure (such as roads, fuel breaks, emergency water sources, power lines or other utilities) that may exacerbate fire risk or that may result in temporary or ongoing impacts to the environment?				×
d) Expose people or structures to significant risks, including downslope or downstream flooding or landslides, as a result of runoff, post-fire slope instability, or drainage changes?				\boxtimes

Discussion of Impacts

- a. The project would not substantially impair an adopted emergency response plan or emergency evacuation plan.
- b. The project, as designed and sited on the property, would not expose project occupants to pollutant concentrations from a wildfire or the uncontrolled spread of a wildfire. The development is located on the north westerly portion of the property where vegetation is less dense than elsewhere on the property.
- c. The project is located within the State Responsibility Area and is designated as a Very High Fire Risk Area. The project will be required to be developed in substantial compliance with the County's Fire Safe Regulations and/or the State's Minimum Fire Regulations depending upon when the project is physically constructed. Standards for road widths, emergency water supply, setbacks for defensible space, gates, ingress/egress must be incorporated into final plans for the development. Significant changes to the State's Minimum Fire Safe Regulations are anticipated to go into effect as of the date of this Initial Study. Fuel breaks and other safety measures may be required unless the implementation of the regulations is delayed by the Board of Forestry. A mitigation measure is added to generally describe all local and state standards applicable to the project. Additional specific conditions related to the implementation of the standards will be placed on the Use Permit (i.e. road standards, establishing an emergency water supply etc.). CAL FIRE will review the Permit to Construct the park for compliance with the current standards.
- d. The project as designed and sited will not expose people or structures to significant risks, including downslope or downstream flooding or landslides, as a result of runoff, post-fire slope instability, or drainage changes

Mitigation Measure: WILDFIRE - 1

The project shall comply with the Del Norte County Fire Safe Regulations (Del Norte County Code Title 19) and/or the California Minimum State Fire Safe Standards depending upon when construction of the project occurs. All structures shall comply with the State's Wildland Urban Interface (WUI) Codes and Standards including Chapter 7A of the California Building Code (CBC) and Chapter R337 of the California Residential Code (CRC).

Timing/Implementation: Some standards will be required prior to issuance of the building permit while some will be verified prior to issuance of a certificate of completion and/or occupancy.

Enforcement: County Community Development Department

Monitoring: Inspections prior to building permit issuance and ongoing until final certificate of completion and/or occupancy is issued by the County.

21. Mandatory Findings of Significance

Would the project:	Potentially Significant Impact	Less Than Significant Impact with Mitigation Incorporated	Less Than Significant Impact	No Impact
a) Does the project have the potential to substantially degrade the quality of the environment, substantially reduce the habitat of a fish or wildlife species, cause a fish or wildlife population to drop below self-sustaining levels, threaten to eliminate a plant or animal community, substantially reduce the number or restrict the range of a rare or endangered plant or animal or eliminate important examples of the major periods of California history or prehistory?				
b) Does the project have impacts that are individually limited, but cumulatively considerable? ("Cumulatively considerable" means that the incremental effects of a project are considerable when viewed in connection with the effects of past projects, the effects of other current projects, and the effects of probable future projects)?				
c) Does the project have environmental effects which will cause substantial adverse effects on human beings, either directly or indirectly?				×

a-c. The project does not have the potential to substantially degrade the quality of the environment, substantially reduce the habitat of a fish or wildlife species, cause a fish or wildlife species to drop below self-sustaining levels, threaten to eliminate a plant or animal community, substantially reduce the number or restrict the range of a rare or endangered plant or animal or eliminate important examples of the major periods of California history or prehistory. Additionally, the project does not have impacts that are individually limited but cumulatively considerable and does not have environmental effects which will cause substantial adverse effects on human beings directly nor directly.



YUROK TRIBE

Public Water Systems



Mr. Marty Barbour 4150 Hwy 169 Klamath, CA 95548

Subject: Will Serve Letter for Taproom and Office at 4150 Hwy 169 Klamath, CA 95548

Dear Mr. Borden,

This letter confirms the Yurok Public Utilities Department has the capacity to provide water to the location in the subject line from our Terwer Public Water System with the following stipulations:

- 1. The property owner will be responsible for the \$5,000 connection fee;
- The property owner will be responsible for all infrastructure and labor costs necessary to complete connections from the metered connection to the property owner's infrastructure;
- 3. The property owner will be responsible for all infrastructure and maintenance on the property owner's side of the meter;
- 4. Due to limitations of existing main lines, property owner will supply and use water storage tanks that will store enough water for daily use of the Taproomn AND any county required fire flow for the property;
- 5. During extreme drought conditions, drought ordinances and water rationing may be implemented for all residential and commercial connections.

Sincerely,

Mike Searcy PWS Manager Yurok Tribe (530) 625-4130 ext. 1625 (707) 768-0566

STOVER ENGINEERING

civil Engineers and Consultants

PO Box 783 - 711 H Street Crescent City CA 95531 Tel: 707.465.6742 Fax: 707.465.5922 falossstovarenga om

MARTIN & SARA BARBOUR PO BOX 741 KLAMATH, CA 95548 Job Number: 4757

28 October 2021

RE: On-site Wastewater Treatment System Evaluation – APN 141-140-013-000

Dear Mr. and Mrs. Barbour,

At your request, Stover Engineering performed an on-site wastewater treatment system (OWTS) evaluation for development on the subject parcel located on Klamath Glen Road (Highway 169) in Klamath, CA. The parcel is approximately 24 acres in size. The proposed development is a 1,200 square foot taproom and a twelve-space seasonal RV park. The taproom and RV park are proposed as two separate phases of development. Separate OWTS systems are proposed for each phase. Water is provided on the site by the Yurok Tribe (McBeth) water system. Based on our investigation, it is our opinion that a pressurized leachfield and reserve areas can be located on the parcel to serve the taproom, and a conventional leachfield and reserve area can be located on the parcel to serve the RV park. This report conforms to the Del Norte County Sewage Disposal Ordinance (design standards).

Our staff performed field observations during wet weather percolation testing season on 15 April 2021 to determine suitability for OWTS systems on the parcel. Branden Hendrix of the Del Norte County Environmental Health Division was notified in advance of the observations but declined to attend. The existing ground at the site slopes down toward the west at approximately five percent. Six test pits were excavated to a depth of 8 feet below ground surface (bgs) with a backhoe and are designated TP-1 through TP-6 as indicated on the attached site sketch and test pit logs. No groundwater or mottling was observed in any of the test pits. Soils observed in the test pits are summarized on Tahle 1.

Table 1 - Soils Observation Results

Table 1 Solid Wobel Fation Teorgian							
Test Pit	Type/Depth		Type/Depth		Type/Depth		Groundwater
TP-1	Topsoil	0'-2'	Loamy Sand	2' - 8'			None observed
TP-2	Topsoil	0'-2'	Loamy Sand	2'-8'		- mine	None observed
TP-3	Topsoil	$0^{2}-1^{2}$	Loamy Sand	1'-8'	T 4 1		None observed
TP-4	Topsoil	0'-2'	Loamy Sand	2'-8'			None observed
TP-5	Topsoil	0'-3'	Loamy Sand	3'-7'	Sandy loam	7'-8'	None observed
TP-6	Topsoil	0'-4'	Loamy Sand	4'-6'	Sandy loam	6'-8'	None observed

Our staff performed wet weather percolation testing for test pits TP-2, TP-3, TP-4, and TP-6 on the same day. All percolation tests were performed at a depth of 3 fect bgs. Percolation testing determined a stabilized percolation rate of 6.7 minutes per inch (MPI) at TP-2, 8.6 MPI at TP-3, 6.7 MPI at TP-4, and 7.5 MPI at TP-6. The percolation rates for all test pits are within the acceptable range for onsite wastewater disposal in accordance with the design standards.

The minimum separation distance to groundwater from the bottom of pressurized leachfields is three feet, in accordance with the Regional Water Quality Control Board's North Coast Basin Plan,

and five feet for conventional systems according to the same. Based on the percolation test results and our calculations, there is sufficient area to locate two separate disposal systems and reserve areas as shown on the attached site sketch. Due to the topography of the site and space constraints, it was necessary to position the disposal areas as shown on the site sketch. Soils observed in Test Pits 1 through 4 were consistent, and percolation testing indicated good disposal characteristics in all test pit areas.

Copies of the site evaluation summary, site sketch, soils exploration logs, percolation test logs, and design calculations are attached with this letter. Note that this report does not constitute construction documents for the proposed pressurized systems. Construction drawings and details will be required prior to obtaining an OWTS permit. Stover Engineering can provide those drawings when they are needed.

Please be informed that grading activities which disturb the reserve or primary areas indicated on the attached site plan will alter the suitability of the existing soils and subsequently invalidate the findings of our report. In addition, the placement of both on-site and off-site future improvements, including but not limited to wells and water lines, must adhere to the setbacks indicated on the Site Evaluation Summary sheets (pages 3 and 4).

The recommendations contained in this letter are based on data obtained during the stated site observations only. Soil conditions may vary throughout the site of the proposed disposal areas. Stover Engineering assumes no liability for conditions that differ from those observed by our staff at the time of the site visit.

We trust that this provides the information you require. Please feel free to contact us if you have any questions.

Very truly yours,

STOVER ENGINEERING

Grant Goddard, EIT Assistant Civil Engineer

Ward L. Stover, PE

Principal

Attachment (20 pages)

Willow Line RV Park and Taproom

Supplemental Information

Project Description:

The proposed Willow Line RV Park and Taproom project includes a taproom, parking lot, and small RV park. The RV Park component will serve up to twelve independent RVs in pull-through spaces with full hookups. The taproom component is a 1200 square-foot barn-style building serving up to 40 patrons, with additional outdoor seating on a deck. The taproom includes an accessible single-user restroom and a parking lot with 13 spaces, including one van accessible space.

Existing Uses:

The project site was previously developed with a residence and horse paddock that have been removed. An existing residence is located approximately 500 feet southeast of the project area on the property. Crivelli's Bar is adjacent to the property. Crivelli's is currently closed indefinitely but was similar to the proposed taproom. The property is also adjacent to an existing mobile home park.

Slope Stability:

The proposed project makes use of existing cleared areas that are relatively flat and level. Slopes at the project site are typically less than 10%. No construction is proposed on slopes steeper than 10%.

Water Information:

Water is provided to the property and the existing residence by the McBeth water system which is owned and operated by the Yurok Nation.

Plan of Operation (Prepared by Sara Barbour):

The project is being proposed as an RV park and tap room. RV Park will be offered for seasonal and tourist use intended for year round, short term stay. (Short term stay is considered up to three months). RV spaces will be offered as full hook up, 30 and 50 amp availability.

Willow Line Tap Room will be a family-friendly (including dogs) tap room where we will offer beer, wine, and non-alcoholic beverages. We would like to showcase local breweries and offer a space for people to socialize and come together. We would like to offer pre-made snacks and appetizers that don't require a commercial kitchen, but our plan of operation is not contingent on this service.

Outdoor activities such as cornhole, washers, and jumbo jenga will be available for guests. An outdoor deck area will be available for additional seating which can be used by out RV guests even during off hours. Our goal is to create a space that appeals to both locals and tourists. We will be 7 days a week in the summer season (Memorial Day – Labor Day) from 12:00 PM - 11:00 PM. During the off season, we plan to be open 4 days a week, Thursday – Sunday 12:00 PM - 9:00 PM. Off season hours may shift, according to sales and number of patrons frequenting the facility.

STOVER ENGINEERING

SITE EVALUATION SUMMARY

Owner: MARTY BARBOUR

Date: 4/15/21

Address: Po Box 741

Job No.: 4757

KLAMATH CA

APN: 141-140-013-000

Location: "4200" KLAMATH GLEN RD- RU PARK AREA

Lot Size: 24 AC+/-

Water System: YURUK TKIB原

UMTER SYSTEM

Ground Slope: < 20% DOWN TO WEST

(UN PRUPERTY)

Setbacks:	Septic tank	Leach Field
(Delnorte County Minimum)		
Property Line	<pre> (10')</pre>	√ (10¹)
Well	√ (100')	✓ (100')
Water Line	(10')	✓ (10¹)
Stream	√ (100')	√ (100')
Drainage Channel	√ (50′)	√ (50')
Ocean, Lake, etc.	и / A (50')	N/A (100')
Bluff or Cutback	(25')	(25')

Primary Area Site(s): TP - 2

Replacement Site(s): TP-G

Other excavations TP-1, TP-3, TP-4, TP-5

Depth to Hardpan, Bedrock, Etc.: ハゥルモ FOUND

Depth To Groundwater: NoNE OBSERVED

Depth to Mottling: NDNで、DBSビRVED

Other Factors:

Soil analysis zone: NOT TESTED Percolation Rate: 6.7 - 7.5 MPI (RANGE)

Depth of Soils

under leachfield Required: 15 FT

Actual Depth Available: 35 FT

Replacement Area Available: YES

Adequate? Y ₹ 5

Other Comments: RV SEPTIC SYSTEM (COMBINED!) NEEDS TO BE UPHILL PROM DISPUSAL FIELD

STOVER ENGINEERING

SITE EVALUATION SUMMARY

Owner: Marty Barbour

Date: 4/15/21

Address: PO Box 741

Job No.: 4757

APN: 141-140-013-000

Klamath CA
95548

Location: "4200" KLAMATH GLEN RD - TAPROOM SITE

Lot Size: 24 AC +/-

Water System: YUROK TRIBE

WATER SYSTEM

Ground Slope: VARIES 3 < スピル WHERE TEST PITS LOCATED

(ON PROPERTY)

Setbacks: (Delnorte County Minimum)

Septic tank	Leach Field

	_
v′ (10')	Y (10')
v′ (100')	(100')
,· (10')	⊌ (10°)
,/ (100')	(100')
, (50')	√ (50°)
. (50')	N/A (100')
, (25')	V (25')
	(100') (10') (100') (50')

Primary Area Site(s): Tp-3

Replacement Site(s): TP-4

Other excavations TP-1, TP-Z, TP-5, TP-6

Depth to Hardpan, Bedrock, Etc.: NON活 FOUND

Depth To Groundwater: NUNT - 039878811

Depth to Mottling: するのわっこ もごろどれりとり

Other Factors: YUROK TRIBE WATER TINE A ZOU SE OF TP- 2 & TF. 4, STRUME US ~ 200 OPHILL

Soil analysis zone: NOT TONED Percolation Rate: 6.7 - 8.6 MPI (RANGE)

Depth of Soils

Actual Depth

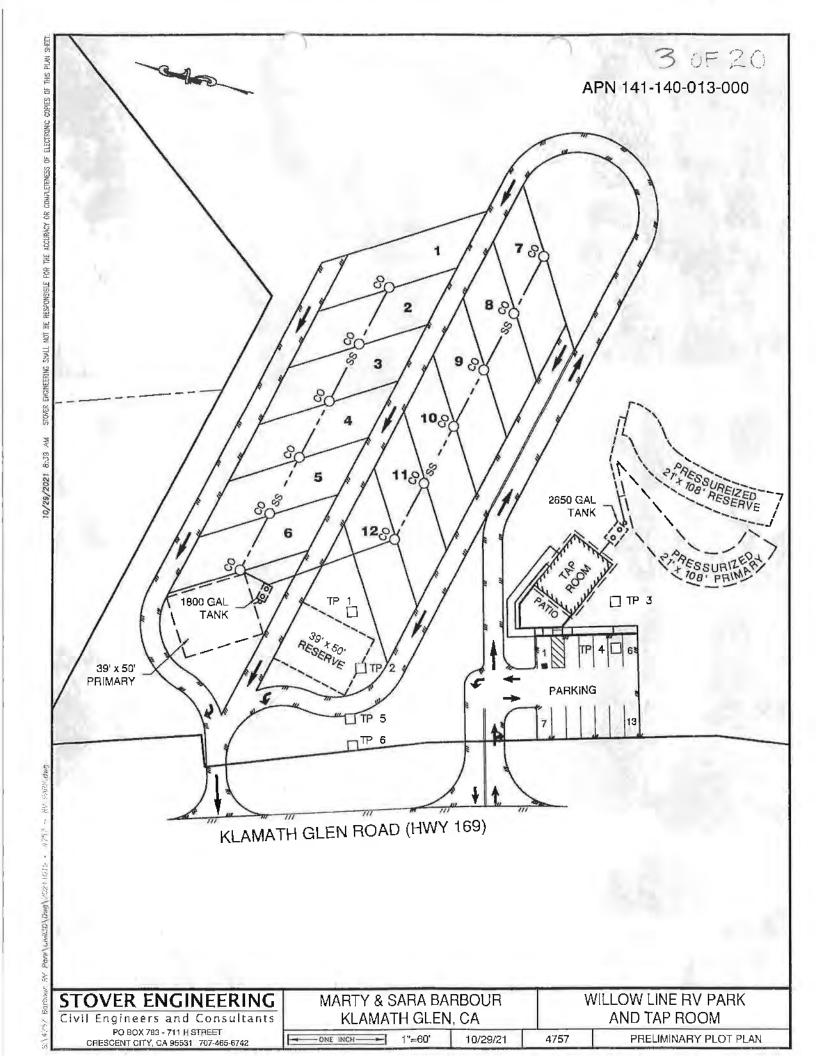
under leachfield Required: 5 FT

Available: っちて

Replacement Area Available: 💚 💆 🥯

Adequate? 965

Other Comments: ADDITIONAL AREAS TESTED FOR FUTURE RV MRK DEVELOPMENT



Project Name B	ARBOUR OWTS	EXPLORATION BY Job Number 4.5	Date 4/15/2 APN (41-19		
Soil Sample	Depth (ft)		Soil D	escription	(
	0'	Color	Type	Structure	Saturation
	1	BRUWH	TOPSOIL	_ Krose	マダイ
	2				
NO PERC	3	_181	YMAGI	C 12 A 3 (BAKFLY
	4	Shimn Lyn	SAND	OKN L.	700000
	5				
	6				
	7				
	8		TTOM AT ?	8' 865 R 085EEVE	t-a
	9		NO WATES	A. 00% & M. C.	₽
	10				
	11				
	12				

Project Name BARBOUR OWTS Hole Number Z		by 686 Job Number 4757 Hole Type BACKHOE		•		
Soil Sample	Depth (ft) 0'	Soil Description				
	U	Color	Туре	Structure	Saturation	
	1	BREDUN	700501L	L005E	DRY	
	2				<i>y</i> ' '	
PERC	3	-				
	4	TAN BROWN	LDAM SAND	BLOCKY	BARBLY	
	5					
	6					
	7					
	8	ì	BOTTOM			
	9	1001	BOTTO W	R 035.		
	10					
	11	-				
-	12					

Project Name BARBOUR OWTS Hole Number 3		Job Number 리	by GBS 1757 CKHOE	Date 4/(5/	Z1 0-013-000	
Soil Sample	Depth (ft)	Soil Description				
	0'	Color	Туре	Structure	Saturation	
	1		TOPSOLL SOME TRASY	- 1-005E	DRY	
	2					
PERC	3	TAN BROWN	LOAMY	SHOCKLY GRUNULAR	DRY.	
	4					
	5					
	6			:		
	7					
	8	The same	11111	11/1/11		
-	9		BOTTOM OF	= HOLE 2 08 SERVE	D	
	10					
	11	_				
-	12					

Project Name BARBOUR OUTS Hole Number			757 CKHOE	,	
Soil Sample	Depth (ft) 0'	Soil Description			
		Color	Туре	Structure	Saturation
	1)		TOPSOIL		DRY
	2		1 863)		
PERC	3	TAN	LOAMY	BLOCKY	
	4	- Blooco 1/2	LOAMY	GRANULAR	DRY
	5			(Y	
-	6				
	7				,
	8				
	9		BOTTOM CO	F HOLE	
	10	Ì		20 74 7	
	11				
	12	+			

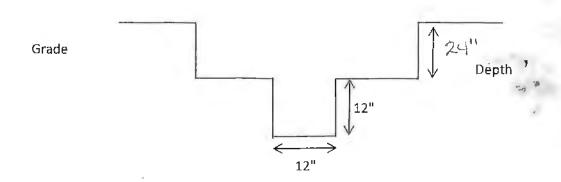
Project Name BARBOUR OWTS Hole Number 5				Date 4/15/2	
Depth Soil Sample (ft)			Soil De	escription	4 10 30,000
	0'	Color	Туре	Structure	Saturation
	1	BROWN	LOAM	GRANULOR	DRY
NO PERC	2	_	(LDAMY)		
	3	1			
	4	TAN BROWN	LOAMY (GRANULAR	DRY
	5	-			
	6				
	7				
	8	GRAY S	YOUA.	Pock V	BARELY MOIST
	9	BC	TTOM OF	HOLE WATER UBS	ERVED
_	10				
	11				
	12	-			

Project Name	ARBUUR. JUUTS	Job Number ႕	ON TEST LOG by GBG 757 CKHOE	Date 4/15/	Z-1 O-013-00G			
Soil Sample	Depth (ft)		Soil Description					
	0'	Color	Туре	Structure	Saturation			
		BROWN	MAG	GRANULAR	DRY			
	1	- 5KvWN	TOPSOIL (LOAMY SAND)	GKAHVLAK				
	2	-			\$			
PERC	3		1	·				
	4							
-	5		OAMY GR. SAND	MALVIAR	BARELY MOIST			
-	6		l n		· · · · · · · · · · · · · · · · · · ·			
-	7		NDY ~		O BARELY			
}	8	GRAY L	DAN COBBLES	DE	NA(ST			
-	9			OF HOLE S OBSERVE!	D			
-	10							
-	11							
	12							

			PERCOL	ATION TEST	ΓLOG		
Project Name	BARE	10 R	Job#	4757	Test	Date4/15/21Logged By	GB6
Hole Number	2	Hole Type	SACKHOE/H	(AND Hole Ele	vation	Water Tabl	e >8'865
Soil Type SANI	MAGLIYC	Water Sup	ply BUC	KET		APN 141-140-0	

Begin Time	End Time	Begin Level (inch)	End Level (inch)	Elapsed Time (minutes)	Drop (inch)	Rate (min/inch)
2:21	236	7.5	14-+	15	6.5	23
2:36	7:51	8	12.25	15	4.75	3.5
2151	3:06	7.75	10.5	15	2.75	5.5
306	3:21	7.5	11.25	15	3.75	4
13/21	3:36	8	10.5.	15	2.5	6
3:36	3:51	8	10.25	15	2.25	6.7
3:51	4:06	8.25	0.0)	15	1.75	8.6
436	4:21	7	9.25	IS	2.25	6.7
4:21	4:36	6.75	9.0	IS	2:15	6.7
76	Þ				ne de la companya de	
				-		

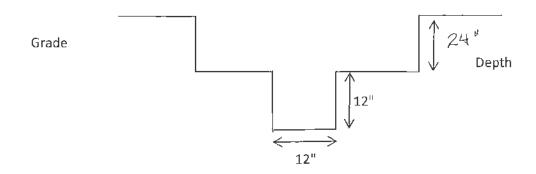
STABILIZED RATE = 6.7 MIN/INCH



		PEI	RCOLATI	ON TEST L		
Project Name	BAT BOU	!<	Job# 3	4757	Test Date 4/15/21	Logged By 영영을
Hole Number	_3	Hole Type BAC	HOE/HAND	Hole Elevati	ion	Water Table > 3 965
Soil Type SAN	DY LOAM	Water Supply	BUCK	<u> </u>	APN [41-140-013-000

Begin Time	End Time	Begin Level (inch)	End Level (inch)	Elapsed Time (minutes)	Drop (inch)	Rate (min/inch)
2:25	2,00	7.25	13.0	15	4.75	3.2
240	2:55	8.75	11.5	15	2.75	S.5
2.55	3:10	9.0	10.75	15	1.25	12
3105	3125	7.0	10.75	(5	3.25	4.6
3'25	3-,40	8.25	10,5	15	2.25	6.7
3,40	3:55	7.75	9,6	15	1.75	8.6
	÷110	6.75	9,0	(5	2.25	6.7
4:10	4:25	7.0	8.75	15	1.75	8.6
4:25	4:40	6.75	<i>ଷ.</i> 5	lS	1.75	8,6
1 .5					5	

STABILIZED RATE = 8.6 MIN/INCH

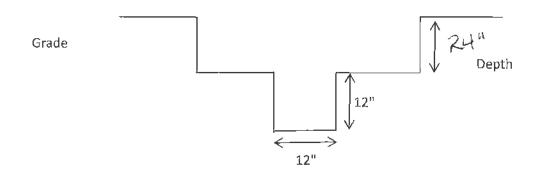


		PEF	RCOLATIO	ON TEST LO		·	
Project Name	BARBOUL	-]	lob# d	4757	Test Date 4/15/21	Logged By	686
Hole Number	11	Hole Type Back	CHKH FEWA			Water Tabl	
Soil Type SAN	MACL YO	Water Supply	BUCK	ET	APN (47		U13-000

Begin Time	End Time	Begin Level (inch)	End Level (inch)	Elapsed Time (minutes)	Drop (inch)	Rate (min/inch)
2:27	2142	8.5	14+	15	5.5	2.7
2:92,	2:57	8	11.25	15	3,25	4.6
2:57	3.12	8.75	10,25	15	1,5	10
3:12	3:27	S	(1.0	(5	3	5
3.27	3:42	9.75	12.25		2.5	6
3:42	3-57	8,5	10.25	15	1.75	8.6
3:57	4:12	7.75	[0,0	15	2.25	6.7
4:17	4:27	7,25	9.5	(5	2.25	6.7
					Service services	

STABILIZED RATE = 6.7

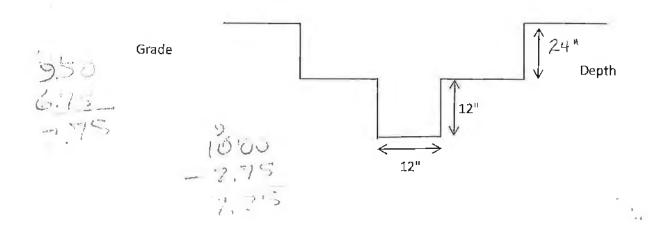
MIN/INCH



			COL	ATION TEST	ΓLOG	-	_	
Project Name	BARBOU	Jo	b#	4757	Test	Date 4/15/21	Logged By	636
Hole Number	6	Hole Type BACK	WE/	HEANDHOLE Ele	vation		Water Tabl	e 78 865
Soil Type SAN	IDY LOAM	Water Supply B	ud	KET		APN (4	1-140-6	13-000

Begin Time	End Time	Begin Level (inch)	End Level (inch)	Elapsed Time (minutes)	Drop (inch)	Rate (min/inch)
7:23	2:38	8,5	14+	15	5,5	2.7
2:38	1:53	8	1225	15	4.25	3.5
2:533	3:03	8.5	11.25	IS	2.75	5.5
3.00	3:23	9,0	12.75	15	3.75	4
3:23	3:38	9.25	11.7.5	15	2.5	6
3:38	3:53	6.75	10.25	15	3.5	4.3
3.53	4:00	6.75	[0.0]	15	3.25	4.6
4:03	4:23	6.75	9.5	15	2.75	5.5
4:23	4:38	6.0	8.5	IS	2.5	6
4:38	4:53	6.75	8,75	[S	2	7.5
4:55	5:10	6.5	8,5	15	2	7.5

STABILIZED RATE = 7.5 MIN/INCH



711 H Street Crescent City, CA 95531 (707) 465-6742 Fax (707) 465-5922

JOB. 4757	
SHEET NO.	of 20
CALCULATED BY 686	DATE 5/3/21

SCALE N/A MARTY BURBOUR - TAPROOM WASTEWATER FLOW CALCULATIONS BASED ON DELL NORTE COUNTY CODE 14.12/130 MPP. B DESIGN LOAD = 40 CUSTOMERS AT MAX CAPACITY WORLST CLASE DESIGNATION "RESTAURANTS W/ BARS AND LOUNGES" . 50 GPD PER SEAT · 1000 GPD MINIMUM PER ESTABLISHMENT 40 SEATS X 50 GPD = 2000 GPD <= U582 CONSTANT WI C19 0 2-2000 GPD > 1000 GPD MINIMUM CHECK ASAINST RESIDENTIAL DESIGN 2000 6PP E HAY EQUIVALENT 3-BEPROOM HOWELS 450 6FD ALTERNATIVE CALCULATION BASED ON EPA 625/1-80-012 "DESIGN MANUAL! ONSITE WASTEWATER TREATMENT AND DISPOSAL SUSTEMS" TABLE 4-16 "BAR" TYPICAL FLOWS - 2,1 GPD/CUSTOMER (5.3 GPD MIX) - 13.2 GPD/BUPLOVEE (15.86PD MAX) ASSUMPTIONS TOPERATING FROM NOW TO TO MY TO WEEL DAY - TWO (2) EMPLOYEES - FURTY (90) MAX CUSTOMERS - FACTOR OF SAFETY USE MAX - AVERAGE DURATION OF VISIT = 1 HOUR 15.86 P.D. 2 EMPLOYERS | 2 2 152 6 P.D. 513 690 X 40 CUSTOMERS , 10 HOURS CUSTONER DAILY 1 HOUR EWALTHE CUMS14+ 4N- 4/ 2000 6000

711 H Street Crescent City, CA 95531 (707) 465-6742 Fax (707) 465-5922

JOB 4757	
SHEET NO. 15	OF 20
CALCULATED BY 686	DATE 5/4/21
OUTLAND TO	

SCALE_NA MARTY BARBOUR - RV PARK WASTEWATER FLOW CALCULATIONS BASED ON DEL NORTE COUNTY CODE 14.12.130 MEP, B DEBIGN LOAD = 12 RV SHADES DESIGNATION "TRAVEL TRAILER PARKS WI INDIVIDUAL WATER AND JEWER HUNKUPS" · too EPO PER SPACE - 500 GPD WINIMUM PER ESTABLISHMENT 12 SEACES X PACE = 1200 GPD 1200 SPP > SOU GED MINIMUM CHECK AGAINST RESIDENTIAL DESIGN 1200 600 430 6PD = 2.7 EQUALENT 3 BEDROOM EGANTS

711 H Street Crescent City, CA 95531 (707) 465-6742 Fax (707) 465-5922

JOB 4757	
SHEET NO. 16	. OF
CALCULATED BY (D) 53	DATE 5/17/21
CHECKED BY	. DATE
SCALE N/A	

TRENCH DETAIL

PLEASE SEE ATTACHMENT SHEETS 19 AND 20.

LEACHFIELD				·		
Percolation Rate =	≤9	MPI	Therefore,	Application Rate =	1.1	GPD/SF

NORTH COAST BASIN PLAN

Table 4-2. RATES OF WASTEWATER APPLICATION FOR ABSORPTION AREAS

Soil Texture	Percolation Rate / Minutes per Inch	Application Rate Gallons per Day per Square Foot
Gravel, coarse sand	<1	Not Suitable
Coarse to medium sand	1-5	1.2
Fine sand, loamy sand	. 6-15	1.1 - 0,8
Sandy loam, loam	16 - 30	0.7 - 0.6
Loam, porous silt loam	31 - 60	0.5 - 0.4
Silty clay loam, clay loam -a,b	. 61 - 120	0.4 - 0.2

Note: Application ratés may be interpolated based on percolation rates, within the ranges listed above.

- a. Soils without expandable clays.
- b. These soils may be easily damaged during construction.

Disposal Field Design - Taproom - Primary and Reserve Disposal

Job Number <u>475</u> 7
Calc By 686
Checked By
17 05 20

01 - Determine Peak Flow	Peak Flow =	2000 gpd									
	Based on Del Norte County Code 14.12.130 Table B										
	Refer to attached calculations										
02 - Determine Septic Tank Size	Septic Tank Size = 2625 gal										
	1000 gal minimum per UPC										
	1200 gal minimum per Del Nor	rte County Code									
	2625 gal minimum per CA Plur	_	• •								
	Use 2650 gallon septic tank (st	andard manufact	ured size)								
03 - Required Absorption Area	Soil Infiltration Rate, IR =	1.1 gpd/	ft ²								
	Based on percolation testing and North Coast Regional Basin Plan 2018										
	AA =	1818 ft ²	(Flow/IR)								
04 - Determine Trench Length	L ₁ =	606 ft	(AA/W ₁)								
	W ₁ =	3 ft									
	Nominal Trench Depth =	4 ft									
	Washrock Depth Under Pipe =	32 in									
	Reduction Factor, RF =	54 %	(Table 3, Manual of								
	H 4 251		Septic Tank Practice)								
	Use 1.25" pressure distribution Use 12" minimum cover above	red bed of washrock.									
	Total 18" cover as measured fr	nsal line									
	Total 15 Cover us measured in										
05 - Determine Adjusted Length	L ₂ =	325 ft	(L ₁ *RF)								
	No. Laterals, No.L =	3									
	Lateral Spacing, S =	6 ft									
	Del Norte requires 6' minimum	n, Humboldt 10' m	inimum								
	Else use twice the depth, W ₁										
	Lateral Length, L ₃ =	108 ft	(L ₂ /No.L) SEE NOTE								
	L ₃ <70' recommended, <100' re	equired for conve	ntional								
	Total Leachfield Width, W =	21 ft	(No.L*W ₁ +S*(No.L-1)								
	Note: For pressure distribution	n network the ma	vimum lateral length								

Note: For pressure distribution network the maximum lateral length may be larger than 100 ft and is determined based on head loss.

Disposal Field Design - RV Park - Primary and Reserve Disposal

Job Number <u>47.5</u> 7
Calc By <u>ら</u> ら
Checked By
18 05 70

01 - Determine Peak Flow	Peak Flow =	1200 gpd	
	Based on Del Norte County Co	de 14.12.130 Table	е В
	Refer to attached calculations		
02 - Determine Septic Tank Size	Septic Tank Size =	 1800 gal	
·	1000 gal minimum per UPC	2	
	1200 gal minimum per Del Nor	te County Code	
	1800 gal minimum per CA Plun	•	H201.1(4) note 1a
	Use 1800 gallan septic tank		, ,
03 - Required Absorption Area	Soil Infiltration Rate, IR =	1.1 gpd/f	
	Based on percolation testing a		
	AA =	1091 ft ²	(Flow/IR)
04 - Determine Trench Length	L ₁ =	36 4 ft	(AA/W ₁)
	$W_1 =$	3 ft	
	Nominal Trench Depth =	3 ft	
	Washrock Depth Under Pipe =	20 in	
	Reduction Factor, RF =	68 %	(Table 3, Manual of
	, , , , , , , , , , , , , , , , , , ,		Septic Tank Practice)
	For Infiltrators, washrock dept	h is equal to depth	
	Use 1.25" disposal pipe over 18		111
05 - Determine Adjusted Length	L ₂ =	248 ft	(L ₁ *RF)
	No. Laterals, No.L =	5	
	Lateral Spacing, S =	6 ft	
	Del Norte requires 6' minimum	ı, Humboldt 10' m	inimum
	Else use twice the depth, W ₁	•	
	. , .		
	Lateral Length, L ₃ =	50 ft	(L ₂ /No.L) OK
	L ₃ <70' recommended, <100' re	equired for conver	ntional
	Total Leachfield Width, W =	39 ft	(No.L*W ₁ +S*(No.L-1)
	Note: For pressure distribution		•
	may be larger than 100 ft and i	is determined basi	ed on head loss,

711 H Street Crescent City, CA 95531 (707) 465-6742 Fax (707) 465-5922

CHECKED BY_____ SCALE_ 1" = 21 TAPROOM. TRENCH DETAIL! FETANLISIA VENTATIVE COVER EXISTING GRADE MOUND SOIL AND SLOPE TO DRAIN A AWAY FROM TRENCH 12" MIN' SOIL COVER -Z MN WASHED ABOVE LATERAL FILTER 48" TABRIC PRESSURIZED . 32" 1-DISPOSAL LATERAL 1-1/1 OTHE WASHED DRAINROCK BELDW LATERAL NOTES 1 ROUGHEN TRENCH 5105WALL5. Z. REMOVE HOOSE MATERIAL FROM BOTTOM OF ITRENCH 3. ALL CONSTRUCTION
SHALL CONFORM TO DEL MORTE COUNTY STANDARPS " REGULATIONS, H WASHIS DRAINFOCK

71 I H Street Crescent City, CA 95531 (707) 465-6742 Fax (707) 465-5922

JOB_ 4757	
SHEET NO. 20	of 20
CALCULATED BY 686	DATE 5/17/21

		`	,,,,,,,,,,,,,,,,,,,,,,,,,,,,,,,,,,,,,,,	′				4	, 0,	,	٠	/				CHEC	KED B	Y							DATE.					
																SCAL	_	1 4	2 %	2'										
-						1- 1				1			I		-	30,12						1		į					Ī	=
1		-						,	İ	*	E	-		İ										İ				III. Colomb tot	1	
		The state of the s							-	1 29	V	13	10	12		DE	110	1.1	F Co	100 000	11	1			-	-				
	-			-	11111	-	-4		-		Y	-	A Property	- C-		lung	100 V	141	- de	C-1	1	-	-	-						
			L	ļ													- Carles									-		İ		
b						1								-	1															
4					-	-			-				-	1	-							ļ		ļ						
				-					1					1	1											-				
																						***************************************				i				-
			F		-			i	-	·······o-			-	-		-			-			-	-		-					
							ļ	ļ	1																		İ			
								i.	-														1				[1	
			1						-					-				-				-				i				
1					ļ					L			<u> </u>	<u> </u>	ļ.,,,				- men	Erg.	CAL	11.15				1				
														-	i i				/	VIE	EL.	KI 1V	£ 0	的小星	jc.					
-			-		ļ	-	1	-		-	marini (EX	157	Ne	GR,	本订高		-	·	i ema		ļ					-	-	-	
			ļ									1		ļ	1			1	L.,	. Whi	POPE	2 5	o! L	NB	D		į			
-				1							,	/					1		/	SL	777	1 000	521	241	W	. i				
and any other a						1			1		1		-	1	-	1	1	1	1	AW	A.Y.	LES	ON	LEE	NC	4				
*									ļ.,	-	/			-	1	/	/								1					
,									1	/		1		1	1-6	1/	11			11										
						Ť	7	17		1	17			1700	1	-	-	77	177	1	1		-	- mentions	-					
		-10		ļ		11.77	10	-	-	ļ		-	1	1	1/	1	1	- 12	1 /A(1	kl-9	Ori-	Low							-	
					1	AND	110		-	- James	-1		1	1	1		1	1	I W	1	- 1	100	1			- tipe		1		
(1-0(1)0)									1		-7		-	T			-		1					SHE		14111		-		
										36	0/			1	Ф	-		/			D	RAI	NR	OCK	1 ×				-	
									İ		1	-	-		1		>	, 1			14	50V	-	ATE	ERA	-			1	
				1						Janes	-			1	i i	h		790	- III (L.	ME	CE	D D	R.AI	NRC	CK				1	-
-			-	-		GRY	POS	X	-	-		1		-		-	-	100	8	1-0	W-	AT	E.12.	11				-		
						LAT	ER	AL		9	1			į	-			1											Ī	
						7) E	3			7	11	11		11	11	11		1											
	-		-				Frinces		ļ	1		12	-	1-3	3611	1	->		-			-		-	1-1					
						1													-		Ne	175	15							
														T								1					1	" "		
	-Hannana		-			-	-	V-411-111-11	-	-	ļ		-		1	-				1	1 KO	DE		16	图 24	74(
																				1		1		1	1 9	Ē				
														i						2	R	野人人	PAR	-1-5	405) E20 (8.5)					
miaii			1			1			1	-			ļ	-	-	-			-		No.	1.1	N.	Manager of the contract of the	- 12.0	INS I	7	-		-
		Homoroe	1											1																
			-												1					1 3	AL	fh- (10 M	STI	UCT	101	-			
			-			-	İ				ion-ei	- artur - 1	-	-	1			ļ—	t		25	I N	1		SIC COU	17	0	-		
					ļ		ļ		Formican			ļ		ļ	<u> </u>	1			ļ		57.	INA	AE	25.3	RE	601	4-71	ONS		
					İ										1										76.AT					
				-		-			1				-	Ť-	1	1			!	1	le boat	13 <u></u>	1/	11 01	0 4		u	132		
		=tototos	1		ļ				losmer-				-	1	1					ļ	- W E	1	16			13				
																				İ										
		in ricerrent				-			100		-	-		1		1			1			-				1				
			ļ.,			ļ	ļ	ļ	<u> </u>	ļ	-		ļ	1	1	-	-		_		ļ	-	-	-	1					
																					İ		E					1		
		A		ware-sec.		- continue			- Committee			Airman)	1		1	1			1	1			-	T.	1			1		
			ļ				-	ļ	-	-			-	1		-			-	ļ	ļ	-					-			
												-		1	1								1							
					Territories in											I		ļ	1		1				700000			1		141-5
							and the same of						1		1		1		1	1		1	1			j				



Development Activities Subject to Del Norte County SRA Fire Safe Regulations Del Norte County Community Development Department 981 H Street, Suite 110 Crescent City, CA 95531 (707) 464-7254

(Only applicable to land located within a designated State Responsibility Area)

Does your project involve any of the following activities?

1)	☐ Yes ■ No
2)	New construction, not related to an existing structure, which requires a building permit. Excluded activities include the enlargement, alteration, repair or improvement to any building or structure that existed prior to January 1, 1991 or new accessory buildings when the building permit for the main building (i.e. residence) was filed before January 1, 1991? ■ Yes □ No Year building permit for main building filed:
3)	Require a use permit (excluding oversize or overheight accessory buildings where the main building (i.e. residence) existed on January 1, 1991, home enterprises within existing residences, home occupations, guest lodging within existing residences, small livestock farming, animal husbandry, hog farming, nurseries, and plant gardens)? ■ Yes □ No
4)	Siting of a manufactured home? ☐ Yes ■ No
5)	Construction of a road that does not currently exist or an extension of an existing road? ☐ Yes ■ No
6)	Repair or maintenance of any road street, or private lane that did not exist prior to January 1, 1991 that requires a development permit? ☐ Yes ■ No
7)	New road construction that is \underline{not} (1) related to an agricultural or mining use solely under one ownership or (2) solely for the management and harvesting of wood products? \square Yes \blacksquare No
If the ansv	ver is YES to any of these items, your activity is subject to the Del Norte County SRA Fire

Form Created 10/23/2016, Revised 11/20/2016

Safe Regulations



Del Norte SRA Fire Safe Regulation Questionnaire for Development Applications

Del Norte County Community Development Department 981 H Street, Suite 110, Crescent City, CA 95531 (707) 464-7254

1. Is the site accessible, gate, locked? If so, gate combination or instructions to access: Driveway access from CA-169. No gate.

2.	Is the project located within ½ mile driving distance of a working fire hydrant? ■ Yes □ No (You may need to contact the water purveyor for clarification)
3.	Is the project within a 5-mile driving distance of a year round fire station? ■ Yes □ No
4.	Is the project site (parcel) 1 acre or larger in size? ■ Yes □ No
5.	If the project involves a structure, will it be located 30 ft. or more from ALL property lines? \blacksquare Yes \square No ¹
6.	Will your project require construction of a new road? ☐ Yes ■ No
	If yes, how long in feet or miles?
	If yes, is any part of the road steep (>16%)?
7.	Will your project require the extension of an existing road? ☐ Yes ■ No
	If yes, how long in feet or miles?
	If yes, is any part of the road steep (>16%)?
8.	Will your project require construction of a new driveway? ☐ Yes ■ No
	If yes, how long in feet or miles?
	If yes, is any part of the driveway steep (>16%)?
9.	Will your project include the extension of an existing driveway? ☐ Yes ■ No
	If yes, how long in feet or miles?
	If yes, is any part of the driveway steep (>16%)?

¹ Newly created parcels larger than 1 acre are required to meet Section 19.20.020 which requires a minimum 30 foot setback for buildings and accessory buildings from all property lines and/or the center of the road.

10.	If NO to questions 6-9 above, describe the existing road/driveway (i.e. width, depth of aggregate base, depth of asphalt etc.): Existing driveway 10 ft wide with dirt/gravel, not compacted. Driveway will be paved as part of project.
	Proposed driveway 12 ft wide with 3 inch asphalt and 6 inch agg base.
11.	Will trees be cut? ■ Yes □ No
1 2 .	Will trees be cut and timber products sold, bartered, traded or exchanged? ☐ Yes ■ No
	If YES, may require a harvest permit from CAL FIRE Resource Management.
13.	Will timberland be converted to non-timber growing use? ☐ Yes ■ No
	IF YES, may require a harvest permit from CAL FIRE Resource Management.
FOR	TIMBER RELATED QUESTIONS, PLEASE CALL 707-464-4969.
14.	Are there existing bridges en route to the proposed project located on your property? ☐ Yes ■ No
15.	Will this project require any bridges to be constructed/installed? ☐ Yes ■ No
16.	Are you requesting any exemptions to the Fire Safe Regulations? ☐ Yes ■ No
	If yes, complete the DN SRA Fire Safe Regulations Exception Request form.
l here in Del	by agree to maintain the project in compliance with the Fire Safe Regulations established. I Norte County Code Title 19 SRA Fire Safe Regulations (Ordinance 2016-03).
Signa	rture of Property Owner(s):
	Martin Barbour & Sara Barbour
	Print Name(s)



County SRA Fire Safe Regulation Development Checklist

Del Norte County Community Development Department

981 H Street, Suite 110, Crescent City, CA 95531 (707) 464-7229

Address: PO Box 741, Klamath CA, 95548 APN: 141-140-013-000	reas
·	reas
These regulations apply to all new construction and development in State Responsibility A (SRA) in Del Norte County effective January 1, 1991. These regulations are not retroactive existing structures and facilities, unless a new use of occupancy is applied for. The follow is a <i>summary</i> of the minimum standards for building permit issuance. It is provided for informational purposes only. Reference to the specific adopted language should be made before construction or development plans are prepared.	e to ing
Road Standards	
✓ Refer to the County Engineering and Surveying Division for road standards specif your project site.	ic to
Driveways and Gates	
✓ Driveways shall be constructed to provide a minimum of one 10' traffic lane with	
14' of unobstructed horizontal clearance and 15' of unobstructed vertical clearance	
Driveways exceeding 150' in length, but less than 800' in length, shall provide a tu	rnout
near the midpoint of the driveway.	
Driveways exceeding 800' in length shall provide turnouts no more than 400' apar	
Driveways over 300' in length shall provide a turnaround within 50' of the building. The grade for all driveways shall not exceed 16%. All gates shall be at least 2' wider than the traffic lane(s) serving the gate with a	
The grade for all driveways shall not exceed 16%.	
minimum of 14' unobstructed horizontal clearance and 15' unobstructed vertical clearance.	
All gates providing access from a road to a driveway shall be located at least 30' f	ra
the roadway and shall open to allow a vehicle to stop without obstructing traffic or	
that road.	
One-way roads accessing gates must have turnaround with 40' radius mini	mum
A deeded easement/right-of-way and turnaround shall be installed 30' before	
gate crossing a roadway.	re a
Security gates shall not be installed without approval of the local authority is	avina.
jurisdiction.	iaviriy

Signi	ing and Numbering
\checkmark	Street and road signs (where required):
	Posted at the beginning of construction and maintained thereafter except at
	intersections with County Maintained Roads.
	✓ Installed and visible from both directions for 100' minimum.
	Minimum size of address sign letters/numbers/symbols are 4" tall, 1/2" stroke and are reflectorized white to contrast with the green reflectorized background of the metal sign. All roadway signage shall be consistent with the current edition of the California Manual of Uniform Traffic Control Devices (CA MUTCD).
	Intersections of roads, streets and private lanes must have a street name sign at all intersecting streets. Height, naming, orientation and numbering are according to County standards.
	Access limitations must be signed at the intersection proceeding and no more than 100' from limitations.
\checkmark	Addresses for buildings:
	Permanently posted address located on the front of the building facing the street frontage or at the driveway entrance if building is not visible from the frontage street. Additional standards apply for parcels with multiple driveways, structures or uses. (DN CC 19.12.090)
	Minimum size of address sign letters/numbers/symbols are 4" tall, 1/2" stroke and are reflectorized white to contrast with the green reflectorized background of the metal sign.
	Posted at beginning of construction and maintained thereafter.
	Address signs along one-way roads are visible from both directions (this means "wrong way" also).
	A single post carries all addresses where multiple addresses are required at a single driveway.
	An address sign is located at the nearest road intersection where a roadway provides access solely to a single commercial or industrial business.
Fuel	Modification and Setbacks
√	Parcels larger than 1 acre shall provide at least 30' minimum setback from property lines and/or center of road for all buildings and accessory buildings. Where a setback listed in Title 20 Zoning and Title 21 Coastal Zoning is more stringent, the more

Distance to property line shall be measured at a right angle from the property line.

stringent requirements shall apply as if part of Title 19.

√	Prior to completion of road construction or final inspection of a building permit, all flammable vegetation and fuels caused by site development and construction, road and driveway construction, and fuel modification shall be properly disposed of or removed.
Provi	Annual maintenance of standards and measures secured through condition of building permit. Provisions deemed to satisfy this requirement include but are not limited to: Recordation of a "Notice of Requirement for Maintenance" with the County Recorder's office. A maintenance association or similar agreement between property owners which is responsible for annual maintenance of fire safe measures for the development and includes the owner's property. Recorded Covenants, Conditions and Restrictions (CCR) for maintenance of individual measures which are binding and enforceable against the property. Other provisions acceptable to the County.
Owne	r's Acknowledgement:
Signa	ture
Олсе	signed these sheets become part of the official project records.



MARTIN & SARA RARROUR

EXCEPTION REQUEST FORM Del Norte County SRA Fire Safe Regulations

Del Norte County Community Development Department 981 H Street, Suite 110, Crescent City, CA 95531 (707) 464-7229

141-140 012 000

Owner:	MARTIN & SARA BARBOUR APN: 141-140-013-000
the Cou	ions to standards within the Del Norte County Fire Safe Regulations ¹ and mitigated practices will be allowed by unty where it can be shown that the exception provides the same overall practical effect as these regulations is providing defensible space ² (DNCC Section 19.04.080).
1.	This request is for an exception from (check all that apply):
	Chapter 19.08 Emergency Access and Egress The road standards have specific provisions that include:
	19.08.020 Road Width Roads shall provide a minimum of two – 10' traffic lanes excluding shoulder and striping. Additional width may be required based on number of lots served.
	19.08.030 Roadway Surface Roads shall be designed and maintained to support fire apparatus weighing at least 75,000 pounds and provide an aggregate base surface.
	19.08.040 Roadway Grades No grade shall exceed 16 percent.
	19.08.050 Roadway Radius No inside radius curve <50'.
	19.08.060 Roadway Turnarounds Driveways and Dead-End Roads – Turnaround minimum radius 40' (60' Hammerhead T)
	19.08.065 Roadway Turnouts Turnouts shall be a minimum of 12' wide and 30' long with a minimum 25' taper on each end. Right-of-way associated with turnout shall be 15' wide and equal to or greater than the length of the turnout.
	19.08.070 Roadway Structures Vertical clearance, load standards, signing and one-lane bridge standards.
	19.08.080 One-Way Roads 12' width minimum, 2,640 maximum length, serving 10 dwellings or less, midpoint turnout.
	19.08.090 Dead-End Roads Zoning dependent. Less than 1 ac. – 800 max; < 5 ac. – 1350' max; < 20 ac 2640' max; < 40 ac. – 5280'; < 160 ac. – 7500'; zoned 160 ac. or more – unlimited. Turnarounds at terminus and at 1320' max intervals

¹ Del Norte County Fire Safe Regulations are known as the SRA Fire Safe Regulations. The SRA Fire Safe Regulations were made effective beginning July 12, 2016, by Del Norte County Ordinance 2016-03. The SRA Fire Safe Regulations received 4290 Certification from the California Board of Forestry and Fire Protection on September 29, 2016. The SRA Fire Safe Regulations are found until Title 19 - Fire Safe Regulations - Chapters 19.04 through 19.28 inclusive. A copy of the SRA Fire Safe Regulations is available online at http://co.del-

norte.ca.us/county-code.

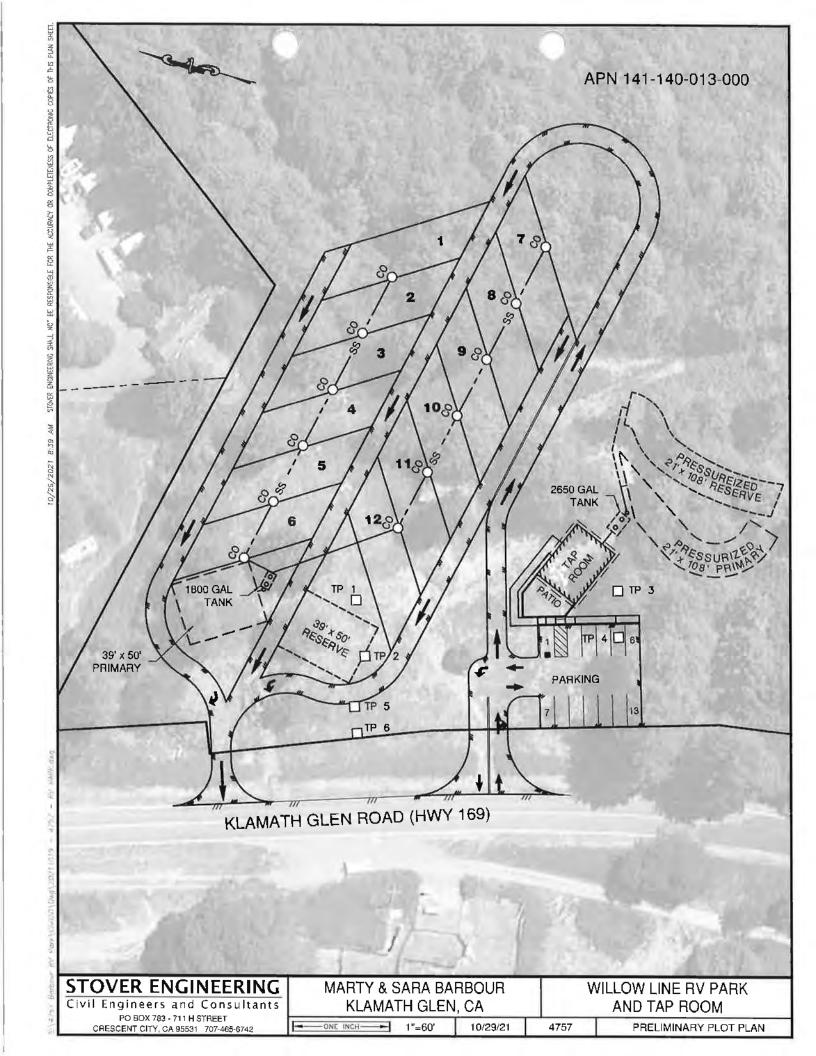
Defensible Space is defined as the area within the perimeter of the parcel where basic wild land fire protection practices are implemented providing the key point of defense from an approaching wildfire or defense against encroaching wildfires or escaping structure fires. The perimeter used is the area encompassing the parcel excluding the physical structure itself. The area is characterized by the establishment and maintenance of emergency vehicle access, emergency water reserves, street names and building identification, and fuel modification measures.

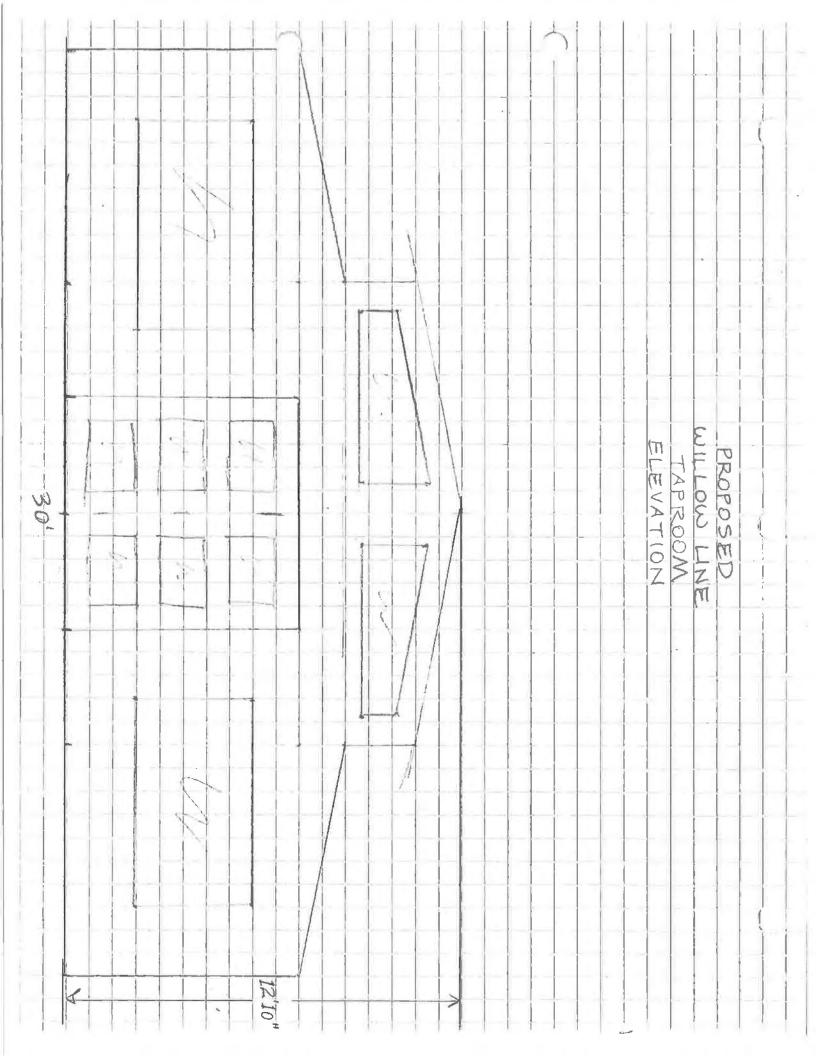
19.08.100 Driveways Minimum 10' width with 14' unobstructed horizontal clearance and 15' unobstructed vertical clearance. Midpoint turnout on driveways exceeding 150' but less than 800'. Driveways exceeding 800' shall have turnouts no more than 400' apart. Turnaround required if driveway over 300' long.
☐ 19.08.110 Gated Entrances 2' wider than traffic lane, minimum 30' from roadway, turnarounds/turnouts, gate clear of roads.
ect proponent must state those specific standards that cannot be met, and provide specific road related egress mitigation measures that will have the same overall practical effect towards providing defensible space.
Chapter 19.12 Signing and Building Numbering
The signing and building numbering sections have specific provisions that include Street and Road Signs Visibility, Legibility, Height, Location, and Installation Standards; as well as requirements for Buildings Addresses. The project proponent must state those specific standards that cannot be met, and provide <u>specific signing and numbering</u> mitigation measures that will have the same overall practical effect towards providing defensible space.
Chapter 19.16 Emergency Water Standards The standards for Emergency Water have specific provisions that include on-site water supply availability for wildfire, hydrant/fire valve installation requirements, and signing of water sources. The project proponent must state those specific standards that cannot be met, and provide specific emergency water supply mitigation measures that will have the same overall practical effect towards providing defensible space.
Chapter 19.20 Fuel Modification Standards – Parcels larger than one (1) acre A minimum 30 foot setback is required for buildings and accessory buildings from all property lines and/or the center of a road. The project proponent must state those specific standards that cannot be met, and state the mitigation measures that will be applied to have the same overall practical effect towards providing defensible space. The standard is to allow legal clearance of vegetation in the 30 foot zone around a structure, as per Public Resources Code 4291. Clearance standards can be found at the following website: http://www.fire.ca.gov/communications/communications_firesafety_100feet .
Other Exception Requested The specific Section of Fire Safe Ordinance must be listed. The standard, why it cannot be met on this project, and appropriate mitigation measures provided that will have the same overall practical effect towards providing defensible space. See questions 2-4 on the following pages.

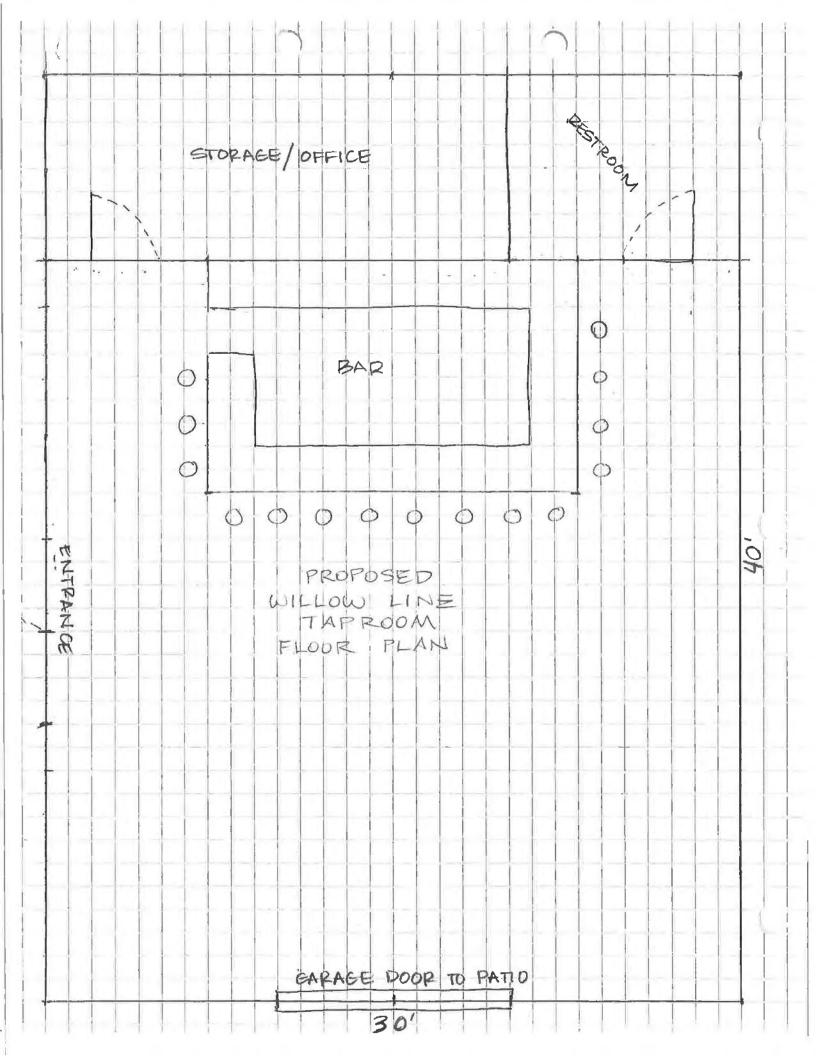
Owner:	MARTIN & SARA BARBOUR APN: 141-140-013-000									
2.	COMPLETE A COPY OF THIS PAGE FOR EACH section of Title 19 that cannot be met.									
	A) Which standard cannot be met? List the code section. Dead-End Roads 19.08.090									
	Dead-Life Roads 19.00.090									
	B) Why is the exception needed? Specify the material facts that support the need for the exception.									
	The driveway for the project site connects to CA-169 also known as Klamath Glen									
	Road. CA-169 is a two-lane asphalt road maintained by CalTrans. CA-169									
	terminates at an intersection with Terwer Riffle Road 0.5 miles southeast of the									
	project site. The length of CA-169 from the US-101 interchange in Klamath to the									
	dead end at Terwer Riffle Rd is 3.2 miles (16,900 feet). There is a paved area at the									
	intersection with Terwer Riffle Rd that is at least 50 ft wide.									
										
	C) What specific mitigation measures are proposed to provide the same practical effect as the needed exception?									
	No practical mitigation measures are foreseeable.									

D) Attached is a plot plan detailing the proposed location and siting of the exception and/or mitigation measures described above.

Form Created: 10/11/2016 Revised 03/29/2018







STOVER ENGINEERING Civil Engineers and Consultants

PO Box 783 - 711 H Street Crescent City CA 95531 Tel: 707.465.6742 Fax: 707.465.5922 info@stovereng.com

HEIDI KUNSTAL, DIRECTOR
COMMUNITY DEVELOPMENT DEPARTMENT
DEL NORTE COUNTY
981 H STREET SUITE 110
CRESCENT CITY CA 95531

Job Number: 4757

30 November 2021

RE: Traffic Calculation Narrative for Proposed Willow Line Taproom and RV Park

Dear Heidi,

This letter includes a narrative to accompany the traffic volume calculations that we have submitted to Del Norte County Community Development Department. The traffic volume calculations were prepared in response to staff recommendations made to the County ERC Committee meeting on 10 November 2021. On 29 November 2021, Assistant County Engineer Rosanna Bower requested that we provide this narrative and address the topics typically included in a transportation impact study. Our narrative for the traffic calculations is included below. It is my opinion this proposed project does not adversely impact traffic in the area.

- 1. Purpose, objectives The purpose of the daily and peak hour trip calculations is to determine the appropriate level of traffic analysis and any mitigation required for the proposed Willow Line Taproom and RV Park project.
- 2. Description of site and study area The project site is a cleared area in the northwesterly corner of APN 141-140-013-000 located near Klamath Gien with frontage on California Highway 169. The closest cross street is Arrow Mill Road which is approximately 500 feet north of the project site. Arrow Mill Road serves approximately 30 single family residences and currently has no left turn lane from Highway 169.
- 3. Existing conditions in area of development The project site is adjacent to Crivelli's Bar (now closed for an indefinite period) and the associated RV park at Crivelli's which is still in operation. The project site previously hosted a mobile home and horse paddock. The areas easterly of the project site are undeveloped woods and residential.
- 4. Anticipated nearby development We are not aware of any other developments in the immediate area of the project.
- 5. Trip generation Average daily trips (ADT) generated by the project were determined using the 2003 San Diego Municipal Code Trip Generation Manual and were based on the project scope submitted with the Use Permit application. Estimated ADT for the Taproom is 120, while the RV Park is estimated at 60. See the attached calculations for the assumptions used.

Heidi Kunstal 30 November 2021 Page 2

- 6. Trip distribution Peak hour trips and direction ratios (in and out) were determined using the most similar land uses available in the Trip Generation Manual. Peak hours will occur in the afternoon. Peak hour traffic for the tap room and RV park are 9.6 and 7.2 respectively. Peak hour left turn movements off Highway 169 to the proposed project is 11.0. See the attached calculations.
- 7. Modal split Traffic entering and exiting the park is expected to be almost entirely automobiles, including motor vehicles towing trailers. We anticipate minimal bicycle or pedestrian traffic due to the forested rural location.
- 8. Traffic assignment resulting from development Our analysis only includes the daily trips and peak hour trips for each portion of the project (taproom and RV park). We used the worst case value for peak hour trips and assumed that up to 100% of traffic arriving at the site would be making a left turn into the proposed project.
- 9. Projected future traffic volume No future increase in the calculated traffic volume is anticipated for this project. The calculation of average daily trips and peak hour trip volumes assumes that the taproom and RV park are fully operational.
- 10. Assessment of the change in roadway operating conditions Based on the peak hour trip calculations we do not anticipate any significant changes to the roadway operating conditions. Per State CEQA Guidelines, Section 15064.3, "[...] a project's effect on automobile delay shall not constitute a significant environmental impact." Vehicle Miles Traveled (VMT) is the primary metric used to determine traffic impacts and mitigation requirements under current CEQA Guidelines. Del Norte County has determined that 110 ADT is the trigger for Traffic Mitigation. The RV Park is conservatively estimated to generate 60 ADT. Trips generated by the taproom are local in nature and may actually reduce VMT in the area by providing amenities closer to Klamath Glen. Trips generated by the RV park do not exceed the threshold requiring mitigation.
- 11. Recommendations for site access and transportation improvements needed to maintain acceptable and safe level of service No transportation improvements are warranted for this proposed project. Driveway improvements subject to a Caltrans Encroachment permit will conform to Caltrans geometric requirements.

We trust that this narrative provides the information described in the staff recommendations. Please contact us if you have any questions.

ARD STOVER *

Very truly yours,

STOVER ENGINEERING

Ward L. Stover, PE

Principal

Attachments

711 H Street Crescent City, CA 95531 (707) 465-6742 Fax (707) 465-5922

JOB_4757	
SHEET NO.	OF
CALCULATED BY 686	DATE 11/23/21
CHECKED BY WLS	DATE 11/29/21

WILLOW LINE RY PARK & TAPROOM PEAK HOUR TRIPS CALCULATION TAPROOM HO SEATS & 3 TRIPS/BEAT = 120 APT AS "QUALITY RESTAURANT" PER SAN DIESO ZOOS TRIP GENERATION MANUAL THELE I KSSUME GUESTS REMAIN IN TAPROOM FOR EXTENDED PERIOD OF TIME -: LIONGER THAN TIME FOR SINGLE MEAL HOURS OF DEFENDION 12:00 PM TO 11:00 PM (SUMMER) - DOES NOT APPLY TO ADT FOR SE 743 MNOLYSIS. LOCAL TRAFFIC MAN HOURS HOT APPLICABLE (NOT DPEN) PM HOURS 31 = 9.6 TRIPS PERSANDIESO 2003 AS ABOVE : TOV. OF PM TRAFFICTENTERING (7:3 IN/OUT) RYPARK 12 SPACES × 8 TRIPS/ROOM = 96 ADT 15 "RESORT HOTEL" TABLET PER SAN DISGO 2003 TRIP GENERATION MANUAL ASSUME SUESTS MAKING USE OF ON SITE AMENITIES 15 LESS THAN 110. 5\$ 743 ANALYSIS NOT 12 150 17 AM HOURS 51 = 4,8 TRIPS 1 PERSINDIEGO 2003 TRIP PM HOURS 71 = 6,7 TRIPS & GENERATION MANUAL TABLE 1 60% OF PHI TRAFFIC IS ENTERINE (6 4 IN/OUT) 12 SPACES & STRIFFS/DWELLING = GO ADT AS "MOBILE HOME FARK" PER SAN DIEGO 2003 TRIP GENERATION MINVAL TABLE I CONSTRUATIVE ESTIMATE - GUESTS TYPICALLY DO NOT STAY LONG TERM AM HOURS 91 = 5.4 TRIPS & PER SAN DIEGO 2003 TRIP PM HOURS 12% = 7,2 TRIPS PGENERATION MANUAL THE E 1 GON OF PM TRAFFIC IS ENTERINE (6:H IN JOUR) USE MOBILE HOME PARK CALCULATION AS WORST CASE 7-2 TRIPS/40 SEE NEXT SHEET

711 H Street Crescent City, CA 95531 (707) 465-6742 Fax (707) 465-5922

JOB 4757	
SHEET NO. 2-	of 2
CALCULATED BY 686	DATE 11/23/21
1823	DATE 11/29/21

COMBINED PEAK HOUR TRIPS AND TURNING MONEMENTS AM PEAK HOURS TAPROOM = Ø 1 . RV PARK = 5.4 TOTAL = 54 AM PEAK HOUR TRIPS. AM TURNING MOVEMENTS - WORST CASE 100% LEFT TURNS ENTERING TAPROOM = Ø BY PARK (\$7 IN/OUT) = 5.4 x 0,3 = 1.6 TOTAL = 16 AM LEST TURNS PM PEAK HOURS TAPROOM = 9.6 2 PARK = 7.12 TOTAL = 16.0 PM PENK HOUR TRIPS PM TURNING MOVEMENTS WORST CASE DOOK LEFT TURNS ENTERING TAPROOM (7:8 N/QUT) = 9.6 × 0.7 = 6.7 RY PARK (6:4 IN/OUT) = 7.2 × 0.6= TOTAL = 11.0 PM LEFT TURKS PROFESSIONA SEDENMARO No. 44207 Expires 6-30-213 OF CALLY OR

711 H Street Crescent City, CA 95531 (707) 465-6742 Fax (707) 465-5922

JOB. 475/	
SHEET NO. 4	of 2
CALCULATED BY 686	DATE 11/23/21
CHECKED BY WL5	DATE 11/29/21

T T		1 1			-					_	_	SCAL	E			_	_								
								i																	
			WIL	401	W.	11	NE		RV	F	AR	K	25-	T	AF	R	00	M							1
				ZAK	1	i	1	1		1	1	2	1	4	1	1	-								
			1100												-										
	TAP	ROD	M																						
	. 46	SE	475	k ;	5 7	RIF	15/	SE	AT	125	120	AT	7	A	5	lau	AL	ITY	PE	651	40	MAS			
		PER																							
			UNIE																						
		1	RIOI	· ·	1	1	ç.	-		1				1	1	1	1	1	4		1 1		16		
utron landaya	({	our	1						1	- 1	1		1	1	\$	1				1	1	1		17	
- DOE	No	1	1											+	2		4.		1	1	3.0	Comment of the second	1		=16
	lister	1	We	1		.7			1	3	4.		2		1										
			10															26	0 2	500.	3	15	181	八八年	
		. 7	ov.	OF	PA	1.	12/	(FF	ic	E	WIT	121	NE	5 (7:	3 (11/1	DUT)						
																			7						aniarite etinester
	RV	PAR	1									enture.				_ e = 41	k-pot-sir	The bound	i din	payay potane	AND VANCOL				
		581		5 ×	8-	TR.	PS,	RO	NOV	\ =	9	G,	d D	τ	15	u	3 EE	or	17	1-10"	rel	И			
		芒序			-7	1	1	1		1	4-1			1						1111					
		Ass	UME	5	UE	51		MA	IKI(16	US	35	OF	O	·	517	· Car	Al	NEN		(83)	3	-		
- ADT																									
			HO																				7	VIP.	
			+(0																						
		1	60%	1		1		1				1		1			1.		1						
	12	SE	ACE	5 5	4 5	71	215	9/	DU	EL	ااسا	16	2	60	1	DT	13	3	Mo I	316	E (4	DAVE	54	18/6	þ
		PER																							
	-	1 1	SEL	1	1 1					I	1	1				1					1	1			M
																		4							
		AN	1 40	OUR	3	2	1.	=	5,6	1	TR	PE	5 6	E	न अ '	- C	AN	D	150		72.	೮೮	3 1	T-2 F	a
			4-(8																						
			60%	4 0	E	12/	(1)	BA	r t	10	15		SIL		11/1	5 (6:	l	170/	OU	()				
		ļļ					mm=						eliisassa akass												
		03	5 N	LOB	LE	4	0,1	1875 1875	121	RI	4,0	AL	CU	LA	T 10	M	45	(1)	्राहर विश्व	5(CA	54			
					-2													-		11-1-1-1-1					
			ļ													5	EE	N	EX	T	SH	EE	7		
		1																							
1 1	1		1	1			1			1	1					1	- 1					-	1	1	

711 H Street Crescent City, CA 95531 (707) 465-6742 Fax (707) 465-5922

JOB_ 4/5/	
SHEET NO. 2.	OF_ Z
CALCULATED BY 680	DATE 11/23/21
CHECKED BY WY	DATE 11/29/21

	SCALE
	COMBINED PEAK HOUR TRIPS AND TURNING AUVENENTS
	AM PEAK HOURS
	TAPROOM = 0
	RV PARK = 5.4
	TOTAL = 54 AM PEAK HOUR TRIPS.
	AM TURNING MOVEMENTS - WORST CASE LOOK LEFT TURNS ENTERING
	TAPIROOM = Ø
	EV FARK (307 IN/OUT) = 5.4 x 0.3 = 1.6
	TOTAL = 16 AM LEFT TURNS
	PM PEAK HOURS
	TAPRIOON = 9.6
	2 PARK = 7, 2
	TOTAL = 19, 5 PM PEAK HOUR TRIPS
	FM TURNING MOVEMENTS - WORST CASE 100% LEFT TURNS ENTERING
	TAPROOM (7:3 16/04) = 9.6 x 0.7 = 6.7
	RY PARK (6:4 IN/OUT) = 7.2 × 0,6 = 4.8
	TOTAL = 11.0 PM LEFT TURNS
	DUE COL
	PROFESSIONAL ON ARD
	No. 44207 ** No. Expires 6-30-2 3 / **
	OF CALIFOR 29

Grant Goddard

From: Jackman, Rex A@DOT < rex.jackman@dot.ca.gov>

Sent:Monday, November 22, 2021 11:51 AMTo:ROBERTSON, JESSE GRAHAM@DOT

Cc: Grant Goddard

Subject: UP for Bar/mini RV park on DN 169

Hi Jesse.

I spoke with Mr. Goddard about a proposed development in Klamath. It sounds like they have applied for a UP/rezone with the County, and gotten direction that they will need to look into CT requirements (possible TIA, etc). From the description he gave me, I told him that I expect it would *probably* not require much analysis/ or VMT-based mitigation, as far as CEQA goes—but that we would need a detailed description, site plan etc., as well as some details about where they are in the entitlement process, timelines, etc. He mentioned the name of the engineer with the County that has been advising him, but I didn't note it.

I cc'd him this email, so he can follow-up with you with more details to determine what will be needed. Thanks.

Rex A. Jackman Branch Chief, Transportation Planning District 1 707.834.2413



YUROK TRIBE

Public Water Systems



Mr. Marty Barbour 4150 Hwy 169 Klamath, CA 95548

Subject: Will Serve Letter for Taproom and Office at 4150 Hwy 169 Klamath, CA 95548

Dear Mr. Borden,

This letter confirms the Yurok Public Utilities Department has the capacity to provide water to the location in the subject line from our Terwer Public Water System with the following stipulations:

- 1. The property owner will be responsible for the \$5,000 connection fee;
- The property owner will be responsible for all infrastructure and labor costs necessary to complete connections from the metered connection to the property owner's infrastructure;
- 3. The property owner will be responsible for all infrastructure and maintenance on the property owner's side of the meter;
- 4. Due to limitations of existing main lines, property owner will supply and use water storage tanks that will store enough water for daily use of the Taproomn AND any county required fire flow for the property;
- 5. During extreme drought conditions, drought ordinances and water rationing may be implemented for all residential and commercial connections.

Sincerely,

Mike Searcy PWS Manager Yurok Tribe (530) 625-4130 ext. 1625 (707) 768-0566



GALEA BIOLOGICAL CONSULTING

200 Raccoon Court Crescent City California 95531
Tel: 707-218-6039 E-mail: frankgalea@charter.net

BIOLOGICAL ASSESSMENT FOR DEVEOPMENT, BARBOUR PROPERTY, HIGHWAY 169, DEL NORTE COUNTY. APN # 141-140-013-00

Submitted to: Stover Engineering

711 H Street

Crescent City, CA 95531

Prepared by: Frank Galea, Certified Wildlife Biologist

Galea Biological Consulting

200 Raccoon Court Crescent City, CA 95531

Submitted: Octobe

October, 2021

fluh

Bv:

TABLE OF CONTENTS

Secti	<u>10n</u>	Page
1.0	SUMMARY	1
2.0	INTRODUCTION	1 1
3.0	METHODS	5
4.0	RESULTS 4.1 Records Search 4.2 Field Investigation 4.3 Habitat Analysis for Fish and Wildlife 4.3a Threatened and Endangered Species 4.3b Non-Sensitive Species 4.3c Sensitive Plants	7 7 7 7
5.0	POTENTIAL IMPACTS	10
6.0	STAFF QUALIFICATIONS	10
FIGU	URES.	
1 2	Topographic map showing Project Site & surroundings	2 6
TAB	<u>LES</u>	
1	Sensitive Species potentially occurring in the area	8

1.0 SUMMARY

A biological assessment was prepared for Marty and Sarah Barbour (Applicants) for a proposed trailer park and tap room to be built in the northwest corner of a 25-acre property located in Klamath Glen, Del Norte County (Figure 1).

Galea Biological Consulting (GBC) Incorporated was contracted to provide a general biological assessment to determine the potential impacts of the project on sensitive wildlife species, including federally or state listed species, and species of special concern. Additionally, GBC conducted a review of habitats within and adjacent to the project area to determine the location of wetlands or watercourses which may be present.

Two northern spotted owl territories are located within 1.3 miles of the project area, however as there would be no habitat alteration or disturbance to these sites, "take" would not occur and consultation with agencies need not be conducted. Osprey nest sites occur within one mile of the property, however no disturbance to osprey nests would occur. No other threatened or endangered wildlife species or their habitats was found in or near the project area.

No wetlands were located on or near the project area. No sensitive resources were located at or near the site. This project should have no impacts on sensitive resources.

2.0

INTRODUCTION

2.1 Project Description

The Applicants propose to put in a small (10 unit) trailer park and a building to house a tap room in the northwest corner of a 25-acre property. The 1.5-acre project area had been the location of a former residence, and most of the 1.5 acres had been previously cleared for that residence.

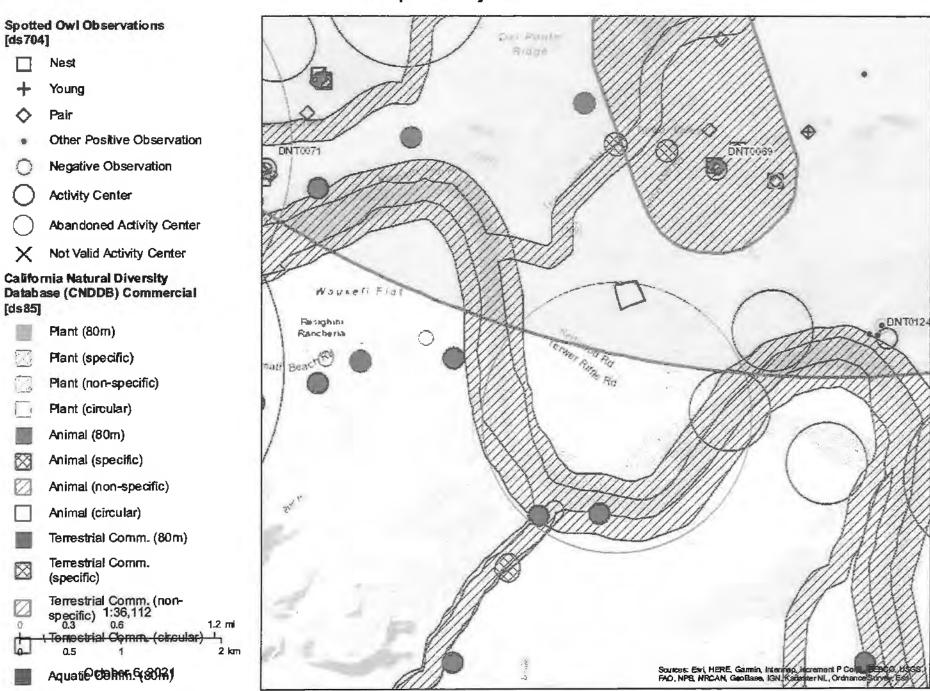
2.2 Environmental Setting

The property is located within a rural area on the north side of Klamath Glen. The 25-acre, hilly property is covered with second-growth redwood (Sequoia sempervirons) forest, with one rural residential home in the middle of the property. Immediately north of the project site is the old Crivelli's restaurant, with associated outbuildings. Behind the restaurant is a trailer park. To the west, across Highway 169, are large, open pastures and farm buildings. The project site is relatively flat with a gradual gradient downhill toward the west

2.3 Physical Environment

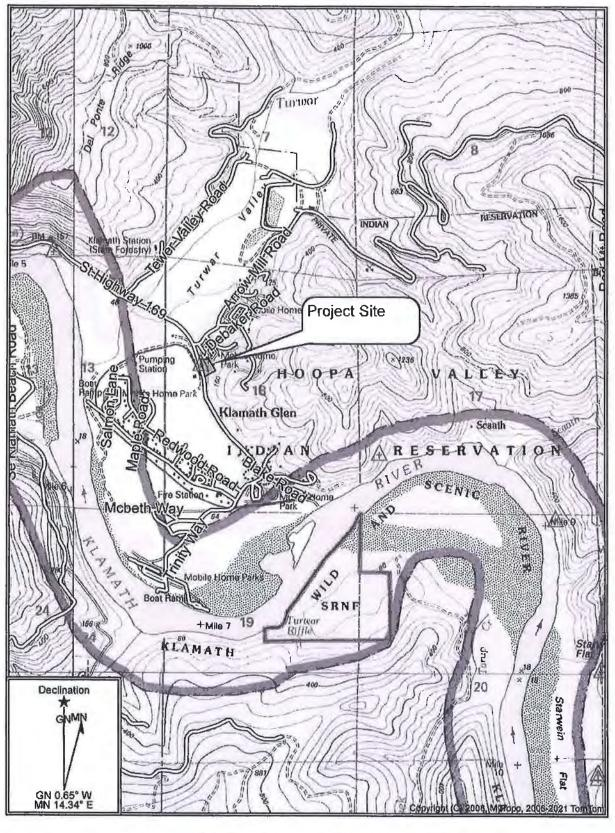
The climate of northern California is characterized as Mediterranean, with cool, wet winters and warm, dry summers with frequent fog. Along the coastline, proximity to the Pacific Ocean produces high levels of humidity and results in abundant fog and fog drip precipitation. The maritime influence diminishes with distance from the coast, resulting in lesser amounts of fog, drier summer conditions and more variable temperatures. Annual precipitation in the project watershed ranges from 60 - 150 inches occurring primarily as rain during the winter months. Air temperatures measured in the Klamath area vary from 30°F to 85°F annually.


Map of Project Area





Aquatic Comm. (specific)





The project is located within the geographic range of several special- status plant and wildlife species. Biological resources on the site may be subject to agency jurisdictions and regulations, as described below.

- (a) U.S. Fish and Wildlife Service (USFWS). The USFWS has jurisdiction over species listed as threatened or endangered under the federal Endangered Species Act (ESA). The ESA protects listed species from "take," broadly defined as to "harass, harm, pursue, hunt, shoot, wound, kill, trap, capture, or collect, or attempt to engage in any such conduct." An activity is defined as a "take" even if unintentional or accidental. An endangered plant or wildlife species is one that is considered in danger of becoming extinct throughout all, or a significant portion of its range. A threatened species is one that is likely to become endangered within the foreseeable future. In addition to endangered and threatened species, the USFWS has a list of candidate species, which are those for which the USFWS currently has enough information to support a proposal for listing. Section 9 of the ESA and its applicable regulations restrict certain activities with respect to endangered and threatened plants. However, these restrictions are less stringent than those applicable to fish and wildlife species. These provisions prohibit the removal of, malicious damage to, or destruction of any listed plant species "from areas under federal jurisdiction." Listed plants may not be cut, dug up, damaged or destroyed, or removed from any other area (including private lands) in knowing violation of a State law or regulation.
- (b) Raptors & Migratory Bird Treaty Act (MBTA). The MBTA (16 United States Code [USC] 703) enacts the provisions of treaties between the United States, Great Britain, Mexico, Japan, and the Soviet Union and authorized the U.S. Secretary of the Interior to protect and regulate the taking of migratory birds. The MBTA sets seasons and bag limits for hunted species and protects migratory birds, their occupied nests, and their eggs (16 USC 703, 50 CFR 21, 50 CFR 10).
- (c) U.S. Army Corps of Engineers. Under Section 404 of the Clean Water Act, the U.S. Army Corps of Engineers is responsible for regulating the discharge of fill material into waters of the U.S. Waters of the U.S. and their lateral limits are defined in 33 CFR (Code of Federal Regulations) Part 328.3 (a) and include streams that are tributary to navigable waters and their adjacent wetlands. Wetlands that are not adjacent to waters of the U.S. are termed "isolated wetlands" and may be subject to U.S. Army Corps of Engineers jurisdiction.
- (d) California Department of Fish and Wildlife (CDF&W). The CDF&W has jurisdiction over threatened or endangered species that are formally listed by the State under the California Endangered Species Act (CESA). The CESA is similar to the federal Endangered Species Act both in process and substance; it is intended to provide additional protection to threatened and endangered species in California.

The CESA does not supersede the federal Endangered Species Act, but operates in conjunction with it. Species may be listed as threatened or endangered under both acts (in which case the provisions of both State and federal laws would apply) or under only one act. The California endangered species laws prohibit the taking of any plant listed as threatened, endangered, or rare. In California, an activity on private lands (such as development) will violate Section 9 of the Endangered Species Act if a plant species, listed under both State and federal endangered species laws, is intentionally

removed, damaged, or destroyed. Under the State Fish and Game Code, the CDF&W also has jurisdiction over species that are designated as "fully protected." These species are protected against direct impacts. The CDF&W maintains informal lists of species of special concern, which are broadly defined as plants and wildlife that are of concern to CDF&W because of population declines and restricted distributions, and/or they are associated with habitats that are declining in California. These species, as well as threatened and endangered species, are inventoried in the California Natural Diversity Database.

The CDF&W also has jurisdiction over the bed and banks of watercourses (Section 1600 to 1616, Fish and Game Code). The Department requires a Streambed Alteration Permit for the fill or removal of any material from any natural drainage. CDF&W's jurisdiction extends to the top of banks and may include the outer edge of riparian vegetation canopy cover.

- (e) California Native Plant Society (CNPS). The CNPS has developed lists of plants of special concern in California. A CNPS List IA plant is a species, subspecies, or variety that is considered to be extinct. A List 1B plant is considered rare, threatened, or endangered in California and elsewhere. A List 2 plant is considered rare, threatened, or endangered in California, but is more common elsewhere. A List 3 plant is a species for which CNPS lacks necessary information to determine if it should be assigned to a list or not. A List 4 plant has a limited distribution in California. All List 1 and List 2 plant species meet the requirements of Section 1901, Chapter 10 (Native Plant Protection Act) or Sections 2062 and 2067 (California Endangered Species Act) of the CDF&G Code, and are eligible for State listing. Therefore, List 1 and 2 species should be considered under CEQA. Very few List 3 and List 4 plants are eligible for listing, but may be locally important, and their listing status could be elevated if conditions change.
- (f) CEQA Guidelines, Section 15380. Although threatened and endangered species are protected by specific federal and State statutes, the CEQA Guidelines in Section 15380(b) provide that a species not included on the federal or State lists of protected species may be considered rare or endangered if the species can be shown to meet certain specified criteria. These criteria have been modeled after the definitions in the federal Endangered Species Act and the CDFG Code. This section was included in the CEQA Guidelines primarily to deal with situations in which a public lead agency is reviewing a project that may have a significant effect on a species that has not yet been listed by either the USFWS or CDFW. Thus, CEQA provides a lead agency with the ability to protect a species from a project's potential impacts until government agencies have an opportunity to designate the species as protected, if warranted.
- (g) Regional Water Quality Control Board. Pursuant to Section 401 of the Clean Water Act, projects that apply for a U.S. Army Corps of Engineers permit for discharge of dredge or fill material, and projects that quality for a Nationwide Permit, must obtain water quality certification from the Regional Water Quality Control Board (RWQCB) that the project will uphold State water quality standards. Alternatively, the RWQCB may elect to notify an applicant that the State may issue Waste Discharge Requirements in lieu of a Section 401 certification.
- (h) California Coastal Commission. The California Coastal Commission (CCC) is a state regulatory agency whose primary role is the protection of coastal resources. This project is not located within the coastal appeal zone, therefore CCC protection measures would not apply.

3.1 Records Search

A records search of the California Department of Fish and Wildlife's (CDF&W) Natural Diversity Data Base (October, 2021) was conducted to determine if special-status plant or animal species had been previously reported near the project area. Listed and sensitive wildlife species potentially occurring within seven miles of the project area were assessed for potential habitat or presence in or near the project site.

Special-Status Species and Significant Natural Communities.

The following special-status species and sensitive community types were considered in this evaluation:

- Species that are listed, or designated as candidates for listing, as threatened or endangered under the federal Endangered Species Act;
- Species that are listed, or designated as candidates for listing as rare (plants), threatened, or endangered under the California Endangered Species Act;
- Wildlife species listed by the CDF&W as species of special concern or fully protected species;
- Communities designated by the CDFW to be "significant" natural communities;
- Plant species on List 1A, List 1B, and List 2, in the California Native Plant Society's Inventory of Rare and Endangered Vascular Plants of California;
- Species that meet the definition of rare or endangered under the California Environmental Quality Act (under Section 15380 of CEQA, a species not included on any formal list "shall nevertheless be considered rare or endangered if the species can be shown to meet the criteria" for listing); and
- Taxa of special concern by local agencies.

3.2 Field Investigation

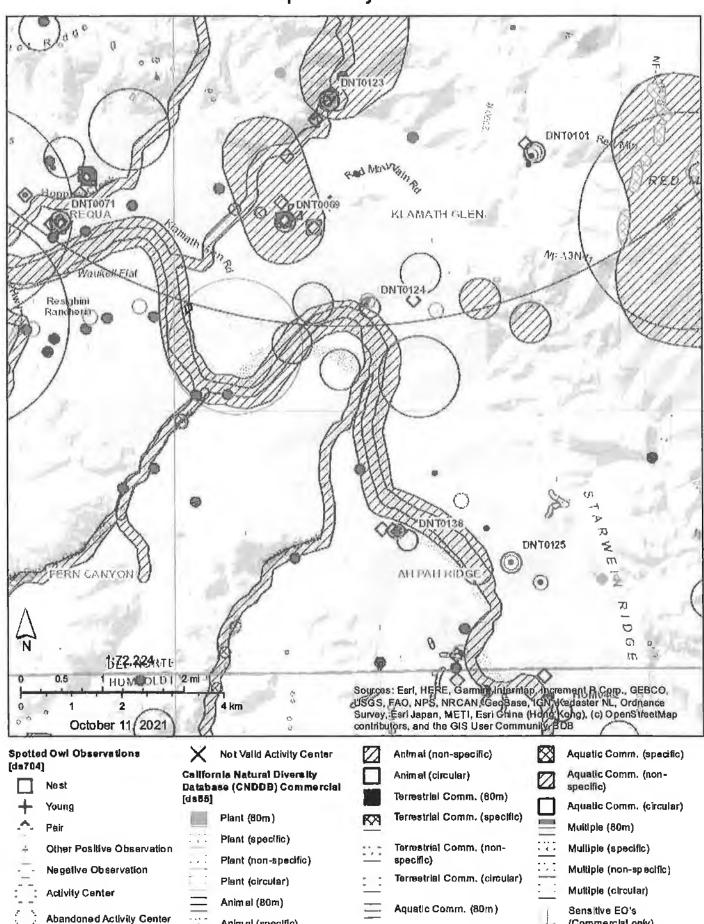
A field investigation of the project area was conducted in October of 2021. All potential wildlife habitats within the project area and within 1.3 miles around the project area were assessed for their potential for listed wildlife species. Certified Wildlife Biologist Frank Galea conducted the field review. The project area was searched for potential wetlands and sensitive plant habitats. Trees were searched with high-power binoculars for nests.

4.0 RESULTS AND POTENTIAL IMPACTS

4.1 Records Search

The CDF&W Natural Diversity Data Base (CNDDB, 2021) provided a summary of those federal and state-listed and sensitive wildlife and plant species and their mapped locations (Figure 2), reported to have occurred at least once within seven miles of the project site.

Map of Project Area



Animal (specific)

(Commercial only)

Author: frankgalea@charter.net Printed from http://bios.dig.ca.gov A list of those sensitive or listed wildlife species with the most potential to occur in the vicinity of the project area is presented in Table 1, including the common and Latin names for each. The listing status of each species and if potential habitat (as determined by GBC, based upon a review of habitat available within the project area) was located within or near the project area is also indicated in Table 1.

Additional species which have occurred within nine miles of the project site, but are unlikely to occur locally due to a lack of habitat, as listed in Appendix A.

4.2 Field Investigation

The project site was very open, having once been the site of a single-family residence with outbuildings. Scattered, young redwoods and alder (*Alnus rubra*) were located around the perimeter of the project area. The flat, open area contained grasses, Himalayan blackberry (*Rubus armeniacus*) and other invasives.

4.3 Habitat Analysis and Impact Assessment for Fisb and Wildlife

4.3a Threatened or Endangered Species

Table 1 shows that the assessment area has potential habitat for the federally-listed northern spotted owl, and in the river systems nearby, the Coho salmon.

The CDF&G northern spotted owl (NSO) database has records of two NSO territories occurring within 1.3 miles of the project area. One (DNT0123) is located one mile north of the property over a hill, in the "Arrow Mills" area on Green Diamond properties. The other (DNT0124) is located over a mile east of the project, directly north of the Klamath river and east of Klamath Glen. Neither NSO territory would be impacted by this project, as there will be no adverse impacts on habitat, and both sites are over a mile distant, therefore there would be no disturbance to potential nest sites. As there is no suitable nesting habitat for NSO on or near the project site, there is no need to survey the property for this species.

The CNDDB provided a list of other species which have occurred within seven miles of the project site, however no habitat for any of these species is present in or near the project. No fish species would be affected by this project, as the property is located .5 miles from the Klamath River, with a highway and open fields between the project site and the river.

4.3b Non-Listed Wildlife

Table 1 lists the northern red-legged frog as potentially occurring in the area. The northern red legged frog was relatively common in wetlands, riparian areas and ponds in northern California. Loss of habitat and predation by non-native frogs has reduced or eliminated populations of a close relative, the California red-legged frog (*Rana draytonii*), in southern and central California.

In Del Norte County the northern red-legged frog this is a very common species in a wide range of habitats. This species breeds in moist areas, requiring standing water. It feeds on a variety of

Table 1. Sensitive Wildlife Species Potentially Occurring in proximity to the Proposed Project Area

(From CNDDB 2021 Quad search, USFWS Del Norte County list, and GWC sources)

Common Name	Latin Name	Federal Status	State Status	Breeding Habitat in Project Area?	Forage Habitat in Project Area?				
BIRDS									
Northern spotted owl	Strix occidentalis caurina	FT	CSC	No	No				
Osprey	Pandion haliaetus	None	CSC	No	No				
	-	FISH		-					
S. OR./N. CA Coho salmon	Oncorhynchus kisutch	FT	Т	No	No				
Coastal cutthroat trout	Oncorhynchus clarki clarki	SC	NL	No	No				
Summer-run steelhead trout	Oncorhynchus mykiss irrideus	None	scs	No	No				
	Al	MPHIBIA!	NS	•	<u> </u>				
Del Norte salamander	Plethodon elongatus	SC	CSC	No	No				
Southern torrent salamander	Rhyacotriton variegatus	SC	CSC	No	No				
Tailed frog	Ascaphus trueii	SC	CSC	No	No				
Northern red- legged frog	Rana aurora aurora	NL	CSC	No	Yes				

Co	Ā	es

	Coucs.						
Federal Status			State Status				
	FE	Federally endangered	CE	California endangered			
	FΤ	Federally threatened	CT	California threatened			
	FC	Federal candidate for listing	CCE	California candidate for endangered listing			
	FSC	Federal species of concern	CSC	California species of concern (CDFG)			
	FPE	Federally proposed for endangered listing	CFP	California fully protected			
	FPT	Federally proposed for threatened listing	NL	Not Listed			
	NL	Not Listed					

invertebrates, and can forage in wet fields, backyards, and in woodlots. It is designated as a Species of Special Concern by the California Department of Fish and Wildlife. Although this species is not a protected species in Del Norte County and is locally relatively abundant, population levels are not doing well in the remainder of its range. Northern red-legged frogs can utilize a variety of habitats for foraging and they are never found far from available, standing water. Due to the lack of water near the project site, it is unlikely that red-legged frogs occur here, therefore there should be no impacts to this species.

Table 1 also includes the Del Norte and torrent salamanders and the tailed frog. Del Norte salamanders are found in a variety of forest types, including redwood, Douglas-fir, montane riparian and montane hardwood-conifer forests to 2,500 feet. Regardless of the forest type, this species requires rocky ground with interstitial spacing which allows for vertical movement to sub-surface refugia. No such habitat is available for this species.

The tailed frog and torrent salamander both require clean, cool flowing water, such as streams and creeks. No potential habitat for these amphibian species was found in or near the project site

The CNDDB noted several osprey nests in the area, however there are no trees of sufficient size on or near the project site for osprey to nest. No nests were observed near the project site.

Black-tailed deer (*Odicoileus hemionus*), black bear (*Ursus americanus*) and other local species are known in the area. No heron or egret rookeries are known of nearby and none were observed during field surveys.

4.3c Sensitive Plants

The California Native Plant Society Inventory includes five lists for categorizing plant species of concern. The plants on the CNPS list 1B and 2 are considered rare, endangered, and threatened plants pursuant to Section 15380 of the California Environmental Quality Act (CEQA). The plants on these lists meet the definitions under the Native Plant Protection Act and/or the California Endangered Species Act of the California Department of Fish and Game Code and are eligible for state listing.

The CNDDB noted that Wolf's evening primrose (Oenothera wolfii) is found in the general area of the project site. This project site and immediate surroundings does not contain habitat for this species, which prefers well-drained sandy soil in coastal strands, roadsides and coastal bluffs.

The CNDDB, when queried for nine quadrants, provided a list of 85 sensitive plants which have been recorded within seven miles of the project area (Appendix A). Most of these plant species, however, require specific habitat types which are not found in or near the project site. The project site is a flat, open area which contained grasses, Himalayan blackberry and other invasives. The site was once used for a residence, and immediately surrounding the site are early seral redwood and a few alder. Habitat for sensitive plants was not available at the project site.

5.0 POTENTIAL IMPACTS FROM PROJECT

The current project site was previously completely cleared and a site for a single-family residence. The site is right next to a highway, and has a commercial enterprise to the immediate north. Across the highway is a ranch and pastureland. The area where the project is proposed does not provide good habitat for wildlife or for sensitive plant species. There would be no additional impacts to wildlife or any sensitive species from this project.

6.0 STAFF QUALIFICATIONS

Habitat assessment and report writing for this project was conducted by Principal Biologist, Frank Galea. Frank is the primary Biological Consultant and owner of Galea Biological Consulting, established in 1989. Frank is certified as a Wildlife Biologist through the Wildlife Society. Frank's qualifications include a Master of Science Degree in Wildlife Management from Humboldt State University and a Bachelor of Science in Zoology from San Diego State University. Frank has been assessing habitat and conducting field surveys for Threatened and Endangered species in Del Norte County for over 30 years. Frank has taken an accredited class on wetland delineation through the Wetland Training Institute, and has successfully completed a Watershed Assessment and Erosion Treatment course through the Salmonid Restoration Federation.

APPENDIX A

CNDDB SEARCH SPECIES LIST

Clarent TiCalasticia & Company - A Clarent C Control Co.		CDEMI C+-+	CA D=== 0.00	.ما <i>د</i> ما.
Element_T'Scientific_P Common_1 Element_C Federal_Sti S	_	_		_
		SSC		4112347
		WL SSC		4112461
				4112348
	indangere:			4112367
•		SSC		4112347
,		WL		4112461
-	ndangere			4112441
Animals - B Brachyram marbled m ABNNN06C Threatenec E	_	-		4112461
•	None	-		4112348
Animals - B Botaurus le American L ABNGA010 None	None	-	-	4112451
Animals - B Charadrius western sn ABNNB030 Threatenec N	None	SSC	-	4112441
Animals - B Falco pere{ American r ABNKD060 Delisted 🔠 [Delisted	FP	-	4112441
Animals - B Pandion ha osprey ABNKC010: None i	Vone	WL	-	4112347
Animals - B Pelecanus : California & ABNFC010: Delisted 🔠 🛚	Delisted	FΡ	-	4112441
Animals - B Phalacroco double-cre. ABNFD010: None	None	WL	-	4112461
Animais - B Bonasa um ruffed grou ABNLC110: None	None	WL	-	4112461
Animals - B 5phyrapicu red-breast: ABNYF050; None	None	-	-	4112461
Animals - B5trix occide Northern S ABNSB120: Threatened	Threatened	-	_	4112347
Animals - B Selasphoru rufous hurr ABNUC510 None	None	-	_	4112461
•	None	_	_	4112451
nimals - F Acipenser r green sturg AFCAA010: Threatened		SSC	_	4112451
		SSC	_	4112451
·			-	4112358
Animals - F Spirinchus Iongfin sme AFCHB030; Candidate			-	4112451
Animals - F Thaleichthy eulachon AFCHB040: Threatened		_	_	4112451
		SSC	_	4112461
·		SSC	_	4112451
•		SSC SSC	_	4112461
•		SSC	_	4112347
•			-	
, ,	None None	-	-	4112451
•	None Threatens	-	-	4112451
Animals - F Oncorhync coho salmc AFCHA020: Threatenec			-	4112347
• •		SSC	-	4112348
•	Candidate I		-	4112451
• •		SSC	•	4112451
	None	-	-	4112461
	None	-	-	4112348
Animals - Ir Limnephilu Fort Dick liı IITRI15020 None	None	-	-	4112451
Animals - N Aplodontia Humboldt : AMAFA010 None	None	-	-	4112451
Animals - N Arborimus Sonoma tre AMAFF230 None	None	SSC	-	4112461
Animals - N Erethizon c North Ame AMAFJ010: None	None	-	-	4112461
Animals - N Gulo gulo California v AMAJF030: None	Threatened	FP	-	4112367
Animals - N Martes cau Humboldt (AMAJF010: Threatened	Endangere	5SC	-	4112368
Animals - N Pekania pe Fisher AMAJF010: None	None	SSC	-	4112461
•	None	-		4112451
· · · · · · · · · · · · · · · · · · ·	None	SSC	-	4112451

Animals - N Lasionycte: silver-haire AMACCO2C None	None	-	-		4112461
Animals - N Lasiurus cir hoary bat AMACCO5C None	None	_	-		4112461
Animals - N Myotis evo long-eared AMACCO1C None	None	_	-		4112461
Animals - N Myotis luci little brows AMACCO1C None	None	_	•		4112461
•		_			
Animals - N Myotis thy: fringed my AMACCO1C None	None	-	-		4112461
Animals - N Myotis vol: long-legger AMACC011 None	None	*	-		4112461
Animals - N Myotis yun Yuma myol AMACCO1C None	None	-	-		4112441
Animals - N Juga chacei Chace juga 1MGASK411 None	None	-	-		4112461
Animals - N Pomatiopsi marsh wall IMGASJ903 None	None	-	-		4112451
Animals - N Gonidea ar western ric IMBIV1901 None	None	•	-		4112358
Plants - Bry Buxbaumia green shiel NBMUS1B(None	None	_	2B.2		4112441
Plants - Bry Discellum r naked flag NBMUS2E(None	None	_	2B.2		4112451
Plants - Bry Fissidens pi minute por NBMUS2W None	None	*	1B.2		4112451
Plants - Bry Triquetrell: coastal triq NBMUS7SC None	None	_	1B.2		4112451
· · ·			10.2	4.3	4112357
Plants - Bry Ptilidium ca Pacific fuzz NBHEP2U0 None	None	-	10.2	4.5	
Plants - Lici Sulcaria spi twisted hoi NLT004256 None	None	-	1B.2		4112461
Plants - Licl Usnea long Methuselal NLLEC5P42 None	None	-		4.2	4112461
Plants - Lici Ramalina tlangel's hair NLLEC3S34 None	None	-	2B.1		4112368
Plants - Vat Allium siski Siskiyou on PMLIL0228 None	None	-		4.3	4112357
Plants - Va: Angelica lu-sea-watch PDAPI0706 None	None	-		4.2	4112441
Plants - Va: Glehnia litt American g PDAPI1301 None	None	-		4.2	4112441
Plants - Vas Lomatium Howell's lo PDAPI1BOL None	None	-		4.3	4112461
Plants - Va: Lomatium Coast Rang PDAPI1B14 None	None		2B.3		4112368
Plants - Va: Lomatium · Tracy's lom PDAP1181Y None	None	_		4.3	4112347
Plants - Va: Sanicula pe Peck's sanic PDAPI1Z0E None	None	_		4.3	4112368
•	None			4.3	4112368
Plants - Va: Tauschia gl glaucous ta PDAPI2702 None		-			
Plants - Va: Antennaria evergreen PDASTOHO! None	None	•		4.3	4112347
Plants - Va: Arnica cern serpentine PDASTOQO None	None	-		4.3	4112347
Plants - Va: Arnica spat Klamath ar PDASTOQ0 None	None	-		4.3	4112347
Plants - Va: Erigeron ce Siskiyou da PDAST3M0 None	None	-		4.3	4112368
Plants - Vas Packera bo seacoast ra PDAST8H0I None	None	-	2B.2		4112368
Plants - Va: Packera m: Siskiyou M: PDAST8H1: None	None	-		4.3	4112368
Plants - Vas Vancouveri Siskiyou ins PDBER090: None	None	~		4.3	4112368
Plants - Vas Boechera k Koehler's s PDBRA060; None	None	_	1B.3		4112367
Plants - Va: Cardamine seaside bit! PDBRAOKO: None	None	_	2B.1		4112461
Plants - Vas Silene scou Scouler's ca PDCAROU1 None	None	_	2B.2		4112461
Plants - Va: Silene serp serpentine PDCAROU2 None	None	_	1B.2		4112461
Plants - Va: Sedum citri Blue Creek PDCRA0A2: None	None		1B.2		4112461
		-	10.2	4.5	
Plants - Va: Sedum flav pale yellow PDCRA0A0 None	None	-	45.5	4.3	4112357
Plants - Va: Sedum pat Smith River PDCRA0A2. None	None	-	1B.2		4112368
Plants - Va: Callitropsis Alaska ced: PGCUP030: None	None	-		4.3	4112367
Plants - Va: Carex lepta bristle-stall PMCYP037 None	None	-	28.2		4112368
Plants - Va: Carex scabi Siskiyou se PMCYP03C None	None	-		4.3	4112367
Plants - Vas Carex serps serpentine PMCYP03K None	None	-	2B.3		4112461
Plants - Va: Arctostaph Howell's m PDERI0423 None	None	-		4.2	4112461
Plants - Va: Arctostaph Del Norte r PDERI0409 None	None	-		4.3	4112461
Plants - Va: Hosackia gi harlequin li PDFAB2A0I None	None	-		4.2	4112451
- <u>u</u>					· -

Plants - Vas Lathyrus de Del Norte p PDFAB250; None	None	-		4.3	4112358
Plants - Va: Lathyrus ja seaside pe: PDFAB250(None	None	4	2B.1		4112441
Plants - Vas Lupinus tra Tracy's lupi PDFAB2B3. None	None	-		4,3	4112357
Plants - Va: Thermopsi: robust fals: PDFAB320I None	None		1B.2	7,3	4112347
•		# /	16.2	4.2	
Plants - Va: Dicentra fo Oregon ble PDFUM04C None	None	•		4.2	4112368
Plants - Va: Ribes laxifl trailing bla: PDGRO020 None	None	-		4.3	4112461
Plants - Vastris innomis Del Norte (PMIRI090F None	None	77		4.3	4112367
Plants - Va: Iris thomps Thompson' PMIRI0912 None	None	4		4.3	4112368
Plants - Va: Pingulcula I horned but PDLNT0104 None	None	-	2B.2		4112368
Plants - Va: Erythroniui giant fawn PMLILOUO(None	None	-	2B.2		4112358
Plants - Va: Erythroniui coast fawn PMLILOUOF None	None	-	2B.2		4112461
Plants - Va: Lilium bola Bolander's PMLIL1A01None	None	-		4.2	4112461
Plants - Va: Lilium pard Vollmer's li PMLIL1A0F None	None	-		4.3	4112461
Plants - Va: Prosartes p Siskiyou be PMLILOR01 None	None	-	1B.2	7.5	4112368
	-		10.2		
Plants - Va: Lycopodiur running-pir PPLYC0108 None	None	•	45.5	4.1	4112461
Plants - Va: Iliamna lati California g PDMALOKO None	None	-	1B.2		4112441
Plants - Va: Sidalcea el: Del Norte c PDMAL110 None	None	-		3.3	4112368
Plants - Va: Sidalcea m: maple-leav PDMAL110 None	None	(-)		4.2	4112461
Plants - Va: Veratrum i Siskiyou fal PMLIL2504 None	None	-		4.3	4112358
Plants - Va: Monotropaghost-pipe PDMON031 None	None	-	28.2		4112358
Plants - Va: Pityopus ca California r PDMON05! None	None	-		4.2	4112357
Plants - Va: Abronia un pink sand-\ PDNYC010 None	None		1B.1		4112451
Plants - Va: Oenothera Wolf's ever PDONA0C1 None	None	-	1B,1		4112461
	None		10,1	4.2	4112368
Plants - Va: Cypripediu California I: PMORCOQ! None		-			
Plants - Va: Listera corc heart-leave PMORC1N(None	None	-		4.2	4112461
Plants - Va: Piperia can white-flow PMORC1X(None	None		1B.2		4112461
Plants - Va: Castilleja lii Oregon co: PD5CR0D0: None	None	-	2B.2		4112441
Plants - Va: Kopsiopsis small grour PDORO010 None	None	-	2B.3		4112461
Plants - Va: Oxalis suks Suksdorf's PDOXA010 None	None	-		4.3	4112461
Plants - Va: Calamagro: Thurber's r PMPOA17(None	None		2B.1		4112348
Plants - Va: Calamagro: leafy reed PMPOA17(None	Rare	-		4.2	4112358
Plants - Va: Pleuropoge nodding se PMPOA4YC None	None) (6)		4.2	4112451
Plants - Vas Poa piperi Piper's blus PMPOA4Z2 None	None			4.3	4112367
Plants - Va: Gilia capita Pacific gilia PDPLM040 None	None		1B.2		4112461
· · · · · · · · · · · · · · · · · · ·			10.2	4.3	4112461
Plants - Va: Leptosipho broad-lobe PDPLM091 None	None		20.2	4.3	
Plants - Va: Polemoniu Oregon pol PDPLMOEO None	None	•	2B.2		4112461
Plants - Va: Eriogonum Del Norte k PDPGN084 None	None	-	2B.2		4112451
Plants - Va! Eriogonum ternate bu PDPGN085 None	None	•		4.3	4112368
Plants - Va: Moneses u woodnym; PDPYR020: None	None	-	2B.2		4112441
Plants - Va: Coptis lacir Oregon gol PDRANOAO None	None			4.2	4112347
Plants - Va: Horkella co Josephine I PDROSOW(None	None		28.1		4112368
Plants - Vas Horkelia se silky horkel PDROSOW(None	None	4		4.3	4112367
Plants - Va: Rosa gymn Gasquet ro PDRO51J1\ None	None		18.3		4112358
Plants - Va: Sanguisorb great burn: PDROS1L0! None	None		2B.2		4112367
Plants - Va: Salix delno Del Norte v PDSAL023F None	None	=	20,2	4.3	4112368
		-			
Plants - Va: Darlingtoni California p PDSAR010: None	None	e		4.2	4112368
Plants - Va: Chrysosple Pacific gold PDSAX0702 None	None			4.3	4112441

Plants - Vas Mitellastra leafy-stemi PDSAXONO: None None - 4.2 4112441
Plants - Vas Tiarella trif trifoliate la PDSAX100: None None - 3.2 4112348

```
Quad_Nam Data_Statu Taxonomic_Sort
                     Animals - Amphibians - Ascaphidae - Ascaphus truei
BLUE CREE Mapped
CHILDS HIL Mapped ar Animals - Amphibians - Plethodontidae - Plethodon elongatus
AH PAH RIC Mapped Animals - Amphibians - Ranidae - Rana aurora
SHIP MOU! Mapped
                     Animals - Amphibians - Ranidae - Rana boylii
BLUE CREE Mapped Animals - Amphibians - Rhyacotritonidae - Rhyacotriton variegatus
CHILDS HIL Unprocess: Animals - Birds - Accipitridae - Accipiter striatus
FERN CAN' Unprocessi Animals - Birds - Accipitridae - Haliaeetus leucocephalus
CHILDS HIL Mapped ar Animals - Birds - Alcidae - Brachyramphus marmoratus
AH PAH RIC Unprocess: Animals - Birds - Ardeidae - Ardea herodias
           Unprocessi Animals - Birds - Ardeidae - Botaurus lentiginosus
FERN CAN' Unprocesse Animals - Birds - Charadriidae - Charadrius nivosus nivosus
FERN CAN' Unprocess: Animals - Birds - Falconidae - Falco peregrinus anatum
BLUE CREE Unprocess: Animals - Birds - Pandlonidae - Pandlon hallaetus
FERN CAN' Unprocessi Animals - Birds - Pelecanidae - Pelecanus occidentalis californicus
CHILDS HIL Mapped ar Animals - Birds - Phalacrocoracidae - Phalacrocorax auritus
CHILDS HIL Unprocess: Animals - Birds - Phasianidae - Bonasa umbellus
CHILDS HIL Unprocess: Animals - Birds - Picldae - Sphyrapicus ruber
BLUE CREE Mapped Animals - Birds - Strigidae - Strix occidentalis caurina
CHILDS HIL Unprocessi Animals - Birds - Trochilidae - Selasphorus rufus
REQUA
           Unprocessi Animals - Crustaceans - Asellidae - Caecidotea tomalensis
REQUA
           Unprocessi Animals - Fish - Acipenseridae - Acipenser medirostris
REQUA
           Unprocessi Animals - Fish - Acipenseridae - Acipenser transmontanus
KLAMATH (Mapped Animals - Fish - Cottidae - Cottus klamathensis polyporus
REQUA
           Mapped ar Animals - Fish - Osmerldae - Spirinchus thaleichthys
REQUA
           Mapped ar Animals - Fish - Osmeridae - Thaleichthys pacificus
CHILDS HIL Unprocess Animals - Fish - Petromyzontidae - Entosphenus tridentatus
REQUA
           Unprocess: Animals - Fish - Petromyzontidae - Lampetra ayresli
CHILDS HIL Unprocess: Animals - Fish - Petromyzontidae - Lampetra richardsoni
BLUE CREE Mapped ar Animals - Fish - Salmonidae - Oncorhynchus clarkii clarkii
REQUA
           Unprocess: Animals - Fish - Salmonidae - Oncorhynchus gorbuscha
REQUA
           Unprocesse Animals - Fish - Salmonidae - Oncorhynchus keta
BLUE CREE Unprocessi Animals - Fish - Salmonidae - Oncorhynchus kisutch pop. 2
AH PAH RI[ Unprocess: Animals - Fish - Salmonidae - Oncorhynchus mykiss irideus pop. 1
REQUA
           Unprocess Animals - Fish - Salmonidae - Oncorhynchus mykiss irideus pop. 36
REQUA
           Unprocessi Animals - Fish - Salmonidae - Oncorhynchus tshawytscha pop. 14
CHILDS HIL Mapped
                      Animals - Insects - Apidae - Bombus caliginosus
AH PAH RII Mapped
                      Animais - Insects - Apidae - Bombus occidentalis
REQUA
           Mapped
                      Animals - Insects - Limnephilidae - Limnephilus atercus
REQUA
                      Animals - Mammals - Aplodontiidae - Aplodontia rufa humboldtiana
           Mapped
CHILDS HIL Mapped ar Animals - Mammals - Cricetidae - Arborimus pomo
CHILDS HIL Mapped ar Animals - Mammals - Erethizontidae - Erethizon dorsatum
SHIP MOUI Mapped
                     Animals - Mammals - Mustelldae - Gulo gulo
CANT HOO Mapped
                     Animals - Mammals - Mustelidae - Martes caurina humboldtensis
CHILDS HIL Unprocess Animals - Mammals - Mustelidae - Pekania pennanti
REQUA
           Mapped
                     Animals - Mammals - Otariidae - Eumetopias jubatus
REQUA
                      Animals - Mammals - Vespertilionidae - Corynorhinus townsendil
           Mapped
```

```
CHILDS HIL Mapped ar Animals - Mammals - Vespertilionidae - Lasionycteris noctivagans
CHILDS HIL Unprocesse Animals - Mammals - Vespertilionidae - Lasiurus cinereus
CHILDS HIL Mapped Animals - Mammals - Vespertilionidae - Myotis evotis
CHILDS HIL Unprocess: Animals - Mammals - Vespertilionidae - Myotis lucifugus
CHILDS HIL Mapped ar Animals - Mammals - Vespertifionidae - Myotis thysanodes
CHILDS HIL Unprocess: Animals - Mammals - Vespertilionidae - Myotis volans
FERN CANY Mapped
                      Animals - Mammals - Vespertilionidae - Myotis yumanensis
CHILDS HIL Mapped
                      Animals - Mollusks - Pleuroceridae - Juga chacei
REQUA
           Unprocesse Animals - Mollusks - Pomatiopsidae - Pomatiopsis chacei
KLAMATH (Mapped
                      Animals - Mollusks - Unionidae - Gonidea angulata
FERN CAN' Unprocesse Plants - Bryophytes - Buxbaumiaceae - Buxbaumia viridis
REQUA
           Mapped
                      Plants - Bryophytes - Disceliaceae - Discelium nudum
REQUA
           Unprocesse Plants - Bryophytes - Fissidentaceae - Fissidens pauperculus
           Mapped
REQUA
                      Plants - Bryophytes - Pottiaceae - Triquetrella californica
SUMMIT V<sub>1</sub> Mapped
                      Plants - Bryophytes - Ptilidiaceae - Ptilidium californicum
CHILDS HIL Mapped
                      Plants - Lichens - Alectoriaceae - Sulcaria spiralifera
CHILDS HIL Mapped ar Plants - Lichens - Parmeliaceae - Usnea longissima
CANT HOO Mapped Plants - Lichens - Ramalinaceae - Ramalina thrausta
SUMMIT V. Unprocesse Plants - Vascular - Alliaceae - Allium sisklyouense
FERN CANY Unprocesse Plants - Vascular - Apiaceae - Angelica Iucida
FERN CAN' Unprocesse Plants - Vascular - Apiaceae - Glehnia littoralis ssp. leiocarpa
CHILDS HIL Unprocessi Plants - Vascular - Apiaceae - Lomatium howellii
CANT HOO Unprocesse Plants - Vascular - Apiaceae - Lomatium martindalei
BLUE CREE Unprocess: Plants - Vascular - Aplaceae - Lomatium tracyi
CANT HOO Unprocessi Plants - Vascular - Apiaceae - Sanicula peckiana
CANT HOO Unprocessi Plants - Vascular - Apiaceae - Tauschia glauca
BLUE CREE Unprocessi Plants - Vascular - Asteraceae - Antennaria suffrutescens
BLUE CREE Unprocessi Plants - Vascular - Asteraceae - Arnica cernua
BLUE CREE Unprocessi Plants - Vascular - Asteraceae - Arnica spathulata
CANT HOO Unprocess(Plants - Vascular - Asteraceae - Erigeron cervinus
CANT HOO Mapped Plants - Vascular - Asteraceae - Packera bolanderi var. bolanderi
CANT HOO Unprocesse Plants - Vascular - Asteraceae - Packera macounii
CANT HOO Unprocesse Plants - Vascular - Berberidaceae - Vancouveria chrysantha
SHIP MOUI Mapped
                      Plants - Vascular - Brassicaceae - Boechera koehleri
CHILDS HIL Mapped ar Plants - Vascular - Brassicaceae - Cardamine angulata
CHILDS HIL Mapped
                      Plants - Vascular - Caryophyllaceae - Silene scouleri ssp. scouleri
CHILDS HIL Mapped
                      Plants - Vascular - Caryophyllaceae - Silene serpentinicola
CHILDS HIL Unprocessi Plants - Vascular - Crassulaceae - Sedum citrinum
SUMMIT V. Mapped ar Plants - Vascular - Crassulaceae - Sedum flavidum
CANT HOO Mapped Plants - Vascular - Crassulaceae - Sedum patens
SHIP MOUI Unprocess Plants - Vascular - Cupressaceae - Callitropsis nootkatensis
CANT HOO Mapped ar Plants - Vascular - Cyperaceae - Carex leptalea
SHIP MOU! Unprocess: Plants - Vascular - Cyperaceae - Carex scabriuscula
CHILDS HIL Unprocessi Plants - Vascular - Cyperaceae - Carex serpenticola
CHILDS HIL Unprocessi Plants - Vascular - Ericaceae - Arctostaphylos hispidula
CHILDS HIL Unprocessi Plants - Vascular - Ericaceae - Arctostaphylos nortensis
REQUA
           Unprocessi Plants - Vascular - Fabaceae - Hosackia gracilis
```

```
KLAMATH (Unprocess) Plants - Vascular - Fabaceae - Lathyrus delnorticus
FERN CAN's Mapped Plants - Vascular - Fabaceae - Lathyrus japonicus
SUMMIT V. Unprocessi Plants - Vascular - Fabaceae - Lupinus tracyi
BLUE CREE Mapped Plants - Vascular - Fabaceae - Thermopsis robusta
CANT HOO Unprocess: Plants - Vascular - Fumariaceae - Dicentra formosa ssp. oregana
CHILDS HIL Unprocess: Plants - Vascular - Grossulariaceae - Ribes laxiflorum
SHIP MOUI Unprocessi Plants - Vascular - Iridaceae - Iris innominata
CANT HOO Unprocess( Plants - Vascular - Irldaceae - Iris thompsonii
CANT HOO Mapped Plants - Vascular - Lentibulariaceae - Pinguicula macroceras
KLAMATH (Unprocesse Plants - Vascular - Liliaceae - Erythronium oregonum
CHILDS HIL Mapped ar Plants - Vascular - Liliaceae - Erythronium revolutum
CHILDS HIL Unprocess(Plants - Vascular - Liliaceae - Lilium bolanderi
CHILDS HIL Unprocesse Plants - Vascular - Liliaceae - Lilium pardalinum ssp. vollmeri
CANT HOO Mapped Plants - Vascular - Liliaceae - Prosartes parvifolia
CHILDS HIL Unprocesse Plants - Vascular - Lycopodiaceae - Lycopodium clavatum
FERN CANY Mapped Plants - Vascular - Malvaceae - Iliamna latibracteata
CANT HOO Unprocesse Plants - Vascular - Malvaceae - Sidalcea elegans
CHILDS HIL Mapped ar Plants - Vascular - Malvaceae - Sidalcea malachroides
KLAMATH (Unprocesse Plants - Vascular - Melanthiaceae - Veratrum insolitum
KLAMATH (Mapped ar Plants - Vascular - Monotropaceae - Monotropa uniflora
SUMMIT V. Unprocessi Plants - Vascular - Monotropaceae - Pityopus californicus
REQUA
           Mapped ar Plants - Vascular - Nyctaginaceae - Abronia umbellata var. breviflora
CHILDS HIL Unprocessi Plants - Vascular - Onagraceae - Oenothera wolfii
CANT HOO Unprocessi Plants - Vascular - Orchidaceae - Cypripedium californicum
CHILDS HIL Unprocessi Plants - Vascular - Orchidaceae - Listera cordata
CHILDS HIL Mapped Plants - Vascular - Orchidaceae - Piperia candida
FERN CAN' Mapped
                      Plants - Vascular - Orobanchaceae - Castilleja litoralis
CHILDS HIL Mapped ar Plants - Vascular - Orobanchaceae - Kopsiopsis hookeri
CHILDS HIL Unprocesse Plants - Vascular - Oxalidaceae - Oxalis suksdorfii
AH PAH RII Mapped Plants - Vascular - Poaceae - Calamagrostis crassiglumis
KLAMATH (Mapped Plants - Vascular - Poaceae - Calamagrostis foliosa
           Unprocessi Plants - Vascular - Poaceae - Pleuropogon refractus
SHIP MOU! Unprocesse Plants - Vascular - Poaceae - Poa piperi
CHILDS HIL Mapped ar Plants - Vascular - Polemoniaceae - Gilia capitata ssp. pacifica
CHILDS HIL Unprocess Plants - Vascular - Polemoniaceae - Leptosiphon latisectus
CHILDS HIL Mapped
                      Plants - Vascular - Polemoniaceae - Polemonium carneum
REQUA
                      Plants - Vascular - Polygonaceae - Erlogonum nudum var. paralinum
           Mapped
CANT HOO Unprocessi Plants - Vascular - Polygonaceae - Eriogonum ternatum
FERN CAN't Mapped ar Plants - Vascular - Pyrolaceae - Moneses uniflora
BLUE CREE Mapped ar Plants - Vascular - Ranunculaceae - Coptis laciniata
CANT HOO Unprocess: Plants - Vascular - Rosaceae - Horkelia congesta var. nemorosa
SHIP MOUI Unprocessi Plants - Vascular - Rosaceae - Horkelia sericata
KLAMATH (Unprocesse Plants - Vascular - Rosaceae - Rosa gymnocarpa var. serpentina
SHIP MOUI Mapped Plants - Vascular - Rosaceae - Sanguisorba officinalis
CANT HOO Unprocess: Plants - Vascular - Salicaceae - Salix delnortensis
CANT HOO Unprocess Plants - Vascular - Sarraceniaceae - Darlingtonia californica
FERN CANY Unprocess: Plants - Vascular - Saxifragaceae - Chrysosplenium glechomifolium
```

FERN CANY Unprocesse Plants - Vascular - Saxifragaceae - Mitellastra caulescens AH PAH RIC Unprocesse Plants - Vascular - Saxifragaceae - Tiarella trifoliata var. trifoliata

Element_T'Scientific_PCommon_1Element_C Federal_Sta	State_State	CDFW_Sta	1CA_Rare_P	Quad_Cod(
Animals - A Ascaphus t Pacific taile AAABA010 None	None	ssc		4112481
Animals - A Plethodon Del Norte s AAAAD120 None	None	WL	-	4112387
Animals - A Rana boylii foothill yell AAABH010 None	Endangere	SSC	-	4112387
Animals - A Rhyacotrite southern to AAAAJ0102 None	None	SSC	•	4112481
Animals - B Accipiter st sharp-shinr ABNKC120; None	None	WL	-	4112461
Animals - B Haliaeetus bald eagle ABNKC100: Delisted	Endangere	FP	-	4112481
Animals - B Brachyram marbled m ABNNN06C Threatened	: Endangere	1-	-	4112378
Animals - B Cypseloide black swift ABNUA010 None	None	SSC	-	4112471
Animals - B Ardea hero great blue ABNGA040 None	None	-	-	4112461
Animals - B Pandion ha osprey ABNKC010: None	None	WL	-	4112471
Animals - B Phalacroco double-cre ABNFD010 None	None	WL	-	4112461
Animals - B Bonasa um ruffed grou ABNLC110: None	None	WL	-	4112461
Animals - B Sphyrapicu red-breast(ABNYF0S0; None	None	-	-	4112461
Animals - B Strix occide Northern S ABNSB120: Threatened		:-	-	4112367
Animals - B Selasphoru rufous hum ABNUC510 None	None	•	-	4112461
Animals - F Entospheni Pacific Jam; AFBAA021(None	None	SSC	-	4112471
Animals - F Lampetra r western br AFBAA021(None	None	SSC	-	4112461
Animals - F Oncorhync coast cutth AFCHA020! None	None	SSC		4112461
Animals - F Oncorhync chum salm AFCHA020: None	None	-	-	4112461
Animals - F Oncorhync coho salmc AFCHA020: Threatened			-	4112461
Animals - F Oncorhync summer-ru AFCHA021: None	Candidate		-	4112471
Animals - F Oncorhync chinook sal AFCHA020! None	None	SSC	-	4112481
Animals - Ir Bombus ca obscure bu IIHYM2438 None	None	-	-	4112387
Animals - It Bombus oc western bu IIHYM2425 None	None	-	-	4112387
Animals - Ir Scaphinotu Behrens' sr IICOL4L07C None	None	-	-	4112471
Animals - Ir Atractelmis Wawona ri IICOL5801(None	None	•	-	4112471
Animals - Ir Polites mar mardon ski IILEP66030 None	None	-	-	4112481
Animals - N Aplodontia Humboldt I AMAFA010 None	None	-	-	4112377
Animals - N Arborimus Sonoma tre AMAFF230 None	None	SSC	-	4112461
Animais - N Erethizon c North Ame AMAFJ010: None	None	-	-	4112378
Animals - N Gulo gulo California v AMAJF030; None	Threatene		-	4112367
Animals - N Martes cau Humboldt i AMAJF010: Threatene	_		-	4112368
Animals - N Pekania pe Fisher AMAJF010; None	None	SSC	-	4112377
Animals - N Lasionycter silver-haire AMACCO2C None	None	-	-	4112377
Animals - N Lasiurus cir hoary bat AMACC05C None	None	-	-	4112461
Animals - N Myotis evo long-eared AMACCO1C None	None	-	-	4112461
Animals - N Myotis luci little browr AMACCO1C None	None	-	-	4112461
Animals - N Myotis thy: fringed my AMACCO1C None	None	-	-	4112461
Animals - N Myotis vola long-legger AMACC011 None	None	-	-	4112461
Animals - N Myotis yun Yuma myol AMACCO1C None	None	-	-	4112461
Animals - N Ancotrema hooded lan IMGAS361: None	None	-	-	4112378
Animals - N Pristinicola pristine pyr IMGASX00: None	None	-	-	4112387
Animals - N Pristinicola pristine pyr IMGASX00: None	None	-	-	4112377
Animals - N Lanx alta highcap lar IMGASL701 None	None	-	-	4112471
Animals - N Margaritife western pe IMBIV2702 None	None	-	•	4112471
Animals - N Juga chacei Chace juga IMGASK41i None	None	-	•	4112471

Animals - R Emys marn western pc ARAAD020 None	None	SSC	-		4112471
Community Darlingtoni Darlingtoni CTT51120C None	None	_	-		4112378
·	None	_	18.2		4112471
Plants - Bry Fissidens p minute por NBMUS2W None		-	10.2		
Plants - Bry Ptilidium c; Pacific fuzz NBHEP2UO None	None	-		4.3	4112387
Plants - Bry Ptilidium ca Pacific fuzz NBHEP2U0 None	None	-		4.3	4112377
Plants - Lici Sulcaria spi twisted hor NLT004256 None	None	_	1B.2		4112461
•					4112471
Plants - Licl Calicium ac spiral-sport NLT000564 None	None	•	2B.2		
Plants - Licl Usnea long Methuselal NLLEC5P42 None	None	-		4.2	4112471
Plants - Lici Peltigera p: fringed pel: NLTEST517 None	None	-	2B.2		4112377
Plants - Lici Ramalina ti angel's hair NLLEC3S34 None	None	-	2B.1		4112368
~				4.7	4112377
Plants - Va: Angelica lu sea-watch PDAPI0706 None	None	-		4.2	
Plants - Va: Lomatium Howell's lo PDAPI1BOL None	None	-		4.3	4112377
Plants - Va: Perideridia California & PDAPI1NO None	None	-		4.2	4112471
Plants - Va: Sanicula pe Peck's sani: PDAPI1Z0E None	None	_		4.3	4112471
Plants - Va: Tauschia gl glaucous ta PDAPI2702 None	None	-		4.3	4112471
~ ~				4.5	
Plants - Va: Asarum ma marbled wi PDARI0207 None	None	_	2B.3		4112387
Plants - Va: Asplenium maidenhai: PPASP021 k None	None	-	2B.1		4112471
Plants - Va: Antennaria evergreen (PDAST0H0: None	None	-		4.3	4112377
Plants - Va: Arnica cern serpentine PDAST0Q0 None	None	_		4,3	4112461
Plants - Va:Arnica spat Klamath ar PDASTOQO None	None			4.3	4112461
•		-		4.5	
Plants - Vas Erigeron bl Waldo dais PDAST3M0 None	None	-	2B.3		4112387
Plants - Va: Erigeron ce Siskiyou da PDAST3M0 None	None	-		4.3	4112387
Plants - Va: Eucephalus Siskiyou as: PDASTECO: None	None	-		4.3	4112471
Plants - Va: Lasthenia c perennial g PDAST5L0C None	None	_	18.2		4112471
					4112471
Plants - Va: Packera bo seacoast ra PDAST8H0! None	None	-	2B.2		
Plants - Va: Packera he western raj PDAST8H1! None	None	-	2B.2		4112378
Plants - Va: Packera m: Siskiyou M: PDAST8H1: None	None	-		4.3	4112481
Plants - Va: Pyrrocoma Del Norte r PDASTDTOI None	None	-	2B.3		4112471
Plants - Vas Vancouveri Siskiyou ins PDBER090: None	None	_		4.3	4112378
				7.5	
Plants - Vas Arabis acul Waldo rock PDBRA060; None	None	-	2B.2		4112387
Plants - Va: Arabis mcd McDonald' PDBRA061! Endangere	: Endangere	(-	18.1		4112387
Plants - Va: Boechera k Koehler's s: PDBRA060; None	None	-	1B.3		4112377
Plants - Va: Cardamine seaside bit! PDBRA0K0: None	None	_	2B.1		4112461
Plants - Va: Streptanth Howell's je PDBRA2GO None	None		1B,2		4112378
		-			
Plants - Va! Downingia Cascade dc PDCAM06C None	None	-	2B.2		4112471
Plants - Va: Sabulina hc Howell's sa PDCAROGO None	None	-	1B.3		4112471
Plants - Va: Silene serp serpentine PDCAROU2 None	None	_	1B.2		4112471
Plants - Va: Calystegia : Butte Coun PDCON040 None	None	-		4.2	4112471
			1B.2	***	4112368
Plants - Va: Sedum citri Blue Creek PDCRA0A2 None	None	-	16.2		
Plants - Va: 5edum flav pale yellow PDCRA0A0 None	None	-		4,3	4112481
Plants - Vas Sedum pati Smith River PDCRA0A2. None	None	-	18.2		4112471
Plants - Va: Callitropsis Alaska ced: PGCUP030: None	None	-		4.3	4112378
Plants - Va: Carex lepta bristle-stall PMCYP037 None	None	_	2B.2		4112368
				43	
Plants - Va: Carex scabi Siskiyou se PMCYP03C None	None	-		4.3	4112367
Plants - Va: Carex serpeserpentine PMCYP03K None	None	-	2B.3		4112368
Plants - Va: Carex viridi green yello PMCYP03E None	None	-	2B.3		4112378
Plants - Va: Rhynchosp white beak PMCYPONC None	None	_	2B.2		4112378
• • • • • • • • • • • • • • • • • • • •					

Plants - Va: Arctostaph Howell's m PDERI0423 None	None	_		4.2	4112461
Plants - Va: Arctostaph Del Norte r PDERI0409 None	None	-		4.3	4112461
Plants - Vas Vaccinium little-leaver PDERI180Y None	None	-	2B.2	7,5	4112377
Plants - Vas Lathyrus de Del Norte r PDFAB250; None			20.2		
	None	**		4.3	4112481
Plants - Va: Dicentra fo Oregon ble PDFUM04C None	None	-		4.2	4112481
Plants - Va: Gentiana sı Mendocinc PDGEN060 None	None	-	1B.2		4112481
Plants - Va: Ribes laxifli trailing bla: PDGRO020 None	None	-		4.3	4112461
Plants - Vas Iris bractea Siskiyou iris PMIRI0902 None	None	-		3.3	4112377
Plants - Vas Iris innomir Del Norte (PMIRI090F None	None			4.3	4112367
Plants - Va: Iris tenax s: Orleans iris PMIRI090Z None	None	_		4.3	4112471
Plants - Va: Iris thomps Thompson' PMIRI0912 None	None				
·		-		4.3	4112471
Plants - Vas Pinguicula I horned but PDLNT0104 None	None	-	2B.2		4112388
Plants - Va: Erythroniu: lemon-colc PMLIL0U04 None	None	-		4.3	411Z388
Plants - Va: Erythroniu: Henderson PMLIL0U07 None	None	-	2B.3		4112471
Plants - Va: Erythroniu: Howell's fa PMLIL0U0E None	None	-	1B.3		4112471
Plants - Va: Erythroniu giant fawn PMLILOUO(None	None	_	2B.2		4112471
Plants - Vas Erythronius coast fawn PMLILOUOF None	None	-	2B.2		4112378
Plants - Va: Fritillaria gl Siskiyou fri PMLILOVO9 None	None	_		4.2	4112388
Plants - Va: Lilium bola Bolander's PMLIL1A01 None	None	-		4.2	4112388
Plants - Va: Lilium kellc Kellogg's lil PMLiL1A04 None					
	None	-		4.3	4112378
Plants - Vas Lilium pard Vollmer's li PMLIL1A0F None	None	•		4.3	4112378
Plants - Va: Lilium pard Vollmer's li PMLIL1A0F None	None	-		4.3	4112461
Plants - Va: Prosartes pSiskiyou be PMLILOR01 None	None	-	1B.2		4112368
Plants - Va: Lycopodiur running-pir PPLYC0108 None	None	-		4.1	4112461
Plants - Va: Sidalcea el Del Norte c PDMAL110 None	None	-		3.3	4112368
Plants - Vas Sidalcea m: maple-leav PDMAL110 None	None	-		4.2	4112461
Plants - Va: Veratrum ii Siskiyou fal PMLIL2504 None	None	_		4.3	4112481
Plants - Va: Monotropaghost-pipe PDMON031 None	None	_	2B,2	1,4	4112461
Plants - Va: Pityopus ca California p PDMON051 None	None	_	20,2	4.2	4112461
·			20.0	4.2	
Plants - Vas Lewisia op; opposite-le PDPOR040 None	None	-	2B.2		4112377
Plants - Va: Montia how Howell's m PDPOR050 None	None	-	2B.2		4112481
Plants - Va: Epilobium ı Siskiyou Mı PDONA060 None	None	•		4.3	4112481
Plants - Va: Oenothera Wolf's ever PDONA0C1 None	None	-	18,1		4112461
Plants - Vas Cypripediu California la PMORCOQI None	None	-		4.2	4112377
Plants - Va: Listera corcheart-leave PMORC1N(None	None	-		4.2	4112461
Plants - Vas Piperia can white-flow PMORC1X(None	None	-	1B.2		4112461
Plants - Va: Castilleja el Siskiyou pa PDSCROD2; None	None	-	2B.2		4112387
Plants - Vas Kopsiopsis small grour PDORO010 None	None	_	28.3		4112481
Plants - Vas Oxalis suks Suksdorf's - PDOXA010 None			20.5	4.7	
	None	-		4.3	4112471
Plants - Vas Calamagro: Thurber's r PMPOA17(None	None	-	2B.1		4112481
Plants - Va: Calamagro: Thurber's r PMPOA17(None	None	-	2B.1		4112388
Plants - Var Pleuropogr nodding se PMPOA4Y(None	None	-		4.2	4112481
Plants - Va: Poa piperi Piper's blu: PMPOA4Z2 None	None	-		4.3	4112388
Plants - Vas Poa rhizom timber blus PMPOA4Z2 None	None	-		4.3	4112388
Plants - Vas Gilia capita Pacific gilia PDPLM040 None	None	•	18.2		4112471
Plants - Va: Leptosipho broad-lobe PDPLM091 None	None	•		4.3	4112461
Plants - Va: Polemoniu Oregon poi PDPLM0E0 None	None	_	2B.2		4112461
and the second of the second o					.~ze701

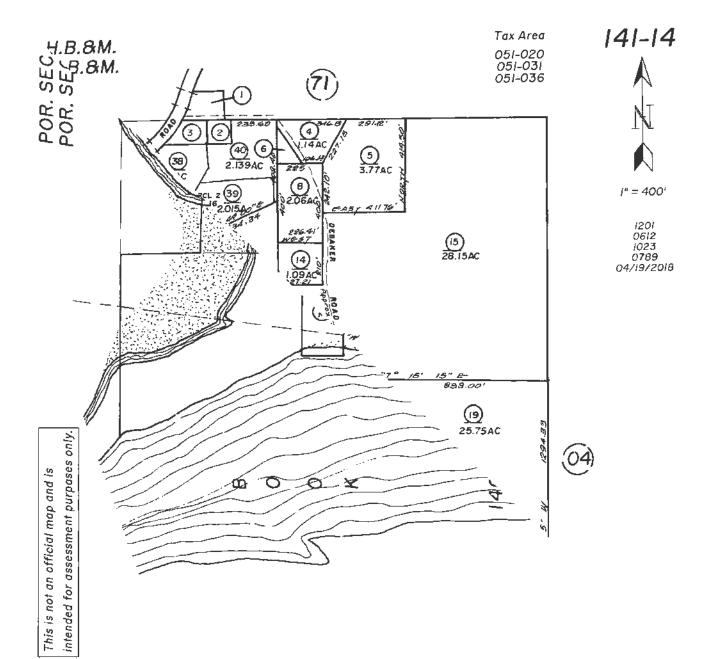
Plants - Va: Eriogonum Waldo wild PDPGN084 None	None	-	2B.2		4112378	
Plants - Va: Eriogonum ternate bu: PDPGN085 None	None	-		4.3	4112368	
Plants - Va: Moneses u woodnymr PDPYR020: None	None	-	2B.2		4112377	
Plants - Vas Coptis lacir Oregon gol PDRANOAO None	None	-		4.2	4112368	
Plants - Vas Horkelia co Josephine PDROSOW(None	None	-	28.1		4112368	
Plants - Va: Rosa gymn Gasquet ro PDROS1J1\ None	None	-	1B.3		4112378	
Plants - Va: Sanguisorb great burn: PDROS1L0: None	None	*	2B.2		4112378	
Plants - Va: Salix delno: Del Norte v PDSAL023F None	None	-		4.3	4112378	
Plants - Va: Darlingtoni California ; PDSAR010: None	None	•		4.2	4112378	
Plants - Va: Cascadia ni Nuttall's sa PDSAX0U1 None	None	-	2B.1		4112471	
Plants - Va: Chrysosple Pacific gold PDSAX0702 None	None	-		4.3	4112471	
Plants - Va: Micranthe: Howell's sa PDSAX0U0' None	None	-		4.3	4112378	
Plants - Va: Micranthe: Marshall's: PDSAX0U0: None	None	-		4.3	4112378	
Plants - Va: Mitellastra leafy-stemi PDSAXONO; None	None	<u></u>		4.2	4112471	
Plants - Va: Tiarella trif trifoliate la PDSAX100: None	None	-		3.2	4112471	
Plants - Va: Viola primi western wi PDVIO040\ None	None	-	18.2		4112471	

```
Quad_Nam Data_Statu Taxonomic_Sort
HIGH DIVIC Mapped ar Animals - Amphibians - Ascaphidae - Ascaphus truei
SHELLY CRI Mapped ar Animals - Amphibians - Plethodontidae - Plethodon elongatus
SHELLY CRI Mapped Animals - Amphibians - Ranidae - Rana boylii
HIGH DIVIC Mapped ar Animals - Amphibians - Rhyacotritonidae - Rhyacotriton variegatus
CHILDS HIL Unprocess: Animals - Birds - Accipitridae - Accipiter striatus
HIGH DIVIC Mapped ar Animals - Birds - Accipitridae - Haliaeetus leucocephalus
GASQUET Mapped
                     Animals - Birds - Alcidae - Brachyramphus marmoratus
HIOUCHI Mapped
                     Animals - Birds - Apodidae - Cypseloides niger
CHILDS HIL Unprocess: Animals - Birds - Ardeidae - Ardea herodias
HIOUCHI Unprocesse Animals - Birds - Pandionidae - Pandion hallaetus
CHILDS HIL Mapped ar Animals - Birds - Phalacrocoracidae - Phalacrocorax auritus
CHILDS HIL Unprocess: Animals - Birds - Phasianidae - Bonasa umbellus
CHILDS HIL Unprocesse Animals - Birds - Picidae - Sphyrapicus ruber
SHIP MOUI Mapped Animals - Birds - Strigidae - Strix occidentalis caurina
CHILDS HIL Unprocess: Animals - Birds - Trochilidae - Selasphorus rufus
HIOUCHI Unprocessi Animals - Fish - Petromyzontidae - Entosphenus tridentatus
CHILDS HIL Unprocess: Animals - Fish - Petromyzontidae - Lampetra richardsonl
CHILDS HIL Mapped ar Animals - Fish - Salmonidae - Oncorhynchus clarkii clarkii
CHILDS HIL Unprocess: Animals - Fish - Salmonidae - Oncorhynchus keta
CHILDS HIL Unprocess Animals - Fish - Salmonidae - Oncorhynchus kisutch pop. 2
HIOUCHI Mapped ar Animals - Fish - Salmonidae - Oncorhynchus mykiss irideus pop. 36
HIGH DIVIE Unprocess (Animals - Fish - Salmonidae - Oncorhynchus tshawytscha pop. 14
SHELLY CRI Mapped Animals - Insects - Apidae - Bombus caliginosus
SHELLY CRE Unprocess: Animals - Insects - Apidae - Bombus occidentalis
HIOUCHI
                     Animals - Insects - Carabidae - Scaphinotus behrensi
          Mapped
HIQUCHI
          Mapped
                     Animals - Insects - Elmidae - Atractelmis wawona
HIGH DIVIE Mapped
                     Animals - Insects - Hesperiidae - Polites mardon
HURDYGUF Mapped
                     Animals - Mammals - Aplodontiidae - Aplodontia rufa humboldtiana
CHILDS HIL Mapped ar Animals - Mammals - Cricetidae - Arborimus pomo
GASQUET Unprocess: Animals - Mammals - Erethizontidae - Erethizon dorsatum
SHIP MOUI Mapped
                     Animals - Mammals - Mustelidae - Gulo gulo
CANT HOO Mapped
                     Animais - Mammais - Mustelidae - Martes caurina humboldtensis
HURDYGUF Mapped
                     Animals - Mammals - Mustelidae - Pekania pennanti
HURDYGUF Mapped
                     Animals - Mammals - Vespertilionidae - Lasionycteris noctivagans
CHILDS HIL Unprocesse Animals - Mammals - Vespertilionidae - Lasiurus cinereus
CHILDS HIL Mapped
                     Animals - Mammals - Vespertilionidae - Myotis evotis
CHILDS HIL Unprocess: Animals - Mammals - Vespertilionidae - Myotis lucifugus
CHILDS HIL Mapped ar Animals - Mammals - Vespertilionidae - Myotis thysanodes
CHILDS HIL Unprocesse Animals - Mammals - Vespertilionidae - Myotis volans
CHILDS HIL Mapped ar Animals - Mammals - Vespertilionidae - Myotis yumanensis
GASQUET Mapped
                     Animals - Mollusks - Haplotrematidae - Ancotrema voyanum
SHELLY CRI Mapped ar Animals - Mollusks - Hydrobiidae - Pristinicola hemphilli
HURDYGUF Mapped
                     Animais - Mollusks - Hydrobiidae - Pristinicola hemphilli
HIOUCHI
          Mapped
                     Animals - Mollusks - Lymnaeidae - Lanx alta
HIOUCHI
          Mapped ar Animals - Mollusks - Margaritiferidae - Margaritifera falcata
HIOUCHI
          Mapped Animals - Mollusks - Pleuroceridae - Juga chacei
```

```
CHILDS HIL Unprocesso Plants - Vascular - Ericaceae - Arctostaphylos hispidula
CHILDS HIL Unprocesso Plants - Vascular - Ericaceae - Arctostaphylos nortensis
HURDYGUI Mapped Plants - Vascular - Ericaceae - Vaccinium scoparlum
HIGH DIVIE Unprocesse Plants - Vascular - Fabaceae - Lathyrus delnorticus
HIGH DIVIC Unprocesse Plants - Vascular - Fumariaceae - Dicentra formosa ssp. oregana
HIGH DIVIC Mapped ar Plants - Vascular - Gentianaceae - Gentiana setigera
CHILDS HIL Unprocesse Plants - Vascular - Grossulariaceae - Ribes laxiflorum
HURDYGU! Unprocesse Plants - Vascular - Iridaceae - Iris bracteata
SHIP MOUI Unprocessi Plants - Vascular - Iridaceae - Iris innominata
HIOUCHI Unprocessi Plants - Vascular - Iridaceae - Iris tenax ssp. klamathensis
HIOUCHI Unprocesse Plants - Vascular - Iridaceae - Iris thompsonii
HIGH PLATI Mapped Plants - Vascular - Lentibulariaceae - Pinguicula macroceras
HIGH PLATI Unprocessi Plants - Vascular - Liliaceae - Erythronium citrinum var. citrinum
HIOUCHI Mapped Plants - Vascular - Liliaceae - Erythronium hendersonii
HIOUCHI
           Mapped Plants - Vascular - Liliaceae - Erythronium howellii
HIOUCHI
           Mapped ar Plants - Vascular - Liliaceae - Erythronium oregonum
GASQUET Mapped Plants - Vascular - Liliaceae - Erythronium revolutum
HIGH PLATI Unprocessi Plants - Vascular - Liliaceae - Fritillaria glauca
HIGH PLATI Unprocessi Plants - Vascular - Liliaceae - Lilium bolanderi
GASQUET Unprocessi Plants - Vascular - Liliaceae - Lilium kelloggii
GASQUET Unprocessi Plants - Vascular - Liliaceae - Lilium pardalinum ssp. vollmeri
CHILDS HIL Unprocesse Plants - Vascular - Liliaceae - Lilium pardalinum ssp. vollmeri
CANT HOO Mapped Plants - Vascular - Liliaceae - Prosartes parvifolia
CHILDS HIL Unprocesse Plants - Vascular - Lycopodiaceae - Lycopodium clavatum
CANT HOO Unprocesse Plants - Vascular - Malvaceae - Sidalcea elegans
CHILDS HIL Mapped ar Plants - Vascular - Malvaceae - Sidalcea malachroides
HIGH DIVIE Unprocesse Plants - Vascular - Melanthiaceae - Veratrum insolitum
CHILDS HIL Mapped ar Plants - Vascular - Monotropaceae - Monotropa uniflora
CHILDS HIL Unprocesse Plants - Vascular - Monotropaceae - Pityopus californicus
HURDYGUF Mapped ar Plants - Vascular - Montiaceae - Lewisia oppositifolia
HIGH DIVIE Mapped ar Plants - Vascular - Montiaceae - Montia howellii
HIGH DIVIC Unprocessi Plants - Vascular - Onagraceae - Epilobium rigidum
CHILDS HIL Unprocessi Plants - Vascular - Onagraceae - Oenothera wolfii
HURDYGUF Unprocess: Plants - Vascular - Orchidaceae - Cypripedium californicum
CHILDS HIL Unprocessi Plants - Vascular - Orchidaceae - Listera cordata
CHILDS HIL Mapped Plants - Vascular - Orchidaceae - Piperia candida
SHELLY CRf Mapped Plants - Vascular - Orobanchaceae - Castilleja elata
HIGH DIVIC Mapped
                      Plants - Vascular - Orobanchaceae - Kopsiopsis hookeri
HIOUCHI Unprocessi Plants - Vascular - Oxalidaceae - Oxalis suksdorfii
HIGH DIVIC Mapped Plants - Vascular - Poaceae - Calamagrostis crassiglumis
                      Plants - Vascular - Poaceae - Calamagrostis crassiglumis
HIGH PLATI Mapped
HIGH DIVIC Unprocessi Plants - Vascular - Poaceae - Pleuropogon refractus
HIGH PLATI Unprocesse Plants - Vascular - Poaceae - Poa piperi
HIGH PLATI Unprocessi Plants - Vascular - Poaceae - Poa rhizomata
HIOUCHI Mapped ar Plants - Vascular - Polemoniaceae - Gilia capitata ssp. pacifica
CHILDS HIL Unprocess Plants - Vascular - Polemoniaceae - Leptosiphon latisectus
CHILDS HIL Mapped Plants - Vascular - Polemoniaceae - Polemonium carneum
```

```
HIOUCHI Unprocessi Animals - Reptiles - Emydidae - Emys marmorata
GASQUET Mapped
                      Community - Terrestrial - Darlingtonia Seep
HIOUCHI Mapped
                      Plants - Bryophytes - Fissidentaceae - Fissidens pauperculus
SHELLY CRI Mapped
                      Plants - Bryophytes - Ptilldiaceae - Ptilldium californicum
HURDYGUF Mapped
                      Plants - Bryophytes - Ptilidiaceae - Ptilidium californicum
CHILDS HIL Mapped
                      Plants - Lichens - Alectoriaceae - Sulcaria spiralifera
HIOUCHI Mapped
                      Plants - Lichens - Caliciaceae - Calicium adspersum
HIOUCHI Mapped ar Plants - Lichens - Parmeliaceae - Usnea longissima
HURDYGUf Mapped
                     Plants - Lichens - Peltigeraceae - Peltigera pacifica
CANT HOO Mapped
                      Plants - Lichens - Ramalinaceae - Ramalina thrausta
HURDYGUF Unprocesse Plants - Vascular - Aplaceae - Angelica lucida
HURDYGUF Unprocesse Plants - Vascular - Apiaceae - Lomatium howellii
HIOUCHI Unprocessi Plants - Vascular - Apiaceae - Perideridia gairdneri ssp. gairdnerì
HIOUCHI Unprocessi Plants - Vascular - Apiaceae - Sanicula peckiana
HIOUCHI Unprocessi Plants - Vascular - Apiaceae - Tauschia glauca
SHELLY CRI Mapped Plants - Vascular - Aristolochlaceae - Asarum marmoratum
HIOUCHI Mapped
                     Plants - Vascular - Aspleniaceae - Asplenium trichomanes ssp. trichomanes
HURDYGUI Unprocessi Plants - Vascular - Asteraceae - Antennaria suffrutescens
CHILDS HIL Unprocessi Plants - Vascular - Asteraceae - Arnica cernua
CHILDS HIL Unprocesse Plants - Vascular - Asteraceae - Arnica spathulata
SHELLY CRI Mapped Plants - Vascular - Asteraceae - Erigeron bloomeri var. nudatus
SHELLY CRf Unprocessi Plants - Vascular - Asteraceae - Erigeron cervinus
HIOUCHI Unprocessi Plants - Vascular - Asteraceae - Eucephalus glabratus
HIOUCHI Mapped
                      Plants - Vascular - Asteraceae - Lasthenia californica ssp. macrantha
HIOUCHI Mapped ar Plants - Vascular - Asteraceae - Packera bolanderi var. bolanderi
GASQUET Mapped ar Plants - Vascular - Asteraceae - Packera hesperia
HIGH DIVIC Unprocess: Plants - Vascular - Asteraceae - Packera macounii
HIOUCHI Mapped
                      Plants - Vascular - Asteraceae - Pyrrocoma racemosa var. congesta
GASQUET Unprocess Plants - Vascular - Berberidaceae - Vancouveria chrysantha
SHELLY CRI Mapped ar Plants - Vascular - Brassicaceae - Arabis aculeolata
SHELLY CRI Mapped Plants - Vascular - Brassicaceae - Arabis mcdonaldiana
HURDYGUf Mapped ar Plants - Vascular - Brassicaceae - Boechera koehleri
CHILDS HIL Mapped ar Plants - Vascular - Brassicaceae - Cardamine angulata
GASQUET Mapped Plants - Vascular - Brassicaceae - Streptanthus howellii
HIOUCHI Mapped
                     Plants - Vascular - Campanulaceae - Downingia willamettensis
HIOUCHI Mapped ar Plants - Vascular - Caryophyllaceae - Sabulina howellil
HIOUCHI
           Mapped ar Plants - Vascular - Caryophyllaceae - Silene serpentinicola
HIOUCHI Mapped ar Plants - Vascular - Convolvulaceae - Calystegia atriplicifolia ssp. buttensis
CANT HOO Unprocess: Plants - Vascular - Crassulaceae - Sedum citrinum
HIGH DIVIE Unprocess: Plants - Vascular - Crassulaceae - Sedum flavidum
HIOUCHI Mapped Plants - Vascular - Crassulaceae - Sedum patens
GASQUET Unprocessi Plants - Vascular - Cupressaceae - Callitropsis nootkatensis
CANT HOO Mapped ar Plants - Vascular - Cyperaceae - Carex leptalea
SHIP MOUI Unprocess: Plants - Vascular - Cyperaceae - Carex scabriuscula
CANT HOO Unprocessi Plants - Vascular - Cyperaceae - Carex serpenticola
GASQUET Mapped ar Plants - Vascular - Cyperaceae - Carex viridula ssp. viridula
GASQUET Unprocessi Plants - Vascular - Cyperaceae - Rhynchospora alba
```

GASQUET Mapped ar Plants - Vascular - Polygonaceae - Eriogonum pendulum CANT HOO Unprocesse Plants - Vascular - Polygonaceae - Eriogonum ternatum Plants - Vascular - Pyrolaceae - Moneses uniflora HURDYGUI Mapped CANT HOO Mapped Plants - Vascular - Ranunculaceae - Coptis laciniata CANT HOO Unprocess: Plants - Vascular - Rosaceae - Horkelia congesta var. nemorosa GASQUET Mapped ar Plants - Vascular - Rosaceae - Rosa gymnocarpa var. serpentina GASQUET Mapped Plants - Vascular - Rosaceae - Sanguisorba officinalis GASQUET Unprocessi Plants - Vascular - Salicaceae - Salix delnortensis GASQUET Unprocessi Plants - Vascular - Sarraceniaceae - Darlingtonia californica HIOUCHI Plants - Vascular - Saxifragaceae - Cascadia nuttallii Mapped HIOUCH Unprocess: Plants - Vascular - Saxifragaceae - Chrysosplenium glechomifolium GASQUET Unprocesse Plants - Vascular - Saxifragaceae - Micranthes howellii GASQUET Unprocesse Plants - Vascular - Saxlfragaceae - Micranthes marshallii Unprocesse Plants - Vascular - Saxifragaceae - Mitellastra caulescens HIOUCHI Unprocessi Plants - Vascular - Saxifragaceae - Tiarella trifoliata var. trifoliata HIOUCHI HIOUCHI Mapped Plants - Vascular - Violaceae - Viola primulifolia ssp. occidentalis



Doc # 20202389
Page 1 of 3
Date: 7/8/2020 01:36P
Filed by: GENERAL PUBLIC
Filed & Recorded in Official Records
of COUNTY OF DEL NORTE
ALISSIA D. NORTHRUP
COUNTY CLERU:-RECORDER
Fee: 194.80

RECORDING REQUESTED BY:

AND AFTER RECORDING RETURN TO:

WEG Lender Services 2625 Townsgate Rd. #101 Westlake Village, CA-91361 File No. 1442436CA

MAIL TAX STATEMENTS TO: Sara Nicole Barbour Martin Lewis Barbour

4250 Hwy 169

Klamath, CA 95548

Recording Requested by and Return to

Visioner 183 Industry Oriva Pfilisburgh, PA 15275

APN: 141-140-013-000

INTERSPOUSAL TRANSFER DEED

Individual Grant Deed (Excluded from Reappraisal Under Proposition 13)

THE UNDERSIGNED GRANTOR(s) DECLARE(s)

DOCUMENTARY TRANSFER TAX is \$0.00 (THERE IS NO CONSIDERATION FOR THIS TRANSFER)

Signature of Sara Nicole Barbour MK/A Sara Barbour or Agent Determining Tax

This is an INTERSPOUSAL TRANSFER under Sec. 63 of the Revenue and Taxation Code. Grantee(s) has (have) checked the applicable exclusion:

__ From joint tenancy to community property

__ From joint tenancy to tenancy in common

_X__ From one spouse to both spouses (see below)

____ From one spouse to the other spouse (see below)

____ To retinquish any community interest and to vest said property in the name of the grantee as his/her sole and separate property.

GRANTOR(S): Sara Nicole Barbour A/K/A Sara Barbour, a married woman, as her sole and separate property

hereby GRANT(S) to Sara Nicole Barbour and Martin Lewis Barbour, wife and husband, as joint tenants, the following described real property in the City of Klamath, County of Del Norte, State of California:

SEE ATTACHED EXHIBIT "A" FOR LEGAL DESCRIPTION Commonly known as: 4250 Hwy 169, Klamath, CA 95548

Saka-Micole Barbour A/K/A Sara Barbour	
A notary public or other officer completing this certificate verifies only the identity of the individual who signed the document to which this certificate is attached, and not the truthfulness, accuracy, or validity of that document.	
STATE OF CALIFORNIA COUNTY OF	
On 6/5/200 before me, Lisa A-PWWatico, a Notary Public, (ins Notary Public and Title), personally appeared Sara Nicole Barbow, who	
on the basis of satisfactory evidence) to be the person(s) whose name(s) is/are subscribed to the within and acknowledged to me that he/she/they executed the same in his/her/their authorized capacity(ies), a his/her/their signature(s) on the instrument the person(s), or the entity upon behalf of which the person executed the instrument.	ind that by
I certify under PENALTY OF PERJURY under the laws of the State of California that the foregoing particle and correct.	aragraph is
WITNESS my hand and official seal. LISA A. PRUMATICO COMM. # 2293925 NOTARY PUBLIC - CALIFORD DEL NORTE COUNTY My Comm. Expires June 18, 20	0
(SIGNATURE OF NOTARY) (SEAL)	

Dated: 10 . 5 . 2020

No title exam performed by the preparer. Legal description and party's names provided by the party.

EXHIBIT "A" LEGAL DESCRIPTION

THE LAND REFERRED TO HEREIN BELOW IS SITUATED IN THE CITY OF KLAMATH, COUNTY OF DEL NORTE, STATE OF CALIFORNIA, AND IS DESCRIBED AS FOLLOWS:

ALL THAT PORTION OF LOTS 2 AND 3 OF SECTION 18, TOWNSHIP 13 NORTH, RANGE 2 EAST, HUMBOLDT MERIDIAN, LYING EASTERLY OF THE LAND CONVEYED TO THE STATE OF CALIFORNIA, BY DEEDS RECORDED OCTOBER 19, 1946 IN BOOK 65 OF DEEDS, PAGE 6, AND AUGUST 4, 1958 IN BOOK 48 OF OFFICIAL RECORDS, PAGE 398.

EXCEPTING THEREFROM THAT PORTION OF LOT 2 OF SAID SECTION LYING NORTHERLY OF ARROW MILL ROAD AS SAID ROAD IS SHOWN AS PARCEL "A" ON THE PARCEL MAP FILED IN THE OFFICE OF THE COUNTY RECORDER OF DEL NORTE COUNTY, CALIFORNIA, ON OCTOBER 7, 1974 IN BOOK 2 OF PARCEL MAPS, PAGE 25.

ALSO EXCEPTING THEREFROM THAT PORTION OF LOT 3 OF SAID SECTION DESCRIBED AS FOLLOWS:

BEGINNING AT THE SOUTHWEST CORNER OF SAID LOT 3: AND RUNNING

THENCE EAST 23.63 CHAINS TO THE SOUTHEAST CORNER OF SAID LOT 3;

THENCE NORTH 5.50 CHAINS;

THENCE WEST 23,63 CHAINS: AND

THENCE SOUTH 5.50 CHAINS TO THE POINT OF BEGINNING.

ALSO THEREFROM THOSE PORTIONS THEREOF CONVEYED BY THE FOLLOWING DEEDS, ALL OF RECORD IN THE OFFICE OF THE RECORDER OF DEL NORTE COUNTY:

- (1) DEED TO KITA DEBACHER RECORDED MAY 24, 1956 IN BOOK 18 OF OFFICIAL RECORDS, PAGE 262.
- (2) DEED TO HENRY L. DOUGLAS AND WIFE, RECORDED JUNE 22, 1956 IN BOOK 19 OF OFFICIAL RECORDS, PAGE 472.
- (3) DEED TO RAYMOND E. WEHLER AND WIFE, RECORDED JULY 12, 1956 IN BOOK 20 OF OFFICIAL RECORDS, PAGE 435.
- (4) DEED TO MARVIN MEYER AND WIFE, RECORDED JULY 12, 1956 IN BOOK 20 OF OFFICIAL RECORDS, PAGE 443.
- (5) DEED TO JOHN J. BISHOP AND WIFE, RECORDED JANUARY 14, 1957 IN BOOK 29 OF OFFICIAL RECORDS, PAGE 449.
- (6) DEED TO THE COUNTY OF DEL NORTE RECORDED NOVEMBER 7, 1974 IN BOOK 182 OF OFFICIAL RECORDS, PAGE 308.

SITUATE IN THE COUNTY OF DEL NORTE, STATE OF CALIFORNIA.

This page is only a pan of a 2016 ALTA® Commitment for Title Insurance issued by WFG National Title Insurance Company. This Commitment is not valid without the Notice; the Commitment to Issue Policy; the Commitment Conditions; Schedule A; Schedule B, Part II—Exceptions; and a counter-signature by the Company or its issuing agent that may be in electronic form.

ALTA Commitment 08-01-2016 WFG Form No 3173800