

County of Fresno

DEPARTMENT OF PUBLIC WORKS AND PLANNING STEVEN E. WHITE, DIRECTOR

DATE: November 19, 2021

TO: Development Services and Capital Projects, Attn: William M. Kettler, Division

Manager

Development Services and Capital Projects, Attn: Chris Motta, Principal Planner Development Services and Capital Projects, Current Planning, Attn: David Randall,

Senior Planner

Development Services and Capital Projects, Policy Planning, ALCC,

Attn: Mohammad Khorsand, Senior Planner

Development Services and Capital Projects, Zoning & Permit Review, Attn: Daniel

Gutierrez/James Anders

Development Services and Capital Projects, Site Plan Review, Attn: Hector Luna

Development Services and Capital Projects, Building & Safety/Plan Check,

Attn: Dan Mather

Development Engineering, Attn: Laurie Kennedy, Grading/Mapping Road Maintenance and Operations, Attn: Wendy Nakagawa/Nadia Lopez Design Division, Transportation Planning, Attn: Brian Spaunhurst/Gloria Hensley

Water and Natural Resources Division, Attn: Glenn Allen/Roy Jimenez

Department of Public Health, Environmental Health Division, Attn: Deep Sidhu/

Kevin Tsuda

San Joaquin Valley Unified Air Pollution Control District (PIC-CEQA Division),

Attn: PIC Supervisor

Fresno Irrigation District; Attn: 'Engr-Review@fresnoirrigation.com

CA Regional Water Quality Control Board, Attn:

centralvalleyfresno@waterboards.ca.gov

CA Department of Fish and Wildlife, Attn: R4CEQA@wildlife.ca.gov

US Fish & Wildlife Service. Attn Mathew Nelson

State Department of Health Services, Office of Drinking Water, Fresno District,

Attn: Caitlin Juarez

North King GSA, Attn: Kassy D. Chauhan

Fresno County Fire Protection District, Attn: FKU Prevention Planning@fire.ca.gov

Ejaz Ahmad, Planner

Development Services and Capital Projects Division FROM:

SUBJECT: Classified Conditional Use Permit Application No. 3717 (Amended); Initial Study

Application No. 8111

APPLICANT: Ken and Susan Blair

DUE DATE: December 4, 2021

The Department of Public Works and Planning, Development Services and Capital Projects Division is reviewing the subject application proposing to amend CUP No. 2402 to allow a micro-brewery and tasting room to an existing Agriculture Commercial Center on a 1.87-acre parcel in the AE-20 (Exclusive Agriculture; 20-acre minimum parcel size) Zone District. The site is located on the east side of Academy Avenue, approximately 180 feet north of Shaw Avenue, and 3.9 miles east of the City of Clovis (308-400-19)

Note: CUP 3717 was originally routed for comments on July 20, 2021 to allow a micro-brewery and tasting room in Suite – A and a grocery store with meat, beer, and wine sales in Suite – B of an existing Agriculture Commercial Center building on the property. This application has been amended to allow a micro-brewery and tasting room in Suite – A and Suite - B of the building. The proposed grocery store with meat, beer, and wine sales has been eliminated from the project.

Based upon this review, a determination will be made regarding conditions to be imposed on the project, including necessary on-site and off-site improvements.

We must have your comments by <u>December 4, 2021.</u> Any comments received after this date may not be used.

If you do not have comments, please provide a "NO COMMENT" response to our office by the above deadline (e-mail is also acceptable; see email address below).

Please address any correspondence or questions related to environmental and/or policy/design issues to me, Ejaz Ahmad, Planner, Development Services and Capital Projects Division, Fresno County Department of Public Works and Planning, 2220 Tulare Street, Sixth Floor, Fresno, CA 93721, or call (559) 600-4204 or email eahmad@fresnocountyca.gov.

EA
G:\4360Devs&PIn\PROJSEC\PROJDOCS\CUP\3700-3799\3717\ROUTING\CUP 3717(Amended) Routing Ltr.doc

Activity Code (Internal Review): 2381

Enclosures

Fresno County Department of Public Works and Planning

MAILING ADDRESS:

Department of Public Works and Planning **Development Services Division**

LOCATION:

Date Received:

Southwest corner of Tulare & "M" Streets, Suite A

Fresno, Ca. 93721 Toll Free: 1-800-742-1011 Ext. 0-449	ד
APPLICATION FOR: Description of proposed use or required and CUP No. 2402 to allow a	ES1:
	ΛE-20
	AE-20
- Amendment to Text	
Conditional Use Permit Determination of Merger	
☐ Variance (Class)/Minor Variance ☐ Agreements	
☐ Site Plan Review/Occupancy Permit ☐ ALCC/RLCC	
☐ No Shoot/Dog Leash Law Boundary ☐ Other	
General Plan Amendment/Specific Plan/SP Amendment)	
☐ Time Extension for	
CEQA DOCUMENTATION: Initial Study PER NA	
PLEASE USE FILL-IN FORM OR PRINT IN BLACK INK. Answer all questions completely. Attach required site plans, forms, stat	ements,
and deeds as specified on the Pre-Application Review. Attach Copy of Deed, including Legal Description.	
LOCATION OF PROPERTY: East side of N. Academy (NEC)	
between N. Academy and Shaw Aves	
Street address: 5054 N. Acdemy Ave., Suites A and B	
APN: 308-400-19 Parcel size: 1.87 +/- acres Section(s)-Twp/Rg: S T S/R	E
ADDITIONAL APN(s): None-	······································
(signature), declare that I am the owner, or authorized representative of the of the phove described property and that the application and attached documents are in all respects true and correct to the knowledge. The foregoing declaration is made under penalty of perjury. Ken and Suzan Blair 3393 Tenton Ave Clovis 93619 559-26 Owner (Print or Type) Address City Zip Phone	
Same as above	
Applicant (Print or Type) Address City Zip Phone	
Maria Spera, Dirk Poeschel Land Developemnt 923 Van Ness Fresno 93721 559-44	E 0374
Representative (Print or Type) Address City Zip Phone	3-0314
CONTACT EMAIL: maria@dplds.com	3-0314
	3-0314
OFFICE USE ONLY (PRINT FORM ON GREEN PAPER) UTILITIES AVAILABLE:	3-03/4
Application Type / No.: CUP 3717 Fee: \$ 571.	3-03/4
Application Type / No.:	
Application Type / No.:	
Application Type / No.: Fee: \$	
Application Type / No.: Fee: \$ Fee	t
Application Type / No.: Fee: \$ Fee: \$ Fee: \$ SEWER: Yes	t
Application Type / No.: Fee: \$ Fee	t
Application Type / No.: Fee: \$ Fee: \$ Fee: \$ SEWER: Yes	t
Application Type / No.: Fee: \$ Fee: \$ Fee: \$ Fee: \$ SEWER: Yes	t
Application Type / No.: Fee: \$ Fee: \$ Fee: \$ Fee: \$ SEWER: Yes	t



County of Fresno

DEPARTMENT OF PUBLIC WORKS AND PLANNING STEVEN E. WHITE, DIRECTOR

INITIAL STUDY APPLICATION

INSTRUCTIONS

Answer all questions completely. An incomplete form may delay processing of your application. Use additional paper if necessary and attach any supplemental information to this form. Attach an operational statement if appropriate. This application will be distributed to several agencies and persons to determine the potential environmental effects of your proposal. Please complete the form in a legible and reproducible manner (i.e., USE BLACKINK OR TYPE).

OFFICE USE ONLY	·
IS No.	
Project No(s)	
Application Rec'd.:	

GENERAL INFORMATION

I.	Property Owner: Ken and Suzan Blair Phone/Fax 559-289-939/
	Mailing Address: 3394 Trenton Ave. Clovis CA/93619 Street City State/Zip
2.	Applicant: Ken and Suzan Blair Phone/Fax: 559-289-939
	Mailing Address: 3394 Trenton Ave. Clovis CA/93619 Street City State/Zip
3.	Representative: Dirk Poesche Land Development Phone/Fax: 559-445-0374
	Mailing Address: 923 Van Ness Ave, #200 Fresno CA /9372/ Street City State/Zip
4,	Proposed Project: Amend CVP No. 2402 to allow for a
	microbreweny.
<i>5</i> .	Project Location: NEC of N. Academy and Shaw Aves.
6.	Project Address: 5054 N. Academy Ave., Suite "A" & "B"
<i>7</i> .	Section/Township/Range: / / 8. Parcel Size: 1.87.ac.
9.	Assessor's Parcel No. 308 - 400-19

10.	Land Conservation Contract No. (If applicable): NA				
11.	What other agencies will you need to get permits or authorization from:				
	LAFCo (annexation or extension of services) CALTRANS CALT				
12.	Will the project utilize Federal funds or require other Federal authorization subject to the provisions of the National Environmental Policy Act (NEPA) of 1969? Yes No				
	If so, please provide a copy of all related grant and/or funding documents, related information and environmental review requirements.				
13.	Existing Zone District ¹ : AE-20				
14.	Existing General Plan Land Use Designation!: Agriculture				
<u>EN</u>	VIRONMENTAL INFORMATION				
15.	Present land use: Ag Commercial Center Describe existing physical improvements including buildings, water (wells) and sewage facilities, roads, and lighting. Include a site plan or map showing these improvements: Please see the attacked site and floor plan.				
•	Describe the major vegetative cover: N/A				
	Any perennial or intermittent water courses? If so, show on map: N/H				
	Is property in a flood-prone area? Describe:				
16.	Describe surrounding land uses (e.g., commercial, agricultural, residential, school, etc.): North: ammercia				
	South: Commercial				
	East: Rural Residential				
	West: <u>Limited Agricultural</u>				

17.	What land u	use(s) in the area may be impacted by your Project?:
18.	What land u	ise(s) in the area may impact your project?: N/H
19.	Transportat	ion:
		e information below will be used in determining traffic impacts from this project. The data ty also show the need for a Traffic Impact Study (TIS) for the project.
		dditional driveways from the proposed project site be necessary to access public roads? Yes No
		raffic generation:
	I.	Residential - Number of Units Lot Size Single Family Apartments
	II.	Commercial - Number of Employees Number of Salesmen Number of Delivery Trucks Total Square Footage of Building
	III.	Describe and quantify other traffic generation activities: See attached
		operational statement.
20.	Describe any	source(s) of noise from your project that may affect the surrounding area:
21.		source(s) of noise in the area that may affect your project:
22.	Describe the	probable source(s) of air pollution from your project:
23.	🔊 private w	urce of water:

24.	Anticipated volume of water to be used (gallons per day)2: Existing Volumes				
25.	Proposed method of liquid waste disposal: (X) septic system/individual () community system³-name				
26.	Estimated volume of liquid waste (gallons per day)2: Existing volumes				
27.	Anticipated type(s) of liquid waste: Existing Volumes				
28.	Anticipated type(s) of hazardous wastes ² : N/A				
29.	Anticipated volume of hazardous wastes ² :				
30.	Proposed method of hazardous waste disposal ² : W/A				
<i>31</i> .	Anticipated type(s) of solid waste: Existing Volumes				
<i>32</i> .	Anticipated amount of solid waste (tons or cubic yards per day): Existing Volumes				
33. <i>.</i>	Anticipated amount of waste that will be recycled (tons or cubic yards per day): Existing Volumes				
34.	Proposed method of solid waste disposal: Private hayler-Granite Solid Waste				
<i>35</i> .	Fire protection district(s) serving this area: Fresno County Fire Protection District				
36.	Has a previous application been processed on this site? If so, list title and date:				
<i>37</i> .	Do you have any underground storage tanks (except septic tanks)? Yes No				
38.	If yes, are they currently in use? Yes No				
To	THE BEST OF MY KNOWLEDGE, THE FOREGOING INFORMATION IS TRUE.				
Mi-Sp (for DP) 11/18/2021					
Sig	GNATURE / D'ATE /				

(Revised 5/2/16)

¹Refer to Development Services Conference Checklist
²For assistance, contact Environmental Health System, (559) 600-3357
³For County Service Areas or Waterworks Districts, contact the Resources Division, (559) 600-4259

NOTICE AND ACKNOWLEDGMENT

INDEMNIFICATION AND DEFENSE

The Board of Supervisors has adopted a policy that applicants should be made aware that they may be responsible for participating in the defense of the County in the event a lawsuit is filed resulting from the County's action on your project. You may be required to enter into an agreement to indemnify and defend the County if it appears likely that litigation could result from the County's action. The agreement would require that you deposit an appropriate security upon notice that a lawsuit has been filed. In the event that you fail to comply with the provisions of the agreement, the County may rescind its approval of the project.

STATE FISH AND WILDLIFE FEE

State law requires that specified fees (effective January 1, 2018: \$3,168.00 for an EIR; \$2,280.75 for a Mitigated/Negative Declaration) be paid to the California Department of Fish and Wildlife (CDFW) for projects which must be reviewed for potential adverse effect on wildlife resources. The County is required to collect the fees on behalf of CDFW. A \$50.00 handling fee will also be charged, as provided for in the legislation, to defray a portion of the County's costs for collecting the fees.

The following projects are exempt from the fees:

- 1. All projects statutorily exempt from the provisions of CEQA (California Environmental Quality Act).
- 2. All projects categorically exempt by regulations of the Secretary of Resources (State of California) from the requirement to prepare environmental documents.

A fee exemption may be issued by CDFW for eligible projects determined by that agency to have "no effect on wildlife." That determination must be provided in advance from CDFG to the County at the request of the applicant. You may wish to call the local office of CDFG at (559) 222-3761 if you need more information.

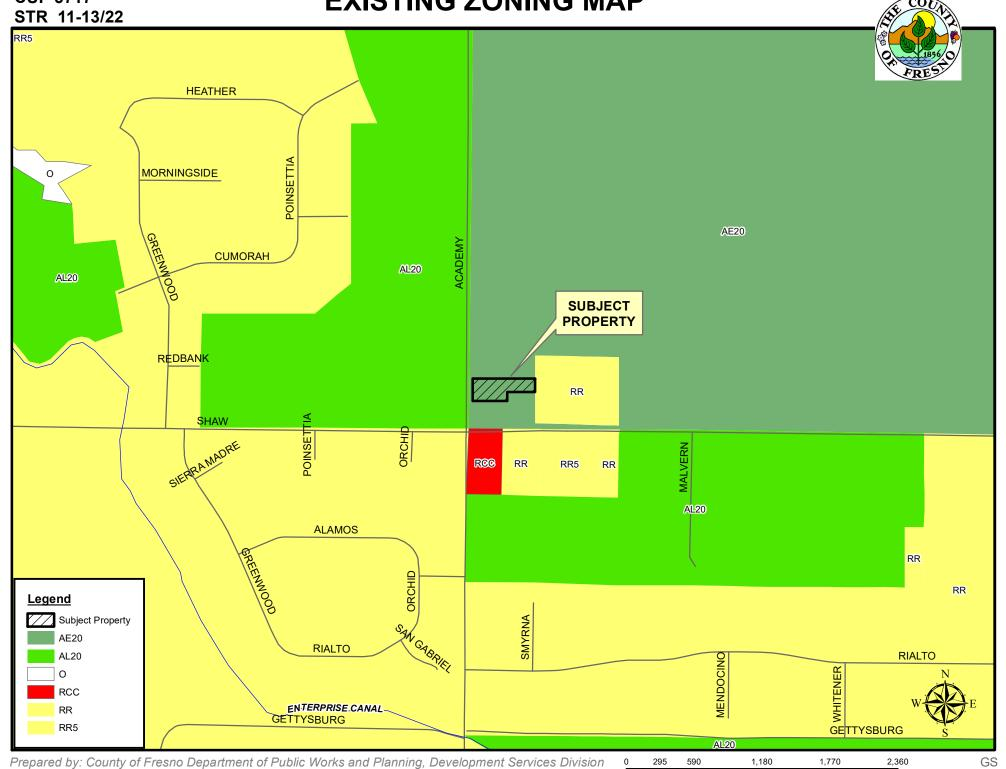
Upon completion of the Initial Study you will be notified of the applicable fee. Payment of the fee will be required before your project will be forwarded to the project analyst for scheduling of any required hearings and final processing. The fee will be refunded if the project should be denied by the County.

(for DP)

Appucant's Signifiure

DOCUMENT1

EXISTING ZONING MAP



0.6

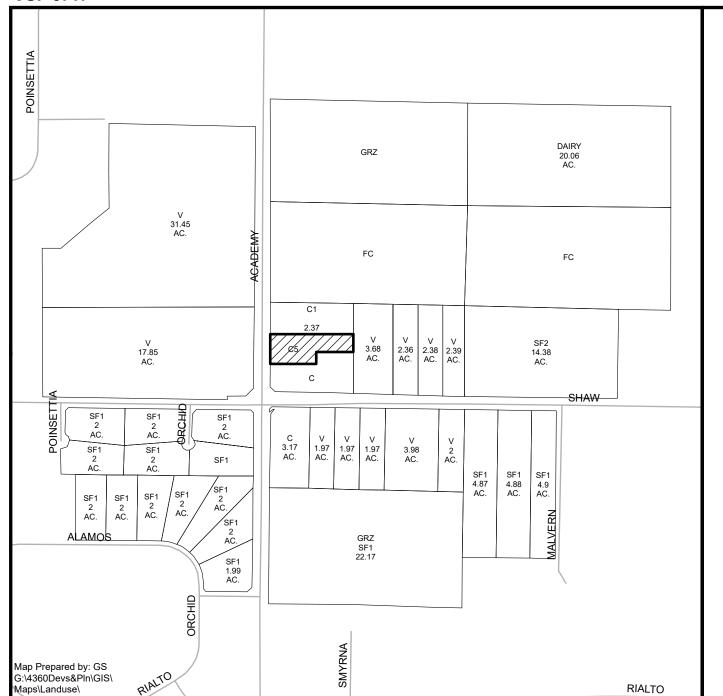
8.0

GS

Prepared by: County of Fresno Department of Public Works and Planning 0

EXISTING LAND USE MAP





LEGEND C - COMMERCIAL C# - COMMERCIAL DAIRY FC - FIELD CROP GRZ - GRAZING SF#- SINGLE FAMILY RESIDENCE V - VACANT

LEGEND:

Subject Property



1,280 0 160 320

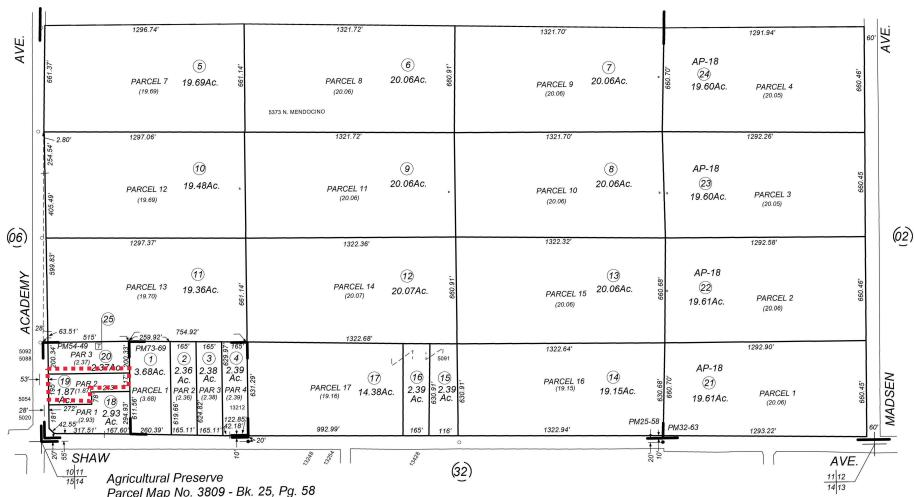
Department of Public Works and Planning **Development Sevices Division**

-NOTE-

This map is for Assessment purposes only. It is not to be construed as portraying legal ownership or divisions of land for purposes of zoning or subdivision law.

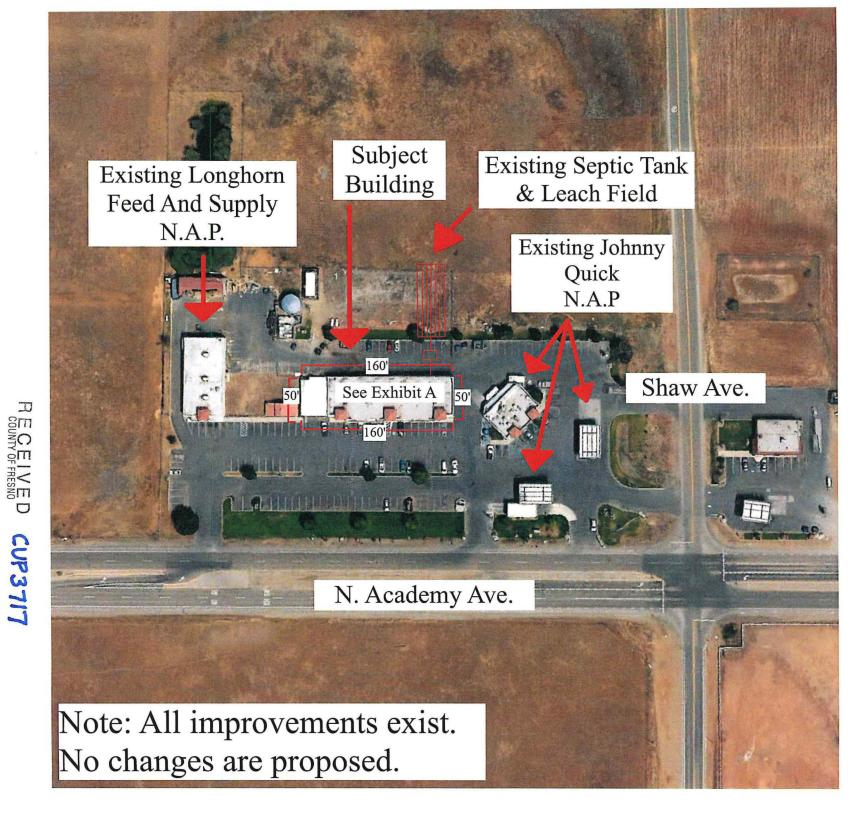
(62)

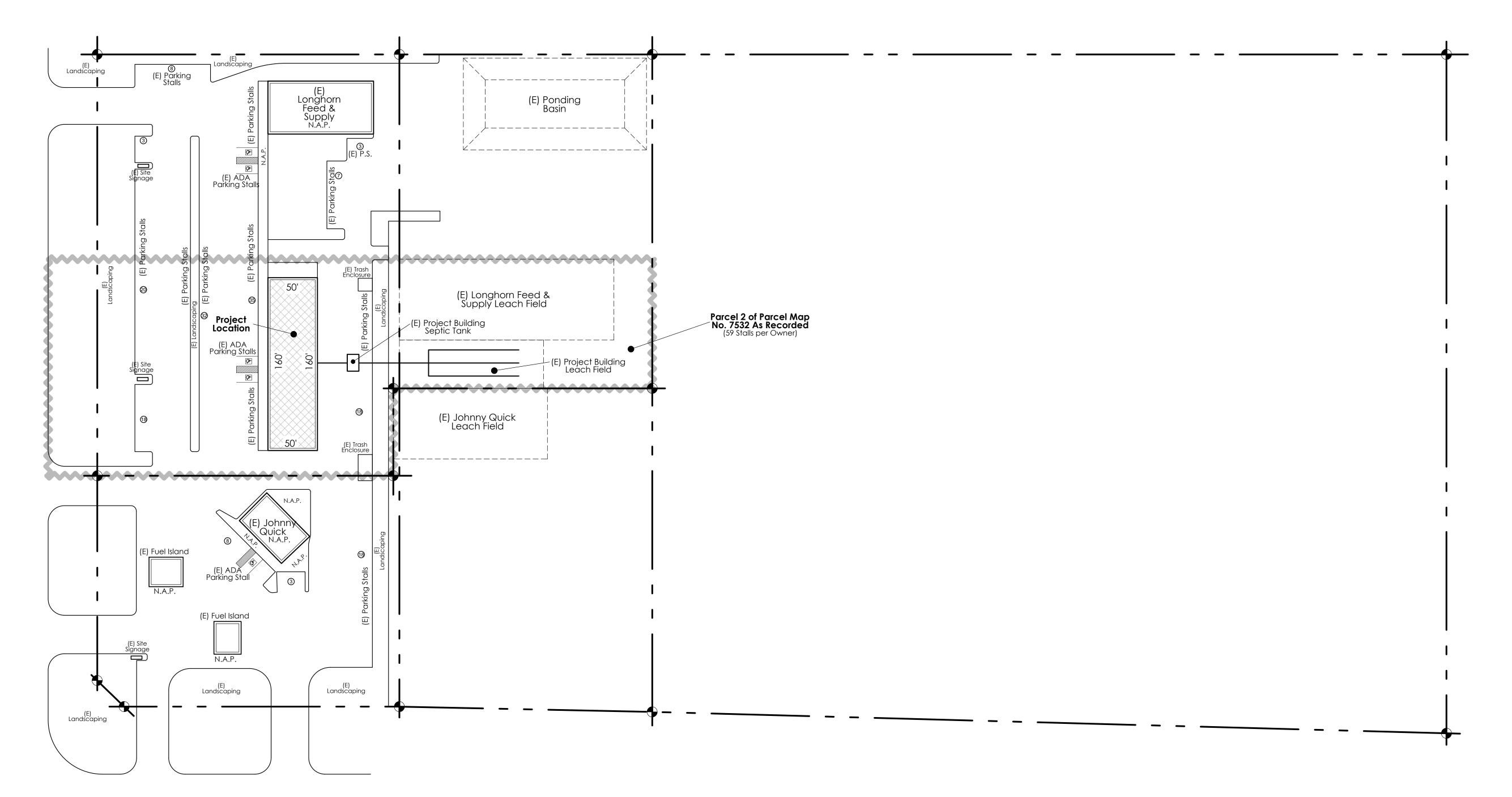
1" = 400'



Parcel Map No. 3809 - Bk. 25, Pg. 58
Parcel Map No. 4700 - Bk. 32, Pg. 63
Parcel Map No. 7532 - Bk. 54, Pgs. 49-50
Parcel Map No. 8141 - Bk. 73, Pgs. 69-71

Assessor's Map Bk. 308 - Pg. 40 County of Fresno, Calif.





SHAW AVENUE



Site Plan Legend

APN: 308-400-19 5054 N. Academy Ave. Address:

Clovis, CA 93619

1.87 +/- acres Site Area:

Existing Use: Neighborhood commercial center

General Plan Designation: Agriculture

Zoning: AE-20 Exclusive Agricultural Source of Water: Community system Source of Sewer: Community system

Source of Gas: Propane

Solid Waste: Granite solid waste Existing on site Storm Drainage: Ken and Suzan Blair Site Owner: Applicant: Same as owner Applicant Representative: Dirk Poeschel

> Land Development Services, Inc. 923 Van Ness Avenue, Suite 200

Fresno, CA 93721

(559) 445-0374

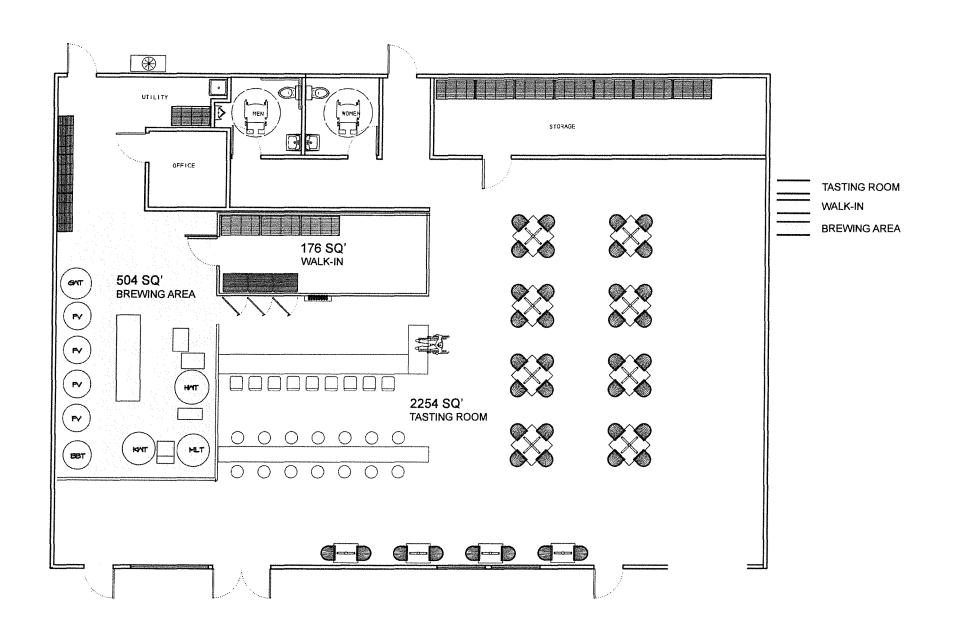
Submittal Set

Job #0721 -- AutoCad File: 0721 Acadamey Marc Dyson 1.DWG Start Date: 09-25-2021 -- Current File Date: 10-04-202

Land Development Services, Inc 923 Van Ness Ave., Suite 200 Fresno, CA 93721 -- 559-445-0374

Drawn by: TR Shrum TR Shrum 10-04-2021

0721 Sheet No.:



SUITE A&B (FLOOR PLAN)

BLAIR EXISTING SHOPPING CENTER SUITES

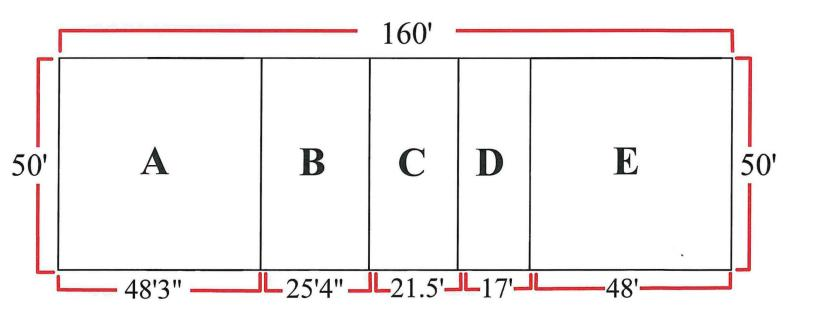


EXHIBIT A



Conditional Use Permit Project Operational Statement Academy Ave. Shopping Center Ken and Suzan Blair

Revised November 16, 2021

Applicant:

Ken and Suzan Blair 3396 Trenton Ave. Clovis, CA 93619 RECEIVED

NOV 1 6 2021

DEPARTMENT OF PUBLIC WORKS
AND PLANNING
DEVELOPMENT SERVICES DIVISION

Record Owners:

Same as above

APN:

308-400-19

Area:

1.87 +/- acres

Location:

NEC of N. Academy & Shaw Avenues

5054 N. Academy Ave.

Clovis, CA 93619

Request:

Amend CUP No. 2402 to allow a microbrewery tasting room in the AE-20 zone

district.

Background

The existing 8,000 square foot mall is located on approximately 1.87 acres and was purchased by the applicants in 2009. The mall consists of five suites and was vacant when purchased by the applicant.

This center operates under a CUP which was approved in December 1990. A corresponding Site Plan Review was approved regarding septic system design and location, flood control, parking, right-of-way dedication, traffic study, off-site road improvements and building design.

A flood study as part of the Site Plan Review was submitted and approved. The on-site sewage disposal system and community non-transient water system is operated and maintained per state guidelines.

1. Nature of the Operation

Existing

Suite "A" consists of 2,412.5 sq. ft. It has been occupied since late 2009 by Two Sisters Vintage Home and Garden. Apotheca Brewing requests to open a microbrewery in Suite "A".

Suite "B" is 1,275 sq. ft. and is currently vacant but had previously been used by a propane sales company. Apotheca Brewing requests to use this suite as well for the operation of the proposed microbrewery.

Suite "C" is 1,050 sq. ft. and is leased to Farrier Supply. They have been tenants for three years. They sell horseshoes and related supplies. It is a family run business with a part-time employee.

Suite "D" is 850 sq. ft. and is occupied by Box Car Pizza.

Suite "E" is 2,412 sq. ft. and is occupied by The Red Caboose Café for over 11 years.

Proposed Uses

Apotheca Brewing (Mr. Marc Dyson) requests to operate a microbrewery in Suites "A" and "B".

2. Operational Time Limits

The mall is open from 8am to 10pm. No change in time is proposed. Apotheca Brewing hours are 11am to 10pm Wednesday thru Sunday. Closed Monday and Tuesday. Some special private seattings may occur from 6-8 times a year on Monday or Tuesday evenings.

3. Visitors - Traffic

As originally proposed, Suite "B" was planned for a different use. When the lease of Suite "B" became available, the applicant for the proposed microbrewery saw an opportunity to expand the leasing area. Also, Suite "B" provided an opportunity for additional storage space that was to be off-site and additional existing restroom facilities for the proposed use.

A compilation of trip generation information found in <u>Trip Generation</u>, 10th Edition, of the ITE was used to estimate trips that would be generated for the proposed microbrewery use. Since "microbrewery" is not a land use category according to the ITE, a combination of trip generation sources was used. The proposed microbrewery will have a tasting room of 2,254 sq. ft. and a brewing/storage area of 504 sq. ft. For the tasting room, Land Use Code 925 – Drinking Place was used from the cited reference. For the brewing area, there will be a maximum of 2 employees from 6am to 1pm, and from 4pm to 10pm there will be two bartenders. The brewing area of the microbrewery was compared to Land Use Code 110 – Light Industrial. This is study protocol that was used in other communities where microbreweries have been proposed.

The previous uses within suite "A" and "B" are best described in ITE, Land Use Code 820 for a Shopping Center, which estimates 3.81 PM Peak trips will be generated for rural shopping centers for each 1,000 sq. ft. of floor area. Both suite "A" and "B" floor area totals 3,688 sq. ft. The total current PM Peak trips generated for both suites is 13.72 PM Peak trips (3.6 X 3.81 PM Peak trips = 13.72 PM Peak trips).

The proposed microbrewery is best described by the ITE, Land Use Code 925 for a *Drinking Place*, which estimates 11.36PM Peak trips will be generated for a tasting room for each 1,000 sq. ft. of floor area. Therefore 26.1 PM Peak trips (2.3 X 11.36PM Peak trips) will be generated by the proposed tasting room of the microbrewery. **No AM peak trips will be generated by the tasting room**.

The proposed microbrewery will operate Wednesday through Sunday, and will be closed Monday and Tuesday. Recall no AM Peak trips will be generated by the tasting room of the proposed microbrewery. As stated above, the very rural and isolated nature of the proposed use likely means the estimated trips are likely overstated.

The brewing area for the proposed microbrewery is best described by the ITE, Land Use Code 110 for *Light Industrial* estimates 4.96 PM Peak trips will be generated for the brewing area for each 1,000 sq. ft. of floor area. Therefore 2.5 PM Peak trips (.504 X 4.96 PM Peak trips = 2.5 PM Peak trips) will be generated by the brewing area of the proposed microbrewery.

In summary, a total of 28.6 PM Peak trips will be generated by the proposed microbrewery use (26.1 Drinking Place + 2.5 Light Industrial = 28.6 PM Peak trips). However, 13.72 PM Peak trips have historically been generated by suite "A" and "B". **Therefore, 12.4 net new PM Peak trips are estimated to be generated by the proposed use** (26.1 drinking place PM Peak trips + 2.5 light industrial PM Peak trips – 13.7 PM Peak current trips for both suite "A" and "B" = 12.4 net new trips).

Recall the use will only operate for three (3) days of PM trip sensitivity. When averaged, the proposed microbrewery would generate 8.16 average daily PM Peak trips. In "worst case" scenario, the proposed microbrewery would generate 40.8 PM Peak trips. As stated before, the rural and isolated nature of the proposed microbrewery likely means the estimated trips are insignificant.



Trip Distribution

Assuming 12.4 total new PM Peak trips are generated by the proposed use it is logical to assume an equal split for north and south bound N. Academy Ave. and westerly Shaw Ave. Therefore, about 4 new PM Peak trips are associated with the proposed project over each roadway segment. Using the Fresno Council of Governments, *County Regional Traffic Modeling Report*, Shaw Ave. traffic at N. Academy Ave. has the most conservative example where 2011 traffic counts totaled 1,290 trips, the estimated 4 new PM Peak project trips represent 0.003 percent of all *existing + project traffic*.

The proposed use will not generate any AM Peak traffic which is atypical of microbreweries. The net increase in total trips is insignificant and the cumulative contribution to background traffic on N. Academy and Shaw Avenues is similarly insignificant and practically imperceptible. Therefore, no further, traffic analysis is necessary.

4. Employees

Apotheca Brewing will have two brewing employees from 6am to 1pm. From 4pm to 10pm there will be two bartenders.

5. Service/Delivery Vehicles

No tenants have service vehicles.

Apotheca Brewing may have two deliveries of beer to wholesale customers per week. Grain, hops, and yeast will be delivered twice a month to the brewery.

6. Site Access

The site is directly accessible from N. Academy Ave. No changes to access paths, driveways or parking areas, parking stalls are necessary or proposed.

7. Number of Parking Spaces

The 8,000 sq. ft. mall has 53 parking spaces in front of the building with an additional 3 handicap parking spaces. There are an additional 13 parking spaces behind the building for employees, etc. The rear parking area is wide enough to allow for loading at each suite's rear door.

8. Goods Sold on Site

Apotheca Brewing will sell approximately 300 barrels of beer a year. Some incidental goods such as corkage, party napkins, wine enthusiasts books etc. will be sold. Small kegs and crower cans will be sold for off sale consumption. Food will be prepared and provided by The Red Caboose Café.

9. Equipment Used

Apotheca Brewing uses their own equipment and will have a still, refrigerator and bottling machine.

10. Supplies/Materials

Apotheca stores its own materials and supplies within the leased suites.

11. Does the Use Cause an Unsightly Appearance, Noise, Glare, Dust, Odor

Appearance

Except for tenant signage, the site exterior will not change.

Noise

Apotheca Brewing will have tasteful background music. All such music will occur indoors.

Odors and Air Quality

Odors

This project will not produce odors. Apotheca Brewing will vent its brewing as per applicable regulations. The very small volume of beer production of 300 barrels will not cause odors.

Air Quality

Apotheca microbrewery uses a distillation system that is heated by an electric steam generator. The system gently heats the hot liquor tank, boil kettle and mash by transferring heat from the generator to jackets built around the tanks. The only byproduct of the system is steam. The thermal efficiency of the generator is 98%. Typically, distillation occurs twice a week. All other microbrewery equipment will be powered by electricity.

By letter dated September 1, 2021, to Fresno County Planner Ejaz Ahmad from Mr. Brian Clements, Director of Permit Services, "annual emissions from construction and operation emissions of criteria are no expected to exceed any of significance thresholds. Due to various circumstances, "the project does not meet the definition of a Development Project as defined and related fees do not apply."

As for the CEQA air quality checklist,

- a. Due to the project's extremely small size and electrical based power equipment, it will not conflict or obstruct implementation of applicable Air Quality Plans.
- b. Due to the project's extremely small size, the project will not result in cumulatively considerable *net* increases of any criteria pollutant.
- c. No excessive pollutant concentrations will be generated by the proposed use due to their size, type of equipment used and the nature of the use. As noted, the byproduct of the distillation process is simply an odorless steam so no sensitive receptors will be exposed to excessive pollutants concentrations.
- d. The project will not result in other emissions adversely affecting a substantial number of people given that the proposed use replaces previous tenants that had a similar use profile that have occurred at this site for decades.

- e. Due to the project's very small size, the project will not generate greenhouse gas emissions either directly or indirectly that may have a significant impact on the environment. Again, the proposed use will replace similar uses that have occurred on this site for decades.
- f. The project does not conflict with an applicable plan, policy or regulation adopted for the purpose of reducing emissions of greenhouse gases. As mentioned above, all equipment will utilize electric power. Indirect sources of greenhouse gases have existed at essentially an identical level as the two tenant spaces have been occupied for decades.

12. Solid/Liquid Waste Produced

Typical residential solid waste will be placed in the existing mall trash bins. Said waste is disposed of in county mandated trash receptacles for removal by a private hauler.

Apotheca Brewing will dispose of its brewing waste in special waste containers. It is estimated that waste will be about 100 gallons per month and not placed in the mall's sewer system.

It is estimated a total of 65 gallons of water daily to 102 gallons/day will be used per day. The project will utilize a CIP (Clean-In-Place) machine that recovers tank cleaning detergent and post-cleaning rinse water in two separate tanks. It is estimated the CIP device will reduce water use by 5% and detergent use by 50% so the reuse of detergent can be used all week not just once.

All high BOD and TSS loads, (spent grain, hops, trub, spent yeast and waste beer) will be trucked off site for disposal.

13. Estimated Volume of Water Used

Water is supplied by an on-site well and storage tank. It is a Transient Noncommunity Water System, System No. 1000453 as assigned by the California Water Board. Annual fees are paid to the California Water Board with required testing and treatment performed by a local water testing lab.

Apotheca Brewing will consume about 250 gallons of water per day for all production components.

14. Proposed Advertising

Apotheca will have its own sign. All signage will meet Fresno County standards.

15. Existing or New Buildings Constructed

No exterior modifications are proposed.

16. Building/Proportion of Buildings Used in the Operation

The applicant intends to utilize the existing suite configuration of the mall. No exterior changes to the mall are proposed or required.

17. Outdoor Lighting or Sound Amplification

During night operation, existing hooded outdoor lighting will illuminate the site. The project will also utilize security cameras covering the facility 24/7. There is no sound amplification system.

18. Landscaping/Fencing

The site is landscaped. No new landscaping is proposed.

19. Other Information Providing Clear Understanding of the Project Operations

All site improvements will be in accordance with Fresno County standards.

c:\users\dirk\datto workplace\current clients\blair, ken 21-13\pdf\operational statement.docx



