

DEPARTMENT OF PLANNING AND COMMUNITY DEVELOPMENT

1010 10TH Street, Suite 3400, Modesto, CA 95354 Planning Phone: (209) 525-6330 Fax: (209) 525-5911 Building Phone: (209) 525-6557 Fax: (209) 525-7759

Referral Early Consultation

Date: October 27, 2021

To: Distribution List (See Attachment A)

From: Teresa McDonald, Associate Planner

Planning and Community Development

Subject: USE PERMIT APPLICATION NO. PLN2021-0056 – N&C SILVEIRA DAIRY –

HULTBERG ROAD

Respond By: November 12, 2021

****PLEASE REVIEW REFERRAL PROCESS POLICY****

The Stanislaus County Department of Planning and Community Development is soliciting comments from responsible agencies under the Early Consultation process to determine: a) whether or not the project is subject to CEQA and b) if specific conditions should be placed upon project approval.

Therefore, please contact this office by the response date if you have any comments pertaining to the proposal. Comments made identifying potential impacts should be as specific as possible and should be based on supporting data (e.g., traffic counts, expected pollutant levels, etc.). Your comments should emphasize potential impacts in areas which your agency has expertise and/or jurisdictional responsibilities.

These comments will assist our Department in preparing a staff report to present to the Planning Commission. Those reports will contain our recommendations for approval or denial. They will also contain recommended conditions to be required should the project be approved. Therefore, please list any conditions that you wish to have included for presentation to the Commission as well as any other comments you may have. Please return all comments and/or conditions as soon as possible or no later than the response date referenced above.

Thank you for your cooperation. Please call (209) 525-6330 if you have any questions.

Applicant: N&C Silveira Dairy

Project Location: 6025 Hultberg Road, east of Christofferson Road, north of the Merced County

line, in the Turlock area.

APN: 057-017-006 and 057-017-007

Williamson Act

Contract: 78-3447

General Plan: Agriculture

Current Zoning: General Agriculture (A-2-40)

Project Description: Request to expand an existing dairy facility located on two parcels, totaling 32.57± acres, in the General Agriculture (A-2-40) zoning district. The applicant proposes to expand the herd from 897 to 1,500 mature cows, which includes an increase of 600 milk and three dry cows. Additionally, the applicant proposes to increase support stock numbers by 40 for a total of 80 heifers, 15-24 months old. Proposed construction includes one new 32,480 square-foot animal housing structure within the existing dairy production area boundary. The applicant will also install a new mechanical manure separator, developing a concrete manure drying area at the northwest corner of the project site. The applicant anticipates an increase of 1,303 cubic feet of additional manure per day generated from the proposed herd expansion for a total of 3,183 cubic feet of manure per day. Nutrients produced from the herd will be utilized to fertilize irrigated cropland on

parcels surrounding the existing dairy operation owned by the property owner. Hours of operation are 24-hours a day, seven days a week.

There is currently one single-family dwelling onsite occupied by the property owner. The proposed request is expected to increase the number of employees by one, for a total of nine employees on a maximum shift. No employee housing is proposed as part of this request. The applicant does not anticipate any customers or visitors onsite. The proposed request is expected to increase the number of feed truck trips from eight to 10 per week. The number of trips associated with the moving of heifers is expected to increase from seven to nine per week. The number of milk truck, tallow truck, and veterinary trips are not expected to increase as part of this request. The existing dairy facility is currently improved with 126,047± square feet of building space and approximately 8.5± acres of corrals, storage ponds, and feed storage. The project site is served by private well and septic system and has access to County-maintained Hultberg Road. Confined Animal Facilities (CAF), which include dairies, are considered to be permitted agricultural uses; however, a use permit is required for new or expanding CAFs requiring a new or modified permit waiver, order, or Waste Discharge Requirements (WDRs) from the Regional Water Quality Control Board (RWQCB), where the issuance of such permit, waiver, order, or WDR requires compliance with the California Environmental Quality Act (CEQA) (Section 21.20.030 (F) of the Stanislaus County Zoning Code). The County adopted the use permit requirement in 2003 in order to allow the County to facilitate the environmental review (in accordance with CEQA) required for issuance of any permit, waiver, order, or WDR by the RWQCB.

Full document with attachments available for viewing at: http://www.stancounty.com/planning/pl/act-projects.shtm



DEPARTMENT OF PLANNING AND COMMUNITY DEVELOPMENT

1010 10TH Street, Suite 3400, Modesto, CA 95354 Planning Phone: (209) 525-6330 Fax: (209) 525-5911 Building Phone: (209) 525-6557 Fax: (209) 525-7759

USE PERMIT APPLICATION NO. PLN2021-0056 - N&C SILVEIRA DAIRY - HULTBERG ROAD Attachment A

Distribution List

Distri	bution List		
Х	CA DEPT OF CONSERVATION Land Resources		STAN CO ALUC
Χ	CA DEPT OF FISH & WILDLIFE		STAN CO ANIMAL SERVICES
	CA DEPT OF FORESTRY (CAL FIRE)	Χ	STAN CO BUILDING PERMITS DIVISION
	CA DEPT OF TRANSPORTATION DIST 10	Χ	STAN CO CEO
Х	CA OPR STATE CLEARINGHOUSE		STAN CO CSA
Х	CA RWQCB CENTRAL VALLEY REGION	Х	STAN CO DER
	CA STATE LANDS COMMISSION	Х	STAN CO DER – DAIRY DIVISION
	CEMETERY DISTRICT	Х	STAN CO ERC
	CENTRAL VALLEY FLOOD PROTECTION	Х	STAN CO FARM BUREAU
	CITY OF:	Х	STAN CO HAZARDOUS MATERIALS
	COMMUNITY SERVICES DIST:	Х	STAN CO MILK AND DAIRY
Х	COOPERATIVE EXTENSION	Х	STAN CO PUBLIC WORKS
Χ	COUNTY OF: MERCED		STAN CO RISK MANAGEMENT
Х	DER GROUNDWATER RESOURCES DIVISION	Х	STAN CO SHERIFF
Х	FIRE PROTECTION DIST: MOUNTAIN VIEW	Х	STAN CO SUPERVISOR DIST 2: CHIESA
Х	GSA: WEST TURLOCK SUBBASIN	Х	STAN COUNTY COUNSEL
	HOSPITAL DIST:		StanCOG
Х	IRRIGATION DIST: TURLOCK	Х	STANISLAUS FIRE PREVENTION BUREAU
Χ	MOSQUITO DIST: TURLOCK	Χ	STANISLAUS LAFCO
X	MOUNTAIN VALLEY EMERGENCY MEDICAL SERVICES	Х	STATE OF CA SWRCB DIVISION OF DRINKING WATER DIST. 10
	MUNICIPAL ADVISORY COUNCIL:		SURROUNDING LAND OWNERS
Х	PACIFIC GAS & ELECTRIC	Х	TELEPHONE COMPANY: AT&T
	POSTMASTER:		TRIBAL CONTACTS (CA Government Code §65352.3)
	RAILROAD:		US ARMY CORPS OF ENGINEERS
Х	SAN JOAQUIN VALLEY APCD	Х	US FISH & WILDLIFE
Х	SCHOOL DIST 1: TURLOCK UNIFIED		US MILITARY (SB 1462) (7 agencies)
Х	SCHOOL DIST 2: CHATOM UNION	Х	USDA NRCS
	WORKFORCE DEVELOPMENT		WATER DIST:
Х	STAN CO AG COMMISSIONER		
	TUOLUMNE RIVER TRUST		



TO:

STANISLAUS COUNTY CEQA REFERRAL RESPONSE FORM

TO:	Stanislaus County Planning & 0 1010 10 th Street, Suite 3400 Modesto, CA 95354	Community Development	
FROM:			
SUBJECT:	USE PERMIT APPLICATION NO HULTBERG ROAD	D. PLN2021-0056 – N&C SILVE	IRA DAIRY -
Based on this project:	agency's particular field(s) of ex	opertise, it is our position the abo	ove described
	Will not have a significant effect on to May have a significant effect on to No Comments.		
capacity, soil to the following the followin	are specific impacts which support ypes, air quality, etc.) – (attach advance possible mitigation measures for WHEN THE MITIGATION OR ECORDING A MAP, PRIOR TO IS	ditional sheet if necessary) or the above-listed impacts: PLEA CONDITION NEEDS TO BE IM SSUANCE OF A BUILDING PERM	ASE BE SURE MPLEMENTED MIT, ETC.):
Response pre	pared by:		
Name	Title	; ;	Date

N&C SILVEIRA DAIRY HULTBURG ROAD UP

AREA MAP

PLN2021-0056

LEGEND

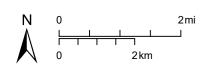
Project Site

Sphere of Influence

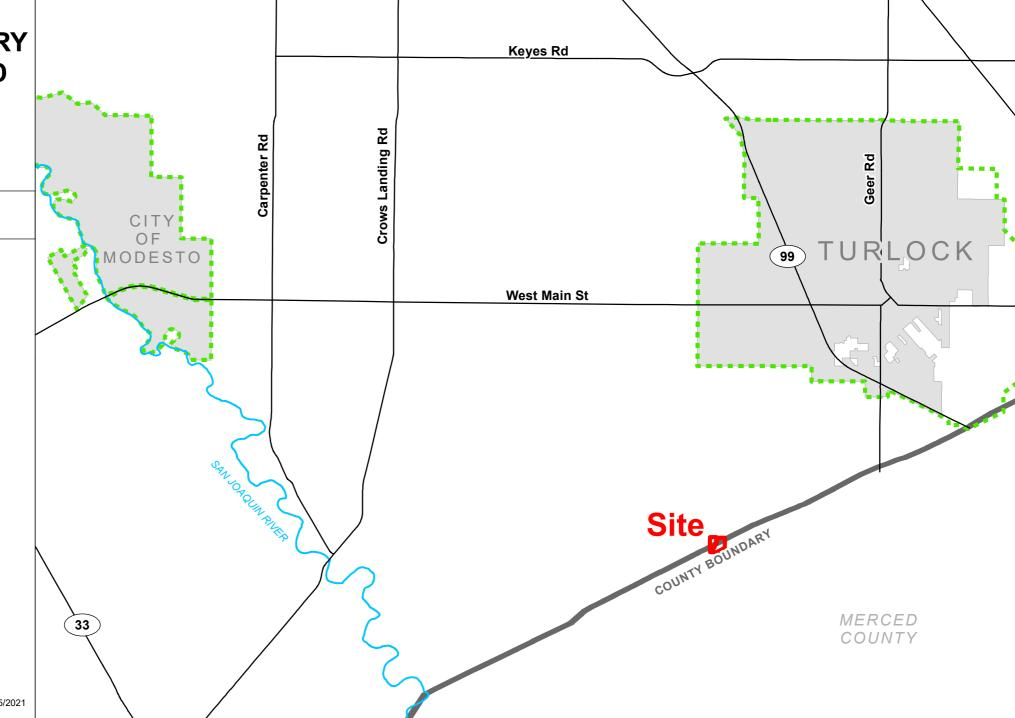
City

Road

River



Source: Planning Department GIS

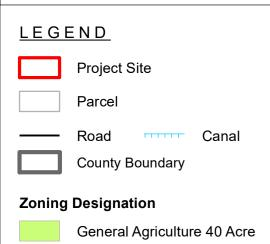


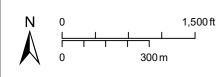
COMMONS RD N&C SILVEIRA DAIRY HULTBURG ROAD AG UP PLN2021-0056 WHITE RD CHRISTOFFERSON RD WASHINGTON RD TID LATERAL NO GENERAL PLAN MAP **AG** LEGEND **Project Site** Parcel Road Canal **County Boundary EHRLICH RD General Plan** Agriculture **AG MERCED** COUNTY 1,500 ft Source: Planning Department GIS Date: 10/25/2021

N&C SILVEIRA DAIRY HULTBURG ROAD

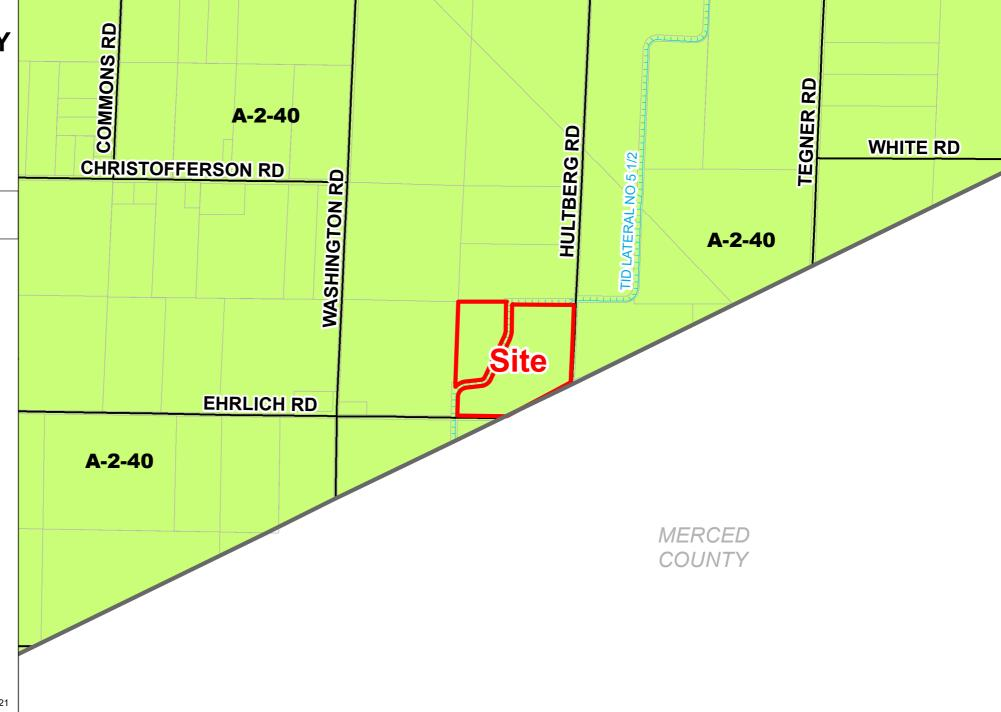
UP PLN2021-0056

ZONING MAP





Source: Planning Department GIS



N&C SILVEIRA DAIRY HULTBURG ROAD

UP PLN2021-0056

2021 AERIAL AREA MAP

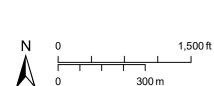
LEGEND

Project Site

Road

Canal

County Boundary



Source: Planning Department GIS



N&C SILVEIRA DAIRY HULTBURG ROAD

UP PLN2021-0056

2021 AERIAL SITE MAP

LEGEND

Project Site

Road

Canal

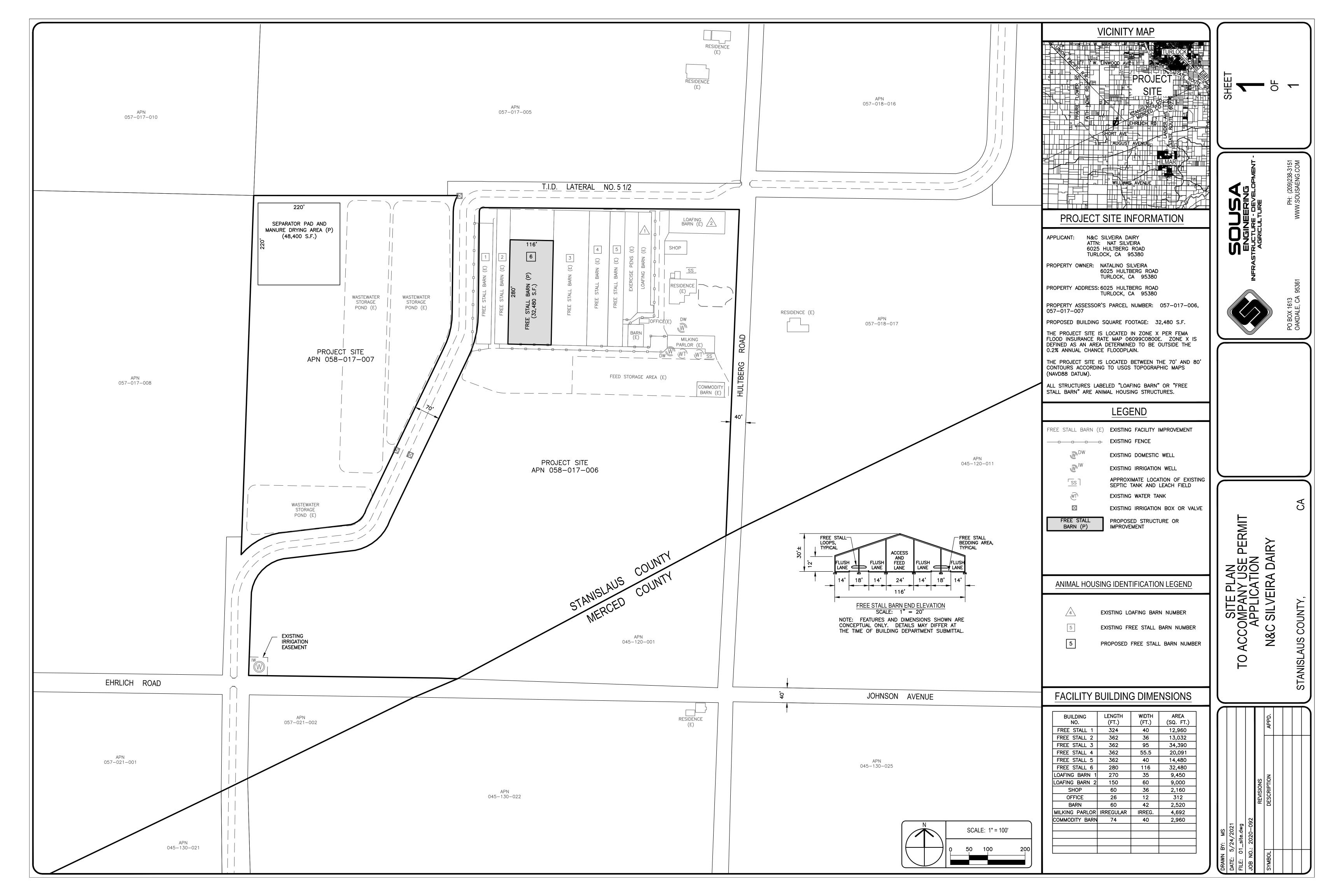
County Boundary

100 m

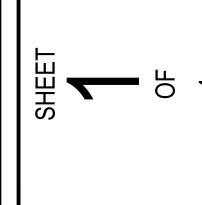
Source: Planning Department GIS











PH: (209)238-3151

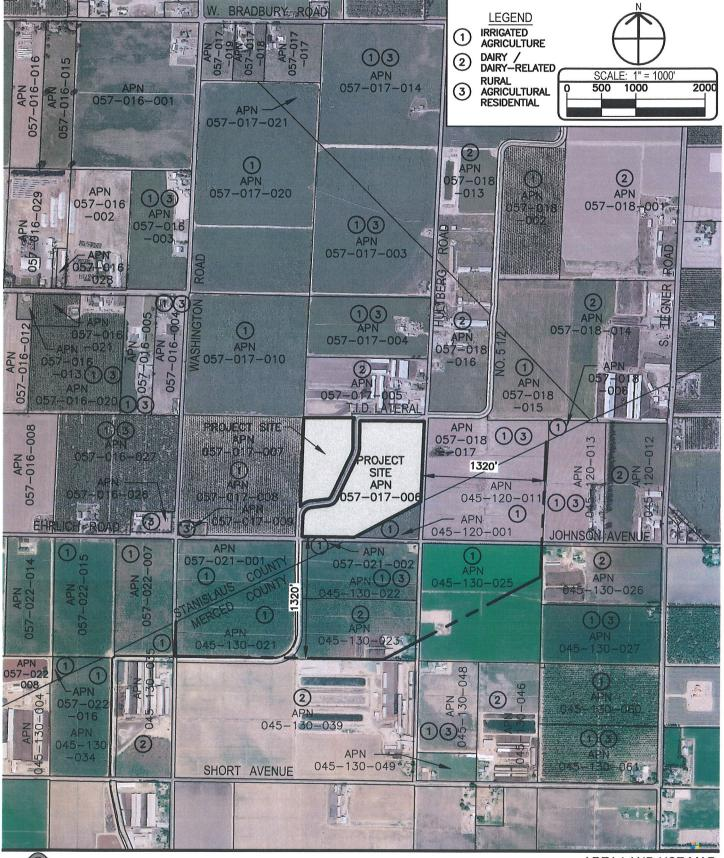
AGRICULTURE

AGRICULTURE

PO BOX 1613 OAKDALE, CA 95361

PERN

DAIL: 0/21/2021	-	
FILE: 01_site.dwg	19	
JOB NO.: 2020-092	092	
	REVISIONS	
SYMBOL	DESCRIPTION	APPI



SOUSA ENGINEERING INFRASTRUCTURE - DEVELOPMENT -AGRICULTURE

AREA LAND USE MAP N&C SILVEIRA DAIRY



APPLICATION QUESTIONNAIRE

*	e Check all applicable boxes	PLANNING STAFF USE ONLY:		
	LICATION FOR:	inina	which applications are passessed	Application No(s): 4PPLN 2021 0056
Stan	is available to assist you with determ	Date: <u>0/4/2</u>		
П	Concret Dian Amendment		Out of the Man	8_5 T_0 R_0
	General Plan Amendment		Subdivision Map	GP Designation:
	Rezone		Parcel Map	Zoning: 4-2-40
X	Use Permit	П	Exception	Fee: \$4,701
			, *	Receipt No. 5907/3
	Variance		Williamson Act Cancellation	Received By:
	Historic Site Permit		Other	Notes:

In order for your application to be considered COMPLETE, please answer all applicable questions on the following pages, and provide all applicable information listed on the checklist on pages i - v. Under State law, upon receipt of this application, staff has 30 days to determine if the application is complete. We typically do not take the full 30 days. It may be necessary for you to provide additional information and/or meet with staff to discuss the application. Pre-application meetings are not required, but are highly recommended. An incomplete application will be placed on hold until all the necessary information is provided to the satisfaction of the requesting agency. An application will not be accepted without all the information identified on the checklist.

Please contact staff at (209) 525-6330 to discuss any questions you may have. Staff will attempt to help you in any way we can.

PROJECT INFORMATION

PROJECT DESCRIPTION: (Describe the project in detail, including physical features of the site, proposed improvements, proposed uses or business, operating hours, number of employees, anticipated customers, etc. – Attach additional sheets as necessary)

*Please note: A detailed project description is essential to the reviewing process of this request. In order to approve a project, the Planning Commission or the Board of Supervisors must decide whether there is enough information available to be able to make very specific statements about the project. These statements are called "Findings". It is your responsibility as an applicant to provide enough information about the proposed project, so that staff can recommend that the Commission or the Board make the required Findings. Specific project Findings are shown on pages 17 – 19 and can be used as a guide for preparing your project description. (If you are applying for a Variance or Exception, please contact staff to discuss special requirements).

The existing dairy facility is currently permitted with the Central Valley Regional Water Quality Control Board for

897 mature cows (milk and dry) and with the San Joaquin Valley Air Pollution Control District for 1,060 mature cows.

The proposed project will expand the existing dairy facility herd size to 1,500 mature cows (1,400 milk and 100 dry).

The project will involve the construction of one (1) new animal housing structure totaling 32,480 square feet within

the existing production area boundary and a new mechanical manure separator with a concrete manure drying area.

PROJECT SITE INFORMATION

Complete and accurate information saves time and is vital to project review and assessment. Please complete each section entirely. If a question is not applicable to your project, please indicated this to show that each question has been carefully considered. Contact the Planning & Community Development Department Staff, $1010 \ 10^{th}$ Street -3^{rd} Floor, (209) 525-6330, if you have any questions. Pre-application meetings are highly recommended.

ASSESSOR'S PARCEL	NUMBER(S):	Book_	058	Page	017	Parcel	006
Additional parcel numbers:	058-017-007						
Project Site Address or Physical Location:	6025 Hultber	g Road, T	urlock, CA 95	380			
Property Area:	Acres:3	32.6	or Squa	are feet:			
Current and Previous Land U	se: (Explain existi	ing and p	revious land ເ	use(s) of site	for the last te	en years)	
Property is an existing dairy	facility and has be	een a dair	y facility sinc	e 1970.			
List any known previous p project name, type of project, an No Conditional Use Permit is	d date of approval)					Map, etc.: (

Existing General Plan & Zon	ning: General Pla	ın : Agric	ulture / Zonir	ng: A-2-40			
Proposed General Plan & Z (if applicable)	oning: n/a (no Ge	eneral Pla	n or Zoning o	changes are p	proposed)		
ADJACENT LAND USE direction of the project site)	E: (Describe adja	acent lan	d uses withir	1,320 feet	(1/4 mile) a	nd/or two pa	rcels in each
East: Rural Residential / Ir	rigated Agricultur	e					
West: Rural Residential / Ir	rigated Agricultur	e			hart-1		
North: Rural Residential / Ir	rigated Agricultur	e / Dairy					
South: Rural Residential / Ir	rigated Agricultur	e					
WILLIAMSON ACT COI	NTRACT:						
Yes 🗵 No 🗖	Is the property Contract Numb				ontract?		
	If yes, has a No	otice of N	on-Renewal b	een filed?			
	Date Filed:						

Yes	No	X	Do you propose to cancel any portion of the Contract?
Yes 🔲	No	X	Are there any agriculture, conservation, open space or similar easements affecting the use of the project site. (Such easements do not include Williamson Act Contracts)
			If yes, please list and provide a recorded copy:
SITE CI	HAR	ACTER	RISTICS: (Check one or more) Flat 🗷 Rolling 🛘 Steep 🗖
VEGET	ATIC	N: Wh	at kind of plants are growing on your property? (Check one or more)
Field crop	s 🗷		Orchard Pasture/Grassland Scattered trees
Shrubs			Woodland ☐ River/Riparian ☐ Other ☐
Explain O	ther:	FERROMETER STATE OF THE PARTY O	
Yes 🛚	No	X	Do you plan to remove any trees? (If yes, please show location of trees planned for removal on plot plan and provide information regarding transplanting or replanting.)
GRADII	NG:		
Yes 🗵	No		Do you plan to do any grading? (If yes, please indicate how many cubic yards and acres to be disturbed. Please show areas to be graded on plot plan.) Approximately 1.85 acres are expected to
			be disturbed and approxomately 2,500 cubic yards are expected to be moved during construction of the proposed animal housing structure.
			STREAMS, LAKES, & PONDS:
Yes 🔲	No	X	Are there any streams, lakes, ponds or other watercourses on the property? (If yes, please show on plot plan)
Yes 🗆	No	X	Will the project change any drainage patterns? (If yes, please explain – provide additional sheet if needed)
Yes 🗆	No	X	Are there any gullies or areas of soil erosion? (If yes, please show on plot plan)
Yes 🗆	No	X	Do you plan to grade, disturb, or in any way change swales, drainages, ditches, gullies, ponds, low lying areas, seeps, springs, streams, creeks, river banks, or other area on the site that carries or holds water for any amount of time during the year? (If yes, please show areas to be graded on plot plan)
			Please note: If the answer above is yes, you may be required to obtain authorization from other agencies such as the Corps of Engineers or California Department of Fish and Game.

STRUC	TUR	RES:					
Yes 🗵	No		Are there structures on the site? (property lines and other features of the		w on plot plan.	Show a rela	itionship to
Yes 🗖	No	X	Will structures be moved or demolish	ed? (If yes, indicate	on plot plan.)		
Yes 🗵	No		Do you plan to build new structures?	(If yes, show location	ı and size on plot	plan.)	
Yes 🗖	No	X	Are there buildings of possible Histo size on plot plan.)	_		plain and show	location and
PROJE	ECT S	SITE CO	VERAGE:				
Existing	Buildir	ng Covera	age: <u>126,047</u> Sq. Ft.	Landsca	aped Area:	0	Sq. Ft.
Propose	d Buik	ding Cove	erage: <u>32,480</u> Sq. Ft.	Paved S	Surface Area: (114,906 (existing and pr	Sq. Ft. roposed)
BUILD	ING (CHARA	CTERISTICS:				
Size of r	iew str	ucture(s)	or building addition(s) in gross sq. ft.:	(Provide additional s	heets if necessar	y)	
One (1)	new s	tructure	totaling 32,480 square feet.				
Number	of floc	ors for eac	ch building: All proposed structures v	will be single story.		en kananakka mangapat kingani a taga manda a shirar si sa	
Building	height	in feet (r	neasured from ground to highest point	t): (Provide additional	sheets if necess	ary)	
Maximu	m bui	lding hei	ghts will be approximately 30'.				
Height o	f othe	r appurte nt poles, e	nances, excluding buildings, measure etc.): (Provide additional sheets if necess	ed from ground to h ary) The proposed	nighest point (i.esolid manure se	e., antennas, r eparator struct	nechanical ure
will hav	e a tot	al height	of approximately 20'.				
Propose material t			erial for parking area: (Provide inform	nation addressing du	st control measu	ıres if non-asph	alt/concrete
No new	parki	ng areas	are proposed. Existing parking areas	consist of asphalt co	oncrete and po	rtland cement	concrete.
UTILIT	IES A	AND IRE	RIGATION FACILITIES:				
Yes 🗵	No		Are there existing public or private ut yes, show location and size on plot plan)	ilities on the site? I	ncludes telepho	one, power, wa	ter, etc. (If
Who pro	vides,	or will pro	ovide the following services to the prop	perty?			
Electrica	l:	Tu	rlock Irrigation District	Sewer*:	Private on-si	ite septic syste	m
Telepho	ne:		AT&T	Gas/Propane: _	Califo	ornia Propane	
\ <i>\\</i> /ater**·			Private on-site well	Irrigation:	Turlock Irr	igation District	:

*Please Note: A "will serve" letter is required if the sewer service will be provided by City, Sanitary District, Community Services District, etc. **Please Note: A "will serve" letter is required if the water source is a City, Irrigation District, Water District, etc., and the water purveyor may be required to provide verification through an Urban Water Management Plan that an adequate water supply exists to service your proposed development. Will any special or unique sewage wastes be generated by this development other than that normally associated with resident or employee restrooms? Industrial, chemical, manufacturing, animal wastes? (Please describe:) The dairy facility involves the generation of animal waste from the herd. Waste will be collected and managed by the existing collection and containment system. Details of the collection and management of waste are included in the facility's Waste Management Plan (WMP) and Nutrient Management Plan (NMP), copies of which are included. with this application. Please Note: Should any waste be generated by the proposed project other than that normally associated with a single family residence, it is likely that Waste Discharge Requirements will be required by the Regional Water Quality Control Board. Detailed descriptions of quantities, quality, treatment, and disposal may be required. Yes X No 🗆 Are there existing irrigation, telephone, or power company easements on the property? (If yes, show location and size on plot plan.) No X Do the existing utilities, including irrigation facilities, need to be moved? (If yes, show location and Yes size on plot plan.) Yes No 🗵 Does the project require extension of utilities? (If yes, show location and size on plot plan.) AFFORDABLE HOUSING/SENIOR: Yes No 🗵 Will the project include affordable or senior housing provisions? (If yes, please explain) **RESIDENTIAL PROJECTS:** (Please complete if applicable – Attach additional sheets if necessary) Total Dwelling Units:_____ Total Acreage:____ Total No. Lots: Gross Density per Acre: Net Density per Acre: Two Family Multi-Family Sinale Multi-Family Duplex **Apartments** Condominium/ Family (complete if applicable) Townhouse Number of Units: Acreage: COMMERCIAL, INDUSTRIAL, MANUFACTURING, RETAIL, USE PERMIT, OR OTHER **PROJECTS:** (Please complete if applicable – Attach additional sheets if necessary) Square footage of each existing or proposed building(s): See Site Plan for existing buildings; one (1) proposed building of 32,480 square feet. Type of use(s): All proposed structures are for animal housing.

Days and hours of oper	ration: Seven days per week, 20-2	4 hours per day (milk parlo	r will operate approximately 20					
hours per day).								
Seasonal operation (i.e., packing shed, huller, etc.) months and hours of operation: Operation is year-round and not seasonal.								
Occupancy/capacity of	building: Proposed buildings are	for animal housing and not	employees or customers.					
Number of employees:	(Maximum Shift): 6	(Minimum S	Shift):6					
Estimated number of da	aily customers/visitors on site at pea	ak time: The site is not reta	ail and has no customers or visitors.					
Other occupants: Vete	rinarian 1 visit every 2 weeks; tallo	ow service 1 visit per week						
Estimated number of tre	uck deliveries/loadings per day:	1.5 feed trucks / da	ay; 2 milk truck trips/day					
	k deliveries/loadings per day:		urs / day					
	of traffic to be generated by trucks:		40%					
	ilroad deliveries/loadings per day:		no railroad deliveries.					
Square footage of:								
Office area:	312	Warehouse area:	n/a					
Sales area:	n/a	Storage area:	feed storage 38,100 sq. ft.					
Loading area:	milk truck loading 900 sq. ft.	Manufacturing area:	n/a					
Other: (explain	type of area) Animal housing: 14	45,883 sq. ft; Feed barns: 5,	120 sq. ft.; Milk Parlor: 4,692					
Yes 🗵 No 🔲	sq. ft.; Miscellane Will the proposed use involve toxic	ous Barn: 2,520 sq. ft. c or hazardous materials or	waste? (Please explain)					
	The proposed use involves the u	se of small amounts of mat	erials that may be considered					
	hazardous, such as cleaning che	micals in the milk parlor and	d diesel and gasoline fuel for					
	equipment. The use will not ger	nerate hazardous waste but	will generate animal waste. The					
	management of this waste is des	scribed in detail in the site's	Waste Management Plan (WMP) ,					
a copy of which is included with this application. ROAD AND ACCESS INFORMATION:								
What County road(s) w	ill provide the project's main access	? (Please show all existing an	d proposed driveways on the plot plan)					
Main access to the pro	ject is provided by Hultberg Road.							
-								

Yes		Are there private or public road or access easements on the property now? (If yes, show location and size on plot plan)								
Yes		No Do you require a private road or easement to access the property? (If yes, show location and size on plot plan)								
Yes		No	X	Do you require security gates and fencing on the access? (If yes, show location and size on plot plan)						
аррі	Please Note: Parcels that do not front on a County-maintained road or require special access may require approval of an Exception to the Subdivision Ordinance. Please contact staff to determine if an exception is needed and to discuss the necessary Findings.									
STO	ORM	DR	AINAG	E:						
emion				andle storm water runoff? (Check one) Drainage Basin Direct Discharge Overland						
				ain)						
If dir	ect di	scha	rge is pro	oposed, what specific waterway are you proposing to discharge to?						
Wate with ERG If yo imple	er Qu your DSIC u plar emen	ality app N C n on g	Control lication. CONTRO	discharge is proposed, you will be required to obtain a NPDES permit from the Regional Board, and must provide evidence that you have contacted them regarding this proposal OL: ny portion of the site, please provide a description of erosion control measures you propose to the proposed strucure standard Best Management Practices will be implemented, such as						
con	struct	ion v	vater for	dust control; fiber rolls and gravel bags for sediment control; and stockpile management.						
				be required to obtain an NPDES Storm Water Permit from the Regional Water Quality pare a Storm Water Pollution Prevention Plan.						
ADI	OITIC	ANC	L INFO	RMATION:						
Please use this space to provide any other information you feel is appropriate for the County to consider during review of your application. (Attach extra sheets if necessary)										
kulayestaninibetura										
CONTRACTOR										

<u>CALIFORNIA REGIONAL WATER QUALITY CONTROL BOARD - STORM WATER</u> PERMIT REQUIREMENTS

Storm water discharges associated with construction activity are a potentially significant source of pollutants. The most common pollutant associated with construction is sediment. Sediment and other construction related wastes can degrade water quality in creeks, rivers, lakes, and other water bodies. In 1992, the State Water Resources Control Board adopted a statewide General Permit for all storm water discharges associated with construction activity that disturbs five or more acres of land. Effective March 10, 2003, all construction sites disturbing one or more acres of land will be required to obtain permit coverage. The General Permit is intended to ensure that construction activity does not impact water quality.

You need to obtain General Permit coverage if storm water discharges from your site and either of the following apply:

- Construction activities result in one or more acres of land disturbance, including clearing, grading, excavating, staging areas, and stockpiles or;
- The project is part of a larger common plan of development or sale (e.g., subdivisions, group of lots with or without a homeowner's association, some lot line adjustments) that result in one or more acres of land disturbance.

It is the applicants responsibility to obtain any necessary permit directly from the California Regional Water Quality Control Board. The applicant(s) signature on this application form signifies an acknowledgment that this statement has been read and understood.

STATE OF CALIFORNIA HAZARDOUS WASTE AND SUBSTANCES SITES LIST (C.G.C. § 65962.5)

Pursuant to California Government Code Section 65962.5(e), before a local agency accepts as complete an application for any development project, the applicant shall consult the latest State of California Hazardous Waste and Substances Sites List on file with the Planning Department and submit a signed statement indicating whether the project is located on a site which is included on the List. The List may be obtained on the California State Department of Toxic Substances Control web site (http://www.envirostor.dtsc.ca.gov/public).

The applicant(s) signature on this application form signifies that they have consulted the latest State of California Hazardous Waste and Substances List on file with the Planning Department, and have determined that the project site **\Delta** is **or \Delta** is **not** included on the List.

Date of List consulted: 4

4/20/2021

Source of the listing:

CA Dept. of Toxic Substances Control Envirostor Database

(To be completed only if the site is included on the List)

ASSESSOR'S INFORMATION WAIVER

The property owner(s) signature on this application authorizes the Stanislaus County Assessor's Office to make any information relating to the current owners assessed value and pursuant to R&T Code Sec. 408, available to the Stanislaus County Department of Planning and Community Development.

General Order No. R5-2007-0035, Attachment C July 1, 2009 deadline

DAIRY FACILITY INFORMATION

A. NAME OF DAIRY OR BUSINESS OPERATING	THE DAIRY:	N & C Silveira	Dairy		
Physical address of dairy:					
6025 Hultberg RD Number and Street	Turlock City		Stanisla County	us	95380 Zip Code
Street and nearest cross street (if no address):					
Date facility was originally placed in operation:	01/01/1970				
Regional Water Quality Control Board Basin Pla	n designation:	San Joaquin	River Basin		
County Assessor Parcel Number(s) for dairy fac	· ·	<u>oan oouquiii</u>			
0057-0170-0006-0000					
B. OPERATOR NAME: Silveira, Natalino			Telephone no.:	(209) 668-2728 Landline	(209) 678-2693 Cellular
6025 Hultberg RD		Turlock		CA	95380
Mailing Address Number and Street		City		State	Zip Code
Operator should receive Regional Board corr C. LEGAL OWNER NAME: Silveira, Natalino	espondence (ch	neck): [X]`		(209) 668-2728	(209) 678-2693
<u></u>			•	Landline	Cellular
6025 Hultberg RD		Turlock		CA	95380
Mailing Address Number and Street		City		State	Zip Code
Owner should receive Regional Board corres	pondence (che	ck): [X] Ye			
D. CONTACT NAME: Machado, Patrick			Telephone no.:	Landline	(209) 678-6720 Cellular
Title: CCA # 385124					Celiulai
7112 Metcalf WAY		Hughson		CA	95326
Mailing Address Number and Street		City		State	Zip Code
CONTACT NAME: Kashefi, Kion			Telephone no.:		(209) 988-1724
Title: Dairy Specialist/CCA				Landline	Cellular
624 E Service RD		Modesto		CA	95358
Mailing Address Number and Street		City		State	Zip Code

N & C Silveira Dairy | 6025 Hultberg RD | Turlock, CA 95380 | Stanislaus County | San Joaquin River Basin

05/25/2021 14:46:55 Page 1 of 30

General Order No. R5-2007-0035, Attachment C July 1, 2009 deadline

AVAILABLE NUTRIENTS

A. HERD INFORMATION

The milk cow dairy is currently regulated under individual Waste Discharge Requirements.

Total number of milk and dry cows combined as a baseline value in response to the Report of Waste Discharge (ROWD) request of October, 2005:

1,500 milk and dry cows combined (regulatory review is required for any expansion)

	Milk Cows	Dry Cows	Bred Heifers (15-24 mo.)	Heifers (7-14 mo. to breeding)	Calves (4-6 mo.)	Calves (0-3 mo.)
Present count	1,400	100	80	0	0	0
Maximum count	1,400	100	80	0	0	0
Avg live weight (lbs)	1,000	1,050	725	0		
Daily hours on flush	22	22	22	0	0	0

Predominant milk cow breed: <u>Jersey</u>

Average milk production: 60 pounds per cow per day

B. IRRIGATION SOURCES

Irrigation Source Name	Туре	Nitrogen (mg/L)	Phosphorus (mg/L)	Potassium (mg/L)	Discharge Rate
Canal Water	Surface water (canal, river)	0.01	0.00	0.00	15 <i>cf</i> s

C. NUTRIENT IMPORTS

No nutrient imports entered.

D. NUTRIENT EXPORTS

Nutrient Type/Name	Quantity	Moisture	Nitrogen	Phosphorus (as P2O5)	Potassium (as K2O)
Wastwater	15,000,000.00 <i>gal</i>	0.0%	0.050%	0.070%	0.060%
Solid Manure	8,000.00 ton	47.0%	2.600%	0.580%	2.250%

Total nitrogen exported: 283,067.50 lbs

Total phosphorus exported: 59,784.44 lbs

Total potassium exported: 220,701.15 lbs

05/25/2021 14:46:55 Page 2 of 30

General Order No. R5-2007-0035, Attachment C July 1, 2009 deadline

E. STORAGE PERIOD

Storage period is the maximum period of time anticipated between land application of process wastewater (from storage ponds/lagoons) to croplands. A qualified agronomist and civil engineer should collaborate and collectively consider predominant soil types, soil infiltration rates, maximum depth, available water, field capacity, permanent wilting point, allowable depletion, crop water use, evapotranspiration, precipitation, irrigation system capacity, water delivery constraints, crop nutrient requirements, soil nutrient adsorbtion/desorption, rooting depth, nutrient accumulation/availability for current and future crop needs, facility wide process wastewater storage capacity and other factors as deemed necessary across all croplands where process wastewater is applied in selecting a storage period. In many cases conflicts will arise between crop water demands, crop nutrient demands and insufficient process wastewater storage capacity. Process wastewater may not be the best choice as a source of either water and/or nutrients to meet crop demands throughout the year. Groundwater and surface water vulnerability has been considered.

The storage period selected in this Nutrient Management Plan is consistent with the storage period selected in the Waste Management Plan.

Storage period: 120 days

05/25/2021 14:46:55 Page 3 of 30

General Order No. R5-2007-0035, Attachment C July 1, 2009 deadline

APPLICATION AREA

A. ASSESSOR PARCEL NUMBER: 0057-0170-0006-0000

Legal owner of parcel: Owned by Dairy

ASSESSOR PARCEL NUMBER: 0057-0170-0007-0000

Legal owner of parcel: Owned by Dairy

ASSESSOR PARCEL NUMBER: 0057-0170-0010-0000

Legal owner of parcel: Owned by Dairy

05/25/2021 14:46:55 Page 4 of 30

Nutrient Management Plan ReportGeneral Order No. R5-2007-0035, Attachment C July 1, 2009 deadline

LD NAME: 1			
Cropable acres:40			
redominant soil type: Loamy sand			
o irrigation system head-to-head flow conditions exist on the	field? []`	res [X] No	
can fresh water for irrigation purposes be delived to the field ye	ear round? [X]	res [] No	
can process wastewater be delivered to the field at agronomic	rates and times? [X]	res [] No	
ailwater management method: Bermed			
crops grown and rotation:			
Crop Type	Plant Date	Harvest Date	Acres Planted
Oats, silage-soft dough	Early November Late April		40
Corn, silage	Early May	Late August	40
Sudangrass, silage	Early September	Middle October	40
LD NAME: 2			
Cropable acres: 4			
redominant soil type: Loamy sand			
Oo irrigation system head-to-head flow conditions exist on the	field? []`	res [X] No	
can fresh water for irrigation purposes be delived to the field ye	ear round? [X]`	res []No	
can process wastewater be delivered to the field at agronomic	rates and times? [X]	res []No	
ailwater management method: Bermed			
rops grown and rotation:			
Crop Type	Plant Date	Harvest Date	Acres Planted
Oats, silage-soft dough	Early November	Late April	4
Oats, silage-soft dough Corn, silage	Early November Early May	Late April Late August	4
	-	·	4
Corn, silage	Early May	Late August	
Corn, silage Sudangrass, silage	Early May	Late August	4
Corn, silage Sudangrass, silage LD NAME: 3	Early May	Late August	4
Corn, silage Sudangrass, silage LD NAME: 3 Cropable acres: 20	Early May Early September	Late August Middle October	4
Corn, silage Sudangrass, silage LD NAME: 3 Cropable acres:	Early May Early September	Late August Middle October Yes [X] No	4
Corn, silage Sudangrass, silage LD NAME: 3 Cropable acres:20 Predominant soil type: Loamy sand Do irrigation system head-to-head flow conditions exist on the file.	Early May Early September field? [] ` ear round? [X] `	Late August Middle October Yes [X] No	4
Corn, silage Sudangrass, silage LD NAME: 3 Cropable acres:	Early May Early September field? [] ` ear round? [X] `	Late August Middle October Yes [X] No Yes [] No	2
Corn, silage Sudangrass, silage LD NAME: 3 Cropable acres:	Early May Early September field? [] ` ear round? [X] `	Late August Middle October Yes [X] No Yes [] No	4
Corn, silage Sudangrass, silage LD NAME: 3 Cropable acres:20 Predominant soil type: Loamy sand Or irrigation system head-to-head flow conditions exist on the field year fresh water for irrigation purposes be delived to the field year process wastewater be delivered to the field at agronomic failwater management method: Bermed Bermed	Early May Early September field? [] ' ear round? [X] ' rates and times? [X] '	Late August Middle October Yes [X] No Yes [] No Yes [] No	4
Corn, silage Sudangrass, silage LD NAME: 3 Cropable acres:20 Credominant soil type: Loamy sand Co irrigation system head-to-head flow conditions exist on the field fresh water for irrigation purposes be delived to the field year process wastewater be delivered to the field at agronomic failwater management method: Bermed	Early May Early September field? [] ` ear round? [X] `	Late August Middle October Yes [X] No Yes [] No	4

N & C Silveira Dairy | 6025 Hultberg RD | Turlock, CA 95380 | Stanislaus County | San Joaquin River Basin

05/25/2021 14:46:55 Page 5 of 30

General Order No. R5-2007-0035, Attachment C July 1, 2009 deadline

C. LAND APPLICATION AREA FIELDS AND PARCELS

Field name	Cropable acres	Total harvests	Parcel number
1	40	3	0057-0170-00100000
2	4	3	0057-0170-00070000
3	20	3	0057-0170-00060000
Land application area totals	64	9	

05/25/2021 14:46:55 Page 6 of 30

General Order No. R5-2007-0035, Attachment C July 1, 2009 deadline

NUTRIENT BUDGET

A. NUTRIENT BUDGET FOR CROP: 1 / Oats, silage-soft dough

Activity / Event	Е	# of Events	N (lbs/acre % avail			Total N (lbs/acre)
Existing soil nutrient content Nutrient source: Soil Application method: Lab results		1	0.0 50%	1		0.0
Pre-irrigation prior to planting (with fertilizer) Nutrient source: Retention pond (lagoon) Application method: Pipeline		1	125.0 35%	1	-	125.0
Irrigation Source	N (lbs/a	icre)	P (lbs/acre)	K (lbs/acre)	Runtime (hrs)	
Canal Water		0.0	0.0	0.0	10.0	
In season irrigation (with fertilizer) Nutrient source: Retention pond (lagoon) Application method: Pipeline			50.0 35%		-	50.0
Irrigation Source	N (lbs/a	icre)	P (lbs/acre)	K (lbs/acre)	Runtime (hrs)	
Canal Water		0.0	0.0	0.0	10.0	
In season irrigation (with fertilizer) Nutrient source: Retention pond (lagoon) Application method: Pipeline		1	50.0 35%		-	50.0
Irrigation Source	N (lbs/a	icre)	P (lbs/acre)	K (lbs/acre)	Runtime (hrs)	
Canal Water		0.0	0.0	0.0 0.0	10.0	

	Total N (lbs/acre)	Total P (lbs/acre)	Total K (lbs/acre)
Irrigation sources	0.0	0.0	0.0
Existing soil nutrient content	0.0	0.1	0.0
Plowdown credit	0.0	0.0	0.0
Commercial fertilizer	0.0	0.0	0.0
Dry manure	0.0	0.0	0.0
Liquid manure	225.0	36.0	495.0
Other	0.0	0.0	0.0
Atmospheric deposition	4.7		
Nutrients applied	229.7	36.1	495.0
Potential crop nutrient removal	193.2	30.8	240.8
Nutrient balance	36.5	5.3	254.2
Applied to removal ratio	1.19	1.17	2.06

Fresh water applied: 0.93 feet Total harvests: ____1

Nutrient Management Plan ReportGeneral Order No. R5-2007-0035, Attachment C July 1, 2009 deadline

NUTRIENT BUDGET FOR CROP: 1 / Corn, silage

Activity / Event		# of Events	(, ,		Total N (lbs/acre)
Existing soil nutrient content Nutrient source: Soil Application method: Lab results		•	0. 50%	-		0.0
Pre-irrigation prior to planting (with fertilizer) Nutrient source: Retention pond (lagoon) Application method: Pipeline			1 110. 35%	-		110.0
Irrigation Source	N (lbs	s/acre)	P (lbs/acre)	K (lbs/acre)	Runtime (hrs)	
Canal Water		0.0	0.0	0.0	10.0	
		0.0	0.0	0.0		
In season irrigation (no fertilizer)		3	0.	0.	0.0	0.0
Nutrient source: Water only Application method: Surface			0%	6 09	% 0%	
Irrigation Source	N (lbs	s/acre)	P (lbs/acre)	K (lbs/acre)	Runtime (hrs)	
Canal Water		0.0	0.0	0.0	10.0	
		0.0	0.0	0.0		
In season irrigation (with fertilizer) Nutrient source: Retention pond (lagoon) Application method: Pipeline		2	55. 35%	-		220.0
Irrigation Source	N (lbs	s/acre)	P (lbs/acre)	K (lbs/acre)	Runtime (hrs)	
Canal Water		0.0	0.0	0.0	10.0	
		0.0	0.0	0.0		

	Total N (lbs/acre)	Total P (lbs/acre)	Total K (lbs/acre)
Irrigation sources	0.1	0.0	0.0
Existing soil nutrient content	0.0	0.1	0.0
Plowdown credit	0.0	0.0	0.0
Commercial fertilizer	0.0	0.0	0.0
Dry manure	0.0	0.0	0.0
Liquid manure	330.0	49.0	660.0
Other	0.0	0.0	0.0
Atmospheric deposition	4.7		
Nutrients applied	334.7	49.1	660.0
Potential crop nutrient removal	256.0	41.6	275.2
Nutrient balance	78.7	7.5	384.8
Applied to removal ratio	1.31	1.18	2.40

Fresh water applied:	2.48 feet	Total harvests:	1

05/25/2021 14:46:55 Page 8 of 30

General Order No. R5-2007-0035, Attachment C July 1, 2009 deadline

NUTRIENT BUDGET FOR CROP: 1 / Sudangrass, silage

Activity / Event	E	# of vents	N (lbs/acre % avail	, , ,	, , ,	Total N (lbs/acre)
Existing soil nutrient content Nutrient source: Soil Application method: Lab results		1	0.0 50%			0.0
In season irrigation (with fertilizer) Nutrient source: Retention pond (lagoon) Application method: Pipeline		1	120.0 35%			120.0
Irrigation Source	N (lbs/ac	re)	P (lbs/acre)	K (lbs/acre)	Runtime (hrs)	
Canal Water		0.0	0.0	0.0	7.0	
		0.0	0.0	0.0		

	Total N (lbs/acre)	Total P (lbs/acre)	Total K (lbs/acre)
Irrigation sources	0.0	0.0	0.0
Existing soil nutrient content	0.0	0.1	0.0
Plowdown credit	0.0	0.0	0.0
Commercial fertilizer	0.0	0.0	0.0
Dry manure	0.0	0.0	0.0
Liquid manure	120.0	20.0	240.0
Other	0.0	0.0	0.0
Atmospheric deposition	4.7		
Nutrients applied	124.7	20.1	240.0
Potential crop nutrient removal	110.0	17.0	120.0
Nutrient balance	14.7	3.1	120.0
Applied to removal ratio	1.13	1.18	2.00

Fresh water applied: 0.22 feet Total harvests: 1

NUTRIENT BUDGET FOR CROP: 2 / Oats, silage-soft dough

Activity / Event	# o Event	(, , ,	, , ,	Total N (lbs/acre)
Existing soil nutrient content Nutrient source: Soil Application method: Lab results		1 0.	-		0.0
Pre-irrigation prior to planting (with fertilizer) Nutrient source: Retention pond (lagoon) Application method: Pipeline		1 125 35°			125.0
Irrigation Source N (bs/acre)	P (lbs/acre)	K (lbs/acre)	Runtime (hrs)	
Canal Water	0.0	0.0	0.0	1.0	
	0.0	0.0	0.0		

05/25/2021 14:46:55 Page 9 of 30

General Order No. R5-2007-0035, Attachment C July 1, 2009 deadline

NUTRIENT BUDGET FOR CROP (CONTINUED): 2 / Oats, silage-soft dough

Activity / Event	# of Events	`	, , ,	, , ,	Total N (lbs/acre)
In season irrigation (with fertilizer) Nutrient source: Retention pond (lagoon) Application method: Pipeline		1 50.0 35%	·		50.0
Irrigation Source	N (lbs/acre)	P (lbs/acre)	K (lbs/acre)	Runtime (hrs)	
Canal Water	0.0	0.0	0.0	1.0	
	0.0	0.0	0.0		
In season irrigation (with fertilizer) Nutrient source: Retention pond (lagoon) Application method: Pipeline		1 50.0 35%			50.0
Irrigation Source	N (lbs/acre)	P (lbs/acre)	K (lbs/acre)	Runtime (hrs)	
Canal Water	0.0	0.0	0.0	1.0	
	0.0	0.0	0.0		

	Total N (lbs/acre)	Total P (lbs/acre)	Total K (lbs/acre)
Irrigation sources	0.0	0.0	0.0
Existing soil nutrient content	0.0	0.1	0.0
Plowdown credit	0.0	0.0	0.0
Commercial fertilizer	0.0	0.0	0.0
Dry manure	0.0	0.0	0.0
Liquid manure	225.0	36.0	495.0
Other	0.0	0.0	0.0
Atmospheric deposition	4.7		
Nutrients applied	229.7	36.1	495.0
Potential crop nutrient removal	193.2	30.8	240.8
Nutrient balance	36.5	5.3	254.2
Applied to removal ratio	1.19	1.17	2.06

Fresh water applied: 0.93 feet Total harvests: 1

NUTRIENT BUDGET FOR CROP: 2 / Corn, silage

Activity / Event	# of Events	N (lbs/acre) % avail.	P (lbs/acre) % avail.	K (lbs/acre) % avail.	Total N (lbs/acre)
Existing soil nutrient content Nutrient source: Soil	1	0.0 50%	0.1 50%	0.0 50%	0.0
Application method: Lab results		0070	0070	0070	

05/25/2021 14:46:55 Page 10 of 30

General Order No. R5-2007-0035, Attachment C July 1, 2009 deadline

NUTRIENT BUDGET FOR CROP (CONTINUED): 2 / Corn, silage

Activity / Event	# Ever	`			Total N (lbs/acre)
Pre-irrigation prior to planting (with fertilizer) Nutrient source: Retention pond (lagoon) Application method: Pipeline		1 110	0.0 17 5% 50	-	110.0
Irrigation Source	N (lbs/acre)	P (lbs/acre	K (lbs/acre)	Runtime (hrs)	
Canal Water	0.0	0.0	0.0	1.0	
	0.0	0.0	0.0		
In season irrigation (no fertilizer)		3	0.0	.0 0.0	0.0
Nutrient source: Water only Application method: Surface			0% 0	% 0%	
Irrigation Source	N (lbs/acre)	P (lbs/acre	K (lbs/acre)	Runtime (hrs)	
Canal Water	0.0	0.0	0.0	1.0	
	0.0	0.0	0.0		
In season irrigation (with fertilizer) Nutrient source: Retention pond (lagoon) Application method: Pipeline		-	5.0 8 5% 50	.0 110.0 % 85%	220.0
Irrigation Source	N (lbs/acre)	P (lbs/acre	K (lbs/acre)	Runtime (hrs)	
Canal Water	0.0	0.0	0.0	1.0	
	0.0	0.0	0.0		

	Total N (lbs/acre)	Total P (lbs/acre)	Total K (lbs/acre)
Irrigation sources	0.1	0.0	0.0
Existing soil nutrient content	0.0	0.1	0.0
Plowdown credit	0.0	0.0	0.0
Commercial fertilizer	0.0	0.0	0.0
Dry manure	0.0	0.0	0.0
Liquid manure	330.0	49.0	660.0
Other	0.0	0.0	0.0
Atmospheric deposition	4.7		
Nutrients applied	334.7	49.1	660.0
Potential crop nutrient removal	256.0	41.6	275.2
Nutrient balance	78.7	7.5	384.8
Applied to removal ratio	1.31	1.18	2.40

Fresh water applied: 2.48 feet Total harvests: ____1

NUTRIENT BUDGET FOR CROP: 2 / Sudangrass, silage

	# of	N (lbs/acre)	P (lbs/acre)	K (lbs/acre)	Total N
Activity / Event	Events	% avail.	% avail.	% avail.	(lbs/acre)

05/25/2021 14:46:55 Page 11 of 30

General Order No. R5-2007-0035, Attachment C July 1, 2009 deadline

NUTRIENT BUDGET FOR CROP (CONTINUED): 2 / Sudangrass, silage

Activity / Event	# of Event	(/	`	, , ,	Total N (lbs/acre)
Existing soil nutrient content Nutrient source: Soil Application method: Lab results		1 0.0 50%	-		0.0
In season irrigation (with fertilizer) Nutrient source: Retention pond (lagoon) Application method: Pipeline		1 120.0 35%			120.0
Irrigation Source	N (lbs/acre)	P (lbs/acre)	K (lbs/acre)	Runtime (hrs)	
Canal Water	0.0	0.0	0.0	0.7	
	0.0	0.0	0.0		

	Total N (lbs/acre)	Total P (lbs/acre)	Total K (lbs/acre)
Irrigation sources	0.0	0.0	0.0
Existing soil nutrient content	0.0	0.1	0.0
Plowdown credit	0.0	0.0	0.0
Commercial fertilizer	0.0	0.0	0.0
Dry manure	0.0	0.0	0.0
Liquid manure	120.0	20.0	240.0
Other	0.0	0.0	0.0
Atmospheric deposition	4.7		
Nutrients applied	124.7	20.1	240.0
Potential crop nutrient removal	110.0	17.0	120.0
Nutrient balance	14.7	3.1	120.0
Applied to removal ratio	1.13	1.18	2.00

Fresh water applied: ______1 feet Total harvests: _____1

NUTRIENT BUDGET FOR CROP: 3 / Oats, silage-soft dough

Activity / Event		# of Events	N (lbs/acre % avai	, ,	, , ,	Total N (lbs/acre)
Existing soil nutrient content Nutrient source: Soil Application method: Lab results		1	0.0 50%	-		0.0
Pre-irrigation prior to planting (with fertilizer) Nutrient source: Retention pond (lagoon) Application method: Pipeline		1	125.0 35%			125.0
Irrigation Source	N (lbs/a	acre)	P (lbs/acre)	K (lbs/acre)	Runtime (hrs)	
Canal Water		0.0	0.0	0.0	5.0	
		0.0	0.0	0.0		

05/25/2021 14:46:55 Page 12 of 30

General Order No. R5-2007-0035, Attachment C July 1, 2009 deadline

NUTRIENT BUDGET FOR CROP (CONTINUED): 3 / Oats, silage-soft dough

Activity / Event	# o Event	\	, ,	, , ,	Total N (lbs/acre)
In season irrigation (with fertilizer) Nutrient source: Retention pond (lagoon) Application method: Pipeline		1 50.0 35%	-	-	50.0
Irrigation Source	N (lbs/acre)	P (lbs/acre)	K (lbs/acre)	Runtime (hrs)	
Canal Water	0.0	0.0	0.0	5.0	
	0.0	0.0	0.0		
In season irrigation (with fertilizer) Nutrient source: Retention pond (lagoon) Application method: Pipeline		1 50.0 35%	-	-	50.0
Irrigation Source	N (lbs/acre)	P (lbs/acre)	K (lbs/acre)	Runtime (hrs)	
Canal Water	0.0	0.0	0.0	5.0	
	0.0	0.0	0.0		

	Total N (lbs/acre)	Total P (lbs/acre)	Total K (lbs/acre)
Irrigation sources	0.0	0.0	0.0
Existing soil nutrient content	0.0	0.1	0.0
Plowdown credit	0.0	0.0	0.0
Commercial fertilizer	0.0	0.0	0.0
Dry manure	0.0	0.0	0.0
Liquid manure	225.0	36.0	495.0
Other	0.0	0.0	0.0
Atmospheric deposition	4.7		
Nutrients applied	229.7	36.1	495.0
Potential crop nutrient removal	193.2	30.8	240.8
Nutrient balance	36.5	5.3	254.2
Applied to removal ratio	1.19	1.17	2.06

Fresh water applied: 0.93 feet Total harvests: 1

NUTRIENT BUDGET FOR CROP: 3 / Corn, silage

Activity / Event	# of Events	N (lbs/acre) % avail.	P (lbs/acre) % avail.	K (lbs/acre) % avail.	Total N (lbs/acre)
Existing soil nutrient content Nutrient source: Soil	1	0.0 50%	0.1 50%	0.0 50%	0.0
Application method: Lab results		0070	0070	0070	

05/25/2021 14:46:55 Page 13 of 30

General Order No. R5-2007-0035, Attachment C July 1, 2009 deadline

NUTRIENT BUDGET FOR CROP (CONTINUED): 3 / Corn, silage

		\ \ \			Total N (lbs/acre)
	•	1	-		110.0
N (lbs	/acre)	P (lbs/acre)	K (lbs/acre)	Runtime (hrs)	
	0.0	0.0	0.0	5.0	
	(-	1		0.0
N (lbs	/acre)	P (lbs/acre)	K (lbs/acre)	Runtime (hrs)	
	0.0	0.0	0.0	5.0	
	4		-		220.0
N (lbs	/acre)	P (lbs/acre)	K (lbs/acre)	Runtime (hrs)	
	0.0	0.0	0.0	5.0	
	N (lbs	N (lbs/acre) 0.0 0.0 0.0 0.0 0.0 0.0 0.0 0.0 0.0 0.	N (lbs/acre) P (lbs/acre) N (lbs/acre) P (lbs/acre) 0.0 0.0 0.0 0.0 0.0 0.0 N (lbs/acre) P (lbs/acre) 0.0 0.0 0.0 0.0 4 55. 356 N (lbs/acre) P (lbs/acre) 0.0 0.0 0.0	Events % avail. % ava 1	Events % avail. % avail. % avail. 1 110.0 17.0 220.0 85% 50% 85%

	Total N (lbs/acre)	Total P (lbs/acre)	Total K (lbs/acre)
Irrigation sources	0.1	0.0	0.0
Existing soil nutrient content	0.0	0.1	0.0
Plowdown credit	0.0	0.0	0.0
Commercial fertilizer	0.0	0.0	0.0
Dry manure	0.0	0.0	0.0
Liquid manure	330.0	34.6	452.4
Other	0.0	0.0	0.0
Atmospheric deposition	4.7		
Nutrients applied	334.7	34.7	452.4
Potential crop nutrient removal	256.0	41.6	275.2
Nutrient balance	78.7	-6.9	177.2
Applied to removal ratio	1.31	0.83	1.64

Total harvests: ____1 Fresh water applied: 2.48 feet

NUTRIENT BUDGET FOR CROP: 3 / Sudangrass, silage

	# of	N (lbs/acre)	P (lbs/acre)	K (lbs/acre)	Total N
Activity / Event	Events	% avail.	% avail.	% avail.	(lbs/acre)

Page 14 of 30 05/25/2021 14:46:55

General Order No. R5-2007-0035, Attachment C July 1, 2009 deadline

NUTRIENT BUDGET FOR CROP (CONTINUED): 3 / Sudangrass, silage

Activity / Event	# o Event	(/	`	, , ,	Total N (lbs/acre)
Existing soil nutrient content Nutrient source: Soil Application method: Lab results		1 0.0 50%	_		0.0
In season irrigation (with fertilizer) Nutrient source: Retention pond (lagoon) Application method: Pipeline		1 120.0 35%			120.0
Irrigation Source	N (lbs/acre)	P (lbs/acre)	K (lbs/acre)	Runtime (hrs)	
Canal Water	0.0	0.0	0.0	4.0	
	0.0	0.0	0.0		

	Total N (lbs/acre)	Total P (lbs/acre)	Total K (lbs/acre)
Irrigation sources	0.0	0.0	0.0
Existing soil nutrient content	0.0	0.1	0.0
Plowdown credit	0.0	0.0	0.0
Commercial fertilizer	0.0	0.0	0.0
Dry manure	0.0	0.0	0.0
Liquid manure	120.0	20.0	240.0
Other	0.0	0.0	0.0
Atmospheric deposition	4.7		
Nutrients applied	124.7	20.1	240.0
Potential crop nutrient removal	110.0	17.0	120.0
Nutrient balance	14.7	3.1	120.0
Applied to removal ratio	1.13	1.18	2.00

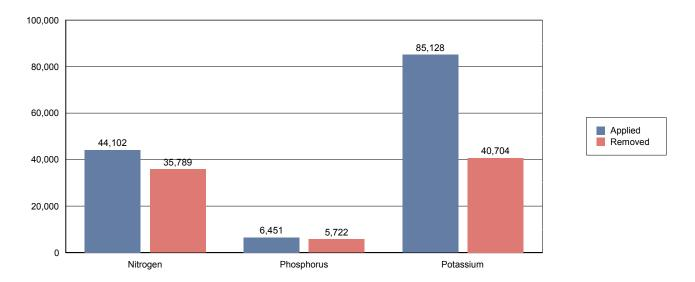
Fresh water applied: 0.25 feet Total harvests: 1

05/25/2021 14:46:55 Page 15 of 30

General Order No. R5-2007-0035, Attachment C July 1, 2009 deadline

NUTRIENT APPLICATIONS, POTENTIAL REMOVAL, AND BALANCE

A. POUNDS OF NUTRIENT APPLIED VS. CROP REMOVAL POTENTIAL

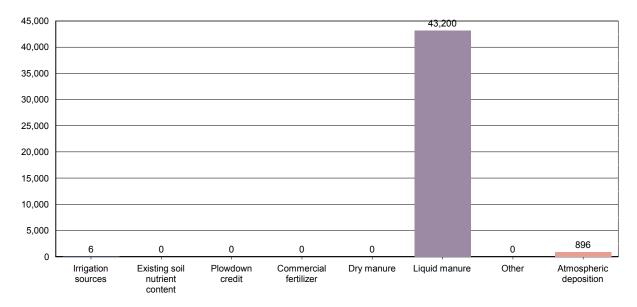


Total N (lbs)	Total P (lbs)	Total K (lbs)
6.3	0.0	0.0
0.0	19.2	0.0
0.0	0.0	0.0
0.0	0.0	0.0
0.0	0.0	0.0
43,200.0	6,432.0	85,128.0
0.0	0.0	0.0
896.0		
44,102.3	6,451.2	85,128.0
35,788.8	5,721.6	40,704.0
8,313.5	729.6	44,424.0
1.23	1.13	2.09
	(lbs) 6.3 0.0 0.0 0.0 43,200.0 0.0 896.0 44,102.3 35,788.8 8,313.5	(lbs) (lbs) 6.3 0.0 0.0 19.2 0.0 0.0 0.0 0.0 0.0 0.0 43,200.0 6,432.0 0.0 0.0 896.0 44,102.3 6,451.2 35,788.8 5,721.6 8,313.5 729.6

05/25/2021 14:46:55 Page 16 of 30

General Order No. R5-2007-0035, Attachment C July 1, 2009 deadline

B. POUNDS OF NITROGEN APPLIED BY NUTRIENT SOURCE



	Total N (lbs)	Total P (lbs)	Total K (lbs)
Irrigation sources	6.3	0.0	0.0
Existing soil nutrient content	0.0	19.2	0.0
Plowdown credit	0.0	0.0	0.0
Commercial fertilizer	0.0	0.0	0.0
Dry manure	0.0	0.0	0.0
Liquid manure	43,200.0	6,432.0	85,128.0
Other	0.0	0.0	0.0
Atmospheric deposition	896.0		
Nutrients applied to all crops	44,102.3	6,451.2	85,128.0
Potential crop nutrient removal	35,788.8	5,721.6	40,704.0
Nutrient balance	8,313.5	729.6	44,424.0
Applied to removal ratio	1.23	1.13	2.09

05/25/2021 14:46:55 Page 17 of 30

General Order No. R5-2007-0035, Attachment C July 1, 2009 deadline

NUTRIENT BALANCE

A. WHOLE FARM BALANCE

	Total N (lbs)	Total P (lbs)	Total K (lbs)
Nutrients in storage from herd*			
Daily gross	1,298.3	217.1	709.4
Annual gross	473,891.7	79,232.7	258,914.9
Net to pond storage after ammonia losses (30% loss applied)	304,080.5	72,630.0	237,338.7
Net to drylot storage after ammonia losses (30% loss applied)	27,643.7	6,602.7	21,576.2
Net in storage (30% loss applied)	331,724.2	79,232.7	258,914.9
Irrigation sources	6.3	0.0	0.0
Atmospheric deposition	896.0		
Imports	0.0	0.0	0.0
Exports	283,067.5	59,784.4	220,701.2
Potential crop nutrient removal	35,788.8	5,721.6	40,704.0
Nutrient balance	13,770.2	13,726.7	-2,490.2
Nutrient balance ratio	1.38	3.40	0.94

^{*} Potassium excretion from milk cows and dry cows only.

05/25/2021 14:46:55 Page 18 of 30

General Order No. R5-2007-0035, Attachment C July 1, 2009 deadline

SAMPLING AND ANALYSIS PLAN

A. MANURE SAMPLING AND ANALYSIS PLAN

			Minimum data col	lection requirements
Frequency	Sampling Methods	Source	Field Analytes	Lab Analytes
Each application to each land application area	For each applied manure source, a composite sample per the "Approved Sampling Procedures for Nutrient and Groundwater Monitoring at Existing Milk Cow Dairies" will be collected. For each applied manure source, a scaled weight by truckload will be recorded.	Corral solids Settling basin solids	Date applied and total weight (tons) applied	Percent moisture
Each offsite export of manure	For each manure source exported, a composite sample "Approved Sampling Procedures for Nutrient and Groundwater Monitoring at Existing Milk Cow Dairies" will be collected. For each manure source exported, a scaled weight by truckload will be recorded.	Corral solids Settling basin solids	Date exported and total weight (tons) exported	Percent moisture

05/25/2021 14:46:55 Page 19 of 30

General Order No. R5-2007-0035, Attachment C July 1, 2009 deadline

A. MANURE SAMPLING AND ANALYSIS PLAN (CONTINUED)

			Minimum data co	llection requirements
Frequency	Sampling Methods	Source	Field Analytes	Lab Analytes
Annually	Annual estimation for total manure dry weight applied to each field will be quantified using the following: Dry weight applied from a source to a crop per application event = weight applied * (1 - (percent moisture / 100)) Dry weight applied to crop per application event = sum of dry weights applied from each source Dry weight applied to a crop = sum of dry weights applied during each application Dry weight applied to a field = sum of dry weights applied to each crop Annual estimation for total manure dry weight exported will	Corral solids Settling basin solids	Total dry weight (tons) manure applied annually to each land application area, and total dry weight (tons) manure exported offsite annually	None required
	be quantified using the following: Dry weight exported from a source per event = weight exported * (1 - (percent moisture / 100)) Dry weight exported per event = sum of dry weights exported from each source Dry weight exported to any offsite destination = sum of dry weights exported per event			

N & C Silveira Dairy | 6025 Hultberg RD | Turlock, CA 95380 | Stanislaus County | San Joaquin River Basin

05/25/2021 14:46:55 Page 20 of 30

General Order No. R5-2007-0035, Attachment C July 1, 2009 deadline

A. MANURE SAMPLING AND ANALYSIS PLAN (CONTINUED)

			Minimum dat	a collection requirements
Frequency	Sampling Methods	Source	Field Analytes	Lab Analytes
Twice per year	For each manure source, a composite sample per the "Approved Sampling Procedures for Nutrient and Groundwater Monitoring at Existing Milk Cow Dairies" will be collected.	Corral solids Settling basin solids Freestall scrapings	None required	Total nitrogen, total phosphorus, total potassium, and percent moisture
Once every two years (biennially)	For each manure source, a composite sample per the "Approved Sampling Procedures for Nutrient and Groundwater Monitoring at Existing Milk Cow Dairies" will be collected.	List individual manure sources, e.g.: Corral solids Settling basin solids Freestall scrapings	None required	General minerals, including: calcium, magnesium, sodium, sulfate, chloride Fixed solids (ash)

B. PROCESS WASTEWATER SAMPLING AND ANALYSIS PLAN

			Minimum data co	ollection requirements
Frequency	Sampling Methods	Source	Field Analytes	Lab Analytes
Each application	For each pond, a composite or grab sample per the "Approved Sampling Procedures for Nutrient and Groundwater Monitoring at Existing Milk Cow Dairies" will be collected.	Wastewater storage	Date applied and volume (gallons or acre-inches) applied	None required
Anually	A composite or grab sample prior to blending with irrigation water per the "Approved Sampling Procedures for Nutrient and Groundwater Monitoring at Existing Milk Cow Dairies" will be collected.	Wastewater Storage	None required	pH, total dissolved solids, electrical conductivity, nitrate-nitrogen, ammonion-nitrogen, total Kjeldahl nitrogen, total phosphorus, and total potassium

05/25/2021 14:46:55 Page 21 of 30

General Order No. R5-2007-0035, Attachment C July 1, 2009 deadline

B. PROCESS WASTEWATER SAMPLING AND ANALYSIS PLAN (CONTINUED)

			Minimum data co	ellection requirements
Frequency	Sampling Methods Source	Source	Field Analytes	Lab Analytes
Once every two years (biennially)	For each pond, a composite or grab sample per the "Approved Sampling Procedures for Nutrient and Groundwater Monitoring at Existing Milk Cow Dairies" will be collected.	Wastewater Storage	None required	General minerals, including: calcium, magnesium, sodium, bicarbonate, carbonate, sulfate, and chloride
Quarterly during one application event	For field measurement: For each pond, a composite or grab sample per the "Approved Sampling Procedures for Nutrient and Groundwater Monitoring at Existing Milk Cow Dairies" will be collected. For laboratory analyses: For each pond, a composite or grab sample per the "Approved Sampling Procedures for Nutrient and Groundwater Monitoring at Existing Milk Cow Dairies" will be collected.	Wastewater Storage	Date applied and electrical conductivity	Nitrate-nitrogen (only when pond is aerated), un-ionized ammonia-nitrogen, total Kjeldahl nitrogen, total phosphorus, total potassium, and total dissolved solids

C. SOIL SAMPLING AND ANALYSIS PLAN

			Minimum dat	a collection requirements
Frequency	Sampling Methods	Source	Field Analytes	Lab Analytes

05/25/2021 14:46:55 Page 22 of 30

General Order No. R5-2007-0035, Attachment C July 1, 2009 deadline

C. SOIL SAMPLING AND ANALYSIS PLAN (CONTINUED)

			Minimum dat	a collection requirements
Frequency	Sampling Methods	Source	Field Analytes	Lab Analytes
Once every five years for each land application area (may be distributed over a 5-year period by sampling 20% of the land application areas annually)	For each field, a composite sample per the "Approved Sampling Procedures for Nutrient and Groundwater Monitoring at Existing Milk Cow Dairies" will be collected.	See LAA Table	None required	Soluble phosphorus
Fall pre-plant for each crop	For each field, a composite sample per the "Approved Sampling Procedures for Nutrient and Groundwater Monitoring at Existing Milk Cow Dairies" will be collected.	See LAA Table	None required	0 to 1 foot: Electrical conductivity, nitrate-nitrogen, soluble phosphorus, potassium, and organic matter 1 to 2 feet: Nitrate-nitrogen
Spring pre-plant for each crop	For each field, a composite sample per the "Approved Sampling Procedures for Nutrient and Groundwater Monitoring at Existing Milk Cow Dairies" will be collected.	See LAA Table	None required	0 to 1 foot: Nitrate-nitrogen and organic matter 1 to 2 foot: Nitrate-nitrogen

D. PLANT TISSUE SAMPLING AND ANALYSIS PLAN

				Minimum data collection requirements		
Frequency Sam	Sampling Methods	Source	Field Analytes	Lab Analytes		
Each crop harvest from each land application area	For each field and crop, a composite sample per the "Approved Sampling Procedures for Nutrient and Groundwater Monitoring at Existing Milk Cow Dairies" will be collected. For each field and crop, a scaled weight by truckload will be recorded.	See LAA Table	Date harvested and total weight (tons) of harvested material removed from each land application area	Percent wet weight of harvested plant removed Laboratory analyses for total nitrogen, total phosphorus, total potassium (expressed on a dry weight basis), fixed solids (ash), and percent moisture		

N & C Silveira Dairy | 6025 Hultberg RD | Turlock, CA 95380 | Stanislaus County | San Joaquin River Basin

05/25/2021 14:46:55 Page 23 of 30

General Order No. R5-2007-0035, Attachment C July 1, 2009 deadline

D. PLANT TISSUE SAMPLING AND ANALYSIS PLAN (CONTINUED)

			Minimum dat	a collection requirements
Frequency	Sampling Methods	Source	Field Analytes	Lab Analytes
Mid-season, as necessary to assess need for additional nitrogen fertilizer during the growing season (only required if Discharger wants to add fertilizer in excess of 1.4 times the nitrogen expected to be removed by the harvested portion of the crop)	For each field and crop, a composite sample per the "Approved Sampling Procedures for Nutrient and Groundwater Monitoring at Existing Milk Cow Dairies" will be collected.	See LAA Table	None required	Total nitrogen, expressed on a dry weight basis

E. IRRIGATION WATER SAMPLING AND ANALYSIS PLAN

			Minimum data collection requirements		
Frequency Sampling Methods Source	Source	Field Analytes	Lab Analytes		
Each fresh water irrigation event for each land application area	Canal - flow rate multiplied by runtime	Canal	Date applied and volume (gallons or acre-inches) applied	None required	
One irrigation event during each irrigation season during actual irrigation events – for each irrigation water source (well and canal)	For each irrigation source, a grab sample per the "Approved Sampling Procedures for Nutrient and Groundwater Monitoring at Existing Milk Cow Dairies" will be collected. In lieu of sampling the irrigation water, the Discharger may provide equivalent data from the local irrigation district.	Canal	None required	Electrical conductivity, total dissolved solids, and total nitrogen	

NUTRIENT MANAGEMENT PLAN REVIEW

A. NUTRIENT MANAGEMENT PLAN REVIEW

Person who created the NMP: See above for contact information. Machado, Patrick

Date the NMP was drafted: 04/28/2021

Person who approved the final NMP: Machado, Patrick See above for contact information.

Date of NMP implementation: 04/28/2021

N & C Silveira Dairy | 6025 Hultberg RD | Turlock, CA 95380 | Stanislaus County | San Joaquin River Basin 05/25/2021 14:46:55 Page 24 of 30

General Order No. R5-2007-0035, Attachment C July 1, 2009 deadline

ATTACHED MAP AND DOCUMENTATION REFERENCES

The following list, based upon user selections and data entries, describes the minimum required attachments that must be submitted with the Nutrient Management Plan for the reporting schedule of 'July 1, 2009'.

A. PRELIMINARY DAIRY FACILITY ASSESSMENT

The NMP will include the initial Preliminary Dairy Facility Assessment (Attachment A) and the annual updates as required by Monitoring and Reporting Program No. R5-2007-0035. Copies of these assessments shall be maintained for 10 years.

B. LAND AREA MAP(S)

Identify each land application area (under the Discharger's control, whether it is owned, rented, or leased, to which manure or process wastewater from the production area is or may be applied for nutrient recycling) on a single published base map

- 1. A field identification system (Assessor's Parcel Number; land application area; crops grown); indication if each land application is owned, rented, or leased by the Discharger; indication of what type of waste is applied (solid manure only, wastewater only, or both solid manure and wastewater); drainage flow direction in each field, nearby surface waters, and storm water discharge points; tailwater and storm water drainage controls; subsurface (tile) drainage systems (including discharge points and lateral extent); irrigation supply wells and groundwater monitoring wells; sampling locations for discharges of storm water and tailwater to surface water from the field.
- Process wastewater conveyance structures, discharge points and discharge mixing points with irrigation water supplies; pumping facilities; flow meter locations; drainage ditches and canals, culverts, draining controls (berms, levees, etc.), and drainage easements.

Application area map reference number	Figure 3
	- -

Identify each field under control of the Discharger and within five miles of the dairy where neither process wastewater nor manure is applied. Each field shall be identified on a single published base map at an appropriate scale by the following:

- 1. Assessor's Parcel Number.
- 2. Total acreage.
- 3. Information on who owns or leases the field

Non-application area map reference number:	None

Setbacks, Buffers, and Other Alternatives to Protect Surface Water (see Technical Standard VII):

- 1. Identify all potential surface waters or conduits to surface water that are within 100 feet of any land application area.
- 2. For each land application area that is within 100 feet of a surface water or a conduit to surface water, identify the setback, vegetated buffer, or other alternative practice that will be implemented to protect surface water (Technical Standard VII).

Setbacks and buffers map reference number:	Figure 3

C. PROCESS WASTEWATER WRITTEN AGREEMENTS

Provide copies of written agreements with third parties that receive process wastewater for their own use from the Discharger's dairy (Technical Standards V.A.1 and V.A.3).

05/25/2021 14:46:55 Page 25 of 30

General Order No. R5-2007-0035, Attachment C July 1, 2009 deadline

SAMPLING AND ANALYSIS PLAN CERTIFICATION

A.	DAIRY FACILITY INFORMATION			
	Name of dairy or business operating the dairy:	N & C Silveira Dairy		
	Physical address of dairy:			
	6025 Hultberg RD	Turlock	Stanislaus	95380
	Physical Address Number and Street	City	County	Zip Code
	Street and nearest cross street (if no address):			
В.	DOCUMENTATION OF QUALIFICATIONS AND	PLAN DEVELOPMENT		
	I certify that I meet the requirements as a certi C of Waste Discharge Requirements General C			
	CCA # 385124			
	TITLE/QUALIFICATIONS OF CERTIFIED NUTRIEN	IT MANAGEMENT SPECIAL	ST	
	THE TIME			5/25/2021
	SIGNATURE OF TRAINED PROFESSIONAL			DATE
	Patrick Machado			
	PRINT OR TYPE NAME			
	7112 Metcalf WAY; Hughson, CA 95326			
	MAILING ADDRESS			
	(209) 678-6720			
	PHONE NUMBER			
C.	OWNER AND/OR OPERATOR CERTIFICATION	N		
	I certify under penalty of law that I have personall attachments and that, based on my inquiry that the information is true, accurate, and information, including the possibility of fine and	of those individuals imme complete. I am aware	diately responsible for obtaining	g the information, I believe
	The state of the s			
	SIGNATURE OF OWNER OF FACILITY	SIGNA	TURE OF OPERATOR OF FACILIT	ГҮ
	Natalino Silveira			
	PRINT OR TYPE NAME	PRINT	OR TYPE NAME	
	5/25/2021			

DATE

05/25/2021 14:46:55 Page 26 of 30

DATE

Nutrient Management Plan ReportGeneral Order No. R5-2007-0035, Attachment C July 1, 2009 deadline

NUTRIENT BUDGET CERTIFICATION

A. DAIRY FACILITY INFORMATION						
Name of dairy or business operating the d	Name of dairy or business operating the dairy: N & C Silveira Dairy					
Physical address of dairy:						
6025 Hultberg RD	Turlock	Stanislaus	95380			
Number and Street	City	County	Zip Code			
Street and nearest cross street (if no address	ess):					
B. DOCUMENTATION OF QUALIFICATIONS	AND PLAN DEVELOPMENT					
I certify that I meet the requirements as a C of Waste Discharge Requirements Gene						
CCA # 385124						
TITLE/QUALIFICATIONS OF CERTIFIED NUT	TRIENT MANAGEMENT SPECIAL	IST	5/25/2021			
SIGNATURE OF TRAINED PROFESSIONAL			DATE			
Datrick Machada						
Patrick Machado PRINT OR TYPE NAME						
7112 Metcalf WAY; Hughson, CA 95326						
MAILING ADDRESS						
(209) 678-6720						
PHONE NUMBER						
C. OWNER AND/OR OPERATOR CERTIFICA	ATION					
I certify under penalty of law that I have p all attachments and that, based on my in that the information is true, accurate, information, including the possibility of fine	quiry of those individuals imme and complete. I am aware	diately responsible for obtainin	g the information, I believe			
The state of the s						
SIGNATURE OF OWNER OF FACILITY	SIGNA	TURE OF OPERATOR OF FACILI	TY			
Natalino Silveira						
PRINT OR TYPE NAME	PRINT	OR TYPE NAME				
5/25/2021						
DATE	DATE					

N & C Silveira Dairy | 6025 Hultberg RD | Turlock, CA 95380 | Stanislaus County | San Joaquin River Basin

05/25/2021 14:46:55 Page 27 of 30

General Order No. R5-2007-0035, Attachment C July 1, 2009 deadline

STATEMENTS OF COMPLETION

Waste Discharge Requirements General Order No. R5-2007-0035 for Existing Milk Cow Dairies (General Order) requires owners and operators of existing milk cow dairies (Dischargers) to develop and implement a Nutrient Management Plan for their land application areas (land under control of the Discharger, whether it is owned, rented, or leased, to which manure or process wastewater from the production area is or may be applied for nutrient cycling). The Discharger is required to maintain the NMP at the dairy, make the NMP available to Central Valley Water Board staff during their inspections, and submit the NMP to the Executive Officer upon request.

The General Order requires the Discharger to submit two Statements of Completion during development of the NMP. The Discharger may use this form to comply with the General Order requirement to submit one or both of these Statements of Completion. Parts A and E must be completed for each Statement of Completion. Parts B, C and D are to be completed for the Statements of Completion due by 1 July 2008, 31 December 2008 and 1 July 2009, respectively. Both the owner and the operator of the dairy must sign this form in Part E below.

A. DAIRY FACILITY INFORMATION

Name of dairy or business operating the dairy: N & C Silveira Dairy						
6025 Hultberg RD	Turlock	Stanisla	us	95380		
Number and Street	City	County		Zip Code		
Street and nearest cross street (if no address):						
Operator name: Telephone no.:						
		<u> </u>	Landline	Cellular		
Mailing Address Number and Street	City		State	Zip Code		
Legal owner name: Silveira, Natalino		Telephone no.:	(209) 668-2728	(209) 678-2693		
		_	Landline	Cellular		
6025 Hultberg RD	Turlock		CA	95380		
Mailing Address Number and Street	City	•	State	Zip Code		

05/25/2021 14:46:55 Page 28 of 30

General Order No. R5-2007-0035, Attachment C July 1, 2009 deadline

В

X Yes

☐ No

B. S	STATEMENT OF COMPLETION DUE 1 JULY 2008
	have completed the following items of the Nutrient Management Plan (check the boxes of completed sections), which are due 1 uly 2008:
×	Item I.A.1 Land Application Information Identification of land used for manure application and needed information on a facility map.
Σ	Item I.B Land Application Information Information list for information provided on map above.
×	Item I.C Land Application Information Copies of written third-party process wastewater agreements.
×	Item I.D Land Application Information Identification of fields under control of the discharger within five miles of the dairy where neither process wastewater nor manure is applied.
×	Item II Sampling and Analysis Plan
×	Item IV Setbacks, Buffers, and Other Alternatives to Protect Surface Water Identification of all potential surface waters or conduits to surface waters within 100 feet of land application areas and appropriate protection.
Σ	Item VI Record-Keeping Requirements Identification of monitoring records that will be maintained as required in the production and land application areas.
F S	Has Item II (Sampling and Analysis Plan) of the Nutrient Management Plan been certified by a Certified Nutrient Management Specialist as required in the General Order?
C. S	STATEMENT OF COMPLETION DUE 31 DECEMBER 2008
1	have completed the following items of the Nutrient Management Plan (check the boxes of completed sections), which are due 31 December 2008:
Σ	Item V Field Risk Assessment Evaluation of the effectiveness of management practices used to control the discharge of waste constituents from land application areas by assessing the water quality monitoring results of discharges of manure, process wastewater, tailwater, subsurface (tile) drainage, or storm water from the land application areas.
D. S	STATEMENT OF COMPLETION DUE 1 JULY 2009
	have completed the following items of the Nutrient Management Plan (check the boxes of completed sections), which are due 1 uly 2009:
×	Item I.A.2 Land Application Area Information Identification of process wastewater conveyance, mixing and drainage information for each land application area on a facility map.
×	Item III Nutrient Budget

N & C Silveira Dairy | 6025 Hultberg RD | Turlock, CA 95380 | Stanislaus County | San Joaquin River Basin

Established planned rates of nutrient applications by crop based on nutrient monitoring results for each land application area.

Has Item III (Nutrient Budget) of the Nutrient Management Plan been certified by a Certified Nutrient Management Specialist as required in the General Order?

05/25/2021 14:46:55 Page 29 of 30

General Order No. R5-2007-0035, Attachment C July 1, 2009 deadline

E. CERTIFICATION STATEMENT

I certify under penalty of law that I have completed the items of the Nutrient Management Plan that are checked in Parts B, C and/or D above for the dairy identified in Part A above and that the appropriate certified nutrient management specialist has certified the items requiring such certification as noted in part B and/or D above and that I have personally examined and am familiar with the information submitted in Parts A, B, C and D of this document and all attachments and that, based on my inquiry of those individuals immediately responsible for obtaining the information, I believe that the information is true, accurate, and complete. I am aware that there are significant penalties for submitting false information, including the possibility of fine and imprisonment.

_/h	
SIGNATURE OF OWNER OF FACILITY	SIGNATURE OF OPERATOR OF FACILITY
Natalino Silveira	
PRINT OR TYPE NAME	PRINT OR TYPE NAME
5/25/2021	
DATE	DATE

N & C Silveira Dairy | 6025 Hultberg RD | Turlock, CA 95380 | Stanislaus County | San Joaquin River Basin

Waste Management Plan For N&C Silveira Dairy Stanislaus County, CA

Prepared For: N&C Silveira Dairy 6025 Hultberg Road Turlock, CA 95380







WASTE MANAGEMENT PLAN FOR N&C SILVEIRA DAIRY STANISLAUS COUNTY, CA

TABLE OF CONTENTS

1. NARRATIVE

- a. Introduction
- b. Compliance Criteria
- c. Results and Conclusions

2. EXHIBITS

- a. Sheet 1 Vicinity Map
- b. Sheet 2 Site Map Land Application Areas
- c. Sheet 3 Site Map Production Area
- d. Sheet 4 Production Area Hydrologic Map
- e. Sheet 5 FEMA Panel No. 06099C0800E

3. DESIGN, CONSTRUCTION, OPERATION, AND MAINTENANCE DOCUMENTATION

- a. Waste Management Plan Report / Process Wastewater Calculations
- b. Vector Control Plan

1. NARRATIVE

INTRODUCTION

This Waste Management Plan (WMP) has been prepared at the request of the subject dairy's owner and/or operator in order to comply with Section H.1.b., *Waste Management Plan*, of Order No. R5-2013-0122, *Reissued Waste Discharge Requirements General Order for Existing Milk Cow Dairies*, (Order) adopted by the California Regional Water Quality Control Board (CRWQCB) Central Valley Region. Per the requirements set forth by the aforementioned Order it is the intent of this plan to provide an evaluation of the existing milk cow facility's design, construction, operation, and maintenance for flood protection and waste containment and to determine whether the facility complies with Prohibition A.14, General Specifications B.1 through B.3, Pond Specifications C.1 through C.3, and Production Area Specifications D.1, D.4, and D.5. Should the evaluation provided by this plan determine that the existing facility does not comply with the requirements of the Order, then modifications will be proposed for the facility that will bring it into compliance and those modifications shall be made a part of this plan.

COMPLIANCE CRITERIA

As required by the Order this plan must evaluate the existing facility's compliance with Prohibition A.14, General Specifications B.1 through B.3, Pond Specifications C.1 through C.3, and Production Area Specifications D.1, D.4, and D.5. The criteria set forth by this Prohibition and General Specifications are as follows:

Prohibition A.14: "The direct discharge of wastewater into groundwater via backflow through water supply or irrigation supply wells is prohibited."

The water, irrigation, and wastewater systems of this facility have been examined by a Registered Civil Engineer licensed in the State of California. It has been determined and hereby documented that there are no existing conditions on the project site that would allow for direct discharge of wastewater into groundwater via backflow through water supply or irrigation supply wells. The existing well that supplies the irrigation system has been constructed with an air gap so as to prevent backflow of wastewater into the well.

General Specification B.1: "The existing milk cow dairy shall have facilities that are designed, constructed, operated, and maintained to retain all facility process wastewater generated during the storage period (maximum period of time anticipated between land application of process wastewater), together with all precipitation on and drainage through manured areas, up to and including during a 25-year, 24-hour storm (see item II of Attachment B, which is attached to and made part of this Order)."

Section 3.a. of this plan contains calculations that demonstrate the facility's ability to retain all process wastewater and precipitation generated by the 25-year, 24-hour storm. The tributary areas for storm drain runoff were determined by utilizing field measurements and aerial photography. The existing Wastewater Basins (WW) were field measured.

General Specification B.2: "In the Sacramento and San Joaquin River Basins, ponds and manured areas at existing milk cow dairies in operation on or before 27 November 1984 shall be protected from inundation or washout by overflow from any stream channel during 20-year peak stream flows. Existing milk cow dairies that were in operation on or before 27 November 1984 and that are protected against 100-year peak stream flows must continue to provide such protection. Existing milk cow dairies built or expanded after 27 November 1984 shall be protected against 100-year peak stream flows (Title 27 Section 22562(c))."

The relevant Flood Zone Map published by the Federal Emergency Management Agency (FEMA) is Panel No. 06099C0800E. This map indicates that the existing dairy facility is in Zone X and is thus outside of the 1% annual chance, or 100-year, floodplain.

General Specification B.3: "In the Tulare Lake Basin, existing milk cow dairies that existed as of 25 July 1975 shall be protected from inundation or washout from overflow from any stream channel during 20-year peak stream flows and existing milk cow dairies constructed after 25 July 1975 shall be protected

from 100-year peak stream flows. Existing milk cow dairies expanded after 8 December 1984 shall be protected from 100-year peak stream flows."

As the facility is in the San Joaquin River Basin this specification is not applicable.

Pond Specification C.1: "The level of waste in the process wastewater retention ponds shall be kept a minimum of two (2) feet from the top of each aboveground embankment and a minimum of one (1) foot from the ground surface of each belowground pond. Less freeboard may be approved by the Executive Officer when a Civil Engineer who is registered pursuant to California law, or other person as may be permitted under the provisions of the California Business and Professions Code to assume responsible charge of such work, demonstrates that the structural integrity of the pond will be maintained with the proposed freeboard.

2' of freeboard has been assigned to the wastewater retention pond WWS as it has been constructed above grade. 1' of freeboard has been assigned to ponds SSB1 and SSB2 as they have been constructed in ground or below grade.

Pond Specification C.2: "Ponds shall be managed and maintained to prevent breeding of mosquitoes and other vectors. In particular,

- a. Small coves and irregularities shall not be allowed around the perimeter of the water surface;
- b. Weeds shall be minimized through control of water depth, harvesting, or other appropriate method;
- c. Dead algae, vegetation, and debris shall not accumulate on the water surface: and
- d. Management shall be in accordance with the requirements of the Mosquito Abatement District."

An Operations and Maintenance Plan addressing these items has been included in Section 3.a. and is hereby made a part of this plan.

Pond Specification C.3: "Ponds designated to contain the 25-year, 24-hour storm event runoff must have a depth marker that clearly indicates the minimum capacity necessary to contain the runoff and direct precipitation from a 25-year, 24-hour storm event."

A marker meeting this specification will be installed in all the facility's ponds by the compliance date.

Production Area Specification D.1: "All dirt or unpaved corrals shall be graded to promote drainage. Cow washing areas shall be paved (concrete or equivalent) and sloped to a drain. Water troughs, permanent feed racks, and mangers shall have paved access, and water troughs shall have a drain to carry water away from the corrals. (Cal Code Regs., title 3, § 646.1.)."

Dirt or unpaved areas are graded to promote drainage.

All cow washing areas are paved with Portland Cement Concrete (PCC) and sloped to a drain which conveys wastewater to the retention ponds.

Water troughs, feed racks, and mangers have access paved with PCC. Water troughs have drains which convey wastewater to the retention ponds.

Production Area Specification D.4: "All roofs, buildings, and non-manured areas located in the production area of the existing milk cow dairy shall be constructed or otherwise designed so that clean rainwater is diverted away from manured areas and waste containment facilities, unless such drainage is fully contained in the wastewater retention ponds. (Title 27, § 22562(b).)."

The production area is designed such that rainwater that is not diverted away from manured areas and waste containment facilities is collected and conveyed to the wastewater retention ponds.

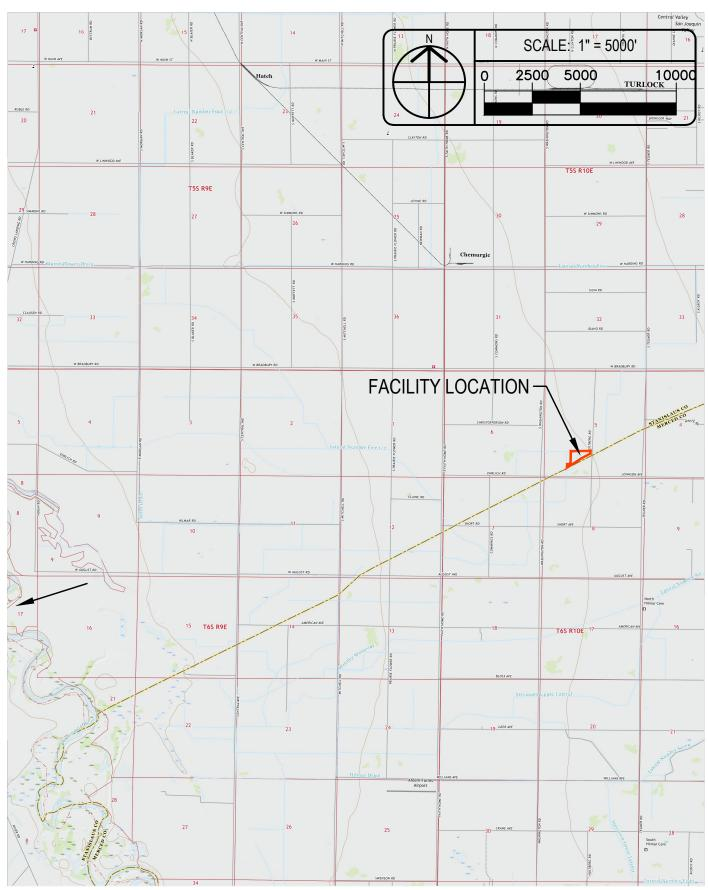
Production Area Specification D.5: "Roof drainage from barns, milk houses, or shelters shall not drain into the corrals unless the corrals are properly graded and drained. (Cal Code Regs., title 3, § 661.)."

Roof drainage is collected by gutters, downspouts, and drains and is conveyed to the wastewater retention ponds, to Turlock Irrigation District Lateral No. 5 ½, or to adjacent fields.

RESULTS AND CONCLUSIONS

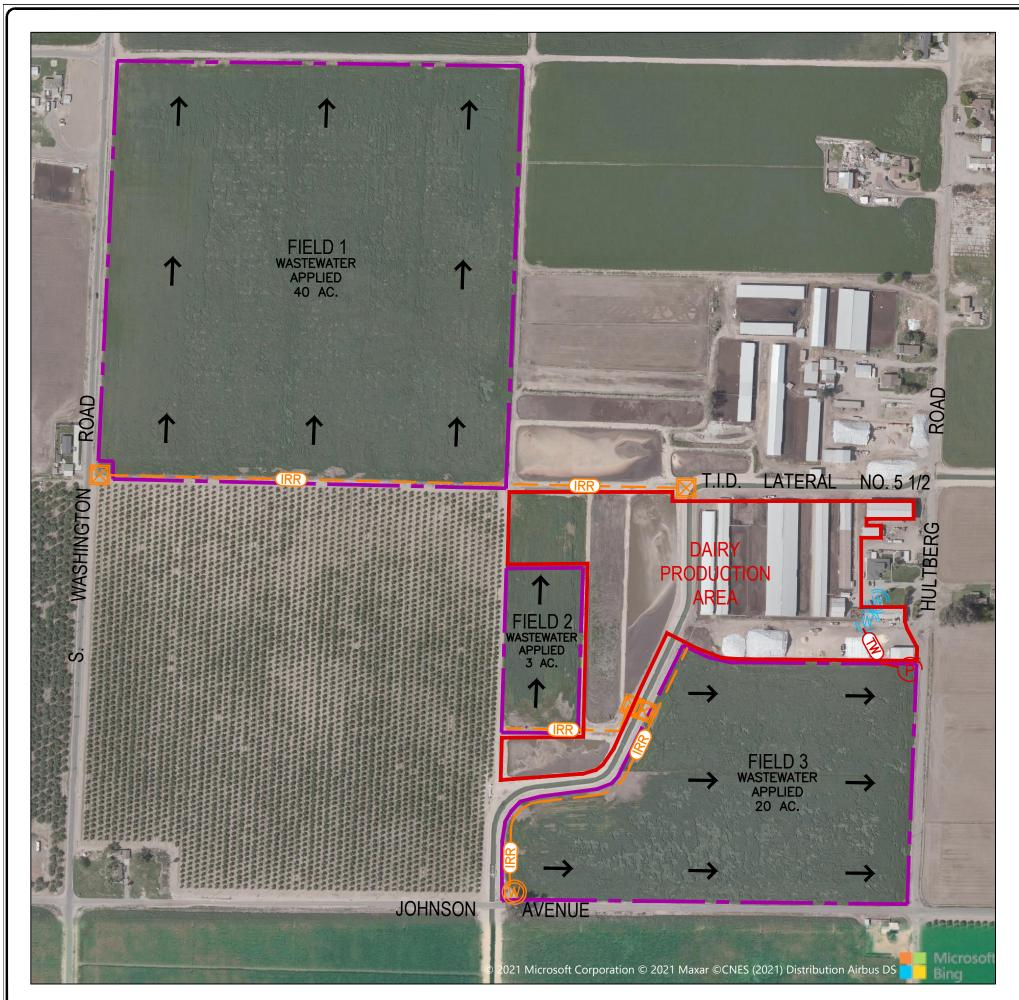
After conducting a visual inspection of the site, obtaining herd and facility information from the operator, performing the required measurements of facility improvements, and performing the calculations included in Section 3.a. it has been determined that the design, construction, operation, and waste containment of this facility are in compliance with Prohibition A.14 and General Specifications B.1 through B.3 and B.10 through B.16 of Order No. R5-2013-0122, *Reissued Waste Discharge Requirements General Order for Existing Milk Cow Dairies*.

2. EXHIBITS

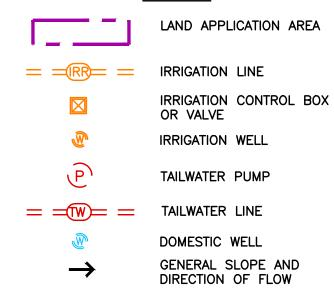




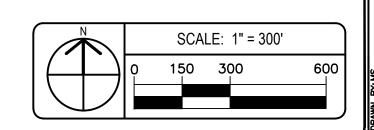
VICINITY MAP N&C SILVEIRA DAIRY



LEGEND



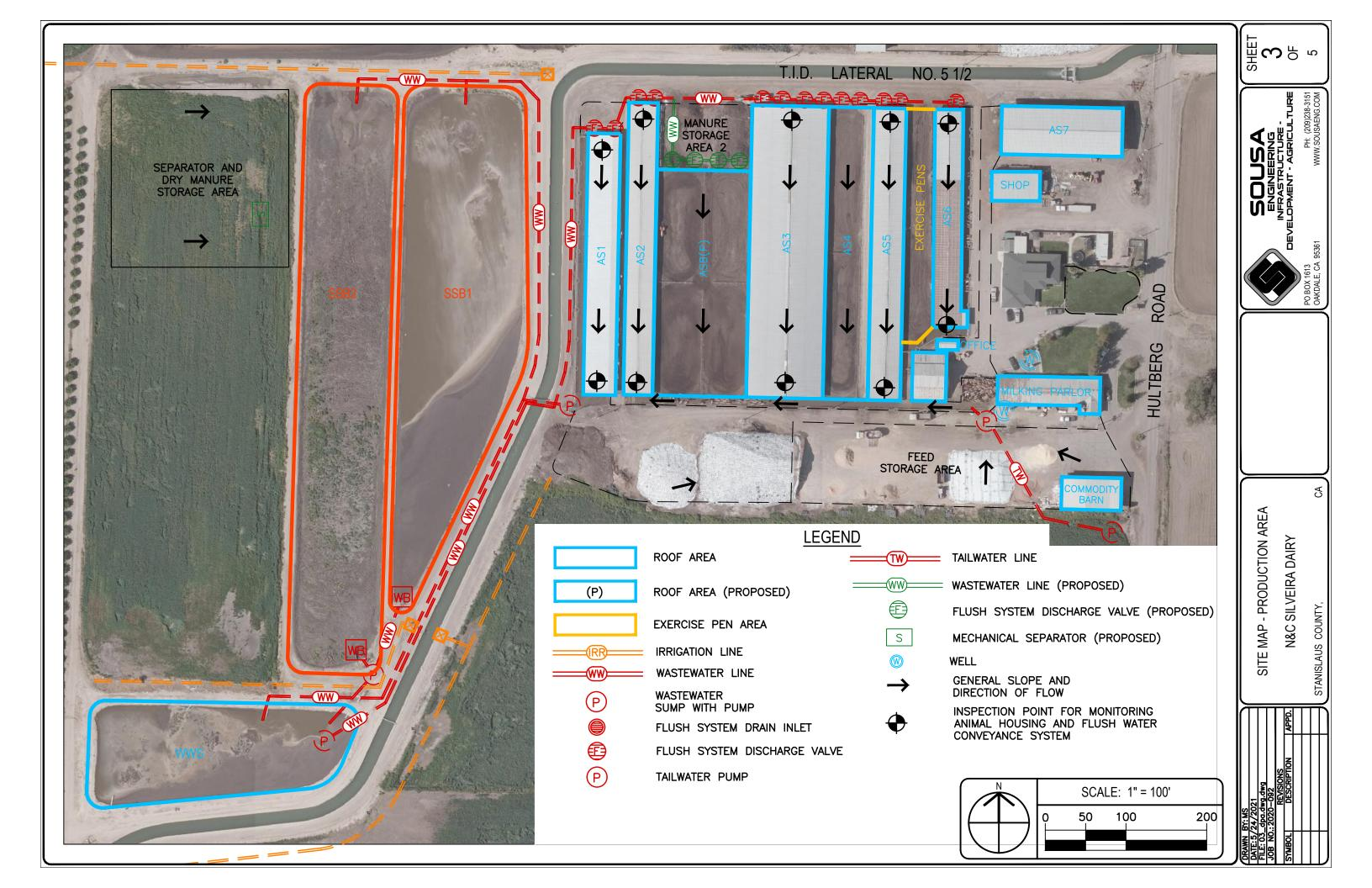
DISCHARGE POINTS					
	LAND APP. AREA	LATITUDE	LONGITUDE		
	FIELD 1	N37° 26' 21.08"	W120° 54' 06.86"		
	FIELD 2	N37° 26' 08.79"	W120° 53' 57.68"		
	FIELD 3	N37° 26' 04.63"	W120° 53′ 49.47″		

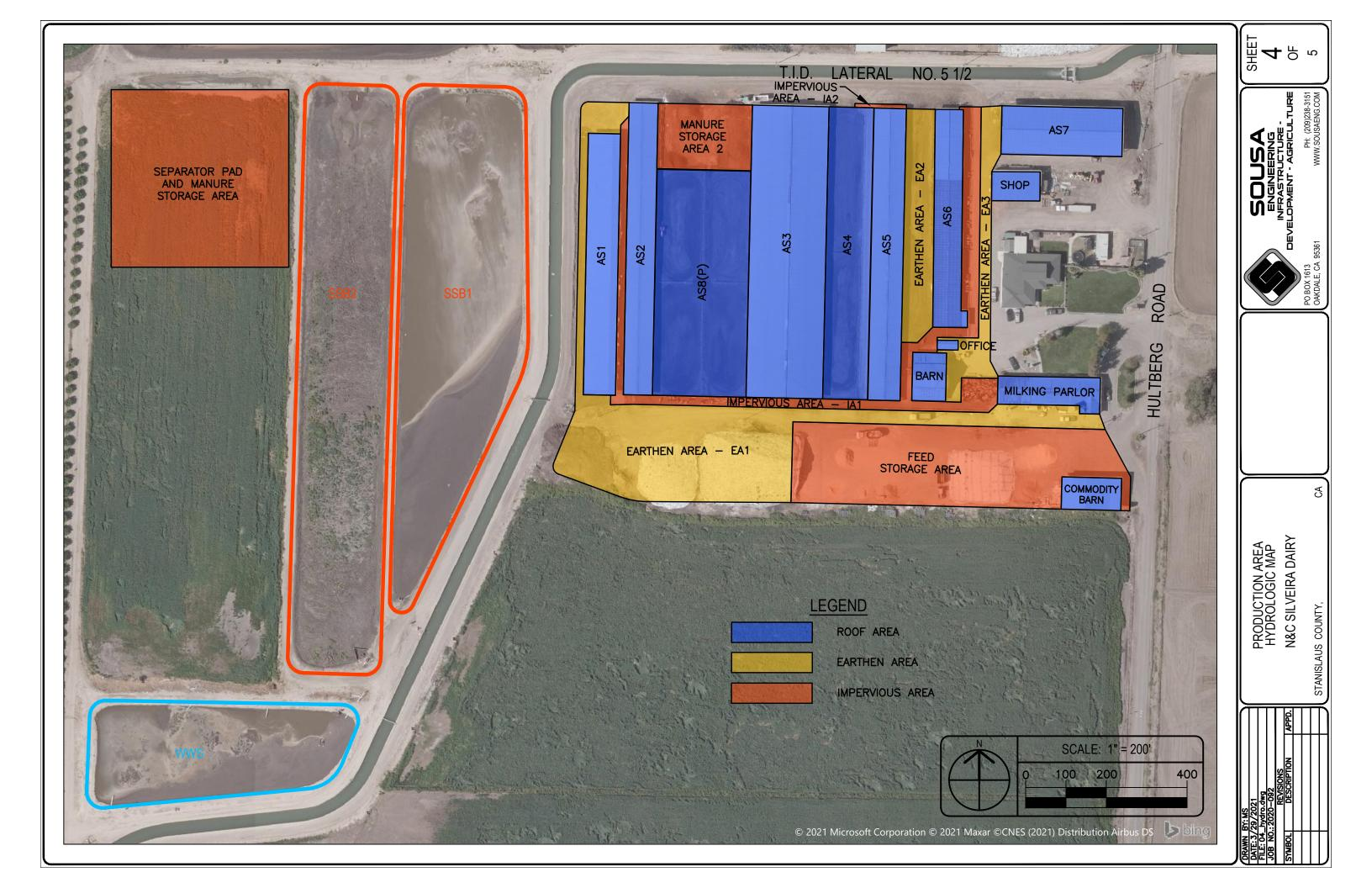


الم

SOUSA ENGINEERING INFRASTRUCTURE LOPMENT - AGRICU

SITE MAP LAND APPLICATION AREAS N&C SILVEIRA DAIRY





National Flood Hazard Layer FIRMette

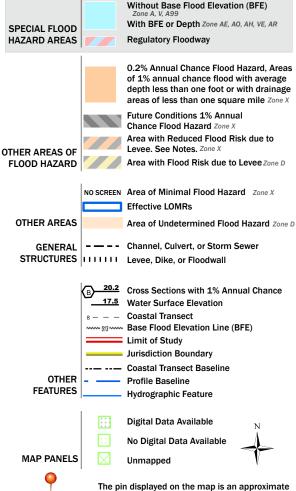


Basemap: USGS National Map: Orthoimagery: Data refreshed October, 2020



Legend

SEE FIS REPORT FOR DETAILED LEGEND AND INDEX MAP FOR FIRM PANEL LAYOUT



This map complies with FEMA's standards for the use of digital flood maps if it is not void as described below. The basemap shown complies with FEMA's basemap accuracy standards

point selected by the user and does not represent

an authoritative property location.

The flood hazard information is derived directly from the authoritative NFHL web services provided by FEMA. This map was exported on 3/28/2021 at 11:25 AM and does not reflect changes or amendments subsequent to this date and time. The NFHL and effective information may change or become superseded by new data over time.

This map image is void if the one or more of the following map elements do not appear: basemap imagery, flood zone labels, legend, scale bar, map creation date, community identifiers, FIRM panel number, and FIRM effective date. Map images for unmapped and unmodernized areas cannot be used for regulatory purposes.

3.	DESIGN, CONSTRUCTION, OPERATION, AND MAINTENANCE DOCUMENT	TATION

General Order No. R5-2007-0035, Attachment B July 1, 2010 deadline

DAIRY FACILITY INFORMATION

A. NAME OF DAIRY OR BUSINESS (PERATING THE DAIRY: N	N&C Silveira Dairy		
Physical address of dairy:				
6025 Hultberg RD Number and Street	Turlock City	Stanisla County	aus	95380 Zip Code
Street and nearest cross street (if r	no address):			
TRS Data and Coordinates:				
6S 10E 5 Township (T) Range (R) Sect	Mt. Diablo ion (S) Baseline meridian	37° 26' 10.04" N Latitude (N)	120° 53' 43.78 Longitude (W)	8" W
. (=/	· _/			
Date facility was originally placed in				
Regional Water Quality Control Box	_	San Joaquin River Basin		
County Assessor Parcel Number(s) for dairy facility:			
0058-0017-0006-0000 0058-0	0017-0007-0000			
B. OPERATOR NAME: Silveira, Nata	alino	Telephone no.	(209) 678-2728	(209) 678-2693
			Landline	Cellular
6025 Hultbert RD		Turlock	CA	95380
Mailing Address Number and Stree	t	City	State	Zip Code
Operator should receive Region	al Board correspondence (ch	eck): [X] Yes [] No		
C. LEGAL OWNER NAME: Silveira,	Natalino	Telephone no.	(209) 678-2728 Landline	(209) 678-2693 Cellular
6025 Hultbert RD		Turlock	CA	95380
Mailing Address Number and Stree	t	City	State	Zip Code
Owner should receive Regional	Board correspondence (chec	k): [X] Yes [] No		
D. CONTACT NAME: Sousa, Manny	,	Telephone no.	(209) 238-3151	
Title: Civil Engineer			Landline	Cellular
P.O. Box 1613		Oakdale	CA	95361
Mailing Address Number and Stree	t	City	State	Zip Code

05/16/2021 20:09:02 Page 1 of 21

General Order No. R5-2007-0035, Attachment B July 1, 2010 deadline

HERD AND MILKING EQUIPMENT

A. HERD AND MILKING

The milk cow dairy is currently regulated under individual Waste Discharge Requirements.

Total number of milk and dry cows combined as a baseline value in response to the Report of Waste Discharge (ROWD) request of October, 2005:

1,500 milk and dry cows combined (regulatory review is required for any expansion)

Type of Animal	Present Count	Maximum Count	Daily Flush Hours	Avg Live Weight (lbs)
Milk Cows	1,400	1,400	22	1,000
Dry Cows	100	100	22	1,050
Bred Heifers (15-24 mo.)	80	80	22	725
Heifers (7-14 mo.)	0	0	0	0
Calves (4-6 mo.)	0	0	0	
Calves (0-3 mo.)	0	0	0	

Predominant milk cow breed:	Jersey
Average milk production:	60 pounds per cow per day
Average number of milk cows per string sent to the milkbarn:	175 milk cows per string
Number of milkings per day:	2.0 milkings per day
Number of times milk tank is emptied/filled each day:	2.0 per day
Number of hours spent milking each day:	16.0 hours per day
B. MILKBARN EQUIPMENT AND FLOOR WASH	
Bulk tank wash and sanitizing:	2.0 run cycles/wash
Bulk tank wash vat volume:	50 gallons/cycle
Bulk tank wash wastewater:	200.0 gallons/day
Pipeline wash and sanitizing:	2.0 run cycles/wash
Pipeline wash vat volume:	50 gallons/cycle
Pipeline wash wastewater:	
Reused / recycled water is the source of parlor floor wash water:	[X] Yes [] No
Milkbarn / parlor floor wash volume:	4,000 gallons/day
Plate coolers type:	Well Water Cooled (Water Reused/Recycled)
Plate coolers volume:	19,534 gallons/day
Vacuum pumps / air compressors / chillers type:	Mechanically/Air Cooled
Vacuum pumps / air compressors / chillers volume:	0 gallons/day
Milkbarn and equipment wastewater volume generated daily:	4,534 gallons/day

05/16/2021 20:09:02 Page 2 of 21

General Order No. R5-2007-0035, Attachment B July 1, 2010 deadline

C. OTHER WATER USES

Reused/recycled water is the source of herd drinking water: [X] Yes [] No

	Milk Cows	Dry Cows	Bred Heifers (15-24 mo.)	Bred Heifers (7-14 mo.)	Calves (4-6 mo.)	Calves (0-3 mo.)
Number of cows drinking from reusable water:	1,400	0	0	0	0	0
	of 1,400	of 100	of 80	of 0	of 0	of 0
Gallons per head per day:	11	0	0	0	0	0

Number of sprinklers in the holding pen: ______1 sprinklers

Duration of each sprinkler cycle: 0.1 minutes

Number of sprinkler pen runs/milking:

1 cycles/milking
Flow rate for each sprinkler head:

0.1 gallons/minute
Total sprinkler pen wastewater volume:

0 gallons/day

Total fresh water used in manure flush lane system(s): 0 gallons/day

D. MISCELLANEOUS EQUIPMENT

No miscellaneous equipment entered.

E. MILKBARN AND EQUIPMENT SUMMARY

Number of days in storage period: 120 days

Water available for reuse/recycle: 19,534 gallons/day
Recycled water reused: 19,400 gallons/day

Recycled water leaving system: 15,400 gallons/day

Reusable water balance: _____134 gallons/day

Volume of milkbarn and equipment wastewater generated for storage period:

544,080 gallons/storage period

MANURE AND BEDDING SOLIDS

A. IMPORTED AND FACILITY GENERATED BEDDING

Bedding Type	Imported or Generated (tons)	Density (lbs/cu. ft.)	Applied Separation Efficiency (default)	Solids to Pond (cu. ft./period)
Facility generated bedding	170	40.0	50%	4,250
			Total:	4,250

B. SOLIDS SEPARATION PROCESS

Combined manure solids separation efficiency (weight basis): 40 %

Description of all solids separation equipment used in flushed lane manure management systems:

A mechanical manure separator will be constructed on this facility.

05/16/2021 20:09:02 Page 3 of 21

General Order No. R5-2007-0035, Attachment B July 1, 2010 deadline

C. MANURE AND BEDDING SOLIDS SUMMARY

	cubic feet		gall	ons
	day	storage period	day	storage period
Manure generated by the herd (pre-separation):	3,183.29	381,995	23,812.67	2,857,520
Manure generated by the herd sent to pond(s):	2,536.15	304,338	18,971.69	2,276,603
Manure generated by the herd sent to dry lot(s):	265.27	31,833	1,984.39	238,127
Manure solids (herd) removed by separation:	184.86	22,183	1,382.86	165,943
Liquid component in separated solids not send to pond(s):	197.01	23,641	1,473.72	176,847
Imported and facility generated bedding sent to pond(s):	35.42	4,250	264.94	31,792
Total manure and bedding sent to pond(s):	2,571.56	308,588	19,236.63	2,308,396
Residual manure solids and bedding sent to pond(s) w/factor:	156.35	18,763	1,169.61	140,354
	cubic feet per year		gallons	per year
Residual manure solids and bedding sent to pond(s) w/factor:	57,069		426,9	

RAINFALL AND RUNOFF

A. RAINFALL ESTIMATES

Rainfall station nearest the facility:	Turlock
25 year/24 hour storm event (default NOAA Atlas 2, 1973):	2.50 inches/storage period
25 year/24 hour storm event (user-override):	inches/storage period
Storage period rainfall (default DWR climate data):	8.56 inches/storage period
Storage period rainfall (user-override):	inches/storage period
Flood zone:	Zone X

B. IMPERVIOUS AREAS

Name	Surface Area (sq. ft.)	Quantity	25yr/24hr Storm Runoff Coefficient	Storage Period Runoff Coefficient	Runoff Destination
Feed Storage Area	38,100	1	0.95	0.50	Drains into pond(s).
Impervious Area 1 - IA1	18,600	1	0.95	0.50	Drains into pond(s).
Impervious Area 2 - IA2	316	1	0.95	0.50	Drains into pond(s).
Manure Storage Area 2	9,490	1	0.95	0.50	Drains into pond(s).
Separator Pad and Manure Drying Area	48,400	1	0.95	0.50	Drains into pond(s).

05/16/2021 20:09:02 Page 4 of 21

General Order No. R5-2007-0035, Attachment B July 1, 2010 deadline

Surface area that does not run off into pond(s):	<u>0</u> sq. ft.
Surface area that runs off into pond(s):	114,906 sq. ft.
Total surface area:	114,906 sq. ft.
Runoff from normal storage period rainfall:	306,575 gallons/storage period
Runoff from normal storage period rainfall with 1.5 factor:	459,863 gallons/storage period
25 year/24 hour storm event runoff:	170,121 gallons/storage period
Total surface area runoff:	476,696 gallons/storage period
Total surface area runoff with 1.5 factor:	629,983 gallons/storage period

C. ROOF AREAS

Name	Surface Area (sq. ft.)	Quantity	Runoff Destination
Animal Shelter 1 - AS1	12,960	1	TID Lateral 5 1/2
Animal Shelter 2 - AS2	13,032	1	Wastewater pond
Animal Shelter 3 - AS3	34,390	1	TID Lateral 5 1/2
Animal Shelter 4 - AS4	20,091	1	TID Lateral 5 1/2
Animal Shelter 5 - AS5	14,480	1	Wastewater pond
Animal Shelter 6 - AS6	9,450	1	Wastewater pond
Animal Shelter 7 - AS7	9,000	1	TID Lateral 5 1/2
Animal Shelter 8 - AS8	32,480	1	TID Lateral 5 1/2 or Field 3
Barn	2,520	1	Wastewater pond
Commodity Barn	2,960	1	Adjacent field
Milking Parlor	4,692	1	Wastewater pond
Office	312	1	Wastewater pond
Shop/Commodity Barn	2,160	1	Adjacent yard

Surface area that does not run off into pond(s):	114,041 sq. ft.
Surface area that runs off into pond(s):	44,486 sq. ft.
Total surface area:	158,527 sq. ft.
Runoff from normal storage period rainfall:	237,382 gallons/storage period
Runoff from normal storage period rainfall with 1.5 factor:	356,073 gallons/storage period
25 year/24 hour storm event runoff:	69,329 gallons/storage period
Total surface area runoff:	306,711 gallons/storage period
Total surface area runoff with 1.5 factor:	425,402 gallons/storage period

D. EARTHEN AREAS

Name	Surface Area (sq. ft.)	Quantity	25yr/24 Storm Coefficient	Storage Period Coefficient	Runoff Destination
Earthen Area 1 - EA1	46,150	1	0.35	0.20	Drains into pond(s).

05/16/2021 20:09:02 Page 5 of 21

General Order No. R5-2007-0035, Attachment B July 1, 2010 deadline

Earthen Area 2 - EA2	10,550	1	0.35	0.20	Drains into pond(s).
Earthen Area 3 - EA3	8,200	1	0.35	0.20	Drains into pond(s).

Surface area that does not run off into pond(s):	<u>0</u> sq. ft.
Surface area that runs off into pond(s):	64,900 sq. ft.
Total surface area:	64,900 sq. ft.
Runoff from normal storage period rainfall:	69,263 gallons/storage period
Runoff from normal storage period rainfall with 1.5 factor:	103,894 gallons/storage period
25 year/24 hour storm event runoff:	35,400 gallons/storage period
Total surface area runoff:	104,663 gallons/storage period
Total surface area runoff with 1.5 factor:	139,294 gallons/storage period

E. TAILWATER MANAGEMENT

No fields with tailwater entered.

05/16/2021 20:09:02 Page 6 of 21

General Order No. R5-2007-0035, Attachment B July 1, 2010 deadline

LIQUID STORAGE

A. POND OR BASIN DESCRIPTION: SSB1

Pond is rectangular in shape: [X] Yes [] No

Dimensions			
Earthen Length (EL):	634 ft.	Earthen Depth (ED):	<u>4</u> ft.
Earthen Width (EW):	128 ft.	Side Slope (S):	1.5 ft. (h:1v)
Free Board (FB):	<u>1</u> ft.	Dead Storage Loss (DS):	0.0 ft.
Calculations			
Liquid Length (LL):	631 ft.	Storage Volume Adjusted	220 F00 ou ft
Liquid Width (LW):	125 ft.	for Dead Storage Loss:	226,500 cu. ft.
Pond Surface Area:	81,152 sq. ft.	Pond Marker Elevation:	2.6 ft.
Storage Volume:	226,500 cu. ft.	Evaporation Volume:	421,568 gals/period
		Adjusted Surface Area:	78,408 sq. ft.

POND OR BASIN DESCRIPTION: SSB2

Pond is rectangular in shape: [X] Yes [] No

	Di	mensions	
Earthen Length (EL):	738 ft.	Earthen Depth (ED):	4 ft.
Earthen Width (EW):	103 ft.	Side Slope (S):	1.5 ft. (h:1v)
Free Board (FB):	<u>1</u> ft.	Dead Storage Loss (DS):	<u>0.0</u> ft.
	Ca	alculations	
Liquid Length (LL):	735 ft.	Storage Volume Adjusted	000 000 ou #
Liquid Width (LW):	100 ft.	for Dead Storage Loss:	209,308 cu. ft.
Pond Surface Area:	76,014 sq. ft.	Pond Marker Elevation:	2.6 ft.
Storage Volume:	209,308 cu. ft.	Evaporation Volume:	392,392 gals/period
		Adjusted Surface Area:	72,981 sq. ft.

05/16/2021 20:09:02 Page 7 of 21

General Order No. R5-2007-0035, Attachment B July 1, 2010 deadline

POND OR BASIN DESCRIPTION: WWS

Pond is rectangular in shape: [X] Yes [] No

Dimensions			
Earthen Length (EL):	306 ft.	Earthen Depth (ED):	12 ft.
Earthen Width (EW):	110 ft.	Side Slope (S):	1.5 ft. (h:1v)
Free Board (FB):	2 ft.	Dead Storage Loss (DS):	1.0 ft.
Calculations			
Liquid Length (LL):	300 ft.	Storage Volume Adjusted	000 004 ou ft
Liquid Width (LW):	104 ft.	for Dead Storage Loss:	233,901 cu. ft.
Pond Surface Area:	33,660 sq. ft.	Pond Marker Elevation:	9.6 ft.
Storage Volume:	254,400 cu. ft.	Evaporation Volume:	166,344 gals/period
		Adjusted Surface Area:	30,938 sq. ft.

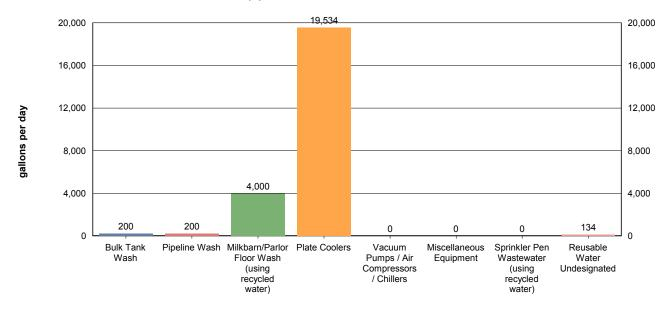
Potential storage losses (due to dead storage): 20,4	199.0 cubic feet - or -	153,343.2 gallons
Liquid storage surface area:	183,575	sq. ft.
Rainfall onto retention pond(s):	1,018,267	gallons/storage period
Rainfall runoff into retention pond(s):	613,220	gallons/storage period
Normal rainfall onto retention pond(s) with 1.5 factor:	1,527,401	gallons/storage period
Normal rainfall runoff into retention pond(s) with 1.5 factor:	919,830	gallons/storage period
Storage period evaporation (default):	11.50	inches/storage period
Storage period evaporation (user-override):		inches/storage period
Storage period evaporation volume:	980,304	gallons/storage period
Manure and bedding sent to pond(s):	2,308,396	gallons/storage period
Milkbarn water sent to pond(s):	544,080	gallons/storage period
Fresh flush water for storage period:	0	gallons/storage period

05/16/2021 20:09:02 Page 8 of 21

General Order No. R5-2007-0035, Attachment B July 1, 2010 deadline

CHARTS

A. MILKBARN WASTEWATER SENT TO POND(S)



Values shown in chart are approximate values per day.

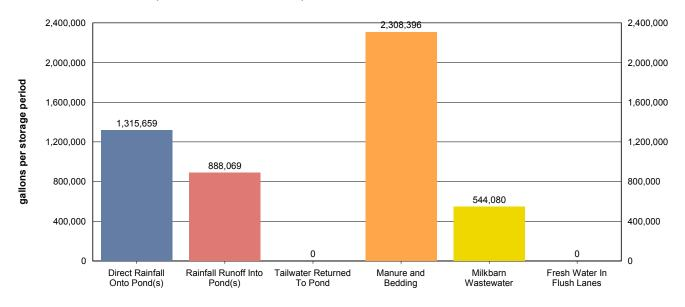
Total milkbarn wastewater generated daily: 4,534 gallons/day

Total milkbarn wastewater generated per period: 544,080 gallons/storage period

05/16/2021 20:09:02 Page 9 of 21

General Order No. R5-2007-0035, Attachment B July 1, 2010 deadline

B. PROCESS WASTEWATER (NORMAL PRECIPITATION)



Values shown in chart are approximate values for storage period.

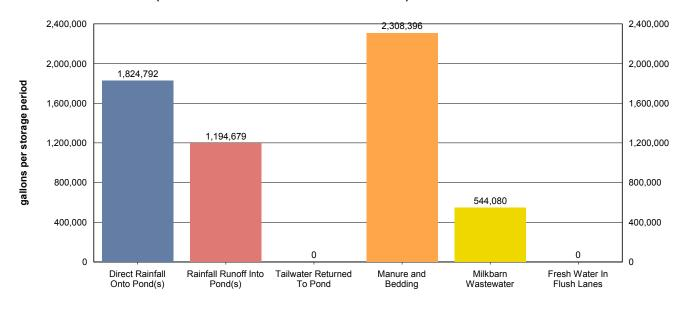
Storage period:	120 days
Total process wastewater generated daily:	42,135 gallons/day
Total process wastewater generated per period:	5,056,203 gallons/storage period
Total process wastewater removed due to evaporation:	980,304 gallons/storage period
Total storage capacity required:	4,075,899 gallons
	544,868 cu. ft.
Existing storage capacity (adjusted for dead storage loss):	5,009,771 gallons
	669,709 cu. ft.

Considering normal precipitation, existing capacity meets estimated storage needs: [X] Yes [] No

05/16/2021 20:09:02 Page 10 of 21

General Order No. R5-2007-0035, Attachment B July 1, 2010 deadline

C. PROCESS WASTEWATER (NORMAL PRECIPITATION WITH 1.5 FACTOR)



Values shown in chart are approximate values for storage period.

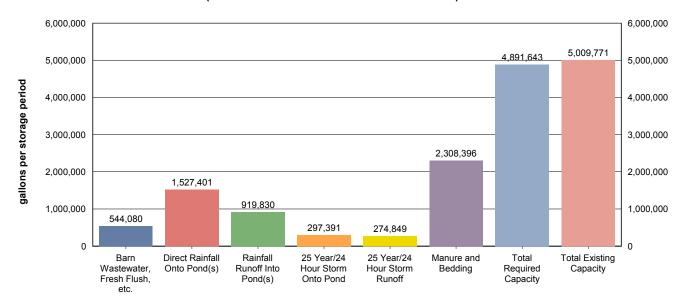
Storage period:	120 days
Total process wastewater generated daily:	48,933 gallons/day
Total process wastewater generated per period:	5,871,947 gallons/storage period
Total process wastewater removed due to evaporation:	980,304 gallons/storage period
Total storage capacity required:	4,891,643 gallons
	653,918 cu. ft.
Existing storage capacity (adjusted for dead storage loss):	5,009,771 gallons
	669,709 cu. ft.

Considering factored precipitation, existing capacity meets estimated storage needs: [X] Yes [] No

05/16/2021 20:09:02 Page 11 of 21

General Order No. R5-2007-0035, Attachment B July 1, 2010 deadline

D. STORAGE VOLUME ASSESSMENT (NORMAL PRECIPITATION WITH 1.5 FACTOR)



Values shown in chart are approximate values for storage period.

Storage period:	120 days
Barn wastewater, fresh flush water, and tailwater:	544,080 gallons/storage period
Manure and bedding sent to pond:	2,308,396 gallons/storage period
Precipitation onto pond:	1,527,401 gallons/storage period
Precipitation runoff:	919,830 gallons/storage period
25 year/24 hour storm onto pond:	
25 year/24 hour storm runoff:	274,849 gallons/storage period
Residual solids after liquids have been removed (liquid equivalent):	140,354 gallons/storage period
Total process wastewater removed due to evaporation:	980,304 gallons/storage period
Total required capacity:	4,891,643 gallons/storage period
Total existing capacity:	5,009,771 gallons/storage period
Existing capacity meets estimated storage needs:	[X] Yes [] No

05/16/2021 20:09:02 Page 12 of 21

General Order No. R5-2007-0035, Attachment B July 1, 2010 deadline

OPERATION AND MAINTENANCE PLAN

The goal of the Operation and Maintenance Plan is to eliminate discharges of waste or storm water to surface waters from the production area and the protection of underlying soils and ground water.

A. POND MAINTENANCE

i. FREEBOARD MONITORING

- 1. Freeboard will be monitored monthly from June 1 through September 1 (dry season) and weekly from October 1 through May 31 (wet season). The results will be recorded on a Dairy Production Area Visual Inspection Form.
- 2. Freeboard will be monitored during and after each significant storm event and the results recorded on a Production Area Significant Storm Event Inspection Form.
- 3. Ponds will be photographed on the first day of each month. Pond photos will be labeled and maintained with the dairy's monitoring records.

ii. PREPARATION FOR MAINTAINING WINTER STORAGE CAPACITY

- 1. The retention pond(s) will begin to be lowered to the minimum operating level on or before a designated date each year.
- 2. The minimum operating level will include the necessary storage volume as identified in Section II.A in Attachment B of the General Order.

iii. OTHER POND MONITORING

- 1. At the time of each monitoring for freeboard, the pond(s) will be inspected for evidence of excessive odors, mosquito breeding, algae, or equipment damage; and issues with berm integrity, including cracking, slumping, erosion, excess vegetation, animal burrows, and seepage. Any issues identified and corrective actions performed will be recorded on a Dairy Production Area Visual Inspection Form Other Pond Monitoring.
- 2. At the time of each monitoring during and after each significant storm event, the ponds will be inspected for evidence of any discharge and issues with berm integrity, including cracking, slumping, erosion, excess vegetation, animal burrows, and seepage. Any issues identified and corrective actions performed will be recorded on a Production Area Significant Storm Event Inspection Form.

iv. SOLIDS REMOVAL PROCEDURES

- 1. The average thickness of the solids accumulated on the bottom of the pond(s) will be measured on the designated interval using the owner, operator, and/or designer specified procedure.
- 2. Once solids/sludge on the bottom of the pond(s) reach the owner, operator, and/or designer specified critical thickness, solids/sludge will be removed so that adequate capacity is maintained.
- 3. When necessary, solids/sludge will be removed using the owner, operator, and/or designer specified methods for protecting any pond liner.

OPERATIONS AND MAINTENANCE PLAN FOR POND: SSB1

Dry season freeboard monitoring will occur on the 1st of each month.

Wet season freeboard monitoring will occur every Monday of each week.

Process wastewater pond contents will be lowered to the minimum operating level (elevation) of 0.0 feet above the pond invert beginning in October of each year.

Sludge accumulation will be measured annually.

The following method will be used to measure solids/sludge accumulation:

Solids will be measured manually after lowering of the liquid pond level.

05/16/2021 20:09:02 Page 13 of 21

General Order No. R5-2007-0035, Attachment B July 1, 2010 deadline

When solids/sludge accumulate to a thickness of 3.0 feet, the following method will be used to maintain adequate storage capacity while protecting any pond liner:

Solids will be removed with an excavator.

OPERATIONS AND MAINTENANCE PLAN FOR POND: SSB2

Dry season freeboard monitoring will occur on the 1st of each month.

Wet season freeboard monitoring will occur every Monday of each week.

Process wastewater pond contents will be lowered to the minimum operating level (elevation) of 0.0 feet above the pond invert beginning in October of each year.

Sludge accumulation will be measured annually.

The following method will be used to measure solids/sludge accumulation:

Solids will be measured manually after lowering of the liquid pond level.

When solids/sludge accumulate to a thickness of 3.0 feet, the following method will be used to maintain adequate storage capacity while protecting any pond liner:

Solids will be removed with an excavator.

OPERATIONS AND MAINTENANCE PLAN FOR POND: WWS

Dry season freeboard monitoring will occur on the 1st of each month.

Wet season freeboard monitoring will occur every Monday of each week.

Process wastewater pond contents will be lowered to the minimum operating level (elevation) of 1.0 feet above the pond invert beginning in October of each year.

Sludge accumulation will be measured annually.

The following method will be used to measure solids/sludge accumulation:

Solids will be measured manually after lowering of the liquid pond level.

When solids/sludge accumulate to a thickness of 3.0 feet, the following method will be used to maintain adequate storage capacity while protecting any pond liner:

Solids will be removed with an excavator.

B. RAINFALL COLLECTION SYSTEM MAINTENANCE

- i. Annually, rainfall collection systems will be assessed to ensure:
 - 1. Conveyances are free of debris and operating within designer/manufacturer specifications.
 - 2. Components are properly fastened according to designer/manufacturer specifications.
 - 3. All downspouts and related infrastructure are connected to conveyances that divert water away from manured areas.
 - 4. Water from the rainfall collection system(s) is diverted to an appropriate destination.

Buildings with rooftop rainfall collection systems	Quantity	Surface Area (sq. ft.)
Animal Shelter 1 - AS1	1	12,960
Animal Shelter 2 - AS2	1	13,032
Animal Shelter 3 - AS3	1	34,390
Animal Shelter 4 - AS4	1	20,091

N&C Silveira Dairy | 6025 Hultberg RD | Turlock, CA 95380 | Stanislaus County | San Joaquin River Basin

General Order No. R5-2007-0035, Attachment B July 1, 2010 deadline

Animal Shelter 5 - AS5	1	14,480
Animal Shelter 6 - AS6	1	9,450
Animal Shelter 7 - AS7	1	9,000
Animal Shelter 8 - AS8	1	32,480
Milking Parlor	1	4,692
Shop/Commodity Barn	1	2,160
Buildings without rooftop rainfall collection systems	Quantity	Surface Area (sq. ft.)
Barn	1	2,520
Commodity Barn	1	2,960
Office	1	312

Assessment for buildings with rooftop rainfall collection systems will occur on or before:	1st of October
Assessment for other rainfall collections systems will occur on or before:	1st of October

Description of how rainfall collection systems will be assessed:

Gutters, downspouts, inlets, and drainage piping will be inspected for proper operation. Repairs will be made as needed prior to the rain season.

C. CORRAL MAINTENANCE

- i. Monthly from June 1st through September 30th (dry season) and weekly from October 1st through May 31st (wet season), the perimeter of the corrals and pens will be assessed to ensure that runon and runoff controls such as berms are functioning correctly, and that all water that contacts waste is collected and diverted into the wastewater retention pond (s). Any issues identified and corrective actions performed will be recorded on a Dairy Production Area Visual Inspection Form Corrals.
- ii. The corrals will be assessed by the designated date to determine:
 - 1. Whether manure needs to be removed from the corrals based on the owner, operator, and/or designer specified conditions.
 - 2. Whether there are depressions within the corrals that should be filled/groomed to prevent ponding.
- iii. Removal of manure and/or regrading, when necessary, will be completed on or before the designated month/day of each year.

Day of the month dry season assessment will occur:	1st of each month
Day of the week wet season assessment will occur:	Monday
Solid manure removal and regrading assessment will occur on or before:	1st of October
Conditions requiring manure removal and/or regrading:	
Solids will be removed with scrapers and/or loaders. Regrading will to ensure proper drainage.	Il be performed as necessary after solids removal
Solid manure removal and/or regrading will occur on or before:	1st of November

D. FEED STORAGE AREA MAINTENANCE

05/16/2021 20:09:02 Page 15 of 21

General Order No. R5-2007-0035, Attachment B July 1, 2010 deadline

- i. During the dry season and prior to the wet season, the perimeter of storage areas will be assessed to ensure all runon and runoff controls such as berms are functioning correctly and runoff and leachate from the areas are collected and diverted into the wastewater pond(s). Any issues identified and corrective actions performed will be recorded on a Dairy Production Area Visual Inspection Form - Manure and Feed Storage Areas.
- ii. During the wet season, feed storage area(s) will be assessed to determine if there are depressions within any feed storage area that should be filled or repaired to prevent ponding.
- iii. Any necessary regrading/resurfacing and berm/conveyance maintenance will be completed on an annual basis.

Day of the month dry season assessment will occur:	1st of each month
Day of the week wet season assessment will occur:	Monday
Regrading/resurfacing and berm maintenance assessment will occur on or before:	1st of October
Regrading/resurfacing and berm maintenance completion will occur on or before:	1st of November

E. SOLID MANURE STORAGE AREA MAINTENANCE

- i. During the dry season and prior to the wet season, the perimeter of manure storage areas will be assessed to ensure all runon and runoff controls such as berms are functioning correctly and runoff and leachate from the areas are collected and diverted into the wastewater pond(s). Any issues identified and corrective actions performed will be recorded on a Dairy Production Area Visual Inspection Form - Manure and Feed Storage Areas.
- ii. During the wet season, manure storage area(s) will be assessed to determine if there are depressions within any manure storage area that should be filled to prevent ponding.
- iii. Any necessary regrading/resurfacing and berm/conveyance maintenance will be completed on an annual basis.

Day of the month dry season assessment will occur:	1st of each month
Day of the month wet season assessment will occur:	Monday
Regrading/resurfacing and berm maintenance assessment will occur on or before:	1st of October
Regrading/resurfacing and berm maintenance completion will occur on or before:	1st of November

F. ANIMAL HOUSING AND FLUSH WATER CONVEYANCE SYSTEM MAINTENANCE

i. A map will be attached that identifies critical points for monitoring the animal housing and flush water conveyance system to verify that water is being managed as identified in this Waste Management Plan. These points will be maintained at owner, operator, and/or designer specified intervals.

Animal housing area assessment will occur on or before: 1st of October Animal housing drainage system maintenance will occur on or before: 1st of October Animal housing area drainage system assessment and maintenance methods:

Animal housing drainage systems will be inspected for proper operation. Repairs will be made as soon as possible after identification of damaged facilities.

G. MORTALITY MANAGEMENT

i. Dead animals will be stored, removed, and disposed of properly.

Rendering company or landfill name: Sisk Tallow Rendering company or landfill telephone number: (209) 667-1451

N&C Silveira Dairy | 6025 Hultberg RD | Turlock, CA 95380 | Stanislaus County | San Joaquin River Basin Page 16 of 21 05/16/2021 20:09:02

General Order No. R5-2007-0035, Attachment B July 1, 2010 deadline

i. A system will be in place, monitored, and maintained to prevent animals from entering any surface waters when a stream or

H. ANIMALS AND SURFACE WATER MANAGEMENT

other surface water crosses or adjoins the corral(s).

Does a stream or any other surface water cross or adjoin the corrals? [] Yes [X] No

I. MONITORING SALT IN ANIMAL RATIONS

i. The combined quantity of minerals as salt in animal drinking water and feed rations will be reviewed by a qualified nutritionist on a routine basis to verify that minerals are limited to the amount required to maintain animal health and optimum production. As feed rations change, mineral content may change.

J. CHEMICAL MANAGEMENT

Assessment interval: Annually

i. Chemicals and other contaminants handled at the facility will not be disposed of in any manure or process wastewater, storm water storage or treatment system unless specifically designed to treat such chemicals and other contaminants.

	mical Name Quantity Units F			Destination (Head	Disposal Company		Collection	
Chemical Name		Units Freque	Frequency	y Usage Area	Destination (Used Chemical / Container)	Name	Phone	Collection Frequency
lodine / Teat Dip	250	gallons	year	Milking Parlor	Picked up by distributor			
Acid	75	gallons	year	Milking Parlor	Picked up by distributor			
CIP Detergent	150	gallons	year	Milking Parlor	Picked up by distributor			

05/16/2021 20:09:02 Page 17 of 21

General Order No. R5-2007-0035, Attachment B July 1, 2010 deadline

REQUIRED ATTACHMENTS

The following list, based upon user selections and data entries, describes the minimum required attachments that must be submitted with the Waste Management Plan for the reporting schedule of 'July 1, 2010'.

A. SITE MAP(S)

Provide a site map (or maps) of appropriate scale to show property boundaries and the location of the features of the production area including the following in sufficient detail: structures used for animal housing, milk parlor, and other buildings; corrals and ponds; solids separation facilities (settling basins or mechanical separators); other areas where animal wastes are deposited or

stored; feed storage areas; drainage flow directions and hearby surface waters; all water supply wells (domestic, irrigation, and barn wells) and groundwater monitoring wells.
Production area map reference number: Exhibit Sheet 3
Provide a site map (or maps) of appropriate scale to show property boundaries and the location of the features of all land application areas (land under the Discharger's control, whether it is owned, rented, or leased, to which manure or process wastewater from the production area is or may be applied for nutrient recycling) including the following in sufficient detail: a field identification system (Assessor's Parcel Number; field by name or number; total acreage of each field; crops grown; indication if each field is owned, leased, or used pursuant to a formal agreement); indication of what type of waste is applied (solid manure only, wastewater only, or both solid manure and wastewater); drainage flow direction in each field, nearby surface waters, and storm water discharge points; tailwater and storm water drainage controls; subsurface (tile) drainage systems (including discharge points and lateral extent); irrigation supply wells and groundwater monitoring wells; sampling locations for discharges of storm water and tailwater to surface water from the field.
Application area map reference number: Exhibit Sheet 2
Provide a site map (or maps) of appropriate scale to show property boundaries and the location of all cropland (land that is part of the dairy but not used for dairy waste application) including the following in sufficient detail: Assessor's Parcel Number, total acreage, crops grown, and information on who owns or leases the field. The Waste Management Plan shall indicate if such cropland is covered under the Conditional Waiver of Waste Discharge Requirements for Discharges from Irrigated Lands (Order No. R5-2006-0053 for Coalition Group or Order No. R5-2006-0054 for Individual Discharger, or updates thereto).
Non-application area map reference number: n/a
Provide a site map (or maps) of appropriate scale to show property boundaries and the location of all off-property domestic wells within 600 feet of the production area or land application area(s) associated with the dairy and the location of all municipal supply wells within 1,500 feet of the production area or land application area(s) associated with the dairy.
Well area map reference number: Exhibit Sheets 2 & 3
Provide a site map (or maps) of appropriate scale to show property boundaries and a vicinity map, north arrow and the date the map was prepared. The map shall be drawn on a published base map (e.g., a topographic map or aerial photo) using an appropriate scale that shows sufficient details of all facilities.
Vicinity map reference number: Exhibit Sheet 1
PROCESS WASTEWATER MAP(S)
Provide a site map (or maps) of appropriate scale to show property boundaries and the location of the features of the production area including the following in sufficient detail: process wastewater conveyance structures, discharge points, and discharge /mixing points with irrigation water supplies; pumping facilities and flow meter locations; upstream diversion structures, drainage ditches

В.

and canals, culverts, drainage controls (berms/levees, etc.), and drainage easements; and any additional components of the waste handling and storage system.

Production infrastructure system area map reference number: **Exhibit Sheet 3**

N&C Silveira Dairy | 6025 Hultberg RD | Turlock, CA 95380 | Stanislaus County | San Joaquin River Basin

General Order No. R5-2007-0035, Attachment B July 1, 2010 deadline

Provide a site map (or maps) of appropriate scale to show property boundaries and the location of the features of all land application areas (land under the Discharger's control, whether it is owned, rented, or leased, to which manure or process wastewater from the production area is or may be applied for nutrient recycling) including the following in sufficient detail: process wastewater conveyance structures, discharge points and discharge mixing points with irrigation water supplies; pumping facilities; flow meter locations; drainage ditches and canals, culverts, drainage controls (berms, levees, etc.), and drainage easements.

	Land application infrastructure system area map referen	nce number:	Exhibit Sheet 2			
C.	EXCESS PRECIPITATION CONTINGENCY REPORT					
	There were no attachment references entered or require	ed for this attac	chment section.			
D.	OPERATION AND MAINTENANCE PLAN					
	Attach a map that identifies critical points for monitoring the system to verify that water is being managed as identified in the Waste Management Plan (see Attachment B, Pg B-7 V.F, V.G, and V.H for additional requirements).					
	Animal housing assessment map reference number:	Exhibit Sheet	3			
E.	FLOOD PROTECTION / INUNDATION REPORT					
	Provide a published flood zone map that shows the facility is outside the relevant flood zones.					
	Flood zone map and/or document reference number:	Exhibit Sheet	5			
F.	BACKFLOW PROTECTION					
	inspector from a state or local governmental agency with such experience and/or training), as specified in	vho has experi n Required Re ross-connectio	rtified by the American Backflow Prevention Association, a ience and/or training in backflow prevention, or a consultar eports and Notices H.1 of Waste Discharge Requirementions that would allow the backflow of wastewater into a water ap.			
	Backflow documentation reference number: WMP Section	tion 1.b.				

05/16/2021 20:09:02 Page 19 of 21

Waste Management Plan Report General Order No. R5-2007-0035, Attachment B July 1, 2010 deadline

	CERTIFICATION		
A. DAIRY FACILITY INFORMATION			
Name of dairy or business operating the dair	ry: N&C Silveira Dairy		
Physical address of dairy:	•		
6025 Hultberg RD	Turlock	Stanislaus	95380
Number and Street	City	County	Zip Code
Street and nearest cross street (if no address	s):		
B. DOCUMENTATION OF QUALIFICATIONS A	ND PLAN DEVELOPMENT		
I have reviewed the portion of the waste ma accordance with Item II, Attachment B of the No. R5-2007-0035 and certify that this plan who is registered pursuant to California law and Professions Code to assume responsible	e Waste Discharge Requirements Gen was prepared by, or under the respon or other person as may be permitted	eral Order for Existing sible charge of, and c	Milk Cow Dairies - Order ertified by a civil engineer
Storage capacity is:			
Insufficient			2055 270
Retrofitting Plan/Schedule/Design C Attachment B, II.B. 1-5 and Attachment			SEL R. SOUSTE
Sufficient		RE G/S,	No. 65370
Certification 1 - Certified in accordar contingency plan)	nce with Attachment B, II. A. 1-8. (no	1 1 1	XP. 09-30-21
Certification 2 - Certified in accordar contingency plan attached)	nce with Attachment B, II. A. 1-8, II. C. (with	OF CALIFORNIE
		CIVIL EN	GINEER'S WET STAMP
	6/2/2021		
SIGNATURE OF CIVIL ENGINEER	DATE		
Manny Sousa			
PRINT OR TYPE NAME			
P.O. Box 1613; Oakdale, CA 95361			
MAILING ADDRESS			
(209) 238-3151 PHONE NUMBER			

N&C Silveira Dairy | 6025 Hultberg RD | Turlock, CA 95380 | Stanislaus County | San Joaquin River Basin

Page 20 of 21 05/16/2021 20:09:02

General Order No. R5-2007-0035, Attachment B July 1, 2010 deadline

I certify under penalty of law that I have personally examined and am familiar with the information submitted in this document and

C. OWNER AND/OR OPERATOR CERTIFICATION

all attachments and that, based on my inquiry of those individuals immediately responsible for obtaining the information, I believe that the information is true, accurate, and complete. I am aware that there are significant penalties for submitting false information, including the sossibility of fine and imprisonment. SIGNATURE OF OWNER SIGNATURE OF OPERATOR Natalino Silveira PRINT OR TYPE NAME PRINT OR TYPE NAME DATE

DATE



PO BOX 1613 OAKDALE, CA 95361 PHONE: (209)238-3151

www.sousaeng.com

VECTOR CONTROL PLAN FOR N&C SILVEIRA DAIRY STANISLAUS COUNTY, CA

TABLE OF CONTENTS

- 1. INTRODUCTION
- 2. BEST MANAGEMENT PRACTICES
 - a. Land Application Areas
 - b. Dairy Production Area (DPA)
- 3. CONTACT INFORMATION

1. INTRODUCTION

Vector control is an important aspect of disease prevention and public health. Without proper management, agricultural production facilities can create or enhance opportunities for vectors to develop and proliferate. Certain land management practices can reduce vector populations thereby reducing long–term vector treatment costs, reducing the amount of pesticides used in vector control operations, helping to protect public health, and contributing to an integrated pest management (IPM) approach to vector control.

Integrated Pest Management is an approach that focuses on site—specific, scientifically sound decisions to manage pest populations by matching a wide variety of techniques with the conditions found on site. These techniques are commonly grouped into four categories:

- 1. Source reduction or physical control—environmental manipulation that results in a reduction of vector development sites.
- 2. Biological Control—use of biological agents to limit vector populations
- 3. Chemical Control—larvicides (materials that kill immature larval vectors and mosquitoes) and adulticides (materials that kill adult vectors and mosquitoes)
- 4. Cultural Control—change the behavior of people so that their actions prevent the development of vectors or the transmission of vector–borne disease.

Through the adoption of these policies and procedures, this Plan will provide an outline to effectively control vectors by physical, cultural, and biological means.

The Vector Reduction Best Management Practices (BMPs) referred to in this document are the recommended land management practices that can provide a reduction in vector populations by various means including: reducing or eliminating breeding areas, increasing the efficacy of biological controls, increasing the efficacy of chemical controls, and improving access for control operations.

While it is generally accepted that vector production from all sources may be reduced through the widespread implementation of vector Reduction BMPs, these policies specifically target the most severe vector problems with the greatest likelihood of responding through the use of BMPs.

2. BEST MANAGEMENT PRACTICES (BMPs)

a. Land Application Areas: for Land Application Areas, the following are areas of concern and recommended BMPs for vector control:

Common Vector Development Areas

- Vegetated ditches
- Seepage or flooding of fallow fields
- Irrigation tail water return sumps
- Blocked ditches or culverts
- Leaky water control structures
- Irrigated pastures
- Low areas caused by improper grading
- Broken or leaky irrigation pipes or valves

Special Concerns

Agricultural practices vary among growers, locations, and conventional or organic production methods. Pesticide regulations can affect the ability to use chemical control. The Best Management Practices below are offered as tools to balance the economic and agronomic requirements of the growers and land owners with the need for effective vector control.

General Vector Reduction Principles

- Prevent or eliminate unnecessary standing water that stands for more than 72 –96 hours during mosquito season which can start as early as March and extend through October depending on weather.
- 2. Maintain access for Abatement District staff to monitor and treat mosquito breeding sources.
- 3. Minimize emergent vegetation and surface debris on the water.
- 4. Contact the County Department of Environmental Health or Mosquito Abatement District for technical guidance or assistance in implementing vector reduction BMPs.

Vector Reduction BMPs for Land Application Areas

Ditches and Drains

- DD-1 Construct or improve ditches with at least 2:1 slopes and a minimum 4-foot bottom. Consider a 3:1 slope or greater to discourage burrowing animal damage, potential seepage problems, and prevent unwanted vegetation growth. Other designs may be approved by the MVCD based on special circumstances.
- **DD-2** Keep ditches clean and well–maintained. Periodically remove accumulated sediment and vegetation. Maintain ditch grade to prevent areas of standing water.

DD-3 Design irrigation systems to use water efficiently and drain completely to avoid standing water.

Irrigated Pastures

- **IP-1** Grade field to achieve efficient use of irrigation water. Use NRCS guidelines for irrigated pastures. Initial laser leveling and periodic maintenance to repair damaged areas are needed to maintain efficient water flow.
- **IP-2** Irrigate only as frequently as is needed to maintain proper soil moisture. Check soil moisture regularly until you know how your pasture behaves
- **IP-3** Do not over fertilize. Excess fertilizers can leach into irrigation tail water, making mosquito production more likely in ditches or further downstream
- **IP-4** Apply only enough water to wet the soil to the depth of rooting.
- IP-5 Drain excess water from the pasture within 24 hours following each irrigation. This prevents scalding and reduces the number of weeds in the pasture. good check slopes are needed to achieve drainage. A drainage ditch may be used to remove water from the lower end of the field.
- IP-6 Inspect fields for drainage and broken checks to see whether re–leveling or reconstruction of levees is needed. Small low areas that hold water can be filled and replanted by hand. Broken checks create cross–leakage that provide habitat for vectors.
- IP-7 Keep animals off the pasture while the soil is soft. An ideal mosquito habitat is created in irrigated pastures when water collects in hoof prints of livestock that were run on wet fields or left in the field during irrigation. Keeping animals off wet fields until soils stiffen also protects the roots of the forage crop and prevents soil compaction that interferes with plant growth.
- IP-8 Break up pastures into smaller fields so that the animals can be rotated from one field to another. This allows fields to dry between irrigations and provides a sufficient growth period between grazings. It also prevents hoof damage (pugging), increases production from irrigated pastures, and helps improve water penetration into the soil by promoting a better root system.
- **b. Dairy Production Area (DPA):** for the Dairy Production Area, the following are areas of concern and recommended BMPs for vector control:

Common Vector Development Areas

- Wastewater lagoons
- Animal washing areas

- Drain ditches
- Sumps/ponds
- Watering troughs

Special Concerns

Dairy and associated agricultural practices vary; however, these practices need to consider mosquito and vector control issues. The Best Management Practices for Vector Reduction below offer options to balance the requirements of the dairy operators with the need for effective vector control.

General Vector Control Principles

- 1. Prevent or eliminate unnecessary standing water that remains for more than 72 –96 hours during mosquito season which can start as early as March and extend through October depending on weather.
- 2. Maintain access for Abatement District staff to monitor and treat mosquito breeding sources.
- 3. Minimize emergent vegetation and surface debris on the water.
- 4. Contact the County Department of Environmental Health or Mosquito Abatement District for technical guidance or assistance in implementing vector reduction BMPs.

Vector Reduction BMPs for Dairy Production Area

- DA-1 All holding ponds should be surrounded by lanes of adequate width to allow safe passage of vector control equipment. This includes keeping the lanes clear of any materials or equipment (e.g. trees, calf pens, hay stacks, silage, tires, equipment, etc.).
- DA-2 If fencing is used around the holding ponds, it should be placed on the outside of the lanes with gates provided for vehicle access.
- DA-3 It is recommended that all interior banks of the holding ponds should have a grade of at least 2:1.
- DA-4 An effective solids separation system should be utilized such as a mechanical separator or two or more solids separator ponds. If ponds are used, they should not exceed sixty feet in surface width.
- DA-5 Drainage lines should not by–pass the separator ponds whenever possible, except those that provide for normal corral run–off and do not contain solids. All drain inlets must be sufficiently graded to prevent solids accumulation.
- DA-6 Floating debris should be minimized in all ponds; mechanical agitators may be used to break up crusts.

- DA-7 Vegetation should be controlled regularly to prevent emergent vegetation and barriers to access. This includes access lanes, interior pond embankments and any weed growth that might become established within the pond surface.
- DA-8 Dairy wastewater discharged for irrigation purposes should be managed so that it does not stand for more than three days.
- DA-9 All structures and water management practices should meet current California Regional Water Quality Control Board requirements.
- DA-10 Tire sidewalls or other objects that will not hold water should be used to hold down tarps (e.g. on silage piles). Whole tires or other water—holding objects should be replaced.

3. CONTACT INFORMATION

 a. Stanislaus County Department of Environmental Health 3800 Cornucopia Way, Suite C Modesto, CA 95358

Phone: (209)525-6700

b. Turlock Mosquito Abatement District 4412 N. Washington Road Turlock, CA 95380 Phone: (209) 634-1234