NOTICE OF DETERMINATION

TO:		County Clerk County of: Riverside 2720 Gateway Drive	FROM:	Lead Agency: Jurupa Community Services District	
		Riverside, CA 92501		Address:	11201 Harrel Street Jurupa Valley, CA 91752
		and		Contact:	Keith Backus,
	\boxtimes	Clerk of the Board County of San Bernardino			Engineering Services Supervisor
		385 N. Arrowhead Ave San Bernardino, CA 92415		Phone:	951.685.7434 ext. 135

TO:	 Office of Planning and Research P. O. Box 3044, Sacramento, CA 95812-3044 	
	1400 Tenth Street Sacramento, California 95814	
	NOD submitted electronically.	

SUBJECT: Filing of Notice of Determination in Compliance with Section 21108 or 21152 of the Public Resources Code.

Project Thie. Enwanda Intervalley	Water Quality and Water Resiliency Project	(District Project No. C133003)
State Clearinghouse Number (If submitted to SCH):	Contact Person: Keith Backus, Engineering Services	Telephone Number: 951.685.7434 ext. 135
202100479	Supervisor	

Specific Project Location – Identify street address and cross street or attach a map showing project site (preferably a USGS 15' or 7 ½' topographical map identified by quadrangle name):

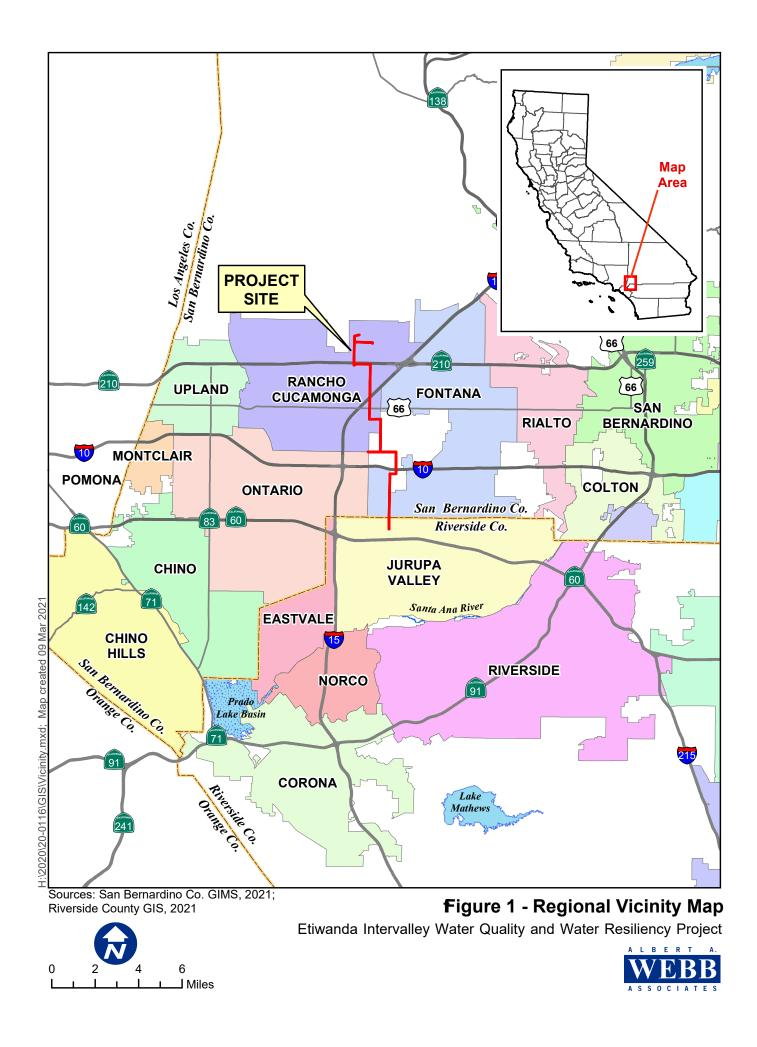
(See attached Figure 1 – Regional Vicinity Map, Figure 2 – District Boundaries, Figure 3 – Potential Well Sites, Figure 4 – Etiwanda Pipeline (Recommended Alignment) and Figure 5 – Pipeline Alternatives)

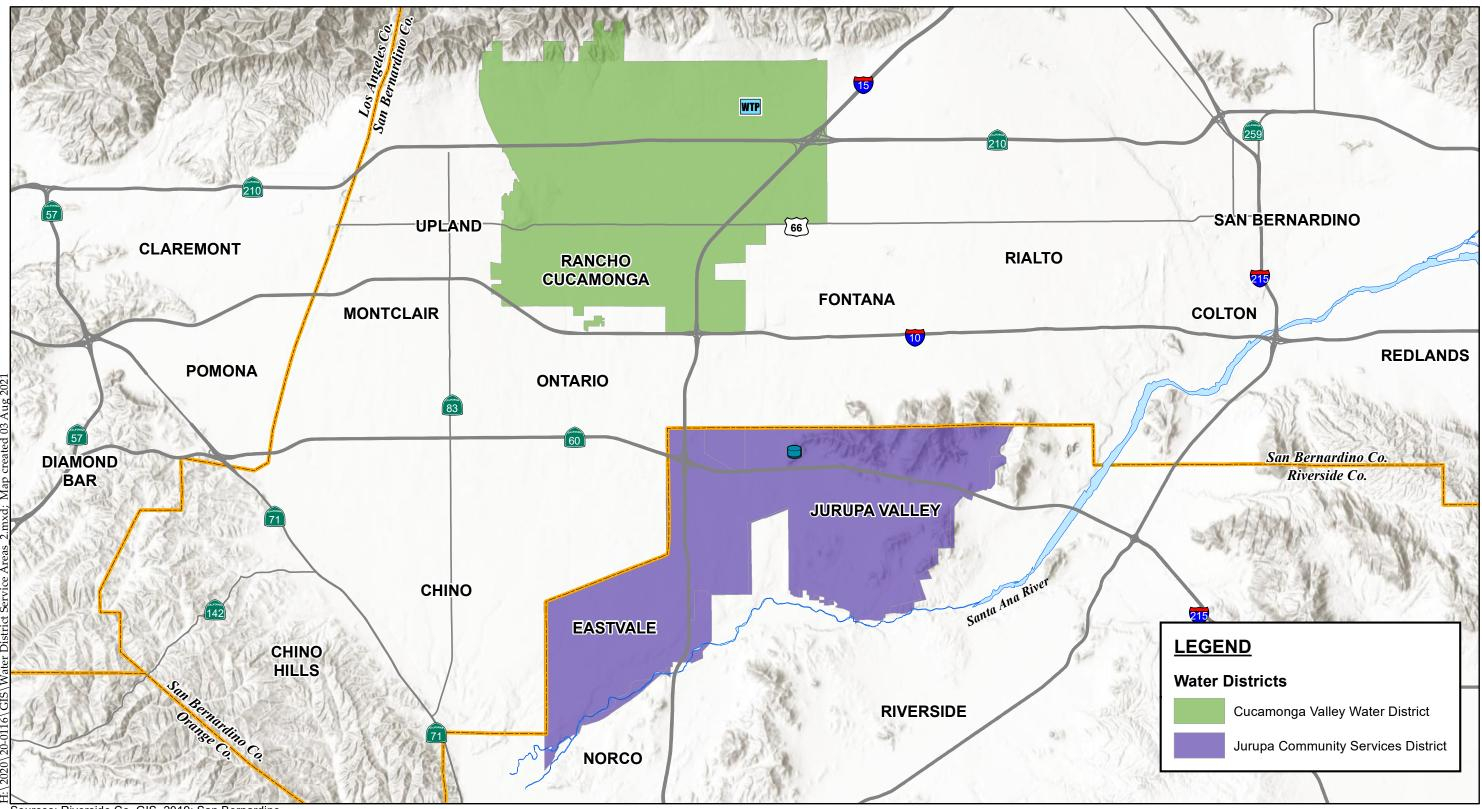
General Project Location (City and/or County): City of Jurupa Valley, in Riverside County, and the cities of Fontana and Rancho Cucamonga and unincorporated territory in San Bernardino County.

Project Description: The Etiwanda Valley Water Resiliency Project (Resiliency Project) is a collaborative effort between the Jurupa Community Services District (JCSD) and the Cucamonga Valley Water District (CVWD) to develop a domestic water supply and conveyance project that will benefit both Districts by increasing water supply, improving water quality, enhancing infrastructure resiliency, and promoting sustainability. The Resiliency Project components include the Etiwanda Pipeline, storage reservoir(s), pressure reducing/flow control station(s), upgrades to existing pumping facilities, new water wells, upgrade/expansion of either CVWD's Lloyd Michaels Water Treatment Plant (LMWTP) or Royer Nesbitt Water Treatment Plant (RNWTP), groundwater treatment of existing JCSD groundwater wells, and hydroelectric generating facilities. This is to advise that the (\boxtimes Lead Agency or \square Responsible Agency) approved the above described project on December 13, 2021, and made the following determinations:

1.		The project will have a significant effect on the environme	ent			
		The project will NOT have a significant effect on the environment				
2.		An Environmental Impact Report was prepared and certified for this project pursuant to the provisions of CEQA and reflects the independent judgment of the Lead Agency.				
		A Negative Declaration was prepared for this project pursuant to the provisions of CEQA and reflects the independent judgment of the Lead Agency.				
		A Mitigated Negative Declaration was prepared for this project pursuant to the provisions of CEQA and reflects the independent judgment of the Lead Agency.				
		An Addendum to the MND was prepared for this project pursuant to the provisions of CEQA and reflects the independent judgement of the Lead Agency.				
3.	\boxtimes	Mitigation measures were made a condition of the approval of the project.				
		Mitigation measures were NOT made a condition of the approval of the project.				
4.	\boxtimes	A Mitigation Monitoring or Reporting Plan was adopted for this project.				
		A Mitigation Monitoring or Reporting Plan was NOT adopted for this project.				
5.		A Statement of Overriding Considerations was adopted for this project.				
	\boxtimes	A Statement of Overriding Considerations was NOT adopted for this project				
6.		Findings were made pursuant to the provisions of CEQA.				
		Findings were NOT made pursuant to the provisions of CEQA.				
7.		This certifies that the location and custodian of the documents which comprise the record of proceedings for the Final EIR (with comments and responses) or Negative Declaration are available to the general public at the following location(s):				
		Custodian:	Location:			
		Jurupa Community Services District	11201 Harrel St			
			Jurupa Valley, CA 91752			

Date:12/13/2021	Ch M Signature:
Date Received for Filing:	Chris Berch, PE Title: General Manager





Sources: Riverside Co. GIS, 2019; San Bernardino USDA NAIP, 2020

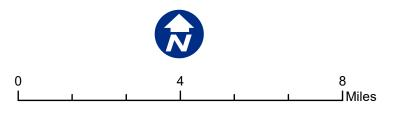
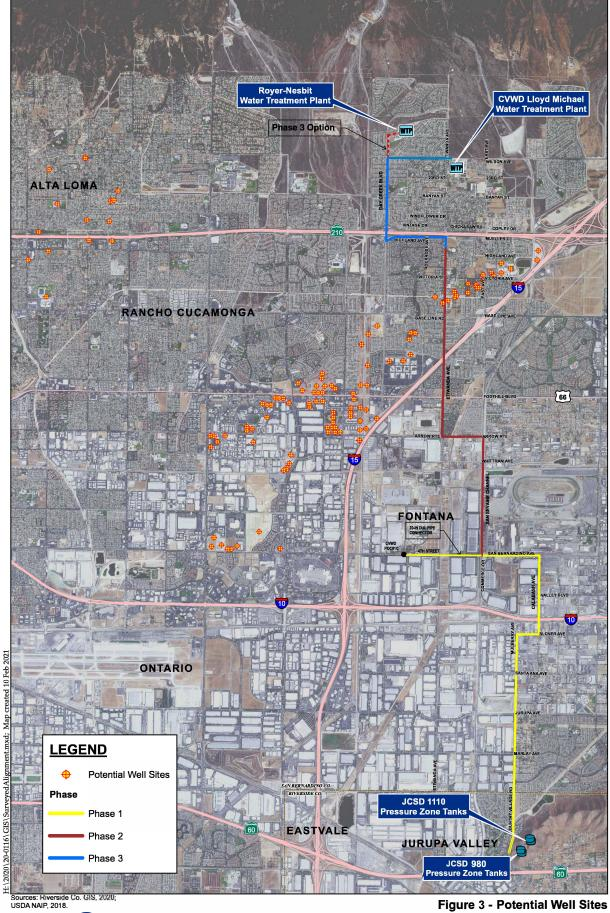


Figure 2 - District Boundaries

Etiwanda Intervalley Water Quality and Water Resiliency Project

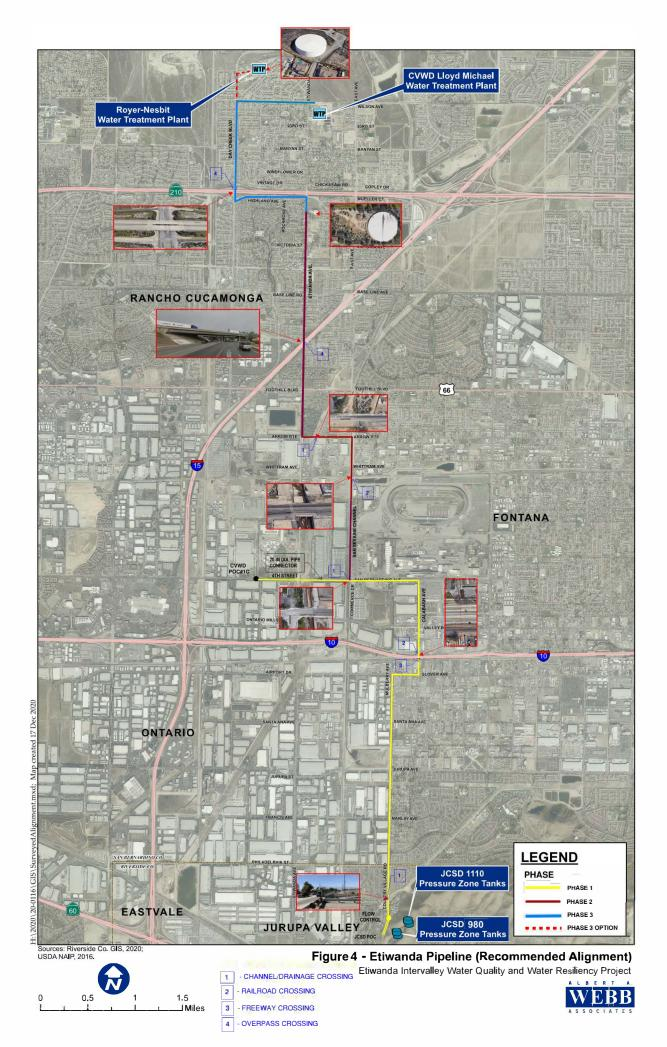


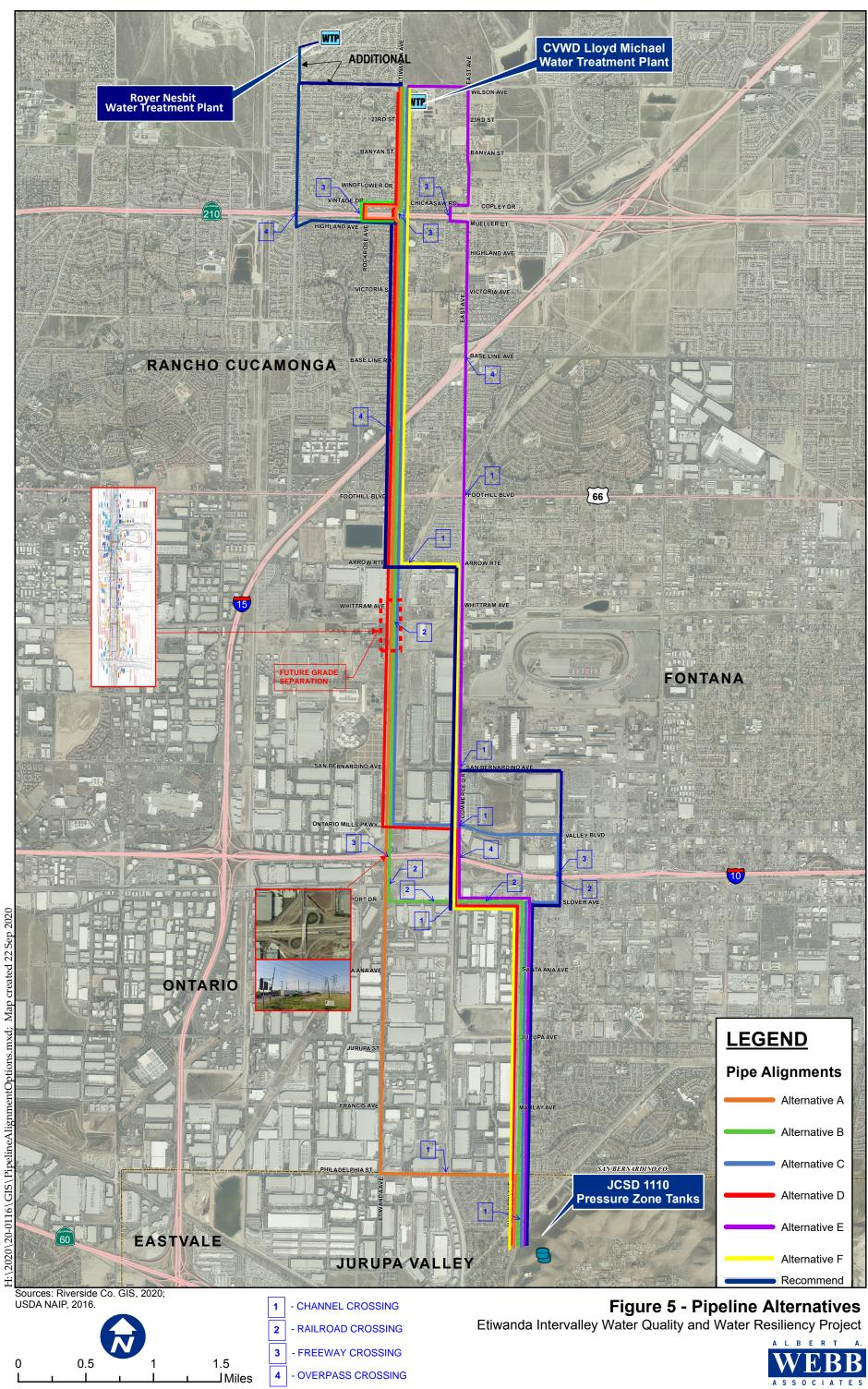


N 0.5 1.5 0 Miles

Figure 3 - Potential Well Sites Etiwanda Intervalley Water Quality and Water Resiliency Project

> F, B





	1	- CHANNEL CROSSING
	2	- RAILROAD CROSSING
	3	- FREEWAY CROSSING
s	4	- OVERPASS CROSSIN