

Initial Site Assessment for 13th Street Bridge Project 13th and Walnut Streets, Ramona, Unincorporated County of San Diego, California

Prepared for: County of San Diego Department of Public Works

Project Number: 60562978

May 2020

Quality Information

This ISA has been prepared under the direction of the following environmental professionals. The environmental professionals attest to the technical information contained herein and the data upon which recommendations, conclusions, and decisions are based.

Prepared by	Checked by	Approved by
Sarah Perhala Project Scientist sarah.perhala@aecom.com		Kirsten Bradford Senior Scientist kirsten.bradford@aecom.com
619-610-7750	213-219-3868	805-388-3577

Revision History

Revision	Revision date	Details	Authorized	Name	Position
01	February 22, 2018	Draft	February 22, 2018	Sarah Perhala	Project Scientist
02	December 12, 2018	Revised Draft	December 12, 2018	Sarah Perhala	Project Scientist
03	May 20, 2020	Revised Draft	May 20, 2020	Sarah Perhala	Project Scientist

Distribution List

# Hard Copies	PDF Required	Association / Company Name		
00 01		County of San Diego Department of Public Works		

Prepared for:

County of San Diego Department of Public Works 5500 Overland Avenue, Suite 310 San Diego, California 92123

Prepared by:

AECOM 401 West A Street, Suite 1200 San Diego, California 92101 USA

www.aecom.com

Copyright © 2020 by AECOM

All rights reserved. No part of this copyrighted work may be reproduced, distributed, or transmitted in any form or by any means without the prior written permission of AECOM.

Table of Contents

	•		viations				
Exec		•					
1.	Intro						
	1.1	-	se				
	1.2	•	of Work				
	1.3	Study L	Limitations	1-2			
	1.4	Site-Re	elated Limiting Conditions	1-3			
	1.5	Data G	Saps/Data Failure	1-3			
2.	Site I	2-1					
	2.1	, 3					
	2.2	Site Lo	cation and Parcel Description	2-1			
	2.3	Project Objectives					
	2.4	Right-of-Way Acquisition					
	2.5	Site Ov	2-5				
	2.6	Site Vis	sit	2-5			
		2.6.1	Site and Facility Description	2-6			
		2.6.2	Surrounding Properties	2-8			
		2.6.3	Petroleum Products and Hazardous Materials	2-8			
		2.6.4	Polychlorinated Biphenyls	2-8			
		2.6.5	Aboveground Storage Tanks	2-8			
		2.6.6	Underground Storage Tanks	2-8			
		2.6.7	Solid Waste	2-9			
		2.6.8	Hazardous Waste	2-9			
		2.6.9	Water	2-9			
		2.6.10	Wastewater	2-9			
		2.6.11	Stormwater	2-10			
		2.6.12	Heating and Cooling	2-10			
		2.6.13	Aerially Deposited Lead	2-10			
		2.6.14	Asbestos-Containing Materials	2-10			
		2.6.15	Lead-Based Paint	2-10			
		2.6.16	Thermoplastic Paint	2-11			
		2.6.17	Utility Lines	2-11			
		2.6.18	Treated Wood Waste	2-11			
3.	Envir	3-1					
	3.1	Topogra	3-1				
	3.2	Surface	3-1				
	3.3	Soil/Ge	3-1				
	3.4	Naturally Occurring Asbestos		3-1			
	3.5	Oil Fiel	3-2				
	3.6	Ground	3-2				
4.	Site	4-1					
	4.1	4-1					
	4.2	Off-site Properties					
	4.3	Previously Prepared Environmental Reports					
	4.4						

5.	Datab	ase and	Records R	leview	5-1
	5.1	User-Pr	ovided Info	ormation	5-1
	5.2	Title Re	cords/Envi	ironmental Liens	5-1
	5.3	Federal	and State	Database Review	5-1
		5.3.1	Summary	y of Site EDR Listings	5-1
		5.3.2	Surround	ling Site EDR Listings	5-2
		5.3.3	EDR Orp	ohan Summary Listings	5-4
		5.3.4	Caltrans	Risk Evaluation	5-4
	5.4	Addition	nal Environ	mental Record Sources	5-6
		5.4.1	County		5-7
		5.4.2	State		5-8
			5.4.2.1	State Water Resources Control Board	5-8
			5.4.2.2	California Department of Toxic Substances Control	5-10
			5.4.2.3	California Department of Resources Recycling and Recovery	5-10
			5.4.2.4	California Governor's Office of Emergency Services	5-10
			5.4.2.5	California Office of Environmental Health Hazard Assessment	5-11
			5.4.2.6	California Fire Department	5-11
		5.4.3	Federal		5-11
6.	Findin	igs and C	pinions		6-1
	6.1	Recogn	ized Envir	onmental Conditions	6-1
	6.2	Control	led Recogr	nized Environmental Conditions	6-1
	6.3	Historic	al Recogni	zed Environmental Conditions	6-1
	6.4	De Mini	mis Condi	tions	6-2
7.	Recor	mmendat	ions		7-1
8.	Enviro	onmental	Profession	nal Statement	8-1
9.	Refer	ences			9-1
	9.1	Persons	s Interview	ed	9-1
	9.2	Agencie	es Contact	ed	9-1
	9.3	Docum	ents Revie	wed	9-2
List	of A	Appen	dices		
		SA Checl			
		•		Photographs	
			orical Sour		
				base Report	
		Dounty of P Resur	•	DEH Records	
List	of T	ables	•		
			-	d Planned ROW Acquisition and Type	
Table	2 Sumi	mary of F	Risk Evalua	ation Associated with Planned ROW Acquisitions	5-5
List	of F	igure	es		
Eigura	. 1 Cita	Location	Man		2.2
_			=		

Acronyms and Abbreviations

AAI all appropriate inquiry
ACM asbestos-containing material
ADL Aerially Deposited Lead

AEC Advantage Environmental Consultants, LLC

AECOM Technical Services, Inc.

amsl above mean sea level
APCD Air Pollution Control District
APN Assessor's Parcel Number
AS/SVE air sparge/soil vapor extraction
aboveground storage tank

ASTM ASTM International

ASTs aboveground storage tanks
AULs activity use limitations
bgs below ground surface

Cal OES California Governor's Office of Emergency Services

CalEPA California Environmental Protection Agency

CalFire California Fire Department

CalRecycle California Department of Resources Recycling and Recovery

Caltrans California Department of Transportation

CAP Corrective Action Plan

CERCLIS Comprehensive Environmental Response, Compensation and Liability Information

System

CERS California Environmental Reporting System

CFR Code of Federal Regulations

CIWQS California Integrated Water Quality System
County County of San Diego Department of Public Works
CREC Controlled Recognized Environmental Condition

CUPA Certified Unified Program Agency
DEH Department of Environmental Health
DigAlert Underground Services Alert of California

DMC de minimis condition

DOGGR California Department of Conservation, Division of Oil, Gas and Geothermal

Resources

DPE dual-phase extraction

DTSC Department of Toxic Substances Control ECHO Enforcement and Compliance History Online

EDR Environmental Data Resources. Inc.

EILAR Associates

Envirofacts Data Warehouse
EP Environmental Professional
ESA Environmental Site Assessment

FEMA Federal Environmental Management Agency

FINDS Facility Index System
FOIA Freedom of Information Act
GIS geographic information system

HAZNET California hazardous waste manifest information

HIST UST historical underground storage tank

HMMD Hazardous Materials and Management Division
HREC Historical Recognized Environmental Condition

HSA Hydrologic Subarea

HWTS Hazardous Waste Tracking System

ISA Initial Site Assessment LBP lead-based paint

LOP Local Oversight Program

LUST Leaking Underground Storage Tank

MCL maximum contaminant level MTBE methyl-tert-butyl ether

N&M Ninyo & Moore

NPDES National Pollutant Discharge Elimination System

NFA no further action

NOA naturally occurring asbestos NPL National Priorities List

NPMS National Pipeline Mapping System

OEHHA Office of Environmental Health Hazard Assessment

OSFM Office of the State Fire Marshall PAH poly-aromatic hydrocarbon PCB polychlorinated biphenyl

PDPM Project Development Procedures Manual

PHMSA Pipeline and Hazardous Materials Safety Administration
PIMMA Pipeline Information Management Mapping Application

ppb parts per billion

RCRA Resource Conservation and Recovery Act
REC Recognized Environmental Condition
RMWD Ramona Municipal Water District

ROW right-of-way

RWQCB Regional Water Quality Control Board

SAM County of San Diego Site Assessment and Remediation

SDG&E San Diego Gas and Electric

SEMS Superfund Enterprise Management System

SER Standard Environmental Reference

SLIC Spills, Leaks, Investigations, and Cleanup

SR State Route

SWEEPS Statewide Environmental Evaluation and Planning System

SWIS Solid Waste Information System
SWRCB State Water Resources Control Board

SWRCY Solid Waste Recycling

TSQ Transaction Screen Questionnaire

TWW treated wood waste

US EPA United States Environmental Protection Agency

USDA US Department of Agriculture

USGS US Geological Survey
UST underground storage tank
VOC Volatile Organic Compounds

Executive Summary

The County of San Diego Department of Public Works (County) contracted with AECOM Technical Services, Inc. (AECOM) to perform an Initial Site Assessment (ISA) of the proposed 13th Street Bridge Project, located in the unincorporated community of Ramona, in northeastern San Diego County, California. This ISA was initiated for the County in February 2018 and updated in December 2018. This May 2020 ISA is an update to the December 2018 ISA. The proposed project consists of bridge, roadway, and stormwater improvements to 13th, Maple, and Walnut Streets, and is generally bounded by Olive Street to the north, 12th Street to the east, Main Street (State Route [SR] 67) to the south, and 14th and Brazos Streets to the west (proposed project area). The purpose of the ISA is to identify potential or known hazardous materials, hazardous waste, and contamination in the proposed project area that have the potential to affect the proposed project area. The format and content of this ISA report is in general accordance with Chapter 10-Hazardous Materials, Hazardous Waste, and Contamination of the California Department of Transportation (Caltrans) Standard Environmental Reference (SER) Online Handbook and the procedures described in Caltrans' Project Development Procedures Manual (PDPM), Chapter 18-Environmental Contamination, Article 3-Policies, dated February 28, 2006, for Initial Site Assessments. The ISA report format is intended to be consistent with the scope and limitations of ASTM International (ASTM, formerly known as American Society of Testing and Materials) Standard Practice for Environmental Site Assessments: Phase I Site Assessment Process (ASTM E 1527-13 Standard).

The proposed 13th Street Bridge Project consists of bridge, roadway, and stormwater improvements within the existing roadways, including the replacement of the existing culvert crossing at Santa Maria Creek with a bridge, channel improvements, roadway improvements along 13th, Maple, and, Walnut Streets, and the addition of multiple storm drain systems that will ultimately discharge into Santa Maria Creek. Construction activities will primarily be limited to the upper (approximate) 3 feet below ground surface (bgs), except where utility relocation/reconstruction is required and where the bridge pilings will be installed, in which case excavation may occur to depths of up to approximately 40 feet bgs.

A site visit of the proposed project area originally occurred on January 31, 2018. An additional site visit was conducted on May 8, 2020, in order to update information on site conditions that may have changed since 2018. The proposed project area consists of a roughly "t" shaped section of 13th, Maple, and Walnut Streets. The 13th Street and Maple Street portion of the proposed project area is an approximately 1,890linear-foot, north-south trending section of roadway, and the Walnut Street section of the proposed project is an approximate 1,100 linear-foot, east/west traversing section of roadway. 13th Street intersects with Main Street/SR 67 to the south, and turns into Maple Street north of the intersection with Walnut Street/Santa Maria Creek. The proposed project area consists of both paved and unpaved sections of the existing roadways along 13th, Maple, and Walnut Streets, as well as portions of the southeastern adjoining properties adjacent to 13th Street at the southern end of the proposed project area. No buildings or other permanent structures are located within the boundary of the proposed project area. The proposed project area crosses Santa Maria Creek, an intermittent stream that is present on the south side of Walnut Street. The proposed project area will primarily be contained within the existing roadways; however, drainage improvements on both sides of the roadways will extend onto the adjoining privatelyowned parent parcels. Additionally, portions of the vacant parent parcels adjacent to the southeastern side of 13th Street are planned for use as a temporary construction staging and laydown area and a temporary construction easement for access during construction of the proposed project.

During the site visit, no visual evidence of underground storage tanks (USTs) (e.g., vent pipes, fill ports), aboveground storage tanks (ASTs), water supply wells, clarifiers, dry wells, septic tanks, or leach fields was observed within the boundary of the proposed project area. Manhole covers associated with underground utility lines and stormwater culverts were observed within the proposed project area. Evidence of two former monitoring wells were observed to the south of the proposed project area in 13th Street near Main Street. These monitoring wells were associated with a gasoline groundwater contaminant plume emanating from the former Ramona Texaco retail gasoline filling station, located across Main Street to the south, approximately 640 feet from the southern boundary of the proposed project area. These monitoring wells were destroyed in late 2018 and the case associated with this site was closed in April 2019.

The proposed project is located in a mixed-use commercial, light industrial, and residential area of the unincorporated community of Ramona, in northeast San Diego County, California. The surrounding area around 13th and Maple Streets consists of mixed-used commercial and residential uses, including a transfer and recycling station, an automobile salvage yard, an electrical substation and storage yard, vacant/undeveloped properties, self-storage facilities, various retail shopping plazas, office buildings, retail gasoline filling stations, some light industrial buildings, and single and multi-family residential properties.

AECOM's historical research indicates that the proposed project area and surrounding area were largely undeveloped land until approximately the early 1960s, when the southern portion of 13th Street was first developed. By the late 1970s, 13th and Maple Streets were present in their entirety. Walnut Street was developed slightly later than 13th and Maple Streets, and though portions were present in the 1960s, the full extent of this road was not present in its entirety in the proposed project area until the early 1990s. A sewage disposal facility was present adjacent to the northern end of the proposed project area from approximately the mid-1950s through the late 1970s. The surrounding area was largely agricultural land until building development increased in the 1970s and 1980s. By the late 1980s to the early 1990s, development in the surrounding area, with the associated infrastructure, was present in its relative current configuration.

Several off-site sources of potential environmental concern were identified in the environmental database searches conducted within the immediate vicinity of the proposed project area. Properties within the area with regulatory actions consisted of gasoline stations, service yards, a furniture manufacturing facility, and various other commercial uses dating back to the mid-1960s. Regulatory agency records for approximately 30 facilities in the vicinity of the proposed project area were reported in the environmental database searches. Based on their regulatory status (i.e., regulatory closure, no violations found), and/or topographical position relative to the proposed project area (i.e., down-gradient or cross-gradient), most of the sites listed were not found to present a recognized environmental condition (REC), as defined by ASTM, with respect to the proposed project area.

Based on the assessment performed, the following RECs were identified in connection with the proposed project area:

- Since the early to mid-1990s, a vehicle salvage yard has operated at 156 Maple Street. This property is located south of Walnut Street and West of 13th Street, and is the parent parcel of the portion of the proposed project area on the southwestern side of 13th Street. The portions of this property observed during AECOM's site visit that are within the proposed project area were not paved. Given the nature of the business that operates at this location, the potential exists for both shallow and deep soil and/or groundwater to be impacted with petroleum hydrocarbons, polychlorinated biphenyl (PCBs), solvents, or other contaminants resulting from leaking vehicles. Although the proposed project area footprint only extends onto the outer boundary of this property, impacted soil may be encountered in shallow soils in this area. Therefore, this vehicle salvage yard property is considered to present a REC to the proposed project area, in AECOM's opinion.
- A sewage disposal facility was present adjacent to the northeastern portion of the proposed project area for approximately 30 years. Three ponds were present in this area, one of which was located adjacent to the northeastern boundary of the proposed project area. Sewage disposal facilities have the potential to receive untreated wastewater from various sources, including domestic, municipal, and/or industrial liquid waste, and it is likely that the ponds were unlined. No information has been found related to the types of wastes disposed at this facility. Untreated sewage may potentially contain contaminants such as oils and greases, heavy metals, PCBs, poly-aromatic hydrocarbons, dioxins, furans, pesticides, phenols, and chlorinated organics. The property in this area has been redeveloped for approximately 40 years with various commercial buildings. It is likely that at the time of redevelopment, shallow soils were reworked during grading and construction activities; however, no information related to the presence or absence of groundwater impacts in this portion of the proposed project area was found. Should dewatering be conducted in this area as part of future construction activities, and if impacted groundwater is present in this area, the potential exists that residual impacts could be pulled toward the proposed project area. Therefore, this former

sewage disposal facility is considered to present a REC to the proposed project area, in AECOM's opinion.

Based on the investigation performed, no Controlled RECs (CRECs) were identified in connection with the proposed project area. The following three historical RECs (HRECs) were identified:

• Uncontrolled releases associated with former leaking underground storage tanks (LUSTs) were identified at four off-site properties in the immediate vicinity of the proposed project area. These include the former Ramona Disposal Facility at 110 14th Street, the former Lakeside Furniture Manufacturing Company at 114 14th Street, the California Department of Transportation (Caltrans) Storage Yard property at 203 12th Street, and the former Ramona Texaco (currently Ramona Valero) retail gasoline filling station at 1210 Main Street. Impacts associated with these LUST sites were remediated to acceptable regulatory levels at the time the assessments were completed, and each of these off-site properties has documented County of San Diego Department of Environmental Health (DEH) concurrence that no further action was needed. Since the source of contamination in the subsurface was terminated and release areas remediated in accordance with state and federal guidelines, the potential for releases from these off-site locations to have a direct impact on the proposed project area are minimal. These facilities are considered HRECs to the proposed project area, in AECOM's opinion.

Based on the investigation performed, the following de minimis conditions (DMCs) were identified in connection with the proposed project area:

- Surficial releases of potentially hazardous fluids and/or petroleum products may be present in the roadways as a result of motor vehicle accidents and/or other releases. Given that the majority of the surfaces of 13th and Maple Streets are unimproved (not paved), it is possible that potential fluids released from motor vehicles could have impacted surficial soil and potentially seeped into the subsurface. Typically, these releases are generally localized and cleaned up fairly quickly; therefore, these potential surficial releases are considered DMCs, in AECOM's opinion.
- The majority of the proposed project area was likely used as agricultural land between the 1940s through the early 1970s. Based on this, there is the potential for pesticides, herbicides, arsenic, and/or fertilizers to have been applied to soils within the proposed project area. Based on the non-residential use of the proposed project area, the potential presence of residual concentrations of these contaminants remaining in shallow on-site soils (if any) is considered a DMC.
- Evidence of illegal dumping and disposal of trash was observed in various portions of the proposed project area (i.e., tires, furniture, etc.). No staining or other concerns (i.e., hazardous materials or wastes) were observed associated with these items, and the presence of such items does not represent a material threat to the environment. Therefore, AECOM considers this a DMC.
- The potential for surficial impacts from Aerially Deposited Lead (ADL) resulting from the historical
 use of leaded gasoline exists in the proposed project area. Lead was an additive used in gasoline
 until the mid-1980s and is commonly found in shallow soils adjacent to high-traffic volume
 roadways. Based on the absence of freeways or major roads within the proposed project area, the
 likelihood of ADL being present is low. Therefore, AECOM considers this a DMC.
- Treated wood waste (TWW) comes from old wood that has been treated with chemical preservatives, such as arsenic, chromium, copper, creosote, and pentachlorophenol, which help protect the wood from insect attack and fungal decay while the wood is being used. These hazardous chemicals are known to be toxic or carcinogenic and can pose a risk to human health and the environment. Harmful exposure to these chemicals may result from touching, inhaling, or ingesting TWW particulate (e.g., sawdust and smoke). TWW in the proposed project area includes the roadside wooden utility poles, which are considered a DMC, in AECOM's opinion.
- Painted curbs and protective bollards that may potentially contain lead-based paint (LBP) were
 noted within the proposed project area boundary in some areas. The Consumer Product Safety
 Commission banned the use of paint containing lead above certain thresholds for residential uses;

- however, it is possible that LBP was used in industrial settings, such as for street improvements. The potential presence of LBP is considered a DMC, in AECOM's opinion.
- Buried utility lines within the proposed project area may have the potential to contain asbestoscontaining materials (ACMs). Relocation of buried utility lines in the project area would be the
 responsibility of the public utility company (i.e., San Diego Gas and Electric [SDG&E); therefore,
 buried utility lines are considered a DMC to the proposed project area, in AECOM's opinion.

Thermoplastic paint and yellow-painted traffic stripes and pavement markings typically contain lead chromate. Residue produced when yellow thermoplastic and yellow paint are removed may contain heavy metals in concentrations that exceed established thresholds and may produce toxic fumes when heated. No yellow thermoplastic paint was observed within the paved portions of the roadways on Maple Street or Walnut Street. Yellow thermoplastic paint was observed in the paved portion of 13th Street adjacent to the southern boundary of the proposed project area. Based on the date of the original construction of 13th Street, the existing yellow thermoplastic paint and pavement marking originally used for traffic striping may contain lead chromate, which is considered a DMC, in AECOM's opinion. Groundwater is generally found between 14 to 21 feet bgs in the vicinity of the proposed project area. Excavation associated with the proposed project area is expected to be relatively shallow in most of the proposed project area (within the upper approximate 3 feet bgs) but is expected to reach a maximum depth of up to approximately 40 feet bas in the vicinity of the proposed bridge near the creek. It is AECOM's understanding that dewatering may be conducted during future construction activities. A sewage disposal facility was historically present in the north, northeastern area of the proposed project area, and groundwater conditions in this area are unknown. There are documented impacts to groundwater to the south of the proposed project area, across Main Street to the south. Impacts associated with the off-site groundwater contaminant plumes to the south have been remediated to the extent required by the regulatory agencies overseeing these properties; therefore, the potential for impacts to the proposed project area as a result of these off-site facilities to the south is minimal. However, if dewatering is conducted during future construction activities, a dewatering study may be needed to determine if any historical off-site release areas would be expected to have a direct impact on the proposed project, and to determine the appropriate handling and disposal of groundwater generated during the proposed project.

Based on the RECs and DMCs identified during this assessment and given the documented history of releases in the area of the proposed project, the potential for contact with both shallow and deep impacted materials exists. Groundwater conditions in the vicinity of the salvage yard and former sewage disposal facility are unknown.

Based on the findings and conclusions of this ISA, AECOM has the following recommendations:

- Based on the presence of the sewage disposal facility for approximately 30 years near the northern
 area of the project and the presence of the auto salvage yard for more than 20 years at 156 Maple
 Street, AECOM recommends conducting a Phase II investigation to characterize soil and
 groundwater conditions in the vicinity of these properties.
 - It is AECOM's understanding that dewatering may be conducted during the proposed project. Historical unauthorized releases to groundwater have occurred from several sites in the surrounding area and groundwater quality in the vicinity of the proposed project area is unknown; therefore, if groundwater will be generated over a period of several days or weeks that will require disposal or other handling, then AECOM recommends conducting a dewatering study. Depending on the results of the dewatering study, groundwater generated during construction may require treatment prior to disposal. Prior to conducting site dewatering activities, all necessary permits should be filed with the Regional Water Quality Control Board (RWQCB) and/or other state or local governing agencies prior to the start of construction.
- Prepare a site-specific health and safety plan(s) in accordance with Caltrans requirements prior to commencing subsurface investigative field activities. Upon completion of the Phase II investigation, the results should be summarized in a site investigation report. Based on the information obtained during the Phase II investigation, the contract special provision, construction plans, and all other

- construction documents should be revised to clearly identify the extent of contamination within the proposed project area, if such contamination is identified, and should clearly state the requirements for proper management of all impacted subsurface materials prior to the start of construction.
- Although no other potential sources of impacts were identified with respect to the proposed project
 area during this assessment, should impacted material be encountered during construction of the
 proposed project area, excavated materials should be handled and disposed of in accordance with
 applicable regulations, and the appropriate health and safety measures should be implemented
 prior to and during construction to ensure the safety of field personnel handling the impacted
 materials.
- Based on the historical use of the proposed project area as agricultural crop land, pesticideimpacted soils may be present in the vicinity of the proposed project area, which if disturbed should
 be evaluated to ensure worker safety. If excavated soils are to be transported off-site from the
 proposed project area, they should also be sampled for classification purposes.
- Based on the potential for the existing yellow thermoplastic paint traffic striping and/or pavement
 marking within the roadway to contain lead or other heavy metals at hazardous concentrations,
 Debris Containment and Removal Work Plan and Lead Compliance Plan should be completed prior
 to commencement of the 13th Street Bridge project; the plan should include a discussion and
 procedures for the removal, containment, storage, and disposal of any painted surfaces within the
 proposed project area.
- Utility relocations are anticipated during the proposed project area. The relocation of utilities within
 the proposed project area would be the responsibility of the public utility companies. Dewatering
 activities associated with these utility relocations are not anticipated.
- ADL may be present in the unpaved areas adjacent to the roadway, which if disturbed should be
 evaluated to ensure worker safety. If excavated soils, are to be transported off-site from the
 proposed project area, they should also be sampled for classification purposes.
- TWW, such as roadside wooden utility poles and signposts, should be handled properly in accordance with applicable regulations, and may require special removal, handling, and disposal.
- Suspect LBP associated with painted curbs and protective bollards within the proposed project area boundary should be sampled and handled in accordance with applicable regulations to ensure worker safety and for classification purposes.
- Illegally dumped materials and trash within the proposed project area should be removed and properly disposed during project construction activities.
- Contractors working on the proposed project area or removing soil materials and/or groundwater
 from the proposed project area should be aware of appropriate handling and disposal methods or
 options. Higher levels of potential contaminants could be present at some locations; therefore,
 material moved or removed may require individual or specific testing to verify it is at levels below
 regulatory action limits.
- California Government Code 4216 requires that any operator or excavator call Underground Services Alert of California ("DigAlert") 2 working days before any planned excavation by dialing 811. Delineation of the proposed excavation area is mandatory. The area to be excavated should be marked with water-soluble or chalk-based white paint on paved surfaces or with other suitable markings, such as flags or stakes, on unpaved areas prior to calling DigAlert.
- As is the case for any project that proposes excavation, the potential exists for unknown hazardous contamination to be revealed during project construction. For any previously unknown hazardous waste/material encountered during construction, the procedures outlined in Caltrans' Chapter 9 Unknown Hazards Procedures should be followed.

Initial Site Assessment for 13th Street Bridge Project

This page intentionally left blank.

May 2020 13th Street ISA_052220.docx

1. Introduction

1.1 Purpose

This Initial Site Assessment (ISA) was performed pursuant to AECOM Technical Services, Inc.'s (AECOM's) written proposal, dated November 30, 2017 and amended on April 23, 2020. The ISA was performed to identify sites, to the extent feasible, that have the potential to affect the proposed 13th Street Bridge Project, hereinafter referred to as the "proposed project area," located on 13th, Maple, and Walnut Streets in the unincorporated community of Ramona, in northeastern San Diego County, California. The purpose of the ISA is to identify hazardous materials and/or wastes from current and historical environmental conditions, and have the potential to create recognized environmental conditions (RECs) in the proposed project area.

The format and content of this ISA report is in general accordance with Chapter 10 of the California Department of Transportation (Caltrans) Standard Environmental Reference (SER) Online Handbook and the procedures described in Caltrans' Project Development Procedures Manual (PDPM), Chapter 18-Environmental Contamination, Article 3-Policies, dated February 28, 2006, for Initial Site Assessments. In addition, this ISA report was performed in general accordance with ASTM International (ASTM, formerly known as American Society of Testing and Materials) *Standard Practice for Environmental Site Assessments: Phase I Site Assessment Process.* 1

Per the ASTM standard, potential findings can include RECs, including historical RECs (HRECs), controlled RECs (CRECs), and de minimis conditions (DMCs). A REC is defined by the ASTM standard as "the presence or likely presence of any hazardous substances or petroleum products in, on, or at a property: (1) due to any release to the environment; (2) under conditions indicative of a release to the environment; or (3) under conditions that pose a material threat of a future release to the environment." The term includes hazardous substances or petroleum products even under conditions in compliance with laws. HRECs are a past release of any hazardous substances or petroleum products that has occurred in connection with the property and has been addressed to the satisfaction of the applicable regulatory authority or meeting unrestricted use criteria established by a regulatory authority, without subjecting the property to any required controls. CRECs are a recognized environmental condition resulting from a past release of hazardous substances or petroleum products that has been addressed to the satisfaction of the applicable regulatory authority, with hazardous substances or petroleum products allowed to remain in place subject to the implementation of required controls. DMCs are those situations that do not present a material risk of harm to public health or the environment and generally would not be subject to enforcement action if brought to the attention of the regulating authority.

This assessment is based on a review of existing conditions, reported preexisting conditions, and observed operations in the proposed project area and adjacent properties.

1.2 Scope of Work

This project was performed in general accordance with AECOM's proposal, dated November 30, 2017 and amended on April 23, 2020. The ISA consisted of a focused regulatory agency database records search and a review of reasonably ascertainable historical information sources (e.g., historical aerial photographs, fire insurance maps, historical topographic maps, business directories, and oil and gas maps) to evaluate whether prior land uses have used or stored hazardous materials within or adjacent to the proposed project area. A visual survey was also performed from rights-of way (ROWs) and/or other publicly accessible areas to document property conditions and activities. Our observations were enhanced through the use of on-line mapping tools and regulatory databases. The Caltrans ISA Checklist for Hazardous Waste is included in **Appendix A**.

In accordance with Caltrans guidance, each potentially affected parcel for which a ROW easement is planned was preliminarily assessed and assigned a risk level. Risk categories consist of high, medium, or

May 2020 13th Street ISA_052220.docx

¹ ATSM Standard Designation E 1527-13, approved in December 2013.

low, consistent with Figure 18-1 Hazardous Waste Sites for Risk Analysis from Chapter 18-Environmental Contamination, Article 4-Procedures of the Caltrans PDPM. A copy of Figure 18-1 is provided in **Appendix A**.

Conclusions reached in this report are based upon the assessment performed and are subject to limitations set forth in Sections 1.3, 1.4, and 1.5 below.

1.3 Study Limitations

This report describes the results of AECOM's ISA to identify the presence of conditions materially affecting the proposed project area and/or property within the limits of the established scope of work as described in our proposal.

As with any due diligence assessment, there is a certain degree of dependence upon oral information provided by facility or site representatives, which is not readily verifiable through visual observations or supported by any available written documentation. AECOM shall not be held responsible for conditions or consequences arising from relevant facts that were concealed, withheld, or not fully disclosed by facility or site representatives at the time this assessment was performed. In addition, the findings and opinions expressed in this report are subject to certain conditions and assumptions, which are noted in the report. Any party reviewing the findings of the report must carefully review and consider all such conditions and assumptions.

This report and all field data and notes were gathered and/or prepared by AECOM in accordance with the agreed upon scope of work and generally accepted engineering and scientific practice in effect at the time of AECOM's assessment of the proposed project area. The statements, findings and opinions contained in this report are only intended to give approximations of the environmental conditions in the proposed project area.

As specified in the ASTM standard (referred to below as "this practice"), it is incumbent that the client and any other parties who review and rely upon this report understand the following inherent conditions surrounding this assessment:

- Uncertainty Not Eliminated No assessment can wholly eliminate uncertainty regarding the
 potential for REC in connection with a property. Performance of this practice is intended to reduce,
 but not eliminate, uncertainty regarding the potential for REC in connection with a property, and this
 practice recognizes reasonable limits of time and costs. (Section 4.5.1 of the ASTM standard)
- Not Exhaustive "All appropriate inquiry" (AAI) does not mean an exhaustive assessment of a
 clean property. There is a point at which the cost of information obtained outweighs the usefulness
 of the information and, in fact, may be a material detriment to the orderly completion of transactions.
 One of the purposes of this practice is to identify a balance between the competing goals of limiting
 the costs and time demands inherent in performing an assessment and the reduction of uncertainty
 about unknown conditions resulting from additional information. (Section 4.5.2 of the ASTM
 standard)
- Comparison with Subsequent Inquiry assessments must be evaluated based on the
 reasonableness of judgments made at the time and under the circumstances in which they were
 made. Subsequent environmental site assessments should not be considered valid standards to
 judge the appropriateness of any prior assessment based on hindsight, new information, use of
 developing technology or analytical techniques, or other factors. (Section 4.5.4 of the ASTM
 standard)

This report was prepared pursuant to an agreement between the County of San Diego Department of Public Works (County) and AECOM, and is for the exclusive use of the County in cooperation with Caltrans. No other party is entitled to rely on the conclusions, observations, specifications, or data contained herein without first obtaining AECOM's written consent and provided any such party signs an

AECOM-generated Reliance Letter. A third party's signing of the AECOM Reliance Letter and AECOM's written consent are conditions precedent to any additional use or reliance on this report.

The passage of time may result in changes in technology, economic conditions, site variations, or regulatory provisions, which would render the report inaccurate. Reliance on this report after the date of issuance as an accurate representation of current site conditions shall be at the user's sole risk.

Per Chapter 10 of the Caltrans SER Online Handbook, this ISA is valid for 1 year from the date of this report. Furthermore, any ISA more than 1 year old is considered out of date and must be reevaluated and updated as needed.

1.4 Site-Related Limiting Conditions

The following site-specific limitations were encountered during the course of this assessment:

- There were no persons with knowledge associated with the current or historical uses of the site
 available to accompany AECOM during the site visit, and no interviews were conducted with
 knowledgeable persons during the ISA. However, based upon historical data collected from other
 sources, this site-specific limiting condition is not considered significant, and is not expected to
 impact the results of this assessment.
- During the May 2020 site reconnaissance, vacant/undeveloped portions of the proposed project were observed overgrown with vegetation limiting observation of these areas. However, based upon the current use of these vacant/undeveloped potions and upon data collected from other sources, this site-specific limiting condition is not considered significant, and is not expected to impact the results of this assessment
- As per the agreed upon scope of work, only publicly accessible areas were inspected during the site reconnaissance. AECOM did not enter buildings or structures on the privately-owned parent parcels upon which the proposed project area crosses. The buildings or structures on the parent parcels are not located within the proposed project area. Since the proposed project area is expected to be limited to the roadway and areas immediately adjacent to the roadway, this site-specific limiting condition is not considered significant and is not expected to impact the results of this assessment.

1.5 Data Gaps/Data Failure

The following data failure/data gaps were encountered during the course of this assessment:

- Title searches and environmental lien searches were not conducted as part of this ISA. AECOM was unable to interview persons with knowledge regarding title records, environmental liens, activity and use limitations, specialized information, and/or real estate value reduction issues associated with the proposed project area. However, the County provided AECOM with title reports for some of the parent parcels within the proposed project area (refer to Table 1). Based on this information and historical data collected from other sources, this data gap is not expected to impact the results of this assessment.
- Per ASTM, current and past owners, operators, and occupants who are likely to have material information regarding the potential for contamination should be contacted to the extent that they can be identified and that the information likely to be obtained is not duplicative of information already obtained from other sources. AECOM was unable to interview current and past owners and/or operators at the time of the site visit and observations were made from the existing roadway and other publicly accessible areas. However, based on information obtained from other sources, this data gap is not expected to impact the results of this assessment.
- Per the agreed scope-of-work and the ASTM Standard, information related to certain site-specific items should be provided by the report user to AECOM. To assist the user in gathering information

that may be material to identifying RECs, AECOM provided the County (the users) with the User Questionnaire from the ASTM Standard; at this time the completed form has not been returned for inclusion in this report. However, this data gap is not expected to represent a significant limitation to this investigation given the historical use of the proposed project area.

2. Site Description

2.1 Project Background

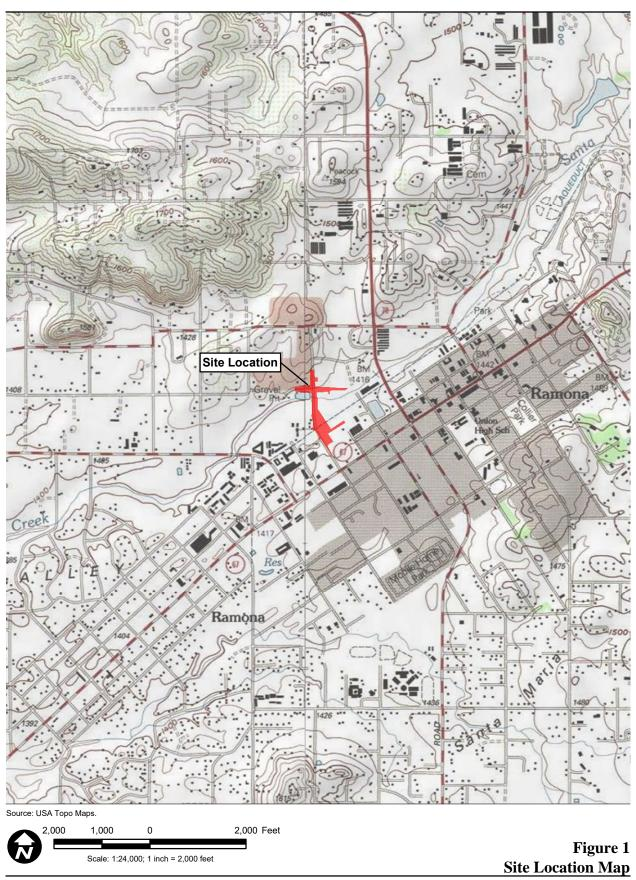
The County, in cooperation with Caltrans, is proposing to construct a bridge and complete roadway, and stormwater improvements where 13th Street crosses Santa Maria Creek, in the unincorporated community of Ramona, in northeastern San Diego County, California. The proposed project area consists of roadway improvements to 13th/Maple Streets between Main Street (State Route 67) to the south and Olive Street to the north, and construction of a new bridge over Santa Maria Creek just south of Walnut Street, which will replace the existing corrugated steel culvert. The new bridge would be a 4-span cast-in-place pre-stressed, post-tensioned concrete box girder structure, approximately 480 feet long and approximately 42 feet wide with three singular column bents and two abutments. The bridge and approaches will include two 12-foot travel lanes on each side of the bridge, 3-foot shoulders on each side of 13th Street, and an approximately 8-foot-wide multi-use pathway to accommodate pedestrians, bicyclists, and equestrians. In addition, three bridge barriers with a total width of approximately 4 feet consisting of two edge deck rails and one pedestrian barrier would be installed to separate pathway users from the travel lane and creek. The pathway across the bridge would connect to the existing southern segment near the Ramona Library and transition users across the bridge to existing and planned facilities north of the bridge. The grade of 13th Street/Maple Street would be raised approximately 10 feet at the Santa Maria Creek crossing to convey potential 100-year storm events based on County and Federal Emergency Management Agency (FEMA) standards.

Storm drain systems are proposed directly to the north and south of the bridge to capture runoff and direct it toward the existing creek. Permeable pavement areas would be incorporated into the project as Green Street features to facilitate meeting water quality requirements and for stormwater management. An existing bioretention basin located south of the bridge that currently treats stormwater from the library and associated parking lot would be redesigned to continue treating those existing areas in addition to the proposed paved roads south of Santa Maria Creek. A site location map is provided on **Figure 1**, and a site plan is provided on **Figure 2**.

2.2 Site Location and Parcel Description

The proposed project area consists of an approximate 1,890-linear foot section of 13th and Maple Streets, and an approximate 1,100 linear-foot section of Walnut Street, and is known as the proposed 13th Street Bridge Project. The proposed project area is located along portions of 12 contiguous parcels of land on 13th, Maple, and Walnut Streets. Portions of the eastern-adjoining properties adjacent to the southern end of 13th Street are also included within the proposed project area. The proposed project area crosses Santa Maria Creek, south of Walnut Street. The proposed project area will primarily be contained within the existing roadways in this area; however, drainage improvements on both sides of the road will extend onto the adjoining properties. Additionally, portions of the vacant parcels adjacent to the southeastern side of 13th Street are planned for use as a temporary construction staging and laydown area and a temporary construction access route.

There is no physical address for the portions of the proposed project area within the existing roadways. According to the County, these sections of 13th, Maple, and Walnut Streets are County maintained and there are no Assessor's Parcel Numbers (APNs) specifically listed for the roadways. The portion of Walnut Street east of 13th/Maple Streets is unpaved and is not shown as a County-maintained roadway in County mapping records. Portions of the proposed project area extend onto the adjacent parent parcels on both sides of these sections of the roadway, and specific ownership of these parent parcels is provided in **Table 1** in Section 2.4. The project footprint is shown on the site plan provided as **Figure 2** and includes the associated APNs and ownership information for the parent parcels.



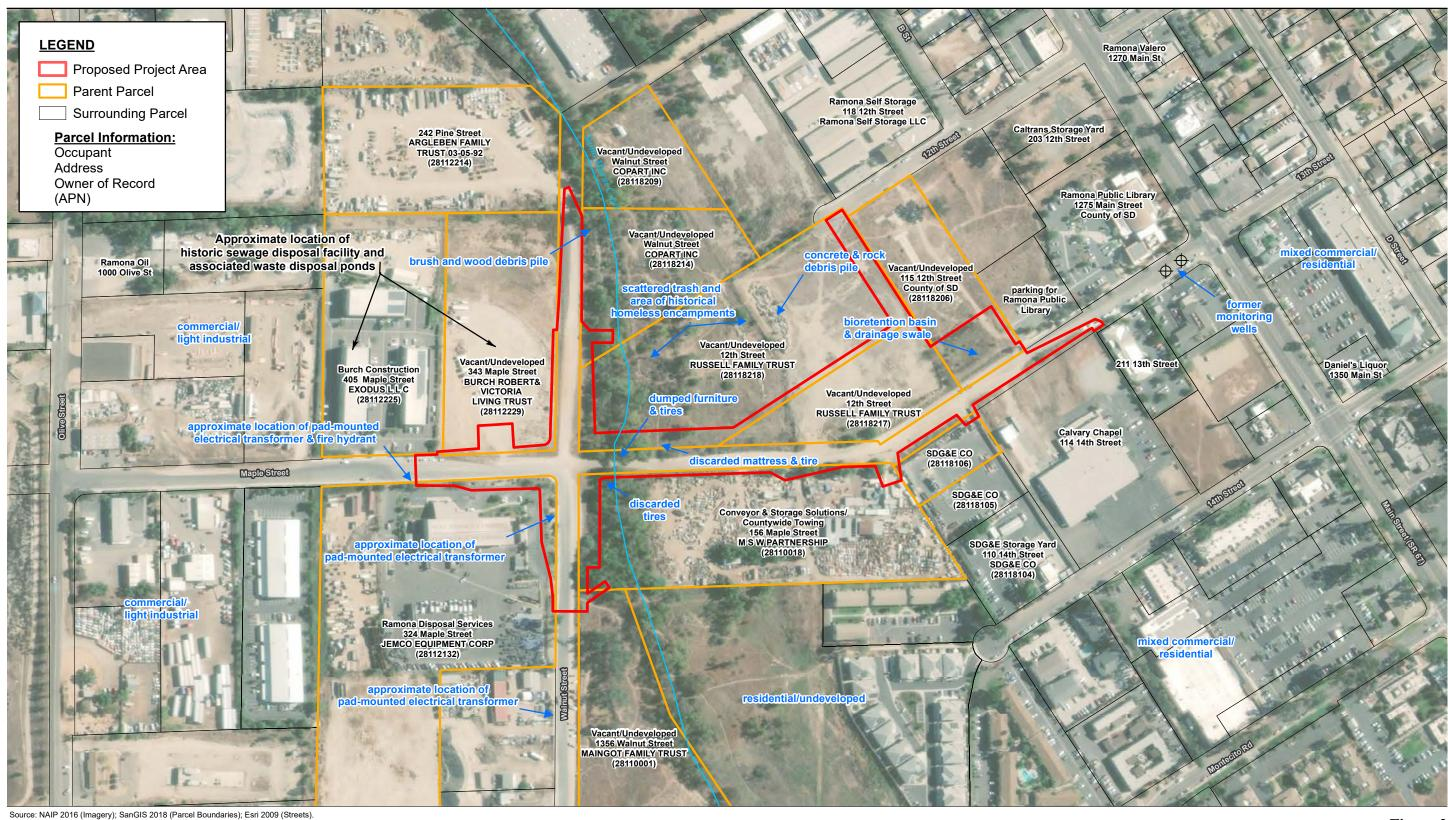


Figure 2 Site Plan Initial Site Assessment

Scale: 1:3,000; 1 inch = 250 feet

250 Feet

Initial Site Assessment for 13th Street Bridge Project

This page intentionally left blank.

2.3 Project Objectives

It is AECOM's understanding that the existing, undersized corrugated steel culvert crossing at Santa Maria Creek in the proposed project area does not have sufficient capacity to convey the volume of stormwater runoff that occurs in this area during storm events. In existing conditions, flooding at this crossing makes the roadway impassable for motor vehicles and pedestrians during portions of the rainy season. Thus, the objective of the proposed project is to provide an adequate and safe crossing that allows for the conveyance of water from a 100-year storm event.

As defined in Section 1.1, the objective of this ISA is to identify sites, to the extent feasible, that have the potential to affect the proposed project area with hazardous materials and/or wastes from current and historical environmental conditions, and have the potential to create RECs to the proposed project area.

2.4 Right-of-Way Acquisition

Temporary construction, permanent drainage, and roadway ROW easements will be required on portions of several of the parent parcels within the proposed project area boundary. A chain of title search for the proposed project area was not performed as part of this ISA; however, chain of title searches for several of the parent parcels within the proposed project area were conducted by the County and were forwarded to AECOM for use and review. The following table provides a summary of the APNs, street address, current owner, current occupant or land use, ROW acquisition type of each parent parcel within the proposed project area boundary, and a summary of AECOM's review of title reports provided by the County for some of the parent parcels located within the proposed project area. AECOM notes that the last parcel listed in Table 1 (APN 281-122-14) is not actually included within the project boundary, but since this property is adjacent to and accessed from Walnut Street, the County requested this parcel be added as a parent parcel. A ROW easement is planned in the southwestern corner of this property.

2.5 Site Ownership

As stated in Section 2.2, 13th, Maple, and Walnut Streets are County-maintained roads and there are no APNs associated with the roadways in this area. Portions of several privately-owned properties (parent parcels) adjoining these streets in this area are included within the proposed project area, and as indicated in Section 2.4, ROW acquisitions are planned for several of these parent parcels. There are no structures requiring relocation on the parent parcels which ROW acquisitions are planned; thus, no relocation of businesses or residences, or structure demolitions will be required during implementation of the proposed project area. **Table 1**, provided in Section 2.4 above, indicates whether a ROW acquisition is expected on the listed parcel as part of the proposed project. A chain of title search for the project area and surrounding parcels was not performed as part of this ISA; however, the County provided title searches for several of the parent parcels, as summarized in **Table 1** in Section 2.4.

2.6 Site Visit

Ms. Sarah Perhala with AECOM's San Diego, California, office initially visited the proposed project area on January 31, 2018. A follow-up site visit was conducted by Ms. Perhala and Mr. Matthew Spencer, also of AECOM, on May 8, 2020. No site representative was available during either site visit; therefore, no interviews were performed. Site-related limiting conditions encountered during this assessment were previously summarized in Section 1.4.

The weather at the time of both the site visits was essentially the same, dry with clear skies and temperatures in the mid-70s. The site visit methodology consisted of performing a driving, visual reconnaissance and walking over select areas of the proposed project area, as well as performing a driving, visual reconnaissance of the surrounding areas. Representative photographs of the proposed project area and surrounding areas taken during the May 2020 site visit are provided in **Appendix B**. The following sections summarize the results of the site visits.

Table 1
APN Summary Table and Planned ROW Acquisition

#	APN	Street Address	Owner of Record	Current Occupant/ Use	ROW Acquisition and Type	Title Search Provided by County as of the Date of Report
1	281-122-25	405 North Maple Street	Exodus, LLC	Burch Construction	Easement	Yes; no environmental liens or activity use limitations (AULs) identified
2	281-122-29	343 Maple Street	Burch Robert & Victoria Living Trust	Mobile Storage Units; vacant	Easement	Yes; no environmental liens or AULs identified
3	281-121-32	324 Maple Street	Jemco Equipment Corporation	Ramona Disposal Services	Easement	No title search provided; easement map does not identify any environmental liens or AULs
4	281-100-01	1356 Walnut Street	Manigot Family Trust	Residence	No Easement	No title search provided
5	281-100-18	156 Maple Street	MSW Partnership	Conveyor & Storage Solutions; County Wide Towing	Easement	Yes; no environmental liens or AULs identified
6	281-182-14	Walnut Street (no street number)	Copart Inc.	Undeveloped	Easement	Yes; no environmental liens or AULs identified
7	281-182-09	Walnut Street (no street number)	Copart Inc.	Undeveloped	Easement	Yes; no environmental liens or AULs identified
8	281-182-18	12 th Street (no street number)	Russell Anthony C Family Trust 03-14-97	Undeveloped	Easement	Yes; no environmental liens or AULs identified
9	281-182-17	12 th Street (no street number)	Russell Anthony C Family Trust 03-14-97	Undeveloped	Easement	Yes; no environmental liens or AULs identified
10	281-181-06	110 14 th Street ²	SDG&E Co	Storage Yard	Easement	Yes; no environmental liens or AULs identified
11	281-182-06	115 12 th Street	County of San Diego	Bioretention basin; unoccupied	No Easement	No title search provided
12	281-122-14	242 Pine Street	Argleben Family Trust 03-05-92	Storage Yard	Easement	Yes; no environmental liens or AULs identified

2.6.1 Site and Facility Description

The proposed 13th Street Bridge Project consists of roughly "t" shaped section of 13th, Maple, and Walnut Streets. The proposed project area includes an approximate 1,890-linear foot north/south trending section of 13th Street that begins in the roadway adjacent to the northwestern corner of the Ramona Library at 1245 Main Street, and extends to the north where it terminates adjacent to the southwestern boundary of 405 North Maple Street (APN 28112225) and the eastern-central area of 324 Maple Street (APN 28112132). 13th Street ends and Maple Street begins at the intersection with Walnut Street. The proposed project area also includes an approximate 1,100 linear-foot-long, east-west-trending section of road on

May 2020 13th Street ISA_052220.docx

² This property comprises three contiguous parcels (APNs 281-181-04; 281-181-05; and 281-181-06) all of which are owned by SDG&E. The largest parcel on the western side of these three parcels (281-181-04) has a physical address of 110 14th street, while the two adjoining smaller parcels do not have a physical address listed. For the purposes of this report, the portion of this property included within the proposed project area (APN 281-181-06) will be referred to as 110 14th Street.

Walnut Street, just north of Santa Maria Creek. The bulk of this section of 13th, Maple, and Walnut Streets is County-maintained, two-lane undivided roadways that are unclassified in the County of San Diego General Plan, Ramona Mobility Element Network; however, the unpaved section of Walnut Street to the east of Maple Street, which dead-ends approximately 600 feet east of Maple Street, is not shown as a County-maintained road in County mapping records.

The proposed project area is composed of paved and unpaved sections of existing roadways. There is an approximate 500-foot section of paved roadway at the southern end of 13th Street, near Main Street. The paved area ends near the northern boundary of the Ramona Library property. The southern (approximate) 250-feet of the proposed project area encroaches onto this paved section of road. The northern portion of the proposed project area, north of the intersection of Walnut and Maple Streets is paved, as well as the portion of Walnut Street, west of Maple Street. Near the central portion of the proposed project area, Santa Maria Creek runs parallel to (south of) Walnut Street.

The proposed project area is located along and encroaches on 12 contiguous parcels of land (parent parcels); however, none of the buildings or other structures on these adjacent parent parcels are within the proposed project area boundary. In several areas, the project boundary extends beyond the limits of the roadway and onto the outer edges of these 12 adjacent parent parcels. Property uses of the adjacent parent parcels within the proposed project area include a San Diego Gas & Electric (SDG&E) storage yard, a towing facility, vehicle storage and salvage yard, a construction contracting facility and warehouse, a transfer and recycling station, a construction company, and undeveloped areas, as listed in the table in Section 2.4. The southeastern portion of the proposed project area is composed of an unpaved, undeveloped parcel owned by Russel Anthony Family Trust (APN 28118217) and a portion of a County-owned property currently utilized as a bioretention basin (APN 28118206). There is no street number associated with the undeveloped property (APN 28118218), except that it is listed on 12th Street. The County-owned property is located at 115 12th Street (APN 28118206). A drainage swale is located on this property along the eastern side of 13th Street, south of the bioretention basin.

The County intends to use the vacant parcel described above for temporary use as a construction laydown and staging area during the proposed bridge construction project. The bioretention basin will be redesigned and regraded, and roadway and drainage improvements are planned at the northern and southern ends of 13th and Maple Streets, and along Walnut Street. A temporary construction easement for an access road is also planned from the cul-de-sac at the northern end of 12th Street to the west, which will provide access to the southern end of the proposed project area during construction.

Other surface features present within the proposed project area include utility manhole covers; stormwater culverts; and undeveloped, vegetated areas. No permanent buildings or other structures are located within the boundary of the proposed project area; however, some adjoining property fencing is present adjacent to the roadways, and some landscaped areas are present on the adjoining properties to the north of Walnut Street, between the sidewalk and street curbs.

No visual evidence of underground storage tanks (USTs) (e.g., vent pipes, fill ports), aboveground storage tanks (ASTs), water supply wells, clarifiers, dry wells, septic tanks, or leach fields was observed in the proposed project area during the site visit. Two monitoring wells were observed within the roadway in the southern end of 13th Street, near Main Street, during the initial site visit conducted in February 2018; however, these monitoring wells have since been destroyed and only an asphalt patch in the concrete associated with each of these monitoring wells remains. These monitoring wells are located more than 200 feet south of the proposed project area boundary and were associated with a gasoline-related groundwater contaminant plume emanating from the Ramona Valero gasoline filling station, located across Main Street to the southeast, at 1210 Main Street. Details associated with this property are further discussed in Section 5.3.2. No visual evidence of discolored soil, water, or unusual vegetative conditions or odors was observed during either site visit. The general layout of the proposed project area is shown on Figure 2, and representative site photographs taken during the May 2020 site visit are provided in Appendix B.

2.6.2 Surrounding Properties

The proposed project area is located in a mixed-use residential and light industrial/commercial area of the unincorporated community of Ramona, in northeast San Diego County, California. The area surrounding 13th, Maple, and Walnut Streets consists of mixed-used commercial and residential uses, including a transfer and recycling station, an automobile salvage yard, an electrical substation and storage yard, vacant/undeveloped properties, self-storage facilities, various retail shopping plazas, office buildings, retail gasoline filling stations, some light industrial buildings, and single and multi-family residential properties.

Several off-site sources of potential environmental concern were identified in the area surrounding the proposed project area, which include several leaking underground storage tank (LUST) facilities and several gasoline filling and service stations. Database record listings related to these surrounding properties are further discussed in Section 5.3.2.

Santa Maria Creek is an intermittent stream located adjacent to (south of) Walnut Street, in the northern portion of the proposed project area. No other sensitive receptors (i.e., day care centers, schools, hospitals) are located adjacent to the proposed project area. There is a preschool, an elementary school, and a high school located to the southeast of the proposed project area across Main Street; however, these facilities are located greater than 500 feet from the proposed project area boundaries.

2.6.3 Petroleum Products and Hazardous Materials

No petroleum products or hazardous materials were observed during either site visit of the proposed project area. No evidence of staining related to the storage of petroleum products or hazardous materials was observed during either site visit. It is possible that minor releases from vehicle accidents may have occurred within the roadway, given that the proposed project area is a fairly well-traveled road; however, due to the limited nature, these releases are considered DMCs, and should not be considered a REC with respect to the proposed project area, in AECOM's opinion.

The proposed project area was not listed in a contamination-related database due to releases associated with traffic accidents or other releases.

2.6.4 Polychlorinated Biphenyls

Polychlorinated biphenyl (PCB)-containing dielectric fluids have been widely used as coolants and lubricants in transformers, capacitors, and other electric equipment due to their insulating and nonflammable properties. Three pad-mounted transformers were observed within the sidewalks in the vicinity of the transfer station at 324 Maple Street (APN 28112132), one of which may be within the boundary of the proposed project area. No staining was observed on these transformers. Based on AECOM's experience, the local utility company typically owns and maintains these transformers and would be responsible in the event of a release, regardless of PCB content.

No other hydraulic equipment (i.e., trash compactors, lifts, elevators) was observed within the proposed project area.

2.6.5 Aboveground Storage Tanks

No ASTs were observed in the proposed project area during either of AECOM's site visits. No ASTs were listed within the proposed project area in the site-specific environmental database report reviewed by AECOM, or otherwise identified during AECOM's review of historical aerial photographs.

2.6.6 Underground Storage Tanks

No visual evidence of USTs (e.g., vent pipes, fill ports) were observed within the proposed project area during either site visit. In addition, no USTs were identified associated with the proposed project area in the site-specific environmental database report.

2.6.7 Solid Waste

A dumpster was observed near the entrance to 156 Maple Street (APN 28110018) in the southwestern portion of the proposed project area during the January 2018 site visit; however, no dumpsters or other trash receptacles were observed in this area during the May 2020 site visit. No other solid waste receptacles were observed within or adjacent to the proposed project area boundaries during either site visit.

Some evidence of improper disposal practices (illicit dumping) was observed along the edges of 13th and Maple Streets near the Santa Margarita Creek. A mattress, broken chair, and several tires were observed in this area. In addition, a small pile of concrete rubble, rock, and wood debris was observed adjacent to the fence on the northern boundary of the property at 156 Maple Street during the January 2018 site visit; however, this was not observed during the May 2020 site visit. A small pile of brush and wood debris was observed adjacent to the north side of the creek on the undeveloped property at the eastern end of Maple Street (APN 28118214), adjacent to (south of) the proposed project area boundary. A large pile of concrete and rock debris is present in an off-site area on the eastern-central portion of the vacant parcel at APN 28118218. No other evidence of improper disposal practices (illicit dumping) was observed within or immediately adjacent to the proposed project area during either site visit. No staining or other concerns (i.e., hazardous materials or wastes) were observed associated with these items, and the presence of such items does not represent a material threat to the environment. Therefore, AECOM considers this a DMC.

An additional area of debris consistent with homeless activity and/or an encampment was observed on the vacant parcel south of the creek in an off-site area, east of 13th and Maple Streets during the January 2018 site visit; however, since this area is off-site and due to safety concerns, AECOM did not verify the presence or absence of homeless activity in this area during the May 2020 site reconnaissance. In addition, due to the presence of overgrown vegetation, this area could not be seen from the proposed project area boundary during the May 2020 site visit. No staining was observed associated with these areas during the January 2018 site visit, and the presence of such items does not represent a material threat to the environment. Regardless, this was in an off-site area and is not within the boundary of the proposed project area.

2.6.8 Hazardous Waste

No evidence of hazardous waste generation was observed within the boundary of the proposed project area. In addition, no hazardous waste generators were identified associated with the proposed project area in the site-specific environmental database report.

2.6.9 Water

Currently, there are no buildings within the proposed project area; therefore, no potable water is supplied to the proposed project area. No water supply wells were observed within the boundary of the proposed project area. The surrounding area receives its potable water supply from the Ramona Municipal Water District (RMWD).

The proposed project area is not located near a Ramona domestic water supply reservoir or municipal potable supply well. According to a LUST closure report reviewed for a downgradient facility (Daniel's Liquor), the RMWD operates a low-volume well field approximately one mile upgradient of the proposed project area; however, it was reported that this water is used for irrigation purposes only.

2.6.10 Wastewater

No evidence of wastewater generation was observed in the proposed project area during either site visit. In addition, there are no buildings in the proposed project area boundaries that generate wastewater.

2.6.11 Stormwater

Stormwater runoff in the proposed project area percolates into the permeable surfaces in the undeveloped, unpaved areas, or is conveyed to the existing drainage system along 13th, Maple, and Walnut Streets. During both of AECOM's site visits, stormwater culverts were observed within the proposed project area boundaries along the north side of Walnut Street and the west side of Maple Street, north of Walnut Street. No staining or other concerns were observed associated with these storm drains during either site visit.

An existing corrugated steel culvert directs stormwater flow beneath 13th Street; however, this drainage system does not have the sufficient capacity to convey the volume of water that collects in this area during storm events. Flooding at this crossing makes the roadway impassable for motor vehicles and pedestrians during portions of the rainy season. As discussed in Section 2.3, the County plans to replace the existing culvert crossing with a bridge, channel improvements, and roadway improvements, and plans to add multiple storm drain systems that will ultimately discharge into Santa Maria Creek. Additionally, the bioretention basin on the eastern side of the County-owned property in the southeastern corner of the proposed project area will be redesigned and regraded as part of the roadway and drainage improvements planned in this area.

2.6.12 Heating and Cooling

The proposed project area consists mainly of paved and unpaved roadways with no buildings or other permanent structures present; therefore, heating and cooling is not provided. SDG&E provides electricity and natural gas service to the surrounding area.

2.6.13 Aerially Deposited Lead

The potential for surficial impacts from Aerially Deposited Lead (ADL) resulting from the historical use of leaded gasoline exists in the proposed project area. Lead was an additive used in gasoline until the mid-1980s and is commonly found in shallow soils adjacent to high-traffic volume roadways. The southern (approximate) 500-feet of 13th Street, the section of Maple Street within the proposed project area, and the western end of Walnut Street are all paved with asphalt. The eastern end of Walnut Street and an approximate 1,200-foot section of 13th Street, as well as some areas adjacent to the paved sections of Walnut and Maple Streets are unpaved. If ADL is present, impacts are generally shallow in nature, and typically decrease with depth. Based on the absence of freeways or major roads within the proposed project area, the likelihood of ADL being present is low. Therefore, AECOM considers this a DMC.

2.6.14 Asbestos-Containing Materials

Commonly encountered potentially asbestos-containing materials (ACMs) in roadways include pipe insulation on subsurface natural gas lines and cementitious water lines (e.g., transite). Buried utility lines within the project area have the potential to contain ACM. Relocation of buried utility lines in the project area would be the responsibility of the public utility company (i.e., SDG&E) and therefore are considered a DMC to the proposed project area, in AECOM's opinion.

No other potential ACM was observed in the project area during either site visit.

2.6.15 Lead-Based Paint

Painted curbs and painted protective bollards were noted within the boundary of the proposed project area, which may contain lead-based paint (LBP). The Consumer Product Safety Commission banned the use of paint containing lead above certain thresholds for residential uses; however, it is possible that LBP is still used in industrial settings, such as for street improvements. The potential presence of LBP is considered a DMC to the proposed project area, in AECOM's opinion. Potential LBP should be sampled and handled properly during project construction in accordance with applicable regulations to ensure worker safety and for classification purposes.

2.6.16 Thermoplastic Paint

Thermoplastic paint and yellow-painted traffic stripes/pavement markings typically contain lead chromate. Residue produced when yellow thermoplastic and yellow paint are removed may contain heavy metals in concentrations that exceed established thresholds and may produce toxic fumes when heated. No yellow thermoplastic paint was observed within the paved portions of the roadways on Maple Street or Walnut Street. Yellow thermoplastic paint was observed in the paved portion of 13th Street adjacent to the southern boundary of the proposed project area. Based on the age of the original construction of 13th Street, the existing yellow thermoplastic paint and pavement marking originally used for traffic striping within the paved portions of the roadways may contain lead. Thus, road materials may contain elevated levels of lead, chromium, or other heavy metals, which will require special removal, handling, and disposal, if disturbed. This is considered a DMC to the proposed project area, in AECOM's opinion.

2.6.17 Utility Lines

Numerous local and regional underground and aboveground utilities parallel and cross the project area. Utility relocations will be required within the project area during construction. There are vaults, wooden utility poles, utility cabinets, pull boxes, street lights, and several fire hydrants that may need relocation. Dewatering activities are not anticipated as part of the utility relocations within the project area; however, dewatering activities may be conducted as part of the installation of the bridge footings and piers during the proposed project area construction.

2.6.18 Treated Wood Waste

Treated wood waste (TWW) comes from old wood that has been treated with chemical preservatives such as arsenic, chromium, copper, creosote, and pentachlorophenol, which help protect the wood from insect attack and fungal decay while it's being used. These hazardous chemicals are known to be toxic or carcinogenic and can pose a risk to human health and the environment. Harmful exposure to these chemicals may result from touching, inhaling, or ingesting TWW particulate (e.g., sawdust and smoke). TWW within the boundary of the proposed project area includes roadside wooden utility poles. TWW, if generated, should be handled properly in accordance with applicable regulations and may require special removal, handling, and disposal. This is considered a DMC to the proposed project area, in AECOM's opinion.

Initial Site Assessment for 13th Street Bridge Project

This page intentionally left blank.

3. Environmental Setting

3.1 Topography

According to the United States Geological Survey (USGS) topographic maps of the project area (Ramona and San Pasqual, California 7.5-minute quadrangle maps) and a review of the Google Earth website, the topography within the proposed project area is relatively flat. The elevation in the southern end of the project area is approximately 1,425 feet above mean sea level (amsl) and approximately 1,430 feet amsl at the northern end of the project area. The topography generally converges toward Santa Maria Creek at approximately 1,410 feet amsl (USGS, 2012a, 2012b).

3.2 Surface Water

Santa Maria Creek is an east-west traversing, intermittent stream that is present along the southern side of Walnut Street, in the northern portion of the proposed project area. Santa Maria Creek was dry at the time of AECOM's site reconnaissance in January 2018; however, flowing water was observed during the May 2020 site visit. No other natural surface water bodies are located within the immediate vicinity of the project area. San Vicente Reservoir is located approximately 7 miles southwest of the proposed project area.

3.3 Soil/Geology

The project area is located in the Peninsular Ranges geomorphic province of Southern California. The Peninsular Ranges extend from the Los Angeles Basin to the tip of Baja California, and are a northwest-southeast oriented complex of blocks separated by similarly trending faults. The Peninsular Ranges contain minor Jurassic and extensive Cretaceous igneous rocks associated with Nevadan plutonism, a few remnants of roof rock of the Sierra Nevada, and marine Cretaceous sedimentary rocks. Post-Cretaceous rocks form a restricted veneer of volcanic, marine, and nonmarine sediments in the Peninsular Ranges.

According to the State of California, Department of Conservation, Geologic Maps of the Ramona and San Pasqual 7.5-Minute Quadrangles, the proposed project area is underlain by young axial channel deposits (Holocene to late Pleistocene) along Santa Maria Creek, which is underlain by Japatul Valley Tonalite (Cretaceous). Young axial channel deposits are typically unconsolidated to slightly consolidated, grayish-brown to dark grayish-brown, fluvial deposits of sand with minor silt, gravel, and cobbles. Japatul Valley Tonalite is light-gray to grayish-white, weathered, medium- to coarse-grained, equigranular and is moderately to strongly foliated (California Department of Conservation, 2006, 2007).

Soils located within the proposed project area consist of Riverwash (Rm); Placentia sandy loam, 2 to 9 percent slopes (PeC); Visalia sandy loam, 0 to 2 percent slopes (VaA); Fallbrook sandy loam, 15 to 30 percent slopes, eroded (FaE2); Fallbrook sandy loam 9 to 15 percent slopes, eroded (FaD2); and Chino silt loam, saline, 0 to 2 percent slopes (CkA). Riverwash typically occurs in intermittent streams and channels. The material is sandy, gravelly, or cobbly and is excessively drained and rapidly permeable (USDA, 1973).

3.4 Naturally Occurring Asbestos

Asbestos is a naturally occurring fibrous mineral found in many parts of California. It is commonly found in ultramafic rocks such as serpentine, and near fault zones. Naturally occurring asbestos (NOA) can be released from ultramafic rock when crushed or due to weathering and erosion processes and may become airborne and stay in the air for long periods of time. Review of geologic conditions did not identify the potential presence of NOA in the vicinity of the project area.

3.5 Oil Fields

The State of California, Department of Conservation, Division of Oil, Gas, and Geothermal Resources (DOGGR) website was reviewed for information regarding oil wells in and near the project area. According to the DOGGR website, no oil or gas wells are in the vicinity of the project area. The proposed project area is not located in an oil or gas field.

3.6 Groundwater/Hydrology

Review of the USGS topographic maps (USGS, 2012a & b) indicate that Santa Maria Creek, an intermittent stream, crosses the northern portion of the project area and, when flowing, generally runs from east to southwest (USGS, 2012a & b).

According to the Regional Water Quality Control Board's (RWQCB) Water Quality Control Plan for the San Diego Basin, the proposed project area is located in the Ramona Hydrologic Subarea (HSA), within the Santa Maria Valley Hydrologic Area and San Dieguito Hydrologic Unit. Existing beneficial uses of groundwater designated for the Ramona HSA are municipal, agricultural, industrial service, and industrial process supply purposes (RWQCB, 2016).

Regional groundwater south of Santa Maria Creek is expected to follow the topography and flow to the northwest. North of the creek, regional groundwater is expected to flow to the south. Site-specific hydrogeologic information was not identified during the course of this assessment; however, several subsurface investigations have been performed at facilities in the surrounding area, and regional groundwater flow direction has been determined to flow as expected in various reports completed for these properties. Based on a review of the State Water Resources Control Board (SWRCB) on-line GeoTracker database, groundwater has been encountered at depths ranging between approximately 11 to 22 feet below ground surface (bgs) at properties in the surrounding area. Groundwater was encountered between approximately 10 to 17 feet bgs during a geotechnical investigation that was conducted on the Russell Family Trust parcels (APNs 28118217 and 28118218) in 2019. Groundwater was encountered between 11 to 14 feet bgs at a facility on Olive Street, approximately 800 feet northeast of the northern boundary of the proposed project area and groundwater was determined to flow in a southwesterly direction at this facility. The depth to groundwater has ranged between 12 to 19 feet bgs at the former Texaco station at 1210 Main Street, approximately 640 feet from the southern boundary of the proposed project area and groundwater was determined to flow in a west-northwesterly direction beneath this facility. Groundwater levels and gradient can fluctuate due to seasonal variations, groundwater withdrawal or injection, and other factors.

4. Site and Area History

Historical information for the proposed project area and surrounding properties is based on AECOM's review and analysis of the following historical sources:

- Aerial photographs dated 1939, 1949, 1953, 1964, 1975, 1979, 1985, 1989, 1990, 1994, 2005, and 2010;
- Topographic maps dated 1903, 1942, 1947, 1954, 1955, 1971, 1975, 1982, 1988, 1997, and 2012;
- <u>City Directories</u> for 13th, Maple, and Walnut Streets searched for the years 1970, 1976, 1980, 1985, 1992, 1995, 2000, 2005, 2010, and 2014; and
- Building Department Records searched for the years 1971 through 2020 provided by Environmental Data Resources, Inc. (EDR).

According to EDR, Sanborn® Fire Insurance map coverage is not available for the proposed project area and immediate vicinity. The historical sources obtained from EDR are included in **Appendix C**.

4.1 Site History

Other than Santa Maria Creek, very few features are visible in the vicinity of the proposed project area until the mid-1950s. A faint path beginning at Main Street, along (present-day) 13th Street is visible on the 1939 aerial photograph. With the exception of the faint path in the vicinity of 13th Street, aerial photography from 1939 and 1949 indicate the proposed project area was primarily undeveloped land at that time. The northeastern and southern ends of the proposed project area appear cleared of vegetation during this time period, or at least do not appear to have living vegetation. There is little change within the boundary of the proposed project area until the mid-1950s, when three man-made ponds associated with a sewage disposal facility to the north of the proposed project area boundary are present. A portion of one of these ponds was located adjacent to the northeastern corner of the proposed project area, on (present-day) Maple Street, near 343 Maple Street (APN 28112229). It is likely that these ponds were unlined, given the time period of their presence. The path that was previously present in the vicinity of 13th Street, from Main Street, is no longer shown on aerial photographs from the mid-1950s. The eastern end of Walnut Street is present at this time although it is not a well-defined road. The southwest/northeast-trending aqueduct traversing the proposed project area south of Santa Maria Creek has been present since approximately the mid-1950s, and 12th Street has also been present since that time.

On the 1963 aerial photograph, the southern portion of 13th Street is shown, and the eastern end of Walnut Street is well defined. A few small structures are present near the proposed project area boundary at the approximate location of (present-day) 343 Maple Street (APN 28112229), and the eastern end of Walnut Street is present. Although the southern end of 13th Street is visible on this photograph, it cuts west to the south of Santa Maria Creek, where it terminates at a large pond-like feature. This feature is shown as a "sand or mud" feature on the topographic maps, and is present in the vicinity of the corner of present-day Walnut and 13th Streets on the property at 156 Maple Street (APN 28110018). A gravel pit is also present near the creek to the north of this sand/mud pit on the 1971 topographic map, and the southern end of 13th Street, south of Walnut Street, is shown as an unspecified light-duty road. The parcels that compose the southeastern boundary of the proposed project area (APNs 28118218, 28118217, and 28118206) appear to be open, cleared fields, possibly agricultural. The structures at the end of 12th Street appear associated with this cleared land.

The proposed project area itself remains essentially unchanged through the mid-1970s, with variances in the density of vegetation on the parcels that compose the southeastern portion of the proposed project area. In the mid-1970s, several small structures are present in the western end of the property located at 110 14th Street (APN 28118104). Several swaths of color consistent with maintained vegetation/ agricultural crops are present on the eastern side of the parcel located at 156 Maple Street (APN 28110018) during this time.

The full extent of 13th Street is present in the 1979 aerial photograph. The property at 110 14th Street (APNs 28118104, 288118105, and 28118106) is also fully developed by 1979. Several additional structures are present, and ground disturbance can be seen in the eastern end of this property, near 13th Street. Ground disturbance is also evident in the eastern portion of the property at 324 Maple Street (APN 28112132) at this time. Activities appear consistent with a gravel pit in this area. One of the ponds associated with the sewage disposal facility to the northeast is no longer present, but two are still evident.

The project area itself remained essentially unchanged through the 1980s, particularly in the southern end, south of Walnut Street. The full extent of 13th Street as an unspecified light-duty road is shown on the 1982 topographic map. The ponds at the former sewage disposal facility are no longer visible by 1985, and that property (343 Maple Street) has several dirt paths across it.

By 1990, there are several structures on the parcel at 324 Maple Street (APN 28112132). The 1994 photograph is essentially unchanged; however, the former sewage disposal facility property has been graded over and there are no more paths present. The full extent of Walnut Street is also present on this photograph. In 1997, three small structures are shown at the approximate location of 156 Maple Street (28110018). City Directories for this property are residential at this time.

The transfer station building at 324 Maple Street (APN 28112132) is present in its approximate current configuration by 2002, and the auto salvage yard appears to occupy the entire property at 156 Maple Street (28110018). City directories reviewed list occupants at this address as Ramona Pallets, Conveyor and Store Solutions during the 2000s.

In the early 2000s, several small structures are present on the County-owned property at 115 12th Street (APN 28118206). By 2004, there is only one structure on this property that appears to be a residential building and a second small structure to the southwest of the residential structure. By 2006, the residential structure on this property has been demolished and there is a large, rectangular structure on the eastern side of this property. Several vehicles and storage trailers are present at various locations across the entire property. In 2008, there is a large dark spot with several structures, possibly vehicles, on the northwestern side of this parcel. The formerly vacant properties to the north (APNs 28118217 and 28118218) are occupied by a gravel pit. By mid-2009, all structures on the County-owned property at 115 12th Street (APN 28118206) have been demolished and only the former building slabs are present. The gravel operation on the parcel to the north (APN 28118218) is no longer present, and only the present-day concrete and rock debris pile remains in the eastern-central portion of this property.

In 2005, two of the three buildings at 405 Maple Street are present and, by 2006, the third building on this property is present. In 2004 and 2005, some evidence of development is also visible at the far northern end of the property at 242 Pine Street (APN 28112214) in an off-site area. An unimproved path that originates adjacent to the north side of Walnut Street at the eastern end provides access to a cleared area on the northern portion of this property. By 2006, this property appears to have been cleared of vegetation and several small structures, possibly parked vehicles or stored construction equipment, are visible on the northern, off-site area of this property.

By 2008, four storage trailers and several vehicles/equipment are present on the 343 Maple Street property. In 2010, several small rectangular structures are present in the northeastern corner of this property, and several piles of rubble and vehicles are present in the southern-central portion of this property. By 2012, the west, north, and east perimeters of the property at 242 Pine Street appear to be utilized as storage areas for construction equipment and trailers. The central and southern portions of this property are largely open space/cleared areas. More equipment is present on the central area of this parcel by 2013. There are no listings for 242 Pine Street in the city directories reviewed. In 2014, the storage trailers at 343 Maple Street are gone but several vehicles and equipment are stored across the western half of this property.

A sewage disposal facility was present adjacent to the northeastern portion of the proposed project area for approximately 30 years. Three ponds were present in this area, one of which was located adjacent to the northeastern boundary of the proposed project area. It is likely that these ponds were unlined. Sewage disposal facilities have the potential to receive untreated wastewater from various sources.

including domestic, municipal, and/or industrial liquid waste. There is no information related to types of waste disposed at this facility. Untreated sewage may potentially contain contaminants such as oils and greases, heavy metals, PCBs, poly-aromatic hydrocarbons (PAHs), dioxins, furans, pesticides, phenols, and chlorinated organics. The former sewage disposal facility property has been redeveloped for approximately 40 years, and during redevelopment it is likely that shallow soils were reworked; however, no information related to the presence or absence of groundwater impacts in this portion of the project area was found. It is AECOM's understanding that excavation is planned for depths of up to 40 feet bgs in the northern area of the project area as part of the bridge construction project, and dewatering may be conducted. Groundwater is typically encountered between 10 to 20 feet in the area of the proposed project area. Although shallow soils are likely to have been reworked during redevelopment of this property, potential impacts associated with deeper soils and groundwater in this area are unknown. Based on the expected depth of excavation and potential for dewatering during the proposed project construction activities, This former sewage disposal facility is considered to present a REC to the proposed project area, in AECOM's opinion.

The majority of the project area was likely utilized as agricultural crop land between the 1940s through the early 1970s. Based on this, there is the potential for pesticides, herbicides, arsenic, and/or fertilizers to have been applied to soils within the project area. Based on the non-residential use of the proposed project area, the potential presence of residual concentrations of these contaminants remaining in shallow soils (if any) is considered a DMC, in AECOM's opinion.

Since the early to mid-1990s, a vehicle salvage yard has operated at 156 Maple Street in the southwestern portion of the project area. The portions of this property readily visible during AECOM's site visit were not paved. Given the nature of the business that operates at this location, the potential exists for shallow soils to have been impacted by petroleum hydrocarbons, PCBs, solvents, and/or other contaminants resulting from site operations. Although the proposed project area footprint only extends onto the outer boundary of this property, impacted soil may be encountered in shallow soils in this area. Therefore, AECOM considers this property to represent a REC to the proposed project area.

4.2 Off-site Properties

Main Street and several streets to the south are present as early as 1903; however, very little development outside of the main roads is present at this time and through the early 1940s. The adjacent 14th and 11th Streets first appear in approximately the late 1930s. On the 1940s and 1950s historical aerial photographs, development is evident in the area to the south and east of the proposed project area, along Main Street and on the side streets to the north of Main Street. The surrounding area appears largely agricultural and includes an orchard to the west of the proposed project area, between Brazos and Alice Streets. Increasing agricultural use is apparent through the 1940s. Although not shown on topographic maps from this time, 12th Street is present on the 1949 aerial photograph, and several structures are present along 12th Street. The area to the north of the project area appears to be a large sandy lot, which is consistent with the presence of a quarry shown on topographic maps from this time.

By 1953, increased development can be seen in the area to the east and southeast of the proposed project area. The sewage disposal facility to the north of the project area is present at this time, and several ponds are visible in this area, one of which encroaches onto the northern boundary of the proposed project area (discussed in Section 4.1).

Increased development in the surrounding area continued through the 1960s and 1970s. The large building to the southwest of the proposed project area, at 114 14th Street is present on the 1975 aerial photograph. Increased development to the south and east continued through the 1980s, as evidenced by the 1985 and 1989 aerial photographs. The storage facility east of 12th Street is present on the 1989 aerial photograph. By the mid-2000s, the surrounding area appears developed essentially to the current configuration.

4.3 Previously Prepared Environmental Reports

Ninyo & Moore (N&M) prepared a draft 'Phase I ISA' for the 13th Street Bridge Project in June 2013. The project boundary shown in N&M's ISA included 11 contiguous properties on 13th, Maple, and Walnut Streets. The site boundary described in N&M's assessment included the full parcel boundary of all properties that the proposed project area touched, and included one additional property at 114 14th Street, which is not part of AECOM's assessment. Since the proposed project area boundary in this area is entirely within the existing roadway and does not actually encroach onto the property at 114 14th Street, this property is not included as part of the project area in this ISA.

A clarifier and an AST were reported as present at both the Ramona Disposal Facility at 324 Maple Street (APN 28112132), and at the SDG&E storage yard at 110 14th Street (APNs 28118104, 28118105, and 28118106), which are both located directly west of the proposed project area boundary. No other information related to these features was described by N&M. A hazardous materials storage area was also reported on the eastern portion of the SDG&E storage yard. N&M indicated that used transformers were drained in the field prior to bringing to this facility, and the drained transformers were temporarily stored at this facility within secondary containment. N&M also observed expired chemicals in the hazardous materials storage area at the time of their assessment. Per the agreed upon scope of work, only publicly accessible areas were inspected during AECOM's site reconnaissance. AECOM did not enter buildings or structures on the privately-owned parent parcels upon which the proposed project area crosses. The buildings or structures on the parent parcels are not located within the proposed project area, which is expected to be limited to the roadway and areas immediately adjacent to the roadway. Therefore, AECOM did not confirm the presence or absence of stored chemicals on the parent parcels associated with the proposed project area limits. Based on the lack of records associated with hazardous materials releases to the environment at this facility and the expected groundwater flow direction beneath this portion of the proposed project area, this facility is not considered a REC with respect to the proposed project area, in AECOM's opinion. Refer to Section 5.3.2. for further discussion related to this facility.

N&M included a discussion of potential ADL, railroad components, TWW, ACM, and LBP. Since lead was used as an additive in gasoline until the mid-1980s, ADL can commonly be found in shallow soils adjacent to freeway ROWs and major roads. Based on the absence of freeways or major roads in the project area, ADL was not identified as a REC by N&M.

N&M did not observe railroad components in the project vicinity during their assessment, and although not observed within the proposed project area, N&M noted that wooden infrastructure (guardrails, telephone poles, fencing, etc.) may be treated with chemicals such as creosote, chromated copper arsenate, alkaline copper quaternary, copper azole, and other chemicals, known as TWW, and that sampling and analysis of potential TWW would be needed to confirm whether or not it had been treated. The potential presence of TWW was not identified as a REC by N&M.

In addition to potential ACM in site buildings, N&M noted that ACM may be present in pipe insulation on subsurface natural gas lines, cementitious water lines, and portions of bridges in the project area. Although LBPs have been banned from use in residential structures, N&M reported that it was still possible that LBP was used on painted curbs, poles, and roadway striping in the street ROWs. The potential presence of ACM and/or LBP was not identified as a REC by N&M.

4.4 Building Permit Records

A building permit records search was conducted by EDR for permits on-file with the San Diego County Development Services between the years 2013 through 2020. A copy of the building permit records provided is included in **Appendix C**. These records included permits for electrical and other building improvements on several parent properties within the proposed project boundary, and properties in the surrounding area along 13, Maple, and Walnut Streets. In 2005, a complaint was filed for a "dangerous building" present at 115 12th Street, the County-owned property in the southeastern corner of the proposed project area. The complaint indicated homeless and drug activity was occurring in this

dangerous structure. The specific location of the building was not indicated. The status of this complaint is closed.

Several permits have been issued for the SDG&E facility at 110 14th Street for electrical upgrades, parking lot improvements, fence upgrades, and other building improvements. An enforcement notice was issued in 2009 for the property at 156 Maple Street for operating as a storage yard for inoperable vehicles with no site plan. Status of this facility is listed as "in violation." No other information is available. A report of "homeless encampment monitoring" was also reported at this address in 2019 and 2020, with a status of "under investigation." No other information is provided.

Based on the information available, no additional violations or other permits listed appear to fall within cross streets of or within the boundary of the proposed project area. There were several additional enforcement actions, complaints, and violations in the permit package for a variety of issues, such as misuse of property (i.e., subletting), non-permitted signage, etc.; however, the locations listed are either vague and/or missing.

Initial Site Assessment for 13th Street Bridge Project

This page intentionally left blank.

5. Database and Records Review

5.1 User-Provided Information

Section 6 of the ASTM standard states that certain tasks, which will help to determine the possibility of RECs associated with the subject property, are generally conducted by the report user. This includes the following: reviewing title records for environmental liens or activity and land use limitations and considering awareness of any specialized knowledge (e.g., information about previous ownership or environmental litigation); experience related to RECs at the subject property; or significant reduction in the purchase price of the subject property. Typically, information related to these items should be provided by the report user. To assist the user in gathering information that may be material to identifying RECs, AECOM has provided the County (the users) with the User Questionnaire from the ASTM standard. The questionnaire has not been returned to the AECOM as of the date of this report.

AECOM was unable to interview persons with knowledge regarding title records, environmental liens, activity and use limitations, specialized information, and/or real estate value reduction issues associated with the proposed project area. The County provided title searches are discussed further in Section 5.2. All other information for this report was obtained from the EDR report, online agency database searches, and historical reports prepared by various entities.

5.2 Title Records/Environmental Liens

Per the agreed upon scope of work, chain-of-title and environmental lien searches were not performed as part of this assessment; however, the County requested title searches for several properties that fall within the proposed project area. As of the date of this report, title searches have been provided for several parcels, as summarized in **Table 1** of Section 2.4. There were no references to environmental liens or AULs in any of the title search reports reviewed to date. However, if information is received from additional title search reports provided by the County that significantly impact the conclusions of this report, this information will be forwarded upon receipt and an addendum to this report will be submitted.

5.3 Federal and State Database Review

Standard environmental record sources are defined in Section 8.2.1 of the ASTM standard. These records consist of selected federal and state environmental databases. ASTM also specifies the appropriate search distances from the proposed project area for which these records should be reviewed. AECOM retained the services of EDR of Shelton, Connecticut, to provide specified state and federal regulatory list information for potential sites of environmental concern located at or in the vicinity of the project area. EDR maintains a computerized geographic information system (GIS) listing of various state and federal databases in accordance with the ASTM standard. The database search was based upon ASTM-specified standard record sources. Additionally, databases searched by EDR satisfy records review requirements of the AAI rule. EDR includes these databases, when available, as a part of its report. Descriptions of each database are provided in Part GR-1 of the EDR report, which is attached to this report as **Appendix D**.

Based on AECOM's research, the proposed project area is not located on or within a 1-mile radius of tribal lands.

5.3.1 Summary of Site EDR Listings

No listings were identified specific to the proposed project area in the environmental agency databases searched by EDR; however, EDR records were reported for several parent parcels within the proposed project area. These sites are summarized in Section 5.3.2

5.3.2 Surrounding Site EDR Listings

According to the EDR report, approximately 44 sites were identified within their respective ASTM and/or EDR search distances from the proposed project area. Some of these sites were also listed in the SWRCB's on-line GeoTracker database. A discussion of select sites provided in the EDR report is provided in the bullets below. In general, the sites discussed were either listed in more than one database or may present a higher risk with respect to potential impacts to the proposed project area. Sites that present less risk, such as those with only waste disposal manifests database listings and no USTs or other high-risk operations, were not included in this discussion. The APN is provided in the discussion of sites associated with the parent parcels that the proposed project area crosses.

- Ramona Material Recovery Facility & Transfer Station, Ramona Recycling; San Diego County Ramona PHHWCF - 324 Maple Street (Map ID B3, B4, and B5, parent parcel APN 28112132): This facility is located in the northwestern corner of the proposed project area boundary, at the corner of Maple and Walnut Streets, and is listed in the Solid Waste Facility/Landfill, Solid Waste Recycling (SWRCY), AST, San Diego County Hazardous Materials Management Division (HMMD), California Environmental Reporting System (CERS) haz-waste, CERS tanks, and the National Pollutant Discharge Elimination System (NPDES), and the California Integrated Water Quality System (CIWQS) databases. This property, owned by Jemco Equipment Corporation, operates as a large-volume transfer and processing facility, with a permitted volume of up to 700 tons of waste per day. Accepted waste includes construction and demolition debris, green materials, agricultural waste, non-hazardous industrial waste, mixed municipal waste, and recycling materials. An AST is registered at this facility; however, the EDR report does not include specifics related to the size or contents of the AST. There is a reference under the permit section of this facility that describes two 500-gallon waste oil and mixed oil tanks, but no other information is reported. According to the HMMD database, several violations have been issued to this facility, the majority of which are compliance-related in nature (e.g., improper waste container labeling, failure to conduct and/or document required inspections and training). Based on N&M's Phase I ISA, discussed in Section 4.3, a clarifier is present at this facility; however, no specifics are reported in the EDR database related to the size or use of the clarifier. The majority of the database listings associated with this facility are compliance-related and are not indicative of a subsurface release. Since this facility has been in operation since the advent of Resource Conservation and Recovery Act (RCRA) regulations, the presence of this facility in and of itself does not represent a REC with respect to the proposed project area. Further, since the proposed project area only includes shallow excavation around the perimeter of this property, this facility is not considered a REC with respect to the proposed project area, in AECOM's opinion.
- SDG&E, SDG&E Ramona C&O, Ramona Disposal Service, Jemco Equipment Corp. 110 14th Street (Map ID D9 through D12, APNs 28118104, 28118105, and 28118106): This property is located in the southwestern portion of the proposed project area boundary and is listed in several databases, including RCRA small quantity generator, Facility Index System (FINDS), Enforcement and Compliance History Online (ECHO), California hazardous waste manifest information (HAZNET) database, AST, LUST, and San Diego County HMMD. Based on these database listings, petroleum products and hazardous materials are used and stored at this facility, and hazardous wastes are generated. This facility uses a parts washer, and an AST is registered for this property, but there is no information in the EDR report related to size or contents. In 2008, a small spill (less than 1 gallon) of diesel fuel was released into an on-site storm drain. The spill was cleaned up and the case was closed. Based on the groundwater flow direction determined by others for off-site properties in the area, groundwater is expected to flow to the west-northwest, away from the proposed project area. Based on the lack of records associated with hazardous materials releases to the environment at this facility and the expected groundwater flow direction beneath this portion of the proposed project area, this facility is not considered a REC with respect to the proposed project area, in AECOM's opinion.

A LUST and San Diego County Site Assessment and Mitigation (SAM) case exists for a former occupant of this property; however, the actual location of the identified release is in the western half

of the property, and not within the proposed project area boundaries. Details related to this LUST are further discussed in Section 5.4.1.

- Lakeside Furniture Manufacturing, Inc., Homestead Supply, Homestead Products 114 14th Street (Map ID G24 and G25): This property is located adjacent to the southwestern boundary of the proposed project area, south of the SDG&E property and is listed in the LUST, San Diego County SAM, San Diego County HMMD, Statewide Environmental Evaluation and Planning System (SWEEPS) UST, Hist CORTESE, San Diego County Local Oversight Program (LOP), and CERS databases. A LUST was identified at this facility in 1988 and was removed, and the case closed in 1989. The EDR report indicates that three USTs were present on this property: a 4,000-gallon diesel UST, a 550-unleaded gasoline UST, and a 550-gallon leaded gasoline UST. There is limited information related to delineation of impacts associated with this property. The EDR report indicates that only soils were affected during this UST closure; however, no groundwater information is available. Based on the expected groundwater flow direction determined for other properties in this area of the proposed project area (west), this facility is expected to be downgradient of the proposed project area. The case was closed with Department of Environmental Health (DEH) concurrence; therefore, this facility is not considered a REC but should be considered an HREC. AECOM notes that the proposed project area boundary in this area lies entirely within the existing roadway and does not encroach onto this parcel.
- Ramona Maintenance Station, Caltrans T0191 203 12th Street (Map ID 27): This property is located to the southeast of the proposed project area, east of the Ramona Library on the corner of Main and 12th Streets and is listed in the LUST, the San Diego County SAM, San Diego County HMMD, SWEEPS UST, Hist CORTESE, San Diego County LOP, and CERS databases. Two USTs (one 1,000-gallon gasoline and one 550-gallon diesel) were removed from this property in 1986, and various stages of remediation and groundwater monitoring have been completed at this property. The case was closed in 2006. Groundwater beneath this property was determined to flow toward the west-northwest, toward the proposed project area. Details related to this facility are further discussed in Section 5.4.1.
- Ramona Texaco, Ramona Chevron, Ramona Valero 1210 Main Street (Map ID J41 through J45): This facility is located across Main Street, approximately 640 feet southeast of the southernmost boundary of the proposed project area, and is listed in the historical underground storage tank (HIST UST), UST, San Diego County SAM and HMMD databases, LUST, AST, SWEEPS UST, San Diego County LOP, CERS, Hazardous Waste Tracking System (HWTS), EMI, and HAZNET databases. A release was discovered at this facility in 1998 during the removal and upgrade of the previous USTs located at this property. At that time, two 10,000-gallon gasoline and one 550-gallon waste oil USTs were removed, and one additional 10,000-gallon gasoline UST was abandoned in place.

Approximately 260 tons of gasoline-impacted soil were excavated at the time the USTs were removed. Several phases of subsurface investigations were completed throughout the early 2000s, and the investigations included soil borings; soil gas surveys, installation of monitoring wells; installation of a dual-phase extraction (DPE) system; and an air sparge/soil vapor extraction (AS/SVE) system to treat impacted soil, soil vapor, and groundwater. The AS/SVE operated at this site between 2013 and 2016. A documented gasoline (benzene, toluene, ethylbenzene, and xylenes [BTEX] and methyl-tert-butyl ether [MTBE]) contaminant plume extended off-site and beneath several properties to the west and across Main Street to the north. Monitoring wells were present on several off-site properties in this area, including beneath the Cavalry Church property at 114 14th Street (former Lakeside Furniture Manufacturing discussed above), the Ramona Library property at 1275 Main Street, and the Caltrans property at 203 12th Street, Two monitoring wells were also present in the southern end of 13th Street. According to a contaminant plume map from June 2017 provided in the October 2017 Corrective Action Plan (CAP), the benzene contaminant plume boundary terminated near the southern side of the Ramona Library building, approximately 250 feet southeast of the southernmost boundary of the proposed project area and hydrogeologically cross-gradient of the proposed project. The benzene concentration in this area

was estimated at 1 part per billion (ppb) in groundwater, which is equal to the federal maximum contaminant level (MCL) for benzene. MTBE is a more volatile compound that was historically used as an additive in gasoline, and the contaminant plume for this compound was much larger. The MTBE plume extended beneath most of the Ramona Library building and continued to the west-northwest where it was estimated to terminate in the vicinity of 14th Street and the vacant parcel south of the Cavalry Chapel property at 114 14th Street, approximately 100 to 150 feet south of the southernmost boundary of the proposed project area and hydrogeologically crossgradient of the proposed project. The plume map from this time period indicated that MTBE was estimated at 5 ppb in this area, which is below the MCL of 13 ppb for MTBE.

The October 2017 CAP also documented a detailed case history of this property and the remedial actions completed, and requested closure of the facility and removal and destruction of the AS/SVE system. A DEH letter of concurrence was issued in January 2018 stating that the DEH was in agreement with the course of action proposed in the CAP, pending completion of the public comment period. The public comment period ended in May 2018 and no comments were received. The CAP proposed remediation by natural attenuation as the course of action for this property. On September 12, 2018, the County of San Diego DEH issued a case closure letter stating that no further action (NFA) was required for this site. The components of the treatment system were removed in the months that followed, and all wells associated with this property were destroyed between August and September 2018. An NFA letter was issued by the San Diego County DEH on April 17, 2019.

The extent of the plume associated with this property is well defined and remediation has been completed, and the case is closed. The source of these impacts was removed and although residual groundwater impacts (benzene, MTBE) still exist in this area, the contaminant concentrations at the time of site closure were below state and federal action levels. With no ongoing source of impacts, contaminant concentrations are expected to attenuate further over time and impacts associated with this off-site contaminant plume are not expected to have a direct impact on the proposed project area. If groundwater pumping is conducted as part of future dewatering activities associated with the proposed project area, the potential that this off-site contaminant plume could be pulled toward the proposed project area at hazardous concentrations is minimal. This property presents an HREC to the proposed project area, in AECOM's opinion.

• Daniel's Liquor – 1350 Main Street (Map ID H31 through H36): This property is located approximately 590 feet south-southwest of the southern boundary of the proposed project area and is listed in several databases, including the UST, LUST, SWEEPS UST, HIST UST, Spills, Leaks, Investigations, and Cleanups (SLIC), CERS, CERS Hazwaste, CERS Tanks, HWTS, and San Diego County SAM and HMMD databases. A release associated with two 10,000-gallon gasoline USTs was discovered in 1998, and subsequent remediation and groundwater monitoring were conducted. The case was closed with DEH concurrence in 2013. Details are further discussed in Section 5.4.1.

Based on the current regulatory status (i.e., closed, no further action) and the distance and direction of the other sites included in the table that are within the search distances from the proposed project area, no other RECs have been identified.

5.3.3 EDR Orphan Summary Listings

EDR's Orphan Summary was also reviewed, which is a listing of sites that EDR was not able to map to specific locations due to insufficient/contradicting address information. No orphan site listings were identified in the EDR report.

5.3.4 Caltrans Risk Evaluation

In accordance with Caltrans guidance, each potentially affected parcel was preliminarily assessed and assigned a risk level. Risk categories consist of high, medium, or low, consistent with Figure 18-1

Hazardous Waste Sites for Risk Analysis from Chapter 18-Environmental Contamination, Article 4-Procedures of the Caltrans' PDPM. Figure 18-1 is included in **Appendix A**.

As stated in the PDPM, the figure is used only as a guide because the cost of investigation and remediation of a site in comparison to the construction costs of the project must also be considered when categorizing sites. Furthermore, the figure's characterization of design changes for the project is not warranted solely as a result of the risk assessment, as other environmental and contextual factors have been considered in the design's development. As such, the risk analysis is useful to assess the relative risks that may affect project cost and schedule. Investigation and remediation costs of low risk sites are generally well understood and are relatively low on average. Moderate risk sites are expected to cost twice as much as low risk sites and will likely require more time to investigate and/or remediate. High risk sites are expected to cost twice as much or more than moderate risk sites and will likely require extended time to investigate and/or remediate.

The criteria for these risk categorizations were based on land use and conditions that have the potential to produce or cause site contamination and materials that require special handling. The basis for determining each parcel's risk was based upon their use, regulatory status, visual observations, and the example sites for risk analysis. Based upon the preliminary screening, each parcel's risk is listed below in **Table 2**.

Table 2
Summary of Risk Evaluation Associated with Planned ROW Acquisitions

#	APN	Street Address	Owner of Record	ROW Acquisition and Type	Risk Level (High, Medium, or Low)	Risk Level Rationale
1	281-122- 25	405 North Maple Street	Exodus, LLC	Easement	High	Historically occupied by a sewage disposal facility (~30 years); historical best management practices unknown; chemical impacts in groundwater unknown; dewatering planned in this area during proposed project area
2	281-122- 29	343 Maple Street	Burch Robert & Victoria Living Trust	Easement	High	Historically occupied by a sewage disposal facility (~30 years); historical best management practices unknown; chemical impacts in groundwater unknown; dewatering planned in this area during proposed project area
3	281-121- 32	324 Maple Street	Jemco Equipment Corporation	Easement	Medium	Occupied by a recycling and waste transfer station since approximately the early 1990s, no records related to releases found; best management practices appear adequate; site operations do not occur within the proposed project area footprint
4	281-100- 01	1356 Walnut Street	Manigot Family Trust	No Easement	Not Applicable	No easement, not applicable

		Street	Owner of	ROW Acquisition	Risk Level (High,	
#	APN	Address	Record	and Type	Medium, or Low)	Risk Level Rationale
5	281-100- 18	156 Maple Street	MSW Partnership	Easement	High	Historically occupied by a junk yard (~20 years); historical best management practices unknown; chemical impacts in groundwater unknown; dewatering planned near the northern end of this property during proposed project area
6	281-182- 14	Walnut Street	Copart Inc.	Easement	Low	Historical and current low risk occupant(s)
7	281-182- 09	Walnut Street (no street number)	Copart Inc.	Easement	Low	Historical and current low risk occupant(s)
8	281-182- 18	12 th Street	Russell Anthony C Family Trust 03-14-97	Easement	Low	Historical and current low risk occupant(s)
9	281-182- 17	12 th Street	Russell Anthony C Family Trust 03-14-97	Easement	Low	Historical and current low risk occupant(s)
10	281-181- 06	110 14 th Street	SDG&E Co	Easement	Medium	Occupied by an electrical substation and storage yard (~40 years);historic best management practices unknown but appear adequate in recent years; site operations do not occur within the proposed project area footprint
11	281-182- 06	115 12 th Street	County of San Diego	No Easement	Not Applicable	No easement, not applicable
12	281-122- 14	242 Pine Street	Argleben Family Trust 03-05-92	Easement	Low	Recently developed (circa 2010) family- owned property utilized as a construction equipment storage yard

5.4 Additional Environmental Record Sources

On February 11, 2018, AECOM submitted public records requests via email to the California Environmental Protection Agency (CalEPA) Office of Environmental Health Hazard Assessment (OEHHA), the City of San Diego Water Utilities Industrial Waste Program, the County of San Diego DEH SAM and HMD, the California Fire Department (CalFire) public records act requests, and the Air Pollution Control District (APCD) – Public Records Office to determine if any files exist for the proposed project area related to a historical hazardous materials release that may have occurred. These initial Freedom of Information Act (FOIA) requests were followed up on by Ms. Perhala on November 14, 2018, and again on May 6, 2020, to determine if additional records had been reported since the initial February 2018 and November 2018 FOIA requests were submitted, as discussed in the following sections.

In addition to the public records requests submitted, AECOM conducted an on-line search of several state and federal agency databases, as discussed in the following sections.

5.4.1 County

AECOM searched the County of San Diego Assessor database for information on the project area. Information obtained from the County Assessor has been incorporated throughout this report where appropriate.

AECOM requested public records from the San Diego County APCD for the project area in February 2018. The APCD responded on February 12, 2018 and provided copies of several complaints that had been submitted at various times throughout 2008 for the property located at 156 Maple Street, which was occupied by H&M Recycling at that time. No details were provided associated with the complaints; however, the all were reported with a status of closed. AECOM followed up with the APCD on November 14, 2018, to inquire if additional records were available since the original February 2018 request. On November 15, 2018, APCD responded and indicated that the Ramona Disposal facility at 324 Maple Street has an area used for asbestos waste, but that APCD does not have a permit on file for this address.

AECOM followed up with the APCD again on May 6, 2020, to inquire if additional records were available since the November 2018 request, and also added additional parcels in the area of the proposed project to the request. On May 7, 2020, the APCD responded that no new records were on file for the properties at 110 14th Street and 156 Maple Street, and indicated they have no records for the property at 242 Pine Street. Compliance violations associated with improper labeling of a piece of construction equipment were issued in September 2019 and February 2020 for the property at 211 13th Street, adjacent to the southernmost extent of the proposed project area. A summary of historic permits from the early 1990s was provided for the property at 114 14th Street (Homestead Products), adjacent to the southwestern end of the proposed project area.

AECOM requested public records from the County of San Diego DEH SAM and HMD for the project area. As part of the May 2020 FOIA request, the DEH provided copies of several environmental assessment documents that were conducted as a result of plans to purchase and redevelop the two vacant parcels owned by the Russel Family Trust (APNs 28118217 and 28118218). Documents reviewed included the following:

- Phase I Environmental Site Assessment (ESA) report for APNs 28118217 and 28118218, dated July 2, 2019 and prepared by Advantage Environmental Consultants, LLC (AEC),
- Geotechnical Due Diligence report for APNs 28118217 and 28118218, dated June 28, 2019 and prepared by NOVA Services, Inc.,
- Transaction Screen Questionnaire (TSQ) completed in March 2020 by Ms. Laura Freitas, the San Diego County Department of General Services project manager and the property owner, Mr. Anthony Russel, and
- Phase I ESA report for APN 28118218, dated June 7, 2006 and prepared by EILAR Associates (EILAR).

No RECs were identified in the AEC or EILAR Phase I ESA reports, and according to the 2019 Phase I ESA and TSQ, the property owner was unaware of any environmental concerns associated with either parcel. During the 2019 geotechnical investigation, five subsurface borings were completed on these parcels. The buildings associated with the proposed development of these parcels would likely be located primarily on 28118217 and the southern portion of 28118218; the borings were focused in this area. Since these borings were completed as part of a geotechnical investigation, no geochemical analysis was performed on any soil samples collected; however, no visual or olfactory impacts were noted in the boring logs reviewed. Fill material was encountered at between approximately 4 to 7 feet bgs, and groundwater was encountered between approximately 10 to 17 feet bgs. Fill materials were described as silty to clayey sands and sandy clays of medium dense and firm consistency. Bedrock was encountered between approximately 30 feet bgs in the northernmost boring to 10 feet bgs in the southernmost boring completed. The boring locations are shown in Figure 3-1 of the geotechnical report, a copy of which is included in **Appendix E**.

In March 2020, the County of San Diego Department of General Services submitted a request to the San Diego County DEH SAM Division to conduct a review of the 2019 environmental documents prepared for APNs 28118217 and 28118218. Mr. James Clay of the County DEH SAM Division summarized his findings in a letter dated March 17, 2020. Copies of this correspondence are included in **Appendix E**. The County DEH concluded that, due to the historical agricultural use of the area, shallow soils should be evaluated for the presence or absence of pesticides. A human health risk assessment was recommended if pesticides were detected in soil at concentrations that exceed California Department of Toxic Substance Control (DTSC) screening levels. The majority of the project area was likely utilized as agricultural crop land between the 1940s through the early 1970s. Based on this, there is the potential for pesticides, herbicides, arsenic, and/or fertilizers to have been applied to soils within the project area. Based on the non-residential use of the proposed project area, the potential presence of residual concentrations of these contaminants remaining in shallow soils (if any) is considered a DMC, in AECOM's opinion.

A retroactive geotechnical boring permit dated March 13, 2020, was reviewed for the completion of four geotechnical borings on the western portion of one of the SDG&E-owned parcels at 110 14th Street. The original boring permit request was submitted in January 2020. The borings were planned in an off-site area to the west of the portion of this property that is adjacent to the proposed project area. Remote Waste Consolidation Annual Reports for 2018 and 2019 were also provided for this property. No additional pertinent information was contained in these documents.

The DEH provided records for several other properties along the project alignment. Many of the records provided were related to compliance inspections for various occupants of the parent parcels adjacent to the proposed project area, or were documents that are available and were reviewed in the EDR report and/or on the SWRCB GeoTracker website. Pertinent information from these records is discussed in Section 5.4.1.

5.4.2 State

5.4.2.1 State Water Resources Control Board

AECOM conducted a search proposed project area on the CalEPA's SWRCB online GeoTracker® database for the project area. The GeoTracker® database contains information regarding contaminated property investigations consisting of LUSTs; Leaking Underground Fuel Tank; SLIC; Military Sites; Land Disposal; permitted UST facilities; Waste Discharge Requirement Sites; and agricultural waivers program sites (Irrigated Lands Regulatory Program). The project area was not listed in the SWRCB database; however, surrounding properties with the potential to have an impact on the proposed project area were identified and are discussed below.

Boring permits from 2012 and 2017 were submitted by Allied Geotechnical Engineers, Inc. on behalf of the County for completion for geotechnical borings to be completed in the public ROW adjacent to 156 Maple Street and near Santa Maria Creek as part of the proposed 13th Street Bridge Project. Both permits indicated that the purpose of the borings was part of a geotechnical investigation for proposed construction. A boring completion report was submitted following completion of the borings in April 2012 and June 2017 presenting the results of these geotechnical evaluations. Since these borings were associated with a geotechnical evaluation, no chemical analysis was conducted during completion of the borings, and no information related to environmental impacts was included in the scope of this report.

A boring permit from February 2018 was submitted by Geocon, Inc. on behalf of Jemco Equipment Corporation for completion of a geotechnical boring at 324 Maple Street. One boring was planned for installation as a monitoring well on this property. A boring completion report was submitted following completion of this boring in April 2018. The boring completion report indicated that no laboratory testing was performed to assess contamination during completion of this boring. Groundwater was encountered at approximately 18.5 feet bgs, and the boring was backfilled with a cement slurry upon completion.

A LUST was reported at Jemco Equipment Corporation (Ramona Disposal Service), at 110 14th Street. This property is currently owned by SDG&E; however, the physical location of this release was on the westernmost portion of the three contiguous parcels owned by SDG&E in this area (see footnote in **Table**

1 in Section 2.2). A 2002 closure report indicates that two USTs, a 10,000-gallon diesel and a 550-gallon waste oil UST, were removed at that time. Holes were observed in the tanks upon removal, and approximately 528 cubic yards of soil and 276 gallons of impacted groundwater were removed and disposed of off-site. Five monitoring wells were installed around the former UST, near the southern central boundary of this property, upon removal of the USTs. The monitoring wells were monitored for just over 2 years following removal of the USTs. This report also indicated there is a production well approximately 90 feet from the excavation but does not specify which direction. Groundwater at this location was encountered between 19 and 22 feet bgs and was determined to flow to the northwest. This case was closed in 2002, and no contaminant compounds were detected in groundwater at the time of closure. No information is available on the current status of these monitoring wells; however, the closure documentation indicates the wells had not been decommissioned at the time of closure (2002). Based on the available information, the release at this property appears to have been limited in nature, and groundwater was determined to flow toward the west, away from the project area. Therefore, this facility is not expected to present a REC with respect to the project area, but rather an HREC.

A LUST was reported at the Lakeside Furniture Manufacturing, Inc. facility located adjacent to the southwestern boundary of the project area at 114 14th Street. This property is currently occupied by the Cavalry Church. Very little information is available on the GeoTracker website associated with this LUST case; however, the San Diego County DEH provided additional records for this property as part of the May 2020 FOIA request. The case was assigned a DEH number H09213-001, opened in August 1988 and closed in January 1989. The DEH conducted an inspection of this property in February 2003 and found that a monitoring well associated with the 1989 LUST case was still present on this site. The DEH ordered this well to either be maintained in accordance with applicable regulatory requirements or destroyed. A monitoring well destruction permit was subsequently filed in June 2003, and the monitoring well was destroyed. There were previously two additional monitoring wells along the southern boundary of this property, which were associated with the groundwater contaminant plume emanating from the Ramona Valero gasoline filling station at 1210 Main Street. These monitoring wells were destroyed sometime between August and September 2018 during site closure activities completed for the Ramona Valero station. Based on the expected groundwater flow direction in this area (west), and since the 1989 LUST case associated with Lakeside Furniture Manufacturing was closed with DEH concurrence, this facility is not considered a REC with respect to the project area, but rather an HREC.

A LUST was reported at the former Caltrans maintenance facility, located at 203 12th Street, approximately 375 feet southeast of the southern boundary of the proposed project area. In 1986, a 1,000-gallon gasoline and a 550-gallon diesel UST were removed from this property. Between 1986 and 2005, various phases of investigation and remediation were conducted subsequent to removal of these USTs, including completion of 63 soil borings, installation of 10 monitoring wells, removal of approximately 175 tons of petroleum-impacted soil, removal of 12,000 gallons of impacted groundwater, and the addition of 60 pounds of oxygen release compound. The depth to groundwater at this facility ranged between approximately 16 and 21 feet bgs, and was determined to flow in a west-northwesterly direction, toward the project area. By 2005, contaminants in groundwater were not detected above laboratory detection limits in the wells closest to the project area. Contaminants detected in the eastern, southeastern portion of this property had indicated a generally stable to decreasing trend, and it was assumed that since the source was removed, natural attenuation of remaining contaminants would occur. In March 2006, the DEH approved closure of this case. Based on the limited nature of the release at this property and well-defined delineation of impacts, it is unlikely that this release would have a direct impact on the project area, and it is not considered a REC, but rather an HREC.

Two LUST cases have been reported for the Ramona Oil Company, located at 1000 Olive Street, approximately 700 feet northeast of the northernmost extent of the project area. The first case has very little information available on the GeoTracker website, apart from the DEH case number H03036-001, opened in May 1988 and closed in January 1989. The second LUST case (H03036-002) was opened in November 1998, and was associated with six gasoline and diesel USTs ranging in size from 8,000 gallons to 10,000 gallons. Four monitoring wells were installed, and limited volatile organic compound (VOC) impacts were detected in groundwater during site monitoring activities. Groundwater was encountered between 11 and 14 feet bgs, and groundwater flow direction was determined to be toward the southwest.

A closure letter and no further action were documented in a letter dated July 13, 2010, by the DEH. At the time of closure, concentrations of contaminants analyzed in groundwater were below laboratory detection limits in the farthest downgradient monitoring well on the property, closest to the project area. The closure report indicates a well destruction permit was issued in April 2010; however, no information related to the current status is available on GeoTracker. Currently, registered USTs are in use at this property. Based on the closed status of the release identified during this UST closure, and based on the distance and direction of this property from the project area, this facility is not considered a REC with respect to the project area.

A LUST case (DEH Case #H20730-002) was reported for Daniel's Liquor at 1350 Main Street, approximately 560 feet south-southwest of the southernmost extent of the proposed project area. Two 10,000-gallon gasoline USTs were removed in 1998, along with 236 tons of gasoline-impacted soil. Seven groundwater monitoring wells were installed and were monitored (approximately) quarterly since that time until 2013 when the case was closed. Several regulatory documents are available for this property on the GeoTracker website; however, most recently a DEH closure letter indicating no further action needed was submitted in March 2013. A permit application to destroy the site monitoring wells was submitted to the DEH in March 2013; however, no information is available relating to the current status of these wells. Groundwater flow beneath this property was determined to be toward the northwest. Given the distance and downgradient/crossgradient direction from the proposed project area, and closed status of this DEH case, releases from this property would not likely have a direct impact on the proposed project area.

The Ramona Texaco facility (currently Ramona Valero) located at 1210 Main Street has an extensive history associated with LUSTs that were discovered in 1998 during the removal and upgrade of the previous USTs. Details associated with this property were discussed in Section 5.3.2.

Numerous additional registered USTs and LUST cases with both open and closed statuses are present along Main Street in both directions from the site. Based on the distance and direction of these facilities from the proposed project area, releases at these locations are not expected to have a direct impact on the proposed project area.

5.4.2.2 California Department of Toxic Substances Control

AECOM searched the DTSC online EnviroStor database for California Cleanup Sites involving the DTSC. The EnviroStor database consists of federal National Priorities List (NPL) sites, state response sites, voluntary cleanup sites, and school cleanup sites. Neither the proposed project area nor surrounding properties in the immediate area were identified in the on-line DTSC EnviroStor database.

5.4.2.3 California Department of Resources Recycling and Recovery

AECOM searched the on-line California Department of Resources, Recycling, and Recovery (CalRecycle) Solid Waste Information System (SWIS), which was reviewed to supplement the information provided in the EDR report. The Ramona Transfer Station at 324 Maple Street was listed in the CalRecycle SWIS database, which is discussed in Section 5.3.1. Ramona Organics was also listed at this location, but no other information was provided.

5.4.2.4 California Governor's Office of Emergency Services

AECOM searched the California Governor's Office of Emergency Services (Cal OES) HazMat Spill Notification database. The Cal OES maintains a database of hazardous materials spill notifications. In California, any significant release or threatened release of hazardous material requires immediate reporting by the responsible party. A search of the HazMat Spill Notification database maintained by Cal OES was performed for Ramona. No listings for 13th, Maple, or Walnut Streets were found in the on-line Cal OES database.

5.4.2.5 California Office of Environmental Health Hazard Assessment

AECOM contacted the OEHHA for information pertaining to environmental health hazards reported on the parcels within the proposed project area boundary. Requests were sent in February and November 2018, and again in May 2020. The OEHHA responded to the 2018 requests and reported that they did not have records for the proposed project area and associated parcels within project boundary. As of the date of this report, an additional response has not been received subsequent to the May 2020 inquiry.

5.4.2.6 California Fire Department

On February 21, AECOM received a response to our February 11, 2018 FOIA request from CalFire indicating that there are no records associated with any site within the proposed project area boundary, but that the Office of the State Fire Marshal (OSFM) indicated a hazardous material incident occurred at the facility at 324 Maple Street. No additional information was provided. On November 14, 2018 AECOM followed up with CalFire and the OSFM to check if any additional records were available since the original February 2018 request. No additional records were reported by OSFM. AECOM followed up with CalFire and the OSFM again on May 6, 2020. A response from the CalFire legal office was received on May 14, 2020 indicating that the Department of Forestry, CalFire, and the OFSM Certified Unified Program Agency (CUPA) found no documents related to the proposed project area or any adjacent parent parcel within the search area.

5.4.3 Federal

AECOM searched the U.S. EPA's Envirofacts and Superfund Enterprise Management System (SEMS) online databases. The SEMS database replaced the Comprehensive Environmental Response, Compensation and Liability Information System (CERCLIS) which has since been retired. SEMS includes the same data fields and content as CERCLIS, which consists of sites being assessed under the Superfund program (NPL sites), hazardous waste sites, and potential hazardous waste sites. AECOM also searched the US EPA's ECHO database, which consists of US EPA compliance history at a site. Lastly, AECOM conducted a search of the US EPA's Envirofacts Data Warehouse (Envirofacts) online databases. The Envirofacts database retrieves information obtained from 17 national systems, including the CERCLIS, Superfund program (NPL sites), hazardous waste sites, and potential hazardous waste sites. The proposed project area boundary was not listed in any of the US EPA databases searched; however, several of the parent parcels were found. The Ramona Disposal Services property at 324 Maple Street and the SDG&E property at 110 14th Street were both listed in the Envirofacts and ECHO databases, which are consistent with the EDR database report listings discussed in Section 5.3.1. The current compliance status for both properties indicates there are no current violations on record. No superfund sites were listed within the vicinity of the proposed project area.

AECOM performed a review of online records available on the National Pipeline Mapping System (NPMS) public map viewer maintained by the U.S. Department of Transportation's Pipeline and Hazardous Materials Safety Administration (PHMSA), for gas transmission or hazardous liquid pipelines on or adjacent to the proposed project area. No gas transmission or hazardous liquid pipelines were identified on or adjacent to the proposed project area that are within the PHMSA's jurisdiction.

Initial Site Assessment for 13th Street Bridge Project

This page intentionally left blank.

6. Findings and Opinions

AECOM performed an ISA for the proposed 13th Street Bridge Project located in the unincorporated community of Ramona, within the County of San Diego, California. This ISA was conducted in general accordance with Chapter 10 of the Caltrans SER Online Handbook and the procedures described in Caltrans' Project Development Procedures Manual, Chapter 18-Environmental Contamination, Article 3-Policies, dated February 28, 2006, for Initial Site Assessments. In addition, this ISA report was performed in general accordance with ASTM E 1527-13. Any exceptions to, or deletions from, this practice are described in Sections 1.3 through 1.5 of this report.

Per the ASTM standard, potential findings can include RECs, including HRECs, CRECs, and DMCs. RECs, CRECs, HRECs, and DMCs were defined in Section 1.1 of this report. Based on the results of the ISA, the following sections summarize the findings and opinions of the proposed project area.

6.1 Recognized Environmental Conditions

Based on the above-described activities, the following RECs were identified in connection with the proposed project area:

- Since the early to mid-1990s, a vehicle salvage yard has operated at 156 Maple Street. This property is located south of Walnut Street and West of 13th Street, and is the parent parcels of the portion of the proposed project area on the southwestern side of 13th Street. The portions of this property observed during AECOM's site visit that are within the proposed project area were not paved. Given the nature of the business that operates at this location, the potential exists for both shallow and deep soil and/or groundwater to be impacted with petroleum hydrocarbons, PCBs, solvents, or other contaminants resulting from leaking vehicles. Although the proposed project area footprint only extends onto the outer boundary of this property, impacted soil may be encountered in shallow soils in this area. Therefore, this vehicle salvage yard property is considered to present a REC to the proposed project area, in AECOM's opinion.
- A sewage disposal facility was present adjacent to the northeastern portion of the proposed project area for approximately 30 years. Three ponds were present in this area, one of which was located adjacent to the northeastern boundary of the proposed project area. Sewage disposal facilities have the potential to receive untreated wastewater from various sources, including domestic, municipal, and/or industrial liquid waste and it is likely that the ponds were unlined. No information has been found related to the types of wastes disposed at this facility. Untreated sewage may potentially contain contaminants such as oils and greases, heavy metals, PCBs, PAHs, dioxins, furans, pesticides, phenols, and chlorinated organics. The property in this area has been redeveloped for approximately 40 years with various commercial buildings. It is likely that at the time of redevelopment, shallow soils were reworked during grading/construction activities; however, no information related to the presence or absence of groundwater impacts in this portion of the proposed project area was found. Should dewatering be conducted as part of future construction activities, if impacted groundwater is present in this area, the potential exists that residual impacts could be pulled toward the proposed project area. Therefore, this former sewage disposal facility presents a REC in connection with the proposed project area, in AECOM's opinion.

6.2 Controlled Recognized Environmental Conditions

Based on the above-described activities, no CRECs were identified in connection with the proposed project area.

6.3 Historical Recognized Environmental Conditions

Based on the above-described activities, the following three HRECs were identified in connection with the proposed project area:

• Uncontrolled releases associated with LUSTs were identified at four off-site properties in the immediate vicinity of the proposed project area. These include the former Ramona Disposal Facility at 110 14th Street, the former Lakeside Furniture Manufacturing Company at 114 14th Street, the Caltrans Storage Yard property located at 203 12th Street, and the former Ramona Texaco (currently Ramona Valero) retail gasoline filling station at 1210 Main Street. Impacts associated with these LUST sites were remediated to acceptable regulatory levels at the time the assessments were completed, and each of these off-site properties has documented San Diego Department of Environmental Health DEH concurrence that no further action was needed. Since the source of contamination in the subsurface was terminated and release areas remediated in accordance with state and federal guidelines, the potential for releases from these off-site locations to have a direct impact on the proposed project area are minimal. These facilities are considered HRECs to the proposed project area, in AECOM's opinion.

6.4 De Minimis Conditions

Based on the above-described activities, the following DMCs were identified in connection with the proposed project area:

- Surficial releases of potentially hazardous fluids and/or petroleum products may be present in the roadways as a result of motor vehicle accidents and/or other releases. Given that the majority of the surfaces of 13th and Maple Streets are unimproved (not paved), it is possible that potential fluids released from motor vehicles could have impacted surficial soil and potentially seeped into the subsurface. Typically, these releases are generally localized and cleaned up fairly quickly; therefore, these potential surficial releases are considered DMCs, in AECOM's opinion.
- The majority of the proposed project area was likely utilized as agricultural land between the 1940s through the early 1970s. Based on this, there is the potential for pesticides, herbicides, arsenic, and/or fertilizers to have been applied to soils within the proposed project area. Based on the non-residential use of the subject property, the potential presence of residual concentrations of these contaminants remaining in shallow on-site soils (if any) is considered a DMC.
- Evidence of illegal dumping/disposal of trash was observed in various portions of the proposed project area (i.e., tires, furniture, etc.). No staining or other concerns (i.e., hazardous materials or wastes) were observed associated with these items, and the presence of such items does not represent a material threat to the environment. Therefore, AECOM considers this a DMC.
- The potential for surficial impacts from ADL resulting from the historical use of leaded gasoline
 exists in the proposed project area. Lead was an additive used in gasoline until the mid-1980s and
 is commonly found in shallow soils adjacent to high-traffic volume roadways. Based on the absence
 of freeways or major roads within the proposed project area, the likelihood of ADL being present is
 low. Therefore, AECOM considers this a DMC.
- TWW comes from old wood that has been treated with chemical preservatives such as arsenic, chromium, copper, creosote, and pentachlorophenol, which help protect the wood from insect attack and fungal decay while it's being used. These hazardous chemicals are known to be toxic or carcinogenic and can pose a risk to human health and the environment. Harmful exposure to these chemicals may result from touching, inhaling, or ingesting TWW particulate (e.g., sawdust and smoke). TWW in the proposed project area includes the roadside wooden utility poles, which are considered a DMC, in AECOM's opinion.
- Painted curbs and protective bollards that may potentially contain LBP were noted within the
 proposed project area boundary in some areas. The Consumer Product Safety Commission
 banned the use of paint containing lead above certain thresholds for residential uses; however, it is
 possible that LBP was used in industrial settings, such as for street improvements. The potential
 presence of LBP is considered a DMC, in AECOM's opinion.

- Buried utility lines within the proposed project area have the potential to contain ACMs. Relocation
 of buried utility lines in the proposed project area would be the responsibility of the public utility
 company (i.e., SDG&E) and therefore are considered a DMC to the proposed project area, in
 AECOM's opinion.
- Thermoplastic paint and yellow-painted traffic stripes/pavement markings typically contain lead chromate. Residue produced when yellow thermoplastic and yellow paint are removed may contain heavy metals in concentrations that exceed established thresholds and may produce toxic fumes when heated. No yellow thermoplastic paint was observed within the paved portions of the roadways on Maple Street or Walnut Street. Yellow thermoplastic paint was observed in the paved portion of 13th Street adjacent to the southern boundary of the proposed project area. Based on the date of the original construction of 13th Street, the existing yellow thermoplastic paint and pavement marking originally used for traffic striping within the paved sections of the roadway in this area may contain lead chromate, which is considered a DMC, in AECOM's opinion.

Initial Site Assessment for 13th Street Bridge Project

This page intentionally left blank.

7. Recommendations

AECOM performed an ISA of the proposed project area in general conformance with the scope and limitations of Caltrans guidance and ASTM Practice E 1527-13. No physical environmental sampling was performed. Any exceptions to, or deletions from, this practice are described in Sections 1.4 and 1.5 of this report. Additional services included are described in Section 1.2 of this report. Based on the findings and conclusions, AECOM has the following recommendations:

- Based on the presence of the sewage disposal facility for approximately 30 years near the northern
 area of the project and the auto salvage yard for more than 20 years at 156 Maple Street, AECOM
 recommends conducting a Phase II investigation to characterize soil and groundwater in the vicinity
 of these properties.
- It is AECOM's understanding that dewatering may be conducted during the proposed project. Historical unauthorized releases to groundwater have occurred from several sites in the surrounding area and groundwater quality in the vicinity of the proposed project area is unknown; therefore, if groundwater will be generated over a period of several days or weeks that will require disposal or other handling, then AECOM recommends conducting a dewatering study. Depending on the results of the dewatering study, groundwater generated during construction may require treatment prior to disposal. Prior to conducting site dewatering activities, all necessary permits should be filed with the RWQCB and/or other state or local governing agencies prior to the start of construction.
- Prepare a site-specific health and safety plan(s) in accordance with Caltrans requirements prior to commencing subsurface investigative field activities. Upon completion of the Phase II investigation, the results should be summarized in a site investigation report. Based on the information obtained during the Phase II investigation, the contract special provision, construction plans, and all other construction documents should be revised to clearly identify the extent of contamination within the project area, if such contamination is identified, and should clearly state the requirements for proper management of all impacted subsurface materials prior to the start of construction.
- Although no other potential sources of impacts were identified with respect to the project area
 during this assessment, should impacted material be encountered during construction of the
 proposed project area, excavated materials should be handled and disposed in accordance with
 applicable regulations, and the appropriate health and safety measures should be implemented
 prior to and during construction to ensure the safety of field personnel handling impacted materials.
- Based on the potential for the existing yellow thermoplastic paint traffic striping and/or pavement
 marking within the roadway to contain lead or other heavy metals at hazardous concentrations, a
 Debris Containment and Removal Work Plan and Lead Compliance Plan should be completed prior
 to commencement of the 13th Street Bridge project, which should include a discussion and
 procedures for the removal, containment, storage, and disposal of any painted surfaces within the
 proposed project area.
- Based on the historical use of the proposed project area as agricultural crop land, pesticideimpacted soils may be present in the vicinity of the proposed project area, which if disturbed should
 be evaluated to ensure worker safety. If excavated soils are to be transported off-site from the
 project area they should also be sampled for classification purposes.
- Utility relocations are anticipated during the proposed project area. The relocation of utilities within
 the proposed project area would be the responsibility of the public utility companies. Dewatering
 activities are not anticipated associated with these utility relocations.
- ADL may be present in the unpaved areas adjacent to the roadway, which if disturbed should be
 evaluated to ensure worker safety. If excavated soils are to be transported off-site from the project
 area they should also be sampled for classification purposes.

- TWW such as roadside wooden utility poles and signposts should be handled properly in accordance with applicable regulations and may require special removal, handling, and disposal.
- Suspect LBP associated with painted curbs and protective bollards within the proposed project area boundary should be sampled and handled in accordance with applicable regulations to ensure worker safety and for classification purposes.
- Illegally dumped materials and trash within the project area should be removed and properly disposed during project construction activities.
- Contractors working on the proposed project area, or removing soil materials and/or groundwater
 from the project area, should be aware of appropriate handling and disposal methods or options.
 Higher levels of potential contaminants could be present at some locations; therefore, material
 moved or removed may require individual or specific testing to verify it is at levels below regulatory
 action limits.
- California Government Code 4216 requires that any operator or excavator call Underground
 Services Alert of California ("DigAlert") two working days before any planned excavation by dialing
 811. Delineation of the proposed excavation area is mandatory. The area to be excavated should
 be marked with water-soluble or chalk-based white paint on paved surfaces or with other suitable
 markings such as flags or stakes on unpaved areas prior to calling DigAlert.
- As is the case for any project that proposes excavation, the potential exists for unknown hazardous contamination to be revealed during project construction. For any previously unknown hazardous waste/material encountered during construction, the procedures outlined in Caltrans' Chapter 9 Unknown Hazards Procedures should be followed.

8. Environmental Professional Statement

Ms. Kirsten Bradford was the Environmental Professional (EP) for this project. Ms. Bradford's EP statement is below and her resume is provided in **Appendix F**.

I declare that, to the best of my professional knowledge and belief, I meet the definition of an EP as defined in §312.10 of 40 Code of Federal Regulations (CFR) and that I have the specific qualifications based on education, training, and experience to assess a property of the nature, history, and setting of the site. I have developed and performed all the appropriate inquiries in conformance with the standards and practices set forth in 40 CFR Part 312.

Signature: Date: May 22, 2020

Initial Site Assessment for 13th Street Bridge Project

This page intentionally left blank.

9. References

9.1 Persons Interviewed

Ms. Keshia Montifolca and Ms. Gayle Getz of the County of San Diego Department of Public Works were contacted for questions regarding site history and proposed project area development plans by Ms. Sheryll DelRosario and Mr. Michael Anguiano of AECOM via teleconference and email correspondence throughout 2018 and May 2020 (respectively) as part of this ISA.

9.2 Agencies Contacted

- Assessor parcel information, reviewed for San Diego County, California at https://arcc.sdcounty.ca.gov/Pages/default.aspx. This information was reviewed online by Ms. Perhala of AECOM on January 30 and November 29, 2018, and May 6, 2020.
- CalFire http://www.calfire.ca.gov/about/about contact us recordsandrequests. Requests emailed to PRA.Request@fire.ca.gov on February 11 and November 14, 2018, and May 6, 2020.
- California Department of Conservation, California Geological Society, Mineral Resources, Hazardous Minerals, http://www.conservation.ca.gov/cgs/minerals/hazardous_minerals/asbestos. Online database search conducted by Ms. Perhala of AECOM on November 29, 2018.
- California Department of Resources Recycling and Recovery (CalRecycle), Solid Waste Information System (SWIS), https://www2.calrecycle.ca.gov/swfacilities/directory. Online database search conducted by Ms. Perhala of AECOM on November 29, 2018 and May 6, 2020.
- City of San Diego Water Utilities Industrial Wastewater Control Program 9192 Topaz Way, MS 901D, San Diego, CA 92123-1119. Faxed request to 858.654.4110 on February 12 and November 14, 2018, and May 6, 2020.
- County of San Diego Department of Environment Health Site Assessment and Mitigation and Hazardous Materials Division. Request emailed to PublicRecords.DEH@sdcounty.ca.gov on February 11 and November 14, 2018, and May 6, 2020.
- County of San Diego Department of Public Works. http://sdcounty.maps.arcgis.com/home/webmap/viewer.html?webmap=0a0c01a81ddb4d60861f0c590082fae3. Records reviewed online by Ms. Perhala on February 11, 2018 and May 6, 2020.
- County of San Diego General Plan https://www.sandiegocounty.gov/content/dam/sdc/pds/gpupdate/docs/GP/MobilityElement.pdf. This information was reviewed online by Ms. Perhala of AECOM on January 30, 2018.
- Environmental Protection Agency Envirofacts database, http://www.epa.gov/enviro/. Online database search conducted by Ms. Perhala of AECOM on November 29, 2018 and May 6, 2020.
- Environmental Protection Agency Superfund Enterprise Management System (SEMS) database, https://cumulis.epa.gov/supercpad/cursites/srchsites.cfm. Online database search conducted by Ms. Perhala of AECOM on November 29, 2018 and May 6, 2020.
- Pipeline and Hazardous Materials Safety Administration (PHMSA), Pipeline Information Management Mapping Application (PIMMA), public map viewer, https://www.npms.phmsa.dot.gov/. Online database search conducted by Ms. Perhala of AECOM on November 29, 2018.
- Public Records Request submitted to Air Pollution Control District (APCD). Request emailed to apcdpermits@sdcounty.ca.gov on February 11 and November 14, 2018, and May 6, 2020.

- Public Records Request submitted to State of California Office of Environmental Health Hazard Assessment (OEHHA) at http://oehha.ca.gov/public_info/oehhapra.html. Monet Vela, Public Records Act Coordinator, 1001 I Street, PO Box 4010, MS 23B (#58c), Sacramento, California 95812, (916) 323-2517, monet.vela@oehha.ca.gov. Request submitted via email on February 11 and November 14, 2018, and May 6, 2020.
- State of California Department of Conservation, Division of Oil, Gas, and Geothermal Resources online database search conducted at http://www.conservation.ca.gov/dog/geothermal/Pages/Index.aspx. Online database search conducted by Ms. Perhala of AECOM on November 29, 2018.
- State of California Department of Conservation, Division of Oil, Gas, and Geothermal Resources (DOGGR), DOGGR Well Finder, http://www.conservation.ca.gov/dog/Pages/WellFinder.aspx. Online database search conducted by Ms. Perhala of AECOM on November 29, 2018.
- State Department of Toxic Substances Control (DTSC). EnviroStor online database search conducted at https://www.envirostor.dtsc.ca.gov/public/map/?myaddress=ramona. This information was reviewed online by Ms. Perhala of AECOM on January 30 and November 29, 2018, and May 6, 2020.
- State Water Resources Control Board (SWRCB). GeoTracker online document search conducted at http://geotracker.waterboards.ca.gov/ on January 30 and November 29, 2018, and May 6, 2020. Reviewed various reports for off-site properties, including but not limited to the reports included in Section 9.3 below.
- State Water Resources Control Board (SWRCB). San Diego Region Basin Plan https://www.water_boards.ca.gov/sandiego/water_issues/programs/basin_plan/docs/sdrwqcb_basinplanmap.pdf.
- United States Environmental Protection Agency (US EPA). Comprehensive Environmental Response, Compensation, and Liability Information System (CERCLIS) online database, https://cumulis.epa.gov/supercpad/cursites/srchrslt.cfm?start=1. Online database search conducted on January 30 and November 29, 2018, and May 6, 2020.
- United States Environmental Protection Agency (US EPA). Enforcement & Compliance History Online (ECHO), https://echo.epa.gov/facilities/facility-search/results. Online database search conducted on January 30 and November 29, 2018, and May 6, 2020.

9.3 Documents Reviewed

- Advantage Environmental Consultants, LLC, Phase I Environmental Site Assessment, Ramona Russell Property, County of San Diego APNs 281-182-17-00 and 281-182-18-00, Ramona, California. July 2, 2019.
- Aerial imagery copyrighted 1994, 1996, 2002, 2003, 2004, 2005, 2008, 2009, 2010, 2012, 2013, 2014, 2015, 2016, 2017, and 2018 of the proposed project area. www.google.earth.com.
- ASTM E 1527-13, Standard Practice for Environmental Site Assessments: Phase I Environmental Site Assessment Process, dated November 2013. www.astm.org.
- California Department of Conservation, Geologic Map of the San Pasqual 7.5-minute Quadrangle, San Diego County, California. 2006 and 2007.
- California Department of Transportation (Caltrans), Project Development Procedures Manual (PDPM), Chapter 18-Environmental Contamination, Article 3-Policies and Article 4-Procedures, dated February 28, 2006, http://www.dot.ca.gov/hq/oppd/pdpm/pdpmn.htm.

- California Department of Transportation (Caltrans), Standard Environmental Reference (SER) Online Handbook, Chapter 10 Hazardous Materials, Hazardous Waste, and Contamination, http://www.dot.ca.gov/ser/vol1/sec3/physical/ch10haz/chap10.htm.
- Compliance Monitoring Services, Corrective Action Plan, Former Ramona Texaco Station, 1210 Main Street, Ramona, California DEH Case #H12984-001, October 11, 2017 reviewed online at http://geotracker.waterboards.ca.gov/esi/uploads/geo_report/4345596551/T0608181922.PDF.
- Compliance Monitoring Services, Well Destruction Reports, Former Ramona Texaco Station, 1210 Main Street, Ramona, California DEH Case #H12984-001, January 31, 2019 reviewed online at https://documents.geotracker.waterboards.ca.gov/esi/uploads/geo_report/1559821009/T0608181_922.PDF.

 https://documents.geotracker.waterboards.ca.gov/esi/uploads/geo_report/4592516422/T0608181_922.PDF.
- County of San Diego Department of Environmental Health. Underground Storage Tank Case #H12984-001 Closure Letter, Ramona Texaco, 1210 Main Street, Ramona, California. April 17, 2019. Reviewed online at https://documents.geotracker.waterboards.ca.gov/regulators/deliverable_documents/2489940822 /H12984-001%20Closure%20No%20Further%20Action%20Letter.pdf.
- County of San Diego Department of Environmental Health. Underground Storage Tank Case #H20730-002 Closure Letter, Daniel's Liquor, 1350 Main Street, Ramona, California. March 27, 2013. Reviewed online at http://geotracker.waterboards.ca.gov/regulators/deliverable_documents/5598922550/H20730%20CL.pdf.
- County of San Diego Department of Environmental Health. Underground Storage Tank Case #H30036-002 Closure Letter, Ramona Oil Company, 1000 Olive Street, Ramona, California. July 13, 2010. Reviewed online at http://geotracker.waterboards.ca.gov/regulators/deliverable_documents/9109329044/H03036-002-710CLO.pdf. All site records available online at http://geotracker.waterboards.ca.gov/profile_report.asp?global_id=T0607302689.
- County of San Diego Department of Environmental Health. Underground Storage Tank Case #H30851-001 Closure Letter, Ramona Disposal Service, 110 14th Street, Ramona, California. December 13, 2002. Reviewed online at http://geotracker.waterboards.ca.gov/site_documents/5215382218/H30851-001.pdf.
- County of San Diego Department of Public Works, County of San Diego Maintained Roads mapping reviewed online at http://sdcounty.maps.arcgis.com/home/webmap/viewer.html?webmap = 0a0c01a81ddb4d60861f0c590082fae3.
- EDR Aerial Photo Decade Package prepared for 13th Street Bridge Project, Ramona, California 92065, dated January 29, 2018. Inquiry number 5169809.12. Aerial Photographs dated 1939, 1949, 1953, 1964, 1975, 1979, 1985, 1989, 1990, 1994, 2005, and 2010. Report prepared by Environmental Data Resources, 6 Armstrong Road, Shelton, Connecticut 06484, 800-352-0050.
- EDR Building Permit Report prepared for 13th Street Bridge Project, Ramona, California 92065, dated May 5, 2020. Inquiry number 6056975.4. Report prepared by Environmental Data Resources, 6 Armstrong Road, Shelton, Connecticut 06484, 800-352-0050.
- EDR City Directory Image Report prepared for 13th Street Bridge Project, Ramona, California 92065, dated December 18, 2018. Inquiry number 5511210.1. City directories reviewed included 1970, 1976, 1980, 1985, 1992, 1995, 2000, 2005, 2010, and 2014. Report prepared by Environmental Data Resources, Inc., 6 Armstrong Road, 4th Floor, Shelton, Connecticut 06484, 800-352-0050.

- EDR Historical Topo Map Report prepared for 13th Street Bridge Project, Ramona, California 92065, dated January 26, 2018. Inquiry number 5169809.4. Topographic Maps 1903, 1942, 1947, 1954, 1955, 1971, 1975, 1982, 1988, 1997, and 2012. Report prepared by Environmental Data Resources, 6 Armstrong Road, Shelton, Connecticut 06484, 800-352-0050.
- EDR Radius Map™ Report with GeoCheck® prepared for 13th Street Bridge Project, Ramona, California 92065, dated February 12, 2018. Inquiry number 5169809.2s. Report prepared by Environmental Data Resources, 6 Armstrong Road, Shelton, Connecticut 06484, 800-352-0050.
- EDR Radius Map™ Report with GeoCheck® prepared for 13th Street Bridge Project, Ramona, California 92065, dated November 26, 2018. Inquiry number 5485713.2s. Report prepared by Environmental Data Resources, 6 Armstrong Road, Shelton, Connecticut 06484, 800-352-0050.
- EDR Radius Map™ Report with GeoCheck® prepared for 13th Street Bridge Project, Ramona, California 92065, dated May 5, 2020. Inquiry number 6056975.2s. Report prepared by Environmental Data Resources, 6 Armstrong Road, Shelton, Connecticut 06484, 800-352-0050.
- EDR Sanborn Map Report (No Coverage) prepared for 13th Street Bridge Project, Ramona, California 92065, dated November 15, 2018. Inquiry number 5485713.3. Report prepared by Environmental Data Resources, 6 Armstrong Road, Shelton, Connecticut 06484, 800-352-0050.
- EILAR Associates (EILAR), Phase I Environmental Site Assessment of the Improved Real Property Known as 12th Street Cul-de-sac, Ramona, California. June 7, 2006.
- Google Earth website, <u>www.google.earth.com</u>. This information was reviewed online by Ms. Perhala of AECOM on February 1 and November 29, 2018, and May 11, 2020.
- Google Maps website, www.google.com/maps. This information was reviewed online by Ms. Perhala of AECOM on February 1 and November 29, 2018, and May 11, 2020.
- Ninyo & Moore, *Draft Initial Site Assessment, 13th Street Bridge Project, Ramona, California.* June 14, 2013.
- Norris and Webb, Geology of California, Second Edition, 1990.
- NOVA Services, Inc., Report Geotechnical Due Diligence, Ramona Russell Property, 13th Street, Ramona, California. June 28, 2019.
- Regional Water Quality Control Board, San Diego Region, Water Quality Control Plan for the San Diego Basin, September 1994, amended through May 17, 2016.
- State of California Department of Conservation and Division of Mines and Geology, Geologic Map of California, San Diego County, 1963.
- State of California Department of Conservation, California Geological Survey, Geologic Data Map No. 2, 2010, reviewed online at http://www.quake.ca.gov/gmaps/GMC/stategeologicmap.html.
- U.S. Department of Agriculture (USDA), Soil survey, San Diego Area, California. Washington, DC: U.S. Soil Conservation Service [now Natural Resources Conservation Service] and U.S. Forest Service, 1973.
- U.S. Geological Survey (USGS). Ramona, California: 7.5-minute series (topographic), Scale 1:24,000, 2012a.
- U.S. Geological Survey (USGS). San Pasqual, California: 7.5-minute series (topographic), Scale 1:24,000, 2012b.

May 2020 13th Street ISA 052220.docx

Appendix A ISA Checklist

Figure 18-4 Initial Site Assessment (ISA) Checklist

DATE: May 20, 2020 PROJECT INFORMATION DISTRICT11 County San Diego Route near 67 KiloPost(PM) EA Scope of Project: Construction of a new bridge on 13th and Maple Streets, where 13th Street Telephone Environmental Coordinator: Telephone					
Scope of Project: Construction of a new bridge on 13th and Maple Streets, where 13th Street crosses Santa Maria Creek. Project Engineer: Environmental Coordinator: Telephone Telephone					
Scope of Project: Construction of a new bridge on 13th and Maple Streets, where 13th Street crosses Santa Maria Creek. Project Engineer: Environmental Coordinator: Telephone Telephone					
Construction of a new bridge on 13th and Maple Streets, where 13th Street crosses Santa Maria Creek. Project Engineer: Environmental Coordinator: Telephone Telephone					
Project Engineer: Telephone Environmental Coordinator: Telephone					
Environmental Coordinator: Telephone					
Environmental Coordinator: Telephone					
Environmental Coordinator: Telephone					
DATE ISA NEEDED: Attach the project location map and an aerial photo to this checklist to show the location of proposed RW and all known and/or potential					
hazardous waste sites.					
1. Project Features: New RW? Excavation? Railroad Involvement:					
Structure Demolition/Modification? ☐ Subsurface Utility Relocation ☑ 2. Project Setting: Rural ☐ Urban ☐					
Current Land Uses: Road, commercial					
Adjacent Land Uses: Commercial, Industrial, Residential					
(Industrial, light industrial, commercial, agriculture, residential, other) 3. Check Federal. State and local environmental and health regulatory agency records as necessary to see if any known hazardous waste site is in or	e noar				
the project area. If a known site is identified, show its location on the attached map and attach additional sheets as needed to provide all information ava	ailable				
pertinent to the proposed project. IS PROJECT AFFECTING SITES LISTED ON CORTESE LIST? NO 🔀 YES 🗌 IF YES DESCRIBE SITE:					
4 Conduct Field Inspection. Sarah Perhala Date May 8, 2020					
4 Conduct Field Inspection. Sarah Perhala Date May 8, 2020					
Storage Structures/Pipelines: None obs Contamination: (spill, leaks, illegal dumping, etc.) Hazardous Materials: (asbestos, lead, etc.)	etc.)				
4 Conduct i eta inspection.					
Storage Structures/Pipelines: None obs Contamination: (spill, leaks, illegal dumping, etc.) Hazardous Materials: (asbestos, lead, etc.)					
Storage Structures/Pipelines: None obs Contamination: (spill, leaks, illegal dumping, etc.) Hazardous Materials: (asbestos, lead, et ustra usual surface staining none observed Buildings no buildings on-site staining no buildings no buildings on-site staining no buildings no buildings on-site staining no buildings no buildings no buildings on-site staining no buildings no b	site				
Storage Structures/Pipelines: None obs Contamination: (spill, leaks, illegal dumping, etc.) Hazardous Materials: (asbestos, lead, etc.) USTs Surface staining none observed Buildings no buildings on-si Surface tanks Oil sheens none observed Sprayed-on	site				
Storage Structures/Pipelines: None obs Contamination: (spill, leaks, illegal dumping, etc.) USTs Surface staining none observed Buildings no buildings on-si Surface tanks Oil sheens none observed Sprayed-on fireproofing no buildings on-si	site				
Storage Structures/Pipelines: None obs Contamination: (spill, leaks, illegal dumping, etc.) USTs Surface staining None observed Surface tanks Surface tanks Surpode	site site				
Storage Structures/Pipelines: None obs USTs Surface staining Oil sheens Oors Inone observed Surgary ponds Grums Dasins Odors Inone observed Display wrap Inone observed Inone obs	site site				
Storage Structures/Pipelines: None obs Contamination: (spill, leaks, illegal dumping, etc.) USTs Surface staining Oil sheens Oil sheens Odors In none observed In obse	site site site site site				
Storage Structures/Pipelines: None obs USTs Surface staining Oil sheens Odors In none observed In none observed In special structures/Pipelines: None observed Surface tanks Surface tanks Surface tanks Oil sheens Odors In none observed It is ponds It	site site site site site				
Storage Structures/Pipelines: None obs Contamination: (spill, leaks, illegal dumping, etc.) USTs Surface staining none observed Buildings no buildings on-si Surface tanks Sumps ponds drums basins Odors none observed Fipe wrap no buildings on-si none observed Pipe wrap no buildings on-si transformers three pad-mounted Vegetation, carnage other TWW, LBP, Serpentine None observed Finable tile no buildings on-si Acoustical plaster no buildings on-si None observed Finable tile no buildings on-si None observed Finable tile No buildings on-si Acoustical plaster no buildings on-si None observed Finable tile No buildings on-si No buildings on-si None observed Finable tile No buildings on-si No buildings on-si None observed Finable tile No buildings on-si No buildings on-si	site site site site site				
Storage Structures/Pipelines: None obs Contamination: (spill, leaks, illegal dumping, etc.) Buildings no buildings on-si Surface tanks Surface tanks Oil sheens Odors In none observed It is ponds It is pon	site site site site site				
Storage Structures/Pipelines: None obs USTs Surface staining Oil sheens Odors transformers Indefill other TWW, LBP, thermoplastic paint Storage Structures/Pipelines: None obs Contamination: (spill, leaks, illegal dumping, etc.) Hazardous Materials: (asbestos, lead, etc.) Buildings no buildings on-si Sprayed-on fireproofing no buildings on-si Pipe wrap no buildings on-si Acoustical plaster no buildings on-si Acoustical plaster no buildings on-si no buildings on-si Acoustical plaster no buildings on-si no buildings on-si other Town, LBP, thermoplastic paint Town observations:	site site site site site				
Storage Structures/Pipelines: None obs Contamination: (spill, leaks, illegal dumping, etc.) Hazardous Materials: (asbestos, lead, etc.) USTs Surface staining None observed Surface tanks Oil sheens Oil sheens None observed Sprayed-on fireproofing No buildings on-si fraible tile No buildings on-si Tww, LBP, thermoplastic paint Other Other Tww, LBP, thermoplastic paint Other Surface staining None observed Fire proofing No buildings on-si Acoustical plaster no buildings on-si Acoustical plaster no buildings on-si no buildings on-si other Tww, LBP, Tww, LBP, To buildings on-si other Serpentine no buildings on-si other Two signs of illicit discharges, significant amounts of illegal dumping, or other hazardous materials releases Was observed during the site visit.	site site site site site site				
Storage Structures/Pipelines: None obs Contamination: (spill, leaks, illegal dumping, etc.) Buildings no buildings on-si Surface tanks Surface tanks Oil sheens Odors none observed fireproofing no buildings on-si fireproofing no buildings on-si fireproofing no buildings on-si fireproofing no buildings on-si transformers three pad-mounted Vegetation, carnage none observed Fipe wrap no buildings on-si Acoustical plaster no buildings on-si other TWW, LBP, thermoplastic paint Serpentine no buildings on-si other 5. Other comments and/or observations: No signs of illicit discharges, significant amounts of illegal dumping, or other hazardous materials releases was observed during the site visit.	site site site site site site				
Storage Structures/Pipelines: None obs Contamination: (spill, leaks, illegal dumping, etc.) Buildings no buildings on-si Surface tanks Oil sheens Oil sheens Odors none observed Fipe wrap no buildings on-si freproofing no buildings on-si Acoustical plaster no buildings o	site site site site site site site site				
Storage Structures/Pipelines: None obs Contamination: (spill, leaks, illegal dumping, etc.) Buildings no buildings on-si Surface staining none observed Surface staining none observed Surface tanks Oil sheens Oil sheens Odors In one observed Pipe wrap In obuildings on-si In ob	site site site site site site site site				

Figure 18-1 Hazardous Waste Sites for Risk Analysis

High Risk Issues	Medium Risk Issues	Low Risk Issues
Major Hazardous Waste Issues	Moderate	Nominal
(Require design change)	(Require mitigation and/or	(No change in design
	minor design change)	or mitigation)
Landfills	ADL	Asbestos in
Historical/Unpermitted		Structures
Permitted	Asbestos in Serpentine	Lead in Structures
Underground Storage Tanks	Storage Tanks	
Gas Stations (Post 1980 use)	Gas Stations (Pre 1980 only)	
History of "noncompliance"	Above Ground Storage Tanks	
Industrial property (>20 years	Industrial property (<20 years of use	
of use and with apparent	and with apparent good best management p	ractices)
poor best management practices)		
Geothermal Plant	Lumber Mills	
Plating Shops	Agricultural Fields	
Chemical Plants	Crop Dusting Operations	
Refineries		
Bulk Fuel Facilities	Railroad Property	
Computer Manufacturer		
Junk Yards	Non Chapter 15 Surface Impoundments	
Former Department of Defense	Mines/Quarries	
Facilities	Class II (ie, clay mining)	
Ship Yards	Debris Laden Fill	

Railroad Yards

Mines

Acid Mine Drainage

Class I

Class I or II Surface Impoundments Metal Recycling Yards NPL Sites

Figure 18-1 should be used in conjunction with Figure 18-2. High-risk sites are expected to cost at least 20 percent of the Construction costs to investigate and remediate (clean up). Medium risk sites are expected to cost between 10 percent and 20 percent of the Construction costs to investigate and remediate. Low risk sites are expected to cost less than 10 percent of the Construction costs to investigate and remediate. The environmental document shall include complete site characterization information for high and medium risk sites.

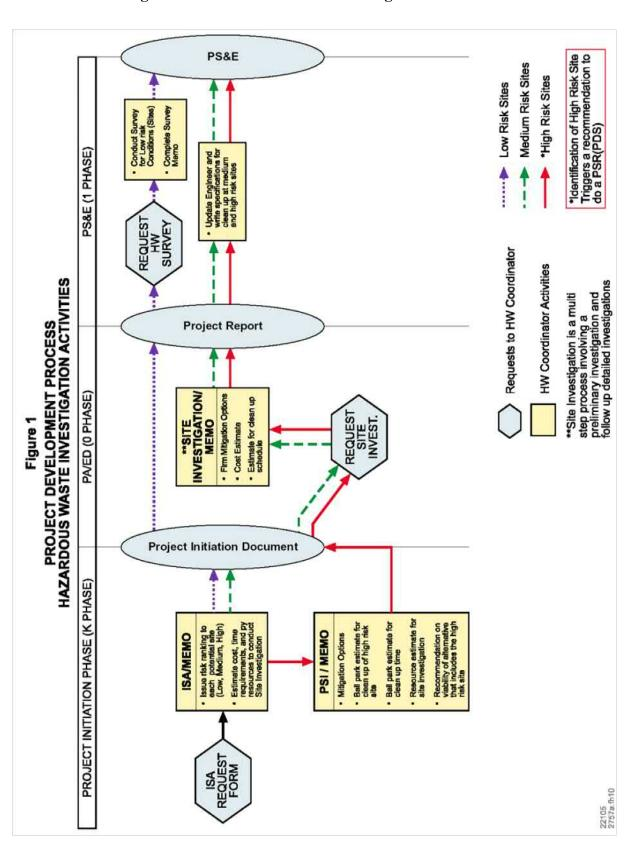


Figure 18-2 Hazardous Waste Investigation Activities

Figure 18-2 Summary

ISA: A regulatory record review, historical research (past land uses), and field review.

- If a parcel is considered to be a high risk to Caltrans subsurface information must be included in the PID.
- If a parcel is considered to be a medium risk to Caltrans further investigations may be delayed until PA&ED.
- If a parcel is considered to be a low risk to Caltrans further investigations may be delayed until PS&E.

The hazardous waste coordinator will include estimated cost, proposed scope of investigation, and schedule for each site/issue in the ISA memorandum to the project engineer.

Conduct detailed site investigation for inclusion in environmental document for high and medium risk sites.

Provide site investigation memorandum to project engineer that includes the consultants recommended mitigation options, cost estimates, and estimated cleanup schedule for each site.

Include subsurface information, preferred mitigation option, and comparison of impact of no build versus cleanup options on site in the environmental document.

Conduct site surveys for low risk sites for inclusion in PS&E package.

Provide survey memorandum to project engineer that includes cleanup options and health and safety concerns.

Update the project engineer and write specifications for cleanup at medium and highrisk sites. Appendix B
Representative Site Photographs



PHOTOGRAPH LOG

Facility Name: 13th Street Bridge Project

Site Location:

13th and Walnut Streets, Ramona, California

Project No. 60562978

Photo No.

Date: 05/08/20

Direction Photo Taken:

North

Description:

View north from paved portion of 13th Street at the south end of the proposed project area.



Photo No.

Date: 05/08/20

Direction Photo Taken:

Northeast

Description:

View northeast from the southern end of the proposed project area near the end of the pavement. Drainage swale adjacent to (east of) 13th Street in center of photograph. Bioretention basin on the Countyowned property at 115 12th Street can be seen in upper right quadrant of photograph.





PHOTOGRAPH LOG

Facility Name:

13th Street Bridge Project

Site Location:

13th and Walnut Streets, Ramona, California

Project No. 60562978

Photo No.

,

Date: 05/08/20

Direction Photo Taken:

Northeast

Description:

View northeast of the retention basin from the County-owned property at 115 12th Street, in the southeastern corner of the proposed project area.



Photo No.

Date: 05/08/20

Direction Photo Taken:

West

Description:

View west of the entrance to the SDG&E transformer yard, on the western side of 13th Street.





Facility Name:

13th Street Bridge Project

Site Location:

13th and Walnut Streets, Ramona, California

Project No. 60562978

Photo No. **5**

Date: 05/08/20

Direction Photo Taken:

South

Description:

View south of one of the former monitoring wells on 13th Street, just north of Main Street. This area is off-site.



Photo No.

Date: 05/08/20

Direction Photo Taken:

West

Description:

View west of the entrance to County Wide Towing, located at 156 Maple Street, on the west side of 13th/Maple Streets.





Facility Name: 13th Street Bridge Project Site Location:

13th and Walnut Streets, Ramona, California

Project No. 60562978

Photo No.

Date: 05/08/20

Direction Photo Taken:

Northwest

Description:

View northwest of the auto storage yard at 156 Maple Street, on the west side of 13th/Maple Streets. This facility shares the same address and APN as the towing company to the south.



Photo No.

Date: 05/08/20

Direction Photo Taken:

West

Description:

A second entrance to the facility described in Photo No. 7.





Facility Name: 13th Street Bridge Project Site Location:

13th and Walnut Streets, Ramona, California

Project No. 60562978

Photo No.

Date: 05/08/20

Direction Photo Taken:

Northwest

Description:

View northwest of the interior area of the auto storage yard. This area is along the fence on the eastern boundary of this property, just west of the proposed project area limits.



Photo No.

Date: 05/08/20

Direction Photo Taken:

Southeast

Description:

View southeast of the vacant parcel APN 281-182-17, in the southeastern area of the proposed project area. Buildings in center of photo are associated with the adjacent Ramona Self Storage facility located across (east of) 12th Street.





Facility Name:

13th Street Bridge Project

Site Location:

13th and Walnut Streets, Ramona, California

Project No. 60562978

Photo No.

Date: 05/08/20

Direction Photo

Taken:

Northeast

Description:

View northeast of the vacant parcel APN 281-182-17. Concrete and rock debris pile on right side of photograph is in the central portion of the adjacent vacant lot (APN 281-182-18).



Photo No.

Date: 05/08/20

Direction Photo Taken:

Southeast

Description:

View southeast of a sewer manhole near the entrance to the vacant parcel at APN 281-182-17. The entrance to this parcel is barricaded with large boulders.





Facility Name: 13th Street Bridge Project Site Location:

13th and Walnut Streets, Ramona, California

Project No. 60562978

Photo No.

Date: 05/08/20

Direction Photo Taken:

Northwest

Description:

View northwest of Maple Street from east side of road. Wooden fencing runs parallel to the auto salvage yard property along Maple Street.



Photo No.

Date: 05/08/20

Direction Photo Taken:

South

Description:

View south of 13th/Maple Street from near the Santa Maria Creek crossing.





Facility Name: 13th Street Bridge Project Site Location:

13th and Walnut Streets, Ramona, California

Project No. 60562978

Photo No.

Date: 05/08/20

Direction Photo Taken:

East

Description:

Discarded mattress and tire on the eastern side of 13th/Maple Streets, just south of Santa Maria Creek.



Photo No.

Date: 05/08/20

Direction Photo Taken:

West

Description:

Tires and trash adjacent to the south side of the creek on the west side of Maple Street.





Facility Name: 13th Street Bridge Project Site Location:

13th and Walnut Streets, Ramona, California

Project No. 60562978

Photo No.

Date: 05/08/20

Direction Photo Taken:

West

Description:

Flowing water through the existing culvert in Santa Maria Creek.



Photo No.

Date: 05/08/20

Direction Photo Taken:

Northeast

Description:

View northeast of the eastern turnoff onto Walnut Street from Maple Street.





Facility Name:

13th Street Bridge Project

Site Location:

13th and Walnut Streets, Ramona, California

Project No. 60562978

Photo No.

Date: 05/08/20

Direction Photo Taken:

Northwest

Description:

View northwest of the western turnoff onto Walnut Street (opposite angle of previous photograph)



Photo No. 20

Date: 05/08/20

Direction Photo Taken:

West

Description:

View west from the far eastern end of Walnut Street.





Facility Name:

13th Street Bridge Project

Site Location:

13th and Walnut Streets, Ramona, California

Project No. 60562978

Photo No. 21

Date: 05/08/20

Direction Photo Taken:

Northeast

Description:

View northeast of the entrance to the property at 242 Pine Street.



Photo No. 22

Date: 05/08/20

Direction Photo Taken:

East

Description:

View east of the eastern dead-end area of Walnut Street.





Facility Name: 13th Street Bridge Project Site Location:

13th and Walnut Streets, Ramona, California

Project No. 60562978

Photo No. 23

Date: 05/08/20

Direction Photo Taken:

Southeast

Description:

Brush and wood debris pile on the southeastern side of Walnut Street.



Photo No. 24

Date: 05/08/20

Direction Photo Taken:

West

Description:

View west of Santa Maria Creek, from the eastern end of Walnut Street.





Facility Name:

13th Street Bridge Project

Site Location:

13th and Walnut Streets, Ramona, California

Project No. 60562978

Photo No. **25**

Date: 05/08/20

Direction Photo Taken:

West

Description:

View west of the western end of Walnut Street from the intersection with Maple Street.



Photo No. **26**

Date: 05/08/20

Direction Photo Taken:

Northeast

Description:

View northeast of the western end of Walnut Street. The recycling facility is visible on the left side of the photograph.





Facility Name: 13th Street Bridge Project Site Location:

13th and Walnut Streets, Ramona, California

Project No. 60562978

Photo No. 27

Date: 05/08/20

Direction Photo Taken:

West

Description:

View west of the western side of Walnut Street, near the intersection with Maple Street. Existing stormwater culvert visible on left side of photograph.



Photo No. 28


Date: 05/08/20

Direction Photo Taken:

North

Description:

View north of the western end of the recycling facility on Walnut Street. Transformer visible at entrance to facility at this end.





Facility Name:

13th Street Bridge Project

Site Location:

13th and Walnut Streets, Ramona, California

Project No. 60562978

Photo No. 29

Date: 05/08/20

Direction Photo Taken:

North

Description:

View north of the northern end of Maple Street from the eastern side of the intersection with Walnut Street.



Photo No.

Date: 05/08/20

Direction Photo Taken:

North

Description:

View north of the northern end of Maple Street, just north of the intersection with Walnut Street.





Facility Name:

13th Street Bridge Project

Site Location:

13th and Walnut Streets, Ramona, California

Project No. 60562978

Photo No. 31

Date: 05/08/20

Direction Photo Taken:

South

Description:

View south of Maple Street from the northern end of the proposed project area.



Photo No. 32


Date: 05/08/20

Direction Photo Taken:

South

Description:

View south of Maple Street from the northern end of the proposed project area.



Appendix C EDR Historical Sources

13th Street Bridge Project

13th Street Ramona, CA 92065

Inquiry Number: 5169809.12

January 29, 2018

The EDR Aerial Photo Decade Package



EDR Aerial Photo Decade Package

01/29/18

Site Name: Client Name:

13th Street Bridge Project AECOM

13th Street 401 West A Street, Suite 1200

Ramona, CA 92065 San Diego, CA 92101 EDR Inquiry # 5169809.12 Contact: Sarah Perhala



Environmental Data Resources, Inc. (EDR) Aerial Photo Decade Package is a screening tool designed to assist environmental professionals in evaluating potential liability on a target property resulting from past activities. EDR's professional researchers provide digitally reproduced historical aerial photographs, and when available, provide one photo per decade.

Search Results:

Year	Scale	<u>Details</u>	Source
2010	1"=500'	Flight Year: 2010	USDA/NAIP
2005	1"=500'	Flight Year: 2005	USDA/NAIP
1994	1"=500'	Acquisition Date: May 31, 1994	USGS/DOQQ
1990	1"=500'	Flight Date: August 29, 1990	USDA
1989	1"=500'	Flight Date: August 14, 1989	USDA
1985	1"=500'	Flight Date: August 05, 1985	USDA
1979	1"=500'	Flight Date: January 27, 1979	EDR Proprietary Landiscor
1975	1"=500'	Flight Date: August 13, 1975	USGS
1964	1"=500'	Flight Date: April 09, 1964	USDA
1953	1"=500'	Flight Date: April 14, 1953	USDA
1949	1"=500'	Flight Date: April 10, 1949	USGS
1939	1"=500'	Flight Date: April 18, 1939	USDA

When delivered electronically by EDR, the aerial photo images included with this report are for ONE TIME USE ONLY. Further reproduction of these aerial photo images is prohibited without permission from EDR. For more information contact your EDR Account Executive.

Disclaimer - Copyright and Trademark Notice


This Report contains certain information obtained from a variety of public and other sources reasonably available to Environmental Data Resources, Inc. It cannot be concluded from this Report that coverage information for the target and surrounding properties does not exist from other sources. NO WARRANTY EXPRESSED OR IMPLIED, IS MADE WHATSOEVER IN CONNECTION WITH THIS REPORT. ENVIRONMENTAL DATA RESOURCES, INC. SPECIFICALLY DISCLAIMS THE MAKING OF ANY SUCH WARRANTIES, INCLUDING WITHOUT LIMITATION, MERCHANTABILITY OR FITNESS FOR A PARTICULAR USE OR PURPOSE. ALL RISK IS ASSUMED BY THE USER. IN NO EVENT SHALL ENVIRONMENTAL DATA RESOURCES, INC. BE LIABLE TO ANYONE, WHETHER ARISING OUT OF ERRORS OR OMISSIONS, NEGLIGENCE, ACCIDENT OR ANY OTHER CAUSE, FOR ANY LOSS OF DAMAGE, INCLUDING, WITHOUT LIMITATION, SPECIAL, INCIDENTAL, CONSEQUENTIAL, OR EXEMPLARY DAMAGES. ANY LIABILITY ON THE PART OF ENVIRONMENTAL DATA RESOURCES, INC. IS STRICTLY LIMITED TO A REFUND OF THE AMOUNT PAID FOR THIS REPORT. Purchaser accepts this Report "AS IS". Any analyses, estimates, ratings, environmental risk levels or risk codes provided in this Report are provided for illustrative purposes only, and are not intended to provide, nor should they be interpreted as providing any facts regarding, or prediction or forecast of, any environmental risk for any property. Only a Phase I Environmental Site Assessment performed by an environmental professional can provide information regarding the environmental risk for any property. Additionally, the information provided in this Report is not to be construed as legal advice.

Copyright 2018 by Environmental Data Resources, Inc. All rights reserved. Reproduction in any media or format, in whole or in part, of any report or map of Environmental Data Resources, Inc., or its affiliates, is prohibited without prior written permission.

EDR and its logos (including Sanborn and Sanborn Map) are trademarks of Environmental Data Resources, Inc. or its affiliates. All other trademarks used herein are the property of their respective owners.







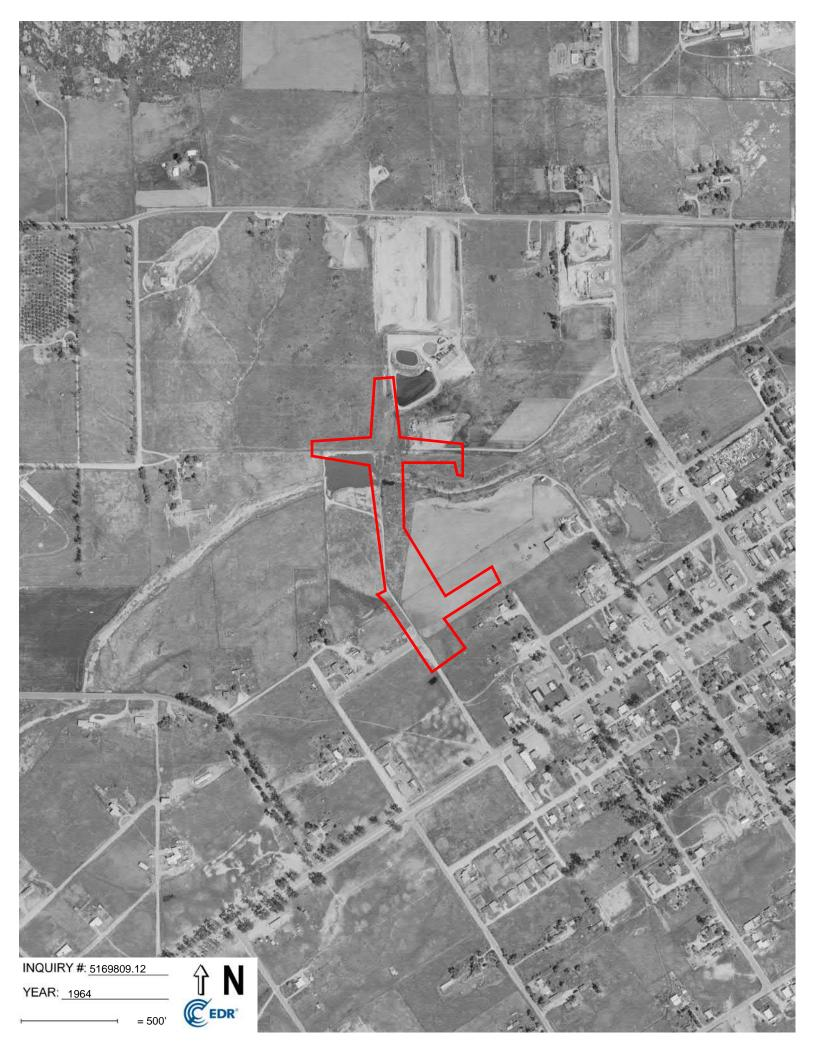





















13th Street Bridge Project 13th Street Ramona, CA 92065

Inquiry Number: 5169809.4

January 26, 2018

EDR Historical Topo Map Report

with QuadMatch™



EDR Historical Topo Map Report

01/26/18

Site Name: Client Name:

13th Street Bridge Project AECOM

13th Street 401 West A Street, Suite 1200

Ramona, CA 92065 San Diego, CA 92101 EDR Inquiry # 5169809.4 Contact: Sarah Perhala



EDR Topographic Map Library has been searched by EDR and maps covering the target property location as provided by AECOM were identified for the years listed below. EDR's Historical Topo Map Report is designed to assist professionals in evaluating potential liability on a target property resulting from past activities. EDRs Historical Topo Map Report includes a search of a collection of public and private color historical topographic maps, dating back to the late 1800s.

Search Results: Coordinates:

P.O.# 60562978.03 Latitude: 33.041684 33° 2' 30" North

Project: 13th Street Bridge Project Longitude: -116.874742 -116° 52' 29" West

 UTM Zone:
 Zone 11 North

 UTM X Meters:
 511695.58

 UTM Y Meters:
 3655915.02

Elevation: 1410.00' above sea level

Maps Provided:

2012 1942

1997 1903

1988

1982

1975

1971

1954, 1955

1947

Disclaimer - Copyright and Trademark Notice

This Report contains certain information obtained from a variety of public and other sources reasonably available to Environmental Data Resources, Inc. It cannot be concluded from this Report that coverage information for the target and surrounding properties does not exist from other sources. NO WARRANTY EXPRESSED OR IMPLIED, IS MADE WHATSOEVER IN CONNECTION WITH THIS REPORT. ENVIRONMENTAL DATA RESOURCES, INC. SPECIFICALLY DISCLAIMS THE MAKING OF ANY SUCH WARRANTIES, INCLUDING WITHOUT LIMITATION, MERCHANTABILITY OR FITNESS FOR A PARTICULAR USE OR PURPOSE. ALL RISK IS ASSUMED BY THE USER. IN NO EVENT SHALL ENVIRONMENTAL DATA RESOURCES, INC. BE LIABLE TO ANYONE, WHETHER ARISING OUT OF ERRORS OR OMISSIONS, NEGLIGENCE, ACCIDENT OR ANY OTHER CAUSE, FOR ANY LOSS OF DAMAGE, INCLUDING, WITHOUT LIMITATION, SPECIAL, INCIDENTAL, CONSEQUENTIAL, OR EXEMPLARY DAMAGES. ANY LIABILITY ON THE PART OF ENVIRONMENTAL DATA RESOURCES, INC. IS STRICTLY LIMITED TO A REFUND OF THE AMOUNT PAID FOR THIS REPORT. Purchaser accepts this Report "AS IS". Any analyses, estimates, ratings, environmental risk levels or risk codes provided in this Report are provided for illustrative purposes only, and are not intended to provide, nor should they be interpreted as providing any facts regarding, or prediction or forecast of, any environmental risk for any property. Only a Phase I Environmental Site Assessment performed by an environmental professional can provide information regarding the environmental risk for any property. Additionally, the information provided in this Report is not to be construed as legal advice.

Copyright 2018 by Environmental Data Resources, Inc. All rights reserved. Reproduction in any media or format, in whole or in part, of any report or map of Environmental Data Resources, Inc., or its affiliates, is prohibited without prior written permission.

EDR and its logos (including Sanborn and Sanborn Map) are trademarks of Environmental Data Resources, Inc. or its affiliates. All other trademarks used herein are the property of their respective owners.

Topo Sheet Key

This EDR Topo Map Report is based upon the following USGS topographic map sheets.

2012 Source Sheets



San Pasqual 2012 7.5-minute, 24000



Ramona 2012 7.5-minute, 24000

1997 Source Sheets



Ramona 1997 7.5-minute, 24000 Aerial Photo Revised 1994



San Pasqual 1997 7.5-minute, 24000 Aerial Photo Revised 1994

1988 Source Sheets



San Pasqual 1988 7.5-minute, 24000 Aerial Photo Revised 1985



Ramona 1988 7.5-minute, 24000 Aerial Photo Revised 1985

1982 Source Sheets



San Pasqual 1982 7.5-minute, 24000 Aerial Photo Revised 1980



Ramona 1982 7.5-minute, 24000 Aerial Photo Revised 1980

Topo Sheet Key

This EDR Topo Map Report is based upon the following USGS topographic map sheets.

1975 Source Sheets



Ramona 1975 7.5-minute, 24000 Aerial Photo Revised 1975

1971 Source Sheets



San Pasqual 1971 7.5-minute, 24000 Aerial Photo Revised 1971



Ramona 1971 7.5-minute, 24000 Aerial Photo Revised 1971

1954, 1955 Source Sheets




San Pasqual 1954 7.5-minute, 24000 Aerial Photo Revised 1949



Ramona 1955 7.5-minute, 24000 Aerial Photo Revised 1949

1947 Source Sheets



RAMONA 1947 15-minute, 50000

Topo Sheet Key

This EDR Topo Map Report is based upon the following USGS topographic map sheets.

1942 Source Sheets

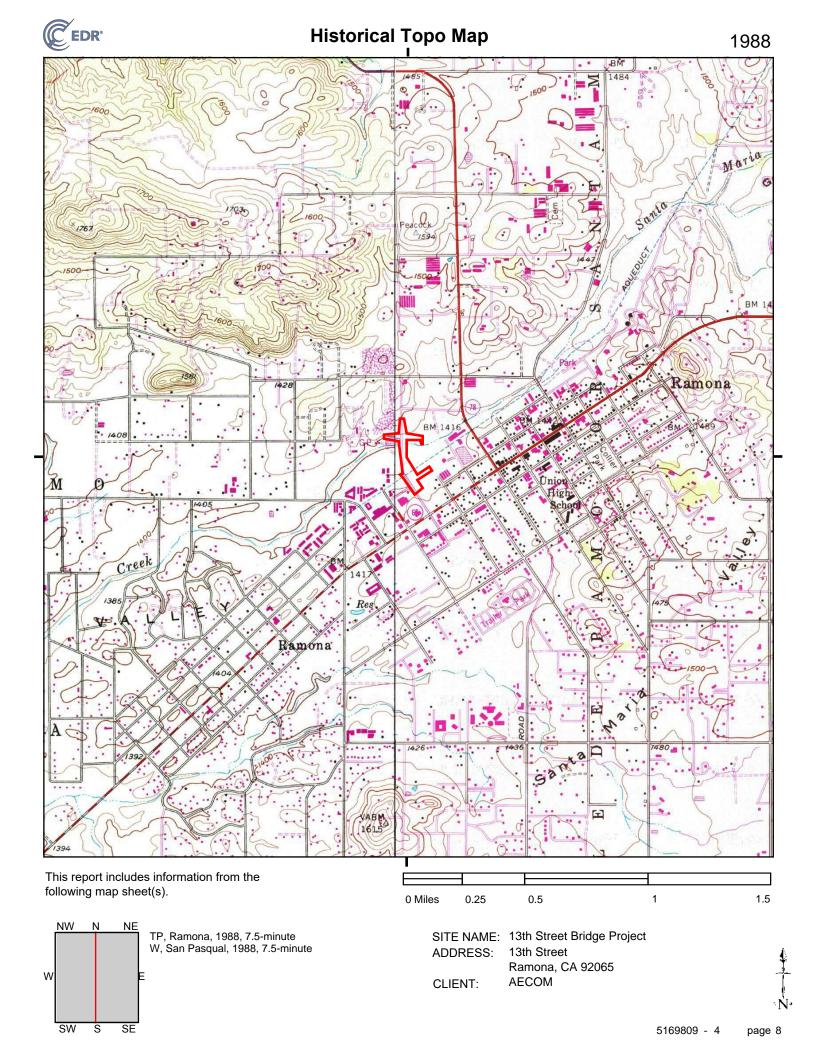


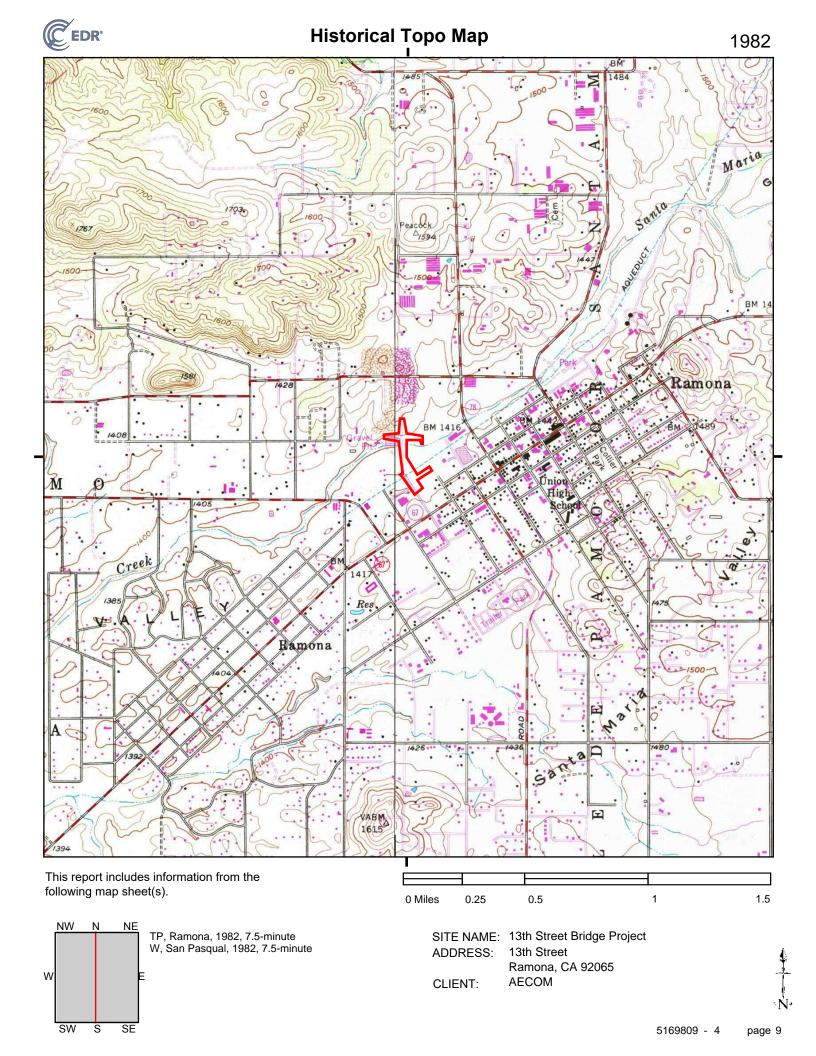
Ramona 1942 15-minute, 62500 Aerial Photo Revised 1939

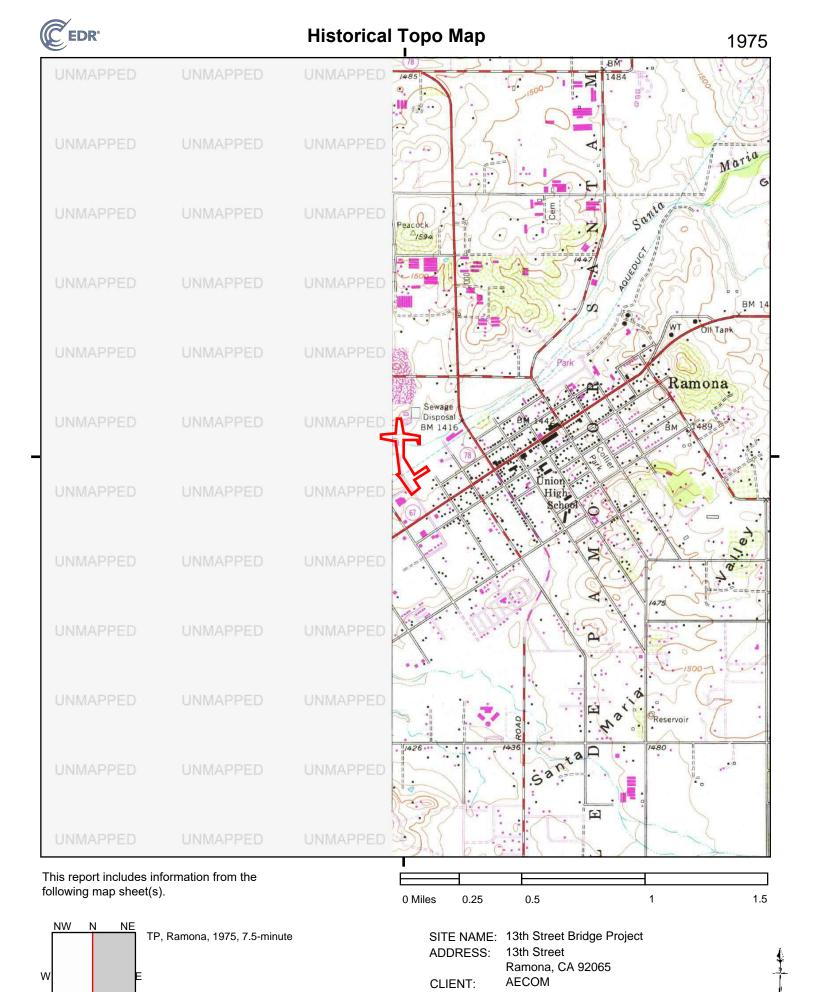
1903 Source Sheets

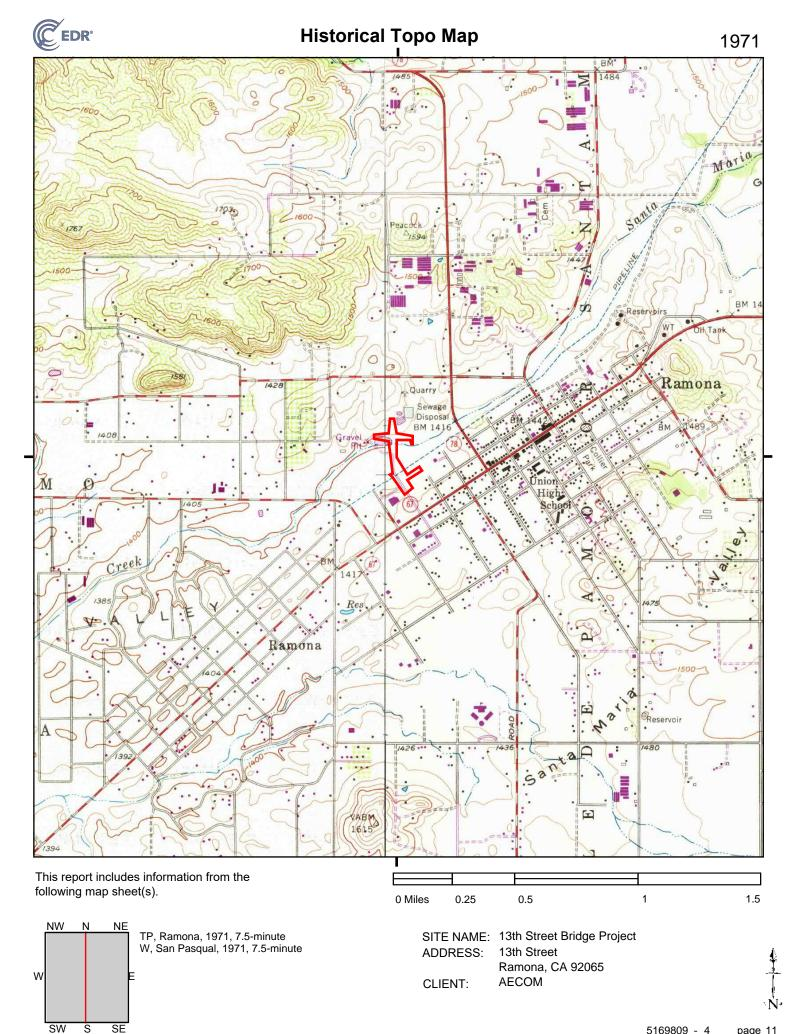


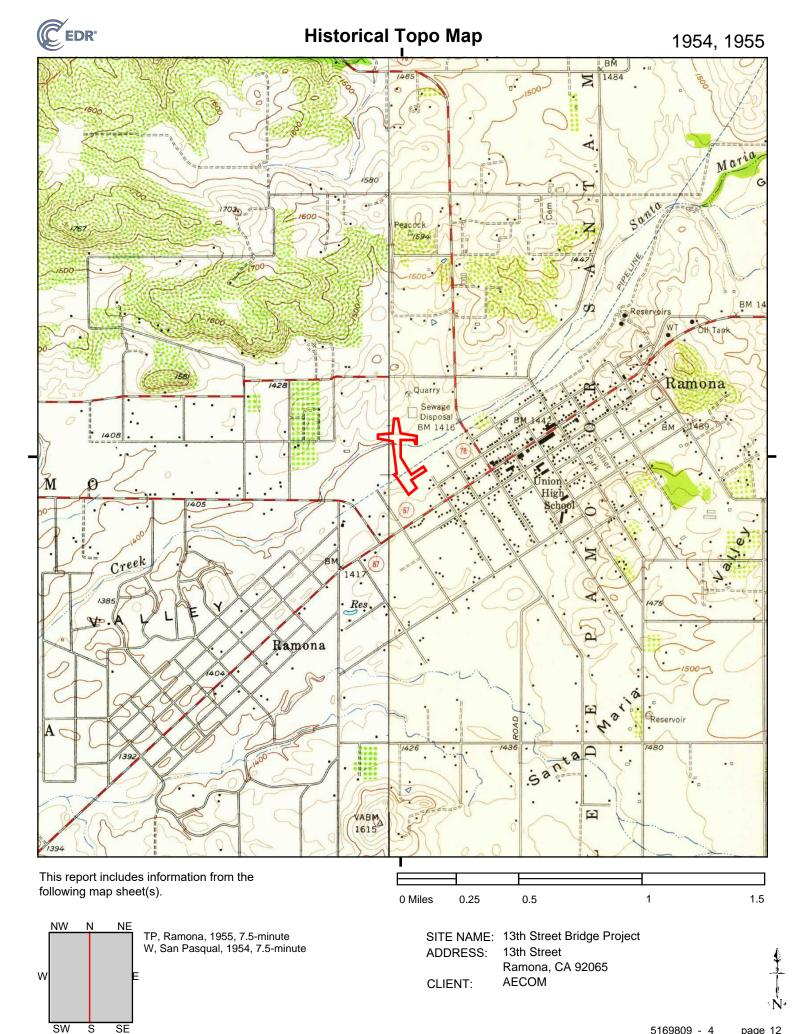
Ramona 1903 30-minute, 125000

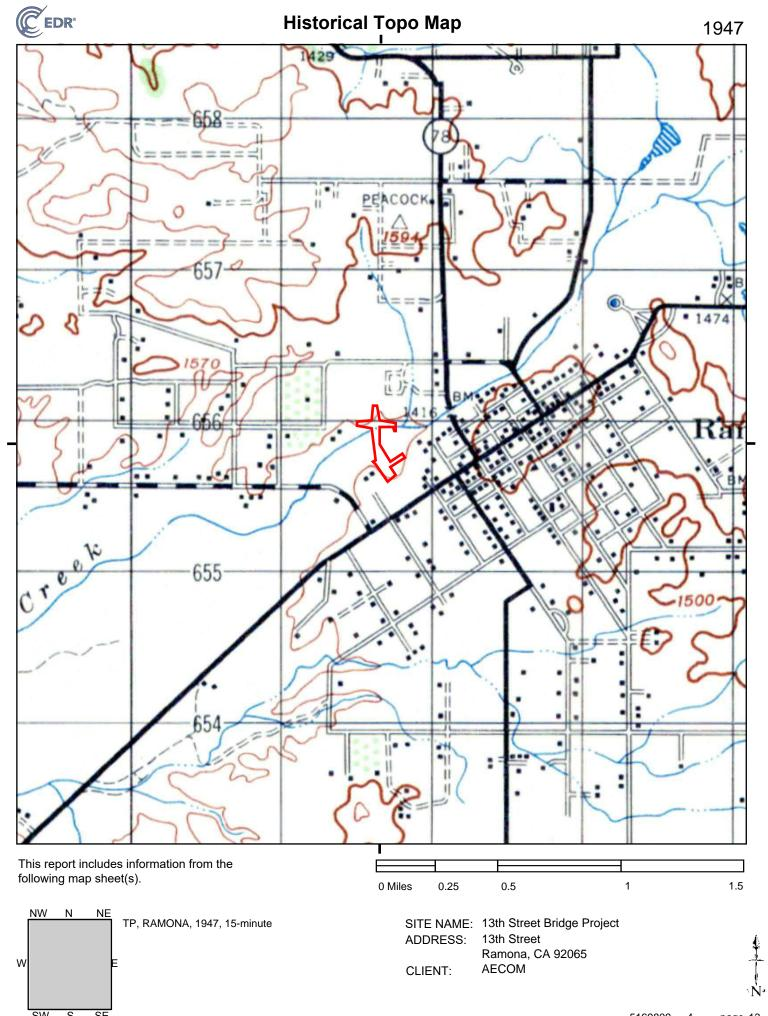


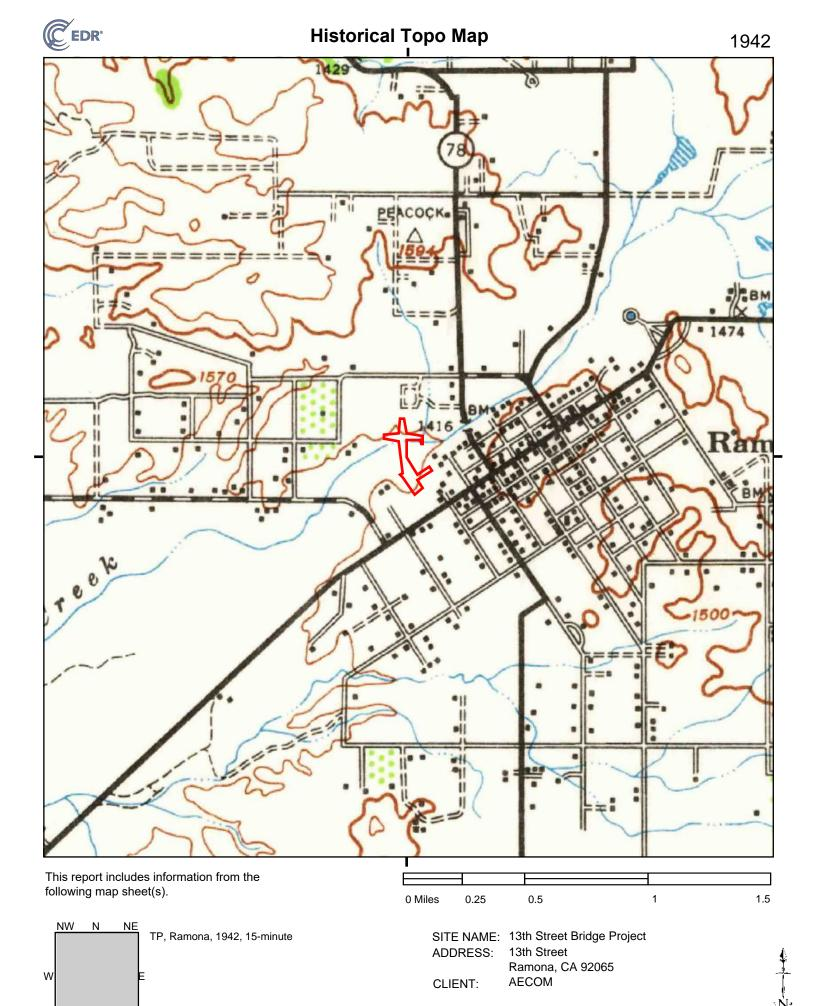












W N NE TP, Ramo

following map sheet(s).

TP, Ramona, 1903, 30-minute SITE NAME: 13th Street Bridge Project

0 Miles

ADDRESS: 13th Street

Ramona, CA 92065

0.5

CLIENT: AECOM

0.25

1.5

13th Street Bridge Project 13th Street Ramona, CA 92065

Inquiry Number: 5485713.3

November 15, 2018

Certified Sanborn® Map Report



6 Armstrong Road, 4th floor Shelton, CT 06484 Toll Free: 800.352.0050 www.edrnet.com

Certified Sanborn® Map Report

11/15/18

Site Name: Client Name:

13th Street Bridge Project AECOM

13th Street 401 West A Street, Suite 1200

Ramona, CA 92065 San Diego, CA 92101 EDR Inquiry # 5485713.3 Contact: Sarah Perhala EDR®

The Sanborn Library has been searched by EDR and maps covering the target property location as provided by AECOM were identified for the years listed below. The Sanborn Library is the largest, most complete collection of fire insurance maps. The collection includes maps from Sanborn, Bromley, Perris & Browne, Hopkins, Barlow, and others. Only Environmental Data Resources Inc. (EDR) is authorized to grant rights for commercial reproduction of maps by the Sanborn Library LLC, the copyright holder for the collection. Results can be authenticated by visiting www.edrnet.com/sanborn.

The Sanborn Library is continually enhanced with newly identified map archives. This report accesses all maps in the collection as of the day this report was generated.

Certified Sanborn Results:

Certification # 2594-4241-8EA9

PO# NA

Project 60562978

UNMAPPED PROPERTY

This report certifies that the complete holdings of the Sanborn Library, LLC collection have been searched based on client supplied target property information, and fire insurance maps covering the target property were not found.



Sanborn® Library search results

Certification #: 2594-4241-8EA9

The Sanborn Library includes more than 1.2 million fire insurance maps from Sanborn, Bromley, Perris & Browne, Hopkins, Barlow and others which track historical property usage in approximately 12,000 American cities and towns. Collections searched:

Library of Congress

University Publications of America

✓ EDR Private Collection

The Sanborn Library LLC Since 1866™

Limited Permission To Make Copies

AECOM (the client) is permitted to make up to FIVE photocopies of this Sanborn Map transmittal and each fire insurance map accompanying this report solely for the limited use of its customer. No one other than the client is authorized to make copies. Upon request made directly to an EDR Account Executive, the client may be permitted to make a limited number of additional photocopies. This permission is conditioned upon compliance by the client, its customer and their agents with EDR's copyright policy; a copy of which is available upon request.

Disclaimer - Copyright and Trademark Notice

This Report contains certain information obtained from a variety of public and other sources reasonably available to Environmental Data Resources, Inc. It cannot be concluded from this Report that coverage information for the target and surrounding properties does not exist from other sources. NO WARRANTY EXPRESSED OR IMPLIED, IS MADE WHATSOEVER IN CONNECTION WITH THIS REPORT. ENVIRONMENTAL DATA RESOURCES, INC. SPECIFICALLY DISCLAIMS THE MAKING OF ANY SUCH WARRANTIES, INCLUDING WITHOUT LIMITATION, MERCHANTABILITY OR FITNESS FOR A PARTICULAR USE OR PURPOSE. ALL RISK IS ASSUMED BY THE USER. IN NO EVENT SHALL ENVIRONMENTAL DATA RESOURCES, INC. BE LIABLE TO ANYONE, WHETHER ARISING OUT OF ERRORS OR OMISSIONS, NEGLIGENCE, ACCIDENT OR ANY OTHER CAUSE, FOR ANY LOSS OF DAMAGE, INCLUDING, WITHOUT LIMITATION, SPECIAL, INCIDENTAL, CONSEQUENTIAL, OR EXEMPLARY DAMAGES. ANY LIABILITY ON THE PART OF ENVIRONMENTAL DATA RESOURCES, INC. IS STRICTLY LIMITED TO A REFUND OF THE AMOUNT PAID FOR THIS REPORT. Purchaser accepts this Report "AS IS". Any analyses, estimates, ratings, environmental risk levels or risk codes provided in this Report are provided for illustrative purposes only, and are not intended to provide, nor should they be interpreted as providing any facts regarding, or prediction or forecast of, any environmental risk for any property. Only a Phase I Environmental Site Assessment performed by an environmental professional can provide information regarding the environmental risk for any property. Additionally, the information provided in this Report is not to be construed as legal advice.

Copyright 2018 by Environmental Data Resources, Inc. All rights reserved. Reproduction in any media or format, in whole or in part, of any report or map of Environmental Data Resources, Inc., or its affiliates, is prohibited without prior written permission.

EDR and its logos (including Sanborn and Sanborn Map) are trademarks of Environmental Data Resources, Inc. or its affiliates. All other trademarks used herein are the property of their respective owners.

13th Street Bridge Project

13th Street Ramona, CA 92065

Inquiry Number: 5511210.1

December 18, 2018

The EDR-City Directory Image Report



TABLE OF CONTENTS

SECTION

Executive Summary

Findings

City Directory Images

Thank you for your business.Please contact EDR at 1-800-352-0050 with any questions or comments.

Disclaimer - Copyright and Trademark Notice

This Report contains certain information obtained from a variety of public and other sources reasonably available to Environmental Data Resources, Inc. It cannot be concluded from this Report that coverage information for the target and surrounding properties does not exist from other sources. NO WARRANTY EXPRESSED OR IMPLIED, IS MADE WHATSOEVER IN CONNECTION WITH THIS REPORT. ENVIRONMENTAL DATA RESOURCES, INC. SPECIFICALLY DISCLAIMS THE MAKING OF ANY SUCH WARRANTIES, INCLUDING WITHOUT LIMITATION, MERCHANTABILITY OR FITNESS FOR A PARTICULAR USE OR PURPOSE. ALL RISK IS ASSUMED BY THE USER. IN NO EVENT SHALL ENVIRONMENTAL DATA RESOURCES, INC. BE LIABLE TO ANYONE, WHETHER ARISING OUT OF ERRORS OR OMISSIONS, NEGLIGENCE, ACCIDENT OR ANY OTHER CAUSE, FOR ANY LOSS OR DAMAGE, INCLUDING. WITHOUT LIMITATION, SPECIAL, INCIDENTAL, CONSEQUENTIAL, OR EXEMPLARY DAMAGES. ANY LIABILITY ON THE PART OF ENVIRONMENTAL DATA RESOURCES, INC. IS STRICTLY LIMITED TO A REFUND OF THE AMOUNT PAID FOR THIS REPORT. Purchaser accepts this Report "AS IS". Any analyses, estimates, ratings, environmental risk levels or risk codes provided in this Report are provided for illustrative purposes only, and are not intended to provide, nor should they be interpreted as providing any facts regarding, or prediction orforecast of, any environmental risk for any property. Only a Phase I Environmental Site Assessment performed by an environmental professional can provide information regarding the environmental risk for any property. Additionally, the information provided in this Report is not to be construed as legal advice.

Copyright 2017 by Environmental Data Resources, Inc. All rights reserved. Reproduction in any media or format, in whole or in part, of any report or map of Environmental Data Resources, Inc. or its affiliates is prohibited without prior written permission.

EDR and its logos (including Sanborn and Sanborn Map) are trademarks of Environmental Data Resources, Inc. or its affiliates. All other trademarks used herein are the property of their respective owners.

EXECUTIVE SUMMARY

DESCRIPTION

Environmental Data Resources, Inc.'s (EDR) City Directory Report is a screening tool designed to assist environmental professionals in evaluating potential liability on a target property resulting from past activities. EDR's City Directory Report includes a search of available city directory data at 5 year intervals.

RECORD SOURCES

EDR's Digital Archive combines historical directory listings from sources such as Cole Information and Dun & Bradstreet. These standard sources of property information complement and enhance each other to provide a more comprehensive report.

EDR is licensed to reproduce certain City Directory works by the copyright holders of those works. The purchaser of this EDR City Directory Report may include it in report(s) delivered to a customer. Reproduction of City Directories without permission of the publisher or licensed vendor may be a violation of copyright.



RESEARCH SUMMARY

The following research sources were consulted in the preparation of this report. A check mark indicates where information was identified in the source and provided in this report.

<u>Year</u>	Target Street	Cross Street	<u>Source</u>
2014	$\overline{\checkmark}$		EDR Digital Archive
2010	$\overline{\checkmark}$		EDR Digital Archive
2005	$\overline{\checkmark}$		EDR Digital Archive
2000	$\overline{\checkmark}$		EDR Digital Archive
1995	$\overline{\checkmark}$		EDR Digital Archive
1992	$\overline{\checkmark}$		EDR Digital Archive
1985	$\overline{\checkmark}$		Haines Criss-Cross Directory
1980	$\overline{\checkmark}$		Haines Criss-Cross Directory
1976	$\overline{\checkmark}$		Haines Criss-Cross Directory
1970			Haines Criss-Cross Directory

FINDINGS

TARGET PROPERTY STREET

13th Street Ramona, CA 92065

<u>Year</u>	CD Image	<u>Source</u>
<u>13TH ST</u>		
2014	pg A1	EDR Digital Archive
2010	pg A5	EDR Digital Archive
2005	pg A9	EDR Digital Archive
2000	pg A13	EDR Digital Archive
1995	pg A17	EDR Digital Archive
1992	pg A21	EDR Digital Archive
1985	pg A25	Haines Criss-Cross Directory
1980	pg A29	Haines Criss-Cross Directory
1976	pg A33	Haines Criss-Cross Directory
1970	pg A37	Haines Criss-Cross Directory

5511210-1 Page 2

FINDINGS

CROSS STREETS

<u>Year</u>	<u>CD Image</u>	Source
MAPLE ST		
2014	pg. A2	EDR Digital Archive
2010	pg. A6	EDR Digital Archive
2005	pg. A10	EDR Digital Archive
2000	pg. A14	EDR Digital Archive
1995	pg. A18	EDR Digital Archive
1992	pg. A22	EDR Digital Archive
1985	pg. A26	Haines Criss-Cross Directory
1980	pg. A30	Haines Criss-Cross Directory
1976	pg. A34	Haines Criss-Cross Directory
1970	pg. A38	Haines Criss-Cross Directory
PINE ST		
2014	pg. A3	EDR Digital Archive
2010	pg. A7	EDR Digital Archive
2005	pg. A11	EDR Digital Archive
2000	pg. A15	EDR Digital Archive
1995	pg. A19	EDR Digital Archive
1992	pg. A23	EDR Digital Archive
1985	pg. A27	Haines Criss-Cross Directory
1980	pg. A31	Haines Criss-Cross Directory
1976	pg. A35	Haines Criss-Cross Directory
1970	pg. A39	Haines Criss-Cross Directory
WALNUT ST		
2014	pg. A4	EDR Digital Archive
2010	pg. A8	EDR Digital Archive
2005	pg. A12	EDR Digital Archive
2000	pg. A16	EDR Digital Archive
1995	pg. A20	EDR Digital Archive
1992	pg. A24	EDR Digital Archive
1985	pg. A28	Haines Criss-Cross Directory

5511210-1 Page 3

FINDINGS

<u>Year</u>	<u>CD Image</u>	<u>Source</u>
1980	pg. A32	Haines Criss-Cross Directory
1976	pg. A36	Haines Criss-Cross Directory
1970	pg. A40	Haines Criss-Cross Directory

5511210-1 Page 4



13TH ST 2014

211	ARCH HEALTH PARTNERS INC
	PIMG A PROFESSIONAL MED CORP
310	DAVES AUTO TRUCK & RV SERVICE
407	GRIMES, DENNIS
	SPILMAN, SHANNON
413	LEANDRO, JAVIER
419	PACHECO, BRIAN E
425	BARRY, ROBERT J
426	TORRES, JAIME G
440	MARTENIS, BRUCE W

MAPLE ST 2014

324	EDCO WASTE & RECYCL SVCS INC
	JEMCO EQUIPMENT CORPORATION
405	ABCORE
425	RAMONA LUMBER CO INC
538	CHRISTIANSEN AMUSEMENTS
730	OCCUPANT UNKNOWN,
733	OCCUPANT UNKNOWN,
821	CARMICHAEL FIBERGLASS CO
	CARMICHAEL, CHARLES D
840	THOMPSON, ANGELICA
910	FISHER, ANTONIA
	ORVAL WELLS
955	L & S EGG RANCH INC
	OCCUPANT UNKNOWN,
956	ARSHAM, MICAH R
1031	WRIGHT, DONALD W
1039	CROUSE LAW OFFICES PLLC
1046	FERGUSON, MELANIE M
1076	ILIC, BORIS
	ZORAN ILIC TRUCKING
1124	OCCUPANT UNKNOWN,
1180	OCCUPANT UNKNOWN,

PINE ST 2014

254	GEHL CONSTRUCTION EQUIPMENT
201	RAMONA EQUIPMENT RENTAL INC
326	AMERIGAS PROPANE LP
	JIMENEZ PLUMBING SOLUTIONS
327	78TH & PINE STREET STORAGE LLC
	ALAMO SELF STORAGE
534	MODE AUTOMOTIVE
	MODE, RYAN P
602	BARRERA, JOSE R
618	HOULETTE, DENISE D
	WOODWARD ROBERT
744	VAZQUEZ, MARIA
748	COFFMAN, KEVIN
	KLEIN, RONALD A
813	STIPP STEPHEN J CAROL D A
	STIPP, STEPHEN J
829	EQUITY CABINET COMPANY

WALNUT ST 2014

1307	IN-LINE FENCE & RAILING CO INC
1307	IN-LINE PHA DESIGN-BUILD JV
1315	ACCURATE UNDERGROUND & GRADING
1313	HANKINS CONSTRUCTION INC
	TOBIASON BROTHERS
1339	D&D INVESTMENT GROUP LLC
1356	
1363	LOCKHART, CHARLES A MOUNTAIN PROFLAME GAS
1303	TITAN PROPANE LLC
1414	MEG ORIGINAL
1414	SEDACH, ALEXANDER
1415	CULLEN, MAREN E
1512	DWYER, TERRYN L
1532	OCCUPANT UNKNOWN,
1745	LUMPKINS, MARK D
1745	THWEATT, ROBERT M
1763	APL FASTENERS AND ABRASIVES
1703	OCCUPANT UNKNOWN,
1801	OCCUPANT UNKNOWN,
1818	MITTMAN, MAX G
1890	DELEON, PONCE
1909	GROVES, ROBERT R
1925	MORELAND, ROBERT M
1923	HAY, MARK A
1020	SILVERWOOD TRAINING CENTER LLC
1951	GARCIA, JUAN B
1001	HARRIS, BOZO
	METZ, LAURA
	METZ, RUDY W
	R&A CASTLE INC
	R&A CASTLE PROPERTIES LLC
	RAMIREZ, AGUSTIN
	WELSCH, MARY
1960	MCCOY & CONNOLLY CONSULTING IN
	MCCOY, PETER J
1963	FARHAT, ABRAHAM A
2005	MEDLAND, JAMES A
2017	VARHOLA, TIMOTHY S
2029	GOFF, ROSA M
2030	BOLES, RICHARD L
2038	KNIGHT, LOREN D
2044	INNOCENTI, GINO
	S E SYSTEMS
2057	HAYBALL, JUDITH A
2060	WILDER, NORMAN E
2118	BIVENS, WILLIAM D
2136	PHILLIPS, RUDY L
	RUDYS KF PARTS
2152	JOAQUIN, JENNIFER L
2159	VILLALOUS, CARLOS

13TH ST 2010

	13TH ST	2010
310	DAVES AUTO TRUCK & RV SERVICE	
401	WOODARD, JAMES C	
407	ALVAREZ, MARINA	
	GRIMES, DENNIS	
	SHINNEMAN, CYNTHIA L	
413	LEANDRO, JAVIER	
419	PACHECO, BRIAN E	
425	OCCUPANT UNKNOWN,	
426	OCCUPANT UNKNOWN,	
440	ROBINSON, FLOYD W	
453	WILLIAMS, M	

MAPLE ST 2010

324	JEMCO EQUIPMENT CORPORATION
432	SIDE SADDLE
538	CHRISTIANSEN AMUSEMENTS
730	BEANE, JONELLE
	BOBS PLUMBING & DRAIN
733	WILLIAMS, MELVIN A
821	CARMICHAEL FIBERGLASS CO
	CARMICHAEL, CHARLES D
840	IBARRA, JUAN M
910	FISHER, JONATHAN M
	MARTINEZ, AMADO I
955	DIAZ, JOSE M
	L & S EGG RANCH INC
	LCHK RAMONA PARTNERS LLC
956	ARSHAM, MICAH R
103	1 WRIGHT, DONALD R
103	9 LUNGULOW, ANTHONY M
104	6 FERGUSON, MELANIE M
107	6 ILIC, BORIS
112	4 OCCUPANT UNKNOWN,
118	0 LONGWORTH, GEORGE H

PINE ST 2010

254	GEHL CONSTRUCTION EQUIPMENT
	RAMONA EQUIPMENT RENTAL INC
326	AMERIGAS PROPANE LP
327	78TH & PINE STREET STORAGE LLC
	ALAMO SELF STORAGE
340	DOOMEY JAKE
	SLAPPYS RUSTED TRUCK FULL SVC
534	CUSTOM WOODS INTERIORS
	MODE, RYAN P
602	MONDRAGON, SARA
618	CARRISOZA, BENJAMIN
744	HORBEY-BROWN, MARGARET H
748	VALDIVIA RAMON
813	OCCUPANT UNKNOWN,
829	EQUITY CABINET COMPANY
848	CERUVANTEF, JAVIER

<u>Target Street</u> <u>Cross Street</u>

<u>Source</u> EDR Digital Archive

WALNUT ST 2010

1315	ACCURATE UNDERGROUND & GRADING
	HANKINS CONSTRUCTION INC
	TOBIASON BROTHERS
1339	D&D INVESTMENT GROUP LLC
	IN-LINE FENCE & RAILING CO
1356	LOCKHART, MILES R
1363	MOUNTAIN PROFLAME GAS
	TITAN PROPANE LLC
1414	SEDACH, ALEXANDER
1415	CULLEN, RICHARD S
1512	FRENCH, GENEVIEVE R
1532	CURTIS, CHARLES D
1745	LUMPKINS, MARK D
1750	THWEATT, MIKE R
1763	OCCUPANT UNKNOWN,
1801	OCCUPANT UNKNOWN,
1818	MITTMAN, LEON P
1890	PONCEDELEON, ELIZABETH A
1909	GROVES, ROBERT R
1925	MORELAND, ROBERT M
1928	HAY, MARK A
	SILVERWOOD TRAINING CENTER LLC
1951	HARRIS, MARY A
	METZ, RUDY V
	OCCUPANT UNKNOWN,
	PEREZ, ENEYDA
	R&A CASTLE PROPERTIES LLC
1960	MCCOY & CONNOLLY CONSULTING IN
	MCCOY, PETER J
1963	HENDERSON, DEREK
2005	MEDLAND, JAMES A
2017	VARHOLA, TIMOTHY S
2029	GOFF, ROSA M
2030	BOLES, RICHARD L
2038	KNIGHT, LOREN D
2044	INNOCENTI, GINO
	S E SYSTEMS
2057	HAYBALL, JUDITH A
2060	WILDER, NORMAN E
2118	BIVENS, WILLIAM D
2136	PHILLIPS, RUDY L
	RUDYS KF PARTS
2152	A TOUCH OF COUNTRY VACATION
	RODERICK, GREG J

	13TH ST	2005
310	DAVES AUTO TRUCK & RV SERVICE	
312	TROY LAW	
401	BROWN, LISA A	
407	OCCUPANT UNKNOWN,	
407	SHINNEMAN, CYNTHIA L	
	STEARNS, VIOLET E	
413	LEANDRO, JAVIER	
419	PACHECO, BRIAN E	
425	BARRY, ROBERT J	
426	OCCUPANT UNKNOWN,	
440	ROBINSON, FLOYD W	
	1.05.1.10011, 1.2015 11	

MAPLE ST 2005

156	RAMONA PALLETS
324	JEMCO EQUIPMENT CORPORATION
425	RAMONA LUMBER CO INC
432	AQUA SOURCE
	SIDE SADDLE
538	CHRISTIANSEN AMUSEMENTS
730	OCCUPANT UNKNOWN,
733	WILLIAMS, MELVIN A
821	CARMICHAEL FIBERGLASS CO
	CARMICHAEL, CHARLES D
840	IBARRA, JUAN M
910	MARTINEZ, AMADO
955	L & S EGG RANCH INC
	LCHK RAMONA PARTNERS LLC
	OCCUPANT UNKNOWN,
956	ARSHAM, FREDERIC J
1031	WRIGHT, DONALD W
1039	CAFFERY, PATRICK J
1046	FERGUSON, JAMES H
1076	ILIC, PETAR I
1124	OCCUPANT UNKNOWN,
1180	LONGWORTH GEORGE H BARBAR
	LONGWORTH, GEORGE H

PINE ST 2005

254	RAMONA EQUIPMENT RENTAL INC
326	AMERIGAS PROPANE LP
327	ALAMO SELF STORAGE
340	DOOMEY JAKE
	FISK DESIGN STUDIO
534	OCCUPANT UNKNOWN,
618	PEREZ, BENJAMIN
744	MYERS, GARY B
748	MONTIJO, JOSE M
	VALDIVIA RAMON
813	OCCUPANT UNKNOWN,
829	LONG DAN M
848	CERUVANTEF, JAVIER

WALNUT ST 2005

4045	A COLUDATE LINIDED ODOLINID A CDADINIO
1315	ACCURATE UNDERGROUND & GRADING
	OCCUPANT UNKNOWN,
4050	TOBIASON BROTHERS
1356	LOCKHART, MILES R
1363	TITAN PROPANE LLC
1414	BARTON, DIANE M
4445	HINTGEN FAMILY TRUST
1415	CULLEN, RICHARD S
1512	COVEY, WINIFRED B
4=00	G W COVEY RANCH
1532	CURTIS, CHARLES D
1745	LUMPKINS, MARK D
1750	THWEATT, ROBERT M
1763	ROWELL, HEATHER D
1801	ROBINSON, SHAWN K
1818	MITTMAN, LEON P
1890	TURNER, H
1909	GROVES, ROBERT R
1925	MORELAND, ROBERTA M
1928	MCKEE, DONALD L
4044	SILVERWOOD TRAINING CENTER LLC
1941	CLARK, FLOYD D
1951	HARRIS, MARY A
	METZ, RUDOLF W
4000	OCCUPANT UNKNOWN,
1960	MCCOY, PETER J
1963	FARHAT, ABE A
2005	MEDLAND, JAMES A
2017	VARHOLA, TIMOTHY S
2029	GOFF, ROSA C
2030	BOLES, RICHARD L
2038	KNIGHT, LOREN D
2044	INNOCENTI, GINO
0057	S E SYSTEMS
2057	HAYBALL, JUDITH A
2060	ECONOLITE INC
0440	KAUBLE, BEVERLY M
2118	BIVENS, DON D
2136	RUDYS KF PARTS
2452	TOTH, MICHAEL P
2152	A TOUCH OF COUNTRY VACATION
2450	BORNSTEIN, MICHAEL L
2159	PRINGLE, WILLIAM O

13TH ST 2000

	2000
310	DAVES AUTO TRUCK & RV SERVICE
401	CRAWLEY, V
407	STEARNS, VIOLET
413	LEANDRO, JAVIER
419	MAGANA, OSCAR
	OCCUPANT INVAIONAL
425	OCCUPANT UNKNOWN,
426	TORRES JAIME ENTERPRISES
	TORRES, JAIME

MAPLE ST 2000

324	JEMCO EQUIPMENT CORPORATION
425	RAMONA LUMBER CO INC
538	CHRISTIANS, JUDY A
733	WILLIAMS, WINONA R
821	CARMICHAEL FIBERGLASS CO
	CARMICHAEL, CHARLES D
910	HERNANDEZ, G
955	DIAZ, MIGUEL
	L & S EGG RANCH INC
956	ARSHAM, SANDRA S
1031	OCCUPANT UNKNOWN,
1046	FERGUSON, JAMES
1076	ILIC, PETAR
	ZORAN ILIC TRUCKING
1124	SIMON, SIDNEY D
1180	BANNISTER, RANDALL W

PINE ST 2000

	PINE 31	2000
254 326 327 340 602 744 748 757 813 829	RAMONA EQUIPMENT RENTAL INC AMERIGAS PROPANE LP ALAMO SELF STORAGE SECURITIES SERVICE NETWOR SADOWSKI, KEITH MYERS, BRUCE OCCUPANT UNKNOWN, OCCUPANT UNKNOWN, OCCUPANT UNKNOWN, LONG DAN M LONG, DAN M	

WALNUT ST 2000

1315	TOBIASON BROTHERS
	TOBIASON MIKE
1356	LOCKHART, BRENDA
1414	HINTGEN, V S
	TYLER, GEORGE E
1415	CULLEN, RICHARD S
1512	COVEY, W B
1532	CURTIS, THYME
1745	LUMPKINS, DEBBIE
	OBSOLETE PARTS
1750	THWEATT, H E
1763	OCCUPANT UNKNOWN,
1801	SCHMIDT, EVELYN J
1818	MITTMAN, LEON P
1909	GROVES, ROBERT R
1928	HEALTH YOURSELF
	LOFTUS, JAMES H
	MCKEE, DONALD L
1941	BELILL, SALLY J
	CLARK, FLOYD
	LAIRSON, JERRY
1960	MCCOY, PETER
1963	FARHAT, ABE
	SUPER 7 FOOD STORE
2005	MCMASTER, TODD R
2017	OCCUPANT UNKNOWN,
2029	OCCUPANT UNKNOWN,
2030	BOLES, RICHARD L
2038	KNIGHT, LOREN D
2060	ECONOLITE INC
	KAUBLE, RONALD K
2136	OCCUPANT UNKNOWN,
2152	OCCUPANT UNKNOWN,
	SOMETHING SPECIAL FACILITY
2159	PRINGLE, WILLIAM O

13TH ST 1995

	10111 01
310	AUTO WORKS
401	CRAWLEY, V
407	PERDEW, WILLIAM J
413	LEANDRO, JAVIER
419	PEREZ, LOUIS
425	HAMPTON, PEARL
426	TORRES, JAIME
440	KILLGROVE, RAYMOND

MAPLE ST 1995

156	J M ENTERPRISES
	ORTIZ, DAVID
	WOHALI TRADERS
324	CHILSON, JACK C
	COAST GRADING COMPANY INC
	TOBIASON BROTHERS
	TOBIASON MICHAEL & VICTORIA B
	TOBIASON MIKE
425	RAMONA LUMBER CO INC
733	WILLIAMS, MELVIN A
821	CARMICHAEL FIBERGLASS CO
910	WELLS, ORVAL
955	L & S EGG RANCH INC
956	ARSHAM, SANDRA S
1031	MICHKA, REED
1039	CAFFERY, PATRICK J
	MAKI, E
	QUASEBARTH, RITA R
1076	ILIC, PETAR
1124	SIMON, SIDNEY D
1180	BANNISTER, RANDALL W

PINE ST 1995

207	BEEMAN BOB DRILLING CO	
254	RAMONA EQUIPMENT RENTAL INC	
326	AMERIGAS PARTNERS LP	
327	RAMONA STORAGE PLACE	
	RYDER TRUCK RENTAL ONE WAY	
340	FISK SIGNS & GRAPHICS INC	
	SUPERIOR READY MIX CON L P	
518	KREIS, JOHN	
534	BILL NAYLOR PLUMBING	
	PETCHAUER, WILLIAM	
602	OCCUPANT UNKNOWNN	
618	NAYLOR, WILLIAM J	
744	BOUCHER, JERI	
748	RAMONA CUSTOM UPHOLSTERY	
813	OCCUPANT UNKNOWNN	
815	SCHNEIDER, CLAIRE M	

WALNUT ST 1995

1356	DRY GUY DESIGNS
1414	MILLER, DONALD H
1415	CULLEN, RICHARD S
1512	INGLIS, DANA
1532	DYSON, JUANITA A
1745	LUMPKINS, MARK
	OBSOLETE PARTS
1750	THWEATT, HARRY E
1763	LUMPKIN, DEBBIE
1801	WETTER, A H
1818	MITTMAN, LEON P
1890	OCCUPANT UNKNOWNN
1909	OCCUPANT UNKNOWNN
1925	MORELAND, DIANE
1928	MCKEE, DONALD L
1941	OCCUPANT UNKNOWNN
1951	OCCUPANT UNKNOWNN
1960	MCCOY, PETER
1963	OCCUPANT UNKNOWNN
2005	MEDLAND, JAMES A
2017	SNEDDON, RICHARD C
2030	BOLES, RICHARD L
2057	MINNOCH, DON R
2060	ECONOLITE INC
	KAUBLE, RONALD K
2118	SCOTT, STEPHEN E
2136	OCCUPANT UNKNOWNN
2152	OCCUPANT UNKNOWNN
2159	PRINGLE, WILLIAM O

13TH ST 1992

040	ALITO MODICO
310	AUTO WORKS
401	CRAWLEY, V
407	PERDEW, WILLIAM J
	I LINDLAN, VAILLIMINI O
425	HAMPTON, PEARL
_	

MAPLE ST 1992

156	J M ENTERPRISES
324	COAST GRADING COMPANY INC
	TOBIASON ANGUS & ARTHUR
733	WILLIAMS, MELVIN A
910	WELLS, ORVAL
955	L & S EGG RANCH INC
1031	MICHKA, REED
1039	MAKI, E
1046	FERGUSON, JAMES
1076	ILIC, PETAR
1124	SIMON, SIDNEY D
1180	GREEN, JIM

PINE ST 1992

207	BEEMAN BOB DRILLING CO	
254	RAMONA EQUIPMENT RENTAL INC	
326	PETROLANE INCORPORATED	
327	RAMONA STORAGE PLACE	
340	PALOMAR TRANSIT MIX CO	
534	NAYLOR, WILLIAM J	
602	ALLEN, LEONARD L JR	

WALNUT ST 1992


1356	DRY GUY DESIGNS
1414	GAGNON, N
	MILLER, DONALD H
1415	CULLEN, RICHARD S
1512	INGLIS, DANA
1745	LUMPKINS, MARK
	OBSOLETE PARTS
1750	THWEATT, HARRY E
1801	WETTER, A H
1818	MITTMAN, LEON P
1925	MORELAND, R M
1941	CLARK, FLOYD
1951	ERWIN, DEBORAH
1960	SPIERS, LARRY A
2030	BOLES, RICHARD L
2057	GRIMSLEY, NEIL
2060	ECONOLITE INC
	KAUBLE, RONALD K
2118	MONTANA MOBILE TRUCK REPAIR
2159	PRINGLE, WILLIAM O

Cross Street

<u>Source</u>

Haines Criss-Cross Directory

13TH ST 1985



Haines Criss-Cross Directory

MAPLE ST 1985

733	WILLIAMS MELVIN A	789-1727
	WILLIAMS WINONA R	789-1727
821	CARMICHAEL FIBERGLS	789-0685
840	SCHEFFLER MICHAEL	789-2569
910	WELLS ORVAL	789-6489
955	FRANCOS EGG RANCH	789-7105
956	XXXX	00
1021	XXXX	00
1031	HAGAN WARREN R	789-2688
1039	ELDER ALTA F	789-6981 +
	FROST JEFFREY E	789-2574
1046	PARKER MELANIE	789-4531
1076	ILIC PETAR	789-6546
1124	SIMON SIDNEY D	789-5460
1180	GRANT CHARLES	789-7197
*	2 BUS 13 RES	1 NEW

PINE ST 1985

PINE	92065 RAMON	A
326	PETROLANE GAS SV	789-3100
327	HILL JOHN L	789-2486 +5
	RAMONA STORAGE PLCE	
	STORAGE PLACE RAM	789-6733 2
534	LEEDOM PATRICIA A	789-4993 +5
602	ALLEN LEONARD L JR	789-0435
618	XXXX	00
702	HOVATEN CHAS T	789-3168 2
740	XXXX	00
744	HOLLAND GERTRUDE M	789-4716 3
748	RAMONA CUSTOM UPHOL	789-2641 4
	SALDIVAR RUBEN	789-9385 +5
813	XXXX	00
816	YAPLE JIM	789-4457 3
825	POLOSKI JOHN A	789-2774
828	XXXX	00
829	EQUITY CABINET CO	789-6041+5
	FIGUEROA JOSE	789-2990 8
	LONG DAN M	789-0603 +5

WALNUT ST 1985


1352		789-7219 1
1000	DRY GUY DESIGNS	789-4632 9
	SAMPSON MICHAEL P	789-1517 7
1414	GAGNON NAPOLEON	789-0476
	MILLER DONALD H	789-0476
1437	XXXX	00
1512	XXXX	00
1532	HART M A	789-7236 +5
1745	LUMPKINS MARK	789-4258 2
1750	THWEATT HE	789-2349
1763	MANDL MICHAEL	789-0297
1801	WETTER A H	789-1165
1818	MITTMAN LEON P	789-0231
	MITTMAN RALPH L	789-9492 +5
1890	SALAS SALVADOR	789-9410 +5
1	SALAS SALVADOR	789-7452 +5
1925	MORELAND ROBT D	789-0746 2 789-4312 8

Cross Street

<u>Source</u>

Haines Criss-Cross Directory

13TH ST 1980



Cross Street

<u>Source</u>

Haines Criss-Cross Directory

MAPLE ST 1980

MAPI	E 92065 RAMO	NA
733	WILLIAMS MELVIN A	789-1727 1
***	WILLIAMS WINONA R	789-1727 1
840	SCHEFFLER MICHAEL	789-2569 3
910	WELLS ORVAL	789-6489+0
955	SCHMIDT CHESTER	789-0152 8
956	ARSHAM FRED	789-2629 8
1021	XXXX	00
1031	HAGAN WARREN R	789-2688 7
1039	GASTELUM RUBEN A JR	789-2424+0
1046	PARKER LESTER T	789-4531+0
1124	SIMON SIDNEY D	789-5460+0
1180	GRANT CHAS	447-7146 9
*	0 BUS 12 RES	4 NEW

Cross Street

Source

Haines Criss-Cross Directory

PINE ST 1980

PINE	92065 RAMONA	A
326*	PETROLANE GAS SV	789-3100 5
534	ONTIVEROS P	789-0991+0
	SOMMER C	789-0991+0
602	ALLEN LEONARD L JR	789-0435 4
618	XXXX	00
702	MILLER CHAS J	789-3075 6
744	XXXX	00
748*	BENEVIDES CONSTR CO	789-2222+0
813	DINERO ERNESTO	789-4606 8
815	BROLLINI B T	789-3228 8
816	DONALDSON DOUGLAS	789-0126 9
825	POLOSKI JOHN A	789-2774 4
828*	RADMEL EGG FARM	789-0194+0
829	FIGUEROA JOSE	789-2990 8

WALNUT ST 1980

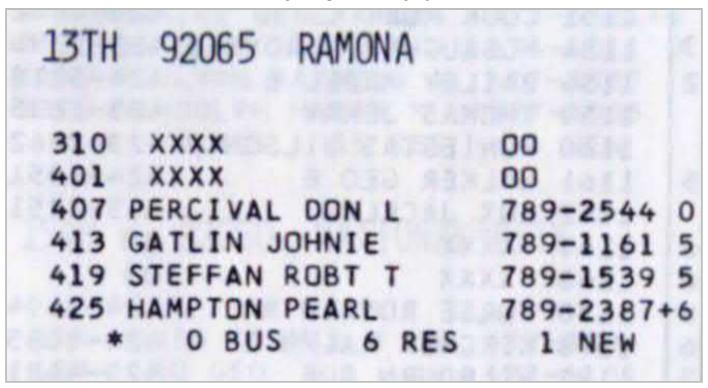
	WALNUI 51 1980	
WAL	NUT 92065 RAI	MONA
1356*	DRY GUY DESIGNS	789-4632 9
	SAMPSON MICHAEL P	789-1517 7
1414	GAGNON NAPOLEON	789-0476+0
	MILLER DONALD H	789-0476 4
1512	XXXX	00
1745	RAGAN EDW	789-2740 4
1750	THWEATT HE	789-2349 5
1763	MANDL MICHAEL	789-0297
1801	WETTER A H	789-1165
1818	MITTMAN LEON P	789-0231 3
1890	XXXX	00
1925	FRENZEL R S	789-0746+0
1928	MCKEE DONALD L	789-4312 8
1941	FOLTS LARRY	789-4488 7
1951	HARRIS ARTHUR L JR	789-0874
	ROTRAMEL RICHARD	789-0783 9
1960	BEESON M C	789-3137 7
2005	KWASTEL	789-1613+0
	KWAST NORMA J	789-1613+0
2017	PHALEN SAML R	789-1412 5
2029	SCHERER DENNIS O	789-0593 4
2030	BOWEN JOHN R	789-2127+0
2060	XXXX	00
2159	HUNT U S	789-0675 1
2249	XXXX	00
NO#	KOWA IGNACY	789-1867 2
NO#	KOWALCZYK CATHERIN	E 789-1867
NO#	KOWALCZYK RAYMOND	789-1867 2
*	1 BUS 27 RES	5 NEW

Cross Street

<u>Source</u>

Haines Criss-Cross Directory

13TH ST 1976




Cross Street

<u>Source</u>

Haines Criss-Cross Directory

MAPLE ST 1976

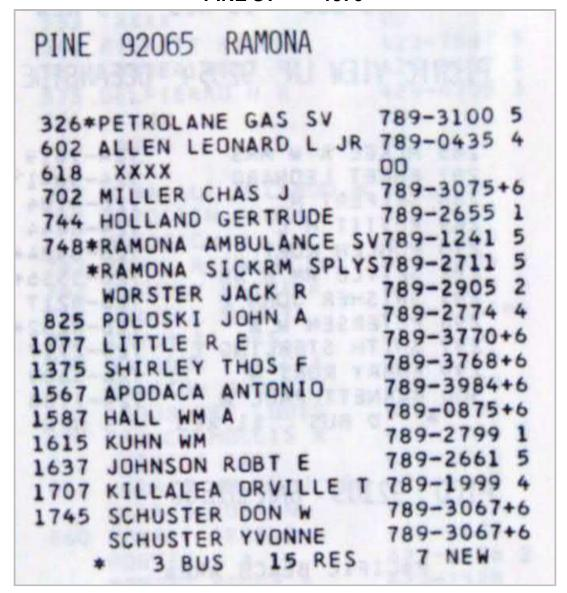


Target Street Cross Street

<u>Source</u>

Haines Criss-Cross Directory

PINE ST 1976



Cross Street

<u>Source</u>

Haines Criss-Cross Directory

WALNUT ST 1976


nac	NUT 92065 RAMONA		
135	DOTSON GARY L	789-1517	9
141	GAGNON NAPOLEON	789-0476	4
	MILLER DONALD H	789-0476	4
151	2 XXXX	00	
174	RAGAN EDW	789-2740	4
175	THWEATT H E	789-2349	5
176	MANDL MICHAEL	789-0297	
180	L WETTER A H	789-1165	
181	MITTMAN LEON P	789-0231	3
1890	SALAS SALVADOR V	789-3789	+6
192	FRENZEL R S	789-0746	3
194	MCVEY DONALD C	789-2843	3
195	L HARRIS ARTHUR L JR	789-0874	
201	7 PHALEN SAML R	789-1412	5
2029	SCHERER DENNIS O	789-0593	4
2060	XXXX	00	
215	HUNT U S	789-0675	1
224		00	
NO I	KOWA IGNACY	789-1867	2
NO I	KOWALCZYK CATHERINE	789-1867	
NO I	KOWALCZYK RAYMOND	789-1867	2
	* 0 BUS 21 RES	1 NEW	

Cross Street

<u>Source</u>

Haines Criss-Cross Directory

13TH ST 1970

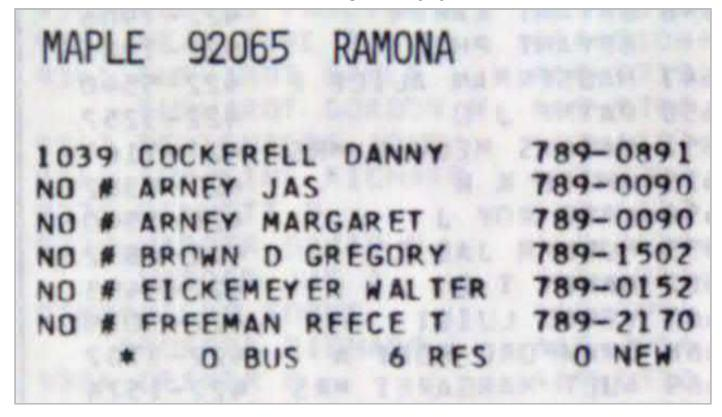


Cross Street

<u>Source</u>

Haines Criss-Cross Directory

MAPLE ST 1970



Cross Street

<u>Source</u>

Haines Criss-Cross Directory

PINE ST 1970


PINE 92065 RAMONA 44*COUNTRY 789-0507 PEPPER MARGARET 789-2415+0 748 789-1859 CHAPMAN CHAS 789-0784 JAS CAMPBELL 789-0784 CAMPBELL NORMA

Cross Street

<u>Source</u>

Haines Criss-Cross Directory

WALNUT ST 1970



13th Street Bridge Project

13th Street Ramona, CA 92065

Inquiry Number: 6056975.4

May 05, 2020

EDR Building Permit Report

Target Property and Adjoining Properties



TABLE OF CONTENTS

SECTION

About This Report
Executive Summary
Findings
Glossary

Thank you for your business.Please contact EDR at 1-800-352-0050 with any questions or comments.

Disclaimer - Copyright and Trademark Notice

This Report contains certain information obtained from a variety of public and other sources reasonably available to Environmental Data Resources, Inc. It cannot be concluded from this Report that coverage information for the target and surrounding properties does not exist from other sources. NO WARRANTY EXPRESSED OR IMPLIED, IS MADE WHATSOEVER IN CONNECTION WITH THIS REPORT. ENVIRONMENTAL DATA RESOURCES, INC. SPECIFICALLY DISCLAIMS THE MAKING OF ANY SUCH WARRANTIES, INCLUDING WITHOUT LIMITATION, MERCHANTABILITY OR FITNESS FOR A PARTICULAR USE OR PURPOSE. ALL RISK IS ASSUMED BY THE USER. IN NO EVENT SHALL ENVIRONMENTAL DATA RESOURCES, INC. BE LIABLE TO ANYONE, WHETHER ARISING OUT OF ERRORS OR OMISSIONS, NEGLIGENCE, ACCIDENT OR ANY OTHER CAUSE, FOR ANY LOSS OR DAMAGE, INCLUDING. WITHOUT LIMITATION, SPECIAL, INCIDENTAL, CONSEQUENTIAL, OR EXEMPLARY DAMAGES. ANY LIABILITY ON THE PART OF ENVIRONMENTAL DATA RESOURCES, INC. IS STRICTLY LIMITED TO A REFUND OF THE AMOUNT PAID FOR THIS REPORT. Purchaser accepts this Report "AS IS". Any analyses, estimates, ratings, environmental risk levels or risk codes provided in this Report are provided for illustrative purposes only, and are not intended to provide, nor should they be interpreted as providing any facts regarding, or prediction orforecast of, any environmental risk for any property. Only a Phase I Environmental Site Assessment performed by an environmental professional can provide information regarding the environmental risk for any property. Additionally, the information provided in this Report is not to be construed as legal advice.

Copyright 2020 by Environmental Data Resources, Inc. All rights reserved. Reproduction in any media or format, in whole or in part, of any report or map of Environmental Data Resources, Inc. or its affiliates is prohibited without prior written permission.

EDR and its logos (including Sanborn and Sanborn Map) are trademarks of Environmental Data Resources, Inc. or its affiliates. All other trademarks used herein are the property of their respective owners.

EDR BUILDING PERMIT REPORT

About This Report

The EDR Building Permit Report provides a practical and efficient method to search building department records for indications of environmental conditions. Generated via a search of municipal building permit records gathered from more than 1,600 cities nationwide, this report will assist you in meeting the search requirements of EPA's Standards and Practices for All Appropriate Inquiries (40 CFR Part 312), the ASTM Standard Practice for Environmental Site Assessments (E 1527-13), or custom requirements developed for the evaluation of environmental risk associated with a parcel of real estate.

Building permit data can be used to identify current and/or former operations and structures/features of environmental concern. The data can provide information on a target property and adjoining properties such as the presence of underground storage tanks, pump islands, sumps, drywells, etc., as well as information regarding water, sewer, natural gas, electrical connection dates, and current/former septic tanks.

ASTM and EPA Requirements

ASTM E 1527-13 lists building department records as a "standard historical source," as detailed in § 8.3.4.7: "Building Department Records - The term building department records means those records of the local government in which the property is located indicating permission of the local government to construct, alter, or demolish improvements on the property." ASTM also states that "Uses in the area surrounding the property shall be identified in the report, but this task is required only to the extent that this information is revealed in the course of researching the property itself."

EPA's Standards and Practices for All Appropriate Inquires (AAI) states: "§312.24: Reviews of historical sources of information. (a) Historical documents and records must be reviewed for the purposes of achieving the objectives and performance factors of §312.20(e) and (f). Historical documents and records may include, but are not limited to, aerial photographs, fire insurance maps, building department records, chain of title documents, and land use records."

Methodology

EDR has developed the EDR Building Permit Report through our partnership with BuildFax, the nation's largest repository of building department records. BuildFax collects, updates, and manages building department records from local municipal governments. The database now includes 30 million permits, on more than 10 million properties across 1,600 cities in the United States.

The EDR Building Permit Report comprises local municipal building permit records, gathered directly from local jurisdictions, including both target property and adjoining properties. Years of coverage vary by municipality. Data reported includes (where available): date of permit, permit type, permit number, status, valuation, contractor company, contractor name, and description.

Incoming permit data is checked at seven stages in a regimented quality control process, from initial data source interview, to data preparation, through final auditing. To ensure the building department is accurate, each of the seven quality control stages contains, on average, 15 additional quality checks, resulting in a process of approximately 105 quality control "touch points."

For more information about the EDR Building Permit Report, please contact your EDR Account Executive at (800) 352-0050.





EXECUTIVE SUMMARY: SEARCH DOCUMENTATION

A search of building department records was conducted by Environmental Data Resources, Inc (EDR) on behalf of AECOM on May 05, 2020.

TARGET PROPERTY

13th Street Ramona, CA 92065

SEARCH METHODS

EDR searches available lists for both the Target Property and Surrounding Properties.

RESEARCH SUMMARY

Building permits identified: YES

The following research sources were consulted in the preparation of this report. An "X" indicates where information was identified in the source and provided in this report.

San Diego County

<u>Year</u>	Source	<u>TP</u>	<u>Adjoining</u>
2020	San Diego County, Development Services		Χ
2019	San Diego County, Development Services		Χ
2018	San Diego County, Development Services		
2017	San Diego County, Development Services		X
2016	San Diego County, Development Services		
2015	San Diego County, Development Services		
2014	San Diego County, Development Services		X
2013	San Diego County, Development Services		
2012	San Diego County, Development Services		
2011	San Diego County, Development Services		
2010	San Diego County, Development Services		Χ
2009	San Diego County, Development Services		Χ
2008	San Diego County, Development Services		
2007	San Diego County, Development Services		X
2006	San Diego County, Development Services		X
2005	San Diego County, Development Services		X
2004	San Diego County, Development Services		
2003	San Diego County, Development Services		
2002	San Diego County, Development Services		
2001	San Diego County, Development Services		X
2000	San Diego County, Development Services		Χ
1999	San Diego County, Development Services		
1998	San Diego County, Development Services		
1997	San Diego County, Development Services		
1996	San Diego County, Development Services		Χ
1995	San Diego County, Development Services		
1994	San Diego County, Development Services		
1993	San Diego County, Development Services		

EXECUTIVE SUMMARY: SEARCH DOCUMENTATION

<u>Year</u>	<u>Source</u>	<u>TP</u>	<u>Adjoining</u>
1992	San Diego County, Development Services		
1991	San Diego County, Development Services		
1990	San Diego County, Development Services		
1989	San Diego County, Development Services		X
1988	San Diego County, Development Services		
1987	San Diego County, Development Services		
1986	San Diego County, Development Services		
1985	San Diego County, Development Services		
1984	San Diego County, Development Services		
1983	San Diego County, Development Services		
1982	San Diego County, Development Services		
1981	San Diego County, Development Services		
1980	San Diego County, Development Services		
1979	San Diego County, Development Services		
1978	San Diego County, Development Services		
1977	San Diego County, Development Services		
1976	San Diego County, Development Services		
1975	San Diego County, Development Services		
1974	San Diego County, Development Services		
1973	San Diego County, Development Services		
1972	San Diego County, Development Services		
1971	San Diego County, Development Services		

Name: JurisdictionName

Years: Years Source: Source Phone: Phone

BUILDING DEPARTMENT RECORDS SEARCHED

Name: San Diego County
Years: 1971-2020
Source: San Diego County, Development Services, RAMONA, CA

Phone: (619) 446-5000

TARGET PROPERTY FINDINGS

TARGET PROPERTY DETAIL

13th Street Ramona, CA 92065

No Permits Found

ADJOINING PROPERTY DETAIL

The following Adjoining Property addresses were researched for this report. Detailed findings are provided for each address.

12TH ST

115 12TH ST

Date: 10/10/2005

Permit Type:

Description: Dangerous building

Permit Description:

Work Class: General Enforcement

Proposed Use:

Permit Number: PDS2005-RFS-05-0002635

Status: Closed Valuation: \$0.00

Contractor Company: Contractor Name:

Date: 3/9/2005

Permit Type:

Description: Dwelling in bad shape falling down, owned by County of San Diego. Drug activity

and transient occupying the structure. Unsafe!!!

Permit Description:

Work Class: General Enforcement

Proposed Use:

Permit Number: PDS2005-RFS-05-0000763

Status: Closed Valuation: \$0.00

Contractor Company: Contractor Name:

Date: 10/21/1996

Permit Type:

Description: CROSS STREET: MAIN DESCRIPTION OF WORK: MISC ELECTRIC FOR SECURITY

LIGHTING POWER NOT FOR HOUSE BUT FOR LIGHTING ONLY

Permit Description:

Work Class: Residential Alteration or Addition

Proposed Use:

Permit Number: PDS1996-E-96007421

Status: Expired Valuation: \$0.00

Contractor Company: Contractor Name:

Date: 5/22/1996

Permit Type:

Description: CROSS STREET: MAIN DESCRIPTION OF WORK: REINSTALL NEW METER

Permit Description:

Work Class: Residential Alteration or Addition

Proposed Use:

Permit Number: PDS1996-E-96003941

Status: Expired Valuation: \$0.00

Contractor Company: Contractor Name:

14TH ST

110 14TH ST

Date: 11/25/2019

Permit Type:

Description: OTC

Cross street: Description of Work: MISC ELECTRICAL FOR RELOCATING IT EQUIPMENT FROM ONE BUILDING TO ANOTHER SITTING NEXT TO EACH OTHER

THEY ARE BOTH SDG&E

Permit Description: Misc. (Antennas, Canopy, Racks)
Work Class: Commercial Alteration or Addition

Proposed Use:

Permit Number: PDS2019-COMALT-000605

Status: Open Valuation: \$0.00

Contractor Company: Contractor Name:

Date: 11/20/2017

Permit Type:

Description: Log In

Cross street: MAIN ST Description of Work: INSTALLATION OF (N) RACKING SYSTEMS;7'6"X10'8" X 40'0" MEZZANINE, 4'X12'X49'3" PALLET RACKS W/BRACING, 5'X16'X48'10" SINGLE SIDE CROSS ARM CANTILEVER. 1 (N) LED

LIGHT & LIGHT FIXTURE AT (E) STORAGE YARD FOR SDGE.

Permit Description: Misc. (Antennas, Canopy, Racks)

Work Class: Commercial Detached Accessory Structure

Proposed Use:

Permit Number: PDS2017-COMACC-000129

Status: Completed Valuation: \$12,312.30

Contractor Company:

Contractor Name: R J DAUM CONSTRUCTION COMPANY

Date: 11/20/2014

Permit Type:

Description: Cross Street: MAIN Description of Work: 2 ELECTRICAL VEHICLE CHARGING

STATION(S) -FOR SDG&E TO EXISTING PARKING LOT SEE PDS2014-CMASPC-

000045 FOR ALL C OF A CHARGER 1

Permit Description:

Work Class: Commercial Detached Accessory Structure

Proposed Use:

Permit Number: PDS2014-COMACC-000147

Status: Completed Valuation: \$0.00

Contractor Company:

Contractor Name: RENO CONTRACTING INC

Date: 11/20/2014

Permit Type:

Description: Cross Street: MAIN Description of Work: 2 ELECTRICAL VEHICLE CHARGING

STATION(S) -FOR SDG&E TO EXISTING PARKING LOT SEE PDS2014-CMASPC-

000045 FOR ALL C OF A CHARGER 2

Permit Description:

Work Class: Commercial Detached Accessory Structure

Proposed Use:

Permit Number: PDS2014-COMACC-000148

Status: Completed Valuation: \$0.00

Contractor Company:

Contractor Name: RENO CONTRACTING INC

Date: 10/15/2014

Permit Type: Description:

Permit Description:

Work Class: Commercial Multi-Building Parent - Plan Check

Proposed Use:

Permit Number: PDS2014-CMASPC-000045

Status: Completed Valuation: \$0.00

Contractor Company:

Contractor Name: RENO CONTRACTING INC

Date: 7/12/2010
Permit Type: 1007
Description: OTC

Cross street: Main St Description of Work New 40 amp circuit for pressure washer

and 24 volt valve control.

Permit Description: PERMIT-ELECTRICAL

Work Class: Residential Alteration or Addition

Proposed Use:

Permit Number: PDS2010-1007-20100560

Status: Completed Valuation: \$0.00

Contractor Company:

Contractor Name: NATIONAL ELECTRIC WORKS INC

Date: 6/29/2010
Permit Type: 1011
Description: OTC

Cross street: Main St Description of Work: Replacing existing pressure washer and

drain valve installation for SDGE maintance site

Permit Description: PERMIT-PLUMBING

Work Class: Residential Alteration or Addition

Proposed Use:

Permit Number: PDS2010-1011-20100100

Status: Completed Valuation: \$0.00

Contractor Company:

Contractor Name: PRAVA CONSTRUCTION SERVICES INC

Date: 12/15/2009
Permit Type: 1021
Description: OTC

Cross street: MAIN ST. Description of Work: INSTALL STRUCTURAL SUPPORT RACK FOR SWAMP COOLER & INSULATE INSIDE OF EXISTING SERVICE BAY FOR

SDG&E

Permit Description: PERMIT-OVER THE COUNTER COMMERCIAL

Work Class: Commercial Alteration or Addition

Proposed Use:

Permit Number: PDS2009-1021-20090208

Status: Completed Valuation: \$0.00

Contractor Company:

Contractor Name: PRAVA CONSTRUCTION SERVICES INC

6056975-4 Page 8

Date: 11/24/2009
Permit Type: 1007
Description: OTC

Cross street: MAIN ST. Description of Work: MISC. ELEC. ADDING TWO CIRCUITS

FOR INFARED HEATERS & SWAMP COOLER

Permit Description: PERMIT-ELECTRICAL

Work Class: Residential Alteration or Addition

Proposed Use:

Permit Number: PDS2009-1007-20090748

Status: Completed Valuation: \$0.00

Contractor Company:

Contractor Name: NATIONAL ELECTRIC WORKS INC

Date: 1/31/2006
Permit Type: 1007
Description: OTC

Cross street: MAIN ST Description of Work: COMM. ELECTRICAL UPGRADE FROM

200 AMP TO 400 AMPS FOR EXISITING SDG&E WAREHOUSE.

Permit Description: PERMIT-ELECTRICAL

Work Class: Residential Alteration or Addition

Proposed Use:

Permit Number: PDS2006-1007-20060090

Status: Completed Valuation: \$0.00

Contractor Company:

Contractor Name: DYNALECTRIC COMPANY

6056975-4 Page 9

Date: 1/13/2006
Permit Type: 1021
Description: OTC

Cross street: MAIN ST. (HWY 67) Foundation: RAISED (remove all that do not apply) Description of Work:1,398 SQ. FT. COMMERCIAL TRAILER, FOR USE BY SDG&E FIELD STAFF FOR LOCKER ROOM AND MEETING ROOM FOR FIELD STAFF. ON PERMANENT FOUNDATION, WITH ACCESS RAMP (293 SQ. FT.) AND STAIRS (55 SQ. FT.) BOTH MAXIMUM 2' HIGH (SO NO PERMIT REQUIRED. INTERIOR). 400 AMP

SERVICE UPGRADE, INCLUDES WORK STATION, COFFEE PREP AREA,

ASSEMBLY AREA, RESTROOMS, LOCKER ROOM-DED, 1/13/06

Permit Description: PERMIT-OVER THE COUNTER COMMERCIAL

Work Class: Commercial Alteration or Addition

Proposed Use:

Permit Number: PDS2006-1021-20060003

Status: Completed Valuation: \$0.00

Contractor Company: Contractor Name:

Date: 9/6/2005
Permit Type: 1021
Description: OTC

Cross street: MAIN ST Description of Work: 360 SQFT STEEL FRAME CARPORT

FOR EMERGENCY VEHICLES FOR SEMPRA ENERGY MISC. ELEC

Permit Description: PERMIT-OVER THE COUNTER COMMERCIAL

Work Class: Commercial Alteration or Addition

Proposed Use:

Permit Number: PDS2005-1021-20050219

Status: Completed Valuation: \$0.00

Contractor Company:

Contractor Name: F C P GENERAL CONTRACTING INC

Date: 1/6/2005
Permit Type: 1007
Description: OTC

Cross street:MAIN ST. BETWEEN 13TH AND MONTECITO RD. Description of Work:ADD 2 TRANSFORMER SWITCHES FOR PORTABLE GENERATORS (DIESEL

FUELED TO EXISTING SDG&E SERVICE YARD.-DED, 1/6/05

Permit Description: PERMIT-ELECTRICAL

Work Class: Residential Alteration or Addition

Proposed Use:

Permit Number: PDS2005-1007-20050020

Status: Completed Valuation: \$0.00

Contractor Company:

Contractor Name: DYNALECTRIC COMPANY

Date: **4/12/2001**Permit Type: **1019**

Description: Cross street: MAIN STREET Description of Work: TI...OFFICE &

WAREHOUSE...THREE (3) SEPARATE STRUCTURES TO BE IMPROVED (2 OFFICES & 1 STORAGE WAREHOUSE). WORK REQUEST BY TENANT: SEMPRA ENERGY 11-15-00 CUSTOMER ADVISED BY DEH THAT PARKING SHOWN ON PLOT PLAN IS ON TOP OF EXISTING LEACH FIELD. CAN NOT APPROVE. CUSTOMER MAY HOOK UP TO RAMONA SEWER. CUSTOMER GIVEN SEWER LETTER FOR SIGNATURE IF HE DETERMINES THAT IS THE ROUTE HE WISHES TO TAKE...CAG UPDATE 27-FEB-

2001: APPLICANT TO ABANDON SEPTIC (WELL TO BE RETAINED FOR

IRRIGATION PURPOSES ONLY) AND TIE INTO PUBLIC SEWER AND WATER (FOR POTABLE SOURCE). NEW LETTER GIVEN FOR RAMONA MWD FOR BOTH.KSG

Permit Description: PERMIT-COMMERCIAL

Work Class: Commercial Alteration or Addition

Proposed Use:

Permit Number: PDS2001-1019-20010082

Status: Completed Valuation: \$0.00

Date: **7/31/2000**Permit Type: **1005**

Description: Cross street: MAIN ST TB 1152 (F-6) Activity Code: 42M102 Description of Work:

DEMO SHOP

Permit Description: PERMIT-COMBO-OVER THE COUNTER

Work Class: Residential Alteration or Addition

Proposed Use:

Permit Number: PDS2000-1005-20000701

Status: Completed Valuation: \$0.00

Contractor Company: Contractor Name:

Date:

Permit Type: Description:

Permit Description: Work Class: Proposed Use: Permit Number:

Status:

Valuation: \$0.00

130 14TH ST

Date: **5/22/2000**Permit Type: **1007**

Description: Cross street:MAIN Description of Work: MISC RELAMP EXISTING & ERECT LIGHT

STANDARDS FULL SHIELD & LESS THAN 4050 LUMENS

Permit Description: PERMIT-ELECTRICAL

Work Class: Residential Alteration or Addition

Proposed Use:

Permit Number: PDS2000-1007-20000475

Status: PC Expired Valuation: \$0.00

Contractor Company:

Contractor Name: RICK BOETTCHER

MAPLE ST

156 MAPLE ST

Date: 2/4/2020

Permit Type:

Description: HOMELESS ENCAMPMENT MONITORING

Permit Description:

Work Class: General Enforcement

Proposed Use:

Permit Number: PDS2020-ENFGEN-000161

Status: Under Investigation

Valuation: \$0.00

Date: 9/26/2019

Permit Type:

Description: HOMELESS ENCAMPMENT

Permit Description:

Work Class: General Enforcement

Proposed Use:

Contractor Name:

Permit Number: PDS2019-ENFGEN-001369

Status: Under Investigation

Valuation: \$0.00 Contractor Company:

Date: 2/9/2009

Permit Type:

Description: STORAGE YARD W/NO SITE PLAN, JUNK AND INOP VEHICLES ON PROPERTY

Permit Description:

Work Class: General Enforcement

Proposed Use:

Permit Number: PDS2009-RFS-09-0049611

Status: In Violation Valuation: \$0.00

Contractor Company: Contractor Name:

Date: 12/13/2007

Permit Type:

Description: Temp Use Permit 07-001 Temporary concrete/asphalt crusher & processing plant

for Emergency recycling of debris casued as a result of the '07 wildfires

Permit Description:

Work Class: General Enforcement

Proposed Use:

Permit Number: PDS2007-RFS-07-0036044

Status: Closed Valuation: \$0.00

Date: 4/15/2005

Permit Type:

Description: Abandoned car

Permit Description:

Work Class: General Enforcement

Proposed Use:

Permit Number: PDS2005-RFS-05-0001084

Status: Closed Valuation: \$0.00

Contractor Company: Contractor Name:

Date: 9/6/2001 Permit Type: 1030

Description: CROSS STREET: DESCRIPTION OF WORK: REST ROOM FOR A TRUCKING YARD

NO ELECTRICAL

Permit Description: PERMIT-HOMEOWNER/BUSINESS OWNER RELIEF

Work Class: Commercial Alteration or Addition

Proposed Use:

Permit Number: PDS2001-1030-20010455

Status: PC Expired Valuation: \$0.00

Date: 9/6/2001 Permit Type: 1030

Description: Cross street: WALNUT

FICO

Description of Work: ~AS BUILT~ ELEVEN (11) B.O.R.A. 8' x 20' SEA CARGO CONTAINERS -- *NONE* OF WHICH SHALL HAVE ELECTRICAL OR PLUMBING

CONNECTED TO THE STRUCTURE IN ANY WAY.

Permit Description: PERMIT-HOMEOWNER/BUSINESS OWNER RELIEF

Work Class: Commercial Alteration or Addition

Proposed Use:

Contractor Name:

Permit Number: PDS2001-1030-20010456

Status: PC Expired Valuation: \$0.00 Contractor Company:

Date: 3/28/2001

Permit Type:

Description: NUMEROUS STRUCTURES W/OUT PERMITS

Permit Description:

Work Class: General Enforcement

Proposed Use:

Permit Number: PDS2001-RFS-01-0003652

Status: Closed Valuation: \$0.00

Contractor Company: Contractor Name:

6056975-4 Page 16

Date: 6/21/2000

Permit Type:

Description: SUBLETTING PROP TO OTHER PEOPLE. HAVE MOVED IN MOBILE HOMES,

TRAILERS AND PEOPLE ARE LIVING THERE. ALSO HAS A BUNCH OF JUNKS ON

PROP.

Permit Description:

Work Class: General Enforcement

Proposed Use:

Permit Number: PDS2000-RFS-00-0001361

Status: Closed Valuation: \$0.00

Contractor Company: Contractor Name:

Date: 7/24/1989

Permit Type:

Description: CROSS STREET: MAIN ST DESCRIPTION OF WORK: ELEC SERVICE FOR TRUCK

REPAIR

Permit Description:

Work Class: Residential Alteration or Addition

Proposed Use:

Permit Number: PDS1989-E-89004521

Status: Completed Valuation: \$0.00

Date: Permit Type: Description:	3/8/1989 CROSS STREET: DESCRIPTION OF WORK: REST ROOM FOR A TRUCKING YARD NO ELECTRICAL
Permit Description: Work Class: Proposed Use: Permit Number: Status: Valuation: Contractor Company: Contractor Name:	New Primary Commercial Structure PDS1989-C-89012851 Completed \$0.00
Date: Permit Type: Description:	3/8/1989 CROSS STREET: DESCRIPTION OF WORK: REST ROOM FOR A TRUCKING YARD NO ELECTRICAL
Permit Description: Work Class: Proposed Use: Permit Number: Status: Valuation: Contractor Company: Contractor Name:	New Primary Commercial Structure PDS1989-C-8901285999 Completed \$0.00
Date: Permit Type: Description: Permit Description: Work Class: Proposed Use: Permit Number:	

Status:

Valuation:

Contractor Company: Contractor Name:

\$0.00

6056975-4 Page 18

N 13TH ST

102 N 13TH ST

Date: 11/9/2017

Permit Type:

Description: Flood review for - SDGE Ramona storage yard

Flood review for - SDGE Ramona storage yard Description of Work: INSTALLATION OF (N) RACKING SYSTEMS;7'6"X10'8" X 40'0" MEZZANINE, 4'X12'X49'3" PALLET RACKS W/BRACING, 5'X16'X48'10" SINGLE SIDE CROSS ARM CANTILEVER. 1 (N)

LED LIGHT & LIGHT FIXTURE AT (E) STORAGE YARD FOR SDGE.

Permit Description:

Work Class: Refer

Proposed Use:

Permit Number: PDS2017-LDREFL-00225

Status: Open Valuation: \$0.00

Contractor Company: Contractor Name:

Date: 8/19/2014

Permit Type:

Description: OTC

Cross street: Main St Description of Work: Replace entry gate (8' max height) w/

electric for SDGE

Permit Description:

Work Class: Commercial Detached Accessory Structure

Proposed Use:

Permit Number: PDS2014-COMACC-000101

Status: Completed Valuation: \$0.00

Contractor Company:

Contractor Name: PRAVA CONSTRUCTION SERVICES INC

GLOSSARY

General Building Department concepts

- ICC: The International Code Council. The governing body for the building/development codes used by all jurisdictions who've adopted the ICC guidelines. MOST of the US has done this. Canada, Mexico, and other countries use ICC codes books and guides as well. There are a few states who have added guidelines to the ICC codes to better fit their needs. For example, California has added seismic retrofit requirements for most commercial structures.
- Building Department (Permitting Authority, Building Codes, Inspections Department, Building and Inspections): This is the department in a jurisdiction where an owner or contractor goes to obtain permits and inspections for building, tearing down, remodeling, adding to, re-roofing, moving or otherwise making changes to any structure, Residential or Commercial.
- Jurisdiction: This is the geographic area representing the properties over which a Permitting Authority has responsibility.
- GC: General Contractor. Usually the primary contractor hired for any Residential or Commercial construction work.
- **Sub:** Subordinate contracting companies or subcontractors. Usually a "trades" contractor working for the GC. These contractors generally have an area of expertise in which they are licensed like Plumbing, Electrical, Heating and Air systems, Gas Systems, Pools etc. (called "trades").
- Journeymen: Sub contractors who have their own personal licenses in one or more trades and work for different contracting companies, wherever they are needed or there is work.
- HVAC (Mechanical, Heating & Air companies): HVAC = Heating, Ventilation, and Air Conditioning.
- ELEC (Electrical, TempPole, TPole, TPower, Temporary Power, Panel, AMP Change, Power Release): Electrical permits can be pulled for many reasons. The most common reason is to increase the AMPs of power in an electrical power panel. This requires a permit in almost every jurisdiction. Other commons reason for Electrical permits is to insert a temporary power pole at a new construction site. Construction requires electricity, and in a new development, power has yet to be run to the lot. The temporary power pole is usually the very first permit pulled for new development. The power is released to the home owner when construction is complete and this sometimes takes the form of a Power Release permit or inspection.
- "Pull" a permit: To obtain and pay for a building permit.
- CBO: Chief Building Official
- Planning Department: The department in the development process where the building /structural plans are reviewed for their completeness and compliance with building codes
- Zoning Department: The department in the development process where the site plans are reviewed for their compliance with the regulations associated with the zoning district in which they are situated.
- Zoning District: A pre-determined geographic boundary within a jurisdiction where certain types of structures are permitted / prohibited. Examples are Residential structure, Commercial/Retail structures, Industrial/Manufacturing structures etc. Each zoning district has regulations associated with it like the sizes of the lots, the density of the structures on the lots, the number of parking spaces required for certain types of structures on the lots etc.
- PIN (TMS, GIS ID, Parcel#): Property Identification Number and Tax Map System number.
- State Card (Business license): A license card issued to a contractor to conduct business.
- Building Inspector (Inspector): The inspector is a building department employee that inspects building construction for compliance to codes.
- C.O.: Certificate of Occupancy. This is the end of the construction process and designates that the owners now have permission to occupy a structure after its building is complete. Sometimes also referred to as a Certificate of Compliance.

GLOSSARY

Permit Content Definitions

- Permit Number: The alphanumerical designation assigned to a permit for tracking within the building department system. Sometimes the permit number gives clues to its role, e.g. a "PL" prefix may designate a plumbing permit.
- Description: A field on the permit form that allows the building department to give a brief description of the work being done. More often than not, this is the most important field for EP's to find clues to the prior use(s) of the property.
- Permit Type: Generally a brief designation of the type of job being done. For example BLDG-RES, BLDG-COM, ELEC, MECH etc.

Sample Building Permit Data

Date: Nov 09, 2000 Permit Type: Bldg -

New Permit Number: 101000000405 Status: Valuation: \$1,000,000.00 Contractor Company: OWNER-BUILDER

Contractor Name:

Description: New one store retail (SAV-ON) with drive-thru pharmacy. Certificate of Occupancy.

Appendix D
Environmental Database Report

13th Street Bridge Project 13th Street Ramona, CA 92065

Inquiry Number: 6056975.2s

May 05, 2020

The EDR Radius Map™ Report with GeoCheck®



6 Armstrong Road, 4th floor Shelton, CT 06484 Toll Free: 800.352.0050 www.edrnet.com

TABLE OF CONTENTS

SECTION	PAGE
Executive Summary	ES1
Overview Map.	2
Detail Map.	3
Map Findings Summary.	4
Map Findings.	9
Orphan Summary	812
Government Records Searched/Data Currency Tracking	GR-1
GEOCHECK ADDENDUM	
Physical Setting Source Addendum	A-1
Physical Setting Source Summary	A-2
Physical Setting SSURGO Soil Map	A-6
Physical Setting Source Map.	A-13
Physical Setting Source Map Findings.	A-15
Physical Setting Source Records Searched	PSGR-1

Thank you for your business.Please contact EDR at 1-800-352-0050 with any questions or comments.

Disclaimer - Copyright and Trademark Notice

This Report contains certain information obtained from a variety of public and other sources reasonably available to Environmental Data Resources, Inc. It cannot be concluded from this Report that coverage information for the target and surrounding properties does not exist from other sources. NO WARRANTY EXPRESSED OR IMPLIED, IS MADE WHATSOEVER IN CONNECTION WITH THIS REPORT. ENVIRONMENTAL DATA RESOURCES, INC. SPECIFICALLY DISCLAIMS THE MAKING OF ANY SUCH WARRANTIES, INCLUDING WITHOUT LIMITATION, MERCHANTABILITY OR FITNESS FOR A PARTICULAR USE OR PURPOSE. ALL RISK IS ASSUMED BY THE USER. IN NO EVENT SHALL ENVIRONMENTAL DATA RESOURCES, INC. BE LIABLE TO ANYONE, WHETHER ARISING OUT OF ERRORS OR OMISSIONS, NEGLIGENCE, ACCIDENT OR ANY OTHER CAUSE, FOR ANY LOSS OF DAMAGE, INCLUDING, WITHOUT LIMITATION, SPECIAL, INCIDENTAL, CONSEQUENTIAL, OR EXEMPLARY DAMAGES. ANY LIABILITY ON THE PART OF ENVIRONMENTAL DATA RESOURCES, INC. IS STRICTLY LIMITED TO A REFUND OF THE AMOUNT PAID FOR THIS REPORT. Purchaser accepts this Report "AS IS". Any analyses, estimates, ratings, environmental risk levels or risk codes provided in this Report are provided for illustrative purposes only, and are not intended to provide, nor should they be interpreted as providing any facts regarding, or prediction or forecast of, any environmental risk for any property. Only a Phase I Environmental Site Assessment performed by an environmental professional can provide information regarding the environmental risk for any property. Additionally, the information provided in this Report is not to be construed as legal advice.

Copyright 2020 by Environmental Data Resources, Inc. All rights reserved. Reproduction in any media or format, in whole or in part, of any report or map of Environmental Data Resources, Inc., or its affiliates, is prohibited without prior written permission.

EDR and its logos (including Sanborn and Sanborn Map) are trademarks of Environmental Data Resources, Inc. or its affiliates. All other trademarks used herein are the property of their respective owners.

A search of available environmental records was conducted by Environmental Data Resources, Inc (EDR). The report was designed to assist parties seeking to meet the search requirements of EPA's Standards and Practices for All Appropriate Inquiries (40 CFR Part 312), the ASTM Standard Practice for Environmental Site Assessments (E 1527-13), the ASTM Standard Practice for Environmental Site Assessments for Forestland or Rural Property (E 2247-16), the ASTM Standard Practice for Limited Environmental Due Diligence: Transaction Screen Process (E 1528-14) or custom requirements developed for the evaluation of environmental risk associated with a parcel of real estate.

TARGET PROPERTY INFORMATION

ADDRESS

13TH STREET RAMONA, CA 92065

COORDINATES

Latitude (North): 33.0424650 - 33° 2' 32.87" Longitude (West): 116.8751930 - 116° 52' 30.69"

Universal Tranverse Mercator: Zone 11 UTM X (Meters): 511653.6 UTM Y (Meters): 3655810.2

Elevation: 1413 ft. above sea level

USGS TOPOGRAPHIC MAP ASSOCIATED WITH TARGET PROPERTY

Target Property Map: 5629761 RAMONA, CA

Version Date: 2012

West Map: 5629767 SAN PASQUAL, CA

Version Date: 2012

AERIAL PHOTOGRAPHY IN THIS REPORT

Portions of Photo from: 20140530, 20140529

Source: USDA

MAPPED SITES SUMMARY

Target Property Address: 13TH STREET RAMONA, CA 92065

Click on Map ID to see full detail.

MAP ID	SITE NAME	ADDRESS		ELATIVE LEVATION	DIST (ft. & mi.) DIRECTION
A1	ARCH HEALTH PARTNERS	211 13TH ST	RCRA NonGen / NLR	Higher	26, 0.005, SSE
A2	ARCH HEALTH PARTNERS	211 13TH ST	San Diego Co. HMMD, CERS HAZ WASTE, HAZNET, CERS	, Higher	26, 0.005, SSE
B3	RAMONA MATERIAL RECO	324 MAPLE ST	RCRA NonGen / NLR	Higher	33, 0.006, North
B4	RAMONA RECYCLING	324 MAPLE ST	SWF/LF, AST, SWRCY, San Diego Co. HMMD, CERS HAZ	Higher	33, 0.006, North
B5	SAN DIEGO COUNTY - E	324 MAPLE ST	RCRA NonGen / NLR	Higher	33, 0.006, North
C6	ACCURATE EQUIPMENT S	432 MAPLE ST STE 10	RCRA NonGen / NLR	Higher	318, 0.060, North
C7	RPM TRUCK N AUTO	432 MAPLE ST STE 3	CERS HAZ WASTE	Higher	318, 0.060, North
C8	RPM TRUCK N AUTO	432 MAPLE ST UNIT #3	RCRA NonGen / NLR	Higher	318, 0.060, North
D9	SDG&E - RAMONA C & O	110 N 14TH ST	AST, San Diego Co. HMMD	Higher	342, 0.065, SSW
D10	RAMONA DISPOSAL SERV	110 14TH ST	CERS HAZ WASTE, CERS TANKS, HAZNET, CERS, HWTS	Higher	342, 0.065, SSW
D11	RAMONA DISPOSAL SERV	110 14TH ST	LUST, SAN DIEGO CO. SAM, San Diego Co. HMMD,	Higher	342, 0.065, SSW
D12	SAN DIEGO GAS AND EL	110 14TH ST	RCRA-SQG, FINDS, ECHO, HAZNET, HWTS	Higher	342, 0.065, SSW
E13	BIG 5 SPORTING GOODS	1312 MAIN ST	RCRA NonGen / NLR	Higher	354, 0.067, SSE
E14	BIG 5 SPORTING GOODS	1312 MAIN ST	San Diego Co. HMMD, CERS HAZ WASTE, HAZNET, CERS	, Higher	354, 0.067, SSE
15	FORMER MYERS REALTY	1259 MAIN ST	RCRA NonGen / NLR	Higher	358, 0.068, SE
E16	99 CENTS ONLY STORES	1326 MAIN ST	RCRA NonGen / NLR	Higher	370, 0.070, SSE
E17	99 CENTS ONLY STORES	1326 MAIN ST	San Diego Co. HMMD, CERS HAZ WASTE, HAZNET, CERS	, Higher	370, 0.070, SSE
F18	SAN DIEGO AUTOMOTIVE	136 10TH ST STE M	RCRA NonGen / NLR	Higher	399, 0.076, ENE
F19	BASELS BODY AND FRAM	136 10TH ST STE L	RCRA-SQG, FINDS, ECHO	Higher	399, 0.076, ENE
F20	ADVANCED AUTO SERVIC	136 TENTH ST STE J	RCRA NonGen / NLR, FINDS, ECHO	Higher	399, 0.076, ENE
F21	JARAMILLO COLLISION	136 10TH ST	CERS HAZ WASTE, HAZNET, CERS, HWTS	Higher	399, 0.076, ENE
F22	RAMONA TRANSMISSIONS	136 10TH ST STE I	RCRA NonGen / NLR	Higher	399, 0.076, ENE
23		1315 WALNUT ST	RCRA NonGen / NLR	Higher	462, 0.087, WNW
G24	HOMESTEAD SUPPLY	114 14TH ST	LUST, SAN DIEGO CO. SAM, San Diego Co. HMMD,	Higher	469, 0.089, South
G25	HOMESTEAD PRODUCTS	114 FOURTEENTH STREE	Notify 65	Higher	469, 0.089, South
E26	HALLMAN FRANK L	1270 MAIN ST	EDR Hist Auto	Higher	475, 0.090, SSE
27	RAMONA MAINTENANCE S	203 12TH ST	LUST, SAN DIEGO CO. SAM, San Diego Co. HMMD,	Higher	489, 0.093, ESE
E28	RAMONA RADIATOR	312 13TH ST	RCRA-SQG, FINDS, ECHO	Higher	606, 0.115, SSE
E29	DAVE'S AUTO TRUCK &	310 13TH ST	CERS HAZ WASTE, CERS	Higher	607, 0.115, SSE
E30	DAVES AUTO TRUCK & R	310 13TH ST	RCRA NonGen / NLR	Higher	607, 0.115, SSE
H31	COUNTRY WINE & SPIRI	1350 MAIN ST	RCRA NonGen / NLR	Higher	632, 0.120, South
H32	DARRS LIQUOR	1350 MAIN ST	LUST, SWEEPS UST	Higher	632, 0.120, South
H33	VENGLER DAN	1350 MAIN ST	EDR Hist Auto	Higher	632, 0.120, South
H34	COUNTRY WINE & SPIRI	1350 MAIN ST	LUST, CPS-SLIC, CERS HAZ WASTE, CERS TANKS, HIST.	Higher	632, 0.120, South
H35	DANIEL'S LIQUOR	1350 MAIN ST	SAN DIEGO CO. SAM, UST	Higher	632, 0.120, South
H36	DARRS LIQUOR	1350 MAIN ST	HIST UST	Higher	632, 0.120, South
137	KAMPS PROPANE INC DB	1000 OLIVE ST	LUST, SAN DIEGO CO. SAM, CPS-SLIC, San Diego Co	Higher	661, 0.125, NNE
138	KAMPS PROPANE CO.8	1000 OLIVE ST	UST	Higher	661, 0.125, NNE
139	RAMONA OIL CO INC	1000 OLIVE ST	HIST UST	Higher	661, 0.125, NNE

MAPPED SITES SUMMARY

Target Property Address: 13TH STREET RAMONA, CA 92065

Click on Map ID to see full detail.

MAP ID	SITE NAME	ADDRESS		RELATIVE ELEVATION	DIST (ft. & mi.) DIRECTION
140	KAMPS PROPANE CO.8	1000 OLIVE ST	AST	Higher	661, 0.125, NNE
J41	RAMONA VALERO	1210 MAIN ST	SAN DIEGO CO. SAM, UST, San Diego Co. HMMD, SWEE	PSHigher	674, 0.128, SE
J42	TEXACO	1210 MAIN AND TWELFT	HIST UST	Higher	674, 0.128, SE
J43	RAMONA CHEVRON	1210 MAIN ST	UST	Higher	674, 0.128, SE
J44	RAMONA CHEVRON	1210 MAIN ST	LUST, San Diego Co. HMMD, CERS HAZ WASTE, HIST	Higher	674, 0.128, SE
J45	RAMONA CHEVRON	1210 MAIN ST	RCRA NonGen / NLR	Higher	674, 0.128, SE
K46	CHRISTIANSEN AMUSEME	538 MAPLE ST	RCRA NonGen / NLR	Higher	743, 0.141, North
K47	CHRISTIANSEN AMUSEME	538 MAPLE ST	San Diego Co. HMMD, CERS HAZ WASTE, CERS	Higher	743, 0.141, North
K48	METAL MAN INC	538 MAPLE ST STE B	RCRA NonGen / NLR	Higher	743, 0.141, North
K49	CHRISTIANSEN AMUSEME	538 MAPLE ST	AST, HAZNET, HWTS	Higher	743, 0.141, North
L50	PACIFIC BELL TELEPHO	1021 A ST	San Diego Co. HMMD, CERS HAZ WASTE, RCRA NonGe	n / Higher	784, 0.148, ENE
L51	RICHARDSON RECYCLING	1028 A ST	SWRCY, NPDES, CERS	Higher	794, 0.150, ENE
K52	RIZZO CABINETS	1050 OLIVE ST	San Diego Co. HMMD, CERS HAZ WASTE, NPDES, CERS	6 Higher	831, 0.157, North
K53	CV PAINTING INC DBA	1050 OLIVE ST STE A	RCRA NonGen / NLR	Higher	831, 0.157, North
J54	WELSHS GAS STATION	1158 MAIN ST	HIST UST	Higher	844, 0.160, SE
J55	WELSHS GAS	1158 MAIN ST	HIST UST	Higher	844, 0.160, SE
J56	RAMONA GAS SHACK	1158 MAIN ST	LUST, SAN DIEGO CO. SAM, San Diego Co. HMMD,	Higher	844, 0.160, SE
M57	MERCY MEDICAL TRANSP	1338 D ST	RCRA NonGen / NLR	Higher	855, 0.162, SSE
N58	ONE STOP EQUIPMENT R	254 PINE ST	AST, San Diego Co. HMMD, CERS HAZ WASTE, CERS	Higher	862, 0.163, NE
O59	ALBERTSON'S # 6725	1459 MAIN ST	RCRA NonGen / NLR	Higher	894, 0.169, SSW
O 60	ALBERTSON'S # 6725	1459 MAIN ST	San Diego Co. HMMD, CERS HAZ WASTE, HAZNET, CER	RS, Higher	894, 0.169, SSW
61	SUPERIOR AUTOMOTIVE	1034 B ST	San Diego Co. HMMD, CERS HAZ WASTE, CERS, HWTS	Higher	900, 0.170, East
P62	CLOVER LEAF TECHNOLO	607 BRAZOS ST STE Q	CERS HAZ WASTE, CERS	Higher	939, 0.178, NW
P63	SOLMAR PRECISION INC	607 BRAZOS ST STE U	RCRA NonGen / NLR	Higher	939, 0.178, NW
P64	ORTHO TECH INC	607 BRAZOS ST STE Q	RCRA NonGen / NLR	Higher	939, 0.178, NW
P65		607 BRAZOS ST	RCRA NonGen / NLR	Higher	939, 0.178, NW
P66	CLOVER LEAF TECHNOLO	607 BRAZOS ST STE Q	RCRA NonGen / NLR	Higher	939, 0.178, NW
L67	BASELS BODY AND FRAM	104 10TH ST	RCRA NonGen / NLR	Higher	949, 0.180, ENE
L68	BASEL'S BODY & FRAME	104 10TH ST	San Diego Co. HMMD, CERS HAZ WASTE, EMI, CERS	Higher	949, 0.180, ENE
M69	CHARLIES GARAGE	402 14TH ST	San Diego Co. HMMD, CERS HAZ WASTE, CERS, HWTS	Higher	954, 0.181, SSE
M70	CHARLIES GARAGE	402 14TH AT	RCRA NonGen / NLR	Higher	954, 0.181, SSE
71	RBS TOWING, INC/DBA	1148 OLIVE STREET	RCRA NonGen / NLR	Higher	964, 0.183, NNW
L72	QUALITY MACHINING	114 10TH ST	RCRA NonGen / NLR	Higher	1002, 0.190, ENE
L73	QUALITY MACHINING	114 10TH ST	CERS HAZ WASTE, HAZNET, CERS, HWTS	Higher	1002, 0.190, ENE
Q74	DEL SOL CYCLES	1077 MAIN ST	San Diego Co. HMMD, CERS HAZ WASTE, CERS, HWTS	Higher	1023, 0.194, ESE
Q75	RAMONA PERFORMANCE M	1077 MAIN ST	RCRA NonGen / NLR	Higher	1023, 0.194, ESE
Q76	7-ELEVEN INC #20211	1076 MAIN ST	SAN DIEGO CO. SAM, UST, SWEEPS UST, SAN DIEGO	CO Higher	1086, 0.206, ESE
Q77	7-ELEVEN #20211	1076 MAIN	LUST, San Diego Co. HMMD, CERS HAZ WASTE, CERS	. Higher	1086, 0.206, ESE
Q78	7 ELEVEN #20211	1076 MAIN ST	LUST, HIST UST, EMI, CERS	Higher	1086, 0.206, ESE

MAPPED SITES SUMMARY

Target Property Address: 13TH STREET RAMONA, CA 92065

Click on Map ID to see full detail.

MAP ID	SITE NAME	ADDRESS	DATABASE ACRONYMS	RELATIVE ELEVATION	DIST (ft. & mi.) DIRECTION
Q79	7-ELEVEN STORE 20211	1076 MAIN ST	RCRA NonGen / NLR	Higher	1086, 0.206, ESE
N80	ESCONDIDO READY MIX	340 PINE ST	SWEEPS UST, HIST UST, NPDES, CIWQS, CERS	Higher	1114, 0.211, NE
R81	PIVA EQUIPMENT RENTA	124 10TH ST	San Diego Co. HMMD, CERS HAZ WASTE, CERS	Higher	1131, 0.214, East
R82	PIVA EQUIPMENT RENTA	124 10TH ST	RCRA NonGen / NLR	Higher	1131, 0.214, East
S83	RECYCLING ON EARTH	1230 OLIVE ST	San Diego Co. HMMD, CERS HAZ WASTE, NPDES, CERS	B Higher	1213, 0.230, NNW
S84	A C E RENTAL AND REP	1230 OLIVE ST	RCRA NonGen / NLR	Higher	1213, 0.230, NNW
S85	RECYCLING ON EARTH	1230 OLIVE ST	SWRCY, San Diego Co. HMMD, CIWQS	Higher	1213, 0.230, NNW
T86	RAMONA AUTO DISMANTL	904 A ST	RCRA NonGen / NLR	Higher	1232, 0.233, ENE
T87	RAMONA AUTO DISMANTL	904 A ST	CERS HAZ WASTE, HAZNET, CERS, HWTS	Higher	1232, 0.233, ENE
88	SUPERIOR READY MIX	940 OLIVE ST	LUST, SAN DIEGO CO. SAM, AST, San Diego Co. HMMD,	Higher	1239, 0.235, NNE
U89	SUN VALLEY TRUCKING	633 BRAZOS ST	RCRA-SQG, FINDS, ECHO	Higher	1262, 0.239, NW
U90	RAMONA PAVING & CONT	633 BRAZOS ST	RCRA NonGen / NLR	Higher	1262, 0.239, NW
V91	WALTER DANIEL GOAN	1015 MAIN ST	HIST UST	Higher	1274, 0.241, East
V92	RAMONA PETROLEUM LLC	1015 MAIN ST	RCRA NonGen / NLR	Higher	1274, 0.241, East
V93	RAMONA ARCO AM/PM #1	1015 MAIN ST	UST	Higher	1274, 0.241, East
V94	JANET REEDY	1015 MAIN ST 1783	SWEEPS UST	Higher	1274, 0.241, East
V95	RAMONA ARCO AM/PM #1	1015 MAIN ST	SAN DIEGO CO. SAM, SAN DIEGO CO LOP	Higher	1274, 0.241, East
V96	TLC ARCO	1015 MAIN ST	LUST, San Diego Co. HMMD, CERS HAZ WASTE, CERS	. Higher	1274, 0.241, East
97	PACIFIC BELL TELEPHO	325 10TH STREET	LUST, HIST UST, RCRA NonGen / NLR, FINDS, ECHO,	Higher	1513, 0.287, East
W98	STAR AUTO SERVICE	902 MAIN ST	LUST, SAN DIEGO CO. SAM, San Diego Co. HMMD,	Higher	1808, 0.342, East
W99	DR. DAVE'S AUTO CARE	902 MAIN ST	LUST, San Diego Co. HMMD, HIST UST, HIST CORTESE	Higher	1808, 0.342, East
100	UNOCAL 76 STATION #5	885 MAIN ST	LUST, SAN DIEGO CO. SAM, San Diego Co. HMMD,	Higher	1845, 0.349, East
X101	DONINA 2,INC/DBA RAM	802 MAIN ST	SAN DIEGO CO. SAM, SAN DIEGO CO LOP	Higher	2177, 0.412, East
X102	CHEVRON STATION	802 MAIN ST	LUST, Cortese, EMI, HIST CORTESE, CERS	Higher	2177, 0.412, East
X103	ACTION AUTO CARE CEN	807 D ST	LUST, SAN DIEGO CO. SAM, San Diego Co. HMMD, CER	S Higher	2395, 0.454, East
104	CRAFTSTONES	505 ELM STREET	Notify 65, WDS	Higher	4699, 0.890, NE
105	OLIVE PIERCE MIDDLE	1521 HANSON LANE	ENVIROSTOR, SCH, CERS	Higher	5265, 0.997, South

TARGET PROPERTY SEARCH RESULTS

The target property was not listed in any of the databases searched by EDR.

DATABASES WITH NO MAPPED SITES

No mapped sites were found in EDR's search of available ("reasonably ascertainable ") government records either on the target property or within the search radius around the target property for the following databases:

STANDARD ENVIRONMENTAL RECORDS

Federal N	VPL s	ite list
-----------	-------	----------

NPL	National Priority List
Proposed NPL	Proposed National Priority List Sites

NPL LIENS..... Federal Superfund Liens

Federal Delisted NPL site list

Delisted NPL...... National Priority List Deletions

Federal CERCLIS list

FEDERAL FACILITY	Federal Facility Site Information listing
SEMS	Superfund Enterprise Management System

Federal CERCLIS NFRAP site list

SEMS-ARCHIVE...... Superfund Enterprise Management System Archive

Federal RCRA CORRACTS facilities list

CORRACTS..... Corrective Action Report

Federal RCRA non-CORRACTS TSD facilities list

RCRA-TSDF..... RCRA - Treatment, Storage and Disposal

Federal RCRA generators list

RCRA-LQG	RCRA -	Large	Quantity	Generators

Generators)

Federal institutional controls / engineering controls registries

LUCIS	Land Use Control Information System
US ENG CONTROLS	Engineering Controls Sites List

US INST CONTROLS...... Institutional Controls Sites List

Federal ERNS list

ERNS..... Emergency Response Notification System

State- and tribal - equivalent NPL

RESPONSE...... State Response Sites

State and tribal leaking storage tank lists

INDIAN LUST..... Leaking Underground Storage Tanks on Indian Land

State and tribal registered storage tank lists

FEMA UST..... Underground Storage Tank Listing

INDIAN UST...... Underground Storage Tanks on Indian Land

State and tribal voluntary cleanup sites

..... Voluntary Cleanup Program Properties

INDIAN VCP..... Voluntary Cleanup Priority Listing

State and tribal Brownfields sites

BROWNFIELDS..... Considered Brownfieds Sites Listing

ADDITIONAL ENVIRONMENTAL RECORDS

Local Brownfield lists

US BROWNFIELDS..... A Listing of Brownfields Sites

Local Lists of Landfill / Solid Waste Disposal Sites

WMUDS/SWAT..... Waste Management Unit Database HAULERS...... Registered Waste Tire Haulers Listing

INDIAN ODI...... Report on the Status of Open Dumps on Indian Lands

ODI...... Open Dump Inventory

DEBRIS REGION 9...... Torres Martinez Reservation Illegal Dump Site Locations IHS OPEN DUMPS...... Open Dumps on Indian Land

Local Lists of Hazardous waste / Contaminated Sites

US HIST CDL..... Delisted National Clandestine Laboratory Register

HIST Cal-Sites _____ Historical Calsites Database

SCH......School Property Evaluation Program

CDL..... Clandestine Drug Labs

San Diego Co. HMMD...... Hazardous Materials Management Division Database

Toxic Pits...... Toxic Pits Cleanup Act Sites

US CDL...... National Clandestine Laboratory Register PFAS Contamination Site Location Listing

Local Lists of Registered Storage Tanks

CA FID UST..... Facility Inventory Database

Local Land Records

LIENS	Environmental Liens Listing
LIENS 2	CERCLA Lien Information
DEED	Deed Restriction Listing

Records of Emergency Release Reports

HMIRS....... Hazardous Materials Information Reporting System
CHMIRS....... California Hazardous Material Incident Report System
LDS....... Land Disposal Sites Listing

MCS...... Military Cleanup Sites Listing
SPILLS 90...... SPILLS 90 data from FirstSearch

Other Ascertainable Records

FUDS....... Formerly Used Defense Sites DOD...... Department of Defense Sites

SCRD DRYCLEANERS...... State Coalition for Remediation of Drycleaners Listing

US FIN ASSUR..... Financial Assurance Information

EPA WATCH LIST..... EPA WATCH LIST

TRIS...... Toxic Chemical Release Inventory System

RMP______Risk Management Plans

ICIS...... Integrated Compliance Information System

FTTS......FIFŘA/ TSCA Tracking System - FIFŘA (Federal Insecticide, Fungicide, & Rodenticide

Act)/TSCA (Toxic Substances Control Act)

MLTS...... Material Licensing Tracking System COAL ASH DOE...... Steam-Electric Plant Operation Data

COAL ASH EPA..... Coal Combustion Residues Surface Impoundments List

PCB TRANSFORMER...... PCB Transformer Registration Database

RADINFO...... Radiation Information Database

HIST FTTS..... FIFRA/TSCA Tracking System Administrative Case Listing

DOT OPS______ Incident and Accident Data

CONSENT..... Superfund (CERCLA) Consent Decrees

INDIAN RESERV.....Indian Reservations

FUSRAP..... Formerly Utilized Sites Remedial Action Program

UMTRA..... Uranium Mill Tailings Sites

LEAD SMELTERS..... Lead Smelter Sites

US AIRS...... Aerometric Information Retrieval System Facility Subsystem

US MINES...... Mines Master Index File ABANDONED MINES..... Abandoned Mines

UXO...... Unexploded Ordnance Sites

FUELS PROGRAM..... EPA Fuels Program Registered Listing

CA BOND EXP. PLAN..... Bond Expenditure Plan

CUPA Listings..... CUPA Resources List DRYCLEANERS..... Cleaner Facilities

EMI_____ Emissions Inventory Data ENF..... Enforcement Action Listing

Financial Assurance Information Listing

HAZNET Facility and Manifest Data

ICE.....ICE

HWP...... EnviroStor Permitted Facilities Listing
HWT...... Registered Hazardous Waste Transporter Database

MINES..... Mines Site Location Listing

MWMP..... Medical Waste Management Program Listing

NPDES Permits Listing

PEST LIC...... Pesticide Regulation Licenses Listing

PROC..... Certified Processors Database

UIC_____UIC Listing

UIC GEO...... UIC GEO (GEOTRACKER) WASTEWATER PITS..... Oil Wastewater Pits Listing WDS______ Waste Discharge System WIP_____ Well Investigation Program Case List

MILITARY PRIV SITES..... MILITARY PRIV SITES (GEOTRACKER)

PROJECT......PROJECT (GEOTRACKER)

WDR...... Waste Discharge Requirements Listing

SAN DIEGO CO LOP..... Local Oversight Program Listing

CIWQS...... California Integrated Water Quality System

CERS..... CERS

NON-CASE INFO...... NON-CASE INFO (GEOTRACKER) OTHER OIL GAS..... OTHER OIL & GAS (GEOTRACKER) PROD WATER PONDS...... PROD WATER PONDS (GEOTRACKER) SAMPLING POINT..... SAMPLING POINT (GEOTRACKER) WELL STIM PROJ...... Well Stimulation Project (GEOTRACKER) HWTS..... Hazardous Waste Tracking System MINES MRDS..... Mineral Resources Data System

EDR HIGH RISK HISTORICAL RECORDS

EDR Exclusive Records

EDR MGP..... EDR Proprietary Manufactured Gas Plants EDR Hist Cleaner EDR Exclusive Historical Cleaners

EDR RECOVERED GOVERNMENT ARCHIVES

Exclusive Recovered Govt. Archives

...... Recovered Government Archive Solid Waste Facilities List RGA LUST...... Recovered Government Archive Leaking Underground Storage Tank

SURROUNDING SITES: SEARCH RESULTS

Surrounding sites were identified in the following databases.

Elevations have been determined from the USGS Digital Elevation Model and should be evaluated on a relative (not an absolute) basis. Relative elevation information between sites of close proximity should be field verified. Sites with an elevation equal to or higher than the target property have been differentiated below from sites with an elevation lower than the target property.

Page numbers and map identification numbers refer to the EDR Radius Map report where detailed data on individual sites can be reviewed.

Sites listed in **bold italics** are in multiple databases.

Unmappable (orphan) sites are not considered in the foregoing analysis.

STANDARD ENVIRONMENTAL RECORDS

Federal RCRA generators list

RCRA-SQG: RCRAInfo is EPA's comprehensive information system, providing access to data supporting the Resource Conservation and Recovery Act (RCRA) of 1976 and the Hazardous and Solid Waste Amendments (HSWA) of 1984. The database includes selective information on sites which generate, transport, store, treat and/or dispose of hazardous waste as defined by the Resource Conservation and Recovery Act (RCRA). Small quantity generators (SQGs) generate between 100 kg and 1,000 kg of hazardous waste per month.

A review of the RCRA-SQG list, as provided by EDR, and dated 12/16/2019 has revealed that there are 4 RCRA-SQG sites within approximately 0.25 miles of the target property.

Equal/Higher Elevation	Address	Direction / Distance	Map ID	Page
SAN DIEGO GAS AND EL EPA ID:: CAR000130856	110 14TH ST	SSW 0 - 1/8 (0.065 mi.)	D12	129
BASELS BODY AND FRAM EPA ID:: CAD982519324	136 10TH ST STE L	ENE 0 - 1/8 (0.076 mi.)	F19	231
RAMONA RADIATOR EPA ID:: CAD981450356	312 13TH ST	SSE 0 - 1/8 (0.115 mi.)	E28	255
SUN VALLEY TRUCKING EPA ID:: CAD982488983	633 BRAZOS ST	NW 1/8 - 1/4 (0.239 mi.)	U89	691

State- and tribal - equivalent CERCLIS

ENVIROSTOR: The Department of Toxic Substances Control's (DTSC's) Site Mitigation and Brownfields Reuse Program's (SMBRP's) EnviroStor database identifies sites that have known contamination or sites for which there may be reasons to investigate further. The database includes the following site types: Federal Superfund sites (National Priorities List (NPL)); State Response, including Military Facilities and State Superfund; Voluntary Cleanup; and School sites. EnviroStor provides similar information to the information that was available in CalSites, and provides additional site information, including, but not limited to, identification of formerly-contaminated properties that have been released for reuse, properties where environmental deed restrictions have been recorded to prevent inappropriate land uses, and risk characterization information that is used to assess potential impacts to public health and the environment at contaminated sites.

A review of the ENVIROSTOR list, as provided by EDR, and dated 01/27/2020 has revealed that there is 1 ENVIROSTOR site within approximately 1 mile of the target property.

Equal/Higher Elevation	Address	Direction / Distance	Map ID	Page
OLIVE PIERCE MIDDLE Facility Id: 37820022	1521 HANSON LANE	S 1/2 - 1 (0.997 mi.)	105	808
Status: No Action Required				

State and tribal landfill and/or solid waste disposal site lists

SWF/LF: The Solid Waste Facilities/Landfill Sites records typically contain an inventory of solid waste disposal facilities or landfills in a particular state. The data come from the Integrated Waste Management Board's Solid Waste Information System (SWIS) database.

A review of the SWF/LF list, as provided by EDR, has revealed that there is 1 SWF/LF site within approximately 0.5 miles of the target property.

Equal/Higher Elevation	Address	Direction / Distance	Map ID	Page
RAMONA RECYCLING	324 MAPLE ST	N 0 - 1/8 (0.006 mi.)	B4	20

Database: SAN DIEGO CO. LF, Date of Government Version: 04/18/2018 Database: SWF/LF (SWIS), Date of Government Version: 02/10/2020 Database: LOS ANGELES CO. LF, Date of Government Version: 01/13/2020

Facility ID: 37-AA-0925 Facility ID: 37-AA-0994

Site ID: 2725 Status: Active

Operational Status: Active Operational Status: ACTIVE Regulation Status: Permitted Regulation Status: Notification Facility Status: ACTIVE SITES

State and tribal leaking storage tank lists

SAN DIEGO CO. SAM: The listing contains all underground tank release cases and projects pertaining to properties contaminated with hazardous substances that are actively under review by the Site Assessment and Mitigation Program.

A review of the SAN DIEGO CO. SAM list, as provided by EDR, and dated 03/23/2010 has revealed that there are 14 SAN DIEGO CO. SAM sites within approximately 0.5 miles of the target property.

Equal/Higher Elevation	Address	Direction / Distance	Map ID	Page
RAMONA DISPOSAL SERV Case Number: H30851-001 Facility Status: Closed Case	110 14TH ST	SSW 0 - 1/8 (0.065 mi.)	D11	123
HOMESTEAD SUPPLY Case Number: H09213-001 Facility Status: Closed Case	114 14TH ST	S 0 - 1/8 (0.089 mi.)	G24	245
RAMONA MAINTENANCE S Case Number: H00161-001 Facility Status: Closed Case	203 12TH ST	ESE 0 - 1/8 (0.093 mi.)	27	250
DANIEL'S LIQUOR Case Number: H20730-001 Case Number: H20730-002 Facility Status: Remedial Investigation Facility Status: Closed Case	1350 MAIN ST	S 0 - 1/8 (0.120 mi.)	Н35	283
KAMPS PROPANE INC DB Case Number: H03036-001	1000 OLIVE ST	NNE 1/8 - 1/4 (0.125 mi.)	<i>1</i> 37	285

Case Number: H03036-002 Facility Status: Remedial Investigation Facility Status: Closed Case				
RAMONA VALERO Case Number: H12984-001 Facility Status: Remedial Investigation	1210 MAIN ST	SE 1/8 - 1/4 (0.128 mi.)	J41	343
RAMONA GAS SHACK Case Number: H20720-001 Facility Status: Closed Case	1158 MAIN ST	SE 1/8 - 1/4 (0.160 mi.)	J56	454
7-ELEVEN INC #20211 Case Number: H20729-001 Facility Status: Closed Case	1076 MAIN ST	ESE 1/8 - 1/4 (0.206 mi.)	Q76	590
SUPERIOR READY MIX Case Number: H20739-001 Facility Status: Closed Case	940 OLIVE ST	NNE 1/8 - 1/4 (0.235 mi.)	88	672
RAMONA ARCO AM/PM #1 Case Number: H05211-001 Facility Status: Remedial Action (Clean-U	1015 MAIN ST	E 1/8 - 1/4 (0.241 mi.)	V95	698
STAR AUTO SERVICE Case Number: H12343-001 Facility Status: Remedial Action (Clean-U	902 MAIN ST	E 1/4 - 1/2 (0.342 mi.)	W98	744
UNOCAL 76 STATION #5 Case Number: H20733-001 Facility Status: Closed Case	885 MAIN ST	E 1/4 - 1/2 (0.349 mi.)	100	770
DONINA 2,INC/DBA RAM Case Number: H13184-001 Facility Status: Remedial Investigation	802 MAIN ST	E 1/4 - 1/2 (0.412 mi.)	X101	776
ACTION AUTO CARE CEN Case Number: H29744-001 Facility Status: Closed Case	807 D ST	E 1/4 - 1/2 (0.454 mi.)	X103	785

LUST: Leaking Underground Storage Tank (LUST) Sites included in GeoTracker. GeoTracker is the Water Boards data management system for sites that impact, or have the potential to impact, water quality in California, with emphasis on groundwater.

A review of the LUST list, as provided by EDR, has revealed that there are 18 LUST sites within approximately 0.5 miles of the target property.

Equal/Higher Elevation	Address	Direction / Distance	Map ID	Page
RAMONA DISPOSAL SERV	110 14TH ST	SSW 0 - 1/8 (0.065 mi.)	D11	123
Database: LUST REG 9, Date of G	overnment Version: 03/01/2001			
Database: LUST, Date of Governm	ent Version: 12/09/2019			
Status: Completed - Case Closed				
Status: Preliminary site assessmen	t workplan submitted			
Global Id: T0607302442				
Case Number: 9UT3676				
HOMESTEAD SUPPLY	114 14TH ST	S 0 - 1/8 (0.089 mi.)	G24	245
Database: LUST REG 9, Date of G	overnment Version: 03/01/2001			
Database: LUST, Date of Governm	ent Version: 12/09/2019			

Status: Completed - Case Closed Closed Date: 1/23/89 Status: Case Closed Global Id: T0607300094 Case Number: 9UT1084 RAMONA MAINTENANCE S 203 12TH ST ESE 0 - 1/8 (0.093 mi.) 27 250 Database: LUST REG 9, Date of Government Version: 03/01/2001 Database: LUST, Date of Government Version: 12/09/2019 Status: Completed - Case Closed Status: Remedial action (cleanup) Underway Global Id: T0607303024 Case Number: 9UT77 DARRS LIQUOR S 0 - 1/8 (0.120 mi.) **1350 MAIN ST** H32 263 Database: LUST REG 9, Date of Government Version: 03/01/2001 Status: Preliminary site assessment underway Case Number: 9UT3687 **COUNTRY WINE & SPIRI 1350 MAIN ST** S 0 - 1/8 (0.120 mi.) H34 265 Database: LUST, Date of Government Version: 12/09/2019 Status: Completed - Case Closed Global Id: T0607302454 KAMPS PROPANE INC DB 1000 OLIVE ST NNE 1/8 - 1/4 (0.125 mi.) 137 285 Database: LUST REG 9, Date of Government Version: 03/01/2001 Database: LUST, Date of Government Version: 12/09/2019 Status: Completed - Case Closed Status: Preliminary site assessment underway Global Id: T0607302689 Case Number: 9UT3929 RAMONA CHEVRON **1210 MAIN ST** SE 1/8 - 1/4 (0.128 mi.) J44 356 Database: LUST, Date of Government Version: 12/09/2019 Status: Completed - Case Closed Global Id: T0608181922 RAMONA GAS SHACK **1158 MAIN ST** SE 1/8 - 1/4 (0.160 mi.) J56 454 Database: LUST REG 9, Date of Government Version: 03/01/2001 Database: LUST, Date of Government Version: 12/09/2019 Status: Completed - Case Closed Closed Date: 10/25/91 Status: Case Closed Global Id: T0607300469 Case Number: 9UT1654 7-ELEVEN #20211 1076 MAIN ESE 1/8 - 1/4 (0.206 mi.) 593 Q77 Database: LUST, Date of Government Version: 12/09/2019 Status: Completed - Case Closed Global Id: T0607302353 7 ELEVEN #20211 **1076 MAIN ST** ESE 1/8 - 1/4 (0.206 mi.) 607 Q78 Database: LUST REG 9, Date of Government Version: 03/01/2001 Status: Preliminary site assessment underway Case Number: 9UT3585 SUPERIOR READY MIX 940 OLIVE ST NNE 1/8 - 1/4 (0.235 mi.) 672 Database: LUST, Date of Government Version: 12/09/2019 Status: Completed - Case Closed Global Id: T0607399281 TLC ARCO **1015 MAIN ST** E 1/8 - 1/4 (0.241 mi.) V96 699 Database: LUST REG 9, Date of Government Version: 03/01/2001 Database: LUST, Date of Government Version: 12/09/2019

Status: Open - Remediation

Status: Remedial action (cleanup) Underway

Global Id: T0607303060 Case Number: 9UT81

PACIFIC BELL TELEPHO 325 10TH STREET E 1/4 - 1/2 (0.287 mi.) 97 739

Database: LUST REG 5, Date of Government Version: 07/01/2008 Database: LUST, Date of Government Version: 12/09/2019

Status: Completed - Case Closed

Status: Case Closed Global Id: T0602900358

STAR AUTO SERVICE 902 MAIN ST E 1/4 - 1/2 (0.342 mi.) W98 744

Database: LUST REG 9, Date of Government Version: 03/01/2001

Status: Preliminary site assessment workplan submitted

Case Number: 9UT3728

DR. DAVE'S AUTO CARE 902 MAIN ST E 1/4 - 1/2 (0.342 mi.) W99 751

Database: LUST, Date of Government Version: 12/09/2019

Status: Completed - Case Closed

Global Id: T0607302495

UNOCAL 76 STATION #5 885 MAIN ST E 1/4 - 1/2 (0.349 mi.) 100 770

Database: LUST REG 9, Date of Government Version: 03/01/2001 Database: LUST, Date of Government Version: 12/09/2019

Status: Completed - Case Closed

Closed Date: 11/3/98 Status: Case Closed Global Id: T0607300327 Case Number: 9UT1508

CHEVRON STATION 802 MAIN ST E 1/4 - 1/2 (0.412 mi.) X102 777

Database: LUST REG 9, Date of Government Version: 03/01/2001

Database: LUST, Date of Government Version: 12/09/2019

Status: Open - Remediation Status: Remediation Plan Global Id: T0607300226 Case Number: 9UT1386

ACTION AUTO CARE CEN 807 D ST E 1/4 - 1/2 (0.454 mi.) X103 785

Database: LUST REG 9, Date of Government Version: 03/01/2001 Database: LUST, Date of Government Version: 12/09/2019

Status: Completed - Case Closed

Closed Date: 7/31/00 Status: Case Closed Global Id: T0607302297 Case Number: 9UT3529

CPS-SLIC: Cleanup Program Sites (CPS; also known as Site Cleanups [SC] and formerly known as Spills, Leaks, Investigations, and Cleanups [SLIC] sites) included in GeoTracker. GeoTracker is the Water Boards data management system for sites that impact, or have the potential to impact, water quality in California, with emphasis on groundwater.

A review of the CPS-SLIC list, as provided by EDR, has revealed that there are 2 CPS-SLIC sites within approximately 0.5 miles of the target property.

Equal/Higher Elevation	Address	Direction / Distance	Map ID	Page
COUNTRY WINE & SPIRI	1350 MAIN ST	S 0 - 1/8 (0.120 mi.)	H34	265
Database: CPS-SLIC, Date of Gove	rnment Version: 12/09/2019			

Facility Status: Completed - Case Closed

Global Id: T0608111290

KAMPS PROPANE INC DB 1000 OLIVE ST NNE 1/8 - 1/4 (0.125 mi.) 137 285

Database: CPS-SLIC, Date of Government Version: 12/09/2019

Facility Status: Completed - Case Closed

Global Id: T0608158192

State and tribal registered storage tank lists

UST: The Underground Storage Tank database contains registered USTs. USTs are regulated under Subtitle I of the Resource Conservation and Recovery Act (RCRA). The data come from the State Water Resources Control Board's Hazardous Substance Storage Container Database.

A review of the UST list, as provided by EDR, has revealed that there are 6 UST sites within approximately 0.25 miles of the target property.

Equal/Higher Elevation	Address	Direction / Distance	Map ID	Page
DANIEL'S LIQUOR Database: UST, Date of Government Facility Id: H20730 Facility Id: 37-000-120730	1350 MAIN ST ent Version: 12/09/2019	S 0 - 1/8 (0.120 mi.)	H35	283
KAMPS PROPANE CO.8 Database: UST, Date of Government Facility Id: 37-000-212799	1000 OLIVE ST ent Version: 12/09/2019	NNE 1/8 - 1/4 (0.125 mi.)	138	340
RAMONA VALERO Database: UST, Date of Government Facility Id: 37-000-204617 Facility Id: H12984	1210 MAIN ST ent Version: 12/09/2019	SE 1/8 - 1/4 (0.128 mi.)	J41	343
RAMONA CHEVRON Database: UST, Date of Government Facility Id: 37-000-204617	1210 MAIN ST ent Version: 12/09/2019	SE 1/8 - 1/4 (0.128 mi.)	J43	356
7-ELEVEN INC #20211 Database: UST, Date of Governme Facility Id: H20729 Facility Id: 37-000-120729	1076 MAIN ST ent Version: 12/09/2019	ESE 1/8 - 1/4 (0.206 mi.)	Q76	590
RAMONA ARCO AM/PM #1 Database: UST, Date of Governme Facility Id: H05211 Facility Id: 37-000-105211	1015 MAIN ST ent Version: 12/09/2019	E 1/8 - 1/4 (0.241 mi.)	V93	696

AST: A listing of aboveground storage tank petroleum storage tank locations.

A review of the AST list, as provided by EDR, has revealed that there are 6 AST sites within approximately 0.25 miles of the target property.

Equal/Higher Elevation	Address	Direction / Distance	Map ID	Page
RAMONA RECYCLING	324 MAPLE ST	N 0 - 1/8 (0.006 mi.)	B4	20
Database: AST, Date of Governme	ent Version: 07/06/2016			
SDG&E - RAMONA C & O	110 N 14TH ST	SSW 0 - 1/8 (0.065 mi.)	D9	89
Database: AST, Date of Governme	ent Version: 07/06/2016			

Equal/Higher Elevation	Address	Direction / Distance	Map ID	Page
KAMPS PROPANE CO.8 Database: AST, Date of Governme	1000 OLIVE ST nt Version: 07/06/2016	NNE 1/8 - 1/4 (0.125 mi.)	140	342
CHRISTIANSEN AMUSEME Database: AST, Date of Governme	538 MAPLE ST nt Version: 07/06/2016	N 1/8 - 1/4 (0.141 mi.)	K49	413
ONE STOP EQUIPMENT R Database: AST, Date of Governme	254 PINE ST nt Version: 07/06/2016	NE 1/8 - 1/4 (0.163 mi.)	N58	461
SUPERIOR READY MIX Database: AST, Date of Governme	940 OLIVE ST nt Version: 07/06/2016	NNE 1/8 - 1/4 (0.235 mi.)	88	672

ADDITIONAL ENVIRONMENTAL RECORDS

Local Lists of Landfill / Solid Waste Disposal Sites

SWRCY: A listing of recycling facilities in California.

A review of the SWRCY list, as provided by EDR, and dated 12/09/2019 has revealed that there are 3 SWRCY sites within approximately 0.5 miles of the target property.

Equal/Higher Elevation	Address	Direction / Distance	Map ID	Page
RAMONA RECYCLING Cert ld: RC9276	324 MAPLE ST	N 0 - 1/8 (0.006 mi.)	B4	20
RICHARDSON RECYCLING Cert Id: RC219856.001	1028 A ST	ENE 1/8 - 1/4 (0.150 mi.)	L51	425
RECYCLING ON EARTH Cert Id: RC146604.001	1230 OLIVE ST	NNW 1/8 - 1/4 (0.230 mi.)	S85	662

Local Lists of Hazardous waste / Contaminated Sites

CERS HAZ WASTE: List of sites in the California Environmental Protection Agency (CalEPA) Regulated Site Portal which fall under the Hazardous Chemical Management, Hazardous Waste Onsite Treatment, Household Hazardous Waste Collection, Hazardous Waste Generator, and RCRA LQ HW Generator programs.

A review of the CERS HAZ WASTE list, as provided by EDR, and dated 01/21/2020 has revealed that there are 26 CERS HAZ WASTE sites within approximately 0.25 miles of the target property.

Equal/Higher Elevation	Address	Direction / Distance	Map ID	Page
ARCH HEALTH PARTNERS	211 13TH ST	SSE 0 - 1/8 (0.005 mi.)	A2	10
RAMONA RECYCLING	324 MAPLE ST	N 0 - 1/8 (0.006 mi.)	B4	20
RPM TRUCK N AUTO	432 MAPLE ST STE 3	N 0 - 1/8 (0.060 mi.)	C7	86
RAMONA DISPOSAL SERV	110 14TH ST	SSW 0 - 1/8 (0.065 mi.)	D10	117
BIG 5 SPORTING GOODS	1312 MAIN ST	SSE 0 - 1/8 (0.067 mi.)	E14	191
99 CENTS ONLY STORES	1326 MAIN ST	SSE 0 - 1/8 (0.070 mi.)	E17	206
JARAMILLO COLLISION	136 10TH ST	ENE 0 - 1/8 (0.076 mi.)	F21	235
DAVE'S AUTO TRUCK &	310 13TH ST	SSE 0 - 1/8 (0.115 mi.)	E29	257
COUNTRY WINE & SPIRI	1350 MAIN ST	S 0 - 1/8 (0.120 mi.)	H34	265
RAMONA CHEVRON	1210 MAIN ST	SE 1/8 - 1/4 (0.128 mi.)	J44	356

Equal/Higher Elevation	Address	Direction / Distance	Map ID	Page
CHRISTIANSEN AMUSEME	538 MAPLE ST	N 1/8 - 1/4 (0.141 mi.)	K47	396
PACIFIC BELL TELEPHO	1021 A ST	ENE 1/8 - 1/4 (0.148 mi.)	L50	415
RIZZO CABINETS	1050 OLIVE ST	N 1/8 - 1/4 (0.157 mi.)	K52	433
ONE STOP EQUIPMENT R	254 PINE ST	NE 1/8 - 1/4 (0.163 mi.)	N58	461
ALBERTSON'S # 6725	1459 MAIN ST	SSW 1/8 - 1/4 (0.169 mi.)	O60	482
SUPERIOR AUTOMOTIVE	1034 B ST	E 1/8 - 1/4 (0.170 mi.)	61	528
CLOVER LEAF TECHNOLO	607 BRAZOS ST STE Q	NW 1/8 - 1/4 (0.178 mi.)	P62	542
BASEL'S BODY & FRAME	104 10TH ST	ENE 1/8 - 1/4 (0.180 mi.)	L68	553
CHARLIES GARAGE	402 14TH ST	SSE 1/8 - 1/4 (0.181 mi.)	M69	564
QUALITY MACHINING	114 10TH ST	ENE 1/8 - 1/4 (0.190 mi.)	L73	574
DEL SOL CYCLES	1077 MAIN ST	ESE 1/8 - 1/4 (0.194 mi.)	Q74	580
7-ELEVEN #20211	1076 MAIN	ESE 1/8 - 1/4 (0.206 mi.)	Q77	593
PIVA EQUIPMENT RENTA	124 10TH ST	E 1/8 - 1/4 (0.214 mi.)	R81	625
RECYCLING ON EARTH	1230 OLIVE ST	NNW 1/8 - 1/4 (0.230 mi.)	S83	641
RAMONA AUTO DISMANTL	904 A ST	ENE 1/8 - 1/4 (0.233 mi.)	T87	665
TLC ARCO	1015 MAIN ST	E 1/8 - 1/4 (0.241 mi.)	V96	699

Local Lists of Registered Storage Tanks

SWEEPS UST: Statewide Environmental Evaluation and Planning System. This underground storage tank listing was updated and maintained by a company contacted by the SWRCB in the early 1990's. The listing is no longer updated or maintained. The local agency is the contact for more information on a site on the SWEEPS list

A review of the SWEEPS UST list, as provided by EDR, and dated 06/01/1994 has revealed that there are 10 SWEEPS UST sites within approximately 0.25 miles of the target property.

Equal/Higher Elevation	Address	Direction / Distance	Map ID	Page
RAMONA DISPOSAL SERV Status: A Tank Status: A Comp Number: 30851	110 14TH ST	SSW 0 - 1/8 (0.065 mi.)	D11	123
HOMESTEAD SUPPLY Comp Number: 9213	114 14TH ST	S 0 - 1/8 (0.089 mi.)	G24	245
RAMONA MAINTENANCE S Status: A Comp Number: 161	203 12TH ST	ESE 0 - 1/8 (0.093 mi.)	27	250
DARRS LIQUOR Status: A Tank Status: A Comp Number: 20730	1350 MAIN ST	S 0 - 1/8 (0.120 mi.)	H32	263
KAMPS PROPANE INC DB Status: A Tank Status: A Comp Number: 3036	1000 OLIVE ST	NNE 1/8 - 1/4 (0.125 mi.)	137	285
RAMONA VALERO Status: A Tank Status: A Comp Number: 12984	1210 MAIN ST	SE 1/8 - 1/4 (0.128 mi.)	J41	343
RAMONA GAS SHACK	1158 MAIN ST	SE 1/8 - 1/4 (0.160 mi.)	J56	454

Status: A
Comp Number: 20720

7-ELEVEN INC #20211
Status: A
Tank Status: A
Comp Number: 20729

ESCONDIDO READY MIX
340 PINE ST

340 PINE ST NE 1/8 - 1/4 (0.211 mi.) N80 616

ESE 1/8 - 1/4 (0.206 mi.)

590

Q76

Status: A Tank Status: A

Comp Number: 20739

JANET REEDY 1015 MAIN ST 1783 E 1/8 - 1/4 (0.241 mi.) V94 697

Status: A Tank Status: A Comp Number: 5211

HIST UST: Historical UST Registered Database.

A review of the HIST UST list, as provided by EDR, and dated 10/15/1990 has revealed that there are 9 HIST UST sites within approximately 0.25 miles of the target property.

Equal/Higher Elevation	Address	Direction / Distance	Map ID	Page
DARRS LIQUOR Facility Id: 00000049491	1350 MAIN ST	S 0 - 1/8 (0.120 mi.)	H36	284
RAMONA OIL CO INC Facility Id: 00000019502	1000 OLIVE ST	NNE 1/8 - 1/4 (0.125 mi.)	139	340
TEXACO Facility Id: 00000007306	1210 MAIN AND TWELFT	SE 1/8 - 1/4 (0.128 mi.)	J42	355
RAMONA CHEVRON Facility Id: 00000056416	1210 MAIN ST	SE 1/8 - 1/4 (0.128 mi.)	J44	356
WELSHS GAS STATION Facility Id: 00000054475	1158 MAIN ST	SE 1/8 - 1/4 (0.160 mi.)	J54	453
WELSHS GAS Facility Id: 00000020181	1158 MAIN ST	SE 1/8 - 1/4 (0.160 mi.)	J55	454
7 ELEVEN #20211 Facility Id: 00000010255	1076 MAIN ST	ESE 1/8 - 1/4 (0.206 mi.)	Q78	607
ESCONDIDO READY MIX Facility Id: 00000014388	340 PINE ST	NE 1/8 - 1/4 (0.211 mi.)	N 80	616
WALTER DANIEL GOAN Facility Id: 00000026626	1015 MAIN ST	E 1/8 - 1/4 (0.241 mi.)	V91	694

CERS TANKS: List of sites in the California Environmental Protection Agency (CalEPA) Regulated Site Portal which fall under the Aboveground Petroleum Storage and Underground Storage Tank regulatory programs.

A review of the CERS TANKS list, as provided by EDR, and dated 01/21/2020 has revealed that there are 8 CERS TANKS sites within approximately 0.25 miles of the target property.

Equal/Higher Elevation	Address	Direction / Distance	Map ID	Page
RAMONA RECYCLING	324 MAPLE ST	N 0 - 1/8 (0.006 mi.)	B4	20
RAMONA DISPOSAL SERV	110 14TH ST	SSW 0 - 1/8 (0.065 mi.)	D10	117

Equal/Higher Elevation	Address	Direction / Distance	Map ID	Page
COUNTRY WINE & SPIRI	1350 MAIN ST	S 0 - 1/8 (0.120 mi.)	H34	265
KAMPS PROPANE INC DB	1000 OLIVE ST	NNE 1/8 - 1/4 (0.125 mi.)	137	285
RAMONA CHEVRON	1210 MAIN ST	SE 1/8 - 1/4 (0.128 mi.)	J44	356
7-ELEVEN #20211	1076 MAIN	ESE 1/8 - 1/4 (0.206 mi.)	Q77	593
SUPERIOR READY MIX	940 OLIVE ST	NNE 1/8 - 1/4 (0.235 mi.)	88	672
TLC ARCO	1015 MAIN ST	E 1/8 - 1/4 (0.241 mi.)	V96	699

Other Ascertainable Records

RCRA NonGen / NLR: RCRAInfo is EPA's comprehensive information system, providing access to data supporting the Resource Conservation and Recovery Act (RCRA) of 1976 and the Hazardous and Solid Waste Amendments (HSWA) of 1984. The database includes selective information on sites which generate, transport, store, treat and/or dispose of hazardous waste as defined by the Resource Conservation and Recovery Act (RCRA). Non-Generators do not presently generate hazardous waste.

A review of the RCRA NonGen / NLR list, as provided by EDR, and dated 12/16/2019 has revealed that there are 36 RCRA NonGen / NLR sites within approximately 0.25 miles of the target property.

Equal/Higher Elevation	Address	Direction / Distance	Map ID	Page
ARCH HEALTH PARTNERS EPA ID:: CAL000391804	211 13TH ST	SSE 0 - 1/8 (0.005 mi.)	A1	9
RAMONA MATERIAL RECO EPA ID:: CAL000144554	324 MAPLE ST	N 0 - 1/8 (0.006 mi.)	В3	19
SAN DIEGO COUNTY - E EPA ID:: CAH111000846	324 MAPLE ST	N 0 - 1/8 (0.006 mi.)	B5	83
ACCURATE EQUIPMENT S EPA ID:: CAL000438965	432 MAPLE ST STE 10	N 0 - 1/8 (0.060 mi.)	C6	85
RPM TRUCK N AUTO EPA ID:: CAL000443740	432 MAPLE ST UNIT #3	N 0 - 1/8 (0.060 mi.)	C8	88
BIG 5 SPORTING GOODS EPA ID:: CAL000410409	1312 MAIN ST	SSE 0 - 1/8 (0.067 mi.)	E13	189
FORMER MYERS REALTY EPA ID:: CAP000195586	1259 MAIN ST	SE 0 - 1/8 (0.068 mi.)	15	203
99 CENTS ONLY STORES EPA ID:: CAL000388512	1326 MAIN ST	SSE 0 - 1/8 (0.070 mi.)	E16	205
SAN DIEGO AUTOMOTIVE EPA ID:: CAL000400242	136 10TH ST STE M	ENE 0 - 1/8 (0.076 mi.)	F18	230
ADVANCED AUTO SERVIC EPA ID:: CAD982507527	136 TENTH ST STE J	ENE 0 - 1/8 (0.076 mi.)	F20	233
RAMONA TRANSMISSIONS EPA ID:: CAL000221653	136 10TH ST STE I	ENE 0 - 1/8 (0.076 mi.)	F22	242
Not reported EPA ID:: CAC003043439	1315 WALNUT ST	WNW 0 - 1/8 (0.087 mi.)	23	244
DAVES AUTO TRUCK & R EPA ID:: CAL000339194	310 13TH ST	SSE 0 - 1/8 (0.115 mi.)	E30	260
COUNTRY WINE & SPIRI	1350 MAIN ST	S 0 - 1/8 (0.120 mi.)	H31	261

EPA ID:: CAL000402957				
RAMONA CHEVRON EPA ID:: CAL000431347	1210 MAIN ST	SE 1/8 - 1/4 (0.128 mi.)	J45	393
CHRISTIANSEN AMUSEME EPA ID:: CAL000235089	538 MAPLE ST	N 1/8 - 1/4 (0.141 mi.)	K46	394
METAL MAN INC EPA ID:: CAL000437818	538 MAPLE ST STE B	N 1/8 - 1/4 (0.141 mi.)	K48	412
PACIFIC BELL TELEPHO EPA ID:: CAD982416513	1021 A ST	ENE 1/8 - 1/4 (0.148 mi.)	L50	415
CV PAINTING INC DBA EPA ID:: CAL000409284	1050 OLIVE ST STE A	N 1/8 - 1/4 (0.157 mi.)	K53	452
MERCY MEDICAL TRANSP EPA ID:: CAL000430310	1338 D ST	SSE 1/8 - 1/4 (0.162 mi.)	M57	459
ALBERTSON'S # 6725 EPA ID:: CAL000384629	1459 MAIN ST	SSW 1/8 - 1/4 (0.169 mi.)	O59	481
SOLMAR PRECISION INC EPA ID:: CAL000408699	607 BRAZOS ST STE U	NW 1/8 - 1/4 (0.178 mi.)	P63	547
ORTHO TECH INC EPA ID:: CAL000402414	607 BRAZOS ST STE Q	NW 1/8 - 1/4 (0.178 mi.)	P64	548
Not reported EPA ID:: CAL000450272	607 BRAZOS ST	NW 1/8 - 1/4 (0.178 mi.)	P65	549
CLOVER LEAF TECHNOLO EPA ID:: CAL000338822	607 BRAZOS ST STE Q	NW 1/8 - 1/4 (0.178 mi.)	P66	551
BASELS BODY AND FRAM EPA ID:: CAL000211676	104 10TH ST	ENE 1/8 - 1/4 (0.180 mi.)	L67	552
CHARLIES GARAGE EPA ID:: CAL000071089	402 14TH AT	SSE 1/8 - 1/4 (0.181 mi.)	M70	570
RBS TOWING, INC/DBA EPA ID:: CAL000437612	1148 OLIVE STREET	NNW 1/8 - 1/4 (0.183 mi.)	71	571
QUALITY MACHINING EPA ID:: CAL000209736	114 10TH ST	ENE 1/8 - 1/4 (0.190 mi.)	L72	572
RAMONA PERFORMANCE M EPA ID:: CAL000296037	1077 MAIN ST	ESE 1/8 - 1/4 (0.194 mi.)	Q75	589
7-ELEVEN STORE 20211 EPA ID:: CAD981407240	1076 MAIN ST	ESE 1/8 - 1/4 (0.206 mi.)	Q79	615
PIVA EQUIPMENT RENTA EPA ID:: CAL000365896	124 10TH ST	E 1/8 - 1/4 (0.214 mi.)	R82	640
A C E RENTAL AND REP EPA ID:: CAL000234996	1230 OLIVE ST	NNW 1/8 - 1/4 (0.230 mi.)	S84	661
RAMONA AUTO DISMANTL EPA ID:: CAL000338759	904 A ST	ENE 1/8 - 1/4 (0.233 mi.)	T86	664
RAMONA PAVING & CONT EPA ID:: CAL000367915	633 BRAZOS ST	NW 1/8 - 1/4 (0.239 mi.)	U90	692
RAMONA PETROLEUM LLC EPA ID:: CAL000401348	1015 MAIN ST	E 1/8 - 1/4 (0.241 mi.)	V92	695

Cortese: The sites for the list are designated by the State Water Resource Control Board (LUST), the Integrated Waste Board (SWF/LS), and the Department of Toxic Substances Control (Cal-Sites).

A review of the Cortese list, as provided by EDR, and dated 12/18/2019 has revealed that there are 2 Cortese sites within approximately 0.5 miles of the target property.

Equal/Higher Elevation	Address	Direction / Distance	Map ID	Page 699	
TLC ARCO Cleanup Status: OPEN - REMEDIATION	1015 MAIN ST	E 1/8 - 1/4 (0.241 mi.)	V96		
CHEVRON STATION Cleanup Status: OPEN - REMEDIATION	802 MAIN ST	E 1/4 - 1/2 (0.412 mi.)	X102	777	

HIST CORTESE: The sites for the list are designated by the State Water Resource Control Board [LUST], the Integrated Waste Board [SWF/LS], and the Department of Toxic Substances Control [CALSITES]. This listing is no longer updated by the state agency.

A review of the HIST CORTESE list, as provided by EDR, and dated 04/01/2001 has revealed that there are 13 HIST CORTESE sites within approximately 0.5 miles of the target property.

Equal/Higher Elevation	Address	Direction / Distance	Map ID	Page	
RAMONA DISPOSAL SERV Reg Id: 9UT3676	110 14TH ST	SSW 0 - 1/8 (0.065 mi.)	D11	123	
HOMESTEAD SUPPLY Reg Id: 9UT1084	114 14TH ST	S 0 - 1/8 (0.089 mi.)	G24	245	
RAMONA MAINTENANCE S Reg ld: 9UT77	203 12TH ST	ESE 0 - 1/8 (0.093 mi.)	27	250	
COUNTRY WINE & SPIRI Reg ld: 9UT3687	1350 MAIN ST	S 0 - 1/8 (0.120 mi.)	H34	265	
KAMPS PROPANE INC DB Reg ld: 9UT3929	1000 OLIVE ST	NNE 1/8 - 1/4 (0.125 mi.)	<i>1</i> 37	285	
RAMONA GAS SHACK Reg ld: 9UT1654	1158 MAIN ST	SE 1/8 - 1/4 (0.160 mi.)	J56	454	
7-ELEVEN #20211 Reg ld: 9UT3585	1076 MAIN	ESE 1/8 - 1/4 (0.206 mi.)	Q77	593	
TLC ARCO Reg ld: 9UT81	1015 MAIN ST	E 1/8 - 1/4 (0.241 mi.)	V96	699	
PACIFIC BELL TELEPHO Reg ld: 5T15000365	325 10TH STREET	E 1/4 - 1/2 (0.287 mi.)	97	739	
DR. DAVE'S AUTO CARE Reg ld: 9UT3728	902 MAIN ST	E 1/4 - 1/2 (0.342 mi.)	W99	751	
UNOCAL 76 STATION #5 Reg ld: 9UT1508	885 MAIN ST	E 1/4 - 1/2 (0.349 mi.)	100	770	
CHEVRON STATION Reg ld: 9UT1386	802 MAIN ST	E 1/4 - 1/2 (0.412 mi.)	X102	777	
ACTION AUTO CARE CEN Reg ld: 9UT3529	807 D ST	E 1/4 - 1/2 (0.454 mi.)	X103	785	

Notify 65: Listings of all Proposition 65 incidents reported to counties by the State Water Resources Control Board and the Regional Water Quality Control Board. This database is no longer updated by the reporting agency.

A review of the Notify 65 list, as provided by EDR, and dated 12/11/2019 has revealed that there are 2 Notify 65 sites within approximately 1 mile of the target property.

Equal/Higher Elevation	Address	Direction / Distance	Map ID	Page	
HOMESTEAD PRODUCTS CRAFTSTONES	114 FOURTEENTH STREE	S 0 - 1/8 (0.089 mi.)	G25	250	
	505 ELM STREET	NE 1/2 - 1 (0.890 mi.)	104	807	

EDR HIGH RISK HISTORICAL RECORDS

EDR Exclusive Records

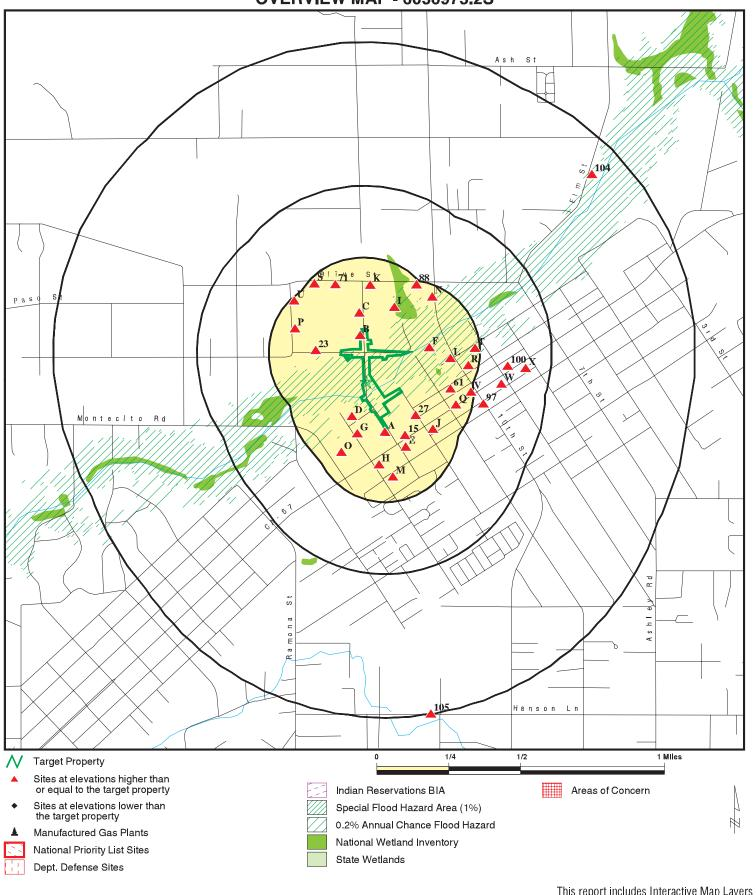
EDR Hist Auto: EDR has searched selected national collections of business directories and has collected listings of potential gas station/filling station/service station sites that were available to EDR researchers. EDR's review was limited to those categories of sources that might, in EDR's opinion, include gas station/filling station/service station establishments. The categories reviewed included, but were not limited to gas, gas station, gasoline station, filling station, auto, automobile repair, auto service station, service station, etc. This database falls within a category of information EDR classifies as "High Risk Historical Records", or HRHR. EDR's HRHR effort presents unique and sometimes proprietary data about past sites and operations that typically create environmental concerns, but may not show up in current government records searches.

A review of the EDR Hist Auto list, as provided by EDR, has revealed that there are 2 EDR Hist Auto sites within approximately 0.125 miles of the target property.

Equal/Higher Elevation	Address	Direction / Distance	Map ID	Page	
HALLMAN FRANK L	1270 MAIN ST	SSE 0 - 1/8 (0.090 mi.)	E26	250	
VENGLER DAN	1350 MAIN ST	S 0 - 1/8 (0.120 mi.)	H33	264	

There were no unmapped sites in this report.

OVERVIEW MAP - 6056975.2S



This report includes Interactive Map Layers to display and/or hide map information. The legend includes only those icons for the default map view.

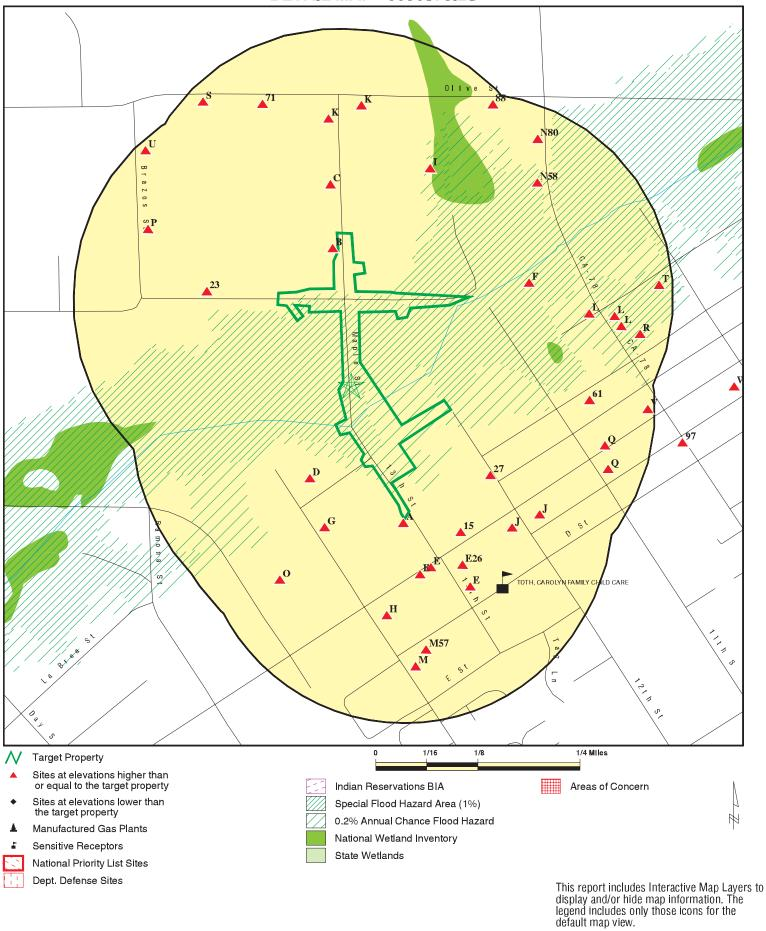
 SITE NAME: 13th Street Bridge Project
 CLIENT: AECOM

 ADDRESS: 13th Street
 CONTACT: Sarah Perhala

 Ramona CA 92065
 INQUIRY #: 6056975.2s

 LAT/LONG: 33.042465 / 116.875193
 DATE: May 05, 2020 5:20 pm

DETAIL MAP - 6056975.2S



SITE NAME: 13th Street Bridge Project

13th Street

Ramona CA 92065

33.042465 / 116.875193

ADDRESS:

LAT/LONG:

CLIENT: AECOM
CONTACT: Sarah Perhala
INQUIRY #: 6056975.2s
DATE: May 05, 2020 5:21 pm

Database	Search Distance (Miles)	Target Property	< 1/8	1/8 - 1/4	1/4 - 1/2	1/2 - 1	>1	Total Plotted
STANDARD ENVIRONMENT	TAL RECORDS							
Federal NPL site list								
NPL Proposed NPL NPL LIENS	1.000 1.000 1.000		0 0 0	0 0 0	0 0 0	0 0 0	NR NR NR	0 0 0
Federal Delisted NPL sit	e list							
Delisted NPL	1.000		0	0	0	0	NR	0
Federal CERCLIS list								
FEDERAL FACILITY SEMS	0.500 0.500		0 0	0 0	0 0	NR NR	NR NR	0 0
Federal CERCLIS NFRA	P site list							
SEMS-ARCHIVE	0.500		0	0	0	NR	NR	0
Federal RCRA CORRACTS facilities list								
CORRACTS	1.000		0	0	0	0	NR	0
Federal RCRA non-COR	RACTS TSD f	acilities list						
RCRA-TSDF	0.500		0	0	0	NR	NR	0
Federal RCRA generator	rs list							
RCRA-LQG RCRA-SQG RCRA-VSQG	0.250 0.250 0.250		0 3 0	0 1 0	NR NR NR	NR NR NR	NR NR NR	0 4 0
Federal institutional con engineering controls reg								
LUCIS	0.500		0	0	0	NR	NR	0
US ENG CONTROLS US INST CONTROLS	0.500 0.500		0 0	0 0	0 0	NR NR	NR NR	0 0
Federal ERNS list								
ERNS	TP		NR	NR	NR	NR	NR	0
State- and tribal - equiva	alent NPL							
RESPONSE	1.000		0	0	0	0	NR	0
State- and tribal - equiva	alent CERCLIS	S						
ENVIROSTOR	1.000		0	0	0	1	NR	1
State and tribal landfill a solid waste disposal site								
SWF/LF	0.500		1	0	0	NR	NR	1
State and tribal leaking	storage tank l	lists						
SAN DIEGO CO. SAM	0.500		4	6	4	NR	NR	14

Database	Search Distance (Miles)	Target Property	< 1/8	1/8 - 1/4	1/4 - 1/2	1/2 - 1	> 1	Total Plotted
LUST INDIAN LUST CPS-SLIC	0.500 0.500 0.500		5 0 1	7 0 1	6 0 0	NR NR NR	NR NR NR	18 0 2
State and tribal registere	ed storage tal	nk lists						
FEMA UST UST AST INDIAN UST	0.250 0.250 0.250 0.250		0 1 2 0	0 5 4 0	NR NR NR NR	NR NR NR NR	NR NR NR NR	0 6 6 0
State and tribal voluntar	y cleanup site	es						
VCP INDIAN VCP	0.500 0.500		0 0	0 0	0 0	NR NR	NR NR	0 0
State and tribal Brownfie	elds sites							
BROWNFIELDS	0.500		0	0	0	NR	NR	0
ADDITIONAL ENVIRONMEN	ITAL RECORD	<u>s</u>						
Local Brownfield lists								
US BROWNFIELDS	0.500		0	0	0	NR	NR	0
Local Lists of Landfill / S Waste Disposal Sites	Solid							
WMUDS/SWAT SWRCY HAULERS INDIAN ODI ODI DEBRIS REGION 9 IHS OPEN DUMPS	0.500 0.500 TP 0.500 0.500 0.500 0.500		0 1 NR 0 0 0	0 2 NR 0 0 0	0 0 NR 0 0 0	NR NR NR NR NR NR	NR NR NR NR NR NR	0 3 0 0 0 0
Local Lists of Hazardous Contaminated Sites	s waste /							
US HIST CDL HIST Cal-Sites SCH CDL San Diego Co. HMMD CERS HAZ WASTE Toxic Pits US CDL PFAS	TP 1.000 0.250 TP TP 0.250 1.000 TP 0.500		NR 0 0 NR NR 9 0 NR	NR 0 0 NR NR 17 0 NR	NR 0 NR NR NR NR 0 NR	NR 0 NR NR NR NR 0 NR	NR NR NR NR NR NR NR NR	0 0 0 0 0 26 0
Local Lists of Registered	d Storage Tar	nks						
SWEEPS UST HIST UST CA FID UST CERS TANKS	0.250 0.250 0.250 0.250		4 1 0 3	6 8 0 5	NR NR NR NR	NR NR NR NR	NR NR NR NR	10 9 0 8
Local Land Records								
LIENS	TP		NR	NR	NR	NR	NR	0

Database	Search Distance (Miles)	Target Property	< 1/8	1/8 - 1/4	1/4 - 1/2	<u>1/2 - 1</u>	> 1	Total Plotted
LIENS 2 DEED	TP 0.500		NR 0	NR 0	NR 0	NR NR	NR NR	0 0
Records of Emergency I	Release Repo	orts						
HMIRS CHMIRS LDS MCS SPILLS 90	TP TP TP TP TP		NR NR NR NR NR	NR NR NR NR NR	NR NR NR NR NR	NR NR NR NR NR	NR NR NR NR NR	0 0 0 0
Other Ascertainable Rec	cords							
RCRA NonGen / NLR FUDS DOD SCRD DRYCLEANERS US FIN ASSUR EPA WATCH LIST 2020 COR ACTION TSCA TRIS SSTS ROD RMP RAATS PRP PADS ICIS FTTS MLTS COAL ASH DOE COAL ASH DOE COAL ASH EPA PCB TRANSFORMER RADINFO HIST FTTS DOT OPS CONSENT INDIAN RESERV FUSRAP UMTRA LEAD SMELTERS US MINES	0.250 1.000 1.000 0.500 TP TP 0.250 TP TP 1.000 TP		14	22 0 0 0 RR 0 RR N 0 RR N N N N N N N N N	N O O O R R R R R O O N N N N N O O O O	NG	NK K K K K K K K K K K K K K K K K K K	36 0 0 0 0 0 0 0 0 0 0 0 0 0 0 0 0 0 0 0
ABANDONED MINES FINDS ECHO DOCKET HWC UXO FUELS PROGRAM CA BOND EXP. PLAN Cortese CUPA Listings	0.250 TP TP TP 1.000 0.250 1.000 0.500 0.250		0 NR NR NR 0 0 0	0 NR NR NR 0 0 1	NR NR NR NR O NR O 1 NR	NR NR NR O NR O NR	NR NR NR NR NR NR NR	0 0 0 0 0 0 0 2

Database	Search Distance (Miles)	Target Property	< 1/8	1/8 - 1/4	1/4 - 1/2	1/2 - 1	> 1	Total Plotted
DRYCLEANERS	0.250		0	0	NR	NR	NR	0
EMI	TP		NR	NR	NR	NR	NR	Ö
ENF	TP		NR	NR	NR	NR	NR	0
Financial Assurance	TP		NR	NR	NR	NR	NR	0
HAZNET	TP		NR	NR	NR	NR	NR	0
ICE	TP		NR	NR	NR	NR	NR	0
HIST CORTESE	0.500		4	4	5	NR	NR	13
HWP HWT	1.000 0.250		0 0	0 0	0 NR	0 NR	NR NR	0 0
MINES	0.250		0	0	NR	NR	NR	0
MWMP	0.250		0	Ö	NR	NR	NR	0
NPDES	TP		NR	NR	NR	NR	NR	Ö
PEST LIC	TP		NR	NR	NR	NR	NR	0
PROC	0.500		0	0	0	NR	NR	0
Notify 65	1.000		1	0	0	1	NR	2
UIC	TP		NR	NR	NR	NR	NR	0
UIC GEO	TP		NR	NR	NR	NR	NR	0
WASTEWATER PITS WDS	0.500 TP		0 NR	0 NR	0 NR	NR NR	NR NR	0
WIP	0.250		0	0	NR NR	NR NR	NR NR	0 0
MILITARY PRIV SITES	0.230 TP		NR	NR	NR	NR	NR	0
PROJECT	TP		NR	NR	NR	NR	NR	0
WDR	TP		NR	NR	NR	NR	NR	Ö
SAN DIEGO CO LOP	TP		NR	NR	NR	NR	NR	0
CIWQS	TP		NR	NR	NR	NR	NR	0
CERS	TP		NR	NR	NR	NR	NR	0
NON-CASE INFO	TP		NR	NR	NR	NR	NR	0
OTHER OIL GAS	TP TP		NR	NR	NR NR	NR NR	NR	0
PROD WATER PONDS SAMPLING POINT	TP		NR NR	NR NR	NR NR	NR NR	NR NR	0 0
WELL STIM PROJ	TP		NR	NR	NR	NR	NR	0
HWTS	TP		NR	NR	NR	NR	NR	0
MINES MRDS	TP		NR	NR	NR	NR	NR	Ō
EDR HIGH RISK HISTORICA	L RECORDS							
EDR Exclusive Records								
EDR MGP	1.000		0	0	0	0	NR	0
EDR Hist Auto	0.125		2	NR	NR	NR	NR	2
EDR Hist Cleaner	0.125		0	NR	NR	NR	NR	0
EDR RECOVERED GOVERNMENT ARCHIVES								
Exclusive Recovered Gov	vt. Archives							
RGA LF	TP		NR	NR	NR	NR	NR	0
RGA LUST	TP		NR	NR	NR	NR	NR	0
- Totals		0	56	89	16	2	0	163

Search

Distance (Miles)

Target Property

< 1/8 1/8 - 1/4

1/4 - 1/2

1/2 - 1

> 1

Total Plotted

NOTES:

Database

TP = Target Property

NR = Not Requested at this Search Distance

Sites may be listed in more than one database

Direction Distance

EDR ID Number Elevation Site Database(s) **EPA ID Number**

Α1 **ARCH HEALTH PARTNERS RAMONA** RCRA NonGen / NLR 1024841828 CAL000391804

SSE 211 13TH ST

RAMONA, CA 92065 < 1/8

0.005 mi.

26 ft. Site 1 of 2 in cluster A Relative: RCRA NonGen / NLR:

Higher Date form received by agency: 2013-12-06 00:00:00.0

Facility name: ARCH HEALTH PARTNERS RAMONA Actual:

Facility address: 211 13TH ST 1423 ft.

RAMONA, CA 92065

EPA ID: CAL000391804

Mailing address: 15611 POMERADO RD STE 400

POWAY, CA 92064-2437

Contact: MARIA REYNA

Contact address: 15611 POMERADO RD #400

POWAY, CA 92064

Contact country: Not reported Contact telephone: 858-652-8944

Contact email: MARIA.REYNA@ARCHHEALTH.ORG

EPA Region: 09

Classification: Non-Generator

Description: Handler: Non-Generators do not presently generate hazardous waste

Owner/Operator Summary:

ARCH HEALTH MEDICAL GROUP Owner/operator name: 15611 POMERADO ROAD STE 400 Owner/operator address:

POWAY, CA 92064

Owner/operator country: Not reported Owner/operator telephone: 858-675-3100 Owner/operator email: Not reported Owner/operator fax: Not reported Owner/operator extension: Not reported Legal status: Other Owner/Operator Type: Owner

Owner/Op start date: Not reported Owner/Op end date: Not reported

MARIA REYNA Owner/operator name:

Owner/operator address: 15611 POMERADO RD #400

POWAY, CA 92064

Not reported Owner/operator country: Owner/operator telephone: 858-652-8944 Owner/operator email: Not reported Owner/operator fax: Not reported Owner/operator extension: Not reported Other Legal status: Owner/Operator Type: Operator Owner/Op start date: Not reported Owner/Op end date: Not reported

Handler Activities Summary:

U.S. importer of hazardous waste: No Mixed waste (haz. and radioactive): No Recycler of hazardous waste: No Transporter of hazardous waste: Yes Treater, storer or disposer of HW: No Underground injection activity: No

Direction Distance

EDR ID Number Elevation Site Database(s) **EPA ID Number**

ARCH HEALTH PARTNERS RAMONA (Continued)

1024841828

On-site burner exemption: No Furnace exemption: No Used oil fuel burner: No Used oil processor: No User oil refiner: No Used oil fuel marketer to burner: No Used oil Specification marketer: No Used oil transfer facility: No Used oil transporter: No

Violation Status: No violations found

A2 ARCH HEALTH PARTNERS RAMONA San Diego Co. HMMD

S117311739 **CERS HAZ WASTE** SSE 211 13TH ST N/A

< 1/8 RAMONA, CA 92065

HAZNET CERS

HWTS

0.005 mi.

Relative:

Higher

Site 2 of 2 in cluster A 26 ft.

> HMMD SAN DIEGO: Name: ARCH HEALTH PARTNERS- RAMONA

> > Not reported

Address: 211 13TH ST Actual:

City,State,Zip: RAMONA, CA 92065 1423 ft.

> Permit Number: Not reported Business Type: Not reported CAL000391804 EPA Id Number: APN: Not reported Last HMMD Inspection: Not reported Facility Telephone: 858-675-3100 Permit Status: Permit Renewed Permit Expiration: Not reported Date Last Updated: 10/17/2017

Facility Mailing Address: 15611 Pomerado Rd Ste 400 Attn: Accts Payable, Poway, CA 92064

Facility Mailing City: Not reported Facility Mailing State: Not reported Facility Mailing Zip: Not reported **UST Owner:** Handle Regulated Hazmat: Not reported Own Or Operate UST: Not reported Subject To APSA: Not reported

Generate Haz Waste: Treat Haz Waste: Ν

Generate Medical Waste: Not reported

Inspection Violation:

Facility Owner:

Record ID: DEH2012-HUPFP-216774

Permit Status: Permit Renewed

Active Permit:

Facility Id Number: 37-000-216774 Program Element: Medical Waste Inspection Type: Routine Inspection Number: 5160106

Return To Compliance Date: 2013-11-12T00:00:00.000

No Violation Classification: Minor Underground Storage Tank Id: Not reported Container/Tank Id: Not reported

2019-09-25T00:00:00.000 Last Update: Inspection Date: 2013-10-24T13:52:00.000

Direction Distance

Elevation Site Database(s) EPA ID Number

ARCH HEALTH PARTNERS RAMONA (Continued)

S117311739

EDR ID Number

Violation Code: HMD4205 Medical SOLID WASTE not secured to deny access to unauthorized

persons. 68.1211

Waste and Materials:

Record ID: DEH2012-HUPFP-216774

Permit Status: Permit Renewed

Active Permit: Y

Child Record Id: DEH2015-HWAST-0068149

Trade Secret: N

Hazardous Material Type: Not reported

Last Updated: 2019-09-25T02:36:14.000

Chemical Name: waste 902 infectious waste, sharps

Common Name: sharps
Case Number: Not reported

Record ID: DEH2012-HUPFP-216774

Permit Status: Permit Renewed

Active Permit: Y

Child Record Id: DEH2015-HWAST-0068150

Trade Secret: N

Hazardous Material Type: Not reported

Last Updated: 2019-09-25T02:36:14.000

Chemical Name: waste 901 infectious waste, general

Common Name: RMW-red bags Case Number: Not reported

Record ID: DEH2012-HUPFP-216774

Permit Status: Permit Renewed

Active Permit: Y

Child Record Id: DEH2015-HWAST-0068151

Trade Secret: N

Hazardous Material Type: Not reported

Last Updated: 2019-09-25T02:36:14.000

Chemical Name: waste 311 pharmaceutical waste CCL-102977

Common Name: expired /unused medications/ NON- RCRA pharmaceutical waste

Case Number: Not reported

Record ID: DEH2012-HUPFP-216774

Permit Status: Permit Renewed

Active Permit:

Child Record Id: DEH2015-HWAST-0068152

Trade Secret:

Hazardous Material Type: Not reported

Last Updated: 2019-09-25T02:36:14.000
Chemical Name: waste 311 Pharmaceutical waste

Common Name: RCRA hazardous waste

Case Number: Not reported

CERS HAZ WASTE:

Name: ARCH HEALTH PARTNERS- RAMONA

Address: 211 13TH ST City,State,Zip: RAMONA, CA 92065

 Site ID:
 6495

 CERS ID:
 10375435

CERS Description: Hazardous Waste Generator

Direction Distance

Elevation Site Database(s) EPA ID Number

ARCH HEALTH PARTNERS RAMONA (Continued)

S117311739

EDR ID Number

HAZNET:

Name: ARCH HEALTH PARTNERS RAMONA

Address: 211 13TH ST
Address 2: Not reported
City,State,Zip: RAMONA, CA 92065
Contact: MARIA REYNA
Telephone: 8586528944
Mailing Name: Not reported

Mailing Address: 15611 POMERADO RD STE 400

Year: 2017

 Gepaid:
 CAL000391804

 TSD EPA ID:
 ARD069748192

CA Waste Code: 311 - Pharmaceutical waste

Disposal Method: H040 - Incineration--Thermal Destruction Other Than Use As A Fuel

Tons: 0.0135

Year: 2016

 Gepaid:
 CAL000391804

 TSD EPA ID:
 ARD069748192

CA Waste Code: 311 - Pharmaceutical waste

Disposal Method: H040 - Incineration--Thermal Destruction Other Than Use As A Fuel

Tons: 0.015

Year: 2016

Gepaid: CAL000391804 TSD EPA ID: ARD069748192

CA Waste Code: 311 - Pharmaceutical waste

Disposal Method: H010 - Metals Recovery Including Retoring, Smelting, Chemicals, Ect

Tons: 0.039

Year: 2015

 Gepaid:
 CAL000391804

 TSD EPA ID:
 ARD069748192

CA Waste Code: 311 - Pharmaceutical waste

Disposal Method: H040 - Incineration--Thermal Destruction Other Than Use As A Fuel

Tons: 0.045

Year: 2013

 Gepaid:
 CAL000391804

 TSD EPA ID:
 ARD069748192

CA Waste Code: 311 - Pharmaceutical waste

Disposal Method: H040 - Incineration--Thermal Destruction Other Than Use As A Fuel

Tons: 0.014

Additional Info:

Year: 2017

Gen EPA ID: CAL000391804

Shipment Date: 20170823

 Creation Date:
 10/5/2018 18:30:14

 Receipt Date:
 20170914

 Manifest ID:
 017721017JJK

 Trans EPA ID:
 CAD981412356

Trans Name: PACIFIC TRANS ENV SERVICES INC

Direction Distance

EDR ID Number Elevation Site Database(s) **EPA ID Number**

ARCH HEALTH PARTNERS RAMONA (Continued)

S117311739

Trans 2 EPA ID: MAD039322250

CLEAN HARBORS ENV SERVICES Trans 2 Name:

TSDF EPA ID: ARD069748192

Trans Name: CLEAN HARBORS (DORADO)

TSDF Alt EPA ID: Not reported TSDF Alt Name: Not reported

311 - Pharmaceutical waste CA Waste Code:

RCRA Code: D024

Disposal Method: H040 - Incineration--Thermal Destruction Other Than Use As A Fuel

Quantity Tons: 0.01 Waste Quantity: 20 Quantity Unit: D013 Additional Code 1: Additional Code 2: D007 Additional Code 3: D005 Additional Code 4: D001 Additional Code 5: Not reported

Shipment Date: 20170216

Creation Date: 5/11/2018 18:30:43 Receipt Date: 20170315

Manifest ID: 014966941JJK Trans EPA ID: CAD981412356

Trans Name: PACIFIC TRANS ENV SERVICES INC

Trans 2 EPA ID: MAD039322250

Trans 2 Name: **CLEAN HARBORS ENVIRO SERV**

TSDF EPA ID: ARD069748192

Trans Name: CLEAN HARBORS (DORADO)

TSDF Alt EPA ID: Not reported TSDF Alt Name: Not reported

311 - Pharmaceutical waste CA Waste Code:

RCRA Code: U075

Disposal Method: H040 - Incineration--Thermal Destruction Other Than Use As A Fuel

Quantity Tons: 0.0015 Waste Quantity: Quantity Unit:

Additional Code 1: Not reported Additional Code 2: Not reported Additional Code 3: Not reported Additional Code 4: Not reported Additional Code 5: Not reported

Shipment Date: 20170216

Creation Date: 5/11/2018 18:30:43 20170315 Receipt Date: Manifest ID: 014966941JJK Trans EPA ID: CAD981412356

Trans Name: PACIFIC TRANS ENV SERVICES INC

Trans 2 EPA ID: MAD039322250

Trans 2 Name: CLEAN HARBORS ENVIRO SERV

TSDF EPA ID: ARD069748192

Trans Name: CLEAN HARBORS (DORADO)

TSDF Alt EPA ID: Not reported TSDF Alt Name: Not reported

311 - Pharmaceutical waste CA Waste Code:

RCRA Code: D024

Disposal Method: H040 - Incineration--Thermal Destruction Other Than Use As A Fuel

Direction Distance

EDR ID Number Elevation Site Database(s) **EPA ID Number**

ARCH HEALTH PARTNERS RAMONA (Continued)

S117311739

Quantity Tons: 0.012 Waste Quantity: 24 Quantity Unit: Р Additional Code 1: D013 Additional Code 2: D007 Additional Code 3: D005 Additional Code 4: D001 Additional Code 5: Not reported

Additional Info:

Year: 2016

Gen EPA ID: CAL000391804

Shipment Date: 20150813 Creation Date: 2/8/2016 22:17:47 Receipt Date: 20150910 Manifest ID: 014964003JJK Trans EPA ID: CAD981412356

Trans Name: PACIFIC TRANS ENV SERVICES INC

Trans 2 EPA ID: MAD039322250

Trans 2 Name: **CLEAN HARBORS ENV SERVICES**

TSDF EPA ID: ARD069748192

Trans Name: CLEAN HARBORS (DORADO)

TSDF Alt EPA ID: Not reported TSDF Alt Name: Not reported

311 - Pharmaceutical waste CA Waste Code:

RCRA Code: D024

Disposal Method: H040 - Incineration--Thermal Destruction Other Than Use As A Fuel

Quantity Tons: 0.025 50 Waste Quantity: Quantity Unit: Additional Code 1: D013 Additional Code 2: D007 Additional Code 3: D005 Additional Code 4: D001 Additional Code 5: Not reported

Shipment Date: 20150128

Creation Date: 8/21/2015 22:15:14 Receipt Date: 20150218 Manifest ID: 011174574JJK Trans EPA ID: CAD981412356

Trans Name: PACIFIC TRANS ENV SERVICES INC

Trans 2 EPA ID: MAD039322250

Trans 2 Name: **CLEAN HARBORS ENV SERVICES**

TSDF EPA ID: ARD069748192

Trans Name: CLEAN HARBORS (DORADO)

TSDF Alt EPA ID: Not reported TSDF Alt Name: Not reported

CA Waste Code: 311 - Pharmaceutical waste

RCRA Code: D024

Disposal Method: H040 - Incineration--Thermal Destruction Other Than Use As A Fuel

Quantity Tons: 0.02 Waste Quantity: 40 Quantity Unit: Additional Code 1: D013 Additional Code 2: D007

Direction Distance

Elevation Site Database(s) EPA ID Number

ARCH HEALTH PARTNERS RAMONA (Continued)

S117311739

EDR ID Number

Additional Code 3: D005
Additional Code 4: D001
Additional Code 5: Not reported

Additional Info:

Year: 2013

Gen EPA ID: CAL000391804

 Shipment Date:
 20131218

 Creation Date:
 6/6/2014 22:15:25

 Receipt Date:
 20140119

 Manifest ID:
 011127399JJK

 Trans EPA ID:
 CAD981412356

Trans Name: PACIFIC TRANS ENV SERVICES INC

Trans 2 EPA ID: MAD039322250

Trans 2 Name: CLEAN HARBORS ENV SERVICES

TSDF EPA ID: ARD069748192

Trans Name: CLEAN HARBORS (DORADO)

TSDF Alt EPA ID: Not reported TSDF Alt Name: Not reported

CA Waste Code: 311 - Pharmaceutical waste

RCRA Code: D024

Disposal Method: H040 - Incineration--Thermal Destruction Other Than Use As A Fuel

Quantity Tons: 0.014 Waste Quantity: 28 Quantity Unit: Ρ Additional Code 1: D013 Additional Code 2: D007 Additional Code 3: D005 Additional Code 4: D001 Additional Code 5: Not reported

Additional Info:

Year: 2015

Gen EPA ID: CAL000391804

 Shipment Date:
 20150813

 Creation Date:
 2/8/2016 22:17:47

 Receipt Date:
 20150910

 Manifest ID:
 014964003JJK

 Trans EPA ID:
 CAD981412356

Trans Name: PACIFIC TRANS ENV SERVICES INC

Trans 2 EPA ID: MAD039322250

Trans 2 Name: CLEAN HARBORS ENV SERVICES

TSDF EPA ID: ARD069748192

Trans Name: CLEAN HARBORS (DORADO)

TSDF Alt EPA ID: Not reported TSDF Alt Name: Not reported

CA Waste Code: 311 - Pharmaceutical waste

RCRA Code: D024

Disposal Method: H040 - Incineration--Thermal Destruction Other Than Use As A Fuel

Quantity Tons:0.025Waste Quantity:50Quantity Unit:PAdditional Code 1:D013Additional Code 2:D007

Direction Distance

Elevation Site Database(s) EPA ID Number

ARCH HEALTH PARTNERS RAMONA (Continued)

S117311739

EDR ID Number

Additional Code 3: D005
Additional Code 4: D001
Additional Code 5: Not reported

Shipment Date: 20150128

 Creation Date:
 8/21/2015 22:15:14

 Receipt Date:
 20150218

 Manifest ID:
 011174574JJK

 Trans EPA ID:
 CAD981412356

Trans Name: PACIFIC TRANS ENV SERVICES INC

Trans 2 EPA ID: MAD039322250

Trans 2 Name: CLEAN HARBORS ENV SERVICES

TSDF EPA ID: ARD069748192

Trans Name: CLEAN HARBORS (DORADO)

TSDF Alt EPA ID: Not reported TSDF Alt Name: Not reported

CA Waste Code: 311 - Pharmaceutical waste

RCRA Code: D024

Disposal Method: H040 - Incineration--Thermal Destruction Other Than Use As A Fuel

 Quantity Tons:
 0.02

 Waste Quantity:
 40

 Quantity Unit:
 P

 Additional Code 1:
 D013

 Additional Code 2:
 D007

 Additional Code 3:
 D005

 Additional Code 4:
 D001

Additional Code 5: Not reported

CERS:

Name: ARCH HEALTH PARTNERS- RAMONA

Address: 211 13TH ST City,State,Zip: RAMONA, CA 92065

Site ID: 6495 CERS ID: 10375435

CERS Description: Chemical Storage Facilities

Evaluation:

Eval General Type: Compliance Evaluation Inspection

Eval Date: 09-26-2016

Violations Found: No

Eval Type: Routine done by local agency

Eval Notes: Inspector: Walsh Todd Inspection ID:5534150
Eval Division: San Diego County Department of Env Health

Eval Program: HW
Eval Source: CERS

Coordinates:

Site ID: 6495

Facility Name: ARCH HEALTH PARTNERS- Ramona

Env Int Type Code: HWG
Program ID: 10375435
Coord Name: Not reported

Ref Point Type Desc: Center of a facility or station.

Latitude: 33.039850 Longitude: -116.874400

Direction Distance

Elevation Site Database(s) EPA ID Number

ARCH HEALTH PARTNERS RAMONA (Continued)

S117311739

EDR ID Number

Affiliation:

Affiliation Type Desc: Facility Mailing Address
Entity Name: Mailing Address
Entity Title: Not reported
Affiliation Address: 211 13th street
Affiliation City: Ramona

Affiliation State: CA
Affiliation Country: Not reported
Affiliation Zip: 92065

Affiliation Phone: Not reported

Affiliation Type Desc: Environmental Contact

Entity Name: Felicia Golia Entity Title: Not reported

Affiliation Address: 15611 Pomerado Road Suite 400

Affiliation City: Poway
Affiliation State: CA

Affiliation Country: Not reported
Affiliation Zip: 92064
Affiliation Phone: Not reported

Affiliation Type Desc: Legal Owner

Entity Name: ARCH HEALTH PARTNERS

Entity Title: Not reported

Affiliation Address: 15611 Pomerado Road Ste 400

Affiliation City: Poway
Affiliation State: CA

Affiliation Country: United States
Affiliation Zip: 92064

Affiliation Phone: (858) 675-3100

Affiliation Type Desc: Document Preparer

Entity Name: Felicia Golia Entity Title: Not reported Affiliation Address: Not reported Affiliation City: Not reported Affiliation State: Not reported Affiliation Country: Not reported Affiliation Zip: Not reported Affiliation Phone: Not reported

Affiliation Type Desc: Operator

Entity Name: Arch Health Partners- Ramona

Entity Title:

Affiliation Address:

Affiliation City:

Affiliation State:

Affiliation Country:

Affiliation Country:

Affiliation Zip:

Affiliation Phone:

Not reported

Not reported

Not reported

Not reported

Not reported

(858) 675-3100

Affiliation Type Desc: Parent Corporation

Entity Name: ARCH HEALTH PARTNERS

Entity Title: Not reported Affiliation Address: Not reported Affiliation City: Not reported Affiliation State: Not reported

Direction Distance

Elevation Site Database(s) EPA ID Number

ARCH HEALTH PARTNERS RAMONA (Continued)

S117311739

EDR ID Number

Affiliation Country: Not reported
Affiliation Zip: Not reported
Affiliation Phone: Not reported

Affiliation Type Desc: Property Owner
Entity Name: PDP Ramona LLC
Entity Title: Not reported

Affiliation Address: 12348 HIGH BLUFF DR SUITE 100

Affiliation City: San Diego
Affiliation State: CA
Affiliation Country: United States
Affiliation Zip: 92130

Affiliation Phone: (858) 794-1900

Affiliation Type Desc: CUPA District

Entity Name: San Diego County Env Health

Entity Title: Not reported
Affiliation Address: PO Box 129261
Affiliation City: San Diego
Affiliation State: CA

Affiliation Country: Not reported
Affiliation Zip: 92112-9261
Affiliation Phone: (858) 505-6880

Affiliation Type Desc: Identification Signer Entity Name: Felicia Golia

Entity Title: Materials Control Coordinator

Affiliation Address: Not reported
Affiliation City: Not reported
Affiliation State: Not reported
Affiliation Country: Not reported
Affiliation Zip: Not reported
Affiliation Phone: Not reported

HWTS:

Name: ARCH HEALTH PARTNERS RAMONA

 Address:
 211 13TH ST

 Address 2:
 Not reported

 City,State,Zip:
 RAMONA, CA 92065

 EPA ID:
 CAL000391804

 Inactive Date:
 Not reported

 Create Date:
 12/06/2013

 Last Act Date:
 01/07/2019

Mailing Name: DOUG ROBINSON
Mailing Address: 15611 POMERADO RD

Mailing Address 2: Not reported
Mailing City,State,Zip: POWAY, CA 92064

Owner Name: ARCH HEALTH MEDICAL GROUP

Owner Address: 15611 POMERADO ROAD

Owner Address 2: STE 400

Owner City, State, Zip: POWAY, CA 920642437
Contact Name: DOUG ROBINSON
Contact Address: 15611 POMERADO RD

Contact Address 2: Not reported
City,State,Zip: POWAY, CA 92064

Direction Distance

Elevation Site Database(s) **EPA ID Number**

ARCH HEALTH PARTNERS RAMONA (Continued)

S117311739

EDR ID Number

NAICS:

CAL000391804 EPA ID: Create Date: 2013-12-06 09:24:31

NAICS Code:

NAICS Description: Freestanding Ambulatory Surgical and Emergency Centers

Issued EPA ID Date: 2013-12-06 09:24:31

Inactive Date: Not reported

ARCH HEALTH PARTNERS RAMONA Facility Name:

Facility Address: 211 13TH ST Facility Address 2: Not reported Facility City: **RAMONA** Facility County: 37

Facility State: CA Facility Zip: 92065

B3 RAMONA MATERIAL RECOVERY FACILITY RCRA NonGen / NLR 1024793971

CAL000144554

324 MAPLE ST RAMONA, CA 92065 < 1/8

0.006 mi.

North

33 ft. Site 1 of 3 in cluster B Relative: RCRA NonGen / NLR:

Higher Date form received by agency: 1996-10-30 00:00:00.0

Facility name: RAMONA MATERIAL RECOVERY FACILITY Actual:

Facility address: 324 MAPLE ST 1439 ft.

RAMONA, CA 92065-0000

EPA ID: CAL000144554 TONY RUIZ Contact: Contact address: 324 MAPLE ST RAMONA, CA 92065

Contact country: Not reported 760-789-0516 Contact telephone:

Contact email: KFOSTER@EDCODISPOSAL.COM

EPA Region:

Classification: Non-Generator

Description: Handler: Non-Generators do not presently generate hazardous waste

Owner/Operator Summary:

Owner/operator name: RAMONA DISPOSAL SERVICE

Owner/operator address: 6670 FEDERAL BLVD

LEMON GROVE, CA 91945

Not reported Owner/operator country: 619-287-7555 Owner/operator telephone: Owner/operator email: Not reported Owner/operator fax: Not reported Owner/operator extension: Not reported Legal status: Other Owner/Operator Type: Owner Owner/Op start date: Not reported Owner/Op end date: Not reported

TONY RUIZ Owner/operator name: Owner/operator address: 324 MAPLE ST

RAMONA, CA 92065

Owner/operator country: Not reported Owner/operator telephone: 760-789-0516

Direction Distance

EDR ID Number Elevation Site Database(s) **EPA ID Number**

RAMONA MATERIAL RECOVERY FACILITY (Continued)

1024793971

Owner/operator email: Not reported Owner/operator fax: Not reported Owner/operator extension: Not reported Legal status: Other Owner/Operator Type: Operator Owner/Op start date: Not reported Owner/Op end date: Not reported

Handler Activities Summary:

U.S. importer of hazardous waste: No Mixed waste (haz. and radioactive): No Recycler of hazardous waste: Nο Transporter of hazardous waste: Yes Treater, storer or disposer of HW: No Underground injection activity: No On-site burner exemption: No Furnace exemption: No Used oil fuel burner: No Used oil processor: No User oil refiner: No Used oil fuel marketer to burner: Nο Used oil Specification marketer: No Used oil transfer facility: No Used oil transporter: No

Violation Status: No violations found

B4 RAMONA RECYCLING 324 MAPLE ST North RAMONA, CA 92065 < 1/8

0.006 mi.

33 ft. Site 2 of 3 in cluster B

Relative: Higher Actual: 1439 ft.

SWF/LF S103241611 **AST** N/A

SWRCY San Diego Co. HMMD **CERS HAZ WASTE**

CERS TANKS NPDES CIWQS **CERS**

SWF/LF (SWIS):

RAMONA MRF AND TRANSFER STATION Name:

Address: 324 MAPLE STREET City,State,Zip: RAMONA, CA Facility ID: 37-AA-0925

Lat/Long: 33.04436 / -116.87579

Owner Name: JEMCO Equipment Corporation

Owner Telephone: 7607289706 Owner Address: Steve South Owner Address2: P.O. Box 1187 Owner City, St, Zip: Ramona, CA 92065

Operational Status: Active

Operator: Ramona Disposal Services

Operator Phone: 7607442700 EDCO Disposal Corp. Operator Address: Operator Address2: 324 Maple St. Operator City, St, Zip: Ramona, CA 92065

Permit Date: 09/20/2016 Permit Status: Permitted Permitted Acreage: \$7.20

Large Volume Transfer/Proc Facility Activity:

Direction Distance

Elevation Site Database(s) EPA ID Number

RAMONA RECYCLING (Continued)

S103241611

EDR ID Number

Regulation Status: Permitted Landuse Name: Industrial GIS Source: Map

Category: Transfer/Processing

Unit Number: 01
Inspection Frequency: Monthly

Accepted Waste: Construction/demolition, Green Materials, Mixed municipal

Closure Date: Not reported
Closure Type: Not reported
Disposal Acreage: Not reported
SWIS Num: 37-AA-0925
Waste Discharge Requirement Num: Not reported

Program Type: MRF
Permitted Throughput with Units: 700
Actual Throughput with Units: Tons/day
Permitted Capacity with Units: 700
Remaining Capacity: Not reported
Remaining Capacity with Units: Tons/day
Lat/Long: 33.04436 / -116.87579

 Name:
 RAMONA ORGANICS

 Address:
 324 MAPLE ST.

 City,State,Zip:
 RAMONA, CA

 Facility ID:
 37-AA-0994

 Lat/Long:
 33.04528 / -116.87768

Owner Name: Jemco Equipment Corporation

Owner Telephone: 7607442700

Owner Address: Steve South, Persident and CEO
Owner Address2: 244 South Las Posas Road
Owner City, St, Zip: San Marcos, CA 92078

Operational Status: Active

Operator: Ramona Disposal Services

Operator Phone: 7607442700
Operator Address: EDCO Disposal Corp.
Operator Address2: 324 Maple St.
Operator City,St,Zip: Ramona, CA 92065
Permit Date: 12/07/2017

Permit Status: Notification
Permitted Acreage: \$3.50

Activity: Chipping and Grinding Activity Fac./ Op.

Regulation Status: Notification
Landuse Name: Not reported
GIS Source: Map
Category: Composting
Unit Number: 01
Inspection Frequency: Quarterly

Accepted Waste: Green Materials, Wood waste

Closure Date: Not reported Closure Type: Not reported Disposal Acreage: Not reported SWIS Num: 37-AA-0994 Waste Discharge Requirement Num: Not reported Program Type: Not reported Permitted Throughput with Units: 200 Tons/day Actual Throughput with Units: Permitted Capacity with Units: 73000 Remaining Capacity: Not reported

Direction Distance

Elevation Site Database(s) EPA ID Number

RAMONA RECYCLING (Continued)

S103241611

EDR ID Number

Remaining Capacity with Units: Tons/year Lat/Long: 33.04528 / -116.87768

SAN DIEGO CO. LF:

Name: RAMONA MATERIALS RECOVERY FACILITY & TRANSFER STATION

Address: 324 MAPLE STREET
City, State, Zip: RAMONA, CA
Facility Status: ACTIVE SITES
Operational Status: ACTIVE
Region: SAN DIEGO
SWIS Number: 37-AA-0925

Owner Name: RAMONA DISPOSAL SERVICES
Operator: JEMCO EQUIPMENT CORPORATION

Facility Type: EXTRA MAJOR LARGE, MAJOR AND MINOR LARGE VOLUME TRANSFER/PROCESSING

Facility Type2: TRANSFER STATION MINOR

PERMTIER: FULL Inspection Frequency: MONTHLY

LOS ANGELES CO. LF:

Name: RAMONA MRF AND TRANSFER STATION

Address: 324 MAPLE ST City,State,Zip: RAMONA, CA 92065

Site ID: 2725
Alt. Address: N/A
Site Contact: Not reported
Site Contact Phone: (760) 789-0516

Site Email: info@ramonadisposal.com
Site Website: http://www.ramonadisposal.com/

Site Type: Out-of-County Facility

Site SWIS Number: 37-AA-0925

Beginning Operation Date: N/A Ending Operation Date: N/A

Local Enforcement Agency: County of San Diego Department of Environmental Health

Maximun Depth Fill(Ft): Not reported

Permitted Capacity: 700

Present Use: Large Volume Transfer/Proc Facility

Remaining Capacity(Million): N/A Status: Active

Waste Accepted: Agricultural; Construction & Demolition; Green Materials; Household Trash; Industrial Non-Hazardous; Metals;

Hours of Operation: Monday - Friday, 8:00 a.m. - 5:00 p.m

Disposal Area (Acre): Not reported

Detail As Of 01/2014:

Operator Name: Unknown Operator Address: Not reported Operator City/State/Zip: Not reported **Operator Contact:** Not reported Operator Telephone: Not reported Operator Email: Not reported Owner Name: Unknown Owner Address: Not reported Owner City/State/Zip: Not reported Owner Contact: Not reported Owner Telephone: Not reported Owner Email: Not reported

Direction Distance

Elevation Site Database(s) EPA ID Number

RAMONA RECYCLING (Continued)

S103241611

EDR ID Number

AST:

Name: RAMONA DISPOSAL SERVICE

Address: 324 MAPLE ST
City/Zip: RAMONA,92065
Certified Unified Program Agencies: Not reported

Owner: JEMCO EQUIPMENT CORP

Total Gallons: Not reported CERSID: 10375108 Facility ID: 37-000-137494

Business Name: EDCO DISPOSAL CORPORATION

 Phone:
 760-789-0516

 Fax:
 Not reported

 Mailing Address:
 224 S. Las Posas Rd

Mailing Address City:San MarcosMailing Address State:CAMailing Address Zip Code:92078Operator Name:JEMCO INCOperator Phone:760-789-0687Owner Phone:760-789-0687

Owner Mail Address: 224 S LAS POSAS RD

Owner State: CA
Owner Zip Code: 92078
Owner Country: United States

Property Owner Name: JEMCO EQUIPMENT CORP

Property Owner Phone: Not reported

Property Owner Mailing Address: 224 S LAS POSAS RD

Property Owner City: SAN MARCOS

Property Owner Stat : CA
Property Owner Zip Code: 92078
Property Owner Country: United States
EPAID: CAL000144554

Name: RAMONA DISPOSAL SERVICE

324 MAPLE ST Address: RAMONA, City/Zip: Certified Unified Program Agencies: San Diego JEMCO INC Owner: Total Gallons: 11605 CERSID: Not reported Facility ID: Not reported Business Name: Not reported Phone: Not reported Fax: Not reported Mailing Address: Not reported Mailing Address City: Not reported Mailing Address State: Not reported Mailing Address Zip Code: Not reported Operator Name: Not reported Operator Phone: Not reported Owner Phone: Not reported Not reported Owner Mail Address: Owner State: Not reported Not reported Owner Zip Code: Owner Country: Not reported Property Owner Name: Not reported Property Owner Phone: Not reported Property Owner Mailing Address: Not reported

Direction Distance

EDR ID Number Elevation Site Database(s) **EPA ID Number**

RAMONA RECYCLING (Continued)

S103241611

Property Owner City: Not reported Not reported Property Owner Stat: Property Owner Zip Code: Not reported Property Owner Country: Not reported EPAID: Not reported

SWRCY:

RAMONA RECYCLING Name: Address: 324 MAPLE ST City,State,Zip: RAMONA, CA 92065 Reg Id: 24092

Cert Id: RC9276

Mailing Address: 224 S Las Posas Rd

Mailing City: San Marcos Mailing State: CA 92078 Mailing Zip Code: Website: Not reported

Email: rhill@edcodisposal.com

Phone Number: (760) 789-0516

Rural:

Operation Begin Date: 10/01/1998

Aluminium: Υ Glass: Υ Plastic: Υ Bimetal:

Hours of Operation: Mon - Fri 8:30 am - 5:00 pm; Sat 8:30 am - 3:00 pm; Sun Closed

Organization ID: 19161

Organization Name: Jemco Equipment Corp

HMMD SAN DIEGO:

Permit Number:

Name: RAMONA DISPOSAL SERVICE

137494

Address: 324 MAPLE ST City,State,Zip: RAMONA, CA 92065

Business Type: 6HK26 EPA Id Number: CAL000144554 APN: 281-121-21-00 Last HMMD Inspection: 09/18/2012 Facility Telephone: 760-789-0516 Permit Status: **OPEN** Permit Expiration: 06/30/2013 Date Last Updated: 11/02/2012 Facility Owner: JEMCO INC Facility Mailing Address: PO BOX 1187 Facility Mailing City: **RAMONA** Facility Mailing State: CA Facility Mailing Zip: 92065-UST Owner: Not reported Handle Regulated Hazmat: Own Or Operate UST:

Not reported Subject To APSA: Not reported

Generate Haz Waste:

Treat Haz Waste: Not reported Generate Medical Waste: Not reported

Inventory Active Permits (not SQG Medical): Permit Number: 137494

Direction Distance Elevation

evation Site Database(s) EPA ID Number

RAMONA RECYCLING (Continued)

S103241611

EDR ID Number

Update Date: 11/02/2012
Case Number: Not reported
Name: ACETYLENE GAS
Other Information: Not reported
Material Waste: Material
Hazardous Categories 1: FIRE
Hazardous Categories 2: Not reported

Permit Number: 137494 Update Date: 11/02/2012 Case Number: MIXTURE

Name: CARBON DIOXIDE/ARGON MIX

Other Information: Not reported Material Waste: Material

Hazardous Categories 1: PRESSURE RELEASE

Hazardous Categories 2: CHRONIC

Permit Number: 137494 Update Date: 11/02/2012 Case Number: 684-76-346 Name: DIESEL Other Information: Not reported Material Material Waste: Hazardous Categories 1: **FIRE ACUTE** Hazardous Categories 2:

Permit Number: 137494
Update Date: 11/02/2012
Case Number: 8002-05-9
Name: OIL; LUBRICATING
Other Information: Not reported

Other Information: Not report Material Waste: Material Hazardous Categories 1: FIRE Hazardous Categories 2: ACUTE

 Permit Number:
 137494

 Update Date:
 11/02/2012

 Case Number:
 7782-44-7

Name: OXYGEN-249 CUFT, ACETYLENE-60 CUFT

Other Information: Not reported Material Waste: Material

Hazardous Categories 1: PRESSURE RELEASE

Hazardous Categories 2: ACUTE

Permit Number: 137494 Update Date: 11/02/2012 Case Number: Not reported

Name: WASTE 134 AQUEOUS SOL'N W/LESS 10% ORG

Other Information: SUMP FROM WASH RACK

Material Waste: Waste
Hazardous Categories 1: Not reported
Hazardous Categories 2: Not reported

Permit Number: 137494 Update Date: 11/02/2012 Case Number: Not reported

Name: WASTE 221 WASTE OIL & MIXED OIL

Direction Distance

Elevation Site Database(s) EPA ID Number

RAMONA RECYCLING (Continued)

S103241611

EDR ID Number

Other Information: USD OIL(2)500 GALLON TNKS

Material Waste: Waste
Hazardous Categories 1: Not reported
Hazardous Categories 2: Not reported

Permit Number: 137494 Update Date: 11/02/2012 Case Number: Not reported

Name: WASTE 223 UNSPEC OIL CONTAINING WASTE

Other Information: OILY ABSORBENT

Material Waste: Waste
Hazardous Categories 1: Not reported
Hazardous Categories 2: Not reported

Permit Number: 137494 Update Date: 11/02/2012 Case Number: Not reported

Name: WASTE 342 ORGANIC LIQUIDS W/METALS

Other Information: ANTIFREEZE-SPENT

Material Waste: Waste
Hazardous Categories 1: Not reported
Hazardous Categories 2: Not reported

Permit Number: 137494 Update Date: 11/02/2012 Case Number: Not reported

Name: WASTE 444 USED BATTERIES

Other Information: INTERSTATE/NAPA

Material Waste: Waste
Hazardous Categories 1: Not reported
Hazardous Categories 2: Not reported

Permit Number: 137494 Update Date: 11/02/2012 Case Number: Not reported

Name: WASTE 888 USED OIL FILTERS
Other Information: DRAINED USED OIL FILTERS

Material Waste: Waste
Hazardous Categories 1: Not reported
Hazardous Categories 2: Not reported

Violations Active Permits:

 Permit Number:
 137494

 Update Date:
 11/02/2012

 Inspection Date:
 11/10/2005

 Violation Code:
 6HV0135

Violation: MANIFESTS/RECEIPTS FOR 3 YEARS NOT ONSIT

Violation Citation: Hazardous waste manifests/receipts for 3 years are not maintained

onsite to document proper disposal of hazardous waste. CCR 66262.40(a)

& 25160.2(b)(3)

Activity: ACTIVE

 Permit Number:
 137494

 Update Date:
 11/02/2012

 Inspection Date:
 11/10/2005

 Violation Code:
 6HV0136

Violation: NO DISPOSAL RECORDS: BATTERIES

Direction Distance

Elevation Site Database(s) EPA ID Number

RAMONA RECYCLING (Continued)

S103241611

EDR ID Number

Violation Citation: Generator has not maintained onsite documentation for lead-acid

battery disposal. CCR 66266.81(a)(4)(B)

Activity: ACTIVE

 Permit Number:
 137494

 Update Date:
 11/02/2012

 Inspection Date:
 11/10/2005

 Violation Code:
 6HV0202

Violation: WASTE CONTAINER W/O LABELS

Violation Citation: Hazardous waste containers &/or tanks are missing labels, accumulation

date and/or are improperly labeled. CCR 66262.34(a)(2);

66262.34(a)(3) & 66262.34(f)

Activity: ACTIVE

 Permit Number:
 137494

 Update Date:
 11/02/2012

 Inspection Date:
 11/10/2005

 Violation Code:
 6HV0209

Violation: WASTE ONSITE >90/180/270 DAYS

Violation Citation: Hazardous waste is stored in excess of allowable time period (90 days)

without a State permit or written variance. CCR 25201(a) &

66262.34(a)&(c)

Activity: ACTIVE

 Permit Number:
 137494

 Update Date:
 11/02/2012

 Inspection Date:
 11/10/2005

 Violation Code:
 6HV0210

Violation: DID NOT CLEAN SPILL TO FLOOR

Violation Citation: Failure to clean up hazardous waste off of floor surface. 66262.10b

Activity: ACTIVE

 Permit Number:
 137494

 Update Date:
 11/02/2012

 Inspection Date:
 11/10/2005

 Violation Code:
 6HV0405

Violation: AISLE SPACE IS OBSTRUCTED

Violation Citation: An aisle space to allow unobstructed movement of personnel & emergency

control equipment is not provided and maintained. CCR 66265.35

Activity: ACTIVE

 Permit Number:
 137494

 Update Date:
 11/02/2012

 Inspection Date:
 03/10/2010

 Violation Code:
 6HV1012

Violation: SPCC PLAN NOT PREPARED

Violation Citation: Spill Prevention Countermeasures & Control Plan not prepared as

required. 25270.5 (c)

Activity: ACTIVE

 Permit Number:
 137494

 Update Date:
 11/02/2012

 Inspection Date:
 03/10/2010

 Violation Code:
 6HV0135

Violation: MANIFESTS/RECEIPTS FOR 3 YEARS NOT ONSIT

Violation Citation: Hazardous waste manifests/receipts for 3 years are not maintained

onsite to document proper disposal of hazardous waste. CCR 66262.40(a)

Direction Distance

Elevation Site Database(s) EPA ID Number

RAMONA RECYCLING (Continued)

S103241611

EDR ID Number

& 25160.2(b)(3)

Activity: ACTIVE

 Permit Number:
 137494

 Update Date:
 11/02/2012

 Inspection Date:
 03/10/2010

 Violation Code:
 6HV0136

Violation: NO DISPOSAL RECORDS: BATTERIES

Violation Citation: Generator has not maintained onsite documentation for lead-acid

battery disposal. CCR 66266.81(a)(4)(B)

Activity: ACTIVE

 Permit Number:
 137494

 Update Date:
 11/02/2012

 Inspection Date:
 03/10/2010

 Violation Code:
 6HV0149

Violation: NO RECEIPTS (3 YRS) FOR OIL/FUEL FILTERS

Violation Citation: Failed to keep disposal receipts (3 years) for drained used oil

filters and/or drained fuel filters. 25250.22 and 66266.130(c)(5)

Activity: ACTIVE

 Permit Number:
 137494

 Update Date:
 11/02/2012

 Inspection Date:
 10/24/2003

 Violation Code:
 6HV0202

Violation: WASTE CONTAINER W/O LABELS

Violation Citation: Hazardous waste containers &/or tanks are missing labels, accumulation

date and/or are improperly labeled. CCR 66262.34(a)(2);

66262.34(a)(3) & 66262.34(f)

Activity: ACTIVE

 Permit Number:
 137494

 Update Date:
 11/02/2012

 Inspection Date:
 10/24/2003

 Violation Code:
 6HV0209

Violation: WASTE ONSITE >90/180/270 DAYS

Violation Citation: Hazardous waste is stored in excess of allowable time period (90 days)

without a State permit or written variance. CCR 25201(a) &

66262.34(a)&(c)

Activity: ACTIVE

 Permit Number:
 137494

 Update Date:
 11/02/2012

 Inspection Date:
 09/18/2012

 Violation Code:
 6HV1018

Violation: INVENTORY INCOMPLETE/NOT AMENDED

Violation Citation: Inventory not amended for 100% increase of hazardous material onsite

or inventory is incomplete. 25509, 25510

Activity: ACTIVE

 Permit Number:
 137494

 Update Date:
 11/02/2012

 Inspection Date:
 09/18/2012

 Violation Code:
 6HV5104

Violation: SPCC PLAN NOT AVAILABLE ONSITE

Violation Citation: Spill Prevention Control and Countermeasures Plan was not available

onsite. 25270.4.5(a), 25270.5 & 25270.12(a) [ref. CFR 112.3(e)]

Direction Distance

Elevation Site Database(s) EPA ID Number

RAMONA RECYCLING (Continued)

S103241611

EDR ID Number

Activity: ACTIVE

Name: SD CNTY RAMONA PHHWCF

Address: 324 MAPLE ST City,State,Zip: RAMONA, CA 92065

Permit Number: 139287 Business Type: 6HK90

 EPA Id Number:
 CAH111000846

 APN:
 281-121-21-00

 Last HMMD Inspection:
 06/01/2011

 Facility Telephone:
 858-694-2801

 Permit Status:
 OPEN

 Permit Expiration:
 01/31/2013

 Date Last Updated:
 11/02/2012

Facility Owner: COUNTY OF SD/RAMONA PHHWCF

Facility Mailing Address: 5500 OVERLAND AV #110

Facility Mailing City: SAN DIEGO
Facility Mailing State: CA
Facility Mailing Zip: 92123
UST Owner: Not reported

Handle Regulated Hazmat: Y

Own Or Operate UST: Not reported Subject To APSA: Not reported

Generate Haz Waste: Y
Treat Haz Waste: Y

Generate Medical Waste: Not reported

Inventory Active Permits (not SQG Medical):
Permit Number: 139287
Update Date: 11/02/2012
Case Number: Not reported

Name: WASTE 612 HOUSEHOLD WASTES

Other Information: Not reported Material Waste: Waste Hazardous Categories 1: Not reported Hazardous Categories 2: Not reported

Violations Active Permits:

 Permit Number:
 139287

 Update Date:
 11/02/2012

 Inspection Date:
 02/03/2006

 Violation Code:
 6HV0202

Violation: WASTE CONTAINER W/O LABELS

Violation Citation: Hazardous waste containers &/or tanks are missing labels, accumulation

date and/or are improperly labeled. CCR 66262.34(a)(2);

66262.34(a)(3) & 66262.34(f)

Activity: ACTIVE

 Permit Number:
 139287

 Update Date:
 11/02/2012

 Inspection Date:
 06/01/2011

 Violation Code:
 6HV6102

Violation: REVISED PBR NOT SUBMITTED

Violation Citation: Failed to submit a revised Permit By Rule (PBR) notification to CUPA

45 days before implementing change. CCR 66270.60(d)(6)(C).

Activity: ACTIVE

Direction Distance

Elevation Site Database(s) EPA ID Number

RAMONA RECYCLING (Continued)

S103241611

EDR ID Number

 Permit Number:
 139287

 Update Date:
 11/02/2012

 Inspection Date:
 06/01/2011

 Violation Code:
 6HV6103

Violation: OPS PLAN MISSING CESQG HANDLING

Violation Citation: Operations plan did not have a description of how CESQG HW will be

received separately from the HHW. CCR 67450.25(a)(3)(B),

67450.4(b)(9)

Activity: ACTIVE

 Permit Number:
 139287

 Update Date:
 11/02/2012

 Inspection Date:
 06/01/2011

 Violation Code:
 6HV0401

Violation: TRAINING RECORDS UNAVAILABLE

Violation Citation: Personnel training records are not maintained to document compliance

with requirements for current and former employees. CCR

66265.16(d)&(e)

Activity: ACTIVE

 Permit Number:
 139287

 Update Date:
 11/02/2012

 Inspection Date:
 06/01/2011

 Violation Code:
 6HV1017

Violation: HMBP NOT CERTIFIED ANNUALLY

Violation Citation: Business Plan not certified annually. 25505(d) & (e)(2)

Activity: ACTIVE

 Permit Number:
 139287

 Update Date:
 11/02/2012

 Inspection Date:
 07/03/2003

 Violation Code:
 6HV0202

Violation: WASTE CONTAINER W/O LABELS

Violation Citation: Hazardous waste containers &/or tanks are missing labels, accumulation

date and/or are improperly labeled. CCR 66262.34(a)(2);

66262.34(a)(3) & 66262.34(f)

Activity: ACTIVE

Name: SD CNTY RAMONA PHHWCF

Address: 324 MAPLE ST
City,State,Zip: RAMONA, CA 92065
Permit Number: Not reported

Business Type: Not reported EPA Id Number: CAH111000846 APN: Not reported Last HMMD Inspection: Not reported Facility Telephone: 858-694-2888 Permit Status: Permit Renewed Permit Expiration: Not reported 01/09/2018 Date Last Updated:

Facility Mailing Address: 5500 OVERLAND AV #170 MS-O-560, SAN DIEGO, CA 92123

Not reported

Facility Mailing City: Not reported Facility Mailing State: Not reported Facility Mailing Zip: Not reported

UST Owner: N

Facility Owner:

Distance Elevation Site

Site Database(s) EPA ID Number

RAMONA RECYCLING (Continued)

S103241611

EDR ID Number

Handle Regulated Hazmat: Not reported Own Or Operate UST: Not reported Subject To APSA: Not reported

Generate Haz Waste: Y
Treat Haz Waste: N

Generate Medical Waste: Not reported

Waste and Materials:

Record ID: DEH2002-HUPFP-139287

Permit Status: Permit Renewed

Active Permit:

Child Record Id: DEH2017-HWAST-0130403

Trade Secret: N

Hazardous Material Type: Not reported

Last Updated: 2018-01-09T02:31:43.000

Chemical Name: WASTE 612 HOUSEHOLD WASTES
Common Name: WASTE 612 HOUSEHOLD WASTES

Case Number: Not reported

Record ID: DEH2002-HUPFP-139287

Permit Status: Permit Renewed

Active Permit: Y

Child Record Id: DEH2018-HWAST-0172509

Trade Secret: N

Hazardous Material Type: Not reported

Last Updated: 2019-01-28T17:30:50.000

Chemical Name: WASTE 612 HOUSEHOLD WASTES
Common Name: WASTE 612 HOUSEHOLD WASTES

Case Number: Not reported

Record ID: DEH2002-HUPFP-139287

Permit Status: Permit Renewed

Active Permit: Y

Child Record Id: DEH2016-HWAST-0088630

Trade Secret: N

Hazardous Material Type: Not reported

Last Updated: 2016-12-23T02:34:26.000

Chemical Name: WASTE 612 HOUSEHOLD WASTES
Common Name: WASTE 612 HOUSEHOLD WASTES

Case Number: Not reported

Record ID: DEH2002-HUPFP-139287

Permit Status: Permit Renewed

Active Permit: Y

Child Record Id: DEH2019-HWAST-0207899

Trade Secret: N

Hazardous Material Type: Not reported

Last Updated: 2019-11-13T03:31:23.000

Chemical Name: WASTE 612 HOUSEHOLD WASTES
Common Name: WASTE 612 HOUSEHOLD WASTES

Case Number: Not reported

Name: RAMONA DISPOSAL SERVICE

Address: 324 MAPLE ST City,State,Zip: RAMONA, CA 92065

Permit Number: 137494 Business Type: 6HK26

Direction Distance

Elevation Site Database(s) **EPA ID Number**

RAMONA RECYCLING (Continued)

S103241611

EDR ID Number

EPA Id Number: CAL000144554 APN: 281-121-21-00 Last HMMD Inspection: 09/18/2012 Facility Telephone: 760-789-0516 Permit Status: **OPEN** Permit Expiration: 06/30/2013 Date Last Updated: 11/02/2012 Facility Owner: JEMCO INC Facility Mailing Address: PO BOX 1187 Facility Mailing City: **RAMONA** Facility Mailing State: CA Facility Mailing Zip: 92065-UST Owner: Not reported

Handle Regulated Hazmat:

Own Or Operate UST: Not reported

Subject To APSA: Generate Haz Waste: Υ

Treat Haz Waste: Not reported Generate Medical Waste: Not reported

Inventory Active Permits (not SQG Medical): 137494 Permit Number: Update Date: 11/02/2012 Case Number: Not reported ACETYLENE GAS Name: Other Information: Not reported Material Waste: Material Hazardous Categories 1: **FIRE** Hazardous Categories 2: Not reported

Permit Number: 137494 Update Date: 11/02/2012 Case Number: **MIXTURE**

CARBON DIOXIDE/ARGON MIX Name:

Other Information: Not reported Material Waste: Material

PRESSURE RELEASE Hazardous Categories 1:

Hazardous Categories 2: **CHRONIC**

Permit Number: 137494 Update Date: 11/02/2012 Case Number: 684-76-346 Name: **DIESEL** Other Information: Not reported Material Waste: Material Hazardous Categories 1: **FIRE** Hazardous Categories 2: **ACUTE**

Permit Number: 137494 Update Date: 11/02/2012 Case Number: 8002-05-9 Name: OIL; LUBRICATING

Other Information: Not reported Material Waste: Material Hazardous Categories 1: FIRE Hazardous Categories 2: **ACUTE**

137494 Permit Number:

Direction Distance

Elevation Site Database(s) EPA ID Number

RAMONA RECYCLING (Continued)

S103241611

EDR ID Number

Update Date: 11/02/2012 Case Number: 7782-44-7

Name: OXYGEN-249 CUFT, ACETYLENE-60 CUFT

Other Information: Not reported Material Waste: Material

Hazardous Categories 1: PRESSURE RELEASE

Hazardous Categories 2: ACUTE

Permit Number: 137494 Update Date: 11/02/2012 Case Number: Not reported

Name: WASTE 134 AQUEOUS SOL'N W/LESS 10% ORG

Other Information: SUMP FROM WASH RACK

Material Waste: Waste
Hazardous Categories 1: Not reported
Hazardous Categories 2: Not reported

Permit Number: 137494 Update Date: 11/02/2012 Case Number: Not reported

Name: WASTE 221 WASTE OIL & MIXED OIL

Other Information: USD OIL(2)500 GALLON TNKS

Material Waste: Waste

Hazardous Categories 1: Not reported Hazardous Categories 2: Not reported

Permit Number: 137494 Update Date: 11/02/2012 Case Number: Not reported

Name: WASTE 223 UNSPEC OIL CONTAINING WASTE

Other Information: OILY ABSORBENT

Material Waste: Waste
Hazardous Categories 1: Not reported
Hazardous Categories 2: Not reported

Permit Number: 137494 Update Date: 11/02/2012 Case Number: Not reported

Name: WASTE 342 ORGANIC LIQUIDS W/METALS

Other Information: ANTIFREEZE-SPENT

Material Waste: Waste
Hazardous Categories 1: Not reported
Hazardous Categories 2: Not reported

Permit Number: 137494 Update Date: 11/02/2012 Case Number: Not reported

Name: WASTE 444 USED BATTERIES

Other Information: INTERSTATE/NAPA

Material Waste: Waste
Hazardous Categories 1: Not reported
Hazardous Categories 2: Not reported

Permit Number: 137494 Update Date: 11/02/2012 Case Number: Not reported

Name: WASTE 888 USED OIL FILTERS

Direction Distance

Elevation Site Database(s) EPA ID Number

RAMONA RECYCLING (Continued)

S103241611

EDR ID Number

Other Information: DRAINED USED OIL FILTERS

Material Waste: Waste
Hazardous Categories 1: Not reported
Hazardous Categories 2: Not reported

Violations Active Permits:

 Permit Number:
 137494

 Update Date:
 11/02/2012

 Inspection Date:
 11/10/2005

 Violation Code:
 6HV0135

Violation: MANIFESTS/RECEIPTS FOR 3 YEARS NOT ONSIT

Violation Citation: Hazardous waste manifests/receipts for 3 years are not maintained

onsite to document proper disposal of hazardous waste. CCR 66262.40(a)

& 25160.2(b)(3)

Activity: ACTIVE

 Permit Number:
 137494

 Update Date:
 11/02/2012

 Inspection Date:
 11/10/2005

 Violation Code:
 6HV0136

Violation: NO DISPOSAL RECORDS: BATTERIES

Violation Citation: Generator has not maintained onsite documentation for lead-acid

battery disposal. CCR 66266.81(a)(4)(B)

Activity: ACTIVE

 Permit Number:
 137494

 Update Date:
 11/02/2012

 Inspection Date:
 11/10/2005

 Violation Code:
 6HV0202

Violation: WASTE CONTAINER W/O LABELS

Violation Citation: Hazardous waste containers &/or tanks are missing labels, accumulation

date and/or are improperly labeled. CCR 66262.34(a)(2);

66262.34(a)(3) & 66262.34(f)

Activity: ACTIVE

 Permit Number:
 137494

 Update Date:
 11/02/2012

 Inspection Date:
 11/10/2005

 Violation Code:
 6HV0209

Violation: WASTE ONSITE >90/180/270 DAYS

Violation Citation: Hazardous waste is stored in excess of allowable time period (90 days)

without a State permit or written variance. CCR 25201(a) &

66262.34(a)&(c)

Activity: ACTIVE

 Permit Number:
 137494

 Update Date:
 11/02/2012

 Inspection Date:
 11/10/2005

 Violation Code:
 6HV0210

Violation: DID NOT CLEAN SPILL TO FLOOR

Violation Citation: Failure to clean up hazardous waste off of floor surface. 66262.10b

Activity: ACTIVE

 Permit Number:
 137494

 Update Date:
 11/02/2012

 Inspection Date:
 11/10/2005

 Violation Code:
 6HV0405

Direction Distance

EDR ID Number Elevation Site Database(s) **EPA ID Number**

RAMONA RECYCLING (Continued)

S103241611

Violation: AISLE SPACE IS OBSTRUCTED

Violation Citation: An aisle space to allow unobstructed movement of personnel & emergency

control equipment is not provided and maintained. CCR 66265.35

Activity: **ACTIVE**

137494 Permit Number: Update Date: 11/02/2012 Inspection Date: 03/10/2010 Violation Code: 6HV1012

SPCC PLAN NOT PREPARED Violation:

Violation Citation: Spill Prevention Countermeasures & Control Plan not prepared as

required. 25270.5 (c)

Activity: **ACTIVE**

Permit Number: 137494 **Update Date:** 11/02/2012 Inspection Date: 03/10/2010 Violation Code: 6HV0135

Violation: MANIFESTS/RECEIPTS FOR 3 YEARS NOT ONSIT

Violation Citation: Hazardous waste manifests/receipts for 3 years are not maintained

onsite to document proper disposal of hazardous waste. CCR 66262.40(a)

& 25160.2(b)(3)

ACTIVE Activity:

Permit Number: 137494 Update Date: 11/02/2012 Inspection Date: 03/10/2010 Violation Code: 6HV0136

NO DISPOSAL RECORDS: BATTERIES Violation:

Violation Citation: Generator has not maintained onsite documentation for lead-acid

battery disposal. CCR 66266.81(a)(4)(B)

Activity: **ACTIVE**

Permit Number: 137494 Update Date: 11/02/2012 Inspection Date: 03/10/2010 Violation Code: 6HV0149

Violation: NO RECEIPTS (3 YRS) FOR OIL/FUEL FILTERS

Violation Citation: Failed to keep disposal receipts (3 years) for drained used oil

filters and/or drained fuel filters. 25250.22 and 66266.130(c)(5)

ACTIVE Activity:

Permit Number: 137494 11/02/2012 **Update Date:** Inspection Date: 10/24/2003 Violation Code: 6HV0202

WASTE CONTAINER W/O LABELS Violation:

Violation Citation: Hazardous waste containers &/or tanks are missing labels, accumulation

date and/or are improperly labeled. CCR 66262.34(a)(2);

66262.34(a)(3) & 66262.34(f)

Activity: **ACTIVE**

Permit Number: 137494 Update Date: 11/02/2012 Inspection Date: 10/24/2003 Violation Code: 6HV0209

Violation: WASTE ONSITE >90/180/270 DAYS

Direction Distance

Elevation Site Database(s) EPA ID Number

RAMONA RECYCLING (Continued)

S103241611

EDR ID Number

Violation Citation: Hazardous waste is stored in excess of allowable time period (90 days)

without a State permit or written variance. CCR 25201(a) &

66262.34(a)&(c)

Activity: ACTIVE

 Permit Number:
 137494

 Update Date:
 11/02/2012

 Inspection Date:
 09/18/2012

 Violation Code:
 6HV1018

Violation: INVENTORY INCOMPLETE/NOT AMENDED

Violation Citation: Inventory not amended for 100% increase of hazardous material onsite

or inventory is incomplete. 25509, 25510

Activity: ACTIVE

 Permit Number:
 137494

 Update Date:
 11/02/2012

 Inspection Date:
 09/18/2012

 Violation Code:
 6HV5104

Violation: SPCC PLAN NOT AVAILABLE ONSITE

Violation Citation: Spill Prevention Control and Countermeasures Plan was not available

onsite. 25270.4.5(a), 25270.5 & 25270.12(a) [ref. CFR 112.3(e)]

Activity: ACTIVE

Name: RAMONA DISPOSAL SERVICE

Address: 324 MAPLE ST
City,State,Zip: RAMONA, CA 92065
Permit Number: Not reported

Business Type: Not reported EPA Id Number: CAL000144554 APN: Not reported Last HMMD Inspection: Not reported Facility Telephone: 760-789-0516 Permit Status: Permit Renewed Permit Expiration: Not reported Date Last Updated: 06/16/2018 Facility Owner: Not reported

Facility Mailing Address: 224 S. Las Posas Rd, San Marcos, CA 92078

Facility Mailing City:

Facility Mailing State:

Not reported

Not reported

Not reported

Not reported

UST Owner: N

Handle Regulated Hazmat: Not reported Own Or Operate UST: Not reported Subject To APSA: Not reported

Generate Haz Waste: Y
Treat Haz Waste: N

Generate Medical Waste: Not reported

Inspection Violation:

Record ID: DEH2002-HUPFP-137494

Permit Status: Permit Renewed

Active Permit: Y

Facility Id Number: 37-000-137494

Program Element: Hazardous Materials Release Response Plans

Inspection Type: Routine
Inspection Number: 5398005

Return To Compliance Date: 2016-07-18T00:00:00.000

Direction Distance

Elevation Site Database(s) EPA ID Number

RAMONA RECYCLING (Continued)

S103241611

EDR ID Number

Nov: No
Violation Classification: Class II
Underground Storage Tank Id: Not reported
Container/Tank Id: Not reported

Last Update: 2019-06-19T00:00:00.000
Inspection Date: 2016-06-29T16:14:00.000

Violation Code: 1010005 Site map not submitted in CERS or not sufficient. HSC

25505(a)(2) and 25508(a)(1)(A)

Record ID: DEH2002-HUPFP-137494

Permit Status: Permit Renewed

Active Permit: Y

Facility Id Number: 37-000-137494
Program Element: Medical Waste
Inspection Type: Routine
Inspection Number: 5937556

Return To Compliance Date: 2018-06-09T00:00:00.000

Nov: No
Violation Classification: Minor
Underground Storage Tank Id: Not reported
Container/Tank Id: Not reported

Last Update: 2019-06-19T00:00:00.000
Inspection Date: 2018-05-10T15:49:00.000

Violation Code: HMD4204 MW designated accumulation area not posted with an approved,

legible biohazardous waste "warning sign" in English & Spanish or in another language, in addition to English which can be read from a

distance of at least 25 feet. HSC 118310

Record ID: DEH2002-HUPFP-137494

Permit Status: Permit Renewed

Active Permit: Y

Facility Id Number: 37-000-137494

Program Element: Hazardous Waste Generator

Inspection Type: Routine Inspection Number: 4100443

Return To Compliance Date: 2013-09-26T00:00:00.000

Nov: Yes
Violation Classification: Class I
Underground Storage Tank Id: Not reported
Container/Tank Id: Not reported

Last Update: 2019-06-19T00:00:00.000
Inspection Date: 2013-09-26T14:59:00.000

Violation Code: 3050002 Failure to properly dispose of hazardous waste at an

authorized location.; HSC 6.5 25189.5(a).

Record ID: DEH2002-HUPFP-137494

Permit Status: Permit Renewed

Active Permit:

Facility Id Number: 37-000-137494

Program Element: Hazardous Waste Generator

Inspection Type: Routine Inspection Number: 4100443

Return To Compliance Date: 2013-10-16T00:00:00.000

Nov: Yes
Violation Classification: Class I
Underground Storage Tank Id: Not reported
Container/Tank Id: Not reported

Direction Distance

Elevation Site Database(s) EPA ID Number

RAMONA RECYCLING (Continued)

S103241611

EDR ID Number

Last Update: 2019-06-19T00:00:00.000
Inspection Date: 2013-09-26T14:59:00.000

Violation Code: 3030005 Failure to determine if the waste generated is a hazardous waste and to maintain analysis results for three years 22 CCR 12

66262.11, 66262.40(c).

Record ID: DEH2002-HUPFP-137494

Permit Status: Permit Renewed

Active Permit: Y

Facility Id Number: 37-000-137494

Program Element: Hazardous Waste Generator

Inspection Type: Routine Inspection Number: 4100443

Return To Compliance Date: 2013-10-16T00:00:00.000

Nov: Yes
Violation Classification: Class I
Underground Storage Tank Id: Not reported
Container/Tank Id: Not reported

Last Update: 2019-06-19T00:00:00.000 Inspection Date: 2013-09-26T14:59:00.000

Violation Code: 3010007 Failure to prepare a hazardous waste manifest for the

transport of a hazardous waste for off-site transfer, treatment,

storage, or disposal.; 22 CCR 12 66262.20.

Record ID: DEH2002-HUPFP-137494

Permit Status: Permit Renewed

Active Permit: Y

Facility Id Number: 37-000-137494

Program Element: Hazardous Waste Generator

Inspection Type: Routine Inspection Number: 4100443

Return To Compliance Date: 2013-10-16T00:00:00.000

Nov: Yes
Violation Classification: Class II
Underground Storage Tank Id: Not reported
Container/Tank Id: Not reported

Last Update: 2019-06-19T00:00:00.000
Inspection Date: 2013-09-26T14:59:00.000

Violation Code: 3030007 Failure to properly label hazardous waste accumulation

containers with the following requirements: "Hazardous Waste", name and address of the generator, physical and chemical characteristics of the Hazardous Waste, and starting accumulation date.; 22 CCR 12

66262.34(f).

Record ID: DEH2002-HUPFP-137494

Permit Status: Permit Renewed

Active Permit:

Facility Id Number: 37-000-137494

Program Element: Hazardous Waste Generator

Inspection Type: Routine
Inspection Number: 5398005

Return To Compliance Date: 2016-07-01T00:00:00.000

Nov: No
Violation Classification: Minor
Underground Storage Tank Id: Not reported
Container/Tank Id: Not reported

Last Update: 2019-06-19T00:00:00.000

Direction Distance

Elevation Site Database(s) EPA ID Number

RAMONA RECYCLING (Continued)

S103241611

EDR ID Number

Inspection Date: 2016-06-29T16:14:00.000

Violation Code: 3130012 Failed to conduct daily inspections and/or maintain the

inspection records for hazardous waste tank system. 22 CCR

66265.195(a)(c)

Record ID: DEH2002-HUPFP-137494

Permit Status: Permit Renewed

Active Permit: Y

Facility Id Number: 37-000-137494

Program Element: Hazardous Waste Generator

Inspection Type: Routine
Inspection Number: 5398005

Return To Compliance Date: 2016-07-01T00:00:00.000

Nov: No
Violation Classification: Minor
Underground Storage Tank Id: Not reported
Container/Tank Id: Not reported

Last Update: 2019-06-19T00:00:00.000
Inspection Date: 2016-06-29T16:14:00.000

Violation Code: 3110013 Failed to obtain and maintain a written assessment certified

by an independent, qualified, registered professional engineer for the hazardous waste tank system. 22 CCR 66265.192(a), 66265.192(h), or

66265.191(a)

Record ID: DEH2002-HUPFP-137494

Permit Status: Permit Renewed

Active Permit:

Facility Id Number: 37-000-137494

Program Element: Hazardous Waste Generator

Inspection Type: Routine Inspection Number: 5937556

Return To Compliance Date: 2018-05-25T00:00:00.000

Nov: No
Violation Classification: Class II
Underground Storage Tank Id: Not reported
Container/Tank Id: Not reported

Last Update: 2019-06-19T00:00:00.000
Inspection Date: 2018-05-10T15:49:00.000

Violation Code: 3130004 Accumulated hazardous waste more than 90 days without a DTSC

storage permit. HSC 25201(a); 22 CCR 66262.34(a) and (c)

Record ID: DEH2002-HUPFP-137494

Permit Status: Permit Renewed

Active Permit: Y

Nov:

Facility Id Number: 37-000-137494

Program Element: Hazardous Waste Generator

Inspection Type: Routine Inspection Number: 5937556

Return To Compliance Date: 2018-05-15T00:00:00.000

No

Violation Classification: Class II
Underground Storage Tank Id: Not reported
Container/Tank Id: Not reported

Last Update: 2019-06-19T00:00:00.000 Inspection Date: 2018-05-10T15:49:00.000

Violation Code: 3130012 Failed to conduct daily inspections and/or maintain the

inspection records for hazardous waste tank system. 22 CCR

Direction Distance

Elevation Site Database(s) EPA ID Number

RAMONA RECYCLING (Continued)

S103241611

EDR ID Number

66265.195(a)(c)

Record ID: DEH2002-HUPFP-137494

Permit Status: Permit Renewed

Active Permit: Y

Facility Id Number: 37-000-137494

Program Element: Hazardous Waste Generator

Inspection Type: Routine
Inspection Number: 5937556

Return To Compliance Date: 2018-05-15T00:00:00.000

Nov: No
Violation Classification: Minor
Underground Storage Tank Id: Not reported
Container/Tank Id: Not reported

Last Update: 2019-06-19T00:00:00.000
Inspection Date: 2018-05-10T15:49:00.000

Violation Code: 3010010 Failed to maintain copies of Uniform Hazardous Waste Manifest,

consolidated manifest, or Bills of Lading for 3 years. HSC 25160.2(b)(3), 25185(a)(4); 22 CCR 66262.40(a), 66262.23(a)(3)

Record ID: DEH2002-HUPFP-137494

Permit Status: Permit Renewed Active Permit: Y

Facility Id Number: 37-000-137494

Program Element: Aboveground Petroleum Storage Act

Inspection Type: Routine Inspection Number: 5398005

Return To Compliance Date: 2016-07-14T00:00:00.000

Nov: No
Violation Classification: Minor
Underground Storage Tank Id: Not reported
Container/Tank Id: Not reported

 Last Update:
 2019-06-19T00:00:00.000

 Inspection Date:
 2016-06-29T16:14:00.000

Violation Code: 4010023 Failed to conduct annual discharge prevention briefings to

ensure understanding of SPCC plan. (40 CFR 112.7(f)(3).) HSC

25270.4.5(a)

Record ID: DEH2002-HUPFP-137494

Permit Status: Permit Renewed

Active Permit: Y

Facility Id Number: 37-000-137494

Program Element: Aboveground Petroleum Storage Act

Inspection Type: Routine
Inspection Number: 5937556

Return To Compliance Date: 2018-05-15T00:00:00.000

Nov: No
Violation Classification: Minor
Underground Storage Tank Id: Not reported
Container/Tank Id: Not reported

Last Update: 2019-06-19T00:00:00.000
Inspection Date: 2018-05-10T15:49:00.000

Violation Code: 4010021 Failed to have record of inspections and integrity tests signed by the appropriate supervisor or inspector, keep written

procedures and records of inspections and integrity tests for at least three years, and/or keep comparison records. (40 CFR 112.7(e), $\,$

112.8(c)(6).) HSC 25270.4.5(a)

Direction Distance

Elevation Site Database(s) EPA ID Number

RAMONA RECYCLING (Continued)

S103241611

EDR ID Number

Record ID: DEH2002-HUPFP-137494

Permit Status: Permit Renewed

Active Permit:

Facility Id Number: 37-000-137494

Program Element: Aboveground Petroleum Storage Act

Inspection Type: Routine Inspection Number: 5398005

Return To Compliance Date: 2016-06-30T00:00:00.000

Nov: No
Violation Classification: Minor
Underground Storage Tank Id: Not reported
Container/Tank Id: Not reported

Last Update: 2019-06-19T00:00:00.000 Inspection Date: 2016-06-29T16:14:00.000

Violation Code: 4010028 Failed to frequently inspect the outside of each storage tank

for signs of deterioration, discharges, accumulation of oil in diked areas, including supports/foundations; failed to keep records of inspections, tests and comparison records. (40 CFR 112.8(c)(6).) HSC

25270.4.5(a)

Record ID: DEH2002-HUPFP-137494

Permit Status: Permit Renewed Active Permit: Y

Facility Id Number: 37-000-137494

Program Element: Hazardous Materials Release Response Plans

Inspection Type: Routine Inspection Number: 5398005

Return To Compliance Date: 2016-06-29T00:00:00.000

Nov: No
Violation Classification: Class II
Underground Storage Tank Id: Not reported
Container/Tank Id: Not reported

Last Update: 2019-06-19T00:00:00.000 Inspection Date: 2016-06-29T16:14:00.000

Violation Code: 1010004 Chemical inventory incomplete or not submitted in CERS. HSC

25505(a)(1); 25506; 25507; and 25508(a)(1)(A)

Record ID: DEH2002-HUPFP-137494

Permit Status: Permit Renewed

Active Permit: Y

Facility Id Number: 37-000-137494

Program Element: Hazardous Materials Release Response Plans

Inspection Type: Routine
Inspection Number: 5937556

Return To Compliance Date: 2018-06-07T00:00:00.000

Nov: No Violation Classification: Class II

Underground Storage Tank Id: Not reported Container/Tank Id: Not reported

Last Update: 2019-06-19T00:00:00.000
Inspection Date: 2018-05-10T15:49:00.000

Violation Code: 1010004 Chemical inventory incomplete or not submitted in CERS. HSC

25505(a)(1); 25507(a); 25508.1(a-b); 19 CCR 2654 (a) or (d)

Waste and Materials:

Record ID: DEH2002-HUPFP-137494

Permit Status: Permit Renewed

Distance Elevation

n Site Database(s) EPA ID Number

RAMONA RECYCLING (Continued)

Active Permit:

Child Record Id: DEH2018-HCHEM-0169213

Trade Secret: N Hazardous Material Type: Pure

Last Updated: 2018-02-10T03:39:19.000

Chemical Name: DIESEL
Common Name: DIESEL
Case Number: 684-76-346

Record ID: DEH2002-HUPFP-137494

Permit Status: Permit Renewed

Active Permit: Y

Child Record Id: DEH2018-HCHEM-0169214

Trade Secret: N Hazardous Material Type: Pure

Last Updated: 2018-02-10T03:39:19.000
Chemical Name: OIL; LUBRICATING
Common Name: OIL; LUBRICATING

Case Number: 8002-05-9

Record ID: DEH2002-HUPFP-137494

Permit Status: Permit Renewed

Active Permit:

Child Record Id: DEH2018-HCHEM-0169215

Trade Secret: N Hazardous Material Type: Pure

Last Updated: 2018-02-10T03:39:19.000
Chemical Name: ACETYLENE GAS
Common Name: ACETYLENE GAS
Case Number: Not reported

Record ID: DEH2002-HUPFP-137494

Permit Status: Permit Renewed

Active Permit: Y

Child Record Id: DEH2018-HCHEM-0169216

Trade Secret: N Hazardous Material Type: Pure

Last Updated: 2018-02-10T03:39:19.000

Chemical Name: OXYGEN
Common Name: OXYGEN
Case Number: 7782-44-7

Record ID: DEH2002-HUPFP-137494

Permit Status: Permit Renewed

Active Permit: Y

Child Record Id: DEH2018-HCHEM-0169217

Trade Secret: N

Hazardous Material Type: Pure

Last Updated: 2018-02-10T03:39:19.000
Chemical Name: ETHLYENE GLYCOL
Common Name: ANTIFREEZE
Case Number: 107-21-1

Record ID: DEH2002-HUPFP-137494

Permit Status: Permit Renewed

Active Permit: Y

Child Record Id: DEH2018-HCHEM-0169218

EDR ID Number

S103241611

Direction Distance Elevation

evation Site Database(s) EPA ID Number

RAMONA RECYCLING (Continued)

S103241611

EDR ID Number

Trade Secret: N Hazardous Material Type: Pure

Last Updated: 2018-02-10T03:39:19.000
Chemical Name: Water Reducible Paint

Common Name: Grey Paint
Case Number: Not reported

Record ID: DEH2002-HUPFP-137494

Permit Status: Permit Renewed

Active Permit: Y

Child Record Id: DEH2018-HCHEM-0169219

Trade Secret: N Hazardous Material Type: Pure

Last Updated: 2018-02-10T03:39:19.000
Chemical Name: ALKALINE SOAP
Common Name: ZEP SOAP/ HOTSEY

Case Number: Not reported

Record ID: DEH2002-HUPFP-137494

Permit Status: Permit Renewed

Active Permit: Y

Child Record Id: DEH2018-HCHEM-0169220

Trade Secret: N

Hazardous Material Type: Pure

Last Updated: 2018-02-10T03:39:19.000

Chemical Name: Propane

Common Name: Liquefied Petroleum Gas (lpg)

Case Number: 74-98-6

Record ID: DEH2002-HUPFP-137494

Permit Status: Permit Renewed

Active Permit: Y

Child Record Id: DEH2018-HWAST-0143336

Trade Secret: N

Hazardous Material Type: Not reported

Last Updated: 2018-02-10T03:39:19.000

Chemical Name: WASTE 342 ORGANIC LIQUIDS W/METALS

Common Name: ANTIFREEZE WASTE

Case Number: Not reported

Record ID: DEH2002-HUPFP-137494

Permit Status: Permit Renewed

Active Permit: Y

Child Record Id: DEH2018-HWAST-0143337

Trade Secret: N

Hazardous Material Type: Not reported

Last Updated: 2018-02-10T03:39:19.000

Chemical Name: WASTE 223 UNSPEC OIL CONTAINING WASTE

Common Name: WASTE ABSORBENT

Case Number: Not reported

Record ID: DEH2002-HUPFP-137494

Permit Status: Permit Renewed

Active Permit: Y

Child Record Id: DEH2018-HWAST-0143338

Trade Secret: N

Hazardous Material Type: Not reported

Direction Distance

Elevation Site Database(s) EPA ID Number

RAMONA RECYCLING (Continued)

S103241611

EDR ID Number

Last Updated: 2018-02-10T03:39:19.000

Chemical Name: WASTE 221 WASTE OIL & MIXED OIL Common Name: WASTE 221 WASTE OIL & MIXED OIL

Case Number: Not reported

Record ID: DEH2002-HUPFP-137494

Permit Status: Permit Renewed

Active Permit: Y

Child Record Id: DEH2018-HWAST-0143339

Trade Secret: N

Hazardous Material Type: Not reported

Last Updated: 2018-02-10T03:39:19.000

Chemical Name: WASTE 222 WASTE OIL/WATER SEPARATOR SLUDGE Common Name: WASTE 222 WASTE OIL/WATER SEPARATOR SLUDGE

Case Number: Not reported

Record ID: DEH2002-HUPFP-137494

Permit Status: Permit Renewed

Active Permit: Y

Child Record Id: DEH2018-HWAST-0143340

Trade Secret: N

Hazardous Material Type: Not reported

Last Updated: 2018-02-10T03:39:19.000
Chemical Name: UNIVERSAL WASTE
Common Name: UNIVERSAL WASTE

Case Number: Not reported

Record ID: DEH2002-HUPFP-137494

Permit Status: Permit Renewed

Active Permit: Y

Child Record Id: DEH2018-HWAST-0143341

Trade Secret: N

Hazardous Material Type: Not reported

Last Updated: 2018-02-10T03:39:19.000
Chemical Name: TREATED WOOD-CREASOTE
Common Name: TREATED WOOD-CREASOTE

Case Number: Not reported

Record ID: DEH2002-HUPFP-137494

Permit Status: Permit Renewed

Active Permit: Y

Child Record Id: DEH2018-HWAST-0143342

Trade Secret: N

Hazardous Material Type: Not reported

Last Updated: 2018-02-10T03:39:19.000

Chemical Name: PAINT WASTE
Common Name: PAINT WASTE
Case Number: Not reported

Record ID: DEH2002-HUPFP-137494

Permit Status: Permit Renewed

Active Permit: Y

Child Record Id: DEH2017-HCHEM-0157796

Trade Secret: N Hazardous Material Type: Pure

Last Updated: 2017-09-23T00:57:50.000

Chemical Name: DIESEL

Direction Distance

Elevation Site Database(s) EPA ID Number

RAMONA RECYCLING (Continued)

S103241611

EDR ID Number

Common Name: DIESEL Case Number: 684-76-346

Record ID: DEH2002-HUPFP-137494

Permit Status: Permit Renewed

Active Permit: Y

Child Record Id: DEH2017-HCHEM-0157797

Trade Secret: N Hazardous Material Type: Pure

Last Updated: 2017-09-23T00:57:50.000
Chemical Name: OIL; LUBRICATING
Common Name: OIL; LUBRICATING

Case Number: 8002-05-9

Record ID: DEH2002-HUPFP-137494

Permit Status: Permit Renewed

Active Permit: Y

Child Record Id: DEH2017-HCHEM-0157798

Trade Secret: N Hazardous Material Type: Pure

Last Updated: 2017-09-23T00:57:50.000
Chemical Name: ACETYLENE GAS
Common Name: ACETYLENE GAS
Case Number: Not reported

Record ID: DEH2002-HUPFP-137494

Permit Status: Permit Renewed

Active Permit:

Child Record Id: DEH2018-HCHEM-0186134

Trade Secret: N Hazardous Material Type: Pure

Last Updated: 2019-01-28T14:28:58.000

Chemical Name: DIESEL
Common Name: DIESEL
Case Number: 684-76-346

Record ID: DEH2002-HUPFP-137494

Permit Status: Permit Renewed

Active Permit: Y

Child Record Id: DEH2018-HCHEM-0186137

Trade Secret: N Hazardous Material Type: Pure

Last Updated: 2019-01-28T14:28:58.000

Chemical Name: OXYGEN
Common Name: OXYGEN
Case Number: 7782-44-7

Record ID: DEH2002-HUPFP-137494

Permit Status: Permit Renewed

Active Permit:

Child Record Id: DEH2018-HCHEM-0186140

Trade Secret: N Hazardous Material Type: Pure

Last Updated: 2019-01-28T14:28:58.000
Chemical Name: ALKALINE SOAP
Common Name: ZEP SOAP/ HOTSEY
Case Number: Not reported

Direction Distance

Elevation Site Database(s) EPA ID Number

RAMONA RECYCLING (Continued)

S103241611

EDR ID Number

Record ID: DEH2002-HUPFP-137494

Permit Status: Permit Renewed

Active Permit: Y

Child Record Id: DEH2018-HCHEM-0186141

Trade Secret: N Hazardous Material Type: Pure

Last Updated: 2019-01-28T14:28:58.000

Chemical Name: Propane

Common Name: Liquefied Petroleum Gas (lpg)

Case Number: 74-98-6

Record ID: DEH2002-HUPFP-137494

Permit Status: Permit Renewed

Active Permit: Y

Child Record Id: DEH2018-HWAST-0161083

Trade Secret: N

Hazardous Material Type: Not reported

Last Updated: 2019-01-28T14:28:58.000

Chemical Name: WASTE 342 ORGANIC LIQUIDS W/METALS

Common Name: ANTIFREEZE WASTE

Case Number: Not reported

Record ID: DEH2002-HUPFP-137494

Permit Status: Permit Renewed

Active Permit:

Child Record Id: DEH2018-HWAST-0161086

Trade Secret: N

Hazardous Material Type: Not reported

Last Updated: 2019-01-28T14:28:58.000

Chemical Name: WASTE 222 WASTE OIL/WATER SEPARATOR SLUDGE Common Name: WASTE 222 WASTE OIL/WATER SEPARATOR SLUDGE

Case Number: Not reported

Record ID: DEH2002-HUPFP-137494

Permit Status: Permit Renewed

Active Permit: Y

Child Record Id: DEH2018-HWAST-0161087

Trade Secret: N

Hazardous Material Type: Not reported

Last Updated: 2019-01-28T14:28:58.000
Chemical Name: UNIVERSAL WASTE
Common Name: UNIVERSAL WASTE

Case Number: Not reported

Record ID: DEH2002-HUPFP-137494

Permit Status: Permit Renewed

Active Permit: Y

Child Record Id: DEH2018-HWAST-0161088

Trade Secret: N

Hazardous Material Type: Not reported

Last Updated: 2019-01-28T14:28:58.000
Chemical Name: TREATED WOOD-CREASOTE
Common Name: TREATED WOOD-CREASOTE

Case Number: Not reported

Record ID: DEH2002-HUPFP-137494

Permit Status: Permit Renewed

Direction Distance

EDR ID Number Elevation Site Database(s) **EPA ID Number**

RAMONA RECYCLING (Continued)

S103241611

Active Permit:

DEH2018-HWAST-0161089 Child Record Id:

Trade Secret: Ν

Hazardous Material Type: Not reported

2019-01-28T14:28:58.000 Last Updated:

Chemical Name: PAINT WASTE Common Name: PAINT WASTE Case Number: Not reported

Record ID: DEH2002-HUPFP-137494

Permit Status: Permit Renewed

Active Permit:

DEH2018-HCHEM-0186135 Child Record Id:

Trade Secret: Ν Hazardous Material Type: Pure

Last Updated: 2019-01-28T14:28:58.000 Chemical Name: OIL: LUBRICATING OIL; LUBRICATING Common Name:

Case Number: 8002-05-9

DEH2002-HUPFP-137494 Record ID:

Permit Status: Permit Renewed

Active Permit:

Child Record Id: DEH2018-HCHEM-0186136

Trade Secret: Ν Hazardous Material Type: Pure

Last Updated: 2019-01-28T14:28:58.000 Chemical Name: **ACETYLENE GAS** Common Name: **ACETYLENE GAS** Case Number: Not reported

Record ID: DEH2002-HUPFP-137494

Permit Status: Permit Renewed

Active Permit:

DEH2018-HCHEM-0186138 Child Record Id:

Trade Secret: Ν Hazardous Material Type: Pure

Last Updated: 2019-01-28T14:28:58.000 Chemical Name: ETHLYENE GLYCOL Common Name: **ANTIFREEZE** Case Number: 107-21-1

Record ID: DEH2002-HUPFP-137494

Permit Status: Permit Renewed

Active Permit:

DEH2018-HCHEM-0186139 Child Record Id:

Trade Secret: Ν

Hazardous Material Type: Pure

2019-01-28T14:28:58.000 Last Updated: Chemical Name: Water Reducible Paint

Common Name: **Grey Paint** Case Number: Not reported

DEH2002-HUPFP-137494 Record ID:

Permit Status: Permit Renewed

Active Permit:

Child Record Id: DEH2018-HWAST-0161084

Direction Distance

Elevation Site Database(s) **EPA ID Number**

RAMONA RECYCLING (Continued)

S103241611

EDR ID Number

Trade Secret: Ν

Hazardous Material Type: Not reported

Last Updated: 2019-01-28T14:28:58.000

Chemical Name: WASTE 223 UNSPEC OIL CONTAINING WASTE

Common Name: WASTE ABSORBENT

Case Number: Not reported

DEH2002-HUPFP-137494 Record ID:

Permit Status: Permit Renewed

Active Permit:

DEH2018-HWAST-0161085 Child Record Id:

Trade Secret:

Hazardous Material Type: Not reported

Last Updated: 2019-01-28T14:28:58.000

WASTE 221 WASTE OIL & MIXED OIL Chemical Name: Common Name: WASTE 221 WASTE OIL & MIXED OIL

Case Number: Not reported

DEH2002-HUPFP-137494 Record ID:

Permit Renewed Permit Status:

Active Permit:

Child Record Id: DEH2019-HCHEM-0216582

Trade Secret: Ν

Hazardous Material Type: Pure

2019-06-19T02:35:17.000 Last Updated:

Chemical Name: DIESEL Common Name: DIESEL Case Number: 684-76-346

DEH2002-HUPFP-137494 Record ID:

Permit Status: Permit Renewed

Active Permit:

Child Record Id: DEH2019-HCHEM-0216583

Trade Secret: Ν Hazardous Material Type: Pure

2019-06-19T02:35:17.000 Last Updated: Chemical Name: OIL; LUBRICATING Common Name: OIL; LUBRICATING

Case Number: 8002-05-9

DEH2002-HUPFP-137494 Record ID:

Permit Status: Permit Renewed

Active Permit:

DEH2019-HCHEM-0216584 Child Record Id:

Trade Secret: Ν

Hazardous Material Type: Pure

Last Updated: 2019-06-19T02:35:17.000 Chemical Name: **ACETYLENE GAS** Common Name: **ACETYLENE GAS** Case Number: Not reported

DEH2002-HUPFP-137494 Record ID:

Permit Status: Permit Renewed

Active Permit:

DEH2019-HCHEM-0216585 Child Record Id:

Trade Secret: Hazardous Material Type: Pure

Direction Distance

EDR ID Number Elevation Site Database(s) **EPA ID Number**

RAMONA RECYCLING (Continued)

S103241611

Last Updated: 2019-06-19T02:35:17.000

OXYGEN Chemical Name: **OXYGEN** Common Name: Case Number: 7782-44-7

Record ID: DEH2002-HUPFP-137494

Permit Status: Permit Renewed

Active Permit:

Child Record Id: DEH2019-HCHEM-0216586

Trade Secret: Ν Hazardous Material Type: Pure

Last Updated: 2019-06-19T02:35:17.000 Chemical Name: ETHLYENE GLYCOL Common Name: **ANTIFREEZE**

Case Number: 107-21-1

Record ID: DEH2002-HUPFP-137494

Permit Status: Permit Renewed

Active Permit:

DEH2019-HCHEM-0216587 Child Record Id:

Trade Secret: Ν Hazardous Material Type: Pure

Last Updated: 2019-06-19T02:35:17.000 Chemical Name: Water Reducible Paint

Common Name: **Grey Paint** Case Number: Not reported

Record ID: DEH2002-HUPFP-137494

Permit Status: Permit Renewed

Active Permit:

Child Record Id: DEH2019-HCHEM-0216588

Trade Secret: Ν Hazardous Material Type: Pure

Last Updated: 2019-06-19T02:35:17.000 ALKALINE SOAP Chemical Name: Common Name: ZEP SOAP/ HOTSEY Case Number:

Not reported

Record ID: DEH2002-HUPFP-137494

Permit Status: Permit Renewed

Active Permit:

Child Record Id: DEH2019-HCHEM-0216589

Trade Secret: Ν Hazardous Material Type: Pure

2019-06-19T02:35:17.000 Last Updated:

Chemical Name: Propane

Common Name: Liquefied Petroleum Gas (lpg)

Case Number: 74-98-6

Record ID: DEH2002-HUPFP-137494

Permit Status: Permit Renewed

Active Permit:

DEH2019-HWAST-0186720 Child Record Id:

Trade Secret:

Not reported Hazardous Material Type:

2019-06-19T02:35:17.000 Last Updated:

Chemical Name: WASTE 342 ORGANIC LIQUIDS W/METALS

Direction Distance

Elevation Site Database(s) EPA ID Number

RAMONA RECYCLING (Continued)

S103241611

EDR ID Number

Common Name: ANTIFREEZE WASTE

Case Number: Not reported

Record ID: DEH2002-HUPFP-137494

Permit Status: Permit Renewed

Active Permit: Y

Child Record Id: DEH2019-HWAST-0186721

Trade Secret: N

Hazardous Material Type: Not reported

Last Updated: 2019-06-19T02:35:17.000

Chemical Name: WASTE 223 UNSPEC OIL CONTAINING WASTE

Common Name: WASTE ABSORBENT

Case Number: Not reported

Record ID: DEH2002-HUPFP-137494

Permit Status: Permit Renewed

Active Permit: Y

Child Record Id: DEH2019-HWAST-0186722

Trade Secret: N

Hazardous Material Type: Not reported

Last Updated: 2019-06-19T02:35:17.000

Chemical Name: WASTE 221 WASTE OIL & MIXED OIL
Common Name: WASTE 221 WASTE OIL & MIXED OIL

Case Number: Not reported

Record ID: DEH2002-HUPFP-137494

Permit Status: Permit Renewed

Active Permit:

Child Record Id: DEH2019-HWAST-0186723

Trade Secret: N

Hazardous Material Type: Not reported

Last Updated: 2019-06-19T02:35:17.000

Chemical Name: WASTE 222 WASTE OIL/WATER SEPARATOR SLUDGE Common Name: WASTE 222 WASTE OIL/WATER SEPARATOR SLUDGE

Case Number: Not reported

Record ID: DEH2002-HUPFP-137494

Permit Status: Permit Renewed

Active Permit: Y

Child Record Id: DEH2019-HWAST-0186724

Trade Secret: N

Hazardous Material Type: Not reported

Last Updated: 2019-06-19T02:35:17.000
Chemical Name: UNIVERSAL WASTE
Common Name: UNIVERSAL WASTE

Case Number: Not reported

Record ID: DEH2002-HUPFP-137494

Permit Status: Permit Renewed

Active Permit: Y

Child Record Id: DEH2019-HWAST-0186725

Trade Secret: N

Hazardous Material Type: Not reported

Last Updated: 2019-06-19T02:35:17.000
Chemical Name: TREATED WOOD-CREASOTE
Common Name: TREATED WOOD-CREASOTE

Case Number: Not reported

Direction Distance

Elevation Site Database(s) EPA ID Number

RAMONA RECYCLING (Continued)

S103241611

EDR ID Number

Record ID: DEH2002-HUPFP-137494

Permit Status: Permit Renewed

Active Permit: Y

Child Record Id: DEH2019-HWAST-0186726

Trade Secret: N

Hazardous Material Type: Not reported

Last Updated: 2019-06-19T02:35:17.000

Chemical Name: PAINT WASTE
Common Name: PAINT WASTE
Case Number: PAINT WASTE
Not reported

Record ID: DEH2002-HUPFP-137494

Permit Status: Permit Renewed

Active Permit: Y

Child Record Id: DEH2017-HCHEM-0157799

Trade Secret: N Hazardous Material Type: Pure

Last Updated: 2017-09-23T00:57:50.000

Chemical Name: OXYGEN
Common Name: OXYGEN
Case Number: 7782-44-7

Record ID: DEH2002-HUPFP-137494

Permit Status: Permit Renewed

Active Permit:

Child Record Id: DEH2017-HCHEM-0157800

Trade Secret: N Hazardous Material Type: Pure

Last Updated: 2017-09-23T00:57:50.000
Chemical Name: ETHLYENE GLYCOL
Common Name: ANTIFREEZE
Case Number: 107-21-1

Record ID: DEH2002-HUPFP-137494

Permit Status: Permit Renewed

Active Permit: Y

Child Record Id: DEH2017-HCHEM-0157801

Trade Secret: N Hazardous Material Type: Pure

Last Updated: 2017-09-23T00:57:50.000
Chemical Name: Water Reducible Paint

Common Name: Grey Paint
Case Number: Not reported

Record ID: DEH2002-HUPFP-137494

Permit Status: Permit Renewed

Active Permit: Y

Child Record Id: DEH2017-HCHEM-0157802

Trade Secret: N Hazardous Material Type: Pure

Last Updated: 2017-09-23T00:57:50.000

Chemical Name: Propane

Common Name: Liquefied Petroleum Gas (lpg)

Case Number: 74-98-6

Record ID: DEH2002-HUPFP-137494

Permit Status: Permit Renewed

Direction Distance

Elevation Site Database(s) EPA ID Number

RAMONA RECYCLING (Continued)

S103241611

EDR ID Number

Active Permit:

Child Record Id: DEH2017-HCHEM-0157803

Trade Secret: N Hazardous Material Type: Pure

Last Updated: 2017-09-23T00:57:50.000
Chemical Name: ALKALINE SOAP
Common Name: ZEP SOAP/ HOTSEY
Case Number: Not reported

Record ID: DEH2002-HUPFP-137494

Permit Status: Permit Renewed

Active Permit: Y

Child Record Id: DEH2017-HWAST-0133348

Trade Secret: N

Hazardous Material Type: Not reported

Last Updated: 2017-09-23T00:57:51.000

Chemical Name: WASTE 342 ORGANIC LIQUIDS W/METALS

Common Name: ANTIFREEZE WASTE

Case Number: Not reported

Record ID: DEH2002-HUPFP-137494

Permit Status: Permit Renewed

Active Permit:

Child Record Id: DEH2017-HWAST-0133349

Trade Secret: N

Hazardous Material Type: Not reported

Last Updated: 2017-09-23T00:57:51.000

Chemical Name: WASTE 223 UNSPEC OIL CONTAINING WASTE

Common Name: WASTE ABSORBENT

Case Number: Not reported

Record ID: DEH2002-HUPFP-137494

Permit Status: Permit Renewed

Active Permit: Y

Child Record Id: DEH2017-HWAST-0133350

Trade Secret: N

Hazardous Material Type: Not reported

Last Updated: 2017-09-23T00:57:51.000

Chemical Name: WASTE 221 WASTE OIL & MIXED OIL
Common Name: WASTE 221 WASTE OIL & MIXED OIL

Case Number: Not reported

Record ID: DEH2002-HUPFP-137494

Permit Status: Permit Renewed

Active Permit: Y

Child Record Id: DEH2017-HWAST-0133351

Trade Secret: N

Hazardous Material Type: Not reported

Last Updated: 2017-09-23T00:57:51.000

Chemical Name: WASTE 222 WASTE OIL/WATER SEPARATOR SLUDGE Common Name: WASTE 222 WASTE OIL/WATER SEPARATOR SLUDGE

Case Number: Not reported

Record ID: DEH2002-HUPFP-137494

Permit Status: Permit Renewed

Active Permit: Y

Child Record Id: DEH2017-HWAST-0133352

Direction Distance Elevation

vation Site Database(s) EPA ID Number

RAMONA RECYCLING (Continued)

S103241611

EDR ID Number

Trade Secret: N

Hazardous Material Type: Not reported

Last Updated: 2017-09-23T00:57:51.000
Chemical Name: UNIVERSAL WASTE
Common Name: UNIVERSAL WASTE
Case Number: Not reported

Record ID: DEH2002-HUPFP-137494

Permit Status: Permit Renewed

Active Permit: Y

Child Record Id: DEH2017-HWAST-0133353

Trade Secret: N

Hazardous Material Type: Not reported

Last Updated: 2017-09-23T00:57:51.000
Chemical Name: TREATED WOOD-CREASOTE
Common Name: TREATED WOOD-CREASOTE

Case Number: Not reported

Record ID: DEH2002-HUPFP-137494

Permit Status: Permit Renewed

Active Permit: Y

Child Record Id: DEH2017-HWAST-0133354

Trade Secret: N

Hazardous Material Type: Not reported

Last Updated: 2017-09-23T00:57:51.000

Chemical Name: PAINT WASTE
Common Name: PAINT WASTE
Case Number: PAINT WASTE
Not reported

Record ID: DEH2002-HUPFP-137494

Permit Status: Permit Renewed

Active Permit: Y

Child Record Id: DEH2016-HCHEM-0109363

Trade Secret: N Hazardous Material Type: Pure

Last Updated: 2016-08-02T01:53:32.000

Chemical Name: DIESEL
Common Name: DIESEL
Case Number: 684-76-346

Record ID: DEH2002-HUPFP-137494

Permit Status: Permit Renewed

Active Permit: Y

Child Record Id: DEH2016-HCHEM-0109364

Trade Secret: N

Hazardous Material Type: Pure

Last Updated: 2016-08-02T01:53:32.000
Chemical Name: OIL; LUBRICATING
Common Name: OIL; LUBRICATING

Case Number: 8002-05-9

Record ID: DEH2002-HUPFP-137494

Permit Status: Permit Renewed

Active Permit: Y

Child Record Id: DEH2016-HCHEM-0109365

Trade Secret: N
Hazardous Material Type: Pure

Distance EDR ID Number
Elevation Site EDR ID Number
Database(s) EPA ID Number

RAMONA RECYCLING (Continued)

S103241611

Last Updated: 2016-08-02T01:53:32.000
Chemical Name: ACETYLENE GAS
Common Name: ACETYLENE GAS
Case Number: Not reported

Record ID: DEH2002-HUPFP-137494

Permit Status: Permit Renewed

Active Permit: Y

Child Record Id: DEH2016-HCHEM-0109366

Trade Secret: N Hazardous Material Type: Pure

Last Updated: 2016-08-02T01:53:32.000

Chemical Name: OXYGEN
Common Name: OXYGEN
Case Number: 7782-44-7

Record ID: DEH2002-HUPFP-137494

Permit Status: Permit Renewed

Active Permit: Y

Child Record Id: DEH2016-HCHEM-0109367

Trade Secret: N Hazardous Material Type: Pure

Last Updated: 2016-08-02T01:53:32.000
Chemical Name: ETHLYENE GLYCOL
Common Name: ANTIFREEZE
Case Number: 107-21-1

Record ID: DEH2002-HUPFP-137494

Permit Status: Permit Renewed

Active Permit: Y

Child Record Id: DEH2016-HCHEM-0109368

Trade Secret: N Hazardous Material Type: Pure

Last Updated: 2016-08-02T01:53:32.000
Chemical Name: Water Reducible Paint

Common Name: Grey Paint
Case Number: Not reported

Record ID: DEH2002-HUPFP-137494

Permit Status: Permit Renewed

Active Permit: Y

Child Record Id: DEH2016-HCHEM-0109369

Trade Secret: N Hazardous Material Type: Pure

Last Updated: 2016-08-02T01:53:32.000

Chemical Name: Propane

Common Name: Liquefied Petroleum Gas (lpg)

Case Number: 74-98-6

Record ID: DEH2002-HUPFP-137494

Permit Status: Permit Renewed

Active Permit:

Child Record Id: DEH2016-HCHEM-0109370

Trade Secret: N Hazardous Material Type: Pure

Last Updated: 2016-08-02T01:53:32.000
Chemical Name: ALKALINE SOAP

Direction Distance

Elevation Site Database(s) EPA ID Number

RAMONA RECYCLING (Continued)

S103241611

EDR ID Number

Common Name: ZEP SOAP/ HOTSEY

Case Number: Not reported

Record ID: DEH2002-HUPFP-137494

Permit Status: Permit Renewed

Active Permit: Y

Child Record Id: DEH2016-HWAST-0090617

Trade Secret: N

Hazardous Material Type: Not reported

Last Updated: 2016-08-02T01:53:33.000

Chemical Name: WASTE 342 ORGANIC LIQUIDS W/METALS

Common Name: ANTIFREEZE WASTE

Case Number: Not reported

Record ID: DEH2002-HUPFP-137494

Permit Status: Permit Renewed

Active Permit: Y

Child Record Id: DEH2016-HWAST-0090618

Trade Secret: N

Hazardous Material Type: Not reported

Last Updated: 2016-08-02T01:53:33.000

Chemical Name: WASTE 223 UNSPEC OIL CONTAINING WASTE

Common Name: WASTE ABSORBENT

Case Number: Not reported

Record ID: DEH2002-HUPFP-137494

Permit Status: Permit Renewed

Active Permit:

Child Record Id: DEH2016-HWAST-0090619

Trade Secret: N

Hazardous Material Type: Not reported

Last Updated: 2016-08-02T01:53:33.000

Chemical Name: WASTE 221 WASTE OIL & MIXED OIL
Common Name: WASTE 221 WASTE OIL & MIXED OIL

Case Number: Not reported

Record ID: DEH2002-HUPFP-137494

Permit Status: Permit Renewed

Active Permit: Y

Child Record Id: DEH2016-HWAST-0090620

Trade Secret: N

Hazardous Material Type: Not reported

Last Updated: 2016-08-02T01:53:33.000

Chemical Name: WASTE 222 WASTE OIL/WATER SEPARATOR SLUDGE Common Name: WASTE 222 WASTE OIL/WATER SEPARATOR SLUDGE

Case Number: Not reported

Record ID: DEH2002-HUPFP-137494

Permit Status: Permit Renewed

Active Permit:

Child Record Id: DEH2016-HWAST-0090621

Trade Secret: N

Hazardous Material Type: Not reported

Last Updated: 2016-08-02T01:53:33.000
Chemical Name: UNIVERSAL WASTE
Common Name: UNIVERSAL WASTE
Case Number: Not reported

Direction Distance

Elevation Site Database(s) EPA ID Number

RAMONA RECYCLING (Continued)

S103241611

EDR ID Number

Record ID: DEH2002-HUPFP-137494

Permit Status: Permit Renewed

Active Permit: Y

Child Record Id: DEH2016-HWAST-0090622

Trade Secret: N

Hazardous Material Type: Not reported

Last Updated: 2016-08-02T01:53:33.000
Chemical Name: TREATED WOOD-CREASOTE
Common Name: TREATED WOOD-CREASOTE

Case Number: Not reported

Record ID: DEH2002-HUPFP-137494

Permit Status: Permit Renewed

Active Permit:

Child Record Id: DEH2016-HWAST-0090623

Trade Secret:

Hazardous Material Type: Not reported

Last Updated: 2016-08-02T01:53:33.000

Chemical Name: PAINT WASTE
Common Name: PAINT WASTE
Case Number: Not reported

CERS HAZ WASTE:

Name: SD CNTY RAMONA PHHWCF

Address: 324 MAPLE ST City,State,Zip: RAMONA, CA 92065

Site ID: 151907 CERS ID: 10375069

CERS Description: Hazardous Waste Generator

Name: SD CNTY RAMONA PHHWCF

Address: 324 MAPLE ST City,State,Zip: RAMONA, CA 92065

Site ID: 151907 CERS ID: 10375069

CERS Description: Household Hazardous Waste Collection

Name: RAMONA DISPOSAL SERVICE

Address: 324 MAPLE ST City,State,Zip: RAMONA, CA 92065

Site ID: 60228 CERS ID: 10375108

CERS Description: Hazardous Waste Generator

CERS TANKS:

Name: RAMONA DISPOSAL SERVICE

Address: 324 MAPLE ST City,State,Zip: RAMONA, CA 92065

 Site ID:
 60228

 CERS ID:
 10375108

CERS Description: Aboveground Petroleum Storage

NPDES:

Name: RAMONA DISPOSAL SERVICE

Address: 324 MAPLE ST

Direction Distance Elevation

nce EDR ID Number tition Site Database(s) EPA ID Number

RAMONA RECYCLING (Continued)

S103241611

City,State,Zip: RAMONA, CA 92065

Facility Status: Active
NPDES Number: CAS000001
Region: 9

Agency Number: 0 Regulatory Measure ID: 218518 Place ID: Not reported Order Number: 97-03-DWQ WDID: 9 371012619 Regulatory Measure Type: Enrollee Program Type: Industrial Adoption Date Of Regulatory Measure: Not reported Effective Date Of Regulatory Measure: 10/30/1996 Termination Date Of Regulatory Measure: Not reported Expiration Date Of Regulatory Measure: Not reported Discharge Address: 224 S Las Posas

Discharge Name: Ramona Disposal Service

Discharge City: San Marcos Discharge State: California Discharge Zip: 92078 Status: Not reported Status Date: Not reported Operator Name: Not reported Operator Address: Not reported Not reported Operator City: Operator State: Not reported Operator Zip: Not reported

NPDES as of 03/2018:

Discharge State:

NPDES Number: Not reported Status: Not reported Agency Number: Not reported

Region: Regulatory Measure ID: 218518 Order Number: Not reported Regulatory Measure Type: Industrial Place ID: Not reported WDID: 9 371012619 Program Type: Not reported Adoption Date Of Regulatory Measure: Not reported Effective Date Of Regulatory Measure: Not reported Expiration Date Of Regulatory Measure: Not reported Termination Date Of Regulatory Measure: Not reported Discharge Name: Not reported Not reported Discharge Address: Discharge City: Not reported

Discharge Zip: Not reported 05/09/2008 Received Date: Processed Date: 10/30/1996 Status: Active Status Date: 10/30/1996 Place Size: 230000 Place Size Unit: SqFt Contact: Lisa Tucker Contact Title: **EHS Manager** Contact Phone: 760-744-5615

Not reported

Contact Phone Ext: 148

Distance
Elevation Site Database(s)

RAMONA RECYCLING (Continued)

S103241611

EDR ID Number

EPA ID Number

Contact Email: ltucker@edcodisposal.com
Operator Name: Ramona Disposal Service

Operator Address:

Operator City:

Operator State:

Operator Zip:

Operator Contact:

Operator Contact:

Operator Contact Title:

Operator Contact Phone:

224 S Las Posas

California

92078

Lisa Tucker

EHS Manager

760-744-5615

Operator Contact Phone Ext: 148

Operator Contact Email: ltucker@edcodisposal.com

Operator Type: **Private Business** Developer: Not reported Developer Address: Not reported Developer City: Not reported Developer State: California Developer Zip: Not reported **Developer Contact:** Not reported **Developer Contact Title:** Not reported Constype Linear Utility Ind: Not reported **Emergency Phone:** Not reported **Emergency Phone Ext:** Not reported Constype Above Ground Ind: Not reported Constype Below Ground Ind: Not reported Not reported Constype Cable Line Ind: Constype Comm Line Ind: Not reported Constype Commertial Ind: Not reported Constype Electrical Line Ind: Not reported Constype Gas Line Ind: Not reported Constype Industrial Ind: Not reported Not reported Constype Other Description: Constype Other Ind: Not reported Constype Recons Ind: Not reported Constype Residential Ind: Not reported Not reported Constype Transport Ind: Constype Utility Description: Not reported Constype Utility Ind: Not reported Constype Water Sewer Ind: Not reported

Dir Discharge Uswater Ind: N

Receiving Water Name: Santa Maria Creek
Certifier: Steve South

Certifier Title: CEO
Certification Date: 26-JUN-15

Primary Sic: 4953-Refuse Systems

Secondary Sic: Not reported Tertiary Sic: Not reported

CAS000001 NPDES Number: Status: Active Agency Number: 0 Region: 9 Regulatory Measure ID: 218518 97-03-DWQ Order Number: Regulatory Measure Type: Enrollee Place ID: Not reported WDID: 9 371012619 Program Type: Industrial

Distance EDR ID Number
Elevation Site EDR ID Number
Database(s) EPA ID Number

RAMONA RECYCLING (Continued)

S103241611

Adoption Date Of Regulatory Measure:

Effective Date Of Regulatory Measure:

Expiration Date Of Regulatory Measure:

Termination Date Of Regulatory Measure:

Termination Date Of Regulatory Measure:

Discharge Name:

Not reported

Not reported

Ramona Disp

Ramona Disposal Service Discharge Address: 224 S Las Posas Discharge City: San Marcos Discharge State: California Discharge Zip: 92078 Received Date: Not reported Processed Date: Not reported Status: Not reported Status Date: Not reported Place Size: Not reported Place Size Unit: Not reported Contact: Not reported Contact Title: Not reported Contact Phone: Not reported Contact Phone Ext: Not reported Contact Email: Not reported Not reported Operator Name: Operator Address: Not reported Not reported Operator City: Operator State: Not reported Operator Zip: Not reported Operator Contact: Not reported Operator Contact Title: Not reported **Operator Contact Phone:** Not reported Operator Contact Phone Ext: Not reported Not reported Operator Contact Email: Operator Type: Not reported Developer: Not reported Developer Address: Not reported Developer City: Not reported Not reported Developer State: Developer Zip: Not reported Developer Contact: Not reported **Developer Contact Title:** Not reported Constype Linear Utility Ind: Not reported **Emergency Phone:** Not reported Emergency Phone Ext: Not reported Not reported Constype Above Ground Ind: Constype Below Ground Ind: Not reported Constype Cable Line Ind: Not reported Constype Comm Line Ind: Not reported Constype Commertial Ind: Not reported Constype Electrical Line Ind: Not reported Constype Gas Line Ind: Not reported Constype Industrial Ind: Not reported Constype Other Description: Not reported Constype Other Ind: Not reported Constype Recons Ind: Not reported Constype Residential Ind: Not reported Constype Transport Ind: Not reported Constype Utility Description: Not reported Constype Utility Ind: Not reported Constype Water Sewer Ind: Not reported

Distance EDR ID Number
Elevation Site EDR ID Number
Database(s) EPA ID Number

RAMONA RECYCLING (Continued)

S103241611

Dir Discharge Uswater Ind: Not reported Not reported Receiving Water Name: Certifier: Not reported Certifier Title: Not reported Certification Date: Not reported Not reported Primary Sic: Secondary Sic: Not reported Tertiary Sic: Not reported

Name: RAMONA DISPOSAL SERVICE

Address: 324 MAPLE ST
City,State,Zip: RAMONA, CA 92065
Facility Status: Not reported

NPDES Number: Not reported Region: Not reported Not reported Agency Number: Regulatory Measure ID: Not reported Place ID: Not reported Order Number: Not reported WDID: 9 37 10 12 61 9 Regulatory Measure Type: Industrial Not reported Program Type: Adoption Date Of Regulatory Measure: Not reported Effective Date Of Regulatory Measure: Not reported Termination Date Of Regulatory Measure: Not reported Expiration Date Of Regulatory Measure: Not reported Discharge Address: Not reported Discharge Name: Not reported Discharge City: Not reported Discharge State: Not reported Discharge Zip: Not reported Status: Active Status Date: 10/30/1996

Operator Name: Ramona Disposal Service

Operator Address: 224 S Las Posas
Operator City: San Marcos
Operator State: California
Operator Zip: 92078

NPDES as of 03/2018:

NPDES Number: Not reported Status: Not reported Agency Number: Not reported

Region: Regulatory Measure ID: 218518 Order Number: Not reported Regulatory Measure Type: Industrial Place ID: Not reported WDID: 9 37 10 12 61 9 Program Type: Not reported Adoption Date Of Regulatory Measure: Not reported Effective Date Of Regulatory Measure: Not reported Expiration Date Of Regulatory Measure: Not reported Termination Date Of Regulatory Measure: Not reported Discharge Name: Not reported Discharge Address: Not reported Discharge City: Not reported

Direction Distance Elevation

n Site Database(s) EPA ID Number

RAMONA RECYCLING (Continued)

S103241611

EDR ID Number

Discharge State: Not reported Not reported Discharge Zip: Received Date: 05/09/2008 Processed Date: 10/30/1996 Status: Active Status Date: 10/30/1996 Place Size: 230000 Place Size Unit: SqFt Contact: Lisa Tucker Contact Title: **EHS Manager** Contact Phone: 760-744-5615

Contact Phone Ext: 148

Operator City:
Operator State:
California
Operator Zip:
Operator Contact:
Operator Contact:
Checker
Departor Contact Title:
Departor Contact Phone:
San Marcos
California
92078
Lisa Tucker
EHS Manager
760-744-5615

Operator Contact Phone Ext: 148

Operator Contact Email: ltucker@edcodisposal.com

Operator Type: **Private Business** Developer: Not reported Developer Address: Not reported Developer City: Not reported **Developer State:** California Developer Zip: Not reported **Developer Contact:** Not reported Developer Contact Title: Not reported Constype Linear Utility Ind: Not reported **Emergency Phone:** Not reported **Emergency Phone Ext:** Not reported Constype Above Ground Ind: Not reported Constype Below Ground Ind: Not reported Constype Cable Line Ind: Not reported Constype Comm Line Ind: Not reported Constype Commertial Ind: Not reported Constype Electrical Line Ind: Not reported Constype Gas Line Ind: Not reported Constype Industrial Ind: Not reported Constype Other Description: Not reported Not reported Constype Other Ind: Constype Recons Ind: Not reported Constype Residential Ind: Not reported Constype Transport Ind: Not reported Constype Utility Description: Not reported Constype Utility Ind: Not reported Constype Water Sewer Ind: Not reported

Dir Discharge Uswater Ind:

Receiving Water Name:

Certifier:

N
Santa Maria Creek
Steve South

Certifier Title: CEO
Certification Date: 26-JUN-15

Primary Sic: 4953-Refuse Systems

Secondary Sic: Not reported

Distance Elevation Sit

Site Database(s) EPA ID Number

RAMONA RECYCLING (Continued)

S103241611

EDR ID Number

Tertiary Sic: Not reported

NPDES Number: CAS000001 Status: Active Agency Number: 0 Region: 218518 Regulatory Measure ID: Order Number: 97-03-DWQ Regulatory Measure Type: Enrollee Place ID: Not reported WDID: 9 371012619 Program Type: Industrial Adoption Date Of Regulatory Measure: Not reported Effective Date Of Regulatory Measure: 10/30/1996 Expiration Date Of Regulatory Measure: Not reported Termination Date Of Regulatory Measure: Not reported

Discharge Name: Ramona Disposal Service

Discharge Address: 224 S Las Posas Discharge City: San Marcos Discharge State: California 92078 Discharge Zip: Received Date: Not reported Processed Date: Not reported Status: Not reported Status Date: Not reported Place Size: Not reported Place Size Unit: Not reported Contact: Not reported Contact Title: Not reported Not reported Contact Phone: Contact Phone Ext: Not reported Contact Email: Not reported Operator Name: Not reported Operator Address: Not reported Not reported Operator City: Not reported Operator State: Not reported Operator Zip: **Operator Contact:** Not reported Operator Contact Title: Not reported **Operator Contact Phone:** Not reported Operator Contact Phone Ext: Not reported Not reported Operator Contact Email: Operator Type: Not reported Developer: Not reported Not reported Developer Address: Developer City: Not reported Developer State: Not reported Developer Zip: Not reported **Developer Contact:** Not reported **Developer Contact Title:** Not reported Constype Linear Utility Ind: Not reported **Emergency Phone:** Not reported **Emergency Phone Ext:** Not reported Constype Above Ground Ind: Not reported Constype Below Ground Ind: Not reported Constype Cable Line Ind: Not reported

Not reported

Constype Comm Line Ind:

Direction Distance Elevation

on Site Database(s) EPA ID Number

RAMONA RECYCLING (Continued)

S103241611

EDR ID Number

Constype Commertial Ind: Not reported Constype Electrical Line Ind: Not reported Constype Gas Line Ind: Not reported Constype Industrial Ind: Not reported Constype Other Description: Not reported Constype Other Ind: Not reported Constype Recons Ind: Not reported Constype Residential Ind: Not reported Constype Transport Ind: Not reported Constype Utility Description: Not reported Constype Utility Ind: Not reported Constype Water Sewer Ind: Not reported Dir Discharge Uswater Ind: Not reported Receiving Water Name: Not reported Not reported Certifier: Not reported Certifier Title: Certification Date: Not reported Not reported Primary Sic: Secondary Sic: Not reported Tertiary Sic: Not reported

CIWQS:

Name: RAMONA DISPOSAL SERVICE

Address: 324 MAPLE ST
City,State,Zip: RAMONA, CA 92065
Agency: Ramona Disposal Service

Agency Address: 224 S Las Posas, San Marcos, CA 92078

Place/Project Type: Industrial - Refuse Systems

 SIC/NAICS:
 4953

 Region:
 9

Program: INDSTW Regulatory Measure Status: Active

Regulatory Measure Type: Storm water industrial Order Number: 2014-0057-DWQ WDID: 9 371012619 NPDES Number: CAS000001 Adoption Date: Not reported Effective Date: 10/30/1996 Not reported Termination Date: Not reported Expiration/Review Date: Design Flow: Not reported Major/Minor: Not reported Complexity: Not reported TTWQ: Not reported

Enforcement Actions within 5 years: 0
Violations within 5 years: 0
Latitude: 33.04512
Longitude: -116.87535

CERS:

Name: RAMONA DISPOSAL SERVICE

Address: 324 MAPLE ST City,State,Zip: RAMONA, CA 92065

Site ID: 60228 CERS ID: 10375108 Map ID MAP FINDINGS Direction

Distance

Elevation **EPA ID Number** Site Database(s)

RAMONA RECYCLING (Continued)

S103241611

EDR ID Number

CERS Description: Chemical Storage Facilities

Violations:

Site ID: 60228

Site Name: RAMONA DISPOSAL SERVICE

Violation Date: 05-10-2018

22 CCR 15 66265.195(c) - California Code of Regulations, Title 22, Citation:

Chapter 15, Section(s) 66265.195(c)

Violation Description: Failure to conduct and document inspections of hazardous waste tank

systems each operating day and retain records of those inspections at

Violation Notes: Returned to compliance on 05/15/2018. Inspection Sequence ID:5937556

Violation Division: San Diego County Department of Env Health

Violation Program: HW Violation Source: **CERS**

Site ID: 60228

Site Name: RAMONA DISPOSAL SERVICE

Violation Date: 02-28-2002

Citation: 2014-0057-DWQ - Industrial General Permit Violation Description: SW - Deficient BMP Implementation

Section A. SWPPP: Not available for review Violation Notes:

Violation Division: Water Boards Violation Program: **INDSTW** Violation Source: **SMARTS**

Site ID: 60228

RAMONA DISPOSAL SERVICE Site Name:

Violation Date: 06-29-2016

Citation: HSC 6.67 25270.4.5(a) - California Health and Safety Code, Chapter

6.67, Section(s) 25270.4.5(a)

Failure to discuss in the SPCC Plan procedures to test or inspect each Violation Description:

> aboveground container for integrity in accordance with industry standards: 1. On a regular schedule. 2. After material repairs are made. 3. By qualified personnel. 4. The frequency and type of testing and inspections based on container size, configuration, and design.

Returned to compliance on 06/30/2016.

Violation Division: San Diego County Department of Env Health

Violation Program: **APSA CERS** Violation Source:

Violation Notes:

Site ID: 60228

Site Name: RAMONA DISPOSAL SERVICE

Violation Date: 05-10-2018

HSC 6.95 25508(a)(1) - California Health and Safety Code, Chapter Citation:

6.95, Section(s) 25508(a)(1)

Violation Description: Failure to complete and electronically submit hazardous material

inventory information for all reportable hazardous materials on site

at or above reportable quantities.

Returned to compliance on 06/07/2018. Inspection Sequence ID:5937556 Violation Notes:

Violation Division: San Diego County Department of Env Health

HMRRP Violation Program: Violation Source: **CERS**

Site ID: 60228

Site Name: RAMONA DISPOSAL SERVICE

Violation Date:

Citation: HSC 6.95 25508(a)(1) - California Health and Safety Code, Chapter Map ID MAP FINDINGS
Direction

Distance Elevation Site EDR ID Number

Database(s) EPA ID Number

RAMONA RECYCLING (Continued)

S103241611

6.95, Section(s) 25508(a)(1)

Violation Description: Failure to complete and electronically submit a site map with all

required content.

Violation Notes: Returned to compliance on 07/18/2016.
Violation Division: San Diego County Department of Env Health

Violation Program: HMRRP
Violation Source: CERS

Site ID: 60228

Site Name: RAMONA DISPOSAL SERVICE

Violation Date: 06-29-2016

Citation: HSC 6.67 25270.4.5(a) - California Health and Safety Code, Chapter

6.67, Section(s) 25270.4.5(a)

Violation Description: Failure to include in the SPCC plan and document discharge prevention

briefings for oil-handling personnel at least once a year, including, but not limited to, known discharges, failures, and malfunctioning

components.

Violation Notes: Returned to compliance on 07/14/2016.
Violation Division: San Diego County Department of Env Health

Violation Program: APSA Violation Source: CERS

Site ID: 60228

Site Name: RAMONA DISPOSAL SERVICE

Violation Date: 02-28-2002

Citation: 2014-0057-DWQ - Industrial General Permit

Violation Description: SW - Deficient BMP Implementation

Violation Notes: Section B. MPRR: Monitoring and evaluation plan not available for

review.

Violation Division:Water BoardsViolation Program:INDSTWViolation Source:SMARTS

Site ID: 60228

Site Name: RAMONA DISPOSAL SERVICE

Violation Date: 05-10-2018

Citation: HSC 6.67 25270.4.5(a) - California Health and Safety Code, Chapter

6.67, Section(s) 25270.4.5(a)

Violation Description: Failure to comply with one or more of the following requirements: 1.

Have record of inspections and integrity tests signed by the appropriate supervisor or inspector. 2. Keep written procedures and records of inspections and integrity tests for at least three years.

3. Keep comparison records.

Violation Notes: Returned to compliance on 05/15/2018. Inspection Sequence ID:5937556

Violation Division: San Diego County Department of Env Health

Violation Program: APSA Violation Source: CERS

Site ID: 60228

Site Name: RAMONA DISPOSAL SERVICE

Violation Date: 11-18-2004

Citation: 2014-0057-DWQ - Industrial General Permit

Violation Description: SW - Deficient BMP Implementation

Violation Notes: Failure to provide a SWPPP and BMP list, implement housekeeping BMP's

move green waste pile away from the rear parking lot storm drain and

maintain the storm water discharge point.

Violation Division: Water Boards

Map ID MAP FINDINGS
Direction

Distance

Elevation Site Database(s) EPA ID Number

RAMONA RECYCLING (Continued)

S103241611

EDR ID Number

Violation Program: INDSTW Violation Source: SMARTS

Site ID: 60228

Site Name: RAMONA DISPOSAL SERVICE

Violation Date: 09-26-2013

Citation: 22 CCR 12 66262.40(c) - California Code of Regulations, Title 22,

Chapter 12, Section(s) 66262.40(c)

Violation Description: Failure to determine if the waste generated is a hazardous waste and

to maintain analysis results for three years.

Violation Notes: Returned to compliance on 10/16/2013.

Violation Division: San Diego County Department of Env Health

Violation Program: HW
Violation Source: CERS

Site ID: 60228

Site Name: RAMONA DISPOSAL SERVICE

Violation Date: 06-29-2016

Citation: 22 CCR 15 66265.195(c) - California Code of Regulations, Title 22,

Chapter 15, Section(s) 66265.195(c)

Violation Description: Failure to conduct and document inspections of hazardous waste tank

systems each operating day and retain records of those inspections at

the facility.

Violation Notes: Returned to compliance on 07/01/2016.
Violation Division: San Diego County Department of Env Health

Violation Program: HW
Violation Source: CERS

Site ID: 60228

Site Name: RAMONA DISPOSAL SERVICE

Violation Date: 09-26-2013

Citation: 22 CCR 12 66262.20 - California Code of Regulations, Title 22, Chapter

12, Section(s) 66262.20

Violation Description: Failure to prepare a hazardous waste manifest for the transport of a

hazardous waste for off-site transfer, treatment, storage, or

disposal.

Violation Notes: Returned to compliance on 10/16/2013.
Violation Division: San Diego County Department of Env Health

Violation Program: HW
Violation Source: CERS

Site ID: 60228

Site Name: RAMONA DISPOSAL SERVICE

Violation Date: 06-29-2016

Citation: HSC 6.95 25508(a)(1) - California Health and Safety Code, Chapter

6.95, Section(s) 25508(a)(1)

Violation Description: Failure to complete and electronically submit hazardous material

inventory information for all reportable hazardous materials on site

at or above reportable quantities.

Violation Notes: Returned to compliance on 06/29/2016.
Violation Division: San Diego County Department of Env Health

Violation Program: HMRRP
Violation Source: CERS

Site ID: 60228

Site Name: RAMONA DISPOSAL SERVICE

Violation Date: 05-10-2018

Map ID MAP FINDINGS
Direction

Distance EDR ID Number
Elevation Site EPA ID Number

RAMONA RECYCLING (Continued)

S103241611

Citation: 22 CCR 12 66262.40(a) - California Code of Regulations, Title 22,

Chapter 12, Section(s) 66262.40(a)

Violation Description: Failure to keep a copy of each properly signed manifest for at least

three years from the date the waste was accepted by the initial transporter. The manifest signed at the time the waste was accepted for transport shall be kept until receiving a signed copy from the

designated facility which received the waste.

Violation Notes: Returned to compliance on 05/15/2018. Inspection Sequence ID:5937556

Violation Division: San Diego County Department of Env Health

Violation Program: HW
Violation Source: CERS

Site ID: 60228

Site Name: RAMONA DISPOSAL SERVICE

Violation Date: 09-26-2013

Citation: HSC 6.5 25189.5(a) - California Health and Safety Code, Chapter 6.5,

Section(s) 25189.5(a)

Violation Description: Failure to properly dispose of hazardous waste at an authorized

location.

Violation Notes: Returned to compliance on 09/26/2013.

Violation Division: San Diego County Department of Env Health

Violation Program: HW
Violation Source: CERS

Site ID: 60228

Site Name: RAMONA DISPOSAL SERVICE

Violation Date: 06-29-2016

Citation: 22 CCR 15 66265.192(a) - California Code of Regulations, Title 22,

Chapter 15, Section(s) 66265.192(a)

Violation Description: Failure to obtain and maintain a written assessment reviewed and

certified by an independent, qualified, professional engineer prior to placing the tank system in service. The written assessment shall state that, the new hazardous waste tank system has sufficient structural integrity, is acceptable for the transferring, storing and treating of hazardous waste, and that the tanks and containment system including the foundation, structural support, seams, connections, and pressure controls (if applicable) are suitably designed to meet the regulation.

Violation Notes: Returned to compliance on 07/01/2016.

Violation Division: San Diego County Department of Env Health

Violation Program: HW
Violation Source: CERS

Site ID: 60228

Site Name: RAMONA DISPOSAL SERVICE

Violation Date: 05-10-2018

Citation: HSC 6.5 25201(a) - California Health and Safety Code, Chapter 6.5,

Section(s) 25201(a)

Violation Description: Failure to obtain a permit or grant of interim status to accumulate

hazardous waste longer than 90 days.

Violation Notes: Returned to compliance on 05/25/2018. Inspection Sequence ID:5937556

Violation Division: San Diego County Department of Env Health

Violation Program: HW
Violation Source: CERS

Site ID: 60228

Site Name: RAMONA DISPOSAL SERVICE

Violation Date: 09-26-2013

Distance EDR ID Number
Elevation Site EDR ID Number
Database(s) EPA ID Number

RAMONA RECYCLING (Continued)

S103241611

Citation: 22 CCR 12 66262.34(f) - California Code of Regulations, Title 22,

Chapter 12, Section(s) 66262.34(f)

Violation Description: Failure to properly label hazardous waste accumulation containers with

the following requirements: "Hazardous Waste", name and address of the

generator, physical and chemical characteristics of the Hazardous

Waste, and starting accumulation date.

Violation Notes: Returned to compliance on 10/16/2013.

Violation Division: San Diego County Department of Env Health

Violation Program: HW
Violation Source: CERS

Evaluation:

Eval General Type: Compliance Evaluation Inspection

Eval Date: 05-10-2018 Violations Found: Yes

Eval Type: Routine done by local agency

Eval Notes: Inspector: Griffin Donelle Inspection ID:5937556
Eval Division: San Diego County Department of Env Health

Eval Program: APSA Eval Source: CERS

Eval General Type: Compliance Evaluation Inspection

Eval Date: 06-29-2016

Violations Found: Yes

Eval Type: Routine done by local agency

Eval Notes: Inspector: Walsh Todd Inspection ID:5398005
Eval Division: San Diego County Department of Env Health

Eval Program: HMRRP Eval Source: CERS

Eval General Type: Compliance Evaluation Inspection

Eval Date: 05-10-2018

Violations Found: Yes

Eval Type: Routine done by local agency

Eval Notes: Inspector: Griffin Donelle Inspection ID:5937556
Eval Division: San Diego County Department of Env Health

Eval Program: HW Eval Source: CERS

Eval General Type: Compliance Evaluation Inspection

Eval Date: 06-29-2016 Violations Found: Yes

Eval Type: Routine done by local agency

Eval Notes: Inspector: Walsh Todd Inspection ID:5398005
Eval Division: San Diego County Department of Env Health

Eval Program: HW
Eval Source: CERS

Eval General Type: Compliance Evaluation Inspection

Eval Date: 09-26-2013

Violations Found: No

Eval Type: Routine done by local agency

Eval Notes: Inspector: Kieu Bridget Inspection ID:4100443
Eval Division: San Diego County Department of Env Health

Eval Program: HMRRP Eval Source: CERS

Distance

Elevation Site Database(s) EPA ID Number

RAMONA RECYCLING (Continued)

S103241611

EDR ID Number

Eval General Type: Compliance Evaluation Inspection

Eval Date: 09-26-2013

Violations Found: Yes

Eval Type: Routine done by local agency

Eval Notes: Inspector: Kieu Bridget Inspection ID:4100443
Eval Division: San Diego County Department of Env Health

Eval Program: HW
Eval Source: CERS

Eval General Type: Compliance Evaluation Inspection

Eval Date: 11-18-2004

Violations Found: No

Eval Type: Industrial Storm Water Compliance Evaluation

Eval Notes: Not reported
Eval Division: Water Boards
Eval Program: INDSTW
Eval Source: SMARTS

Eval General Type: Compliance Evaluation Inspection

Eval Date: 02-28-2002

Violations Found: No

Eval Type: Industrial Storm Water Compliance Evaluation

Eval Notes: Not reported
Eval Division: Water Boards
Eval Program: INDSTW
Eval Source: SMARTS

Eval General Type: Compliance Evaluation Inspection

Eval Date: 05-10-2018 Violations Found: Yes

Eval Type: Routine done by local agency

Eval Notes: Inspector: Griffin Donelle Inspection ID:5937556
Eval Division: San Diego County Department of Env Health

Eval Program: HMRRP
Eval Source: CERS

Eval General Type: Compliance Evaluation Inspection

Eval Date: 06-29-2016 Violations Found: Yes

Eval Type: Routine done by local agency

Eval Notes: Inspector: Walsh Todd Inspection ID:5398005
Eval Division: San Diego County Department of Env Health

Eval Program: APSA Eval Source: CERS

Enforcement Action:

Site ID: 60228

Site Name: RAMONA DISPOSAL SERVICE

Site Address: 324 MAPLE ST
Site City: RAMONA
Site Zip: 92065
Enf Action Date: 02-04-2005
Enf Action Type: Notice of Violation
Enf Action Description: Notice of Violation

Enf Action Notes: Failure to provide a SWPPP and BMP list, implement housekeeping BMP's

move green waste pile away from the rear parking lot storm drain and

maintain the storm water discharge point.

Direction Distance

Elevation Site Database(s) EPA ID Number

RAMONA RECYCLING (Continued)

S103241611

EDR ID Number

Enf Action Division: Water Boards
Enf Action Program: INDSTW
Enf Action Source: SMARTS

Coordinates:

Site ID: 60228

Facility Name: RAMONA DISPOSAL SERVICE

Env Int Type Code: HWG
Program ID: 10375108
Coord Name: Not reported

Ref Point Type Desc: Center of a facility or station.

Latitude: 33.044920 Longitude: -116.876250

Affiliation:

Affiliation Type Desc: **Document Preparer Entity Name:** Lucia Gomez Entity Title: Not reported Affiliation Address: Not reported Affiliation City: Not reported Affiliation State: Not reported Affiliation Country: Not reported Affiliation Zip: Not reported Affiliation Phone: Not reported

Affiliation Type Desc: Owner/Operator

Entity Name: Ramona Disposal Service

Entity Title: Operator
Affiliation Address: 224 S Las Posas
Affiliation City: San Marcos

Affiliation State: CA

Affiliation Country: Not reported
Affiliation Zip: 92078
Affiliation Phone: Not reported

Affiliation Type Desc: Parent Corporation

Entity Name: EDCO DISPOSAL CORPORATION

Entity Title:
Affiliation Address:
Affiliation City:
Affiliation State:
Affiliation Country:
Affiliation Zip:
Affiliation Phone:
Not reported
Not reported
Not reported
Not reported
Not reported

Affiliation Type Desc: Operator Entity Name: JEMCO INC Entity Title: Not reported Affiliation Address: Not reported Affiliation City: Not reported Affiliation State: Not reported Affiliation Country: Not reported Affiliation Zip: Not reported Affiliation Phone: (760) 789-0687

Affiliation Type Desc: CUPA District

Distance Elevation Site

vation Site Database(s) EPA ID Number

RAMONA RECYCLING (Continued)

S103241611

EDR ID Number

Entity Name: San Diego County Env Health

Entity Title: Not reported
Affiliation Address: PO Box 129261
Affiliation City: San Diego
Affiliation State: CA

Affiliation Country: Not reported
Affiliation Zip: 92112-9261
Affiliation Phone: (858) 505-6880

Affiliation Type Desc: Environmental Contact
Entity Name: Ricardo Osunabaez
Entity Title: Not reported

Affiliation Address: 224 S. Las Posas Rd

Affiliation City: San Marcos

Affiliation State: CA
Affiliation Country: Not a

Affiliation Country: Not reported
Affiliation Zip: 92078
Affiliation Phone: Not reported

Affiliation Type Desc: Facility Mailing Address

Mailing Address

Entity Name: Mailing Address
Entity Title: Not reported
Affiliation Address: 224 S. Las Posas Rd

Affiliation Address: 224 S. Las Posas R

Affiliation City: San Marcos
Affiliation State: CA
Affiliation Country: Not reported
Affiliation Zip: 92078
Affiliation Phone: Not reported

Affiliation Type Desc: Identification Signer Entity Name: Ricardo Osunabaez **Entity Title: EHS Director** Affiliation Address: Not reported Affiliation City: Not reported Affiliation State: Not reported Affiliation Country: Not reported Affiliation Zip: Not reported Affiliation Phone: Not reported

Affiliation Type Desc: Legal Owner

Entity Name: JEMCO EQUIPMENT CORP

Entity Title: Not reported

Affiliation Address: 224 S LAS POSAS RD

Affiliation City: SAN MARCOS

Affiliation State: CA

Affiliation Country: United States
Affiliation Zip: 92078

Affiliation Phone: (760) 789-0687

Name: RAMONA DISPOSAL SERVICE

Address: 324 MAPLE ST City,State,Zip: RAMONA, CA 92065

Site ID: 60228 CERS ID: 251583

CERS Description: Industrial Facility Storm Water

Map ID MAP FINDINGS
Direction

Distance

Elevation Site Database(s) EPA ID Number

RAMONA RECYCLING (Continued)

S103241611

EDR ID Number

Violations:

Site ID: 60228

Site Name: RAMONA DISPOSAL SERVICE

Violation Date: 05-10-2018

Citation: 22 CCR 15 66265.195(c) - California Code of Regulations, Title 22,

Chapter 15, Section(s) 66265.195(c)

Violation Description: Failure to conduct and document inspections of hazardous waste tank

systems each operating day and retain records of those inspections at

the facility.

Violation Notes: Returned to compliance on 05/15/2018. Inspection Sequence ID:5937556

Violation Division: San Diego County Department of Env Health

Violation Program: HW
Violation Source: CERS

Site ID: 60228

Site Name: RAMONA DISPOSAL SERVICE

Violation Date: 02-28-2002

Citation: 2014-0057-DWQ - Industrial General Permit

Violation Description: SW - Deficient BMP Implementation

Violation Notes: Section A. SWPPP: Not available for review

Violation Division: Water Boards
Violation Program: INDSTW
Violation Source: SMARTS

Site ID: 60228

Site Name: RAMONA DISPOSAL SERVICE

Violation Date: 06-29-2016

Citation: HSC 6.67 25270.4.5(a) - California Health and Safety Code, Chapter

6.67, Section(s) 25270.4.5(a)

Violation Description: Failure to discuss in the SPCC Plan procedures to test or inspect each

aboveground container for integrity in accordance with industry standards: 1. On a regular schedule. 2. After material repairs are made. 3. By qualified personnel. 4. The frequency and type of testing and inspections based on container size, configuration, and design.

Violation Notes: Returned to compliance on 06/30/2016.

Violation Division: San Diego County Department of Env Health

Violation Program: APSA Violation Source: CERS

Site ID: 60228

Site Name: RAMONA DISPOSAL SERVICE

Violation Date: 05-10-2018

Citation: HSC 6.95 25508(a)(1) - California Health and Safety Code, Chapter

6.95, Section(s) 25508(a)(1)

Violation Description: Failure to complete and electronically submit hazardous material

inventory information for all reportable hazardous materials on site

at or above reportable quantities.

Violation Notes: Returned to compliance on 06/07/2018. Inspection Sequence ID:5937556

Violation Division: San Diego County Department of Env Health

Violation Program: HMRRP Violation Source: CERS

Site ID: 60228

Site Name: RAMONA DISPOSAL SERVICE

Violation Date: 06-29-2016

Citation: HSC 6.95 25508(a)(1) - California Health and Safety Code, Chapter

6.95, Section(s) 25508(a)(1)

Map ID MAP FINDINGS
Direction

Distance Elevation Site EDR ID Number

Database(s) EPA ID Number

RAMONA RECYCLING (Continued)

S103241611

Violation Description: Failure to complete and electronically submit a site map with all

required content.

Violation Notes: Returned to compliance on 07/18/2016.
Violation Division: San Diego County Department of Env Health

Violation Program: HMRRP
Violation Source: CERS

Site ID: 60228

Site Name: RAMONA DISPOSAL SERVICE

Violation Date: 06-29-2016

Citation: HSC 6.67 25270.4.5(a) - California Health and Safety Code, Chapter

6.67, Section(s) 25270.4.5(a)

Violation Description: Failure to include in the SPCC plan and document discharge prevention

briefings for oil-handling personnel at least once a year, including, but not limited to, known discharges, failures, and malfunctioning

components.

Violation Notes: Returned to compliance on 07/14/2016.

Violation Division: San Diego County Department of Env Health

Violation Program: APSA Violation Source: CERS

Site ID: 60228

Site Name: RAMONA DISPOSAL SERVICE

Violation Date: 02-28-2002

Citation: 2014-0057-DWQ - Industrial General Permit

Violation Description: SW - Deficient BMP Implementation

Violation Notes: Section B. MPRR: Monitoring and evaluation plan not available for

review.

Violation Division: Water Boards
Violation Program: INDSTW
Violation Source: SMARTS

Site ID: 60228

Site Name: RAMONA DISPOSAL SERVICE

Violation Date: 05-10-2018

Citation: HSC 6.67 25270.4.5(a) - California Health and Safety Code, Chapter

6.67, Section(s) 25270.4.5(a)

Violation Description: Failure to comply with one or more of the following requirements: 1.

Have record of inspections and integrity tests signed by the appropriate supervisor or inspector. 2. Keep written procedures and records of inspections and integrity tests for at least three years.

3. Keep comparison records.

Violation Notes: Returned to compliance on 05/15/2018. Inspection Sequence ID:5937556

Violation Division: San Diego County Department of Env Health

Violation Program: APSA Violation Source: CERS

Site ID: 60228

Site Name: RAMONA DISPOSAL SERVICE

Violation Date: 11-18-2004

Citation: 2014-0057-DWQ - Industrial General Permit

Violation Description: SW - Deficient BMP Implementation

Violation Notes: Failure to provide a SWPPP and BMP list, implement housekeeping BMP's

move green waste pile away from the rear parking lot storm drain and

maintain the storm water discharge point.

Violation Division: Water Boards
Violation Program: INDSTW

Direction Distance

Elevation Site Database(s) EPA ID Number

RAMONA RECYCLING (Continued)

Violation Notes:

S103241611

EDR ID Number

Violation Source: SMARTS

Site ID: 60228

Site Name: RAMONA DISPOSAL SERVICE

Violation Date: 09-26-2013

Citation: 22 CCR 12 66262.40(c) - California Code of Regulations, Title 22,

Chapter 12, Section(s) 66262.40(c)

Violation Description: Failure to determine if the waste generated is a hazardous waste and

to maintain analysis results for three years. Returned to compliance on 10/16/2013.

Violation Division: San Diego County Department of Env Health
Violation Program: HW
Violation Source: CERS

Site ID: 60228

Site Name: RAMONA DISPOSAL SERVICE

Violation Date: 06-29-2016

Citation: 22 CCR 15 66265.195(c) - California Code of Regulations, Title 22,

Chapter 15, Section(s) 66265.195(c)

Violation Description: Failure to conduct and document inspections of hazardous waste tank

systems each operating day and retain records of those inspections at

the facility.

Violation Notes: Returned to compliance on 07/01/2016.
Violation Division: San Diego County Department of Env Health

Violation Program: HW
Violation Source: CERS

Site ID: 60228

Site Name: RAMONA DISPOSAL SERVICE

Violation Date: 09-26-2013

Citation: 22 CCR 12 66262.20 - California Code of Regulations, Title 22, Chapter

12, Section(s) 66262.20

Violation Description: Failure to prepare a hazardous waste manifest for the transport of a

hazardous waste for off-site transfer, treatment, storage, or

disposal.

Violation Notes: Returned to compliance on 10/16/2013.

Violation Division: San Diego County Department of Env Health

Violation Program: HW
Violation Source: CERS

Site ID: 60228

Site Name: RAMONA DISPOSAL SERVICE

Violation Date: 06-29-2016

Citation: HSC 6.95 25508(a)(1) - California Health and Safety Code, Chapter

6.95, Section(s) 25508(a)(1)

Violation Description: Failure to complete and electronically submit hazardous material

inventory information for all reportable hazardous materials on site

at or above reportable quantities.

Violation Notes: Returned to compliance on 06/29/2016.

Violation Division: San Diego County Department of Env Health

Violation Program: HMRRP
Violation Source: CERS

Site ID: 60228

Site Name: RAMONA DISPOSAL SERVICE

Violation Date: 05-10-2018

Citation: 22 CCR 12 66262.40(a) - California Code of Regulations, Title 22,

Map ID MAP FINDINGS
Direction

Distance EDR ID Number
Elevation Site EPA ID Number

RAMONA RECYCLING (Continued)

S103241611

Chapter 12, Section(s) 66262.40(a)

Violation Description: Failure to keep a copy of each properly signed manifest for at least

three years from the date the waste was accepted by the initial transporter. The manifest signed at the time the waste was accepted for transport shall be kept until receiving a signed copy from the

designated facility which received the waste.

Violation Notes: Returned to compliance on 05/15/2018. Inspection Sequence ID:5937556

Violation Division: San Diego County Department of Env Health

Violation Program: HW
Violation Source: CERS

Site ID: 60228

Site Name: RAMONA DISPOSAL SERVICE

Violation Date: 09-26-2013

Citation: HSC 6.5 25189.5(a) - California Health and Safety Code, Chapter 6.5,

Section(s) 25189.5(a)

Violation Description: Failure to properly dispose of hazardous waste at an authorized

location.

Violation Notes: Returned to compliance on 09/26/2013.

Violation Division: San Diego County Department of Env Health

Violation Program: HW
Violation Source: CERS

Site ID: 60228

Site Name: RAMONA DISPOSAL SERVICE

Violation Date: 06-29-2016

Citation: 22 CCR 15 66265.192(a) - California Code of Regulations, Title 22,

Chapter 15, Section(s) 66265.192(a)

Violation Description: Failure to obtain and maintain a written assessment reviewed and

certified by an independent, qualified, professional engineer prior to placing the tank system in service. The written assessment shall state that, the new hazardous waste tank system has sufficient structural integrity, is acceptable for the transferring, storing and treating of hazardous waste, and that the tanks and containment system including the foundation, structural support, seams, connections, and pressure controls (if applicable) are suitably designed to meet the regulation.

Returned to compliance on 07/01/2016.

Violation Division: San Diego County Department of Env Health
Violation Program: HW
Violation Source: CERS

Violation Notes:

Site ID: 60228

Site Name: RAMONA DISPOSAL SERVICE

Violation Date: 05-10-2018

Citation: HSC 6.5 25201(a) - California Health and Safety Code, Chapter 6.5,

Section(s) 25201(a)

Violation Description: Failure to obtain a permit or grant of interim status to accumulate

hazardous waste longer than 90 days.

Violation Notes: Returned to compliance on 05/25/2018. Inspection Sequence ID:5937556

Violation Division: San Diego County Department of Env Health

Violation Program: HW
Violation Source: CERS

Site ID: 60228

Site Name: RAMONA DISPOSAL SERVICE

Violation Date: 09-26-2013

Citation: 22 CCR 12 66262.34(f) - California Code of Regulations, Title 22,

Map ID MAP FINDINGS
Direction

Distance EDR ID Number
Elevation Site EPA ID Number

RAMONA RECYCLING (Continued)

S103241611

Chapter 12, Section(s) 66262.34(f)

Violation Description: Failure to properly label hazardous waste accumulation containers with

the following requirements: "Hazardous Waste", name and address of the

generator, physical and chemical characteristics of the Hazardous

Waste, and starting accumulation date.
Returned to compliance on 10/16/2013.
San Diego County Department of Env Health

Violation Program: HW
Violation Source: CERS

Evaluation:

Violation Notes:

Violation Division:

Eval General Type: Compliance Evaluation Inspection

Eval Date: 05-10-2018

Violations Found: Yes

Eval Type: Routine done by local agency

Eval Notes: Inspector: Griffin Donelle Inspection ID:5937556
Eval Division: San Diego County Department of Env Health

Eval Program: APSA Eval Source: CERS

Eval General Type: Compliance Evaluation Inspection

Eval Date: 06-29-2016 Violations Found: Yes

Eval Type: Routine done by local agency

Eval Notes: Inspector: Walsh Todd Inspection ID:5398005
Eval Division: San Diego County Department of Env Health

Eval Program: HMRRP Eval Source: CERS

Eval General Type: Compliance Evaluation Inspection

Eval Date: 05-10-2018

Violations Found: Yes

Eval Type: Routine done by local agency

Eval Notes: Inspector: Griffin Donelle Inspection ID:5937556
Eval Division: San Diego County Department of Env Health

Eval Program: HW
Eval Source: CERS

Eval General Type: Compliance Evaluation Inspection

Eval Date: 06-29-2016 Violations Found: Yes

Eval Type: Routine done by local agency

Eval Notes: Inspector: Walsh Todd Inspection ID:5398005
Eval Division: San Diego County Department of Env Health

Eval Program: HW Eval Source: CERS

Eval General Type: Compliance Evaluation Inspection

Eval Date: 09-26-2013

Violations Found: No

Eval Type: Routine done by local agency

Eval Notes: Inspector: Kieu Bridget Inspection ID:4100443
Eval Division: San Diego County Department of Env Health

Eval Program: HMRRP Eval Source: CERS

Eval General Type: Compliance Evaluation Inspection

Direction Distance

Elevation Site Database(s) EPA ID Number

RAMONA RECYCLING (Continued)

S103241611

EDR ID Number

Eval Date: 09-26-2013 Violations Found: Yes

Eval Type: Routine done by local agency

Eval Notes: Inspector: Kieu Bridget Inspection ID:4100443
Eval Division: San Diego County Department of Env Health

Eval Program: HW Eval Source: CERS

Eval General Type: Compliance Evaluation Inspection

Eval Date: 11-18-2004

Violations Found: No

Eval Type: Industrial Storm Water Compliance Evaluation

Eval Notes: Not reported
Eval Division: Water Boards
Eval Program: INDSTW
Eval Source: SMARTS

Eval General Type: Compliance Evaluation Inspection

Eval Date: 02-28-2002

Violations Found: No

Eval Type: Industrial Storm Water Compliance Evaluation

Eval Notes: Not reported
Eval Division: Water Boards
Eval Program: INDSTW
Eval Source: SMARTS

Eval General Type: Compliance Evaluation Inspection

Eval Date: 05-10-2018 Violations Found: Yes

Eval Type: Routine done by local agency

Eval Notes: Inspector: Griffin Donelle Inspection ID:5937556
Eval Division: San Diego County Department of Env Health

Eval Program: HMRRP Eval Source: CERS

Eval General Type: Compliance Evaluation Inspection

Eval Date: 06-29-2016 Violations Found: Yes

Eval Type: Routine done by local agency

Eval Notes: Inspector: Walsh Todd Inspection ID:5398005
Eval Division: San Diego County Department of Env Health

Eval Program: APSA Eval Source: CERS

Enforcement Action:

Site ID: 60228

Site Name: RAMONA DISPOSAL SERVICE

Site Address: 324 MAPLE ST
Site City: RAMONA
Site Zip: 92065
Enf Action Date: 02-04-2005
Enf Action Type: Notice of Violation
Enf Action Description: Notice of Violation

Enf Action Notes: Failure to provide a SWPPP and BMP list, implement housekeeping BMP's

move green waste pile away from the rear parking lot storm drain and

maintain the storm water discharge point.

Enf Action Division: Water Boards

Distance

Elevation Site Database(s) EPA ID Number

RAMONA RECYCLING (Continued)

S103241611

EDR ID Number

Enf Action Program: INDSTW Enf Action Source: SMARTS

Coordinates:

Site ID: 60228

Facility Name: RAMONA DISPOSAL SERVICE

Env Int Type Code: HWG
Program ID: 10375108
Coord Name: Not reported

Ref Point Type Desc: Center of a facility or station.

Latitude: 33.044920 Longitude: -116.876250

Affiliation:

Affiliation Type Desc: **Document Preparer** Entity Name: Lucia Gomez Entity Title: Not reported Affiliation Address: Not reported Affiliation City: Not reported Affiliation State: Not reported Affiliation Country: Not reported Affiliation Zip: Not reported Affiliation Phone: Not reported

Affiliation Type Desc: Owner/Operator

Entity Name: Ramona Disposal Service

Entity Title: Operator
Affiliation Address: 224 S Las Posas
Affiliation City: San Marcos

Affiliation State: CA

Affiliation Country: Not reported
Affiliation Zip: 92078
Affiliation Phone: Not reported

Affiliation Type Desc: Parent Corporation

Entity Name: EDCO DISPOSAL CORPORATION

Entity Title: Not reported
Affiliation Address: Not reported
Affiliation City: Not reported
Affiliation State: Not reported
Affiliation Country: Not reported
Affiliation Zip: Not reported
Affiliation Phone: Not reported

Affiliation Type Desc: Operator Entity Name: JEMCO INC **Entity Title:** Not reported Affiliation Address: Not reported Affiliation City: Not reported Affiliation State: Not reported Affiliation Country: Not reported Affiliation Zip: Not reported Affiliation Phone: (760) 789-0687

Affiliation Type Desc: CUPA District

Entity Name: San Diego County Env Health

Direction Distance

Elevation Site Database(s) EPA ID Number

(858) 505-6880

RAMONA RECYCLING (Continued)

Affiliation Phone:

S103241611

EDR ID Number

Entity Title:

Affiliation Address:

Affiliation City:

Affiliation State:

Affiliation Country:

Affiliation City:

Affiliation Country:

Affiliation Zip:

PO Box 129261

San Diego

CA

Not reported

Not reported

92112-9261

Affiliation Type Desc: Environmental Contact Entity Name: Ricardo Osunabaez

Entity Title: Not reported
Affiliation Address: 224 S. Las Posas Rd

Affiliation City: San Marcos

Affiliation State: CA

Affiliation Country: Not reported Affiliation Zip: 92078
Affiliation Phone: Not reported

Affiliation Type Desc: Facility Mailing Address
Entity Name: Mailing Address
Entity Title: Not reported

Affiliation Address: 224 S. Las Posas Rd

Affiliation City: San Marcos

Affiliation State: CA

Affiliation Country: Not reported Affiliation Zip: 92078
Affiliation Phone: Not reported

Identification Signer Affiliation Type Desc: **Entity Name:** Ricardo Osunabaez **EHS** Director Entity Title: Affiliation Address: Not reported Affiliation City: Not reported Affiliation State: Not reported Affiliation Country: Not reported Affiliation Zip: Not reported Affiliation Phone: Not reported

Affiliation Type Desc: Legal Owner

Entity Name: JEMCO EQUIPMENT CORP

Entity Title: Not reported

Affiliation Address: 224 S LAS POSAS RD

Affiliation City: SAN MARCOS

Affiliation State: CA

Affiliation Country: United States
Affiliation Zip: 92078

Affiliation Phone: (760) 789-0687

Name: RAMONA MRF AND TRANSFER STATION

Address: 324 MAPLE STREET City,State,Zip: RAMONA, CA

City, State, Zip: RAMONA, C Site ID: 511216 CERS ID: 37-AA-0925

CERS Description: Solid Waste and Recycle Sites

Affiliation:

Affiliation Type Desc: Legal Operator

Direction Distance

Elevation Site Database(s) EPA ID Number

RAMONA RECYCLING (Continued)

S103241611

EDR ID Number

Entity Name: Ramona Disposal Services

Entity Title: Not reported

Affiliation Address: EDCO Disposal Corp.324 Maple St.

Affiliation City: Ramona
Affiliation State: CA
Affiliation Country: Not reported
Affiliation Zip: 92065
Affiliation Phone: 7607442700

Affiliation Type Desc: Legal Owner

Entity Name: Jemco Equipment Corporation

Entity Title: Not reported

Affiliation Address: Steve SouthP.O. Box 1187

Affiliation City: Ramona
Affiliation State: CA
Affiliation Country: Not reported
Affiliation Zip: 92065
Affiliation Phone: 7607289706

Name: SD CNTY RAMONA PHHWCF

Address: 324 MAPLE ST City,State,Zip: RAMONA, CA 92065

Site ID: 151907 CERS ID: 10375069

CERS Description: Chemical Storage Facilities

Evaluation:

Eval General Type: Compliance Evaluation Inspection

Eval Date: 11-15-2018

Violations Found: No

Eval Type: Routine done by local agency

Eval Notes: Inspector: Martinez Wendy Inspection ID:5942450
Eval Division: San Diego County Department of Env Health

Eval Program: HHW
Eval Source: CERS

Eval General Type: Compliance Evaluation Inspection

Eval Date: 11-15-2018

Violations Found: No

Eval Type: Routine done by local agency

Eval Notes: Inspector: Martinez Wendy Inspection ID:5942450
Eval Division: San Diego County Department of Env Health

Eval Program: HW
Eval Source: CERS

Eval General Type: Compliance Evaluation Inspection

Eval Date: 04-24-2014

Violations Found: No

Eval Type: Routine done by local agency

Eval Notes: Inspector: Martinez Wendy Inspection ID:4588075
Eval Division: San Diego County Department of Env Health

Eval Program: HHW
Eval Source: CERS

Eval General Type: Compliance Evaluation Inspection

Eval Date: 04-24-2014

Violations Found: No

Direction Distance

Elevation Site Database(s) EPA ID Number

RAMONA RECYCLING (Continued)

S103241611

EDR ID Number

Eval Type: Routine done by local agency

Eval Notes: Inspector: Martinez Wendy Inspection ID:4588075
Eval Division: San Diego County Department of Env Health

Eval Program: HW
Eval Source: CERS

Eval General Type: Compliance Evaluation Inspection

Eval Date: 07-07-2016

Violations Found: No

Eval Type: Routine done by local agency

Eval Notes: Inspector: Schiess Romina Inspection ID:5423644
Eval Division: San Diego County Department of Env Health

Eval Program: HHW Eval Source: CERS

Eval General Type: Compliance Evaluation Inspection

Eval Date: 07-07-2016

Violations Found: No

Eval Type: Routine done by local agency

Eval Notes: Inspector: Schiess Romina Inspection ID:5423644
Eval Division: San Diego County Department of Env Health

Eval Program: HMRRP Eval Source: CERS

Eval General Type: Compliance Evaluation Inspection

Eval Date: 07-07-2016

Violations Found: No

Eval Type: Routine done by local agency

Eval Notes: Inspector: Schiess Romina Inspection ID:5423644
Eval Division: San Diego County Department of Env Health

Eval Program: HW
Eval Source: CERS

Coordinates:

Site ID: 151907

Facility Name: SD CNTY RAMONA PHHWCF

Env Int Type Code: HWG
Program ID: 10375069
Coord Name: Not reported

Ref Point Type Desc: Center of a facility or station.

Latitude: 33.044920 Longitude: -116.876250

Affiliation:

Affiliation Type Desc: Environmental Contact Entity Name: MELISSA PORTER

Entity Title: Not reported

Affiliation Address: 5500 ÖVERLAND AV #110
Affiliation City: SAN DIEGO

Affiliation City: SAN
Affiliation State: CA

Affiliation State: CA
Affiliation Country: Not reported
Affiliation Zip: 92123
Affiliation Phone: Not reported

Affiliation Type Desc: Parent Corporation

Entity Name: SD CNTY RAMONA PHHWCF

Direction Distance

Elevation Site Database(s) EPA ID Number

RAMONA RECYCLING (Continued)

S103241611

EDR ID Number

Entity Title: Not reported
Affiliation Address: Not reported
Affiliation City: Not reported
Affiliation State: Not reported
Affiliation Country: Not reported
Affiliation Zip: Not reported
Affiliation Phone: Not reported

Affiliation Type Desc: Facility Mailing Address
Entity Name: Mailing Address
Entity Title: Not reported

Affiliation Address: 5500 OVERLAND AV #110 MS O-560

Affiliation City: SAN DIEGO

Affiliation State: CA

Affiliation Country: Not reported
Affiliation Zip: 92123
Affiliation Phone: Not reported

Affiliation Type Desc: Identification Signer Entity Name: Melissa Porter

Entity Title: Env. Health Specialist III

Affiliation Address:

Affiliation City:

Affiliation State:

Affiliation Country:

Affiliation Country:

Affiliation Zip:

Affiliation Phone:

Not reported

Not reported

Not reported

Not reported

Affiliation Type Desc: Operator

Entity Name: county of san diego Entity Title: Not reported Affiliation Address: Not reported Affiliation City: Not reported Affiliation State: Not reported Not reported Affiliation Country: Affiliation Zip: Not reported Affiliation Phone: (858) 694-2801

Affiliation Type Desc: CUPA District

Entity Name: San Diego County Env Health

Entity Title: Not reported
Affiliation Address: PO Box 129261
Affiliation City: San Diego
Affiliation State: CA

Affiliation Country: Not reported
Affiliation Zip: 92112-9261
Affiliation Phone: (858) 505-6880

Affiliation Type Desc: **Document Preparer** Entity Name: Melissa Porter Entity Title: Not reported Affiliation Address: Not reported Affiliation City: Not reported Affiliation State: Not reported Affiliation Country: Not reported Not reported Affiliation Zip: Affiliation Phone: Not reported

Direction Distance

Elevation Site Database(s) EPA ID Number

RAMONA RECYCLING (Continued)

S103241611

EDR ID Number

Affiliation Type Desc: Legal Owner

Entity Name: County of San Diego - DEH

Entity Title: Not reported

Affiliation Address: 5500 Overland Avenue, Suite 170 MS-O-560

Affiliation City: San Diego
Affiliation State: CA

Affiliation Country: United States
Affiliation Zip: 92123

Affiliation Phone: (858) 565-5173

 Name:
 RAMONA ORGANICS

 Address:
 324 MAPLE ST.

 City,State,Zip:
 RAMONA, CA

 Site ID:
 511217

 CERS ID:
 37-AA-0994

CERS Description: Solid Waste and Recycle Sites

Affiliation:

Affiliation Type Desc: Legal Operator

Entity Name: Ramona Disposal Services

Entity Title: Not reported

Affiliation Address: EDCO Disposal Corp.324 Maple St.

Affiliation City: Ramona
Affiliation State: CA
Affiliation Country: Not reported
Affiliation Zip: 92065
Affiliation Phone: 7607442700

Affiliation Type Desc: Legal Owner

Entity Name: Jemco Equipment Corporation

Entity Title: Not reported

Affiliation Address: Steve South, Persident and CEO244 South Las Posas Road

Affiliation City: San Marcos
Affiliation State: CA

Affiliation Country: Not reported Affiliation Zip: 92078
Affiliation Phone: 7607442700

B5 SAN DIEGO COUNTY - ENVIRO HEALTH

RCRA NonGen / NLR 1024784762

CAH111000846

< 1/8 RAMONA, CA 92065

324 MAPLE ST

0.006 mi.

North

33 ft. Site 3 of 3 in cluster B
Relative: RCRA NonGen / NLR:

Higher Date form received by agency: 2000-01-21 00:00:00.0

Actual: Facility name: SAN DIEGO COUNTY - ENVIRO HEALTH

1439 ft. Facility address: 324 MAPLE ST

RAMONA, CA 92065-0000

EPA ID: CAH111000846

Mailing address: 5500 OVERLAND AVE STE 110

SAN DIEGO, CA 92112-9261

Contact: MELISSA PORTER
Contact address: PO BOX 129261

SAN DIEGO, CA 92112-9261

Contact country: Not reported

MAP FINDINGS Map ID

Direction Distance

EDR ID Number Elevation Site Database(s) **EPA ID Number**

SAN DIEGO COUNTY - ENVIRO HEALTH (Continued)

1024784762

Contact telephone: 858-694-2801 Contact email: Not reported

EPA Region: 09

Classification: Non-Generator

Description: Handler: Non-Generators do not presently generate hazardous waste

Owner/Operator Summary:

Owner/operator name: SAN DIEGO COUNTY Owner/operator address: PO BOX 129261 SAN DIEGO, CA 92112

Owner/operator country: Not reported Owner/operator telephone: 000-000-0000 Owner/operator email: Not reported Owner/operator fax: Not reported Owner/operator extension: Not reported Legal status: Other Owner/Operator Type: Owner Owner/Op start date: Not reported Owner/Op end date: Not reported

MELISSA PORTER Owner/operator name: PO BOX 129261 Owner/operator address:

SAN DIEGO, CA 92112

Owner/operator country: Not reported 858-694-2801 Owner/operator telephone: Owner/operator email: Not reported Owner/operator fax: Not reported Owner/operator extension: Not reported Legal status: Other Owner/Operator Type: Operator Not reported Owner/Op start date: Owner/Op end date: Not reported

Handler Activities Summary:

U.S. importer of hazardous waste: No Mixed waste (haz. and radioactive): No Recycler of hazardous waste: No Transporter of hazardous waste: Yes Treater, storer or disposer of HW: No Underground injection activity: Nο On-site burner exemption: No Furnace exemption: No Used oil fuel burner: No Used oil processor: No User oil refiner: No Used oil fuel marketer to burner: No Used oil Specification marketer: No Used oil transfer facility: No Used oil transporter: No

Violation Status: No violations found

Direction Distance

Elevation Site Database(s) EPA ID Number

C6 ACCURATE EQUIPMENT SERVICE INC RCRA NonGen / NLR 1024870337

North 432 MAPLE ST STE 10 CAL000438965

North 432 MAPLE ST STE 10 < 1/8 RAMONA, CA 92065

0.060 mi.

318 ft. Site 1 of 3 in cluster C

Relative: RCRA NonGen / NLR:

Contact:
Contact address:

Higher Date form received by agency: 2018-09-11 00:00:00.0

Actual: Facility name: ACCURATE EQUIPMENT SERVICE INC

1472 ft. Facility address: 432 MAPLE ST STE 10

RAMONA, CA 92065 CAL000438965

EPA ID: CAL000438965
Mailing address: P.O. BOX 412

RAMONA, CA 92065 RHIANNON AXFORD 2137 MONTECITO RD

RAMONA, CA 92065

Contact country: Not reported Contact telephone: 760-789-9911

Contact email: RHI@AESERVICEINC.COM

EPA Region: 09

Classification: Non-Generator

Description: Handler: Non-Generators do not presently generate hazardous waste

Owner/Operator Summary:

Owner/operator name: ACCURATE EQUIPMENT SERVICE INC

Owner/operator address: 2137 MONTECITO RD

RAMONA, CA 92065

Owner/operator country: Not reported
Owner/operator telephone: 760-803-9035
Owner/operator email: Not reported
Owner/operator fax: Not reported
Owner/operator extension: Not reported
Legal status: Other
Owner/Operator Type: Owner
Owner/Op start date: Not reported

Owner/Op start date: Not reported
Owner/Op end date: Not reported

Owner/operator name: RHIANNON AXFORD
Owner/operator address: 2137 MONTECITO RD
RAMONA, CA 92065

Owner/operator country: Not reported Owner/operator telephone: 760-789-9911 Owner/operator email: Not reported Owner/operator fax: Not reported Owner/operator extension: Not reported Other Legal status: Owner/Operator Type: Operator Owner/Op start date: Not reported Owner/Op end date: Not reported

Handler Activities Summary:

U.S. importer of hazardous waste: No Mixed waste (haz. and radioactive): No Recycler of hazardous waste: No Transporter of hazardous waste: Yes Treater, storer or disposer of HW: No Underground injection activity: No

EDR ID Number

MAP FINDINGS Map ID

Direction Distance

EDR ID Number Elevation Site Database(s) **EPA ID Number**

ACCURATE EQUIPMENT SERVICE INC (Continued)

1024870337

On-site burner exemption: No Furnace exemption: No Used oil fuel burner: No Used oil processor: No User oil refiner: No Used oil fuel marketer to burner: No Used oil Specification marketer: No Used oil transfer facility: No Used oil transporter: No

Violation Status: No violations found

C7 RPM TRUCK N AUTO CERS HAZ WASTE S125423943 North 432 MAPLE ST STE 3 N/A

RPM TRUCK N AUTO

432 MAPLE ST STE 3

< 1/8

RAMONA, CA 92065

0.060 mi.

Site 2 of 3 in cluster C 318 ft.

Relative: Higher

CERS HAZ WASTE:

Name: Address: Actual: City, State, Zip: 1472 ft.

RAMONA, CA 92065 Site ID: 555800 CERS ID: 10823842

CERS Description: Hazardous Waste Generator

Affiliation:

Affiliation Type Desc: **CUPA District**

Entity Name: San Diego County Env Health

Entity Title: Not reported Affiliation Address: PO Box 129261 Affiliation City: San Diego Affiliation State: CA

Affiliation Country: Not reported 92112-9261 Affiliation Zip: Affiliation Phone: (858) 505-6880

Affiliation Type Desc: **Document Preparer Entity Name:** Patricia Pinon Entity Title: Not reported Affiliation Address: Not reported Affiliation City: Not reported Affiliation State: Not reported Affiliation Country: Not reported Affiliation Zip: Not reported Affiliation Phone: Not reported

Affiliation Type Desc: Facility Mailing Address Entity Name: Mailing Address Entity Title: Not reported Affiliation Address: 432 Maple st, STE 3

Affiliation City: Ramona Affiliation State: CA Not reported Affiliation Country:

Affiliation Zip: 92065 Affiliation Phone: Not reported

Affiliation Type Desc: Operator Miguel A Pinon **Entity Name:**

Distance Elevation Site

tion Site Database(s) EPA ID Number

RPM TRUCK N AUTO (Continued)

S125423943

EDR ID Number

Entity Title:

Affiliation Address:

Affiliation City:

Affiliation State:

Affiliation Country:

Affiliation Country:

Affiliation Zip:

Affiliation Phone:

Not reported

Not reported

Not reported

Not reported

(619) 564-2926

Affiliation Type Desc: Parent Corporation Entity Name: RPM Truck N Auto Entity Title: Not reported Affiliation Address: Not reported Affiliation City: Not reported Affiliation State: Not reported Affiliation Country: Not reported Not reported Affiliation Zip: Affiliation Phone: Not reported

Affiliation Type Desc: Environmental Contact

Entity Name: Miguel Pinon
Entity Title: Not reported
Affiliation Address: 432 Maple st, STE 3

Affiliation City: Temecula
Affiliation State: CA
Affiliation Country: Not reported

Affiliation Zip: 92591
Affiliation Phone: Not reported

Affiliation Type Desc: Identification Signer
Entity Name: Patricia Pinon
Entity Title: Accounts Receivable

Affiliation Address:

Affiliation City:

Affiliation State:

Affiliation Country:

Affiliation Country:

Affiliation Zip:

Affiliation Phone:

Not reported

Not reported

Not reported

Affiliation Type Desc:

Entity Name:

Entity Title:

Affiliation Address:

Legal Owner

Miguel A Pinon

Not reported

432 Maple st, STE 3

Affiliation City: Ramona
Affiliation State: CA

Affiliation Country: United States
Affiliation Zip: 92065

Affiliation Phone: (619) 749-5577

MAP FINDINGS Map ID

Direction Distance

EDR ID Number Elevation Site Database(s) **EPA ID Number**

C8 **RPM TRUCK N AUTO** RCRA NonGen / NLR 1024875082 CAL000443740

North 432 MAPLE ST UNIT #3 < 1/8 **RAMONA, CA 92065**

0.060 mi.

318 ft. Site 3 of 3 in cluster C Relative: RCRA NonGen / NLR:

Higher Date form received by agency: 2019-02-14 00:00:00.0 Facility name: RPM TRUCK N AUTO Actual: Facility address: 432 MAPLE ST UNIT #3 1472 ft.

RAMONA, CA 92065

EPA ID: CAL000443740 MIGUEL PINON Contact: Contact address: 432 MAPLE ST UNIT #3 RAMONA, CA 92065

Contact country: Not reported Contact telephone: 619-749-5577

Contact email: RPMTRUCKNAUTO@GMAIL.COM

EPA Region: 09

Classification: Non-Generator

Description: Handler: Non-Generators do not presently generate hazardous waste

Owner/Operator Summary:

Owner/operator name: MIGUEL PINON

Owner/operator address: 41770 MARGARITA RD APT #1100

TEMECULA, CA 92591

Owner/operator country: Not reported Owner/operator telephone: 619-564-2926 Owner/operator email: Not reported Owner/operator fax: Not reported Owner/operator extension: Not reported Legal status: Other Owner/Operator Type: Owner Owner/Op start date: Not reported Owner/Op end date: Not reported

MIGUEL PINON Owner/operator name: Owner/operator address: 432 MAPLE ST UNIT #3

RAMONA, CA 92065

Owner/operator country: Not reported Owner/operator telephone: 619-749-5577 Owner/operator email: Not reported Owner/operator fax: Not reported Owner/operator extension: Not reported Legal status: Other Operator Owner/Operator Type: Owner/Op start date: Not reported Owner/Op end date: Not reported

Handler Activities Summary:

U.S. importer of hazardous waste: No Mixed waste (haz. and radioactive): No Recycler of hazardous waste: No Transporter of hazardous waste: Yes Treater, storer or disposer of HW: No Underground injection activity: No On-site burner exemption: No Furnace exemption: No

Direction Distance

Distance Elevation Site EDR ID Number

EDR ID Number

EPA ID Number

RPM TRUCK N AUTO (Continued) 1024875082

Used oil fuel burner:
Used oil processor:
No
User oil refiner:
No
Used oil fuel marketer to burner:
No
Used oil Specification marketer:
No
Used oil transfer facility:
No
Used oil transporter:
No

Violation Status: No violations found

D9 SDG&E - RAMONA C & O AST S106070786

SSW 110 N 14TH ST San Diego Co. HMMD N/A

< 1/8 RAMONA, CA 92065

0.065 mi.

342 ft. Site 1 of 4 in cluster D

 Relative:
 AST:

 Higher
 Name:
 SDG&E - RAMONA C & O

Actual: Address: 110 14TH ST
1413 ft. City/Zip: RAMONA,92065
Certified Unified Program Agencies: Not reported

 Owner:
 SDG&E

 Total Gallons:
 Not reported

 CERSID:
 10375216

 Facility ID:
 37-000-200678

 Business Name:
 SDG&E

 Phone:
 760-480-7673

 Fax:
 Not reported

Mailing Address: 8315 CENTURY PARK CT, CP21L

Mailing Address City: SAN DIEGO
Mailing Address State: CA
Mailing Address Zip Code: 92123

Operator Name: SDG&E - RAMONA C & O

Operator Phone: 760-738-6751 Owner Phone: 858-650-6171

Owner Mail Address: 8315 CENTURY PARK CT, CP21L

Owner State: CA
Owner Zip Code: 92123
Owner Country: United States
Property Owner Name: SDG&E
Property Owner Phone: 858-650-6171

Property Owner Mailing Address: 8315 CENTURY PARK CT, CP21L

Property Owner City: SAN DIEGO
Property Owner Stat: CA
Property Owner Zip Code: 92123
Property Owner Country: United States
EPAID: CAR000130856

HMMD SAN DIEGO:

Name: SDG&E - RAMONA C & O

Address: 110 N 14TH ST
City,State,Zip: RAMONA, CA 92065
Permit Number: Not reported

Business Type: Not reported
EPA Id Number: CAR000130856
APN: Not reported
Last HMMD Inspection: Not reported
Facility Telephone: 760-480-7673

MAP FINDINGS Map ID

Direction Distance

EDR ID Number Elevation Site Database(s) **EPA ID Number**

SDG&E - RAMONA C & O (Continued)

S106070786

Permit Status: Permit Renewed Permit Expiration: Not reported Date Last Updated: 03/07/2018 Facility Owner: Not reported

Facility Mailing Address: 8315 CENTURY PARK CT, CP21L, SAN DIEGO, CA 92123

Facility Mailing City: Not reported Facility Mailing State: Not reported Facility Mailing Zip: Not reported UST Owner:

Handle Regulated Hazmat: Not reported Own Or Operate UST: Not reported Subject To APSA: Not reported

Generate Haz Waste: Treat Haz Waste: Ν

Generate Medical Waste: Not reported

Waste and Materials:

DEH2002-HUPFP-200678 Record ID:

Permit Status: Permit Renewed

Active Permit:

DEH2017-HCHEM-0137548 Child Record Id:

Trade Secret: Ν Hazardous Material Type: Mixture

Last Updated: 2017-10-23T22:05:04.000

Chemical Name: Distillates (petroleum), hydrotreated heavy paraffinic

MOTOR OIL Common Name: Case Number: 64742-54-7

Record ID: DEH2002-HUPFP-200678

Permit Status: Permit Renewed

Active Permit:

Child Record Id: DEH2017-HCHEM-0137549

Trade Secret: Ν Hazardous Material Type: Pure

Last Updated: 2017-10-23T22:05:04.000 Chemical Name: Diesel Fuel No. 2 Common Name: Diesel Fuel No. 2 Case Number: 68476-34-6

DEH2002-HUPFP-200678 Record ID:

Permit Status: Permit Renewed

Active Permit:

Child Record Id: DEH2017-HCHEM-0137550

Trade Secret: Hazardous Material Type: Pure

Last Updated: 2017-10-23T22:05:04.000

Chemical Name: Gasoline Common Name: Gasoline 86290-81-5 Case Number:

DEH2002-HUPFP-200678 Record ID:

Permit Status: Permit Renewed

Active Permit:

Child Record Id: DEH2017-HCHEM-0137551

Trade Secret: Ν Hazardous Material Type: Mixture

Last Updated: 2017-10-23T22:05:04.000 BlueDEF Diesel Exhaust Fluid Chemical Name:

Direction Distance

Elevation Site Database(s) EPA ID Number

SDG&E - RAMONA C & O (Continued)

S106070786

EDR ID Number

Common Name: DEF Case Number: 57-13-6

Record ID: DEH2002-HUPFP-200678

Permit Status: Permit Renewed

Active Permit: Y

Child Record Id: DEH2017-HWAST-0115952

Trade Secret: N

Hazardous Material Type: Not reported

Last Updated: 2017-10-23T22:05:04.000

Chemical Name: WASTE 352- OTHER ORGANICS SOILDS

Common Name: WASTE - GAS/ DIESEL FUEL

Case Number: Not reported

Record ID: DEH2002-HUPFP-200678

Permit Status: Permit Renewed

Active Permit: Y

Child Record Id: DEH2017-HWAST-0115953

Trade Secret: N

Hazardous Material Type: Not reported

Last Updated: 2017-10-23T22:05:04.000

Chemical Name: WASTE 221 WASTE OIL & MIXED OIL

Common Name: USED OIL
Case Number: Not reported

Record ID: DEH2002-HUPFP-200678

Permit Status: Permit Renewed

Active Permit:

Child Record Id: DEH2017-HWAST-0115954

Trade Secret: N

Hazardous Material Type: Not reported

Last Updated: 2017-10-23T22:05:04.000
Chemical Name: WASTE ETHYLENE GLYCOL
Common Name: WASTE ANTIFREEZE SOLUTION

Case Number: Not reported

Record ID: DEH2002-HUPFP-200678

Permit Status: Permit Renewed

Active Permit: Y

Child Record Id: DEH2017-HWAST-0115955

Trade Secret: N

Hazardous Material Type: Not reported

Last Updated: 2017-10-23T22:05:04.000

Chemical Name: Not reported

Common Name: TRANSFORMER OIL (MINERAL)

Case Number: Not reported

Record ID: DEH2002-HUPFP-200678

Permit Status: Permit Renewed

Active Permit: Y

Child Record Id: DEH2017-HWAST-0115956

Trade Secret: N

Hazardous Material Type: Not reported

Last Updated: 2017-10-23T22:05:04.000

Chemical Name: Not reported

Common Name: WASTE - OIL CONTAMINATED DEBRIS (ABSORBENT, RAGS, FILTERS, DIRT)

Case Number: Not reported

Direction Distance

Elevation Site Database(s) EPA ID Number

SDG&E - RAMONA C & O (Continued)

S106070786

EDR ID Number

Record ID: DEH2002-HUPFP-200678

Permit Status: Permit Renewed

Active Permit: Y

Child Record Id: DEH2018-HCHEM-0172240

Trade Secret: N Hazardous Material Type: Pure

Last Updated: 2019-04-25T01:01:30.000

Chemical Name: OXYGEN GAS
Common Name: OXYGEN GAS
Case Number: 7782-44-7

Record ID: DEH2002-HUPFP-200678

Permit Status: Permit Renewed

Active Permit: Y

Child Record Id: DEH2018-HCHEM-0172243

Trade Secret: N Hazardous Material Type: Pure

Last Updated: 2019-04-25T01:01:30.000
Chemical Name: Diesel Fuel No. 2
Common Name: Diesel Fuel No. 2
Case Number: 68476-34-6

Record ID: DEH2002-HUPFP-200678

Permit Status: Permit Renewed

Active Permit:

Child Record Id: DEH2018-HCHEM-0172244

Trade Secret: N Hazardous Material Type: Pure

Last Updated: 2019-04-25T01:01:30.000

Chemical Name: Gasoline
Common Name: Gasoline
Case Number: 86290-81-5

Record ID: DEH2002-HUPFP-200678

Permit Status: Permit Renewed

Active Permit: Y

Child Record Id: DEH2018-HCHEM-0172241

Trade Secret: N Hazardous Material Type: Mixture

Last Updated: 2019-04-25T01:01:30.000

Chemical Name: Distillates (petroleum), hydrotreated heavy paraffinic

Common Name: MOTOR OIL Case Number: 64742-54-7

Record ID: DEH2002-HUPFP-200678

Permit Status: Permit Renewed

Active Permit: Y

Child Record Id: DEH2018-HCHEM-0172242

Trade Secret: N
Hazardous Material Type: Mixture

Last Updated: 2019-04-25T01:01:30.000
Chemical Name: BlueDEF Diesel Exhaust Fluid

Common Name: DEF Case Number: 57-13-6

Record ID: DEH2002-HUPFP-200678

Permit Status: Permit Renewed

Direction Distance

Elevation Site Database(s) EPA ID Number

SDG&E - RAMONA C & O (Continued)

S106070786

EDR ID Number

Active Permit:

Child Record Id: DEH2018-HWAST-0146306

Trade Secret: N

Hazardous Material Type: Not reported

Last Updated: 2019-04-25T01:01:31.000

Chemical Name: WASTE 352- OTHER ORGANICS SOILDS

Common Name: WASTE - GAS/ DIESEL FUEL

Case Number: Not reported

Record ID: DEH2002-HUPFP-200678

Permit Status: Permit Renewed

Active Permit: Y

Child Record Id: DEH2017-HCHEM-0163795

Trade Secret: N Hazardous Material Type: Pure

Last Updated: 2018-01-17T02:32:08.000

Chemical Name: OXYGEN GAS
Common Name: OXYGEN GAS
Case Number: 7782-44-7

Record ID: DEH2002-HUPFP-200678

Permit Status: Permit Renewed

Active Permit:

Child Record Id: DEH2017-HCHEM-0163796

Trade Secret: N Hazardous Material Type: Mixture

Last Updated: 2018-01-17T02:32:08.000

Chemical Name: Distillates (petroleum), hydrotreated heavy paraffinic

Common Name: MOTOR OIL Case Number: 64742-54-7

Record ID: DEH2002-HUPFP-200678

Permit Status: Permit Renewed

Active Permit: Y

Child Record Id: DEH2017-HCHEM-0163797

Trade Secret: N Hazardous Material Type: Pure

Last Updated: 2018-01-17T02:32:08.000

Chemical Name: Diesel Fuel No. 2
Common Name: Diesel Fuel No. 2
Case Number: 68476-34-6

Record ID: DEH2002-HUPFP-200678

Permit Status: Permit Renewed

Active Permit: Y

Child Record Id: DEH2017-HCHEM-0163798

Trade Secret: N

Hazardous Material Type: Pure

Last Updated: 2018-01-17T02:32:08.000

Chemical Name: Gasoline
Common Name: Gasoline
Case Number: 86290-81-5

Record ID: DEH2002-HUPFP-200678

Permit Status: Permit Renewed

Active Permit: Y

Child Record Id: DEH2017-HCHEM-0163799

Direction Distance

Elevation Site Database(s) EPA ID Number

SDG&E - RAMONA C & O (Continued)

Trade Secret: N Hazardous Material Type: Mixt

Hazardous Material Type: Mixture
Last Updated: 2018-01-17T02:32:08.000

Chemical Name: BlueDEF Diesel Exhaust Fluid

Common Name: DEF Case Number: 57-13-6

Record ID: DEH2002-HUPFP-200678

Permit Status: Permit Renewed

Active Permit: Y

Child Record Id: DEH2017-HWAST-0139294

Trade Secret: N

Hazardous Material Type: Not reported

Last Updated: 2018-01-17T02:32:08.000

Chemical Name: WASTE 352- OTHER ORGANICS SOILDS

Common Name: WASTE - GAS/ DIESEL FUEL

Case Number: Not reported

Record ID: DEH2002-HUPFP-200678

Permit Status: Permit Renewed

Active Permit: Y

Child Record Id: DEH2017-HWAST-0139295

Trade Secret: N

Hazardous Material Type: Not reported

Last Updated: 2018-01-17T02:32:08.000

Chemical Name: WASTE 221 WASTE OIL & MIXED OIL

Common Name: USED OIL
Case Number: Not reported

Record ID: DEH2002-HUPFP-200678

Permit Status: Permit Renewed

Active Permit: Y

Child Record Id: DEH2017-HWAST-0139296

Trade Secret: N

Hazardous Material Type: Not reported

Last Updated: 2018-01-17T02:32:08.000
Chemical Name: WASTE ETHYLENE GLYCOL
Common Name: WASTE ANTIFREEZE SOLUTION

Case Number: Not reported

Record ID: DEH2002-HUPFP-200678

Permit Status: Permit Renewed

Active Permit: Y

Child Record Id: DEH2017-HWAST-0139297

Trade Secret: N

Hazardous Material Type: Not reported

Last Updated: 2018-01-17T02:32:08.000

Chemical Name: Not reported

Common Name: TRANSFORMER OIL (MINERAL)

Case Number: Not reported

Record ID: DEH2002-HUPFP-200678

Permit Status: Permit Renewed

Active Permit: Y

Child Record Id: DEH2017-HWAST-0139298

Trade Secret: N

Hazardous Material Type: Not reported

EDR ID Number

S106070786

MAP FINDINGS Map ID

Direction Distance

EDR ID Number Elevation Site Database(s) **EPA ID Number**

SDG&E - RAMONA C & O (Continued)

S106070786

Last Updated: 2018-01-17T02:32:08.000

Chemical Name: Not reported

WASTE - OIL CONTAMINATED DEBRIS (ABSORBENT, RAGS, FILTERS, DIRT) Common Name:

Case Number: Not reported

DEH2002-HUPFP-200678 Record ID:

Permit Status: Permit Renewed

Active Permit:

Child Record Id: DEH2018-HWAST-0146307

Trade Secret:

Hazardous Material Type: Not reported

2019-04-25T01:01:31.000 Last Updated:

WASTE 221 WASTE OIL & MIXED OIL Chemical Name:

Common Name: **USED OIL** Case Number: Not reported

Record ID: DEH2002-HUPFP-200678

Permit Status: Permit Renewed

Active Permit:

DEH2018-HWAST-0146308 Child Record Id:

Trade Secret: Ν

Hazardous Material Type: Not reported

Last Updated: 2019-04-25T01:01:31.000 Chemical Name: WASTE ETHYLENE GLYCOL Common Name: WASTE ANTIFREEZE SOLUTION

Case Number: Not reported

Record ID: DEH2002-HUPFP-200678

Permit Status: Permit Renewed

Active Permit:

Child Record Id: DEH2018-HWAST-0146309

Trade Secret:

Hazardous Material Type: Not reported

Last Updated: 2019-04-25T01:01:31.000

Not reported Chemical Name:

TRANSFORMER OIL (MINERAL) Common Name:

Not reported Case Number:

DEH2002-HUPFP-200678 Record ID:

Permit Status: Permit Renewed

Active Permit:

Child Record Id: DEH2018-HWAST-0146310

Trade Secret:

Hazardous Material Type: Not reported

2019-04-25T01:01:31.000 Last Updated:

Chemical Name: Not reported

Common Name: WASTE - OIL CONTAMINATED DEBRIS (ABSORBENT, RAGS, FILTERS, DIRT)

Case Number: Not reported

Record ID: DEH2002-HUPFP-200678

Permit Status: Permit Renewed

Active Permit:

DEH2018-HWAST-0146311 Child Record Id:

Trade Secret:

Hazardous Material Type: Not reported

2019-04-25T01:01:31.000 Last Updated:

Chemical Name: Waste Brake Fluid, DOT 4 SYNTHETIC

Direction Distance

Elevation Site Database(s) EPA ID Number

SDG&E - RAMONA C & O (Continued)

S106070786

EDR ID Number

Common Name: Waste Brake Fluid
Case Number: Not reported

Record ID: DEH2002-HUPFP-200678

Permit Status: Permit Renewed

Active Permit:

Child Record Id: DEH2017-HCHEM-0137547

Trade Secret: N Hazardous Material Type: Pure

Last Updated: 2017-10-23T22:05:04.000

Chemical Name: OXYGEN GAS
Common Name: OXYGEN GAS
Case Number: 7782-44-7

Record ID: DEH2002-HUPFP-200678

Permit Status: Permit Renewed

Active Permit: Y

Child Record Id: DEH2019-HCHEM-0222491

Trade Secret: N Hazardous Material Type: Pure

Last Updated: 2019-11-19T05:39:26.000

Chemical Name: OXYGEN GAS
Common Name: OXYGEN GAS
Case Number: 7782-44-7

Record ID: DEH2002-HUPFP-200678

Permit Status: Permit Renewed

Active Permit:

Child Record Id: DEH2019-HCHEM-0222492

Trade Secret: N Hazardous Material Type: Mixture

Last Updated: 2019-11-19T05:39:26.000

Chemical Name: Distillates (petroleum), hydrotreated heavy paraffinic

Common Name: MOTOR OIL Case Number: 64742-54-7

Record ID: DEH2002-HUPFP-200678

Permit Status: Permit Renewed

Active Permit: Y

Child Record Id: DEH2019-HCHEM-0222493

Trade Secret: N Hazardous Material Type: Mixture

Last Updated: 2019-11-19T05:39:26.000
Chemical Name: BlueDEF Diesel Exhaust Fluid

Common Name: DEF Case Number: 57-13-6

Record ID: DEH2002-HUPFP-200678

Permit Status: Permit Renewed

Active Permit:

Child Record Id: DEH2019-HCHEM-0222494

Trade Secret: N Hazardous Material Type: Pure

Last Updated: 2019-11-19T05:39:26.000
Chemical Name: Diesel Fuel No. 2
Common Name: Diesel Fuel No. 2
Case Number: 68476-34-6

Direction Distance

Elevation Site Database(s) EPA ID Number

SDG&E - RAMONA C & O (Continued)

S106070786

EDR ID Number

Record ID: DEH2002-HUPFP-200678

Permit Status: Permit Renewed

Active Permit:

Child Record Id: DEH2019-HCHEM-0222495

Trade Secret: N Hazardous Material Type: Pure

Last Updated: 2019-11-19T05:39:26.000

Chemical Name: Gasoline
Common Name: Gasoline
Case Number: 86290-81-5

Record ID: DEH2002-HUPFP-200678

Permit Status: Permit Renewed

Active Permit: Y

Child Record Id: DEH2019-HWAST-0192197

Trade Secret: N

Hazardous Material Type: Not reported

Last Updated: 2019-11-19T05:39:26.000

Chemical Name: WASTE 352- OTHER ORGANICS SOILDS

Common Name: WASTE - GAS/ DIESEL FUEL

Case Number: Not reported

Record ID: DEH2002-HUPFP-200678

Permit Status: Permit Renewed

Active Permit:

Child Record Id: DEH2019-HWAST-0192198

Trade Secret: N

Hazardous Material Type: Not reported

Last Updated: 2019-11-19T05:39:26.000

Chemical Name: WASTE 221 WASTE OIL & MIXED OIL

Common Name: USED OIL
Case Number: Not reported

Record ID: DEH2002-HUPFP-200678

Permit Status: Permit Renewed

Active Permit: Y

Child Record Id: DEH2016-HCHEM-0122933

Trade Secret: N Hazardous Material Type: Pure

Last Updated: 2017-01-10T02:34:03.000

Chemical Name: OXYGEN GAS
Common Name: OXYGEN GAS
Case Number: 7782-44-7

Record ID: DEH2002-HUPFP-200678

Permit Status: Permit Renewed

Active Permit: Y

Child Record Id: DEH2016-HCHEM-0122934

Trade Secret: N Hazardous Material Type: Mixture

Last Updated: 2017-01-10T02:34:03.000

Chemical Name: Distillates (petroleum), hydrotreated heavy paraffinic

Common Name: MOTOR OIL Case Number: 64742-54-7

Record ID: DEH2002-HUPFP-200678

Permit Status: Permit Renewed

Direction Distance

Elevation Site Database(s) EPA ID Number

SDG&E - RAMONA C & O (Continued)

Active Permit:

Child Record Id: DEH2016-HCHEM-0122935

Trade Secret: N Hazardous Material Type: Pure

Last Updated: 2017-01-10T02:34:03.000
Chemical Name: Diesel Fuel No. 2
Common Name: Diesel Fuel No. 2
Case Number: 68476-34-6

Record ID: DEH2002-HUPFP-200678

Permit Status: Permit Renewed

Active Permit: Y

Child Record Id: DEH2016-HCHEM-0122936

Trade Secret: N Hazardous Material Type: Pure

Last Updated: 2017-01-10T02:34:03.000

Chemical Name: Gasoline
Common Name: Gasoline
Case Number: 86290-81-5

Record ID: DEH2002-HUPFP-200678

Permit Status: Permit Renewed

Active Permit:

Child Record Id: DEH2016-HCHEM-0122937

Trade Secret: N Hazardous Material Type: Mixture

Last Updated: 2017-01-10T02:34:03.000
Chemical Name: BlueDEF Diesel Exhaust Fluid

Common Name: DEF Case Number: 57-13-6

Record ID: DEH2002-HUPFP-200678

Permit Status: Permit Renewed

Active Permit: Y

Child Record Id: DEH2016-HWAST-0102790

Trade Secret: N

Hazardous Material Type: Not reported

Last Updated: 2017-01-10T02:34:03.000

Chemical Name: WASTE 352- OTHER ORGANICS SOILDS

Common Name: WASTE - GAS/ DIESEL FUEL

Case Number: Not reported

Record ID: DEH2002-HUPFP-200678

Permit Status: Permit Renewed

Active Permit: Y

Child Record Id: DEH2016-HWAST-0102791

Trade Secret: N

Hazardous Material Type: Not reported

Last Updated: 2017-01-10T02:34:03.000

Chemical Name: Not reported

Common Name: WASTE-Transformer Oil (mineral) [Used Oil] with PCB

Case Number: Not reported

Record ID: DEH2002-HUPFP-200678

Permit Status: Permit Renewed

Active Permit: Y

Child Record Id: DEH2016-HWAST-0102792

EDR ID Number

S106070786

Direction Distance

Elevation Site Database(s) EPA ID Number

SDG&E - RAMONA C & O (Continued)

S106070786

EDR ID Number

Trade Secret: N

Hazardous Material Type: Not reported

Last Updated: 2017-01-10T02:34:03.000

Chemical Name: WASTE 221 WASTE OIL & MIXED OIL

Common Name: USED OIL
Case Number: Not reported

Record ID: DEH2002-HUPFP-200678

Permit Status: Permit Renewed

Active Permit: Y

Child Record Id: DEH2016-HWAST-0102793

Trade Secret: N

Hazardous Material Type: Not reported

Last Updated: 2017-01-10T02:34:03.000
Chemical Name: WASTE ETHYLENE GLYCOL
Common Name: WASTE ANTIFREEZE SOLUTION

Case Number: Not reported

Record ID: DEH2002-HUPFP-200678

Permit Status: Permit Renewed

Active Permit: Y

Child Record Id: DEH2016-HWAST-0102794

Trade Secret: N

Hazardous Material Type: Not reported

Last Updated: 2017-01-10T02:34:03.000

Chemical Name: Not reported

Common Name: TRANSFORMER OIL (MINERAL)

Case Number: Not reported

Record ID: DEH2002-HUPFP-200678

Permit Status: Permit Renewed

Active Permit: Y

Child Record Id: DEH2016-HWAST-0102795

Trade Secret: N

Hazardous Material Type: Not reported

Last Updated: 2017-01-10T02:34:03.000

Chemical Name: Not reported

Common Name: WASTE - OIL CONTAMINATED DEBRIS (ABSORBENT, RAGS, FILTERS, DIRT)

Case Number: Not reported

Record ID: DEH2002-HUPFP-200678

Permit Status: Permit Renewed

Active Permit: Y

Child Record Id: DEH2019-HWAST-0192199

Trade Secret: N

Hazardous Material Type: Not reported

Last Updated: 2019-11-19T05:39:26.000
Chemical Name: WASTE ETHYLENE GLYCOL
Common Name: WASTE ANTIFREEZE SOLUTION

Case Number: Not reported

Record ID: DEH2002-HUPFP-200678

Permit Status: Permit Renewed

Active Permit: Y

Child Record Id: DEH2019-HWAST-0192200

Trade Secret:

Hazardous Material Type: Not reported

Direction Distance

Elevation Site Database(s) EPA ID Number

SDG&E - RAMONA C & O (Continued)

S106070786

EDR ID Number

Last Updated: 2019-11-19T05:39:26.000

Chemical Name: Not reported

Common Name: TRANSFORMER OIL (MINERAL)

Case Number: Not reported

Record ID: DEH2002-HUPFP-200678

Permit Status: Permit Renewed

Active Permit: Y

Child Record Id: DEH2019-HWAST-0192201

Trade Secret: N

Hazardous Material Type: Not reported

Last Updated: 2019-11-19T05:39:26.000

Chemical Name: Not reported

Common Name: WASTE - OIL CONTAMINATED DEBRIS (ABSORBENT, RAGS, FILTERS, DIRT)

Case Number: Not reported

Record ID: DEH2002-HUPFP-200678

Permit Status: Permit Renewed

Active Permit:

Child Record Id: DEH2019-HWAST-0192202

Trade Secret: N

Hazardous Material Type: Not reported

Last Updated: 2019-11-19T05:39:26.000

Chemical Name: Waste Brake Fluid, DOT 4 SYNTHETIC

Common Name: Waste Brake Fluid Case Number: Not reported

Name: SDG&E - RAMONA C & O

Address: 110 N 14TH ST City,State,Zip: RAMONA, CA 92065

Permit Number: 200678 Business Type: 6HK52

 EPA Id Number:
 CAR000130856

 APN:
 281-181-04-00

 Last HMMD Inspection:
 07/24/2012

 Facility Telephone:
 760-788-4351

 Permit Status:
 OPEN

 Permit Expiration:
 01/31/2013

 Date Last Updated:
 11/02/2012

Facility Owner: SAN DIEGO GAS & ELECTRIC
Facility Mailing Address: 8315 CENTURY PARK CT, CP21L

Facility Mailing City: SAN DIEGO
Facility Mailing State: CA
Facility Mailing Zip: 92123
UST Owner: Not reported

Handle Regulated Hazmat: Y

Own Or Operate UST: Not reported Subject To APSA: Not reported

Generate Haz Waste: Y

Treat Haz Waste: Not reported Generate Medical Waste: Not reported

Inventory Active Permits (not SQG Medical):
Permit Number: 200678
Update Date: 11/02/2012
Case Number: Not reported

Name: ARGON/ CARBON DIOXIDE MIXTURE

Direction Distance

Elevation Site Database(s) EPA ID Number

SDG&E - RAMONA C & O (Continued)

S106070786

EDR ID Number

Other Information: COMPRESSED GAS MIXTURE

Material Waste: Material Hazardous Categories 1: FIRE Hazardous Categories 2: ACUTE

Permit Number: 200678 Update Date: 11/02/2012 Case Number: Not reported

Name: CARCINOGENS &/OR REPRODUCTIVE TOXINS

Other Information: BELOW STATE DISCLOSURE AMTS ARE/MAY BE ON SITE

Material Waste: Not reported Hazardous Categories 1: Not reported Hazardous Categories 2: Not reported

Permit Number: 200678
Update Date: 11/02/2012
Case Number: Not reported
Name: DIESEL FUEL

Other Information: (STORED FOR EMERGENCY GENERATOR)

Material Waste: Material Hazardous Categories 1: FIRE Hazardous Categories 2: ACUTE

Permit Number: 200678
Update Date: 11/02/2012
Case Number: 7782-44-7
Name: OXYGEN GAS
Other Information: Not reported
Material Waste: Material
Hazardous Categories 1: FIRE

Hazardous Categories 2: PRESSURE RELEASE

Permit Number: 200678 Update Date: 11/02/2012 Case Number: Not reported

Name: WASTE 134 AQUEOUS SOL'N W/LESS 10% ORG

Other Information: BRAKE WASHER/ PARTS WASHER

Material Waste: Waste
Hazardous Categories 1: Not reported
Hazardous Categories 2: Not reported

Permit Number: 200678 Update Date: 11/02/2012 Case Number: Not reported

Name: WASTE 221 WASTE OIL & MIXED OIL

Other Information: USED OIL

Material Waste: Waste

Hazardous Categories 1: Not reported

Hazardous Categories 2: Not reported

Permit Number: 200678 Update Date: 11/02/2012 Case Number: Not reported

Name: WASTE 223 UNSPEC OIL CONTAINING WASTE

Other Information: OILY ABSORBENT/RAGS

Material Waste: Waste
Hazardous Categories 1: Not reported

MAP FINDINGS Map ID

Direction Distance

EDR ID Number Elevation Site Database(s) **EPA ID Number**

SDG&E - RAMONA C & O (Continued)

S106070786

Hazardous Categories 2: Not reported

200678 Permit Number: Update Date: 11/02/2012 Case Number: Not reported

WASTE 331 OFF-SPEC, AGED, SURPLUS ORGANICS Name:

GAS/ DIESEL FUEL WASTE Other Information:

Material Waste: Waste Hazardous Categories 1: Not reported Hazardous Categories 2: Not reported

Permit Number: 200678 Update Date: 11/02/2012 Case Number: 107-21-1

WASTE 342 ORGANIC LIQUIDS W/METALS Name:

Other Information: WASTE ANTIFREEZE

Material Waste: Waste Hazardous Categories 1: Not reported Hazardous Categories 2: Not reported

200678 Permit Number: Update Date: 11/02/2012 Case Number: Not reported

Name: WASTE 513 EMPTY CONTNR(LESS THAN 30 GAL)

Other Information: **AEROSOL CANS**

Material Waste: Waste Hazardous Categories 1: Not reported Hazardous Categories 2: Not reported

Permit Number: 200678 11/02/2012 Update Date: Case Number: Not reported

Name: WASTE 731 LIQUIDS W PCB - R

Other Information: TRANSFORMER OIL (CONTAINING PCB)

Material Waste: Waste Hazardous Categories 1: Not reported Hazardous Categories 2: Not reported

200678 Permit Number: Update Date: 11/02/2012 Case Number: Not reported

WASTE 888 USED OIL FILTERS Name:

Other Information: **USED OIL FILTERS**

Material Waste: Waste Hazardous Categories 1: Not reported Hazardous Categories 2: Not reported

Name: SDG&E - RAMONA C & O

Address: 110 N 14TH ST RAMONA, CA 92065 City,State,Zip:

Permit Number: 200678 Business Type: 6HK52

EPA Id Number: CAR000130856 APN: 281-181-04-00 Last HMMD Inspection: 07/24/2012 Facility Telephone: 760-788-4351

Direction Distance

Elevation Site Database(s) EPA ID Number

SDG&E - RAMONA C & O (Continued)

S106070786

EDR ID Number

Permit Status: OPEN
Permit Expiration: 01/31/2013
Date Last Updated: 11/02/2012

Facility Owner: SAN DIEGO GAS & ELECTRIC
Facility Mailing Address: 8315 CENTURY PARK CT, CP21L

Facility Mailing City: SAN DIEGO
Facility Mailing State: CA
Facility Mailing Zip: 92123
UST Owner: Not reported

Handle Regulated Hazmat: Y

Own Or Operate UST: Not reported Subject To APSA: Not reported

Generate Haz Waste: Y

Treat Haz Waste: Not reported Generate Medical Waste: Not reported

Inventory Active Permits (not SQG Medical):
Permit Number: 200678
Update Date: 11/02/2012
Case Number: Not reported

Name: ARGON/ CARBON DIOXIDE MIXTURE

Other Information: COMPRESSED GAS MIXTURE

Material Waste: Material Hazardous Categories 1: FIRE Hazardous Categories 2: ACUTE

Permit Number: 200678 Update Date: 11/02/2012 Case Number: Not reported

Name: CARCINOGENS &/OR REPRODUCTIVE TOXINS

Other Information: BELOW STATE DISCLOSURE AMTS ARE/MAY BE ON SITE

Material Waste: Not reported Hazardous Categories 1: Not reported Hazardous Categories 2: Not reported

Permit Number: 200678
Update Date: 11/02/2012
Case Number: Not reported
Name: DIESEL FUEL

Other Information: (STORED FOR EMERGENCY GENERATOR)

Material Waste: Material Hazardous Categories 1: FIRE Hazardous Categories 2: ACUTE

Permit Number: 200678
Update Date: 11/02/2012
Case Number: 7782-44-7
Name: OXYGEN GAS
Other Information: Not reported
Material Waste: Material
Hazardous Categories 1: FIRE

Hazardous Categories 2: PRESSURE RELEASE

Permit Number: 200678 Update Date: 11/02/2012 Case Number: Not reported

Name: WASTE 134 AQUEOUS SOL'N W/LESS 10% ORG

Other Information: BRAKE WASHER/ PARTS WASHER

Direction Distance

Elevation Site Database(s) EPA ID Number

SDG&E - RAMONA C & O (Continued)

S106070786

EDR ID Number

Material Waste: Waste
Hazardous Categories 1: Not reported
Hazardous Categories 2: Not reported

Permit Number: 200678 Update Date: 11/02/2012 Case Number: Not reported

Name: WASTE 221 WASTE OIL & MIXED OIL

Other Information: USED OIL
Material Waste: Waste
Hazardous Categories 1: Not reported
Hazardous Categories 2: Not reported

Permit Number: 200678 Update Date: 11/02/2012 Case Number: Not reported

Name: WASTE 223 UNSPEC OIL CONTAINING WASTE

Other Information: OILY ABSORBENT/RAGS

Material Waste: Waste
Hazardous Categories 1: Not reported
Hazardous Categories 2: Not reported

Permit Number: 200678
Update Date: 11/02/2012
Case Number: Not reported

Name: WASTE 331 OFF-SPEC, AGED, SURPLUS ORGANICS

Other Information: GAS/ DIESEL FUEL WASTE

Material Waste: Waste
Hazardous Categories 1: Not reported
Hazardous Categories 2: Not reported

 Permit Number:
 200678

 Update Date:
 11/02/2012

 Case Number:
 107-21-1

Name: WASTE 342 ORGANIC LIQUIDS W/METALS

Other Information: WASTE ANTIFREEZE

Material Waste: Waste
Hazardous Categories 1: Not reported
Hazardous Categories 2: Not reported

Permit Number: 200678 Update Date: 11/02/2012 Case Number: Not reported

Name: WASTE 513 EMPTY CONTNR(LESS THAN 30 GAL)

Other Information: AEROSOL CANS

Material Waste: Waste
Hazardous Categories 1: Not reported
Hazardous Categories 2: Not reported

Permit Number: 200678 Update Date: 11/02/2012 Case Number: Not reported

Name: WASTE 731 LIQUIDS W PCB - R

Other Information: TRANSFORMER OIL (CONTAINING PCB)

Material Waste: Waste
Hazardous Categories 1: Not reported
Hazardous Categories 2: Not reported

Direction Distance

Elevation Site Database(s) EPA ID Number

SDG&E - RAMONA C & O (Continued)

S106070786

EDR ID Number

Permit Number: 200678
Update Date: 11/02/2012
Case Number: Not reported

Name: WASTE 888 USED OIL FILTERS

Other Information: USED OIL FILTERS

Material Waste: Waste
Hazardous Categories 1: Not reported
Hazardous Categories 2: Not reported

Name: SDG&E - RAMONA C & O

Address: 110 N 14TH ST City,State,Zip: RAMONA, CA 92065

Permit Number: 200678 Business Type: 6HK52

 EPA Id Number:
 CAR000130856

 APN:
 281-181-04-00

 Last HMMD Inspection:
 07/24/2012

 Facility Telephone:
 760-788-4351

 Permit Status:
 OPEN

 Permit Expiration:
 01/31/2013

 Date Last Updated:
 11/02/2012

Facility Owner: SAN DIEGO GAS & ELECTRIC
Facility Mailing Address: 8315 CENTURY PARK CT, CP21L

Facility Mailing City: SAN DIEGO
Facility Mailing State: CA
Facility Mailing Zip: 92123
UST Owner: Not reported

Handle Regulated Hazmat: Y

Own Or Operate UST:
Subject To APSA:
Not reported
Not reported

Generate Haz Waste: Y

Treat Haz Waste: Not reported Generate Medical Waste: Not reported

Inventory Active Permits (not SQG Medical):
Permit Number: 200678
Update Date: 11/02/2012
Case Number: Not reported

Name: ARGON/ CARBON DIOXIDE MIXTURE
Other Information: COMPRESSED GAS MIXTURE

Material Waste: Material Hazardous Categories 1: FIRE Hazardous Categories 2: ACUTE

Permit Number: 200678 Update Date: 11/02/2012 Case Number: Not reported

Name: CARCINOGENS &/OR REPRODUCTIVE TOXINS

Other Information: BELOW STATE DISCLOSURE AMTS ARE/MAY BE ON SITE

Material Waste: Not reported Hazardous Categories 1: Not reported Hazardous Categories 2: Not reported

Permit Number: 200678
Update Date: 11/02/2012
Case Number: Not reported
Name: DIESEL FUEL

Direction Distance

Elevation Site Database(s) EPA ID Number

SDG&E - RAMONA C & O (Continued)

S106070786

EDR ID Number

Other Information: (STORED FOR EMERGENCY GENERATOR)

Material Waste: Material Hazardous Categories 1: FIRE Hazardous Categories 2: ACUTE

Permit Number: 200678
Update Date: 11/02/2012
Case Number: 7782-44-7
Name: OXYGEN GAS
Other Information: Not reported
Material Waste: Material
Hazardous Categories 1: FIRE

Hazardous Categories 2: PRESSURE RELEASE

Permit Number: 200678
Update Date: 11/02/2012
Case Number: Not reported

Name: WASTE 134 AQUEOUS SOL'N W/LESS 10% ORG

Other Information: BRAKE WASHER/ PARTS WASHER

Material Waste: Waste
Hazardous Categories 1: Not reported
Hazardous Categories 2: Not reported

Permit Number: 200678 Update Date: 11/02/2012 Case Number: Not reported

Name: WASTE 221 WASTE OIL & MIXED OIL

Other Information: USED OIL

Material Waste: Waste

Hazardous Categories 1: Not reported

Hazardous Categories 2: Not reported

Permit Number: 200678 Update Date: 11/02/2012 Case Number: Not reported

Name: WASTE 223 UNSPEC OIL CONTAINING WASTE

Other Information: OILY ABSORBENT/RAGS

Material Waste: Waste
Hazardous Categories 1: Not reported
Hazardous Categories 2: Not reported

Permit Number: 200678 Update Date: 11/02/2012 Case Number: Not reported

Name: WASTE 331 OFF-SPEC,AGED,SURPLUS ORGANICS

Other Information: GAS/ DIESEL FUEL WASTE

Material Waste: Waste
Hazardous Categories 1: Not reported
Hazardous Categories 2: Not reported

 Permit Number:
 200678

 Update Date:
 11/02/2012

 Case Number:
 107-21-1

Name: WASTE 342 ORGANIC LIQUIDS W/METALS

Other Information: WASTE ANTIFREEZE

Material Waste: Waste
Hazardous Categories 1: Not reported

Direction Distance

Elevation Site Database(s) EPA ID Number

SDG&E - RAMONA C & O (Continued)

S106070786

EDR ID Number

Hazardous Categories 2: Not reported

Permit Number: 200678 Update Date: 11/02/2012 Case Number: Not reported

Name: WASTE 513 EMPTY CONTNR(LESS THAN 30 GAL)

Other Information: AEROSOL CANS

Material Waste: Waste
Hazardous Categories 1: Not reported
Hazardous Categories 2: Not reported

Permit Number: 200678 Update Date: 11/02/2012 Case Number: Not reported

Name: WASTE 731 LIQUIDS W PCB - R

Other Information: TRANSFORMER OIL (CONTAINING PCB)

Material Waste: Waste
Hazardous Categories 1: Not reported
Hazardous Categories 2: Not reported

Permit Number: 200678 Update Date: 11/02/2012 Case Number: Not reported

Name: WASTE 888 USED OIL FILTERS

Other Information: USED OIL FILTERS

Material Waste: Waste
Hazardous Categories 1: Not reported
Hazardous Categories 2: Not reported

Name: SDG&E - RAMONA C & O

Address: 110 N 14TH ST City,State,Zip: RAMONA, CA 92065

Permit Number: 200678 Business Type: 6HK52

 EPA Id Number:
 CAR000130856

 APN:
 281-181-04-00

 Last HMMD Inspection:
 07/24/2012

 Facility Telephone:
 760-788-4351

 Permit Status:
 OPEN

 Permit Expiration:
 01/31/2013

 Date Last Updated:
 11/02/2012

Facility Owner: SAN DIEGO GAS & ELECTRIC Facility Mailing Address: 8315 CENTURY PARK CT, CP21L

Facility Mailing City: SAN DIEGO
Facility Mailing State: CA
Facility Mailing Zip: 92123
UST Owner: Not reported
Handle Regulated Hazmat: Y

Own Or Operate UST: Not reported Subject To APSA: Not reported

Generate Haz Waste: Y

Treat Haz Waste: Not reported Generate Medical Waste: Not reported

Inventory Active Permits (not SQG Medical):
Permit Number: 200678
Update Date: 11/02/2012

Direction Distance

EDR ID Number Elevation Site Database(s) **EPA ID Number**

SDG&E - RAMONA C & O (Continued)

S106070786

Case Number: Not reported

ARGON/ CARBON DIOXIDE MIXTURE Name: Other Information: COMPRESSED GAS MIXTURE

Material Waste: Material Hazardous Categories 1: **FIRE ACUTE** Hazardous Categories 2:

Permit Number: 200678 Update Date: 11/02/2012 Case Number: Not reported

CARCINOGENS &/OR REPRODUCTIVE TOXINS Name:

BELOW STATE DISCLOSURE AMTS ARE/MAY BE ON SITE Other Information:

Material Waste: Not reported Hazardous Categories 1: Not reported Hazardous Categories 2: Not reported

Permit Number: 200678 Update Date: 11/02/2012 Case Number: Not reported Name: **DIESEL FUEL**

Other Information: (STORED FOR EMERGENCY GENERATOR)

Material Material Waste: Hazardous Categories 1: **FIRE** Hazardous Categories 2: **ACUTE**

Permit Number: 200678 Update Date: 11/02/2012 Case Number: 7782-44-7 Name: **OXYGEN GAS** Other Information: Not reported Material Waste: Material Hazardous Categories 1: **FIRE**

Hazardous Categories 2: PRESSURE RELEASE

Permit Number: 200678 Update Date: 11/02/2012 Case Number: Not reported

WASTE 134 AQUEOUS SOL'N W/LESS 10% ORG Name:

Other Information: BRAKE WASHER/ PARTS WASHER

Material Waste: Waste Hazardous Categories 1: Not reported Hazardous Categories 2: Not reported

Permit Number: 200678 Update Date: 11/02/2012 Case Number: Not reported

Name: WASTE 221 WASTE OIL & MIXED OIL

Other Information: **USED OIL** Material Waste: Waste Hazardous Categories 1: Not reported Hazardous Categories 2: Not reported

Permit Number: 200678 Update Date: 11/02/2012 Case Number: Not reported

WASTE 223 UNSPEC OIL CONTAINING WASTE Name:

Other Information: OILY ABSORBENT/RAGS

Direction Distance

Elevation Site Database(s) EPA ID Number

SDG&E - RAMONA C & O (Continued)

S106070786

EDR ID Number

Material Waste: Waste
Hazardous Categories 1: Not reported
Hazardous Categories 2: Not reported

Permit Number: 200678 Update Date: 11/02/2012 Case Number: Not reported

Name: WASTE 331 OFF-SPEC, AGED, SURPLUS ORGANICS

Other Information: GAS/ DIESEL FUEL WASTE

Material Waste: Waste
Hazardous Categories 1: Not reported
Hazardous Categories 2: Not reported

 Permit Number:
 200678

 Update Date:
 11/02/2012

 Case Number:
 107-21-1

Name: WASTE 342 ORGANIC LIQUIDS W/METALS

Other Information: WASTE ANTIFREEZE

Material Waste: Waste
Hazardous Categories 1: Not reported
Hazardous Categories 2: Not reported

Permit Number: 200678 Update Date: 11/02/2012 Case Number: Not reported

Name: WASTE 513 EMPTY CONTNR(LESS THAN 30 GAL)

Other Information: AEROSOL CANS

Material Waste: Waste
Hazardous Categories 1: Not reported
Hazardous Categories 2: Not reported

Permit Number: 200678 Update Date: 11/02/2012 Case Number: Not reported

Name: WASTE 731 LIQUIDS W PCB - R

Other Information: TRANSFORMER OIL (CONTAINING PCB)

Material Waste: Waste
Hazardous Categories 1: Not reported
Hazardous Categories 2: Not reported

Permit Number: 200678 Update Date: 11/02/2012 Case Number: Not reported

Name: WASTE 888 USED OIL FILTERS

Other Information: USED OIL FILTERS

Material Waste: Waste
Hazardous Categories 1: Not reported
Hazardous Categories 2: Not reported

 Name:
 SDG&E - RAMONA C & O

 Address:
 110 N 14TH ST

 City,State,Zip:
 RAMONA, CA 92065

 Permit Number:
 200678

 Business Type:
 6HK52

 EPA Id Number:
 CAR000130856

 APN:
 281-181-04-00

Direction Distance

Elevation Site Database(s) EPA ID Number

SDG&E - RAMONA C & O (Continued)

S106070786

EDR ID Number

 Last HMMD Inspection:
 07/24/2012

 Facility Telephone:
 760-788-4351

 Permit Status:
 OPEN

 Permit Expiration:
 01/31/2013

 Date Last Updated:
 11/02/2012

Facility Owner: SAN DIEGO GAS & ELECTRIC Facility Mailing Address: 8315 CENTURY PARK CT, CP21L

Facility Mailing City: SAN DIEGO Facility Mailing State: CA Facility Mailing Zip: 92123 UST Owner: Not reported Handle Regulated Hazmat: Not reported Own Or Operate UST: Not reported Subject To APSA: Not reported Generate Haz Waste: Not reported Treat Haz Waste: Not reported Generate Medical Waste: Not reported

Inventory Active Permits (not SQG Medical):
Permit Number: 200678
Update Date: 11/02/2012
Case Number: Not reported

Name: ARGON/ CARBON DIOXIDE MIXTURE

Other Information: COMPRESSED GAS MIXTURE

Material Waste: Material Hazardous Categories 1: FIRE Hazardous Categories 2: ACUTE

Permit Number: 200678 Update Date: 11/02/2012 Case Number: Not reported

Name: CARCINOGENS &/OR REPRODUCTIVE TOXINS

Other Information: BELOW STATE DISCLOSURE AMTS ARE/MAY BE ON SITE

Material Waste: Not reported Hazardous Categories 1: Not reported Hazardous Categories 2: Not reported

Permit Number: 200678
Update Date: 11/02/2012
Case Number: Not reported
Name: DIESEL FUEL

Other Information: (STORED FOR EMERGENCY GENERATOR)

Material Waste: Material Hazardous Categories 1: FIRE Hazardous Categories 2: ACUTE

Permit Number: 200678
Update Date: 11/02/2012
Case Number: 7782-44-7
Name: OXYGEN GAS
Other Information: Not reported
Material Waste: Material
Hazardous Categories 1: FIRE

Hazardous Categories 2: PRESSURE RELEASE

Permit Number: 200678 Update Date: 11/02/2012 Case Number: Not reported

Direction Distance

Elevation Site Database(s) EPA ID Number

SDG&E - RAMONA C & O (Continued)

S106070786

EDR ID Number

Name: WASTE 134 AQUEOUS SOL'N W/LESS 10% ORG

Other Information: BRAKE WASHER/ PARTS WASHER

Material Waste: Waste
Hazardous Categories 1: Not reported
Hazardous Categories 2: Not reported

Permit Number: 200678 Update Date: 11/02/2012 Case Number: Not reported

Name: WASTE 221 WASTE OIL & MIXED OIL

Other Information: USED OIL

Material Waste: Waste

Hazardous Categories 1: Not reported

Hazardous Categories 2: Not reported

Permit Number: 200678 Update Date: 11/02/2012 Case Number: Not reported

Name: WASTE 223 UNSPEC OIL CONTAINING WASTE

Other Information: OILY ABSORBENT/RAGS

Material Waste: Waste
Hazardous Categories 1: Not reported
Hazardous Categories 2: Not reported

Permit Number: 200678 Update Date: 11/02/2012 Case Number: Not reported

Name: WASTE 331 OFF-SPEC,AGED,SURPLUS ORGANICS

Other Information: GAS/ DIESEL FUEL WASTE

Material Waste: Waste
Hazardous Categories 1: Not reported
Hazardous Categories 2: Not reported

 Permit Number:
 200678

 Update Date:
 11/02/2012

 Case Number:
 107-21-1

Name: WASTE 342 ORGANIC LIQUIDS W/METALS

Other Information: WASTE ANTIFREEZE

Material Waste: Waste
Hazardous Categories 1: Not reported
Hazardous Categories 2: Not reported

Permit Number: 200678
Update Date: 11/02/2012
Case Number: Not reported

Name: WASTE 513 EMPTY CONTNR(LESS THAN 30 GAL)

Other Information: AEROSOL CANS

Material Waste: Waste
Hazardous Categories 1: Not reported
Hazardous Categories 2: Not reported

Permit Number: 200678
Update Date: 11/02/2012
Case Number: Not reported

Name: WASTE 731 LIQUIDS W PCB - R

Other Information: TRANSFORMER OIL (CONTAINING PCB)

Material Waste: Waste

Direction Distance

Elevation Site Database(s) EPA ID Number

SDG&E - RAMONA C & O (Continued)

S106070786

EDR ID Number

Hazardous Categories 1: Not reported Hazardous Categories 2: Not reported

Permit Number: 200678 Update Date: 11/02/2012 Case Number: Not reported

Name: WASTE 888 USED OIL FILTERS

Other Information: USED OIL FILTERS

Material Waste: Waste
Hazardous Categories 1: Not reported
Hazardous Categories 2: Not reported

Name: SDG&E - RAMONA C & O

Address: 110 N 14TH ST City,State,Zip: RAMONA, CA 92065

Permit Number: 200678 Business Type: 6HK52

 EPA Id Number:
 CAR000130856

 APN:
 281-181-04-00

 Last HMMD Inspection:
 07/24/2012

 Facility Telephone:
 760-788-4351

 Permit Status:
 OPEN

 Permit Expiration:
 01/31/2013

 Date Last Updated:
 11/02/2012

Facility Owner: SAN DIEGO GAS & ELECTRIC
Facility Mailing Address: 8315 CENTURY PARK CT, CP21L

Facility Mailing City: SAN DIEGO

Facility Mailing State: CA
Facility Mailing Zip: 92123
UST Owner: Not reported

Handle Regulated Hazmat: Y

Own Or Operate UST: Not reported Subject To APSA: Not reported

Generate Haz Waste: Y

Treat Haz Waste: Not reported Generate Medical Waste: Not reported

Inventory Active Permits (not SQG Medical):
Permit Number: 200678
Update Date: 11/02/2012
Case Number: Not reported

Name: ARGON/ CARBON DIOXIDE MIXTURE

Other Information: COMPRESSED GAS MIXTURE

Material Waste: Material Hazardous Categories 1: FIRE Hazardous Categories 2: ACUTE

Permit Number: 200678 Update Date: 11/02/2012 Case Number: Not reported

Name: CARCINOGENS &/OR REPRODUCTIVE TOXINS

Other Information: BELOW STATE DISCLOSURE AMTS ARE/MAY BE ON SITE

Material Waste: Not reported Hazardous Categories 1: Not reported Hazardous Categories 2: Not reported

Permit Number: 200678

Direction Distance

Elevation Site Database(s) EPA ID Number

SDG&E - RAMONA C & O (Continued)

S106070786

EDR ID Number

Update Date: 11/02/2012
Case Number: Not reported
Name: DIESEL FUEL

Other Information: (STORED FOR EMERGENCY GENERATOR)

Material Waste: Material Hazardous Categories 1: FIRE Hazardous Categories 2: ACUTE

Permit Number: 200678
Update Date: 11/02/2012
Case Number: 7782-44-7
Name: OXYGEN GAS
Other Information: Not reported
Material Waste: Material
Hazardous Categories 1: FIRE

Hazardous Categories 2: PRESSURE RELEASE

Permit Number: 200678 Update Date: 11/02/2012 Case Number: Not reported

Name: WASTE 134 AQUEOUS SOL'N W/LESS 10% ORG

Other Information: BRAKE WASHER/ PARTS WASHER

Material Waste: Waste

Hazardous Categories 1: Not reported Hazardous Categories 2: Not reported

Permit Number: 200678 Update Date: 11/02/2012 Case Number: Not reported

Name: WASTE 221 WASTE OIL & MIXED OIL

Other Information: USED OIL

Material Waste: Waste

Hazardous Categories 1: Not reported

Hazardous Categories 2: Not reported

Permit Number: 200678 Update Date: 11/02/2012 Case Number: Not reported

Name: WASTE 223 UNSPEC OIL CONTAINING WASTE

Other Information: OILY ABSORBENT/RAGS

Material Waste: Waste
Hazardous Categories 1: Not reported
Hazardous Categories 2: Not reported

Permit Number: 200678 Update Date: 11/02/2012 Case Number: Not reported

Name: WASTE 331 OFF-SPEC,AGED,SURPLUS ORGANICS

Other Information: GAS/ DIESEL FUEL WASTE

Material Waste: Waste

Hazardous Categories 1: Not reported Not reported Not reported

 Permit Number:
 200678

 Update Date:
 11/02/2012

 Case Number:
 107-21-1

Name: WASTE 342 ORGANIC LIQUIDS W/METALS

Direction Distance

Elevation Site Database(s) EPA ID Number

SDG&E - RAMONA C & O (Continued)

S106070786

EDR ID Number

Other Information: WASTE ANTIFREEZE

Material Waste: Waste
Hazardous Categories 1: Not reported
Hazardous Categories 2: Not reported

Permit Number: 200678 Update Date: 11/02/2012 Case Number: Not reported

Name: WASTE 513 EMPTY CONTNR(LESS THAN 30 GAL)

Other Information: AEROSOL CANS

Material Waste: Waste
Hazardous Categories 1: Not reported
Hazardous Categories 2: Not reported

Permit Number: 200678 Update Date: 11/02/2012 Case Number: Not reported

Name: WASTE 731 LIQUIDS W PCB - R

Other Information: TRANSFORMER OIL (CONTAINING PCB)

Material Waste: Waste
Hazardous Categories 1: Not reported
Hazardous Categories 2: Not reported

Permit Number: 200678 Update Date: 11/02/2012 Case Number: Not reported

Name: WASTE 888 USED OIL FILTERS

Other Information: USED OIL FILTERS

Material Waste: Waste
Hazardous Categories 1: Not reported
Hazardous Categories 2: Not reported

Name: SDG&E - RAMONA C & O

Address: 110 N 14TH ST City, State, Zip: RAMONA, CA 92065

 Permit Number:
 200678

 Business Type:
 6HK52

 EPA Id Number:
 CAR000130856

 APN:
 281-181-04-00

 Last HMMD Inspection:
 07/24/2012

 Facility Telephone:
 760-788-4351

 Permit Status:
 OPEN

 Permit Expiration:
 01/31/2013

 Date Last Updated:
 11/02/2012

Facility Owner: SAN DIEGO GAS & ELECTRIC
Facility Mailing Address: 8315 CENTURY PARK CT, CP21L

Facility Mailing City: SAN DIEGO
Facility Mailing State: CA
Facility Mailing Zip: 92123
UST Owner: Not reported

Handle Regulated Hazmat: Y

Own Or Operate UST: Not reported Subject To APSA: Not reported Generate Haz Waste: Y

Treat Haz Waste: Not reported

Generate Medical Waste: Not reported

Direction Distance

Elevation Site Database(s) EPA ID Number

SDG&E - RAMONA C & O (Continued)

S106070786

EDR ID Number

Inventory Active Permits (not SQG Medical):
Permit Number: 200678
Update Date: 11/02/2012
Case Number: Not reported

Name: ARGON/ CARBON DIOXIDE MIXTURE

Other Information: COMPRESSED GAS MIXTURE

Material Waste: Material Hazardous Categories 1: FIRE Hazardous Categories 2: ACUTE

Permit Number: 200678 Update Date: 11/02/2012 Case Number: Not reported

Name: CARCINOGENS &/OR REPRODUCTIVE TOXINS

Other Information: BELOW STATE DISCLOSURE AMTS ARE/MAY BE ON SITE

Material Waste: Not reported Hazardous Categories 1: Not reported Hazardous Categories 2: Not reported

Permit Number: 200678
Update Date: 11/02/2012
Case Number: Not reported
Name: DIESEL FUEL

Other Information: (STORED FOR EMERGENCY GENERATOR)

Material Waste: Material Hazardous Categories 1: FIRE Hazardous Categories 2: ACUTE

Permit Number: 200678
Update Date: 11/02/2012
Case Number: 7782-44-7
Name: OXYGEN GAS
Other Information: Not reported
Material Waste: Material
Hazardous Categories 1: FIRE

Hazardous Categories 2: PRESSURE RELEASE

Permit Number: 200678
Update Date: 11/02/2012
Case Number: Not reported

Name: WASTE 134 AQUEOUS SOL'N W/LESS 10% ORG

Other Information: BRAKE WASHER/ PARTS WASHER

Material Waste: Waste
Hazardous Categories 1: Not reported
Hazardous Categories 2: Not reported

Permit Number: 200678
Update Date: 11/02/2012
Case Number: Not reported

Name: WASTE 221 WASTE OIL & MIXED OIL

Other Information: USED OIL
Material Waste: Waste
Hazardous Categories 1: Not reported
Hazardous Categories 2: Not reported

 Permit Number:
 200678

 Update Date:
 11/02/2012

Direction Distance

EDR ID Number Elevation Site Database(s) **EPA ID Number**

SDG&E - RAMONA C & O (Continued)

S106070786

Case Number: Not reported

WASTE 223 UNSPEC OIL CONTAINING WASTE Name:

Other Information: OILY ABSORBENT/RAGS

Material Waste: Waste Hazardous Categories 1: Not reported Not reported Hazardous Categories 2:

Permit Number: 200678 Update Date: 11/02/2012 Case Number: Not reported

WASTE 331 OFF-SPEC, AGED, SURPLUS ORGANICS Name:

Other Information: GAS/ DIESEL FUEL WASTE

Material Waste: Waste Hazardous Categories 1: Not reported Hazardous Categories 2: Not reported

Permit Number: 200678 11/02/2012 Update Date: Case Number: 107-21-1

WASTE 342 ORGANIC LIQUIDS W/METALS Name:

Other Information: WASTE ANTIFREEZE

Material Waste: Waste Hazardous Categories 1: Not reported Hazardous Categories 2: Not reported

Permit Number: 200678 Update Date: 11/02/2012 Case Number: Not reported

WASTE 513 EMPTY CONTNR(LESS THAN 30 GAL) Name:

Other Information: **AEROSOL CANS**

Material Waste: Waste Hazardous Categories 1: Not reported Hazardous Categories 2: Not reported

Permit Number: 200678 Update Date: 11/02/2012 Case Number: Not reported

WASTE 731 LIQUIDS W PCB - R Name:

Other Information: TRANSFORMER OIL (CONTAINING PCB)

Material Waste: Waste Hazardous Categories 1: Not reported Hazardous Categories 2: Not reported

Permit Number: 200678 Update Date: 11/02/2012 Case Number: Not reported

Name: WASTE 888 USED OIL FILTERS

Other Information: **USED OIL FILTERS**

Material Waste: Waste Hazardous Categories 1: Not reported Hazardous Categories 2: Not reported

Direction Distance

Distance Elevation Site EDR ID Number

EDR ID Number

EPA ID Number

D10 RAMONA DISPOSAL SERVICE CERS HAZ WASTE S113034830

SSW 110 14TH ST CERS TANKS N/A

< 1/8 RAMONA, CA 92065 HAZNET 0.065 mi. CERS

0.065 mi. 342 ft. Site 2 of 4 in cluster D

Relative: CERS HAZ WASTE:

 Higher
 Name:
 SDG&E - RAMONA C & O

 Actual:
 Address:
 110 14TH ST

 Actual:
 Address:
 110 14TH ST

 1413 ft.
 City,State,Zip:
 RAMONA, CA 92065

Site ID: 152105 CERS ID: 10375216

CERS Description: Hazardous Waste Generator

CERS TANKS:

Name: SDG&E - RAMONA C & O

Address: 110 14TH ST City,State,Zip: RAMONA, CA 92065

Site ID: 152105 CERS ID: 10375216

CERS Description: Aboveground Petroleum Storage

HAZNET:

Name: RAMONA DISPOSAL SERVICE

Address: 110 14TH ST Address 2: Not reported

City,State,Zip: RAMONA, CA 920650000
Contact: INACTIVE USE CAL000017462

Telephone:

Mailing Name: Not reported Mailing Address: PO BOX 1187

Year: 1998

Gepaid: CAL000034052 TSD EPA ID: CAT080025711

CA Waste Code: 134 - Aqueous solution with total organic residues less than 10 percent

Disposal Method: R01 - Recycler

Tons: 1.26

Year: 1997

 Gepaid:
 CAL000034052

 TSD EPA ID:
 CAT080013352

CA Waste Code: 135 - Unspecified aqueous solution

Disposal Method: R01 - Recycler

Tons: 0.231

Year: 1993

 Gepaid:
 CAL000034052

 TSD EPA ID:
 CAT080013352

CA Waste Code: 221 - Waste oil and mixed oil

Disposal Method: R01 - Recycler

Tons: 0.19

Additional Info:

Year: 1993

Gen EPA ID: CAL000034052

HWTS

Direction Distance

EDR ID Number Elevation Site Database(s) **EPA ID Number**

RAMONA DISPOSAL SERVICE (Continued)

S113034830

Shipment Date: 19931206 9/14/1995 0:00:00 Creation Date: Receipt Date: 19931211 Manifest ID: 93255305 Trans EPA ID: CAD983618513 Trans Name: Not reported Trans 2 EPA ID: CAD040370645 Trans 2 Name: Not reported TSDF EPA ID: CAT080013352 Trans Name: Not reported TSDF Alt EPA ID: Not reported Not reported TSDF Alt Name:

CA Waste Code: 221 - Waste oil and mixed oil

RCRA Code: Not reported R01 - Recycler Disposal Method:

Quantity Tons: 0.19 Waste Quantity: 50 Quantity Unit: G

Additional Code 1: Not reported Additional Code 2: Not reported Additional Code 3: Not reported Additional Code 4: Not reported Additional Code 5: Not reported

Additional Info:

Year: 1998

Gen EPA ID: CAL000034052

Shipment Date: 19980625 Creation Date: 9/3/1998 0:00:00 Receipt Date: 19980702 Manifest ID: 98018867 Trans EPA ID: CAR000011205 Trans Name: Not reported Trans 2 EPA ID: Not reported Not reported Trans 2 Name: CAT080025711 TSDF EPA ID: Trans Name: Not reported TSDF Alt EPA ID: Not reported Not reported TSDF Alt Name:

CA Waste Code: 134 - Aqueous solution with <10% total organic residues

RCRA Code: Not reported Disposal Method: R01 - Recycler

1.26 **Quantity Tons:** Waste Quantity: 300 Quantity Unit:

Additional Code 1: Not reported Additional Code 2: Not reported Additional Code 3: Not reported Additional Code 4: Not reported Additional Code 5: Not reported

Additional Info:

Year: 1997

Gen EPA ID: CAL000034052

Direction Distance

Elevation Site Database(s) EPA ID Number

RAMONA DISPOSAL SERVICE (Continued)

S113034830

EDR ID Number

Shipment Date: 19970806 7/23/1998 0:00:00 Creation Date: Receipt Date: 19970807 Manifest ID: 96806852 Trans EPA ID: CAD028277036 Trans Name: Not reported Trans 2 EPA ID: Not reported Trans 2 Name: Not reported TSDF EPA ID: CAT080013352 Trans Name: Not reported CAT080013352 TSDF Alt EPA ID: TSDF Alt Name: Not reported

CA Waste Code: 135 - Unspecified aqueous solution

RCRA Code: Not reported
Disposal Method: R01 - Recycler

Quantity Tons:0.231Waste Quantity:55Quantity Unit:G

Additional Code 1: Not reported Additional Code 2: Not reported Additional Code 3: Not reported Additional Code 4: Not reported Additional Code 5: Not reported

CERS:

Name: SDG&E - RAMONA C & O

Address: 110 14TH ST City,State,Zip: RAMONA, CA 92065

Site ID: 152105 CERS ID: 10375216

CERS Description: Chemical Storage Facilities

Evaluation:

Eval General Type: Compliance Evaluation Inspection

Eval Date: 08-22-2017 Violations Found: No

Eval Type: Routine done by local agency

Eval Notes: Inspector: Griffin Donelle Inspection ID:5746136
Eval Division: San Diego County Department of Env Health

Eval Program: HW
Eval Source: CERS

Eval General Type: Compliance Evaluation Inspection

Eval Date: 09-23-2015

Violations Found: No

Eval Type: Routine done by local agency

Eval Notes: Inspector: Fitzmaurice Mark Inspection ID:4721127
Eval Division: San Diego County Department of Env Health

Eval Program: APSA Eval Source: CERS

Eval General Type: Compliance Evaluation Inspection

Eval Date: 11-15-2019

Violations Found: No

Eval Type: Routine done by local agency

Eval Notes: Inspector: Denslow Vikki Inspection ID:6245421
Eval Division: San Diego County Department of Env Health

Direction Distance

Elevation Site Database(s) EPA ID Number

RAMONA DISPOSAL SERVICE (Continued)

S113034830

EDR ID Number

Eval Program: HW
Eval Source: CERS

Eval General Type: Compliance Evaluation Inspection

Eval Date: 11-15-2019

Violations Found: No

Eval Type: Routine done by local agency

Eval Notes: Inspector: Denslow Vikki Inspection ID:6245421
Eval Division: San Diego County Department of Env Health

Eval Program: HMRRP Eval Source: CERS

Eval General Type: Compliance Evaluation Inspection

Eval Date: 08-22-2017

Violations Found: No

Eval Type: Routine done by local agency

Eval Notes: Inspector: Griffin Donelle Inspection ID:5746136
Eval Division: San Diego County Department of Env Health

Eval Program: HMRRP Eval Source: CERS

Eval General Type: Compliance Evaluation Inspection

Eval Date: 09-23-2015

Violations Found: No

Eval Type: Routine done by local agency

Eval Notes: Inspector: Fitzmaurice Mark Inspection ID:4721127
Eval Division: San Diego County Department of Env Health

Eval Program: HMRRP Eval Source: CERS

Eval General Type: Compliance Evaluation Inspection

Eval Date: 11-15-2019

Violations Found: No

Eval Type: Routine done by local agency

Eval Notes: Inspector: Denslow Vikki Inspection ID:6245421
Eval Division: San Diego County Department of Env Health

Eval Program: APSA Eval Source: CERS

Eval General Type: Compliance Evaluation Inspection

Eval Date: 08-22-2017

Violations Found: No

Eval Type: Routine done by local agency

Eval Notes: Inspector: Griffin Donelle Inspection ID:5746136
Eval Division: San Diego County Department of Env Health

Eval Program: APSA Eval Source: CERS

Eval General Type: Compliance Evaluation Inspection

Eval Date: 09-23-2015

Violations Found: No

Eval Type: Routine done by local agency

Eval Notes: Inspector: Fitzmaurice Mark Inspection ID:4721127
Eval Division: San Diego County Department of Env Health

Eval Program: HW
Eval Source: CERS

Direction Distance Elevation

Site Database(s) EPA ID Number

RAMONA DISPOSAL SERVICE (Continued)

S113034830

EDR ID Number

Coordinates:

Site ID: 152105

Facility Name: SDG&E - RAMONA C & O

Env Int Type Code: HWG
Program ID: 10375216
Coord Name: Not reported
Ref Point Type Desc: Unknown
Latitude: 33.040810
Longitude: -116.876068

Affiliation:

Affiliation Type Desc: Parent Corporation

Entity Name: SDG&E Entity Title: Not reported Affiliation Address: Not reported Affiliation City: Not reported Affiliation State: Not reported Affiliation Country: Not reported Not reported Affiliation Zip: Affiliation Phone: Not reported

Affiliation Type Desc: Property Owner

Entity Name: SDG&E
Entity Title: Not reported

Affiliation Address: 8315 CENTURY PARK CT, CP21L

Affiliation City: SAN DIEGO

Affiliation State: CA

Affiliation Country: United States
Affiliation Zip: 92123

Affiliation Phone: (858) 650-6171

Affiliation Type Desc: CUPA District

Entity Name: San Diego County Env Health

Entity Title: Not reported
Affiliation Address: PO Box 129261
Affiliation City: San Diego
Affiliation State: CA

Affiliation Country: Not reported
Affiliation Zip: 92112-9261
Affiliation Phone: (858) 505-6880

Affiliation Type Desc: **Document Preparer Entity Name:** JENNIFER DAVIS Entity Title: Not reported Affiliation Address: Not reported Affiliation City: Not reported Affiliation State: Not reported Affiliation Country: Not reported Affiliation Zip: Not reported Affiliation Phone: Not reported

Affiliation Type Desc: Environmental Contact Entity Name: JENNIFER DAVIS Entity Title: Not reported

Affiliation Address: 571 ENTERPRISE ST

Affiliation City: ESCONDIDO

Direction Distance

Elevation Site Database(s) **EPA ID Number**

RAMONA DISPOSAL SERVICE (Continued)

S113034830

EDR ID Number

Affiliation State: CA

Not reported Affiliation Country: Affiliation Zip: 92029 Affiliation Phone: Not reported

Affiliation Type Desc: Identification Signer Entity Name: JENNIFER DAVIS

Entity Title: **ENVIRONMENTAL SPECIALIST**

Affiliation Address: Not reported Affiliation City: Not reported Affiliation State: Not reported Affiliation Country: Not reported Affiliation Zip: Not reported Affiliation Phone: Not reported

Affiliation Type Desc: Legal Owner **Entity Name:** SDG&E Entity Title: Not reported

8315 CENTURY PARK CT, CP21L Affiliation Address:

Affiliation City: SAN DIEGO

Affiliation State: CA

United States Affiliation Country: Affiliation Zip: 92123

(858) 650-6171 Affiliation Phone:

Affiliation Type Desc: **Facility Mailing Address** Entity Name: Mailing Address **Entity Title:** Not reported

Affiliation Address: 8315 CENTURY PARK CT, CP21L

Affiliation City: SAN DIEGO

Affiliation State: CA

Affiliation Country: Not reported Affiliation Zip: 92123 Affiliation Phone: Not reported

Affiliation Type Desc: Operator

Entity Name: SDG&E - RAMONA C & O

Entity Title: Not reported Affiliation Address: Not reported Affiliation City: Not reported Affiliation State: Not reported Affiliation Country: Not reported Affiliation Zip: Not reported (760) 738-6751 Affiliation Phone:

HWTS:

RAMONA DISPOSAL SERVICE Name:

Address: 110 14TH ST Address 2: Not reported

City,State,Zip: RAMONA, CA 920650000

CAL000034052 EPA ID: Inactive Date: 01/01/1900 Create Date: 05/16/1990 08/18/1999 Last Act Date: Mailing Name: Not reported PO BOX 1187 Mailing Address:

Direction Distance

EDR ID Number Elevation Site Database(s) **EPA ID Number**

RAMONA DISPOSAL SERVICE (Continued)

S113034830

Mailing Address 2: Not reported

RAMONA, CA 920650000 Mailing City, State, Zip:

Owner Name: **OLD CORP** Owner Address: PO BOX 1187 Owner Address 2: Not reported

Owner City, State, Zip: RAMONA, CA 920650000 Contact Name: INACTIVE USE CAL000017462

Contact Address:

Contact Address 2: Not reported City, State, Zip: --, 99 --

D11 RAMONA DISPOSAL SERVICE LUST S100943200

SSW SAN DIEGO CO. SAM 110 14TH ST N/A

< 1/8 San Diego Co. HMMD

RAMONA, CA 92065 0.065 mi. **SWEEPS UST**

CHMIRS 342 ft. Site 3 of 4 in cluster D **HIST CORTESE** Relative: SAN DIEGO CO LOP Higher **CERS**

Actual:

LUST: 1413 ft. Name: JEMCO EQUIPMENT CORPORATION

Address: 110 14TH ST

RAMONA, CA 920652117 City, State, Zip: SAN DIEGO COUNTY LOP Lead Agency:

Case Type: **LUST Cleanup Site**

Geo Track: http://geotracker.waterboards.ca.gov/profile report.asp?global id=T0607302442

T0607302442 Global Id: 33.0406533 Latitude: Longitude: -116.8764961

Status: Completed - Case Closed

Status Date: 12/13/2002 Case Worker: Not reported RB Case Number: 9UT3676 Local Agency: Not reported File Location: Local Agency Local Case Number: H30851-001

Potential Media Affect: Aguifer used for drinking water supply

Potential Contaminants of Concern: Diesel Site History: Not reported

LUST:

Global Id: T0607302442 **ENFORCEMENT** Action Type: Date: 12/13/2002

Action: Closure/No Further Action Letter

Global Id: T0607302442 Action Type: Other Date: 06/25/1998 Action: Leak Reported

Global Id: T0607302442 Action Type: Other 06/20/1998 Date: Action: Leak Began

Global Id: T0607302442

Direction Distance

EDR ID Number Elevation Site Database(s) **EPA ID Number**

RAMONA DISPOSAL SERVICE (Continued)

S100943200

Action Type: Other Date: 06/20/1998 Action: Leak Discovery

Global Id: T0607302442 Action Type: **ENFORCEMENT** Date: 08/06/1998

Action: Notice of Responsibility

Global Id: T0607302442 Action Type: Other 06/20/1998 Date: Action: Leak Stopped

LUST:

Global Id: T0607302442

Status: Open - Case Begin Date

Status Date: 06/20/1998

T0607302442 Global Id:

Completed - Case Closed Status:

Status Date: 12/13/2002

LUST REG 9:

Region:

Status: Preliminary site assessment workplan submitted

Case Number: 9UT3676 H30851-001 Local Case: Diesel Substance: Qty Leaked: Abate Method: Not reported

Local Agency: San Diego Tank Closure How Found: How Stopped: Close Tank Source: Tank Cause: Corrosion Lead Agency: Local Agency Case Type: Soil only 06/25/1998 Date Found: Date Stopped: 06/25/1998 Confirm Date: 07/15/1998 8/6/98 Submit Workplan: Prelim Assess: / /

Desc Pollution: Not reported

Remed Plan: //

Not reported Remed Action: Began Monitor: Not reported Release Date: 06/28/1998 Enforce Date: Not reported Closed Date: Not reported Not reported Enforce Type: Pilot Program: LOP Basin Number: 905.41 GW Depth: 25' Beneficial Use: MUNBU

Direction Distance

Elevation Site Database(s) EPA ID Number

RAMONA DISPOSAL SERVICE (Continued)

S100943200

EDR ID Number

NPDES Number: Not reported

Priority: Low priority. Priority ranking can change over time.

File Dispn: Administratively opened on database, however no file physically exists

Interim Remedial Actions:

Cleanup and Abatement order Number:

Waste Discharge Requirement Number:

Not reported

Not reported

SAN DIEGO CO. SAM:

Name: JEMCO EQUIPMENT CORPORATION

Address: 110 14TH ST

City, State, Zip: RAMONA, CA 920652117

Case Number: H30851-001

Agency: DEH Site Assessment & Mitigation

Funding: LOP - Federal Fund

Facility Type: Drinking Water Aquifer Impacted

Facility Status: Closed Case
Date: 12/13/2002
Date Began: 6/20/1998

HMMD SAN DIEGO:

Name: JEMCO EQUIPMENT CORPORATION

Address: 110 14TH ST

City, State, Zip: RAMONA, CA 92065

Permit Number: 130851
Business Type: Not reported
EPA Id Number: CAL000034052
APN: 281-181-04-00
Last HMMD Inspection: 05/08/1998
Facility Telephone: 619-789-0516
Permit Status: INAC

Permit Expiration: Not reported
Date Last Updated: 11/02/2012

Facility Owner: JEM CO EQUIPMENT CORP

Facility Mailing Address: P O BOX 1187
Facility Mailing City: RAMONA
Facility Mailing State: CA
Facility Mailing Zip: 92065-0862
UST Owner: Not reported

Handle Regulated Hazmat: Not reported Own Or Operate UST: Not reported Subject To APSA: Not reported Generate Haz Waste: Not reported Treat Haz Waste: Not reported Generate Medical Waste: Not reported

UST:

UST Name: UNDERGROUND TANK 130851 T001

Last Update: 2012-11-02 14:17:38

Permit Number: 130851
Tank Type: SINGLE WALL
Additional Id: 1 DIESEL
Capacity Gallons: 10000
UST Contents: DIESEL
Other Content Info: DIESEL
Reg Status: REMOVED

Remove Close Date: 1998-06-25 00:00:00

Year Installed: Not reported

Direction Distance

EDR ID Number Elevation Site Database(s) **EPA ID Number**

RAMONA DISPOSAL SERVICE (Continued)

S100943200

SINGLE WALL Pipe Type: **PRESSURE** Delivery System:

Monitor Code: 05

UST Monitor Method: SW TANK DW PIPE W/ POS SHUTOFF-ALARM ON LLD W/ SIRS:SIR ANALY

MONTHLY, TANK TEST BIENNIALLY, PIPE TEST ANN 0.1 G/HR OR MO 0.2 G/HR

UST Name: UNDERGROUND TANK 130851 T002

Last Update: 2012-11-02 14:17:38

Permit Number: 130851 SINGLE WALL Tank Type:

Additional Id: 2 Capacity Gallons: 550 UST Contents:

Not reported Other Content Info: WASTE OIL **REMOVED** Reg Status:

Remove Close Date: 1998-06-25 00:00:00

Year Installed: Not reported Pipe Type: Not reported Delivery System: Not reported

Monitor Code: 05

UST Monitor Method: SW TANK DW PIPE W/ POS SHUTOFF-ALARM ON LLD W/ SIRS:SIR ANALY

MONTHLY, TANK TEST BIENNIALLY, PIPE TEST ANN 0.1 G/HR OR MO 0.2 G/HR

SWEEPS UST:

Name: JEMCO EQUIPMENT CORPORATION

Address: 110 14TH ST City: **RAMONA** Status: Active Comp Number: 30851 Number: 9

Board Of Equalization: Not reported Referral Date: Not reported 06-26-92 Action Date: Created Date: 02-29-88 Owner Tank Id: Not reported

SWRCB Tank Id: 37-000-030851-000001

Tank Status: Α 10000 Capacity: Active Date: Not reported Tank Use: M.V. FUEL

STG: Content: **OTHER** Number Of Tanks:

JEMCO EQUIPMENT CORPORATION Name:

Address: 110 14TH ST **RAMONA** City: Status: Active Comp Number: 30851 Number:

Board Of Equalization: Not reported Referral Date: Not reported Action Date: 06-26-92 Created Date: 02-29-88 Owner Tank Id: Not reported

37-000-030851-000002 SWRCB Tank Id:

MAP FINDINGS Map ID Direction

Distance

Elevation Site Database(s) **EPA ID Number**

RAMONA DISPOSAL SERVICE (Continued)

S100943200

EDR ID Number

Tank Status: 550 Capacity:

Active Date: Not reported Tank Use: PETROLEUM.

STG: Ρ

Content: Not reported Not reported Number Of Tanks:

CHMIRS:

Name: Not reported

110 14TH ST Address:

City, State, Zip: RAMONA, CA 92065

OES Incident Number: 08-0870 01/28/2008 OES notification: OES Date: Not reported OES Time: Not reported **Date Completed:** Not reported Property Use: Not reported Agency Id Number: Not reported Agency Incident Number: Not reported Time Notified: Not reported Not reported Time Completed: Surrounding Area: Not reported Not reported Estimated Temperature:

Property Management: Not reported More Than Two Substances Involved?: Not reported Resp Agncy Personel # Of Decontaminated: Not reported Responding Agency Personel # Of Injuries: Not reported Responding Agency Personel # Of Fatalities: Not reported Others Number Of Decontaminated: Not reported Others Number Of Injuries: Not reported Others Number Of Fatalities: Not reported Vehicle Make/year: Not reported Vehicle License Number: Not reported Vehicle State: Not reported Vehicle Id Number: Not reported Not reported

CA DOT PUC/ICC Number:

Company Name:

Reporting Officer Name/ID: Not reported Report Date: Not reported Facility Telephone: Not reported Waterway Involved: Yes Waterway: Storm Drain Spill Site: Merchant/Business Cleanup By: Contractor

Containment: Not reported What Happened: Not reported Type: Not reported Measure: Gal(s) Other: Not reported Date/Time: 1230 Year: 2008

San Diego Gas and Electric Agency:

1/28/2008 Incident Date:

Admin Agency: San Diego County Health Services Dept.

Not reported

Amount: Not reported

Contained: Yes

Direction Distance

Elevation Site Database(s) EPA ID Number

RAMONA DISPOSAL SERVICE (Continued)

S100943200

EDR ID Number

Site Type: Storm Drain E Date: Not reported Substance: Diesel Fuel

Quantity Released:

Unknown: Not reported Substance #2: Not reported Substance #3: Not reported

Evacuations: 0
Number of Injuries: 0
Number of Fatalities: 0

#1 Pipeline: Not reported #2 Pipeline: Not reported #3 Pipeline: Not reported #1 Vessel >= 300 Tons: Not reported #2 Vessel >= 300 Tons: Not reported #3 Vessel >= 300 Tons: Not reported Evacs: Not reported Injuries: Not reported Fatals: Not reported Comments: Not reported

Description: RP states that a vendor truck was leaking fuel

which caused a release of less than one gallon

down a storm drain.

HIST CORTESE:

edr_fname: RAMONA DISPOSAL SERVICE

 edr_fadd1:
 110 14TH

 City,State,Zip:
 RAMONA, CA

 Region:
 CORTESE

 Facility County Code:
 37

 Reg By:
 LTNKA

Reg Id: 9UT3676

SAN DIEGO CO LOP:

Name: JEMCO EQUIPMENT CORPORATION

 Address:
 110 14TH ST

 City, State, Zip:
 RAMONA, CA 92065

 Record ID:
 DEH1998-LSAM-H30851-001

Record Status: Completed
Opened Date: 06/25/1998
Parcel Number: 281-181-04-00

Case Type: LOP - Local Oversight Program Historical Name: RAMONA DISPOSAL SERVICE

SWRCB Global ID: T0607302442
Funding: F - LOP Federal Fund

Lead Agency: DEH/SAM
Lead Agency Date: 07/15/1998
Census Tract: 208.06
Community: Ramona

Jurisdiction: UNINCORPORATED

Watershed Basin Number: 905.41

Water Purveyor: RAMONA MUNICIPAL WATER DISTRICT

Fire Agency: RAMONA MUNI WATER DIST

 Latitude:
 33.0408093

 Longitude:
 -116.8760656

 X MapCoord:
 6369792.192

Direction Distance

Elevation Site Database(s) EPA ID Number

RAMONA DISPOSAL SERVICE (Continued)

S100943200

EDR ID Number

Y MapCoord: 1959070.833

CERS:

Name: JEMCO EQUIPMENT CORPORATION

Address: 110 14TH ST

City, State, Zip: RAMONA, CA 920652117

Site ID: 218956 CERS ID: T0607302442

CERS Description: Leaking Underground Storage Tank Cleanup Site

D12 SAN DIEGO GAS AND ELECTRIC RCRA-SQG 1006805663
SSW 110 14TH ST FINDS CAR000130856
< 1/8 RAMONA, CA 92065 ECHO

< 1/8 RAMONA, CA 92065 0.065 mi.

 0.065 mi.
 HAZNET

 342 ft.
 Site 4 of 4 in cluster D
 HWTS

Relative: RCRA-SQG:

Higher Date form received by agency: 2018-09-19 00:00:00.0

Actual: Facility name: SAN DIEGO GAS AND ELECTRIC

1413 ft. Facility address: 110 14TH ST

RAMONA, CA 92065

EPA ID: CAR000130856
Mailing address: CONSOLIDATED WAY

SAN DIEGO, CA 92121
Contact: LINDA COLLINS

Contact address: 101 ASH ST HQ 5D SAN DIEGO, CA 92101

Contact country: US

Contact telephone: 619-696-2523 Contact email: Not reported

EPA Region: 09

Classification: Small Small Quantity Generator

Description: Handler: generates more than 100 and less than 1000 kg of hazardous

waste during any calendar month and accumulates less than 6000 kg of hazardous waste at any time; or generates 100 kg or less of hazardous waste during any calendar month, and accumulates more than 1000 kg of

hazardous waste at any time

Owner/Operator Summary:

Owner/operator name: SAN DIEGO GAS AND ELECTRIC

Owner/operator address: PO BOX 129831

SAN DIEGO, CA 92112

Owner/operator country: US

Owner/operator telephone:
Owner/operator email:
Owner/operator fax:
Owner/operator extension:
Legal status:
Owner/Operator Type:
Owner/Operator telephone:
619-696-2473
Not reported
Not reported
Private
Owner

Owner/Op start date: 2000-07-02 00:00:00.

Owner/Op end date: Not reported

Owner/operator name: SAN DIEGO GAS AND ELECTRIC

Owner/operator address: PO BOX 129831

SAN DIEGO, CA 92112

Owner/operator country: US

Owner/operator telephone: 619-696-2473

Direction Distance

Elevation Site Database(s) EPA ID Number

SAN DIEGO GAS AND ELECTRIC (Continued)

1006805663

EDR ID Number

Owner/operator email: Not reported
Owner/operator fax: Not reported
Owner/operator extension: Not reported
Legal status: Private
Owner/Operator Type: Operator

Owner/Op start date: 2000-07-02 00:00:00.

Owner/Op end date: Not reported

Handler Activities Summary:

U.S. importer of hazardous waste: No Mixed waste (haz. and radioactive): No Recycler of hazardous waste: Nο Transporter of hazardous waste: No Treater, storer or disposer of HW: No Underground injection activity: No On-site burner exemption: No Furnace exemption: No Used oil fuel burner: No Used oil processor: No User oil refiner: No Used oil fuel marketer to burner: Nο Used oil Specification marketer: No Used oil transfer facility: No Used oil transporter: No

Historical Generators:

Date form received by agency: 2002-11-18 00:00:00.0

Site name: SAN DIEGO GAS AND ELECTRIC

Classification: Small Quantity Generator

Hazardous Waste Summary:

. Waste code: D001

. Waste name: IGNITABLE WASTE

Waste code: D002

. Waste name: CORROSIVE WASTE

. Waste code: F001

. Waste name: THE FOLLOWING SPENT HALOGENATED SOLVENTS USED IN DEGREASING:

TETRACHLOROETHYLENE, TRICHLORETHYLENE, METHYLENE CHLORIDE, 1,1,1-TRICHLOROETHANE, CARBON TETRACHLORIDE AND CHLORINATED

FLUOROCARBONS; ALL SPENT SOLVENT MIXTURES/BLENDS USED IN DEGREASING CONTAINING, BEFORE USE, A TOTAL OF TEN PERCENT OR MORE (BY VOLUME) OF ONE OR MORE OF THE ABOVE HALOGENATED SOLVENTS OR THOSE SOLVENTS LISTED

IN F002, F004, AND F005; AND STILL BOTTOMS FROM THE RECOVERY OF THESE

SPENT SOLVENTS AND SPENT SOLVENT MIXTURES.

Waste code: F003

. Waste name: THE FOLLOWING SPENT NONHALOGENATED SOLVENTS: XYLENE, ACETONE, ETHYL

ACETATE, ETHYL BENZENE, ETHYL ETHER, METHYL ISOBUTYL KETONE, N-BUTYL ALCOHOL, CYCLOHEXANONE, AND METHANOL; ALL SPENT SOLVENT MIXTURES/BLENDS CONTAINING, BEFORE USE, ONLY THE ABOVE SPENT NONHALOGENATED SOLVENTS; AND ALL SPENT SOLVENT MIXTURES/BLENDS

CONTAINING, BEFORE USE, ONE OR MORE OF THE ABOVE NONHALOGENATED SOLVENTS, AND A TOTAL OF TEN PERCENT OR MORE (BY VOLUME) OF ONE OR

Direction Distance

Elevation Site Database(s) EPA ID Number

SAN DIEGO GAS AND ELECTRIC (Continued)

1006805663

EDR ID Number

MORE OF THOSE SOLVENTS LISTED IN F001, F002, F004, AND F005; AND STILL BOTTOMS FROM THE RECOVERY OF THESE SPENT SOLVENTS AND SPENT SOLVENT

MIXTURES.

Violation Status: No violations found

FINDS:

Registry ID: 110014377209

Facility URL: http://ofmpub.epa.gov/enviro/fii_query_detail.disp_program_facility?p_

registry_id=110014377209

Environmental Interest/Information System:

California Hazardous Waste Tracking System - Datamart (HWTS-DATAMART)

provides California with information on hazardous waste shipments for

generators, transporters, and treatment, storage, and disposal

facilities.

RCRAInfo is a national information system that supports the Resource Conservation and Recovery Act (RCRA) program through the tracking of

events and activities related to facilities that generate, transport,

and treat, store, or dispose of hazardous waste. RCRAInfo allows RCRA

program staff to track the notification, permit, compliance, and

corrective action activities required under RCRA.

Registry ID: 110055885378

Facility URL: http://ofmpub.epa.gov/enviro/fii_query_detail.disp_program_facility?p_

registry_id=110055885378

Environmental Interest/Information System:

STATE MASTER

Click this hyperlink while viewing on your computer to access

additional FINDS: detail in the EDR Site Report.

ECHO:

Envid: 1006805663 Registry ID: 110014377209

DFR URL: http://echo.epa.gov/detailed-facility-report?fid=110014377209

Name: SAN DIEGO GAS AND ELECTRIC

Address: 110 14TH ST City,State,Zip: RAMONA, CA 92065

HAZNET:

Name: SAN DIEGO GAS AND ELECTRIC

Address: 110 14TH ST Address 2: Not reported

City,State,Zip: RAMONA, CA 920650000
Contact: JAMES SCRUGGS
Telephone: 8586533104

Mailing Name: Not reported

Mailing Address: 6875 CONSOLIDATED WAY # SD1373

Year: 2017

 Gepaid:
 CAR000130856

 TSD EPA ID:
 CAD981168107

CA Waste Code: 221 - Waste oil and mixed oil

Disposal Method: H141 - Storage, Bulking, And/Or Transfer Off Site--No

Treatment/Reovery (H010-H129) Or (H131-H135)

Tons: 1.2205

Year: 2017

Direction Distance

Elevation **EPA ID Number** Site Database(s)

SAN DIEGO GAS AND ELECTRIC (Continued)

1006805663

EDR ID Number

Gepaid: CAR000130856 TSD EPA ID: CAD981168107

CA Waste Code: 352 - Other organic solids

Disposal Method: H141 - Storage, Bulking, And/Or Transfer Off Site--No

Treatment/Reovery (H010-H129) Or (H131-H135)

Tons: 0.123

Year: 2017

CAR000130856 Gepaid: TSD EPA ID: CAD981168107

CA Waste Code: 134 - Aqueous solution with total organic residues less than 10 percent

Disposal Method: H141 - Storage, Bulking, And/Or Transfer Off Site--No

Treatment/Reovery (H010-H129) Or (H131-H135)

Tons:

Year: 2016

Gepaid: CAR000130856 TSD EPA ID: CAD981168107

CA Waste Code: 352 - Other organic solids

H141 - Storage, Bulking, And/Or Transfer Off Site--No Disposal Method:

Treatment/Reovery (H010-H129) Or (H131-H135)

Tons: 0.25

Year: 2016

CAR000130856 Gepaid: TSD EPA ID: CAD981168107

CA Waste Code: 221 - Waste oil and mixed oil

Disposal Method: H141 - Storage, Bulking, And/Or Transfer Off Site--No

Treatment/Reovery (H010-H129) Or (H131-H135)

Tons: 0.6695

Year: 2016

Gepaid: CAR000130856 TSD EPA ID: CAD981168107

CA Waste Code: 213 - Hydrocarbon solvents (benzene, hexane, Stoddard, Etc.) H141 - Storage, Bulking, And/Or Transfer Off Site--No Disposal Method:

Treatment/Reovery (H010-H129) Or (H131-H135)

Tons: 0.0075

Year: 2015

Gepaid: CAR000130856 TSD EPA ID: CAD981168107

CA Waste Code: 134 - Aqueous solution with total organic residues less than 10 percent

Disposal Method: H141 - Storage, Bulking, And/Or Transfer Off Site--No

Treatment/Reovery (H010-H129) Or (H131-H135)

Tons: 0.2

Year: 2015

CAR000130856 Gepaid: TSD EPA ID: CAD981168107

CA Waste Code: 213 - Hydrocarbon solvents (benzene, hexane, Stoddard, Etc.) Disposal Method:

H141 - Storage, Bulking, And/Or Transfer Off Site--No

Treatment/Reovery (H010-H129) Or (H131-H135)

Tons: 0.041

Year: 2015

Gepaid: CAR000130856

Direction Distance

Elevation Site Database(s) EPA ID Number

SAN DIEGO GAS AND ELECTRIC (Continued)

1006805663

EDR ID Number

TSD EPA ID: CAD981168107

CA Waste Code: 221 - Waste oil and mixed oil

Disposal Method: H141 - Storage, Bulking, And/Or Transfer Off Site--No

Treatment/Reovery (H010-H129) Or (H131-H135)

Tons: 1.8115

Year: 2015

 Gepaid:
 CAR000130856

 TSD EPA ID:
 CAD981168107

CA Waste Code: 352 - Other organic solids

Disposal Method: H141 - Storage, Bulking, And/Or Transfer Off Site--No

Treatment/Reovery (H010-H129) Or (H131-H135)

Tons: 0.26

<u>Click this hyperlink</u> while viewing on your computer to access 45 additional CA HAZNET: record(s) in the EDR Site Report.

Additional Info:

Year: 2016

Gen EPA ID: CAR000130856

 Shipment Date:
 20151223

 Creation Date:
 3/4/2016 22:15:12

 Receipt Date:
 20151223

 Manifest ID:
 008008245JJK

 Trans EPA ID:
 CAT000618843

Trans Name: SAN DIEGO GAS & ELECTRIC COMPANY

Trans 2 EPA ID: Not reported
Trans 2 Name: Not reported
TSDF EPA ID: CAD981168107

Trans Name: SAN DIEGO GAS & ELECTRIC-MIRAMAR HAZMAT

TSDF Alt EPA ID: Not reported TSDF Alt Name: Not reported

CA Waste Code: 134 - Aqueous solution with <10% total organic residues

RCRA Code: Not reported

Disposal Method: H141 - Storage, Bulking, And/Or Transfer Off Site--No Treatment/Reovery (H010-H129) Or (H131-H135)

Quantity Tons:0.04Waste Quantity:80Quantity Unit:P

Additional Code 1: Not reported Additional Code 2: Not reported Additional Code 3: Not reported Additional Code 4: Not reported Additional Code 5: Not reported Not reported

 Shipment Date:
 20151207

 Creation Date:
 2/8/2016 22:17:20

 Receipt Date:
 20151207

 Manifest ID:
 008008223JJK

 Trans EPA ID:
 CAT000618843

Trans Name: SAN DIEGO GAS & ELECTRIC COMPANY

Trans 2 EPA ID: Not reported
Trans 2 Name: Not reported
TSDF EPA ID: CAD981168107

Trans Name: SAN DIEGO GAS & ELECTRIC-MIRAMAR HAZMAT

Direction Distance

EDR ID Number Elevation Site Database(s) **EPA ID Number**

SAN DIEGO GAS AND ELECTRIC (Continued)

1006805663

TSDF Alt EPA ID: Not reported Not reported TSDF Alt Name:

CA Waste Code: 221 - Waste oil and mixed oil

RCRA Code: Not reported

Disposal Method: H141 - Storage, Bulking, And/Or Transfer Off Site--No

Treatment/Reovery (H010-H129) Or (H131-H135)

Quantity Tons: 0.125 Waste Quantity: 250 Quantity Unit:

Additional Code 1: Not reported Additional Code 2: Not reported Additional Code 3: Not reported Additional Code 4: Not reported Additional Code 5: Not reported

Shipment Date: 20151207 Creation Date: 2/8/2016 22:17:20 Receipt Date: 20151207 Manifest ID: 008008223JJK Trans EPA ID: CAT000618843

Trans Name: SAN DIEGO GAS & ELECTRIC COMPANY

Trans 2 EPA ID: Not reported Not reported Trans 2 Name: TSDF EPA ID: CAD981168107

Trans Name: SAN DIEGO GAS & ELECTRIC-MIRAMAR HAZMAT

TSDF Alt EPA ID: Not reported TSDF Alt Name: Not reported

CA Waste Code: 134 - Aqueous solution with <10% total organic residues

RCRA Code: Not reported

H141 - Storage, Bulking, And/Or Transfer Off Site--No Disposal Method:

Treatment/Reovery (H010-H129) Or (H131-H135)

Quantity Tons: 0.02 Waste Quantity: 40 Quantity Unit:

Additional Code 1: Not reported Additional Code 2: Not reported Additional Code 3: Not reported Additional Code 4: Not reported Additional Code 5: Not reported

Shipment Date: 20151207 Creation Date: 2/8/2016 22:17:20 Receipt Date: 20151207 Manifest ID: 008008223JJK Trans EPA ID: CAT000618843

Trans Name: SAN DIEGO GAS & ELECTRIC COMPANY

Trans 2 EPA ID: Not reported Trans 2 Name: Not reported CAD981168107 TSDF EPA ID:

SAN DIEGO GAS & ELECTRIC-MIRAMAR HAZMAT Trans Name:

TSDF Alt EPA ID: Not reported TSDF Alt Name: Not reported

221 - Waste oil and mixed oil CA Waste Code:

RCRA Code: Not reported

Disposal Method: H141 - Storage, Bulking, And/Or Transfer Off Site--No

Treatment/Reovery (H010-H129) Or (H131-H135)

Quantity Tons: 0.4215

Direction Distance Flevation

Elevation Site Database(s) EPA ID Number

SAN DIEGO GAS AND ELECTRIC (Continued)

1006805663

EDR ID Number

Waste Quantity: 843
Quantity Unit: P

Additional Code 1: Not reported Additional Code 2: Not reported Additional Code 3: Not reported Additional Code 4: Not reported Additional Code 5: Not reported

 Shipment Date:
 20150918

 Creation Date:
 11/4/2015 22:15:36

 Receipt Date:
 20150908

 Manifest ID:
 008008157JJK

 Trans EPA ID:
 CAT000618843

Trans Name: SAN DIEGO GAS & ELECTRIC COMPANY

Trans 2 EPA ID: Not reported
Trans 2 Name: Not reported
TSDF EPA ID: CAD981168107

Trans Name: SAN DIEGO GAS & ELECTRIC-MIRAMAR HAZMAT

TSDF Alt EPA ID: Not reported TSDF Alt Name: Not reported

CA Waste Code: 134 - Aqueous solution with <10% total organic residues

RCRA Code: Not reported

Disposal Method: H141 - Storage, Bulking, And/Or Transfer Off Site--No

Treatment/Reovery (H010-H129) Or (H131-H135)

Quantity Tons: 0.12
Waste Quantity: 240
Quantity Unit: P

Additional Code 1: Not reported Additional Code 2: Not reported Additional Code 3: Not reported Additional Code 4: Not reported Additional Code 5: Not reported Not reported

Shipment Date: 20150918

Creation Date: 11/4/2015 22:15:36

 Receipt Date:
 20150908

 Manifest ID:
 008008157JJK

 Trans EPA ID:
 CAT000618843

Trans Name: SAN DIEGO GAS & ELECTRIC COMPANY

Trans 2 EPA ID: Not reported
Trans 2 Name: Not reported
TSDF EPA ID: CAD981168107

Trans Name: SAN DIEGO GAS & ELECTRIC-MIRAMAR HAZMAT

TSDF Alt EPA ID: Not reported
TSDF Alt Name: Not reported

OA Wester Code:

CA Waste Code: 221 - Waste oil and mixed oil

RCRA Code: Not reported

Disposal Method: H141 - Storage, Bulking, And/Or Transfer Off Site--No

Treatment/Reovery (H010-H129) Or (H131-H135)

Quantity Tons:0.211Waste Quantity:422Quantity Unit:P

Additional Code 1: Not reported Additional Code 2: Not reported Additional Code 3: Not reported Additional Code 4: Not reported Additional Code 5: Not reported

Direction Distance

Elevation Site Database(s) EPA ID Number

SAN DIEGO GAS AND ELECTRIC (Continued)

1006805663

EDR ID Number

Shipment Date: 20150918

 Creation Date:
 11/4/2015 22:15:36

 Receipt Date:
 20150908

 Manifest ID:
 008008157JJK

 Trans EPA ID:
 CAT000618843

Trans Name: SAN DIEGO GAS & ELECTRIC COMPANY

Trans 2 EPA ID: Not reported
Trans 2 Name: Not reported
TSDF EPA ID: CAD981168107

Trans Name: SAN DIEGO GAS & ELECTRIC-MIRAMAR HAZMAT

TSDF Alt EPA ID: Not reported TSDF Alt Name: Not reported

CA Waste Code: 352 - Other organic solids

RCRA Code: Not reported

Disposal Method: H141 - Storage, Bulking, And/Or Transfer Off Site--No

Treatment/Reovery (H010-H129) Or (H131-H135)

Quantity Tons:0.1Waste Quantity:200Quantity Unit:P

Additional Code 1: Not reported Additional Code 2: Not reported Additional Code 3: Not reported Additional Code 4: Not reported Additional Code 5: Not reported

Shipment Date: 20150729

 Creation Date:
 10/1/2015 22:15:28

 Receipt Date:
 20150729

 Manifest ID:
 008008123JJK

 Trans EPA ID:
 CAT000618843

Trans Name: SAN DIEGO GAS & ELECTRIC COMPANY

Trans 2 EPA ID: Not reported
Trans 2 Name: Not reported
TSDF EPA ID: CAD981168107

Trans Name: SAN DIEGO GAS & ELECTRIC-MIRAMAR HAZMAT

TSDF Alt EPA ID: Not reported TSDF Alt Name: Not reported

CA Waste Code: 213 - Hydrocarbon solvents (benzene, hexane, Stoddard, etc.

RCRA Code: D018

Disposal Method: H141 - Storage, Bulking, And/Or Transfer Off Site--No

Treatment/Reovery (H010-H129) Or (H131-H135)

Quantity Tons: 0.02 Waste Quantity: 40 Р Quantity Unit: Additional Code 1: D001 Additional Code 2: Not reported Additional Code 3: Not reported Additional Code 4: Not reported Additional Code 5: Not reported

Shipment Date: 20150622

 Creation Date:
 8/20/2015 22:15:10

 Receipt Date:
 20150622

 Manifest ID:
 008008059JJK

 Trans EPA ID:
 CAT000618843

Trans Name: SAN DIEGO GAS & ELECTRIC COMPANY

Trans 2 EPA ID: Not reported

Direction Distance

EDR ID Number Elevation Site Database(s) **EPA ID Number**

SAN DIEGO GAS AND ELECTRIC (Continued)

1006805663

Trans 2 Name: Not reported TSDF EPA ID: CAD981168107

Trans Name: SAN DIEGO GAS & ELECTRIC-MIRAMAR HAZMAT

TSDF Alt EPA ID: Not reported TSDF Alt Name: Not reported

221 - Waste oil and mixed oil CA Waste Code:

RCRA Code: Not reported

Disposal Method: H141 - Storage, Bulking, And/Or Transfer Off Site--No

Treatment/Reovery (H010-H129) Or (H131-H135)

Quantity Tons: 0.4215 843 Waste Quantity: Quantity Unit:

Additional Code 1: Not reported Additional Code 2: Not reported Additional Code 3: Not reported Additional Code 4: Not reported Additional Code 5: Not reported

Shipment Date: 20150622

8/20/2015 22:15:10 Creation Date: Receipt Date: 20150622

008008059JJK Manifest ID: Trans EPA ID: CAT000618843

Trans Name: SAN DIEGO GAS & ELECTRIC COMPANY

Trans 2 EPA ID: Not reported Trans 2 Name: Not reported CAD981168107 TSDF EPA ID:

Trans Name: SAN DIEGO GAS & ELECTRIC-MIRAMAR HAZMAT

TSDF Alt EPA ID: Not reported TSDF Alt Name: Not reported

CA Waste Code: 221 - Waste oil and mixed oil

RCRA Code: Not reported

Disposal Method: H141 - Storage, Bulking, And/Or Transfer Off Site--No

Treatment/Reovery (H010-H129) Or (H131-H135)

Quantity Tons: 0.211 Waste Quantity: 422 Quantity Unit:

Additional Code 1: Not reported Not reported Additional Code 2: Additional Code 3: Not reported Additional Code 4: Not reported Additional Code 5: Not reported

Additional Info:

Year: 2011

Gen EPA ID: CAR000130856

Shipment Date: 20111220 Creation Date: 3/12/2012 20:30:14 Receipt Date: 20111220 Manifest ID: 003095303FLE

Trans EPA ID: CAT000618843

SAN DIEGO GAS & ELECTRIC COMPANY Trans Name: Not reported Trans 2 EPA ID:

Not reported Trans 2 Name: TSDF EPA ID: CAD981168107

SAN DIEGO GAS & ELECTRIC-MIRAMAR HAZMAT Trans Name:

Direction Distance

EDR ID Number Elevation Site Database(s) **EPA ID Number**

SAN DIEGO GAS AND ELECTRIC (Continued)

1006805663

TSDF Alt EPA ID: Not reported TSDF Alt Name: Not reported

CA Waste Code: 134 - Aqueous solution with <10% total organic residues

RCRA Code: Not reported

Disposal Method: H141 - Storage, Bulking, And/Or Transfer Off Site--No

Treatment/Reovery (H010-H129) Or (H131-H135)

Quantity Tons: 0.02 Waste Quantity: 40 Quantity Unit:

Additional Code 1: Not reported Additional Code 2: Not reported Additional Code 3: Not reported Additional Code 4: Not reported Additional Code 5: Not reported

Shipment Date: 20111220

Creation Date: 3/12/2012 20:30:14 Receipt Date: 20111220 Manifest ID: 003095303FLE Trans EPA ID: CAT000618843

Trans Name: SAN DIEGO GAS & ELECTRIC COMPANY

Trans 2 EPA ID: Not reported Not reported Trans 2 Name: TSDF EPA ID: CAD981168107

SAN DIEGO GAS & ELECTRIC-MIRAMAR HAZMAT Trans Name:

TSDF Alt EPA ID: Not reported TSDF Alt Name: Not reported

CA Waste Code: 221 - Waste oil and mixed oil

RCRA Code: Not reported

H141 - Storage, Bulking, And/Or Transfer Off Site--No Disposal Method:

Treatment/Reovery (H010-H129) Or (H131-H135)

Quantity Tons: 0.2 Waste Quantity: 400 Quantity Unit:

Additional Code 1: Not reported Additional Code 2: Not reported Additional Code 3: Not reported Additional Code 4: Not reported Additional Code 5: Not reported

Shipment Date: 20110922

Creation Date: 12/13/2011 18:30:24

Receipt Date: 20110922 Manifest ID: 003095238FLE Trans EPA ID: CAT000618843

Trans Name: SAN DIEGO GAS & ELECTRIC COMPANY

Trans 2 EPA ID: Not reported Trans 2 Name: Not reported CAD981168107 TSDF EPA ID:

SAN DIEGO GAS & ELECTRIC-MIRAMAR HAZMAT Trans Name:

TSDF Alt EPA ID: Not reported TSDF Alt Name: Not reported

221 - Waste oil and mixed oil CA Waste Code:

RCRA Code: Not reported

Disposal Method: H141 - Storage, Bulking, And/Or Transfer Off Site--No

Treatment/Reovery (H010-H129) Or (H131-H135)

Quantity Tons: 0.4

Direction Distance

EDR ID Number Elevation Site Database(s) **EPA ID Number**

SAN DIEGO GAS AND ELECTRIC (Continued)

1006805663

Waste Quantity: 800 Quantity Unit:

Additional Code 1: Not reported Additional Code 2: Not reported Additional Code 3: Not reported Additional Code 4: Not reported Additional Code 5: Not reported

Shipment Date: 20110831

Creation Date: 11/8/2011 18:30:28

Receipt Date: 20110831 Manifest ID: 003095217FLE Trans EPA ID: CAT000618843

Trans Name: SAN DIEGO GAS & ELECTRIC COMPANY

Trans 2 EPA ID: Not reported Trans 2 Name: Not reported TSDF EPA ID: CAD981168107

Trans Name: SAN DIEGO GAS & ELECTRIC-MIRAMAR HAZMAT

TSDF Alt EPA ID: Not reported TSDF Alt Name: Not reported

CA Waste Code: 352 - Other organic solids

RCRA Code: D018

Disposal Method: H141 - Storage, Bulking, And/Or Transfer Off Site--No

Treatment/Reovery (H010-H129) Or (H131-H135)

Quantity Tons: 0.2 Waste Quantity: 400 Quantity Unit:

Additional Code 1: Not reported Additional Code 2: Not reported Additional Code 3: Not reported Additional Code 4: Not reported Additional Code 5: Not reported

Shipment Date: 20110831

11/8/2011 18:30:28 Creation Date:

Receipt Date: 20110831 Manifest ID: 003095217FLE Trans EPA ID: CAT000618843

SAN DIEGO GAS & ELECTRIC COMPANY Trans Name:

Trans 2 EPA ID: Not reported Trans 2 Name: Not reported TSDF EPA ID: CAD981168107

Trans Name: SAN DIEGO GAS & ELECTRIC-MIRAMAR HAZMAT

TSDF Alt EPA ID: Not reported TSDF Alt Name: Not reported

CA Waste Code: 213 - Hydrocarbon solvents (benzene, hexane, Stoddard, etc.

RCRA Code:

Disposal Method: H141 - Storage, Bulking, And/Or Transfer Off Site--No

Treatment/Reovery (H010-H129) Or (H131-H135)

Quantity Tons: 0.2 Waste Quantity: 400 Quantity Unit: Additional Code 1: D001 Additional Code 2: Not reported Additional Code 3: Not reported Additional Code 4: Not reported Additional Code 5: Not reported

Direction Distance

Elevation Site Database(s) EPA ID Number

SAN DIEGO GAS AND ELECTRIC (Continued)

1006805663

EDR ID Number

Shipment Date: 20110831

 Creation Date:
 11/8/2011 18:30:28

 Receipt Date:
 20110831

 Manifest ID:
 003095217FLE

 Trans EPA ID:
 CAT000618843

Trans Name: SAN DIEGO GAS & ELECTRIC COMPANY

Trans 2 EPA ID: Not reported
Trans 2 Name: Not reported
TSDF EPA ID: CAD981168107

Trans Name: SAN DIEGO GAS & ELECTRIC-MIRAMAR HAZMAT

TSDF Alt EPA ID: Not reported TSDF Alt Name: Not reported

CA Waste Code: 134 - Aqueous solution with <10% total organic residues

RCRA Code: Not reported

Disposal Method: H141 - Storage, Bulking, And/Or Transfer Off Site--No

Treatment/Reovery (H010-H129) Or (H131-H135)

Quantity Tons:0.02Waste Quantity:40Quantity Unit:P

Additional Code 1: Not reported
Additional Code 2: Not reported
Additional Code 3: Not reported
Additional Code 4: Not reported
Additional Code 5: Not reported

 Shipment Date:
 20110713

 Creation Date:
 9/1/2011 18:31:36

 Receipt Date:
 20110713

 Manifest ID:
 008007865JJK

 Trans EPA ID:
 CAT000618843

Trans Name: SAN DIEGO GAS & ELECTRIC COMPANY

Trans 2 EPA ID: Not reported
Trans 2 Name: Not reported
TSDF EPA ID: CAD981168107

Trans Name: SAN DIEGO GAS & ELECTRIC-MIRAMAR HAZMAT

TSDF Alt EPA ID: Not reported TSDF Alt Name: Not reported

CA Waste Code: 352 - Other organic solids

RCRA Code: D018

Disposal Method: H141 - Storage, Bulking, And/Or Transfer Off Site--No

Treatment/Reovery (H010-H129) Or (H131-H135)

Quantity Tons: 0.075
Waste Quantity: 150
Quantity Unit: P

Additional Code 1: Not reported
Additional Code 2: Not reported
Additional Code 3: Not reported
Additional Code 4: Not reported
Additional Code 5: Not reported

 Shipment Date:
 20110713

 Creation Date:
 9/1/2011 18:31:36

 Receipt Date:
 20110713

 Manifest ID:
 008007865JJK

 Trans EPA ID:
 CAT000618843

Trans Name: SAN DIEGO GAS & ELECTRIC COMPANY

Trans 2 EPA ID: Not reported

Direction Distance

Elevation Site Database(s) EPA ID Number

SAN DIEGO GAS AND ELECTRIC (Continued)

1006805663

EDR ID Number

Trans 2 Name: Not reported TSDF EPA ID: CAD981168107

Trans Name: SAN DIEGO GAS & ELECTRIC-MIRAMAR HAZMAT

TSDF Alt EPA ID: Not reported TSDF Alt Name: Not reported

CA Waste Code: 221 - Waste oil and mixed oil

RCRA Code: Not reported

Disposal Method: H141 - Storage, Bulking, And/Or Transfer Off Site--No

Treatment/Reovery (H010-H129) Or (H131-H135)

Quantity Tons:0.2Waste Quantity:400Quantity Unit:P

Additional Code 1: Not reported Additional Code 2: Not reported Additional Code 3: Not reported Additional Code 4: Not reported Additional Code 5: Not reported

Shipment Date: 20110510

 Creation Date:
 6/4/2011 18:30:48

 Receipt Date:
 20110510

 Manifest ID:
 008007929JJK

 Trans EPA ID:
 CAT000618843

Trans Name: SAN DIEGO GAS & ELECTRIC COMPANY

Trans 2 EPA ID: Not reported
Trans 2 Name: Not reported
TSDF EPA ID: CAD981168107

Trans Name: SAN DIEGO GAS & ELECTRIC-MIRAMAR HAZMAT

TSDF Alt EPA ID: Not reported TSDF Alt Name: Not reported

CA Waste Code: 213 - Hydrocarbon solvents (benzene, hexane, Stoddard, etc.

RCRA Code: D018

Disposal Method: H141 - Storage, Bulking, And/Or Transfer Off Site--No

Treatment/Reovery (H010-H129) Or (H131-H135)

Quantity Tons:0.0075Waste Quantity:15Quantity Unit:PAdditional Code 1:D001Additional Code 2:Not reportedAdditional Code 3:Not reportedAdditional Code 4:Not reportedAdditional Code 5:Not reported

Shipment Date: 20110510

 Creation Date:
 6/4/2011 18:30:48

 Receipt Date:
 20110510

 Manifest ID:
 008007929JJK

 Trans EPA ID:
 CAT000618843

Trans Name: SAN DIEGO GAS & ELECTRIC COMPANY

Trans 2 EPA ID: Not reported
Trans 2 Name: Not reported
TSDF EPA ID: CAD981168107

Trans Name: SAN DIEGO GAS & ELECTRIC-MIRAMAR HAZMAT

TSDF Alt EPA ID: Not reported TSDF Alt Name: Not reported

CA Waste Code: 352 - Other organic solids

RCRA Code: D018

Direction Distance

EDR ID Number Elevation Site Database(s) **EPA ID Number**

SAN DIEGO GAS AND ELECTRIC (Continued)

1006805663

Disposal Method: H141 - Storage, Bulking, And/Or Transfer Off Site--No

Treatment/Reovery (H010-H129) Or (H131-H135)

Quantity Tons: 0.1 Waste Quantity: 200 Quantity Unit:

Additional Code 1: Not reported Additional Code 2: Not reported Additional Code 3: Not reported Additional Code 4: Not reported Additional Code 5: Not reported

Additional Info:

2005 Year:

Gen EPA ID: CAR000130856

Shipment Date: 20051227

Creation Date: 3/14/2007 18:30:24

Receipt Date: 20051227 Manifest ID: 24175230 Trans EPA ID: CAT000618843

Trans Name: SAN DIEGO GAS AND ELECTRIC

Trans 2 EPA ID: Not reported Trans 2 Name: Not reported CAD981168107 TSDF EPA ID:

SDGE - MIRAMAR HAZMAT Trans Name:

TSDF Alt EPA ID: CAD981168107 TSDF Alt Name: Not reported

CA Waste Code: 352 - Other organic solids

RCRA Code: Not reported

H01 - Transfer Station Disposal Method:

Quantity Tons: 0.3 Waste Quantity: 600 Quantity Unit:

Additional Code 1: Not reported Additional Code 2: Not reported Not reported Additional Code 3: Additional Code 4: Not reported Additional Code 5: Not reported

Shipment Date: 20051227

Creation Date: 3/14/2007 18:30:24

Receipt Date: 20051227 Manifest ID: 24175230 Trans EPA ID: CAT000618843

Trans Name: SAN DIEGO GAS AND ELECTRIC

Trans 2 EPA ID: Not reported Trans 2 Name: Not reported TSDF EPA ID: CAD981168107

SDGE - MIRAMAR HAZMAT Trans Name:

TSDF Alt EPA ID: CAD981168107 TSDF Alt Name: Not reported

CA Waste Code: 221 - Waste oil and mixed oil

RCRA Code: Not reported

H01 - Transfer Station Disposal Method:

Quantity Tons: 0.2 Waste Quantity: 400 Ρ Quantity Unit:

Direction Distance Elevation

stance EDR ID Number evation Site Database(s) EPA ID Number

SAN DIEGO GAS AND ELECTRIC (Continued)

1006805663

Additional Code 1: Not reported Additional Code 2: Not reported Additional Code 3: Not reported Additional Code 4: Not reported Additional Code 5: Not reported Not reported

 Shipment Date:
 20051227

 Creation Date:
 3/14/2007 18:30:24

 Receipt Date:
 20051227

 Manifest ID:
 24175230

 Trans EPA ID:
 CAT000618843

Trans Name: SAN DIEGO GAS AND ELECTRIC

Trans 2 EPA ID: Not reported
Trans 2 Name: Not reported
TSDF EPA ID: CAD981168107

Trans Name: SDGE - MIRAMAR HAZMAT

TSDF Alt EPA ID: CAD981168107
TSDF Alt Name: Not reported

CA Waste Code: 352 - Other organic solids

RCRA Code: Not reported

Disposal Method: H01 - Transfer Station

Quantity Tons:0.0125Waste Quantity:25Quantity Unit:P

Additional Code 1: Not reported Additional Code 2: Not reported Additional Code 3: Not reported Additional Code 4: Not reported Additional Code 5: Not reported

Shipment Date: 20050906

Creation Date: 4/13/2006 18:46:51

 Receipt Date:
 20050906

 Manifest ID:
 24146867

 Trans EPA ID:
 CAT000618843

Trans Name: SAN DIEGO GAS AND ELECTRIC

Trans 2 EPA ID:
Not reported
Trans 2 Name:
Not reported
TSDF EPA ID:
CAD981168107
Trans Name:
SDGE - MIRAMAR MM
TSDF Alt EPA ID:
CAD981168107
TSDF Alt Name:
Not reported

CA Waste Code: 221 - Waste oil and mixed oil

RCRA Code: Not reported

Disposal Method: H01 - Transfer Station

Quantity Tons:0.205Waste Quantity:410Quantity Unit:P

Additional Code 1: Not reported Additional Code 2: Not reported Additional Code 3: Not reported Additional Code 4: Not reported Additional Code 5: Not reported Not reported

Shipment Date: 20050906

Creation Date: 4/13/2006 18:46:51

Receipt Date: 20050906

Direction Distance

EDR ID Number Elevation Site Database(s) **EPA ID Number**

SAN DIEGO GAS AND ELECTRIC (Continued)

1006805663

Manifest ID: 24146867 CAT000618843 Trans EPA ID:

Trans Name: SAN DIEGO GAS AND ELECTRIC

Trans 2 EPA ID: Not reported Trans 2 Name: Not reported CAD981168107 TSDF EPA ID: SDGE - MIRAMAR MM Trans Name: TSDF Alt EPA ID: CAD981168107 TSDF Alt Name: Not reported

CA Waste Code: 352 - Other organic solids

RCRA Code: Not reported

H01 - Transfer Station Disposal Method:

Quantity Tons: 0.11 Waste Quantity: 220 Quantity Unit:

Additional Code 1: Not reported Additional Code 2: Not reported Additional Code 3: Not reported Additional Code 4: Not reported Additional Code 5: Not reported

Shipment Date: 20050906

Creation Date: 4/13/2006 18:46:51

Receipt Date: 20050906 Manifest ID: 24146867 Trans EPA ID: CAT000618843

Trans Name: SAN DIEGO GAS AND ELECTRIC

Trans 2 EPA ID: Not reported Trans 2 Name: Not reported CAD981168107 TSDF EPA ID: SDGE - MIRAMAR MM Trans Name: TSDF Alt EPA ID: CAD981168107 TSDF Alt Name: Not reported

221 - Waste oil and mixed oil CA Waste Code:

Not reported RCRA Code:

H01 - Transfer Station Disposal Method:

0.41 Quantity Tons: Waste Quantity: 820 Quantity Unit: Р

Additional Code 1: Not reported Additional Code 2: Not reported Additional Code 3: Not reported Additional Code 4: Not reported Additional Code 5: Not reported

20050516 Shipment Date:

Creation Date: 8/25/2005 15:02:32 Receipt Date: 20050516 Manifest ID: 24075961

Trans EPA ID: CAT000618843

SAN DIEGO GAS AND ELECTRIC Trans Name:

Trans 2 EPA ID: Not reported Not reported Trans 2 Name: CAD981168107 TSDF EPA ID: SDGE - MIRAMAR MM Trans Name: TSDF Alt EPA ID: HYHQ36007729 TSDF Alt Name: Not reported

Direction Distance

EDR ID Number Elevation Site Database(s) **EPA ID Number**

SAN DIEGO GAS AND ELECTRIC (Continued)

1006805663

CA Waste Code: 352 - Other organic solids

D018 RCRA Code: Disposal Method: - Not reported Quantity Tons: 0.0125 Waste Quantity: 25 Quantity Unit:

Additional Code 1: Not reported Additional Code 2: Not reported Additional Code 3: Not reported Additional Code 4: Not reported Additional Code 5: Not reported

Shipment Date: 20050516

Creation Date: 8/25/2005 15:02:32

Receipt Date: 20050516 Manifest ID: 24075961 Trans EPA ID: CAT000618843

SAN DIEGO GAS AND ELECTRIC Trans Name:

Trans 2 EPA ID: Not reported Trans 2 Name: Not reported TSDF EPA ID: CAD981168107 Trans Name: SDGE - MIRAMAR MM TSDF Alt EPA ID: HYHQ36007729 TSDF Alt Name: Not reported

352 - Other organic solids CA Waste Code:

RCRA Code: Not reported Disposal Method: - Not reported

Quantity Tons: 0.1 Waste Quantity: 200 Quantity Unit:

Additional Code 1: Not reported Additional Code 2: Not reported Additional Code 3: Not reported Additional Code 4: Not reported Additional Code 5: Not reported

Shipment Date: 20050516 Creation Date: 8/25/2005 15:02:32

Receipt Date: 20050516 Manifest ID: 24075961 Trans EPA ID: CAT000618843

Trans Name: SAN DIEGO GAS AND ELECTRIC

Trans 2 EPA ID: Not reported Trans 2 Name: Not reported TSDF EPA ID: CAD981168107 SDGE - MIRAMAR MM Trans Name: TSDF Alt EPA ID: HYHQ36007729 TSDF Alt Name: Not reported

CA Waste Code: 221 - Waste oil and mixed oil

RCRA Code: Not reported Disposal Method: - Not reported

Quantity Tons: 0.4 800 Waste Quantity: Quantity Unit:

Additional Code 1: Not reported Additional Code 2: Not reported Additional Code 3: Not reported

Direction Distance

EDR ID Number Elevation Site Database(s) **EPA ID Number**

SAN DIEGO GAS AND ELECTRIC (Continued)

1006805663

Additional Code 4: Not reported Additional Code 5: Not reported

Shipment Date: 20050406

Creation Date: 8/25/2005 15:01:44

Receipt Date: 20050406 Manifest ID: 24075827 Trans EPA ID: CAT000618843

Trans Name: SAN DIEGO GAS AND ELECTRIC

Trans 2 EPA ID: Not reported Trans 2 Name: Not reported TSDF EPA ID: CAD981168107 SDGE - MIRAMAR MM Trans Name: TSDF Alt EPA ID: HYHQ36007729 TSDF Alt Name: Not reported

352 - Other organic solids CA Waste Code:

D018 RCRA Code:

Disposal Method: - Not reported

Quantity Tons: 0.01 Waste Quantity: 20 Quantity Unit:

Additional Code 1: Not reported Additional Code 2: Not reported Additional Code 3: Not reported Additional Code 4: Not reported Additional Code 5: Not reported

Additional Info:

Year: 2012

Gen EPA ID: CAR000130856

Shipment Date: 20121231

Creation Date: 2/18/2013 22:15:20 Receipt Date: 20121231 Manifest ID: 003097632FLE Trans EPA ID: CAT000618843

Trans Name: SAN DIEGO GAS & ELECTRIC COMPANY

Trans 2 EPA ID: Not reported Not reported Trans 2 Name: TSDF EPA ID: CAD981168107

SAN DIEGO GAS & ELECTRIC-MIRAMAR HAZMAT Trans Name:

TSDF Alt EPA ID: Not reported TSDF Alt Name: Not reported

221 - Waste oil and mixed oil CA Waste Code:

RCRA Code: Not reported

H141 - Storage, Bulking, And/Or Transfer Off Site--No Disposal Method: Treatment/Reovery (H010-H129) Or (H131-H135)

Quantity Tons: 0.1 Waste Quantity: 200

Quantity Unit: Additional Code 1: Not reported Additional Code 2: Not reported Additional Code 3: Not reported Additional Code 4: Not reported Additional Code 5: Not reported

Shipment Date: 20121231

Direction Distance

EDR ID Number Elevation Site Database(s) **EPA ID Number**

SAN DIEGO GAS AND ELECTRIC (Continued)

1006805663

Creation Date: 2/18/2013 22:15:20 Receipt Date: 20121231 Manifest ID: 003097632FLE Trans EPA ID: CAT000618843

Trans Name: SAN DIEGO GAS & ELECTRIC COMPANY

Trans 2 EPA ID: Not reported Trans 2 Name: Not reported TSDF EPA ID: CAD981168107

Trans Name: SAN DIEGO GAS & ELECTRIC-MIRAMAR HAZMAT

TSDF Alt EPA ID: Not reported TSDF Alt Name: Not reported

221 - Waste oil and mixed oil CA Waste Code:

RCRA Code: Not reported

Disposal Method: H141 - Storage, Bulking, And/Or Transfer Off Site--No

Treatment/Reovery (H010-H129) Or (H131-H135)

Quantity Tons: 0.205 Waste Quantity: 410 Quantity Unit:

Additional Code 1: Not reported Additional Code 2: Not reported Additional Code 3: Not reported Additional Code 4: Not reported Additional Code 5: Not reported

Shipment Date: 20121205

Creation Date: 2/18/2013 22:15:20 Receipt Date: 20121205 Manifest ID: 003097616FLE Trans EPA ID: CAT000618843

Trans Name: SAN DIEGO GAS & ELECTRIC COMPANY

Trans 2 EPA ID: Not reported Trans 2 Name: Not reported TSDF EPA ID: CAD981168107

Trans Name: SAN DIEGO GAS & ELECTRIC-MIRAMAR HAZMAT

TSDF Alt EPA ID: Not reported TSDF Alt Name: Not reported

352 - Other organic solids CA Waste Code:

RCRA Code: Not reported

H141 - Storage, Bulking, And/Or Transfer Off Site--No Disposal Method:

Treatment/Reovery (H010-H129) Or (H131-H135)

Quantity Tons: 0.005 Waste Quantity: 10 Quantity Unit:

Additional Code 1: Not reported Additional Code 2: Not reported Additional Code 3: Not reported Additional Code 4: Not reported Additional Code 5: Not reported

Shipment Date: 20121205 Creation Date: 2/18/2013 22:15:20

Receipt Date: 20121205 Manifest ID: 003097616FLE Trans EPA ID: CAT000618843

Trans Name: SAN DIEGO GAS & ELECTRIC COMPANY

Trans 2 EPA ID: Not reported Trans 2 Name: Not reported

Direction Distance

EDR ID Number Elevation Site Database(s) **EPA ID Number**

SAN DIEGO GAS AND ELECTRIC (Continued)

1006805663

TSDF EPA ID: CAD981168107

SAN DIEGO GAS & ELECTRIC-MIRAMAR HAZMAT Trans Name:

TSDF Alt EPA ID: Not reported TSDF Alt Name: Not reported

221 - Waste oil and mixed oil CA Waste Code:

RCRA Code: Not reported

Disposal Method: H141 - Storage, Bulking, And/Or Transfer Off Site--No

Treatment/Reovery (H010-H129) Or (H131-H135)

Quantity Tons: 0.2 Waste Quantity: 400 Quantity Unit:

Additional Code 1: Not reported Additional Code 2: Not reported Additional Code 3: Not reported Additional Code 4: Not reported Additional Code 5: Not reported

Shipment Date: 20121009

Creation Date: 12/6/2012 22:15:54 Receipt Date: 20121009

Manifest ID: 003097552FLE Trans EPA ID: CAT000618843

Trans Name: SAN DIEGO GAS & ELECTRIC COMPANY

Trans 2 EPA ID: Not reported Trans 2 Name: Not reported TSDF EPA ID: CAD981168107

Trans Name: SAN DIEGO GAS & ELECTRIC-MIRAMAR HAZMAT

TSDF Alt EPA ID: Not reported TSDF Alt Name: Not reported

221 - Waste oil and mixed oil CA Waste Code:

RCRA Code: Not reported

Disposal Method: H141 - Storage, Bulking, And/Or Transfer Off Site--No

Treatment/Reovery (H010-H129) Or (H131-H135)

Quantity Tons: 0.2 400 Waste Quantity: Quantity Unit:

Additional Code 1: Not reported Additional Code 2: Not reported Additional Code 3: Not reported Additional Code 4: Not reported Additional Code 5: Not reported

Shipment Date: 20121009

Creation Date: 12/6/2012 22:15:54 Receipt Date: 20121009 Manifest ID: 003097552FLE Trans EPA ID: CAT000618843

Trans Name: SAN DIEGO GAS & ELECTRIC COMPANY

Trans 2 EPA ID: Not reported Trans 2 Name: Not reported CAD981168107 TSDF EPA ID:

Trans Name: SAN DIEGO GAS & ELECTRIC-MIRAMAR HAZMAT

TSDF Alt EPA ID: Not reported TSDF Alt Name: Not reported

CA Waste Code: 352 - Other organic solids

RCRA Code: D018

Disposal Method: H141 - Storage, Bulking, And/Or Transfer Off Site--No

Direction Distance Elevation

stance EDR ID Number evation Site Database(s) EPA ID Number

SAN DIEGO GAS AND ELECTRIC (Continued)

1006805663

Treatment/Reovery (H010-H129) Or (H131-H135)

Quantity Tons:0.1Waste Quantity:200Quantity Unit:P

Additional Code 1:

Additional Code 2:

Additional Code 3:

Additional Code 4:

Additional Code 5:

Not reported

Not reported

Not reported

Not reported

Not reported

Shipment Date: 20120907

Creation Date: 10/23/2012 22:15:21

 Receipt Date:
 20120907

 Manifest ID:
 003097519FLE

 Trans EPA ID:
 CAT000618843

Trans Name: SAN DIEGO GAS & ELECTRIC COMPANY

Trans 2 EPA ID: Not reported
Trans 2 Name: Not reported
TSDF EPA ID: CAD981168107

Trans Name: SAN DIEGO GAS & ELECTRIC-MIRAMAR HAZMAT

TSDF Alt EPA ID: Not reported TSDF Alt Name: Not reported

CA Waste Code: 134 - Aqueous solution with <10% total organic residues

RCRA Code: Not reported

Disposal Method: H141 - Storage, Bulking, And/Or Transfer Off Site--No

Treatment/Reovery (H010-H129) Or (H131-H135)

Quantity Tons:0.02Waste Quantity:40Quantity Unit:P

Additional Code 1: Not reported Additional Code 2: Not reported Additional Code 3: Not reported Additional Code 4: Not reported Additional Code 5: Not reported Not reported

Shipment Date: 20120821

Creation Date: 10/10/2012 22:15:27

 Receipt Date:
 20120812

 Manifest ID:
 003097509FLE

 Trans EPA ID:
 CAT000618843

Trans Name: SAN DIEGO GAS & ELECTRIC COMPANY

Trans 2 EPA ID: Not reported
Trans 2 Name: Not reported
TSDF EPA ID: CAD981168107

Trans Name: SAN DIEGO GAS & ELECTRIC-MIRAMAR HAZMAT

TSDF Alt EPA ID: Not reported TSDF Alt Name: Not reported

CA Waste Code: 221 - Waste oil and mixed oil

RCRA Code: Not reported

Disposal Method: H141 - Storage, Bulking, And/Or Transfer Off Site--No Treatment/Reovery (H010-H129) Or (H131-H135)

Quantity Tons:0.20Waste Quantity:410Quantity Unit:P

Additional Code 1: Not reported Additional Code 2: Not reported Additional Code 3: Not reported

Direction Distance

Elevation Site Database(s) EPA ID Number

SAN DIEGO GAS AND ELECTRIC (Continued)

1006805663

EDR ID Number

Additional Code 4: Not reported Additional Code 5: Not reported

 Shipment Date:
 20120619

 Creation Date:
 9/17/2012 22:15:10

 Receipt Date:
 20120619

 Manifest ID:
 003095456FLE

 Trans EPA ID:
 CAT000618843

Trans Name: SAN DIEGO GAS & ELECTRIC COMPANY

Trans 2 EPA ID: Not reported
Trans 2 Name: Not reported
TSDF EPA ID: CAD981168107

Trans Name: SAN DIEGO GAS & ELECTRIC-MIRAMAR HAZMAT

TSDF Alt EPA ID: Not reported TSDF Alt Name: Not reported

CA Waste Code: 134 - Aqueous solution with <10% total organic residues

RCRA Code: Not reported

Disposal Method: H141 - Storage, Bulking, And/Or Transfer Off Site--No

Treatment/Reovery (H010-H129) Or (H131-H135)

Quantity Tons:0.04Waste Quantity:80Quantity Unit:P

Additional Code 1:

Additional Code 2:

Additional Code 3:

Additional Code 4:

Additional Code 4:

Additional Code 5:

Not reported

Not reported

Shipment Date: 20120619

 Creation Date:
 9/17/2012 22:15:10

 Receipt Date:
 20120619

 Manifest ID:
 003095456FLE

Manifest ID: 003095456FLE Trans EPA ID: CAT000618843

Trans Name: SAN DIEGO GAS & ELECTRIC COMPANY

Trans 2 EPA ID: Not reported
Trans 2 Name: Not reported
TSDF EPA ID: CAD981168107

Trans Name: SAN DIEGO GAS & ELECTRIC-MIRAMAR HAZMAT

TSDF Alt EPA ID: Not reported TSDF Alt Name: Not reported

CA Waste Code: 213 - Hydrocarbon solvents (benzene, hexane, Stoddard, etc.

RCRA Code: D018

Disposal Method: H141 - Storage, Bulking, And/Or Transfer Off Site--No

Treatment/Reovery (H010-H129) Or (H131-H135) 0.021

Waste Quantity:

Quantity Unit:

Additional Code 1:

Additional Code 2:

Additional Code 3:

Additional Code 4:

Additional Code 5:

Not reported

Not reported

Not reported

Additional Info:

Quantity Tons:

Year: 2006

Gen EPA ID: CAR000130856

Direction Distance

Elevation Site Database(s) EPA ID Number

SAN DIEGO GAS AND ELECTRIC (Continued)

1006805663

EDR ID Number

 Shipment Date:
 20061116

 Creation Date:
 8/9/2007 18:30:52

 Receipt Date:
 20061116

 Manifest ID:
 000453564JJK

 Trans EPA ID:
 CAT000618843

Trans Name: SAN DIEGO GAS & ELECTRIC CO

Trans 2 EPA ID: Not reported
Trans 2 Name: Not reported
TSDF EPA ID: CAD981168107

Trans Name: SDGE-MIRAMAR HAZMAT

TSDF Alt EPA ID: Not reported TSDF Alt Name: Not reported

CA Waste Code: 221 - Waste oil and mixed oil

RCRA Code: Not reported

Disposal Method: H141 - Storage, Bulking, And/Or Transfer Off Site--No

Treatment/Reovery (H010-H129) Or (H131-H135)

Quantity Tons:0.2Waste Quantity:400Quantity Unit:P

Additional Code 1: Not reported
Additional Code 2: Not reported
Additional Code 3: Not reported
Additional Code 4: Not reported
Additional Code 5: Not reported

 Shipment Date:
 20060928

 Creation Date:
 8/9/2007 18:30:52

 Receipt Date:
 20060928

 Manifest ID:
 000445869JJK

 Trans EPA ID:
 CAT000618843

Trans Name: SAN DIEGO GAS & ELECTRIC CO

Trans 2 EPA ID: Not reported
Trans 2 Name: Not reported
TSDF EPA ID: CAD981168107

Trans Name: SDGE-MIRAMAR HAZMAT

TSDF Alt EPA ID: Not reported TSDF Alt Name: Not reported

CA Waste Code: 221 - Waste oil and mixed oil

RCRA Code: Not reported

Disposal Method: H141 - Storage, Bulking, And/Or Transfer Off Site--No

Treatment/Reovery (H010-H129) Or (H131-H135)

Quantity Tons: 0.4
Waste Quantity: 800
Quantity Unit: P

Additional Code 1: Not reported
Additional Code 2: Not reported
Additional Code 3: Not reported
Additional Code 4: Not reported
Additional Code 5: Not reported

Shipment Date: 20060613

 Creation Date:
 9/13/2006 18:31:19

 Receipt Date:
 20060613

Manifest ID: 23643307
Trans EPA ID: CAT000618843

Trans Name: SAN DIEGO GAS ELECTRIC CO

Trans 2 EPA ID: Not reported

Direction Distance Elevation

evation Site Database(s) EPA ID Number

SAN DIEGO GAS AND ELECTRIC (Continued)

1006805663

EDR ID Number

Trans 2 Name: Not reported TSDF EPA ID: CAD981168107

Trans Name: SDGE MIRAMAR HAZMAT

TSDF Alt EPA ID: CAD981168107 TSDF Alt Name: Not reported

CA Waste Code: 135 - Unspecified aqueous solution

RCRA Code: D037

Disposal Method: H01 - Transfer Station

Quantity Tons:1.58Waste Quantity:3160Quantity Unit:P

Additional Code 1: Not reported Additional Code 2: Not reported Additional Code 3: Not reported Additional Code 4: Not reported Additional Code 5: Not reported Not reported

Shipment Date: 20060517

Creation Date: 9/14/2006 18:35:38

 Receipt Date:
 20060517

 Manifest ID:
 23643243

 Trans EPA ID:
 CAT000618843

Trans Name: SAN DIEGO GAS ELECTRIC CO

Trans 2 EPA ID: Not reported
Trans 2 Name: Not reported
TSDF EPA ID: CAD981168107

Trans Name: SDGE MIRAMAR HAZMAT

TSDF Alt EPA ID: CAD981168107
TSDF Alt Name: Not reported

CA Waste Code: 352 - Other organic solids

RCRA Code: D018

Disposal Method: H01 - Transfer Station

Quantity Tons:0.015Waste Quantity:30Quantity Unit:P

Additional Code 1: Not reported
Additional Code 2: Not reported
Additional Code 3: Not reported
Additional Code 4: Not reported
Additional Code 5: Not reported

Shipment Date: 20060517

Creation Date: 9/14/2006 18:35:38

 Receipt Date:
 20060517

 Manifest ID:
 23643243

 Trans EPA ID:
 CAT000618843

Trans Name: SAN DIEGO GAS ELECTRIC CO

Trans 2 EPA ID: Not reported
Trans 2 Name: Not reported
TSDF EPA ID: CAD981168107

Trans Name: SDGE MIRAMAR HAZMAT

TSDF Alt EPA ID: CAD981168107
TSDF Alt Name: Not reported

CA Waste Code: 221 - Waste oil and mixed oil

RCRA Code: Not reported

Disposal Method: H01 - Transfer Station

Quantity Tons: 0.205

Direction Distance

EDR ID Number Elevation Site Database(s) **EPA ID Number**

SAN DIEGO GAS AND ELECTRIC (Continued)

1006805663

Waste Quantity: 410 Quantity Unit:

Additional Code 1: Not reported Additional Code 2: Not reported Additional Code 3: Not reported Additional Code 4: Not reported Additional Code 5: Not reported

Shipment Date: 20060403

Creation Date: 9/14/2006 18:35:38

Receipt Date: 20060403 Manifest ID: 24174941 Trans EPA ID: CAT000618843

Trans Name: SAN DIEGO GAS ELECTRIC CO

Trans 2 EPA ID: Not reported Trans 2 Name: Not reported TSDF EPA ID: CAD981168107

SDGE MIRAMAR HAZMAT Trans Name:

TSDF Alt EPA ID: CAD981168107 TSDF Alt Name: Not reported

CA Waste Code: 221 - Waste oil and mixed oil

RCRA Code: Not reported

Disposal Method: H01 - Transfer Station

Quantity Tons: 0.2 Waste Quantity: 400 Quantity Unit: Р

Additional Code 1: Not reported Additional Code 2: Not reported Additional Code 3: Not reported Additional Code 4: Not reported Additional Code 5: Not reported

Shipment Date: 20060403

Creation Date: 9/14/2006 18:35:38

20060403 Receipt Date: Manifest ID: 24174940 Trans EPA ID: CAT000618843

Trans Name: SAN DIEGO GAS ELECTRIC CO

Trans 2 EPA ID: Not reported Trans 2 Name: Not reported TSDF EPA ID: CAD981168107

Trans Name: SDGE MIRAMAR HAZMAT

TSDF Alt EPA ID: CAD981168107 TSDF Alt Name: Not reported

352 - Other organic solids CA Waste Code:

RCRA Code: D018

Disposal Method: H01 - Transfer Station

0.05 Quantity Tons: Waste Quantity: 100 Quantity Unit:

Additional Code 1: Not reported Additional Code 2: Not reported Not reported Additional Code 3: Additional Code 4: Not reported Additional Code 5: Not reported

Shipment Date: 20060403

Direction Distance

EDR ID Number Elevation Site Database(s) **EPA ID Number**

SAN DIEGO GAS AND ELECTRIC (Continued)

1006805663

Creation Date: 9/14/2006 18:35:38 20060403 Receipt Date:

Manifest ID: 24174940 Trans EPA ID: CAT000618843

Trans Name: SAN DIEGO GAS ELECTRIC CO

Trans 2 EPA ID: Not reported Trans 2 Name: Not reported TSDF EPA ID: CAD981168107

Trans Name: SDGE MIRAMAR HAZMAT

TSDF Alt EPA ID: CAD981168107 TSDF Alt Name: Not reported

221 - Waste oil and mixed oil CA Waste Code:

RCRA Code: Not reported

Disposal Method: H01 - Transfer Station

Quantity Tons: 0.2 Waste Quantity: 400 Quantity Unit:

Additional Code 1: Not reported Additional Code 2: Not reported Not reported Additional Code 3: Additional Code 4: Not reported Additional Code 5: Not reported

Shipment Date: 20060403

Creation Date: 9/14/2006 18:35:38

Receipt Date: 20060403 Manifest ID: 24174940 Trans EPA ID: CAT000618843

Trans Name: SAN DIEGO GAS ELECTRIC CO

Trans 2 EPA ID: Not reported Not reported Trans 2 Name: TSDF EPA ID: CAD981168107

Trans Name: SDGE MIRAMAR HAZMAT

TSDF Alt EPA ID: CAD981168107 TSDF Alt Name: Not reported

CA Waste Code: 352 - Other organic solids

Not reported RCRA Code:

Disposal Method: H01 - Transfer Station

Quantity Tons: 0.075 Waste Quantity: 150 Quantity Unit:

Additional Code 1: Not reported Additional Code 2: Not reported Not reported Additional Code 3: Not reported Additional Code 4: Additional Code 5: Not reported

Additional Info:

2008 Year:

Gen EPA ID: CAR000130856

Shipment Date: 20080930

Creation Date: 11/17/2008 18:30:08

Receipt Date: 20080930 Manifest ID: 000445374JJK Trans EPA ID: CAT000618843

SAN DIEGO GAS & ELECTRIC CO Trans Name:

Direction Distance

Elevation Site Database(s) EPA ID Number

SAN DIEGO GAS AND ELECTRIC (Continued)

1006805663

EDR ID Number

Trans 2 EPA ID: Not reported
Trans 2 Name: Not reported
TSDF EPA ID: CAD981168107

Trans Name: SDGE - MIRAMAR HAZMAT

TSDF Alt EPA ID: Not reported TSDF Alt Name: Not reported

CA Waste Code: 223 - Unspecified oil-containing waste

RCRA Code: Not reported

Disposal Method: H141 - Storage, Bulking, And/Or Transfer Off Site--No

Treatment/Reovery (H010-H129) Or (H131-H135)

Quantity Tons:0.02Waste Quantity:40Quantity Unit:P

Additional Code 1: Not reported Additional Code 2: Not reported Additional Code 3: Not reported Additional Code 4: Not reported Additional Code 5: Not reported

Shipment Date: 20080930

Creation Date: 11/17/2008 18:30:08

 Receipt Date:
 20080930

 Manifest ID:
 000445374JJK

 Trans EPA ID:
 CAT000618843

Trans Name: SAN DIEGO GAS & ELECTRIC CO

Trans 2 EPA ID: Not reported
Trans 2 Name: Not reported
TSDF EPA ID: CAD981168107

Trans Name: SDGE - MIRAMAR HAZMAT

TSDF Alt EPA ID: Not reported TSDF Alt Name: Not reported

CA Waste Code: 221 - Waste oil and mixed oil

RCRA Code: Not reported

Disposal Method: H141 - Storage, Bulking, And/Or Transfer Off Site--No

Treatment/Reovery (H010-H129) Or (H131-H135)

Quantity Tons:0.4Waste Quantity:800Quantity Unit:P

Additional Code 1: Not reported Additional Code 2: Not reported Additional Code 3: Not reported Additional Code 4: Not reported Additional Code 5: Not reported

Shipment Date: 20080930

Creation Date: 11/17/2008 18:30:08

 Receipt Date:
 20080930

 Manifest ID:
 000445374JJK

 Trans EPA ID:
 CAT000618843

Trans Name: SAN DIEGO GAS & ELECTRIC CO

Trans 2 EPA ID: Not reported
Trans 2 Name: Not reported
TSDF EPA ID: CAD981168107

Trans Name: SDGE - MIRAMAR HAZMAT

TSDF Alt EPA ID: Not reported
TSDF Alt Name: Not reported

CA Waste Code: 221 - Waste oil and mixed oil

Direction Distance

Elevation Site Database(s) EPA ID Number

SAN DIEGO GAS AND ELECTRIC (Continued)

1006805663

EDR ID Number

RCRA Code: Not reported

Disposal Method: H141 - Storage, Bulking, And/Or Transfer Off Site--No

Treatment/Reovery (H010-H129) Or (H131-H135)

Quantity Tons:0.125Waste Quantity:250Quantity Unit:P

Additional Code 1: Not reported Additional Code 2: Not reported Additional Code 3: Not reported Additional Code 4: Not reported Additional Code 5: Not reported

Shipment Date: 20080605

Creation Date: 8/20/2008 18:30:08

 Receipt Date:
 20080605

 Manifest ID:
 000454992JJK

 Trans EPA ID:
 CAT000618843

Trans Name: SAN DIEGO GAS & ELECTRIC CO

Trans 2 EPA ID: Not reported
Trans 2 Name: Not reported
TSDF EPA ID: CAD981168107

Trans Name: SDGE - MIRAMAR HAZMAT

TSDF Alt EPA ID: Not reported TSDF Alt Name: Not reported

CA Waste Code: 343 - Unspecified organic liquid mixture

RCRA Code: D018

Disposal Method: H141 - Storage, Bulking, And/Or Transfer Off Site--No

Treatment/Reovery (H010-H129) Or (H131-H135)

Quantity Tons:0.0075Waste Quantity:15Quantity Unit:PAdditional Code 1:D001Additional Code 2:Not reportedAdditional Code 3:Not reportedAdditional Code 4:Not reportedAdditional Code 5:Not reported

Shipment Date: 20080605

Creation Date: 8/20/2008 18:30:08

 Receipt Date:
 20080605

 Manifest ID:
 000454992JJK

 Trans EPA ID:
 CAT000618843

Trans Name: SAN DIEGO GAS & ELECTRIC CO

Trans 2 EPA ID: Not reported
Trans 2 Name: Not reported
TSDF EPA ID: CAD981168107

Trans Name: SDGE - MIRAMAR HAZMAT

TSDF Alt EPA ID: Not reported TSDF Alt Name: Not reported

CA Waste Code: 343 - Unspecified organic liquid mixture

RCRA Code: Not reported

Disposal Method: H141 - Storage, Bulking, And/Or Transfer Off Site--No

Treatment/Reovery (H010-H129) Or (H131-H135)

Quantity Tons:0.2Waste Quantity:400Quantity Unit:P

Additional Code 1: Not reported

Direction Distance

EDR ID Number Elevation Site Database(s) **EPA ID Number**

SAN DIEGO GAS AND ELECTRIC (Continued)

1006805663

Additional Code 2: Not reported Additional Code 3: Not reported Additional Code 4: Not reported Additional Code 5: Not reported

20080605 Shipment Date:

Creation Date: 8/20/2008 18:30:08

Receipt Date: 20080605 Manifest ID: 000454992JJK Trans EPA ID: CAT000618843

Trans Name: SAN DIEGO GAS & ELECTRIC CO

Trans 2 EPA ID: Not reported Trans 2 Name: Not reported TSDF EPA ID: CAD981168107

Trans Name: SDGE - MIRAMAR HAZMAT

TSDF Alt EPA ID: Not reported TSDF Alt Name: Not reported

223 - Unspecified oil-containing waste CA Waste Code:

RCRA Code: Not reported

H141 - Storage, Bulking, And/Or Transfer Off Site--No Disposal Method:

Treatment/Reovery (H010-H129) Or (H131-H135)

Quantity Tons: 0.0075 Waste Quantity: 15 Quantity Unit:

Additional Code 1: Not reported Additional Code 2: Not reported Additional Code 3: Not reported Additional Code 4: Not reported Additional Code 5: Not reported

Shipment Date: 20080605

Creation Date: 8/20/2008 18:30:08

Receipt Date: 20080605 Manifest ID: 000454992JJK Trans EPA ID: CAT000618843

SAN DIEGO GAS & ELECTRIC CO Trans Name:

Trans 2 EPA ID: Not reported Trans 2 Name: Not reported CAD981168107 TSDF EPA ID:

SDGE - MIRAMAR HAZMAT Trans Name:

TSDF Alt EPA ID: Not reported TSDF Alt Name: Not reported

CA Waste Code: 221 - Waste oil and mixed oil

RCRA Code: Not reported

Disposal Method: H141 - Storage, Bulking, And/Or Transfer Off Site--No

Treatment/Reovery (H010-H129) Or (H131-H135)

Quantity Tons: 0.4 Waste Quantity: 800 Quantity Unit:

Not reported Additional Code 1: Additional Code 2: Not reported Additional Code 3: Not reported Additional Code 4: Not reported Additional Code 5: Not reported

Shipment Date: 20080307

Creation Date: 4/16/2008 18:30:09

Direction Distance

Elevation Site Database(s) EPA ID Number

SAN DIEGO GAS AND ELECTRIC (Continued)

1006805663

EDR ID Number

 Receipt Date:
 20080307

 Manifest ID:
 000454931JJK

 Trans EPA ID:
 CAT000618843

Trans Name: SAN DIEGO GAS & ELECTRIC CO

Trans 2 EPA ID:

Not reported
Trans 2 Name:

TSDF EPA ID:

Not reported
CAD981168107

Trans Name: SDGE - MIRAMAR HAZMAT

TSDF Alt EPA ID: Not reported TSDF Alt Name: Not reported

CA Waste Code: 223 - Unspecified oil-containing waste

RCRA Code: Not reported

Disposal Method: H141 - Storage, Bulking, And/Or Transfer Off Site--No

Treatment/Reovery (H010-H129) Or (H131-H135)

Quantity Tons:0.1Waste Quantity:200Quantity Unit:P

Additional Code 1: Not reported Additional Code 2: Not reported Additional Code 3: Not reported Additional Code 4: Not reported Additional Code 5: Not reported

Shipment Date: 20080204

Creation Date: 4/16/2008 18:30:09

 Receipt Date:
 20080204

 Manifest ID:
 000454904JJK

 Trans EPA ID:
 CAT000618843

Trans Name: SAN DIEGO GAS & ELECTRIC CO

Trans 2 EPA ID: Not reported
Trans 2 Name: Not reported
TSDF EPA ID: CAD981168107

Trans Name: SDGE - MIRAMAR HAZMAT

TSDF Alt EPA ID: Not reported TSDF Alt Name: Not reported

CA Waste Code: 221 - Waste oil and mixed oil

RCRA Code: Not reported

Disposal Method: H141 - Storage, Bulking, And/Or Transfer Off Site--No

Treatment/Reovery (H010-H129) Or (H131-H135)

Quantity Tons:0.125Waste Quantity:250Quantity Unit:P

Additional Code 1: Not reported
Additional Code 2: Not reported
Additional Code 3: Not reported
Additional Code 4: Not reported
Additional Code 5: Not reported

Shipment Date: 20080204

 Creation Date:
 4/16/2008 18:30:09

 Receipt Date:
 20080204

 Manifest ID:
 000454904JJK

 Trans EPA ID:
 CAT000618843

Trans Name: SAN DIEGO GAS & ELECTRIC CO

Trans 2 EPA ID: Not reported
Trans 2 Name: Not reported
TSDF EPA ID: CAD981168107

Direction Distance

EDR ID Number Elevation Site Database(s) **EPA ID Number**

SAN DIEGO GAS AND ELECTRIC (Continued)

1006805663

Trans Name: SDGE - MIRAMAR HAZMAT

TSDF Alt EPA ID: Not reported TSDF Alt Name: Not reported

CA Waste Code: 221 - Waste oil and mixed oil

RCRA Code: Not reported

H141 - Storage, Bulking, And/Or Transfer Off Site--No Disposal Method:

Treatment/Reovery (H010-H129) Or (H131-H135)

Quantity Tons: Waste Quantity: 800 Quantity Unit:

Additional Code 1: Not reported Additional Code 2: Not reported Additional Code 3: Not reported Additional Code 4: Not reported Additional Code 5: Not reported

Additional Info:

Trans EPA ID:

Year: 2009

Gen EPA ID: CAR000130856

Shipment Date: 20091103

Creation Date: 1/11/2010 18:30:07 Receipt Date: 20091103

Manifest ID: 004829456JJK Trans EPA ID: CAT000618843

Trans Name: SAN DIEGO GAS & ELECTRIC COMPANY

Trans 2 EPA ID: Not reported Trans 2 Name: Not reported TSDF EPA ID: CAD981168107

SAN DIEGO GAS & ELECTRIC-MIRAMAR HAZMAT Trans Name:

TSDF Alt EPA ID: Not reported TSDF Alt Name: Not reported

221 - Waste oil and mixed oil CA Waste Code:

RCRA Code: Not reported

Disposal Method: H141 - Storage, Bulking, And/Or Transfer Off Site--No

Treatment/Reovery (H010-H129) Or (H131-H135)

Quantity Tons: 0.605 Waste Quantity: 1210 Quantity Unit:

Additional Code 1: Not reported Additional Code 2: Not reported Additional Code 3: Not reported Additional Code 4: Not reported Additional Code 5: Not reported

Shipment Date: 20091103 Creation Date: 1/11/2010 18:30:07 Receipt Date: 20091103 Manifest ID: 004829456JJK

Trans Name: SAN DIEGO GAS & ELECTRIC COMPANY

Trans 2 EPA ID: Not reported Not reported Trans 2 Name: TSDF EPA ID: CAD981168107

Trans Name: SAN DIEGO GAS & ELECTRIC-MIRAMAR HAZMAT

CAT000618843

TSDF Alt EPA ID: Not reported TSDF Alt Name: Not reported

Direction Distance

EDR ID Number Elevation Site Database(s) **EPA ID Number**

SAN DIEGO GAS AND ELECTRIC (Continued)

1006805663

CA Waste Code: 133 - Aqueous solution with 10% or more total organic residues

RCRA Code: Not reported

Disposal Method: H141 - Storage, Bulking, And/Or Transfer Off Site--No

Treatment/Reovery (H010-H129) Or (H131-H135)

Quantity Tons: 0.0075 Waste Quantity: 15 Quantity Unit: Р

Additional Code 1: Not reported Additional Code 2: Not reported Additional Code 3: Not reported Additional Code 4: Not reported Additional Code 5: Not reported

Shipment Date: 20090702

8/12/2009 18:30:28 Creation Date:

Receipt Date: 20090702 Manifest ID: 000445214JJK Trans EPA ID: CAT000618843

Trans Name: SAN DIEGO GAS & ELECTRIC COMPANY

Trans 2 EPA ID: Not reported Trans 2 Name: Not reported TSDF EPA ID: CAD981168107

SAN DIEGO GAS & ELECTRIC-MIRAMAR HAZMAT Trans Name:

TSDF Alt EPA ID: Not reported TSDF Alt Name: Not reported

CA Waste Code: 221 - Waste oil and mixed oil

RCRA Code: Not reported

Disposal Method: H141 - Storage, Bulking, And/Or Transfer Off Site--No

Treatment/Reovery (H010-H129) Or (H131-H135)

Quantity Tons: 0.4345 Waste Quantity: 869 Quantity Unit:

Additional Code 1: Not reported Additional Code 2: Not reported Additional Code 3: Not reported Additional Code 4: Not reported Additional Code 5: Not reported

Shipment Date: 20090702

8/12/2009 18:30:28 Creation Date:

Receipt Date: 20090702 Manifest ID: 000445214JJK Trans EPA ID: CAT000618843

SAN DIEGO GAS & ELECTRIC COMPANY Trans Name:

Trans 2 EPA ID: Not reported Trans 2 Name: Not reported TSDF EPA ID: CAD981168107

Trans Name: SAN DIEGO GAS & ELECTRIC-MIRAMAR HAZMAT

TSDF Alt EPA ID: Not reported TSDF Alt Name: Not reported

223 - Unspecified oil-containing waste CA Waste Code:

RCRA Code: Not reported

H141 - Storage, Bulking, And/Or Transfer Off Site--No Disposal Method:

Treatment/Reovery (H010-H129) Or (H131-H135)

Quantity Tons: 0.1 Waste Quantity: 200 Quantity Unit: Ρ

Direction Distance

EDR ID Number Elevation Site Database(s) **EPA ID Number**

SAN DIEGO GAS AND ELECTRIC (Continued)

1006805663

Additional Code 1: Not reported Additional Code 2: Not reported Additional Code 3: Not reported Additional Code 4: Not reported Additional Code 5: Not reported

Shipment Date: 20090323 Creation Date: 4/21/2009 18:30:21 Receipt Date: 20090323 Manifest ID: 000445132JJK Trans EPA ID: CAT000618843

Trans Name: SAN DIEGO GAS & ELECTRIC COMPANY

Trans 2 EPA ID: Not reported Trans 2 Name: Not reported CAD981168107 TSDF EPA ID:

Trans Name: SAN DIEGO GAS & ELECTRIC-MIRAMAR HAZMAT

TSDF Alt EPA ID: Not reported TSDF Alt Name: Not reported

CA Waste Code: 352 - Other organic solids

RCRA Code: Not reported

Disposal Method: H141 - Storage, Bulking, And/Or Transfer Off Site--No

Treatment/Reovery (H010-H129) Or (H131-H135)

Quantity Tons: 0.002 Waste Quantity: 4 Quantity Unit:

Additional Code 1: Not reported Additional Code 2: Not reported Additional Code 3: Not reported Additional Code 4: Not reported Additional Code 5: Not reported

Shipment Date: 20090323 Creation Date: 4/21/2009 18:30:21

Receipt Date: 20090323 Manifest ID: 000445132JJK Trans EPA ID: CAT000618843

SAN DIEGO GAS & ELECTRIC COMPANY Trans Name:

Trans 2 EPA ID: Not reported Trans 2 Name: Not reported TSDF EPA ID: CAD981168107

Trans Name: SAN DIEGO GAS & ELECTRIC-MIRAMAR HAZMAT

TSDF Alt EPA ID: Not reported TSDF Alt Name: Not reported

343 - Unspecified organic liquid mixture CA Waste Code:

Not reported RCRA Code:

Disposal Method: H141 - Storage, Bulking, And/Or Transfer Off Site--No Treatment/Reovery (H010-H129) Or (H131-H135)

Quantity Tons: 0.2 Waste Quantity: 400 Quantity Unit:

Additional Code 1: Not reported Additional Code 2: Not reported Additional Code 3: Not reported Additional Code 4: Not reported Additional Code 5: Not reported

Shipment Date: 20090323

Direction Distance

Elevation Site Database(s) EPA ID Number

SAN DIEGO GAS AND ELECTRIC (Continued)

1006805663

EDR ID Number

 Creation Date:
 4/21/2009 18:30:21

 Receipt Date:
 20090323

 Manifest ID:
 000445132JJK

 Trans EPA ID:
 CAT000618843

Trans Name: SAN DIEGO GAS & ELECTRIC COMPANY

Trans 2 EPA ID: Not reported
Trans 2 Name: Not reported
TSDF EPA ID: CAD981168107

Trans Name: SAN DIEGO GAS & ELECTRIC-MIRAMAR HAZMAT

TSDF Alt EPA ID: Not reported TSDF Alt Name: Not reported

CA Waste Code: 343 - Unspecified organic liquid mixture

RCRA Code: D018

Disposal Method: H141 - Storage, Bulking, And/Or Transfer Off Site--No

Treatment/Reovery (H010-H129) Or (H131-H135)

Quantity Tons:

Waste Quantity:

Quantity Unit:

Additional Code 1:

Additional Code 2:

Additional Code 3:

Additional Code 4:

Additional Code 5:

Not reported

Not reported

Not reported

 Shipment Date:
 20090323

 Creation Date:
 4/21/2009 18:30:21

 Receipt Date:
 20090323

 Manifest ID:
 000445132JJK

 Trans EPA ID:
 CAT000618843

Trans Name: SAN DIEGO GAS & ELECTRIC COMPANY

Trans 2 EPA ID: Not reported
Trans 2 Name: Not reported
TSDF EPA ID: CAD981168107

Trans Name: SAN DIEGO GAS & ELECTRIC-MIRAMAR HAZMAT

TSDF Alt EPA ID: Not reported TSDF Alt Name: Not reported

CA Waste Code: 221 - Waste oil and mixed oil

RCRA Code: Not reported

Disposal Method: H141 - Storage, Bulking, And/Or Transfer Off Site--No

Treatment/Reovery (H010-H129) Or (H131-H135)

Quantity Tons:0.55Waste Quantity:1100Quantity Unit:P

Additional Code 1: Not reported
Additional Code 2: Not reported
Additional Code 3: Not reported
Additional Code 4: Not reported
Additional Code 5: Not reported

 Shipment Date:
 20090109

 Creation Date:
 2/20/2009 18:30:08

 Receipt Date:
 20090109

 Manifest ID:
 000445321JJK

 Trans EPA ID:
 CAT000618843

Trans Name: SAN DIEGO GAS & ELECTRIC CO

Trans 2 EPA ID: Not reported Trans 2 Name: Not reported

Direction Distance

EDR ID Number Elevation Site Database(s) **EPA ID Number**

SAN DIEGO GAS AND ELECTRIC (Continued)

1006805663

TSDF EPA ID: CAD981168107

SDGE - MIRAMAR HAZMAT Trans Name:

TSDF Alt EPA ID: Not reported TSDF Alt Name: Not reported

221 - Waste oil and mixed oil CA Waste Code:

RCRA Code: Not reported

Disposal Method: H141 - Storage, Bulking, And/Or Transfer Off Site--No

Treatment/Reovery (H010-H129) Or (H131-H135)

Quantity Tons: 0.4 Waste Quantity: 800 Quantity Unit:

Additional Code 1: Not reported Additional Code 2: Not reported Additional Code 3: Not reported Additional Code 4: Not reported Additional Code 5: Not reported

Shipment Date: 20090109

Creation Date: 2/20/2009 18:30:08

Receipt Date: 20090109 Manifest ID: 000445321JJK Trans EPA ID: CAT000618843

Trans Name: SAN DIEGO GAS & ELECTRIC CO

Trans 2 EPA ID: Not reported Trans 2 Name: Not reported TSDF EPA ID: CAD981168107

Trans Name: SDGE - MIRAMAR HAZMAT

TSDF Alt EPA ID: Not reported TSDF Alt Name: Not reported

223 - Unspecified oil-containing waste CA Waste Code:

Not reported RCRA Code:

Disposal Method: H141 - Storage, Bulking, And/Or Transfer Off Site--No

Treatment/Reovery (H010-H129) Or (H131-H135)

Quantity Tons: 0.075 150 Waste Quantity: Quantity Unit:

Additional Code 1: Not reported Additional Code 2: Not reported Additional Code 3: Not reported Additional Code 4: Not reported Additional Code 5: Not reported

Additional Info:

Year: 2017

Gen EPA ID: CAR000130856

Shipment Date: 20171110

Creation Date: 5/30/2018 18:33:39 20171110 Receipt Date: Manifest ID: 014476957JJK Trans EPA ID: CAL000408547

Trans Name: SAN DIEGO GAS & ELECTRIC COMPANY

Trans 2 EPA ID: Not reported Trans 2 Name: Not reported TSDF EPA ID: CAD981168107

Trans Name: SAN DIEGO GAS & ELECTRIC-MIRAMAR

TSDF Alt EPA ID: Not reported

Direction Distance

Elevation Site Database(s) EPA ID Number

SAN DIEGO GAS AND ELECTRIC (Continued)

1006805663

EDR ID Number

TSDF Alt Name: Not reported

CA Waste Code: 221 - Waste oil and mixed oil

RCRA Code: Not reported

Disposal Method: H141 - Storage, Bulking, And/Or Transfer Off Site--No

Treatment/Reovery (H010-H129) Or (H131-H135)

Quantity Tons:0.192Waste Quantity:384Quantity Unit:P

Additional Code 1:
Additional Code 2:
Additional Code 3:
Additional Code 4:
Additional Code 4:
Additional Code 5:
Not reported
Not reported

Shipment Date: 20171110

Creation Date: 5/30/2018 18:33:39

 Receipt Date:
 20171110

 Manifest ID:
 014476957JJK

 Trans EPA ID:
 CAL000408547

Trans Name: SAN DIEGO GAS & ELECTRIC COMPANY

Trans 2 EPA ID: Not reported
Trans 2 Name: Not reported
TSDF EPA ID: CAD981168107

Trans Name: SAN DIEGO GAS & ELECTRIC-MIRAMAR

TSDF Alt EPA ID: Not reported TSDF Alt Name: Not reported

CA Waste Code: 134 - Aqueous solution with <10% total organic residues

RCRA Code: Not reported

Disposal Method: H141 - Storage, Bulking, And/Or Transfer Off Site--No

Treatment/Reovery (H010-H129) Or (H131-H135)

Quantity Tons: 0.048
Waste Quantity: 96
Quantity Unit: P

Additional Code 1: Not reported Additional Code 2: Not reported Additional Code 3: Not reported Additional Code 4: Not reported Additional Code 5: Not reported Not reported

Shipment Date: 20171110

Creation Date: 5/30/2018 18:33:39

 Receipt Date:
 20171110

 Manifest ID:
 014476957JJK

 Trans EPA ID:
 CAL000408547

Trans Name: SAN DIEGO GAS & ELECTRIC COMPANY

Trans 2 EPA ID: Not reported
Trans 2 Name: Not reported
TSDF EPA ID: CAD981168107

Trans Name: SAN DIEGO GAS & ELECTRIC-MIRAMAR

TSDF Alt EPA ID: Not reported TSDF Alt Name: Not reported

CA Waste Code: 221 - Waste oil and mixed oil

RCRA Code: Not reported

Disposal Method: H141 - Storage, Bulking, And/Or Transfer Off Site--No

Treatment/Reovery (H010-H129) Or (H131-H135)

Quantity Tons: 0.123 Waste Quantity: 246

Direction Distance

EDR ID Number Elevation Site Database(s) **EPA ID Number**

SAN DIEGO GAS AND ELECTRIC (Continued)

1006805663

Quantity Unit:

Additional Code 1: Not reported Additional Code 2: Not reported Additional Code 3: Not reported Additional Code 4: Not reported Additional Code 5: Not reported

Shipment Date: 20170821

Creation Date: 7/30/2018 18:30:20

Receipt Date: 20170821 Manifest ID: 014476889JJK CAL000408547 Trans EPA ID:

SAN DIEGO GAS & ELECTRIC COMPANY Trans Name:

Trans 2 EPA ID: Not reported Trans 2 Name: Not reported CAD981168107 TSDF EPA ID:

SAN DIEGO GAS & ELECTRIC-MIRAMAR Trans Name:

TSDF Alt EPA ID: Not reported TSDF Alt Name: Not reported

352 - Other organic solids CA Waste Code:

D008 RCRA Code:

Disposal Method: H141 - Storage, Bulking, And/Or Transfer Off Site--No

Treatment/Reovery (H010-H129) Or (H131-H135)

Quantity Tons: 0.013 Waste Quantity: 26 Quantity Unit: Р Additional Code 1: D007 Additional Code 2: Not reported Additional Code 3: Not reported Additional Code 4: Not reported Additional Code 5: Not reported

Shipment Date: 20170821

Creation Date: 7/30/2018 18:30:20

Receipt Date: 20170821 Manifest ID: 014476889JJK Trans EPA ID: CAL000408547

Trans Name: SAN DIEGO GAS & ELECTRIC COMPANY

Trans 2 EPA ID: Not reported Trans 2 Name: Not reported TSDF EPA ID: CAD981168107

Trans Name: SAN DIEGO GAS & ELECTRIC-MIRAMAR

TSDF Alt EPA ID: Not reported TSDF Alt Name: Not reported

221 - Waste oil and mixed oil CA Waste Code:

RCRA Code: Not reported

Disposal Method: H141 - Storage, Bulking, And/Or Transfer Off Site--No

Treatment/Reovery (H010-H129) Or (H131-H135)

Quantity Tons: 0.192 Waste Quantity: 384 Quantity Unit:

Additional Code 1: Not reported Not reported Additional Code 2: Additional Code 3: Not reported Additional Code 4: Not reported Additional Code 5: Not reported

Direction Distance

EDR ID Number Elevation Site Database(s) **EPA ID Number**

SAN DIEGO GAS AND ELECTRIC (Continued)

1006805663

Shipment Date: 20170622

5/21/2018 18:30:38 Creation Date: Receipt Date: 20170622 Manifest ID: 014476823JJK Trans EPA ID: CAL000408547

SAN DIEGO GAS & ELECTRIC COMPANY Trans Name:

Trans 2 EPA ID: Not reported Trans 2 Name: Not reported TSDF EPA ID: CAD981168107

Trans Name: SAN DIEGO GAS & ELECTRIC-MIRAMAR

TSDF Alt EPA ID: Not reported TSDF Alt Name: Not reported

221 - Waste oil and mixed oil CA Waste Code:

RCRA Code: Not reported

Disposal Method: H141 - Storage, Bulking, And/Or Transfer Off Site--No

Treatment/Reovery (H010-H129) Or (H131-H135)

Quantity Tons: 0.192 Waste Quantity: 384 Quantity Unit:

Additional Code 1: Not reported Additional Code 2: Not reported Additional Code 3: Not reported Additional Code 4: Not reported Additional Code 5: Not reported

Shipment Date: 20170622

Creation Date: 5/21/2018 18:30:38

Receipt Date: 20170622 Manifest ID: 014476823JJK Trans EPA ID: CAL000408547

SAN DIEGO GAS & ELECTRIC COMPANY Trans Name:

Trans 2 EPA ID: Not reported Trans 2 Name: Not reported TSDF EPA ID: CAD981168107

SAN DIEGO GAS & ELECTRIC-MIRAMAR Trans Name:

TSDF Alt EPA ID: Not reported TSDF Alt Name: Not reported

CA Waste Code: 352 - Other organic solids

RCRA Code: Not reported

Disposal Method: H141 - Storage, Bulking, And/Or Transfer Off Site--No

Treatment/Reovery (H010-H129) Or (H131-H135)

Quantity Tons: 0.11 Waste Quantity: 220 Quantity Unit:

Additional Code 1: Not reported Additional Code 2: Not reported Additional Code 3: Not reported Additional Code 4: Not reported Additional Code 5: Not reported

Shipment Date: 20170418 Creation Date: 5/4/2018 18:30:52 Receipt Date: 20170418 Manifest ID: 014476770JJK Trans EPA ID: CAL000408547

SAN DIEGO GAS & ELECTRIC COMPANY Trans Name:

Trans 2 EPA ID: Not reported

Direction Distance

EDR ID Number Elevation Site Database(s) **EPA ID Number**

SAN DIEGO GAS AND ELECTRIC (Continued)

1006805663

Trans 2 Name: Not reported TSDF EPA ID: CAD981168107

Trans Name: SAN DIEGO GAS & ELECTRIC-MIRAMAR

TSDF Alt EPA ID: Not reported TSDF Alt Name: Not reported

221 - Waste oil and mixed oil CA Waste Code:

RCRA Code: Not reported

Disposal Method: H141 - Storage, Bulking, And/Or Transfer Off Site--No

Treatment/Reovery (H010-H129) Or (H131-H135)

Quantity Tons: 0.322 Waste Quantity: 644 Quantity Unit:

Additional Code 1: Not reported Additional Code 2: Not reported Additional Code 3: Not reported Additional Code 4: Not reported Additional Code 5: Not reported

Shipment Date: 20170201

3/27/2017 18:30:29 Creation Date: Receipt Date: 20170201 Manifest ID: 014476714JJK Trans EPA ID: CAT000618843

Trans Name: SAN DIEGO GAS & ELECTRIC COMPANY

Trans 2 EPA ID: Not reported Trans 2 Name: Not reported CAD981168107 TSDF EPA ID:

Trans Name: SAN DIEGO GAS & ELECTRIC-MIRAMAR

TSDF Alt EPA ID: Not reported TSDF Alt Name: Not reported

CA Waste Code: 221 - Waste oil and mixed oil

RCRA Code: Not reported

Disposal Method: H141 - Storage, Bulking, And/Or Transfer Off Site--No

Treatment/Reovery (H010-H129) Or (H131-H135)

Quantity Tons: 0.1995 Waste Quantity: 399 Quantity Unit:

Additional Code 1: Not reported Not reported Additional Code 2: Additional Code 3: Not reported Additional Code 4: Not reported Additional Code 5: Not reported

Additional Info:

2013 Year:

Gen EPA ID: CAR000130856

Shipment Date: 20131230 Creation Date: 2/18/2014 22:15:13 Receipt Date: 20131230 Manifest ID: 008010055JJK Trans EPA ID: CAT000618843

SAN DIEGO GAS & ELECTRIC COMPANY Trans Name:

Not reported Trans 2 EPA ID: Not reported Trans 2 Name: TSDF EPA ID: CAD981168107

SAN DIEGO GAS & ELECTRIC-MIRAMAR HAZMAT Trans Name:

Direction Distance

EDR ID Number Elevation Site Database(s) **EPA ID Number**

SAN DIEGO GAS AND ELECTRIC (Continued)

1006805663

TSDF Alt EPA ID: Not reported TSDF Alt Name: Not reported

CA Waste Code: 213 - Hydrocarbon solvents (benzene, hexane, Stoddard, etc.

RCRA Code:

Disposal Method: H141 - Storage, Bulking, And/Or Transfer Off Site--No

Treatment/Reovery (H010-H129) Or (H131-H135)

Quantity Tons: 0.0125 Waste Quantity: 25 Quantity Unit: Additional Code 1: D001 Additional Code 2: Not reported Additional Code 3: Not reported Additional Code 4: Not reported Additional Code 5: Not reported

Shipment Date: 20131230

Creation Date: 2/18/2014 22:15:13 Receipt Date: 20131230 Manifest ID: 008010055JJK Trans EPA ID: CAT000618843

Trans Name: SAN DIEGO GAS & ELECTRIC COMPANY

Trans 2 EPA ID: Not reported Not reported Trans 2 Name: TSDF EPA ID: CAD981168107

SAN DIEGO GAS & ELECTRIC-MIRAMAR HAZMAT Trans Name:

TSDF Alt EPA ID: Not reported TSDF Alt Name: Not reported

CA Waste Code: 352 - Other organic solids

RCRA Code: D008

H141 - Storage, Bulking, And/Or Transfer Off Site--No Disposal Method:

Treatment/Reovery (H010-H129) Or (H131-H135)

Quantity Tons: 1.025 Waste Quantity: 2050 Quantity Unit: D006 Additional Code 1: Additional Code 2: D005 Additional Code 3: Not reported Additional Code 4: Not reported Additional Code 5: Not reported

Shipment Date: 20131230

Creation Date: 2/18/2014 22:15:13 Receipt Date: 20131230 Manifest ID: 008010055JJK Trans EPA ID: CAT000618843

Trans Name: SAN DIEGO GAS & ELECTRIC COMPANY

Trans 2 EPA ID: Not reported Trans 2 Name: Not reported CAD981168107 TSDF EPA ID:

SAN DIEGO GAS & ELECTRIC-MIRAMAR HAZMAT Trans Name:

TSDF Alt EPA ID: Not reported TSDF Alt Name: Not reported

221 - Waste oil and mixed oil CA Waste Code:

RCRA Code: Not reported

Disposal Method: H141 - Storage, Bulking, And/Or Transfer Off Site--No

Treatment/Reovery (H010-H129) Or (H131-H135)

Quantity Tons: 0.41

Direction Distance

EDR ID Number Elevation Site Database(s) **EPA ID Number**

SAN DIEGO GAS AND ELECTRIC (Continued)

1006805663

Waste Quantity: 820 Quantity Unit:

Additional Code 1: Not reported Additional Code 2: Not reported Additional Code 3: Not reported Additional Code 4: Not reported Additional Code 5: Not reported

Shipment Date: 20130913

Creation Date: 10/23/2013 22:15:07

Receipt Date: 20130913 Manifest ID: 000454447JJK Trans EPA ID: CAT000618843

Trans Name: SAN DIEGO GAS & ELECTRIC COMPANY

Trans 2 EPA ID: Not reported Trans 2 Name: Not reported TSDF EPA ID: CAD981168107

Trans Name: SAN DIEGO GAS & ELECTRIC-MIRAMAR HAZMAT

TSDF Alt EPA ID: Not reported TSDF Alt Name: Not reported

CA Waste Code: 221 - Waste oil and mixed oil

RCRA Code: Not reported

H141 - Storage, Bulking, And/Or Transfer Off Site--No Disposal Method:

Treatment/Reovery (H010-H129) Or (H131-H135)

Quantity Tons: 0.225 Waste Quantity: 450 Quantity Unit:

Additional Code 1: Not reported Additional Code 2: Not reported Additional Code 3: Not reported Additional Code 4: Not reported Additional Code 5: Not reported

Shipment Date: 20130913

10/23/2013 22:15:07 Creation Date:

Receipt Date: 20130913 Manifest ID: 000454447JJK Trans EPA ID: CAT000618843

SAN DIEGO GAS & ELECTRIC COMPANY Trans Name:

Trans 2 EPA ID: Not reported Trans 2 Name: Not reported TSDF EPA ID: CAD981168107

Trans Name: SAN DIEGO GAS & ELECTRIC-MIRAMAR HAZMAT

TSDF Alt EPA ID: Not reported TSDF Alt Name: Not reported

352 - Other organic solids CA Waste Code:

RCRA Code: Not reported

Disposal Method: H141 - Storage, Bulking, And/Or Transfer Off Site--No

Treatment/Reovery (H010-H129) Or (H131-H135)

Quantity Tons: 0.15 Waste Quantity: 300 Quantity Unit:

Additional Code 1: Not reported Additional Code 2: Not reported Additional Code 3: Not reported Additional Code 4: Not reported Additional Code 5: Not reported

Direction Distance

Elevation Site Database(s) EPA ID Number

SAN DIEGO GAS AND ELECTRIC (Continued)

1006805663

EDR ID Number

Shipment Date: 20130612

 Creation Date:
 8/29/2013 22:15:07

 Receipt Date:
 20130612

 Manifest ID:
 003097850FLE

 Trans EPA ID:
 CAT000618843

Trans Name: SAN DIEGO GAS & ELECTRIC COMPANY

Trans 2 EPA ID: Not reported
Trans 2 Name: Not reported
TSDF EPA ID: CAD981168107

Trans Name: SAN DIEGO GAS & ELECTRIC-MIRAMAR HAZMAT

TSDF Alt EPA ID: Not reported TSDF Alt Name: Not reported

CA Waste Code: 221 - Waste oil and mixed oil

RCRA Code: Not reported

Disposal Method: H141 - Storage, Bulking, And/Or Transfer Off Site--No

Treatment/Reovery (H010-H129) Or (H131-H135)

Quantity Tons:0.225Waste Quantity:450Quantity Unit:P

Additional Code 1: Not reported Additional Code 2: Not reported Additional Code 3: Not reported Additional Code 4: Not reported Additional Code 5: Not reported

Shipment Date: 20130612

 Creation Date:
 8/29/2013 22:15:07

 Receipt Date:
 20130612

 Manifest ID:
 003097850FLE

 Trans EPA ID:
 CAT000618843

Trans Name: SAN DIEGO GAS & ELECTRIC COMPANY

Trans 2 EPA ID: Not reported
Trans 2 Name: Not reported
TSDF EPA ID: CAD981168107

Trans Name: SAN DIEGO GAS & ELECTRIC-MIRAMAR HAZMAT

TSDF Alt EPA ID: Not reported TSDF Alt Name: Not reported

CA Waste Code: 134 - Aqueous solution with <10% total organic residues

RCRA Code: Not reported

Disposal Method: H141 - Storage, Bulking, And/Or Transfer Off Site--No

Treatment/Reovery (H010-H129) Or (H131-H135)

Quantity Tons:0.02Waste Quantity:40Quantity Unit:P

Additional Code 1: Not reported
Additional Code 2: Not reported
Additional Code 3: Not reported
Additional Code 4: Not reported
Additional Code 5: Not reported

Shipment Date: 20130404

 Creation Date:
 5/14/2013 22:15:21

 Receipt Date:
 20130404

 Manifest ID:
 003097753FLE

 Trans EPA ID:
 CAT000618843

Trans Name: SAN DIEGO GAS & ELECTRIC COMPANY

Trans 2 EPA ID: Not reported

Direction Distance

Elevation Site Database(s) EPA ID Number

SAN DIEGO GAS AND ELECTRIC (Continued)

1006805663

EDR ID Number

Trans 2 Name: Not reported TSDF EPA ID: CAD981168107

Trans Name: SAN DIEGO GAS & ELECTRIC-MIRAMAR HAZMAT

TSDF Alt EPA ID: Not reported TSDF Alt Name: Not reported

CA Waste Code: 352 - Other organic solids

RCRA Code: Not reported

Disposal Method: H141 - Storage, Bulking, And/Or Transfer Off Site--No

Treatment/Reovery (H010-H129) Or (H131-H135)

Quantity Tons:0.0175Waste Quantity:35Quantity Unit:P

Additional Code 1: Not reported Additional Code 2: Not reported Additional Code 3: Not reported Additional Code 4: Not reported Additional Code 5: Not reported

Shipment Date: 20130404

 Creation Date:
 5/14/2013 22:15:21

 Receipt Date:
 20130404

 Manifest ID:
 003097753FLE

Trans EPA ID: 003097753FLE CAT000618843

Trans Name: SAN DIEGO GAS & ELECTRIC COMPANY

Trans 2 EPA ID: Not reported
Trans 2 Name: Not reported
TSDF EPA ID: CAD981168107

Trans Name: SAN DIEGO GAS & ELECTRIC-MIRAMAR HAZMAT

TSDF Alt EPA ID: Not reported TSDF Alt Name: Not reported

CA Waste Code: 134 - Aqueous solution with <10% total organic residues

RCRA Code: Not reported

Disposal Method: H141 - Storage, Bulking, And/Or Transfer Off Site--No

Treatment/Reovery (H010-H129) Or (H131-H135)

Quantity Tons:0.04Waste Quantity:80Quantity Unit:P

Additional Code 1:

Additional Code 2:

Additional Code 3:

Additional Code 4:

Additional Code 5:

Not reported

Not reported

Not reported

Not reported

Shipment Date: 20130404

Trans EPA ID:

 Creation Date:
 5/14/2013 22:15:21

 Receipt Date:
 20130404

 Manifest ID:
 003097753FLE

Trans Name: SAN DIEGO GAS & ELECTRIC COMPANY

Trans 2 EPA ID: Not reported
Trans 2 Name: Not reported
TSDF EPA ID: CAD981168107

Trans Name: SAN DIEGO GAS & ELECTRIC-MIRAMAR HAZMAT

CAT000618843

TSDF Alt EPA ID: Not reported TSDF Alt Name: Not reported

CA Waste Code: 213 - Hydrocarbon solvents (benzene, hexane, Stoddard, etc.

RCRA Code: D018

Direction Distance

EDR ID Number Elevation Site Database(s) **EPA ID Number**

SAN DIEGO GAS AND ELECTRIC (Continued)

1006805663

Disposal Method: H141 - Storage, Bulking, And/Or Transfer Off Site--No

Treatment/Reovery (H010-H129) Or (H131-H135)

Quantity Tons: 0.021 Waste Quantity: 42 Quantity Unit: Р Additional Code 1: D001 Additional Code 2: Not reported Additional Code 3: Not reported Additional Code 4: Not reported Additional Code 5: Not reported

Additional Info:

2014 Year:

Gen EPA ID: CAR000130856

Shipment Date: 20141107

Creation Date: 1/22/2015 22:14:45

Receipt Date: 20141107 Manifest ID: 008010324JJK Trans EPA ID: CAT000618843

Trans Name: SAN DIEGO GAS & ELECTRIC COMPANY

Trans 2 EPA ID: Not reported Trans 2 Name: Not reported CAD981168107 TSDF EPA ID:

Trans Name: SAN DIEGO GAS & ELECTRIC-MIRAMAR HAZMAT

TSDF Alt EPA ID: Not reported TSDF Alt Name: Not reported

CA Waste Code: 221 - Waste oil and mixed oil

RCRA Code: Not reported

H141 - Storage, Bulking, And/Or Transfer Off Site--No Disposal Method:

Treatment/Reovery (H010-H129) Or (H131-H135)

Quantity Tons: 0.213 Waste Quantity: 426 Quantity Unit:

Additional Code 1: Not reported Additional Code 2: Not reported Additional Code 3: Not reported Additional Code 4: Not reported Additional Code 5: Not reported

Shipment Date: 20140811

Creation Date: 10/26/2014 22:15:13

Receipt Date: 20140811 Manifest ID: 008010259JJK Trans EPA ID: CAT000618843

SAN DIEGO GAS & ELECTRIC COMPANY Trans Name:

Trans 2 EPA ID: Not reported Trans 2 Name: Not reported CAD981168107 TSDF EPA ID:

Trans Name: SAN DIEGO GAS & ELECTRIC-MIRAMAR HAZMAT

TSDF Alt EPA ID: Not reported TSDF Alt Name: Not reported

221 - Waste oil and mixed oil CA Waste Code:

RCRA Code: Not reported

Disposal Method: H141 - Storage, Bulking, And/Or Transfer Off Site--No

Treatment/Reovery (H010-H129) Or (H131-H135)

Quantity Tons: 0.275

Direction Distance

Elevation Site Database(s) EPA ID Number

SAN DIEGO GAS AND ELECTRIC (Continued)

1006805663

EDR ID Number

Waste Quantity: 550
Quantity Unit: P

Additional Code 1: Not reported Additional Code 2: Not reported Additional Code 3: Not reported Additional Code 4: Not reported Additional Code 5: Not reported

 Shipment Date:
 20140623

 Creation Date:
 8/17/2014 22:15:06

 Receipt Date:
 20140623

 Manifest ID:
 008010230JJK

 Trans EPA ID:
 CAT000618843

Trans Name: SAN DIEGO GAS & ELECTRIC COMPANY

Trans 2 EPA ID: Not reported
Trans 2 Name: Not reported
TSDF EPA ID: CAD981168107

Trans Name: SAN DIEGO GAS & ELECTRIC-MIRAMAR HAZMAT

TSDF Alt EPA ID: Not reported TSDF Alt Name: Not reported

CA Waste Code: 221 - Waste oil and mixed oil

RCRA Code: Not reported

Disposal Method: H141 - Storage, Bulking, And/Or Transfer Off Site--No

Treatment/Reovery (H010-H129) Or (H131-H135)

Quantity Tons:0.205Waste Quantity:410Quantity Unit:P

Additional Code 1: Not reported Additional Code 2: Not reported Additional Code 3: Not reported Additional Code 4: Not reported Additional Code 5: Not reported Not reported

Shipment Date: 20140328

Creation Date: 5/22/2014 22:14:58

 Receipt Date:
 20140328

 Manifest ID:
 008010127JJK

 Trans EPA ID:
 CAT000618843

Trans Name: SAN DIEGO GAS & ELECTRIC COMPANY

Trans 2 EPA ID: Not reported
Trans 2 Name: Not reported
TSDF EPA ID: CAD981168107

Trans Name: SAN DIEGO GAS & ELECTRIC-MIRAMAR HAZMAT

TSDF Alt EPA ID: Not reported
TSDF Alt Name: Not reported

OA Wester Code:

CA Waste Code: 221 - Waste oil and mixed oil

RCRA Code: Not reported

Disposal Method: H141 - Storage, Bulking, And/Or Transfer Off Site--No

Treatment/Reovery (H010-H129) Or (H131-H135)

Quantity Tons:0.275Waste Quantity:550Quantity Unit:P

Additional Code 1: Not reported Additional Code 2: Not reported Additional Code 3: Not reported Additional Code 4: Not reported Additional Code 5: Not reported

Direction Distance

EDR ID Number Elevation Site Database(s) **EPA ID Number**

SAN DIEGO GAS AND ELECTRIC (Continued)

1006805663

Shipment Date: 20140328

5/22/2014 22:14:58 Creation Date: Receipt Date: 20140328 Manifest ID: 008010127JJK Trans EPA ID: CAT000618843

SAN DIEGO GAS & ELECTRIC COMPANY Trans Name:

Trans 2 EPA ID: Not reported Trans 2 Name: Not reported TSDF EPA ID: CAD981168107

Trans Name: SAN DIEGO GAS & ELECTRIC-MIRAMAR HAZMAT

TSDF Alt EPA ID: Not reported Not reported TSDF Alt Name:

352 - Other organic solids CA Waste Code:

RCRA Code: Not reported

Disposal Method: H141 - Storage, Bulking, And/Or Transfer Off Site--No

Treatment/Reovery (H010-H129) Or (H131-H135)

Quantity Tons: 0.11 Waste Quantity: 220 Quantity Unit:

Additional Code 1: Not reported Additional Code 2: Not reported Additional Code 3: Not reported Additional Code 4: Not reported Additional Code 5: Not reported

Shipment Date: 20140328

Creation Date: 5/22/2014 22:14:58 Receipt Date: 20140328 Manifest ID: 008010126JJK Trans EPA ID: CAT000618843

SAN DIEGO GAS & ELECTRIC COMPANY Trans Name:

Trans 2 EPA ID: Not reported Trans 2 Name: Not reported TSDF EPA ID: CAD981168107

SAN DIEGO GAS & ELECTRIC-MIRAMAR HAZMAT Trans Name:

TSDF Alt EPA ID: Not reported TSDF Alt Name: Not reported

CA Waste Code: 223 - Unspecified oil-containing waste

RCRA Code: Not reported

Disposal Method: H141 - Storage, Bulking, And/Or Transfer Off Site--No

Treatment/Reovery (H010-H129) Or (H131-H135)

Quantity Tons: 0.1375 Waste Quantity: 275 Quantity Unit:

Additional Code 1: Not reported Additional Code 2: Not reported Additional Code 3: Not reported Additional Code 4: Not reported Additional Code 5: Not reported

Shipment Date: 20140328

Creation Date: 5/22/2014 22:14:58 Receipt Date: 20140328 Manifest ID: 008010126JJK Trans EPA ID: CAT000618843

SAN DIEGO GAS & ELECTRIC COMPANY Trans Name:

Trans 2 EPA ID: Not reported

Direction Distance

EDR ID Number Elevation Site Database(s) **EPA ID Number**

SAN DIEGO GAS AND ELECTRIC (Continued)

1006805663

Trans 2 Name: Not reported TSDF EPA ID: CAD981168107

SAN DIEGO GAS & ELECTRIC-MIRAMAR HAZMAT Trans Name:

TSDF Alt EPA ID: Not reported TSDF Alt Name: Not reported

213 - Hydrocarbon solvents (benzene, hexane, Stoddard, etc. CA Waste Code:

RCRA Code: Not reported

Disposal Method: H141 - Storage, Bulking, And/Or Transfer Off Site--No

Treatment/Reovery (H010-H129) Or (H131-H135)

Quantity Tons: 0.02 Waste Quantity: 40 Quantity Unit:

Additional Code 1: Not reported Additional Code 2: Not reported Additional Code 3: Not reported Additional Code 4: Not reported Additional Code 5: Not reported

Shipment Date: 20140328

5/22/2014 22:14:58 Creation Date: Receipt Date: 20140328 008010126JJK Manifest ID: Trans EPA ID: CAT000618843

Trans Name: SAN DIEGO GAS & ELECTRIC COMPANY

Trans 2 EPA ID: Not reported Trans 2 Name: Not reported TSDF EPA ID: CAD981168107

Trans Name: SAN DIEGO GAS & ELECTRIC-MIRAMAR HAZMAT

TSDF Alt EPA ID: Not reported TSDF Alt Name: Not reported

134 - Aqueous solution with <10% total organic residues CA Waste Code:

RCRA Code: Not reported

Disposal Method: H141 - Storage, Bulking, And/Or Transfer Off Site--No

Treatment/Reovery (H010-H129) Or (H131-H135)

Quantity Tons: 0.02 Waste Quantity: 40 Quantity Unit:

Additional Code 1: Not reported Additional Code 2: Not reported Additional Code 3: Not reported Additional Code 4: Not reported Additional Code 5: Not reported

Shipment Date: 20140328

Creation Date: 5/22/2014 22:14:58 Receipt Date: 20140328 Manifest ID: 008010127JJK Trans EPA ID: CAT000618843

Trans Name: SAN DIEGO GAS & ELECTRIC COMPANY

Trans 2 EPA ID: Not reported Trans 2 Name: Not reported TSDF EPA ID: CAD981168107

SAN DIEGO GAS & ELECTRIC-MIRAMAR HAZMAT Trans Name:

TSDF Alt EPA ID: Not reported TSDF Alt Name: Not reported

352 - Other organic solids CA Waste Code:

RCRA Code: Not reported

Direction Distance

Elevation Site Database(s) EPA ID Number

SAN DIEGO GAS AND ELECTRIC (Continued)

1006805663

EDR ID Number

Disposal Method: H141 - Storage, Bulking, And/Or Transfer Off Site--No

Treatment/Reovery (H010-H129) Or (H131-H135)

Quantity Tons:0.0175Waste Quantity:35Quantity Unit:P

Additional Code 1:

Additional Code 2:

Additional Code 3:

Additional Code 4:

Additional Code 5:

Not reported

Not reported

Not reported

Not reported

Additional Info:

Year: 2010

Gen EPA ID: CAR000130856

Shipment Date: 20101030

Creation Date: 1/12/2011 18:30:09

 Receipt Date:
 20101030

 Manifest ID:
 003095154FLE

 Trans EPA ID:
 CAT000618843

Trans Name: SAN DIEGO GAS & ELECTRIC COMPANY

Trans 2 EPA ID: Not reported
Trans 2 Name: Not reported
TSDF EPA ID: CAD981168107

Trans Name: SAN DIEGO GAS & ELECTRIC-MIRAMAR HAZMAT

TSDF Alt EPA ID: Not reported TSDF Alt Name: Not reported

CA Waste Code: 221 - Waste oil and mixed oil

RCRA Code: Not reported

Disposal Method: H141 - Storage, Bulking, And/Or Transfer Off Site--No

Treatment/Reovery (H010-H129) Or (H131-H135)

Quantity Tons:0.41Waste Quantity:820Quantity Unit:P

Additional Code 1: Not reported Additional Code 2: Not reported Additional Code 3: Not reported Additional Code 4: Not reported Additional Code 5: Not reported Not reported

Shipment Date: 20101030

Creation Date: 1/12/2011 18:30:09

 Receipt Date:
 20101030

 Manifest ID:
 003095154FLE

 Trans EPA ID:
 CAT000618843

Trans Name: SAN DIEGO GAS & ELECTRIC COMPANY

Trans 2 EPA ID: Not reported
Trans 2 Name: Not reported
TSDF EPA ID: CAD981168107

Trans Name: SAN DIEGO GAS & ELECTRIC-MIRAMAR HAZMAT

TSDF Alt EPA ID: Not reported TSDF Alt Name: Not reported

CA Waste Code: 352 - Other organic solids

RCRA Code: Not reported

Disposal Method: H141 - Storage, Bulking, And/Or Transfer Off Site--No

Treatment/Reovery (H010-H129) Or (H131-H135)

Quantity Tons: 0.015

Direction Distance

EDR ID Number Elevation Site Database(s) **EPA ID Number**

SAN DIEGO GAS AND ELECTRIC (Continued)

1006805663

Waste Quantity: 30 Quantity Unit:

Additional Code 1: Not reported Additional Code 2: Not reported Additional Code 3: Not reported Additional Code 4: Not reported Additional Code 5: Not reported

Shipment Date: 20100625

Creation Date: 9/10/2010 18:30:40

Receipt Date: 20100625 Manifest ID: 003095086FLE Trans EPA ID: CAT000618843

Trans Name: SAN DIEGO GAS & ELECTRIC COMPANY

Trans 2 EPA ID: Not reported Trans 2 Name: Not reported TSDF EPA ID: CAD981168107

Trans Name: SAN DIEGO GAS & ELECTRIC-MIRAMAR HAZMAT

TSDF Alt EPA ID: Not reported TSDF Alt Name: Not reported

CA Waste Code: 343 - Unspecified organic liquid mixture

RCRA Code: D018

Disposal Method: H141 - Storage, Bulking, And/Or Transfer Off Site--No

Treatment/Reovery (H010-H129) Or (H131-H135)

Quantity Tons: 0.015 Waste Quantity: 30 Quantity Unit: Ρ Additional Code 1: D001 Additional Code 2:

Not reported Additional Code 3: Not reported Additional Code 4: Not reported Additional Code 5: Not reported

Shipment Date: 20100625

9/10/2010 18:30:40 Creation Date:

Receipt Date: 20100625 Manifest ID: 003095086FLE Trans EPA ID: CAT000618843

SAN DIEGO GAS & ELECTRIC COMPANY Trans Name:

Trans 2 EPA ID: Not reported Trans 2 Name: Not reported TSDF EPA ID: CAD981168107

Trans Name: SAN DIEGO GAS & ELECTRIC-MIRAMAR HAZMAT

TSDF Alt EPA ID: Not reported TSDF Alt Name: Not reported

352 - Other organic solids CA Waste Code:

RCRA Code: Not reported

Disposal Method: H141 - Storage, Bulking, And/Or Transfer Off Site--No

Treatment/Reovery (H010-H129) Or (H131-H135)

Quantity Tons: 0.1 Waste Quantity: 200 Quantity Unit:

Additional Code 1: Not reported Additional Code 2: Not reported Additional Code 3: Not reported Additional Code 4: Not reported Additional Code 5: Not reported

Direction Distance

Elevation Site Database(s) EPA ID Number

SAN DIEGO GAS AND ELECTRIC (Continued)

1006805663

EDR ID Number

Shipment Date: 20100625

 Creation Date:
 9/10/2010 18:30:40

 Receipt Date:
 20100625

 Manifest ID:
 003095086FLE

 Trans EPA ID:
 CAT000618843

Trans Name: SAN DIEGO GAS & ELECTRIC COMPANY

Trans 2 EPA ID: Not reported
Trans 2 Name: Not reported
TSDF EPA ID: CAD981168107

Trans Name: SAN DIEGO GAS & ELECTRIC-MIRAMAR HAZMAT

TSDF Alt EPA ID: Not reported TSDF Alt Name: Not reported

CA Waste Code: 221 - Waste oil and mixed oil

RCRA Code: Not reported

Disposal Method: H141 - Storage, Bulking, And/Or Transfer Off Site--No

Treatment/Reovery (H010-H129) Or (H131-H135)

Quantity Tons:0.4Waste Quantity:800Quantity Unit:P

Additional Code 1: Not reported
Additional Code 2: Not reported
Additional Code 3: Not reported
Additional Code 4: Not reported
Additional Code 5: Not reported

Shipment Date: 20100310

 Creation Date:
 6/10/2010 18:30:25

 Receipt Date:
 20100310

 Manifest ID:
 003095006FLE

 Trans EPA ID:
 CAT000618843

Trans Name: SAN DIEGO GAS & ELECTRIC COMPANY

Trans 2 EPA ID: Not reported
Trans 2 Name: Not reported
TSDF EPA ID: CAD981168107

Trans Name: SAN DIEGO GAS & ELECTRIC-MM HAZMAT

TSDF Alt EPA ID: Not reported TSDF Alt Name: Not reported

CA Waste Code: 343 - Unspecified organic liquid mixture

RCRA Code: D018

Disposal Method: H141 - Storage, Bulking, And/Or Transfer Off Site--No

Treatment/Reovery (H010-H129) Or (H131-H135)

Quantity Tons: 0.005 Waste Quantity: 10 Р Quantity Unit: Additional Code 1: D001 Additional Code 2: Not reported Additional Code 3: Not reported Additional Code 4: Not reported Additional Code 5: Not reported

Shipment Date: 20100310

 Creation Date:
 6/10/2010 18:30:25

 Receipt Date:
 20100310

 Manifest ID:
 003095006FLE

 Trans EPA ID:
 CAT000618843

Trans Name: SAN DIEGO GAS & ELECTRIC COMPANY

Trans 2 EPA ID: Not reported

Direction Distance

EDR ID Number Elevation Site Database(s) **EPA ID Number**

SAN DIEGO GAS AND ELECTRIC (Continued)

1006805663

Trans 2 Name: Not reported TSDF EPA ID: CAD981168107

Trans Name: SAN DIEGO GAS & ELECTRIC-MM HAZMAT

TSDF Alt EPA ID: Not reported TSDF Alt Name: Not reported

343 - Unspecified organic liquid mixture CA Waste Code:

RCRA Code: Not reported

Disposal Method: H141 - Storage, Bulking, And/Or Transfer Off Site--No

Treatment/Reovery (H010-H129) Or (H131-H135)

Quantity Tons: 400 Waste Quantity: Quantity Unit:

Additional Code 1: Not reported Additional Code 2: Not reported Additional Code 3: Not reported Additional Code 4: Not reported Additional Code 5: Not reported

Shipment Date: 20100310

6/10/2010 18:30:25 Creation Date: Receipt Date: 20100310 Manifest ID: 003095006FLE

Trans EPA ID: CAT000618843 Trans Name: SAN DIEGO GAS & ELECTRIC COMPANY

Trans 2 EPA ID: Not reported Trans 2 Name: Not reported CAD981168107 TSDF EPA ID:

Trans Name: SAN DIEGO GAS & ELECTRIC-MM HAZMAT

TSDF Alt EPA ID: Not reported TSDF Alt Name: Not reported

352 - Other organic solids CA Waste Code:

RCRA Code: Not reported

Disposal Method: H141 - Storage, Bulking, And/Or Transfer Off Site--No

Treatment/Reovery (H010-H129) Or (H131-H135)

Quantity Tons: 0.005 Waste Quantity: 10 Quantity Unit:

Additional Code 1: Not reported Additional Code 2: Not reported Additional Code 3: Not reported Additional Code 4: Not reported Additional Code 5: Not reported

Shipment Date: 20100310

Creation Date: 6/10/2010 18:30:25 Receipt Date: 20100310 Manifest ID: 003095006FLE Trans EPA ID: CAT000618843

Trans Name: SAN DIEGO GAS & ELECTRIC COMPANY

Trans 2 EPA ID: Not reported Not reported Trans 2 Name: CAD981168107 TSDF EPA ID:

SAN DIEGO GAS & ELECTRIC-MM HAZMAT Trans Name:

TSDF Alt EPA ID: Not reported TSDF Alt Name: Not reported

CA Waste Code: 221 - Waste oil and mixed oil

RCRA Code: Not reported

Direction Distance

EDR ID Number Elevation Site Database(s) **EPA ID Number**

SAN DIEGO GAS AND ELECTRIC (Continued)

1006805663

Disposal Method: H141 - Storage, Bulking, And/Or Transfer Off Site--No

Treatment/Reovery (H010-H129) Or (H131-H135)

0.405 Quantity Tons: Waste Quantity: 810 Quantity Unit:

Additional Code 1: Not reported Additional Code 2: Not reported Additional Code 3: Not reported Additional Code 4: Not reported Additional Code 5: Not reported

Additional Info:

2007 Year:

Gen EPA ID: CAR000130856

20071128 Shipment Date: Creation Date: 3/4/2008 18:31:09 Receipt Date: 20071128 Manifest ID: 000454860JJK Trans EPA ID: CAT000618843

Trans Name: SAN DIEGO GAS & ELECTRIC CO

Trans 2 EPA ID: Not reported Trans 2 Name: Not reported CAD981168107 TSDF EPA ID:

SDGE - MIRAMAR HAZMAT Trans Name:

TSDF Alt EPA ID: Not reported TSDF Alt Name: Not reported

CA Waste Code: 352 - Other organic solids

RCRA Code: Not reported

Disposal Method: H141 - Storage, Bulking, And/Or Transfer Off Site--No

Treatment/Reovery (H010-H129) Or (H131-H135)

Quantity Tons: 0.055 Waste Quantity: 110 Quantity Unit:

Additional Code 1: Not reported Additional Code 2: Not reported Not reported Additional Code 3: Additional Code 4: Not reported Additional Code 5: Not reported

Shipment Date: 20071128 Creation Date: 3/4/2008 18:31:09 Receipt Date: 20071128 Manifest ID: 000454860JJK Trans EPA ID: CAT000618843

SAN DIEGO GAS & ELECTRIC CO Trans Name:

Trans 2 EPA ID: Not reported Trans 2 Name: Not reported CAD981168107 TSDF EPA ID:

Trans Name: SDGE - MIRAMAR HAZMAT

TSDF Alt EPA ID: Not reported TSDF Alt Name: Not reported

221 - Waste oil and mixed oil CA Waste Code:

RCRA Code: Not reported

Disposal Method: H141 - Storage, Bulking, And/Or Transfer Off Site--No

Treatment/Reovery (H010-H129) Or (H131-H135)

Quantity Tons: 0.405

Direction Distance

EDR ID Number Elevation Site Database(s) **EPA ID Number**

SAN DIEGO GAS AND ELECTRIC (Continued)

1006805663

Waste Quantity: 810 Quantity Unit:

Additional Code 1: Not reported Additional Code 2: Not reported Additional Code 3: Not reported Additional Code 4: Not reported Additional Code 5: Not reported

Shipment Date: 20071128 Creation Date: 3/4/2008 18:31:09 Receipt Date: 20071128 Manifest ID: 000454860JJK Trans EPA ID: CAT000618843

Trans Name: SAN DIEGO GAS & ELECTRIC CO

Trans 2 EPA ID: Not reported Trans 2 Name: Not reported TSDF EPA ID: CAD981168107

Trans Name: SDGE - MIRAMAR HAZMAT

TSDF Alt EPA ID: Not reported TSDF Alt Name: Not reported

CA Waste Code: 343 - Unspecified organic liquid mixture

RCRA Code: Not reported

H141 - Storage, Bulking, And/Or Transfer Off Site--No Disposal Method:

Treatment/Reovery (H010-H129) Or (H131-H135)

Quantity Tons: 0.2 Waste Quantity: 400 Quantity Unit:

Additional Code 1: Not reported Additional Code 2: Not reported Additional Code 3: Not reported Additional Code 4: Not reported Additional Code 5: Not reported

Shipment Date: 20070911 3/6/2008 18:30:26 Creation Date: Receipt Date: 20070911 Manifest ID: 000447636JJK Trans EPA ID: CAT000618843

SAN DIEGO GAS & ELECTRIC CO Trans Name:

Trans 2 EPA ID: Not reported Trans 2 Name: Not reported TSDF EPA ID: CAD981168107

Trans Name: SDGE - MIRAMAR HAZMAT

TSDF Alt EPA ID: Not reported TSDF Alt Name: Not reported

133 - Aqueous solution with 10% or more total organic residues CA Waste Code:

RCRA Code: Not reported Disposal Method: - Not reported Quantity Tons: 0.0075 Waste Quantity: 15 Quantity Unit:

Additional Code 1: Not reported Not reported Additional Code 2: Additional Code 3: Not reported Additional Code 4: Not reported Additional Code 5: Not reported

Direction Distance

EDR ID Number Elevation Site Database(s) **EPA ID Number**

SAN DIEGO GAS AND ELECTRIC (Continued)

1006805663

Shipment Date: 20070911

3/6/2008 18:30:26 Creation Date: Receipt Date: 20070911 Manifest ID: 000447636JJK Trans EPA ID: CAT000618843

SAN DIEGO GAS & ELECTRIC CO Trans Name:

Trans 2 EPA ID: Not reported Trans 2 Name: Not reported TSDF EPA ID: CAD981168107

Trans Name: SDGE - MIRAMAR HAZMAT

TSDF Alt EPA ID: Not reported TSDF Alt Name: Not reported

223 - Unspecified oil-containing waste CA Waste Code:

RCRA Code: D018 Disposal Method: - Not reported **Quantity Tons:** 0.005 Waste Quantity: 10 Quantity Unit:

Additional Code 1: Not reported Additional Code 2: Not reported Additional Code 3: Not reported Additional Code 4: Not reported Additional Code 5: Not reported

Shipment Date: 20070911 3/6/2008 18:30:26 Creation Date: Receipt Date: 20070911 Manifest ID: 000447636JJK Trans EPA ID: CAT000618843

Trans Name: SAN DIEGO GAS & ELECTRIC CO

Trans 2 EPA ID: Not reported Trans 2 Name: Not reported TSDF EPA ID: CAD981168107

Trans Name: SDGE - MIRAMAR HAZMAT

TSDF Alt EPA ID: Not reported TSDF Alt Name: Not reported

CA Waste Code: 221 - Waste oil and mixed oil

RCRA Code: Not reported Disposal Method: - Not reported 0.4295 **Quantity Tons:** Waste Quantity: 859 Quantity Unit:

Additional Code 1: Not reported Not reported Additional Code 2: Not reported Additional Code 3: Additional Code 4: Not reported Additional Code 5: Not reported

Shipment Date: 20070615

Creation Date: 12/28/2007 18:31:37 20070615 Receipt Date: Manifest ID: 000454747JJK CAT000618843 Trans EPA ID:

Trans Name: SAN DIEGO GAS & ELECTRIC CO

Trans 2 EPA ID: Not reported Not reported Trans 2 Name: TSDF EPA ID: CAD981168107

Direction Distance Flevation

Elevation Site Database(s) EPA ID Number

SAN DIEGO GAS AND ELECTRIC (Continued)

1006805663

EDR ID Number

Trans Name: SDGE - MIRAMAR HAZMAT

TSDF Alt EPA ID: Not reported TSDF Alt Name: Not reported

CA Waste Code: 221 - Waste oil and mixed oil

RCRA Code: Not reported

Disposal Method: H141 - Storage, Bulking, And/Or Transfer Off Site--No

Treatment/Reovery (H010-H129) Or (H131-H135)

Quantity Tons:0.175Waste Quantity:350Quantity Unit:P

Additional Code 1: Not reported Additional Code 2: Not reported Additional Code 3: Not reported Additional Code 4: Not reported Additional Code 5: Not reported

Shipment Date: 20070615

Creation Date: 12/28/2007 18:31:37

 Receipt Date:
 20070615

 Manifest ID:
 000454747JJK

 Trans EPA ID:
 CAT000618843

Trans Name: SAN DIEGO GAS & ELECTRIC CO

Trans 2 EPA ID: Not reported
Trans 2 Name: Not reported
TSDF EPA ID: CAD981168107

Trans Name: SDGE - MIRAMAR HAZMAT

TSDF Alt EPA ID: Not reported TSDF Alt Name: Not reported

CA Waste Code: 352 - Other organic solids

RCRA Code: Not reported

Disposal Method: H141 - Storage, Bulking, And/Or Transfer Off Site--No

Treatment/Reovery (H010-H129) Or (H131-H135)

Quantity Tons:0.005Waste Quantity:10Quantity Unit:P

Additional Code 1: Not reported Additional Code 2: Not reported Additional Code 3: Not reported Additional Code 4: Not reported Additional Code 5: Not reported Not reported

Shipment Date: 20070411

 Creation Date:
 8/23/2007 18:30:34

 Receipt Date:
 20070412

 Manifest ID:
 000454765JJK

Trans EPA ID: CAT000618843
Trans Name: SAN DIEGO GAS & ELECTRIC CO

Trans 2 EPA ID: Not reported
Trans 2 Name: Not reported
TSDF EPA ID: CAD981168107

Trans Name: SDGE - MIRAMAR HAZMAT

TSDF Alt EPA ID: Not reported TSDF Alt Name: Not reported

CA Waste Code: 221 - Waste oil and mixed oil

RCRA Code: Not reported

Disposal Method: H141 - Storage, Bulking, And/Or Transfer Off Site--No

Treatment/Reovery (H010-H129) Or (H131-H135)

Direction Distance

Elevation Site Database(s) EPA ID Number

SAN DIEGO GAS AND ELECTRIC (Continued)

1006805663

EDR ID Number

Quantity Tons:0.075Waste Quantity:150Quantity Unit:P

Additional Code 1: Not reported Additional Code 2: Not reported Additional Code 3: Not reported Additional Code 4: Not reported Additional Code 5: Not reported

Shipment Date: 20070320

Creation Date: 1/25/2008 18:31:06

 Receipt Date:
 20070320

 Manifest ID:
 000445782JJK

 Trans EPA ID:
 CAT000618843

Trans Name: SAN DIEGO GAS & ELECTRIC CO

Trans 2 EPA ID: Not reported
Trans 2 Name: Not reported
TSDF EPA ID: CAD981168107

Trans Name: SDGE-MIRAMAR HAZMAT

TSDF Alt EPA ID: Not reported TSDF Alt Name: Not reported

CA Waste Code: 221 - Waste oil and mixed oil

RCRA Code: Not reported

Disposal Method: H141 - Storage, Bulking, And/Or Transfer Off Site--No

Treatment/Reovery (H010-H129) Or (H131-H135)

Quantity Tons:0.125Waste Quantity:250Quantity Unit:P

Additional Code 1: Not reported Additional Code 2: Not reported Additional Code 3: Not reported Additional Code 4: Not reported Additional Code 5: Not reported

Additional Info:

Year: 2015

Gen EPA ID: CAR000130856

 Shipment Date:
 20151223

 Creation Date:
 3/4/2016 22:15:12

 Receipt Date:
 20151223

 Manifest ID:
 008008245JJK

 Trans EPA ID:
 CAT000618843

Trans Name: SAN DIEGO GAS & ELECTRIC COMPANY

Trans 2 EPA ID: Not reported
Trans 2 Name: Not reported
TSDF EPA ID: CAD981168107

Trans Name: SAN DIEGO GAS & ELECTRIC-MIRAMAR HAZMAT

TSDF Alt EPA ID: Not reported TSDF Alt Name: Not reported

CA Waste Code: 134 - Aqueous solution with <10% total organic residues

RCRA Code: Not reported

Disposal Method: H141 - Storage, Bulking, And/Or Transfer Off Site--No

Treatment/Reovery (H010-H129) Or (H131-H135)

Quantity Tons:0.04Waste Quantity:80Quantity Unit:P

Direction Distance

EDR ID Number Elevation Site Database(s) **EPA ID Number**

SAN DIEGO GAS AND ELECTRIC (Continued)

1006805663

Additional Code 1: Not reported Additional Code 2: Not reported Additional Code 3: Not reported Additional Code 4: Not reported Additional Code 5: Not reported

Shipment Date: 20151207 Creation Date: 2/8/2016 22:17:20 Receipt Date: 20151207 Manifest ID: 008008223JJK Trans EPA ID: CAT000618843

Trans Name: SAN DIEGO GAS & ELECTRIC COMPANY

Trans 2 EPA ID: Not reported Trans 2 Name: Not reported CAD981168107 TSDF EPA ID:

Trans Name: SAN DIEGO GAS & ELECTRIC-MIRAMAR HAZMAT

TSDF Alt EPA ID: Not reported TSDF Alt Name: Not reported

CA Waste Code: 221 - Waste oil and mixed oil

RCRA Code: Not reported

Disposal Method: H141 - Storage, Bulking, And/Or Transfer Off Site--No

Treatment/Reovery (H010-H129) Or (H131-H135)

Quantity Tons: 0.125 Waste Quantity: 250 Quantity Unit:

Additional Code 1: Not reported Additional Code 2: Not reported Additional Code 3: Not reported Additional Code 4: Not reported Additional Code 5: Not reported

Shipment Date: 20151207 Creation Date: 2/8/2016 22:17:20 Receipt Date: 20151207 Manifest ID: 008008223JJK Trans EPA ID: CAT000618843

SAN DIEGO GAS & ELECTRIC COMPANY Trans Name:

Trans 2 EPA ID: Not reported Trans 2 Name: Not reported TSDF EPA ID: CAD981168107

Trans Name: SAN DIEGO GAS & ELECTRIC-MIRAMAR HAZMAT

TSDF Alt EPA ID: Not reported TSDF Alt Name: Not reported

134 - Aqueous solution with <10% total organic residues CA Waste Code:

Not reported RCRA Code:

Disposal Method: H141 - Storage, Bulking, And/Or Transfer Off Site--No Treatment/Reovery (H010-H129) Or (H131-H135)

Quantity Tons: 0.02 Waste Quantity: 40 Quantity Unit:

Additional Code 1: Not reported Additional Code 2: Not reported Additional Code 3: Not reported Additional Code 4: Not reported Additional Code 5: Not reported

Shipment Date: 20151207

Direction Distance

EDR ID Number Elevation Site Database(s) **EPA ID Number**

SAN DIEGO GAS AND ELECTRIC (Continued)

1006805663

Creation Date: 2/8/2016 22:17:20 Receipt Date: 20151207 Manifest ID: 008008223JJK Trans EPA ID: CAT000618843

Trans Name: SAN DIEGO GAS & ELECTRIC COMPANY

Trans 2 EPA ID: Not reported Trans 2 Name: Not reported TSDF EPA ID: CAD981168107

Trans Name: SAN DIEGO GAS & ELECTRIC-MIRAMAR HAZMAT

TSDF Alt EPA ID: Not reported TSDF Alt Name: Not reported

221 - Waste oil and mixed oil CA Waste Code:

RCRA Code: Not reported

Disposal Method: H141 - Storage, Bulking, And/Or Transfer Off Site--No

Treatment/Reovery (H010-H129) Or (H131-H135)

Quantity Tons: 0.4215 Waste Quantity: 843 Quantity Unit:

Additional Code 1: Not reported Additional Code 2: Not reported Additional Code 3: Not reported Additional Code 4: Not reported Additional Code 5: Not reported

Shipment Date: 20150918 Creation Date: 11/4/2015 22:15:36 Receipt Date: 20150908 Manifest ID: 008008157JJK Trans EPA ID: CAT000618843

Trans Name: SAN DIEGO GAS & ELECTRIC COMPANY

Trans 2 EPA ID: Not reported Trans 2 Name: Not reported TSDF EPA ID: CAD981168107

Trans Name: SAN DIEGO GAS & ELECTRIC-MIRAMAR HAZMAT

TSDF Alt EPA ID: Not reported TSDF Alt Name: Not reported

134 - Aqueous solution with <10% total organic residues CA Waste Code:

RCRA Code: Not reported

H141 - Storage, Bulking, And/Or Transfer Off Site--No Disposal Method:

Treatment/Reovery (H010-H129) Or (H131-H135)

Quantity Tons: 0.12 Waste Quantity: 240 Quantity Unit:

Additional Code 1: Not reported Additional Code 2: Not reported Additional Code 3: Not reported Additional Code 4: Not reported Additional Code 5: Not reported

Shipment Date: 20150918 Creation Date: 11/4/2015 22:15:36 Receipt Date: 20150908 008008157JJK Manifest ID: Trans EPA ID: CAT000618843

Trans Name: SAN DIEGO GAS & ELECTRIC COMPANY

Trans 2 EPA ID: Not reported Trans 2 Name: Not reported

Direction Distance

Elevation Site Database(s) EPA ID Number

SAN DIEGO GAS AND ELECTRIC (Continued)

1006805663

EDR ID Number

TSDF EPA ID: CAD981168107

Trans Name: SAN DIEGO GAS & ELECTRIC-MIRAMAR HAZMAT

TSDF Alt EPA ID: Not reported TSDF Alt Name: Not reported

CA Waste Code: 221 - Waste oil and mixed oil

RCRA Code: Not reported

Disposal Method: H141 - Storage, Bulking, And/Or Transfer Off Site--No

Treatment/Reovery (H010-H129) Or (H131-H135)

Quantity Tons:0.211Waste Quantity:422Quantity Unit:P

Additional Code 1: Not reported Additional Code 2: Not reported Additional Code 3: Not reported Additional Code 4: Not reported Additional Code 5: Not reported

Shipment Date: 20150918

Creation Date: 11/4/2015 22:15:36

 Receipt Date:
 20150908

 Manifest ID:
 008008157JJK

 Trans EPA ID:
 CAT000618843

Trans Name: SAN DIEGO GAS & ELECTRIC COMPANY

Trans 2 EPA ID: Not reported
Trans 2 Name: Not reported
TSDF EPA ID: CAD981168107

Trans Name: SAN DIEGO GAS & ELECTRIC-MIRAMAR HAZMAT

TSDF Alt EPA ID: Not reported TSDF Alt Name: Not reported

CA Waste Code: 352 - Other organic solids

RCRA Code: Not reported

Disposal Method: H141 - Storage, Bulking, And/Or Transfer Off Site--No

Treatment/Reovery (H010-H129) Or (H131-H135)

Quantity Tons:0.1Waste Quantity:200Quantity Unit:P

Additional Code 1:

Additional Code 2:

Additional Code 3:

Additional Code 4:

Additional Code 4:

Additional Code 5:

Not reported

Not reported

Not reported

Not reported

Shipment Date: 20150729

 Creation Date:
 10/1/2015 22:15:28

 Receipt Date:
 20150729

 Manifest ID:
 008008123JJK

 Trans EPA ID:
 CAT000618843

Trans Name: SAN DIEGO GAS & ELECTRIC COMPANY

Trans 2 EPA ID:

Not reported

Trans 2 Name:

Not reported

Not reported

CAD981168107

Trans Name: SAN DIEGO GAS & ELECTRIC-MIRAMAR HAZMAT

TSDF Alt EPA ID: Not reported TSDF Alt Name: Not reported

CA Waste Code: 213 - Hydrocarbon solvents (benzene, hexane, Stoddard, etc.

RCRA Code: D018

Disposal Method: H141 - Storage, Bulking, And/Or Transfer Off Site--No

Direction Distance

EDR ID Number Elevation Site Database(s) **EPA ID Number**

SAN DIEGO GAS AND ELECTRIC (Continued)

1006805663

Treatment/Reovery (H010-H129) Or (H131-H135)

Quantity Tons: 0.02 Waste Quantity: 40 Quantity Unit: Р D001 Additional Code 1: Additional Code 2: Not reported Additional Code 3: Not reported Additional Code 4: Not reported Additional Code 5: Not reported

Shipment Date: 20150622

Creation Date: 8/20/2015 22:15:10

Receipt Date: 20150622 Manifest ID: 008008059JJK Trans EPA ID: CAT000618843

Trans Name: SAN DIEGO GAS & ELECTRIC COMPANY

Trans 2 EPA ID: Not reported Trans 2 Name: Not reported TSDF EPA ID: CAD981168107

SAN DIEGO GAS & ELECTRIC-MIRAMAR HAZMAT Trans Name:

TSDF Alt EPA ID: Not reported TSDF Alt Name: Not reported

CA Waste Code: 221 - Waste oil and mixed oil

RCRA Code: Not reported

Disposal Method: H141 - Storage, Bulking, And/Or Transfer Off Site--No

Treatment/Reovery (H010-H129) Or (H131-H135)

Quantity Tons: 0.4215 Waste Quantity: 843 Ρ Quantity Unit:

Additional Code 1: Not reported Additional Code 2: Not reported Additional Code 3: Not reported Additional Code 4: Not reported Additional Code 5: Not reported

Shipment Date: 20150622

Creation Date: 8/20/2015 22:15:10

Receipt Date: 20150622 008008059JJK Manifest ID: Trans EPA ID: CAT000618843

Trans Name: SAN DIEGO GAS & ELECTRIC COMPANY

Trans 2 EPA ID: Not reported Trans 2 Name: Not reported TSDF EPA ID: CAD981168107

Trans Name: SAN DIEGO GAS & ELECTRIC-MIRAMAR HAZMAT

TSDF Alt EPA ID: Not reported TSDF Alt Name: Not reported

CA Waste Code: 221 - Waste oil and mixed oil

RCRA Code: Not reported

Disposal Method: H141 - Storage, Bulking, And/Or Transfer Off Site--No Treatment/Reovery (H010-H129) Or (H131-H135)

Quantity Tons: 422 Waste Quantity: Quantity Unit:

Additional Code 1: Not reported Additional Code 2: Not reported Additional Code 3: Not reported

Direction Distance

EDR ID Number Elevation Site Database(s) **EPA ID Number**

SAN DIEGO GAS AND ELECTRIC (Continued)

1006805663

Additional Code 4: Not reported Additional Code 5: Not reported

HWTS:

Name: SAN DIEGO GAS AND ELECTRIC

Address: 110 14TH ST Address 2: Not reported

RAMONA, CA 920650000 City, State, Zip:

EPA ID: CAR000130856 Inactive Date: Not reported Create Date: 06/21/2004 Last Act Date: 08/05/2019 Mailing Name: Not reported

6875 CONSOLIDATED WAY # SD1373 Mailing Address:

Mailing Address 2: Not reported

Mailing City, State, Zip: SAN DIEGO, CA 921212602 Owner Name: SAN DIEGO GAS AND ELECTRIC Owner Address: 6875 CONSOLIDATED WAY # SD1373

Owner Address 2: Not reported

SAN DIEGO, CA 921212602 Owner City, State, Zip:

Contact Name: **JAMES SCRUGGS**

6875 CONSOLIDATED WAY, SD1373 Contact Address:

Contact Address 2: Not reported

SAN DIEGO, CA 921212602 City, State, Zip:

NAICS:

EPA ID: CAR000130856 Create Date: 2009-12-03 12:41:18

NAICS Code: 22121

NAICS Description: Natural Gas Distribution Issued EPA ID Date: 2004-06-21 15:39:42

Inactive Date: Not reported

Facility Name: SAN DIEGO GAS AND ELECTRIC

Facility Address: 110 14TH ST Facility Address 2: Not reported Facility City: **RAMONA** Facility County: 37 Facility State: CA 920650000 Facility Zip:

BIG 5 SPORTING GOODS #442 E13 RCRA NonGen / NLR 1024851772 CAL000410409

SSE **1312 MAIN ST** < 1/8 RAMONA, CA 92065

0.067 mi.

354 ft. Site 1 of 8 in cluster E

RCRA NonGen / NLR: Relative: Higher Date form received by agency: 2015-09-16 00:00:00.0

Facility name: BIG 5 SPORTING GOODS #442 Actual:

Facility address: 1312 MAIN ST 1426 ft.

RAMONA, CA 92065

EPA ID: CAL000410409

Mailing address: 2525 E EL SEGUNDO BLVD

EL SEGUNDO, CA 90245

ROGER TANAKA EXT 5523 Contact: 2525 E EL SEGUNDO BLVD Contact address:

EL SEGUNDO, CA 90245

Direction Distance

Elevation Site Database(s) EPA ID Number

BIG 5 SPORTING GOODS #442 (Continued)

1024851772

EDR ID Number

Contact country: Not reported Contact telephone: 310-536-0611

Contact email: ASHLEY.CAMPBELL@STERICYCLE.COM

EPA Region: 09

Classification: Non-Generator

Description: Handler: Non-Generators do not presently generate hazardous waste

Owner/Operator Summary:

Owner/operator name: BIG 5 CORP

Owner/operator address: 2525 E EL SEGUNDO BLVD EL SEGUNDO, CA 90245

Owner/operator country: Not reported 310-536-0611 Owner/operator telephone: Owner/operator email: Not reported Owner/operator fax: Not reported Owner/operator extension: Not reported Legal status: Other Owner/Operator Type: Owner Owner/Op start date: Not reported Owner/Op end date: Not reported

Owner/operator name: ROGER TANAKA EXT 5523
Owner/operator address: 2525 E EL SEGUNDO BLVD

EL SEGUNDO, CA 90245

Owner/operator country: Not reported Owner/operator telephone: 310-536-0611 Owner/operator email: Not reported Owner/operator fax: Not reported Owner/operator extension: Not reported Legal status: Other Owner/Operator Type: Operator Owner/Op start date: Not reported Owner/Op end date: Not reported

Handler Activities Summary:

U.S. importer of hazardous waste: No Mixed waste (haz. and radioactive): No Recycler of hazardous waste: No Transporter of hazardous waste: Yes Treater, storer or disposer of HW: Nο Underground injection activity: No On-site burner exemption: No Furnace exemption: No Used oil fuel burner: No Used oil processor: No User oil refiner: No Used oil fuel marketer to burner: No Used oil Specification marketer: No Used oil transfer facility: No Used oil transporter: No

Violation Status: No violations found

Direction Distance

Distance Elevation Site EDR ID Number

EDR ID Number

EPA ID Number

E14 BIG 5 SPORTING GOODS #442 San Diego Co. HMMD S119096218 SSE 1312 MAIN ST CERS HAZ WASTE N/A

< 1/8 RAMONA, CA 92065

HAZNET

0.067 mi.

HAZNET CERS HWTS

354 ft. Site 2 of 8 in cluster E

Relative: HMMD SAN DIEGO:
Higher Name: BIG 5 SPORTING GOODS #442

 Actual:
 Address:
 1312 MAIN ST

 1426 ft.
 City,State,Zip:
 RAMONA, CA 92065

Permit Number: Not reported Business Type: Not reported EPA Id Number: CAL000410409 APN: Not reported Last HMMD Inspection: Not reported Facility Telephone: 760-787-0726 Permit Status: Permit Renewed Permit Expiration: Not reported Date Last Updated: 06/19/2018 Facility Owner: Not reported

Facility Mailing Address: 2525 E. EL SEGUNDO BLVD, EL SEGUNDO, CA 90245

Facility Mailing City:

Facility Mailing State:

Facility Mailing State:

Not reported

Generate Haz Waste: Y
Treat Haz Waste: N

Generate Medical Waste: Not reported

Inspection Violation:

Record ID: DEH2016-HUPFP-002572

Permit Status: Permit Renewed Active Permit: Y

Facility Id Number: 37-000-002572

Program Element: Hazardous Waste Generator

Inspection Type: Routine
Inspection Number: 5909615

Return To Compliance Date: 2018-02-28T00:00:00.000

Nov: No
Violation Classification: Minor
Underground Storage Tank Id: Not reported
Container/Tank Id: Not reported

Last Update: 2019-06-21T00:00:00.000
Inspection Date: 2018-02-22T12:05:00.000

Violation Code: 3010010 Failed to maintain copies of Uniform Hazardous Waste Manifest,

consolidated manifest, or Bills of Lading for 3 years. HSC 25160.2(b)(3), 25185(a)(4); 22 CCR 66262.40(a), 66262.23(a)(3)

Waste and Materials:

Record ID: DEH2016-HUPFP-002572

Permit Status: Permit Renewed

Active Permit:

Child Record Id: DEH2017-HWAST-0110697

Trade Secret:

Hazardous Material Type: Not reported

Last Updated: 2017-06-27T02:32:29.000

Direction Distance

Elevation Site Database(s) EPA ID Number

BIG 5 SPORTING GOODS #442 (Continued)

S119096218

EDR ID Number

Chemical Name: AEROSOLS, FLAMMABLE
Common Name: WASTE AEROSOLS, FLAMMABLE

Case Number: Not reported

Record ID: DEH2016-HUPFP-002572

Permit Status: Permit Renewed

Active Permit: Y

Child Record Id: DEH2017-HWAST-0110698

Trade Secret: N

Hazardous Material Type: Not reported

Last Updated: 2017-06-27T02:32:29.000
Chemical Name: CORROSIVE LIQUIDS, ACIDIC
Common Name: WASTE CORROSIVE LIQUID, ACIDIC

Case Number: Not reported

Record ID: DEH2016-HUPFP-002572

Permit Status: Permit Renewed

Active Permit: Y

Child Record Id: DEH2017-HWAST-0110699

Trade Secret: N

Hazardous Material Type: Not reported

Last Updated: 2017-06-27T02:32:29.000
Chemical Name: CORROSIVE LIQUIDS, BASIC
Common Name: WASTE CORROSIVE LIQUID, BASIC

Case Number: Not reported

Record ID: DEH2016-HUPFP-002572

Permit Status: Permit Renewed

Active Permit: Y

Child Record Id: DEH2017-HWAST-0110700

Trade Secret: N

Hazardous Material Type: Not reported

Last Updated: 2017-06-27T02:32:29.000

Chemical Name: TOXIC LIQUIDS

Common Name: WASTE TOXIC LIQUIDS

Case Number: Not reported

Record ID: DEH2016-HUPFP-002572

Permit Status: Permit Renewed

Active Permit: Y

Child Record Id: DEH2017-HWAST-0110701

Trade Secret: N

Hazardous Material Type: Not reported

Last Updated: 2017-06-27T02:32:29.000

Chemical Name: TOXIC SOLIDS

Common Name: WASTE TOXIC SOLIDS

Case Number: Not reported

Record ID: DEH2016-HUPFP-002572

Permit Status: Permit Renewed

Active Permit: Y

Child Record Id: DEH2017-HWAST-0110702

Trade Secret:

Hazardous Material Type: Not reported

Last Updated: 2017-06-27T02:32:29.000
Chemical Name: OXIDIZER LIQUIDS
Common Name: WASTE OXIDIZER LIQUIDS

Direction Distance

Elevation Site Database(s) EPA ID Number

BIG 5 SPORTING GOODS #442 (Continued)

S119096218

EDR ID Number

Case Number: Not reported

Record ID: DEH2016-HUPFP-002572

Permit Status: Permit Renewed

Active Permit: Y

Child Record Id: DEH2017-HWAST-0110703

Trade Secret: N

Hazardous Material Type: Not reported

Last Updated: 2017-06-27T02:32:29.000

Chemical Name: FLUORESCENT BULBS CRUSHED
Common Name: HAZARDOUS WASTE, SOLID (MERCURY)

Case Number: Not reported

Record ID: DEH2016-HUPFP-002572

Permit Status: Permit Renewed

Active Permit: Y

Child Record Id: DEH2017-HWAST-0110704

Trade Secret: N

Hazardous Material Type: Not reported

Last Updated: 2017-06-27T02:32:29.000
Chemical Name: FLAMMABLE LIQUID

Common Name: WASTE FLAMMABLE LIQUID

Case Number: Not reported

Record ID: DEH2016-HUPFP-002572

Permit Status: Permit Renewed

Active Permit:

Child Record Id: DEH2017-HWAST-0110705

Trade Secret: N

Hazardous Material Type: Not reported

Last Updated: 2017-06-27T02:32:29.000
Chemical Name: FLAMMABLE SOLIDS
Common Name: WASTE FLAMMABLE SOLID

Case Number: Not reported

Record ID: DEH2016-HUPFP-002572

Permit Status: Permit Renewed

Active Permit: Y

Child Record Id: DEH2018-HWAST-0146512

Trade Secret: N

Hazardous Material Type: Not reported

Last Updated: 2018-07-27T07:06:50.000
Chemical Name: AEROSOLS, FLAMMABLE
Common Name: WASTE AEROSOLS, FLAMMABLE

Case Number: Not reported

Record ID: DEH2016-HUPFP-002572

Permit Status: Permit Renewed

Active Permit:

Child Record Id: DEH2018-HWAST-0146513

Trade Secret:

Hazardous Material Type: Not reported

Last Updated: 2018-07-27T07:06:50.000
Chemical Name: CORROSIVE LIQUIDS, ACIDIC
Common Name: WASTE CORROSIVE LIQUID, ACIDIC

Case Number: Not reported

Map ID MAP FINDINGS
Direction

Distance Flevation

Elevation Site Database(s) EPA ID Number

BIG 5 SPORTING GOODS #442 (Continued)

S119096218

EDR ID Number

Record ID: DEH2016-HUPFP-002572

Permit Status: Permit Renewed

Active Permit: Y

Child Record Id: DEH2018-HWAST-0146514

Trade Secret: N

Hazardous Material Type: Not reported

Last Updated: 2018-07-27T07:06:50.000
Chemical Name: CORROSIVE LIQUIDS, BASIC
Common Name: WASTE CORROSIVE LIQUID, BASIC

Case Number: Not reported

Record ID: DEH2016-HUPFP-002572

Permit Status: Permit Renewed

Active Permit: Y

Child Record Id: DEH2018-HWAST-0146515

Trade Secret: N

Hazardous Material Type: Not reported

Last Updated: 2018-07-27T07:06:50.000

Chemical Name: TOXIC LIQUIDS

Common Name: WASTE TOXIC LIQUIDS

Case Number: Not reported

Record ID: DEH2016-HUPFP-002572

Permit Status: Permit Renewed

Active Permit:

Child Record Id: DEH2018-HWAST-0146516

Trade Secret: N

Hazardous Material Type: Not reported

Last Updated: 2018-07-27T07:06:50.000

Chemical Name: TOXIC SOLIDS
Common Name: WASTE TOXIC SOLIDS

Case Number: Not reported

Record ID: DEH2016-HUPFP-002572

Permit Status: Permit Renewed

Active Permit: Y

Child Record Id: DEH2018-HWAST-0146517

Trade Secret: N

Hazardous Material Type: Not reported

Last Updated: 2018-07-27T07:06:50.000
Chemical Name: OXIDIZER LIQUIDS
Common Name: WASTE OXIDIZER LIQUIDS

Case Number: Not reported

Record ID: DEH2016-HUPFP-002572

Permit Status: Permit Renewed

Active Permit: Y

Child Record Id: DEH2018-HWAST-0146518

Trade Secret: N

Hazardous Material Type: Not reported

Last Updated: 2018-07-27T07:06:50.000

Chemical Name: FLUORESCENT BULBS CRUSHED
Common Name: HAZARDOUS WASTE, SOLID (MERCURY)

Case Number: Not reported

Record ID: DEH2016-HUPFP-002572

Permit Status: Permit Renewed

Direction Distance

Elevation Site Database(s) EPA ID Number

BIG 5 SPORTING GOODS #442 (Continued)

S119096218

EDR ID Number

Active Permit:

Child Record Id: DEH2018-HWAST-0146519

Trade Secret: N

Hazardous Material Type: Not reported

Last Updated: 2018-07-27T07:06:50.000
Chemical Name: FLAMMABLE LIQUID
Common Name: WASTE FLAMMABLE LIQUID

Case Number: Not reported

Record ID: DEH2016-HUPFP-002572

Permit Status: Permit Renewed

Active Permit: Y

Child Record Id: DEH2018-HWAST-0146520

Trade Secret: N

Hazardous Material Type: Not reported

Last Updated: 2018-07-27T07:06:50.000
Chemical Name: FLAMMABLE SOLIDS
Common Name: WASTE FLAMMABLE SOLID

Case Number: Not reported

Record ID: DEH2016-HUPFP-002572

Permit Status: Permit Renewed

Active Permit:

Child Record Id: DEH2019-HWAST-0179806

Trade Secret: N

Hazardous Material Type: Not reported

Last Updated: 2019-06-21T02:33:21.000 Chemical Name: AEROSOLS, FLAMMABLE

Common Name: WASTE AEROSOLS, FLAMMABLE

Case Number: Not reported

Record ID: DEH2016-HUPFP-002572

Permit Status: Permit Renewed

Active Permit: Y

Child Record Id: DEH2019-HWAST-0179807

Trade Secret: N

Hazardous Material Type: Not reported

Last Updated: 2019-06-21T02:33:21.000
Chemical Name: CORROSIVE LIQUIDS, ACIDIC
Common Name: WASTE CORROSIVE LIQUID, ACIDIC

Case Number: Not reported

Record ID: DEH2016-HUPFP-002572

Permit Status: Permit Renewed

Active Permit: Y

Child Record Id: DEH2019-HWAST-0179808

Trade Secret: N

Hazardous Material Type: Not reported

Last Updated: 2019-06-21T02:33:21.000
Chemical Name: CORROSIVE LIQUIDS, BASIC
Common Name: WASTE CORROSIVE LIQUID, BASIC

Case Number: Not reported

Record ID: DEH2016-HUPFP-002572

Permit Status: Permit Renewed

Active Permit: Y

Child Record Id: DEH2019-HWAST-0179809

Direction Distance Elevation

ation Site Database(s) EPA ID Number

BIG 5 SPORTING GOODS #442 (Continued)

S119096218

EDR ID Number

Trade Secret: N

Hazardous Material Type: Not reported

Last Updated: 2019-06-21T02:33:21.000
Chemical Name: TOXIC LIQUIDS
Common Name: WASTE TOXIC LIQUIDS

Case Number: Not reported

Record ID: DEH2016-HUPFP-002572

Permit Status: Permit Renewed

Active Permit: Y

Child Record Id: DEH2019-HWAST-0179810

Trade Secret: N

Hazardous Material Type: Not reported

Last Updated: 2019-06-21T02:33:21.000

Chemical Name: TOXIC SOLIDS

Common Name: WASTE TOXIC SOLIDS

Case Number: Not reported

Record ID: DEH2016-HUPFP-002572

Permit Status: Permit Renewed

Active Permit: Y

Child Record Id: DEH2019-HWAST-0179811

Trade Secret: N

Hazardous Material Type: Not reported

Last Updated: 2019-06-21T02:33:21.000
Chemical Name: OXIDIZER LIQUIDS
Common Name: WASTE OXIDIZER LIQUIDS

Case Number: Not reported

Record ID: DEH2016-HUPFP-002572

Permit Status: Permit Renewed

Active Permit: Y

Child Record Id: DEH2019-HWAST-0179812

Trade Secret: N

Hazardous Material Type: Not reported

Last Updated: 2019-06-21T02:33:21.000

Chemical Name: FLUORESCENT BULBS CRUSHED
Common Name: HAZARDOUS WASTE, SOLID (MERCURY)

Case Number: Not reported

Record ID: DEH2016-HUPFP-002572

Permit Status: Permit Renewed

Active Permit: Y

Child Record Id: DEH2019-HWAST-0179813

Trade Secret: N

Hazardous Material Type: Not reported

Last Updated: 2019-06-21T02:33:21.000
Chemical Name: FLAMMABLE LIQUID
Common Name: WASTE FLAMMABLE LIQUID

Case Number: Not reported

Record ID: DEH2016-HUPFP-002572

Permit Status: Permit Renewed

Active Permit: Y

Child Record Id: DEH2019-HWAST-0179814

Trade Secret: N

Hazardous Material Type: Not reported

Direction Distance

Elevation Site Database(s) EPA ID Number

BIG 5 SPORTING GOODS #442 (Continued)

S119096218

EDR ID Number

Last Updated: 2019-06-21T02:33:21.000
Chemical Name: FLAMMABLE SOLIDS
Common Name: WASTE FLAMMABLE SOLID

Case Number: Not reported

CERS HAZ WASTE:

Name: BIG 5 SPORTING GOODS #442

Address: 1312 MAIN ST City,State,Zip: RAMONA, CA 92065

Site ID: 369474 CERS ID: 10670677

CERS Description: Hazardous Waste Generator

HAZNET:

Name: BIG 5 SPORTING GOODS #442

Address: 1312 MAIN ST
Address 2: Not reported
City,State,Zip: RAMONA, CA 92065
Contact: ROGER TANAKA EXT 5523

Telephone: 3105360611 Mailing Name: Not reported

Mailing Address: 2525 E EL SEGUNDO BLVD

Year: 2017

 Gepaid:
 CAL000410409

 TSD EPA ID:
 CAD008364432

CA Waste Code: 181 - Other inorganic solid waste

Disposal Method: H141 - Storage, Bulking, And/Or Transfer Off Site--No

Treatment/Reovery (H010-H129) Or (H131-H135)

Tons: 0.0165

Year: 2017

 Gepaid:
 CAL000410409

 TSD EPA ID:
 CAD008364432

CA Waste Code: 331 - Off-specification, aged or surplus organics
Disposal Method: H141 - Storage, Bulking, And/Or Transfer Off Site--No

Treatment/Reovery (H010-H129) Or (H131-H135)

Tons: 0.0005

Year: 2017

 Gepaid:
 CAL000410409

 TSD EPA ID:
 CAD008364432

CA Waste Code: 122 - Alkaline solution without metals pH >= 12.5
Disposal Method: H141 - Storage, Bulking, And/Or Transfer Off Site--No

Treatment/Reovery (H010-H129) Or (H131-H135)

Tons: 0.0005

Year: 2017

 Gepaid:
 CAL000410409

 TSD EPA ID:
 CAD008364432

CA Waste Code: 791 - Liquids with pH <= 2

Disposal Method: H141 - Storage, Bulking, And/Or Transfer Off Site--No

Treatment/Reovery (H010-H129) Or (H131-H135)

Tons: 0.0005

Direction Distance Elevation

Elevation Site Database(s) EPA ID Number

BIG 5 SPORTING GOODS #442 (Continued)

S119096218

EDR ID Number

Year: 2016

 Gepaid:
 CAL000410409

 TSD EPA ID:
 CAD008364432

CA Waste Code: 181 - Other inorganic solid waste

Disposal Method: H141 - Storage, Bulking, And/Or Transfer Off Site--No

Treatment/Reovery (H010-H129) Or (H131-H135)

Tons: 0.0025

Year: 2016

 Gepaid:
 CAL000410409

 TSD EPA ID:
 CAD008364432

CA Waste Code: 331 - Off-specification, aged or surplus organics
Disposal Method: H141 - Storage, Bulking, And/Or Transfer Off Site--No

Treatment/Reovery (H010-H129) Or (H131-H135)

Tons: 0.004

Year: 2016

 Gepaid:
 CAL000410409

 TSD EPA ID:
 CAD008364432

CA Waste Code: 791 - Liquids with pH <= 2

Disposal Method: H141 - Storage, Bulking, And/Or Transfer Off Site--No

Treatment/Reovery (H010-H129) Or (H131-H135)

Tons: 0.002

Additional Info:

Year: 2017

Gen EPA ID: CAL000410409

Shipment Date: 20171120

 Creation Date:
 6/13/2018 18:31:23

 Receipt Date:
 20171205

 Manifest ID:
 009349909FLE

 Trans EPA ID:
 MNS000110924

Trans Name: STERICYCLE SPECIALTY WASTE SOLUTIONS INC

Trans 2 EPA ID: CAR000217000

Trans 2 Name: LA CHIQUITA TRUCKING

TSDF EPA ID: CAD008364432
Trans Name: RHO CHEM LLC
TSDF Alt EPA ID: Not reported
TSDF Alt Name: Not reported

CA Waste Code: 122 - Alkaline solution without metals (pH > 12.5

RCRA Code: D002

Disposal Method: H141 - Storage, Bulking, And/Or Transfer Off Site--No

Treatment/Reovery (H010-H129) Or (H131-H135)

Quantity Tons:0.0005Waste Quantity:1Quantity Unit:P

Additional Code 1:

Additional Code 2:

Additional Code 3:

Additional Code 4:

Additional Code 4:

Additional Code 5:

Not reported

Not reported

Not reported

Shipment Date: 20170526

Creation Date: 7/24/2018 18:30:44

Receipt Date: 20170602

Direction Distance

EDR ID Number Elevation Site Database(s) **EPA ID Number**

BIG 5 SPORTING GOODS #442 (Continued)

S119096218

Manifest ID: 009200251FLE Trans EPA ID: MNS000110924

Trans Name: STERICYCLE SPECIALTY WASTE SOLUTIONS INC

Trans 2 EPA ID: NED986382133

Trans 2 Name: SST

CAD008364432 TSDF EPA ID: **RHO CHEM LLC** Trans Name: TSDF Alt EPA ID: Not reported TSDF Alt Name: Not reported

CA Waste Code: 181 - Other inorganic solid waste Organics

RCRA Code: D009

H141 - Storage, Bulking, And/Or Transfer Off Site--No Disposal Method:

Treatment/Reovery (H010-H129) Or (H131-H135)

Quantity Tons: Waste Quantity: 33 Quantity Unit:

Additional Code 1: Not reported Additional Code 2: Not reported Additional Code 3: Not reported Additional Code 4: Not reported Additional Code 5: Not reported

Shipment Date: 20170526

Creation Date: 7/24/2018 18:30:44

Receipt Date: 20170602 Manifest ID: 009200251FLE Trans EPA ID: MNS000110924

Trans Name: STERICYCLE SPECIALTY WASTE SOLUTIONS INC

Trans 2 EPA ID: NED986382133

Trans 2 Name: SST

TSDF EPA ID: CAD008364432 Trans Name: **RHO CHEM LLC** TSDF Alt EPA ID: Not reported TSDF Alt Name: Not reported

331 - Off-specification, aged, or surplus organics CA Waste Code:

RCRA Code: D001

Disposal Method: H141 - Storage, Bulking, And/Or Transfer Off Site--No

Treatment/Reovery (H010-H129) Or (H131-H135)

Quantity Tons: 0.0005 Waste Quantity: Ρ Quantity Unit:

Additional Code 1: Not reported Additional Code 2: Not reported Additional Code 3: Not reported Additional Code 4: Not reported Additional Code 5: Not reported

Shipment Date: 20170526

Creation Date: 7/24/2018 18:30:44

Receipt Date: 20170602 Manifest ID: 009200251FLE Trans EPA ID: MNS000110924

STERICYCLE SPECIALTY WASTE SOLUTIONS INC Trans Name:

Trans 2 EPA ID: NED986382133

Trans 2 Name: SST

TSDF EPA ID: CAD008364432 Trans Name: **RHO CHEM LLC**

Direction Distance

EDR ID Number Elevation Site Database(s) **EPA ID Number**

BIG 5 SPORTING GOODS #442 (Continued)

S119096218

TSDF Alt EPA ID: Not reported TSDF Alt Name: Not reported

CA Waste Code: 791 - Liquids with pH < 2 792 Liquids with pH < 2 with metals

RCRA Code:

Disposal Method: H141 - Storage, Bulking, And/Or Transfer Off Site--No

Treatment/Reovery (H010-H129) Or (H131-H135)

Quantity Tons: 0.0005 Waste Quantity: Quantity Unit:

Additional Code 1: Not reported Additional Code 2: Not reported Additional Code 3: Not reported Additional Code 4: Not reported Additional Code 5: Not reported

CERS:

BIG 5 SPORTING GOODS #442 Name:

Address: 1312 MAIN ST City, State, Zip: RAMONA, CA 92065

Site ID: 369474 CERS ID: 10670677

CERS Description: Chemical Storage Facilities

Violations:

Site ID: 369474

BIG 5 SPORTING GOODS #442 Site Name:

Violation Date: 02-22-2018

Citation: 22 CCR 12 66262.40(a) - California Code of Regulations, Title 22,

Chapter 12, Section(s) 66262.40(a)

Failure to keep a copy of each properly signed manifest for at least Violation Description:

three years from the date the waste was accepted by the initial transporter. The manifest signed at the time the waste was accepted for transport shall be kept until receiving a signed copy from the

designated facility which received the waste.

Violation Notes: Returned to compliance on 02/28/2018. Manifest copies sent but did not

complete the corrective action form.

Violation Division: San Diego County Department of Env Health

Violation Program: HW Violation Source: **CERS**

Evaluation:

Eval General Type: Compliance Evaluation Inspection

Eval Date: 02-22-2018 Violations Found: Yes

Eval Type: Routine done by local agency

Inspector: Griffin Donelle Inspection ID:5909615 **Eval Notes: Eval Division:** San Diego County Department of Env Health

HW Eval Program: **CERS** Eval Source:

Eval General Type: Compliance Evaluation Inspection

Eval Date: 05-20-2016

Violations Found: No

Eval Type: Routine done by local agency

Eval Notes: Inspector: Khan Steven Inspection ID:5494530 **Eval Division:** San Diego County Department of Env Health

HMRRP Eval Program:

Direction Distance

Elevation Site Database(s) EPA ID Number

BIG 5 SPORTING GOODS #442 (Continued)

S119096218

EDR ID Number

Eval Source: CERS

Eval General Type: Compliance Evaluation Inspection

Eval Date: 05-20-2016

Violations Found: No

Eval Type: Routine done by local agency

Eval Notes: Inspector: Khan Steven Inspection ID:5494530
Eval Division: San Diego County Department of Env Health

Eval Program: HW
Eval Source: CERS

Coordinates:

Site ID: 369474

Facility Name: BIG 5 SPORTING GOODS #442

Env Int Type Code: HWG
Program ID: 10670677
Coord Name: Not reported

Ref Point Type Desc: Center of a facility or station.

Latitude: 33.039190 Longitude: -116.873620

Affiliation:

Affiliation Type Desc: Environmental Contact Entity Name: ROGER TANAKA Entity Title: Not reported

Affiliation Address: 2525 E. EL SEGUNDO BLVD

Affiliation City: EL SEGUNDO

Affiliation State: CA

Affiliation Country: Not reported
Affiliation Zip: 90245
Affiliation Phone: Not reported

Affiliation Type Desc: Parent Corporation
Entity Name: BIG 5 SPORTING GOODS

Entity Title: Not reported
Affiliation Address: Not reported
Affiliation City: Not reported
Affiliation State: Not reported
Affiliation Country: Not reported
Affiliation Zip: Not reported
Affiliation Phone: Not reported

Affiliation Type Desc: Document Preparer
Entity Name: ASHLEY CAMPBELL

Entity Title: Not reported
Affiliation Address: Not reported
Affiliation City: Not reported
Affiliation State: Not reported
Affiliation Country: Not reported
Affiliation Zip: Not reported
Affiliation Phone: Not reported

Affiliation Type Desc: Operator

Entity Name: BIG 5 SPORTING GOODS #442

Entity Title: Not reported Affiliation Address: Not reported

Direction Distance

Elevation Site Database(s) EPA ID Number

BIG 5 SPORTING GOODS #442 (Continued)

S119096218

EDR ID Number

Affiliation City: Not reported
Affiliation State: Not reported
Affiliation Country: Not reported
Affiliation Zip: Not reported
Affiliation Phone: (760) 787-0726

Affiliation Type Desc: Legal Owner

Entity Name: BIG 5 SPORTING GOODS CORPORATION

Entity Title: Not reported

Affiliation Address: 2525 E. EL SEGUNDO BLVD

Affiliation City: EL SEGUNDO

Affiliation State: CA

Affiliation Country: United States
Affiliation Zip: 90245

Affiliation Phone: (310) 350-2413

Affiliation Type Desc: CUPA District

Entity Name: San Diego County Env Health

Entity Title: Not reported
Affiliation Address: PO Box 129261
Affiliation City: San Diego
Affiliation State: CA

Affiliation Country: Not reported
Affiliation Zip: 92112-9261
Affiliation Phone: (858) 505-6880

Affiliation Type Desc: Facility Mailing Address
Entity Name: Mailing Address
Entity Title: Not reported

Affiliation Address: 2525 E. EL SEGUNDO BLVD/ATTN: ROGER TANAKA

Affiliation City: EL SEGUNDO

Affiliation State: CA

Affiliation Country: Not reported
Affiliation Zip: 90245
Affiliation Phone: Not reported

Affiliation Type Desc: Identification Signer Entity Name: Ashley Campbell

Entity Title: ENVIRONMENTAL COMPLIANCE SPECIALIST

Affiliation Address: Not reported
Affiliation City: Not reported
Affiliation State: Not reported
Affiliation Country: Not reported
Affiliation Zip: Not reported
Affiliation Phone: Not reported

HWTS:

Name: BIG 5 SPORTING GOODS #442

Address: 1312 MAIN ST
Address 2: Not reported
City,State,Zip: RAMONA, CA 92065
EPA ID: CAL000410409
Inactive Date: Not reported
Create Date: 09/16/2015

Last Act Date: 09/13/2019
Mailing Name: Not reported

Direction Distance

Elevation Site Database(s) **EPA ID Number**

BIG 5 SPORTING GOODS #442 (Continued)

S119096218

1025880683

CAP000195586

EDR ID Number

Mailing Address: 2525 E EL SEGUNDO BLVD

Mailing Address 2: Not reported

Mailing City, State, Zip: EL SEGUNDO, CA 90245

Owner Name: **BIG 5 CORP**

Owner Address: 2525 E EL SEGUNDO BLVD

Owner Address 2: Not reported

EL SEGUNDO, CA 90245 Owner City, State, Zip: Contact Name: **ROGER TANAKA EXT 5523** 2525 E EL SEGUNDO BLVD Contact Address:

Contact Address 2: Not reported

EL SEGUNDO, CA 90245 City,State,Zip:

NAICS:

CAL000410409 EPA ID: Create Date: 2015-09-16 08:58:25

NAICS Code: 45111

NAICS Description: **Sporting Goods Stores** 2015-09-16 08:58:25 Issued EPA ID Date:

Inactive Date: Not reported

Facility Name: BIG 5 SPORTING GOODS #442

Facility Address: 1312 MAIN ST Facility Address 2: Not reported Facility City: **RAMONA** Facility County: Facility State: CA

Facility Zip: 92065

15 FORMER MYERS REALTY HOUSE SE **1259 MAIN ST**

< 1/8 RAMONA, CA 92065

0.068 mi. 358 ft.

Relative: RCRA NonGen / NLR:

Higher Date form received by agency: 2009-01-05 00:00:00.0

Facility name: FORMER MYERS REALTY HOUSE Actual:

Facility address: **1259 MAIN ST** 1424 ft. RAMONA, CA 92065

CAP000195586

EPA ID: Mailing address: 9325 HAZARD WY

SAN DIEGO, CA 92123

RENE VAN VREESWYK Contact: 9325 HAZARD WY Contact address: SAN DIEGO, CA 92123

Contact country: US

Contact telephone: 858-694-2170

Contact email: RENE.VANVREESWYK@SDCOUNTY.CA.GOV

EPA Region:

Classification: Non-Generator

Description: Handler: Non-Generators do not presently generate hazardous waste

Owner/Operator Summary:

COUNTY OF SAN DIEGO Owner/operator name:

Owner/operator address: Not reported

Not reported

Owner/operator country: Not reported Owner/operator telephone: Not reported RCRA NonGen / NLR

Direction Distance Elevation

tion Site Database(s) EPA ID Number

FORMER MYERS REALTY HOUSE (Continued)

1025880683

EDR ID Number

Owner/operator email: Not reported
Owner/operator fax: Not reported
Owner/operator extension: Not reported
Legal status: County
Owner/Operator Type: Operator

Owner/Op start date: 2008-10-02 00:00:00.

Owner/Op end date: Not reported

Owner/operator name: COUNTY OF SAN DIEGO

Owner/operator address: 5555 OVERLAND DR BLDG 2 RM 260

SAN DIEGO, CA 92123

Owner/operator country: US

Owner/operator telephone: Not reported Nor reported Legal status: County Owner/Operator Type: Owner

Owner/Op start date: 1995-01-01 00:00:00.

Owner/Op end date: Not reported

Handler Activities Summary:

U.S. importer of hazardous waste: No Mixed waste (haz. and radioactive): No Recycler of hazardous waste: No Transporter of hazardous waste: No Treater, storer or disposer of HW: No Underground injection activity: No On-site burner exemption: No Furnace exemption: No Used oil fuel burner: No Used oil processor: No User oil refiner: No Used oil fuel marketer to burner: No Used oil Specification marketer: No Used oil transfer facility: No Used oil transporter: No

Historical Generators:

Date form received by agency: 2008-09-30 00:00:00.0

Site name: FORMER MYERS REALTY HOUSE

Classification: Small Quantity Generator

Hazardous Waste Summary:

Waste code: D008
Waste name: LEAD

Violation Status: No violations found

Direction Distance

Distance Elevation Site EDR ID Number

EDR ID Number

EPA ID Number

E16 99 CENTS ONLY STORES RCRA NonGen / NLR 1024840101 SSE 1326 MAIN ST CAL000388512

SSE 1326 MAIN ST < 1/8 RAMONA, CA 92065

0.070 mi.

370 ft. Site 3 of 8 in cluster E

Relative: RCRA NonGen / NLR:

Higher Date form received by agency: 2013-08-09 00:00:00.0

Actual: 99 CENTS ONLY STORES

1426 ft. Facility address: 1326 MAIN ST

RAMONA, CA 92065

EPA ID: CAL000388512

Mailing address: 4000 UNION PACIFIC AVENUE

COMMERCE, CA 90023

Contact: EDGAR FLORES

Contact address: 4000 UNION PACIFIC AVE

COMMERCE, CA 90023

Contact country: Not reported Contact telephone: 323-919-3290

Contact email: EDGAR.FLORES@99ONLY.COM

EPA Region: 09

Classification: Non-Generator

Description: Handler: Non-Generators do not presently generate hazardous waste

Owner/Operator Summary:

Owner/operator name: EDGAR FLORES

Owner/operator address: 4000 UNION PACIFIC AVE

COMMERCE, CA 90023

Owner/operator country:
Owner/operator telephone:
Owner/operator email:
Owner/operator fax:
Owner/operator extension:
Legal status:
Owner/Operator Type:
Not reported
Not reported
Other
Other
Operator

Owner/Op start date:

Owner/Op end date:

Not reported

Not reported

Not reported

Owner/operator name: 99 CENTS ONLY STORES
Owner/operator address: 4000 UNION PACIFIC AVENUE

COMMERCE, CA 90023

Owner/operator country: Not reported Owner/operator telephone: 323-980-8145 Owner/operator email: Not reported Owner/operator fax: Not reported Owner/operator extension: Not reported Other Legal status: Owner/Operator Type: Owner Owner/Op start date: Not reported Owner/Op end date: Not reported

Handler Activities Summary:

U.S. importer of hazardous waste: No Mixed waste (haz. and radioactive): No Recycler of hazardous waste: No Transporter of hazardous waste: Yes Treater, storer or disposer of HW: No Underground injection activity: No

Direction Distance

EDR ID Number Elevation Site Database(s) **EPA ID Number**

99 CENTS ONLY STORES (Continued)

1024840101

CERS

HWTS

On-site burner exemption: No Furnace exemption: No Used oil fuel burner: No Used oil processor: No User oil refiner: No Used oil fuel marketer to burner: No Used oil Specification marketer: No Used oil transfer facility: No Used oil transporter: No

Violation Status: No violations found

E17 99 CENTS ONLY STORES San Diego Co. HMMD S118937371

CERS HAZ WASTE SSE **1326 MAIN ST** N/A **HAZNET**

< 1/8 RAMONA, CA 92065 0.070 mi.

Site 4 of 8 in cluster E 370 ft.

Relative: HMMD SAN DIEGO: Higher Name: 99 CENTS ONLY STORES #382

Address: 1326 MAIN ST Actual: City, State, Zip: RAMONA, CA 92065 1426 ft.

> Permit Number: Not reported Not reported Business Type: CAL000388512 EPA Id Number: APN: Not reported Last HMMD Inspection: Not reported Facility Telephone: (760) 788-9999 Permit Status: Permit Renewed Permit Expiration: Not reported Date Last Updated: 04/21/2018

Not reported Facility Mailing Address: 4000 Union Pacific Avenue, Commerce, CA 90023

Facility Mailing City: Not reported Facility Mailing State: Not reported Facility Mailing Zip: Not reported **UST Owner:** Handle Regulated Hazmat: Not reported Own Or Operate UST: Not reported Subject To APSA: Not reported

Generate Haz Waste: Treat Haz Waste: Ν

Generate Medical Waste: Not reported

Inspection Violation:

Facility Owner:

Record ID: DEH2014-HUPFP-000868

Permit Status: Permit Renewed

Active Permit:

Facility Id Number: 37-000-000868

Program Element: Hazardous Materials Release Response Plans

Inspection Type: Routine Inspection Number: 5842522

Return To Compliance Date: 2017-12-14T00:00:00.000

No Violation Classification: Minor Underground Storage Tank Id: Not reported Container/Tank Id: Not reported

2019-04-23T00:00:00.000 Last Update: 2017-12-01T12:59:00.000 Inspection Date:

Direction Distance Elevation

tance EDR ID Number vation Site Database(s) EPA ID Number

99 CENTS ONLY STORES (Continued)

S118937371

Violation Code: 1010005 Site map not submitted in CERS or not sufficient. HSC

25505(a)(2); 25508.1(f); 19 CCR 2652(a)(3)

Waste and Materials:

Record ID: DEH2014-HUPFP-000868

Permit Status: Permit Renewed

Active Permit: Y

Child Record Id: DEH2017-HCHEM-0136308

Trade Secret: N

Hazardous Material Type: Pure

Last Updated: 2017-04-11T02:35:12.000

Chemical Name: Helium
Common Name: Helium
Case Number: 7440-59-7

Record ID: DEH2014-HUPFP-000868

Permit Status: Permit Renewed

Active Permit:

Child Record Id: DEH2017-HWAST-0114624

Trade Secret: N

Hazardous Material Type: Not reported

Last Updated: 2017-04-11T02:35:12.000
Chemical Name: Waste 135 - Misc Toxic Waste

Common Name: Toxic Wastes
Case Number: Not reported

Record ID: DEH2014-HUPFP-000868

Permit Status: Permit Renewed

Active Permit: Y

Child Record Id: DEH2017-HWAST-0114625

Trade Secret: N

Hazardous Material Type: Not reported

Last Updated: 2017-04-11T02:35:12.000

Chemical Name: Waste 131
Common Name: Oxidizer Wastes
Case Number: Not reported

Record ID: DEH2014-HUPFP-000868

Permit Status: Permit Renewed

Active Permit: Y

Child Record Id: DEH2017-HWAST-0114626

Trade Secret:

Hazardous Material Type: Not reported

Last Updated: 2017-04-11T02:35:12.000
Chemical Name: Waste 214 - Flammable Liquid

Common Name: Flammable Wastes
Case Number: Not reported

Record ID: DEH2014-HUPFP-000868

Permit Status: Permit Renewed

Active Permit: Y

Child Record Id: DEH2017-HWAST-0114627

Trade Secret: N

Hazardous Material Type: Not reported

Last Updated: 2017-04-11T02:35:12.000
Chemical Name: Waste 123 - Unspecified Alkaline

Common Name: Corrosive Wastes

Map ID MAP FINDINGS
Direction

Distance

Elevation Site Database(s) EPA ID Number

99 CENTS ONLY STORES (Continued)

S118937371

EDR ID Number

Case Number: Not reported

Record ID: DEH2014-HUPFP-000868

Permit Status: Permit Renewed

Active Permit: Y

Child Record Id: DEH2017-HCHEM-0128604

Trade Secret: N Hazardous Material Type: Pure

Last Updated: 2017-01-31T01:13:56.000

Chemical Name: Helium
Common Name: Helium
Case Number: 7440-59-7

Record ID: DEH2014-HUPFP-000868

Permit Status: Permit Renewed

Active Permit: Y

Child Record Id: DEH2017-HWAST-0107220

Trade Secret:

Hazardous Material Type: Not reported

Last Updated: 2017-01-31T01:13:57.000
Chemical Name: Waste 135 - Misc Toxic Waste

Common Name: Toxic Wastes
Case Number: Not reported

Record ID: DEH2014-HUPFP-000868

Permit Status: Permit Renewed

Active Permit:

Child Record Id: DEH2017-HWAST-0107221

Trade Secret:

Hazardous Material Type: Not reported

Last Updated: 2017-01-31T01:13:57.000

Chemical Name: Waste 131
Common Name: Oxidizer Wastes
Case Number: Not reported

Record ID: DEH2014-HUPFP-000868

Permit Status: Permit Renewed

Active Permit: Y

Child Record Id: DEH2017-HWAST-0107222

Trade Secret: N

Hazardous Material Type: Not reported

Last Updated: 2017-01-31T01:13:57.000
Chemical Name: Waste 214 - Flammable Liquid

Common Name: Flammable Wastes
Case Number: Not reported

Record ID: DEH2014-HUPFP-000868

Permit Status: Permit Renewed

Active Permit:

Child Record Id: DEH2017-HWAST-0107223

Trade Secret:

Hazardous Material Type: Not reported

Last Updated: 2017-01-31T01:13:57.000
Chemical Name: Waste 123 - Unspecified Alkaline

Common Name: Corrosive Wastes
Case Number: Not reported

Distance

Elevation Site Database(s) EPA ID Number

99 CENTS ONLY STORES (Continued)

S118937371

EDR ID Number

Record ID: DEH2014-HUPFP-000868

Permit Status: Permit Renewed

Active Permit: Y

Child Record Id: DEH2019-HCHEM-0211676

Trade Secret: N Hazardous Material Type: Pure

Last Updated: 2019-04-23T02:35:02.000

Chemical Name: Helium
Common Name: Helium
Case Number: 7440-59-7

Record ID: DEH2014-HUPFP-000868

Permit Status: Permit Renewed

Active Permit: Y

Child Record Id: DEH2019-HWAST-0183920

Trade Secret: N

Hazardous Material Type: Not reported

Last Updated: 2019-04-23T02:35:02.000
Chemical Name: Waste 135 - Misc Toxic Waste

Common Name: Toxic Wastes
Case Number: Not reported

Record ID: DEH2014-HUPFP-000868

Permit Status: Permit Renewed

Active Permit:

Child Record Id: DEH2019-HWAST-0183921

Trade Secret:

Hazardous Material Type: Not reported

Last Updated: 2019-04-23T02:35:02.000

Chemical Name: Waste 131
Common Name: Oxidizer Wastes
Case Number: Not reported

Record ID: DEH2014-HUPFP-000868

Permit Status: Permit Renewed

Active Permit: Y

Child Record Id: DEH2019-HWAST-0183922

Trade Secret: N

Hazardous Material Type: Not reported

Last Updated: 2019-04-23T02:35:02.000
Chemical Name: Waste 214 - Flammable Liquid

Common Name: Flammable Wastes Case Number: Not reported

Record ID: DEH2014-HUPFP-000868

Permit Status: Permit Renewed

Active Permit: Y

Child Record Id: DEH2019-HWAST-0183923

Trade Secret: N

Hazardous Material Type: Not reported

Last Updated: 2019-04-23T02:35:02.000
Chemical Name: Waste 123 - Unspecified Alkaline

Common Name: Corrosive Wastes
Case Number: Not reported

Record ID: DEH2014-HUPFP-000868

Permit Status: Permit Renewed

Direction Distance Elevation

tion Site Database(s) EPA ID Number

99 CENTS ONLY STORES (Continued)

S118937371

EDR ID Number

Active Permit: Y

Child Record Id: DEH2018-HCHEM-0169229

Trade Secret: N Hazardous Material Type: Pure

Last Updated: 2018-04-21T02:33:51.000

Chemical Name: Helium
Common Name: Helium
Case Number: 7440-59-7

Record ID: DEH2014-HUPFP-000868

Permit Status: Permit Renewed

Active Permit: Y

Child Record Id: DEH2018-HWAST-0143352

Trade Secret: N

Hazardous Material Type: Not reported

Last Updated: 2018-04-21T02:33:51.000
Chemical Name: Waste 135 - Misc Toxic Waste

Common Name: Toxic Wastes
Case Number: Not reported

Record ID: DEH2014-HUPFP-000868

Permit Status: Permit Renewed

Active Permit:

Child Record Id: DEH2018-HWAST-0143353

Trade Secret:

Hazardous Material Type: Not reported

Last Updated: 2018-04-21T02:33:51.000

Chemical Name: Waste 131
Common Name: Oxidizer Wastes
Case Number: Not reported

Record ID: DEH2014-HUPFP-000868

Permit Status: Permit Renewed

Active Permit: Y

Child Record Id: DEH2018-HWAST-0143354

Trade Secret: N

Hazardous Material Type: Not reported

Last Updated: 2018-04-21T02:33:51.000
Chemical Name: Waste 214 - Flammable Liquid

Common Name: Flammable Wastes
Case Number: Not reported

Record ID: DEH2014-HUPFP-000868

Permit Status: Permit Renewed

Active Permit: Y

Child Record Id: DEH2018-HWAST-0143355

Trade Secret: N

Hazardous Material Type: Not reported

Last Updated: 2018-04-21T02:33:51.000
Chemical Name: Waste 123 - Unspecified Alkaline

Common Name: Corrosive Wastes
Case Number: Not reported

Record ID: DEH2014-HUPFP-000868

Permit Status: Permit Renewed

Active Permit: Y

Child Record Id: DEH2017-HCHEM-0163677

Direction Distance

Elevation Site Database(s) EPA ID Number

99 CENTS ONLY STORES (Continued)

S118937371

EDR ID Number

Trade Secret: N Hazardous Material Type: Pure

Last Updated: 2018-01-17T16:43:05.000

Chemical Name: Helium
Common Name: Helium
Case Number: 7440-59-7

Record ID: DEH2014-HUPFP-000868

Permit Status: Permit Renewed

Active Permit: Y

Child Record Id: DEH2017-HWAST-0139217

Trade Secret: N

Hazardous Material Type: Not reported

Last Updated: 2018-01-17T16:43:05.000
Chemical Name: Waste 135 - Misc Toxic Waste

Common Name: Toxic Wastes
Case Number: Not reported

Record ID: DEH2014-HUPFP-000868

Permit Status: Permit Renewed

Active Permit: Y

Child Record Id: DEH2017-HWAST-0139218

Trade Secret: N

Hazardous Material Type: Not reported

Last Updated: 2018-01-17T16:43:05.000

Chemical Name: Waste 131
Common Name: Oxidizer Wastes
Case Number: Not reported

Record ID: DEH2014-HUPFP-000868

Permit Status: Permit Renewed

Active Permit: Y

Child Record Id: DEH2017-HWAST-0139219

Trade Secret: N

Hazardous Material Type: Not reported

Last Updated: 2018-01-17T16:43:05.000 Chemical Name: Waste 214 - Flammable Liquid

Common Name: Flammable Wastes
Case Number: Not reported

Record ID: DEH2014-HUPFP-000868

Permit Status: Permit Renewed

Active Permit: Y

Child Record Id: DEH2017-HWAST-0139220

Trade Secret: N

Hazardous Material Type: Not reported

Last Updated: 2018-01-17T16:43:05.000
Chemical Name: Waste 123 - Unspecified Alkaline

Common Name: Corrosive Wastes
Case Number: Not reported

CERS HAZ WASTE:

Name: 99 CENTS ONLY STORES #382

Address: 1326 MAIN ST City,State,Zip: RAMONA, CA 92065

Site ID: 88531

Direction Distance

Elevation Site Database(s) EPA ID Number

99 CENTS ONLY STORES (Continued)

S118937371

EDR ID Number

CERS ID: 10487887

CERS Description: Hazardous Waste Generator

HAZNET:

Name: 99 CENTS ONLY STORES

Address: 1326 MAIN ST Address 2: Not reported

City,State,Zip: RAMONA, CA 92065
Contact: EDGAR FLORES
Telephone: 3239193290
Mailing Name: Not reported

Mailing Address: 4000 UNION PACIFIC AVENUE

Year: 2017

 Gepaid:
 CAL000388512

 TSD EPA ID:
 CAD008364432

CA Waste Code: 214 - Unspecified solvent mixture

Disposal Method: H141 - Storage, Bulking, And/Or Transfer Off Site--No

Treatment/Reovery (H010-H129) Or (H131-H135)

Tons: 0.018

Year: 2017

 Gepaid:
 CAL000388512

 TSD EPA ID:
 CAD008364432

CA Waste Code: 331 - Off-specification, aged or surplus organics
Disposal Method: H141 - Storage, Bulking, And/Or Transfer Off Site--No

Treatment/Reovery (H010-H129) Or (H131-H135)

Tons: 0.0015

Year: 2017

 Gepaid:
 CAL000388512

 TSD EPA ID:
 CAD008364432

CA Waste Code: 181 - Other inorganic solid waste

Disposal Method: H141 - Storage, Bulking, And/Or Transfer Off Site--No

Treatment/Reovery (H010-H129) Or (H131-H135)

Tons: 0.0005

Year: 2017

 Gepaid:
 CAL000388512

 TSD EPA ID:
 CAD008364432

CA Waste Code: 122 - Alkaline solution without metals pH >= 12.5
Disposal Method: H141 - Storage, Bulking, And/Or Transfer Off Site--No

Treatment/Reovery (H010-H129) Or (H131-H135)

Tons: 0.0095

Year: 2016

 Gepaid:
 CAL000388512

 TSD EPA ID:
 CAD008364432

CA Waste Code: 181 - Other inorganic solid waste

Disposal Method: H141 - Storage, Bulking, And/Or Transfer Off Site--No

Treatment/Reovery (H010-H129) Or (H131-H135)

Tons: 0.001

Year: 2016

 Gepaid:
 CAL000388512

 TSD EPA ID:
 CAD008364432

CA Waste Code: 214 - Unspecified solvent mixture

Direction Distance

EDR ID Number Elevation Site **EPA ID Number** Database(s)

99 CENTS ONLY STORES (Continued)

S118937371

Disposal Method: H141 - Storage, Bulking, And/Or Transfer Off Site--No

Treatment/Reovery (H010-H129) Or (H131-H135)

0.011 Tons:

Year: 2016

CAL000388512 Gepaid: TSD EPA ID: CAD008364432

CA Waste Code: 331 - Off-specification, aged or surplus organics Disposal Method: H141 - Storage, Bulking, And/Or Transfer Off Site--No

Treatment/Reovery (H010-H129) Or (H131-H135)

Tons: 0.0235

Year: 2016

Gepaid: CAL000388512 TSD EPA ID: CAD008364432

CA Waste Code: 122 - Alkaline solution without metals pH >= 12.5 Disposal Method: H141 - Storage, Bulking, And/Or Transfer Off Site--No

Treatment/Reovery (H010-H129) Or (H131-H135)

Tons: 0.0145

Year: 2015

CAL000388512 Gepaid: TSD EPA ID: CAD008364432

CA Waste Code: 214 - Unspecified solvent mixture

Disposal Method: H141 - Storage, Bulking, And/Or Transfer Off Site--No

Treatment/Reovery (H010-H129) Or (H131-H135)

Tons: 0.011

Year: 2015

CAL000388512 Gepaid: CAD008364432 TSD EPA ID:

CA Waste Code: 331 - Off-specification, aged or surplus organics Disposal Method: H141 - Storage, Bulking, And/Or Transfer Off Site--No

Treatment/Reovery (H010-H129) Or (H131-H135)

Tons: 0.0115

> Click this hyperlink while viewing on your computer to access 3 additional CA HAZNET: record(s) in the EDR Site Report.

Additional Info:

Year: 2017

CAL000388512 Gen EPA ID:

Shipment Date: 20171120 Creation Date: Not reported Receipt Date: Not reported 009349908FLE Manifest ID: Trans EPA ID: MNS000110924

Trans Name: STERICYCLE SPECIALTY WASTE SOLUTIONS INC

Trans 2 EPA ID: CAR000217000

Trans 2 Name: LA CHIQUITA TRUCKING

TSDF EPA ID: CAD008364432 **RHO CHEM LLC** Trans Name: TSDF Alt EPA ID: Not reported TSDF Alt Name: Not reported

CA Waste Code: 331 - Off-specification, aged, or surplus organics

Direction Distance

EDR ID Number Elevation Site Database(s) **EPA ID Number**

99 CENTS ONLY STORES (Continued)

S118937371

RCRA Code: Not reported

Disposal Method: H141 - Storage, Bulking, And/Or Transfer Off Site--No

Treatment/Reovery (H010-H129) Or (H131-H135)

Quantity Tons: 0.054 Waste Quantity: 108 Quantity Unit:

Additional Code 1: Not reported Additional Code 2: Not reported Additional Code 3: Not reported Additional Code 4: Not reported Additional Code 5: Not reported

Shipment Date: 20171120

Creation Date: 6/28/2018 18:30:17 Receipt Date: 20171205 009349908FLE Manifest ID: Trans EPA ID: MNS000110924

Trans Name: STERICYCLE SPECIALTY WASTE SOLUTIONS INC

Trans 2 EPA ID: CAR000217000

LA CHIQUITA TRUCKING Trans 2 Name:

TSDF EPA ID: CAD008364432 Trans Name: **RHO CHEM LLC** TSDF Alt EPA ID: Not reported TSDF Alt Name: Not reported

214 - Unspecified solvent mixture CA Waste Code:

RCRA Code: D001

Disposal Method: H141 - Storage, Bulking, And/Or Transfer Off Site--No

Treatment/Reovery (H010-H129) Or (H131-H135)

Quantity Tons: 0.0005 Waste Quantity: Quantity Unit: Р

Additional Code 1: Not reported Additional Code 2: Not reported Additional Code 3: Not reported Additional Code 4: Not reported Additional Code 5: Not reported

Shipment Date: 20171120 Creation Date: 6/28/2018 18:30:17

Receipt Date: 20171205 Manifest ID: 009349908FLE Trans EPA ID: MNS000110924

Trans Name: STERICYCLE SPECIALTY WASTE SOLUTIONS INC

Trans 2 EPA ID: CAR000217000

Trans 2 Name: LA CHIQUITA TRUCKING

TSDF EPA ID: CAD008364432 Trans Name: **RHO CHEM LLC** TSDF Alt EPA ID: Not reported TSDF Alt Name: Not reported

122 - Alkaline solution without metals (pH > 12.5 CA Waste Code:

RCRA Code:

Disposal Method: H141 - Storage, Bulking, And/Or Transfer Off Site--No

Treatment/Reovery (H010-H129) Or (H131-H135)

Quantity Tons: 0.0025 Waste Quantity: 5 Quantity Unit:

Additional Code 1: Not reported

Direction Distance

EDR ID Number Elevation Site Database(s) **EPA ID Number**

99 CENTS ONLY STORES (Continued)

S118937371

Additional Code 2: Not reported Not reported Additional Code 3: Additional Code 4: Not reported Additional Code 5: Not reported

Shipment Date: 20171120

Creation Date: 6/28/2018 18:30:17 Receipt Date: 20171205 Manifest ID: 009349908FLE Trans EPA ID: MNS000110924

STERICYCLE SPECIALTY WASTE SOLUTIONS INC Trans Name:

Trans 2 EPA ID: CAR000217000

Trans 2 Name: LA CHIQUITA TRUCKING

TSDF EPA ID: CAD008364432 **RHO CHEM LLC** Trans Name: TSDF Alt EPA ID: Not reported TSDF Alt Name: Not reported

331 - Off-specification, aged, or surplus organics CA Waste Code:

RCRA Code: D001

H141 - Storage, Bulking, And/Or Transfer Off Site--No Disposal Method:

Treatment/Reovery (H010-H129) Or (H131-H135)

Quantity Tons: 0.0015 Waste Quantity: 3 Quantity Unit:

Additional Code 1: Not reported Additional Code 2: Not reported Additional Code 3: Not reported Additional Code 4: Not reported Additional Code 5: Not reported

Shipment Date: 20171120

Creation Date: 6/28/2018 18:30:17

Receipt Date: 20171205 Manifest ID: 009349908FLE Trans EPA ID: MNS000110924

STERICYCLE SPECIALTY WASTE SOLUTIONS INC Trans Name:

Trans 2 EPA ID: CAR000217000

Trans 2 Name: LA CHIQUITA TRUCKING

TSDF EPA ID: CAD008364432 Trans Name: **RHO CHEM LLC** TSDF Alt EPA ID: Not reported TSDF Alt Name: Not reported

CA Waste Code: 214 - Unspecified solvent mixture

RCRA Code: D001

H141 - Storage, Bulking, And/Or Transfer Off Site--No Disposal Method:

Treatment/Reovery (H010-H129) Or (H131-H135)

Quantity Tons: 0.0155 Waste Quantity: 31 Quantity Unit:

Additional Code 1: Not reported Additional Code 2: Not reported Additional Code 3: Not reported Additional Code 4: Not reported Additional Code 5: Not reported

Shipment Date: 20171120 Creation Date: Not reported

Direction Distance

EDR ID Number Elevation Site Database(s) **EPA ID Number**

99 CENTS ONLY STORES (Continued)

S118937371

Receipt Date: Not reported 009349908FLE Manifest ID: Trans EPA ID: MNS000110924

Trans Name: STERICYCLE SPECIALTY WASTE SOLUTIONS INC

Trans 2 EPA ID: CAR000217000

LA CHIQUITA TRUCKING Trans 2 Name:

TSDF EPA ID: CAD008364432 Trans Name: **RHO CHEM LLC** TSDF Alt EPA ID: Not reported TSDF Alt Name: Not reported

331 - Off-specification, aged, or surplus organics CA Waste Code:

Not reported RCRA Code:

H141 - Storage, Bulking, And/Or Transfer Off Site--No Disposal Method:

Treatment/Reovery (H010-H129) Or (H131-H135)

Quantity Tons: 0.007 Waste Quantity: 14 Quantity Unit:

Additional Code 1: Not reported Additional Code 2: Not reported Additional Code 3: Not reported Additional Code 4: Not reported Additional Code 5: Not reported

Shipment Date: 20171120 Creation Date: Not reported Receipt Date: Not reported Manifest ID: 009349908FLE Trans EPA ID: MNS000110924

STERICYCLE SPECIALTY WASTE SOLUTIONS INC Trans Name:

Trans 2 EPA ID: CAR000217000

LA CHIQUITA TRUCKING Trans 2 Name:

TSDF EPA ID: CAD008364432 Trans Name: **RHO CHEM LLC** TSDF Alt EPA ID: Not reported TSDF Alt Name: Not reported

CA Waste Code: 181 - Other inorganic solid waste Organics

RCRA Code:

Disposal Method: H141 - Storage, Bulking, And/Or Transfer Off Site--No

Treatment/Reovery (H010-H129) Or (H131-H135)

Quantity Tons: 0.0015 Waste Quantity: 3 **Quantity Unit:**

Additional Code 1: Not reported Not reported Additional Code 2: Not reported Additional Code 3: Additional Code 4: Not reported Additional Code 5: Not reported

Shipment Date: 20170526 Creation Date: Not reported Receipt Date: Not reported Manifest ID: 009200252FLE Trans EPA ID: MNS000110924

Trans Name: STERICYCLE SPECIALTY WASTE SOLUTIONS INC

Trans 2 EPA ID: NED986382133

Trans 2 Name: SST

TSDF EPA ID: CAD008364432

Direction Distance

Elevation Site Database(s) EPA ID Number

99 CENTS ONLY STORES (Continued)

S118937371

EDR ID Number

Trans Name: RHO CHEM LLC
TSDF Alt EPA ID: Not reported
TSDF Alt Name: Not reported

CA Waste Code: 331 - Off-specification, aged, or surplus organics

RCRA Code: Not reported

Disposal Method: H141 - Storage, Bulking, And/Or Transfer Off Site--No

Treatment/Reovery (H010-H129) Or (H131-H135)

Quantity Tons:0.01Waste Quantity:20Quantity Unit:P

Additional Code 1: Not reported Additional Code 2: Not reported Additional Code 3: Not reported Additional Code 4: Not reported Additional Code 5: Not reported

 Shipment Date:
 20170526

 Creation Date:
 Not reported

 Receipt Date:
 Not reported

 Manifest ID:
 009200252FLE

 Trans EPA ID:
 MNS000110924

Trans Name: STERICYCLE SPECIALTY WASTE SOLUTIONS INC

 Trans 2 EPA ID:
 NED986382133

 Trans 2 Name:
 SST

 TSDF EPA ID:
 CAD008364432

 Trans Name:
 RHO CHEM LLC

 TSDF Alt EPA ID:
 Not reported

CA Waste Code: 331 - Off-specification, aged, or surplus organics

RCRA Code: Not reported

Disposal Method: H141 - Storage, Bulking, And/Or Transfer Off Site--No

Not reported

Treatment/Reovery (H010-H129) Or (H131-H135)

Quantity Tons:0.0405Waste Quantity:81Quantity Unit:P

TSDF Alt Name:

Additional Code 1: Not reported Additional Code 2: Not reported Additional Code 3: Not reported Additional Code 4: Not reported Additional Code 5: Not reported Not reported

Shipment Date: 20170526

 Creation Date:
 7/24/2018 18:30:44

 Receipt Date:
 20170602

 Manifest ID:
 009200252FLE

 Trans EPA ID:
 MNS000110924

Trans Name: STERICYCLE SPECIALTY WASTE SOLUTIONS INC

Trans 2 EPA ID: NED986382133

Trans 2 Name: SST

TSDF EPA ID: CAD008364432
Trans Name: RHO CHEM LLC
TSDF Alt EPA ID: Not reported
TSDF Alt Name: Not reported

CA Waste Code: 181 - Other inorganic solid waste Organics

RCRA Code: D009

Disposal Method: H141 - Storage, Bulking, And/Or Transfer Off Site--No

Treatment/Reovery (H010-H129) Or (H131-H135)

Direction Distance

Elevation Site Database(s) EPA ID Number

99 CENTS ONLY STORES (Continued)

S118937371

EDR ID Number

Quantity Tons:0.0005Waste Quantity:1Quantity Unit:P

Additional Code 1: Not reported Additional Code 2: Not reported Additional Code 3: Not reported Additional Code 4: Not reported Additional Code 5: Not reported

Additional Info:

Year: 2015

Gen EPA ID: CAL000388512

Shipment Date: 20151203

Creation Date: 3/25/2016 22:15:42

 Receipt Date:
 20151211

 Manifest ID:
 008634197FLE

 Trans EPA ID:
 MNS000110924

Trans Name: STERICYCLE SPECIALTY WASTE SOLUTIONS INC

Trans 2 EPA ID: CAD983649880

Trans 2 Name: PSC ENVIRONMENTAL SERVICES LP

TSDF EPA ID: CAD008364432
Trans Name: RHO CHEM LLC
TSDF Alt EPA ID: Not reported
TSDF Alt Name: Not reported

CA Waste Code: 214 - Unspecified solvent mixture

RCRA Code: D001

Disposal Method: H141 - Storage, Bulking, And/Or Transfer Off Site--No

Treatment/Reovery (H010-H129) Or (H131-H135)

Quantity Tons:0.0015Waste Quantity:3Quantity Unit:P

Additional Code 1: Not reported
Additional Code 2: Not reported
Additional Code 3: Not reported
Additional Code 4: Not reported
Additional Code 5: Not reported

Shipment Date: 20151203

Creation Date: 3/25/2016 22:15:42

 Receipt Date:
 20151211

 Manifest ID:
 008634197FLE

 Trans EPA ID:
 MNS000110924

Trans Name: STERICYCLE SPECIALTY WASTE SOLUTIONS INC

Trans 2 EPA ID: CAD983649880

Trans 2 Name: PSC ENVIRONMENTAL SERVICES LP

TSDF EPA ID: CAD008364432
Trans Name: RHO CHEM LLC
TSDF Alt EPA ID: Not reported
TSDF Alt Name: Not reported

CA Waste Code: 331 - Off-specification, aged, or surplus organics

RCRA Code: D00°

Disposal Method: H141 - Storage, Bulking, And/Or Transfer Off Site--No

Treatment/Reovery (H010-H129) Or (H131-H135)

Quantity Tons:0.0065Waste Quantity:13Quantity Unit:P

Direction Distance

Elevation Site Database(s) EPA ID Number

99 CENTS ONLY STORES (Continued)

S118937371

EDR ID Number

Additional Code 1: Not reported Additional Code 2: Not reported Additional Code 3: Not reported Additional Code 4: Not reported Additional Code 5: Not reported

Shipment Date: 20151203

 Creation Date:
 3/25/2016 22:15:42

 Receipt Date:
 20151211

 Manifest ID:
 008634197FLE

 Trans EPA ID:
 MNS000110924

Trans Name: STERICYCLE SPECIALTY WASTE SOLUTIONS INC

Trans 2 EPA ID: CAD983649880

Trans 2 Name: PSC ENVIRONMENTAL SERVICES LP

TSDF EPA ID: CAD008364432
Trans Name: RHO CHEM LLC
TSDF Alt EPA ID: Not reported
TSDF Alt Name: Not reported

CA Waste Code: 214 - Unspecified solvent mixture

RCRA Code: D001

Disposal Method: H141 - Storage, Bulking, And/Or Transfer Off Site--No

Treatment/Reovery (H010-H129) Or (H131-H135)

Quantity Tons:0.008Waste Quantity:16Quantity Unit:PAdditional Code 1:Not re

Additional Code 1: Not reported Additional Code 2: Not reported Additional Code 3: Not reported Additional Code 4: Not reported Additional Code 5: Not reported

 Shipment Date:
 20151203

 Creation Date:
 Not reported

 Receipt Date:
 Not reported

 Manifest ID:
 008634197FLE

 Trans EPA ID:
 MNS000110924

Trans Name: STERICYCLE SPECIALTY WASTE SOLUTIONS INC

Trans 2 EPA ID: CAD983649880

Trans 2 Name: PSC ENVIRONMENTAL SERVICES LP

TSDF EPA ID: CAD008364432
Trans Name: RHO CHEM LLC
TSDF Alt EPA ID: Not reported
TSDF Alt Name: Not reported

CA Waste Code: 331 - Off-specification, aged, or surplus organics

RCRA Code: Not reported

Disposal Method: H141 - Storage, Bulking, And/Or Transfer Off Site--No Treatment/Reovery (H010-H129) Or (H131-H135)

Quantity Tons:0.106Waste Quantity:212Quantity Unit:P

Additional Code 1: Not reported Additional Code 2: Not reported Additional Code 3: Not reported Additional Code 4: Not reported Additional Code 5: Not reported

Shipment Date: 20151203

Direction Distance

Elevation Site Database(s) EPA ID Number

99 CENTS ONLY STORES (Continued)

S118937371

EDR ID Number

Creation Date: Not reported
Receipt Date: Not reported
Manifest ID: 008634197FLE
Trans EPA ID: MNS000110924

Trans Name: STERICYCLE SPECIALTY WASTE SOLUTIONS INC

Trans 2 EPA ID: CAD983649880

Trans 2 Name: PSC ENVIRONMENTAL SERVICES LP

TSDF EPA ID: CAD008364432
Trans Name: RHO CHEM LLC
TSDF Alt EPA ID: Not reported
TSDF Alt Name: Not reported

CA Waste Code: 181 - Other inorganic solid waste Organics

RCRA Code: Not reported

Disposal Method: H141 - Storage, Bulking, And/Or Transfer Off Site--No

Treatment/Reovery (H010-H129) Or (H131-H135)

Quantity Tons:0.0025Waste Quantity:5Quantity Unit:P

Additional Code 1: Not reported
Additional Code 2: Not reported
Additional Code 3: Not reported
Additional Code 4: Not reported
Additional Code 5: Not reported

 Shipment Date:
 20151203

 Creation Date:
 Not reported

 Receipt Date:
 Not reported

 Manifest ID:
 008634197FLE

 Trans EPA ID:
 MNS000110924

Trans Name: STERICYCLE SPECIALTY WASTE SOLUTIONS INC

Trans 2 EPA ID: CAD983649880

Trans 2 Name: PSC ENVIRONMENTAL SERVICES LP

TSDF EPA ID: CAD008364432
Trans Name: RHO CHEM LLC
TSDF Alt EPA ID: Not reported
TSDF Alt Name: Not reported

CA Waste Code: 181 - Other inorganic solid waste Organics

RCRA Code: Not reported

Disposal Method: H141 - Storage, Bulking, And/Or Transfer Off Site--No

Treatment/Reovery (H010-H129) Or (H131-H135)

Quantity Tons:0.001Waste Quantity:2Quantity Unit:P

Additional Code 1: Not reported
Additional Code 2: Not reported
Additional Code 3: Not reported
Additional Code 4: Not reported
Additional Code 5: Not reported

Shipment Date: 20151203

 Creation Date:
 3/25/2016 22:15:42

 Receipt Date:
 20151211

 Manifest ID:
 008634197FLE

 Trans EPA ID:
 MNS000110924

Trans Name: STERICYCLE SPECIALTY WASTE SOLUTIONS INC

Trans 2 EPA ID: CAD983649880

Trans 2 Name: PSC ENVIRONMENTAL SERVICES LP

Direction Distance

EDR ID Number Elevation Site Database(s) **EPA ID Number**

99 CENTS ONLY STORES (Continued)

S118937371

TSDF EPA ID: CAD008364432 RHO CHEM LLC Trans Name: TSDF Alt EPA ID: Not reported TSDF Alt Name: Not reported

CA Waste Code: 141 - Off-specification, aged, or surplus inorganics

RCRA Code: D001

Disposal Method: H141 - Storage, Bulking, And/Or Transfer Off Site--No

Treatment/Reovery (H010-H129) Or (H131-H135)

Quantity Tons: 0.0005 Waste Quantity: Quantity Unit: Р

Additional Code 1: Not reported Additional Code 2: Not reported Additional Code 3: Not reported Additional Code 4: Not reported Additional Code 5: Not reported

Shipment Date: 20151203 Creation Date: Not reported Receipt Date: Not reported Manifest ID: 008634197FLE Trans EPA ID: MNS000110924

Trans Name: STERICYCLE SPECIALTY WASTE SOLUTIONS INC

Trans 2 EPA ID: CAD983649880

Trans 2 Name: PSC ENVIRONMENTAL SERVICES LP

TSDF EPA ID: CAD008364432 Trans Name: **RHO CHEM LLC** TSDF Alt EPA ID: Not reported TSDF Alt Name: Not reported

122 - Alkaline solution without metals (pH > 12.5 CA Waste Code:

RCRA Code: D002

Disposal Method: H141 - Storage, Bulking, And/Or Transfer Off Site--No

Treatment/Reovery (H010-H129) Or (H131-H135)

Quantity Tons: 0.0015 Waste Quantity: 3 Quantity Unit:

Additional Code 1: Not reported Additional Code 2: Not reported Additional Code 3: Not reported Additional Code 4: Not reported Additional Code 5: Not reported

Shipment Date: 20151203 Creation Date: Not reported Not reported Receipt Date: Manifest ID: 008634197FLE Trans EPA ID: MNS000110924

Trans Name: STERICYCLE SPECIALTY WASTE SOLUTIONS INC

CAD983649880 Trans 2 EPA ID:

Trans 2 Name: PSC ENVIRONMENTAL SERVICES LP

TSDF EPA ID: CAD008364432 Trans Name: **RHO CHEM LLC** TSDF Alt EPA ID: Not reported TSDF Alt Name: Not reported

CA Waste Code: 181 - Other inorganic solid waste Organics

RCRA Code:

Disposal Method: H141 - Storage, Bulking, And/Or Transfer Off Site--No

Direction Distance

EDR ID Number Elevation Site Database(s) **EPA ID Number**

99 CENTS ONLY STORES (Continued)

S118937371

Treatment/Reovery (H010-H129) Or (H131-H135)

Quantity Tons: 0.0005 Waste Quantity: 1 Quantity Unit: Р

Additional Code 1: Not reported Additional Code 2: Not reported Not reported Additional Code 3: Additional Code 4: Not reported Additional Code 5: Not reported

Shipment Date: 20151203 Creation Date: Not reported Receipt Date: Not reported Manifest ID: 008634197FLE Trans EPA ID: MNS000110924

Trans Name: STERICYCLE SPECIALTY WASTE SOLUTIONS INC

Trans 2 EPA ID: CAD983649880

PSC ENVIRONMENTAL SERVICES LP Trans 2 Name:

TSDF EPA ID: CAD008364432 **RHO CHEM LLC** Trans Name: TSDF Alt EPA ID: Not reported TSDF Alt Name: Not reported

CA Waste Code: 331 - Off-specification, aged, or surplus organics

RCRA Code: Not reported

Disposal Method: H141 - Storage, Bulking, And/Or Transfer Off Site--No

Treatment/Reovery (H010-H129) Or (H131-H135)

Quantity Tons: 0.0935 Waste Quantity: 187 Ρ Quantity Unit:

Additional Code 1: Not reported Additional Code 2: Not reported Additional Code 3: Not reported Additional Code 4: Not reported Additional Code 5: Not reported

Additional Info:

Year: 2016

CAL000388512 Gen EPA ID:

Shipment Date: 20151203

Creation Date: 3/25/2016 22:15:42

Receipt Date: 20151211 Manifest ID: 008634197FLE Trans EPA ID: MNS000110924

Trans Name: STERICYCLE SPECIALTY WASTE SOLUTIONS INC

Trans 2 EPA ID: CAD983649880

PSC ENVIRONMENTAL SERVICES LP Trans 2 Name:

TSDF EPA ID: CAD008364432 **RHO CHEM LLC** Trans Name: TSDF Alt EPA ID: Not reported TSDF Alt Name: Not reported

CA Waste Code: 214 - Unspecified solvent mixture

RCRA Code: D001

Disposal Method: H141 - Storage, Bulking, And/Or Transfer Off Site--No

Treatment/Reovery (H010-H129) Or (H131-H135)

Quantity Tons: 0.008 Waste Quantity: 16

Direction Distance

EDR ID Number Elevation Site Database(s) **EPA ID Number**

99 CENTS ONLY STORES (Continued)

S118937371

Quantity Unit:

Additional Code 1: Not reported Additional Code 2: Not reported Additional Code 3: Not reported Additional Code 4: Not reported Additional Code 5: Not reported

Shipment Date: 20151203

Creation Date: 3/25/2016 22:15:42

Receipt Date: 20151211 Manifest ID: 008634197FLE MNS000110924 Trans EPA ID:

Trans Name: STERICYCLE SPECIALTY WASTE SOLUTIONS INC

Trans 2 EPA ID: CAD983649880

Trans 2 Name: PSC ENVIRONMENTAL SERVICES LP

TSDF EPA ID: CAD008364432 **RHO CHEM LLC** Trans Name: TSDF Alt EPA ID: Not reported TSDF Alt Name: Not reported

331 - Off-specification, aged, or surplus organics CA Waste Code:

D001 RCRA Code:

Disposal Method: H141 - Storage, Bulking, And/Or Transfer Off Site--No

Treatment/Reovery (H010-H129) Or (H131-H135)

Quantity Tons: 0.0065 Waste Quantity: 13 Quantity Unit: Р

Not reported Additional Code 1: Additional Code 2: Not reported Additional Code 3: Not reported Additional Code 4: Not reported Additional Code 5: Not reported

Shipment Date: 20151203 Creation Date: Not reported Not reported Receipt Date: Manifest ID: 008634197FLE Trans EPA ID: MNS000110924

Trans Name: STERICYCLE SPECIALTY WASTE SOLUTIONS INC

Trans 2 EPA ID: CAD983649880

PSC ENVIRONMENTAL SERVICES LP Trans 2 Name:

TSDF EPA ID: CAD008364432 Trans Name: RHO CHEM LLC TSDF Alt EPA ID: Not reported TSDF Alt Name: Not reported

331 - Off-specification, aged, or surplus organics CA Waste Code:

RCRA Code: Not reported

Disposal Method: H141 - Storage, Bulking, And/Or Transfer Off Site--No

Treatment/Reovery (H010-H129) Or (H131-H135)

Quantity Tons: 0.106 Waste Quantity: 212 Quantity Unit:

Additional Code 1: Not reported Not reported Additional Code 2: Additional Code 3: Not reported Additional Code 4: Not reported Additional Code 5: Not reported

Direction Distance

EDR ID Number Elevation Site Database(s) **EPA ID Number**

99 CENTS ONLY STORES (Continued)

S118937371

Shipment Date: 20151203 Creation Date: Not reported Receipt Date: Not reported Manifest ID: 008634197FLE Trans EPA ID: MNS000110924

STERICYCLE SPECIALTY WASTE SOLUTIONS INC Trans Name:

Trans 2 EPA ID: CAD983649880

Trans 2 Name: PSC ENVIRONMENTAL SERVICES LP

TSDF EPA ID: CAD008364432 Trans Name: RHO CHEM LLC TSDF Alt EPA ID: Not reported TSDF Alt Name: Not reported

331 - Off-specification, aged, or surplus organics CA Waste Code:

RCRA Code: Not reported

Disposal Method: H141 - Storage, Bulking, And/Or Transfer Off Site--No

Treatment/Reovery (H010-H129) Or (H131-H135)

Quantity Tons: 0.0935 Waste Quantity: 187 Quantity Unit:

Additional Code 1: Not reported Additional Code 2: Not reported Additional Code 3: Not reported Additional Code 4: Not reported Additional Code 5: Not reported

Shipment Date: 20151203 Creation Date: Not reported Receipt Date: Not reported Manifest ID: 008634197FLE Trans EPA ID: MNS000110924

STERICYCLE SPECIALTY WASTE SOLUTIONS INC Trans Name:

Trans 2 EPA ID: CAD983649880

Trans 2 Name: PSC ENVIRONMENTAL SERVICES LP

TSDF EPA ID: CAD008364432 RHO CHEM LLC Trans Name: TSDF Alt EPA ID: Not reported TSDF Alt Name: Not reported

CA Waste Code: 181 - Other inorganic solid waste Organics

RCRA Code: Not reported

Disposal Method: H141 - Storage, Bulking, And/Or Transfer Off Site--No

Treatment/Reovery (H010-H129) Or (H131-H135)

Quantity Tons: 0.001 Waste Quantity: 2 Р Quantity Unit:

Additional Code 1: Not reported Additional Code 2: Not reported Additional Code 3: Not reported Additional Code 4: Not reported Additional Code 5: Not reported

Shipment Date: 20151203 Creation Date: Not reported Not reported Receipt Date: Manifest ID: 008634197FLE Trans EPA ID: MNS000110924

STERICYCLE SPECIALTY WASTE SOLUTIONS INC Trans Name:

Trans 2 EPA ID: CAD983649880

Direction Distance

Elevation Site Database(s) EPA ID Number

99 CENTS ONLY STORES (Continued)

S118937371

EDR ID Number

Trans 2 Name: PSC ENVIRONMENTAL SERVICES LP

TSDF EPA ID: CAD008364432
Trans Name: RHO CHEM LLC
TSDF Alt EPA ID: Not reported
TSDF Alt Name: Not reported

CA Waste Code: 181 - Other inorganic solid waste Organics

RCRA Code: Not reported

Disposal Method: H141 - Storage, Bulking, And/Or Transfer Off Site--No

Treatment/Reovery (H010-H129) Or (H131-H135)

Quantity Tons:0.0025Waste Quantity:5Quantity Unit:P

Additional Code 1: Not reported
Additional Code 2: Not reported
Additional Code 3: Not reported
Additional Code 4: Not reported
Additional Code 5: Not reported

 Shipment Date:
 20151203

 Creation Date:
 Not reported

 Receipt Date:
 Not reported

 Manifest ID:
 008634197FLE

 Trans EPA ID:
 MNS000110924

Trans Name: STERICYCLE SPECIALTY WASTE SOLUTIONS INC

Trans 2 EPA ID: CAD983649880

Trans 2 Name: PSC ENVIRONMENTAL SERVICES LP

TSDF EPA ID: CAD008364432
Trans Name: RHO CHEM LLC
TSDF Alt EPA ID: Not reported
TSDF Alt Name: Not reported

CA Waste Code: 181 - Other inorganic solid waste Organics

RCRA Code: D009

Disposal Method: H141 - Storage, Bulking, And/Or Transfer Off Site--No

Treatment/Reovery (H010-H129) Or (H131-H135)

Quantity Tons:0.0005Waste Quantity:1Quantity Unit:P

Additional Code 1:

Additional Code 2:

Additional Code 3:

Additional Code 4:

Additional Code 4:

Additional Code 5:

Not reported

Not reported

Not reported

 Shipment Date:
 20151203

 Creation Date:
 Not reported

 Receipt Date:
 Not reported

 Manifest ID:
 008634197FLE

 Trans EPA ID:
 MNS000110924

Trans Name: STERICYCLE SPECIALTY WASTE SOLUTIONS INC

Trans 2 EPA ID: CAD983649880

Trans 2 Name: PSC ENVIRONMENTAL SERVICES LP

TSDF EPA ID: CAD008364432
Trans Name: RHO CHEM LLC
TSDF Alt EPA ID: Not reported
TSDF Alt Name: Not reported

CA Waste Code: 122 - Alkaline solution without metals (pH > 12.5

RCRA Code: D002

Direction Distance

EDR ID Number Elevation Site Database(s) **EPA ID Number**

99 CENTS ONLY STORES (Continued)

S118937371

Disposal Method: H141 - Storage, Bulking, And/Or Transfer Off Site--No

Treatment/Reovery (H010-H129) Or (H131-H135)

0.0015 Quantity Tons: Waste Quantity: 3 Quantity Unit: Р

Additional Code 1: Not reported Additional Code 2: Not reported Additional Code 3: Not reported Additional Code 4: Not reported Additional Code 5: Not reported

20151203 Shipment Date:

Creation Date: 3/25/2016 22:15:42

Receipt Date: 20151211 Manifest ID: 008634197FLE Trans EPA ID: MNS000110924

Trans Name: STERICYCLE SPECIALTY WASTE SOLUTIONS INC

Trans 2 EPA ID: CAD983649880

Trans 2 Name: PSC ENVIRONMENTAL SERVICES LP

TSDF EPA ID: CAD008364432 Trans Name: **RHO CHEM LLC** TSDF Alt EPA ID: Not reported TSDF Alt Name: Not reported

CA Waste Code: 214 - Unspecified solvent mixture

RCRA Code: D001

Disposal Method: H141 - Storage, Bulking, And/Or Transfer Off Site--No

Treatment/Reovery (H010-H129) Or (H131-H135)

Quantity Tons: 0.0015 Waste Quantity: 3 Quantity Unit: Р

Additional Code 1: Not reported Additional Code 2: Not reported Additional Code 3: Not reported Additional Code 4: Not reported Additional Code 5: Not reported

Shipment Date: 20151203 Creation Date: 3/25/2016 22:15:42 Receipt Date: 20151211 Manifest ID: 008634197FLE Trans EPA ID: MNS000110924

Trans Name: STERICYCLE SPECIALTY WASTE SOLUTIONS INC

Trans 2 EPA ID: CAD983649880

PSC ENVIRONMENTAL SERVICES LP Trans 2 Name:

TSDF EPA ID: CAD008364432 **RHO CHEM LLC** Trans Name: TSDF Alt EPA ID: Not reported TSDF Alt Name: Not reported

CA Waste Code: 141 - Off-specification, aged, or surplus inorganics

RCRA Code:

H141 - Storage, Bulking, And/Or Transfer Off Site--No Disposal Method:

Treatment/Reovery (H010-H129) Or (H131-H135)

Quantity Tons: 0.0005 Waste Quantity: Quantity Unit:

Additional Code 1: Not reported Additional Code 2: Not reported

Direction Distance

Elevation Site Database(s) EPA ID Number

99 CENTS ONLY STORES (Continued)

S118937371

EDR ID Number

Additional Code 3: Not reported Additional Code 4: Not reported Additional Code 5: Not reported

CERS:

Name: 99 CENTS ONLY STORES #382

Address: 1326 MAIN ST City,State,Zip: RAMONA, CA 92065

 Site ID:
 88531

 CERS ID:
 10487887

CERS Description: Chemical Storage Facilities

Violations:

Site ID: 88531

Site Name: 99 Cents Only Stores #382

Violation Date: 12-01-2017

Citation: HSC 6.95 25508(a)(1) - California Health and Safety Code, Chapter

6.95, Section(s) 25508(a)(1)

Violation Description: Failure to complete and electronically submit a site map with all

required content.

Violation Notes: Returned to compliance on 12/14/2017.
Violation Division: San Diego County Department of Env Health

Violation Program: HMRRP Violation Source: CERS

Evaluation:

Eval General Type: Compliance Evaluation Inspection

Eval Date: 12-01-2017 Violations Found: Yes

Eval Type: Routine done by local agency

Eval Notes: Inspector: Griffin Donelle Inspection ID:5842522
Eval Division: San Diego County Department of Env Health

Eval Program: HMRRP Eval Source: CERS

Eval General Type: Compliance Evaluation Inspection

Eval Date: 02-03-2016

Violations Found: No

Eval Type: Routine done by local agency

Eval Notes: Inspector: Walsh Todd Inspection ID:5430508
Eval Division: San Diego County Department of Env Health

Eval Program: HW
Eval Source: CERS

Eval General Type: Compliance Evaluation Inspection

Eval Date: 02-03-2016

Violations Found: No

Eval Type: Routine done by local agency

Eval Notes: Inspector: Walsh Todd Inspection ID:5430508
Eval Division: San Diego County Department of Env Health

Eval Program: HMRRP Eval Source: CERS

Eval General Type: Compliance Evaluation Inspection

Eval Date: 12-01-2017

Violations Found: No

Eval Type: Routine done by local agency

Direction Distance

EDR ID Number Elevation Site Database(s) **EPA ID Number**

99 CENTS ONLY STORES (Continued)

S118937371

Eval Notes: Inspector: Griffin Donelle Inspection ID:5842522 Eval Division: San Diego County Department of Env Health

Eval Program: HW Eval Source: **CERS**

Coordinates:

Site ID: 88531

Facility Name: 99 Cents Only Stores #382

Env Int Type Code: **HWG** Program ID: 10487887 Coord Name: Not reported

Ref Point Type Desc: Center of a facility or station.

Latitude: 33.039090 Longitude: -116.873800

Affiliation:

Document Preparer Affiliation Type Desc: Entity Name: Janelle Brown Entity Title: Not reported Affiliation Address: Not reported Affiliation City: Not reported Affiliation State: Not reported Affiliation Country: Not reported Not reported Affiliation Zip: Not reported Affiliation Phone:

Affiliation Type Desc: Property Owner

Highway Properties, L.P. **Entity Name:**

Entity Title: Not reported

Affiliation Address: 5330 Carroll Canyon Road, Suite 200

Affiliation City: San Diego Affiliation State: CA

United States Affiliation Country: Affiliation Zip: 92121 Affiliation Phone: (858) 373-1234

Affiliation Type Desc: **Environmental Contact** Entity Name: **EDGAR FLORES** Entity Title: Not reported

Affiliation Address: 4000 Union Pacific Ave

Affiliation City: Commerce

Affiliation State: CA

Affiliation Country: Not reported Affiliation Zip: 90023 Affiliation Phone: Not reported

Identification Signer Affiliation Type Desc: Entity Name: **Edgar Flores** Entity Title: Compliance Manager

Affiliation Address: Not reported Affiliation City: Not reported Affiliation State: Not reported Affiliation Country: Not reported Affiliation Zip: Not reported Affiliation Phone: Not reported

Direction Distance

Elevation Site Database(s) EPA ID Number

99 CENTS ONLY STORES (Continued)

S118937371

EDR ID Number

Affiliation Type Desc: Legal Owner

Entity Name: 99 Cents Only Stores

Entity Title: Not reported

Affiliation Address: 4000 Union Pacific Avenue

Affiliation City: Commerce

Affiliation State: CA

Affiliation Country: United States
Affiliation Zip: 90023

Affiliation Phone: (323) 980-8145

Affiliation Type Desc: Parent Corporation
Entity Name: 99 Cents Only Stores LLC

Entity Title: Not reported
Affiliation Address: Not reported
Affiliation City: Not reported
Affiliation State: Not reported
Affiliation Country: Not reported
Affiliation Zip: Not reported
Affiliation Phone: Not reported

Affiliation Type Desc: Facility Mailing Address

Entity Name: Mailing Address
Entity Title: Not reported

Affiliation Address: 4000 Union Pacific Avenue

Affiliation City: Commerce
Affiliation State: CA
Affiliation Country: Not reported
Affiliation Zip: 90023
Affiliation Phone: Not reported

Affiliation Type Desc: CUPA District

Entity Name: San Diego County Env Health

Entity Title: Not reported
Affiliation Address: PO Box 129261
Affiliation City: San Diego
Affiliation State: CA

Affiliation Country: Not reported
Affiliation Zip: 92112-9261
Affiliation Phone: (858) 505-6880

Affiliation Type Desc: Operator

Entity Name: 99 Cents Only Stores

Entity Title: Not reported
Affiliation Address: Not reported
Affiliation City: Not reported
Affiliation State: Not reported
Affiliation Country: Not reported
Affiliation Zip: Not reported
Affiliation Zip: Not reported
Affiliation Phone: (760) 788-9999

HWTS:

Name: 99 CENTS ONLY STORES

Address: 1326 MAIN ST Address 2: Not reported

City,State,Zip: RAMONA, CA 92065 EPA ID: CAL000388512

Direction Distance

Elevation Site Database(s) EPA ID Number

99 CENTS ONLY STORES (Continued)

S118937371

EDR ID Number

Inactive Date:

Create Date:

08/09/2013

Last Act Date:

Mailing Name:

Not reported
08/09/2013

08/20/2019

EDGAR FLORES

Mailing Address: 4000 UNION PACIFIC AVENUE

Mailing Address 2: Not reported

Mailing City, State, Zip: COMMERCE, CA 90023
Owner Name: 99 CENTS ONLY STORES
Owner Address: 4000 UNION PACIFIC AVENUE

Owner Address 2: Not reported

Owner City,State,Zip: COMMERCE, CA 90023
Contact Name: EDGAR FLORES
Contact Address: 4000 UNION PACIFIC AVE

Contact Address 2: Not reported

City, State, Zip: COMMERCE, CA 90023

NAICS:

EPA ID: CAL000388512 Create Date: 2013-08-09 11:53:53

NAICS Code: 45299

NAICS Description: All Other General Merchandise Stores

Issued EPA ID Date: 2013-08-09 11:53:53

Inactive Date: Not reported

Facility Name: 99 CENTS ONLY STORES

Facility Address: 1326 MAIN ST
Facility Address 2: Not reported
Facility City: RAMONA
Facility County: 37
Facility State: CA
Facility Zip: 92065

F18 SAN DIEGO AUTOMOTIVE AND FABRICATION

RCRA NonGen / NLR 1024846308 CAL000400242

ENE 136 10TH ST STE M < 1/8 RAMONA, CA 92065

0.076 mi.

399 ft. Site 1 of 5 in cluster F

Relative: RCRA NonGen / NLR:

Higher Date form received by agency: 2014-09-08 00:00:00.0

Actual: Facility name: SAN DIEGO AUTOMOTIVE AND FABRICATION

1420 ft. Facility address: 136 10TH ST STE M

RAMONA, CA 92065

EPA ID: CAL000400242

Contact: MATTHEW FUNKHOUSER
Contact address: 136 10TH ST STE M
RAMONA, CA 92065

Contact country: Not reported Contact telephone: 760-801-8596

Contact email: SDAUTOFAB@GMAIL.COM

EPA Region: 09

Classification: Non-Generator

Description: Handler: Non-Generators do not presently generate hazardous waste

Owner/Operator Summary:

Owner/operator name: MATTHEW FUNZHOUSR
Owner/operator address: 136 10TH ST STE M
RAMONA, CA 92065

Direction Distance

Elevation Site Database(s) EPA ID Number

SAN DIEGO AUTOMOTIVE AND FABRICATION (Continued)

1024846308

EDR ID Number

Owner/operator country: Not reported 760-801-8596 Owner/operator telephone: Owner/operator email: Not reported Not reported Owner/operator fax: Owner/operator extension: Not reported Legal status: Other Owner/Operator Type: Owner Owner/Op start date: Not reported Owner/Op end date: Not reported

Owner/operator name: MATTHEW FUNKHOUSER
Owner/operator address: 136 10TH ST STE M
RAMONA, CA 92065

Not reported

Owner/operator telephone: 760-801-8596 Owner/operator email: Not reported Owner/operator fax: Not reported Owner/operator extension: Not reported Legal status: Other Owner/Operator Type: Operator Not reported Owner/Op start date: Owner/Op end date: Not reported

Handler Activities Summary:

Owner/operator country:

U.S. importer of hazardous waste: No Mixed waste (haz. and radioactive): No Recycler of hazardous waste: No Transporter of hazardous waste: Yes Treater, storer or disposer of HW: No Underground injection activity: No On-site burner exemption: No Furnace exemption: No Used oil fuel burner: No Used oil processor: No User oil refiner: No Used oil fuel marketer to burner: No Used oil Specification marketer: No Used oil transfer facility: No Used oil transporter: No

Violation Status: No violations found

F19 BASELS BODY AND FRAME RCRA-SQG 1000205416
ENE 136 10TH ST STE L FINDS CAD982519324

< 1/8 RAMONA, CA 92065

0.076 mi.

399 ft. Site 2 of 5 in cluster F

Relative: RCRA-SQG:

HigherDate form received by agency: 1989-03-30 00:00:00.0Actual:Facility name:BASELS BODY AND FRAME1420 ft.Facility address:136 10TH ST STE L

RAMONA, CA 92065

EPA ID: CAD982519324

Contact: ENVIRONMENTAL MANAGER

Contact address: 136 10TH ST STE L RAMONA, CA 92065

Contact country: US

ECHO

Direction Distance Elevation

evation Site Database(s) EPA ID Number

BASELS BODY AND FRAME (Continued)

1000205416

EDR ID Number

Contact telephone: 619-788-9605 Contact email: Not reported

EPA Region: 09

Classification: Small Small Quantity Generator

Description: Handler: generates more than 100 and less than 1000 kg of hazardous

waste during any calendar month and accumulates less than 6000 kg of hazardous waste at any time; or generates 100 kg or less of hazardous waste during any calendar month, and accumulates more than 1000 kg of

hazardous waste at any time

Owner/Operator Summary:

Owner/operator name: JEFF BASEL
Owner/operator address: NOT REQUIRED

NOT REQUIRED, ME 99999

Owner/operator country: Not reported Owner/operator telephone: 415-555-1212 Owner/operator email: Not reported Owner/operator fax: Not reported Owner/operator extension: Not reported Legal status: Private Owner/Operator Type: Owner Owner/Op start date: Not reported Owner/Op end date: Not reported

Owner/operator name: NOT REQUIRED Owner/operator address: NOT REQUIRED

NOT REQUIRED, ME 99999

Owner/operator country: Not reported Owner/operator telephone: 415-555-1212 Owner/operator email: Not reported Owner/operator fax: Not reported Owner/operator extension: Not reported Legal status: Private Owner/Operator Type: Operator Owner/Op start date: Not reported Owner/Op end date: Not reported

Handler Activities Summary:

U.S. importer of hazardous waste: No Mixed waste (haz. and radioactive): No Recycler of hazardous waste: No Transporter of hazardous waste: No Treater, storer or disposer of HW: No Underground injection activity: No On-site burner exemption: No Furnace exemption: No Used oil fuel burner: No Used oil processor: No User oil refiner: No Used oil fuel marketer to burner: No Used oil Specification marketer: No Used oil transfer facility: No Used oil transporter: No

Violation Status: No violations found

Direction Distance

EDR ID Number Elevation Site Database(s) **EPA ID Number**

BASELS BODY AND FRAME (Continued)

1000205416

FINDS:

Registry ID: 110009547473

Facility URL: http://ofmpub.epa.gov/enviro/fii_query_detail.disp_program_facility?p_

registry_id=110009547473

Environmental Interest/Information System:

RCRAInfo is a national information system that supports the Resource Conservation and Recovery Act (RCRA) program through the tracking of events and activities related to facilities that generate, transport,

and treat, store, or dispose of hazardous waste. RCRAInfo allows RCRA

program staff to track the notification, permit, compliance, and

corrective action activities required under RCRA.

Click this hyperlink while viewing on your computer to access

additional FINDS: detail in the EDR Site Report.

ECHO:

Envid: 1000205416 Registry ID: 110009547473

DFR URL: http://echo.epa.gov/detailed-facility-report?fid=110009547473

BASELS BODY AND FRAME Name:

Address: 136 10TH ST STE L City, State, Zip: RAMONA, CA 92065

F20 ADVANCED AUTO SERVICE CENTER

RCRA NonGen / NLR 1000151449

FINDS CAD982507527

ECHO

< 1/8 0.076 mi.

ENE

399 ft.

RAMONA, CA 92065 Site 3 of 5 in cluster F

136 TENTH ST STE J

Relative: RCRA NonGen / NLR:

Date form received by agency: 1998-04-01 00:00:00.0 Higher

Facility name: ADVANCED AUTO SERVICE CENTER Actual:

Facility address: 136 TENTH ST STE J 1420 ft.

RAMONA, CA 92065 EPA ID: CAD982507527

Contact: ALAN HORRALL Contact address: 136 TENTH ST STE J RAMONA, CA 92065

US Contact country:

Contact telephone: 619-789-7121 Contact email: Not reported

EPA Region: 09

Classification: Non-Generator

Handler: Non-Generators do not presently generate hazardous waste Description:

Owner/Operator Summary:

NOT REQUIRED Owner/operator name: Owner/operator address: **NOT REQUIRED**

NOT REQUIRED, ME 99999

Owner/operator country: Not reported 415-555-1212 Owner/operator telephone: Not reported Owner/operator email: Owner/operator fax: Not reported Owner/operator extension: Not reported Legal status: Private Owner/Operator Type: Operator Owner/Op start date: Not reported

Direction Distance

Elevation Site Database(s) **EPA ID Number**

ADVANCED AUTO SERVICE CENTER (Continued)

1000151449

EDR ID Number

Owner/Op end date: Not reported

ALAN T HORRALL Owner/operator name: Owner/operator address: **NOT REQUIRED**

NOT REQUIRED, ME 99999

Owner/operator country: Not reported Owner/operator telephone: 415-555-1212 Owner/operator email: Not reported Owner/operator fax: Not reported Owner/operator extension: Not reported Legal status: Private Owner Owner/Operator Type: Owner/Op start date: Not reported Owner/Op end date: Not reported

Handler Activities Summary:

U.S. importer of hazardous waste: No Mixed waste (haz. and radioactive): No Recycler of hazardous waste: No Transporter of hazardous waste: No Treater, storer or disposer of HW: Nο Underground injection activity: No On-site burner exemption: No Furnace exemption: No Used oil fuel burner: No Used oil processor: No User oil refiner: No Used oil fuel marketer to burner: No Used oil Specification marketer: No Used oil transfer facility: No Used oil transporter: No

Historical Generators:

Date form received by agency: 1989-06-29 00:00:00.0

ADVANCED AUTO SERVICE CENTER Site name:

Small Quantity Generator Classification:

Violation Status: No violations found

FINDS:

110002836539 Registry ID:

Facility URL: http://ofmpub.epa.gov/enviro/fii_query_detail.disp_program_facility?p_

registry_id=110002836539

Environmental Interest/Information System:

RCRAInfo is a national information system that supports the Resource Conservation and Recovery Act (RCRA) program through the tracking of events and activities related to facilities that generate, transport, and treat, store, or dispose of hazardous waste. RCRAInfo allows RCRA program staff to track the notification, permit, compliance, and corrective action activities required under RCRA.

Click this hyperlink while viewing on your computer to access additional FINDS: detail in the EDR Site Report.

ECHO:

Envid: 1000151449 Registry ID: 110002836539

Direction Distance

EDR ID Number Elevation Site Database(s) **EPA ID Number**

ADVANCED AUTO SERVICE CENTER (Continued)

1000151449

DFR URL: http://echo.epa.gov/detailed-facility-report?fid=110002836539

ADVANCED AUTO SERVICE CENTER Name:

136 TENTH ST STE J Address: City,State,Zip: RAMONA, CA 92065

CERS HAZ WASTE \$113031919 F21 **JARAMILLO COLLISION REPAIR ENE**

136 10TH ST **HAZNET** N/A

< 1/8 RAMONA, CA 92065 **CERS HWTS**

0.076 mi.

Relative:

Site 4 of 5 in cluster F 399 ft.

CERS HAZ WASTE:

Higher Name: JARAMILLO COLLISION REPAIR

Address: 136 10TH ST Actual:

RAMONA, CA 92065 City,State,Zip: 1420 ft.

Site ID: 274441 CERS ID: 10618090

CERS Description: Hazardous Waste Generator

RAMONA TRANSMISSION Name: Address: 136 10TH ST STE I City,State,Zip: RAMONA, CA 92065

Site ID: 146439 CERS ID: 10375105

CERS Description: Hazardous Waste Generator

HAZNET:

RAMONA TRANSMISSION Name:

Address: 136 10TH ST Address 2: Not reported

City,State,Zip: RAMONA, CA 920650000 Contact: TONY NAGEM/OWNER

6197880200 Telephone: Mailing Name: Not reported Mailing Address: 136 10TH ST

1999 Year:

Gepaid: CAL000027962 TSD EPA ID: CAT080033681

CA Waste Code: 491 - Unspecified sludge waste

Disposal Method: R01 - Recycler 0.2919 Tons:

Additional Info:

1999 Year:

Gen EPA ID: CAL000027962

Shipment Date: 19990211 Creation Date: 5/4/1999 0:00:00 Receipt Date: 19990226 Manifest ID: 98850853 Trans EPA ID: CAD028277036 Trans Name: Not reported CAD028277036 Trans 2 EPA ID: Trans 2 Name: Not reported TSDF EPA ID: CAT080033681

Direction Distance

Elevation Site Database(s) EPA ID Number

JARAMILLO COLLISION REPAIR (Continued)

S113031919

EDR ID Number

Trans Name: Not reported
TSDF Alt EPA ID: CAT080033681
TSDF Alt Name: Not reported

CA Waste Code: 491 - Unspecified sludge waste

RCRA Code:

Disposal Method:

Quantity Tons:

Waste Quantity:

Quantity Unit:

Not reported

R01 - Recycler

0.2919

70

G

Additional Code 1: Not reported Additional Code 2: Not reported Additional Code 3: Not reported Additional Code 4: Not reported Additional Code 5: Not reported

CERS:

Name: RAMONA TRANSMISSION
Address: 136 10TH ST STE I
City,State,Zip: RAMONA, CA 92065

Site ID: 146439 CERS ID: 10375105

CERS Description: Chemical Storage Facilities

Violations:

Site ID: 146439

Site Name: RAMONA TRANSMISSION

Violation Date: 10-31-2017

Citation: 22 CCR 12 66262.12 - California Code of Regulations, Title 22, Chapter

12, Section(s) 66262.12

Violation Description: Failure to obtain an Identification Number prior to treating, storing,

disposing of, transporting or offering for transportation any

hazardous waste.

Violation Notes: Returned to compliance on 11/09/2017.
Violation Division: San Diego County Department of Env Health

Violation Program: HW
Violation Source: CERS

Site ID: 146439

Site Name: RAMONA TRANSMISSION

Violation Date: 01-14-2014

Citation: 19 CCR 4 2729.5 - California Code of Regulations, Title 19, Chapter 4,

Section(s) 2729.5

Violation Description: Failure to submit inventory reports (Activities, Owner/Operator,

Hazardous Materials Descriptions and Map pages, if required.

Documentation must be resubmitted (for facilities which exceed EPCRA thresholds) or re-certified (for facilities which do not exceed EPCRA

thresholds) by March 1.

Violation Notes: Returned to compliance on 02/07/2014.
Violation Division: San Diego County Department of Env Health

Violation Program: HMRRP
Violation Source: CERS

Site ID: 146439

Site Name: RAMONA TRANSMISSION

Violation Date: 01-14-2014

Citation: HSC 6.95 25505(c) - California Health and Safety Code, Chapter 6.95,

Section(s) 25505(c)

MAP FINDINGS Map ID Direction

Distance

EDR ID Number Elevation Site Database(s) **EPA ID Number**

JARAMILLO COLLISION REPAIR (Continued)

S113031919

Violation Description: Failure to review, revise, and recertify the business plan at least

once every three years.

Returned to compliance on 02/07/2014. Violation Notes: San Diego County Department of Env Health Violation Division:

Violation Program: **HMRRP** Violation Source: CERS

Site ID: 146439

Site Name: RAMONA TRANSMISSION

Violation Date: 10-31-2017

HSC 6.95 25508.2 - California Health and Safety Code, Chapter 6.95, Citation:

Section(s) 25508.2

Violation Description: Failure to annually review and electronically certify that the

business plan is complete and accurate on or before the annual due

Violation Notes: Returned to compliance on 03/21/2018. Violation Division: San Diego County Department of Env Health

Violation Program: **HMRRP** Violation Source: **CERS**

Evaluation:

Eval General Type: Compliance Evaluation Inspection

Eval Date: 01-14-2014 Violations Found: Yes

Routine done by local agency Eval Type:

Inspector: Kieu Bridget Inspection ID:4092320 **Eval Notes:** San Diego County Department of Env Health **Eval Division:**

Eval Program: **HMRRP** Eval Source: CERS

Eval General Type: Compliance Evaluation Inspection

Eval Date: 01-06-2016

Violations Found:

Eval Type: Routine done by local agency

Eval Notes: Inspector: Walsh Todd Inspection ID:5398004 **Eval Division:** San Diego County Department of Env Health

HMRRP Eval Program: CERS Eval Source:

Eval General Type: Compliance Evaluation Inspection

01-06-2016 Eval Date:

Violations Found: No

Eval Type: Routine done by local agency

Eval Notes: Inspector: Walsh Todd Inspection ID:5398004 **Eval Division:** San Diego County Department of Env Health

Eval Program: HW Eval Source: **CERS**

Eval General Type: Compliance Evaluation Inspection

10-31-2017 Eval Date:

Violations Found: No

Eval Type: Routine done by local agency

Eval Notes: Inspector: Griffin Donelle Inspection ID:5821264 **Eval Division:** San Diego County Department of Env Health

HMRRP Eval Program: Eval Source: **CERS**

Direction Distance

EDR ID Number Elevation Site Database(s) **EPA ID Number**

JARAMILLO COLLISION REPAIR (Continued)

S113031919

Eval General Type: Compliance Evaluation Inspection

01-14-2014 Eval Date:

Violations Found: No

Routine done by local agency Eval Type:

Eval Notes: Inspector: Kieu Bridget Inspection ID:4092320 San Diego County Department of Env Health **Eval Division:**

Eval Program: HW **CERS** Eval Source:

Eval General Type: Compliance Evaluation Inspection

Eval Date: 10-31-2017

Violations Found: No

Routine done by local agency Eval Type:

Eval Notes: Inspector: Griffin Donelle Inspection ID:5821264 **Eval Division:** San Diego County Department of Env Health

Eval Program: HW Eval Source: **CERS**

Eval General Type: Compliance Evaluation Inspection

10-31-2017 Eval Date:

Violations Found: Yes

Eval Type: Routine done by local agency

Eval Notes: Inspector: Griffin Donelle Inspection ID:5842505 **Eval Division:** San Diego County Department of Env Health

Eval Program: **HMRRP** Eval Source: CERS

Eval General Type: Compliance Evaluation Inspection

Eval Date: 10-31-2017 Violations Found: Yes

Eval Type: Routine done by local agency

Eval Notes: Inspector: Griffin Donelle Inspection ID:5842505 **Eval Division:** San Diego County Department of Env Health

Not reported

Eval Program: HW **CERS** Eval Source:

Affiliation:

Affiliation Phone:

Affiliation Type Desc: **Environmental Contact**

Entity Name: jason falls Entity Title: Not reported

Affiliation Address: 136 N 10TH ST Suite i

Affiliation City: **RAMONA** Affiliation State: Not reported Affiliation Country: Affiliation Zip: 92065

Affiliation Type Desc: **Facility Mailing Address**

Entity Name: Mailing Address Not reported **Entity Title:** Affiliation Address: 136 10TH ST #I Affiliation City: **RAMONA** Affiliation State: CA

Affiliation Country: Not reported Affiliation Zip: 92065-2136 Affiliation Phone: Not reported

Direction Distance

Elevation Site Database(s) EPA ID Number

JARAMILLO COLLISION REPAIR (Continued)

S113031919

EDR ID Number

Affiliation Type Desc: CUPA District

Entity Name: San Diego County Env Health

Entity Title: Not reported
Affiliation Address: PO Box 129261
Affiliation City: San Diego
Affiliation State: CA

Affiliation Country: Not reported
Affiliation Zip: 92112-9261
Affiliation Phone: (858) 505-6880

Affiliation Type Desc:

Entity Name:

Entity Title:

Legal Owner
jason falls
Not reported

Affiliation Address: 136 10th Street, Suite I

Affiliation City: Ramona
Affiliation State: CA

Affiliation Country: United States
Affiliation Zip: 92065

Affiliation Phone: (760) 788-0200

Affiliation Type Desc: Operator

JASON R. FALLS Entity Name: Entity Title: Not reported Affiliation Address: Not reported Affiliation City: Not reported Affiliation State: Not reported Affiliation Country: Not reported Affiliation Zip: Not reported (760) 788-0200 Affiliation Phone:

Affiliation Type Desc: Parent Corporation

Entity Name: RAMONA TRANSMISSION

Entity Title: Not reported
Affiliation Address: Not reported
Affiliation City: Not reported
Affiliation State: Not reported
Affiliation Country: Not reported
Affiliation Zip: Not reported
Affiliation Phone: Not reported

Name: JARAMILLO COLLISION REPAIR

Address: 136 10TH ST City,State,Zip: RAMONA, CA 92065

Site ID: 274441 CERS ID: 10618090

CERS Description: Chemical Storage Facilities

Violations:

Site ID: 274441

Site Name: JARAMILLO COLLISION REPAIR

Violation Date: 01-10-2020

Citation: 22 CCR 12 66262.12 - California Code of Regulations, Title 22, Chapter

12, Section(s) 66262.12

Violation Description: Failure to obtain an Identification Number prior to treating, storing,

disposing of, transporting or offering for transportation any

hazardous waste.

Violation Notes: Inspection Sequence ID:6097533

Direction Distance

EDR ID Number Elevation Site Database(s) **EPA ID Number**

JARAMILLO COLLISION REPAIR (Continued)

S113031919

Violation Division: San Diego County Department of Env Health

HW Violation Program: Violation Source: **CERS**

Site ID: 274441

JARAMILLO COLLISION REPAIR Site Name:

01-25-2017 Violation Date:

Citation: 22 CCR 12 66262.12 - California Code of Regulations, Title 22, Chapter

12, Section(s) 66262.12

Violation Description: Failure to obtain an Identification Number prior to treating, storing,

disposing of, transporting or offering for transportation any

hazardous waste.

Violation Notes: Returned to compliance on 02/10/2017. Violation Division: San Diego County Department of Env Health

Violation Program: HW Violation Source: **CERS**

Evaluation:

Eval General Type: Compliance Evaluation Inspection

Eval Date: 01-25-2017 Violations Found: Yes

Eval Type: Routine done by local agency

Eval Notes: Inspector: Griffin Donelle Inspection ID:5610737 San Diego County Department of Env Health Eval Division:

Eval Program: HW Eval Source: **CERS**

Eval General Type: Compliance Evaluation Inspection

Eval Date: 02-18-2015

Violations Found: No

Eval Type: Routine done by local agency

Eval Notes: Inspector: Kieu Bridget Inspection ID:5317360 **Eval Division:** San Diego County Department of Env Health

Eval Program: HW Eval Source: **CERS**

Eval General Type: Compliance Evaluation Inspection

Eval Date: 01-10-2020 Violations Found: Yes

Eval Type: Routine done by local agency

Inspector: White Ryan Inspection ID:6097533 **Eval Notes: Eval Division:** San Diego County Department of Env Health

Eval Program: HW Eval Source: **CERS**

Coordinates:

Site ID: 274441

Facility Name: JARAMILLO COLLISION REPAIR

Env Int Type Code: **HWG** Program ID: 10618090 Coord Name: Not reported

Ref Point Type Desc: Center of a facility or station.

Latitude: 33.044310 Longitude: -116.871440

Direction Distance Elevation

on Site Database(s) EPA ID Number

JARAMILLO COLLISION REPAIR (Continued)

S113031919

EDR ID Number

Affiliation:

Affiliation Type Desc:
Entity Name:
Entity Title:
Affiliation Address:

Legal Owner
Versain Jaramillo
Not reported
136 10th St., Ste. D

Affiliation City: Ramona
Affiliation State: CA

Affiliation Country: United States
Affiliation Zip: 92065

Affiliation Phone: (760) 644-9900

Affiliation Type Desc: Parent Corporation

Entity Name: JARAMILLO COLLISION REPAIR

Entity Title: Not reported
Affiliation Address: Not reported
Affiliation City: Not reported
Affiliation State: Not reported
Affiliation Country: Not reported
Affiliation Zip: Not reported
Affiliation Phone: Not reported

Affiliation Type Desc: Environmental Contact Entity Name: Versain Jaramillo Entity Title: Not reported Affiliation Address: 136 10th St., Ste. D

Affiliation City: Ramona
Affiliation State: CA

Affiliation Country: Not reported
Affiliation Zip: 92065
Affiliation Phone: Not reported

Affiliation Type Desc: Identification Signer Versain Jaramillo **Entity Name:** Entity Title: Not reported Affiliation Address: Not reported Affiliation City: Not reported Affiliation State: Not reported Affiliation Country: Not reported Not reported Affiliation Zip: Affiliation Phone: Not reported

Affiliation Type Desc: CUPA District

Entity Name: San Diego County Env Health

Entity Title: Not reported
Affiliation Address: PO Box 129261
Affiliation City: San Diego
Affiliation State: CA

Affiliation Country: Not reported
Affiliation Zip: 92112-9261
Affiliation Phone: (858) 505-6880

Affiliation Type Desc:

Entity Name:

Entity Title:

Affiliation Address:

Affiliation City:

Affiliation State:

Document Preparer

Versain Jaramillo

Not reported

Not reported

Not reported

Not reported

Direction Distance

Elevation Site Database(s) EPA ID Number

JARAMILLO COLLISION REPAIR (Continued)

S113031919

EDR ID Number

Affiliation Country: Not reported
Affiliation Zip: Not reported
Affiliation Phone: Not reported

Affiliation Type Desc: Facility Mailing Address
Entity Name: Mailing Address
Entity Title: Not reported
Affiliation Address: 136 10th St., Ste. D

Affiliation City: Ramona
Affiliation State: CA
Affiliation Country: Not reported
Affiliation Zip: 92065
Affiliation Phone: Not reported

Affiliation Type Desc: Operator **Entity Name:** Versain Jaramillo Entity Title: Not reported Affiliation Address: Not reported Affiliation City: Not reported Not reported Affiliation State: Affiliation Country: Not reported Affiliation Zip: Not reported Affiliation Phone: (760) 644-9900

HWTS:

Name: RAMONA TRANSMISSION

Address: 136 10TH ST Address 2: Not reported

City,State,Zip: RAMONA, CA 920650000

 EPA ID:
 CAL000027962

 Inactive Date:
 06/30/1998

 Create Date:
 05/10/1990

 Last Act Date:
 04/27/1999

 Mailing Name:
 Not reported

 Mailing Address:
 136 10TH ST

 Mailing Address 2:
 Not reported

Mailing City, State, Zip: RAMONA, CA 920652102

Owner Name: NAGE TONY
Owner Address: 136 10TH ST
Owner Address 2: Not reported

Owner City, State, Zip: RAMONA, CA 920652102 Contact Name: TONY NAGEM/OWNER

Contact Address: INACT PER 98VQ FINAL NOTICE

Contact Address 2: - BATCH 4/27

City,State,Zip: RAMONA, CA 920652102

F22 RAMONA TRANSMISSIONS RCRA NonGen / NLR 1024800687 ENE 136 10TH ST STE I CAL000221653

< 1/8 RAMONA, CA 92065

0.076 mi.

399 ft. Site 5 of 5 in cluster F
Relative: RCRA NonGen / NLR:

Higher Date form received by agency: 2000-12-15 00:00:00.0

Actual: RAMONA TRANSMISSIONS

1420 ft. Facility address: 136 10TH ST STE I

Direction Distance

EDR ID Number Elevation Site Database(s) **EPA ID Number**

RAMONA TRANSMISSIONS (Continued)

1024800687

RAMONA, CA 92065-0000

EPA ID: CAL000221653

JASON FALLS-OWNER Contact: Contact address: 136 10TH ST STE I

RAMONA, CA 92065-0000

Contact country: Not reported 760-788-0200 Contact telephone: Contact email: Not reported

EPA Region: 09

Classification: Non-Generator

Description: Handler: Non-Generators do not presently generate hazardous waste

Owner/Operator Summary:

Owner/operator name: JASON FALLS-OWNER Owner/operator address: 136 10TH ST STE I RAMONA, CA 92065 Owner/operator country: Not reported

Owner/operator telephone: 760-788-0200 Owner/operator email: Not reported Owner/operator fax: Not reported Owner/operator extension: Not reported Legal status: Other Owner/Operator Type: Operator Owner/Op start date: Not reported Owner/Op end date: Not reported

JASON FALLS Owner/operator name: Owner/operator address: 136 10TH ST STE I

RAMONA, CA 92065 Not reported

Owner/operator telephone: 760-787-1954 Owner/operator email: Not reported Owner/operator fax: Not reported Owner/operator extension: Not reported Legal status: Other Owner/Operator Type: Owner Owner/Op start date: Not reported Owner/Op end date: Not reported

Handler Activities Summary:

Owner/operator country:

U.S. importer of hazardous waste: No Mixed waste (haz. and radioactive): No Recycler of hazardous waste: No Transporter of hazardous waste: Yes Treater, storer or disposer of HW: No Underground injection activity: No On-site burner exemption: No Furnace exemption: No Used oil fuel burner: No Used oil processor: No User oil refiner: No Used oil fuel marketer to burner: No Used oil Specification marketer: No Used oil transfer facility: No Used oil transporter: No

Direction Distance

EDR ID Number Elevation Site Database(s) **EPA ID Number**

RAMONA TRANSMISSIONS (Continued)

1024800687

Violation Status: No violations found

RCRA NonGen / NLR 23 1025862708 WNW

1315 WALNUT ST CAC003043439

< 1/8 **RAMONA, CA 92065**

0.087 mi. 462 ft.

Relative: RCRA NonGen / NLR:

Higher Date form received by agency: 2019-11-15 00:00:00.0

Facility name: Not reported Actual: Facility address: 1315 WALNUT ST 1422 ft.

RAMONA, CA 92065-1840 EPA ID: CAC003043439

KELLY ROE OR MICHAEL G TOBIASON Contact:

Contact address: 1315 WALNUT ST

RAMONA, CA 92065-1840

Contact country: Not reported Contact telephone: 760-789-8792

Contact email: KELLY@ACCURATEUNDERGROUNDANDGRADING.COM

EPA Region: nα

Classification: Non-Generator

Description: Handler: Non-Generators do not presently generate hazardous waste

Owner/Operator Summary:

Owner/operator name: KELLY ROE OR MICHAEL G TOBIASON

Owner/operator address: 1315 WALNUT ST

RAMONA, CA 92065

Owner/operator country: Not reported Owner/operator telephone: 760-789-8792 Owner/operator email: Not reported Owner/operator fax: Not reported Owner/operator extension: Not reported Legal status: Other Owner/Operator Type: Operator Owner/Op start date: Not reported Owner/Op end date: Not reported

Owner/operator name: MICHAEL G TOBIASON Owner/operator address: 1315 WALNUT ST

RAMONA, CA 92065 Not reported

760-789-8792 Owner/operator telephone: Owner/operator email: Not reported Owner/operator fax: Not reported Owner/operator extension: Not reported Legal status: Other Owner/Operator Type: Owner Owner/Op start date: Not reported Owner/Op end date: Not reported

Handler Activities Summary:

Owner/operator country:

U.S. importer of hazardous waste: No

Mixed waste (haz. and radioactive): Not reported

Recycler of hazardous waste: No Transporter of hazardous waste: No Treater, storer or disposer of HW: No Underground injection activity: No

Direction Distance

EDR ID Number Elevation Site Database(s) **EPA ID Number**

(Continued) 1025862708

On-site burner exemption: No Furnace exemption: No Used oil fuel burner: No Used oil processor: No User oil refiner: No Used oil fuel marketer to burner: No Used oil Specification marketer: No Used oil transfer facility: No Used oil transporter: No

Violation Status: No violations found

G24 HOMESTEAD SUPPLY LUST S102431471

SAN DIEGO CO. SAM South 114 14TH ST N/A

< 1/8 RAMONA, CA 92065

San Diego Co. HMMD 0.089 mi. **SWEEPS UST HIST CORTESE** 469 ft. Site 1 of 2 in cluster G

SAN DIEGO CO LOP Relative: **CERS** Higher

LUST: Actual: LAKESIDE FURNITURE MFG INC Name: 1418 ft.

Address: 114 14TH ST

> RAMONA, CA 920652117 City, State, Zip: SAN DIEGO COUNTY LOP Lead Agency:

Case Type: LUST Cleanup Site

Geo Track: http://geotracker.waterboards.ca.gov/profile_report.asp?global_id=T0607300094

Global Id: T0607300094 Latitude: 33.040285 Longitude: -116.875147

Status: Completed - Case Closed

Status Date: 01/23/1989 Case Worker: Not reported 9UT1084 RB Case Number: Local Agency: Not reported File Location: Local Agency Local Case Number: H09213-001 Potential Media Affect: Not reported Potential Contaminants of Concern: Not reported Site History: Not reported

LUST:

Global Id: T0607300094

Status: Open - Case Begin Date

08/30/1988 Status Date:

Global Id: T0607300094

Status: Completed - Case Closed

01/23/1989 Status Date:

LUST REG 9:

Region:

Status: Case Closed Case Number: 9UT1084 Local Case: H09213-001 Substance: Gasoline Qty Leaked:

Abate Method: Excavate and Dispose - remove contaminated soil and dispose in

Direction Distance

Elevation Site Database(s) EPA ID Number

HOMESTEAD SUPPLY (Continued)

S102431471

EDR ID Number

approved site Local Agency: San Diego How Found: Tank Closure How Stopped: Close Tank Source: Unknown Cause: Unknown Lead Agency: Local Agency Case Type: Soil only Date Found: 08/24/1988 Date Stopped: 08/24/1988 08/30/1988 Confirm Date: Submit Workplan: Not reported Prelim Assess: 08/31/1988 Desc Pollution: Not reported

Remed Plan: Remed Action: Not reported Began Monitor: Not reported 08/31/1988 Release Date: Enforce Date: Not reported 1/23/89 Closed Date: Enforce Type: Not reported Pilot Program: LOP Basin Number: 905.41 GW Depth: Not reported Beneficial Use: Not reported

Priority: Low priority. Priority ranking can change over time.

File Dispn: File discarded, case closed Interim Remedial Actions: Yes

Cleanup and Abatement order Number: Not reported Waste Discharge Requirement Number: Not reported

Not reported

SAN DIEGO CO. SAM:

NPDES Number:

Name: LAKESIDE FURNITURE MFG INC

Address: 114 14TH ST

City,State,Zip: RAMONA, CA 920652117

Case Number: H09213-001

Agency: DEH Site Assessment & Mitigation

Funding: LOP - Federal Fund

Facility Type: Soils Only
Facility Status: Closed Case
Date: 1/23/1989
Date Began: 8/30/1988

HMMD SAN DIEGO:

Name: LAKESIDE FURNITURE MFG INC

Address: 114 14TH ST

City, State, Zip: RAMONA, CA 92065

 Permit Number:
 109213

 Business Type:
 Not reported

 EPA Id Number:
 CAD981573736

 APN:
 281-181-02-00

Last HMMD Inspection: 01/06/1989
Facility Telephone: 789-2314
Permit Status: INAC
Permit Expiration: 01/06/1989

Direction Distance

Elevation Site Database(s) **EPA ID Number**

HOMESTEAD SUPPLY (Continued)

S102431471

EDR ID Number

Date Last Updated: 11/02/2012 Facility Owner: WILLIAM CONNOR Facility Mailing Address: 500 N OAK ST Facility Mailing City: **INGLEWOOD**

Facility Mailing State: CA

Facility Mailing Zip: 90302-2942 Not reported UST Owner: Handle Regulated Hazmat: Not reported Own Or Operate UST: Not reported Subject To APSA: Not reported

Generate Haz Waste:

Treat Haz Waste: Not reported Not reported Generate Medical Waste:

UST:

UST Name: UNDERGROUND TANK 109213 T001

Last Update: 2012-11-02 14:17:38

Permit Number: 109213 Tank Type: SINGLE WALL

Additional Id: 4000 Capacity Gallons: **UST Contents: DIESEL** Other Content Info: DIESEL Reg Status: **REMOVED**

1988-08-24 00:00:00 Remove Close Date:

Year Installed: Not reported Pipe Type: Not reported Delivery System: Not reported

Monitor Code:

NO MONITORING ALTERNATIVE SELECTED. VERIFY AND ENTER MONITORING **UST Monitor Method:**

ALTERNATIVE DURING INSPECTION.

UST Name: UNDERGROUND TANK 109213 T002

Last Update: 2012-11-02 14:17:38

Permit Number: 109213 Tank Type: SINGLE WALL 2

Additional Id:

Capacity Gallons: 550

UST Contents: REGULAR UNLEADED Other Content Info: REGULAR UNLEADED

Reg Status: **REMOVED**

Remove Close Date: 1988-08-24 00:00:00 Year Installed: Not reported

Pipe Type: Not reported Delivery System: Not reported

Monitor Code:

NO MONITORING ALTERNATIVE SELECTED. VERIFY AND ENTER MONITORING **UST Monitor Method:**

ALTERNATIVE DURING INSPECTION.

UST Name: UNDERGROUND TANK 109213 T003

Last Update: 2012-11-02 14:17:38

Permit Number: 109213 Tank Type: SINGLE WALL

Additional Id: Capacity Gallons: 550 LEADED **UST Contents:** Other Content Info: **LEADED REMOVED** Reg Status:

Direction Distance

EDR ID Number Elevation Site Database(s) **EPA ID Number**

HOMESTEAD SUPPLY (Continued)

S102431471

Remove Close Date: 1988-08-24 00:00:00 Year Installed: Not reported Pipe Type: Not reported Delivery System: Not reported

Monitor Code: 90

NO MONITORING ALTERNATIVE SELECTED. VERIFY AND ENTER MONITORING **UST Monitor Method:**

ALTERNATIVE DURING INSPECTION.

SWEEPS UST:

Address:

Owner Tank Id:

HOMESTEAD PRODUCTS Name:

Address: 114 14TH ST **RAMONA** City: Status: Not reported Comp Number: 9213 Number: Not reported Board Of Equalization: 44-022428 Referral Date: Not reported Action Date: Not reported Not reported Created Date: Owner Tank Id: Not reported

37-000-009213-000001 SWRCB Tank Id:

Tank Status: Not reported Capacity: 4000 Not reported Active Date: Tank Use: M.V. FUEL STG: **PRODUCT** Content: **OTHER** Number Of Tanks:

HOMESTEAD PRODUCTS Name:

114 14TH ST

Not reported

City: **RAMONA** Status: Not reported Comp Number: 9213 Not reported Number: 44-022428 Board Of Equalization: Referral Date: Not reported Not reported Action Date: Created Date: Not reported

SWRCB Tank Id: 37-000-009213-000002

Tank Status: Not reported

550 Capacity:

Active Date: Not reported Tank Use: M.V. FUEL **PRODUCT** STG: **REG UNLEADED** Content: Number Of Tanks: Not reported

Name: HOMESTEAD PRODUCTS

Address: 114 14TH ST **RAMONA** City: Status: Not reported Comp Number: 9213 Number: Not reported Board Of Equalization: 44-022428

Direction Distance

Elevation Site Database(s) EPA ID Number

HOMESTEAD SUPPLY (Continued)

S102431471

EDR ID Number

Referral Date: Not reported
Action Date: Not reported
Created Date: Not reported
Owner Tank Id: Not reported

SWRCB Tank Id: 37-000-009213-000003

Tank Status: Not reported

Capacity: 550

Active Date: Not reported
Tank Use: M.V. FUEL
STG: PRODUCT
Content: LEADED
Number Of Tanks: Not reported

HIST CORTESE:

edr_fname: HOMESTEAD SUPPLY

edr_fadd1: 114 14TH

City,State,Zip: RAMONA, CA 92065

Region: CORTESE
Facility County Code: 37
Reg By: LTNKA
Reg Id: 9UT1084

SAN DIEGO CO LOP:

Name: LAKESIDE FURNITURE MFG INC

Address: 114 14TH ST City,State,Zip: RAMONA, CA 92065

Record ID: DEH1988-LSAM-H09213-001

Record Status: Completed
Opened Date: 08/30/1988
Parcel Number: 281-181-02-00

Case Type: LOP - Local Oversight Program Historical Name: HOMESTEAD PRODUCTS

SWRCB Global ID: T0607300094 Funding: F - LOP Federal Fund

Lead Agency: DEH/SAM
Lead Agency Date: 08/30/1988
Census Tract: 208.06
Community: Ramona

Jurisdiction: UNINCORPORATED

Watershed Basin Number: 905.41

Water Purveyor: RAMONA MUNICIPAL WATER DISTRICT

Fire Agency: RAMONA MUNI WATER DIST

 Latitude:
 33.0402784

 Longitude:
 -116.8751518

 X MapCoord:
 6370081.711

 Y MapCoord:
 1958891.559

CERS:

Name: LAKESIDE FURNITURE MFG INC

Address: 114 14TH ST

City, State, Zip: RAMONA, CA 920652117

 Site ID:
 230448

 CERS ID:
 T0607300094

CERS Description: Leaking Underground Storage Tank Cleanup Site

Direction

Distance

EDR ID Number

Elevation Site

Database(s) EPA ID Number

G25 HOMESTEAD PRODUCTS Notify 65 S100178745

N/A

N/A

< 1/8 RAMONA, CA 92065

0.089 mi.

South

469 ft. Site 2 of 2 in cluster G

Relative: NOTIFY 65:

HigherDate Reported:Not reportedActual:Staff Initials:Not reported1418 ft.Board File Number:Not reportedFacility Type:Not reported

114 FOURTEENTH STREET

Facility Type: Not reported Discharge Date: Not reported Issue Date: Not reported Incident Description: Not reported

E26 HALLMAN FRANK L EDR Hist Auto 1022179869

SSE 1270 MAIN ST < 1/8 RAMONA, CA 92065

0.090 mi.

475 ft. Site 5 of 8 in cluster E

Relative: Higher EDR Hist Auto

Actual: Year: Name: Type:

1426 ft. 1971 HALLMAN FRANK L Gasoline Service Stations 1972 HALLMAN FRANK L Gasoline Service Stations

1072 TIMELIAM TO MAKE

27 RAMONA MAINTENANCE STATION LUST S101301866

ESE 203 12TH ST SAN DIEGO CO. SAM N/A

< 1/8 RAMONA, CA 92065 San Diego Co. HMMD

0.093 mi. SWEEPS UST
489 ft. HIST CORTESE
Relative: SAN DIEGO CO LOP
Higher CERS

Actual: LUST:

 1423 ft.
 Name:
 CALTRANS T0191

 Address:
 203 12TH ST

City,State,Zip: RAMONA, CA 920652111 Lead Agency: SAN DIEGO COUNTY LOP

Case Type: LUST Cleanup Site

Geo Track: http://geotracker.waterboards.ca.gov/profile_report.asp?global_id=T0607303024

 Global Id:
 T0607303024

 Latitude:
 33.0410273

 Longitude:
 -116.872523

Status: Completed - Case Closed

Status Date: 04/03/2006
Case Worker: Not reported
RB Case Number: 9UT77
Local Agency: Not reported
File Location: Local Agency
Local Case Number: H00161-001

Potential Media Affect: Aquifer used for drinking water supply

Potential Contaminants of Concern: Diesel
Site History: Not reported

LUST:

Global Id: T0607303024 Action Type: ENFORCEMENT

Direction Distance Elevation

ance EDR ID Number
vation Site Database(s) EPA ID Number

RAMONA MAINTENANCE STATION (Continued)

S101301866

Date: 03/28/2006

Action: Closure/No Further Action Letter

 Global Id:
 T0607303024

 Action Type:
 Other

 Date:
 07/29/1986

 Action:
 Leak Reported

 Global Id:
 T0607303024

 Action Type:
 Other

 Date:
 07/29/1986

 Action:
 Leak Began

 Global Id:
 T0607303024

 Action Type:
 Other

 Date:
 07/29/1986

 Action:
 Leak Discovery

 Global Id:
 T0607303024

 Action Type:
 ENFORCEMENT

 Date:
 07/29/1986

Action: Notice of Responsibility

 Global Id:
 T0607303024

 Action Type:
 Other

 Date:
 07/29/1986

 Action:
 Leak Stopped

LUST:

Global Id: T0607303024

Status: Open - Case Begin Date

Status Date: 07/29/1986

Global Id: T0607303024

Status: Completed - Case Closed

Status Date: 04/03/2006

LUST REG 9:

Confirm Date:

Region: 9

Status: Remedial action (cleanup) Underway

07/29/1986

Case Number: 9UT77
Local Case: H00161-001
Substance: Unleaded Gasoline

Qty Leaked: 0 Abate Method: **GTIT** Local Agency: San Diego How Found: Tank Closure How Stopped: Close Tank Source: Piping Cause: Other Cause Local Agency Lead Agency: Case Type: Aquifer affected 07/29/1986 Date Found: Date Stopped: 07/24/1986

Direction Distance

Elevation Site Database(s) **EPA ID Number**

RAMONA MAINTENANCE STATION (Continued)

S101301866

EDR ID Number

Submit Workplan: Not reported Prelim Assess: 10/07/1986 Desc Pollution: Not reported Remed Plan: 04/01/1988 Remed Action: 9/6/90 Began Monitor: Not reported 07/29/1986 Release Date: 7/29/86 Enforce Date: Closed Date: Not reported Enforce Type: SEL LOP Pilot Program:

905.41 22' Beneficial Use: Municipal groundwater use

NPDES Number: Not reported

Priority: 2A

Basin Number:

GW Depth:

Not reported File Dispn:

Interim Remedial Actions: Yes

Cleanup and Abatement order Number: Not reported Waste Discharge Requirement Number: Not reported

SAN DIEGO CO. SAM:

Name: CALTRANS T0191 Address: 203 12TH ST

City,State,Zip: RAMONA, CA 920652111

H00161-001 Case Number:

DEH Site Assessment & Mitigation Agency:

Funding: LOP - Federal Fund

Facility Type: **Drinking Water Aquifer Impacted**

Closed Case Facility Status: 4/3/2006 Date: Date Began: 7/29/1986

HMMD SAN DIEGO:

CALTRANS T0191 Name: Address: 203 12TH ST City, State, Zip: RAMONA, CA 92065

Permit Number: 100161 Business Type: Not reported EPA Id Number: Not reported 281-191-02-00 APN: Last HMMD Inspection: Not reported Facility Telephone: Not reported Permit Status: INAC

Permit Expiration: Not reported Date Last Updated: 11/02/2012 Facility Owner: **CALTRANS** Facility Mailing Address: 12TH & MAIN Facility Mailing City: **RAMONA** Facility Mailing State: CA Facility Mailing Zip: 92065-UST Owner: **CALTRANS** Handle Regulated Hazmat: Not reported Own Or Operate UST: Not reported Subject To APSA: Not reported Generate Haz Waste: Not reported

Direction Distance

EDR ID Number Elevation Site Database(s) **EPA ID Number**

RAMONA MAINTENANCE STATION (Continued)

S101301866

Treat Haz Waste: Not reported Generate Medical Waste: Not reported

UST:

UST Name: UNDERGROUND TANK 100161 T001

2012-11-02 14:17:38 Last Update:

Permit Number: 100161 SINGLE WALL Tank Type: Additional Id: AT0328-1 Capacity Gallons: 550 **UST Contents:** DIESEL Other Content Info: DIESEL Reg Status: **REMOVED**

Remove Close Date: 1987-01-12 00:00:00 Year Installed: Not reported Pipe Type: Not reported Delivery System: Not reported

Monitor Code:

UST Monitor Method: NO MONITORING ALTERNATIVE SELECTED. VERIFY AND ENTER MONITORING

ALTERNATIVE DURING INSPECTION.

UST Name: UNDERGROUND TANK 100161 T002

Last Update: 2012-11-02 14:17:38

Permit Number: 100161 Tank Type: SINGLE WALL Additional Id: AT0328-2 Capacity Gallons: 1000

UST Contents: REGULAR UNLEADED Other Content Info: **REGULAR UNLEADED**

Reg Status: **REMOVED**

Remove Close Date: 1987-01-12 00:00:00

Year Installed: Not reported Pipe Type: Not reported Delivery System: Not reported

Monitor Code: 90

UST Monitor Method: NO MONITORING ALTERNATIVE SELECTED. VERIFY AND ENTER MONITORING

ALTERNATIVE DURING INSPECTION.

SWEEPS UST:

CALTRANS T0191 Name: Address: 203 12TH ST City: **RAMONA** Status: Active Comp Number: 161 Number:

Board Of Equalization: 44-013177 Referral Date: Not reported Action Date: 06-26-92 Created Date: 02-29-88 Not reported Owner Tank Id: SWRCB Tank Id: Not reported Not reported Tank Status: Capacity: Not reported Active Date: Not reported Tank Use: Not reported STG: Not reported

Direction Distance

EDR ID Number Elevation Site Database(s) **EPA ID Number**

RAMONA MAINTENANCE STATION (Continued)

S101301866

Content: Not reported Number Of Tanks: Not reported

Name: **CALTRANS T0191** Address: 203 12TH ST **RAMONA** City: Status: Not reported Comp Number: 161

Number: Not reported Board Of Equalization: 44-013177 Not reported Referral Date: Action Date: Not reported Created Date: Not reported Owner Tank Id: Not reported

37-000-000161-000001 SWRCB Tank Id:

Tank Status: Not reported

Capacity: 550

Active Date: Not reported Tank Use: M.V. FUEL **PRODUCT** STG: Content: OTHER Number Of Tanks: 2

Name: CALTRANS T0191 Address: 203 12TH ST City: **RAMONA** Status: Not reported

Comp Number:

Number: Not reported Board Of Equalization: 44-013177 Referral Date: Not reported Action Date: Not reported Created Date: Not reported Owner Tank Id: Not reported

37-000-000161-000002 SWRCB Tank Id:

Not reported Tank Status: Capacity: 1000 Active Date: Not reported M.V. FUEL Tank Use: **PRODUCT** STG: Content: **REG UNLEADED** Number Of Tanks: Not reported

HIST CORTESE:

RAMONA MAINTENACE STATIO edr_fname:

edr_fadd1: 203 12TH

RAMONA, CA 90265 City,State,Zip:

CORTESE Region: Facility County Code: 37 LTNKA Reg By: Reg Id: 9UT77

SAN DIEGO CO LOP:

CALTRANS T0191 Name: Address: 203 12TH ST City, State, Zip: RAMONA, CA 92065

Direction Distance

EDR ID Number Elevation Site Database(s) **EPA ID Number**

RAMONA MAINTENANCE STATION (Continued)

S101301866

DEH1986-LSAM-H00161-001 Record ID:

Record Status: Completed Opened Date: 07/29/1986 Parcel Number: 281-191-02-00

Case Type: LOP - Local Oversight Program

Historical Name: **CALTRANS RAMONA**

SWRCB Global ID: T0607303024 F - LOP Federal Fund Funding:

Lead Agency: DEH/SAM Lead Agency Date: 07/29/1986

Census Tract: 208.06 Community: Ramona

UNINCORPORATED Jurisdiction:

Watershed Basin Number: 905.41

Water Purveyor: RAMONA MUNICIPAL WATER DISTRICT

Fire Agency: RAMONA MUNI WATER DIST

Latitude: 33.0406062 Longitude: -116.8722807 X MapCoord: 6370954.654 Y MapCoord: 1958990.578

CERS:

Name: CALTRANS T0191 Address: 203 12TH ST

City,State,Zip: RAMONA, CA 920652111

Site ID: 209264 CERS ID: T0607303024

CERS Description: Leaking Underground Storage Tank Cleanup Site

E28 **RAMONA RADIATOR** RCRA-SQG 1000338298 SSE 312 13TH ST **FINDS** CAD981450356

< 1/8 0.115 mi.

606 ft. Site 6 of 8 in cluster E

RAMONA, CA 92065

Relative: RCRA-SQG:

Higher Date form received by agency: 1986-03-04 00:00:00.0 RAMONA RADIATOR Facility name: Actual: Facility address: 312 13TH ST 1426 ft.

RAMONA, CA 92065

EPA ID: CAD981450356 Mailing address: THIRTEEN ST RAMONA, CA 92065

Contact: ENVIRONMENTAL MANAGER

Contact address: 312 THIRTEEN ST

RAMONA, CA 92065

Contact country: US

Contact telephone: 619-789-2756 Contact email: Not reported

EPA Region:

Small Small Quantity Generator Classification:

Description: Handler: generates more than 100 and less than 1000 kg of hazardous

waste during any calendar month and accumulates less than 6000 kg of hazardous waste at any time; or generates 100 kg or less of hazardous waste during any calendar month, and accumulates more than 1000 kg of

hazardous waste at any time

ECHO

Direction Distance Elevation

vation Site Database(s) EPA ID Number

RAMONA RADIATOR (Continued)

1000338298

EDR ID Number

Owner/Operator Summary:

Owner/operator name: DOUGLAS THOMSEN Owner/operator address: NOT REQUIRED

NOT REQUIRED, ME 99999

Owner/operator country: Not reported Owner/operator telephone: 415-555-1212 Owner/operator email: Not reported Owner/operator fax: Not reported Owner/operator extension: Not reported Legal status: Private Owner/Operator Type: Owner Owner/Op start date: Not reported Owner/Op end date: Not reported

Owner/operator name: NOT REQUIRED Owner/operator address: NOT REQUIRED

NOT REQUIRED, ME 99999

Owner/operator country: Not reported Owner/operator telephone: 415-555-1212 Owner/operator email: Not reported Owner/operator fax: Not reported Owner/operator extension: Not reported Legal status: Private Owner/Operator Type: Operator Owner/Op start date: Not reported Owner/Op end date: Not reported

Handler Activities Summary:

U.S. importer of hazardous waste: No Mixed waste (haz. and radioactive): No Recycler of hazardous waste: No Transporter of hazardous waste: No Treater, storer or disposer of HW: No Underground injection activity: No On-site burner exemption: No Furnace exemption: No Used oil fuel burner: No Used oil processor: No User oil refiner: No Used oil fuel marketer to burner: Nο Used oil Specification marketer: No Used oil transfer facility: No Used oil transporter: Nο

Violation Status: No violations found

FINDS:

Registry ID: 110002711263

Facility URL: http://ofmpub.epa.gov/enviro/fii_query_detail.disp_program_facility?p_

registry_id=110002711263

Environmental Interest/Information System:

RCRAInfo is a national information system that supports the Resource Conservation and Recovery Act (RCRA) program through the tracking of events and activities related to facilities that generate, transport, and treat, store, or dispose of hazardous waste. RCRAInfo allows RCRA program staff to track the notification, permit, compliance, and

Direction Distance

EDR ID Number Elevation Site Database(s) **EPA ID Number**

RAMONA RADIATOR (Continued)

1000338298

corrective action activities required under RCRA.

Click this hyperlink while viewing on your computer to access

additional FINDS: detail in the EDR Site Report.

ECHO:

1000338298 Envid: Registry ID: 110002711263

DFR URL: http://echo.epa.gov/detailed-facility-report?fid=110002711263

Name: RAMONA RADIATOR

Address: 312 13TH ST

City, State, Zip: RAMONA, CA 92065

E29 **DAVE'S AUTO TRUCK & RV CERS HAZ WASTE** S123505653

SSE 310 13TH ST **CFRS** N/A

< 1/8 RAMONA, CA 92065

0.115 mi.

607 ft. Site 7 of 8 in cluster E

Relative: CERS HAZ WASTE:

Higher Name: DAVE'S AUTO TRUCK & RV

310 13TH ST Address: Actual:

City,State,Zip: RAMONA, CA 92065 1426 ft.

Site ID: 23971 CERS ID: 10375369

CERS Description: Hazardous Waste Generator

CERS:

DAVE'S AUTO TRUCK & RV Name:

Address: 310 13TH ST

City,State,Zip: RAMONA, CA 92065

Site ID: 23971 CERS ID: 10375369

CERS Description: Chemical Storage Facilities

Violations:

Site ID: 23971

DAVE'S AUTO TRUCK & RV Site Name:

Violation Date: 10-14-2015

Citation: HSC 6.95 25505(a)(4) - California Health and Safety Code, Chapter

6.95, Section(s) 25505(a)(4)

Violation Description: Failure to provide initial and annual training to all employees in

> safety procedures in the event of a release or threatened release of a hazardous material or failure to document and maintain training

records for a minimum of three years.

Violation Notes: Returned to compliance on 06/08/2016. Inspection Sequence ID:4092216

Violation Division: San Diego County Department of Env Health

Violation Program: **HMRRP** Violation Source: **CERS**

Site ID: 23971

DAVE'S AUTO TRUCK & RV Site Name:

Violation Date: 09-21-2017

Citation: HSC 6.5 Multiple - California Health and Safety Code, Chapter 6.5,

Section(s) Multiple

Violation Description: Hazardous Waste Generator Program - Administration/Documentation -

General

Violation Notes: Returned to compliance on 09/21/2017. Inspection Sequence

Direction Distance

Elevation Site Database(s) EPA ID Number

DAVE'S AUTO TRUCK & RV (Continued)

S123505653

EDR ID Number

ID:5759279; Violation: HMD0131 Unified Program Facility Permit not obtained &/or maintained for the generation of hazardous waste. HSC

25404.1; SDCC 68.905

Violation Division: San Diego County Department of Env Health

Violation Program: HW
Violation Source: CERS

Site ID: 23971

Site Name: DAVE'S AUTO TRUCK & RV

Violation Date: 10-14-2015

Citation: HSC 6.95 25508(d) - California Health and Safety Code, Chapter 6.95,

Section(s) 25508(d)

Violation Description: Failure to complete and/or electronically submit a business plan when

storing/handling a hazardous material at or above reportable

quantities.

Violation Notes: Returned to compliance on 06/08/2016. Inspection Sequence ID:4092216

Violation Division: San Diego County Department of Env Health

Violation Program: HMRRP
Violation Source: CERS

Site ID: 23971

Site Name: DAVE'S AUTO TRUCK & RV

Violation Date: 10-14-2015

Citation: HSC 6.5 Multiple Sections - California Health and Safety Code, Chapter

6.5, Section(s) Multiple Sections

Violation Description: Haz Waste Generator Program - Operations/Maintenance - General Violation Notes: Returned to compliance on 06/08/2016. Inspection Sequence

ID:4092216; Violation: HMD0226 Did not accumulate waste in a container

or tank. (40 CFR 262.34(d)(2).) 22 CCR 66262.34(d)(2)

Violation Division: San Diego County Department of Env Health

Violation Program: HW
Violation Source: CERS

Evaluation:

Eval General Type: Compliance Evaluation Inspection

Eval Date: 10-14-2015

Violations Found: Yes

Eval Type: Routine done by local agency

Eval Notes: Inspector: Fitzmaurice Mark Inspection ID:4092216
Eval Division: San Diego County Department of Env Health

Eval Program: HMRRP Eval Source: CERS

Eval General Type: Compliance Evaluation Inspection

Eval Date: 09-21-2017

Violations Found: No

Eval Type: Routine done by local agency

Eval Notes: Inspector: Griffin Donelle Inspection ID:5759279
Eval Division: San Diego County Department of Env Health

Eval Program: HMRRP Eval Source: CERS

Eval General Type: Compliance Evaluation Inspection

Eval Date: 09-21-2017 Violations Found: Yes

Eval Type: Routine done by local agency

Eval Notes: Inspector: Griffin Donelle Inspection ID:5759279

Direction Distance

Elevation Site Database(s) EPA ID Number

DAVE'S AUTO TRUCK & RV (Continued)

S123505653

EDR ID Number

Eval Division: San Diego County Department of Env Health

Eval Program: HW Eval Source: CERS

Eval General Type: Compliance Evaluation Inspection

Eval Date: 10-14-2015 Violations Found: Yes

Eval Type: Routine done by local agency

Eval Notes: Inspector: Fitzmaurice Mark Inspection ID:4092216
Eval Division: San Diego County Department of Env Health

Eval Program: HW
Eval Source: CERS

Coordinates:

Site ID: 23971

Facility Name: DAVE'S AUTO TRUCK & RV

Env Int Type Code: HWG
Program ID: 10375369
Coord Name: Not reported

Ref Point Type Desc: Center of a facility or station.

Latitude: 33.039220 Longitude: -116.873150

Affiliation:

Affiliation Type Desc: Parent Corporation

Entity Name: DAVE'S AUTO TRUCK & RV

Entity Title: Not reported
Affiliation Address: Not reported
Affiliation City: Not reported
Affiliation State: Not reported
Affiliation Country: Not reported
Affiliation Zip: Not reported
Affiliation Phone: Not reported

Affiliation Type Desc:
Entity Name:
Entity Title:
Affiliation Address:
Affiliation City:
Affiliation State:

Environmental Contact
KIMBERLY FRYE
Not reported
310 13th Street
RAMONA
CA

Affiliation State: CA
Affiliation Country: Not reported
Affiliation Zip: 92065
Affiliation Phone: Not reported

Affiliation Type Desc:
Entity Name:
Entity Title:
Affiliation Address:
Affiliation City:
Affiliation State:

Legal Owner
KIMBERLY FRYE
RIMBERLY FRYE
RIMBERLY FRYE
RAMONA
Affiliation City:
RAMONA
CA

Affiliation Country: United States
Affiliation Zip: 92065

Affiliation Phone: (760) 788-1770

Affiliation Type Desc: Operator

Entity Name: KIMBERLY FRYE

Direction Distance

EDR ID Number Elevation Site Database(s) **EPA ID Number**

DAVE'S AUTO TRUCK & RV (Continued)

S123505653

1024822020

CAL000339194

Entity Title: Not reported Affiliation Address: Not reported Affiliation City: Not reported Affiliation State: Not reported Affiliation Country: Not reported Affiliation Zip: Not reported Affiliation Phone: (760) 788-1770

Affiliation Type Desc: **CUPA** District

Entity Name: San Diego County Env Health

Entity Title: Not reported Affiliation Address: PO Box 129261 Affiliation City: San Diego Affiliation State: CA Affiliation Country: Not reported 92112-9261 Affiliation Zip:

Affiliation Type Desc: Facility Mailing Address Mailing Address **Entity Name:** Entity Title: Not reported Affiliation Address: 310 13TH ST Affiliation City: **RAMONA**

Affiliation State: CA

Affiliation Phone:

Affiliation Country: Not reported Affiliation Zip: 92065

Affiliation Phone: Not reported

(858) 505-6880

E30 **DAVES AUTO TRUCK & RV** SSE 310 13TH ST

< 1/8 RAMONA, CA 92065

0.115 mi. 607 ft. Site 8 of 8 in cluster E

Relative: RCRA NonGen / NLR:

Higher Date form received by agency: 2008-12-19 00:00:00.0 Facility name: DAVES AUTO TRUCK & RV Actual:

Facility address: 310 13TH ST 1426 ft.

RAMONA, CA 92065-2732

EPA ID: CAL000339194 Contact: KIMBERLY FRYE 310 13TH ST Contact address:

RAMONA, CA 92065-2732

Contact country: Not reported Contact telephone: 760-788-1770

KIMFRYE.DAVESAUTO@GMAIL.COM Contact email:

EPA Region: 09

Classification: Non-Generator

Description: Handler: Non-Generators do not presently generate hazardous waste

Owner/Operator Summary:

Owner/operator name: KIMBERLY FRYE Owner/operator address: 310 13TH ST

RAMONA, CA 92065

Owner/operator country: Not reported Owner/operator telephone: 760-788-1770 RCRA NonGen / NLR

Direction Distance

Elevation Site Database(s) EPA ID Number

DAVES AUTO TRUCK & RV (Continued)

1024822020

EDR ID Number

Owner/operator email:

Owner/operator fax:

Owner/operator extension:

Legal status:

Owner/Operator Type:

Owner/Operator date:

Owner/Op end date:

Not reported

Oother

Operator

Not reported

Not reported

Owner/operator name: KIMBERLY FRYE
Owner/operator address: 310 13TH STREET
RAMONA, CA 92065

Owner/operator country: Not reported 760-788-1770 Owner/operator telephone: Owner/operator email: Not reported Owner/operator fax: Not reported Owner/operator extension: Not reported Other Legal status: Owner/Operator Type: Owner Owner/Op start date: Not reported Owner/Op end date: Not reported

Handler Activities Summary:

U.S. importer of hazardous waste: No Mixed waste (haz. and radioactive): No Recycler of hazardous waste: No Transporter of hazardous waste: Yes Treater, storer or disposer of HW: No Underground injection activity: No On-site burner exemption: No Furnace exemption: No Used oil fuel burner: No Used oil processor: No User oil refiner: No Used oil fuel marketer to burner: No Used oil Specification marketer: No Used oil transfer facility: No Used oil transporter: No

Violation Status: No violations found

H31 COUNTRY WINE & SPIRITS South 1350 MAIN ST RCRA NonGen / NLR 1024847788 CAL000402957

< 1/8 RAMO 0.120 mi.

RAMONA, CA 92065

632 ft. Site 1 of 6 in cluster H

Relative: RCRA NonGen / NLR:

Higher Date form received by agency: 2014-12-12 00:00:00.0
Actual: COUNTRY WINE & SPIRITS

1429 ft. Facility address: 1350 MAIN ST

RAMONA, CA 92065
EPA ID: CAL000402957
Contact: SHAWN KATTOULE
Contact address: 1350 MAIN ST

RAMONA, CA 92065

Contact country: Not reported Contact telephone: 760-798-1336

Contact email: SHERMI13@CWSPIRITS.COM

Direction Distance

EDR ID Number Elevation Site Database(s) **EPA ID Number**

COUNTRY WINE & SPIRITS (Continued)

1024847788

EPA Region: 09

Classification: Non-Generator

Description: Handler: Non-Generators do not presently generate hazardous waste

Owner/Operator Summary:

COUNTRY WINE & SPIRITS INC Owner/operator name:

Owner/operator address: 1350 MAIN ST

RAMONA, CA 92065

Owner/operator country: Not reported Owner/operator telephone: 760-798-1336 Owner/operator email: Not reported Owner/operator fax: Not reported Owner/operator extension: Not reported Legal status: Other Owner/Operator Type: Owner Owner/Op start date: Not reported Owner/Op end date: Not reported

SHAWN KATTOULE Owner/operator name: Owner/operator address: 1350 MAIN ST

RAMONA, CA 92065

Owner/operator country: Not reported Owner/operator telephone: 760-798-1336 Owner/operator email: Not reported Owner/operator fax: Not reported Owner/operator extension: Not reported Other Legal status: Owner/Operator Type: Operator Owner/Op start date: Not reported Owner/Op end date: Not reported

Handler Activities Summary:

U.S. importer of hazardous waste: No Mixed waste (haz. and radioactive): No Recycler of hazardous waste: No Transporter of hazardous waste: Yes Treater, storer or disposer of HW: No Underground injection activity: No On-site burner exemption: No Furnace exemption: No Used oil fuel burner: No Used oil processor: No User oil refiner: No Used oil fuel marketer to burner: No Used oil Specification marketer: No Used oil transfer facility: No Used oil transporter: No

Violation Status: No violations found

Direction Distance

Elevation Site Database(s) **EPA ID Number**

H32 **DARRS LIQUOR** LUST S103472104 South **1350 MAIN ST SWEEPS UST** N/A

RAMONA, CA 92065 < 1/8

0.120 mi.

632 ft. Site 2 of 6 in cluster H

LUST REG 9: Relative:

Higher Region:

Status: Preliminary site assessment underway Actual:

Case Number: 9UT3687 1429 ft. Local Case: H20730-002 Substance: Unleaded Gasoline

Qty Leaked:

Abate Method: Not reported Local Agency: San Diego How Found: Tank Closure How Stopped: Close Tank Source: Tank Cause: Unknown Lead Agency: Local Agency Case Type: Soil only Date Found: 06/03/1998 Date Stopped: 06/03/1998 Confirm Date: // Not reported Submit Workplan:

Prelim Assess: 07/27/1998 Desc Pollution: Not reported

Remed Plan: 11 Not reported Remed Action: Began Monitor: Not reported 07/23/1998 Release Date: Enforce Date: Not reported Closed Date: Not reported Enforce Type: Not reported Pilot Program: LOP

Basin Number: 905.41 Not reported GW Depth: Beneficial Use: MUNBU NPDES Number: Not reported

Priority:

File Dispn: Administratively opened on database, however no file physically exists

Interim Remedial Actions: Not reported Cleanup and Abatement order Number: Not reported Waste Discharge Requirement Number: Not reported

SWEEPS UST:

Name: **DARRS LIQUOR** 1350 MAIN ST Address: City: **RAMONA** Status: Active Comp Number: 20730 Number: 9

Board Of Equalization: 44-023300 Referral Date: Not reported Action Date: 06-26-92 Created Date: 02-29-88 Owner Tank Id: Not reported

SWRCB Tank Id: 37-000-020730-000001

Tank Status: Α **EDR ID Number**

Direction Distance

EDR ID Number Elevation Site Database(s) **EPA ID Number**

DARRS LIQUOR (Continued)

Number Of Tanks:

S103472104

Capacity: 10000 Active Date: Not reported M.V. FUEL Tank Use: STG: Content: **LEADED**

Name: **DARRS LIQUOR** Address: 1350 MAIN ST City: **RAMONA** Status: Active Comp Number: 20730 Number:

Board Of Equalization: 44-023300 Referral Date: Not reported Action Date: 06-26-92 02-29-88 Created Date: Owner Tank Id: Not reported

SWRCB Tank Id: 37-000-020730-000002

Tank Status: Α 10000 Capacity: Active Date: Not reported Tank Use: M.V. FUEL STG:

REG UNLEADED Content: Number Of Tanks: Not reported

1021891983 H33 **VENGLER DAN EDR Hist Auto**

South **1350 MAIN ST** < 1/8 RAMONA, CA 92065

0.120 mi.

632 ft. Site 3 of 6 in cluster H

Relative: Higher

EDR Hist Auto

Year: Name: Actual: 1429 ft. 1980 DARRS LIQUOR 1982 DARRS LIQUOR 1983 DARRS LIQUOR 1985 DARRS LIQUOR 1986 **DARRS LIQUOR** 1987 DARRS LIQUOR 1988 **DARRS LIQUOR** 1989 **DARRS LIQUOR DARRS LIQUOR** 1990 1991 DARRS LIQUOR

1992 DARRS LIQUOR 1993 DARRS LIQUOR 1994 **DARRS LIQUOR** 1995 **VENGLER DAN** 1996 VENGLER DAN 1997 VENGLER DAN VENGLER DAN 1998 1999 **VENGLER DAN**

2000 **VENGLER DAN** 2001 VENGLER DAN 2002 **VENGLER DAN** 2003 **VENGLER DAN**

Type: Liquor Stores Gasoline Service Stations, NEC Gasoline Service Stations, NEC Gasoline Service Stations, NEC

Convenience Stores Liquor Stores

N/A

Direction Distance

EDR ID Number Elevation Site Database(s) **EPA ID Number**

VENGLER DAN (Continued) 1021891983

2004 **VENGLER DAN** Convenience Stores 2005 **VENGLER DAN** Liquor Stores

2006 **VENGLER DAN** Gasoline Service Stations, NEC

VENGLER DAN Convenience Stores 2007 2008 **VENGLER DAN** Convenience Stores 2009 VENGLER DAN Liquor Stores 2010 VENGLER DAN Liquor Stores 2011 **VENGLER DAN** Liquor Stores 2012 **VENGLER DAN** Liquor Stores 2013 VENGLER DAN Liquor Stores

2014 VENGLER DAN Gasoline Service Stations, NEC

COUNTRY WINE & SPIRITS S103959785 H34 LUST

South **1350 MAIN ST CPS-SLIC** N/A

< 1/8 RAMONA, CA 92065 **CERS HAZ WASTE** 0.120 mi. **CERS TANKS**

632 ft. Site 4 of 6 in cluster H **HIST CORTESE CERS**

Relative: **HWTS** Higher

LUST: Actual: Name: DANIEL'S LIQUOR 1429 ft.

Address: 1350 MAIN ST

RAMONA, CA 920652127 City, State, Zip: Lead Agency: SAN DIEGO COUNTY LOP Case Type: **LUST Cleanup Site**

Geo Track: http://geotracker.waterboards.ca.gov/profile report.asp?global id=T0607302454

Global Id: T0607302454 33.0388014 Latitude: Longitude: -116.874072

Status: Completed - Case Closed

Status Date: 03/27/2013 Case Worker: ΕM 9UT3687 RB Case Number:

SAN DIEGO COUNTY LOP Local Agency:

File Location: Local Agency Local Case Number: H20730-002

Potential Media Affect: Aguifer used for drinking water supply

Potential Contaminants of Concern: Gasoline

Site History: In June of 1998, the underground storage tanks, dispenser, and

> contaminated soil were removed from the site. Site assessment has been occurring since that time. It is in a groundwater dependent basin with alluvial material overlying fractured granitic rock. CAP

submitted for Natural Attentuation and approved.

LUST:

Global Id: T0607302454

Contact Type: Local Agency Caseworker

Contact Name: **EWAN MOFFAT**

Organization Name: SAN DIEGO COUNTY LOP

Address: P.O. Box 129261 City: San Diego

Email: ewan.moffat@sdcounty.ca.gov

Phone Number: Not reported

LUST:

Global Id: T0607302454 Action Type: **ENFORCEMENT**

Direction Distance

Elevation Site Database(s) EPA ID Number

COUNTRY WINE & SPIRITS (Continued)

S103959785

EDR ID Number

Date: 11/08/2012

Action: Notice of Responsibility

 Global Id:
 T0607302454

 Action Type:
 Other

 Date:
 07/23/1998

 Action:
 Leak Reported

 Global Id:
 T0607302454

 Action Type:
 ENFORCEMENT

 Date:
 11/08/2012

Action: Technical Correspondence / Assistance / Other

 Global Id:
 T0607302454

 Action Type:
 ENFORCEMENT

 Date:
 07/09/2009

 Action:
 Letter - Notice

 Global Id:
 T0607302454

 Action Type:
 ENFORCEMENT

 Date:
 05/20/2010

Action: Technical Correspondence / Assistance / Other

 Global Id:
 T0607302454

 Action Type:
 ENFORCEMENT

 Date:
 01/26/2011

Action: Clean Up Fund - Case Closure Review Summary Report (RSR)

 Global Id:
 T0607302454

 Action Type:
 ENFORCEMENT

 Date:
 04/12/2012

Action: Clean Up Fund - Case Closure Review Summary Report (RSR)

Global Id: T0607302454
Action Type: ENFORCEMENT
Date: 09/30/2010

Action: Technical Correspondence / Assistance / Other

Global Id: T0607302454
Action Type: ENFORCEMENT
Date: 03/28/2011

Action: Technical Correspondence / Assistance / Other

Global Id: T0607302454
Action Type: Other
Date: 06/03/1998
Action: Leak Began

 Global Id:
 T0607302454

 Action Type:
 Other

 Date:
 06/03/1998

 Action:
 Leak Discovery

 Global Id:
 T0607302454

 Action Type:
 ENFORCEMENT

 Date:
 07/17/2007

 Action:
 Notice of Violation

Direction Distance

Elevation Site Database(s) EPA ID Number

COUNTRY WINE & SPIRITS (Continued)

S103959785

EDR ID Number

 Global Id:
 T0607302454

 Action Type:
 ENFORCEMENT

 Date:
 02/01/2011

Action: Technical Correspondence / Assistance / Other

 Global Id:
 T0607302454

 Action Type:
 ENFORCEMENT

 Date:
 01/26/2011

Action: Technical Correspondence / Assistance / Other

 Global Id:
 T0607302454

 Action Type:
 RESPONSE

 Date:
 04/28/2011

Action: Monitoring Report - Semi-Annually - Regulator Responded

 Global Id:
 T0607302454

 Action Type:
 RESPONSE

 Date:
 12/30/2011

Action: Corrective Action Plan / Remedial Action Plan - Regulator Responded

Global Id: T0607302454
Action Type: RESPONSE
Date: 03/21/2012

Action: CAP/RAP - Other Report - Regulator Responded

 Global Id:
 T0607302454

 Action Type:
 ENFORCEMENT

 Date:
 08/04/1998

Action: Notice of Responsibility

 Global Id:
 T0607302454

 Action Type:
 ENFORCEMENT

 Date:
 01/20/2012

 Action:
 Warning Letter

 Global Id:
 T0607302454

 Action Type:
 ENFORCEMENT

 Date:
 03/27/2013

Action: Closure/No Further Action Letter

Global Id: T0607302454
Action Type: ENFORCEMENT
Date: 10/25/2012

Action: Technical Correspondence / Assistance / Other

 Global Id:
 T0607302454

 Action Type:
 Other

 Date:
 06/03/1998

 Action:
 Leak Stopped

LUST:

Global Id: T0607302454

Status: Open - Case Begin Date

Status Date: 06/03/1998

Global Id: T0607302454 Status: Open - Remediation

Direction Distance

Elevation Site Database(s) EPA ID Number

COUNTRY WINE & SPIRITS (Continued)

S103959785

EDR ID Number

Status Date: 12/30/2002

Global Id: T0607302454

Status: Open - Site Assessment

Status Date: 05/17/2010

Global Id: T0607302454

Status: Completed - Case Closed

Status Date: 03/27/2013

CPS-SLIC:

Name: DANIEL'S LIQUOR Address: 1350 MAIN ST

City, State, Zip: RAMONA, CA 920652127

Region: STATE

Facility Status: Completed - Case Closed

 Status Date:
 02/27/1989

 Global Id:
 T0608111290

Lead Agency: SAN DIEGO COUNTY LOP

 Lead Agency Case Number:
 H20730-001

 Latitude:
 33.038406

 Longitude:
 -116.874469

Case Type: Cleanup Program Site

Case Worker:

Local Agency:

RB Case Number:

File Location:

Potential Media Affected:

Not reported

Not reported

Local Agency

Under Investigation

Potential Contaminants of Concern: Gasoline
Site History: Not reported

Click here to access the California GeoTracker records for this facility:

CERS HAZ WASTE:

Name: COUNTRY WINE & SPIRITS

Address: 1350 MAIN ST City,State,Zip: RAMONA, CA 92065

 Site ID:
 23856

 CERS ID:
 10375117

CERS Description: Hazardous Waste Generator

CERS TANKS:

Name: COUNTRY WINE & SPIRITS

Address: 1350 MAIN ST City,State,Zip: RAMONA, CA 92065

 Site ID:
 23856

 CERS ID:
 10375117

CERS Description: Underground Storage Tank

HIST CORTESE:

edr_fname: DANIEL LIQUOR edr_fadd1: 1350 MAIN

City, State, Zip: RAMONA, CA 92065

Region: CORTESE

Direction Distance

Elevation Site Database(s) EPA ID Number

COUNTRY WINE & SPIRITS (Continued)

S103959785

EDR ID Number

Facility County Code: 37
Reg By: LTNKA
Reg Id: 9UT3687

CERS:

Name: DANIEL'S LIQUOR Address: 1350 MAIN ST

City, State, Zip: RAMONA, CA 920652127

 Site ID:
 201842

 CERS ID:
 T0608111290

 CERS Description:
 Cleanup Program Site

Affiliation:

Affiliation Type Desc: Local Agency Caseworker

Entity Name: EWAN MOFFAT - SAN DIEGO COUNTY LOP

Entity Title: Not reported
Affiliation Address: P.O. Box 129261
Affiliation City: San Diego
Affiliation State: CA

Affiliation Country: Not reported Affiliation Zip: Not reported Affiliation Phone: Not reported

Name: DANIEL'S LIQUOR Address: 1350 MAIN ST

City, State, Zip: RAMONA, CA 920652127

 Site ID:
 201842

 CERS ID:
 T0607302454

CERS Description: Leaking Underground Storage Tank Cleanup Site

Affiliation:

Affiliation Type Desc: Local Agency Caseworker

Entity Name: EWAN MOFFAT - SAN DIEGO COUNTY LOP

Entity Title:

Affiliation Address:

Affiliation City:

Affiliation State:

Affiliation Country:

Not reported

P.O. Box 129261

San Diego

CA

Not reported

Affiliation Country: Not reported
Affiliation Zip: Not reported
Affiliation Phone: Not reported

Name: COUNTRY WINE & SPIRITS

Address: 1350 MAIN ST City,State,Zip: RAMONA, CA 92065

 Site ID:
 23856

 CERS ID:
 10375117

CERS Description: Chemical Storage Facilities

Violations:

Site ID: 23856

Site Name: Country Wine & Spirits

Violation Date: 02-10-2015 Citation: Un-Specified

Violation Description: UST Program - Administration/Documentation - For use of Local

Ordinance only

Violation Notes: Returned to compliance on 12/17/2015. Inspection Sequence

Direction Distance

Elevation Site Database(s) EPA ID Number

COUNTRY WINE & SPIRITS (Continued)

S103959785

EDR ID Number

ID:5247243; Violation: HMD3101 Current UPF Permit not obtained/not

available. 25284, 68.905, 68.1005

Violation Division: San Diego County Department of Env Health

Violation Program: UST Violation Source: CERS

Site ID: 23856

Site Name: Country Wine & Spirits

Violation Date: 01-31-2019

Citation: 23 CCR 16 2712(b)(1)(F) - California Code of Regulations, Title 23,

Chapter 16, Section(s) 2712(b)(1)(F)

Violation Description: "Failure to conduct secondary containment testing, or one or more of

the following requirements: Perform the test of the secondary containment system upon installation, within six months of installation and every 36 months thereafter. Perform the test of a secondary containment component within 30 days of a repair or discontinuing vacuum, pressure or hydrostatic monitoring. Use a procedure that demonstrates the system works as well as at installation. Use applicable manufacturer guidelines, industry codes, engineering standard, or professional engineer approval. Performed by

a certified service technician. Maintain records of secondary

containment testing for 36 months.'

Violation Notes: Returned to compliance on 10/11/2019. Inspection Sequence

ID:6076362; Tank ID:25927,25925,25926; Violation Description: (TCR 9d) Failure to conduct secondary containment testing, or one or more of the following requirements: Perform the test of the secondary containment system upon installation, within six months of installation, and every 36 months thereafter. Perform the test of a secondary containment component within 30 days of a repair or discontinuing vacuum, pressure or hydrostatic monitoring. Use a procedure that demonstrates the system works as well as at installation. Use applicable manufacturer guidelines, industry codes, engineering standard, or professional engineer approval. Performed by

a certified service technician. Maintain records of secondary containment testing for 36 months. 23 CCR 2637(a)(c)(d), 2637(b-d),

2712(b)(1)(F)

Violation Division: San Diego County Department of Env Health

Violation Program: UST Violation Source: CERS

Site ID: 23856

Site Name: Country Wine & Spirits

Violation Date: 01-30-2018

Citation: HSC 6.95 25508.2 - California Health and Safety Code, Chapter 6.95,

Section(s) 25508.2

Violation Description: Failure to annually review and electronically certify that the

business plan is complete and accurate on or before the annual due

date.

Violation Notes: Returned to compliance on 03/24/2018. Inspection Sequence ID:5831716

Violation Division: San Diego County Department of Env Health

Violation Program: HMRRP
Violation Source: CERS

Site ID: 23856

Site Name: Country Wine & Spirits

Violation Date: 02-02-2016

Citation: 23 CCR 16 2715 - California Code of Regulations, Title 23, Chapter 16,

Map ID MAP FINDINGS
Direction

Distance Elevation Sit

vation Site Database(s) EPA ID Number

COUNTRY WINE & SPIRITS (Continued)

Violation Notes:

S103959785

EDR ID Number

Section(s) 2715

Violation Description: Failure to comply with one or more of the designated operator monthly

inspection requirements: failed to inspect the monthly alarm history report; attach a copy of the alarm history; failed to inspect for the presence of liquid or debris in the spill container/spill bucket and under dispenser containment; failed to inspect the under dispenser containment to ensure that monitoring equipment is placed in the proper position; failure to inspect for liquid or debris in the containment sump where an alarm occurred or for which there is no

record of a service visit; or failure to check that all testing and maintenance has been completed and documented.

Returned to compliance on 04/14/2016. Inspection Sequence

ID:5404645; Tank ID:25927,25925; Violation Description: Failure to comply

with one or more of the designated operator monthly inspection requirements: failed to inspect the monthly alarm history report; attach a copy of the alarm history; failed to inspect for the presence of liquid or debris in the spill container/spill bucket and under dispenser containment; failed to inspect the under dispenser containment to ensure that monitoring equipment is placed in the proper position; failure to inspect for liquid or debris in the

containment sump where an alarm occurred or for which there is no record of a service visit; or failure to check that all testing and maintenance has been completed and documented. 23 CCR 2715

Violation Division: San Diego County Department of Env Health

Violation Program: UST Violation Source: CERS

Site ID: 23856

Site Name: Country Wine & Spirits

Violation Date: 02-24-2014

Citation: 23 CCR 16 2641(a) - California Code of Regulations, Title 23, Chapter

16, Section(s) 2641(a)

Violation Description: Failure of sensor to be located in the proper position/location.

Violation Notes: Returned to compliance on 02/24/2014. Inspection Sequence

ID:4968834; Tank ID:87; Violation Description: Failure of sensor to be located in the proper position/location. 23 CCR 16 2630(d), 2641(a).

Violation Division: San Diego County Department of Env Health

Violation Program: UST Violation Source: CERS

Site ID: 23856

Site Name: Country Wine & Spirits

Violation Date: 01-31-2019

Citation: 23 CCR 16 2712(b)(1)(G) - California Code of Regulations, Title 23,

Chapter 16, Section(s) 2712(b)(1)(G)

Violation Description: Failure to comply with one or more of the following overfill

prevention equipment requirements: Alert the transfer operator when the tank is 90 percent full by restricting the flow into the tank or triggering an audible and visual alarm; or Restrict delivery of flow to the tank at least 30 minutes before the tank overfills, provided the restriction occurs when the tank is filled to no more than 95 percent of capacity; and activate an audible alarm at least five minutes before the tank overfills; or Provide positive shut-off of flow to the tank when the tank is filled to no more than 95 percent of capacity; or Provide positive shut-off of flow to the tank so that none of the fittings located on the top of the tank are exposed to product due to overfilling. Install/retrofit overfill prevention

Map ID MAP FINDINGS Direction

Distance Elevation

EPA ID Number Site Database(s)

COUNTRY WINE & SPIRITS (Continued)

S103959785

EDR ID Number

equipment that does not use flow restrictors on vent piping to meet overfill prevention equipment requirements when the overfill prevention equipment is installed, repaired, or replaced on and after October 1,- 2018. For USTs installed before October 1, 2018, perform an inspection by October 13, 2018 and every 36 months thereafter. For USTs installed on and after October- 1,- 2018, perform an inspection at installation and every 36 months thereafter. Inspected within 30 days after a repair to the overfill prevention equipment. Inspected using an applicable manufacturer quidelines, industry codes, engineering standards, or a method approved by a professional engineer. Inspected by a certified UST service technician. Maintain records of overfill prevention equipment inspection for 36 months. Returned to compliance on 10/11/2019. Inspection Sequence

Violation Notes:

ID:6076362; Tank ID:25927, 25925, 25926; Violation Description: (TCR 9b) Failure to comply with one or more of the following overfill

prevention equipment requirements: 1. Alert the transfer operator when

the tank is 90% full by restricting the flow into the tank or triggering an audible and visual alarm; or 2. Restrict delivery of flow to the tank at least 30m before the tank overfills, provided the restriction occurs when the tank is filled to no more than 95% of capacity and activate an audible alarm at least 5m before the tank overfills; or 3. Provide positive shut-off of flow to the tank when the tank is filled to no more than 95% of capacity; or 4. Provide positive shut-off of flow to the tank so that none of the fittings located on the top of the tank are exposed to product due to overfilling. 5. Install/retrofit overfill prevention equipment that does not use flow restrictors on vent piping to meet overfill prevention equipment requirements when the overfill prev

Violation Division: San Diego County Department of Env Health

UST Violation Program: **CERS** Violation Source:

Site ID: 23856

Country Wine & Spirits Site Name:

Violation Date: 02-02-2016

Citation: 23 CCR 16 2636(f)(2) - California Code of Regulations, Title 23,

Chapter 16, Section(s) 2636(f)(2)

Violation Description: Failure of the pressurized piping to meet one or more of the following

> requirements: monitored at least hourly with the capability of detecting a release of 3.0 gallons per hour, and will restrict the flow of product through the piping or trigger an alarm when a release

Violation Notes: Returned to compliance on 02/02/2016. Inspection Sequence

ID:5404645; Tank ID:25925; Violation Description: (RD) Failure of the pressurized piping to meet one or more of the following requirements: monitored at least hourly with the capability of detecting a release of 3.0 gallons per hour, and will restrict the flow or product through the piping or trigger an alarm when a release occurs. 23 CCR

2636(f)(2)

Violation Division: San Diego County Department of Env Health

Violation Program: UST Violation Source: **CERS**

Site ID: 23856

Site Name: Country Wine & Spirits

Violation Date: 01-30-2017

23 CCR 16 2712(i) - California Code of Regulations, Title 23, Chapter Citation:

Map ID MAP FINDINGS
Direction

Distance

Elevation Site Database(s) EPA ID Number

COUNTRY WINE & SPIRITS (Continued)

S103959785

EDR ID Number

16, Section(s) 2712(i)

Violation Description: Failure to have a UST Response Plan available on site.

Violation Notes: Returned to compliance on 01/23/2018. Inspection Sequence

ID:5578704; Tank ID:25927, 25925, 25926; Violation Description: Failure to submit, obtain approval, or maintain a complete/accurate response

plan. 23 CCR 2632, 2634(e), 2641(h), 2712(i) San Diego County Department of Env Health

Violation Division: San Di Violation Program: UST Violation Source: CERS

Site ID: 23856

Site Name: Country Wine & Spirits

Violation Date: 01-30-2017

Citation: HSC 6.75 25299.30-25299.34 - California Health and Safety Code,

Chapter 6.75, Section(s) 25299.30-25299.34

Violation Description: Failure to submit and maintain complete and current Certification of

 $\label{thm:constraints} \mbox{Financial Responsibility or other mechanism of financial assurance}.$

Violation Notes: Returned to compliance on 01/23/2018. Inspection Sequence

ID:5578704; Tank ID:25927,25925,25926; Violation Description: Failure to submit and maintain complete and current Certification of Financial Responsibility or other mechanism of financial assurance. HSC 25292.2,

25299.30-25299.34; 23 CCR 2711; 2808.1, 2809-2809.2

Violation Division: San Diego County Department of Env Health

Violation Program: UST Violation Source: CERS

Site ID: 23856

Site Name: Country Wine & Spirits

Violation Date: 01-30-2017

Citation: 23 CCR 16 2715(a) - California Code of Regulations, Title 23, Chapter

16, Section(s) 2715(a)

Violation Description: Failure to notify the CUPA of the designated operator (DO)

identification and/or change of the DO within 30 days.

Violation Notes: Returned to compliance on 01/23/2018. Inspection Sequence

ID:5578704;Tank ID:25927,25925,25926;Violation Description:The owner/operator has failed to designate an UST operator or to inform the CUPA of any change in the designated UST operator(s) within 30

days after a change. 23 CCR 2715(a)

Violation Division: San Diego County Department of Env Health

Violation Program: UST Violation Source: CERS

Site ID: 23856

Site Name: Country Wine & Spirits

Violation Date: 02-24-2014

Citation: 19 CCR 4 2729.5 - California Code of Regulations, Title 19, Chapter 4,

Section(s) 2729.5

Violation Description: Failure to submit inventory reports (Activities, Owner/Operator,

Hazardous Materials Descriptions and Map pages, if required.

Documentation must be resubmitted (for facilities which exceed EPCRA

thresholds) or re-certified (for facilities which do not exceed EPCRA

thresholds) by March 1.

Violation Notes: Returned to compliance on 01/08/2015. Inspection Sequence ID:4968834

Violation Division: San Diego County Department of Env Health

Violation Program: HMRRP
Violation Source: CERS

Direction Distance

Elevation Site Database(s) EPA ID Number

COUNTRY WINE & SPIRITS (Continued)

S103959785

EDR ID Number

Site ID: 23856

Site Name: Country Wine & Spirits

Violation Date: 01-30-2017

Citation: 22 CCR 12 66262.12 - California Code of Regulations, Title 22, Chapter

12, Section(s) 66262.12

Violation Description: Failure to obtain an Identification Number prior to treating, storing,

disposing of, transporting or offering for transportation any

hazardous waste.

Violation Notes: Returned to compliance on 01/30/2018. Inspection Sequence ID:5578704

Violation Division: San Diego County Department of Env Health

Violation Program: HW
Violation Source: CERS

Site ID: 23856

Site Name: Country Wine & Spirits

Violation Date: 01-30-2018

Citation: 23 CCR 16 2637(e) - California Code of Regulations, Title 23, Chapter

16, Section(s) 2637(e)

Violation Description: Failure to submit a copy of the secondary containment test results to

the UPA within 30 days after the test.

Violation Notes: Returned to compliance on 10/11/2019. Inspection Sequence

ID:5831716;Tank ID:25926,25925,25927;Violation Description:Failure to submit a copy of the secondary containment test results to the CUPA

within 30 days after the test. 23 CCR 2637(e)

Violation Division: San Diego County Department of Env Health

Violation Program: UST Violation Source: CERS

Site ID: 23856

Site Name: Country Wine & Spirits

Violation Date: 02-10-2015

Citation: 23 CCR 16 2712(b) - California Code of Regulations, Title 23, Chapter

16, Section(s) 2712(b)

Violation Description: Failure to maintain records of cathodic protection systems testing

within six months of installation and at least every three years thereafter. and/or Failure to maintain records for the 60 calendar day inspection of the impressed-current system. and/or Failure to maintain records for sacrificial angles testing every three years, and/or

records for sacrificial anodes testing every three years. and/or Failure to have written monitoring and maintenance records on-site or off-site at a readily available location if approved by the CUPA.

Violation Notes: Returned to compliance on 02/26/2015. Inspection Sequence

ID:5247243;Tank ID:00;Violation Description:Failure to maintain records of cathodic protection systems testing within six months of installation and at least every three years thereafter. and/or Failure to maintain records for the 60 calendar day inspection of the impressed-current system. and/or Failure to maintain records for sacrificial anodes testing every three years. and/or Failure to have written monitoring and maintenance records on-site or off-site at a readily available location if approved by the CUPA. 23 CCR 16 2635,

2712(b)

Violation Division: San Diego County Department of Env Health

Violation Program: UST Violation Source: CERS

Site ID: 23856

Site Name: Country Wine & Spirits

Violation Date: 02-10-2015

Map ID MAP FINDINGS Direction

Distance

EDR ID Number Elevation Site **EPA ID Number** Database(s)

COUNTRY WINE & SPIRITS (Continued)

S103959785

Citation: 23 CCR 16 2666(c) - California Code of Regulations, Title 23, Chapter

16, Section(s) 2666(c)

Failure of line leak detector to detect a leak and/or failure of Violation Description:

audible and visual alarm.

Violation Notes: Returned to compliance on 04/02/2015. Inspection Sequence

> ID:5247243; Tank ID:00; Violation Description: Failure of line leak detector to detect a leak and/or failure of audible and visual alarm.

23 CCR 16 2636(f)(2), 2666.

Violation Division: San Diego County Department of Env Health

Violation Program: UST Violation Source: **CERS**

Site ID: 23856

Site Name: Country Wine & Spirits

Violation Date: 02-24-2014

Citation: HSC 6.7 Multiple Sections - California Health and Safety Code, Chapter

6.7, Section(s) Multiple Sections

Violation Description: UST Program - Administration/Documentation - General Violation Notes: Returned to compliance on 02/10/2015. Inspection Sequence

ID:4968834; Tank ID:87,91,03; Violation: HMD3101 Current UPF Permit not

obtained/not available. 25284; 68.905, 68.1003, 68.1005

Violation Division: San Diego County Department of Env Health

Violation Program: UST Violation Source: **CERS**

Site ID: 23856

Country Wine & Spirits Site Name:

Violation Date: 02-24-2014

Citation: HSC 6.7 25284 - California Health and Safety Code, Chapter 6.7,

Section(s) 25284

Violation Description: Failure to obtain and maintain a valid operation permit from the CUPA.

Violation Notes: Returned to compliance on 02/10/2015. Inspection Sequence

ID:4968834; Tank ID:87,91,03; Violation Description: Failure to obtain and maintain a valid operation permit from the CUPA. 23 CCR 16

2712(i); HSC 6.7 25284

Violation Division: San Diego County Department of Env Health

UST Violation Program: Violation Source: **CERS**

Site ID: 23856

Site Name: Country Wine & Spirits

01-31-2019 Violation Date:

Citation: 23 CCR 16 2636(f)(1) - California Code of Regulations, Title 23,

Chapter 16, Section(s) 2636(f)(1)

Failure of the double-walled pressurized piping to be continuously Violation Description:

monitored with a system that activates an audible and visual alarm or

stops flow at the dispenser when a leak is detected.

Violation Notes: Returned to compliance on 01/31/2019. Inspection Sequence

> ID:6076362; Tank ID:25927,25925,25926; Violation Description: (TCR 9d) Failure of the double-walled pressurized piping to be continuously monitored with a system that activates an audible and visual alarm or stops flow at dispenser when a leak is detected. 23 CCR 2636(f)(1)

San Diego County Department of Env Health Violation Division:

Violation Program: UST Violation Source: **CERS**

Site ID: 23856 Map ID MAP FINDINGS
Direction

Distance

Elevation Site Database(s) EPA ID Number

COUNTRY WINE & SPIRITS (Continued)

Violation Notes:

S103959785

EDR ID Number

Site Name: Country Wine & Spirits

Violation Date: 01-30-2018

Citation: 23 CCR 16 2636(f)(2) - California Code of Regulations, Title 23,

Chapter 16, Section(s) 2636(f)(2)

Violation Description: Failure of the functional line leak detector (LLD) monitoring

pressurized piping to meet one or more of the following requirements: Monitored at least hourly with the capability of detecting a release of 3.0 gallons per hour leak at 10 p.s.i.g. and restrict or shut off the flow of product through the piping when a leak is detected. Returned to compliance on 01/31/2018. Inspection Sequence

ID:5831716;Tank ID:25926,25925,25927;Violation Description:(RD) Failure of the line leak detector (LLD) monitoring pressurized piping to meet one or more of the following requirements: Monitored at least hourly. with the capability of detecting a release of 3.0 gallons per hour leak at 10 p.s.i.g. and restrict or shut off the flow of product through the piping when a leak is detected. 23 CCR 2636(f)(2)

Violation Division: San Diego County Department of Env Health

Violation Program: UST Violation Source: CERS

Site ID: 23856

Site Name: Country Wine & Spirits

Violation Date: 01-30-2017

Citation: 23 CCR 16 2632(d)(1)(C), 2641(h), 2711(a)(8) - California Code of

Regulations, Title 23, Chapter 16, Section(s) 2632(d)(1)(C), 2641(h),

2711(a)(8)

Violation Description: Failure to submit or update a plot plan.

Violation Notes: Returned to compliance on 01/23/2018. Inspection Sequence

ID:5578704; Tank ID:25927,25925,25926; Violation Description: Failure to submit, obtain approval, or maintain a complete/accurate plot plan. 23

CCR 2632(d)(1)(C), 2711(a)(8)

Violation Division: San Diego County Department of Env Health

Violation Program: UST Violation Source: CERS

Site ID: 23856

Site Name: Country Wine & Spirits

Violation Date: 02-24-2014

Citation: HSC 6.75 25299.30-25299.34 - California Health and Safety Code,

Chapter 6.75, Section(s) 25299.30-25299.34

Violation Description: Failure to submit and maintain complete and current Certification of

Financial Responsibility or other mechanism of financial assurance. Returned to compliance on 02/10/2015. Inspection Sequence

Violation Notes: Returned to compliance on 02/10/2015. Inspection Sequence ID:4968834;Tank ID:87,91,03;Violation Description:Failure to submit

and maintain complete and current Certification of Financial

Responsibility or other mechanism of financial assurance. 23 CCR 16

Responsibility or other mechanism of financial assurance. 23 CCR 16 2711; 23 CCR 18 2808.1, 2809-2809.2; HSC 6.7 25292.2; HSC 6.75

25299.30-25299.34

Violation Division: San Diego County Department of Env Health

23856

Violation Program: UST Violation Source: CERS

Site ID:

Site Name: Country Wine & Spirits

Violation Date: 01-30-2018

Citation: 23 CCR 16 2715(c) - California Code of Regulations, Title 23, Chapter

16, Section(s) 2715(c)

Map ID MAP FINDINGS
Direction

Distance

Elevation Site Database(s) EPA ID Number

COUNTRY WINE & SPIRITS (Continued)

S103959785

EDR ID Number

Violation Description: Failure to comply with one or more of the following designated

operator (DO) monthly inspection requirements: Be performed by an ICC certified DO. Inspect monthly alarm history report, check that alarms are documented and responded to appropriately, and attach a copy. Inspect for the presence of liquid/debris in spill containers. Inspect for the presence of liquid/debris in under dispenser containment (UDC) and ensure that the monitoring equipment is positioned correctly. Inspect for liquid or debris in containment sumps where an alarm occurred with no service visit. Check that all testing and maintenance has been completed and documented. Verify that all facility employees

have been trained in accordance with 23 CCR 2715(f)(2).

Violation Notes: Returned to compliance on 03/01/2018. Inspection Sequence

ID:5831716;Tank ID:25926,25925,25927;Violation Description:Failure to comply with one or more of the following designated operator (DO) monthly inspection requirements: Be performed by an ICC certified DO. Inspect monthly alarm history report, check that alarms are documented and responded to appropriately, and attach a copy. Inspect for the

presence of liquid/debris in spill containers. Inspect for the

presence of liquid/debris in under dispenser containment (UDC) and ensure that the monitoring equipment is positioned correctly. Inspect for liquid or debris in containment sumps where an alarm occurred with no service visit. Check that all testing and maintenance has been completed and documented. Verify that all facility employees have been

trained in accordance with 23 CCR 2715(f)(2), 2715(c)

Violation Division: San Diego County Department of Env Health

Violation Program: UST Violation Source: CERS

Site ID: 23856

Site Name: Country Wine & Spirits

Violation Date: 01-30-2018

Citation: 22 CCR 12 66262.12 - California Code of Regulations, Title 22, Chapter

12, Section(s) 66262.12

Violation Description: Failure to obtain an Identification Number prior to treating, storing,

disposing of, transporting or offering for transportation any

hazardous waste.

Violation Notes: Returned to compliance on 05/03/2018. Inspection Sequence ID:5831716

Violation Division: San Diego County Department of Env Health

Violation Program: HW
Violation Source: CERS

Evaluation:

Eval General Type: Compliance Evaluation Inspection

Eval Date: 01-30-2018 Violations Found: Yes

Eval Type: Routine done by local agency

Eval Notes: Inspector: Fernandez Juan Inspection ID:5831716
Eval Division: San Diego County Department of Env Health

Eval Program: HMRRP Eval Source: CERS

Eval General Type: Compliance Evaluation Inspection

Eval Date: 01-31-2019

Violations Found: No

Eval Type: Routine done by local agency

Eval Notes: Inspector: Fernandez Juan Inspection ID:6076362
Eval Division: San Diego County Department of Env Health

Direction Distance

Elevation Site Database(s) EPA ID Number

COUNTRY WINE & SPIRITS (Continued)

S103959785

EDR ID Number

Eval Program: HMRRP Eval Source: CERS

Eval General Type: Compliance Evaluation Inspection

Eval Date: 02-10-2015

Violations Found: No

Eval Type: Routine done by local agency

Eval Notes: Inspector: Fernandez Juan Inspection ID:5247243
Eval Division: San Diego County Department of Env Health

Eval Program: HMRRP
Eval Source: CERS

Eval General Type: Compliance Evaluation Inspection

Eval Date: 02-10-2015

Violations Found: No

Eval Type: Routine done by local agency

Eval Notes: Inspector: Fernandez Juan Inspection ID:5247243
Eval Division: San Diego County Department of Env Health

Eval Program: HW
Eval Source: CERS

Eval General Type: Compliance Evaluation Inspection

Eval Date: 02-24-2014

Violations Found: No

Eval Type: Routine done by local agency

Eval Notes: Inspector: Tank HT202 Inspection ID:4968834
Eval Division: San Diego County Department of Env Health

Eval Program: HW
Eval Source: CERS

Eval General Type: Compliance Evaluation Inspection

Eval Date: 01-30-2018 Violations Found: Yes

Eval Type: Routine done by local agency

Eval Notes: Inspector: Fernandez Juan Inspection ID:5831716
Eval Division: San Diego County Department of Env Health

Eval Program: UST Eval Source: CERS

Eval General Type: Compliance Evaluation Inspection

Eval Date: 02-10-2015

Violations Found: Yes

Eval Type: Routine done by local agency

Eval Notes: Inspector: Fernandez Juan Inspection ID:5247243
Eval Division: San Diego County Department of Env Health

Eval Program: UST Eval Source: CERS

Eval General Type: Compliance Evaluation Inspection

Eval Date: 02-24-2014

Violations Found: Yes

Eval Type: Routine done by local agency

Eval Notes: Inspector: Tank HT202 Inspection ID:4968834
Eval Division: San Diego County Department of Env Health

Eval Program: UST Eval Source: CERS

Direction Distance

Elevation Site Database(s) EPA ID Number

COUNTRY WINE & SPIRITS (Continued)

S103959785

EDR ID Number

Eval General Type: Compliance Evaluation Inspection

Eval Date: 01-30-2017

Violations Found: No

Eval Type: Routine done by local agency

Eval Notes: Inspector: Beacon Ellen Inspection ID:5578704
Eval Division: San Diego County Department of Env Health

Eval Program: HMRRP Eval Source: CERS

Eval General Type: Compliance Evaluation Inspection

Eval Date: 01-30-2017 Violations Found: Yes

Eval Type: Routine done by local agency

Eval Notes: Inspector: Beacon Ellen Inspection ID:5578704
Eval Division: San Diego County Department of Env Health

Eval Program: HW
Eval Source: CERS

Eval General Type: Compliance Evaluation Inspection

Eval Date: 01-30-2017

Violations Found: Yes

Eval Type: Routine done by local agency

Eval Notes: Inspector: Beacon Ellen Inspection ID:5578704
Eval Division: San Diego County Department of Env Health

Eval Program: UST Eval Source: CERS

Eval General Type: Compliance Evaluation Inspection

Eval Date: 01-31-2019 Violations Found: Yes

Eval Type: Routine done by local agency

Eval Notes: Inspector: Fernandez Juan Inspection ID:6076362
Eval Division: San Diego County Department of Env Health

Eval Program: UST Eval Source: CERS

Eval General Type: Compliance Evaluation Inspection

Eval Date: 01-30-2018 Violations Found: Yes

Eval Type: Routine done by local agency

Eval Notes: Inspector: Fernandez Juan Inspection ID:5831716
Eval Division: San Diego County Department of Env Health

Eval Program: HW
Eval Source: CERS

Eval General Type: Compliance Evaluation Inspection

Eval Date: 01-31-2019

Violations Found: No

Eval Type: Routine done by local agency

Eval Notes: Inspector: Fernandez Juan Inspection ID:6076362
Eval Division: San Diego County Department of Env Health

Eval Program: HW Eval Source: CERS

Eval General Type: Compliance Evaluation Inspection

Eval Date: 02-02-2016

Violations Found: No

Direction Distance

Elevation Site Database(s) EPA ID Number

COUNTRY WINE & SPIRITS (Continued)

S103959785

EDR ID Number

Eval Type: Routine done by local agency

Eval Notes: Inspector: Beacon Ellen Inspection ID:5404645
Eval Division: San Diego County Department of Env Health

Eval Program: HMRRP Eval Source: CERS

Eval General Type: Compliance Evaluation Inspection

Eval Date: 02-02-2016 Violations Found: Yes

Eval Type: Routine done by local agency

Eval Notes: Inspector: Beacon Ellen Inspection ID:5404645
Eval Division: San Diego County Department of Env Health

Eval Program: UST Eval Source: CERS

Eval General Type: Compliance Evaluation Inspection

Eval Date: 02-24-2014 Violations Found: Yes

Eval Type: Routine done by local agency

Eval Notes: Inspector: Tank HT202 Inspection ID:4968834
Eval Division: San Diego County Department of Env Health

Eval Program: HMRRP Eval Source: CERS

Coordinates:

Site ID: 23856

Facility Name: Country Wine & Spirits

Env Int Type Code: HWG
Program ID: 10375117
Coord Name: Not reported

Ref Point Type Desc: Center of a facility or station.

Latitude: 33.038380 Longitude: -116.874440

Affiliation:

Affiliation Type Desc: Facility Mailing Address

Entity Name: Mailing Address
Entity Title: Not reported
Affiliation Address: 1350 Main St
Affiliation City: RAMONA
Affiliation State: CA

Affiliation Country: Not reported
Affiliation Zip: 92065-2127
Affiliation Phone: Not reported

Affiliation Type Desc: Operator Entity Name: Shawn Kattoula Entity Title: Not reported Affiliation Address: Not reported Affiliation City: Not reported Affiliation State: Not reported Affiliation Country: Not reported Affiliation Zip: Not reported Affiliation Phone: (858) 282-1050

Affiliation Type Desc: UST Tank Owner

Direction Distance

Elevation Site Database(s) EPA ID Number

COUNTRY WINE & SPIRITS (Continued)

S103959785

EDR ID Number

Entity Name: Shawn Kattoula Entity Title: Not reported

Affiliation Address: 10601 Tierrasanta Blvd Suite O

Affiliation City: San Diego
Affiliation State: Ca

Affiliation Country: United States
Affiliation Zip: 92124

Affiliation Phone: (858) 280-1050

Affiliation Type Desc: UST Property Owner Name

Entity Name: Hwy Properties Lp
Entity Title: Not reported

Affiliation Address: 5330 Carroll Canyon Rd

Affiliation City: San Diego
Affiliation State: CA

Affiliation Country: United States
Affiliation Zip: 92121

Affiliation Phone: (858) 280-1050

Affiliation Type Desc: **Document Preparer Entity Name:** Paul Vidakovich Entity Title: Not reported Affiliation Address: Not reported Affiliation City: Not reported Not reported Affiliation State: Affiliation Country: Not reported Affiliation Zip: Not reported Affiliation Phone: Not reported

Affiliation Type Desc: Environmental Contact Entity Name: Paul Vidakovich-PCET

Entity Title: Not reported

Affiliation Address: 3720 Oceanic Way #205

Affiliation City: Oceanside Affiliation State: CA

Affiliation Country: Not reported
Affiliation Zip: 92054
Affiliation Phone: Not reported

Affiliation Type Desc: Legal Owner

Entity Name: HIGHWAY PROPERTIES L P

Entity Title: Not reported

Affiliation Address: 5330 CARROLL CANYON RD #200

Affiliation City: SAN DIEGO

Affiliation State: CA

Affiliation Country: United States
Affiliation Zip: 92121
Affiliation Phone: (619) 282-1050

Affiliation Type Desc: **UST Permit Applicant** Entity Name: Shawn Kattoula Entity Title: President Affiliation Address: Not reported Affiliation City: Not reported Affiliation State: Not reported Affiliation Country: Not reported Affiliation Zip: Not reported

Direction Distance

Elevation Site Database(s) **EPA ID Number**

COUNTRY WINE & SPIRITS (Continued)

S103959785

EDR ID Number

Affiliation Phone: (858) 280-1050

CUPA District Affiliation Type Desc:

Entity Name: San Diego County Env Health

Entity Title: Not reported Affiliation Address: PO Box 129261 Affiliation City: San Diego Affiliation State: CA

Affiliation Country: Not reported Affiliation Zip: 92112-9261 (858) 505-6880 Affiliation Phone:

Affiliation Type Desc: Identification Signer Entity Name: Paul Vidakovich Entity Title: Consultant Affiliation Address: Not reported Affiliation City: Not reported Affiliation State: Not reported Affiliation Country: Not reported Not reported Affiliation Zip: Affiliation Phone: Not reported

Affiliation Type Desc: Parent Corporation Entity Name: Country Wine & Spirits

Entity Title: Not reported Affiliation Address: Not reported Affiliation City: Not reported Affiliation State: Not reported Affiliation Country: Not reported Affiliation Zip: Not reported Affiliation Phone: Not reported

Affiliation Type Desc: Property Owner

HIGHWAY PROPERTIES L P **Entity Name:**

Entity Title: Not reported

Affiliation Address: 5330 CARROLL CANYON RD #200

Affiliation City: SAN DIEGO

Affiliation State: CA

United States Affiliation Country: Affiliation Zip: 92121

Affiliation Phone: (619) 282-1050

Affiliation Type Desc: **UST Tank Operator** Entity Name: Shawn Kattoula Entity Title: Not reported Affiliation Address: 1350 Main St Affiliation City: Ramona Affiliation State: CA Affiliation Country: **United States** Affiliation Zip: 92065

Affiliation Phone:

(858) 280-1050

HWTS:

COUNTRY WINE & SPIRITS Name:

Address: 1350 MAIN ST Address 2: Not reported

Direction Distance

Elevation Site Database(s) EPA ID Number

COUNTRY WINE & SPIRITS (Continued)

S103959785

EDR ID Number

City, State, Zip: RAMONA, CA 92065 CAL000402957 EPA ID: Inactive Date: Not reported Create Date: 12/12/2014 Last Act Date: 05/03/2018 Mailing Name: Not reported Mailing Address: 1350 MAIN ST Mailing Address 2: Not reported

Mailing City, State, Zip: RAMONA, CA 92065

Owner Name: COUNTRY WINE & SPIRITS INC

Owner Address: 1350 MAIN ST
Owner Address 2: Not reported
Owner City,State,Zip: RAMONA, CA 92065
Contact Name: SHAWN KATTOULE
Contact Address: 1350 MAIN ST
Contact Address 2: Not reported

City, State, Zip: RAMONA, CA 92065

NAICS:

EPA ID: CAL000402957 Create Date: 2014-12-12 16:15:39

NAICS Code: 44719

NAICS Description: Other Gasoline Stations Issued EPA ID Date: 2014-12-12 16:15:39

Inactive Date: Not reported

Facility Name: COUNTRY WINE & SPIRITS

Facility Address: 1350 MAIN ST
Facility Address 2: Not reported
Facility City: RAMONA
Facility County: 37
Facility State: CA
Facility Zip: 92065

 H35
 DANIEL'S LIQUOR
 SAN DIEGO CO. SAM
 U003971555

 South
 1350 MAIN ST
 UST
 N/A

< 1/8 0.120 mi.

632 ft.

).120 mi.

RAMONA, CA 92065

Site 5 of 6 in cluster H

Relative: SAN DIEGO CO. SAM:

Higher Name: DANIEL'S LIQUOR
Actual: Address: 1350 MAIN ST

 1429 ft.
 City, State, Zip:
 RAMONA, CA 920652127

 Case Number:
 H20730-001

Agency: DEH Site Assessment & Mitigation

Funding:

Facility Type:
Facility Status:
Date:
Date:
Date Began:

Non Billable
Failed Integrity Test
Closed Case
2/27/1989
11/30/1988

Name: DANIEL'S LIQUOR Address: 1350 MAIN ST

City, State, Zip: RAMONA, CA 920652127

Case Number: H20730-002

Agency: DEH Site Assessment & Mitigation

Funding: LOP - State Fund

Direction Distance

Distance Elevation Site EDR ID Number

EDR ID Number

EPA ID Number

DANIEL'S LIQUOR (Continued) U003971555

Facility Type: Drinking Water Aquifer Impacted

Facility Status: Remedial Investigation

Date: 12/30/2002 Date Began: 6/3/1998

UST:

Name: COUNTRY WINE & SPIRITS

 Address:
 1350 MAIN ST

 City, State, Zip:
 RAMONA, CA 92065

 Facility ID:
 37-000-120730

Permitting Agency: San Diego County Department of Environmental Health

Latitude: 33.03838 Longitude: -116.87444

Name: DANIEL'S LIQUOR
Address: 1350 MAIN ST
City,State,Zip: RAMONA, CA 92065

Facility ID: H20730

Permitting Agency: SAN DIEGO COUNTY

Latitude: 33.0396234 Longitude: -116.8730891

H36 DARRS LIQUOR HIST UST U001572111
South 1350 MAIN ST N/A

< 1/8 RAMONA, CA 92065

0.120 mi.

632 ft. Site 6 of 6 in cluster H

632 II. Site 6 Oi 6 III Cluster H

 Relative:
 HIST UST:

 Higher
 Name:
 DARRS LIQUOR

 Actual:
 Address:
 1350 MAIN ST

 1429 ft.
 City,State,Zip:
 RAMONA, CA 92065

File Number: 0002B0B4

URL: http://geotracker.waterboards.ca.gov/ustpdfs/pdf/0002B0B4.pdf

Region: STATE
Facility ID: 00000049491
Facility Type: Gas Station
Other Type: Not reported
Contact Name: DONALD T. SOULE
Telephone: 6197891336

Owner Name: DARR'S LIQUOR-DONALD T. & ALIC

Owner Address: 1350 MAIN ST.
Owner City,St,Zip: RAMONA, CA 92065

Total Tanks: 0002

Tank Num: 001
Container Num: 1
Year Installed: 1972
Tank Capacity: 00010000
Tank Used for: PRODUCT
Type of Fuel: PREMIUM
Container Construction Thickness: Not reported
Leak Detection: Pressure Test

Tank Num: 002
Container Num: 2
Year Installed: 1972

Direction Distance

Elevation Site Database(s) EPA ID Number

DARRS LIQUOR (Continued) U001572111

Tank Capacity: 00010000
Tank Used for: PRODUCT
Type of Fuel: UNLEADED
Container Construction Thickness: Leak Detection: Pressure Test

Click here for Geo Tracker PDF:

137 KAMPS PROPANE INC DBA RAMONA ENERGY LUST \$104025589

NNE 1000 OLIVE ST SAN DIEGO CO. SAM N/A

NNE 1000 OLIVE SI SAN DIEGO CO. SAM N/A

1/8-1/4 RAMONA, CA 92065 CPS-SLIC 0.125 mi. San Diego Co. HMMD

0.125 mi.
661 ft. Site 1 of 4 in cluster I

Relative:
Higher
San Diego Co. HMMD
SWEEPS UST
CERS TANKS
HIST CORTESE
CERS

Actual: 1424 ft. LUST:

Name: RAMONA OIL CO INC Address: 1000 OLIVE ST

City, State, Zip: RAMONA, CA 920651821 Lead Agency: SAN DIEGO COUNTY LOP

Case Type: LUST Cleanup Site

Geo Track: http://geotracker.waterboards.ca.gov/profile_report.asp?global_id=T0607302689

Global Id: T0607302689
Latitude: 33.0474121
Longitude: -116.8731099

Status: Completed - Case Closed

 Status Date:
 07/13/2010

 Case Worker:
 CF

 RB Case Number:
 9UT3929

Local Agency: SAN DIEGO COUNTY LOP

File Location: Local Agency Local Case Number: H03036-002

Potential Media Affect: Aquifer used for drinking water supply

Potential Contaminants of Concern: Diesel

Site History: A soil investigation was performed in November 1998 at a card-lock

service station and bulk plant located at 1000 Olive Street in Ramona, California. The purpose of the investigation was to evaluate soil conditions in proximity to underground storage tanks (USTs) prior to lining the interior of tanks. Four vertical borings and

eight, 30-degree-angle borings were advanced near the east and west ends of six USTs located on the property. Four of the USTs contained diesel and two contained gasoline. One of the diesel USTs had a 10,000-gallon capacity, while the remaining USTs each had a capacity of 8,000 gallons. Analytical results for one soil sample collected from the borings indicated the presence of diesel and gasoline. Groundwater was encountered in three of the vertical borings at a depth of approximately 18 feet below ground surface (bgs). Analytical results for a groundwater "grab" sample collected from one of the vertical borings indicated impact by gasoline and the fuel oxygenate methyl tert-butyl ether (MTBE). Based on these soil and groundwater results, DEH opened Case #H03036-002. During upgrade of product piping in June 2004, analytical results for soil samples collected beneath two former dispensers also indicated gasoline and diesel impacts, respectively. Four groundwater monitoring wells were installed at the site in December 2005. Groundwater was encountered

during drilling in decomposed granite from 25 to 30 feet bgs. Water

EDR ID Number

Direction Distance Elevation

Site Database(s) EPA ID Number

KAMPS PROPANE INC DBA RAMONA ENERGY (Continued)

S104025589

EDR ID Number

levels stabilized in the unconsolidated overburden at depths from approximately 11 to 14 feet bgs. MTBE was consistently detected in groundwater samples collected from one site monitoring well (MW-1) since its installation. MW-1 is located immediately down-gradient of the 8,000-gallon gasoline and diesel USTs and the fuel dispenser area. The maximum detected MTBE concentration in the MW-1 samples was 23.9 micrograms per liter (a%g/L). However, no petroleum hydrocarbons, aromatic volatile organic compounds, or other fuel oxygenates were detected in the MW-1 groundwater samples. None of these compounds (including MTBE) were detected in the groundwater samples collected from the three remaining site monitoring wells. A Corrective Action Plan (CAP) for remediation of gasoline and diesel in site soil and MTBE in groundwater was approved by DEH in March 2010. The approved remediation method is natural attenuation. The consultant (EnvirOmega Consultants, Inc.) estimates that 100 to 200 cubic yards of primarily diesel-impacted soil remains at the site. The horizontal extent of the dissolved MTBE plume was estimated by the consultant to be 100 square yards. The MTBE concentration detected in the MW-1 groundwater sample collected during the last sampling round (November 2007) was 18 a%g/L. The nearest receptors to the site are three water supply wells located within the Ramona Municipal Water District. These wells are located in an commercially-developed area and are approximately 450 to 850 feet southeast of the UST/dispenser area at the site. The groundwater flow direction beneath the site is to the southwest. Santa Maria Creek is located 1000 feet to the south. Based on the limited horizontal extent of the dissolved MTBE plume, MTBE concentrations that are close to its respective Primary and Secondary Maximum Contaminant Levels, and the lack of volatility of the petroleum-hydrocarbon-impacted soils, the consultant has recommended no further action and case closure. DEH concurs with these recommendations.

LUST:

Global Id: T0607302689

Contact Type: Local Agency Caseworker

Contact Name: CAROL FENNER

Organization Name: SAN DIEGO COUNTY LOP

Address: P.O. Box 129261 City: San Diego

Email: carol.fenner@sdcounty.ca.gov

Phone Number: Not reported

LUST:

 Global Id:
 T0607302689

 Action Type:
 Other

 Date:
 05/26/1999

 Action:
 Leak Reported

 Global Id:
 T0607302689

 Action Type:
 ENFORCEMENT

 Date:
 08/06/2009

 Action:
 Letter - Notice

 Global Id:
 T0607302689

 Action Type:
 ENFORCEMENT

 Date:
 11/18/2009

Direction Distance

Elevation Site Database(s) EPA ID Number

KAMPS PROPANE INC DBA RAMONA ENERGY (Continued)

S104025589

EDR ID Number

Action: Technical Correspondence / Assistance / Other

 Global Id:
 T0607302689

 Action Type:
 ENFORCEMENT

 Date:
 03/24/2010

Action: Technical Correspondence / Assistance / Other

Global Id: T0607302689
Action Type: ENFORCEMENT
Date: 07/13/2010

Action: Closure/No Further Action Letter

 Global Id:
 T0607302689

 Action Type:
 RESPONSE

 Date:
 08/21/2009

Action: CAP/RAP - Other Report

 Global Id:
 T0607302689

 Action Type:
 Other

 Date:
 11/20/1998

 Action:
 Leak Began

 Global Id:
 T0607302689

 Action Type:
 Other

 Date:
 11/20/1998

 Action:
 Leak Discovery

 Global Id:
 T0607302689

 Action Type:
 ENFORCEMENT

 Date:
 07/08/1999

Action: Notice of Responsibility

LUST:

Global Id: T0607302689

Status: Open - Case Begin Date

Status Date: 11/20/1998

Global Id: T0607302689
Status: Open - Remediation

Status Date: 01/26/2006

Global Id: T0607302689

Status: Open - Site Assessment

Status Date: 01/26/2006

Global Id: T0607302689

Status: Completed - Case Closed

Status Date: 07/13/2010

LUST REG 9:

Region: 9

Status: Preliminary site assessment underway

Case Number: 9UT3929 Local Case: H03036-002 Substance: Diesel

MAP FINDINGS Map ID

Direction Distance

EDR ID Number Elevation Site Database(s) **EPA ID Number**

KAMPS PROPANE INC DBA RAMONA ENERGY (Continued)

S104025589

Qty Leaked:

Abate Method: Not reported Local Agency: San Diego How Found: Other Means How Stopped: Other Means Source: Unknown Cause: Unknown Lead Agency: Local Agency

Case Type: Other ground water affected

Date Found: 11/20/1998 06/24/1999 Date Stopped:

Confirm Date: //

Not reported Submit Workplan: Prelim Assess: 12/18/1998 Desc Pollution: Not reported

Remed Plan:

Remed Action: Not reported Began Monitor: Not reported Release Date: 05/26/1999 Enforce Date: Not reported Closed Date: Not reported Enforce Type: Not reported Pilot Program: LOP Basin Number: 905.41 GW Depth: Not reported Beneficial Use: MUNBU NPDES Number: Not reported

Priority: Low priority. Priority ranking can change over time.

File Dispn: Administratively opened on database, however no file physically exists

Interim Remedial Actions: Not reported Cleanup and Abatement order Number: Not reported Waste Discharge Requirement Number: Not reported

SAN DIEGO CO. SAM:

RAMONA OIL CO INC Name: 1000 OLIVE ST Address:

City,State,Zip: RAMONA, CA 920651821

Case Number: H03036-001

Agency: **DEH Site Assessment & Mitigation**

Funding: Non Billable Facility Type: Failed Integrity Test Facility Status: **Closed Case** Date: 1/11/1989 Date Began: 5/25/1988

RAMONA OIL CO INC Name: Address: 1000 OLIVE ST City,State,Zip: RAMONA, CA 920651821

H03036-002 Case Number:

DEH Site Assessment & Mitigation Agency:

Funding: LOP - State Fund

Facility Type: **Drinking Water Aquifer Impacted**

Facility Status: Remedial Investigation

12/18/1998 Date: Date Began: 11/20/1998

Direction Distance

Elevation Site Database(s) EPA ID Number

KAMPS PROPANE INC DBA RAMONA ENERGY (Continued)

S104025589

EDR ID Number

CPS-SLIC:

Name: RAMONA OIL CO INC Address: 1000 OLIVE ST

City, State, Zip: RAMONA, CA 920651821

Region: STATE

Facility Status: Completed - Case Closed

 Status Date:
 01/11/1989

 Global Id:
 T0608158192

Lead Agency: SAN DIEGO COUNTY LOP

Lead Agency Case Number: H03036-001 Latitude: 33.047135 Longitude: -116.873483

Case Type: Cleanup Program Site

Case Worker: Not reported Local Agency: Not reported RB Case Number: Not reported File Location: Local Agency Potential Media Affected: Not reported Potential Contaminants of Concern: Not reported Site History: Not reported

Click here to access the California GeoTracker records for this facility:

HMMD SAN DIEGO:

Name: KAMPS PROPANE INC DBA RAMONA ENERGY

Address: 1000 OLIVE ST City,State,Zip: RAMONA, CA 92065

 Permit Number:
 212799

 Business Type:
 6HK78

 EPA Id Number:
 CAL002704999

APN: 281-122-04-00 Last HMMD Inspection: 09/26/2012 760-789-0410 Facility Telephone: Permit Status: **OPEN** Permit Expiration: 01/31/2013 Date Last Updated: 11/02/2012 Facility Owner: JOHN KAMPS Facility Mailing Address: 1915 MOFFAT BLVD

Facility Mailing City: MANTECA
Facility Mailing State: CA
Facility Mailing Zip: 95336

UST Owner: KAMPS PROPANE INC

Handle Regulated Hazmat: Y
Own Or Operate UST: Y

Subject To APSA: Not reported

Generate Haz Waste: Y

Treat Haz Waste: Not reported Generate Medical Waste: Not reported

Inventory Active Permits (not SQG Medical):
Permit Number: 212799

 Permit Number:
 212799

 Update Date:
 11/02/2012

 Case Number:
 684-76-346

 Name:
 DIESEL

Other Information: UNDERGROUND TANK 103036 T001

Material Waste: Material Hazardous Categories 1: FIRE

Direction Distance

Elevation Site Database(s) EPA ID Number

KAMPS PROPANE INC DBA RAMONA ENERGY (Continued)

S104025589

EDR ID Number

Hazardous Categories 2: Not reported

 Permit Number:
 212799

 Update Date:
 11/02/2012

 Case Number:
 8002-05-9

 Name:
 DIESEL

Other Information: UNDERGROUND TANK 103036 T007

Material Waste: Material Hazardous Categories 1: FIRE Hazardous Categories 2: Not reported

Permit Number: 212799 Update Date: 11/02/2012 Case Number: MIXTURE

Name: PETROLEUM DISTILLATE

Other Information: MOTOR OIL
Material Waste: Material
Hazardous Categories 1: FIRE
Hazardous Categories 2: ACUTE

Permit Number: 212799
Update Date: 11/02/2012
Case Number: 74-98-6
Name: PROPANE
Other Information: Not reported
Material Waste: Material
Hazardous Categories 1: FIRE

Hazardous Categories 2: PRESSURE RELEASE

 Permit Number:
 212799

 Update Date:
 11/02/2012

 Case Number:
 8006-61-9

Name: REGULAR UNLEADED

Other Information: UNDERGROUND TANK 103036 T004 UNLEADED FUEL

Material Waste: Material Hazardous Categories 1: FIRE Hazardous Categories 2: Not reported

 Permit Number:
 212799

 Update Date:
 11/02/2012

 Case Number:
 8006-61-9

Name: REGULAR UNLEADED

Other Information: UNDERGROUND TANK 103036 T008 UNLEADED FUEL

Material Waste: Material
Hazardous Categories 1: FIRE
Hazardous Categories 2: Not reported

Violations Active Permits:

 Permit Number:
 212799

 Update Date:
 11/02/2012

 Inspection Date:
 09/28/2010

 Violation Code:
 6HV3102

Violation: OPER. PERMIT NOT CURRENT/ONSITE

Violation Citation: Current Operating Permit not available at facility. 25284(a),

25286(a); 2712(i); 68.1003

Activity: ACTIVE

Direction Distance

Elevation Site Database(s) EPA ID Number

KAMPS PROPANE INC DBA RAMONA ENERGY (Continued)

S104025589

EDR ID Number

 Permit Number:
 212799

 Update Date:
 11/02/2012

 Inspection Date:
 09/28/2010

 Violation Code:
 6HV3158

Violation: ALL OPERATING CONDITIONS NOT MET
Violation Citation: All permit operating conditions not met. 25284; 2712

Activity: ACTIVE

 Permit Number:
 212799

 Update Date:
 11/02/2012

 Inspection Date:
 09/28/2010

 Violation Code:
 6HV3152

Violation: ALL MAINT/MONITOR RECORDS NOT AVAILABLE

Violation Citation: All maintenance/monitoring/calibration/ repair records not available.

25293; 2712 (b)

Activity: ACTIVE

 Permit Number:
 212799

 Update Date:
 11/02/2012

 Inspection Date:
 09/28/2010

 Violation Code:
 6HV3411

Violation: LLD NOT INSTALLED/NOT FUNCTIONAL

Violation Citation: DOUBLE WALLED PRESSURIZED PIPING-Including Under Dispenser Containment

(UDC):Line leak detector is not installed, not functional, or not

tested. 2636(f)(2), 25284.1(a)(4)(C), 2641(j)

Activity: ACTIVE

 Permit Number:
 212799

 Update Date:
 11/02/2012

 Inspection Date:
 09/28/2010

 Violation Code:
 6HV0132

Violation: EPA ID NUMBER NOT OBTAINED/MAINTAINED

Violation Citation: Generator of hazardous waste has not obtained/maintained an EPA

identification number. CCR 66262.12(a)

Activity: ACTIVE

 Permit Number:
 212799

 Update Date:
 11/02/2012

 Inspection Date:
 09/28/2010

 Violation Code:
 6HV0224

Violation: MISMANAGED EMPTY CONTAINERS >5GALS.

Violation Citation: Failed to mark date on empty container larger than 5 gallons and/or

manage it within one year. 66261.7(e) & (f).

Activity: ACTIVE

 Permit Number:
 212799

 Update Date:
 11/02/2012

 Inspection Date:
 09/28/2010

 Violation Code:
 6HV0225

Violation: ACCUMULATED HW>180 OR >270 DAYS

Violation Citation: Accumulated waste too long (>180 or 270 days). 66262.34(d), CFR

262.34(e)&(f), &/or 25201(a) [>90 days for AHW waste]

Activity: ACTIVE

 Permit Number:
 212799

 Update Date:
 11/02/2012

 Inspection Date:
 09/28/2011

Direction Distance

Elevation Site Database(s) EPA ID Number

KAMPS PROPANE INC DBA RAMONA ENERGY (Continued)

S104025589

EDR ID Number

Violation Code: 6HV3261

Violation: DISPENSER CONTAINMENT NOT DRY

Violation Citation: Dispenser containment not free of liquid. 2631(d)(4)

Activity: ACTIVE

 Permit Number:
 212799

 Update Date:
 11/02/2012

 Inspection Date:
 09/28/2011

 Violation Code:
 6HV3261

Violation: DISPENSER CONTAINMENT NOT DRY

Violation Citation: Dispenser containment not free of liquid. 2631(d)(4)

Activity: ACTIVE

 Permit Number:
 212799

 Update Date:
 11/02/2012

 Inspection Date:
 09/28/2011

 Violation Code:
 6HV3104

Violation: FORMS A & B NOT AVAIL./SUBMITTED

Violation Citation: CUPA UST form(s) A and/or B not available/complete/submitted to HMD.

25286(a); 2711

Activity: ACTIVE

 Permit Number:
 212799

 Update Date:
 11/02/2012

 Inspection Date:
 09/28/2011

 Violation Code:
 6HV3105

Violation: NO CURRENT FINANCIAL RESPONSIBILITY

Violation Citation: Current evidence of financial responsibility not available.

25292.2(a), 25299.33; 2809

Activity: ACTIVE

 Permit Number:
 212799

 Update Date:
 11/02/2012

 Inspection Date:
 09/28/2011

 Violation Code:
 6HV1009

Violation: HMBP: INADEQUATE SITE MAP

Violation Citation: Business Plan does not have a site map which provides sufficient or

complete information for emergency response agencies. HSC 25509(a)(5)

& 25505(a)(2)

Activity: ACTIVE

 Permit Number:
 212799

 Update Date:
 11/02/2012

 Inspection Date:
 09/28/2011

 Violation Code:
 6HV0224

Violation: MISMANAGED EMPTY CONTAINERS >5GALS.

Violation Citation: Failed to mark date on empty container larger than 5 gallons and/or

manage it within one year. 66261.7(e) & (f).

Activity: ACTIVE

UST:

UST Name: UNDERGROUND TANK 103036 T001

Last Update: 2012-11-02 14:17:38

Permit Number: 212799
Tank Type: SINGLE WALL

Additional Id: RT1204 DIESEL FUEL/RT2681

Capacity Gallons: 8000

Direction Distance

Elevation Site Database(s) EPA ID Number

KAMPS PROPANE INC DBA RAMONA ENERGY (Continued)

S104025589

EDR ID Number

UST Contents: DIESEL

Other Content Info: RED DYE DIESEL

Reg Status: ACTIVE
Remove Close Date: Not reported

Year Installed: 1979-01-01 00:00:00
Pipe Type: DOUBLE WALL
Delivery System: PRESSURE

Monitor Code: 15

UST Monitor Method: SW TANK DW PRESSURE PIPE W/ SHUTOFF AND ALARM ON LLD AND CERTIFIED

ATG: IN-TANK TEST MONTHLY

UST Name: UNDERGROUND TANK 103036 T002

Last Update: 2012-11-02 14:17:38

Permit Number: 212799
Tank Type: SINGLE WALL

Additional Id: RT1204 DIESEL FUEL/RT2681/AT5482

Capacity Gallons: 8000
UST Contents: DIESEL
Other Content Info: DIESEL
Reg Status: REMOVED

 Remove Close Date:
 2010-12-01 00:00:00

 Year Installed:
 1979-01-01 00:00:00

 Pipe Type:
 DOUBLE WALL

 Delivery System:
 PRESSURE

Monitor Code: 15

UST Monitor Method: SW TANK DW PRESSURE PIPE W/ SHUTOFF AND ALARM ON LLD AND CERTIFIED

ATG: IN-TANK TEST MONTHLY

UST Name: UNDERGROUND TANK 103036 T003

Last Update: 2012-11-02 14:17:38

Permit Number: 212799
Tank Type: SINGLE WALL

Additional Id: RT1204 UNLEADED FUEL/RT2681/AT5482

Capacity Gallons: 8000

UST Contents: REGULAR UNLEADED
Other Content Info: REGULAR UNLEADED

Reg Status: REMOVED

 Remove Close Date:
 2010-12-01 00:00:00

 Year Installed:
 1979-01-01 00:00:00

 Pipe Type:
 DOUBLE WALL

 Delivery System:
 PRESSURE

Monitor Code: 15

UST Monitor Method: SW TANK DW PRESSURE PIPE W/ SHUTOFF AND ALARM ON LLD AND CERTIFIED

ATG: IN-TANK TEST MONTHLY

UST Name: UNDERGROUND TANK 103036 T004

Last Update: 2012-11-02 14:17:38 Permit Number: 212799

Tank Type: SINGLE WALL
Additional Id: RT1204 UNLEADED FUEL/RT2681

Capacity Gallons: 8000

UST Contents: PREMIUM UNLEADED
Other Content Info: PREMIUM UNLEADED

Reg Status: ACTIVE
Remove Close Date: Not reported
Year Installed: 1979-01-01 00:00:00
Pipe Type: DOUBLE WALL

Direction Distance

Elevation Site Database(s) EPA ID Number

KAMPS PROPANE INC DBA RAMONA ENERGY (Continued)

S104025589

EDR ID Number

Delivery System: PRESSURE

Monitor Code: 15

UST Monitor Method: SW TANK DW PRESSURE PIPE W/ SHUTOFF AND ALARM ON LLD AND CERTIFIED

ATG: IN-TANK TEST MONTHLY

UST Name: UNDERGROUND TANK 103036 T007

Last Update: 2012-11-02 14:17:38

Permit Number: 212799
Tank Type: SINGLE WALL
Additional Id: RT1204 DIESEL FUEL

Capacity Gallons: 8000 **UST Contents:** DIESEL Other Content Info: DIESEL Reg Status: **ACTIVE** Remove Close Date: Not reported 1969-01-01 00:00:00 Year Installed: Pipe Type: DOUBLE WALL Delivery System: **PRESSURE**

Monitor Code: 13

UST Monitor Method: SW TANK W/ CERT ATG SW PRESSURE PIPE W/ SHUTOFF LLD + CERT ATG:

IN-TANK TEST MONTHLY, PIPE TEST ANN 0.1 G/HR OR MO 0.2 G/HR

UST Name: UNDERGROUND TANK 103036 T008

Last Update: 2012-11-02 14:17:38

Permit Number: 212799
Tank Type: SINGLE WALL

Additional Id: RT1204 UNLEADED FUEL

Capacity Gallons: 8000

UST Contents: REGULAR UNLEADED
Other Content Info: REGULAR UNLEADED
Reg Status: ACTIVE

Remove Close Date: Not reported
Year Installed: 1969-01-01 00:00:00
Pipe Type: DOUBLE WALL
Delivery System: PRESSURE

Monitor Code: 13

UST Monitor Method: SW TANK W/ CERT ATG SW PRESSURE PIPE W/ SHUTOFF LLD + CERT ATG:

IN-TANK TEST MONTHLY, PIPE TEST ANN 0.1 G/HR OR MO 0.2 G/HR

Name: KAMPS PROPANE CO.8

Address: 1000 OLIVE ST
City,State,Zip: RAMONA, CA 92065
Permit Number: Not reported

Business Type: Not reported EPA Id Number: CAL002704999 APN: Not reported Last HMMD Inspection: Not reported 760-789-7079 Facility Telephone: Permit Status: Permit Renewed Permit Expiration: Not reported Date Last Updated: 12/27/2017 Facility Owner: Not reported

Facility Mailing Address: 1262 Dupont Court, Manteca, CA 95336

Facility Mailing City: Not reported
Facility Mailing State: Not reported
Facility Mailing Zip: Not reported

Direction Distance

Elevation Site Database(s) EPA ID Number

KAMPS PROPANE INC DBA RAMONA ENERGY (Continued)

S104025589

EDR ID Number

UST Owner: Y

Handle Regulated Hazmat: Not reported Own Or Operate UST: Not reported Subject To APSA: Not reported

Generate Haz Waste: N Treat Haz Waste: N

Generate Medical Waste: Not reported

Inspection Violation:

Record ID: DEH2010-HUPFP-212799

Permit Status: Permit Renewed

Active Permit:

Facility Id Number: 37-000-212799

Program Element: Underground Storage Tank

Inspection Type: Routine
Inspection Number: 5481502

Return To Compliance Date: 2016-08-31T00:00:00.000

Nov: No

Violation Classification: Not reported Underground Storage Tank Id: 16812 Container/Tank Id: Not reported

Last Update: 2018-12-25T00:00:00.000
Inspection Date: 2016-08-22T17:00:00.000

Violation Code: 2030067 Failure to conduct the required enhanced leak detection

testing for single walled UST systems located within 1,000 feet of a public drinking water well every 36 months. 23 CCR 2644.1(a)(3)

Record ID: DEH2010-HUPFP-212799

Permit Status: Permit Renewed

Active Permit: Y

Facility Id Number: 37-000-212799

Program Element: Underground Storage Tank

Inspection Type: Routine
Inspection Number: 4350654

Return To Compliance Date: 2013-09-27T00:00:00.000

Nov: No

Violation Classification:
Underground Storage Tank Id:
Container/Tank Id:
Not reported
Not reported

Last Update: 2019-09-19T01:58:06.000 Inspection Date: 2013-09-24T16:26:00.000

Violation Code: 2030060 Failure to maintain entry fitting such that it properly seals

to the containment. 23 CCR 16 2630, 2635(d), 2636(c), 2666.

Record ID: DEH2010-HUPFP-212799

Permit Status: Permit Renewed

Active Permit: Y

Facility Id Number: 37-000-212799

Program Element: Underground Storage Tank

Inspection Type: Routine
Inspection Number: 4350654

Return To Compliance Date: 2013-09-27T00:00:00.000

Nov: No

Violation Classification: Not reported Underground Storage Tank Id: 16815
Container/Tank Id: Not reported

Last Update: 2019-09-19T01:58:06.000 Inspection Date: 2013-09-24T16:26:00.000

Direction Distance

Elevation Site Database(s) EPA ID Number

KAMPS PROPANE INC DBA RAMONA ENERGY (Continued)

S104025589

EDR ID Number

Violation Code: 2030025 Failure of the pressurized piping to meet one or more of the

following requirements: monitored at least hourly with the capability of detecting a release of 3.0 gallons per hour, and will restrict the flow of product through the piping or trigger an alarm when a release

occurs. 23 CCR 16 2636(f)(2).

Record ID: DEH2010-HUPFP-212799

Permit Status: Permit Renewed

Active Permit: Y

Facility Id Number: 37-000-212799

Program Element: Underground Storage Tank

Inspection Type: Routine Inspection Number: 5122137

Return To Compliance Date: 2014-10-28T00:00:00.000

Nov: No

Violation Classification: Not reported

Underground Storage Tank Id: 87

Container/Tank Id: Not reported

Last Update: 2019-09-19T01:58:06.000 Inspection Date: 2014-09-16T13:39:00.000

Violation Code: 2030002 Failure to test leak detection equipment as required every 12

months (VPH, sensor, LLD, ATG, etc.) and/or submit monitoring system certification to the CUPA within 30 days of completion of the test. 23

CCR 16 2638

Record ID: DEH2010-HUPFP-212799

Permit Status: Permit Renewed

Active Permit:

Facility Id Number: 37-000-212799

Program Element: Underground Storage Tank

Inspection Type: Routine
Inspection Number: 5333864

Return To Compliance Date: 2015-09-11T00:00:00.000

Nov: No

Violation Classification: Not reported Underground Storage Tank Id: 16815 Not reported Not reported

Last Update: 2019-09-19T01:58:06.000 Inspection Date: 2015-08-28T15:27:00.000

Violation Code: 2030026 Failure of line leak detector to detect a leak and/or failure

of audible and visual alarm. 23 CCR 2636(f)(2)

Record ID: DEH2010-HUPFP-212799

Permit Status: Permit Renewed

Active Permit: Y

Facility Id Number: 37-000-212799

Program Element: Underground Storage Tank

Inspection Type: Routine
Inspection Number: 5333864

Return To Compliance Date: 2015-09-11T00:00:00.000

Nov: No

Violation Classification: Not reported Underground Storage Tank Id: 16812 Container/Tank Id: Not reported

Last Update: 2019-09-19T01:58:06.000 Inspection Date: 2015-08-28T15:27:00.000

Violation Code: 2030008 Failure to maintain under dispenser containment, sumps, and/or

Direction Distance

Elevation Site Database(s) EPA ID Number

KAMPS PROPANE INC DBA RAMONA ENERGY (Continued)

S104025589

EDR ID Number

other secondary containment in good condition and/or free of

debris/liquid. HSC 25290.1, 25290.2, 25291

Record ID: DEH2010-HUPFP-212799

Permit Status: Permit Renewed

Active Permit:

Facility Id Number: 37-000-212799

Program Element: Underground Storage Tank

Inspection Type: Routine Inspection Number: 5333864

Return To Compliance Date: 2015-09-11T00:00:00.000

Nov: No

Violation Classification: Not reported Underground Storage Tank Id: 16812 Not reported Not reported

Last Update: 2019-09-19T01:58:06.000 Inspection Date: 2015-08-28T15:27:00.000

Violation Code: 2030048 Failure to comply with one or more of the following: conduct

secondary containment testing, within six months of installation and every 3 months thereafter, conducted in accordance with proper

practices, protocols, or test methods. 23 CCR 2637

Record ID: DEH2010-HUPFP-212799

Permit Status: Permit Renewed

Active Permit:

Facility Id Number: 37-000-212799

Program Element: Underground Storage Tank

Inspection Type: Routine
Inspection Number: 5481502

Return To Compliance Date: 2016-08-31T00:00:00.000

No

Nov:

Violation Classification:
Underground Storage Tank Id:
Container/Tank Id:
Not reported
Not reported

Last Update: 2019-09-19T01:58:06.000 Inspection Date: 2016-08-22T00:00:00.000

Violation Code: 2010010 Failure to prepare, maintain, and submit accurate CUPA UST

Operating Permit Application for Facility information and/or Tank

information. HSC 25286(a); 23 CCR 2711

Record ID: DEH2010-HUPFP-212799

Permit Status: Permit Renewed

Active Permit: Y

Facility Id Number: 37-000-212799

Program Element: Underground Storage Tank

Inspection Type: Routine Inspection Number: 5481502

Return To Compliance Date: 2016-09-16T00:00:00.000

No

Nov:

Violation Classification: Not reported Underground Storage Tank Id: 16819 Container/Tank Id: Not reported

Last Update: 2019-09-19T01:58:06.000 Inspection Date: 2016-08-22T00:00:00.000

Violation Code: 2030047 Failure to maintain secondary containment, as evidenced by

failure of secondary containment testing. HSC 25290.1(c)(2),

25290.2(c)(2), 25291(a), 25292(e); 23 CCR 2662

Direction Distance

Elevation Site Database(s) EPA ID Number

KAMPS PROPANE INC DBA RAMONA ENERGY (Continued)

S104025589

EDR ID Number

Record ID: DEH2010-HUPFP-212799

Permit Status: Permit Renewed

Active Permit:

Facility Id Number: 37-000-212799

Program Element: Underground Storage Tank

Inspection Type: Routine Inspection Number: 5481502

Return To Compliance Date: 2016-08-31T00:00:00.000

Nov: No

Violation Classification:
Underground Storage Tank Id:
Container/Tank Id:
Not reported
Not reported

Last Update: 2019-09-19T01:58:06.000
Inspection Date: 2016-08-22T00:00:00.000

Violation Code: 2030068 Failure to conduct the required enhanced leak detection

testing for single and double walled UST systems located within 1,000

feet of a public drinking water well. HSC 25292.4, 25292.5

Record ID: DEH2010-HUPFP-212799

Permit Status: Permit Renewed

Active Permit: Y

Facility Id Number: 37-000-212799

Program Element: Underground Storage Tank

Inspection Type: Routine
Inspection Number: 5952680

Return To Compliance Date: 2018-09-14T00:00:00.000

ov: No

Violation Classification: Not reported Underground Storage Tank Id: 16815
Container/Tank Id: Not reported

Last Update: 2019-99-19T01:58:06.000 Inspection Date: 2018-08-10T15:49:00.000

Violation Code: 2060020 (RP) Failure to comply with one or more of the following:

Failure to install or maintain a liquid-tight spill bucket, have a minimum capacity of 5 gallons, have a functional drain valve or other

method for the removal of liquid from the spill bucket/spill

container, and/or be resistant to galvanic corrosion. 23 CCR 2635(b),

2665

Record ID: DEH2010-HUPFP-212799

Permit Status: Permit Renewed

Active Permit: Y

Facility Id Number: 37-000-212799

Program Element: Underground Storage Tank

Inspection Type: Routine
Inspection Number: 6213415

Return To Compliance Date: 2019-09-17T00:00:00.000

lov: N

Violation Classification: Not reported Underground Storage Tank Id: 16812
Container/Tank Id: Not reported

Last Update: 2019-09-19T01:58:06.000
Inspection Date: 2019-08-23T00:00:00.000

Violation Code: 2030043 (TCR 9d) Failure of the leak detection equipment to be

installed, calibrated, operated, and/or maintained properly. 23 CCR

2638(a), 2641(j)

MAP FINDINGS Map ID Direction

Distance Elevation

Site Database(s) **EPA ID Number**

KAMPS PROPANE INC DBA RAMONA ENERGY (Continued)

S104025589

EDR ID Number

UST DTL:

Record ID: DEH2010-HUPFP-212799

Permit Status: Permit Renewed

Active Permit:

Facility Id Number: 37-000-212799 Facility Type (Ust Facility): Motor Vehicle Fueling Tank Owner Name: Kamps Propane

16815 Tankid: Tank Status: Active Date Ust Permanently Closed: Not reported

Tank Use: Motor Vehicle Fueling

Piping System Type: Pressure

Last Updated: 2019-09-19T01:58:06.000

Tank Capacityin Gallons: 8000

Tank Contents: Premium Unleaded

Type Of Tank: Single Wall

Record ID: DEH2010-HUPFP-212799

Permit Status: Permit Renewed

Active Permit:

Facility Id Number: 37-000-212799 Facility Type (Ust Facility): Motor Vehicle Fueling Tank Owner Name: Kamps Propane

Tankid: 16818 Tank Status: Active Date Ust Permanently Closed: Not reported

Motor Vehicle Fueling Tank Use: Piping System Type: Pressure

Last Updated: 2019-09-19T01:58:06.000

Tank Capacityin Gallons: 8000 Tank Contents: Diesel Type Of Tank: Single Wall

Record ID: DEH2010-HUPFP-212799

Permit Status: Permit Renewed

Active Permit:

Facility Id Number: 37-000-212799 Facility Type (Ust Facility): Motor Vehicle Fueling Tank Owner Name: Kamps Propane

16819 Tankid: Active Tank Status: Date Ust Permanently Closed: Not reported

Tank Use: Motor Vehicle Fueling

Piping System Type: Pressure

Last Updated: 2019-09-19T01:58:06.000

Tank Capacityin Gallons: 8000

Tank Contents: Regular Unleaded Type Of Tank: Single Wall

DEH2010-HUPFP-212799 Record ID:

Permit Status: Permit Renewed

Active Permit:

Facility Id Number: 37-000-212799 Facility Type (Ust Facility): Motor Vehicle Fueling Tank Owner Name: Kamps Propane

Tankid: 16812 Tank Status: Active

Direction Distance

Elevation Site Database(s) EPA ID Number

KAMPS PROPANE INC DBA RAMONA ENERGY (Continued)

S104025589

EDR ID Number

Date Ust Permanently Closed: Not reported

Tank Use: Motor Vehicle Fueling

Piping System Type: Pressure

Last Updated: 2019-09-19T01:58:06.000

Tank Capacityin Gallons: 8000
Tank Contents: Diesel
Type Of Tank: Single Wall

Waste and Materials:

Record ID: DEH2010-HUPFP-212799

Permit Status: Permit Renewed

Active Permit:

Child Record Id: DEH2016-HCHEM-0111209

Trade Secret: N Hazardous Material Type: Pure

Last Updated: 2017-01-20T00:00:00.000
Chemical Name: REGULAR UNLEADED

Common Name: UNDERGROUND TANK 103036 T004 REGULAR UNLEADED FUEL

Case Number: 8006-61-9

Record ID: DEH2010-HUPFP-212799

Permit Status: Permit Renewed

Active Permit: Y

Child Record Id: DEH2016-HCHEM-0111210

Trade Secret: N Hazardous Material Type: Pure

Last Updated: 2017-01-20T00:00:00.000
Chemical Name: CLEAR ULS DIESEL

Common Name: CLEAR ULS DIESEL UNDERGROUND TANK 103036 T002

Case Number: 8002-05-9

Record ID: DEH2010-HUPFP-212799

Permit Status: Permit Renewed

Active Permit: Y

Child Record Id: DEH2016-HCHEM-0111211

Trade Secret: N Hazardous Material Type: Pure

Last Updated: 2017-01-20T00:00:00.000
Chemical Name: PREMIUM UNLEADED

Common Name: UNDERGROUND TANK 103036 T003 PREMIUM UNLEADED FUEL

Case Number: 8006-61-9

Record ID: DEH2010-HUPFP-212799

Permit Status: Permit Renewed

Active Permit: Y

Child Record Id: DEH2016-HCHEM-0111212

Trade Secret: N Hazardous Material Type: Pure

Last Updated: 2017-01-20T00:00:00.000
Chemical Name: RED-DYED DIESEL

Common Name: RED-DYED ULS DIESEL UNDERGROUND TANK 103036 T001

Case Number: 684-76-346

Record ID: DEH2010-HUPFP-212799

Permit Status: Permit Renewed

Active Permit: Y

Child Record Id: DEH2016-HCHEM-0111213

Direction Distance

Elevation Site Database(s) EPA ID Number

KAMPS PROPANE INC DBA RAMONA ENERGY (Continued)

S104025589

EDR ID Number

Trade Secret: N Hazardous Material Type: Pure

Last Updated: 2017-01-20T00:00:00.000

Chemical Name: PROPANE
Common Name: PROPANE
Case Number: 74-98-6

Record ID: DEH2010-HUPFP-212799

Permit Status: Permit Renewed

Active Permit: Y

Child Record Id: DEH2016-HCHEM-0111214

Trade Secret: N Hazardous Material Type: Mixture

Last Updated: 2017-01-20T00:00:00.000
Chemical Name: PETROLEUM DISTILLATE

Common Name: MOTOR OIL
Case Number: MIXTURE

Record ID: DEH2010-HUPFP-212799

Permit Status: Permit Renewed

Active Permit: Y

Child Record Id: DEH2018-HCHEM-0190499

Trade Secret: N

Hazardous Material Type: Pure

Last Updated: 2018-12-25T02:31:50.000
Chemical Name: RED-DYED DIESEL

Common Name: RED-DYED ULS DIESEL UNDERGROUND TANK 103036 T001

Case Number: 684-76-346

Record ID: DEH2010-HUPFP-212799

Permit Status: Permit Renewed

Active Permit: Y

Child Record Id: DEH2018-HCHEM-0190501

Trade Secret: N Hazardous Material Type: Mixture

Last Updated: 2018-12-25T02:31:50.000
Chemical Name: PETROLEUM DISTILLATE

Common Name: MOTOR OIL
Case Number: MIXTURE

Record ID: DEH2010-HUPFP-212799

Permit Status: Permit Renewed

Active Permit: Y

Child Record Id: DEH2017-HCHEM-0149129

Trade Secret: N Hazardous Material Type: Pure

Last Updated: 2017-12-27T02:31:12.000
Chemical Name: REGULAR UNLEADED

Common Name: UNDERGROUND TANK 103036 T004 REGULAR UNLEADED FUEL

Case Number: 8006-61-9

Record ID: DEH2010-HUPFP-212799

Permit Status: Permit Renewed

Active Permit: Y

Child Record Id: DEH2017-HCHEM-0149130

Trade Secret: N
Hazardous Material Type: Pure

Direction Distance

Elevation Site Database(s) EPA ID Number

KAMPS PROPANE INC DBA RAMONA ENERGY (Continued)

S104025589

EDR ID Number

Last Updated: 2017-12-27T02:31:12.000
Chemical Name: CLEAR ULS DIESEL

Common Name: CLEAR ULS DIESEL UNDERGROUND TANK 103036 T002

Case Number: 8002-05-9

Record ID: DEH2010-HUPFP-212799

Permit Status: Permit Renewed

Active Permit: Y

Child Record Id: DEH2017-HCHEM-0149131

Trade Secret: N Hazardous Material Type: Pure

Last Updated: 2017-12-27T02:31:12.000
Chemical Name: PREMIUM UNLEADED

Common Name: UNDERGROUND TANK 103036 T003 PREMIUM UNLEADED FUEL

Case Number: 8006-61-9

Record ID: DEH2010-HUPFP-212799

Permit Status: Permit Renewed

Active Permit:

Child Record Id: DEH2019-HCHEM-0229036

Trade Secret: N Hazardous Material Type: Pure

Last Updated: 2019-09-19T01:58:06.000
Chemical Name: REGULAR UNLEADED

Common Name: UNDERGROUND TANK 103036 T004 REGULAR UNLEADED FUEL

Case Number: 8006-61-9

Record ID: DEH2010-HUPFP-212799

Permit Status: Permit Renewed

Active Permit: Y

Child Record Id: DEH2019-HCHEM-0229037

Trade Secret: N Hazardous Material Type: Pure

Last Updated: 2019-09-19T01:58:06.000
Chemical Name: CLEAR ULS DIESEL

Common Name: CLEAR ULS DIESEL UNDERGROUND TANK 103036 T002

Case Number: 8002-05-9

Record ID: DEH2010-HUPFP-212799

Permit Status: Permit Renewed

Active Permit: Y

Child Record Id: DEH2019-HCHEM-0229038

Trade Secret: N Hazardous Material Type: Pure

Last Updated: 2019-09-19T01:58:06.000 Chemical Name: PREMIUM UNLEADED

Common Name: UNDERGROUND TANK 103036 T003 PREMIUM UNLEADED FUEL

Case Number: 8006-61-9

Record ID: DEH2010-HUPFP-212799

Permit Status: Permit Renewed

Active Permit: Y

Child Record Id: DEH2019-HCHEM-0229039

Trade Secret: N Hazardous Material Type: Pure

Last Updated: 2019-09-19T01:58:06.000
Chemical Name: RED-DYED DIESEL

Direction Distance

Elevation Site Database(s) EPA ID Number

KAMPS PROPANE INC DBA RAMONA ENERGY (Continued)

S104025589

EDR ID Number

Common Name: RED-DYED ULS DIESEL UNDERGROUND TANK 103036 T001

Case Number: 684-76-346

Record ID: DEH2010-HUPFP-212799

Permit Status: Permit Renewed

Active Permit:

Child Record Id: DEH2019-HCHEM-0229040

Trade Secret: N Hazardous Material Type: Pure

Last Updated: 2019-09-19T01:58:06.000

Chemical Name: PROPANE
Common Name: PROPANE
Case Number: 74-98-6

Record ID: DEH2010-HUPFP-212799

Permit Status: Permit Renewed

Active Permit: Y

Child Record Id: DEH2019-HCHEM-0229041

Trade Secret: N Hazardous Material Type: Mixture

Last Updated: 2019-09-19T01:58:06.000 Chemical Name: PETROLEUM DISTILLATE

Common Name: MOTOR OIL Case Number: MIXTURE

Record ID: DEH2010-HUPFP-212799

Permit Status: Permit Renewed

Active Permit:

Child Record Id: DEH2017-HCHEM-0149132

Trade Secret: N Hazardous Material Type: Pure

Last Updated: 2017-12-27T02:31:12.000
Chemical Name: RED-DYED DIESEL

Common Name: RED-DYED ULS DIESEL UNDERGROUND TANK 103036 T001

Case Number: 684-76-346

Record ID: DEH2010-HUPFP-212799

Permit Status: Permit Renewed

Active Permit: Y

Child Record Id: DEH2017-HCHEM-0149133

Trade Secret: N Hazardous Material Type: Pure

Last Updated: 2017-12-27T02:31:12.000

Chemical Name: PROPANE
Common Name: PROPANE
Case Number: 74-98-6

Record ID: DEH2010-HUPFP-212799

Permit Status: Permit Renewed

Active Permit: Y

Child Record Id: DEH2017-HCHEM-0149134

Trade Secret: N Hazardous Material Type: Mixture

Last Updated: 2017-12-27T02:31:12.000
Chemical Name: PETROLEUM DISTILLATE

Common Name: MOTOR OIL
Case Number: MIXTURE

Direction Distance

Elevation Site Database(s) EPA ID Number

KAMPS PROPANE INC DBA RAMONA ENERGY (Continued)

S104025589

EDR ID Number

Record ID: DEH2010-HUPFP-212799

Permit Status: Permit Renewed

Active Permit:

Child Record Id: DEH2018-HCHEM-0190496

Trade Secret: N Hazardous Material Type: Pure

Last Updated: 2018-12-25T02:31:50.000
Chemical Name: REGULAR UNLEADED

Common Name: UNDERGROUND TANK 103036 T004 REGULAR UNLEADED FUEL

Case Number: 8006-61-9

Record ID: DEH2010-HUPFP-212799

Permit Status: Permit Renewed

Active Permit: Y

Child Record Id: DEH2018-HCHEM-0190497

Trade Secret: N Hazardous Material Type: Pure

Last Updated: 2018-12-25T02:31:50.000
Chemical Name: CLEAR ULS DIESEL

Common Name: CLEAR ULS DIESEL UNDERGROUND TANK 103036 T002

Case Number: 8002-05-9

Record ID: DEH2010-HUPFP-212799

Permit Status: Permit Renewed

Active Permit:

Child Record Id: DEH2018-HCHEM-0190498

Trade Secret: N Hazardous Material Type: Pure

Last Updated: 2018-12-25T02:31:50.000
Chemical Name: PREMIUM UNLEADED

Common Name: UNDERGROUND TANK 103036 T003 PREMIUM UNLEADED FUEL

Case Number: 8006-61-9

Record ID: DEH2010-HUPFP-212799

Permit Status: Permit Renewed

Active Permit: Y

Child Record Id: DEH2018-HCHEM-0190500

Trade Secret: N Hazardous Material Type: Pure

Last Updated: 2018-12-25T02:31:50.000

Chemical Name: PROPANE
Common Name: PROPANE
Case Number: 74-98-6

Name: RAMONA OIL CO INC
Address: 1000 OLIVE ST
City,State,Zip: RAMONA, CA 92065

Permit Number: 103036 Business Type: 6HK78 EPA Id Number: Not reported APN: 281-122-04-00 Last HMMD Inspection: 09/07/2006 Facility Telephone: 760-789-0410 Permit Status: **CHNG** Permit Expiration: 05/31/2007 Date Last Updated: 11/02/2012

Direction Distance

Elevation Site Database(s) EPA ID Number

KAMPS PROPANE INC DBA RAMONA ENERGY (Continued)

S104025589

EDR ID Number

Facility Owner: WILLIAM L GROVES

Facility Mailing Address: P O BOX 88
Facility Mailing City: RAMONA
Facility Mailing State: CA
Facility Mailing Zip: 92065-0088

UST Owner: RAMONA OIL CO INC

Handle Regulated Hazmat: Y
Own Or Operate UST: Y

Subject To APSA: Not reported

Generate Haz Waste: Y

Treat Haz Waste: Not reported Generate Medical Waste: Not reported

UST:

UST Name: UNDERGROUND TANK 103036 T001

Last Update: 2012-11-02 14:17:38

Permit Number: 103036
Tank Type: SINGLE WALL

Additional Id: RT1204 DIESEL FUEL/RT2681

Capacity Gallons: 8000 UST Contents: DIESEL

Other Content Info: RED DYE DIESEL

Reg Status: ACTIVE
Remove Close Date: Not reported
Year Installed: 1979-01-01 00:00:00
Pipe Type: DOUBLE WALL
Delivery System: PRESSURE

Monitor Code: 15

UST Monitor Method: SW TANK DW PRESSURE PIPE W/ SHUTOFF AND ALARM ON LLD AND CERTIFIED

ATG: IN-TANK TEST MONTHLY

UST Name: UNDERGROUND TANK 103036 T002

Last Update: 2012-11-02 14:17:38

Permit Number: 103036
Tank Type: SINGLE WALL

Additional Id: RT1204 DIESEL FUEL/RT2681

Capacity Gallons: 8000
UST Contents: DIESEL
Other Content Info: DIESEL
Reg Status: REMOVED
Remove Close Date: Not reported
Year Installed: 1979-01-01 00:00:00

Pipe Type: DOUBLE WALL
Delivery System: PRESSURE

Monitor Code: 15

UST Monitor Method: SW TANK DW PRESSURE PIPE W/ SHUTOFF AND ALARM ON LLD AND CERTIFIED

ATG: IN-TANK TEST MONTHLY

UST Name: UNDERGROUND TANK 103036 T003

Last Update: 2012-11-02 14:17:38

Permit Number: 103036
Tank Type: SINGLE WALL

Additional Id: RT1204 UNLEADED FUEL/RT2681

Capacity Gallons: 8000

UST Contents: REGULAR UNLEADED
Other Content Info: REGULAR UNLEADED

Reg Status: REMOVED
Remove Close Date: Not reported

Direction Distance

Elevation Site Database(s) EPA ID Number

KAMPS PROPANE INC DBA RAMONA ENERGY (Continued)

S104025589

EDR ID Number

Year Installed: 1979-01-01 00:00:00
Pipe Type: DOUBLE WALL
Delivery System: PRESSURE

Monitor Code: 15

UST Monitor Method: SW TANK DW PRESSURE PIPE W/ SHUTOFF AND ALARM ON LLD AND CERTIFIED

ATG: IN-TANK TEST MONTHLY

UST Name: UNDERGROUND TANK 103036 T004

Last Update: 2012-11-02 14:17:38

Permit Number: 103036
Tank Type: SINGLE WALL

Additional Id: RT1204 UNLEADED FUEL/RT2681

Capacity Gallons: 8000

UST Contents: PREMIUM UNLEADED
Other Content Info: PREMIUM UNLEADED

Reg Status: ACTIVE
Remove Close Date: Not reported
Year Installed: 1979-01-01 00:00:00
Pipe Type: DOUBLE WALL
Delivery System: PRESSURE

Monitor Code: 15

UST Monitor Method: SW TANK DW PRESSURE PIPE W/ SHUTOFF AND ALARM ON LLD AND CERTIFIED

ATG: IN-TANK TEST MONTHLY

UST Name: UNDERGROUND TANK 103036 T005

Last Update: 2012-11-02 14:17:38

Permit Number: 103036 Tank Type: SINGLE WALL

Additional Id: 5
Capacity Gallons: 4500
UST Contents: DIESEL
Other Content Info: DIESEL
Reg Status: REMOVED

 Remove Close Date:
 1986-11-08 00:00:00

 Year Installed:
 1977-01-01 00:00:00

 Pipe Type:
 Not reported

 Delivery System:
 Not reported

Monitor Code: 90

UST Monitor Method: NO MONITORING ALTERNATIVE SELECTED. VERIFY AND ENTER MONITORING

ALTERNATIVE DURING INSPECTION.

UST Name: UNDERGROUND TANK 103036 T006

Last Update: 2012-11-02 14:17:38

Permit Number: 103036
Tank Type: SINGLE WALL
Additional Id: 6

Capacity Gallons: 4500
UST Contents: DIESEL
Other Content Info: DIESEL
Reg Status: REMOVED

 Remove Close Date:
 1986-11-08 00:00:00

 Year Installed:
 1977-01-01 00:00:00

 Pipe Type:
 Not reported

 Delivery System:
 Not reported

Monitor Code: 90

UST Monitor Method: NO MONITORING ALTERNATIVE SELECTED. VERIFY AND ENTER MONITORING

ALTERNATIVE DURING INSPECTION.

Direction Distance

Elevation Site Database(s) EPA ID Number

KAMPS PROPANE INC DBA RAMONA ENERGY (Continued)

S104025589

EDR ID Number

UST Name: UNDERGROUND TANK 103036 T007

Last Update: 2012-11-02 14:17:38

Permit Number: 103036
Tank Type: SINGLE WALL
Additional Id: RT1204 DIESEL FUEL

Capacity Gallons: 8000 UST Contents: **DIESEL** Other Content Info: DIESEL Reg Status: **ACTIVE** Remove Close Date: Not reported Year Installed: 1969-01-01 00:00:00 Pipe Type: SINGLE WALL Delivery System: **PRESSURE**

Monitor Code: 13

UST Monitor Method: SW TANK W/ CERT ATG SW PRESSURE PIPE W/ SHUTOFF LLD + CERT ATG:

IN-TANK TEST MONTHLY, PIPE TEST ANN 0.1 G/HR OR MO 0.2 G/HR

UST Name: UNDERGROUND TANK 103036 T008

Last Update: 2012-11-02 14:17:38

Permit Number: 103036
Tank Type: SINGLE WALL

Additional Id: RT1204 UNLEADED FUEL

Capacity Gallons: 10000

UST Contents: REGULAR UNLEADED
Other Content Info: REGULAR UNLEADED

Reg Status: ACTIVE
Remove Close Date: Not reported
Year Installed: 1969-01-01 00:00:00

Pipe Type: SINGLE WALL
Delivery System: PRESSURE

Monitor Code: 13

UST Monitor Method: SW TANK W/ CERT ATG SW PRESSURE PIPE W/ SHUTOFF LLD + CERT ATG:

IN-TANK TEST MONTHLY, PIPE TEST ANN 0.1 G/HR OR MO 0.2 G/HR

UST Name: UNDERGROUND TANK 103036 T009

Last Update: 2012-11-02 14:17:38

Permit Number: 103036 Tank Type: SINGLE WALL

Additional Id: 9
Capacity Gallons: 10000
UST Contents: DIESEL
Other Content Info: DIESEL
Reg Status: REMOVED

 Remove Close Date:
 1988-09-13 00:00:00

 Year Installed:
 1969-01-01 00:00:00

 Pipe Type:
 LINED TRENCH

 Delivery System:
 PRESSURE

Monitor Code: 05

UST Monitor Method: SW TANK DW PIPE W/ POS SHUTOFF-ALARM ON LLD W/ SIRS:SIR ANALY

MONTHLY, TANK TEST BIENNIALLY, PIPE TEST ANN 0.1 G/HR OR MO 0.2 G/HR

UST Name: UNDERGROUND TANK 103036 T010

Last Update: 2012-11-02 14:17:38

Permit Number: 103036 Tank Type: SINGLE WALL

Additional Id: 10
Capacity Gallons: 6000

Direction Distance

Elevation Site Database(s) EPA ID Number

KAMPS PROPANE INC DBA RAMONA ENERGY (Continued)

S104025589

EDR ID Number

UST Contents: Not reported

Other Content Info: SEE FILE FOR CONTENTS

Reg Status: REMOVED

 Remove Close Date:
 1986-11-08 00:00:00

 Year Installed:
 1969-01-01 00:00:00

 Pipe Type:
 Not reported

 Delivery System:
 Not reported

Monitor Code: 90

UST Monitor Method: NO MONITORING ALTERNATIVE SELECTED. VERIFY AND ENTER MONITORING

ALTERNATIVE DURING INSPECTION.

UST Name: UNDERGROUND TANK 103036 T011

Last Update: 2012-11-02 14:17:38

Permit Number: 103036 Tank Type: SINGLE WALL

Additional Id: 11
Capacity Gallons: 5000
UST Contents: Not reported

Other Content Info: SEE FILE FOR CONTENTS

Reg Status: REMOVED

Remove Close Date: 1986-11-08 00:00:00 Year Installed: 1969-01-01 00:00:00

Pipe Type: Not reported Delivery System: Not reported

Monitor Code: 90

UST Monitor Method: NO MONITORING ALTERNATIVE SELECTED. VERIFY AND ENTER MONITORING

ALTERNATIVE DURING INSPECTION.

Name: PATRIOT PROPANE Address: 1000 OLIVE ST City,State,Zip: RAMONA, CA 92065

Permit Number: 211139 Business Type: 6HK18 EPA Id Number: Not reported APN: 281-122-03-00 Last HMMD Inspection: 09/01/2009 Facility Telephone: 760-789-7079 Permit Status: **CHNG** Permit Expiration: 08/31/2010 Date Last Updated: 11/02/2012

Facility Owner: MALCOLM BARRETT

Facility Mailing Address: PO BOX 2402
Facility Mailing City: PRESCOTT
Facility Mailing State: CA
Facility Mailing Zip: 86302
UST Owner: Not reported

Handle Regulated Hazmat:

Own Or Operate UST: Not reported

Subject To APSA:

Generate Haz Waste:

Treat Haz Waste:

Generate Medical Waste:

Not reported

Not reported

Not reported

Name: RAMONA OIL CO Address: 1000 OLIVE ST City,State,Zip: RAMONA, CA 92065

Direction Distance

Elevation Site Database(s) EPA ID Number

KAMPS PROPANE INC DBA RAMONA ENERGY (Continued)

S104025589

EDR ID Number

Permit Number: 208370 Business Type: 6HK78 EPA Id Number: CAL000

 EPA Id Number:
 CAL000264392

 APN:
 281-122-04-00

 Last HMMD Inspection:
 09/30/2009

 Facility Telephone:
 760-789-0410

 Permit Status:
 CHNG

 Permit Expiration:
 07/31/2010

 Date Last Updated:
 11/02/2012

Facility Owner: RAMONA ENERGY, INC

Facility Mailing Address: PO BOX 3959
Facility Mailing City: PRESCOTT

Facility Mailing State: AZ
Facility Mailing Zip: 92056

UST Owner: RAMONA ENERGY, INC DBA RAMONOA OIL CO

Handle Regulated Hazmat: Y
Own Or Operate UST: Y

Subject To APSA: Not reported

Generate Haz Waste: Y

Treat Haz Waste: Not reported Generate Medical Waste: Not reported

UST:

UST Name: UNDERGROUND TANK 103036 T001

Last Update: 2012-11-02 14:17:38

Permit Number: 208370
Tank Type: SINGLE WALL

Additional Id: RT1204 DIESEL FUEL/RT2681

Capacity Gallons: 8000 UST Contents: DIESEL

Other Content Info: RED DYE DIESEL

Reg Status:ACTIVERemove Close Date:Not reportedYear Installed:1979-01-01 00:00:00Pipe Type:DOUBLE WALLDelivery System:PRESSURE

Monitor Code: 15

UST Monitor Method: SW TANK DW PRESSURE PIPE W/ SHUTOFF AND ALARM ON LLD AND CERTIFIED

ATG: IN-TANK TEST MONTHLY

UST Name: UNDERGROUND TANK 103036 T002

Last Update: 2012-11-02 14:17:38

Permit Number: 208370
Tank Type: SINGLE WALL

Additional Id: RT1204 DIESEL FUEL/RT2681

Capacity Gallons: 8000 **UST Contents:** DIESEL Other Content Info: DIESEL **REMOVED** Reg Status: Not reported Remove Close Date: 1979-01-01 00:00:00 Year Installed: Pipe Type: **DOUBLE WALL** Delivery System: **PRESSURE** Monitor Code: 15

UST Monitor Method: SW TANK DW PRESSURE PIPE W/ SHUTOFF AND ALARM ON LLD AND CERTIFIED

ATG: IN-TANK TEST MONTHLY

UST Name: UNDERGROUND TANK 103036 T003

Direction Distance

Elevation Site Database(s) EPA ID Number

KAMPS PROPANE INC DBA RAMONA ENERGY (Continued)

S104025589

EDR ID Number

Last Update: 2012-11-02 14:17:38

Permit Number: 208370
Tank Type: SINGLE WALL

Additional Id: RT1204 UNLEADED FUEL/RT2681

Capacity Gallons: 8000

UST Contents: REGULAR UNLEADED Other Content Info: REGULAR UNLEADED

Reg Status: REMOVED
Remove Close Date: Not reported
Year Installed: 1979-01-01 00:00:00
Pipe Type: DOUBLE WALL
Delivery System: PRESSURE

Monitor Code: 15

UST Monitor Method: SW TANK DW PRESSURE PIPE W/ SHUTOFF AND ALARM ON LLD AND CERTIFIED

ATG: IN-TANK TEST MONTHLY

UST Name: UNDERGROUND TANK 103036 T004

Last Update: 2012-11-02 14:17:38

Permit Number: 208370
Tank Type: SINGLE WALL

Additional Id: RT1204 UNLEADED FUEL/RT2681

Capacity Gallons: 8000

UST Contents: PREMIUM UNLEADED
Other Content Info: PREMIUM UNLEADED

Reg Status: ACTIVE
Remove Close Date: Not reported
Year Installed: 1979-01-01 00:00:00
Pipe Type: DOUBLE WALL
Delivery System: PRESSURE

Monitor Code: 15

UST Monitor Method: SW TANK DW PRESSURE PIPE W/ SHUTOFF AND ALARM ON LLD AND CERTIFIED

ATG: IN-TANK TEST MONTHLY

UST Name: UNDERGROUND TANK 103036 T007

Last Update: 2012-11-02 14:17:38

Permit Number: 208370
Tank Type: SINGLE WALL
Additional Id: RT1204 DIESEL FUEL

Capacity Gallons: 8000 UST Contents: **DIESEL** Other Content Info: DIESEL Reg Status: **ACTIVE** Remove Close Date: Not reported Year Installed: 1969-01-01 00:00:00 Pipe Type: SINGLE WALL Delivery System: **PRESSURE**

Monitor Code: 13

UST Monitor Method: SW TANK W/ CERT ATG SW PRESSURE PIPE W/ SHUTOFF LLD + CERT ATG:

IN-TANK TEST MONTHLY, PIPE TEST ANN 0.1 G/HR OR MO 0.2 G/HR

UST Name: UNDERGROUND TANK 103036 T008

Last Update: 2012-11-02 14:17:38

Permit Number: 208370
Tank Type: SINGLE WALL

Additional Id: RT1204 UNLEADED FUEL

Capacity Gallons: 10000

UST Contents: REGULAR UNLEADED

Direction Distance

Elevation Site Database(s) EPA ID Number

KAMPS PROPANE INC DBA RAMONA ENERGY (Continued)

S104025589

EDR ID Number

Other Content Info: REGULAR UNLEADED

Reg Status: ACTIVE
Remove Close Date: Not reported
Year Installed: 1969-01-01 00:00:00
Pipe Type: SINGLE WALL
Delivery System: PRESSURE

Monitor Code: 13

UST Monitor Method: SW TANK W/ CERT ATG SW PRESSURE PIPE W/ SHUTOFF LLD + CERT ATG:

IN-TANK TEST MONTHLY, PIPE TEST ANN 0.1 G/HR OR MO 0.2 G/HR

 Name:
 RAMONA OIL CO

 Address:
 1000 OLIVE ST

 City, State, Zip:
 RAMONA, CA 92065

 Permit Number:
 208370

 Business Type:
 6HK78

 EPA Id Number:
 CAL000264392

 APN:
 281-122-04-00

 Last HMMD Inspection:
 09/30/2009

Facility Telephone: 760-789-0410
Permit Status: CHNG
Permit Expiration: 07/31/2010
Date Last Updated: 11/02/2012

Facility Owner: RAMONA ENERGY, INC

Facility Mailing Address: PO BOX 3959
Facility Mailing City: PRESCOTT
Facility Mailing State: AZ

Facility Mailing State: AZ
Facility Mailing Zip: 92056

UST Owner: RAMONA ENERGY, INC DBA RAMONOA OIL CO

Handle Regulated Hazmat: Y
Own Or Operate UST: Y

Subject To APSA: Not reported

Generate Haz Waste: Y

Treat Haz Waste: Not reported Generate Medical Waste: Not reported

UST:

UST Name: UNDERGROUND TANK 103036 T001

Last Update: 2012-11-02 14:17:38

Permit Number: 208370
Tank Type: SINGLE WALL

Additional Id: RT1204 DIESEL FUEL/RT2681

Capacity Gallons: 8000 UST Contents: DIESEL

Other Content Info: RED DYE DIESEL

Reg Status: ACTIVE
Remove Close Date: Not reported
Year Installed: 1979-01-01 00:00:00
Pipe Type: DOUBLE WALL
Delivery System: PRESSURE

Monitor Code: 15

UST Monitor Method: SW TANK DW PRESSURE PIPE W/ SHUTOFF AND ALARM ON LLD AND CERTIFIED

ATG: IN-TANK TEST MONTHLY

UST Name: UNDERGROUND TANK 103036 T002

Last Update: 2012-11-02 14:17:38

Permit Number: 208370
Tank Type: SINGLE WALL

Direction Distance

Elevation Site Database(s) EPA ID Number

KAMPS PROPANE INC DBA RAMONA ENERGY (Continued)

S104025589

EDR ID Number

Additional Id: RT1204 DIESEL FUEL/RT2681

Capacity Gallons: 8000 **UST Contents:** DIESEL Other Content Info: DIESEL Reg Status: **REMOVED** Remove Close Date: Not reported Year Installed: 1979-01-01 00:00:00 DOUBLE WALL Pipe Type: Delivery System: **PRESSURE**

Monitor Code: 15

UST Monitor Method: SW TANK DW PRESSURE PIPE W/ SHUTOFF AND ALARM ON LLD AND CERTIFIED

ATG: IN-TANK TEST MONTHLY

UST Name: UNDERGROUND TANK 103036 T003

Last Update: 2012-11-02 14:17:38

Permit Number: 208370
Tank Type: SINGLE WALL

Additional Id: RT1204 UNLEADED FUEL/RT2681

Capacity Gallons: 8000

UST Contents: REGULAR UNLEADED
Other Content Info: REGULAR UNLEADED

Reg Status: REMOVED
Remove Close Date: Not reported
Year Installed: 1979-01-01 00:00:00
Pipe Type: DOUBLE WALL
Delivery System: PRESSURE

Monitor Code: 15

UST Monitor Method: SW TANK DW PRESSURE PIPE W/ SHUTOFF AND ALARM ON LLD AND CERTIFIED

ATG: IN-TANK TEST MONTHLY

UST Name: UNDERGROUND TANK 103036 T004

Last Update: 2012-11-02 14:17:38

Permit Number: 208370
Tank Type: SINGLE WALL

Additional Id: RT1204 UNLEADED FUEL/RT2681

Capacity Gallons: 8000

UST Contents: PREMIUM UNLEADED
Other Content Info: PREMIUM UNLEADED

Reg Status: ACTIVE
Remove Close Date: Not reported
Year Installed: 1979-01-01 00:00:00
Pipe Type: DOUBLE WALL
Delivery System: PRESSURE

Monitor Code: 15

UST Monitor Method: SW TANK DW PRESSURE PIPE W/ SHUTOFF AND ALARM ON LLD AND CERTIFIED

ATG: IN-TANK TEST MONTHLY

UST Name: UNDERGROUND TANK 103036 T007

Last Update: 2012-11-02 14:17:38

Permit Number: 208370
Tank Type: SINGLE WALL

Additional Id: RT1204 DIESEL FUEL

Capacity Gallons: 8000
UST Contents: DIESEL
Other Content Info: DIESEL
Reg Status: ACTIVE
Remove Close Date: Not reported

MAP FINDINGS Map ID

Direction Distance

EDR ID Number Elevation Site Database(s) **EPA ID Number**

KAMPS PROPANE INC DBA RAMONA ENERGY (Continued)

S104025589

Year Installed: 1969-01-01 00:00:00 SINGLE WALL Pipe Type: Delivery System: **PRESSURE**

Monitor Code: 13

UST Monitor Method: SW TANK W/ CERT ATG SW PRESSURE PIPE W/ SHUTOFF LLD + CERT ATG:

IN-TANK TEST MONTHLY, PIPE TEST ANN 0.1 G/HR OR MO 0.2 G/HR

UST Name: UNDERGROUND TANK 103036 T008

2012-11-02 14:17:38 Last Update:

Permit Number: 208370 Tank Type: SINGLE WALL

Additional Id: RT1204 UNLEADED FUEL

Capacity Gallons: 10000

UST Contents: REGULAR UNLEADED REGULAR UNLEADED Other Content Info:

Reg Status: **ACTIVE** Remove Close Date: Not reported 1969-01-01 00:00:00 Year Installed: Pipe Type: SINGLE WALL Delivery System: **PRESSURE** Monitor Code: 13

SW TANK W/ CERT ATG SW PRESSURE PIPE W/ SHUTOFF LLD + CERT ATG: UST Monitor Method:

IN-TANK TEST MONTHLY, PIPE TEST ANN 0.1 G/HR OR MO 0.2 G/HR

Name: KAMPS PROPANE INC DBA RAMONA ENERGY

Address: 1000 OLIVE ST City, State, Zip: RAMONA, CA 92065

Permit Number: 212799 Business Type: 6HK78 EPA Id Number: CAL002704999 APN: 281-122-04-00 Last HMMD Inspection: 09/26/2012 Facility Telephone: 760-789-0410

Permit Status: **OPEN** Permit Expiration: 01/31/2013 Date Last Updated: 11/02/2012 Facility Owner: JOHN KAMPS Facility Mailing Address: 1915 MOFFAT BLVD

Facility Mailing City: MANTECA Facility Mailing State: CA Facility Mailing Zip: 95336

UST Owner: KAMPS PROPANE INC

Handle Regulated Hazmat: Own Or Operate UST: Υ

Subject To APSA: Not reported

Generate Haz Waste:

Treat Haz Waste: Not reported Generate Medical Waste: Not reported

Inventory Active Permits (not SQG Medical): Permit Number: 212799 Update Date: 11/02/2012 Case Number: 684-76-346 Name: DIESEL

Other Information: UNDERGROUND TANK 103036 T001

Material Waste: Material Hazardous Categories 1: **FIRE**

Direction Distance

Elevation Site Database(s) EPA ID Number

KAMPS PROPANE INC DBA RAMONA ENERGY (Continued)

S104025589

EDR ID Number

Hazardous Categories 2: Not reported

 Permit Number:
 212799

 Update Date:
 11/02/2012

 Case Number:
 8002-05-9

 Name:
 DIESEL

Other Information: UNDERGROUND TANK 103036 T007

Material Waste: Material Hazardous Categories 1: FIRE Hazardous Categories 2: Not reported

Permit Number: 212799
Update Date: 11/02/2012
Case Number: MIXTURE

Name: PETROLEUM DISTILLATE

Other Information: MOTOR OIL
Material Waste: Material
Hazardous Categories 1: FIRE
Hazardous Categories 2: ACUTE

Permit Number: 212799
Update Date: 11/02/2012
Case Number: 74-98-6
Name: PROPANE
Other Information: Not reported
Material Waste: Material
Hazardous Categories 1: FIRE

Hazardous Categories 2: PRESSURE RELEASE

 Permit Number:
 212799

 Update Date:
 11/02/2012

 Case Number:
 8006-61-9

Name: REGULAR UNLEADED

Other Information: UNDERGROUND TANK 103036 T004 UNLEADED FUEL

Material Waste: Material Hazardous Categories 1: FIRE Hazardous Categories 2: Not reported

 Permit Number:
 212799

 Update Date:
 11/02/2012

 Case Number:
 8006-61-9

Name: REGULAR UNLEADED

Other Information: UNDERGROUND TANK 103036 T008 UNLEADED FUEL

Material Waste: Material
Hazardous Categories 1: FIRE
Hazardous Categories 2: Not reported

Violations Active Permits:

 Permit Number:
 212799

 Update Date:
 11/02/2012

 Inspection Date:
 09/28/2010

 Violation Code:
 6HV3102

Violation: OPER. PERMIT NOT CURRENT/ONSITE

Violation Citation: Current Operating Permit not available at facility. 25284(a),

25286(a); 2712(i); 68.1003

Activity: ACTIVE

MAP FINDINGS Map ID

Direction Distance

EDR ID Number Elevation Site Database(s) **EPA ID Number**

KAMPS PROPANE INC DBA RAMONA ENERGY (Continued)

S104025589

Permit Number: 212799 Update Date: 11/02/2012 Inspection Date: 09/28/2010 Violation Code: 6HV3158

ALL OPERATING CONDITIONS NOT MET Violation: Violation Citation: All permit operating conditions not met. 25284; 2712

Activity: **ACTIVE**

Permit Number: 212799 Update Date: 11/02/2012 Inspection Date: 09/28/2010 Violation Code: 6HV3152

ALL MAINT/MONITOR RECORDS NOT AVAILABLE Violation:

Violation Citation: All maintenance/monitoring/calibration/ repair records not available.

25293; 2712 (b)

Activity: **ACTIVE**

Permit Number: 212799 Update Date: 11/02/2012 Inspection Date: 09/28/2010 Violation Code: 6HV3411

LLD NOT INSTALLED/NOT FUNCTIONAL Violation:

Violation Citation: DOUBLE WALLED PRESSURIZED PIPING-Including Under Dispenser Containment

(UDC):Line leak detector is not installed, not functional, or not

tested. 2636(f)(2), 25284.1(a)(4)(C), 2641(j)

Activity: **ACTIVE**

Permit Number: 212799 Update Date: 11/02/2012 Inspection Date: 09/28/2010 Violation Code: 6HV0132

Violation: EPA ID NUMBER NOT OBTAINED/MAINTAINED

Violation Citation: Generator of hazardous waste has not obtained/maintained an EPA

identification number. CCR 66262.12(a)

Activity: **ACTIVE**

Permit Number: 212799 Update Date: 11/02/2012 Inspection Date: 09/28/2010 Violation Code: 6HV0224

MISMANAGED EMPTY CONTAINERS >5GALS. Violation:

Failed to mark date on empty container larger than 5 gallons and/or Violation Citation:

manage it within one year. 66261.7(e) & (f).

Activity: **ACTIVE**

Permit Number: 212799 Update Date: 11/02/2012 Inspection Date: 09/28/2010 Violation Code: 6HV0225

ACCUMULATED HW>180 OR >270 DAYS Violation:

Violation Citation: Accumulated waste too long (>180 or 270 days), 66262.34(d), CFR

262.34(e)&(f), &/or 25201(a) [>90 days for AHW waste]

Activity: **ACTIVE**

Permit Number: 212799 Update Date: 11/02/2012 Inspection Date: 09/28/2011

Direction Distance

Elevation Site Database(s) EPA ID Number

KAMPS PROPANE INC DBA RAMONA ENERGY (Continued)

S104025589

EDR ID Number

Violation Code: 6HV3261

Violation: DISPENSER CONTAINMENT NOT DRY

Violation Citation: Dispenser containment not free of liquid. 2631(d)(4)

Activity: ACTIVE

 Permit Number:
 212799

 Update Date:
 11/02/2012

 Inspection Date:
 09/28/2011

 Violation Code:
 6HV3261

Violation: DISPENSER CONTAINMENT NOT DRY

Violation Citation: Dispenser containment not free of liquid. 2631(d)(4)

Activity: ACTIVE

 Permit Number:
 212799

 Update Date:
 11/02/2012

 Inspection Date:
 09/28/2011

 Violation Code:
 6HV3104

Violation: FORMS A & B NOT AVAIL./SUBMITTED

Violation Citation: CUPA UST form(s) A and/or B not available/complete/submitted to HMD.

25286(a); 2711

Activity: ACTIVE

 Permit Number:
 212799

 Update Date:
 11/02/2012

 Inspection Date:
 09/28/2011

 Violation Code:
 6HV3105

Violation: NO CURRENT FINANCIAL RESPONSIBILITY

Violation Citation: Current evidence of financial responsibility not available.

25292.2(a), 25299.33; 2809

Activity: ACTIVE

 Permit Number:
 212799

 Update Date:
 11/02/2012

 Inspection Date:
 09/28/2011

 Violation Code:
 6HV1009

Violation: HMBP: INADEQUATE SITE MAP

Violation Citation: Business Plan does not have a site map which provides sufficient or

complete information for emergency response agencies. HSC 25509(a)(5)

& 25505(a)(2)

Activity: ACTIVE

 Permit Number:
 212799

 Update Date:
 11/02/2012

 Inspection Date:
 09/28/2011

 Violation Code:
 6HV0224

Violation: MISMANAGED EMPTY CONTAINERS >5GALS.

Violation Citation: Failed to mark date on empty container larger than 5 gallons and/or

manage it within one year. 66261.7(e) & (f).

Activity: ACTIVE

UST:

UST Name: UNDERGROUND TANK 103036 T001

Last Update: 2012-11-02 14:17:38

Permit Number: 212799
Tank Type: SINGLE WALL

Additional Id: RT1204 DIESEL FUEL/RT2681

Capacity Gallons: 8000

Direction Distance

Elevation Site Database(s) EPA ID Number

KAMPS PROPANE INC DBA RAMONA ENERGY (Continued)

S104025589

EDR ID Number

UST Contents: DIESEL

Other Content Info: RED DYE DIESEL

Reg Status: ACTIVE Remove Close Date: Not reported

Year Installed: 1979-01-01 00:00:00
Pipe Type: DOUBLE WALL
Delivery System: PRESSURE

Monitor Code: 15

UST Monitor Method: SW TANK DW PRESSURE PIPE W/ SHUTOFF AND ALARM ON LLD AND CERTIFIED

ATG: IN-TANK TEST MONTHLY

UST Name: UNDERGROUND TANK 103036 T002

Last Update: 2012-11-02 14:17:38

Permit Number: 212799
Tank Type: SINGLE WALL

Additional Id: RT1204 DIESEL FUEL/RT2681/AT5482

Capacity Gallons: 8000
UST Contents: DIESEL
Other Content Info: DIESEL
Reg Status: REMOVED

 Remove Close Date:
 2010-12-01 00:00:00

 Year Installed:
 1979-01-01 00:00:00

 Pipe Type:
 DOUBLE WALL

 Delivery System:
 PRESSURE

Monitor Code: 15

UST Monitor Method: SW TANK DW PRESSURE PIPE W/ SHUTOFF AND ALARM ON LLD AND CERTIFIED

ATG: IN-TANK TEST MONTHLY

UST Name: UNDERGROUND TANK 103036 T003

Last Update: 2012-11-02 14:17:38

Permit Number: 212799
Tank Type: SINGLE WALL

Additional Id: RT1204 UNLEADED FUEL/RT2681/AT5482

Capacity Gallons: 8000

UST Contents: REGULAR UNLEADED
Other Content Info: REGULAR UNLEADED

Reg Status: REMOVED

 Remove Close Date:
 2010-12-01 00:00:00

 Year Installed:
 1979-01-01 00:00:00

 Pipe Type:
 DOUBLE WALL

 Delivery System:
 PRESSURE

Monitor Code: 15

UST Monitor Method: SW TANK DW PRESSURE PIPE W/ SHUTOFF AND ALARM ON LLD AND CERTIFIED

ATG: IN-TANK TEST MONTHLY

UST Name: UNDERGROUND TANK 103036 T004

Last Update: 2012-11-02 14:17:38 Permit Number: 212799

Tank Type: SINGLE WALL
Additional Id: RT1204 UNLEADED FUEL/RT2681

Capacity Gallons: 8000

UST Contents: PREMIUM UNLEADED
Other Content Info: PREMIUM UNLEADED

Reg Status: ACTIVE
Remove Close Date: Not reported
Year Installed: 1979-01-01 00:00:00
Pipe Type: DOUBLE WALL

Direction Distance

Elevation Site Database(s) EPA ID Number

KAMPS PROPANE INC DBA RAMONA ENERGY (Continued)

S104025589

EDR ID Number

Delivery System: PRESSURE

Monitor Code: 15

UST Monitor Method: SW TANK DW PRESSURE PIPE W/ SHUTOFF AND ALARM ON LLD AND CERTIFIED

ATG: IN-TANK TEST MONTHLY

UST Name: UNDERGROUND TANK 103036 T007

Last Update: 2012-11-02 14:17:38

Permit Number: 212799
Tank Type: SINGLE WALL
Additional Id: RT1204 DIESEL FUEL

Capacity Gallons: 8000 **UST Contents:** DIESEL Other Content Info: DIESEL Reg Status: **ACTIVE** Remove Close Date: Not reported 1969-01-01 00:00:00 Year Installed: Pipe Type: DOUBLE WALL **PRESSURE** Delivery System:

Monitor Code: 13

UST Monitor Method: SW TANK W/ CERT ATG SW PRESSURE PIPE W/ SHUTOFF LLD + CERT ATG:

IN-TANK TEST MONTHLY, PIPE TEST ANN 0.1 G/HR OR MO 0.2 G/HR

UST Name: UNDERGROUND TANK 103036 T008

Last Update: 2012-11-02 14:17:38

Permit Number: 212799
Tank Type: SINGLE WALL

Additional Id: RT1204 UNLEADED FUEL

Capacity Gallons: 8000

UST Contents: REGULAR UNLEADED
Other Content Info: REGULAR UNLEADED
Reg Status: ACTIVE

Remove Close Date: Not reported
Year Installed: 1969-01-01 00:00:00
Pipe Type: DOUBLE WALL
Delivery System: PRESSURE

Monitor Code: 13

UST Monitor Method: SW TANK W/ CERT ATG SW PRESSURE PIPE W/ SHUTOFF LLD + CERT ATG:

IN-TANK TEST MONTHLY, PIPE TEST ANN 0.1 G/HR OR MO 0.2 G/HR

Name: KAMPS PROPANE INC DBA RAMONA ENERGY

Address: 1000 OLIVE ST City,State,Zip: RAMONA, CA 92065

Permit Number: 212799 Business Type: 6HK78

EPA Id Number: CAL002704999 APN: 281-122-04-00 Last HMMD Inspection: 09/26/2012 Facility Telephone: 760-789-0410 Permit Status: **OPEN** Permit Expiration: 01/31/2013 Date Last Updated: 11/02/2012 Facility Owner: JOHN KAMPS Facility Mailing Address: 1915 MOFFAT BLVD

Facility Mailing City: MANTECA
Facility Mailing State: CA
Facility Mailing Zip: 95336

MAP FINDINGS Map ID

Direction Distance

EDR ID Number Elevation Site Database(s) **EPA ID Number**

KAMPS PROPANE INC DBA RAMONA ENERGY (Continued)

KAMPS PROPANE INC

Handle Regulated Hazmat: Own Or Operate UST: Υ

UST Owner:

Subject To APSA: Not reported

Generate Haz Waste:

Treat Haz Waste: Not reported Generate Medical Waste: Not reported

Inventory Active Permits (not SQG Medical): Permit Number: 212799

Update Date: 11/02/2012 Case Number: 684-76-346 Name: **DIESEL**

Other Information: UNDERGROUND TANK 103036 T001

Material Waste: Material Hazardous Categories 1: **FIRE** Hazardous Categories 2: Not reported

Permit Number: 212799 Update Date: 11/02/2012 Case Number: 8002-05-9 Name: DIESEL

Other Information: UNDERGROUND TANK 103036 T007

Material Waste: Material Hazardous Categories 1: **FIRE** Hazardous Categories 2: Not reported

Permit Number: 212799 Update Date: 11/02/2012 Case Number: **MIXTURE**

PETROLEUM DISTILLATE Name:

Other Information: MOTOR OIL Material Waste: Material Hazardous Categories 1: **FIRE ACUTE** Hazardous Categories 2:

Permit Number: 212799 11/02/2012 Update Date: Case Number: 74-98-6 **PROPANE** Name: Other Information: Not reported Material Waste: Material Hazardous Categories 1:

Hazardous Categories 2: PRESSURE RELEASE

Permit Number: 212799 Update Date: 11/02/2012 Case Number: 8006-61-9

REGULAR UNLEADED Name:

UNDERGROUND TANK 103036 T004 UNLEADED FUEL Other Information:

Material Waste: Material Hazardous Categories 1: **FIRE** Hazardous Categories 2: Not reported

Permit Number: 212799 Update Date: 11/02/2012 Case Number: 8006-61-9

REGULAR UNLEADED Name:

S104025589

Direction Distance

Elevation Site Database(s) EPA ID Number

KAMPS PROPANE INC DBA RAMONA ENERGY (Continued)

S104025589

EDR ID Number

Other Information: UNDERGROUND TANK 103036 T008 UNLEADED FUEL

Material Waste: Material
Hazardous Categories 1: FIRE
Hazardous Categories 2: Not reported

Violations Active Permits:

 Permit Number:
 212799

 Update Date:
 11/02/2012

 Inspection Date:
 09/28/2010

 Violation Code:
 6HV3102

Violation: OPER. PERMIT NOT CURRENT/ONSITE

Violation Citation: Current Operating Permit not available at facility. 25284(a),

25286(a); 2712(i); 68.1003

Activity: ACTIVE

 Permit Number:
 212799

 Update Date:
 11/02/2012

 Inspection Date:
 09/28/2010

 Violation Code:
 6HV3158

Violation: ALL OPERATING CONDITIONS NOT MET
Violation Citation: All permit operating conditions not met. 25284; 2712

Activity: ACTIVE

 Permit Number:
 212799

 Update Date:
 11/02/2012

 Inspection Date:
 09/28/2010

 Violation Code:
 6HV3152

Violation: ALL MAINT/MONITOR RECORDS NOT AVAILABLE

Violation Citation: All maintenance/monitoring/calibration/ repair records not available.

25293; 2712 (b)

Activity: ACTIVE

 Permit Number:
 212799

 Update Date:
 11/02/2012

 Inspection Date:
 09/28/2010

 Violation Code:
 6HV3411

Violation: LLD NOT INSTALLED/NOT FUNCTIONAL

Violation Citation: DOUBLE WALLED PRESSURIZED PIPING-Including Under Dispenser Containment

(UDC):Line leak detector is not installed, not functional, or not

tested. 2636(f)(2), 25284.1(a)(4)(C), 2641(j)

Activity: ACTIVE

 Permit Number:
 212799

 Update Date:
 11/02/2012

 Inspection Date:
 09/28/2010

 Violation Code:
 6HV0132

Violation: EPA ID NUMBER NOT OBTAINED/MAINTAINED

Violation Citation: Generator of hazardous waste has not obtained/maintained an EPA

identification number. CCR 66262.12(a)

Activity: ACTIVE

 Permit Number:
 212799

 Update Date:
 11/02/2012

 Inspection Date:
 09/28/2010

 Violation Code:
 6HV0224

Violation: MISMANAGED EMPTY CONTAINERS >5GALS.

Violation Citation: Failed to mark date on empty container larger than 5 gallons and/or

Direction Distance

Elevation Site Database(s) EPA ID Number

KAMPS PROPANE INC DBA RAMONA ENERGY (Continued)

S104025589

EDR ID Number

manage it within one year. 66261.7(e) & (f).

Activity: ACTIVE

 Permit Number:
 212799

 Update Date:
 11/02/2012

 Inspection Date:
 09/28/2010

 Violation Code:
 6HV0225

Violation: ACCUMULATED HW>180 OR >270 DAYS

Violation Citation: Accumulated waste too long (>180 or 270 days). 66262.34(d), CFR

262.34(e)&(f), &/or 25201(a) [>90 days for AHW waste]

Activity: ACTIVE

 Permit Number:
 212799

 Update Date:
 11/02/2012

 Inspection Date:
 09/28/2011

 Violation Code:
 6HV3261

Violation: DISPENSER CONTAINMENT NOT DRY

Violation Citation: Dispenser containment not free of liquid. 2631(d)(4)

Activity: ACTIVE

 Permit Number:
 212799

 Update Date:
 11/02/2012

 Inspection Date:
 09/28/2011

 Violation Code:
 6HV3261

Violation: DISPENSER CONTAINMENT NOT DRY

Violation Citation: Dispenser containment not free of liquid. 2631(d)(4)

Activity: ACTIVE

 Permit Number:
 212799

 Update Date:
 11/02/2012

 Inspection Date:
 09/28/2011

 Violation Code:
 6HV3104

Violation: FORMS A & B NOT AVAIL./SUBMITTED

Violation Citation: CUPA UST form(s) A and/or B not available/complete/submitted to HMD.

25286(a); 2711

Activity: ACTIVE

 Permit Number:
 212799

 Update Date:
 11/02/2012

 Inspection Date:
 09/28/2011

 Violation Code:
 6HV3105

Violation: NO CURRENT FINANCIAL RESPONSIBILITY

Violation Citation: Current evidence of financial responsibility not available.

25292.2(a), 25299.33; 2809

Activity: ACTIVE

 Permit Number:
 212799

 Update Date:
 11/02/2012

 Inspection Date:
 09/28/2011

 Violation Code:
 6HV1009

Violation: HMBP: INADEQUATE SITE MAP

Violation Citation: Business Plan does not have a site map which provides sufficient or

complete information for emergency response agencies. HSC 25509(a)(5)

& 25505(a)(2)

Activity: ACTIVE

Permit Number: 212799

Direction Distance

Elevation Site Database(s) EPA ID Number

KAMPS PROPANE INC DBA RAMONA ENERGY (Continued)

S104025589

EDR ID Number

Update Date: 11/02/2012 Inspection Date: 09/28/2011 Violation Code: 6HV0224

Violation: MISMANAGED EMPTY CONTAINERS >5GALS.

Violation Citation: Failed to mark date on empty container larger than 5 gallons and/or

manage it within one year. 66261.7(e) & (f).

Activity: ACTIVE

UST:

UST Name: UNDERGROUND TANK 103036 T001

Last Update: 2012-11-02 14:17:38

Permit Number: 212799
Tank Type: SINGLE WALL

Additional Id: RT1204 DIESEL FUEL/RT2681

Capacity Gallons: 8000 UST Contents: DIESEL

Other Content Info: RED DYE DIESEL

Reg Status: ACTIVE
Remove Close Date: Not reported
Year Installed: 1979-01-01 00:00:00
Pipe Type: DOUBLE WALL
Delivery System: PRESSURE

Monitor Code: 15

UST Monitor Method: SW TANK DW PRESSURE PIPE W/ SHUTOFF AND ALARM ON LLD AND CERTIFIED

ATG: IN-TANK TEST MONTHLY

UST Name: UNDERGROUND TANK 103036 T002

Last Update: 2012-11-02 14:17:38

Permit Number: 212799
Tank Type: SINGLE WALL

Additional Id: RT1204 DIESEL FUEL/RT2681/AT5482

Capacity Gallons: 8000
UST Contents: DIESEL
Other Content Info: DIESEL
Reg Status: REMOVED

 Remove Close Date:
 2010-12-01 00:00:00

 Year Installed:
 1979-01-01 00:00:00

 Pipe Type:
 DOUBLE WALL

 Delivery System:
 PRESSURE

Monitor Code: 15

UST Monitor Method: SW TANK DW PRESSURE PIPE W/ SHUTOFF AND ALARM ON LLD AND CERTIFIED

ATG: IN-TANK TEST MONTHLY

UST Name: UNDERGROUND TANK 103036 T003

Last Update: 2012-11-02 14:17:38

Permit Number: 212799
Tank Type: SINGLE WALL

Additional Id: RT1204 UNLEADED FUEL/RT2681/AT5482

Capacity Gallons: 8000

UST Contents: REGULAR UNLEADED
Other Content Info: REGULAR UNLEADED

Reg Status: REMOVED

 Remove Close Date:
 2010-12-01 00:00:00

 Year Installed:
 1979-01-01 00:00:00

 Pipe Type:
 DOUBLE WALL

 Delivery System:
 PRESSURE

Monitor Code: 15

MAP FINDINGS Map ID

Direction Distance

Elevation Site Database(s) **EPA ID Number**

KAMPS PROPANE INC DBA RAMONA ENERGY (Continued)

S104025589

EDR ID Number

SW TANK DW PRESSURE PIPE W/ SHUTOFF AND ALARM ON LLD AND CERTIFIED **UST Monitor Method:**

ATG: IN-TANK TEST MONTHLY

UST Name: UNDERGROUND TANK 103036 T004

Last Update: 2012-11-02 14:17:38

Permit Number: 212799 Tank Type: SINGLE WALL

Additional Id: RT1204 UNLEADED FUEL/RT2681

Capacity Gallons: 8000

UST Contents: PREMIUM UNLEADED Other Content Info: PREMIUM UNLEADED

Reg Status: **ACTIVE** Remove Close Date: Not reported Year Installed: 1979-01-01 00:00:00 **DOUBLE WALL** Pipe Type: Delivery System: **PRESSURE** Monitor Code:

SW TANK DW PRESSURE PIPE W/ SHUTOFF AND ALARM ON LLD AND CERTIFIED **UST Monitor Method:**

ATG: IN-TANK TEST MONTHLY

UST Name: UNDERGROUND TANK 103036 T007

15

Last Update: 2012-11-02 14:17:38

Permit Number: 212799

Tank Type: SINGLE WALL

RT1204 DIESEL FUEL Additional Id:

Capacity Gallons: 8000 **UST Contents:** DIESEL Other Content Info: DIESEL Reg Status: **ACTIVE** Remove Close Date: Not reported Year Installed: 1969-01-01 00:00:00 Pipe Type: DOUBLE WALL Delivery System: **PRESSURE**

Monitor Code:

SW TANK W/ CERT ATG SW PRESSURE PIPE W/ SHUTOFF LLD + CERT ATG: **UST Monitor Method:**

IN-TANK TEST MONTHLY, PIPE TEST ANN 0.1 G/HR OR MO 0.2 G/HR

UST Name: UNDERGROUND TANK 103036 T008

Last Update: 2012-11-02 14:17:38

Permit Number: 212799 Tank Type: SINGLE WALL

Additional Id: RT1204 UNLEADED FUEL

Capacity Gallons: 8000

UST Contents: REGULAR UNLEADED Other Content Info: **REGULAR UNLEADED**

Reg Status: **ACTIVE** Remove Close Date: Not reported 1969-01-01 00:00:00 Year Installed: Pipe Type: DOUBLE WALL Delivery System: **PRESSURE**

Monitor Code:

SW TANK W/ CERT ATG SW PRESSURE PIPE W/ SHUTOFF LLD + CERT ATG: **UST Monitor Method:**

IN-TANK TEST MONTHLY, PIPE TEST ANN 0.1 G/HR OR MO 0.2 G/HR

Name: KAMPS PROPANE INC DBA RAMONA ENERGY

Address: 1000 OLIVE ST

MAP FINDINGS Map ID

Direction Distance

EDR ID Number Elevation Site Database(s) **EPA ID Number**

1915 MOFFAT BLVD

KAMPS PROPANE INC DBA RAMONA ENERGY (Continued)

City, State, Zip: RAMONA, CA 92065

Permit Number: 212799 Business Type: 6HK78 EPA Id Number: CAL002704999 APN: 281-122-04-00 Last HMMD Inspection: 09/26/2012 Facility Telephone: 760-789-0410 Permit Status: **OPEN** Permit Expiration: 01/31/2013 Date Last Updated: 11/02/2012 Facility Owner: JOHN KAMPS Facility Mailing Address:

Facility Mailing City: MANTECA Facility Mailing State: CA Facility Mailing Zip: 95336

UST Owner: KAMPS PROPANE INC

Handle Regulated Hazmat: Own Or Operate UST: Υ

Subject To APSA: Not reported

Generate Haz Waste:

Treat Haz Waste: Not reported Generate Medical Waste: Not reported

Inventory Active Permits (not SQG Medical): Permit Number: 212799 Update Date: 11/02/2012 Case Number: 684-76-346 Name: DIESEL

Other Information: UNDERGROUND TANK 103036 T001

Material Waste: Material Hazardous Categories 1: **FIRE** Hazardous Categories 2: Not reported

Permit Number: 212799 Update Date: 11/02/2012 Case Number: 8002-05-9 Name: **DIESEL**

Other Information: UNDERGROUND TANK 103036 T007

Material Waste: Material Hazardous Categories 1: **FIRE** Hazardous Categories 2: Not reported

Permit Number: 212799 Update Date: 11/02/2012 Case Number: **MIXTURE**

PETROLEUM DISTILLATE Name:

Other Information: MOTOR OIL Material Waste: Material Hazardous Categories 1: **FIRE** Hazardous Categories 2: **ACUTE**

Permit Number: 212799 Update Date: 11/02/2012 Case Number: 74-98-6 **PROPANE** Name: Other Information: Not reported Material Waste: Material Hazardous Categories 1: **FIRE**

S104025589

Direction Distance

Elevation Site Database(s) EPA ID Number

KAMPS PROPANE INC DBA RAMONA ENERGY (Continued)

S104025589

EDR ID Number

Hazardous Categories 2: PRESSURE RELEASE

 Permit Number:
 212799

 Update Date:
 11/02/2012

 Case Number:
 8006-61-9

Name: REGULAR UNLEADED

Other Information: UNDERGROUND TANK 103036 T004 UNLEADED FUEL

Material Waste: Material Hazardous Categories 1: FIRE Hazardous Categories 2: Not reported

 Permit Number:
 212799

 Update Date:
 11/02/2012

 Case Number:
 8006-61-9

Name: REGULAR UNLEADED

Other Information: UNDERGROUND TANK 103036 T008 UNLEADED FUEL

Material Waste: Material Hazardous Categories 1: FIRE Hazardous Categories 2: Not reported

Violations Active Permits:

 Permit Number:
 212799

 Update Date:
 11/02/2012

 Inspection Date:
 09/28/2010

 Violation Code:
 6HV3102

Violation: OPER. PERMIT NOT CURRENT/ONSITE

Violation Citation: Current Operating Permit not available at facility. 25284(a),

25286(a); 2712(i); 68.1003

Activity: ACTIVE

 Permit Number:
 212799

 Update Date:
 11/02/2012

 Inspection Date:
 09/28/2010

 Violation Code:
 6HV3158

Violation: ALL OPERATING CONDITIONS NOT MET
Violation Citation: All permit operating conditions not met. 25284; 2712

Activity: ACTIVE

 Permit Number:
 212799

 Update Date:
 11/02/2012

 Inspection Date:
 09/28/2010

 Violation Code:
 6HV3152

Violation: ALL MAINT/MONITOR RECORDS NOT AVAILABLE

Violation Citation: All maintenance/monitoring/calibration/ repair records not available.

25293; 2712 (b)

Activity: ACTIVE

 Permit Number:
 212799

 Update Date:
 11/02/2012

 Inspection Date:
 09/28/2010

 Violation Code:
 6HV3411

Violation: LLD NOT INSTALLED/NOT FUNCTIONAL

Violation Citation: DOUBLE WALLED PRESSURIZED PIPING-Including Under Dispenser Containment

(UDC):Line leak detector is not installed, not functional, or not

tested. 2636(f)(2), 25284.1(a)(4)(C), 2641(j)

Activity: ACTIVE

Direction Distance

Elevation Site Database(s) EPA ID Number

KAMPS PROPANE INC DBA RAMONA ENERGY (Continued)

S104025589

EDR ID Number

 Permit Number:
 212799

 Update Date:
 11/02/2012

 Inspection Date:
 09/28/2010

 Violation Code:
 6HV0132

Violation: EPA ID NUMBER NOT OBTAINED/MAINTAINED

Violation Citation: Generator of hazardous waste has not obtained/maintained an EPA

identification number. CCR 66262.12(a)

Activity: ACTIVE

 Permit Number:
 212799

 Update Date:
 11/02/2012

 Inspection Date:
 09/28/2010

 Violation Code:
 6HV0224

Violation: MISMANAGED EMPTY CONTAINERS >5GALS.

Violation Citation: Failed to mark date on empty container larger than 5 gallons and/or

manage it within one year. 66261.7(e) & (f).

Activity: ACTIVE

 Permit Number:
 212799

 Update Date:
 11/02/2012

 Inspection Date:
 09/28/2010

 Violation Code:
 6HV0225

Violation: ACCUMULATED HW>180 OR >270 DAYS

Violation Citation: Accumulated waste too long (>180 or 270 days). 66262.34(d), CFR

262.34(e)&(f), &/or 25201(a) [>90 days for AHW waste]

Activity: ACTIVE

 Permit Number:
 212799

 Update Date:
 11/02/2012

 Inspection Date:
 09/28/2011

 Violation Code:
 6HV3261

Violation: DISPENSER CONTAINMENT NOT DRY

Violation Citation: Dispenser containment not free of liquid. 2631(d)(4)

Activity: ACTIVE

 Permit Number:
 212799

 Update Date:
 11/02/2012

 Inspection Date:
 09/28/2011

 Violation Code:
 6HV3261

Violation: DISPENSER CONTAINMENT NOT DRY

Violation Citation: Dispenser containment not free of liquid. 2631(d)(4)

Activity: ACTIVE

 Permit Number:
 212799

 Update Date:
 11/02/2012

 Inspection Date:
 09/28/2011

 Violation Code:
 6HV3104

Violation: FORMS A & B NOT AVAIL./SUBMITTED

Violation Citation: CUPA UST form(s) A and/or B not available/complete/submitted to HMD.

25286(a); 2711

Activity: ACTIVE

 Permit Number:
 212799

 Update Date:
 11/02/2012

 Inspection Date:
 09/28/2011

 Violation Code:
 6HV3105

Violation: NO CURRENT FINANCIAL RESPONSIBILITY

Direction Distance

Elevation Site Database(s) EPA ID Number

KAMPS PROPANE INC DBA RAMONA ENERGY (Continued)

S104025589

EDR ID Number

Violation Citation: Current evidence of financial responsibility not available.

25292.2(a), 25299.33; 2809

Activity: ACTIVE

 Permit Number:
 212799

 Update Date:
 11/02/2012

 Inspection Date:
 09/28/2011

 Violation Code:
 6HV1009

Violation: HMBP: INADEQUATE SITE MAP

Violation Citation: Business Plan does not have a site map which provides sufficient or

complete information for emergency response agencies. HSC 25509(a)(5)

& 25505(a)(2)

Activity: ACTIVE

 Permit Number:
 212799

 Update Date:
 11/02/2012

 Inspection Date:
 09/28/2011

 Violation Code:
 6HV0224

Violation: MISMANAGED EMPTY CONTAINERS >5GALS.

Violation Citation: Failed to mark date on empty container larger than 5 gallons and/or

manage it within one year. 66261.7(e) & (f).

Activity: ACTIVE

UST:

UST Name: UNDERGROUND TANK 103036 T001

Last Update: 2012-11-02 14:17:38

Permit Number: 212799
Tank Type: SINGLE WALL

Additional Id: RT1204 DIESEL FUEL/RT2681

Capacity Gallons: 8000 UST Contents: DIESEL

Other Content Info: RED DYE DIESEL

Reg Status: ACTIVE
Remove Close Date: Not reported

Year Installed: 1979-01-01 00:00:00
Pipe Type: DOUBLE WALL
Delivery System: PRESSURE

Monitor Code: 15

UST Monitor Method: SW TANK DW PRESSURE PIPE W/ SHUTOFF AND ALARM ON LLD AND CERTIFIED

ATG: IN-TANK TEST MONTHLY

UST Name: UNDERGROUND TANK 103036 T002

Last Update: 2012-11-02 14:17:38

Permit Number: 212799
Tank Type: SINGLE WALL

Additional Id: RT1204 DIESEL FUEL/RT2681/AT5482

Capacity Gallons: 8000
UST Contents: DIESEL
Other Content Info: DIESEL
Reg Status: REMOVED

 Remove Close Date:
 2010-12-01 00:00:00

 Year Installed:
 1979-01-01 00:00:00

 Pipe Type:
 DOUBLE WALL

 Delivery System:
 PRESSURE

Monitor Code: 15

UST Monitor Method: SW TANK DW PRESSURE PIPE W/ SHUTOFF AND ALARM ON LLD AND CERTIFIED

ATG: IN-TANK TEST MONTHLY

Direction Distance

Elevation Site Database(s) EPA ID Number

KAMPS PROPANE INC DBA RAMONA ENERGY (Continued)

S104025589

EDR ID Number

UST Name: UNDERGROUND TANK 103036 T003

Last Update: 2012-11-02 14:17:38

Permit Number: 212799
Tank Type: SINGLE WALL

Additional Id: RT1204 UNLEADED FUEL/RT2681/AT5482

Capacity Gallons: 8000

UST Contents: REGULAR UNLEADED
Other Content Info: REGULAR UNLEADED

Reg Status: REMOVED

 Remove Close Date:
 2010-12-01 00:00:00

 Year Installed:
 1979-01-01 00:00:00

 Pipe Type:
 DOUBLE WALL

 Delivery System:
 PRESSURE

Monitor Code: 15

UST Monitor Method: SW TANK DW PRESSURE PIPE W/ SHUTOFF AND ALARM ON LLD AND CERTIFIED

ATG: IN-TANK TEST MONTHLY

UST Name: UNDERGROUND TANK 103036 T004

Last Update: 2012-11-02 14:17:38

Permit Number: 212799
Tank Type: SINGLE WALL

Additional Id: RT1204 UNLEADED FUEL/RT2681

Capacity Gallons: 8000

UST Contents: PREMIUM UNLEADED
Other Content Info: PREMIUM UNLEADED

Reg Status: ACTIVE
Remove Close Date: Not reported
Year Installed: 1979-01-01 00:00:00
Pipe Type: DOUBLE WALL

Delivery System: PR Monitor Code: 15

UST Monitor Method: SW TANK DW PRESSURE PIPE W/ SHUTOFF AND ALARM ON LLD AND CERTIFIED

ATG: IN-TANK TEST MONTHLY

UST Name: UNDERGROUND TANK 103036 T007

PRESSURE

Last Update: 2012-11-02 14:17:38

Permit Number: 212799
Tank Type: SINGLE WALL
Additional Id: RT1204 DIESEL FUEL

Capacity Gallons: 8000 **UST Contents: DIESEL** Other Content Info: DIESEL Reg Status: **ACTIVE** Remove Close Date: Not reported Year Installed: 1969-01-01 00:00:00 **DOUBLE WALL** Pipe Type: Delivery System: **PRESSURE**

Monitor Code: 13

UST Monitor Method: SW TANK W/ CERT ATG SW PRESSURE PIPE W/ SHUTOFF LLD + CERT ATG:

IN-TANK TEST MONTHLY, PIPE TEST ANN 0.1 G/HR OR MO 0.2 G/HR

UST Name: UNDERGROUND TANK 103036 T008

Last Update: 2012-11-02 14:17:38

Permit Number: 212799
Tank Type: SINGLE WALL

Additional Id: RT1204 UNLEADED FUEL

Capacity Gallons: 8000

MAP FINDINGS Map ID

Direction Distance

EDR ID Number Elevation Site Database(s) **EPA ID Number**

KAMPS PROPANE INC DBA RAMONA ENERGY (Continued)

S104025589

UST Contents: REGULAR UNLEADED Other Content Info: REGULAR UNLEADED

PRESSURE

Reg Status: **ACTIVE** Remove Close Date: Not reported 1969-01-01 00:00:00 Year Installed: **DOUBLE WALL** Pipe Type:

Monitor Code: 13

UST Monitor Method: SW TANK W/ CERT ATG SW PRESSURE PIPE W/ SHUTOFF LLD + CERT ATG:

IN-TANK TEST MONTHLY, PIPE TEST ANN 0.1 G/HR OR MO 0.2 G/HR

SWEEPS UST:

Name:

Owner Tank Id:

Delivery System:

RAMONA OIL CO INC Name: Address: 1000 OLIVE ST **RAMONA** City: Status: Active Comp Number: 3036 Number: 9

Board Of Equalization: 44-021778 Referral Date: Not reported 06-26-92 Action Date: Created Date: 02-29-88 Not reported Owner Tank Id:

37-000-003036-000001 SWRCB Tank Id:

RAMONA OIL CO INC

Tank Status: 8000 Capacity: Active Date: Not reported M.V. FUEL Tank Use:

Р STG: OTHER Content: Number Of Tanks:

Address: 1000 OLIVE ST **RAMONA** City: Active Status: Comp Number: 3036 Number: 9 Board Of Equalization: 44-021778 Referral Date: Not reported Action Date: 06-26-92 Created Date: 02-29-88

37-000-003036-000002 SWRCB Tank Id:

Not reported

Tank Status: Α 8000 Capacity: Not reported Active Date: M.V. FUEL Tank Use: STG: Ρ

Content: **OTHER** Number Of Tanks: Not reported

RAMONA OIL CO INC Name: Address: 1000 OLIVE ST City: **RAMONA** Status: Active

MAP FINDINGS Map ID

Direction Distance

Elevation Site Database(s) **EPA ID Number**

KAMPS PROPANE INC DBA RAMONA ENERGY (Continued)

S104025589

EDR ID Number

Comp Number: 3036 Number: 9 Board Of Equalization: 44-021778 Referral Date:

Not reported Action Date: 06-26-92 Created Date: 02-29-88 Not reported Owner Tank Id:

SWRCB Tank Id: 37-000-003036-000003

Tank Status: Capacity: 8000 Active Date: Not reported M.V. FUEL Tank Use:

STG:

Content: **REG UNLEADED** Number Of Tanks: Not reported

RAMONA OIL CO INC Name: 1000 OLIVE ST Address: City: **RAMONA** Status: Active Comp Number: 3036 Number: 9

Board Of Equalization: 44-021778 Referral Date: Not reported Action Date: 06-26-92 Created Date: 02-29-88 Owner Tank Id: Not reported

SWRCB Tank Id: 37-000-003036-000004

Tank Status: Capacity: 8000 Active Date: Not reported Tank Use: M.V. FUEL STG:

Content: **LEADED** Number Of Tanks: Not reported

Name: RAMONA OIL CO INC Address: 1000 OLIVE ST **RAMONA** City: Status: Active Comp Number: 3036 Number:

Board Of Equalization: 44-021778 Referral Date: Not reported 06-26-92 Action Date: Created Date: 02-29-88 Owner Tank Id: Not reported

37-000-003036-000007 SWRCB Tank Id: Α

Tank Status:

8000 Capacity: Active Date: Not reported Tank Use: M.V. FUEL STG: Content: OTHER

Number Of Tanks: Not reported

Name: RAMONA OIL CO INC

Direction Distance

Elevation Site Database(s) EPA ID Number

KAMPS PROPANE INC DBA RAMONA ENERGY (Continued)

S104025589

EDR ID Number

Address: 1000 OLIVE ST
City: RAMONA
Status: Active
Comp Number: 3036
Number: 9
Board Of Equalization: 44-021778

Board Of Equalization: 44-021778
Referral Date: Not reported
Action Date: 06-26-92
Created Date: 02-29-88
Owner Tank Id: Not reported

SWRCB Tank Id: 37-000-003036-000008

Tank Status: A
Capacity: 10000
Active Date: Not reported
Tank Use: M.V. FUEL

STG: P

Content: REG UNLEADED Number Of Tanks: Not reported

CERS TANKS:

Name: KAMPS PROPANE CO.8
Address: 1000 OLIVE ST
City,State,Zip: RAMONA, CA 92065

Site ID: 395708 CERS ID: 10395649

CERS Description: Underground Storage Tank

HIST CORTESE:

edr_fname: RAMONA OIL COMPANY

edr_fadd1: 1000 OLIVE City,State,Zip: RAMONA, CA 92065

Region: CORTESE
Facility County Code: 37
Reg By: LTNKA
Reg Id: 9UT3929

CERS:

Name: RAMONA OIL CO INC Address: 1000 OLIVE ST

City,State,Zip: RAMONA, CA 920651821

 Site ID:
 192095

 CERS ID:
 T0607302689

CERS Description: Leaking Underground Storage Tank Cleanup Site

Affiliation:

Affiliation Phone:

Affiliation Type Desc: Local Agency Caseworker

Entity Name: CAROL FENNER - SAN DIEGO COUNTY LOP

Not reported

Entity Title:

Affiliation Address:

Affiliation City:

Affiliation State:

Affiliation Country:

Affiliation Country:

Affiliation Zip:

Not reported

Not reported

Direction Distance

Elevation Site Database(s) EPA ID Number

KAMPS PROPANE INC DBA RAMONA ENERGY (Continued)

S104025589

EDR ID Number

Name: KAMPS PROPANE CO.8
Address: 1000 OLIVE ST
City,State,Zip: RAMONA, CA 92065

 Site ID:
 395708

 CERS ID:
 10395649

CERS Description: Chemical Storage Facilities

Violations:

Site ID: 395708

Site Name: KAMPS PROPANE Co.8

Violation Date: 08-22-2016

Citation: 23 CCR 6.7 25284, 25286 - California Code of Regulations, Title 23,

Chapter 6.7, Section(s) 25284, 25286

Violation Description: Failure to submit a complete and accurate application for a permit to

operate a UST, or for renewal of the permit.

Violation Notes: Returned to compliance on 08/31/2016. Inspection Sequence

ID:5481502;Tank ID:16812,16815,16818,16819;Violation

Description:Failure to prepare, maintain, and submit accurate CUPA UST

Operating Permit Application for Facility information and/or Tank

information. HSC 25286(a); 23 CCR 2711

Violation Division: San Diego County Department of Env Health

Violation Program: UST Violation Source: CERS

Site ID: 395708

Site Name: KAMPS PROPANE Co.8

Violation Date: 08-28-2015

Citation: 23 CCR 16 2666(c) - California Code of Regulations, Title 23, Chapter

16, Section(s) 2666(c)

Violation Description: Failure of line leak detector to detect a leak and/or failure of

audible and visual alarm.

Violation Notes: Returned to compliance on 09/11/2015. Inspection Sequence

ID:5333864; Tank ID:16815,16818,16819; Violation Description: Failure of

line leak detector to detect a leak and/or failure of audible and

visual alarm. 23 CCR 2636(f)(2)

Violation Division: San Diego County Department of Env Health

Violation Program: UST Violation Source: CERS

Site ID: 395708

Site Name: KAMPS PROPANE Co.8

Violation Date: 08-23-2019

Citation: 23 CCR 16 2641(j) - California Code of Regulations, Title 23, Chapter

16, Section(s) 2641(j)

Violation Description: Failure of the leak detection equipment to be installed, calibrated,

operated, and/or maintained properly.

Violation Notes: Returned to compliance on 09/17/2019. Inspection Sequence

ID:6213415; Tank ID:16812,16815,16818,16819; Violation Description: (TCR

9d) Failure of the leak detection equipment to be installed,

calibrated, operated, and/or maintained properly. 23 CCR 2638(a),

2641(j)

Violation Division: San Diego County Department of Env Health

Violation Program: UST Violation Source: CERS

Site ID: 395708

Site Name: KAMPS PROPANE Co.8

Violation Date: 08-28-2015

Map ID MAP FINDINGS Direction

Distance

EDR ID Number Elevation **EPA ID Number** Site Database(s)

KAMPS PROPANE INC DBA RAMONA ENERGY (Continued)

S104025589

Citation: HSC 6.7 25291 - California Health and Safety Code, Chapter 6.7,

Section(s) 25291

Violation Description: Failure to maintain under-dispenser containment, sumps, and/or other

secondary containment in good condition and/or free of debris/liquid.

Violation Notes: Returned to compliance on 09/11/2015. Inspection Sequence

> ID:5333864; Tank ID:16812,16815,16818; Violation Description: Failure to maintain under dispenser containment, sumps, and/or other secondary containment in good condition and/or free of debris/liquid. HSC

25290.1, 25290.2, 25291

Violation Division: San Diego County Department of Env Health

Violation Program: UST **CERS** Violation Source:

Site ID: 395708

Site Name: KAMPS PROPANE Co.8

Violation Date: 08-22-2016

HSC 6.7 25290.1(c), 25290.2(c), 25291(a)(2), 25292(e) - California Citation:

Health and Safety Code, Chapter 6.7, Section(s) 25290.1(c),

25290.2(c), 25291(a)(2), 25292(e)

Violation Description: Failure to maintain secondary containment (e.g. failure of secondary

containment testing).

Violation Notes: Returned to compliance on 09/16/2016. Inspection Sequence

> ID:5481502:Tank ID:16819:Violation Description:Failure to maintain secondary containment, as evidenced by failure of secondary containment testing. HSC 25290.1(c)(2), 25290.2(c)(2), 25291(a),

25292(e); 23 CCR 2662

Violation Division: San Diego County Department of Env Health

Violation Program: UST Violation Source: **CERS**

Site ID: 395708

Site Name: KAMPS PROPANE Co.8

Violation Date: 08-10-2018

Citation: 23 CCR 16 2665 - California Code of Regulations, Title 23, Chapter 16,

Section(s) 2665

Failure to comply with one or more of the following: Failure to Violation Description:

install or maintain a liquid-tight spill bucket. Have a minimum capacity of five gallons. Have a functional drain valve or other method for the removal of liquid from the spill bucket/spill

container. Be resistant to galvanic corrosion.

Violation Notes: Returned to compliance on 09/14/2018. Inspection Sequence

ID:5952680; Tank ID:16815; Violation Description: (RP) Failure to comply with one or more of the following: Failure to install or maintain a liquid-tight spill bucket, have a minimum capacity of 5 gallons, have a functional drain valve or other method for the removal of liquid from the spill bucket/spill container, and/or be resistant to galvanic

corrosion. 23 CCR 2635(b), 2665

Violation Division: San Diego County Department of Env Health

Violation Program: UST **CERS** Violation Source:

Site ID: 395708

KAMPS PROPANE Co.8 Site Name:

Violation Date: 09-24-2013

23 CCR 16 2666 - California Code of Regulations, Title 23, Chapter 16, Citation:

Section(s) 2666

Violation Description: Failure to maintain entry fitting such that it properly seals to the

Direction Distance Elevation

EPA ID Number Site Database(s)

KAMPS PROPANE INC DBA RAMONA ENERGY (Continued)

S104025589

EDR ID Number

containment.

Violation Notes: Returned to compliance on 09/27/2013. Inspection Sequence

ID:4350654; Tank ID:16812; Violation Description: Failure to maintain entry fitting such that it properly seals to the containment. 23 CCR

16 2630, 2635(d), 2636(c), 2666.

Violation Division: San Diego County Department of Env Health

Violation Program: UST Violation Source: **CERS**

Site ID: 395708

KAMPS PROPANE Co.8 Site Name:

Violation Date: 08-28-2015

Citation: 23 CCR 16 2637 - California Code of Regulations, Title 23, Chapter 16,

Section(s) 2637

Violation Description: Failure to comply with one or more of the following: conduct secondary

> containment testing, within six months of installation and every 36 months thereafter, conducted in accordance with proper practices,

protocols, or test methods.

Violation Notes: Returned to compliance on 09/11/2015. Inspection Sequence

> ID:5333864; Tank ID:16812,16815,16818,16819; Violation Description: Failure to comply with one or more of the following: conduct secondary containment testing, within six months of installation and every 3 months thereafter, conducted in accordance

with proper practices, protocols, or test methods. 23 CCR 2637

Violation Division: San Diego County Department of Env Health

UST Violation Program: Violation Source: **CERS**

Site ID: 395708

KAMPS PROPANE Co.8 Site Name:

Violation Date: 09-24-2013

Citation: 23 CCR 16 2636(f)(2) - California Code of Regulations, Title 23,

Chapter 16, Section(s) 2636(f)(2)

Violation Description: Failure of the pressurized piping to meet one or more of the following

> requirements: monitored at least hourly with the capability of detecting a release of 3.0 gallons per hour, and will restrict the flow of product through the piping or trigger an alarm when a release

occurs.

Returned to compliance on 09/27/2013. Inspection Sequence Violation Notes:

ID:4350654; Tank ID:16815,16819; Violation Description: Failure of the pressurized piping to meet one or more of the following requirements: monitored at least hourly with the capability of detecting a release of 3.0 gallons per hour, and will restrict the flow of product through the piping or trigger an alarm when a release occurs. 23 CCR 16

2636(f)(2).

Violation Division: San Diego County Department of Env Health

Violation Program: UST Violation Source: **CERS**

Site ID: 395708

Site Name: KAMPS PROPANE Co.8

Violation Date: 08-22-2016

HSC 6.7 25292.4(a), 25292.5(a) - California Health and Safety Code, Citation:

Chapter 6.7, Section(s) 25292.4(a), 25292.5(a)

Violation Description: Failure to conduct the required initial or periodic enhanced leak

detection (ELD) test for UST systems located within 1,000 feet of a

public drinking water well.

Direction Distance

Elevation Site Database(s) EPA ID Number

KAMPS PROPANE INC DBA RAMONA ENERGY (Continued)

S104025589

EDR ID Number

Violation Notes: Returned to compliance on 08/31/2016. Inspection Sequence

ID:5481502;Tank ID:16812,16815,16818;Violation Description:Failure to conduct the required enhanced leak detection testing for single and double walled UST systems located within 1,000 feet of a public

drinking water well. HSC 25292.4, 25292.5 San Diego County Department of Env Health

Violation Division: San Diego C
Violation Program: UST
Violation Source: CERS

Site ID: 395708

Site Name: KAMPS PROPANE Co.8

Violation Date: 09-16-2014

Citation: 23 CCR 16 2638 - California Code of Regulations, Title 23, Chapter 16,

Section(s) 2638

Violation Description: Failure to test leak detection equipment as required every 12 months

(VPH, sensor, LLD, ATG, etc.) and/or submit monitoring system certification to the CUPA within 30 days of completion of the test Returned to compliance on 10/28/2014. Inspection Sequence

ID:5122137;Tank ID:87,3;Violation Description:Failure to test leak detection equipment as required every 12 months (VPH, sensor, LLD, ATG, etc.) and/or submit monitoring system certification to the CUPA

within 30 days of completion of the test. 23 CCR 16 2638

Violation Division: San Diego County Department of Env Health

Violation Program: UST Violation Source: CERS

Evaluation:

Violation Notes:

Eval General Type: Compliance Evaluation Inspection

Eval Date: 08-23-2019

Violations Found: No

Eval Type: Routine done by local agency

Eval Notes: Inspector: Quintong Sean Inspection ID:6213415
Eval Division: San Diego County Department of Env Health

Eval Program: HMRRP Eval Source: CERS

Eval General Type: Compliance Evaluation Inspection

Eval Date: 09-24-2013

Violations Found: Yes

Eval Type: Routine done by local agency

Eval Notes: Inspector: Kieu Bridget Inspection ID:4350654
Eval Division: San Diego County Department of Env Health

Eval Program: UST Eval Source: CERS

Eval General Type: Compliance Evaluation Inspection

Eval Date: 08-22-2016

Violations Found: No

Eval Type: Routine done by local agency

Eval Notes: Inspector: Walsh Todd Inspection ID:5481502
Eval Division: San Diego County Department of Env Health

Eval Program: HMRRP Eval Source: CERS

Eval General Type: Compliance Evaluation Inspection

Eval Date: 08-22-2017

Violations Found: No

Direction Distance

Elevation Site Database(s) EPA ID Number

KAMPS PROPANE INC DBA RAMONA ENERGY (Continued)

S104025589

EDR ID Number

Eval Type: Routine done by local agency

Eval Notes: Inspector: Griffin Donelle Inspection ID:5704063
Eval Division: San Diego County Department of Env Health

Eval Program: HMRRP Eval Source: CERS

Eval General Type: Compliance Evaluation Inspection

Eval Date: 08-22-2017 Violations Found: No

Eval Type: Routine done by local agency

Eval Notes: Inspector: Griffin Donelle Inspection ID:5704063
Eval Division: San Diego County Department of Env Health

Eval Program: UST Eval Source: CERS

Eval General Type: Compliance Evaluation Inspection

Eval Date: 09-16-2014

Violations Found: No

Eval Type: Routine done by local agency

Eval Notes: Inspector: Kieu Bridget Inspection ID:5122137
Eval Division: San Diego County Department of Env Health

Eval Program: HMRRP Eval Source: CERS

Eval General Type: Compliance Evaluation Inspection

Eval Date: 09-16-2014

Violations Found: Yes

Eval Type: Routine done by local agency

Eval Notes: Inspector: Kieu Bridget Inspection ID:5122137
Eval Division: San Diego County Department of Env Health

Eval Program: UST Eval Source: CERS

Eval General Type: Compliance Evaluation Inspection

Eval Date: 08-10-2018 Violations Found: Yes

Eval Type: Routine done by local agency

Eval Notes: Inspector: Griffin Donelle Inspection ID:5952680
Eval Division: San Diego County Department of Env Health

Eval Program: UST Eval Source: CERS

Eval General Type: Compliance Evaluation Inspection

Eval Date: 08-22-2016

Violations Found: Yes

Eval Type: Routine done by local agency

Eval Notes: Inspector: Walsh Todd Inspection ID:5481502
Eval Division: San Diego County Department of Env Health

Eval Program: UST Eval Source: CERS

Eval General Type: Compliance Evaluation Inspection

Eval Date: 08-23-2019 Violations Found: Yes

Eval Type: Routine done by local agency

Eval Notes: Inspector: Quintong Sean Inspection ID:6213415
Eval Division: San Diego County Department of Env Health

Direction Distance

Elevation Site Database(s) EPA ID Number

KAMPS PROPANE INC DBA RAMONA ENERGY (Continued)

S104025589

EDR ID Number

Eval Program: UST Eval Source: CERS

Eval General Type: Compliance Evaluation Inspection

Eval Date: 08-28-2015 Violations Found: Yes

Eval Type: Routine done by local agency

Eval Notes: Inspector: Fitzmaurice Mark Inspection ID:5333864
Eval Division: San Diego County Department of Env Health

Eval Program: UST Eval Source: CERS

Eval General Type: Compliance Evaluation Inspection

Eval Date: 09-24-2013

Violations Found: No

Eval Type: Routine done by local agency

Eval Notes: Inspector: Kieu Bridget Inspection ID:4350654
Eval Division: San Diego County Department of Env Health

Eval Program: HMRRP Eval Source: CERS

Eval General Type: Compliance Evaluation Inspection

Eval Date: 08-28-2015

Violations Found: No

Eval Type: Routine done by local agency

Eval Notes: Inspector: Fitzmaurice Mark Inspection ID:5333864
Eval Division: San Diego County Department of Env Health

Eval Program: HMRRP Eval Source: CERS

Coordinates:

Site ID: 395708

Facility Name: KAMPS PROPANE Co.8

Env Int Type Code: HMBP
Program ID: 10395649
Coord Name: Not reported

Ref Point Type Desc: Center of a facility or station.

Latitude: 33.047190 Longitude: -116.873570

Affiliation:

Affiliation Type Desc: Property Owner
Entity Name: Kamps Propane
Entity Title: Not reported
Affiliation Address: 1262 Dupont Court

Affiliation City: Manteca
Affiliation State: CA
Affiliation Country: United States
Affiliation Zip: 95336
Affiliation Phone: (209) 823-8924

Affiliation Type Desc: UST Tank Operator

Entity Name: Kamps Propane dba Ramona Energy

Entity Title: Not reported
Affiliation Address: 1000 Olive Street
Affiliation City: Ramona

Distance

Elevation Site Database(s) EPA ID Number

KAMPS PROPANE INC DBA RAMONA ENERGY (Continued)

S104025589

EDR ID Number

Affiliation State: CA

Affiliation Country: United States
Affiliation Zip: 92065
Affiliation Phone: (800) 789-0410

Affiliation Type Desc: CUPA District

Entity Name: San Diego County Env Health

Entity Title: Not reported
Affiliation Address: PO Box 129261
Affiliation City: San Diego
Affiliation State: CA

Affiliation Country: Not reported
Affiliation Zip: 92112-9261
Affiliation Phone: (858) 505-6880

Affiliation Type Desc: Identification Signer

Jeff Jones Entity Name: Entity Title: manager Affiliation Address: Not reported Affiliation City: Not reported Affiliation State: Not reported Affiliation Country: Not reported Affiliation Zip: Not reported Affiliation Phone: Not reported

Affiliation Type Desc:

Entity Name:
Entity Title:
Affiliation Address:

Legal Owner
Kamps Propane
Not reported
1262 Dupont Court

Affiliation City: Manteca
Affiliation State: CA

Affiliation Country: United States
Affiliation Zip: 95336

Affiliation Phone: (209) 823-8924

Affiliation Type Desc: UST Permit Applicant Entity Name: UST Permit Applicant ATTN: BILL GROVES

Entity Title: Manager
Affiliation Address: Not reported
Affiliation City: Not reported
Affiliation State: Not reported
Affiliation Country: Not reported
Affiliation Zip: Not reported
Affiliation Phone: (800) 789-0410

Affiliation Type Desc: Document Preparer

Entity Name: Bill Groves **Entity Title:** Not reported Affiliation Address: Not reported Affiliation City: Not reported Affiliation State: Not reported Affiliation Country: Not reported Not reported Affiliation Zip: Affiliation Phone: Not reported

Affiliation Type Desc: Environmental Contact

Entity Name: Bill Groves

Direction Distance

Elevation Site Database(s) EPA ID Number

KAMPS PROPANE INC DBA RAMONA ENERGY (Continued)

S104025589

EDR ID Number

Entity Title: Not reported
Affiliation Address: 1000 Olive Street

Affiliation City: Ramona
Affiliation State: CA
Affiliation Country: Not reported
Affiliation Zip: 92065
Affiliation Phone: Not reported

Affiliation Type Desc: Facility Mailing Address
Entity Name: Mailing Address
Entity Title: Not reported
Affiliation Address: 1000 Olive Street

Affiliation City: Ramona
Affiliation State: CA
Affiliation Country: Not reported
Affiliation Zip: 92065
Affiliation Phone: Not reported

Affiliation Type Desc: Operator Kamps Propane **Entity Name:** Entity Title: Not reported Affiliation Address: Not reported Affiliation City: Not reported Affiliation State: Not reported Affiliation Country: Not reported Not reported Affiliation Zip: (760) 789-7079 Affiliation Phone:

Affiliation Type Desc: Parent Corporation
Entity Name: KAMPS PROPANE Co.8

Entity Title: Not reported
Affiliation Address: Not reported
Affiliation City: Not reported
Affiliation State: Not reported
Affiliation Country: Not reported
Affiliation Zip: Not reported
Affiliation Phone: Not reported

Affiliation Type Desc: UST Property Owner Name

Entity Name: Kamps Propane
Entity Title: Not reported
Affiliation Address: 1262 Dupont Court

Affiliation City: MANTECA
Affiliation State: CA

Affiliation Country: United States
Affiliation Zip: 95336

Affiliation Phone: (209) 823-8924

Affiliation Type Desc: UST Tank Owner

Entity Name: KAMPS PROPANE - Company 18

Entity Title: Not reported
Affiliation Address: 1262 Dupont Court

Affiliation City: Manteca
Affiliation State: CA

Affiliation Country: United States
Affiliation Zip: 95336

Affiliation Phone: (209) 823-8924

Direction Distance

Elevation Site Database(s) EPA ID Number

KAMPS PROPANE INC DBA RAMONA ENERGY (Continued)

S104025589

EDR ID Number

Name: RAMONA OIL CO INC
Address: 1000 OLIVE ST
City,State,Zip: RAMONA, CA 920651821

 Site ID:
 192095

 CERS ID:
 T0608158192

 CERS Description:
 Cleanup Program Site

Affiliation:

Affiliation Type Desc: Local Agency Caseworker

Entity Name: CAROL FENNER - SAN DIEGO COUNTY LOP

Entity Title:

Affiliation Address:

Affiliation City:

Affiliation State:

Affiliation Country:

Affiliation City:

Affiliation Country:

Affiliation Zip:

Affiliation Phone:

Not reported

Not reported

·

I38 KAMPS PROPANE CO.8 UST U004262236
NNE 1000 OLIVE ST N/A

1/8-1/4 RAMONA, CA 92065

0.125 mi.

661 ft. Site 2 of 4 in cluster I

 Relative:
 UST:

 Higher
 Name:
 KAMPS PROPANE CO.8

 Actual:
 Address:
 1000 OLIVE ST

 1424 ft
 City State Zio:
 RAMONA CA 92065

 1424 ft.
 City,State,Zip:
 RAMONA, CA 92065

 Facility ID:
 37-000-212799

Permitting Agency: San Diego County Department of Environmental Health

Latitude: 33.04719 Longitude: -116.87357

I39 RAMONA OIL CO INC HIST UST U001572133

NNE 1000 OLIVE ST N/A
1/8-1/4 RAMONA, CA 92065

0.125 mi.

661 ft. Site 3 of 4 in cluster I

661 ft. Site 3 of 4 in cluster i

 Relative:
 HIST UST:

 Higher
 Name:
 RAMONA OIL CO INC

 Actual:
 Address:
 1000 OLIVE ST

 1424 ft.
 City,State,Zip:
 RAMONA, CA 92065

 File Number:
 0002F1CB

URL: http://geotracker.waterboards.ca.gov/ustpdfs/pdf/0002F1CB.pdf

Region: STATE
Facility ID: 00000019502
Facility Type: Other

Other Type: BULK OIL PLANT
Contact Name: WILLIAM GROVES
Telephone: 6197890410

Owner Name: RAMONA OIL CO., INC.
Owner Address: 1000 OLIVE ST.
Owner City,St,Zip: RAMONA, CA 92065

Total Tanks: 0011

Direction
Distance
Elevation

evation Site Database(s) EPA ID Number

RAMONA OIL CO INC (Continued)

U001572133

EDR ID Number

Tank Num: 001
Container Num: 1
Year Installed: 1979
Tank Capacity: 00008000
Tank Used for: PRODUCT
Type of Fuel: DIESEL
Container Construction Thickness: 1/4

Leak Detection: Stock Inventor

 Tank Num:
 002

 Container Num:
 2

 Year Installed:
 1979

 Tank Capacity:
 00008000

 Tank Used for:
 PRODUCT

 Type of Fuel:
 DIESEL

 Container Construction Thickness:
 1/4

Leak Detection: Stock Inventor

 Tank Num:
 003

 Container Num:
 3

 Year Installed:
 1979

 Tank Capacity:
 00008000

 Tank Used for:
 PRODUCT

 Type of Fuel:
 UNLEADED

Container Construction Thickness: 1/4

Leak Detection: Stock Inventor

Tank Num: 004
Container Num: 4
Year Installed: 1979
Tank Capacity: 00008000
Tank Used for: PRODUCT
Type of Fuel: PREMIUM
Container Construction Thickness: 1/4

Leak Detection: Stock Inventor

Tank Num: 005
Container Num: 5
Year Installed: 1977
Tank Capacity: 00004500
Tank Used for: PRODUCT
Type of Fuel: DIESEL
Container Construction Thickness: 1/4

Leak Detection: Stock Inventor

Tank Num: 006
Container Num: 6
Year Installed: 1977
Tank Capacity: 00004500
Tank Used for: PRODUCT
Type of Fuel: DIESEL
Container Construction Thickness: 1/4

Leak Detection: Stock Inventor

Tank Num: 007
Container Num: 7
Year Installed: 1969

Direction Distance

Elevation Site Database(s) EPA ID Number

RAMONA OIL CO INC (Continued)

U001572133

EDR ID Number

Tank Capacity: 00008000
Tank Used for: PRODUCT
Type of Fuel: UNLEADED

Container Construction Thickness: 1/4

Leak Detection: Stock Inventor

Tank Num: 008
Container Num: 8
Year Installed: 1969
Tank Capacity: 00010000
Tank Used for: PRODUCT
Type of Fuel: REGULAR
Container Construction Thickness: 1/4

Leak Detection: Stock Inventor

Tank Num: 009
Container Num: 9
Year Installed: 1969
Tank Capacity: 00010000
Tank Used for: PRODUCT
Type of Fuel: DIESEL
Container Construction Thickness: 1/4

Leak Detection: Stock Inventor

Tank Num: 010
Container Num: 10
Year Installed: 1969
Tank Capacity: 00006000
Tank Used for: PRODUCT
Type of Fuel: Not reported

Container Construction Thickness: 1/4

Leak Detection: Stock Inventor

 Tank Num:
 011

 Container Num:
 11

 Year Installed:
 1969

 Tank Capacity:
 00005000

 Tank Used for:
 PRODUCT

 Type of Fuel:
 Not reported

Container Construction Thickness: 1/4

Leak Detection: Stock Inventor

Click here for Geo Tracker PDF:

I40 KAMPS PROPANE CO.8

1000 OLIVE ST RAMONA, CA 92065

1/8-1/4 0.125 mi.

NNE

661 ft. Site 4 of 4 in cluster I

Relative: AST:

Higher Name: KAMPS PROPANE CO.8

Actual: Address: 1000 OLIVE ST
1424 ft. City/Zip: RAMONA,92065
Certified Unified Program Agencies: Not reported

Owner: Kamps Propane
Total Gallons: Not reported
CERSID: Not reported
10395649

AST

A100421375

N/A

Direction Distance

Elevation Site Database(s) EPA ID Number

KAMPS PROPANE CO.8 (Continued)

A100421375

UST

CERS

HWTS

San Diego Co. HMMD

SAN DIEGO CO LOP

SWEEPS UST

N/A

EDR ID Number

Facility ID: 37-000-212799

Business Name: KAMPS PROPANE Co.8

Phone: 760-789-7079
Fax: 760-789-8955
Mailing Address: 1000 Olive Street

Mailing Address City: Ramona
Mailing Address State: CA
Mailing Address Zip Code: 92065

Operator Name: Kamps Propane
Operator Phone: 760-789-7079

Owner Phone: 209-823-8924 ext. 5002 Owner Mail Address: 1262 Dupont Court

Owner State: CA
Owner Zip Code: 95336
Owner Country: United States
Property Owner Name: Kamps Propane
Property Owner Phone: 209-823-8924 ext. 5002
Property Owner Mailing Address: 1262 Dupont Court

Property Owner City: Manteca
Property Owner Stat: CA
Property Owner Zip Code: 95336
Property Owner Country: United States
EPAID: Not reported

RAMONA VALERO SAN DIEGO CO. SAM U003789404

SE 1210 MAIN ST

1/8-1/4 RAMONA, CA 92065 0.128 mi.

674 ft. Site 1 of 8 in cluster J

Relative: Higher

J41

Actual: SAN DIEGO CO. SAM:

 1426 ft.
 Name:
 RAMONA TEXACO

 Address:
 1210 MAIN ST

City, State, Zip: RAMONA, CA 920652125

Case Number: H12984-001

Agency: DEH Site Assessment & Mitigation

Funding: LOP - State Fund

Facility Type: Drinking Water Aquifer Impacted

Facility Status: Remedial Investigation

Date: 5/12/2005 Date Began: 10/28/1998

UST:

Name: RAMONA TEXACO
Address: 1210 MAIN ST
City,State,Zip: RAMONA, CA 92065

Facility ID: H12984

Permitting Agency: SAN DIEGO COUNTY

Latitude: 33.0411907 Longitude: -116.8704418

Name: RAMONA VALERO Address: 1210 MAIN ST

City, State, Zip: RAMONA, CA 92065-2125

Facility ID: 37-000-204617

Direction Distance

Elevation Site Database(s) EPA ID Number

RAMONA VALERO (Continued)

U003789404

EDR ID Number

Permitting Agency: San Diego County Department of Environme

Latitude: 33.03993 Longitude: -116.8718

HMMD SAN DIEGO:

Name: RAMONA VALERO
Address: 1210 MAIN ST
City,State,Zip: RAMONA, CA 92065

Permit Number: 203467 Business Type: 6HK28 EPA Id Number: CAL000278746 APN: 281-222-18-00 Last HMMD Inspection: 09/20/2004 Facility Telephone: 760-789-2411 Permit Status: **CHNG** Permit Expiration: 05/31/2005 Date Last Updated: 11/02/2012 Facility Owner: KASAY ESHO Facility Mailing Address: 1210 MAIN ST Facility Mailing City: **RAMONA** Facility Mailing State: CA Facility Mailing Zip: 92065

Handle Regulated Hazmat: Y
Own Or Operate UST: Y

Subject To APSA: Not reported

Generate Haz Waste: Y

Treat Haz Waste: Not reported Generate Medical Waste: Not reported

UST:

UST Owner:

UST Name: UNDERGROUND TANK 112984 T005

KASAY ESHO

Last Update: 2012-11-02 14:17:38

Permit Number: 203467
Tank Type: DOUBLE WALL
Additional Id: Not reported
Capacity Gallons: 10000

UST Contents: REGULAR UNLEADED
Other Content Info: REGULAR UNLEADED

Reg Status: ACTIVE
Remove Close Date: Not reported
Year Installed: 1998-01-01 00:00:00
Pipe Type: DOUBLE WALL
Delivery System: PRESSURE

Monitor Code: 20

UST Monitor Method: DW TANK DW PRESSURE PIPE W/ SHUT OFF AND ALARM ON LINE LEAK

DETECTOR: INTERSTITIAL

UST Name: UNDERGROUND TANK 112984 T006

Last Update: 2012-11-02 14:17:38

Permit Number: 203467
Tank Type: DOUBLE WALL
Additional Id: Not reported
Capacity Gallons: 10000

UST Contents: PREMIUM UNLEADED
Other Content Info: PREMIUM UNLEADED

Reg Status: ACTIVE

Direction Distance

Elevation Site Database(s) EPA ID Number

RAMONA VALERO (Continued)

U003789404

EDR ID Number

Remove Close Date: Not reported
Year Installed: 1998-01-01 00:00:00
Pipe Type: DOUBLE WALL
Delivery System: PRESSURE

Monitor Code: 20

UST Monitor Method: DW TANK DW PRESSURE PIPE W/ SHUT OFF AND ALARM ON LINE LEAK

DETECTOR: INTERSTITIAL

UST Name: UNDERGROUND TANK 112984 T007

Last Update: 2012-11-02 14:17:38

Permit Number: 203467 **DOUBLE WALL** Tank Type: Additional Id: Not reported Capacity Gallons: 10000 **UST Contents:** DIESEL Other Content Info: DIESEL Reg Status: **ACTIVE** Remove Close Date: Not reported 1998-01-01 00:00:00 Year Installed:

Pipe Type: DOUBLE WALL
Delivery System: PRESSURE

Monitor Code: 20

UST Monitor Method: DW TANK DW PRESSURE PIPE W/ SHUT OFF AND ALARM ON LINE LEAK

DETECTOR: INTERSTITIAL

Name: RAMONA VALERO Address: 1210 MAIN ST City,State,Zip: RAMONA, CA 92065

Permit Number: 203467 Business Type: 6HK28 EPA Id Number: CAL000278746 APN: 281-222-18-00 Last HMMD Inspection: 09/20/2004 Facility Telephone: 760-789-2411 Permit Status: **CHNG** Permit Expiration: 05/31/2005

Date Last Updated: 11/02/2012
Facility Owner: KASAY ESHO
Facility Mailing Address: 1210 MAIN ST
Facility Mailing City: RAMONA
Facility Mailing State: CA
Facility Mailing Zip: 92065
UST Owner: KASAY ESHO

Handle Regulated Hazmat: Y
Own Or Operate UST: Y

Subject To APSA: Not reported Generate Haz Waste: Y

Treat Haz Waste: Not reported Generate Medical Waste: Not reported

UST:

UST Name: UNDERGROUND TANK 112984 T005

Last Update: 2012-11-02 14:17:38

Permit Number: 203467
Tank Type: DOUBLE WALL
Additional Id: Not reported
Capacity Gallons: 10000

MAP FINDINGS Map ID

Direction Distance

Elevation Site Database(s) **EPA ID Number**

RAMONA VALERO (Continued)

U003789404

EDR ID Number

UST Contents: REGULAR UNLEADED REGULAR UNLEADED Other Content Info:

Reg Status: **ACTIVE** Remove Close Date: Not reported 1998-01-01 00:00:00 Year Installed: **DOUBLE WALL** Pipe Type: Delivery System: **PRESSURE** Monitor Code:

UST Monitor Method: DW TANK DW PRESSURE PIPE W/ SHUT OFF AND ALARM ON LINE LEAK

DETECTOR: INTERSTITIAL

UST Name: UNDERGROUND TANK 112984 T006

Last Update: 2012-11-02 14:17:38

Permit Number: 203467 **DOUBLE WALL** Tank Type: Additional Id: Not reported Capacity Gallons: 10000

PREMIUM UNLEADED **UST Contents:** Other Content Info: PREMIUM UNLEADED

Reg Status: **ACTIVE** Remove Close Date: Not reported 1998-01-01 00:00:00 Year Installed: Pipe Type: DOUBLE WALL Delivery System: **PRESSURE** 20

Monitor Code:

UST Monitor Method: DW TANK DW PRESSURE PIPE W/ SHUT OFF AND ALARM ON LINE LEAK

DETECTOR: INTERSTITIAL

UST Name: UNDERGROUND TANK 112984 T007

Last Update: 2012-11-02 14:17:38

Permit Number: 203467 Tank Type: **DOUBLE WALL** Additional Id: Not reported Capacity Gallons: 10000 **UST Contents: DIESEL** Other Content Info: DIESEL Reg Status: **ACTIVE** Remove Close Date: Not reported 1998-01-01 00:00:00 Year Installed: DOUBLE WALL Pipe Type: Delivery System: **PRESSURE**

Monitor Code:

UST Monitor Method: DW TANK DW PRESSURE PIPE W/ SHUT OFF AND ALARM ON LINE LEAK

DETECTOR: INTERSTITIAL

Name: **RAMONA TEXACO** Address: 1210 MAIN ST City,State,Zip: RAMONA, CA 92065

Permit Number: 112984 Business Type: 6HK29 EPA Id Number: CAL000057376 APN: 281-222-18-00 Last HMMD Inspection: 07/30/2003 Facility Telephone: 760-789-2411

Permit Status: **CHNG** Permit Expiration: 05/31/2004

Direction Distance

Elevation Site Database(s) EPA ID Number

RAMONA VALERO (Continued)

U003789404

EDR ID Number

Date Last Updated: 11/02/2012
Facility Owner: JIM MARKERT
Facility Mailing Address: 2036 PARAISO AV
Facility Mailing City: SPRING VALLEY

Facility Mailing State: CA
Facility Mailing Zip: 91977UST Owner: JIM MARKERT

Handle Regulated Hazmat: Y
Own Or Operate UST: Y

Subject To APSA: Not reported

Generate Haz Waste: Y

Treat Haz Waste: Not reported Generate Medical Waste: Not reported

UST:

UST Name: UNDERGROUND TANK 112984 T001

Last Update: 2012-11-02 14:17:38

Permit Number: 112984
Tank Type: SINGLE WALL
Additional Id: 2 UNLEADED
Capacity Gallons: 10000

UST Contents: REGULAR UNLEADED
Other Content Info: REGULAR UNLEADED

Reg Status: REMOVED

 Remove Close Date:
 1998-10-28 00:00:00

 Year Installed:
 1960-01-01 00:00:00

 Pipe Type:
 SINGLE WALL

 Delivery System:
 PRESSURE

Monitor Code: 07

UST Monitor Method: SW TANK SW PRESSURE PIPE W/RESTRICTIVE LLD W/DAILY RECONCILIATION OR

WEEKLY GAUGING: TANK AND PIPE TEST ANNUALLY

UST Name: UNDERGROUND TANK 112984 T002

Last Update: 2012-11-02 14:17:38

Permit Number: 112984

Tank Times. 2012-11-02 14:17:38

Tank Type: SINGLE WALL
Additional Id: 1 UNLEADED
Capacity Gallons: 10000

UST Contents: REGULAR UNLEADED
Other Content Info: REGULAR UNLEADED

Reg Status: REMOVED

 Remove Close Date:
 1998-10-28 00:00:00

 Year Installed:
 1960-01-01 00:00:00

 Pipe Type:
 SINGLE WALL

 Delivery System:
 PRESSURE

Monitor Code: 07

UST Monitor Method: SW TANK SW PRESSURE PIPE W/RESTRICTIVE LLD W/DAILY RECONCILIATION OR

WEEKLY GAUGING: TANK AND PIPE TEST ANNUALLY

UST Name: UNDERGROUND TANK 112984 T003

Last Update: 2012-11-02 14:17:38

Permit Number: 112984
Tank Type: SINGLE WALL
Additional Id: 3 UNLEADED
Capacity Gallons: 10000

UST Contents: REGULAR UNLEADED
Other Content Info: REGULAR UNLEADED

Reg Status: CLOSED

Direction Distance

Elevation Site Database(s) EPA ID Number

RAMONA VALERO (Continued)

U003789404

EDR ID Number

 Remove Close Date:
 1998-10-28 00:00:00

 Year Installed:
 1960-01-01 00:00:00

 Pipe Type:
 SINGLE WALL

 Delivery System:
 PRESSURE

Monitor Code: 07

UST Monitor Method: SW TANK SW PRESSURE PIPE W/RESTRICTIVE LLD W/DAILY RECONCILIATION OR

WEEKLY GAUGING: TANK AND PIPE TEST ANNUALLY

UST Name: UNDERGROUND TANK 112984 T004

Last Update: 2012-11-02 14:17:38

Permit Number: 112984
Tank Type: SINGLE WALL
Additional Id: 4 WASTE OIL

Capacity Gallons: 550

UST Contents: Not reported Other Content Info: WASTE OIL Reg Status: REMOVED

 Remove Close Date:
 1998-10-28 00:00:00

 Year Installed:
 1970-01-01 00:00:00

 Pipe Type:
 Not reported

 Delivery System:
 GRAVITY

Monitor Code: 22

UST Monitor Method: SW TANK (< 551 GALLONS) SW GRAVITY PIPE USING WEEKLY GAUGING:

NON-EXEMPT PIPING TEST BIENNIALLY

UST Name: UNDERGROUND TANK 112984 T005

Last Update: 2012-11-02 14:17:38

Permit Number: 112984
Tank Type: DOUBLE WALL
Additional Id: NT2132/RT2280

Capacity Gallons: 10000

UST Contents: REGULAR UNLEADED
Other Content Info: REGULAR UNLEADED

Reg Status: ACTIVE
Remove Close Date: Not reported
Year Installed: 1998-01-01 00:00:00
Pipe Type: DOUBLE WALL
Delivery System: PRESSURE

Monitor Code: 20

UST Monitor Method: DW TANK DW PRESSURE PIPE W/ SHUT OFF AND ALARM ON LINE LEAK

DETECTOR: INTERSTITIAL.

UST Name: UNDERGROUND TANK 112984 T006

PRESSURE

Last Update: 2012-11-02 14:17:38

Permit Number: 112984

Tank Type: DOUBLE WALL Additional Id: NT2132/RT2280

Capacity Gallons: 10000

UST Contents: PREMIUM UNLEADED
Other Content Info: PREMIUM UNLEADED

Reg Status: ACTIVE
Remove Close Date: Not reported
Year Installed: 1998-01-01 00:00:00
Pipe Type: DOUBLE WALL

Monitor Code: 20

Delivery System:

UST Monitor Method: DW TANK DW PRESSURE PIPE W/ SHUT OFF AND ALARM ON LINE LEAK

Direction Distance

Elevation Site Database(s) EPA ID Number

RAMONA VALERO (Continued)

U003789404

EDR ID Number

DETECTOR: INTERSTITIAL.

UST Name: UNDERGROUND TANK 112984 T007

Last Update: 2012-11-02 14:17:38

Permit Number: 112984
Tank Type: DOUBLE WALL
Additional Id: NT2132/RT2280

Capacity Gallons: 10000 **UST Contents:** DIESEL Other Content Info: **DIESEL** Reg Status: **ACTIVE** Remove Close Date: Not reported Year Installed: 1998-01-01 00:00:00 Pipe Type: **DOUBLE WALL** Delivery System: **PRESSURE**

Monitor Code: 20

UST Monitor Method: DW TANK DW PRESSURE PIPE W/ SHUT OFF AND ALARM ON LINE LEAK

DETECTOR: INTERSTITIAL.

SWEEPS UST:

Name: RAMONA TEXACO
Address: 1210 MAIN ST
City: RAMONA
Status: Active
Comp Number: 12984
Number: 9

Board Of Equalization: Not reported Referral Date: Not reported Action Date: 06-26-92 Created Date: 02-29-88 Owner Tank Id: Not reported

SWRCB Tank ld: 37-000-012984-000001

Tank Status: A

Capacity: 10000
Active Date: Not reported
Tank Use: M.V. FUEL
STG: P
Content: LEADED
Number Of Tanks: 4

Name: RAMONA TEXACO
Address: 1210 MAIN ST
City: RAMONA
Status: Active

Comp Number: 12984 Number: 9

Board Of Equalization: Not reported Referral Date: Not reported Action Date: 06-26-92 Created Date: 02-29-88 Owner Tank Id: Not reported

SWRCB Tank ld: 37-000-012984-000002

Tank Status: A
Capacity: 10000
Active Date: Not reported
Tank Use: M.V. FUEL

Direction Distance

Elevation Site Database(s) EPA ID Number

RAMONA VALERO (Continued)

U003789404

EDR ID Number

STG: F

Content: REG UNLEADED Number Of Tanks: Not reported

Name: RAMONA TEXACO
Address: 1210 MAIN ST
City: RAMONA
Status: Active
Comp Number: 12984
Number: 9

Board Of Equalization: Not reported Referral Date: Not reported Action Date: 06-26-92 Created Date: 02-29-88 Owner Tank Id: Not reported

SWRCB Tank Id: 37-000-012984-000003

Tank Status: A
Capacity: 10000
Active Date: Not reported
Tank Use: M.V. FUEL

STG:

Content: REG UNLEADED Number Of Tanks: Not reported

Name: RAMONA TEXACO
Address: 1210 MAIN ST
City: RAMONA
Status: Active
Comp Number: 12984
Number: 9

Board Of Equalization: Not reported Referral Date: Not reported Action Date: 06-26-92 Created Date: 02-29-88 Owner Tank Id: Not reported

SWRCB Tank Id: 37-000-012984-000004

Tank Status: A Capacity: 550

Active Date: Not reported Tank Use: PETROLEUM

STG: W

Content: Not reported Number Of Tanks: Not reported

SAN DIEGO CO LOP:

Name: RAMONA TEXACO
Address: 1210 MAIN ST
City,State,Zip: RAMONA, CA 92065

Record ID: DEH2001-LSAM-H12984-001

Record Status: Completed
Opened Date: 06/05/2001
Parcel Number: 281-222-18-00

Case Type: LOP - Local Oversight Program

Historical Name: RAMONA TEXACO SWRCB Global ID: T0608181922 Funding: S - LOP State Fund

Lead Agency: DEH/SAM

MAP FINDINGS Map ID

Direction Distance

EDR ID Number Elevation Site Database(s) **EPA ID Number**

RAMONA VALERO (Continued)

U003789404

Lead Agency Date: 06/21/2001 208.06 Census Tract: Community: Ramona

Jurisdiction: UNINCORPORATED

Watershed Basin Number: 905.41

Water Purveyor: RAMONA MUNICIPAL WATER DISTRICT

Fire Agency: RAMONA MUNI WATER DIST

Latitude: 33.0399338 Longitude: -116.8717944 X MapCoord: 6371114.192 Y MapCoord: 1958733.034

CERS:

RAMONA TEXACO Name: Address: 1210 MAIN ST

RAMONA, CA 920652125 City,State,Zip:

Site ID: 242486 CERS ID: T0608181922

CERS Description: Leaking Underground Storage Tank Cleanup Site

Affiliation:

Local Agency Caseworker Affiliation Type Desc:

Entity Name: JAMES CLAY - SAN DIEGO COUNTY LOP

Entity Title: Not reported Affiliation Address: P.O. Box 129261 Affiliation City: San Diego Affiliation State: CA

Affiliation Country: Not reported Affiliation Zip: Not reported Affiliation Phone: Not reported

HWTS:

RAMONA TEXACO Name: Address: 1210 MAIN ST Address 2: Not reported

City,State,Zip: RAMONA, CA 920690000

EPA ID: CAL000007408 06/01/1997 Inactive Date: Create Date: 11/14/1989 Last Act Date: 04/08/1998 Mailing Name: Not reported Mailing Address: 1210 MAIN ST Mailing Address 2: Not reported

Mailing City, State, Zip: RAMONA, CA 920650000 Owner Name: LARSON GEORGE

Owner Address:

Owner Address 2: Not reported Owner City, State, Zip: --, 99 --

BUSINESS SOLD OUT Contact Name:

Contact Address:

Contact Address 2: Not reported City,State,Zip: --, 99 --

RAMONA VALERO Name: Address: **1210 MAIN ST** Address 2: Not reported

Direction Distance Elevation

tion Site Database(s) EPA ID Number

Not reported

92065

RAMONA VALERO (Continued)

U003789404

EDR ID Number

RAMONA, CA 92065 City, State, Zip: CAL000286780 EPA ID: Inactive Date: 06/30/2005 Create Date: 09/27/2004 Last Act Date: 04/11/2006 Mailing Name: Not reported Mailing Address: 1210 MAIN ST Mailing Address 2: Not reported Mailing City, State, Zip: RAMONA, CA 92065

Mailing City, State, Zip: RAMONA, CA 92065
Owner Name: MUNDADHEL YOUSIF
Owner Address: 1210 MAIN ST

Owner Address 2: Not reported
Owner City, State, Zip: RAMONA, CA 92065
Contact Name: MUNADHEL YOUSIF
Contact Address: 1210 MAIN ST

City, State, Zip: RAMONA, CA 92065

NAICS:

Facility Zip:

Contact Address 2:

EPA ID: CAL000286780 Create Date: 2004-09-27 10:06:16

NAICS Code: 44719

NAICS Description: Other Gasoline Stations Issued EPA ID Date: 2004-09-27 10:06:16 2005-06-30 10:01:00 Inactive Date: RAMONA VALERO Facility Name: Facility Address: **1210 MAIN ST** Facility Address 2: Not reported Facility City: **RAMONA** Facility County: 37 Facility State: CA

Name:RAMONA VALEROAddress:1210 MAIN STAddress 2:Not reportedCity,State,Zip:RAMONA, CA 92065

EPA ID: CAL000412238 06/30/2016 Inactive Date: Create Date: 11/12/2015 Last Act Date: 01/12/2017 Mailing Name: Not reported Mailing Address: 1210 MAIN ST Mailing Address 2: Not reported Mailing City, State, Zip: RAMONA, CA 92065 Owner Name: METHAK DAWOOD Owner Address: 1210 MAIN ST

Owner Address 2: Not reported
Owner City,State,Zip: RAMONA, CA 92065
Contact Name: METHAK DAWOOD
Contact Address: 1210 MAIN ST
Contact Address 2: Not reported

City,State,Zip: RAMONA, CA 92065

NAICS:

EPA ID: CAL000412238 Create Date: 2015-11-12 09:44:43

Distance

Elevation Site Database(s) EPA ID Number

RAMONA VALERO (Continued)

U003789404

EDR ID Number

NAICS Code: 44719

NAICS Description: Other Gasoline Stations Issued EPA ID Date: 2015-11-12 09:44:43 Inactive Date: 2016-06-30 00:00:00 Facility Name: RAMONA VALERO Facility Address: **1210 MAIN ST** Facility Address 2: Not reported Facility City: RAMONA Facility County: 37 Facility State: CA 92065 Facility Zip:

Name: RAMONA TEXACO Address: 1210 MAIN ST Address 2: Not reported City, State, Zip: RAMONA, CA 92065 CAL000278746 EPA ID: Inactive Date: 06/30/2005 01/30/2004 Create Date: Last Act Date: 01/30/2004 Mailing Name: Not reported Mailing Address: **1210 MAIN ST** Mailing Address 2: Not reported Mailing City, State, Zip: RAMONA, CA 92065 Owner Name: KASAY ESHO Owner Address: **1210 MAIN ST** Owner Address 2: Not reported

Owner City, State, Zip:

Contact Name:

Contact Address:

Contact Address 2:

Not reported

City, State, Zip:

RAMONA, CA 92065

KASAY ESHO

1210 MAIN ST

Not reported

City, State, Zip: RAMONA, CA 92065

NAICS:

EPA ID: CAL000278746 Create Date: 2004-01-30 10:43:25

NAICS Code: 44719

NAICS Description: Other Gasoline Stations Issued EPA ID Date: 2004-01-30 10:43:25 Inactive Date: 2005-06-30 15:01:00 Facility Name: RAMONA TEXACO Facility Address: 1210 MAIN ST Facility Address 2: Not reported Facility City: RAMONA Facility County: 37

Facility County: 37
Facility State: CA
Facility Zip: 92065

Name: RAMONA TEXACO Address: 1210 MAIN ST Address 2: Not reported

City, State, Zip: RAMONA, CA 920650000

EPA ID: CAL000024371
Inactive Date: 01/01/1995
Create Date: 11/14/1989
Last Act Date: 06/28/2001

MAP FINDINGS Map ID Direction

Distance

EDR ID Number Elevation Site Database(s) **EPA ID Number**

RAMONA VALERO (Continued)

U003789404

Mailing Name: Not reported 1210 MAIN ST Mailing Address: Mailing Address 2: Not reported

Mailing City, State, Zip: RAMONA, CA 920650000

Owner Name: JIM MARKERT

Owner Address:

Owner Address 2: Not reported Owner City, State, Zip: --. 99 --

Contact Name: **INACTIVE PER SURVEY**

Contact Address: 1210 MAIN ST Contact Address 2: Not reported RAMONA, CA --City,State,Zip:

Name: RAMONA VALERO Address: 1210 MAIN ST Address 2: Not reported City, State, Zip: RAMONA, CA 92065

CAL000409470 EPA ID: Inactive Date: 06/30/2016 08/20/2015 Create Date: Last Act Date: 01/12/2017 Mailing Name: Not reported Mailing Address: **1210 MAIN ST** Mailing Address 2: Not reported

Mailing City, State, Zip: RAMONA, CA 92065 Owner Name: METHAK DAWOOD Owner Address: **1210 MAIN ST** Owner Address 2: Not reported RAMONA, CA 92065 Owner City, State, Zip: METHAK DAWOOD Contact Name:

Contact Address: 245 S SLINCOLD AVE STE 23

Contact Address 2: Not reported

City, State, Zip: EL CAJON, CA 92020

NAICS:

EPA ID: CAL000409470 Create Date: 2015-08-20 10:24:33

NAICS Code: 44719

NAICS Description: Other Gasoline Stations Issued EPA ID Date: 2015-08-20 10:24:33 Inactive Date: 2016-06-30 00:00:00 Facility Name: RAMONA VALERO Facility Address: **1210 MAIN ST** Facility Address 2: Not reported RAMONA Facility City:

Facility County: 37 Facility State: CA Facility Zip: 92065

Direction Distance

Distance Elevation Site EDR ID Number

EDR ID Number

EPA ID Number

 J42
 TEXACO
 HIST UST
 U001572136

 SE
 1210 MAIN AND TWELFTH
 N/A

SE 1210 MAIN AND TWELFTH 1/8-1/4 SAN DIEGO, CA 92065

0.128 mi.

674 ft. Site 2 of 8 in cluster J

Relative: HIST UST: Higher Name:

Actual:Address:1210 MAIN AND TWELFTH1426 ft.City,State,Zip:SAN DIEGO, CA 92065

File Number: 0002F38E

URL: http://geotracker.waterboards.ca.gov/ustpdfs/pdf/0002F38E.pdf

TEXACO

Region: STATE Facility ID: 0000007306 Facility Type: Gas Station Other Type: Not reported Contact Name: DAVID A. MAXWELL Telephone: 6197891043 Owner Name: TEXACO U.S.A. 3350 WILSHIRE BLVD. Owner Address: Owner City, St, Zip: LOS ANGELES, CA 90010

Total Tanks: 0004

Tank Num: 001
Container Num: 1
Year Installed: 1960
Tank Capacity: 00000550
Tank Used for: WASTE
Type of Fuel: WASTE OIL
Container Construction Thickness: Not reported

Leak Detection: None

Tank Num: 002
Container Num: 2
Year Installed: 1960
Tank Capacity: 00010000
Tank Used for: PRODUCT
Type of Fuel: UNLEADED
Container Construction Thickness: Not reported

Leak Detection: 10

003 Tank Num: Container Num: 3 Year Installed: 1960 00010000 Tank Capacity: Tank Used for: **PRODUCT** Type of Fuel: **REGULAR** Container Construction Thickness: Not reported Leak Detection: Stock Inventor, 10

Tank Num: 004 Container Num: 4 Year Installed: 1960 Tank Capacity: 00010000 **PRODUCT** Tank Used for: Type of Fuel: **PREMIUM** Container Construction Thickness: Not reported Leak Detection: Stock Inventor, 10

Direction Distance

EDR ID Number Elevation Site Database(s) **EPA ID Number**

TEXACO (Continued) U001572136

Click here for Geo Tracker PDF:

RAMONA CHEVRON U004274007 J43 UST

N/A

HWTS

1210 MAIN ST 1/8-1/4 RAMONA, CA 92065

0.128 mi.

SE

Site 3 of 8 in cluster J 674 ft.

Relative: UST:

Higher Name: RAMONA CHEVRON Address: **1210 MAIN ST** Actual: 1426 ft.

RAMONA, CA 92065-2125 City,State,Zip:

Facility ID: 37-000-204617

Permitting Agency: San Diego County Department of Environmental Health

Latitude: 33.03993 Longitude: -116.8718

LUST **RAMONA CHEVRON** U001572120 .144

San Diego Co. HMMD SE **1210 MAIN ST** N/A

1/8-1/4 RAMONA, CA 92065 **CERS HAZ WASTE**

HIST UST 0.128 mi.

CERS TANKS 674 ft. Site 4 of 8 in cluster J **FMI** Relative: **CERS**

Higher Actual:

LUST: 1426 ft. RAMONA TEXACO Name:

Address: 1210 MAIN ST

City, State, Zip: RAMONA, CA 920652125 Lead Agency: SAN DIEGO COUNTY LOP

LUST Cleanup Site Case Type:

Geo Track: $http://geotracker.waterboards.ca.gov/profile_report.asp?global_id=T0608181922$

Global Id: T0608181922 Latitude: 33.039955 Longitude: -116.871798

Completed - Case Closed Status:

Status Date: 04/17/2019

Case Worker:

RB Case Number: Not reported

SAN DIEGO COUNTY LOP Local Agency:

File Location: Local Agency Local Case Number: H12984-001

Potential Media Affect: Aquifer used for drinking water supply

Benzene, MTBE / TBA / Other Fuel Oxygenates, Gasoline Potential Contaminants of Concern: Site History:

The Site is currently Ramona Valero Fuel Facility. The gasoline release was first identified during the removal and closure of

underground storage tanks (USTs) and product pipelines at the Former Ramona Texaco station (the Site) in 1998. Two 10,000-gallon gasoline USTs (T001 and T002) and the single 550-gallon waste oil UST (T004) were removed while one 10,000-gallon gasoline UST (T003) was closed in place due to its proximity beneath the west end of the building. Approximately 262 tons of impacted soil were over-excavated. Based on

the soil sample analyses, Unauthorized Release Case H12984-001 was opened on July 2, 2001. A total of 17 groundwater monitoring wells have been installed as part of the case. Non-aqueous phase liquid

Map ID Direction Distance Elevation MAP FINDINGS

Site

Database(s)

EDR ID Number EPA ID Number

RAMONA CHEVRON (Continued)

U001572120

hydrocarbons (NAPL) was not identified during any phase of the site assessment or groundwater monitoring. In May 2006, 12 soil vapor probes were installed to determine the human health risk associated with potential benzene vapor migration from soils beneath the on-site building and down-gradient building located at 1236 Main Street. The estimated human health cancer risk was 5.14E-08, well below the 1.00E-06 threshold. Between April 28 and May 21, 2007, Interim Remedial Action and Pilot Testing was conducted using high vacuum dual phase extraction (HVDPE) to remove a reported 10,540 pounds of gasoline vapor and 54,000 gallons of contaminated groundwater. Data collected from the Air Sparge Feasibility Testing on April 18, 2007 indicated that air sparging and soil vapor extraction (AS/SVE) was appropriate for interim remedial action for the Site. The SVE system was operated with and without air sparging for an estimated total 10,567 hours after remedial operations began on March 20, 2013. An estimated 31,444 pounds of TPH was removed between startup of the AS/SVE system in March 2013 and January 28, 2016. This mass recovered by AS/SVE is in addition to the estimated 10,540 pounds of TPH recovered during 743 hours of HVDPE operations in 2007. Therefore, the total estimated mass of TPH removed by active remediation to date is 41,984 pounds, or approximately 6,772 equivalent gallons of gasoline. The data show that active remediation significantly reduced soil and groundwater contamination in the short-term and will substantially reduce the time needed to attain maximum contaminant levels (MCLs). It is estimated that all wells will attain MCLs for benzene, ethylbenzene and MTBE by 2024. Gasoline-impacted soil was primarily contained in a layer at 15 to 25 feet below ground surface. This depth corresponds to the vadose zone and capillary fringe at the water table. As a result of groundwater migration, MTBE-impacted soil extends downgradient to the west for several hundred feet. It is estimated that the volume of soil that is potentially impacted with TPH greater than 100 mg/kg is 2,200 cubic yards. Because the TPH was measured in soil samples collected between 8 and 14 years ago and before active remediation, it is likely that contaminated soil is reduced in concentration and extent from previous measurements. In 2015, DEH directed the investigation of possible vapor risk to occupants of a proposed Senior Center directly across Main Street from the Site. Four soil vapor probes were installed to 5 and 10 feet below ground surface to assess potential benzene vapors in the proposed location of the Senior Center. While benzene vapors were not detected in any of the soil gas samples, tetrachloroethane (PCE), a chemical not typically associated with gasoline, was detected at relatively low levels. The levels indicate a possible source of PCE in the area of the proposed Senior Center. The potential cancer risk from benzene or PCE to a theoretical building occupant was calculated to be less than 1.00E-06. The case was evaluated under the States Low-Threat Underground Storage Tank Case Closure Policy (the Policy). Current and historical soil and groundwater data indicate that the secondary source has been adequately removed and a stable to decreasing plume remains. DEH concurs that the case qualifies for a low-risk closure designation. Public notification was completed per the Policy. All monitoring wells associated with the case were destroyed under permits DEH2018-LMWP-003587 and DEH2018-LMWP-003597. The closure of the case is based on the current use of the property as a store and active service station. ANY CONTAMINATED SOIL EXCAVATED AS PART OF SUBSURFACE CONSTRUCTION WORK MUST BE MANAGED IN ACCORDANCE WITH THE LEGAL REQUIREMENTS AT THAT TIME.

Direction Distance

Elevation Site Database(s) EPA ID Number

RAMONA CHEVRON (Continued)

U001572120

EDR ID Number

LUST:

Global Id: T0608181922

Contact Type: Local Agency Caseworker

Contact Name: JAMES CLAY

Organization Name: SAN DIEGO COUNTY LOP

Address: P.O. Box 129261 City: San Diego

Email: james.clay@sdcounty.ca.gov

Phone Number: Not reported

LUST:

Global Id: T0608181922
Action Type: ENFORCEMENT
Date: 11/15/2010

Action: Technical Correspondence / Assistance / Other

 Global Id:
 T0608181922

 Action Type:
 ENFORCEMENT

 Date:
 09/20/2012

Action: Technical Correspondence / Assistance / Other

 Global Id:
 T0608181922

 Action Type:
 ENFORCEMENT

 Date:
 03/09/2018

Action: Technical Correspondence / Assistance / Other

 Global Id:
 T0608181922

 Action Type:
 Other

 Date:
 06/05/2001

 Action:
 Leak Reported

 Global Id:
 T0608181922

 Action Type:
 ENFORCEMENT

 Date:
 09/24/2008

Action: Technical Correspondence / Assistance / Other

 Global Id:
 T0608181922

 Action Type:
 ENFORCEMENT

 Date:
 02/17/2009

Action: Technical Correspondence / Assistance / Other

Global Id: T0608181922
Action Type: ENFORCEMENT
Date: 12/17/2008

Action: Technical Correspondence / Assistance / Other

 Global Id:
 T0608181922

 Action Type:
 ENFORCEMENT

 Date:
 04/10/2013

Action: Technical Correspondence / Assistance / Other

Global Id: T0608181922
Action Type: ENFORCEMENT
Date: 06/28/2013

Action: Technical Correspondence / Assistance / Other

Direction Distance

Elevation Site Database(s) EPA ID Number

RAMONA CHEVRON (Continued)

U001572120

EDR ID Number

Global Id: T0608181922
Action Type: ENFORCEMENT
Date: 11/13/2013

Action: Technical Correspondence / Assistance / Other

 Global Id:
 T0608181922

 Action Type:
 ENFORCEMENT

 Date:
 01/24/2018

Action: Technical Correspondence / Assistance / Other

 Global Id:
 T0608181922

 Action Type:
 ENFORCEMENT

 Date:
 07/07/2017

Action: Technical Correspondence / Assistance / Other

Global Id: T0608181922
Action Type: RESPONSE
Date: 11/08/2013

Action: Pilot Study/ Treatability Report

Global Id: T0608181922
Action Type: ENFORCEMENT
Date: 07/09/2009

Action: Technical Correspondence / Assistance / Other

Global Id: T0608181922
Action Type: ENFORCEMENT
Date: 10/27/2009

Action: Technical Correspondence / Assistance / Other

 Global Id:
 T0608181922

 Action Type:
 ENFORCEMENT

 Date:
 06/06/2018

Action: Technical Correspondence / Assistance / Other

 Global Id:
 T0608181922

 Action Type:
 ENFORCEMENT

 Date:
 09/01/2017

Action: Technical Correspondence / Assistance / Other

 Global Id:
 T0608181922

 Action Type:
 ENFORCEMENT

 Date:
 09/12/2018

Action: Technical Correspondence / Assistance / Other

Global Id: T0608181922
Action Type: ENFORCEMENT
Date: 04/17/2019

Action: Closure/No Further Action Letter

Global Id: T0608181922
Action Type: RESPONSE
Date: 02/19/2014

Action: Remedial Progress Report

Global Id: T0608181922 Action Type: RESPONSE

MAP FINDINGS Map ID

Direction Distance

EDR ID Number Elevation Site Database(s) **EPA ID Number**

RAMONA CHEVRON (Continued)

U001572120

Date: 05/01/2015

Interim Remedial Action Report Action:

Global Id: T0608181922 Action Type: **RESPONSE** 10/04/2014 Date:

Action: Remedial Progress Report

Global Id: T0608181922 Action Type: **ENFORCEMENT** Date: 10/27/2009

Technical Correspondence / Assistance / Other Action:

Global Id: T0608181922 Action Type: **ENFORCEMENT** Date: 02/11/2010

Action: Technical Correspondence / Assistance / Other

Global Id: T0608181922 Action Type: **ENFORCEMENT** Date: 04/01/2014

Action: Technical Correspondence / Assistance / Other

Global Id: T0608181922 Action Type: **RESPONSE** Date: 10/30/2009

Action: Monitoring Report - Quarterly

T0608181922 Global Id: **RESPONSE** Action Type: 09/17/2009 Date:

Action: Site Assessment Report

Global Id: T0608181922 **RESPONSE** Action Type: 10/13/2009 Date:

Action: Well Installation Workplan

T0608181922 Global Id: RESPONSE Action Type: Date: 01/30/2010

Action: Monitoring Report - Quarterly

T0608181922 Global Id: **RESPONSE** Action Type: Date: 01/28/2010

Action: Site Assessment Report

Global Id: T0608181922 Action Type: **RESPONSE** Date: 04/01/2010

Action: Other Report / Document

Global Id: T0608181922 Action Type: RESPONSE 04/30/2010 Date:

Action: Monitoring Report - Quarterly

Direction Distance

Elevation Site Database(s) EPA ID Number

RAMONA CHEVRON (Continued)

U001572120

EDR ID Number

 Global Id:
 T0608181922

 Action Type:
 RESPONSE

 Date:
 03/20/2015

Action: Interim Remedial Action Report

 Global Id:
 T0608181922

 Action Type:
 ENFORCEMENT

 Date:
 05/27/2010

Action: Technical Correspondence / Assistance / Other

 Global Id:
 T0608181922

 Action Type:
 ENFORCEMENT

 Date:
 10/02/2014

Action: Technical Correspondence / Assistance / Other

Global Id: T0608181922
Action Type: ENFORCEMENT
Date: 03/23/2011

Action: Clean Up Fund - Case Closure Review Summary Report (RSR)

Global Id: T0608181922
Action Type: ENFORCEMENT
Date: 02/13/2012

Action: Clean Up Fund - Case Closure Review Summary Report (RSR)

Global Id: T0608181922
Action Type: ENFORCEMENT
Date: 01/26/2016

Action: Clean Up Fund - Case Closure Review Summary Report (RSR)

 Global Id:
 T0608181922

 Action Type:
 RESPONSE

 Date:
 12/24/2014

Action: Remedial Progress Report

 Global Id:
 T0608181922

 Action Type:
 RESPONSE

 Date:
 02/09/2015

Action: Monitoring Report - Semi-Annually

 Global Id:
 T0608181922

 Action Type:
 ENFORCEMENT

 Date:
 08/18/2011

Action: Technical Correspondence / Assistance / Other

Global Id: T0608181922
Action Type: ENFORCEMENT
Date: 03/13/2015

Action: Technical Correspondence / Assistance / Other

Global Id: T0608181922
Action Type: Other
Date: 10/28/1998
Action: Leak Began

Global Id: T0608181922
Action Type: RESPONSE

Direction Distance

Elevation Site Database(s) EPA ID Number

RAMONA CHEVRON (Continued)

U001572120

EDR ID Number

Date: 08/02/2010

Action: Monitoring Report - Quarterly

Global Id: T0608181922
Action Type: RESPONSE
Date: 11/02/2010

Action: Monitoring Report - Quarterly

Global Id: T0608181922
Action Type: ENFORCEMENT
Date: 09/21/2010

Action: Technical Correspondence / Assistance / Other

 Global Id:
 T0608181922

 Action Type:
 Other

 Date:
 10/28/1998

 Action:
 Leak Discovery

Global Id: T0608181922
Action Type: RESPONSE
Date: 03/18/2014

Action: Monitoring Report - Other

 Global Id:
 T0608181922

 Action Type:
 RESPONSE

 Date:
 07/31/2015

Action: Monitoring Report - Semi-Annually

Global Id: T0608181922
Action Type: RESPONSE
Date: 07/30/2017

Action: Monitoring Report - Semi-Annually

 Global Id:
 T0608181922

 Action Type:
 RESPONSE

 Date:
 02/12/2019

 Action:
 Request for Closure

 Global Id:
 T0608181922

 Action Type:
 RESPONSE

 Date:
 05/04/2017

Action: Remedial Progress Report

 Global Id:
 T0608181922

 Action Type:
 ENFORCEMENT

 Date:
 02/03/2011

Action: Technical Correspondence / Assistance / Other

Global Id: T0608181922
Action Type: ENFORCEMENT
Date: 03/02/2016

Action: Technical Correspondence / Assistance / Other

 Global Id:
 T0608181922

 Action Type:
 ENFORCEMENT

 Date:
 05/23/2016

Action: Technical Correspondence / Assistance / Other

Direction Distance

Elevation Site Database(s) EPA ID Number

RAMONA CHEVRON (Continued)

U001572120

EDR ID Number

 Global Id:
 T0608181922

 Action Type:
 RESPONSE

 Date:
 02/12/2019

 Action:
 Request for Closure

 Global Id:
 T0608181922

 Action Type:
 RESPONSE

 Date:
 01/30/2017

Action: Monitoring Report - Semi-Annually

Global Id: T0608181922
Action Type: RESPONSE
Date: 07/29/2011

Action: Monitoring Report - Semi-Annually - Regulator Responded

Global Id: T0608181922
Action Type: RESPONSE
Date: 08/29/2012

Action: Monitoring Report - Semi-Annually - Regulator Responded

Global Id: T0608181922
Action Type: RESPONSE
Date: 03/18/2013

Action: Soil and Water Investigation Workplan - Regulator Responded

Global Id: T0608181922
Action Type: RESPONSE
Date: 09/05/2013

Action: Monitoring Report - Semi-Annually - Regulator Responded

 Global Id:
 T0608181922

 Action Type:
 RESPONSE

 Date:
 02/19/2014

Action: Monitoring Report - Semi-Annually - Regulator Responded

 Global Id:
 T0608181922

 Action Type:
 RESPONSE

 Date:
 05/18/2015

Action: Soil Vapor Intrusion Investigation Workplan - Regulator Responded

 Global Id:
 T0608181922

 Action Type:
 RESPONSE

 Date:
 07/31/2015

Action: Remedial Progress Report - Regulator Responded

 Global Id:
 T0608181922

 Action Type:
 RESPONSE

 Date:
 07/21/2017

Action: CAP/RAP - Other Report - Regulator Responded

Global Id: T0608181922
Action Type: RESPONSE
Date: 03/09/2018

Action: Other Report / Document - Regulator Responded

Global Id: T0608181922 Action Type: RESPONSE

Direction Distance Elevation

levation Site Database(s) EPA ID Number

RAMONA CHEVRON (Continued)

U001572120

EDR ID Number

Date: 05/05/2017

Action: Soil Vapor Intrusion Investigation Report - Regulator Responded

Global Id: T0608181922
Action Type: RESPONSE
Date: 10/11/2017

Action: CAP/RAP - Other Report - Regulator Responded

 Global Id:
 T0608181922

 Action Type:
 REMEDIATION

 Date:
 04/18/2007

Action: In Situ Physical/Chemical Treatment (other than SVE)

 Global Id:
 T0608181922

 Action Type:
 Other

 Date:
 10/28/1998

 Action:
 Leak Stopped

 Global Id:
 T0608181922

 Action Type:
 REMEDIATION

 Date:
 04/28/2007

Action: Dual Phase Extraction

 Global Id:
 T0608181922

 Action Type:
 REMEDIATION

 Date:
 10/01/1998

 Action:
 Excavation

 Global Id:
 T0608181922

 Action Type:
 REMEDIATION

 Date:
 03/01/2013

Action: Soil Vapor Extraction (SVE)

 Global Id:
 T0608181922

 Action Type:
 ENFORCEMENT

 Date:
 07/02/2001

Action: Notice of Responsibility

 Global Id:
 T0608181922

 Action Type:
 ENFORCEMENT

 Date:
 11/02/2010

Action: Notice of Responsibility

 Global Id:
 T0608181922

 Action Type:
 ENFORCEMENT

 Date:
 10/01/2013

Action: Technical Correspondence / Assistance / Other

LUST:

Global Id: T0608181922

Status: Open - Case Begin Date

Status Date: 10/28/1998

Global Id: T0608181922
Status: Open - Remediation

Status Date: 01/27/2004

Direction Distance

Elevation Site Database(s) EPA ID Number

RAMONA CHEVRON (Continued)

U001572120

EDR ID Number

Global Id: T0608181922

Status: Open - Assessment & Interim Remedial Action

Status Date: 05/24/2010

Global Id: T0608181922

Status: Completed - Case Closed

Status Date: 04/17/2019

HMMD SAN DIEGO:

Name: RAMONA VALERO
Address: 1210 MAIN ST
City,State,Zip: RAMONA, CA 92065

Permit Number: 204617 Business Type: 6HK28

EPA Id Number: CAL000338564 APN: 281-222-18-00 Last HMMD Inspection: 08/15/2012 Facility Telephone: 760-789-2411 Permit Status: **EXPR** Permit Expiration: 10/31/2012 Date Last Updated: 11/02/2012 Facility Owner: YOUSIF YOUSIF Facility Mailing Address: 1210 MAIN ST Facility Mailing City: **RAMONA**

Facility Mailing State: CA
Facility Mailing Zip: 92065
UST Owner: Not reported

Handle Regulated Hazmat: Y
Own Or Operate UST: Y

Subject To APSA: Not reported

Generate Haz Waste: Y

Treat Haz Waste: Not reported Generate Medical Waste: Not reported

Inventory Active Permits (not SQG Medical):
Permit Number: 204617
Update Date: 11/02/2012
Case Number: 68476-34-6
Name: DIESEL FUEL

Other Information: UNDERGROUND TANK 112984 T007

Material Waste: Material Hazardous Categories 1: FIRE Hazardous Categories 2: CHRONIC

 Permit Number:
 204617

 Update Date:
 11/02/2012

 Case Number:
 8006-61-9

Name: PREMIUM UNLEADED

Other Information: UNDERGROUND TANK 112984 T006

Material Waste: Material Hazardous Categories 1: FIRE Hazardous Categories 2: CHRONIC

 Permit Number:
 204617

 Update Date:
 11/02/2012

 Case Number:
 68476-85-7

Direction Distance

Elevation Site Database(s) EPA ID Number

RAMONA CHEVRON (Continued)

U001572120

EDR ID Number

Name: PROPANE
Other Information: Not reported
Material Waste: Material
Hazardous Categories 1: FIRE

Hazardous Categories 2: PRESSURE RELEASE

 Permit Number:
 204617

 Update Date:
 11/02/2012

 Case Number:
 8006-61-9

Name: REGULAR UNLEADED

Other Information: UNDERGROUND TANK 112984 T005

Material Waste: Material Hazardous Categories 1: FIRE Hazardous Categories 2: CHRONIC

Permit Number: 204617 Update Date: 11/02/2012 Case Number: Not reported

Name: WASTE 134 AQUEOUS SOL'N W/LESS 10% ORG

Other Information: WATER & FUEL

Material Waste: Waste
Hazardous Categories 1: Not reported
Hazardous Categories 2: Not reported

Permit Number: 204617 Update Date: 11/02/2012 Case Number: Not reported

Name: WASTE 352 ORGANIC SOLIDS (OTHER)

Other Information: FUEL FILTERS
Material Waste: Waste
Hazardous Categories 1: Not reported
Hazardous Categories 2: Not reported

UST:

UST Name: UNDERGROUND TANK 112984 T005

Last Update: 2012-11-02 14:17:38

Permit Number: 204617
Tank Type: DOUBLE WALL
Additional Id: RT4635
Capacity Gallons: 10000

UST Contents: REGULAR UNLEADED Other Content Info: REGULAR UNLEADED

Reg Status: ACTIVE
Remove Close Date: Not reported
Year Installed: 1998-01-01 00:00:00
Pipe Type: DOUBLE WALL
Delivery System: PRESSURE
Monitor Code: 31A

UST Monitor Method: DW TANK, DW PRESSURIZED PIPE W/ DRY TANK ANNULAR; POSITIVE SHUT-OFF &

FAILSAFE, 3.0LLD; UDC W/ POSITIVE SHUT-OFF

UST Name: UNDERGROUND TANK 112984 T006

Last Update: 2012-11-02 14:17:38

Permit Number: 204617
Tank Type: DOUBLE WALL
Additional Id: RT4635
Capacity Gallons: 10000

Direction Distance

Elevation Site Database(s) EPA ID Number

RAMONA CHEVRON (Continued)

U001572120

EDR ID Number

UST Contents: PREMIUM UNLEADED
Other Content Info: PREMIUM UNLEADED

Reg Status: ACTIVE
Remove Close Date: Not reported
Year Installed: 1998-01-01 00:00:00
Pipe Type: DOUBLE WALL
Delivery System: PRESSURE
Monitor Code: 31C

UST Monitor Method: DW TANK, DW PRESSURIZED PIPE W/ DRY TANK ANNULAR; POSITIVE SHUT-OFF &

FAILSAFE, 3.0LLD; UDC W/STAND ALONE SENSOR

UST Name: UNDERGROUND TANK 112984 T007

Last Update: 2012-11-02 14:17:38

Permit Number: 204617
Tank Type: DOUBLE WALL
Additional Id: RT4635
Capacity Gallons: 10000
UST Contents: DIESEL
Other Content Info: DIESEL
Reg Status: ACTIVE

Remove Close Date: Not reported
Year Installed: 1998-01-01 00:00:00
Pipe Type: DOUBLE WALL
Delivery System: PRESSURE

Monitor Code: 31C

UST Monitor Method: DW TANK, DW PRESSURIZED PIPE W/ DRY TANK ANNULAR; POSITIVE SHUT-OFF &

FAILSAFE, 3.0LLD; UDC W/STAND ALONE SENSOR

Name: RAMONA VALERO
Address: 1210 MAIN ST
City,State,Zip: RAMONA, CA 92065

 Permit Number:
 204617

 Business Type:
 6HK28

 EPA Id Number:
 CAL000338564

 APN:
 281-222-18-00

 Last HMMD Inspection:
 08/15/2012

 Facility Telephone:
 760-789-2411

Permit Status: **EXPR** Permit Expiration: 10/31/2012 Date Last Updated: 11/02/2012 Facility Owner: YOUSIF YOUSIF Facility Mailing Address: 1210 MAIN ST Facility Mailing City: **RAMONA** Facility Mailing State: CA Facility Mailing Zip: 92065 UST Owner: Not reported

Handle Regulated Hazmat: Y
Own Or Operate UST: Y

Subject To APSA: Not reported

Generate Haz Waste: Y

Treat Haz Waste: Not reported Generate Medical Waste: Not reported

Inventory Active Permits (not SQG Medical):
Permit Number: 204617

Update Date: 11/02/2012 Case Number: 68476-34-6

Direction Distance

Elevation Site Database(s) EPA ID Number

RAMONA CHEVRON (Continued)

U001572120

EDR ID Number

Name: DIESEL FUEL

Other Information: UNDERGROUND TANK 112984 T007

Material Waste: Material Hazardous Categories 1: FIRE Hazardous Categories 2: CHRONIC

 Permit Number:
 204617

 Update Date:
 11/02/2012

 Case Number:
 8006-61-9

Name: PREMIUM UNLEADED

Other Information: UNDERGROUND TANK 112984 T006

Material Waste: Material Hazardous Categories 1: FIRE Hazardous Categories 2: CHRONIC

Permit Number: 204617
Update Date: 11/02/2012
Case Number: 68476-85-7
Name: PROPANE
Other Information: Not reported
Material Waste: Material
Hazardous Categories 1: FIRE

Hazardous Categories 2: PRESSURE RELEASE

 Permit Number:
 204617

 Update Date:
 11/02/2012

 Case Number:
 8006-61-9

Name: REGULAR UNLEADED

Other Information: UNDERGROUND TANK 112984 T005

Material Waste: Material Hazardous Categories 1: FIRE Hazardous Categories 2: CHRONIC

Permit Number: 204617 Update Date: 11/02/2012 Case Number: Not reported

Name: WASTE 134 AQUEOUS SOL'N W/LESS 10% ORG

Other Information: WATER & FUEL

Material Waste: Waste
Hazardous Categories 1: Not reported
Hazardous Categories 2: Not reported

Permit Number: 204617 Update Date: 11/02/2012 Case Number: Not reported

Name: WASTE 352 ORGANIC SOLIDS (OTHER)

Other Information: FUEL FILTERS

Material Waste: Waste
Hazardous Categories 1: Not reported
Hazardous Categories 2: Not reported

UST:

UST Name: UNDERGROUND TANK 112984 T005

Last Update: 2012-11-02 14:17:38

Permit Number: 204617
Tank Type: DOUBLE WALL
Additional Id: RT4635

Direction Distance

Elevation Site Database(s) EPA ID Number

RAMONA CHEVRON (Continued)

U001572120

EDR ID Number

Capacity Gallons: 10000

UST Contents: REGULAR UNLEADED
Other Content Info: REGULAR UNLEADED

Reg Status: ACTIVE
Remove Close Date: Not reported
Year Installed: 1998-01-01 00:00:00
Pipe Type: DOUBLE WALL
Delivery System: PRESSURE
Monitor Code: 31A

UST Monitor Method: DW TANK, DW PRESSURIZED PIPE W/ DRY TANK ANNULAR; POSITIVE SHUT-OFF &

FAILSAFE, 3.0LLD; UDC W/ POSITIVE SHUT-OFF

UST Name: UNDERGROUND TANK 112984 T006

Last Update: 2012-11-02 14:17:38

Permit Number: 204617
Tank Type: DOUBLE WALL
Additional Id: RT4635
Capacity Gallons: 10000

UST Contents: PREMIUM UNLEADED
Other Content Info: PREMIUM UNLEADED

Reg Status: ACTIVE
Remove Close Date: Not reported
Year Installed: 1998-01-01 00:00:00
Pipe Type: DOUBLE WALL
Delivery System: PRESSURE

Monitor Code: 31C

UST Monitor Method: DW TANK, DW PRESSURIZED PIPE W/ DRY TANK ANNULAR; POSITIVE SHUT-OFF &

FAILSAFE, 3.0LLD; UDC W/STAND ALONE SENSOR

UST Name: UNDERGROUND TANK 112984 T007

Last Update: 2012-11-02 14:17:38

Permit Number: 204617 Tank Type: **DOUBLE WALL** Additional Id: RT4635 Capacity Gallons: 10000 **UST Contents:** DIESEL Other Content Info: DIESEL Reg Status: **ACTIVE** Remove Close Date: Not reported 1998-01-01 00:00:00 Year Installed: Pipe Type: **DOUBLE WALL** Delivery System: **PRESSURE** Monitor Code: 31C

UST Monitor Method: DW TANK, DW PRESSURIZED PIPE W/ DRY TANK ANNULAR; POSITIVE SHUT-OFF &

FAILSAFE, 3.0LLD; UDC W/STAND ALONE SENSOR

Name: RAMONA CHEVRON
Address: 1210 MAIN ST
City,State,Zip: RAMONA, CA 92065
Permit Number: Not reported

Business Type: Not reported
EPA Id Number: CAL000431347
APN: Not reported
Last HMMD Inspection: Not reported
Facility Telephone: 760-789-2411
Permit Status: Permit Renewed

Direction Distance Flevation

Elevation Site Database(s) EPA ID Number

RAMONA CHEVRON (Continued)

U001572120

EDR ID Number

Permit Expiration: Not reported
Date Last Updated: 01/16/2018
Facility Owner: Not reported

Facility Mailing Address: 1210 MAIN ST, RAMONA, CA 92065

Facility Mailing City:

Facility Mailing State:

Facility Mailing State:

Facility Mailing Zip:

UST Owner:

Not reported

Not reported

Y

Handle Regulated Hazmat: Not reported Own Or Operate UST: Not reported Subject To APSA: Not reported

Generate Haz Waste: Y
Treat Haz Waste: N

Generate Medical Waste: Not reported

Inspection Violation:

Record ID: DEH2004-HUPFP-204617

Permit Status: Permit Renewed

Active Permit:

Facility Id Number: 37-000-204617

Program Element: Underground Storage Tank

Inspection Type: Routine Inspection Number: 4977854

Return To Compliance Date: 2014-08-14T00:00:00.000

Nov: Not reported Violation Classification: Not reported

Underground Storage Tank Id: 87

Container/Tank Id: Not reported

Last Update: 2019-10-10T00:00:00.000
Inspection Date: 2014-08-14T12:41:00.000

Violation Code: 2030043 Failure of the leak detection equipment to be properly

programmed or properly operated. 23 CCR 16 2632, 2634, 2636, 2666

Record ID: DEH2004-HUPFP-204617

Permit Status: Permit Renewed Active Permit: Y

Facility Id Number: 37-000-204617

Program Element: Underground Storage Tank

Inspection Type:
Inspection Number:

Return To Compliance Date:
Nov:
Not reported
Not reported
Violation Classification:
Underground Storage Tank Id:
Not reported

Last Update: 2019-10-10T00:00:00.000 Inspection Date: 2015-08-12T10:23:00.000

Violation Code: 2010001 Failure to obtain and maintain a valid Board of Equalization

account number. HSC 25286

Record ID: DEH2004-HUPFP-204617

Permit Status: Permit Renewed

Active Permit: Y

Facility Id Number: 37-000-204617

Program Element: Underground Storage Tank

Inspection Type: Routine
Inspection Number: 6228324

Return To Compliance Date: 2019-08-14T00:00:00.000

Distance

Elevation Site Database(s) EPA ID Number

RAMONA CHEVRON (Continued)

U001572120

EDR ID Number

Nov: No
Violation Classification: Class II
Underground Storage Tank Id: 22349
Container/Tank Id: Not reported

Last Update: 2019-10-10T00:00:00.000
Inspection Date: 2019-08-14T16:03:06.000

Violation Code: 2030036 (TCR 9b) Failure to comply with one or more of the following

overfill prevention equipment requirements: 1. Alert the transfer operator when the tank is 90% full by restricting the flow into the tank or triggering an audible and visual alarm; or 2. Restrict delivery of flow to the tank at least 30m before the tank overfills, provided the restriction occurs when the tank is filled to no more than 95% of capacity and activate an audible alarm at least 5m before the tank overfills; or 3. Provide positive shut-off of flow to the tank when the tank is filled to no more than 95% of capacity; or 4. Provide positive shut-off of flow to the tank so that none of the fittings located on the top of the tank are exposed to product due to overfilling. 5. Install/retrofit overfill prevention equipment that does not use flow restrictors on vent piping to meet overfill prevention equipment is installed, repaired, or replaced on and after October 1, 2018. 6. For USTs installed before October 1, 2018, perform an

inspection by October 13, 2018 and every 36 months thereafter. 7. For USTs installed on and after October 1, 2018, perform an inspection at installation and every 36 months thereafter. 8. Inspected within 30 days after a repair to the overfill prevention equipment. 9. Inspected using an applicable manufacturer guidelines, industry codes, engineering standards, or a method approved by a professional engineer. 10. Inspected by a certified UST service technician. 11. Maintain records of overfill prevention equipment inspection for 36 months. 23 CCR 2635(c)(1), 2635(d), 2637.2(a-c), 2665, 2712(b)(1)(G)

Record ID: DEH2004-HUPFP-204617

Permit Status: Permit Renewed

Active Permit: Y

Facility Id Number: 37-000-204617

Program Element: Hazardous Waste Generator

Inspection Type: Routine
Inspection Number: 5162157

Return To Compliance Date: 2016-03-07T00:00:00.000

Nov: No
Violation Classification: Minor
Underground Storage Tank Id: Not reported
Container/Tank Id: Not reported

Last Update: 2019-10-10T00:00:00.000
Inspection Date: 2015-08-12T10:23:00.000

Violation Code: 3010002 Failed to obtain and/or maintain an active EPA ID. 22 CCR

66262.12

Record ID: DEH2004-HUPFP-204617

Permit Status: Permit Renewed

Active Permit: Y

Facility Id Number: 37-000-204617

Program Element: Hazardous Waste Generator

Inspection Type: Routine Inspection Number: 5696123

Return To Compliance Date: 2017-10-10T00:00:00.000

Direction Distance

Elevation Site Database(s) EPA ID Number

RAMONA CHEVRON (Continued)

U001572120

EDR ID Number

Nov: No
Violation Classification: Minor
Underground Storage Tank Id: Not reported
Container/Tank Id: Not reported

Last Update: 2019-10-10T00:00:00.000
Inspection Date: 2017-08-09T00:00:00.000

Violation Code: 3010002 Failed to obtain &/or maintain an active EPA ID Number. 22 CCR

66262.12(a)

Record ID: DEH2004-HUPFP-204617

Permit Status: Permit Renewed

Active Permit: Y

Facility Id Number: 37-000-204617

Program Element: Hazardous Waste Generator

Inspection Type: Routine Inspection Number: 5696123

Return To Compliance Date: 2018-08-31T00:00:00.000

Nov: No
Violation Classification: Minor
Underground Storage Tank Id: Not reported
Container/Tank Id: Not reported

Last Update: 2019-10-10T00:00:00.000
Inspection Date: 2017-08-09T00:00:00.000

Violation Code: 3030010 Accumulated waste too long (>180 or 270 days) or (>90 days).

HSC 25201(a); 22 CCR 66262.34(d); 40 CFR 262.34(e) and (f)

Record ID: DEH2004-HUPFP-204617

Permit Status: Permit Renewed

Active Permit: Y

Facility Id Number: 37-000-204617

Program Element: Underground Storage Tank

Inspection Type: Routine Inspection Number: 5162157

Return To Compliance Date: 2015-08-12T00:00:00.000

Nov: No

Violation Classification:
Underground Storage Tank Id:
Container/Tank Id:
Not reported
Not reported
Not reported

Last Update: 2019-10-10T00:00:00.000
Inspection Date: 2015-08-12T10:23:00.000

Violation Code: 2060015 (RD) Failure of sensor to be located in the proper

position/location. 23 CCR 2630(d), 2641(a)

Record ID: DEH2004-HUPFP-204617

Permit Status: Permit Renewed Active Permit: Y

Facility Id Number: 37-000-204617

Program Element: Underground Storage Tank

Inspection Type: Routine
Inspection Number: 5470652

Return To Compliance Date: 2016-09-06T00:00:00.000

ov: No

Violation Classification: Not reported Underground Storage Tank Id: 22349 Container/Tank Id: Not reported

Last Update: 2019-10-10T00:00:00.000
Inspection Date: 2016-08-10T12:06:00.000

Direction Distance

Elevation Site Database(s) EPA ID Number

RAMONA CHEVRON (Continued)

U001572120

EDR ID Number

Violation Code: 2060015 (RD) Failure of sensor to be located in the proper

position/location. 23 CCR 2630(d), 2641(a)

Record ID: DEH2004-HUPFP-204617

Permit Status: Permit Renewed

Active Permit:

Facility Id Number: 37-000-204617

Program Element: Underground Storage Tank

Inspection Type: Routine Inspection Number: 5696123

Return To Compliance Date: 2017-08-09T00:00:00.000

Nov: No
Violation Classification: Class II
Underground Storage Tank Id: 22351
Container/Tank Id: Not reported

Last Update: 2019-10-10T00:00:00.000
Inspection Date: 2017-08-09T00:00:00.000

Violation Code: 2060015 (RD) Failure of leak detection equipment to be located such

that equipment is capable of detecting a leak at the earliest possible

opportunity. 23 CCR 2630(d), 2641(a)

Record ID: DEH2004-HUPFP-204617

Permit Status: Permit Renewed Active Permit: Y

Facility Id Number: 37-000-204617

Program Element: Hazardous Materials Release Response Plans

Inspection Type: Routine
Inspection Number: 5696123

Return To Compliance Date: 2017-10-04T00:00:00.000

Nov: No
Violation Classification: Minor
Underground Storage Tank Id: Not reported
Container/Tank Id: Not reported

Last Update: 2019-10-10T00:00:00.000
Inspection Date: 2017-08-09T00:00:00.000

Violation Code: 1010004 Chemical inventory incomplete or not submitted in CERS. HSC

25505(a)(1); 25507(a); 25508(a)(1)(A); 25508.1(a-b); 19 CCR 2654 (a)

or (d)

Record ID: DEH2004-HUPFP-204617

Permit Status: Permit Renewed

Active Permit: Y

Facility Id Number: 37-000-204617

Program Element: Hazardous Materials Release Response Plans

Inspection Type: Routine Inspection Number: 5943349

Return To Compliance Date: 2018-10-02T00:00:00.000

Nov: No
Violation Classification: Minor
Underground Storage Tank Id: Not reported
Container/Tank Id: Not reported

Last Update: 2019-10-10T00:00:00.000
Inspection Date: 2018-08-31T12:07:00.000

Violation Code: 1010008 HMBP not certified annually as complete and accurate in CERS.

HSC 25508(a)(1)(A), 25508.2, 19 CCR 2654(b)

MAP FINDINGS Map ID

Direction Distance Elevation

Site Database(s) **EPA ID Number**

RAMONA CHEVRON (Continued)

U001572120

EDR ID Number

UST DTL:

Record ID: DEH2004-HUPFP-204617

Permit Status: Permit Renewed

Active Permit:

Facility Id Number: 37-000-204617 Facility Type (Ust Facility): Motor Vehicle Fueling Tank Owner Name: Ramona Chevron

Tankid: 22349 Tank Status: Active Date Ust Permanently Closed: Not reported

Tank Use: Motor Vehicle Fueling

Piping System Type: Pressure

Last Updated: 2019-10-10T02:32:13.000

Tank Capacityin Gallons: 10000

Tank Contents: Premium Unleaded Type Of Tank: Double Wall

Record ID: DEH2004-HUPFP-204617

Permit Status: Permit Renewed

Active Permit:

Facility Id Number: 37-000-204617 Facility Type (Ust Facility): Motor Vehicle Fueling Tank Owner Name: Ramona Chevron

Tankid: 22350 Tank Status: Active Date Ust Permanently Closed: Not reported Motor Vehicle Fueling Tank Use:

Piping System Type: Pressure

2019-10-10T02:32:13.000 Last Updated:

Tank Capacityin Gallons: 10000

Tank Contents: Regular Unleaded Type Of Tank: Double Wall

DEH2004-HUPFP-204617 Record ID:

Permit Renewed Permit Status:

Active Permit:

Facility Id Number: 37-000-204617 Facility Type (Ust Facility): Motor Vehicle Fueling Tank Owner Name: Ramona Chevron

Tankid: 22351 Tank Status: Active Date Ust Permanently Closed: Not reported

Tank Use: Motor Vehicle Fueling

Piping System Type: Pressure

Last Updated: 2019-10-10T02:32:13.000

Tank Capacityin Gallons: 10000 Tank Contents: Diesel Type Of Tank: Double Wall

Waste and Materials:

DEH2004-HUPFP-204617 Record ID:

Permit Status: Permit Renewed

Active Permit:

DEH2016-HCHEM-0114112 Child Record Id:

Trade Secret: Hazardous Material Type: Pure

MAP FINDINGS Map ID

Direction Distance

EDR ID Number Elevation Site Database(s) **EPA ID Number**

RAMONA CHEVRON (Continued)

U001572120

Last Updated: 2016-10-29T02:31:20.000 Chemical Name: REGULAR UNLEADED

UNDERGROUND TANK 112984 T005 Common Name:

Case Number: 8006-61-9

Record ID: DEH2004-HUPFP-204617

Permit Status: Permit Renewed

Active Permit:

Child Record Id: DEH2016-HCHEM-0114113

Trade Secret: Ν Hazardous Material Type: Pure

Last Updated: 2016-10-29T02:31:20.000 PREMIUM UNLEADED Chemical Name:

Common Name: UNDERGROUND TANK 112984 T006

Case Number: 8006-61-9

Record ID: DEH2004-HUPFP-204617

Permit Status: Permit Renewed

Active Permit:

DEH2016-HCHEM-0114114 Child Record Id:

Trade Secret: Ν Hazardous Material Type: Pure

Last Updated: 2016-10-29T02:31:20.000

Chemical Name: **PROPANE PROPANE** Common Name: Case Number: 74-98-6

Record ID: DEH2004-HUPFP-204617

Permit Status: Permit Renewed

Active Permit:

Child Record Id: DEH2016-HCHEM-0114115

Trade Secret: Ν Hazardous Material Type: Pure

Last Updated: 2016-10-29T02:31:20.000

Chemical Name: **DIESEL FUEL**

Common Name: UNDERGROUND TANK 112984 T007

Case Number: 68476-34-6

Record ID: DEH2004-HUPFP-204617

Permit Status: Permit Renewed

Active Permit:

Child Record Id: DEH2016-HWAST-0095306

Trade Secret:

Hazardous Material Type: Not reported

Last Updated: 2016-10-29T02:31:20.000

WASTE 134 AQUEOUS SOL'N W/LESS 10% ORG Chemical Name:

Common Name: WATER & FUEL Case Number: Not reported

Record ID: DEH2004-HUPFP-204617

Permit Status: Permit Renewed

Active Permit:

DEH2019-HCHEM-0228334 Child Record Id:

Trade Secret: Hazardous Material Type: Pure

2019-10-10T02:32:13.000 Last Updated: Chemical Name: **REGULAR UNLEADED**

Direction Distance

Elevation Site Database(s) EPA ID Number

RAMONA CHEVRON (Continued)

U001572120

EDR ID Number

Common Name: UNDERGROUND TANK 112984 T005

Case Number: 8006-61-9

Record ID: DEH2004-HUPFP-204617

Permit Status: Permit Renewed

Active Permit: Y

Child Record Id: DEH2019-HCHEM-0228335

Trade Secret: N Hazardous Material Type: Pure

Last Updated: 2019-10-10T02:32:13.000
Chemical Name: PREMIUM UNLEADED

Common Name: UNDERGROUND TANK 112984 T006

Case Number: 8006-61-9

Record ID: DEH2004-HUPFP-204617

Permit Status: Permit Renewed

Active Permit: Y

Child Record Id: DEH2019-HCHEM-0228336

Trade Secret: N Hazardous Material Type: Pure

Last Updated: 2019-10-10T02:32:13.000

Chemical Name: PROPANE
Common Name: PROPANE
Case Number: 74-98-6

Record ID: DEH2004-HUPFP-204617

Permit Status: Permit Renewed

Active Permit:

Child Record Id: DEH2019-HCHEM-0228337

Trade Secret: N Hazardous Material Type: Pure

Last Updated: 2019-10-10T02:32:13.000

Chemical Name: DIESEL FUEL

Common Name: UNDERGROUND TANK 112984 T007

Case Number: 68476-34-6

Record ID: DEH2004-HUPFP-204617

Permit Status: Permit Renewed

Active Permit: Y

Child Record Id: DEH2019-HWAST-0198231

Trade Secret: N

Hazardous Material Type: Not reported

Last Updated: 2019-10-10T02:32:13.000

Chemical Name: WASTE 134 AQUEOUS SOL'N W/LESS 10% ORG

Common Name: WATER & FUEL Case Number: Not reported

Record ID: DEH2004-HUPFP-204617

Permit Status: Permit Renewed

Active Permit:

Child Record Id: DEH2017-HCHEM-0160359

Trade Secret: N Hazardous Material Type: Pure

Last Updated: 2018-01-16T18:47:10.000
Chemical Name: REGULAR UNLEADED

Common Name: UNDERGROUND TANK 112984 T005

Case Number: 8006-61-9

Direction
Distance

Elevation Site Database(s) EPA ID Number

RAMONA CHEVRON (Continued)

U001572120

EDR ID Number

Record ID: DEH2004-HUPFP-204617

Permit Status: Permit Renewed

Active Permit:

Child Record Id: DEH2017-HCHEM-0160360

Trade Secret: N Hazardous Material Type: Pure

Last Updated: 2018-01-16T18:47:10.000 Chemical Name: PREMIUM UNLEADED

Common Name: UNDERGROUND TANK 112984 T006

Case Number: 8006-61-9

Record ID: DEH2004-HUPFP-204617

Permit Status: Permit Renewed

Active Permit: Y

Child Record Id: DEH2017-HCHEM-0160361

Trade Secret: N Hazardous Material Type: Pure

Last Updated: 2018-01-16T18:47:10.000

Chemical Name: PROPANE
Common Name: PROPANE
Case Number: 74-98-6

Record ID: DEH2004-HUPFP-204617

Permit Status: Permit Renewed

Active Permit:

Child Record Id: DEH2017-HCHEM-0160362

Trade Secret: N Hazardous Material Type: Pure

Last Updated: 2018-01-16T18:47:10.000

Chemical Name: DIESEL FUEL

Common Name: UNDERGROUND TANK 112984 T007

Case Number: 68476-34-6

Record ID: DEH2004-HUPFP-204617

Permit Status: Permit Renewed

Active Permit: Y

Child Record Id: DEH2017-HWAST-0135847

Trade Secret: N

Hazardous Material Type: Not reported

Last Updated: 2018-01-16T18:47:10.000

Chemical Name: WASTE 134 AQUEOUS SOL'N W/LESS 10% ORG

Common Name: WATER & FUEL Case Number: Not reported

Record ID: DEH2004-HUPFP-204617

Permit Status: Permit Renewed

Active Permit: Y

Child Record Id: DEH2018-HCHEM-0192828

Trade Secret: N Hazardous Material Type: Pure

Last Updated: 2019-04-20T23:47:23.000

Chemical Name: DIESEL FUEL

Common Name: UNDERGROUND TANK 112984 T007

Case Number: 68476-34-6

Record ID: DEH2004-HUPFP-204617

Permit Status: Permit Renewed

Direction Distance Elevation

evation Site Database(s) EPA ID Number

RAMONA CHEVRON (Continued)

U001572120

EDR ID Number

Active Permit:

Child Record Id: DEH2018-HCHEM-0192826

Trade Secret: N Hazardous Material Type: Pure

Last Updated: 2019-04-20T23:47:23.000
Chemical Name: PREMIUM UNLEADED

Common Name: UNDERGROUND TANK 112984 T006

Case Number: 8006-61-9

Record ID: DEH2004-HUPFP-204617

Permit Status: Permit Renewed

Active Permit: Y

Child Record Id: DEH2018-HCHEM-0192827

Trade Secret: N Hazardous Material Type: Pure

Last Updated: 2019-04-20T23:47:23.000

Chemical Name: PROPANE
Common Name: PROPANE
Case Number: 74-98-6

Record ID: DEH2004-HUPFP-204617

Permit Status: Permit Renewed

Active Permit:

Child Record Id: DEH2017-HCHEM-0140290

Trade Secret: N Hazardous Material Type: Pure

Last Updated: 2017-05-04T00:36:31.000 Chemical Name: REGULAR UNLEADED

Common Name: UNDERGROUND TANK 112984 T005

Case Number: 8006-61-9

Record ID: DEH2004-HUPFP-204617

Permit Status: Permit Renewed

Active Permit: Y

Child Record Id: DEH2017-HCHEM-0140291

Trade Secret: N Hazardous Material Type: Pure

Last Updated: 2017-05-04T00:36:31.000
Chemical Name: PREMIUM UNLEADED

Common Name: UNDERGROUND TANK 112984 T006

Case Number: 8006-61-9

Record ID: DEH2004-HUPFP-204617

Permit Status: Permit Renewed

Active Permit: Y

Child Record Id: DEH2017-HCHEM-0140292

Trade Secret: N

Hazardous Material Type: Pure

Last Updated: 2017-05-04T00:36:31.000

Chemical Name: PROPANE
Common Name: PROPANE
Case Number: 74-98-6

Record ID: DEH2004-HUPFP-204617

Permit Status: Permit Renewed

Active Permit: Y

Child Record Id: DEH2017-HCHEM-0140293

Direction Distance

Elevation Site Database(s) EPA ID Number

RAMONA CHEVRON (Continued)

U001572120

EDR ID Number

Trade Secret: N Hazardous Material Type: Pure

Last Updated: 2017-05-04T00:36:31.000

Chemical Name: DIESEL FUEL

Common Name: UNDERGROUND TANK 112984 T007

Case Number: 68476-34-6

Record ID: DEH2004-HUPFP-204617

Permit Status: Permit Renewed

Active Permit: Y

Child Record Id: DEH2017-HWAST-0118765

Trade Secret: N

Hazardous Material Type: Not reported

Last Updated: 2017-05-04T00:36:32.000

Chemical Name: WASTE 134 AQUEOUS SOL'N W/LESS 10% ORG

Common Name: WATER & FUEL Case Number: Not reported

Record ID: DEH2004-HUPFP-204617

Permit Status: Permit Renewed

Active Permit: Y

Child Record Id: DEH2018-HCHEM-0192825

Trade Secret: N

Hazardous Material Type: Pure

Last Updated: 2019-04-20T23:47:23.000
Chemical Name: REGULAR UNLEADED

Common Name: UNDERGROUND TANK 112984 T005

Case Number: 8006-61-9

Record ID: DEH2004-HUPFP-204617

Permit Status: Permit Renewed

Active Permit: Y

Child Record Id: DEH2018-HWAST-0166686

Trade Secret: N

Hazardous Material Type: Not reported

Last Updated: 2019-04-20T23:47:23.000

Chemical Name: WASTE 134 AQUEOUS SOL'N W/LESS 10% ORG

Common Name: WATER & FUEL Case Number: Not reported

CERS HAZ WASTE:

Name: RAMONA CHEVRON Address: 1210 MAIN ST

City,State,Zip: RAMONA, CA 92065-2125

 Site ID:
 400354

 CERS ID:
 10395655

CERS Description: Hazardous Waste Generator

HIST UST:

Name: MAXWELLS TEXACO
Address: 1210 MAIN ST
City,State,Zip: RAMONA, CA 92065

File Number: 0002B0BF

URL: http://geotracker.waterboards.ca.gov/ustpdfs/pdf/0002B0BF.pdf

Region: STATE

Direction Distance

Elevation Site Database(s) EPA ID Number

RAMONA CHEVRON (Continued)

U001572120

EDR ID Number

Facility ID: 00000056416 Facility Type: Gas Station Other Type: Not reported Contact Name: D.A. MAXWELL Telephone: 6197891043 Owner Name: DAVID A MAXWELL 525 FIFTH ST. Owner Address: Owner City,St,Zip: RAMONA, CA 92065

Total Tanks: 0004

Tank Num: 001
Container Num: 1
Year Installed: 1960
Tank Capacity: 00010000
Tank Used for: PRODUCT
Type of Fuel: REGULAR
Container Construction Thickness: Not reported
Leak Detection: Stock Inventor

Tank Num: 002 Container Num: 2 Year Installed: 1960 Tank Capacity: 00010000 Tank Used for: **PRODUCT** UNLEADED Type of Fuel: Container Construction Thickness: Not reported Leak Detection: Stock Inventor

003 Tank Num: Container Num: 3 Year Installed: 1960 Tank Capacity: 00010000 Tank Used for: **PRODUCT** Type of Fuel: **UNLEADED** Container Construction Thickness: Not reported Leak Detection: Stock Inventor

Tank Num: 004 Container Num: 4 Year Installed: 1970 Tank Capacity: 00000550 Tank Used for: WASTE WASTE OIL Type of Fuel: Container Construction Thickness: Not reported Leak Detection: Stock Inventor

Click here for Geo Tracker PDF:

CERS TANKS:

Name: RAMONA CHEVRON Address: 1210 MAIN ST

City, State, Zip: RAMONA, CA 92065-2125

 Site ID:
 400354

 CERS ID:
 10395655

CERS Description: Underground Storage Tank

Direction Distance

Elevation Site Database(s) EPA ID Number

RAMONA CHEVRON (Continued)

U001572120

EDR ID Number

EMI:

Name: TEXACO / MAIN ST
Address: 1210 MAIN ST
City,State,Zip: RAMONA, CA 92065

 Year:
 2000

 County Code:
 37

 Air Basin:
 SD

 Facility ID:
 4562

 Air District Name:
 SD

 SIC Code:
 5541

Air District Name: SAN DIEGO COUNTY APCD

Community Health Air Pollution Info System: Not reported Consolidated Emission Reporting Rule: Not reported

Total Organic Hydrocarbon Gases Tons/Yr: 0
Reactive Organic Gases Tons/Yr: 0
Carbon Monoxide Emissions Tons/Yr: 0
NOX - Oxides of Nitrogen Tons/Yr: 0
SOX - Oxides of Sulphur Tons/Yr: 0
Particulate Matter Tons/Yr: 0
Part. Matter 10 Micrometers and Smllr Tons/Yr:0

 Name:
 TEXACO / MAIN ST

 Address:
 1210 MAIN ST

 City,State,Zip:
 RAMONA, CA 92065

 Year:
 2001

 County Code:
 37

 Air Basin:
 SD

 Facility ID:
 4562

 Air District Name:
 SD

 SIC Code:
 5541

Air District Name: SAN DIEGO COUNTY APCD

Community Health Air Pollution Info System: Not reported Consolidated Emission Reporting Rule: Not reported

Total Organic Hydrocarbon Gases Tons/Yr: 0
Reactive Organic Gases Tons/Yr: 0
Carbon Monoxide Emissions Tons/Yr: 0
NOX - Oxides of Nitrogen Tons/Yr: 0
SOX - Oxides of Sulphur Tons/Yr: 0
Particulate Matter Tons/Yr: 0
Part. Matter 10 Micrometers and Smllr Tons/Yr:0

Name: TEXACO / MAIN ST Address: 1210 MAIN ST City, State, Zip: RAMONA, CA 92065

 Year:
 2002

 County Code:
 37

 Air Basin:
 SD

 Facility ID:
 4562

 Air District Name:
 SD

 SIC Code:
 5541

Air District Name: SAN DIEGO COUNTY APCD

Community Health Air Pollution Info System: Not reported Consolidated Emission Reporting Rule: Not reported

Total Organic Hydrocarbon Gases Tons/Yr: 0
Reactive Organic Gases Tons/Yr: 0
Carbon Monoxide Emissions Tons/Yr: 0
NOX - Oxides of Nitrogen Tons/Yr: 0

MAP FINDINGS Map ID

Direction Distance

EDR ID Number Elevation Site Database(s) **EPA ID Number**

RAMONA CHEVRON (Continued)

U001572120

SOX - Oxides of Sulphur Tons/Yr: 0 Particulate Matter Tons/Yr: 0 Part. Matter 10 Micrometers and Smllr Tons/Yr:0

TEXACO MAIN ST Name: Address: **1210 MAIN ST** RAMONA, CA 92065 City,State,Zip:

Year: 2003 County Code: 37 Air Basin: SD Facility ID: 4562 Air District Name: SD SIC Code: 5541

Air District Name: SAN DIEGO COUNTY APCD

Community Health Air Pollution Info System: Not reported Consolidated Emission Reporting Rule: Not reported

Total Organic Hydrocarbon Gases Tons/Yr: 0 Reactive Organic Gases Tons/Yr: 0 Carbon Monoxide Emissions Tons/Yr: 0 NOX - Oxides of Nitrogen Tons/Yr: 0 SOX - Oxides of Sulphur Tons/Yr: 0 Particulate Matter Tons/Yr: 0 Part. Matter 10 Micrometers and Smllr Tons/Yr:0

TEXACO MAIN ST Name: 1210 MAIN ST Address: City,State,Zip: RAMONA, CA 92065

Year: 2004 County Code: 37 Air Basin: SD Facility ID: 4562 Air District Name: SD SIC Code: 5541

SAN DIEGO COUNTY APCD Air District Name:

Community Health Air Pollution Info System: Not reported Consolidated Emission Reporting Rule: Not reported Total Organic Hydrocarbon Gases Tons/Yr: 0.3577 Reactive Organic Gases Tons/Yr: 0.3577 Carbon Monoxide Emissions Tons/Yr: 0 NOX - Oxides of Nitrogen Tons/Yr: 0 SOX - Oxides of Sulphur Tons/Yr: 0 Particulate Matter Tons/Yr: Part. Matter 10 Micrometers and Smllr Tons/Yr:0

TEXACO MAIN ST Name: 1210 MAIN ST Address: City,State,Zip: RAMONA, CA 92065

Year: 2005 County Code: 37 Air Basin: SD Facility ID: 4562 Air District Name: SD SIC Code: 5541

SAN DIEGO COUNTY APCD Air District Name:

Community Health Air Pollution Info System: Not reported Not reported Consolidated Emission Reporting Rule: Total Organic Hydrocarbon Gases Tons/Yr: .3577

MAP FINDINGS Map ID

Direction Distance

EDR ID Number Elevation Site Database(s) **EPA ID Number**

RAMONA CHEVRON (Continued)

U001572120

Reactive Organic Gases Tons/Yr: .3577 Carbon Monoxide Emissions Tons/Yr: 0 NOX - Oxides of Nitrogen Tons/Yr: O SOX - Oxides of Sulphur Tons/Yr: 0 Particulate Matter Tons/Yr: 0 Part. Matter 10 Micrometers and Smllr Tons/Yr:0

Name: TEXACO MAIN ST 1210 MAIN ST Address: City, State, Zip: RAMONA, CA 92065

2006 Year: County Code: 37 Air Basin: SD Facility ID: 4562 Air District Name: SD SIC Code: 5541

SAN DIEGO COUNTY APCD Air District Name:

Community Health Air Pollution Info System: Not reported Consolidated Emission Reporting Rule: Not reported Total Organic Hydrocarbon Gases Tons/Yr: .3577 Reactive Organic Gases Tons/Yr: .3577 Carbon Monoxide Emissions Tons/Yr: 0 NOX - Oxides of Nitrogen Tons/Yr: 0 SOX - Oxides of Sulphur Tons/Yr: 0 Particulate Matter Tons/Yr: Part. Matter 10 Micrometers and Smllr Tons/Yr:0

CERS:

Name: TEXACO / MAIN ST Address: **1210 MAIN ST** City,State,Zip: RAMONA, CA 92065

Site ID: 498298 CERS ID: 110021284377

CERS Description: US EPA Air Emission Inventory System (EIS)

RAMONA CHEVRON Name: Address: **1210 MAIN ST**

City, State, Zip: RAMONA, CA 92065-2125

Site ID: 400354 CERS ID: 10395655

CERS Description: Chemical Storage Facilities

Violations:

Site ID: 400354

RAMONA CHEVRON Site Name:

Violation Date: 08-14-2019

Citation: 23 CCR 16 2712(b)(1)(G) - California Code of Regulations, Title 23,

Chapter 16, Section(s) 2712(b)(1)(G)

Violation Description: Failure to comply with one or more of the following overfill

prevention equipment requirements: Alert the transfer operator when the tank is 90 percent full by restricting the flow into the tank or triggering an audible and visual alarm; or Restrict delivery of flow to the tank at least 30 minutes before the tank overfills, provided the restriction occurs when the tank is filled to no more than 95 percent of capacity; and activate an audible alarm at least five minutes before the tank overfills; or Provide positive shut-off of flow to the tank when the tank is filled to no more than 95 percent of

Map ID MAP FINDINGS
Direction

Distance
Elevation Site Database(s)

RAMONA CHEVRON (Continued)

Violation Notes:

Violation Division:

Violation Notes:

U001572120

EDR ID Number

EPA ID Number

capacity; or Provide positive shut-off of flow to the tank so that none of the fittings located on the top of the tank are exposed to product due to overfilling. Install/retrofit overfill prevention equipment that does not use flow restrictors on vent piping to meet overfill prevention equipment requirements when the overfill prevention equipment is installed, repaired, or replaced on and after October 1,- 2018. For USTs installed before October 1, 2018, perform an inspection by October 13, 2018 and every 36 months thereafter. For USTs installed on and after October- 1,- 2018, perform an inspection at installation and every 36 months thereafter. Inspected within 30 days after a repair to the overfill prevention equipment. Inspected using an applicable manufacturer guidelines, industry codes, engineering standards, or a method approved by a professional engineer. Inspected by a certified UST service technician. Maintain records of overfill prevention equipment inspection for 36 months. Returned to compliance on 08/14/2019. Inspection Sequence

ID:6228324; Tank ID:22349,22350,22351; Violation Description: (TCR 9b)

Failure to comply with one or more of the following overfill

prevention equipment requirements: 1. Alert the transfer operator when

the tank is 90% full by restricting the flow into the tank or triggering an audible and visual alarm; or 2. Restrict delivery of flow to the tank at least 30m before the tank overfills, provided the restriction occurs when the tank is filled to no more than 95% of capacity and activate an audible alarm at least 5m before the tank overfills; or 3. Provide positive shut-off of flow to the tank when the tank is filled to no more than 95% of capacity; or 4. Provide positive shut-off of flow to the tank so that none of the fittings located on the top of the tank are exposed to product due to overfilling. 5. Install/retrofit overfill prevention equipment that does not use flow restrictors on vent piping to meet overfill prevention equipment requirements when the overfill prev

San Diego County Department of Env Health

Violation Program: UST Violation Source: CERS

Site ID: 400354

Site Name: RAMONA CHEVRON

Violation Date: 08-10-2016

Citation: 23 CCR 16 2641(a) - California Code of Regulations, Title 23, Chapter

16, Section(s) 2641(a)

Violation Description: Failure of leak detection equipment to be located such that equipment

is capable of detecting a leak at the earliest possible opportunity. Returned to compliance on 08/10/2016. Inspection Sequence

ID:5470652; Tank ID:22349,22351; Violation Description: (RD) Failure of sensor to be located in the proper position/location. 23 CCR 2630(d),

2641(a)

Violation Division: San Diego County Department of Env Health

Violation Program: UST Violation Source: CERS

Site ID: 400354

Site Name: RAMONA CHEVRON

Violation Date: 08-09-2017

Citation: 23 CCR 16 2641(a) - California Code of Regulations, Title 23, Chapter

16, Section(s) 2641(a)

Violation Description: Failure of leak detection equipment to be located such that equipment

is capable of detecting a leak at the earliest possible opportunity.

Map ID MAP FINDINGS
Direction

Distance Elevation Site EDR ID Number

EAR ID Number

EAR ID Number

EAR ID Number

RAMONA CHEVRON (Continued)

U001572120

Violation Notes: Returned to compliance on 08/09/2017. Inspection Sequence

ID:5696123; Tank ID:22351; Violation Description: (RD) Failure of leak detection equipment to be located such that equipment is capable of detecting a leak at the earliest possible opportunity. 23 CCR 2630(d),

2641(a)

Violation Division: San Diego County Department of Env Health

Violation Program: UST Violation Source: CERS

Site ID: 400354

Site Name: RAMONA CHEVRON

Violation Date: 08-31-2018

Citation: HSC 6.95 25508.2 - California Health and Safety Code, Chapter 6.95,

Section(s) 25508.2

Violation Description: Failure to annually review and electronically certify that the

business plan is complete and accurate on or before the annual due

date.

Violation Notes: Returned to compliance on 10/02/2018. Inspection Sequence ID:5943349

Violation Division: San Diego County Department of Env Health

Violation Program: HMRRP
Violation Source: CERS

Site ID: 400354

Site Name: RAMONA CHEVRON

Violation Date: 08-12-2015

Citation: 23 CCR 16 2641(a) - California Code of Regulations, Title 23, Chapter

16, Section(s) 2641(a)

Violation Description: Failure of sensor to be located in the proper position/location.

Violation Notes: Returned to compliance on 08/12/2015. Inspection Sequence

ID:5162157; Tank ID:22351,22350; Violation Description: (RD) Failure of sensor to be located in the proper position/location. 23 CCR 2630(d),

2641(a)

Violation Division: San Diego County Department of Env Health

Violation Program: UST Violation Source: CERS

Site ID: 400354

Site Name: RAMONA CHEVRON

Violation Date: 08-09-2017

Citation: 22 CCR 12 66262.34(d) - California Code of Regulations, Title 22,

Chapter 12, Section(s) 66262.34(d)

Violation Description: Failure to send hazardous waste offsite for treatment, storage, or

disposal within 180 days (or 270 days if waste is transported over 200 miles) for a generator who generates less than 1000 kilogram per month

if all of the following conditions are met: (1) The quantity of

hazardous waste accumulated onsite never exceeds 6,000 kilograms. (2) The generator complies with the requirements of 40 Code of Federal Regulations section 262.34(d), (e) and (f). (3) The generator does not hold acutely hazardous waste or extremely hazardous waste in an amount

greater than one kilogram for more than 90 days.

Violation Notes: Returned to compliance on 08/31/2018. Inspection Sequence ID:5696123

Violation Division: San Diego County Department of Env Health

Violation Program: HW
Violation Source: CERS

Site ID: 400354

Site Name: RAMONA CHEVRON

Map ID MAP FINDINGS Direction

Distance

EDR ID Number Elevation **EPA ID Number** Site Database(s)

RAMONA CHEVRON (Continued)

U001572120

Violation Date: 08-12-2015

HSC 6.7 25286 - California Health and Safety Code, Chapter 6.7, Citation:

Section(s) 25286

Violation Description: Failure to obtain and maintain a valid Board of Equalization account

Violation Notes: Returned to compliance on 09/21/2016. Inspection Sequence

> ID:5162157; Tank ID:00; Violation Description: Failure to obtain and maintain a valid Board of Equalization account number. HSC 25286

Violation Division: San Diego County Department of Env Health

Violation Program: UST Violation Source: **CERS**

Site ID: 400354

Site Name: RAMONA CHEVRON

Violation Date: 08-09-2017

Citation: 22 CCR 12 66262.12 - California Code of Regulations, Title 22, Chapter

12, Section(s) 66262.12

Violation Description: Failure to obtain an Identification Number prior to treating, storing,

disposing of, transporting or offering for transportation any

hazardous waste.

Violation Notes: Returned to compliance on 10/10/2017. Inspection Sequence ID:5696123

Violation Division: San Diego County Department of Env Health

Violation Program: HW Violation Source: **CERS**

Site ID: 400354

Site Name: RAMONA CHEVRON

Violation Date: 08-09-2017

Citation: HSC 6.95 25508(a)(1) - California Health and Safety Code, Chapter

6.95, Section(s) 25508(a)(1)

Violation Description: Failure to complete and electronically submit hazardous material

inventory information for all reportable hazardous materials on site

at or above reportable quantities.

Violation Notes: Returned to compliance on 10/04/2017. Inspection Sequence ID:5696123

San Diego County Department of Env Health Violation Division:

HMRRP Violation Program: **CERS** Violation Source:

Site ID: 400354

Site Name: RAMONA CHEVRON

Violation Date: 08-12-2015

Citation: 22 CCR 12 66262.12 - California Code of Regulations, Title 22, Chapter

12, Section(s) 66262.12

Violation Description: Failure to obtain and/or maintain an Active EPA ID.

Returned to compliance on 03/07/2016. Inspection Sequence ID:5162157 Violation Notes:

Violation Division: San Diego County Department of Env Health

Violation Program: HW Violation Source: **CERS**

Site ID: 400354

Site Name: RAMONA CHEVRON

Violation Date: 08-14-2014

23 CCR 16 2632, 2634, 2636, 2666 - California Code of Regulations, Citation:

Title 23, Chapter 16, Section(s) 2632, 2634, 2636, 2666

Failure of the leak detection equipment to be properly programmed or Violation Description:

properly operated.

Violation Notes: Returned to compliance on 08/14/2014. Inspection Sequence

MAP FINDINGS Map ID Direction

Distance Elevation

EDR ID Number Site Database(s) **EPA ID Number**

RAMONA CHEVRON (Continued)

U001572120

ID:4977854; Tank ID:87,91,03; Violation Description: Failure of the leak detection equipment to be properly programmed or properly operated. 23

CCR 16 2632, 2634, 2636, 2666

Violation Division: San Diego County Department of Env Health

Violation Program: UST **CERS** Violation Source:

Evaluation:

Eval General Type: Compliance Evaluation Inspection

Eval Date: 08-09-2017

Violations Found: Yes

Eval Type: Routine done by local agency

Inspector: Fernandez Juan Inspection ID:5696123 **Eval Notes: Eval Division:** San Diego County Department of Env Health

Eval Program: UST **Eval Source: CERS**

Eval General Type: Compliance Evaluation Inspection

Eval Date: 08-14-2014 Violations Found: Yes

Eval Type: Routine done by local agency

Eval Notes: Inspector: Kiener Michael Inspection ID:4977854 **Eval Division:** San Diego County Department of Env Health

Eval Program: UST **CERS Eval Source:**

Eval General Type: Compliance Evaluation Inspection

Eval Date: 08-31-2018

Violations Found: No

Routine done by local agency Eval Type:

Eval Notes: Inspector: Fernandez Juan Inspection ID:5943349 **Eval Division:** San Diego County Department of Env Health

Eval Program: HW **Eval Source: CERS**

Eval General Type: Compliance Evaluation Inspection

Eval Date: 08-10-2016

Violations Found: No

Eval Type: Routine done by local agency

Inspector: Beacon Ellen Inspection ID:5470652 **Eval Notes:** San Diego County Department of Env Health **Eval Division:**

Eval Program: **HMRRP Eval Source: CERS**

Eval General Type: Compliance Evaluation Inspection

08-10-2016 Eval Date:

Violations Found: No

Routine done by local agency Eval Type:

Inspector: Beacon Ellen Inspection ID:5470652 **Eval Notes: Eval Division:** San Diego County Department of Env Health

Eval Program: HW **Eval Source: CERS**

Eval General Type: Compliance Evaluation Inspection

Eval Date: 08-12-2015 Violations Found:

Eval Type: Routine done by local agency

Distance

Elevation Site Database(s) EPA ID Number

RAMONA CHEVRON (Continued)

U001572120

EDR ID Number

Eval Notes: Inspector: Beacon Ellen Inspection ID:5162157
Eval Division: San Diego County Department of Env Health

Eval Program: HW
Eval Source: CERS

Eval General Type: Compliance Evaluation Inspection

Eval Date: 08-19-2013

Violations Found: No

Eval Type: Routine done by local agency

Eval Notes: Inspector: Khan Steven Inspection ID:4091992
Eval Division: San Diego County Department of Env Health

Eval Program: HMRRP Eval Source: CERS

Eval General Type: Compliance Evaluation Inspection

Eval Date: 08-19-2013

Violations Found: No

Eval Type: Routine done by local agency

Eval Notes: Inspector: Khan Steven Inspection ID:4091992
Eval Division: San Diego County Department of Env Health

Eval Program: HW Eval Source: CERS

Eval General Type: Compliance Evaluation Inspection

Eval Date: 08-12-2015

Violations Found: No

Eval Type: Routine done by local agency

Eval Notes: Inspector: Beacon Ellen Inspection ID:5162157
Eval Division: San Diego County Department of Env Health

Eval Program: HMRRP Eval Source: CERS

Eval General Type: Compliance Evaluation Inspection

Eval Date: 08-12-2015 Violations Found: Yes

Eval Type: Routine done by local agency

Eval Notes: Inspector: Beacon Ellen Inspection ID:5162157
Eval Division: San Diego County Department of Env Health

Eval Program: UST Eval Source: CERS

Eval General Type: Compliance Evaluation Inspection

Eval Date: 08-14-2019

Violations Found: No

Eval Type: Routine done by local agency

Eval Notes: Inspector: Fernandez Juan Inspection ID:6228324
Eval Division: San Diego County Department of Env Health

Eval Program: HMRRP Eval Source: CERS

Eval General Type: Compliance Evaluation Inspection

Eval Date: 08-14-2019 Violations Found: Yes

Eval Type: Routine done by local agency

Eval Notes: Inspector: Fernandez Juan Inspection ID:6228324
Eval Division: San Diego County Department of Env Health

Eval Program: UST

MAP FINDINGS Map ID

Direction Distance

EDR ID Number Elevation Site Database(s) **EPA ID Number**

RAMONA CHEVRON (Continued)

U001572120

Eval Source: CERS

Eval General Type: Compliance Evaluation Inspection

Eval Date: 08-19-2013

Violations Found: No

Eval Type: Routine done by local agency

Eval Notes: Inspector: Khan Steven Inspection ID:4091992 **Eval Division:** San Diego County Department of Env Health

Eval Program: UST **Eval Source: CERS**

Eval General Type: Compliance Evaluation Inspection

08-31-2018 Eval Date: Violations Found: Yes

Eval Type: Routine done by local agency

Eval Notes: Inspector: Fernandez Juan Inspection ID:5943349 Eval Division: San Diego County Department of Env Health

Eval Program: **HMRRP** Eval Source: **CERS**

Eval General Type: Compliance Evaluation Inspection

Eval Date: 08-09-2017

Violations Found:

Eval Type: Routine done by local agency

Inspector: Griffin Donelle Inspection ID:5781902 **Eval Notes:** San Diego County Department of Env Health **Eval Division:**

Eval Program: UST **Eval Source: CERS**

Compliance Evaluation Inspection Eval General Type:

08-09-2017 Eval Date: Violations Found: Yes

Eval Type: Routine done by local agency

Eval Notes: Inspector: Fernandez Juan Inspection ID:5696123 San Diego County Department of Env Health Eval Division:

HMRRP Eval Program: **CERS** Eval Source:

Eval General Type: Compliance Evaluation Inspection

08-09-2017 Eval Date: Violations Found: Yes

Eval Type: Routine done by local agency

Eval Notes: Inspector: Fernandez Juan Inspection ID:5696123 **Eval Division:** San Diego County Department of Env Health

Eval Program: HW Eval Source: **CERS**

Eval General Type: Compliance Evaluation Inspection

Eval Date: 08-10-2016

Violations Found: Yes

Eval Type: Routine done by local agency

Eval Notes: Inspector: Beacon Ellen Inspection ID:5470652 San Diego County Department of Env Health Eval Division:

Eval Program: UST **Eval Source: CERS**

Eval General Type: Compliance Evaluation Inspection

Direction Distance

Elevation Site Database(s) EPA ID Number

RAMONA CHEVRON (Continued)

U001572120

EDR ID Number

Eval Date: 08-14-2014

Violations Found: No

Eval Type: Routine done by local agency

Eval Notes: Inspector: Kiener Michael Inspection ID:4977854
Eval Division: San Diego County Department of Env Health

Eval Program: HMRRP Eval Source: CERS

Eval General Type: Compliance Evaluation Inspection

Eval Date: 08-14-2014

Violations Found: No

Eval Type: Routine done by local agency

Eval Notes: Inspector: Kiener Michael Inspection ID:4977854
Eval Division: San Diego County Department of Env Health

Eval Program: HW
Eval Source: CERS

Eval General Type: Compliance Evaluation Inspection

Eval Date: 08-14-2019

Violations Found: No

Eval Type: Routine done by local agency

Eval Notes: Inspector: Fernandez Juan Inspection ID:6228324
Eval Division: San Diego County Department of Env Health

Eval Program: HW
Eval Source: CERS

Eval General Type: Compliance Evaluation Inspection

Eval Date: 08-31-2018

Violations Found: No

Eval Type: Routine done by local agency

Eval Notes: Inspector: Fernandez Juan Inspection ID:5943349
Eval Division: San Diego County Department of Env Health

Eval Program: UST Eval Source: CERS

Affiliation:

Affiliation Type Desc: Environmental Contact

Entity Name: Paul Vidakovich
Entity Title: Not reported
Affiliation Address: 1210 MAIN ST
Affiliation City: Oceanside
Affiliation State: CA

Affiliation Country: Not reported Affiliation Zip: 92056
Affiliation Phone: Not reported

Affiliation Type Desc: **Document Preparer** Paul Vidakovich **Entity Name:** Entity Title: Not reported Affiliation Address: Not reported Not reported Affiliation City: Affiliation State: Not reported Not reported Affiliation Country: Affiliation Zip: Not reported Affiliation Phone: Not reported

Affiliation Type Desc: Operator

Map ID MAP FINDINGS
Direction

Distance Elevation

Site Database(s) EPA ID Number

RAMONA CHEVRON (Continued)

U001572120

EDR ID Number

Entity Name: RAMONA CHEVRON

Entity Title:

Affiliation Address:

Affiliation City:

Affiliation State:

Affiliation Country:

Affiliation City:

Affiliation Country:

Affiliation Zip:

Affiliation Phone:

Not reported

Not reported

Not reported

(619) 252-0703

Affiliation Type Desc:

UST Tank Operator
Entity Name:

Noel Hanna

Not reported

Affiliation Address:

1210 Main Street

Affiliation City: Ramona
Affiliation State: CA

Affiliation Country: United States
Affiliation Zip: 92065

Affiliation Phone: (619) 252-0703

Affiliation Type Desc: Facility Mailing Address

Entity Name: Mailing Address Not reported Entity Title: Affiliation Address: **1210 MAIN ST** Affiliation City: **RAMONA** Affiliation State: CA Affiliation Country: Not reported Affiliation Zip: 92065 Affiliation Phone: Not reported

Affiliation Type Desc: CUPA District

Entity Name: San Diego County Env Health

Entity Title: Not reported
Affiliation Address: PO Box 129261
Affiliation City: San Diego
Affiliation State: CA

Affiliation Country: Not reported
Affiliation Zip: 92112-9261
Affiliation Phone: (858) 505-6880

Affiliation Type Desc: Identification Signer Entity Name: Paul Vidakovich Entity Title: Consultant Affiliation Address: Not reported Affiliation City: Not reported Affiliation State: Not reported Affiliation Country: Not reported Affiliation Zip: Not reported Affiliation Phone: Not reported

Affiliation Type Desc:

Entity Name:

Entity Title:

Affiliation Address:

Affiliation City:

Affiliation State:

Legal Owner

KEVIN ESHO

Not reported

1210 MAIN ST

RAMONA

CA

Affiliation Country: United States
Affiliation Zip: 92065

MAP FINDINGS Map ID

Direction Distance

EDR ID Number Elevation Site Database(s) **EPA ID Number**

RAMONA CHEVRON (Continued)

U001572120

Affiliation Phone: (619) 726-4307

Parent Corporation Affiliation Type Desc: Entity Name: RAMONA VALERO **Entity Title:** Not reported Affiliation Address: Not reported Affiliation City: Not reported Affiliation State: Not reported Affiliation Country: Not reported Affiliation Zip: Not reported Affiliation Phone: Not reported

Affiliation Type Desc: Property Owner **Entity Name:** Kevin Esho Entity Title: Not reported Affiliation Address: 1210 MAIN ST **RAMONA** Affiliation City: Affiliation State: CA

United States Affiliation Country:

Affiliation Zip: 92065

Affiliation Phone: (619) 726-4307

Affiliation Type Desc: **UST Permit Applicant** Entity Name: Paul Vidakovich Entity Title: Consultant Affiliation Address: Not reported Affiliation City: Not reported Affiliation State: Not reported Affiliation Country: Not reported Affiliation Zip: Not reported Affiliation Phone: (760) 421-0400

Affiliation Type Desc: **UST Property Owner Name**

Entity Name: Kevin Esho Entity Title: Not reported Affiliation Address: 1210 MAIN ST Affiliation City: **RAMONA** Affiliation State: CA

United States Affiliation Country: Affiliation Zip: 92065

Affiliation Phone: (619) 726-4307

Affiliation Type Desc: **UST Tank Owner** Entity Name: **KEVIN ESHO** Entity Title: Not reported Affiliation Address: 1210 MAIN ST Affiliation City: **RAMONA** Affiliation State: CA Affiliation Country: **United States**

Affiliation Zip: 92065 Affiliation Phone:

(619) 726-4307

HWTS:

RAMONA CHEVRON Name: Address: **1210 MAIN ST** Address 2: Not reported

Direction Distance

Elevation Site Database(s) EPA ID Number

RAMONA CHEVRON (Continued)

U001572120

EDR ID Number

City, State, Zip: RAMONA, CA 92065 CAL000431347 EPA ID: Inactive Date: Not reported Create Date: 10/09/2017 Last Act Date: 10/09/2017 Mailing Name: Not reported 1210 MAIN ST Mailing Address: Mailing Address 2: Not reported Mailing City, State, Zip: RAMONA, CA 92065 Owner Name: METHAH DAWOOD Owner Address: 110 MAIN ST

Owner Address 2:

Owner City, State, Zip:

Contact Name:

Contact Address:

Contact Address:

Contact Address 2:

Cottact Address 2:

City, State, Zip:

Not reported

RAMONA, CA 92065

NAICS:

EPA ID: CAL000431347 Create Date: 2017-10-09 13:52:52

NAICS Code: 447190

NAICS Description: Other Gasoline Stations Issued EPA ID Date: 2017-10-09 13:52:52

Inactive Date: Not reported

Facility Name:
RAMONA CHEVRON
Facility Address:
1210 MAIN ST
Facility Address 2:
Not reported
Facility City:
RAMONA
Facility County:
37
Facility State:
CA

Facility State: CA Facility Zip: 92065

J45 RAMONA CHEVRON RCRA NonGen / NLR 1024862823 SE 1210 MAIN ST CAL000431347

1/8-1/4 RAMONA, CA 92065 0.128 mi.

674 ft. Site 5 of 8 in cluster J

Relative: RCRA NonGen / NLR:
Higher Date form received by agency: 2017-10-09 00:00:00.0

Actual: RAMONA CHEVRON

1426 ft. Facility address: 1210 MAIN ST RAMONA, CA 92065

EPA ID: CAL000431347
Contact: NOEL GEORGE
Contact address: 1210 MAIN ST
RAMONA, CA 92065

Contact country: Not reported 760-789-2411

Contact email: NOELGEORG2008@YAHOO.COM

EPA Region: 09

Classification: Non-Generator

Description: Handler: Non-Generators do not presently generate hazardous waste

Owner/Operator Summary:

Owner/operator name: METHAH DAWOOD

Direction Distance

Elevation Site Database(s) EPA ID Number

RAMONA CHEVRON (Continued)

1024862823

EDR ID Number

Owner/operator address: 110 MAIN ST

RAMONA, CA 92065

Owner/operator country: Not reported Owner/operator telephone: 619-252-8233 Owner/operator email: Not reported Owner/operator fax: Not reported Owner/operator extension: Not reported Legal status: Other Owner/Operator Type: Owner Owner/Op start date: Not reported Owner/Op end date: Not reported

Owner/operator name: NOEL GEORGE
Owner/operator address: 1210 MAIN ST

RAMONA, CA 92065

Not reported

Owner/operator country: Not reported 760-789-2411 Owner/operator telephone: Owner/operator email: Not reported Owner/operator fax: Not reported Owner/operator extension: Not reported Legal status: Other Owner/Operator Type: Operator Not reported Owner/Op start date:

Handler Activities Summary:

Owner/Op end date:

U.S. importer of hazardous waste: No Mixed waste (haz. and radioactive): No Recycler of hazardous waste: No Transporter of hazardous waste: Yes Treater, storer or disposer of HW: No Underground injection activity: No On-site burner exemption: No Furnace exemption: No Used oil fuel burner: No Used oil processor: No User oil refiner: No Used oil fuel marketer to burner: No Used oil Specification marketer: No Used oil transfer facility: No Used oil transporter: No

Violation Status: No violations found

K46 CHRISTIANSEN AMUSEMENTS INC North 538 MAPLE ST RCRA NonGen / NLR 1024801964

CAL000235089

1/8-1/4 RAMONA, CA 92065

0.141 mi.

743 ft. Site 1 of 6 in cluster K
Relative: RCRA NonGen / NLR:

Higher Date form received by agency: 2002-03-18 00:00:00.0

Actual: Facility name: CHRISTIANSEN AMUSEMENTS INC

1483 ft. Facility address: 538 MAPLE ST

RAMONA, CA 92065

EPA ID: CAL000235089

Mailing address: 1725 S ESCONDIDO BLVD STE E

ESCONDIDO, CA 92025-0000

Direction Distance

EDR ID Number Elevation Site Database(s) **EPA ID Number**

CHRISTIANSEN AMUSEMENTS INC (Continued)

1024801964

Contact: TOM BROWN 538 MAPLE ST Contact address:

RAMONA, CA 92065

Contact country: Not reported Contact telephone: 619-520-8652

Contact email: TOM@AMUSEMENTS.COM

EPA Region: 09

Classification: Non-Generator

Description: Handler: Non-Generators do not presently generate hazardous waste

Owner/Operator Summary:

Owner/operator name: CHRISTIANSEN AMUSEMENTS INC 1725 S ESCONDIDO BLVD STE E Owner/operator address:

ESCONDIDO, CA 92025

Owner/operator country: Not reported Owner/operator telephone: 760-735-8542 Owner/operator email: Not reported Owner/operator fax: Not reported Owner/operator extension: Not reported Legal status: Other Owner/Operator Type: Owner Owner/Op start date: Not reported Owner/Op end date: Not reported

TOM BROWN Owner/operator name: Owner/operator address: 538 MAPLE ST RAMONA. CA 92065

Not reported

Owner/operator telephone: 619-520-8652 Owner/operator email: Not reported Owner/operator fax: Not reported Owner/operator extension: Not reported Legal status: Other Owner/Operator Type: Operator Owner/Op start date: Not reported Owner/Op end date: Not reported

Handler Activities Summary:

Owner/operator country:

U.S. importer of hazardous waste: No Mixed waste (haz. and radioactive): No Recycler of hazardous waste: No Transporter of hazardous waste: Yes Treater, storer or disposer of HW: No Underground injection activity: No On-site burner exemption: No Furnace exemption: No Used oil fuel burner: No Used oil processor: No User oil refiner: No Used oil fuel marketer to burner: No Used oil Specification marketer: No Used oil transfer facility: No Used oil transporter: No

Violation Status: No violations found

Direction Distance

EDR ID Number Elevation Site Database(s) **EPA ID Number**

K47 **CHRISTIANSEN AMUSEMENTS INC** San Diego Co. HMMD S100925989 North

CERS HAZ WASTE 538 MAPLE ST N/A

1/8-1/4 RAMONA, CA 92065 **CERS**

0.141 mi. 743 ft.

HMMD SAN DIEGO: Relative:

Higher CHRISTIANSEN AMUSEMENTS INC Name:

Address: 538 MAPLE ST Actual: City,State,Zip: RAMONA, CA 92065 1483 ft.

Site 2 of 6 in cluster K

Permit Number: 123377 Business Type: 6HK26

EPA Id Number: CAL000235089 APN: 281-121-09-00 Last HMMD Inspection: 10/12/2010 Facility Telephone: 760-789-5225 Permit Status: **OPEN** Permit Expiration: 07/31/2013 Date Last Updated: 11/02/2012

CHRISTIANSEN AMUSEMENTS, INC. Facility Owner:

Facility Mailing Address: 538 MAPLE ST Facility Mailing City: **RAMONA** Facility Mailing State: CA Facility Mailing Zip: 92065

UST Owner: Not reported Handle Regulated Hazmat:

Own Or Operate UST: Not reported Subject To APSA: Not reported

Generate Haz Waste:

Treat Haz Waste: Not reported Generate Medical Waste: Not reported

Inventory Active Permits (not SQG Medical): Permit Number: 123377 11/02/2012

Update Date: Case Number: 111-76-2

2-BUTOXYETHANOL 5% Name:

Other Information: COMBAT ALKALINE DEGREASER

Material Waste: Material Hazardous Categories 1: **ACUTE** Hazardous Categories 2: Not reported

Permit Number: 123377 Update Date: 11/02/2012 Case Number: 74-86-2

Name: ACETYLENE- COMPRESSED GAS

Other Information: Not reported Material Waste: Material

PRESSURE RELEASE Hazardous Categories 1:

Hazardous Categories 2: Not reported

Permit Number: 123377 Update Date: 11/02/2012 Case Number: 7440-3-1 Name: **ARGON**

AR COMPRESSED GAS Other Information:

Material Waste: Material

Hazardous Categories 1: PRESSURE RELEASE

Hazardous Categories 2: **ACUTE**

Direction Distance Elevation

evation Site Database(s) EPA ID Number

CHRISTIANSEN AMUSEMENTS INC (Continued)

S100925989

EDR ID Number

 Permit Number:
 123377

 Update Date:
 11/02/2012

 Case Number:
 8002-05-9

Name: OIL, LUBRICATING: MOTOR, GEAR, HYDRAULIC

Other Information: Not reported
Material Waste: Material
Hazardous Categories 1: ACUTE
Hazardous Categories 2: Not reported

 Permit Number:
 123377

 Update Date:
 11/02/2012

 Case Number:
 7782-44-7

Name: OXYGEN-COMPRESSED GAS

Other Information: Not reported Material Waste: Material

Hazardous Categories 1: PRESSURE RELEASE

Hazardous Categories 2: Not reported

Permit Number: 123377
Update Date: 11/02/2012
Case Number: Not reported

Name: WASTE 221 WASTE OIL & MIXED OIL

Other Information:

Material Waste: Waste
Hazardous Categories 1: Not reported
Hazardous Categories 2: Not reported

Permit Number: 123377
Update Date: 11/02/2012
Case Number: Not reported

Name: WASTE 342 ORGANIC LIQUIDS W/METALS

Other Information: WASTE ANTIFREEZE

Material Waste: Waste
Hazardous Categories 1: Not reported
Hazardous Categories 2: Not reported

Permit Number: 123377 Update Date: 11/02/2012 Case Number: Not reported

Name: WASTE 444 USED BATTERIES

Other Information: CAR QUEST
Material Waste: Waste
Hazardous Categories 1: Not reported
Hazardous Categories 2: Not reported

Permit Number: 123377
Update Date: 11/02/2012
Case Number: Not reported

Name: WASTE 461 PAINT SLUDGE
Other Information: PAINT THINNER/SLUDGE

Material Waste: Waste
Hazardous Categories 1: Not reported
Hazardous Categories 2: Not reported

Permit Number: 123377 Update Date: 11/02/2012 Case Number: Not reported

Direction Distance

Elevation Site Database(s) EPA ID Number

CHRISTIANSEN AMUSEMENTS INC (Continued)

S100925989

EDR ID Number

Name: WASTE 888 USED OIL FILTERS

Other Information: SPENT OIL FILTERS

Material Waste: Waste
Hazardous Categories 1: Not reported
Hazardous Categories 2: Not reported

Violations Active Permits:

 Permit Number:
 123377

 Update Date:
 11/02/2012

 Inspection Date:
 10/12/2010

 Violation Code:
 6HV0223

Violation: MISMANAGED NON-EMPTY CONTAINER/LINER

Violation Citation: Failed to properly manage non-empty container or inner liner removed

from a container. 66261.7 (b), (d) &/or (r)

Activity: ACTIVE

 Permit Number:
 123377

 Update Date:
 11/02/2012

 Inspection Date:
 10/12/2010

 Violation Code:
 6HV0224

Violation: MISMANAGED EMPTY CONTAINERS >5GALS.

Violation Citation: Failed to mark date on empty container larger than 5 gallons and/or

manage it within one year. 66261.7(e) & (f).

Activity: ACTIVE

 Permit Number:
 123377

 Update Date:
 11/02/2012

 Inspection Date:
 10/12/2010

 Violation Code:
 6HV0225

Violation: ACCUMULATED HW>180 OR >270 DAYS

Violation Citation: Accumulated waste too long (>180 or 270 days). 66262.34(d), CFR

262.34(e)&(f), &/or 25201(a) [>90 days for AHW waste]

Activity: ACTIVE

 Permit Number:
 123377

 Update Date:
 11/02/2012

 Inspection Date:
 10/12/2010

 Violation Code:
 6HV0227

Violation: HAZWASTE TANK/CONTAINER W/O LABEL/DATE

Violation Citation: Failed to properly label/date hazardous waste container &/or tank.

66262.34(f)

Activity: ACTIVE

 Permit Number:
 123377

 Update Date:
 11/02/2012

 Inspection Date:
 04/18/2006

 Violation Code:
 6HV0135

Violation: MANIFESTS/RECEIPTS FOR 3 YEARS NOT ONSIT

Violation Citation: Hazardous waste manifests/receipts for 3 years are not maintained

onsite to document proper disposal of hazardous waste. CCR 66262.40(a)

& 25160.2(b)(3)

Activity: ACTIVE

 Permit Number:
 123377

 Update Date:
 11/02/2012

 Inspection Date:
 04/18/2006

 Violation Code:
 6HV0209

Direction Distance

EDR ID Number Elevation Site Database(s) **EPA ID Number**

CHRISTIANSEN AMUSEMENTS INC (Continued)

S100925989

Violation: WASTE ONSITE >90/180/270 DAYS

Hazardous waste is stored in excess of allowable time period (90 days) Violation Citation:

without a State permit or written variance. CCR 25201(a) &

66262.34(a)&(c)

Activity: **ACTIVE**

Permit Number: 123377 Update Date: 11/02/2012 Inspection Date: 04/18/2006 Violation Code: 6HV0202

WASTE CONTAINER W/O LABELS Violation:

Hazardous waste containers &/or tanks are missing labels, accumulation Violation Citation:

date and/or are improperly labeled. CCR 66262.34(a)(2);

66262.34(a)(3) & 66262.34(f)

Activity: **ACTIVE**

Permit Number: 123377 Update Date: 11/02/2012 Inspection Date: 04/18/2006 Violation Code: 6HV0205

WASTE CONTAINER: POOR CONDITION Violation:

Violation Citation: Failed to transfer hazardous waste from a container that leaked or was

in poor condition to another container in good condition. CCR

66265.171

Activity: **ACTIVE**

Permit Number: 123377 Update Date: 11/02/2012 Inspection Date: 11/16/2004 6HV0207 Violation Code:

FIRE/EXPLOSION/RELEASE NOT MINIMIZED Violation:

Violation Citation: Facility not maintained &/operated to minimize possibility of fire,

explosion or release. CCR 66265.31

Activity: **ACTIVE**

Permit Number: 123377 Update Date: 11/02/2012 Inspection Date: 11/16/2004 Violation Code: 6HV0210

DID NOT CLEAN SPILL TO FLOOR Violation:

Violation Citation: Failure to clean up hazardous waste off of floor surface. 66262.10b

Activity: **ACTIVE**

123377 Permit Number: Update Date: 11/02/2012 Inspection Date: 11/16/2004 Violation Code: 6HV0216

HAZMATS WITHOUT PROPER LABELS Violation:

Violation Citation: Hazardous materials have not been adequately labeled within 10 days &

are now declared hazardous waste. HSC 25124(b)(3)(A) & 66262.34(f)

Activity: **ACTIVE**

Permit Number: 123377 Update Date: 11/02/2012 11/16/2004 Inspection Date: Violation Code: 6HV0304

Violation: WASTE DETERMINATION NOT MADE

Direction Distance

Elevation Site Database(s) EPA ID Number

CHRISTIANSEN AMUSEMENTS INC (Continued)

S100925989

EDR ID Number

Violation Citation: Generator of a waste has not determined if that waste is a hazardous

waste as defined by law. CCR 66262.11 & 66260.200(c)

Activity: ACTIVE

Name: CHRISTIANSEN AMUSEMENTS INC

Address: 538 MAPLE ST City,State,Zip: RAMONA, CA 92065

Permit Number: 123377
Business Type: 6HK26
EPA Id Number: CAL000

 EPA Id Number:
 CAL000235089

 APN:
 281-121-09-00

 Last HMMD Inspection:
 10/12/2010

 Facility Telephone:
 760-789-5225

 Permit Status:
 OPEN

 Permit Expiration:
 07/31/2013

 Date Last Updated:
 11/02/2012

Facility Owner: CHRISTIANSEN AMUSEMENTS, INC.

Facility Mailing Address: 538 MAPLE ST
Facility Mailing City: RAMONA
Facility Mailing State: CA
Facility Mailing Zip: 92065
UST Owner: Not reported

Handle Regulated Hazmat:

Own Or Operate UST: Not reported Subject To APSA: Not reported

Generate Haz Waste: Y

Treat Haz Waste: Not reported Generate Medical Waste: Not reported

Inventory Active Permits (not SQG Medical):

 Permit Number:
 123377

 Update Date:
 11/02/2012

 Case Number:
 111-76-2

Name: 2-BUTOXYETHANOL 5%

Other Information: COMBAT ALKALINE DEGREASER

Material Waste: Material Hazardous Categories 1: ACUTE Hazardous Categories 2: Not reported

 Permit Number:
 123377

 Update Date:
 11/02/2012

 Case Number:
 74-86-2

Name: ACETYLENE- COMPRESSED GAS

Other Information: Not reported Material Waste: Material

Hazardous Categories 1: PRESSURE RELEASE

Hazardous Categories 2: Not reported

 Permit Number:
 123377

 Update Date:
 11/02/2012

 Case Number:
 7440-3-1

 Name:
 ARGON

Other Information: AR COMPRESSED GAS

Material Waste: Material

Hazardous Categories 1: PRESSURE RELEASE

Hazardous Categories 2: ACUTE

Direction Distance

Elevation Site Database(s) EPA ID Number

CHRISTIANSEN AMUSEMENTS INC (Continued)

S100925989

EDR ID Number

 Permit Number:
 123377

 Update Date:
 11/02/2012

 Case Number:
 8002-05-9

Name: OIL, LUBRICATING: MOTOR, GEAR, HYDRAULIC

Other Information:

Material Waste:

Hazardous Categories 1:

Hazardous Categories 2:

Not reported

Not reported

 Permit Number:
 123377

 Update Date:
 11/02/2012

 Case Number:
 7782-44-7

Name: OXYGEN-COMPRESSED GAS

Other Information: Not reported Material Waste: Material

Hazardous Categories 1: PRESSURE RELEASE

Hazardous Categories 2: Not reported

Permit Number: 123377
Update Date: 11/02/2012
Case Number: Not reported

Name: WASTE 221 WASTE OIL & MIXED OIL

Other Information:

Material Waste: Waste
Hazardous Categories 1: Not reported
Hazardous Categories 2: Not reported

Permit Number: 123377 Update Date: 11/02/2012 Case Number: Not reported

Name: WASTE 342 ORGANIC LIQUIDS W/METALS

Other Information: WASTE ANTIFREEZE

Material Waste: Waste
Hazardous Categories 1: Not reported
Hazardous Categories 2: Not reported

Permit Number: 123377 Update Date: 11/02/2012 Case Number: Not reported

Name: WASTE 444 USED BATTERIES

Other Information: CAR QUEST
Material Waste: Waste
Hazardous Categories 1: Not reported
Hazardous Categories 2: Not reported

Permit Number: 123377
Update Date: 11/02/2012
Case Number: Not reported

Name: WASTE 461 PAINT SLUDGE
Other Information: PAINT THINNER/SLUDGE

Material Waste: Waste
Hazardous Categories 1: Not reported
Hazardous Categories 2: Not reported

Permit Number: 123377 Update Date: 11/02/2012 Case Number: Not reported

Direction Distance

Elevation Site Database(s) EPA ID Number

CHRISTIANSEN AMUSEMENTS INC (Continued)

S100925989

EDR ID Number

Name: WASTE 888 USED OIL FILTERS

Other Information: SPENT OIL FILTERS

Material Waste: Waste
Hazardous Categories 1: Not reported
Hazardous Categories 2: Not reported

Violations Active Permits:

 Permit Number:
 123377

 Update Date:
 11/02/2012

 Inspection Date:
 10/12/2010

 Violation Code:
 6HV0223

Violation: MISMANAGED NON-EMPTY CONTAINER/LINER

Violation Citation: Failed to properly manage non-empty container or inner liner removed

from a container. 66261.7 (b), (d) &/or (r)

Activity: ACTIVE

 Permit Number:
 123377

 Update Date:
 11/02/2012

 Inspection Date:
 10/12/2010

 Violation Code:
 6HV0224

Violation: MISMANAGED EMPTY CONTAINERS >5GALS.

Violation Citation: Failed to mark date on empty container larger than 5 gallons and/or

manage it within one year. 66261.7(e) & (f).

Activity: ACTIVE

 Permit Number:
 123377

 Update Date:
 11/02/2012

 Inspection Date:
 10/12/2010

 Violation Code:
 6HV0225

Violation: ACCUMULATED HW>180 OR >270 DAYS

Violation Citation: Accumulated waste too long (>180 or 270 days). 66262.34(d), CFR

262.34(e)&(f), &/or 25201(a) [>90 days for AHW waste]

Activity: ACTIVE

 Permit Number:
 123377

 Update Date:
 11/02/2012

 Inspection Date:
 10/12/2010

 Violation Code:
 6HV0227

Violation: HAZWASTE TANK/CONTAINER W/O LABEL/DATE

Violation Citation: Failed to properly label/date hazardous waste container &/or tank.

66262.34(f)

Activity: ACTIVE

 Permit Number:
 123377

 Update Date:
 11/02/2012

 Inspection Date:
 04/18/2006

 Violation Code:
 6HV0135

Violation: MANIFESTS/RECEIPTS FOR 3 YEARS NOT ONSIT

Violation Citation: Hazardous waste manifests/receipts for 3 years are not maintained

onsite to document proper disposal of hazardous waste. CCR 66262.40(a)

& 25160.2(b)(3)

Activity: ACTIVE

 Permit Number:
 123377

 Update Date:
 11/02/2012

 Inspection Date:
 04/18/2006

 Violation Code:
 6HV0209

Direction Distance

Elevation Site Database(s) EPA ID Number

CHRISTIANSEN AMUSEMENTS INC (Continued)

S100925989

EDR ID Number

Violation: WASTE ONSITE >90/180/270 DAYS

Violation Citation: Hazardous waste is stored in excess of allowable time period (90 days)

without a State permit or written variance. CCR 25201(a) &

66262.34(a)&(c)

Activity: ACTIVE

 Permit Number:
 123377

 Update Date:
 11/02/2012

 Inspection Date:
 04/18/2006

 Violation Code:
 6HV0202

Violation: WASTE CONTAINER W/O LABELS

Violation Citation: Hazardous waste containers &/or tanks are missing labels, accumulation

date and/or are improperly labeled. CCR 66262.34(a)(2);

66262.34(a)(3) & 66262.34(f)

Activity: ACTIVE

 Permit Number:
 123377

 Update Date:
 11/02/2012

 Inspection Date:
 04/18/2006

 Violation Code:
 6HV0205

Violation: WASTE CONTAINER: POOR CONDITION

Violation Citation: Failed to transfer hazardous waste from a container that leaked or was

in poor condition to another container in good condition. CCR

66265.171

Activity: ACTIVE

 Permit Number:
 123377

 Update Date:
 11/02/2012

 Inspection Date:
 11/16/2004

 Violation Code:
 6HV0207

Violation: FIRE/EXPLOSION/RELEASE NOT MINIMIZED

Violation Citation: Facility not maintained &/operated to minimize possibility of fire,

explosion or release. CCR 66265.31

Activity: ACTIVE

 Permit Number:
 123377

 Update Date:
 11/02/2012

 Inspection Date:
 11/16/2004

 Violation Code:
 6HV0210

Violation: DID NOT CLEAN SPILL TO FLOOR

Violation Citation: Failure to clean up hazardous waste off of floor surface. 66262.10b

Activity: ACTIVE

 Permit Number:
 123377

 Update Date:
 11/02/2012

 Inspection Date:
 11/16/2004

 Violation Code:
 6HV0216

Violation: HAZMATS WITHOUT PROPER LABELS

Violation Citation: Hazardous materials have not been adequately labeled within 10 days &

are now declared hazardous waste. HSC 25124(b)(3)(A) & 66262.34(f)

Activity: ACTIVE

 Permit Number:
 123377

 Update Date:
 11/02/2012

 Inspection Date:
 11/16/2004

 Violation Code:
 6HV0304

Violation: WASTE DETERMINATION NOT MADE

Direction Distance

Elevation Site Database(s) EPA ID Number

CHRISTIANSEN AMUSEMENTS INC (Continued)

S100925989

EDR ID Number

Violation Citation: Generator of a waste has not determined if that waste is a hazardous

waste as defined by law. CCR 66262.11 & 66260.200(c)

Activity: ACTIVE

Name: CHRISTIANSEN AMUSEMENTS INC

Address: 538 MAPLE ST
City,State,Zip: RAMONA, CA 92065
Permit Number: Not reported

Business Type: Not reported EPA Id Number: CAL000235089 APN: Not reported Last HMMD Inspection: Not reported Facility Telephone: 760-789-5225 Permit Status: Permit Renewed Permit Expiration: Not reported Date Last Updated: 04/11/2018 Facility Owner: Not reported

Facility Mailing Address: 1725 S. Escondido Blvd. Ste E, Escondido, CA 92025

Facility Mailing City:

Facility Mailing State:

Facility Mailing State:

Not reported

Subject To APSA: Not reported Generate Haz Waste: Y
Treat Haz Waste: N

Generate Medical Waste: Not reported

Inspection Violation:

Record ID: DEH2002-HUPFP-123377
Permit Status: Permit Suspended

Active Permit: N

Facility Id Number: 37-000-123377

Program Element: Hazardous Waste Generator

Inspection Type: Routine
Inspection Number: 4092022

Return To Compliance Date: 2014-10-10T00:00:00.000

Nov: No
Violation Classification: Minor
Underground Storage Tank Id: Not reported
Container/Tank Id: Not reported

Last Update: 2018-10-25T16:01:20.000 Inspection Date: 2014-09-26T17:23:00.000

Violation Code: 3030019 Failure to inspect hazardous waste storage areas at least

weekly.; 22 CCR 12 66262.34(d)(2); 40 CFR 1 265.174.

Record ID: DEH2002-HUPFP-123377
Permit Status: Permit Suspended

Active Permit: N

Facility Id Number: 37-000-123377

Program Element: Hazardous Waste Generator

Inspection Type: Routine Inspection Number: 4092022

Return To Compliance Date: 2014-10-03T00:00:00.000

Nov: No Violation Classification: Minor

Direction Distance

Elevation Site Database(s) EPA ID Number

CHRISTIANSEN AMUSEMENTS INC (Continued)

S100925989

EDR ID Number

Underground Storage Tank Id: Not reported Container/Tank Id: Not reported

Last Update: 2018-10-25T16:01:20.000 Inspection Date: 2014-09-26T17:23:00.000

Violation Code: HMD0226 Did not accumulate waste in container or tank. 66262.34(d)(2).

Record ID: DEH2002-HUPFP-123377
Permit Status: Permit Suspended

Active Permit:

Facility Id Number: 37-000-123377

Program Element: Hazardous Waste Generator

Inspection Type: Routine Inspection Number: 4092022

Return To Compliance Date: 2014-09-26T00:00:00.000

Nov: No
Violation Classification: Class I
Underground Storage Tank Id: Not reported
Container/Tank Id: Not reported

Last Update: 2018-10-25T16:01:20.000 Inspection Date: 2014-09-26T17:23:00.000

Violation Code: 3050002 Failure to properly dispose of hazardous waste at an

authorized location.; HSC 6.5 25189.5(a).

Record ID: DEH2002-HUPFP-123377
Permit Status: Permit Suspended

Active Permit: N

Facility Id Number: 37-000-123377

Program Element: Hazardous Waste Generator

Inspection Type: Routine Inspection Number: 4092022

Return To Compliance Date: 2014-10-03T00:00:00.000

Nov: No
Violation Classification: Minor
Underground Storage Tank Id: Not reported
Container/Tank Id: Not reported

Last Update: 2018-10-25T16:01:20.000 Inspection Date: 2014-09-26T17:23:00.000

Violation Code: 3010014 Failure to retain disposal records of spent lead batteries for

three years.; 22 CCR 16 66266.81(a)(4)(B).

Record ID: DEH2002-HUPFP-123377
Permit Status: Permit Suspended

Active Permit: N

Facility Id Number: 37-000-123377

Program Element: Hazardous Waste Generator

Inspection Type: Routine
Inspection Number: 4092022

Return To Compliance Date: 2014-10-29T00:00:00.000

No

Nov:

Violation Classification: Minor
Underground Storage Tank Id: Not reported
Container/Tank Id: Not reported

Last Update: 2018-10-25T16:01:20.000 Inspection Date: 2014-09-26T17:23:00.000

Violation Code: HMD0224 Empty cont not managed. Failed to mark date on empty container

larger than 5 gallons &/or manage it within one year. 22CCR 66261.7(e)

& (f).

Direction Distance

Elevation Site Database(s) EPA ID Number

CHRISTIANSEN AMUSEMENTS INC (Continued)

S100925989

EDR ID Number

Record ID: DEH2002-HUPFP-123377
Permit Status: Permit Suspended

Active Permit: N

Facility Id Number: 37-000-123377

Program Element: Hazardous Waste Generator

Inspection Type: Routine Inspection Number: 4092022

Return To Compliance Date: 2014-10-03T00:00:00.000

Nov: No
Violation Classification: Minor
Underground Storage Tank Id: Not reported
Container/Tank Id: Not reported

Last Update: 2018-10-25T16:01:20.000 Inspection Date: 2014-09-26T17:23:00.000

Violation Code: 3010010 Failure to maintain uniform hazardous waste manifest,

consolidated manifest, or bills of lading copies for three years.; 22

CCR 12 66262.40(a).

Record ID: DEH2002-HUPFP-123377
Permit Status: Permit Suspended

Active Permit: N

Facility Id Number: 37-000-123377

Program Element: Hazardous Waste Generator

Inspection Type: Routine
Inspection Number: 4092022

Return To Compliance Date: 2014-10-16T00:00:00.000

Nov: No
Violation Classification: Class II
Underground Storage Tank Id: Not reported
Container/Tank Id: Not reported

Last Update: 2018-10-25T16:01:20.000 Inspection Date: 2014-09-26T17:23:00.000

Violation Code: 3030005 Failure to determine if the waste generated is a hazardous

waste and to maintain analysis results for three years 22 CCR 12

66262.11, 66262.40(c).

Record ID: DEH2002-HUPFP-123377
Permit Status: Permit Suspended

Active Permit: N

Facility Id Number: 37-000-123377

Program Element: Hazardous Waste Generator

Inspection Type: Routine Inspection Number: 4092022

Return To Compliance Date: 2014-10-10T00:00:00.000

Nov: No
Violation Classification: Class II
Underground Storage Tank Id: Not reported
Container/Tank Id: Not reported

Last Update: 2018-10-25T16:01:20.000 Inspection Date: 2014-09-26T17:23:00.000

Violation Code: 3020001 Failure to ensure employees are familiar with the handling and compliance of hazardous waste regulations and emergency response. 22

CCR 12 66262.34(d)(2); 40 CFR 1 262.34(d)(5)(iii)

Record ID: DEH2002-HUPFP-123377
Permit Status: Permit Suspended

Active Permit: N

Direction Distance

Elevation Site Database(s) **EPA ID Number**

CHRISTIANSEN AMUSEMENTS INC (Continued)

Facility Id Number:

37-000-123377

Program Element: Hazardous Waste Generator

Inspection Type: Routine Inspection Number: 4092022

2014-10-03T00:00:00.000 Return To Compliance Date:

No Violation Classification: Minor Underground Storage Tank Id: Not reported Container/Tank Id: Not reported

Last Update: 2018-10-25T16:01:20.000 Inspection Date: 2014-09-26T17:23:00.000

Violation Code: HMD0216 Failed to label hazardous material container that is

> mislabeled or not adequately labeled within 10 days after the container was discovered to be mislabeled or inadequately labeled.

HSC 25124(b)(3)(A) & 22CCR 66262.34(f).

Record ID: DEH2002-HUPFP-123377 Permit Status: Permit Suspended

Active Permit:

37-000-123377 Facility Id Number:

Program Element: Hazardous Waste Generator

Inspection Type: Routine Inspection Number: 4092022

Return To Compliance Date: 2014-10-03T00:00:00.000

Nov:

No Minor

Violation Classification: Underground Storage Tank Id: Not reported Container/Tank Id: Not reported

Last Update: 2018-10-25T16:01:20.000 Inspection Date: 2014-09-26T17:23:00.000

3030010 Failure to dispose of hazardous waste within 180 days (or 270 Violation Code:

if waste is transported over 200 miles) for the generator who generates less than 1000 kilogram per month, but more than 100

kilograms per month.; 22 CCR 12 66262.34(d).

DEH2002-HUPFP-123377 Record ID: Permit Suspended Permit Status:

Active Permit:

Facility Id Number: 37-000-123377

Program Element: Hazardous Waste Generator

Inspection Type: Routine Inspection Number: 4092022

Return To Compliance Date: 2014-10-03T00:00:00.000

Nov: No Violation Classification: Minor Underground Storage Tank Id: Not reported Container/Tank Id: Not reported

Last Update: 2018-10-25T16:01:20.000 Inspection Date: 2014-09-26T17:23:00.000

Violation Code: 3030007 Failure to properly label hazardous waste accumulation containers with the following requirements: "Hazardous Waste", name

and address of the generator, physical and chemical characteristics of the Hazardous Waste, and starting accumulation date.; 22 CCR 12

66262.34(f).

Record ID: DEH2002-HUPFP-123377 Permit Status: Permit Suspended

EDR ID Number

S100925989

Map ID MAP FINDINGS Direction

Distance

Elevation **EPA ID Number** Site Database(s)

CHRISTIANSEN AMUSEMENTS INC (Continued)

S100925989

EDR ID Number

Active Permit: Ν

37-000-123377 Facility Id Number:

Hazardous Waste Generator Program Element:

Inspection Type: Routine Inspection Number: 4092022

2014-10-03T00:00:00.000 Return To Compliance Date:

Nov: No Violation Classification: Minor Underground Storage Tank Id: Not reported Container/Tank Id: Not reported

Last Update: 2018-10-25T16:01:20.000 2014-09-26T17:23:00.000 Inspection Date:

Violation Code: 3040004 Failure of the universal waste handler of electronic devices,

CRTs, and CRT glass to prevent the release of the universal waste to the environment under reasonable conditions by the following methods: 1) Immediately clean spills and leaks of universal wastes; and 2) Place all universal waste spills and leaks in containers that are

structurally sound and compatible with the universal waste.; 22 CCR 23

66273.33.5.

Record ID: DEH2002-HUPFP-123377 Permit Status: Permit Suspended Active Permit: Ν Facility Id Number: 37-000-123377

Program Element: Hazardous Waste Generator

Inspection Type: Routine Inspection Number: 4092022

Return To Compliance Date: 2014-10-03T00:00:00.000

Violation Classification: Minor Not reported Underground Storage Tank Id: Container/Tank Id: Not reported

Last Update: 2018-10-25T16:01:20.000 Inspection Date: 2014-09-26T17:23:00.000

Violation Code: 3030008 Failure to properly label the following categories of

universal waste as: 1) Each batteries or the container in which the batteries are contained as "Universal Waste-Battery(ies)". 2) Each mercury-containing equipment or the container in which the mercury-containing equipment is contained as "Universal Waste -Mercury-Containing Equipment". 3) Each Florescent lamp or the container or package in which the lamps are contained as "Universal Waste-Lamp(s)". 4) Each electronic devices or the container or pallet in or on which the electronic devices are contained as "Universal Waste-Electronic Device(s)". 5) Each CRTs or the container or pallet in or on which the CRTs are contained as "Universal Waste-CRT(s)". 6) A container of CRT glass shall be labeled or marked clearly with the following phrase: "Universal Waste-CRT glass". 7) In lieu of labeling individual electronic devices, CRTs, and/or containers of CRT glass pursuant to subsections d) through f) of this section, a universal waste handler may combine, package, and accumulate those universal wastes in appropriate containers or within a designated area demarcated by boundaries that are clearly labeled with the applicable

portion(s) of the following phrase: "Universal Waste-Electronic Device(s)/Universal Waste - CRT(s)/Universal Waste-CRT Glass". 22 CCR

23 66273.34.

Record ID: DEH2002-HUPFP-123377

Direction Distance

EDR ID Number Elevation Site Database(s) **EPA ID Number**

CHRISTIANSEN AMUSEMENTS INC (Continued)

S100925989

Permit Status: Permit Suspended

Active Permit:

Facility Id Number: 37-000-123377

Program Element: Aboveground Petroleum Storage Act

Inspection Type: Routine Inspection Number: 4092022

2014-11-07T00:00:00.000 Return To Compliance Date:

Nο Violation Classification: Class II Underground Storage Tank Id: Not reported Container/Tank Id: Not reported

Last Update: 2018-10-25T16:01:20.000 Inspection Date: 2014-09-26T17:23:00.000

Violation Code: 4010012 SPCC Basic Plan Requirements [HSC 25270.4.5(a); ref. CFR

112.3, 112.7, 112.7(a)].

Record ID: DEH2002-HUPFP-123377 Permit Status: Permit Suspended

Active Permit:

37-000-123377 Facility Id Number:

Program Element: Hazardous Materials Release Response Plans

Inspection Type: Routine Inspection Number: 4092022

Return To Compliance Date: 2014-10-10T00:00:00.000

No

Nov:

Violation Classification: Class II Underground Storage Tank Id: Not reported Container/Tank Id: Not reported

Last Update: 2018-10-25T16:01:20.000 Inspection Date: 2014-09-26T17:23:00.000

Violation Code: 1020001 Failure to include an adequate training program in the

business plan, which is reasonable and appropriate for the size of the business and the nature of the hazardous material handled; 19 CCR 4

2732(a); HSC 6.95 25504(c).

DEH2002-HUPFP-123377 Record ID: Permit Suspended Permit Status:

Active Permit:

Facility Id Number: 37-000-123377

Program Element: Hazardous Materials Release Response Plans

Inspection Type: Routine Inspection Number: 4092022

Return To Compliance Date: 2014-11-19T00:00:00.000

Nov: No Violation Classification: Minor Underground Storage Tank Id: Not reported Container/Tank Id: Not reported

Last Update: 2018-10-25T16:01:20.000 Inspection Date: 2014-09-26T17:23:00.000

Violation Code: 1010008 Failure to submit inventory reports (Activities,

> Owner/Operator, Hazardous Materials Descriptions and Map pages, if required. Documentation must be resubmitted (for facilities which exceed EPCRA thresholds) or re-certified (for facilities which do not exceed EPCRA thresholds) by March 1; 19 CCR 4 2729.4(b), 2729.5.

Direction Distance

EDR ID Number Elevation Site Database(s) **EPA ID Number**

CHRISTIANSEN AMUSEMENTS INC (Continued)

S100925989

CERS HAZ WASTE:

METAL MAN, INC. Name: 538 MAPLE ST STE B Address: City,State,Zip: RAMONA, CA 92065

Site ID: 105410 CERS ID: 10767823

Hazardous Waste Generator **CERS** Description:

CERS:

METAL MAN, INC. Name: Address: 538 MAPLE ST STE B City,State,Zip: RAMONA, CA 92065

Site ID: 105410 CERS ID: 10767823

CERS Description: Chemical Storage Facilities

Evaluation:

Eval General Type: Compliance Evaluation Inspection

Eval Date: 07-12-2018

Violations Found: No

Eval Type: Routine done by local agency

Eval Notes: Inspector: Griffin Donelle Inspection ID:6023440 **Eval Division:** San Diego County Department of Env Health

HW Eval Program: **CERS** Eval Source:

Affiliation:

Affiliation Type Desc: **Environmental Contact**

Entity Name: Barry Slad Entity Title: Not reported Affiliation Address: P.O. Box 16 Affiliation City: Ramona Affiliation State:

Affiliation Country: Not reported Affiliation Zip: 92065 Affiliation Phone: Not reported

Affiliation Type Desc: Parent Corporation Metal Man, Inc. Entity Name: Entity Title: Not reported Affiliation Address: Not reported Affiliation City: Not reported Affiliation State: Not reported Affiliation Country: Not reported Affiliation Zip: Not reported Affiliation Phone: Not reported

Affiliation Type Desc: **CUPA District**

Entity Name: San Diego County Env Health

Entity Title: Not reported Affiliation Address: PO Box 129261 Affiliation City: San Diego

Affiliation State: Affiliation Country: Not reported Affiliation Zip: 92112-9261 Affiliation Phone: (858) 505-6880

Distance Elevation

ration Site Database(s) EPA ID Number

CHRISTIANSEN AMUSEMENTS INC (Continued)

S100925989

EDR ID Number

Affiliation Type Desc: Document Preparer Entity Name: Barry Slad

Entity Title:
Not reported
Affiliation Address:
Not reported
Affiliation City:
Not reported
Affiliation State:
Not reported
Affiliation Country:
Not reported
Affiliation Zip:
Not reported
Affiliation Phone:
Not reported

Affiliation Type Desc:
Entity Name:
Entity Title:
Affiliation Address:

Legal Owner
Barry Slad
Not reported
538 Maple St Ste B

Affiliation City: Ramona
Affiliation State: CA

Affiliation Country: United States
Affiliation Zip: 92065

Affiliation Phone: (760) 703-3779

Affiliation Type Desc: Operator **Entity Name:** Metal Man Inc. **Entity Title:** Not reported Affiliation Address: Not reported Affiliation City: Not reported Affiliation State: Not reported Affiliation Country: Not reported Affiliation Zip: Not reported Affiliation Phone: (760) 703-3779

Affiliation Type Desc: Facility Mailing Address
Entity Name: Mailing Address
Entity Title: Not reported
Affiliation Address: P.O. Box16
Affiliation City: Ramona

Affiliation City: Ram
Affiliation State: CA

Affiliation Country: Not reported
Affiliation Zip: 92065
Affiliation Phone: Not reported

Affiliation Type Desc: Identification Signer

Entity Name: Barry Slad **Entity Title:** President Affiliation Address: Not reported Affiliation City: Not reported Affiliation State: Not reported Affiliation Country: Not reported Affiliation Zip: Not reported Affiliation Phone: Not reported

Direction Distance

Elevation Site Database(s) **EPA ID Number**

K48 **METAL MAN INC** RCRA NonGen / NLR 1024869206 CAL000437818

North 538 MAPLE ST STE B 1/8-1/4 RAMONA, CA 92065

0.141 mi.

743 ft. Site 3 of 6 in cluster K Relative: RCRA NonGen / NLR:

Higher Date form received by agency: 2018-07-26 00:00:00.0 Facility name: METAL MAN INC Actual:

Facility address: 538 MAPLE ST STE B 1483 ft. RAMONA, CA 92065

> EPA ID: CAL000437818 Mailing address: PO BOX 16

RAMONA, CA 92065

BARRY SLAD Contact: Contact address: 538 MAPLE ST STE B

RAMONA, CA 92065

Contact country: Not reported 760-703-3779 Contact telephone: Contact email: BASLAD@AOL.COM

EPA Region: 09

Classification: Non-Generator

Description: Handler: Non-Generators do not presently generate hazardous waste

Owner/Operator Summary:

METAL MAN INC Owner/operator name: Owner/operator address: 538 MAPLE ST STE B RAMONA, CA 92065

Not reported

Owner/operator country: Owner/operator telephone: 760-708-6465 Owner/operator email: Not reported Owner/operator fax: Not reported Owner/operator extension: Not reported Legal status: Other Owner/Operator Type: Owner Owner/Op start date: Not reported Owner/Op end date: Not reported

BARRY SLAD Owner/operator name:

Owner/operator address: 538 MAPLE ST STE B

RAMONA, CA 92065

Owner/operator country: Not reported 760-703-3779 Owner/operator telephone: Owner/operator email: Not reported Owner/operator fax: Not reported Owner/operator extension: Not reported Other Legal status: Owner/Operator Type: Operator Owner/Op start date: Not reported Owner/Op end date: Not reported

Handler Activities Summary:

U.S. importer of hazardous waste: No Mixed waste (haz. and radioactive): No Recycler of hazardous waste: No Transporter of hazardous waste: Yes Treater, storer or disposer of HW: No Underground injection activity: No

EDR ID Number

Direction Distance

Distance Elevation Site EDR ID Number

Database(s) EPA ID Number

METAL MAN INC (Continued) 1024869206

On-site burner exemption: No Furnace exemption: No Used oil fuel burner: No Used oil processor: No User oil refiner: No Used oil fuel marketer to burner: No Used oil Specification marketer: No Used oil transfer facility: No Used oil transporter: No

Violation Status: No violations found

K49 CHRISTIANSEN AMUSEMENTS INC AST \$112930705

North 538 MAPLE ST HAZNET N/A

1/8-1/4 RAMONA, CA 92065 HWTS

0.141 mi.

743 ft. Site 4 of 6 in cluster K

 Relative:
 AST:

 Higher
 Name:

 CHRISTIANSEN AMUSEMENTS INC

Actual: Address: 538 MAPLE ST
1483 ft. City/Zip: RAMONA,92065
Certified Unified Program Agencies: Not reported

Owner: Thomas and Stacy Brown

Total Gallons: Not reported CERSID: 10375162 Facility ID: 37-000-123377

Business Name: CHRISTIANSEN AMUSEMENTS INC

Phone: 760-789-5225
Fax: 760-789-5867
Mailing Address: 538 MAPLE ST
Mailing Address City: RAMONA
Mailing Address State: CA
Mailing Address Zip Code: 92065

Operator Name: CHRISTIANSEN AMUSEMENTS, INC.

Operator Phone: 760-789-5225 Owner Phone: 760-735-8542

Owner Mail Address: 1725 S. Escondido Blvd. Ste E

Owner State: CA
Owner Zip Code: 92025
Owner Country: United States

Property Owner Name: CHRISTIANSEN RALPH E&BARBARA M

Property Owner Phone: 619-520-8650
Property Owner Mailing Address: 3136 BERNARDO LN
Property Owner City: ESCONDIDO

Property Owner Stat : CA
Property Owner Zip Code: 92029
Property Owner Country: United States
EPAID: CAL00023589

HAZNET:

Name: CHRISTIANSEN AMUSEMENTS INC

Address: 538 MAPLE ST
Address 2: Not reported
City,State,Zip: RAMONA, CA 92065
Contact: CHRIS GRISSON
Telephone: 7607895225
Mailing Name: Not reported

Direction Distance

Elevation Site Database(s) EPA ID Number

CHRISTIANSEN AMUSEMENTS INC (Continued)

S112930705

EDR ID Number

Mailing Address: 538 MAPLE ST

Year: 2003

 Gepaid:
 CAC002566648

 TSD EPA ID:
 CAD008252405

CA Waste Code: 343 - Unspecified organic liquid mixture

Disposal Method: R01 - Recycler

Tons: 0.187

Year: 2003

 Gepaid:
 CAC002566648

 TSD EPA ID:
 CAT080013352

CA Waste Code: 343 - Unspecified organic liquid mixture

Disposal Method: R01 - Recycler

Tons: 0.119

Additional Info:

Year: 2003

Gen EPA ID: CAC002566648

Shipment Date: 20030627

Creation Date: 7/23/2004 13:23:15

Receipt Date: 20030710 Manifest ID: 22456243 Trans EPA ID: CAD028277036 Trans Name: Not reported Trans 2 EPA ID: Not reported Trans 2 Name: Not reported TSDF EPA ID: CAD008252405 Trans Name: Not reported TSDF Alt EPA ID: CAD008252405 TSDF Alt Name: Not reported

CA Waste Code: 343 - Unspecified organic liquid mixture

RCRA Code: D001

Disposal Method: R01 - Recycler

Quantity Tons:0.187Waste Quantity:55Quantity Unit:G

Additional Code 1: Not reported
Additional Code 2: Not reported
Additional Code 3: Not reported
Additional Code 4: Not reported
Additional Code 5: Not reported

Shipment Date: 20030627

Creation Date: 7/26/2004 18:31:36

Receipt Date: 20030711 Manifest ID: 22456242 Trans EPA ID: CAD028277036 Not reported Trans Name: Trans 2 EPA ID: Not reported Not reported Trans 2 Name: TSDF EPA ID: CAT080013352 Trans Name: Not reported TSDF Alt EPA ID: CAT080013352 TSDF Alt Name: Not reported

Direction Distance

EDR ID Number Elevation Site Database(s) **EPA ID Number**

CHRISTIANSEN AMUSEMENTS INC (Continued)

S112930705

CA Waste Code: 343 - Unspecified organic liquid mixture

D001 RCRA Code: Disposal Method: R01 - Recycler

Quantity Tons: 0.119 Waste Quantity: 35 Quantity Unit: G

Additional Code 1: Not reported Additional Code 2: Not reported Additional Code 3: Not reported Additional Code 4: Not reported Additional Code 5: Not reported

HWTS:

CHRISTIANSEN AMUSEMENTS INC Name:

Address: 538 MAPLE ST Address 2: Not reported City, State, Zip: RAMONA, CA 92065 EPA ID: CAC002566648 Inactive Date: 12/16/2003 06/18/2003 Create Date: Last Act Date: 06/18/2003 Mailing Name: Not reported Mailing Address: 538 MAPLE ST Mailing Address 2: Not reported

Mailing City, State, Zip: RAMONA, CA 92065

Owner Name: CHRISTIANSEN AMUSEMENTS INC

Owner Address: 3136 Bernardo Ln Owner Address 2: Not reported

Owner City, State, Zip: Escondido, CA 92029 Contact Name: **CHRIS GRISSON** Contact Address: 538 MAPLE ST Contact Address 2: Not reported

City, State, Zip: RAMONA, CA 92065

L50 PACIFIC BELL TELEPHONE CO DBA AT&T CALIF San Diego Co. HMMD 1000250235 **ENE** 1021 A ST CERS HAZ WASTE CAD982416513

RCRA NonGen / NLR 1/8-1/4 RAMONA, CA 92065

0.148 mi. **FINDS** Site 1 of 6 in cluster L **ECHO** 784 ft. **CERS**

Relative:

Higher HMMD SAN DIEGO:

PACIFIC BELL DBA AT&T CALIFORNIA (DB738) Name: Actual:

Address: 1021 A ST 1423 ft.

City, State, Zip: RAMONA, CA 92065

Permit Number: 119715 Business Type: 6HK52

EPA Id Number: CAD982416513 APN: 281-261-05-00 Last HMMD Inspection: 10/12/2010 Facility Telephone: 760-789-4607 Permit Status: **OPEN** Permit Expiration: 04/30/2013 Date Last Updated: 11/02/2012

Facility Owner: PACIFIC BELL DBA AT&T CALIFORNIA (DB738)

Facility Mailing Address: 2600 CAMINO RAMON, ROOM 3E000

Facility Mailing City: SAN RAMON

Direction Distance

Elevation Site Database(s) EPA ID Number

PACIFIC BELL TELEPHONE CO DBA AT&T CALIF (Continued)

1000250235

EDR ID Number

Facility Mailing State: CA

Facility Mailing Zip: 94583-0995 UST Owner: Not reported

Handle Regulated Hazmat: Y

Own Or Operate UST: Not reported Subject To APSA: Not reported

Generate Haz Waste: Y

Treat Haz Waste: Not reported Generate Medical Waste: Not reported

Inventory Active Permits (not SQG Medical):
Permit Number: 119715
Update Date: 11/02/2012
Case Number: 68476-34-6

Name: DIESEL FUEL (NO 2 LS DYED)

Other Information:
Material Waste:
Hazardous Categories 1:
Hazardous Categories 2:
Not reported
Not reported

Permit Number: 119715
Update Date: 11/02/2012
Case Number: 7440-59-7
Name: HELIUM GAS
Other Information: Not reported
Material Waste: Material

Hazardous Categories 1: PRESSURE RELEASE

Hazardous Categories 2: Not reported

Permit Number: 119715 Update Date: 11/02/2012 Case Number: MIXTURE

Name: LUBRICATING-OIL, ATF, MOTOR

Other Information:

Material Waste:

Hazardous Categories 1:

Hazardous Categories 2:

Not reported

Not reported

Not reported

Permit Number: 119715 Update Date: 11/02/2012 Case Number: Not reported

Name: PROPANE GAS-CYLINDER (1 GALLON OF PROPANE=37CF)

Other Information: Not reported Material Waste: Material

Hazardous Categories 1: PRESSURE RELEASE

Hazardous Categories 2: Not reported

Permit Number: 119715 Update Date: 11/02/2012 Case Number: Not reported

Name: WASTE 135 UNSPECIFIED AQUEOUS SOL'N

Other Information: PARTS WASHER

Material Waste: Waste
Hazardous Categories 1: Not reported
Hazardous Categories 2: Not reported

Permit Number: 119715 Update Date: 11/02/2012

Direction Distance

Elevation Site Database(s) EPA ID Number

PACIFIC BELL TELEPHONE CO DBA AT&T CALIF (Continued)

1000250235

EDR ID Number

Case Number: Not reported

Name: WASTE 135 UNSPECIFIED AQUEOUS SOL'N

Other Information: WASTE FUEL, BRAKE FLUID

Material Waste: Waste
Hazardous Categories 1: Not reported
Hazardous Categories 2: Not reported

Permit Number: 119715 Update Date: 11/02/2012 Case Number: Not reported

Name: WASTE 221 WASTE OIL & MIXED OIL

Other Information:
Material Waste:
Hazardous Categories 1:
Hazardous Categories 2:
Not reported
Not reported

Permit Number: 119715 Update Date: 11/02/2012 Case Number: Not reported

Name: WASTE 223 UNSPEC OIL CONTAINING WASTE

Other Information:

Material Waste:

Hazardous Categories 1:

Hazardous Categories 2:

Not reported

Not reported

Permit Number: 119715 Update Date: 11/02/2012 Case Number: Not reported

Name: WASTE 342 ORGANIC LIQUIDS W/METALS

Other Information:

Material Waste:

Hazardous Categories 1:

Hazardous Categories 2:

Not reported

Not reported

Permit Number: 119715 Update Date: 11/02/2012 Case Number: Not reported

Name: WASTE 352 ORGANIC SOLIDS (OTHER)
Other Information: ABSRBNT&FLTRS FR PRTS WSH

Material Waste: Waste
Hazardous Categories 1: Not reported
Hazardous Categories 2: Not reported

Permit Number: 119715 Update Date: 11/02/2012 Case Number: Not reported

Name: WASTE 444 USED BATTERIES

Other Information: SPENT LEAD ACID BATTERIES, INTERSTATE

Material Waste: Waste
Hazardous Categories 1: Not reported
Hazardous Categories 2: Not reported

Permit Number: 119715 Update Date: 11/02/2012 Case Number: Not reported

Name: WASTE 888 USED OIL FILTERS
Other Information: DRAINED USED OIL FILTERS.

Direction Distance Elevation

stance EDR ID Number evation Site Database(s) EPA ID Number

PACIFIC BELL TELEPHONE CO DBA AT&T CALIF (Continued)

1000250235

Material Waste: Waste
Hazardous Categories 1: Not reported
Hazardous Categories 2: Not reported

Name: AT&T CALIFORNIA - DB738

Not reported

Address: 1021 A ST

City, State, Zip: RAMONA, CA 92065

Business Type: Not reported EPA Id Number: CAD982416513 APN: Not reported Last HMMD Inspection: Not reported Facility Telephone: (619) 607-2131 Permit Status: Permit Renewed Permit Expiration: Not reported Date Last Updated: 04/14/2018 Facility Owner: Not reported

Facility Mailing Address: 5001 Executive Pkwy, RM 4W200I, San Ramon, CA 94583

Facility Mailing City:

Facility Mailing State:

Facility Mailing State:

Not reported

Generate Haz Waste: Y
Treat Haz Waste: N

Generate Medical Waste: Not reported

Waste and Materials:

Permit Number:

Record ID: DEH2002-HUPFP-119715

Permit Status: Permit Renewed

Active Permit: Y

Child Record Id: DEH2018-HCHEM-0196000

Trade Secret: N
Hazardous Material Type: Pure

Last Updated: 2019-08-30T03:39:25.000
Chemical Name: Diesel Fuel No. 2
Common Name: Diesel Fuel No. 2
Case Number: 68476-34-6

Record ID: DEH2002-HUPFP-119715

Permit Status: Permit Renewed

Active Permit: Y

Child Record Id: DEH2018-HWAST-0169132

Trade Secret: N

Hazardous Material Type: Not reported

Last Updated: 2019-08-30T03:39:26.000

Chemical Name: MIXTURE

Common Name: Waste Misc Aerosols

Case Number: Not reported

Record ID: DEH2002-HUPFP-119715

Permit Status: Permit Renewed

Active Permit: Y

Child Record Id: DEH2018-HWAST-0169133

Trade Secret: N

MAP FINDINGS Map ID Direction

Distance

EDR ID Number Elevation Site Database(s) **EPA ID Number**

PACIFIC BELL TELEPHONE CO DBA AT&T CALIF (Continued)

1000250235

Hazardous Material Type: Not reported

2019-08-30T03:39:26.000 Last Updated:

Chemical Name: Not reported

Common Name: Hazardous Wastes - Solids Lab Packs

Case Number: Not reported

Record ID: DEH2002-HUPFP-119715

Permit Status: Permit Renewed

Active Permit:

Child Record Id: DEH2018-HWAST-0169134

Trade Secret: Ν

Not reported Hazardous Material Type:

2019-08-30T03:39:26.000 Last Updated:

Chemical Name: Not reported

Common Name: Hazardous Wastes - Liquid Lab Packs

Case Number: Not reported

DEH2002-HUPFP-119715 Record ID:

Permit Status: Permit Renewed

Active Permit:

Child Record Id: DEH2017-HCHEM-0126187

Trade Secret: Ν

Hazardous Material Type: Mixture

Last Updated: 2017-04-18T12:23:39.000

Chemical Name: Mixture

Common Name: Diesel No.2 LS (Dyed)

Case Number: 68476-34-6

DEH2002-HUPFP-119715 Record ID:

Permit Status: Permit Renewed

Active Permit:

Child Record Id: DEH2017-HWAST-0104990

Trade Secret:

Hazardous Material Type: Not reported

2017-04-18T12:23:39.000 Last Updated:

Chemical Name: **MIXTURE**

Common Name: Waste Misc Aerosols

Case Number: Not reported

DEH2002-HUPFP-119715 Record ID:

Permit Status: Permit Renewed

Active Permit:

Child Record Id: DEH2017-HWAST-0104991

Trade Secret:

Hazardous Material Type: Not reported

2017-04-18T12:23:39.000 Last Updated:

Chemical Name: Not reported

Common Name: Hazardous Wastes - Solids Lab Packs

Case Number: Not reported

DEH2002-HUPFP-119715 Record ID:

Permit Status: Permit Renewed

Active Permit:

Child Record Id: DEH2017-HWAST-0104992

Trade Secret:

Hazardous Material Type: Not reported

Last Updated: 2017-04-18T12:23:39.000

Direction Distance

Elevation Site Database(s) EPA ID Number

PACIFIC BELL TELEPHONE CO DBA AT&T CALIF (Continued)

1000250235

EDR ID Number

Chemical Name: Not reported

Common Name: Hazardous Wastes - Liquid Lab Packs

Case Number: Not reported

Record ID: DEH2002-HUPFP-119715
Permit Status: Permit Renewed

Active Permit: Y

Child Record Id: DEH2017-HCHEM-0159215

Trade Secret: N Hazardous Material Type: Mixture

Last Updated: 2018-04-14T02:31:17.000

Chemical Name: Mixture

Common Name: Diesel No.2 LS (Dyed)

Case Number: 68476-34-6

Record ID: DEH2002-HUPFP-119715

Permit Status: Permit Renewed

Active Permit: Y

Child Record Id: DEH2017-HWAST-0135085

Trade Secret: N

Hazardous Material Type: Not reported

Last Updated: 2018-04-14T02:31:17.000

Chemical Name: MIXTURE

Common Name: Waste Misc Aerosols

Case Number: Not reported

Record ID: DEH2002-HUPFP-119715

Permit Status: Permit Renewed

Active Permit: Y

Child Record Id: DEH2017-HWAST-0135086

Trade Secret: N

Hazardous Material Type: Not reported

Last Updated: 2018-04-14T02:31:17.000

Chemical Name: Not reported

Common Name: Hazardous Wastes - Solids Lab Packs

Case Number: Not reported

Record ID: DEH2002-HUPFP-119715

Permit Status: Permit Renewed

Active Permit: Y

Child Record Id: DEH2017-HWAST-0135087

Trade Secret: N

Hazardous Material Type: Not reported

Last Updated: 2018-04-14T02:31:17.000

Chemical Name: Not reported

Common Name: Hazardous Wastes - Liquid Lab Packs

Case Number: Not reported

CERS HAZ WASTE:

Name: AT&T CALIFORNIA - DB738

Address: 1021 A ST

City, State, Zip: RAMONA, CA 92065

 Site ID:
 385671

 CERS ID:
 10375009

CERS Description: Hazardous Waste Generator

Direction Distance

Elevation Site Database(s) EPA ID Number

PACIFIC BELL TELEPHONE CO DBA AT&T CALIF (Continued)

1000250235

EDR ID Number

RCRA NonGen / NLR:

Date form received by agency: 1988-03-01 00:00:00.0

Facility name: PACIFIC BELL TELEPHONE CO DBA AT&T CALIF

Facility address: 1021 A ST

RAMONA, CA 92065-0000

EPA ID: CAD982416513

Mailing address: 308 S. AKARD ST. 17TH FLOOR

DALLAS, TX 75202-0000

Contact: DERONICA LAMB

Contact address: 308 S. AKARD ST. 17TH FLOOR

DALLAS, TX 75202

Contact country: Not reported
Contact telephone: 214-741-0464
Contact email: DR1429@ATT.COM

EPA Region: 09

Classification: Non-Generator

Description: Handler: Non-Generators do not presently generate hazardous waste

Owner/Operator Summary:

Owner/operator name: PACIFIC BELL

Owner/operator address: 308 S. AKARD ST. 17TH 17TH FLOOR

Owner/operator country: Not reported
Owner/operator telephone: 214-741-0464
Owner/operator email: Not reported

Owner/operator fax:
Owner/operator extension:
Legal status:
Owner/Operator Type:
Owner/Op start date:
Owner/Op end date:
Not reported
Not reported
Not reported

Owner/operator name: PACIFIC BELL
Owner/operator address: NOT REQUIRED

NOT REQUIRED, ME 99999

Owner/operator country:
Owner/operator telephone:
Owner/operator email:
Owner/operator fax:
Owner/operator extension:
Legal status:
Owner/Operator Type:
Owner/Operator Type:
Not reported
Not reported
Private
Owner

Owner/Operator Type: Owner
Owner/Op start date: Not reported
Owner/Op end date: Not reported

Owner/operator name: DERONICA LAMB

Owner/operator address: 308 S. AKARD ST. 17TH FLOOR

DALLAS, TX 75202

Owner/operator country: Not reported Owner/operator telephone: 214-741-0464 Owner/operator email: Not reported Owner/operator fax: Not reported Owner/operator extension: Not reported Legal status: Other Operator Owner/Operator Type: Owner/Op start date: Not reported

Direction Distance

EDR ID Number Elevation Site Database(s) **EPA ID Number**

PACIFIC BELL TELEPHONE CO DBA AT&T CALIF (Continued)

1000250235

Owner/Op end date: Not reported

Handler Activities Summary:

U.S. importer of hazardous waste: No Mixed waste (haz. and radioactive): No Recycler of hazardous waste: Yes Transporter of hazardous waste: Yes Treater, storer or disposer of HW: Yes Underground injection activity: No On-site burner exemption: No Furnace exemption: No Used oil fuel burner: Nο Used oil processor: No User oil refiner: No Used oil fuel marketer to burner: No Used oil Specification marketer: No Used oil transfer facility: No Used oil transporter: No

Historical Generators:

Date form received by agency: 1987-12-14 00:00:00.0

PACIFIC BELL C O ALLEN DB738 Site name:

Classification: Large Quantity Generator

Violation Status: No violations found

FINDS:

Registry ID: 110055877751

Facility URL: http://ofmpub.epa.gov/enviro/fii_query_detail.disp_program_facility?p_

registry_id=110055877751

Environmental Interest/Information System:

STATE MASTER

Registry ID: 110002808873

Facility URL: http://ofmpub.epa.gov/enviro/fii_query_detail.disp_program_facility?p_

registry_id=110002808873

Environmental Interest/Information System:

California Hazardous Waste Tracking System - Datamart (HWTS-DATAMART) provides California with information on hazardous waste shipments for generators, transporters, and treatment, storage, and disposal

facilities.

RCRAInfo is a national information system that supports the Resource Conservation and Recovery Act (RCRA) program through the tracking of events and activities related to facilities that generate, transport,

and treat, store, or dispose of hazardous waste. RCRAInfo allows RCRA

program staff to track the notification, permit, compliance, and

corrective action activities required under RCRA.

Click this hyperlink while viewing on your computer to access additional FINDS: detail in the EDR Site Report.

ECHO:

1000250235 Envid: Registry ID: 110002808873

DFR URL: http://echo.epa.gov/detailed-facility-report?fid=110002808873

PACIFIC BELL TELEPHONE CO DBA AT&T CALIF Name:

Address: 1021 A ST

Direction Distance

Elevation Site Database(s) EPA ID Number

PACIFIC BELL TELEPHONE CO DBA AT&T CALIF (Continued)

1000250235

EDR ID Number

City,State,Zip:

RAMONA, CA 92065

CERS:

Name: AT&T CALIFORNIA - DB738

Address: 1021 A ST

City, State, Zip: RAMONA, CA 92065

 Site ID:
 385671

 CERS ID:
 10375009

CERS Description: Chemical Storage Facilities

Evaluation:

Eval General Type: Compliance Evaluation Inspection

Eval Date: 01-05-2017

Violations Found: No

Eval Type: Routine done by local agency

Eval Notes: Inspector: Griffin Donelle Inspection ID:5591682
Eval Division: San Diego County Department of Env Health

Eval Program: HMRRP Eval Source: CERS

Eval General Type: Compliance Evaluation Inspection

Eval Date: 01-22-2015

Violations Found: No.

Eval Type: Routine done by local agency

Eval Notes: Inspector: Schiess Romina Inspection ID:4088972
Eval Division: San Diego County Department of Env Health

Eval Program: HW
Eval Source: CERS

Eval General Type: Compliance Evaluation Inspection

Eval Date: 07-25-2019

Violations Found: No

Eval Type: Routine done by local agency

Eval Notes: Inspector: Moreau Marie Inspection ID:6081628
Eval Division: San Diego County Department of Env Health

Eval Program: HMRRP Eval Source: CERS

Eval General Type: Compliance Evaluation Inspection

Eval Date: 07-25-2019

Violations Found: No

Eval Type: Routine done by local agency

Eval Notes: Inspector: Moreau Marie Inspection ID:6081628
Eval Division: San Diego County Department of Env Health

Eval Program: HW
Eval Source: CERS

Eval General Type: Compliance Evaluation Inspection

Eval Date: 01-22-2015

Violations Found: No

Eval Type: Routine done by local agency

Eval Notes: Inspector: Schiess Romina Inspection ID:4088972
Eval Division: San Diego County Department of Env Health

Eval Program: HMRRP
Eval Source: CERS

Eval General Type: Compliance Evaluation Inspection

Direction Distance

Elevation Site Database(s) EPA ID Number

PACIFIC BELL TELEPHONE CO DBA AT&T CALIF (Continued)

1000250235

EDR ID Number

Eval Date: 01-05-2017

Violations Found: No

Eval Type: Routine done by local agency

Eval Notes: Inspector: Griffin Donelle Inspection ID:5591682
Eval Division: San Diego County Department of Env Health

Eval Program: HW
Eval Source: CERS

Coordinates:

Site ID: 385671

Facility Name: AT&T California - DB738

Env Int Type Code: HMBP
Program ID: 10375009
Coord Name: Not reported

Ref Point Type Desc: Center of a facility or station.

Latitude: 33.044160 Longitude: -116.869320

Affiliation:

Affiliation Type Desc: CUPA District

Entity Name: San Diego County Env Health

Entity Title: Not reported
Affiliation Address: PO Box 129261
Affiliation City: San Diego
Affiliation State: CA
Affiliation Country: Not reported
Affiliation Zip: 92112-9261
Affiliation Phone: (858) 505-6880

Affiliation Type Desc: Document Preparer

Entity Name: Peter Burnell, Sigma Consultants, Inc.

Entity Title: Not reported
Affiliation Address: Not reported
Affiliation City: Not reported
Affiliation State: Not reported
Affiliation Country: Not reported
Affiliation Zip: Not reported
Affiliation Phone: Not reported

Affiliation Type Desc: Parent Corporation

Entity Name: Pacific Bell Telephone Company dba AT&T California

Entity Title: Not reported
Affiliation Address: Not reported
Affiliation City: Not reported
Affiliation State: Not reported
Affiliation Country: Not reported
Affiliation Zip: Not reported
Affiliation Phone: Not reported

Affiliation Type Desc: Identification Signer Entity Name: Jeremy McGrue

Entity Title: National EPCRA Manager

Affiliation Address: Not reported
Affiliation City: Not reported
Affiliation State: Not reported
Affiliation Country: Not reported

Direction Distance

EDR ID Number Elevation Site Database(s) **EPA ID Number**

PACIFIC BELL TELEPHONE CO DBA AT&T CALIF (Continued)

1000250235

Affiliation Zip: Not reported Not reported Affiliation Phone:

Affiliation Type Desc: Legal Owner

Entity Name: Pacific Bell Telephone Company dba AT&T California

Entity Title: Not reported

Affiliation Address: 308 S. Akard St., 17th Floor

Affiliation City: Dallas Affiliation State: TX

Affiliation Country: **United States** Affiliation Zip: 75202

Affiliation Phone: (214) 464-1712

Affiliation Type Desc: **Environmental Contact**

Entity Name: AT&T EH&S Hotline - Option #1

Entity Title: Not reported

Affiliation Address: 308 S. Akard St., 17th Floor

Affiliation City: Dallas Affiliation State: ΤX

Not reported Affiliation Country: Affiliation Zip: 75202 Affiliation Phone: Not reported

Affiliation Type Desc: Facility Mailing Address Entity Name: Mailing Address Entity Title: Not reported

Affiliation Address: 308 S. Akard St., 17th Floor

Affiliation City: Dallas Affiliation State: TX

Affiliation Country: Not reported Affiliation Zip: 75202 Affiliation Phone: Not reported

Affiliation Type Desc: Operator AT&T California Entity Name: Entity Title: Not reported Affiliation Address: Not reported Affiliation City: Not reported Not reported Affiliation State: Affiliation Country: Not reported Affiliation Zip: Not reported Affiliation Phone: (800) 566-9347

L51 **RICHARDSON RECYCLING**

ENE 1028 A ST 1/8-1/4 RAMONA, CA 92065

0.150 mi.

794 ft. Site 2 of 6 in cluster L

SWRCY: Relative:

Higher RICHARDSON RECYCLING Name:

Address: 1028 A ST Actual:

City, State, Zip: RAMONA, CA 92065 1423 ft.

Reg Id: 219856 Cert Id: RC219856.001 Mailing Address: 1028 A St Mailing City: Ramona

S117388400

N/A

SWRCY

NPDES

CERS

Direction Distance

EDR ID Number Elevation Site Database(s) **EPA ID Number**

RICHARDSON RECYCLING (Continued)

S117388400

Mailing State: CA 92065 Mailing Zip Code: Website: Not reported Email: Not reported (760) 789-9041 Phone Number:

Rural:

Operation Begin Date: 12/01/2014

Aluminium: Υ Glass: Υ Plastic: Υ Bimetal:

Hours of Operation: Mon Closed; Tue - Fri 9:00 am - 5:00 pm; Sat 8:00 am - 5:00 pm; Sun Closed

Organization ID: 219856

Organization Name: Richardson Recycling

NPDES:

RICHARDSON RECYCLING Name:

Address: 1028 A ST

City, State, Zip: RAMONA, CA 92065

Facility Status: Active NPDES Number: CAS000001

Region: Agency Number: 468000 Regulatory Measure ID: Not reported Place ID: Order Number: 97-03-DWQ WDID: 9 37NEC001719 Regulatory Measure Type: Enrollee

Program Type: Industrial Adoption Date Of Regulatory Measure: Not reported Effective Date Of Regulatory Measure: 12/23/2015 Termination Date Of Regulatory Measure: Not reported **Expiration Date Of Regulatory Measure:** Not reported 1028 A st Discharge Address:

Discharge Name: richardson recycling

Discharge City: ramona Discharge State: California Discharge Zip: 92065 Not reported Status: Not reported Status Date: Not reported Operator Name: Operator Address: Not reported Operator City: Not reported Operator State: Not reported Operator Zip: Not reported

NPDES as of 03/2018:

CAS000001 NPDES Number: Status: Active Agency Number: 0 Region: 9 Regulatory Measure ID: 468000 97-03-DWQ Order Number: Regulatory Measure Type: Enrollee Place ID: Not reported WDID: 9 37NEC001719 Program Type: Industrial

Distance EDR ID Number
Elevation Site EDR ID Number
Database(s) EPA ID Number

Not reported

12/23/2015

Not reported

Not reported

Not reported

Not reported

RICHARDSON RECYCLING (Continued)

Adoption Date Of Regulatory Measure:

Effective Date Of Regulatory Measure:

S117388400

Expiration Date Of Regulatory Measure: Not reported Termination Date Of Regulatory Measure: Not reported Discharge Name: richardson recycling Discharge Address: 1028 A st Discharge City: ramona Discharge State: California Discharge Zip: 92065 Received Date: Not reported Processed Date: Not reported Status: Not reported Status Date: Not reported Place Size: Not reported Place Size Unit: Not reported Contact: Not reported Contact Title: Not reported Contact Phone: Not reported Contact Phone Ext: Not reported Contact Email: Not reported Operator Name: Not reported Operator Address: Not reported Not reported Operator City: Operator State: Not reported Operator Zip: Not reported Operator Contact: Not reported Operator Contact Title: Not reported **Operator Contact Phone:** Not reported Operator Contact Phone Ext: Not reported Not reported Operator Contact Email: Operator Type: Not reported Developer: Not reported Developer Address: Not reported Developer City: Not reported Not reported Developer State: Developer Zip: Not reported Developer Contact: Not reported **Developer Contact Title:** Not reported Constype Linear Utility Ind: Not reported **Emergency Phone:** Not reported Emergency Phone Ext: Not reported Not reported Constype Above Ground Ind: Constype Below Ground Ind: Not reported Constype Cable Line Ind: Not reported Constype Comm Line Ind: Not reported Constype Commertial Ind: Not reported Constype Electrical Line Ind: Not reported Constype Gas Line Ind: Not reported Constype Industrial Ind: Not reported Constype Other Description: Not reported Constype Other Ind: Not reported Constype Recons Ind: Not reported Constype Residential Ind: Not reported

Constype Transport Ind:

Constype Utility Ind:

Constype Utility Description:

Constype Water Sewer Ind:

MAP FINDINGS Map ID Direction

Distance Elevation Site

EDR ID Number Database(s) **EPA ID Number**

RICHARDSON RECYCLING (Continued)

S117388400

Dir Discharge Uswater Ind: Not reported Not reported Receiving Water Name: Certifier: Not reported Certifier Title: Not reported Certification Date: Not reported Not reported Primary Sic: Secondary Sic: Not reported Tertiary Sic: Not reported

NPDES Number: Not reported Status: Not reported Agency Number: Not reported

Region: Regulatory Measure ID: 468000 Order Number: Not reported Regulatory Measure Type: Industrial Place ID: Not reported WDID: 9 37NEC001719 Program Type: Not reported Adoption Date Of Regulatory Measure: Not reported Effective Date Of Regulatory Measure: Not reported Expiration Date Of Regulatory Measure: Not reported Termination Date Of Regulatory Measure: Not reported Discharge Name: Not reported Not reported Discharge Address: Discharge City: Not reported Discharge State: Not reported Discharge Zip: Not reported Received Date: 12/21/2015 12/23/2015 Processed Date: Status: Active Status Date: 12/23/2015 Place Size: 20000 Place Size Unit: SqFt

ron richardson Contact: Contact Title: Owner 760-789-9041 Contact Phone: Contact Phone Ext: Not reported

debronrichardson@gmail.com Contact Email:

Operator Name: richardson recycling

Operator Address: 1028 A st Operator City: ramona Operator State: California Operator Zip: 92065

Operator Contact: ronald richardson Operator Contact Title: Not reported **Operator Contact Phone:** 760-789-9041 Operator Contact Phone Ext: Not reported

Operator Contact Email: debronrichardson@gmail.com

Operator Type: **Private Business** Developer: Not reported Developer Address: Not reported Not reported Developer City: Developer State: California Developer Zip: Not reported **Developer Contact:** Not reported **Developer Contact Title:** Not reported

Elevation Site

Distance

Database(s)

EDR ID Number EPA ID Number

RICHARDSON RECYCLING (Continued)

S117388400

Constype Linear Utility Ind: Not reported 7607899041 **Emergency Phone:** Emergency Phone Ext: Not reported Constype Above Ground Ind: Not reported Constype Below Ground Ind: Not reported Constype Cable Line Ind: Not reported Constype Comm Line Ind: Not reported Constype Commertial Ind: Not reported Constype Electrical Line Ind: Not reported Constype Gas Line Ind: Not reported Constype Industrial Ind: Not reported Constype Other Description: Not reported Constype Other Ind: Not reported Constype Recons Ind: Not reported Constype Residential Ind: Not reported Constype Transport Ind: Not reported Constype Utility Description: Not reported Constype Utility Ind: Not reported Constype Water Sewer Ind: Not reported Dir Discharge Uswater Ind: Not reported Receiving Water Name: Not reported Certifier: ronald richardson Certifier Title: ceo

Certification Date: 02-SEP-16
Primary Sic: 3221-Glass Containers

Secondary Sic: Not reported Tertiary Sic: Not reported

Name: RICHARDSON RECYCLING

Address: 1028 A ST

City,State,Zip: RAMONA, CA 92065

Facility Status: Not reported NPDES Number: Not reported Not reported Region: Not reported Agency Number: Not reported Regulatory Measure ID: Place ID: Not reported Order Number: Not reported 9 37NEC001719 WDID: Regulatory Measure Type: Industrial Program Type: Not reported Adoption Date Of Regulatory Measure: Not reported Effective Date Of Regulatory Measure: Not reported Termination Date Of Regulatory Measure: Not reported

Expiration Date Of Regulatory Measure: Not reported Discharge Address: Not reported Discharge Name: Not reported Discharge City: Not reported Discharge State: Not reported Discharge Zip: Not reported Status: Active Status Date: 12/23/2015

Operator Name: richardson recycling

Operator Address: 1028 A st Operator City: ramona Operator State: California

Direction Distance Elevation

on Site Database(s) EPA ID Number

RICHARDSON RECYCLING (Continued)

S117388400

EDR ID Number

Operator Zip: 92065

NPDES as of 03/2018:

CAS000001 NPDES Number: Status: Active Agency Number: Region: 9 468000 Regulatory Measure ID: 97-03-DWQ Order Number: Regulatory Measure Type: Enrollee Place ID: Not reported WDID: 9 37NEC001719 Program Type: Industrial Adoption Date Of Regulatory Measure: Not reported Effective Date Of Regulatory Measure: 12/23/2015 Expiration Date Of Regulatory Measure: Not reported

Termination Date Of Regulatory Measure: Not reported Discharge Name: Not recycling

Discharge Address: 1028 A st
Discharge City: ramona
Discharge State: California
Discharge Zip: 92065
Received Date: Not reported
Processed Date: Not reported

Not reported Status: Not reported Status Date: Not reported Place Size: Not reported Not reported Place Size Unit: Contact: Not reported Contact Title: Not reported Contact Phone: Not reported Contact Phone Ext: Not reported Contact Email: Not reported Operator Name: Not reported Operator Address: Not reported Operator City: Not reported Operator State: Not reported

Operator Zip: Not reported **Operator Contact:** Not reported Operator Contact Title: Not reported Not reported **Operator Contact Phone:** Operator Contact Phone Ext: Not reported Operator Contact Email: Not reported Operator Type: Not reported Developer: Not reported Developer Address: Not reported Developer City: Not reported Developer State: Not reported

Developer Zip:

Developer Contact:

Developer Contact Title:

Constype Linear Utility Ind:

Emergency Phone:

Not reported

Not reported

Not reported

Emergency Phone Ext:

Constype Above Ground Ind:

Constype Below Ground Ind:

Constype Cable Line Ind:

Constype Comm Line Ind:

Not reported

Not reported

Not reported

Not reported

Distance EDR ID Number
Elevation Site EDR ID Number
Database(s) EPA ID Number

RICHARDSON RECYCLING (Continued)

S117388400

Constype Commertial Ind: Not reported Constype Electrical Line Ind: Not reported Constype Gas Line Ind: Not reported Constype Industrial Ind: Not reported Constype Other Description: Not reported Constype Other Ind: Not reported Not reported Constype Recons Ind: Constype Residential Ind: Not reported Constype Transport Ind: Not reported Constype Utility Description: Not reported Constype Utility Ind: Not reported Constype Water Sewer Ind: Not reported Dir Discharge Uswater Ind: Not reported Receiving Water Name: Not reported Certifier: Not reported Certifier Title: Not reported Certification Date: Not reported Primary Sic: Not reported Secondary Sic: Not reported **Tertiary Sic:** Not reported

NPDES Number: Not reported Not reported Status: Agency Number: Not reported Region: Regulatory Measure ID: 468000 Order Number: Not reported Regulatory Measure Type: Industrial Place ID: Not reported WDID: 9 37NEC001719 Program Type: Not reported Adoption Date Of Regulatory Measure: Not reported Effective Date Of Regulatory Measure: Not reported Expiration Date Of Regulatory Measure: Not reported Termination Date Of Regulatory Measure: Not reported Discharge Name: Not reported Discharge Address: Not reported Discharge City: Not reported Discharge State: Not reported Discharge Zip: Not reported Received Date: 12/21/2015 Processed Date: 12/23/2015 Status: Active Status Date: 12/23/2015 Place Size: 20000 Place Size Unit: SqFt

Contact: ron richardson
Contact Title: Owner
Contact Phone: 760-789-9041
Contact Phone Ext: Not reported

Contact Email: debronrichardson@gmail.com

Operator Name: richardson recycling

Operator Address: 1028 A st
Operator City: ramona
Operator State: California
Operator Zip: 92065

Operator Contact: ronald richardson

Direction Distance

Elevation Site Database(s) **EPA ID Number**

RICHARDSON RECYCLING (Continued)

S117388400

EDR ID Number

Operator Contact Title: Not reported 760-789-9041 Operator Contact Phone: Operator Contact Phone Ext: Not reported

Operator Contact Email: debronrichardson@gmail.com

Operator Type: **Private Business** Developer: Not reported Developer Address: Not reported Developer City: Not reported Developer State: California Developer Zip: Not reported **Developer Contact:** Not reported **Developer Contact Title:** Not reported Constype Linear Utility Ind: Not reported **Emergency Phone:** 7607899041 Emergency Phone Ext: Not reported Constype Above Ground Ind: Not reported Constype Below Ground Ind: Not reported Constype Cable Line Ind: Not reported Constype Comm Line Ind: Not reported Constype Commertial Ind: Not reported Constype Electrical Line Ind: Not reported Constype Gas Line Ind: Not reported Constype Industrial Ind: Not reported Constype Other Description: Not reported Not reported Constype Other Ind: Constype Recons Ind: Not reported Constype Residential Ind: Not reported Constype Transport Ind: Not reported Constype Utility Description: Not reported Constype Utility Ind: Not reported Constype Water Sewer Ind: Not reported Dir Discharge Uswater Ind: Not reported Receiving Water Name: Not reported

ronald richardson Certifier Title: ceo Certification Date: 02-SEP-16

3221-Glass Containers Primary Sic:

Secondary Sic: Not reported **Tertiary Sic:** Not reported

CERS:

Certifier:

Name: RICHARDSON RECYCLING

Address: 1028 A ST

City, State, Zip: RAMONA, CA 92065

Site ID: 540842 CERS ID: 843474

CERS Description: Industrial Facility Storm Water

Affiliation:

Owner/Operator Affiliation Type Desc: Entity Name: richardson recycling

Entity Title: Operator Affiliation Address: 1028 A st Affiliation City: ramona Affiliation State: CA

Affiliation Country: Not reported

Direction Distance

EDR ID Number Elevation Site Database(s) **EPA ID Number**

RICHARDSON RECYCLING (Continued)

S117388400

NPDES

CERS

Affiliation Zip: 92065 Affiliation Phone: Not reported

K52 **RIZZO CABINETS** S106062914 San Diego Co. HMMD **CERS HAZ WASTE** North 1050 OLIVE ST N/A

CLASSICS AUTO BODY AND COLLISION

1/8-1/4 RAMONA, CA 92065

0.157 mi.

Site 5 of 6 in cluster K 831 ft.

Relative: HMMD SAN DIEGO: Higher Name:

Address: 1050 OLIVE ST A Actual: City,State,Zip: RAMONA, CA 92065 1460 ft. Permit Number:

Not reported Business Type: Not reported EPA Id Number: CAL000409284 APN: Not reported Last HMMD Inspection: Not reported Facility Telephone: 760-788-1466 Permit Status: Permit Renewed Permit Expiration: Not reported Date Last Updated: 06/19/2018 Facility Owner: Not reported

Facility Mailing Address: 1050 Olive St. Suite A, Ramona, CA 92065

Facility Mailing City: Not reported Facility Mailing State: Not reported Facility Mailing Zip: Not reported

UST Owner: Ν

Handle Regulated Hazmat: Not reported Own Or Operate UST: Not reported Subject To APSA: Not reported

Generate Haz Waste: Υ Treat Haz Waste: N

Generate Medical Waste: Not reported

Inspection Violation:

DEH2007-HUPFP-208569 Record ID:

Permit Status: Expired Active Permit: Ν

Facility Id Number: 37-000-208569

Program Element: Hazardous Materials Release Response Plans

Inspection Type: Routine 5523955 Inspection Number:

Return To Compliance Date: 2016-07-20T00:00:00.000

Nov: No Violation Classification: Class I Underground Storage Tank Id: Not reported Container/Tank Id: Not reported

2019-10-01T05:01:44.000 Last Update: Inspection Date: 2016-07-20T17:23:00.000

HMD1001 Unified Program Facility permit not obtained for hazardous Violation Code:

materials. SDCC 68.905

Record ID: DEH2007-HUPFP-208569

Permit Status: Expired Active Permit: Ν

Facility Id Number: 37-000-208569

Direction Distance

Elevation Site Database(s) EPA ID Number

RIZZO CABINETS (Continued)

S106062914

EDR ID Number

Program Element: Hazardous Materials Release Response Plans

Inspection Type: Routine
Inspection Number: 5523955

Return To Compliance Date: 2016-07-20T00:00:00.000

Nov: No
Violation Classification: Class II
Underground Storage Tank Id: Not reported
Container/Tank Id: Not reported

Last Update: 2019-10-01T05:01:44.000 Inspection Date: 2016-07-20T17:23:00.000

Violation Code: 1010002 HMBP not submitted to the CUPA in CERS. HSC 25508(a)(1)(A);

HSC 25404(e)(4); 27 CCR 15188(a), (d)

Record ID: DEH2007-HUPFP-208569

Permit Status: Expired Active Permit: N

Facility Id Number: 37-000-208569

Program Element: Hazardous Materials Release Response Plans

Inspection Type: Routine Inspection Number: 5523955

Return To Compliance Date: 2016-07-20T00:00:00.000

Nov: No
Violation Classification: Class II
Underground Storage Tank Id: Not reported
Container/Tank Id: Not reported

Last Update: 2019-10-01T05:01:44.000 Inspection Date: 2016-07-20T17:23:00.000

Violation Code: 1010001 HMBP not established/ implemented. HSC 25505(a) and 25507(a)

Record ID: DEH2007-HUPFP-208569

Permit Status: Expired Active Permit: N

Facility Id Number: 37-000-208569

Program Element: Hazardous Waste Generator

Inspection Type: Routine
Inspection Number: 5523955

Return To Compliance Date: 2016-07-20T00:00:00.000

Nov: No
Violation Classification: Minor
Underground Storage Tank Id: Not reported
Container/Tank Id: Not reported

Last Update: 2019-10-01T05:01:44.000 Inspection Date: 2016-07-20T17:23:00.000

Violation Code: 3030007 Failed to properly label/date hazardous waste container and/or

tank. 22 CCR 66262.34(f)

Record ID: DEH2007-HUPFP-208569

Permit Status: Expired Active Permit: N

Facility Id Number: 37-000-208569

Program Element: Hazardous Waste Generator

Inspection Type: Routine
Inspection Number: 5523955

Return To Compliance Date: 2016-07-20T00:00:00.000

Nov: Yes
Violation Classification: Class I
Underground Storage Tank Id: Not reported

Direction Distance

Elevation Site Database(s) EPA ID Number

RIZZO CABINETS (Continued)

S106062914

EDR ID Number

Container/Tank Id: Not reported

Last Update: 2019-10-01T05:01:44.000 Inspection Date: 2016-07-20T17:23:00.000

Violation Code: HMD0131 Unified Program Facility Permit not obtained &/or maintained

for the generation of hazardous waste. HSC 25404.1; SDCC 68.905;

68.906, 68.907

Record ID: DEH2007-HUPFP-208569

Permit Status: Expired Active Permit: N

Facility Id Number: 37-000-208569

Program Element: Hazardous Materials Release Response Plans

Inspection Type: Routine
Inspection Number: 5523955

Return To Compliance Date: 2016-07-20T00:00:00.000

Nov: No
Violation Classification: Class II
Underground Storage Tank Id: Not reported
Container/Tank Id: Not reported

Last Update: 2019-10-01T05:01:44.000 Inspection Date: 2016-07-20T17:23:00.000

Violation Code: 1010005 Site map not submitted in CERS or not sufficient. HSC

25505(a)(2) and 25508(a)(1)(A)

Record ID: DEH2007-HUPFP-208569

Permit Status: Expired Active Permit: N

Facility Id Number: 37-000-208569

Program Element: Hazardous Materials Release Response Plans

Inspection Type: Routine Inspection Number: 5952598

Return To Compliance Date: 2018-06-20T00:00:00.000

Nov: No
Violation Classification: Class II
Underground Storage Tank Id: Not reported
Container/Tank Id: Not reported

Last Update: 2019-10-01T05:01:44.000 Inspection Date: 2018-06-15T15:24:00.000

Violation Code: 1020002 Initial &/or annual employee training not conducted in safety

procedures for a hazardous material release or threatened release &/or employee training records not available or not maintained for 3 years.

HSC 25505(a)(4); 19 CCR 2659(b)

Waste and Materials:

Record ID: DEH2007-HUPFP-208569

Permit Status: Permit Renewed

Active Permit: Y

Child Record Id: DEH2016-HCHEM-0108593

Trade Secret: N Hazardous Material Type: Pure

Last Updated: 2017-10-31T02:30:43.000

Chemical Name: Oxygen Gas
Common Name: Oxygen Gas
Case Number: Not reported

Record ID: DEH2007-HUPFP-208569

Permit Status: Permit Renewed

Direction Distance

Elevation Site Database(s) EPA ID Number

RIZZO CABINETS (Continued)

S106062914

EDR ID Number

Active Permit:

Child Record Id: DEH2016-HWAST-0089907

Trade Secret: N

Hazardous Material Type: Not reported

Last Updated: 2017-10-31T02:30:43.000

Chemical Name: Paint Waste
Common Name: Paint Waste
Case Number: Not reported

Name: PRESTIGE COLLISION CENTER

Address: 1050 OLIVE ST City,State,Zip: RAMONA, CA 92065

Permit Number: 206342
Business Type: 6HK27
EPA Id Number: CAL000302396

APN: 281-122-20-00 Last HMMD Inspection: 02/03/2006 Facility Telephone: 760-788-1466 Permit Status: **CHNG** Permit Expiration: 06/30/2008 Date Last Updated: 11/02/2012 Facility Owner: **CARLOS VERA** Facility Mailing Address: 1050 OLIVE ST #A

Facility Mailing City: **RAMONA** Facility Mailing State: CA Facility Mailing Zip: 92065 **UST Owner:** Not reported Handle Regulated Hazmat: Not reported Own Or Operate UST: Not reported Not reported Subject To APSA: Generate Haz Waste: Not reported Treat Haz Waste: Not reported

Name: PRESTIGE COLLISION CENTER

Not reported

Address: 1050 OLIVE ST City,State,Zip: RAMONA, CA 92065

Permit Number: 206342
Business Type: 6HK27
EPA Id Number: CAL000302396

Generate Medical Waste:

281-122-20-00 APN: Last HMMD Inspection: 02/03/2006 Facility Telephone: 760-788-1466 Permit Status: **CHNG** Permit Expiration: 06/30/2008 Date Last Updated: 11/02/2012 Facility Owner: **CARLOS VERA** Facility Mailing Address: 1050 OLIVE ST #A

Facility Mailing City: RAMONA
Facility Mailing State: CA
Facility Mailing Zip: 92065
UST Owner: Not reported

Handle Regulated Hazmat: Y

Own Or Operate UST: Not reported Subject To APSA: Not reported

Generate Haz Waste: Y

Direction Distance

Elevation Site Database(s) EPA ID Number

RIZZO CABINETS (Continued)

S106062914

EDR ID Number

Treat Haz Waste: Not reported Generate Medical Waste: Not reported

Name: PRESTIGE
Address: 1050 OLIVE ST
City,State,Zip: RAMONA, CA 92065

Permit Number: 129366 Business Type: 6HK18 EPA Id Number: Not reported APN: 281-122-20-00 Last HMMD Inspection: 05/03/2000 Facility Telephone: 760-788-1466 Permit Status: **CHNG** Permit Expiration: 08/31/2003 Date Last Updated: 11/02/2012

Facility Owner: CARLOS VILLALOBOS
Facility Mailing Address: 1050 OLIVE ST #A

Facility Mailing City: RAMONA Facility Mailing State: CA

Facility Mailing Zip: 92065-1821
UST Owner: Not reported
Handle Regulated Hazmat: Not reported
Own Or Operate UST: Not reported
Subject To APSA: Not reported
Generate Haz Waste: Y
Treat Haz Waste: Not reported

Treat Haz Waste: Not reported Generate Medical Waste: Not reported

Name: DAVE'S PRESTIGE COLLISION CENTER

Address: 1050 OLIVE ST City,State,Zip: RAMONA, CA 92065

 Permit Number:
 208569

 Business Type:
 6HK27

 EPA Id Number:
 CAL000324387

 APN:
 281-122-20-00

 Last HMMD Inspection:
 05/26/2011

Facility Telephone: 760-788-1466
Permit Status: OPEN
Permit Expiration: 01/31/2013
Date Last Updated: 11/02/2012
Facility Owner: DAVE LEE
Facility Mailing Address: 1050 OLIVE ST #A

Facility Mailing City:

Facility Mailing State:

Facility Mailing Zip:

UST Owner:

RAMONA

CA

92065

Not reported

Handle Regulated Hazmat: Y

Own Or Operate UST: Not reported Subject To APSA: Not reported

Generate Haz Waste: Y

Treat Haz Waste: Not reported Generate Medical Waste: Not reported

Inventory Active Permits (not SQG Medical):
Permit Number: 208569
Update Date: 11/02/2012
Case Number: Not reported

Name: WASTE 461 PAINT SLUDGE

Direction Distance

Elevation Site Database(s) EPA ID Number

RIZZO CABINETS (Continued)

S106062914

EDR ID Number

Other Information: Not reported Material Waste: Waste Hazardous Categories 1: Not reported Hazardous Categories 2: Not reported

Name: DAVE'S PRESTIGE COLLISION CENTER

Address: 1050 OLIVE ST City,State,Zip: RAMONA, CA 92065

Permit Number: 208569 Business Type: 6HK27

EPA Id Number: CAL000324387 APN: 281-122-20-00 Last HMMD Inspection: 05/26/2011 Facility Telephone: 760-788-1466 Permit Status: **OPEN** Permit Expiration: 01/31/2013 Date Last Updated: 11/02/2012 Facility Owner: DAVE LEE

Facility Mailing Address: 1050 OLIVE ST #A

Facility Mailing City: **RAMONA** Facility Mailing State: CA Facility Mailing Zip: 92065 UST Owner: Not reported Handle Regulated Hazmat: Not reported Own Or Operate UST: Not reported Subject To APSA: Not reported Generate Haz Waste: Not reported Treat Haz Waste: Not reported Generate Medical Waste: Not reported

Inventory Active Permits (not SQG Medical):

Permit Number: 208569 Update Date: 11/02/2012 Case Number: Not reported

Name: WASTE 461 PAINT SLUDGE

Other Information:

Material Waste:

Hazardous Categories 1:

Hazardous Categories 2:

Not reported

Not reported

Name: DAVE'S PRESTIGE COLLISION CENTER

Address: 1050 OLIVE ST City,State,Zip: RAMONA, CA 92065

Permit Number: 208569
Business Type: 6HK27
EPA Id Number: CAL000

 EPA Id Number:
 CAL000324387

 APN:
 281-122-20-00

 Last HMMD Inspection:
 05/26/2011

 Facility Telephone:
 760-788-1466

 Permit Status:
 OPEN

 Permit Expiration:
 01/31/2013

 Date Last Updated:
 11/02/2012

 Facility Owner:
 DAVE LEE

Facility Mailing Address: 1050 OLIVE ST #A

Facility Mailing City: RAMONA Facility Mailing State: CA

Direction Distance Elevation

vation Site Database(s) EPA ID Number

RIZZO CABINETS (Continued)

S106062914

EDR ID Number

Facility Mailing Zip: 92065 UST Owner: Not reported

Handle Regulated Hazmat:

Own Or Operate UST: Not reported Subject To APSA: Not reported

Generate Haz Waste: Y

Treat Haz Waste: Not reported Generate Medical Waste: Not reported

Inventory Active Permits (not SQG Medical):
Permit Number: 208569
Update Date: 11/02/2012
Case Number: Not reported

Name: WASTE 461 PAINT SLUDGE

Other Information: Not reported Material Waste: Waste Hazardous Categories 1: Not reported Hazardous Categories 2: Not reported

Name: DAVE'S PRESTIGE COLLISION CENTER

Address: 1050 OLIVE ST City,State,Zip: RAMONA, CA 92065

 Permit Number:
 208569

 Business Type:
 6HK27

 EPA Id Number:
 CAL000324387

 APN:
 281-122-20-00

 Last HMMD Inspection:
 05/36/2011

Last HMMD Inspection: 05/26/2011
Facility Telephone: 760-788-1466
Permit Status: OPEN
Permit Expiration: 01/31/2013
Date Last Updated: 11/02/2012
Facility Owner: DAVE LEE
Facility Mailing Address: 1050 OLIVE ST #A

Facility Mailing City:

Facility Mailing State:

Facility Mailing Zip:

UST Owner:

RAMONA

CA

92065

Not reported

Handle Regulated Hazmat:

Own Or Operate UST: Not reported Subject To APSA: Not reported

Generate Haz Waste: Y

Treat Haz Waste: Not reported Generate Medical Waste: Not reported

Inventory Active Permits (not SQG Medical):
Permit Number: 208569
Update Date: 11/02/2012
Case Number: Not reported

Name: WASTE 461 PAINT SLUDGE

Other Information:

Material Waste:

Hazardous Categories 1:

Hazardous Categories 2:

Not reported

Not reported

Name: PRESTIGE COLLISION CENTER

Address: 1050 OLIVE ST

Direction Distance

EDR ID Number Elevation Site Database(s) **EPA ID Number**

RIZZO CABINETS (Continued)

S106062914

City, State, Zip: RAMONA, CA 92065

Permit Number: 206342 Business Type: 6HK27 EPA Id Number: CAL000302396

APN: 281-122-20-00 Last HMMD Inspection: 02/03/2006 Facility Telephone: 760-788-1466 Permit Status: **CHNG** Permit Expiration: 06/30/2008 Date Last Updated: 11/02/2012 Facility Owner: **CARLOS VERA** Facility Mailing Address: 1050 OLIVE ST #A

Facility Mailing City: **RAMONA** Facility Mailing State: CA Facility Mailing Zip: 92065 UST Owner: Not reported

Handle Regulated Hazmat:

Own Or Operate UST: Not reported Subject To APSA: Not reported

Generate Haz Waste:

Treat Haz Waste: Not reported Generate Medical Waste: Not reported

CERS HAZ WASTE:

CLASSICS AUTO BODY AND COLLISION Name:

Address: 1050 OLIVE ST City, State, Zip: RAMONA, CA 92065

Site ID: 23980 CERS ID: 10375354

CERS Description: Hazardous Waste Generator

NPDES:

Name: **RIZZO CABINETS** 1050 OLIVE ST Address: City,State,Zip: RAMONA, CA 92065

Facility Status: Not reported NPDES Number: Not reported Region: Not reported Agency Number: Not reported Regulatory Measure ID: Not reported Place ID: Not reported Order Number: Not reported WDID: 9 37NEC000620 Regulatory Measure Type: Industrial

Program Type: Not reported Adoption Date Of Regulatory Measure: Not reported Effective Date Of Regulatory Measure: Not reported Termination Date Of Regulatory Measure: Not reported Expiration Date Of Regulatory Measure: Not reported Not reported Discharge Address: Discharge Name: Not reported Discharge City: Not reported Discharge State: Not reported Discharge Zip: Not reported Active Status: Status Date: 09/15/2015

Distance Elevation

on Site Database(s) EPA ID Number

RIZZO CABINETS (Continued)

S106062914

EDR ID Number

Operator Name:
Operator Address:
Operator City:
Operator State:
Operator Zip:
Operator Zip:
Rizzo Cabinets
Oploye St
Ramona
California
92065

NPDES as of 03/2018:

NPDES Number: CAS000001 Status: Active Agency Number: Region: 460185 Regulatory Measure ID: Order Number: 97-03-DWQ Regulatory Measure Type: Enrollee Place ID: Not reported WDID: 9 37NEC000620 Program Type: Industrial Adoption Date Of Regulatory Measure: Not reported Effective Date Of Regulatory Measure: 09/15/2015 Expiration Date Of Regulatory Measure: Not reported Termination Date Of Regulatory Measure: Not reported Discharge Name: Rizzo Cabinets 1050 Olive St Discharge Address: Discharge City: Ramona Discharge State: California Discharge Zip: 92065 Received Date: Not reported Processed Date: Not reported Status: Not reported Status Date: Not reported Not reported Place Size: Place Size Unit: Not reported Contact: Not reported Contact Title: Not reported Not reported Contact Phone: Contact Phone Ext: Not reported Contact Email: Not reported Operator Name: Not reported Operator Address: Not reported Operator City: Not reported Not reported Operator State: Not reported Operator Zip: **Operator Contact:** Not reported Operator Contact Title: Not reported Operator Contact Phone: Not reported Operator Contact Phone Ext: Not reported Operator Contact Email: Not reported Operator Type: Not reported Not reported Developer: Developer Address: Not reported Developer City: Not reported Developer State: Not reported Developer Zip: Not reported Developer Contact: Not reported **Developer Contact Title:** Not reported Constype Linear Utility Ind: Not reported **Emergency Phone:** Not reported Emergency Phone Ext: Not reported

Distance Elevation

Site Database(s) EPA ID Number

RIZZO CABINETS (Continued)

S106062914

EDR ID Number

Constype Above Ground Ind: Not reported Not reported Constype Below Ground Ind: Constype Cable Line Ind: Not reported Constype Comm Line Ind: Not reported Constype Commertial Ind: Not reported Constype Electrical Line Ind: Not reported Not reported Constype Gas Line Ind: Constype Industrial Ind: Not reported Constype Other Description: Not reported Constype Other Ind: Not reported Constype Recons Ind: Not reported Constype Residential Ind: Not reported Constype Transport Ind: Not reported Constype Utility Description: Not reported Constype Utility Ind: Not reported Constype Water Sewer Ind: Not reported Dir Discharge Uswater Ind: Not reported Receiving Water Name: Not reported Certifier: Not reported Certifier Title: Not reported Certification Date: Not reported Primary Sic: Not reported Secondary Sic: Not reported **Tertiary Sic:** Not reported

NPDES Number: Not reported Status: Not reported Agency Number: Not reported Region: Regulatory Measure ID: 460185 Order Number: Not reported Regulatory Measure Type: Industrial Place ID: Not reported WDID: 9 37NEC000620 Program Type: Not reported Adoption Date Of Regulatory Measure: Not reported Effective Date Of Regulatory Measure: Not reported Expiration Date Of Regulatory Measure: Not reported Termination Date Of Regulatory Measure: Not reported Discharge Name: Not reported Discharge Address: Not reported Discharge City: Not reported Discharge State: Not reported Discharge Zip: Not reported Received Date: 09/08/2015 09/15/2015 Processed Date: Status: Active Status Date: 09/15/2015 Place Size: 1000 Place Size Unit: SqFt

Contact: Daniel Rizzo
Contact Title: Not reported
Contact Phone: 760-789-1922
Contact Phone Ext: Not reported

Contact Email: rizmom4@yahoo.com
Operator Name: Rizzo Cabinets
Operator Address: 1050 Olive St

Distance Elevation

Site Database(s) EPA ID Number

RIZZO CABINETS (Continued)

S106062914

EDR ID Number

Operator City: Ramona
Operator State: California
Operator Zip: 92065
Operator Contact: Daniel Rizzo
Operator Contact Title: Not reported
Operator Contact Phone: 760-789-1922
Operator Contact Phone Ext: Not reported

Operator Contact Email: rizmom4@yahoo.com Operator Type: **Private Business** Developer: Not reported Developer Address: Not reported Developer City: Not reported Developer State: California Developer Zip: Not reported **Developer Contact:** Not reported **Developer Contact Title:** Not reported Constype Linear Utility Ind: Not reported **Emergency Phone:** Not reported Emergency Phone Ext: Not reported Constype Above Ground Ind: Not reported Constype Below Ground Ind: Not reported Constype Cable Line Ind: Not reported Constype Comm Line Ind: Not reported Constype Commertial Ind: Not reported Not reported Constype Electrical Line Ind: Constype Gas Line Ind: Not reported Constype Industrial Ind: Not reported Constype Other Description: Not reported Constype Other Ind: Not reported Constype Recons Ind: Not reported Constype Residential Ind: Not reported Constype Transport Ind: Not reported Constype Utility Description: Not reported Constype Utility Ind: Not reported Constype Water Sewer Ind: Not reported Dir Discharge Uswater Ind: Not reported Receiving Water Name: Not reported Certifier: Daniel Rizzo Certifier Title: Owner Operator

Primary Sic: 2499-Wood Products, NEC

29-AUG-16

Secondary Sic:

Tertiary Sic:

Not reported

Not reported

Certification Date:

Name:RIZZO CABINETSAddress:1050 OLIVE STCity,State,Zip:RAMONA, CA 92065

Facility Status: Active NPDES Number: CAS000001

 Region:
 9

 Agency Number:
 0

 Regulatory Measure ID:
 460185

 Place ID:
 Not reported

 Order Number:
 97-03-DWQ

 WDID:
 9 37NEC000620

Regulatory Measure Type: Enrollee

Distance Elevation Site

Database(s)

S106062914

EDR ID Number

EPA ID Number

RIZZO CABINETS (Continued)

Program Type: Industrial Adoption Date Of Regulatory Measure: Not reported Effective Date Of Regulatory Measure: 09/15/2015 Termination Date Of Regulatory Measure: Not reported **Expiration Date Of Regulatory Measure:** Not reported 1050 Olive St Discharge Address: Discharge Name: Rizzo Cabinets Discharge City: Ramona Discharge State: California Discharge Zip: 92065 Status: Not reported Not reported Status Date: Operator Name: Not reported Operator Address: Not reported Operator City: Not reported Operator State: Not reported Operator Zip: Not reported

NPDES as of 03/2018:

Operator Contact:

Operator Contact Title:

Operator Contact Phone:

Operator Contact Phone Ext:

NPDES Number: CAS000001 Status: Active Agency Number: Λ Region: 9 Regulatory Measure ID: 460185 97-03-DWQ Order Number: Regulatory Measure Type: Enrollee Place ID: Not reported WDID: 9 37NEC000620 Program Type: Industrial

Adoption Date Of Regulatory Measure: Not reported 09/15/2015 Effective Date Of Regulatory Measure: Expiration Date Of Regulatory Measure: Not reported Termination Date Of Regulatory Measure: Not reported Discharge Name: Rizzo Cabinets Discharge Address: 1050 Olive St Discharge City: Ramona Discharge State: California Discharge Zip: 92065 Received Date: Not reported Processed Date: Not reported Not reported Status: Not reported Status Date: Place Size: Not reported Place Size Unit: Not reported Contact: Not reported Contact Title: Not reported Contact Phone: Not reported Contact Phone Ext: Not reported Contact Email: Not reported Operator Name: Not reported Operator Address: Not reported Operator City: Not reported Operator State: Not reported Operator Zip: Not reported

Not reported

Not reported

Not reported

Not reported

Distance EDR ID Number
Elevation Site EDR ID Number
Database(s) EPA ID Number

RIZZO CABINETS (Continued)

S106062914

Operator Contact Email: Not reported Operator Type: Not reported Not reported Developer: Developer Address: Not reported Developer City: Not reported Developer State: Not reported Developer Zip: Not reported **Developer Contact:** Not reported **Developer Contact Title:** Not reported Constype Linear Utility Ind: Not reported **Emergency Phone:** Not reported Emergency Phone Ext: Not reported Constype Above Ground Ind: Not reported Constype Below Ground Ind: Not reported Constype Cable Line Ind: Not reported Constype Comm Line Ind: Not reported Constype Commertial Ind: Not reported Constype Electrical Line Ind: Not reported Constype Gas Line Ind: Not reported Constype Industrial Ind: Not reported Constype Other Description: Not reported Constype Other Ind: Not reported Constype Recons Ind: Not reported Constype Residential Ind: Not reported Constype Transport Ind: Not reported Constype Utility Description: Not reported Constype Utility Ind: Not reported Constype Water Sewer Ind: Not reported Dir Discharge Uswater Ind: Not reported Receiving Water Name: Not reported Certifier: Not reported Certifier Title: Not reported Certification Date: Not reported Primary Sic: Not reported Secondary Sic: Not reported Not reported Tertiary Sic:

NPDES Number: Not reported Status: Not reported Agency Number: Not reported Not reported

Region: 9 Regulatory Measure ID: 460185 Order Number: Not reported Regulatory Measure Type: Industrial Place ID: Not reported WDID: 9 37NEC000620 Program Type: Not reported Adoption Date Of Regulatory Measure: Not reported Effective Date Of Regulatory Measure: Not reported Expiration Date Of Regulatory Measure: Not reported Termination Date Of Regulatory Measure: Not reported Discharge Name: Not reported Not reported Discharge Address: Discharge City: Not reported Discharge State: Not reported Discharge Zip: Not reported Received Date: 09/08/2015

Elevation Site

Distance

ite Database(s) EPA ID Number

RIZZO CABINETS (Continued)

S106062914

EDR ID Number

 Processed Date:
 09/15/2015

 Status:
 Active

 Status Date:
 09/15/2015

 Place Size:
 1000

 Place Size Unit:
 SqFt

 Contact:
 Daniel Rizzo

Contact: Daniel Rizzo
Contact Title: Not reported
Contact Phone: 760-789-1922
Contact Phone Ext: Not reported

Contact Email: rizmom4@yahoo.com Operator Name: Rizzo Cabinets 1050 Olive St Operator Address: Operator City: Ramona Operator State: California Operator Zip: 92065 **Operator Contact:** Daniel Rizzo Operator Contact Title: Not reported **Operator Contact Phone:** 760-789-1922 Operator Contact Phone Ext: Not reported rizmom4@yahoo.com Operator Contact Email:

Operator Type: **Private Business** Developer: Not reported Developer Address: Not reported Developer City: Not reported California Developer State: Developer Zip: Not reported **Developer Contact:** Not reported **Developer Contact Title:** Not reported Constype Linear Utility Ind: Not reported **Emergency Phone:** Not reported Emergency Phone Ext: Not reported Constype Above Ground Ind: Not reported Constype Below Ground Ind: Not reported Constype Cable Line Ind: Not reported Constype Comm Line Ind: Not reported Constype Commertial Ind: Not reported Constype Electrical Line Ind: Not reported Constype Gas Line Ind: Not reported Constype Industrial Ind: Not reported Constype Other Description: Not reported Constype Other Ind: Not reported Constype Recons Ind: Not reported Constype Residential Ind: Not reported Not reported Constype Transport Ind: Constype Utility Description: Not reported Constype Utility Ind: Not reported Constype Water Sewer Ind: Not reported Dir Discharge Uswater Ind: Not reported Receiving Water Name: Not reported Certifier: Daniel Rizzo

Primary Sic: 2499-Wood Products, NEC

Owner Operator

29-AUG-16

Secondary Sic: Not reported Tertiary Sic: Not reported

Certifier Title:

Certification Date:

MAP FINDINGS Map ID Direction

Distance

Elevation Site Database(s) **EPA ID Number**

RIZZO CABINETS (Continued)

S106062914

EDR ID Number

CERS:

RIZZO CABINETS Name: Address: 1050 OLIVE ST City,State,Zip: RAMONA, CA 92065

Site ID: 541005 CERS ID: 838584

CERS Description: Industrial Facility Storm Water

Evaluation:

Eval General Type: Compliance Evaluation Inspection

10-01-2015 Eval Date: Violations Found: No

Eval Type: Industrial Storm Water Compliance Evaluation

Eval Notes: Inspected during lunch and no one was avaliable to conduct the

> inspection. Facility is located in a small shoping center and there was no inductrial materials or processes stored outside. Site entrance

is a roll-up door overlooking a clean parking lot.

Water Boards **Eval Division:** Eval Program: **INDSTW SMARTS** Eval Source:

Affiliation:

Affiliation Type Desc: Owner/Operator Rizzo Cabinets **Entity Name:** Entity Title: Operator Affiliation Address: 1050 Olive St Affiliation City: Ramona Affiliation State: CA

Affiliation Country: Not reported Affiliation Zip: 92065 Affiliation Phone: Not reported

CLASSICS AUTO BODY AND COLLISION Name:

1050 OLIVE ST Address: RAMONA, CA 92065 City,State,Zip:

Site ID: 23980 CERS ID: 10375354

CERS Description: Chemical Storage Facilities

Violations:

Violation Source:

Site ID:

Site Name: Classics Auto Body and Collision

Violation Date: 07-20-2016

Citation: HSC 6.95 Multiple - California Health and Safety Code, Chapter 6.95,

Section(s) Multiple

Violation Description: Business Plan Program - Administration/Documentation - General

Violation Notes: Returned to compliance on 07/20/2016. Inspection Sequence ID:5523955; Violation: HMD1001 Unified Program Facility permit not

obtained for hazardous materials. SDCC 68.905

Violation Division: San Diego County Department of Env Health Violation Program: **HMRRP** CERS

Site ID:

Classics Auto Body and Collision Site Name:

Violation Date: 07-20-2016 Map ID MAP FINDINGS Direction

Distance

EDR ID Number Elevation **EPA ID Number** Site Database(s)

RIZZO CABINETS (Continued)

S106062914

Citation: HSC 6.95 25508(a)(1) - California Health and Safety Code, Chapter

6.95, Section(s) 25508(a)(1)

Failure to complete and electronically submit a business plan when Violation Description:

storing/handling a hazardous material at or above reportable

quantities.

Returned to compliance on 07/20/2016. Inspection Sequence ID:5523955 Violation Notes:

Violation Division: San Diego County Department of Env Health

Violation Program: **HMRRP** Violation Source: **CERS**

Site ID: 23980

Site Name: Classics Auto Body and Collision

Violation Date: 07-20-2016

HSC 6.95 25507 - California Health and Safety Code, Chapter 6.95, Citation:

Section(s) 25507

Violation Description: Failure to adequately establish and implement a business plan when

storing/handling a hazardous material at or above reportable

quantities.

Violation Notes: Returned to compliance on 07/20/2016. Inspection Sequence ID:5523955

Violation Division: San Diego County Department of Env Health

HMRRP Violation Program: Violation Source: **CERS**

Site ID: 23980

Site Name: Classics Auto Body and Collision

Violation Date: 06-15-2018

Citation: HSC 6.95 25505(a)(4) - California Health and Safety Code, Chapter

6.95, Section(s) 25505(a)(4)

Violation Description: Failure to provide initial and annual training to all employees in

safety procedures in the event of a release or threatened release of a hazardous material or failure to document and maintain training

records for a minimum of three years.

Violation Notes: Returned to compliance on 06/20/2018. Inspection Sequence ID:5952598

Violation Division: San Diego County Department of Env Health

HMRRP Violation Program: Violation Source: **CERS**

Site ID: 23980

Site Name: Classics Auto Body and Collision

Violation Date: 07-20-2016

Citation: 22 CCR 12 66262.34(f) - California Code of Regulations, Title 22,

Chapter 12, Section(s) 66262.34(f)

Violation Description: Failure to properly label hazardous waste accumulation containers and

portable tanks with the following requirements: "Hazardous Waste",

name and address of the generator, physical and chemical

characteristics of the Hazardous Waste, and starting accumulation

Violation Notes: Returned to compliance on 07/20/2016. Inspection Sequence ID:5523955

Violation Division: San Diego County Department of Env Health

Violation Program: HW Violation Source: **CERS**

Site ID: 23980

Site Name: Classics Auto Body and Collision

Violation Date: 07-20-2016

HSC 6.5 Multiple - California Health and Safety Code, Chapter 6.5. Citation:

Section(s) Multiple

Map ID MAP FINDINGS
Direction

Distance Elevation Site EDR ID Number

Database(s) EPA ID Number

RIZZO CABINETS (Continued) S106062914

Violation Description: Hazardous Waste Generator Program - Administration/Documentation -

General

Violation Notes: Returned to compliance on 07/20/2016. Inspection Sequence

ID:5523955; Violation: HMD0131 Unified Program Facility Permit not obtained &/or maintained for the generation of hazardous waste. HSC

25404.1; SDCC 68.905; 68.906, 68.907

Violation Division: San Diego County Department of Env Health

Violation Program: HW
Violation Source: CERS

Site ID: 23980

Site Name: Classics Auto Body and Collision

Violation Date: 07-20-2016

Citation: HSC 6.95 25508(a)(1) - California Health and Safety Code, Chapter

6.95, Section(s) 25508(a)(1)

Violation Description: Failure to complete and electronically submit a site map with all

required content.

Violation Notes: Returned to compliance on 07/20/2016. Inspection Sequence ID:5523955

Violation Division: San Diego County Department of Env Health

Violation Program: HMRRP Violation Source: CERS

Evaluation:

Eval General Type: Compliance Evaluation Inspection

Eval Date: 06-15-2018 Violations Found: Yes

Eval Type: Routine done by local agency

Eval Notes: Inspector: Griffin Donelle Inspection ID:5952598
Eval Division: San Diego County Department of Env Health

Eval Program: HMRRP Eval Source: CERS

Eval General Type: Compliance Evaluation Inspection

Eval Date: 07-20-2016

Violations Found: Yes

Eval Type: Routine done by local agency

Eval Notes: Inspector: Walsh Todd Inspection ID:5523955
Eval Division: San Diego County Department of Env Health

Eval Program: HMRRP Eval Source: CERS

Eval General Type: Compliance Evaluation Inspection

Eval Date: 07-20-2016 Violations Found: Yes

Eval Type: Routine done by local agency

Eval Notes: Inspector: Walsh Todd Inspection ID:5523955
Eval Division: San Diego County Department of Env Health

Eval Program: HW Eval Source: CERS

Eval General Type: Compliance Evaluation Inspection

Eval Date: 10-09-2014

Violations Found: No

Eval Type: Routine done by local agency

Eval Notes: Inspector: Kieu Bridget Inspection ID:4555365
Eval Division: San Diego County Department of Env Health

Eval Program: HMRRP

Direction Distance

EDR ID Number Elevation Site Database(s) **EPA ID Number**

RIZZO CABINETS (Continued)

S106062914

Eval Source: CERS

Eval General Type: Compliance Evaluation Inspection

Eval Date: 06-15-2018

Violations Found: No

Eval Type: Routine done by local agency

Eval Notes: Inspector: Griffin Donelle Inspection ID:5952598 Eval Division: San Diego County Department of Env Health

Eval Program: HW Eval Source: **CERS**

Eval General Type: Compliance Evaluation Inspection

10-09-2014 Eval Date:

Violations Found:

Eval Type: Routine done by local agency

Inspector: Kieu Bridget Inspection ID:4555365 **Eval Notes:** Eval Division: San Diego County Department of Env Health

Eval Program: HW Eval Source: **CERS**

Coordinates:

Site ID: 23980

Facility Name: Classics Auto Body and Collision

Env Int Type Code: **HWG** Program ID: 10375354 Coord Name: Not reported

Ref Point Type Desc: Center of a facility or station.

Latitude: 33.046900 Longitude: -116.874960

Affiliation:

Affiliation Type Desc: **CUPA District**

Entity Name: San Diego County Env Health

Entity Title: Not reported Affiliation Address: PO Box 129261 Affiliation City: San Diego Affiliation State: CA

Not reported Affiliation Country: 92112-9261 Affiliation Zip: Affiliation Phone: (858) 505-6880

Affiliation Type Desc: **Environmental Contact**

Carlos Vera **Entity Name:** Entity Title: Not reported

Affiliation Address: 1050 Olive St. Suite A

Affiliation City: Ramona Affiliation State: CA Affiliation Country: Not reported Affiliation Zip: 92065 Affiliation Phone: Not reported

Affiliation Type Desc: Legal Owner Entity Name: Carlos Vera Entity Title: Not reported

Affiliation Address: 1050 Olive St. Suite A

Affiliation City: Ramona

Direction

Elevation Site Database(s) EPA ID Number

RIZZO CABINETS (Continued)

S106062914

EDR ID Number

Affiliation State: CA

Affiliation Country: United States
Affiliation Zip: 92065
Affiliation Phone: (760) 315-1664

Affiliation Type Desc: Facility Mailing Address
Entity Name: Mailing Address
Entity Title: Not reported

Affiliation Address: 1050 Olive St. Suite A

Affiliation City: Ramona
Affiliation State: CA

Affiliation Country: Not reported
Affiliation Zip: 92065
Affiliation Phone: Not reported

Affiliation Type Desc: Identification Signer

Entity Name: Carlos Vera Entity Title: Owner Affiliation Address: Not reported Affiliation City: Not reported Affiliation State: Not reported Affiliation Country: Not reported Affiliation Zip: Not reported Affiliation Phone: Not reported

Affiliation Type Desc: Operator **Entity Name:** Carlos Vera **Entity Title:** Not reported Affiliation Address: Not reported Affiliation City: Not reported Affiliation State: Not reported Not reported Affiliation Country: Affiliation Zip: Not reported Affiliation Phone: (760) 315-1664

Affiliation Type Desc: Parent Corporation

Entity Name: Classics Auto Body and Collision

Entity Title: Not reported
Affiliation Address: Not reported
Affiliation City: Not reported
Affiliation State: Not reported
Affiliation Country: Not reported
Affiliation Zip: Not reported
Affiliation Phone: Not reported

Affiliation Type Desc: Document Preparer

Entity Name: Carlos Vera **Entity Title:** Not reported Affiliation Address: Not reported Affiliation City: Not reported Affiliation State: Not reported Affiliation Country: Not reported Not reported Affiliation Zip: Affiliation Phone: Not reported

Direction Distance

Elevation Site Database(s) EPA ID Number

K53 CV PAINTING INC DBA CLASSICS AUTO BODY & COLLISION RCRA NonGen / NLR 1024851104
North 1050 OLIVE ST STE A CAL000409284

North 1050 OLIVE ST STE A 1/8-1/4 RAMONA, CA 92065

0.157 mi.

831 ft. Site 6 of 6 in cluster K
Relative: RCRA NonGen / NLR:

Higher Date form received by agency: 2015-08-13 00:00:00.0

Actual: Facility name: CV PAINTING INC DBA CLASSICS AUTO BODY & COLLISION

1460 ft. Facility address: 1050 OLIVE ST STE A

RAMONA, CA 92065 CAL000409284

EPA ID: CAL000409284
Mailing address: 612 SHADY SPRINGS LN

RAMONA, CA 92065

CARLOS VERA

Contact: CARLOS VERA

Contact address: 612 SHADY SPRINGS LN

RAMONA, CA 92065

Contact country: Not reported Contact telephone: 760-788-1466

Contact email: C.VERAPAINTING@ATT.NET

EPA Region: 09

Classification: Non-Generator

Description: Handler: Non-Generators do not presently generate hazardous waste

Owner/Operator Summary:

Owner/operator name: CARLOS VERA

Owner/operator address: 13741 AVENIDA DEL CHARRO

EL CAJON, CA 92021

Owner/operator country: Not reported Owner/operator telephone: 760-315-1664 Owner/operator email: Not reported Owner/operator fax: Not reported Owner/operator extension: Not reported Legal status: Other Owner/Operator Type: Owner Owner/Op start date: Not reported

Owner/Op start date: Not reported Owner/Op end date: Not reported

Owner/operator name: CARLOS VERA

Owner/operator address: 612 SHADY SPRINGS LN

RAMONA, CA 92065

Owner/operator country: Not reported Owner/operator telephone: 760-788-1466 Owner/operator email: Not reported Owner/operator fax: Not reported Owner/operator extension: Not reported Other Legal status: Owner/Operator Type: Operator Owner/Op start date: Not reported Owner/Op end date: Not reported

Handler Activities Summary:

U.S. importer of hazardous waste: No Mixed waste (haz. and radioactive): No Recycler of hazardous waste: No Transporter of hazardous waste: Yes Treater, storer or disposer of HW: No Underground injection activity: No

EDR ID Number

Direction Distance

Elevation Site Database(s) EPA ID Number

CV PAINTING INC DBA CLASSICS AUTO BODY & COLLISION (Continued)

1024851104

EDR ID Number

On-site burner exemption: No Furnace exemption: No Used oil fuel burner: No Used oil processor: No User oil refiner: No Used oil fuel marketer to burner: No Used oil Specification marketer: No Used oil transfer facility: No Used oil transporter: No

Violation Status: No violations found

J54 WELSHS GAS STATION HIST UST U001572142
SE 1158 MAIN ST N/A

SE 1158 MAIN ST 1/8-1/4 RAMONA, CA 92065

0.160 mi.

844 ft. Site 6 of 8 in cluster J

Relative: HIST UST:
Higher Name: WELSHS GAS STATION

 Actual:
 Address:
 1158 MAIN ST

 1426 ft.
 City,State,Zip:
 RAMONA, CA 92065

File Number: 0002B0C3

URL: http://geotracker.waterboards.ca.gov/ustpdfs/pdf/0002B0C3.pdf

Region: STATE 00000054475 Facility ID: Facility Type: Gas Station Other Type: Not reported Contact Name: Not reported Telephone: 6197891001 Owner Name: DAVID C. WELSH Owner Address: 1174 MAIN ST. Owner City, St, Zip: RAMONA, CA 92065

Total Tanks: 0002

 Tank Num:
 001

 Container Num:
 1

 Year Installed:
 1973

 Tank Capacity:
 00010000

 Tank Used for:
 PRODUCT

 Type of Fuel:
 UNLEADED

 Container Construction Thickness:
 Not reported

Leak Detection: None

Tank Num: 002 Container Num: #2 Year Installed: 1973 Tank Capacity: 00010000 **PRODUCT** Tank Used for: Type of Fuel: **REGULAR Container Construction Thickness:** Not reported Leak Detection: None

Click here for Geo Tracker PDF:

Direction Distance

EDR ID Number Elevation Site Database(s) **EPA ID Number**

J55 **WELSHS GAS** HIST UST U001572141 SE **1158 MAIN ST**

N/A

1/8-1/4 RAMONA, CA 92065

0.160 mi.

844 ft. Site 7 of 8 in cluster J

HIST UST: Relative:

Higher WELSHS GAS Name: Address: 1158 MAIN ST Actual: City,State,Zip: RAMONA, CA 92065 1426 ft.

File Number: 0002F576

URL: http://geotracker.waterboards.ca.gov/ustpdfs/pdf/0002F576.pdf

Region: STATE Facility ID: 00000020181 Facility Type: Gas Station Other Type: Not reported Contact Name: C.E. WELSH Telephone: 6197891001

Owner Name: WELSH REALTY INC. 1174 MAIN ST. P.O. BOX 156 Owner Address:

Owner City, St, Zip: RAMONA, CA 92065

0002 Total Tanks:

Tank Num: 001 Container Num: 2 Year Installed: 1975 00010000 Tank Capacity: Tank Used for: **PRODUCT** Type of Fuel: **REGULAR** Container Construction Thickness: Not reported Leak Detection: Stock Inventor

Tank Num: 002 Container Num: 1 Year Installed: 1975 Tank Capacity: 00010000 Tank Used for: **PRODUCT** UNLEADED Type of Fuel: Container Construction Thickness: Not reported Leak Detection: Stock Inventor

Click here for Geo Tracker PDF:

J56 **RAMONA GAS SHACK** S100731673 LUST SE SAN DIEGO CO. SAM **1158 MAIN ST** N/A

1/8-1/4 RAMONA, CA 92065 San Diego Co. HMMD

0.160 mi. **SWEEPS UST** 844 ft. Site 8 of 8 in cluster J **HIST CORTESE SAN DIEGO CO LOP** Relative: **CERS** Higher

LUST: Actual:

1426 ft. Name: RAMONA GAS SHACK

> Address: 1158 MAIN ST

City,State,Zip: RAMONA, CA 920652123 SAN DIEGO COUNTY LOP Lead Agency:

Case Type: LUST Cleanup Site

Geo Track: http://geotracker.waterboards.ca.gov/profile_report.asp?global_id=T0607300469

T0607300469 Global Id: Latitude: 33.0404854

Direction
Distance

Elevation Site Database(s) EPA ID Number

RAMONA GAS SHACK (Continued)

S100731673

EDR ID Number

Longitude: -116.8710049

Status: Completed - Case Closed

Status Date: 10/28/1991 Case Worker: Not reported RB Case Number: 9UT1654 Local Agency: Not reported File Location: Local Agency Local Case Number: H20720-001 Potential Media Affect: Soil Potential Contaminants of Concern: Gasoline Site History: Not reported

LUST:

 Global Id:
 T0607300469

 Action Type:
 ENFORCEMENT

 Date:
 10/25/1991

Action: Closure/No Further Action Letter

 Global Id:
 T0607300469

 Action Type:
 Other

 Date:
 03/22/1990

 Action:
 Leak Reported

 Global Id:
 T0607300469

 Action Type:
 Other

 Date:
 03/22/1990

 Action:
 Leak Began

 Global Id:
 T0607300469

 Action Type:
 Other

 Date:
 03/22/1990

 Action:
 Leak Discovery

 Global Id:
 T0607300469

 Action Type:
 Other

 Date:
 03/15/1990

 Action:
 Leak Stopped

LUST:

Global Id: T0607300469

Status: Open - Case Begin Date

Status Date: 03/15/1990

Global Id: T0607300469

Status: Completed - Case Closed

Status Date: 10/28/1991

LUST REG 9:

Region: 9

Status: Case Closed
Case Number: 9UT1654
Local Case: H20720-001
Substance: Unleaded Gasoline

Qty Leaked: 0

Abate Method: Excavate and Dispose - remove contaminated soil and dispose in

approved site

Direction Distance

Elevation Site Database(s) EPA ID Number

RAMONA GAS SHACK (Continued)

S100731673

EDR ID Number

Local Agency: San Diego How Found: Tank Closure How Stopped: Close Tank Source: Piping Cause: Overfill Lead Agency: Local Agency Case Type: Soil only Date Found: 03/23/1990 Date Stopped: 03/23/1990 Confirm Date: 03/15/1990 Submit Workplan: Not reported

Prelim Assess: / /

Desc Pollution: Not reported

Remed Plan: //

Remed Action: Not reported Began Monitor: Not reported Release Date: 03/26/1990 Enforce Date: Not reported Closed Date: 10/25/91 Enforce Type: Not reported Pilot Program: LOP Basin Number: 905.41 GW Depth: 10.6 Beneficial Use: Not reported NPDES Number: Not reported

Priority: Low priority. Priority ranking can change over time.

File Dispn: File discarded, case closed Interim Remedial Actions: Yes

Cleanup and Abatement order Number: Not reported Waste Discharge Requirement Number: Not reported

SAN DIEGO CO. SAM:

Name: RAMONA GAS SHACK

Address: 1158 MAIN ST

City, State, Zip: RAMONA, CA 920652123

Case Number: H20720-001

Agency: DEH Site Assessment & Mitigation

Funding: LOP - State Fund Facility Type: Soils Only

Facility Status: Closed Case
Date: 10/28/1991
Date Began: 3/22/1990

HMMD SAN DIEGO:

Name: RAMONA GAS SHACK

Address: 1158 MAIN ST

City, State, Zip: RAMONA, CA 92065

Permit Number: 120720
Business Type: Not reported

 EPA Id Number:
 Not reported

 APN:
 281-232-15-00

 Last HMMD Inspection:
 09/19/1989

 Facility Telephone:
 619-789-9735

Permit Status: INAC
Permit Expiration: Not reported
Date Last Updated: 11/02/2012

Direction Distance

Elevation Site Database(s) EPA ID Number

RAMONA GAS SHACK (Continued)

S100731673

EDR ID Number

Facility Owner: DAVE WELSH
Facility Mailing Address: 1158 MAIN ST SP46

Facility Mailing City: **RAMONA** Facility Mailing State: CA Facility Mailing Zip: 92065-2123 UST Owner: J & H GAS Handle Regulated Hazmat: Not reported Own Or Operate UST: Not reported Subject To APSA: Not reported Generate Haz Waste: Not reported Treat Haz Waste: Not reported Generate Medical Waste: Not reported

UST:

UST Name: UNDERGROUND TANK 120720 T001

Last Update: 2012-11-02 14:17:38

Permit Number: 120720 Tank Type: UNKNOWN

Additional Id: 2
Capacity Gallons: 10000

UST Contents: REGULAR UNLEADED
Other Content Info: REGULAR UNLEADED

Reg Status: REMOVED

Remove Close Date: 1990-03-15 00:00:00 Year Installed: 1975-01-01 00:00:00

Pipe Type: Not reported Delivery System: Not reported

Monitor Code: 05

UST Monitor Method: SW TANK DW PIPE W/ POS SHUTOFF-ALARM ON LLD W/ SIRS:SIR ANALY

MONTHLY, TANK TEST BIENNIALLY, PIPE TEST ANN 0.1 G/HR OR MO 0.2 G/HR

UST Name: UNDERGROUND TANK 120720 T002

Last Update: 2012-11-02 14:17:38

Permit Number: 120720
Tank Type: SINGLE WALL
Additional Id: 1

Capacity Gallons: 10000
UST Contents: LEADED
Other Content Info: LEADED
Reg Status: REMOVED

Remove Close Date: 1990-03-15 00:00:00
Year Installed: 1975-01-01 00:00:00
Pipe Type: Not reported

Pipe Type: Not reported Delivery System: Not reported

Monitor Code: 05

UST Monitor Method: SW TANK DW PIPE W/ POS SHUTOFF-ALARM ON LLD W/ SIRS:SIR ANALY

MONTHLY, TANK TEST BIENNIALLY, PIPE TEST ANN 0.1 G/HR OR MO 0.2 G/HR

SWEEPS UST:

Name: RAMONA GAS SHACK

Address: 1158 MAIN ST
City: RAMONA
Status: Active
Comp Number: 20720
Number: 9

Board Of Equalization: 44-023295

Direction Distance Elevation

evation Site Database(s) EPA ID Number

RAMONA GAS SHACK (Continued)

S100731673

EDR ID Number

Referral Date: Not reported 06-26-92 Action Date: Created Date: 02-29-88 Owner Tank Id: Not reported SWRCB Tank Id: Not reported Not reported Tank Status: Not reported Capacity: Active Date: Not reported Tank Use: Not reported STG: Not reported Content: Not reported Number Of Tanks: Not reported

Name: RAMONA GAS SHACK

1158 MAIN ST Address: **RAMONA** City: Status: Not reported 20720 Comp Number: Number: Not reported Board Of Equalization: 44-023295 Referral Date: Not reported Action Date: Not reported Created Date: Not reported Owner Tank Id: Not reported

SWRCB Tank ld: 37-000-020720-000001

Tank Status: Not reported
Capacity: 10000
Active Date: Not reported
Tank Use: M.V. FUEL
STG: PRODUCT
Content: REG UNLEADED

Number Of Tanks: 2

Name: RAMONA GAS SHACK

1158 MAIN ST Address: **RAMONA** City: Status: Not reported Comp Number: 20720 Not reported Number: Board Of Equalization: 44-023295 Referral Date: Not reported Action Date: Not reported Created Date: Not reported Not reported Owner Tank Id:

SWRCB Tank Id: 37-000-020720-000002

Tank Status: Not reported
Capacity: 10000
Active Date: Not reported
Tank Use: M.V. FUEL
STG: PRODUCT
Content: LEADED
Number Of Tanks: Not reported

HIST CORTESE:

edr_fname: RAMONA GAS SHACK

edr_fadd1: 1158 MAIN
City,State,Zip: RAMONA, CA

Direction Distance

Elevation Site Database(s) EPA ID Number

RAMONA GAS SHACK (Continued)

S100731673

EDR ID Number

Region: CORTESE
Facility County Code: 37
Reg By: LTNKA
Reg Id: 9UT1654

SAN DIEGO CO LOP:

 Name:
 RAMONA GAS SHACK

 Address:
 1158 MAIN ST

 City, State, Zip:
 RAMONA, CA 92065

 Record ID:
 DEH1990-LSAM-H20720-001

Record Status: Completed
Opened Date: 03/22/1990
Parcel Number: 281-232-15-00

Case Type: LOP - Local Oversight Program Historical Name: RAMONA GAS SHACK

Historical Name: RAMONA GAS SHA SWRCB Global ID: T0607300469 Funding: S - LOP State Fund

Lead Agency:DEH/SAMLead Agency Date:03/22/1990Census Tract:208.06Community:Ramona

Jurisdiction: UNINCORPORATED

Watershed Basin Number: 905.41

Water Purveyor: RAMONA MUNICIPAL WATER DISTRICT

Fire Agency: RAMONA MUNI WATER DIST

 Latitude:
 33.0403968

 Longitude:
 -116.8708028

 X MapCoord:
 6371414.326

 Y MapCoord:
 1958900.510

CERS:

Name: RAMONA GAS SHACK Address: 1158 MAIN ST

City,State,Zip: RAMONA, CA 920652123

Site ID: 246138 CERS ID: 70607300469

CERS Description: Leaking Underground Storage Tank Cleanup Site

M57 MERCY MEDICAL TRANSP INC RCRA NonGen / NLR 1024861821

SSE 1338 D ST

1/8-1/4 RAMONA, CA 92065

0.162 mi.

855 ft. Site 1 of 3 in cluster M

Relative: RCRA NonGen / NLR:

Higher Date form received by agency: 2017-08-29 00:00:00.0

Actual: Facility name: MERCY MEDICAL TRANSP INC

1427 ft. Facility address: 1338 D ST

RAMONA, CA 92065

EPA ID: CAL000430310

Mailing address: 13933 CRENSHAW BLVD

HAWTHORNE, CA 90250

Contact: JOHN R TEMPLAR
Contact address: 13933 CRENSHAW BLVD

HAWTHORNE, CA 90250

Contact country: Not reported Contact telephone: 310-219-1779

CAL000430310

Direction Distance

EDR ID Number Elevation Site Database(s) **EPA ID Number**

MERCY MEDICAL TRANSP INC (Continued)

1024861821

Contact email: Not reported

EPA Region: 09

Classification: Non-Generator

Description: Handler: Non-Generators do not presently generate hazardous waste

Owner/Operator Summary:

JOHN R TEMPLAR Owner/operator name: 13933 CRENSHAW BLVD Owner/operator address: HAWTHORNE, CA 90250

Owner/operator country: Not reported Owner/operator telephone: 310-219-1779 Owner/operator email: Not reported Owner/operator fax: Not reported Owner/operator extension: Not reported Other Legal status: Owner/Operator Type: Operator Owner/Op start date: Not reported Owner/Op end date: Not reported

MERCY MEDICAL TRANSP INC Owner/operator name: 2537 OLD SAN PASQUAL RD Owner/operator address:

ESCONDIDO, CA 92027

Owner/operator country: Not reported 760-525-2688 Owner/operator telephone: Owner/operator email: Not reported Owner/operator fax: Not reported Owner/operator extension: Not reported Legal status: Other Owner/Operator Type: Owner Owner/Op start date: Not reported

Owner/Op end date: Not reported

Handler Activities Summary:

U.S. importer of hazardous waste: No Mixed waste (haz. and radioactive): No Recycler of hazardous waste: No Transporter of hazardous waste: Yes Treater, storer or disposer of HW: No Underground injection activity: No On-site burner exemption: Nο Furnace exemption: No Used oil fuel burner: No Used oil processor: No User oil refiner: No Used oil fuel marketer to burner: No Used oil Specification marketer: No Used oil transfer facility: No Used oil transporter: No

Violation Status: No violations found

Direction Distance

1427 ft.

Elevation Site Database(s) **EPA ID Number**

N58 ONE STOP EQUIPMENT RENTAL **AST** S106062750

NE 254 PINE ST San Diego Co. HMMD N/A

CERS HAZ WASTE 1/8-1/4 RAMONA, CA 92065 0.163 mi. **CERS**

862 ft. Site 1 of 2 in cluster N

Relative: AST: Higher ONE STOP EQUIPMENT RENTAL

Name: 254 PINE ST Address: Actual:

RAMONA, City/Zip: Certified Unified Program Agencies: San Diego

Owner: JOHN SOUZA Total Gallons: 2240

CERSID: Not reported Facility ID: Not reported **Business Name:** Not reported Phone: Not reported Fax: Not reported Mailing Address: Not reported Mailing Address City: Not reported Mailing Address State: Not reported Mailing Address Zip Code: Not reported Operator Name: Not reported Operator Phone: Not reported Owner Phone: Not reported Owner Mail Address: Not reported Not reported Owner State: Not reported Owner Zip Code: Owner Country: Not reported Property Owner Name: Not reported Property Owner Phone: Not reported Property Owner Mailing Address: Not reported Property Owner City: Not reported Property Owner Stat: Not reported Property Owner Zip Code: Not reported Not reported Property Owner Country:

HMMD SAN DIEGO:

EPAID:

Name: ONE STOP EQUIPMENT RENTAL

Not reported

Not reported

Address: 254 PINE ST City,State,Zip: RAMONA, CA 92065

Permit Number: 128739 Business Type: 6HK26 EPA Id Number: CAL000311793 APN: 281-122-22-00 Last HMMD Inspection: 09/15/2011 Facility Telephone: 760-789-8010 Permit Status: **EXPR**

Permit Expiration: 01/31/2012 Date Last Updated: 11/02/2012 Facility Owner: JOHN SOUZA Facility Mailing Address: PO BOX 1679 Facility Mailing City: **RAMONA** Facility Mailing State: CA Facility Mailing Zip: 92065-UST Owner:

Handle Regulated Hazmat:

Own Or Operate UST: Not reported **EDR ID Number**

Direction Distance

EDR ID Number Elevation Site Database(s) **EPA ID Number**

ONE STOP EQUIPMENT RENTAL (Continued)

S106062750

Subject To APSA: Not reported

Generate Haz Waste:

Treat Haz Waste: Not reported Generate Medical Waste: Not reported

Inventory Active Permits (not SQG Medical): 128739

Permit Number: Update Date: 11/02/2012 Case Number: 68476-34-6

Name: DIESEL FUEL OIL NO. 2

Other Information: Not reported Material Waste: Material FIRE Hazardous Categories 1: Hazardous Categories 2: **CHRONIC**

Permit Number: 128739 Update Date: 11/02/2012 . Case Number: 8006-61-9 Name: **GASOLINE** Other Information: Not reported Material Waste: Material Hazardous Categories 1: **FIRE** Hazardous Categories 2: **ACUTE**

Permit Number: 128739 Update Date: 11/02/2012 Case Number: Not reported

OIL, LUBRICATING: MOTOR OIL, HYDRAULIC Name:

Other Information: Not reported Material Waste: Material Hazardous Categories 1: **FIRE ACUTE** Hazardous Categories 2:

Permit Number: 128739 Update Date: 11/02/2012 Case Number: Not reported

WASTE 221 WASTE OIL & MIXED OIL Name:

WASTE OIL Other Information: Material Waste: Waste Hazardous Categories 1: Not reported Hazardous Categories 2: Not reported

Permit Number: 128739 Update Date: 11/02/2012 Case Number: Not reported

Name: WASTE 222 OIL/WATER SEPARATION SLUDGE

Other Information: SUMP SLUDGE

Material Waste: Waste Hazardous Categories 1: Not reported Hazardous Categories 2: Not reported

Permit Number: 128739 Update Date: 11/02/2012 Case Number: Not reported

WASTE 342 ORGANIC LIQUIDS W/METALS Name:

ANTIFREEZE Other Information: Material Waste: Waste Hazardous Categories 1: Not reported

Direction Distance

Elevation Site Database(s) EPA ID Number

ONE STOP EQUIPMENT RENTAL (Continued)

S106062750

EDR ID Number

Hazardous Categories 2: Not reported

Permit Number: 128739 Update Date: 11/02/2012 Case Number: Not reported

Name: WASTE 343 UNSPEC ORGANIC LIQUID MIXTURE

Other Information: WASTE FUEL.

Material Waste: Waste

Hazardous Categories 1: Not reported

Hazardous Categories 2: Not reported

Permit Number: 128739 Update Date: 11/02/2012 Case Number: Not reported

Name: WASTE 444 USED BATTERIES

Other Information: SPENT LEAD ACID BATTERIES, POWERSTRIDE

Material Waste: Waste
Hazardous Categories 1: Not reported
Hazardous Categories 2: Not reported

Permit Number: 128739 Update Date: 11/02/2012 Case Number: Not reported

Name: WASTE 888 USED OIL FILTERS

Other Information: SPENT OIL FILTERS

Material Waste: Waste
Hazardous Categories 1: Not reported
Hazardous Categories 2: Not reported

Name: ONE STOP EQUIPMENT RENTAL

Address: 254 PINE ST City,State,Zip: RAMONA, CA 92065

Permit Number: 128739
Business Type: 6HK26
EPA Id Number: CAL000311793

APN: 281-122-22-00 Last HMMD Inspection: 09/15/2011 Facility Telephone: 760-789-8010 Permit Status: **EXPR** Permit Expiration: 01/31/2012 Date Last Updated: 11/02/2012 Facility Owner: JOHN SOUZA Facility Mailing Address: PO BOX 1679 Facility Mailing City: **RAMONA** Facility Mailing State: CA Facility Mailing Zip: 92065-UST Owner: Not reported

Handle Regulated Hazmat: Y
Own Or Operate UST: Not reported

Subject To APSA: Not reported Generate Haz Waste: Y

Treat Haz Waste: Not reported Generate Medical Waste: Not reported

Inventory Active Permits (not SQG Medical):
Permit Number: 128739
Update Date: 11/02/2012

Direction Distance

EDR ID Number Elevation Site Database(s) **EPA ID Number**

ONE STOP EQUIPMENT RENTAL (Continued)

S106062750

Case Number: 68476-34-6

DIESEL FUEL OIL NO. 2 Name:

Other Information: Not reported Material Waste: Material . Hazardous Categories 1: **FIRE CHRONIC** Hazardous Categories 2:

Permit Number: 128739 Update Date: 11/02/2012 Case Number: 8006-61-9 **GASOLINE** Name: Other Information: Not reported Material Waste: Material Hazardous Categories 1: **FIRE** Hazardous Categories 2: **ACUTE**

Permit Number: 128739 Update Date: 11/02/2012 Case Number: Not reported

OIL, LUBRICATING: MOTOR OIL, HYDRAULIC Name:

Other Information: Not reported Material Waste: Material Hazardous Categories 1: **FIRE** Hazardous Categories 2: **ACUTE**

Permit Number: 128739 Update Date: 11/02/2012 Case Number: Not reported

WASTE 221 WASTE OIL & MIXED OIL Name:

Other Information: WASTE OIL Material Waste: Waste Hazardous Categories 1: Not reported Hazardous Categories 2: Not reported

Permit Number: 128739 Update Date: 11/02/2012 Case Number: Not reported

Name: WASTE 222 OIL/WATER SEPARATION SLUDGE

Other Information: SUMP SLUDGE

Material Waste: Waste Hazardous Categories 1: Not reported Hazardous Categories 2: Not reported

Permit Number: 128739 Update Date: 11/02/2012 Case Number: Not reported

Name: WASTE 342 ORGANIC LIQUIDS W/METALS

Other Information: **ANTIFREEZE** Material Waste: Waste Hazardous Categories 1: Not reported Hazardous Categories 2: Not reported

Permit Number: 128739 Update Date: 11/02/2012 Case Number: Not reported

WASTE 343 UNSPEC ORGANIC LIQUID MIXTURE Name:

Other Information: WASTE FUEL.

Direction Distance

EDR ID Number Elevation Site Database(s) **EPA ID Number**

ONE STOP EQUIPMENT RENTAL (Continued)

S106062750

Material Waste: Waste Hazardous Categories 1: Not reported Hazardous Categories 2: Not reported

Permit Number: 128739 Update Date: 11/02/2012 Case Number: Not reported

Name: WASTE 444 USED BATTERIES

Other Information: SPENT LEAD ACID BATTERIES, POWERSTRIDE

Material Waste: Hazardous Categories 1: Not reported Hazardous Categories 2: Not reported

Permit Number: 128739 Update Date: 11/02/2012 Case Number: Not reported

Name: WASTE 888 USED OIL FILTERS

Other Information: SPENT OIL FILTERS

Material Waste: Waste Hazardous Categories 1: Not reported Hazardous Categories 2: Not reported

Name: ONE STOP EQUIPMENT RENTAL

Address: 254 PINE ST RAMONA, CA 92065 City,State,Zip:

Permit Number: 128739 Business Type: 6HK26 EPA Id Number: CAL000311793 APN: 281-122-22-00 Last HMMD Inspection: 09/15/2011 Facility Telephone: 760-789-8010 Permit Status: **EXPR** Permit Expiration: 01/31/2012 Date Last Updated: 11/02/2012

Facility Owner: JOHN SOUZA Facility Mailing Address: PO BOX 1679 Facility Mailing City: **RAMONA** Facility Mailing State: CA Facility Mailing Zip: 92065-UST Owner: Not reported

Handle Regulated Hazmat:

Own Or Operate UST: Not reported

Subject To APSA: Generate Haz Waste: Υ

Treat Haz Waste: Not reported Not reported Generate Medical Waste:

Inventory Active Permits (not SQG Medical):

Permit Number: 128739 Update Date: 11/02/2012 Case Number: 68476-34-6

Name: DIESEL FUEL OIL NO. 2

Other Information: Not reported Material Waste: Material Hazardous Categories 1: **FIRE** Hazardous Categories 2: **CHRONIC**

Direction Distance

Elevation Site Database(s) EPA ID Number

ONE STOP EQUIPMENT RENTAL (Continued)

S106062750

EDR ID Number

Permit Number: 128739 Update Date: 11/02/2012 Case Number: 8006-61-9 Name: **GASOLINE** Other Information: Not reported Material Waste: Material Hazardous Categories 1: **FIRE** ACUTE Hazardous Categories 2:

Permit Number: 128739
Update Date: 11/02/2012
Case Number: Not reported

Name: OIL, LUBRICATING: MOTOR OIL, HYDRAULIC

Other Information: Not reported Material Waste: Material Hazardous Categories 1: FIRE Hazardous Categories 2: ACUTE

Permit Number: 128739 Update Date: 11/02/2012 Case Number: Not reported

Name: WASTE 221 WASTE OIL & MIXED OIL

Other Information: WASTE OIL
Material Waste: Waste
Hazardous Categories 1: Not reported
Hazardous Categories 2: Not reported

Permit Number: 128739 Update Date: 11/02/2012 Case Number: Not reported

Name: WASTE 222 OIL/WATER SEPARATION SLUDGE

Other Information: SUMP SLUDGE Material Waste: Waste

Hazardous Categories 1: Not reported Not reported Not reported

Permit Number: 128739 Update Date: 11/02/2012 Case Number: Not reported

Name: WASTE 342 ORGANIC LIQUIDS W/METALS

Other Information: ANTIFREEZE
Material Waste: Waste
Hazardous Categories 1: Not reported
Hazardous Categories 2: Not reported

Permit Number: 128739
Update Date: 11/02/2012
Case Number: Not reported

Name: WASTE 343 UNSPEC ORGANIC LIQUID MIXTURE

Other Information: WASTE FUEL.

Material Waste: Waste
Hazardous Categories 1: Not reported
Hazardous Categories 2: Not reported

Permit Number: 128739 Update Date: 11/02/2012 Case Number: Not reported

MAP FINDINGS Map ID

Direction Distance

EDR ID Number Elevation Site Database(s) **EPA ID Number**

ONE STOP EQUIPMENT RENTAL (Continued)

S106062750

WASTE 444 USED BATTERIES Name:

SPENT LEAD ACID BATTERIES, POWERSTRIDE Other Information:

Material Waste: Waste Hazardous Categories 1: Not reported Hazardous Categories 2: Not reported

128739 Permit Number: Update Date: 11/02/2012 Case Number: Not reported

Name: WASTE 888 USED OIL FILTERS

SPENT OIL FILTERS Other Information:

Material Waste: Waste Hazardous Categories 1: Not reported Hazardous Categories 2: Not reported

ONE STOP EQUIPMENT RENTAL Name:

254 PINE ST Address: City,State,Zip: RAMONA, CA 92065

Permit Number: Not reported Business Type: Not reported EPA Id Number: cal000311793 APN: Not reported Last HMMD Inspection: Not reported 760-789-8010 Facility Telephone: Permit Renewed Permit Status: Permit Expiration: Not reported Date Last Updated: 06/01/2018 Facility Owner: Not reported

Facility Mailing Address: 254 pine st, Ramona, CA 92065

Facility Mailing City: Not reported Facility Mailing State: Not reported Facility Mailing Zip: Not reported

UST Owner:

Handle Regulated Hazmat: Not reported Own Or Operate UST: Not reported Subject To APSA: Not reported

Generate Haz Waste: Treat Haz Waste: Ν

Generate Medical Waste: Not reported

Inspection Violation:

Record ID: DEH2002-HUPFP-128739

Permit Status: Expired Active Permit:

Facility Id Number: 37-000-128739

Hazardous Waste Generator Program Element:

Inspection Type: Routine 4098602 Inspection Number:

2016-05-31T00:00:00.000 Return To Compliance Date:

Nov: No Violation Classification: Minor Underground Storage Tank Id: Not reported Container/Tank Id: Not reported

Last Update: 2019-07-01T05:00:21.000 Inspection Date: 2014-01-29T10:25:00.000

Violation Code: 3110001 RCRA: Failure to obtain and/or maintain an Active EPA ID. 22

CCR 12 66262.12.

Direction Distance

Elevation Site Database(s) EPA ID Number

ONE STOP EQUIPMENT RENTAL (Continued)

S106062750

EDR ID Number

Record ID: DEH2002-HUPFP-128739

Permit Status: Expired Active Permit: N

Facility Id Number: 37-000-128739

Program Element: Hazardous Waste Generator

Inspection Type: Routine Inspection Number: 4098602

Return To Compliance Date: 2016-05-31T00:00:00.000

Nov: No
Violation Classification: Minor
Underground Storage Tank Id: Not reported
Container/Tank Id: Not reported

Last Update: 2019-07-01T05:00:21.000
Inspection Date: 2014-01-29T10:25:00.000

Violation Code: 3030004 Failure to properly handle, manage, label, and recycle used

oil and fuel filters.; 22 CCR 16 66266.130.

Record ID: DEH2002-HUPFP-128739

Permit Status: Expired Active Permit: N

Facility Id Number: 37-000-128739

Program Element: Hazardous Waste Generator

Inspection Type: Routine
Inspection Number: 4098602

Return To Compliance Date: 2016-05-31T00:00:00.000

Nov: No
Violation Classification: Minor
Underground Storage Tank Id: Not reported
Container/Tank Id: Not reported

Last Update: 2019-07-01T05:00:21.000 Inspection Date: 2014-01-29T10:25:00.000

Violation Code: 3010014 Failure to retain disposal records of spent lead batteries for

three years.; 22 CCR 16 66266.81(a)(4)(B).

Record ID: DEH2002-HUPFP-128739

Permit Status: Expired Active Permit: N

Facility Id Number: 37-000-128739

Program Element: Hazardous Waste Generator

Inspection Type: Routine
Inspection Number: 4098602

Return To Compliance Date: 2016-05-31T00:00:00.000

Nov: Yes
Violation Classification: Class I
Underground Storage Tank Id: Not reported
Container/Tank Id: Not reported

Last Update: 2019-07-01T05:00:21.000 Inspection Date: 2014-01-29T10:25:00.000

Violation Code: HMD0131 No Unified Program Facility (UPF) permit not obtained for the

generation of hazardous waste. SDCC 68.905.

Record ID: DEH2002-HUPFP-128739

Permit Status: Expired Active Permit: N

Facility Id Number: 37-000-128739

Program Element: Hazardous Waste Generator

Inspection Type: Routine

MAP FINDINGS Map ID

Direction Distance

EDR ID Number Elevation Site Database(s) **EPA ID Number**

ONE STOP EQUIPMENT RENTAL (Continued)

S106062750

Inspection Number: 4098602

2016-05-31T00:00:00.000 Return To Compliance Date:

Nov: No Violation Classification: Minor Underground Storage Tank Id: Not reported Container/Tank Id: Not reported

2019-07-01T05:00:21.000 Last Update: Inspection Date: 2014-01-29T10:25:00.000

Violation Code: HMD0149 Failed to keep disposal receipts (3 years) for drained used

oil filters &/or drained fuel filters. 25250.22 & 66266.130(c)(5).

DEH2002-HUPFP-128739 Record ID:

Permit Status: Expired Active Permit: Ν

Facility Id Number: 37-000-128739

Program Element: Hazardous Waste Generator

Inspection Type: Routine Inspection Number: 4098602

2016-05-31T00:00:00.000 Return To Compliance Date:

Nov: No Violation Classification: Minor Underground Storage Tank Id: Not reported Container/Tank Id: Not reported

2019-07-01T05:00:21.000 Last Update: Inspection Date: 2014-01-29T10:25:00.000

Violation Code: HMD0224 Empty cont not managed. Failed to mark date on empty container

larger than 5 gallons &/or manage it within one year. 22CCR 66261.7(e)

& (f).

DEH2002-HUPFP-128739 Record ID:

Permit Status: Expired Active Permit: Ν

Facility Id Number: 37-000-128739

Program Element: Hazardous Waste Generator

Inspection Type: Routine Inspection Number: 4098602

Return To Compliance Date: 2016-05-31T00:00:00.000

No Violation Classification: Minor Underground Storage Tank Id: Not reported Container/Tank Id: Not reported

Last Update: 2019-07-01T05:00:21.000 Inspection Date: 2014-01-29T10:25:00.000

Violation Code: 3110005 RCRA: Failure to maintain uniform hazardous waste manifest,

consolidated manifest, or bills of lading copies for three years.; 22

CCR 12 66262.40(a).

DEH2002-HUPFP-128739 Record ID:

Permit Status: Expired Active Permit: Ν

Facility Id Number: 37-000-128739

Program Element: Hazardous Waste Generator

Inspection Type: Routine Inspection Number: 4098602

Return To Compliance Date: 2016-05-31T00:00:00.000

No Violation Classification: Minor

Direction Distance

Elevation Site Database(s) EPA ID Number

ONE STOP EQUIPMENT RENTAL (Continued)

S106062750

EDR ID Number

Underground Storage Tank ld: Not reported Container/Tank ld: Not reported

Last Update: 2019-07-01T05:00:21.000 Inspection Date: 2014-01-29T10:25:00.000

Violation Code: HMD0216 Failed to label hazardous material container that is mislabeled or not adequately labeled within 10 days after the

container was discovered to be mislabeled or inadequately labeled.

HSC 25124(b)(3)(A) & 22CCR 66262.34(f).

Record ID: DEH2002-HUPFP-128739

Permit Status: Expired Active Permit: N

Facility Id Number: 37-000-128739

Program Element: Hazardous Waste Generator

Inspection Type: Routine Inspection Number: 4098602

Return To Compliance Date: 2016-05-31T00:00:00.000

Nov: No
Violation Classification: Minor
Underground Storage Tank Id: Not reported
Container/Tank Id: Not reported

Last Update: 2019-07-01T05:00:21.000 Inspection Date: 2014-01-29T10:25:00.000

Violation Code: 3030010 Failure to dispose of hazardous waste within 180 days (or 270

if waste is transported over 200 miles) for the generator who generates less than 1000 kilogram per month, but more than 100

kilograms per month.; 22 CCR 12 66262.34(d).

Record ID: DEH2002-HUPFP-128739

Permit Status: Expired Active Permit: N

Facility Id Number: 37-000-128739

Program Element: Hazardous Waste Generator

Inspection Type: Routine
Inspection Number: 4098602

Return To Compliance Date: 2016-05-31T00:00:00.000

Nov: No
Violation Classification: Minor
Underground Storage Tank Id: Not reported
Container/Tank Id: Not reported

Last Update: 2019-07-01T05:00:21.000 Inspection Date: 2014-01-29T10:25:00.000

Violation Code: 3030007 Failure to properly label hazardous waste accumulation

containers with the following requirements: "Hazardous Waste", name and address of the generator, physical and chemical characteristics of the Hazardous Waste, and starting accumulation date.; 22 CCR 12

66262.34(f).

Record ID: DEH2002-HUPFP-128739

Permit Status: Expired Active Permit: N

Facility Id Number: 37-000-128739

Program Element: Hazardous Waste Generator

Inspection Type: Routine Inspection Number: 5397818

Return To Compliance Date: 2016-05-31T00:00:00.000

Nov: No

Direction Distance

Elevation Site Database(s) EPA ID Number

ONE STOP EQUIPMENT RENTAL (Continued)

S106062750

EDR ID Number

Violation Classification: Class II
Underground Storage Tank Id: Not reported
Container/Tank Id: Not reported

Last Update: 2019-07-01T05:00:21.000 Inspection Date: 2016-05-31T08:23:00.000

Violation Code: 3010002 Failed to obtain and/or maintain an active EPA ID. 22 CCR

66262.12

Record ID: DEH2002-HUPFP-128739

Permit Status: Expired Active Permit: N

Facility Id Number: 37-000-128739

Program Element: Hazardous Waste Generator

Inspection Type: Routine Inspection Number: 5397818

Return To Compliance Date: 2016-05-31T00:00:00.000

Nov: No
Violation Classification: Minor
Underground Storage Tank Id: Not reported
Container/Tank Id: Not reported

Last Update: 2019-07-01T05:00:21.000 Inspection Date: 2016-05-31T08:23:00.000

Violation Code: 3030007 Failed to properly label/date hazardous waste container and/or

tank. 22 CCR 66262.34(f)

Record ID: DEH2002-HUPFP-128739

Permit Status: Expired Active Permit: N

Facility Id Number: 37-000-128739

Program Element: Hazardous Waste Generator

Inspection Type: Routine Inspection Number: 5397818

Return To Compliance Date: 2016-05-31T00:00:00.000

Nov: No
Violation Classification: Class II
Underground Storage Tank Id: Not reported
Container/Tank Id: Not reported

Last Update: 2019-07-01T05:00:21.000 Inspection Date: 2016-05-31T08:23:00.000

Violation Code: HMD0226 Did not accumulate waste in a container or tank. (40 CFR

262.34(d)(2).) 22 CCR 66262.34(d)(2)

Record ID: DEH2002-HUPFP-128739

Permit Status: Expired Active Permit: N

Facility Id Number: 37-000-128739

Program Element: Hazardous Waste Generator

Inspection Type: Routine Inspection Number: 5501277

Return To Compliance Date: 2016-07-11T00:00:00.000

Nov: Yes
Violation Classification: Class I
Underground Storage Tank Id: Not reported
Container/Tank Id: Not reported

Last Update: 2019-07-01T05:00:21.000
Inspection Date: 2016-06-02T08:00:00.000

Violation Code: HMD0131 Unified Program Facility Permit not obtained &/or maintained

Direction Distance

Elevation Site Database(s) EPA ID Number

ONE STOP EQUIPMENT RENTAL (Continued)

S106062750

EDR ID Number

for the generation of hazardous waste. HSC 25404.1; SDCC 68.905;

68.906, 68.907

Record ID: DEH2002-HUPFP-128739

Permit Status: Expired Active Permit: N

Facility Id Number: 37-000-128739

Program Element: Hazardous Waste Generator

Inspection Type: Initial Inspection Inspection Number: 5917177

Return To Compliance Date: 2018-04-17T00:00:00.000

Nov: No
Violation Classification: Minor
Underground Storage Tank Id: Not reported
Container/Tank Id: Not reported

Last Update: 2019-07-01T05:00:21.000 Inspection Date: 2018-03-26T00:00:00.000

Violation Code: HMD0150 Failed to submit complete and accurate Facility Information in

CERS. 27 CCR 15188(b-c); SDCC 68.904(b)

Record ID: DEH2002-HUPFP-128739

Permit Status: Expired Active Permit: N

Facility Id Number: 37-000-128739

Program Element: Aboveground Petroleum Storage Act

Inspection Type: Routine
Inspection Number: 4098602

Return To Compliance Date: 2016-05-31T00:00:00.000

Nov: No
Violation Classification: Minor
Underground Storage Tank Id: Not reported
Container/Tank Id: Not reported

 Last Update:
 2019-07-01T05:00:21.000

 Inspection Date:
 2014-01-29T10:25:00.000

Violation Code: 4010009 Failure to perform a five-year review of the SPCC plan. 40 CFR

1 112.5(b); HSC 6.67 25270.4.5(a).

Record ID: DEH2002-HUPFP-128739

Permit Status: Expired Active Permit: N

Facility Id Number: 37-000-128739

Program Element: Hazardous Materials Release Response Plans

Inspection Type: Routine Inspection Number: 4098602

Return To Compliance Date: 2016-05-31T00:00:00.000

Nov: No
Violation Classification: Minor
Underground Storage Tank Id: Not reported
Container/Tank Id: Not reported

Last Update: 2019-07-01T05:00:21.000 Inspection Date: 2014-01-29T10:25:00.000

Violation Code: HMD1013 Copy of HMBP not onsite for inspector's review. 25505(e).

Record ID: DEH2002-HUPFP-128739

Permit Status: Expired Active Permit: N

Facility Id Number: 37-000-128739

Direction Distance

Elevation Site Database(s) EPA ID Number

ONE STOP EQUIPMENT RENTAL (Continued)

S106062750

EDR ID Number

Program Element: Hazardous Materials Release Response Plans

Inspection Type: Routine
Inspection Number: 4098602

Return To Compliance Date: 2016-07-11T00:00:00.000

Nov: Yes
Violation Classification: Class I
Underground Storage Tank Id: Not reported
Container/Tank Id: Not reported

Last Update: 2019-07-01T05:00:21.000 Inspection Date: 2014-01-29T10:25:00.000

Violation Code: HMD1001 Unified Program Facility (UPF) permit was not obtained for the

handling of hazardous materials; SDCC 68.905.

Record ID: DEH2002-HUPFP-128739

Permit Status: Expired Active Permit: N

Facility Id Number: 37-000-128739

Program Element: Hazardous Materials Release Response Plans

Inspection Type: Routine
Inspection Number: 4098602

Return To Compliance Date: 2016-05-31T00:00:00.000

Nov: No
Violation Classification: Minor
Underground Storage Tank Id: Not reported
Container/Tank Id: Not reported

Last Update: 2019-07-01T05:00:21.000
Inspection Date: 2014-01-29T10:25:00.000

Violation Code: 1020002 Failure to include provisions in the business plan to ensure that appropriate personnel receive initial and annual training. 19

CCR 4 2732(b); HSC 6.95 25504(c).

Record ID: DEH2002-HUPFP-128739

Permit Status: Expired Active Permit: N

Facility Id Number: 37-000-128739

Program Element: Hazardous Materials Release Response Plans

Inspection Type: Routine
Inspection Number: 4098602

Return To Compliance Date: 2016-05-31T00:00:00.000

Nov: No
Violation Classification: Minor
Underground Storage Tank Id: Not reported
Container/Tank Id: Not reported

Last Update: 2019-07-01T05:00:21.000 Inspection Date: 2014-01-29T10:25:00.000

Violation Code: 1020001 Failure to include an adequate training program in the

business plan, which is reasonable and appropriate for the size of the business and the nature of the hazardous material handled; 19 CCR 4

2732(a); HSC 6.95 25504(c).

Record ID: DEH2002-HUPFP-128739

Permit Status: Expired
Active Permit: N

Facility Id Number: 37-000-128739

Program Element: Hazardous Materials Release Response Plans

Inspection Type: Routine
Inspection Number: 4098602

Direction Distance

Elevation Site Database(s) EPA ID Number

ONE STOP EQUIPMENT RENTAL (Continued)

S106062750

EDR ID Number

Return To Compliance Date: 2016-05-31T00:00:00.000

Nov: No
Violation Classification: Minor
Underground Storage Tank Id: Not reported
Container/Tank Id: Not reported

Last Update: 2019-07-01T05:00:21.000 Inspection Date: 2014-01-29T10:25:00.000

Violation Code: 1010008 Failure to submit inventory reports (Activities,

Owner/Operator, Hazardous Materials Descriptions and Map pages, if required. Documentation must be resubmitted (for facilities which exceed EPCRA thresholds) or re-certified (for facilities which do not exceed EPCRA thresholds) by March 1; 19 CCR 4 2729.4(b), 2729.5.

CERS HAZ WASTE:

Name: ONE STOP EQUIPMENT RENTAL

Address: 254 PINE ST City,State,Zip: RAMONA, CA 92065

Site ID: 53894 CERS ID: 10375048

CERS Description: Hazardous Waste Generator

CERS:

Name: ONE STOP EQUIPMENT RENTAL

Address: 254 PINE ST City,State,Zip: RAMONA, CA 92065

Site ID: 53894 CERS ID: 10375048

CERS Description: Chemical Storage Facilities

Violations:

Site ID: 53894

Site Name: ONE STOP EQUIPMENT RENTAL

Violation Date: 01-29-2014

Citation: 22 CCR 12 66262.34(f) - California Code of Regulations, Title 22,

Chapter 12, Section(s) 66262.34(f)

Violation Description: Failure to properly label hazardous waste accumulation containers with

the following requirements: "Hazardous Waste", name and address of the $\,$

generator, physical and chemical characteristics of the Hazardous Waste, and starting accumulation date.

Violation Notes: Returned to compliance on 05/31/2016. Inspection Sequence ID:4098602

Violation Division: San Diego County Department of Env Health

Violation Program: HW Violation Source: CERS

Site ID: 53894

Site Name: ONE STOP EQUIPMENT RENTAL

Violation Date: 01-29-2014

Citation: HSC 6.67 Multiple - California Health and Safety Code, Chapter 6.67,

Section(s) Multiple

Violation Description: Haz Waste Generator Program - Administration/Documentation - General

Violation Notes: Returned to compliance on 05/31/2016. Inspection Sequence

ID:4098602; Violation: HMD0131 No Unified Program Facility (UPF) permit

not obtained for the generation of hazardous waste. SDCC 68.905.

Violation Division: San Diego County Department of Env Health

Violation Program: HW
Violation Source: CERS

Direction Distance

Elevation Site Database(s) EPA ID Number

ONE STOP EQUIPMENT RENTAL (Continued)

S106062750

EDR ID Number

Site ID: 53894

Site Name: ONE STOP EQUIPMENT RENTAL

Violation Date: 01-29-2014

Citation: HSC 6.67 Multiple - California Health and Safety Code, Chapter 6.67,

Section(s) Multiple

Violation Description: Haz Waste Generator Program - Operations/Maintenance - General

Violation Notes: Returned to compliance on 05/31/2016. Inspection Sequence

ID:4098602; Violation: HMD0224 Empty cont not managed. Failed to mark date on empty container larger than 5 gallons &/or manage it within

one year. 22CCR 66261.7(e) & (f).

Violation Division: San Diego County Department of Env Health

Violation Program: HW
Violation Source: CERS

Site ID: 53894

Site Name: ONE STOP EQUIPMENT RENTAL

Violation Date: 01-29-2014

Citation: HSC 6.95 25504(c) - California Health and Safety Code, Chapter 6.95,

Section(s) 25504(c)

Violation Description: Failure to include an adequate training program in the business plan,

which is reasonable and appropriate for the size of the business and

the nature of the hazardous material handled.

Violation Notes: Returned to compliance on 05/31/2016. Inspection Sequence ID:4098602

Violation Division: San Diego County Department of Env Health

Violation Program: HMRRP Violation Source: CERS

Site ID: 53894

Site Name: ONE STOP EQUIPMENT RENTAL

Violation Date: 01-29-2014

Citation: 22 CCR 16 66266.130 - California Code of Regulations, Title 22,

Chapter 16, Section(s) 66266.130

Violation Description: Failure to properly handle, manage, label, and recycle used oil and

fuel filters.

Violation Notes: Returned to compliance on 05/31/2016. Inspection Sequence ID:4098602

Violation Division: San Diego County Department of Env Health

Violation Program: HW
Violation Source: CERS

Site ID: 53894

Site Name: ONE STOP EQUIPMENT RENTAL

Violation Date: 05-31-2016

Citation: 22 CCR 12 66262.34(f) - California Code of Regulations, Title 22,

Chapter 12, Section(s) 66262.34(f)

Violation Description: Failure to properly label hazardous waste accumulation containers with

the following requirements: "Hazardous Waste", name and address of the generator, physical and chemical characteristics of the Hazardous

Waste, and starting accumulation date.

Violation Notes: Returned to compliance on 05/31/2016. Inspection Sequence ID:5397818

Violation Division: San Diego County Department of Env Health

Violation Program: HW
Violation Source: CERS

Site ID: 53894

Site Name: ONE STOP EQUIPMENT RENTAL

Violation Date: 01-29-2014

Citation: HSC 6.95 Multiple - California Health and Safety Code, Chapter 6.95,

Map ID MAP FINDINGS
Direction

Distance

Elevation Site Database(s) EPA ID Number

ONE STOP EQUIPMENT RENTAL (Continued)

S106062750

EDR ID Number

Section(s) Multiple

Violation Description: Business Plan Program - Administration/Documentation - General Violation Notes: Returned to compliance on 07/11/2016. Inspection Sequence

ID:4098602; Violation: HMD1001 Unified Program Facility (UPF) permit was not obtained for the handling of hazardous materials; SDCC 68.905.

San Diego County Department of Env Health

Violation Division: San Diego Coun Violation Program: HMRRP

Violation Source: CERS

Site ID: 53894

Site Name: ONE STOP EQUIPMENT RENTAL

Violation Date: 01-29-2014

Citation: 19 CCR 4 2729.5 - California Code of Regulations, Title 19, Chapter 4,

Section(s) 2729.5

Violation Description: Failure to submit inventory reports (Activities, Owner/Operator,

Hazardous Materials Descriptions and Map pages, if required.

Documentation must be resubmitted (for facilities which exceed EPCRA thresholds) or re-certified (for facilities which do not exceed EPCRA

thresholds) by March 1.

Violation Notes: Returned to compliance on 05/31/2016. Inspection Sequence ID:4098602

Violation Division: San Diego County Department of Env Health

Violation Program: HMRRP Violation Source: CERS

Site ID: 53894

Site Name: ONE STOP EQUIPMENT RENTAL

Violation Date: 01-29-2014

Citation: HSC 6.67 25270.4.5(a) - California Health and Safety Code, Chapter

6.67, Section(s) 25270.4.5(a)

Violation Description: Failure to perform a five-year review of the SPCC plan.

Violation Notes: Returned to compliance on 05/31/2016. Inspection Sequence ID:4098602

Violation Division: San Diego County Department of Env Health

Violation Program: APSA Violation Source: CERS

Site ID: 53894

Site Name: ONE STOP EQUIPMENT RENTAL

Violation Date: 01-29-2014

Citation: HSC 6.95 Multiple - California Health and Safety Code, Chapter 6.95,

Section(s) Multiple

Violation Description: Business Plan Program - Administration/Documentation - General Violation Notes: Returned to compliance on 05/31/2016. Inspection Sequence

ID:4098602; Violation: HMD1013 Copy of HMBP not onsite for inspector's

review. 25505(e).

Violation Division: San Diego County Department of Env Health

Violation Program: HMRRP
Violation Source: CERS

Site ID: 53894

Site Name: ONE STOP EQUIPMENT RENTAL

Violation Date: 01-29-2014

Citation: 22 CCR 12 66262.34(d) - California Code of Regulations, Title 22,

Chapter 12, Section(s) 66262.34(d)

Violation Description: Failure to dispose of hazardous waste within 180 days (or 270 if waste

is transported over 200 miles) for the generator who generates less than 1000 kilogram per month, but more than 100 kilograms per month.

Violation Notes: Returned to compliance on 05/31/2016. Inspection Sequence ID:4098602

Direction Distance

Elevation Site Database(s) EPA ID Number

ONE STOP EQUIPMENT RENTAL (Continued)

S106062750

EDR ID Number

Violation Division: San Diego County Department of Env Health

Violation Program: HW
Violation Source: CERS

Site ID: 53894

Site Name: ONE STOP EQUIPMENT RENTAL

Violation Date: 05-31-2016

Citation: HSC 6.5 Multiple Sections - California Health and Safety Code, Chapter

6.5, Section(s) Multiple Sections

Violation Description: Haz Waste Generator Program - Operations/Maintenance - General Violation Notes: Returned to compliance on 05/31/2016. Inspection Sequence

ID:5397818; Violation: HMD0226 Did not accumulate waste in a container

or tank. (40 CFR 262.34(d)(2).) 22 CCR 66262.34(d)(2)

Violation Division: San Diego County Department of Env Health

Violation Program: HW
Violation Source: CERS

Site ID: 53894

Site Name: ONE STOP EQUIPMENT RENTAL

Violation Date: 01-29-2014

Citation: HSC 6.67 Multiple - California Health and Safety Code, Chapter 6.67,

Section(s) Multiple

Violation Description: Haz Waste Generator Program - Administration/Documentation - General

Violation Notes: Returned to compliance on 05/31/2016. Inspection Sequence

ID:4098602; Violation: HMD0149 Failed to keep disposal receipts (3

years) for drained used oil filters &/or drained fuel filters.

25250.22 & 66266.130(c)(5).

Violation Division: San Diego County Department of Env Health

Violation Program: HW
Violation Source: CERS

Site ID: 53894

Site Name: ONE STOP EQUIPMENT RENTAL

Violation Date: 03-26-2018

Citation: HSC 6.5 Multiple - California Health and Safety Code, Chapter 6.5,

Section(s) Multiple

Violation Description: Hazardous Waste Generator Program - Administration/Documentation -

General

Violation Notes: Returned to compliance on 05/11/2018. Inspection Sequence

ID:5917177; Violation: HMD0150 Failed to submit complete and accurate Facility Information in CERS. 27 CCR 15188(b-c); SDCC 68.904(b)

Violation Division: San Diego County Department of Env Health

Violation Program: HW
Violation Source: CERS

Site ID: 53894

Site Name: ONE STOP EQUIPMENT RENTAL

Violation Date: 01-29-2014

Citation: HSC 6.67 Multiple - California Health and Safety Code, Chapter 6.67,

Section(s) Multiple

Violation Description: Haz Waste Generator Program - Operations/Maintenance - General Violation Notes: Returned to compliance on 05/31/2016. Inspection Sequence

ID:4098602; Violation: HMD0216 Failed to label hazardous material container that is mislabeled or not adequately labeled within 10 days after the container was discovered to be mislabeled or inadequately

labeled. HSC 25124(b)(3)(A) & 22CCR 66262.34(f).

Violation Division: San Diego County Department of Env Health

Direction Distance

Elevation Site Database(s) EPA ID Number

ONE STOP EQUIPMENT RENTAL (Continued)

S106062750

EDR ID Number

Violation Program: HW
Violation Source: CERS

Site ID: 53894

Site Name: ONE STOP EQUIPMENT RENTAL

Violation Date: 06-02-2016

Citation: HSC 6.5 Multiple - California Health and Safety Code, Chapter 6.5,

Section(s) Multiple

Violation Description: Hazardous Waste Generator Program - Administration/Documentation -

General

Violation Notes: Returned to compliance on 07/11/2016. Inspection Sequence

ID:5501277; Violation: HMD0131 Unified Program Facility Permit not obtained &/or maintained for the generation of hazardous waste. HSC

25404.1; SDCC 68.905; 68.906, 68.907

Violation Division: San Diego County Department of Env Health

Violation Program: HW
Violation Source: CERS

Site ID: 53894

Site Name: ONE STOP EQUIPMENT RENTAL

Violation Date: 01-29-2014

Citation: 22 CCR 16 66266.81(a)(4)(B) - California Code of Regulations, Title

22, Chapter 16, Section(s) 66266.81(a)(4)(B)

Violation Description: Failure to retain disposal records of spent lead batteries for three

years.

Violation Notes: Returned to compliance on 05/31/2016. Inspection Sequence ID:4098602

Violation Division: San Diego County Department of Env Health

Violation Program: HW
Violation Source: CERS

Site ID: 53894

Site Name: ONE STOP EQUIPMENT RENTAL

Violation Date: 05-31-2016

Citation: 22 CCR 12 66262.12 - California Code of Regulations, Title 22, Chapter

12, Section(s) 66262.12

Violation Description: Failure to obtain and/or maintain an Active EPA ID.

Violation Notes: Returned to compliance on 05/31/2016. Inspection Sequence ID:5397818

Violation Division: San Diego County Department of Env Health

Violation Program: HW
Violation Source: CERS

Site ID: 53894

Site Name: ONE STOP EQUIPMENT RENTAL

Violation Date: 01-29-2014

Citation: HSC 6.95 25504(c) - California Health and Safety Code, Chapter 6.95,

Section(s) 25504(c)

Violation Description: Failure to include provisions in the business plan to ensure that

appropriate personnel receive initial and annual training.

Violation Notes: Returned to compliance on 05/31/2016. Inspection Sequence ID:4098602

Violation Division: San Diego County Department of Env Health

Violation Program: HMRRP Violation Source: CERS

Evaluation:

Eval General Type: Compliance Evaluation Inspection

Eval Date: 06-02-2016 Violations Found: Yes

Direction Distance

Elevation Site Database(s) EPA ID Number

ONE STOP EQUIPMENT RENTAL (Continued)

S106062750

EDR ID Number

Eval Type: Routine done by local agency

Eval Notes: Inspector: Walsh Todd Inspection ID:5501277
Eval Division: San Diego County Department of Env Health

Eval Program: HW Eval Source: CERS

Eval General Type: Compliance Evaluation Inspection

Eval Date: 05-31-2016 Violations Found: Yes

Eval Type: Routine done by local agency

Eval Notes: Inspector: Walsh Todd Inspection ID:5397818
Eval Division: San Diego County Department of Env Health

Eval Program: HW
Eval Source: CERS

Eval General Type: Compliance Evaluation Inspection

Eval Date: 01-29-2014 Violations Found: Yes

Eval Type: Routine done by local agency

Eval Notes: Inspector: North HN001 Inspection ID:4098602
Eval Division: San Diego County Department of Env Health

Eval Program: HMRRP Eval Source: CERS

Eval General Type: Compliance Evaluation Inspection

Eval Date: 01-29-2014

Violations Found: Yes

Eval Type: Routine done by local agency

Eval Notes: Inspector: North HN001 Inspection ID:4098602
Eval Division: San Diego County Department of Env Health

Eval Program: HW
Eval Source: CERS

Eval General Type: Compliance Evaluation Inspection

Eval Date: 03-26-2018 Violations Found: Yes

Eval Type: Routine done by local agency

Eval Notes: Inspector: Griffin Donelle Inspection ID:5917177
Eval Division: San Diego County Department of Env Health

Eval Program: HW
Eval Source: CERS

Eval General Type: Compliance Evaluation Inspection

Eval Date: 01-29-2014

Violations Found: Yes

Eval Type: Routine done by local agency

Eval Notes: Inspector: North HN001 Inspection ID:4098602
Eval Division: San Diego County Department of Env Health

Eval Program: APSA Eval Source: CERS

Coordinates:

Site ID: 53894

Facility Name: ONE STOP EQUIPMENT RENTAL

Env Int Type Code: HWG
Program ID: 10375048
Coord Name: Not reported

Distance

Elevation Site Database(s) EPA ID Number

ONE STOP EQUIPMENT RENTAL (Continued)

S106062750

EDR ID Number

Ref Point Type Desc: Center of a facility or station.

Latitude: 33.046050 Longitude: -116.871620

Affiliation:

Parent Corporation Affiliation Type Desc: Entity Name: Kevin Brown Entity Title: Not reported Affiliation Address: Not reported Affiliation City: Not reported Affiliation State: Not reported Affiliation Country: Not reported Affiliation Zip: Not reported Affiliation Phone: Not reported

Affiliation Type Desc: Environmental Contact

Entity Name: Kevin Brown
Entity Title: Not reported
Affiliation Address: 254 PINE ST
Affiliation City: RAMONA
Affiliation State: CA

Affiliation Country: Not reported
Affiliation Zip: 92065
Affiliation Phone: Not reported

Affiliation Type Desc: Facility Mailing Address

Entity Name: Mailing Address
Entity Title: Not reported
Affiliation Address: 254 Pine Street
Affiliation City: Ramona
Affiliation State: CA

Affiliation Country: Not reported
Affiliation Zip: 92065
Affiliation Phone: Not reported

Affiliation Type Desc: CUPA District

Entity Name: San Diego County Env Health

Entity Title: Not reported
Affiliation Address: PO Box 129261
Affiliation City: San Diego
Affiliation State: CA

Affiliation Country: Not reported
Affiliation Zip: 92112-9261
Affiliation Phone: (858) 505-6880

Document Preparer Affiliation Type Desc: Entity Name: Kevin Brown Entity Title: Not reported Affiliation Address: Not reported Affiliation City: Not reported Not reported Affiliation State: Affiliation Country: Not reported Affiliation Zip: Not reported Affiliation Phone: Not reported

Affiliation Type Desc: Identification Signer Entity Name: Kevin Brown

MAP FINDINGS Map ID

Direction Distance

Elevation Site Database(s) **EPA ID Number**

ONE STOP EQUIPMENT RENTAL (Continued)

S106062750

EDR ID Number

Entity Title: owner Affiliation Address: Not reported Affiliation City: Not reported Affiliation State: Not reported Affiliation Country: Not reported Not reported Affiliation Zip: Affiliation Phone: Not reported

Affiliation Type Desc: Operator Entity Name: Kevin Brown Entity Title: Not reported Affiliation Address: Not reported Affiliation City: Not reported Affiliation State: Not reported Affiliation Country: Not reported Affiliation Zip: Not reported Affiliation Phone: (760) 877-3134

Affiliation Type Desc: Legal Owner **Entity Name:** Kevin Brown Entity Title: Not reported Affiliation Address: 254 pine st. Affiliation City: Ramona Affiliation State: CA

United States Affiliation Country: 92065

Affiliation Zip:

Affiliation Phone: (760) 789-8010

ALBERTSON'S # 6725 **RCRA NonGen / NLR** 1024838175 CAL000384629

SSW **1459 MAIN ST** 1/8-1/4 RAMONA, CA 92065

0.169 mi.

O59

894 ft. Site 1 of 2 in cluster O

Relative: RCRA NonGen / NLR:

Higher Date form received by agency: 2013-04-16 00:00:00.0 Facility name: ALBERTSON'S # 6725 Actual: Facility address: **1459 MAIN ST** 1423 ft. RAMONA, CA 92065

EPA ID: CAL000384629

Mailing address: 250 E PARKCENTER BLVD DEPT 81014

BOISE, ID 83706-3940

Contact: JILL WASHBURN PO BOX 20, DEPT. 81014 Contact address:

BOISE, ID 83726

Contact country: Not reported 208-395-3949 Contact telephone:

JILL.WASHBURN@ALBERTSONS.COM Contact email:

EPA Region: 09

Classification:

Description: Handler: Non-Generators do not presently generate hazardous waste

Owner/Operator Summary:

Owner/operator name: ALBERTSONS, LLC

250 E PARKCENTER BLVD DEPT 81014 Owner/operator address:

BOISE, ID 83706

MAP FINDINGS Map ID

Direction Distance

Elevation Site Database(s) **EPA ID Number**

ALBERTSON'S # 6725 (Continued)

1024838175

EDR ID Number

Owner/operator country: Not reported 208-395-4793 Owner/operator telephone: Owner/operator email: Not reported Owner/operator fax: Not reported Owner/operator extension: Not reported Legal status: Other Owner/Operator Type: Owner Owner/Op start date: Not reported Owner/Op end date: Not reported

Owner/operator name: JILL WASHBURN Owner/operator address: PO BOX 20, DEPT. 81014

BOISE, ID 83726 Not reported

208-395-3949 Owner/operator telephone: Owner/operator email: Not reported Not reported Owner/operator fax: Owner/operator extension: Not reported Legal status: Other Owner/Operator Type: Operator Not reported Owner/Op start date: Owner/Op end date: Not reported

Handler Activities Summary:

Owner/operator country:

U.S. importer of hazardous waste: No Mixed waste (haz. and radioactive): No Recycler of hazardous waste: No Transporter of hazardous waste: Yes Treater, storer or disposer of HW: No Underground injection activity: No On-site burner exemption: No Furnace exemption: No Used oil fuel burner: No Used oil processor: No User oil refiner: No Used oil fuel marketer to burner: No Used oil Specification marketer: No Used oil transfer facility: No Used oil transporter: No

Violation Status: No violations found

ALBERTSON'S # 6725 **1459 MAIN ST**

SSW 1/8-1/4 RAMONA, CA 92065 0.169 mi.

O60

Site 2 of 2 in cluster O 894 ft.

HMMD SAN DIEGO: Relative:

Higher ALBERTSONS #725 Name: Address: 1459 MAIN ST Actual: City,State,Zip: RAMONA, CA 92065 1423 ft.

Permit Number: Not reported Business Type: Not reported EPA Id Number: CAL000384629 APN: Not reported

Last HMMD Inspection: Not reported Facility Telephone: 760-789-0023 S109278730

N/A

San Diego Co. HMMD

CERS HAZ WASTE

HAZNET

CERS

HWTS

Direction Distance

Elevation Site Database(s) EPA ID Number

ALBERTSON'S # 6725 (Continued)

S109278730

EDR ID Number

Permit Status: Permit Renewed
Permit Expiration: Not reported
Date Last Updated: 03/06/2018
Facility Owner: Not reported

Facility Mailing Address: PO Box 29096, MS #6531, Phoenix, AZ 85038

Facility Mailing City:

Facility Mailing State:

Not reported

Facility Mailing Zip:

Not reported

UST Owner:

Handle Regulated Hazmat: Not reported Own Or Operate UST: Not reported Subject To APSA: Not reported

Generate Haz Waste: Y
Treat Haz Waste: N

Generate Medical Waste: Not reported

Inspection Violation:

Record ID: DEH2006-HUPFP-207118

Permit Status: Permit Renewed

Active Permit: Y

Facility Id Number: 37-000-207118

Program Element: Hazardous Waste Generator

Inspection Type: Routine
Inspection Number: 4091272

Return To Compliance Date: 2015-01-29T00:00:00.000

Nov: No
Violation Classification: Class II
Underground Storage Tank Id: Not reported
Container/Tank Id: Not reported

Last Update: 2019-09-20T00:00:00.000
Inspection Date: 2015-01-22T00:00:00.000

Violation Code: 3020001 Failure to ensure employees are familiar with the handling and

compliance of hazardous waste regulations and emergency response. 22

CCR 12 66262.34(d)(2); 40 CFR 1 262.34(d)(5)(iii)

Record ID: DEH2006-HUPFP-207118

Permit Status: Permit Renewed

Active Permit:

Facility Id Number: 37-000-207118

Program Element: Hazardous Waste Generator

Inspection Type: Routine Inspection Number: 4091272

Return To Compliance Date: 2015-01-22T00:00:00.000

Nov: No
Violation Classification: Minor
Underground Storage Tank Id: Not reported
Container/Tank Id: Not reported

Last Update: 2019-09-20T00:00:00.000
Inspection Date: 2015-01-22T00:00:00.000

Violation Code: 3030007 Failure to properly label hazardous waste accumulation

containers with the following requirements: "Hazardous Waste", name and address of the generator, physical and chemical characteristics of the Hazardous Waste, and starting accumulation date.; 22 CCR 12

66262.34(f).

Record ID: DEH2006-HUPFP-207118

Permit Status: Permit Renewed

Active Permit: Y

Direction Distance

Elevation Site Database(s) EPA ID Number

ALBERTSON'S # 6725 (Continued)

S109278730

EDR ID Number

Facility Id Number: 37-000-207118

Program Element: Hazardous Materials Release Response Plans

Inspection Type: Routine Inspection Number: 5591700

Return To Compliance Date: 2017-01-18T00:00:00.000

Nov: No
Violation Classification: Minor
Underground Storage Tank Id: Not reported
Container/Tank Id: Not reported

Last Update: 2019-09-20T00:00:00.000
Inspection Date: 2017-01-11T13:43:00.000

Violation Code: 1010005 Site map not submitted in CERS or not sufficient. HSC

25505(a)(2) and 25508(a)(1)(A)

Waste and Materials:

Record ID: DEH2006-HUPFP-207118

Permit Status: Permit Renewed

Active Permit:

Child Record Id: DEH2019-HCHEM-0214715

Trade Secret: N Hazardous Material Type: Pure

Last Updated: 2019-09-20T02:36:04.000

Chemical Name: PROPANE
Common Name: PROPANE/LPG

Case Number: 74-98-6

Record ID: DEH2006-HUPFP-207118

Permit Status: Permit Renewed

Active Permit: Y

Child Record Id: DEH2019-HCHEM-0214716

Trade Secret: N Hazardous Material Type: Mixture

Last Updated: 2019-09-20T02:36:04.000
Chemical Name: R-408A Refrigerant
Common Name: R-408A Refrigerant
Case Number: Not reported

Record ID: DEH2006-HUPFP-207118

Permit Status: Permit Renewed

Active Permit:

Child Record Id: DEH2019-HWAST-0184692

Trade Secret: N

Hazardous Material Type: Not reported

Last Updated: 2019-09-20T02:36:04.000

Chemical Name: Retail Hazardous Waste corrosives
Common Name: Retail Hazardous Waste corrosives

Case Number: Not reported

Record ID: DEH2006-HUPFP-207118

Permit Status: Permit Renewed

Active Permit: Y

Child Record Id: DEH2019-HWAST-0184693

Trade Secret: N

Hazardous Material Type: Not reported

Last Updated: 2019-09-20T02:36:04.000

Chemical Name: Retail Hazardous WASTE 141 AQUEOUS SOL'N W/REACTIVE ANION

Common Name: Retail Hazardous Waste 141 oxidizers

Direction Distance Elevation

vation Site Database(s) EPA ID Number

ALBERTSON'S # 6725 (Continued)

S109278730

EDR ID Number

Case Number: Not reported

Record ID: DEH2006-HUPFP-207118

Permit Status: Permit Renewed

Active Permit: Y

Child Record Id: DEH2019-HWAST-0184694

Trade Secret:

Hazardous Material Type: Not reported

Last Updated: 2019-09-20T02:36:04.000

Chemical Name: WASTE 311 PHARMACEUTICAL WASTE (P listed)

Common Name: RCRA HAZARDOUS WASTE

Case Number: Not reported

Record ID: DEH2006-HUPFP-207118

Permit Status: Permit Renewed

Active Permit: Y

Child Record Id: DEH2019-HWAST-0184695

Trade Secret: N

Hazardous Material Type: Not reported

Last Updated: 2019-09-20T02:36:04.000

Chemical Name: WASTE 902 INFECTIOUS WASTE, SHARPS

Common Name: SHARPS MAILBACK

Case Number: Not reported

Record ID: DEH2006-HUPFP-207118

Permit Status: Permit Renewed

Active Permit:

Child Record Id: DEH2019-HWAST-0184696

Trade Secret: N

Hazardous Material Type: Not reported

Last Updated: 2019-09-20T02:36:04.000

Chemical Name: Retail Hazardous Waste aerosols and flammables
Common Name: Retail Hazardous Waste aerosols and flammables

Case Number: Not reported

Record ID: DEH2006-HUPFP-207118

Permit Status: Permit Renewed

Active Permit: Y

Child Record Id: DEH2019-HWAST-0184697

Trade Secret: N

Hazardous Material Type: Not reported

Last Updated: 2019-09-20T02:36:04.000

Chemical Name: Retail Hazardous Waste 331, state regulated waste Common Name: Retail Hazardous Waste 331 State Regulated waste

Case Number: Not reported

Record ID: DEH2006-HUPFP-207118

Permit Status: Permit Renewed

Active Permit:

Child Record Id: DEH2019-HWAST-0184698

Trade Secret:

Hazardous Material Type: Not reported

Last Updated: 2019-09-20T02:36:04.000

Chemical Name: Retail Hazardous Waste - OTC Pharmaceuticals
Common Name: Retail Hazardous Waste - OTC Pharmaceuticals

Case Number: Not reported

Direction Distance

Elevation Site Database(s) EPA ID Number

ALBERTSON'S # 6725 (Continued)

S109278730

EDR ID Number

Record ID: DEH2006-HUPFP-207118

Permit Status: Permit Renewed

Active Permit:

Child Record Id: DEH2019-HWAST-0184699

Trade Secret:

Hazardous Material Type: Not reported

Last Updated: 2019-09-20T02:36:04.000

Chemical Name: Retail Hazardous Waste - toxic waste
Common Name: Retail Hazardous Waste - toxic waste

Case Number: Not reported

Record ID: DEH2006-HUPFP-207118

Permit Status: Permit Renewed

Active Permit: Y

Child Record Id: DEH2019-HWAST-0184700

Trade Secret: N

Hazardous Material Type: Not reported

Last Updated: 2019-09-20T02:36:04.000

Chemical Name: Retail Hazardous Waste corrosive acids
Common Name: Retail Hazardous Waste corrosive acids

Case Number: Not reported

Record ID: DEH2006-HUPFP-207118

Permit Status: Permit Renewed

Active Permit:

Child Record Id: DEH2019-HWAST-0184701

Trade Secret:

Hazardous Material Type: Not reported

Last Updated: 2019-09-20T02:36:04.000

Chemical Name: Retail Hazardous Waste broken/crushed lamps
Common Name: Retail Hazardous Waste broken/crushed lamps

Case Number: Not reported

Record ID: DEH2006-HUPFP-207118

Permit Status: Permit Renewed

Active Permit: Y

Child Record Id: DEH2018-HCHEM-0172556

Trade Secret: N Hazardous Material Type: Pure

Last Updated: 2018-10-06T02:33:49.000

Chemical Name: PROPANE
Common Name: PROPANE/LPG

Case Number: 74-98-6

Record ID: DEH2006-HUPFP-207118

Permit Status: Permit Renewed

Active Permit: Y

Child Record Id: DEH2018-HWAST-0146567

Trade Secret: N

Hazardous Material Type: Not reported

Last Updated: 2018-10-06T02:33:49.000

Chemical Name: Retail Hazardous WASTE 141 UNSPECIFIED ALKALINE SOL'N

Common Name: Retail Hazardous Waste 141 corrosives

Case Number: Not reported

Record ID: DEH2006-HUPFP-207118

Permit Status: Permit Renewed

Direction Distance

Elevation Site Database(s) EPA ID Number

ALBERTSON'S # 6725 (Continued)

S109278730

EDR ID Number

Active Permit:

Child Record Id: DEH2018-HWAST-0146568

Trade Secret: N

Hazardous Material Type: Not reported

Last Updated: 2018-10-06T02:33:49.000

Chemical Name: Retail Hazardous WASTE 141 AQUEOUS SOL'N W/REACTIVE ANION

Common Name: Retail Hazardous Waste 141 oxidizers

Case Number: Not reported

Record ID: DEH2006-HUPFP-207118

Permit Status: Permit Renewed

Active Permit: Y

Child Record Id: DEH2018-HWAST-0146569

Trade Secret: N

Hazardous Material Type: Not reported

Last Updated: 2018-10-06T02:33:49.000

Chemical Name: WASTE 311 PHARMACEUTICAL WASTE (P listed)

Common Name: RCRA HAZARDOUS WASTE

Case Number: Not reported

Record ID: DEH2006-HUPFP-207118

Permit Status: Permit Renewed

Active Permit:

Child Record Id: DEH2018-HWAST-0146570

Trade Secret: N

Hazardous Material Type: Not reported

Last Updated: 2018-10-06T02:33:49.000

Chemical Name: WASTE 902 INFECTIOUS WASTE, SHARPS

Common Name: SHARPS MAILBACK

Case Number: Not reported

Record ID: DEH2006-HUPFP-207118

Permit Status: Permit Renewed

Active Permit: Y

Child Record Id: DEH2018-HWAST-0146571

Trade Secret: N

Hazardous Material Type: Not reported

Last Updated: 2018-10-06T02:33:49.000

Chemical Name: Retail Hazardous WASTE 214 UNSPEC SOLVENT MIXTURE
Common Name: Retail Hazardous Waste 214 aerosols and flammables

Case Number: Not reported

Record ID: DEH2006-HUPFP-207118

Permit Status: Permit Renewed

Active Permit: Y

Child Record Id: DEH2018-HWAST-0146572

Trade Secret: N

Hazardous Material Type: Not reported

Last Updated: 2018-10-06T02:33:49.000

Chemical Name: Retail Hazardous Waste 331, state regulated liquids
Common Name: Retail Hazardous Waste 331 State Regulated Liquids

Case Number: Not reported

Record ID: DEH2006-HUPFP-207118

Permit Status: Permit Renewed

Active Permit: Y

Child Record Id: DEH2018-HWAST-0146573

Direction Distance Elevation

evation Site Database(s) EPA ID Number

ALBERTSON'S # 6725 (Continued)

S109278730

EDR ID Number

Trade Secret: N

Hazardous Material Type: Not reported

Last Updated: 2018-10-06T02:33:49.000

Chemical Name: Retail Hazardous Waste 331 State Regulated Solids
Common Name: Retail Hazardous Waste 331 State Regulated Solids

Case Number: Not reported

Record ID: DEH2006-HUPFP-207118

Permit Status: Permit Renewed

Active Permit: Y

Child Record Id: DEH2018-HWAST-0146574

Trade Secret: N

Hazardous Material Type: Not reported

Last Updated: 2018-10-06T02:33:49.000

Chemical Name: Retail Hazardous Waste - toxic waste Common Name: Retail Hazardous Waste - toxic waste

Case Number: Not reported

Record ID: DEH2006-HUPFP-207118

Permit Status: Permit Renewed

Active Permit: Y

Child Record Id: DEH2018-HWAST-0146575

Trade Secret: N

Hazardous Material Type: Not reported

Last Updated: 2018-10-06T02:33:49.000

Chemical Name: Retail Hazardous Waste 331 flammable solids
Common Name: Retail Hazardous Waste 331 flammable solids

Case Number: Not reported

Record ID: DEH2006-HUPFP-207118

Permit Status: Permit Renewed

Active Permit: Y

Child Record Id: DEH2018-HWAST-0146576

Trade Secret: N

Hazardous Material Type: Not reported

Last Updated: 2018-10-06T02:33:49.000

Chemical Name: Retail Hazardous Waste broken/crushed lamps
Common Name: Retail Hazardous Waste broken/crushed lamps

Case Number: Not reported

Record ID: DEH2006-HUPFP-207118

Permit Status: Permit Renewed

Active Permit: Y

Child Record Id: DEH2017-HCHEM-0127664

Trade Secret: N

Hazardous Material Type: Pure

Last Updated: 2017-10-14T00:44:35.000

Chemical Name: PROPANE
Common Name: PROPANE/LPG

Case Number: 74-98-6

Record ID: DEH2006-HUPFP-207118

Permit Status: Permit Renewed

Active Permit: Y

Child Record Id: DEH2017-HWAST-0106667

Trade Secret: N

Hazardous Material Type: Not reported

Direction Distance

Elevation Site Database(s) EPA ID Number

ALBERTSON'S # 6725 (Continued)

S109278730

EDR ID Number

Last Updated: 2017-10-14T00:44:36.000

Chemical Name: Retail Hazardous WASTE 141 UNSPECIFIED ALKALINE SOL'N

Common Name: Retail Hazardous Waste 141 corrosives

Case Number: Not reported

Record ID: DEH2006-HUPFP-207118

Permit Status: Permit Renewed

Active Permit: Y

Child Record Id: DEH2017-HWAST-0106668

Trade Secret: N

Hazardous Material Type: Not reported

Last Updated: 2017-10-14T00:44:36.000

Chemical Name: Retail Hazardous WASTE 141 AQUEOUS SOL'N W/REACTIVE ANION

Common Name: Retail Hazardous Waste 141 oxidizers

Case Number: Not reported

Record ID: DEH2006-HUPFP-207118

Permit Status: Permit Renewed

Active Permit: Y

Child Record Id: DEH2017-HWAST-0106669

Trade Secret: N

Hazardous Material Type: Not reported

Last Updated: 2017-10-14T00:44:36.000

Chemical Name: WASTE 311 PHARMACEUTICAL WASTE (P listed)

Common Name: RCRA HAZARDOUS WASTE

Case Number: Not reported

Record ID: DEH2006-HUPFP-207118

Permit Status: Permit Renewed

Active Permit: Y

Child Record Id: DEH2017-HWAST-0106670

Trade Secret: N

Hazardous Material Type: Not reported

Last Updated: 2017-10-14T00:44:36.000

Chemical Name: WASTE 902 INFECTIOUS WASTE, SHARPS

Common Name: SHARPS MAILBACK

Case Number: Not reported

Record ID: DEH2006-HUPFP-207118

Permit Status: Permit Renewed

Active Permit: Y

Child Record Id: DEH2017-HWAST-0106671

Trade Secret: N

Hazardous Material Type: Not reported

Last Updated: 2017-10-14T00:44:36.000

Chemical Name: Retail Hazardous WASTE 214 UNSPEC SOLVENT MIXTURE
Common Name: Retail Hazardous Waste 214 aerosols and flammables

Case Number: Not reported

Record ID: DEH2006-HUPFP-207118

Permit Status: Permit Renewed

Active Permit:

Child Record Id: DEH2017-HWAST-0106672

Trade Secret: N

Hazardous Material Type: Not reported

Last Updated: 2017-10-14T00:44:36.000

Chemical Name: Retail Hazardous Waste 331, state regulated liquids

Direction Distance

Elevation Site Database(s) EPA ID Number

ALBERTSON'S # 6725 (Continued)

S109278730

EDR ID Number

Common Name: Retail Hazardous Waste 331 State Regulated Liquids

Case Number: Not reported

Record ID: DEH2006-HUPFP-207118

Permit Status: Permit Renewed

Active Permit: Y

Child Record Id: DEH2017-HWAST-0106673

Trade Secret: N

Hazardous Material Type: Not reported

Last Updated: 2017-10-14T00:44:36.000

Chemical Name: Retail Hazardous Waste 331 State Regulated Solids
Common Name: Retail Hazardous Waste 331 State Regulated Solids

Case Number: Not reported

Record ID: DEH2006-HUPFP-207118

Permit Status: Permit Renewed

Active Permit: Y

Child Record Id: DEH2017-HWAST-0106674

Trade Secret: N

Hazardous Material Type: Not reported

Last Updated: 2017-10-14T00:44:36.000

Chemical Name: Retail Hazardous Waste 331 - toxic waste
Common Name: Retail Hazardous Waste 331 - toxic waste

Case Number: Not reported

Record ID: DEH2006-HUPFP-207118

Permit Status: Permit Renewed

Active Permit:

Child Record Id: DEH2017-HWAST-0106675

Trade Secret: N

Hazardous Material Type: Not reported

Last Updated: 2017-10-14T00:44:36.000

Chemical Name: Retail Hazardous Waste 331 flammable solids
Common Name: Retail Hazardous Waste 331 flammable solids

Case Number: Not reported

Record ID: DEH2006-HUPFP-207118

Permit Status: Permit Renewed

Active Permit: Y

Child Record Id: DEH2017-HWAST-0106676

Trade Secret: N

Hazardous Material Type: Not reported

Last Updated: 2017-10-14T00:44:36.000

Chemical Name: Retail Hazardous Waste 791 - acidic corrosives
Common Name: Retail Hazardous Waste 791 - acidic corrosives

Case Number: Not reported

Name: ALBERTSON'S #6725 Address: 1459 MAIN ST City,State,Zip: RAMONA, CA 92065

Permit Number: 207118 Business Type: 6HK42

 EPA Id Number:
 CAL000324866

 APN:
 281-173-08-00

 Last HMMD Inspection:
 05/03/2011

 Facility Telephone:
 760-789-0023

Direction Distance

Elevation Site Database(s) EPA ID Number

ALBERTSON'S # 6725 (Continued)

S109278730

EDR ID Number

Permit Status: OPEN
Permit Expiration: 10/31/2013
Date Last Updated: 11/02/2012

Facility Owner: AMERICAN STORES COMPANY LLC

Facility Mailing Address: P O BOX 20, DEPT #72405

Facility Mailing City:

Facility Mailing State:

Facility Mailing Zip:

BOISE

ID

Facility Mailing Zip:

83726

UST Owner:

Not reported

Handle Regulated Hazmat: Y

Own Or Operate UST: Not reported Subject To APSA: Not reported

Generate Haz Waste: Y

Treat Haz Waste: Not reported

Generate Medical Waste: Y

Inventory Active Permits (not SQG Medical):
Permit Number: 207118
Update Date: 11/02/2012
Case Number: 68476-85-7
Name: PROPANE
Other Information: Not reported
Material Waste: Material
Hazardous Categories 1: FIRE

Hazardous Categories 2: PRESSURE RELEASE

Permit Number: 207118 Update Date: 11/02/2012 Case Number: Not reported

Name: WASTE 123 UNSPECIFIED ALKALINE SOL'N

Other Information: WASTE CORROSIVE - BASES

Material Waste: Waste
Hazardous Categories 1: Not reported
Hazardous Categories 2: Not reported

Permit Number: 207118 Update Date: 11/02/2012 Case Number: Not reported

Name: WASTE 131 AQUEOUS SOL'N W/REACTIVE ANION

Other Information: WASTE OXIDIZERS

Material Waste: Waste
Hazardous Categories 1: Not reported
Hazardous Categories 2: Not reported

Permit Number: 207118 Update Date: 11/02/2012 Case Number: Not reported

Name: WASTE 214 UNSPEC SOLVENT MIXTURE

Other Information: AEROSOLS & FLAMMABLES

Material Waste: Waste
Hazardous Categories 1: Not reported
Hazardous Categories 2: Not reported

Permit Number: 207118 Update Date: 11/02/2012 Case Number: Not reported

Name: WASTE 311 PHARMACEUTICAL WASTE

Other Information: RCRA HAZARDOUS WASTE

Direction Distance

Elevation Site Database(s) EPA ID Number

ALBERTSON'S # 6725 (Continued)

S109278730

EDR ID Number

Material Waste: Waste
Hazardous Categories 1: Not reported
Hazardous Categories 2: Not reported

Permit Number: 207118 Update Date: 11/02/2012 Case Number: Not reported

Name: WASTE 791 LIQUIDS WITH PH <OR= 2

Other Information: SPENT SM-F1 CARTRIDGES

Material Waste: Waste
Hazardous Categories 1: Not reported
Hazardous Categories 2: Not reported

Permit Number: 207118 Update Date: 11/02/2012 Case Number: Not reported

Name: WASTE 902 INFECTIOUS WASTE, SHARPS

Other Information: MAILBACK
Material Waste: Waste
Hazardous Categories 1: Not reported
Hazardous Categories 2: Not reported

Violations Active Permits:

 Permit Number:
 207118

 Update Date:
 11/02/2012

 Inspection Date:
 05/03/2011

 Violation Code:
 6HV1009

Violation: HMBP: INADEQUATE SITE MAP

Violation Citation: Business Plan does not have a site map which provides sufficient or

complete information for emergency response agencies. HSC 25509(a)(5)

& 25505(a)(2)

Activity: ACTIVE

 Permit Number:
 207118

 Update Date:
 11/02/2012

 Inspection Date:
 05/03/2011

 Violation Code:
 6HV0225

Violation: ACCUMULATED HW>180 OR >270 DAYS

Violation Citation: Accumulated waste too long (>180 or 270 days). 66262.34(d), CFR

262.34(e)&(f), &/or 25201(a) [>90 days for AHW waste]

Activity: ACTIVE

 Permit Number:
 207118

 Update Date:
 11/02/2012

 Inspection Date:
 05/03/2011

 Violation Code:
 6HV0135

Violation: MANIFESTS/RECEIPTS FOR 3 YEARS NOT ONSIT

Violation Citation: Hazardous waste manifests/receipts for 3 years are not maintained

onsite to document proper disposal of hazardous waste. CCR 66262.40(a)

& 25160.2(b)(3)

Activity: ACTIVE

 Permit Number:
 207118

 Update Date:
 11/02/2012

 Inspection Date:
 06/16/2009

 Violation Code:
 6HV0147

Violation: UW RECORDS NOT KEPT ONSITE FOR 3 YEARS

MAP FINDINGS Map ID

Direction Distance

EDR ID Number Elevation Site Database(s) **EPA ID Number**

ALBERTSON'S # 6725 (Continued)

S109278730

Violation Citation: Failed to keep universal waste record for 3 years for offsite

shipment. SQH:66273.19(b)&(c)(2); LQH:66273.39(b)&(c)(2)

ACTIVE Activity:

ALBERTSON'S #6725 Name: Address: 1459 MAIN ST City,State,Zip: RAMONA, CA 92065

Permit Number: 207118 Business Type: 6HK42

EPA Id Number: CAL000324866 APN: 281-173-08-00 Last HMMD Inspection: 05/03/2011 Facility Telephone: 760-789-0023 Permit Status: **OPEN** Permit Expiration: 10/31/2013 Date Last Updated: 11/02/2012

AMERICAN STORES COMPANY LLC Facility Owner:

Facility Mailing Address: P O BOX 20, DEPT #72405

Facility Mailing City: **BOISE** Facility Mailing State: ID Facility Mailing Zip: 83726 **UST Owner:** Not reported Handle Regulated Hazmat:

Own Or Operate UST: Not reported Subject To APSA: Not reported

Generate Haz Waste:

Treat Haz Waste: Not reported Generate Medical Waste: Not reported

Inventory Active Permits (not SQG Medical):

Permit Number: 207118 Update Date: 11/02/2012 Case Number: 68476-85-7 **PROPANE** Name: Other Information: Not reported Material Waste: Material Hazardous Categories 1: **FIRE**

Hazardous Categories 2: PRESSURE RELEASE

207118 Permit Number: Update Date: 11/02/2012 Case Number: Not reported

Name: WASTE 123 UNSPECIFIED ALKALINE SOL'N

WASTE CORROSIVE - BASES Other Information:

Material Waste: Waste Hazardous Categories 1: Not reported Hazardous Categories 2: Not reported

Permit Number: 207118 Update Date: 11/02/2012 Case Number: Not reported

WASTE 131 AQUEOUS SOL'N W/REACTIVE ANION Name:

WASTE OXIDIZERS Other Information:

Material Waste: Waste Hazardous Categories 1: Not reported Hazardous Categories 2: Not reported

Direction Distance

Elevation Site Database(s) EPA ID Number

ALBERTSON'S # 6725 (Continued)

S109278730

EDR ID Number

Permit Number: 207118
Update Date: 11/02/2012
Case Number: Not reported

Name: WASTE 214 UNSPEC SOLVENT MIXTURE

Other Information: AEROSOLS & FLAMMABLES

Material Waste: Waste
Hazardous Categories 1: Not reported
Hazardous Categories 2: Not reported

Permit Number: 207118
Update Date: 11/02/2012
Case Number: Not reported

Name: WASTE 311 PHARMACEUTICAL WASTE

Other Information: RCRA HAZARDOUS WASTE

Material Waste: Waste
Hazardous Categories 1: Not reported
Hazardous Categories 2: Not reported

Permit Number: 207118 Update Date: 11/02/2012 Case Number: Not reported

Name: WASTE 791 LIQUIDS WITH PH <OR= 2

Other Information: SPENT SM-F1 CARTRIDGES

Material Waste: Waste
Hazardous Categories 1: Not reported
Hazardous Categories 2: Not reported

Permit Number: 207118 Update Date: 11/02/2012 Case Number: Not reported

Name: WASTE 902 INFECTIOUS WASTE, SHARPS

Other Information: MAILBACK
Material Waste: Waste
Hazardous Categories 1: Not reported
Hazardous Categories 2: Not reported

Violations Active Permits:

 Permit Number:
 207118

 Update Date:
 11/02/2012

 Inspection Date:
 05/03/2011

 Violation Code:
 6HV1009

Violation: HMBP: INADEQUATE SITE MAP

Violation Citation: Business Plan does not have a site map which provides sufficient or

complete information for emergency response agencies. HSC 25509(a)(5)

& 25505(a)(2)

Activity: ACTIVE

 Permit Number:
 207118

 Update Date:
 11/02/2012

 Inspection Date:
 05/03/2011

 Violation Code:
 6HV0225

Violation: ACCUMULATED HW>180 OR >270 DAYS

Violation Citation: Accumulated waste too long (>180 or 270 days). 66262.34(d), CFR

262.34(e)&(f), &/or 25201(a) [>90 days for AHW waste]

Activity: ACTIVE

Permit Number: 207118

Direction Distance

Elevation Site Database(s) EPA ID Number

ALBERTSON'S # 6725 (Continued)

S109278730

EDR ID Number

Update Date: 11/02/2012 Inspection Date: 05/03/2011 Violation Code: 6HV0135

Violation: MANIFESTS/RECEIPTS FOR 3 YEARS NOT ONSIT

Violation Citation: Hazardous waste manifests/receipts for 3 years are not maintained

onsite to document proper disposal of hazardous waste. CCR 66262.40(a)

& 25160.2(b)(3)

Activity: ACTIVE

 Permit Number:
 207118

 Update Date:
 11/02/2012

 Inspection Date:
 06/16/2009

 Violation Code:
 6HV0147

Violation: UW RECORDS NOT KEPT ONSITE FOR 3 YEARS
Violation Citation: Failed to keep universal waste record for 3 years for offsite

shipment. SQH:66273.19(b)&(c)(2); LQH:66273.39(b)&(c)(2)

Activity: ACTIVE

Name: ALBERTSON'S #6725
Address: 1459 MAIN ST
City State 7ip: PAMONA CA 22065

City,State,Zip: RAMONA, CA 92065

Permit Number: 207118 Business Type: 6HK42 EPA Id Number: CAL000324866 APN: 281-173-08-00 Last HMMD Inspection: 05/03/2011 Facility Telephone: 760-789-0023 Permit Status: **OPEN** Permit Expiration: 10/31/2013 Date Last Updated: 11/02/2012

Facility Owner: AMERICAN STORES COMPANY LLC

Facility Mailing Address: P O BOX 20, DEPT #72405

Facility Mailing City:
Facility Mailing State:
Facility Mailing State:
ID
Facility Mailing Zip:
UST Owner:
Handle Regulated Hazmat:
Own Or Operate UST:
Subject To APSA:
Not reported
Not reported

Generate Haz Waste: Y

Treat Haz Waste: Not reported Generate Medical Waste: Not reported

Inventory Active Permits (not SQG Medical):
Permit Number: 207118
Update Date: 11/02/2012
Case Number: 68476-85-7
Name: PROPANE
Other Information: Not reported
Material Waste: Material
Hazardous Categories 1: FIRE

Hazardous Categories 2: PRESSURE RELEASE

Permit Number: 207118 Update Date: 11/02/2012 Case Number: Not reported

Name: WASTE 123 UNSPECIFIED ALKALINE SOL'N

Direction Distance

Elevation Site Database(s) EPA ID Number

ALBERTSON'S # 6725 (Continued)

S109278730

EDR ID Number

Other Information: WASTE CORROSIVE - BASES

Material Waste: Waste
Hazardous Categories 1: Not reported
Hazardous Categories 2: Not reported

Permit Number: 207118 Update Date: 11/02/2012 Case Number: Not reported

Name: WASTE 131 AQUEOUS SOL'N W/REACTIVE ANION

Other Information: WASTE OXIDIZERS

Material Waste: Waste
Hazardous Categories 1: Not reported
Hazardous Categories 2: Not reported

Permit Number: 207118 Update Date: 11/02/2012 Case Number: Not reported

Name: WASTE 214 UNSPEC SOLVENT MIXTURE

Other Information: AEROSOLS & FLAMMABLES

Material Waste: Waste
Hazardous Categories 1: Not reported
Hazardous Categories 2: Not reported

Permit Number: 207118 Update Date: 11/02/2012 Case Number: Not reported

Name: WASTE 311 PHARMACEUTICAL WASTE

Other Information: RCRA HAZARDOUS WASTE

Material Waste: Waste
Hazardous Categories 1: Not reported
Hazardous Categories 2: Not reported

Permit Number: 207118 Update Date: 11/02/2012 Case Number: Not reported

Name: WASTE 791 LIQUIDS WITH PH <OR= 2

Other Information: SPENT SM-F1 CARTRIDGES

Material Waste: Waste
Hazardous Categories 1: Not reported
Hazardous Categories 2: Not reported

Permit Number: 207118 Update Date: 11/02/2012 Case Number: Not reported

Name: WASTE 902 INFECTIOUS WASTE, SHARPS

Other Information: MAILBACK
Material Waste: Waste
Hazardous Categories 1: Not reported
Hazardous Categories 2: Not reported

Violations Active Permits:

 Permit Number:
 207118

 Update Date:
 11/02/2012

 Inspection Date:
 05/03/2011

 Violation Code:
 6HV1009

Violation: HMBP: INADEQUATE SITE MAP

Violation Citation: Business Plan does not have a site map which provides sufficient or

Direction Distance

Elevation Site Database(s) EPA ID Number

ALBERTSON'S # 6725 (Continued)

S109278730

EDR ID Number

complete information for emergency response agencies. HSC 25509(a)(5)

& 25505(a)(2)

Activity: ACTIVE

 Permit Number:
 207118

 Update Date:
 11/02/2012

 Inspection Date:
 05/03/2011

 Violation Code:
 6HV0225

Violation: ACCUMULATED HW>180 OR >270 DAYS

Violation Citation: Accumulated waste too long (>180 or 270 days). 66262.34(d), CFR

262.34(e)&(f), &/or 25201(a) [>90 days for AHW waste]

Activity: ACTIVE

 Permit Number:
 207118

 Update Date:
 11/02/2012

 Inspection Date:
 05/03/2011

 Violation Code:
 6HV0135

Violation: MANIFESTS/RECEIPTS FOR 3 YEARS NOT ONSIT

Violation Citation: Hazardous waste manifests/receipts for 3 years are not maintained

onsite to document proper disposal of hazardous waste. CCR 66262.40(a)

& 25160.2(b)(3)

Activity: ACTIVE

 Permit Number:
 207118

 Update Date:
 11/02/2012

 Inspection Date:
 06/16/2009

 Violation Code:
 6HV0147

Violation: UW RECORDS NOT KEPT ONSITE FOR 3 YEARS
Violation Citation: Failed to keep universal waste record for 3 years for offsite

shipment. SQH:66273.19(b)&(c)(2); LQH:66273.39(b)&(c)(2)

Activity: ACTIVE

 Name:
 ALBERTSON'S #6725

 Address:
 1459 MAIN ST

 City, State, Zip:
 RAMONA, CA 92065

 Permit Number:
 207118

 Business Type:
 6HK42

 EPA Id Number:
 CAL000324866

 APN:
 281-173-08-00

 Last HMMD Inspection:
 05/03/2011

 Facility Telephone:
 760-789-0023

 Permit Status:
 OPEN

 Permit Expiration:
 10/31/2013

 Date Last Updated:
 11/02/2012

Facility Owner: AMERICAN STORES COMPANY LLC

Facility Mailing Address: P O BOX 20, DEPT #72405

Facility Mailing City:
Facility Mailing State:
Facility Mailing State:
ID
Facility Mailing Zip:
UST Owner:
Handle Regulated Hazmat:
Own Or Operate UST:
Subject To APSA:
Not reported
Not reported
Not reported

Generate Haz Waste: Y

Treat Haz Waste: Not reported Generate Medical Waste: Not reported

Direction Distance

Elevation Site Database(s) EPA ID Number

ALBERTSON'S # 6725 (Continued)

Hazardous Categories 1:

S109278730

EDR ID Number

Inventory Active Permits (not SQG Medical):
Permit Number: 207118
Update Date: 11/02/2012
Case Number: 68476-85-7
Name: PROPANE
Other Information: Not reported
Material Waste: Material

Hazardous Categories 2: PRESSURE RELEASE

Permit Number: 207118 Update Date: 11/02/2012 Case Number: Not reported

Name: WASTE 123 UNSPECIFIED ALKALINE SOL'N

Other Information: WASTE CORROSIVE - BASES

FIRE

Material Waste: Waste
Hazardous Categories 1: Not reported
Hazardous Categories 2: Not reported

Permit Number: 207118 Update Date: 11/02/2012 Case Number: Not reported

Name: WASTE 131 AQUEOUS SOL'N W/REACTIVE ANION

Other Information: WASTE OXIDIZERS

Material Waste: Waste
Hazardous Categories 1: Not reported
Hazardous Categories 2: Not reported

Permit Number: 207118 Update Date: 11/02/2012 Case Number: Not reported

Name: WASTE 214 UNSPEC SOLVENT MIXTURE

Other Information: AEROSOLS & FLAMMABLES

Material Waste: Waste
Hazardous Categories 1: Not reported
Hazardous Categories 2: Not reported

Permit Number: 207118
Update Date: 11/02/2012
Case Number: Not reported

Name: WASTE 311 PHARMACEUTICAL WASTE

Other Information: RCRA HAZARDOUS WASTE

Material Waste: Waste
Hazardous Categories 1: Not reported
Hazardous Categories 2: Not reported

Permit Number: 207118 Update Date: 11/02/2012 Case Number: Not reported

Name: WASTE 791 LIQUIDS WITH PH <OR= 2

Other Information: SPENT SM-F1 CARTRIDGES

Material Waste: Waste
Hazardous Categories 1: Not reported
Hazardous Categories 2: Not reported

Permit Number: 207118 Update Date: 11/02/2012

Direction Distance

Elevation Site Database(s) EPA ID Number

ALBERTSON'S # 6725 (Continued)

S109278730

EDR ID Number

Case Number: Not reported

Name: WASTE 902 INFECTIOUS WASTE, SHARPS

Other Information: MAILBACK
Material Waste: Waste
Hazardous Categories 1: Not reported
Hazardous Categories 2: Not reported

Violations Active Permits:

 Permit Number:
 207118

 Update Date:
 11/02/2012

 Inspection Date:
 05/03/2011

 Violation Code:
 6HV1009

Violation: HMBP: INADEQUATE SITE MAP

Violation Citation: Business Plan does not have a site map which provides sufficient or

complete information for emergency response agencies. HSC 25509(a)(5)

& 25505(a)(2)

Activity: ACTIVE

 Permit Number:
 207118

 Update Date:
 11/02/2012

 Inspection Date:
 05/03/2011

 Violation Code:
 6HV0225

Violation: ACCUMULATED HW>180 OR >270 DAYS

Violation Citation: Accumulated waste too long (>180 or 270 days). 66262.34(d), CFR

262.34(e)&(f), &/or 25201(a) [>90 days for AHW waste]

Activity: ACTIVE

 Permit Number:
 207118

 Update Date:
 11/02/2012

 Inspection Date:
 05/03/2011

 Violation Code:
 6HV0135

Violation: MANIFESTS/RECEIPTS FOR 3 YEARS NOT ONSIT

Violation Citation: Hazardous waste manifests/receipts for 3 years are not maintained

onsite to document proper disposal of hazardous waste. CCR 66262.40(a)

& 25160.2(b)(3)

Activity: ACTIVE

 Permit Number:
 207118

 Update Date:
 11/02/2012

 Inspection Date:
 06/16/2009

 Violation Code:
 6HV0147

Violation: UW RECORDS NOT KEPT ONSITE FOR 3 YEARS
Violation Citation: Failed to keep universal waste record for 3 years for offsite

shipment. SQH:66273.19(b)&(c)(2); LQH:66273.39(b)&(c)(2)

Activity: ACTIVE

Name: ALBERTSON'S #6725 Address: 1459 MAIN ST City,State,Zip: RAMONA, CA 92065

 Permit Number:
 205609

 Business Type:
 6HK15

 EPA Id Number:
 Not reported

 APN:
 281-173-08-00

 Last HMMD Inspection:
 04/13/2006

Last HMMD Inspection: 04/13/2006
Facility Telephone: 760-789-0023
Permit Status: CHNG

MAP FINDINGS Map ID

Direction Distance

EDR ID Number Elevation Site Database(s) **EPA ID Number**

ALBERTSON'S # 6725 (Continued)

S109278730

Permit Expiration: 08/31/2007 Date Last Updated: 11/02/2012

Facility Owner: ALBERTSON'S INC Facility Mailing Address: P.O BOX 20, DEPT. 72405

Facility Mailing City: BOISE Facility Mailing State: ID Facility Mailing Zip: 83726 UST Owner: Not reported Handle Regulated Hazmat: Not reported Own Or Operate UST: Not reported Subject To APSA: Not reported

Generate Haz Waste:

Treat Haz Waste: Not reported Generate Medical Waste: Not reported

CERS HAZ WASTE:

ALBERTSONS #725 Name: Address: 1459 MAIN ST City,State,Zip: RAMONA, CA 92065

Site ID: 4039 10139183 CERS ID:

CERS Description: Hazardous Waste Generator

HAZNET:

Name: ALBERTSON'S # 6725 Address: **1459 MAIN ST** Address 2: Not reported City, State, Zip: RAMONA, CA 92065 Contact: JILL WASHBURN Telephone: 2083953949 Mailing Name: Not reported

Mailing Address: 250 E PARKCENTER BLVD DEPT 81014

2017 Year:

Gepaid: CAL000384629 TSD EPA ID: CAD008364432

CA Waste Code: 311 - Pharmaceutical waste

H141 - Storage, Bulking, And/Or Transfer Off Site--No Disposal Method:

Treatment/Reovery (H010-H129) Or (H131-H135)

Tons: 0.0045

Year: 2017

CAL000384629 Gepaid: TSD EPA ID: CAD008364432

CA Waste Code: 141 - Off-specification, aged or surplus inorganics Disposal Method: H141 - Storage, Bulking, And/Or Transfer Off Site--No Treatment/Reovery (H010-H129) Or (H131-H135)

Tons: 0.0085

Year: 2017

Gepaid: CAL000384629 CAD008364432 TSD EPA ID:

CA Waste Code: 331 - Off-specification, aged or surplus organics Disposal Method: H141 - Storage, Bulking, And/Or Transfer Off Site--No

Treatment/Reovery (H010-H129) Or (H131-H135)

Tons: 0.0275

Distance Flevation Site

Elevation Site Database(s) EPA ID Number

ALBERTSON'S # 6725 (Continued)

S109278730

EDR ID Number

Year: 2017

 Gepaid:
 CAL000384629

 TSD EPA ID:
 CAD008364432

CA Waste Code: 214 - Unspecified solvent mixture

Disposal Method: H141 - Storage, Bulking, And/Or Transfer Off Site--No

Treatment/Reovery (H010-H129) Or (H131-H135)

Tons: 0.0005

Year: 2016

 Gepaid:
 CAL000384629

 TSD EPA ID:
 CAD008364432

CA Waste Code: 352 - Other organic solids

Disposal Method: H141 - Storage, Bulking, And/Or Transfer Off Site--No

Treatment/Reovery (H010-H129) Or (H131-H135)

Tons: 0.0145

Year: 2016

 Gepaid:
 CAL000384629

 TSD EPA ID:
 CAD008364432

CA Waste Code: 141 - Off-specification, aged or surplus inorganics
Disposal Method: H141 - Storage, Bulking, And/Or Transfer Off Site--No

Treatment/Reovery (H010-H129) Or (H131-H135)

Tons: 0.0015

Year: 2016

Gepaid: CAL000384629 TSD EPA ID: CAD008364432

CA Waste Code: 214 - Unspecified solvent mixture

Disposal Method: H141 - Storage, Bulking, And/Or Transfer Off Site--No

Treatment/Reovery (H010-H129) Or (H131-H135)

Tons: 0.002

Year: 2016

 Gepaid:
 CAL000384629

 TSD EPA ID:
 CAD008364432

CA Waste Code: 311 - Pharmaceutical waste

Disposal Method: H141 - Storage, Bulking, And/Or Transfer Off Site--No

Treatment/Reovery (H010-H129) Or (H131-H135)

Tons: 0.0025

Year: 2016

 Gepaid:
 CAL000384629

 TSD EPA ID:
 CAD008364432

CA Waste Code: 331 - Off-specification, aged or surplus organics
Disposal Method: H141 - Storage, Bulking, And/Or Transfer Off Site--No

Treatment/Reovery (H010-H129) Or (H131-H135)

Tons: 0.0225

Year: 2015

Gepaid: CAL000384629 TSD EPA ID: CAD008364432

CA Waste Code: 311 - Pharmaceutical waste

Disposal Method: H141 - Storage, Bulking, And/Or Transfer Off Site--No

Treatment/Reovery (H010-H129) Or (H131-H135)

Tons: 0.001

Direction Distance

Elevation Site Database(s) EPA ID Number

ALBERTSON'S # 6725 (Continued)

S109278730

EDR ID Number

Click this hyperlink while viewing on your computer to access 16 additional CA HAZNET: record(s) in the EDR Site Report.

Additional Info:

Year: 2014

Gen EPA ID: CAL000384629

Shipment Date: 20141218

 Creation Date:
 6/25/2015 22:15:06

 Receipt Date:
 20141230

 Manifest ID:
 007328926FLF

Manifest ID: 007328926FLE
Trans EPA ID: MNS000110924

Trans Name: STERICYCLE SPECIALTY WASTE SOLUTIONS INC

Trans 2 EPA ID: CAD983649880

Trans 2 Name: PSC ENVIRONMENTAL SERVICES OF POMONA LP

TSDF EPA ID: CAD008364432
Trans Name: RHO CHEM LLC
TSDF Alt EPA ID: Not reported
TSDF Alt Name: Not reported

CA Waste Code: 331 - Off-specification, aged, or surplus organics

RCRA Code: D001

Disposal Method: H141 - Storage, Bulking, And/Or Transfer Off Site--No

Treatment/Reovery (H010-H129) Or (H131-H135)

Quantity Tons: 0.003
Waste Quantity: 6
Quantity Unit: P

Additional Code 1:

Additional Code 2:

Additional Code 3:

Additional Code 4:

Additional Code 4:

Additional Code 5:

Not reported

Not reported

Not reported

Shipment Date: 20141218

Creation Date: 6/25/2015 22:15:06

 Receipt Date:
 20141230

 Manifest ID:
 007328926FLE

 Trans EPA ID:
 MNS000110924

Trans Name: STERICYCLE SPECIALTY WASTE SOLUTIONS INC

Trans 2 EPA ID: CAD983649880

Trans 2 Name: PSC ENVIRONMENTAL SERVICES OF POMONA LP

TSDF EPA ID: CAD008364432
Trans Name: RHO CHEM LLC
TSDF Alt EPA ID: Not reported
TSDF Alt Name: Not reported

CA Waste Code: 214 - Unspecified solvent mixture

RCRA Code: D001

Disposal Method: H141 - Storage, Bulking, And/Or Transfer Off Site--No

Treatment/Reovery (H010-H129) Or (H131-H135)

Quantity Tons:0.001Waste Quantity:2Quantity Unit:P

Additional Code 1: Not reported Additional Code 2: Not reported Additional Code 3: Not reported Additional Code 4: Not reported Additional Code 5: Not reported Not reported

Direction Distance

EDR ID Number Elevation Site Database(s) **EPA ID Number**

ALBERTSON'S # 6725 (Continued)

S109278730

Shipment Date: 20141218

Creation Date: 6/25/2015 22:15:06 Receipt Date: 20141230 Manifest ID: 007328926FLE Trans EPA ID: MNS000110924

STERICYCLE SPECIALTY WASTE SOLUTIONS INC Trans Name:

Trans 2 EPA ID: CAD983649880

Trans 2 Name: PSC ENVIRONMENTAL SERVICES OF POMONA LP

TSDF EPA ID: CAD008364432 Trans Name: **RHO CHEM LLC** TSDF Alt EPA ID: Not reported TSDF Alt Name: Not reported

CA Waste Code: 214 - Unspecified solvent mixture

RCRA Code:

Disposal Method: H141 - Storage, Bulking, And/Or Transfer Off Site--No

Treatment/Reovery (H010-H129) Or (H131-H135)

Quantity Tons: 0.008 Waste Quantity: 16 Quantity Unit:

Additional Code 1: Not reported Additional Code 2: Not reported Additional Code 3: Not reported Additional Code 4: Not reported Additional Code 5: Not reported

Shipment Date: 20141218

Creation Date: 6/25/2015 22:15:06 Receipt Date: 20141230 Manifest ID: 007328926FLE Trans EPA ID: MNS000110924

STERICYCLE SPECIALTY WASTE SOLUTIONS INC Trans Name:

Trans 2 EPA ID: CAD983649880

Trans 2 Name: PSC ENVIRONMENTAL SERVICES OF POMONA LP

TSDF EPA ID: CAD008364432 Trans Name: RHO CHEM LLC TSDF Alt EPA ID: Not reported TSDF Alt Name: Not reported

CA Waste Code: 131 - Aqueous solution (2 < pH < 12.5) containing reactive anions

(azide, bromate, chlorate, cyanide, fluoride, hypochlorite, nitrite,

perchlorate, and sulfide anions

RCRA Code: D001

H141 - Storage, Bulking, And/Or Transfer Off Site--No Disposal Method:

Treatment/Reovery (H010-H129) Or (H131-H135)

0.0005 Quantity Tons: Waste Quantity: 1 Quantity Unit:

Additional Code 1: Not reported Additional Code 2: Not reported Additional Code 3: Not reported Additional Code 4: Not reported Additional Code 5: Not reported

20140922 Shipment Date: Creation Date: Not reported Receipt Date: Not reported 007194062FLE Manifest ID: Trans EPA ID: MNS000110924

Direction Distance

EDR ID Number Elevation Site Database(s) **EPA ID Number**

ALBERTSON'S # 6725 (Continued)

S109278730

Trans Name: STERICYCLE SPECIALTY WASTE SOLUTIONS INC

Trans 2 EPA ID: OKD981588791

Trans 2 Name: TRIAD TRANSPORT INC

TSDF EPA ID: CAD008364432 Trans Name: **RHO CHEM LLC** TSDF Alt EPA ID: Not reported TSDF Alt Name: Not reported CA Waste Code: - Not reported Not reported RCRA Code:

H141 - Storage, Bulking, And/Or Transfer Off Site--No Disposal Method:

Treatment/Reovery (H010-H129) Or (H131-H135)

Quantity Tons: 0.0015 Waste Quantity: 3 Quantity Unit: Ρ

Additional Code 1: Not reported Additional Code 2: Not reported Additional Code 3: Not reported Additional Code 4: Not reported Additional Code 5: Not reported

Shipment Date: 20140922 Creation Date: Not reported Receipt Date: Not reported 007194062FLE Manifest ID: Trans EPA ID: MNS000110924

STERICYCLE SPECIALTY WASTE SOLUTIONS INC Trans Name:

Trans 2 EPA ID: OKD981588791

Trans 2 Name: TRIAD TRANSPORT INC

TSDF EPA ID: CAD008364432 **RHO CHEM LLC** Trans Name: TSDF Alt EPA ID: Not reported TSDF Alt Name: Not reported CA Waste Code: - Not reported RCRA Code: Not reported

Disposal Method: H141 - Storage, Bulking, And/Or Transfer Off Site--No

Treatment/Reovery (H010-H129) Or (H131-H135)

Quantity Tons: 0.002 Waste Quantity: Quantity Unit: Р

Additional Code 1: Not reported Additional Code 2: Not reported Additional Code 3: Not reported Additional Code 4: Not reported Additional Code 5: Not reported

20140922 Shipment Date: Creation Date: Not reported Receipt Date: Not reported Manifest ID: 007194062FLE Trans EPA ID: MNS000110924

STERICYCLE SPECIALTY WASTE SOLUTIONS INC Trans Name:

Trans 2 EPA ID: OKD981588791

TRIAD TRANSPORT INC Trans 2 Name:

TSDF EPA ID: CAD008364432 Trans Name: **RHO CHEM LLC** TSDF Alt EPA ID: Not reported TSDF Alt Name: Not reported

Direction Distance

EDR ID Number Elevation Site Database(s) **EPA ID Number**

ALBERTSON'S # 6725 (Continued)

S109278730

CA Waste Code: 131 - Aqueous solution (2 < pH < 12.5) containing reactive anions

(azide, bromate, chlorate, cyanide, fluoride, hypochlorite, nitrite,

perchlorate, and sulfide anions

RCRA Code: D001

Disposal Method: H141 - Storage, Bulking, And/Or Transfer Off Site--No

Treatment/Reovery (H010-H129) Or (H131-H135)

Quantity Tons: 0.001 Waste Quantity: 2 Quantity Unit:

Additional Code 1: Not reported Additional Code 2: Not reported Additional Code 3: Not reported Additional Code 4: Not reported Additional Code 5: Not reported

Shipment Date: 20140922 Creation Date: Not reported Receipt Date: Not reported Manifest ID: 007194062FLE Trans EPA ID: MNS000110924

Trans Name: STERICYCLE SPECIALTY WASTE SOLUTIONS INC

Trans 2 EPA ID: OKD981588791

TRIAD TRANSPORT INC Trans 2 Name:

TSDF EPA ID: CAD008364432 Trans Name: **RHO CHEM LLC** TSDF Alt EPA ID: Not reported TSDF Alt Name: Not reported CA Waste Code: - Not reported RCRA Code: Not reported

H141 - Storage, Bulking, And/Or Transfer Off Site--No Disposal Method:

Treatment/Reovery (H010-H129) Or (H131-H135)

Quantity Tons: 0.008 Waste Quantity: 16 Quantity Unit:

Additional Code 1: Not reported Additional Code 2: Not reported Additional Code 3: Not reported Additional Code 4: Not reported Additional Code 5: Not reported

Shipment Date: 20140922 Creation Date: Not reported Receipt Date: Not reported Manifest ID: 007194062FLE MNS000110924 Trans EPA ID:

Trans Name: STERICYCLE SPECIALTY WASTE SOLUTIONS INC

Trans 2 EPA ID: OKD981588791

Trans 2 Name: TRIAD TRANSPORT INC

TSDF EPA ID: CAD008364432 **RHO CHEM LLC** Trans Name: TSDF Alt EPA ID: Not reported TSDF Alt Name: Not reported

214 - Unspecified solvent mixture CA Waste Code:

RCRA Code:

Disposal Method: H141 - Storage, Bulking, And/Or Transfer Off Site--No

Treatment/Reovery (H010-H129) Or (H131-H135)

Quantity Tons: 0.0005

Direction Distance

EDR ID Number Elevation Site Database(s) **EPA ID Number**

ALBERTSON'S # 6725 (Continued)

S109278730

Waste Quantity: 1 Quantity Unit: Р

Additional Code 1: Not reported Additional Code 2: Not reported Additional Code 3: Not reported Additional Code 4: Not reported Additional Code 5: Not reported

Shipment Date: 20140922 Creation Date: Not reported Receipt Date: Not reported Manifest ID: 007194062FLE MNS000110924 Trans EPA ID:

Trans Name: STERICYCLE SPECIALTY WASTE SOLUTIONS INC

Trans 2 EPA ID: OKD981588791

TRIAD TRANSPORT INC Trans 2 Name:

TSDF EPA ID: CAD008364432 Trans Name: **RHO CHEM LLC** TSDF Alt EPA ID: Not reported TSDF Alt Name: Not reported

CA Waste Code: 122 - Alkaline solution without metals (pH > 12.5

RCRA Code: D002

Disposal Method: H141 - Storage, Bulking, And/Or Transfer Off Site--No

Treatment/Reovery (H010-H129) Or (H131-H135)

Quantity Tons: 0.0395 Waste Quantity: 79 Quantity Unit:

Additional Code 1: Not reported Additional Code 2: Not reported Additional Code 3: Not reported Additional Code 4: Not reported Additional Code 5: Not reported

Additional Info:

Year: 2016

Gen EPA ID: CAL000384629

Shipment Date: 20151203

Creation Date: 3/25/2016 22:15:42

Receipt Date: 20151211 Manifest ID: 008634196FLE Trans EPA ID: MNS000110924

Trans Name: STERICYCLE SPECIALTY WASTE SOLUTIONS INC

Trans 2 EPA ID: CAD983649880

Trans 2 Name: PSC ENVIRONMENTAL SERVICES LP

TSDF EPA ID: CAD008364432 Trans Name: **RHO CHEM LLC** TSDF Alt EPA ID: Not reported TSDF Alt Name: Not reported

CA Waste Code: 214 - Unspecified solvent mixture

RCRA Code:

Disposal Method: H141 - Storage, Bulking, And/Or Transfer Off Site--No

Treatment/Reovery (H010-H129) Or (H131-H135)

Quantity Tons: 0.003 Waste Quantity: 6 Quantity Unit:

Additional Code 1: Not reported

Direction Distance

Elevation Site Database(s) EPA ID Number

ALBERTSON'S # 6725 (Continued)

S109278730

EDR ID Number

Additional Code 2: Not reported Additional Code 3: Not reported Additional Code 4: Not reported Additional Code 5: Not reported

Shipment Date: 20151203

Creation Date: 3/25/2016 22:15:42

 Receipt Date:
 20151211

 Manifest ID:
 008634196FLE

 Trans EPA ID:
 MNS000110924

Trans Name: STERICYCLE SPECIALTY WASTE SOLUTIONS INC

Trans 2 EPA ID: CAD983649880

Trans 2 Name: PSC ENVIRONMENTAL SERVICES LP

TSDF EPA ID: CAD008364432
Trans Name: RHO CHEM LLC
TSDF Alt EPA ID: Not reported
TSDF Alt Name: Not reported

CA Waste Code: 214 - Unspecified solvent mixture

RCRA Code: D001

Disposal Method: H141 - Storage, Bulking, And/Or Transfer Off Site--No

Treatment/Reovery (H010-H129) Or (H131-H135)

Quantity Tons:0.0005Waste Quantity:1Quantity Unit:P

Additional Code 1: Not reported Additional Code 2: Not reported Additional Code 3: Not reported Additional Code 4: Not reported Additional Code 5: Not reported

Shipment Date: 20151203

Creation Date: 3/25/2016 22:15:42

 Receipt Date:
 20151211

 Manifest ID:
 008634196FLE

 Trans EPA ID:
 MNS000110924

Trans Name: STERICYCLE SPECIALTY WASTE SOLUTIONS INC

Trans 2 EPA ID: CAD983649880

Trans 2 Name: PSC ENVIRONMENTAL SERVICES LP

TSDF EPA ID: CAD008364432
Trans Name: RHO CHEM LLC
TSDF Alt EPA ID: Not reported
TSDF Alt Name: Not reported

CA Waste Code: 131 - Aqueous solution (2 < pH < 12.5) containing reactive anions

(azide, bromate, chlorate, cyanide, fluoride, hypochlorite, nitrite,

perchlorate, and sulfide anions

RCRA Code: D001

Disposal Method: H141 - Storage, Bulking, And/Or Transfer Off Site--No

Treatment/Reovery (H010-H129) Or (H131-H135)

Quantity Tons:0.0005Waste Quantity:1Quantity Unit:P

Additional Code 1: Not reported Additional Code 2: Not reported Additional Code 3: Not reported Additional Code 4: Not reported Additional Code 5: Not reported Not reported

Direction Distance

EDR ID Number Elevation Site Database(s) **EPA ID Number**

ALBERTSON'S # 6725 (Continued)

S109278730

Shipment Date: 20151203

Creation Date: 3/25/2016 22:15:42

Receipt Date: 20151211 Manifest ID: 008634196FLE Trans EPA ID: MNS000110924

STERICYCLE SPECIALTY WASTE SOLUTIONS INC Trans Name:

Trans 2 EPA ID: CAD983649880

Trans 2 Name: PSC ENVIRONMENTAL SERVICES LP

TSDF EPA ID: CAD008364432 Trans Name: **RHO CHEM LLC** TSDF Alt EPA ID: Not reported TSDF Alt Name: Not reported

CA Waste Code: 311 - Pharmaceutical waste

RCRA Code: P001

Disposal Method: H141 - Storage, Bulking, And/Or Transfer Off Site--No

Treatment/Reovery (H010-H129) Or (H131-H135)

0.0005 Quantity Tons: Waste Quantity: Quantity Unit: Р

Additional Code 1: Not reported Additional Code 2: Not reported Additional Code 3: Not reported Additional Code 4: Not reported Additional Code 5: Not reported

Shipment Date: 20151203 Creation Date: Not reported Receipt Date: Not reported Manifest ID: 008634196FLE Trans EPA ID: MNS000110924

STERICYCLE SPECIALTY WASTE SOLUTIONS INC Trans Name:

Trans 2 EPA ID: CAD983649880

Trans 2 Name: PSC ENVIRONMENTAL SERVICES LP

TSDF EPA ID: CAD008364432 RHO CHEM LLC Trans Name: TSDF Alt EPA ID: Not reported TSDF Alt Name: Not reported

CA Waste Code: 141 - Off-specification, aged, or surplus inorganics

RCRA Code: Not reported

Disposal Method: H141 - Storage, Bulking, And/Or Transfer Off Site--No

Treatment/Reovery (H010-H129) Or (H131-H135)

Quantity Tons: 0.029 Waste Quantity: 58 Р Quantity Unit:

Additional Code 1: Not reported Additional Code 2: Not reported Additional Code 3: Not reported Additional Code 4: Not reported Additional Code 5: Not reported

Shipment Date: 20151203 Creation Date: Not reported Not reported Receipt Date: Manifest ID: 008634196FLE Trans EPA ID: MNS000110924

STERICYCLE SPECIALTY WASTE SOLUTIONS INC Trans Name:

Trans 2 EPA ID: CAD983649880

Direction Distance

EDR ID Number Elevation Site Database(s) **EPA ID Number**

ALBERTSON'S # 6725 (Continued)

S109278730

Trans 2 Name: PSC ENVIRONMENTAL SERVICES LP

TSDF EPA ID: CAD008364432 **RHO CHEM LLC** Trans Name: TSDF Alt EPA ID: Not reported TSDF Alt Name: Not reported

181 - Other inorganic solid waste Organics CA Waste Code:

RCRA Code: D009

Disposal Method: H141 - Storage, Bulking, And/Or Transfer Off Site--No

Treatment/Reovery (H010-H129) Or (H131-H135)

Quantity Tons: 0.0005 Waste Quantity: Quantity Unit: Р

Additional Code 1: Not reported Additional Code 2: Not reported Additional Code 3: Not reported Not reported Additional Code 4: Additional Code 5: Not reported

Shipment Date: 20151203 Creation Date: Not reported Receipt Date: Not reported Manifest ID: 008634196FLE Trans EPA ID: MNS000110924

Trans Name: STERICYCLE SPECIALTY WASTE SOLUTIONS INC

Trans 2 EPA ID: CAD983649880

Trans 2 Name: PSC ENVIRONMENTAL SERVICES LP

TSDF EPA ID: CAD008364432 Trans Name: **RHO CHEM LLC** TSDF Alt EPA ID: Not reported TSDF Alt Name: Not reported

141 - Off-specification, aged, or surplus inorganics CA Waste Code:

RCRA Code: Not reported

Disposal Method: H141 - Storage, Bulking, And/Or Transfer Off Site--No

Treatment/Reovery (H010-H129) Or (H131-H135)

Quantity Tons: 0.0175 Waste Quantity: 35 Quantity Unit:

Additional Code 1: Not reported Additional Code 2: Not reported Additional Code 3: Not reported Additional Code 4: Not reported Additional Code 5: Not reported

Shipment Date: 20151203 Creation Date: Not reported Receipt Date: Not reported Manifest ID: 008634196FLE Trans EPA ID: MNS000110924

Trans Name: STERICYCLE SPECIALTY WASTE SOLUTIONS INC

Trans 2 EPA ID: CAD983649880

Trans 2 Name: PSC ENVIRONMENTAL SERVICES LP

TSDF EPA ID: CAD008364432 RHO CHEM LLC Trans Name: TSDF Alt EPA ID: Not reported TSDF Alt Name: Not reported

181 - Other inorganic solid waste Organics CA Waste Code:

RCRA Code: Not reported

Direction Distance

EDR ID Number Elevation Site Database(s) **EPA ID Number**

ALBERTSON'S # 6725 (Continued)

S109278730

Disposal Method: H141 - Storage, Bulking, And/Or Transfer Off Site--No

Treatment/Reovery (H010-H129) Or (H131-H135)

0.0015 Quantity Tons: Waste Quantity: 3 Quantity Unit: Р

Additional Code 1: Not reported Additional Code 2: Not reported Additional Code 3: Not reported Additional Code 4: Not reported Additional Code 5: Not reported

Shipment Date: 20151203 Creation Date: Not reported Receipt Date: Not reported Manifest ID: 008634196FLE MNS000110924 Trans EPA ID:

Trans Name: STERICYCLE SPECIALTY WASTE SOLUTIONS INC

Trans 2 EPA ID: CAD983649880

Trans 2 Name: PSC ENVIRONMENTAL SERVICES LP

TSDF EPA ID: CAD008364432 Trans Name: **RHO CHEM LLC** TSDF Alt EPA ID: Not reported TSDF Alt Name: Not reported

CA Waste Code: 122 - Alkaline solution without metals (pH > 12.5

RCRA Code: D002

Disposal Method: H141 - Storage, Bulking, And/Or Transfer Off Site--No

Treatment/Reovery (H010-H129) Or (H131-H135)

Quantity Tons: 0.0005 Waste Quantity: Quantity Unit: Р

Additional Code 1: Not reported Additional Code 2: Not reported Additional Code 3: Not reported Additional Code 4: Not reported Additional Code 5: Not reported

Shipment Date: 20150914 Creation Date: Not reported Receipt Date: Not reported Manifest ID: 008442754FLE Trans EPA ID: MNS000110924

Trans Name: STERICYCLE SPECIALTY WASTE SOLUTIONS INC

Trans 2 EPA ID: CAD983649880

PSC ENVIRONMENTAL SERVICES LP Trans 2 Name:

TSDF EPA ID: CAD008364432 Trans Name: **RHO CHEM LLC** TSDF Alt EPA ID: Not reported TSDF Alt Name: Not reported

CA Waste Code: 141 - Off-specification, aged, or surplus inorganics

RCRA Code: Not reported

H141 - Storage, Bulking, And/Or Transfer Off Site--No Disposal Method:

Treatment/Reovery (H010-H129) Or (H131-H135)

Quantity Tons: 0.038 Waste Quantity: 76 Quantity Unit:

Additional Code 1: Not reported Additional Code 2: Not reported

Direction Distance

EDR ID Number Elevation Site Database(s) **EPA ID Number**

ALBERTSON'S # 6725 (Continued)

S109278730

Additional Code 3: Not reported Additional Code 4: Not reported Additional Code 5: Not reported

Additional Info:

2015 Year:

Gen EPA ID: CAL000384629

Shipment Date: 20151203

Creation Date: 3/25/2016 22:15:42

Receipt Date: 20151211 Manifest ID: 008634196FLE Trans EPA ID: MNS000110924

Trans Name: STERICYCLE SPECIALTY WASTE SOLUTIONS INC

Trans 2 EPA ID: CAD983649880

Trans 2 Name: PSC ENVIRONMENTAL SERVICES LP

TSDF EPA ID: CAD008364432 Trans Name: **RHO CHEM LLC** TSDF Alt EPA ID: Not reported TSDF Alt Name: Not reported

311 - Pharmaceutical waste CA Waste Code:

RCRA Code: P001

Disposal Method: H141 - Storage, Bulking, And/Or Transfer Off Site--No

Treatment/Reovery (H010-H129) Or (H131-H135)

Quantity Tons: 0.0005 Waste Quantity: Quantity Unit: Р Additional Code 1:

Not reported Additional Code 2: Not reported Additional Code 3: Not reported Additional Code 4: Not reported Additional Code 5: Not reported

Shipment Date: 20151203 Creation Date: Not reported Receipt Date: Not reported Manifest ID: 008634196FLE Trans EPA ID: MNS000110924

STERICYCLE SPECIALTY WASTE SOLUTIONS INC Trans Name:

Trans 2 EPA ID: CAD983649880

PSC ENVIRONMENTAL SERVICES LP Trans 2 Name:

TSDF EPA ID: CAD008364432 Trans Name: **RHO CHEM LLC** TSDF Alt EPA ID: Not reported TSDF Alt Name: Not reported

CA Waste Code: 122 - Alkaline solution without metals (pH > 12.5

RCRA Code: D002

H141 - Storage, Bulking, And/Or Transfer Off Site--No Disposal Method:

Treatment/Reovery (H010-H129) Or (H131-H135)

Quantity Tons: 0.0005 Waste Quantity: 1 Quantity Unit:

Additional Code 1: Not reported Additional Code 2: Not reported Additional Code 3: Not reported Additional Code 4: Not reported Additional Code 5: Not reported

Direction Distance

EDR ID Number Elevation Site Database(s) **EPA ID Number**

ALBERTSON'S # 6725 (Continued)

S109278730

Shipment Date: 20151203 Creation Date: Not reported Receipt Date: Not reported Manifest ID: 008634196FLE Trans EPA ID: MNS000110924

STERICYCLE SPECIALTY WASTE SOLUTIONS INC Trans Name:

Trans 2 EPA ID: CAD983649880

Trans 2 Name: PSC ENVIRONMENTAL SERVICES LP

TSDF EPA ID: CAD008364432 Trans Name: **RHO CHEM LLC** TSDF Alt EPA ID: Not reported TSDF Alt Name: Not reported

141 - Off-specification, aged, or surplus inorganics CA Waste Code:

RCRA Code: Not reported

Disposal Method: H141 - Storage, Bulking, And/Or Transfer Off Site--No

Treatment/Reovery (H010-H129) Or (H131-H135)

0.029 Quantity Tons: Waste Quantity: 58 Quantity Unit:

Additional Code 1: Not reported Additional Code 2: Not reported Additional Code 3: Not reported Additional Code 4: Not reported Additional Code 5: Not reported

20151203 Shipment Date: Creation Date: Not reported Receipt Date: Not reported Manifest ID: 008634196FLE Trans EPA ID: MNS000110924

STERICYCLE SPECIALTY WASTE SOLUTIONS INC Trans Name:

Trans 2 EPA ID: CAD983649880

Trans 2 Name: PSC ENVIRONMENTAL SERVICES LP

TSDF EPA ID: CAD008364432 RHO CHEM LLC Trans Name: TSDF Alt EPA ID: Not reported TSDF Alt Name: Not reported

CA Waste Code: 181 - Other inorganic solid waste Organics

RCRA Code: Not reported

Disposal Method: H141 - Storage, Bulking, And/Or Transfer Off Site--No

Treatment/Reovery (H010-H129) Or (H131-H135)

Quantity Tons: 0.0015 Waste Quantity: 3 Р Quantity Unit:

Additional Code 1: Not reported Additional Code 2: Not reported Additional Code 3: Not reported Additional Code 4: Not reported Additional Code 5: Not reported

Shipment Date: 20151203

Creation Date: 3/25/2016 22:15:42

Receipt Date: 20151211 Manifest ID: 008634196FLE Trans EPA ID: MNS000110924

STERICYCLE SPECIALTY WASTE SOLUTIONS INC Trans Name:

Trans 2 EPA ID: CAD983649880

Direction Distance

EDR ID Number Elevation Site Database(s) **EPA ID Number**

ALBERTSON'S # 6725 (Continued)

S109278730

Trans 2 Name: PSC ENVIRONMENTAL SERVICES LP

TSDF EPA ID: CAD008364432 Trans Name: **RHO CHEM LLC** TSDF Alt EPA ID: Not reported TSDF Alt Name: Not reported

131 - Aqueous solution (2 < pH < 12.5) containing reactive anions CA Waste Code:

(azide, bromate, chlorate, cyanide, fluoride, hypochlorite, nitrite,

perchlorate, and sulfide anions

RCRA Code: D001

Disposal Method: H141 - Storage, Bulking, And/Or Transfer Off Site--No

Treatment/Reovery (H010-H129) Or (H131-H135)

Quantity Tons: 0.0005 Waste Quantity: Quantity Unit: Ρ

Additional Code 1: Not reported Additional Code 2: Not reported Additional Code 3: Not reported Additional Code 4: Not reported Additional Code 5: Not reported

Shipment Date: 20151203 Creation Date: Not reported Receipt Date: Not reported Manifest ID: 008634196FLE Trans EPA ID: MNS000110924

Trans Name: STERICYCLE SPECIALTY WASTE SOLUTIONS INC

Trans 2 EPA ID: CAD983649880

Trans 2 Name: PSC ENVIRONMENTAL SERVICES LP

TSDF EPA ID: CAD008364432 **RHO CHEM LLC** Trans Name: TSDF Alt EPA ID: Not reported TSDF Alt Name: Not reported

CA Waste Code: 181 - Other inorganic solid waste Organics

RCRA Code: D009

Disposal Method: H141 - Storage, Bulking, And/Or Transfer Off Site--No

Treatment/Reovery (H010-H129) Or (H131-H135)

Quantity Tons: 0.0005 Waste Quantity: Quantity Unit: Р

Additional Code 1: Not reported Additional Code 2: Not reported Additional Code 3: Not reported Additional Code 4: Not reported Additional Code 5: Not reported

Shipment Date: 20151203

Creation Date: 3/25/2016 22:15:42

Receipt Date: 20151211 Manifest ID: 008634196FLE Trans EPA ID: MNS000110924

Trans Name: STERICYCLE SPECIALTY WASTE SOLUTIONS INC

Trans 2 EPA ID: CAD983649880

PSC ENVIRONMENTAL SERVICES LP Trans 2 Name:

TSDF EPA ID: CAD008364432 Trans Name: **RHO CHEM LLC** TSDF Alt EPA ID: Not reported TSDF Alt Name: Not reported

Direction Distance

EDR ID Number Elevation Site Database(s) **EPA ID Number**

ALBERTSON'S # 6725 (Continued)

S109278730

CA Waste Code: 214 - Unspecified solvent mixture

RCRA Code: D001

H141 - Storage, Bulking, And/Or Transfer Off Site--No Disposal Method:

Treatment/Reovery (H010-H129) Or (H131-H135)

Quantity Tons: 0.003 Waste Quantity: 6 Quantity Unit: Р

Additional Code 1: Not reported Additional Code 2: Not reported Additional Code 3: Not reported Additional Code 4: Not reported Additional Code 5: Not reported

Shipment Date: 20151203

Creation Date: 3/25/2016 22:15:42

Receipt Date: 20151211 Manifest ID: 008634196FLE Trans EPA ID: MNS000110924

Trans Name: STERICYCLE SPECIALTY WASTE SOLUTIONS INC

Trans 2 EPA ID: CAD983649880

Trans 2 Name: PSC ENVIRONMENTAL SERVICES LP

TSDF EPA ID: CAD008364432 **RHO CHEM LLC** Trans Name: TSDF Alt EPA ID: Not reported TSDF Alt Name: Not reported

214 - Unspecified solvent mixture CA Waste Code:

RCRA Code:

Disposal Method: H141 - Storage, Bulking, And/Or Transfer Off Site--No

Treatment/Reovery (H010-H129) Or (H131-H135)

Quantity Tons: 0.0005 Waste Quantity: Quantity Unit:

Additional Code 1: Not reported Additional Code 2: Not reported Additional Code 3: Not reported Additional Code 4: Not reported Additional Code 5: Not reported

20151203 Shipment Date: Creation Date: Not reported Receipt Date: Not reported Manifest ID: 008634196FLE Trans EPA ID: MNS000110924

Trans Name: STERICYCLE SPECIALTY WASTE SOLUTIONS INC

Trans 2 EPA ID: CAD983649880

PSC ENVIRONMENTAL SERVICES LP Trans 2 Name:

TSDF EPA ID: CAD008364432 Trans Name: **RHO CHEM LLC** TSDF Alt EPA ID: Not reported TSDF Alt Name: Not reported

CA Waste Code: 141 - Off-specification, aged, or surplus inorganics

RCRA Code: Not reported

H141 - Storage, Bulking, And/Or Transfer Off Site--No Disposal Method:

Treatment/Reovery (H010-H129) Or (H131-H135)

Quantity Tons: 0.0175 Waste Quantity: 35 Quantity Unit: Ρ

Direction Distance

EDR ID Number Elevation Site Database(s) **EPA ID Number**

ALBERTSON'S # 6725 (Continued)

S109278730

Additional Code 1: Not reported Not reported Additional Code 2: Additional Code 3: Not reported Additional Code 4: Not reported Additional Code 5: Not reported

20150914 Shipment Date: Creation Date: Not reported Receipt Date: Not reported Manifest ID: 008442754FLE Trans EPA ID: MNS000110924

Trans Name: STERICYCLE SPECIALTY WASTE SOLUTIONS INC

Trans 2 EPA ID: CAD983649880

Trans 2 Name: PSC ENVIRONMENTAL SERVICES LP

TSDF EPA ID: CAD008364432 Trans Name: **RHO CHEM LLC** TSDF Alt EPA ID: Not reported TSDF Alt Name: Not reported

CA Waste Code: 141 - Off-specification, aged, or surplus inorganics

RCRA Code: Not reported

Disposal Method: H141 - Storage, Bulking, And/Or Transfer Off Site--No

Treatment/Reovery (H010-H129) Or (H131-H135)

Quantity Tons: 0.0005 Waste Quantity: Quantity Unit: P

Additional Code 1: Not reported Additional Code 2: Not reported Additional Code 3: Not reported Additional Code 4: Not reported Additional Code 5: Not reported

Additional Info:

Year: 2013

CAL000384629 Gen EPA ID:

Shipment Date: 20131011 Creation Date: Not reported Receipt Date: Not reported Manifest ID: 005521754FLE Trans EPA ID: MNS000110924

STERICYCLE SPECIALTY WASTE SOLUTIONS INC Trans Name:

Trans 2 EPA ID: OKD981588791

Trans 2 Name: TRIAD TRANSPORT INC

TSDF EPA ID: INR000110197 STERICYCLE INC Trans Name: TSDF Alt EPA ID: Not reported TSDF Alt Name: Not reported

311 - Pharmaceutical waste CA Waste Code:

RCRA Code: P001

Disposal Method: H141 - Storage, Bulking, And/Or Transfer Off Site--No

Treatment/Reovery (H010-H129) Or (H131-H135)

Quantity Tons: 0.0005 Waste Quantity: Quantity Unit: Р

Additional Code 1: Not reported Additional Code 2: Not reported Additional Code 3: Not reported

Direction Distance

EDR ID Number Elevation Site Database(s) **EPA ID Number**

ALBERTSON'S # 6725 (Continued)

S109278730

Additional Code 4: Not reported Additional Code 5: Not reported

Shipment Date: 20131011

Creation Date: 3/12/2014 22:15:10 Receipt Date: 20131023 Manifest ID: 005521754FLE Trans EPA ID: MNS000110924

Trans Name: STERICYCLE SPECIALTY WASTE SOLUTIONS INC

Trans 2 EPA ID: OKD981588791

Trans 2 Name: TRIAD TRANSPORT INC

TSDF EPA ID: INR000110197 STERICYCLE INC Trans Name: TSDF Alt EPA ID: Not reported TSDF Alt Name: Not reported

311 - Pharmaceutical waste CA Waste Code:

P075 RCRA Code:

H141 - Storage, Bulking, And/Or Transfer Off Site--No Disposal Method:

Treatment/Reovery (H010-H129) Or (H131-H135)

Quantity Tons: 0.0005 Waste Quantity: Quantity Unit: Ρ Additional Code 1: P001 Additional Code 2: Not reported Additional Code 3: Not reported Additional Code 4: Not reported Additional Code 5: Not reported

Shipment Date: 20131011 Creation Date: Not reported Receipt Date: Not reported Manifest ID: 005521754FLE Trans EPA ID: MNS000110924

Trans Name: STERICYCLE SPECIALTY WASTE SOLUTIONS INC

Trans 2 EPA ID: OKD981588791

TRIAD TRANSPORT INC Trans 2 Name:

TSDF EPA ID: INR000110197 Trans Name: STERICYCLE INC TSDF Alt EPA ID: Not reported TSDF Alt Name: Not reported

CA Waste Code: 122 - Alkaline solution without metals (pH > 12.5

RCRA Code:

Disposal Method: H141 - Storage, Bulking, And/Or Transfer Off Site--No

Treatment/Reovery (H010-H129) Or (H131-H135)

Quantity Tons: 0.0115 Waste Quantity: 23 Quantity Unit: Ρ

Additional Code 1: Not reported Additional Code 2: Not reported Additional Code 3: Not reported Additional Code 4: Not reported Additional Code 5: Not reported

Shipment Date: 20131011 Creation Date: Not reported Receipt Date: Not reported Manifest ID: 005521754FLE

Direction Distance

EDR ID Number Elevation Site Database(s) **EPA ID Number**

ALBERTSON'S # 6725 (Continued)

S109278730

Trans EPA ID: MNS000110924

STERICYCLE SPECIALTY WASTE SOLUTIONS INC Trans Name:

Trans 2 EPA ID: OKD981588791

Trans 2 Name: TRIAD TRANSPORT INC

TSDF EPA ID: INR000110197 Trans Name: STERICYCLE INC TSDF Alt EPA ID: Not reported TSDF Alt Name: Not reported CA Waste Code: - Not reported RCRA Code: Not reported Disposal Method: - Not reported Quantity Tons: 0.0005 Waste Quantity: Quantity Unit: Ρ

Additional Code 1: Not reported Additional Code 2: Not reported Additional Code 3: Not reported Additional Code 4: Not reported Additional Code 5: Not reported

Shipment Date: 20131011 Creation Date: Not reported Receipt Date: Not reported Manifest ID: 005521754FLE Trans EPA ID: MNS000110924

STERICYCLE SPECIALTY WASTE SOLUTIONS INC Trans Name:

Trans 2 EPA ID: OKD981588791

Trans 2 Name: TRIAD TRANSPORT INC

TSDF EPA ID: INR000110197 Trans Name: STERICYCLE INC TSDF Alt EPA ID: Not reported TSDF Alt Name: Not reported

CA Waste Code: 141 - Off-specification, aged, or surplus inorganics

RCRA Code: Not reported Disposal Method: - Not reported Quantity Tons: 0.078 Waste Quantity: 156 Quantity Unit:

Additional Code 1: Not reported Not reported Additional Code 2: Additional Code 3: Not reported Additional Code 4: Not reported Additional Code 5: Not reported

Shipment Date: 20131011 Creation Date: Not reported Receipt Date: Not reported Manifest ID: 005521754FLE Trans EPA ID: MNS000110924

Trans Name: STERICYCLE SPECIALTY WASTE SOLUTIONS INC

Trans 2 EPA ID: OKD981588791

Trans 2 Name: TRIAD TRANSPORT INC

INR000110197 TSDF EPA ID: Trans Name: STERICYCLE INC TSDF Alt EPA ID: Not reported TSDF Alt Name: Not reported CA Waste Code: - Not reported

Direction Distance

EDR ID Number Elevation Site Database(s) **EPA ID Number**

ALBERTSON'S # 6725 (Continued)

S109278730

RCRA Code: Not reported - Not reported Disposal Method: Quantity Tons: 0.0005 Waste Quantity: Quantity Unit: Р

Additional Code 1: Not reported Additional Code 2: Not reported Additional Code 3: Not reported Additional Code 4: Not reported Additional Code 5: Not reported

Shipment Date: 20131011 Creation Date: Not reported Receipt Date: Not reported Manifest ID: 005521754FLE Trans EPA ID: MNS000110924

Trans Name: STERICYCLE SPECIALTY WASTE SOLUTIONS INC

Trans 2 EPA ID: OKD981588791

Trans 2 Name: TRIAD TRANSPORT INC

TSDF EPA ID: INR000110197 Trans Name: STERICYCLE INC TSDF Alt EPA ID: Not reported TSDF Alt Name: Not reported

CA Waste Code: 141 - Off-specification, aged, or surplus inorganics

RCRA Code: Not reported Disposal Method: - Not reported 0.144 Quantity Tons: Waste Quantity: 288 Quantity Unit:

Additional Code 1: Not reported Additional Code 2: Not reported Additional Code 3: Not reported Additional Code 4: Not reported Additional Code 5: Not reported

20131011 Shipment Date: Creation Date: Not reported Receipt Date: Not reported 005521754FLE Manifest ID: Trans EPA ID: MNS000110924

STERICYCLE SPECIALTY WASTE SOLUTIONS INC Trans Name:

Trans 2 EPA ID: OKD981588791

TRIAD TRANSPORT INC Trans 2 Name:

TSDF EPA ID: INR000110197 Trans Name: STERICYCLE INC TSDF Alt EPA ID: Not reported TSDF Alt Name: Not reported

CA Waste Code: 214 - Unspecified solvent mixture

RCRA Code:

Disposal Method: H141 - Storage, Bulking, And/Or Transfer Off Site--No Treatment/Reovery (H010-H129) Or (H131-H135)

Quantity Tons: Waste Quantity: 8 Quantity Unit:

Not reported Additional Code 1: Additional Code 2: Not reported Additional Code 3: Not reported

Direction Distance

EDR ID Number Elevation Site Database(s) **EPA ID Number**

ALBERTSON'S # 6725 (Continued)

S109278730

Additional Code 4: Not reported Additional Code 5: Not reported

Shipment Date: 20131011

Creation Date: 3/12/2014 22:15:10 Receipt Date: 20131023 Manifest ID: 005521754FLE Trans EPA ID: MNS000110924

Trans Name: STERICYCLE SPECIALTY WASTE SOLUTIONS INC

Trans 2 EPA ID: OKD981588791

Trans 2 Name: TRIAD TRANSPORT INC

TSDF EPA ID: INR000110197 Trans Name: STERICYCLE INC TSDF Alt EPA ID: Not reported TSDF Alt Name: Not reported

214 - Unspecified solvent mixture CA Waste Code:

D001 RCRA Code:

Disposal Method: H141 - Storage, Bulking, And/Or Transfer Off Site--No

Treatment/Reovery (H010-H129) Or (H131-H135)

Quantity Tons: 0.0015 Waste Quantity: 3 Quantity Unit: Ρ

Additional Code 1: Not reported Additional Code 2: Not reported Additional Code 3: Not reported Additional Code 4: Not reported Additional Code 5: Not reported

Shipment Date: 20131011

Creation Date: 3/12/2014 22:15:10

Receipt Date: 20131023 Manifest ID: 005521754FLE Trans EPA ID: MNS000110924

Trans Name: STERICYCLE SPECIALTY WASTE SOLUTIONS INC

Trans 2 EPA ID: OKD981588791

TRIAD TRANSPORT INC Trans 2 Name:

TSDF EPA ID: INR000110197 Trans Name: STERICYCLE INC TSDF Alt EPA ID: Not reported TSDF Alt Name: Not reported

CA Waste Code: 131 - Aqueous solution (2 < pH < 12.5) containing reactive anions

(azide, bromate, chlorate, cyanide, fluoride, hypochlorite, nitrite,

perchlorate, and sulfide anions

RCRA Code: D001

Disposal Method: H141 - Storage, Bulking, And/Or Transfer Off Site--No

Treatment/Reovery (H010-H129) Or (H131-H135)

Quantity Tons: 0.001 Waste Quantity: Quantity Unit:

Additional Code 1: Not reported Additional Code 2: Not reported Additional Code 3: Not reported Additional Code 4: Not reported Additional Code 5: Not reported

Additional Info:

Year: 2017

Direction Distance

EDR ID Number Elevation Site Database(s) **EPA ID Number**

ALBERTSON'S # 6725 (Continued)

S109278730

Gen EPA ID: CAL000384629

Shipment Date: 20171013

Creation Date: 7/17/2018 18:30:18 Receipt Date: 20171025

Manifest ID: 009203360FLE Trans EPA ID: MNS000110924

Trans Name: STERICYCLE SPECIALTY WASTE SOLUTIONS INC

Trans 2 EPA ID: CAR000217554

Trans 2 Name: CRUZ CONTAINERS LOGISTICS INC

TSDF EPA ID: CAD008364432 **RHO CHEM LLC** Trans Name: TSDF Alt EPA ID: Not reported TSDF Alt Name: Not reported

311 - Pharmaceutical waste CA Waste Code:

RCRA Code: D010

Disposal Method: H141 - Storage, Bulking, And/Or Transfer Off Site--No

Treatment/Reovery (H010-H129) Or (H131-H135)

Quantity Tons: 0.0005 Waste Quantity: Quantity Unit: P Additional Code 1: D007 Additional Code 2: Not reported

Additional Code 3: Not reported Additional Code 4: Not reported Additional Code 5: Not reported

Shipment Date: 20171013 Creation Date: Not reported Receipt Date: Not reported Manifest ID: 009203360FLE Trans EPA ID: MNS000110924

Trans Name: STERICYCLE SPECIALTY WASTE SOLUTIONS INC

Trans 2 EPA ID: CAR000217554

CRUZ CONTAINERS LOGISTICS INC Trans 2 Name:

TSDF EPA ID: CAD008364432 **RHO CHEM LLC** Trans Name: TSDF Alt EPA ID: Not reported TSDF Alt Name: Not reported

CA Waste Code: 331 - Off-specification, aged, or surplus organics

RCRA Code: D001

H141 - Storage, Bulking, And/Or Transfer Off Site--No Disposal Method:

Treatment/Reovery (H010-H129) Or (H131-H135)

0.0025 Quantity Tons: Waste Quantity: 5 Quantity Unit:

Additional Code 1: Not reported Additional Code 2: Not reported Additional Code 3: Not reported Additional Code 4: Not reported Additional Code 5: Not reported

Shipment Date: 20171013 Creation Date: Not reported Receipt Date: Not reported 009203360FLE Manifest ID: Trans EPA ID: MNS000110924

Direction Distance

Elevation Site Database(s) EPA ID Number

ALBERTSON'S # 6725 (Continued)

S109278730

EDR ID Number

Trans Name: STERICYCLE SPECIALTY WASTE SOLUTIONS INC

Trans 2 EPA ID: CAR000217554

Trans 2 Name: CRUZ CONTAINERS LOGISTICS INC

TSDF EPA ID: CAD008364432
Trans Name: RHO CHEM LLC
TSDF Alt EPA ID: Not reported
TSDF Alt Name: Not reported

CA Waste Code: 141 - Off-specification, aged, or surplus inorganics

RCRA Code: D002

Disposal Method: H141 - Storage, Bulking, And/Or Transfer Off Site--No

Treatment/Reovery (H010-H129) Or (H131-H135)

Quantity Tons:0.002Waste Quantity:4Quantity Unit:P

Additional Code 1: Not reported Additional Code 2: Not reported Additional Code 3: Not reported Additional Code 4: Not reported Additional Code 5: Not reported

 Shipment Date:
 20171013

 Creation Date:
 Not reported

 Receipt Date:
 Not reported

 Manifest ID:
 009203360FLE

 Trans EPA ID:
 MNS000110924

Trans Name: STERICYCLE SPECIALTY WASTE SOLUTIONS INC

Trans 2 EPA ID: CAR000217554

Trans 2 Name: CRUZ CONTAINERS LOGISTICS INC

TSDF EPA ID: CAD008364432
Trans Name: RHO CHEM LLC
TSDF Alt EPA ID: Not reported
TSDF Alt Name: Not reported

CA Waste Code: 331 - Off-specification, aged, or surplus organics

RCRA Code: Not reported

Disposal Method: H141 - Storage, Bulking, And/Or Transfer Off Site--No

Treatment/Reovery (H010-H129) Or (H131-H135)

Quantity Tons:0.017Waste Quantity:34Quantity Unit:P

Additional Code 1: Not reported Additional Code 2: Not reported Additional Code 3: Not reported Additional Code 4: Not reported Additional Code 5: Not reported Not reported

Shipment Date: 20171013

Creation Date: 7/17/2018 18:30:18

 Receipt Date:
 20171025

 Manifest ID:
 009203360FLE

 Trans EPA ID:
 MNS000110924

Trans Name: STERICYCLE SPECIALTY WASTE SOLUTIONS INC

Trans 2 EPA ID: CAR000217554

Trans 2 Name: CRUZ CONTAINERS LOGISTICS INC

TSDF EPA ID: CAD008364432
Trans Name: RHO CHEM LLC
TSDF Alt EPA ID: Not reported
TSDF Alt Name: Not reported

Direction Distance Elevation

EDR ID Number Site Database(s) **EPA ID Number**

ALBERTSON'S # 6725 (Continued)

S109278730

331 - Off-specification, aged, or surplus organics CA Waste Code:

D001 RCRA Code:

H141 - Storage, Bulking, And/Or Transfer Off Site--No Disposal Method:

Treatment/Reovery (H010-H129) Or (H131-H135)

Quantity Tons: 0.0165 Waste Quantity: 33 Quantity Unit: Р

Additional Code 1: Not reported Additional Code 2: Not reported Additional Code 3: Not reported Additional Code 4: Not reported Additional Code 5: Not reported

Shipment Date: 20171013

Creation Date: 7/17/2018 18:30:18

Receipt Date: 20171025 Manifest ID: 009203360FLE Trans EPA ID: MNS000110924

Trans Name: STERICYCLE SPECIALTY WASTE SOLUTIONS INC

Trans 2 EPA ID: CAR000217554

Trans 2 Name: CRUZ CONTAINERS LOGISTICS INC

TSDF EPA ID: CAD008364432 **RHO CHEM LLC** Trans Name: TSDF Alt EPA ID: Not reported TSDF Alt Name: Not reported

311 - Pharmaceutical waste CA Waste Code:

RCRA Code: D024

Disposal Method: H141 - Storage, Bulking, And/Or Transfer Off Site--No

Treatment/Reovery (H010-H129) Or (H131-H135)

Quantity Tons: 0.0005 Waste Quantity: Quantity Unit: Additional Code 1: D009 Additional Code 2: Not reported Additional Code 3: Not reported Additional Code 4: Not reported Additional Code 5: Not reported

Shipment Date: 20171013 Creation Date: Not reported Receipt Date: Not reported Manifest ID: 009203360FLE Trans EPA ID: MNS000110924

Trans Name: STERICYCLE SPECIALTY WASTE SOLUTIONS INC

Trans 2 EPA ID: CAR000217554

CRUZ CONTAINERS LOGISTICS INC Trans 2 Name:

TSDF EPA ID: CAD008364432 Trans Name: RHO CHEM LLC TSDF Alt EPA ID: Not reported TSDF Alt Name: Not reported

331 - Off-specification, aged, or surplus organics CA Waste Code:

RCRA Code: Not reported

H141 - Storage, Bulking, And/Or Transfer Off Site--No Disposal Method:

Treatment/Reovery (H010-H129) Or (H131-H135)

Quantity Tons: 0.0085 Waste Quantity: 17 Quantity Unit: Ρ

Direction Distance

EDR ID Number Elevation Site Database(s) **EPA ID Number**

ALBERTSON'S # 6725 (Continued)

S109278730

Additional Code 1: Not reported Not reported Additional Code 2: Additional Code 3: Not reported Additional Code 4: Not reported Additional Code 5: Not reported

Shipment Date: 20171013

Creation Date: 7/17/2018 18:30:18 Receipt Date: 20171025

Manifest ID: 009203360FLE Trans EPA ID: MNS000110924

Trans Name: STERICYCLE SPECIALTY WASTE SOLUTIONS INC

Trans 2 EPA ID: CAR000217554

Trans 2 Name: CRUZ CONTAINERS LOGISTICS INC

TSDF EPA ID: CAD008364432 Trans Name: RHO CHEM LLC TSDF Alt EPA ID: Not reported TSDF Alt Name: Not reported

CA Waste Code: 311 - Pharmaceutical waste

RCRA Code: P001

Disposal Method: H141 - Storage, Bulking, And/Or Transfer Off Site--No

Treatment/Reovery (H010-H129) Or (H131-H135)

Quantity Tons: 0.0005 Waste Quantity: Quantity Unit: Additional Code 1:

Not reported Additional Code 2: Not reported Additional Code 3: Not reported Additional Code 4: Not reported Additional Code 5: Not reported

Shipment Date: 20170719

Creation Date: 7/19/2018 18:30:21

Receipt Date: 20170726 Manifest ID: 010676115FLE Trans EPA ID: MNS000110924

STERICYCLE SPECIALTY WASTE SOLUTIONS INC Trans Name:

Trans 2 EPA ID: CAR000217000

LA CHIQUITA TRUCKING Trans 2 Name:

TSDF EPA ID: CAD008364432 Trans Name: **RHO CHEM LLC** TSDF Alt EPA ID: Not reported TSDF Alt Name: Not reported

331 - Off-specification, aged, or surplus organics CA Waste Code:

RCRA Code:

Disposal Method: H141 - Storage, Bulking, And/Or Transfer Off Site--No

Treatment/Reovery (H010-H129) Or (H131-H135)

Quantity Tons: 0.0055 Waste Quantity: 11 Quantity Unit:

Additional Code 1: Not reported Additional Code 2: Not reported Additional Code 3: Not reported Additional Code 4: Not reported Additional Code 5: Not reported

Shipment Date: 20170719

Direction Distance

Elevation Site Database(s) EPA ID Number

ALBERTSON'S # 6725 (Continued)

S109278730

EDR ID Number

Creation Date: Not reported
Receipt Date: Not reported
Manifest ID: 010676115FLE
Trans EPA ID: MNS000110924

Trans Name: STERICYCLE SPECIALTY WASTE SOLUTIONS INC

Trans 2 EPA ID: CAR000217000

Trans 2 Name: LA CHIQUITA TRUCKING

TSDF EPA ID: CAD008364432
Trans Name: RHO CHEM LLC
TSDF Alt EPA ID: Not reported
TSDF Alt Name: Not reported

CA Waste Code: 331 - Off-specification, aged, or surplus organics

RCRA Code: Not reported

Disposal Method: H141 - Storage, Bulking, And/Or Transfer Off Site--No

Treatment/Reovery (H010-H129) Or (H131-H135)

Quantity Tons: 0.051
Waste Quantity: 102
Quantity Unit: P

Additional Code 1: Not reported Additional Code 2: Not reported Additional Code 3: Not reported Additional Code 4: Not reported Additional Code 5: Not reported

CERS:

Name: ALBERTSONS #725
Address: 1459 MAIN ST
City,State,Zip: RAMONA, CA 92065

Site ID: 4039 CERS ID: 10139183

CERS Description: Chemical Storage Facilities

Violations:

Site ID: 4039

Site Name: Albertsons #725 Violation Date: 01-22-2015

Citation: 22 CCR 12 66262.34(f) - California Code of Regulations, Title 22,

Chapter 12, Section(s) 66262.34(f)

Violation Description: Failure to properly label hazardous waste accumulation containers with

the following requirements: "Hazardous Waste", name and address of the generator, physical and chemical characteristics of the Hazardous

Waste, and starting accumulation date.

Returned to compliance on 01/22/2015

Violation Notes: Returned to compliance on 01/22/2015.
Violation Division: San Diego County Department of Env Health

Violation Program: HW
Violation Source: CERS

Site ID: 4039

Site Name: Albertsons #725 Violation Date: 01-11-2017

Citation: HSC 6.95 25508(a)(1) - California Health and Safety Code, Chapter

6.95, Section(s) 25508(a)(1)

Violation Description: Failure to complete and electronically submit a site map with all

required content.

Violation Notes: Returned to compliance on 01/18/2017.
Violation Division: San Diego County Department of Env Health

Violation Program: HMRRP

Map ID MAP FINDINGS
Direction

Distance

Elevation Site Database(s) EPA ID Number

ALBERTSON'S # 6725 (Continued)

S109278730

EDR ID Number

Violation Source: CERS

Evaluation:

Eval General Type: Compliance Evaluation Inspection

Eval Date: 01-11-2017 Violations Found: Yes

Eval Type: Routine done by local agency

Eval Notes: Inspector: Griffin Donelle Inspection ID:5591700
Eval Division: San Diego County Department of Env Health

Eval Program: HMRRP Eval Source: CERS

Eval General Type: Compliance Evaluation Inspection

Eval Date: 01-22-2015

Violations Found: No

Eval Type: Routine done by local agency

Eval Notes: Inspector: Schiess Romina Inspection ID:4091272
Eval Division: San Diego County Department of Env Health

Eval Program: HMRRP Eval Source: CERS

Eval General Type: Compliance Evaluation Inspection

Eval Date: 07-25-2019

Violations Found: No

Eval Type: Routine done by local agency

Eval Notes: Inspector: Moreau Marie Inspection ID:6086645
Eval Division: San Diego County Department of Env Health

Eval Program: HMRRP Eval Source: CERS

Eval General Type: Compliance Evaluation Inspection

Eval Date: 01-11-2017

Violations Found: No

Eval Type: Routine done by local agency

Eval Notes: Inspector: Griffin Donelle Inspection ID:5591700
Eval Division: San Diego County Department of Env Health

Eval Program: HW
Eval Source: CERS

Eval General Type: Compliance Evaluation Inspection

Eval Date: 01-22-2015 Violations Found: Yes

Eval Type: Routine done by local agency

Eval Notes: Inspector: Schiess Romina Inspection ID:4091272
Eval Division: San Diego County Department of Env Health

Eval Program: HW
Eval Source: CERS

Eval General Type: Compliance Evaluation Inspection

Eval Date: 07-25-2019

Violations Found: No

Eval Type: Routine done by local agency

Eval Notes: Inspector: Moreau Marie Inspection ID:6086645
Eval Division: San Diego County Department of Env Health

Eval Program: HW
Eval Source: CERS

Map ID MAP FINDINGS
Direction

Distance Elevation

ation Site Database(s) EPA ID Number

ALBERTSON'S # 6725 (Continued)

S109278730

EDR ID Number

Coordinates:

Site ID: 4039

Facility Name: Albertsons #725

Env Int Type Code: HWG
Program ID: 10139183
Coord Name: Not reported

Ref Point Type Desc: Center of a facility or station.

Latitude: 33.038780 Longitude: -116.877100

Affiliation:

Affiliation Type Desc: Environmental Contact

Entity Name: Jill Washburn Entity Title: Not reported

Affiliation Address: PO Box 20, Dept. #81014

Affiliation City: BOISE Affiliation State: ID

Affiliation Country: Not reported
Affiliation Zip: 83726
Affiliation Phone: Not reported

Affiliation Type Desc:

Entity Name:

Entity Title:

Legal Owner

Albertsons, LLC

Not reported

Affiliation Address: PO Box 20, Dept. 81014

Affiliation City: Boise Affiliation State: MN

Affiliation Country: United States
Affiliation Zip: 83726

Affiliation Phone: (208) 395-3949

Affiliation Type Desc: **Document Preparer Entity Name:** Jill Washburn Entity Title: Not reported Affiliation Address: Not reported Affiliation City: Not reported Affiliation State: Not reported Not reported Affiliation Country: Affiliation Zip: Not reported Affiliation Phone: Not reported

Affiliation Type Desc: Facility Mailing Address
Entity Name: Mailing Address

Entity Title: Not reported

Affiliation Address: P O BOX 20, DEPT #81014

Affiliation City: BOISE Affiliation State: ID

Affiliation Country: Not reported
Affiliation Zip: 83726
Affiliation Phone: Not reported

Affiliation Type Desc:

Entity Name:

Entity Title:

Albertsons #725

Entity Title:

Not reported

Affiliation Address:

Not reported

Affiliation City:

Not reported

Direction Distance

Elevation Site Database(s) EPA ID Number

ALBERTSON'S # 6725 (Continued)

S109278730

EDR ID Number

Affiliation State: Not reported
Affiliation Country: Not reported
Affiliation Zip: Not reported
Affiliation Phone: (760) 789-0023

Affiliation Type Desc: Parent Corporation Entity Name: Albertsons Entity Title: Not reported Affiliation Address: Not reported Affiliation City: Not reported Not reported Affiliation State: Affiliation Country: Not reported Affiliation Zip: Not reported Affiliation Phone: Not reported

Affiliation Type Desc: CUPA District

Entity Name: San Diego County Env Health

Entity Title: Not reported
Affiliation Address: PO Box 129261
Affiliation City: San Diego
Affiliation State: CA

Affiliation Country: Not reported
Affiliation Zip: 92112-9261
Affiliation Phone: (858) 505-6880

Affiliation Type Desc: Identification Signer Entity Name: Jill Washburn

Entity Title: Environmental Coordinator

Affiliation Address:

Affiliation City:

Affiliation State:

Affiliation Country:

Affiliation Country:

Affiliation Zip:

Affiliation Phone:

Not reported

Not reported

Not reported

HWTS:

Name: ALBERTSON'S # 6725
Address: 1459 MAIN ST
Address 2: Not reported
City,State,Zip: RAMONA, CA 92065
EPA ID: CAL000384629

EPA ID: CAL0003846
Inactive Date: Not reported
Create Date: 04/16/2013
Last Act Date: 10/01/2019
Mailing Name: Not reported
Mailing Address: 250 E PARK

Mailing Address: 250 E PARKCENTER BLVD DEPT 81014

Mailing Address 2: Not reported

Mailing City, State, Zip: BOISE, ID 837063940
Owner Name: ALBERTSONS, LLC

Owner Address: 250 E PARKCENTER BLVD DEPT 81014

Owner Address 2: Not reported

Owner City, State, Zip:
Contact Name:
Contact Address:
BOISÉ, ID 837063940
JILL WASHBURN
PO BOX 20, DEPT. 81014

Contact Address 2: Not reported
City,State,Zip: BOISE, ID 83726

Direction Distance

Elevation Site Database(s) EPA ID Number

ALBERTSON'S # 6725 (Continued)

S109278730

S104745035

N/A

San Diego Co. HMMD

CERS HAZ WASTE

CERS

HWTS

EDR ID Number

NAICS:

EPA ID: CAL000384629 Create Date: 2013-04-16 14:01:05

NAICS Code: 45291

NAICS Description: Warehouse Clubs and Superstores

Issued EPA ID Date: 2013-04-16 14:01:05

Inactive Date: Not reported

Facility Name: ALBERTSON'S # 6725
Facility Address: 1459 MAIN ST

Facility Address 2: Not reported Facility City: RAMONA

Facility County: 37
Facility State: CA
Facility Zip: 92065

61 SUPERIOR AUTOMOTIVE

1034 B ST

1/8-1/4 RAMONA, CA 92065

0.170 mi. 900 ft.

East

Relative: HMMD SAN DIEGO:

Higher Name: SUPERIOR AUTOMOTIVE

Actual: Address: 1034 B ST

1423 ft. City, State, Zip: RAMONA, CA 92065

Permit Number: 100565 Business Type: 6HK26

EPA Id Number: CAL000254526 APN: 281-263-14-00 Last HMMD Inspection: 07/23/2012 Facility Telephone: 760-789-2800 Permit Status: OPEN Permit Expiration: 12/31/2012 Date Last Updated: 11/02/2012 Facility Owner: RANDY PARKER Facility Mailing Address: 1034 B ST

Facility Mailing Address: 1034 B ST Facility Mailing City: RAMONA Facility Mailing State: CA Facility Mailing Zip: 92065-UST Owner: Not reported Handle Regulated Hazmat: Not reported Own Or Operate UST: Not reported Subject To APSA: Not reported

Generate Haz Waste: Y

Treat Haz Waste: Not reported Generate Medical Waste: Not reported

Inventory Active Permits (not SQG Medical):
Permit Number: 100565

Update Date: 11/02/2012
Case Number: Not reported

Name: WASTE 221 WASTE OIL & MIXED OIL

Other Information: WASTE OIL
Material Waste: Waste
Hazardous Categories 1: Not reported
Hazardous Categories 2: Not reported

Direction Distance

Elevation Site Database(s) EPA ID Number

SUPERIOR AUTOMOTIVE (Continued)

S104745035

EDR ID Number

Permit Number: 100565 Update Date: 11/02/2012 Case Number: Not reported

Name: WASTE 444 USED BATTERIES

Other Information: INTERSTATE
Material Waste: Waste
Hazardous Categories 1: Not reported
Hazardous Categories 2: Not reported

Permit Number: 100565 Update Date: 11/02/2012 Case Number: Not reported

Name: WASTE 888 USED OIL FILTERS

Other Information: CRUSHED FILTERS

Material Waste: Waste
Hazardous Categories 1: Not reported
Hazardous Categories 2: Not reported

Violations Active Permits:

 Permit Number:
 100565

 Update Date:
 11/02/2012

 Inspection Date:
 04/11/2008

 Violation Code:
 6HV0225

Violation: ACCUMULATED HW>180 OR >270 DAYS

Violation Citation: Accumulated waste too long (>180 or 270 days). 66262.34(d), CFR

262.34(e)&(f), &/or 25201(a) [>90 days for AHW waste]

Activity: ACTIVE

 Permit Number:
 100565

 Update Date:
 11/02/2012

 Inspection Date:
 07/23/2012

 Violation Code:
 6HV0225

Violation: ACCUMULATED HW>180 OR >270 DAYS

Violation Citation: Accumulated waste too long (>180 or 270 days). 66262.34(d), CFR

262.34(e)&(f), &/or 25201(a) [>90 days for AHW waste]

Activity: ACTIVE

 Permit Number:
 100565

 Update Date:
 11/02/2012

 Inspection Date:
 11/02/2005

 Violation Code:
 6HV0202

Violation: WASTE CONTAINER W/O LABELS

Violation Citation: Hazardous waste containers &/or tanks are missing labels, accumulation

date and/or are improperly labeled. CCR 66262.34(a)(2);

66262.34(a)(3) & 66262.34(f)

Activity: ACTIVE

 Permit Number:
 100565

 Update Date:
 11/02/2012

 Inspection Date:
 11/02/2005

 Violation Code:
 6HV0209

Violation: WASTE ONSITE >90/180/270 DAYS

Violation Citation: Hazardous waste is stored in excess of allowable time period (90 days)

without a State permit or written variance. CCR 25201(a) &

66262.34(a)&(c)

Activity: ACTIVE

Direction Distance

EDR ID Number Elevation Site Database(s) **EPA ID Number**

SUPERIOR AUTOMOTIVE (Continued)

S104745035

Permit Number: 100565 11/02/2012 Update Date: Inspection Date: 11/02/2005 Violation Code: 6HV1002

Violation: HMBP NOT ESTABISHED/IMPLEMENTED.

Violation Citation: Hazardous materials handler has not established/implemented a business

plan. HSC 25503.5(a)

Activity: **ACTIVE**

Permit Number: 100565 Update Date: 11/02/2012 Inspection Date: 03/10/2010 Violation Code: 6HV0225

Violation: ACCUMULATED HW>180 OR >270 DAYS

Violation Citation: Accumulated waste too long (>180 or 270 days). 66262.34(d), CFR

262.34(e)&(f), &/or 25201(a) [>90 days for AHW waste]

ACTIVE Activity:

Permit Number: 100565 11/02/2012 Update Date: Inspection Date: 03/10/2010 Violation Code: 6HV0218

FILTERS:FUEL/OIL NOT LABELED OR CLOSED Violation:

Violation Citation: Failed to label &/or close drained used oil filters &/or used fuel

filters. 25250.22 and 66266.130(c)(3)

Activity: **ACTIVE**

Permit Number: 100565 Update Date: 11/02/2012 Inspection Date: 04/01/2004 Violation Code: 6HV0209

Violation: WASTE ONSITE >90/180/270 DAYS

Violation Citation: Hazardous waste is stored in excess of allowable time period (90 days)

without a State permit or written variance. CCR 25201(a) &

66262.34(a)&(c)

Activity: **ACTIVE**

SUPERIOR AUTOMOTIVE Name:

Address: 1034 B ST

City,State,Zip: RAMONA, CA 92065

Permit Number: 100565 Business Type: 6HK26 EPA Id Number: CAL000254526

APN: 281-263-14-00 Last HMMD Inspection: 07/23/2012 Facility Telephone: 760-789-2800 Permit Status: **OPEN** Permit Expiration: 12/31/2012 Date Last Updated: 11/02/2012 Facility Owner: RANDY PARKER Facility Mailing Address: 1034 B ST Facility Mailing City: **RAMONA** Facility Mailing State:

Facility Mailing Zip: 92065-UST Owner: Not reported Handle Regulated Hazmat: Not reported

Direction Distance

Elevation Site Database(s) EPA ID Number

SUPERIOR AUTOMOTIVE (Continued)

S104745035

EDR ID Number

Own Or Operate UST: Not reported Subject To APSA: Not reported

Generate Haz Waste: Y

Treat Haz Waste: Not reported Generate Medical Waste: Not reported

Inventory Active Permits (not SQG Medical):

Permit Number: 100565 Update Date: 11/02/2012 Case Number: Not reported

Name: WASTE 221 WASTE OIL & MIXED OIL

Other Information: WASTE OIL

Material Waste: Waste

Hazardous Categories 1: Not reported

Hazardous Categories 2: Not reported

Permit Number: 100565 Update Date: 11/02/2012 Case Number: Not reported

Name: WASTE 444 USED BATTERIES

Other Information: INTERSTATE
Material Waste: Waste
Hazardous Categories 1: Not reported
Hazardous Categories 2: Not reported

Permit Number: 100565 Update Date: 11/02/2012 Case Number: Not reported

Name: WASTE 888 USED OIL FILTERS

Other Information: CRUSHED FILTERS

Material Waste: Waste
Hazardous Categories 1: Not reported
Hazardous Categories 2: Not reported

Violations Active Permits:

 Permit Number:
 100565

 Update Date:
 11/02/2012

 Inspection Date:
 04/11/2008

 Violation Code:
 6HV0225

Violation: ACCUMULATED HW>180 OR >270 DAYS

Violation Citation: Accumulated waste too long (>180 or 270 days). 66262.34(d), CFR

262.34(e)&(f), &/or 25201(a) [>90 days for AHW waste]

Activity: ACTIVE

 Permit Number:
 100565

 Update Date:
 11/02/2012

 Inspection Date:
 07/23/2012

 Violation Code:
 6HV0225

Violation: ACCUMULATED HW>180 OR >270 DAYS

Violation Citation: Accumulated waste too long (>180 or 270 days). 66262.34(d), CFR

262.34(e)&(f), &/or 25201(a) [>90 days for AHW waste]

Activity: ACTIVE

 Permit Number:
 100565

 Update Date:
 11/02/2012

 Inspection Date:
 11/02/2005

 Violation Code:
 6HV0202

Direction Distance

EDR ID Number Elevation Site Database(s) **EPA ID Number**

SUPERIOR AUTOMOTIVE (Continued)

S104745035

Violation: WASTE CONTAINER W/O LABELS

Hazardous waste containers &/or tanks are missing labels, accumulation Violation Citation:

date and/or are improperly labeled. CCR 66262.34(a)(2);

66262.34(a)(3) & 66262.34(f)

Activity: **ACTIVE**

Permit Number: 100565 Update Date: 11/02/2012 Inspection Date: 11/02/2005 Violation Code: 6HV0209

WASTE ONSITE >90/180/270 DAYS Violation:

Hazardous waste is stored in excess of allowable time period (90 days) Violation Citation:

without a State permit or written variance. CCR 25201(a) &

66262.34(a)&(c)

Activity: **ACTIVE**

Permit Number: 100565 Update Date: 11/02/2012 Inspection Date: 11/02/2005 Violation Code: 6HV1002

HMBP NOT ESTABISHED/IMPLEMENTED. Violation:

Violation Citation: Hazardous materials handler has not established/implemented a business

plan. HSC 25503.5(a)

Activity: **ACTIVE**

Permit Number: 100565 Update Date: 11/02/2012 Inspection Date: 03/10/2010 Violation Code: 6HV0225

ACCUMULATED HW>180 OR >270 DAYS Violation:

Violation Citation: Accumulated waste too long (>180 or 270 days). 66262.34(d), CFR

262.34(e)&(f), &/or 25201(a) [>90 days for AHW waste]

Activity: **ACTIVE**

Permit Number: 100565 11/02/2012 Update Date: Inspection Date: 03/10/2010 Violation Code:

FILTERS:FUEL/OIL NOT LABELED OR CLOSED Violation:

Violation Citation: Failed to label &/or close drained used oil filters &/or used fuel

filters. 25250.22 and 66266.130(c)(3)

ACTIVE Activity:

Permit Number: 100565 Update Date: 11/02/2012 Inspection Date: 04/01/2004 Violation Code: 6HV0209

Violation: WASTE ONSITE >90/180/270 DAYS

Violation Citation: Hazardous waste is stored in excess of allowable time period (90 days)

without a State permit or written variance. CCR 25201(a) &

66262.34(a)&(c)

Activity: **ACTIVE**

SUPERIOR AUTOMOTIVE Name:

Address: 1034 B ST

City, State, Zip: RAMONA, CA 92065

Direction Distance

Elevation Site Database(s) EPA ID Number

SUPERIOR AUTOMOTIVE (Continued)

S104745035

EDR ID Number

Permit Number: 100565 6HK26 Business Type: EPA Id Number: CAL000254526 APN: 281-263-14-00 Last HMMD Inspection: 07/23/2012 Facility Telephone: 760-789-2800 Permit Status: **OPEN** Permit Expiration: 12/31/2012 Date Last Updated: 11/02/2012 Facility Owner: RANDY PARKER Facility Mailing Address: 1034 B ST Facility Mailing City: **RAMONA** Facility Mailing State: CA Facility Mailing Zip: 92065-

Handle Regulated Hazmat: Y

UST Owner:

Own Or Operate UST: Not reported Subject To APSA: Not reported

Generate Haz Waste: Y

Treat Haz Waste: Not reported Generate Medical Waste: Not reported

Inventory Active Permits (not SQG Medical):
Permit Number: 100565
Update Date: 11/02/2012
Case Number: Not reported

Name: WASTE 221 WASTE OIL & MIXED OIL

Not reported

Other Information: WASTE OIL
Material Waste: Waste
Hazardous Categories 1: Not reported
Hazardous Categories 2: Not reported

Permit Number: 100565
Update Date: 11/02/2012
Case Number: Not reported

Name: WASTE 444 USED BATTERIES

Other Information: INTERSTATE
Material Waste: Waste
Hazardous Categories 1: Not reported
Hazardous Categories 2: Not reported

Permit Number: 100565 Update Date: 11/02/2012 Case Number: Not reported

Name: WASTE 888 USED OIL FILTERS

Other Information: CRUSHED FILTERS

Material Waste: Waste
Hazardous Categories 1: Not reported
Hazardous Categories 2: Not reported

Violations Active Permits:

 Permit Number:
 100565

 Update Date:
 11/02/2012

 Inspection Date:
 04/11/2008

 Violation Code:
 6HV0225

Violation: ACCUMULATED HW>180 OR >270 DAYS

Violation Citation: Accumulated waste too long (>180 or 270 days). 66262.34(d), CFR

Direction Distance

Elevation Site Database(s) EPA ID Number

SUPERIOR AUTOMOTIVE (Continued)

S104745035

EDR ID Number

262.34(e)&(f), &/or 25201(a) [>90 days for AHW waste]

Activity: ACTIVE

 Permit Number:
 100565

 Update Date:
 11/02/2012

 Inspection Date:
 07/23/2012

 Violation Code:
 6HV0225

Violation: ACCUMULATED HW>180 OR >270 DAYS

Violation Citation: Accumulated waste too long (>180 or 270 days). 66262.34(d), CFR

262.34(e)&(f), &/or 25201(a) [>90 days for AHW waste]

Activity: ACTIVE

 Permit Number:
 100565

 Update Date:
 11/02/2012

 Inspection Date:
 11/02/2005

 Violation Code:
 6HV0202

Violation: WASTE CONTAINER W/O LABELS

Violation Citation: Hazardous waste containers &/or tanks are missing labels, accumulation

date and/or are improperly labeled. CCR 66262.34(a)(2);

66262.34(a)(3) & 66262.34(f)

Activity: ACTIVE

 Permit Number:
 100565

 Update Date:
 11/02/2012

 Inspection Date:
 11/02/2005

 Violation Code:
 6HV0209

Violation: WASTE ONSITE >90/180/270 DAYS

Violation Citation: Hazardous waste is stored in excess of allowable time period (90 days)

without a State permit or written variance. CCR 25201(a) &

66262.34(a)&(c)

Activity: ACTIVE

 Permit Number:
 100565

 Update Date:
 11/02/2012

 Inspection Date:
 11/02/2005

 Violation Code:
 6HV1002

Violation: HMBP NOT ESTABISHED/IMPLEMENTED.

Violation Citation: Hazardous materials handler has not established/implemented a business

plan. HSC 25503.5(a)

Activity: ACTIVE

 Permit Number:
 100565

 Update Date:
 11/02/2012

 Inspection Date:
 03/10/2010

 Violation Code:
 6HV0225

Violation: ACCUMULATED HW>180 OR >270 DAYS

Violation Citation: Accumulated waste too long (>180 or 270 days). 66262.34(d), CFR

262.34(e)&(f), &/or 25201(a) [>90 days for AHW waste]

Activity: ACTIVE

 Permit Number:
 100565

 Update Date:
 11/02/2012

 Inspection Date:
 03/10/2010

 Violation Code:
 6HV0218

Violation: FILTERS:FUEL/OIL NOT LABELED OR CLOSED

Violation Citation: Failed to label &/or close drained used oil filters &/or used fuel

filters. 25250.22 and 66266.130(c)(3)

Direction Distance

Elevation Site Database(s) EPA ID Number

SUPERIOR AUTOMOTIVE (Continued)

S104745035

EDR ID Number

Activity: ACTIVE

 Permit Number:
 100565

 Update Date:
 11/02/2012

 Inspection Date:
 04/01/2004

 Violation Code:
 6HV0209

Violation: WASTE ONSITE >90/180/270 DAYS

Violation Citation: Hazardous waste is stored in excess of allowable time period (90 days)

without a State permit or written variance. CCR 25201(a) &

66262.34(a)&(c)

Activity: ACTIVE

Name: SUPERIOR AUTOMOTIVE

Address: 1034 B ST

City, State, Zip: RAMONA, CA 92065

Permit Number: 100565 Business Type: 6HK26

EPA Id Number: CAL000254526 APN: 281-263-14-00 Last HMMD Inspection: 07/23/2012 Facility Telephone: 760-789-2800 Permit Status: **OPEN** Permit Expiration: 12/31/2012 Date Last Updated: 11/02/2012 RANDY PARKER Facility Owner: Facility Mailing Address: 1034 B ST Facility Mailing City: **RAMONA** Facility Mailing State: CA Facility Mailing Zip: 92065-UST Owner: Not reported Handle Regulated Hazmat: Not reported

Generate Haz Waste: Y

Own Or Operate UST:

Subject To APSA:

Treat Haz Waste: Not reported Generate Medical Waste: Not reported

Inventory Active Permits (not SQG Medical):
Permit Number: 100565
Update Date: 11/02/2012
Case Number: Not reported

Name: WASTE 221 WASTE OIL & MIXED OIL

Not reported

Not reported

Other Information: WASTE OIL
Material Waste: Waste
Hazardous Categories 1: Not reported
Hazardous Categories 2: Not reported

Permit Number: 100565
Update Date: 11/02/2012
Case Number: Not reported

Name: WASTE 444 USED BATTERIES

Other Information: INTERSTATE
Material Waste: Waste
Hazardous Categories 1: Not reported
Hazardous Categories 2: Not reported

Permit Number: 100565

Direction Distance

Elevation Site Database(s) EPA ID Number

SUPERIOR AUTOMOTIVE (Continued)

S104745035

EDR ID Number

Update Date: 11/02/2012
Case Number: Not reported

Name: WASTE 888 USED OIL FILTERS

Other Information: CRUSHED FILTERS

Material Waste: Waste
Hazardous Categories 1: Not reported
Hazardous Categories 2: Not reported

Violations Active Permits:

 Permit Number:
 100565

 Update Date:
 11/02/2012

 Inspection Date:
 04/11/2008

 Violation Code:
 6HV0225

Violation: ACCUMULATED HW>180 OR >270 DAYS

Violation Citation: Accumulated waste too long (>180 or 270 days). 66262.34(d), CFR

262.34(e)&(f), &/or 25201(a) [>90 days for AHW waste]

Activity: ACTIVE

 Permit Number:
 100565

 Update Date:
 11/02/2012

 Inspection Date:
 07/23/2012

 Violation Code:
 6HV0225

Violation: ACCUMULATED HW>180 OR >270 DAYS

Violation Citation: Accumulated waste too long (>180 or 270 days). 66262.34(d), CFR

262.34(e)&(f), &/or 25201(a) [>90 days for AHW waste]

Activity: ACTIVE

 Permit Number:
 100565

 Update Date:
 11/02/2012

 Inspection Date:
 11/02/2005

 Violation Code:
 6HV0202

Violation: WASTE CONTAINER W/O LABELS

Violation Citation: Hazardous waste containers &/or tanks are missing labels, accumulation

date and/or are improperly labeled. CCR 66262.34(a)(2);

66262.34(a)(3) & 66262.34(f)

Activity: ACTIVE

 Permit Number:
 100565

 Update Date:
 11/02/2012

 Inspection Date:
 11/02/2005

 Violation Code:
 6HV0209

Violation: WASTE ONSITE >90/180/270 DAYS

Violation Citation: Hazardous waste is stored in excess of allowable time period (90 days)

without a State permit or written variance. CCR 25201(a) &

66262.34(a)&(c)

Activity: ACTIVE

 Permit Number:
 100565

 Update Date:
 11/02/2012

 Inspection Date:
 11/02/2005

 Violation Code:
 6HV1002

Violation: HMBP NOT ESTABISHED/IMPLEMENTED.

Violation Citation: Hazardous materials handler has not established/implemented a business

plan. HSC 25503.5(a)

Activity: ACTIVE

Permit Number: 100565

Direction Distance

Elevation Site Database(s) EPA ID Number

SUPERIOR AUTOMOTIVE (Continued)

S104745035

EDR ID Number

Update Date: 11/02/2012 Inspection Date: 03/10/2010 Violation Code: 6HV0225

Violation: ACCUMULATED HW>180 OR >270 DAYS

Violation Citation: Accumulated waste too long (>180 or 270 days). 66262.34(d), CFR

262.34(e)&(f), &/or 25201(a) [>90 days for AHW waste]

Activity: ACTIVE

 Permit Number:
 100565

 Update Date:
 11/02/2012

 Inspection Date:
 03/10/2010

 Violation Code:
 6HV0218

Violation: FILTERS:FUEL/OIL NOT LABELED OR CLOSED

Violation Citation: Failed to label &/or close drained used oil filters &/or used fuel

filters. 25250.22 and 66266.130(c)(3)

Activity: ACTIVE

 Permit Number:
 100565

 Update Date:
 11/02/2012

 Inspection Date:
 04/01/2004

 Violation Code:
 6HV0209

Violation: WASTE ONSITE >90/180/270 DAYS

Violation Citation: Hazardous waste is stored in excess of allowable time period (90 days)

without a State permit or written variance. CCR 25201(a) &

66262.34(a)&(c)

Activity: ACTIVE

Name: SUPERIOR AUTOMOTIVE

Address: 1034 B ST

City,State,Zip: RAMONA, CA 92065 Permit Number: Not reported

Business Type: Not reported EPA Id Number: CAL000254526 APN: Not reported Last HMMD Inspection: Not reported Facility Telephone: 760-789-2800 Permit Status: Permit Renewed Permit Expiration: Not reported Date Last Updated: 01/16/2018 Facility Owner: Not reported

Facility Mailing Address: 1034 B ST, RAMONA, CA 92065

Facility Mailing City: Not reported
Facility Mailing State: Not reported
Facility Mailing Zip: Not reported

UST Owner: N

Handle Regulated Hazmat: Not reported Own Or Operate UST: Not reported Subject To APSA: Not reported

Generate Haz Waste: Y
Treat Haz Waste: N

Generate Medical Waste: Not reported

Inspection Violation:

Record ID: DEH2002-HUPFP-100565

Permit Status: Permit Renewed

Active Permit: Y

Facility Id Number: 37-000-100565

Direction Distance

Elevation Site Database(s) EPA ID Number

SUPERIOR AUTOMOTIVE (Continued)

S104745035

EDR ID Number

Program Element: Hazardous Waste Generator

Inspection Type: Routine
Inspection Number: 5759312

Return To Compliance Date: 2017-10-15T00:00:00.000

Nov: No
Violation Classification: Class II
Underground Storage Tank Id: Not reported
Container/Tank Id: Not reported

Last Update: 2019-05-06T19:01:28.000 Inspection Date: 2017-09-29T00:00:00.000

Violation Code: 3030010 Accumulated waste too long (>180 or 270 days) or (>90 days).

HSC 25201(a); 22 CCR 66262.34(d); 40 CFR 262.34(e) and (f)

Record ID: DEH2002-HUPFP-100565

Permit Status: Permit Renewed

Active Permit: Y

Facility Id Number: 37-000-100565

Program Element: Hazardous Materials Release Response Plans

Inspection Type: Routine
Inspection Number: 4092004

Return To Compliance Date: 2015-12-01T00:00:00.000

Nov: No

Violation Classification: CLASS II
Underground Storage Tank Id: Not reported
Container/Tank Id: Not reported

Last Update: 2019-05-06T19:01:28.000 Inspection Date: 2015-10-14T15:31:00.000

Violation Code: 1010002 HMBP not submitted to the CUPA in CERS. HSC 25508(a)(1)(A);

HSC 25404(e)(4); 27 CCR 15188(a), (d)

Waste and Materials:

Record ID: DEH2002-HUPFP-100565

Permit Status: Permit Renewed

Active Permit: Y

Child Record Id: DEH2016-HWAST-0093115

Trade Secret:

Hazardous Material Type: Not reported

Last Updated: 2017-04-06T19:20:27.000

Chemical Name: WASTE 221 WASTE OIL & MIXED OIL

Common Name: WASTE OIL
Case Number: Not reported

Record ID: DEH2002-HUPFP-100565

Permit Status: Permit Renewed

Active Permit: Y

Child Record Id: DEH2017-HWAST-0134269

Trade Secret: N

Hazardous Material Type: Not reported

Last Updated: 2019-05-06T19:01:28.000

Chemical Name: WASTE 221 WASTE OIL & MIXED OIL

Common Name: WASTE OIL
Case Number: Not reported

CERS HAZ WASTE:

Name: SUPERIOR AUTOMOTIVE

Direction Distance

Elevation Site Database(s) EPA ID Number

SUPERIOR AUTOMOTIVE (Continued)

S104745035

EDR ID Number

Address: 1034 B ST

City, State, Zip: RAMONA, CA 92065

Site ID: 158282 CERS ID: 10375102

CERS Description: Hazardous Waste Generator

CERS:

Name: SUPERIOR AUTOMOTIVE

Address: 1034 B ST

City, State, Zip: RAMONA, CA 92065

Site ID: 158282 CERS ID: 10375102

CERS Description: Chemical Storage Facilities

Violations:

Site ID: 158282

Site Name: SUPERIOR AUTOMOTIVE

Violation Date: 09-29-2017

Citation: 22 CCR 12 66262.34(d) - California Code of Regulations, Title 22,

Chapter 12, Section(s) 66262.34(d)

Violation Description: Failure to send hazardous waste offsite for treatment, storage, or

disposal within 180 days (or 270 days if waste is transported over 200 miles) for a generator who generates less than 1000 kilogram per month

if all of the following conditions are met: (1) The quantity of

hazardous waste accumulated onsite never exceeds 6,000 kilograms. (2) The generator complies with the requirements of 40 Code of Federal Regulations section 262.34(d), (e) and (f). (3) The generator does not hold acutely hazardous waste or extremely hazardous waste in an amount

greater than one kilogram for more than 90 days.

Violation Notes: Returned to compliance on 10/15/2017. Inspection Sequence ID:5759312

Violation Division: San Diego County Department of Env Health

Violation Program: HW
Violation Source: CERS

Site ID: 158282

Site Name: SUPERIOR AUTOMOTIVE

Violation Date: 10-14-2015

Citation: HSC 6.95 25508(d) - California Health and Safety Code, Chapter 6.95,

Section(s) 25508(d)

Violation Description: Failure to complete and/or electronically submit a business plan when

storing/handling a hazardous material at or above reportable

quantities.

Violation Notes: Returned to compliance on 12/01/2015.

Violation Division: San Diego County Department of Env Health

Violation Program: HMRRP
Violation Source: CERS

Evaluation:

Eval General Type: Compliance Evaluation Inspection

Eval Date: 09-29-2017 Violations Found: Yes

Eval Type: Routine done by local agency

Eval Notes: Inspector: Griffin Donelle Inspection ID:5759312
Eval Division: San Diego County Department of Env Health

Eval Program: HW Eval Source: CERS

Direction Distance

Elevation Site Database(s) EPA ID Number

SUPERIOR AUTOMOTIVE (Continued)

S104745035

EDR ID Number

Eval General Type: Compliance Evaluation Inspection

Eval Date: 10-14-2015 Violations Found: Yes

Eval Type: Routine done by local agency

Eval Notes: Inspector: Fitzmaurice Mark Inspection ID:4092004
Eval Division: San Diego County Department of Env Health

Eval Program: HMRRP Eval Source: CERS

Eval General Type: Compliance Evaluation Inspection

Eval Date: 09-29-2017

Violations Found: No

Eval Type: Routine done by local agency

Eval Notes: Inspector: Griffin Donelle Inspection ID:5759312
Eval Division: San Diego County Department of Env Health

Eval Program: HMRRP Eval Source: CERS

Eval General Type: Compliance Evaluation Inspection

Eval Date: 10-14-2015

Violations Found: No

Eval Type: Routine done by local agency

Eval Notes: Inspector: Fitzmaurice Mark Inspection ID:4092004
Eval Division: San Diego County Department of Env Health

Eval Program: HW
Eval Source: CERS

Coordinates:

Site ID: 158282

Facility Name: SUPERIOR AUTOMOTIVE

Env Int Type Code: HWG
Program ID: 10375102
Coord Name: Not reported

Ref Point Type Desc: Center of a facility or station.

Latitude: 33.042120 Longitude: -116.870100

Affiliation:

Affiliation Type Desc: Document Preparer

Entity Name: same Entity Title: Not reported Affiliation Address: Not reported Affiliation City: Not reported Affiliation State: Not reported Affiliation Country: Not reported Affiliation Zip: Not reported Affiliation Phone: Not reported

Affiliation Type Desc: Environmental Contact

Entity Name: Randy Parker
Entity Title: Not reported
Affiliation Address: 1034 B ST
Affiliation City: RAMONA
Affiliation State: CA

Affiliation Country: Not reported
Affiliation Zip: 92065

Direction Distance Elevation

EDR ID Number Site Database(s) **EPA ID Number**

SUPERIOR AUTOMOTIVE (Continued)

S104745035

Affiliation Phone: Not reported

Affiliation Type Desc: Legal Owner Entity Name: PARKER RANDY **Entity Title:** Not reported Affiliation Address: 1034 B ST Affiliation City: **RAMONA** Affiliation State: CA

Affiliation Country: **United States** Affiliation Zip: 92065

(760) 789-2800 Affiliation Phone:

Affiliation Type Desc: **CUPA** District

Entity Name: San Diego County Env Health

Entity Title: Not reported Affiliation Address: PO Box 129261 Affiliation City: San Diego Affiliation State: CA

Affiliation Country: Not reported 92112-9261 Affiliation Zip: Affiliation Phone: (858) 505-6880

Affiliation Type Desc: Operator Entity Name: Randy Parker Entity Title: Not reported Affiliation Address: Not reported Affiliation City: Not reported Affiliation State: Not reported Affiliation Country: Not reported Affiliation Zip: Not reported Affiliation Phone: (760) 789-2800

Affiliation Type Desc: Parent Corporation SUPERIOR AUTOMOTIVE **Entity Name:**

Entity Title: Not reported Affiliation Address: Not reported Affiliation City: Not reported Affiliation State: Not reported Affiliation Country: Not reported Affiliation Zip: Not reported Affiliation Phone: Not reported

Affiliation Type Desc: Facility Mailing Address Entity Name: Mailing Address Entity Title: Not reported Affiliation Address: 1034 B ST Affiliation City: **RAMONA** Affiliation State: CA Affiliation Country: Not reported Affiliation Zip: 92065

Affiliation Phone: Not reported

Affiliation Type Desc: Identification Signer Entity Name: Randy Parker Entity Title: Owner Affiliation Address: Not reported Affiliation City: Not reported

Direction Distance

Elevation Site Database(s) EPA ID Number

SUPERIOR AUTOMOTIVE (Continued)

S104745035

EDR ID Number

Affiliation State: Not reported
Affiliation Country: Not reported
Affiliation Zip: Not reported
Affiliation Phone: Not reported

HWTS:

Name: SUPERIOR AUTOMOTIVE

Address: 1034 B ST Address 2: Not reported RAMONA, CA 92065 City, State, Zip: EPA ID: CAL000254526 Inactive Date: 06/30/2017 Create Date: 06/24/2002 Last Act Date: 10/06/2016 Mailing Name: Not reported Mailing Address: 1034 B ST Mailing Address 2: Not reported

Mailing City, State, Zip: RAMONA, CA 920650000

Owner Name: RANDY PARKER
Owner Address: 1034 B ST
Owner Address 2: Not reported

Owner City, State, Zip: RAMONA, CA 920650000
Contact Name: RANDY PARKER OWNER

Contact Address: 1034 B ST Contact Address 2: Not reported

City, State, Zip: RAMONA, CA 920650000

NAICS:

EPA ID: CAL000254526 Create Date: 2002-06-24 14:04:50

NAICS Code: 811111

NAICS Description: General Automotive Repair Issued EPA ID Date: 2002-06-24 14:04:49 Inactive Date: 2017-06-30 00:00:00 Facility Name: SUPERIOR AUTOMOTIVE

Facility Address: 1034 B ST
Facility Address 2: Not reported
Facility City: RAMONA
Facility County: 37
Facility State: CA
Facility Zip: 92065

CLOVER LEAF TECHNOLOGIES, INC

607 BRAZOS ST STE Q

CERS HAZ WASTE S113132209

CERS N/A

1/8-1/4 RAMONA, CA 92065

0.178 mi.

P62

NW

939 ft. Site 1 of 5 in cluster P

Relative: CERS HAZ WASTE:

Higher Name: CLOVER LEAF TECHNOLOGIES, INC

 Actual:
 Address:
 607 BRAZOS ST STE Q

 1445 ft.
 City,State,Zip:
 RAMONA, CA 92065

 Site ID:
 106907

 CERS ID:
 10375399

CERS Description: Hazardous Waste Generator

Direction Distance

EDR ID Number Elevation Site Database(s) **EPA ID Number**

CLOVER LEAF TECHNOLOGIES, INC (Continued)

S113132209

Name: ORTHO-TECH, INC (RAMONA) 607 BRAZOS ST STE Q-1 Address: City,State,Zip: RAMONA, CA 92065

Site ID: 443362 CERS ID: 10592635

CERS Description: Hazardous Waste Generator

CERS:

Name: CLOVER LEAF TECHNOLOGIES, INC

Address: 607 BRAZOS ST STE Q City,State,Zip: RAMONA, CA 92065

106907 Site ID: CERS ID: 10375399

CERS Description: Chemical Storage Facilities

Evaluation:

Eval General Type: Compliance Evaluation Inspection

09-11-2018 Eval Date:

Violations Found: No

Routine done by local agency Eval Type:

Eval Notes: Inspector: Griffin Donelle Inspection ID:6006629 **Eval Division:** San Diego County Department of Env Health

Eval Program: Eval Source: **CERS**

Compliance Evaluation Inspection Eval General Type:

Eval Date: 09-26-2016

Violations Found: No

Eval Type: Routine done by local agency

Eval Notes: Inspector: Walsh Todd Inspection ID:5537819 Eval Division: San Diego County Department of Env Health

Eval Program: HW **Eval Source: CERS**

Eval General Type: Compliance Evaluation Inspection

10-29-2014 Eval Date:

Violations Found: No

Eval Type: Routine done by local agency

Inspector: Kieu Bridget Inspection ID:4095505 **Eval Notes:** San Diego County Department of Env Health **Eval Division:**

Eval Program: HW Eval Source: **CERS**

Affiliation:

Document Preparer Affiliation Type Desc: Entity Name: Tom Luckie **Entity Title:** Not reported Affiliation Address: Not reported Affiliation City: Not reported Affiliation State: Not reported Not reported Affiliation Country: Affiliation Zip: Not reported Affiliation Phone: Not reported

Affiliation Type Desc: Parent Corporation

Entity Name: CLOVER LEAF TECHNOLOGIES, INC

Entity Title: Not reported

Direction Distance

Elevation Site Database(s) **EPA ID Number**

CLOVER LEAF TECHNOLOGIES, INC (Continued)

S113132209

EDR ID Number

Affiliation Address: Not reported Affiliation City: Not reported Affiliation State: Not reported Affiliation Country: Not reported Affiliation Zip: Not reported Affiliation Phone: Not reported

Affiliation Type Desc: **CUPA District**

Entity Name: San Diego County Env Health

Entity Title: Not reported Affiliation Address: PO Box 129261 Affiliation City: San Diego Affiliation State: CA

Affiliation Country: Not reported 92112-9261 Affiliation Zip: Affiliation Phone: (858) 505-6880

Environmental Contact Affiliation Type Desc:

Entity Name: TOM LUCKIE Entity Title: Not reported

Affiliation Address: 24323 DEL AMO RD

Identification Signer

Affiliation City: RAMONA Affiliation State: CA Affiliation Country: Not reported

Affiliation Zip: 92065 Affiliation Phone: Not reported

Affiliation Type Desc:

Entity Name: Tom Luckie Entity Title: President Affiliation Address: Not reported Affiliation City: Not reported Affiliation State: Not reported Affiliation Country: Not reported Not reported Affiliation Zip: Affiliation Phone: Not reported

Affiliation Type Desc: Legal Owner TOM LUCKIE **Entity Name:** Entity Title: Not reported Affiliation Address: 24323 Del Amo Rd.

Affiliation City: Ramona Affiliation State: CA

Affiliation Country: **United States** Affiliation Zip: 92065

Affiliation Phone: (858) 602-6068

Affiliation Type Desc: **Property Owner** Entity Name: Tom Luckie Entity Title: Not reported Affiliation Address: 607 Brazos St Affiliation City: Ramona Affiliation State: CA

United States Affiliation Country: Affiliation Zip: 92065

Affiliation Phone: (858) 602-6068

Direction Distance

Elevation Site Database(s) EPA ID Number

CLOVER LEAF TECHNOLOGIES, INC (Continued)

S113132209

EDR ID Number

Affiliation Type Desc: Facility Mailing Address
Entity Name: Mailing Address
Entity Title: Not reported
Affiliation Address: 24323 DEL AMO RD

Affiliation City: RAMONA
Affiliation State: CA
Affiliation Country: Not reported
Affiliation Zip: 92065
Affiliation Phone: Not reported

Affiliation Type Desc: Operator

Entity Name: TOM J LUCKIE JR Entity Title: Not reported Affiliation Address: Not reported Affiliation City: Not reported Not reported Affiliation State: Affiliation Country: Not reported Affiliation Zip: Not reported Affiliation Phone: (858) 602-6068

Name: ORTHO-TECH, INC (RAMONA)
Address: 607 BRAZOS ST STE Q-1
City,State,Zip: RAMONA, CA 92065

Site ID: 443362 CERS ID: 10592635

CERS Description: Chemical Storage Facilities

Violations:

Site ID: 443362

Site Name: ORTHO-TECH, INC (RAMONA)

Violation Date: 09-11-2018

Citation: HSC 6.5 Multiple - California Health and Safety Code, Chapter 6.5,

Section(s) Multiple

Violation Description: Hazardous Waste Generator Program - Administration/Documentation -

General

Violation Notes: Inspection Sequence ID:6118165; Violation: HMD0131 Unified Program

Facility Permit not obtained &/or maintained for the generation of

hazardous waste. SDCC 68.905

Violation Division: San Diego County Department of Env Health

Violation Program: HW
Violation Source: CERS

Evaluation:

Eval General Type: Compliance Evaluation Inspection

Eval Date: 09-11-2018

Violations Found: Yes

Eval Type: Routine done by local agency

Eval Notes: Inspector: Griffin Donelle Inspection ID:6118165
Eval Division: San Diego County Department of Env Health

Eval Program: HW
Eval Source: CERS

Affiliation:

Affiliation Type Desc: CUPA District

Entity Name: San Diego County Env Health

Entity Title: Not reported

Direction Distance

Elevation Site Database(s) EPA ID Number

CLOVER LEAF TECHNOLOGIES, INC (Continued)

S113132209

EDR ID Number

Affiliation Address: PO Box 129261
Affiliation City: San Diego
Affiliation State: CA
Affiliation Country: Not reported
Affiliation Zip: 92112-9261
Affiliation Phone: (858) 505-6880

Affiliation Type Desc:

Entity Name:

Entity Title:

Legal Owner

Eric J. Faulkner

Not reported

Affiliation Address: 607 Brazos St Ste Q-1

Affiliation City: Ramona
Affiliation State: CA

Affiliation Country: United States
Affiliation Zip: 92065

Affiliation Phone: (858) 504-0458

Affiliation Type Desc: Operator Entity Name: Eric J. Faulkner Entity Title: Not reported Affiliation Address: Not reported Affiliation City: Not reported Affiliation State: Not reported Affiliation Country: Not reported Not reported Affiliation Zip: Affiliation Phone: (858) 504-0458

Affiliation Type Desc: **Document Preparer Entity Name:** Eric Faulkner Entity Title: Not reported Affiliation Address: Not reported Affiliation City: Not reported Affiliation State: Not reported Affiliation Country: Not reported Not reported Affiliation Zip: Affiliation Phone: Not reported

Affiliation Type Desc: Environmental Contact
Entity Name: Eric J. Faulkner
Entity Title: Not reported

Affiliation Address: 607 Brazos St Ste Q-1

Affiliation City: Ramona
Affiliation State: CA

Affiliation Country: Not reported
Affiliation Zip: 92065
Affiliation Phone: Not reported

Affiliation Type Desc: Facility Mailing Address
Entity Name: Mailing Address
Entity Title: Not reported

Affiliation Address: 607 Brazos St Ste Q-1

Affiliation City: Ramona
Affiliation State: CA
Affiliation Country: Not reported
Affiliation Zip: 92065

Affiliation Phone: Not reported

Direction Distance

EDR ID Number Elevation Site Database(s) **EPA ID Number**

CLOVER LEAF TECHNOLOGIES, INC (Continued)

S113132209

1024850784

CAL000408699

RCRA NonGen / NLR

Affiliation Type Desc: Identification Signer **Entity Name:** Eric Faulkner Entity Title: President Affiliation Address: Not reported Affiliation City: Not reported Affiliation State: Not reported Not reported Affiliation Country: Not reported Affiliation Zip: Affiliation Phone: Not reported

Affiliation Type Desc: Parent Corporation ORTHO-TECH, INC Entity Name: Entity Title: Not reported Affiliation Address: Not reported Affiliation City: Not reported Affiliation State: Not reported

Affiliation Country: Not reported Affiliation Zip: Not reported Affiliation Phone: Not reported

P63 **SOLMAR PRECISION INC** NW **607 BRAZOS ST STE U** 1/8-1/4

RAMONA, CA 92065

0.178 mi.

939 ft. Site 2 of 5 in cluster P

Relative: RCRA NonGen / NLR:

Higher Date form received by agency: 2015-07-22 00:00:00.0 SOLMAR PRECISION INC Facility name: Actual: Facility address: 607 BRAZOS ST STE U 1445 ft. RAMONA, CA 92065

CAL000408699

EPA ID: SCOTT POINDEXTER Contact:

Contact address: 607 BRAZOS ST STE U RAMONA, CA 92065

Contact country: Not reported 760-789-9040 Contact telephone:

LYNN@SOLMARPRECISION.COM Contact email:

EPA Region:

Classification: Non-Generator

Description: Handler: Non-Generators do not presently generate hazardous waste

Owner/Operator Summary:

Owner/operator name: SOLMAR PRECISION INC Owner/operator address: 607 BRAZOS ST STE U RAMONA, CA 92065

Not reported Owner/operator country: 760-789-9040 Owner/operator telephone: Owner/operator email: Not reported Owner/operator fax: Not reported Owner/operator extension: Not reported Legal status: Other Owner/Operator Type: Owner Owner/Op start date: Not reported Owner/Op end date: Not reported

Direction Distance

EDR ID Number Elevation Site Database(s) **EPA ID Number**

SOLMAR PRECISION INC (Continued)

1024850784

Owner/operator name: SCOTT POINDEXTER 607 BRAZOS ST STE U Owner/operator address:

RAMONA, CA 92065

Owner/operator country: Not reported Owner/operator telephone: 760-789-9040 Owner/operator email: Not reported Owner/operator fax: Not reported Owner/operator extension: Not reported Other Legal status: Owner/Operator Type: Operator Owner/Op start date: Not reported Owner/Op end date: Not reported

Handler Activities Summary:

U.S. importer of hazardous waste: No Mixed waste (haz. and radioactive): No Recycler of hazardous waste: No Transporter of hazardous waste: Yes Treater, storer or disposer of HW: No Underground injection activity: No On-site burner exemption: Nο Furnace exemption: No Used oil fuel burner: No Used oil processor: No User oil refiner: No Used oil fuel marketer to burner: No Used oil Specification marketer: No Used oil transfer facility: No Used oil transporter: No

Violation Status: No violations found

P64 **ORTHO TECH INC** NW **607 BRAZOS ST STE Q** 1/8-1/4 RAMONA, CA 92065

0.178 mi.

939 ft. Site 3 of 5 in cluster P

Relative: RCRA NonGen / NLR:

EPA ID:

Higher Date form received by agency: 2014-11-20 00:00:00.0 ORTHO TECH INC Facility name: Actual: 1445 ft. Facility address: 607 BRAZOS ST STE Q RAMONA, CA 92065

CAL000402414

Contact: **ERIC FAULKNER - OWNER** Contact address: 607 BRAZOS ST STE Q RAMONA, CA 92065

Contact country: Not reported 858-504-0456 Contact telephone:

Contact email: ERIC.I.FAULKNER@GMAIL.COM

EPA Region:

Classification: Non-Generator

Description: Handler: Non-Generators do not presently generate hazardous waste

Owner/Operator Summary:

ERIC FAULKNER - OWNER Owner/operator name: Owner/operator address: 607 BRAZOS ST STE Q RAMONA, CA 92065

1024847490

CAL000402414

RCRA NonGen / NLR

Direction Distance

Elevation Site Database(s) EPA ID Number

ORTHO TECH INC (Continued)

1024847490

EDR ID Number

Owner/operator country: Not reported 858-504-0456 Owner/operator telephone: Owner/operator email: Not reported Not reported Owner/operator fax: Owner/operator extension: Not reported Legal status: Other Owner/Operator Type: Operator Owner/Op start date: Not reported Owner/Op end date: Not reported

Owner/operator name: ORTHO TECH INC
Owner/operator address: 607 BRAZOS ST STE Q
RAMONA, CA 92065

Owner/operator country: Not reported Owner/operator telephone: 858-504-0458 Owner/operator email: Not reported Not reported Owner/operator fax: Owner/operator extension: Not reported Legal status: Other Owner/Operator Type: Owner Not reported Owner/Op start date: Owner/Op end date: Not reported

Handler Activities Summary:

U.S. importer of hazardous waste: No Mixed waste (haz. and radioactive): No Recycler of hazardous waste: No Transporter of hazardous waste: Yes Treater, storer or disposer of HW: No Underground injection activity: No On-site burner exemption: No Furnace exemption: No Used oil fuel burner: No Used oil processor: No User oil refiner: No Used oil fuel marketer to burner: No Used oil Specification marketer: No Used oil transfer facility: No Used oil transporter: No

Violation Status: No violations found

NW 607 BRAZOS ST 1/8-1/4 RAMONA, CA 92065

0.178 mi.

P65

939 ft. Site 4 of 5 in cluster P

Relative: RCRA NonGen / NLR:

Higher Date form received by agency: 2019-10-28 00:00:00.0

Actual: Facility name: Not reported

1445 ft. Facility address: 607 BRAZOS ST
RAMONA, CA 92065

EPA ID: CAL000450272

Contact: STEVE SMART

Contact address: 607 BRAZOS ST

RAMONA, CA 92065

Contact country: Not reported

TC6056975.2s Page 549

1025877134

CAL000450272

RCRA NonGen / NLR

Distance

Elevation Site Database(s) EPA ID Number

(Continued) 1025877134

Contact telephone: 760-654-3456

Contact email: STEVE@BILLETBADGES.COM

EPA Region: 09

Classification: Non-Generator

Description: Handler: Non-Generators do not presently generate hazardous waste

Owner/Operator Summary:

Owner/operator name: BILLET BADGES INC
Owner/operator address: 25129 KERRI LN
RAMONA, CA 92065

Owner/operator country: Not reported Owner/operator telephone: 619-818-1965 Owner/operator email: Not reported Owner/operator fax: Not reported Not reported Owner/operator extension: Legal status: Other Owner/Operator Type: Owner Owner/Op start date: Not reported Owner/Op end date: Not reported

Owner/operator name: STEVE SMART
Owner/operator address: 607 BRAZOS ST

RAMONA, CA 92065 Not reported

Owner/operator telephone: 760-654-3456 Owner/operator email: Not reported Owner/operator fax: Not reported Owner/operator extension: Not reported Legal status: Other Owner/Operator Type: Operator Not reported Owner/Op start date: Owner/Op end date: Not reported

Handler Activities Summary:

Owner/operator country:

U.S. importer of hazardous waste: No

Mixed waste (haz. and radioactive): Not reported

Recycler of hazardous waste: No Transporter of hazardous waste: No Treater, storer or disposer of HW: No Underground injection activity: No On-site burner exemption: No Furnace exemption: No Used oil fuel burner: No Used oil processor: No User oil refiner: No Used oil fuel marketer to burner: No Used oil Specification marketer: No Used oil transfer facility: No Used oil transporter: No

Violation Status: No violations found

EDR ID Number

Direction Distance

Elevation Site Database(s) **EPA ID Number**

P66 **CLOVER LEAF TECHNOLOGIES INC** RCRA NonGen / NLR 1024821899 CAL000338822

NW **607 BRAZOS ST STE Q** 1/8-1/4 **RAMONA, CA 92065**

0.178 mi.

939 ft. Site 5 of 5 in cluster P Relative: RCRA NonGen / NLR:

Higher Date form received by agency: 2008-12-12 00:00:00.0

CLOVER LEAF TECHNOLOGIES INC Facility name: Actual:

Facility address: 607 BRAZOS ST STE Q 1445 ft.

RAMONA, CA 92065-1887

EPA ID: CAL000338822 Mailing address: 24323 DEL AMO RD

RAMONA, CA 92065-4075

TOM LUCKIE JR Contact: Contact address: 24323 DEL AMO RD

RAMONA, CA 92065

Contact country: Not reported 858-602-6068 Contact telephone:

TOMLUCKIE@COX.NET Contact email:

EPA Region: 09

Classification: Non-Generator

Description: Handler: Non-Generators do not presently generate hazardous waste

Owner/Operator Summary:

CLOVER LEAF TECHNOLOGIES INC Owner/operator name:

24323 DEL AMO RD Owner/operator address: RAMONA, CA 92065

Not reported

Owner/operator country: Owner/operator telephone: 858-602-6068 Owner/operator email: Not reported Owner/operator fax: Not reported Owner/operator extension: Not reported Legal status: Other Owner/Operator Type: Owner Owner/Op start date: Not reported Owner/Op end date: Not reported

TOM LUCKIE JR Owner/operator name: Owner/operator address: 24323 DEL AMO RD RAMONA, CA 92065

Owner/operator country: Not reported Owner/operator telephone: 858-602-6068 Owner/operator email: Not reported Owner/operator fax: Not reported Owner/operator extension: Not reported Other Legal status: Owner/Operator Type: Operator Owner/Op start date: Not reported

Owner/Op end date: Not reported

Handler Activities Summary:

U.S. importer of hazardous waste: No Mixed waste (haz. and radioactive): No Recycler of hazardous waste: No Transporter of hazardous waste: Yes Treater, storer or disposer of HW: No Underground injection activity: No

EDR ID Number

Direction Distance

EDR ID Number Elevation Site Database(s) **EPA ID Number**

CLOVER LEAF TECHNOLOGIES INC (Continued)

1024821899

CAL000211676

On-site burner exemption: No Furnace exemption: No Used oil fuel burner: No Used oil processor: No User oil refiner: No Used oil fuel marketer to burner: No Used oil Specification marketer: No Used oil transfer facility: No Used oil transporter: No

Violation Status: No violations found

L67 **BASELS BODY AND FRAME** RCRA NonGen / NLR 1024799487

ENE 104 10TH ST

1/8-1/4 RAMONA, CA 92065

0.180 mi.

Site 3 of 6 in cluster L 949 ft. Relative: RCRA NonGen / NLR:

Higher Date form received by agency: 1999-09-21 00:00:00.0 BASELS BODY AND FRAME Facility name: Actual:

Facility address: 104 10TH ST 1423 ft.

RAMONA, CA 92065-0000

EPA ID: CAL000211676 JEFF BASEL Contact: Contact address:

104 10TH ST RAMONA, CA 92065

Contact country: Not reported Contact telephone: 760-788-9605

BASELSAUTO@GMAIL.COM Contact email:

EPA Region: 09

Classification: Non-Generator

Description: Handler: Non-Generators do not presently generate hazardous waste

Owner/Operator Summary:

Owner/Op end date:

Owner/operator name: JEFF BASEL Owner/operator address: 104 10TH ST

RAMONA, CA 92065

Owner/operator country: Not reported Owner/operator telephone: 760-788-9605 Owner/operator email: Not reported Owner/operator fax: Not reported Owner/operator extension: Not reported Legal status: Other Owner/Operator Type: Operator Owner/Op start date: Not reported

JEFF BASEL Owner/operator name: Owner/operator address: 104 10TH ST

RAMONA, CA 92065

Not reported

Owner/operator country: Not reported Owner/operator telephone: 760-788-9605 Owner/operator email: Not reported Owner/operator fax: Not reported Owner/operator extension: Not reported Legal status: Other Owner/Operator Type: Owner

Direction Distance

EDR ID Number Elevation Site Database(s) **EPA ID Number**

BASELS BODY AND FRAME (Continued)

1024799487

S104583217

N/A

San Diego Co. HMMD

CERS HAZ WASTE

EMI

CERS

Owner/Op start date: Not reported Owner/Op end date: Not reported

Handler Activities Summary:

U.S. importer of hazardous waste: No No Mixed waste (haz. and radioactive): Recycler of hazardous waste: No Transporter of hazardous waste: Yes Treater, storer or disposer of HW: No Underground injection activity: No On-site burner exemption: No Furnace exemption: Nο Used oil fuel burner: No Used oil processor: No User oil refiner: No Used oil fuel marketer to burner: No Used oil Specification marketer: No Used oil transfer facility: No Used oil transporter: No

Violation Status: No violations found

L68 **BASEL'S BODY & FRAME**

ENE 104 10TH ST 1/8-1/4 RAMONA, CA 92065

0.180 mi.

949 ft. Site 4 of 6 in cluster L

Relative:

Higher

HMMD SAN DIEGO:

BASEL'S BODY & FRAME Name: Address: 104 10TH ST

Actual: 1423 ft.

City, State, Zip: RAMONA, CA 92065 Permit Number: Not reported Not reported Business Type:

EPA Id Number: CAL000211676 APN: Not reported Last HMMD Inspection: Not reported 760-788-9605 Facility Telephone: Permit Status: Permit Renewed Permit Expiration: Not reported

Date Last Updated: 10/23/2017 Facility Owner: Not reported

104 10TH, RAMONA, CA 92065 Facility Mailing Address: Facility Mailing City: Not reported

Facility Mailing State: Not reported Facility Mailing Zip: Not reported UST Owner:

Handle Regulated Hazmat: Not reported Own Or Operate UST: Not reported Subject To APSA: Not reported

Generate Haz Waste: Treat Haz Waste: Ν

Generate Medical Waste: Not reported

Waste and Materials:

Record ID: DEH2002-HUPFP-133782

Permit Status: Permit Renewed

Active Permit:

Child Record Id: DEH2017-HWAST-0125601

Direction Distance

Elevation Site Database(s) EPA ID Number

BASEL'S BODY & FRAME (Continued)

S104583217

EDR ID Number

Trade Secret: N

Hazardous Material Type: Not reported

Last Updated: 2019-08-24T02:36:26.000 Chemical Name: WASTE 461 PAINT SLUDGE

Common Name: PAINT WASTE Case Number: Not reported

Record ID: DEH2002-HUPFP-133782

Permit Status: Permit Renewed

Active Permit: Y

Child Record Id: DEH2017-HWAST-0125602

Trade Secret: N

Hazardous Material Type: Not reported

Last Updated: 2019-08-24T02:36:26.000

Chemical Name: WASTE 133 AQUEOUS SOL'N W/ 10% ORG RESID

Common Name: WATER BORNE SOLUTION WASTE

Case Number: Not reported

Record ID: DEH2002-HUPFP-133782

Permit Status: Permit Renewed

Active Permit: Y

Child Record Id: DEH2017-HWAST-0125603

Trade Secret: N

Hazardous Material Type: Not reported

Last Updated: 2019-08-24T02:36:26.000
Chemical Name: paint booth filters
Common Name: paint booth filters
Case Number: Not reported

Record ID: DEH2002-HUPFP-133782

Permit Status: Permit Renewed

Active Permit: Y

Child Record Id: DEH2015-HWAST-0057391

Trade Secret: N

Hazardous Material Type: Not reported

Last Updated: 2016-08-16T02:32:07.000
Chemical Name: WASTE 461 PAINT SLUDGE

Common Name: PAINT WASTE
Case Number: Not reported

Record ID: DEH2002-HUPFP-133782

Permit Status: Permit Renewed

Active Permit: Y

Child Record Id: DEH2015-HWAST-0057392

Trade Secret: N

Hazardous Material Type: Not reported

Last Updated: 2016-08-16T02:32:07.000

Chemical Name: WASTE 133 AQUEOUS SOL'N W/ 10% ORG RESID

Common Name: WATER BORNE SOLUTION WASTE

Case Number: Not reported

Record ID: DEH2002-HUPFP-133782

Permit Status: Permit Renewed

Active Permit: Y

Child Record Id: DEH2015-HWAST-0057393

Trade Secret: N

Hazardous Material Type: Not reported

Direction Distance

Elevation Site Database(s) EPA ID Number

BASEL'S BODY & FRAME (Continued)

S104583217

EDR ID Number

Last Updated: 2016-08-16T02:32:07.000
Chemical Name: paint booth filters
Common Name: paint booth filters
Case Number: Not reported

Name: BASEL'S BODY & FRAME

Address: 104 10TH ST City,State,Zip: RAMONA, CA 92065

Permit Number: 133782 Business Type: 6HK27 EPA Id Number: CAL000211676 APN: 281-272-12-00 Last HMMD Inspection: 12/07/2011 Facility Telephone: 760-788-9605 Permit Status: **OPEN** Permit Expiration: 09/30/2013 Date Last Updated: 11/02/2012

Facility Owner: JEFFERY A BASEL

Facility Mailing Address: 104 10TH Facility Mailing City: **RAMONA** Facility Mailing State: CA Facility Mailing Zip: 92065-UST Owner: Not reported Not reported Handle Regulated Hazmat: Own Or Operate UST: Not reported Subject To APSA: Not reported

Generate Haz Waste: Y

Treat Haz Waste: Not reported Generate Medical Waste: Not reported

Inventory Active Permits (not SQG Medical):

Permit Number: 133782 Update Date: 11/02/2012 Case Number: Not reported

Name: WASTE 133 AQUEOUS SOL'N W/ 10% ORG RESID

Other Information: WATER BORNE SOLUTION WASTE

Material Waste: Waste
Hazardous Categories 1: Not reported
Hazardous Categories 2: Not reported

Permit Number: 133782 Update Date: 11/02/2012 Case Number: Not reported

Name: WASTE 461 PAINT SLUDGE

Other Information: PAINT WASTE
Material Waste: Waste
Hazardous Categories 1: Not reported
Hazardous Categories 2: Not reported

Violations Active Permits:

 Permit Number:
 133782

 Update Date:
 11/02/2012

 Inspection Date:
 12/07/2011

 Violation Code:
 6HV1017

Violation: HMBP NOT CERTIFIED ANNUALLY

Violation Citation: Business Plan not certified annually. 25505(d) & (e)(2)

Direction Distance

Elevation Site Database(s) **EPA ID Number**

BASEL'S BODY & FRAME (Continued)

S104583217

EDR ID Number

ACTIVE Activity:

Permit Number: 133782 Update Date: 11/02/2012 Inspection Date: 12/07/2011 Violation Code: 6HV1018

INVENTORY INCOMPLETE/NOT AMENDED Violation:

Violation Citation: Inventory not amended for 100% increase of hazardous material onsite

or inventory is incomplete. 25509, 25510

Activity: **ACTIVE**

BASEL'S BODY & FRAME Name:

Address: 104 10TH ST City,State,Zip: RAMONA, CA 92065

Permit Number: 133782 Business Type: 6HK27

EPA Id Number: CAL000211676 APN: 281-272-12-00 Last HMMD Inspection: 12/07/2011 Facility Telephone: 760-788-9605 Permit Status: **OPEN** Permit Expiration: 09/30/2013 Date Last Updated: 11/02/2012

Facility Owner: JEFFERY A BASEL

Facility Mailing Address: 104 10TH Facility Mailing City: **RAMONA** Facility Mailing State: CA Facility Mailing Zip: 92065-UST Owner: Not reported Handle Regulated Hazmat: Not reported Own Or Operate UST: Not reported Subject To APSA: Not reported

Generate Haz Waste:

Treat Haz Waste: Not reported Generate Medical Waste: Not reported

Inventory Active Permits (not SQG Medical): Permit Number: 133782 Update Date: 11/02/2012 Case Number: Not reported

WASTE 133 AQUEOUS SOL'N W/ 10% ORG RESID Name:

Other Information: WATER BORNE SOLUTION WASTE

Material Waste: Waste Not reported Hazardous Categories 1: Hazardous Categories 2: Not reported

Permit Number: 133782 Update Date: 11/02/2012 Case Number: Not reported

WASTE 461 PAINT SLUDGE Name:

Other Information: PAINT WASTE Material Waste: Waste Hazardous Categories 1: Not reported Hazardous Categories 2: Not reported

Violations Active Permits:

Direction Distance

EDR ID Number Elevation Site Database(s) **EPA ID Number**

BASEL'S BODY & FRAME (Continued)

S104583217

Permit Number: 133782 11/02/2012 Update Date: Inspection Date: 12/07/2011 Violation Code: 6HV1017

HMBP NOT CERTIFIED ANNUALLY Violation:

Violation Citation: Business Plan not certified annually. 25505(d) & (e)(2)

Activity: **ACTIVE**

Permit Number: 133782 Update Date: 11/02/2012 Inspection Date: 12/07/2011 Violation Code: 6HV1018

INVENTORY INCOMPLETE/NOT AMENDED Violation:

Violation Citation: Inventory not amended for 100% increase of hazardous material onsite

or inventory is incomplete. 25509, 25510

ACTIVE Activity:

CERS HAZ WASTE:

BASEL'S BODY & FRAME Name:

Address: 104 10TH ST City,State,Zip: RAMONA, CA 92065

Site ID: 97489 CERS ID: 10375201

CERS Description: Hazardous Waste Generator

EMI:

BASELS BODY AND FRAME Name:

Address: 104 10TH ST

City,State,Zip: RAMONA, CA 920650000

Year: 2000 County Code: Air Basin: SD Facility ID: 96539 Air District Name: SD SIC Code: 7532

SAN DIEGO COUNTY APCD Air District Name:

Community Health Air Pollution Info System: Not reported Consolidated Emission Reporting Rule: Not reported

Total Organic Hydrocarbon Gases Tons/Yr: 0 Reactive Organic Gases Tons/Yr: 0 Carbon Monoxide Emissions Tons/Yr: 0 NOX - Oxides of Nitrogen Tons/Yr: 0 SOX - Oxides of Sulphur Tons/Yr: 0 Particulate Matter Tons/Yr: 0 Part. Matter 10 Micrometers and Smllr Tons/Yr:0

BASELS BODY AND FRAME Name:

Address: 104 10TH ST

City,State,Zip: RAMONA, CA 920650000

Year: 2001 County Code: 37 Air Basin: SD Facility ID: 96539 Air District Name: SD SIC Code: 7532

Direction Distance

EDR ID Number Elevation Site Database(s) **EPA ID Number**

BASEL'S BODY & FRAME (Continued)

S104583217

Air District Name: SAN DIEGO COUNTY APCD

Community Health Air Pollution Info System: Not reported Consolidated Emission Reporting Rule: Not reported

Total Organic Hydrocarbon Gases Tons/Yr: Reactive Organic Gases Tons/Yr: 0 Carbon Monoxide Emissions Tons/Yr: 0 NOX - Oxides of Nitrogen Tons/Yr: 0 SOX - Oxides of Sulphur Tons/Yr: 0 Particulate Matter Tons/Yr: 0 Part. Matter 10 Micrometers and Smllr Tons/Yr:0

BASELS BODY AND FRAME Name:

Address: 104 10TH ST

City, State, Zip: RAMONA, CA 920650000

Year: 2002 County Code: 37 SD Air Basin: Facility ID: 96539 Air District Name: SD SIC Code: 7532

SAN DIEGO COUNTY APCD Air District Name:

Community Health Air Pollution Info System: Not reported Consolidated Emission Reporting Rule: Not reported

Total Organic Hydrocarbon Gases Tons/Yr: Reactive Organic Gases Tons/Yr: 0 Carbon Monoxide Emissions Tons/Yr: 0 NOX - Oxides of Nitrogen Tons/Yr: 0 SOX - Oxides of Sulphur Tons/Yr: 0 Particulate Matter Tons/Yr: 0 Part. Matter 10 Micrometers and Smllr Tons/Yr:0

Name: BASELS BODY AND FRAME

Address: 104 10TH ST

City, State, Zip: RAMONA, CA 920650000

Year: 2003 County Code: 37 Air Basin: SD Facility ID: 96539 Air District Name: SD SIC Code: 7532

Air District Name: SAN DIEGO COUNTY APCD

Community Health Air Pollution Info System: Not reported Consolidated Emission Reporting Rule: Not reported

Total Organic Hydrocarbon Gases Tons/Yr: 0 Reactive Organic Gases Tons/Yr: 0 Carbon Monoxide Emissions Tons/Yr: 0 NOX - Oxides of Nitrogen Tons/Yr: 0 SOX - Oxides of Sulphur Tons/Yr: 0 Particulate Matter Tons/Yr: 0 Part. Matter 10 Micrometers and Smllr Tons/Yr:0

Name: BASELS BODY AND FRAME

Address: 104 10TH ST

City,State,Zip: RAMONA, CA 920650000

Year: 2004 County Code: 37 Air Basin: SD

Direction Distance

EDR ID Number Elevation Site Database(s) **EPA ID Number**

BASEL'S BODY & FRAME (Continued)

S104583217

Facility ID: 96539 Air District Name: SD SIC Code: 7532

SAN DIEGO COUNTY APCD Air District Name:

Community Health Air Pollution Info System: Not reported Consolidated Emission Reporting Rule: Not reported Total Organic Hydrocarbon Gases Tons/Yr: 0.28477431 Reactive Organic Gases Tons/Yr: 0.26265 Carbon Monoxide Emissions Tons/Yr: 0 NOX - Oxides of Nitrogen Tons/Yr: 0 0 SOX - Oxides of Sulphur Tons/Yr: Particulate Matter Tons/Yr: 0 Part. Matter 10 Micrometers and Smllr Tons/Yr:0

BASELS BODY AND FRAME Name:

104 10TH ST Address:

RAMONA, CA 920650000 City, State, Zip:

Year: 2005 County Code: 37 SD Air Basin: Facility ID: 96539 Air District Name: SD SIC Code: 7532

SAN DIEGO COUNTY APCD Air District Name:

Community Health Air Pollution Info System: Not reported Not reported Consolidated Emission Reporting Rule: Total Organic Hydrocarbon Gases Tons/Yr: .28477431 Reactive Organic Gases Tons/Yr: .26265 Carbon Monoxide Emissions Tons/Yr: 0 NOX - Oxides of Nitrogen Tons/Yr: 0 SOX - Oxides of Sulphur Tons/Yr: 0 Particulate Matter Tons/Yr: 0 Part. Matter 10 Micrometers and Smllr Tons/Yr:0

BASELS BODY AND FRAME Name:

104 10TH ST Address:

RAMONA, CA 920650000 City, State, Zip:

Year: 2006 County Code: 37 Air Basin: SD Facility ID: 96539 Air District Name: SD SIC Code: 7532

SAN DIEGO COUNTY APCD Air District Name:

Community Health Air Pollution Info System: Not reported Consolidated Emission Reporting Rule: Not reported

Total Organic Hydrocarbon Gases Tons/Yr: .15 Reactive Organic Gases Tons/Yr: .14 Carbon Monoxide Emissions Tons/Yr: 0 NOX - Oxides of Nitrogen Tons/Yr: 0 SOX - Oxides of Sulphur Tons/Yr: 0 Particulate Matter Tons/Yr: Part. Matter 10 Micrometers and Smllr Tons/Yr:0

Name: BASELS BODY AND FRAME

104 10TH ST Address:

City, State, Zip: RAMONA, CA 920650000

Direction Distance

EDR ID Number Elevation Site Database(s) **EPA ID Number**

BASEL'S BODY & FRAME (Continued)

S104583217

Year: 2007 County Code: 37 Air Basin: SD Facility ID: 96539 Air District Name: SD SIC Code: 7532

Air District Name: SAN DIEGO COUNTY APCD

Community Health Air Pollution Info System: Not reported Consolidated Emission Reporting Rule: Not reported

Total Organic Hydrocarbon Gases Tons/Yr: .15 Reactive Organic Gases Tons/Yr: .14 Carbon Monoxide Emissions Tons/Yr: 0 NOX - Oxides of Nitrogen Tons/Yr: 0 SOX - Oxides of Sulphur Tons/Yr: 0 Particulate Matter Tons/Yr: Part. Matter 10 Micrometers and Smllr Tons/Yr:0

BASELS BODY AND FRAME Name:

Address: 104 10TH ST RAMONA, CA 92065 City,State,Zip:

2008 Year: County Code: 37 Air Basin: SD Facility ID: 96539 Air District Name: SD SIC Code: 7532

Air District Name: SAN DIEGO COUNTY APCD

Community Health Air Pollution Info System: Not reported Consolidated Emission Reporting Rule: Not reported

Total Organic Hydrocarbon Gases Tons/Yr: .15 Reactive Organic Gases Tons/Yr: .14 Carbon Monoxide Emissions Tons/Yr: 0 NOX - Oxides of Nitrogen Tons/Yr: 0 SOX - Oxides of Sulphur Tons/Yr: 0 Particulate Matter Tons/Yr: 0 Part. Matter 10 Micrometers and Smllr Tons/Yr:0

Name: BASELS BODY AND FRAME

Address: 104 10TH ST City, State, Zip: RAMONA, CA 92065

2009 Year: County Code: 37 Air Basin: SD Facility ID: 96539 Air District Name: SD SIC Code: 7532

Air District Name: SAN DIEGO COUNTY APCD

Community Health Air Pollution Info System: Not reported Consolidated Emission Reporting Rule: Not reported

Total Organic Hydrocarbon Gases Tons/Yr: 0.1499999999999999 Reactive Organic Gases Tons/Yr: 0.14000000000000001

Carbon Monoxide Emissions Tons/Yr: NOX - Oxides of Nitrogen Tons/Yr: 0 SOX - Oxides of Sulphur Tons/Yr: 0 Particulate Matter Tons/Yr: Part. Matter 10 Micrometers and Smllr Tons/Yr:0

Direction Distance

Elevation Site Database(s) EPA ID Number

BASEL'S BODY & FRAME (Continued)

S104583217

EDR ID Number

Name: BASELS BODY AND FRAME

Address: 104 10TH ST City,State,Zip: RAMONA, CA 92065

 Year:
 2010

 County Code:
 37

 Air Basin:
 SD

 Facility ID:
 96539

 Air District Name:
 SD

 SIC Code:
 7532

Air District Name: SAN DIEGO COUNTY APCD

Community Health Air Pollution Info System: Not reported Consolidated Emission Reporting Rule: Not reported

Carbon Monoxide Emissions Tons/Yr: 0
NOX - Oxides of Nitrogen Tons/Yr: 0
SOX - Oxides of Sulphur Tons/Yr: 0
Particulate Matter Tons/Yr: 0
Part. Matter 10 Micrometers and Smllr Tons/Yr:0

CERS:

Name: BASELS BODY AND FRAME

Address: 104 10TH ST City,State,Zip: RAMONA, CA 92065

Site ID: 453786 CERS ID: 110021320337

CERS Description: US EPA Air Emission Inventory System (EIS)

Affiliation:

Affiliation Type Desc: Environmental Contact

Entity Name: JEFF BASEL
Entity Title: Not reported
Affiliation Address: 104 10TH STREET

Affiliation City: RAMONA
Affiliation State: Not reported
Affiliation Country: Not reported
Affiliation Zip: Not reported
Affiliation Phone: Not reported

Name: BASEL'S BODY & FRAME

Address: 104 10TH ST City,State,Zip: RAMONA, CA 92065

 Site ID:
 97489

 CERS ID:
 10375201

CERS Description: Chemical Storage Facilities

Violations:

Site ID: 97489

Site Name: BASEL'S BODY & FRAME

Violation Date: 01-10-2020

Citation: HSC 6.5 Multiple - California Health and Safety Code, Chapter 6.5,

Section(s) Multiple

Violation Description: Hazardous Waste Generator Program - Operations/Maintenance - General

Violation Notes: Returned to compliance on 01/10/2020. Inspection Sequence

ID:6213421;Violation:HMD0152 Failed to report &/or update the required inventory information for hazardous waste(s) generated at the facility

in CERS. SDCC 68.904(a)(2)

Direction Distance

Elevation Site Database(s) EPA ID Number

BASEL'S BODY & FRAME (Continued)

S104583217

EDR ID Number

Violation Division: San Diego County Department of Env Health

Violation Program: HW
Violation Source: CERS

Evaluation:

Eval General Type: Compliance Evaluation Inspection

Eval Date: 07-10-2017

Violations Found: No

Eval Type: Routine done by local agency

Eval Notes: Inspector: Griffin Donelle Inspection ID:5723645
Eval Division: San Diego County Department of Env Health

Eval Program: HW
Eval Source: CERS

Eval General Type: Compliance Evaluation Inspection

Eval Date: 01-10-2020 Violations Found: Yes

Eval Type: Routine done by local agency

Eval Notes: Inspector: White Ryan Inspection ID:6213421
Eval Division: San Diego County Department of Env Health

Eval Program: HW
Eval Source: CERS

Eval General Type: Compliance Evaluation Inspection

Eval Date: 08-21-2015

Violations Found: No

Eval Type: Routine done by local agency

Eval Notes: Inspector: Fitzmaurice Mark Inspection ID:4555336
Eval Division: San Diego County Department of Env Health

Eval Program: HW
Eval Source: CERS

Coordinates:

Site ID: 97489

Facility Name: BASEL'S BODY & FRAME

Env Int Type Code: HWG
Program ID: 10375201
Coord Name: Not reported

Ref Point Type Desc: Center of a facility or station.

Latitude: 33.043770 Longitude: -116.869510

Affiliation:

Affiliation Type Desc: Environmental Contact

Entity Name:

Entity Title:

Affiliation Address:

Affiliation City:

Affiliation State:

Affiliation Country:

Affiliation Country: Not reported
Affiliation Zip: 92065
Affiliation Phone: Not reported

Affiliation Type Desc: Operator

Entity Name: JEFFERY A BASEL Entity Title: Not reported

Distance

Elevation Site Database(s) EPA ID Number

BASEL'S BODY & FRAME (Continued)

S104583217

EDR ID Number

Affiliation Address:

Affiliation City:

Affiliation State:

Affiliation Country:

Affiliation Zip:

Affiliation Phone:

Not reported

(760) 788-9605

Affiliation Type Desc: Facility Mailing Address
Entity Name: Mailing Address
Entity Title: Not reported
Affiliation Address: 104 10TH
Affiliation City: RAMONA
Affiliation State: CA

Affiliation Country: Not reported
Affiliation Zip: 92065
Affiliation Phone: Not reported

Affiliation Type Desc: Parent Corporation

Entity Name: BASEL'S BODY & FRAME

Entity Title: Not reported
Affiliation Address: Not reported
Affiliation City: Not reported
Affiliation State: Not reported
Affiliation Country: Not reported
Affiliation Zip: Not reported
Affiliation Phone: Not reported

Affiliation Type Desc: CUPA District

Entity Name: San Diego County Env Health

Entity Title: Not reported
Affiliation Address: PO Box 129261
Affiliation City: San Diego
Affiliation State: CA

Affiliation Country: Not reported
Affiliation Zip: 92112-9261
Affiliation Phone: (858) 505-6880

Affiliation Type Desc:

Entity Name:

Entity Title:

Affiliation Address:

Affiliation City:

Affiliation State:

Legal Owner

BASEL JEFFREY A

Not reported

104 10TH ST

RAMONA

CA

Affiliation Country: United States
Affiliation Zip: 92065

Affiliation Phone: (760) 788-9605

Direction Distance

954 ft.

Elevation Site Database(s) EPA ID Number

M69 CHARLIES GARAGE San Diego Co. HMMD S104752831

SSE 402 14TH ST CERS HAZ WASTE N/A

1/8-1/4 RAMONA, CA 92065 CERS 0.181 mi. HWTS

Relative: HMMD SAN DIEGO:

Site 2 of 3 in cluster M

Higher Name: CHARLIES GARAGE

 Actual:
 Address:
 402 14TH ST

 1428 ft.
 City,State,Zip:
 RAMONA, CA 92065

Permit Number:
Business Type:
EPA Id Number:
APN:
Last HMMD Inspection:
Facility Telephone:
Permit Status:
Not reported
Not reported
Not reported
Facility Telephone:
Permit Status:
Not reported
Permit Renewed

Permit Status: Permit Renew Not reported Date Last Updated: 09/07/2017

Facility Owner: 760-789-5509

Permit Renew Not reported 09/07/2017

Not reported

Facility Mailing Address: 402 14TH ST, RAMONA, CA 92065-2738

Facility Mailing City:
Facility Mailing State:
Not reported
Facility Mailing Zip:
Not reported
UST Owner:
N
Handle Regulated Hazmat:
Not reported

Own Or Operate UST: Not reported Subject To APSA: Not reported

Generate Haz Waste: Y
Treat Haz Waste: N

Generate Medical Waste: Not reported

Inspection Violation:

Record ID: DEH2002-HUPFP-131638

Permit Status: Permit Renewed

Active Permit: Y

Facility Id Number: 37-000-131638

Program Element: Hazardous Waste Generator

Inspection Type: Routine Inspection Number: 5507564

Return To Compliance Date: 2016-09-07T00:00:00.000

Nov: No
Violation Classification: Minor
Underground Storage Tank Id: Not reported
Container/Tank Id: Not reported

Last Update: 2019-09-25T00:00:00.000
Inspection Date: 2016-09-07T16:04:00.000

Violation Code: 3010002 Failed to obtain and/or maintain an active EPA ID. 22 CCR

66262.12

Waste and Materials:

Record ID: DEH2002-HUPFP-131638

Permit Status: Permit Renewed

Active Permit:

Child Record Id: DEH2018-HWAST-0167206

Trade Secret: N

Hazardous Material Type: Not reported

Last Updated: 2019-09-25T02:38:07.000

Chemical Name: WASTE 221 WASTE OIL & MIXED OIL

EDR ID Number

Direction Distance

Elevation Site Database(s) EPA ID Number

CHARLIES GARAGE (Continued)

S104752831

EDR ID Number

Common Name: WASTE OIL
Case Number: Not reported

Record ID: DEH2002-HUPFP-131638

Permit Status: Permit Renewed

Active Permit: Y

Child Record Id: DEH2018-HWAST-0167207

Trade Secret: N

Hazardous Material Type: Not reported

Last Updated: 2019-09-25T02:38:07.000

Chemical Name: WASTE 342 ORGANIC LIQUIDS W/METALS

Common Name: ANTIFREEZE Case Number: Not reported

Record ID: DEH2002-HUPFP-131638

Permit Status: Permit Renewed

Active Permit: Y

Child Record Id: DEH2016-HWAST-0094075

Trade Secret: N

Hazardous Material Type: Not reported

Last Updated: 2018-08-28T03:15:58.000

Chemical Name: WASTE 221 WASTE OIL & MIXED OIL

Common Name: WASTE OIL
Case Number: Not reported

Record ID: DEH2002-HUPFP-131638

Permit Status: Permit Renewed

Active Permit:

Child Record Id: DEH2016-HWAST-0094076

Trade Secret: N

Hazardous Material Type: Not reported

Last Updated: 2018-08-28T03:15:58.000

Chemical Name: WASTE 342 ORGANIC LIQUIDS W/METALS

Common Name: ANTIFREEZE Case Number: Not reported

Name: CHARLIES GARAGE
Address: 402 14TH ST
City,State,Zip: RAMONA, CA 92065

 Permit Number:
 131638

 Business Type:
 6HK26

 EPA Id Number:
 CAL000071089

APN: 281-210-10-00 Last HMMD Inspection: 07/23/2012 Facility Telephone: 760-789-5509 Permit Status: **OPEN** Permit Expiration: 09/30/2013 Date Last Updated: 11/02/2012 Facility Owner: CHARLIE BIGNELL Facility Mailing Address: 402 14TH ST

Facility Mailing City: RAMONA
Facility Mailing State: CA
Facility Mailing Zip: 92065-2738
UST Owner: Not reported
Handle Regulated Hazmat: Not reported
Own Or Operate UST: Not reported

Direction Distance

Elevation Site Database(s) EPA ID Number

CHARLIES GARAGE (Continued)

S104752831

EDR ID Number

Subject To APSA: Not reported

Generate Haz Waste: Y

Treat Haz Waste: Not reported Generate Medical Waste: Not reported

Inventory Active Permits (not SQG Medical):
Permit Number: 131638
Update Date: 11/02/2012
Case Number: 7440-37-1

Name: ARGON-CARBON DIOXIDE, COMPRESSED GAS

Other Information: Not reported Material Waste: Material Hazardous Categories 1: ACUTE Hazardous Categories 2: Not reported

Permit Number: 131638 Update Date: 11/02/2012 Case Number: Not reported

Name: WASTE 135 UNSPECIFIED AQUEOUS SOL'N

Other Information: SK COLD PARTS WASHER

Material Waste: Waste
Hazardous Categories 1: Not reported
Hazardous Categories 2: Not reported

Permit Number: 131638 Update Date: 11/02/2012 Case Number: Not reported

Name: WASTE 221 WASTE OIL & MIXED OIL

Other Information: WASTE OIL
Material Waste: Waste
Hazardous Categories 1: Not reported
Hazardous Categories 2: Not reported

Permit Number: 131638 Update Date: 11/02/2012 Case Number: Not reported

Name: WASTE 342 ORGANIC LIQUIDS W/METALS

Other Information:
Material Waste:
Hazardous Categories 1:
Hazardous Categories 2:
Not reported
Not reported

Permit Number: 131638 Update Date: 11/02/2012 Case Number: Not reported

Name: WASTE 444 USED BATTERIES
Other Information: INTERSTATE/ AC DELCO/NAPA

Material Waste: Waste
Hazardous Categories 1: Not reported
Hazardous Categories 2: Not reported

Permit Number: 131638 Update Date: 11/02/2012 Case Number: Not reported

Name: WASTE 888 USED OIL FILTERS

Other Information: SPENT OIL FILTERS

Material Waste: Waste
Hazardous Categories 1: Not reported

Direction Distance

Elevation Site Database(s) EPA ID Number

CHARLIES GARAGE (Continued)

S104752831

EDR ID Number

Hazardous Categories 2: Not reported

Violations Active Permits:

 Permit Number:
 131638

 Update Date:
 11/02/2012

 Inspection Date:
 12/12/2006

 Violation Code:
 6HV0228

Violation: CONTAINER NOT KEPT CLOSED

Violation Citation: Failed to keep container closed. CFR 265.173

Activity: ACTIVE

CERS HAZ WASTE:

Name: CHARLIES GARAGE
Address: 402 14TH ST
City, State, Zip: RAMONA, CA 92065

Site ID: 18026 CERS ID: 10375075

CERS Description: Hazardous Waste Generator

CERS:

Name: CHARLIES GARAGE
Address: 402 14TH ST
City,State,Zip: RAMONA, CA 92065

Site ID: 18026 CERS ID: 10375075

CERS Description: Chemical Storage Facilities

Violations:

Site ID: 18026

Site Name: CHARLIES GARAGE

Violation Date: 09-07-2016

Citation: 22 CCR 12 66262.12 - California Code of Regulations, Title 22, Chapter

12, Section(s) 66262.12

Violation Description: Failure to obtain an Identification Number prior to treating, storing,

disposing of, transporting or offering for transportation any

hazardous waste.

Violation Notes: Returned to compliance on 09/07/2016.
Violation Division: San Diego County Department of Env Health

Violation Program: HW
Violation Source: CERS

Evaluation:

Eval General Type: Compliance Evaluation Inspection

Eval Date: 08-28-2018

Violations Found: No

Eval Type: Routine done by local agency

Eval Notes: Inspector: Griffin Donelle Inspection ID:5993639
Eval Division: San Diego County Department of Env Health

Eval Program: HMRRP Eval Source: CERS

Eval General Type: Compliance Evaluation Inspection

Eval Date: 08-28-2018

Violations Found: No

Eval Type: Routine done by local agency

Direction Distance

Elevation Site Database(s) EPA ID Number

CHARLIES GARAGE (Continued)

S104752831

EDR ID Number

Eval Notes: Inspector: Griffin Donelle Inspection ID:5993639
Eval Division: San Diego County Department of Env Health

Eval Program: HW
Eval Source: CERS

Eval General Type: Compliance Evaluation Inspection

Eval Date: 09-07-2016

Violations Found: No

Eval Type: Routine done by local agency

Eval Notes: Inspector: Walsh Todd Inspection ID:5507564
Eval Division: San Diego County Department of Env Health

Eval Program: HMRRP
Eval Source: CERS

Eval General Type: Compliance Evaluation Inspection

Eval Date: 09-07-2016 Violations Found: Yes

Eval Type: Routine done by local agency

Eval Notes: Inspector: Walsh Todd Inspection ID:5507564
Eval Division: San Diego County Department of Env Health

Eval Program: HW
Eval Source: CERS

Eval General Type: Compliance Evaluation Inspection

Eval Date: 09-10-2014

Violations Found: No

Eval Type: Routine done by local agency

Eval Notes: Inspector: Kieu Bridget Inspection ID:4092543
Eval Division: San Diego County Department of Env Health

Eval Program: HMRRP Eval Source: CERS

Eval General Type: Compliance Evaluation Inspection

Eval Date: 09-10-2014

Violations Found: No

Eval Type: Routine done by local agency

Eval Notes: Inspector: Kieu Bridget Inspection ID:4092543
Eval Division: San Diego County Department of Env Health

Eval Program: HW
Eval Source: CERS

Coordinates:

Site ID: 18026

Facility Name: CHARLIES GARAGE

Env Int Type Code: HWG
Program ID: 10375075
Coord Name: Not reported

Ref Point Type Desc: Center of a facility or station.

Latitude: 33.037510 Longitude: -116.873760

Affiliation:

Affiliation Type Desc: CUPA District

Entity Name: San Diego County Env Health

Entity Title: Not reported
Affiliation Address: PO Box 129261

Direction Distance

Elevation Site Database(s) EPA ID Number

CHARLIES GARAGE (Continued)

S104752831

EDR ID Number

Affiliation City: San Diego
Affiliation State: CA
Affiliation Country: Not reported
Affiliation Zip: 92112-9261
Affiliation Phone: (858) 505-6880

Affiliation Type Desc:

Entity Name:

CHARLIE BIGNELL

Entity Title:

Not reported

Affiliation Address:

402 14TH ST

Affiliation City:

RAMONA

Affiliation State:

CA

Affiliation Country: United States
Affiliation Zip: 92065

Affiliation Phone: (760) 789-5509

Affiliation Type Desc: Parent Corporation
Entity Name: CHARLIES GARAGE

Entity Title: Not reported
Affiliation Address: Not reported
Affiliation City: Not reported
Affiliation State: Not reported
Affiliation Country: Not reported
Affiliation Zip: Not reported
Affiliation Phone: Not reported

Affiliation Type Desc: Facility Mailing Address
Entity Name: Mailing Address

Entity Title: Not reported
Affiliation Address: 402 14TH ST
Affiliation City: RAMONA
Affiliation State: CA

Affiliation Country: Not reported Affiliation Zip: 92065-2738
Affiliation Phone: Not reported

Affiliation Type Desc:
Entity Name:
Entity Title:
Affiliation Address:
Affiliation City:
Environmental Contact
CHARLIE BIGNELL
Not reported
402 14TH ST
RAMONA

Affiliation State: CA

Affiliation Country: Not reported
Affiliation Zip: 92065
Affiliation Phone: Not reported

Affiliation Type Desc: Operator

Entity Name: CHARLIE BIGNELL

Entity Title: Not reported
Affiliation Address: Not reported
Affiliation City: Not reported
Affiliation State: Not reported
Affiliation Country: Not reported
Affiliation Zip: Not reported
Affiliation Phone: (760) 789-5509

Direction Distance

EDR ID Number Elevation Site Database(s) **EPA ID Number**

CHARLIES GARAGE (Continued)

S104752831

1024789784

CAL000071089

RCRA NonGen / NLR

HWTS:

CHARLIES GARAGE Name: Address: 402 14TH ST Address 2: Not reported

City, State, Zip: RAMONA, CA 920650000

EPA ID: CAL000076005 06/30/1996 Inactive Date: Create Date: 06/18/1992 Last Act Date: 08/19/1999 Mailing Name: Not reported Mailing Address: 402 14TH ST Not reported Mailing Address 2:

Mailing City, State, Zip: RAMONA, CA 920650000 **CHARLIES GARAGE** Owner Name: Owner Address: 402 14TH ST

Owner Address 2: Not reported

Owner City, State, Zip: RAMONA, CA 920650000 Contact Name: **DEACT PER VQ96L** Contact Address: 402 14TH ST Contact Address 2: Not reported

RAMONA, CA 920650000 City,State,Zip:

M70 **CHARLIES GARAGE** SSE 402 14TH AT

1/8-1/4 RAMONA, CA 92065

0.181 mi.

954 ft. Site 3 of 3 in cluster M

Relative: RCRA NonGen / NLR: Higher

Date form received by agency: 1993-07-30 00:00:00.0 Facility name: **CHARLIES GARAGE** Actual: 402 14TH AT 1428 ft.

Facility address:

RAMONA, CA 92065-0000 CAL000071089

EPA ID: Mailing address: 402 14TH ST

RAMONA, CA 92065-2738

CHARLIE BIGNELL Contact:

Contact address: 402 14TH ST

RAMONA, CA 92065-2738 Contact country: Not reported

Contact telephone: 760-789-5509

BIGNELLCHARLIE@YAHOO.COM Contact email:

EPA Region: 09

Classification: Non-Generator

Description: Handler: Non-Generators do not presently generate hazardous waste

Owner/Operator Summary:

CHARLIE BIGNELL Owner/operator name: Owner/operator address: 402 14TH ST

RAMONA, CA 92065

Owner/operator country: Not reported Owner/operator telephone: 760-789-5509 Owner/operator email: Not reported Owner/operator fax: Not reported Owner/operator extension: Not reported Legal status: Other Owner/Operator Type: Owner

Map ID MAP FINDINGS Direction

Distance

Elevation Site Database(s) **EPA ID Number**

CHARLIES GARAGE (Continued)

1024789784

EDR ID Number

Owner/Op start date: Not reported Not reported Owner/Op end date:

CHARLIE BIGNELL Owner/operator name: Owner/operator address: 402 14TH ST

RAMONA, CA 92065

Owner/operator country: Not reported Owner/operator telephone: 760-789-5509 Owner/operator email: Not reported Owner/operator fax: Not reported Owner/operator extension: Not reported Legal status: Other Owner/Operator Type: Operator Owner/Op start date: Not reported Owner/Op end date: Not reported

Handler Activities Summary:

U.S. importer of hazardous waste: No Mixed waste (haz. and radioactive): No Recycler of hazardous waste: No Transporter of hazardous waste: Yes Treater, storer or disposer of HW: No Underground injection activity: No On-site burner exemption: No Furnace exemption: No Used oil fuel burner: No Used oil processor: No User oil refiner: No Used oil fuel marketer to burner: No Used oil Specification marketer: No Used oil transfer facility: Nο Used oil transporter: No

Violation Status: No violations found

RBS TOWING, INC/DBA RBS TOWING

RCRA NonGen / NLR 1024869003 CAL000437612

NNW 1148 OLIVE STREET 1/8-1/4 RAMONA, CA 92065 0.183 mi. 964 ft.

71

Relative: RCRA NonGen / NLR:

Higher Date form received by agency: 2018-07-19 00:00:00.0

RBS TOWING, INC/DBA RBS TOWING Facility name: Actual:

Facility address: 1148 OLIVE STREET 1484 ft. RAMONA, CA 92065

EPA ID: CAL000437612 Mailing address: 543 MAIN STREET RAMONA, CA 92065

Contact: FRANK LEVY Contact address: **543 MAIN STREET** RAMONA, CA 92065

Not reported Contact country: Contact telephone: 619-990-9495

Contact email: FRANK.LEVY@FIXAUTO.COM

EPA Region: 09

Classification: Non-Generator

Handler: Non-Generators do not presently generate hazardous waste Description:

Direction Distance

EDR ID Number Elevation Site Database(s) **EPA ID Number**

RBS TOWING, INC/DBA RBS TOWING (Continued)

1024869003

Owner/Operator Summary:

RBS TOWING, INC. Owner/operator name: Owner/operator address: **543 MAIN STREET** RAMONA, CA 92065

Owner/operator country: Not reported Owner/operator telephone: 760-789-0086 Owner/operator email: Not reported Owner/operator fax: Not reported Owner/operator extension: Not reported Legal status: Other Owner/Operator Type: Owner Owner/Op start date: Not reported Owner/Op end date: Not reported

Owner/operator name: FRANK LEVY Owner/operator address: **543 MAIN STREET**

RAMONA, CA 92065 Not reported

Owner/operator telephone: 619-990-9495 Owner/operator email: Not reported Owner/operator fax: Not reported Owner/operator extension: Not reported Legal status: Other Owner/Operator Type: Operator Owner/Op start date: Not reported Owner/Op end date: Not reported

Handler Activities Summary:

Owner/operator country:

U.S. importer of hazardous waste: No Mixed waste (haz. and radioactive): No Recycler of hazardous waste: No Transporter of hazardous waste: Yes Treater, storer or disposer of HW: No Underground injection activity: No On-site burner exemption: No Furnace exemption: No Used oil fuel burner: No Used oil processor: No User oil refiner: No Used oil fuel marketer to burner: Nο Used oil Specification marketer: No Used oil transfer facility: No Used oil transporter: Nο

Violation Status: No violations found

L72 **QUALITY MACHINING**

1024799426 RCRA NonGen / NLR

CAL000209736

1/8-1/4 0.190 mi.

RAMONA, CA 92065

ENE

1002 ft. Site 5 of 6 in cluster L

114 10TH ST

Relative: RCRA NonGen / NLR:

Higher Date form received by agency: 2000-03-16 00:00:00.0 Facility name: QUALITY MACHINING Actual:

Facility address: 114 10TH ST 1423 ft.

RAMONA, CA 92065-2103

EPA ID: CAL000209736

Direction Distance

EDR ID Number Elevation Site Database(s) **EPA ID Number**

QUALITY MACHINING (Continued)

1024799426

Contact: MELITTA BLAHA Contact address: 114 10TH ST

RAMONA, CA 92065

Contact country: Not reported Contact telephone: 760-789-9791

Contact email: QMRAMONA@AOL.COM

EPA Region: 09

Classification: Non-Generator

Description: Handler: Non-Generators do not presently generate hazardous waste

Owner/Operator Summary:

Owner/operator name: MELITTA BLAHA & OLDA BLAHA

Owner/operator address: 114 10TH ST

RAMONA, CA 92065

Owner/operator country: Not reported Owner/operator telephone: 760-789-9791 Owner/operator email: Not reported Owner/operator fax: Not reported Owner/operator extension: Not reported Legal status: Other Owner Owner/Operator Type: Owner/Op start date: Not reported Owner/Op end date: Not reported

Owner/operator name: MELITTA BLAHA Owner/operator address: 114 10TH ST

RAMONA. CA 92065

Not reported

Owner/operator telephone: 760-789-9791 Owner/operator email: Not reported Owner/operator fax: Not reported Owner/operator extension: Not reported Legal status: Other Owner/Operator Type: Operator Owner/Op start date: Not reported Owner/Op end date: Not reported

Handler Activities Summary:

Owner/operator country:

U.S. importer of hazardous waste: No Mixed waste (haz. and radioactive): No Recycler of hazardous waste: No Transporter of hazardous waste: Yes Treater, storer or disposer of HW: No Underground injection activity: No On-site burner exemption: No Furnace exemption: No Used oil fuel burner: No Used oil processor: No User oil refiner: No Used oil fuel marketer to burner: No Used oil Specification marketer: No Used oil transfer facility: No Used oil transporter: No

Violation Status: No violations found

Direction Distance

Elevation Site Database(s) **EPA ID Number**

L73 **QUALITY MACHINING** CERS HAZ WASTE S113106849 **ENE**

114 10TH ST **HAZNET** N/A

1/8-1/4 RAMONA, CA 92065 **CERS** 0.190 mi. **HWTS**

1002 ft. Site 6 of 6 in cluster L

CERS HAZ WASTE: Relative: Higher **QUALITY MACHINING** Name:

Address: 114 10TH ST Actual: City,State,Zip: RAMONA, CA 92065 1423 ft.

Site ID: 59406 CERS ID: 10375078

CERS Description: Hazardous Waste Generator

HAZNET:

QUALITY MACHINING Name:

Address: 114 10TH ST Address 2: Not reported

City,State,Zip: RAMONA, CA 920652103

Contact: MELITTA BLAHA Telephone: 7607899791 Mailing Name: Not reported Mailing Address: 114 10TH ST

Year: 2015

CAL000209736 Gepaid: TSD EPA ID: CAT080013352

CA Waste Code: 223 - Unspecified oil-containing waste

Disposal Method: H039 - Other Recovery Of Reclamation For Reuse Including Acid

Regeneration, Organics Recovery Ect

Tons: 2.8773

2013 Year:

Gepaid: CAL000209736 TSD EPA ID: CAD981696420

CA Waste Code: 223 - Unspecified oil-containing waste

H141 - Storage, Bulking, And/Or Transfer Off Site--No Disposal Method:

Treatment/Reovery (H010-H129) Or (H131-H135)

Tons: 0.80481

2012 Year:

Gepaid: CAL000209736 TSD EPA ID: CAD981696420

CA Waste Code: 223 - Unspecified oil-containing waste

Disposal Method: H141 - Storage, Bulking, And/Or Transfer Off Site--No

Treatment/Reovery (H010-H129) Or (H131-H135)

Tons: 0.60048

Year: 2009

CAL000209736 Gepaid: TSD EPA ID: CAD981696420

CA Waste Code: 223 - Unspecified oil-containing waste

Disposal Method: H141 - Storage, Bulking, And/Or Transfer Off Site--No

Treatment/Reovery (H010-H129) Or (H131-H135)

0.5421 Tons:

Additional Info:

EDR ID Number

Direction Distance

Elevation Site Database(s) EPA ID Number

QUALITY MACHINING (Continued)

S113106849

EDR ID Number

Year: 2013

Gen EPA ID: CAL000209736

Shipment Date: 20130528

 Creation Date:
 8/10/2013 22:15:16

 Receipt Date:
 20130529

 Manifest ID:
 010595019JJK

 Trans EPA ID:
 CAD982413262

Trans Name: EVERGREEN ENVIRONMENTAL SERVICES

Trans 2 EPA ID: Not reported
Trans 2 Name: Not reported
TSDF EPA ID: CAD981696420

Trans Name: EVERGREEN ENVIRONMENTAL SERVICES

TSDF Alt EPA ID: Not reported TSDF Alt Name: Not reported

CA Waste Code: 223 - Unspecified oil-containing waste

RCRA Code: Not reported

Disposal Method: H141 - Storage, Bulking, And/Or Transfer Off Site--No

Treatment/Reovery (H010-H129) Or (H131-H135)

Quantity Tons:0.80481Waste Quantity:193Quantity Unit:G

Additional Code 1: Not reported Additional Code 2: Not reported Additional Code 3: Not reported Additional Code 4: Not reported Additional Code 5: Not reported Not reported

Additional Info:

Year: 2015

Gen EPA ID: CAL000209736

Shipment Date: 20150728

 Creation Date:
 9/23/2015 22:15:29

 Receipt Date:
 20150730

 Manifest ID:
 014664000JJK

 Trans EPA ID:
 CAD028277036

Trans Name: ASBURY ENVIRONMENTAL SERVICES

Trans 2 EPA ID:

Not reported
Trans 2 Name:

TSDF EPA ID:

Not reported
CAT080013352

Trans Name: DEMENNO / KERDOON

TSDF Alt EPA ID: Not reported TSDF Alt Name: Not reported

CA Waste Code: 223 - Unspecified oil-containing waste

RCRA Code: Not reported

Disposal Method: H039 - Other Recovery Of Reclamation For Reuse Including Acid

Regeneration, Organics Recovery Ect

Quantity Tons:2.8773Waste Quantity:690Quantity Unit:G

Additional Code 1: Not reported Additional Code 2: Not reported Additional Code 3: Not reported Additional Code 4: Not reported Additional Code 5: Not reported Not reported

Direction Distance

EDR ID Number Elevation Site Database(s) **EPA ID Number**

QUALITY MACHINING (Continued)

S113106849

Additional Info:

Year: 2012

Gen EPA ID: CAL000209736

Shipment Date: 20120411

5/30/2012 20:30:16 Creation Date: Receipt Date: 20120411 008380772JJK Manifest ID: Trans EPA ID: CAD982413262

Trans Name: **EVERGREEN ENVIRONMENTAL SERVICES**

Trans 2 EPA ID: Not reported Trans 2 Name: Not reported TSDF EPA ID: CAD981696420

Trans Name: **EVERGREEN ENVIRONMENTAL SERVICES**

TSDF Alt EPA ID: Not reported TSDF Alt Name: Not reported

223 - Unspecified oil-containing waste CA Waste Code:

RCRA Code: Not reported

Disposal Method: H141 - Storage, Bulking, And/Or Transfer Off Site--No

Treatment/Reovery (H010-H129) Or (H131-H135)

0.60048 Quantity Tons: Waste Quantity: 144 Quantity Unit:

Additional Code 1: Not reported Additional Code 2: Not reported Additional Code 3: Not reported Additional Code 4: Not reported Additional Code 5: Not reported

Additional Info:

Year: 2009

Gen EPA ID: CAL000209736

Shipment Date: 20091029 Creation Date: 1/8/2010 18:30:49 Receipt Date: 20091029 Manifest ID: 006019650JJK Trans EPA ID: CAD982413262

Trans Name: **EVERGREEN ENVIRONMENTAL SERVICES**

Trans 2 EPA ID: Not reported Trans 2 Name: Not reported TSDF EPA ID: CAD981696420

EVERGREEN ENVIRONMENTAL SERVICES Trans Name:

TSDF Alt EPA ID: Not reported TSDF Alt Name: Not reported

CA Waste Code: 223 - Unspecified oil-containing waste

RCRA Code: Not reported

Disposal Method: H141 - Storage, Bulking, And/Or Transfer Off Site--No

Treatment/Reovery (H010-H129) Or (H131-H135)

Quantity Tons: 0.5421 Waste Quantity: 130 Quantity Unit: G

Additional Code 1: Not reported Additional Code 2: Not reported Additional Code 3: Not reported Additional Code 4: Not reported

Direction Distance

Elevation Site Database(s) EPA ID Number

QUALITY MACHINING (Continued)

S113106849

EDR ID Number

Additional Code 5: Not reported

CERS:

Name: QUALITY MACHINING

Address: 114 10TH ST

City,State,Zip: RAMONA, CA 92065

 Site ID:
 59406

 CERS ID:
 10375078

CERS Description: Chemical Storage Facilities

Evaluation:

Eval General Type: Compliance Evaluation Inspection

Eval Date: 08-29-2017

Violations Found: No

Eval Type: Routine done by local agency

Eval Notes: Inspector: Griffin Donelle Inspection ID:5740335
Eval Division: San Diego County Department of Env Health

Eval Program: HW
Eval Source: CERS

Eval General Type: Compliance Evaluation Inspection

Eval Date: 08-29-2017

Violations Found: No

Eval Type: Routine done by local agency

Eval Notes: Inspector: Griffin Donelle Inspection ID:5740335
Eval Division: San Diego County Department of Env Health

Eval Program: HMRRP Eval Source: CERS

Eval General Type: Compliance Evaluation Inspection

Eval Date: 09-14-2015

Violations Found: No

Eval Type: Routine done by local agency

Eval Notes: Inspector: Fitzmaurice Mark Inspection ID:5343183
Eval Division: San Diego County Department of Env Health

Eval Program: HW Eval Source: CERS

Coordinates:

Site ID: 59406

Facility Name: QUALITY MACHINING

Env Int Type Code: HWG
Program ID: 10375078
Coord Name: Not reported

Ref Point Type Desc: Center of a facility or station.

Latitude: 33.043590 Longitude: -116.869370

Affiliation:

Affiliation Type Desc: CUPA District

Entity Name: San Diego County Env Health

Entity Title: Not reported
Affiliation Address: PO Box 129261
Affiliation City: San Diego
Affiliation State: CA

Affiliation Country: Not reported

MAP FINDINGS Map ID Direction

Distance

Elevation Site Database(s) **EPA ID Number**

QUALITY MACHINING (Continued)

S113106849

EDR ID Number

Affiliation Zip: 92112-9261 Affiliation Phone: (858) 505-6880

Affiliation Type Desc: **Facility Mailing Address Entity Name:** Mailing Address

Entity Title: Not reported Affiliation Address: 114 10TH ST Affiliation City: RAMONA Affiliation State: CA

Affiliation Country: Not reported 92065 Affiliation Zip: Affiliation Phone: Not reported

Affiliation Type Desc: Document Preparer Entity Name: melitta blaha Entity Title: Not reported Affiliation Address: Not reported Affiliation City: Not reported Affiliation State: Not reported Affiliation Country: Not reported Affiliation Zip: Not reported Affiliation Phone: Not reported

Affiliation Type Desc: **Environmental Contact** melitta or olda blaha Entity Name:

Not reported Entity Title: Affiliation Address: 114 10th st. Affiliation City: ramona Affiliation State: CA

Affiliation Country: Not reported Affiliation Zip: 92065 Affiliation Phone: Not reported

Affiliation Type Desc: Legal Owner

BLAHA FAMILY TRUST 06-05-02 Entity Name:

Entity Title: Not reported Affiliation Address: 2203 MOUNTAIN LN

Affiliation City: **RAMONA** Affiliation State: CA

United States Affiliation Country: Affiliation Zip: 92065

Affiliation Phone: (760) 789-4615

Parent Corporation Affiliation Type Desc: Entity Name: **Quality Machining** Entity Title: Not reported Affiliation Address: Not reported Affiliation City: Not reported Affiliation State: Not reported Affiliation Country: Not reported Affiliation Zip: Not reported Affiliation Phone: Not reported

Affiliation Type Desc: Identification Signer MELITTA BLAHA Entity Name:

Entity Title: **OWNER** Affiliation Address: Not reported

Direction Distance

Elevation Site Database(s) EPA ID Number

QUALITY MACHINING (Continued)

S113106849

EDR ID Number

Affiliation City: Not reported
Affiliation State: Not reported
Affiliation Country: Not reported
Affiliation Zip: Not reported
Affiliation Phone: Not reported

Affiliation Type Desc: Operator

Entity Name: OLDA & MELITTA BLAHA

Entity Title:

Affiliation Address:

Affiliation City:

Affiliation State:

Affiliation Country:

Affiliation Country:

Affiliation Zip:

Affiliation Phone:

Not reported

HWTS:

Name: QUALITY MACHINING

Address: 114 10TH ST Address 2: Not reported

City,State,Zip: RAMONA, CA 920652103

EPA ID: CAL000209736
Inactive Date: Not reported
Create Date: 03/16/2000
Last Act Date: 08/19/2019
Mailing Name: Not reported
Mailing Address: 114 10TH ST
Mailing Address 2: Not reported

Mailing City, State, Zip: RAMONA, CA 920652103
Owner Name: MELITTA BLAHA & OLDA BLAHA

Owner Address: 114 10TH ST Owner Address 2: Not reported

Owner City, State, Zip: RAMONA, CA 920652103

Contact Name: MELITTA BLAHA
Contact Address: 114 10TH ST
Contact Address 2: Not reported

City,State,Zip: RAMONA, CA 92065

NAICS:

EPA ID: CAL000209736 Create Date: 2002-03-14 16:36:29

NAICS Code: 3327

NAICS Description: Machine Shops; Turned Product; and Screw, Nut, and Bolt Manufacturing

Issued EPA ID Date: 2000-03-16 00:00:00

Inactive Date: Not reported

Facility Name: QUALITY MACHINING

Facility Address:
Facility Address:
Facility Address 2:
Facility City:
Facility County:
Facility State:
Facility Zip:
Facility Zip:
Facility Zip:
Facility Address 2:
Facility County:
Facility County:
Facility State:
Facility Zip:
Facility Zip:
Facility Address:
Facility City:
Facility County:
Facility State:
Facility City:
Facility City:
Facility State:
Facility City:
F

Direction Distance

EDR ID Number Elevation Site Database(s) **EPA ID Number**

Q74 **DEL SOL CYCLES** San Diego Co. HMMD S104752021 **CERS HAZ WASTE ESE 1077 MAIN ST** N/A

1/8-1/4 RAMONA, CA 92065 **CERS HWTS**

0.194 mi.

1023 ft. Site 1 of 6 in cluster Q

HMMD SAN DIEGO: Relative: Higher RAMONA PERFORMANCE MOTORCYCLES, INC Name:

1077 MAIN ST Address: Actual: RAMONA, CA 92065 City,State,Zip: 1426 ft.

Permit Number: 205031 Business Type: 6HK26

EPA Id Number: CAL000296037 APN: 281-263-23-00 Last HMMD Inspection: 05/25/2010 Facility Telephone: 760-788-2453 Permit Status: **OPEN** Permit Expiration: 07/31/2013 Date Last Updated: 11/02/2012

RAMONA PERFORMANCE MOTORCYCLES, INC Facility Owner:

Facility Mailing Address: 1077 MAIN ST Facility Mailing City: **RAMONA** Facility Mailing State: CA Facility Mailing Zip: 92065 **UST Owner:** Not reported Handle Regulated Hazmat: Not reported Own Or Operate UST: Not reported Subject To APSA: Not reported

Generate Haz Waste:

Treat Haz Waste: Not reported Generate Medical Waste: Not reported

Inventory Active Permits (not SQG Medical): Permit Number: 205031 Update Date: 11/02/2012 Case Number: 8002-05-9

OILS, LUBRICATING Name:

Other Information: Not reported Material Waste: Material Hazardous Categories 1: **FIRE** Hazardous Categories 2: **CHRONIC**

205031 Permit Number: Update Date: 11/02/2012 Case Number: 7782-44-7 Name: **OXYGEN GAS** Other Information: Not reported Material Waste: Material Hazardous Categories 1: **FIRE**

Hazardous Categories 2: PRESSURE RELEASE

Permit Number: 205031 Update Date: 11/02/2012 Case Number: Not reported

WASTE 213 HYDROCARBON SOLVENTS Name:

PARTS WASHER Other Information:

Material Waste: Waste Hazardous Categories 1: Not reported Hazardous Categories 2: Not reported

Direction Distance

Elevation Site Database(s) EPA ID Number

DEL SOL CYCLES (Continued)

S104752021

EDR ID Number

Permit Number: 205031 Update Date: 11/02/2012 Case Number: Not reported

Name: WASTE 221 WASTE OIL & MIXED OIL

Other Information: USED OIL

Material Waste: Waste

Hazardous Categories 1: Not reported

Hazardous Categories 2: Not reported

Permit Number: 205031 Update Date: 11/02/2012 Case Number: Not reported

Name: WASTE 888 USED OIL FILTERS

Other Information: USED OIL FILTERS

Material Waste: Waste
Hazardous Categories 1: Not reported
Hazardous Categories 2: Not reported

Violations Active Permits:

 Permit Number:
 205031

 Update Date:
 11/02/2012

 Inspection Date:
 10/08/2008

 Violation Code:
 6HV1013

Violation: HMBP NOT AVAILABLE FOR REVIEW

Violation Citation: Copy of HMBP not onsite for inspector's review. 25505(e)

Activity: ACTIVE

Name: BUSHEY'S MACHINE SHOP

Address: 1077 MAIN ST City,State,Zip: RAMONA, CA 92065

Permit Number: 129364
Business Type: 6HK26
EPA Id Number: CAL000071204

281-263-23-00 APN: Last HMMD Inspection: 10/30/1996 619-789-2455 Facility Telephone: Permit Status: INAC Permit Expiration: 10/30/1996 Date Last Updated: 11/02/2012 Facility Owner: **CHESS BUSHEY** Facility Mailing Address: 1077 MAIN ST Facility Mailing City: **RAMONA**

Facility Mailing State: CA
Facility Mailing Zip: 92065-2120
UST Owner: Not reported
Handle Regulated Hazmat: Not reported
Own Or Operate UST: Not reported
Subject To APSA: Not reported

Generate Haz Waste: Y

Treat Haz Waste: Not reported Generate Medical Waste: Not reported

Name: DEL SOL CYCLES
Address: 1077 MAIN ST
City,State,Zip: RAMONA, CA 92065

Permit Number: 202171

Direction Distance Elevation

stance EDR ID Number evation Site Database(s) EPA ID Number

DEL SOL CYCLES (Continued)

S104752021

Business Type: 6HK26

 EPA Id Number:
 CAL000271260

 APN:
 281-263-23-00

 Last HMMD Inspection:
 07/23/2003

 Facility Telephone:
 760-788-9911

 Permit Status:
 CHNG

 Permit Expiration:
 01/31/2005

 Date Last Updated:
 11/02/2012

Facility Owner: DEL SOL CYCLES INC

Facility Mailing Address: 1077 MAIN ST **RAMONA** Facility Mailing City: Facility Mailing State: CA Facility Mailing Zip: 92065 UST Owner: Not reported Handle Regulated Hazmat: Not reported Own Or Operate UST: Not reported Subject To APSA: Not reported Generate Haz Waste: Not reported Treat Haz Waste: Not reported Generate Medical Waste: Not reported

Name: DEL SOL CYCLES
Address: 1077 MAIN ST
City,State,Zip: RAMONA, CA 92065

Permit Number: 202171 Business Type: 6HK26 EPA Id Number: CAL000271260 APN: 281-263-23-00 Last HMMD Inspection: 07/23/2003 Facility Telephone: 760-788-9911 Permit Status: **CHNG** Permit Expiration: 01/31/2005

Date Last Updated: 11/02/2012
Facility Owner: DEL SOL CYCLES INC

Facility Mailing Address: 1077 MAIN ST Facility Mailing City: **RAMONA** Facility Mailing State: CA Facility Mailing Zip: 92065 **UST Owner:** Not reported Handle Regulated Hazmat: Not reported Own Or Operate UST: Not reported Subject To APSA: Not reported

Generate Haz Waste: Y

Treat Haz Waste: Not reported Generate Medical Waste: Not reported

Name: RAMONA PERFORMANCE MOTORCYCLES, INC

Address: 1077 MAIN ST City,State,Zip: RAMONA, CA 92065

Permit Number: Not reported Business Type: Not reported EPA Id Number: CAL000296037 APN: Not reported Last HMMD Inspection: Not reported Facility Telephone: 760-788-2453 Permit Status: Permit Renewed Permit Expiration: Not reported

Direction Distance

Elevation Site Database(s) **EPA ID Number**

DEL SOL CYCLES (Continued)

S104752021

EDR ID Number

Date Last Updated: 07/04/2018 Facility Owner: Not reported

Facility Mailing Address: 1077 MAIN ST, RAMONA, CA 92065

Facility Mailing City: Not reported Facility Mailing State: Not reported Facility Mailing Zip: Not reported

UST Owner: Ν

Handle Regulated Hazmat: Not reported Own Or Operate UST: Not reported Subject To APSA: Not reported

Generate Haz Waste: Υ Treat Haz Waste: Ν

Generate Medical Waste: Not reported

Inspection Violation:

Record ID: DEH2005-HUPFP-205031

Permit Status: Permit Renewed

Active Permit:

Facility Id Number: 37-000-205031

Program Element: Hazardous Waste Generator

Inspection Type: Routine Inspection Number: 5923211

Return To Compliance Date: 2018-04-11T00:00:00.000

No Violation Classification: Class II Underground Storage Tank Id: Not reported Container/Tank Id: Not reported

2019-06-21T00:00:00.000 Last Update: Inspection Date: 2018-04-05T14:57:00.000

Violation Code: 3030004 Failed to properly manage, store, label &/or recycle used oil

filters &/or used fuel filters. HSC 25250.22; 22 CCR 66266.130

Record ID: DEH2005-HUPFP-205031

Permit Status: Permit Renewed Active Permit: Facility Id Number: 37-000-205031

Program Element: Hazardous Waste Generator

Inspection Type: Routine Inspection Number: 5923211

2018-04-05T00:00:00.000 Return To Compliance Date:

Nov: No Violation Classification: Class II Underground Storage Tank Id: Not reported Container/Tank Id: Not reported

2019-06-21T00:00:00.000 Last Update: Inspection Date: 2018-04-05T14:57:00.000

3030010 Accumulated waste too long (>180 or 270 days) or (>90 days). Violation Code:

HSC 25201(a), 25123.3(h)(1); 22 CCR 66262.34(d); 40 CFR 262.34(e)

and/or (f)

Waste and Materials:

Record ID: DEH2005-HUPFP-205031

Permit Status: Permit Renewed

Active Permit:

Child Record Id: DEH2018-HWAST-0152259

Trade Secret:

Hazardous Material Type: Not reported

Direction Distance

Elevation Site Database(s) EPA ID Number

DEL SOL CYCLES (Continued)

S104752021

EDR ID Number

Last Updated: 2019-06-21T02:34:46.000

Chemical Name: WASTE 221 WASTE OIL & MIXED OIL

Common Name: USED OIL
Case Number: Not reported

Record ID: DEH2005-HUPFP-205031

Permit Status: Permit Renewed

Active Permit: Y

Child Record Id: DEH2016-HWAST-0086402

Trade Secret: N

Hazardous Material Type: Not reported

Last Updated: 2017-06-24T02:33:13.000

Chemical Name: WASTE 221 WASTE OIL & MIXED OIL

Common Name: USED OIL
Case Number: Not reported

Name: RAMONA PERFORMANCE MOTORCYCLES, INC

Address: 1077 MAIN ST City,State,Zip: RAMONA, CA 92065

Permit Number: 205031 Business Type: 6HK26 EPA Id Number: CAL000296037 APN: 281-263-23-00 Last HMMD Inspection: 05/25/2010 Facility Telephone: 760-788-2453 Permit Status: **OPEN** Permit Expiration: 07/31/2013 Date Last Updated: 11/02/2012

Facility Owner: RAMONA PERFORMANCE MOTORCYCLES, INC

Facility Mailing Address: 1077 MAIN ST Facility Mailing City: **RAMONA** Facility Mailing State: CA Facility Mailing Zip: 92065 UST Owner: Not reported Handle Regulated Hazmat: Not reported Own Or Operate UST: Not reported Subject To APSA: Not reported

Generate Haz Waste: Y

Treat Haz Waste: Not reported Generate Medical Waste: Not reported

Inventory Active Permits (not SQG Medical):
Permit Number: 205031
Update Date: 11/02/2012
Case Number: 8002-05-9

Name: OILS, LUBRICATING

Other Information:

Material Waste:

Hazardous Categories 1:
Hazardous Categories 2:

CHRONIC

Permit Number: 205031
Update Date: 11/02/2012
Case Number: 7782-44-7
Name: OXYGEN GAS
Other Information: Not reported
Material Waste: Material

Direction Distance

EDR ID Number Elevation Site Database(s) **EPA ID Number**

DEL SOL CYCLES (Continued)

S104752021

Hazardous Categories 1: **FIRE**

PRESSURE RELEASE Hazardous Categories 2:

Permit Number: 205031 Update Date: 11/02/2012 Case Number: Not reported

Name: WASTE 213 HYDROCARBON SOLVENTS

Other Information: PARTS WASHER

Material Waste: Waste Hazardous Categories 1: Not reported Hazardous Categories 2: Not reported

Permit Number: 205031 Update Date: 11/02/2012 Case Number: Not reported

Name: WASTE 221 WASTE OIL & MIXED OIL

Other Information: **USED OIL** Material Waste: Waste Hazardous Categories 1: Not reported Hazardous Categories 2: Not reported

Permit Number: 205031 Update Date: 11/02/2012 Case Number: Not reported

WASTE 888 USED OIL FILTERS Name:

Other Information: **USED OIL FILTERS**

Material Waste: Waste Hazardous Categories 1: Not reported Hazardous Categories 2: Not reported

Violations Active Permits:

Permit Number: 205031 Update Date: 11/02/2012 Inspection Date: 10/08/2008 Violation Code: 6HV1013

HMBP NOT AVAILABLE FOR REVIEW Violation:

Copy of HMBP not onsite for inspector's review. 25505(e) Violation Citation:

Activity: **ACTIVE**

CERS HAZ WASTE:

Name: RAMONA PERFORMANCE MOTORCYCLES, INC

Address: 1077 MAIN ST RAMONA, CA 92065 City,State,Zip:

146431 Site ID: CERS ID: 10375282

CERS Description: Hazardous Waste Generator

CERS:

Name: RAMONA PERFORMANCE MOTORCYCLES, INC

Address: 1077 MAIN ST RAMONA, CA 92065 City,State,Zip:

Site ID: 146431 CERS ID: 10375282

CERS Description: Chemical Storage Facilities Map ID MAP FINDINGS
Direction

Distance

Elevation Site Database(s) EPA ID Number

DEL SOL CYCLES (Continued)

S104752021

EDR ID Number

Violations:

Site ID: 146431

Site Name: RAMONA PERFORMANCE MOTORCYCLES, INC

Violation Date: 04-05-2018

Citation: HSC 6.5 25123.3(h)(1) - California Health and Safety Code, Chapter

6.5, Section(s) 25123.3(h)(1)

Violation Description: Failure to send hazardous waste offsite for treatment, storage, or

disposal within 180 days (or 270 days if waste is transported over 200 miles) for a generator who generates less than 1000 kilogram per month

if all of the following conditions are met: (1) The quantity of

hazardous waste accumulated onsite never exceeds 6,000 kilograms. (2) The generator complies with the requirements of 40 Code of Federal Regulations section 262.34(d), (e) and (f). (3) The generator does not hold acutely hazardous waste or extremely hazardous waste in an amount

greater than one kilogram for more than 90 days.

Violation Notes: Returned to compliance on 04/05/2018.
Violation Division: San Diego County Department of Env Health

Violation Program: HW
Violation Source: CERS

Site ID: 146431

Site Name: RAMONA PERFORMANCE MOTORCYCLES, INC

Violation Date: 04-05-2018

Citation: HSC 6.5 25250.22 - California Health and Safety Code, Chapter 6.5,

Section(s) 25250.22

Violation Description: Failure to properly manage used oil and/or fuel filters in accordance

with the requirements.

Violation Notes: Returned to compliance on 04/11/2018.

Violation Division: San Diego County Department of Env Health

Violation Program: HW
Violation Source: CERS

Evaluation:

Eval General Type: Compliance Evaluation Inspection

Eval Date: 04-05-2018 Violations Found: No

Eval Type: Routine done by local agency

Eval Notes: Inspector: Griffin Donelle Inspection ID:5923211
Eval Division: San Diego County Department of Env Health

Eval Program: HMRRP Eval Source: CERS

Eval General Type: Compliance Evaluation Inspection

Eval Date: 04-05-2018 Violations Found: Yes

Eval Type: Routine done by local agency

Eval Notes: Inspector: Griffin Donelle Inspection ID:5923211
Eval Division: San Diego County Department of Env Health

Eval Program: HW Eval Source: CERS

Eval General Type: Compliance Evaluation Inspection

Eval Date: 10-24-2013 Violations Found: No

Eval Type: Routine done by local agency

Eval Notes: Inspector: Kieu Bridget Inspection ID:4089820

Direction Distance

EDR ID Number Elevation Site Database(s) **EPA ID Number**

DEL SOL CYCLES (Continued)

S104752021

Eval Division: San Diego County Department of Env Health

Eval Program: **HMRRP** Eval Source: **CERS**

Eval General Type: Compliance Evaluation Inspection

Eval Date: 10-24-2013 Violations Found: No

Eval Type: Routine done by local agency

Eval Notes: Inspector: Kieu Bridget Inspection ID:4089820 **Eval Division:** San Diego County Department of Env Health

Eval Program: HW Eval Source: **CERS**

Eval General Type: Compliance Evaluation Inspection

Eval Date: 06-08-2016

Violations Found: No

Eval Type: Routine done by local agency

Inspector: Walsh Todd Inspection ID:5398121 **Eval Notes: Eval Division:** San Diego County Department of Env Health

HMRRP Eval Program: CERS Eval Source:

Eval General Type: Compliance Evaluation Inspection

Eval Date: 06-08-2016

Violations Found: No

Eval Type: Routine done by local agency

Eval Notes: Inspector: Walsh Todd Inspection ID:5398121 **Eval Division:** San Diego County Department of Env Health

Eval Program: HW Eval Source: **CERS**

Coordinates:

Site ID: 146431

Facility Name: RAMONA PERFORMANCE MOTORCYCLES, INC

Env Int Type Code: **HWG** Program ID: 10375282 Coord Name: Not reported

Ref Point Type Desc: Center of a facility or station.

Latitude: 33.041370 Longitude: -116.869850

Affiliation:

Affiliation Type Desc: **CUPA District**

Entity Name: San Diego County Env Health

Entity Title: Not reported Affiliation Address: PO Box 129261 Affiliation City: San Diego Affiliation State: CA Affiliation Country: Not reported

Affiliation Zip: 92112-9261 Affiliation Phone: (858) 505-6880

Affiliation Type Desc: Facility Mailing Address Entity Name: Mailing Address Entity Title: Not reported Affiliation Address: 1077 MAIN ST

Direction Distance

Elevation Site Database(s) EPA ID Number

DEL SOL CYCLES (Continued)

S104752021

EDR ID Number

Affiliation City: RAMONA
Affiliation State: CA
Affiliation Country: Not reported
Affiliation Zip: 92065
Affiliation Phone: Not reported

Affiliation Type Desc: Operator

Entity Name: RAMONA PERFORMANCE MOTORCYCLES, INC

Entity Title: Not reported
Affiliation Address: Not reported
Affiliation City: Not reported
Affiliation State: Not reported
Affiliation Country: Not reported
Affiliation Zip: Not reported
Affiliation Phone: (760) 788-2453

Affiliation Type Desc: Parent Corporation

Entity Name: RAMONA PERFORMANCE MOTORCYCLES, INC

Entity Title: Not reported
Affiliation Address: Not reported
Affiliation City: Not reported
Affiliation State: Not reported
Affiliation Country: Not reported
Affiliation Zip: Not reported
Affiliation Phone: Not reported

Affiliation Type Desc: Environmental Contact

Entity Name: KEVIN RIGGS
Entity Title: Not reported
Affiliation Address: 1077 Main Street

Affiliation City: Ramona
Affiliation State: CA

Affiliation Country: Not reported
Affiliation Zip: 92065
Affiliation Phone: Not reported

Affiliation Type Desc: Legal Owner

Entity Name: Ramona Performance Motorcycle Inc.

Entity Title: Not reported
Affiliation Address: 1077 MAIN ST
Affiliation City: RAMONA
Affiliation State: CA

Affiliation Country: United States
Affiliation Zip: 92065

Affiliation Phone: (760) 788-2453

HWTS:

Name: DEL SOL CYCLES
Address: 1077 MAIN ST
Address 2: Not reported

City, State, Zip: RAMONA, CA 920652120

 EPA ID:
 CAL000271260

 Inactive Date:
 06/30/2004

 Create Date:
 06/05/2003

 Last Act Date:
 03/28/2005

 Mailing Name:
 Not reported

Direction Distance

Elevation Site Database(s) **EPA ID Number**

DEL SOL CYCLES (Continued)

S104752021

EDR ID Number

Mailing Address: 1077 MAIN ST Mailing Address 2: Not reported

Mailing City, State, Zip: RAMONA, CA 920652120 Owner Name: **DEL SOL CYCLES INC**

Owner Address: 1077 MAIN ST Owner Address 2: Not reported

Owner City, State, Zip: RAMONA, CA 920650000 PAULA PROCTOR Contact Name: 1077 MAIN ST Contact Address: Contact Address 2: Not reported

City,State,Zip: RAMONA, CA 920652120

NAICS:

EPA ID: CAL000271260 Create Date: 2003-06-05 10:12:09

NAICS Code: 441221

NAICS Description: Motorcycle Dealers Issued EPA ID Date: 2003-06-05 10:12:09 Inactive Date: 2004-06-30 15:01:00 Facility Name: **DEL SOL CYCLES** Facility Address: 1077 MAIN ST Facility Address 2: Not reported Facility City: **RAMONA** Facility County: 37 Facility State: CA

Facility Zip: 920652120

Q75 RAMONA PERFORMANCE MOTORCYCLE INC. RCRA NonGen / NLR 1024811652

CAL000296037

ESE 1077 MAIN ST 1/8-1/4 RAMONA, CA 92065

0.194 mi.

1023 ft. Site 2 of 6 in cluster Q

Relative: Higher Date form received by agency: 2005-07-05 00:00:00.0

RCRA NonGen / NLR:

Facility name: RAMONA PERFORMANCE MOTORCYCLE INC. Actual:

1426 ft. Facility address: 1077 MAIN ST

RAMONA, CA 92065

EPA ID: CAL000296037 Contact: KEVIN RIGGS Contact address: 1077 MAIN ST RAMONA, CA 92065

Contact country: Not reported Contact telephone: 760-788-2453

Contact email: SSCHHIM@YAHOO.COM

EPA Region:

Classification: Non-Generator

Description: Handler: Non-Generators do not presently generate hazardous waste

Owner/Operator Summary:

Owner/operator name: RAMONA PERFORMANCE MOTORCYCLE

Owner/operator address: 1077 MAIN ST

RAMONA, CA 92065

Owner/operator country: Not reported 760-788-2453 Owner/operator telephone: Owner/operator email: Not reported Owner/operator fax: Not reported

Direction Distance

EDR ID Number Elevation Site Database(s) **EPA ID Number**

RAMONA PERFORMANCE MOTORCYCLE INC. (Continued)

1024811652

Owner/operator extension: Not reported Other Legal status: Owner/Operator Type: Owner Owner/Op start date: Not reported Owner/Op end date: Not reported

Owner/operator name: **KEVIN RIGGS** Owner/operator address: 1077 MAIN ST RAMONA, CA 92065

Owner/operator country: Not reported Owner/operator telephone: 760-788-2453 Owner/operator email: Not reported Owner/operator fax: Not reported Owner/operator extension: Not reported Legal status: Other Owner/Operator Type: Operator Not reported Owner/Op start date: Owner/Op end date: Not reported

Handler Activities Summary:

U.S. importer of hazardous waste: Nο Mixed waste (haz. and radioactive): No Recycler of hazardous waste: No Transporter of hazardous waste: Yes Treater, storer or disposer of HW: No Underground injection activity: No On-site burner exemption: No Furnace exemption: No Used oil fuel burner: No Used oil processor: No User oil refiner: No Used oil fuel marketer to burner: No Used oil Specification marketer: No Used oil transfer facility: No Used oil transporter: No

Violation Status: No violations found

Q76 7-ELEVEN INC #20211 **ESE**

1076 MAIN ST

0.206 mi.

1/8-1/4 RAMONA, CA 92065

1086 ft.

Site 3 of 6 in cluster Q

SAN DIEGO CO. SAM: Relative: Higher Name:

Address: Actual: 1427 ft.

City,State,Zip: RAMONA, CA 920652121

Case Number: H20729-001

DEH Site Assessment & Mitigation Agency:

1076 MAIN ST

7-ELEVEN FOOD STORE #20211

Funding: LOP - Federal Fund Facility Type: **Drinking Water Aquifer Impacted**

Facility Status: **Closed Case** Date: 12/11/2006 10/10/1997 Date Began:

UST:

Name: 7-ELEVEN FOOD STORE #20211 U003937297

N/A

SAN DIEGO CO. SAM

SAN DIEGO CO LOP

SWEEPS UST

UST

CERS

Direction Distance

Elevation Site Database(s) EPA ID Number

7-ELEVEN INC #20211 (Continued)

U003937297

EDR ID Number

Address: 1076 MAIN ST City,State,Zip: RAMONA, CA 92065

Facility ID: H20729

Permitting Agency: SAN DIEGO COUNTY

Latitude: 33.04223 Longitude: -116.8683852

 Name:
 7-ELEVEN INC #20211

 Address:
 1076 MAIN ST

 City,State,Zip:
 RAMONA, CA 92065

 Facility ID:
 37-000-120729

Permitting Agency: San Diego County Department of Environmental Health

Latitude: 33.04097 Longitude: -116.86977

SWEEPS UST:

Name: 7-ELEVEN FOOD STORE #20211

Address: 1076 MAIN ST
City: RAMONA
Status: Active
Comp Number: 20729
Number: 9
Board Of Equalization: 44-002251

Referral Date: Not reported Action Date: 06-26-92 Created Date: 02-29-88 Owner Tank Id: Not reported

SWRCB Tank ld: 37-000-020729-000001

Tank Status: A
Capacity: 9528
Active Date: Not reported
Tank Use: M.V. FUEL

STG: F

Content: REG UNLEADED

Number Of Tanks: 3

Name: 7-ELEVEN FOOD STORE #20211

Address: 1076 MAIN ST
City: RAMONA
Status: Active
Comp Number: 20729
Number: 9

Board Of Equalization: 44-002251
Referral Date: Not reported
Action Date: 06-26-92
Created Date: 02-29-88
Owner Tank Id: Not reported

SWRCB Tank Id: 37-000-020729-000002

Tank Status: A
Capacity: 9728
Active Date: Not reported
Tank Use: M.V. FUEL
STG: P
Content: LEADED
Number Of Tanks: Not reported

Name: 7-ELEVEN FOOD STORE #20211

Direction Distance

Elevation Site Database(s) EPA ID Number

7-ELEVEN INC #20211 (Continued)

U003937297

EDR ID Number

Address: 1076 MAIN ST
City: RAMONA
Status: Active
Comp Number: 20729
Number: 9
Page of Fauglination: 44,003354

Board Of Equalization: 44-002251
Referral Date: Not reported
Action Date: 06-26-92
Created Date: 02-29-88
Owner Tank Id: Not reported

SWRCB Tank Id: 37-000-020729-000003

Tank Status: A
Capacity: 9528
Active Date: Not reported
Tank Use: M.V. FUEL

STG: P

Content: REG UNLEADED Number Of Tanks: Not reported

SAN DIEGO CO LOP:

Name: 7-ELEVEN FOOD STORE #20211

Address: 1076 MAIN ST City,State,Zip: RAMONA, CA 92065

Record ID: DEH1997-LSAM-H20729-001

Record Status: Completed
Opened Date: 10/10/1997
Parcel Number: 281-251-18-00

Case Type: LOP - Local Oversight Program

Historical Name: 7-ELEVEN #20211
SWRCB Global ID: T0607302353
Funding: F - LOP Federal Fund

Lead Agency:DEH/SAMLead Agency Date:11/12/1997Census Tract:208.06Community:Ramona

Jurisdiction: UNINCORPORATED

Watershed Basin Number:

Water Purveyor: RAMONA MUNICIPAL WATER DISTRICT

Fire Agency: RAMONA MUNI WATER DIST

 Latitude:
 33.0409753

 Longitude:
 -116.8697671

 X MapCoord:
 6371730.783

 Y MapCoord:
 1959110.383

CERS:

Name: 7-ELEVEN FOOD STORE #20211

Address: 1076 MAIN ST

City,State,Zip: RAMONA, CA 920652121

 Site ID:
 208687

 CERS ID:
 T0607302353

CERS Description: Leaking Underground Storage Tank Cleanup Site

Affiliation:

Affiliation Type Desc: Local Agency Caseworker

Entity Name: JAMES CLAY - SAN DIEGO COUNTY LOP

Entity Title: Not reported
Affiliation Address: P.O. Box 129261

Direction Distance

EDR ID Number Elevation Site Database(s) **EPA ID Number**

7-ELEVEN INC #20211 (Continued)

U003937297

Affiliation City: San Diego Affiliation State: CA Affiliation Country: Not reported Affiliation Zip: Not reported Affiliation Phone: Not reported

7-ELEVEN #20211 Q77 LUST S103621982

San Diego Co. HMMD **ESE 1076 MAIN** N/A

CERS HAZ WASTE 1/8-1/4 RAMONA, CA 92065

0.206 mi. **CERS TANKS** 1086 ft. Site 4 of 6 in cluster Q **HIST CORTESE CERS**

Relative: Higher

LUST: 7-ELEVEN FOOD STORE #20211 Name:

Actual: Address: 1076 MAIN ST 1427 ft.

City, State, Zip: RAMONA, CA 920652121

SAN DIEGO COUNTY LOP Lead Agency:

Case Type: **LUST Cleanup Site**

Geo Track: http://geotracker.waterboards.ca.gov/profile_report.asp?global_id=T0607302353

Global Id: T0607302353 33.0412084 Latitude: -116.8697019 Longitude:

Status: Completed - Case Closed

12/11/2006 Status Date: Case Worker: JC RB Case Number: 9UT3585

SAN DIEGO COUNTY LOP Local Agency:

File Location: Local Agency Local Case Number: H20729-001

Aquifer used for drinking water supply Potential Media Affect:

Potential Contaminants of Concern: Gasoline Not reported Site History:

LUST:

Global Id: T0607302353

Local Agency Caseworker Contact Type:

JAMES CLAY Contact Name:

SAN DIEGO COUNTY LOP Organization Name:

Address: P.O. Box 129261 City: San Diego

Email: james.clay@sdcounty.ca.gov

Not reported Phone Number:

LUST:

Global Id: T0607302353 Action Type: Other Date: 10/10/1997 Action: Leak Reported

Global Id: T0607302353 Action Type: Other Date: 10/10/1997 Action: Leak Began

T0607302353 Global Id: Action Type: Other

Direction Distance

Elevation Site Database(s) EPA ID Number

7-ELEVEN #20211 (Continued)

S103621982

EDR ID Number

Date: 10/10/1997 Action: Leak Discovery

 Global Id:
 T0607302353

 Action Type:
 ENFORCEMENT

 Date:
 01/20/1998

Action: Notice of Responsibility

 Global Id:
 T0607302353

 Action Type:
 Other

 Date:
 10/10/1997

 Action:
 Leak Stopped

Global Id: T0607302353
Action Type: ENFORCEMENT
Date: 12/13/2006

Action: Closure/No Further Action Letter

LUST:

Global Id: T0607302353

Status: Open - Case Begin Date

Status Date: 10/10/1997

Global Id: T0607302353

Status: Completed - Case Closed

Status Date: 12/11/2006

HMMD SAN DIEGO:

 Name:
 7-ELEVEN #20211

 Address:
 1076 MAIN ST

 City,State,Zip:
 RAMONA, CA 92065

Permit Number: 120729
Business Type: 6HK28
EPA Id Number: CAD981407240

APN: 281-251-18-00 Last HMMD Inspection: 07/18/2012 Facility Telephone: 760-789-1712 Permit Status: **OPEN** Permit Expiration: 06/30/2013 Date Last Updated: 11/02/2012 Facility Owner: 7-ELEVEN, INC. Facility Mailing Address: P O BOX 711 Facility Mailing City: **DALLAS** Facility Mailing State: TX Facility Mailing Zip: 75221-

UST Owner: 7-ELEVEN, INC.

Handle Regulated Hazmat:

Own Or Operate UST: Not reported Subject To APSA: Not reported

Generate Haz Waste:

Treat Haz Waste: Not reported Generate Medical Waste: Not reported

Inventory Active Permits (not SQG Medical):
Permit Number: 120729
Update Date: 11/02/2012

Direction Distance

Elevation Site Database(s) EPA ID Number

7-ELEVEN #20211 (Continued)

S103621982

EDR ID Number

Case Number: 8006-61-9

Name: PREMIUM UNLEADED

Other Information: UNDERGROUND TANK 120729 T003

Material Waste: Material Hazardous Categories 1: FIRE Hazardous Categories 2: Not reported

 Permit Number:
 120729

 Update Date:
 11/02/2012

 Case Number:
 8006-61-9

Name: REGULAR UNLEADED

Other Information: UNDERGROUND TANK 120729 T001

Material Waste: Material Hazardous Categories 1: FIRE Hazardous Categories 2: Not reported

Permit Number: 120729 Update Date: 11/02/2012 Case Number: Not reported

Name: WASTE 134 AQUEOUS SOL'N W/LESS 10% ORG

Other Information: WATER & FUEL

Material Waste: Waste
Hazardous Categories 1: Not reported
Hazardous Categories 2: Not reported

Permit Number: 120729 Update Date: 11/02/2012 Case Number: Not reported

Name: WASTE 352 ORGANIC SOLIDS (OTHER)

Other Information: GASOLINE FILTERS

Material Waste: Waste
Hazardous Categories 1: Not reported
Hazardous Categories 2: Not reported

Violations Active Permits:

 Permit Number:
 120729

 Update Date:
 11/02/2012

 Inspection Date:
 08/03/2005

 Violation Code:
 6HV3262

Violation: SEC CONT PIPING DRAINAGE OBSTRUCTED

Violation Citation: Secondary containment piping obstructed preventing drainage to sump.

2632

Activity: ACTIVE

 Permit Number:
 120729

 Update Date:
 11/02/2012

 Inspection Date:
 07/31/2003

 Violation Code:
 6HV3112

Violation: 2NDRY CONT TEST NOT DONE (6/36 MOS.)

Violation Citation: Secondary containment testing not conducted at 6months/36 months.

25284.1; 2637(a)

Activity: ACTIVE

 Permit Number:
 120729

 Update Date:
 11/02/2012

 Inspection Date:
 07/10/2009

 Violation Code:
 6HV3257

Direction Distance

Elevation Site Database(s) EPA ID Number

7-ELEVEN #20211 (Continued)

S103621982

EDR ID Number

Violation: 2NDRY CONTAINMENT NOT LIQUID FREE

Violation Citation: Secondary containment system components not liquid free. 2631(d)(4)

Activity: ACTIVE

 Permit Number:
 120729

 Update Date:
 11/02/2012

 Inspection Date:
 08/03/2004

 Violation Code:
 6HV3105

Violation: NO CURRENT FINANCIAL RESPONSIBILITY

Violation Citation: Current evidence of financial responsibility not available.

25292.2(a), 25299.33; 2809

Activity: ACTIVE

 Permit Number:
 120729

 Update Date:
 11/02/2012

 Inspection Date:
 08/03/2004

 Violation Code:
 6HV3106

Violation: NO OWNER/OPERATOR AGREEMENT

Violation Citation: Owner/operator agreement not available/complete/submitted to HMD.

25284(a)(3); 2620(b)

Activity: ACTIVE

Permit Number: 120729 Update Date: 11/02/2012 Inspection Date: 08/03/2004 Violation Code: 6HV3114

Violation: 2NDRY CONT TEST NOT DONE/SENT TO CUPA

Violation Citation: Secondary containment testing not done at 6/36 months and/or not sent

to CUPA within 30 days. 25284.1; 2637(a)&(e)

Activity: ACTIVE

 Permit Number:
 120729

 Update Date:
 11/02/2012

 Inspection Date:
 08/03/2004

 Violation Code:
 6HV3158

Violation: ALL OPERATING CONDITIONS NOT MET
Violation Citation: All permit operating conditions not met. 25284; 2712

Activity: ACTIVE

 Permit Number:
 120729

 Update Date:
 11/02/2012

 Inspection Date:
 08/08/2007

 Violation Code:
 6HV3255

Violation: SPILL CONTAIN. NOT DRY/IN GOOD CONDITION
Violation Citation: Spill container is not in good condition and/or liquid free.

2635(b)(1), 2636(a)(1)

Activity: ACTIVE

UST:

UST Name: UNDERGROUND TANK 120729 T004

Last Update: 2012-11-02 14:17:38

Permit Number: 120729
Tank Type: DOUBLE WALL

Additional Id: NT2387 (POST JULY 1, 2003 INSTALLATION), RT4045

Capacity Gallons: 10000

UST Contents: PREMIUM UNLEADED
Other Content Info: PREMIUM UNLEADED

Direction Distance

Elevation Site Database(s) EPA ID Number

7-ELEVEN #20211 (Continued)

S103621982

EDR ID Number

Reg Status: ACTIVE
Remove Close Date: Not reported
Year Installed: Not reported
Pipe Type: DOUBLE WALL
Delivery System: PRESSURE

Monitor Code: 30A

UST Monitor Method: DW TANK, DW PRESSURIZED PIPE W/ WET TANK ANNULAR; POSITIVE SHUT-OFF &

FAILSAFE, 3.0LLD; UDC W/ POSITIVE SHUT-OFF

UST Name: UNDERGROUND TANK 120729 T005

Last Update: 2012-11-02 14:17:38

Permit Number: 120729
Tank Type: DOUBLE WALL

Additional Id: NT2387(POST JULY 1, 2003 INSTALLATION), RT4045

Capacity Gallons: 15000

UST Contents: REGULAR UNLEADED
Other Content Info: REGULAR UNLEADED

Reg Status: ACTIVE
Remove Close Date: Not reported
Year Installed: Not reported
Pipe Type: DOUBLE WALL
Delivery System: PRESSURE
Monitor Code: 30A

UST Monitor Method: DW TANK, DW PRESSURIZED PIPE W/ WET TANK ANNULAR; POSITIVE SHUT-OFF &

FAILSAFE, 3.0LLD; UDC W/ POSITIVE SHUT-OFF

UST Name: UNDERGROUND TANK 120729 T001

Last Update: 2012-11-02 14:17:38

Permit Number: 120729
Tank Type: SINGLE WALL

Additional Id: RT1475 UNLEADED/NT2387

Capacity Gallons: 10000

UST Contents: REGULAR UNLEADED Other Content Info: REGULAR UNLEADED

Reg Status: REMOVED

 Remove Close Date:
 2003-09-24 00:00:00

 Year Installed:
 1978-01-01 00:00:00

 Pipe Type:
 SINGLE WALL

 Delivery System:
 PRESSURE

Monitor Code: 13

UST Monitor Method: SW TANK W/ CERT ATG SW PRESSURE PIPE W/ SHUTOFF LLD + CERT ATG:

IN-TANK TEST MONTHLY, PIPE TEST ANN 0.1 G/HR OR MO 0.2 G/HR

UST Name: UNDERGROUND TANK 120729 T002

Last Update: 2012-11-02 14:17:38 Permit Number: 120729

Tank Type: 120729
SINGLE WALL

Additional Id: RT1475 UNLEADED RT2229/NT2387

Capacity Gallons: 10000

UST Contents: MIDGRADE UNLEADED
Other Content Info: MIDGRADE UNLEADED

Reg Status: REMOVED

 Remove Close Date:
 2003-09-24 00:00:00

 Year Installed:
 1983-01-01 00:00:00

 Pipe Type:
 SINGLE WALL

 Delivery System:
 PRESSURE

Monitor Code: 13

Direction Distance

Elevation Site Database(s) EPA ID Number

7-ELEVEN #20211 (Continued)

S103621982

EDR ID Number

UST Monitor Method: SW TANK W/ CERT ATG SW PRESSURE PIPE W/ SHUTOFF LLD + CERT ATG:

IN-TANK TEST MONTHLY, PIPE TEST ANN 0.1 G/HR OR MO 0.2 G/HR

UST Name: UNDERGROUND TANK 120729 T003

Last Update: 2012-11-02 14:17:38

Permit Number: 120729
Tank Type: SINGLE WALL

Additional Id: RT1475 UNLEADED/NT2387

Capacity Gallons: 10000

UST Contents: PREMIUM UNLEADED
Other Content Info: PREMIUM UNLEADED

Reg Status: REMOVED

 Remove Close Date:
 2003-09-24 00:00:00

 Year Installed:
 1978-01-01 00:00:00

 Pipe Type:
 SINGLE WALL

 Delivery System:
 PRESSURE

Monitor Code: 13

UST Monitor Method: SW TANK W/ CERT ATG SW PRESSURE PIPE W/ SHUTOFF LLD + CERT ATG:

IN-TANK TEST MONTHLY, PIPE TEST ANN 0.1 G/HR OR MO 0.2 G/HR

Name: 7-ELEVEN INC #20211

Address: 1076 MAIN ST

City, State, Zip: RAMONA, CA 92065

Permit Number: Not reported Business Type: Not reported EPA Id Number: CAD981407240 APN: Not reported Last HMMD Inspection: Not reported 760-789-1712 Facility Telephone: Permit Status: Permit Renewed Permit Expiration: Not reported Date Last Updated: 06/20/2018 Facility Owner: Not reported

Facility Mailing Address: PO BOX 711, ATTN: ENVIRONMENTAL DEPARTMENT, DALLAS, TX 75221

Facility Mailing City:

Facility Mailing State:

Not reported

Not reported

Not reported

UST Owner: Y

Handle Regulated Hazmat: Not reported Own Or Operate UST: Not reported Subject To APSA: Not reported

Generate Haz Waste: Y
Treat Haz Waste: N

Generate Medical Waste: Not reported

Inspection Violation:

Record ID: DEH2002-HUPFP-120729

Permit Status: Permit Renewed

Active Permit: Y

Facility Id Number: 37-000-120729

Program Element: Underground Storage Tank

Inspection Type: Routine Inspection Number: 5451614

Return To Compliance Date: 2016-06-23T00:00:00.000

Nov: No

Violation Classification: Not reported Underground Storage Tank Id: 32321

Direction Distance

EDR ID Number Elevation Site Database(s) **EPA ID Number**

7-ELEVEN #20211 (Continued)

S103621982

Container/Tank Id: Not reported

2019-06-22T01:53:21.000 Last Update: Inspection Date: 2016-06-22T13:30:00.000

Violation Code: 2030017 Failure to maintain all product piping outside the dispenser

to be fail-safe & shut down the pump when a leak is detected and the monitoring system shuts down the pump or flow restriction occurs when

a leak is detected in the under dispenser containment. 23 CCR

2636(f)(5)

UST DTL:

Record ID: DEH2002-HUPFP-120729

Permit Status: Permit Renewed

Active Permit: Υ

Facility Id Number: 37-000-120729 Facility Type (Ust Facility): Motor Vehicle Fueling

Tank Owner Name: VIJAY J. & RAGINI V. MANDANIA

Tankid: 32322 Tank Status: Active Date Ust Permanently Closed: Not reported

Tank Use: Motor Vehicle Fueling

Piping System Type: Pressure

Last Updated: 2019-06-22T01:53:21.000

Tank Capacityin Gallons: 15000

Tank Contents: Regular Unleaded Type Of Tank: Double Wall

Record ID: DEH2002-HUPFP-120729

Permit Status: Permit Renewed

Active Permit:

37-000-120729 Facility Id Number: Facility Type (Ust Facility): Motor Vehicle Fueling

Tank Owner Name: VIJAY J. & RAGINI V. MANDANIA

Tankid: 32321 Tank Status: Active Date Ust Permanently Closed:

Not reported Tank Use: Motor Vehicle Fueling

Piping System Type: Pressure

Last Updated: 2019-06-22T01:53:21.000

Tank Capacityin Gallons: 10000

Tank Contents: Premium Unleaded Type Of Tank: Double Wall

Waste and Materials:

Record ID: DEH2002-HUPFP-120729

Permit Status: Permit Renewed

Active Permit:

Child Record Id: DEH2017-HCHEM-0126900

Trade Secret: Ν Mixture Hazardous Material Type:

2017-07-27T13:32:56.000 Last Updated:

Chemical Name: **GASOLINE**

GASOLINE (GRADES: REGULAR AND PREMIUM) Common Name:

8006-61-9 Case Number:

Record ID: DEH2002-HUPFP-120729

Permit Status: Permit Renewed

Direction Distance

EDR ID Number Elevation Site Database(s) **EPA ID Number**

7-ELEVEN #20211 (Continued)

S103621982

Active Permit:

DEH2017-HCHEM-0126901 Child Record Id:

Trade Secret: Ν Hazardous Material Type: Pure

Last Updated: 2017-07-27T13:32:56.000 Chemical Name: **CARBON DIOXIDE**

CARBON DIOXIDE, REFRIGERATED LIQUID Common Name:

Case Number: 124-38-9

Record ID: DEH2002-HUPFP-120729

Permit Status: Permit Renewed

Active Permit:

Child Record Id: DEH2017-HWAST-0105914

Trade Secret:

Hazardous Material Type: Not reported

2017-07-27T13:32:56.000 Last Updated:

Chemical Name: WASTE ABSORBENT & SPENT DISPENSER FUEL FILTERS WASTE ABSORBENT & SPENT DISPENSER FUEL FILTERS Common Name:

Case Number: Not reported

Record ID: DEH2002-HUPFP-120729

Permit Status: Permit Renewed

Active Permit:

Child Record Id: DEH2019-HCHEM-0209047

Trade Secret: Ν Hazardous Material Type: Mixture

Last Updated: 2019-06-22T01:53:21.000

Chemical Name: **GASOLINE**

GASOLINE (GRADES: REGULAR AND PREMIUM) Common Name:

Case Number: 8006-61-9

Record ID: DEH2002-HUPFP-120729

Permit Status: Permit Renewed

Active Permit:

DEH2019-HCHEM-0209048 Child Record Id:

Trade Secret: Ν Hazardous Material Type: Pure

Last Updated: 2019-06-22T01:53:21.000 **CARBON DIOXIDE** Chemical Name:

CARBON DIOXIDE, REFRIGERATED LIQUID Common Name:

Case Number: 124-38-9

Record ID: DEH2002-HUPFP-120729

Permit Status: Permit Renewed

Active Permit:

DEH2019-HWAST-0181474 Child Record Id:

Trade Secret:

Hazardous Material Type: Not reported

Last Updated: 2019-06-22T01:53:21.000

Chemical Name: WASTE ABSORBENT & SPENT DISPENSER FUEL FILTERS WASTE ABSORBENT & SPENT DISPENSER FUEL FILTERS Common Name:

Case Number: Not reported

Record ID: DEH2002-HUPFP-120729

Permit Status: Permit Renewed

Active Permit:

Child Record Id: DEH2018-HCHEM-0171934

Direction Distance

EDR ID Number Elevation Site Database(s) **EPA ID Number**

7-ELEVEN #20211 (Continued)

S103621982

Trade Secret: Ν Hazardous Material Type: Mixture

Last Updated: 2018-07-27T12:09:13.000

Chemical Name: **GASOLINE**

GASOLINE (GRADES: REGULAR AND PREMIUM) Common Name:

Case Number: 8006-61-9

DEH2002-HUPFP-120729 Record ID:

Permit Status: Permit Renewed

Active Permit:

DEH2018-HCHEM-0171935 Child Record Id:

Trade Secret: Ν Hazardous Material Type: Pure

Last Updated: 2018-07-27T12:09:13.000 **CARBON DIOXIDE** Chemical Name:

CARBON DIOXIDE, REFRIGERATED LIQUID Common Name:

Case Number: 124-38-9

DEH2002-HUPFP-120729 Record ID:

Permit Renewed Permit Status:

Active Permit:

Child Record Id: DEH2018-HWAST-0145877

Trade Secret: Ν

Hazardous Material Type: Not reported

2018-07-27T12:09:13.000 Last Updated:

Chemical Name: WASTE ABSORBENT & SPENT DISPENSER FUEL FILTERS Common Name: WASTE ABSORBENT & SPENT DISPENSER FUEL FILTERS

Case Number: Not reported

CERS HAZ WASTE:

Name: 7-ELEVEN INC #20211 Address: 1076 MAIN ST City,State,Zip: RAMONA, CA 92065

Site ID: 87878

CERS ID: 10165865

CERS Description: Hazardous Waste Generator

CERS TANKS:

7-ELEVEN INC #20211 Name: Address: 1076 MAIN ST City,State,Zip: RAMONA, CA 92065

Site ID: 87878 CERS ID: 10165865

Underground Storage Tank **CERS** Description:

HIST CORTESE:

edr_fname: 7-ELEVEN #20211 edr_fadd1: 1076 MAIN

City,State,Zip: RAMONA, CA 92065

Region: CORTESE Facility County Code: 37 Reg By: **LTNKA** Reg Id: 9UT3585

Direction Distance

EDR ID Number Elevation Site Database(s) **EPA ID Number**

7-ELEVEN #20211 (Continued)

S103621982

CERS:

7-ELEVEN INC #20211 Name: Address: 1076 MAIN ST City,State,Zip: RAMONA, CA 92065

Site ID: 87878 CERS ID: 10165865

CERS Description: Chemical Storage Facilities

Violations:

Site ID: 87878

7-Eleven INC #20211 Site Name:

Violation Date: 06-22-2016

23 CCR 16 2636(f)(5) - California Code of Regulations, Title 23, Citation:

Chapter 16, Section(s) 2636(f)(5)

Violation Description: "Failure to meet one or more of the following monitoring requirements

> in lieu of the requirement to be tightness tested annually: The monitoring system maintains all product piping outside the dispenser to be fail-safe and shut down the pump when a leak is detected. The monitoring system shuts down the pump or stops flow when a leak is

detected in the under dispenser containment (UDC)."

Violation Notes: Returned to compliance on 06/23/2016. Violation Division: San Diego County Department of Env Health

UST Violation Program: Violation Source: **CERS**

Evaluation:

Eval General Type: Compliance Evaluation Inspection

Eval Date: 06-21-2017

Violations Found: No

Routine done by local agency Eval Type:

Eval Notes: Inspector: Beacon Ellen Inspection ID:5664278 **Eval Division:** San Diego County Department of Env Health

Eval Program: HW **Eval Source: CERS**

Eval General Type: Compliance Evaluation Inspection

Eval Date: 06-22-2016

Violations Found: Yes

Eval Type: Routine done by local agency

Inspector: Beacon Ellen Inspection ID:5451614 **Eval Notes:** San Diego County Department of Env Health **Eval Division:**

Eval Program: UST **Eval Source: CERS**

Eval General Type: Compliance Evaluation Inspection

07-08-2014 Eval Date:

Violations Found: No

Routine done by local agency Eval Type:

Inspector: Khan Steven Inspection ID:4977872 **Eval Notes: Eval Division:** San Diego County Department of Env Health

Eval Program: **HMRRP Eval Source:** CERS

Eval General Type: Compliance Evaluation Inspection

Eval Date: 07-08-2015

Violations Found:

Eval Type: Routine done by local agency

Distance

Elevation Site Database(s) EPA ID Number

7-ELEVEN #20211 (Continued)

S103621982

EDR ID Number

Eval Notes: Inspector: Beacon Ellen Inspection ID:5161641
Eval Division: San Diego County Department of Env Health

Eval Program: HMRRP Eval Source: CERS

Eval General Type: Compliance Evaluation Inspection

Eval Date: 06-21-2018

Violations Found: No

Eval Type: Routine done by local agency

Eval Notes: Inspector: Fernandez Juan Inspection ID:5909762
Eval Division: San Diego County Department of Env Health

Eval Program: HMRRP Eval Source: CERS

Eval General Type: Compliance Evaluation Inspection

Eval Date: 06-21-2018

Violations Found: No

Eval Type: Routine done by local agency

Eval Notes: Inspector: Fernandez Juan Inspection ID:5909762
Eval Division: San Diego County Department of Env Health

Eval Program: HW
Eval Source: CERS

Eval General Type: Compliance Evaluation Inspection

Eval Date: 06-21-2019

Violations Found: No

Eval Type: Routine done by local agency

Eval Notes: Inspector: Fernandez Juan Inspection ID:6178540
Eval Division: San Diego County Department of Env Health

Eval Program: HMRRP Eval Source: CERS

Eval General Type: Compliance Evaluation Inspection

Eval Date: 06-21-2019

Violations Found: No

Eval Type: Routine done by local agency

Eval Notes: Inspector: Fernandez Juan Inspection ID:6178540
Eval Division: San Diego County Department of Env Health

Eval Program: HW
Eval Source: CERS

Eval General Type: Compliance Evaluation Inspection

Eval Date: 07-08-2014

Violations Found: No

Eval Type: Routine done by local agency

Eval Notes: Inspector: Khan Steven Inspection ID:4977872
Eval Division: San Diego County Department of Env Health

Eval Program: UST Eval Source: CERS

Eval General Type: Compliance Evaluation Inspection

Eval Date: 07-08-2015

Violations Found: No

Eval Type: Routine done by local agency

Eval Notes: Inspector: Beacon Ellen Inspection ID:5161641
Eval Division: San Diego County Department of Env Health

Eval Program: UST

Distance EDR ID Number
Elevation Site EDR ID Number
Database(s) EPA ID Number

7-ELEVEN #20211 (Continued)

S103621982

Eval Source: CERS

Eval General Type: Compliance Evaluation Inspection

Eval Date: 06-21-2017 Violations Found: No

Eval Type: Routine done by local agency

Eval Notes: Inspector: Beacon Ellen Inspection ID:5664278
Eval Division: San Diego County Department of Env Health

Eval Program: UST Eval Source: CERS

Eval General Type: Compliance Evaluation Inspection

Eval Date: 06-22-2016

Violations Found: No

Eval Type: Routine done by local agency

Eval Notes: Inspector: Beacon Ellen Inspection ID:5451614
Eval Division: San Diego County Department of Env Health

Eval Program: HMRRP Eval Source: CERS

Eval General Type: Compliance Evaluation Inspection

Eval Date: 07-08-2014

Violations Found: No

Eval Type: Routine done by local agency

Eval Notes: Inspector: Khan Steven Inspection ID:4977872
Eval Division: San Diego County Department of Env Health

Eval Program: HW
Eval Source: CERS

Eval General Type: Compliance Evaluation Inspection

Eval Date: 06-21-2017

Violations Found: No

Eval Type: Routine done by local agency

Eval Notes: Inspector: Beacon Ellen Inspection ID:5664278
Eval Division: San Diego County Department of Env Health

Eval Program: HMRRP Eval Source: CERS

Eval General Type: Compliance Evaluation Inspection

Eval Date: 06-21-2018

Violations Found: No

Eval Type: Routine done by local agency

Eval Notes: Inspector: Fernandez Juan Inspection ID:5909762
Eval Division: San Diego County Department of Env Health

Eval Program: UST Eval Source: CERS

Eval General Type: Compliance Evaluation Inspection

Eval Date: 06-21-2019

Violations Found: No

Eval Type: Routine done by local agency

Eval Notes: Inspector: Fernandez Juan Inspection ID:6178540
Eval Division: San Diego County Department of Env Health

Eval Program: UST Eval Source: CERS

Eval General Type: Compliance Evaluation Inspection

Direction Distance

Elevation Site Database(s) EPA ID Number

7-ELEVEN #20211 (Continued)

S103621982

EDR ID Number

Eval Date: 06-22-2016

Violations Found: No

Eval Type: Routine done by local agency

Eval Notes: Inspector: Beacon Ellen Inspection ID:5451614
Eval Division: San Diego County Department of Env Health

Eval Program: HW Eval Source: CERS

Eval General Type: Compliance Evaluation Inspection

Eval Date: 07-08-2015

Violations Found: No

Eval Type: Routine done by local agency

Eval Notes: Inspector: Beacon Ellen Inspection ID:5161641
Eval Division: San Diego County Department of Env Health

Eval Program: HW
Eval Source: CERS

Coordinates:

Site ID: 87878

Facility Name: 7-Eleven INC #20211

Env Int Type Code: HWG
Program ID: 10165865
Coord Name: Not reported

Ref Point Type Desc: Center of a facility or station.

Latitude: 33.040970 Longitude: -116.869770

Affiliation:

Affiliation Type Desc: Environmental Contact Entity Name: JAMIL HERSHEWE

Entity Title: Not reported

Affiliation Address: PO BOX 711, ATTN: ENVIRONMENTAL DEPARTMENT

Affiliation City:

Affiliation State:

Affiliation Country:

Affiliation Zip:

Affiliation Phone:

DALLAS

TX

Not reported

Not reported

Affiliation Type Desc: Facility Mailing Address
Entity Name: Mailing Address

Entity Title: Not reported

Affiliation Address: PO BOX 711, ATTN: ENVIRONMENTAL DEPARTMENT Affiliation City: DALLAS

Affiliation City: DALLA
Affiliation State: TX

Affiliation Country: Not reported
Affiliation Zip: 75221
Affiliation Phone: Not reported

Affiliation Type Desc: Property Owner

Entity Name: 7-ELEVEN INC EMPLOYEES' TRUST

Entity Title: Not reported

Affiliation Address: 515 S FLOWER ST STE 2700

Affiliation City: LOS ANGELES

Affiliation State: CA

Affiliation Country: United States
Affiliation Zip: 90071

Direction Distance

EDR ID Number Elevation Site Database(s) **EPA ID Number**

7-ELEVEN #20211 (Continued)

S103621982

Affiliation Phone: (800) 828-0711

Affiliation Type Desc: Legal Owner Entity Name: 7-ELEVEN INC **Entity Title:** Not reported

PO BOX 711, ATTN: ENVIRONMENTAL DEPARTMENT Affiliation Address:

Affiliation City: **DALLAS** Affiliation State: TX

Affiliation Country: **United States** Affiliation Zip: 75221

(800) 828-0711 Affiliation Phone:

UST Tank Owner Affiliation Type Desc: Entity Name: 7-ELEVEN INC Entity Title: Not reported

Affiliation Address: PO BOX 711, ATTN: ENVIRONMENTAL DEPARTMENT

Affiliation City: **DALLAS** Affiliation State: TX

United States Affiliation Country: Affiliation Zip: 75221

Affiliation Phone: (800) 828-0711

Affiliation Type Desc: Identification Signer STEPHEN BOYD Entity Name:

Entity Title: REGIONAL GASOLINE ENVIRONMENTAL COMPLIANCE MANAGER

Affiliation Address: Not reported Affiliation City: Not reported Affiliation State: Not reported Affiliation Country: Not reported Affiliation Zip: Not reported Affiliation Phone: Not reported

Affiliation Type Desc: **UST Tank Operator**

Entity Name: VIJAY J. & RAGINI V. MANDANIA

Entity Title: Not reported Affiliation Address: 1076 MAIN ST Affiliation City: **RAMONA** Affiliation State: CA

United States Affiliation Country: Affiliation Zip: 92065 Affiliation Phone: (760) 789-1712

Affiliation Type Desc: **CUPA District**

Entity Name: San Diego County Env Health

Entity Title: Not reported Affiliation Address: PO Box 129261 Affiliation City: San Diego Affiliation State: CA Affiliation Country: Not reported

Affiliation Zip: 92112-9261 (858) 505-6880 Affiliation Phone:

Affiliation Type Desc: **Document Preparer**

Entity Name: ELSA NGUYEN, BELSHIRE ENVIRONMENTAL SERVICES, INC.

Entity Title: Not reported Affiliation Address: Not reported Affiliation City: Not reported

Direction Distance

EDR ID Number Elevation Site Database(s) **EPA ID Number**

7-ELEVEN #20211 (Continued)

S103621982

Affiliation State: Not reported Not reported Affiliation Country: Not reported Affiliation Zip: Affiliation Phone: Not reported

Affiliation Type Desc: Operator

VIJAY J. & RAGINI V. MANDANIA Entity Name:

Entity Title: Not reported Affiliation Address: Not reported Affiliation City: Not reported Affiliation State: Not reported Affiliation Country: Not reported Not reported Affiliation Zip: Affiliation Phone: (760) 789-1712

Affiliation Type Desc: Parent Corporation Entity Name: 7-ELEVEN INC. Entity Title: Not reported Affiliation Address: Not reported Affiliation City: Not reported Affiliation State: Not reported Affiliation Country: Not reported Not reported Affiliation Zip: Affiliation Phone: Not reported

Affiliation Type Desc: **UST Permit Applicant** STEPHEN BOYD **Entity Name:**

Entity Title: REGIONAL GASOLINE ENVIRONMENTAL COMPLIANCE MANAGER

Affiliation Address: Not reported Affiliation City: Not reported Affiliation State: Not reported Not reported Affiliation Country: Affiliation Zip: Not reported Affiliation Phone: (714) 771-5484

UST Property Owner Name Affiliation Type Desc:

Entity Name: 7-ELEVEN INC EMPLOYEES' TRUST

Entity Title: Not reported

Affiliation Address: 515 S FLOWER ST. STE. 2700

LOS ANGELES Affiliation City:

Affiliation State: CA

Affiliation Country: **United States** Affiliation Zip: 90071

(800) 828-0711 Affiliation Phone:

7 ELEVEN #20211 LUST 1000281972

1076 MAIN ST HIST UST N/A

ESE

1/8-1/4 RAMONA, CA 92065 **EMI**

0.206 mi. **CERS**

Relative: LUST REG 9:

Site 5 of 6 in cluster Q

Q78

1086 ft.

Higher Region:

Status: Preliminary site assessment underway Actual:

9UT3585 Case Number: 1427 ft.

H20729-001 Local Case: Substance: Unleaded Gasoline

Direction Distance

EDR ID Number Elevation Site Database(s) **EPA ID Number**

7 ELEVEN #20211 (Continued)

1000281972

Qty Leaked:

Not reported Abate Method: San Diego Local Agency:

How Found: Subsurface Monitoring

How Stopped: Not reported Source: Unknown Cause: Unknown Lead Agency: Local Agency Case Type: Soil only Date Found: 10/10/1997 10/10/1997 Date Stopped:

Confirm Date: / /

Not reported Submit Workplan: Prelim Assess: 01/20/1998 Desc Pollution: Not reported

Remed Plan:

Remed Action: Not reported Began Monitor: Not reported Release Date: 10/10/1997 Enforce Date: Not reported Closed Date: Not reported Enforce Type: Not reported Pilot Program: LOP Basin Number: 905.41 GW Depth: Not reported Beneficial Use: MUNBU NPDES Number: Not reported

Priority:

File Dispn: Administratively opened on database, however no file physically exists

Interim Remedial Actions: Not reported Cleanup and Abatement order Number: Not reported Waste Discharge Requirement Number: Not reported

HIST UST:

7-ELEVEN FOOD STORE 20211 Name:

Address: 1076 MAIN ST City, State, Zip: RAMONA, CA 92065

File Number: 0002F3F3

http://geotracker.waterboards.ca.gov/ustpdfs/pdf/0002F3F3.pdf URL:

Region: STATE Facility ID: 00000010255 Facility Type: Gas Station Other Type: Not reported

RICHARD SCHWEITZER Contact Name:

Telephone: 6192681070

THE SOUTHLAND CORPORATION Owner Name: Owner Address: 7839 UNIVERSITY AVENUE

LA MESA, CA 92041 Owner City, St, Zip:

Total Tanks: 0003

Tank Num: 001 Container Num: 20211-1 Year Installed: 1978 Tank Capacity: 00009528 Tank Used for: **PRODUCT** Type of Fuel: UNLEADED

Container Construction Thickness: 0.25

Direction Distance

Elevation Site Database(s) EPA ID Number

7 ELEVEN #20211 (Continued)

1000281972

EDR ID Number

Leak Detection: Stock Inventor

Tank Num: 002
Container Num: 20211-2
Year Installed: 1983
Tank Capacity: 00009728
Tank Used for: PRODUCT
Type of Fuel: REGULAR
Container Construction Thickness: 0.25

Leak Detection: Stock Inventor

Tank Num: 003
Container Num: 20211-3
Year Installed: 1978
Tank Capacity: 00009528
Tank Used for: PRODUCT
Type of Fuel: PREMIUM
Container Construction Thickness: 0.25

Leak Detection: Stock Inventor

Click here for Geo Tracker PDF:

EMI:

 Name:
 7 ELEVEN #20211

 Address:
 1076 MAIN ST

City, State, Zip: RAMONA, CA 920652121

 Year:
 2006

 County Code:
 37

 Air Basin:
 SD

 Facility ID:
 493

 Air District Name:
 SD

 SIC Code:
 5541

Air District Name: SAN DIEGO COUNTY APCD Community Health Air Pollution Info System: Not reported

Consolidated Emission Reporting Rule: Not reported Total Organic Hydrocarbon Gases Tons/Yr: 1.79
Reactive Organic Gases Tons/Yr: 1.79
Carbon Monoxide Emissions Tons/Yr: 0
NOX - Oxides of Nitrogen Tons/Yr: 0
SOX - Oxides of Sulphur Tons/Yr: 0
Particulate Matter Tons/Yr: 0
Part. Matter 10 Micrometers and Smllr Tons/Yr:0

 Name:
 7 ELEVEN #20211

 Address:
 1076 MAIN ST

 City,State,Zip:
 RAMONA, CA 93263

 Year:
 2007

 County Code:
 37

 Air Basin:
 SD

 Facility ID:
 493

 Air District Name:
 SD

 SIC Code:
 5541

Air District Name: SAN DIEGO COUNTY APCD

Community Health Air Pollution Info System: Not reported Consolidated Emission Reporting Rule: Not reported Total Organic Hydrocarbon Gases Tons/Yr: 1.79 Reactive Organic Gases Tons/Yr: 1.79

Direction Distance

Elevation Site Database(s) EPA ID Number

7 ELEVEN #20211 (Continued)

1000281972

EDR ID Number

Carbon Monoxide Emissions Tons/Yr: 0
NOX - Oxides of Nitrogen Tons/Yr: 0
SOX - Oxides of Sulphur Tons/Yr: 0
Particulate Matter Tons/Yr: 0
Part. Matter 10 Micrometers and Smllr Tons/Yr:0

 Name:
 7 ELEVEN #20211

 Address:
 1076 MAIN ST

 City,State,Zip:
 RAMONA, CA 92065

 Year:
 2008

 County Code:
 37

 Air Basin:
 SD

 Facility ID:
 493

 Air District Name:
 SD

 SIC Code:
 5541

Air District Name: SAN DIEGO COUNTY APCD

Community Health Air Pollution Info System: Not reported Consolidated Emission Reporting Rule: Not reported Total Organic Hydrocarbon Gases Tons/Yr: 1.79

Reactive Organic Gases Tons/Yr: 1.79
Carbon Monoxide Emissions Tons/Yr: 0
NOX - Oxides of Nitrogen Tons/Yr: 0
SOX - Oxides of Sulphur Tons/Yr: 0
Particulate Matter Tons/Yr: 0
Part. Matter 10 Micrometers and Smllr Tons/Yr:0

 Name:
 7 ELEVEN #20211

 Address:
 1076 MAIN ST

 City,State,Zip:
 RAMONA, CA 92065

 Year:
 2009

 County Code:
 37

 Air Basin:
 SD

 Facility ID:
 493

 Air District Name:
 SD

 SIC Code:
 5541

Air District Name: SAN DIEGO COUNTY APCD

Community Health Air Pollution Info System: Not reported Consolidated Emission Reporting Rule: Not reported Total Organic Hydrocarbon Gases Tons/Yr: 1.79 1.79

Carbon Monoxide Emissions Tons/Yr: 0
NOX - Oxides of Nitrogen Tons/Yr: 0
SOX - Oxides of Sulphur Tons/Yr: 0
Particulate Matter Tons/Yr: 0
Part. Matter 10 Micrometers and Smllr Tons/Yr:0

 Name:
 7 ELEVEN #20211

 Address:
 1076 MAIN ST

 City,State,Zip:
 RAMONA, CA 92065

 Year:
 2010

 County Code:
 37

 Air Basin:
 SD

 Facility ID:
 493

 Air District Name:
 SD

 SIC Code:
 5541

Air District Name: SAN DIEGO COUNTY APCD

Community Health Air Pollution Info System: Not reported

Direction Distance

EDR ID Number Elevation Site Database(s) **EPA ID Number**

7 ELEVEN #20211 (Continued)

1000281972

Consolidated Emission Reporting Rule: Not reported Total Organic Hydrocarbon Gases Tons/Yr: 1.79

Reactive Organic Gases Tons/Yr: 1.79 Carbon Monoxide Emissions Tons/Yr: 0 NOX - Oxides of Nitrogen Tons/Yr: 0 SOX - Oxides of Sulphur Tons/Yr: 0 Particulate Matter Tons/Yr: 0 Part. Matter 10 Micrometers and Smllr Tons/Yr:0

Name: 7 ELEVEN #20211 Address: 1076 MAIN ST City,State,Zip: RAMONA, CA 92065

Year: 2011 County Code: 37 Air Basin: SD Facility ID: 493 Air District Name: SD SIC Code: 5541

SAN DIEGO COUNTY APCD Air District Name:

Community Health Air Pollution Info System: Not reported Consolidated Emission Reporting Rule: Not reported Total Organic Hydrocarbon Gases Tons/Yr: 1.79 Reactive Organic Gases Tons/Yr: 1.79

Carbon Monoxide Emissions Tons/Yr: 0 NOX - Oxides of Nitrogen Tons/Yr: 0 SOX - Oxides of Sulphur Tons/Yr: 0 Particulate Matter Tons/Yr: 0 Part. Matter 10 Micrometers and Smllr Tons/Yr:0

7 ELEVEN #20211 Name: 1076 MAIN ST Address: City, State, Zip: RAMONA, CA 92065

Year: 2012 County Code: 37 SD Air Basin: 493 Facility ID: Air District Name: SD SIC Code: 5541

SAN DIEGO COUNTY APCD Air District Name:

Community Health Air Pollution Info System: Not reported Consolidated Emission Reporting Rule: Not reported

Total Organic Hydrocarbon Gases Tons/Yr: 1.79 Reactive Organic Gases Tons/Yr: 1.79 Carbon Monoxide Emissions Tons/Yr: 0 NOX - Oxides of Nitrogen Tons/Yr: 0 SOX - Oxides of Sulphur Tons/Yr: 0 Particulate Matter Tons/Yr: 0 Part. Matter 10 Micrometers and Smllr Tons/Yr:0

7 ELEVEN #20211 Name: Address: 1076 MAIN ST City,State,Zip: RAMONA, CA 92065

Year: 2013 County Code: 37 Air Basin: SD Facility ID: 493 Air District Name: SD

Direction Distance

EDR ID Number Elevation Site Database(s) **EPA ID Number**

7 ELEVEN #20211 (Continued)

1000281972

SIC Code: 5541

SAN DIEGO COUNTY APCD Air District Name:

Community Health Air Pollution Info System: Not reported Consolidated Emission Reporting Rule: Not reported Total Organic Hydrocarbon Gases Tons/Yr: 1.79 Reactive Organic Gases Tons/Yr: 1.79 Carbon Monoxide Emissions Tons/Yr: O

NOX - Oxides of Nitrogen Tons/Yr: 0 SOX - Oxides of Sulphur Tons/Yr: 0 Particulate Matter Tons/Yr: 0 Part. Matter 10 Micrometers and Smllr Tons/Yr:0

7 ELEVEN #20211 Name: Address: 1076 MAIN ST City, State, Zip: RAMONA, CA 92065

Year: 2014 County Code: 37 Air Basin: SD Facility ID: 493 SD Air District Name: SIC Code: 5541

SAN DIEGO COUNTY APCD Air District Name:

Community Health Air Pollution Info System: Not reported Consolidated Emission Reporting Rule: Not reported Total Organic Hydrocarbon Gases Tons/Yr: 1.79 Reactive Organic Gases Tons/Yr: 1.79

Carbon Monoxide Emissions Tons/Yr: 0 NOX - Oxides of Nitrogen Tons/Yr: 0 SOX - Oxides of Sulphur Tons/Yr: 0 Particulate Matter Tons/Yr: 0 Part. Matter 10 Micrometers and Smllr Tons/Yr:0

7 ELEVEN #20211 Name: Address: 1076 MAIN ST RAMONA, CA 92065 City, State, Zip:

Year: 2015 County Code: 37 Air Basin: SD Facility ID: 493 Air District Name: SD SIC Code: 5541

SAN DIEGO COUNTY APCD Air District Name:

Community Health Air Pollution Info System: Not reported Consolidated Emission Reporting Rule: Not reported

Total Organic Hydrocarbon Gases Tons/Yr: 1.79 Reactive Organic Gases Tons/Yr: 1.79 Carbon Monoxide Emissions Tons/Yr: 0 NOX - Oxides of Nitrogen Tons/Yr: 0 SOX - Oxides of Sulphur Tons/Yr: 0 Particulate Matter Tons/Yr: 0 Part. Matter 10 Micrometers and Smllr Tons/Yr:0

7 ELEVEN #20211 Name: Address: 1076 MAIN ST City, State, Zip: RAMONA, CA 92065

Year: 2016 County Code: 37

Direction Distance

EDR ID Number Elevation Site Database(s) **EPA ID Number**

7 ELEVEN #20211 (Continued)

1000281972

Air Basin: SD Facility ID: 493 Air District Name: SD SIC Code: 5541

SAN DIEGO COUNTY APCD Air District Name:

Community Health Air Pollution Info System: Not reported Consolidated Emission Reporting Rule: Not reported Total Organic Hydrocarbon Gases Tons/Yr: 1.79 Reactive Organic Gases Tons/Yr: 1.79 Carbon Monoxide Emissions Tons/Yr: Not reported NOX - Oxides of Nitrogen Tons/Yr: Not reported

SOX - Oxides of Sulphur Tons/Yr: Not reported Particulate Matter Tons/Yr: Not reported Part. Matter 10 Micrometers and Smllr Tons/Yr:Not reported

Name: 7 ELEVEN #20211 1076 MAIN ST Address: RAMONA, CA 92065 City, State, Zip:

Year: 2017 County Code: 37 Air Basin: SD Facility ID: 493 Air District Name: SD SIC Code: 5541

SAN DIEGO COUNTY APCD Air District Name:

Not reported Community Health Air Pollution Info System: Consolidated Emission Reporting Rule: Not reported Total Organic Hydrocarbon Gases Tons/Yr: 1.79 Reactive Organic Gases Tons/Yr: 1.79 Carbon Monoxide Emissions Tons/Yr: Not reported NOX - Oxides of Nitrogen Tons/Yr: Not reported

SOX - Oxides of Sulphur Tons/Yr: Not reported Particulate Matter Tons/Yr: Not reported Part. Matter 10 Micrometers and Smllr Tons/Yr:Not reported

CERS:

Name: 7 ELEVEN #20211 Address: 1076 MAIN ST City,State,Zip: RAMONA, CA 92065

Site ID: 448654 CERS ID: 110013824709

CERS Description: US EPA Air Emission Inventory System (EIS)

Affiliation:

Affiliation Type Desc: **Environmental Contact** Entity Name: **DISPATCH 1**

Entity Title: EMERGENCY SERVICES

Affiliation Address: POBOX 711 ATTN ENVIRONMENTAL DEPARTMENT

DALLAS Affiliation City: Affiliation State: TX

Affiliation Country: Not reported Affiliation Zip: Not reported Affiliation Phone: Not reported

Affiliation Type Desc: **Environmental Contact** Entity Name: JAMIL HERSHEWE

Entity Title: **ENVIRONMENTAL CONTACT**

Direction Distance

EDR ID Number Elevation Site Database(s) **EPA ID Number**

7 ELEVEN #20211 (Continued)

1000281972

Affiliation Address: POBOX 711 ATTN ENVIRONMENTAL DEPARTMENT

Affiliation City: **DALLAS** Affiliation State: TX

Affiliation Country: Not reported Affiliation Zip: Not reported Affiliation Phone: Not reported

Affiliation Type Desc: Facility Owner

Entity Name: 7 11 **OWNER** Entity Title:

POBOX 711 ATTN ENVIRONMENTAL DEPARTMENT Affiliation Address:

Affiliation City: **DALLAS** Affiliation State: TX

Affiliation Country: Not reported Affiliation Zip: Not reported Not reported Affiliation Phone:

UST PO Name Affiliation Type Desc:

7 11; EMPLOYEES TRST Entity Name:

Entity Title: Not reported

Affiliation Address: 515 S FLOWER ST STE 2700

Affiliation City: LOSANGELES Affiliation State: Not reported Affiliation Country: Not reported Affiliation Zip: Not reported Affiliation Phone: Not reported

Affiliation Type Desc: Operator

Entity Name: VIJAY J AND RAGINI V MANDANIA

Entity Title: **OPERATOR**

Affiliation Address: POBOX 711 ATTN ENVIRONMENTAL DEPARTMENT

Affiliation City: **DALLAS** Affiliation State: TX

Affiliation Country: Not reported Not reported Affiliation Zip: Affiliation Phone: Not reported

Affiliation Type Desc: Property Owner

7 11; EMPLOYEES TRST Entity Name:

Entity Title: Not reported

Affiliation Address: 515 S FLOWER ST STE 2700

Affiliation City: LOSANGELES Affiliation State: Not reported Affiliation Country: Not reported Affiliation Zip: Not reported Affiliation Phone: Not reported

Affiliation Type Desc: **Environmental Contact**

VIJAY J AND RAGINI V MANDANIA JAY AND SONS Entity Name:

Entity Title: FRANCHISEE

Affiliation Address: POBOX 711 ATTN ENVIRONMENTAL DEPARTMENT

Affiliation City: **DALLAS** Affiliation State: TX

Affiliation Country: Not reported Affiliation Zip: Not reported Affiliation Phone: Not reported

Direction Distance

Elevation Site Database(s) EPA ID Number

Q79 7-ELEVEN STORE 20211 RCRA NonGen / NLR 1024782879
ESE 1076 MAIN ST CAD981407240

ESE 1076 MAIN ST 1/8-1/4 RAMONA, CA 92065

0.206 mi.

1086 ft. Site 6 of 6 in cluster Q

Relative: RCRA NonGen / NLR:

Higher Date form received by agency: 1987-04-10 00:00:00.0 Actual: 7-ELEVEN STORE 20211

1427 ft. Facility address: 1076 MAIN ST

RAMONA, CA 92065-0000

EPA ID: CAD981407240 Mailing address: PO BOX 711

DALLAS, TX 75221

Contact: JOSE RIOS

Contact address: 1722 ROUTH STREET SUITE 1000

DALLAS, TX 75201

Contact country: Not reported Contact telephone: 972-828-6592

Contact email: JOSE.RIOS@7-11.COM

EPA Region: 09

Classification: Non-Generator

Description: Handler: Non-Generators do not presently generate hazardous waste

Owner/Operator Summary:

Owner/operator name: 7-ELEVEN INC.
Owner/operator address: PO BOX 711

DALLAS, TX 75221

Owner/operator country: Not reported Owner/operator telephone: 714-771-5484 Owner/operator email: Not reported Owner/operator fax: Not reported Owner/operator extension: Not reported Legal status: Other Owner/Operator Type: Owner Owner/Op start date: Not reported Owner/Op end date: Not reported

Owner/operator name: JOSE RIOS

Owner/operator address: 1722 ROUTH STREET SUITE 1000

DALLAS, TX 75201

Owner/operator country: Not reported Owner/operator telephone: 972-828-6592 Owner/operator email: Not reported Owner/operator fax: Not reported Owner/operator extension: Not reported Other Legal status: Owner/Operator Type: Operator Owner/Op start date: Not reported Owner/Op end date: Not reported

Handler Activities Summary:

U.S. importer of hazardous waste: No Mixed waste (haz. and radioactive): No Recycler of hazardous waste: No Transporter of hazardous waste: Yes Treater, storer or disposer of HW: No Underground injection activity: No

EDR ID Number

Direction Distance

EDR ID Number Elevation Site Database(s) **EPA ID Number**

7-ELEVEN STORE 20211 (Continued)

1024782879

CIWQS

CERS

On-site burner exemption: No Furnace exemption: No Used oil fuel burner: No Used oil processor: No User oil refiner: No Used oil fuel marketer to burner: No Used oil Specification marketer: No Used oil transfer facility: No Used oil transporter: No

Violation Status: No violations found

N80 **ESCONDIDO READY MIX RAMONA TRA** SWEEPS UST

U001572124 340 PINE ST NE **HIST UST** N/A **NPDES**

1/8-1/4 RAMONA, CA 92065

0.211 mi.

Relative:

1114 ft. Site 2 of 2 in cluster N

SWEEPS UST:

Higher **CAL-MAT PTM RAMONA** Name:

Address: 340 PINE ST Actual: City: **RAMONA** 1441 ft.

Status: Active Comp Number: 20739 Number: Board Of Equalization: 44-022383

Referral Date: Not reported Action Date: 06-26-92 Created Date: 02-29-88 Not reported Owner Tank Id:

SWRCB Tank Id: 37-000-020739-000001

Tank Status: Α 10000 Capacity: Active Date: Not reported Tank Use: M.V. FUEL STG: **OTHER** Content: Number Of Tanks:

HIST UST:

Name: PALOMAR TRANSIT MIX INC

Address: 340 PINE STREET City, State, Zip: RAMONA, CA 92065

File Number: 0002F15D

URL: http://geotracker.waterboards.ca.gov/ustpdfs/pdf/0002F15D.pdf

Region: STATE Facility ID: 00000014388 Facility Type: Other

CONCRETE SALES Other Type: R.A. BERGHOUSE Contact Name: Telephone: 6197891180

PALOMAR TRANSIT MIX INC. Owner Name:

Owner Address: P.O. BOX 247 Owner City, St, Zip: RAMONA, CA 92065

Total Tanks: 0001

Tank Num: 001 Container Num: 340

Direction Distance

Elevation Site Database(s) EPA ID Number

ESCONDIDO READY MIX RAMONA TRA (Continued)

U001572124

EDR ID Number

Year Installed: 1969
Tank Capacity: 00010000
Tank Used for: PRODUCT
Type of Fuel: DIESEL
Container Construction Thickness: 1/4

Leak Detection: Visual, Stock Inventor

Click here for Geo Tracker PDF:

NPDES:

Name: ESCONDIDO READY MIX RAMONA TRA

Address: 340 PINE ST City,State,Zip: RAMONA, CA 92065

Facility Status: Active
NPDES Number: CAS000001

Region: Agency Number: 0 Regulatory Measure ID: 218468 Place ID: Not reported Order Number: 97-03-DWQ WDID: 9 371011375 Regulatory Measure Type: Enrollee Program Type: Industrial Adoption Date Of Regulatory Measure: Not reported Effective Date Of Regulatory Measure: 01/25/1995 Termination Date Of Regulatory Measure: Not reported Expiration Date Of Regulatory Measure: Not reported Discharge Address: 1508 Mission Rd Discharge Name: Escondido Ready Mix

Discharge City: Escondido Discharge State: California Discharge Zip: 92029 Status: Not reported Status Date: Not reported Operator Name: Not reported Operator Address: Not reported Operator City: Not reported Operator State: Not reported Operator Zip: Not reported

NPDES as of 03/2018:

NPDES Number: CAS000001 Status: Active Agency Number: 0 Region: 9 Regulatory Measure ID: 218468 Order Number: 97-03-DWQ Regulatory Measure Type: Enrollee Place ID: Not reported WDID: 9 371011375 Program Type: Industrial Adoption Date Of Regulatory Measure: Not reported Effective Date Of Regulatory Measure: 01/25/1995 Expiration Date Of Regulatory Measure: Not reported Termination Date Of Regulatory Measure: Not reported

Discharge Name: Escondido Ready Mix
Discharge Address: 1508 Mission Rd

Distance Elevation Site

Database(s)

ise(s) EPA ID Number

EDR ID Number

ESCONDIDO READY MIX RAMONA TRA (Continued)

U001572124

Discharge City: Escondido Discharge State: California Discharge Zip: 92029 Received Date: Not reported Processed Date: Not reported Not reported Status: Not reported Status Date: Place Size: Not reported Place Size Unit: Not reported Contact: Not reported Contact Title: Not reported Contact Phone: Not reported Contact Phone Ext: Not reported Contact Email: Not reported Operator Name: Not reported Operator Address: Not reported Not reported Operator City: Operator State: Not reported Operator Zip: Not reported **Operator Contact:** Not reported Operator Contact Title: Not reported **Operator Contact Phone:** Not reported Not reported Operator Contact Phone Ext: Operator Contact Email: Not reported Operator Type: Not reported Developer: Not reported Developer Address: Not reported Developer City: Not reported Developer State: Not reported Developer Zip: Not reported Developer Contact: Not reported **Developer Contact Title:** Not reported Constype Linear Utility Ind: Not reported **Emergency Phone:** Not reported Emergency Phone Ext: Not reported Constype Above Ground Ind: Not reported Constype Below Ground Ind: Not reported Constype Cable Line Ind: Not reported Constype Comm Line Ind: Not reported Constype Commertial Ind: Not reported Constype Electrical Line Ind: Not reported Not reported Constype Gas Line Ind: Constype Industrial Ind: Not reported Constype Other Description: Not reported Constype Other Ind: Not reported Constype Recons Ind: Not reported Constype Residential Ind: Not reported Constype Transport Ind: Not reported Constype Utility Description: Not reported Constype Utility Ind: Not reported Constype Water Sewer Ind: Not reported Dir Discharge Uswater Ind: Not reported Receiving Water Name: Not reported Certifier: Not reported Certifier Title: Not reported Certification Date: Not reported Primary Sic: Not reported

Distance

Elevation Site Database(s) EPA ID Number

ESCONDIDO READY MIX RAMONA TRA (Continued)

U001572124

EDR ID Number

Secondary Sic: Not reported Tertiary Sic: Not reported

NPDES Number: Not reported Status: Not reported Agency Number: Not reported

Region: Regulatory Measure ID: 218468 Order Number: Not reported Regulatory Measure Type: Industrial Place ID: Not reported WDID: 9 371011375 Program Type: Not reported Adoption Date Of Regulatory Measure: Not reported Effective Date Of Regulatory Measure: Not reported Expiration Date Of Regulatory Measure: Not reported Termination Date Of Regulatory Measure: Not reported Discharge Name: Not reported Discharge Address: Not reported Discharge City: Not reported Discharge State: Not reported Discharge Zip: Not reported Received Date: 05/09/2008 Processed Date: 01/25/1995 Status: Active Status Date: 01/25/1995 Acres

Place Size: 2
Place Size Unit: Acres
Contact: Pam Klein
Contact Title: Plant Batchperson
Contact Phone: 760-789-1180
Contact Phone Ext: Not reported

Contact Email: smendoza@superiorrm.com
Operator Name: Escondido Ready Mix
Operator Address: 1508 Mission Rd
Operator City: Escondido
Operator State: California
Operator Zip: 92029

Operator Contact: Shawn Mendoza

Operator Contact Title: Environmental Coordinator

Operator Contact Phone: 760-745-0556

Operator Contact Phone Ext: 1104

Operator Contact Email: smendoza@superiorrm.com

Operator Type: **Private Business** Developer: Not reported Developer Address: Not reported Developer City: Not reported Developer State: California Developer Zip: Not reported **Developer Contact:** Not reported **Developer Contact Title:** Not reported Constype Linear Utility Ind: Not reported 760-789-1180 **Emergency Phone:** Emergency Phone Ext: Not reported Constype Above Ground Ind: Not reported Constype Below Ground Ind: Not reported Constype Cable Line Ind: Not reported

Direction Distance Elevation

on Site Database(s) EPA ID Number

ESCONDIDO READY MIX RAMONA TRA (Continued)

U001572124

EDR ID Number

Constype Comm Line Ind: Not reported Constype Commertial Ind: Not reported Constype Electrical Line Ind: Not reported Constype Gas Line Ind: Not reported Constype Industrial Ind: Not reported Constype Other Description: Not reported Constype Other Ind: Not reported Constype Recons Ind: Not reported Constype Residential Ind: Not reported Constype Transport Ind: Not reported Constype Utility Description: Not reported Constype Utility Ind: Not reported Constype Water Sewer Ind: Not reported Dir Discharge Uswater Ind:

Receiving Water Name: Santa Maria Creek Certifier: Shawn Mendoza

Certifier Title: Legally Responsible Person

Certification Date: 09-JUN-15

Primary Sic: 3273-Ready-Mixed Concrete

Secondary Sic: Not reported Tertiary Sic: Not reported

Name: ESCONDIDO READY MIX RAMONA TRA

Address: 340 PINE ST

City,State,Zip: RAMONA, CA 92065 Facility Status: Not reported

NPDES Number: Not reported Region: Not reported Not reported Agency Number: Regulatory Measure ID: Not reported Place ID: Not reported Order Number: Not reported WDID: 9 371011375 Regulatory Measure Type: Industrial Not reported Program Type: Adoption Date Of Regulatory Measure: Not reported Effective Date Of Regulatory Measure: Not reported Termination Date Of Regulatory Measure: Not reported Expiration Date Of Regulatory Measure: Not reported Discharge Address: Not reported Discharge Name: Not reported Discharge City: Not reported Discharge State: Not reported Discharge Zip: Not reported Status: Active

Status Date: 01/25/1995
Operator Name: Escondido Ready Mix
Operator Address: 1508 Mission Rd
Operator City: Escondido
Operator State: California
Operator Zip: 92029

NPDES as of 03/2018:

NPDES Number: CAS000001 Status: Active Agency Number: 0 Region: 9

Distance
Elevation Site Database(s)

ESCONDIDO READY MIX RAMONA TRA (Continued)

U001572124

EDR ID Number

EPA ID Number

Regulatory Measure ID: 218468 97-03-DWQ Order Number: Regulatory Measure Type: Enrollee Place ID: Not reported WDID: 9 371011375 Program Type: Industrial Adoption Date Of Regulatory Measure: Not reported Effective Date Of Regulatory Measure: 01/25/1995 Expiration Date Of Regulatory Measure: Not reported Termination Date Of Regulatory Measure: Not reported

Discharge Name: Escondido Ready Mix Discharge Address: 1508 Mission Rd Discharge City: Escondido Discharge State: California Discharge Zip: 92029 Received Date: Not reported Processed Date: Not reported Status: Not reported Status Date: Not reported Place Size: Not reported Place Size Unit: Not reported Contact: Not reported Not reported Contact Title: Contact Phone: Not reported Contact Phone Ext: Not reported Contact Email: Not reported Operator Name: Not reported Operator Address: Not reported Operator City: Not reported Operator State: Not reported Operator Zip: Not reported **Operator Contact:** Not reported Operator Contact Title: Not reported Operator Contact Phone: Not reported Not reported Operator Contact Phone Ext: Not reported Operator Contact Email: Not reported Operator Type: Developer: Not reported Developer Address: Not reported Not reported Developer City: Developer State: Not reported Not reported Developer Zip: **Developer Contact:** Not reported **Developer Contact Title:** Not reported Constype Linear Utility Ind: Not reported **Emergency Phone:** Not reported Emergency Phone Ext: Not reported Constype Above Ground Ind: Not reported Constype Below Ground Ind: Not reported Not reported Constype Cable Line Ind: Constype Comm Line Ind: Not reported Constype Commertial Ind: Not reported Constype Electrical Line Ind: Not reported Constype Gas Line Ind: Not reported Constype Industrial Ind: Not reported Constype Other Description: Not reported Constype Other Ind: Not reported

Direction Distance Elevation

tion Site Database(s) EPA ID Number

ESCONDIDO READY MIX RAMONA TRA (Continued)

U001572124

EDR ID Number

Constype Recons Ind: Not reported Constype Residential Ind: Not reported Constype Transport Ind: Not reported Constype Utility Description: Not reported Constype Utility Ind: Not reported Constype Water Sewer Ind: Not reported Not reported Dir Discharge Uswater Ind: Receiving Water Name: Not reported Certifier: Not reported Certifier Title: Not reported Certification Date: Not reported Not reported Primary Sic: Secondary Sic: Not reported Tertiary Sic: Not reported

NPDES Number: Not reported Status: Not reported Agency Number: Not reported

Not reported Region: Regulatory Measure ID: 218468 Order Number: Not reported Regulatory Measure Type: Industrial Place ID: Not reported WDID: 9 37 10 11 37 5 Program Type: Not reported Adoption Date Of Regulatory Measure: Not reported Effective Date Of Regulatory Measure: Not reported Expiration Date Of Regulatory Measure: Not reported Termination Date Of Regulatory Measure: Not reported Discharge Name: Not reported Discharge Address: Not reported Discharge City: Not reported Discharge State: Not reported Discharge Zip: Not reported 05/09/2008 Received Date: Processed Date: 01/25/1995 Active Status:

 Place Size:
 2

 Place Size Unit:
 Acres

 Contact:
 Pam Klein

 Contact Title:
 Plant Batchperson

 Contact Phone:
 760-789-1180

 Contact Phone Ext:
 Not reported

01/25/1995

Contact Email: smendoza@superiorrm.com
Operator Name: Escondido Ready Mix
Operator Address: 1508 Mission Rd
Operator City: Escondido
Operator State: California
Operator Zip: 92029

Operator Contact: Shawn Mendoza

Operator Contact Title: Environmental Coordinator

Operator Contact Phone: 760-745-0556

Operator Contact Phone Ext: 1104

Status Date:

Operator Contact Email: smendoza@superiorrm.com

Operator Type: Private Business
Developer: Not reported

Direction Distance Elevation

vation Site Database(s) EPA ID Number

ESCONDIDO READY MIX RAMONA TRA (Continued)

U001572124

EDR ID Number

Developer Address: Not reported Not reported Developer City: Developer State: California Developer Zip: Not reported **Developer Contact:** Not reported **Developer Contact Title:** Not reported Constype Linear Utility Ind: Not reported 760-789-1180 **Emergency Phone: Emergency Phone Ext:** Not reported Constype Above Ground Ind: Not reported Constype Below Ground Ind: Not reported Not reported Constype Cable Line Ind: Constype Comm Line Ind: Not reported Constype Commertial Ind: Not reported Constype Electrical Line Ind: Not reported Constype Gas Line Ind: Not reported Constype Industrial Ind: Not reported Constype Other Description: Not reported Constype Other Ind: Not reported Constype Recons Ind: Not reported Constype Residential Ind: Not reported Constype Transport Ind: Not reported Constype Utility Description: Not reported Constype Utility Ind: Not reported Constype Water Sewer Ind: Not reported Dir Discharge Uswater Ind:

Receiving Water Name: Santa Maria Creek
Certifier: Shawn Mendoza

Certifier Title: Legally Responsible Person

Certification Date: 09-JUN-15

Primary Sic: 3273-Ready-Mixed Concrete

Secondary Sic: Not reported Tertiary Sic: Not reported

CIWQS:

Name: ESCONDIDO READY MIX RAMONA TRA

Address: 340 PINE ST
City,State,Zip: RAMONA, CA 92065
Agency: Escondido Ready Mix

Agency Address: 1508 Mission Rd, Escondido, CA 92029
Place/Project Type: Industrial - Ready-Mixed Concrete

SIC/NAICS: 3273
Region: 9
Program: INDSTW
Regulatory Measure Status: Active

Regulatory Measure Type: Storm water industrial Order Number: 2014-0057-DWQ 9 371011375 WDID: NPDES Number: CAS000001 Adoption Date: Not reported Effective Date: 01/25/1995 Not reported Termination Date: Expiration/Review Date: Not reported Design Flow: Not reported Major/Minor: Not reported Complexity: Not reported

Direction Distance

Elevation Site Database(s) **EPA ID Number**

ESCONDIDO READY MIX RAMONA TRA (Continued)

U001572124

EDR ID Number

TTWQ: Not reported

Enforcement Actions within 5 years: 0 Violations within 5 years: n 33.0467 Latitude: Longitude: -116.87107

CERS:

ESCONDIDO READY MIX RAMONA TRA Name:

Address: 340 PINE ST

City,State,Zip: RAMONA, CA 92065

Site ID: 531487 CERS ID: 251587

CERS Description: Industrial Facility Storm Water

Violations:

Site ID: 531487

Escondido Ready Mix Ramona Tra Site Name:

Violation Date: 02-28-2002

Citation: 2014-0057-DWQ - Industrial General Permit

Violation Description: SW - Deficient BMP Implementation

Violation Notes: Section A. SWPPP: incomplete site map, no pollution prevention team and deficient BMPs- no secondary containment for hazardous materials,

leaking parts, and stains.

Violation Division: Water Boards INDSTW Violation Program: Violation Source: **SMARTS**

Site ID: 531487

Site Name: Escondido Ready Mix Ramona Tra

Violation Date: 06-06-2003

2014-0057-DWQ - Industrial General Permit Citation:

Violation Description: SW - Deficient BMP Implementation

Violation Notes: Violation of section A. - inadequate SWPPP, not up-to-date, incomplete

site map

Violation Division: Water Boards **INDSTW** Violation Program: Violation Source: **SMARTS**

Site ID: 531487

Site Name: Escondido Ready Mix Ramona Tra

Violation Date: 02-28-2002

2014-0057-DWQ - Industrial General Permit Citation:

Violation Description: SW - Deficient BMP Implementation

Violation Notes: Section B. MPRR: SW monitoring and evaluation plan was not available

for review

Violation Division: Water Boards Violation Program: **INDSTW** Violation Source: **SMARTS**

Evaluation:

Eval General Type: Compliance Evaluation Inspection

Eval Date: 02-28-2002

Violations Found: No

Industrial Storm Water Compliance Evaluation Eval Type:

Eval Notes: Not reported **Eval Division:** Water Boards Eval Program: **INDSTW**

Direction Distance

Elevation Site Database(s) **EPA ID Number**

ESCONDIDO READY MIX RAMONA TRA (Continued)

U001572124

EDR ID Number

Eval Source: SMARTS

Eval General Type: Case Development Inspection

Eval Date: 06-06-2003

Violations Found: No

Industrial Storm Water Enforcement Follow-up Eval Type:

Eval Notes: Not reported Eval Division: Water Boards Eval Program: **INDSTW** Eval Source: **SMARTS**

Enforcement Action:

Site ID: 531487

Site Name: Escondido Ready Mix Ramona Tra

Site Address: 340 PINE ST Site City: **RAMONA** Site Zip: 92065 Enf Action Date: 06-06-2003 Enf Action Type: Notice to Comply Enf Action Description: Notice to Comply

Violation of section A. - inadequate SWPPP, incomplete site map, not Enf Action Notes:

up-to-date

Enf Action Division: Water Boards Enf Action Program: **INDSTW** Enf Action Source: **SMARTS**

Affiliation:

Owner/Operator Affiliation Type Desc: **Entity Name:** Escondido Ready Mix

Entity Title: Operator Affiliation Address: 1508 Mission Rd Affiliation City: Escondido

Affiliation State:

Not reported Affiliation Country: Affiliation Zip: 92029 Affiliation Phone: Not reported

R81 **PIVA EQUIPMENT RENTAL** San Diego Co. HMMD **East** 124 10TH ST **CERS HAZ WASTE** 1/8-1/4 RAMONA, CA 92065

0.214 mi.

1131 ft. Site 1 of 2 in cluster R

Relative: HMMD SAN DIEGO: Higher PIVA EQUIPMENT SERVICES Name:

124 10TH ST Address: Actual: RAMONA, CA 92065 1425 ft.

City,State,Zip: Permit Number: 215289 Business Type: 6HK26 EPA Id Number: Not reported

APN: 281-272-10-00 Last HMMD Inspection: 07/14/2011 Facility Telephone: 760-788-4443

Permit Status: **EXPR** Permit Expiration: 10/31/2011 Date Last Updated: 11/02/2012 S105539748

N/A

CERS

Direction Distance

Elevation Site Database(s) EPA ID Number

PIVA EQUIPMENT RENTAL (Continued)

S105539748

EDR ID Number

Facility Owner: MELANIE PIVA
Facility Mailing Address: 124 10TH ST
Facility Mailing City: RAMONA
Facility Mailing State: CA
Facility Mailing Zip: 92065
UST Owner: Not reported

Handle Regulated Hazmat: Y

Own Or Operate UST: Not reported Subject To APSA: Not reported

Generate Haz Waste: Y

Treat Haz Waste: Not reported Generate Medical Waste: Not reported

Inventory Active Permits (not SQG Medical):
Permit Number: 215289
Update Date: 11/02/2012
Case Number: 74-98-6

Name: PROPANE, COMPRESSED LIQUIFIED PETROLEUM GAS

Other Information: Not reported Material Waste: Material Hazardous Categories 1: FIRE

Hazardous Categories 2: PRESSURE RELEASE

Permit Number: 215289
Update Date: 11/02/2012
Case Number: Not reported

Name: WASTE 221 WASTE OIL & MIXED OIL

Other Information: USED OIL

Material Waste: Waste

Hazardous Categories 1: Not reported

Hazardous Categories 2: Not reported

Permit Number: 215289
Update Date: 11/02/2012
Case Number: Not reported

Name: WASTE 888 USED OIL FILTERS
Other Information: DRAINED USED OIL FILTERS

Material Waste: Waste
Hazardous Categories 1: Not reported
Hazardous Categories 2: Not reported

Name: PIVA EQUIPMENT SERVICES

 Address:
 124 10TH ST

 City, State, Zip:
 RAMONA, CA 92065

 Permit Number:
 215289

Business Type: 6HK26 EPA Id Number: Not reported APN: 281-272-10-00 Last HMMD Inspection: 07/14/2011 Facility Telephone: 760-788-4443 Permit Status: **EXPR** Permit Expiration: 10/31/2011 Date Last Updated: 11/02/2012 MELANIE PIVA Facility Owner: Facility Mailing Address: 124 10TH ST Facility Mailing City: **RAMONA** Facility Mailing State: CA

Direction Distance

EDR ID Number Elevation Site Database(s) **EPA ID Number**

PIVA EQUIPMENT RENTAL (Continued)

S105539748

Facility Mailing Zip: 92065 Not reported UST Owner:

Handle Regulated Hazmat: Υ

Own Or Operate UST: Not reported Subject To APSA: Not reported

Generate Haz Waste:

Treat Haz Waste: Not reported Generate Medical Waste: Not reported

Inventory Active Permits (not SQG Medical): Permit Number: 215289 Update Date: 11/02/2012 Case Number: 74-98-6

PROPANE, COMPRESSED LIQUIFIED PETROLEUM GAS Name:

Other Information: Not reported Material Waste: Material Hazardous Categories 1: **FIRE**

PRESSURE RELEASE Hazardous Categories 2:

Permit Number: 215289 Update Date: 11/02/2012 Case Number: Not reported

Name: WASTE 221 WASTE OIL & MIXED OIL

Other Information: **USED OIL** Material Waste: Waste Hazardous Categories 1: Not reported Hazardous Categories 2: Not reported

Permit Number: 215289 Update Date: 11/02/2012 Not reported Case Number:

WASTE 888 USED OIL FILTERS Name: Other Information: DRAINED USED OIL FILTERS

Material Waste: Waste Hazardous Categories 1: Not reported Hazardous Categories 2: Not reported

Name: PIVA EQUIPMENT SERVICES

Address: 124 10TH ST RAMONA, CA 92065 City,State,Zip: Permit Number:

215289 Business Type: 6HK26 EPA Id Number: Not reported APN: 281-272-10-00 Last HMMD Inspection: 07/14/2011 Facility Telephone: 760-788-4443 Permit Status: **EXPR** Permit Expiration: 10/31/2011 Date Last Updated: 11/02/2012 Facility Owner: **MELANIE PIVA** Facility Mailing Address: 124 10TH ST Facility Mailing City: **RAMONA** Facility Mailing State: CA Facility Mailing Zip: 92065 UST Owner: Not reported

Handle Regulated Hazmat:

Own Or Operate UST: Not reported

Direction Distance

Elevation Site Database(s) EPA ID Number

PIVA EQUIPMENT RENTAL (Continued)

S105539748

EDR ID Number

Subject To APSA: Not reported

Generate Haz Waste: Y

Treat Haz Waste: Not reported Generate Medical Waste: Not reported

Inventory Active Permits (not SQG Medical):
Permit Number: 215289
Update Date: 11/02/2012
Case Number: 74-98-6

Name: PROPANE, COMPRESSED LIQUIFIED PETROLEUM GAS

Other Information: Not reported Material Waste: Material Hazardous Categories 1: FIRE

Hazardous Categories 2: PRESSURE RELEASE

Permit Number: 215289 Update Date: 11/02/2012 Case Number: Not reported

Name: WASTE 221 WASTE OIL & MIXED OIL

Other Information: USED OIL
Material Waste: Waste
Hazardous Categories 1: Not reported
Hazardous Categories 2: Not reported

Permit Number: 215289
Update Date: 11/02/2012
Case Number: Not reported

Name: WASTE 888 USED OIL FILTERS
Other Information: DRAINED USED OIL FILTERS

Material Waste: Waste
Hazardous Categories 1: Not reported
Hazardous Categories 2: Not reported

Name: PIVA EQUIPMENT SERVICES

Not reported

Address: 124 10TH ST City,State,Zip: RAMONA, CA 92065

Permit Number: 215289 Business Type: 6HK26 EPA Id Number: Not reported APN: 281-272-10-00 Last HMMD Inspection: 07/14/2011 Facility Telephone: 760-788-4443 Permit Status: **EXPR** Permit Expiration: 10/31/2011 Date Last Updated: 11/02/2012 Facility Owner: MELANIE PIVA Facility Mailing Address: 124 10TH ST Facility Mailing City: **RAMONA** Facility Mailing State: CA Facility Mailing Zip: 92065

Handle Regulated Hazmat: Y

UST Owner:

Own Or Operate UST: Not reported Subject To APSA: Not reported

Generate Haz Waste: Y

Treat Haz Waste: Not reported Generate Medical Waste: Not reported

Direction Distance

Elevation Site Database(s) EPA ID Number

PIVA EQUIPMENT RENTAL (Continued)

S105539748

EDR ID Number

Inventory Active Permits (not SQG Medical):
Permit Number: 215289
Update Date: 11/02/2012
Case Number: 74-98-6

Name: PROPANE, COMPRESSED LIQUIFIED PETROLEUM GAS

Other Information: Not reported Material Waste: Material Hazardous Categories 1: FIRE

Hazardous Categories 2: PRESSURE RELEASE

Permit Number: 215289 Update Date: 11/02/2012 Case Number: Not reported

Name: WASTE 221 WASTE OIL & MIXED OIL

Other Information: USED OIL
Material Waste: Waste
Hazardous Categories 1: Not reported
Hazardous Categories 2: Not reported

Permit Number: 215289 Update Date: 11/02/2012 Case Number: Not reported

Name: WASTE 888 USED OIL FILTERS
Other Information: DRAINED USED OIL FILTERS

Material Waste: Waste
Hazardous Categories 1: Not reported
Hazardous Categories 2: Not reported

Name: PIVA EQUIPMENT SERVICES

215289

Address: 124 10TH ST City,State,Zip: RAMONA, CA 92065

Business Type: 6HK26 EPA Id Number: Not reported APN: 281-272-10-00 Last HMMD Inspection: 07/14/2011 Facility Telephone: 760-788-4443 Permit Status: **EXPR** Permit Expiration: 10/31/2011 Date Last Updated: 11/02/2012 Facility Owner: **MELANIE PIVA** Facility Mailing Address: 124 10TH ST Facility Mailing City: **RAMONA** Facility Mailing State: CA Facility Mailing Zip: 92065 UST Owner: Not reported

Handle Regulated Hazmat: Y

Permit Number:

Own Or Operate UST: Not reported Subject To APSA: Not reported

Generate Haz Waste: Y

Treat Haz Waste: Not reported Generate Medical Waste: Not reported

Inventory Active Permits (not SQG Medical):
Permit Number: 215289
Update Date: 11/02/2012

Direction
Distance

Elevation Site Database(s) EPA ID Number

PIVA EQUIPMENT RENTAL (Continued)

S105539748

EDR ID Number

Case Number: 74-98-6

Name: PROPANE, COMPRESSED LIQUIFIED PETROLEUM GAS

Other Information: Not reported Material Waste: Material Hazardous Categories 1: FIRE

Hazardous Categories 2: PRESSURE RELEASE

Permit Number: 215289
Update Date: 11/02/2012
Case Number: Not reported

Name: WASTE 221 WASTE OIL & MIXED OIL

Other Information: USED OIL

Material Waste: Waste

Hazardous Categories 1: Not reported

Hazardous Categories 2: Not reported

Permit Number: 215289 Update Date: 11/02/2012 Case Number: Not reported

Name: WASTE 888 USED OIL FILTERS
Other Information: DRAINED USED OIL FILTERS

Material Waste: Waste
Hazardous Categories 1: Not reported
Hazardous Categories 2: Not reported

Name: PIVA EQUIPMENT SERVICES

Address: 124 10TH ST City,State,Zip: RAMONA, CA 92065

Permit Number: 215289 Business Type: 6HK26 EPA Id Number: Not reported 281-272-10-00 Last HMMD Inspection: 07/14/2011 Facility Telephone: 760-788-4443 Permit Status: **EXPR** Permit Expiration: 10/31/2011 Date Last Updated: 11/02/2012 Facility Owner: MELANIE PIVA Facility Mailing Address: 124 10TH ST Facility Mailing City: **RAMONA** Facility Mailing State: CA Facility Mailing Zip: 92065 UST Owner: Not reported

Handle Regulated Hazmat: Y

Own Or Operate UST: Not reported Subject To APSA: Not reported Generate Haz Waste: Y

Treat Haz Waste: Not reported Generate Medical Waste: Not reported

Inventory Active Permits (not SQG Medical):
Permit Number: 215289
Update Date: 11/02/2012
Case Number: 74-98-6

Name: PROPANE, COMPRESSED LIQUIFIED PETROLEUM GAS

Other Information: Not reported Material Waste: Material

Direction Distance

Elevation Site Database(s) EPA ID Number

PIVA EQUIPMENT RENTAL (Continued)

S105539748

EDR ID Number

Hazardous Categories 1: FIRE

Hazardous Categories 2: PRESSURE RELEASE

Permit Number: 215289 Update Date: 11/02/2012 Case Number: Not reported

Name: WASTE 221 WASTE OIL & MIXED OIL

Other Information: USED OIL

Material Waste: Waste

Hazardous Categories 1: Not reported

Hazardous Categories 2: Not reported

Permit Number: 215289 Update Date: 11/02/2012 Case Number: Not reported

Name: WASTE 888 USED OIL FILTERS
Other Information: DRAINED USED OIL FILTERS

Material Waste: Waste
Hazardous Categories 1: Not reported
Hazardous Categories 2: Not reported

Name: PIVA EQUIPMENT SERVICES

Address: 124 10TH ST

City,State,Zip: RAMONA, CA 92065

Permit Number: Not reported Business Type: Not reported EPA Id Number: cal000365896 APN: Not reported Last HMMD Inspection: Not reported Facility Telephone: 760-788-4443 Permit Status: Permit Renewed Permit Expiration: Not reported 11/01/2017 Date Last Updated: Facility Owner: Not reported

Facility Mailing Address: 124 10TH ST, RAMONA, CA 92065

Facility Mailing City:

Facility Mailing State:

Not reported

Not reported

Not reported

Not reported

Not reported

UST Owner: N

Handle Regulated Hazmat: Not reported Own Or Operate UST: Not reported Subject To APSA: Not reported

Generate Haz Waste: Y
Treat Haz Waste: N

Generate Medical Waste: Not reported

Inspection Violation:

Record ID: DEH2011-HUPFP-215289

Permit Status: Permit Renewed

Active Permit: Y

Facility Id Number: 37-000-215289

Program Element: Hazardous Waste Generator

Inspection Type: Routine Inspection Number: 4721396

Return To Compliance Date: 2015-02-06T00:00:00.000

Nov: No

Violation Classification: Minor

Direction Distance

Elevation Site Database(s) EPA ID Number

PIVA EQUIPMENT RENTAL (Continued)

S105539748

EDR ID Number

Underground Storage Tank Id: Not reported Container/Tank Id: Not reported

Last Update: 2019-11-01T00:00:00.000
Inspection Date: 2015-01-23T00:00:00.000

Violation Code: 3030010 Failure to dispose of hazardous waste within 180 days (or 270

if waste is transported over 200 miles) for the generator who generates less than 1000 kilogram per month, but more than 100

kilograms per month.; 22 CCR 12 66262.34(d).

Record ID: DEH2011-HUPFP-215289

Permit Status: Permit Renewed

Active Permit:

Facility Id Number: 37-000-215289

Program Element: Hazardous Waste Generator

Inspection Type: Routine Inspection Number: 5592572

Return To Compliance Date: 2017-01-10T00:00:00.000

Nov: No
Violation Classification: Minor
Underground Storage Tank Id: Not reported
Container/Tank Id: Not reported

Last Update: 2019-11-01T00:00:00.000
Inspection Date: 2017-01-05T11:37:00.000

Violation Code: 3010010 Failed to maintain uniform hazardous waste manifest,

consolidated manifest, or bills of lading copies for 3 years. HSC

25160.2(b)(3), 25185(a)(4); 22 CCR 66262.40(a)

Record ID: DEH2011-HUPFP-215289

Permit Status: Permit Renewed

Active Permit: Y

Facility Id Number: 37-000-215289

Program Element: Hazardous Materials Release Response Plans

Inspection Type: Routine Inspection Number: 5592572

Return To Compliance Date: 2017-01-10T00:00:00.000

Nov: No
Violation Classification: Minor
Underground Storage Tank Id: Not reported
Container/Tank Id: Not reported

Last Update: 2019-11-01T00:00:00.000
Inspection Date: 2017-01-05T11:37:00.000

Violation Code: 1010005 Site map not submitted in CERS or not sufficient. HSC

25505(a)(2) and 25508(a)(1)(A)

Record ID: DEH2011-HUPFP-215289

Permit Status: Permit Renewed

Active Permit:

Facility Id Number: 37-000-215289

Program Element: Hazardous Waste Generator

Inspection Type: Routine Inspection Number: 4721396

Return To Compliance Date: 2015-02-09T00:00:00.000

Nov: No
Violation Classification: Minor
Underground Storage Tank Id: Not reported
Container/Tank Id: Not reported

Last Update: 2019-11-01T00:00:00.000

Direction Distance

Elevation Site Database(s) EPA ID Number

PIVA EQUIPMENT RENTAL (Continued)

S105539748

EDR ID Number

Inspection Date: 2015-01-23T00:00:00.000

Violation Code: 3020001 Failure to ensure employees are familiar with the handling and

compliance of hazardous waste regulations and emergency response. 22

CCR 12 66262.34(d)(2); 40 CFR 1 262.34(d)(5)(iii)

Record ID: DEH2011-HUPFP-215289

Permit Status: Permit Renewed

Active Permit: Y

Facility Id Number: 37-000-215289

Program Element: Hazardous Materials Release Response Plans

Inspection Type: Routine
Inspection Number: 4721396

Return To Compliance Date: 2015-02-09T00:00:00.000

Nov: No
Violation Classification: Minor
Underground Storage Tank Id: Not reported
Container/Tank Id: Not reported

Last Update: 2019-11-01T00:00:00.000
Inspection Date: 2015-01-23T00:00:00.000

Violation Code: 1020002 Failure to provide initial and/or annual training to all

employees in safety procedures in the event of a release or threatened release of a hazardous material or failure to document and maintain training records for a minimum of three years. HSC 6.95 25505(a)4

Record ID: DEH2011-HUPFP-215289

Permit Status: Permit Renewed

Active Permit: Y

Facility Id Number: 37-000-215289

Program Element: Hazardous Materials Release Response Plans

Inspection Type: Routine Inspection Number: 5592572

Return To Compliance Date: 2017-01-10T00:00:00.000

Nov: No
Violation Classification: Minor
Underground Storage Tank Id: Not reported
Container/Tank Id: Not reported

Last Update: 2019-11-01T00:00:00.000
Inspection Date: 2017-01-05T11:37:00.000

Violation Code: 1020002 Initial and/or annual employee training not conducted for

hazardous materials management and/or employee training records not

available or not maintained for 3 years. HSC 25505(a)(4)

Waste and Materials:

Record ID: DEH2011-HUPFP-215289

Permit Status: Permit Renewed

Active Permit: Y

Child Record Id: DEH2018-HCHEM-0190502

Trade Secret: N Hazardous Material Type: Pure

Last Updated: 2019-11-01T02:34:45.000

Chemical Name: PROPANE, COMPRESSED LIQUIFIED PETROLEUM GAS
Common Name: PROPANE, COMPRESSED LIQUIFIED PETROLEUM GAS

Case Number: 74-98-6

Record ID: DEH2011-HUPFP-215289

Permit Status: Permit Renewed

Active Permit: Y

Distance

Elevation Site Database(s) EPA ID Number

PIVA EQUIPMENT RENTAL (Continued)

S105539748

EDR ID Number

Child Record Id: DEH2018-HWAST-0164965

Trade Secret: N

Hazardous Material Type: Not reported

Last Updated: 2019-11-01T02:34:45.000

Chemical Name: WASTE 221 WASTE OIL & MIXED OIL

Common Name: USED OIL
Case Number: Not reported

Record ID: DEH2011-HUPFP-215289

Permit Status: Permit Renewed

Active Permit: Y

Child Record Id: DEH2017-HCHEM-0126679

Trade Secret: N Hazardous Material Type: Pure

Last Updated: 2017-11-01T02:34:11.000

Chemical Name: PROPANE, COMPRESSED LIQUIFIED PETROLEUM GAS
Common Name: PROPANE, COMPRESSED LIQUIFIED PETROLEUM GAS

Case Number: 74-98-6

Record ID: DEH2011-HUPFP-215289

Permit Status: Permit Renewed

Active Permit:

Child Record Id: DEH2017-HWAST-0105644

Trade Secret:

Hazardous Material Type: Not reported

Last Updated: 2017-11-01T02:34:11.000

Chemical Name: WASTE 221 WASTE OIL & MIXED OIL

Common Name: USED OIL
Case Number: Not reported

Name: PIVA EQUIPMENT RENTAL

Address: 124 10TH ST City,State,Zip: RAMONA, CA 92065

Permit Number: 138075
Business Type: 6HK60
EPA Id Number: CAL000191923

 APN:
 281-272-10-00

 Last HMMD Inspection:
 03/10/2008

 Facility Telephone:
 760-788-4445

 Permit Status:
 CHNG

 Permit Expiration:
 10/31/2009

 Date Last Updated:
 11/02/2012

Facility Owner: YOU HAUL CONCRETE, INC.

Facility Mailing Address:

Facility Mailing City:

Facility Mailing State:

Facility Mailing State:

Facility Mailing Zip:

UST Owner:

Handle Regulated Hazmat:

124 10TH ST
RAMONA
CA
92065Not reported
Y

Own Or Operate UST:
Subject To APSA:
Not reported
Not reported

Generate Haz Waste: Y

Treat Haz Waste: Not reported Generate Medical Waste: Not reported

Name: PIVA EQUIPMENT RENTAL

Direction Distance Elevation

vation Site Database(s) EPA ID Number

PIVA EQUIPMENT RENTAL (Continued)

S105539748

EDR ID Number

Address: 124 10TH ST City,State,Zip: RAMONA, CA 92065

Permit Number: 211727 Business Type: 6HK60 EPA Id Number: Not reported APN: 281-272-10-00 Last HMMD Inspection: 01/12/2010 Facility Telephone: 760-788-4443 Permit Status: **CHNG** Permit Expiration: 04/30/2011 Date Last Updated: 11/02/2012

Facility Owner: MELANIE & JAMES PIVA

Facility Mailing Address: 124 10TH ST
Facility Mailing City: RAMONA
Facility Mailing State: CA
Facility Mailing Zip: 92065
UST Owner: Not reported

Handle Regulated Hazmat: Y

Own Or Operate UST: Not reported Subject To APSA: Not reported

Generate Haz Waste: Y

Treat Haz Waste: Not reported Generate Medical Waste: Not reported

Name: PIVA EQUIPMENT RENTAL

Address: 124 10TH ST City,State,Zip: RAMONA, CA 92065

Permit Number: 211727 Business Type: 6HK60 EPA Id Number: Not reported APN: 281-272-10-00 Last HMMD Inspection: 01/12/2010 Facility Telephone: 760-788-4443 Permit Status: **CHNG** Permit Expiration: 04/30/2011 Date Last Updated: 11/02/2012

Facility Owner: MELANIE & JAMES PIVA

Facility Mailing Address: 124 10TH ST
Facility Mailing City: RAMONA
Facility Mailing State: CA
Facility Mailing Zip: 92065
UST Owner: Not reported

Handle Regulated Hazmat: Y

Own Or Operate UST: Not reported Subject To APSA: Not reported

Generate Haz Waste: Y

Treat Haz Waste: Not reported Generate Medical Waste: Not reported

Name: PIVA EQUIPMENT RENTAL

Address: 124 10TH ST City,State,Zip: RAMONA, CA 92065

 Permit Number:
 211727

 Business Type:
 6HK60

 EPA Id Number:
 Not reported

 APN:
 281-272-10-00

 Last HMMD Inspection:
 01/12/2010

Direction Distance

Elevation Site Database(s) EPA ID Number

PIVA EQUIPMENT RENTAL (Continued)

S105539748

EDR ID Number

Facility Telephone: 760-788-4443
Permit Status: CHNG
Permit Expiration: 04/30/2011
Date Last Updated: 11/02/2012

Facility Owner: MELANIE & JAMES PIVA

Facility Mailing Address: 124 10TH ST
Facility Mailing City: RAMONA
Facility Mailing State: CA
Facility Mailing Zip: 92065
UST Owner: Not reported

Handle Regulated Hazmat: Y

Own Or Operate UST: Not reported Subject To APSA: Not reported

Generate Haz Waste: Y

Treat Haz Waste: Not reported Generate Medical Waste: Not reported

Name: PIVA EQUIPMENT RENTAL

Address: 124 10TH ST City,State,Zip: RAMONA, CA 92065

Permit Number: 211727 Business Type: 6HK60 EPA Id Number: Not reported APN: 281-272-10-00 Last HMMD Inspection: 01/12/2010 Facility Telephone: 760-788-4443 Permit Status: **CHNG** Permit Expiration: 04/30/2011 Date Last Updated: 11/02/2012

Facility Owner: MELANIE & JAMES PIVA

Facility Mailing Address: 124 10TH ST
Facility Mailing City: RAMONA
Facility Mailing State: CA
Facility Mailing Zip: 92065
UST Owner: Not reported

Handle Regulated Hazmat: Y

Own Or Operate UST: Not reported Subject To APSA: Not reported

Generate Haz Waste: Y

Treat Haz Waste: Not reported Generate Medical Waste: Not reported

CERS HAZ WASTE:

Name: PIVA EQUIPMENT SERVICES

Address: 124 10TH ST City, State, Zip: RAMONA, CA 92065

 Site ID:
 399643

 CERS ID:
 10375420

CERS Description: Hazardous Waste Generator

CERS:

Name: PIVA EQUIPMENT SERVICES

Address: 124 10TH ST City,State,Zip: RAMONA, CA 92065

Site ID: 399643 CERS ID: 10375420 Map ID MAP FINDINGS Direction

Distance

Elevation **EPA ID Number** Site Database(s)

PIVA EQUIPMENT RENTAL (Continued)

S105539748

EDR ID Number

CERS Description: Chemical Storage Facilities

Violations:

Site ID: 399643

Site Name: PIVA EQUIPMENT SERVICES

Violation Date: 01-23-2015

22 CCR 12 66262.34(d) - California Code of Regulations, Title 22, Citation:

Chapter 12, Section(s) 66262.34(d)

Violation Description: Failure to dispose of hazardous waste within 180 days (or 270 if waste

is transported over 200 miles) for the generator who generates less

than 1000 kilogram per month, but more than 100 kilograms per month.

Violation Notes: Returned to compliance on 02/06/2015.

Violation Division: San Diego County Department of Env Health

Violation Program: HW Violation Source: **CERS**

Site ID: 399643

PIVA EQUIPMENT SERVICES Site Name:

Violation Date: 01-05-2017

Citation: 22 CCR 12 66262.40(a) - California Code of Regulations, Title 22,

Chapter 12, Section(s) 66262.40(a)

Violation Description: Failure to keep a copy of each properly signed manifest for at least

> three years from the date the waste was accepted by the initial transporter. The manifest signed at the time the waste was accepted for transport shall be kept until receiving a signed copy from the

designated facility which received the waste.

Violation Notes: Returned to compliance on 01/10/2017. San Diego County Department of Env Health Violation Division:

Violation Program: HW Violation Source: **CERS**

Site ID: 399643

Site Name: PIVA EQUIPMENT SERVICES

Violation Date: 01-23-2015

HSC 6.95 25505(a)(4) - California Health and Safety Code, Chapter Citation:

6.95, Section(s) 25505(a)(4)

Violation Description: Failure to provide initial and annual training to all employees in

> safety procedures in the event of a release or threatened release of a hazardous material or failure to document and maintain training

records for a minimum of three years.

Violation Notes: Returned to compliance on 02/09/2015. Violation Division: San Diego County Department of Env Health

Violation Program: **HMRRP** Violation Source: **CERS**

Site ID: 399643

PIVA EQUIPMENT SERVICES Site Name:

Violation Date: 01-05-2017

HSC 6.95 25505(a)(4) - California Health and Safety Code, Chapter Citation:

6.95, Section(s) 25505(a)(4)

Violation Description: Failure to provide initial and annual training to all employees in

> safety procedures in the event of a release or threatened release of a hazardous material or failure to document and maintain training

records for a minimum of three years.

Violation Notes: Returned to compliance on 01/10/2017. Violation Division: San Diego County Department of Env Health

Violation Program: **HMRRP** Violation Source: **CERS**

Direction Distance

EDR ID Number Elevation Site Database(s) **EPA ID Number**

PIVA EQUIPMENT RENTAL (Continued)

S105539748

Site ID: 399643

PIVA EQUIPMENT SERVICES Site Name:

01-05-2017 Violation Date:

HSC 6.95 25508(a)(1) - California Health and Safety Code, Chapter Citation:

6.95, Section(s) 25508(a)(1)

Failure to complete and electronically submit a site map with all Violation Description:

required content.

Violation Notes: Returned to compliance on 01/10/2017. Violation Division: San Diego County Department of Env Health

Violation Program: **HMRRP** Violation Source: **CERS**

Evaluation:

Eval General Type: Compliance Evaluation Inspection

Eval Date: 01-05-2017 Violations Found: Yes

Eval Type: Routine done by local agency

Eval Notes: Inspector: Griffin Donelle Inspection ID:5592572 **Eval Division:** San Diego County Department of Env Health

HMRRP Eval Program: **CERS Eval Source:**

Eval General Type: Compliance Evaluation Inspection

Eval Date: 08-02-2019

Violations Found: No

Eval Type: Routine done by local agency

Inspector: Moreau Marie Inspection ID:6081637 **Eval Notes: Eval Division:** San Diego County Department of Env Health

Eval Program: HW **CERS** Eval Source:

Eval General Type: Compliance Evaluation Inspection

Eval Date: 01-23-2015

Violations Found: Yes

Eval Type: Routine done by local agency

Eval Notes: Inspector: Kieu Bridget Inspection ID:4721396 **Eval Division:** San Diego County Department of Env Health

Eval Program: HW **CERS Eval Source:**

Eval General Type: Compliance Evaluation Inspection

Eval Date: 08-02-2019

Violations Found:

Eval Type: Routine done by local agency

Eval Notes: Inspector: Moreau Marie Inspection ID:6081637 **Eval Division:** San Diego County Department of Env Health

Eval Program: **HMRRP** CERS Eval Source:

Eval General Type: Compliance Evaluation Inspection

01-05-2017 Eval Date: Violations Found:

Eval Type: Routine done by local agency

Eval Notes: Inspector: Griffin Donelle Inspection ID:5592572 **Eval Division:** San Diego County Department of Env Health

Eval Program: HW **Eval Source: CERS**

Direction Distance

Elevation Site Database(s) EPA ID Number

PIVA EQUIPMENT RENTAL (Continued)

S105539748

EDR ID Number

Eval General Type: Compliance Evaluation Inspection

Eval Date: 01-23-2015

Violations Found: Yes

Eval Type: Routine done by local agency

Eval Notes: Inspector: Kieu Bridget Inspection ID:4721396
Eval Division: San Diego County Department of Env Health

Eval Program: HMRRP Eval Source: CERS

Coordinates:

Site ID: 399643

Facility Name: PIVA EQUIPMENT SERVICES

Env Int Type Code: HMBP
Program ID: 10375420
Coord Name: Not reported

Ref Point Type Desc: Center of a facility or station.

Latitude: 33.043260 Longitude: -116.869310

Affiliation:

Affiliation Type Desc: CUPA District

Entity Name: San Diego County Env Health

Entity Title: Not reported
Affiliation Address: PO Box 129261
Affiliation City: San Diego
Affiliation State: CA

Affiliation Country: Not reported
Affiliation Zip: 92112-9261
Affiliation Phone: (858) 505-6880

Affiliation Type Desc:
Entity Name:
Entity Title:
Affiliation Address:

Affiliation City:

Affiliation City:

BAMONA

Affiliation City: RAMONA
Affiliation State: CA

Affiliation Country: Not reported
Affiliation Zip: 92065
Affiliation Phone: Not reported

Affiliation Type Desc: Facility Mailing Address

Entity Name: Mailing Address
Entity Title: Not reported
Affiliation Address: 124 10TH ST
Affiliation City: RAMONA
Affiliation State: CA

Affiliation Country: Not reported
Affiliation Zip: 92065
Affiliation Phone: Not reported

Affiliation Type Desc:

Entity Name:

Entity Title:

Affiliation Address:

Affiliation City:

Affiliation State:

Legal Owner

MELANIE PIVA

Not reported

124 10th St.

RAMONA

CA

Direction Distance

Distance Elevation Site EDR ID Number

Database(s) EPA ID Number

PIVA EQUIPMENT RENTAL (Continued)

S105539748

Affiliation Country: United States
Affiliation Zip: 92065
Affiliation Phone: (760) 788-4443

Affiliation Type Desc: Operator MELANIE PIVA **Entity Name:** Not reported Entity Title: Affiliation Address: Not reported Affiliation City: Not reported Affiliation State: Not reported Not reported Affiliation Country: Affiliation Zip: Not reported Affiliation Phone: (760) 788-4443

Affiliation Type Desc: Parent Corporation

Entity Name: PIVA EQUIPMENT SERVICES

Entity Title:

Affiliation Address:

Affiliation City:

Affiliation State:

Affiliation Country:

Affiliation Country:

Affiliation Zip:

Affiliation Phone:

Not reported

Not reported

Not reported

R82 PIVA EQUIPMENT RENTAL RCRA NonGen / NLR 1024830640
East 124 10TH ST CAL000365896

1/8-1/4 RAMONA, CA 92065

0.214 mi. 1131 ft.

214 mi

Relative: RCRA NonGen / NLR:

Site 2 of 2 in cluster R

Higher Date form received by agency: 2011-07-19 00:00:00.0

Actual: PIVA EQUIPMENT RENTAL

1425 ft. Facility address: 124 10TH ST

RAMONA, CA 92065-2103

EPA ID: CAL000365896
Contact: MELANIE PIVA
Contact address: 124 10TH ST

RAMONA, CA 92065 Contact country: Not reported

Contact country: Not reported

Contact telephone: 760-788-4443

Contact email: MELPIVA@COX.NET

EPA Region: 09

Classification: Non-Generator

Description: Handler: Non-Generators do not presently generate hazardous waste

Owner/Operator Summary:

Owner/operator name: PIVA EQUIPMENT SERVICES INC

Owner/operator address: 124 10TH ST

RAMONA, CA 92065

Owner/operator country:
Owner/operator telephone:
Owner/operator email:
Owner/operator fax:
Owner/operator extension:
Legal status:

Not reported
Not reported
Not reported
Other

Direction Distance

Elevation Site Database(s) EPA ID Number

PIVA EQUIPMENT RENTAL (Continued)

1024830640

EDR ID Number

Owner/Operator Type: Owner
Owner/Op start date: Not reported
Owner/Op end date: Not reported

Owner/operator name: MELANIE PIVA
Owner/operator address: 124 10TH ST

RAMONA, CA 92065

Not reported

Owner/operator telephone: 760-788-4443 Owner/operator email: Not reported Owner/operator fax: Not reported Not reported Owner/operator extension: Legal status: Other Owner/Operator Type: Operator Owner/Op start date: Not reported Owner/Op end date: Not reported

Handler Activities Summary:

Owner/operator country:

U.S. importer of hazardous waste: Mixed waste (haz. and radioactive): No Recycler of hazardous waste: Nο Transporter of hazardous waste: Yes Treater, storer or disposer of HW: No Underground injection activity: No On-site burner exemption: No Furnace exemption: Nο Used oil fuel burner: No Used oil processor: No User oil refiner: No Used oil fuel marketer to burner: No Used oil Specification marketer: No Used oil transfer facility: No

Violation Status: No violations found

No

ACES RENTAL & REPAIR INC

S83 RECYCLING ON EARTH NNW 1230 OLIVE ST

RAMONA, CA 92065

Used oil transporter:

1213 ft. Site 1 of 3 in cluster S

1/8-1/4

0.230 mi.

Relative: HMMD SAN DIEGO: Higher Name:

 Actual:
 Address:
 1230 OLIVE ST

 1479 ft.
 City,State,Zip:
 RAMONA, CA 92065

Permit Number: Not reported Business Type: Not reported EPA Id Number: CAL000234996 APN: Not reported Last HMMD Inspection: Not reported Facility Telephone: 760-789-5595 Permit Status: Permit Renewed Permit Expiration: Not reported Date Last Updated: 04/10/2018 Facility Owner: Not reported

Facility Mailing Address: P O BOX 190, Ramona, CA 92065

Facility Mailing City: Not reported

S106071853

N/A

San Diego Co. HMMD

CERS HAZ WASTE

NPDES

CERS

Direction Distance

Elevation Site Database(s) EPA ID Number

RECYCLING ON EARTH (Continued)

S106071853

EDR ID Number

Facility Mailing State: Not reported Facility Mailing Zip: Not reported

UST Owner: N

Handle Regulated Hazmat:

Own Or Operate UST:

Subject To APSA:

Not reported

Not reported

Not reported

Not reported

Generate Haz Waste: Y
Treat Haz Waste: N

Generate Medical Waste: Not reported

Inspection Violation:

Record ID: DEH2003-HUPFP-201876

Permit Status: Permit Renewed

Active Permit:

Facility Id Number: 37-000-201876

Program Element: Hazardous Waste Generator

Inspection Type: Routine
Inspection Number: 4092213

Return To Compliance Date: 2013-09-18T00:00:00.000

Nov: No
Violation Classification: Minor
Underground Storage Tank Id: Not reported
Container/Tank Id: Not reported

Last Update: 2019-03-23T00:00:00.000
Inspection Date: 2013-09-12T15:17:00.000

Violation Code: 3010010 Failure to maintain uniform hazardous waste manifest,

consolidated manifest, or bills of lading copies for three years.; 22

CCR 12 66262.40(a).

Record ID: DEH2003-HUPFP-201876

Permit Status: Permit Renewed

Active Permit: Y

Facility Id Number: 37-000-201876

Program Element: Hazardous Materials Release Response Plans

Inspection Type: Routine Inspection Number: 4092213

Return To Compliance Date: 2013-09-18T00:00:00.000

No

Nov:

Violation Classification: Minor
Underground Storage Tank Id: Not reported
Container/Tank Id: Not reported

Last Update: 2019-03-23T00:00:00.000
Inspection Date: 2013-09-12T15:17:00.000

Violation Code: HMD1013 Copy of HMBP not onsite for inspector's review. 25505(e).

Record ID: DEH2003-HUPFP-201876

Permit Status: Permit Renewed

Active Permit: Y

Facility Id Number: 37-000-201876

Program Element: Hazardous Materials Release Response Plans

Inspection Type: Routine
Inspection Number: 5398060

Return To Compliance Date: 2016-05-25T00:00:00.000

Nov: No
Violation Classification: Class II
Underground Storage Tank Id: Not reported
Container/Tank Id: Not reported

Last Update: 2019-03-23T00:00:00.000

Direction Distance

Elevation Site Database(s) EPA ID Number

RECYCLING ON EARTH (Continued)

S106071853

EDR ID Number

Inspection Date: 2016-05-25T16:28:08.000

Violation Code: 1010004 Chemical inventory incomplete or not submitted in CERS. HSC

25505(a)(1); 25506; 25507; and 25508(a)(1)(A)

Record ID: DEH2003-HUPFP-201876

Permit Status: Permit Renewed

Active Permit: Y

Facility Id Number: 37-000-201876

Program Element: Hazardous Materials Release Response Plans

Inspection Type: Routine
Inspection Number: 5913861

Return To Compliance Date: 2018-04-04T00:00:00.000

Nov: No
Violation Classification: Class II
Underground Storage Tank Id: Not reported
Container/Tank Id: Not reported

Last Update: 2019-03-23T00:00:00.000
Inspection Date: 2018-03-26T16:15:00.000

Violation Code: 1020002 Initial &/or annual employee training not conducted in safety

procedures for a hazardous material release or threatened release &/or employee training records not available or not maintained for 3 years.

HSC 25505(a)(4); 19 CCR 2659(b)

Record ID: DEH2003-HUPFP-201876

Permit Status: Permit Renewed

Active Permit:

Facility Id Number: 37-000-201876

Program Element: Hazardous Waste Generator

Inspection Type: Routine
Inspection Number: 4092213

Return To Compliance Date: 2013-09-18T00:00:00.000

Nov: No
Violation Classification: Minor
Underground Storage Tank Id: Not reported
Container/Tank Id: Not reported

Last Update: 2019-03-23T00:00:00.000
Inspection Date: 2013-09-12T15:17:00.000

Violation Code: HMD0149 Failed to keep disposal receipts (3 years) for drained used

oil filters &/or drained fuel filters. 25250.22 & 66266.130(c)(5).

Waste and Materials:

Record ID: DEH2003-HUPFP-201876

Permit Status: Permit Renewed

Active Permit: Y

Child Record Id: DEH2016-HWAST-0085070

Trade Secret: N

Hazardous Material Type: Not reported

Last Updated: 2018-03-15T02:31:27.000

Chemical Name: WASTE 221 WASTE OIL & MIXED OIL

Common Name: USED OIL
Case Number: Not reported

Record ID: DEH2003-HUPFP-201876

Permit Status: Permit Renewed

Active Permit: Y

Child Record Id: DEH2016-HCHEM-0103217

Trade Secret: N

Direction Distance

Elevation Site Database(s) EPA ID Number

RECYCLING ON EARTH (Continued)

S106071853

EDR ID Number

Hazardous Material Type: Pure

Last Updated: 2018-03-15T02:31:27.000

Chemical Name: PROPANE
Common Name: PROPANE
Case Number: 68476-85-7

Record ID: DEH2003-HUPFP-201876

Permit Status: Permit Renewed

Active Permit: Y

Child Record Id: DEH2016-HCHEM-0103218

Trade Secret: N Hazardous Material Type: Pure

Last Updated: 2018-03-15T02:31:27.000

Chemical Name: NAPTHA

Common Name: PETROLEUM NAPTHA SOLVENT 142-66

Case Number: 8030-30-6

Record ID: DEH2003-HUPFP-201876

Permit Status: Permit Renewed

Active Permit: Y

Child Record Id: DEH2016-HCHEM-0103219

Trade Secret: N

Hazardous Material Type: Pure

Last Updated: 2018-03-15T02:31:27.000

Chemical Name: OXYGEN GAS
Common Name: OXYGEN GAS
Case Number: 7782-44-7

Record ID: DEH2003-HUPFP-201876

Permit Status: Permit Renewed

Active Permit: Y

Child Record Id: DEH2016-HCHEM-0103220

Trade Secret: N Hazardous Material Type: Pure

Last Updated: 2018-03-15T02:31:27.000
Chemical Name: ACETYLENE GAS
Common Name: ACETYLENE GAS

Case Number: 74-86-2

Record ID: DEH2003-HUPFP-201876

Permit Status: Permit Renewed

Active Permit: Y

Child Record Id: DEH2016-HCHEM-0103221

Trade Secret: N Hazardous Material Type: Pure

Last Updated: 2018-03-15T02:31:27.000

Chemical Name: DIESEL FUEL
Common Name: DIESEL FUEL
Case Number: Not reported

Record ID: DEH2003-HUPFP-201876

Permit Status: Permit Renewed

Active Permit: Y

Child Record Id: DEH2018-HWAST-0150342

Trade Secret: N

Hazardous Material Type: Not reported

Last Updated: 2019-03-23T02:33:29.000

Distance Flevation

Elevation Site Database(s) EPA ID Number

RECYCLING ON EARTH (Continued)

S106071853

EDR ID Number

Chemical Name: Non Metal Filters/Oily Debris
Common Name: Non Metal Filters/Oily Debris

Case Number: Not reported

Record ID: DEH2003-HUPFP-201876

Permit Status: Permit Renewed

Active Permit: Y

Child Record Id: DEH2018-HCHEM-0175705

Trade Secret: N Hazardous Material Type: Pure

Last Updated: 2019-03-23T02:33:29.000

Chemical Name: PROPANE
Common Name: PROPANE
Case Number: 68476-85-7

Record ID: DEH2003-HUPFP-201876

Permit Status: Permit Renewed

Active Permit: Y

Child Record Id: DEH2018-HCHEM-0175706

Trade Secret: N Hazardous Material Type: Pure

Last Updated: 2019-03-23T02:33:29.000

Chemical Name: OXYGEN GAS
Common Name: OXYGEN GAS
Case Number: 7782-44-7

Record ID: DEH2003-HUPFP-201876

Permit Status: Permit Renewed

Active Permit: Y

Child Record Id: DEH2018-HCHEM-0175707

Trade Secret: N Hazardous Material Type: Pure

Last Updated: 2019-03-23T02:33:29.000
Chemical Name: ACETYLENE GAS
Common Name: ACETYLENE GAS

Case Number: 74-86-2

Record ID: DEH2003-HUPFP-201876

Permit Status: Permit Renewed

Active Permit: Y

Child Record Id: DEH2018-HCHEM-0175708

Trade Secret: N Hazardous Material Type: Pure

Last Updated: 2019-03-23T02:33:29.000

Chemical Name: DIESEL FUEL
Common Name: DIESEL FUEL
Case Number: Not reported

Record ID: DEH2003-HUPFP-201876

Permit Status: Permit Renewed

Active Permit:

Child Record Id: DEH2018-HWAST-0150341

Trade Secret:

Hazardous Material Type: Not reported

Last Updated: 2019-03-23T02:33:29.000

Chemical Name: WASTE 221 WASTE OIL & MIXED OIL

Common Name: USED OIL

Direction Distance

Elevation Site Database(s) EPA ID Number

RECYCLING ON EARTH (Continued)

Case Number:

S106071853

EDR ID Number

Not reported

Name: ACES RENTAL & REPAIR INC Address: 1230 OLIVE ST

City,State,Zip: RAMONA, CA 92065

Permit Number: 201876 Business Type: 6HK26

 EPA Id Number:
 CAL000234996

 APN:
 281-121-11-00

 Last HMMD Inspection:
 08/11/2011

 Facility Telephone:
 760-789-5595

 Permit Status:
 OPEN

 Permit Expiration:
 03/31/2013

 Date Last Updated:
 11/02/2012

Facility Owner: ACE RENTAL & REPAIR, INC

Facility Mailing Address: P O BOX 190
Facility Mailing City: RAMONA
Facility Mailing State: CA
Facility Mailing Zip: 92065
UST Owner: Not reported

Handle Regulated Hazmat: Y

Own Or Operate UST: Not reported Subject To APSA: Not reported

Generate Haz Waste:

Treat Haz Waste: Not reported Generate Medical Waste: Not reported

Inventory Active Permits (not SQG Medical):
Permit Number: 201876
Update Date: 11/02/2012
Case Number: 74-86-2

Name: ACETYLENE GAS
Other Information: Not reported
Material Waste: Material
Hazardous Categories 1: FIRE

Hazardous Categories 2: PRESSURE RELEASE

 Permit Number:
 201876

 Update Date:
 11/02/2012

 Case Number:
 8030-30-6

 Name:
 NAPTHA

Other Information: PETROLEUM NAPTHA SOLVENT 142-66

Material Waste: Material Hazardous Categories 1: FIRE Hazardous Categories 2: REACTIVE

Permit Number: 201876
Update Date: 11/02/2012
Case Number: 7782-44-7
Name: OXYGEN GAS
Other Information: Not reported
Material Waste: Material
Hazardous Categories 1: FIRE

Hazardous Categories 2: PRESSURE RELEASE

Permit Number: 201876 Update Date: 11/02/2012

Direction Distance

Elevation Site Database(s) EPA ID Number

RECYCLING ON EARTH (Continued)

S106071853

EDR ID Number

Case Number: 68476-85-7
Name: PROPANE
Other Information: Not reported
Material Waste: Material
Hazardous Categories 1: FIRE

Hazardous Categories 2: PRESSURE RELEASE

Permit Number: 201876 Update Date: 11/02/2012 Case Number: Not reported

Name: WASTE 221 WASTE OIL & MIXED OIL

Other Information: USED OIL
Material Waste: Waste
Hazardous Categories 1: Not reported
Hazardous Categories 2: Not reported

Permit Number: 201876 Update Date: 11/02/2012 Case Number: Not reported

Name: WASTE 444 USED BATTERIES
Other Information: USED LEAD ACID BATTERIES

Material Waste: Waste
Hazardous Categories 1: Not reported
Hazardous Categories 2: Not reported

Permit Number: 201876 Update Date: 11/02/2012 Case Number: Not reported

Name: WASTE 888 USED OIL FILTERS

Other Information: USED OIL FILTERS

Material Waste: Waste
Hazardous Categories 1: Not reported
Hazardous Categories 2: Not reported

Violations Active Permits:

 Permit Number:
 201876

 Update Date:
 11/02/2012

 Inspection Date:
 02/09/2010

 Violation Code:
 6HV0225

Violation: ACCUMULATED HW>180 OR >270 DAYS

Violation Citation: Accumulated waste too long (>180 or 270 days). 66262.34(d), CFR

262.34(e)&(f), &/or 25201(a) [>90 days for AHW waste]

Activity: ACTIVE

 Permit Number:
 201876

 Update Date:
 11/02/2012

 Inspection Date:
 02/09/2010

 Violation Code:
 6HV0227

Violation: HAZWASTE TANK/CONTAINER W/O LABEL/DATE

Violation Citation: Failed to properly label/date hazardous waste container &/or tank.

66262.34(f)

Activity: ACTIVE

 Permit Number:
 201876

 Update Date:
 11/02/2012

 Inspection Date:
 11/02/2005

 Violation Code:
 6HV0136

Direction Distance

Elevation Site Database(s) EPA ID Number

RECYCLING ON EARTH (Continued)

S106071853

EDR ID Number

Violation: NO DISPOSAL RECORDS: BATTERIES

Violation Citation: Generator has not maintained onsite documentation for lead-acid

battery disposal. CCR 66266.81(a)(4)(B)

Activity: ACTIVE

 Permit Number:
 201876

 Update Date:
 11/02/2012

 Inspection Date:
 11/02/2005

 Violation Code:
 6HV0202

Violation: WASTE CONTAINER W/O LABELS

Violation Citation: Hazardous waste containers &/or tanks are missing labels, accumulation

date and/or are improperly labeled. CCR 66262.34(a)(2);

66262.34(a)(3) & 66262.34(f)

Activity: ACTIVE

 Permit Number:
 201876

 Update Date:
 11/02/2012

 Inspection Date:
 11/02/2005

 Violation Code:
 6HV0204

Violation: WASTE CONTAINER: IMPROPER MGMT

Violation Citation: Hazardous waste storage container is not handled or stored in a manner

which will prevent leaks or rupture. CCR 66265.173

Activity: ACTIVE

 Permit Number:
 201876

 Update Date:
 11/02/2012

 Inspection Date:
 11/02/2005

 Violation Code:
 6HV1002

Violation: HMBP NOT ESTABISHED/IMPLEMENTED.

Violation Citation: Hazardous materials handler has not established/implemented a business

plan. HSC 25503.5(a)

Activity: ACTIVE

 Permit Number:
 201876

 Update Date:
 11/02/2012

 Inspection Date:
 11/02/2005

 Violation Code:
 6HV1006

Violation: HMBP: INVENTORY INADEQUATE

Violation Citation: Business Plan inventory does not list all hazardous materials on site

in disclosable quantities. HSC 25504(a),25503.5

Activity: ACTIVE

 Permit Number:
 201876

 Update Date:
 11/02/2012

 Inspection Date:
 11/02/2005

 Violation Code:
 6HV0207

Violation: FIRE/EXPLOSION/RELEASE NOT MINIMIZED

Violation Citation: Facility not maintained &/operated to minimize possibility of fire,

explosion or release. CCR 66265.31

Activity: ACTIVE

 Permit Number:
 201876

 Update Date:
 11/02/2012

 Inspection Date:
 10/10/2003

 Violation Code:
 6HV0131

Violation: UPF Permit NOT OBTAINED for HAZWASTE

Violation Citation: A Unified Program Facility permit has not been obtained for the

Direction Distance

EDR ID Number Elevation Site Database(s) **EPA ID Number**

RECYCLING ON EARTH (Continued)

S106071853

generation of hazardous waste. 68.905

ACTIVE Activity:

Permit Number: 201876 Update Date: 11/02/2012 Inspection Date: 10/10/2003 Violation Code: 6HV0202

Violation: WASTE CONTAINER W/O LABELS

Violation Citation: Hazardous waste containers &/or tanks are missing labels, accumulation

date and/or are improperly labeled. CCR 66262.34(a)(2);

66262.34(a)(3) & 66262.34(f)

ACTIVE Activity:

Permit Number: 201876 Update Date: 11/02/2012 Inspection Date: 10/10/2003 Violation Code: 6HV1601

HAZWASTE TANKS W/O P.E. ASSESSMENT Violation:

Violation Citation: Failed to obtain a P.E. assessment for hazardous waste tank system.

66265.191(a) or 66265.192(a)

Activity: **ACTIVE**

Permit Number: 201876 Update Date: 11/02/2012 Inspection Date: 10/10/2003 Violation Code: 6HV1603

Violation: NO 2ND CONTAINMENT FOR HW TANK

Violation Citation: Failed to provide proper secondary containment and/or leak detection

for Hazardous waste tank system. 66265.193(a)

ACTIVE Activity:

Permit Number: 201876 Update Date: 11/02/2012 Inspection Date: 08/11/2011 Violation Code: 6HV0135

MANIFESTS/RECEIPTS FOR 3 YEARS NOT ONSIT Violation:

Hazardous waste manifests/receipts for 3 years are not maintained Violation Citation:

onsite to document proper disposal of hazardous waste. CCR 66262.40(a)

& 25160.2(b)(3)

Activity: **ACTIVE**

Permit Number: 201876 Update Date: 11/02/2012 Inspection Date: 08/11/2011 Violation Code: 6HV0149

NO RECEIPTS (3 YRS) FOR OIL/FUEL FILTERS Violation:

Violation Citation: Failed to keep disposal receipts (3 years) for drained used oil

filters and/or drained fuel filters. 25250.22 and 66266.130(c)(5)

Activity: **ACTIVE**

CERS HAZ WASTE:

ACES RENTAL & REPAIR INC Name:

1230 OLIVE ST Address: City,State,Zip: RAMONA, CA 92065

Site ID: 89540 CERS ID: 10375234

MAP FINDINGS Map ID Direction

Distance Elevation Site

EDR ID Number Database(s) **EPA ID Number**

RECYCLING ON EARTH (Continued)

S106071853

CERS Description: Hazardous Waste Generator

NPDES:

Name: RECYCLING ON EARTH 1230 OLIVE ST Address:

City, State, Zip: RAMONA, CA 92065 Facility Status: Not reported

NPDES Number: Not reported Region: Not reported Agency Number: Not reported Regulatory Measure ID: Not reported Place ID: Not reported Order Number: Not reported WDID: 9 371024883 Regulatory Measure Type: Industrial Program Type: Not reported Adoption Date Of Regulatory Measure: Not reported Effective Date Of Regulatory Measure: Not reported Termination Date Of Regulatory Measure: Not reported Expiration Date Of Regulatory Measure: Not reported Discharge Address: Not reported Discharge Name: Not reported Discharge City: Not reported Discharge State: Not reported Discharge Zip: Not reported Status: Active 05/28/2014 Status Date: Operator Name: David Roe Operator Address: PO Box 190 Operator City: Ramona Operator State: California Operator Zip: 92065

NPDES as of 03/2018:

NPDES Number: CAS000001 Status: Active Agency Number: Region: Regulatory Measure ID: 446701 97-03-DWQ Order Number: Regulatory Measure Type: Enrollee Place ID: Not reported WDID: 9 371024883 Program Type: Industrial Adoption Date Of Regulatory Measure: Not reported Effective Date Of Regulatory Measure: 05/28/2014 Expiration Date Of Regulatory Measure: Not reported Termination Date Of Regulatory Measure: Not reported Discharge Name: David Roe Discharge Address: PO Box 190 Discharge City: Ramona Discharge State: California Discharge Zip: 92065 Received Date: Not reported Processed Date: Not reported Not reported Status: Status Date: Not reported

Distance Elevation Site

Site Database(s) EPA ID Number

RECYCLING ON EARTH (Continued)

S106071853

EDR ID Number

Place Size: Not reported Place Size Unit: Not reported Not reported Contact: Contact Title: Not reported Contact Phone: Not reported Not reported Contact Phone Ext: Not reported Contact Email: Operator Name: Not reported Not reported Operator Address: Operator City: Not reported Operator State: Not reported Operator Zip: Not reported **Operator Contact:** Not reported Operator Contact Title: Not reported **Operator Contact Phone:** Not reported Operator Contact Phone Ext: Not reported Not reported Operator Contact Email: Operator Type: Not reported Developer: Not reported Developer Address: Not reported Developer City: Not reported Developer State: Not reported Developer Zip: Not reported **Developer Contact:** Not reported **Developer Contact Title:** Not reported Constype Linear Utility Ind: Not reported **Emergency Phone:** Not reported **Emergency Phone Ext:** Not reported Constype Above Ground Ind: Not reported Constype Below Ground Ind: Not reported Constype Cable Line Ind: Not reported Constype Comm Line Ind: Not reported Constype Commertial Ind: Not reported Constype Electrical Line Ind: Not reported Not reported Constype Gas Line Ind: Constype Industrial Ind: Not reported Constype Other Description: Not reported Constype Other Ind: Not reported Constype Recons Ind: Not reported Constype Residential Ind: Not reported Constype Transport Ind: Not reported Constype Utility Description: Not reported Constype Utility Ind: Not reported Constype Water Sewer Ind: Not reported Dir Discharge Uswater Ind: Not reported Receiving Water Name: Not reported Certifier: Not reported Certifier Title: Not reported Certification Date: Not reported Not reported Primary Sic: Secondary Sic: Not reported Tertiary Sic: Not reported

NPDES Number: Not reported Status: Not reported Agency Number: Not reported Not reported

Region: 9

Elevation Site

Distance

Database(s)

S106071853

EDR ID Number

EPA ID Number

RECYCLING ON EARTH (Continued)

Regulatory Measure ID: 446701 Order Number: Not reported Regulatory Measure Type: Industrial Place ID: Not reported WDID: 9 371024883 Program Type: Not reported Not reported Adoption Date Of Regulatory Measure: Effective Date Of Regulatory Measure: Not reported Expiration Date Of Regulatory Measure: Not reported Termination Date Of Regulatory Measure: Not reported Discharge Name: Not reported Discharge Address: Not reported Discharge City: Not reported Discharge State: Not reported Not reported Discharge Zip: Received Date: 05/28/2014 Processed Date: 05/28/2014 Status: Active Status Date: 05/28/2014 Place Size: 2 Place Size Unit: Acres Contact: David Roe

Place Size Unit:

Contact:

Contact Title:

Contact Phone:

Contact Phone Ext:

Acres

David Roe

Partner Owner

760-789-9430

Not reported

Contact Email: RECYCLINGONEARTH@ATT.NET

Operator Name: David Roe Operator Address: PO Box 190 Operator City: Ramona Operator State: California Operator Zip: 92065 **Operator Contact:** David Roe Operator Contact Title: Partner Owner **Operator Contact Phone:** 760-644-2762 Operator Contact Phone Ext: Not reported Not reported Operator Contact Email: Private Business Operator Type: Developer: Not reported Developer Address: Not reported Developer City: Not reported Developer State: California Developer Zip: Not reported **Developer Contact:** Not reported **Developer Contact Title:** Not reported Constype Linear Utility Ind: Not reported **Emergency Phone:** Not reported Emergency Phone Ext: Not reported Constype Above Ground Ind: Not reported Constype Below Ground Ind: Not reported Constype Cable Line Ind: Not reported Constype Comm Line Ind: Not reported Constype Commertial Ind: Not reported Not reported Constype Electrical Line Ind: Constype Gas Line Ind: Not reported Constype Industrial Ind: Not reported Constype Other Description: Not reported Constype Other Ind: Not reported

Direction Distance Elevation

vation Site Database(s) EPA ID Number

RECYCLING ON EARTH (Continued)

S106071853

EDR ID Number

Constype Recons Ind:

Constype Residential Ind:

Constype Transport Ind:

Constype Utility Description:

Constype Utility Ind:

Constype Water Sewer Ind:

Dir Discharge Uswater Ind:

Not reported

Not reported

Not reported

Not reported

Receiving Water Name:

Certifier:

Certifier Title:

Certification Date:

Santa Maria Creek
DAVID ROE
PARTNER
04-FEB-15

Primary Sic: 5093-Scrap and Waste Materials

Secondary Sic: Not reported Tertiary Sic: Not reported

Name: RECYCLING ON EARTH Address: 1230 OLIVE ST

Address: 1230 OLIVE ST City,State,Zip: RAMONA, CA 92065

Facility Status: Active
NPDES Number: CAS000001

Region: 9 Agency Number: 0 Regulatory Measure ID: 446701 Place ID: Not reported Order Number: 97-03-DWQ WDID: 9 371024883 Regulatory Measure Type: Enrollee Program Type: Industrial Adoption Date Of Regulatory Measure: Not reported Effective Date Of Regulatory Measure: 05/28/2014

Termination Date Of Regulatory Measure: Not reported Expiration Date Of Regulatory Measure: Not reported Discharge Address: PO Box 190 Discharge Name: David Roe Discharge City: Ramona Discharge State: California Discharge Zip: 92065 Status: Not reported Status Date: Not reported Operator Name: Not reported Operator Address: Not reported Operator City: Not reported Operator State: Not reported

Not reported

NPDES as of 03/2018:

Operator Zip:

CAS000001 NPDES Number: Active Status: Agency Number: n Region: 9 Regulatory Measure ID: 446701 Order Number: 97-03-DWQ Regulatory Measure Type: Enrollee Place ID: Not reported WDID: 9 371024883 Program Type: Industrial Adoption Date Of Regulatory Measure: Not reported

Distance Elevation Site

Site Database(s) EPA ID Number

RECYCLING ON EARTH (Continued)

S106071853

EDR ID Number

Effective Date Of Regulatory Measure: 05/28/2014 Expiration Date Of Regulatory Measure: Not reported Termination Date Of Regulatory Measure: Not reported David Roe Discharge Name: Discharge Address: PO Box 190 Discharge City: Ramona Discharge State: California Discharge Zip: 92065 Received Date: Not reported Processed Date: Not reported Not reported Status: Status Date: Not reported Place Size: Not reported Place Size Unit: Not reported Contact: Not reported Contact Title: Not reported Not reported Contact Phone: Contact Phone Ext: Not reported Contact Email: Not reported Operator Name: Not reported Operator Address: Not reported Operator City: Not reported Operator State: Not reported Operator Zip: Not reported Operator Contact: Not reported Operator Contact Title: Not reported **Operator Contact Phone:** Not reported Operator Contact Phone Ext: Not reported Operator Contact Email: Not reported Operator Type: Not reported Developer: Not reported Developer Address: Not reported Developer City: Not reported Developer State: Not reported Not reported Developer Zip: **Developer Contact:** Not reported **Developer Contact Title:** Not reported Constype Linear Utility Ind: Not reported **Emergency Phone:** Not reported Not reported Emergency Phone Ext: Constype Above Ground Ind: Not reported Constype Below Ground Ind: Not reported Constype Cable Line Ind: Not reported Constype Comm Line Ind: Not reported Constype Commertial Ind: Not reported Constype Electrical Line Ind: Not reported Constype Gas Line Ind: Not reported Constype Industrial Ind: Not reported Constype Other Description: Not reported Constype Other Ind: Not reported Constype Recons Ind: Not reported Constype Residential Ind: Not reported Constype Transport Ind: Not reported Constype Utility Description: Not reported Constype Utility Ind: Not reported Constype Water Sewer Ind: Not reported Dir Discharge Uswater Ind: Not reported

MAP FINDINGS Map ID Direction

Distance Elevation Site

EDR ID Number Database(s) **EPA ID Number**

S106071853

RECYCLING ON EARTH (Continued)

Receiving Water Name: Not reported Not reported Certifier: Certifier Title: Not reported Certification Date: Not reported Primary Sic: Not reported Not reported Secondary Sic: Not reported **Tertiary Sic:**

NPDES Number: Not reported Status: Not reported Agency Number: Not reported

Region: Regulatory Measure ID: 446701 Order Number: Not reported Regulatory Measure Type: Industrial Place ID: Not reported WDID: 9 371024883 Program Type: Not reported Adoption Date Of Regulatory Measure: Not reported Effective Date Of Regulatory Measure: Not reported Expiration Date Of Regulatory Measure: Not reported Termination Date Of Regulatory Measure: Not reported Discharge Name: Not reported Discharge Address: Not reported Not reported Discharge City: Discharge State: Not reported Discharge Zip: Not reported Received Date: 05/28/2014 Processed Date: 05/28/2014 Status: Active 05/28/2014 Status Date:

Place Size: 2 Place Size Unit: Acres Contact: David Roe Contact Title: Partner Owner Contact Phone: 760-789-9430 Contact Phone Ext: Not reported

Contact Email: RECYCLINGONEARTH@ATT.NET

Operator Name: David Roe Operator Address: PO Box 190 Operator City: Ramona Operator State: California Operator Zip: 92065 **Operator Contact:** David Roe Operator Contact Title: Partner Owner Operator Contact Phone: 760-644-2762 Operator Contact Phone Ext: Not reported Operator Contact Email: Not reported Operator Type: **Private Business** Developer: Not reported Developer Address: Not reported Developer City: Not reported California Developer State: Developer Zip: Not reported **Developer Contact:** Not reported **Developer Contact Title:** Not reported Constype Linear Utility Ind: Not reported

Direction Distance Elevation

ation Site Database(s) EPA ID Number

RECYCLING ON EARTH (Continued)

S106071853

EDR ID Number

Emergency Phone: Not reported Emergency Phone Ext: Not reported Constype Above Ground Ind: Not reported Constype Below Ground Ind: Not reported Constype Cable Line Ind: Not reported Constype Comm Line Ind: Not reported Constype Commertial Ind: Not reported Constype Electrical Line Ind: Not reported Constype Gas Line Ind: Not reported Constype Industrial Ind: Not reported Constype Other Description: Not reported Constype Other Ind: Not reported Constype Recons Ind: Not reported Constype Residential Ind: Not reported Not reported Constype Transport Ind: Constype Utility Description: Not reported Constype Utility Ind: Not reported Constype Water Sewer Ind: Not reported

Dir Discharge Uswater Ind:

Receiving Water Name:
Certifier:
Certifier Title:
Certification Date:
Santa Maria Creek
DAVID ROE
PARTNER
04-FEB-15

Primary Sic: 5093-Scrap and Waste Materials

Secondary Sic: Not reported Tertiary Sic: Not reported

CERS:

Name: RECYCLING ON EARTH
Address: 1230 OLIVE ST
City,State,Zip: RAMONA, CA 92065

 Site ID:
 540546

 CERS ID:
 829606

CERS Description: Industrial Facility Storm Water

Affiliation:

Affiliation Type Desc:

Entity Name:

Entity Title:

Affiliation Address:

Affiliation City:

Affiliation State:

Owner/Operator

David Roe

Operator

PO Box 190

Ramona

CA

Affiliation Country: Not reported
Affiliation Zip: 92065
Affiliation Phone: Not reported

Name: ACES RENTAL & REPAIR INC

Address: 1230 OLIVE ST
City,State,Zip: RAMONA, CA 92065

 Site ID:
 89540

 CERS ID:
 10375234

CERS Description: Chemical Storage Facilities

Violations:

Site ID: 89540

Site Name: ACES RENTAL & REPAIR INC

Map ID MAP FINDINGS
Direction

Distance EDR ID Number Elevation Site EDR ID Number Database(s) EPA ID Number

RECYCLING ON EARTH (Continued)

S106071853

Violation Date: 09-12-2013

Citation: 22 CCR 12 66262.40(a) - California Code of Regulations, Title 22,

Chapter 12, Section(s) 66262.40(a)

Violation Description: Failure to maintain uniform hazardous waste manifest, consolidated

manifest, or bills of lading copies for three years.

Violation Notes: Returned to compliance on 09/18/2013. Inspection Sequence ID:4092213

Violation Division: San Diego County Department of Env Health

Violation Program: HW
Violation Source: CERS

Site ID: 89540

Site Name: ACES RENTAL & REPAIR INC

Violation Date: 05-25-2016

Citation: HSC 6.95 25508(a)(1) - California Health and Safety Code, Chapter

6.95, Section(s) 25508(a)(1)

Violation Description: Failure to complete and electronically submit hazardous material

inventory information for all reportable hazardous materials on site

at or above reportable quantities.

Violation Notes: Returned to compliance on 05/25/2016.
Violation Division: San Diego County Department of Env Health

Violation Program: HMRRP
Violation Source: CERS

Site ID: 89540

Site Name: ACES RENTAL & REPAIR INC

Violation Date: 09-12-2013

Citation: HSC 6.95 Multiple - California Health and Safety Code, Chapter 6.95,

Section(s) Multiple

Violation Description: Business Plan Program - Administration/Documentation - General Violation Notes: Returned to compliance on 09/18/2013. Inspection Sequence

ID:4092213; Violation: HMD1013 Copy of HMBP not onsite for inspector's

review. 25505(e).

Violation Division: San Diego County Department of Env Health

Violation Program: HMRRP
Violation Source: CERS

Site ID: 89540

Site Name: ACES RENTAL & REPAIR INC

Violation Date: 09-12-2013

Citation: 22 CCR 12 66262.40(a) - California Code of Regulations, Title 22,

Chapter 12, Section(s) 66262.40(a)

Violation Description: Failure to maintain uniform hazardous waste manifest, consolidated

manifest, or bills of lading copies for three years.

Violation Notes: Returned to compliance on 09/18/2013.

Violation Division: San Diego County Department of Env Health

Violation Program: HW
Violation Source: CERS

Site ID: 89540

Site Name: ACES RENTAL & REPAIR INC

Violation Date: 03-26-2018

Citation: HSC 6.95 25505(a)(4) - California Health and Safety Code, Chapter

6.95, Section(s) 25505(a)(4)

Violation Description: Failure to provide initial and annual training to all employees in

safety procedures in the event of a release or threatened release of a hazardous material or failure to document and maintain training

records for a minimum of three years.

Map ID MAP FINDINGS
Direction

Distance

Elevation Site Database(s) EPA ID Number

RECYCLING ON EARTH (Continued)

S106071853

EDR ID Number

Violation Notes: Returned to compliance on 04/04/2018.

Violation Division: San Diego County Department of Env Health

Violation Program: HMRRP Violation Source: CERS

Site ID: 89540

Site Name: ACES RENTAL & REPAIR INC

Violation Date: 09-12-2013

Citation: HSC 6.67 Multiple - California Health and Safety Code, Chapter 6.67,

Section(s) Multiple

Violation Description: Haz Waste Generator Program - Administration/Documentation - General

Violation Notes: Returned to compliance on 09/18/2013. Inspection Sequence

ID:4092213; Violation: HMD0149 Failed to keep disposal receipts (3

years) for drained used oil filters &/or drained fuel filters.

25250.22 & 66266.130(c)(5).

Violation Division: San Diego County Department of Env Health

Violation Program: HW
Violation Source: CERS

Evaluation:

Eval General Type: Compliance Evaluation Inspection

Eval Date: 09-12-2013 Violations Found: Yes

Eval Type: Routine done by local agency

Eval Notes: Inspector: Kieu Bridget Inspection ID:4092213
Eval Division: San Diego County Department of Env Health

Eval Program: HMRRP Eval Source: CERS

Eval General Type: Compliance Evaluation Inspection

Eval Date: 03-26-2018

Violations Found: No

Eval Type: Routine done by local agency

Eval Notes: Inspector: Griffin Donelle Inspection ID:5913861
Eval Division: San Diego County Department of Env Health

Eval Program: HW
Eval Source: CERS

Eval General Type: Compliance Evaluation Inspection

Eval Date: 05-25-2016

Violations Found: No

Eval Type: Routine done by local agency

Eval Notes: Inspector: Walsh Todd Inspection ID:5398060
Eval Division: San Diego County Department of Env Health

Eval Program: HW
Eval Source: CERS

Eval General Type: Other/Unknown
Eval Date: 09-12-2013

Violations Found: No

Eval Type: Other, not routine, done by local agency
Eval Notes: Inspector: Kieu Bridget Inspection ID:4918624
Eval Division: San Diego County Department of Env Health

Eval Program: HMRRP Eval Source: CERS

Eval General Type: Compliance Evaluation Inspection

Direction Distance

Elevation Site Database(s) EPA ID Number

RECYCLING ON EARTH (Continued)

S106071853

EDR ID Number

Eval Date: 09-12-2013 Violations Found: Yes

Eval Type: Routine done by local agency

Eval Notes: Inspector: Kieu Bridget Inspection ID:4092213
Eval Division: San Diego County Department of Env Health

Eval Program: HW Eval Source: CERS

Eval General Type: Other/Unknown
Eval Date: 09-12-2013
Violations Found: Yes

Eval Type: Other, not routine, done by local agency
Eval Notes: Inspector: Kieu Bridget Inspection ID:4918624
Eval Division: San Diego County Department of Env Health

Eval Program: HW Eval Source: CERS

Eval General Type: Compliance Evaluation Inspection

Eval Date: 03-26-2018

Violations Found: Yes

Eval Type: Routine done by local agency

Eval Notes: Inspector: Griffin Donelle Inspection ID:5913861
Eval Division: San Diego County Department of Env Health

Eval Program: HMRRP Eval Source: CERS

Eval General Type: Compliance Evaluation Inspection

Eval Date: 05-25-2016 Violations Found: Yes

Eval Type: Routine done by local agency

Eval Notes: Inspector: Walsh Todd Inspection ID:5398060
Eval Division: San Diego County Department of Env Health

Eval Program: HMRRP
Eval Source: CERS

Coordinates:

Site ID: 89540

Facility Name: ACES RENTAL & REPAIR INC

Env Int Type Code: HWG
Program ID: 10375234
Coord Name: Not reported

Ref Point Type Desc: Center of a facility or station.

Latitude: 33.047590 Longitude: -116.878240

Affiliation:

Affiliation Type Desc: CUPA District

Entity Name: San Diego County Env Health

Entity Title: Not reported
Affiliation Address: PO Box 129261
Affiliation City: San Diego
Affiliation State: CA

Affiliation State: CA
Affiliation Country: Not reported
Affiliation Zip: 92112-9261
Affiliation Phone: (858) 505-6880

Direction Distance Elevation

evation Site Database(s) EPA ID Number

RECYCLING ON EARTH (Continued)

S106071853

EDR ID Number

Affiliation Type Desc: Facility Mailing Address Mailing Address **Entity Name:** Entity Title: Not reported Affiliation Address: P O BOX 190 **RAMONA** Affiliation City: Affiliation State: CA Affiliation Country: Not reported Affiliation Zip: 92065 Affiliation Phone: Not reported

Affiliation Type Desc: Legal Owner

Entity Name: A.C.E. RENTAL & REPAIR, INC

Entity Title: Not reported
Affiliation Address: P O BOX 190
Affiliation City: RAMONA
Affiliation State: CA

Affiliation Country: United States
Affiliation Zip: 92065

Affiliation Phone: (760) 789-5595

Affiliation Type Desc: Operator

Entity Name: ACE RENTAL & REPAIR, INC

Entity Title: Not reported
Affiliation Address: Not reported
Affiliation City: Not reported
Affiliation State: Not reported
Affiliation Country: Not reported
Affiliation Zip: Not reported
Affiliation Phone: (760) 789-5595

Document Preparer Affiliation Type Desc: **Entity Name: ELISE KELLY** Entity Title: Not reported Affiliation Address: Not reported Affiliation City: Not reported Affiliation State: Not reported Affiliation Country: Not reported Affiliation Zip: Not reported Affiliation Phone: Not reported

Affiliation Type Desc: Environmental Contact

Entity Name: DAVID ROE
Entity Title: Not reported
Affiliation Address: 1230 olive street
Affiliation City: RAMONA

Affiliation State: CA
Affiliation Country: Not re

Affiliation Country: Not reported
Affiliation Zip: 92065
Affiliation Phone: Not reported

Affiliation Type Desc: Parent Corporation

Entity Name: ACES RENTAL & REPAIR INC

Entity Title: Not reported
Affiliation Address: Not reported
Affiliation City: Not reported
Affiliation State: Not reported
Affiliation Country: Not reported

Direction Distance

EDR ID Number Elevation Site Database(s) **EPA ID Number**

RECYCLING ON EARTH (Continued)

S106071853

Affiliation Zip: Not reported Affiliation Phone: Not reported

Affiliation Type Desc: Identification Signer **Entity Name: ELISE KELLY** Entity Title: OFFICE MANAGER Affiliation Address: Not reported Affiliation City: Not reported Affiliation State: Not reported Affiliation Country: Not reported Affiliation Zip: Not reported Affiliation Phone: Not reported

1024801947 **S84** A C E RENTAL AND REPAIR INC RCRA NonGen / NLR CAL000234996

NNW **1230 OLIVE ST** 1/8-1/4 RAMONA, CA 92065

0.230 mi.

Relative:

1213 ft. Site 2 of 3 in cluster S

Higher Date form received by agency: 2002-03-06 00:00:00.0

RCRA NonGen / NLR:

A C E RENTAL AND REPAIR INC Facility name: Actual:

Facility address: 1230 OLIVE ST 1479 ft.

RAMONA, CA 92065-0000

EPA ID: CAL000234996 Mailing address: PO BOX 190

1230 OLIVE STREET

RAMONA, CA 92065-0000 ELISE KELLY

Contact: Contact address: PO BOX 190

RAMONA, CA 92065

Contact country: Not reported 760-789-5595 Contact telephone:

A.C.E.RENTAL@SBCGLOBAL.NET Contact email:

EPA Region:

Classification: Non-Generator

Description: Handler: Non-Generators do not presently generate hazardous waste

Owner/Operator Summary:

Owner/operator name: A C E RENTAL AND REPAIR INC

Owner/operator address: PO BOX 190

RAMONA, CA 92065

Owner/operator country: Not reported Owner/operator telephone: 760-789-5595 Owner/operator email: Not reported Owner/operator fax: Not reported Owner/operator extension: Not reported Legal status: Other Owner/Operator Type: Owner Owner/Op start date: Not reported Owner/Op end date: Not reported

Owner/operator name: ELISE KELLY Owner/operator address: PO BOX 190

RAMONA, CA 92065

Owner/operator country: Not reported

Direction Distance

EDR ID Number Elevation Site Database(s) **EPA ID Number**

A C E RENTAL AND REPAIR INC (Continued)

1024801947

Owner/operator telephone: 760-789-5595 Owner/operator email: Not reported Owner/operator fax: Not reported Owner/operator extension: Not reported Legal status: Other Owner/Operator Type: Operator Owner/Op start date: Not reported Owner/Op end date: Not reported

Handler Activities Summary:

U.S. importer of hazardous waste: No Mixed waste (haz. and radioactive): No Recycler of hazardous waste: No Transporter of hazardous waste: Yes Treater, storer or disposer of HW: No Underground injection activity: No On-site burner exemption: No Furnace exemption: No Used oil fuel burner: No Used oil processor: No User oil refiner: No Used oil fuel marketer to burner: No Used oil Specification marketer: No Used oil transfer facility: No Used oil transporter: No

Violation Status: No violations found

S85 **RECYCLING ON EARTH** S104753011 SWRCY NNW **1230 OLIVE ST** San Diego Co. HMMD N/A

RAMONA, CA 92065

Not reported

1/8-1/4 0.230 mi.

Site 3 of 3 in cluster S 1213 ft.

RAMONA, CA 92065

City, State, Zip:

Website:

SWRCY: Relative: Higher

Actual: 1479 ft. Name: RECYCLING ON EARTH Address: 1230 OLIVE ST

Reg Id: 146604 Cert Id: RC146604.001 Mailing Address: PO Box 190 Mailing City: Ramona Mailing State: CA Mailing Zip Code: 92065

Email: recyclingonearth@att.net

Phone Number: (760) 789-9430 Rural:

Operation Begin Date: 03/30/2012

Aluminium: Υ Glass: Υ Υ Plastic: Bimetal:

Hours of Operation: Mon - Fri 8:00 am - 5:00 pm; Sat 8:00 am - 1:00 pm; Sun Closed

Organization ID: 146604

Organization Name: Recycling On Earth **CIWQS**

Direction Distance

Elevation Site Database(s) EPA ID Number

RECYCLING ON EARTH (Continued)

S104753011

EDR ID Number

HMMD SAN DIEGO:

Name: RAMONA READY MIX Address: 1230 OLIVE ST City,State,Zip: RAMONA, CA 92065

Permit Number: 132168 Business Type: Not reported EPA Id Number: Not reported APN: 281-121-11-00 Last HMMD Inspection: 10/15/1991 Facility Telephone: 619-788-0535 Permit Status: INAC Permit Expiration: 10/15/1991 Date Last Updated: 11/02/2012 Facility Owner: JOHN RIIS Facility Mailing Address: PO BOX 1350 Facility Mailing City: **RAMONA** Facility Mailing State: CA Facility Mailing Zip: 92065-UST Owner: Not reported Handle Regulated Hazmat: Not reported Own Or Operate UST: Not reported Subject To APSA: Not reported

Generate Haz Waste: Y

Treat Haz Waste: Not reported Generate Medical Waste: Not reported

CIWQS:

Name: RECYCLING ON EARTH

Address: 1230 OLIVE ST
City,State,Zip: RAMONA, CA 92065

Agency: David Roe

Agency Address: PO Box 190, Ramona, CA 92065
Place/Project Type: Industrial - Scrap and Waste Materials

SIC/NAICS: 5093
Region: 9
Program: INDSTW
Regulatory Measure Status: Active

Regulatory Measure Type: Storm water industrial Order Number: 2014-0057-DWQ WDID: 9 371024883 NPDES Number: CAS000001 Adoption Date: Not reported 05/28/2014 Effective Date: Not reported Termination Date: Expiration/Review Date: Not reported Design Flow: Not reported Major/Minor: Not reported Complexity: Not reported TTWQ: Not reported Enforcement Actions within 5 years: 0

Enforcement Actions within 5 years:

Violations within 5 years:

Latitude:

Longitude:

0

33.04765

-116.87829

Direction Distance

EDR ID Number Elevation Site Database(s) **EPA ID Number**

T86 **RAMONA AUTO DISMANTLING** RCRA NonGen / NLR 1024821875 CAL000338759

ENE 904 A ST

1/8-1/4 RAMONA, CA 92065

0.233 mi.

1232 ft. Site 1 of 2 in cluster T Relative: RCRA NonGen / NLR:

Higher Date form received by agency: 2008-12-11 00:00:00.0

Facility name: RAMONA AUTO DISMANTLING Actual:

Facility address: 904 A ST 1426 ft.

RAMONA, CA 92065-1926

EPA ID: CAL000338759

BARBARA HERNANDEZ/OFFICE MGR Contact:

Contact address: 904 A ST

RAMONA, CA 92065

Contact country: Not reported Contact telephone: 760-789-0331

Contact email: RAMONATOWING@YAHOO.COM

EPA Region: 09

Classification: Non-Generator

Description: Handler: Non-Generators do not presently generate hazardous waste

Owner/Operator Summary:

Owner/operator name: RAMONA TOWING AND DISMANTLING YARD

Owner/operator address: 904 A ST

RAMONA, CA 92065

Owner/operator country: Not reported Owner/operator telephone: 760-789-0331 Owner/operator email: Not reported Owner/operator fax: Not reported Owner/operator extension: Not reported Legal status: Other Owner/Operator Type: Owner Owner/Op start date: Not reported Owner/Op end date: Not reported

BARBARA HERNANDEZ/OFFICE MGR Owner/operator name:

Owner/operator address: 904 A ST

RAMONA, CA 92065

Owner/operator country: Not reported 760-789-0331 Owner/operator telephone: Owner/operator email: Not reported Owner/operator fax: Not reported Owner/operator extension: Not reported Legal status: Other Owner/Operator Type: Operator Owner/Op start date: Not reported Owner/Op end date: Not reported

Handler Activities Summary:

U.S. importer of hazardous waste: No Mixed waste (haz. and radioactive): No Recycler of hazardous waste: No Transporter of hazardous waste: Yes Treater, storer or disposer of HW: No Underground injection activity: No On-site burner exemption: No Furnace exemption: No

Direction Distance

EDR ID Number Elevation Site Database(s) **EPA ID Number**

RAMONA AUTO DISMANTLING (Continued)

1024821875

Used oil fuel burner: No Used oil processor: No User oil refiner: No Used oil fuel marketer to burner: No Used oil Specification marketer: No Used oil transfer facility: No Used oil transporter: No

No violations found Violation Status:

T87 RAMONA AUTO DISMANTLING CERS HAZ WASTE S113049661

ENE 904 A ST **HAZNET** N/A

1/8-1/4 RAMONA, CA 92065 **CERS** 0.233 mi. **HWTS**

1232 ft. Site 2 of 2 in cluster T

CERS HAZ WASTE: Relative:

Higher Name: RAMONA AUTO DISMANTLING

Address: 904 A ST Actual:

1426 ft. City,State,Zip: RAMONA, CA 92065

Site ID: 60221 CERS ID: 10375393

CERS Description: Hazardous Waste Generator

HAZNET:

Name: RAMONA AUTO DISMANTLING

Address: 904 A ST Address 2: Not reported

City,State,Zip: RAMONA, CA 920650000

STEVEN FROTHINGER MANAGER Contact:

Telephone: 7607890331 Mailing Name: Not reported Mailing Address: 904 A ST

2006 Year:

Gepaid: CAL000073329 TSD EPA ID: CAD097030993

CA Waste Code: 491 - Unspecified sludge waste

Disposal Method: H14 -Tons: 0.1251

Year: 1998

Gepaid: CAL000073329 TSD EPA ID: CAT080033681

CA Waste Code: 352 - Other organic solids

Disposal Method: R01 - Recycler

Tons: 0.15

Additional Info:

Year: 1998

Gen EPA ID: CAL000073329

Shipment Date: 19981203 Creation Date: 2/8/1999 0:00:00 Receipt Date: 19981209 Manifest ID: 98513283 Trans EPA ID: CAD028277036

Direction Distance

EDR ID Number Elevation Site Database(s) **EPA ID Number**

RAMONA AUTO DISMANTLING (Continued)

S113049661

Trans Name: Not reported Not reported Trans 2 EPA ID: Trans 2 Name: Not reported TSDF EPA ID: CAT080033681 Trans Name: Not reported TSDF Alt EPA ID: CAT080033681 TSDF Alt Name: Not reported

352 - Other organic solids CA Waste Code:

RCRA Code: Not reported Disposal Method: R01 - Recycler

Quantity Tons: 0.15 Waste Quantity: 300 Quantity Unit:

Additional Code 1: Not reported Additional Code 2: Not reported Additional Code 3: Not reported Additional Code 4: Not reported Additional Code 5: Not reported

Additional Info:

2006 Year:

Gen EPA ID: CAL000073329

Shipment Date: 20060912

Creation Date: 4/19/2007 18:30:06

20060921 Receipt Date: Manifest ID: 000518316JJK Trans EPA ID: CAD028277036

ASBURY ENVIRONMENTAL SERVICES Trans Name:

Trans 2 EPA ID: Not reported Trans 2 Name: Not reported TSDF EPA ID: CAD097030993

SIEMENS WATER TECHNOLOGIES CORP Trans Name:

TSDF Alt EPA ID: Not reported TSDF Alt Name: Not reported

491 - Unspecified sludge waste CA Waste Code:

RCRA Code: Not reported Disposal Method: H14 - Not reported

0.1251 Quantity Tons: Waste Quantity: 30 Quantity Unit: G

Additional Code 1: Not reported Additional Code 2: Not reported Additional Code 3: Not reported Additional Code 4: Not reported Additional Code 5: Not reported

CERS:

RAMONA AUTO DISMANTLING Name:

Address: 904 A ST

City,State,Zip: RAMONA, CA 92065

Site ID: 60221 CERS ID: 10375393

CERS Description: Chemical Storage Facilities

Violations:

Site ID: 60221

Direction Distance

Elevation Site Database(s) EPA ID Number

RAMONA AUTO DISMANTLING (Continued)

S113049661

EDR ID Number

Site Name: RAMONA AUTO DISMANTLING

Violation Date: 01-14-2014

Citation: HSC 6.95 25505(b) - California Health and Safety Code, Chapter 6.95,

Section(s) 25505(b)

Violation Description: Failure to submit a revised business plan upon a substantial change in

the handler's operations.

Violation Notes: Returned to compliance on 01/14/2014.
Violation Division: San Diego County Department of Env Health

Violation Program: HMRRP
Violation Source: CERS

Site ID: 60221

Site Name: RAMONA AUTO DISMANTLING

Violation Date: 01-14-2014

Citation: 19 CCR 4 2729.5 - California Code of Regulations, Title 19, Chapter 4,

Section(s) 2729.5

Violation Description: Failure to submit inventory reports (Activities, Owner/Operator,

Hazardous Materials Descriptions and Map pages, if required.

Documentation must be resubmitted (for facilities which exceed EPCRA thresholds) or re-certified (for facilities which do not exceed EPCRA

thresholds) by March 1.

Violation Notes: Returned to compliance on 01/14/2014.

Violation Division: San Diego County Department of Env Health

Violation Program: HMRRP
Violation Source: CERS

Site ID: 60221

Site Name: RAMONA AUTO DISMANTLING

Violation Date: 01-14-2014

Citation: HSC 6.95 25505(c) - California Health and Safety Code, Chapter 6.95,

Section(s) 25505(c)

Violation Description: Failure to review, revise, and recertify the business plan at least

once every three years.

Violation Notes: Returned to compliance on 01/14/2014.

Violation Division: San Diego County Department of Env Health

Violation Program: HMRRP Violation Source: CERS

Evaluation:

Eval General Type: Compliance Evaluation Inspection

Eval Date: 01-06-2016

Violations Found: No

Eval Type: Routine done by local agency

Eval Notes: Inspector: Walsh Todd Inspection ID:5398241
Eval Division: San Diego County Department of Env Health

Eval Program: HMRRP Eval Source: CERS

Eval General Type: Compliance Evaluation Inspection

Eval Date: 01-14-2014 Violations Found: Yes

Eval Type: Routine done by local agency

Eval Notes: Inspector: Kieu Bridget Inspection ID:4084937
Eval Division: San Diego County Department of Env Health

Eval Program: HMRRP
Eval Source: CERS

Direction Distance

EDR ID Number Elevation Site Database(s) **EPA ID Number**

RAMONA AUTO DISMANTLING (Continued)

S113049661

Eval General Type: Compliance Evaluation Inspection

01-06-2016 Eval Date:

Violations Found: No

Routine done by local agency Eval Type:

Eval Notes: Inspector: Walsh Todd Inspection ID:5398241 Eval Division: San Diego County Department of Env Health

Eval Program: HW **CERS** Eval Source:

Eval General Type: Compliance Evaluation Inspection

Eval Date: 01-14-2014

Violations Found: No

Routine done by local agency Eval Type:

Eval Notes: Inspector: Kieu Bridget Inspection ID:4084937 **Eval Division:** San Diego County Department of Env Health

Eval Program: HW Eval Source: **CERS**

Eval General Type: Compliance Evaluation Inspection

10-31-2017 Eval Date:

Violations Found: No

Eval Type: Routine done by local agency

Eval Notes: Inspector: Griffin Donelle Inspection ID:5821216 **Eval Division:** San Diego County Department of Env Health

Eval Program: **HMRRP** Eval Source: **CERS**

Eval General Type: Compliance Evaluation Inspection

Eval Date: 10-31-2017

Violations Found: No

Eval Type: Routine done by local agency

Eval Notes: Inspector: Griffin Donelle Inspection ID:5821216 **Eval Division:** San Diego County Department of Env Health

Eval Program: HW **CERS** Eval Source:

Coordinates:

Site ID: 60221

RAMONA AUTO DISMANTLING Facility Name:

Env Int Type Code: HWG Program ID: 10375393 Coord Name: Not reported

Ref Point Type Desc: Center of a facility or station.

Latitude: 33.044160 Longitude: -116.868610

Affiliation:

Affiliation Type Desc: Facility Mailing Address

Entity Name: Mailing Address Entity Title: Not reported 904 A STREET Affiliation Address: Affiliation City: **RAMONA**

Affiliation State: CA Affiliation Country: Not reported 92065 Affiliation Zip: Affiliation Phone: Not reported

Direction Distance

EDR ID Number Elevation Site Database(s) **EPA ID Number**

RAMONA AUTO DISMANTLING (Continued)

S113049661

Affiliation Type Desc: Identification Signer

Entity Name: Juan Salas Entity Title: Owner Affiliation Address: Not reported Affiliation City: Not reported Affiliation State: Not reported Affiliation Country: Not reported Affiliation Zip: Not reported Affiliation Phone: Not reported

Affiliation Type Desc: Legal Owner Entity Name: Joseph Booth Entity Title: Not reported Affiliation Address: PO Box 2725 Affiliation City: Ramona Affiliation State: CA

Affiliation Country: **United States** Affiliation Zip: 92065

Affiliation Phone: (760) 789-0331

Affiliation Type Desc: **Document Preparer**

Entity Name: Juan Salas **Entity Title:** Not reported Affiliation Address: Not reported Not reported Affiliation City: Affiliation State: Not reported Affiliation Country: Not reported Affiliation Zip: Not reported Affiliation Phone: Not reported

Environmental Contact Affiliation Type Desc:

Entity Name: JUAN SALAS **Entity Title:** Not reported Affiliation Address: 904 A STREET Affiliation City: Ramona Affiliation State:

Affiliation Country: Not reported Affiliation Zip: 92065 Affiliation Phone: Not reported

Affiliation Type Desc: Operator Entity Name: Juan Jose Salas **Entity Title:** Not reported Affiliation Address: Not reported Affiliation City: Not reported Affiliation State: Not reported Affiliation Country: Not reported Affiliation Zip: Not reported Affiliation Phone: (760) 445-5037

Affiliation Type Desc: Parent Corporation

Entity Name: RAMONA AUTO DISMANTLING/Ramona Towing & Dismantling Yard, INC

Entity Title: Not reported Affiliation Address: Not reported Affiliation City: Not reported Affiliation State: Not reported Affiliation Country: Not reported

Direction Distance

Elevation Site Database(s) EPA ID Number

RAMONA AUTO DISMANTLING (Continued)

S113049661

EDR ID Number

Affiliation Zip: Not reported Affiliation Phone: Not reported

Affiliation Type Desc: Property Owner

Entity Name: Joseph E Booth (DCSD)

Entity Title: Not reported
Affiliation Address: PO Box 2752
Affiliation City: Ramona
Affiliation State: CA

Affiliation Country: United States
Affiliation Zip: 92065

Affiliation Phone: (760) 789-0331

Affiliation Type Desc: CUPA District

Entity Name: San Diego County Env Health

Entity Title: Not reported
Affiliation Address: PO Box 129261
Affiliation City: San Diego
Affiliation State: CA

Affiliation Country: Not reported
Affiliation Zip: 92112-9261
Affiliation Phone: (858) 505-6880

HWTS:

Name: RAMONA AUTO DISMANTLING

Address: 904 A ST Address 2: Not reported

City,State,Zip: RAMONA, CA 920650000

 EPA ID:
 CAL000073329

 Inactive Date:
 02/19/2009

 Create Date:
 07/22/1993

 Last Act Date:
 04/15/2009

 Mailing Name:
 Not reported

 Mailing Address:
 904 A ST

 Mailing Address 2:
 Not reported

Mailing City, State, Zip:RAMONA, CA 920650000Owner Name:RICHARD E JAMESOwner Address:629 AMIGOS RDOwner Address 2:Not reported

Owner City, State, Zip: RAMONA, CA 920650000

Contact Name: STEVEN FROTHINGER MANAGER

Contact Address: 904 A ST.
Contact Address 2: Not reported

City,State,Zip: RAMONA, CA 920650000

NAICS:

EPA ID: CAL000073329 Create Date: 2002-03-14 16:36:27

NAICS Code: 4211

NAICS Description: Motor Vehicle and Motor Vehicle Parts and Supplies Wholesalers

 Issued EPA ID Date:
 1993-07-22 00:00:00

 Inactive Date:
 2009-02-19 00:00:00

Facility Name: RAMONA AUTO DISMANTLING

Facility Address: 904 A ST
Facility Address 2: Not reported
Facility City: RAMONA

Direction Distance

Elevation Site Database(s) EPA ID Number

RAMONA AUTO DISMANTLING (Continued)

S113049661

EDR ID Number

Facility County: 37
Facility State: CA

Facility Zip: 920650000

EPA ID: CAL000073329
Create Date: 2003-10-23 15:27:19

NAICS Code: 42114

NAICS Description: Motor Vehicle Parts (Used) Wholesalers

Issued EPA ID Date: 1993-07-22 00:00:00 Inactive Date: 2009-02-19 00:00:00

Facility Name: RAMONA AUTO DISMANTLING

Facility Address: 904 A ST
Facility Address 2: Not reported
Facility City: RAMONA
Facility County: 37
Facility State: CA

Facility Zip: 920650000

Name: RAMONA AUTO DISMANTLING

Address: 904 A ST Address 2: Not reported

City, State, Zip: RAMONA, CA 920650000

 EPA ID:
 CAL000340734

 Inactive Date:
 06/30/2009

 Create Date:
 02/19/2009

 Last Act Date:
 04/13/2010

 Mailing Name:
 Not reported

 Mailing Address:
 904 A ST

 Mailing Address 2:
 Not reported

Mailing City,State,Zip:

Owner Name:

Owner Address:

Owner Address 2:

RAMONA, CA 920650000

JUAN JOSE SALAS

629 AMIGOS RD

Not reported

Owner City, State, Zip: RAMONA, CA 920652915

Contact Name: STEVEN FROTHINGER MANAGER

Contact Address: 904 A ST.
Contact Address 2: Not reported

City,State,Zip: RAMONA, CA 920650000

NAICS:

EPA ID: CAL000340734 Create Date: 2009-02-19 14:25:10

NAICS Code: 44131

NAICS Description: Automotive Parts and Accessories Stores

 Issued EPA ID Date:
 2009-02-19 14:25:10

 Inactive Date:
 2009-06-30 00:00:00

Facility Name: RAMONA AUTO DISMANTLING

Facility Address: 904 A ST
Facility Address 2: Not reported
Facility City: RAMONA
Facility County: 37
Facility State: CA

Facility Zip: 920650000

Direction Distance

Distance Elevation Site EDR ID Number

EDR ID Number

EPA ID Number

88 SUPERIOR READY MIX LUST S104749554

NNE 940 OLIVE ST SAN DIEGO CO. SAM N/A

AST

0.235 mi. San Diego Co. HMMD
1239 ft. CERS TANKS
CERS TANKS

Relative:

1/8-1/4

Higher LUST:

RAMONA, CA 92065

Actual: Name: RAMONA TRANSIT MIX

1439 ft. Address: 940 OLIVE ST

City,State,Zip: RAMONA, CA 920651850 Lead Agency: SAN DIEGO COUNTY LOP

Case Type: LUST Cleanup Site

Geo Track: http://geotracker.waterboards.ca.gov/profile_report.asp?global_id=T0607399281

Global Id: T0607399281 Latitude: 33.046517 Longitude: -116.872618

Status: Completed - Case Closed

Status Date: 07/25/2002 Case Worker: Not reported RB Case Number: 9UT4043 Local Agency: Not reported File Location: Local Agency H20739-001 Local Case Number: Potential Media Affect: Soil Potential Contaminants of Concern: Diesel Site History: Not reported

LUST:

Global Id: T0607399281
Action Type: ENFORCEMENT

Date: 07/25/2002

Action: Closure/No Further Action Letter

 Global Id:
 T0607399281

 Action Type:
 Other

 Date:
 01/07/2000

 Action:
 Leak Reported

 Global Id:
 T0607399281

 Action Type:
 Other

 Date:
 03/22/1999

 Action:
 Leak Began

 Global Id:
 T0607399281

 Action Type:
 Other

 Date:
 03/22/1999

 Action:
 Leak Discovery

 Global Id:
 T0607399281

 Action Type:
 ENFORCEMENT

 Date:
 04/24/2000

Action: Notice of Responsibility

 Global Id:
 T0607399281

 Action Type:
 Other

 Date:
 03/22/1999

 Action:
 Leak Stopped

Direction Distance

Elevation Site Database(s) EPA ID Number

SUPERIOR READY MIX (Continued)

S104749554

EDR ID Number

LUST:

Global Id: T0607399281

Status: Open - Case Begin Date

Status Date: 03/22/1999

Global Id: T0607399281

Status: Completed - Case Closed

Status Date: 07/25/2002

SAN DIEGO CO. SAM:

Name: RAMONA TRANSIT MIX

Address: 940 OLIVE ST

City, State, Zip: RAMONA, CA 920651850

Case Number: H20739-001

Agency: DEH Site Assessment & Mitigation

Funding: LOP - Federal Fund

Facility Type: Soils Only
Facility Status: Closed Case
Date: 7/25/2002
Date Began: 3/22/1999

AST:

Name: SUPERIOR READY MIX

Address: 940 OLIVE ST
City/Zip: RAMONA,92065
Certified Unified Program Agencies: Not reported

Owner: SUPERIOR READY MIX CONCRETE, L.P.

Total Gallons: Not reported CERSID: 10375159 Facility ID: 37-000-120739

Business Name: SUPERIOR READY MIX

Phone: 760-789-1180
Fax: 760-789-2730
Mailing Address: 1508 W MISSION RD

Mailing Address City: ESCONDIDO

Mailing Address State: CA
Mailing Address Zip Code: 92029

Operator Name: SUPERIOR READY MIX

 Operator Phone:
 760-789-4013

 Owner Phone:
 760-745-0556

Owner Mail Address: 1508 W. MISSION RD.

Owner State: CA
Owner Zip Code: 92029
Owner Country: United States

Property Owner Name: SUPERIOR READY MIX CONCRETE, L.P.

Property Owner Phone: 760-745-0556
Property Owner Mailing Address: 1508 W. MISSION RD.

Property Owner City: ESCONDIDO

Property Owner Stat : CA
Property Owner Zip Code: 92029
Property Owner Country: United States
EPAID: Not reported

HMMD SAN DIEGO:

Direction Distance

Elevation Site Database(s) EPA ID Number

SUPERIOR READY MIX (Continued)

S104749554

EDR ID Number

Name: SUPERIOR READY MIX Address: 940 OLIVE ST

City, State, Zip: RAMONA, CA 92065
Permit Number: 120739

Business Type: 6HK70 EPA Id Number: Not reported APN: 280-085-04-00 Last HMMD Inspection: 08/16/2012 Facility Telephone: 760-789-1180 Permit Status: **OPEN** Permit Expiration: 12/31/2012 Date Last Updated: 11/02/2012

Facility Owner: SUPERIOR READY MIX Facility Mailing Address: 1508 W MISSION RD

Facility Mailing City: ESCONDIDO

Facility Mailing State: CA Facility Mailing Zip: 92029

UST Owner: SUPERIOR READY MIX CANCRETE

Handle Regulated Hazmat: Y

Own Or Operate UST: Not reported

Subject To APSA: Y
Generate Haz Waste: Y

Treat Haz Waste: Not reported Generate Medical Waste: Not reported

Inventory Active Permits (not SQG Medical):

 Permit Number:
 120739

 Update Date:
 11/02/2012

 Case Number:
 6419-19-8

Name: ATMP SODIM SALT 5%

Other Information: EUCAN DS
Material Waste: Material
Hazardous Categories 1: ACUTE
Hazardous Categories 2: Not reported

 Permit Number:
 120739

 Update Date:
 11/02/2012

 Case Number:
 10124-37-5

Name: CALCIUM NITRATE 40% (POZZOLITH - NC534)

Other Information: ACCELGUARD NCA

Material Waste: Material Hazardous Categories 1: ACUTE Hazardous Categories 2: Not reported

Permit Number: 120739 Update Date: 11/02/2012 Case Number: **MIXTURE** Name: CEMENT(BULK) Other Information: Not reported Material Material Waste: Hazardous Categories 1: **ACUTE** Not reported Hazardous Categories 2:

Permit Number: 120739 Update Date: 11/02/2012 Case Number: 68476-34-6

Name: DIESEL FUEL FUEL OIL #2

Other Information: Not reported

Direction Distance

Elevation Site Database(s) EPA ID Number

SUPERIOR READY MIX (Continued)

S104749554

EDR ID Number

Material Waste: Material
Hazardous Categories 1: CHRONIC
Hazardous Categories 2: Not reported

 Permit Number:
 120739

 Update Date:
 11/02/2012

 Case Number:
 107-21-1

Name: ETHYLENE GLYCOL
Other Information: ANTIFREEZE
Material Waste: Material
Hazardous Categories 1: CHRONIC
Hazardous Categories 2: Not reported

 Permit Number:
 120739

 Update Date:
 11/02/2012

 Case Number:
 8002-05-9

Name: OILS, LUBRICATING

Other Information:

Material Waste:

Hazardous Categories 1:

Hazardous Categories 2:

Not reported

Not reported

 Permit Number:
 120739

 Update Date:
 11/02/2012

 Case Number:
 102-71-6

Name: TRIETHANOLAMINE 10% (PAZZOLITH 322-N)

Other Information: EUCON NW
Material Waste: Material
Hazardous Categories 1: ACUTE
Hazardous Categories 2: Not reported

Violations Active Permits:

 Permit Number:
 120739

 Update Date:
 11/02/2012

 Inspection Date:
 04/22/2008

 Violation Code:
 6HV0216

Violation: HAZMATS WITHOUT PROPER LABELS

Violation Citation: Hazardous materials have not been adequately labeled within 10 days &

are now declared hazardous waste. HSC 25124(b)(3)(A) & 66262.34(f)

Activity: ACTIVE

 Permit Number:
 120739

 Update Date:
 11/02/2012

 Inspection Date:
 05/23/2003

 Violation Code:
 6HV1012

Violation: SPCC PLAN NOT PREPARED

Violation Citation: Spill Prevention Countermeasures & Control Plan not prepared as

required. 25270.5 (c)

Activity: ACTIVE

UST:

UST Name: UNDERGROUND TANK 120739 T001

Last Update: 2012-11-02 14:17:38

Permit Number: 120739
Tank Type: SINGLE WALL
Additional Id: 340 DIESEL

Direction Distance

EDR ID Number Elevation Site Database(s) **EPA ID Number**

SUPERIOR READY MIX (Continued)

S104749554

Capacity Gallons: 10000 **DIESEL UST Contents:** Other Content Info: DIESEL Reg Status: **REMOVED**

Remove Close Date: 1999-03-22 00:00:00 Year Installed: 1969-01-01 00:00:00 Pipe Type: SINGLE WALL Delivery System: SUCTION Monitor Code: 06

UST Monitor Method: SW TANK SW SUCTION PIPE W/DAILY RECONCILIATION OR WEEKLY GAUGING:

TANK TEST ANNUAL (EXEMPT IF UST < 551 GAL), PIPE TEST TRIENNIALLY

Name: SUPERIOR READY MIX

Address: 940 OLIVE ST City,State,Zip: RAMONA, CA 92065

Permit Number: Not reported Business Type: Not reported EPA Id Number: Not reported APN: Not reported Last HMMD Inspection: Not reported Facility Telephone: 760-789-1180 Permit Status: Permit Renewed Permit Expiration: Not reported 04/10/2018 Date Last Updated: Not reported Facility Owner:

Facility Mailing Address: 1508 W MISSION RD, ESCONDIDO, CA 92029

Facility Mailing City: Not reported Facility Mailing State: Not reported Facility Mailing Zip: Not reported

UST Owner:

Handle Regulated Hazmat: Not reported Own Or Operate UST: Not reported Subject To APSA: Not reported

Generate Haz Waste: Ν Treat Haz Waste:

Generate Medical Waste: Not reported

Inspection Violation:

DEH2002-HUPFP-120739 Record ID:

Permit Status: Permit Renewed

Active Permit:

Facility Id Number: 37-000-120739

Program Element: Hazardous Materials Release Response Plans

Inspection Type: Routine Inspection Number: 4087117

2015-10-16T00:00:00.000 Return To Compliance Date:

Nov: No Violation Classification: CLASS II Underground Storage Tank Id: Not reported Container/Tank Id: Not reported

Last Update: 2019-10-10T00:42:01.000 Inspection Date: 2015-10-16T10:16:00.000

1010002 HMBP not submitted to the CUPA in CERS. HSC 25508(a)(1)(A); Violation Code:

HSC 25404(e)(4); 27 CCR 15188(a), (d)

Record ID: DEH2002-HUPFP-120739

Permit Status: Permit Renewed

Direction Distance

Elevation Site Database(s) EPA ID Number

SUPERIOR READY MIX (Continued)

S104749554

EDR ID Number

Active Permit:

Facility Id Number: 37-000-120739

Program Element: Hazardous Materials Release Response Plans

Inspection Type: Routine Inspection Number: 5760265

Return To Compliance Date: 2018-01-23T00:00:00.000

Nov: No
Violation Classification: Class II
Underground Storage Tank Id: Not reported
Container/Tank Id: Not reported

Last Update: 2019-10-10T00:42:01.000
Inspection Date: 2017-09-29T10:26:00.000

Violation Code: 1010005 Site map not submitted in CERS or not sufficient. HSC

25505(a)(2); 25508(a)(1)(A); 25508.1(f); 19 CCR 2652(a)(3)

Record ID: DEH2002-HUPFP-120739

Permit Status: Permit Renewed

Active Permit: Y

Facility Id Number: 37-000-120739

Program Element: Hazardous Materials Release Response Plans

Inspection Type: Routine Inspection Number: 5760265

Return To Compliance Date: 2018-01-23T00:00:00.000

Nov:

Violation Classification: Class II
Underground Storage Tank Id: Not reported
Container/Tank Id: Not reported

Last Update: 2019-10-10T00:42:01.000
Inspection Date: 2017-09-29T10:26:00.000

Violation Code: 1010004 Chemical inventory incomplete or not submitted in CERS. HSC

 $25505(a)(1); 25507(a); 25508(a)(1)(A); 25508.1(a-b); 19 \ CCR \ 2654 \ (a)$

or (d)

No

UST DTL:

Record ID: DEH2002-HUPFP-120739

Permit Status: Permit Renewed

Active Permit:

Facility Id Number: 37-000-120739 Facility Type (Ust Facility): Not reported

Tank Owner Name: SUPERIOR READY MIX

Tankid: 25948
Tank Status: Removed
Date Ust Permanently Closed: 03/22/1999

Tank Use: 01 Piping System Type: 02

Last Updated: 2019-10-10T00:42:08.000

Tank Capacityin Gallons: 10000
Tank Contents: Diesel
Type Of Tank: 01

Waste and Materials:

Record ID: DEH2002-HUPFP-120739

Permit Status: Permit Renewed

Active Permit: Y

Child Record Id: DEH2017-HCHEM-0129912

Trade Secret: N

Direction Distance Elevation

vation Site Database(s) EPA ID Number

SUPERIOR READY MIX (Continued)

Hazardous Material Type: Pure

Last Updated: 2018-04-10T11:24:42.000
Chemical Name: ETHYLENE GLYCOL
Common Name: ANTIFREEZE
Case Number: 107-21-1

Record ID: DEH2002-HUPFP-120739

Permit Status: Permit Renewed

Active Permit: Y

Child Record Id: DEH2017-HCHEM-0129913

Trade Secret: N Hazardous Material Type: Pure

Last Updated: 2018-04-10T11:24:42.000
Chemical Name: DIESEL FUEL FUEL OIL #2
Common Name: DIESEL FUEL FUEL OIL #2

Case Number: 68476-34-6

Record ID: DEH2002-HUPFP-120739

Permit Status: Permit Renewed

Active Permit: Y

Child Record Id: DEH2017-HCHEM-0129914

Trade Secret: N

Hazardous Material Type: Pure

Last Updated: 2018-04-10T11:24:42.000
Chemical Name: Nitric acid, calcium salt (2:1)

Common Name: Concrete additive - Accelerguard NCA

Case Number: 10124-37-5

Record ID: DEH2002-HUPFP-120739

Permit Status: Permit Renewed

Active Permit: Y

Child Record Id: DEH2017-HCHEM-0129915

Trade Secret: N Hazardous Material Type: Mixture

Last Updated: 2018-04-10T11:24:42.000
Chemical Name: Nitric acid, calcium salt (2:1)
Common Name: Concrete additive - Eucon X15

Case Number: 10124-37-5

Record ID: DEH2002-HUPFP-120739

Permit Status: Permit Renewed

Active Permit: Y

Child Record Id: DEH2017-HCHEM-0129916

Trade Secret: N Hazardous Material Type: Pure

Last Updated: 2018-04-10T11:24:42.000

Chemical Name: Rosin, fumarated

Common Name: Concrete additive - Eucon Air mix

Case Number: 65997-04-8

Record ID: DEH2002-HUPFP-120739

Permit Status: Permit Renewed

Active Permit: Y

Child Record Id: DEH2019-HCHEM-0233333

Trade Secret: N Hazardous Material Type: Pure

Last Updated: 2019-10-10T00:42:07.000

EDR ID Number

S104749554

Direction Distance Elevation

evation Site Database(s) EPA ID Number

SUPERIOR READY MIX (Continued)

S104749554

EDR ID Number

Chemical Name: ETHYLENE GLYCOL
Common Name: ANTIFREEZE
Case Number: 107-21-1

Record ID: DEH2002-HUPFP-120739

Permit Status: Permit Renewed

Active Permit: Y

Child Record Id: DEH2019-HCHEM-0233334

Trade Secret: N Hazardous Material Type: Pure

Last Updated: 2019-10-10T00:42:07.000
Chemical Name: DIESEL FUEL FUEL OIL #2
Common Name: DIESEL FUEL FUEL OIL #2

Case Number: 68476-34-6

Record ID: DEH2002-HUPFP-120739

Permit Status: Permit Renewed

Active Permit: Y

Child Record Id: DEH2019-HCHEM-0233335

Trade Secret: N Hazardous Material Type: Pure

Last Updated: 2019-10-10T00:42:07.000
Chemical Name: Nitric acid, calcium salt (2:1)

Common Name: Concrete additive - Accelerguard NCA

Case Number: 10124-37-5

Record ID: DEH2002-HUPFP-120739

Permit Status: Permit Renewed

Active Permit: Y

Child Record Id: DEH2019-HCHEM-0233336

Trade Secret: N Hazardous Material Type: Mixture

Last Updated: 2019-10-10T00:42:07.000
Chemical Name: Nitric acid, calcium salt (2:1)
Common Name: Concrete additive - Eucon X15

Case Number: 10124-37-5

Record ID: DEH2002-HUPFP-120739

Permit Status: Permit Renewed

Active Permit: Y

Child Record Id: DEH2019-HCHEM-0233337

Trade Secret: N Hazardous Material Type: Pure

Last Updated: 2019-10-10T00:42:07.000

Chemical Name: Rosin, fumarated

Common Name: Concrete additive - Eucon Air mix

Case Number: 65997-04-8

Record ID: DEH2002-HUPFP-120739

Permit Status: Permit Renewed

Active Permit:

Child Record Id: DEH2018-HCHEM-0193959

Trade Secret: N Hazardous Material Type: Pure

Last Updated: 2018-12-04T02:34:31.000
Chemical Name: ETHYLENE GLYCOL
Common Name: ANTIFREEZE

MAP FINDINGS Map ID Direction

Distance

Elevation Site Database(s) **EPA ID Number**

SUPERIOR READY MIX (Continued)

S104749554

EDR ID Number

Case Number: 107-21-1

DEH2002-HUPFP-120739 Record ID:

Permit Status: Permit Renewed

Active Permit:

DEH2018-HCHEM-0193960 Child Record Id:

Trade Secret: Ν Hazardous Material Type: Pure

Last Updated: 2018-12-04T02:34:31.000 Chemical Name: DIESEL FUEL FUEL OIL #2 Common Name: DIESEL FUEL FUEL OIL #2

Case Number: 68476-34-6

Record ID: DEH2002-HUPFP-120739

Permit Status: Permit Renewed

Active Permit:

Child Record Id: DEH2018-HCHEM-0193961

Trade Secret: Ν Hazardous Material Type: Pure

2018-12-04T02:34:31.000 Last Updated: Chemical Name: Nitric acid, calcium salt (2:1)

Common Name: Concrete additive - Accelerguard NCA

Case Number: 10124-37-5

DEH2002-HUPFP-120739 Record ID:

Permit Status: Permit Renewed

Active Permit:

Child Record Id: DEH2018-HCHEM-0193962

Trade Secret: Hazardous Material Type: Mixture

2018-12-04T02:34:31.000 Last Updated: Chemical Name: Nitric acid, calcium salt (2:1) Common Name: Concrete additive - Eucon X15

Case Number: 10124-37-5

Record ID: DEH2002-HUPFP-120739

Permit Status: Permit Renewed

Active Permit:

DEH2018-HCHEM-0193963 Child Record Id:

Trade Secret: Ν Hazardous Material Type: Pure

Last Updated: 2018-12-04T02:34:31.000

Chemical Name: Rosin, fumarated

Common Name: Concrete additive - Eucon Air mix

120739

Case Number: 65997-04-8

SUPERIOR READY MIX Name:

Address: 940 OLIVE ST City,State,Zip: RAMONA, CA 92065 Permit Number:

Business Type: 6HK70 EPA Id Number: Not reported APN: 280-085-04-00 Last HMMD Inspection: 08/16/2012 Facility Telephone: 760-789-1180 Permit Status: **OPEN**

Direction Distance

Elevation Site Database(s) EPA ID Number

SUPERIOR READY MIX (Continued)

S104749554

EDR ID Number

Permit Expiration: 12/31/2012 Date Last Updated: 11/02/2012

Facility Owner: SUPERIOR READY MIX
Facility Mailing Address: 1508 W MISSION RD
Facility Mailing City: ESCONDIDO

Facility Mailing State: CA Facility Mailing Zip: 92029

UST Owner: SUPERIOR READY MIX CANCRETE

Handle Regulated Hazmat: Y

Own Or Operate UST: Not reported

Subject To APSA: Y
Generate Haz Waste: Y

Treat Haz Waste: Not reported Generate Medical Waste: Not reported

Inventory Active Permits (not SQG Medical):
Permit Number: 120739
Update Date: 11/02/2012
Case Number: 6419-19-8

Name: ATMP SODIM SALT 5%

Other Information: EUCAN DS
Material Waste: Material
Hazardous Categories 1: ACUTE
Hazardous Categories 2: Not reported

 Permit Number:
 120739

 Update Date:
 11/02/2012

 Case Number:
 10124-37-5

Name: CALCIUM NITRATE 40% (POZZOLITH - NC534)

Other Information: ACCELGUARD NCA

Material Waste: Material
Hazardous Categories 1: ACUTE
Hazardous Categories 2: Not reported

Permit Number: 120739 Update Date: 11/02/2012 Case Number: **MIXTURE** CEMENT(BULK) Name: Other Information: Not reported Material Waste: Material Hazardous Categories 1: **ACUTE** Hazardous Categories 2: Not reported

 Permit Number:
 120739

 Update Date:
 11/02/2012

 Case Number:
 68476-34-6

Name: DIESEL FUEL FUEL OIL #2

Other Information: Not reported Material Waste: Material Hazardous Categories 1: CHRONIC Hazardous Categories 2: Not reported

 Permit Number:
 120739

 Update Date:
 11/02/2012

 Case Number:
 107-21-1

Name: ETHYLENE GLYCOL

Other Information: ANTIFREEZE Material Waste: Material

Direction Distance

Elevation Site Database(s) EPA ID Number

SUPERIOR READY MIX (Continued)

S104749554

EDR ID Number

Hazardous Categories 1: CHRONIC
Hazardous Categories 2: Not reported

 Permit Number:
 120739

 Update Date:
 11/02/2012

 Case Number:
 8002-05-9

Name: OILS, LUBRICATING

Other Information:

Material Waste:

Hazardous Categories 1:

Hazardous Categories 2:

Not reported

Not reported

 Permit Number:
 120739

 Update Date:
 11/02/2012

 Case Number:
 102-71-6

Name: TRIETHANOLAMINE 10% (PAZZOLITH 322-N)

Other Information: EUCON NW
Material Waste: Material
Hazardous Categories 1: ACUTE
Hazardous Categories 2: Not reported

Violations Active Permits:

 Permit Number:
 120739

 Update Date:
 11/02/2012

 Inspection Date:
 04/22/2008

 Violation Code:
 6HV0216

Violation: HAZMATS WITHOUT PROPER LABELS

Violation Citation: Hazardous materials have not been adequately labeled within 10 days &

are now declared hazardous waste. HSC 25124(b)(3)(A) & 66262.34(f)

Activity: ACTIVE

 Permit Number:
 120739

 Update Date:
 11/02/2012

 Inspection Date:
 05/23/2003

 Violation Code:
 6HV1012

Violation: SPCC PLAN NOT PREPARED

Violation Citation: Spill Prevention Countermeasures & Control Plan not prepared as

required. 25270.5 (c)

Activity: ACTIVE

UST:

UST Name: UNDERGROUND TANK 120739 T001

Last Update: 2012-11-02 14:17:38

Permit Number: 120739
Tank Type: SINGLE WALL
Additional Id: 340 DIESEL
Capacity Gallons: 10000
UST Contents: DIESEL
Other Content Info: DIESEL
Reg Status: REMOVED

 Remove Close Date:
 1999-03-22 00:00:00

 Year Installed:
 1969-01-01 00:00:00

 Pipe Type:
 SINGLE WALL

 Delivery System:
 SUCTION

Monitor Code: 06

UST Monitor Method: SW TANK SW SUCTION PIPE W/DAILY RECONCILIATION OR WEEKLY GAUGING:

Direction Distance

Elevation Site Database(s) EPA ID Number

SUPERIOR READY MIX (Continued)

S104749554

EDR ID Number

TANK TEST ANNUAL (EXEMPT IF UST < 551 GAL), PIPE TEST TRIENNIALLY

Name: SUPERIOR READY MIX

Address: 940 OLIVE ST City,State,Zip: RAMONA, CA 92065

Permit Number: 120739 Business Type: 6HK70 EPA Id Number: Not reported APN: 280-085-04-00 Last HMMD Inspection: 08/16/2012 Facility Telephone: 760-789-1180 Permit Status: **OPEN** Permit Expiration: 12/31/2012 Date Last Updated: 11/02/2012

Facility Owner: SUPERIOR READY MIX Facility Mailing Address: 1508 W MISSION RD

Facility Mailing City: ESCONDIDO Facility Mailing State: CA Facility Mailing Zip: 92029

UST Owner: SUPERIOR READY MIX CANCRETE

Handle Regulated Hazmat: Y

Own Or Operate UST: Not reported Subject To APSA: Not reported Generate Haz Waste: Y

Treat Haz Waste: Not reported Generate Medical Waste: Not reported

Inventory Active Permits (not SQG Medical):
Permit Number: 120739
Update Date: 11/02/2012
Case Number: 6419-19-8

Name: ATMP SODIM SALT 5%

Other Information: EUCAN DS
Material Waste: Material
Hazardous Categories 1: ACUTE
Hazardous Categories 2: Not reported

 Permit Number:
 120739

 Update Date:
 11/02/2012

 Case Number:
 10124-37-5

Name: CALCIUM NITRATE 40% (POZZOLITH - NC534)

Other Information: ACCELGUARD NCA

Material Waste: Material Hazardous Categories 1: ACUTE Hazardous Categories 2: Not reported

Permit Number: 120739 Update Date: 11/02/2012 Case Number: **MIXTURE** Name: CEMENT(BULK) Other Information: Not reported Material Waste: Material **ACUTE** Hazardous Categories 1: Hazardous Categories 2: Not reported

Permit Number: 120739 Update Date: 11/02/2012

Direction Distance

EDR ID Number Elevation Site Database(s) **EPA ID Number**

SUPERIOR READY MIX (Continued)

S104749554

Case Number: 68476-34-6

DIESEL FUEL FUEL OIL #2 Name:

Other Information: Not reported Material Waste: Material . Hazardous Categories 1: **CHRONIC** Hazardous Categories 2: Not reported

Permit Number: 120739 Update Date: 11/02/2012 Case Number: 107-21-1

ETHYLENE GLYCOL Name: Other Information: **ANTIFREEZE** Material Waste: Material

Hazardous Categories 1: **CHRONIC** Hazardous Categories 2: Not reported

Permit Number: 120739 11/02/2012 Update Date: Case Number: 8002-05-9

OILS, LUBRICATING Name:

Other Information: Not reported Material Waste: Material Hazardous Categories 1: ACUTE Hazardous Categories 2: Not reported

120739 Permit Number: Update Date: 11/02/2012 Case Number: 102-71-6

TRIETHANOLAMINE 10% (PAZZOLITH 322-N) Name:

Other Information: **EUCON NW** Material Waste: Material Hazardous Categories 1: ACUTE Hazardous Categories 2: Not reported

Violations Active Permits:

Permit Number: 120739 Update Date: 11/02/2012 Inspection Date: 04/22/2008 Violation Code: 6HV0216

HAZMATS WITHOUT PROPER LABELS Violation:

Hazardous materials have not been adequately labeled within 10 days & Violation Citation:

are now declared hazardous waste. HSC 25124(b)(3)(A) & 66262.34(f)

Activity: **ACTIVE**

Permit Number: 120739 11/02/2012 Update Date: Inspection Date: 05/23/2003 Violation Code: 6HV1012

SPCC PLAN NOT PREPARED Violation:

Violation Citation: Spill Prevention Countermeasures & Control Plan not prepared as

required. 25270.5 (c)

Activity: **ACTIVE**

UST:

UST Name: UNDERGROUND TANK 120739 T001

Last Update: 2012-11-02 14:17:38

Direction Distance

Elevation Site Database(s) EPA ID Number

SUPERIOR READY MIX (Continued)

S104749554

EDR ID Number

Permit Number: 120739
Tank Type: SINGLE WALL
Additional Id: 340 DIESEL
Capacity Gallons: 10000
UST Contents: DIESEL
Other Content Info: DIESEL
Reg Status: REMOVED

 Remove Close Date:
 1999-03-22 00:00:00

 Year Installed:
 1969-01-01 00:00:00

 Pipe Type:
 SINGLE WALL

 Delivery System:
 SUCTION

Monitor Code: 06

UST Monitor Method: SW TANK SW SUCTION PIPE W/DAILY RECONCILIATION OR WEEKLY GAUGING:

TANK TEST ANNUAL (EXEMPT IF UST < 551 GAL), PIPE TEST TRIENNIALLY

Name: SUPERIOR READY MIX

Address: 940 OLIVE ST City,State,Zip: RAMONA, CA 92065

Permit Number: 120739 Business Type: 6HK70 EPA Id Number: Not reported APN: 280-085-04-00 Last HMMD Inspection: 08/16/2012 Facility Telephone: 760-789-1180 Permit Status: **OPEN** Permit Expiration: 12/31/2012 Date Last Updated: 11/02/2012

Facility Owner: SUPERIOR READY MIX Facility Mailing Address: 1508 W MISSION RD

Facility Mailing City: ESCONDIDO

Facility Mailing State: CA Facility Mailing Zip: 92029

UST Owner: SUPERIOR READY MIX CANCRETE

Handle Regulated Hazmat: Y

Own Or Operate UST: Not reported

Subject To APSA: Y
Generate Haz Waste: N

Treat Haz Waste: Not reported Generate Medical Waste: Not reported

Inventory Active Permits (not SQG Medical):
Permit Number: 120739
Update Date: 11/02/2012
Case Number: 6419-19-8

Name: ATMP SODIM SALT 5%

Other Information: EUCAN DS
Material Waste: Material
Hazardous Categories 1: ACUTE
Hazardous Categories 2: Not reported

 Permit Number:
 120739

 Update Date:
 11/02/2012

 Case Number:
 10124-37-5

Name: CALCIUM NITRATE 40% (POZZOLITH - NC534)

Other Information: ACCELGUARD NCA

Material Waste: Material Hazardous Categories 1: ACUTE

Direction Distance

EDR ID Number Elevation Site Database(s) **EPA ID Number**

SUPERIOR READY MIX (Continued)

S104749554

Hazardous Categories 2: Not reported

Permit Number: 120739 Update Date: 11/02/2012 Case Number: **MIXTURE** Name: CEMENT(BULK) Other Information: Not reported Material Waste: Material Hazardous Categories 1: ACUTE Hazardous Categories 2: Not reported

Permit Number: 120739 Update Date: 11/02/2012 Case Number: 68476-34-6

Name: DIESEL FUEL FUEL OIL #2

Other Information: Not reported Material Waste: Material Hazardous Categories 1: **CHRONIC** Hazardous Categories 2: Not reported

Permit Number: 120739 Update Date: 11/02/2012 Case Number: 107-21-1

Name: ETHYLENE GLYCOL

Other Information: **ANTIFREEZE** Material Waste: Material Hazardous Categories 1: CHRONIC Not reported Hazardous Categories 2:

Permit Number: 120739 11/02/2012 Update Date: Case Number: 8002-05-9

Name: OILS, LUBRICATING

Other Information: Not reported Material Waste: Material Hazardous Categories 1: **ACUTE** Hazardous Categories 2: Not reported

Permit Number: 120739 Update Date: 11/02/2012 Case Number: 102-71-6

TRIETHANOLAMINE 10% (PAZZOLITH 322-N) Name:

Other Information: **EUCON NW** Material Waste: Material Hazardous Categories 1: **ACUTE** Hazardous Categories 2: Not reported

Violations Active Permits:

Permit Number: 120739 Update Date: 11/02/2012 Inspection Date: 04/22/2008 Violation Code: 6HV0216

HAZMATS WITHOUT PROPER LABELS Violation:

Violation Citation: Hazardous materials have not been adequately labeled within 10 days &

are now declared hazardous waste. HSC 25124(b)(3)(A) & 66262.34(f)

Activity: **ACTIVE**

Direction Distance

Elevation Site Database(s) EPA ID Number

SUPERIOR READY MIX (Continued)

S104749554

EDR ID Number

 Permit Number:
 120739

 Update Date:
 11/02/2012

 Inspection Date:
 05/23/2003

 Violation Code:
 6HV1012

Violation: SPCC PLAN NOT PREPARED

Violation Citation: Spill Prevention Countermeasures & Control Plan not prepared as

required. 25270.5 (c)

Activity: ACTIVE

UST:

UST Name: UNDERGROUND TANK 120739 T001

Last Update: 2012-11-02 14:17:38

Permit Number: 120739
Tank Type: SINGLE WALL
Additional Id: 340 DIESEL
Capacity Gallons: 10000
UST Contents: DIESEL
Other Content Info: DIESEL
Reg Status: REMOVED

 Remove Close Date:
 1999-03-22 00:00:00

 Year Installed:
 1969-01-01 00:00:00

 Pipe Type:
 SINGLE WALL

 Delivery System:
 SUCTION

Monitor Code: 06

UST Monitor Method: SW TANK SW SUCTION PIPE W/DAILY RECONCILIATION OR WEEKLY GAUGING:

TANK TEST ANNUAL (EXEMPT IF UST < 551 GAL), PIPE TEST TRIENNIALLY

CERS TANKS:

Name: SUPERIOR READY MIX

Address: 940 OLIVE ST
City,State,Zip: RAMONA, CA 92065

 Site ID:
 158341

 CERS ID:
 10375159

CERS Description: Aboveground Petroleum Storage

CERS:

Name: RAMONA TRANSIT MIX

Address: 940 OLIVE ST

City,State,Zip: RAMONA, CA 920651850

Site ID: 193037 CERS ID: 19607399281

CERS Description: Leaking Underground Storage Tank Cleanup Site

Name: SUPERIOR READY MIX

Address: 940 OLIVE ST
City,State,Zip: RAMONA, CA 92065

Site ID: 158341 CERS ID: 10375159

CERS Description: Chemical Storage Facilities

Violations:

Site ID: 158341

Site Name: SUPERIOR READY MIX

Violation Date: 10-16-2015

Citation: HSC 6.95 25508(d) - California Health and Safety Code, Chapter 6.95,

Map ID MAP FINDINGS
Direction

Distance

Elevation Site Database(s) EPA ID Number

SUPERIOR READY MIX (Continued)

S104749554

EDR ID Number

Section(s) 25508(d)

Violation Description: Failure to complete and/or electronically submit a business plan when

storing/handling a hazardous material at or above reportable

quantities.

Violation Notes: Returned to compliance on 10/16/2015.

Violation Division: San Diego County Department of Env Health

Violation Program: HMRRP
Violation Source: CERS

Site ID: 158341

Site Name: SUPERIOR READY MIX

Violation Date: 09-29-2017

Citation: HSC 6.95 25508(a)(1) - California Health and Safety Code, Chapter

6.95, Section(s) 25508(a)(1)

Violation Description: Failure to complete and electronically submit hazardous material

inventory information for all reportable hazardous materials on site

at or above reportable quantities.

Violation Notes: Returned to compliance on 01/23/2018. Verified in CERS no corrective

action form sent to me.

Violation Division: San Diego County Department of Env Health

Violation Program: HMRRP Violation Source: CERS

Site ID: 158341

Site Name: SUPERIOR READY MIX

Violation Date: 09-29-2017

Citation: HSC 6.95 25508(a)(1) - California Health and Safety Code, Chapter

6.95, Section(s) 25508(a)(1)

Violation Description: Failure to complete and electronically submit a site map with all

required content.

Violation Notes: Returned to compliance on 01/23/2018. Verified in CERS no corrective

action form sent to me.

Violation Division: San Diego County Department of Env Health

Violation Program: HMRRP Violation Source: CERS

Evaluation:

Eval General Type: Compliance Evaluation Inspection

Eval Date: 09-29-2017

Violations Found: No

Eval Type: Routine done by local agency

Eval Notes: Inspector: Griffin Donelle Inspection ID:5760265
Eval Division: San Diego County Department of Env Health

Eval Program: APSA Eval Source: CERS

Eval General Type: Compliance Evaluation Inspection

Eval Date: 10-16-2015 Violations Found: Yes

Eval Type: Routine done by local agency

Eval Notes: Inspector: Fitzmaurice Mark Inspection ID:4087117
Eval Division: San Diego County Department of Env Health

Eval Program: HMRRP
Eval Source: CERS

Eval General Type: Compliance Evaluation Inspection

Eval Date: 09-29-2017

Direction Distance

Elevation Site Database(s) EPA ID Number

SUPERIOR READY MIX (Continued)

S104749554

EDR ID Number

Violations Found: Yes

Eval Type: Routine done by local agency

Eval Notes: Inspector: Griffin Donelle Inspection ID:5760265
Eval Division: San Diego County Department of Env Health

Eval Program: HMRRP Eval Source: CERS

Coordinates:

Site ID: 158341

Facility Name: SUPERIOR READY MIX

Env Int Type Code: HMBP
Program ID: 10375159
Coord Name: Not reported

Ref Point Type Desc: Center of a facility or station.

Latitude: 33.063790 Longitude: -116.849530

Affiliation:

Affiliation Type Desc: CUPA District

Entity Name: San Diego County Env Health

Entity Title: Not reported
Affiliation Address: PO Box 129261
Affiliation City: San Diego
Affiliation State: CA

Affiliation Country: Not reported
Affiliation Zip: 92112-9261
Affiliation Phone: (858) 505-6880

Affiliation Type Desc: Facility Mailing Address
Entity Name: Mailing Address
Entity Title: Not reported

Affiliation Address: 1508 W MISSION RD

Affiliation City: ESCONDIDO

Affiliation State: CA

Affiliation Country: Not reported
Affiliation Zip: 92029
Affiliation Phone: Not reported

Affiliation Type Desc: Identification Signer Entity Name: Shawn Mendoza

Entity Title: Environmental Coordinator

Affiliation Address:

Affiliation City:

Affiliation State:

Affiliation Country:

Affiliation Zip:

Affiliation Phone:

Not reported

Not reported

Not reported

Affiliation Type Desc: Property Owner

Entity Name: SUPERIOR READY MIX CONCRETE, L.P.

Entity Title: Not reported

Affiliation Address: 1508 W. MISSION RD.

Affiliation City: ESCONDIDO

Affiliation State: CA

Affiliation Country: United States
Affiliation Zip: 92029

Distance

Elevation Site Database(s) EPA ID Number

SUPERIOR READY MIX (Continued)

S104749554

EDR ID Number

Affiliation Phone: (760) 745-0556

Affiliation Type Desc: Environmental Contact
Entity Name: SHAWN MENDOZA
Entity Title: Net concerted.

Entity Title: Not reported

Affiliation Address: 1508 W MISSION RD.

Affiliation City: ESCONDIDO

Affiliation State: CA

Affiliation Country: Not reported Affiliation Zip: 92029
Affiliation Phone: Not reported

Affiliation Type Desc: Document Preparer Entity Name: SHAWN MENDOZA

Entity Title: Not reported
Affiliation Address: Not reported
Affiliation City: Not reported
Affiliation State: Not reported
Affiliation Country: Not reported
Affiliation Zip: Not reported
Affiliation Phone: Not reported

Affiliation Type Desc: Operator

Entity Name: SUPERIOR READY MIX

Entity Title:

Affiliation Address:

Affiliation City:

Affiliation State:

Affiliation Country:

Affiliation Zip:

Affiliation Phone:

Not reported

Not reported

Not reported

Not reported

(760) 789-4013

Affiliation Type Desc: Parent Corporation
Entity Name: SUPERIOR READY MIX

Entity Title: Not reported
Affiliation Address: Not reported
Affiliation City: Not reported
Affiliation State: Not reported
Affiliation Country: Not reported
Affiliation Zip: Not reported
Affiliation Phone: Not reported

Affiliation Type Desc: Legal Owner

Entity Name: Superior Ready Mix Concrete, L.P.

Entity Title: Not reported

Affiliation Address: 1508 W. MISSION RD.

Affiliation City: ESCONDIDO

Affiliation State: CA
Affiliation Country: United States

Affiliation Zip: 92029

Affiliation Phone: (760) 745-0556

Direction Distance

Elevation Site Database(s) EPA ID Number

 U89
 SUN VALLEY TRUCKING
 RCRA-SQG
 1000135459

 NW
 633 BRAZOS ST
 FINDS
 CAD982488983

1/8-1/4 RAMONA, CA 92065

0.239 mi.

1262 ft. Site 1 of 2 in cluster U

Relative: RCRA-SQG:

Higher Date form received by agency: 1990-04-24 00:00:00.0

Actual: SUN VALLEY TRUCKING

1477 ft. Facility address: 633 BRAZOS ST RAMONA, CA 92065

EPA ID: CAD982488983
Mailing address: PO BOX 2144

RAMONA, CA 92065

Contact: ENVIRONMENTAL MANAGER

Contact address: 633 BRAZOS ST

RAMONA, CA 92065

Contact country: US

Contact telephone: 619-789-1180 Contact email: Not reported

EPA Region: 09

Classification: Small Small Quantity Generator

Description: Handler: generates more than 100 and less than 1000 kg of hazardous

waste during any calendar month and accumulates less than 6000 kg of hazardous waste at any time; or generates 100 kg or less of hazardous waste during any calendar month, and accumulates more than 1000 kg of

hazardous waste at any time

Owner/Operator Summary:

Owner/operator name: RON BERGHOUSE Owner/operator address: NOT REQUIRED

NOT REQUIRED, ME 99999

Owner/operator country: Not reported Owner/operator telephone: 415-555-1212 Owner/operator email: Not reported Owner/operator fax: Not reported Owner/operator extension: Not reported Legal status: Private Owner/Operator Type: Owner Owner/Op start date: Not reported Owner/Op end date: Not reported

Owner/operator name: NOT REQUIRED Owner/operator address: NOT REQUIRED

NOT REQUIRED, ME 99999

Owner/operator country: Not reported Owner/operator telephone: 415-555-1212 Owner/operator email: Not reported Owner/operator fax: Not reported Owner/operator extension: Not reported Legal status: Private Owner/Operator Type: Operator Owner/Op start date: Not reported Owner/Op end date: Not reported

Handler Activities Summary:

U.S. importer of hazardous waste: No Mixed waste (haz. and radioactive): No

EDR ID Number

ECHO

Direction Distance

EDR ID Number Elevation Site Database(s) **EPA ID Number**

SUN VALLEY TRUCKING (Continued)

1000135459

Recycler of hazardous waste: No Transporter of hazardous waste: No Treater, storer or disposer of HW: No Underground injection activity: No On-site burner exemption: No Furnace exemption: No Used oil fuel burner: No Used oil processor: Nο User oil refiner: No Used oil fuel marketer to burner: No Used oil Specification marketer: No Used oil transfer facility: No Used oil transporter: No

Violation Status: No violations found

FINDS:

Registry ID: 110002828904

Facility URL: http://ofmpub.epa.gov/enviro/fii_query_detail.disp_program_facility?p_

registry_id=110002828904

Environmental Interest/Information System:

RCRAInfo is a national information system that supports the Resource Conservation and Recovery Act (RCRA) program through the tracking of events and activities related to facilities that generate, transport, and treat, store, or dispose of hazardous waste. RCRAInfo allows RCRA program staff to track the notification, permit, compliance, and

corrective action activities required under RCRA.

Click this hyperlink while viewing on your computer to access additional FINDS: detail in the EDR Site Report.

ECHO:

Envid: 1000135459 Registry ID: 110002828904

DFR URL: http://echo.epa.gov/detailed-facility-report?fid=110002828904

SUN VALLEY TRUCKING Name:

Address: 633 BRAZOS ST City, State, Zip: RAMONA, CA 92065

U90

RAMONA PAVING & CONTRUCTION RCRA NonGen / NLR 1024831361 **633 BRAZOS ST** CAL000367915

1/8-1/4 RAMONA, CA 92065

0.239 mi.

NW

1262 ft. Site 2 of 2 in cluster U Relative: RCRA NonGen / NLR:

Higher Date form received by agency: 2011-09-29 00:00:00.0

Facility name: **RAMONA PAVING & CONTRUCTION** Actual:

Facility address: 633 BRAZOS ST 1477 ft.

RAMONA, CA 92065-1883

EPA ID: CAL000367915 Mailing address: 1303 OLIVE ST

RAMONA, CA 92065-0000

Contact: THOMAS THEAKER Contact address: 1303 OLIVE ST

RAMONA, CA 92065

Contact country: Not reported 760-788-2847 Contact telephone:

Direction Distance Elevation

nce EDR ID Number tion Site Database(s) EPA ID Number

RAMONA PAVING & CONTRUCTION (Continued)

1024831361

Contact email: INFO@RAMONAPAVING.COM

EPA Region: 09

Classification: Non-Generator

Description: Handler: Non-Generators do not presently generate hazardous waste

Owner/Operator Summary:

Owner/operator name: THOMAS THEAKER
Owner/operator address: 1303 OLIVE ST
RAMONA, CA 92065

Owner/operator country: Not reported Owner/operator telephone: 760-788-2847 Owner/operator email: Not reported Owner/operator fax: Not reported Owner/operator extension: Not reported Other Legal status: Owner/Operator Type: Operator Owner/Op start date: Not reported Owner/Op end date: Not reported

Owner/operator name: THOMAS THEAKER
Owner/operator address: 1303 OLIVE ST

RAMONA, CA 92065

Owner/operator country: Not reported 760-788-2847 Owner/operator telephone: Owner/operator email: Not reported Owner/operator fax: Not reported Not reported Owner/operator extension: Legal status: Other Owner/Operator Type: Owner Owner/Op start date: Not reported Owner/Op end date: Not reported

Handler Activities Summary:

U.S. importer of hazardous waste: No Mixed waste (haz. and radioactive): No Recycler of hazardous waste: No Transporter of hazardous waste: Yes Treater, storer or disposer of HW: No Underground injection activity: No On-site burner exemption: Nο Furnace exemption: No Used oil fuel burner: No Used oil processor: No User oil refiner: No Used oil fuel marketer to burner: No Used oil Specification marketer: No Used oil transfer facility: No Used oil transporter: No

Violation Status: No violations found

Direction Distance

Elevation Site Database(s) EPA ID Number

V91 WALTER DANIEL GOAN HIST UST U001572140
East 1015 MAIN ST N/A

East 1015 MAIN ST 1/8-1/4 RAMONA, CA 92065

0.241 mi.

1274 ft. Site 1 of 6 in cluster V

Relative: HIST UST: Higher Name:

 Actual:
 Address:
 1015 MAIN ST

 1427 ft.
 City,State,Zip:
 RAMONA, CA 92065

File Number: 0002ABB4

URL: http://geotracker.waterboards.ca.gov/ustpdfs/pdf/0002ABB4.pdf

WALTER DANIEL GOAN

Region: STATE
Facility ID: 00000026626
Facility Type: Gas Station
Other Type: Not reported
Contact Name: Not reported
Telephone: 0000000000

Owner Name: ARCO PETROLEUM PRODUCTS CO.
Owner Address: 515 SOUTH FLOWER STREET
Owner City, St, Zip: LOS ANGELES, CA 90071

Total Tanks: 0005

 Tank Num:
 001

 Container Num:
 0000000001

 Year Installed:
 1967

 Tank Capacity:
 00004000

 Tank Used for:
 PRODUCT

 Type of Fuel:
 06

 Container Construction Thickness:
 0000167

Leak Detection: Stock Inventor, 10

Tank Num: 002

 Container Num:
 0000000002

 Year Installed:
 1967

 Tank Capacity:
 00004000

 Tank Used for:
 PRODUCT

 Type of Fuel:
 06

 Container Construction Thickness:
 0000167

Leak Detection: Stock Inventor, 10

Tank Num: 003

 Container Num:
 0000000003

 Year Installed:
 1967

 Tank Capacity:
 00006000

 Tank Used for:
 PRODUCT

 Type of Fuel:
 06

 Container Construction Thickness:
 0000240

Leak Detection: Stock Inventor, 10

Tank Num: 004

Container Num: 0000000004
Year Installed: 1973
Tank Capacity: 00006000
Tank Used for: PRODUCT
Type of Fuel: 06
Container Construction Thickness: 0000240

Leak Detection: Stock Inventor, 10

Direction Distance

Elevation Site Database(s) EPA ID Number

WALTER DANIEL GOAN (Continued)

U001572140

EDR ID Number

Tank Num: 005

Container Num: 0000000005
Year Installed: 1967
Tank Capacity: 00000280
Tank Used for: PRODUCT
Type of Fuel: WASTE OIL
Container Construction Thickness: 0000093
Leak Detection: Stock Inventor

Click here for Geo Tracker PDF:

V92 RAMONA PETROLEUM LLC DBA ARCO AMPM

RCRA NonGen / NLR 1024846850

CAL000401348

East 1015 MAIN ST 1/8-1/4 RAMONA, CA 92065

0.241 mi.

1274 ft. Site 2 of 6 in cluster V

Relative: RCRA NonGen / NLR:

Higher Date form received by agency: 2014-10-17 00:00:00.0

Actual: Facility name: RAMONA PETROLEUM LLC DBA ARCO AMPM

1427 ft. Facility address: 1015 MAIN ST

RAMONA, CA 92065-2120

EPA ID: CAL000401348
Mailing address: 1015 MAIN ST.

RAMONA, CA 92065

Contact: CHRIS SALEM
Contact address: 1015 MAIN ST.
RAMONA, CA 92065

Natura d

Contact country: Not reported 760-789-7328

Contact email: INFO@RELYENVIRONMENTAL.COM

EPA Region: 09

Classification: Non-Generator

Description: Handler: Non-Generators do not presently generate hazardous waste

Owner/Operator Summary:

Owner/operator name: RAMONA PETROLEUM LLC

Owner/operator address: 1015 MAIN STREET

RAMONA, CA 92065

Owner/operator country: Not reported Owner/operator telephone: 760-789-7328 Owner/operator email: Not reported Not reported Owner/operator fax: Not reported Owner/operator extension: Legal status: Other Owner/Operator Type: Owner Owner/Op start date: Not reported Owner/Op end date: Not reported

Owner/operator name: CHRIS SALEM
Owner/operator address: 1015 MAIN ST.

RAMONA, CA 92065

Owner/operator country: Not reported
Owner/operator telephone: 760-789-7328
Owner/operator email: Not reported
Owner/operator fax: Not reported
Owner/operator extension: Not reported

Direction Distance

Distance Elevation Site EDR ID Number

EDR ID Number

EPA ID Number

RAMONA PETROLEUM LLC DBA ARCO AMPM (Continued)

1024846850

U003941303

N/A

UST

Legal status: Other
Owner/Operator Type: Operator
Owner/Op start date: Not reported
Owner/Op end date: Not reported

Handler Activities Summary:

U.S. importer of hazardous waste: No Mixed waste (haz. and radioactive): No Recycler of hazardous waste: No Transporter of hazardous waste: Yes Treater, storer or disposer of HW: No Underground injection activity: Nο On-site burner exemption: No Furnace exemption: No Used oil fuel burner: No Used oil processor: No User oil refiner: No Used oil fuel marketer to burner: No Used oil Specification marketer: No Used oil transfer facility: No Used oil transporter: No

Violation Status: No violations found

V93 RAMONA ARCO AM/PM #1783

East 1015 MAIN ST 1/8-1/4 RAMONA, CA 92065

0.241 mi.

1274 ft. Site 3 of 6 in cluster V

Relative: UST: Higher Na

HigherName:TLC ARCOActual:Address:1015 MAIN ST.1427 ft.City,State,Zip:RAMONA, CA 92605

Facility ID: Not reported

Permitting Agency: San Diego County Department of Environme

Latitude: 33.66917 Longitude: -118.0014

Name: RAMONA PETROLEUM

 Address:
 1015 MAIN ST

 City,State,Zip:
 RAMONA, CA 92065

 Facility ID:
 37-000-105211

Permitting Agency: San Diego County Department of Environmental Health

 Latitude:
 33.04217

 Longitude:
 -116.86903

Name: TLC ARCO
Address: 1015 MAIN ST.
City,State,Zip: RAMONA, CA 92605

Facility ID: Not reported

Permitting Agency: San Diego County Department of Environmental Health

Latitude: 33.66917 Longitude: -118.0014

Name: RAMONA ARCO AM/PM #1783

Address: 1015 MAIN ST City,State,Zip: RAMONA, CA 92065

Direction Distance

EDR ID Number Elevation Site Database(s) **EPA ID Number**

RAMONA ARCO AM/PM #1783 (Continued)

U003941303

SWEEPS UST \$106927725

N/A

Facility ID: H05211

Permitting Agency: SAN DIEGO COUNTY

33.0434795 Latitude: Longitude: -116.8678675

V94 JANET REEDY East 1015 MAIN ST 1783 1/8-1/4 RAMONA, CA 92065

0.241 mi.

1274 ft. Site 4 of 6 in cluster V

SWEEPS UST: Relative:

Higher Name: JANET REEDY Address: 1015 MAIN ST 1783 Actual: **RAMONA** 1427 ft. City:

Status: Active Comp Number: 5211 Number: Board Of Equalization: 44-000506

Referral Date: Not reported 06-26-92 Action Date: Created Date: 02-29-88 Not reported Owner Tank Id:

37-000-005211-000006 SWRCB Tank Id:

Tank Status: 12000 Capacity: Active Date: Not reported Tank Use: M.V. FUEL

Р STG:

REG UNLEADED Content:

Number Of Tanks:

JANET REEDY Name: 1015 MAIN ST 1783 Address:

RAMONA City: Status: Active Comp Number: 5211 Number: 9 Board Of Equalization: 44-000506

Referral Date: Not reported Action Date: 06-26-92 Created Date: 02-29-88 Owner Tank Id: Not reported

37-000-005211-000007 SWRCB Tank Id:

Tank Status: Α Capacity: 12000 Not reported Active Date: M.V. FUEL Tank Use:

STG:

Content: **REG UNLEADED** Number Of Tanks: Not reported

JANET REEDY Name: Address: 1015 MAIN ST 1783

City: **RAMONA** Status: Active Comp Number: 5211 Number: 9

Direction Distance

EDR ID Number Elevation Site Database(s) **EPA ID Number**

JANET REEDY (Continued)

S106927725

S108407199

N/A

SAN DIEGO CO LOP

Board Of Equalization: 44-000506 Not reported Referral Date: Action Date: 06-26-92 Created Date: 02-29-88 Owner Tank Id: Not reported

SWRCB Tank Id: 37-000-005211-000008

Tank Status: Α Capacity: 12000 Active Date: Not reported Tank Use: M.V. FUEL

STG:

REG UNLEADED Content: Number Of Tanks: Not reported

V95 RAMONA ARCO AM/PM #1783 SAN DIEGO CO. SAM

1015 MAIN ST East

1/8-1/4 RAMONA, CA 92065

0.241 mi.

1274 ft. Site 5 of 6 in cluster V

SAN DIEGO CO. SAM: Relative:

Higher Name: RAMONA ARCO AM/PM #1783

Address: 1015 MAIN ST Actual:

City,State,Zip: RAMONA, CA 920652120 1427 ft. Case Number: H05211-001

DEH Site Assessment & Mitigation Agency:

Funding: LOP - State Fund

Facility Type: **Drinking Water Aquifer Impacted** Remedial Action (Clean-Up) Facility Status:

9/8/2003 Date: Date Began: 1/30/1987

SAN DIEGO CO LOP:

Name: RAMONA ARCO AM/PM #1783

Address: 1015 MAIN ST City, State, Zip: RAMONA, CA 92065 Record ID: DEH1987-LSAM-H05211-001

Record Status: Open Opened Date: 04/19/1987 Parcel Number: 281-263-03-00

Case Type: LOP - Local Oversight Program

Historical Name: **ARCO 1783** SWRCB Global ID: T0607303060 S - LOP State Fund Funding:

Lead Agency: DEH/SAM Lead Agency Date: 01/30/1987 Census Tract: 208.06 Community: Ramona

UNINCORPORATED Jurisdiction:

Watershed Basin Number:

RAMONA MUNICIPAL WATER DISTRICT Water Purveyor:

Fire Agency: RAMONA MUNI WATER DIST

Latitude: 33.0421731 Lonaitude: -116.8690340 X MapCoord: 6371959.736 Y MapCoord: 1959544.785

Direction Distance

Elevation Site Database(s) **EPA ID Number**

V96 **TLC ARCO** LUST S100225280

East 1015 MAIN ST San Diego Co. HMMD N/A

CERS HAZ WASTE 1/8-1/4 RAMONA, CA 92065

0.241 mi. **CERS TANKS** 1274 ft. Site 6 of 6 in cluster V Cortese

EMI Relative: **HAZNET** Higher **HIST CORTESE** Actual: **CERS HWTS**

1427 ft.

LUST:

RAMONA ARCO AM/PM #1783 Name:

Address: 1015 MAIN ST

City,State,Zip: RAMONA, CA 920652120 SAN DIEGO COUNTY LOP Lead Agency:

Case Type: LUST Cleanup Site

Geo Track: http://geotracker.waterboards.ca.gov/profile_report.asp?global_id=T0607303060

Global Id: T0607303060 33.0419253 Latitude: Longitude: -116.8688848 Open - Remediation Status:

Status Date: 07/30/2003 Case Worker: JC RB Case Number: 9UT81

SAN DIEGO COUNTY LOP Local Agency:

File Location: Local Agency Local Case Number: H05211-001

Potential Media Affect: Aquifer used for drinking water supply

Potential Contaminants of Concern: Gasoline

Site History: Contamination was identified in March 1987 on this site based on a

> failed precision tank test. Site assessment activities have been conducted to determine the extent of contamination on this site. Additionally, remediation has occured to further reduce the

environmental impact on this site. Additional assessment is required to accurately delineate the extent of contamination on site. Please

see the Environmental Data tab for additional site specific

information.

LUST:

Global Id: T0607303060

Contact Type: Local Agency Caseworker

Contact Name: JAMES CLAY

Organization Name: SAN DIEGO COUNTY LOP

Address: P.O. Box 129261 City: San Diego

james.clay@sdcounty.ca.gov Email:

Phone Number: Not reported

LUST:

Global Id: T0607303060 Action Type: **ENFORCEMENT** Date: 09/22/2008

Action: Technical Correspondence / Assistance / Other

Global Id: T0607303060 Action Type: Other 04/19/1987 Date: Action: Leak Reported

Direction Distance

Elevation Site Database(s) EPA ID Number

TLC ARCO (Continued) S100225280

 Global Id:
 T0607303060

 Action Type:
 RESPONSE

 Date:
 01/30/2013

Action: Monitoring Report - Semi-Annually

 Global Id:
 T0607303060

 Action Type:
 RESPONSE

 Date:
 07/30/2013

Action: Monitoring Report - Semi-Annually

 Global Id:
 T0607303060

 Action Type:
 RESPONSE

 Date:
 07/30/2012

Action: Monitoring Report - Semi-Annually

Global Id: T0607303060
Action Type: RESPONSE
Date: 01/30/2014

Action: Monitoring Report - Semi-Annually

 Global Id:
 T0607303060

 Action Type:
 ENFORCEMENT

 Date:
 07/15/2009

 Action:
 Letter - Notice

Global Id: T0607303060
Action Type: RESPONSE
Date: 05/04/2009

Action: Monitoring Report - Quarterly

Global Id: T0607303060
Action Type: RESPONSE
Date: 07/31/2015

Action: Monitoring Report - Semi-Annually

 Global Id:
 T0607303060

 Action Type:
 RESPONSE

 Date:
 07/31/2009

Action: Monitoring Report - Quarterly

 Global Id:
 T0607303060

 Action Type:
 RESPONSE

 Date:
 01/30/2009

Action: Monitoring Report - Quarterly

Global Id: T0607303060
Action Type: RESPONSE
Date: 10/30/2008

Action: Monitoring Report - Quarterly

 Global Id:
 T0607303060

 Action Type:
 RESPONSE

 Date:
 02/21/2014

 Action:
 Correspondence

Global Id: T0607303060
Action Type: RESPONSE

Distance

Elevation Site Database(s) EPA ID Number

TLC ARCO (Continued) S100225280

Date: 07/30/2014

Action: Monitoring Report - Semi-Annually

Global Id: T0607303060
Action Type: ENFORCEMENT
Date: 01/26/2016

Action: Technical Correspondence / Assistance / Other

 Global Id:
 T0607303060

 Action Type:
 Other

 Date:
 01/30/1987

 Action:
 Leak Began

 Global Id:
 T0607303060

 Action Type:
 Other

 Date:
 01/30/1987

 Action:
 Leak Discovery

 Global Id:
 T0607303060

 Action Type:
 RESPONSE

 Date:
 10/30/2009

Action: Monitoring Report - Quarterly

 Global Id:
 T0607303060

 Action Type:
 RESPONSE

 Date:
 07/30/2010

Action: Monitoring Report - Semi-Annually

Global Id: T0607303060
Action Type: RESPONSE
Date: 01/30/2010

Action: Monitoring Report - Semi-Annually

 Global Id:
 T0607303060

 Action Type:
 ENFORCEMENT

 Date:
 05/23/2011

Action: Technical Correspondence / Assistance / Other

Global Id: T0607303060
Action Type: RESPONSE
Date: 01/30/2011

Action: Monitoring Report - Semi-Annually

 Global Id:
 T0607303060

 Action Type:
 RESPONSE

 Date:
 07/22/2015

Action: Email Correspondence

 Global Id:
 T0607303060

 Action Type:
 ENFORCEMENT

 Date:
 01/30/1987

Action: Notice of Responsibility

 Global Id:
 T0607303060

 Action Type:
 RESPONSE

 Date:
 07/30/2011

Action: Monitoring Report - Semi-Annually

Direction Distance

Elevation Site Database(s) EPA ID Number

TLC ARCO (Continued) S100225280

Global Id: T0607303060
Action Type: RESPONSE
Date: 12/23/2010

Action: Soil and Water Investigation Workplan - Regulator Responded

 Global Id:
 T0607303060

 Action Type:
 RESPONSE

 Date:
 01/31/2015

Action: Monitoring Report - Semi-Annually - Regulator Responded

 Global Id:
 T0607303060

 Action Type:
 RESPONSE

 Date:
 06/15/2012

Action: Correspondence - Regulator Responded

Global Id: T0607303060
Action Type: RESPONSE
Date: 01/30/2014

Action: Correspondence - Regulator Responded

Global Id: T0607303060
Action Type: RESPONSE
Date: 06/26/2015

Action: CAP/RAP - Other Report - Regulator Responded

Global Id: T0607303060
Action Type: REMEDIATION
Date: 08/09/2004

Action: Soil Vapor Extraction (SVE)

Global Id: T0607303060
Action Type: ENFORCEMENT
Date: 04/12/2012

Action: Technical Correspondence / Assistance / Other

 Global Id:
 T0607303060

 Action Type:
 Other

 Date:
 04/19/1987

 Action:
 Leak Stopped

 Global Id:
 T0607303060

 Action Type:
 RESPONSE

 Date:
 01/30/2012

Action: Monitoring Report - Semi-Annually

Global Id: T0607303060
Action Type: ENFORCEMENT
Date: 04/12/2013

Action: Technical Correspondence / Assistance / Other

LUST:

Global Id: T0607303060

Status: Open - Case Begin Date

Status Date: 01/30/1987

Global Id: T0607303060 Status: Open - Remediation

Direction Distance

Elevation Site Database(s) **EPA ID Number**

TLC ARCO (Continued) S100225280

Status Date: 07/30/2003

LUST REG 9:

Region:

Status: Remedial action (cleanup) Underway

Case Number: 9UT81 H05211-001 Local Case: Substance: Gasoline Qty Leaked: Not reported Abate Method: Not reported San Diego Local Agency: How Found: Tank Closure How Stopped: Not reported Not reported Source: Cause: Not reported Lead Agency: Local Agency Case Type: Aquifer affected Date Found: 01/30/1987 04/19/1987 Date Stopped: 04/19/1987 Confirm Date: Submit Workplan: Not reported Prelim Assess: 01/12/1989 Desc Pollution: Not reported 11/13/1992 Remed Plan: Remed Action: 5/7/87 Began Monitor: Not reported Release Date: 04/09/1987 Enforce Date: Not reported Closed Date: Not reported Enforce Type: Not reported Pilot Program: LOP

Basin Number: 905.41 GW Depth: 15'

Beneficial Use: Municipal groundwater use

NPDES Number: Not reported

Priority: 2B File Dispn: Not reported

Interim Remedial Actions: Yes

Cleanup and Abatement order Number: Not reported Waste Discharge Requirement Number: Not reported

HMMD SAN DIEGO:

ARCO FACILITY NO. 1783 Name:

Address: 1015 MAIN ST

City, State, Zip: RAMONA, CA 92065

Permit Number: 105211 Business Type: 6HK28

EPA Id Number: CAL000225436 APN: 281-263-03-00 Last HMMD Inspection: 01/17/2012 Facility Telephone: 760-789-3830 Permit Status: **OPEN** Permit Expiration: 01/31/2013 Date Last Updated: 11/02/2012

Facility Owner: **BP WEST COAST PRODUCTS**

Direction Distance

Elevation Site Database(s) EPA ID Number

TLC ARCO (Continued) S100225280

Facility Mailing Address: P O BOX 6038
Facility Mailing City: ARTESIA
Facility Mailing State: CA

Facility Mailing Zip: 90702-6038

UST Owner: BP WEST COAST PRODUCTS LLC

Handle Regulated Hazmat: Y
Own Or Operate UST: Y

Subject To APSA: Not reported

Generate Haz Waste: Y

Treat Haz Waste: Not reported Generate Medical Waste: Not reported

Inventory Active Permits (not SQG Medical):
Permit Number: 105211
Update Date: 11/02/2012
Case Number: 8006-61-9

Name: PREMIUM UNLEADED

Other Information: UNDERGROUND TANK 105211 T008

Material Waste: Material Hazardous Categories 1: FIRE Hazardous Categories 2: Not reported

 Permit Number:
 105211

 Update Date:
 11/02/2012

 Case Number:
 8006-61-9

Name: REGULAR UNLEADED

Other Information: UNDERGROUND TANK 105211 T006

Material Waste: Material Hazardous Categories 1: FIRE Hazardous Categories 2: Not reported

 Permit Number:
 105211

 Update Date:
 11/02/2012

 Case Number:
 8006-61-9

Name: REGULAR UNLEADED

Other Information: UNDERGROUND TANK 105211 T007

Material Waste: Material Hazardous Categories 1: FIRE Hazardous Categories 2: Not reported

Permit Number: 105211 Update Date: 11/02/2012 Case Number: Not reported

Name: WASTE 134 AQUEOUS SOL'N W/LESS 10% ORG

Other Information: TEST WATER
Material Waste: Waste
Hazardous Categories 1: Not reported
Hazardous Categories 2: Not reported

Permit Number: 105211 Update Date: 11/02/2012 Case Number: Not reported

Name: WASTE 352 ORGANIC SOLIDS (OTHER)

Other Information: GASOLINE FILTERS

Material Waste: Waste
Hazardous Categories 1: Not reported
Hazardous Categories 2: Not reported

Direction Distance

EDR ID Number Elevation Site Database(s) **EPA ID Number**

TLC ARCO (Continued) S100225280

Violations Active Permits:

Permit Number: 105211 Update Date: 11/02/2012 Inspection Date: 01/26/2005 Violation Code: 6HV3255

SPILL CONTAIN. NOT DRY/IN GOOD CONDITION Violation: Violation Citation: Spill container is not in good condition and/or liquid free.

2635(b)(1), 2636(a)(1)

Activity: **ACTIVE**

Permit Number: 105211 Update Date: 11/02/2012 Inspection Date: 01/26/2005 Violation Code: 6HV3255

SPILL CONTAIN. NOT DRY/IN GOOD CONDITION Violation: Violation Citation: Spill container is not in good condition and/or liquid free.

2635(b)(1), 2636(a)(1)

ACTIVE Activity:

UST:

UST Name: UNDERGROUND TANK 105211 T001

Last Update: 2012-11-02 14:17:38

Permit Number: 105211

Tank Type: SINGLE WALL

Additional Id: 0000000001 UNLEADED

Capacity Gallons: 4000

UST Contents: REGULAR UNLEADED Other Content Info: **REGULAR UNLEADED**

REMOVED Reg Status:

Remove Close Date: 1988-01-27 00:00:00 Year Installed: 1967-01-01 00:00:00 Pipe Type: Not reported Delivery System: Not reported

Monitor Code: 05

SW TANK DW PIPE W/ POS SHUTOFF-ALARM ON LLD W/ SIRS:SIR ANALY **UST Monitor Method:**

MONTHLY, TANK TEST BIENNIALLY, PIPE TEST ANN 0.1 G/HR OR MO 0.2 G/HR

UST Name: UNDERGROUND TANK 105211 T002

Last Update: 2012-11-02 14:17:38

Permit Number: 105211 Tank Type: SINGLE WALL

Additional Id: 0000000002 UNLEADED

Capacity Gallons: 4000

UST Contents: **REGULAR UNLEADED** Other Content Info: **REGULAR UNLEADED**

Reg Status: **REMOVED**

Remove Close Date: 1988-01-27 00:00:00 Year Installed: 1967-01-01 00:00:00 Pipe Type: Not reported Delivery System: Not reported

Monitor Code:

SW TANK DW PIPE W/ POS SHUTOFF-ALARM ON LLD W/ SIRS:SIR ANALY **UST Monitor Method:**

MONTHLY, TANK TEST BIENNIALLY, PIPE TEST ANN 0.1 G/HR OR MO 0.2 G/HR

UST Name: UNDERGROUND TANK 105211 T003

Last Update: 2012-11-02 14:17:38

Direction Distance

EDR ID Number Elevation Site Database(s) **EPA ID Number**

TLC ARCO (Continued) S100225280

Permit Number: 105211 SINGLE WALL Tank Type: Additional Id: 000000003 Capacity Gallons: 6000 **UST Contents: LEADED** Other Content Info: **LEADED** Reg Status: **REMOVED**

1988-01-27 00:00:00 Remove Close Date: Year Installed: 1967-01-01 00:00:00 Pipe Type: Not reported Delivery System: Not reported

Monitor Code: 05

UST Monitor Method: SW TANK DW PIPE W/ POS SHUTOFF-ALARM ON LLD W/ SIRS:SIR ANALY

MONTHLY, TANK TEST BIENNIALLY, PIPE TEST ANN 0.1 G/HR OR MO 0.2 G/HR

UNDERGROUND TANK 105211 T004 **UST Name:**

Last Update: 2012-11-02 14:17:38

Permit Number: 105211 Tank Type: SINGLE WALL 000000004 Additional Id:

Capacity Gallons: 6000

REGULAR UNLEADED **UST Contents:** Other Content Info: REGULAR UNLEADED

Reg Status: **REMOVED**

Remove Close Date: 1986-11-08 00:00:00 Year Installed: 1973-01-01 00:00:00 Pipe Type: Not reported Delivery System: **PRESSURE**

Monitor Code: 05

SW TANK DW PIPE W/ POS SHUTOFF-ALARM ON LLD W/ SIRS:SIR ANALY **UST Monitor Method:**

MONTHLY, TANK TEST BIENNIALLY, PIPE TEST ANN 0.1 G/HR OR MO 0.2 G/HR

UST Name: UNDERGROUND TANK 105211 T005

Last Update: 2012-11-02 14:17:38

Permit Number: 105211 SINGLE WALL Tank Type: Additional Id: 000000005

Capacity Gallons: 280

UST Contents: Not reported WASTE OIL Other Content Info: Reg Status: **REMOVED**

Remove Close Date: 1986-11-08 00:00:00 Year Installed: 1967-01-01 00:00:00

Pipe Type: Not reported Delivery System: Not reported

Monitor Code:

UST Monitor Method: NO MONITORING ALTERNATIVE SELECTED. VERIFY AND ENTER MONITORING

ALTERNATIVE DURING INSPECTION.

UST Name: UNDERGROUND TANK 105211 T006

Last Update: 2012-11-02 14:17:38

Permit Number: 105211 Tank Type: **DOUBLE WALL**

Additional Id: RT1572 UNLEADED, RT3368, RT4271, RT5175, RT5753

Capacity Gallons: 12000

UST Contents: REGULAR UNLEADED Other Content Info: **REGULAR UNLEADED**

Direction Distance

Elevation Site Database(s) EPA ID Number

TLC ARCO (Continued) S100225280

Reg Status: ACTIVE
Remove Close Date: Not reported
Year Installed: 1987-01-01 00:00:00

Pipe Type: DOUBLE WALL
Delivery System: PRESSURE

Monitor Code: 31A

UST Monitor Method: DW TANK, DW PRESSURIZED PIPE W/ DRY TANK ANNULAR; POSITIVE SHUT-OFF &

FAILSAFE, 3.0LLD; UDC W/ POSITIVE SHUT-OFF

UST Name: UNDERGROUND TANK 105211 T007

Last Update: 2012-11-02 14:17:38

Permit Number: 105211
Tank Type: DOUBLE WALL

Additional Id: RT1572 UNLEADED, RT3368, RT4271,RT5175,RT5753

Capacity Gallons: 12000

UST Contents: REGULAR UNLEADED Other Content Info: REGULAR UNLEADED

Reg Status: ACTIVE
Remove Close Date: Not reported
Year Installed: 1987-01-01 00:00:00
Pipe Type: DOUBLE WALL
Delivery System: PRESSURE
Monitor Code: 31A

UST Monitor Method: DW TANK, DW PRESSURIZED PIPE W/ DRY TANK ANNULAR; POSITIVE SHUT-OFF &

FAILSAFE, 3.0LLD; UDC W/ POSITIVE SHUT-OFF

UST Name: UNDERGROUND TANK 105211 T008

Last Update: 2012-11-02 14:17:38

Permit Number: 105211
Tank Type: DOUBLE WALL

Additional Id: RT1572 UNLEADED, RT3368, RT4271,RT5175,RT5753

Capacity Gallons: 12000

UST Contents: PREMIUM UNLEADED Other Content Info: PREMIUM UNLEADED

Reg Status: ACTIVE
Remove Close Date: Not reported
Year Installed: 1987-01-01 00:00:00
Pipe Type: DOUBLE WALL
Delivery System: PRESSURE
Monitor Code: 31A

UST Monitor Method: DW TANK, DW PRESSURIZED PIPE W/ DRY TANK ANNULAR; POSITIVE SHUT-OFF &

FAILSAFE, 3.0LLD; UDC W/ POSITIVE SHUT-OFF

Name: RAMONA PETROLEUM

Address: 1015 MAIN ST

City,State,Zip: RAMONA, CA 92065

Permit Number: Not reported Business Type: Not reported EPA Id Number: CAL000401348 Not reported APN: Last HMMD Inspection: Not reported Facility Telephone: 760-789-7328 Permit Status: Permit Renewed Permit Expiration: Not reported Date Last Updated: 07/21/2018 Facility Owner: Not reported

Direction Distance

Elevation Site Database(s) EPA ID Number

TLC ARCO (Continued) S100225280

Facility Mailing Address: 1015 Main Street, Ramona, CA 92065-2120

Facility Mailing City:

Facility Mailing State:

Facility Mailing Zip:

Vot reported

Not reported

Not reported

Not reported

Y

Handle Regulated Hazmat: Not reported Own Or Operate UST: Not reported Subject To APSA: Not reported

Generate Haz Waste: Y
Treat Haz Waste: N

Generate Medical Waste: Not reported

Inspection Violation:

Record ID: DEH2002-HUPFP-105211

Permit Status: Permit Renewed

Active Permit: Y

Facility Id Number: 37-000-105211

Program Element: Underground Storage Tank

Inspection Type: Routine Inspection Number: 5771380

Return To Compliance Date: 2017-08-28T00:00:00.000

Nov: No

Violation Classification:
Underground Storage Tank Id:
Container/Tank Id:
Not reported
Not reported

Last Update: 2019-08-16T00:00:00.000
Inspection Date: 2017-08-01T06:05:00.000

Violation Code: 2030025 (RD) Failure of the line leak detector (LLD) monitoring

pressurized piping to meet one or more of the following requirements: Monitored at least hourly, be capable of detecting a release of 3.0 gallons per hour, restrict or shut off the flow of product through the piping or trigger an alarm when a leak is detected. 23 CCR 2636(f)(2)

Record ID: DEH2002-HUPFP-105211

Permit Status: Permit Renewed

Active Permit:

Facility Id Number: 37-000-105211

Program Element: Underground Storage Tank

Inspection Type: Routine
Inspection Number: 5937711

Return To Compliance Date: 2018-07-18T00:00:00.000

Nov: No

Violation Classification: Not reported

Underground Storage Tank Id: 2016-1106-1 Container/Tank Id: Not reported

Last Update: 2019-08-16T00:00:00.000
Inspection Date: 2018-07-18T13:29:00.000

Violation Code: 2030036 (RP) Failure of the overfill prevention system to meet one of the following requirements: 1. Alert the transfer operator when the

the following requirements: 1. Alert the transfer operator when the tank is 90% full by restricting the flow into the tank or triggering an audible and visual alarm; or 2. Restrict delivery of flow to the tank at least 30m before the tank overfills, provided the restriction occurs when the tank is filled to no more than 95% of capacity; and activate an audible alarm at least 5m before the tank overfills; or 3. Provide positive shut-off of flow to the tank when the tank is filled to no more than 95% of capacity; or 4. Provide positive shut-off of flow to the tank so that none of the fittings located on the top of the tank are exposed to product due to overfilling. 23 CCR 2635(b)(2),

Direction Distance

Elevation Site Database(s) EPA ID Number

TLC ARCO (Continued) S100225280

2665

Record ID: DEH2002-HUPFP-105211

Permit Status: Permit Renewed

Active Permit:

Facility Id Number: 37-000-105211

Program Element: Hazardous Materials Release Response Plans

Inspection Type: Routine
Inspection Number: 5771380

Return To Compliance Date: 2017-09-18T00:00:00.000

Nov: No
Violation Classification: Minor
Underground Storage Tank Id: Not reported
Container/Tank Id: Not reported

Last Update: 2019-08-16T00:00:00.000
Inspection Date: 2017-08-01T06:05:00.000

Violation Code: 1010006 Failed to update HMBP in CERS within 30 days of a substantial

change to any portion of the HMBP, including inventory changes or facility information. HSC 25508.1(a-f); 19 CCR 2654(d); SDCC

68.904(c)(6)

Record ID: DEH2002-HUPFP-105211

Permit Status: Permit Renewed

Active Permit:

Facility Id Number: 37-000-105211
Program Element: Underground Storage Tank

Inspection Type: Routine
Inspection Number: 4968781

Return To Compliance Date: 2014-09-18T00:00:00.000

Nov: No

Violation Classification: Not reported

Underground Storage Tank Id: 87

Container/Tank Id: Not reported

Last Update: 2019-08-16T00:00:00.000
Inspection Date: 2014-01-29T15:44:00.000

Violation Code: 2030013 Failure to comply with one or more of the designated operator

monthly inspection requirements: failed to inspect the monthly alarm history report; attach a copy of the alarm history; failed to inspect for the presence of liquid or debris in the spill container/spill bucket and under dispenser containment; failed to inspect the under dispenser containment to ensure that monitoring equipment is placed in the proper position; failure to inspect for liquid or debris in the containment sump where an alarm occurred or for which there is no record of a service visit; or failure to check that all testing and

maintenance has been completed and documented. 23 CCR 16 2715

Record ID: DEH2002-HUPFP-105211

Permit Status: Permit Renewed

Active Permit:

Facility Id Number: 37-000-105211

Program Element: Underground Storage Tank

Inspection Type: Routine
Inspection Number: 6191600

Return To Compliance Date: 2019-07-25T00:00:00.000

Nov: No Violation Classification: Class II Underground Storage Tank Id: 19169

Direction Distance Elevation

istance EDR ID Number evation Site Database(s) EPA ID Number

TLC ARCO (Continued) S100225280

Container/Tank Id: Not reported

Last Update: 2019-08-16T00:00:00.000 Inspection Date: 2019-07-25T14:48:33.000

Violation Code: 2030036 (TCR 9b) Failure to comply with one or more of the following

overfill prevention equipment requirements: 1. Alert the transfer operator when the tank is 90% full by restricting the flow into the tank or triggering an audible and visual alarm; or 2. Restrict delivery of flow to the tank at least 30m before the tank overfills, provided the restriction occurs when the tank is filled to no more than 95% of capacity and activate an audible alarm at least 5m before the tank overfills; or 3. Provide positive shut-off of flow to the tank when the tank is filled to no more than 95% of capacity; or 4. Provide positive shut-off of flow to the tank so that none of the fittings located on the top of the tank are exposed to product due to overfilling. 5. Install/retrofit overfill prevention equipment that does not use flow restrictors on vent piping to meet overfill prevention equipment requirements when the overfill prevention equipment is installed, repaired, or replaced on and after October 1, 2018. 6. For USTs installed before October 1, 2018, perform an inspection by October 13, 2018 and every 36 months thereafter. 7. For USTs installed on and after October 1, 2018, perform an inspection at installation and every 36 months thereafter. 8. Inspected within 30 days after a repair to the overfill prevention equipment. 9. Inspected using an applicable manufacturer guidelines, industry codes, engineering standards, or a method approved by a professional engineer. 10. Inspected by a certified UST service technician. 11. Maintain records of overfill prevention equipment inspection for 36 months. 23 CCR 2635(c)(1), 2635(d), 2637.2(a-c), 2665, 2712(b)(1)(G)

UST DTL:

Record ID: DEH2002-HUPFP-105211

Permit Status: Permit Renewed
Active Permit: Y
Facility Id Number: 37-000-105211

Facility Type (Ust Facility): Motor Vehicle Fueling
Tank Owner Name: Ramona Petroleum, LLC

Tankid: 19170
Tank Status: Active
Date Ust Permanently Closed: Not reported

Tank Use: Motor Vehicle Fueling Piping System Type: Pressure

Last Updated: 2019-08-16T02:34:23.000

Tank Capacityin Gallons: 12000

Tank Contents: Regular Unleaded Type Of Tank: Double Wall

Record ID: DEH2002-HUPFP-105211

Permit Status: Permit Renewed

Active Permit: Y

Facility Id Number: 37-000-105211
Facility Type (Ust Facility): Motor Vehicle Fueling
Tank Owner Name: Ramona Petroleum, LLC

Tankid: 19171
Tank Status: Active
Date Ust Permanently Closed: Not reported
Tank Use: Motor Vehicle Fueling

Piping System Type: Pressure

Distance

Elevation Site Database(s) EPA ID Number

TLC ARCO (Continued) S100225280

Last Updated: 2019-08-16T02:34:23.000

Tank Capacityin Gallons: 12000

Tank Contents: Premium Unleaded Type Of Tank: Proble Wall

Record ID: DEH2002-HUPFP-105211

Permit Status: Permit Renewed

Active Permit: Y

Facility Id Number: 37-000-105211
Facility Type (Ust Facility): Motor Vehicle Fueling
Tank Owner Name: Ramona Petroleum, LLC

Tankid: 2016-1106-1
Tank Status: Active
Date Ust Permanently Closed: Not reported
Tank Use: Motor Vehicle Fueling

Piping System Type: Pressure

Last Updated: 2019-08-16T02:34:23.000

Tank Capacityin Gallons: 10000
Tank Contents: Diesel
Type Of Tank: Double Wall

Record ID: DEH2002-HUPFP-105211

Permit Status: Permit Renewed Active Permit: Y

Facility Id Number: 37-000-105211
Facility Type (Ust Facility): Motor Vehicle Fueling
Tank Owner Name: Ramona Petroleum, LLC
Tankid: 2016-1106-2

Tank Status: Active
Date Ust Permanently Closed: Not reported
Tank Use: Motor Vehicle Fueling

Piping System Type: Pressure

Last Updated: 2019-08-16T02:34:23.000

Tank Capacityin Gallons: 10000
Tank Contents: 12
Type Of Tank: Double Wall

Record ID: DEH2002-HUPFP-105211

Permit Status: Permit Renewed

Active Permit: Y

Facility Id Number: 37-000-105211
Facility Type (Ust Facility): Motor Vehicle Fueling
Tank Owner Name: Ramona Petroleum, LLC

Tankid: 19169
Tank Status: Active
Date Ust Permanently Closed: Not reported

Tank Use: Motor Vehicle Fueling

Piping System Type: Pressure

Last Updated: 2019-08-16T02:34:23.000

Tank Capacityin Gallons: 12000
Tank Contents: Regular Unleaded
Type Of Tank: Double Wall

Waste and Materials:

Record ID: DEH2002-HUPFP-105211

Permit Status: Permit Renewed

Active Permit: Y

MAP FINDINGS Map ID Direction

Distance

EDR ID Number Elevation Site Database(s) **EPA ID Number**

TLC ARCO (Continued) S100225280

Child Record Id: DEH2017-HWAST-0126728

Trade Secret: Ν

Hazardous Material Type: Not reported

Last Updated: 2018-01-17T08:28:54.000

Chemical Name: Used Spill Kit and Used Fuel Filters

Fuel Contaminated Waste Absorbent & Used Fuel Filters (HAZWASTE) Common Name:

Case Number: Not reported

Record ID: DEH2002-HUPFP-105211

Permit Status: Permit Renewed

Active Permit:

Child Record Id: DEH2019-HCHEM-0225109

Trade Secret: Ν Hazardous Material Type: Pure

2019-08-16T02:34:23.000 Last Updated: Chemical Name: Gasoline Regular Unleaded Gasoline - UST (87 Octane) Common Name:

86290-81-5 Case Number:

Record ID: DEH2002-HUPFP-105211

Permit Status: Permit Renewed

Active Permit:

Child Record Id: DEH2019-HCHEM-0225110

Trade Secret: Ν Hazardous Material Type: Pure

Last Updated: 2019-08-16T02:34:23.000 Chemical Name: Gasoline Regular Unleaded Common Name: Gasoline - UST (87 Octane)

86290-81-5 Case Number:

Record ID: DEH2002-HUPFP-105211

Permit Status: Permit Renewed

Active Permit:

Child Record Id: DEH2019-HCHEM-0225111

Trade Secret: Ν Hazardous Material Type: Pure

2019-08-16T02:34:23.000 Last Updated: Chemical Name: Gasoline Premium Unleaded Gasoline - UST (91 Octane) Common Name:

Case Number: 86290-81-5

Record ID: DEH2002-HUPFP-105211

Permit Status: Permit Renewed

Active Permit:

Child Record Id: DEH2019-HCHEM-0225112

Trade Secret: Ν Hazardous Material Type: Pure

Last Updated: 2019-08-16T02:34:23.000

Chemical Name: Ethanol E 85 Fuel Common Name: Case Number: 64-17-5

DEH2002-HUPFP-105211 Record ID:

Permit Status: Permit Renewed

Active Permit:

Child Record Id: DEH2019-HCHEM-0225113

Trade Secret:

Direction Distance

EDR ID Number Elevation Site Database(s) **EPA ID Number**

TLC ARCO (Continued) S100225280

Hazardous Material Type: Pure

2019-08-16T02:34:23.000 Last Updated:

Chemical Name: Carbon Dioxide Common Name: Carbon Dioxide Case Number: 124-38-9

Record ID: DEH2002-HUPFP-105211

Permit Status: Permit Renewed

Active Permit:

Child Record Id: DEH2019-HCHEM-0225114

Trade Secret: Ν Pure Hazardous Material Type:

2019-08-16T02:34:23.000 Last Updated:

Chemical Name: Propane Common Name: Propane Case Number: 74-98-6

DEH2002-HUPFP-105211 Record ID:

Permit Status: Permit Renewed

Active Permit:

Child Record Id: DEH2019-HCHEM-0225115

Trade Secret: Ν

Hazardous Material Type: Pure

Last Updated: 2019-08-16T02:34:23.000 Chemical Name: Diesel Fuel No. 2 Common Name: Diesel Fuel No. 2 Case Number: 68476-34-6

DEH2002-HUPFP-105211 Record ID:

Permit Status: Permit Renewed

Active Permit:

Child Record Id: DEH2019-HWAST-0194988

Trade Secret:

Hazardous Material Type: Not reported

2019-08-16T02:34:23.000 Last Updated: Chemical Name: Gasoline Contaminated Liquids

Common Name: Sump Water, Spill Bucket Water, SB989 Testing Water (HAZWASTE)

Case Number: Not reported

DEH2002-HUPFP-105211 Record ID:

Permit Status: Permit Renewed

Active Permit:

Child Record Id: DEH2019-HWAST-0194989

Trade Secret:

Hazardous Material Type: Not reported

2019-08-16T02:34:23.000 Last Updated:

Chemical Name: Used Spill Kit and Used Fuel Filters

Common Name: Fuel Contaminated Waste Absorbent & Used Fuel Filters (HAZWASTE)

Case Number: Not reported

DEH2002-HUPFP-105211 Record ID:

Permit Status: Permit Renewed

Active Permit:

Child Record Id: DEH2018-HCHEM-0178201

Trade Secret: Ν Hazardous Material Type: Pure

Last Updated: 2018-04-11T01:42:36.000

Distance

Elevation Site Database(s) EPA ID Number

TLC ARCO (Continued) S100225280

Chemical Name: Gasoline Regular Unleaded Common Name: Gasoline - UST (87 Octane)

Case Number: 86290-81-5

Record ID: DEH2002-HUPFP-105211
Permit Status: Permit Renewed

Active Permit: Y

Child Record Id: DEH2018-HCHEM-0178202

Trade Secret: N Hazardous Material Type: Pure

Last Updated: 2018-04-11T01:42:36.000
Chemical Name: Gasoline Regular Unleaded
Common Name: Gasoline - UST (87 Octane)

Case Number: 86290-81-5

Record ID: DEH2002-HUPFP-105211

Permit Status: Permit Renewed

Active Permit: Y

Child Record Id: DEH2018-HCHEM-0178203

Trade Secret: N Hazardous Material Type: Pure

Last Updated: 2018-04-11T01:42:36.000
Chemical Name: Gasoline Premium Unleaded
Common Name: Gasoline - UST (91 Octane)

Case Number: 86290-81-5

Record ID: DEH2002-HUPFP-105211

Permit Status: Permit Renewed

Active Permit: Y

Child Record Id: DEH2018-HCHEM-0178204

Trade Secret: N Hazardous Material Type: Pure

Last Updated: 2018-04-11T01:42:36.000

Chemical Name: Carbon Dioxide
Common Name: Carbon Dioxide
Case Number: 124-38-9

Record ID: DEH2002-HUPFP-105211

Permit Status: Permit Renewed

Active Permit: Y

Child Record Id: DEH2018-HWAST-0152745

Trade Secret: N

Hazardous Material Type: Not reported

Last Updated: 2018-04-11T01:42:36.000

Chemical Name: Used Spill Kit and Used Fuel Filters

Common Name: Fuel Contaminated Waste Absorbent & Used Fuel Filters (HAZWASTE)

Case Number: Not reported

Record ID: DEH2002-HUPFP-105211

Permit Status: Permit Renewed

Active Permit: Y

Child Record Id: DEH2019-HCHEM-0216790

Trade Secret: N Hazardous Material Type: Pure

Last Updated: 2019-04-12T03:41:28.000
Chemical Name: Gasoline Regular Unleaded
Common Name: Gasoline - UST (87 Octane)

MAP FINDINGS Map ID Direction

Distance

EDR ID Number Elevation Site Database(s) **EPA ID Number**

TLC ARCO (Continued) S100225280

Case Number: 86290-81-5

DEH2002-HUPFP-105211 Record ID:

Permit Status: Permit Renewed

Active Permit:

Child Record Id: DEH2019-HCHEM-0216791

Trade Secret: Ν Hazardous Material Type: Pure

Last Updated: 2019-04-12T03:41:28.000 Chemical Name: Gasoline Regular Unleaded Common Name: Gasoline - UST (87 Octane)

86290-81-5 Case Number:

Record ID: DEH2002-HUPFP-105211

Permit Status: Permit Renewed

Active Permit:

Child Record Id: DEH2019-HCHEM-0216792

Trade Secret: Ν Hazardous Material Type: Pure

2019-04-12T03:41:28.000 Last Updated: Gasoline Premium Unleaded Chemical Name: Gasoline - UST (91 Octane) Common Name:

Case Number: 86290-81-5

DEH2002-HUPFP-105211 Record ID:

Permit Status: Permit Renewed

Active Permit:

Child Record Id: DEH2019-HCHEM-0216793

Trade Secret: Ν Hazardous Material Type: Pure

Last Updated: 2019-04-12T03:41:28.000

Chemical Name: Ethanol Common Name: E 85 Fuel Case Number: 64-17-5

Record ID: DEH2002-HUPFP-105211

Permit Status: Permit Renewed

Active Permit:

DEH2019-HCHEM-0216794 Child Record Id:

Trade Secret: Ν Pure Hazardous Material Type:

Last Updated: 2019-04-12T03:41:28.000

Chemical Name: Carbon Dioxide Common Name: Carbon Dioxide Case Number: 124-38-9

Record ID: DEH2002-HUPFP-105211

Permit Status: Permit Renewed

Active Permit:

Child Record Id: DEH2019-HCHEM-0216795

Trade Secret: Ν Hazardous Material Type: Pure

2019-04-12T03:41:28.000 Last Updated: Chemical Name: Diesel Fuel No. 2 Common Name: Diesel Fuel No. 2 Case Number: 68476-34-6

Direction
Distance

Elevation Site Database(s) EPA ID Number

TLC ARCO (Continued) S100225280

Record ID: DEH2002-HUPFP-105211

Permit Status: Permit Renewed

Active Permit: Y

Child Record Id: DEH2019-HCHEM-0216796

Trade Secret: N Hazardous Material Type: Pure

Last Updated: 2019-04-12T03:41:28.000

Chemical Name: Propane
Common Name: Propane
Case Number: 74-98-6

Record ID: DEH2002-HUPFP-105211

Permit Status: Permit Renewed

Active Permit: Y

Child Record Id: DEH2019-HWAST-0186900

Trade Secret:

Hazardous Material Type: Not reported

Last Updated: 2019-04-12T03:41:29.000
Chemical Name: Gasoline Contaminated Liquids

Common Name: Sump Water, Spill Bucket Water, SB989 Testing Water (HAZWASTE)

Case Number: Not reported

Record ID: DEH2002-HUPFP-105211

Permit Status: Permit Renewed

Active Permit:

Child Record Id: DEH2019-HWAST-0186901

Trade Secret:

Hazardous Material Type: Not reported

Last Updated: 2019-04-12T03:41:29.000

Chemical Name: Used Spill Kit and Used Fuel Filters

Common Name: Fuel Contaminated Waste Absorbent & Used Fuel Filters (HAZWASTE)

Case Number: Not reported

Record ID: DEH2002-HUPFP-105211

Permit Status: Permit Renewed

Active Permit: Y

Child Record Id: DEH2016-HCHEM-0113586

Trade Secret: N Hazardous Material Type: Pure

Last Updated: 2016-12-20T00:41:53.000
Chemical Name: Gasoline Regular Unleaded
Common Name: Gasoline - UST (87 Octane)

Case Number: 86290-81-5

Record ID: DEH2002-HUPFP-105211

Permit Status: Permit Renewed

Active Permit: Y

Child Record Id: DEH2016-HCHEM-0113587

Trade Secret: N Hazardous Material Type: Pure

Last Updated: 2016-12-20T00:41:53.000
Chemical Name: Gasoline Regular Unleaded
Common Name: Gasoline - UST (87 Octane)

Case Number: 86290-81-5

Record ID: DEH2002-HUPFP-105211

Permit Status: Permit Renewed

Direction Distance

EDR ID Number Elevation Site Database(s) **EPA ID Number**

TLC ARCO (Continued) S100225280

Active Permit:

DEH2016-HCHEM-0113588 Child Record Id:

Trade Secret: Ν Hazardous Material Type: Pure

2016-12-20T00:41:53.000 Last Updated: Chemical Name: Gasoline Premium Unleaded Common Name: Gasoline - UST (91 Octane)

86290-81-5 Case Number:

Record ID: DEH2002-HUPFP-105211

Permit Status: Permit Renewed

Active Permit:

Child Record Id: DEH2016-HCHEM-0113589

Trade Secret: Ν Hazardous Material Type: Pure

2016-12-20T00:41:53.000 Last Updated:

Chemical Name: Carbon Dioxide Common Name: Carbon Dioxide Case Number: 124-38-9

Record ID: DEH2002-HUPFP-105211

Permit Status: Permit Renewed

Active Permit:

Child Record Id: DEH2016-HWAST-0094902

Trade Secret:

Hazardous Material Type: Not reported

Last Updated: 2016-12-20T00:41:53.000 Chemical Name: Gasoline Contaminated Liquids

Sump Water, Spill Bucket Water, SB989 Testing Water (HAZWASTE) Common Name:

Not reported Case Number:

Record ID: DEH2002-HUPFP-105211

Permit Status: Permit Renewed

Active Permit:

DEH2016-HWAST-0094903 Child Record Id:

Trade Secret:

Hazardous Material Type: Not reported

Last Updated: 2016-12-20T00:41:53.000

Used Spill Kit and Used Fuel Filters Chemical Name:

Common Name: Fuel Contaminated Waste Absorbent & Used Fuel Filters (HAZWASTE)

Case Number: Not reported

Record ID: DEH2002-HUPFP-105211

Permit Status: Permit Renewed

Active Permit:

DEH2018-HCHEM-0170364 Child Record Id:

Trade Secret: Ν

Hazardous Material Type: Pure

2018-02-21T01:27:05.000 Last Updated: Chemical Name: Gasoline Regular Unleaded Common Name: Gasoline - UST (87 Octane)

Case Number: 86290-81-5

Record ID: DEH2002-HUPFP-105211

Permit Status: Permit Renewed

Active Permit:

Child Record Id: DEH2018-HCHEM-0178205

Direction Distance Elevation

stance EDR ID Number evation Site Database(s) EPA ID Number

TLC ARCO (Continued) S100225280

Trade Secret: N Hazardous Material Type: Pure

Last Updated: 2018-04-11T01:42:36.000
Chemical Name: Diesel Fuel No. 2
Common Name: Diesel Fuel No. 2
Case Number: 68476-34-6

Record ID: DEH2002-HUPFP-105211

Permit Status: Permit Renewed

Active Permit: Y

Child Record Id: DEH2018-HCHEM-0178206

Trade Secret: N Hazardous Material Type: Pure

Last Updated: 2018-04-11T01:42:36.000

Chemical Name: Ethanol
Common Name: Ethyl Alcohol
Case Number: 64-17-5

Record ID: DEH2002-HUPFP-105211

Permit Status: Permit Renewed

Active Permit: Y

Child Record Id: DEH2018-HWAST-0152744

Trade Secret: N

Hazardous Material Type: Not reported

Last Updated: 2018-04-11T01:42:36.000
Chemical Name: Gasoline Contaminated Liquids

Common Name: Sump Water, Spill Bucket Water, SB989 Testing Water (HAZWASTE)

Case Number: Not reported

Record ID: DEH2002-HUPFP-105211

Permit Status: Permit Renewed

Active Permit: Y

Child Record Id: DEH2017-HCHEM-0148401

Trade Secret: N Hazardous Material Type: Pure

Last Updated: 2018-01-17T08:28:53.000
Chemical Name: Gasoline Regular Unleaded
Common Name: Gasoline - UST (87 Octane)

Case Number: 86290-81-5

Record ID: DEH2002-HUPFP-105211

Permit Status: Permit Renewed

Active Permit: Y

Child Record Id: DEH2017-HCHEM-0148402

Trade Secret: N

Hazardous Material Type: Pure

Last Updated: 2018-01-17T08:28:53.000
Chemical Name: Gasoline Regular Unleaded
Common Name: Gasoline - UST (87 Octane)

Case Number: 86290-81-5

Record ID: DEH2002-HUPFP-105211

Permit Status: Permit Renewed

Active Permit: Y

Child Record Id: DEH2017-HCHEM-0148403

Trade Secret: N
Hazardous Material Type: Pure

Direction Distance

Elevation Site Database(s) EPA ID Number

TLC ARCO (Continued) S100225280

Last Updated: 2018-01-17T08:28:53.000
Chemical Name: Gasoline Premium Unleaded
Common Name: Gasoline - UST (91 Octane)

Case Number: 86290-81-5

Record ID: DEH2002-HUPFP-105211

Permit Status: Permit Renewed

Active Permit: Y

Child Record Id: DEH2017-HCHEM-0148404

Trade Secret: N Hazardous Material Type: Pure

Last Updated: 2018-01-17T08:28:53.000

Chemical Name: Carbon Dioxide
Common Name: Carbon Dioxide
Case Number: 124-38-9

Record ID: DEH2002-HUPFP-105211

Permit Status: Permit Renewed

Active Permit: Y

Child Record Id: DEH2017-HCHEM-0148405

Trade Secret: N Hazardous Material Type: Pure

Last Updated: 2018-01-17T08:28:53.000
Chemical Name: Diesel Fuel No. 2
Common Name: Diesel Fuel No. 2
Case Number: 68476-34-6

Record ID: DEH2002-HUPFP-105211
Permit Status: Permit Renewed

Active Permit: Y

Child Record Id: DEH2017-HCHEM-0148406

Trade Secret: N Hazardous Material Type: Pure

Last Updated: 2018-01-17T08:28:53.000

Chemical Name: Ethanol
Common Name: Ethyl Alcohol
Case Number: 64-17-5

Record ID: DEH2002-HUPFP-105211

Permit Status: Permit Renewed

Active Permit: Y

Child Record Id: DEH2017-HCHEM-0148407

Trade Secret: N Hazardous Material Type: Pure

Last Updated: 2018-01-17T08:28:53.000

Chemical Name: Propane

Common Name: Liquefied Petroleum Gas (lpg)

Case Number: 74-98-6

Record ID: DEH2002-HUPFP-105211

Permit Status: Permit Renewed

Active Permit:

Child Record Id: DEH2017-HWAST-0126727

Trade Secret: N

Hazardous Material Type: Not reported

Last Updated: 2018-01-17T08:28:54.000
Chemical Name: Gasoline Contaminated Liquids

Distance

Elevation Site Database(s) EPA ID Number

TLC ARCO (Continued) S100225280

Common Name: Sump Water, Spill Bucket Water, SB989 Testing Water (HAZWASTE)

Case Number: Not reported

Record ID: DEH2002-HUPFP-105211

Permit Status: Permit Renewed

Active Permit: Y

Child Record Id: DEH2018-HCHEM-0170370

Trade Secret: N Hazardous Material Type: Pure

Last Updated: 2018-02-21T01:27:05.000

Chemical Name: Ethanol
Common Name: Ethyl Alcohol
Case Number: 64-17-5

Record ID: DEH2002-HUPFP-105211

Permit Status: Permit Renewed

Active Permit: Y

Child Record Id: DEH2018-HCHEM-0170365

Trade Secret: N Hazardous Material Type: Pure

Last Updated: 2018-02-21T01:27:05.000
Chemical Name: Gasoline Regular Unleaded
Common Name: Gasoline - UST (87 Octane)

Case Number: 86290-81-5

Record ID: DEH2002-HUPFP-105211

Permit Status: Permit Renewed

Active Permit:

Child Record Id: DEH2018-HCHEM-0170366

Trade Secret: N Hazardous Material Type: Pure

Last Updated: 2018-02-21T01:27:05.000
Chemical Name: Gasoline Premium Unleaded
Common Name: Gasoline - UST (91 Octane)

Case Number: 86290-81-5

Record ID: DEH2002-HUPFP-105211

Permit Status: Permit Renewed

Active Permit: Y

Child Record Id: DEH2018-HCHEM-0170367

Trade Secret: N Hazardous Material Type: Pure

Last Updated: 2018-02-21T01:27:05.000

Chemical Name: Carbon Dioxide
Common Name: Carbon Dioxide
Case Number: 124-38-9

Record ID: DEH2002-HUPFP-105211

Permit Status: Permit Renewed

Active Permit:

Child Record Id: DEH2018-HCHEM-0170368

Trade Secret: N Hazardous Material Type: Pure

Last Updated: 2018-02-21T01:27:05.000

Chemical Name: Propane

Common Name: Liquefied Petroleum Gas (lpg)

Case Number: 74-98-6

Direction Distance

Elevation Site Database(s) EPA ID Number

TLC ARCO (Continued) S100225280

Record ID: DEH2002-HUPFP-105211

Permit Status: Permit Renewed

Active Permit: Y

Child Record Id: DEH2018-HCHEM-0170369

Trade Secret: N Hazardous Material Type: Pure

Last Updated: 2018-02-21T01:27:05.000
Chemical Name: Diesel Fuel No. 2
Common Name: Diesel Fuel No. 2
Case Number: 68476-34-6

Record ID: DEH2002-HUPFP-105211

Permit Status: Permit Renewed

Active Permit: Y

Child Record Id: DEH2018-HWAST-0144333

Trade Secret: N

Hazardous Material Type: Not reported

Last Updated: 2018-02-21T01:27:06.000

Chemical Name: Used Spill Kit and Used Fuel Filters

Common Name: Fuel Contaminated Waste Absorbent & Used Fuel Filters (HAZWASTE)

Case Number: Not reported

Record ID: DEH2002-HUPFP-105211

Permit Status: Permit Renewed

Active Permit:

Child Record Id: DEH2018-HWAST-0144332

Trade Secret:

Hazardous Material Type: Not reported

Last Updated: 2018-02-21T01:27:06.000
Chemical Name: Gasoline Contaminated Liquids

Common Name: Sump Water, Spill Bucket Water, SB989 Testing Water (HAZWASTE)

Case Number: Not reported

Record ID: DEH2002-HUPFP-105211

Permit Status: Permit Renewed

Active Permit: Y

Child Record Id: DEH2018-HCHEM-0188957

Trade Secret: N Hazardous Material Type: Pure

Last Updated: 2018-10-26T20:26:27.000
Chemical Name: Gasoline Regular Unleaded
Common Name: Gasoline - UST (87 Octane)

Case Number: 86290-81-5

Record ID: DEH2002-HUPFP-105211

Permit Status: Permit Renewed

Active Permit: Y

Child Record Id: DEH2018-HCHEM-0188958

Trade Secret: N Hazardous Material Type: Pure

Last Updated: 2018-10-26T20:26:27.000
Chemical Name: Gasoline Regular Unleaded
Common Name: Gasoline - UST (87 Octane)

Case Number: 86290-81-5

Record ID: DEH2002-HUPFP-105211

Permit Status: Permit Renewed

Direction Distance Elevation

stance EDR ID Number evation Site Database(s) EPA ID Number

TLC ARCO (Continued) S100225280

Active Permit: Y

Child Record Id: DEH2018-HCHEM-0188959

Trade Secret: N Hazardous Material Type: Pure

Last Updated: 2018-10-26T20:26:27.000
Chemical Name: Gasoline Premium Unleaded
Common Name: Gasoline - UST (91 Octane)

Case Number: 86290-81-5

Record ID: DEH2002-HUPFP-105211

Permit Status: Permit Renewed

Active Permit: Y

Child Record Id: DEH2018-HCHEM-0188960

Trade Secret: N Hazardous Material Type: Pure

Last Updated: 2018-10-26T20:26:27.000

Chemical Name: Carbon Dioxide
Common Name: Carbon Dioxide
Case Number: 124-38-9

Record ID: DEH2002-HUPFP-105211

Permit Status: Permit Renewed

Active Permit:

Child Record Id: DEH2018-HCHEM-0188961

Trade Secret: N Hazardous Material Type: Pure

Last Updated: 2018-10-26T20:26:27.000
Chemical Name: Diesel Fuel No. 2
Common Name: Diesel Fuel No. 2
Case Number: 68476-34-6

Record ID: DEH2002-HUPFP-105211

Permit Status: Permit Renewed

Active Permit: Y

Child Record Id: DEH2018-HCHEM-0188962

Trade Secret: N Hazardous Material Type: Pure

Last Updated: 2018-10-26T20:26:27.000

Chemical Name: Ethanol
Common Name: E 85 Fuel
Case Number: 64-17-5

Record ID: DEH2002-HUPFP-105211

Permit Status: Permit Renewed

Active Permit: Y

Child Record Id: DEH2018-HWAST-0163488

Trade Secret: N

Hazardous Material Type: Not reported

Last Updated: 2018-10-26T20:26:27.000
Chemical Name: Gasoline Contaminated Liquids

Common Name: Sump Water, Spill Bucket Water, SB989 Testing Water (HAZWASTE)

Case Number: Not reported

Record ID: DEH2002-HUPFP-105211

Permit Status: Permit Renewed

Active Permit: Y

Child Record Id: DEH2018-HWAST-0163489

Direction Distance

Elevation Site Database(s) EPA ID Number

TLC ARCO (Continued) S100225280

Trade Secret: N

Hazardous Material Type: Not reported

Last Updated: 2018-10-26T20:26:27.000

Chemical Name: Used Spill Kit and Used Fuel Filters

Common Name: Fuel Contaminated Waste Absorbent & Used Fuel Filters (HAZWASTE)

Case Number: Not reported

CERS HAZ WASTE:

Name: RAMONA PETROLEUM
Address: 1015 MAIN ST
City,State,Zip: RAMONA, CA 92065
Site ID: 146432

 Site ID:
 146432

 CERS ID:
 10375153

CERS Description: Hazardous Waste Generator

CERS TANKS:

Name: RAMONA PETROLEUM

Address: 1015 MAIN ST City,State,Zip: RAMONA, CA 92065

Site ID: 146432 CERS ID: 10375153

CERS Description: Underground Storage Tank

CORTESE:

Name: RAMONA ARCO AM/PM #1783

Address: 1015 MAIN ST

City, State, Zip: RAMONA, CA 920652120

Region: CORTESE
Envirostor Id: Not reported
Global ID: T0607303060

Site/Facility Type: LUST CLEANUP SITE Cleanup Status: OPEN - REMEDIATION

Status Date: Not reported Site Code: Not reported Not reported Latitude: Longitude: Not reported Owner: Not reported Enf Type: Not reported Swat R: Not reported Flag: active Order No: Not reported

Waste Discharge System No: Not reported Effective Date: Not reported Region 2: Not reported WID Id: Not reported Solid Waste Id No: Not reported Waste Management Uit Name: Not reported File Name: Active Open

EMI:

Name: ARCO AM PM MINI MARKET #1783

Address: 1015 MAIN ST
City,State,Zip: RAMONA, CA 92065

Year: 2006

Direction Distance

EDR ID Number Elevation Site Database(s) **EPA ID Number**

TLC ARCO (Continued) S100225280

County Code: 37 SD Air Basin: Facility ID: 3880 Air District Name: SD SIC Code: 5541

SAN DIEGO COUNTY APCD Air District Name: Community Health Air Pollution Info System: Not reported

Consolidated Emission Reporting Rule: Not reported Total Organic Hydrocarbon Gases Tons/Yr: 3.51 Reactive Organic Gases Tons/Yr: 3.51 Carbon Monoxide Emissions Tons/Yr: 0 NOX - Oxides of Nitrogen Tons/Yr: 0 SOX - Oxides of Sulphur Tons/Yr: 0 Particulate Matter Tons/Yr: Part. Matter 10 Micrometers and Smllr Tons/Yr:0

ARCO AM PM MINI MARKET #1783 Name:

Address: 1015 MAIN ST City, State, Zip: RAMONA, CA 92065

2007 Year: County Code: 37 Air Basin: SD Facility ID: 3880 Air District Name: SD SIC Code: 5541

SAN DIEGO COUNTY APCD Air District Name:

Community Health Air Pollution Info System: Not reported Consolidated Emission Reporting Rule: Not reported Total Organic Hydrocarbon Gases Tons/Yr: 3.51 3.51

Reactive Organic Gases Tons/Yr: Carbon Monoxide Emissions Tons/Yr: 0 NOX - Oxides of Nitrogen Tons/Yr: 0 SOX - Oxides of Sulphur Tons/Yr: 0 Particulate Matter Tons/Yr: Part. Matter 10 Micrometers and Smllr Tons/Yr:0

Name: ARCO AM PM MINI MARKET #1783

Address: 1015 MAIN ST RAMONA, CA 92065 City, State, Zip:

Year: 2008 County Code: 37 Air Basin: SD Facility ID: 3880 Air District Name: SD SIC Code: 5541

SAN DIEGO COUNTY APCD Air District Name:

Community Health Air Pollution Info System: Not reported Consolidated Emission Reporting Rule: Not reported Total Organic Hydrocarbon Gases Tons/Yr: 3.51 Reactive Organic Gases Tons/Yr: 3.51 Carbon Monoxide Emissions Tons/Yr: 0

NOX - Oxides of Nitrogen Tons/Yr: 0 SOX - Oxides of Sulphur Tons/Yr: 0 Particulate Matter Tons/Yr: Part. Matter 10 Micrometers and Smllr Tons/Yr:0

Direction Distance Elevation

nce EDR ID Number ation Site Database(s) EPA ID Number

TLC ARCO (Continued) S100225280

HAZNET:

Name: TLC ARCO
Address: 1015 MAIN ST
Address 2: Not reported
City,State,Zip: RAMONA, CA 92065
Contact: TIMOTHY L CARUTHERS

Telephone: 6197335673 Mailing Name: Not reported

Mailing Address: 5360 JACKSON DR STE 116

Year: 2014

Gepaid: CAL000390104 TSD EPA ID: CAD982444481

CA Waste Code: 352 - Other organic solids

Disposal Method: H141 - Storage, Bulking, And/Or Transfer Off Site--No

Treatment/Reovery (H010-H129) Or (H131-H135)

Tons: 0.165

Year: 2013

 Gepaid:
 CAL000390104

 TSD EPA ID:
 INR000110197

CA Waste Code: 131 - Aqueous solution (2 < pH < 12.5) containing reactive anions ...

Disposal Method: H141 - Storage, Bulking, And/Or Transfer Off Site--No

Treatment/Reovery (H010-H129) Or (H131-H135)

Tons: 0.0015

Year: 2013

Gepaid: CAL000390104 TSD EPA ID: INR000110197

CA Waste Code: 311 - Pharmaceutical waste

Disposal Method: H141 - Storage, Bulking, And/Or Transfer Off Site--No

Treatment/Reovery (H010-H129) Or (H131-H135)

Tons: 0.0005

Year: 2013

 Gepaid:
 CAL000390104

 TSD EPA ID:
 INR000110197

CA Waste Code: 214 - Unspecified solvent mixture

Disposal Method: H141 - Storage, Bulking, And/Or Transfer Off Site--No

Treatment/Reovery (H010-H129) Or (H131-H135)

Tons: 0.0035

Additional Info:

Year: 2014

Gen EPA ID: CAL000390104

Shipment Date: 20141013

Creation Date: 12/19/2014 22:15:01
Receipt Date: 20141021
Manifest ID: 012427573 LIK

 Manifest ID:
 012427573JJK

 Trans EPA ID:
 CAR000172460

Trans Name: ENVIRONMENTAL LOGISTICS INC

Trans 2 EPA ID: Not reported
Trans 2 Name: Not reported
TSDF EPA ID: CAD982444481

Direction Distance

Elevation Site Database(s) EPA ID Number

TLC ARCO (Continued) S100225280

Trans Name: FILTER RECYCLING SERVICES

TSDF Alt EPA ID: Not reported TSDF Alt Name: Not reported

CA Waste Code: 352 - Other organic solids

RCRA Code: Not reported

Disposal Method: H141 - Storage, Bulking, And/Or Transfer Off Site--No

Treatment/Reovery (H010-H129) Or (H131-H135)

Quantity Tons:0.05Waste Quantity:100Quantity Unit:P

Additional Code 1:

Additional Code 2:

Additional Code 3:

Additional Code 4:

Additional Code 4:

Additional Code 5:

Not reported

Not reported

Shipment Date: 20140328

 Creation Date:
 5/22/2014 22:14:58

 Receipt Date:
 20140410

 Manifest ID:
 011133217JJK

Trans EPA ID: CAR000172460

Trans Name: ENVIRONMENTAL LOGISTICS INC

Trans 2 EPA ID: Not reported
Trans 2 Name: Not reported
TSDF EPA ID: CAD982444481

Trans Name: FILTER RECYCLING SERVICES

TSDF Alt EPA ID: Not reported TSDF Alt Name: Not reported

CA Waste Code: 352 - Other organic solids

RCRA Code: Not reported

Disposal Method: H141 - Storage, Bulking, And/Or Transfer Off Site--No

Treatment/Reovery (H010-H129) Or (H131-H135)

Quantity Tons:0.11Waste Quantity:230Quantity Unit:P

Additional Code 1: Not reported Additional Code 2: Not reported Additional Code 3: Not reported Additional Code 4: Not reported Additional Code 5: Not reported Not reported

Additional Info:

Year: 2013

Gen EPA ID: CAL000390104

 Shipment Date:
 20130918

 Creation Date:
 Not reported

 Receipt Date:
 Not reported

 Manifest ID:
 006263110FLE

 Trans EPA ID:
 MNS000110924

Trans Name: STERICYCLE SPECIALTY WASTE SOLUTIONS INC

Trans 2 EPA ID: NED986382133

Trans 2 Name: SMITH SYSTEMS TRANSP

TSDF EPA ID: INR000110197
Trans Name: STERICYCLE INC
TSDF Alt EPA ID: Not reported
TSDF Alt Name: Not reported

Direction Distance

EDR ID Number Elevation Site Database(s) **EPA ID Number**

TLC ARCO (Continued) S100225280

CA Waste Code: 311 - Pharmaceutical waste

RCRA Code: Not reported Disposal Method: - Not reported Quantity Tons: 0.0005 Waste Quantity: Quantity Unit:

Additional Code 1: Not reported Additional Code 2: Not reported Additional Code 3: Not reported Additional Code 4: Not reported Additional Code 5: Not reported

20130918 Shipment Date: Creation Date: Not reported Receipt Date: Not reported 006263110FLE Manifest ID: Trans EPA ID: MNS000110924

STERICYCLE SPECIALTY WASTE SOLUTIONS INC Trans Name:

Trans 2 EPA ID: NED986382133

SMITH SYSTEMS TRANSP Trans 2 Name:

TSDF EPA ID: INR000110197 Trans Name: STERICYCLE INC TSDF Alt EPA ID: Not reported TSDF Alt Name: Not reported CA Waste Code: - Not reported RCRA Code: Not reported Disposal Method: - Not reported Quantity Tons: 0.0015 Waste Quantity: Quantity Unit:

Additional Code 1: Not reported Additional Code 2: Not reported Additional Code 3: Not reported Additional Code 4: Not reported Additional Code 5: Not reported

Shipment Date: 20130918 Creation Date: Not reported Receipt Date: Not reported 006263110FLE Manifest ID: Trans EPA ID: MNS000110924

Trans Name: STERICYCLE SPECIALTY WASTE SOLUTIONS INC

Trans 2 EPA ID: NED986382133

Trans 2 Name: SMITH SYSTEMS TRANSP

TSDF EPA ID: INR000110197 Trans Name: STERICYCLE INC TSDF Alt EPA ID: Not reported TSDF Alt Name: Not reported CA Waste Code: 561 - Not reported RCRA Code: Not reported Disposal Method: - Not reported 0.008

Quantity Tons: Waste Quantity: 16 Quantity Unit:

Additional Code 1: Not reported Additional Code 2: Not reported Additional Code 3: Not reported

Direction Distance

EDR ID Number Elevation Site Database(s) **EPA ID Number**

TLC ARCO (Continued) S100225280

Additional Code 4: Not reported Additional Code 5: Not reported

Shipment Date: 20130918 Creation Date: 1/28/2014 22:15:31 Receipt Date: 20131007 Manifest ID: 006263110FLE Trans EPA ID: MNS000110924

Trans Name: STERICYCLE SPECIALTY WASTE SOLUTIONS INC

Trans 2 EPA ID: NED986382133

Trans 2 Name: SMITH SYSTEMS TRANSP

TSDF EPA ID: INR000110197 Trans Name: STERICYCLE INC TSDF Alt EPA ID: Not reported TSDF Alt Name: Not reported

214 - Unspecified solvent mixture CA Waste Code:

D001 RCRA Code:

Disposal Method: H141 - Storage, Bulking, And/Or Transfer Off Site--No

Treatment/Reovery (H010-H129) Or (H131-H135)

Quantity Tons: 0.0025 Waste Quantity: 5 Quantity Unit: Ρ

Additional Code 1: Not reported Additional Code 2: Not reported Additional Code 3: Not reported Additional Code 4: Not reported Additional Code 5: Not reported

Shipment Date: 20130918

Creation Date: 1/28/2014 22:15:31 Receipt Date: 20131007 Manifest ID: 006263110FLE Trans EPA ID: MNS000110924

Trans Name: STERICYCLE SPECIALTY WASTE SOLUTIONS INC

Trans 2 EPA ID: NED986382133

SMITH SYSTEMS TRANSP Trans 2 Name:

TSDF EPA ID: INR000110197 Trans Name: STERICYCLE INC TSDF Alt EPA ID: Not reported TSDF Alt Name: Not reported

131 - Aqueous solution (2 < pH < 12.5) containing reactive anions CA Waste Code:

(azide, bromate, chlorate, cyanide, fluoride, hypochlorite, nitrite,

perchlorate, and sulfide anions

RCRA Code: D001

Disposal Method: H141 - Storage, Bulking, And/Or Transfer Off Site--No

Treatment/Reovery (H010-H129) Or (H131-H135)

Quantity Tons: 0.0015 Waste Quantity: Quantity Unit:

Additional Code 1: Not reported Additional Code 2: Not reported Additional Code 3: Not reported Additional Code 4: Not reported Additional Code 5: Not reported

Shipment Date: 20130918

Creation Date: 1/28/2014 22:15:31

Direction Distance

EDR ID Number Elevation Site Database(s) **EPA ID Number**

TLC ARCO (Continued) S100225280

Receipt Date: 20131007 Manifest ID: 006263110FLE Trans EPA ID: MNS000110924

Trans Name: STERICYCLE SPECIALTY WASTE SOLUTIONS INC

Trans 2 EPA ID: NED986382133

Trans 2 Name: SMITH SYSTEMS TRANSP

TSDF EPA ID: INR000110197 Trans Name: STERICYCLE INC TSDF Alt EPA ID: Not reported TSDF Alt Name: Not reported

214 - Unspecified solvent mixture CA Waste Code:

D001 RCRA Code:

H141 - Storage, Bulking, And/Or Transfer Off Site--No Disposal Method:

Treatment/Reovery (H010-H129) Or (H131-H135)

Quantity Tons: 0.001 Waste Quantity: Quantity Unit:

Additional Code 1: Not reported Additional Code 2: Not reported Additional Code 3: Not reported Additional Code 4: Not reported Additional Code 5: Not reported

Shipment Date: 20130918

Creation Date: 1/28/2014 22:15:31 Receipt Date: 20131007 Manifest ID: 006263110FLE Trans EPA ID: MNS000110924

Trans Name: STERICYCLE SPECIALTY WASTE SOLUTIONS INC

Trans 2 EPA ID: NED986382133

SMITH SYSTEMS TRANSP Trans 2 Name:

TSDF EPA ID: INR000110197 Trans Name: STERICYCLE INC TSDF Alt EPA ID: Not reported TSDF Alt Name: Not reported

CA Waste Code: 311 - Pharmaceutical waste

RCRA Code:

Disposal Method: H141 - Storage, Bulking, And/Or Transfer Off Site--No

Treatment/Reovery (H010-H129) Or (H131-H135)

Quantity Tons: 0.0005 Waste Quantity: 1 Quantity Unit:

Additional Code 1: Not reported Not reported Additional Code 2: Not reported Additional Code 3: Additional Code 4: Not reported Additional Code 5: Not reported

HIST CORTESE:

ARCO SERVICE STATION edr_fname:

edr_fadd1: 1015 MAIN

City,State,Zip: RAMONA, CA 92065

Region: CORTESE Facility County Code: 37 Reg By: **LTNKA** Reg Id: 9UT81

Direction Distance

EDR ID Number Elevation Site **EPA ID Number** Database(s)

TLC ARCO (Continued) S100225280

CERS:

RAMONA ARCO AM/PM #1783 Name:

Address: 1015 MAIN ST

RAMONA, CA 920652120 City,State,Zip:

Site ID: 222226 CERS ID: T0607303060

CERS Description: Leaking Underground Storage Tank Cleanup Site

Affiliation:

Affiliation Type Desc: Local Agency Caseworker

ED PAREDES - SAN DIEGO COUNTY LOP **Entity Name:**

Entity Title: Not reported Affiliation Address: P.O. Box 129261 Affiliation City: SAN DIEGO

Affiliation State:

Affiliation Country: Not reported Not reported Affiliation Zip: Affiliation Phone: 8585056806

RAMONA PETROLEUM Name:

Address: 1015 MAIN ST

City, State, Zip: RAMONA, CA 92065

Site ID: 146432 CERS ID: 10375153

CERS Description: Chemical Storage Facilities

Violations:

Site ID: 146432

Site Name: Ramona Petroleum 07-25-2019 Violation Date:

23 CCR 16 2712(b)(1)(G) - California Code of Regulations, Title 23, Citation:

Chapter 16, Section(s) 2712(b)(1)(G)

Violation Description: Failure to comply with one or more of the following overfill

> prevention equipment requirements: Alert the transfer operator when the tank is 90 percent full by restricting the flow into the tank or triggering an audible and visual alarm; or Restrict delivery of flow to the tank at least 30 minutes before the tank overfills, provided the restriction occurs when the tank is filled to no more than 95 percent of capacity; and activate an audible alarm at least five minutes before the tank overfills; or Provide positive shut-off of flow to the tank when the tank is filled to no more than 95 percent of capacity; or Provide positive shut-off of flow to the tank so that none of the fittings located on the top of the tank are exposed to product due to overfilling. Install/retrofit overfill prevention equipment that does not use flow restrictors on vent piping to meet

overfill prevention equipment requirements when the overfill prevention equipment is installed, repaired, or replaced on and after October 1,- 2018. For USTs installed before October 1, 2018, perform an inspection by October 13, 2018 and every 36 months thereafter. For USTs installed on and after October- 1,- 2018, perform an inspection at installation and every 36 months thereafter. Inspected within 30 days after a repair to the overfill prevention equipment. Inspected using an applicable manufacturer guidelines, industry codes, engineering standards, or a method approved by a professional engineer. Inspected by a certified UST service technician. Maintain

records of overfill prevention equipment inspection for 36 months. Violation Notes: Returned to compliance on 07/25/2019. Inspection Sequence

Map ID MAP FINDINGS
Direction

Distance EDR ID Number
Elevation Site EPA ID Number

TLC ARCO (Continued) S100225280

ID:6191600; Tank ID:19169,19170,19171; Violation Description: (TCR 9b) Failure to comply with one or more of the following overfill prevention equipment requirements: 1. Alert the transfer operator when the tank is 90% full by restricting the flow into the tank or triggering an audible and visual alarm; or 2. Restrict delivery of flow to the tank at least 30m before the tank overfills, provided the restriction occurs when the tank is filled to no more than 95% of capacity and activate an audible alarm at least 5m before the tank overfills; or 3. Provide positive shut-off of flow to the tank when the tank is filled to no more than 95% of capacity; or 4. Provide positive shut-off of flow to the tank so that none of the fittings located on the top of the tank are exposed to product due to overfilling. 5. Install/retrofit overfill prevention equipment that does not use flow restrictors on vent piping to meet overfill

prevention equipment requirements when the overfill prev

San Diego County Department of Env Health

Violation Program: UST Violation Source: CERS

Violation Division:

Site ID: 146432

Site Name: Ramona Petroleum

Violation Date: 01-29-2014

Citation: 23 CCR 16 2715 - California Code of Regulations, Title 23, Chapter 16,

Section(s) 2715

Violation Description: Failure to comply with one or more of the designated operator monthly

inspection requirements: failed to inspect the monthly alarm history report; attach a copy of the alarm history; failed to inspect for the presence of liquid or debris in the spill container/spill bucket and under dispenser containment; failed to inspect the under dispenser containment to ensure that monitoring equipment is placed in the proper position; failure to inspect for liquid or debris in the containment sump where an alarm occurred or for which there is no

maintenance has been completed and documented.

record of a service visit; or failure to check that all testing and

Violation Notes: Returned to compliance on 09/18/2014. Inspection Sequence

ID:4968781; Tank ID:87,91; Violation Description: Failure to comply with

one or more of the designated operator monthly inspection requirements: failed to inspect the monthly alarm history report; attach a copy of the alarm history; failed to inspect for the presence of liquid or debris in the spill container/spill bucket and under dispenser containment; failed to inspect the under dispenser containment to ensure that monitoring equipment is placed in the proper position; failure to inspect for liquid or debris in the

containment sump where an alarm occurred or for which there is no record of a service visit; or failure to check that all testing and

maintenance has been completed and documented. 23 CCR 16 2715

Violation Division: San Diego County Department of Env Health

Violation Program: UST Violation Source: CERS

Site ID: 146432

Site Name: Ramona Petroleum Violation Date: 08-01-2017

Citation: 23 CCR 16 2636(f)(2) - California Code of Regulations, Title 23,

Chapter 16, Section(s) 2636(f)(2)

Violation Description: Failure of the line leak detector (LLD) monitoring pressurized piping

to meet one or more of the following requirements: Monitor at least

Map ID MAP FINDINGS
Direction

Distance EDR ID Number Elevation Site EDR ID Number Database(s) EPA ID Number

TLC ARCO (Continued) S100225280

hourly.Be capable of detecting a release of 3.0 gallons per hour at 10 p.s.i.g. Restrict or shut off the flow of product through the piping

when a leak is detected.

Violation Notes: Returned to compliance on 08/28/2017. LLD certified by E.B. at PC

final re-inspection on 8/28/2017.

Violation Division: San Diego County Department of Env Health

Violation Program: UST Violation Source: CERS

Site ID: 146432

Site Name: Ramona Petroleum Violation Date: 07-18-2018

Citation: 23 CCR 16 2665 - California Code of Regulations, Title 23, Chapter 16,

Section(s) 2665

Violation Description: Failure of the overfill prevention system to meet one of the following

requirements: Alert the transfer operator when the tank is 90 percent full by restricting the flow into the tank or triggering an audible and visual alarm; or Restrict delivery of flow to the tank at least 30 minutes before the tank overfills, provided the restriction occurs when the tank is filled to no more than 95 percent of capacity; and activate an audible alarm at least five minutes before the tank overfills; or Provide positive shut-off of flow to the tank when the tank is filled to no more than 95 percent of capacity; or Provide positive shut-off of flow to the tank so that none of the fittings located on the top of the tank are exposed to product due to

overfilling.

Violation Notes: Returned to compliance on 07/18/2018. Inspection Sequence

 $ID: 5937711; Tank\ ID: 2016-1106-1, 2016-1106-2, 19171, 19169, 19170; Violation$

Description:(RP) Failure of the overfill prevention system to meet one of the following requirements: 1. Alert the transfer operator when the tank is 90% full by restricting the flow into the tank or triggering an audible and visual alarm; or 2. Restrict delivery of flow to the tank at least 30m before the tank overfills, provided the restriction occurs when the tank is filled to no more than 95% of capacity; and activate an audible alarm at least 5m before the tank overfills; or 3. Provide positive shut-off of flow to the tank when the tank is filled to no more than 95% of capacity; or 4. Provide positive shut-off of flow to the tank so that none of the fittings located on the top of

the tank are exposed to product due to overfilling. 23 CCR 2635(b)(2),

2665

Violation Division: San Diego County Department of Env Health

Violation Program: UST Violation Source: CERS

Site ID: 146432

Site Name: Ramona Petroleum

Violation Date: 08-01-2017

Citation: HSC 6.95 25508.1(a)-(f) - California Health and Safety Code, Chapter

6.95, Section(s) 25508.1(a)-(f)

Violation Description: Failure to electronically update business plan within 30 days of any

one of the following events: A 100 percent or more increase in the quantity of a previously disclosed material. Any handling of a previously undisclosed hazardous materials at or above reportable quantities. A change of business address, business ownership, or business name. A substantial change in the handler's operations that

requires modification to any portion of the business plan.

Violation Notes: Returned to compliance on 09/18/2017. All CERS elements accepted as of

Direction Distance

Elevation Site Database(s) EPA ID Number

TLC ARCO (Continued) S100225280

09/18/2017.

Violation Division: San Diego County Department of Env Health

Violation Program: HMRRP Violation Source: CERS

Evaluation:

Eval General Type: Compliance Evaluation Inspection

Eval Date: 01-12-2017

Violations Found: No

Eval Type: Routine done by local agency

Eval Notes: Inspector: Beacon Ellen Inspection ID:5567398
Eval Division: San Diego County Department of Env Health

Eval Program: HMRRP Eval Source: CERS

Eval General Type: Compliance Evaluation Inspection

Eval Date: 01-29-2014

Violations Found: No

Eval Type: Routine done by local agency

Eval Notes: Inspector: Tank HT203 Inspection ID:4968781
Eval Division: San Diego County Department of Env Health

Eval Program: HMRRP Eval Source: CERS

Eval General Type: Compliance Evaluation Inspection

Eval Date: 01-12-2017

Violations Found: No

Eval Type: Routine done by local agency

Eval Notes: Inspector: Beacon Ellen Inspection ID:5567398
Eval Division: San Diego County Department of Env Health

Eval Program: HW Eval Source: CERS

Eval General Type: Compliance Evaluation Inspection

Eval Date: 01-12-2017

Violations Found: No

Eval Type: Routine done by local agency

Eval Notes: Inspector: Beacon Ellen Inspection ID:5567398
Eval Division: San Diego County Department of Env Health

Eval Program: UST Eval Source: CERS

Eval General Type: Compliance Evaluation Inspection

Eval Date: 01-14-2016

Violations Found: No

Eval Type: Routine done by local agency

Eval Notes: Inspector: Beacon Ellen Inspection ID:5238286
Eval Division: San Diego County Department of Env Health

Eval Program: HW Eval Source: CERS

Eval General Type: Compliance Evaluation Inspection

Eval Date: 01-15-2015

Violations Found: No

Eval Type: Routine done by local agency

Eval Notes: Inspector: Fernandez Juan Inspection ID:5126717
Eval Division: San Diego County Department of Env Health

Direction Distance

Elevation Site Database(s) EPA ID Number

TLC ARCO (Continued) S100225280

Eval Program: UST Eval Source: CERS

Eval General Type: Compliance Evaluation Inspection

Eval Date: 07-18-2018

Violations Found: No

Eval Type: Routine done by local agency

Eval Notes: Inspector: Fernandez Juan Inspection ID:5937711
Eval Division: San Diego County Department of Env Health

Eval Program: HW
Eval Source: CERS

Eval General Type: Compliance Evaluation Inspection

Eval Date: 08-01-2017 Violations Found: Yes

Eval Type: Routine done by local agency

Eval Notes: Inspector: Kiener Michael Inspection ID:5771380
Eval Division: San Diego County Department of Env Health

Eval Program: UST Eval Source: CERS

Eval General Type: Compliance Evaluation Inspection

Eval Date: 01-14-2016

Violations Found: No

Eval Type: Routine done by local agency

Eval Notes: Inspector: Beacon Ellen Inspection ID:5238286
Eval Division: San Diego County Department of Env Health

Eval Program: HMRRP Eval Source: CERS

Eval General Type: Compliance Evaluation Inspection

Eval Date: 01-29-2014

Violations Found: No

Eval Type: Routine done by local agency

Eval Notes: Inspector: Tank HT203 Inspection ID:4968781
Eval Division: San Diego County Department of Env Health

Eval Program: HW
Eval Source: CERS

Eval General Type: Compliance Evaluation Inspection

Eval Date: 07-18-2018

Violations Found: No

Eval Type: Routine done by local agency

Eval Notes: Inspector: Fernandez Juan Inspection ID:5937711
Eval Division: San Diego County Department of Env Health

Eval Program: HMRRP Eval Source: CERS

Eval General Type: Compliance Evaluation Inspection

Eval Date: 01-14-2016

Violations Found: No

Eval Type: Routine done by local agency

Eval Notes: Inspector: Beacon Ellen Inspection ID:5238286
Eval Division: San Diego County Department of Env Health

Eval Program: UST Eval Source: CERS

Direction Distance

EDR ID Number Elevation Site Database(s) **EPA ID Number**

TLC ARCO (Continued) S100225280

Eval General Type: Compliance Evaluation Inspection

01-15-2015 Eval Date:

Violations Found: No

Routine done by local agency Eval Type:

Eval Notes: Inspector: Fernandez Juan Inspection ID:5126717 San Diego County Department of Env Health **Eval Division:**

HMRRP Eval Program: Eval Source: **CERS**

Eval General Type: Compliance Evaluation Inspection

01-15-2015 Eval Date:

Violations Found: No

Eval Type: Routine done by local agency

Eval Notes: Inspector: Fernandez Juan Inspection ID:5126717 **Eval Division:** San Diego County Department of Env Health

Eval Program: HW Eval Source: **CERS**

Eval General Type: Compliance Evaluation Inspection

Eval Date: 01-29-2014

Violations Found: Yes

Eval Type: Routine done by local agency

Inspector: Tank HT203 Inspection ID:4968781 **Eval Notes: Eval Division:** San Diego County Department of Env Health

Eval Program: UST **Eval Source: CERS**

Eval General Type: Compliance Evaluation Inspection

Eval Date: 07-25-2019

Violations Found: No

Eval Type: Routine done by local agency

Eval Notes: Inspector: Fernandez Juan Inspection ID:6191600 **Eval Division:** San Diego County Department of Env Health

Eval Program: **HMRRP CERS Eval Source:**

Eval General Type: Compliance Evaluation Inspection

Eval Date: 07-25-2019

Violations Found: No

Eval Type: Routine done by local agency

Eval Notes: Inspector: Fernandez Juan Inspection ID:6191600 **Eval Division:** San Diego County Department of Env Health

Eval Program: HW **Eval Source: CERS**

Eval General Type: Compliance Evaluation Inspection

Eval Date: 08-01-2017

Violations Found:

Eval Type: Routine done by local agency

Inspector: Kiener Michael Inspection ID:5771380 **Eval Notes: Eval Division:** San Diego County Department of Env Health

Eval Program: **CERS** Eval Source:

Eval General Type: Compliance Evaluation Inspection

07-18-2018 Eval Date: Violations Found: Yes

Direction Distance

Elevation Site Database(s) EPA ID Number

TLC ARCO (Continued) S100225280

Eval Type: Routine done by local agency

Eval Notes: Inspector: Fernandez Juan Inspection ID:5937711
Eval Division: San Diego County Department of Env Health

Eval Program: UST Eval Source: CERS

Eval General Type: Compliance Evaluation Inspection

Eval Date: 07-25-2019 Violations Found: Yes

Eval Type: Routine done by local agency

Eval Notes: Inspector: Fernandez Juan Inspection ID:6191600
Eval Division: San Diego County Department of Env Health

Eval Program: UST Eval Source: CERS

Eval General Type: Compliance Evaluation Inspection

Eval Date: 08-01-2017 Violations Found: Yes

Eval Type: Routine done by local agency

Eval Notes: Inspector: Kiener Michael Inspection ID:5771380
Eval Division: San Diego County Department of Env Health

Eval Program: HMRRP Eval Source: CERS

Enforcement Action:

Site ID: 146432

 Site Name:
 Ramona Petroleum

 Site Address:
 1015 MAIN ST

 Site City:
 RAMONA

 Site Zip:
 92065

 Enf Action Date:
 03-26-2013

Enf Action Type: AEO - Unified Program

Enf Action Description: Administrative Enforcement Order Based on the Unified Program Statute

Enf Action Notes: Not reported

Enf Action Division: San Diego County Department of Env Health

Enf Action Program: UNSPEC Enf Action Source: CERS

Coordinates:

Site ID: 146432

Facility Name: Ramona Petroleum

Env Int Type Code: HWG
Program ID: 10375153
Coord Name: Not reported

Ref Point Type Desc: Center of a facility or station.

Latitude: 33.042170 Longitude: -116.869030

Affiliation:

Affiliation Type Desc: CUPA District

Entity Name: San Diego County Env Health

Entity Title: Not reported
Affiliation Address: PO Box 129261
Affiliation City: San Diego
Affiliation State: CA

Affiliation Country: Not reported

Distance

Elevation Site Database(s) EPA ID Number

TLC ARCO (Continued) S100225280

Affiliation Zip: 92112-9261
Affiliation Phone: (858) 505-6880

Affiliation Type Desc: Environmental Contact Entity Name: Rely Environmental

Entity Title: Not reported

Affiliation Address: 3276 Rosecrans Street, Suite 201

Affiliation City: San Diego
Affiliation State: CA

Affiliation Country: Not reported
Affiliation Zip: 92110
Affiliation Phone: Not reported

Affiliation Type Desc: UST Permit Applicant Entity Name: T. CARUTHERS CORP.

Entity Title: OWNER
Affiliation Address: Not reported
Affiliation City: Not reported
Affiliation State: Not reported
Affiliation Country: Not reported
Affiliation Zip: Not reported
Affiliation Phone: (619) 733-5673

Affiliation Type Desc: Facility Mailing Address

Entity Name: Mailing Address
Entity Title: Not reported
Affiliation Address: 1015 Main Street

Affiliation City: Ramona
Affiliation State: CA

Affiliation Country: Not reported
Affiliation Zip: 92065-2120
Affiliation Phone: Not reported

Affiliation Type Desc: Legal Owner

Entity Name: Ramona Petroleum, LLC

Entity Title: Not reported
Affiliation Address: 1015 Main Street

Affiliation City: Ramona Affiliation State: CA

Affiliation Country: United States
Affiliation Zip: 92065-2120
Affiliation Phone: (760) 789-7328

Affiliation Type Desc: UST Tank Operator Entity Name: Ramona Petroleum, LLC

Entity Title: Not reported
Affiliation Address: 1015 Main Street

Affiliation City: Ramona
Affiliation State: ca

Affiliation Country: United States
Affiliation Zip: 92065
Affiliation Phone: (619) 733-5673

Affiliation Type Desc: Operator

Entity Name: Ramona Petroleum, LLC

Entity Title: Not reported Affiliation Address: Not reported

Direction Distance Elevation

evation Site Database(s) EPA ID Number

TLC ARCO (Continued) S100225280

Affiliation City: Not reported
Affiliation State: Not reported
Affiliation Country: Not reported
Affiliation Zip: Not reported
Affiliation Phone: (760) 789-7328

Parent Corporation Affiliation Type Desc: Entity Name: Ramona Petroleum Entity Title: Not reported Affiliation Address: Not reported Affiliation City: Not reported Affiliation State: Not reported Affiliation Country: Not reported Affiliation Zip: Not reported Affiliation Phone: Not reported

Affiliation Type Desc: UST Tank Owner
Entity Name: Ramona Petroleum, LLC

Entity Title: Not reported
Affiliation Address: 1015 Main Street

Affiliation City: Ramona
Affiliation State: CA
Affiliation Country: United States
Affiliation Zip: 92065
Affiliation Phone: (619) 733-5673

Affiliation Type Desc: **Document Preparer Entity Name:** Gloria Jimenez **Entity Title:** Not reported Affiliation Address: Not reported Affiliation City: Not reported Affiliation State: Not reported Affiliation Country: Not reported Affiliation Zip: Not reported Affiliation Phone: Not reported

Affiliation Type Desc: Identification Signer Entity Name: Gloria Jimenez Entity Title: CERS Administrator

Affiliation Address: Not reported
Affiliation City: Not reported
Affiliation State: Not reported
Affiliation Country: Not reported
Affiliation Zip: Not reported
Affiliation Phone: Not reported

Affiliation Type Desc: UST Property Owner Name Entity Name: Ramona Petroleum, LLC

Entity Title: Not reported
Affiliation Address: 1015 Main Street

Affiliation City: Ramona
Affiliation State: CA

Affiliation Country: United States
Affiliation Zip: 92065

Affiliation Phone: (619) 733-5673

Direction Distance

EDR ID Number Elevation Site Database(s) **EPA ID Number**

TLC ARCO (Continued) S100225280

HWTS:

TLC ARCO Name: 1015 MAIN ST Address: Address 2: Not reported City, State, Zip: RAMONA, CA 92065

EPA ID: CAL000390104 06/30/2014 Inactive Date: 10/09/2013 Create Date: Last Act Date: 01/27/2016 Mailing Name: Not reported

Mailing Address: 5360 JACKSON DR STE 116

Mailing Address 2: Not reported

Mailing City, State, Zip: LA MESA, CA 91942

TIMOTHY L CARUTHERS CORP Owner Name: Owner Address: 5360 JACKSON DR STE 116

Owner Address 2: Not reported

Owner City, State, Zip: LA MESA, CA 91942 Contact Name: TIMOTHY L CARUTHERS Contact Address: 5360 JACKSON DR STE 116

Contact Address 2: Not reported

LA MESA, CA 91942 City,State,Zip:

NAICS:

EPA ID: CAL000390104 Create Date: 2013-10-09 09:12:01

NAICS Code: 44719

NAICS Description: Other Gasoline Stations Issued EPA ID Date: 2013-10-09 09:12:01 Inactive Date: 2014-06-30 00:00:00

Facility Name: TLC ARCO Facility Address: 1015 MAIN ST Facility Address 2: Not reported Facility City: **RAMONA** Facility County: 37

Facility State: CA Facility Zip: 92065

PACIFIC BELL TELEPHONE CO DBA AT&T CALIF 97 LUST 1000250507 East **325 10TH STREET HIST UST** CAT080030570

1/4-1/2 RAMONA, CA 92065 RCRA NonGen / NLR 0.287 mi. **FINDS ECHO** 1513 ft. **HIST CORTESE**

Relative: **CERS** Higher

LUST: Actual: Name: 1429 ft.

CHEVRON #90-127 Address: 325 10TH ST N City,State,Zip: TAFT, CA 93268 Lead Agency: KERN COUNTY Case Type: **LUST Cleanup Site**

> Geo Track: http://geotracker.waterboards.ca.gov/profile_report.asp?global_id=T0602900358

Global Id: T0602900358 Latitude: 35.1500741 -119.4651615 Longitude:

Completed - Case Closed Status:

Status Date: 08/15/1990

Direction
Distance

Elevation Site Database(s) EPA ID Number

PACIFIC BELL TELEPHONE CO DBA AT&T CALIF (Continued)

1000250507

EDR ID Number

Case Worker: UNK
RB Case Number: 5T15000365
Local Agency: KERN COUNTY
File Location: Not reported
Local Case Number: 350027
Potential Media Affect: Soil
Potential Contaminants of Concern: Gasoline
Site History: Not reported

LUST:

Global Id: T0602900358

Contact Type: Regional Board Caseworker

Contact Name: JOHN WHITING

Organization Name: CENTRAL VALLEY RWQCB (REGION 5F)

Address: 1685 E STREET City: FRESNO

Email: john.whiting@waterboards.ca.gov

Phone Number: Not reported

Global Id: T0602900358

Contact Type: Local Agency Caseworker

Contact Name: X - UNK
Organization Name: KERN COUNTY
Address: Not reported
City: R5 UNKNOWN
Email: Not reported
Phone Number: Not reported

LUST:

 Global Id:
 T0602900358

 Action Type:
 Other

 Date:
 06/29/1989

 Action:
 Leak Discovery

 Global Id:
 T0602900358

 Action Type:
 Other

 Date:
 06/29/1989

 Action:
 Leak Reported

LUST:

Global Id: T0602900358

Status: Open - Case Begin Date

Status Date: 06/29/1989

Global Id: T0602900358

Status: Open - Site Assessment

Status Date: 06/29/1989

Global Id: T0602900358

Status: Open - Site Assessment

Status Date: 07/13/1989

Global Id: T0602900358
Status: Open - Remediation

Status Date: 02/13/1990

Global Id: T0602900358

Direction Distance

EDR ID Number Elevation Site Database(s) **EPA ID Number**

PACIFIC BELL TELEPHONE CO DBA AT&T CALIF (Continued)

1000250507

Status: Open - Remediation

06/06/1990 Status Date:

Global Id: T0602900358

Completed - Case Closed Status:

08/15/1990 Status Date:

LUST REG 5:

Name: CHEVRON #90-127 325 10TH ST N Address:

City: **TAFT** Region: 5

Case Closed Status: 5T15000365 Case Number: Soil only Case Type: Substance: **GASOLINE** Staff Initials: **JDW** Lead Agency: Local LUST Program: MTBE Code: N/A

HIST UST:

PACIFIC BELL (DB-150) Name:

Address: 325 10TH ST RAMONA, CA 92065 City,State,Zip:

File Number: Not reported URL: Not reported Region: STATE Facility ID: 00000057842 Facility Type: Other Other Type: SIC 4800 Contact Name: E.J.KOEHLER Telephone: 4155426758 Owner Name: PACIFIC BELL Owner Address: 370 THIRD STREET

Owner City, St, Zip: SAN FRANCISCO, CA 94107

Total Tanks: 0001

001 Tank Num: Container Num: 1 Year Installed: 1959 Tank Capacity: 00000550 Tank Used for: **PRODUCT** Type of Fuel: DIESEL Container Construction Thickness: Not reported Leak Detection: None

RCRA NonGen / NLR:

Date form received by agency: 1982-07-23 00:00:00.0

PACIFIC BELL TELEPHONE CO DBA AT&T CALIF Facility name:

Facility address: 325 10TH ST

RAMONA, CA 92065-0000

EPA ID: CAT080030570

Mailing address: 308 S. AKARD ST. 17TH FLOOR

DALLAS, TX 75202-0000

Direction Distance

Elevation Site Database(s) EPA ID Number

PACIFIC BELL TELEPHONE CO DBA AT&T CALIF (Continued)

1000250507

EDR ID Number

Contact: DERONICA LAMB

Contact address: 308 S. AKARD ST. 17TH FLOOR

DALLAS, TX 75202

Contact country: Not reported
Contact telephone: 214-741-0464
Contact email: DR1429@ATT.COM

EPA Region: 09

Classification: Non-Generator

Description: Handler: Non-Generators do not presently generate hazardous waste

Owner/Operator Summary:

Owner/operator name: THE PACIFIC TELEPHONE AND TELEGRAPH CO

Owner/operator address: NOT REQUIRED

NOT REQUIRED, ME 99999

Owner/operator country: Not reported Owner/operator telephone: 415-555-1212 Owner/operator email: Not reported Owner/operator fax: Not reported Owner/operator extension: Not reported Legal status: Private Owner Owner/Operator Type: Owner/Op start date: Not reported Owner/Op end date: Not reported

Owner/operator name: PACIFIC BELL

Owner/operator address: 308 S. AKARD ST. 17TH 17TH FLOOR

DALLAS, TX 75202

Owner/operator country: Not reported Owner/operator telephone: 214-741-0464 Owner/operator email: Not reported Owner/operator fax: Not reported Owner/operator extension: Not reported Legal status: Other Owner/Operator Type: Owner Owner/Op start date: Not reported Owner/Op end date: Not reported

Owner/operator name: DERONICA LAMB

Owner/operator address: 308 S. AKARD ST. 17TH FLOOR

DALLAS, TX 75202

Owner/operator country: Not reported Owner/operator telephone: 214-741-0464 Owner/operator email: Not reported Owner/operator fax: Not reported Owner/operator extension: Not reported Legal status: Other Owner/Operator Type: Operator Not reported Owner/Op start date: Owner/Op end date: Not reported

Handler Activities Summary:

U.S. importer of hazardous waste: No Mixed waste (haz. and radioactive): No Recycler of hazardous waste: Yes Transporter of hazardous waste: Yes Treater, storer or disposer of HW: Yes

Direction Distance

Elevation Site Database(s) EPA ID Number

PACIFIC BELL TELEPHONE CO DBA AT&T CALIF (Continued)

1000250507

EDR ID Number

Underground injection activity: No On-site burner exemption: No Furnace exemption: Nο Used oil fuel burner: No Used oil processor: No User oil refiner: No Used oil fuel marketer to burner: No Used oil Specification marketer: Nο Used oil transfer facility: No Used oil transporter: No

Historical Generators:

Date form received by agency: 1981-02-23 00:00:00.0
Site name: PACIFIC BELL
Classification: Large Quantity Generator

Violation Status: No violations found

FINDS:

Registry ID: 110055877779

Facility URL: http://ofmpub.epa.gov/enviro/fii_query_detail.disp_program_facility?p_

registry_id=110055877779

Environmental Interest/Information System:

STATE MASTER

Registry ID: 110002955954

Facility URL: http://ofmpub.epa.gov/enviro/fii_query_detail.disp_program_facility?p_

registry_id=110002955954

Environmental Interest/Information System:

California Hazardous Waste Tracking System - Datamart (HWTS-DATAMART) provides California with information on hazardous waste shipments for generators, transporters, and treatment, storage, and disposal

facilities

RCRAInfo is a national information system that supports the Resource Conservation and Recovery Act (RCRA) program through the tracking of

events and activities related to facilities that generate, transport,

and treat, store, or dispose of hazardous waste. RCRAInfo allows RCRA

program staff to track the notification, permit, compliance, and

corrective action activities required under RCRA.

<u>Click this hyperlink</u> while viewing on your computer to access additional FINDS: detail in the EDR Site Report.

ECHO:

Envid: 1000250507 Registry ID: 110002955954

DFR URL: http://echo.epa.gov/detailed-facility-report?fid=110002955954

Name: PACIFIC BELL TELEPHONE CO DBA AT&T CALIF

Address: 325 10TH STREET City,State,Zip: RAMONA, CA 92065

HIST CORTESE:

edr_fname: CHEVRON #90-127

edr_fadd1: 325 10TH
City,State,Zip: TAFT, CA
Region: CORTESE
Facility County Code: 15

Direction Distance

Elevation Site Database(s) **EPA ID Number**

PACIFIC BELL TELEPHONE CO DBA AT&T CALIF (Continued)

1000250507

EDR ID Number

Reg By: **LTNKA** 5T15000365 Reg Id:

CERS:

Name: CHEVRON #90-127 Address: 325 10TH ST N TAFT, CA 93268 City,State,Zip: 237376 Site ID: CERS ID: T0602900358

CERS Description: Leaking Underground Storage Tank Cleanup Site

Affiliation:

Local Agency Caseworker Affiliation Type Desc: X - UNK - KERN COUNTY Entity Name:

Entity Title: Not reported Affiliation Address: Not reported R5 UNKNOWN Affiliation City:

Affiliation State: CA

Affiliation Country: Not reported Not reported Affiliation Zip: Affiliation Phone: Not reported

Affiliation Type Desc: Regional Board Caseworker

Entity Name: JOHN WHITING - CENTRAL VALLEY RWQCB (REGION 5F)

Entity Title: Not reported 1685 É STREET Affiliation Address: Affiliation City: **FRESNO** Affiliation State: CA

Affiliation Country: Not reported Affiliation Zip: Not reported Affiliation Phone: Not reported

STAR AUTO SERVICE

East 902 MAIN ST 1/4-1/2 RAMONA, CA 92065

0.342 mi.

W98

1808 ft.

Site 1 of 2 in cluster W

Relative: Higher

LUST REG 9: Actual: Region: 1430 ft.

Status: Preliminary site assessment workplan submitted

9UT3728 Case Number: H12343-001 Local Case: **Unleaded Gasoline** Substance:

Qty Leaked: n

Abate Method: Not reported Local Agency: San Diego Tank Closure How Found: How Stopped: Close Tank Source: Tank Cause: Unknown Local Agency Lead Agency: Case Type: Soil only Date Found: 08/31/1998 Date Stopped: 08/31/1998

LUST

CERS

HWTS

SAN DIEGO CO. SAM

San Diego Co. HMMD **SWEEPS UST**

SAN DIEGO CO LOP

S102270583

N/A

MAP FINDINGS Map ID Direction

Distance

EDR ID Number Elevation Site Database(s) **EPA ID Number**

STAR AUTO SERVICE (Continued)

S102270583

Confirm Date: 09/24/1998 Submit Workplan: 10/6/98 Prelim Assess: 11

Desc Pollution: Not reported

Remed Plan: / /

Remed Action: Not reported Not reported Began Monitor: Release Date: 08/31/1998 Enforce Date: Not reported Closed Date: Not reported Enforce Type: Not reported Pilot Program: LOP Basin Number: 905.41 GW Depth: Not reported MUNBU Beneficial Use: NPDES Number: Not reported Priority: Not reported

File Dispn: Administratively opened on database, however no file physically exists

Interim Remedial Actions: Not reported Cleanup and Abatement order Number: Not reported Waste Discharge Requirement Number: Not reported

SAN DIEGO CO. SAM:

AUTO & TIRE CENTER Name:

Address: 902 MAIN ST

City,State,Zip: RAMONA, CA 920651934

H12343-001 Case Number:

DEH Site Assessment & Mitigation Agency:

Funding: LOP - State Fund

Facility Type: Drinking Water Aquifer Impacted Facility Status: Remedial Action (Clean-Up)

Date: 5/24/2005 Date Began: 8/31/1998

HMMD SAN DIEGO:

Name: **AUTO & TIRE CENTER**

Address: 902 MAIN ST RAMONA, CA 92065 City, State, Zip:

Permit Number: 112343 Business Type: Not reported EPA Id Number: CAL000137820 APN: 281-281-20-00

03/29/1999 Last HMMD Inspection: Facility Telephone: 619-789-1921 Permit Status: **INAC**

Permit Expiration: Not reported Date Last Updated: 11/02/2012 Facility Owner: OTIS AUCLAIR Facility Mailing Address: 902 MAIN ST Facility Mailing City: RAMONA Facility Mailing State: Facility Mailing Zip: 92065-

UST Owner: LINNIE B. CORBETT TRUST

Handle Regulated Hazmat: Not reported Own Or Operate UST: Not reported Subject To APSA: Not reported

Direction Distance

EDR ID Number Elevation Site Database(s) **EPA ID Number**

STAR AUTO SERVICE (Continued)

S102270583

Generate Haz Waste:

Not reported Treat Haz Waste: Generate Medical Waste: Not reported

UST:

UNDERGROUND TANK 112343 T001 **UST Name:**

2012-11-02 14:17:38 Last Update:

Permit Number: 112343 SINGLE WALL Tank Type: Additional Id: 1 UNLEADED

Capacity Gallons: 4000

UST Contents: REGULAR UNLEADED Other Content Info: **REGULAR UNLEADED**

Reg Status: **REMOVED**

Remove Close Date: 1998-08-14 00:00:00 Year Installed: Not reported SINGLE WALL Pipe Type: SUCTION Delivery System:

Monitor Code:

SW TANK SW SUCTION PIPE W/DAILY RECONCILIATION OR WEEKLY GAUGING: **UST Monitor Method:**

TANK TEST ANNUAL (EXEMPT IF UST < 551 GAL), PIPE TEST TRIENNIALLY

UNDERGROUND TANK 112343 T002 **UST Name:**

Last Update: 2012-11-02 14:17:38

Permit Number: 112343 SINGLE WALL Tank Type:

Additional Id: R2 REGULAR LEADED

Capacity Gallons: 4000

UST Contents: REGULAR UNLEADED Other Content Info: **REGULAR UNLEADED**

Reg Status: **REMOVED**

Remove Close Date: 1998-08-14 00:00:00 Year Installed: Not reported SINGLE WALL Pipe Type: Delivery System: SUCTION

Monitor Code:

SW TANK SW SUCTION PIPE W/DAILY RECONCILIATION OR WEEKLY GAUGING: **UST Monitor Method:**

TANK TEST ANNUAL (EXEMPT IF UST < 551 GAL), PIPE TEST TRIENNIALLY

UST Name: UNDERGROUND TANK 112343 T003

Last Update: 2012-11-02 14:17:38

Permit Number: 112343 Tank Type: SINGLE WALL

Additional Id: R3 REGULAR LEADED

Capacity Gallons: 4000

UST Contents: REGULAR UNLEADED Other Content Info: **REGULAR UNLEADED**

Reg Status: **REMOVED**

Remove Close Date: 1998-08-14 00:00:00 Year Installed: Not reported SINGLE WALL Pipe Type: Delivery System: SUCTION

Monitor Code:

SW TANK SW SUCTION PIPE W/DAILY RECONCILIATION OR WEEKLY GAUGING: **UST Monitor Method:**

TANK TEST ANNUAL (EXEMPT IF UST < 551 GAL), PIPE TEST TRIENNIALLY

UNDERGROUND TANK 112343 T004 **UST Name:**

Last Update: 2012-11-02 14:17:38

Direction Distance

Elevation Site Database(s) EPA ID Number

STAR AUTO SERVICE (Continued)

S102270583

EDR ID Number

Permit Number: 112343
Tank Type: SINGLE WALL
Additional Id: U4 UNLEADED

Capacity Gallons: 6000

UST Contents: REGULAR UNLEADED Other Content Info: REGULAR UNLEADED

Reg Status: REMOVED
Remove Close Date: 1998-08-14 00:00:00
Year Installed: Not reported
Pipe Type: SINGLE WALL
Delivery System: SUCTION

Monitor Code: 06

UST Monitor Method: SW TANK SW SUCTION PIPE W/DAILY RECONCILIATION OR WEEKLY GAUGING:

TANK TEST ANNUAL (EXEMPT IF UST < 551 GAL), PIPE TEST TRIENNIALLY

UST Name: UNDERGROUND TANK 112343 T005

Last Update: 2012-11-02 14:17:38

Permit Number: 112343
Tank Type: SINGLE WALL
Additional Id: K5 KEROSENE

Capacity Gallons: 550

UST Contents: Not reported
Other Content Info: KEROSENE
Reg Status: REMOVED

Remove Close Date: 1998-08-14 00:00:00
Year Installed: Not reported
Pipe Type: Not reported
Delivery System: GRAVITY

Monitor Code: 22

UST Monitor Method: SW TANK (< 551 GALLONS) SW GRAVITY PIPE USING WEEKLY GAUGING:

NON-EXEMPT PIPING TEST BIENNIALLY

UST Name: UNDERGROUND TANK 112343 T006

Last Update: 2012-11-02 14:17:38

Permit Number: 112343
Tank Type: SINGLE WALL
Additional Id: WO6 WASTE OIL

Capacity Gallons: 500

UST Contents: Not reported
Other Content Info: WASTE OIL
Reg Status: REMOVED
Remove Close Date: 1998-08-14 00:00:00

Year Installed: Not reported
Pipe Type: Not reported
Delivery System: GRAVITY

Monitor Code: 22

UST Monitor Method: SW TANK (< 551 GALLONS) SW GRAVITY PIPE USING WEEKLY GAUGING:

NON-EXEMPT PIPING TEST BIENNIALLY

SWEEPS UST:

Name: STAR AUTO SERVICE

Address: 902 MAIN ST
City: RAMONA
Status: Active
Comp Number: 12343
Number: 9

Direction Distance

Elevation Site Database(s) EPA ID Number

STAR AUTO SERVICE (Continued)

Board Of Equalization: 44-022551
Referral Date: Not reported
Action Date: 06-26-92
Created Date: 02-29-88
Owner Tank Id: Not reported

SWRCB Tank ld: 37-000-012343-000001

Tank Status: A
Capacity: 4000
Active Date: Not reported
Tank Use: M.V. FUEL

STG: P

Content: REG UNLEADED

Number Of Tanks: 6

Name: STAR AUTO SERVICE

Address: 902 MAIN ST
City: RAMONA
Status: Active
Comp Number: 12343
Number: 9

Board Of Equalization: 44-022551
Referral Date: Not reported
Action Date: 06-26-92
Created Date: 02-29-88
Owner Tank Id: Not reported

SWRCB Tank Id: 37-000-012343-000002

Tank Status: A
Capacity: 4000
Active Date: Not reported
Tank Use: M.V. FUEL
STG: P

Content: LEADED
Number Of Tanks: Not reported

Name: STAR AUTO SERVICE

 Address:
 902 MAIN ST

 City:
 RAMONA

 Status:
 Active

 Comp Number:
 12343

 Number:
 9

Board Of Equalization: 44-022551
Referral Date: Not reported
Action Date: 06-26-92
Created Date: 02-29-88
Owner Tank Id: Not reported

SWRCB Tank Id: 37-000-012343-000003

Tank Status: A
Capacity: 4000
Active Date: Not reported
Tank Use: M.V. FUEL
STG: P
Content: LEADED
Number Of Tanks: Not reported

Name: STAR AUTO SERVICE

Address: 902 MAIN ST City: RAMONA

S102270583

Direction
Distance

Elevation Site Database(s) EPA ID Number

STAR AUTO SERVICE (Continued)

Status: Active
Comp Number: 12343
Number: 9

Number: 9
Board Of Equalization: 44-022551
Referral Date: Not reported
Action Date: 06-26-92
Created Date: 02-29-88
Owner Tank Id: Not reported

SWRCB Tank Id: 37-000-012343-000004

Tank Status: A
Capacity: 6000
Active Date: Not reported
Tank Use: M.V. FUEL

STG: P

Content: REG UNLEADED Number Of Tanks: Not reported

Name: STAR AUTO SERVICE

Address: 902 MAIN ST
City: RAMONA
Status: Active
Comp Number: 12343
Number: 9
Board Of Equalization: 44-022551

Board Of Equalization: 44-022551
Referral Date: Not reported
Action Date: 06-26-92
Created Date: 02-29-88
Owner Tank Id: Not reported

SWRCB Tank ld: 37-000-012343-000005

Tank Status: A
Capacity: 550
Active Date: Not reported
Tank Use: CHEMICAL

STG: P

Content: Not reported Number Of Tanks: Not reported

Name: STAR AUTO SERVICE

Address: 902 MAIN ST
City: RAMONA
Status: Active
Comp Number: 12343
Number: 9

Board Of Equalization: 44-022551
Referral Date: Not reported
Action Date: 06-26-92
Created Date: 02-29-88
Owner Tank Id: Not reported

SWRCB Tank ld: 37-000-012343-000006

Tank Status: A Capacity: 280

Active Date: Not reported Tank Use: PETROLEUM

STG: W

Content: Not reported Number Of Tanks: Not reported

S102270583

Direction Distance

Elevation Site Database(s) EPA ID Number

STAR AUTO SERVICE (Continued)

S102270583

EDR ID Number

SAN DIEGO CO LOP:

Name: AUTO & TIRE CENTER

 Address:
 902 MAIN ST

 City, State, Zip:
 RAMONA, CA 92065

 Record ID:
 DEH1998-LSAM-H12343-001

Record Status: Completed
Opened Date: 08/31/1998
Parcel Number: 281-281-20-00

Case Type: LOP - Local Oversight Program Historical Name: AUTO & TIRE CENTER

SWRCB Global ID: T0607302495
Funding: S - LOP State Fund
Lead Agency: RWQCB

Lead Agency Date: 07/01/2013
Census Tract: 208.09
Community: Ramona

Jurisdiction: UNINCORPORATED

Watershed Basin Number: 905.41

Water Purveyor: RAMONA MUNI WATER IMP DIST A Fire Agency: RAMONA MUNI WATER DIST

Latitude: 33.0425288
Longitude: -116.8669535
X MapCoord: 6372551.29139285
Y MapCoord: 1959639.05116513

CERS:

Name: AUTO & TIRE CENTER

Address: 902 MAIN ST

City, State, Zip: RAMONA, CA 920651934

 Site ID:
 232121

 CERS ID:
 T0607302495

CERS Description: Leaking Underground Storage Tank Cleanup Site

HWTS:

Name: STAR AUTO SERVICE

Address: 902 MAIN ST Address 2: Not reported

City,State,Zip: RAMONA, CA 920650000

 EPA ID:
 CAL000074401

 Inactive Date:
 06/30/1995

 Create Date:
 03/24/1992

 Last Act Date:
 07/10/2001

 Mailing Name:
 Not reported

 Mailing Address:
 902 MAIN ST

 Mailing Address 2:
 Not reported

Mailing City,State,Zip: RAMONA, CA 920650000
Owner Name: LINNIE B CORBETT TRUST

Owner Address:

Owner Address 2: Not reported Owner City, State, Zip: --, 99 --

Contact Name: DEACT NON-DELIV. PER 95 FEES -

Contact Address: P.H.
Contact Address 2: Not reported
City,State,Zip: --, 99 --

Direction Distance

Elevation Site Database(s) EPA ID Number

W99 DR. DAVE'S AUTO CARE LUST S102864341

East 902 MAIN ST San Diego Co. HMMD N/A

1/4-1/2 RAMONA, CA 92065 HIST UST 0.342 mi. HIST CORTESE

1808 ft. Site 2 of 2 in cluster W

Relative: LUST:
Higher Name: AUTO & TIRE CENTER

 Actual:
 Address:
 902 MAIN ST

 1430 ft.
 City,State,Zip:
 RAMONA, CA 920651934

Lead Agency: SAN DIEGO RWQCB (REGION 9)

Case Type: LUST Cleanup Site

Geo Track: http://geotracker.waterboards.ca.gov/profile_report.asp?global_id=T0607302495

Global Id: T060⁷302495

Latitude: 33.0426071806186

Longitude: -116.867072467494

Status: Completed - Case Closed

Status Date: 11/21/2014
Case Worker: Not reported
RB Case Number: 9UT3728
Local Agency: Not reported
File Location: Local Agency
Local Case Number: Not reported

Potential Media Affect: Aquifer used for drinking water supply

Potential Contaminants of Concern: Gasoline

Site History: Six underground storage tanks were removed on August 14, 1998. Soil

sampling indicated there was a release of total petroleum

hydrocarbons in both the gasoline and diesel ranges. Additionally, total recoverable petroleum hydrocarbons were observed near the former waste oil tank. A groundwater investigation determined that groundwater was impacted with gasoline, diesel, and oxygenates. Various investigations were conducted over the years to determine the extent of contamination at the site. The groundwater plume has migrated off site towards the Arco located at Main Street and Pine. Both Arco and Ramona Auto and Tire have been directed to conduct joint ground water sampling to delineate the groundwater plume. A Corrective Action Plan was submitted on January 24, 2007,

recommending remediation through natural attenuation. This remedial option was not approved, as the groundwater plume was not adequately

delineated to evaluate this method.

LUST:

 Global Id:
 T0607302495

 Action Type:
 ENFORCEMENT

 Date:
 07/17/2013

Action: Notification - Public Notice of Case Closure

Global Id: T0607302495
Action Type: ENFORCEMENT
Date: 05/12/2012

Action: Technical Correspondence / Assistance / Other

 Global Id:
 T0607302495

 Action Type:
 Other

 Date:
 08/31/1998

 Action:
 Leak Reported

Global Id: T0607302495
Action Type: ENFORCEMENT
Date: 09/29/2010

Direction Distance

Elevation Site Database(s) EPA ID Number

DR. DAVE'S AUTO CARE (Continued)

S102864341

EDR ID Number

Action: Technical Correspondence / Assistance / Other

Global Id: T0607302495
Action Type: ENFORCEMENT
Date: 12/09/2008

Action: Technical Correspondence / Assistance / Other

 Global Id:
 T0607302495

 Action Type:
 ENFORCEMENT

 Date:
 05/26/2009

Action: Technical Correspondence / Assistance / Other

 Global Id:
 T0607302495

 Action Type:
 ENFORCEMENT

 Date:
 07/01/2013

Action: Referral to Regional Board

 Global Id:
 T0607302495

 Action Type:
 ENFORCEMENT

 Date:
 07/17/2013

Action: Notification - Fee Title Owners Notice

 Global Id:
 T0607302495

 Action Type:
 ENFORCEMENT

 Date:
 03/30/2009

Action: Technical Correspondence / Assistance / Other

 Global Id:
 T0607302495

 Action Type:
 ENFORCEMENT

 Date:
 08/06/2009

Action: Technical Correspondence / Assistance / Other

Global Id: T0607302495
Action Type: ENFORCEMENT
Date: 11/21/2014

Action: Closure/No Further Action Letter

 Global Id:
 T0607302495

 Action Type:
 ENFORCEMENT

 Date:
 01/27/2014

Action: Technical Correspondence / Assistance / Other

Global Id: T0607302495
Action Type: ENFORCEMENT
Date: 03/24/2011

Action: Clean Up Fund - Case Closure Review Summary Report (RSR)

 Global Id:
 T0607302495

 Action Type:
 RESPONSE

 Date:
 07/09/2009

Action: Monitoring Report - Quarterly

 Global Id:
 T0607302495

 Action Type:
 RESPONSE

 Date:
 01/11/2010

Action: Site Assessment Report

Direction Distance

Elevation Site Database(s) EPA ID Number

DR. DAVE'S AUTO CARE (Continued)

S102864341

EDR ID Number

 Global Id:
 T0607302495

 Action Type:
 RESPONSE

 Date:
 05/16/2014

 Action:
 Correspondence

Global Id: T0607302495
Action Type: RESPONSE
Date: 10/24/2014

Action: Other Report / Document

 Global Id:
 T0607302495

 Action Type:
 ENFORCEMENT

 Date:
 06/06/2011

Action: Technical Correspondence / Assistance / Other

 Global Id:
 T0607302495

 Action Type:
 Other

 Date:
 08/31/1998

 Action:
 Leak Began

 Global Id:
 T0607302495

 Action Type:
 Other

 Date:
 08/31/1998

 Action:
 Leak Discovery

Global Id: T0607302495
Action Type: RESPONSE
Date: 02/22/2011

Action: Monitoring Report - Quarterly

 Global Id:
 T0607302495

 Action Type:
 RESPONSE

 Date:
 07/27/2011

Action: Monitoring Report - Semi-Annually

 Global Id:
 T0607302495

 Action Type:
 RESPONSE

 Date:
 11/09/2011

Action: CAP/RAP - Other Report - Regulator Responded

 Global Id:
 T0607302495

 Action Type:
 ENFORCEMENT

 Date:
 01/25/2012

Action: Technical Correspondence / Assistance / Other

 Global Id:
 T0607302495

 Action Type:
 Other

 Date:
 08/31/1998

 Action:
 Leak Stopped

 Global Id:
 T0607302495

 Action Type:
 RESPONSE

 Date:
 03/06/2012

 Action:
 Correspondence

Global Id: T0607302495
Action Type: ENFORCEMENT

Direction Distance

Elevation Site Database(s) EPA ID Number

DR. DAVE'S AUTO CARE (Continued)

S102864341

EDR ID Number

Date: 10/06/1998

Action: Notice of Responsibility

LUST:

Global Id: T0607302495

Status: Open - Case Begin Date

Status Date: 08/31/1998

Global Id: T0607302495
Status: Open - Remediation

Status Date: 02/07/2007

Global Id: T0607302495

Status: Open - Eligible for Closure

Status Date: 08/15/2013

Global Id: T0607302495

Status: Completed - Case Closed

Status Date: 11/21/2014

HMMD SAN DIEGO:

Name: DR. DAVE'S AUTO CARE

Address: 902 MAIN ST

City, State, Zip: RAMONA, CA 92065

Permit Number: 135074 Business Type: 6HK26

 EPA Id Number:
 CAL000255540

 APN:
 281-281-20-00

 Last HMMD Inspection:
 02/01/2011

 Facility Telephone:
 760-787-9102

 Permit Status:
 OPEN

 Permit Expiration:
 02/28/2013

 Date Last Updated:
 11/02/2012

Facility Owner:

Pacility Mailing Address:

Pacility Mailing City:

Pacility Mailing City:

Pacility Mailing State:

Pacility Mailing State:

Pacility Mailing Zip:

Pacility Mailing Xiv.

Pacility Mailing Zip:

Pacility Mailing Z

Facility Mailing Zip: 92065-UST Owner: Not reported Handle Regulated Hazmat: Not reported Own Or Operate UST: Not reported Subject To APSA: Not reported

Generate Haz Waste: Y

Treat Haz Waste: Not reported Generate Medical Waste: Not reported

Inventory Active Permits (not SQG Medical):

Permit Number: 135074
Update Date: 11/02/2012
Case Number: Not reported

Name: WASTE 213 HYDROCARBON SOLVENTS

Other Information:

Material Waste:

Hazardous Categories 1:

Hazardous Categories 2:

Not reported

Not reported

Direction Distance

Elevation Site Database(s) EPA ID Number

DR. DAVE'S AUTO CARE (Continued)

S102864341

EDR ID Number

Permit Number: 135074 Update Date: 11/02/2012 Case Number: Not reported

Name: WASTE 221 WASTE OIL & MIXED OIL

Other Information:

Material Waste:

Hazardous Categories 1:

Hazardous Categories 2:

Not reported

Not reported

Permit Number: 135074
Update Date: 11/02/2012
Case Number: Not reported

Name: WASTE 342 ORGANIC LIQUIDS W/METALS

Other Information: WASTE ANTIFREEZE

Material Waste: Waste
Hazardous Categories 1: Not reported
Hazardous Categories 2: Not reported

Permit Number: 135074 Update Date: 11/02/2012 Case Number: Not reported

Name: WASTE 444 USED BATTERIES

Other Information: INTERSTATE
Material Waste: Waste
Hazardous Categories 1: Not reported
Hazardous Categories 2: Not reported

Permit Number: 135074 Update Date: 11/02/2012 Case Number: Not reported

Name: WASTE 888 USED OIL FILTERS

Other Information: VORTEX
Material Waste: Waste
Hazardous Categories 1: Not reported
Hazardous Categories 2: Not reported

Violations Active Permits:

Permit Number: 135074 Update Date: 11/02/2012 Inspection Date: 02/01/2011 Violation Code: 6HV0135

Violation: MANIFESTS/RECEIPTS FOR 3 YEARS NOT ONSIT

Violation Citation: Hazardous waste manifests/receipts for 3 years are not maintained

onsite to document proper disposal of hazardous waste. CCR 66262.40(a)

& 25160.2(b)(3)

Activity: ACTIVE

 Permit Number:
 135074

 Update Date:
 11/02/2012

 Inspection Date:
 02/01/2011

 Violation Code:
 6HV0226

Violation: HW NOT ACCUMULATED IN TANK/CONTAINER

Violation Citation: Did not accumulate waste in container or tank. 66262.34 (d)(2)

Activity: ACTIVE

Permit Number: 135074 Update Date: 11/02/2012

Direction Distance

EDR ID Number Elevation Site Database(s) **EPA ID Number**

DR. DAVE'S AUTO CARE (Continued)

S102864341

Inspection Date: 04/18/2006 Violation Code: 6HV0131

UPF Permit NOT OBTAINED for HAZWASTE Violation:

Violation Citation: A Unified Program Facility permit has not been obtained for the

generation of hazardous waste. 68.905

Activity: **ACTIVE**

Permit Number: 135074 Update Date: 11/02/2012 Inspection Date: 04/18/2006 Violation Code: 6HV0135

MANIFESTS/RECEIPTS FOR 3 YEARS NOT ONSIT Violation:

Violation Citation: Hazardous waste manifests/receipts for 3 years are not maintained

onsite to document proper disposal of hazardous waste. CCR 66262.40(a)

& 25160.2(b)(3)

Activity: **ACTIVE**

Permit Number: 135074 Update Date: 11/02/2012 Inspection Date: 04/18/2006 Violation Code: 6HV0202

Violation: WASTE CONTAINER W/O LABELS

Violation Citation: Hazardous waste containers &/or tanks are missing labels, accumulation

date and/or are improperly labeled. CCR 66262.34(a)(2);

66262.34(a)(3) & 66262.34(f)

Activity: **ACTIVE**

Permit Number: 135074 Update Date: 11/02/2012 Inspection Date: 04/18/2006 Violation Code: 6HV0210

Violation: DID NOT CLEAN SPILL TO FLOOR

Violation Citation: Failure to clean up hazardous waste off of floor surface. 66262.10b

Activity: **ACTIVE**

Permit Number: 135074 Update Date: 11/02/2012 Inspection Date: 04/18/2006 Violation Code: 6HV0209

Violation: WASTE ONSITE >90/180/270 DAYS

Violation Citation: Hazardous waste is stored in excess of allowable time period (90 days)

without a State permit or written variance. CCR 25201(a) &

66262.34(a)&(c)

ACTIVE Activity:

135074 Permit Number: Update Date: 11/02/2012 Inspection Date: 04/18/2006 Violation Code: 6HV1002

HMBP NOT ESTABISHED/IMPLEMENTED. Violation:

Violation Citation: Hazardous materials handler has not established/implemented a business

plan. HSC 25503.5(a)

Activity: **ACTIVE**

Permit Number: 135074 Update Date: 11/02/2012 Inspection Date: 04/18/2006

Direction Distance

EDR ID Number Elevation Site Database(s) **EPA ID Number**

DR. DAVE'S AUTO CARE (Continued)

S102864341

Violation Code: 6HV0401

TRAINING RECORDS UNAVAILABLE Violation:

Violation Citation: Personnel training records are not maintained to document compliance

with requirements for current and former employees. CCR

66265.16(d)&(e)

ACTIVE Activity:

Permit Number: 135074 Update Date: 11/02/2012 Inspection Date: 03/21/2003 Violation Code: 6HV0131

UPF Permit NOT OBTAINED for HAZWASTE Violation:

Violation Citation: A Unified Program Facility permit has not been obtained for the

generation of hazardous waste. 68.905

Activity: **ACTIVE**

Permit Number: 135074 Update Date: 11/02/2012 Inspection Date: 03/21/2003 Violation Code: 6HV0210

DID NOT CLEAN SPILL TO FLOOR Violation:

Violation Citation: Failure to clean up hazardous waste off of floor surface. 66262.10b

ACTIVE Activity:

135074 Permit Number: Update Date: 11/02/2012 Inspection Date: 10/15/2004 Violation Code: 6HV0202

Violation: WASTE CONTAINER W/O LABELS

Hazardous waste containers &/or tanks are missing labels, accumulation Violation Citation:

date and/or are improperly labeled. CCR 66262.34(a)(2);

66262.34(a)(3) & 66262.34(f)

Activity: **ACTIVE**

Permit Number: 135074 11/02/2012 Update Date: Inspection Date: 10/15/2004 Violation Code: 6HV0201

WASTE CONTAINER NOT CLOSED Violation:

Violation Citation: Hazardous waste containers are not kept closed while in storage. CCR

66265.173(a)

ACTIVE Activity:

Permit Number: 135074 Update Date: 11/02/2012 Inspection Date: 10/15/2004 Violation Code: 6HV0135

MANIFESTS/RECEIPTS FOR 3 YEARS NOT ONSIT Violation:

Violation Citation: Hazardous waste manifests/receipts for 3 years are not maintained

onsite to document proper disposal of hazardous waste. CCR 66262.40(a)

& 25160.2(b)(3)

Activity: **ACTIVE**

Permit Number: 135074 **Update Date:** 11/02/2012 Inspection Date: 10/15/2004 Violation Code: 6HV0131

Direction Distance

EDR ID Number Elevation Site Database(s) **EPA ID Number**

DR. DAVE'S AUTO CARE (Continued)

S102864341

Violation: UPF Permit NOT OBTAINED for HAZWASTE

A Unified Program Facility permit has not been obtained for the Violation Citation:

generation of hazardous waste. 68.905

ACTIVE Activity:

135074 Permit Number: Update Date: 11/02/2012 Inspection Date: 10/15/2004 Violation Code: 6HV0406

CONT PLAN NOT PREPARED/ONSITE Violation:

Violation Citation: Owner/Operator has not prepared an Emergency Contingency Plan, or

maintained a copy on site, or submitted a copy to the HMMD. CCR

66265.51(a), 66265.53(a)&(b)

Activity: **ACTIVE**

Permit Number: 135074 11/02/2012 Update Date: Inspection Date: 04/01/2009 Violation Code: 6HV1013

HMBP NOT AVAILABLE FOR REVIEW Violation:

Violation Citation: Copy of HMBP not onsite for inspector's review. 25505(e)

Activity: **ACTIVE**

Permit Number: 135074 Update Date: 11/02/2012 Inspection Date: 04/01/2009 Violation Code: 6HV0225

Violation: ACCUMULATED HW>180 OR >270 DAYS

Violation Citation: Accumulated waste too long (>180 or 270 days). 66262.34(d), CFR

262.34(e)&(f), &/or 25201(a) [>90 days for AHW waste]

Activity: **ACTIVE**

Permit Number: 135074 **Update Date:** 11/02/2012 Inspection Date: 04/01/2009 Violation Code: 6HV0135

MANIFESTS/RECEIPTS FOR 3 YEARS NOT ONSIT Violation:

Violation Citation: Hazardous waste manifests/receipts for 3 years are not maintained

onsite to document proper disposal of hazardous waste. CCR 66262.40(a)

& 25160.2(b)(3)

Activity: **ACTIVE**

Permit Number: 135074 11/02/2012 Update Date: Inspection Date: 06/19/2007 Violation Code: 6HV1016

Violation: ER RESPONSE PLAN NOT ADEQUATE

Violation Citation: Failure to have an adequate emergency response plan 25504 (b); 2731

Activity: **ACTIVE**

Permit Number: 135074 Update Date: 11/02/2012 Inspection Date: 06/19/2007 Violation Code: 6HV0131

Violation: UPF Permit NOT OBTAINED for HAZWASTE

A Unified Program Facility permit has not been obtained for the Violation Citation:

generation of hazardous waste. 68.905

Direction Distance

Elevation Site Database(s) EPA ID Number

DR. DAVE'S AUTO CARE (Continued)

S102864341

EDR ID Number

Activity: ACTIVE

 Permit Number:
 135074

 Update Date:
 11/02/2012

 Inspection Date:
 06/19/2007

 Violation Code:
 6HV0301

Violation: HAZWASTE:UNAUTHORIZED DISPOSAL

Violation Citation: Disposal or causing the disposal of hazardous waste to an unauthorized

point (ground, storm drain, sewer system, trash, or air). HSC

25189.5(a) or 25189(d)

Activity: ACTIVE

 Permit Number:
 135074

 Update Date:
 11/02/2012

 Inspection Date:
 06/19/2007

 Violation Code:
 6HV0227

Violation: HAZWASTE TANK/CONTAINER W/O LABEL/DATE

Violation Citation: Failed to properly label/date hazardous waste container &/or tank.

66262.34(f)

Activity: ACTIVE

Name: DR. DAVE'S AUTO CARE

Address: 902 MAIN ST City,State,Zip: RAMONA, CA 92065

City,State,Zip: RAMON Permit Number: 135074

Business Type: 6HK26 EPA Id Number: CAL000255540 APN: 281-281-20-00 Last HMMD Inspection: 02/01/2011 Facility Telephone: 760-787-9102 Permit Status: **OPEN** Permit Expiration: 02/28/2013 Date Last Updated: 11/02/2012

Facility Owner: DAVE GOLDSTONE Facility Mailing Address: 902 MAIN ST

Facility Mailing Address: 902 MAIN ST Facility Mailing City: RAMONA Facility Mailing State: CA Facility Mailing Zip: 92065-UST Owner: Not reported Handle Regulated Hazmat: Not reported Own Or Operate UST: Not reported Subject To APSA: Not reported

Generate Haz Waste: Y

Treat Haz Waste: Not reported Generate Medical Waste: Not reported

Inventory Active Permits (not SQG Medical):
Permit Number: 135074

Permit Number: 135074
Update Date: 11/02/2012
Case Number: Not reported

Name: WASTE 213 HYDROCARBON SOLVENTS

Other Information: Not reported Material Waste: Waste Hazardous Categories 1: Not reported Hazardous Categories 2: Not reported

Permit Number: 135074

Direction Distance

Elevation Site Database(s) EPA ID Number

DR. DAVE'S AUTO CARE (Continued)

S102864341

EDR ID Number

Update Date: 11/02/2012
Case Number: Not reported

Name: WASTE 221 WASTE OIL & MIXED OIL

Other Information:

Material Waste:

Hazardous Categories 1:

Hazardous Categories 2:

Not reported

Not reported

Permit Number: 135074 Update Date: 11/02/2012 Case Number: Not reported

Name: WASTE 342 ORGANIC LIQUIDS W/METALS

Other Information: WASTE ANTIFREEZE

Material Waste: Waste
Hazardous Categories 1: Not reported
Hazardous Categories 2: Not reported

Permit Number: 135074
Update Date: 11/02/2012
Case Number: Not reported

Name: WASTE 444 USED BATTERIES

Other Information: INTERSTATE Material Waste: Waste

Hazardous Categories 1: Not reported Not reported Not reported

Permit Number: 135074 Update Date: 11/02/2012 Case Number: Not reported

Name: WASTE 888 USED OIL FILTERS

Other Information: VORTEX
Material Waste: Waste
Hazardous Categories 1: Not reported
Hazardous Categories 2: Not reported

Violations Active Permits:

 Permit Number:
 135074

 Update Date:
 11/02/2012

 Inspection Date:
 02/01/2011

 Violation Code:
 6HV0135

Violation: MANIFESTS/RECEIPTS FOR 3 YEARS NOT ONSIT

Violation Citation: Hazardous waste manifests/receipts for 3 years are not maintained

onsite to document proper disposal of hazardous waste. CCR 66262.40(a)

& 25160.2(b)(3)

Activity: ACTIVE

 Permit Number:
 135074

 Update Date:
 11/02/2012

 Inspection Date:
 02/01/2011

 Violation Code:
 6HV0226

Violation: HW NOT ACCUMULATED IN TANK/CONTAINER

Violation Citation: Did not accumulate waste in container or tank. 66262.34 (d)(2)

Activity: ACTIVE

 Permit Number:
 135074

 Update Date:
 11/02/2012

 Inspection Date:
 04/18/2006

Direction Distance

Elevation Site Database(s) EPA ID Number

DR. DAVE'S AUTO CARE (Continued)

S102864341

EDR ID Number

Violation Code: 6HV0131

Violation: UPF Permit NOT OBTAINED for HAZWASTE

Violation Citation: A Unified Program Facility permit has not been obtained for the

generation of hazardous waste. 68.905

Activity: ACTIVE

 Permit Number:
 135074

 Update Date:
 11/02/2012

 Inspection Date:
 04/18/2006

 Violation Code:
 6HV0135

Violation: MANIFESTS/RECEIPTS FOR 3 YEARS NOT ONSIT

Violation Citation: Hazardous waste manifests/receipts for 3 years are not maintained

onsite to document proper disposal of hazardous waste. CCR 66262.40(a)

& 25160.2(b)(3)

Activity: ACTIVE

 Permit Number:
 135074

 Update Date:
 11/02/2012

 Inspection Date:
 04/18/2006

 Violation Code:
 6HV0202

Violation: WASTE CONTAINER W/O LABELS

Violation Citation: Hazardous waste containers &/or tanks are missing labels, accumulation

date and/or are improperly labeled. CCR 66262.34(a)(2);

66262.34(a)(3) & 66262.34(f)

Activity: ACTIVE

 Permit Number:
 135074

 Update Date:
 11/02/2012

 Inspection Date:
 04/18/2006

 Violation Code:
 6HV0210

Violation: DID NOT CLEAN SPILL TO FLOOR

Violation Citation: Failure to clean up hazardous waste off of floor surface. 66262.10b

Activity: ACTIVE

 Permit Number:
 135074

 Update Date:
 11/02/2012

 Inspection Date:
 04/18/2006

 Violation Code:
 6HV0209

Violation: WASTE ONSITE >90/180/270 DAYS

Violation Citation: Hazardous waste is stored in excess of allowable time period (90 days)

without a State permit or written variance. CCR 25201(a) &

66262.34(a)&(c)

Activity: ACTIVE

 Permit Number:
 135074

 Update Date:
 11/02/2012

 Inspection Date:
 04/18/2006

 Violation Code:
 6HV1002

Violation: HMBP NOT ESTABISHED/IMPLEMENTED.

Violation Citation: Hazardous materials handler has not established/implemented a business

plan. HSC 25503.5(a)

Activity: ACTIVE

 Permit Number:
 135074

 Update Date:
 11/02/2012

 Inspection Date:
 04/18/2006

 Violation Code:
 6HV0401

Direction Distance

EDR ID Number Elevation Site Database(s) **EPA ID Number**

DR. DAVE'S AUTO CARE (Continued)

S102864341

Violation: TRAINING RECORDS UNAVAILABLE

Violation Citation: Personnel training records are not maintained to document compliance

with requirements for current and former employees. CCR

66265.16(d)&(e)

Activity: **ACTIVE**

Permit Number: 135074 Update Date: 11/02/2012 Inspection Date: 03/21/2003 Violation Code: 6HV0131

UPF Permit NOT OBTAINED for HAZWASTE Violation:

A Unified Program Facility permit has not been obtained for the Violation Citation:

generation of hazardous waste. 68.905

Activity: **ACTIVE**

Permit Number: 135074 11/02/2012 Update Date: Inspection Date: 03/21/2003 Violation Code: 6HV0210

DID NOT CLEAN SPILL TO FLOOR Violation:

Violation Citation: Failure to clean up hazardous waste off of floor surface. 66262.10b

Activity: **ACTIVE**

Permit Number: 135074 Update Date: 11/02/2012 Inspection Date: 10/15/2004 Violation Code: 6HV0202

Violation: WASTE CONTAINER W/O LABELS

Violation Citation: Hazardous waste containers &/or tanks are missing labels, accumulation

date and/or are improperly labeled. CCR 66262.34(a)(2);

66262.34(a)(3) & 66262.34(f)

Activity: **ACTIVE**

Permit Number: 135074 Update Date: 11/02/2012 Inspection Date: 10/15/2004 Violation Code: 6HV0201

Violation: WASTE CONTAINER NOT CLOSED

Violation Citation: Hazardous waste containers are not kept closed while in storage. CCR

66265.173(a)

ACTIVE Activity:

Permit Number: 135074 11/02/2012 **Update Date:** Inspection Date: 10/15/2004 Violation Code: 6HV0135

MANIFESTS/RECEIPTS FOR 3 YEARS NOT ONSIT Violation:

Violation Citation: Hazardous waste manifests/receipts for 3 years are not maintained

onsite to document proper disposal of hazardous waste. CCR 66262.40(a)

& 25160.2(b)(3)

Activity: **ACTIVE**

Permit Number: 135074 Update Date: 11/02/2012 Inspection Date: 10/15/2004 Violation Code: 6HV0131

Violation: UPF Permit NOT OBTAINED for HAZWASTE

Direction Distance

EDR ID Number Elevation Site Database(s) **EPA ID Number**

DR. DAVE'S AUTO CARE (Continued)

S102864341

Violation Citation: A Unified Program Facility permit has not been obtained for the

generation of hazardous waste. 68.905

ACTIVE Activity:

Permit Number: 135074 **Update Date:** 11/02/2012 Inspection Date: 10/15/2004 6HV0406 Violation Code:

CONT PLAN NOT PREPARED/ONSITE Violation:

Violation Citation: Owner/Operator has not prepared an Emergency Contingency Plan, or

maintained a copy on site, or submitted a copy to the HMMD. CCR

66265.51(a), 66265.53(a)&(b)

Activity: **ACTIVE**

Permit Number: 135074 **Update Date:** 11/02/2012 Inspection Date: 04/01/2009 Violation Code: 6HV1013

Violation: HMBP NOT AVAILABLE FOR REVIEW

Violation Citation: Copy of HMBP not onsite for inspector's review. 25505(e)

Activity: ACTIVE

Permit Number: 135074 Update Date: 11/02/2012 Inspection Date: 04/01/2009 Violation Code: 6HV0225

Violation: ACCUMULATED HW>180 OR >270 DAYS

Violation Citation: Accumulated waste too long (>180 or 270 days), 66262.34(d), CFR

262.34(e)&(f), &/or 25201(a) [>90 days for AHW waste]

Activity: **ACTIVE**

Permit Number: 135074 Update Date: 11/02/2012 Inspection Date: 04/01/2009 Violation Code: 6HV0135

MANIFESTS/RECEIPTS FOR 3 YEARS NOT ONSIT Violation:

Hazardous waste manifests/receipts for 3 years are not maintained Violation Citation:

onsite to document proper disposal of hazardous waste. CCR 66262.40(a)

& 25160.2(b)(3)

Activity: **ACTIVE**

Permit Number: 135074 Update Date: 11/02/2012 Inspection Date: 06/19/2007 Violation Code: 6HV1016

ER RESPONSE PLAN NOT ADEQUATE Violation:

Violation Citation: Failure to have an adequate emergency response plan 25504 (b); 2731

Activity: **ACTIVE**

Permit Number: 135074 Update Date: 11/02/2012 Inspection Date: 06/19/2007 Violation Code: 6HV0131

UPF Permit NOT OBTAINED for HAZWASTE Violation:

Violation Citation: A Unified Program Facility permit has not been obtained for the

generation of hazardous waste, 68,905

Activity: **ACTIVE**

Direction Distance

Elevation Site Database(s) EPA ID Number

DR. DAVE'S AUTO CARE (Continued)

S102864341

EDR ID Number

 Permit Number:
 135074

 Update Date:
 11/02/2012

 Inspection Date:
 06/19/2007

 Violation Code:
 6HV0301

Violation: HAZWASTE:UNAUTHORIZED DISPOSAL

Violation Citation: Disposal or causing the disposal of hazardous waste to an unauthorized

point (ground, storm drain, sewer system, trash, or air). HSC

25189.5(a) or 25189(d)

Activity: ACTIVE

 Permit Number:
 135074

 Update Date:
 11/02/2012

 Inspection Date:
 06/19/2007

 Violation Code:
 6HV0227

Violation: HAZWASTE TANK/CONTAINER W/O LABEL/DATE

Violation Citation: Failed to properly label/date hazardous waste container &/or tank.

66262.34(f)

Activity: ACTIVE

Name: DR. DAVE'S AUTO CARE

Address: 902 MAIN ST

City, State, Zip: RAMONA, CA 92065

Permit Number: 135074 Business Type: 6HK26

EPA Id Number: CAL000255540

APN: 281-281-20-00

Last HMMD Inspection: 02/01/2011

Facility Telephone: 760-787-9102

Permit Status: OPEN

Pormit Expiration: 02/28/2013

Permit Expiration: 02/28/2013
Date Last Updated: 11/02/2012
Facility Owner: DAVE GOLDSTONE
Facility Mailing Address: 902 MAIN ST

Facility Mailing City:
RAMONA
Facility Mailing State:
CA
Facility Mailing Zip:
UST Owner:
Not reported
Handle Regulated Hazmat:
Own Or Operate UST:
Not reported
Not reported
Not reported
Not reported
Not reported
Not reported

Generate Haz Waste: Y

Treat Haz Waste: Not reported Generate Medical Waste: Not reported

Inventory Active Permits (not SQG Medical):
Permit Number: 135074
Update Date: 11/02/2012
Case Number: Not reported

Name: WASTE 213 HYDROCARBON SOLVENTS

Other Information: Not reported Material Waste: Waste Hazardous Categories 1: Not reported Hazardous Categories 2: Not reported

Permit Number: 135074 Update Date: 11/02/2012 Case Number: Not reported

Direction Distance

Elevation Site Database(s) EPA ID Number

DR. DAVE'S AUTO CARE (Continued)

S102864341

EDR ID Number

Name: WASTE 221 WASTE OIL & MIXED OIL

Other Information:

Material Waste:

Hazardous Categories 1:

Hazardous Categories 2:

Not reported

Not reported

Permit Number: 135074 Update Date: 11/02/2012 Case Number: Not reported

Name: WASTE 342 ORGANIC LIQUIDS W/METALS

Other Information: WASTE ANTIFREEZE

Material Waste: Waste
Hazardous Categories 1: Not reported
Hazardous Categories 2: Not reported

Permit Number: 135074 Update Date: 11/02/2012 Case Number: Not reported

Name: WASTE 444 USED BATTERIES

Other Information: INTERSTATE
Material Waste: Waste
Hazardous Categories 1: Not reported
Hazardous Categories 2: Not reported

Permit Number: 135074 Update Date: 11/02/2012 Case Number: Not reported

Name: WASTE 888 USED OIL FILTERS

Other Information: VORTEX
Material Waste: Waste
Hazardous Categories 1: Not reported
Hazardous Categories 2: Not reported

Violations Active Permits:

 Permit Number:
 135074

 Update Date:
 11/02/2012

 Inspection Date:
 02/01/2011

 Violation Code:
 6HV0135

Violation: MANIFESTS/RECEIPTS FOR 3 YEARS NOT ONSIT

Violation Citation: Hazardous waste manifests/receipts for 3 years are not maintained

onsite to document proper disposal of hazardous waste. CCR 66262.40(a)

& 25160.2(b)(3)

Activity: ACTIVE

 Permit Number:
 135074

 Update Date:
 11/02/2012

 Inspection Date:
 02/01/2011

 Violation Code:
 6HV0226

Violation: HW NOT ACCUMULATED IN TANK/CONTAINER

Violation Citation: Did not accumulate waste in container or tank. 66262.34 (d)(2)

Activity: ACTIVE

 Permit Number:
 135074

 Update Date:
 11/02/2012

 Inspection Date:
 04/18/2006

 Violation Code:
 6HV0131

Violation: UPF Permit NOT OBTAINED for HAZWASTE

Direction Distance

EDR ID Number Elevation Site Database(s) **EPA ID Number**

DR. DAVE'S AUTO CARE (Continued)

S102864341

Violation Citation: A Unified Program Facility permit has not been obtained for the

generation of hazardous waste. 68.905

ACTIVE Activity:

Permit Number: 135074 **Update Date:** 11/02/2012 Inspection Date: 04/18/2006 Violation Code: 6HV0135

MANIFESTS/RECEIPTS FOR 3 YEARS NOT ONSIT Violation:

Violation Citation: Hazardous waste manifests/receipts for 3 years are not maintained

onsite to document proper disposal of hazardous waste. CCR 66262.40(a)

& 25160.2(b)(3)

Activity: **ACTIVE**

Permit Number: 135074 **Update Date:** 11/02/2012 Inspection Date: 04/18/2006 Violation Code: 6HV0202

Violation: WASTE CONTAINER W/O LABELS

Hazardous waste containers &/or tanks are missing labels, accumulation Violation Citation:

date and/or are improperly labeled. CCR 66262.34(a)(2);

66262.34(a)(3) & 66262.34(f)

ACTIVE Activity:

Permit Number: 135074 Update Date: 11/02/2012 Inspection Date: 04/18/2006 Violation Code: 6HV0210

DID NOT CLEAN SPILL TO FLOOR Violation:

Violation Citation: Failure to clean up hazardous waste off of floor surface. 66262.10b

Activity: **ACTIVE**

Permit Number: 135074 **Update Date:** 11/02/2012 Inspection Date: 04/18/2006 Violation Code: 6HV0209

WASTE ONSITE >90/180/270 DAYS Violation:

Violation Citation: Hazardous waste is stored in excess of allowable time period (90 days)

without a State permit or written variance. CCR 25201(a) &

66262.34(a)&(c)

Activity: **ACTIVE**

Permit Number: 135074 11/02/2012 **Update Date:** Inspection Date: 04/18/2006 Violation Code: 6HV1002

Violation: HMBP NOT ESTABISHED/IMPLEMENTED.

Violation Citation: Hazardous materials handler has not established/implemented a business

plan. HSC 25503.5(a)

ACTIVE Activity:

Permit Number: 135074 Update Date: 11/02/2012 Inspection Date: 04/18/2006 Violation Code: 6HV0401

TRAINING RECORDS UNAVAILABLE Violation:

Violation Citation: Personnel training records are not maintained to document compliance

Direction Distance

EDR ID Number Elevation Site Database(s) **EPA ID Number**

DR. DAVE'S AUTO CARE (Continued)

S102864341

with requirements for current and former employees. CCR

66265.16(d)&(e)

ACTIVE Activity:

Permit Number: 135074 **Update Date:** 11/02/2012 Inspection Date: 03/21/2003 Violation Code: 6HV0131

UPF Permit NOT OBTAINED for HAZWASTE Violation:

Violation Citation: A Unified Program Facility permit has not been obtained for the

generation of hazardous waste. 68.905

ACTIVE Activity:

Permit Number: 135074 Update Date: 11/02/2012 Inspection Date: 03/21/2003 Violation Code: 6HV0210

DID NOT CLEAN SPILL TO FLOOR Violation:

Violation Citation: Failure to clean up hazardous waste off of floor surface. 66262.10b

Activity: **ACTIVE**

Permit Number: 135074 Update Date: 11/02/2012 Inspection Date: 10/15/2004 Violation Code: 6HV0202

WASTE CONTAINER W/O LABELS Violation:

Violation Citation: Hazardous waste containers &/or tanks are missing labels, accumulation

date and/or are improperly labeled. CCR 66262.34(a)(2);

66262.34(a)(3) & 66262.34(f)

Activity: **ACTIVE**

Permit Number: 135074 Update Date: 11/02/2012 Inspection Date: 10/15/2004 Violation Code: 6HV0201

WASTE CONTAINER NOT CLOSED Violation:

Violation Citation: Hazardous waste containers are not kept closed while in storage. CCR

66265.173(a)

Activity: **ACTIVE**

Permit Number: 135074 Update Date: 11/02/2012 Inspection Date: 10/15/2004 Violation Code: 6HV0135

MANIFESTS/RECEIPTS FOR 3 YEARS NOT ONSIT Violation:

Violation Citation: Hazardous waste manifests/receipts for 3 years are not maintained

onsite to document proper disposal of hazardous waste. CCR 66262.40(a)

& 25160.2(b)(3)

Activity: **ACTIVE**

Permit Number: 135074 Update Date: 11/02/2012 Inspection Date: 10/15/2004 Violation Code: 6HV0131

UPF Permit NOT OBTAINED for HAZWASTE Violation:

Violation Citation: A Unified Program Facility permit has not been obtained for the

generation of hazardous waste. 68.905

Direction Distance

Elevation Site Database(s) EPA ID Number

DR. DAVE'S AUTO CARE (Continued)

S102864341

EDR ID Number

Activity: ACTIVE

 Permit Number:
 135074

 Update Date:
 11/02/2012

 Inspection Date:
 10/15/2004

 Violation Code:
 6HV0406

Violation: CONT PLAN NOT PREPARED/ONSITE

Violation Citation: Owner/Operator has not prepared an Emergency Contingency Plan, or

maintained a copy on site, or submitted a copy to the HMMD. CCR

66265.51(a), 66265.53(a)&(b)

Activity: ACTIVE

 Permit Number:
 135074

 Update Date:
 11/02/2012

 Inspection Date:
 04/01/2009

 Violation Code:
 6HV1013

Violation: HMBP NOT AVAILABLE FOR REVIEW

Violation Citation: Copy of HMBP not onsite for inspector's review. 25505(e)

Activity: ACTIVE

 Permit Number:
 135074

 Update Date:
 11/02/2012

 Inspection Date:
 04/01/2009

 Violation Code:
 6HV0225

Violation: ACCUMULATED HW>180 OR >270 DAYS

Violation Citation: Accumulated waste too long (>180 or 270 days). 66262.34(d), CFR

262.34(e)&(f), &/or 25201(a) [>90 days for AHW waste]

Activity: ACTIVE

 Permit Number:
 135074

 Update Date:
 11/02/2012

 Inspection Date:
 04/01/2009

 Violation Code:
 6HV0135

Violation: MANIFESTS/RECEIPTS FOR 3 YEARS NOT ONSIT

Violation Citation: Hazardous waste manifests/receipts for 3 years are not maintained

onsite to document proper disposal of hazardous waste. CCR 66262.40(a)

& 25160.2(b)(3)

Activity: ACTIVE

 Permit Number:
 135074

 Update Date:
 11/02/2012

 Inspection Date:
 06/19/2007

 Violation Code:
 6HV1016

Violation: ER RESPONSE PLAN NOT ADEQUATE

Violation Citation: Failure to have an adequate emergency response plan 25504 (b); 2731

Activity: ACTIVE

 Permit Number:
 135074

 Update Date:
 11/02/2012

 Inspection Date:
 06/19/2007

 Violation Code:
 6HV0131

Violation: UPF Permit NOT OBTAINED for HAZWASTE

Violation Citation: A Unified Program Facility permit has not been obtained for the

generation of hazardous waste. 68.905

Activity: ACTIVE

Permit Number: 135074

Direction Distance

EDR ID Number Elevation Site Database(s) **EPA ID Number**

DR. DAVE'S AUTO CARE (Continued)

S102864341

Update Date: 11/02/2012 Inspection Date: 06/19/2007 Violation Code: 6HV0301

Violation: HAZWASTE: UNAUTHORIZED DISPOSAL

Violation Citation: Disposal or causing the disposal of hazardous waste to an unauthorized

point (ground, storm drain, sewer system, trash, or air). HSC

25189.5(a) or 25189(d)

ACTIVE Activity:

Permit Number: 135074 Update Date: 11/02/2012 Inspection Date: 06/19/2007 Violation Code: 6HV0227

Violation: HAZWASTE TANK/CONTAINER W/O LABEL/DATE

Violation Citation: Failed to properly label/date hazardous waste container &/or tank.

66262.34(f)

ACTIVE Activity:

HIST UST:

1392596 HOWARD BLANCHARD Name:

Address: 902 MAIN STREET City, State, Zip: RAMONA, CA 92065

0002F045 File Number:

URL: http://geotracker.waterboards.ca.gov/ustpdfs/pdf/0002F045.pdf

Region: Not reported Facility ID: Not reported Facility Type: Not reported Other Type: Not reported Contact Name: Not reported Telephone: Not reported Not reported Owner Name: Owner Address: Not reported Owner City, St, Zip: Not reported Total Tanks: Not reported

Tank Num: Not reported Container Num: Not reported Not reported Year Installed: Tank Capacity: Not reported Tank Used for: Not reported Type of Fuel: Not reported Container Construction Thickness: Not reported Leak Detection: Not reported

Click here for Geo Tracker PDF:

HIST CORTESE:

edr_fname: **AUTO & TIRE CENTER**

edr fadd1: 902 MAIN

City, State, Zip: RAMONA, CA 92065

CORTESE Region: Facility County Code: LTNKA Reg By: Reg Id: 9UT3728

Direction Distance

EDR ID Number Elevation Site Database(s) **EPA ID Number**

100 **UNOCAL 76 STATION #5164** LUST S100225284

SAN DIEGO CO. SAM **East** 885 MAIN ST N/A

1/4-1/2 RAMONA, CA 92065 San Diego Co. HMMD 0.349 mi. **SWEEPS UST** 1845 ft. HIST CORTESE SAN DIEGO CO LOP Relative: **CERS**

Higher

LUST: Actual: **UNOCAL SERV STATION #5164** Name: 1430 ft.

Address: 885 MAIN ST

> City, State, Zip: RAMONA, CA 920651931 SAN DIEGO COUNTY LOP Lead Agency:

Case Type: **LUST Cleanup Site**

Geo Track: http://geotracker.waterboards.ca.gov/profile_report.asp?global_id=T0607300327

Global Id: T0607300327 Latitude: 33.043349 Longitude: -116.866735

Status: Completed - Case Closed

Status Date: 11/03/1998 Case Worker: Not reported RB Case Number: 9UT1508 Local Agency: Not reported File Location: Local Agency Local Case Number: H20733-001 Potential Media Affect: Soil Potential Contaminants of Concern: Gasoline Site History: Not reported

LUST:

Global Id: T0607300327 Action Type: Other 07/18/1989 Date: Action: Leak Reported

Global Id: T0607300327 Action Type: Other Date: 07/18/1989 Action: Leak Began

Global Id: T0607300327 Action Type: Other 07/18/1989 Date: Action: Leak Discovery

Global Id: T0607300327 Action Type: **ENFORCEMENT** Date: 10/02/1998

Action: Clean Up Fund - Case Closure Review Summary Report (RSR)

Global Id: T0607300327 **ENFORCEMENT** Action Type: Date: 09/25/1989

Action: Notice of Responsibility

Global Id: T0607300327 Action Type: Other Date: 07/18/1989 Action: Leak Stopped

Direction Distance

Elevation Site Database(s) EPA ID Number

UNOCAL 76 STATION #5164 (Continued)

S100225284

EDR ID Number

Global Id: T0607300327
Action Type: ENFORCEMENT
Date: 11/06/1998

Action: Closure/No Further Action Letter

LUST:

Global Id: T0607300327

Status: Open - Case Begin Date

Status Date: 07/18/1989

Global Id: T0607300327

Status: Completed - Case Closed

Status Date: 11/03/1998

LUST REG 9:

Region: 9

Status: Case Closed
Case Number: 9UT1508
Local Case: H20733-001
Substance: Gasoline

Qty Leaked:

Abate Method: Not reported Local Agency: San Diego How Found: Tank Closure How Stopped: Close Tank Source: Unknown Cause: Unknown Lead Agency: Local Agency Soil only Case Type: Date Found: 09/25/1989 Date Stopped: 09/25/1989 Confirm Date: 09/25/1989 Submit Workplan: Not reported Prelim Assess: 12/18/1989 Desc Pollution: Not reported

Remed Plan: / /

Remed Action: Not reported Began Monitor: Not reported 09/25/1989 Release Date: Enforce Date: Not reported Closed Date: 11/3/98 Enforce Type: Not reported Pilot Program: LOP Basin Number: 905.41 GW Depth: 14.9

Beneficial Use: Municipal groundwater use

NPDES Number: Not reported

Priority: 2B

File Dispn: File discarded, case closed Interim Remedial Actions: Yes

Cleanup and Abatement order Number: Not reported Waste Discharge Requirement Number: Not reported

SAN DIEGO CO. SAM:

Name: UNOCAL SERV STATION #5164

Direction Distance

Elevation Site Database(s) EPA ID Number

UNOCAL 76 STATION #5164 (Continued)

S100225284

EDR ID Number

Address: 885 MAIN ST

City, State, Zip: RAMONA, CA 920651931

Case Number: H20733-001

Agency: DEH Site Assessment & Mitigation

Funding: LOP - Federal Fund

Facility Type: Soils Only
Facility Status: Closed Case
Date: 11/3/1998
Date Began: 7/18/1989

HMMD SAN DIEGO:

Name: UNOCAL SERV STATION #5164

Address: 885 MAIN ST City,State,Zip: RAMONA, CA 92065

Permit Number: 120733
Business Type: 6HK28
EPA Id Number: CAL000007410

 APN:
 281-303-08-00

 Last HMMD Inspection:
 12/05/1997

 Facility Telephone:
 619-789-1600

 Permit Status:
 INAC

 Permit Expiration:
 12/05/1997

 Date Last Updated:
 11/02/2012

Facility Owner: UNOCAL ME&C
Facility Mailing Address: 376 S VALENCIA

Facility Mailing City:

Facility Mailing State:

CA

Facility Mailing Zip:

UST Owner:

UNOCAL

Handle Regulated Hazmat:

Own Or Operate UST:

Not reported

Subject To APSA:

Not reported

Generate Haz Waste: Y

Treat Haz Waste: Not reported Generate Medical Waste: Not reported

UST:

UST Name: UNDERGROUND TANK 120733 T001

Last Update: 2012-11-02 14:17:38

Permit Number: 120733
Tank Type: SINGLE WALL
Additional Id: 5164-22
Capacity Gallons: 10000

UST Contents: PREMIUM UNLEADED
Other Content Info: PREMIUM UNLEADED

Reg Status: REMOVED

 Remove Close Date:
 1989-07-18 00:00:00

 Year Installed:
 1968-01-01 00:00:00

 Pipe Type:
 Not reported

Delivery System: Not reported

Monitor Code: 05

UST Monitor Method: SW TANK DW PIPE W/ POS SHUTOFF-ALARM ON LLD W/ SIRS:SIR ANALY

MONTHLY, TANK TEST BIENNIALLY, PIPE TEST ANN 0.1 G/HR OR MO 0.2 G/HR

UST Name: UNDERGROUND TANK 120733 T002

Last Update: 2012-11-02 14:17:38

Permit Number: 120733

Direction Distance

Elevation Site Database(s) EPA ID Number

UNOCAL 76 STATION #5164 (Continued)

S100225284

EDR ID Number

Tank Type: SINGLE WALL Additional Id: 5164-11 Capacity Gallons: 10000

UST Contents: REGULAR UNLEADED
Other Content Info: REGULAR UNLEADED

Reg Status: REMOVED

Remove Close Date: 1989-07-18 00:00:00
Year Installed: 1968-01-01 00:00:00
Pipe Type: Not reported
Delivery System: Not reported

Monitor Code: 05

UST Monitor Method: SW TANK DW PIPE W/ POS SHUTOFF-ALARM ON LLD W/ SIRS:SIR ANALY

MONTHLY, TANK TEST BIENNIALLY, PIPE TEST ANN 0.1 G/HR OR MO 0.2 G/HR

UST Name: UNDERGROUND TANK 120733 T003

Last Update: 2012-11-02 14:17:38

Permit Number: 120733
Tank Type: SINGLE WALL
Additional Id: 5164-34
Capacity Gallons: 550

UST Contents: Not reported Other Content Info: WASTE OIL Reg Status: REMOVED

Remove Close Date: 1989-07-18 00:00:00
Year Installed: 1968-01-01 00:00:00
Pipe Type: Not reported
Delivery System: Not reported

Monitor Code: 07

UST Monitor Method: SW TANK SW PRESSURE PIPE W/RESTRICTIVE LLD W/DAILY RECONCILIATION OR

WEEKLY GAUGING: TANK AND PIPE TEST ANNUALLY

UST Name: UNDERGROUND TANK 120733 T004

Last Update: 2012-11-02 14:17:38

Permit Number: 120733
Tank Type: DOUBLE WALL

Additional Id: 4
Capacity Gallons: 12000

UST Contents: REGULAR UNLEADED
Other Content Info: REGULAR UNLEADED

Reg Status: REMOVED

 Remove Close Date:
 1997-11-18 00:00:00

 Year Installed:
 1989-01-01 00:00:00

 Pipe Type:
 DOUBLE WALL

 Delivery System:
 PRESSURE

Monitor Code: 26

UST Monitor Method: EXTERNAL MONITORING: MONTHLY (MINIMUM) GROUND WATER MONITORING

UST Name: UNDERGROUND TANK 120733 T005

Last Update: 2012-11-02 14:17:38

Permit Number: 120733
Tank Type: DOUBLE WALL

Additional Id: 5
Capacity Gallons: 12000

UST Contents: REGULAR UNLEADED
Other Content Info: REGULAR UNLEADED

Reg Status: REMOVED

Remove Close Date: 1997-11-18 00:00:00

Direction Distance

Elevation Site Database(s) EPA ID Number

UNOCAL 76 STATION #5164 (Continued)

S100225284

EDR ID Number

Year Installed: 1989-01-01 00:00:00
Pipe Type: DOUBLE WALL
Delivery System: PRESSURE

Monitor Code: 26

UST Monitor Method: EXTERNAL MONITORING: MONTHLY (MINIMUM) GROUND WATER MONITORING

UST Name: UNDERGROUND TANK 120733 T006

Last Update: 2012-11-02 14:17:38

Permit Number: 120733
Tank Type: DOUBLE WALL

Additional Id: 6
Capacity Gallons: 500
UST Contents: Not reported
Other Content Info: WASTE OIL
Reg Status: REMOVED

Remove Close Date: 1997-11-18 00:00:00
Year Installed: 1989-01-01 00:00:00
Pipe Type: Not reported
Delivery System: Not reported

Delivery System: No Monitor Code: 26

UST Monitor Method: EXTERNAL MONITORING: MONTHLY (MINIMUM) GROUND WATER MONITORING

SWEEPS UST:

Name: UNOCAL SERV STATION #5164

 Address:
 885 MAIN ST

 City:
 RAMONA

 Status:
 Active

 Comp Number:
 20733

 Number:
 9

Board Of Equalization: 44-000051
Referral Date: Not reported
Action Date: 06-26-92
Created Date: 02-29-88
Owner Tank Id: Not reported

SWRCB Tank Id: 37-000-020733-000004

Tank Status: A
Capacity: 12000
Active Date: Not reported
Tank Use: M.V. FUEL

STG: W

Content: REG UNLEADED

Number Of Tanks: 3

Name: UNOCAL SERV STATION #5164

Address: 885 MAIN ST
City: RAMONA
Status: Active
Comp Number: 20733
Number: 9

Board Of Equalization: 44-000051
Referral Date: Not reported
Action Date: 06-26-92
Created Date: 02-29-88
Owner Tank Id: Not reported

SWRCB Tank ld: 37-000-020733-000005

Tank Status: A

Direction Distance

Elevation Site Database(s) EPA ID Number

UNOCAL 76 STATION #5164 (Continued)

S100225284

EDR ID Number

Capacity: 12000
Active Date: Not reported
Tank Use: M.V. FUEL
STG: P

Content: REG UNLEADED Number Of Tanks: Not reported

Name: UNOCAL SERV STATION #5164

 Address:
 885 MAIN ST

 City:
 RAMONA

 Status:
 Active

 Comp Number:
 20733

 Number:
 9

Board Of Equalization: 44-000051
Referral Date: Not reported
Action Date: 06-26-92
Created Date: 02-29-88
Owner Tank Id: Not reported

SWRCB Tank Id: 37-000-020733-000006

Tank Status: A Capacity: 500

Active Date: Not reported
Tank Use: PETROLEUM
STG: W
Content: Not reported
Number Of Tanks: Not reported

HIST CORTESE:

edr_fname: UNOCAL 76 STATION #5164

edr_fadd1: 885 MAIN

City, State, Zip: RAMONA, CA 92065

Region: CORTESE
Facility County Code: 37
Reg By: LTNKA
Reg Id: 9UT1508

SAN DIEGO CO LOP:

Name: UNOCAL SERV STATION #5164

 Address:
 885 MAIN ST

 City, State, Zip:
 RAMONA, CA 92065

 Record ID:
 DEH1989-LSAM-H20733-001

Record ID: DEFI 1989-LSAM-H
Record Status: Completed

Opened Pote: 07/49/4099

 Opened Date:
 07/18/1989

 Parcel Number:
 281-303-08-00

Case Type: LOP - Local Oversight Program

Historical Name: UNOCAL #5164
SWRCB Global ID: T0607300327
Funding: F - LOP Federal Fund

Lead Agency:DEH/SAMLead Agency Date:07/18/1989Census Tract:208.09Community:Ramona

Jurisdiction: UNINCORPORATED

Watershed Basin Number: 905.41

Water Purveyor: RAMONA MUNICIPAL WATER DISTRICT

Fire Agency: RAMONA MUNI WATER DIST

Direction Distance

Distance Elevation Site EDR ID Number

EDR ID Number

EPA ID Number

UNOCAL 76 STATION #5164 (Continued)

S100225284

Latitude: 33.0432406 Longitude: -116.8669381 X MapCoord: 6372602.285 Y MapCoord: 1959924.512

CERS:

Name: UNOCAL SERV STATION #5164

Address: 885 MAIN ST

City, State, Zip: RAMONA, CA 920651931

Site ID: 219849

CERS ID: T0607300327

CERS Description: Leaking Underground Storage Tank Cleanup Site

X101 DONINA 2,INC/DBA RAMONA CHEVRO SAN DIEGO CO. SAM S108407028
East 802 MAIN ST SAN DIEGO CO LOP N/A

1/4-1/2 RAMONA, CA 92065

0.412 mi.

2177 ft. Site 1 of 3 in cluster X

Relative: SAN DIEGO CO. SAM:

Higher Name: DONINA 2,INC/DBA RAMONA CHEVRO

Actual: Address: 802 MAIN ST

1433 ft. City, State, Zip: RAMONA, CA 920651932

Case Number: H13184-001

Agency: DEH Site Assessment & Mitigation

Funding: LOP - State Fund

Facility Type: Drinking Water Aquifer Impacted

Facility Status: Remedial Investigation

Date: 1/5/1989 Date Began: 10/26/1988

SAN DIEGO CO LOP:

Name: DONINA 2,INC/DBA RAMONA CHEVRO

Address: 802 MAIN ST City,State,Zip: RAMONA, CA 92065

Record ID: DEH1988-LSAM-H13184-001

Record Status: Completed
Opened Date: 10/26/1988
Parcel Number: 281-291-20-00

Case Type: LOP - Local Oversight Program

Historical Name: CHEVRON
SWRCB Global ID: T0607300226
Funding: S - LOP State Fund

Lead Agency:RWQCBLead Agency Date:07/01/2015Census Tract:208.09Community:Ramona

Jurisdiction: UNINCORPORATED

Watershed Basin Number: 905.41

Water Purveyor: RAMONA MUNICIPAL WATER DISTRICT

Fire Agency: RAMONA MUNI WATER DIST

 Latitude:
 33.0433160

 Longitude:
 -116.8655101

 X MapCoord:
 6373042.711

 Y MapCoord:
 1959952.730

Direction Distance

Elevation Site Database(s) EPA ID Number

X102 CHEVRON STATION LUST S101301865

East 802 MAIN ST Cortese N/A

1/4-1/2 RAMONA, CA 92065 EMI 0.412 mi. HIST CORTESE

0.412 mi. HIS 2177 ft. Site 2 of 3 in cluster X

Relative: LUST:

Higher Name: DONINA 2,INC/DBA RAMONA CHEVRO

Actual: Address: 802 MAIN ST

1433 ft. City, State, Zip: RAMONA, CA 920651932

Lead Agency: SAN DIEGO RWQCB (REGION 9)

Case Type: LUST Cleanup Site

Geo Track: http://geotracker.waterboards.ca.gov/profile_report.asp?global_id=T0607300226

 Global Id:
 T0607300226

 Latitude:
 33.0433830810915

 Longitude:
 -116.865497081615

 Status:
 Open - Remediation

Status Date: 07/10/2017
Case Worker: LT

RB Case Number: 9UT1386
Local Agency: Not reported
File Location: Regional Board
Local Case Number: Not reported

Potential Media Affect: Aquifer used for drinking water supply

Potential Contaminants of Concern: MTBE / TBA / Other Fuel Oxygenates, Gasoline, Waste Oil / Motor /

Hydraulic / Lubricating

Site History: Soil contamination was discovered during station underground storage

tank replacement activities in 1988. See ESI for additional

information.

LUST:

Global Id: T0607300226

Contact Type: Regional Board Caseworker
Contact Name: LALITHA THOTAKURA

Organization Name: SAN DIEGO RWQCB (REGION 9)
Address: 2375 NORTHSIDE DRIVE, SUITE 100

City: SAN DIEGO

Email: lalitha.thotakura@waterboards.ca.gov

Phone Number: 6195213002

LUST:

Global Id: T0607300226
Action Type: ENFORCEMENT
Date: 11/12/2008

Action: Notification - Public Notice of ROD/RAP/CAP

 Global Id:
 T0607300226

 Action Type:
 ENFORCEMENT

 Date:
 09/30/2014

Action: Clean Up Fund - Case Closure Review Summary Report (RSR)

 Global Id:
 T0607300226

 Action Type:
 Other

 Date:
 10/26/1988

 Action:
 Leak Reported

 Global Id:
 T0607300226

 Action Type:
 RESPONSE

 Date:
 04/30/2013

EDR ID Number

CERS

Direction Distance

Elevation Site Database(s) EPA ID Number

CHEVRON STATION (Continued)

S101301865

EDR ID Number

Action: Monitoring Report - Semi-Annually

 Global Id:
 T0607300226

 Action Type:
 ENFORCEMENT

 Date:
 01/29/2009

Action: Technical Correspondence / Assistance / Other

Global Id: T0607300226
Action Type: ENFORCEMENT
Date: 10/17/2013

Action: Technical Correspondence / Assistance / Other

 Global Id:
 T0607300226

 Action Type:
 ENFORCEMENT

 Date:
 11/25/2013

Action: Technical Correspondence / Assistance / Other

 Global Id:
 T0607300226

 Action Type:
 ENFORCEMENT

 Date:
 09/30/2014

Action: Clean Up Fund - Case Closure Review Summary Report (RSR)

 Global Id:
 T0607300226

 Action Type:
 ENFORCEMENT

 Date:
 07/08/2009

 Action:
 Letter - Notice

 Global Id:
 T0607300226

 Action Type:
 ENFORCEMENT

 Date:
 07/31/2009

Action: Technical Correspondence / Assistance / Other

 Global Id:
 T0607300226

 Action Type:
 ENFORCEMENT

 Date:
 01/03/2014

Action: Technical Correspondence / Assistance / Other

 Global Id:
 T0607300226

 Action Type:
 ENFORCEMENT

 Date:
 05/12/2015

Action: Technical Correspondence / Assistance / Other

Global Id: T0607300226
Action Type: ENFORCEMENT
Date: 08/01/1991

Action: Technical Correspondence / Assistance / Other

 Global Id:
 T0607300226

 Action Type:
 RESPONSE

 Date:
 10/30/2009

Action: Monitoring Report - Semi-Annually

Global Id: T0607300226
Action Type: ENFORCEMENT
Date: 08/12/2019

Action: Clean Up Fund - Case Closure Review Summary Report (RSR)

Direction Distance

Elevation Site Database(s) EPA ID Number

CHEVRON STATION (Continued)

S101301865

EDR ID Number

 Global Id:
 T0607300226

 Action Type:
 RESPONSE

 Date:
 04/30/2010

Action: Monitoring Report - Semi-Annually

 Global Id:
 T0607300226

 Action Type:
 ENFORCEMENT

 Date:
 11/19/2014

Action: Technical Correspondence / Assistance / Other

 Global Id:
 T0607300226

 Action Type:
 ENFORCEMENT

 Date:
 04/23/2014

Action: Technical Correspondence / Assistance / Other

 Global Id:
 T0607300226

 Action Type:
 Other

 Date:
 10/26/1988

 Action:
 Leak Began

Global Id: T0607300226
Action Type: RESPONSE
Date: 10/30/2010

Action: Monitoring Report - Semi-Annually

 Global Id:
 T0607300226

 Action Type:
 RESPONSE

 Date:
 10/23/2015

Action: Monitoring Report - Quarterly

 Global Id:
 T0607300226

 Action Type:
 ENFORCEMENT

 Date:
 07/09/2014

Action: Technical Correspondence / Assistance / Other

 Global Id:
 T0607300226

 Action Type:
 ENFORCEMENT

 Date:
 06/30/2015

Action: Referral to Regional Board

 Global Id:
 T0607300226

 Action Type:
 Other

 Date:
 10/26/1988

 Action:
 Leak Discovery

 Global Id:
 T0607300226

 Action Type:
 RESPONSE

 Date:
 04/05/2016

Action: Monitoring Report - Quarterly

Global Id: T0607300226
Action Type: ENFORCEMENT
Date: 12/06/1990

Action: Technical Correspondence / Assistance / Other

Global Id: T0607300226 Action Type: RESPONSE

Direction Distance

EDR ID Number Elevation Site Database(s) **EPA ID Number**

CHEVRON STATION (Continued)

S101301865

Date: 04/30/2011

Monitoring Report - Semi-Annually Action:

Global Id: T0607300226 Action Type: **RESPONSE** 08/31/2015 Date:

Action: Monitoring Report - Quarterly

Global Id: T0607300226 Action Type: **RESPONSE** 09/28/2018 Date: Action: Correspondence

Global Id: T0607300226 Action Type: **RESPONSE** Date: 07/24/2019 Action: Correspondence

Global Id: T0607300226 **RESPONSE** Action Type: Date: 09/21/2018

Action: Monitoring Report - Quarterly

Global Id: T0607300226 **RESPONSE** Action Type: Date: 04/11/2017

Action: Monitoring Report - Semi-Annually

T0607300226 Global Id: Action Type: **RESPONSE** 11/02/2017 Date:

Action: Monitoring Report - Quarterly

Global Id: T0607300226 **ENFORCEMENT** Action Type: Date: 08/29/2011

Action: Technical Correspondence / Assistance / Other

T0607300226 Global Id: Action Type: **ENFORCEMENT** Date: 08/29/2016

Action: Technical Correspondence / Assistance / Other

T0607300226 Global Id: **RESPONSE** Action Type: Date: 10/30/2011

Action: Monitoring Report - Semi-Annually

Global Id: T0607300226 Action Type: **RESPONSE** Date: 04/30/2019

Action: Monitoring Report - Semi-Annually

Global Id: T0607300226 RESPONSE Action Type: Date: 10/30/2019 Action: Request for Closure

Direction Distance

Elevation Site Database(s) EPA ID Number

CHEVRON STATION (Continued)

S101301865

EDR ID Number

Global Id: T0607300226
Action Type: RESPONSE
Date: 04/25/2018

Action: Monitoring Report - Quarterly

Global Id: T0607300226
Action Type: RESPONSE
Date: 11/03/2016

Action: Monitoring Report - Quarterly

 Global Id:
 T0607300226

 Action Type:
 RESPONSE

 Date:
 01/02/2013

Action: Request for Closure - Regulator Responded

Global Id: T0607300226
Action Type: RESPONSE
Date: 10/28/2013

Action: Monitoring Report - Semi-Annually - Regulator Responded

Global Id: T0607300226
Action Type: RESPONSE
Date: 04/18/2014

Action: Monitoring Report - Quarterly - Regulator Responded

 Global Id:
 T0607300226

 Action Type:
 RESPONSE

 Date:
 06/13/2014

Action: CAP/RAP - Other Report - Regulator Responded

Global Id: T0607300226
Action Type: RESPONSE
Date: 03/25/2015

Action: Monitoring Report - Quarterly - Regulator Responded

 Global Id:
 T0607300226

 Action Type:
 RESPONSE

 Date:
 10/10/2014

Action: Monitoring Report - Quarterly - Regulator Responded

 Global Id:
 T0607300226

 Action Type:
 RESPONSE

 Date:
 05/06/2014

Action: Correspondence - Regulator Responded

 Global Id:
 T0607300226

 Action Type:
 REMEDIATION

 Date:
 01/01/2000

Action: In Situ Physical/Chemical Treatment (other than SVE)

 Global Id:
 T0607300226

 Action Type:
 ENFORCEMENT

 Date:
 08/05/1988

Action: Notice of Responsibility

Global Id: T0607300226 Action Type: Other

Direction
Distance

Elevation Site Database(s) EPA ID Number

CHEVRON STATION (Continued)

S101301865

EDR ID Number

Date: 10/26/1988 Action: Leak Stopped

 Global Id:
 T0607300226

 Action Type:
 RESPONSE

 Date:
 03/29/2012

Action: Well Installation Report

 Global Id:
 T0607300226

 Action Type:
 RESPONSE

 Date:
 04/30/2012

Action: Monitoring Report - Semi-Annually

 Global Id:
 T0607300226

 Action Type:
 RESPONSE

 Date:
 06/14/2012

Action: Site Assessment Report

 Global Id:
 T0607300226

 Action Type:
 ENFORCEMENT

 Date:
 05/01/2013

Action: Technical Correspondence / Assistance / Other

 Global Id:
 T0607300226

 Action Type:
 RESPONSE

 Date:
 10/30/2012

Action: Monitoring Report - Semi-Annually

LUST:

Global Id: T0607300226

Status: Open - Case Begin Date

Status Date: 08/05/1988

Global Id: T0607300226 Status: Open - Remediation

Status Date: 01/05/1989

Global Id: T0607300226

Status: Open - Site Assessment

Status Date: 04/23/2009

Global Id: T0607300226 Status: Open - Remediation

Status Date: 07/10/2017

LUST REG 9:

Region: 9

Status: Remediation Plan
Case Number: 9UT1386
Local Case: H13184-001
Substance: Gasoline
Qty Leaked: Not reported

Abate Method: Remove Free Product - remove floating product from water table

Local Agency: San Diego How Found: Tank Closure

Direction
Distance

Elevation Site Database(s) EPA ID Number

CHEVRON STATION (Continued)

S101301865

EDR ID Number

How Stopped: Close Tank Unknown Source: Cause: Unknown Lead Agency: Local Agency Case Type: Aquifer affected Date Found: 10/26/1988 Date Stopped: 10/26/1988 Confirm Date: 10/31/1988 Submit Workplan: Not reported Prelim Assess: 06/06/1989 Desc Pollution: Not reported 04/29/1992 Remed Plan: Not reported Remed Action: Began Monitor: Not reported 06/06/1989 Release Date: Enforce Date: Not reported Closed Date: Not reported Enforce Type: Not reported Pilot Program: LOP Basin Number: 905.41 GW Depth: 13'

Beneficial Use: Municipal groundwater use

NPDES Number: Not reported Priority: 2A File Dispn: Not reported

Interim Remedial Actions: Yes
Cleanup and Abatement order Number: Not reported
Waste Discharge Requirement Number: Not reported

CORTESE:

Name: DONINA 2,INC/DBA RAMONA CHEVRO

Address: 802 MAIN ST

City, State, Zip: RAMONA, CA 920651932

Region: CORTESE
Envirostor Id: Not reported
Global ID: T0607300226

Site/Facility Type: LUST CLEANUP SITE Cleanup Status: OPEN - REMEDIATION

Status Date: Not reported Site Code: Not reported Latitude: Not reported Longitude: Not reported Owner: Not reported Enf Type: Not reported Swat R: Not reported Flag: active Order No: Not reported Waste Discharge System No: Not reported Effective Date: Not reported Region 2: Not reported Not reported WID Id: Solid Waste Id No: Not reported Not reported Waste Management Uit Name: Active Open File Name:

EMI:

Direction Distance Elevation

EDR ID Number
on Site Database(s) EPA ID Number

CHEVRON STATION (Continued)

S101301865

Name: RAMONA CHEVRON
Address: 802 MAIN ST
City,State,Zip: RAMONA, CA 92065

 Year:
 2006

 County Code:
 37

 Air Basin:
 SD

 Facility ID:
 4532

 Air District Name:
 SD

 SIC Code:
 5541

Air District Name: SAN DIEGO COUNTY APCD Community Health Air Pollution Info System: Not reported

Community Health Air Pollution Info System: Not reported Consolidated Emission Reporting Rule: Not reported Total Organic Hydrocarbon Gases Tons/Yr: 5.04 Reactive Organic Gases Tons/Yr: 5.04 Carbon Monoxide Emissions Tons/Yr: 0

NOX - Oxides of Nitrogen Tons/Yr: 0 SOX - Oxides of Sulphur Tons/Yr: 0 Particulate Matter Tons/Yr: 0 Part. Matter 10 Micrometers and Smllr Tons/Yr:0

 Name:
 RAMONA CHEVRON

 Address:
 802 MAIN ST

 City, State, Zip:
 RAMONA, CA 92065

 Year:
 2007

 County Code:
 37

 Air Basin:
 SD

 Facility ID:
 4532

 Air District Name:
 SD

 SIC Code:
 5541

Air District Name: SAN DIEGO COUNTY APCD

Community Health Air Pollution Info System: Not reported Consolidated Emission Reporting Rule: Not reported Total Organic Hydrocarbon Gases Tons/Yr: 5.04 Reactive Organic Gases Tons/Yr: 5.04 Carbon Monoxide Emissions Tons/Yr: 0 NOX - Oxides of Nitrogen Tons/Yr: 0 SOX - Oxides of Sulphur Tons/Yr: 0 Particulate Matter Tons/Yr: 0

Name:RAMONA CHEVRONAddress:802 MAIN STCity,State,Zip:RAMONA, CA 92065

 Year:
 2008

 County Code:
 37

 Air Basin:
 SD

 Facility ID:
 4532

 Air District Name:
 SD

 SIC Code:
 5541

Part. Matter 10 Micrometers and Smllr Tons/Yr:0

Air District Name: SAN DIEGO COUNTY APCD

Community Health Air Pollution Info System:
Consolidated Emission Reporting Rule:
Not reported
Total Organic Hydrocarbon Gases Tons/Yr:
Reactive Organic Gases Tons/Yr:
Carbon Monoxide Emissions Tons/Yr:
0
Not reported
Not reported
5.04
5.04

NOX - Oxides of Nitrogen Tons/Yr: 0 SOX - Oxides of Sulphur Tons/Yr: 0

Direction Distance

EDR ID Number Elevation Site Database(s) **EPA ID Number**

CHEVRON STATION (Continued)

S101301865

Particulate Matter Tons/Yr: Part. Matter 10 Micrometers and Smllr Tons/Yr:0

HIST CORTESE:

edr_fname: **CHEVRON STATION**

edr_fadd1: 802 MAIN

RAMONA, CA 92065 City,State,Zip:

CORTESE Region: Facility County Code: 37 Reg By: **LTNKA** Reg Id: 9UT1386

CERS:

DONINA 2,INC/DBA RAMONA CHEVRO Name:

Address: 802 MAIN ST

City,State,Zip: RAMONA, CA 920651932

Site ID: 246708 CERS ID: T0607300226

CERS Description: Leaking Underground Storage Tank Cleanup Site

Affiliation:

Affiliation Type Desc: Regional Board Caseworker

Entity Name: LALITHA THOTAKURA - SAN DIEGO RWQCB (REGION 9)

Entity Title: Not reported

Affiliation Address: 2375 NORTHSIDE DRIVE, SUITE 100

Affiliation City: SAN DIEGO

Affiliation State: CA

Affiliation Country: Not reported Affiliation Zip: Not reported 6195213002 Affiliation Phone:

X103 **ACTION AUTO CARE CENTER** LUST S100943199

SAN DIEGO CO. SAM East 807 D ST N/A 1/4-1/2 **RAMONA, CA 92065** San Diego Co. HMMD

0.454 mi. **CERS HAZ WASTE** 2395 ft. Site 3 of 3 in cluster X **SWEEPS UST**

HIST CORTESE Relative: **SAN DIEGO CO LOP** Higher **CERS** Actual: **HWTS**

1436 ft.

LUST: **RAMONA AUTO & TRUCK CARE** Name:

> Address: 807 D ST

RAMONA, CA 920652331 City, State, Zip: SAN DIEGO COUNTY LOP Lead Agency:

Case Type: **LUST Cleanup Site**

Geo Track: http://geotracker.waterboards.ca.gov/profile_report.asp?global_id=T0607302297

Global Id: T0607302297 33.04304 Latitude: Longitude: -116.865093

Status: Completed - Case Closed

Status Date: 07/31/2000 Case Worker: NS RB Case Number: 9UT3529

SAN DIEGO COUNTY LOP Local Agency:

Direction Distance

EDR ID Number Elevation Site Database(s) **EPA ID Number**

ACTION AUTO CARE CENTER (Continued)

S100943199

File Location: Local Agency H29744-001 Local Case Number:

Potential Media Affect: Soil

Potential Contaminants of Concern: Waste Oil / Motor / Hydraulic / Lubricating

Site History: Not reported

LUST:

Global Id: T0607302297

Contact Type: Local Agency Caseworker

Contact Name: NASSER SIONIT

Organization Name: SAN DIEGO COUNTY LOP

Address: P.O. Box 129261 City: San Diego

Email: nasser.sionit@sdcounty.ca.gov

Phone Number: Not reported

LUST:

Global Id: T0607302297 Action Type: Other 08/07/1997 Date: Action: Leak Reported

Global Id: T0607302297 Action Type: Other 08/07/1997 Date: Action: Leak Began

Global Id: T0607302297 Action Type: Other Date: 08/07/1997 Action: Leak Discovery

Global Id: T0607302297 Action Type: **ENFORCEMENT** Date: 09/09/1997

Action: Notice of Responsibility

Global Id: T0607302297 **ENFORCEMENT** Action Type: Date: 07/26/2000

Closure/No Further Action Letter - #H29744-001 Action:

Global Id: T0607302297 Action Type: Other Date: 08/07/1997 Action: Leak Stopped

LUST:

T0607302297 Global Id:

Open - Case Begin Date Status:

Status Date: 08/07/1997

Global Id: T0607302297

Completed - Case Closed Status:

07/31/2000 Status Date:

Direction Distance

EDR ID Number Elevation Site Database(s) **EPA ID Number**

ACTION AUTO CARE CENTER (Continued)

S100943199

LUST REG 9:

Region:

Case Closed Status: Case Number: 9UT3529 Local Case: H29744-001 Waste Oil Substance:

Qty Leaked:

Abate Method: Excavate and Dispose - remove contaminated soil and dispose in

approved site

Local Agency: San Diego How Found: Tank Closure How Stopped: Close Tank Source: Tank Cause: Corrosion Lead Agency: Local Agency Case Type: Soil only Date Found: 08/07/1997 Date Stopped: 08/07/1997 Confirm Date: 08/07/1997 Submit Workplan: 8/7/97 Prelim Assess: 11

Desc Pollution: Not reported

Remed Plan:

Remed Action: Not reported Began Monitor: Not reported Release Date: 08/07/1997 Enforce Date: 9/9/97 Closed Date: 7/31/00 Enforce Type: SEL LOP Pilot Program: Basin Number: 905.41 GW Depth: 25 Beneficial Use: **MUNBU** NPDES Number: Not reported

Priority: Low priority. Priority ranking can change over time.

File Dispn: Administratively opened on database, however no file physically exists

Interim Remedial Actions: Not reported Cleanup and Abatement order Number: Not reported Waste Discharge Requirement Number: Not reported

SAN DIEGO CO. SAM:

Name: **RAMONA AUTO & TRUCK CARE**

Address: 807 D ST

RAMONA, CA 920652331 City,State,Zip:

H29744-001 Case Number:

Agency: **DEH Site Assessment & Mitigation**

Funding: LOP - Federal Fund

Facility Type: Soils Only Closed Case Facility Status: 7/31/2000 Date: Date Began: 8/7/1997

HMMD SAN DIEGO:

ACTION AUTO CARE CENTER Name:

Address: 807 D ST

City,State,Zip: RAMONA, CA 92065

Direction Distance Elevation

vation Site Database(s) EPA ID Number

ACTION AUTO CARE CENTER (Continued)

S100943199

EDR ID Number

Permit Number: 202856 Business Type: 6HK26

EPA Id Number: CAL000268737 APN: 281-291-02-00 Last HMMD Inspection: 11/02/2005 Facility Telephone: 760-788-4849 Permit Status: **CHNG** Permit Expiration: 04/30/2006 Date Last Updated: 11/02/2012 Facility Owner: DAVE ELLISON Facility Mailing Address: 807 D ST Facility Mailing City: **RAMONA** Facility Mailing State: CA Facility Mailing Zip: 92065 UST Owner: Not reported

Handle Regulated Hazmat: Y

Own Or Operate UST: Not reported Subject To APSA: Not reported

Generate Haz Waste: Y

Treat Haz Waste: Not reported Generate Medical Waste: Not reported

Name: RAMONA AUTO & TRUCK CARE

Address: 807 D ST

City, State, Zip: RAMONA, CA 92065

Permit Number: 129744 Business Type: 6HK26

 EPA Id Number:
 CAL000026275

 APN:
 281-291-02-00

 Last HMMD Inspection:
 10/22/2002

 Facility Telephone:
 760-789-0183

Permit Status: INAC
Permit Expiration: 11/30/2001
Date Last Updated: 11/02/2012
Facility Owner: S.L.R. INC.
Facility Mailing Address: PO BOX 1143
Facility Mailing City: RAMONA
Facility Mailing State: CA

Facility Mailing Zip: 92065-0937
UST Owner: Not reported
Handle Regulated Hazmat: Not reported
Own Or Operate UST: Not reported
Subject To APSA: Not reported

Generate Haz Waste: Y

Treat Haz Waste: Not reported Generate Medical Waste: Not reported

UST:

UST Name: UNDERGROUND TANK 129744 T001

Last Update: 2012-11-02 14:17:38

Permit Number: 129744
Tank Type: SINGLE WALL
Additional Id: AT 3876 WASTE OIL

Capacity Gallons: 500
UST Contents: Not reported
Other Content Info: WASTE OIL
Reg Status: REMOVED

Remove Close Date: 1997-07-08 00:00:00

Direction Distance

Elevation Site Database(s) **EPA ID Number**

ACTION AUTO CARE CENTER (Continued)

S100943199

EDR ID Number

Year Installed: Not reported Pipe Type: Not reported Delivery System: Not reported

Monitor Code: 90

NO MONITORING ALTERNATIVE SELECTED. VERIFY AND ENTER MONITORING **UST Monitor Method:**

ALTERNATIVE DURING INSPECTION.

Name: **ACTION AUTO CARE**

Address: 807 D ST

City,State,Zip: RAMONA, CA 92065 Permit Number:

Business Type: 6HK26 EPA Id Number: CAL000314593 281-291-02-00 Last HMMD Inspection: 01/31/2012 Facility Telephone: 760-788-4849

Permit Status: **OPEN** Permit Expiration: 09/30/2013 Date Last Updated: 11/02/2012

Facility Owner: **ACTION AUTOMOTIVE GROUP INC**

206730

Facility Mailing Address: 807 D ST Facility Mailing City: **RAMONA** Facility Mailing State: CA Facility Mailing Zip: 92065 UST Owner: Not reported

Handle Regulated Hazmat:

Own Or Operate UST: Not reported Subject To APSA: Not reported

Generate Haz Waste:

Treat Haz Waste: Not reported Generate Medical Waste: Not reported

Inventory Active Permits (not SQG Medical):

Permit Number: 206730 Update Date: 11/02/2012 Case Number: 8002-05-9

Name: OILS, LUBRICATING Other Information: TRANSMISSION FLUID

Material Waste: Material Hazardous Categories 1: **FIRE** Hazardous Categories 2: **CHRONIC**

Permit Number: 206730 Update Date: 11/02/2012 Case Number: Not reported

WASTE 135 UNSPECIFIED AQUEOUS SOL'N Name:

Other Information: PARTS WASHER

Material Waste: Waste Hazardous Categories 1: Not reported Hazardous Categories 2: Not reported

Permit Number: 206730 Update Date: 11/02/2012 Case Number: Not reported

Name: WASTE 221 WASTE OIL & MIXED OIL

Other Information: USED OIL/ DOUBLE WALLED

Material Waste: Waste

Direction Distance

Elevation Site Database(s) EPA ID Number

ACTION AUTO CARE CENTER (Continued)

S100943199

EDR ID Number

Hazardous Categories 1: Not reported Hazardous Categories 2: Not reported

Permit Number: 206730 Update Date: 11/02/2012 Case Number: Not reported

Name: WASTE 342 ORGANIC LIQUIDS W/METALS

Other Information: ANTIFREEZE / COOL AS NEW

Material Waste: Waste
Hazardous Categories 1: Not reported
Hazardous Categories 2: Not reported

Permit Number: 206730 Update Date: 11/02/2012 Case Number: Not reported

Name: WASTE 444 USED BATTERIES

Other Information: USED LEAD ACID BATTERIES/ BRODINGS

Material Waste: Waste
Hazardous Categories 1: Not reported
Hazardous Categories 2: Not reported

Permit Number: 206730 Update Date: 11/02/2012 Case Number: Not reported

Name: WASTE 888 USED OIL FILTERS

Other Information: USED OIL FILTERS

Material Waste: Waste
Hazardous Categories 1: Not reported
Hazardous Categories 2: Not reported

Violations Active Permits:

 Permit Number:
 206730

 Update Date:
 11/02/2012

 Inspection Date:
 04/11/2008

 Violation Code:
 6HV1004

Violation: HMBP NOT SUBMITTED TO HMD

Violation Citation: Hazardous Materials Handler has not submitted a completed Business

Plan to the HMMD. HSC 25505(a)

Activity: ACTIVE

 Permit Number:
 206730

 Update Date:
 11/02/2012

 Inspection Date:
 01/12/2010

 Violation Code:
 6HV0132

Violation: EPA ID NUMBER NOT OBTAINED/MAINTAINED

Violation Citation: Generator of hazardous waste has not obtained/maintained an EPA

identification number. CCR 66262.12(a)

Activity: ACTIVE

 Permit Number:
 206730

 Update Date:
 11/02/2012

 Inspection Date:
 01/12/2010

 Violation Code:
 6HV0228

Violation: CONTAINER NOT KEPT CLOSED

Violation Citation: Failed to keep container closed. CFR 265.173

Activity: ACTIVE

Direction Distance

Elevation Site Database(s) EPA ID Number

ACTION AUTO CARE CENTER (Continued)

S100943199

EDR ID Number

 Permit Number:
 206730

 Update Date:
 11/02/2012

 Inspection Date:
 01/31/2012

 Violation Code:
 6HV1009

Violation: HMBP: INADEQUATE SITE MAP

Violation Citation: Business Plan does not have a site map which provides sufficient or

complete information for emergency response agencies. HSC 25509(a)(5)

& 25505(a)(2)

Activity: ACTIVE

Name: ACTION AUTO CARE

Address: 807 D ST

City, State, Zip: RAMONA, CA 92065

 Permit Number:
 206730

 Business Type:
 6HK26

 EPA Id Number:
 CAL000314593

 APN:
 281-291-02-00

 Last HMMD Inspection:
 01/31/2012

 Facility Telephone:
 760-788-4849

 Permit Status:
 OPEN

 Permit Expiration:
 09/30/2013

 Date Last Updated:
 11/02/2012

Facility Owner: ACTION AUTOMOTIVE GROUP INC

Facility Mailing Address: 807 D ST
Facility Mailing City: RAMONA
Facility Mailing State: CA
Facility Mailing Zip: 92065
UST Owner: Not reported

Handle Regulated Hazmat: N

Own Or Operate UST: Not reported Subject To APSA: Not reported

Generate Haz Waste: Y

Treat Haz Waste: Not reported Generate Medical Waste: Not reported

Inventory Active Permits (not SQG Medical):
Permit Number: 206730
Update Date: 11/02/2012
Case Number: 8002-05-9

Name: OILS, LUBRICATING
Other Information: TRANSMISSION FLUID

Material Waste: Material Hazardous Categories 1: FIRE Hazardous Categories 2: CHRONIC

Permit Number: 206730 Update Date: 11/02/2012 Case Number: Not reported

Name: WASTE 135 UNSPECIFIED AQUEOUS SOL'N

Other Information: PARTS WASHER

Material Waste: Waste
Hazardous Categories 1: Not reported
Hazardous Categories 2: Not reported

Permit Number: 206730 Update Date: 11/02/2012 Case Number: Not reported

Direction Distance

Elevation Site Database(s) EPA ID Number

ACTION AUTO CARE CENTER (Continued)

S100943199

EDR ID Number

Name: WASTE 221 WASTE OIL & MIXED OIL

Other Information: USED OIL/ DOUBLE WALLED

Material Waste: Waste
Hazardous Categories 1: Not reported
Hazardous Categories 2: Not reported

Permit Number: 206730 Update Date: 11/02/2012 Case Number: Not reported

Name: WASTE 342 ORGANIC LIQUIDS W/METALS

Other Information: ANTIFREEZE / COOL AS NEW

Material Waste: Waste
Hazardous Categories 1: Not reported
Hazardous Categories 2: Not reported

Permit Number: 206730 Update Date: 11/02/2012 Case Number: Not reported

Name: WASTE 444 USED BATTERIES

Other Information: USED LEAD ACID BATTERIES/ BRODINGS

Material Waste: Waste
Hazardous Categories 1: Not reported
Hazardous Categories 2: Not reported

Permit Number: 206730 Update Date: 11/02/2012 Case Number: Not reported

Name: WASTE 888 USED OIL FILTERS

Other Information: USED OIL FILTERS

Material Waste: Waste
Hazardous Categories 1: Not reported
Hazardous Categories 2: Not reported

Violations Active Permits:

 Permit Number:
 206730

 Update Date:
 11/02/2012

 Inspection Date:
 04/11/2008

 Violation Code:
 6HV1004

Violation: HMBP NOT SUBMITTED TO HMD

Violation Citation: Hazardous Materials Handler has not submitted a completed Business

Plan to the HMMD. HSC 25505(a)

Activity: ACTIVE

 Permit Number:
 206730

 Update Date:
 11/02/2012

 Inspection Date:
 01/12/2010

 Violation Code:
 6HV0132

Violation: EPA ID NUMBER NOT OBTAINED/MAINTAINED

Violation Citation: Generator of hazardous waste has not obtained/maintained an EPA

identification number. CCR 66262.12(a)

Activity: ACTIVE

 Permit Number:
 206730

 Update Date:
 11/02/2012

 Inspection Date:
 01/12/2010

 Violation Code:
 6HV0228

Violation: CONTAINER NOT KEPT CLOSED

Direction Distance

Elevation Site Database(s) EPA ID Number

ACTION AUTO CARE CENTER (Continued)

S100943199

EDR ID Number

Violation Citation: Failed to keep container closed. CFR 265.173

Activity: ACTIVE

 Permit Number:
 206730

 Update Date:
 11/02/2012

 Inspection Date:
 01/31/2012

 Violation Code:
 6HV1009

Violation: HMBP: INADEQUATE SITE MAP

Violation Citation: Business Plan does not have a site map which provides sufficient or

complete information for emergency response agencies. HSC 25509(a)(5)

& 25505(a)(2)

Activity: ACTIVE

Name: ACTION AUTO CARE

Address: 807 D ST

City, State, Zip: RAMONA, CA 92065

Permit Number: 206730 Business Type: 6HK26

 EPA Id Number:
 CAL000314593

 APN:
 281-291-02-00

 Last HMMD Inspection:
 01/31/2012

 Facility Telephone:
 760-788-4849

 Permit Status:
 OPEN

 Permit Expiration:
 09/30/2013

 Date Last Updated:
 11/02/2012

Facility Owner: ACTION AUTOMOTIVE GROUP INC

Facility Mailing Address: 807 D ST
Facility Mailing City: RAMONA
Facility Mailing State: CA
Facility Mailing Zip: 92065
UST Owner: Not reported

Handle Regulated Hazmat: Y

Own Or Operate UST: Not reported Subject To APSA: Not reported

Generate Haz Waste: Y

Treat Haz Waste: Not reported Generate Medical Waste: Not reported

Inventory Active Permits (not SQG Medical):
Permit Number: 206730
Update Date: 11/02/2012
Case Number: 8002-05-9

Name: OILS, LUBRICATING
Other Information: TRANSMISSION FLUID

Material Waste: Material
Hazardous Categories 1: FIRE
Hazardous Categories 2: CHRONIC

Permit Number: 206730 Update Date: 11/02/2012 Case Number: Not reported

Name: WASTE 135 UNSPECIFIED AQUEOUS SOL'N

Other Information: PARTS WASHER

Material Waste: Waste
Hazardous Categories 1: Not reported
Hazardous Categories 2: Not reported

Direction Distance

Elevation Site Database(s) EPA ID Number

ACTION AUTO CARE CENTER (Continued)

S100943199

EDR ID Number

Permit Number: 206730 Update Date: 11/02/2012 Case Number: Not reported

Name: WASTE 221 WASTE OIL & MIXED OIL
Other Information: USED OIL/ DOUBLE WALLED

Material Waste: Waste
Hazardous Categories 1: Not reported
Hazardous Categories 2: Not reported

Permit Number: 206730 Update Date: 11/02/2012 Case Number: Not reported

Name: WASTE 342 ORGANIC LIQUIDS W/METALS

Other Information: ANTIFREEZE / COOL AS NEW

Material Waste: Waste
Hazardous Categories 1: Not reported
Hazardous Categories 2: Not reported

Permit Number: 206730 Update Date: 11/02/2012 Case Number: Not reported

Name: WASTE 444 USED BATTERIES

Other Information: USED LEAD ACID BATTERIES/ BRODINGS

Material Waste: Waste
Hazardous Categories 1: Not reported
Hazardous Categories 2: Not reported

Permit Number: 206730 Update Date: 11/02/2012 Case Number: Not reported

Name: WASTE 888 USED OIL FILTERS

Other Information: USED OIL FILTERS

Material Waste: Waste
Hazardous Categories 1: Not reported
Hazardous Categories 2: Not reported

Violations Active Permits:

 Permit Number:
 206730

 Update Date:
 11/02/2012

 Inspection Date:
 04/11/2008

 Violation Code:
 6HV1004

Violation: HMBP NOT SUBMITTED TO HMD

Violation Citation: Hazardous Materials Handler has not submitted a completed Business

Plan to the HMMD. HSC 25505(a)

Activity: ACTIVE

 Permit Number:
 206730

 Update Date:
 11/02/2012

 Inspection Date:
 01/12/2010

 Violation Code:
 6HV0132

Violation: EPA ID NUMBER NOT OBTAINED/MAINTAINED

Violation Citation: Generator of hazardous waste has not obtained/maintained an EPA

identification number. CCR 66262.12(a)

Activity: ACTIVE

 Permit Number:
 206730

 Update Date:
 11/02/2012

Direction Distance

Elevation Site Database(s) EPA ID Number

ACTION AUTO CARE CENTER (Continued)

S100943199

EDR ID Number

Inspection Date: 01/12/2010 Violation Code: 6HV0228

Violation: CONTAINER NOT KEPT CLOSED

Violation Citation: Failed to keep container closed. CFR 265.173

Activity: ACTIVE

 Permit Number:
 206730

 Update Date:
 11/02/2012

 Inspection Date:
 01/31/2012

 Violation Code:
 6HV1009

Violation: HMBP: INADEQUATE SITE MAP

Violation Citation: Business Plan does not have a site map which provides sufficient or

complete information for emergency response agencies. HSC 25509(a)(5)

& 25505(a)(2)

Activity: ACTIVE

Name: ACTION AUTO CARE

Address: 807 D ST

City, State, Zip: RAMONA, CA 92065

Permit Number: Not reported Business Type: Not reported EPA Id Number: CAL000314593 APN: Not reported Last HMMD Inspection: Not reported 760-788-4849 Facility Telephone: Permit Status: Permit Renewed Permit Expiration: Not reported Date Last Updated: 09/24/2017 Facility Owner: Not reported

Facility Mailing Address: 807 D ST, RAMONA, CA 92065

Facility Mailing City:

Facility Mailing State:

Facility Mailing Zip:

Not reported

Not reported

UST Owner: N

Handle Regulated Hazmat: Not reported Own Or Operate UST: Not reported Subject To APSA: Not reported

Generate Haz Waste: Y
Treat Haz Waste: N

Generate Medical Waste: Not reported

Inspection Violation:

Record ID: DEH2006-HUPFP-206730

Permit Status: Permit Renewed

Active Permit: Y

Facility Id Number: 37-000-206730

Program Element: Hazardous Materials Release Response Plans

Inspection Type: Routine
Inspection Number: 4100957

Return To Compliance Date: 2015-03-27T00:00:00.000

Nov: No
Violation Classification: Class II
Underground Storage Tank Id: Not reported
Container/Tank Id: Not reported

Last Update: 2019-09-26T00:00:00.000
Inspection Date: 2015-03-27T00:00:00.000

Violation Code: 1010007 Failure to submit a revised business plan upon a substantial

Direction Distance

Elevation Site Database(s) EPA ID Number

ACTION AUTO CARE CENTER (Continued)

S100943199

EDR ID Number

change in the handler's operations; HSC 6.95 25508.1(f)

Record ID: DEH2006-HUPFP-206730

Permit Status: Permit Renewed

Active Permit:

Facility Id Number: 37-000-206730

Program Element: Hazardous Materials Release Response Plans

Inspection Type: Routine
Inspection Number: 4100957

Return To Compliance Date: 2015-04-03T00:00:00.000

Nov: No
Violation Classification: Class II
Underground Storage Tank Id: Not reported
Container/Tank Id: Not reported

Last Update: 2019-09-26T00:00:00.000
Inspection Date: 2015-03-27T00:00:00.000

Violation Code: 1020001 Failure to include an adequate training program in the

business plan, which is reasonable and appropriate for the size of the business and the nature of the hazardous material handled; HSC 6.95

25505(a)4

Record ID: DEH2006-HUPFP-206730

Permit Status: Permit Renewed

Active Permit: Yacility Id Number: 3

Facility Id Number: 37-000-206730
Program Element: Hazardous Materials Release Response Plans

Inspection Type: Routine Inspection Number: 5646475

Return To Compliance Date: 2017-04-07T00:00:00.000

Nov: No
Violation Classification: Minor
Underground Storage Tank Id: Not reported
Container/Tank Id: Not reported

Last Update: 2019-09-26T00:00:00.000
Inspection Date: 2017-03-23T11:39:00.000

Violation Code: 1010008 HMBP not certified annually as complete and accurate in CERS.

HSC 25508.2

Record ID: DEH2006-HUPFP-206730

Permit Status: Permit Renewed

Active Permit: Y

Facility Id Number: 37-000-206730

Program Element: Hazardous Materials Release Response Plans

Inspection Type: Routine Inspection Number: 5646475

Return To Compliance Date: 2017-03-27T00:00:00.000

Nov: No
Violation Classification: Minor
Underground Storage Tank Id: Not reported
Container/Tank Id: Not reported

Last Update: 2019-09-26T00:00:00.000
Inspection Date: 2017-03-23T11:39:00.000

Violation Code: 1020002 Initial and/or annual employee training not conducted for hazardous materials management and/or employee training records not

nazardous materiais management and/or employee training records r

available or not maintained for 3 years. HSC 25505(a)(4)

Direction Distance Elevation

evation Site Database(s) EPA ID Number

ACTION AUTO CARE CENTER (Continued)

S100943199

EDR ID Number

Waste and Materials:

Record ID: DEH2006-HUPFP-206730

Permit Status: Permit Renewed

Active Permit: Y

Child Record Id: DEH2019-HWAST-0195432

Trade Secret: N

Hazardous Material Type: Not reported

Last Updated: 2019-09-26T02:34:38.000

Chemical Name: WASTE 342 ORGANIC LIQUIDS W/METALS

Common Name: ANTIFREEZE/Waste and New

Case Number: Not reported

Record ID: DEH2006-HUPFP-206730

Permit Status: Permit Renewed

Active Permit:

Child Record Id: DEH2019-HWAST-0195433

Trade Secret: N

Hazardous Material Type: Not reported

Last Updated: 2019-09-26T02:34:38.000

Chemical Name: WASTE 135 UNSPECIFIED AQUEOUS SOL'N

Common Name: PARTS WASHER
Case Number: Not reported

Record ID: DEH2006-HUPFP-206730

Permit Status: Permit Renewed

Active Permit: Y

Child Record Id: DEH2019-HWAST-0195434

Trade Secret: N

Hazardous Material Type: Not reported

Last Updated: 2019-09-26T02:34:38.000

Chemical Name: WASTE 221 WASTE OIL & MIXED OIL

Common Name: USED OIL/ Steel drums

Case Number: Not reported

Record ID: DEH2006-HUPFP-206730

Permit Status: Permit Renewed

Active Permit:

Child Record Id: DEH2019-HWAST-0195435

Trade Secret: N

Hazardous Material Type: Not reported

Last Updated: 2019-09-26T02:34:38.000

Chemical Name: Not reported

Common Name: Used Oil Filters (Drained)

Case Number: Not reported

Record ID: DEH2006-HUPFP-206730

Permit Status: Permit Renewed

Active Permit: Y

Child Record Id: DEH2015-HCHEM-0060030

Trade Secret: N Hazardous Material Type: Pure

Last Updated: 2016-09-08T02:30:54.000
Chemical Name: OILS, LUBRICATING
Common Name: OILS, LUBRICATING

Case Number: 8002-05-9

Record ID: DEH2006-HUPFP-206730

Direction Distance

Elevation Site Database(s) EPA ID Number

ACTION AUTO CARE CENTER (Continued)

S100943199

EDR ID Number

Permit Status: Permit Renewed

Active Permit:

Child Record Id: DEH2015-HWAST-0045244

Trade Secret: N

Hazardous Material Type: Not reported

Last Updated: 2016-09-08T02:30:54.000

Chemical Name: WASTE 342 ORGANIC LIQUIDS W/METALS

Common Name: ANTIFREEZE/Waste and New

Case Number: Not reported

Record ID: DEH2006-HUPFP-206730

Permit Status: Permit Renewed

Active Permit: Y

Child Record Id: DEH2015-HWAST-0045245

Trade Secret: N

Hazardous Material Type: Not reported

Last Updated: 2016-09-08T02:30:54.000

Chemical Name: WASTE 135 UNSPECIFIED AQUEOUS SOL'N

Common Name: PARTS WASHER
Case Number: Not reported

Record ID: DEH2006-HUPFP-206730

Permit Status: Permit Renewed

Active Permit:

Child Record Id: DEH2015-HWAST-0045246

Trade Secret: N

Hazardous Material Type: Not reported

Last Updated: 2016-09-08T02:30:54.000

Chemical Name: WASTE 221 WASTE OIL & MIXED OIL

Common Name: USED OIL/ Steel drums

Case Number: Not reported

Record ID: DEH2006-HUPFP-206730

Permit Status: Permit Renewed

Active Permit: Y

Child Record Id: DEH2018-HWAST-0163973

Trade Secret: N

Hazardous Material Type: Not reported

Last Updated: 2018-09-26T02:32:22.000

Chemical Name: WASTE 342 ORGANIC LIQUIDS W/METALS

Common Name: ANTIFREEZE/Waste and New

Case Number: Not reported

Record ID: DEH2006-HUPFP-206730

Permit Status: Permit Renewed

Active Permit: Y

Child Record Id: DEH2018-HWAST-0163974

Trade Secret:

Hazardous Material Type: Not reported

Last Updated: 2018-09-26T02:32:22.000

Chemical Name: WASTE 135 UNSPECIFIED AQUEOUS SOL'N

Common Name: PARTS WASHER
Case Number: Not reported

Record ID: DEH2006-HUPFP-206730

Permit Status: Permit Renewed

Active Permit: Y

MAP FINDINGS Map ID

Direction Distance

EDR ID Number Elevation Site Database(s) **EPA ID Number**

ACTION AUTO CARE CENTER (Continued)

S100943199

Child Record Id: DEH2018-HWAST-0163975

Trade Secret: Ν

Hazardous Material Type: Not reported

Last Updated: 2018-09-26T02:32:22.000

Chemical Name: WASTE 221 WASTE OIL & MIXED OIL

USED OIL/ Steel drums Common Name:

Case Number: Not reported

Record ID: DEH2006-HUPFP-206730

Permit Status: Permit Renewed

Active Permit:

DEH2018-HWAST-0163976 Child Record Id:

Trade Secret:

Hazardous Material Type: Not reported

2018-09-26T02:32:22.000 Last Updated:

Chemical Name: Not reported

Common Name: Used Oil Filters (Drained)

Case Number: Not reported

Record ID: DEH2006-HUPFP-206730

Permit Status: Permit Renewed

Active Permit:

Child Record Id: DEH2017-HWAST-0117048

Trade Secret:

Hazardous Material Type: Not reported

Last Updated: 2017-09-24T02:30:44.000

WASTE 342 ORGANIC LIQUIDS W/METALS Chemical Name:

Common Name: ANTIFREEZE/Waste and New

Case Number: Not reported

Record ID: DEH2006-HUPFP-206730

Permit Status: Permit Renewed

Active Permit:

Child Record Id: DEH2017-HWAST-0117049

Trade Secret:

Hazardous Material Type: Not reported

2017-09-24T02:30:44.000 Last Updated:

Chemical Name: WASTE 135 UNSPECIFIED AQUEOUS SOL'N

Common Name: PARTS WASHER Case Number: Not reported

Record ID: DEH2006-HUPFP-206730

Permit Status: Permit Renewed

Active Permit:

Child Record Id: DEH2017-HWAST-0117050

Trade Secret:

Hazardous Material Type: Not reported

2017-09-24T02:30:44.000 Last Updated:

Chemical Name: WASTE 221 WASTE OIL & MIXED OIL

Common Name: USED OIL/ Steel drums

Case Number: Not reported

DEH2006-HUPFP-206730 Record ID:

Permit Status: Permit Renewed

Active Permit:

Child Record Id: DEH2017-HWAST-0117051

Trade Secret:

Direction Distance

Elevation Site Database(s) EPA ID Number

ACTION AUTO CARE CENTER (Continued)

S100943199

EDR ID Number

Hazardous Material Type: Not reported

Last Updated: 2017-09-24T02:30:44.000

Chemical Name: Not reported

Common Name: Used Oil Filters (Drained)

Case Number: Not reported

Name: ACTION AUTO CARE

Address: 807 D ST

City, State, Zip: RAMONA, CA 92065

Permit Number: 206730 Business Type: 6HK26 EPA Id Number: CAL000314593 APN: 281-291-02-00 Last HMMD Inspection: 01/31/2012 Facility Telephone: 760-788-4849 Permit Status: **OPEN** Permit Expiration: 09/30/2013

Permit Expiration: 09/30/2013 Date Last Updated: 11/02/2012

Facility Owner: ACTION AUTOMOTIVE GROUP INC

Facility Mailing Address: 807 D ST
Facility Mailing City: RAMONA
Facility Mailing State: CA
Facility Mailing Zip: 92065
UST Owner: Not reported

Handle Regulated Hazmat: N

Own Or Operate UST: Not reported Subject To APSA: Not reported

Generate Haz Waste: Y

Treat Haz Waste: Not reported Generate Medical Waste: Not reported

Inventory Active Permits (not SQG Medical):
Permit Number: 206730
Update Date: 11/02/2012

Case Number: 11/02/2012 8002-05-9

Name: OILS, LUBRICATING
Other Information: TRANSMISSION FLUID

Material Waste: Material Hazardous Categories 1: FIRE Hazardous Categories 2: CHRONIC

Permit Number: 206730 Update Date: 11/02/2012 Case Number: Not reported

Name: WASTE 135 UNSPECIFIED AQUEOUS SOL'N

Other Information: PARTS WASHER

Material Waste: Waste
Hazardous Categories 1: Not reported
Hazardous Categories 2: Not reported

Permit Number: 206730 Update Date: 11/02/2012 Case Number: Not reported

Name: WASTE 221 WASTE OIL & MIXED OIL

Other Information: USED OIL/ DOUBLE WALLED

Material Waste: Waste
Hazardous Categories 1: Not reported

Direction Distance

Elevation Site Database(s) EPA ID Number

ACTION AUTO CARE CENTER (Continued)

S100943199

EDR ID Number

Hazardous Categories 2: Not reported

Permit Number: 206730 Update Date: 11/02/2012 Case Number: Not reported

Name: WASTE 342 ORGANIC LIQUIDS W/METALS

Other Information: ANTIFREEZE / COOL AS NEW

Material Waste: Waste
Hazardous Categories 1: Not reported
Hazardous Categories 2: Not reported

Permit Number: 206730 Update Date: 11/02/2012 Case Number: Not reported

Name: WASTE 444 USED BATTERIES

Other Information: USED LEAD ACID BATTERIES/ BRODINGS

Material Waste: Waste
Hazardous Categories 1: Not reported
Hazardous Categories 2: Not reported

Permit Number: 206730 Update Date: 11/02/2012 Case Number: Not reported

Name: WASTE 888 USED OIL FILTERS

Other Information: USED OIL FILTERS

Material Waste: Waste
Hazardous Categories 1: Not reported
Hazardous Categories 2: Not reported

Violations Active Permits:

 Permit Number:
 206730

 Update Date:
 11/02/2012

 Inspection Date:
 04/11/2008

 Violation Code:
 6HV1004

Violation: HMBP NOT SUBMITTED TO HMD

Violation Citation: Hazardous Materials Handler has not submitted a completed Business

Plan to the HMMD. HSC 25505(a)

Activity: ACTIVE

 Permit Number:
 206730

 Update Date:
 11/02/2012

 Inspection Date:
 01/12/2010

 Violation Code:
 6HV0132

Violation: EPA ID NUMBER NOT OBTAINED/MAINTAINED

Violation Citation: Generator of hazardous waste has not obtained/maintained an EPA

identification number. CCR 66262.12(a)

Activity: ACTIVE

 Permit Number:
 206730

 Update Date:
 11/02/2012

 Inspection Date:
 01/12/2010

 Violation Code:
 6HV0228

Violation: CONTAINER NOT KEPT CLOSED

Violation Citation: Failed to keep container closed. CFR 265.173

Activity: ACTIVE

Permit Number: 206730

Direction Distance

Elevation Site Database(s) EPA ID Number

ACTION AUTO CARE CENTER (Continued)

S100943199

EDR ID Number

Update Date: 11/02/2012 Inspection Date: 01/31/2012 Violation Code: 6HV1009

Violation: HMBP: INADEQUATE SITE MAP

Violation Citation: Business Plan does not have a site map which provides sufficient or

complete information for emergency response agencies. HSC 25509(a)(5)

& 25505(a)(2)

Activity: ACTIVE

CERS HAZ WASTE:

Name: ACTION AUTO CARE

Address: 807 D ST

City, State, Zip: RAMONA, CA 92065

 Site ID:
 2954

 CERS ID:
 10375321

CERS Description: Hazardous Waste Generator

SWEEPS UST:

Name: RAMONA CHEVRON AUTO CARE

Address: 807 D ST
City: RAMONA
Status: Active
Comp Number: 29744
Number: 9

Board Of Equalization: Not reported Referral Date: Not reported Action Date: 06-26-92 Created Date: 02-29-88 Owner Tank Id: Not reported

SWRCB Tank Id: 37-000-029744-000001

Tank Status: A Capacity: 500

Active Date: Not reported Tank Use: PETROLEUM

STG: W

Content: Not reported

Number Of Tanks: 1

HIST CORTESE:

edr_fname: NAPA TRUCK edr_fadd1: 807 D

City, State, Zip: RAMONA, CA 92065

Region: CORTESE
Facility County Code: 37
Reg By: LTNKA
Reg Id: 9UT3529

SAN DIEGO CO LOP:

Name: RAMONA AUTO & TRUCK CARE

Address: 807 D ST

City,State,Zip: RAMONA, CA 92065

Record ID: DEH1997-LSAM-H29744-001

Record Status: Completed Opened Date: 08/07/1997

Direction Distance

Elevation Site Database(s) EPA ID Number

ACTION AUTO CARE CENTER (Continued)

S100943199

EDR ID Number

Parcel Number: 281-291-02-00

Case Type: LOP - Local Oversight Program

Historical Name: NAPA TRUCK SWRCB Global ID: T0607302297 Funding: F - LOP Federal Fund

Lead Agency:DEH/SAMLead Agency Date:08/07/1997Census Tract:208.09Community:Ramona

Jurisdiction: UNINCORPORATED

Watershed Basin Number: 905.41

Water Purveyor: RAMONA MUNICIPAL WATER DISTRICT

Fire Agency: RAMONA MUNI WATER DIST

 Latitude:
 33.0430215

 Longitude:
 -116.8650807

 X MapCoord:
 6373173.834

 Y MapCoord:
 1959844.983

CERS:

Name: RAMONA AUTO & TRUCK CARE

Address: 807 D ST

City, State, Zip: RAMONA, CA 920652331

 Site ID:
 236016

 CERS ID:
 T0607302297

CERS Description: Leaking Underground Storage Tank Cleanup Site

Affiliation:

Affiliation Type Desc: Local Agency Caseworker

Entity Name: NASSER SIONIT - SAN DIEGO COUNTY LOP

Entity Title: Not reported
Affiliation Address: P.O. Box 129261
Affiliation City: San Diego
Affiliation State: CA

Affiliation Country: Not reported Affiliation Zip: Not reported Affiliation Phone: Not reported

Name: ACTION AUTO CARE

Address: 807 D ST

City, State, Zip: RAMONA, CA 92065

 Site ID:
 2954

 CERS ID:
 10375321

CERS Description: Chemical Storage Facilities

Violations:

Site ID: 2954

Site Name: ACTION AUTO CARE

Violation Date: 03-23-2017

Citation: HSC 6.95 25508.2 - California Health and Safety Code, Chapter 6.95,

Section(s) 25508.2

Violation Description: Failure to annually review and electronically certify that the

business plan is complete and accurate on or before the annual due

date.

Violation Notes: Returned to compliance on 04/07/2017.

Violation Division: San Diego County Department of Env Health

Violation Program: HMRRP Violation Source: CERS

MAP FINDINGS Map ID

Direction Distance

Elevation Site Database(s) **EPA ID Number**

ACTION AUTO CARE CENTER (Continued)

S100943199

EDR ID Number

Site ID: 2954

ACTION AUTO CARE Site Name:

Violation Date: 03-27-2015

HSC 6.95 25508.1(f) - California Health and Safety Code, Chapter 6.95, Citation:

Section(s) 25508.1(f)

Violation Description: Failure to electronically update the business plan within 30 days of a

substantial change.

Violation Notes: Returned to compliance on 03/27/2015. Violation Division: San Diego County Department of Env Health

Violation Program: **HMRRP CERS** Violation Source:

Site ID: 2954

Site Name: **ACTION AUTO CARE**

Violation Date: 03-23-2017

HSC 6.95 25505(a)(4) - California Health and Safety Code, Chapter

6.95, Section(s) 25505(a)(4)

Failure to provide initial and annual training to all employees in safety procedures in the event of a release or threatened release of a

hazardous material or failure to document and maintain training

records for a minimum of three years. Returned to compliance on 03/27/2017. San Diego County Department of Env Health

Violation Program: **HMRRP** Violation Source: CERS

Site ID: 2954

Site Name: **ACTION AUTO CARE**

Violation Date: 03-27-2015

HSC 6.95 25508(a)(1) - California Health and Safety Code, Chapter Citation:

6.95, Section(s) 25508(a)(1)

Violation Description: Failure to establish and electronically submit an adequate training

program in safety procedures in the event of a release or threatened

release of a hazardous material.

Returned to compliance on 04/03/2015. Violation Notes: San Diego County Department of Env Health Violation Division:

Violation Program: **HMRRP** Violation Source: **CERS**

Evaluation:

Citation:

Violation Description:

Violation Notes:

Violation Division:

Eval General Type: Compliance Evaluation Inspection

Eval Date: 03-27-2015 Violations Found: Yes

Eval Type: Routine done by local agency

Eval Notes: Inspector: Jaramillo Marcie Inspection ID:4100957 **Eval Division:** San Diego County Department of Env Health

Eval Program: **HMRRP** Eval Source: CERS

Eval General Type: Compliance Evaluation Inspection

03-23-2017 Eval Date: Violations Found:

Eval Type: Routine done by local agency

Eval Notes: Inspector: Griffin Donelle Inspection ID:5646475 **Eval Division:** San Diego County Department of Env Health

Eval Program: **HMRRP Eval Source: CERS**

Direction Distance

Elevation Site Database(s) EPA ID Number

ACTION AUTO CARE CENTER (Continued)

S100943199

EDR ID Number

Eval General Type: Compliance Evaluation Inspection

Eval Date: 03-27-2015

Violations Found: No

Eval Type: Routine done by local agency

Eval Notes: Inspector: Jaramillo Marcie Inspection ID:4100957
Eval Division: San Diego County Department of Env Health

Eval Program: HW
Eval Source: CERS

Eval General Type: Compliance Evaluation Inspection

Eval Date: 03-23-2017

Violations Found: No

Eval Type: Routine done by local agency

Eval Notes: Inspector: Griffin Donelle Inspection ID:5646475
Eval Division: San Diego County Department of Env Health

Eval Program: HW
Eval Source: CERS

Coordinates:

Site ID: 2954

Facility Name: ACTION AUTO CARE

Env Int Type Code: HWG
Program ID: 10375321
Coord Name: Not reported

Ref Point Type Desc: Center of a facility or station.

Latitude: 33.043020 Longitude: -116.865080

Affiliation:

Affiliation Type Desc: CUPA District

Entity Name: San Diego County Env Health

Entity Title: Not reported
Affiliation Address: PO Box 129261
Affiliation City: San Diego
Affiliation State: CA

Affiliation Country: Not reported
Affiliation Zip: 92112-9261
Affiliation Phone: (858) 505-6880

Affiliation Type Desc: Identification Signer Entity Name: DAVID RADFORD

Entity Title:

Affiliation Address:

Affiliation City:

Affiliation State:

Affiliation Country:

Affiliation Zip:

Affiliation Phone:

OWNER

Not reported

Not reported

Not reported

Not reported

Not reported

Not reported

Affiliation Type Desc: Property Owner

Entity Name: ACTION AUTOMOTIVE GROUP INC

Entity Title: Not reported
Affiliation Address: 15216 AMSO ST

Affiliation City: POWAY
Affiliation State: CA

Affiliation Country: United States

MAP FINDINGS Map ID

Direction Distance

EDR ID Number Elevation Site Database(s) **EPA ID Number**

ACTION AUTO CARE CENTER (Continued)

S100943199

Affiliation Zip: 92064

Affiliation Phone: (858) 735-8463

Affiliation Type Desc: **Environmental Contact Entity Name:** David Radford Entity Title: Not reported Affiliation Address: 807 D ST Affiliation City: RAMONA Affiliation State: CA

Affiliation Country: Not reported 92065 Affiliation Zip: Affiliation Phone: Not reported

Affiliation Type Desc: Parent Corporation Entity Name: Action Auto Care Entity Title: Not reported Affiliation Address: Not reported Affiliation City: Not reported Affiliation State: Not reported Affiliation Country: Not reported Affiliation Zip: Not reported Affiliation Phone: Not reported

Affiliation Type Desc: Facility Mailing Address

Entity Name: Mailing Address Entity Title: Not reported Affiliation Address: 807 D ST Affiliation City: **RAMONA** Affiliation State: CA

Affiliation Country: Not reported Affiliation Zip: 92065 Affiliation Phone: Not reported

Affiliation Type Desc: Legal Owner

ACTION AUTOMOTIVE GROUP INC Entity Name:

CA

Entity Title: Not reported Affiliation Address: 15216 AMSO ST Affiliation City: **POWAY**

Affiliation State: **United States** Affiliation Country: Affiliation Zip: 92064

Affiliation Phone: (760) 788-4849

Affiliation Type Desc: Operator

Entity Name: **ACTION AUTOMOTIVE GROUP INC**

Entity Title: Not reported Affiliation Address: Not reported Affiliation City: Not reported Affiliation State: Not reported Affiliation Country: Not reported Not reported Affiliation Zip: Affiliation Phone: (760) 788-4849

HWTS:

Name: **ACTION AUTO CARE CENTER**

807 D ST Address:

Direction Distance

Elevation Site Database(s) EPA ID Number

ACTION AUTO CARE CENTER (Continued)

S100943199

EDR ID Number

Address 2: Not reported RAMONA, CA 92065 City,State,Zip: CAL000268737 EPA ID: Inactive Date: 06/30/2006 Create Date: 04/07/2003 Last Act Date: 05/25/2007 Mailing Name: Not reported Mailing Address: 807 D ST Mailing Address 2: Not reported Mailing City, State, Zip: RAMONA, CA 92065

Owner Name: DAVID ELLISON
Owner Address: 807 D ST
Owner Address 2: Not reported
Owner City,State,Zip: RAMONA, CA 92065
Contact Name: DAVID ELLISON
Contact Address: 807 D ST
Contact Address 2: Not reported

City,State,Zip: RAMONA, CA 92065

NAICS:

EPA ID: CAL000268737 Create Date: 2003-04-07 11:56:22

NAICS Code: 811111

NAICS Description: General Automotive Repair Issued EPA ID Date: 2003-04-07 11:56:22 Inactive Date: 2006-06-30 10:14:52

Facility Name: ACTION AUTO CARE CENTER

Facility Address: 807 D ST
Facility Address 2: Not reported
Facility City: RAMONA
Facility County: 37
Facility State: CA
Facility Zip: 92065

 CRAFTSTONES
 Notify 65
 \$100178591

 505 ELM STREET
 WDS
 N/A

1/2-1 RAMONA, CA 92065 0.890 mi. 4699 ft.

104

NE

Relative: NOTIFY 65:

Higher Date Reported: Not reported

Actual: Staff Initials: Not reported
1446 ft. Board File Number: Not reported
Facility Type: Not reported
Discharge Date: Not reported

Discharge Date: Not reported Issue Date: Not reported Incident Description: Not reported

WDS:

Name: CRAFTSTONES Address: 505 ELM STREET

City: RAMONA

Facility ID: San Diego 37I003047

Facility Type: Industrial - Facility that treats and/or disposes of liquid or

semisolid wastes from any servicing, producing, manufacturing or processing operation of whatever nature, including mining, gravel

Direction Distance

EDR ID Number Elevation Site **EPA ID Number** Database(s)

CRAFTSTONES (Continued) S100178591

> washing, geothermal operations, air conditioning, ship building and repairing, oil production, storage and disposal operations, water

pumping.

Facility Status: Active - Any facility with a continuous or seasonal discharge that is

under Waste Discharge Requirements.

NPDES Number: CAS000001 The 1st 2 characters designate the state. The remaining 7

are assigned by the Regional Board

Subregion:

Facility Telephone: Not reported Facility Contact: Not reported Agency Name: CRAFTSTONES Agency Address: Not reported

Agency City, St, Zip:

Agency Contact: Not reported Agency Telephone: Not reported Agency Type: Private SIC Code:

SIC Code 2: Not reported Primary Waste Type: Not reported Primary Waste: Not reported Waste Type2: Not reported Waste2: Not reported Primary Waste Type: Not reported Secondary Waste: Not reported Secondary Waste Type: Not reported 0

Design Flow: Baseline Flow: 0

Reclamation: Not reported POTW: Not reported

Minor Threat to Water Quality. A violation of a regional board order Treat To Water:

should cause a relatively minor impairment of beneficial uses compared to a major or minor threat. Not: All nurds without a TTWQ will be considered a minor threat to water quality unless coded at a higher Level. A Zero (0) may be used to code those NURDS that are found to

represent no threat to water quality.

Complexity: Category C - Facilities having no waste treatment systems, such as

cooling water dischargers or thosewho must comply through best management practices, facilities with passive waste treatment and disposal systems, such as septic systems with subsurface disposal, or dischargers having waste storage systems with land disposal such as

dairy waste ponds.

105 **OLIVE PIERCE MIDDLE SCHOOL**

South **1521 HANSON LANE** 1/2-1 RAMONA, CA 92065 **ENVIROSTOR** S118756880 SCH N/A **CERS**

0.997 mi. 5265 ft.

Relative: **ENVIROSTOR:**

Higher OLIVE PIERCE MIDDLE SCHOOL Name:

Address: 1521 HANSON LANE Actual: 1434 ft. City,State,Zip: RAMONA, CA 92065

Facility ID: 37820022

No Action Required Status:

Status Date: 08/28/2003 Site Code: 404465

Site Type: School Investigation

Site Type Detailed: School

MAP FINDINGS Map ID

Direction Distance

EDR ID Number Elevation Site Database(s) **EPA ID Number**

OLIVE PIERCE MIDDLE SCHOOL (Continued)

S118756880

Acres: 20 NO NPL: **SMBRP** Regulatory Agencies: **SMBRP** Lead Agency: Program Manager: Not reported Supervisor: Shahir Haddad

Division Branch: Southern California Schools & Brownfields Outreach

Assembly: 71 38 Senate:

Special Program: Not reported

Restricted Use: NO

NONE SPECIFIED Site Mgmt Req: Funding: School District Latitude: 33.0257 Longitude: -116.8687

NONE SPECIFIED APN:

Past Use: * EDUCATIONAL SERVICES

NONE SPECIFIED No Contaminants found Potential COC:

Confirmed COC: NONE SPECIFIED

Potential Description: NMA

Alias Name: OLIVE PIERCE MIDDLE SCHOOL

Alias Type: Alternate Name

Alias Name: RAMONA UNIFIED SCHOOL DISTRICT

Alias Type: Alternate Name

RAMONA USD-OLIVE PIERCE MIDDLE SCHOOL Alias Name:

Alias Type: Alternate Name Alias Name: 110021995974 Alias Type: EPA (FRS#) Alias Name: 404465

Project Code (Site Code) Alias Type:

37820022 Alias Name:

Alias Type: **Envirostor ID Number**

Completed Info:

Completed Area Name: PROJECT WIDE Completed Sub Area Name: Not reported Completed Document Type: Phase 1 08/28/2003 Completed Date: Comments: Not reported

PROJECT WIDE Completed Area Name: Completed Sub Area Name: Not reported

Completed Document Type: Site Inspections/Visit (Non LUR)

Completed Date: 08/28/2003 Comments: Not reported

PROJECT WIDE Completed Area Name: Completed Sub Area Name: Not reported

Completed Document Type: Cost Recovery Closeout Memo

Completed Date: 08/29/2003 Comments: Not reported

PROJECT WIDE Completed Area Name: Completed Sub Area Name: Not reported Completed Document Type: Correspondence Completed Date: 12/10/2003

Comments: Refund letter for portion of advanced payment remaining after work

complete.

Direction Distance

Elevation Site Database(s) EPA ID Number

OLIVE PIERCE MIDDLE SCHOOL (Continued)

S118756880

EDR ID Number

Future Area Name: Not reported Not reported Future Sub Area Name: Future Document Type: Not reported Future Due Date: Not reported Schedule Area Name: Not reported Schedule Sub Area Name: Not reported Not reported Schedule Document Type: Schedule Due Date: Not reported Schedule Revised Date: Not reported

SCH:

Name: OLIVE PIERCE MIDDLE SCHOOL

Address: 1521 HANSON LANE City, State, Zip: RAMONA, CA 92065

Facility ID: 37820022

Site Type: School Investigation

Site Type Detail: School

Site Mgmt. Req.: NONE SPECIFIED

Acres: 20
National Priorities List: NO
Cleanup Oversight Agencies: SMBRP
Lead Agency: SMBRP

Lead Agency Description: DTSC - Site Cleanup Program

Project Manager: Not reported Supervisor: Shahir Haddad

Division Branch: Southern California Schools & Brownfields Outreach

 Site Code:
 404465

 Assembly:
 71

 Senate:
 38

Special Program Status: Not reported Status: No Action Required

Status Date: 08/28/2003
Restricted Use: NO
Funding: School District
Latitude: 33.0257
Longitude: -116.8687
APN: NONE SPECIFIED

AFN. NONE SPECIFIED

Past Use: * EDUCATIONAL SERVICES

Potential COC: NONE SPECIFIED, No Contaminants found Confirmed COC: NONE SPECIFIED

Potential Description: NMA

Alias Name: OLIVE PIERCE MIDDLE SCHOOL

Alias Type: Alternate Name

Alias Name: RAMONA UNIFIED SCHOOL DISTRICT

Alias Type: Alternate Name

Alias Name: RAMONA USD-OLIVE PIERCE MIDDLE SCHOOL

Alias Type: Alternate Name
Alias Name: 110021995974
Alias Type: EPA (FRS #)
Alias Name: 404465

Alias Type: Project Code (Site Code)

Alias Name: 37820022

Alias Type: Envirostor ID Number

Completed Info:

Completed Area Name: PROJECT WIDE

Direction Distance

Elevation Site Database(s) EPA ID Number

OLIVE PIERCE MIDDLE SCHOOL (Continued)

S118756880

EDR ID Number

Completed Sub Area Name: Not reported Completed Document Type: Phase 1 08/28/2003 Comments: Not reported

Completed Area Name: PROJECT WIDE Completed Sub Area Name: Not reported

Completed Document Type: Site Inspections/Visit (Non LUR)

Completed Date: 08/28/2003 Comments: Not reported

Completed Area Name: PROJECT WIDE Completed Sub Area Name: Not reported

Completed Document Type: Cost Recovery Closeout Memo

Completed Date: 08/29/2003 Comments: Not reported

Completed Area Name: PROJECT WIDE
Completed Sub Area Name: Not reported
Completed Document Type: Correspondence
Completed Date: 12/10/2003

Comments: Refund letter for portion of advanced payment remaining after work

complete.

Future Area Name: Not reported Not reported Future Sub Area Name: Future Document Type: Not reported Future Due Date: Not reported Schedule Area Name: Not reported Not reported Schedule Sub Area Name: Not reported Schedule Document Type: Schedule Due Date: Not reported Schedule Revised Date: Not reported

CERS:

Name: OLIVE PIERCE MIDDLE
Address: 1521 HANSON LANE
City,State,Zip: RAMONA, CA 92065

 Site ID:
 371443

 CERS ID:
 37820022

CERS Description: School Investigation

Affiliation:

Supervisor Affiliation Type Desc: Entity Name: SHAHIR HADDAD Entity Title: Not reported Affiliation Address: Not reported Affiliation City: Not reported Affiliation State: Not reported Affiliation Country: Not reported Affiliation Zip: Not reported Affiliation Phone: Not reported

Count: 0 records. ORPHAN SUMMARY

City EDR ID Site Name Site Address Zip Database(s)

NO SITES FOUND

To maintain currency of the following federal and state databases, EDR contacts the appropriate governmental agency on a monthly or quarterly basis, as required.

Number of Days to Update: Provides confirmation that EDR is reporting records that have been updated within 90 days from the date the government agency made the information available to the public.

STANDARD ENVIRONMENTAL RECORDS

Federal NPL site list

NPL: National Priority List

National Priorities List (Superfund). The NPL is a subset of CERCLIS and identifies over 1,200 sites for priority cleanup under the Superfund Program. NPL sites may encompass relatively large areas. As such, EDR provides polygon coverage for over 1,000 NPL site boundaries produced by EPA's Environmental Photographic Interpretation Center (EPIC) and regional EPA offices.

Date of Government Version: 01/30/2020 Source: EPA
Date Data Arrived at EDR: 02/05/2020 Telephone: N/A

Date Made Active in Reports: 02/14/2020 Last EDR Contact: 03/25/2020

Number of Days to Update: 9 Next Scheduled EDR Contact: 07/13/2020
Data Release Frequency: Quarterly

NPL Site Boundaries

Sources

EPA's Environmental Photographic Interpretation Center (EPIC)

Telephone: 202-564-7333

EPA Region 1 EPA Region 6

Telephone 617-918-1143 Telephone: 214-655-6659

EPA Region 3 EPA Region 7

Telephone 215-814-5418 Telephone: 913-551-7247

EPA Region 4 EPA Region 8

Telephone 404-562-8033 Telephone: 303-312-6774

EPA Region 5 EPA Region 9

Telephone 312-886-6686 Telephone: 415-947-4246

EPA Region 10

Telephone 206-553-8665

Proposed NPL: Proposed National Priority List Sites

A site that has been proposed for listing on the National Priorities List through the issuance of a proposed rule in the Federal Register. EPA then accepts public comments on the site, responds to the comments, and places on the NPL those sites that continue to meet the requirements for listing.

Date of Government Version: 01/30/2020 Source: EPA
Date Data Arrived at EDR: 02/05/2020 Telephone: N/A

Date Made Active in Reports: 02/14/2020 Last EDR Contact: 04/02/2020 Number of Days to Update: 9 Next Scheduled EDR Contact:

Next Scheduled EDR Contact: 07/13/2020 Data Release Frequency: Quarterly

NPL LIENS: Federal Superfund Liens

Federal Superfund Liens. Under the authority granted the USEPA by CERCLA of 1980, the USEPA has the authority to file liens against real property in order to recover remedial action expenditures or when the property owner received notification of potential liability. USEPA compiles a listing of filed notices of Superfund Liens.

Date of Government Version: 10/15/1991 Date Data Arrived at EDR: 02/02/1994 Date Made Active in Reports: 03/30/1994

Number of Days to Update: 56

Source: EPA

Telephone: 202-564-4267 Last EDR Contact: 08/15/2011

Next Scheduled EDR Contact: 11/28/2011 Data Release Frequency: No Update Planned

Federal Delisted NPL site list

Delisted NPL: National Priority List Deletions

The National Oil and Hazardous Substances Pollution Contingency Plan (NCP) establishes the criteria that the EPA uses to delete sites from the NPL. In accordance with 40 CFR 300.425.(e), sites may be deleted from the NPL where no further response is appropriate.

Date of Government Version: 01/30/2020 Date Data Arrived at EDR: 02/05/2020 Date Made Active in Reports: 02/14/2020

Number of Days to Update: 9

Source: EPA Telephone: N/A

Last EDR Contact: 04/02/2020

Next Scheduled EDR Contact: 07/13/2020 Data Release Frequency: Quarterly

Federal CERCLIS list

FEDERAL FACILITY: Federal Facility Site Information listing

A listing of National Priority List (NPL) and Base Realignment and Closure (BRAC) sites found in the Comprehensive Environmental Response, Compensation and Liability Information System (CERCLIS) Database where EPA Federal Facilities Restoration and Reuse Office is involved in cleanup activities.

Date of Government Version: 04/03/2019 Date Data Arrived at EDR: 04/05/2019 Date Made Active in Reports: 05/14/2019

Number of Days to Update: 39

Source: Environmental Protection Agency Telephone: 703-603-8704

Last EDR Contact: 04/03/2020

Next Scheduled EDR Contact: 07/13/2020 Data Release Frequency: Varies

SEMS: Superfund Enterprise Management System

SEMS (Superfund Enterprise Management System) tracks hazardous waste sites, potentially hazardous waste sites, and remedial activities performed in support of EPA's Superfund Program across the United States. The list was formerly know as CERCLIS, renamed to SEMS by the EPA in 2015. The list contains data on potentially hazardous waste sites that have been reported to the USEPA by states, municipalities, private companies and private persons, pursuant to Section 103 of the Comprehensive Environmental Response, Compensation, and Liability Act (CERCLA). This dataset also contains sites which are either proposed to or on the National Priorities List (NPL) and the sites which are in the screening and assessment phase for possible inclusion on the NPL.

Date of Government Version: 01/30/2020 Date Data Arrived at EDR: 02/05/2020 Date Made Active in Reports: 02/14/2020

Number of Days to Update: 9

Source: EPA

Telephone: 800-424-9346 Last EDR Contact: 04/02/2020

Next Scheduled EDR Contact: 07/27/2020 Data Release Frequency: Quarterly

Federal CERCLIS NFRAP site list

SEMS-ARCHIVE: Superfund Enterprise Management System Archive

SEMS-ARCHIVE (Superfund Enterprise Management System Archive) tracks sites that have no further interest under the Federal Superfund Program based on available information. The list was formerly known as the CERCLIS-NFRAP, renamed to SEMS ARCHIVE by the EPA in 2015. EPA may perform a minimal level of assessment work at a site while it is archived if site conditions change and/or new information becomes available. Archived sites have been removed and archived from the inventory of SEMS sites. Archived status indicates that, to the best of EPA's knowledge, assessment at a site has been completed and that EPA has determined no further steps will be taken to list the site on the National Priorities List (NPL), unless information indicates this decision was not appropriate or other considerations require a recommendation for listing at a later time. The decision does not necessarily mean that there is no hazard associated with a given site; it only means that based upon available information, the location is not judged to be potential NPL site.

Date of Government Version: 01/30/2020 Date Data Arrived at EDR: 02/05/2020 Date Made Active in Reports: 02/14/2020

Number of Days to Update: 9

Source: EPA

Telephone: 800-424-9346 Last EDR Contact: 04/02/2020

Next Scheduled EDR Contact: 07/27/2020 Data Release Frequency: Quarterly

Federal RCRA CORRACTS facilities list

CORRACTS: Corrective Action Report

CORRACTS identifies hazardous waste handlers with RCRA corrective action activity.

Date of Government Version: 12/16/2019 Date Data Arrived at EDR: 12/16/2019 Date Made Active in Reports: 12/20/2019

Number of Days to Update: 4

Source: EPA

Telephone: 800-424-9346 Last EDR Contact: 03/25/2020

Next Scheduled EDR Contact: 07/06/2020 Data Release Frequency: Quarterly

Federal RCRA non-CORRACTS TSD facilities list

RCRA-TSDF: RCRA - Treatment, Storage and Disposal

RCRAInfo is EPA's comprehensive information system, providing access to data supporting the Resource Conservation and Recovery Act (RCRA) of 1976 and the Hazardous and Solid Waste Amendments (HSWA) of 1984. The database includes selective information on sites which generate, transport, store, treat and/or dispose of hazardous waste as defined by the Resource Conservation and Recovery Act (RCRA). Transporters are individuals or entities that move hazardous waste from the generator offsite to a facility that can recycle, treat, store, or dispose of the waste. TSDFs treat, store, or dispose of the waste.

Date of Government Version: 12/16/2019 Date Data Arrived at EDR: 12/16/2019 Date Made Active in Reports: 12/20/2019

Number of Days to Update: 4

Source: Environmental Protection Agency

Telephone: (415) 495-8895 Last EDR Contact: 03/25/2020

Next Scheduled EDR Contact: 07/06/2020 Data Release Frequency: Quarterly

Federal RCRA generators list

RCRA-LQG: RCRA - Large Quantity Generators

RCRAInfo is EPA's comprehensive information system, providing access to data supporting the Resource Conservation and Recovery Act (RCRA) of 1976 and the Hazardous and Solid Waste Amendments (HSWA) of 1984. The database includes selective information on sites which generate, transport, store, treat and/or dispose of hazardous waste as defined by the Resource Conservation and Recovery Act (RCRA). Large quantity generators (LQGs) generate over 1,000 kilograms (kg) of hazardous waste, or over 1 kg of acutely hazardous waste per month.

Date of Government Version: 12/16/2019
Date Data Arrived at EDR: 12/16/2019
Date Made Active in Reports: 12/20/2019

Number of Days to Update: 4

Source: Environmental Protection Agency Telephone: (415) 495-8895

Last EDR Contact: 03/25/2020

Next Scheduled EDR Contact: 07/06/2020 Data Release Frequency: Quarterly

RCRA-SQG: RCRA - Small Quantity Generators

RCRAInfo is EPA's comprehensive information system, providing access to data supporting the Resource Conservation and Recovery Act (RCRA) of 1976 and the Hazardous and Solid Waste Amendments (HSWA) of 1984. The database includes selective information on sites which generate, transport, store, treat and/or dispose of hazardous waste as defined by the Resource Conservation and Recovery Act (RCRA). Small quantity generators (SQGs) generate between 100 kg and 1,000 kg of hazardous waste per month.

Date of Government Version: 12/16/2019 Date Data Arrived at EDR: 12/16/2019 Date Made Active in Reports: 12/20/2019

Number of Days to Update: 4

Source: Environmental Protection Agency

Telephone: (415) 495-8895 Last EDR Contact: 03/25/2020

Next Scheduled EDR Contact: 07/06/2020 Data Release Frequency: Quarterly

RCRA-VSQG: RCRA - Very Small Quantity Generators (Formerly Conditionally Exempt Small Quantity Generators)
RCRAInfo is EPA's comprehensive information system, providing access to data supporting the Resource Conservation
and Recovery Act (RCRA) of 1976 and the Hazardous and Solid Waste Amendments (HSWA) of 1984. The database
includes selective information on sites which generate, transport, store, treat and/or dispose of hazardous waste
as defined by the Resource Conservation and Recovery Act (RCRA). Very small quantity generators (VSQGs) generate
less than 100 kg of hazardous waste, or less than 1 kg of acutely hazardous waste per month.

Date of Government Version: 12/16/2019 Date Data Arrived at EDR: 12/16/2019 Date Made Active in Reports: 12/20/2019

Number of Days to Update: 4

Source: Environmental Protection Agency

Telephone: (415) 495-8895 Last EDR Contact: 03/25/2020

Next Scheduled EDR Contact: 07/06/2020 Data Release Frequency: Quarterly

Federal institutional controls / engineering controls registries

LUCIS: Land Use Control Information System

LUCIS contains records of land use control information pertaining to the former Navy Base Realignment and Closure properties.

Date of Government Version: 11/04/2019 Date Data Arrived at EDR: 11/13/2019 Date Made Active in Reports: 01/28/2020

Number of Days to Update: 76

Source: Department of the Navy Telephone: 843-820-7326 Last EDR Contact: 02/10/2020

Next Scheduled EDR Contact: 05/25/2020 Data Release Frequency: Varies

US ENG CONTROLS: Engineering Controls Sites List

A listing of sites with engineering controls in place. Engineering controls include various forms of caps, building foundations, liners, and treatment methods to create pathway elimination for regulated substances to enter environmental media or effect human health.

Date of Government Version: 11/22/2019 Date Data Arrived at EDR: 11/22/2019 Date Made Active in Reports: 01/28/2020

Number of Days to Update: 67

Source: Environmental Protection Agency

Telephone: 703-603-0695 Last EDR Contact: 02/20/2020

Next Scheduled EDR Contact: 06/08/2020 Data Release Frequency: Varies

US INST CONTROLS: Institutional Controls Sites List

A listing of sites with institutional controls in place. Institutional controls include administrative measures, such as groundwater use restrictions, construction restrictions, property use restrictions, and post remediation care requirements intended to prevent exposure to contaminants remaining on site. Deed restrictions are generally required as part of the institutional controls.

Date of Government Version: 11/22/2019 Date Data Arrived at EDR: 11/22/2019 Date Made Active in Reports: 01/28/2020

Number of Days to Update: 67

Source: Environmental Protection Agency

Telephone: 703-603-0695 Last EDR Contact: 02/20/2020

Next Scheduled EDR Contact: 06/08/2020

Data Release Frequency: Varies

Federal ERNS list

ERNS: Emergency Response Notification System

Emergency Response Notification System. ERNS records and stores information on reported releases of oil and hazardous substances.

Date of Government Version: 12/16/2019 Date Data Arrived at EDR: 12/19/2019 Date Made Active in Reports: 03/06/2020

Number of Days to Update: 78

Source: National Response Center, United States Coast Guard

Telephone: 202-267-2180 Last EDR Contact: 03/24/2020

Next Scheduled EDR Contact: 07/06/2020 Data Release Frequency: Quarterly

State- and tribal - equivalent NPL

RESPONSE: State Response Sites

Identifies confirmed release sites where DTSC is involved in remediation, either in a lead or oversight capacity.

These confirmed release sites are generally high-priority and high potential risk.

Date of Government Version: 01/27/2020 Date Data Arrived at EDR: 01/28/2020 Date Made Active in Reports: 04/09/2020

Number of Days to Update: 72

Source: Department of Toxic Substances Control

Telephone: 916-323-3400 Last EDR Contact: 04/28/2020

Next Scheduled EDR Contact: 08/10/2020 Data Release Frequency: Quarterly

State- and tribal - equivalent CERCLIS

ENVIROSTOR: EnviroStor Database

The Department of Toxic Substances Control's (DTSC's) Site Mitigation and Brownfields Reuse Program's (SMBRP's) EnviroStor database identifes sites that have known contamination or sites for which there may be reasons to investigate further. The database includes the following site types: Federal Superfund sites (National Priorities List (NPL)); State Response, including Military Facilities and State Superfund; Voluntary Cleanup; and School sites. EnviroStor provides similar information to the information that was available in CalSites, and provides additional site information, including, but not limited to, identification of formerly-contaminated properties that have been released for reuse, properties where environmental deed restrictions have been recorded to prevent inappropriate land uses, and risk characterization information that is used to assess potential impacts to public health and the environment at contaminated sites.

Date of Government Version: 01/27/2020 Date Data Arrived at EDR: 01/28/2020 Date Made Active in Reports: 04/09/2020

Number of Days to Update: 72

Source: Department of Toxic Substances Control

Telephone: 916-323-3400 Last EDR Contact: 04/28/2020

Next Scheduled EDR Contact: 08/10/2020 Data Release Frequency: Quarterly

State and tribal landfill and/or solid waste disposal site lists

SWF/LF (SWIS): Solid Waste Information System

Active, Closed and Inactive Landfills. SWF/LF records typically contain an inventory of solid waste disposal facilities or landfills. These may be active or inactive facilities or open dumps that failed to meet RCRA Section 4004 criteria for solid waste landfills or disposal sites.

Date of Government Version: 02/10/2020 Date Data Arrived at EDR: 02/11/2020 Date Made Active in Reports: 04/20/2020

Number of Days to Update: 69

Source: Department of Resources Recycling and Recovery

Telephone: 916-341-6320 Last EDR Contact: 02/11/2020

Next Scheduled EDR Contact: 05/25/2020 Data Release Frequency: Quarterly

State and tribal leaking storage tank lists

LUST REG 9: Leaking Underground Storage Tank Report

Orange, Riverside, San Diego counties. For more current information, please refer to the State Water Resources Control Board's LUST database.

Date of Government Version: 03/01/2001 Date Data Arrived at EDR: 04/23/2001 Date Made Active in Reports: 05/21/2001

Number of Days to Update: 28

Source: California Regional Water Quality Control Board San Diego Region (9)

Telephone: 858-637-5595 Last EDR Contact: 09/26/2011

Next Scheduled EDR Contact: 01/09/2012 Data Release Frequency: No Update Planned

LUST REG 8: Leaking Underground Storage Tanks

California Regional Water Quality Control Board Santa Ana Region (8). For more current information, please refer to the State Water Resources Control Board's LUST database.

Date of Government Version: 02/14/2005 Date Data Arrived at EDR: 02/15/2005 Date Made Active in Reports: 03/28/2005

Number of Days to Update: 41

Source: California Regional Water Quality Control Board Santa Ana Region (8)

Telephone: 909-782-4496 Last EDR Contact: 08/15/2011

Next Scheduled EDR Contact: 11/28/2011 Data Release Frequency: No Update Planned

LUST REG 7: Leaking Underground Storage Tank Case Listing

Leaking Underground Storage Tank locations. Imperial, Riverside, San Diego, Santa Barbara counties.

Date of Government Version: 02/26/2004 Date Data Arrived at EDR: 02/26/2004 Date Made Active in Reports: 03/24/2004

Number of Days to Update: 27

Source: California Regional Water Quality Control Board Colorado River Basin Region (7)

Telephone: 760-776-8943 Last EDR Contact: 08/01/2011

Next Scheduled EDR Contact: 11/14/2011 Data Release Frequency: No Update Planned

LUST REG 5: Leaking Underground Storage Tank Database

Leaking Underground Storage Tank locations. Alameda, Alpine, Amador, Butte, Colusa, Contra Costa, Calveras, El Dorado, Fresno, Glenn, Kern, Kings, Lake, Lassen, Madera, Mariposa, Merced, Modoc, Napa, Nevada, Placer, Plumas, Sacramento, San Joaquin, Shasta, Solano, Stanislaus, Sutter, Tehama, Tulare, Tuolumne, Yolo, Yuba counties.

Date of Government Version: 07/01/2008 Date Data Arrived at EDR: 07/22/2008 Date Made Active in Reports: 07/31/2008

Number of Days to Update: 9

Source: California Regional Water Quality Control Board Central Valley Region (5)

Telephone: 916-464-4834 Last EDR Contact: 07/01/2011

Next Scheduled EDR Contact: 10/17/2011 Data Release Frequency: No Update Planned

LUST REG 4: Underground Storage Tank Leak List

Los Angeles, Ventura counties. For more current information, please refer to the State Water Resources Control Board's LUST database.

Date of Government Version: 09/07/2004 Date Data Arrived at EDR: 09/07/2004 Date Made Active in Reports: 10/12/2004

Number of Days to Update: 35

Source: California Regional Water Quality Control Board Los Angeles Region (4)

Telephone: 213-576-6710 Last EDR Contact: 09/06/2011

Next Scheduled EDR Contact: 12/19/2011 Data Release Frequency: No Update Planned

LUST REG 3: Leaking Underground Storage Tank Database

Leaking Underground Storage Tank locations. Monterey, San Benito, San Luis Obispo, Santa Barbara, Santa Cruz counties.

Date of Government Version: 05/19/2003 Date Data Arrived at EDR: 05/19/2003 Date Made Active in Reports: 06/02/2003

Number of Days to Update: 14

Source: California Regional Water Quality Control Board Central Coast Region (3)

Telephone: 805-542-4786 Last EDR Contact: 07/18/2011

Next Scheduled EDR Contact: 10/31/2011 Data Release Frequency: No Update Planned

LUST REG 2: Fuel Leak List

Leaking Underground Storage Tank locations. Alameda, Contra Costa, Marin, Napa, San Francisco, San Mateo, Santa Clara, Solano, Sonoma counties.

Date of Government Version: 09/30/2004 Date Data Arrived at EDR: 10/20/2004 Date Made Active in Reports: 11/19/2004

Number of Days to Update: 30

Source: California Regional Water Quality Control Board San Francisco Bay Region (2)

Telephone: 510-622-2433 Last EDR Contact: 09/19/2011

Next Scheduled EDR Contact: 01/02/2012 Data Release Frequency: No Update Planned

LUST REG 1: Active Toxic Site Investigation

Del Norte, Humboldt, Lake, Mendocino, Modoc, Siskiyou, Sonoma, Trinity counties. For more current information, please refer to the State Water Resources Control Board's LUST database.

Date of Government Version: 02/01/2001 Date Data Arrived at EDR: 02/28/2001 Date Made Active in Reports: 03/29/2001

Number of Days to Update: 29

Source: California Regional Water Quality Control Board North Coast (1)

Telephone: 707-570-3769 Last EDR Contact: 08/01/2011

Next Scheduled EDR Contact: 11/14/2011 Data Release Frequency: No Update Planned

LUST REG 6V: Leaking Underground Storage Tank Case Listing

Leaking Underground Storage Tank locations. Inyo, Kern, Los Angeles, Mono, San Bernardino counties.

Date of Government Version: 06/07/2005 Date Data Arrived at EDR: 06/07/2005 Date Made Active in Reports: 06/29/2005

Number of Days to Update: 22

Source: California Regional Water Quality Control Board Victorville Branch Office (6)

Telephone: 760-241-7365 Last EDR Contact: 09/12/2011

Next Scheduled EDR Contact: 12/26/2011 Data Release Frequency: No Update Planned

LUST REG 6L: Leaking Underground Storage Tank Case Listing

For more current information, please refer to the State Water Resources Control Board's LUST database.

Date of Government Version: 09/09/2003 Date Data Arrived at EDR: 09/10/2003 Date Made Active in Reports: 10/07/2003

Number of Days to Update: 27

Source: California Regional Water Quality Control Board Lahontan Region (6)

Telephone: 530-542-5572 Last EDR Contact: 09/12/2011

Next Scheduled EDR Contact: 12/26/2011 Data Release Frequency: No Update Planned

LUST: Leaking Underground Fuel Tank Report (GEOTRACKER)

Leaking Underground Storage Tank (LUST) Sites included in GeoTracker. GeoTracker is the Water Boards data management system for sites that impact, or have the potential to impact, water quality in California, with emphasis on groundwater.

Date of Government Version: 12/09/2019 Date Data Arrived at EDR: 12/10/2019 Date Made Active in Reports: 02/14/2020

Number of Days to Update: 66

Source: State Water Resources Control Board

Telephone: see region list Last EDR Contact: 03/10/2020

Next Scheduled EDR Contact: 06/22/2020 Data Release Frequency: Quarterly

INDIAN LUST R1: Leaking Underground Storage Tanks on Indian Land

A listing of leaking underground storage tank locations on Indian Land.

Date of Government Version: 10/01/2019 Date Data Arrived at EDR: 12/04/2019 Date Made Active in Reports: 02/10/2020

Number of Days to Update: 68

Source: EPA Region 1 Telephone: 617-918-1313 Last EDR Contact: 04/24/2020

Next Scheduled EDR Contact: 08/03/2020 Data Release Frequency: Varies

INDIAN LUST R5: Leaking Underground Storage Tanks on Indian Land

Leaking underground storage tanks located on Indian Land in Michigan, Minnesota and Wisconsin.

Date of Government Version: 10/01/2019 Date Data Arrived at EDR: 12/04/2019 Date Made Active in Reports: 02/10/2020

Number of Days to Update: 68

Source: EPA, Region 5 Telephone: 312-886-7439 Last EDR Contact: 04/24/2020

Next Scheduled EDR Contact: 08/03/2020 Data Release Frequency: Varies

INDIAN LUST R6: Leaking Underground Storage Tanks on Indian Land

LUSTs on Indian land in New Mexico and Oklahoma.

Date of Government Version: 10/02/2019 Date Data Arrived at EDR: 12/04/2019 Date Made Active in Reports: 02/10/2020

Number of Days to Update: 68

Source: EPA Region 6 Telephone: 214-665-6597 Last EDR Contact: 04/24/2020

Next Scheduled EDR Contact: 08/03/2020 Data Release Frequency: Varies

INDIAN LUST R8: Leaking Underground Storage Tanks on Indian Land

LUSTs on Indian land in Colorado, Montana, North Dakota, South Dakota, Utah and Wyoming.

Date of Government Version: 10/03/2019 Date Data Arrived at EDR: 12/04/2019 Date Made Active in Reports: 02/14/2020

Number of Days to Update: 72

Source: EPA Region 8 Telephone: 303-312-6271 Last EDR Contact: 04/24/2020

Next Scheduled EDR Contact: 08/03/2020 Data Release Frequency: Varies

INDIAN LUST R4: Leaking Underground Storage Tanks on Indian Land LUSTs on Indian land in Florida, Mississippi and North Carolina.

Date of Government Version: 10/10/2019 Date Data Arrived at EDR: 12/05/2019 Date Made Active in Reports: 02/10/2020

Number of Days to Update: 67

Source: EPA Region 4 Telephone: 404-562-8677 Last EDR Contact: 04/24/2020

Next Scheduled EDR Contact: 08/03/2020 Data Release Frequency: Varies

INDIAN LUST R7: Leaking Underground Storage Tanks on Indian Land LUSTs on Indian land in Iowa, Kansas, and Nebraska

Date of Government Version: 10/15/2019 Date Data Arrived at EDR: 12/17/2019 Date Made Active in Reports: 02/10/2020

Number of Days to Update: 55

Source: EPA Region 7 Telephone: 913-551-7003 Last EDR Contact: 04/24/2020

Next Scheduled EDR Contact: 08/03/2020 Data Release Frequency: Varies

INDIAN LUST R10: Leaking Underground Storage Tanks on Indian Land LUSTs on Indian land in Alaska, Idaho, Oregon and Washington.

Date of Government Version: 10/11/2019 Date Data Arrived at EDR: 12/04/2019 Date Made Active in Reports: 02/10/2020

Number of Days to Update: 68

Source: EPA Region 10 Telephone: 206-553-2857 Last EDR Contact: 04/23/2020

Next Scheduled EDR Contact: 08/02/2020 Data Release Frequency: Varies

INDIAN LUST R9: Leaking Underground Storage Tanks on Indian Land LUSTs on Indian land in Arizona, California, New Mexico and Nevada

Date of Government Version: 10/04/2019 Date Data Arrived at EDR: 12/04/2019 Date Made Active in Reports: 02/27/2020

Number of Days to Update: 85

Source: Environmental Protection Agency Telephone: 415-972-3372

Last EDR Contact: 04/24/2020

Next Scheduled EDR Contact: 08/03/2020 Data Release Frequency: Varies

CPS-SLIC: Statewide SLIC Cases (GEOTRACKER)

Cleanup Program Sites (CPS; also known as Site Cleanups [SC] and formerly known as Spills, Leaks, Investigations, and Cleanups [SLIC] sites) included in GeoTracker. GeoTracker is the Water Boards data management system for sites that impact, or have the potential to impact, water quality in California, with emphasis on groundwater.

Date of Government Version: 12/09/2019 Date Data Arrived at EDR: 12/10/2019 Date Made Active in Reports: 02/18/2020

Number of Days to Update: 70

Source: State Water Resources Control Board

Telephone: 866-480-1028 Last EDR Contact: 03/10/2020

Next Scheduled EDR Contact: 06/22/2020 Data Release Frequency: Varies

SLIC REG 1: Active Toxic Site Investigations

The SLIC (Spills, Leaks, Investigations and Cleanup) program is designed to protect and restore water quality

from spills, leaks, and similar discharges.

Date of Government Version: 04/03/2003 Date Data Arrived at EDR: 04/07/2003 Date Made Active in Reports: 04/25/2003

Number of Days to Update: 18

Source: California Regional Water Quality Control Board, North Coast Region (1)

Telephone: 707-576-2220 Last EDR Contact: 08/01/2011

Next Scheduled EDR Contact: 11/14/2011 Data Release Frequency: No Update Planned

SLIC REG 2: Spills, Leaks, Investigation & Cleanup Cost Recovery Listing

The SLIC (Spills, Leaks, Investigations and Cleanup) program is designed to protect and restore water quality

from spills, leaks, and similar discharges.

Date of Government Version: 09/30/2004 Date Data Arrived at EDR: 10/20/2004 Date Made Active in Reports: 11/19/2004

Number of Days to Update: 30

Source: Regional Water Quality Control Board San Francisco Bay Region (2)

Telephone: 510-286-0457 Last EDR Contact: 09/19/2011

Next Scheduled EDR Contact: 01/02/2012 Data Release Frequency: No Update Planned

SLIC REG 3: Spills, Leaks, Investigation & Cleanup Cost Recovery Listing

The SLIC (Spills, Leaks, Investigations and Cleanup) program is designed to protect and restore water quality

from spills, leaks, and similar discharges.

Date of Government Version: 05/18/2006 Date Data Arrived at EDR: 05/18/2006 Date Made Active in Reports: 06/15/2006

Number of Days to Update: 28

Source: California Regional Water Quality Control Board Central Coast Region (3)

Telephone: 805-549-3147 Last EDR Contact: 07/18/2011

Next Scheduled EDR Contact: 10/31/2011 Data Release Frequency: No Update Planned

SLIC REG 4: Spills, Leaks, Investigation & Cleanup Cost Recovery Listing

The SLIC (Spills, Leaks, Investigations and Cleanup) program is designed to protect and restore water quality

from spills, leaks, and similar discharges.

Date of Government Version: 11/17/2004 Date Data Arrived at EDR: 11/18/2004 Date Made Active in Reports: 01/04/2005

Number of Days to Update: 47

Source: Region Water Quality Control Board Los Angeles Region (4)

Telephone: 213-576-6600 Last EDR Contact: 07/01/2011

Next Scheduled EDR Contact: 10/17/2011
Data Release Frequency: No Update Planned

SLIC REG 5: Spills, Leaks, Investigation & Cleanup Cost Recovery Listing

The SLIC (Spills, Leaks, Investigations and Cleanup) program is designed to protect and restore water quality

from spills, leaks, and similar discharges.

Date of Government Version: 04/01/2005 Date Data Arrived at EDR: 04/05/2005 Date Made Active in Reports: 04/21/2005

Number of Days to Update: 16

Source: Regional Water Quality Control Board Central Valley Region (5)

Telephone: 916-464-3291 Last EDR Contact: 09/12/2011

Next Scheduled EDR Contact: 12/26/2011 Data Release Frequency: No Update Planned

SLIC REG 6V: Spills, Leaks, Investigation & Cleanup Cost Recovery Listing

The SLIC (Spills, Leaks, Investigations and Cleanup) program is designed to protect and restore water quality

from spills, leaks, and similar discharges.

Date of Government Version: 05/24/2005 Date Data Arrived at EDR: 05/25/2005 Date Made Active in Reports: 06/16/2005

Number of Days to Update: 22

Source: Regional Water Quality Control Board, Victorville Branch

Telephone: 619-241-6583 Last EDR Contact: 08/15/2011

Next Scheduled EDR Contact: 11/28/2011 Data Release Frequency: No Update Planned

SLIC REG 6L: SLIC Sites

The SLIC (Spills, Leaks, Investigations and Cleanup) program is designed to protect and restore water quality

from spills, leaks, and similar discharges.

Date of Government Version: 09/07/2004 Date Data Arrived at EDR: 09/07/2004 Date Made Active in Reports: 10/12/2004

Number of Days to Update: 35

Source: California Regional Water Quality Control Board, Lahontan Region

Telephone: 530-542-5574 Last EDR Contact: 08/15/2011

Next Scheduled EDR Contact: 11/28/2011 Data Release Frequency: No Update Planned

SLIC REG 7: SLIC List

The SLIC (Spills, Leaks, Investigations and Cleanup) program is designed to protect and restore water quality

from spills, leaks, and similar discharges.

Date of Government Version: 11/24/2004 Date Data Arrived at EDR: 11/29/2004 Date Made Active in Reports: 01/04/2005

Number of Days to Update: 36

Source: California Regional Quality Control Board, Colorado River Basin Region

Telephone: 760-346-7491 Last EDR Contact: 08/01/2011

Next Scheduled EDR Contact: 11/14/2011 Data Release Frequency: No Update Planned

SLIC REG 8: Spills, Leaks, Investigation & Cleanup Cost Recovery Listing

The SLIC (Spills, Leaks, Investigations and Cleanup) program is designed to protect and restore water quality

from spills, leaks, and similar discharges.

Date of Government Version: 04/03/2008 Date Data Arrived at EDR: 04/03/2008 Date Made Active in Reports: 04/14/2008

Number of Days to Update: 11

Source: California Region Water Quality Control Board Santa Ana Region (8)

Telephone: 951-782-3298 Last EDR Contact: 09/12/2011

Next Scheduled EDR Contact: 12/26/2011
Data Release Frequency: No Update Planned

SLIC REG 9: Spills, Leaks, Investigation & Cleanup Cost Recovery Listing

The SLIC (Spills, Leaks, Investigations and Cleanup) program is designed to protect and restore water quality

from spills, leaks, and similar discharges.

Date of Government Version: 09/10/2007 Date Data Arrived at EDR: 09/11/2007 Date Made Active in Reports: 09/28/2007

Number of Days to Update: 17

Source: California Regional Water Quality Control Board San Diego Region (9)

Telephone: 858-467-2980 Last EDR Contact: 08/08/2011

Next Scheduled EDR Contact: 11/21/2011 Data Release Frequency: No Update Planned

State and tribal registered storage tank lists

FEMA UST: Underground Storage Tank Listing

A listing of all FEMA owned underground storage tanks.

Date of Government Version: 08/27/2019 Date Data Arrived at EDR: 08/28/2019 Date Made Active in Reports: 11/11/2019

Number of Days to Update: 75

Source: FEMA

Telephone: 202-646-5797 Last EDR Contact: 03/19/2020

Next Scheduled EDR Contact: 07/20/2020 Data Release Frequency: Varies

UST CLOSURE: Proposed Closure of Underground Storage Tank (UST) Cases

UST cases that are being considered for closure by either the State Water Resources Control Board or the Executive Director have been posted for a 60-day public comment period. UST Case Closures being proposed for consideration by the State Water Resources Control Board. These are primarily UST cases that meet closure criteria under the decisional framework in State Water Board Resolution No. 92-49 and other Board orders. UST Case Closures proposed for consideration by the Executive Director pursuant to State Water Board Resolution No. 2012-0061. These are cases that meet the criteria of the Low-Threat UST Case Closure Policy. UST Case Closure Review Denials and Approved Orders.

Date of Government Version: 12/06/2019 Date Data Arrived at EDR: 12/10/2019 Date Made Active in Reports: 02/25/2020

Number of Days to Update: 77

Source: State Water Resources Control Board

Telephone: 916-327-7844 Last EDR Contact: 03/11/2020

Next Scheduled EDR Contact: 06/22/2020 Data Release Frequency: Varies

MILITARY UST SITES: Military UST Sites (GEOTRACKER)

Military ust sites

Date of Government Version: 12/09/2019 Date Data Arrived at EDR: 12/10/2019 Date Made Active in Reports: 02/18/2020

Number of Days to Update: 70

Source: State Water Resources Control Board

Telephone: 866-480-1028 Last EDR Contact: 03/10/2020

Next Scheduled EDR Contact: 06/22/2020 Data Release Frequency: Varies

UST: Active UST Facilities

Active UST facilities gathered from the local regulatory agencies

Date of Government Version: 12/09/2019 Date Data Arrived at EDR: 12/10/2019 Date Made Active in Reports: 02/21/2020

Number of Days to Update: 73

Source: SWRCB Telephone: 916-341-5851 Last EDR Contact: 03/10/2020

Next Scheduled EDR Contact: 06/22/2020 Data Release Frequency: Semi-Annually

AST: Aboveground Petroleum Storage Tank Facilities

A listing of aboveground storage tank petroleum storage tank locations.

Date of Government Version: 07/06/2016 Date Data Arrived at EDR: 07/12/2016 Date Made Active in Reports: 09/19/2016

Number of Days to Update: 69

Source: California Environmental Protection Agency

Telephone: 916-327-5092 Last EDR Contact: 03/12/2020

Next Scheduled EDR Contact: 06/29/2020

Data Release Frequency: Varies

INDIAN UST R10: Underground Storage Tanks on Indian Land

The Indian Underground Storage Tank (UST) database provides information about underground storage tanks on Indian land in EPA Region 10 (Alaska, Idaho, Oregon, Washington, and Tribal Nations).

Date of Government Version: 10/11/2019 Date Data Arrived at EDR: 12/04/2019 Date Made Active in Reports: 02/10/2020

Number of Days to Update: 68

Source: EPA Region 10 Telephone: 206-553-2857 Last EDR Contact: 04/24/2020

Next Scheduled EDR Contact: 08/03/2020

Data Release Frequency: Varies

INDIAN UST R1: Underground Storage Tanks on Indian Land

The Indian Underground Storage Tank (UST) database provides information about underground storage tanks on Indian land in EPA Region 1 (Connecticut, Maine, Massachusetts, New Hampshire, Rhode Island, Vermont and ten Tribal Nations).

Date of Government Version: 10/01/2019 Date Data Arrived at EDR: 12/04/2019 Date Made Active in Reports: 02/10/2020

Number of Days to Update: 68

Source: EPA, Region 1 Telephone: 617-918-1313 Last EDR Contact: 04/24/2020

Next Scheduled EDR Contact: 08/03/2020 Data Release Frequency: Varies

INDIAN UST R4: Underground Storage Tanks on Indian Land

The Indian Underground Storage Tank (UST) database provides information about underground storage tanks on Indian land in EPA Region 4 (Alabama, Florida, Georgia, Kentucky, Mississippi, North Carolina, South Carolina, Tennessee and Tribal Nations)

Date of Government Version: 10/10/2019 Date Data Arrived at EDR: 12/05/2019 Date Made Active in Reports: 02/10/2020

Number of Days to Update: 67

Source: EPA Region 4 Telephone: 404-562-9424 Last EDR Contact: 04/24/2020

Next Scheduled EDR Contact: 08/03/2020 Data Release Frequency: Varies

INDIAN UST R5: Underground Storage Tanks on Indian Land

The Indian Underground Storage Tank (UST) database provides information about underground storage tanks on Indian land in EPA Region 5 (Michigan, Minnesota and Wisconsin and Tribal Nations).

Date of Government Version: 10/01/2019 Date Data Arrived at EDR: 12/04/2019 Date Made Active in Reports: 02/10/2020

Number of Days to Update: 68

Source: EPA Region 5 Telephone: 312-886-6136 Last EDR Contact: 04/24/2020

Next Scheduled EDR Contact: 08/03/2020 Data Release Frequency: Varies

INDIAN UST R6: Underground Storage Tanks on Indian Land

The Indian Underground Storage Tank (UST) database provides information about underground storage tanks on Indian land in EPA Region 6 (Louisiana, Arkansas, Oklahoma, New Mexico, Texas and 65 Tribes).

Date of Government Version: 10/02/2019 Date Data Arrived at EDR: 12/04/2019 Date Made Active in Reports: 02/10/2020

Number of Days to Update: 68

Source: EPA Region 6 Telephone: 214-665-7591 Last EDR Contact: 04/24/2020

Next Scheduled EDR Contact: 08/03/2020 Data Release Frequency: Varies

INDIAN UST R7: Underground Storage Tanks on Indian Land

The Indian Underground Storage Tank (UST) database provides information about underground storage tanks on Indian land in EPA Region 7 (Iowa, Kansas, Missouri, Nebraska, and 9 Tribal Nations).

Date of Government Version: 10/11/2019 Date Data Arrived at EDR: 12/04/2019 Date Made Active in Reports: 02/10/2020

Number of Days to Update: 68

Source: EPA Region 7 Telephone: 913-551-7003 Last EDR Contact: 04/24/2020

Next Scheduled EDR Contact: 08/03/2020

Data Release Frequency: Varies

INDIAN UST R8: Underground Storage Tanks on Indian Land

The Indian Underground Storage Tank (UST) database provides information about underground storage tanks on Indian land in EPA Region 8 (Colorado, Montana, North Dakota, South Dakota, Utah, Wyoming and 27 Tribal Nations).

Date of Government Version: 10/03/2019 Date Data Arrived at EDR: 12/04/2019 Date Made Active in Reports: 02/14/2020

Number of Days to Update: 72

Source: EPA Region 8 Telephone: 303-312-6137 Last EDR Contact: 04/24/2020

Next Scheduled EDR Contact: 08/03/2020 Data Release Frequency: Varies

INDIAN UST R9: Underground Storage Tanks on Indian Land

The Indian Underground Storage Tank (UST) database provides information about underground storage tanks on Indian land in EPA Region 9 (Arizona, California, Hawaii, Nevada, the Pacific Islands, and Tribal Nations).

Date of Government Version: 10/04/2019 Date Data Arrived at EDR: 12/04/2019 Date Made Active in Reports: 02/27/2020

Number of Days to Update: 85

Source: EPA Region 9 Telephone: 415-972-3368 Last EDR Contact: 04/24/2020

Next Scheduled EDR Contact: 08/03/2020 Data Release Frequency: Varies

State and tribal voluntary cleanup sites

VCP: Voluntary Cleanup Program Properties

Contains low threat level properties with either confirmed or unconfirmed releases and the project proponents have request that DTSC oversee investigation and/or cleanup activities and have agreed to provide coverage for DTSC's costs.

Date of Government Version: 01/27/2020 Date Data Arrived at EDR: 01/28/2020 Date Made Active in Reports: 04/09/2020

Number of Days to Update: 72

Source: Department of Toxic Substances Control

Telephone: 916-323-3400 Last EDR Contact: 04/28/2020

Next Scheduled EDR Contact: 08/10/2020 Data Release Frequency: Quarterly

INDIAN VCP R1: Voluntary Cleanup Priority Listing

A listing of voluntary cleanup priority sites located on Indian Land located in Region 1.

Date of Government Version: 07/27/2015
Date Data Arrived at EDR: 09/29/2015
Date Made Active in Reports: 02/18/2016

Number of Days to Update: 142

Source: EPA, Region 1 Telephone: 617-918-1102 Last EDR Contact: 03/18/2020

Next Scheduled EDR Contact: 07/06/2020 Data Release Frequency: Varies

INDIAN VCP R7: Voluntary Cleanup Priority Lisitng

A listing of voluntary cleanup priority sites located on Indian Land located in Region 7.

Date of Government Version: 03/20/2008 Date Data Arrived at EDR: 04/22/2008 Date Made Active in Reports: 05/19/2008

Number of Days to Update: 27

Source: EPA, Region 7 Telephone: 913-551-7365 Last EDR Contact: 04/20/2009

Next Scheduled EDR Contact: 07/20/2009

Data Release Frequency: Varies

State and tribal Brownfields sites

BROWNFIELDS: Considered Brownfieds Sites Listing

A listing of sites the SWRCB considers to be Brownfields since these are sites have come to them through the MOA Process.

Date of Government Version: 12/18/2019 Date Data Arrived at EDR: 12/19/2019 Date Made Active in Reports: 02/19/2020

Number of Days to Update: 62

Source: State Water Resources Control Board

Telephone: 916-323-7905 Last EDR Contact: 03/24/2020

Next Scheduled EDR Contact: 07/06/2020 Data Release Frequency: Quarterly

ADDITIONAL ENVIRONMENTAL RECORDS

Local Brownfield lists

US BROWNFIELDS: A Listing of Brownfields Sites

Brownfields are real property, the expansion, redevelopment, or reuse of which may be complicated by the presence or potential presence of a hazardous substance, pollutant, or contaminant. Cleaning up and reinvesting in these properties takes development pressures off of undeveloped, open land, and both improves and protects the environment. Assessment, Cleanup and Redevelopment Exchange System (ACRES) stores information reported by EPA Brownfields grant recipients on brownfields properties assessed or cleaned up with grant funding as well as information on Targeted Brownfields Assessments performed by EPA Regions. A listing of ACRES Brownfield sites is obtained from Cleanups in My Community. Cleanups in My Community provides information on Brownfields properties for which information is reported back to EPA, as well as areas served by Brownfields grant programs.

Date of Government Version: 12/02/2019 Date Data Arrived at EDR: 12/16/2019 Date Made Active in Reports: 03/06/2020

Number of Days to Update: 81

Source: Environmental Protection Agency

Telephone: 202-566-2777 Last EDR Contact: 03/17/2020

Next Scheduled EDR Contact: 06/29/2020 Data Release Frequency: Semi-Annually

Local Lists of Landfill / Solid Waste Disposal Sites

WMUDS/SWAT: Waste Management Unit Database

Waste Management Unit Database System. WMUDS is used by the State Water Resources Control Board staff and the Regional Water Quality Control Boards for program tracking and inventory of waste management units. WMUDS is composed of the following databases: Facility Information, Scheduled Inspections Information, Waste Management Unit Information, SWAT Program Information, SWAT Report Summary Information, SWAT Report Summary Data, Chapter 15 (formerly Subchapter 15) Information, Chapter 15 Monitoring Parameters, TPCA Program Information, RCRA Program Information, Closure Information, and Interested Parties Information.

Date of Government Version: 04/01/2000 Date Data Arrived at EDR: 04/10/2000 Date Made Active in Reports: 05/10/2000

Number of Days to Update: 30

Source: State Water Resources Control Board

Telephone: 916-227-4448 Last EDR Contact: 04/16/2020

Next Scheduled EDR Contact: 08/10/2020 Data Release Frequency: No Update Planned

SWRCY: Recycler Database

A listing of recycling facilities in California.

Date of Government Version: 12/09/2019 Date Data Arrived at EDR: 12/10/2019 Date Made Active in Reports: 02/19/2020

Number of Days to Update: 71

Source: Department of Conservation

Telephone: 916-323-3836 Last EDR Contact: 03/10/2020

Next Scheduled EDR Contact: 06/22/2020 Data Release Frequency: Quarterly

HAULERS: Registered Waste Tire Haulers Listing A listing of registered waste tire haulers.

Date of Government Version: 11/15/2019 Date Data Arrived at EDR: 11/15/2019 Date Made Active in Reports: 01/23/2020

Number of Days to Update: 69

Source: Integrated Waste Management Board

Telephone: 916-341-6422 Last EDR Contact: 02/07/2020

Next Scheduled EDR Contact: 05/25/2020 Data Release Frequency: Varies

INDIAN ODI: Report on the Status of Open Dumps on Indian Lands

Location of open dumps on Indian land.

Date of Government Version: 12/31/1998 Date Data Arrived at EDR: 12/03/2007 Date Made Active in Reports: 01/24/2008

Number of Days to Update: 52

Source: Environmental Protection Agency

Telephone: 703-308-8245 Last EDR Contact: 04/16/2020

Next Scheduled EDR Contact: 08/10/2020 Data Release Frequency: Varies

ODI: Open Dump Inventory

An open dump is defined as a disposal facility that does not comply with one or more of the Part 257 or Part 258 Subtitle D Criteria.

Date of Government Version: 06/30/1985 Date Data Arrived at EDR: 08/09/2004 Date Made Active in Reports: 09/17/2004

Number of Days to Update: 39

Source: Environmental Protection Agency

Telephone: 800-424-9346 Last EDR Contact: 06/09/2004 Next Scheduled EDR Contact: N/A

Data Release Frequency: No Update Planned

DEBRIS REGION 9: Torres Martinez Reservation Illegal Dump Site Locations

A listing of illegal dump sites location on the Torres Martinez Indian Reservation located in eastern Riverside County and northern Imperial County, California.

Date of Government Version: 01/12/2009 Date Data Arrived at EDR: 05/07/2009 Date Made Active in Reports: 09/21/2009

Number of Days to Update: 137

Source: EPA, Region 9 Telephone: 415-947-4219 Last EDR Contact: 04/09/2020

Next Scheduled EDR Contact: 08/03/2020 Data Release Frequency: No Update Planned

IHS OPEN DUMPS: Open Dumps on Indian Land

A listing of all open dumps located on Indian Land in the United States

Date of Government Version: 04/01/2014 Date Data Arrived at EDR: 08/06/2014 Date Made Active in Reports: 01/29/2015

Telephone: 301-443-1452 Last EDR Contact: 05/01/2020

Number of Days to Update: 176

Next Scheduled EDR Contact: 08/10/2020 Data Release Frequency: Varies

Source: Department of Health & Human Serivces, Indian Health Service

Local Lists of Hazardous waste / Contaminated Sites

US HIST CDL: National Clandestine Laboratory Register

A listing of clandestine drug lab locations that have been removed from the DEAs National Clandestine Laboratory Register.

Date of Government Version: 06/11/2019 Date Data Arrived at EDR: 06/13/2019 Date Made Active in Reports: 09/03/2019

Telephone: 202-307-1000 Last EDR Contact: 02/21/2020

Number of Days to Update: 82

Next Scheduled EDR Contact: 06/08/2020 Data Release Frequency: No Update Planned

Source: Drug Enforcement Administration

HIST CAL-SITES: Calsites Database

The Calsites database contains potential or confirmed hazardous substance release properties. In 1996, California EPA reevaluated and significantly reduced the number of sites in the Calsites database. No longer updated by the state agency. It has been replaced by ENVIROSTOR.

Date of Government Version: 08/08/2005 Date Data Arrived at EDR: 08/03/2006 Date Made Active in Reports: 08/24/2006 Source: Department of Toxic Substance Control Telephone: 916-323-3400

Last EDR Contact: 02/23/2009

Number of Days to Update: 21

Next Scheduled EDR Contact: 05/25/2009 Data Release Frequency: No Update Planned

SCH: School Property Evaluation Program

This category contains proposed and existing school sites that are being evaluated by DTSC for possible hazardous materials contamination. In some cases, these properties may be listed in the CalSites category depending on the level of threat to public health and safety or the environment they pose.

Date of Government Version: 01/27/2020 Date Data Arrived at EDR: 01/28/2020

Source: Department of Toxic Substances Control

Date Made Active in Reports: 04/09/2020

Telephone: 916-323-3400 Last EDR Contact: 04/28/2020

Number of Days to Update: 72

Next Scheduled EDR Contact: 08/10/2020 Data Release Frequency: Quarterly

CDL: Clandestine Drug Labs

A listing of drug lab locations. Listing of a location in this database does not indicate that any illegal drug lab materials were or were not present there, and does not constitute a determination that the location either requires or does not require additional cleanup work.

Date of Government Version: 12/31/2018 Date Data Arrived at EDR: 02/05/2020

Source: Department of Toxic Substances Control

Date Made Active in Reports: 04/15/2020

Telephone: 916-255-6504 Last EDR Contact: 04/20/2020

Number of Days to Update: 70

Next Scheduled EDR Contact: 07/20/2020

Data Release Frequency: Varies

CERS HAZ WASTE: CERS HAZ WASTE

List of sites in the California Environmental Protection Agency (CalEPA) Regulated Site Portal which fall under the Hazardous Chemical Management, Hazardous Waste Onsite Treatment, Household Hazardous Waste Collection, Hazardous Waste Generator, and RCRA LQ HW Generator programs.

Date of Government Version: 01/21/2020 Date Data Arrived at EDR: 01/22/2020 Date Made Active in Reports: 04/01/2020

Number of Days to Update: 70

Source: CalEPA

Telephone: 916-323-2514 Last EDR Contact: 04/21/2020

Next Scheduled EDR Contact: 08/03/2020 Data Release Frequency: Quarterly

TOXIC PITS: Toxic Pits Cleanup Act Sites

Toxic PITS Cleanup Act Sites. TOXIC PITS identifies sites suspected of containing hazardous substances where cleanup

has not yet been completed.

Date of Government Version: 07/01/1995 Date Data Arrived at EDR: 08/30/1995 Date Made Active in Reports: 09/26/1995

Number of Days to Update: 27

Source: State Water Resources Control Board

Telephone: 916-227-4364 Last EDR Contact: 01/26/2009

Next Scheduled EDR Contact: 04/27/2009

Data Release Frequency: No Update Planned

US CDL: Clandestine Drug Labs

A listing of clandestine drug lab locations. The U.S. Department of Justice ("the Department") provides this web site as a public service. It contains addresses of some locations where law enforcement agencies reported they found chemicals or other items that indicated the presence of either clandestine drug laboratories or dumpsites. In most cases, the source of the entries is not the Department, and the Department has not verified the entry and does not guarantee its accuracy. Members of the public must verify the accuracy of all entries by, for example, contacting local law enforcement and local health departments.

Date of Government Version: 06/11/2019 Date Data Arrived at EDR: 06/13/2019 Date Made Active in Reports: 09/03/2019

Number of Days to Update: 82

Source: Drug Enforcement Administration

Telephone: 202-307-1000 Last EDR Contact: 02/21/2020

Next Scheduled EDR Contact: 06/08/2020 Data Release Frequency: Quarterly

PFAS: PFAS Contamination Site Location Listing

A listing of PFAS contaminated sites included in the GeoTracker database.

Date of Government Version: 12/09/2019 Date Data Arrived at EDR: 12/10/2019 Date Made Active in Reports: 02/19/2020

Number of Days to Update: 71

Source: State Water Resources Control Board

Telephone: 866-480-1028 Last EDR Contact: 03/10/2020

Next Scheduled EDR Contact: 06/22/2020

Data Release Frequency: Varies

Local Lists of Registered Storage Tanks

SWEEPS UST: SWEEPS UST Listing

Statewide Environmental Evaluation and Planning System. This underground storage tank listing was updated and maintained by a company contacted by the SWRCB in the early 1990's. The listing is no longer updated or maintained. The local agency is the contact for more information on a site on the SWEEPS list.

Date of Government Version: 06/01/1994 Date Data Arrived at EDR: 07/07/2005 Date Made Active in Reports: 08/11/2005

Number of Days to Update: 35

Source: State Water Resources Control Board

Telephone: N/A

Last EDR Contact: 06/03/2005 Next Scheduled EDR Contact: N/A

Data Release Frequency: No Update Planned

UST MENDOCINO: Mendocino County UST Database

A listing of underground storage tank locations in Mendocino County.

Date of Government Version: 12/19/2019
Date Data Arrived at EDR: 12/23/2019
Date Made Active in Reports: 02/21/2020

Number of Days to Update: 60

Source: Department of Public Health Telephone: 707-463-4466

Last EDR Contact: 02/21/2020

Next Scheduled EDR Contact: 06/08/2020 Data Release Frequency: Annually

HIST UST: Hazardous Substance Storage Container Database

The Hazardous Substance Storage Container Database is a historical listing of UST sites. Refer to local/county source for current data.

Date of Government Version: 10/15/1990 Date Data Arrived at EDR: 01/25/1991 Date Made Active in Reports: 02/12/1991

Number of Days to Update: 18

Source: State Water Resources Control Board

Telephone: 916-341-5851 Last EDR Contact: 07/26/2001 Next Scheduled EDR Contact: N/A

Data Release Frequency: No Update Planned

SAN FRANCISCO AST: Aboveground Storage Tank Site Listing

Aboveground storage tank sites

Date of Government Version: 08/01/2019 Date Data Arrived at EDR: 08/02/2019 Date Made Active in Reports: 10/11/2019

Number of Days to Update: 70

Source: San Francisco County Department of Public Health

Telephone: 415-252-3896 Last EDR Contact: 04/23/2020

Next Scheduled EDR Contact: 08/17/2020

Data Release Frequency: Varies

CA FID UST: Facility Inventory Database

The Facility Inventory Database (FID) contains a historical listing of active and inactive underground storage tank locations from the State Water Resource Control Board. Refer to local/county source for current data.

Date of Government Version: 10/31/1994 Date Data Arrived at EDR: 09/05/1995 Date Made Active in Reports: 09/29/1995

Number of Days to Update: 24

Source: California Environmental Protection Agency

Telephone: 916-341-5851 Last EDR Contact: 12/28/1998 Next Scheduled EDR Contact: N/A

Data Release Frequency: No Update Planned

CERS TANKS: California Environmental Reporting System (CERS) Tanks

List of sites in the California Environmental Protection Agency (CalEPA) Regulated Site Portal which fall under the Aboveground Petroleum Storage and Underground Storage Tank regulatory programs.

Date of Government Version: 01/21/2020 Date Data Arrived at EDR: 01/22/2020 Date Made Active in Reports: 04/01/2020

Number of Days to Update: 70

Source: California Environmental Protection Agency

Telephone: 916-323-2514 Last EDR Contact: 04/21/2020

Next Scheduled EDR Contact: 08/03/2020 Data Release Frequency: Quarterly

Local Land Records

LIENS: Environmental Liens Listing

A listing of property locations with environmental liens for California where DTSC is a lien holder.

Date of Government Version: 12/02/2019 Date Data Arrived at EDR: 12/04/2019 Date Made Active in Reports: 02/04/2020

Number of Days to Update: 62

Source: Department of Toxic Substances Control

Telephone: 916-323-3400 Last EDR Contact: 02/27/2020

Next Scheduled EDR Contact: 06/15/2020 Data Release Frequency: Varies

LIENS 2: CERCLA Lien Information

A Federal CERCLA ('Superfund') lien can exist by operation of law at any site or property at which EPA has spent Superfund monies. These monies are spent to investigate and address releases and threatened releases of contamination. CERCLIS provides information as to the identity of these sites and properties.

Date of Government Version: 01/30/2020 Date Data Arrived at EDR: 02/05/2020 Date Made Active in Reports: 02/14/2020

Number of Days to Update: 9

Source: Environmental Protection Agency Telephone: 202-564-6023

Last EDR Contact: 04/02/2020

Next Scheduled EDR Contact: 07/13/2020 Data Release Frequency: Semi-Annually

DEED: Deed Restriction Listing

Site Mitigation and Brownfields Reuse Program Facility Sites with Deed Restrictions & Hazardous Waste Management Program Facility Sites with Deed / Land Use Restriction. The DTSC Site Mitigation and Brownfields Reuse Program (SMBRP) list includes sites cleaned up under the program's oversight and generally does not include current or former hazardous waste facilities that required a hazardous waste facility permit. The list represents deed restrictions that are active. Some sites have multiple deed restrictions. The DTSC Hazardous Waste Management Program (HWMP) has developed a list of current or former hazardous waste facilities that have a recorded land use restriction at the local county recorder's office. The land use restrictions on this list were required by the DTSC HWMP as a result of the presence of hazardous substances that remain on site after the facility (or part of the facility) has been closed or cleaned up. The types of land use restriction include deed notice, deed restriction, or a land use restriction that binds current and future owners.

Date of Government Version: 12/03/2019 Date Data Arrived at EDR: 12/04/2019 Date Made Active in Reports: 02/04/2020

Number of Days to Update: 62

Source: DTSC and SWRCB Telephone: 916-323-3400 Last EDR Contact: 03/03/2020

Next Scheduled EDR Contact: 06/15/2020 Data Release Frequency: Semi-Annually

Records of Emergency Release Reports

HMIRS: Hazardous Materials Information Reporting System

Hazardous Materials Incident Report System. HMIRS contains hazardous material spill incidents reported to DOT.

Date of Government Version: 12/05/2019 Date Data Arrived at EDR: 12/06/2019 Date Made Active in Reports: 02/14/2020

Number of Days to Update: 70

Source: U.S. Department of Transportation

Telephone: 202-366-4555 Last EDR Contact: 03/24/2020

Next Scheduled EDR Contact: 07/06/2020 Data Release Frequency: Quarterly

CHMIRS: California Hazardous Material Incident Report System

California Hazardous Material Incident Reporting System. CHMIRS contains information on reported hazardous material incidents (accidental releases or spills).

Date of Government Version: 12/24/2019 Date Data Arrived at EDR: 01/22/2020 Date Made Active in Reports: 03/30/2020

Number of Days to Update: 68

Source: Office of Emergency Services

Telephone: 916-845-8400 Last EDR Contact: 04/21/2020

Next Scheduled EDR Contact: 08/03/2020 Data Release Frequency: Semi-Annually

LDS: Land Disposal Sites Listing (GEOTRACKER)

Land Disposal sites (Landfills) included in GeoTracker. GeoTracker is the Water Boards data management system for sites that impact, or have the potential to impact, water quality in California, with emphasis on groundwater.

Date of Government Version: 12/09/2019 Date Data Arrived at EDR: 12/10/2019 Date Made Active in Reports: 02/14/2020

Number of Days to Update: 66

Source: State Water Quality Control Board

Telephone: 866-480-1028 Last EDR Contact: 03/10/2020

Next Scheduled EDR Contact: 06/22/2020 Data Release Frequency: Quarterly

MCS: Military Cleanup Sites Listing (GEOTRACKER)

Military sites (consisting of: Military UST sites; Military Privatized sites; and Military Cleanup sites [formerly known as DoD non UST]) included in GeoTracker. GeoTracker is the Water Boards data management system for sites that impact, or have the potential to impact, water quality in California, with emphasis on groundwater.

Date of Government Version: 12/09/2019 Date Data Arrived at EDR: 12/10/2019 Date Made Active in Reports: 02/18/2020

Number of Days to Update: 70

Source: State Water Resources Control Board

Telephone: 866-480-1028 Last EDR Contact: 03/10/2020

Next Scheduled EDR Contact: 06/22/2020 Data Release Frequency: Quarterly

SPILLS 90: SPILLS90 data from FirstSearch

Spills 90 includes those spill and release records available exclusively from FirstSearch databases. Typically, they may include chemical, oil and/or hazardous substance spills recorded after 1990. Duplicate records that are already included in EDR incident and release records are not included in Spills 90.

Date of Government Version: 06/06/2012 Date Data Arrived at EDR: 01/03/2013 Date Made Active in Reports: 02/22/2013

Number of Days to Update: 50

Source: FirstSearch Telephone: N/A

Last EDR Contact: 01/03/2013 Next Scheduled EDR Contact: N/A

Data Release Frequency: No Update Planned

Other Ascertainable Records

RCRA NonGen / NLR: RCRA - Non Generators / No Longer Regulated

RCRAInfo is EPA's comprehensive information system, providing access to data supporting the Resource Conservation and Recovery Act (RCRA) of 1976 and the Hazardous and Solid Waste Amendments (HSWA) of 1984. The database includes selective information on sites which generate, transport, store, treat and/or dispose of hazardous waste as defined by the Resource Conservation and Recovery Act (RCRA). Non-Generators do not presently generate hazardous waste.

Date of Government Version: 12/16/2019 Date Data Arrived at EDR: 12/16/2019 Date Made Active in Reports: 12/20/2019

Number of Days to Update: 4

Source: Environmental Protection Agency

Telephone: (415) 495-8895 Last EDR Contact: 03/25/2020

Next Scheduled EDR Contact: 07/06/2020 Data Release Frequency: Quarterly

FUDS: Formerly Used Defense Sites

The listing includes locations of Formerly Used Defense Sites properties where the US Army Corps of Engineers is actively working or will take necessary cleanup actions.

Date of Government Version: 11/12/2019 Date Data Arrived at EDR: 11/19/2019 Date Made Active in Reports: 01/28/2020

Number of Days to Update: 70

Source: U.S. Army Corps of Engineers

Telephone: 202-528-4285 Last EDR Contact: 02/19/2020

Next Scheduled EDR Contact: 06/01/2020 Data Release Frequency: Varies

DOD: Department of Defense Sites

This data set consists of federally owned or administered lands, administered by the Department of Defense, that have any area equal to or greater than 640 acres of the United States, Puerto Rico, and the U.S. Virgin Islands.

Date of Government Version: 12/31/2005 Date Data Arrived at EDR: 11/10/2006 Date Made Active in Reports: 01/11/2007

Number of Days to Update: 62

Source: USGS

Telephone: 888-275-8747 Last EDR Contact: 04/10/2020

Next Scheduled EDR Contact: 07/20/2020 Data Release Frequency: Semi-Annually

FEDLAND: Federal and Indian Lands

Federally and Indian administrated lands of the United States. Lands included are administrated by: Army Corps of Engineers, Bureau of Reclamation, National Wild and Scenic River, National Wildlife Refuge, Public Domain Land, Wilderness, Wilderness Study Area, Wildlife Management Area, Bureau of Indian Affairs, Bureau of Land Management, Department of Justice, Forest Service, Fish and Wildlife Service, National Park Service.

Date of Government Version: 04/02/2018 Date Data Arrived at EDR: 04/11/2018 Date Made Active in Reports: 11/06/2019

Number of Days to Update: 574

Source: U.S. Geological Survey Telephone: 888-275-8747 Last EDR Contact: 04/06/2020

Next Scheduled EDR Contact: 07/20/2020

Data Release Frequency: N/A

SCRD DRYCLEANERS: State Coalition for Remediation of Drycleaners Listing

The State Coalition for Remediation of Drycleaners was established in 1998, with support from the U.S. EPA Office of Superfund Remediation and Technology Innovation. It is comprised of representatives of states with established drycleaner remediation programs. Currently the member states are Alabama, Connecticut, Florida, Illinois, Kansas, Minnesota, Missouri, North Carolina, Oregon, South Carolina, Tennessee, Texas, and Wisconsin.

Date of Government Version: 01/01/2017 Date Data Arrived at EDR: 02/03/2017 Date Made Active in Reports: 04/07/2017

Number of Days to Update: 63

Source: Environmental Protection Agency

Telephone: 615-532-8599 Last EDR Contact: 02/13/2020

Next Scheduled EDR Contact: 05/25/2020 Data Release Frequency: Varies

US FIN ASSUR: Financial Assurance Information

All owners and operators of facilities that treat, store, or dispose of hazardous waste are required to provide proof that they will have sufficient funds to pay for the clean up, closure, and post-closure care of their facilities.

Date of Government Version: 12/16/2019 Date Data Arrived at EDR: 12/19/2019 Date Made Active in Reports: 02/27/2020

Number of Days to Update: 70

Source: Environmental Protection Agency

Telephone: 202-566-1917 Last EDR Contact: 03/24/2020

Next Scheduled EDR Contact: 07/06/2020 Data Release Frequency: Quarterly

EPA WATCH LIST: EPA WATCH LIST

EPA maintains a "Watch List" to facilitate dialogue between EPA, state and local environmental agencies on enforcement matters relating to facilities with alleged violations identified as either significant or high priority. Being on the Watch List does not mean that the facility has actually violated the law only that an investigation by EPA or a state or local environmental agency has led those organizations to allege that an unproven violation has in fact occurred. Being on the Watch List does not represent a higher level of concern regarding the alleged violations that were detected, but instead indicates cases requiring additional dialogue between EPA, state and local agencies - primarily because of the length of time the alleged violation has gone unaddressed or unresolved.

Date of Government Version: 08/30/2013
Date Data Arrived at EDR: 03/21/2014
Date Made Active in Reports: 06/17/2014

Number of Days to Update: 88

Source: Environmental Protection Agency

Telephone: 617-520-3000 Last EDR Contact: 05/04/2020

Next Scheduled EDR Contact: 08/17/2020 Data Release Frequency: Quarterly

2020 COR ACTION: 2020 Corrective Action Program List

The EPA has set ambitious goals for the RCRA Corrective Action program by creating the 2020 Corrective Action Universe. This RCRA cleanup baseline includes facilities expected to need corrective action. The 2020 universe contains a wide variety of sites. Some properties are heavily contaminated while others were contaminated but have since been cleaned up. Still others have not been fully investigated yet, and may require little or no remediation. Inclusion in the 2020 Universe does not necessarily imply failure on the part of a facility to meet its RCRA obligations.

Date of Government Version: 09/30/2017 Date Data Arrived at EDR: 05/08/2018 Date Made Active in Reports: 07/20/2018

Number of Days to Update: 73

Source: Environmental Protection Agency

Telephone: 703-308-4044 Last EDR Contact: 02/07/2020

Next Scheduled EDR Contact: 05/18/2020 Data Release Frequency: Varies

TSCA: Toxic Substances Control Act

Toxic Substances Control Act. TSCA identifies manufacturers and importers of chemical substances included on the TSCA Chemical Substance Inventory list. It includes data on the production volume of these substances by plant site.

Date of Government Version: 12/31/2016
Date Data Arrived at EDR: 06/21/2017
Date Made Active in Reports: 01/05/2018

Number of Days to Update: 198

Source: EPA

Telephone: 202-260-5521 Last EDR Contact: 03/20/2020

Next Scheduled EDR Contact: 06/29/2020 Data Release Frequency: Every 4 Years

TRIS: Toxic Chemical Release Inventory System

Toxic Release Inventory System. TRIS identifies facilities which release toxic chemicals to the air, water and land in reportable quantities under SARA Title III Section 313.

Date of Government Version: 12/31/2018 Date Data Arrived at EDR: 02/05/2020 Date Made Active in Reports: 04/24/2020

Number of Days to Update: 79

Source: EPA

Telephone: 202-566-0250 Last EDR Contact: 02/05/2020

Next Scheduled EDR Contact: 06/01/2020 Data Release Frequency: Annually

SSTS: Section 7 Tracking Systems

Section 7 of the Federal Insecticide, Fungicide and Rodenticide Act, as amended (92 Stat. 829) requires all registered pesticide-producing establishments to submit a report to the Environmental Protection Agency by March 1st each year. Each establishment must report the types and amounts of pesticides, active ingredients and devices being produced, and those having been produced and sold or distributed in the past year.

Date of Government Version: 05/01/2019 Date Data Arrived at EDR: 10/23/2019 Date Made Active in Reports: 01/15/2020

Number of Days to Update: 84

Source: EPA Telephone: 202-564-4203

Last EDR Contact: 04/21/2020

Next Scheduled EDR Contact: 08/03/2020 Data Release Frequency: Annually

ROD: Records Of Decision

Record of Decision. ROD documents mandate a permanent remedy at an NPL (Superfund) site containing technical and health information to aid in the cleanup.

Date of Government Version: 01/30/2020 Date Data Arrived at EDR: 02/05/2020 Date Made Active in Reports: 02/14/2020

Number of Days to Update: 9

Source: EPA

Telephone: 703-416-0223 Last EDR Contact: 04/02/2020

Next Scheduled EDR Contact: 06/15/2020 Data Release Frequency: Annually

RMP: Risk Management Plans

When Congress passed the Clean Air Act Amendments of 1990, it required EPA to publish regulations and guidance for chemical accident prevention at facilities using extremely hazardous substances. The Risk Management Program Rule (RMP Rule) was written to implement Section 112(r) of these amendments. The rule, which built upon existing industry codes and standards, requires companies of all sizes that use certain flammable and toxic substances to develop a Risk Management Program, which includes a(n): Hazard assessment that details the potential effects of an accidental release, an accident history of the last five years, and an evaluation of worst-case and alternative accidental releases; Prevention program that includes safety precautions and maintenance, monitoring, and employee training measures; and Emergency response program that spells out emergency health care, employee training measures and procedures for informing the public and response agencies (e.g the fire department) should an accident occur.

Date of Government Version: 11/05/2019 Date Data Arrived at EDR: 11/20/2019 Date Made Active in Reports: 04/17/2020

Number of Days to Update: 149

Source: Environmental Protection Agency

Telephone: 202-564-8600 Last EDR Contact: 04/15/2020

Next Scheduled EDR Contact: 08/03/2020 Data Release Frequency: Varies

RAATS: RCRA Administrative Action Tracking System

RCRA Administration Action Tracking System. RAATS contains records based on enforcement actions issued under RCRA pertaining to major violators and includes administrative and civil actions brought by the EPA. For administration actions after September 30, 1995, data entry in the RAATS database was discontinued. EPA will retain a copy of the database for historical records. It was necessary to terminate RAATS because a decrease in agency resources made it impossible to continue to update the information contained in the database.

Date of Government Version: 04/17/1995 Date Data Arrived at EDR: 07/03/1995 Date Made Active in Reports: 08/07/1995

Number of Days to Update: 35

Source: EPA

Telephone: 202-564-4104 Last EDR Contact: 06/02/2008

Next Scheduled EDR Contact: 09/01/2008 Data Release Frequency: No Update Planned

PRP: Potentially Responsible Parties

A listing of verified Potentially Responsible Parties

Date of Government Version: 01/30/2020 Date Data Arrived at EDR: 02/06/2020 Date Made Active in Reports: 02/14/2020

Number of Days to Update: 8

Source: EPA

Telephone: 202-564-6023 Last EDR Contact: 04/02/2020

Next Scheduled EDR Contact: 05/18/2020 Data Release Frequency: Quarterly

PADS: PCB Activity Database System

PCB Activity Database. PADS Identifies generators, transporters, commercial storers and/or brokers and disposers of PCB's who are required to notify the EPA of such activities.

Date of Government Version: 10/09/2019 Date Data Arrived at EDR: 10/11/2019 Date Made Active in Reports: 12/20/2019

Number of Days to Update: 70

Source: EPA

Telephone: 202-566-0500 Last EDR Contact: 04/10/2020

Next Scheduled EDR Contact: 07/20/2020 Data Release Frequency: Annually

ICIS: Integrated Compliance Information System

The Integrated Compliance Information System (ICIS) supports the information needs of the national enforcement and compliance program as well as the unique needs of the National Pollutant Discharge Elimination System (NPDES) program.

Date of Government Version: 11/18/2016 Date Data Arrived at EDR: 11/23/2016 Date Made Active in Reports: 02/10/2017

Number of Days to Update: 79

Source: Environmental Protection Agency

Telephone: 202-564-2501 Last EDR Contact: 03/26/2020

Next Scheduled EDR Contact: 07/20/2020 Data Release Frequency: Quarterly

FTTS: FIFRA/ TSCA Tracking System - FIFRA (Federal Insecticide, Fungicide, & Rodenticide Act)/TSCA (Toxic Substances Control Act)

FTTS tracks administrative cases and pesticide enforcement actions and compliance activities related to FIFRA, TSCA and EPCRA (Emergency Planning and Community Right-to-Know Act). To maintain currency, EDR contacts the Agency on a quarterly basis.

Date of Government Version: 04/09/2009 Date Data Arrived at EDR: 04/16/2009 Date Made Active in Reports: 05/11/2009

Number of Days to Update: 25

Source: EPA/Office of Prevention, Pesticides and Toxic Substances

Telephone: 202-566-1667 Last EDR Contact: 08/18/2017

Next Scheduled EDR Contact: 12/04/2017 Data Release Frequency: No Update Planned

FTTS INSP: FIFRA/ TSCA Tracking System - FIFRA (Federal Insecticide, Fungicide, & Rodenticide Act)/TSCA (Toxic Substances Control Act) A listing of FIFRA/TSCA Tracking System (FTTS) inspections and enforcements.

Date of Government Version: 04/09/2009 Date Data Arrived at EDR: 04/16/2009 Date Made Active in Reports: 05/11/2009

Number of Days to Update: 25

Source: EPA

Telephone: 202-566-1667 Last EDR Contact: 08/18/2017

Next Scheduled EDR Contact: 12/04/2017 Data Release Frequency: No Update Planned

MLTS: Material Licensing Tracking System

MLTS is maintained by the Nuclear Regulatory Commission and contains a list of approximately 8,100 sites which possess or use radioactive materials and which are subject to NRC licensing requirements. To maintain currency, EDR contacts the Agency on a quarterly basis.

Date of Government Version: 10/25/2019 Date Data Arrived at EDR: 10/25/2019 Date Made Active in Reports: 01/15/2020

Number of Days to Update: 82

Source: Nuclear Regulatory Commission Telephone: 301-415-7169

Last EDR Contact: 04/10/2020

Next Scheduled EDR Contact: 08/03/2020 Data Release Frequency: Quarterly

COAL ASH DOE: Steam-Electric Plant Operation Data
A listing of power plants that store ash in surface ponds.

Date of Government Version: 12/31/2018 Date Data Arrived at EDR: 12/04/2019 Date Made Active in Reports: 01/15/2020

Number of Days to Update: 42

Source: Department of Energy Telephone: 202-586-8719 Last EDR Contact: 03/06/2020

Next Scheduled EDR Contact: 06/15/2020 Data Release Frequency: Varies

COAL ASH EPA: Coal Combustion Residues Surface Impoundments List

A listing of coal combustion residues surface impoundments with high hazard potential ratings.

Date of Government Version: 01/12/2017 Date Data Arrived at EDR: 03/05/2019 Date Made Active in Reports: 11/11/2019

Number of Days to Update: 251

Source: Environmental Protection Agency

Telephone: N/A

Last EDR Contact: 02/27/2020

Next Scheduled EDR Contact: 06/15/2020 Data Release Frequency: Varies

PCB TRANSFORMER: PCB Transformer Registration Database

The database of PCB transformer registrations that includes all PCB registration submittals.

Date of Government Version: 09/13/2019 Date Data Arrived at EDR: 11/06/2019 Date Made Active in Reports: 02/10/2020

Number of Days to Update: 96

Source: Environmental Protection Agency

Telephone: 202-566-0517 Last EDR Contact: 02/07/2020

Next Scheduled EDR Contact: 05/18/2020

Data Release Frequency: Varies

RADINFO: Radiation Information Database

The Radiation Information Database (RADINFO) contains information about facilities that are regulated by U.S. Environmental Protection Agency (EPA) regulations for radiation and radioactivity.

Date of Government Version: 07/01/2019 Date Data Arrived at EDR: 07/01/2019 Date Made Active in Reports: 09/23/2019

Number of Days to Update: 84

Source: Environmental Protection Agency

Telephone: 202-343-9775 Last EDR Contact: 07/01/2019

Next Scheduled EDR Contact: 07/13/2020 Data Release Frequency: Quarterly

HIST FTTS: FIFRA/TSCA Tracking System Administrative Case Listing

A complete administrative case listing from the FIFRA/TSCA Tracking System (FTTS) for all ten EPA regions. The information was obtained from the National Compliance Database (NCDB). NCDB supports the implementation of FIFRA (Federal Insecticide, Fungicide, and Rodenticide Act) and TSCA (Toxic Substances Control Act). Some EPA regions are now closing out records. Because of that, and the fact that some EPA regions are not providing EPA Headquarters with updated records, it was decided to create a HIST FTTS database. It included records that may not be included in the newer FTTS database updates. This database is no longer updated.

Date of Government Version: 10/19/2006 Date Data Arrived at EDR: 03/01/2007 Date Made Active in Reports: 04/10/2007

Number of Days to Update: 40

Source: Environmental Protection Agency

Telephone: 202-564-2501 Last EDR Contact: 12/17/2007

Next Scheduled EDR Contact: 03/17/2008

Data Release Frequency: No Update Planned

HIST FTTS INSP: FIFRA/TSCA Tracking System Inspection & Enforcement Case Listing

A complete inspection and enforcement case listing from the FIFRA/TSCA Tracking System (FTTS) for all ten EPA regions. The information was obtained from the National Compliance Database (NCDB). NCDB supports the implementation of FIFRA (Federal Insecticide, Fungicide, and Rodenticide Act) and TSCA (Toxic Substances Control Act). Some EPA regions are now closing out records. Because of that, and the fact that some EPA regions are not providing EPA Headquarters with updated records, it was decided to create a HIST FTTS database. It included records that may not be included in the newer FTTS database updates. This database is no longer updated.

Date of Government Version: 10/19/2006 Date Data Arrived at EDR: 03/01/2007 Date Made Active in Reports: 04/10/2007

Number of Days to Update: 40

Source: Environmental Protection Agency

Telephone: 202-564-2501 Last EDR Contact: 12/17/2008

Next Scheduled EDR Contact: 03/17/2008 Data Release Frequency: No Update Planned

DOT OPS: Incident and Accident Data

Department of Transporation, Office of Pipeline Safety Incident and Accident data.

Date of Government Version: 01/02/2020 Date Data Arrived at EDR: 01/28/2020 Date Made Active in Reports: 04/17/2020

Number of Days to Update: 80

Source: Department of Transporation, Office of Pipeline Safety

Telephone: 202-366-4595 Last EDR Contact: 04/28/2020

Next Scheduled EDR Contact: 08/10/2020 Data Release Frequency: Quarterly

CONSENT: Superfund (CERCLA) Consent Decrees

Major legal settlements that establish responsibility and standards for cleanup at NPL (Superfund) sites. Released periodically by United States District Courts after settlement by parties to litigation matters.

Date of Government Version: 12/31/2019 Date Data Arrived at EDR: 01/17/2020 Date Made Active in Reports: 03/06/2020

Number of Days to Update: 49

Source: Department of Justice, Consent Decree Library

Telephone: Varies

Last EDR Contact: 03/26/2020

Next Scheduled EDR Contact: 07/20/2020

Data Release Frequency: Varies

BRS: Biennial Reporting System

The Biennial Reporting System is a national system administered by the EPA that collects data on the generation and management of hazardous waste. BRS captures detailed data from two groups: Large Quantity Generators (LQG) and Treatment, Storage, and Disposal Facilities.

Date of Government Version: 12/31/2015 Date Data Arrived at EDR: 02/22/2017 Date Made Active in Reports: 09/28/2017

Number of Days to Update: 218

Source: EPA/NTIS Telephone: 800-424-9346 Last EDR Contact: 03/25/2020

Next Scheduled EDR Contact: 07/06/2020 Data Release Frequency: Biennially

INDIAN RESERV: Indian Reservations

This map layer portrays Indian administered lands of the United States that have any area equal to or greater than 640 acres.

Date of Government Version: 12/31/2014 Date Data Arrived at EDR: 07/14/2015 Date Made Active in Reports: 01/10/2017

Number of Days to Update: 546

Source: USGS

Telephone: 202-208-3710 Last EDR Contact: 04/10/2020

Next Scheduled EDR Contact: 07/20/2020 Data Release Frequency: Semi-Annually

FUSRAP: Formerly Utilized Sites Remedial Action Program

DOE established the Formerly Utilized Sites Remedial Action Program (FUSRAP) in 1974 to remediate sites where radioactive contamination remained from Manhattan Project and early U.S. Atomic Energy Commission (AEC) operations.

Date of Government Version: 08/08/2017 Date Data Arrived at EDR: 09/11/2018 Date Made Active in Reports: 09/14/2018

Number of Days to Update: 3

Source: Department of Energy Telephone: 202-586-3559 Last EDR Contact: 04/29/2020

Next Scheduled EDR Contact: 08/17/2020 Data Release Frequency: Varies

UMTRA: Uranium Mill Tailings Sites

Uranium ore was mined by private companies for federal government use in national defense programs. When the mills shut down, large piles of the sand-like material (mill tailings) remain after uranium has been extracted from the ore. Levels of human exposure to radioactive materials from the piles are low; however, in some cases tailings were used as construction materials before the potential health hazards of the tailings were recognized.

Date of Government Version: 08/30/2019 Date Data Arrived at EDR: 11/15/2019 Date Made Active in Reports: 01/28/2020

Number of Days to Update: 74

Source: Department of Energy Telephone: 505-845-0011 Last EDR Contact: 02/21/2020

Next Scheduled EDR Contact: 06/01/2020 Data Release Frequency: Varies

LEAD SMELTER 1: Lead Smelter Sites

A listing of former lead smelter site locations.

Date of Government Version: 01/30/2020 Date Data Arrived at EDR: 02/05/2020 Date Made Active in Reports: 02/14/2020

Number of Days to Update: 9

Source: Environmental Protection Agency

Telephone: 703-603-8787 Last EDR Contact: 04/02/2020

Next Scheduled EDR Contact: 07/13/2020 Data Release Frequency: Varies

LEAD SMELTER 2: Lead Smelter Sites

A list of several hundred sites in the U.S. where secondary lead smelting was done from 1931and 1964. These sites may pose a threat to public health through ingestion or inhalation of contaminated soil or dust

Date of Government Version: 04/05/2001 Date Data Arrived at EDR: 10/27/2010 Date Made Active in Reports: 12/02/2010

Number of Days to Update: 36

Source: American Journal of Public Health Telephone: 703-305-6451

Last EDR Contact: 12/02/2009

Next Scheduled EDR Contact: N/A

Data Release Frequency: No Update Planned

US AIRS (AFS): Aerometric Information Retrieval System Facility Subsystem (AFS)

The database is a sub-system of Aerometric Information Retrieval System (AIRS). AFS contains compliance data on air pollution point sources regulated by the U.S. EPA and/or state and local air regulatory agencies. This information comes from source reports by various stationary sources of air pollution, such as electric power plants, steel mills, factories, and universities, and provides information about the air pollutants they produce. Action, air program, air program pollutant, and general level plant data. It is used to track emissions and compliance data from industrial plants.

Date of Government Version: 10/12/2016 Date Data Arrived at EDR: 10/26/2016 Date Made Active in Reports: 02/03/2017

Number of Days to Update: 100

Source: EPA

Telephone: 202-564-2496 Last EDR Contact: 09/26/2017

Next Scheduled EDR Contact: 01/08/2018 Data Release Frequency: Annually

US AIRS MINOR: Air Facility System Data A listing of minor source facilities.

Date of Government Version: 10/12/2016 Date Data Arrived at EDR: 10/26/2016 Date Made Active in Reports: 02/03/2017

Number of Days to Update: 100

Source: EPA

Telephone: 202-564-2496 Last EDR Contact: 09/26/2017

Next Scheduled EDR Contact: 01/08/2018 Data Release Frequency: Annually

MINES VIOLATIONS: MSHA Violation Assessment Data

Mines violation and assessment information. Department of Labor, Mine Safety & Health Administration.

Date of Government Version: 12/03/2019 Date Data Arrived at EDR: 12/03/2019 Date Made Active in Reports: 01/28/2020

Number of Days to Update: 56

Source: DOL, Mine Safety & Health Admi

Telephone: 202-693-9424 Last EDR Contact: 03/02/2020

Next Scheduled EDR Contact: 06/15/2020 Data Release Frequency: Quarterly

US MINES: Mines Master Index File

Contains all mine identification numbers issued for mines active or opened since 1971. The data also includes violation information.

Date of Government Version: 11/06/2019 Date Data Arrived at EDR: 11/25/2019 Date Made Active in Reports: 01/28/2020

Number of Days to Update: 64

Source: Department of Labor, Mine Safety and Health Administration

Telephone: 303-231-5959 Last EDR Contact: 02/25/2020

Next Scheduled EDR Contact: 06/08/2020 Data Release Frequency: Semi-Annually

US MINES 2: Ferrous and Nonferrous Metal Mines Database Listing

This map layer includes ferrous (ferrous metal mines are facilities that extract ferrous metals, such as iron ore or molybdenum) and nonferrous (Nonferrous metal mines are facilities that extract nonferrous metals, such as gold, silver, copper, zinc, and lead) metal mines in the United States.

Date of Government Version: 12/05/2005 Date Data Arrived at EDR: 02/29/2008 Date Made Active in Reports: 04/18/2008

Number of Days to Update: 49

Source: USGS

Telephone: 703-648-7709 Last EDR Contact: 02/28/2020

Next Scheduled EDR Contact: 06/08/2020 Data Release Frequency: Varies

US MINES 3: Active Mines & Mineral Plants Database Listing

Active Mines and Mineral Processing Plant operations for commodities monitored by the Minerals Information Team of the USGS.

Date of Government Version: 04/14/2011 Date Data Arrived at EDR: 06/08/2011 Date Made Active in Reports: 09/13/2011

Number of Days to Update: 97

Source: USGS

Telephone: 703-648-7709 Last EDR Contact: 02/28/2020

Next Scheduled EDR Contact: 06/08/2020

Data Release Frequency: Varies

ABANDONED MINES: Abandoned Mines

An inventory of land and water impacted by past mining (primarily coal mining) is maintained by OSMRE to provide information needed to implement the Surface Mining Control and Reclamation Act of 1977 (SMCRA). The inventory contains information on the location, type, and extent of AML impacts, as well as, information on the cost associated with the reclamation of those problems. The inventory is based upon field surveys by State, Tribal, and OSMRE program officials. It is dynamic to the extent that it is modified as new problems are identified and existing problems are reclaimed.

Date of Government Version: 12/09/2019 Date Data Arrived at EDR: 12/11/2019 Date Made Active in Reports: 02/27/2020

Number of Days to Update: 78

Source: Department of Interior Telephone: 202-208-2609 Last EDR Contact: 03/05/2020

Next Scheduled EDR Contact: 06/22/2020 Data Release Frequency: Quarterly

FINDS: Facility Index System/Facility Registry System

Facility Index System. FINDS contains both facility information and 'pointers' to other sources that contain more detail. EDR includes the following FINDS databases in this report: PCS (Permit Compliance System), AIRS (Aerometric Information Retrieval System), DOCKET (Enforcement Docket used to manage and track information on civil judicial enforcement cases for all environmental statutes), FURS (Federal Underground Injection Control), C-DOCKET (Criminal Docket System used to track criminal enforcement actions for all environmental statutes), FFIS (Federal Facilities Information System), STATE (State Environmental Laws and Statutes), and PADS (PCB Activity Data System).

Date of Government Version: 11/22/2019 Date Data Arrived at EDR: 12/04/2019 Date Made Active in Reports: 03/02/2020

Number of Days to Update: 89

Source: EPA

Telephone: (415) 947-8000 Last EDR Contact: 03/03/2020

Next Scheduled EDR Contact: 06/15/2020 Data Release Frequency: Quarterly

UXO: Unexploded Ordnance Sites

A listing of unexploded ordnance site locations

Date of Government Version: 12/31/2017 Date Data Arrived at EDR: 01/17/2019 Date Made Active in Reports: 04/01/2019

Number of Days to Update: 74

Source: Department of Defense Telephone: 703-704-1564 Last EDR Contact: 04/03/2020

Next Scheduled EDR Contact: 07/27/2020 Data Release Frequency: Varies

DOCKET HWC: Hazardous Waste Compliance Docket Listing

A complete list of the Federal Agency Hazardous Waste Compliance Docket Facilities.

Date of Government Version: 05/31/2018 Date Data Arrived at EDR: 07/26/2018 Date Made Active in Reports: 10/05/2018

Number of Days to Update: 71

Source: Environmental Protection Agency

Telephone: 202-564-0527 Last EDR Contact: 02/21/2020

Next Scheduled EDR Contact: 06/08/2020 Data Release Frequency: Varies

ECHO: Enforcement & Compliance History Information

ECHO provides integrated compliance and enforcement information for about 800,000 regulated facilities nationwide.

Date of Government Version: 01/05/2020 Date Data Arrived at EDR: 01/07/2020 Date Made Active in Reports: 03/06/2020

Number of Days to Update: 59

Source: Environmental Protection Agency

Telephone: 202-564-2280 Last EDR Contact: 04/07/2020

Next Scheduled EDR Contact: 07/20/2020 Data Release Frequency: Quarterly

FUELS PROGRAM: EPA Fuels Program Registered Listing

This listing includes facilities that are registered under the Part 80 (Code of Federal Regulations) EPA Fuels

Programs. All companies now are required to submit new and updated registrations.

Date of Government Version: 11/18/2019 Date Data Arrived at EDR: 11/19/2019 Date Made Active in Reports: 01/28/2020

Number of Days to Update: 70

Source: EPA

Telephone: 800-385-6164 Last EDR Contact: 02/19/2020

Next Scheduled EDR Contact: 06/01/2020 Data Release Frequency: Quarterly

CA BOND EXP. PLAN: Bond Expenditure Plan

Department of Health Services developed a site-specific expenditure plan as the basis for an appropriation of

Hazardous Substance Cleanup Bond Act funds. It is not updated.

Date of Government Version: 01/01/1989 Date Data Arrived at EDR: 07/27/1994 Date Made Active in Reports: 08/02/1994

Number of Days to Update: 6

Source: Department of Health Services

Telephone: 916-255-2118 Last EDR Contact: 05/31/1994 Next Scheduled EDR Contact: N/A

Data Release Frequency: No Update Planned

CORTESE: "Cortese" Hazardous Waste & Substances Sites List

The sites for the list are designated by the State Water Resource Control Board (LUST), the Integrated Waste

Board (SWF/LS), and the Department of Toxic Substances Control (Cal-Sites).

Date of Government Version: 12/18/2019 Date Data Arrived at EDR: 12/20/2019 Date Made Active in Reports: 02/20/2020

Number of Days to Update: 62

Source: CAL EPA/Office of Emergency Information

Telephone: 916-323-3400 Last EDR Contact: 03/24/2020

Next Scheduled EDR Contact: 07/06/2020 Data Release Frequency: Quarterly

CUPA SAN FRANCISCO CO: CUPA Facility Listing

Cupa facilities

Date of Government Version: 02/03/2020 Date Data Arrived at EDR: 02/04/2020 Date Made Active in Reports: 04/09/2020

Number of Days to Update: 65

Source: San Francisco County Department of Environmental Health

Telephone: 415-252-3896 Last EDR Contact: 04/23/2020

Next Scheduled EDR Contact: 08/17/2020 Data Release Frequency: Varies

CUPA LIVERMORE-PLEASANTON: CUPA Facility Listing

list of facilities associated with the various CUPA programs in Livermore-Pleasanton

Date of Government Version: 05/01/2019 Date Data Arrived at EDR: 05/14/2019 Date Made Active in Reports: 07/17/2019

Number of Days to Update: 64

Source: Livermore-Pleasanton Fire Department

Telephone: 925-454-2361 Last EDR Contact: 02/14/2020

Next Scheduled EDR Contact: 05/25/2020 Data Release Frequency: Varies

DRYCLEAN SOUTH COAST: South Coast Air Quality Management District Drycleaner Listing

A listing of dry cleaners in the South Coast Air Quality Management District

Date of Government Version: 01/31/2020 Date Data Arrived at EDR: 01/31/2020 Date Made Active in Reports: 04/09/2020

Number of Days to Update: 69

Source: South Coast Air Quality Management District

Telephone: 909-396-3211 Last EDR Contact: 02/21/2020

Next Scheduled EDR Contact: 06/08/2020

Data Release Frequency: Varies

DRYCLEANERS: Cleaner Facilities

A list of drycleaner related facilities that have EPA ID numbers. These are facilities with certain SIC codes: power laundries, family and commercial; garment pressing and cleaner's agents; linen supply; coin-operated laundries and cleaning; drycleaning plants, except rugs; carpet and upholster cleaning; industrial launderers; laundry and garment services.

Date of Government Version: 12/04/2019 Date Data Arrived at EDR: 01/29/2020 Date Made Active in Reports: 04/09/2020

Number of Days to Update: 71

Source: Department of Toxic Substance Control

Telephone: 916-327-4498 Last EDR Contact: 02/27/2020

Next Scheduled EDR Contact: 06/15/2020 Data Release Frequency: Annually

DRYCLEAN AVAQMD: Antelope Valley Air Quality Management District Drycleaner Listing

A listing of dry cleaners in the Antelope Valley Air Quality Management District.

Date of Government Version: 12/02/2019 Date Data Arrived at EDR: 12/03/2019 Date Made Active in Reports: 02/04/2020

Number of Days to Update: 63

Source: Antelope Valley Air Quality Management District

Telephone: 661-723-8070 Last EDR Contact: 02/27/2020

Next Scheduled EDR Contact: 06/15/2020 Data Release Frequency: Varies

EMI: Emissions Inventory Data

Toxics and criteria pollutant emissions data collected by the ARB and local air pollution agencies.

Date of Government Version: 12/31/2017 Date Data Arrived at EDR: 06/24/2019 Date Made Active in Reports: 08/22/2019

Number of Days to Update: 59

Source: California Air Resources Board

Telephone: 916-322-2990 Last EDR Contact: 03/20/2020

Next Scheduled EDR Contact: 06/29/2020 Data Release Frequency: Varies

ENF: Enforcement Action Listing

A listing of Water Board Enforcement Actions. Formal is everything except Oral/Verbal Communication, Notice of Violation, Expedited Payment Letter, and Staff Enforcement Letter.

Date of Government Version: 04/03/2020 Date Data Arrived at EDR: 04/07/2020 Date Made Active in Reports: 04/15/2020

Number of Days to Update: 8

Source: State Water Resoruces Control Board

Telephone: 916-445-9379 Last EDR Contact: 04/03/2020

Next Scheduled EDR Contact: 08/03/2020

Data Release Frequency: Varies

Financial Assurance 1: Financial Assurance Information Listing

Financial Assurance information

Date of Government Version: 01/21/2020 Date Data Arrived at EDR: 01/23/2020 Date Made Active in Reports: 04/01/2020

Number of Days to Update: 69

Source: Department of Toxic Substances Control

Telephone: 916-255-3628 Last EDR Contact: 04/09/2020

Next Scheduled EDR Contact: 08/03/2020 Data Release Frequency: Varies

Financial Assurance 2: Financial Assurance Information Listing

A listing of financial assurance information for solid waste facilities. Financial assurance is intended to ensure that resources are available to pay for the cost of closure, post-closure care, and corrective measures if the owner or operator of a regulated facility is unable or unwilling to pay.

Date of Government Version: 02/19/2020 Date Data Arrived at EDR: 02/20/2020 Date Made Active in Reports: 04/24/2020

Number of Days to Update: 64

Source: California Integrated Waste Management Board

Telephone: 916-341-6066 Last EDR Contact: 04/29/2020

Next Scheduled EDR Contact: 08/24/2020 Data Release Frequency: Varies

HAZNET: Facility and Manifest Data

Facility and Manifest Data. The data is extracted from the copies of hazardous waste manifests received each year by the DTSC. The annual volume of manifests is typically 700,000 - 1,000,000 annually, representing approximately 350,000 - 500,000 shipments. Data are from the manifests submitted without correction, and therefore many contain some invalid values for data elements such as generator ID, TSD ID, waste category, and disposal method. This database begins with calendar year 1993.

Date of Government Version: 12/31/2017 Date Data Arrived at EDR: 05/29/2019 Date Made Active in Reports: 07/22/2019

Number of Days to Update: 54

Source: California Environmental Protection Agency

Telephone: 916-255-1136 Last EDR Contact: 04/15/2020

Next Scheduled EDR Contact: 07/20/2020 Data Release Frequency: Annually

ICE: ICE

Contains data pertaining to the Permitted Facilities with Inspections / Enforcements sites tracked in Envirostor.

Date of Government Version: 02/18/2020 Date Data Arrived at EDR: 02/19/2020 Date Made Active in Reports: 04/24/2020

Number of Days to Update: 65

Source: Department of Toxic Subsances Control

Telephone: 877-786-9427 Last EDR Contact: 02/19/2020

Next Scheduled EDR Contact: 06/01/2020 Data Release Frequency: Quarterly

HIST CORTESE: Hazardous Waste & Substance Site List

The sites for the list are designated by the State Water Resource Control Board [LUST], the Integrated Waste Board [SWF/LS], and the Department of Toxic Substances Control [CALSITES]. This listing is no longer updated by the state agency.

Date of Government Version: 04/01/2001 Date Data Arrived at EDR: 01/22/2009 Date Made Active in Reports: 04/08/2009

Number of Days to Update: 76

Source: Department of Toxic Substances Control

Telephone: 916-323-3400 Last EDR Contact: 01/22/2009 Next Scheduled EDR Contact: N/A

Data Release Frequency: No Update Planned

HWP: EnviroStor Permitted Facilities Listing

Detailed information on permitted hazardous waste facilities and corrective action ("cleanups") tracked in EnviroStor.

Date of Government Version: 02/18/2020 Date Data Arrived at EDR: 02/19/2020 Date Made Active in Reports: 04/24/2020

Number of Days to Update: 65

Source: Department of Toxic Substances Control

Telephone: 916-323-3400 Last EDR Contact: 02/19/2020

Next Scheduled EDR Contact: 06/01/2020 Data Release Frequency: Quarterly

HWT: Registered Hazardous Waste Transporter Database

A listing of hazardous waste transporters. In California, unless specifically exempted, it is unlawful for any person to transport hazardous wastes unless the person holds a valid registration issued by DTSC. A hazardous waste transporter registration is valid for one year and is assigned a unique registration number.

Date of Government Version: 01/06/2020 Date Data Arrived at EDR: 01/07/2020 Date Made Active in Reports: 03/05/2020

Number of Days to Update: 58

Source: Department of Toxic Substances Control

Telephone: 916-440-7145 Last EDR Contact: 04/09/2020

Next Scheduled EDR Contact: 07/20/2020 Data Release Frequency: Quarterly

MINES: Mines Site Location Listing

A listing of mine site locations from the Office of Mine Reclamation.

Date of Government Version: 12/09/2019 Date Data Arrived at EDR: 12/10/2019 Date Made Active in Reports: 02/24/2020

Number of Days to Update: 76

Source: Department of Conservation

Telephone: 916-322-1080 Last EDR Contact: 03/10/2020

Next Scheduled EDR Contact: 06/22/2020 Data Release Frequency: Quarterly

MWMP: Medical Waste Management Program Listing

The Medical Waste Management Program (MWMP) ensures the proper handling and disposal of medical waste by permitting and inspecting medical waste Offsite Treatment Facilities (PDF) and Transfer Stations (PDF) throughout the

state. MWMP also oversees all Medical Waste Transporters.

Date of Government Version: 11/22/2019 Date Data Arrived at EDR: 12/04/2019 Date Made Active in Reports: 02/04/2020

Number of Days to Update: 62

Source: Department of Public Health

Telephone: 916-558-1784 Last EDR Contact: 03/03/2020

Next Scheduled EDR Contact: 06/15/2020

Data Release Frequency: Varies

NPDES: NPDES Permits Listing

A listing of NPDES permits, including stormwater.

Date of Government Version: 02/10/2020 Date Data Arrived at EDR: 02/11/2020 Date Made Active in Reports: 04/20/2020

Number of Days to Update: 69

Source: State Water Resources Control Board

Telephone: 916-445-9379 Last EDR Contact: 02/11/2020

Next Scheduled EDR Contact: 05/25/2020 Data Release Frequency: Quarterly

PEST LIC: Pesticide Regulation Licenses Listing

A listing of licenses and certificates issued by the Department of Pesticide Regulation. The DPR issues licenses and/or certificates to: Persons and businesses that apply or sell pesticides; Pest control dealers and brokers; Persons who advise on agricultural pesticide applications.

Date of Government Version: 12/03/2019 Date Data Arrived at EDR: 12/04/2019 Date Made Active in Reports: 02/04/2020

Number of Days to Update: 62

Source: Department of Pesticide Regulation

Telephone: 916-445-4038 Last EDR Contact: 03/03/2020

Next Scheduled EDR Contact: 06/15/2020 Data Release Frequency: Quarterly

PROC: Certified Processors Database A listing of certified processors.

> Date of Government Version: 12/09/2019 Date Data Arrived at EDR: 12/10/2019 Date Made Active in Reports: 02/19/2020

Number of Days to Update: 71

Source: Department of Conservation

Telephone: 916-323-3836 Last EDR Contact: 03/10/2020

Next Scheduled EDR Contact: 06/22/2020 Data Release Frequency: Quarterly

NOTIFY 65: Proposition 65 Records

Listings of all Proposition 65 incidents reported to counties by the State Water Resources Control Board and the Regional Water Quality Control Board. This database is no longer updated by the reporting agency.

Date of Government Version: 12/11/2019 Date Data Arrived at EDR: 12/12/2019 Date Made Active in Reports: 02/21/2020

Number of Days to Update: 71

Source: State Water Resources Control Board

Telephone: 916-445-3846 Last EDR Contact: 03/12/2020

Next Scheduled EDR Contact: 06/29/2020 Data Release Frequency: No Update Planned

UIC: UIC Listing

A listing of wells identified as underground injection wells, in the California Oil and Gas Wells database.

Date of Government Version: 12/06/2019 Date Data Arrived at EDR: 12/10/2019 Date Made Active in Reports: 02/19/2020

Number of Days to Update: 71

Source: Deaprtment of Conservation

Telephone: 916-445-2408 Last EDR Contact: 03/10/2020

Next Scheduled EDR Contact: 06/22/2020 Data Release Frequency: Varies

UIC GEO: Underground Injection Control Sites (GEOTRACKER)

Underground control injection sites

Date of Government Version: 12/09/2019 Date Data Arrived at EDR: 12/10/2019 Date Made Active in Reports: 02/18/2020

Number of Days to Update: 70

Source: State Water Resource Control Board

Telephone: 866-480-1028 Last EDR Contact: 03/10/2020

Next Scheduled EDR Contact: 06/22/2020

Data Release Frequency: Varies

WASTEWATER PITS: Oil Wastewater Pits Listing

Water officials discovered that oil producers have been dumping chemical-laden wastewater into hundreds of unlined pits that are operating without proper permits. Inspections completed by the Central Valley Regional Water Quality Control Board revealed the existence of previously unidentified waste sites. The water boards review found that more than one-third of the region's active disposal pits are operating without permission.

Date of Government Version: 11/19/2019 Date Data Arrived at EDR: 01/07/2020 Date Made Active in Reports: 03/09/2020

Number of Days to Update: 62

Source: RWQCB, Central Valley Region

Telephone: 559-445-5577 Last EDR Contact: 04/10/2020

Next Scheduled EDR Contact: 07/20/2020

Data Release Frequency: Varies

WDS: Waste Discharge System

Sites which have been issued waste discharge requirements.

Date of Government Version: 06/19/2007 Date Data Arrived at EDR: 06/20/2007 Date Made Active in Reports: 06/29/2007

Number of Days to Update: 9

Source: State Water Resources Control Board

Telephone: 916-341-5227 Last EDR Contact: 02/14/2020

Next Scheduled EDR Contact: 06/01/2020 Data Release Frequency: No Update Planned

WIP: Well Investigation Program Case List

Well Investigation Program case in the San Gabriel and San Fernando Valley area.

Date of Government Version: 07/03/2009 Date Data Arrived at EDR: 07/21/2009 Date Made Active in Reports: 08/03/2009

Number of Days to Update: 13

Source: Los Angeles Water Quality Control Board

Telephone: 213-576-6726 Last EDR Contact: 03/18/2020

Next Scheduled EDR Contact: 07/06/2020 Data Release Frequency: No Update Planned

MILITARY PRIV SITES: Military Privatized Sites (GEOTRACKER)

Military privatized sites

Date of Government Version: 12/09/2019 Date Data Arrived at EDR: 12/10/2019 Date Made Active in Reports: 02/18/2020

Number of Days to Update: 70

Source: State Water Resources Control Board

Telephone: 866-480-1028 Last EDR Contact: 03/10/2020

Next Scheduled EDR Contact: 06/22/2020

Data Release Frequency: Varies

PROJECT: Project Sites (GEOTRACKER)

Projects sites

Date of Government Version: 12/09/2019 Date Data Arrived at EDR: 12/10/2019 Date Made Active in Reports: 02/18/2020

Number of Days to Update: 70

Source: State Water Resources Control Board

Telephone: 866-480-1028 Last EDR Contact: 03/10/2020

Next Scheduled EDR Contact: 06/22/2020 Data Release Frequency: Varies

WDR: Waste Discharge Requirements Listing

In general, the Waste Discharge Requirements (WDRs) Program (sometimes also referred to as the "Non Chapter 15 (Non 15) Program") regulates point discharges that are exempt pursuant to Subsection 20090 of Title 27 and not subject to the Federal Water Pollution Control Act. Exemptions from Title 27 may be granted for nine categories of discharges (e.g., sewage, wastewater, etc.) that meet, and continue to meet, the preconditions listed for each specific exemption. The scope of the WDRs Program also includes the discharge of wastes classified as inert, pursuant to section 20230 of Title 27.

Date of Government Version: 12/09/2019
Date Data Arrived at EDR: 12/10/2019
Date Made Active in Reports: 02/19/2020

Number of Days to Update: 71

Source: State Water Resources Control Board

Telephone: 916-341-5810 Last EDR Contact: 03/10/2020

Next Scheduled EDR Contact: 06/22/2020 Data Release Frequency: Quarterly

CIWQS: California Integrated Water Quality System

The California Integrated Water Quality System (CIWQS) is a computer system used by the State and Regional Water Quality Control Boards to track information about places of environmental interest, manage permits and other orders, track inspections, and manage violations and enforcement activities.

Date of Government Version: 12/03/2019 Date Data Arrived at EDR: 12/04/2019 Date Made Active in Reports: 02/04/2020

Number of Days to Update: 62

Source: State Water Resources Control Board

Telephone: 866-794-4977 Last EDR Contact: 03/03/2020

Next Scheduled EDR Contact: 06/15/2020

Data Release Frequency: Varies

CERS: CalEPA Regulated Site Portal Data

The CalEPA Regulated Site Portal database combines data about environmentally regulated sites and facilities in California into a single database. It combines data from a variety of state and federal databases, and provides an overview of regulated activities across the spectrum of environmental programs for any given location in California. These activities include hazardous materials and waste, state and federal cleanups, impacted ground and surface waters, and toxic materials

Date of Government Version: 01/21/2020 Date Data Arrived at EDR: 01/22/2020 Date Made Active in Reports: 04/01/2020

Number of Days to Update: 70

Source: California Environmental Protection Agency

Telephone: 916-323-2514 Last EDR Contact: 04/21/2020

Next Scheduled EDR Contact: 08/03/2020 Data Release Frequency: Varies

NON-CASE INFO: Non-Case Information Sites (GEOTRACKER)

Non-Case Information sites

Date of Government Version: 12/09/2019 Date Data Arrived at EDR: 12/10/2019 Date Made Active in Reports: 02/18/2020

Number of Days to Update: 70

Source: State Water Resources Control Board

Telephone: 866-480-1028 Last EDR Contact: 03/10/2020

Next Scheduled EDR Contact: 06/22/2020 Data Release Frequency: Varies

OTHER OIL GAS: Other Oil & Gas Projects Sites (GEOTRACKER)

Other Oil & Gas Projects sites

Date of Government Version: 12/09/2019 Date Data Arrived at EDR: 12/10/2019 Date Made Active in Reports: 02/18/2020

Number of Days to Update: 70

Source: State Water Resources Control Board

Telephone: 866-480-1028 Last EDR Contact: 03/10/2020

Next Scheduled EDR Contact: 06/22/2020

Data Release Frequency: Varies

PROD WATER PONDS: Produced Water Ponds Sites (GEOTRACKER)

Produced water ponds sites

Date of Government Version: 12/09/2019 Date Data Arrived at EDR: 12/10/2019 Date Made Active in Reports: 02/18/2020

Number of Days to Update: 70

Source: State Water Resources Control Board

Telephone: 866-480-1028 Last EDR Contact: 03/10/2020

Next Scheduled EDR Contact: 06/22/2020 Data Release Frequency: Varies

SAMPLING POINT: Sampling Point? Public Sites (GEOTRACKER)

Sampling point - public sites

Date of Government Version: 12/09/2019 Date Data Arrived at EDR: 12/10/2019 Date Made Active in Reports: 02/18/2020

Number of Days to Update: 70

Source: State Water Resources Control Board

Telephone: 866-480-1028 Last EDR Contact: 03/10/2020

Next Scheduled EDR Contact: 06/22/2020 Data Release Frequency: Varies

WELL STIM PROJ: Well Stimulation Project (GEOTRACKER)

Includes areas of groundwater monitoring plans, a depiction of the monitoring network, and the facilities, boundaries, and subsurface characteristics of the oilfield and the features (oil and gas wells, produced water ponds, UIC

wells, water supply wells, etc?) being monitored

Date of Government Version: 12/09/2019 Date Data Arrived at EDR: 12/10/2019 Date Made Active in Reports: 02/18/2020

Number of Days to Update: 70

Source: State Water Resources Control Board

Telephone: 866-480-1028 Last EDR Contact: 03/10/2020

Next Scheduled EDR Contact: 06/22/2020

Data Release Frequency: Varies

MINES MRDS: Mineral Resources Data System

Mineral Resources Data System

Date of Government Version: 04/06/2018 Date Data Arrived at EDR: 10/21/2019 Date Made Active in Reports: 10/24/2019

Number of Days to Update: 3

Source: USGS

Telephone: 703-648-6533 Last EDR Contact: 02/28/2020

Next Scheduled EDR Contact: 06/08/2020 Data Release Frequency: Varies

HWTS: Hazardous Waste Tracking System

The Hazardous Waste Tracking System (HWTS) is the Department of Toxic Substances Control?s data repository for hazardous waste Identification (ID) numbers and manifest information. HWTS generates reports on hazardous waste shipments for generators, transporters, and TSDFs.

Date of Government Version: 10/15/2019 Date Data Arrived at EDR: 11/14/2019 Date Made Active in Reports: 02/07/2020

Number of Days to Update: 85

Source: Department of Toxic Substances Control

Telephone: 916-324-2444 Last EDR Contact: 03/26/2020

Next Scheduled EDR Contact: 07/20/2020

Data Release Frequency: Varies

EDR HIGH RISK HISTORICAL RECORDS

EDR Exclusive Records

EDR MGP: EDR Proprietary Manufactured Gas Plants

The EDR Proprietary Manufactured Gas Plant Database includes records of coal gas plants (manufactured gas plants) compiled by EDR's researchers. Manufactured gas sites were used in the United States from the 1800's to 1950's to produce a gas that could be distributed and used as fuel. These plants used whale oil, rosin, coal, or a mixture of coal, oil, and water that also produced a significant amount of waste. Many of the byproducts of the gas production, such as coal tar (oily waste containing volatile and non-volatile chemicals), sludges, oils and other compounds are potentially hazardous to human health and the environment. The byproduct from this process was frequently disposed of directly at the plant site and can remain or spread slowly, serving as a continuous source of soil and groundwater contamination.

Date of Government Version: N/A
Date Data Arrived at EDR: N/A
Date Made Active in Reports: N/A
Number of Days to Update: N/A

Source: EDR, Inc. Telephone: N/A Last EDR Contact: N/A

Next Scheduled EDR Contact: N/A

Data Release Frequency: No Update Planned

EDR Hist Auto: EDR Exclusive Historical Auto Stations

EDR has searched selected national collections of business directories and has collected listings of potential gas station/filling station/service station sites that were available to EDR researchers. EDR's review was limited to those categories of sources that might, in EDR's opinion, include gas station/filling station/service station establishments. The categories reviewed included, but were not limited to gas, gas station, gasoline station, filling station, auto, automobile repair, auto service station, service station, etc. This database falls within a category of information EDR classifies as "High Risk Historical Records", or HRHR. EDR's HRHR effort presents unique and sometimes proprietary data about past sites and operations that typically create environmental concerns, but may not show up in current government records searches.

Date of Government Version: N/A Date Data Arrived at EDR: N/A Date Made Active in Reports: N/A Number of Days to Update: N/A Source: EDR, Inc. Telephone: N/A Last EDR Contact: N/A

Next Scheduled EDR Contact: N/A Data Release Frequency: Varies

EDR Hist Cleaner: EDR Exclusive Historical Cleaners

EDR has searched selected national collections of business directories and has collected listings of potential dry cleaner sites that were available to EDR researchers. EDR's review was limited to those categories of sources that might, in EDR's opinion, include dry cleaning establishments. The categories reviewed included, but were not limited to dry cleaners, cleaners, laundry, laundromat, cleaning/laundry, wash & dry etc. This database falls within a category of information EDR classifies as "High Risk Historical Records", or HRHR. EDR's HRHR effort presents unique and sometimes proprietary data about past sites and operations that typically create environmental concerns, but may not show up in current government records searches.

Date of Government Version: N/A Date Data Arrived at EDR: N/A Date Made Active in Reports: N/A Number of Days to Update: N/A Source: EDR, Inc. Telephone: N/A Last EDR Contact: N/A

Next Scheduled EDR Contact: N/A Data Release Frequency: Varies

EDR RECOVERED GOVERNMENT ARCHIVES

Exclusive Recovered Govt. Archives

RGA LF: Recovered Government Archive Solid Waste Facilities List

The EDR Recovered Government Archive Landfill database provides a list of landfills derived from historical databases and includes many records that no longer appear in current government lists. Compiled from Records formerly available from the Department of Resources Recycling and Recovery in California.

Date of Government Version: N/A
Date Data Arrived at EDR: 07/01/2013
Date Made Active in Reports: 01/13/2014
Number of Days to Update: 196

Source: Department of Resources Recycling and Recovery

Telephone: N/A

Last EDR Contact: 06/01/2012 Next Scheduled EDR Contact: N/A Data Release Frequency: Varies

RGA LUST: Recovered Government Archive Leaking Underground Storage Tank

The EDR Recovered Government Archive Leaking Underground Storage Tank database provides a list of LUST incidents derived from historical databases and includes many records that no longer appear in current government lists. Compiled from Records formerly available from the State Water Resources Control Board in California.

Date of Government Version: N/A
Date Data Arrived at EDR: 07/01/2013
Date Made Active in Reports: 12/30/2013
Number of Days to Update: 182

Source: State Water Resources Control Board

Telephone: N/A

Last EDR Contact: 06/01/2012 Next Scheduled EDR Contact: N/A Data Release Frequency: Varies

COUNTY RECORDS

ALAMEDA COUNTY:

CS ALAMEDA: Contaminated Sites

A listing of contaminated sites overseen by the Toxic Release Program (oil and groundwater contamination from chemical releases and spills) and the Leaking Underground Storage Tank Program (soil and ground water contamination

from leaking petroleum USTs).

Date of Government Version: 01/09/2019 Date Data Arrived at EDR: 01/11/2019 Date Made Active in Reports: 03/05/2019

Number of Days to Update: 53

Source: Alameda County Environmental Health Services

Telephone: 510-567-6700 Last EDR Contact: 03/26/2020

Next Scheduled EDR Contact: 07/20/2020 Data Release Frequency: Semi-Annually

UST ALAMEDA: Underground Tanks

Underground storage tank sites located in Alameda county.

Date of Government Version: 01/06/2020 Date Data Arrived at EDR: 01/07/2020 Date Made Active in Reports: 03/06/2020

Number of Days to Update: 59

Source: Alameda County Environmental Health Services

Telephone: 510-567-6700 Last EDR Contact: 04/20/2020

Next Scheduled EDR Contact: 07/20/2020 Data Release Frequency: Semi-Annually

AMADOR COUNTY:

CUPA AMADOR: CUPA Facility List

Cupa Facility List

Date of Government Version: 09/06/2019 Date Data Arrived at EDR: 09/10/2019 Date Made Active in Reports: 10/31/2019

Number of Days to Update: 51

Source: Amador County Environmental Health

Telephone: 209-223-6439 Last EDR Contact: 02/27/2020

Next Scheduled EDR Contact: 06/15/2020

Data Release Frequency: Varies

BUTTE COUNTY:

CUPA BUTTE: CUPA Facility Listing

Cupa facility list.

Date of Government Version: 04/21/2017 Date Data Arrived at EDR: 04/25/2017 Date Made Active in Reports: 08/09/2017

Number of Days to Update: 106

Source: Public Health Department Telephone: 530-538-7149 Last EDR Contact: 03/26/2020

Next Scheduled EDR Contact: 07/20/2020 Data Release Frequency: No Update Planned

CALVERAS COUNTY:

CUPA CALVERAS: CUPA Facility Listing

Cupa Facility Listing

Date of Government Version: 12/02/2019 Date Data Arrived at EDR: 12/03/2019 Date Made Active in Reports: 02/04/2020

Number of Days to Update: 63

Source: Calveras County Environmental Health

Telephone: 209-754-6399 Last EDR Contact: 03/18/2020

Next Scheduled EDR Contact: 07/06/2020 Data Release Frequency: Quarterly

COLUSA COUNTY:

CUPA COLUSA: CUPA Facility List

Cupa facility list.

Date of Government Version: 08/14/2019 Date Data Arrived at EDR: 08/20/2019 Date Made Active in Reports: 10/18/2019

Number of Days to Update: 59

Source: Health & Human Services Telephone: 530-458-0396 Last EDR Contact: 04/06/2020

Next Scheduled EDR Contact: 08/17/2020 Data Release Frequency: Semi-Annually

CONTRA COSTA COUNTY:

SL CONTRA COSTA: Site List

List includes sites from the underground tank, hazardous waste generator and business plan/2185 programs.

Date of Government Version: 02/14/2020 Date Data Arrived at EDR: 02/18/2020 Date Made Active in Reports: 04/24/2020

Number of Days to Update: 66

Source: Contra Costa Health Services Department

Telephone: 925-646-2286 Last EDR Contact: 04/16/2020

Next Scheduled EDR Contact: 08/10/2020 Data Release Frequency: Semi-Annually

DEL NORTE COUNTY:

CUPA DEL NORTE: CUPA Facility List

Cupa Facility list

Date of Government Version: 12/27/2019 Date Data Arrived at EDR: 01/28/2020 Date Made Active in Reports: 04/09/2020

Number of Days to Update: 72

Source: Del Norte County Environmental Health Division

Telephone: 707-465-0426 Last EDR Contact: 04/16/2020

Next Scheduled EDR Contact: 08/10/2020

Data Release Frequency: Varies

EL DORADO COUNTY:

CUPA EL DORADO: CUPA Facility List

CUPA facility list.

Date of Government Version: 12/31/2019 Date Data Arrived at EDR: 01/03/2020 Date Made Active in Reports: 03/05/2020

Number of Days to Update: 62

Source: El Dorado County Environmental Management Department

Telephone: 530-621-6623 Last EDR Contact: 04/15/2020

Next Scheduled EDR Contact: 08/09/2020

Data Release Frequency: Varies

FRESNO COUNTY:

CUPA FRESNO: CUPA Resources List

Certified Unified Program Agency. CUPA's are responsible for implementing a unified hazardous materials and hazardous waste management regulatory program. The agency provides oversight of businesses that deal with hazardous materials, operate underground storage tanks or aboveground storage tanks.

Date of Government Version: 10/08/2019 Date Data Arrived at EDR: 10/10/2019 Date Made Active in Reports: 12/11/2019

Number of Days to Update: 62

Source: Dept. of Community Health Telephone: 559-445-3271 Last EDR Contact: 03/31/2020

Next Scheduled EDR Contact: 07/13/2020 Data Release Frequency: Semi-Annually

GLENN COUNTY:

CUPA GLENN: CUPA Facility List

Cupa facility list

Date of Government Version: 01/22/2018 Date Data Arrived at EDR: 01/24/2018 Date Made Active in Reports: 03/14/2018

Number of Days to Update: 49

Source: Glenn County Air Pollution Control District

Telephone: 830-934-6500 Last EDR Contact: 04/09/2020

Next Scheduled EDR Contact: 08/03/2020 Data Release Frequency: No Update Planned

HUMBOLDT COUNTY:

CUPA HUMBOLDT: CUPA Facility List

CUPA facility list.

Date of Government Version: 11/13/2019 Date Data Arrived at EDR: 11/14/2019 Date Made Active in Reports: 01/23/2020

Number of Days to Update: 70

Source: Humboldt County Environmental Health

Telephone: N/A

Last EDR Contact: 03/26/2020

Next Scheduled EDR Contact: 06/01/2020 Data Release Frequency: Semi-Annually

IMPERIAL COUNTY:

CUPA IMPERIAL: CUPA Facility List

Cupa facility list.

Date of Government Version: 01/21/2020 Date Data Arrived at EDR: 01/23/2020 Date Made Active in Reports: 03/30/2020

Number of Days to Update: 67

Source: San Diego Border Field Office

Telephone: 760-339-2777 Last EDR Contact: 04/09/2020

Next Scheduled EDR Contact: 08/03/2020

Data Release Frequency: Varies

INYO COUNTY:

CUPA INYO: CUPA Facility List

Cupa facility list.

Date of Government Version: 04/02/2018 Date Data Arrived at EDR: 04/03/2018 Date Made Active in Reports: 06/14/2018

Number of Days to Update: 72

Source: Inyo County Environmental Health Services

Telephone: 760-878-0238 Last EDR Contact: 02/13/2020

Next Scheduled EDR Contact: 06/01/2020

Data Release Frequency: Varies

KERN COUNTY:

UST KERN: Underground Storage Tank Sites & Tank Listing

Kern County Sites and Tanks Listing.

Date of Government Version: 01/31/2020 Date Data Arrived at EDR: 02/05/2020 Date Made Active in Reports: 04/15/2020

Number of Days to Update: 70

Source: Kern County Environment Health Services Department

Telephone: 661-862-8700 Last EDR Contact: 04/23/2020

Next Scheduled EDR Contact: 08/17/2020 Data Release Frequency: Quarterly

KINGS COUNTY:

CUPA KINGS: CUPA Facility List

A listing of sites included in the county's Certified Unified Program Agency database. California's Secretary for Environmental Protection established the unified hazardous materials and hazardous waste regulatory program as required by chapter 6.11 of the California Health and Safety Code. The Unified Program consolidates the administration, permits, inspections, and enforcement activities.

Date of Government Version: 02/13/2020 Date Data Arrived at EDR: 02/14/2020 Date Made Active in Reports: 04/24/2020

Number of Days to Update: 70

Source: Kings County Department of Public Health

Telephone: 559-584-1411 Last EDR Contact: 02/13/2020

Next Scheduled EDR Contact: 06/01/2020 Data Release Frequency: Varies

LAKE COUNTY:

CUPA LAKE: CUPA Facility List

Cupa facility list

Date of Government Version: 01/15/2020 Date Data Arrived at EDR: 01/16/2020 Date Made Active in Reports: 04/01/2020

Number of Days to Update: 76

Source: Lake County Environmental Health

Telephone: 707-263-1164 Last EDR Contact: 04/13/2020

Next Scheduled EDR Contact: 07/27/2020 Data Release Frequency: Varies

LASSEN COUNTY:

CUPA LASSEN: CUPA Facility List

Cupa facility list

Date of Government Version: 01/30/2020 Date Data Arrived at EDR: 01/31/2020 Date Made Active in Reports: 04/09/2020

Number of Days to Update: 69

Source: Lassen County Environmental Health

Telephone: 530-251-8528 Last EDR Contact: 04/09/2020

Next Scheduled EDR Contact: 08/03/2020 Data Release Frequency: Varies

LOS ANGELES COUNTY:

AOCONCERN: Key Areas of Concerns in Los Angeles County

San Gabriel Valley areas where VOC contamination is at or above the MCL as designated by region 9 EPA office. Date of Government Version: 3/30/2009 Exide Site area is a cleanup plan of lead-impacted soil surrounding the former Exide Facility as designated by the DTSC. Date of Government Version: 7/17/2017

Date of Government Version: 03/30/2009 Date Data Arrived at EDR: 03/31/2009 Date Made Active in Reports: 10/23/2009

Number of Days to Update: 206

Source: N/A Telephone: N/A

Last EDR Contact: 03/12/2020

Next Scheduled EDR Contact: 06/29/2020 Data Release Frequency: No Update Planned

HMS LOS ANGELES: HMS: Street Number List

Industrial Waste and Underground Storage Tank Sites.

Date of Government Version: 01/15/2020 Date Data Arrived at EDR: 01/16/2020 Date Made Active in Reports: 02/07/2020

Number of Days to Update: 22

Source: Department of Public Works

Telephone: 626-458-3517 Last EDR Contact: 03/26/2020

Next Scheduled EDR Contact: 07/20/2020 Data Release Frequency: Semi-Annually

LF LOS ANGELES: List of Solid Waste Facilities Solid Waste Facilities in Los Angeles County.

> Date of Government Version: 01/13/2020 Date Data Arrived at EDR: 01/14/2020 Date Made Active in Reports: 03/24/2020

Number of Days to Update: 70

Source: La County Department of Public Works

Telephone: 818-458-5185 Last EDR Contact: 04/14/2020

Next Scheduled EDR Contact: 07/27/2020 Data Release Frequency: Varies

LF LOS ANGELES CITY: City of Los Angeles Landfills

Landfills owned and maintained by the City of Los Angeles.

Date of Government Version: 01/01/2019 Date Data Arrived at EDR: 01/15/2019 Date Made Active in Reports: 03/07/2019

Number of Days to Update: 51

Source: Engineering & Construction Division

Telephone: 213-473-7869 Last EDR Contact: 04/02/2020

Next Scheduled EDR Contact: 07/27/2020

Data Release Frequency: Varies

LOS ANGELES AST: Active & Inactive AST Inventory

A listing of active & inactive above ground petroleum storage tank site locations, located in the City of Los Angeles.

Date of Government Version: 06/01/2019 Date Data Arrived at EDR: 06/25/2019 Date Made Active in Reports: 08/22/2019

Number of Days to Update: 58

Source: Los Angeles Fire Department

Telephone: 213-978-3800 Last EDR Contact: 03/27/2020

Next Scheduled EDR Contact: 07/06/2020

Data Release Frequency: Varies

LOS ANGELES CO LF METHANE: Methane Producing Landfills

This data was created on April 30, 2012 to represent known disposal sites in Los Angeles County that may produce and emanate methane gas. The shapefile contains disposal sites within Los Angeles County that once accepted degradable refuse material. Information used to create this data was extracted from a landfill survey performed by County Engineers (Major Waste System Map, 1973) as well as historical records from CalRecycle, Regional Water Quality Control Board, and Los Angeles County Department of Public Health

Date of Government Version: 04/30/2012 Date Data Arrived at EDR: 04/17/2019 Date Made Active in Reports: 05/29/2019

Number of Days to Update: 42

Source: Los Angeles County Department of Public Works

Telephone: 626-458-6973 Last EDR Contact: 04/17/2020

Next Scheduled EDR Contact: 07/27/2020 Data Release Frequency: No Update Planned

LOS ANGELES HM: Active & Inactive Hazardous Materials Inventory

A listing of active & inactive hazardous materials facility locations, located in the City of Los Angeles.

Date of Government Version: 06/01/2019 Date Data Arrived at EDR: 06/25/2019 Date Made Active in Reports: 08/22/2019

Number of Days to Update: 58

Source: Los Angeles Fire Department

Telephone: 213-978-3800 Last EDR Contact: 03/27/2020

Next Scheduled EDR Contact: 07/06/2020 Data Release Frequency: Varies

LOS ANGELES UST: Active & Inactive UST Inventory

A listing of active & inactive underground storage tank site locations and underground storage tank historical sites, located in the City of Los Angeles.

Date of Government Version: 06/01/2019 Date Data Arrived at EDR: 06/25/2019 Date Made Active in Reports: 08/22/2019

Number of Days to Update: 58

Source: Los Angeles Fire Department

Telephone: 213-978-3800 Last EDR Contact: 03/27/2020

Next Scheduled EDR Contact: 07/06/2020

Data Release Frequency: Varies

SITE MIT LOS ANGELES: Site Mitigation List

Industrial sites that have had some sort of spill or complaint.

Date of Government Version: 12/31/2019 Date Data Arrived at EDR: 01/14/2020 Date Made Active in Reports: 03/24/2020

Number of Days to Update: 70

Source: Community Health Services Telephone: 323-890-7806 Last EDR Contact: 04/14/2020

Next Scheduled EDR Contact: 07/27/2020 Data Release Frequency: Annually

UST EL SEGUNDO: City of El Segundo Underground Storage Tank Underground storage tank sites located in El Segundo city.

Date of Government Version: 01/21/2017 Date Data Arrived at EDR: 04/19/2017 Date Made Active in Reports: 05/10/2017

Number of Days to Update: 21

Source: City of El Segundo Fire Department

Telephone: 310-524-2236 Last EDR Contact: 04/02/2020

Next Scheduled EDR Contact: 07/27/2020 Data Release Frequency: No Update Planned

UST LONG BEACH: City of Long Beach Underground Storage Tank
Underground storage tank sites located in the city of Long Beach.

Date of Government Version: 04/22/2019 Date Data Arrived at EDR: 04/23/2019 Date Made Active in Reports: 06/27/2019

Number of Days to Update: 65

Source: City of Long Beach Fire Department

Telephone: 562-570-2563 Last EDR Contact: 04/09/2020

Next Scheduled EDR Contact: 08/03/2020

Data Release Frequency: Varies

UST TORRANCE: City of Torrance Underground Storage Tank
Underground storage tank sites located in the city of Torrance.

Date of Government Version: 06/27/2019 Date Data Arrived at EDR: 07/30/2019 Date Made Active in Reports: 10/02/2019

Number of Days to Update: 64

Source: City of Torrance Fire Department

Telephone: 310-618-2973 Last EDR Contact: 04/09/2020

Next Scheduled EDR Contact: 08/03/2020 Data Release Frequency: Semi-Annually

MADERA COUNTY:

CUPA MADERA: CUPA Facility List

A listing of sites included in the county's Certified Unified Program Agency database. California's Secretary for Environmental Protection established the unified hazardous materials and hazardous waste regulatory program as required by chapter 6.11 of the California Health and Safety Code. The Unified Program consolidates the administration, permits, inspections, and enforcement activities.

Date of Government Version: 11/18/2019 Date Data Arrived at EDR: 11/20/2019 Date Made Active in Reports: 01/27/2020

Number of Days to Update: 68

Source: Madera County Environmental Health

Telephone: 559-675-7823 Last EDR Contact: 02/14/2020

Next Scheduled EDR Contact: 06/01/2020 Data Release Frequency: Varies

MARIN COUNTY:

UST MARIN: Underground Storage Tank Sites Currently permitted USTs in Marin County.

> Date of Government Version: 09/26/2018 Date Data Arrived at EDR: 10/04/2018 Date Made Active in Reports: 11/02/2018

Number of Days to Update: 29

Source: Public Works Department Waste Management

Telephone: 415-473-6647 Last EDR Contact: 03/20/2020

Next Scheduled EDR Contact: 07/13/2020 Data Release Frequency: Semi-Annually

MERCED COUNTY:

CUPA MERCED: CUPA Facility List

CUPA facility list.

Date of Government Version: 11/18/2019 Date Data Arrived at EDR: 11/20/2019 Date Made Active in Reports: 01/03/2020

Number of Days to Update: 44

Source: Merced County Environmental Health

Telephone: 209-381-1094 Last EDR Contact: 02/13/2020

Next Scheduled EDR Contact: 06/01/2020

Data Release Frequency: Varies

MONO COUNTY:

CUPA MONO: CUPA Facility List

CUPA Facility List

Date of Government Version: 11/20/2019 Date Data Arrived at EDR: 12/02/2019 Date Made Active in Reports: 02/07/2020

Number of Days to Update: 67

Source: Mono County Health Department

Telephone: 760-932-5580 Last EDR Contact: 02/21/2020

Next Scheduled EDR Contact: 06/08/2020

Data Release Frequency: Varies

MONTEREY COUNTY:

CUPA MONTEREY: CUPA Facility Listing

CUPA Program listing from the Environmental Health Division.

Date of Government Version: 11/06/2019 Date Data Arrived at EDR: 11/07/2019 Date Made Active in Reports: 01/08/2020

Number of Days to Update: 62

Source: Monterey County Health Department

Telephone: 831-796-1297 Last EDR Contact: 04/13/2020

Next Scheduled EDR Contact: 07/13/2020

Data Release Frequency: Varies

NAPA COUNTY:

LUST NAPA: Sites With Reported Contamination

A listing of leaking underground storage tank sites located in Napa county.

Date of Government Version: 01/09/2017 Date Data Arrived at EDR: 01/11/2017 Date Made Active in Reports: 03/02/2017

Number of Days to Update: 50

Source: Napa County Department of Environmental Management

Telephone: 707-253-4269 Last EDR Contact: 02/21/2020

Next Scheduled EDR Contact: 06/08/2020 Data Release Frequency: No Update Planned

UST NAPA: Closed and Operating Underground Storage Tank Sites Underground storage tank sites located in Napa county.

Date of Government Version: 09/05/2019 Date Data Arrived at EDR: 09/09/2019 Date Made Active in Reports: 10/31/2019

Number of Days to Update: 52

Source: Napa County Department of Environmental Management

Telephone: 707-253-4269 Last EDR Contact: 03/05/2020

Next Scheduled EDR Contact: 06/08/2020 Data Release Frequency: No Update Planned

NEVADA COUNTY:

CUPA NEVADA: CUPA Facility List CUPA facility list.

Date of Government Version: 02/05/2020 Date Data Arrived at EDR: 02/06/2020 Date Made Active in Reports: 04/15/2020

Number of Days to Update: 69

Source: Community Development Agency

Telephone: 530-265-1467 Last EDR Contact: 04/16/2020

Next Scheduled EDR Contact: 08/10/2020 Data Release Frequency: Varies

ORANGE COUNTY:

IND_SITE ORANGE: List of Industrial Site Cleanups

Petroleum and non-petroleum spills.

Date of Government Version: 01/02/2020 Date Data Arrived at EDR: 02/05/2020 Date Made Active in Reports: 04/15/2020

Number of Days to Update: 70

Source: Health Care Agency Telephone: 714-834-3446 Last EDR Contact: 05/04/2020

Next Scheduled EDR Contact: 08/17/2020 Data Release Frequency: Annually

LUST ORANGE: List of Underground Storage Tank Cleanups Orange County Underground Storage Tank Cleanups (LUST).

Date of Government Version: 01/02/2020 Date Data Arrived at EDR: 02/05/2020 Date Made Active in Reports: 04/15/2020

Number of Days to Update: 70

Source: Health Care Agency Telephone: 714-834-3446 Last EDR Contact: 05/04/2020

Next Scheduled EDR Contact: 08/17/2020 Data Release Frequency: Quarterly

UST ORANGE: List of Underground Storage Tank Facilities
Orange County Underground Storage Tank Facilities (UST).

Date of Government Version: 01/02/2020 Date Data Arrived at EDR: 02/04/2020 Date Made Active in Reports: 04/10/2020

Number of Days to Update: 66

Source: Health Care Agency Telephone: 714-834-3446 Last EDR Contact: 02/04/2020

Next Scheduled EDR Contact: 05/18/2020 Data Release Frequency: Quarterly

PLACER COUNTY:

MS PLACER: Master List of Facilities

List includes aboveground tanks, underground tanks and cleanup sites.

Date of Government Version: 12/02/2019 Date Data Arrived at EDR: 12/03/2019 Date Made Active in Reports: 02/07/2020

Number of Days to Update: 66

Source: Placer County Health and Human Services

Telephone: 530-745-2363 Last EDR Contact: 02/27/2020

Next Scheduled EDR Contact: 06/15/2020 Data Release Frequency: Semi-Annually

PLUMAS COUNTY:

CUPA PLUMAS: CUPA Facility List

Plumas County CUPA Program facilities.

Date of Government Version: 03/31/2019 Date Data Arrived at EDR: 04/23/2019 Date Made Active in Reports: 06/26/2019

Number of Days to Update: 64

Source: Plumas County Environmental Health

Telephone: 530-283-6355 Last EDR Contact: 04/09/2020

Next Scheduled EDR Contact: 08/03/2020

Data Release Frequency: Varies

RIVERSIDE COUNTY:

LUST RIVERSIDE: Listing of Underground Tank Cleanup Sites

Riverside County Underground Storage Tank Cleanup Sites (LUST).

Date of Government Version: 10/17/2019 Date Data Arrived at EDR: 10/22/2019 Date Made Active in Reports: 12/13/2019

Number of Days to Update: 52

Source: Department of Environmental Health

Telephone: 951-358-5055 Last EDR Contact: 02/10/2020

Next Scheduled EDR Contact: 06/29/2020 Data Release Frequency: Quarterly

UST RIVERSIDE: Underground Storage Tank Tank List

Underground storage tank sites located in Riverside county.

Date of Government Version: 10/17/2019 Date Data Arrived at EDR: 10/22/2019 Date Made Active in Reports: 01/03/2020

Number of Days to Update: 73

Source: Department of Environmental Health

Telephone: 951-358-5055 Last EDR Contact: 02/10/2020

Next Scheduled EDR Contact: 06/29/2020 Data Release Frequency: Quarterly

SACRAMENTO COUNTY:

CS SACRAMENTO: Toxic Site Clean-Up List

List of sites where unauthorized releases of potentially hazardous materials have occurred.

Date of Government Version: 11/14/2019 Date Data Arrived at EDR: 12/23/2019 Date Made Active in Reports: 02/20/2020

Number of Days to Update: 59

Source: Sacramento County Environmental Management

Telephone: 916-875-8406 Last EDR Contact: 03/31/2020

Next Scheduled EDR Contact: 07/13/2020 Data Release Frequency: Quarterly

ML SACRAMENTO: Master Hazardous Materials Facility List

Any business that has hazardous materials on site - hazardous material storage sites, underground storage tanks, waste generators.

Date of Government Version: 11/14/2019 Date Data Arrived at EDR: 12/23/2019 Date Made Active in Reports: 02/21/2020

Number of Days to Update: 60

Source: Sacramento County Environmental Management

Telephone: 916-875-8406 Last EDR Contact: 03/31/2020

Next Scheduled EDR Contact: 07/13/2020 Data Release Frequency: Quarterly

SAN BENITO COUNTY:

CUPA SAN BENITO: CUPA Facility List

Cupa facility list

Date of Government Version: 02/12/2020 Date Data Arrived at EDR: 02/13/2020 Date Made Active in Reports: 04/23/2020

Number of Days to Update: 70

Source: San Benito County Environmental Health

Telephone: N/A

Last EDR Contact: 04/23/2020

Next Scheduled EDR Contact: 08/17/2020 Data Release Frequency: Varies

SAN BERNARDINO COUNTY:

PERMITS SAN BERNARDINO: Hazardous Material Permits

This listing includes underground storage tanks, medical waste handlers/generators, hazardous materials handlers, hazardous waste generators, and waste oil generators/handlers.

Date of Government Version: 11/26/2019 Date Data Arrived at EDR: 11/27/2019 Date Made Active in Reports: 02/04/2020

Number of Days to Update: 69

Source: San Bernardino County Fire Department Hazardous Materials Division

Telephone: 909-387-3041 Last EDR Contact: 04/23/2020

Next Scheduled EDR Contact: 08/17/2020 Data Release Frequency: Quarterly

SAN DIEGO COUNTY:

HMMD SAN DIEGO: Hazardous Materials Management Division Database

The database includes: HE58 - This report contains the business name, site address, business phone number, establishment 'H' permit number, type of permit, and the business status. HE17 - In addition to providing the same information provided in the HE58 listing, HE17 provides inspection dates, violations received by the establishment, hazardous waste generated, the quantity, method of storage, treatment/disposal of waste and the hauler, and information on underground storage tanks. Unauthorized Release List - Includes a summary of environmental contamination cases in San Diego County (underground tank cases, non-tank cases, groundwater contamination, and soil contamination are included.)

Date of Government Version: 12/03/2019 Date Data Arrived at EDR: 12/04/2019 Date Made Active in Reports: 02/04/2020

Number of Days to Update: 62

Source: Hazardous Materials Management Division

Telephone: 619-338-2268 Last EDR Contact: 03/03/2020

Next Scheduled EDR Contact: 06/15/2020 Data Release Frequency: Quarterly

LF SAN DIEGO: Solid Waste Facilities

San Diego County Solid Waste Facilities.

Date of Government Version: 04/18/2018 Date Data Arrived at EDR: 04/24/2018 Date Made Active in Reports: 06/19/2018

Number of Days to Update: 56

Source: Department of Health Services

Telephone: 619-338-2209 Last EDR Contact: 04/09/2020

Next Scheduled EDR Contact: 08/03/2020

Data Release Frequency: Varies

SAN DIEGO CO LOP: Local Oversight Program Listing

A listing of all LOP release sites that are or were under the County of San Diego's jurisdiction. Included are closed or transferred cases, open cases, and cases that did not have a case type indicated. The cases without a case type are mostly complaints; however, some of them could be LOP cases.

Date of Government Version: 12/26/2019 Date Data Arrived at EDR: 01/22/2020 Date Made Active in Reports: 04/01/2020

Number of Days to Update: 70

Source: Department of Environmental Health

Telephone: 858-505-6874 Last EDR Contact: 04/09/2020

Next Scheduled EDR Contact: 08/03/2020 Data Release Frequency: Varies

SAN DIEGO CO SAM: Environmental Case Listing

The listing contains all underground tank release cases and projects pertaining to properties contaminated with hazardous substances that are actively under review by the Site Assessment and Mitigation Program.

Date of Government Version: 03/23/2010 Date Data Arrived at EDR: 06/15/2010 Date Made Active in Reports: 07/09/2010

Number of Days to Update: 24

Source: San Diego County Department of Environmental Health

Telephone: 619-338-2371 Last EDR Contact: 02/27/2020

Next Scheduled EDR Contact: 06/15/2020 Data Release Frequency: No Update Planned

SAN FRANCISCO COUNTY:

LUST SAN FRANCISCO: Local Oversite Facilities

A listing of leaking underground storage tank sites located in San Francisco county.

Date of Government Version: 09/19/2008 Date Data Arrived at EDR: 09/19/2008 Date Made Active in Reports: 09/29/2008

Number of Days to Update: 10

Source: Department Of Public Health San Francisco County

Telephone: 415-252-3920 Last EDR Contact: 04/23/2020

Next Scheduled EDR Contact: 08/17/2020 Data Release Frequency: No Update Planned

UST SAN FRANCISCO: Underground Storage Tank Information Underground storage tank sites located in San Francisco county.

Date of Government Version: 01/08/2020 Date Data Arrived at EDR: 01/09/2020 Date Made Active in Reports: 03/06/2020

Number of Days to Update: 57

Source: Department of Public Health Telephone: 415-252-3920 Last EDR Contact: 04/23/2020

Next Scheduled EDR Contact: 08/17/2020 Data Release Frequency: Quarterly

SAN JOAQUIN COUNTY:

UST SAN JOAQUIN: San Joaquin Co. UST

A listing of underground storage tank locations in San Joaquin county.

Date of Government Version: 06/22/2018 Date Data Arrived at EDR: 06/26/2018 Date Made Active in Reports: 07/11/2018

Number of Days to Update: 15

Source: Environmental Health Department

Telephone: N/A

Last EDR Contact: 03/12/2020

Next Scheduled EDR Contact: 06/29/2020 Data Release Frequency: Semi-Annually

SAN LUIS OBISPO COUNTY:

CUPA SAN LUIS OBISPO: CUPA Facility List Cupa Facility List.

> Date of Government Version: 02/18/2020 Date Data Arrived at EDR: 02/20/2020 Date Made Active in Reports: 04/24/2020

Number of Days to Update: 64

Source: San Luis Obispo County Public Health Department

Telephone: 805-781-5596 Last EDR Contact: 02/14/2020

Next Scheduled EDR Contact: 06/01/2020

Data Release Frequency: Varies

SAN MATEO COUNTY:

BI SAN MATEO: Business Inventory

List includes Hazardous Materials Business Plan, hazardous waste generators, and underground storage tanks.

Date of Government Version: 02/20/2020 Date Data Arrived at EDR: 02/20/2020 Date Made Active in Reports: 04/24/2020

Number of Days to Update: 64

Source: San Mateo County Environmental Health Services Division

Telephone: 650-363-1921 Last EDR Contact: 02/20/2020

Next Scheduled EDR Contact: 06/22/2020 Data Release Frequency: Annually

LUST SAN MATEO: Fuel Leak List

A listing of leaking underground storage tank sites located in San Mateo county.

Date of Government Version: 03/29/2019 Date Data Arrived at EDR: 03/29/2019 Date Made Active in Reports: 05/29/2019

Number of Days to Update: 61

Source: San Mateo County Environmental Health Services Division

Telephone: 650-363-1921 Last EDR Contact: 03/05/2020

Next Scheduled EDR Contact: 06/22/2020 Data Release Frequency: Semi-Annually

SANTA BARBARA COUNTY:

CUPA SANTA BARBARA: CUPA Facility Listing

CUPA Program Listing from the Environmental Health Services division.

Date of Government Version: 09/08/2011 Date Data Arrived at EDR: 09/09/2011 Date Made Active in Reports: 10/07/2011

Number of Days to Update: 28

Source: Santa Barbara County Public Health Department

Telephone: 805-686-8167 Last EDR Contact: 02/14/2020

Next Scheduled EDR Contact: 06/01/2020 Data Release Frequency: No Update Planned

SANTA CLARA COUNTY:

CUPA SANTA CLARA: Cupa Facility List

Cupa facility list

Date of Government Version: 02/14/2020 Date Data Arrived at EDR: 02/19/2020 Date Made Active in Reports: 04/24/2020

Number of Days to Update: 65

Source: Department of Environmental Health

Telephone: 408-918-1973 Last EDR Contact: 02/14/2020

Next Scheduled EDR Contact: 06/01/2020

Data Release Frequency: Varies

HIST LUST SANTA CLARA: HIST LUST - Fuel Leak Site Activity Report

A listing of open and closed leaking underground storage tanks. This listing is no longer updated by the county.

Leaking underground storage tanks are now handled by the Department of Environmental Health.

Date of Government Version: 03/29/2005 Date Data Arrived at EDR: 03/30/2005 Date Made Active in Reports: 04/21/2005

Number of Days to Update: 22

Source: Santa Clara Valley Water District

Telephone: 408-265-2600 Last EDR Contact: 03/23/2009

Next Scheduled EDR Contact: 06/22/2009 Data Release Frequency: No Update Planned

LUST SANTA CLARA: LOP Listing

A listing of leaking underground storage tanks located in Santa Clara county.

Date of Government Version: 03/03/2014 Date Data Arrived at EDR: 03/05/2014 Date Made Active in Reports: 03/18/2014

Number of Days to Update: 13

Source: Department of Environmental Health

Telephone: 408-918-3417 Last EDR Contact: 02/21/2020

Next Scheduled EDR Contact: 06/08/2020 Data Release Frequency: No Update Planned

SAN JOSE HAZMAT: Hazardous Material Facilities

Hazardous material facilities, including underground storage tank sites.

Date of Government Version: 10/30/2019 Date Data Arrived at EDR: 11/01/2019 Date Made Active in Reports: 01/08/2020

Number of Days to Update: 68

Source: City of San Jose Fire Department

Telephone: 408-535-7694 Last EDR Contact: 04/23/2020

Next Scheduled EDR Contact: 08/17/2020 Data Release Frequency: Annually

SANTA CRUZ COUNTY:

CUPA SANTA CRUZ: CUPA Facility List

CUPA facility listing.

Date of Government Version: 01/21/2017 Date Data Arrived at EDR: 02/22/2017 Date Made Active in Reports: 05/23/2017

Number of Days to Update: 90

Source: Santa Cruz County Environmental Health

Telephone: 831-464-2761 Last EDR Contact: 02/14/2020

Next Scheduled EDR Contact: 06/01/2020 Data Release Frequency: Varies

SHASTA COUNTY:

CUPA SHASTA: CUPA Facility List

Cupa Facility List.

Date of Government Version: 06/15/2017 Date Data Arrived at EDR: 06/19/2017 Date Made Active in Reports: 08/09/2017

Number of Days to Update: 51

Source: Shasta County Department of Resource Management

Telephone: 530-225-5789 Last EDR Contact: 02/14/2020

Next Scheduled EDR Contact: 06/01/2020

Data Release Frequency: Varies

SOLANO COUNTY:

LUST SOLANO: Leaking Underground Storage Tanks

A listing of leaking underground storage tank sites located in Solano county.

Date of Government Version: 06/04/2019 Date Data Arrived at EDR: 06/06/2019 Date Made Active in Reports: 08/13/2019

Number of Days to Update: 68

Source: Solano County Department of Environmental Management

Telephone: 707-784-6770 Last EDR Contact: 02/27/2020

Next Scheduled EDR Contact: 06/15/2020 Data Release Frequency: Quarterly

UST SOLANO: Underground Storage Tanks

Underground storage tank sites located in Solano county.

Date of Government Version: 12/09/2019 Date Data Arrived at EDR: 12/11/2019 Date Made Active in Reports: 02/21/2020

Number of Days to Update: 72

Source: Solano County Department of Environmental Management

Telephone: 707-784-6770 Last EDR Contact: 02/27/2020

Next Scheduled EDR Contact: 06/15/2020 Data Release Frequency: Quarterly

SONOMA COUNTY:

CUPA SONOMA: Cupa Facility List

Cupa Facility list

Date of Government Version: 02/25/2020 Date Data Arrived at EDR: 02/26/2020 Date Made Active in Reports: 03/11/2020

Number of Days to Update: 14

Source: County of Sonoma Fire & Emergency Services Department

Telephone: 707-565-1174 Last EDR Contact: 03/18/2020

Next Scheduled EDR Contact: 07/06/2020

Data Release Frequency: Varies

LUST SONOMA: Leaking Underground Storage Tank Sites

A listing of leaking underground storage tank sites located in Sonoma county.

Date of Government Version: 01/02/2020 Date Data Arrived at EDR: 01/03/2020 Date Made Active in Reports: 03/05/2020

Number of Days to Update: 62

Source: Department of Health Services

Telephone: 707-565-6565 Last EDR Contact: 04/06/2020

Next Scheduled EDR Contact: 07/06/2020 Data Release Frequency: Quarterly

STANISLAUS COUNTY:

CUPA STANISLAUS: CUPA Facility List

Cupa facility list

Date of Government Version: 02/04/2020 Date Data Arrived at EDR: 02/05/2020 Date Made Active in Reports: 04/15/2020

Number of Days to Update: 70

Source: Stanislaus County Department of Ennvironmental Protection

Telephone: 209-525-6751 Last EDR Contact: 04/02/2020

Next Scheduled EDR Contact: 07/27/2020 Data Release Frequency: Varies

SUTTER COUNTY:

UST SUTTER: Underground Storage Tanks

Underground storage tank sites located in Sutter county.

Date of Government Version: 12/02/2019 Date Data Arrived at EDR: 12/03/2019 Date Made Active in Reports: 02/07/2020

Number of Days to Update: 66

Source: Sutter County Environmental Health Services

Telephone: 530-822-7500 Last EDR Contact: 02/27/2020

Next Scheduled EDR Contact: 06/15/2020 Data Release Frequency: Semi-Annually

TEHAMA COUNTY:

CUPA TEHAMA: CUPA Facility List

Cupa facilities

Date of Government Version: 05/20/2019 Date Data Arrived at EDR: 05/21/2019 Date Made Active in Reports: 07/18/2019

Number of Days to Update: 58

Source: Tehama County Department of Environmental Health

Telephone: 530-527-8020 Last EDR Contact: 03/17/2020

Next Scheduled EDR Contact: 05/18/2020

Data Release Frequency: Varies

TRINITY COUNTY:

CUPA TRINITY: CUPA Facility List

Cupa facility list

Date of Government Version: 01/21/2020 Date Data Arrived at EDR: 01/23/2020 Date Made Active in Reports: 03/30/2020

Number of Days to Update: 67

Source: Department of Toxic Substances Control

Telephone: 760-352-0381 Last EDR Contact: 04/09/2020

Next Scheduled EDR Contact: 08/03/2020

Data Release Frequency: Varies

TULARE COUNTY:

CUPA TULARE: CUPA Facility List Cupa program facilities

Date of Government Version: 02/10/2020 Date Data Arrived at EDR: 02/11/2020 Date Made Active in Reports: 04/20/2020

Number of Days to Update: 69

Source: Tulare County Environmental Health Services Division

Telephone: 559-624-7400 Last EDR Contact: 04/23/2020

Next Scheduled EDR Contact: 08/17/2020

Data Release Frequency: Varies

TUOLUMNE COUNTY:

CUPA TUOLUMNE: CUPA Facility List

Cupa facility list

Date of Government Version: 04/23/2018 Date Data Arrived at EDR: 04/25/2018 Date Made Active in Reports: 06/25/2018

Number of Days to Update: 61

Source: Divison of Environmental Health

Telephone: 209-533-5633 Last EDR Contact: 04/09/2020

Next Scheduled EDR Contact: 08/03/2020

Data Release Frequency: Varies

VENTURA COUNTY:

BWT VENTURA: Business Plan, Hazardous Waste Producers, and Operating Underground Tanks

The BWT list indicates by site address whether the Environmental Health Division has Business Plan (B), Waste

Producer (W), and/or Underground Tank (T) information.

Date of Government Version: 12/26/2019 Date Data Arrived at EDR: 01/24/2020 Date Made Active in Reports: 04/01/2020

Number of Days to Update: 68

Source: Ventura County Environmental Health Division

Telephone: 805-654-2813 Last EDR Contact: 04/20/2020

Next Scheduled EDR Contact: 08/03/2020 Data Release Frequency: Quarterly

LF VENTURA: Inventory of Illegal Abandoned and Inactive Sites

Ventura County Inventory of Closed, Illegal Abandoned, and Inactive Sites.

Date of Government Version: 12/01/2011 Date Data Arrived at EDR: 12/01/2011 Date Made Active in Reports: 01/19/2012

Number of Days to Update: 49

Source: Environmental Health Division

Telephone: 805-654-2813 Last EDR Contact: 03/20/2020

Next Scheduled EDR Contact: 07/13/2020 Data Release Frequency: No Update Planned

LUST VENTURA: Listing of Underground Tank Cleanup Sites

Ventura County Underground Storage Tank Cleanup Sites (LUST).

Date of Government Version: 05/29/2008 Date Data Arrived at EDR: 06/24/2008 Date Made Active in Reports: 07/31/2008

Number of Days to Update: 37

Source: Environmental Health Division

Telephone: 805-654-2813 Last EDR Contact: 04/29/2020

Next Scheduled EDR Contact: 08/24/2020 Data Release Frequency: No Update Planned

MED WASTE VENTURA: Medical Waste Program List

To protect public health and safety and the environment from potential exposure to disease causing agents, the Environmental Health Division Medical Waste Program regulates the generation, handling, storage, treatment and disposal of medical waste throughout the County.

Date of Government Version: 12/26/2019 Date Data Arrived at EDR: 01/24/2020 Date Made Active in Reports: 04/01/2020

Number of Days to Update: 68

Source: Ventura County Resource Management Agency

Telephone: 805-654-2813 Last EDR Contact: 04/20/2020

Next Scheduled EDR Contact: 08/03/2020 Data Release Frequency: Quarterly

UST VENTURA: Underground Tank Closed Sites List

Ventura County Operating Underground Storage Tank Sites (UST)/Underground Tank Closed Sites List.

Date of Government Version: 11/26/2019 Date Data Arrived at EDR: 12/10/2019 Date Made Active in Reports: 02/21/2020

Number of Days to Update: 73

Source: Environmental Health Division Telephone: 805-654-2813

Last EDR Contact: 03/10/2020

Next Scheduled EDR Contact: 06/22/2020 Data Release Frequency: Quarterly

YOLO COUNTY:

UST YOLO: Underground Storage Tank Comprehensive Facility Report

Underground storage tank sites located in Yolo county.

Date of Government Version: 12/12/2019 Date Data Arrived at EDR: 01/15/2020 Date Made Active in Reports: 03/25/2020

Number of Days to Update: 70

Source: Yolo County Department of Health

Telephone: 530-666-8646 Last EDR Contact: 03/20/2020

Next Scheduled EDR Contact: 07/13/2020 Data Release Frequency: Annually

YUBA COUNTY:

GOVERNMENT RECORDS SEARCHED / DATA CURRENCY TRACKING

CUPA YUBA: CUPA Facility List

CUPA facility listing for Yuba County.

Date of Government Version: 01/27/2020 Date Data Arrived at EDR: 02/12/2020 Date Made Active in Reports: 04/23/2020

Number of Days to Update: 71

Source: Yuba County Environmental Health Department

Telephone: 530-749-7523 Last EDR Contact: 04/16/2020

Next Scheduled EDR Contact: 08/10/2020

Data Release Frequency: Varies

OTHER DATABASE(S)

Depending on the geographic area covered by this report, the data provided in these specialty databases may or may not be complete. For example, the existence of wetlands information data in a specific report does not mean that all wetlands in the area covered by the report are included. Moreover, the absence of any reported wetlands information does not necessarily mean that wetlands do not exist in the area covered by the report.

CT MANIFEST: Hazardous Waste Manifest Data

Facility and manifest data. Manifest is a document that lists and tracks hazardous waste from the generator through transporters to a tsd facility.

Date of Government Version: 01/30/2020 Date Data Arrived at EDR: 01/30/2020 Date Made Active in Reports: 03/09/2020

Number of Days to Update: 39

Source: Department of Energy & Environmental Protection

Telephone: 860-424-3375 Last EDR Contact: 01/30/2020

Next Scheduled EDR Contact: 05/25/2020 Data Release Frequency: No Update Planned

NJ MANIFEST: Manifest Information

Hazardous waste manifest information.

Date of Government Version: 12/31/2018 Date Data Arrived at EDR: 04/10/2019 Date Made Active in Reports: 05/16/2019

Number of Days to Update: 36

Source: Department of Environmental Protection

Telephone: N/A

Last EDR Contact: 04/10/2020

Next Scheduled EDR Contact: 07/20/2020 Data Release Frequency: Annually

NY MANIFEST: Facility and Manifest Data

Manifest is a document that lists and tracks hazardous waste from the generator through transporters to a TSD facility.

Date of Government Version: 01/01/2019 Date Data Arrived at EDR: 05/01/2019 Date Made Active in Reports: 06/21/2019

Number of Days to Update: 51

Source: Department of Environmental Conservation

Telephone: 518-402-8651 Last EDR Contact: 04/29/2020

Next Scheduled EDR Contact: 08/10/2020 Data Release Frequency: Quarterly

PA MANIFEST: Manifest Information

Hazardous waste manifest information.

Date of Government Version: 06/30/2018 Date Data Arrived at EDR: 07/19/2019 Date Made Active in Reports: 09/10/2019

Number of Days to Update: 53

Source: Department of Environmental Protection

Telephone: 717-783-8990 Last EDR Contact: 04/02/2020

Next Scheduled EDR Contact: 07/27/2020 Data Release Frequency: Annually

RI MANIFEST: Manifest information

Hazardous waste manifest information

Date of Government Version: 12/31/2018 Date Data Arrived at EDR: 10/02/2019 Date Made Active in Reports: 12/10/2019

Number of Days to Update: 69

Source: Department of Environmental Management

Telephone: 401-222-2797 Last EDR Contact: 02/18/2020

Next Scheduled EDR Contact: 06/01/2020 Data Release Frequency: Annually

GOVERNMENT RECORDS SEARCHED / DATA CURRENCY TRACKING

WI MANIFEST: Manifest Information

Hazardous waste manifest information.

Date of Government Version: 05/31/2018 Date Data Arrived at EDR: 06/19/2019 Date Made Active in Reports: 09/03/2019

Number of Days to Update: 76

Source: Department of Natural Resources

Telephone: N/A

Last EDR Contact: 03/09/2020

Next Scheduled EDR Contact: 06/22/2020 Data Release Frequency: Annually

Oil/Gas Pipelines

Source: Endeavor Business Media

Petroleum Bundle (Crude Oil, Refined Products, Petrochemicals, Gas Liquids (LPG/NGL), and Specialty Gases (Miscellaneous)) N = Natural Gas Bundle (Natural Gas, Gas Liquids (LPG/NGL), and Specialty Gases (Miscellaneous)). This map includes information copyrighted by Endeavor Business Media. This information is provided on a best effort basis and Endeavor Business Media does not guarantee its accuracy nor warrant its fitness for any particular purpose. Such information has been reprinted with the permission of Endeavor Business Media.

Electric Power Transmission Line Data

Source: Endeavor Business Media

This map includes information copyrighted by Endeavor Business Media. This information is provided on a best effort basis and Endeavor Business Media does not guarantee its accuracy nor warrant its fitness for any particular purpose. Such information has been reprinted with the permission of Endeavor Business Media.

Sensitive Receptors: There are individuals deemed sensitive receptors due to their fragile immune systems and special sensitivity to environmental discharges. These sensitive receptors typically include the elderly, the sick, and children. While the location of all sensitive receptors cannot be determined, EDR indicates those buildings and facilities - schools, daycares, hospitals, medical centers, and nursing homes - where individuals who are sensitive receptors are likely to be located.

AHA Hospitals:

Source: American Hospital Association, Inc.

Telephone: 312-280-5991

The database includes a listing of hospitals based on the American Hospital Association's annual survey of hospitals.

Medical Centers: Provider of Services Listing

Source: Centers for Medicare & Medicaid Services

Telephone: 410-786-3000

A listing of hospitals with Medicare provider number, produced by Centers of Medicare & Medicaid Services,

a federal agency within the U.S. Department of Health and Human Services.

Nursing Homes

Source: National Institutes of Health

Telephone: 301-594-6248

Information on Medicare and Medicaid certified nursing homes in the United States.

Public Schools

Source: National Center for Education Statistics

Telephone: 202-502-7300

The National Center for Education Statistics' primary database on elementary

and secondary public education in the United States. It is a comprehensive, annual, national statistical database of all public elementary and secondary schools and school districts, which contains data that are comparable across all states.

Private Schools

Source: National Center for Education Statistics

Telephone: 202-502-7300

The National Center for Education Statistics' primary database on private school locations in the United States.

Daycare Centers: Licensed Facilities Source: Department of Social Services

Telephone: 916-657-4041

Flood Zone Data: This data was obtained from the Federal Emergency Management Agency (FEMA). It depicts 100-year and 500-year flood zones as defined by FEMA. It includes the National Flood Hazard Layer (NFHL) which incorporates Flood Insurance Rate Map (FIRM) data and Q3 data from FEMA in areas not covered by NFHL.

Source: FEMA

Telephone: 877-336-2627

Date of Government Version: 2003, 2015

GOVERNMENT RECORDS SEARCHED / DATA CURRENCY TRACKING

NWI: National Wetlands Inventory. This data, available in select counties across the country, was obtained by EDR in 2002, 2005 and 2010 from the U.S. Fish and Wildlife Service.

State Wetlands Data: Wetland Inventory
Source: Department of Fish and Wildlife

Telephone: 916-445-0411

Current USGS 7.5 Minute Topographic Map Source: U.S. Geological Survey

STREET AND ADDRESS INFORMATION

© 2015 TomTom North America, Inc. All rights reserved. This material is proprietary and the subject of copyright protection and other intellectual property rights owned by or licensed to Tele Atlas North America, Inc. The use of this material is subject to the terms of a license agreement. You will be held liable for any unauthorized copying or disclosure of this material.

GEOCHECK®-PHYSICAL SETTING SOURCE ADDENDUM

TARGET PROPERTY ADDRESS

13TH STREET BRIDGE PROJECT 13TH STREET RAMONA, CA 92065

TARGET PROPERTY COORDINATES

Latitude (North): 33.042465 - 33° 2' 32.87" Longitude (West): 116.875193 - 116° 52' 30.69"

Universal Tranverse Mercator: Zone 11 UTM X (Meters): 511653.6 UTM Y (Meters): 3655810.2

Elevation: 1413 ft. above sea level

USGS TOPOGRAPHIC MAP

Target Property Map: 5629761 RAMONA, CA

Version Date: 2012

West Map: 5629767 SAN PASQUAL, CA

Version Date: 2012

EDR's GeoCheck Physical Setting Source Addendum is provided to assist the environmental professional in forming an opinion about the impact of potential contaminant migration.

Assessment of the impact of contaminant migration generally has two principle investigative components:

- 1. Groundwater flow direction, and
- 2. Groundwater flow velocity.

Groundwater flow direction may be impacted by surface topography, hydrology, hydrogeology, characteristics of the soil, and nearby wells. Groundwater flow velocity is generally impacted by the nature of the geologic strata.

GROUNDWATER FLOW DIRECTION INFORMATION

Groundwater flow direction for a particular site is best determined by a qualified environmental professional using site-specific well data. If such data is not reasonably ascertainable, it may be necessary to rely on other sources of information, such as surface topographic information, hydrologic information, hydrogeologic data collected on nearby properties, and regional groundwater flow information (from deep aquifers).

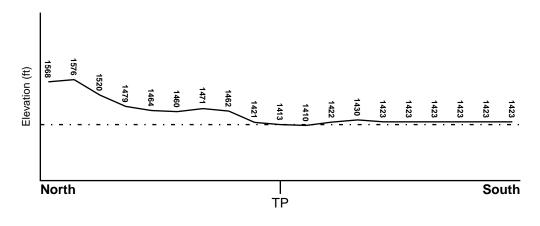
TOPOGRAPHIC INFORMATION

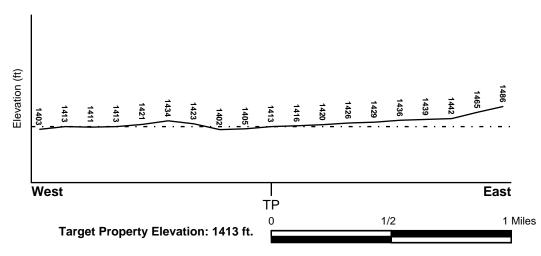
Surface topography may be indicative of the direction of surficial groundwater flow. This information can be used to assist the environmental professional in forming an opinion about the impact of nearby contaminated properties or, should contamination exist on the target property, what downgradient sites might be impacted.

TARGET PROPERTY TOPOGRAPHY

General Topographic Gradient: General SSW

SURROUNDING TOPOGRAPHY: ELEVATION PROFILES





Source: Topography has been determined from the USGS 7.5' Digital Elevation Model and should be evaluated on a relative (not an absolute) basis. Relative elevation information between sites of close proximity should be field verified.

HYDROLOGIC INFORMATION

Surface water can act as a hydrologic barrier to groundwater flow. Such hydrologic information can be used to assist the environmental professional in forming an opinion about the impact of nearby contaminated properties or, should contamination exist on the target property, what downgradient sites might be impacted.

Refer to the Physical Setting Source Map following this summary for hydrologic information (major waterways and bodies of water).

FEMA FLOOD ZONE

Flood Plain Panel at Target Property

06073C1117G

FEMA FIRM Flood data

Additional Panels in search area:

06073C1136G

06073C1119G

06073C1119G

FEMA FIRM Flood data

NATIONAL WETLAND INVENTORY

NWI Property

NWI Quad at Target Property

Data Coverage

RAMONA YES - refer to the Overview Map and Detail Map

HYDROGEOLOGIC INFORMATION

Hydrogeologic information obtained by installation of wells on a specific site can often be an indicator of groundwater flow direction in the immediate area. Such hydrogeologic information can be used to assist the environmental professional in forming an opinion about the impact of nearby contaminated properties or, should contamination exist on the target property, what downgradient sites might be impacted.

Site-Specific Hydrogeological Data*:

Search Radius: 1.25 miles Status: Not found

AQUIFLOW®

Search Radius: 1.000 Mile.

EDR has developed the AQUIFLOW Information System to provide data on the general direction of groundwater flow at specific points. EDR has reviewed reports submitted by environmental professionals to regulatory authorities at select sites and has extracted the date of the report, groundwater flow direction as determined hydrogeologically, and the depth to water table.

	LOCATION	GENERAL DIRECTION
MAP ID	FROM TP	GROUNDWATER FLOW
1	1/8 - 1/4 Mile ESE	N
A2	1/4 - 1/2 Mile East	SW
8	1/2 - 1 Mile ESE	Not Reported
9	1/2 - 1 Mile ENE	NW
1G	1/2 - 1 Mile ENE	NW
2G	1/4 - 1/2 Mile East	SW

GEOCHECK[®] - PHYSICAL SETTING SOURCE SUMMARY

LOCATION GENERAL DIRECTION MAP ID 3G FROM TP GROUNDWATER FLOW

1/8 - 1/4 Mile ESE

4G 1/2 - 1 Mile ESE Not Reported

For additional site information, refer to Physical Setting Source Map Findings.

GROUNDWATER FLOW VELOCITY INFORMATION

Groundwater flow velocity information for a particular site is best determined by a qualified environmental professional using site specific geologic and soil strata data. If such data are not reasonably ascertainable, it may be necessary to rely on other sources of information, including geologic age identification, rock stratigraphic unit and soil characteristics data collected on nearby properties and regional soil information. In general, contaminant plumes move more quickly through sandy-gravelly types of soils than silty-clayey types of soils.

GEOLOGIC INFORMATION IN GENERAL AREA OF TARGET PROPERTY

Geologic information can be used by the environmental professional in forming an opinion about the relative speed at which contaminant migration may be occurring.

ROCK STRATIGRAPHIC UNIT

GEOLOGIC AGE IDENTIFICATION

Era: Mesozoic Category: Plutonic and Intrusive Rocks

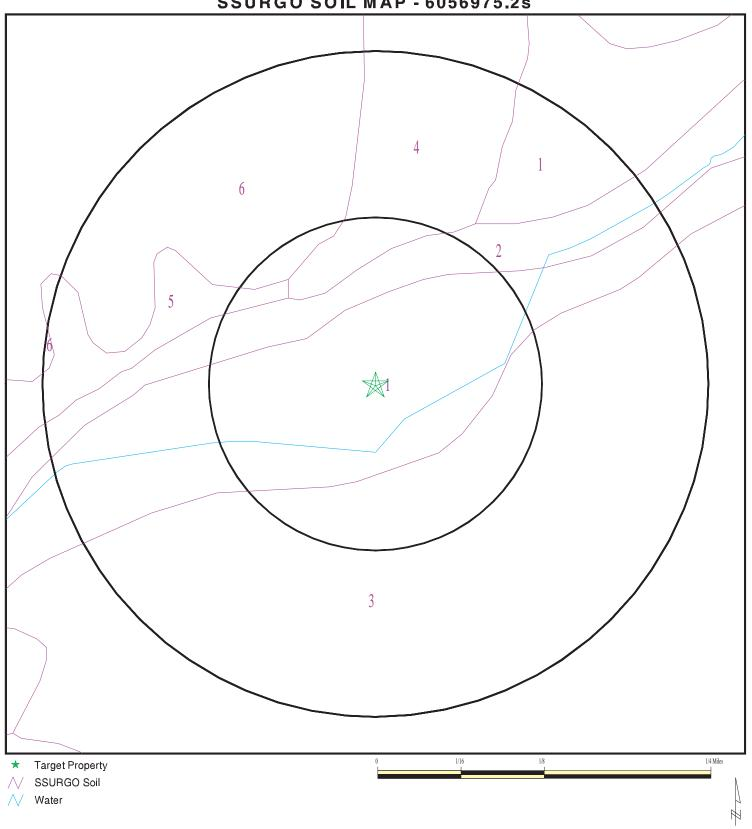
System: Cretaceous

Series: Cretaceous granitic rocks

Code: Kg (decoded above as Era, System & Series)

Geologic Age and Rock Stratigraphic Unit Source: P.G. Schruben, R.E. Arndt and W.J. Bawiec, Geology of the Conterminous U.S. at 1:2,500,000 Scale - a digital representation of the 1974 P.B. King and H.M. Beikman Map, USGS Digital Data Series DDS - 11 (1994).

SSURGO SOIL MAP - 6056975.2s



SITE NAME: 13th Street Bridge Project ADDRESS: 13th Street

Ramona CA 92065 LAT/LONG: 33.042465 / 116.875193 CLIENT: AECOM
CONTACT: Sarah Perhala
INQUIRY#: 6056975.2s
DATE: May 05, 2020 5:22 pm

DOMINANT SOIL COMPOSITION IN GENERAL AREA OF TARGET PROPERTY

The U.S. Department of Agriculture's (USDA) Soil Conservation Service (SCS) leads the National Cooperative Soil Survey (NCSS) and is responsible for collecting, storing, maintaining and distributing soil survey information for privately owned lands in the United States. A soil map in a soil survey is a representation of soil patterns in a landscape. The following information is based on Soil Conservation Service SSURGO data.

Soil Map ID: 1

Soil Component Name: VISALIA

Soil Surface Texture: sandy loam

Hydrologic Group: Class B - Moderate infiltration rates. Deep and moderately deep,

moderately well and well drained soils with moderately coarse

textures.

Soil Drainage Class: Well drained

Hydric Status: Partially hydric

Corrosion Potential - Uncoated Steel: Moderate

Depth to Bedrock Min: > 0 inches

	Soil Layer Information							
	Bou	Boundary	Classi	Classification				
Layer	Upper	Lower	Soil Texture Class	AASHTO Group	Unified Soil	hydraulic conductivity micro m/sec	Oon Roudin	
1	0 inches	11 inches	sandy loam	Silt-Clay Materials (more than 35 pct. passing No. 200), Silty Soils.	FINE-GRAINED SOILS, Silts and Clays (liquid limit less than 50%), silt.	Max: 42 Min: 14	Max: 6.5 Min: 6.1	
2	11 inches	40 inches	sandy loam	Silt-Clay Materials (more than 35 pct. passing No. 200), Silty Soils.	FINE-GRAINED SOILS, Silts and Clays (liquid limit less than 50%), silt.	Max: 42 Min: 14	Max: 6.5 Min: 6.1	
3	40 inches	59 inches	very fine sandy loam	Silt-Clay Materials (more than 35 pct. passing No. 200), Silty Soils.	FINE-GRAINED SOILS, Silts and Clays (liquid limit less than 50%), silt.	Max: 42 Min: 14	Max: 6.5 Min: 6.1	

Soil Map ID: 2

Soil Component Name: RIVERWASH

Soil Surface Texture: gravelly coarse sand

Hydrologic Group: Class D - Very slow infiltration rates. Soils are clayey, have a high

water table, or are shallow to an impervious layer.

Soil Drainage Class: Excessively drained

Hydric Status: All hydric

Corrosion Potential - Uncoated Steel: Not Reported

Depth to Bedrock Min: > 0 inches

Depth to Watertable Min: > 168 inches

	Soil Layer Information						
	Воц	ındary		Classi	fication	Saturated hydraulic	
Layer	Upper	Lower	Soil Texture Class	AASHTO Group	Unified Soil	conductivity micro m/sec	Oon reaction
1	0 inches	5 inches	gravelly coarse sand	Granular materials (35 pct. or less passing No. 200), Stone Fragments, Gravel and Sand.	COARSE-GRAINED SOILIS, Gravels, Clean Gravels, Well-graded gravel.	Max: 141 Min: 42	Max: Min:
2	5 inches	59 inches	stratified extremely gravelly coarse sand to gravelly sand	Granular materials (35 pct. or less passing No. 200), Stone Fragments, Gravel and Sand.	COARSE-GRAINED SOILIS, Gravels, Clean Gravels, Well-graded gravel.	Max: 141 Min: 42	Max: Min:

Soil Map ID: 3

Soil Component Name: PLACENTIA

Soil Surface Texture: sandy loam

Hydrologic Group: Class D - Very slow infiltration rates. Soils are clayey, have a high

water table, or are shallow to an impervious layer.

Soil Drainage Class: Moderately well drained

Hydric Status: Partially hydric

Corrosion Potential - Uncoated Steel: High

Depth to Bedrock Min: > 0 inches

Depth to Watertable Min: > 0 inches

Soil Layer Information							
	Bou	ındary		Classi	fication	Saturated hydraulic	
Layer	Upper	Lower	Soil Texture Class	AASHTO Group	Unified Soil	conductivity micro m/sec	
1	0 inches	12 inches	sandy loam	Silt-Clay Materials (more than 35 pct. passing No. 200), Silty Soils.	COARSE-GRAINED SOILS, Sands, Sands with fines, Clayey sand.	Max: 0.42 Min: 0.01	Max: 8.4 Min: 7.9
2	12 inches	33 inches	sandy clay	Silt-Clay Materials (more than 35 pct. passing No. 200), Silty Soils.	COARSE-GRAINED SOILS, Sands, Sands with fines, Clayey sand.	Max: 0.42 Min: 0.01	Max: 8.4 Min: 7.9
3	33 inches	62 inches	clay loam	Silt-Clay Materials (more than 35 pct. passing No. 200), Silty Soils.	COARSE-GRAINED SOILS, Sands, Sands with fines, Clayey sand.	Max: 0.42 Min: 0.01	Max: 8.4 Min: 7.9

Soil Map ID: 4

Soil Component Name: FALLBROOK
Soil Surface Texture: sandy loam

Hydrologic Group: Class C - Slow infiltration rates. Soils with layers impeding downward

movement of water, or soils with moderately fine or fine textures.

Soil Drainage Class: Well drained

Hydric Status: Not hydric

Corrosion Potential - Uncoated Steel: Moderate

Depth to Bedrock Min: > 0 inches

Soil Layer Information							
	Вои	ındary		Classification		Saturated hydraulic	
Layer	Upper	Lower	Soil Texture Class	AASHTO Group	Unified Soil	conductivity micro m/sec	Soil Reaction (pH)
1	0 inches	1 inches	sandy loam	Silt-Clay Materials (more than 35 pct. passing No. 200), Silty Soils.	Not reported	Max: Min:	Max: Min:
2	1 inches	24 inches	sandy clay loam	Silt-Clay Materials (more than 35 pct. passing No. 200), Silty Soils.	Not reported	Max: Min:	Max: Min:
3	24 inches	27 inches	sandy loam	Silt-Clay Materials (more than 35 pct. passing No. 200), Silty Soils.	Not reported	Max: Min:	Max: Min:
4	27 inches	31 inches	weathered bedrock	Silt-Clay Materials (more than 35 pct. passing No. 200), Silty Soils.	Not reported	Max: Min:	Max: Min:

Soil Map ID: 5

Soil Component Name: CHINO

Soil Surface Texture: silt loam

Hydrologic Group: Class B - Moderate infiltration rates. Deep and moderately deep,

moderately well and well drained soils with moderately coarse

textures.

Soil Drainage Class: Moderately well drained

Hydric Status: Partially hydric

Corrosion Potential - Uncoated Steel: High

Depth to Bedrock Min: > 0 inches

	Soil Layer Information							
	Bou	ndary		Classification		Saturated hydraulic		
Layer	Upper	Lower	Soil Texture Class	AASHTO Group	Unified Soil	conductivity micro m/sec	Soil Reaction (pH)	
1	0 inches	20 inches	silt loam	Silt-Clay Materials (more than 35 pct. passing No. 200), Silty Soils.	FINE-GRAINED SOILS, Silts and Clays (liquid limit less than 50%), Lean Clay. FINE-GRAINED SOILS, Silts and Clays (liquid limit less than 50%), silt.	Max: 4 Min: 1.4	Max: 8.4 Min: 7.9	
2	20 inches	33 inches	silt loam	Silt-Clay Materials (more than 35 pct. passing No. 200), Silty Soils.	FINE-GRAINED SOILS, Silts and Clays (liquid limit less than 50%), Lean Clay. FINE-GRAINED SOILS, Silts and Clays (liquid limit less than 50%), silt.	Max: 4 Min: 1.4	Max: 8.4 Min: 7.9	
3	33 inches	59 inches	silt loam	Silt-Clay Materials (more than 35 pct. passing No. 200), Silty Soils.	FINE-GRAINED SOILS, Silts and Clays (liquid limit less than 50%), Lean Clay. FINE-GRAINED SOILS, Silts and Clays (liquid limit less than 50%), silt.	Max: 4 Min: 1.4	Max: 8.4 Min: 7.9	

Soil Map ID: 6

Soil Component Name: FALLBROOK
Soil Surface Texture: sandy loam

Hydrologic Group: Class B - Moderate infiltration rates. Deep and moderately deep,

moderately well and well drained soils with moderately coarse

textures.

Soil Drainage Class: Well drained

Hydric Status: Not hydric

Corrosion Potential - Uncoated Steel: Moderate

Depth to Bedrock Min: > 0 inches

	Soil Layer Information							
	Вои	ındary		Classi	fication	Saturated hydraulic		
Layer	Upper	Lower	Soil Texture Class	AASHTO Group	Unified Soil	conductivity micro m/sec	Soil Reaction (pH)	
1	0 inches	5 inches	sandy loam	Silt-Clay Materials (more than 35 pct. passing No. 200), Silty Soils.	Not reported	Max: Min:	Max: Min:	
2	5 inches	11 inches	loam	Silt-Clay Materials (more than 35 pct. passing No. 200), Silty Soils.	Not reported	Max: Min:	Max: Min:	
3	11 inches	27 inches	sandy clay loam	Silt-Clay Materials (more than 35 pct. passing No. 200), Silty Soils.	Not reported	Max: Min:	Max: Min:	
4	27 inches	46 inches	loam	Silt-Clay Materials (more than 35 pct. passing No. 200), Silty Soils.	Not reported	Max: Min:	Max: Min:	
5	46 inches	51 inches	weathered bedrock	Silt-Clay Materials (more than 35 pct. passing No. 200), Silty Soils.	Not reported	Max: Min:	Max: Min:	

LOCAL / REGIONAL WATER AGENCY RECORDS

EDR Local/Regional Water Agency records provide water well information to assist the environmental professional in assessing sources that may impact ground water flow direction, and in forming an opinion about the impact of contaminant migration on nearby drinking water wells.

WELL SEARCH DISTANCE INFORMATION

DATABASE SEARCH DISTANCE (miles)

Federal USGS 1.000

Federal FRDS PWS Nearest PWS within 1 mile

State Database 1.000

FEDERAL USGS WELL INFORMATION

MAP ID WELL ID LOCATION FROM TP

No Wells Found

FEDERAL FRDS PUBLIC WATER SUPPLY SYSTEM INFORMATION

MAP ID WELL ID LOCATION FROM TP

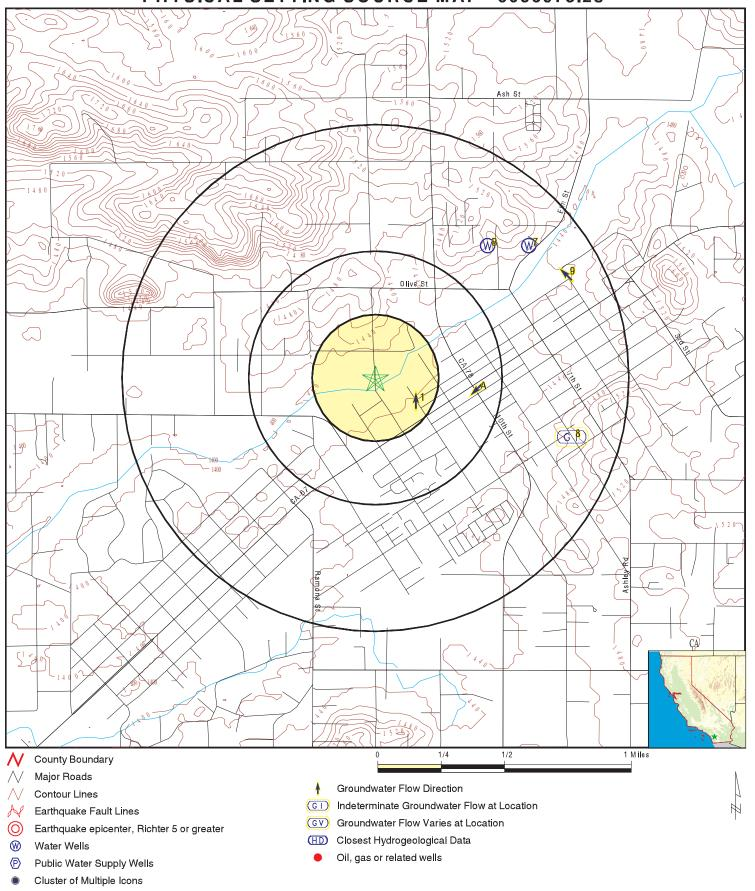
A3 CA3700918 1/4 - 1/2 Mile East

Note: PWS System location is not always the same as well location.

STATE DATABASE WELL INFORMATION

WELL ID	LOCATION FROM TP
11293	1/2 - 1 Mile NE
11285	1/2 - 1 Mile NE
11291	1/2 - 1 Mile NE
11292	1/2 - 1 Mile NE
	11293 11285 11291

PHYSICAL SETTING SOURCE MAP - 6056975.2s



SITE NAME: 13th Street Bridge Project ADDRESS: 13th Street

Ramona CA 92065 LAT/LONG: 33.042465 / 116.875193 CLIENT: AECOM CONTACT: Sarah Perhala INQUIRY #: 6056975.2s

DATE: May 05, 2020 5:22 pm

Map ID Direction Distance

Elevation Database EDR ID Number

ESE 1/8 - 1/4 Mile Higher Site ID: 9UT0191
Groundwater Flow: N

Shallow Water Depth: 19 Deep Water Depth: 28

Average Water Depth: Not Reported Date: 11/11/1998

A2 East 1/4 - 1/2 Mile Higher Site ID: Not Reported Groundwater Flow: SW

Shallow Water Depth: Not Reported Deep Water Depth: Not Reported

Average Water Depth: 15
Date: 10/1989

A3
East FRDS PWS CA3700918
1/4 - 1/2 Mile

Higher

Epa region: 09 State: CA

Pwsid: CA3700918 Pwsname: RANCHO SANTA TERESA MW CO.

Cityserved:Not ReportedStateserved:CAZipserved:Not ReportedFipscounty:06073Status:ActiveRetpopsrvd:74

Pwssvcconn:37Psource longname:GroundwaterPwstype:CWSOwner:Private

Contact: DAN HADDOW Contactorgname: RANCHO SANTA TERESA MW CO.

Contactphone:7607870637Contactaddress1:P.O. BOX 1586Contactaddress2:Not ReportedContactcity:RAMONAContactstate:CAContactzip:92065

Pwsactivitycode: A

PWS ID: CA3700918 PWS name: RANCHO SANTA TERESA

Address: Not Reported Care of: Not Reported

City: RAMONA State: CA

Zip: 92065 Owner: RANCHO SANTA TERESA

Source code: Ground water Population: 83

PWS ID: CA3700918 PWS type: System Owner/Responsible Party

PWS name: RANCHO SANTA TERESA MUTUAL WATER CO.
PWS address: Not Reported PWS city: RAMONA
PWS state: CA PWS zip: 920650895

PWS name: RANCHO SANTA TERESA MW CO.

PWS type code: C Retail population served: 74

Contact: DAN HADDOW Contact address: P.O. BOX 1586

Contact address: RAMONA Contact city: CA

Contact state: 92 Contact zip: 7607870637

Contact telephone: Not Reported

PWS ID: CA3700918 Activity status: Active

Date system activated: 7706 Date system deactivated: Not Reported

Retail population: 00000060 System name: RANCHO SANTA TERESA

System address: RANCHO SANTA TERESA MUTUAL WATER CO.

System address: HWY 78/5 MI. EAST System city: RAMONA System state: CA System zip: 92065

Population served: Under 101 Persons Treatment: Untreated

AQUIFLOW

AQUIFLOW

33916

38810

Latitude: 330230 Longitude: 1165201

Violation id:0401283Orig code:SState:CAViolation Year:2004

Contamination code: 3100 Contamination Name: Coliform (TCR)
Violation code: 22 Violation name: MCL, Monthly (TCR)

Rule code: 110 Rule name: TCR

Violation measur:Not ReportedUnit of measure:Not ReportedState mcl:Not ReportedCmp bdt:07/01/2004

Cmp edt: 07/31/2004

Violation id:0501529Orig code:SState:CAViolation Year:2005

Contamination code: 3100 Contamination Name: Coliform (TCR)
Violation code: 22 Violation name: MCL, Monthly (TCR)

Rule code: 110 Rule name: TCR
Violation measur: Not Reported Unit of measure: Not Reported

State mcl: Not Reported Onlt of measure: Not Reported
State mcl: Cmp bdt: 03/01/2005
Cmp edt: 03/31/2005

Violation id:0501874Orig code:SState:CAViolation Year:2005

Contamination code: 3100 Contamination Name: Coliform (TCR)
Violation code: 22 Violation name: MCL, Monthly (TCR)

Rule code: 110 Rule name: TCR

Violation measur:

Not Reported

State mcl:

Not Reported

Unit of measure:

Not Reported

Cmp bdt:

07/01/2005

Cmp edt: 07/31/2005

Cmp edt:

Violation id:0602210Orig code:SState:CAViolation Year:2006

Contamination code: 3100 Contamination Name: Coliform (TCR)
Violation code: 22 Violation name: MCL, Monthly (TCR)

Rule code: 110 Rule name: TCR

Violation measur:

Not Reported

State mcl:

Not Reported

Cmp bdt:

Violation measure:

Not Reported

O9/01/2006

State mcl: Not Reported Cmp bdt: Cmp edt: 09/30/2006

01/31/2007

Violation id:0702304Orig code:SState:CAViolation Year:2007

Contamination code: 3100 Contamination Name: Coliform (TCR)
Violation code: 22 Violation name: MCL, Monthly (TCR)

Rule code: 110 Rule name: TCR

Violation measur:

Not Reported

Unit of measure:

Not Reported

State mcl:

Not Reported

Cmp bdt:

01/01/2007

Violation id: 0802517 Orig code:

State: CA Violation Year: 2007
Contamination code: 3100 Contamination Name: Coliform (TCR)

Violation code: 22 Violation name: MCL, Monthly (TCR)

Rule code: 110 Rule name: TCR
Violation measur: Not Reported Unit of measure: Not Reported
State mcl: Cmp bdt: 10/01/2007

 State mcl:
 Not Reported
 Cmp bdt:
 10/4

 Cmp edt:
 10/31/2007

Violation id:0802735Orig code:SState:CAViolation Year:2008

Contamination code: 3100 Contamination Name: Coliform (TCR)

Violation code: 25 Violation name: Monitoring, Repeat Major (TCR)

Rule code: 110 Rule name: TCR

Violation measur: Not Reported Unit of measure: Not Reported

S

06/01/2008 State mcl: Not Reported Cmp bdt:

Cmp edt: 06/30/2008

0802744 S Violation id: Orig code: Violation Year: State: CA 2008

Contamination code: 3100 Contamination Name: Coliform (TCR) Violation code: 22 Violation name: MCL, Monthly (TCR)

Rule code: 110 Rule name: Not Reported Not Reported Unit of measure: Violation measur: Not Reported 07/01/2008 State mcl: Cmp bdt:

07/31/2008 Cmp edt:

Violation id: 0902830 Orig code: S State: CA Violation Year: 2008

Contamination code: 3100 Contamination Name: Coliform (TCR) MCL, Monthly (TCR) Violation code: 22 Violation name:

Rule code: 110 Rule name: **TCR** Not Reported Not Reported Violation measur: Unit of measure: Not Reported 11/01/2008 State mcl: Cmp bdt:

11/30/2008 Cmp edt:

Violation id: 0902894 Orig code: S Violation Year: State: CA 2009

3100 Coliform (TCR) Contamination code: Contamination Name:

Violation code: Violation name: Monitoring, Routine Major (TCR) 23

Rule code: 110 Rule name: Not Reported Violation measur: Not Reported Unit of measure: 02/01/2009

Not Reported State mcl: Cmp bdt: Cmp edt: 02/28/2009

Violation id: 95V0001 Orig code: State: CA Violation Year: 1993

Lead and Copper Rule Contamination code: 5000 Contamination Name:

Violation name: Initial Tap Sampling for Pb and Cu Violation code: 51

Rule code: 350 Rule name: **LCR** Violation measur: 0 Unit of measure: Not Reported 07/01/1993 State mcl: Cmp bdt:

Cmp edt: Not Reported

Violation ID: 0501529 Orig Code:

Enforcemnt FY: 2005 **Enforcement Action:**

04/10/2005

Enforcement Detail: St AO (w/o penalty) issued Formal **Enforcement Category:**

Violation ID: 0602210 Orig Code:

Enforcemnt FY: 2006 **Enforcement Action:** 09/14/2006 **Enforcement Detail:** St Boil Water Order **Enforcement Category:** Informal

0702304 Violation ID: Orig Code:

Enforcemnt FY: 2007 **Enforcement Action:** 02/06/2007 **Enforcement Detail:** St AO (w/o penalty) issued

Enforcement Category: Formal

Enforcement Category:

Violation ID: 0802735 Orig Code:

07/15/2008 Enforcemnt FY: 2008 **Enforcement Action:**

St AO (w/o penalty) issued **Enforcement Detail: Enforcement Category:** Formal

Formal

Violation ID: 0802744 Orig Code:

07/23/2008 Enforcemnt FY: 2008 **Enforcement Action:**

Enforcement Detail: St AO (w/o penalty) issued

Violation ID: 0902830 Orig Code: S

Enforcement FY: 2009 Enforcement Action: 11/20/2008

Enforcement Detail: St AO (w/o penalty) issued

Enforcement Category: Formal

Violation ID: 0902894 Orig Code: S

Enforcemnt FY: 2009 Enforcement Action: 03/11/2009

Enforcement Detail: St AO (w/o penalty) issued

Enforcement Category: Formal

Violation ID: 95V0001 Orig Code: F

Enforcement FY: 2005 Enforcement Action: 09/30/2005 Enforcement Detail: Fed Compliance achieved Enforcement Category: Resolving

PWS name: RANCHO SANTA TERESA MW CO.

Population served: 74 PWS type code: C

Violation ID: 0401283 Contaminant: COLIFORM (TCR)

Violation type: Max Contaminant Level, Monthly (TCR)

Compliance start date: 7/1/2004 0:00:00 Compliance end date: 7/31/2004 0:00:00 Enforcement date: No Enf Action as of Enforcement action: 7/8/2009 0:00:00

Violation measurement: Not Reported

PWS name: RANCHO SANTA TERESA MW CO.

Population served: 74 PWS type code: C

Violation ID: 0501529 Contaminant: COLIFORM (TCR)

Violation type: Max Contaminant Level, Monthly (TCR)

Compliance start date: 3/1/2005 0:00:00 Compliance end date: 3/31/2005 0:00:00

Enforcement date: 4/10/2005 0:00:00 Enforcement action: State AO (w/o Penalty) Issued

Violation measurement: Not Reported

PWS name: RANCHO SANTA TERESA MW CO.

Population served: 74 PWS type code: C

Violation ID: 0602210 Contaminant: COLIFORM (TCR)

Violation type: Max Contaminant Level, Acute (TCR)

Compliance start date: 9/1/2006 0:00:00 Compliance end date: 9/30/2006 0:00:00 Enforcement date: 9/14/2006 0:00:00 Enforcement action: State Boil Water Order

Violation measurement: Not Reported

PWS name: RANCHO SANTA TERESA MW CO.

Population served: 74 PWS type code: C

Violation ID: 0702304 Contaminant: COLIFORM (TCR)

Violation type: Max Contaminant Level, Monthly (TCR)

Compliance start date: 1/1/2007 0:00:00 Compliance end date: 1/31/2007 0:00:00

Enforcement date: 2/6/2007 0:00:00 Enforcement action: State AO (w/o Penalty) Issued

Violation measurement: Not Reported

PWS name: RANCHO SANTA TERESA MW CO.

Population served: 74 PWS type code: C

Violation ID: 0802735 Contaminant: COLIFORM (TCR)

Violation type: Monitoring, Repeat Major (TCR)

Compliance start date: 6/1/2008 0:00:00 Compliance end date: 6/30/2008 0:00:00

Enforcement date: 7/15/2008 0:00:00 Enforcement action: State AO (w/o Penalty) Issued

Violation measurement: Not Reported

PWS name: RANCHO SANTA TERESA MW CO.

Population served: 74 PWS type code: C

Violation ID: 0802744 Contaminant: COLIFORM (TCR)

Violation type: Max Contaminant Level, Monthly (TCR)

Compliance start date: 7/1/2008 0:00:00 Compliance end date: 7/31/2008 0:00:00

Enforcement date: 7/23/2008 0:00:00 Enforcement action: State AO (w/o Penalty) Issued

Violation measurement: Not Reported

PWS name: RANCHO SANTA TERESA MW CO.

Population served: 74 PWS type code: C

Violation ID: 0902830 Contaminant: COLIFORM (TCR)

Violation type: Max Contaminant Level, Monthly (TCR)

Compliance start date: 11/1/2008 0:00:00 Compliance end date: 11/30/2008 0:00:00

Enforcement date: 11/20/2008 0:00:00 Enforcement action: State AO (w/o Penalty) Issued

Violation measurement: Not Reported

PWS name: RANCHO SANTA TERESA MW CO.

Population served: 74 PWS type code: C

Violation ID: 95V0001 Contaminant: LEAD & COPPER RULE

Violation type: Initial Tap Sampling for Pb and Cu

Compliance start date: 7/1/1993 0:00:00 Compliance end date: 9/30/2005 0:00:00

Enforcement date: 9/30/2005 0:00:00 Enforcement action: Fed Compliance Achieved

Violation measurement: 0

B4
NE CA WELLS 11293

1/2 - 1 Mile Higher

Seq: 11293 Prim sta c: 13S/01E-15M01 S

 Frds no:
 3710019009
 County:
 37

 District:
 14
 User id:
 WAT

 System no:
 3710019
 Water type:
 G

Source nam: WELL 08 - INACTIVE Station ty: WELL/AMBNT/MUN/INTAKE/SUPPLY

 Latitude:
 330300.0
 Longitude:
 1165200.0

 Precision:
 8
 Status:
 IR

Comment 1: Not Reported Comment 2: Not Reported Comment 3: Not Reported Comment 4: Not Reported Comment 5: Not Reported Comment 6: Not Reported

Comment 7: Not Reported

System no: 3710019 System nam: Ramona Municipal Wd Hqname: Not Reported Address: 105 Earlham Street

City: Ramona State: CA

 Zip:
 92065
 Zip ext:
 Not Reported

 Pop serv:
 34000
 Connection:
 7679

Area serve: RAMONA & VICINITY Connection: 7679

B5 NE

1/2 - 1 Mile Higher

Seq: 11285 Prim sta c: 13S/01E-10J01 S

 Frds no:
 3710019006
 County:
 37

 District:
 14
 User id:
 WAT

 System no:
 3710019
 Water type:
 G

Source nam: WELL 04 - INACTIVE Station ty: WELL/AMBNT/MUN/INTAKE/SUPPLY

 Latitude:
 330300.0
 Longitude:
 1165200.0

 Precision:
 8
 Status:
 IR

Comment 1: Not Reported Comment 2: Not Reported Comment 3: Not Reported Comment 4: Not Reported Comment 5: Not Reported Comment 6: Not Reported

Comment 7: Not Reported

System no: 3710019 System nam: Ramona Municipal Wd Hqname: Not Reported Address: 105 Earlham Street

City: Ramona State: CA

CA WELLS

11285

 Zip:
 92065
 Zip ext:
 Not Reported

 Pop serv:
 34000
 Connection:
 7679

Area serve: RAMONA & VICINITY

NE CA WELLS 11291

1/2 - 1 Mile Higher

Higher

Seq: 11291 Prim sta c: 13S/01E-15B01 S

 Frds no:
 3710019008
 County:
 37

 District:
 14
 User id:
 WAT

 System no:
 3710019
 Water type:
 G

Source nam: WELL 07 - INACTIVE Station ty: WELL/AMBNT/MUN/INTAKE/SUPPLY

 Latitude:
 330300.0
 Longitude:
 1165200.0

 Precision:
 8
 Status:
 IR

Comment 1: Not Reported Comment 2: Not Reported Comment 3: Not Reported Comment 4: Not Reported Comment 5: Not Reported Comment 6: Not Reported

Comment 7: Not Reported

System no: 3710019 System nam: Ramona Municipal Wd Hqname: Not Reported Address: 105 Earlham Street

City: Ramona State: CA

Zip: 92065 Zip ext: Not Reported

Pop serv: 34000 Connection: 7679
Area serve: RAMONA & VICINITY

7 NE CA WELLS 11292 1/2 - 1 Mile

Seq: 11292 Prim sta c: 13S/01E-15B03 S

 Frds no:
 3710019007
 County:
 37

 District:
 14
 User id:
 WAT

 System no:
 3710019
 Water type:
 G

Source nam: WELL 06 - INACTIVE Station ty: WELL/AMBNT Latitude: 330300.0 Longitude: 1165150.0 Precision: 2 Status: IR

Comment 1: Not Reported Comment 2: Not Reported Comment 3: Not Reported Comment 4: Not Reported Comment 5: Not Reported Comment 6: Not Reported Comment 7: Not Reported

System no: 3710019 System nam: Ramona Municipal Wd Hqname: Not Reported Address: 105 Earlham Street

City: Ramona State: CA

Zip: 92065 Zip ext: Not Reported

Pop serv: 34000 Connection: 7679
Area serve: RAMONA & VICINITY

8 Site ID: Not Reported
ESE Groundwater Flow: Not Reported
AQUIFLOW 38741

1/2 - 1 Mile
Higher
Shallow Water Depth:
Deep Water Depth:
Not Reported
Not Reported
Not Reported
Not Reported

Average Water Depth: 9.5
Date: 09/15/1995

Map ID Direction Distance Elevation Database EDR ID Number 9 ENE Site ID: Not Reported **AQUIFLOW** 38764 Groundwater Flow: NW1/2 - 1 Mile Shallow Water Depth: 12 Higher Deep Water Depth: 17 Average Water Depth: Not Reported 05/1995 Date: Site ID: Not Reported ĖNE **AQUIFLOW** 38764 Groundwater Flow: NW1/2 - 1 Mile Shallow Water Depth: 12 Lower Deep Water Depth: 17 Average Water Depth: Not Reported 05/1995 Date: Site ID: Not Reported 2G East **AQUIFLOW** 38810 Groundwater Flow: SW 1/4 - 1/2 Mile Shallow Water Depth: Not Reported Lower Deep Water Depth: Not Reported Average Water Depth: 15 Date: 10/1989 3G Site ID: 9UT0191 ESE 1/8 - 1/4 Mile **AQUIFLOW** 33916 Groundwater Flow: Ν Shallow Water Depth: 19 Lower Deep Water Depth: 28 Average Water Depth: Not Reported 11/11/1998 Date: Site ID: 4G Not Reported ESE **AQUIFLOW** 38741 Groundwater Flow: Not Reported 1/2 - 1 Mile Not Reported Shallow Water Depth: Lower Deep Water Depth: Not Reported Average Water Depth: 9.5 09/15/1995 Date:

AREA RADON INFORMATION

State Database: CA Radon

Radon Test Results

Zipcode	Num Tests	> 4 pCi/L
		
92065	59	6

Federal EPA Radon Zone for SAN DIEGO County: 3

Note: Zone 1 indoor average level > 4 pCi/L.

: Zone 2 indoor average level >= 2 pCi/L and <= 4 pCi/L.

: Zone 3 indoor average level < 2 pCi/L.

Federal Area Radon Information for SAN DIEGO COUNTY, CA

Number of sites tested: 30

Area	Average Activity	% <4 pCi/L	% 4-20 pCi/L	% >20 pCi/L
Living Area - 1st Floor	0.677 pCi/L	100%	0%	0%
Living Area - 2nd Floor	0.400 pCi/L	100%	0%	0%
Basement	Not Reported	Not Reported	Not Reported	Not Reported

PHYSICAL SETTING SOURCE RECORDS SEARCHED

TOPOGRAPHIC INFORMATION

USGS 7.5' Digital Elevation Model (DEM)

Source: United States Geologic Survey

EDR acquired the USGS 7.5' Digital Elevation Model in 2002 and updated it in 2006. The 7.5 minute DEM corresponds to the USGS 1:24,000- and 1:25,000-scale topographic quadrangle maps. The DEM provides elevation data with consistent elevation units and projection.

Current USGS 7.5 Minute Topographic Map Source: U.S. Geological Survey

HYDROLOGIC INFORMATION

Flood Zone Data: This data was obtained from the Federal Emergency Management Agency (FEMA). It depicts 100-year and 500-year flood zones as defined by FEMA. It includes the National Flood Hazard Layer (NFHL) which incorporates Flood Insurance Rate Map (FIRM) data and Q3 data from FEMA in areas not covered by NFHL.

Source: FEMA

Telephone: 877-336-2627

Date of Government Version: 2003, 2015

NWI: National Wetlands Inventory. This data, available in select counties across the country, was obtained by EDR in 2002, 2005 and 2010 from the U.S. Fish and Wildlife Service.

State Wetlands Data: Wetland Inventory Source: Department of Fish and Wildlife

Telephone: 916-445-0411

HYDROGEOLOGIC INFORMATION

AQUIFLOW^R Information System

Source: EDR proprietary database of groundwater flow information

EDR has developed the AQUIFLOW Information System (AIS) to provide data on the general direction of groundwater flow at specific points. EDR has reviewed reports submitted to regulatory authorities at select sites and has extracted the date of the report, hydrogeologically determined groundwater flow direction and depth to water table information.

GEOLOGIC INFORMATION

Geologic Age and Rock Stratigraphic Unit

Source: P.G. Schruben, R.E. Arndt and W.J. Bawiec, Geology of the Conterminous U.S. at 1:2,500,000 Scale - A digital representation of the 1974 P.B. King and H.M. Beikman Map, USGS Digital Data Series DDS - 11 (1994).

STATSGO: State Soil Geographic Database

Source: Department of Agriculture, Natural Resources Conservation Service (NRCS)

The U.S. Department of Agriculture's (USDA) Natural Resources Conservation Service (NRCS) leads the national Conservation Soil Survey (NCSS) and is responsible for collecting, storing, maintaining and distributing soil survey information for privately owned lands in the United States. A soil map in a soil survey is a representation of soil patterns in a landscape. Soil maps for STATSGO are compiled by generalizing more detailed (SSURGO) soil survey maps.

SSURGO: Soil Survey Geographic Database

Source: Department of Agriculture, Natural Resources Conservation Service (NRCS)

Telephone: 800-672-5559

SSURGO is the most detailed level of mapping done by the Natural Resources Conservation Service, mapping scales generally range from 1:12,000 to 1:63,360. Field mapping methods using national standards are used to construct the soil maps in the Soil Survey Geographic (SSURGO) database. SSURGO digitizing duplicates the original soil survey maps. This level of mapping is designed for use by landowners, townships and county natural resource planning and management.

PHYSICAL SETTING SOURCE RECORDS SEARCHED

LOCAL / REGIONAL WATER AGENCY RECORDS

FEDERAL WATER WELLS

PWS: Public Water Systems

Source: EPA/Office of Drinking Water

Telephone: 202-564-3750

Public Water System data from the Federal Reporting Data System. A PWS is any water system which provides water to at least 25 people for at least 60 days annually. PWSs provide water from wells, rivers and other sources.

PWS ENF: Public Water Systems Violation and Enforcement Data

Source: EPA/Office of Drinking Water

Telephone: 202-564-3750

Violation and Enforcement data for Public Water Systems from the Safe Drinking Water Information System (SDWIS) after August 1995. Prior to August 1995, the data came from the Federal Reporting Data System (FRDS).

USGS Water Wells: USGS National Water Inventory System (NWIS)

This database contains descriptive information on sites where the USGS collects or has collected data on surface water and/or groundwater. The groundwater data includes information on wells, springs, and other sources of groundwater.

STATE RECORDS

Water Well Database

Source: Department of Water Resources

Telephone: 916-651-9648

California Drinking Water Quality Database Source: Department of Public Health

Telephone: 916-324-2319

The database includes all drinking water compliance and special studies monitoring for the state of California since 1984. It consists of over 3,200,000 individual analyses along with well and water system information.

OTHER STATE DATABASE INFORMATION

California Oil and Gas Well Locations

Source: Dept of Conservation, Geologic Energy Management Division

Telephone: 916-323-1779

Oil and Gas well locations in the state.

California Earthquake Fault Lines

Source: California Division of Mines and Geology

The fault lines displayed on EDR's Topographic map are digitized quaternary fault lines prepared in 1975 by the United State Geological Survey. Additional information (also from 1975) regarding activity at specific fault lines comes from California's Preliminary Fault Activity Map prepared by the California Division of Mines and Geology.

RADON

State Database: CA Radon

Source: Department of Public Health

Telephone: 916-210-8558 Radon Database for California

Area Radon Information

Source: USGS

Telephone: 703-356-4020

The National Radon Database has been developed by the U.S. Environmental Protection Agency

(USEPA) and is a compilation of the EPA/State Residential Radon Survey and the National Residential Radon Survey. The study covers the years 1986 - 1992. Where necessary data has been supplemented by information collected at

private sources such as universities and research institutions.

PHYSICAL SETTING SOURCE RECORDS SEARCHED

EPA Radon Zones Source: EPA

Telephone: 703-356-4020

Sections 307 & 309 of IRAA directed EPA to list and identify areas of U.S. with the potential for elevated indoor

radon levels.

OTHER

Airport Landing Facilities: Private and public use landing facilities

Source: Federal Aviation Administration, 800-457-6656

Epicenters: World earthquake epicenters, Richter 5 or greater

Source: Department of Commerce, National Oceanic and Atmospheric Administration

California Earthquake Fault Lines: The fault lines displayed on EDR's Topographic map are digitized quaternary fault lines, prepared in 1975 by the United State Geological Survey. Additional information (also from 1975) regarding activity at specific fault lines comes from California's Preliminary Fault Activity Map prepared by the California Division of Mines and Geology.

STREET AND ADDRESS INFORMATION

© 2015 TomTom North America, Inc. All rights reserved. This material is proprietary and the subject of copyright protection and other intellectual property rights owned by or licensed to Tele Atlas North America, Inc. The use of this material is subject to the terms of a license agreement. You will be held liable for any unauthorized copying or disclosure of this material.

Appendix E
County of San Diego DEH Records



MARKO MEDVED, PE, CEM DIRECTOR (858) 694-2527

5560 OVERLAND AVENUE, SUITE 410, SAN DIEGO, CA 92123

NICOLE J. ALEJANDRE ASSISTANT DIRECTOR (858) 694-3885

COUNTY OF SAN DIEGO REQUEST FOR REVIEW OF TRANSACTION SCREEN AND PHASE I & II ASSESSMENT INFORMATION

March 5, 2020

To: James Clay, Environmental Health Specialist III

Re: Site Assessment and Mitigation Program (D-561)

From: Laura Freitas, Real Property Agent

Real Estate Services Division (Mail Stop O-200)

858-694-8879 phone

or email laura.freitas@sdcounty.ca.gov

This is a request for your office to review the Transaction Screen, information for the project described below:

- 1. Project Name: DGS RAMONA INTERGENERATIONAL COMMUNITY CAMPUS
- 2. Project Address: Behind the Ramona Library at 1275 Main Street, Ramona and; APN 281-182-17 & 281-182-18 see attached TSQ's map. Nearest cross street/distance from project: Between 12th & 13th Streets, Ramona.
- 3. Project Description: 7.86-acres pf vacant land behind the Ramona Library.

Transaction Screen Questionnaire Preparer: Mr. Anthony Russell , Owner

Note: A minimum of 3 weeks prior notice is generally required; longer notice is preferable, especially for large projects.

4. Department's opinion of the results of the Transaction Screen Questionnaire for the proposed of project: DGS did not see evidence of any soils issues during site visit.



The following information must be submitted to the Site Assessment and Mitigation Program DEH/SAM with this request:

- Transaction Screen Questionnaire completed by the owner.
- A plat map

Sincerely,

Laura Freitas

Laura Freitas, Sr. Real Property Agent Real Estate Services Division

Enclosures

FOR DEH/SAM USE ONLY

Project Number:
Work Authorization Number:
Date Completed:

Date Completed: DEH: SAM/***** (3-05)



DEPARTMENT OF ENVIRONMENTAL HEALTH LAND AND WATER QUALITY DIVISION

AMY HARBERT
ASSISTANT DIRECTOR

P.O. BOX 129261, SAN DIEGO, CA 92112-9261 Phone: (858) 505-6700 or (800) 253-9933 Fax: (858) 514-6583 www.sdcdeh.org

March 17, 2020

Ms. Laura Freitas County of San Diego Department of General Services 5510 Overland Avenue, #410 San Diego, California 92123

Dear Ms. Freitas:

DGS – RAMONA INTERGENERATIONAL COMMUNITY CAMPUS – GSM-00343 DEH2020-LSAM-000608

APNS: 281-182-17-00 AND 281-182-18-00

On March 5, 2020, the Department of Environmental Health (DEH), Site Assessment and Mitigation Program (SAM), received a *Request for Review of Transaction Screen and Phase I & II Assessment Information* from the Department of General Services (DGS) requesting SAM's review and comments regarding the above-referenced parcel. DGS proposes the acquisition of 7.86 acres of vacant land behind the Ramona Library (herein referred to as the "Site").

SAM staff reviewed the June 28, 2019 *Geotechnical Due Diligence Report* (prepared by NOVA Services Inc.), the July 2, 2019 *Phase I Environmental Site Assessment* (prepared by AEC), Transaction Screen Questionnaires, the United States Environmental Protection Agency's Cleanup in My Community (CIMC) database, the State Water Resources Control Board's GeoTracker geographic information system, the Department of Toxic Substances Control EnviroStor database, the County of San Diego Accela database, and the County of San Diego Geographic Information System (GIS) to determine if there are environmental impacts or potential environmental impacts to the Site.

FINDINGS

GEOTECHNICAL DUE DILIGENCE REPORT

According to the Geotechnical Due Diligence Report, the Site is bounded on the west by 13th Street, on the north by Walnut Street, and by vacant land on the east and on the south. The cul-de-sac for 12th street encroaches onto the southeast corner of this parcel.

The preliminary site layout provided to NOVA by Chelsea Investment Corporation (Chelsea), the project proponent, indicates that portions of both parcels are proposed to be developed, with the majority of structures and improvements constructed on the southern half of the site, which is where NOVA focused the subsurface investigation.

Since 1953, the property has never been developed with structures; however, it appears to have been used for agricultural operations in the 1960's possibly through the 1980s. Chelsea may consider having

the soils tested by an environmental consultant, as some pesticides may have been used in the past that are considered to be unsafe for use in surface and near-surface soils by today's standards.

Some grading was done on the parcels starting between 1996 and 2002. Graded pads are visible in the southern portion of the property. In 2003, it appears the site was used for oversized rock storage. Piles of rock appear along the southwestern boundary, as well as an area in the center of the Site.

The Santa Maria Aqueduct is mapped through the Site directly under the proposed development. Through a brief conversation with an employee of the County of San Diego Public Utility Department, NOVA learned that, while the department does not refer to this as an aqueduct, there is a 48- or 60-inch transmission line that transects the property in the location where the aqueduct is indicated, but depth of the line is unknown at the time of this report.

Based on observations during the field investigation, groundwater occurs at depths on the order of 10 feet below ground surface. While groundwater depth should not be considered a constraint during remedial grading, it could potentially be encountered in utility trenches if utilities are around 10 feet in depth.

PHASE I ENVIRONMENTAL SITE ASSESSMENT

According to the Phase I Environmental Site Assessment, AEC revealed no evidence of recognized environmental conditions in connection with the Site.

TRANSACTION SCREEN QUESTIONNAIRE (TSQ)

TSQs were completed by Mr. Anthony Russell, property owner, and Ms. Laura Freitas, Project Manager for the County of San Diego DGS. Only unanswered questions and responses of "Yes" on each TSQ will be discussed further. Mr. Russell did not answer Questions 10a, 22, 23, and 24. Mr. Russell answered "No" to all other Questions. Ms. Freitas answered "No" to all Questions but did not answer Questions 22, 23, and 24.

Question 10a asked the following: Did you observe evidence, or do you have any prior knowledge that there are currently any registered or unregistered storage tanks (above or underground) located on the property?

It appears that Mr. Russell forgot to answer this question. Ms. Freitas answered "No" to this question, so no further inquiry is required.

Question 22 asked the following: Do any of the following Federal government record systems list the property or any property within the circumference of the area note below:

National Priorities List (NPL) - within 1.0 mile?

CERCLIS List - within 0.5 mile?

RCRA CORRACTS Facilities- within 1.0 mile?

RCRA non-CORRACTS TSD Facilities - within 0.5 mile?

Question 23 asked the following: Do any of the following state record systems list the property or any property within the circumference of the area note below:

List maintained by state environmental agency of hazardous waste sites identified for investigation or remediation that is the state agency equivalent to NPL - within 1.0 mile?

List maintained by state environmental agency of sites identified for investigation or remediation that is the state equivalent to CERCLIS- within 0.5 mile?

Leaking Underground Storage Tank (LUST) List- within 0.5 mile?

Solid Waste/Landfill Facilities- within 0.5 mile?

In relation to Questions 22 and 23 on the TSQ, SAM searched the CIMC, GeoTracker, and EnviroStor databases and verified that neither the Site nor properties within the specified circumferences are listed in the following Federal government record systems and their California equivalents: National Priorities List (1.0 mile), CERCLIS List (0.5 mile), RCRA CORRACTS Facilities (1.0 mile), and RCRA non-CORRACTS TSD Facilities (0.5 mile). SAM verified that there are no Waste/Landfill Facilities cases within 0.5 miles of the Site. There are 2 Cleanup Program cases and 13 LUST cases within 0.5 mile of the Site.

- 1. H00161-001 Caltrans T0191 203 12th Street, Ramona. Based on the case closure specifics, this LUST case is unlikely to have adversely affected the Site.
- 2. H12984-001 Ramona Texaco 1210 Main Street, Ramona. Based on the case closure specifics and the southwesterly groundwater gradient, this LUST case is unlikely to have adversely affected the Site.
- 3. H20720-001 Ramona Gas Shack 1158 Main Street. Based on the case closure specifics and the distance of the LUST case from the Site, it is unlikely to have adversely affected the Site.
- 4. H20729-001 7-Eleven Food Store #20211 1076 Main Street. Based on the case closure specifics and the distance of the LUST case from the Site, it is unlikely to have adversely affected the Site.
- 5. H05211-001 Ramona ARCO AM/PM #1783 1015 Main Street. This is an open DEH LUST case. Based on the case specifics and the distance of the LUST case from the Site, it is unlikely to have adversely affected the Site.
- 6. H12343-001 Auto & Tire Center 902 Main Street, Ramona. Based on the case closure specifics and the distance of the LUST case from the Site, it is unlikely to have adversely affected the Site.
- 7. H20733-001 Unocal Serv. Station #5164 885 Main Street, Ramona. Based on the case closure specifics and the distance of the LUST case from the Site, it is unlikely to have adversely affected the Site.
- 8. H13184-001 Donina 2, Inc./DBA Ramona Chevron 802 Main Street. This is an open RWQCB LUST case. Based on the case specifics and the distance of the LUST case from the Site, it is unlikely to have adversely affected the Site.
- 9. H29744-001 Ramona Auto & Truck Care 807 D Street, Ramona. Based on the case closure specifics and the distance of the LUST case from the Site, it is unlikely to have adversely affected the Site.
- 10. H30851-001 JEMCO Equipment Corp. 110 14th Street, Ramona. Based on the case closure specifics and the distance of the LUST case from the Site, it is unlikely to have adversely affected the Site.

- 11. H09213-001 Lakeside Furniture MFG Inc. 114 14th Street, Ramona. Based on the case closure specifics and the distance of the LUST case from the Site, it is unlikely to have adversely affected the Site.
- 12. H20730-001 Daniel's Liquor 1350 Main Street, Ramona. This is a Cleanup Program case opened to investigate a failed precision test of the Underground Storage Tank System. Based on the case closure specifics and the distance of the case from the Site, it is unlikely to have adversely affected the Site.
- 13. H20730-002 Daniel's Liquor 1350 Main Street, Ramona. Based on the case closure specifics and the distance of the LUST case from the Site, it is unlikely to have adversely affected the Site.
- 14. H03036-001 Ramona Oil Co. Inc. –1000 Olive Street, Ramona. This is a Cleanup Program case opened to investigate a failed precision test of the Underground Storage Tank System. Based on the case closure specifics and the distance of the case from the Site, it is unlikely to have adversely affected the Site.
- 15. H03036-002 Ramona Oil Co. Inc. 1000 Olive Street, Ramona. Based on the case closure specifics and the distance of the LUST case from the Site, it is unlikely to have adversely affected the Site.

Question 24 asked the following: Based upon a review of fire insurance maps or consultation with the local fire department serving the property, all as specified in the guide, are any buildings or other improvements on the property or on an adjoining property identified as having been used for an industrial use or uses likely to lead to contamination of the property?

Question 24 relates to information contained in fire department records. No further inquiry regarding this question is necessary.

UNITED STATES ENVIRONMENTAL PROTECTION AGENCY'S CIMC DATABASE

The Site and adjoining properties within one mile of the Site are not listed on the CIMC database.

Based on the information reviewed, no further inquiry regarding the CIMC database is necessary.

STATE OF CALIFORNIA GEOTRACKER DATABASE

SAM searched the GeoTracker database and neither the Site nor properties within the specified circumference area are on the state agency equivalent to the NPL or CERCLIS. There are 2 Cleanup Program cases and 13 LUST cases within 0.5 mile of the Site that were discussed above.

Based on the information reviewed, no further inquiry regarding the GeoTracker database is necessary.

STATE OF CALIFORNIA ENVIROSTOR DATABASE

SAM searched the EnviroStor database and the Site is not on the State agency equivalent to the NPL, LUST or CERCLIS, and there are no solid waste/landfill facilities within 0.5 miles of the Site. There are 2 Cleanup Program cases and 13 LUST cases within 0.5 mile of the Site that were discussed above.

Based on the information reviewed, no further inquiry regarding the EnviroStor database is necessary.

COUNTY OF SAN DIEGO ACCELA DATABASE SEARCH

SAM's research of available databases indicates that there are no "Open" or "Closed" SAM cases associated with the Site or adjacent properties. There are no active or inactive Hazardous Materials Division (HMD) permits associated with the Site or adjacent properties. There is one water supply well permit associated with an adjacent property.

Based on the information reviewed, no further inquiry regarding the Accela database is necessary.

COUNTY OF SAN DIEGO GIS SEARCH

The Site is open space. Adjacent properties are primarily commercial/industrial.

RECOMMENDATIONS

Based on the information reviewed regarding this due diligence environmental evaluation, SAM recommends conducting soils testing for pesticides on the Site in the area of the former agricultural operations. A human health risk assessment is recommended if the results of soil testing exceeds Department of Toxic Substances Control (DTSC)-Modified Human Health Risk Assessment Note 3 Screening Levels.

LIMITATIONS

This letter does not relieve current or future property owners and/or facility operators of any liability under the California Health and Safety Code or Water Code for past, present, or future operations at the subject property. This letter does not relieve the current or future property owners and/or facility operators of the responsibility to clean up existing, additional, or previously unidentified conditions at the subject property which cause or threaten to cause pollution or nuisance or otherwise pose a threat to water quality or public health.

Should the proposed use of the subject property change, the recommendations presented in this letter will no longer be valid and the subject property must be reevaluated accordingly.

If you have any questions, please do not hesitate to contact me at (858) 505-6969.

Sincerely,

James Clay

JAMES CLAY, Environmental Health Specialist III

Site Assessment and Mitigation Program

ATTACHMENT A - RICC SITE MAP WILLIAM P. P. F. Winter Guy (Ra Legend Mu Ramona Elementis Monteckery Ramona Branch Continuatio Vision' San Niego International Course Library Agademy Fauro Buch Independen Study Second Ramoria Substations U.S. Post

0.15

0.3 Miles

0.3

WGS_1984_Web_Mercator_Auxiliary_Sphere

Department of Public Works



YELLOW - RICC RED - RUSSELL PROPERTY 7.86 ACRES APN 281-182-17 & 18 RUSSELL PROPERTY

This map is a user generated static output from an Internet mapping site and is for reference only. Data layers that appear on this map may or may not be accurate, current, or otherwise reliable.

THIS MAP IS NOT TO BE USED FOR NAVIGATION

1: 9,311

PHASE ONE ENVIRONMENTAL SITE ASSESSMENT

of the

Improved Real Property Known As 12th Street Cul-de-sac Ramona, California

APN: 281-182-18-00

Prepared for

Susan Wagner 11090 East Verbena Lane Scottsdale, Arizona 85255 Phone: 480-496-3187

Prepared by

EILAR ASSOCIATES
Environmental & Acoustical Consulting
539 Encinitas Boulevard, Suite 206
Encinitas, California 92024
www.eilarassociates.com
Phone 760-753-1865
Fax 760-753-2597

Project #A60518S1

TABLE OF CONTENTS

			Page
1.0	INTR	CODUCTION	1
2.0	SITE	DESCRIPTION	2
	2.1	Site Location	
	2.2	General Site Characteristics	
	2.3	Site Improvements	
	2.4	Adjacent Properties	
3.0	SITE	ENVIRONMENTAL SETTING	4
	3.1	Regional Physiography	
	3.2	Geology and Soils	
	3.3	Groundwater Conditions and Wells	
4.0	SITE	HISTORY	6
	4.1	Research Methods and Summary	
	4.2	Review of Aerial Photograph, Maps, and Historic Records	
	4.3	Title Review	
	4.4	Tenants and Site Usage	
5.0	RESU	JLTS OF THE SITE INSPECTION	8
	5.1	Underground and Aboveground Storage Tanks	
	5.2	Polychlorinated Biphenyls	
	5.3	Hazardous Materials/Solid Wastes	
	5.4	Wastewater and Stormwater	
	5.5	Air Emissions	
	5.6	Asbestos	
	5.7	Lead	
	5.8	Radon	
	5.9	Radiation	
6.0	REGI	JLATORY AGENCY REVIEW	12
	6.1	Regulatory Agency Contacts	
	6.2	Environmental Regulatory Database Review	
7.0	FIND	DINGS AND RECOMMENDATIONS	14

9.0	PERSONS AND AGENCIES CONTACTED	16

15

8.0

CERTIFICATION AND LIMITATIONS

LIST OF APPENDICES

Appendix A - Fi	gures
-----------------	-------

- Thomas Guide Vicinity Map
- USGS Topographic Map
- Assessor's Parcel Map
- Satellite Aerial Photograph
- Existing Land Use Map
- Planned Land Use Map

Appendix B - Site Photographs

Appendix C - Records of Contacts with Departments

Appendix D- Preliminary Title Report and Assessor's Records

Appendix E - Environmental Data Resources Inc. (EDR) Radius Map Search, dated May 15, 2006

Appendix F - EDR - Historical Street Directories and Sanborn Map Report

Appendix G - EDR - Historical Topographic Map Report

Appendix H-EDR - Historical Aerial Photographs

Appendix I - County of San Diego Department of Environmental Health, Environmental Assessment Listing of Permitted Site

Records

Appendix J - County of San Diego Department of Environmental Health Site Assessment and Mitigation Program (SAM) Case
Listings

Appendix K - County of San Diego Department of Environmental Health, Hazardous Materials Department, Case Records (for Ramona Maintenance Station and Ramona Oil Company)

Appendix L - Statement of Qualifications

1.0 INTRODUCTION

Eilar Associates has conducted a Phase One Environmental Site Assessment of the property identified by Assessor's Parcel Numbers (APN) 281-182-18-00, located at the 12th Street Cul-de-sac, Ramona, California. The site assessment was prepared for Susan Wagner, by Natalia Hobbs and Micheal Alberson. Natalia Hobbs inspected the subject property and vicinity on May 16, 2006, to assess the site and local environmental conditions.

The scope of this assessment complies with the agreement between Eilar Associates and Susan Wagner and generally conforms to the standards established by the American Society for Testing and Materials (ASTM) E-1527-00 for Phase One Environmental Site Assessments. The scope of services for this assessment does not include any sampling for asbestos, lead, Polychlorinated Biphenyls (PCBs), or soil analysis, groundwater monitoring, or radioactivity measurements.

The scope of this site assessment does include:

- A detailed visual inspection of the site, in its present condition, including identification of any locations on the site that are likely to contain hazardous materials, such as petroleum hydrocarbons, solvents, or PCB's, and the location and description of any groundwater wells.
- Interviews with persons knowledgeable of present and prior usages of the property, including managers, supervisors, or property
 management personnel, as well as representatives of neighboring properties and public officials.
- A records check of sources at local jurisdictions and other sources publicly available or known to us. This phase of work includes investigation of all potential sources of contamination in the vicinity, records of sites with current permits for storage of hazardous materials or for generation of hazardous wastes, and historical records review, as appropriate. This records check assists in determining whether there has been any official or unofficial reporting of leakage from storage tanks, trucking, or by other means in, on, or about the property. Included in this element is an independent, expert database search of relevant state and federally maintained databases for waste sites and sources of contamination.
- An inspection of adjacent and surrounding land uses that might affect the subject property. This includes a discussion of prior uses of the property and the surrounding area, and whether any of the properties within a radius of up to one mile are on regulatory agencies' lists of contaminated sites.
- A final report summarizing the results of the above elements as well as other applicable factors for the particular property, including conclusions, recommendations, and a photographic documentation of the site.

2.0 SITE DESCRIPTION

2.1 Site Location

Subject property consists of one parcel located at the end of the 12th Street Cul-de-sac, Ramona, California. The parcel is bounded on the north by Maple Street and Walnut Street, on the west, east and northeast by vacant land, on the southeast by a dirt parking lot, and on the south by a single family residence. This neighborhood is located in the southwestern portion of the Community of Ramona, in San Diego County, California.

The location of subject property is shown on the San Diego County Thomas Guide (page 1152, grid F-6) and the USGS topographic map. The Assessor's Parcel Number (APN) is 281-182-18-00, as shown on a copy of the Assessor's Map. The parcels are also shown on the satellite aerial photograph, all figures are provided in Appendix A.

2.2 General Site Characteristics

The parcel is relatively rectangular shaped the northern portion of the parcel forming a triangle point at Maple and Walnut Street. Direct access to the site is via the 12th Street cul-de-sac or along upper portions of 13th Street and a portion of Walnut Street. According to the Assessor's Parcel Map, the parcel is 5.66 acres.

The site is vacant with compacted dirt and scattered vegetation. There is a large rock pile traversing east to west in the central portion of the site and at several other locations on-site.

The topography of the parcel is flat. The properties surrounding the site appear to be at grade elevation with the site. The site vegetation is made up of scattered grasses on the southern portions of the site, compacted dirt and large rock boulders around the southeast perimeter and the central portion of the sites, and dense vegetation on the northern portion of the site.

According to the County of San Diego, Department of Planning and Land Use, the zoning for subject property is C-37, Heavy Commercial. This zone designation permits heavy commercial land uses that include industrial uses conforming to performance and power standards. Residences may be permitted as secondary uses. The permitted land uses include: hotels, motels, civic center, care facilities, inside and outside storage are allowed uses without conditional uses without conditional use permits. Neighboring and surrounding land uses are C-36, light commercial, and C-34 properties, which are office and professional land uses.

Electric power and gas are provided to the subject property by San Diego Gas & Electric Company, via aboveground power lines that traverse the center of the property in an east/west direction. Water service is provided by Ramona Municipal Water District.

Photographs of the subject property and vicinity are provided in Appendix B.

2.3 Site Improvements

The site is currently vacant. Site improvements include and 15' rock trench for the 100-year flood plain surrounding the site and 3000 loads of imported compacted dirt. Periodic inspection of the premises is conducted by the fire marshal.

2.4 Adjacent Properties

The subject property is currently surrounded by vacant land, a single-family residence to the south, and commercial land uses. A recycle center is located to the north of the property, across Walnut Street. There is a vacant lot adjacent to the subject property on the west and northeast. A parking lot and vacant land lies to the east.

Additional information on the neighborhood is provided in the historical section, Section 4, of this report.

3.0 SITE ENVIRONMENTAL SETTING

3.1 Regional Physiography

According to the available published geologic literature, the subject property is located within the Peninsular Ranges geomorphic province. This province encompasses an area that extends 125 miles south from the Transverse Ranges and the Los Angeles basin to the Mexican border, and varies in width from 30 to 100 miles.

The subject site lies within the foothills section of the geomorphic province, the belt of narrow winding valleys and rolling to hilly uplands between the coastal plains and the mountains, approximately 25 miles from the Pacific Ocean. The elevation of the subject property is approximately 1,413 feet above mean sea level. The property lies within the San Diego watershed and the northern portion of the property is reported to lie within a 100-year floodway and the southern portion of the property is reported to lie within a 100-year floodplain.

3.2 Geology and Soils

In the region of subject property, the geologic strata consists primarily of granitic, plutonic, and intrusive rocks of the Mesozoic era. In the project's vicinity, the deeper soil types consist of weathered bedrock, stratified gravelly- fine sandy loam, very fine sandy loam and silty clay loam.

According to the Soil Conservation Service that leads the National Cooperative Soil Survey, the soil type on subject property is classified as Ramona sandy loam. These soils are well-drained and have intermediate water holding capacity. The depth to the water table is more than six feet. Ramona soils are Hydrologic group, Class B, which have moderate infiltration rates, deep to moderately deep, moderately well and well drained soils with moderately coarse textures.

Southern California is known to have a number of earthquake faults. The nearest to the subject property is the La Nacion fault, which lies generally along Interstate 5, somewhat parallel to the coastline. It is known to stretch from downtown San Diego into the Central part of Chula Vista. Other faults include the Elsinore and San Jacinto Fault Zones which are 50 to 80 miles to the north of subject property. Other known faults lie offshore to the west of the Rose Canyon Fault. A number of lesser faults, which may be inactive or not well studied, are in the area. There are no hazardous materials on-site which could be released by an earthquake event.

3.3 Groundwater Conditions and Wells

No groundwater investigations are known to have been performed on-site, and the exact depth, gradient, and quality of the groundwater, if any, is not known.

Table 1 lists the private wells recorded in the County of San Diego's Department of Environmental Health, Federal U.S.G.S. Well Information or State Database Well Information records.

	Table 1. Private Wells in the Project Site Area				
Date	Well ID	Location from TP	GW Flow	Well Depth/Deep Water Depth	
	USGS3106188	½ - 1 mile NE	Not Reported	Not Reported	
	CA3700918	1/4 - ½ mile East	Not Reported	Not Reported	
	11293	½ - 1 mile NE	Not Reported	Not Reported	
	11285	½ - 1 mile NE	Not Reported	Not Reported	
	11291	½ - 1 mile NE	Not Reported	Not Reported	
	11292	½ - 1 mile NE	Not Reported	Not Reported	
11/11/98	9UT0191	1/8 -1/4 mile SE	North	28 feet	
10/1989	Not Reported	1/4 -1/2 mile East	SW	Not Reported	

Please refer to pages A-6 to A-14 of the EDR Radius Map Search in Appendix E for detailed information.

4.0 SITE HISTORY

4.1 Research Methods and Summary

To investigate the history of land use and ownership, our staff typically:

- · reviews historical aerial photographs and maps;
- · reviews building permit and building plan records;
- reviews Assessor's records;
- · makes inquiries of current and former owners and/or operators of subject property;
- · makes inquiries of contractors and other professionals who may have personal knowledge or records pertaining to subject property;
- · makes inquiries of public agencies and nearby property owners and agents;
- · reviews local historical records, street directories, and Sanborn Fire Insurance Maps.

Please see Section 9 for persons and agencies contacted and Appendix C for a record of various departments contacted for this study.

4.2 Review of Aerial Photographs, Maps, and Historic Records

Historical aerial photographs were reviewed for the years 1939, 1953, 1963, 1974, 1989, and 1996. The photographs are black and white, with various scales. The 1939, 1953 and 1963 photographs have a scale of 1'' = 555'. The 1974 photograph has a scale of 1'' = 600'. The 1989 and 1996 photographs have a scale of 1'' = 666'. Please refer to Appendix H for historical aerial photographs.

The 1939 photograph is low quality yet shows vacant land, with no buildings present on the subject property. There appears to be one single-family residence to the east and one to the south of the subject property. The majority of the surrounding property is vacant with evidence of farming and cultivated land in the vicinity.

The 1953 photograph is high quality and shows the subject property as vacant. The property appears to be clear of vegetation with several scattered trees on the northern portion of the property. The land to the north and west are vacant without structures and have sparse vegetation. The land to the east continues to have a single-family style structure. The land immediately to the south has a small structure with access to the what appears to be a dirt street.

The 1963 photograph is a good quality photo and provides excellent views of the property and surrounding area. The property appears to be unchanged from the previous photo with the exception of a dirt road that enters the property from the east and more land in the vicinity of the property appears to be cleared of vegetation. There are a few more structures to the south

and west of the property. The area to the east and west have grown in both residential and business properties.

The 1974 photograph continues to show the dirt road at runs east/west through the northern portion of the property, the property remains vacant. The surrounding property appears unchanged from the previous photo.

The 1989 photograph shows quite a few changes. The subject property has several more dirt roads traversing the land and appears to have vegetation on-site. The land to the northwest of what is now Maple Street shows several structures and the land on the northeast of Maple Street has multiple dirt roads scattering the land. The structure to the east is no longer there. The land to the south appears unchanged from the last photo. The land to the west appears to be separated into parcels by dirt roads. On the southeast corner a structure, which appears to be similar to the existing storage units, has been built. Generally the land surrounding subject property on the south, east and west have been heavily built up.

The 1996 photograph shows the parcel as vacant with natural vegetation. The dirt roads no longer appear. The structure directly to the south no longer exists and the land further to the south also appears to be without structures. The land to the north appear to be as it is in present day. A portion of the land to the west has been developed as an industrial site.

Sanborn Maps are normally reviewed to ascertain a historical "moving picture" of the property's status and development, as well as the surrounding area. However, Sanborn Maps were not available for Ramona, please see Appendix F.

The County of San Diego Assessor's Office records did not reveal any building plans, please see Appendix D.

The Haines Cris-Cross historical street directory provided limited information on commercial and residential enterprises in the immediate vicinity. No listings were found for 12^{th} Street, please refer to Appendix F.

4.3 Preliminary Title Review

The APN for the subject property is 281-182-18-00. According to the preliminary title report the current owner of the subject property is Anthony C. Russell, Trustee of the Anthony C. Russell Family Trust, as of March 14, 1997. For legal descriptions of Parcel 1 though 3 please refer to Exhibit A in the Preliminary Title Report in Appendix D.

4.4 Tenants and Site Usage

The subject property has no usage history from any sources, as the parcel has not yet been developed.

An interview with John Snyder, general manager of Ramona Disposal Service, was conducted. He stated that he was unaware of any environmental concerns in the area.

5.0 RESULTS OF THE SITE INSPECTION

Ms. Hobbs inspected the subject property and vicinity on May 16, 2006, at 3:00 p.m., to assess the site and local environmental conditions. The site inspection included a walk of and around the subject property.

Pictures were taken as appropriate, and are included in Appendix B. The site inspection also included driving around the neighborhood, visual inspection of neighboring properties, including some nearby listed sites, with County permits for hazardous materials and/or hazardous waste.

Eilar Associates evaluated information obtained from the site inspection, site contact interviews, and other available data to determine the potential for environmental impairment or hazardous conditions on subject property. This evaluation focused on the possible presence of hazardous substances on-site and the potential for release of suspect contaminants into the surrounding environment.

5.1 Underground and Aboveground Storage Tanks

No evidence of underground or aboveground storage tanks was observed during the site inspection. Nor was there any evidence suggesting past presence or contamination from aboveground or belowground storage tanks. There was no evidence of underground petroleum pipelines observed on-site.

In addition to the personal on-site inspection, public records were reviewed for locations of fuel storage tanks. Records of the County of San Diego, Department of Environmental Health, Hazardous Materials Department were inspected for sites that were listed in the Environmental Data Resources (EDR) Radius Map Search (Appendix E), in the County of San Diego Department of Environmental Health, Hazardous Materials Department Environmental Assessment Listing of Permitted Site Records (Appendix I), and in the County of San Diego Department of Environmental Health Site Assessment and Mitigation Program (SAM) Case Listings (Appendix J).

Review of County Health Department records confirmed that there was no history of storage tanks on the subject property. There are no reports of presently leaking underground or aboveground storage tanks that would have an impact on subject property. For locations of listed underground or aboveground storage tanks, refer to the site location map in Appendix E. An explanation of the different databases searched is also included in that Appendix.

Our public record searches revealed that there are sites with current or former underground and aboveground storage tanks in the vicinity of the property. The sites that are listed as "Open" or "further monitoring required" or "post remedial action monitoring" in the County of San Diego, Department of Environmental Health, HMD assessment files, include Ramona Texaco:

Ramona Maintenance Station, 203 12th Street, approximately 1/8 to 1/4 miles southeast of the site, reported a two tank release. Structural failure resulted in the release of unleaded gasoline and diesel. Two tanks, one 550 gallon diesel and one 1000 gallon regular unleaded, were removed July 24, 1986. Remediation included the treatment and removal of the affected material including,

175 tons of soil removed and treated off-site, 6000 gallons of water removed and treated off-site, 100 gallons of product/water removed and treated off-site, 1213 cubic yards of soil treated on-site, 6190 gallons of water treated on-site, and the removal and recycling of 2 tanks. Remediation occurred between July 23, 1986 and June 21, 2005. Per a letter from the County of San Diego, Department of Environmental Health, dated March 28, 2006 "No further action related tot eh petroleum release at the site is required".

- Ramona Texaco, at 1210 Main Street, approximately 1/8 to 1/4 miles southeast of the site, is reported to have had a release from an underground storage tank, beginning October 28, 1998. According to a letter from the County of San Diego, Department of Environmental Health, Land and Water Quality Division, dated May 6, 2002, a soil and groundwater investigation was called for to assess the impact of the release, as initial studies indicated a "significant release of petroleum hydrocarbons to the subsurface." A follow-up letter dated September 12, 2002 requested the report for the investigations. The case is still open (Appendix E).
- Ramona Oil Company, at 1000 Olive Street, approximately 1/4 to 1/2 mile north of the site, is reported to have six underground storage tanks. Testing was conducted and the tanks were shown to be in good condition yet water samples revealed that groundwater had been impacted and the nitrate concentration exceeded drinking water standards. The results deemed the water as not potable. Per a letter from the County of San Diego Department of Environmental Health, Land and Water Quality Division, dated May 4, 2006 "The need for further monitoring or site characteristics will be determined following the evaluation of the next written report".

The Ramona Maintenance Station case listed in the EDR as having a status of post remedial action monitoring but the County Hazardous Materials office lists the case as being closed. Remediation has been completed and this site is not considered to pose a significant risk to the subject property. Because of the direction of groundwater flow, there is a very low likelihood of contamination to subject property from the Ramona Texaco and the Ramona Oil Company. Additionally, these sites are not considered to pose a significant risk because of the distance from the subject property. However, a definitive determination cannot be made within the scope of a Phase One investigation. Because groundwater may take some time to migrate, there is no assurance that there would or would not be contamination on-site until such time as extensive regional groundwater testing has been conducted and even then, there is still the possibility of change with time. We recommend that the concerned party remain appraised with the ongoing investigation at the neighboring sites. We do not feel that there is a need to recommend subsurface testing, but if the reader believes that it is extremely important to ascertain the soil and groundwater quality, then subsurface testing would help to define the environmental conditions.

There appears to be no significant environmental risk to subject property from any other properties in the neighborhood. There are no other reported incidences of leaks or spills in the immediate area during the period of time that the County Hazardous Materials Department and the EPA have been keeping records.

5.2 Polychlorinated Biphenyls

No ground-mounted or pole-mounted electrical transformers were observed on or near the premises of subject property.

Some of the rooms in the buildings on subject property contain fluorescent lighting mounts, in working condition. These fixtures, if older, may contain small amounts of PCB's, which have been known to leak.

There appear to be no activities or other materials in use at subject property which would introduce PCBs.

5.3 Hazardous Materials/Solid Wastes

Regulation of the storage, use, and disposal of hazardous materials in San Diego County falls under the jurisdiction of the HMD and the EPA. The County HMD records (Appendices I and K) indicate no hazardous waste or materials on-site.

The review of public records and the environmental database record search indicate that there are a number of other sites in the area where hazardous materials are used, stored, or generated. All known current operations appear to have permits with the County Department of Environmental Health, San Diego Air Pollution Control District (APCD) and/or the EPA. These records identify several sites in the immediate vicinity of subject property (listed in Appendix E); locations of the sites are indicated on a map included in that Appendix. These sites and others are also identified in the County HMD Permit listing, provided in Appendix I, the County SAM case listings, Appendix J, and The County of San Diego HMD case records, Appendix K.

Representatives of the surrounding properties and the Ramona Fire Department were contacted. The site with a past history of significant environmental hazards, Ramona Texaco, Ramona Maintenance Station and Ramona Oil Company, discussed above, were reported to have experienced hydrocarbon petroleum releases into the subsurface and groundwater. The cases are listed as Open" or "further monitoring required" or "post remedial action monitoring" with the County of San Diego Department of Environmental Health, Department of Hazardous Materials. No other sites have a history of environmental hazards in the past or present that would indicate any significant present or future risk to the subject property.

Although sites have been identified in the immediate area that have hazardous materials or have had hazardous materials on-site in prior years, beyond the sites mentioned above, there is no particular site that appears to present a threat or risk of pollution to subject property. Due to the nature of these operations and materials, the current regulations and enforcement by the HMD and the EPA, and the distance of these sites from subject property, it is unlikely that

significant or detectable amounts of hazardous material from any of these facilities would be found on the subject property or present a risk to the subject property.

5.4 Wastewater and Stormwater

Potable water service is available to the site from nearby underground water mains. The general water supply for the entire area is supplied by the Ramona Municipal Water District, and is piped in from distant sources through the County Water Authority. The sewer lines are also provided and maintained by the Ramona Municipal Water District. Toilets and sinks drain directly into the sewer line that runs east-west across the southern side of the parcels.

Currently, there is no permit or process required of a business that generates a low quantity of urban storm runoff. However, new regulations will likely require stormwater pollution prevention plans for developments on properties of one acre or larger, after January 2003.

5.5 Air Emissions

The are no structures or other potential air emission sources on the site that require permits. No current permits for the subject property are required from the County Air Pollution Control District (APCD). No evidence of open burning or other unauthorized air emissions was observed on-site or in the vicinity. No unusual odors were detected during the inspection of the property.

5.6 Asbestos

No records relating to the presence or removal of asbestos containing materials (ACMs) were found.

An asbestos inspection was excluded from the scope of work for this assessment, no other certain conclusions or observations are made.

5.7 Lead

No records relating to the presence or removal of lead containing materials were found. Since lead inspection requires special equipment and since it was excluded from the scope of work for this assessment, no other certain conclusions or observations are made.

5.8 Radon

No radon inspection or testing is known to have been performed on-site. Radon exposures are not generally a concern in this area and do not appear to present a liability at the site, but site-specific testing would be required to confirm this. Radon gas accumulation in San Diego County is not considered to be significant by the California EPA.

5.9 Radiation

No site inspection for radiation was conducted as part of this investigation and none was considered necessary.

6.0 REGULATORY AGENCY REVIEW

Some of the commercial activities in the general area may involve storage and use of fuels, solvents or other chemicals or materials that are classified as hazardous materials. However, quantities at most of these facilities are small, and only those closest to the site would be of any concern. Nearby sites that are reported to have current problems with leaks or contamination, according to records of the County Hazardous Materials Management Division, are Ramona Texaco, Ramona Maintenance Station and Ramona Oil Company, (discussed above). Due to the distance from the subject property and the direction of groundwater flow, it is unlikely that any historic releases of hazardous materials would pose a significant risk for subject property.

6.1 Regulatory Agency Contacts

Agencies with jurisdiction over the environmental issues in the vicinity of subject property include, but are not limited to, the U.S. Environmental Protection Agency (EPA), California EPA (Cal-EPA), the State Regional Water Quality Control Board (RWQCB), the State Department of Health Services, the County of San Diego Department of Health Services/HMD, the County of San Diego Air Pollution Control District (APCD), and the local sanitation and fire departments.

Our staff contacted the RWQCB, Information from the County HMD and the environmental database were deemed sufficient to conclude that the RWQCB had no significant interest in the subject property. We do not feel that there is a need to recommend subsurface testing, but if the reader believes that it is extremely important to ascertain the groundwater quality, then subsurface testing would define the environmental conditions.

The current uses of the subject property are of a type that do not normally require any environmental permits with local, state, or federal agencies. Both the HMD and APCD were contacted. A representative of the APCD informed us that there were no records of air quality issues at this site.

The Ramona Fire Department was contacted by telephone. The fire department representative indicated that no hazardous materials cases or records were associated with the subject property.

6.2 Environmental Regulatory Database Review

Eilar Associates obtained an environmental records database search from Environmental Data Resources Inc, (EDR) (Appendix E). According to the computerized databases presented in this report, there are identified sites within one mile of subject property where there have been previous unauthorized releases (leaks, spills) of hazardous materials from aboveground or belowground storage tanks. However, most of these sites have been cleaned up or otherwise determined not to need further evaluation or remediation. The sites still under investigation do not appear to be in a proximity close enough to subject property to present a concern, or are downstream in groundwater flow. However, a definitive determination cannot be made within the scope of a Phase One investigation. While we do not believe that there is a need to recommend subsurface testing, if the reader believes that it is extremely important to ascertain the soil and groundwater quality, subsurface testing would establish the environmental conditions.

There are some permitted sites for storage or use of hazardous materials or generation of hazardous wastes within one-quarter mile of subject property. At the present time, all of these sites in the immediate vicinity of subject property are regulated sites with operating permits in good standing. None of the sites appear to pose any significant risk to subject property.

In addition to the environmental records database search, records of the County of San Diego HMD were checked. This department is considered the central clearing house for records and enforcement for hazardous materials in the County. Both the index of permits for underground storage tanks and the index of unauthorized releases were reviewed. Since no hazardous material sites are considered significant to subject property, details on these sites and others in the general area are not described further here, but are listed in Appendix E.

	7.0 FINDINGS	AND RECOMMENDATIONS	
		Assessment of the properties identified b	
existing documentation		nent included an on-site inspection, inter . No inspection or testing for asbestos-cor ion.	
Eilar Associates	Project #A60518S1	June 7, 2006	Page 13

There appears to be no significant environmental risk to subject property from any other properties in the neighborhood, except as stated below in recommendations. There are no reported sites with active hazardous leaks or spills in the immediate area, according to the County HMD, the RWQCB, and the EPA, except for the sites (described in this report) that have been remediated and have a "Case Closed" or "remediated" status or do not appear to be in a proximity close enough to subject property to present a concern or are downstream in groundwater flow.

Based on these findings, no further environmental investigations are recommended for subject property, except for the following:

- · There are properties in the area that stock or generate on-site hazardous materials, but none appear to represent a risk to subject property.
- While County of San Diego records indicate unauthorized hazardous material releases from underground storage tanks in the vicinity of the subject property, only the Ramona Maintenance Station and Ramona Oil Company sites are considered to be of any potential concern (due to distance and/or direction); however, the Ramona Maintenance site has been remediated and the County of San Diego Hazardous Materials Division lists the case as closed with "no further action required", and the monitoring of the Ramona Oil Company site indicates that, regarding the petroleum release to the soil, "further characterization does not appear warranted". The water however has been determined to be non-potable. We do not feel that there is a need to recommend subsurface testing, but if anyone with an interest in the property believes that it is extremely important to ascertain the water quality relative to the Ramona Oil Company site, then subsurface testing would help to determine the environmental conditions.

8.0 CERTIFICATION AND LIMITATIONS

The site investigation and research for this report was conducted by Natalia Hobbs and Michael Alberson. No asbestos or lead samples were taken. The conclusions and recommendations presented herein represent professional judgement and are based upon the findings of the investigation and the interpretation of such data, based on our experience and background. The completeness and accuracy of our report is limited to the information available to us at the time of the research. This acknowledgment is made in lieu of all warranties either express or implied. A statement of qualifications for the study participants are provided in Appendix K.

Natalia Hobbs	Michael Alberson
Environmental Analyst	REA # 1-08062

9.0 PERSONS AND AGENCIES CONTACTED

Property Owners, Local Businesses, Tenants, Private Parties

David Demarest, CB Richard Ellis, Broker, 858-546-4657

John Snyder, Ramona Disposal Service, General Manager, 760-789-0516

Public Agencies

City of San Diego:

Public Library, Newspaper Room and California Room, 619-236-5834

Community of Ramona:

Chamber of Commerce, 960 Main Street, Ramona, 760-789-1311

Fire Department, Fire Marshall's Office, 760-788-2244

Public Library, 1406 Montecito Road, Ramona, 760-738-2434

County of San Diego:

Air Pollution Control District, Mary Perry, 858-650-4518

Office of the Assessor, 1600 Pacific Highway, San Diego

Department of Environmental Health Services:

Hazardous Materials Management Division, Joyce Ellman, 619-338-2222

Land Use Division, 619-694-3124

State of California, Regional Water Quality Control Board, San Diego Region, Sylvia

Walnuts, 858-637-5593

State of California, Regional Water Quality Control Board, San Diego Region, 858-467-2952

Internet and Electronic Media Resources

County of San Diego, Department of Environmental Health Services

Hazardous Materials Establishment Listing Search:

http://www.co.san-diego.ca.us/cnty/cntydepts/landuse/env_health/permits/index.html

County of San Diego, Department of Environmental Health Services

Site Assessment and Mitigation Program, Case Listings:

http://www.co.san-diego.ca.us/cnty/cntydepts/landuse/env_health/lwq/sam/pdf_files/s_caselisting_7-8-02.pdf

GIS Data for the Geologic Map of California

By California Department of Conservation

Division of Mine and Geology

C.J. Saucedo, D. R. Bedford, G.L. Raines, R.J. Miller and C.M. Wentworth

EILAR ASSOCIATES ENVIRONMENTAL & ACOUSTICAL CONSULTING

June 2, 2006

Susan Wagner 11090 East Verbena Lane Scottsdale, Arizona 95255 Phone 480-596-3187 Project # A60518S1

Subject: Phase One Environmental Site Assessment of the 12th Street Cul-de-sac; APN 281-182-18-00

Eilar Associates has conducted the majority of a Phase One Environmental Site Assessment of the above-referenced property in Ramona, California. The conclusions herein are based in part on a site inspection, in part on public records, and in part on personal interviews of pertinent parties.

Records from the El Cajon branch of the Assessor's Office still need to be reviewed. Pending any information that may contradict our finding the results of our investigation indicate that:

- 1. There are properties in the area that stock or generate on-site hazardous materials, but none appear to represent a risk to subject property.
- 2. While County of San Diego records indicate unauthorized hazardous material releases from underground storage tanks in the vicinity of the subject property, only the Ramona Maintenance Station and Ramona Oil Company sites are considered to be of any potential concern (due to distance and/or direction); however, the Ramona Maintenance site has been remediated and the Environmental Data Resources Inc. (EDR) Radius Map search and County of San Diego Hazardous Materials Division lists the case as closed with "no further action required", and the monitoring of the Ramona Oil Company site indicates that, regarding the petroleum release to the soil, "further characterization does not appear warranted". The water however has been determined to be non-potable. We do not feel that there is a need to recommend subsurface testing, but if anyone with an interest in the property believes that it is extremely important to ascertain the water quality relative to the Ramona Oil Company site, then subsurface testing would help to determine the environmental conditions.

It is our opinion that this Phase One Environmental Site Investigation constitutes prudent and sufficient inquiry into the potential existence of hazardous materials at the subject properties. No additional investigations are recommended at this time. Further, if the property owner or pertinent party believes that it is extremely important to ascertain the soil and groundwater quality, then subsurface testing would be necessary.

This report is hereby certified by the undersigned as a completed Phase One Environmental Site Assessment for use by Susan Wagner and/or other associated or authorized parties with a current interest in the acquisition, sale, financing or use of subject property. Eilar Associates looks forward to providing you with continued support and service.

EILAR ASSOCIATES

Natalia Hobbs Environmental Analyst Michael Alberson REA #1-08062



PHASE I ENVIRONMENTAL SITE ASSESSMENT

Ramona Russell Property County of San Diego APNs 281-182-17-00 and 281-182-18-00 Ramona, California

AEC Project No. 19-311SD July 2, 2019

Prepared for:

Chelsea Investment Corporation 6339 Paseo Del Lago Carlsbad, CA 92011

Prepared by:

Advantage Environmental Consultants, LLC 145 Vallecitos De Oro, Suite 201 San Marcos, California 92069 Phone (760) 744-3363 • FAX (760) 744-3383



July 2, 2019

Jamil Wade Acquisitions Development Analyst Chelsea Investment Corporation 6339 Paseo Del Lago Carlsbad, CA 92011

Subject: Phase I Environmental Site Assessment

Ramona Russell Property

APNs 281-182-17-00 and 281-182-18-00

Ramona, California

AEC Project No. 19-311SD

Dear Mr. Wade:

Advantage Environmental Consultants, LLC (AEC) has performed a Phase I Environmental Site Assessment (ESA) in conformance with the scope and limitations of American Society for Testing and Materials Practice E 1527-13 and 40 Code of Federal Regulations Part 312, of the Ramona Russell Property identified by County of San Diego Assessor's Parcel Numbers 281-182-17-00 and 281-182-18-00 in the community of Ramona, San Diego County, California. This ESA included public environmental agency and historical record reviews, interviews, site observations, and report preparation. This report includes AEC's findings, conclusions, recommendations, and supporting documentation.

We appreciate the opportunity to be of service on this project. If you should have any questions regarding this report, or if we can be of further assistance, please contact me at (760) 744-3363.

Sincerely,

ADVANTAGE ENVIRONMENTAL CONSULTANTS, LLC

Daniel Weis, R.E.H.S. Branch Manager

Western Regional Office

2 Weis

145 Vallecitos De Oro Suite 201 San Marcos, CA 92069 Phone: 760-744-3363 Fax: 760-744-3383 Email: dweis@aec-env.com

TABLE OF CONTENTS

1.0	INTRODUCTION	1
	DETAILED SCOPE OF SERVICES SIGNIFICANT ASSUMPTIONS	2 3
1.4 1.5 1.6	SPECIAL TERMS AND CONDITIONS USER RELIANCE	4 4
2.0	SITE DESCRIPTION	5
	SITE AND VICINITY GENERAL CHARACTERISTICSCURRENT USE OF THE SITEDESCRIPTION OF STRUCTURES, ROADS, OTHER IMPROVEMENTS ON THE SITE	5 5 5
3.0	USER PROVIDED INFORMATION	6
3.3 3.4	ENVIRONMENTAL LIENS OR ACTIVITY AND USE LIMITATIONS SPECIALIZED KNOWLEDGE COMMONLY KNOWN OR REASONABLY ASCERTAINABLE INFORMATION VALUATION REDUCTION FOR ENVIRONMENTAL ISSUES OWNER, PROPERTY MANAGER, AND OCCUPANT INFORMATION REASON FOR PERFORMING PHASE I ESA OTHER	
4.0	RECORDS REVIEW	8
4.2 4.3 4.3. 4.3. 4.4 4.4. 4.4.	STANDARD ENVIRONMENTAL RECORD SOURCES. ADDITIONAL ENVIRONMENTAL RECORD SOURCES PHYSICAL SETTING SOURCES1TOPOGRAPHY AND HYDROLOGY2GEOLOGY3HYDROGEOLOGYHISTORICAL USE INFORMATION1FIRE INSURANCE MAPS2AERIAL PHOTOGRAPHS .3TOPOGRAPHIC MAPS4STATE OF CALIFORNIA DIVISION OF OIL AND GAS RECORDS	
5.0	SITE RECONNAISSANCE	16
5.2	METHODOLOGY AND LIMITING CONDITIONS GENERAL SITE SETTING SITE OBSERVATIONS	16
6.0	INTERVIEW INFORMATION	18
6.2	INTERVIEW WITH OWNER INTERVIEW WITH SITE MANAGER INTERVIEWS WITH OCCUPANTS	18

6.4	INTERVIEW WITH LOCAL GOVERNMENT OFFICIAL	18
6.5	INTERVIEW WITH OTHERS	18
7.0	ADDITIONAL SERVICES	19
8.0	FINDINGS, OPINIONS, CONCLUSIONS AND RECOMMENDATIONS	20
9.0	DEVIATIONS AND DATA GAPS	21
10.0	REFERENCES	22
11.0	SIGNATURES AND QUALIFICATIONS OF ENVIRONMENTAL PROFESSIONALS	23
12.0	APPENDICES	

- 12.1 VICINITY MAP
- 12.2 SITE PLAN12.3 SITE PHOTOGRAPHS
- 12.4 REGULATORY DATABASE REPORT
- 12.5 FIRE INSURANCE MAPS
- 12.6 QUALIFICATIONS OF THE ENVIRONMENTAL PROFESSIONALS

1.0 Introduction

1.1 Purpose

The purpose of this Phase I Environmental Site Assessment (ESA) is to provide a professional opinion on the presence of recognized environmental conditions and other potential environmental conditions in connection with the Site, as they existed on the date of the Site inspection, and to recommend whether further investigation is required. Recognized environmental conditions also include historical recognized environmental conditions and controlled recognized environmental conditions. 40 CFR Part 312 Standards for Conducting AAI and ASTM International Standard E1527-13 specify minimum requirements for conducting an ESA of a parcel of commercial real estate with respect to the range of contaminants pertinent to the scope of the Comprehensive Environmental Response, Compensation and Liability Act (CERCLA), as well as petroleum products. As such, this ESA is intended to satisfy one of the threshold criteria for satisfying the landowner liability protections to CERCLA liability assuming compliance with other elements of the defense. In other words, this ESA represents one of the practices that constitute "all appropriate inquiry" into the previous ownership and uses of the property consistent with good commercial and customary practice, as defined in 42 USC Section 9601(35)(B) and 40 CFR Part 312.

The goal of the process is to identify all environmental conditions and recognized environmental conditions (RECs), which are defined by the Practice as "the presence or likely presence of any hazardous substances or petroleum products in, on, or at a property: 1) due to any release to the environment; 2) under conditions indicative of a release to the environment; or 3) under conditions that pose a material threat of a future release to the environment. The term recognized environmental condition includes hazardous substances or petroleum products even under conditions in compliance with laws. In addition, the term also includes historical recognized environmental conditions and controlled recognized environmental conditions. A historical recognized environmental condition is defined by the Practice as "a past release of hazardous substances or petroleum products that has occurred in connection with a property and has been addressed to the satisfaction of the applicable regulatory authority or meeting unrestricted use criteria established by a regulatory authority, without subjecting the property to any required controls (for example, property use restrictions, activity and use limitations, institutional controls, or engineering controls)." A controlled recognized environmental condition is defined by the Practice as "a recognized environmental condition resulting from a past release of hazardous substances or petroleum products that has been addressed to the satisfaction of the applicable regulatory authority (for example, as evidenced by the issuance of a no further action letter or equivalent, or meeting risk-based criteria established by regulatory authority), with hazardous substances or petroleum products allowed to remain in place subject to the implementation of required controls (for example, property use restrictions, activity and use limitations, institutional controls, or engineering controls)." The term recognized environmental condition is not intended to include de minimis conditions that generally do not present a material risk of harm to public health or the environment and that generally would not be the subject of an enforcement action if brought to the attention of appropriate governmental agencies.

The term "environment" is defined in CERCLA 42 USC 9601(8) as "(A) the navigable waters, the water of the contiguous zone, and the ocean waters of which the natural resources are under the exclusive management authority of the United States under the Magnuson-Stevens Fishery Conservation and Management Act, and (B) any other surface water, groundwater, drinking water

supply, land surface or subsurface strata, or ambient air within the United States or under the jurisdiction of the United States.

The term "release" means any spilling, leaking, pumping, pouring, emitting, emptying, discharging, injecting, escaping, leaching, dumping, or disposing into the environment (including the abandonment or discarding of barrels, containers, and other closed receptacles containing any hazardous substance or pollutant or contaminant), but excludes (A) any release which results in exposure to persons solely within a workplace, with respect to a claim which such persons may assert against the employer of such persons, (B) emissions from the engine exhaust of a motor vehicle, rolling stock, aircraft, vessel, or pipeline pumping station engine, (C) release of source, byproduct, or special nuclear material from a nuclear incident, as those terms are defined in the Atomic Energy Act of 1954 [42 U.S.C. 2011 et seq.], if such release is subject to requirements with respect to financial protection established by the Nuclear Regulatory Commission under section 170 of such Act [42 U.S.C. 2210], or, for the purposes of 42 USC 9604 or any other response action, any release of source byproduct, or special nuclear material from any processing site designated under section 7912(a)(1) or 7942(a) of this title, and (D) the normal application of fertilizer.

1.2 Detailed Scope of Services

The Phase I ESA was conducted in accordance with generally accepted Phase I industry standards using ASTM Standard Practice E 1527-13, 40 Code of Federal Regulations (CFR) Part 312 and the scope of work for the project proposed by AEC. The following services were provided for this assessment:

- A search for environmental liens and other potential environmental-related encumbrances to title of the Site.
- An evaluation of standard environmental record sources contained within Federal, State and local environmental databases within specific search distances.
- An evaluation of additional environmental record sources obtained from regulatory departments/agencies.
- A qualitative evaluation of the physical characteristics of the Site through a review of published topographic, geologic, and hydrogeologic maps; published groundwater data; and area observations to characterize surface water flow in the Site area.
- An evaluation of past Site and adjacent/nearby property uses through a review of historical resources including topographic maps, aerial photographs and city directories.
- A physical inspection of the Site conducted to search for conditions indicative of potential environmental concerns including underground storage tanks (USTs), aboveground storage tanks (ASTs), associated tank piping; stained soil or pavement; equipment that may contain or have historically contained polychlorinated biphenyls (PCBs); and other potential environmental concerns as defined in the ASTM E 1527-13 standard.
- A physical assessment of indications of past uses and visual observations of adjacent and surrounding properties (from curbside or public spaces) to assess potential impacts to the Site.

- Interviews completed with the client, the Site owner, and a local regulatory agency representative.
- The preparation of this Phase I ESA report, which includes the findings of the study and our opinion regarding their level of significance. Conclusions have been drawn based on the significance levels of the findings with subsequent recommendations provided.

1.3 Significant Assumptions

This Phase I ESA was conducted in accordance with ASTM guidelines, 40 CFR Part 312 and the scope of work for the project proposed by AEC. No other warranties either express or implied, are made by AEC. AEC's evaluations, analyses, and opinions should not be taken as representations regarding subsurface conditions or the actual value of the Site. Subsurface conditions may differ from the conditions implied by the surficial observations, and can only be reliably evaluated through intrusive techniques.

Documentation and data provided by the client, designated representatives, other interested third parties, or from the public domain, and referred to in the preparation of this assessment, are assumed to be complete and correct and have been used and referenced with the understanding that AEC assumes no responsibility or liability for their accuracy. AEC's conclusions are based upon such information and documentation and on our observations of Site conditions, as they existed on the date of the site inspection. Because Site conditions may change significantly over a short period of time and additional data may become available, data reported and conclusions drawn in this report are limited to current conditions and may not be relied upon on a significantly later date.

1.4 Limitations and Exceptions

Reasonable efforts have been made during this assessment to uncover evidence of USTs, ASTs and ancillary equipment associated with such features. "Reasonable efforts" are limited to information gained from visual observation of unobstructed areas, recorded database information held in public record, and available information gathered from interviews. Such methods may not identify subsurface equipment that may have been hidden from view due to paving, construction or debris pile storage, or incorrect information from sources.

This investigation was not an environmental compliance audit. While some observations and discussion in this report may address conditions and/or operations that may be regulated, the regulatory compliance of those conditions and/or operations is outside the scope of this investigation. Nothing in this report constitutes a legal opinion or legal advice. For information regarding specific individual or organizational liability, AEC recommends consultation with independent legal counsel.

According to 40 CFR Part 312, Standards and Practices for All Appropriate Inquiry: Final Rule, CERCLA liability rests with the owner or operator of a property and not with an environmental professional hired by the prospective landowner and who is not involved with the ownership or operation of the property. This report meets the requirements set forth in 40 CFR Part 312 Standards and Practices for All Appropriate Inquiries; Final Rule. However, in order to qualify for certain landowner liability protections under CERCLA. Bona Fide Prospective Purchasers, Contiguous Property Owners, and/or Innocent Landowners must meet additional requirements of CERCLA (42 U.S.C. 9601 (35)(B)).

This ESA does not address non-scope ASTM considerations including asbestos, lead-based paint, radon gas, mold, lead in drinking water, wetlands, protected environments and habitat, industrial hygiene concerns, indoor air quality (unrelated to releases of hazardous substances and petroleum products) and high voltage power lines.

1.5 Special Terms and Conditions

No special terms and conditions between AEC and the client pertinent to the findings of this ESA or methodology used to complete this assessment are noted. In addition, AEC does not have a financial interest in the Site.

1.6 User Reliance

This report was prepared for use solely and exclusively by the client and is not for the use or benefit of, nor may it be relied upon by, any other person or entity for any purpose without the advance written consent of AEC. AEC makes no representation to any third party except that it has used the degree of care and skill ordinarily exercised by a reasonable prudent environmental professional in the same community and in the same time frame given the same or similar facts and circumstances. No other use or disclosure is intended or authorized by AEC. In the preparation of this ESA, AEC has used the degree of care and skill ordinarily exercised by a reasonably prudent environmental professional in the same community and in the same time frame given the same or similar facts and circumstances. No other warranties are made to any third party, either express or implied.

2.0 Site Description

2.1 Location and Legal Description

The Site is a reported 7.86 acres in size and consists of two contagious legal parcels that are further identified by San Diego County Assessor's Parcel Numbers (APNs) 281-182-17-00 and 281-182-18-00 in Ramona, San Diego County, California. The Site has no recorded physical address. The Site is situated to the east of 13th Street and Maple Street, south of Walnut Street, and west of 12th Street. A Vicinity Map depicting the general location of the Site is included in Section 12.1.

2.2 Site and Vicinity General Characteristics

The Site and its adjacent/nearby properties are situated within the community of Ramona, California in an area comprised of a mixture of residential and commercial development and undeveloped land. Additional details pertaining to the Site and its adjoining properties are provided in the sections below.

2.3 Current Use of the Site

The Site is currently undeveloped land.

2.4 Description of Structures, Roads, Other Improvements on the Site

As stated previously, the Site is situated on a reported 7.86 acres of land and is currently undeveloped. Vehicular access to the Site is from Maple Street to the west. Potable water and sanitary sewer service in the area are provided to the area by the Ramona Municipal Water District. Electricity and natural gas in the area are supplied to the area by San Diego Gas and Electric (SDG&E). A Site Plan is included in Section 12.2. Photographs taken of the Site are included in Section 12.3.

2.5 Current Uses of the Adjoining Properties

The area surrounding the Site consists generally of residential and commercial properties and undeveloped land. AEC performed a visual inspection of adjoining properties from adjacent sidewalks and other access points. No significant environmental concerns to the Site relative to the adjacent properties were noted. The following table identifies the immediately adjacent property uses:

Direction	Adjoining Property Use
North	Walnut Street, then undeveloped land.
South	Undeveloped land, then Ramona Community Library.
East	Undeveloped land, then 12 th Street.
West	13th Street and Maple Street, then a utility yard and a salvage yard.

3.0 User Provided Information

3.1 Title Records

AEC reviewed a preliminary title report pertaining to the Site prepared by Chicago Title Company, dated May 30, 2019. According to the report, the Site is currently vested in Anthony C. Russell, Trustee of the Anthony C. Russell Family Trust dated March 14, 1997. No environmentally related liens, deed restrictions or activity and use limitations pertaining to the Site were noted in the title report and during research completed with the San Diego County Tax Assessor. In addition, the client is unaware of such encumbrances recorded against the Site.

3.2 Environmental Liens or Activity and Use Limitations

The client is unaware of environmental related liens or activity use limitations (i.e. engineering or institutional controls) that are related to potential environmental issues at the Site.

3.3 Specialized Knowledge

The client is unaware of specialized knowledge pertinent to potential recognized environmental conditions at the Site.

3.4 Commonly Known or Reasonably Ascertainable Information

The client is unaware of commonly known or reasonably ascertainable information pertinent to potential recognized environmental conditions at the Site.

3.5 Valuation Reduction for Environmental Issues

The client is unaware of information pertaining to the relationship of the purchase price or appraised value of the Site to the estimated fair market value of the Site that might indicate that significant contamination exists.

3.6 Owner, Property Manager, and Occupant Information

The Site is currently owned and managed by the Russell Family Trust. The Site is currently undeveloped.

3.7 Reason for Performing Phase I ESA

AEC has been retained to conduct this Phase I ESA to identify environmental issues which may be present and in connection with the planned acquisition of the Site.

3.8 Other

AEC was provided with a prior report prepared by others entitled "Hazards Assessment for the Ramona Intergenerational Community Campus Project", dated August 19, 2015. The report was

conducted for the proposed 15-acre Ramona Intergenerational Community Campus Project (RICC). The proposed RICC consists of a community center which would be utilized by young, elderly and infirm individuals. The Site is a part of the northern portion of the proposed RICC property. The report noted that the RICC property was listed in the HIST CORTESE, LUST, SWEEPS UST, San Diego Co. HMMD and San Diego Co SAM databases for the CalTrans Ramona Maintenance Station (203 12th Street) located at the southeastern corner of the RICC property. This facility is not located on-Site and is located to the south. The CalTrans property was issued a case closure letter from the San Diego County Department of Environmental Health (DEH) dated March 18, 2006. The report also noted a Ramona Texaco facility located adjacent to the southeast of the RICC property as having a release of gasoline to soil that extended to the southern portion of the RICC property, and not the subject Site of our Phase I ESA. The Ramona Texaco facility which was issued case closure by the DEH on April 17, 2019.

4.0 Records Review

4.1 Standard Environmental Record Sources

AEC reviewed Federal, State and local environmental databases provided by Environmental Risk Information Services (ERIS), for information pertaining to documented and/or suspected releases of regulated hazardous substances and/or petroleum products within specified search distances. A copy of the ERIS Report is included in Section 12.4.

AEC also reviewed unmappable sites listed in the environmental database report by cross-referencing addresses and site names. Unmappable ("orphan") sites are sites that cannot be plotted with confidence but can be located by zip code or city name. In general, a site cannot be mapped because of inaccurate or missing location information in the record provided by the regulatory agency. Any unmappable sites that AEC identifies within the specified search radii were evaluated as part of the preparation of this report. None of the orphan listings are considered to be an environmental concern to the Site.

The following Federal databases related to potential on-site and off-site sources of contamination were reviewed and interpreted by AEC:

Federal Databases	Search Distance From Site
National Priorities List (NPL)	One mile
National Priority List – Proposed (Proposed NPL)	One mile
Deleted National Priorities List (Deleted NPL)	One-half mile
Superfund Enterprise Management System (SEMS)	One-half mile
SEMS Archive Sites (SEMS Archive)	One-half mile
Inventory of Open Dumps, June 1985 (ODI)	One-half mile
EPA Report on the Status of Open Dumps on Indian Lands (IODI)	One-half mile
Comprehensive Environmental Response, Compensation and Liability Information System (CERCLIS)	One-half mile
CERCLIS No Further Remedial Action Planned (CERCLIS NFRAP)	One-half mile
CERCLIS Liens (CERCLIS LIENS)	Property only
Resource Conservation and Recovery Act (RCRA) CORRACTS Corrective Action	One mile
RCRA non-CORRACTS Treatment, Storage, and Disposal (TSD) Facilities	One-half mile
RCRA Large-Quantity Generator (LQG)	One-quarter mile
RCRA Small-Quantity Generator (SQG)	One-quarter mile
RCRA Conditionally Exempt Small Quantity Generator (CESQG)	One-quarter mile
RCRA Non-Generators (RCRA NON GEN)	One-quarter mile
Federal Engineering Controls (FED ENG)	One-half mile
Federal Institutional Controls (FED INST)	One-half mile
Emergency Response Notification System (ERNS)	Property only
Federal Brownfields (FED BROWNFIELDS)	One-half mile
Federal Emergency Management Agency Underground Storage Tank (FEMA UST)	One-quarter mile
Superfund Enterprise Management System Liens (SEMS LIENS)	Property Only
Petroleum Refineries (REFN)	One-quarter mile
Petroleum Product and Crude Oil Rail Terminals (BULK TERMINAL)	One-quarter mile
Superfund Decision Documents (SUPERFUND ROD)	One mile

The following State/local databases related to potential on-site and off-site sources of contamination were also searched and reviewed:

State/Local Databases	Search Distance From
	Site
State Response Sites (RESPONSE)	One mile
EnviroStor Database (ENVIROSTOR)	One mile
Delisted EnviroStor Database (DELISTED ENVS)	One mile
Solid Waste Information System (SWF/LF)	One-half mile
EnviroStor Hazardous Waste Facilities (HWP)	One mile
Land Disposal Sites (LDS)	One-half mile
Sites Listed in the Solid Waste Assessment Test Program Report (SWAT)	One-half mile
Leaking Underground Fuel Tank Reports (LUST)	One-half mile
Delisted Leaking Storage Tanks (DELISTED LST)	One-half mile
Permitted Underground Storage Tanks (UST) in Geotracker	One-quarter mile
Solid Waste Disposal Sites with Waste Constituents Above Hazardous Waste Levels (SWRCB SWF)	One-half mile
Proposed Closure of Underground Storage Tank Cases (UST Closure)	One-half mile
Historical Hazardous Substance Storage Information Database (HHSS)	One-quarter mile
Aboveground Storage Tanks (AST)	One-quarter mile
Delisted Storage Tanks (Delisted TNK)	One-quarter mile
California Environmental Reporting Systems Tank (CERS TANK)	One-quarter mile
Site Mitigation and Brownfields Reuse Program Facility Sites with Land Use Restrictions (LUR)	One-half mile
Hazardous Waste Management Program Facility Sites with Deed/Land Use Restrictions (HLUR)	One-half mile
Deed Restriction and Land Use Restriction (Deed)	One-half mile
Voluntary Cleanup Program (VCP)	One-half mile
GeoTracker Cleanup Sites Data (Cleanup Sites)	One-half mile
Delisted CERS Tank (DELISTED CTNK)	One-quarter mile
Historical Hazardous Substance Storage Container Information (HIST TANK)	One-quarter mile
Leaking Underground Storage Tank (LUST) on Indian Lands (INDIAN LUST)	One-half mile
Underground Storage Tank (LUST) on Indian Lands (INDIAN UST)	One-quarter mile
Delisted Leaking Storage Tanks (DELISTED LUST)	One-half mile
Delisted Underground Storage Tanks (DELISTED UST)	One-quarter mile
Delisted County Records (DELISTED COUNTY)	One-quarter mile
San Diego County Hazardous Materials Management Division Database (SAN DIEGO HAZ)	One-quarter mile
San Diego County Site Assessment and Mitigation Investigation Sites (SANDIEGO SAM)	One-half mile
San Diego County Solid Waste Facility List (SAN DIEGO SWF)	One-half mile
San Diego County UST List (SAN DIEGO UST)	One-quarter mile
San Diego County Local Oversight Program List (SAN DIEGO LOP)	One-half mile

Descriptions/sources of each of the above referenced regulatory databases and the dates these databases were last updated by the applicable regulatory agencies are included in the ERIS report.

Subject Site

The Site is not listed on any of the standard databases searched by ERIS.

Adjoining and Nearby Properties

Multiple listings are mapped in the standard regulatory databases within one-eighth mile of the Site. The table below presents a summary of the listed properties and an opinion regarding the potential impact to the Site.

Listed Property and Address	Database(s)	Mapped Distance and Direction From Site	Details	Significant Concern To Site?
Ramona Integration Community Campus 135 12 th St	SANDIEGO SAM	0.06-mile SE	Referenced with a completed regulatory case status as of 7/1/2003.	No
Ramona Disposal Service, SD Cnty Ramona PHHWCF, Ramona Organics, San Diego County Enviro Health 324 Maple St	AST CERS TANK SANDIEGO HAZ SWF/LF RCRA NONGEN	0.07-mile NNW	Referenced in the AST database with no reported violations or indications of any release. Referenced as a hazardous waste generator with violations reported as being administrative in nature with no indications of any release. Referenced as a large volume transfer facility. Referenced as a non-generator of hazardous waste.	No
Lakeside Furniture Mfg, Inc. 114 14 th St	LUST	0.07-mile SSW	Referenced with a closed regulatory case status as of 1/23/1989.	No
Caltrans T0191 203 12 th St	LUST SANDIEGO HAZ SANDIEGO LOP SANDIEGO SAM	0.08-mile SE	Referenced with a closed regulatory case status as of 4/3/2006. Referenced with a unified program facility permit.	No
Arch Health Partners 211 13 th St	SANDIEGO HAZ RCRA NONGEN	0.09-mile S	Referenced with a unified program facility permit for medical waste. Referenced as a non-generator of hazardous waste.	No
Jemco Development, SDG&E – Ramona C&O 110 14 th St	LUST SANDIEGO HAZ CERS TANK SANDIEGO LOP RCRA-GEN SANDIEGO SAM	0.11-mile SW	Referenced with closed regulatory and completed case statuses as of 7/15/1998 and 12/13/2002. Referenced with a unified program facility permit. Referenced as a small quantity generator of hazardous waste.	No
Vorhies Technologies Inc, Lakeside Furniture MFG Inc 114 S 14 th St	LUST SANDIEGO LOP SANDIEGO HAZ	0.12-mile SSW	Referenced with a closed regulatory case status as of 1/23/1989. Referenced with a unified program facility permit.	No

The properties listed in the table above are not considered to be significant environmental concerns to the Site. There are also additional (three RCRA-GEN, 20 RCRA NONGEN, 11 LUST, six UST, six HHSS, one AST, three DELISTED TNK, four CERS TANK, two CLEANUP SITES, one DELISTED CTNK, six HIST TANK, one DELISTED COUNTY, 85 SAN DIEGO HAZ, 16 SAN DIEGO SAM, three SAN DIEGO UST and 13 SAN DIEGO LOP) listings mapped between one-eighth and one mile of the Site. These listings are also not considered to be environmental concerns to the Site. These opinions are based on several factors including the nature of the regulatory database listings, distance of the off-Site listed properties from the Site, orientation of the listed properties relative to the Site, interpreted direction of groundwater flow and/or regulatory case status information for the various properties as described in the databases.

Non-ASTM Database Reviews

Below is a list of non-ASTM databases searched by ERIS and reviewed by AEC during the preparation of this assessment. The descriptions of each database and their data release frequency are included in the ERIS report, included in Section 12.4.

Federal

FINDS/FRS – Facility Registry Service/Facility Index

TRIS – Toxic Chemical Release Inventory System

HMIRS – Hazardous Materials Information Reporting System

NCDL - National Clandestine Drug Labs

TSCA – Toxic Substances Control Act

HIST TSCA - Toxic Substances Control Act

FTTS ADMIN – Federal Insecticide, Fungicide, & Rodenticide (FIFRA) and Toxic Substances Control Act (TSCA), together known as FTTS, Administrative Case Listing

FTTS INSP - FTTS Inspection Case Listing

PRP – Potentially Responsible Parties List

SCRD DRYCLEANER – State Coalition for Remediation of Drycleaners Listing

ICIS - Integrated Compliance Information System

FED DRYCLEANERS – Drycleaner Facilities

DELISTED FED DRY - Delisted Drycleaner Facilities

FUDS - Formerly Used Defense Sites:

MLTS - Material Licensing Tracking System

HIST MLTS - Historic Material Licensing Tracking System sites:

MINES - Mines Master Index File

ALT FUELS - Alternative Fueling Stations

SSTS - Registered Pesticide Establishments

PCB - Polychlorinated Biphenyl Notifiers

State

DRYCLEANERS - Cleaner Facilities

DELISTED DRYCLEANERS – Delisted Drycleaners

DRYC GRANT - Non Toxic Dry Cleaning Incentive Program

HWSS CLEANUP - Hazardous Waste and Substances Site List

DTSC HWF – Waste Facilities Subject to Corrective Action

INSP COMP ENF – EnviroStor Inspection, Compliance, and Enforcement

CDL – Clandestine Drug Labs

SCH – School Property Evaluation Program Sites

CHMIRS - California Hazardous Material Incident Report System

HAZNET - Facility and Manifest Data

CDO/CAO – Cease and Desist Orders and Cleanup and Abatement Orders

HIST CHMIRS – Historical California Hazardous Material Incident Report System

HIST MANIFEST - Historical Hazardous Waste Manifest Data

HIST CORTESE - Historical Cortese List

CERS HAZ - California Environmental Reporting System Hazardous Waste Sites

DELISTED HAZ - Delisted Environmental Reporting System Hazardous Waste Sites

GEOTRACKER - Sites in Geotracker

WASTE DISCHG - Waste Discharge Requirements

EMISSIONS - Toxic Pollutant Emissions Facilities

Non-ASTM Database Listings

The Site is not listed on the non-ASTM databases searched by ERIS. Several nearby properties within the specified search distances were listed on various non-ASTM regulatory databases. Such properties are not considered to be significant environmental concerns to the Site. This opinion is based on several factors including the nature of the regulatory database listings, distance of the off-Site listed properties from the Site, the orientation of the listed properties relative to the Site, interpreted direction of groundwater flow, and/or regulatory case status information for the various properties as described in the databases.

4.2 Additional Environmental Record Sources

California State Water Resources Control Board (Geotracker)

The Site and its adjacent properties are not identified on the online SWRCB Geotracker database. Information included in the SWRCB Geotracker database regarding nearby properties is consistent with information found in the ERIS regulatory database report.

San Diego County DEH

AEC requested records pertaining to the Site form the DEH. The DEH returned permits and records pertaining to geotechnical borings conducted for a preliminary planning of a proposed bridge in the vicinity of Maple Street and Walnut Street. No environmental concerns were noted in the geotechnical reports.

4.3 Physical Setting Sources

The following physical setting sources were reviewed to provide information about the topographic, hydrologic, geologic and/or hydrogeologic characteristics of the Site.

4.3.1 Topography and Hydrology

USGS Topographic Quadrangle

Based on a review of the United States Geological Survey (USGS) 7.5-Minute Series, Ramona, California topographic quadrangle map dated 2018; the elevation of the Site is approximately 1,400 feet above mean sea level. Site topography generally appears level with a slight slope to the southwest. Santa Maria Creek is depicted trending east – west through the northern portion of the Site. No structures are depicted on this map. The Vicinity Map included in Section 12.1 of this report is a reproduction of the 2018 USGS topographic map.

Hydrology/Storm Water Management

Surface drainage at the Site and along public roadways occurs as sheet flow, or along natural drainages into the Santa Maria Creek at the northern portion of the Site. The Site does not appear to receive significant drainage from off-Site properties.

4.3.2 Geology

The Site lies within the Peninsular Ranges Geologic Province of California. This geomorphic province is traversed by a group of northwest trending sub-parallel fault zones and encompasses an area that extends 125 miles from the Transverse Ranges and the Los Angeles Basin south to the Mexican Border and beyond another 775 miles to the tip of Baja California. Rocks within the Peninsular Range Province were emplaced during Cretaceous age orogenic events and uplifted into the present mountain ranges during the late Tertiary and Quaternary. Igneous, metamorphic and sedimentary rocks are all found within the Peninsular Ranges. The area is seismically active, with several known active faults crossing the Province including the Pre-Quaternary aged Temescal Fault to the east of the Site and the Rose Canyon Fault Zone farther to the west. Based on geologic map sources reviewed, the Site is underlain by Japatul Valley Tonalite consisting of biotite-hornblende tonalite, hornblend-biolite and borderline tonalite/granodiorite.

4.3.3 Hydrogeology

The Site is situated within the Ramona Hydrologic Sub Area of the Santa Maria Valley Hydrologic Area within the San Dieguito Hydrologic Unit. The Santa Maria Valley Hydrologic Area has existing beneficial use designations for municipal, agricultural, and industrial supply purposes (SWRCB, 2014). Based on information from the State Water Resources Control Board online Geotracker database, depth to groundwater beneath the Site is anticipated to be approximately 15 feet below the ground surface with a groundwater flow direction toward the west. The depth and flow of groundwater beneath the Site may vary with seasonal rainfall, groundwater pumping rates, bedrock structure, local faulting and other factors.

4.4 Historical Use Information

Historical sources (as described in the following sections) were reviewed to develop a history of the previous uses of the Site and adjacent/nearby properties to help identify the likelihood of past uses having led to recognized environmental conditions in connection with the Site.

4.4.1 Fire Insurance Maps

Fire Insurance maps are not available for the Site. A copy of the no coverage letter is provided in Section 12.5.

4.4.2 Aerial Photographs

AEC reviewed aerial photographs dated 1953, 1964, 1968, 1971, 1981, 1989, 1994, 1996, 2002, 2003, 2005, 2009, 2012 and 2014 from online sources. No environmental concerns in connection with the Site were noted during the aerial photograph review. The results of the aerial photograph review are summarized in the following table:

	Aerial Review
Year	Observations
	SITE: The Site appears to be utilized for dry farming or ranching purposes. The existing Santa Maria Creek appears at the northern portion of the Site.
1953-1968	SURROUNDING AREA: The surrounding area appears to be generally utilized for agricultural or ranching purposes. A residential property appears adjacent to the south of the Site. 13 th Street/Maple Street appears adjacent to the west of the Site in 1964.
	SITE: The Site appears as vacant undeveloped land.
1971-1981	SURROUNDING AREA: The adjacent properties appear to be undeveloped land. Additional ancillary structures appear on the southern adjacent residential property.
	SITE: The Site appears as undeveloped land.
1989	SURROUNDING AREA: A storage facility similar to its current configuration appears adjacent to the southeast of the Site.
	SITE: The Site appears to be developed in its current configuration as undeveloped land.
1994	SURROUNDING AREA: A salvage yard similar to its current configuration appears on the western adjacent property. A storage yard appears similar to its current configuration on the southwestern adjacent property.
2002-2014	SITE: The southern half of the Site appears to have been graded and cleared with rock piles appearing in the central portion of the Site, similar to its current configuration.
	SURROUNDING AREA: The adjacent properties generally appear similar to their current configurations.

As stated above, the Site appears to have been previously used for agricultural purposes (dry farming). During historical agricultural activities throughout the State of California, various pesticides and more specifically organochlorine pesticides were commonly applied during the normal course of agricultural operations (primarily irrigated row crops). Such compounds have since been banned from production and use in the United States. Section 105215 of the California Health and Safety Code discusses the regulatory reporting of incidents that pertain to pesticide spills and accidental releases of pesticide products. Based on the regulatory and historical research completed during the preparation of this assessment, no information has been revealed that would lead AEC to believe that an accidental spill or release of pesticide products has occurred at the Site. In addition, the historical agricultural activities appeared to be associated with dry farming activities and neither stressed vegetation nor evidence of the storage of pesticides was observed on the Site during the Site reconnaissance or based on regulatory and historical research reviews. As such, the historical agricultural use of the Site is not considered to be a recognized environmental condition in connection with the Site. However, if the client desires a higher degree of confidence regarding the potential presence of residual agricultural chemicals in shallow soil at the Site, soil sampling and analysis can be conducted.

4.4.3 Topographic Maps

AEC reviewed topographic maps for the Site dated 1947, 1957, 1960, 1963, 1973, 1978, 1984, 1988, 200, 2012 and 2015 from online sources. The Site is depicted as vacant on all topographic

maps reviewed. Santa Maria Creek is depicted trending east – west through the northern portion of the Site. 13th Street and Maple Street are first depicted adjacent to the west of the Site on the 1973 map.

4.4.4 State of California Division of Oil and Gas Records

According to online resources provided by the California Department of Conservation, Division of Oil, Gas and Geothermal Resources, there are no oil, gas or geothermal wells located on the Site or its adjacent properties.

5.0 Site Reconnaissance

The objective of the Site reconnaissance was to obtain information indicating the likelihood of recognized environmental conditions in connection with the Site. The reconnaissance was conducted on June 25, 2019, by Mr. Keith Sy of AEC's Western Regional Office. Mr. Sy was unescorted during the Site reconnaissance.

5.1 Methodology and Limiting Conditions

The Site reconnaissance consisted of walking the Site and along public sidewalks (for viewing of adjacent/nearby properties). Full access to the Site was provided. As stated previously, a Site Plan is included in 12.2. Photographs of the Site were taken to document existing Site conditions and are included and described in Section 12.3.

5.2 General Site Setting

The Site and its adjacent/nearby properties are situated within the community of Ramona, California in an area comprised of a mixture of residential and commercial development and undeveloped land. The Site is currently undeveloped land. The current uses of the Site and its adjacent properties are not indicative of the use, treatment, storage, disposal or generation of significant quantities of hazardous substances or petroleum products (based on visual observations and regulatory database review) that have adversely impacted the Site.

5.3 Site Observations

AEC examined the Site for evidence of the following potential environmental concerns:

Conditions	Not Observed or Noted	Observed or Noted	Significant Environmental Concern?
Hazardous Substances/Petroleum Products	X		
Waste Generation/Storage/Disposal	X		
ASTs	X		
USTs	X		
PCB Containing Equipment	X		
Chemical/Petroleum Odors	X		
Pools of Liquid	X		
Floor Drains/Sumps/Wells	X		
Drums	X		
Stains or Corrosion	X		
Unidentified Substance Containers	X		
Stained Soil or Pavement	X		
Stressed Vegetation	X		
Pits, Ponds or Lagoons	X		
Wastewater Discharges/Disposal Systems	X		
Septic Systems/Cesspools	X		
Non-Hazardous Solid Waste Disposal Areas		X	No
Drinking Water Systems/Water Wells	X		
Other Wells		Х	No

The items noted in the table above are discussed below.

Non-Hazardous Solid Waste Disposal Areas

Miscellaneous household debris was noted in the northern portions of the Site. Other debris such as automobile tires, general loose litter and a mattress were also noted on-Site. No hazardous materials, staining, stressed vegetation or odors were observed.

Other Wells

A possible abandoned steel wellhead with associated piping was noted in the northeastern area of the Site. No records pertaining to water supply wells were on file with the County of San Diego and no suspect environmental conditions were noted in the vicinity of this feature. If this feature is determined to be a water supply well and the well is no longer planned for use, it should be properly abandoned in accordance with local and State regulations.

6.0 Interview Information

6.1. Interview With Owner

As stated previously, the Site is currently owned by the Russell Family Trust. The Site owner is unaware of environmental concerns at the Site.

6.2 Interview With Site Manager

The Site owner is also considered to be the Site Manager. Please refer to Section 6.1.

6.3 Interviews With Occupants

The Site is vacant with no known occupants.

6.4 Interview With Local Government Official

During the preparation of this assessment, multiple governmental agency representatives were interviewed regarding the availability of public records pertaining to the Site.

6.5 Interview With Others

No interviews with other persons knowledgeable of the historical use of the Site were conducted during the preparation of this ESA.

7.0 Additional Services

No additional services were completed by AEC during the preparation of this assessment.

8.0 Findings, Opinions, Conclusions and Recommendations

Advantage Environmental Consultants, LLC has performed a Phase I Environmental Site Assessment, in conformance with the scope and limitations of ASTM Practice E 1527-13 and 40 CFR Part 312 of the Russell Ramona Property (County of San Diego APNs 281-182-17-00 and 281-182-18-00) in Ramona, San Diego County, California. Any exceptions to, or deletions from, this practice are described in Section 9.0 of this report. This assessment has revealed no evidence of recognized environmental conditions in connection with the Site.

9.0 Deviations and Data Gaps

No deviations or data gaps of significance as defined in the ASTM-2013 standard are noted.

10.0 References

ASTM, "Standard Practice for Environmental Site Assessments: Phase I Environmental Site Assessment Process," ASTM Designation E 1527-13;

"All Appropriate Inquiry" as necessary to satisfy the defenses available under 42 U.S.C. §§ 9607(b)(3), 9607(r)(1), and 9607(q), relying on definitions provided at 42 U.S.C. §§ 9601(35)(B); and as further explained in 40 CFR §§ 312.1 - 312.31;

California Geological Survey (CGS), 2002, California Geomorphic Provinces Note 36, Electronic Copy, Revised December;

California Regional Water Quality Control Board - San Diego Region 9, 1994, Water Quality Control Plan - Colorado River Region: California State Water Resources Control Board Publication:

ERIS Database Report dated June 27, 2019;

HIG Fire Insurance Maps No Coverage Statement dated June 27, 2019;

State of California Department of Conservation, Division of Oil and Gas and Geothermal Resources: http://www.consrv.ca.gov/DOG/maps/index map.htm;

State of California Water Resources Control Board (SWRCB) GeoTracker database: http://geotracker.swrcb.ca.gov/; and

USGS topographic map, Ramona, California Quadrangle (2018).

11.0 Signatures and Qualifications of Environmental Professionals

I declare that, to the best of my professional knowledge and belief, I meet the definition of Environmental Professional as defined in 40 CFR 312.10. I have the specific qualifications based on education, training, and experience to assess a property of the nature, history and setting of the subject Site. I have developed and performed the all appropriate inquiries in conformance with the standards and practices set forth in 40 CFR Part 312.

Daniel Weis, R.E.H.S.


Weis

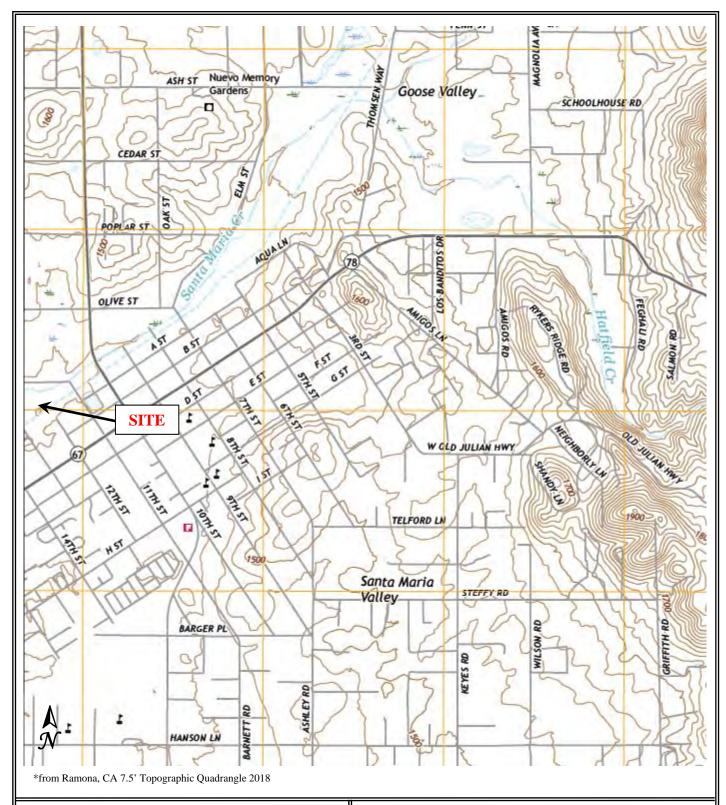
Branch Manager

Western Regional Office

Qualifications for the environmental professionals involved in the performance of the Phase I ESA are included in Section 12.6.









145 Vallecitos De Oro, Suite 201 San Marcos, CA 92069

Phone: 760-744-3363 Fax: 760-744-3383

VICINITY MAP

County of San Diego APNs 281-182-17-00 and 281-182-18-00 Ramona, California

Work Order No.: 19-311SD Report Date: July 2019 Drawn By: KS





Approximate Site Boundary




145 Vallecitos De Oro, Suite 201 San Marcos, CA 92069

Phone: 760-744-3363 Fax: 760-744-3383

SITE PLAN

County of San Diego APNs 281-182-17-00 and 281-182-18-00 Ramona, California

Work Order No.: 19-311SD Report Date: July 2019 Drawn By: KS







1. View north of the western border of the Site from the southwest corner.



2. View north of the Site from the southwest corner.



3. View east of the southern portion of the Site.



View of the Site access from Maple Street at the central western area of the Site.



View east of foot trails near the central area of the Site.



6. View north of foot trails near the central area of the Site.





7. Possible former wellhead at the central eastern area of the Site.



8. View east of overhead utility lines near the central area of the Site.



9. Household debris in the northern portion of the



10. Household debris in the northern portion of the Site.



11. View east of the northern area of the Site.



12. Debris on Site.





13. Debris on Site.



14. Debris on Site.



15. View west along the northern border of the Site.



16. Northern adjacent property.



17. Western adjacent property.



18. Eastern adjacent property.





19. Southwestern adjacent property.



20. Southern adjacent property.



21. View southeast towards the eastern adjacent properties.



22. View south along the western adjacent Maple Street.

REPORT GEOTECHNICAL DUE DILIGENCE

Ramona Russell Property 13th Street, Ramona California

PREPARED FOR



Chelsea Investment Corporation 6339 Paseo Del Lago Carlsbad, CA 92011

PREPARED BY



NOVA Services, Inc. 4373 Viewridge Avenue, Suite B San Diego, CA 92123

> June 28, 2019 NOVA Project 2019130



GEOTECHNICAL • MATERIALS • SPECIAL INSPECTIONS SBE • SLBE • SCOOP

Chelsea Investment Corporation 6339 Paseo Del Lago Carlsbad, CA 92011

June 28, 2019 NOVA Project No. 2019130

Attention: Jamil Wade

Subject: Report

Due Diligence Geotechnical Site Assessment Ramona Russell Property, 13th Street, Ramona, CA

Dear Mr. Wade:

This report provides the findings of a pre-acquisition ('due diligence') geotechnical assessment of the Ramona Russell property located on 13th Street, in Ramona, California. NOVA understands that Chelsea Investment Corporation is contemplating the purchase of the subject property.

The work reported herein was completed by NOVA Services, Inc. (NOVA) for Chelsea Investment Corporation (Chelsea) in accordance with the scope of work identified in NOVA's proposal dated June 6, 2019, as authorized on June 10, 2019.

NOVA appreciates the opportunity to be of service to Chelsea. Should you have any questions regarding this report or other matters, please contact the undersigned at (858) 292-7570.

Sincerely,

NOVA Services, Inc.

Wail Mokhtar

Senior Project Manager

John F. O'Brien, P.E., G.E.
Principal Geotechnical Engineer

651 EXPIRES 3-31-2021

Melissa Stayner, C.E.G.

Senior Geologist

Report Due Diligence Geotechnical Assessment Ramona Russell Property, Ramona, California

TABLE OF CONTENTS

1.0	INTRODUCTION	1
	1.1 Terms of Reference	1
	1.2 Objective, Scope, and Limitations of This Work	1
	1.3 Understood Use of This Report	3
	1.4 Report Organization	3
2.0	SITE DESCRIPTION	4
	2.1 Location	4
	2.2 Recent Property Use	5
	2.3 Existing Site Condition	7
3.0	SUBSURFACE EXPLORATION	9
	3.1 Overview	9
4.0	SITE CONDITIONS	11
	4.1 Geologic Setting	11
	4.2 Site Conditions	12
5.0	REVIEW OF GEOLOGIC, SOIL AND SITE HAZARDS	15
	5.1 Overview	15
	5.2 Geologic Hazards	15
	5.3 Soil Hazards	17
	5.4 Siting Hazards	18
6.0	SUMMARY AND RECOMMENDATIONS	21
	6.1 Summary	21
	6.2 Recommendations	22
7.0	REFERENCES	23

List of Appendices

Appendix A Guidance regarding the use and limitations of this report

Appendix B Logs of Borings

Appendix C Logs of Borings

List of Tables

- Table 3-1. Abstract of the Geotechnical borings
- Table 5-1. Qualitative Descriptors of Expansion Potential Based upon EI

List of Figures

- Figure 1-1. Vicinity Map
- Figure 2-1. Site Location and Approximate Limits
- Figure 2-2. Preliminary Site Layout
- Figure 2-3. 1996 Historical Photo of the Site
- Figure 2-4. 2002 Historical Photo of the Site
- Figure 2-5. View Looking Northwest from the Terminus of 12th Street
- Figure 2-6. Oversized Material Along Western Boundary Along 13th Street (Looking South)
- Figure 2-7. Looking Northeast from Center of Site at Oversized Material Along Eastern Portion of Site
- Figure 3-1. Location of Geotechnical Borings
- Figure 3-2. Drilling Operations, June 6, 2019
- Figure 4-1. Regional Geologic Map
- Figure 4-2. Undocument Artificial Fill-Silty to Clayey Sand
- Figure 4-3. Quaternary Alluvium- Silty Sand
- Figure 4-4. Tonalite Bedrock Increasing in Depth, and Decreasing n Weathering
- Figure 5-1. Regional Fault Location Map
- Figure 5-2. Flood Hazard Mapping of the Site Area



1.0 INTRODUCTION

1.1 Terms of Reference

The work reported herein was completed by NOVA Services, Inc. (NOVA) for Chelsea Investment Corporation (Chelsea) in accordance with the scope of work detailed in NOVA's proposal dated June 6, 2019, as authorized on June 10, 2019.

The report presents the findings of a due diligence geotechnical assessment of the undeveloped property known as Ramona Russell, located on 13th Street in Ramona, California (hereinafter, referenced as 'the property'). The property consists of two parcels, with APNs 281-182-17-00 and 281-182-18-00. Figure 1-1 provides a graphic that depicts the site vicinity.



Figure 1-1. Vicinity Map

1.2 Objective, Scope, and Limitations of This Work

1.2.1 Objective

The objective of the work proposed herein is to assess the current condition of the property and characterize depths and quality of fill and alluvium in the areas of the proposed development. In addition, this report addresses other geotechnical challenges, constraints, and considerations for site development at a due diligence level of detail.

June 28, 2019 NOVA Project 2019130

1.2.2 Scope

In order to accomplish the above-described objective, NOVA undertook the task-based scope of services described below.

- 1. <u>Task 1, Pre-Mobilization Activities</u>. Prior to initiating any subsurface exploration, NOVA undertook the series of subtasks described below.
 - Subtask 1-1, Background Review, including review of publicly available geologic and geotechnical reports, and records to establish the geologic and seismic setting of the site.
 - Subtask 1-2, Utility Clearance, including contacting underground service alert (USA) and a private utility locator to determine the presence of underground utilities at the boring locations.
 - Subtask 1-3, Subcontracting. A specialty contractor was retained to conduct the drilling.
 - Subtask 1-4, Coordination. Coordinated to obtain access for the field work.
- 2. <u>Task 2</u>, <u>Subsurface Exploration</u>. A NOVA geologist directed a geotechnical-focused subsurface exploration that included the subtasks listed below.
 - Subtask 2-1, Geotechnical Borings. Drilled, logged, and sampled five (5) hollow-stem auger borings. The geotechnical borings were sampled and tested utilizing ASTM methods.
 - Subtask 2-2, Closure. Following completion, the geotechnical borings were backfilled with cuttings.
- 3. <u>Task 3, Laboratory Testing</u>. NOVA tested samples collected during Subtask 2-1 for soil characterization, and expansion potential.
- 4. <u>Task 4, Engineering Evaluations</u>. The findings of Tasks 1-3 were utilized to support geotechnical-related evaluations of the subject property.
- 5. Task 5, Reporting. Submittal of this report completes NOVA's scope of work.

1.2.3 Limitations

The recommendations included in this report are not final. Geotechnical and geologic studies are characterized by uncertainty. The recommendations provided in this report are developed by NOVA using judgment and opinion and based upon the limited information available from the borings. NOVA can finalize its recommendations only by observing actual subsurface conditions revealed during construction. NOVA cannot assume responsibility or liability for the report's recommendations if NOVA does not perform construction observation.

This report does not address any environmental assessment or investigation for the presence or absence of hazardous or toxic materials in the soil, groundwater, or surface water within or beyond the site.

Appendix A to this report provides important additional guidance regarding the use and limitations of this report. This information should be reviewed by all users of the report.

1.3 Understood Use of This Report

NOVA expects that Chelsea will utilize the findings of this work in support of decision-making regarding the potential development of the subject parcels. Such decisions could incorporate evaluations of the costs and risks of development of the subject property as it may be potentially affected by the physical setting, including seismic, geologic, and subsurface conditions.

1.4 Report Organization

The remainder of this report is organized as abstracted below.

- Section 2 describes historical use and existing site condition.
- Section 3 describes the subsurface investigation.
- Section 4 describes the site-specific geologic, surface and subsurface conditions.
- Section 5 reviews geologic, soil and siting hazards common to civil works in this region, considering each for its potential to affect this development.
- Section 6 provides recommendations related to this assessment.
- Section 7 lists the principal references utilized in the development of the report.

Figures and tables intended to amplify the discussions in the text are embedded therein.

The report is supported by three appendices. Appendix A provides guidance regarding the use and limitations of this report. Appendix B presents logs of the engineering borings. Appendix C provides records of the geotechnical laboratory testing.



2.0 SITE DESCRIPTION

2.1 Location

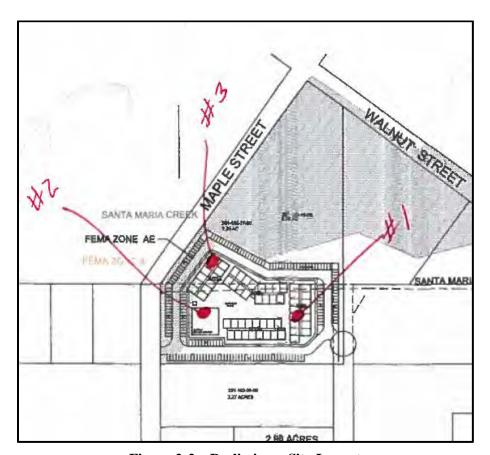
The Ramona Russell property consists of two adjacent parcels, APNs 281-182-17-00 and 281-182-18-00, and is approximately 8.7 acres in total area. The site is bounded on the west by 13th Street which turns into Maple Street where the road jogs from a northwest direction to a north direction. It is bounded by Walnut Street on the north, and by vacant land on the east and on the south. The cul-de-sac for 12th street encroaches onto the southeast corner of this parcel. Figure 2-1 shows the location and limits of the combined parcels.

The preliminary site layout provided to NOVA by Chelsea, indicates that portions of both parcels are proposed to be developed, with the majority of structures and improvements constructed on the southern half of the site, which is where NOVA focused the subsurface investigation. The preliminary site layout is shown in Figure 2.2.



Figure 2-1. Site Location and Approximate Limits





June 28, 2019

NOVA Project 2019130

Figure 2-2. Preliminary Site Layout

(Source: Hedencamp Architecture & Planning, 2019, Ramona Senior Center with Low Income Senior Housing dated March 28, 2019)

2.2 Recent Property Use

Review of historic aerial photography since 1953 indicates that this property has never been developed with structures, however, it appears to have been used for agricultural operations in the 1960's possibly through the 1980s (Historicaerials.com). Chelsea may consider having the soils tested by an environmental consultant, as some pesticides may have been used in the past that are considered to be unsafe for use as surface and near-surface soils by today's standards.

Some grading was done on the parcels starting between 1996 and 2002. Graded pads are visible in the southern portion of the property. In 2003, it appears the site was used for oversized rock storage. Piles of rock appear along the southwestern boundary, as well as an area in the center of the site. Aerial photographs dated March 2008 show the site was regraded and used for rock crushing operations at that time (Google Earth).



Figure 2-3. 1996 Historical Photo of the Site (Source: Historicaerials.com)



Figure 2-4. 2002 Historical Photo of the Site (Source: Historicaerials.com)

2.3 Existing Site Condition

The site is relatively flat, varying in elevation between +1413 feet above mean sea level (msl) in the north portion of the site to +1418 feet msl on the southwestern corner. The southern rectangular portion of the site, where the majority of the proposed construction will take place, is largely clear of vegetation, with sparse coverage of native weeds and some large trees along 13th Street, and along the extension of 12th Street. North of this rectangle, extending to the northern boundary of the site, the area is covered in dense vegetation with several trees, increasing in number and density closer to the ephemeral stream bed on the north.

The Santa Maria Aqueduct is mapped through the site directly under the proposed development. Through a brief conversation with an employee of the County of San Diego Public Utility Department, NOVA learned that, while the department does not refer to this as an aqueduct, there is a 48- or 60-inch transmission line that transects the property in the location where the aqueduct is indicated, but depth of the line is unknown at the time of this report.

Oversized rock from 2003 is still present. It appears to have been pushed along the western edge of the property, and is still present in the central eastern portion as well. This oversized rock appears to be derived of the local tonalite and granodiorite formations, composing the majority of the bedrock in the Ramona area.

Figures 2-5 through 2-7, below, present the existing condition of the site in June 2019.



Figure 2-5. View Looking Northwest from the Terminus of 12th Street.





Figure 2-6. Oversized Material Along Western Boundary Along 13th Street (Looking South).



Figure 2-7. Looking Northeast from Center of Site at Oversized Material Along Central Eastern Portion of Site.

3.0 SUBSURFACE EXPLORATION

3.1 Overview

A subsurface exploration was completed by NOVA on June 6, 2019. The subsurface exploration included five (5) geotechnical borings (referenced as 'B-1' to 'B-5'). Figure 3-1 indicate the location of the geotechnical borings. The geotechnical borings were completed by a specialty subcontractor retained by NOVA. All work was completed under the continuous supervision of a NOVA geologist.




Figure 3-1. Locations of Geotechnical Borings B-1 through B-5

3.1.1 General

The geotechnical borings were advanced by a truck-mounted drilling rig utilizing hollow-stem auger drilling equipment. Locations were determined in the field by the NOVA geologist. Elevations of the ground surface at the borings are estimated.

Table 3-1 provides an abstract of the geotechnical borings. Figure 3-2 (following page) depicts drilling operations on June 6, 2019, and Appendix B presents the boring logs.



Approximate **Total Depth** Elevation at Depth to Depth to Boring Groundwater **Ground Surface Below Ground** Completion Formation Reference Elevation (feet, msl) Surface (feet) (feet, msl) (feet) (feet) +1.385 B-1 +1.416 30.5 30.5 16.5 B-2 +1,418 16.5 +1,401 9.5 not encountered B-3 +1.41815.5 +1.40210.5 not encountered B-4 +1,415 15.5 +1.39913.5 not encountered B-5 +1.41716.5 +1.40010.5 not encountered

Table 3-1. Abstract of the Geotechnical Borings

3.1.2 Logging and Sampling

A NOVA geologist directed sampling and maintained a log of the subsurface materials that were encountered. Both disturbed and relatively undisturbed samples were recovered from the borings, sampling of soils is described below.

- 1. The Modified California sampler ('ring sampler', after ASTM D 3550) was driven using a 140-pound hammer falling for 30 inches with a total penetration of 18 inches, recording blow counts for each 6 inches of penetration.
- 2. The Standard Penetration Test sampler ('SPT', after ASTM D 1586) was driven in the same manner as the ring sampler, recording blow counts in the same fashion. SPT blow counts for the final 12 inches of penetration comprise the SPT 'N' value, an index of soil strength and compressibility.

Upon completion of drilling and logging, borings were backfilled with cuttings. Logs of the borings are provided in Appendix B.



Figure 3-2. Drilling Operations, June 6, 2019



4.1 Geologic Setting

4.1.1 Regional

The project area is located in the Peninsular Range geomorphic province. This geomorphic province encompasses an area that extends approximately 900 miles from the Transverse Ranges and the Los Angeles Basin south to the southern tip of Baja California. The province varies in width from approximately 30 to 100 miles. The area is tectonically and seismically active with four fault zones making up the Pacific Plate/North American Plate Boundary. The coastal areas of the province have undergone several episodes of marine inundation and subsequent marine regression (coastline changes) throughout the last 54 million years. These events have resulted in the deposition of a thick sequence of marine and nonmarine sedimentary rocks on the basement igneous rocks of the Southern California Batholith and metamorphic rocks.

The subject site is located within the central portion of the Peninsular Ranges, generally characterized by formations which are part of the Southern California Batholith. The eastern portion of the batholith, where the site is located is composed of mid- to late Cretaceous formations composed of felsic plutonic rocks, such as tonalite, granodiorite, and monzogranite intruding older metamorphic rocks.

4.1.2 Site Specific

General

The geologic units encountered during the site investigation include undocumented artificial fill (map symbol Afu), Quaternary alluvium (Qal), and Japatul Valley Tonalite bedrock (Kjv-w). Figure 4-1 presents the geologic map of the near-surface the geology of the site area (Hernandez et al, 2007 and Todd et al, 2006).

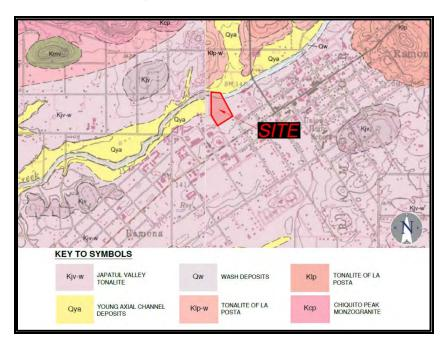


Figure 4-1. Regional Geologic Map

4.2 Site Conditions

4.2.1 Surface

Surface drainage is from south to north on the site with El +1413 feet msl on the north edge of the property to approximately +1418 feet msl in the southeastern portion.

4.2.2 Subsurface

For the purposes of this report, the subsurface may be generalized to occur as the sequence of soil and rock described below. Figures 4-2 through 4-4 (following page) depicts these units.

- 1. Artificial Fill (Qaf). In the location of our borings, fill was encountered at depths ranging from ground surface to between 4.5 and 7 feet below ground surface (bgs). This fill consists of silty to clayer sands and sandy clays of medium dense and firm consistency. The fill contains some gravel and cobbles. This fill is variable in density, potentially compressible, and should be removed.
- 1. Quaternary Alluvium (Qal). Below the fill is a layer of young axial channel deposits (alluvium). The unit was generally found to consist of silty sand, which was loose to medium dense and firm to stiff consistency. The alluvial material ranges in depth across the site. The alluvium was found to be deepest in the northernmost boring and decrease in thickness moving southward. In Boring B-1 (north), the alluvium is 26 feet in thickness, while it is 9 feet in thickness in Boring B-4 (southwest), and 4.5 feet in thickness in Boring B-3 (southeast).
- 2. <u>Japatul Valley Tonalite (Kjv-w)</u>. A large portion of Ramona is underlain by this Cretaceous-aged tonalite bedrock. This unit was encountered in borings B-1, B-3, and B-4. A highly weathered zone, a few feet in thickness, was encountered overlying the relatively unweathered rock.

The depth to the bedrock appears to decrease from north to south across the site. In the five borings advanced for this investigation, the depth to the tonalite ranged from 30.5 feet below ground surface (bgs) in Boring B-1, closest to the drainage on the north side of the property, to 10.5 feet bgs in Boring B-3. In the interest of time, borings B-2 and B-5 were terminated prior to reaching bedrock, but the depth to bedrock is expected to be between the low and high elevations of B-1 and B-3.



Figure 4-2. Undocumented Artificial Fill-Silty to Clayey Sand.



Figure 4-3. Quaternary Alluvium-Silty Sand.





Figure 4-4. Tonalite Bedrock Increasing in Depth and Decreasing in Weathering (from Left to Right).

4.2.3 Groundwater

Groundwater was encountered in borings B-1, B-2, and B-5 between approximately 10 and 17 feet bgs. After water was detected during drilling, groundwater was allowed to stabilize in the boring. Table 1 summarizes measured groundwater levels.

During the site investigation, no surface water was present in the stream on the north side of the property; however, this steam is anticipated to have ephemeral water during rainy periods and is identified by FEMA to be a regulatory floodway (see Section 5.4.1 of this report).

5.0 REVIEW OF GEOLOGIC, SOIL AND SITE HAZARDS

5.1 Overview

This section provides a review of geologic, soil and siting-related hazards common to this region of California, considering each for its potential to affect the subject property.

The primary hazard identified by this review is that the site is at risk for moderate-to-severe ground shaking in response to large-magnitude earthquakes during the lifetime of the proposed development. Due to the coarse-grained, unconsolidated nature of the onsite material, combined with shallow groundwater, liquefaction or seismic phenomena related to liquefaction, could potentially affect the site.

The following subsections describe NOVA's review of geologic, soil and siting-related hazards.

5.2 Geologic Hazards

5.2.1 Strong Ground Motion

The site is located in a seismically active area, as is the majority of southern California. The potential for strong ground motion is considered significant during the design life of the proposed structure.

The tectonic setting includes north and northwest striking fault zones, the most prominent and active of which is the Elsinore fault zone, located approximately 13 miles east of the site. Major known active faults in the region consist generally of *en echelon*, northwest striking, right-lateral, strike-slip faults. These include the San Andreas, and San Jacinto faults located east of the site; and, the Rose Canyon, San Clemente, San Diego Trough, and Agua Blanca-Coronado Bank faults located to the west of the site.

Fault segments within the Elsinore fault zone can generate an earthquake with a moment magnitude (MW) of up to MW = 7.5. The web-based analytical tool provided by the USGS was used to estimate a corresponding risk-based Peak Ground Acceleration (PGA_{M}) of $PGA_{M} \sim 0.41$ g.

Figure 5-1 (following page) maps faulting in the site area.

June 28, 2019

Report of Due Diligence Geotechnical Assessment Ramona Russell Property

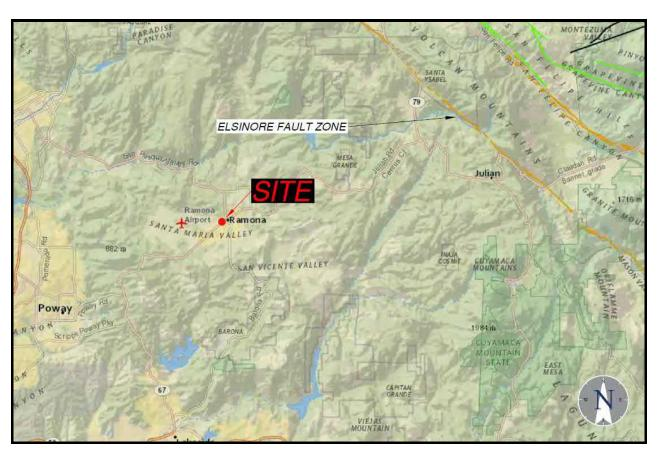


Figure 5-1. Regional Fault Location Map

(source: adapted from the San Diego Association of Geologists. DRAFT Provisional Fault Map for the San Diego/Tijuana Earthquake Scenario, found at http://sandiegogeologists.org/Faults map.html)

5.2.2 Fault Rupture

An Earthquake Fault Zone, formerly known as an Alquist-Priolo Earthquake Fault Zone, are regulatory zones mapped by the State of California around active faults. This site is not located in an Earthquake Fault Zone. The nearest active fault is the Elsinore Fault Zone, located approximately 13 miles northeast.

5.2.3 Landslide

As used herein, 'landslide' describes downslope displacement of a mass of rock, soil, and/or debris by sliding, flowing, or falling. Such mass earth movements are greater than about 10 feet thick and larger than 300 feet across. Landslides typically include cohesive block glides and disrupted slumps that are formed by translation or rotation of the slope materials along one or more slip surfaces.

The causes of classic landslides start with a preexisting condition- characteristically, a plane of weak soil or rock- inherent within the rock or soil mass. Thereafter, movement may be precipitated by earthquakes, wet weather, and changes to the structure or loading conditions on a slope (e.g., by erosion, cutting, filling, release of water from broken pipes, etc.).

In consideration of the level ground at and around the site, NOVA considers the landslide hazard at the site to be 'negligible' for the site and the surrounding area.

5.3 Soil Hazards

5.3.1 Embankment Stability

As used herein, 'embankment stability' is intended to mean the safety of localized natural or man-made embankments against failure. Unlike landslides described above, embankment stability can include smaller scale slope failures such as erosion-related washouts and more subtle, less evident processes such as soil creep.

Embankment stability should be evaluated during a full geotechnical investigation.

5.3.2 Seismic

Liquefaction

'Liquefaction' refers to the loss of soil strength during a seismic event. The phenomenon is observed in areas that include geologically 'younger' soils (i.e., soils of Holocene age), shallow water table (less than about 60 feet depth), and cohesionless (i.e., sandy and silty) soils of looser consistency. The seismic ground motions increase soil water pressures, decreasing grain-to-grain contact among the soil particles, which causes the soils to lose strength.

Resistance of a soil mass to liquefaction increases with increasing density, plasticity (associated with clay-sized particles), geologic age, cementation, and stress history. The underlying alluvial soils are young in geologic age, have a relatively high groundwater condition, are loose to medium dense, and therefore there is potential for liquefaction on the site.

If Chelsea chooses to move forward with this property, NOVA recommends performing a liquefaction analysis in order to quantify the potential settlement that may occur in the event of an earthquake. In NOVA's experience, the potential settlements can be mitigated through the engineering of the foundations by using the correct geotechnical engineering parameters. These measures may include mat foundations, rock columns or deep foundations.

Lateral Spreading

Lateral spreading is a phenomenon in which large blocks of intact, non-liquefied soil move downslope on a liquefied soil layer. Due to the relatively flat surrounding topography, potential for lateral spreading is considered very low.

5.3.3 Expansive Soil

Expansive soils are characterized by their ability to undergo significant volume changes (shrinking or swelling) due to variations in moisture content, the magnitude of which is related to both clay content and plasticity index. These volume changes can be damaging to structures. Nationally, the annual value of real estate damage caused by expansive soils is exceeded only by that caused by insects.

The soils have been characterized by testing to determine Expansion Index ('EI' after ASTM D 4829). Originally developed in Orange County in the 1960s, EI is a basic soil index property, comparable to indices such as the Atterberg limits. EI has been adopted by the 2016 California Building Code ('CBC', Section 1803.5.3) for characterization of expansive soils. Table 5-1 summarizes the qualitative descriptors of expansion potential based upon Expansion Index.

Expansion Index ('EI'), **Expansion Potential. Expansion Classification**, **ASTM D 4829 ASTM D 4829** 2016 CBC 0 to 20 Non-Expansive Very Low 21 to 50 Low 51 to 90 Medium Expansive 91 to 130 High >130 Very high

Table 5-1. Qualitative Descriptors of Expansion Potential Based upon EI

It is assumed that remedial removals would include removal, mixing, moisture conditioning and recompaction of existing fill and alluviual materials, which will support the proposed structure at grade. These materials are anticipated to have Low to Medium expansion potential.

5.3.4 Hydro-Collapsible Soils

Hydro-collapsible soils are common in the arid climates of the western United States in specific depositional environments- principally, in areas of young alluvial fans, debris flow sediments, and loess (wind-blown sediment) deposits. These soils are characterized by low *in situ* density, low moisture contents, and relatively high unwetted strength.

The soil grains of hydro-collapsible soils were initially deposited in a loose state (i.e., high initial 'void ratio') and thereafter lightly bonded by water sensitive binding agents (e.g., clay particles, low-grade cementation, etc.). While relatively strong in a dry state, the introduction of water into these soils causes the binding agents to fail. Destruction of the bonds/binding causes relatively rapid densification and volume loss (collapse) of the soil. This change is manifested at the ground surface as subsidence or settlement. Ground settlements from the wetting can be damaging to structures and civil works. Human activities that can facilitate soil collapse include irrigation, water impoundment, changes to the natural drainage, disposal of wastewater, etc.

The onsite soils and bedrock do not have the characteristics of hydro-collapsible soils, and therefore it is not considered a hazard to development.

5.3.5 Corrosivity

Corrosivity of onsite soils was beyond the scope of NOVA's due diligence investigation, but should be evaluated during the geotechnical investigation to determine potential corrosivity to onsite concrete and buried metal.

5.4 Siting Hazards

5.4.1 Flood

The northern portion of the site is located within a FEMA-designated regulatory floodway, and the southern portion where the proposed construction will be is considered Zone X: 0.2% annual chance of



flood hazard. Mapped by FIRM Panel 06073C1136G, effective on 05/16/2012. This flood hazard may require the building pad to be raised above flood levels and/or other mitigation measures by the County of San Diego.

Figure 5-2 reproduces flood mapping by FEMA of the site area.

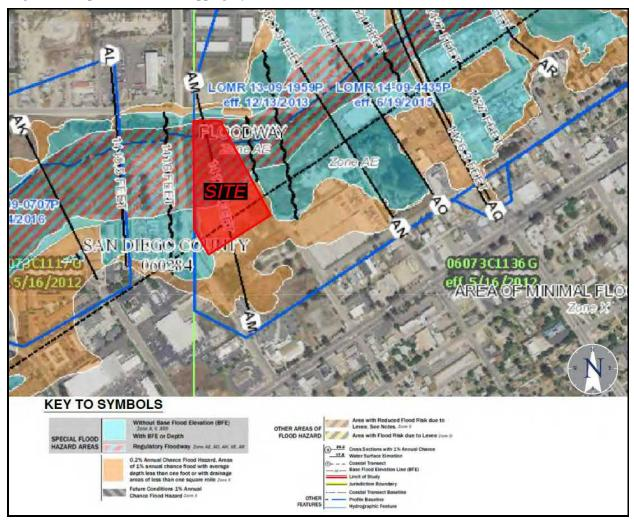


Figure 5-2. Flood Hazard Mapping of the Site Area

(source: adapted from FIRM Panel 06073C1136G, effective 5/16/2012)

5.4.1 Tsunami

Tsunami is a term that describes a series of fast-moving, long period ocean waves caused by earthquakes or volcanic eruptions. The altitude and distance of the site from the ocean preclude this threat.



5.4.2 Seiche

Seiches are standing waves that develop in an enclosed or partially enclosed body of water such as lakes or reservoirs. Harbors or inlets can also develop seiches. Most commonly caused by strong winds and rapid atmospheric pressure changes, seiches can be effected by seismic events and tsunamis.

The site is not located near a body of water that could generate a seiche.

6.0 SUMMARY AND RECOMMENDATIONS

6.1 Summary

It is NOVA's judgment that, from a geotechnical standpoint, the site is suitable for its intended use. This judgment is based upon the results and observations of the limited field investigation, as well as review of geologic and geotechnical hazards that commonly affect construction in San Diego County. There are factors that may affect the design and economics of the project that should be considered prior to creation of the project proforma. Below is a summary of findings from the due diligence investigation.

- 1. Existing Water Line. Several local maps and the exhibit prepared by Hedenkamp Architecture & Planning indicate the Santa Maria Aqueduct transects the site, and is shown below the proposed construction. The building locations will likely have to be relocated away from the transmission line. Care should be taken to make sure buildings are set back, such that the transmission line is outside of the zone of influence of any future foundations.
- 2. <u>Aggrecultural Site.</u> The site appears to have been used for agricultural purposes in the past, and therefore, Chelsea may consider having soils evaluated by an environmental engineer for suitability for use as surface and near-surface soils.
- 3. Oversized Material. There are large boulders onsite, that are too large to be buried in fill without breaking. This material will likely have to be hauled off, or used as landscaping rock.
- 4. <u>No-Fault Rupture</u>. The potential for damage to the site by geologic hazards such as fault surface rupture is low to nonexistent.
- 5. Strong Ground Motion, Liquefaction, and Seismic Settlement. The primary geologic hazard is the prospect that the site may be affected by ground shaking from active regional faults. NOVA recommends that a liquefaction and seismic settlement analysis be performed to evaluate the degree of potential settlements at the site in the event of a large earthquake.
- 6. <u>Inundation</u>. Review of mapping published by FEMA indicates there is a risk of inundation by flooding. This will likely require mitigation measures such as raising the site grade.
- 7. <u>Unfavorable Subsurface Materials</u>. Based on our subsurface explorations, the site appears to be underlain by about 4 to 7 feet of man-made fill. Below this level, the site is underlain by loose to medium dense Quaternary alluvium. The risk associated with settlement from the existing fills and underlying alluvial deposits will have to be mitigated by: (i) Remedial grading on the order of 5 to 7 feet below the existing surface in the locations of the structures, and 2 feet below existing surface in areas of pavement and flatwork. (ii) Densification of loose soils by means of rock columns or similar densification methods. (iii) Support of settlement-sensitive structures and improvements on deep foundations.
- 8. <u>High Groundwater</u>. Based on observations during the field investigation, groundwater occurs at depths on the order of 10 feet below ground surface. While groundwater depth should not be considered a constraint during remedial grading, it could potentially be encountered in utility trenches if utilities are around 10 feet in depth.

6.2 Recommendations

6.2.1 Additional Geotechnical Inquiry

If the property is to be purchased and developed, more detailed design basis geotechnical analysis will be required at the time of design. Seismic considerations, as well as design-specific recommendations for structures and pavements will be provided within that report. Design infiltration testing can also be performed by NOVA, providing infiltration rates of the underlying soils for the use of designing onsite storm water best management practices (BMPs).

7.0 REFERENCES

USGS, Earthquake Hazards Program, *Seismic Design Maps & Tools*, accessed 11 October 2018 at http://earthquake.usgs.gov/hazards/designmaps/

Bryant, W.A., (compiler), 2005, Digital Database of Quaternary and Younger Faults from the Fault Activity Map of California, Version 2.0 California Geological Survey, found at http://www.conservation.ca.gov/cgs/information/publications/Pages/QuaternaryFaults ver2.aspx.

California Department of Water Resources, Water Data Library: found at http://www.water.ca.gov/waterdatalibrary/

California Geological Survey, 2018, Earthquake Fault Zones, A guide for Government Agencies, Property owners/Developers, and Geoscience Practitioners for Assessing Fault Rupture Hazards in California, Special Publication 42, Revised 2018.

Google Earth, Map showing location of Ramona Russell Property, earth.google.com/web/.

Hedencamp Architecture & Planning, 2019, Ramona Senior Center with Low Income Senior Housing dated March 28, 2019

Hernandez, J.L., Todd, V.R., Busch L.L., and Tan S.S., 2007, Geologic Map of the San Pasqual 7.5 Quadrangle, San Diego County, California, California Geological Survey, scale 1:24,000

Historic Aerials Website: www.historicaerials.com/viewer, accessed June, 2019.

Jennings, C. W. and Bryant, W. A., 2010, *Fault Activity Map of California*, California Geological Survey, Geologic Data Map No. 6.

Norris, R. M. and Webb, R. W., 1990, Geology of California, Second Edition: John Wiley & Sons, Inc.

San Diego Association of Geologists, 1991, Geotechnical Engineering Case Histories in San Diego County, John H. Hoobs, ed.

San Diego Association of Geologists, 2018, *DRAFT Provisional Fault Map for San Diego/Tijuana Earthquake Scenario*, found at http://sandiegogeologists.org/Faults_map.html.

Todd, V.R., Busch L.L., Foster, B.D., Hernandez, J.L., and Tan S.S., 2006, Geologic Map of the Ramona 7.5 Quadrangle, San Diego County, California, California Geological Survey, scale 1:24,000.

United States Federal Emergency Management Agency (FEMA), 2012, *Flood Insurance Rate Map (FIRM)*, Panel 0673C1136G, effective 5/16/2012.

United States Geological Survey and California Geological Survey, 2011, *Quaternary Fault and Fold database for the United States*, http://earthquake.usgs.gov/regional/qfaults/.

PLATES





NOVA
4373 VIEWRIDGE AVENUE, SUITE B
SAN DIEGO, CALIFORNIA

858-292-7575 858-292-7570 (FAX)

WWW.USA-NOVA.COM

RAMONA RUSSELL 13TH STREET

CALIFORNIA

RAMONA,

PROJECT NO: DATE: DRAWN BY: REVIEWED BY:

2019130 JUNE 2019 DTW DM

SUBSURFACE INVESTIGATION MAP



0 120' 240' PLATE 1

Qaf

Kjv

V GRANITIC ROCK



SITE LIMITS

Qal

ALLUVIUM

8

LOCATION OF GEOTECHNICAL BORING

APPENDIX A USE OF THE GEOTECHNICAL REPORT



Important Information About Your

Geotechnical Engineering Report

Subsurface problems are a principal cause of construction delays, cost overruns, claims, and disputes.

The following information is provided to help you manage your risks.

Geotechnical Services Are Performed for Specific Purposes, Persons, and Projects

Geotechnical engineers structure their services to meet the specific needs of their clients. A geotechnical engineering study conducted for a civil engineer may not fulfill the needs of a construction contractor or even another civil engineer. Because each geotechnical engineering study is unique, each geotechnical engineering report is unique, prepared *solely* for the client. No one except you should rely on your geotechnical engineering report without first conferring with the geotechnical engineer who prepared it. *And no one — not even you —* should apply the report for any purpose or project except the one originally contemplated.

Read the Full Report

Serious problems have occurred because those relying on a geotechnical engineering report did not read it all. Do not rely on an executive summary. Do not read selected elements only.

A Geotechnical Engineering Report Is Based on A Unique Set of Project-Specific Factors

Geotechnical engineers consider a number of unique, project-specific factors when establishing the scope of a study. Typical factors include: the client's goals, objectives, and risk management preferences; the general nature of the structure involved, its size, and configuration; the location of the structure on the site; and other planned or existing site improvements, such as access roads, parking lots, and underground utilities. Unless the geotechnical engineer who conducted the study specifically indicates otherwise, do not rely on a geotechnical engineering report that was:

- not prepared for you,
- not prepared for your project,
- · not prepared for the specific site explored, or
- completed before important project changes were made.

Typical changes that can erode the reliability of an existing geotechnical engineering report include those that affect:

 the function of the proposed structure, as when it's changed from a parking garage to an office building, or from a light industrial plant to a refrigerated warehouse,

- elevation, configuration, location, orientation, or weight of the proposed structure,
- · composition of the design team, or
- project ownership.

As a general rule, *always* inform your geotechnical engineer of project changes—even minor ones—and request an assessment of their impact. *Geotechnical engineers cannot accept responsibility or liability for problems that occur because their reports do not consider developments of which they were not informed.*

Subsurface Conditions Can Change

A geotechnical engineering report is based on conditions that existed at the time the study was performed. *Do not rely on a geotechnical engineering report* whose adequacy may have been affected by: the passage of time; by man-made events, such as construction on or adjacent to the site; or by natural events, such as floods, earthquakes, or groundwater fluctuations. *Always* contact the geotechnical engineer before applying the report to determine if it is still reliable. A minor amount of additional testing or analysis could prevent major problems.

Most Geotechnical Findings Are Professional Opinions

Site exploration identifies subsurface conditions only at those points where subsurface tests are conducted or samples are taken. Geotechnical engineers review field and laboratory data and then apply their professional judgment to render an opinion about subsurface conditions throughout the site. Actual subsurface conditions may differ—sometimes significantly—from those indicated in your report. Retaining the geotechnical engineer who developed your report to provide construction observation is the most effective method of managing the risks associated with unanticipated conditions.

A Report's Recommendations Are Not Final

Do not overrely on the construction recommendations included in your report. *Those recommendations are not final*, because geotechnical engineers develop them principally from judgment and opinion. Geotechnical engineers can finalize their recommendations only by observing actual

subsurface conditions revealed during construction. *The geotechnical engineer who developed your report cannot assume responsibility or liability for the report's recommendations if that engineer does not perform construction observation.*

A Geotechnical Engineering Report Is Subject to Misinterpretation

Other design team members' misinterpretation of geotechnical engineering reports has resulted in costly problems. Lower that risk by having your geotechnical engineer confer with appropriate members of the design team after submitting the report. Also retain your geotechnical engineer to review pertinent elements of the design team's plans and specifications. Contractors can also misinterpret a geotechnical engineering report. Reduce that risk by having your geotechnical engineer participate in prebid and preconstruction conferences, and by providing construction observation.

Do Not Redraw the Engineer's Logs

Geotechnical engineers prepare final boring and testing logs based upon their interpretation of field logs and laboratory data. To prevent errors or omissions, the logs included in a geotechnical engineering report should *never* be redrawn for inclusion in architectural or other design drawings. Only photographic or electronic reproduction is acceptable, *but recognize that separating logs from the report can elevate risk*.

Give Contractors a Complete Report and Guidance

Some owners and design professionals mistakenly believe they can make contractors liable for unanticipated subsurface conditions by limiting what they provide for bid preparation. To help prevent costly problems, give contractors the complete geotechnical engineering report, *but* preface it with a clearly written letter of transmittal. In that letter, advise contractors that the report was not prepared for purposes of bid development and that the report's accuracy is limited; encourage them to confer with the geotechnical engineer who prepared the report (a modest fee may be required) and/or to conduct additional study to obtain the specific types of information they need or prefer. A prebid conference can also be valuable. *Be sure contractors have sufficient time* to perform additional study. Only then might you be in a position to give contractors the best information available to you, while requiring them to at least share some of the financial responsibilities stemming from unanticipated conditions.

Read Responsibility Provisions Closely

Some clients, design professionals, and contractors do not recognize that geotechnical engineering is far less exact than other engineering disciplines. This lack of understanding has created unrealistic expectations that

have led to disappointments, claims, and disputes. To help reduce the risk of such outcomes, geotechnical engineers commonly include a variety of explanatory provisions in their reports. Sometimes labeled "limitations" many of these provisions indicate where geotechnical engineers' responsibilities begin and end, to help others recognize their own responsibilities and risks. *Read these provisions closely.* Ask questions. Your geotechnical engineer should respond fully and frankly.

Geoenvironmental Concerns Are Not Covered

The equipment, techniques, and personnel used to perform a *geoenvironmental* study differ significantly from those used to perform a *geotechnical* study. For that reason, a geotechnical engineering report does not usually relate any geoenvironmental findings, conclusions, or recommendations; e.g., about the likelihood of encountering underground storage tanks or regulated contaminants. *Unanticipated environmental problems have led to numerous project failures*. If you have not yet obtained your own geoenvironmental information, ask your geotechnical consultant for risk management guidance. *Do not rely on an environmental report prepared for someone else*.

Obtain Professional Assistance To Deal with Mold

Diverse strategies can be applied during building design, construction, operation, and maintenance to prevent significant amounts of mold from growing on indoor surfaces. To be effective, all such strategies should be devised for the express purpose of mold prevention, integrated into a comprehensive plan, and executed with diligent oversight by a professional mold prevention consultant. Because just a small amount of water or moisture can lead to the development of severe mold infestations, a number of mold prevention strategies focus on keeping building surfaces dry. While groundwater, water infiltration, and similar issues may have been addressed as part of the geotechnical engineering study whose findings are conveyed in this report, the geotechnical engineer in charge of this project is not a mold prevention consultant; none of the services performed in connection with the geotechnical engineer's study were designed or conducted for the purpose of mold prevention. Proper implementation of the recommendations conveyed in this report will not of itself be sufficient to prevent mold from growing in or on the structure involved.

Rely, on Your ASFE-Member Geotechncial Engineer for Additional Assistance

Membership in ASFE/The Best People on Earth exposes geotechnical engineers to a wide array of risk management techniques that can be of genuine benefit for everyone involved with a construction project. Confer with you ASFE-member geotechnical engineer for more information.



8811 Colesville Road/Suite G106, Silver Spring, MD 20910 Telephone: 301/565-2733 Facsimile: 301/589-2017 e-mail: info@asfe.org www.asfe.org

Copyright 2004 by ASFE, Inc. Duplication, reproduction, or copying of this document, in whole or in part, by any means whatsoever, is strictly prohibited, except with ASFE's specific written permission. Excerpting, quoting, or otherwise extracting wording from this document is permitted only with the express written permission of ASFE, and only for purposes of scholarly research or book review. Only members of ASFE may use this document as a complement to or as an element of a geotechnical engineering report. Any other firm, individual, or other entity that so uses this document without being an ASFE member could be committing negligent or intentional (fraudulent) misrepresentation.



APPENDIX B LOGS OF BORINGS



BORING LOG B-1 LAB TEST ABBREVIATIONS DATE EXCAVATED: JUNE 14, 2019 **EQUIPMENT:** CME 95 CORROSIVITY MAXIMUM DENSITY DIRECT SHEAR ΕI EXPANSION INDEX **EXCAVATION DESCRIPTION: 8-INCH DIAMETER AUGER BORING** GPS COORD.: N/A ΑL ATTERBERG LIMITS SA SIEVE ANALYSIS RV RESISTANCE VALUE **GROUNDWATER DEPTH:** 16.5 FT **ELEVATION:** ± 1,416 FT MSL CONSOLIDATION SAND EQUIVALENT SAMPLE BLOWS PER 12-INCHES -ABORATORY SOIL CLASS. (USCS) **SOIL DESCRIPTION** GRAPHIC LOG **BULK SAMPI** DEPTH (FT) SUMMARY OF SUBSURFACE CONDITIONS CAL/SPT (USCS: COLOR, MOISTURE, DENSITY, GRAIN SIZE, OTHER) **REMARKS** SM-ML FILL (Qaf): SILTY SAND-SANDY SILT; LIGHT BROWN, DRY, MEDIUM DENSE-VERY 30 STIFF, FINE TO COARSE GRAINED, SCATTERED GRAVEL, TRACE COBBLE ≤ 4", SCATTERED CONCRETE DEBRIS SC CLAYEY SAND; BROWN, DAMP, LOOSE, FINE TO MEDIUM GRAINED, SCATTERED SΔ **GRAVEL** ALLUVIUM (Qal): SILTY SAND WITH CLAY; DARK BROWN, DAMP, MEDIUM DENSE, FINE SM TO MEDIUM GRAINED, MICACEOUS SA 17# SCATTERED GRAVEL INCREASE SILT CONTENT, LESS CLAY, TRACE TO NO GRAVEL, VERY FINE GRAINED SAND 15 BROWN, DAMP TO MOIST SA 8 MOIST TO WET 8 POORLY-GRADED; GRAY BROWN, SATURATED, LOOSE, FINE TO COARSE GRAINED SP SA 8 FINE TO MEDIUM GRAINED MEDIUM DENSE 11 **KEY TO SYMBOLS RAMONA RUSSELL** \mathbf{Y}/\mathbf{Y} GROUNDWATER / STABILIZED **ERRONEOUS BLOW COUNT** 13TH STREET RAMONA, CALIFORNIA \boxtimes **BULK SAMPLE** NO SAMPLE RECOVERY \square SPT SAMPLE (ASTM D1586) GEOLOGIC CONTACT LOGGED BY: DEM DATE: JUN 2019 CAL. MOD. SAMPLE (ASTM D3550) ВМН PROJECT NO.: 2019130 **APPENDIX B.1** SOIL TYPE CHANGE REVIEWED BY:

(CONTINUED) BORING LOG B-1 LAB TEST ABBREVIATIONS DATE EXCAVATED: JUNE 14, 2019 **EQUIPMENT:** CME 95 CORROSIVITY MAXIMUM DENSITY DIRECT SHEAR EXPANSION INDEX **EXCAVATION DESCRIPTION: 8-INCH DIAMETER AUGER BORING** GPS COORD.: AL SA ATTERBERG LIMITS SIEVE ANALYSIS RV RESISTANCE VALUE **GROUNDWATER DEPTH:** 16.5 FT **ELEVATION:** ± 1,416 FT MSL CONSOLIDATION SAND EQUIVALENT CAL/SPT SAMPLE BLOWS PER 12-INCHES LABORATORY SOIL CLASS. (USCS) **SOIL DESCRIPTION** GRAPHIC LOG **BULK SAMPL** DEPTH (FT) SUMMARY OF SUBSURFACE CONDITIONS (USCS; COLOR, MOISTURE, DENSITY, GRAIN SIZE, OTHER) **REMARKS** 50/1 ALLUVIUM (Qal): (CONTINUED) POORLY-GRADED; GRAY BROWN, SATURATED, MEDIUM DENSE, FINE TO MEDIUM GRAINED BORING TERMINATED AT 30.5 FT ON VERY DENSE GRANITIC ROCK (Kgr). GROUNDWATER ENCOUNTERED AT 20 FT. GROUNDWATER STABILIZED AT 16.5 FT. NO CAVING. 35 **KEY TO SYMBOLS RAMONA RUSSELL** \mathbf{Y}/\mathbf{Y} GROUNDWATER / STABILIZED **ERRONEOUS BLOW COUNT** 13TH STREET RAMONA, CALIFORNIA \boxtimes **BULK SAMPLE** NO SAMPLE RECOVERY SPT SAMPLE (ASTM D1586) GEOLOGIC CONTACT LOGGED BY: DEM DATE: JUN 2019 CAL. MOD. SAMPLE (ASTM D3550) **APPENDIX B.2** PROJECT NO.: 2019130 SOIL TYPE CHANGE REVIEWED BY: **BMH**

BORING LOG B-2 LAB TEST ABBREVIATIONS DATE EXCAVATED: JUNE 14, 2019 **EQUIPMENT:** CME 95 CORROSIVITY MAXIMUM DENSITY DIRECT SHEAR ΕI EXPANSION INDEX **EXCAVATION DESCRIPTION: 8-INCH DIAMETER AUGER BORING** GPS COORD.: N/A AL SA ATTERBERG LIMITS SIEVE ANALYSIS RV RESISTANCE VALUE **GROUNDWATER DEPTH:** 9.5 FT **ELEVATION:** ± 1,418 FT MSL CONSOLIDATION SAND EQUIVALENT CAL/SPT SAMPLE BLOWS PER 12-INCHES -ABORATORY SOIL CLASS. (USCS) **SOIL DESCRIPTION** GRAPHIC LOG **BULK SAMPL** DEPTH (FT) SUMMARY OF SUBSURFACE CONDITIONS (USCS: COLOR, MOISTURE, DENSITY, GRAIN SIZE, OTHER) **REMARKS** FILL (Qaf): CLAYEY SAND; LIGHT BROWN, DRY, LOOSE, FINE TO MEDIUM GRAINED. 8 SCATTERED GRAVEL, TRACE COBBLE≤5", TRACE CONCRETE DEBRIS 30 MOTTLED DARK BROWN 8 ALLUVIUM (Qal): SILTY SAND-SANDY SILT; DARK BROWN, DAMP TO MOIST, MEDIUM SM-ML DENSE-FIRM, FINE TO MEDIUM GRAINED 10 *# WET, LOOSE-FIRM SC CLAYEY SAND; BROWN, WET, VERY LOOSE, FINE GRAINED SA 2 BORING TERMINATED AT 16.5 FT. GROUNDWATER ENCOUNTERED AT 12 FT. GROUNDWATER STABILIZED AT 9.5 FT. NO CAVING. **KEY TO SYMBOLS RAMONA RUSSELL** \mathbf{Y}/\mathbf{Y} GROUNDWATER / STABILIZED **ERRONEOUS BLOW COUNT** 13TH STREET RAMONA, CALIFORNIA \boxtimes **BULK SAMPLE** NO SAMPLE RECOVERY \square SPT SAMPLE (ASTM D1586) GEOLOGIC CONTACT LOGGED BY: DEM DATE: JUN 2019 CAL. MOD. SAMPLE (ASTM D3550) BMH PROJECT NO.: 2019130 **APPENDIX B.3** SOIL TYPE CHANGE REVIEWED BY:

									ВО	RII	٧G	LC)G E	3-	3																
DATE EXCAVATED: JUNE 14, 2019 EQUIPMENT: CME 95										CR CORROS																					
EXCAVATION DESCRIPTION: 8-INCH D							JGER B	BORING		GPS COO		N/A					_	MD DS EI AL SA RV		MAXIMU DIR EXPAN ATTERB	IM DENS ECT SHI SION INI ERG LIN E ANALY	EAR DEX MITS YSIS									
GROU	NDV	VAT	ER [DEPTH:	GR	ROUNDW	ATER NOT	ENCO	UNTERED	<u> </u>	ELEVATION	ON:	± 1,418	FT MS	SL			$-\mid$	CN SE			SOLIDAT	ION								
ОЕРТН (FT)	GRAPHIC LOG	BULK SAMPLE	CAL/SPT SAMPLE	SOIL CLASS. (USCS)	BLOWS PER 12-INCHES		SOIL DESCRIPTION SUMMARY OF SUBSURFACE CONDITIONS (USCS; COLOR, MOISTURE, DENSITY, GRAIN SIZE, OTHER)										SOIL DESCRIPTION SUMMARY OF SUBSURFACE CONDITIONS (USCS; COLOR, MOISTURE, DENSITY, GRAIN SIZE, OTHER)									LABORATORY					
0 5			<i>Z</i>	SC	18 50/1" *#	MEDIU DEBRI	JM GRAII	NED, S	SCATTER							SE, FINE T CONCRE															
_ _ 10 — _			Z	ML	30	AND C	/IUM (Qa COBBLES RAVEL OI	,		T; DARK	(BROWN	I, DAM	1P, FIRM	TO ST	TIFF, S	SOME GRA	VEL														
15	\ \ <u>\</u>	X	_	SM	50/4"		RANITIC ROCK (Kgr): SILTY SAND; LIGHT ORANGE BROWN, DAMP, MEDIUM DENSE D DENSE, FINE TO COARSE GRAINED																								
20 —							RING TERMINATED AT 15.5 FT. NO GROUNDWATER ENCOUNTERED. NO CAVING.																								
					KE	Y TO	SYMB	OLS						RAI	MONA	RUSSELL															
	Z	GF	OUN		R / STABIL BULK SAN		# *	EF	RRONEOL NO SAM	JS BLOW MPLE REC						STREET CALIFORNI	IA														
		,	SPT S		(ASTM D					LOGIC CO		LOG	GED BY:		DEM	DATE:	J	UN 2	019	N	107	VΑ									
CAL. MOD. SAMPLE (ASTM D3550) — — SOIL TYPE CHANGE REVIEWED BY: BMH PROJECT NO									T NO.:	2019	130	A	PPEND	IX B.4																	

BORING LOG B-4 LAB TEST ABBREVIATIONS DATE EXCAVATED: JUNE 14, 2019 **EQUIPMENT:** CME 95 CORROSIVITY MAXIMUM DENSITY DIRECT SHEAR ΕI EXPANSION INDEX **EXCAVATION DESCRIPTION: 8-INCH DIAMETER AUGER BORING** GPS COORD.: N/A ΑL ATTERBERG LIMITS SA SIEVE ANALYSIS RV RESISTANCE VALUE **GROUNDWATER DEPTH:** GROUNDWATER NOT ENCOUNTERED **ELEVATION:** ± 1,415 FT MSL CONSOLIDATION SAND EQUIVALENT SAMPLE BLOWS PER 12-INCHES -ABORATORY SOIL CLASS. (USCS) **SOIL DESCRIPTION** GRAPHIC LOG **BULK SAMPL** DEPTH (FT) SUMMARY OF SUBSURFACE CONDITIONS CAL/SPT (USCS: COLOR, MOISTURE, DENSITY, GRAIN SIZE, OTHER) **REMARKS** SC-CL FILL (Qaf): CLAYEY SAND-SANDY CLAY: DARK BROWN MOTTLED GRAY, DRY, MEDIUM DENSE-FIRM TO STIFF, FINE TO MEDIUM GRAINED, SCATTERED GRAVEL, SCATTERED COBBLE≤5" DAMP 29 ALLUVIUM (Qal): SILTY SAND WITH CLAY; DARK BROWN, DAMP TO MOIST, VERY SM DENSE, FINE GRAINED 54 CL. SĀ SANDY CLAY: GRAY BROWN MOTTLED BROWN, DAMP TO MOIST, STIFF CLAYEY SAND; BROWN, DAMP TO MOIST, MEDIUM DENSE, FINE TO MEDIUM GRAINED SC 19 SA GRANITIC ROCK (Kgr): SILTY SAND; ORANGE BROWN, DAMP, VERY DENSE, FINE TO SM COARSE GRAINED 50/6" BORING TERMINATED AT 15.5 FT. NO GROUNDWATER ENCOUNTERED. NO CAVING. **KEY TO SYMBOLS RAMONA RUSSELL** \mathbf{Y}/\mathbf{Y} GROUNDWATER / STABILIZED **ERRONEOUS BLOW COUNT** 13TH STREET RAMONA, CALIFORNIA \boxtimes **BULK SAMPLE** NO SAMPLE RECOVERY \square SPT SAMPLE (ASTM D1586) GEOLOGIC CONTACT LOGGED BY: DEM DATE: JUN 2019 CAL. MOD. SAMPLE (ASTM D3550) **APPENDIX B.5** PROJECT NO.: 2019130 SOIL TYPE CHANGE REVIEWED BY: **BMH**

						BORING	LOG B	-5			
DATE E	XCA\	/ATE	D:	JUN	E 14, 2019	EQUIPME	ENT: CME 95				LAB TEST ABBREVIATIONS CR CORROSIVITY
EXCAV	ATIOI	N DE:	SCRIPTI	ON: 8-IN	ICH DIAMETER AUGER (BORING GPS COC	PRD.: N/A			_	MD MAXIMUM DENSITY DS DIRECT SHEAR EI EXPANSION INDEX AL ATTERBERG LIMITS SA SIEVE ANALYSIS RV RESISTANCE VAI UF
GROUN	IDWA [*]	TER	DEPTH:	10.5	FT	ELEVATI	ON: ± 1,417 FT	MSL		$- \downarrow$	RV RESISTANCE VALUE CN CONSOLIDATION SE SAND EQUIVALENT
DEPTH (FT)	BULK SAMPLE	CAL/SPT SAMPLE	SOIL CLASS. (USCS)	BLOWS PER 12-INCHES	(USC	SOIL DES SUMMARY OF SUBSI S; COLOR, MOISTURE, L	URFACE CONDITIO		ER)	LABORATORY	REMARKS
0	X		SM	20		AND WITH GRAVEL; LIGH ARSE GRAINED, SUBAN		MEDIUM I	DENSE TO		
5 —				27							
		Z	SM-ML	8		.TY SAND-SANDY SILT; L TO MEDIUM GRAINED, N		MP, MED	IUM		
10		Z		12							
15 — ** —	_	7	 sc	13	CLAYEY SAND; MED DENSE, FINE GRAIN	I	 LED DARK RED BF	 ROWN, M	OIST, MEDIUM	SA	
20 — 25 — 30						ED AT 16.5 FT. GROUNDI ABILIZED AT 10.5 FT. NC		ERED AT	- 12 FT.		
				KE	Y TO SYMBOLS		R	RAMONA	RUSSELL		
	G	ROUN		R / STABILI BULK SAM		RRONEOUS BLOW COUNT NO SAMPLE RECOVERY		13TH S			
		SPT		(ASTM D1		GEOLOGIC CONTACT	LOGGED BY:	DEM	DATE:	JUN 20	NOVA
	CAL.	MOD.	SAMPLE	(ASTM D3	550)	SOIL TYPE CHANGE	REVIEWED BY:	ВМН	PROJECT NO.		



APPENDIX C LABORATORY ANALYTICAL RESULTS



Laboratory tests were performed in accordance with the generally accepted American Society for Testing and Materials (ASTM) test methods or suggested procedures. Brief descriptions of the tests performed are presented below:

- CLASSIFICATION: Field classifications were verified in the laboratory by visual examination. The final soil classifications are in accordance with the Unified Soils Classification System and are presented on the exploration logs in Appendix B.
- GRADATION ANALYSIS (ASTM C 136 and/or ASTM D422): Tests were performed on selected representative soil samples in general accordance with ASTM D422. The grain size distributions of selected samples were determined in accordance with ASTM C 136 and/or ASTM D422. The results of the tests are summarized on Appendix C.3 through Appendix C.10.



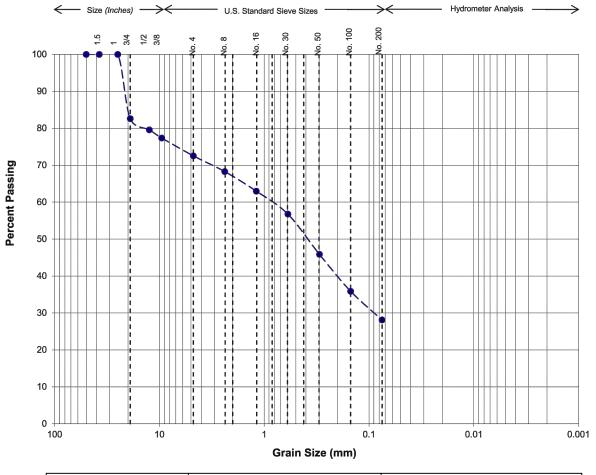
4373 VIEWRIDGE AVENUE, SUITE B SAN DIEGO, CALIFORNIA

PHONE: 858-292-7575 FAX: 858-292-7570

LAB TEST SUMMARY

RAMONA RUSSELL 13TH STREET

RAMONA, CALIFORNIA



Grav	⁄el		Sand		Silt or Clay
Coarse	Fine	Coarse	Medium	Fine	

Depth (ft): 1.5'

USCS Soil Type: SC

Passing No. 200 (%): 28



4373 VIEWRIDGE AVENUE, SUITE B

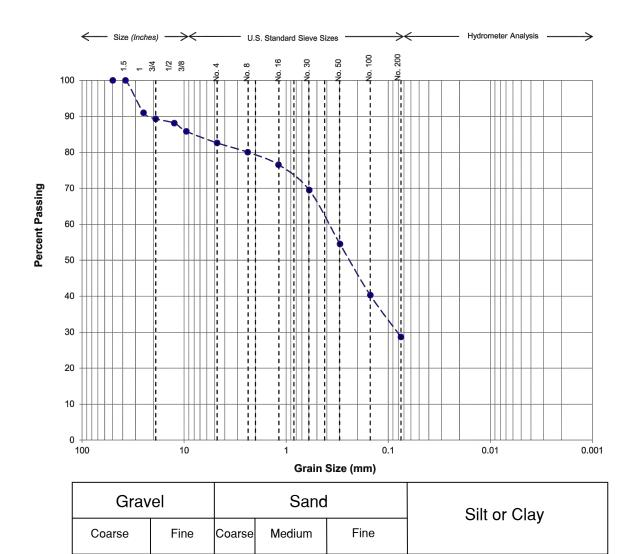
SAN DIEGO, CALIFORNIA PHONE: 858-292-7575 FAX: 858-292-7570

GRADATION ANALYSIS TEST RESULTS

RAMONA RUSSELL

13TH STREET

RAMONA, CALIFORNIA



Depth (ft): 5.0'

USCS Soil Type: SM

Passing No. 200 (%): 29



4373 VIEWRIDGE AVENUE, SUITE B SAN DIEGO, CALIFORNIA

PHONE: 858-292-7575 FAX: 858-292-7570

GRADATION ANALYSIS TEST RESULTS

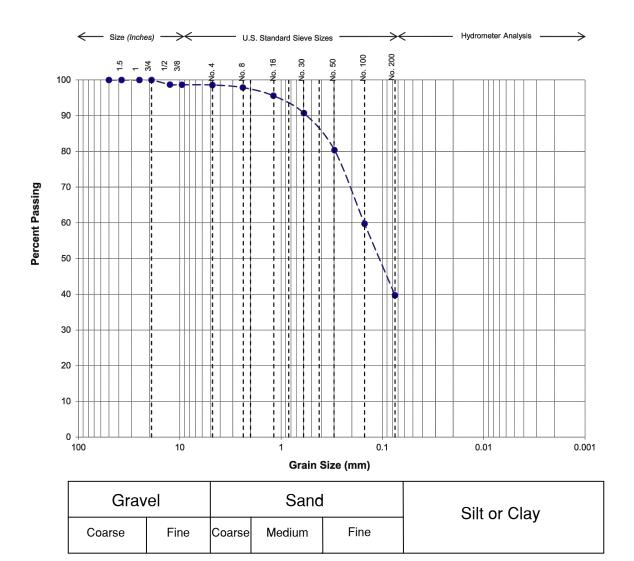
RAMONA RUSSELL

13TH STREET

RAMONA, CALIFORNIA

APPENDIX: C.4

BY: HP DATE:JUNE 2019 PROJECT: 2019130



Depth (ft): 10.0'

USCS Soil Type: SM

Passing No. 200 (%): 40



4373 VIEWRIDGE AVENUE, SUITE B SAN DIEGO, CALIFORNIA

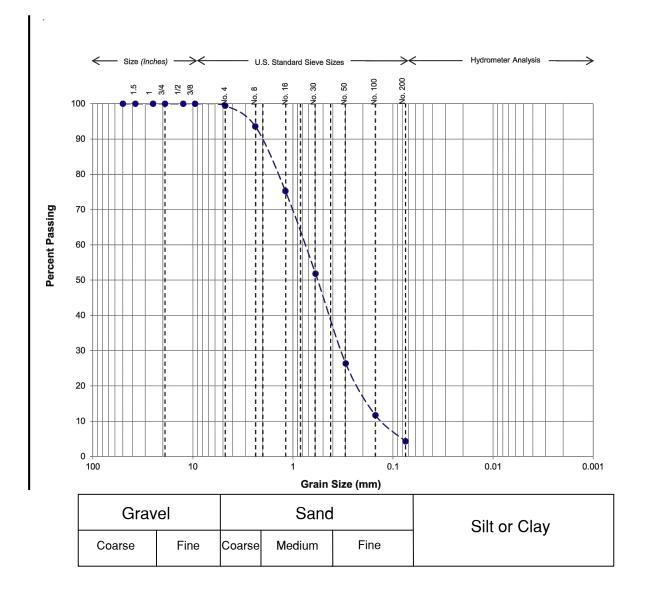
PHONE: 858-292-7575 FAX: 858-292-7570

GRADATION ANALYSIS TEST RESULTS

RAMONA RUSSELL

13TH STREET

RAMONA, CALIFORNIA



Depth (ft): 20.0'

USCS Soil Type: SP

Passing No. 200 (%): 4



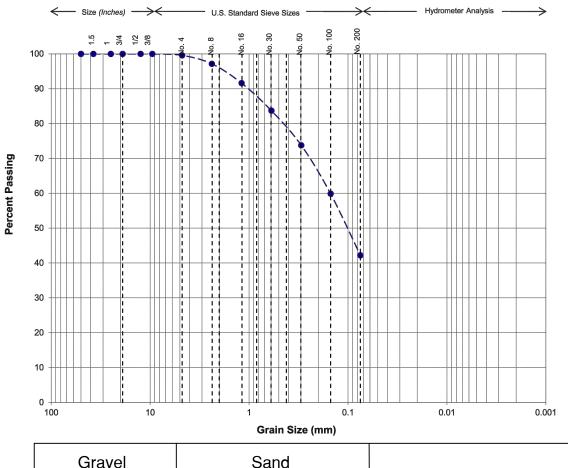
4373 VIEWRIDGE AVENUE, SUITE B SAN DIEGO, CALIFORNIA PHONE: 858-292-7575 FAX: 858-292-7570

GRADATION ANALYSIS TEST RESULTS

RAMONA RUSSELL

13TH STREET

RAMONA, CALIFORNIA



Grav	Gravel Sand				Silt or Clay
Coarse	Fine	Coarse	Medium	Fine	Sin or stay

> Depth (ft): 15.0'

USCS Soil Type: SC

Passing No. 200 (%): 42



4373 VIEWRIDGE AVENUE, SUITE B SAN DIEGO, CALIFORNIA

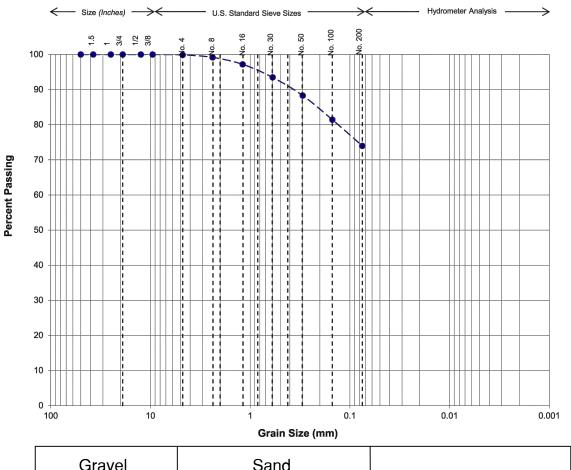
PHONE: 858-292-7575 FAX: 858-292-7570

GRADATION ANALYSIS TEST RESULTS

RAMONA RUSSELL

13TH STREET RAMONA, CALIFORNIA

DATE:JUNE 2019 PROJECT: 2019130 BY: HP APPENDIX: C.7



Grav	Gravel Sand			l	Silt or Clay
Coarse	Fine	Coarse	Medium	Fine	

Depth (ft): 7.5'

USCS Soil Type: CL

Passing No. 200 (%): 74



4373 VIEWRIDGE AVENUE, SUITE B SAN DIEGO, CALIFORNIA

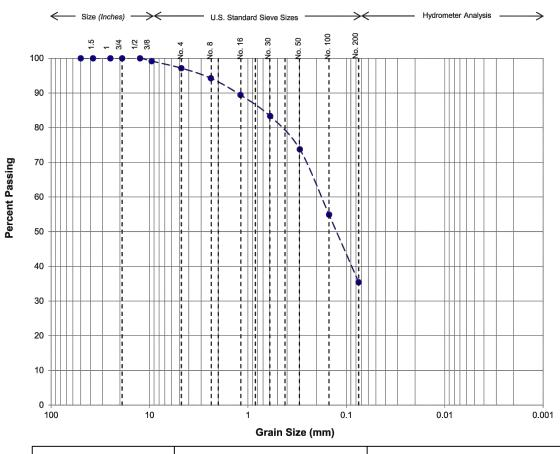
PHONE: 858-292-7575 FAX: 858-292-7570

GRADATION ANALYSIS TEST RESULTS

RAMONA RUSSELL

13TH STREET

RAMONA, CALIFORNIA



Grav	Gravel Sand			l	Silt or Clay
Coarse	Fine	Coarse	Medium	Fine	

Depth (ft): 10.0'

USCS Soil Type: SC

Passing No. 200 (%): 35



GRADATION ANALYSIS TEST RESULTS

RAMONA RUSSELL

13TH STREET

RAMONA, CALIFORNIA

SAN DIEGO, CALIFORNIA

PHONE: 858-292-7575 FAX: 858-292-7570

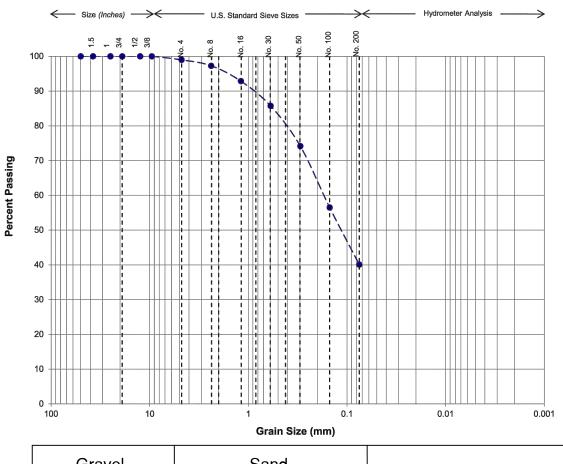
4373 VIEWRIDGE AVENUE, SUITE B

BY: HP

DATE:JUNE 2019

PROJECT: 2019130

APPENDIX: C.9



Grav	Gravel Sand			l	Silt or Clay
Coarse	Fine	Coarse	Medium	Fine	one or only

> Depth (ft): 15.0'

USCS Soil Type: SC

Passing No. 200 (%): 40



4373 VIEWRIDGE AVENUE, SUITE B SAN DIEGO, CALIFORNIA

PHONE: 858-292-7575 FAX: 858-292-7570

GRADATION ANALYSIS TEST RESULTS

RAMONA RUSSELL

13TH STREET

RAMONA, CALIFORNIA

DATE:JUNE 2019 PROJECT: 2019130 BY: HP APPENDIX: C.10

COUNTY OF SAN DIEGO TRANSACTION SCREEN QUESTIONNAIRE (TSQ)

PROJECT NAME: Ramona Intergenerational Community Campus
DEPARTMENT INITIATING THE PROJECT: General Services
PROJECT MANAGER: Laura Freitas, Real Estate Services
TELEPHONE:858-694-8879
ACCESSOR'S PARCEL NUMBER(s): 281-182-17 & 281-182-18.
LOCATION & LIMITS OF PROPOSED PROJECT: 7.86-acres of vacant land behind the Ramona Library at 1275 Main Street between 12 th and 13 th Streets, Ramona
DESCRIPTION OF SITE: Approximately 7.86-acres of raw land, immediately north of the Ramona Library – RICC site.

Question	Ov	vner	Occupants	(if applicable)	Observed During	n Cha Maria
1a. Is the property used for an industrial use?	Yes	(Nd	Yes	No	Observed During	No No
1b. Did you observe evidence or do you have any prior knowledge that any adjoining property is used for an industrial use?	Yes	No	Yes	No	Yes	No
2a. Did you observe evidence or do you have any prior knowledge that the property has been used for an industrial use in the past?	Yes	(A)	Yes	No	Yes	No
2b. Did you observe evidence or do you have any prior knowledge that any adjoining property has been used for an industrial use in the past?	Yes	No	Yes	No	Yes	No
3a. Is the property used as a gasoline station, motor repair facility, commercial printing facility, dry cleaners, photo developing laboratory, junkyard or landfill, or as a waste treatment storage, disposal, processing or recycling facility (if applicable, identify which)?	Yes	(No	Yes	No	Yes	No
3b. Did you observe evidence or do you have any prior knowledge that any adjoining property is used as a gasoline station, motor repair facility, commercial printing facility, dry cleaners, photo developing laboratory, junkyard or landfill, or as a waste treatment, storage, disposal, processing, or recycling facility (if applicable, identify which)?	Yes	(Ng	Yes	No	Yes	No

DEH:SAM-1311

Question	0	wner 🕢	Occupants	(if applicable)	Observed During	Site Vinit
4a. Did you observe evidence or do you have any prior knowledge that the property has been used as a gasoline statlon, motor repair facility, commercial printing facility, dry cleaners, photo developing laboratory, junkyard or landfill or as a waste treatment, storage, disposal processing, or recycling facility (if applicable, identify which)?	Yes	(No)	Yes	No	Yes	No
4b. Did you observe evidence or do you have any prior knowledge that any adjoining property has been used as a gasoline station, motor repair facility, commercial printing facility, dry cleaners, photo developing laboratory junkyard or landfill or as a waste treatment, storage, disposal processing or recycling facility (if applicable, identify which)?	Yes	(No)	Yes	No	Yes	No
5a. Did you observe evidence or do you have any prior knowledge that there are currently any damaged or discarded automotive or industrial batteries, pesticides, paints, or other chemicals in individual containers of >5 gal (19 L) in volume or 50 Val (190 L) in the aggregate, stored on or used at the <i>property</i> of at the facility?	Yes	No	Yes	No	Yes	No
5b. Did you observe evidence or do you have any prior knowledge that there have been previously any damaged or discarded automotive or industrial batteries, or pesticides, paints, or other chemical in individual containers of >5 gal (19 L) in volume or 50 gal (190 L) in the aggregate, stored on or used at the property or at the facility?	Yes	No	Yes	No	Yes	No
6a. Did you observe evidence or do you have any prior knowledge that there are currently any industrial drums (typically 55 gal (208 L) or sacks of chemicals located, on the property or at the facility?	Yes	No	Yes	No	Yes	No
6b. Did you observe evidence or do you have any prior knowledge that there have been previously any industrial <i>drums</i> (typically 55 gal (208 L) or sacks of chemicals located on the property or at the facility	Yes	No	Yes	No	Yes	No
7a. Did you observe evidence or do you have any prior knowledge that fill dirt has been brought onto the property that originated from a contaminated site?	Yes	(No	Yes	No	Yes	No
7b. Did you observe evidence or do you have any prior knowledge that fill dirt has been brought onto the property that is of an unknown origin?	Yes	(No)	Yes	No	Yes	No
8a. Did you observe evidence or do you have any prior knowledge that there are currently any pits, ponds or lagoons located on the property in connection with waste treatment or waste disposal?	Yes	No	Yes	No	Yes	10
8b. Did you observe evidence or do you have any prior knowledge that them have been previously, any pits, ponds, or legoons located on the property in connection with waste treatment or waste disposal?	Yes	(No)	Yes	No	Yes	No
9a. Did you observe evidence or do you have any prior knowledge that there is currently any stained soil on the property?	Yes	No	Yes	No	Yes	No

Question)wner_	Occupante	(if applicable)	Channed During	
9b. Did you observe evidence or do you have	Yes	No	Yes	No No	Observed During Yes	Site Visit
any prior knowledge that there has been previously, any stained soil on the property?					163	CIVO
10a. Did you observe evidence or do you have any prior knowledge that there are currently any registered or unregistered storage tanks (above or underground) located on the property?	Yes	No	Yes	No	Yes	No
10b. Did you observe evidence or do you have any prior knowledge that there have been previously, any registered or unregistered storage tanks (above or underground) located on the property?	Yes	No	Yes	No	Yes	No
11a. Did you observe evidence or do you have any prior knowledge that there are currently any vent pipes, fill pipes, or access ways indicating a fill pipe protruding from the ground on the property or adjacent to any structure located on the property?	Yes	(No)	Yes	No	Yes	No
11b. Did you observe evidence or do you have any prior knowledge that there have been previously, any vent pipes, fill pipes, or access ways indicating a fill pipe protruding from the ground on the property or adjacent to any structure located on the property?	Yes	(No)	Yes	No	Yes	No
12a. Did you observe evidence or do you have any prior knowledge that there are currently any flooring, drains, or walls located within the facility that are stained by substances other than water or are emitting foul odors?	Yes	No	Yes	No	Yes	No
12b. Did you observe evidence or do you have any prior knowledge that there have been previously any flooring, drains, or walls within the facility that were stained by substances other than water or were emitting foul odors?	Yes	No	Yes	No	Yes	No
13a. Is the property served by a private well or non-public water system? A A C 1 + 1	Yes	No	Yes	No	Yes	No
13b. If the property is served by a private well or non-public water system, is there evidence or do you have prior knowledge that contaminants have been identified in the well or system that exceed guidelines applicable to the water system?	Yes	No	Yes	No	Yes	No
13c. If the property is served by a private well or non-public water system, is there evidence or do you have prior knowledge that the well has been designated as contaminated by any government environmental/health agency?	Yes	No	Yes	No	Yes	No
14. Does the owner or occupant of the property have any knowledge of environmental liens or governmental notification relating to past or recurrent violations of environmental laws with respect to the property or any facility located on the property?	Yes	No	Yes	No		
15a. Has the owner or occupant of the prop- been informed of the past existence of hazardous substances or petroleum products with respect to the property or any facility located on the property?	Yes	No	Yes	No		
DEH:SAM-1371	-			,		I

Question	-	wner	Occupants	(if applicable)	Observed Duri	na Site Visit
15b. Has the owner or occupant of the property been informed of the current existence of hazardous substances or petroleum products with respect to the property or any facility located on the property?	Yes	(No)	Yes	No		9 - 10 10 10 10 10 10 10 10 10 10 10 10 10
15c. Has the owner or occupant of the property been informed of the past existence of environmental violations with respect to the property or any facility located on the property?	Yes	(No)	Yes	No		
15d. Has the owner or occupant of the property been informed of the current existence of environmental violations with respect to the property or any facility located on the property?	Yes	No	Yes	No		
16. Does the owner or occupant of the property have any knowledge of any environmental site assessment of the property or facility that indicated the presence of hezerdous substances or petroleum products on, or contamination of, the property or recommended further assessment of the property?	Yes	(No)	Yes	No		
17. Does the owner or occupant of the property know of any past, threatened, or pending lawsuits or administrative proceedings concerning a release or threatened release of any hazardous substance or petroleum products involving the property by any owner or occupant of the property?	Yes	(No)	Yes	No		
18a. Did you observe evidence or do you have any prior knowledge that the <i>property</i> discharges waste water, on or adjacent to the <i>property</i> , other than storm water, into a storm water sewer system?	Yes	No	Yes	No	Yes	No
18b. Did you observe evidence or do you have any prior knowledge that the property discharges waste water, on or adjacent to the property, other than storm water, into a sanitary sewer system?	Yes	(No)	Yes	No	Yes	No
18c. Did you observe evidence or do you have any prior knowledge that the <i>property</i> discharges waste water on or adjacent to the property, other than storm water into a subsurface disposal system such as septic tanks, vertical seepage pits, or other systems designed to hold or convey sanitary waste.	Yes	No	Yes	No	Yes	No
19. Did you observe evidence or do you have any prior knowledge that any hazardous substances or petroleum products, unidentified waste materials, tires, automotive or industrial batteries or any other waste materials have been dumped above grade, buried and/or burned on the property?	Yes	(No)	Yes	No	Yes	No
20. Did you observe evidence or do you have any prior knowledge that there is a transformer, capacitor or any hydraulic equipment for which there are any records indicating the presence of PCBs?	Yes	(No)	Yes	No	Yes	No
21. Are there any structures on the property? If yes, contact OHP for potential asbestos/lead investigation.	Yes	No	Yes	No	Yes	No

DEH:SAM-1311

Government Records/ Historical Sources Inquiry (See guide, Section 10) Questions 22 thru 24 filled out by County

22. Do any of the following Federal government record systems list the property or any property within the circumference of the area noted below: National Priorities List within 1.0 mile (1.6 Km)? CERCLIS List within 0.5 mile (0.8 Km)? RCRA CORRACTS Facilities within 1.0 mile (1.6 Km)? RCRA non-CORRACTS TSD Facilities-within 0.5 mile (0.8 Km)?	Yes Yes Yes Yes	No No No No
23. Do any of the following state record systems list the property or any property within the circumference of the area noted below:		
List maintained by state environmental agency of hazardous waste sites identified for investigation or remediation that is the state agency equivalent to NPL within approximately 1.0 mile (1.6 Km)?	Yes	No
List maintained by state environmental agency of sites identified for investigation or remediation that is the state equivalent to CERCLIS within 0.5 mile as Km)?	Yes	No
Leaking Underground Storage Tank (LUST) List within 0.5 mile (0.8 Km)?	Yes	No
Solid Waste/Landfill Facilities - within 0.5 mile (0.5 Km)?	Yes	No
24. Based upon a review of <i>fire insurance maps</i> or consultation with the local fire department serving the <i>property</i> , all as specified in the guide, did you observe evidence or do you have any prior knowledge that any buildings or other improvements on the <i>property</i> or on an adjoining property identified have been used for an industrial use or uses likely to lead to contamination of the <i>property</i> ?	Yes	No

The <i>preparer</i> of of "preparer" an	the transaction screen questionnaire must complete and sign the following statement. (For definition d "user," see 5.3 or 3.3.25.)					
This questionna	ire was completed by:					
Name	Anthony C. Russell Manual Charles					
Title	Owner C. Russell / nothing					
Firm						
Address	4054 Via Cangrejo					
	San Diego, CA 92130					
Dh M						
Phone Number Date	858-663-3399					
Date						
If the preparer is	different than the user, complete the following:					
Name of user						
User's address						
Manufact.						
User's phone nu	mber					
Preparer's Relati	onship to cita					
Preparer's relation	orising to site					
(for example, prin	nicipal					
employee, agent	ncipal, consultant) OBSERVED - LAURA FREITAS, DGS					
	MANNED MAINT INCITAD, 600					
Copies of the cor	npleted questionnaire have been filed at:					
Conies of the con	poloted question size by the state of the st					
cobies of the coll	npleted questionnaire have been mailed or delivered to:					
Droparor ropeasa	não ábot to the bound of the					
and to the best of	nts that to the best of the preparer's knowledge the above statements and facts are true and correct					
15 and 500; 6;	the preparer's actual knowledge no material facts have been suppressed or misstated.					
(Losson						
	my Ressel 2/28/2020					
Signature	Date					
Signature						
oignamie /	Date 2/2/200					
-1	Mitted 2020					
Signature /	Date					

- 8. This appraisal report has been prepared for the exclusive benefit of the County of San Diego for potential acquisition for possible intergenerational community center development. It may not be used or relied upon by any other party for any other purpose. Any party who uses or relies upon any information in this report without the preparer's written consent does so at his/her own risk.
- 9. All estimates of value are presented as the appraiser's considered opinions, based upon the facts and data set forth in this report as of the effective date of the appraisal. The appraiser assumes no responsibility for changes in market conditions or the inability of the owner to locate a purchaser within a reasonable time at the appraised value. The appraiser reserves the right to adjust or modify the analyses, opinions and conclusions, based on additional or more reliable information which may subsequently become available.
- 10. The appraiser is not required to give testimony or appear in court because of having appraised the property in question, unless arrangements have been previously made thereof.
- 11. Neither all nor any part of the contents of this report shall be conveyed to the public through advertising, public relations, news, sales or other media without the written consent and approval of the author, particularly as to the valuation conclusions, the identity of the appraiser or any reference to the Appraisal Institute or the MAI, SRPA, RM and SRA designations.

EXTRAORDINARY ASSUMPTIONS

No recent soil analyses were provided. A March 23, 1999 Limited Foundation Investigation by Sage Engineering, Inc. was provided by the property owner. They conducted some soil testing and made geotechnical recommendations specific to a 1999 proposed mini-storage development. Sage Engineering recommended overexcavation and recompacting prior to fill placement as surficial soils were susceptible to settlement upon loading and there is shallow groundwater. The recommendations called for different treatment in the area of the proposed mini-storage buildings than in the "non-structural" areas of the proposed development.

In the interim, the property owner described digging down fifteen feet to near bedrock on the southern portion of the property and installing a lining and boulder riprap, then filling and recompacting the site. Overexcavation to fifteen feet exceeds the recommendation of Sage Engineering. Grading Permit L013068 was issued for import of 29,000 CY. Upon interview of the property owner at the inspection October 12, 2018, he admitted importing more fill than 29,000 CY and increasing the area of the fill toward 13th Street to create approximately three acres of usable area on Assessor Parcel 281-182-18 and approximately two acres on Assessor Parcel 281-182-17. The property owner is a general contractor and reportedly supervised the soil work himself. I was unable to confirm that the soil work was inspected or approved. There were no code compliance or grading violations noted in the County of San Diego development file or known to the Ramona Community Planning Group. The property



owner reports being told that the grading permit would have to be updated when applying for building permits.

It is unknown whether the fill and compaction performed by the property owner complied with the geotechnical recommendations by Sage Engineering, or current grading regulations. For the purpose of this appraisal the extraordinary assumption is made that the usable area is defined by the flood maps as the approximately 4.6-acre area within the 500-year flood plain and 100-year flood plain that are in the Rural Commercial land use designation.

Additional soil tests may be required to confirm existing soil conditions support the highest and best uses discussed in this report. No warranty is made as to the legality of the grading, soil conditions, soil compaction, seismic stability or geological conditions of the subject land. No responsibility is assumed for engineering studies which might be required to discover such factors. The client is advised to retain a specialist in this field to determine conclusively that the property is unaffected by adverse soil or geological conditions.

2. There is a pending public project to improve the 13th Street Bridge over Santa Maria Creek. This project has been discussed for over 10 years. The County of San Diego has identified federal funds and is proceeding with project design and construction plans. The property owner has been advised of the pending project, but not the precise impact. Until the project is scheduled and an offer is received to acquire property rights for the required right of way, it would be premature to attribute benefits to the future project to the subject property at the date of value. Plans to date do not appear to negatively impact the usable area of the property. There does appear to be impact to the wetland habitat along the creekbed at the frontages of 13th Street and Walnut Street. The extraordinary assumption is used that the proposed 13th Street Bridge project does not impact the highest and best use of the property and if future right of way acquisition is needed that the property owner would be compensated accordingly.

HYPOTHETICAL CONDITIONS

None.



Appendix F EP Resume



Kirsten Bradford Senior Scientist

Professional History

Education

BS, Chemistry, New Mexico Institute of Mining & Technology (New Mexico Tech), 2000

Years of Experience

With AECOM: 13 With other firms: 2

Training

Effective Scientific & Technical Writing Environmental Auditor Environmental Due Diligence

Bloodborne Pathogens CPR/ First Aid / AED HAZWOPER 40-Hour Ms. Bradford has 15 years of experience conducting environmental site assessments (ESAs) and compliance evaluations, and 20 years of experience in chemical and research laboratory environments including environmental applications. Ms. Bradford has conducted Phase I ESAs and compliance evaluations of commercial and industrial properties and facilities throughout the United States, including agricultural sites and large tracts of land, assembly and manufacturing facilities, automotive and heavy-duty truck repair facilities, food-processing facilities, gasoline service stations, mineralogical sites, multi-tenant office buildings and commercial/industrial business parks, power plants and utility facilities, retail centers, and warehouse/distribution facilities. Issues addressed during assessments have included current and historical storage and use of hazardous and acutely hazardous materials; disposal and/or recycling of hazardous waste; underground storage tanks; and industrial wastewater discharge.

Additionally, Ms. Bradford assists in the site reconnaissance and development of stormwater pollution prevention plans (SWPPPs) for facilities, in support of National Pollution Discharge Elimination System (NPDES) permitting, and she has assisted in the development of integrated pollution prevention and countermeasure plans, including hazardous material business plans (HMBPs), all for aerospace manufacturing facilities, food production plants, heavy-vehicle break manufacturing facilities, municipal airports, numerous natural gas compressor stations and facilities, power plants, and utility-operated pipeline construction sites, among others.

Project Management

Ms. Bradford has served as project manager for over 100 Phase I ESAs, including multi-site Phase I ESA portfolios. Ms. Bradford has also served as project manager on Phase II ESAs and other due diligence projects, including contaminated properties case closure work, wastewater pretreatment, soil vapor intrusion, and fuel station compliance oversight.



Highlighted Experience

AECOM Australia, Phase I Environmental Site and Limited Compliance Assessment, Boise, Idaho. Conducted a Phase I environmental site assessment (ESA) and limited environmental compliance assessment (ECA) of a semi-conductor fabrication facility. The property assessed consisted of approximately 270,000 square feet of leasable space on a larger campus. The assessment included the historical use of approximately 500 chemicals at the facility. AECOM observed an aboveground chemical delivery system, bulk delivery chemical rooms, waste aboveground storage tanks (ASTs), and an onsite wastewater treatment plant.

Air Liquide, Phase I Environmental Site Assessment & Equipment Inventory, Union City, California. Conducted a Phase I environmental site assessment (ESA) of a property developed with an active gas fill plant and an inactive air separation plant. Ancillary equipment included active aboveground storage tanks and trailers (e.g., liquid nitrogen, carbon dioxide, helium, hydrogen, liquid hydrogen, argon, nitrogen, oxygen), lime (calcium hydroxide) silos, a hazardous materials storage area, an aboveground acetone tote storage, calcium carbide tote storage, outdoor cylinder storage areas, inactive aboveground storage tanks (e.g., nitrogen, argon, and oxygen), a cold box, cooling towers, an electrical substation, a battery storage room, a chemical storage building, a hazardous materials storage area, and a maintenance shop. Four recognized environmental conditions (RECs) were identified in connection with the property, attributed to both on-site and off-site sources.

Constellation Generation Group, Phase I Environmental Site Assessment, Jamestown, California. Conducted a Phase I environmental site assessment (ESA) of a property developed with a 25.6-megawatt biomass- fueled power plant facility. Facility operations assessed included hydraulic truck dumpers; a biomass fuel storage area; conveyors and a biomass fuel hopper; a boiler, steam turbine generator, and air cooled condenser (ACC) basin contained as part of the power block area; an operations and maintenance shop building; a parts/equipment storage building and associated lay-down yards; and a series of stormwater retention basins.

Teachers Insurance & Annuity Association, Phase I Environmental Site Assessment, Stanislaus County, California. Conducted a Phase I environmental site assessment (ESA) of approximately 741 acres of agricultural land located near Oakdale. The property was comprised of a commercial turkey farm, cattle grazing, and residential uses. The ESA identified the former presence of two on-site historical fueling underground storage tanks (USTs). Additionally, four domestic water wells were sampled for drinking water analyses, including: coliforms, Total and Escherichia Coli (E.coli) (presence/absence); nitrite (as N) and nitrate (as NO3) (EPA Method 300.0); total recoverable arsenic, cadmium, and lead (EPA 200.8); and organochlorine pesticides (OCPs)/PCBs (EPA Method 505).